

KwaZulu-Natal Province KwaZulu-Natal Provinsie

ISIFUNDAZWE SAKWAZULU-NATALI


Provincial Gazette • Provinsiale Koerant • Igazethi Yesifundazwe

(Registered at the post office as a newspaper) • (As 'n nuusblad by die poskantoor geregistreer) (Irejistiwee njengephephandaba eposihhovisi)

Vol: 16

PIETERMARITZBURG

1 SEPTEMBER 2022 1 SEPTEMBER 2022 No: 2447



IMPORTANT NOTICE:

The Government Printing Works will not be held responsible for any errors that might occur due to the submission of incomplete / incorrect / illegible copy.

NO FUTURE QUERIES WILL BE HANDLED IN CONNECTION WITH THE ABOVE.

Contents

No.		Gazette No.	Page No.
	PROVINCIAL NOTICES • PROVINSIALE KENNISGEWINGS		
310	KwaZulu-Natal Land Administration and Immovable Asset Management Act, 2014 (Act No. 2 of 2014): Erf 2062 Esikhawini J	2447	3
311	Road Carrier Permits: KwaZulu-Natal	2447	4

This gazette is also available free online at www.gpwonline.co.za

KWAZULU-NATAL LAND ADMINISTRATION AND IMMOVABLE ASSET MANAGEMENT ACT, 2014 (ACT No. 2 OF 2014)

NOTICE IN TERMS OF SECTION 5 (3) OF THE KWAZULU-NATAL LAND ADMINISTRATION AND IMMOVABLE ASSET MANAGEMENT ACT, 2014 (ACT NO. 2 OF 2014) In terms of Section 5 (2) of the KwaZulu-Natal Land Administration and Immovable Asset Management Act, 2014 (Act No. 2 of 2014), the Member of the Executive Council for Human Settlements and Public Works of the KwaZulu-Natal Provincial Government hereby gives notice of intention to dispose Erf 2062 Esikhawini J to the Ngoboyolwazi Creche (Non-profit organization) by way of donation for the community at Esikhaleni Township.

ription	roperty description Street Address	Extent Title Deed	Title Deed	Applicable rights over property	Applicable Current Zoning Magisterial rights over District property	Magisterial District	Current usage Improvements	Improvements
Erf 2062 Esikhawini J, Registration division - GU	, J2062 Imbabala Street, Esikhaleni	0.3890ha	0.3890ha T24298/2020	None	Eucation	Umhlathuze	Ngoboyolwazi Creche	None

Written representations with regard to the proposed disposal can be made, within thirty (30) days of the publication of this notice to the Head: Public Works (KwaZulu-Natal) at the address hereunder for consideration

<u>Contact details</u>		
Head: Public Works KZN		
Physical address:		
191 Prince Alfred Street, Pietermaritzburg 3201	Enquiries perso	Enquiries person: Mr S Tsama
Postal address:		
Private Bag X 9142	Tel. No.:	(033) 260 4204
Pietermaritzburg	Fax. No.:	(033) 260 4191
3200	Attention:	Mr S Tsama

PROVINCIAL NOTICES • PROVINSIALE KENNISGEWINGS

PROVINCIAL NOTICE 310 OF 2022

PROVINCIAL NOTICE 311 OF 2022

		transport Department: Transport Province of KwaZulu-Natal		GAZETTE LGKZNG18-2022-AUG REGION: ALL
1)	Application Nun	nber: APP0048904	2)	Gazette Number: LGKZNG18-2022-AUG
3)	Applicant: BC M ID NO. 48011205 Association: IZI		4)	Applicant Address: P O BOX 121 IZINGOLWENI 4260
5)	Existing Licence ID NO. NOT APP	• Holder: NOT APPLICABLE LICABLE	6)	Existing Licence Holder Address: NOT APPLICABLE
7)	Type of applicat	ion: ADD AUTHORISATIONS/ROUTES	8)	Operating Licence Number: LGKZN1003000093
9)	Vehicle Type: M	NIBUS	10)	1 X 15 (SEATED) + 0 (STANDING)
11)	Region: UGU-O	GWINI		
12.1	FROM APPROVE	1050684 - IZINGOLWENI TO DURBAN 2D TAXI RANK IN IZINGOLWENI, TURN LEFT INTO N2-22 9, LOAD AND RETURN ALONG THE FORWARD ROUTE I	2, AND TURN LE IN REVERSE.	EFT INTO M4. PROCEED ALONG M4 TO DURBAN APPROVED TAXI
12.2				HROUGH TO PORT SHEPSTONE TAXI RANK AND RETURN ALONG

		transport Department: Transport Province of KwaZulu-Natal		GAZETTE LGKZNG18-2022-AUG REGION: ALL
1)	Application Nun	nber: APP0135560	2)	Gazette Number: LGKZNG18-2022-AUG
3)	Applicant: DH N ID NO. 66110555 Association: DU		4)	Applicant Address: F799 NTUZUMA TOWNSHIP KWAMASHU 4359
5)	Existing Licence ID NO. NOT APF	e Holder: NOT APPLICABLE PLICABLE	6)	Existing Licence Holder Address: NOT APPLICABLE
7)	Type of applicat	ion: ADD AUTHORISATIONS/ROUTES	8)	Operating Licence Number: LGKZN1303001493
9)	Vehicle Type: M	INIBUS	10)	1 X 15 (SEATED) + 0 (STANDING)
11)	Region: DURBA	N CENTRAL		
12.1	FROM APPROVE RIGHT TO N2 PF GLUCKSTAD, BE	ROCEED UNTIL REACHING DOKODWENI PLAZA OFFI FORE VRYHEID TURN LEFT TO R33, PASS PAULPIE S, RIGHT TO R3G, LEFT TO R40, RIGHT TO OLD PRE	RAMP AND JOIN TERSBURG, PAS	MASABALALA YENGWA STEET, CROSS ARGYLE ROAD AND JOIN M, R34, PASS GINGINDLOVU, PASS ESHOWE, PASS MELMOTH, PASS S PIET RETIEF,PASS AMSTERDAM, RIGHT TO N7, LEFT TO R541, OCEED UNTIL REACHING NELSPRUIT TAXI RANK AND RETURN ON

		transport Department: Transport Province of KwaZulu-Natal		GAZETTE LGKZNG18-2022-AUG REGION: ALL
1)	Application Nun	nber: APP0136053	2)	Gazette Number: LGKZNG18-2022-AUG
3)	Applicant: PE K ID NO. 84101003 Association: NY		4)	Applicant Address: P.O BOX 196 IZOTSHA NYANDEZULU 4242
5)	Existing Licence ID NO. NOT APP	e Holder: NOT APPLICABLE PLICABLE	6)	Existing Licence Holder Address: NOT APPLICABLE
7)	Type of applicat	tion: ADD AUTHORISATIONS/ROUTES	8)	Operating Licence Number: LGKZN1003000206
9)	Vehicle Type: M	INIBUS	10)	1 X 15 (SEATED) + 0 (STANDING)
11)	Region: UGU-O	GWINI		
12.1	2206LS22067A10	0054998 - GUGULETHU TO PORT SHEPSTONE		
	1. GUGULETHU D916, OKHALWENI, MADLALA, RAILWAY TRACKING, TURN RIGHT TO 755 NORTON FARM. NYANDEZULU RANK, KWANTAKA, BOMELA CHURCH, FAITH CHURCH, KWATATA, NQOKO BOTTLE STORE, MDLUNGWANA, SANGWENI RANK, BETENIA, SPORT GROUND, FLUSNER FARM SETTLEMENT STORE, TURN LEFT IZOTSHA ROBOTS, ZEST, APOSTODEN, MEMEZI, NORWEGIAN CHURCH, KZT, JOIN 12 MARBURG AND TURN RIGHT MANDELA DRIVE GATES, PORT NATAL, TAJ HOTEL, TURN LEFT ROBOTS AND RIGHT INTO PORT SHEPSTONE RANK DIRECT AND RETURN. (THESE ARE PICKING AND DROPPINGS).			
	ALTERNATIVE 1.			
	MADLALA, MANS		JMBAZI,	PADDOCK ROAD, TURN LEFT AT PLANGWENI, MATHANGE, TURN OFF NORTON FARM, NYANDEZULU TAXI RANK, PROCEED TREET TO PORT SHEPSTONE TAXI RANK DIRECT AND RETURN.
	ALTERNATIVE 2.			
		MAFU, NO. 1 THINGWANA BRIDGE, MADWALENI, KWAMAFU I		MZINDLE, KWA MAFU, NOI. THINGWANA BRIDGE, MADWALENI, ILWAY TRACKING TURN RIGHT 755 USING ROUTE STATE ON
	ALTERNATIVE 3.			
	OF GOD, SANGV OSLO BEACH 01	WENI, BUYANI, CROSS IZOTSHA ROBOTS P55, FOSI, TURN LI I, OLSO BEACH 02, DAWN VIEW, SHIP WRECK, HOSPITAL, CO	EFT MYC	55 NYANDEZULU, KWANTAKA, BOMELA, KWATATA, ASSEMBLIES JLA, DRIVE INN, MC DONALD FARM, NASH GARAGE, BOBOYI RIVER, STREET, MCARTHUR STREET REYNOLD STREET, DENNIS INTO RIDER STREET INTO PORT SHEPSTONE TAXI RANK DIRECT
12.2	22067A22067A00	0055002 - ESIGQONGWENI TO PORT SHEPSTONE		
	STORE, MDLUN APOSTOLIDEN, RANK DIRECT A	GWANA, SANGWENI, RANK, BETINIA, SPORT GROUND, KLUS MEMEZI, NORWEGIAN CHURCH, KZT JOIN N2 MARBURG AN ND RETURN.	SNER FÁ	BOMELA CHURCH, FAITH MISSION, KWATATA, NQOKO BOTTLE RM SETTLEMENT STORE, TURN LEFT IZOTSHA ROBOTS, ZEST, RIGHT INTO MANDELA DRIVE, BATES, PORT SHEPSTONE TAXI
12.3	22067A2206EZ00	0055003 - ESIGQONGWENI TO MARGATE		
	BOTTLE STORE KWAFOSI, SOUT PARK DROP OF SANDS, TURN R	, MDLUNGWANA, SANGWENI RANK, BETINA SPORT GROUNI TH COAST MALL, JOIN R620. SHELLY BEACH BUS STOP, UNI F, FEDERATED TIMBERS, MANABA, LUCKY LOMATI, MIDAS,	D, KLUSI ION MOT TURN LE	TAKA, BOMELA CHURCH, FAITH MISSION, KWATATA, NQOKO NER FARM SETTLEMENT STORE, GO THROUGH IZOTSHA ROBOTS, ORS, ST MITCHEL, UVONGO BUS STOP, DOUGLAS MITCHEL, BIRD FT AT ROBOT INTO MARINE ORIVE, MARGATE HOTEL, MARGATE SAPS, AND TURN LEFT INTO 1620 TO MARGATE TAXI RANK DIRECT

		transport Department: Transport Province of KwaZulu-Natal		GAZETTE LGKZNG18-2022-AUG REGION: ALL
1)	Application Nun	nber: APP0136073	2)	Gazette Number: LGKZNG18-2022-AUG
3)	Applicant: PBN ID NO. 83030857 Association: BE		4)	Applicant Address: P.O BOX 2044 PORT SHEPSTONE
5)	Existing Licence ID NO. NOT APF	e Holder: NOT APPLICABLE PLICABLE	6)	4240 Existing Licence Holder Address: NOT APPLICABLE
7)	Type of applicat	ion: ADD AUTHORISATIONS/ROUTES	8)	Operating Licence Number: LGKZN1003001340
9)	Vehicle Type: M	INIBUS	10)	1 X 15 (SEATED) + 0 (STANDING)
11)	Region: UGU-O	GWINI		
12.1	2206LS22067A10	0052412 - ST WILLIAMS TO PORT SHEPSTONE		
				D923. PROCEED ALONG D923 INTO P68/1. PROCEED ALONG P68/1 D, LOAD AND RETURN ALONG THE FORWARD ROUTE IN REVERSE
12.2	22067A22067A00	0052413 - ST FAITHS TO PORT SHEPSTONE		
		ED TAXI RANK IN ST FAITHS TURN INTO F68/1 AND IN FFLOAD, LOAD AND RETURN ALONG THE FORWARD		EED ALONG P68/2, INTO P3-1, INTO APPROVED TAXI RANK IN PORT ERSE.
12.3	22067A22067A00	0052414 - ENQANQALA TO PORT SHEPSTONE		
	ALONG P68/1, IN			921 AND AT THE T-JUNCTION, TURN RIGHT INTO 168/1. PROCEED RANK IN PORT SHEPSTONE. OFFLOAD, LOAD AND RETURN

		transport		GAZETTE
2		Department:		LGKZNG18-2022-AUG
		Transport Province of KwaZulu-Natal		REGION: ALL
	SNOT			
1)		nber: APP0136455	2)	Gazette Number: LGKZNG18-2022-AUG
3)	Applicant: MI SI ID NO. 62070855 Association: TH		4)	Applicant Address: 20 SWINTON ROAD MOBENI 4052
5)	Existing Licence ID NO. NOT APP	e Holder: NOT APPLICABLE PLICABLE	6)	Existing Licence Holder Address: NOT APPLICABLE
7) 9)	Type of applicat	tion: ADD AUTHORISATIONS/ROUTES	8) 10)	Operating Licence Number: LGKZN1003000208 1 X 15 (SEATED) + 0 (STANDING)
11)	Region: UGU-O		,	
, 12.1	22026D22026D0	0052022 - HARDING TO BIZANA.		
		PROVED TAXI RANK IN BIZANA IN THE EASTERN CAP		ዊ, PROCEED UNTIL YOU JOIN GUNDRIFT/BIZANA, AND TURN LEFT OAD AND RETURN ALONG THE FORWARD ROUTE FORWARD
12.2	22026D22026D00052024 - FROM APPROVED TAXI RANK IN HARDING PROCEED ALONG HAWKINS STREET INTO N2, PROCEED TOWARDS KOKSTAD THEN TURN LEFT INTO N2 TOWARDS UMTATA, TURN LEFT INTO N61 (PHAKADE) PROCEED INTO APPROVED TAXI RANK IN FLAGSTAFF. OFFLOAD, LOAD AND RETURN ALONG THE FORWARD ROUTE IN REVERSE.			
	ALTERNATIVEL HARDING.	Y: TURN AT MAGUSHENI (R61) TOWARDS BIZANA, TURI	N LEFT AND JO	DIN HARDING ROAD AT THE NOMLACU TURN OFF PROCEED TO
12.3	22026D21004R1	0052004 - HARDING TAXI RANK TO DURBAN.		
	APPROVED TAXI RANK IN HARDING, TURN LEFT TO FIELD STREET UPON REACHING THE INTERSECTION, TURN LEFT INTO LIVINGSTONE STREET UNTIL APPROACHING LIVINGSTONE / HAWKINS STREET INTERSECTION, TURN RIGHT INTO HAWKINS STREET LEADING TO Nº. PROCEED ALONG Nº AND TURN TO THE RIGHT (EAST) PROCEED AND TURN LEFT INTO JOYNER ROAD, TURN LEFT INTO PROSPECTON ROAD, TURN RIGHT TO WILCOX ROAD, TURN RIGHT TO OLD MAIN ROAD (TE HUIS), TURN RIGHT TO MOBENI ROAD JOIN HIMALAYAS ROAD (PENDLEBURY ROAD), TO RANK59A (OFFLOAD & LOAD), (SWINTON ROAD), PROCEED TO Nº UNTIL YOU JOIN SMITH STREET, WARWICK AVENUE, OLD DUTCH ROAD, CENTENARY UNTIL YOU JOIN SMITH STREET, WARWICK AVENUE, OLD DUTCH ROAD, CENTENARY UNTIL YOU REACH RANK B. OFFLOAD, LOAD AND RETURN ALONG THE FORWARD ROUTE IN REVERSE.			
12.4	22026D22068T10	0052008 - HARDING TAXI RANK TO PIETERMARITZBUR	RG.	
	FROM HARDING TAXI RANK, TURN LEFT TO FIELD STREET, UPON REACHING THE INTERSECTION, TURN LEFT INTO LIVINGSTONE STREET UNTIL APPROACHING THE LIVINGSTONE / HAWKINS STREET INTERSECTION AND TURN RIGHT INTO HAWKINS STREET LEADING TO N. AT N2, TURN TO THE LEFT (WEST) PROCEED UNTIL TURNING RIGHT TO R6. PROCEED ALONG R56 AND PASS UMZIMKULU, IXOPO, RICHMOND, AND AT PIETERMARITZBURG EITHER TURN LEFT INTO COLLEGE ROAD OR TURN LEFT INTO COMMERCIAL ROAD UNTIL JOINING LONGMARKET STREET INTO APPROVED TAXI RANK IN PIETERMARITZBURG. OFFLOAD, LOAD AND RETURN ALONG THE FORWARD ROUTE IN REVERSE.			
		F AT MZIMKHULU, IXOPO AND RICHMOND.		
12.5	22026D22024E1	0052009 - HARDING TAXI RANK TO KOKSTAD.		
	STREET UNTIL Y	YOU APPROACH THE LIVINGSTONE / HAWKINS STREE	ET INTERSECT	EACHING THE INTERSECTION, TURN LEFT INTO LIVINGSTONE ON TURN RIGHT INTO HAWKINS STREET LEADING TO N2. INTER TAXI RANK IN KOKSTAD TAXI RANK OFFLOAD, LOAD AND
12.6	22026D22026D0	0052007 - HARDING TAXI RANK TO IZINGOLWENI.		
	STREET UNTIL PROCEED ALON	YOU APPROACH THE LIVINGSTONE / HAWKINS STREE	T INTERSECT	EACHING THE INTERSECTION YOU TURN LEFT INTO LIVINGSTONE ON; TURN RIGHT INTO HAWKINS STREET LEADING TO N2. TO THE RIGHT INTO APPROVED TAXI RANK IN IZINGOLWENI.
12.7	22026D11008Z10	0052026 - HARDING TO JOHANNESBURG		
	AND JOIN ALEX	ANDRA ROAD INTO COMMERCIAL STREET IN PIETERN ELBERG, BOKSBURG, SPRUIT, ALBERTON AND JOININ	MARITZBURG, IG M2 TO RISSI	TO Nº, JOIN R56, PASS UMZIMKHULU, RICHMOND, THORNVILLE, JOIN Nº AND PASS HOWICK, MOOI RIVER, HARRISMITH, WARDEN, K STREET AND TURN RIGHT INTO DE VILLIERS IN JOHANNESBURG JRG. OFFLOAD, LOAD AND RETURN ALONG THE FORWARD ROUTE
12.8	TURN LEFT TOV (DROP OFF), PR	VARDS UMTATA AND TURN LEFT INTO R61 (PHAKADE ROCEED ALONG R61 TO LUSIKISIKI TAXI RANK. OFFLO) PROCEDD AN AD, LOAD AND	NG HAWKINS STREET INTO N2, PROCEED AND PASS KOKSTAD AND ID TURN RIGHT AT MAGUSHENI AND PROCEED TO FLAGSTAFF RETURN ALONG THE FORWARD ROUTE IN REVERSE. DIN HARDING ROAD AT THE NOMLACU TURN OFF AND PROCEED TC
12.9		0052021 - HARDING TO UMZIMKHULU. ED TAXI RANK IN HARDING PROCEED ALONG HAWKIN	IS STREET INT	O N2, JOIN R56 TO APPROVED TAXI RANK UMZIMKHULU. OFFLOAD,
L	LOAD AND RETU	JRN ALONG THE FORWARD ROUTE IN REVERSE.		,
12.10	UPON LEAVING UNTIL APPROAC ALONG N2, TUR	CHING THE LIVINGSTONE / HAWKINS STREET INTERS	ECTION, AND 1	NG THE INTERSECTION, TURN LEFT INTO LIVINGSTONE STREET URN RIGHT INTO HAWKINS STREET LEADING TO N2. PROCEED N PORT SHEPSTONE. OFFLOAD, LOAD AND RETURN ALONG THE



transport

Department: Transport **Province of KwaZulu-Natal**

GAZETTE LGKZNG18-2022-AUG

REGION: ALL

12.11 2100HE6100G710150059 - HARDING TO ORKNEY

	FROM APPROVED TAXI RANK IN HARDING EXIT AND TURN LEFT TO FIELD STREET, UPON REACHING THE INTERSECTION TURN LEFT INTO LIVINGSTONE STREET UNTIL YOU APPROACH LIVINGSTONE / HAWKINS STREET INTERSECTION, TURN RIGHT INTO HAWKINS STREET LEADING TO 1%, AT 1% JOIN R56 PASS UMZIMKULU, IXOPO, RICHMOND, PIETERMARITZBURG (DROP AND PASS), JOIN THE 1% PASS HOWICK, MOOI RIVER, HARRISMITH, TURN TOWARDS BETLEHEM, PASS BETLEHEM, LANDRY& KROONSTAD AND STRAIGHT TO THE TAXI RANK IN ORKNEY AND USE THE SAME ROUTE ON RETURN.
12.12	2100HE6100IN10150055 - HARDING TO RUSTENBURG
	FROM APPROVED TAXI RANK IN HARDING EXIT AND TURN LEFT TO FIELD STREET, UPON REACHING THE INTERSECTION TURN LEFT INTO LIVINGSTONE STREET UNTIL YOU APPROACH LIVINGSTONE / HAWKINS STREET INTERSECTION, TURN RIGHT INTO HAWKINS STREET LEADING № AT N2 JOIN R56, PASS UMZIMKULU, IXOPO, RICHMOND, PIETERMARITZBURG (DROP AND PASS), JOIN № TO JOHANNESBURG PROCEED UNTIL YOU JOIN N1 NORTH GOING PASS BOKSBURG, JOIN N1 TO PRETORIA TURN INTO P662, PROCEED UNTIL JOINING R511 PROCEED TO N4 TO RUSTENBURG TAXI RANK AND USE THE SAME ROUTE ON RETURN.
12.13	2100HE61002P10150056 - HARDING TO CARLETONVILLE (NW)
	FROM APPROVED TAXI RANK IN HARDING EXIT AND TURN LEFT TO FIELD STREET, UPON REACHING THE INTERSECTION TURN LEFT INTO LIVINGSTONE STREET UNTIL YOU APPROACH LIVINGSTONE /HAWKINS STREET INTERSECTION, TURN RIGHT INTO HAWKINS STREET LEADING TO NO AT Nº JOIN R56, PASS UMZIMKULU, IXOPO, MOOI RIVER, HARRISMITH, WARDEN VILLERS, VEREENINING (DROP & PASS), JOIN Mº TO CARTONVILLE TAXI RANK (DROP & PASS) JOIN Mº TO CARLETON TAXI RANK AND ON RETURN USE THE SAME ROUTE.
12.14	22026D7204W610052027 - HARDING TO WELKOM
	FROM APPROVED TAXI RANK IN HARDING PROCEED ALONG HAWKINS STREET INTO N2, JOIN R56, PASS UMZIMKHULU, RICHMOND, THORNVILLE, AND JOIN ALEXANDRA ROAD INTO COMMERCIAL STREET IN PIETERMARITZBURG, JOIN N3 AND PASS HOWICK, MOOI RIVER, HARRISMITH, JOIN N5 AND PASS BETHLEHEM, SENEKAL, WINBURG, JOIN R73 TO VIRGINIA INTO WELKOM TAXI RANK. OFFLOAD, LOAD AND RETURN ALONG THE FORWARD ROUTE IN REVERSE.
12.15	2100HE32019O10150038 - HARDING TO MATATIELE
	FROM AN APPROVED TAXI RANK IN HARDING EXIT AND TURN LEFT TO FIELD STREET, UPON REACHING THE INTERSECTION TURN LEFT INTO LIVINGSTONE STREET UNTIL YOU APPROACH LIVINGSTONE HAWKINS STREET INTERSECTION, TURN RIGHT INTO HAWKINS STREET LEADING TO 102, AT 102 TURN TO LEFT (WEST), PROCEED VIA KOKSTAD (OFF LOAD), CEDARVILLE (OFF-LOAD) PROCEED UNTIL YOU REACH MATATIELE TAXI RANK AND USE THE SAME ROUTE ON RETURN.

		transport Department: Transport Province of KwaZulu-Natal		GAZETTE LGKZNG18-2022-AUG REGION: ALL
1)	Application Num	ber: APP0136488	2)	Gazette Number: LGKZNG18-2022-AUG
3)	Applicant: MS QU ID NO. 511230526 Association: IZIN		4)	Applicant Address: PO. BOX 1 IZINGOLWENI 4260
5)	Existing Licence ID NO. NOT APPL	Holder: NOT APPLICABLE ICABLE	6)	Existing Licence Holder Address: NOT APPLICABLE
7)	Type of application	on: ADD AUTHORISATIONS/ROUTES	8)	Operating Licence Number: LGKZN1003001165
9)	Vehicle Type: MIN	NIBUS	10)	1 X 15 (SEATED) + 0 (STANDING)
11)	Region: UGU-OG	WINI		
12.1				HROUGH TO PORT SHEPSTONE TAXI RANK AND RETURN ALONG

		transport Department: Transport Province of KwaZulu-Natal		GAZETTE LGKZNG18-2022-AUG REGION: ALL
1)	Application Num	nber: APP0136489	2)	Gazette Number: LGKZNG18-2022-AUG
3)	Applicant: MS Q ID NO. 51123052 Association: IZII		4)	Applicant Address: PO. BOX 1 IZINGOLWENI 4260
5)	Existing Licence ID NO. NOT APP	Holder: NOT APPLICABLE LICABLE	6)	Existing Licence Holder Address: NOT APPLICABLE
7)	Type of applicat	ion: ADD AUTHORISATIONS/ROUTES	8)	Operating Licence Number: LGKZN1003001164
9)	Vehicle Type: MI	NIBUS	10)	1 X 15 (SEATED) + 0 (STANDING)
11)	Region: UGU-OC	GWINI		
12.1				HROUGH TO PORT SHEPSTONE TAXI RANK AND RETURN ALONG

		transport Department: Transport Province of KwaZulu-Natal		GAZETTE LGKZNG18-2022-AUG REGION: ALL
1)	Application Nur	nber: APP0136997	2)	Gazette Number: LGKZNG18-2022-AUG
3)	Applicant: BC N ID NO. 68020259 Association: M7		4)	Applicant Address: P O BOX 370 HIBERDENE
				4240
5)	Existing Licence ID NO. NOT APP	e Holder: NOT APPLICABLE PLICABLE	6)	Existing Licence Holder Address: NOT APPLICABLE
7)	Type of applicat	tion: ADD AUTHORISATIONS/ROUTES	8)	Operating Licence Number: LGKZN1003001597
9)	Vehicle Type: M	INIBUS	10)	1 X 15 (SEATED) + 0 (STANDING)
11)	Region: UGU-O	GWINI		
12.1	FROM MTWALU MOORE ROAD C CANONGATE RO FROM AN APPR STREET, RIGHT	DFF-RAMP, RIGHT INTO WARWICK AVENUE, LEFT IN DAD AND WARWICK AVENUE AND RETURN AS PERI OVED TAXI RANK AT THE CORNER OF WARWICK AV	TO ETNA LANE A .1. 'ENUE AND CAOI	G THE N2, INTO M4 (ALBERT LUTHULI FREEWAY), LEFT INTO ND PROCEED TO AN APPROVED TAXI RANK AT THE CORNER OF NGATE ROAD, LEFT INTO WARWICK AVENUE, RIGHT INTO ALICE JTHULI FREEWAY) ALONG THE M4, INTO THE M2 AND PROCEED AS

		transport Department: Transport Province of KwaZulu-Natal		GAZETTE LGKZNG18-2022-AUG REGION: ALL
1)	Application Nun	nber: APP0137394	2)	Gazette Number: LGKZNG18-2022-AUG
3)	Applicant: PM K ID NO. 71100354 Association: SI		4)	Applicant Address: DALTON MENS HOSTER BLOCK B ROOM 66 DURBAN 4000
5)	Existing Licence ID NO. NOT APP	e Holder: NOT APPLICABLE PLICABLE	6)	Existing Licence Holder Address: NOT APPLICABLE
7)	Type of applicat	tion: ADD AUTHORISATIONS/ROUTES	8)	Operating Licence Number: LGKZN1403001645
9)	Vehicle Type: M	INIBUS	10)	1 X 15 (SEATED) + 0 (STANDING)
11)	Region: GREAT	ER NORTH		
12.1	KZPRERC2741758 - FORWARD JOURNEY FROM KWAMASHU HOSTEL TO MUSA ROAD RIGHT TO NTOKOZO ROAD, PICK UP PASSENGERS, RIGHT TO JABULA ROAD, PICK UP PASSENGERS, RIGHT TO BANTUBANHLE ROAD, PICK UP PASSENGERS, LEFT TO SIVUMELWANO ROAD, PICK UP PASSENGER INTO XOLANI ROAD, PICK UP PASSENGERS, INTO MUSA ROAD, PICK UP PASSENGERS, RIGHT TO MALANDELA ROAD, PICK UP PASSENGERS, INTO M25, PICK UP PASSENGERS, OFF-RAMP TO BHEJANE ROAD, RIGHT TO NKUNZANA ROAD, TO BRIDGE CITY TAXI RANK. RETURN JOURNEY FROM BRIDGE CITY TAXI RANK TO NKUNZANA ROAD, LEFT TO BHEJANE, INTO BRIDGE CITY BOULEVARD, RIGHT TO TORVALLE, RIGHT TO MALANDEL/ ROAD, LEFT TO MUSA ROAD, TO KWAMASHU TAXI RANK.			
	PASSENGERS, I PASSENGERS, I	HU TAXI RANK TO MUSA ROAD, PICK UP PASSENGERS LEFT TO MARUBI NOGANGA WAY, PICK UP PASSENGE	ŔS, LEFT TO N IGHT TO M25,	NDELA ROAD, PICK PASSENGERS, RIGHT TO HUNSLETT, PICK UP NOMASWAZI, PICK UP PASSENGERS, RIGHT TO HEIRESSES, PICK U OFF-RAMP TO NTUZUMA ACCESS, RIGHT TO BOULEVARD, RIGHT E ROUTE.

		transport Department: Fransport Province of KwaZulu-Natal		GAZETTE LGKZNG18-2022-AUG REGION: ALL
1)	Application Numb	er: APP0137792	2)	Gazette Number: LGKZNG18-2022-AUG
3)	Applicant: PA CEL ID NO. 4508080409 Association: UMZ		4)	Applicant Address: P.O BOX 11233 UMZINTO 4200
5)	Existing Licence F ID NO. NOT APPLI	HOIDER: NOT APPLICABLE CABLE	6)	Existing Licence Holder Address: NOT APPLICABLE
7)	Type of applicatio	n: ADD AUTHORISATIONS/ROUTES	8)	Operating Licence Number: LGKZN1003000734
9)	Vehicle Type: MIN	IBUS	10)	1 X 15 (SEATED) + 0 (STANDING)
11)	Region: UGU-OGV	VINI		
	FREEWAY SOUTHI RETURN: DEPART FROM BH BOUND AT SOUTH SEZELA ROAD, OF AND OFF LOAD AT AT ENGINE MOTOF	BOUND UNTIL THE END OF THE FREEWAY PROCEED A IZANA TAXI RANK AND TURN RIGHT INTO R61 FREEWA BROOM PROCEED ALONG THE N2 FREEWAY, TURN LE F LOAD AT BURTON AND OFF LOAD AT NYUSWA, OFF MAHLUBI STORE, OFF LOAD AT BHINIVA, OFF LOAD A	Y PROCEE FT AT THE LAOD AT K T EPULANC	RN LEFT ESPERANZA SEZELA ROAD AND TURN RIGHT INTO DIRECT TO BHIZANA TAXI RANK. D STRAIGHT UNTIL BEGINNING OF THE Nº FREEWAY NORTH : SEZELA INTERSECTION, TURN LEFT AGAIN INTO ESPERANZA WA SHABALALA, OFF LOAD AT GILBHEN, OFF LOAD AT NDLOVIN 3WEN, OFF LOAD AT CHIBINI, OFF LOAD AT ESPERANZA , OFF LOAD RE AND OFF LOAD AT CHECKOUT STORE , PASS ROBOT TURN RIGH
12.2	FORWARD JOURN DEPART FROM UN	IZINTO TAXI RANK AND TURN LEFT AT UMZINTO OLD N BOUND UNTIL THE END OF THE FREEWAY AND PROCI		, TURN LEFT INTO ESPERANZA SEZELA ROAD, TURN RIGHT INTO 🛚 3 R61 DIRECT TO LUSIKISIKI MUNICIPALITY TAXI RANK.
	DEPART FROM LU AT SOUTH BROOM OFF LOAD PASSE	SIKISKI TAXI RANK, TURN RIGHT INTO F61 FREEWAY, F I, PROCEED ALONG THE N2 FREEWAY, TURN LEFT AT IGERS AT EPULANGWENI, OFF LOAD PASSENGERS AT DK KISMET STORE AND OFF LOAD AT CHECKOUT STOF	SEZELA INT T CHIBINI A	STRAIGHT UNTIL THE BEGINNING OF Nº FREEWAY NORTH BOUND TER CHANGE, TURN LEFT AGAIN INTO ESPERANZA SEZELA ROAD, ND OFF LOAD PASSENGERS AT ESPERANZA, OFF LOAD AT ENGINE O, PASS ROBOTS, TURN RIGHT, OFF LOAD PASSENGERS AT
12.3	(FORWARD JOURN	,		LEFT INTO ESPERANZA SEZELA ROAD, TURN RIGHT INTO 12 TO PORT ST. JOHNS MUNICIPALITY TAXI RANK.
	SOUTH BROOM, P OFF LOAD AT BUR LOAD PASSENGEF PULANGWENI, OFF	, RT ST. JOHNS TAXI RANK, TURN RIGHT INTO №1, PRO ROCEED ALONG THE №2 FREEWAY, TURN LEFT AT THE TON POINT AND OFF LOAD PASSENGERS AT NYUSWA RS AT NDLOVINI, OFF LOAD PASSENGERS AT MAHLUBI	E SEZELA II A TURN OFF I STORE, O GERS AT ES	AIGHT UNTIL THE BEGINNING OF N2 FREEWAY NORTH BOUND, AT NTERCHANGE, TURN LEFT AGAIN INTO ESPERANZA SEZELA ROAD, , OFF LOAD AT SHABALALA POINT, OFF LOAD AT GILIBHENI, OFF FF LOAD PASSENGERS, BENEVA OFF LOAD PASSENGERS AT SPERANZA, OFF LOAD AT ENGEN GARAGE, OFF LOAD AT FNB AND ZINTO TAXI RANK, OFF LOAD PASSENGERS.

		transport		GAZETTE
2		Department:		
2		Transport		LGKZNG18-2022-AUG
	AND AND AND	Province of KwaZulu-Natal		REGION: ALL
1)	Application Nur	nber: APP0138657	2)	Gazette Number: LGKZNG18-2022-AUG
3)	Applicant: IS ZU		4)	Applicant Address:
	ID NO. 63012409 Association: ZA	575080 MOKUHLE TAXI ASSSOCIATION (PORT SHEPS)		P O BOX 314 SHELLY BEACH
				KWA-ZULU NATAL
				4265
5)	Existing Licenc ID NO. NOT APP	e Holder: NOT APPLICABLE PLICABLE	6)	Existing Licence Holder Address: NOT APPLICABLE
7)	Type of application	tion: ADD AUTHORISATIONS/ROUTES	8)	Operating Licence Number: LGKZN1003000770
9)	Vehicle Type: M		10)	1 X 15 (SEATED) + 0 (STANDING)
11)	Region: UGU-O			
12.1		0054976 - PORT SHEPSTONE TO DURBAN		
	ROAD TO OFF L			BBERDENE, FAFA, UMKOMAAS, AMANZIMTOTI JOINING JOURNEY IRN TO PORT SHEPSTONE OFFLOAD, UMTHWALUME, HIBBERDENE
12.2	2100HE3202US1	0054979 - PORT SHEPSTONE TO MTATA		
	PORT SHEPSTO UMTATA TO MA SHEPSTONE TA	DERIA STREET, AND RETURN TO PORT SHEPSTONE. OFF	NI- HARDI LOAD PAI	NG- KOKSTAD OFF LOAD MT AYLIFF, QUMBU, TSOLO, MT FREE TO DOOCK, MURCHISON, BOBOYI, MARBURG BATES DIRECT TO PORT
12.3	22067A22066O1	0054977 - 2. PORT SHEPSTONE TO UMZINTO		
	PORT SHEPSTO	ONE TAXI RANK OFF LOAD FAFA, HIBBERDENE DIRECT TO		N JOINING SEZELA ROAD TO UMZINTO TAXI RANK RETURN TO EPSTONE TAXI RANK.
12.4	FORWARD: FROM APPROVI QUALITY STREE TURN LEFT INTO REDOUBT, PELF RETURN: FROM APPROVI RANK LEFT INTO	ET AND RIGHT INTO NELSON MANDELA DRIVE, PROCEED 1 O N2, PROCEED AND TURN RIGHT INTO R61 NO PICK UP O EPELE, PROCEED ALONG R61 AND LEFT INTO APPROVED 1 ED TAXI RANK BIZANA INTO R61 PROCEED ALONG R61 NO	FURN LEF F PASSEN TAXI RANI PICKING I AND TURN	JP PASSENGERS BEFORE REACHING PORT SHEPSTONE TAXI LEFT INTO QUALITY STREET, PROCEED TURN RIGHT INTO
12.5	FORWARD: FROM APPROVI QUALITY STREE BHUKUZINI PRC PROCEED, TUR RETURN: FROM APPROVI	ET, PROCEED TURN RIGHT INTO OSCAR NERO STREET AN ICEED AND APSS AT NHLEZI, FLAGSTAFF, PLANGWENI, NH N LEFT INTO APPROVED TAXI RANK LUSIKISIKI. ED TAXI RANK LUSIKISIKI TURN LEFT INTO F61 NO PICK UF	id turn l Konzo, m 9 on the	IHT INTO NELSON MANDELA DRIVE, PROCEED TURN LEFT INTO EFT №, PROCEED ALONG R61 NO PICK UP ON THE ROAD, PASS AT AGWAMBU, PHAMATHOU, THANDATHO, SAINT ELIZABETH HOSPITAI ROAD, PROCEED ALONG R61 NO PICK UP AT FLAGSTAFF, BIZANA,
	PROCEED AND LEFT INTO R620 N2, PROCEED, T AND TURN LEFT	PASS AT REBOUDT, LUKHOLO, PELEPELE, SEAVIEW, POR), PASS MARGATE, PASS SHELLY BEACH TURN LEFT INTO	T EDWAR RI03 IZOT QUALITY SHEPSTC	D, TONGASI, SOUTH BROOM TURN RIGHT INTO ALFODAVE TURN SHA ROAD TURN RIGHT INTO R61 PROCEED AND TURN LEFT INTO STREET, TURN RIGHT INTO NELSON MANDELA DRIVE, PROCEED
12.6	FORWARD: FROM APPROVI			
	APPROVED TAX RETURN:	(I RANK KOKSTAD AND OFF-LOAD PASSENGERS.		N ROAD RIGHT INTO HOPE STREET, PROCEED TURN RIGHT INTO
	PROCEED PASS APPROVED TAX	S MURCHISON, BHOBHOYI, MARBURG TURN LEFT INTO NE (I RANK PORT SHEPSTONE AND OFF-LOAD PASSENGERS.		NDELA DRIVE, TURN LEFT INTO RYDER STREET AND INTO
12.7	FORWARD:	49 - PORT SHEPSTONE TO UMZIMKHULU (NEW)		
	FROM APPROVI		F66, PRO	FINTO NELSON MANDELA DRIVE, PROCEED TURN RIGHT INTO N CEED AND PASS AT MBIZWENI HOSPITAL, PASS AT RIETVLEI
	FROM APPROVI		LEFT INT	TURN LEFT INTO N2, PROCEED PASS HARDING, PROCEED PASS O NELSON MANDELA DRIVE TURN LEFT INTO RYDER STREET AND ON THE ROUTE TO PORT SHEPSTONE.

		transport Department: Transport Province of KwaZulu-Natal		GAZETTE LGKZNG18-2022-AUG REGION: ALL
1)	Application Nur	mber: APP0139743	2)	Gazette Number: LGKZNG18-2022-AUG
3)	Applicant: MM I ID NO. 7908155 Association: MI		4)	Applicant Address: C 1543 SISHI MAIN RD MPUMALANGA T/SHIP HAMMARSDALE 3699
5)	Existing Licenc ID NO. 53041854	æ Holder: MG MZULWINI 412088	6)	Existing Licence Holder Address: C 1543 SISHI MAIN RD MPUMALANGA T/SHIP HAMMARSDALE 3699
7)	Type of application	tion: DECEASED TRANSFER AND NEW OPERATING	8)	Operating Licence Number: 253889
9)	Vehicle Type: M		10)	1 X 9-16 (SEATED) + 0 (STANDING)
11)	Region: DURBA	AN WEST		
12.1	MPUMALANGA	TAXI RANK TO EMALANGENI		
	SHEZI STREET, TO P385. PICK A	PICK UP PASSENGERS, RIGHT TO MEYIWA STREET, LEFT	TO SHEZ OP, RIGH	ERS, RIGHT TO MEYIWA ROAD, PICK UP PASSENGERS, LEFT TO I MAIN ROAD, PICK AND DROP PASSENGERS, RIGHT TO/4085IGHT IT TO LUBEX ROAD, PICK AND DROP, RIGHT TO SIBISI ROAD, PICK TAXI RANK(KWAMCOYI).
12.2	MPUMALANGA	TAXI RANK TO HILLCREST		
	RIGHT TO MEYI AND DROP PAS P385, PICK UP F RIGHT TO OLD I	WA ROAD, PICK AND DROP PASSENGERS, LEFT TO SHEZI S SENGERS, LEFT TO SHEZI STREET, PICK AND DROP PASSE PASSENGERS, JOIN N3 (NO PICKING UP OF PASSENGERS),	STREET, ENGERS LEFT TO	PASSENGERS, RIGHT TO MEYIWA ROAD, PICK UP PASSENGERS, PICK AND DROP PASSENGERS, RIGHT TO MEYIWA STREET, PICK , RIGHT TO74085 STREET, PICK AND DROP PASSENGERS, RIGHT TO M13, OFF-RAMP AND TURN LEFT KASSIER ROAD ROAD(M46), D INANDA ROAD, DROP OFF PASSENGERS, TURN RIGHT TO
12.3	MPUMALANGA	TAXI RANK TO MPUMALANGA MALL		
	SHEZI MAIN RO		UP PASS	EERS, RIGHT TO MEYIWA ROAD, PICK UP PASSENGERS, LEFT TO SENGERS, RIGHT TO KUNENE STREET, PICK UP PASSENGERS, NGA TAXI RANK (KWAMCOYI)
12.4	MPUMALANGA	TAXI RANK TO MLABA VILLAGE		
	PASSENGERS,	RIGHT TO 74095 STREET, PICK AND DROP PASSENGERS, C	ROSS P3	BERS, RIGHT TO MEYIWA ROAD, PICK UP TO SHEZI STREET, PICK UP 85 HEADING MLABA VILLAGE MAIN ROAD, PICK AND DROP A TAXI RANK ON THE SAME ROUTE TO MPUMALANGA TAXI RANK
12.5	FROM LYELL ST PROCEED ALON STREET, ALONO HIGH STREET, T	NG R616, TURN LEFT INTO R74, TURN LEFT INTO KINGSWAY G WEST STREET, TURN LEFT INTO APPROVED TAXI RANK II TURN RIGHT INTO SHAWATT STREET, TURN RIGHT INTO SC	STREE N BERGV OUTH ST	STREET, TURN LEFT INTO NI , ALONG N11, TURN RIGHT INTO R616, T, TURN RIGHT INTO SOUTH STREET, TURN LEFT INTO WEST /ILLE OUTBOUND: FROM APPROVED TAXI RANK IN BERGVILLE, INTO REET, TURN LEFT INTO KINGSWAY STREET, TURN RIGHT INTO R , T INTO N11, INTO LYELL STREET, TURN RIGHT INTO LYELL STREET
12.6	INBOUND FROM INTO HARRISMI ALONG MAMLO APPROVED TAX ROAD, PROCEE	ITH R103, ALONG HARRISMITH R103 ROAD, INTO R527 PROC OT STREET INTO PHUTHADITSHABA CORNER MAMDOI STR (I RANK IN PHUTHADITSHABA, CORNER MAMDOI STREET A	CEED R5 IEET AND ND MOT HARRISM	AN LEFT INTO DEATE STREET, INTO HARRISMITH ROAD, TURN LEFT 27, TURN LEFT INTO MOMLOOT STREET QWAQWA, PROCEED D MOTEBANG STREET TAXI RANK IN QWAQWA OUTBOUND FROM EGANG STREET, INTO MAMPOI STREET, TURN RIGHT INTO 1827 IITH ROAD R103, PROCEED ALONG HARRISMITH R103, INTO PORT ELL STREET TAXI RANK
12.7	22026D22026D0	0052013 - HARDING TAXI RANK TO WEZA SAWMILL.		
	STREET UNTIL	YOU APPROACH THE LIVINGSTONE / HAWKINS STREET INT NG N2 AND TURN LEFT (WEZA ROAD) INTO APPROVED TAXI	ERSECT	ACHING THE INTERSECTION, TURN LEFT INTO LIVINGSTONE ION; TURN RIGHT INTO HAWKINS STREET LEADING TO N2. N SAWMILL. OFFLOAD, LOAD AND RETURN ALONG THE FORWARD
12.8	22065K22065K0	0052050 - CHARTER SERVICE.		
	FROM MPUMAL	ANGA TAXI RANK TO POINT WITHIN THE PROVINCE OF KZN	ONLY.N	IO PICKING UP OR SETTING DOWN OF PASSENGERS EN ROUTE.
12.9	22065K2206LS0	0052048 - MPUMALANGA TAXI RANK TO DURBAN.		
	PASS MARRIAN BEREA ROAD N STREET AND PI	IHILL TOLL PLAZA, OR N3, LEFT M13, LEFT ÓLD MAIN ROAD I IORTH, RIGHT INTO BEREA ROAD, INTO WEST STREET, LEF INE STREET.	PINETOV	, TURN RIGHT 74095 STREET, TURN RIGHT P385, TURN RIGHT N3, VN, RIGHT STAPLETON ROAD, LEFT M13, LEFT N3, TURN LEFT INTO RUSSELL STREET AND RANK AT THE INTERSECTION OF RUSSELL
	ALTERNATIVE F	ROUTE.		
	SMITH STREET, STREET, LEFT 1	, RIGHT TURN RUSSELL STREET AND PROCEED TO RANK A TURN INTO N3, FROM THE N3 DRIVE BACKWARDS ON THE S	S ABOVI	RIGHT INTO GREY STREET, BECOMING BROAD STREET, RIGHT TURN E, RETURN TRIP- FROM RANK AT THE INTERSECTION OF PINE UTE AS THE FORWARD TRIP.
12.10	22065K2206R40	0052047 - MPUMALANGA TO WESTMEAD.		
	PASS MARIANH	IILL TOLL PLAZA, LEFT RICHMOND ROAD, LEFT WESTMEAD	ROAD, L	, TURN RIGHT 74095 STREET, TURN RIGHT P385, TURN RIGHT N3, EFT ALEXANDER ROAD, RIGHT TRAFFORD ROAD, LEFT RICHMOND AND RETURN BACK ON THE SAME ROUTE TO ALL UNITS WITHIN

		transport Department: Transport Province of KwaZulu-Natal	GAZETTE LGKZNG18-2022-AUG REGION: ALL
12.11	22065P22019O1	0052040 - MPUMALANGA TAXI RANK TO MAT	ATIELE.
	PIETERMARITZE	BURG, AND TURN OFF TO R56 UMLAAS ROAD) MEYIWA ROAD, TURN LEFT TO GEORGEDALE ROAD, JOIN R03, N3 TO). LOAD MATATIELE, MARKET STREET, STATION ROAD, INTO MATATIELE TAXI RANK.
		OM MATATIELE TAXI RANK, STATION ROAD, S ROAD, CAMPERDOWN, CATO RIDGE GEOR	MARKET ROAD56 TO UMLAAS ROAD IGEDALE TO MPUMALANGA TOWNSHIP AND EMALANGENI.
12.12	22065P2202EN1	0052039 - MPUMALANGA TAXI RANK TO EST	COURT.
		/ MPUMALANGA TAXI RANK, TURN RIGHT TO ET, ALEXANDRA STREET TO ESTCOURT TAX) MEYIWA MAIN ROAD, GEORGEDALE ROAD, JOIN RI03,N3, OFF RAMP ESTCOURT, II RANK.
	OUTBOUND: FR RIDGE, OFF RAI EMALANGENI).	OM ESTCOURT TAXI RANK – ALEXANDRA ST NK JOIN R103, TURN RIGHT GEORGEDALE	REET – HARDING STREET TO R103, JOIN N3 DURBAN, MPUMALANGA, INCHANGA, CATO ROAD – MEYIWA MAIN ROAD TO MPUMALANGA TOWNSHIP (ALL SECTIONS AND
12.13	22065P22065F10	0052033 - MPUMALANGA – CAMPERDOWN.	
		/I MPUMALANGA. 3, P418, CHURCH STREET, VR PLANK SQUAF	RE TO CAMPERDOWN TAXI RANK- ADJACENT TO CAMPERDOWN STATION (KPC0021).
		OM CAMPERDOWN TAXI RANK – ADJACENT NK SQUARE, SHEPSTONE, BISHOP, P418, N3	
12.14	22065P22065P00	0052035 - MPUMALANGA TAXI RANK TO UML	AAS ROAD.
	P385, TURN LEF	/I MPUMALANGA TAXI RANK, TURN RIGHT TO T R603. EDALE, CATO RIDGE, CAMPERDOWN DESTI) MEYIWA MAIN ROAD, TURN LEFT2011 STREET, TURN RIGHT 74095 STREET, TURN LEFT NATION UMLAAS ROAD.
	MEYIWA MAIN F	IOAD.	/ INCHANGA / CATO RIDGE OFF-RAMP- JOIN R103, TURN RIGHT GEORGEDALE ROAD, NATION MPUMALANGA TOWNSHIP (ALL SECTIONS INCLUDING EMALANGENI).
12.15		0052043 - MPUMALANGA TO HAMMERSDALE	
	TURN KELY RÓ		N ROAD, TURN LEFT2011 STREET, TURN RIGHT 74095 STREET, TURN RIGHT P385, RIGHT INDUSTRIES AND RETURN BACK ON THE SAME ROUTE TO ALL UNITS WITHIN
12.16	22065P22065Q0	0052034 - MPUMALANGA TAXI RANK TO CAT	D RIDGE AND ABBATOIR.
			N LEFT 2011 STREET, TURN RIGHT 74095 STREET, TURN LEFT P385 BECOMING R103/P1-3, BBATTOIR TAXI RANK AND RETURN BACK ON THE SAME ROUTE.
12.17	22065P22068T10	0052032 - MPUMALANGA - PIETERMARITZBUF	RG (VIA CHURCH STREET).
		/I MPUMALANGA, P385, N3, N3/P338 (UMLAAS KWANA (EAST), BOOM STREET TO BOOM / F	; ROAD) INTERCHANGE, N3, MARKET ROAD INTERCHANGE, N3, BHAMBATHA (GREYTOWN), IETIEF TAXI TERMINAL (KP@013).
	OUTBOUND: FR ROAD), INTERC	OM BOOM / TAXI TERMINAL (KP00013), BOOM HANGE, N3, P385.	/I STREET, MASUKWANA STREET (EAST), ECHO ROAD, ORTHMANN, NB, N3/P338 (UMLAAS
	ALTERNATIVE-	INBOUND	
			AMPERDOWN TAXI RANK KPX0021, VR PLANK SQUARE, SHEPSTONE, BISHOP, P418, N3 / TERCHANGE, N3, BHAMBATHA (GREYTOWN), CHURCH STREET, MASUKWANA (EAST),
	P338 (UMLAAS F		AMPERDOWN TAXI RANK KPX0021), VR PLANK SQUARE, SHEPSTONE, BISHOP, P418, N3 / ITERCHANGE, N3, ARMITAGE, CHATTERTON, BOSHOFF, BOOM STREET, RETIEF STREET,
	ALTERNATIVE-	OUTBOUND,	
		ET, MASUKWANA (EAST), ECHO, ORTHMANN STONE, BISHOP, P418, N3, P385.	I, NB, N3 / P338 (UMLAAS ROAD) INTERCHANGE, P418, CHURCH STREET, VR PLANK
			AMP, ONLY OFFLOADING OF PASSENGERS IS PERMITTED. THE LOADING OF PASSENGERS
12.18	22065P2206RK0	0052046 - MPUMALANGA TAXI RANK TO PINE	TOWN.
	LEFT M13, PASS	SEVERTON, MAYTIME STORES, KLOOF, LEFT	, TURN LEFT2011 STREET, TURN RIGHT74095 STREET, TURN RIGHT P385, TURN RIGHT N3, "TURN OLD MAIN ROAD, RIGHT ANDERSON ROAD, LEFT TURN STANFIELD LANE, RIGHT AME ROUTE TO ALL UNITS WITHIN MPUMALANGA.

	transpor Department: Transport Province of Kwa		GAZETTE LGKZNG18-2022-AUG REGION: ALL
1)	Application Number: APP0139909	2)	Gazette Number: LGKZNG18-2022-AUG
3)	Applicant: KB SHEZI ID NO. 6106140498089 Association: UMZINTO TAXI OWNER:	4) S ASSOCIATION	Applicant Address: PO BOX 11233 UMZINTO 4200
5)	Existing Licence Holder: NOT APPLIC ID NO. NOT APPLICABLE	CABLE 6)	Existing Licence Holder Address: NOT APPLICABLE
7)	Type of application: ADD AUTHORISA	ATIONS/ROUTES 8)	Operating Licence Number: LGKZN1003001105
9)	Vehicle Type: MINIBUS	10)	1 X 15 (SEATED) + 0 (STANDING)
11)	Region: UGU-OGWINI		
12.1	2209WC2209WC00053654 - UMZINTO TO) LUSIKISIKI.	
	FORWARD JOURNEY.		
			ND, TURN LEFT INTO ESPERANZA SEZELA ROAD, TURN RIGHT INTO M NG R1 DIRECT TO LUSIKISIKI MUNICIPALITY TAXI RANK.
	RETURN JOURNEY.		
	AT SOUTH BROOM, PROCEED ALONG T OFF LOAD PASSENGERS AT EPULANGV	HE N2 FREEWAY, TURN LEFT AT SEZELA I NENI, OFF LOAD PASSENGERS AT CHIBINI	D STRAIGHT UNTIL THE BEGINNING OF № FREEWAY NORTH BOUND NTER CHANGE, TURN LEFT AGAIN INTO ESPERANZA SEZELA ROAD, AND OFF LOAD PASSENGERS AT ESPERANZA, OFF LOAD AT ENGINE ITO, PASS ROBOTS, TURN RIGHT, OFF LOAD PASSENGERS AT
12.2	2209WC2206LS00053655 - UMZINTO TO (FORWARD JOURNEY)	PORT ST. JOHNS	
			N LEFT INTO ESPERANZA SEZELA ROAD, TURN RIGHT INTO 12 CT TO PORT ST. JOHNS MUNICIPALITY TAXI RANK.
	(RETURN JOURNEY)		
	SOUTH BROOM, PROCEED ALONG THE OFF LOAD AT BURTON POINT AND OFF LOAD PASSENGERS AT NDLOVINI, OFF PULANGWENI, OFF LOAD PASSENGERS	N2 FREEWAY, TURN LEFT AT THE SEZELA LOAD PASSENGERS AT NYUSWA TURN O LOAD PASSENGERS AT MAHLUBI STORE, S AT CHIBINI, OFF LOAD PASSENGERS AT	RAIGHT UNTIL THE BEGINNING OF N2 FREEWAY NORTH BOUND, AT A INTERCHANGE, TURN LEFT AGAIN INTO ESPERANZA SEZELA ROAD, FF, OFF LOAD AT SHABALALA POINT, OFF LOAD AT GILIBHENI, OFF OFF LOAD PASSENGERS, BENEVA OFF LOAD PASSENGERS AT ESPERANZA, OFF LOAD AT ENGEN GARAGE, OFF LOAD AT FNB AND IMZINTO TAXI RANK, OFF LOAD PASSENGERS.
12.3	2209WC31001F10053650 - UMZINTO TO	BHIZANA AND RETURN:	
	FREEWAY SOUTHBOUND UNTIL THE EN RETURN: DEPART FROM BHIZANA TAXI RANK AN BOUND AT SOUTHBROOM PROCEED AI SEZELA ROAD, OFF LOAD AT BURTON A AND OFF LOAD AT MAHLUBI STORE, OF	ND OF THE FREEWAY PROCEED ALONG 16 D TURN RIGHT INTO 161 FREEWAY PROCE ONG THE N2 FREEWAY, TURN LEFT AT TH AND OFF LOAD AT NYUSWA, OFF LAOD AT F LOAD AT BHINIVA, OFF LOAD AT EPULAI	URN LEFT ESPERANZA SEZELA ROAD AND TURN RIGHT INTO 1 DIRECT TO BHIZANA TAXI RANK. EED STRAIGHT UNTIL BEGINNING OF THE N2 FREEWAY NORTH HE SEZELA INTERSECTION, TURN LEFT AGAIN INTO ESPERANZA KWA SHABALALA, OFF LOAD AT GILBHEN, OFF LOAD AT NDLOVIN NGWEN, OFF LOAD AT CHIBINI, OFF LOAD AT SPERANZA, OFF LOAD DRE AND OFF LOAD AT CHECKOUT STORE, PASS ROBOT TURN RIGH

	I I I I I I I I I I I I I I I I I I I	transport Department: Transport Province of KwaZulu-Natal		GAZETTE LGKZNG18-2022-AUG REGION: ALL
1)	Application Numb	per: APP0140400	2)	Gazette Number: LGKZNG18-2022-AUG
3)	Applicant: GS CE ID NO. 790128552 Association: VUL		4)	Applicant Address: 25 OCEANIC GROOVE PARK RYNIE 4182
5)	Existing Licence I ID NO. NOT APPL	Holder: NOT APPLICABLE ICABLE	6)	Existing Licence Holder Address: NOT APPLICABLE
7)	Type of application	n: ADD AUTHORISATIONS/ROUTES	8)	Operating Licence Number: LGKZN1003000571
9)	Vehicle Type: MIN	IBUS	10)	1 X 13 (SEATED) + 0 (STANDING)
11)	Region: UGU-OG	WINI		
12.1	2206SL2206SH000	55297 - AMANDAWE TO SCOTTBURGH		
	THEN PARK IN TH REVERSE ROUTE FOR PURPOSE OF STREET TRAFFIC FORWARS ROUTE PARK RYNE, PRO	E TAXI RANK IN SCOTTBURGH. SETTING DOWN PASSENGERS WHOSE DESTINATIO CIRCLE THEN DRIVE BACK INTO AIRTH STREET AND IN REVERSE, AS STATED ABOVE IN12. THE DIRECTION	N POINTS IS DRIVE STRA ON WILL LEA	NTO R102 SCOTTBURGH DIRECTION THEN LEFT AIRTH STREET PARK RYNE, PROCEED ALONG AIRTH STREET TOWARDS SCOTT IGHT THEN TURN LEFT INTO R02 AND FOLLOW THE SAME D BACK TO THE STARTING POINT IN AMANDAWE JUNCTION. TO TAXI RANK ON THE LEFT HAND SIDE. AFTER SETTING DOWN

		transport Department: Transport Province of KwaZulu-Natal		GAZETTE LGKZNG18-2022-AUG REGION: ALL
1)	Application Nur	nber: APP0140463	2)	Gazette Number: LGKZNG18-2022-AUG
3)	Applicant: ZA M ID NO. 4501145 Association: IZI		4)	Applicant Address: P O BOX 247 IZINGOLWENI
5)	Existing Licenc ID NO. NOT APF	e Holder: NOT APPLICABLE PLICABLE	6)	4260 Existing Licence Holder Address: NOT APPLICABLE
7)	Type of applicat	tion: ADD AUTHORISATIONS/ROUTES	8)	Operating Licence Number: LGKZN1003000490
9)	Vehicle Type: MINIBUS		10)	1 X 15 (SEATED) + 0 (STANDING)
11)	Region: UGU-O	GWINI		
12.1	21008S2100HE10050765 - IZINGOLWENI TO PORT SHEPSTONE TAXI RANK.			
	FROM IZINGOLWENI TAXI RANK TAKE F284, THEN TURN LEFT TO N2-22 STRAIGHT THROUGH TO PORT SHEPSTONE TAXI RANK AND RETURN ALONG THE SAME ROUTE.			

	transport Department: Transport Province of KwaZulu-Nat	al	GAZETTE LGKZNG18-2022-AUG REGION: ALL
1)	Application Number: APP0140466	2)	Gazette Number: LGKZNG18-2022-AUG
3)	Applicant: ZA MBOTHO ID NO. 4501145179084 Association: IZINGOLWENI TAXI OWNERS ASSO	4) DCIATION	Applicant Address: P O BOX 247 IZINGOLWENI
5)	Existing Licence Holder: NOT APPLICABLE ID NO. NOT APPLICABLE	6)	4260 Existing Licence Holder Address: NOT APPLICABLE
7)	Type of application: ADD AUTHORISATIONS/ROU	UTES 8)	Operating Licence Number: LGKZN1003001103
9)	Vehicle Type: MINIBUS	10)	1 X 15 (SEATED) + 0 (STANDING)
11)	Region: UGU-OGWINI		
12.1	21008S21004R10050684 - IZINGOLWENI TO DURBAN		
	FROM APPROVED TAXI RANK IN IZINGOLWENI, TURI RANK. OFFLOAD, LOAD AND RETURN ALONG THE FO		EFT INTO M4. PROCEED ALONG M4 TO DURBAN APPROVED TAXI

		transport Department: Transport Province of KwaZulu-Natal		GAZETTE LGKZNG18-2022-AUG REGION: ALL
1)	Application Nun	nber: APP0140781	2)	Gazette Number: LGKZNG18-2022-AUG
3)	Applicant: ZP M ID NO. 82092611 Association: IZI		4)	Applicant Address: PO BOX 28 IZINGOLWENI
5)	Existing Licence ID NO. NOT APF	e Holder: NOT APPLICABLE PLICABLE	6)	4260 Existing Licence Holder Address: NOT APPLICABLE
7)	Type of applicat	tion: ADD AUTHORISATIONS/ROUTES	8)	Operating Licence Number: LGKZN1003000510
9)	Vehicle Type: M	INIBUS	10)	1 X 15 (SEATED) + 0 (STANDING)
11)	Region: UGU-O	GWINI		
12.1	21008S21008S00	0050687 - IZINGOLWENI TO EDEN STORE		
	FROM IZINGOLV REVERSE.	VENI TAXI RANK TAKE P284 TO EDEN STORE APPROVED	FAXI RANK	. OFFLOAD, LOAD AND RETURN ALONG THE FORWARD ROUTE IN
12.2		0050732 - FROM IZINGOLWENI TAXI RANK TAKE P284, TUF THE FORWARD ROUTE IN REVERSE.	RN LEFT TO	O P57 ROAD AND INTO BIZANA TAXI RANK. OFFLOAD, LOAD AND
12.3	21008S2100HE1	0050765 - IZINGOLWENI TO PORT SHEPSTONE TAXI RANK	ς.	
	FROM IZINGOLV		FRAIGHT T	HROUGH TO PORT SHEPSTONE TAXI RANK AND RETURN ALONG
12.4	21008S21008S00	0050769 - IZINGOLWENI TO THONJENI / MAHLABATHINI.		
	FROM IZINGOLV	VENI TAXI RANK, TURN LEFT TO N2-22, TURN RIGHT TO DA	360 TO TH	ONJENI / MAHLABATHINI AND RETURN ALONG THE SAME ROUTE.
12.5	22064C2206LS10	0050681 - IZINGOLWENI TO CHIBINI		
		ED TAXI RANK IN IZINGOLWENI TURN RIGHT INTO 1284,IN THE FORWARD ROUTE IN REVERSE.	TO N2,TUR	IN LEFT INTO P58, TO CHIBINI TAXI RANK. OFF LOAD, LOAD AND
12.6	21008S21004R10	0050684 - IZINGOLWENI TO DURBAN		
		ED TAXI RANK IN IZINGOLWENI, TURN LEFT INTO №-22, Aİ D, LOAD AND RETURN ALONG THE FORWARD ROUTE IN F		LEFT INTO M4. PROCEED ALONG M4 TO DURBAN APPROVED TAXI
12.7	21008S21008S00	0050709 - IZINGOLWENI RURAL TO HARDING		
	FROM IZINGOLV FORWARD ROU		2-22 INTO	HARDING TAXI RANK.OFFLOAD, LOAD AND RETURN ALONG THE

		transport		CAZETTE
2		transport Department:		GAZETTE
24		Transport		LGKZNG18-2022-AUG
	ALANDER SALE	Province of KwaZulu-Natal		REGION: ALL
1)	Application Num	iber: APP0140835	2)	Gazette Number: LGKZNG18-2022-AUG
3)	Applicant: ZA G/ ID NO. 72100354		4)	Applicant Address: P O BOX 12860
		MOKUHLE TAXI ASSSOCIATION (PORT SHEPS)		4260
5)	Existing Licence ID NO. NOT APP	• Holder: NOT APPLICABLE LICABLE	6)	Existing Licence Holder Address: NOT APPLICABLE
7)	Type of applicat	ion: ADD AUTHORISATIONS/ROUTES	8)	Operating Licence Number: LGKZN1003001606
9)	Vehicle Type: MI	NIBUS	10)	1 X 15 (SEATED) + 0 (STANDING)
11)	Region: UGU-OC	GWINI		
12.1	2.1 KZPRERC2808202 - PORT SHEPSTONE TO LUSIKISIKI (NEW) FORWARD: FORWARD: FROM APPROVED TAXI RANK PORT SHEPSTONE ALONG RYDER STREET TURN RIGHT INTO NELSON MANDELA DRIVE, PROCEED TURN LEFT QUALITY STREET, PROCEED TURN RIGHT INTO OSCAR NERO STREET AND TURN LEFT №, PROCEED ALONG R61 NO PICK UP ON THE ROAD, BHUKUZINI PROCEED AND APSS AT NHLEZI, FLAGSTAFF, PLANGWENI, NKONZO, MAGWAMBU, PHAMATHOU, THANDATHO, SAINT ELIZABETH PROCEED, TURN LEFT INTO APPROVED TAXI RANK LUSIKISIKI. RETURN: FROM APPROVED TAXI RANK LUSIKISIKI TURN LEFT INTO R61 NO PICK UP ON THE ROAD, PROCEED ALONG R61 NO PICK UP AT FLAGSTAFF, I PROCEED AND PASS AT REBOUDT, LUKHOLO, PELEPELE, SEAVIEW, PORT EDWARD, TONGASI, SOUTH BROOM TURN RIGHT INTO ALFODAVE LEFT INTO R620, PASS MARGATE, PASS SHELLY BEACH TURN LEFT INTO R03 IZOTSHA ROAD TURN RIGHT INTO NELSON MANDELA DRIVE, PR AND TURN LEFT INTO NEET INTO OSCAR NERO STREET TURN LEFT INTO QUALITY STREET, TURN RIGHT INTO NELSON MANDELA DRIVE, PR AND TURN LEFT INTO NEET INTO OSCAR NERO STREET TURN AD VIENT ON THE NIGHT INTO NELSON MANDELA DRIVE, PR AND TURN LEFT INTO RODEN STREET INTO APPROVED TAXI RANK PORT SHEPSTONE AND OFF-LOAD.			EFT №, PROCEED ALONG R61 NO PICK UP ON THE ROAD, PASS AT AGWAMBU, PHAMATHOU, THANDATHO, SAINT ELIZABETH HOSPITAI ROAD, PROCEED ALONG R61 NO PICK UP AT FLAGSTAFF, BIZANA, D, TONGASI, SOUTH BROOM TURN RIGHT INTO ALFODAVE TURN SHA ROAD TURN RIGHT INTO R61 PROCEED AND TURN LEFT INTO STREET, TURN RIGHT INTO NELSON MANDELA DRIVE, PROCEED
12.2	 KZPRERC2808251 - PORT SHEPSTONE TO BIZANA (NEW) FORWARD: FROM APPROVED TAXI RANK PORT SHEPSTONE INTO RYDER STREET TURN RIGHT INTO NELSON MANDELA DRIVE, PROCEED TURN LEFT INTO QUALITY STREET AND RIGHT INTO NELSON MANDELA DRIVE, PROCEED TURN LEFT INTO QUALITY STREET AND RIGHT INTO OSCAR NERO STRE TURN LEFT INTO N2, PROCEED AND TURN RIGHT INTO 661 NO PICK UP OF PASSENGERS ON THE ROUTE, PROCEED ALONG 661 PASS SEA VIEW, REDOUBT, PELEPELE, PROCEED ALONG 661 AND LEFT INTO APPROVED TAXI RANK IN BIZANA AND OFF-LOAD. RETURN: FROM APPROVED TAXI RANK BIZANA INTO 661 PROCEED ALONG 661 NO PICKING UP PASSENGERS BEFORE REACHING PORT SHEPSTONE TAXI RANK LEFT INTO N2 PROCEED TURN RIGHT INTO OSCAR NERO STREET AND TURN LEFT INTO QUALITY STREET, PROCEED TURN RIGHT INTO NELSON MANDELA DRIVE AND TURN LEFT INTO OSCAR NERO STREET AND INTO APPROVED TAXI RANK PORT SHEPSTONE AND OFF-LOAD. 			T INTO QUALITY STREET AND RIGHT INTO OSCAR NERO STREET, IGERS ON THE ROUTE, PROCEED ALONG P61 PASS SEA VIEW, (IN BIZANA AND OFF-LOAD. JP PASSENGERS BEFORE REACHING PORT SHEPSTONE TAXI I LEFT INTO QUALITY STREET, PROCEED TURN RIGHT INTO
12.3	KZPRERC2808349 - PORT SHEPSTONE TO UMZIMKHULU (NEW) FORWARD: FROM APPROVED TAXI RANK PORT SHEPSTONE INTO RYDER STREET TURN RIGHT INTO NELSON MANDELA DRIVE, PROCEED TURN RIGHT INTO NO AND PROCEED ALONG, NO PICKING UP PASSENGERS, TURN RIGHT INTO F66, PROCEED AND PASS AT MBIZWENI HOSPITAL, PASS AT RIETVLEI PROCEED TO APPROVED TAXI RANK UMZIMKHULU AND OFF-LOAD PASSENGERS. RETURN: FROM APPROVED TAXI RANK UMZIMKHULU TURN INTO F66 PROCEED ALONG R56 TURN LEFT INTO N2, PROCEED PASS HARDING, PROCEED PASS IZINGOLWENI, MURCHISON, BHOBHOYI, MARBURG, PROCEED ALONG TO NULSON MANDELA DRIVE TURN LEFT INTO RYDER STREET ANI INTO APPROVED TAXI RANK PORT SHEPSTONE. NO PICKING UP OF PASSENGERS ON THE ROUTE TO PORT SHEPSTONE.			CEED AND PASS AT MBIZWENI HOSPITAL, PASS AT RIETVLEI FURN LEFT INTO N2, PROCEED PASS HARDING, PROCEED PASS O NELSON MANDELA DRIVE TURN LEFT INTO RYDER STREET AND
12.4	FORWARD: FROM APPROVE PICK UP ON N2, APPROVED TAXI RETURN: FROM APPROVE PROCEED PASS	PROCEED AND TURN INTO R56 PROCEED AND JOIN KOKST RANK KOKSTAD AND OFF-LOAD PASSENGERS.	fad Main To Main	T INTO NELSON MANDELA DRIVE PROCEED, TURN RIGHT N2 NO N ROAD RIGHT INTO HOPE STREET, PROCEED TURN RIGHT INTO ROAD JOIN F66 NO PICK UP ON THE ROAD TURN LEFT INTO N2, NDELA DRIVE, TURN LEFT INTO RYDER STREET AND INTO
12.5		054980 - 4. PORT SHEPSTONE TO JOHANNESBURG.		
	PORT SHEPSTO N3 WEST JOHAN RETURN.	NE TAXI RANK TO RYDER STREET JOINING RI02 TO HIBBEF INESBURG, INTO AND ALONG HARROW ROAD, ANDERSON	RDENE T STREET	URN WINKELSPRUIT TO UMBUMBULU TO PIETERMARITZBURG TO TO WANDERERS STREET TAXI RANK JOHANNESBURG AND
12.6	2100HE21004R10	0054976 - PORT SHEPSTONE TO DURBAN		
	ROAD TO OFF LO			BBERDENE, FAFA, UMKOMAAS, AMANZIMTOTI JOINING JOURNEY JRN TO PORT SHEPSTONE OFFLOAD, UMTHWALUME, HIBBERDENE

		transport		GAZETTE
2		Department:		LGKZNG18-2022-AUG
4		Transport		REGION: ALL
	ANALY SALVE	Province of KwaZulu-Natal		
1)		nber: APP0141184	2)	Gazette Number: LGKZNG18-2022-AUG
3)	Applicant: V SA ID NO. 63010652	207082	4)	Applicant Address: 71 MEMBREY RD
	Association: INI	NERCITY CIRCLE MINIBUS ASSOCIATION		CLARE ESTATE DURBAN
5)	Existing Licence	e Holder: N HOOSEN	6)	4001 Existing Licence Holder Address:
3)	ID NO. 73050552		0)	75 WEST STREET 47 ROBERNE COURT
				DURBAN
7)	Type of applicat	ion: NORMAL TRANSFER	8)	4001 Operating Licence Number: LGKZN1303000564
9)	Vehicle Type: M		10)	1 X 15 (SEATED) + 0 (STANDING)
11)	Region: DURBA			
12.1	FROM RANK NO	1053080 - DURBAN ALICE STREET AND MARKET). 448, SOUTH SIDE OF ALICE STREET AND MAR ROAD AT SOUTHAMPTON STREET.		20INT ROAD TO RANK NO. 44D IN POINT ROAD AT FISHER STREET OR TO RANK
	ROAD/PLAYFAIF		O BRICKHILL ROAD,	ER STREET, RIGHT INTO SOMTSEU ROAD, RIGHT INTO BRICKHILL INTO POINT ROAD, INTO RANK44D ON POINT ROAD AT FISHER T.
		A, SOUTH SIDE OF LEOPOLD STREET BEFORE M AD AT SOUTHAMPTON STREET.	IARKET ROAD TO RA	NK 44D INTO POINT ROAD AT FISHER STREET OR TO RANK44C
	44C INTO POINT	OAD, LEFT INTO WEST STREET, RIGHT INTO PO ROAD AT SOUTHAMPTON STREET.	NNT ROAD INTO RAN	K44D ON POINT ROAD AT FISHER STREET OR PROCEED TO RANK
	OR			
	ROAD/PLAYFAIF STREET OR PRO	ROAD, RIGHT INTO OLD FORT ROAD, LEFT INTO DCEED TO RANK 44C INTO POINT ROAD AT SOU	O BRICKHILL ROAD, THAMPTON STREET.	
12.2	FROM RANK 440	1053081 - DURBAN RANK 44D POINT ROAD TO DI) IN POINT ROAD AT FISHER STREET TO RANKS NTO LEOPOLD STREET, [TO RANK44A ON, LEOP	44A AND 44B, ALONG	44B 3 POINT ROAD, LEFT INTO PINE STREET, RIGHT INTO RUSSELL
	OR			
	INTO CANONGA SOUTH EAST CO OR	TE ROAD, RIGHT INTO WARWICK AVENUE, INTO DRNER OF ALICE STREET AND MARKET ROAD.	CENTENARY ROAD,	INTO MARKET ROAD, LEFT INTO ALICE STREET, TO RANK44B ON
		OAD, INTO BRICKHILL ROAD, LEFT INTO SOMTS E ROAD INTO LEOPOLD STREET TO RANK 44A (D- STANGER STREET, INTO PRINCE ALFRED STREET, RIGHT T.
	OR			
		E ROAD LEFT INTO NMR AVENUE INTO WALNUT ET NEAR BEREA STATION	ROAD RIGHT INTO C	RDINANCE ROAD- INTO LEOPOLD STREET – TO RANK 44A ON
	LEOPOLD STRE	ET, RIGHT INTO WARWICK AVENUE, INTO CENTI OAD, LEFT INTO ALICE STREET, TO RANK44B O	ENARY ROAD,"U" TUF N SOUTH EAST CORI	RN BEFORE SYDENHAM ROAD BACK INTO CENTENARY ROAD, NER OF ALICE STREET AND MARKET ROAD.
	ALONG POINT R	CIN POINT ROAD AT SOUTHAMPTON STREET TO OAD, INTO SHEPSTONE STREET, RIGHT INTO B FAREWELL STREET, RIGHT INTO SMITH STREET	ELL STREET, LEFT IN	ITO PRINCE STREET, INTO GILLESPIE STREET, LEFT INTO WEST
	OR			
	RIGHT INTO POI	NT ROAD, INTO BRICKHILL ROAD, LEFT INTO SC	MTSEU ROAD, LEFT	INTO - STANGER STREET, INTO PRINCE ALFRED STREET.
	OR			
	STATION.	ITO WALNUT ROAD– RIGHT INTO ORDINANCE R	OAD, INTO LEOPOLD	STREET - TO RANK 44A ON LEOPOLD STREET NEAR BEREA
		RWICK AVENUE, INTO CENTENARY ROAD, TURN O ALICE STREET, TO RANK44B ON SOUTH EAST		DENHAM ROAD BACK INTO CENTENARY ROAD, INTO MARKET STREET AND MARKET ROAD.
	OR			
		OAD, INTO SHEPSTONE STREET INTO MAZZEPA SSELL STREET, LEFT INTO LEOPOLD STREET TO		NDER STREET, LEFT INTO POINT ROAD, LEFT INTO PINE STREET, OLD STREET NEAR BEREA STATION -
	OR			
	LEFT INTO ALIC	RWICK AVENUE, INTO CENTENARY ROAD,"U"TU E STREET, TO RANK44B ON SOUTH EAST CORN RS TO BE PICKED UP/DROPPED OFF ALONG THE	ER OF ALICE STREE	

		transport		GAZETTE
23		Department:		
		Transport		
	ALASSING SALE	Province of KwaZulu-Natal		REGION: ALL
1)	Application Nun	nber: APP0141350	2)	Gazette Number: LGKZNG18-2022-AUG
	Applicant: F MB ID NO. 53062955		4)	Applicant Address: P O BOX 835
		ERMONT AND KWADABEKA TAXI OWNERS ASS.		NEW GERMANY
5)	Existing Licence	Holder: NOT APPLICABLE	6)	3620 Existing Licence Holder Address:
	ID NO. NOT APP		-,	NOT APPLICABLE
	T		-	
1	Vehicle Type: M	ion: NEW OPERATING LICENCE	8) 10)	Operating Licence Number: LGKZN1503000151 1 X 15 (SEATED) + 0 (STANDING)
	Region: DURBA		10)	
, 12.1	2206PC2206RK0	0048113 - KWADABEKA KK HOSTEL TO PINETOWN		
	RIGHT INTO CRO STREET INTO HI LAUTH STREET	DMPTON STREET TURN RIGHT INTO UNION LANE TURN LEI LL STREET TAXI RANK AND RETURN WITH HILL STREET TU	FT INTO (JRN LEFT EPSTONE	N DINKELMAN ROAD TURN RIGHT INTO SHEPSTONE ROAD TURN SLENUGIE ROAD JOIN MOODIE STREET TURN LEFT INTO HILL INTO MOODIE STREET JOIN GLENUGIE ROAD TURN RIGHT INTO E ROAD TURN RIGHT INTO DUNKELMAN ROAD TURN RIGHT INTO ANK.
12.2	2206PC2206R40	0048114 - KWADABEKA KK TO WESTMEAD		
	TURN LEFT INTO RICHMOND ROA AND RETURN AL TURN RIGHT INTI INTO LAUGHT S JOIN HILLCLIMB WESTMEAD / BA SHEPSTONE RC OLD MAIN ROAE	D CROMPTON STREET TURN RIGHT INTO LAUTH STREET J D TURN RIGHT INTO TRAFFORD STREET JOIN GOODWOO ONG THE SAME ROUTE TO KK TAXI RANK. (11) KK TO WES TO 12TH STREET JOIN DINKELMAN ROAD TURN RIGHT INTT TREET TURN LEFT INTO GLENUGIE ROAD TURN RIGHT INT ROAD TO MONZA ROAD TO A DESIGNATED TAXI STOP AN KERYFROM KK TAXI RANK TURN LEFT INTO NORTH ROAD IAD TURN RIGHT INTO CROMPTON STREET TURN RIGHT IN RICHMOND ROAD TURN RIGHT INTO ALEXANDE ROAD, TI	URN LEF D ROAD T TMEAD / I D SHEPST O OLD M/ D RETURI , TURN RI ITO LAUG JRN LEFT	T, JOIN DINKELMAN ROAD TURN RIGHT INTO SHEPSTONE ROAD T INTO GLENUGIE ROAD TURN RIGHT INTO OLD MAIN ROAD, URN LEFT INTO MAHOGANY ROAD TO A DESIGNATED TAXI STOP METROFILE FROM KK TAXI RANK TURN LEFT INTO NORTH ROAD ONE ROAD TURN RIGHT INTO CROMPTON STREET TURN RIGHT INN ROAD RICHMOND ROAD TURN RIGHT INTO TRAFFORD STREET V ALONG THE SAME ROUTE TO KK TAXI RANK.1(1) KK TO GHT INTO3RD AVENUE JOIN DINKELMAN ROAD TURN RIGHT INTO INTO MALCOM ROAD TURN RIGHT INTO CIRCUIT ROAD TURN INTO MALCOM ROAD TURN RIGHT INTO CIRCUIT ROAD TURN AXI STOP AND RETURN ALONG THE SAME ROUTE TO KK TAXI SAME ROUTE TO KK TAXI RANK.1(1) KK TO INTO MALCOM ROAD TURN RIGHT INTO CIRCUIT ROAD TURN INTO MALCOM ROAD TURN ALONG THE SAME ROUTE TO KK TAXI
12.3	2206PB2206RK0	0048116 - CLERMONT TO PINETOWN		
	STREET, TURN I RANK AND RETU	RIGHT INTO UNION LANE, TURN LEFT INTO GLENUGIE ROA JRN WITH HILL STREET TURN LEFT INTO MOODIE STREET REET, TURN LEFT INTO SHEPSTONE ROAD JOIN POLSSELT	d Join M Join Gle	OAD JOIN SHEPSTONE ROAD, TURN RIGHT INTO CROMPTON DODIE, TURN RIGHT INTO HILL STREET INTO HILL STREET TAXI NUGIE ROAD TURN RIGHT INTO LAUGHT STREET, TURN LEFT INTO .ERMONT ROAD JOIN CLERMONT ROAD TURN RIGHT INTO NORTH
12.4	2206PB2206R40	0048117 - CLERMONT TO WESTMEAD		
	TURN RIGHT INT TRAFFORD ROA ROUTE TO CLEF CLERMONT ROA LEFT INTO GLEN MONZA ROAD T WESTMEAD/BAF TURN RIGHT INT JOIN RICHMONE	TO LAUGHT STREET TURN LEFT INTO GLENUGIE ROAD, TU D JOIN GOODWOOD ROAD, TURN LEFT INTO MAHOGANY F MONT TAXI RANK. (II)CLERMONT TO WESTMEAD/ METRO D JOIN POSSELT ROAD JOIN SHEPSTONE ROAD TURN RIG JUGIE ROAD TURN RIGHT INTO OLD MAIN ROAD JOIN RICH O A DESIGNATED TAXI STOP AND RETURN TO CLERMONT TERY AND RETURN FROM CLERMONT TAXI RANK TURN RIG TO CROMPTON STREET TURN RIGHT INTO LAUGHT STREE F ROAD TURN RIGHT INTO ALEXANDER ROAD TURN LEFT T	RN LEFT ROAD A T FILE AND AHT INTO MOND RO TAXI RAN AHT INTO T TURN L TO MALCO	CROMPTON STREET TURN RIGHT INTO LAUGHT STREET TURN DAD TURN RIGHT INTO TRAFFORD ROAD JOIN HILLCLIMB ROAD TO
12.5	21004R2206RK0	0048118 - CLERMONT TO DURBAN		
	ROAD, TURN RIC ALIWAL STREET UNIVERSITY AV	GHT INTO M13 JOIN N3, WESTERN FREE WAY, TURN RIGHT , TURN LEFT INTO PINE STREET, TURN RIGHT INTO RUSSE	INTO GR	ROAD, TURN LEFT INTO OTTO VOLEK ROAD JOIN STAPLETON EY STREET, TURN LEFT INTO WEST STREET, TURN LEFT INTO ET, TURN LEFT INTO LEOPOLD STREET, JOIN MARKET STREET, IRN WITH WARWICK AVENUE, TURN LEFT INTO CANNONGATE
12.6	2206PC2206RK0	0048107 - KWADABEKA TO PINETOWN		
12.7	TURN RIGHT INT JOINING MOODI STREET JOIN ST ROAD TURN RIG	O SHEPSTONE ROAD, TURN RIGHT INTO CROMPTON STR E STREET, TURN LEFT INTO HILL STREET, INTO HILL STRE	EET, TUR ET TAXI F REET, TU	AD, TURN LEFT INTORD AVENUE, JOINING DINKELMAN ROAD, N RIGHT INTO UNION LANE, TURN LEFT INTO GLENUGIE ROAD ANK AND RETURN WITH HILL STREET, TURN LEFT INTO MOODIE RN LEFT INTO CROMPTON STREET, TURN LEFT INTO SHEPSTONE ROCEED TO KWA-DABEKA "A" TAXI RANK.
	JOINING OTTO V TURN LEFT INTO INTO LEOPOLD AVENUE TURN I KWA-DABEKA "A	YOLEK ROAD, JOIN STAPLETON ROAD, JOIN M13, JOIN N3 T) WEST STREET, TURN LEFT INTO ALIWAL STREET, TURN I STREET, TO CITY MARKET, UNIVERSITY AVENUE TURN RIG LEFT INTO CANNONGATE ROAD ALONG № OFF RAMP AND " TAXI RANK.	URN RIGI EFT INTO HT INTO	AD, TURN RIGHT INTOIRD AVENUE JOIN DINKELMAN ROAD, IT INTO WESTERN FREEWAY, TURN RIGHT INTO GREY STREET PRINE STREET, TURN RIGHT INTO RUSSEL STREET, TURN LEFT RANK NO231 WARWICK AVENUE AND RETURN WITH WARWICK E SAME ROUTE IN THE OPPOSITE DIRECTION AND PROCEED TO
12.8		0048110 - KWADABEKA TO PINETOWN		
	ROAD, TURN RIG JOIN MOODIE S GLENUGIE ROA	GHT INTO SHEPSTONE ROAD, TURN RIGHT CROMPTON ST FREET, TURN RIGHT INTO HILL STREET, INTO HILL TAXI RA	REET, TU NK AND F MPTON S	NORTH ROAD, TURN RIGHT INTO&RD AVENUE JOIN DINKELMAN RN RIGHT INTO UNION LANE, TURN LEFT INTO GLENUGIE ROAD IETURN WITH HILL STREET, TURN LEFT INTO MOODIE STREET JOIN STREET, TURN LEFT INTO SHEPTONE ROAD, TURN RIGHT INTO DCEED TO KWA-DABEKA "D" TAXI RANK.

		transport		GAZETTE
Q2		Department:		LGKZNG18-2022-AUG
		Transport Province of KwaZulu-Nata	ı	REGION: ALL
12.9	2206PC21004R0	0048111 - KWADABEKA D TO DURBAN		1
	FROM KWA-DAE ROAD, JOIN OT INTO WEST STF STREET TURN F	BEKA D TAXI RANK, PASSING KWA-DAI TO VOLEK ROAD JOIN STAPLETON RO REET TURN LEFT INTO ALIWAL STREE RIGHT INTO CITY MARKET UNIVERSIT LEFT INTO CANNONGATE ROAD ALON	BEKA CLINIC TURN RIGHT INTO NORTH ROAD TU JAD, TURN LEFT TO M13 JOIN WESTERN FREE WA T TURN LEFT INTO PINE STREET, TURN RIGHT IN Y AVENUE TURN RIGHT INTO RANK NO231 WARW IG N8 OFF RAMP AND USING THE SAME ROUTE IN	AY, TURN RIGHT INTO GREY STREET TURN LEFT ITO RUSSEL STREET TURN LEFT INTO LEOPOLD /ICK AVENUE AND RETURN WITH WARWICK
12.10	2206PC21004R0	0048112 - KWADABEKA KK HOSTEL TO	DURBAN	
	ROAD TURN RIC LEFT INTO ALIW UNIVERSITY AV	GHT INTO M13 JOIN N3 TURN RIGHT IN AY STREET TURN LEFT INTO PINE ST ENUE TURN RIGHT INTO RANK NO231		Y STREET TURN LEFT INTO WEST STREET TURN I LEFT INTO LEOPOLD STREET, TO CITY MARKET WITH WARWICK AVENUE TURNING LEFT INTO
12.11	2206PB21004R0	0048115 - CLERMONT TO DURBAN		
	M13 JOIN N3, W INTO PINE STRE RANK NO. 231 W	ESTERN FREE WAY TURN RIGHT INTO EET, TURN RIGHT INTO RUSSEL STRE	RMONT ROAD TURN LEFT INTO OTTO VOLEK RO) GREY STREET TURN LEFT INTO WEST STREET ET, TURN LEFT INTO LEOPOLD, JOIN MARKET ST I WARWICK AVENUE TURN LEFT INTO CANNONG,	TURN LEFT INTO ALIWAL STREET TURN LEFT REET, UNIVERSITY AVENUE TURN RIGHT INTO
12.12	GENERAL CONE 1).PASSENGERS 2) ON THE INBO AVENUE TAXI R 3) ON THE TRIP 4) ENTRY OR RA	UND TRIP TO DURBAN, NO PASSENG ANK NO231 TO MOLWENI WYEBANK, NO PASSEN	: WN ONLY AT DESIGNATED TAXI RANKS OR TAXI ERS MAY BE PICKED UPEN ROUTE FROM ENTER GERS MAY BE SET DOWN UNTIL REACHING M3. DT PERMITTED WITHOUT THE WRITTEN PERMISS	ING THE NB, UNTIL REACHING UNIVERSITY
	5) WITHOUT HAI 2000, THE PICON, THANKS, W RANK. EXCESS 7)RANK PERMIT AND CITLES AND 8) THE ALLOCA FAITH AND THA DUE TO IT HAVI SUCH INSTANCI 9) THE VEHICLE	VING ENTERED INTO AN AGREEMENT NG UP OR SETTING OF PASSENGERS HETHER ON-STREET OR OFF-STREET VEHICLES MUST HOLD ELSEWHERE. S OR LETTERS OF AUTHORITY MUST IN PARTICULAR INTER-PROVINCIAL TION OF ANY ROUTE OR PORTION OF T SUCH ROUTE WILL BE INVALID SHO NG BEEN APPROVED BASED ON INCC E THE OPERATING LICENCE MUST BE MUST BE COVERED BY MOTOR VEHI	DESTINATIONS. ROUTE IS SUBJECT TO THE CONDITION THAT IT ULD IT TRANSPIRE THAT THE ROUTE OR PORTIC PRECT OR FALSE INFORMATION SUPPLIED TO T RETURNED TO THE BOARD FOR CORRECTION. CLE INSURANCE AS WELL AS PERSONAL LIABILI	THE BOARD. IN THE DEMARCATED AREA MAY OCCUPY THE UNICIPAL AREAS, IN PARTICULAR MAJOR TOWNS HAS BEEN APPROVED AND ALLOCATED IN GOOI ON THERE OF WILL, OR HAS CAUSED CONFLICT THE BOARD OR AS RESULT OF AN ERROR.IN
12.13	2206PC2206LS0	0050241 - KWADABEKA D TO DURBAN		
	ROAD, JOIN OT LEFT INTO WES LEOPOLD STRE WARWICK AVEN	TO VOLEK ROAD, JOIN STAPLETON RO T STREET, TURN LEFT INTO ALIWAL S ET, TURN RIGHT INTO CITY MARKET,	EKA CLINIC TURN RIGHT INTO NORTH ROAD, TUF OAD, TURN LEFT TO M13, JOIN N3, WESTERN FRE STREET, TURN LEFT INTO PINE STREET, TURN RI UNIVERSITY AVENUE, TURN RIGHT INTO RANK N ROAD ALONG N3 OFF RAMP AND USING THE SAM	E WAY, TURN RIGHT INTO GREY STREET, TURN GHT INTO RUSSEL STREET, TURN LEFT INTO IO231 WARWICK AVENUE AND RETURN WITH
12.14	2206PC2206LS0	0050243 - KK HOSTEL TO DURBAN		
	STAPLETON RO STREET, TURN CITY MARKET, U	AD, TURN RIGHT INTO M13 JOIN N3, T LEFT INTO AILWAL STREET, TURN LEI JNIVERSITY AVENUE, TURN RIGHT IN	TURN RIGHT INTO12TH STREET JOIN DINKELMA URN RIGHT INTO WESTERN FREEWAY, TURN RIG TT INTO PINE STREET, TURN RIGHT INTO RUSSEI TO RANK NO.231/ WARWICK AVENUE AND RETUR G THE SAME ROUTE PROCEEDING TO KK HOSTE	GHT INTO GREY STREET, TURN LEFT INTO WEST L STREET, TURN LEFT INTO LEOPOLD STREET, TURN WITH WARWICK AVENUE TURNING LEFT INTO
12.15	2206PC2206RK0	00050246 - KK HOSTEL TO PINETOWN		
	TURN RIGHT IN HILL STREET IN INTO LAUTH ST	TO CROMPTON STREET, TURN RIGHT TO HILL STREET TAXI RANK AND RET REET, TURN LEFT INTO CROMPTON S	N RIGHT INTO 12TH STREET, JOIN DINKELMAN RC INTO UNION LANE, TURN LEFT INTO GLENUGIE I URN WITH HILL STREET, TURN LEFT INTO MOOD ITREET, TURN LEFT INTO SHEPSTONE ROAD, TUI URN RIGHT INTO AND INTO KK TAXI RANK.	ROAD, JOIN MOODIE STREET, TURN LEFT INTO IE STREET, JOIN GLENUGIE ROAD, TURN RIGHT
12.16	2206LS2206RK0	0050252 - DURBAN TO PINETOWN		
			F-RAMP, JOIN N8, TO JOIN M13 TO JOIN UNDERW TREET AND INTO HILL STREET TAXI RANK AND R	
12.17	2206PC21004R0	0048109 - KWADABEKA A TO DURBAN		
	JOINING OTTO TURN LEFT INTO INTO LEOPOLD	VOLEK ROAD, JOIN STAPLETON ROAE O WEST STREET, TURN LEFT INTO AL STREET, TO CITY MARKET, UNIVERSI LEFT INTO CANNONGATE ROAD ALON	EL TURN LEFT INTO NORTH ROAD, TURN RIGHT I), JOIN M13, JOIN N3 TURN RIGHT INTO WESTERN IWAL STREET, TURN LEFT INTO PINE STREET, TL TY AVENUE TURN RIGHT INTO RANK NO231 WAR IG N8 OFF RAMP AND USING THE SAME ROUTE IN	N FREEWAY, TURN RIGHT INTO GREY STREET JRN RIGHT INTO RUSSEL STREET, TURN LEFT RWICK AVENUE AND RETURN WITH WARWICK
12.18	21004R2206RK0	0048119 - CLERMONT TO PINETOWN		
			RMONT ROAD JOIN POSSELT ROAD JOIN SHEPS' INTO GLENUGIE ROAD JOIN MOODIE STREET, TU	TONE ROAD, TURN RIGHT INTO CROMPTON JRN RIGHT INTO HILL STREET INTO HILL STREET
	RETURN			
			T JOIN GLENUGIE ROAD, TURN RIGHT INTO LAU OSSELT ROAD JOIN CLERMONT ROAD TURN RIG	

		transport		GAZETTE
Sh		Department: Transport		LGKZNG18-2022-AUG
		Province of KwaZulu-Natal		REGION: ALL
	SAAM SAAM	Flovince of Kwazulu-Natar		
12.19	21004R2206P900	0048120 - CLERMONT TO WESTMEAD		
	TURN RIGHT IN TRAFFORD ROA	TO LAUGHT STREET, TURN LEFT INTO GLEN	NUGIE ROAD, TURN LEFT INTO OLD MAIN F	ROAD, TURN RIGHT INTO CROMPTON STREET, ROAD, JOIN RICHMOND ROAD, TURN RIGHT INTO TAXI STOP AND RETURN ALONG THE SAME
	STREET, TURN	RIGHT INTO LAUTH STREET, TURN LEFT INT	FO GLENUGIE ROAD, TURN RIGHT INTO OL	TONE ROAD, TURN RIGHT INTO CROMPTON ID MAIN ROAD JOIN RICHMOND ROAD, TURN RETURN TO CLERMONT TAXI RANK ALONG THE
	TURN RIGHT IN ALEXANDER RO	TO LAUTH STREET, TURN LEFT INTO GLENU	JGIE ROAD TURN RIGHT INTO OLD MAIN R RIGHT INTO CIRCUIT ROAD, TURN RIGHT	E ROAD, TURN RIGHT INTO CROMPTON STREET, OAD JOIN RICHMOND ROAD, TURN RIGHT INTO INTO CLARK ROAD, TURN LEFT INTO ALEXANDER NK.
12.20	2206PC2206RK0	00050236 - KWADABEKA A TO PINETOWN		
	TURN RIGHT IN JOINING MOODI STREET JOIN G	TO SHEPSTONE ROAD, TURN RIGHT INTO C IE STREET, TURN LEFT INTO HILL STREET, I	ROMPTON STREET, TURN RIGHT INTO UN NTO HILL STREET TAXI RANK AND RETURI TREET, TURN LEFT INTO CROMPTON STRI	NTOIRD AVENUE JOINING DINKELMAN ROAD, ION LANE, TURN LEFT INTO GLENUGIE ROAD N WITH HILL STREET, TURN LEFT INTO MOODIE EET, TURN LEFT INTO SHEPSTONE ROAD TURN XI RANK.
12.21	2206PC2206RK0	00050238 - KWADABEKA D TO PINETOWN		
	ROAD, TURN RIG ROAD JOIN MOO STREET JOIN G	GHT INTO SHEPSTONE ROAD, TURN RIGHT DDIE STREET, TURN RIGHT INTO HILL STRE	INTO CROMPTON STREET, TURN RIGHT IN ET, INTO HILL TAXI RANK AND RETURN WI STREET, TURN LEFT INTO CROMPTON STR	EET, TURN LEFT INTO SHEPSTONE ROAD, TURN
12.22	2206PC2206RK0	00050247 - KK HOSTEL TO WESTMEAD		
	TURN LEFT INTO RICHMOND ROA	O CROMPTON STREET, TURN RIGHT INTO L	AUTH STREET, TURN LEFT INTO GLENUGI JOIN GOODWOOD ROAD, TURN LEFT INTO	AN ROAD, TURN RIGHT INTO SHEPSTONE ROAD, E ROAD, TURN RIGHT INTO OLD MAIN ROAD, MAHOGANY ROAD TO A DESIGNATED TAXI STOP
	ROAD, TURN RIG ROAD, TURN RIG		INTO CROMPTON STREET, TURN RIGHT IN AD, TURN RIGHT INTO TRAFFORD STREET	N ITO LAUGHT STREET, TURN LEFT INTO GLENUGIE JOIN HILLCLIMB ROAD, TO MONZA ROAD TO A
	ROAD, TURN RIG ROAD, TURN RIG INTO CIRCUIT R	GHT INTO OLD MAIN ROAD, RICHMOND ROA	INTO CROMPTON STREET, TURN RIGHT IN AD, TURN RIGHT INTO ALEXANDER ROAD,	N ITO LAUGHT ROAD, TURN LEFT INTO GLENUGIE TURN LEFT INTO MALCOM ROAD, TURN RIGHT SIGNATED TAXI STOP, AND RETURN ALONG THE

		transport Department: Transport Province of KwaZulu-Natal		GAZETTE LGKZNG18-2022-AUG REGION: ALL	
1)	Application Nun	nber: APP0141571	2)	Gazette Number: LGKZNG18-2022-AUG	
3)	Applicant: DERI ID NO. 6107295 Association: SC ASSOCIATION		4)	Applicant Address: 24 GLENEAGLES DRIVE DURBAN NORTH 4051	
5)	Existing Licence ID NO. NOT APP	e Holder: NOT APPLICABLE PLICABLE	6)	Existing Licence Holder Address: NOT APPLICABLE	
7)	Type of applicat	tion: NEW OPERATING LICENCE	8)	Operating Licence Number: NOTAVAILABLE	
9)	Vehicle Type: M		10)	1 X 15 (SEATED) + 0 (STANDING)	
11)	Region: DURBA	N CENTRAL			
12.1	FROM RANK (1 PICK UP DROP, PICK UP AND DF DROP OFF, LEF BEREA ROAD TO STREET, RIGHT ERSKINE TERRA	LEFT INTO BOSCOMBE PLACE AND ONTO MONTY NAICKER, ROP OFF, ONTO DAVID WEBSTER, INTO STEVE BIKO ROAD, I T INTO KING DINIZULU ROAD PICK UP AND DROP OFF OPPO D RANK 112 A ADDINGTON HOSPITAL FROM BEREA ROAD (K INTO MAHATMA GHANDI ROAD, LEFT INTO BELL STREET, LE ACE INTO RANK 112A AT ADDINGTON HOSPITAL. PICKING U	To ruti Pick up Pick up Site be Ing din Eft into P and d		E NI
12.2	2206LS2206LS00	0142039 - BLUE LAGOON 112C TO BEREA ROAD THROUGH S	T ANDR	REWS.	
	INTO ARGYLE, L SOMTSEU ROAD PLAYFAIR, RIGH INTO ST ANDRE RANK 112B. PICI	EFT INTO PLAYFAIR ROAD, RIGHT INTO SANDOWN ROAD, P 0, RIGHT INTO PLAYFAIR LEFT INTO K E MASINGA ROAD, RIG IT INTO DR. PRIXLEY KASEME ROAD, LEFT INTO MAHATMA (W?S STREET, STOP AT THE DESIGNATED STOP AREA, THEN KING UP AND DROPPING OFF ALONG THE WAY ON DESIGNA	ICK UP / AHT INTO AHANDI, N LEFT II NTED AR	I, RIGHT INTO ANTON LEMBEDE, LEFT INTO BROAD STREET, RIGHT INTO JOSEPH NDULI, LEFT INTO ANTO LEMBEDE STREET, ONTO	
	RIGHT INTO PAR STOP FOR PICK WAY, LEFT INTO SOMTSEU ROAL INTO SNELL PAR	3K STREET PICK UP AND DRÓP OFF, RIGHT INTO ALEXANDE UP?S AND DROP OFF?S, LEFT INTO JOSEPH NDULI STREET O GILLESPIE STREET, RIGHT INTO BOSCOMBE PLACE, LEFT), RIGHT INTO SOL HARRIS CRESCENT, RIGHT INTO SANDO'	R STRE , RIGHT INTO K.E WN ROA	EFT, LEFT INTO ST ANDREWS STREET, STOP AT THE DESIGNATED IT INTO DR PIXLEY KASEME DROP OFF AND PICK UP ALONG THE E MASINGA ROAD, RIGHT INTO PLAYFAIR ROAD, LEFT INTO AD, LEFT INTO PLAYFAIR ROAD, RIGHT INTO ARGYLE ROAD, LEFT EN RIGHT INTO SNELL PARADE, LEFT INTO RANK 12C. PICKING UP	1
	THE DESIGNATE ROAD, PICK UP ROAD, RIGHT IN INTO JULIUS NY	JE LAGOON THROUGH PINE STREET TO BEREA ROAD (KING ED STOP, PICK UP AND DROP OFF, LEFT INTO SNELL PARAD AND DROP OFF, LEFT INTO SOL HARRIS CRESCENT, LEFT IN TO BOSCOMBE, ONTO MONTY NAICKER STREET, RIGHT INT	E, RIGH NTO SON O JOSE	ULU)FROM RANK 112C ON SNELL PARADE, INTO SUN COAST CASIN HT INTO ARGYLE, LEFT INTO PLAYFAIR ROAD, RIGHT INTO SANDO DMTSEU ROAD, RIGHT INTO PLAYFAIR, LEFT INTO K.E MASINGA EPH NDULI STREET, LEFT INTO DAVID WEBSTER STREET, RIGHT O ROAD, LEFT INTO BOTANIC GARDENS ROAD, LEFT INTO KING	
				EY KASEME, LEFT INTO GILLESPIE STREET, RIGHT INTO BOSCOMBI SA ROAD, RIGHT INTO PLAYFAIR ROAD, LEFT INTO SOMTSEU, RIGH	
12.3	2206LS2206LS00	0142041 - RANK 112B BEREA ROAD TO 112A ADDINGTON HO	SPITAL.]
	FROM RANK 112B IN BEREA ROAD (KING DINIZULU), PICK UP AND DROP OFF, RIGHT INTO PARK STREET PICK UP AND DROP OFF, RIGHT INTO ALEXANDER STREET, LEFT INTO ST ANDREWS STREET, STOP AT THE DESIGNATED STOP FOR PICK UPS AND DROP OFFS, LEFT INTO JOSEPH NDULI STREET, RIGHT INTO DR. PIXLEY KASEME DROP OFF AND PICK UP ALONG THE WAY, RIGHT INTO MAHATMA GHANDI ROAD, THEN LEFT BELL STREET LEFT INTO PRINCE STREET, RIGHT INTO SOUTH BEACH AVENUE, LEFT INTO ERSKINE TERRACE, ONTO RANK1 12A ADDINGTON HOSPITAL. PICK UP AND DROP OFF ALONG THE WAY				
	STREET PICK AI AVENUE, PICK U	ND DROP, LEFT INTO DR. PIXLEY KASEME, LEFT INTO MAHA	tma Gh E Biko,	NTO RUTHERFORD STREET PICK AND DROP, RIGHT INTO GILLESPI HANDI, RIGHT INTO ANTON LEMBEDE, RIGHT INTO JULIUS NYERER), LEFT INTO BOTANIC GARDENS ROAD PICK UP AND DROP OFF, LE N BEREA ROAD (KING DINIZULU ROAD).	RE
12.4	FROM RANK 112 ALEXANDER ST RIGHT INTO DR K.E MASINGA RO LEFT INTO PLAY	REET, LEFT INTO ST ANDREWS STOP AT THE DESIGNATED : PIXLEY KASEME DROP OFF AND PICK UP ALONG THE WAY, ADD, RIGHT INTO PLAYFAIR ROAD, LEFT INTO SOMTSEU RO	OP OFF, STOP FO LEFT IN AD, RIG	F, RIGHT INTO PARK STREET PICK UP AND DROP OFF, RIGHT INTO FOR PICK UPS AND DROP OFFS, LEFT INTO JOSEPH NDULI STREET NTO GILLESPIE STREET, RIGHT INTO BOSCOMBE PLACE, LEFT INT GHT INTO SOL HARRIS CRESCENT, RIGHT INTO SANDOWN ROAD, E, RIGHT INTO DESIGNATED STOP AT SUNCOAST CASINO, THEN	Г,
	INTO ARGYLE, L SOMTSEU ROAL PLAYFAIR RIGH INTO ST ANDRE	.EFT INTO PLAYFAIR ROAD, RIGHT INTO SANDOWN ROAD, P D, RIGHT INTO PLAYFAIR, LEFT INTO K.E MASINGA ROAD, RII T INTO DR. PIXLEY KASEME ROAD, LEFT INTO MAHATMA GH	ICK UP / GHT INT ANDI, R T INTO J	RIGHT INTO ANTON LEMBEDE, LEFT INTO BROAD STREET, RIGHT 9 JOSEPH NDULI, LEFT INTO ANTON LEMBEDE STREET, RIGHT INTO	

		transport Department: Transport Province of KwaZulu-Natal		GAZETTE LGKZNG18-2022-AUG REGION: ALL	
1)	Application Nun	nber: APP0141664	2)	Gazette Number: LGKZNG18-2022-AUG	
3)	Applicant: C NA ID NO. 74082152 Association: SY		4)	Applicant Address: 98 CLAYTON ROAD ASHERVILLE 4091	
5)	Existing Licence ID NO. 81020859	e Holder: TS NZAMA 907083	6)	Existing Licence Holder Address: 8 MORUS PLACE BONELA 4091	
7)	Type of applicat	tion: NORMAL TRANSFER	8)	Operating Licence Number: LGKZN1303001373	
9)	Vehicle Type: M		10)	1 X 15 (SEATED) + 0 (STANDING)	
11)	Region: DURBA	N CENTRAL			
	2104R2206L600048659 - DURBAN TO SYDENHAM DURBAN TO SYDENHAM AND RETURN. FROM APPROVED TAXI RANK53A ON SOLDIERS WAY, ALONG SOLDIERS WAY, RIGHT INTO PINE STREET, RIGHT INTO RUSSEL STREET, LEFT INTO LEOPOLD STREET, INTO MARKET REOAD, RIGHT INTO SMITH STREET, RIGHT INTO WARWICK AVENUE, LEFT INTO CANNONGATE ROAD, INTO THE WESTERN FREEWAY (NS), WESTBOUND, ALONG N3, LEFT INTO BRICKFIELD ROAD OFF-RAMP, INTO GARTH ROAD, ALONG GARTH ROAD PASSING JESUS DOME CHRISTIAN CENTRE, TURNING RIGHT INTO ALPINE ROAD PROCEED ALONG ALPINE INTO ONTERSITE AVENUE, THEN LEFT INTO ILALA ROAD, INTO STANLEY COPLEY DRIVE, TURNING LEFT INTO ALPINE ROAD PROCEED ALONG ALPINE INTO ONTERSITE AVENUE, THEN LEFT INTO ILALA ROAD, INTO SUPPLY ROAD LEFT INTO ELECTRON ROAD, INTO ROYAL PALM, RIGHT INTO INTERSITE AVENUE, INTO ALPINE BOAD PROCEED ALONG ALPINE TURNING RIGHT INTO STANLEY COPLEY DRIVE, TO THE RANK ON STANLEY COPLEY DRIVE, NEAR KING GEORGE HOSPITAL 'S MAIN GATE FROM THE RANK ON STANLEY COPLEY DRIVE, OUTSIDE KING GEORGE HOSPITAL, PROCEED STRAIGHT INTO RIPPON ROAD, TURN LEFT INTO ABREY ROAD, INTO SPARKS ROAD, TURNING RIGHT INTO RANDLES ROAD, LEFT ALONG RANDLES INTO WESTERN FREEWAY (NS), EASTBOUND, ALONG THE N3 INTO OLD DUTCH ROAD LICT STREET, RIGHT INTO GREY STREET, TURNING LEFT INTO COMMERCIAL ROAD LEFT INTO ALDER THE N3 INTO OLD DUTCH ROAD INTO STREET, RIGHT INTO GREY STREET, TURNING LEFT INTO COMMERCIAL ROAD LEFT INTO STREET, RIGHT INTO PRINCE EDWARD STREET, RIGHT INTO SOLDIERS WAY AND PROCEED TO RANK53A ON SOLDIERS WAYNB: PASSENGERS TO BE PICKED UP AND DROPPED OFF AT THE TAXI STOPS PROVIDED AND AUTHORISED BY THE MUNICIPALITY.RESTRICTED FROM PICKING UP PASSENGERS ALONG THE INNER CIRCLE ROUTE.				
12.2	DURBAN TO SYI FROM APPROVE LEOPOLD STRE WESTERN FREE LEFT INTO FOX LEFT INTO STAN ROAD, INTO DAI INTO INTERSITE AVENUE, INTO A ON-RAMP TO TH LEFT INTO ALIW PASSENGERS T	ET, INTO MARKET ROAD, RIGHT INTO SMITH STREET, RIGH EWAY (N3), WESTBOUND, ALONG N3, LEFT INTO AN OFF-RA SLOVE PLACE, PLACE, TURNING AROUND GOING UP DAHL NLEY COPELY DRIVE, LEFT INTO LUPIN ROAD AROUND THH HLIA ROAD, TURNING RIGHT INTO LARKSPUR ROAD, THEN AVENUE, THEN LEFT INTO ILALA ROAD, INTO SUPPLY RO. ALPINE ROAD PROCEED ALONG ALPINE TURNING RIGHT IN IE WESTERN FREEWAY (N3), EASTBOUND, ALONG THE N3, AL STREET, LEFT INTO ORDNANCE ROAD, LEFT INTO SOLI	IT INTO W MP TO BF IA ROAD, TRAFFIC TURNING AD LEFT I ITO BRICI TURNING DIERS WA PROVIDEI	D AND AUTHORISED BY THE MUNICIPALITY. RESTRICTED FROM	

		transport Department: Transport Province of KwaZulu-Natal		GAZETTE LGKZNG18-2022-AUG REGION: ALL
1)	Application Nur	nber: APP0141847	2)	Gazette Number: LGKZNG18-2022-AUG
3)	Applicant: B NC ID NO. 6012215 Association: MI		4)	Applicant Address: MID ILLOVO SCHOOL P O MID ILLOVO KWA-ZULU NATAL 3750
5)	Existing Licenc ID NO. NOT APP	e Holder: NOT APPLICABLE PLICABLE	6)	Existing Licence Holder Address: NOT APPLICABLE
7)	Type of applica	tion: NEW OPERATING LICENCE	8)	Operating Licence Number: NOTAVAILABLE
9) 11)	Vehicle Type: M Region: NINGIZ		10)	1 X 15 (SEATED) + 0 (STANDING)
, 12.1		0050220 - CONDITIONS / RESTRICTIONS	DESIGNATED TA	XI RANKS OR TAXI STOPS, WHICH SHALL EXCLUDE BUS STOPS.
				OUTE FROM REACHING MALUKAZI, UNTIL REACHING THE ISIPINGO
		IRN TRIP TO UMBUMBULU. NO PASSENGERS MAY BE	E SET DOWN UN	TIL PASSING MALUKAZI , SUBJECT TO CONDITION5 BELOW.
	4.ENTRY OR RA	NKING ON PRIVATE PROPERTY IS NOT PERMITTED		RITTEN PERMISSION OF THE LANDLORD, A COPY OF WHICH MUST
		/ING ENTERED INTO AN AGREEMENT WITH OTHER C D, THE PICKING UP OR SETTING DOWN OF PASSENG		A COMMON ROUTE, AS CONTEMPLATED BY SECTION88(2)(B) OF ROUTE IS NOT PERMITTED. A COPY OF SUCH AGREEMENT MUST
		HETHER ON-STREET OR OFF-STREET, ONLY THE TA VEHICLES MUST HOLD ELSEWHERE AT DESIGNATE		BE ACCOMMODATED IN THE DEMARCATED AREA MAY OCCUPY THE EAS
		S OR LETTERS OF AUTHORITY MUST BE PRODUCED ROVINCIAL DESTINATIONS) IN RESPECT O	F ALL RANKS IN MUNICIPAL AREAS, MAJOR TOWNS AND CITIES
	GOOD FAITH AN CONFLICT DUE	ND THAT SUCH ROUTE WILL BE INVALID SHOULD IT T	RANSPIRE THA T OR FALSE INF	CONDITION THAT IT HAS BEEN APPROVED AND ALLOCATED IN T THE ROUTE OR PORTION THEREOF WILL OR HAS CAUSED ORMATION SUPPLIED TO THE BOARD OR AS A RESULT OF AN E BOARD FOR CORRECTION.
		MUST BE COVERED BY MOTOR VEHICLE INSURANC	E AS WELL AS P	ERSONAL LIABILITY INSURANCE
12.2	STARTING POIN GOING TO EMA YOU REACH EM ROAD D1143 TU SUPERMARKET ESTMONT ROAL POLICE STATIO ROAD PASS D1 ROAD PASS D1 ROAD PASS WHICH IS H.P.SCHOOL AN AND WE PASS I YOUR RIGHT AN EFOLWENI POL CROSS THE RIV AND PASS BP C FIND AN APPRO	TSHOLWANE HIGH SCHOOL TURN BACK TO THE RO. IATSHOLWANE AND PASS KWAMPOFANA HIGH PRIM IRN LEFT AND REACH THE ROAD DISB PASS IT AND (CON YOUR LEFT TURN LEFT BEFORE YOU REACH TH DON THE RIGHT HAND SIDE PASS CALTEX GARAGE IN THERE IS A SPAR SUPERMARKET PASS THE RIVE! 48 WHICH IS GOING STRAIGHT WHICH IS RE03 AND PASS I RIE GOING WITH KINGSBURG ROAD AND PASS EZIM GOING TO EMAKHOLWENI AND TURN AT THE RING A UP PASS D2174 WHICH IS AT YOUR RIGHT AND PASS JMBUMBULU POLICE STATION PASS SIBUSISIWE HIC IOE PASS D2094 WHICH IS AT YOUR RIGHT AND PASS FO ICE STATION WHICH IS AT YOUR LEFT AND PASS FO JERE GOING WITH KINGSBURG AND LEFT AND PASS FO JARAGE AND RAILWAY STATION IN JADWART STREE DYED TAXI RANK AND RETURN.	AD 1674 CONTININ ARY UNTIL YOU CROSS ULLOVU IE T- JUNCTION ON THE RIGHT (R (MSUNDUZI RI NTIL YOU REAC DI75 WHICH IS (WINI AT YOUR R WINI AT YOUR R SIG33 AT YOUR R H SCHOOL ANE KINGSBURG RG LWENI LOCATIC IELL GARAGE W	AZI ROAD WHICH IS 1674 AND TURN RIGHT TO L675 WHICH IS JE AND PASS YISE HIGH SCHOOL IN THAT ROAD CONTINUE UNTIL REACH 10066 TURN WITH IT ON THE RING BACK AND JOIN THE RIVER GOING STRAIGHT AND CONTINUE YOU WILL FIND JABULA TAKE ESTON ROAD AND PASS MID ILLOVO WHERE WE MEET. PASS ON YOUR LEFT THERE IS MID ILLOVO POLICE STATION OPPOSITE VER) GOING STRAIGHT THERE IS ROAD ON YOUR LEFT ESTON H RICHMOND ROAD WHICH IS R624 (R56) TAKE RIGHT WHICH IS ON YOUR LEFT AND PASS GUNTREE STORE WHICH IS ON YOUR IGHT SIDE GO DOWN WITH TANGSBURG ROAD YOU WILL FIND BURG ROAD AND CONTINUE AND TAKE 12174 AND PASS EPITILA (GHT AND ENTER WE TAKE NEW LOADS AT UMBUMBULU COURT J PASS F40 AT YOUR RIGHT AND PASS 0283 WHICH TURNS AT IS AND TAKE LEFT 1055 WHICH I GOING TO ISIPINGO AND PASS IN AND PASS ENSIMBINI LOCATION WHICH IS AT YOUR IGHT AND HICH IS AT YOUR LEFT AND ENTER LEFT MS OLD MAIN ROAD M35 EFT IN ALEXANDRA AVENUE ENTER WITH LEFT WHERE YOU WILL
12.3	FROM MPEKUL RETURN AND P EMPEKULA AND STORE AND RE APPROVED TAX WHICH LEADS 1 JOIN IT UP TO I GARAGE ON TH THE RIVER (MS RICHMOND RO) LEFT AND PASS SIDE GO DOWN AND CONTINUE ENTER WE TAK AT YOUR RIGHT M35 WHICH IS O FOLWENI LOCA SHELL GARAGE	ASS UMBO CLINIC ON YOUR LEFT HAND SIDE AND N D RETURN WITH D1143 UNTIL YOU REACH D1065 ENT TURN AND JOIN D1143 CROSS ILLOVU AND TURN AT (I RANK AND RETURN BACK AGAIN AND JOIN D1143 L TO KWAPHUTHAZA AND CROSS ILLOVU RIVER AGAIN KWAJABULA SUPERMARKET AND TAKE LEFT STRAIG IE RIGHT ON YOUR LEFT THERE IS MID ILLOVO POLI UNDUZI RIVER) GOING STRAIGHT WITH ESTON ROAL AD WHICH IS R624 (R66) TAKE RIGHT WHICH IS R624 6 GUNTREE STORE WHICH IS ON YOUR RIGHT IF YOU I WITH TANGSBURG YOU WILL FIND D645 WHICH IS R624 5 AND TAKE D2174 AND PASS EPITILA H.P SCHOOL AN E NEW LOADS AT UMBUMBULU COURT AND WE PAS T AND PASS D83 WHICH TURNS AT YOUR RIGHT AND GOING TO ISIPINGO AND RETURN TO UMBUMBULU RA	GILANYONI H.P ER WITH D1065 IG4 ON YOUR RI JNTIL WE REACI AT TO MID ILLO CE STATION OP D PASS D148 WH YOU WILL FIND J ARE GOING W JOING TO EMAKI ND PASS D2174 V S UMBUMBULU D PASS D2174 V S UMBUMBULU D PASS D94 WH 603 AND PASS E YOUR RIGHT AN D MAIN ROAD AN	BACK JOIN THE ROAD DI 143 WHICH IS GOING TO NGILANYONI AND SCHOOL AND CONTINUE YOU WILL FIND EMANGWANENI AND IT COMES TO EMAHLAVINI AND TURN AT THE KWAMAKHONELA (GHT WHICH IS GOING TO ISIGODI WHERE YOU REACH AN H THE ROAD D158 ON THE LEFT HAND SIDE AND TURN WITH IT ACH 1674 AT KWAMKONTO SUPERMARKET RETURN BACK TO DI 143 VO PASS ESMONT ROAD ON THE RIGHT HAND SUIDE PASS CALTE: POSITE POLICE STATION THERE IS SPAR SUPERMARKET PASS IICH IS GOING STRAIGHT WITH ESTON ROAD UNTIL YOU REACH TANGBURG WHICH IS RE03 AND PASS DI 75 WHICH IS ON YOUR ITH KINGSBURG ROAD AND PASS EZIMWINI AT YOUR RIGHT HAND HICH IS AT YOUR RIGHT AND PASS ID 75 WHICH IS ON YOUR ITH KINGSBURG ROAD AND PASS EZIMWINI AT YOUR RIGHT AND POLICE STATION PASS IBUSISIWE HIGH SCHOOL AND PASS 740 ICH IS AT YOUR RIGHT B. WE LEAVE KINGSBURG RE03 AND TAKE FOLWENI POLICE STATION WHICH IS AT YOUR RIGHT AND PASS D CROSS THE RIVER IZIMBOKODO AND PASS MALUKAZI AND PASS D CROSS THE RIVER IZIMBOKODO AND PASS MALUKAZI AND PASS D PASS BP GARAGE AND RAILWAY STATION IN JADWART STREET PPROVED TAXI AND RETURN.



transport

Department: Transport **Province of KwaZulu-Natal**

GAZETTE LGKZNG18-2022-AUG REGION: ALL

12.4 2209WC2209WC00050592 - KWADWENGU TO ISIPINGO.

2209WC2209WC20050592 - KWADWENGU TO ISIPINGO. STARTING POINT AT KWADWENGU PASS DWENGU HIGH SCHOOL ON YOUR RIGHT HAND SIDE CONTINUE AND PASS MID ILLOVO PRIMARY ON YOUR LEFT CONTINUE TO MYALUZA STORE ON YOUR RIGHT YOU WILL FIND A T JUNCTION FROM ISMONT THEN TURN LEFT TO KWAJABULA STORE TO ANOTHER T- JUNCTION THERE IS ROSEBANK AND RICHMOND AND ESTON THEN TURN RIGHT TO ESTON ROAD PASS CALTEX GARAGE ON YOUR RIGHT YOU WILL FIND MID ILLOVO POLICE STATION OPPOSITE OPPOSITE POLICE STATION THERE IS A SPAR SUPERMARKET PASS THE RIVER (MSUNDUZ) RIVER) GOING STRAIGHT THERE IS A ROAD ON YOUR LEFT ESTON ROAD PASS D48 WHICH IS GOING STRAIGHT WITH ESTON ROAD UNTIL YOU REACH RICHMOND ROAD WHICH IS R624 (R56) TAKE RIGHT WHICH IS R624 YOU WILL FIND TANGSBURG ROAD MGICH IS R603 AND PASS D175 WHICH IS ON YOUR LEFT AND PASS GUNTREE STORE WHICH IS NO YOUR RIGHT IF YOU ARE GOING WITH KINGSBURG ROAD AND PASS D175 WHICH IS ON YOUR LEFT AND DASS GUNTREE STORE WHICH IS NO YOUR RIGHT IF YOU ARE GOING WITH KINGSBURG ROAD AND TASS D175 WHICH IS ON YOUR RIGHT TAND SIDE GO DOWN WITH TANGSBURG YOU WILL FIND D455 WHICH IS GOING TO EMAKHOLWENI AND TURN AT THE RING AND JOIN KINGSBURG ROAD AND CONTINUE AND TAKE D2174 AND PASS EPITILA H.P SCHOOL AND PASS D2174 WHICH IS AT YOUR RIGHT AND PASS L633 AT YOUR RIGHT AND ENTER WE TAKE NEW LOADS AT UMBUMBULU COURT AND WE PASS UMBUMBULU POLICE STATION PASS SIBUSISIWE HIGH SCHOOL AND PASS D94 WHICH IS AT YOUR RIGHT. WE LEAVE KINGSBURG R603 AND TAKE M55 WHICH IS GOING TO ISIPINGO AND RETURN TO UMBUMBULU R603 AND PASS EFOLWENI POLICE STATION WHICH TURNS AT YOUR RIGHT AND PASS B83 WHICH TURNS B84 WHICH TURNS AT YOUR RIGHT AND PASS D94 WHICH IS AT YOUR RIGHT. WE LEAVE KINGSBURG R603 AND TAKE M55 WHICH IS GOING TO ISIPINGO AND RETURN TO UMBUMBULU R603 AND PASS EFOLWENI POLICE STATION WHICH IS AT YOUR RIGHT AND PASS B84 WHICH TAND PASS B83 WHICH TURNS AT YOUR RIGHT AND CROSS THE RIVER IZIMBOKODO AND PASS MALIKAZI AND PASS SHELL GARAGE WHICH IS AT YOUR RIGHT AND PASS B894 WHICH IS AT YOUR RIGHT AND PAS

		transport Department: Transport Province of KwaZulu-Natal		GAZETTE LGKZNG18-2022-AUG REGION: ALL			
1)	Application Nun	nber: APP0141853	2)	Gazette Number: LGKZNG18-2022-AUG			
3)	Applicant: ZM G ID NO. 93111059 Association: SIG		4)	Applicant Address: P.O. BOX 130 TONGAAT 4400			
5)	Existing Licence ID NO. 66010179	e Holder: NTN GUMEDE 921080	6)	Existing Licence Holder Address: P O BOX 130 TONGAAT KWAZULU NATAL			
7)	Type of applicat	ion: DECEASED TRANSFER AND NEW OPERATING	8)	4400 Operating Licence Number: LGKZN0903000200			
9) 11)	Vehicle Type: M Region: ILEMBE		10)	1 X 15 (SEATED) + 0 (STANDING)			
12.1	FROM TONGAAT	047542 - TONGAAT CBD TO BELVERDERE I TAXI RANK TO BELVEDERE NE TURN RIGHT INTO MAIN ROAD R102 TURN RIGHT INTO D	AHLJA F	ROAD TO STATION AND PROCEED TO RANK.			
12.2	FROM TONGAAT	0047543 - TONGAAT CBD TO BHAMSHELA FTO BHAMSHELA NE TURN LEFT AT ROBOT TO RI02 MAIN ROAD TURN LEFT F	R614 TAK	E NOORDSBURG ROAD AND PROCEED TO BHAMSHELA TAXI RANK.			
12.3	FROM TONGAAT	0047544 - TONGAAT TO CHIBINI I TAXI RANK ON MARKET LANE TURN LEFT INTO RI02 MAIN IHT PASS DEDA SCHOOL AND PROCEED TO THE CHIBINI TA		URN LEFT INTO NOODSBURG ROAD (R614),PASS BHAMSHELA TAXI (AND RETURN ALONG THE SAME ROUTE.			
12.4	FROM TONGAAT M13 JS MRWICK	0047547 - TONGAAT TO PINETOWN T TAXI RANK ON MARKET LANE TURN INTO RI02 MAIN ROAD HIGHWAY TAKE OLD MAIN ROAD OFF-RAMP RIGHT INTO O THE SAME ROUTE.) INTO N LD MAIN	IAIN ROAD (R102) INTOM41 SOUTH ONTO N2 WEST INTO N3 ONTO I ROAD INTO ANDERSON STREET TO PINETOWN TAXI RANK AND			
12.5	TONGAAT TAXI I TONGAAT TAXI I	0047549 - TONGAAT AT EMPANGENI RANK TO EMPANGENI RANK ON MARKET LANE TURN LEFT INTO RI02 MAIN ROAD II TAXI RANK NEAR BOXER SUPERMARKET AND RETURN AL		NGINDLOVU PASS FELIXTON TO R34 TURN LEFT AND PROCEED TO HE SAME ROUTE.			
12.6	FROM CHIBINI T			BHAMSHELA PASS NSUZE POLICE STATION PASS KWAMAZIBUKO NGAAT TAXI RANK AND RETURN ALONG THE SAME ROUTE.			
12.7	FROM BHAMSHE	0047554 - BHAMSHELA TO KWA-MAPHUMULO ELA TAXI RANK ROAD R614 PASS NSUZE POLICE STATION L URN TOWARDS KWA-MAPHUMULO TAXI.	EFT TUI	RN TO QINISANI SCHOOL CROSS THE BRIDGE TO UMVOTI T			
12.8	FROM TAXI RAN	0047528 - BHAMSHELA TO TONGAAT K TO R614,PASS NSUZE POLICE STATION PICKING UP AND 2 PROCEED TO TONGAAT WITH MAIN ROAD, TURN RIGHT II		NG OFF, PASS QINISANI SCHOOL UP TO FAIRBREEZE ROBOT,TURN RKET LANE TO TONGAAT TAXI RANK.			
12.9	FROM TONGAAT	T AND PROCEED TO STANGER TAXI RANK NEAR CHECKER		URN LEFT INTO CHIEF ALBERT LUTHULI STREET, TURN RIGHT INTO PING CENTRE AND FROM STANGER TO TONGAAT TAXI RANK ALON(
12.10	2202H12206U20047533 - TONGAAT TO VERULAM FROM TONGAAT TAXI RANK ON MARKET LANE TURN RIGHT TO R02 MAIN ROAD, TURN LEFT INTO VINCENT DICKSON STREET, TURN LEFT INTO WICK STREET, LEFT INTO IRELAND STREET AND PROCEED TO THE TAXI RANK ON IRELAND STREET AND FROM VERULAM TO TONGAAT TAXI RANK ALONG THE SAME ROUTE.						
12.11	FROM TONGAAT			RN LEFT AT NOORDSBURG ROAD,R614,PASS NEWTOWN, SBHUDU, RETURN TO TONGAAT TAXI RANK ALONG THE SAME ROUTE.			
12.12	FROM TONGAAT BOYD HIGHWAY DRIEFONTEIN T	(M4) TURN RIGHT INTO BALLITO DRIVE (M4), LEFT INTO CO	MPENSA O HAWA	2 TURN LEFT ONTO WATSON HIGHWAY (M43) TURN LEFT ON LEO TION BEACH ROAD TO DRIEFONTEIN TAXI RANK .FROM (INS ROAD BALLITO DRIVE (M4) ACROSS N2 LEFT INTO R102 TO			
12.13	FROM TONGAAT	0047541 - TONGAAT TO LA MERCY I TAXI RANK ON MARKET LANE TURN LEFT AT MAIN ROAD (ENUE, LEFT AT SOUTH BEACH ROAD TO RANK AT LA MERC		GHT AT WATSON HIGHWAY (M43)RIGHT AT GENAZZANO ROAD, LEFT IRN ALONG THE SAME ROUTE.			
12.14	2202H12100CV10047545 - TONGAAT TO MAPHUMULO FROM TONGAAT TAXI RANK ON MARKET LANE TO RIO2 MAIN ROAD TURN LEFT TO NOODSBURG ROAD R614,TURN RIGHT INTO KWAMAZIBUKO, PASS QINISANI HIGH SCHOOL PROCEED INTO CROSS THE BRIDGE PASS UMVOTI AND PROCEED TO KWA-MAPHUMULO TAXI RANK AND RETURN ALONG THE SAME ROUTE.						
12.15	2202H12100H310047546 - TONGAAT TO PIETERMARITZBURG FROM TONGAAT TAXI RANK ON MARKET LANE TURN RIGHT ONTO MAIN ROAD (RI02)INTO M41 TURN SOUTH ON THE N2 TURN WEST ON N3 TAKE CHURCH STREET OFF- RAMP INTO PIETERMARITZBURG ALONG CHURCH STREET RIGHT INTO EAST STREET, LEFT INTO PIETERMARITZ STREET (M80) TO PIETERMARITZ STREET TAXI RANK, LEFT INTO CHURCH STREET TO N3 RETURN ALONG THE SAME ROUTE.						
12.16	1.PASSENGERS 2. ENTRY OR RA MUST BE SUPPL 3. WITHOUT HAN ACT22 OF 2000	TO PIETERMARITZ STREET TAXI RANK, LEFT INTO CHURCH STREET TO NO RETURN ALONG THE SAME ROUTE. 2202H12202H100047559 - CONDITIONS 1.PASSENGERS MAY BE PICKED UP AND/ OR SET DOWN ONLY AT DESIGNATED TAXI RANKS OR TAXI STOPS, WHICH SHALL EXCLUDE BUS STOPS. 2. ENTRY OR RANKING ON PRIVATE PROPERTY IS NOT PERMITTED WITHOUT THE WRITTEN PERMISSION OF THE LANDLORD, A COPY OF WHICH MUST BE SUPPLIED TO THE BOARD. 3. WITHOUT HAVING ENTERED INTO AN AGREEMENT WITH OTHER OPERATORS ON A COMMON ROUTE AS CONTEMPLATED BY SECTION88(2)(B) OF ACT22 OF 2000 THE PICKING UP OR SETTING DOWN OF PASSENGERS ON SUCH ROUTE IS NOT PERMITTED. A COPY OF SUCH AGREEMENT MUST BE SUPPLIED TO THE BOARD.					





2202H12202H100047562 - TONGAAT TO UMVOTI FROM TONGAAT TAXI RANK ON MARKET LANE TURN LEFT INTO RI02 MAIN ROAD TURN LEFT NOODSBURG ROAD R614 TURN RIGHT KWAMAZIBUKO PASS QINISANI HIGH SCHOOL STRAIGHT AND CROSS THE BRIDGE PROCEED TO UMVOTI TAXI RANK RETURN ALONG THE SAME ROUTE. 12.17

		transport		GAZETTE	
\mathcal{Q}		Department:		LGKZNG18-2022-AUG	
		Transport		REGION: ALL	
	AND	Province of KwaZulu-Natal		REGION. ALL	
1)	Application Nun	nber: APP0141854	2)	Gazette Number: LGKZNG18-2022-AUG	
3)	Applicant: D S M ID NO. 62060359 Association: NT		4)	Applicant Address: 144 SAWFISH ROAD NEWLANDS EAST 4037	
5)	Existing Licence ID NO. NOT APF	e Holder: NOT APPLICABLE PLICABLE	6)	Existing Licence Holder Address: NOT APPLICABLE	
7)	Type of applicat	ion: NEW OPERATING LICENCE	8)	Operating Licence Number: LGKZN1403000604	
9)	Vehicle Type: M		10)	1 X 15 (SEATED) + 0 (STANDING)	
11)	Region: GREAT	ER NORTH			
10.0	 21004R2206MY00050293 - DURBAN TO NTUZUMA A & B: RETURN ROUTE: 2.1. FROM RANK 251 B INTO AND ALONG FIELD STREET, INTO ALBERT STREET INTO UMGENI ROAD (R02), INTO NORTH COAST ROAD, LEFT INTO SEACOW LAKE ROAD, INTO INANDA ROAD (M21). 2.2. INTO ALBERT STREET, INTO UMGENI ROAD, INTO NEW UMGENI ROAD (M9), TURN RIGHT INTO OFF-RAMP FROM THE N2 TO M21, LEFT INTO INANDA ROAD (M21). 2.2. INTO ALBERT STREET, INTO UMGENI ROAD, INTO NEW UMGENI ROAD (M9), TURN RIGHT INTO OFF-RAMP FROM THE N2 TO M21, LEFT INTO INANDA ROAD (M21). 2.2. INTO ALBERT STREET, INTO UMGENI ROAD, INTO NEW UMGENI ROAD (M9), TURN RIGHT INTO OFF-RAMP FROM THE N2 TO M21, LEFT INTO NINANDA ROAD (M21). 2.2. INTO ALBERT STREET, INTO UMGENI ROAD, INTO NEW UMGENI ROAD (M9), TURN RIGHT INTO CASTLEHILL DRIVE, LEFT INTO NEWLANDS WEST DRIVE, RIGHT INTO CASTLEHILL DRIVE, LEFT INTO NEWLANDS EXPRESSWAY (NTUZUMA MAIN), RIGHT INTO MPISI ROAD, LEFT INTO BHEJANE ROAD, LEFT INTO MPANGELE ROAD, RIGHT INTO NEWLANDS ALONG INGCEBO DRIVE TO THE BUS DEPOT AND RETURN ALONG INGCEBO DRIVE TO ANY OF THE ROUTES ON THE ABOVE ANNEXURE IN REVERSE. 2.3. FROM RANK 251 IN WARWICK AVENUE, RIGHT INTO ALICE STREET, LEFT INTO ALBERT STREET AND PROCEED AS PER 2 OR 2.1 TO NTUZUMA. NB: ALL RESTRICTION IMPOSED DURING PROVISIONAL REGISTRATION STILL APPLY. 				
12.2	1.1. FROM NTINI ROAD, LEFT INT ROAD, RIGHT IN 1.2. FROM NTINI ROAD, LEFT INTO LEFT INTO MPAI HILLDALE DRIVE 1.3. FROM NTINI STREET, RIGHT RIGHT INTO ZAZ RIGHT INTO PHI ALTERNATIVE R 1.4. FROM ANY ((M21), INTO UMO FIELD STREET. OR	O EGUGWINI STREET, RIGHT INTO MPALA ROAD, LEFT INT TO MALANDELA ROAD, INTO INANDA ROAD (M21). TAXI STOP ON INGCEBO DRIVE, ALONG INGCEBO DRIVE T O EGUGWINI STREET, RIGHT INTO MPALA ROAD, RIGHT IN NGELE ROAD, RIGHT INTO BHEJANE ROAD, RIGHT MPISI R E, RIGHT INTO BRIARDALE DRIVE, RIGHT INTO INANDA ROA TAXI STOP ON INGCEBO DRIVE TO NTUZUMA BUS DEPOT INTO MPALA ROAD, RIGHT INTO MQHAWE ROAD, LEFT INT 21 ROAD, INTO PHEPHENS ROAD, LEFT INTO SIGODI ROAD, NDAGEWE ROAD, LEFT INTO MPANGELE ROAD, RIGHT INT OUTE. DF THE ABOVE ROUTES WITHIN NTUZUMA A & B, INTO INAI GENI ROAD (R102), INTO SOLDIERS WAY, RIGHT INTO QUEB	TO MQHAY TO NTUZL TTO MQH OAD, LEF AD (M21). AND REI TO INGCE LEFT INT TO MALAN NDA ROA EN STREE	UMA BUS DEPORT AND RETURN, TURNING LEFT INTO MQHAWE WE ROAD, RIGHT INTO MNCAKA ROAD, LEFT INTO MPANGELE JMA BUS DEPOT AND RETURN, TURNING LEFT INTO MANAWE AWE ROAD, LEFT INTO INGCEBO DRIVE LEFT INTO NKASA ROAD, TINTO NTUZUMA MAIN, LEFT INTO CASTLEHILL DRIVE, LEFT INTO FURN, TURNING LEFT INTO MQHAWE ROAD, LEFT INTO EGUGWINI BO DRIVE, LEFT INTO NKASA ROAD, RIGHT INTO KHWEZI ROAD, TO ZAZI ROAD, LEFT INTO NKASA ROAD, RIGHT INTO KHWEZI ROAD, IDELA ROAD, LITI NITO INANDA ROAD (M21). D (M21) ALONG M21 INTO INANDA HIGHWAY, INTO INANDA ROAD ET, RIGHT INTO FIELD STREET AND PROCEED TO RANK251 ON TO RANK251 IN WARWICK AVENUE (WARWICK AVENUE/OLD DUTCH	
	1.5. RIGHT INTO ROAD TAXI RAN		RUCEED	TO HAINEST IN WARWICK AVENUE (WARWICK AVENUE/OLD DUTCH	

		transport Department: Transport Province of KwaZulu-Natal		GAZETTE LGKZNG18-2022-AUG REGION: ALL
1)	Application Nun	nber: APP0141878	2)	Gazette Number: LGKZNG18-2022-AUG
3)	Applicant: S NA ID NO. 72051952 Association: NC	271083	4)	Applicant Address: 27 NARAGON CR SHALLCROSS 4093
5)	Existing Licence ID NO. NOT APF	• Holder: NOT APPLICABLE LICABLE	6)	Existing Licence Holder Address: NOT APPLICABLE
7)	Type of applicat	ion: NEW OPERATING LICENCE	8)	Operating Licence Number: 1324982
9)	Vehicle Type: M	DIBUS	10)	1 X 17-35 (SEATED) + 0 (STANDING)
11)	Region: ETHEK	VENI AND ILEMBE		
12.1	KZPRERC28761	5 - CHARTER SERVICE AND THEIR PERSONAL	EFFECTS:	
	FROM 27 NARAYAN CRESCENT, SHALLCROSS TO PRE-ARRANGED PICK-UP POINTS WITHIN THE PROVINCE OF KWA-ZULU NATAL AND FROM SUCH POINT TO POINTS WITHIN THE RSA AND RETURN.			

2		transport Department: Transport Province of KwaZulu-Natal		GAZETTE LGKZNG18-2022-AUG REGION: ALL
1)	Application Num	ber: APP0141879	2)	Gazette Number: LGKZNG18-2022-AUG
3)	Applicant: S NA ID NO. 72051952 Association: NC	71083	4)	Applicant Address: 27 NARAGON CR SHALLCROSS 4093
5)	Existing Licence ID NO. NOT APP	• Holder: NOT APPLICABLE LICABLE	6)	Existing Licence Holder Address: NOT APPLICABLE
7)	Type of applicat	ion: NEW OPERATING LICENCE	8)	Operating Licence Number: 1324671
9)	Vehicle Type: MI	DIBUS	10)	1 X 17-35 (SEATED) + 0 (STANDING)
11)	Region: ETHEK	VENI AND ILEMBE		
12.1	FROM 27 NARAY	5 - CHARTER SERVICE AND THEIR PERSONAL E AN CRESCENT, SHALLCROSS TO PRE-ARRANG S WITHIN THE RSA AND RETURN.		WITHIN THE PROVINCE OF KWA-ZULU NATAL AND FROM SUCH

		transport Department: Transport Province of KwaZulu-Natal		GAZETTE LGKZNG18-2022-AUG REGION: ALL	
1)	Application Nur	nber: APP0142055	2)	Gazette Number: LGKZNG18-2022-AUG	
3)	Applicant: MH N ID NO. 72032954 Association: KV		4)	Applicant Address: 39 LINSCOTT ROAD ATHLONE PARK AMANZIMTOTI 4126	
5)	Existing Licenc ID NO. NOT APP	e Holder: NOT APPLICABLE PLICABLE	6)	Existing Licence Holder Address: NOT APPLICABLE	
7)	Type of application	tion: NEW OPERATING LICENCE	8)	Operating Licence Number: LGKZN1203000127	
9)	Vehicle Type: M	INIBUS	10)	1 X 15 (SEATED) + 0 (STANDING)	
11)	Region: NINGIZ	MU 2			
12.1	2206QB21004R0	0049767 - UMLAZI SECTION Z TO DURBAN METRO			
	FROM Z RANK JOIN ROAD 2403 TO PHASE 4.5.6.7.8, LEFT INTO ROAD 2456 INTO ROAD 2474 AND RETURN ALONG ROAD 2456, RIGHT INTO ROAD 2403, RIGHT INTO 107159, RIGHT INTO SOUTH SPINAL ROAD, TURN INTO (MR60), UMBUMBULU ROAD TO Y SECTION PHILANI AREA AND RETURN, TURN LEFT INTO MR60, RIGHT INTO ROAD 2103 U SECTION, TURN LEFT INTO ROAD 2108, RIGHT INTO MAYIBUYE DRIVE, TURN LEFT INTO GUM TREE CRESCENT, JOIN MAYIBUYE DRIVE AND PROCEED AS PER ROUTES.				
12.2	2206QB21004R0	00049768 - UMLAZI SECTION Z TO DURBAN METRO			
	FROM Z RANK JOIN MKHIWANE STREET, LEFT INTO MAYIBUYE DRIVE, TURN RIGHT INTO ROAD1603, TURN RIGHT INTO UMDLEBE ROAD, RIGHT INTO BANANA ROAD, LEFT JOIN UMDLEBE ROAD, RIGHT INTO ROAD 1603 INTO ROAD 1703, 1702, UNIT 17, TURN RIGHT, JOIN MANGOSUTHU HIGHWAY AND PROCEED AS PER ROUTE 5.				
12.3	FROM Z RANK,	TO NGWENYA GROVE, TURN RIGHT INTO BOYI SIMELANE		GHT INTO DINIZULU GROVE, TURN RIGHT INTO BHUBESI PLACE AA, LEFT INTO MUGABE ROAD, LEFT INTO SOUTH SPINAL ROAD AND	
12.4	2206QB21004R0	0049766 - UMLAZI SECTION Z TO DURBAN METRO			
	SECTION, SOUT	TH SPINAL ROAD, TURN INTO BHAMBATHA STREET, TURN I E LN, TURN RIGHT INTO MAFUKUZELA STREET, TURN LEFT	NTO SHA INTO MS	AA AND RETURN RIGHT INTO SOUTH SPINAL ROAD TO CC KA CIRCLE (BB). TURN RIGHT INTO BHAMBATHA STREET, TURN QHOBOZA CRESCENT, TURN LEFT INTO MNYANDU ROAD, TURN LEFT INTO SOUTH SPINAL ROAD AND PROCEED AND PROCEED AS	
12.5	2206QB21004R0	00049769 - UMLAZI SECTION Z TO DURBAN METRO			
	ROAD, TURN RI TURN LEFT INTO JOIN M4 FREEW	GHT INTO ROAD 2403, INTO MAYIBUYE STREET, TURN LEF O ROAD 421 AND JOIN MANGOSUTHU HIGHWAY, V ROBOT,	T INTO PI PASS EZ RN LEFT I	ENZANGAKHONA CLOSE AND RETURN RIGHT INTO SOUTH SPINAL HAMBILI ROAD, P SECTION, TURN RIGHT INTO MAYIBUYE DRIVE, IMBUZINI, PASS MSHIYENI HOSPITAL, PASS REUNION, JOIN 1000, NTO FIELD STREET, TURN LEFT INTO PINE STREET, ALONG N REVERSE.	
	ROAD, RIGHT IN INTO SARNIA RO	ITOMANGOSUTHU HIGHWAY TO SOUTH COAST ROAD PAS	S WEMA,	CHT INTO ROAD1603, INTOEPHRAIM MDALA INTO MAPHUMULO MOBENI, CLAIRWOOD, LEFT INTO EDWIN SWALES VCDRIVE RIGHT RWICK AVENUE, RIGHT INTO ALICE STREET, RIGHT INTO MARKET	
				ING LEFT INTO EZIMBUZINI TAXI RANK OR PROCEED JOINING OLD OSI ALBERTLUTHULI FREEWAY AND PROCEED TO RANK101/50.	
	HIGHWAY INTO		LBERT LL	SPITAL AND TURNING LEFT INTO AN ONRAMP TO MANGOSUTHU JTHULI FREEWAY). LEFT INTO MOORE ROAD OFF RAMP INTO ROCEED TO RANKI01/50 ON MARKET ROAD.	
	ALTERNATIVE				
	ROAD, INTO LEO		CE STREE	RACE, RIGHT INTO STANGER STREET, LEFT INTO ORDNANCE ET, RIGHT INTO MARKET ROAD AND PROCEED TO RANK01/50 ON SE.	
				T INTO ALICE STREET, RIGHT INTO GREYSTREET, RIGHT INTO ANK101 AND RETURN SUBSTANTIALLY ALONG THE SAME ROUTE IN	

		transport Department: Transport Province of KwaZulu-Natal		GAZETTE LGKZNG18-2022-AUG REGION: ALL
1)	Application Nun	nber: APP0142132	2)	Gazette Number: LGKZNG18-2022-AUG
3)	Applicant: VE ID NO. 2007/125 Association: NC		4)	Applicant Address: PO BOX 1390 RICHARDS BAY 3900
5)	Existing Licence ID NO. NOT APP	• Holder: NOT APPLICABLE LICABLE	6)	Existing Licence Holder Address: NOT APPLICABLE
7)	Type of applicat	ion: NEW OPERATING LICENCE	8)	Operating Licence Number: NOTAVAILABLE
9)	Vehicle Type: O	ſHER	10)	1 X 0 (SEATED)
11)	Region: KING C	ETSHWAYO		
12.1	KZPRERC287626 RETURN.	3 - FROM DUBE VILLAGE IN ESIKHAWINI TO PRE-	ARRANGED DIFFE	RENT DESTINATIONS WITHIN KWAZULU NATAL PROVINCE AND

K		transport		GAZETTE
2		Department:		
		Transport		LGKZNG18-2022-AUG
	ALL ALL ALL	Province of KwaZulu-Natal		REGION: ALL
1)	Application Nur	nber: APP0142156	2)	Gazette Number: LGKZNG18-2022-AUG
3)	Applicant: TI Q\ ID NO. 65052103 Association: NO		4)	Applicant Address: PO BOX 1851 NONGOMA
5)	Existing Licenc ID NO. 85070658	e Holder: MV NXUMALO 887081	6)	3950 Existing Licence Holder Address: PO BOX 1851 NONGOMA 3950
7)	Type of application	tion: RENEWAL AND DECEASED TRANSFER	8)	Operating Licence Number: LGKZN0803000924
9)	Vehicle Type: M		10)	1 X 15 (SEATED) + 0 (STANDING)
11)	Region: ZULUL/			
12.1	22076l21004R10	050355 - NONGOMA TO DURBAN		
	MELMOTH (NO I ESHOWE TOWN PASS GINGINDL PASS THROUGH DURBAN INTO C WARWICK AVEN	DROP OR PICK UP WILL BE MADE). PROCEED INTO R34 AN I TURN LEFT TO TOTAL GARAGE (WHICH IS REFRESHMEN OVU (NO DROP OR PICK UP WILL BE MADE), AND PROCEI I UMVOTI PLAZA AND PASS BALLITO AND TURN INTO RIGI DRDINANCE ROAD, TURN LEFT INTO SOLDIERS WAY (DRO VUE, TURN RIGHT AND (DROP CAN BE MADE AT MARKET,	ID PASS N T AREA. N ED TO DOI HT INTO M P OFF AT NO PICK-U	D INTO R66, PROCEED ALONG R66 AND PASS ULUNDI AND DUNDULU AND TURN RIGHT INTO R66 AND PASS ESHOWE. FROM IO DROP OR PICK UP WILL BE MADE). PROCEED ALONG R66 AND KODWENI N2 ON-RAMP TURN RIGHT AND JOIN N2 TOLL ROAD, I (DROP MAY BE MADE, NO PICKUPS), AND PROCEED ALONG M4 TO THE KINGS GATE), TURN RIGHT INTO LEOPOLD ROAD REACHING IPS. PROCEED TO ALBERT ROAD AND TURN RIGHT TO UMNGENI OAD, LOAD AND RETURN ALONG THE FORWARD ROUTE IN
	PLAZA AND EXI	ED TAXI RANK IN NONGOMA FOLLOW ROUTE AS PER NO.1	JRN LEFT	P TO BALLITO, PROCEED ALONG N2 TOLL ROAD THROUGH UMVOTI AND DROP OFF AT THE DURBAN STATION, PROCEED TO LEOPOLD
	ENGEN GARAG	ED TAXI RANK IN NONGOMA, PROCEED TO N2 TOLL ROAD		LEFT INTO N3. PROCEED ALONG N3, EXIT TO M13. DROP-OFF AT ILL BE MADE AT GREY STREET), PROCEED TO AN APPROVED RANK
12.2	22076l2202BQ10	0050359 - NONGOMA TO NEWCASTLE		
	TO R33 ALONG CAN BE MADE C	VRYHEID. PROCEED ALONG R33 AND BLOOD RIVIER T-JU	NCTION T ADADENI (OME (DROP ONLY), AND TURN LEFT INTO F69, AND CROSS OVER URN RIGHT INTO F34 PROCEED ALONG F34 TO UTRECHT (DROP NO DROP ONLY) AND PROCEED TO NEWCASTLE, INTO NEWCASTLE RSE.
12.3	22076l2207J510	050360 - NONGOMA TO VRYHEID		
	TURN LEFT INT	O R69, PROCEED ALONG TO VRYHEID TAXI RANK. OFFLOA		OME (DROP CAN BE MADE ONLY), PROCEED ALONG P618 AND AND RETURN ALONG FORWARD ROUTE IN REVERSE.
12.4	220761220761000	050361 - NONGOMA TO PONGOLA		
	MAGUDU ALON		NTERING	SS MAHLANGASI (DROP CAN BE MADE), AND PROCEED TO TOWN, AND TURN RIGHT TO THE APPROVED TAXI RANK IN
12.5	22076l22077Z10	050362 - NONGOMA TO MKHUZE		
	LEFT ALONG P2	34, AND PASS EKUTHOKOZENI (PICK-UPS IS MADE SUBJ MKHUZE MAIN ROAD AND TURN LEFT TO APPROVED TA	ECT TO C	INCTION AND TAKE RIGHT ALONG B 18 AT SIPHAMBANWENI, TURN ONDITIONS BELOW), PROCEED ALONG P234 TO N2 AND CROSS I MKHUZE. OFFLOAD AND LOAD RETURN ALONG THE FORWARD
12.6	22076l2207XJ10	050363 - NONGOMA TO EMPANGENI		
	(NO PICK AND E MADE, NO PICK	DROP MADE), PROCEED TO MATUBATUBA, AT THE N2 JUNC	TION, TUR	RN RIGHT ALONG 16:18, AND PASS ALONG BUXEDEN AND HLABISA RN RIGHT INTO N2 AND PROCEED TO RICHARDS BAY (DROP IS PASSENGERS ATB' RANK AND PROCEED TO 'A' RANK. OFF-LOAD,
	WILL BE MADE	IA TAXI RANK, TURN RIGHT ALONG R66 AND PASS ULUNDI	, AND PRO	OR DROP) AND PROCEED TO MELMOTH ALONG R66 AND DROP DCEED ALONG R64 TO EMPANGENI. OFFLOAD AND LOAD AT
12.7	22076l11008Z10	050364 - NONGOMA TO JOHANNESBURG		
	AND PASS VRYI PICK UP OR DR PICK), TURN LE N3 SUBWAY AN LEFT INTO M2. F	HEID AND CROSS OVER INTO R33; AT BLOOD RIVIER T JUN OP WILL BE MADE). AT NEWCASTLE TURN RIGHT INTO N1 FT INTO R23 AND PROCEED TO STANDERTON, HEIDELBEF D TURN RIGHT INTO N9. PROCEED ALONG N3 TO JOHANNI	NCTION TU I. PROCEE RG AND BA ESBURG, A T, INTO W	ITO 1818, PROCEED ALONG R618 INTO R69. PROCEED ALONG R69 JRN RIGHT INTO R84, AND PASS UTRECHT AND NEWCASTLE (NO D ALONG N11 TO VOLKRUST (REFRESHMENT POINT) (NO PICK UP ALFOUR (DROP CAN BE MADE, NO PICKS UPS), AND PROCEED INTO AND PASS BOKSBURG, VOSLOORUS (NO PICK OR DROP) AND TURN OLMARANS STREET, TURN RIGHT INTO WANDERERS STREET AND DNG THE FORWARD ROUTE IN REVERSE.

		transport Department: Transport Province of KwaZulu-Natal		GAZETTE LGKZNG18-2022-AUG REGION: ALL
12.8	2207612207610005	0373 - CONDITIONS/RESTRICTIONS		
	1. PASSENGERS	MAY BE PICKED UP AND/OR SET DOWN ON	LY AT DESIGNATED TAXI RANK OR TAXI ST	OP, WHICH SHALL EXCLUDE BUS STOPS.
		IND TRIP TO DURBAN, VOSLOORUS, NEWCA FROM LEAVING THE MAGISTERIAL OF NONG		AND ULUNDI, NO PASSENGERS MAY BE PICKED RANK.
	3. ON THE RETU	RN TRIP TO NONGOMA, NO PASSENGERS M	AY BE SET DOWN UNTIL REACHING THE M	AGISTERIAL DISTRICT OF NONGOMA.
		NKING ON PRIVATE PROPERTY IS NOT PERI BEFORE ISSUE OPERATING LICENCE.	MITTED WITHOUT PERMISSION OF THE LAN	IDLORD, A COPY OF WHICH MUST BE SUPPLIED
		THE PICKING UP OR SETTING DOWN OF PA		E, AS CONTEMPLATED BY SECTION88 (2) (B) OF ITTED. A COPY OF SUCH AGREEMENT MUST BE
		IETHER ON -STREET OR OFF-STREET, ONLY 'EHICLES MUST HOLD ELSEWHERE AT DESI		D IN THE DEMARCATED AREA MAY OCCUPY TH
	7. RANK PERMIT TOWNS AND CIT	S OR LETTERS OF AUTHORITY MUST BE PRO	ODUCED IN RESPECT OF ALL RANKS IN MU	NICIPAL ARREARS, IN PARTICULAR MAJOR
	GOOD FAITH ANI CONFLICT DUE T	D THAT SUCH ROUTE WILL BE INVALID SHOP	ULD IT TRANSPIRE THAT THE ROUTE OR PONCORRECT OR FALSE INFORMATION SUPP	LIED TO THE BOARD OR AS A RESULT OF AN

9. THE VEHICLE MUST BE COVERED BY MOTOR VEHICLE INSURANCE AS WELL AS PERSONAL LIABILITY INSURANCE.

	transport Department: Transport Province of KwaZulu-Natal		GAZETTE LGKZNG18-2022-AUG REGION: ALL
1)	Application Number: APP0142172	2)	Gazette Number: LGKZNG18-2022-AUG
3)	Applicant: SG NGUBENI ID NO. 5404085517083 Association: MPUMALANGA AND DISTRICT TAXI ASSOCIATION	4)	Applicant Address: A 1813 MPUMALANGA TOWNSHIP HAMMARSDALE KWA-ZULU NATAL 3700
5)	Existing Licence Holder: NOT APPLICABLE ID NO. NOT APPLICABLE	6)	Existing Licence Holder Address: NOT APPLICABLE
7)	Type of application: NEW OPERATING LICENCE	8)	Operating Licence Number: LGKZN1503001100
9)	Vehicle Type: MINIBUS	10)	1 X 15 (SEATED) + 0 (STANDING)
11)	Region: DURBAN WEST		
	INBOUND: FROM MPUMALANGA. ROUTE: P385, N3, P418, CHURCH STREET, VR PLANK SQUARE TO CAM OUTBOUND: FROM CAMPERDOWN TAXI RANK – ADJACENT TO CAMPE ROUTE: VR PLANK SQUARE, SHEPSTONE, BISHOP, P418, N3, P385 TO M	RDOWN STA	TION (KP@021) A.
12.2	 22065P22068T10052032 - MPUMALANGA - PIETERMARITZBURG (VIA CH INBOUND: FROM MPUMALANGA, P385, N3, N3/P338 (UMLAAS ROAD) INT CHURCH, MASUKWANA (EAST), BOOM STREET TO BOOM / RETIEF TAX OUTBOUND: FROM BOOM / TAXI TERMINAL (KP0013), BOOM STREET, ROAD), INTERCHANGE, N3, P385. ALTERNATIVE - INBOUND (A) P385, N3, P418, CHURCH STREET, VR PLANK SQUARE (CAMPERDOD P338 (UMLAAS ROAD) INTERCHANGE, N3, MARKET ROAD INTERCHANGE MOM. (B) P385, N3, P418, CHURCH STREET, VR PLANK SQUARE (CAMPERDOD P338 (UMLAAS ROAD), INTERCHANGE, N3, MARKET ROAD INTERCHANGE MOM. (B) P385, N3, P418, CHURCH STREET, VR PLANK SQUARE (CAMPERDOD P338 (UMLAAS ROAD), INTERCHANGE, N3, MARKET ROAD INTERCHANGE MOM. (B) P385, N3, P418, CHURCH STREET, VR PLANK SQUARE (CAMPERDOD P338 (UMLAAS ROAD), INTERCHANGE, N3, MARKET ROAD INTERCHANGE MOM. (B) P385, N3, P418, CHURCH STREET, VR PLANK SQUARE (CAMPERDOD P338 (UMLAAS ROAD), INTERCHANGE, N3, MARKET ROAD INTERCHANGE MOM. (B) P385, N3, P418, CHURCH STREET, VR PLANK SQUARE (CAMPERDOD P338 (UMLAAS ROAD), INTERCHANGE, N3, MARKET ROAD INTERCHANGE MOM. (B) P385, N3, P418, CHURCH STREET, VR PLANK SQUARE (CAMPERDOD P338 (UMLAAS ROAD), INTERCHANGE, N3, MARKET ROAD INTERCHANGE P1ETERMARITZ STREET, PINE STREET, BOUND, (A) BOOM STREET, MASUKWANA (EAST), ECHO, ORTHMANN, N8, N3 / P1 SQUARE, SHEPSTONE, BISHOP, P418, N3, P385. RESTRICTIONS: ALONG MARKET ROAD, OFF-RAMP TO MARKET ROAD, ON-RAMP, ONLY 	TERCHANGE (I TERMINAL (MASUKWAN/ WN TAXI RAN GE, N3, BHAM WN TAXI RAN GE, N3, ARMI	, N3, MARKET ROAD INTERCHANGE, N3, BHAMBATHA (GREYTOWN), (KP@013). A STREET (EAST), ECHO ROAD, ORTHMANN, N8, N3/P338 (UMLAAS NK KPX0021, VR PLANK SQUARE, SHEPSTONE, BISHOP, P418, N3 / IBATHA (GREYTOWN), CHURCH STREET, MASUKWANA (EAST), NK KPX0021), VR PLANK SQUARE, SHEPSTONE, BISHOP, P418, N3 / ITAGE, CHATTERTON, BOSHOFF, BOOM STREET, RETIEF STREET,

		transport Department: Transport Province of KwaZulu-Natal		GAZETTE LGKZNG18-2022-AUG REGION: ALL
1)	Application Nun	nber: APP0142173	2)	Gazette Number: LGKZNG18-2022-AUG
3)	Applicant: NJ N ID NO. 73112153 Association: IMI		4)	Applicant Address: 380 UNIT 18 IMBALI PIETERMARITZBURG 3201
5)	Existing Licence ID NO. NOT APP	e Holder: NOT APPLICABLE PLICABLE	6)	Existing Licence Holder Address: NOT APPLICABLE
7)	Type of applicat	tion: NEW OPERATING LICENCE	8)	Operating Licence Number: NOTAVAILABLE
9)	Vehicle Type: M		10)	1 X 15 (SEATED) + 0 (STANDING)
11)	Region: UMGUN	IGUNDLOVU		
12.1	22069J20018300	049204 - IMBALI 1&2 (VIA FJ. SITHOLE OR MTHOMBOTH	HI) TO SLATTE	R STREET PMB
	MATHUNGA ROAD TERMINUS (KPE0002) SLATTER STREET TAXI TERMINAL(KPC0023).			
	FROM MATHUNG	GA, SINKWAZI,F.J.SITHOLE, SUTHERLAND, MOSES MA	BHIDA(EDEND	ALE),LONGMARKET, (LANGALIBALELE), RETIEF, PIETERMARITZ,
	OUTBOUND: SLA	ATTER STREET TAXI TERMINAL (KPC0023) TO MATHUN	IGA ROAD TEF	RMINAS (KPED002)
	FROM SLATTER	STREET, PIETERMARITZ, PINE, MOSES MABHIDA EDE	ENDALE, SUTH	ERLANDS, F.J.SITHOLE, SINKWAZI, MATHUNGA.
	ALTERNATIVE R	OUTE		
	INBOUND.			
		SINKWAZI, MBHELEBHELE,SIKALE,MTHOMBOTHI,SIBH , RETIEF, PIETERMARITZ	UBHU, SURTH	ERLAND, NOSES MABHUDA (EDENDALE), LANGALIBALELE
	OUTBOUND:			
	A.1. PIETERMAR	RITZ, WEST STREET BUS/TAXI STATION, WEST, LOOP,	EDENDALE, S	UTHERLAND, F.J.SITHOLE, SINKWAZI, MATHUNGA.
	A.2. PIETERMAR	RITZ, WEST STREET BUS/TAXI, STATION, WEST, BURGI	ER, EDENDALE	E,SUTHERLAND, F.J.SITHOLE,SINKWAZI,MATHUNGA.
	A.3. PIETERMAR MATHUNGA.	RITZ, WEST STREET BUS/TAXI STATION, WEST, PRINCE	E ALFRED, CAI	MPDRIFT, EDENDALE, SUTHERLAND, F.J.SITHOLE, SINKWAZI,
		RITZ, WEST STREET BUS/TAXI STATION STATION, WES E, SINKWAZI, MATHUNGA.	T, LOOP, EDE	NDALE, SUTHERLAND, SIBHUBHU, MTHOMBOTHI, SIKALE,
		RITZ,WEST STREET BUS/TAXISTATION,WEST,BURGER IBHUBHU,MTHOMBOTHI,SIKALE,MBHELEMBHELE,SIKV		IGA.
	SIKALE, MBHELE	EMBHELE, SNKWAZI, MATHUNGA.	E ALFRED, CAI	MPDRIFT, EDENDALE, SUTHERLAND, SIBHUBHU, MTHOMBOTHI,
12.2		0049432 - IMBALI UNIT BB TO SLATTER STREET PMB		
	ROAD, RIGHT IN		EET, (JABU NI	EIN ROAD, INTO FJ SITHOLE ROAD, LEFT INTO SUTHERLAND DLOVU STREET), LEFT INTO RETIEF STREET, LEFT INTO MARITZBURG.
	RETURN.			
		STREET TAXI RANK INTO PIETERMARITZ STREET TO IERLAND, RIGHT INTO FJ SITHOLE INTO WILLOWFONT		T TAXI RANK, RIGHT INTO LOOP STREET, INTO EDENDALE ROAD, N10 INTO TAXI RANK AT UNIT BB.
	RESTRICTION	AND DROPPING OFF ON ROUTE BETWEEN UNIT BB A	ND RANK IN P	IETERMABITZBURG CENTRAL
12.3	22069J238QHB0	0049433 - IMBALI UNIT 18 TO SLATTER STREET PMB		
	ALONG N1 ROAD ROAD, RIGHT IN	D, INTO N10 ROAD, INTO WILLOWFONTEIN ROAD,INTO	FJ SITHOLE F	/ HERE SAME ROUTE AS ROUTE 1: FROM TAXI RANK AT UNIT BB ROAD, LEFT INTO SUTHERLAND ROAD, RIGHT INTO EDENDALE TIEF STREET, LEFT INTO PIETERMARITZ STREET TO SLATTER
	RETURN			
		STREET RANK INTO PIETERMARITZ STREET TO WES D LEFT INTO SUTHERLAND , RIGHT INTO FJ SITHOLE		IK, INTO WEST STREET, RIGHT INTO LOOP STREET, INTO FONTEIN ROAD INTO T3 TO RANK IN UNIT 18
	RESTRICTION SAME RESTRICT	TION AS IN ROUTE 1.		

		transport Department: Transport Province of KwaZulu-Natal		GAZETTE LGKZNG18-2022-AUG REGION: ALL
1)	Application Nur	nber: APP0142219	2)	Gazette Number: LGKZNG18-2022-AUG
3)	Applicant: NG N ID NO. 6912230 Association: UN		4)	Applicant Address: 687 ROAD 6 MALUKAZI ISIPINGO 4133
5)	Existing Licenc ID NO. 64022250	e Holder: BC MNGUNI 624081	6)	Existing Licence Holder Address: POBOX42 UMLAZI, DURBAN KWAZULU-NATAL KWA-ZULU NATAL 4031
7)	Type of applicate LICENCE	tion: DECEASED TRANSFER AND NEW OPERATING	8)	Operating Licence Number: LKNKZN0111322
9)	Vehicle Type: M		10)	1 X 9-16 (SEATED) + 0 (STANDING)
11)	Region: NINGIZ	MU 1		
12.1	FROM APPROV	0050218 - UMBUMBULU TO ESTON ED TAXI RANK AT UMBUMBULU NEAR MAGISTRATES COUR ROVED TAXI RANK AND RETURN TO UMBUMBULU ALONG O		EED TO MAIN ROAD 1803, TURN RIGHT AND PROCEED ALONG 19603 ARD ROUTE IN REVERSE.
	2206K92209WC00050219 - UMBUMBULU TO ISIPINGO. FROM APPROVED TAXI RANK AT UMBUMBULU NEAR MAGISTRATES COURT, PROCEED TO THE MAIN ROAD 16 03, TURN LEFT INTO R603 AND PROCEED ALONG R603, LEFT INTO UMBUMBULU ROAD (M38) AND PROCEED PASSING FOLWENI AND MALAKAZI, LEFT INTO OLD MAIN ROAD AT ISIPINGO, LEFT INTO ALEXANDRA AVENUE, RIGHT INTO THOMAS AVENUE INTO APPROVED TAXI RANK OPPOSITE CHECKOUT CENTRE AND RETURN INTO AND ALONG THOMAS AVENUE, RIGHT INTO CHURCH LANE, RIGHT INTO OLD MAIN ROAD AND PROCEED TO UMBUMBULU ALONG THIS FORWARE ROUTE IN REVERSE.			
12.3		0050220 - CONDITIONS / RESTRICTIONS 9 MAY BE PICKED UP AND / OR SET DOWN ONLY AT DESIGN	ATED TA	XI RANKS OR TAXI STOPS, WHICH SHALL EXCLUDE BUS STOPS.
	2.ON THE INBOUTAXI RANK.	UND TRIP TO ISIPINGO, NO PASSENGERS MAY BE PICKED U	IP END F	ROUTE FROM REACHING MALUKAZI, UNTIL REACHING THE ISIPINGC
	3.ON THE RETU	RN TRIP TO UMBUMBULU, NO PASSENGERS MAY BE SET D	OWN UN	TIL PASSING MALUKAZI, SUBJECT TO CONDITIONS BELOW.
	4.ENTRY OR RA BE SUPPLIED T		JT THE V	VRITTEN PERMISSION OF THE LANDLORD, A COPY OF WHICH MUST
	5.WITHOUT HAV ACT 22 OF 2000 BE SUPPLIED T), THE PICKING UP OR SETTING DOWN OF PASSENGERS ON	ORS ON I SUCH I	A COMMON ROUTE, AS CONTEMPLATED BY SECTION88(2)(B) OF ROUTE IS NOT PERMITTED. A COPY OF SUCH AGREEMENT MUST
		HETHER ON-STREET OR OFF-STREET, ONLY THE TAXIS THA VEHICLES MUST HOLD ELSEWHERE AT DESIGNATED HOLD		BE ACCOMMODATED IN THE DEMARCATED AREA MAY OCCUPY THE REAS
		S OR LETTERS OF AUTHORITY MUST BE PRODUCED IN RESOVINCIAL DESTINATIONS	SPECT C	F ALL RANKS IN MUNICIPAL AREAS, MAJOR TOWNS AND CITIES
	GOOD FAITH AN CONFLICT DUE	ID THAT SUCH ROUTE WILL BE INVALID SHOULD IT TRANSF	IRE THA	CONDITION THAT IT HAS BEEN APPROVED AND ALLOCATED IN T THE ROUTE OR PORTION THEREOF WILL OR HAS CAUSED ORMATION SUPPLIED TO THE BOARD OR AS A RESULT OF AN E BOARD FOR CORRECTION.
	9.THE VEHICLE	MUST BE COVERED BY MOTOR VEHICLE INSURANCE AS W	ELL AS F	PERSONAL LIABILITY INSURANCE

		transport Department: Transport Province of KwaZulu-Natal		GAZETTE LGKZNG18-2022-AUG REGION: ALL
1)	Application Nun	nber: APP0142223	2)	Gazette Number: LGKZNG18-2022-AUG
3)	Applicant: NG M ID NO. 69122307 Association: UN		4)	Applicant Address: 687 ROAD 6 MALUKAZI ISIPINGO 4133
5)	Existing Licence ID NO. 64022256	e Holder: BC MNGUNI S24081	6)	Existing Licence Holder Address: POBOX42 UMLAZI, DURBAN KWAZULU-NATAL KWA-ZULU NATAL 4031
7)	Type of applicat	ion: DECEASED TRANSFER AND NEW OPERATING	8)	Operating Licence Number: LKNKZN0111324
9)	Vehicle Type: M	INIBUS TAXI	10)	1 X 9-16 (SEATED) + 0 (STANDING)
11)	Region: NINGIZ	MU 1		
12.1	1 2206K92206LS00050218 - UMBUMBULU TO ESTON FROM APPROVED TAXI RANK AT UMBUMBULU NEAR MAGISTRATES COURT PROCEED TO MAIN ROAD 1603, TURN RIGHT AND PROCEED ALONG P603 TO ESTON APPROVED TAXI RANK AND RETURN TO UMBUMBULU ALONG ON FORWARD ROUTE IN REVERSE.			
12.2	FROM APPROV PROCEED ALON ISIPINGO, LEFT	INTO ALEXANDRA AVENUE, RIGHT INTO THOMAS AVENUE G THOMAS AVENUE, RIGHT INTO CHURCH LANE, RIGHT IN	D PASSI	EED TO THE MAIN ROAD 1803, TURN LEFT INTO R603 AND NG FOLWENI AND MALAKAZI, LEFT INTO OLD MAIN ROAD AT PROVED TAXI RANK OPPOSITE CHECKOUT CENTRE AND RETURN MAIN ROAD AND PROCEED TO UMBUMBULU ALONG THIS FORWARE

		transport Department: Transport Province of KwaZulu-Natal		GAZETTE LGKZNG18-2022-AUG REGION: ALL
1)	Application Nun	nber: APP0142226	2)	Gazette Number: LGKZNG18-2022-AUG
3)	Applicant: NG M ID NO. 69122307 Association: UN		4)	Applicant Address: 687 ROAD 6 MALUKAZI ISIPINGO 4133
5)	Existing Licence ID NO. 64022256	e Holder: BC MNGUNI 624081	6)	Existing Licence Holder Address: POBOX42 UMLAZI, DURBAN KWAZULU-NATAL KWA-ZULU NATAL 4031
7)	Type of applicat	tion: DECEASED TRANSFER AND NEW OPERATING	8)	Operating Licence Number: LKNKZN0111323
9)	Vehicle Type: M		10)	1 X 9-16 (SEATED) + 0 (STANDING)
11)	Region: NINGIZ			
12.1	2206K92206LS00050218 - UMBUMBULU TO ESTON FROM APPROVED TAXI RANK AT UMBUMBULU NEAR MAGISTRATES COURT PROCEED TO MAIN ROAD 1803, TURN RIGHT AND PROCEED ALONG F603 TO ESTON APPROVED TAXI RANK AND RETURN TO UMBUMBULU ALONG ON FORWARD ROUTE IN REVERSE.			
12.2	FROM APPROV PROCEED ALON ISIPINGO, LEFT	INTO ALEXANDRA AVENUE, RIGHT INTO THOMAS AVENUE IG THOMAS AVENUE, RIGHT INTO CHURCH LANE, RIGHT IN	D PASSI	EED TO THE MAIN ROAD 1803, TURN LEFT INTO R603 AND NG FOLWENI AND MALAKAZI, LEFT INTO OLD MAIN ROAD AT PROVED TAXI RANK OPPOSITE CHECKOUT CENTRE AND RETURN WAIN ROAD AND PROCEED TO UMBUMBULU ALONG THIS FORWARE
12.3	2206LS2206LS00 1.PASSENGERS	0050220 - CONDITIONS / RESTRICTIONS MAY BE PICKED UP AND / OR SET DOWN ONLY AT DESIGN	ATED TA	XI RANKS OR TAXI STOPS, WHICH SHALL EXCLUDE BUS STOPS.
	2.ON THE INBOU TAXI RANK.	JND TRIP TO ISIPINGO, NO PASSENGERS MAY BE PICKED U	IP END F	BOUTE FROM REACHING MALUKAZI, UNTIL REACHING THE ISIPINGO
	3.ON THE RETU	RN TRIP TO UMBUMBULU, NO PASSENGERS MAY BE SET D	OWN UN	ITIL PASSING MALUKAZI , SUBJECT TO CONDITIONS BELOW.
	4.ENTRY OR RA BE SUPPLIED TO		JT THE V	WRITTEN PERMISSION OF THE LANDLORD, A COPY OF WHICH MUST
	5.WITHOUT HAV ACT 22 OF 2000 BE SUPPLIED TO), THE PICKING UP OR SETTING DOWN OF PASSENGERS ON	ORS ON N SUCH F	A COMMON ROUTE, AS CONTEMPLATED BY SECTION88(2)(B) OF ROUTE IS NOT PERMITTED. A COPY OF SUCH AGREEMENT MUST
		HETHER ON-STREET OR OFF-STREET, ONLY THE TAXIS THA VEHICLES MUST HOLD ELSEWHERE AT DESIGNATED HOLD		BE ACCOMMODATED IN THE DEMARCATED AREA MAY OCCUPY THE REAS
		S OR LETTERS OF AUTHORITY MUST BE PRODUCED IN RESOVINCIAL DESTINATIONS	SPECT O	OF ALL RANKS IN MUNICIPAL AREAS, MAJOR TOWNS AND CITIES
	GOOD FAITH AN	ID THAT SUCH ROUTE WILL BE INVALID SHOULD IT TRANSF	PIRE THA	CONDITION THAT IT HAS BEEN APPROVED AND ALLOCATED IN IT THE ROUTE OR PORTION THEREOF WILL OR HAS CAUSED FORMATION SUPPLIED TO THE BOARD OR AS A RESULT OF AN E BOARD FOR CORRECTION.
	9.THE VEHICLE	MUST BE COVERED BY MOTOR VEHICLE INSURANCE AS W	ELL AS F	PERSONAL LIABILITY INSURANCE

		transport Department: Transport Province of KwaZulu-Natal		GAZETTE LGKZNG18-2022-AUG REGION: ALL
1)	Application Num	ber: APP0142297	2)	Gazette Number: LGKZNG18-2022-AUG
3)	Applicant: IS MB ID NO. 76021254 Association: NO	71082	4)	Applicant Address: D 358 MOZAMBIQUE AREA INANDA 4309
5)	Existing Licence ID NO. NOT APP	Holder: NOT APPLICABLE LICABLE	6)	Existing Licence Holder Address: NOT APPLICABLE
7)	Type of applicati	on: NEW OPERATING LICENCE	8)	Operating Licence Number: NOTAVAILABLE
9)	Vehicle Type: OT	HER	10)	1 X 0 (SEATED)
11)	Region: ETHEKV	VENI AND ILEMBE		
12.1	NO.E358 MOZAM THE VEHICLE ST PICK UP 4 LEARN PROCEED STRAI PICK UP 1 LEARN HEXHAM ROAD T HANNAFORD DR	IERS AT HOUSE NO.E366 PROCEED STRAIGHT AND T GHT AND JOIN JUBILEE MKHIZE ROAD AND PICK UP 5 IER AT HOUSE NO 247 PROCEED STRAIGHT AND PAS HEN LEFT TO LENHAM DRIVE PROCEED STRAIGHT IVE PROCEED AND TURN RIGHT TO GROVE END DRIV	URN LEFT TO 5 LEARNERS H 35 KASI GRILL THEN RIGHT TO VE AND REACH	IERS THEN RIGHT TO UNNAMED ROAD PROCEED STRAIGHT AND UNNAMED ROAD AND PICK UP3 LEARNERS AT HOUSE NO.E371 OUSE NO.591 PROCEED AND TURN LEFT TO 121566 STREET AND THEN LEFT TO 1A8757 STREET PROCEED STRAIGHT AND JOIN O SUNFORD DRIVE PROCEED STRAIGHT THEN LEFT TO 4 STANMORE PRIMARY SCHOOL. 1E ROUTE TO DROP OFF ALL LEARNERS TO THEIR HOMES.

		transport		GAZETTE	
9		Department: Transport		LGKZNG18-2022-AUG	
~	ATTAINANT STATE	Province of KwaZulu-Natal		REGION: ALL	
1)	Application Num	nber: APP0142299	2)	Gazette Number: LGKZNG18-2022-AUG	
3)	Applicant: BC B ID NO. 66042955 Association: BH		4)	Applicant Address: P O BOX 20829 NKANDLA	
5)	Existing Licence ID NO. NOT APP	e Holder: NOT APPLICABLE PLICABLE	6)	3855 Existing Licence Holder Address: NOT APPLICABLE	
7)	Type of applicat	tion: NEW OPERATING LICENCE	8)	Operating Licence Number: NOTAVAILABLE	
9)	Vehicle Type: M		10)	1 X 15 (SEATED) + 0 (STANDING)	
11)	Region: KING C				
12.1	2.1 2207EP1205GJ10121271 - NKANDLA TO JOHANNESBURG CBD FROM DOLWANE (NKANDLA) TAXI RANK TAKE PI6/2 & P16/3 ROAD, TO R55, TURN LEFT TO R48, THEN LEFT TO R68 IN NQUTHU TO BLOOD RIVER STREET, INTO R34, UTRECHT CONTINUE TO STOP STREET, TURN RIGHT INTO R23 VOLKSRUST ROAD, INTO LAINGNEK STREET, TURN LEFT INTO JOUBERT STREET, RIGHT AGAIN INTO PIENAAR STREET IN VOLKSRUST, CONTINUE ALONG R23, INTO BOTHA STREET, RIGHT ON LOMBARD STREET, LEFT TO R23, PASS ON KROGH STREET, IN STANDERTON, CONTINUE ON R23, PASS GREYLINGSTAD, BALFOUR, TURNING RIGHT INTO N8, CONTINUE LEFT INTO M2 WEST, SET DOWN PASSENGERS, RIGHT INTO MAIN REEF ROAD, TURNING LEFT ON THE SAME STREET, JOIN JOHN PAGE ROAD, INTO JEPPE STATION, TURN LEFT INTO COMMISSIONER STREET SET DOWN PASSENGERS, CONTINUE TURN RIGHT INTO VON WIELLIGH, SET DOWN PASSENGERS, CONTINUE TURN LEFT INTO PLEIN STREET, SET DOWN PASSENGERS, CONTINUE TURN RIGHT INTO RISSIK STREET, SET DOWN PASSENGERS, CONTINUE TURN RIGHT INTO DE VILIERS STREET, SET DOWN PASSENGERS, CONTINUE INTO PARK CITY IN THE MUNICIPALITY OF JOHANNESBURG				
	INTO JOHN PAG	E INTO MAIN REEF TURN INTO M2, CONTINUE LEFT INTO FR		INUE TURN LEFT INTO MARKET STREET, CONTINUE TURN RIGHT CONTINUE SAME ROUTE AS ON THE FORWARD JOURNEY.	
12.2	FROM (NKANDL STOP SIGN , TU TURN LEFT TO .	RN RIGHT SET DOWN TO JOIN R74, GO (RESTRICTED FROM	PICKING	OWN, TO JOHNSONS DRIFT UP TO KRANSKOP, PICK UP ON THE & UP AND SETTING DOWN) PASS KRANSKOP, BEFORE GREYTOWN, FT TO JOIN 183 AND GREYTOWN ROAD, BHAMBATHA ROAD, JUST IE TAXI RANK AND NOT RETURN TRIP.	
12.3	FROM (NKANDL TO JOIN R74, PA	0121257 - DOLWANE TO DURBAN A) DOLWANE TAXI RANK, TURN RIGHT O JOIN RI6/2, DOWN T SS KRANSKOP, DOWN TO STANGER, PASS STANGER AND H JOIN MARKET STREET, TURN LEFT TO MARKET TAXI RANK A	KEEP LE	ISON'S DRIFT UP TO KRANSKOP, ON THE STOP SIGN TURN RIGHT FT TO JOIN 12 TO DURBAN, TURN LEFT TO JOIN VICTORY STREET, 'URN	
12.4	FROM DOLWAN NQUTU, PICK UF PASSENGERS, (DOWN PASSEN	P AND SET DOWN PASSENGERS, TAKE THE RIGHT HAND TO	JOIN P9 URN LE N RIGH	ASSENGERS, GO AHEAD TILL Y-JUNCTION, WRITTEN QUDENI AND 0, GO DOWN AND CROSS NSUZE BRIDGE, PICK UP AND SET DOWN FT TO JOIN 188, GO ON AND CROSS MHLATHUZE BRIDGE, SET T TO JOIN 184, FROM ULUNDI, SET DOWN PASSENGERS, GO N INTO MELMOTH TAXI RANK.	
12.5	2207EP2206YH1	0121270 - 8.DOLWANE TO ULUNDI.			
	AND NOUTU, PIO NSUZE BRIDGE, JOIN R68, GO O	OK UP AND SET DOWN PASSENGERS, TAKE THE RIGHT HAN , GO ON AND PASS VULEKA TILL STOP SIGN, SET DOWN PAS N AND CROSS MHLATHUZE BRIDGE, SET DOWN PASS KATA	D TO JO SSENGE ZA, JUS	T DOWN PASSENGERS, GO ON TILL Y-JUNCTION WRITTEN QUDEN IN 190, PICK UP AND SET DOWN PASSENGERS, GO DOWN TILL RS ONLY, TURN LEFT TO JOIN 80/3, DRIVE 1KM, TURN RIGHT TO T AFTER KATAZA, TURN LEFT, GO STRAIGHT PASS MTHONJANENI ER RAILWAY BRIDGE, TURN RIGHT TO ULUNDI TAXI RANK AND NO	
12.6	FROM (NKANDL) TURN LEFT TO J TO LINDELA, AT	JOIN P15, PICK UP AND SET DOWN PASSENGERS, GO AHEAI	D TILL N N ₱5, GC	CK UP PASSENGERS, JUST BEFORE JOHNSONS DRIFT BRIDGE, SUZE BRIDGE, PICK AND SET DOWN PASSENGERS, CROSS IT UP A HEAD TILL STOP SIGN P50/2, TURN RIGHT, GO STRAIGHT AND RN.	
12.7	FROM (NKANDL QUDENI AND NO DOWN, CROSS	QÚTU, TAKE THE RIGHT HAND, JOIN P90, PICK UP AND SET D	OWN P/	WN PASSENGERS #6/2, GO AHEAD TILL Y-JUNCTION, WRITTEN ISSENGERS, GO ON TILL NSUZE BRIDGE, NO PICK UP AND SET N, TURN RIGHT TO JOIN 80/3, GO STRAIGHT TO TOWN PASS	
12.8	FROM (NKANDL THE LEFT HAND TAXI RANK, PAS DOWN PASSEN) TO JOIN P16/3, PICK UP AND SET DOWN PASSENGERS, DRI S MACHUWNINI CLINIC, UP TO SLUTSHANA PICK UP AND SE	VE ON T DOW	DWN GO ON THE Y-JUNCTION, WRITTEN QUDENI AND NQUTU, TAKE TO PASS EKOMBE POLICE STATION AND HOSPITAL, PASS QUDENI N PASSENGERS, ON THE STOP SIGN TURN LEFT TO JOIN R 8, SET THT TO SET DOWN PASSENGERS, TURN LEFT TO NQUTU TAXI RANK	
12.9	FROM (NKANDL DOWN PASSEN			SET DOWN PASSENGERS TO JOHNSONS DRIFT, PICK UP AND SET PICK UP AND SET DOWN PASSENGERS, TILL TO KRANSKOP, AT THE	

		transport Department: Transport Province of KwaZulu-Natal		GAZETTE LGKZNG18-2022-AUG REGION: ALL	
1)	Application Nun	nber: APP0142301	2)	Gazette Number: LGKZNG18-2022-AUG	
3)	Applicant: SA Z ID NO. 67082856 Association: BH		4)	Applicant Address: PO BOX 471 NKANDLA 3855	
5)	Existing Licence ID NO. NOT APF	e Holder: NOT APPLICABLE PLICABLE	6)	Existing Licence Holder Address: NOT APPLICABLE	
7)	Type of applicat	tion: NEW OPERATING LICENCE	8)	Operating Licence Number: NOTAVAILABLE	
9)	Vehicle Type: M		10)	1 X 15 (SEATED) + 0 (STANDING)	
11)	Region: KING C		,		
12.1	2.1 2207EP1205GJ10121271 - NKANDLA TO JOHANNESBURG CBD FROM DOLWANE (NKANDLA) TAXI RANK TAKE PI6/2 & P16/3 ROAD, TO R55, TURN LEFT TO R48, THEN LEFT TO R68 IN NQUTHU TO BLOOD RIVER STREET, INTO R34, UTRECHT CONTINUE TO STOP STREET, TURN RIGHT INTO R23 VOLKSRUST ROAD, INTO LAINGNEK STREET, TURN LEFT INTO JOUBERT STREET, RIGHT AGAIN INTO PIENAAR STREET IN VOLKSRUST, CONTINUE ALONG R2, INTO BOTHA STREET, RIGHT ON LOMBARD STREET, LEFT TO R23, PASS ON KROGH STREET, IN STANDERTON, CONTINUE ON R23, PASS GREYLINGSTAD, BALFOUR, TURNING RIGHT INTO N8, CONTINUE LEFT INTO M2 WEST, SET DOWN PASSENGERS, RIGHT INTO MAIN REEF ROAD, TURNING LEFT ON THE SAME STREET, JOIN JOHN PAGE ROAD, INTO JEPPE STATION, TURN LEFT INTO COMMISSIONER STREET, SET DOWN PASSENGERS, CONTINUE TURN RIGHT INTO VON WIELLIGH, SET DOWN PASSENGERS, CONTINUE TURN LEFT INTO PLEIN STREET, SET DOWN PASSENGERS, CONTINUE TURN RIGHT INTO RISSIK STREET, SET DOWN PASSENGERS, CONTINUE TURN RIGHT INTO DE VILIERS STREET, SET DOWN PASSENGERS, CONTINUE INTO PARK CITY IN THE MUNICIPALITY OF JOHANNESBURG				
	FROM PARK CITY ON THE DE VILLIERS, TURN LEFT INTO HARRISON STREET, CONTINUE TURN LEFT INTO MARKET STREET, CONTINUE TURN RIGHT INTO JOHN PAGE INTO MAIN REEF TURN INTO M2, CONTINUE LEFT INTO FREEWAY, CONTINUE SAME ROUTE AS ON THE FORWARD JOURNEY.				
12.2	2 2207EP22068T10121256 - DOLWANE TO PIETERMARITZBURG FROM (NKANDLA) DOLWANE TAXI RANK, TURN RIGHT ON PI6/2, PICK UP AND SET DOWN, TO JOHNSONS DRIFT UP TO KRANSKOP, PICK UP ON THE STOP SIGN, TURN RIGHT SET DOWN TO JOIN R74, GO (RESTRICTED FROM PICKING UP AND SETTING DOWN) PASS KRANSKOP, BEFORE GREYTOWN, TURN LEFT TO JOIN R33, GO AHEAD TO PASS MISAPH, AT THE STOP SIGN TURN LEFT TO JOIN R3 AND GREYTOWN ROAD, BHAMBATHA ROAD, JUST BEFORE ENTERING THE TOWN (PIETERMARITZBURG), TURN RIGHT TO MASUKWANE TAXI RANK AND NOT RETURN TRIP.				
12.3	FROM (NKANDL TO JOIN R74, PA TURN LEFT TO J	\SS KRANSKOP, DOWN TO STANGER, PASS STANGE JOIN MARKET STREET, TURN LEFT TO MARKET TAXI	R AND KEEP LE	SON'S DRIFT UP TO KRANSKOP, ON THE STOP SIGN TURN RIGHT FT TO JOIN 12 TO DURBAN, TURN LEFT TO JOIN VICTORY STREET, URN	
12.4	FROM DOLWAN NQUTU, PICK UP PASSENGERS, O DOWN PASSEN	P AND SET DOWN PASSENGERS, TAKE THE RIGHT H GO AND PASS VULEKA, GO AHEAD AGAIN TILL STOP	AND TO JOIN 190 SIGN, TURN LEI GN, TURN RIGHT	SSENGERS, GO AHEAD TILL Y-JUNCTION, WRITTEN QUDENI AND , GO DOWN AND CROSS NSUZE BRIDGE, PICK UP AND SET DOWN T TO JOIN 188, GO ON AND CROSS MHLATHUZE BRIDGE, SET TO JOIN 184, FROM ULUNDI, SET DOWN PASSENGERS, GO VINTO MELMOTH TAXI RANK.	
12.5	2207EP2206YH1	0121270 - 8.DOLWANE TO ULUNDI.			
	AND NQUTU, PIO NSUZE BRIDGE, JOIN R68, GO OI LODGE TILL STO RETURN TRIPS.	CK UP AND SET DOWN PASSENGERS, TAKE THE RIG GO ON AND PASS VULEKA TILL STOP SIGN, SET DO N AND CROSS MHLATHUZE BRIDGE, SET DOWN PAS OP SIGN, TURN LEFT TO JOIN R6, GO DOWN TURN F	HT HAND TO JO WN PASSENGEI S KATAZA, JUST	T DOWN PASSENGERS, GO ON TILL Y-JUNCTION WRITTEN QUDEN IN ®0, PICK UP AND SET DOWN PASSENGERS, GO DOWN TILL RS ONLY, TURN LEFT TO JOIN ®0/3, DRIVE 1KM, TURN RIGHT TO F AFTER KATAZA, TURN LEFT, GO STRAIGHT PASS MTHONJANENI FR RAILWAY BRIDGE, TURN RIGHT TO ULUNDI TAXI RANK AND NO	
12.6	FROM (NKANDL TURN LEFT TO TO LINDELA, AT	JOIN P15, PICK UP AND SET DOWN PASSENGERS, GO	O AHEAD TILL NO IGHT ON PP5, GO	CK UP PASSENGERS, JUST BEFORE JOHNSONS DRIFT BRIDGE, SUZE BRIDGE, PICK AND SET DOWN PASSENGERS, CROSS IT UP AHEAD TILL STOP SIGN P50/2, TURN RIGHT, GO STRAIGHT AND RN.	
12.7	FROM (NKANDL QUDENI AND NO DOWN, CROSS	QÚTU, TAKE THE RIGHT HAND, JOIN P90, PICK UP AN	D SET DOWN PA TILL STOP SIGN	VN PASSENGERS #6/2, GO AHEAD TILL Y-JUNCTION, WRITTEN SSENGERS, GO ON TILL NSUZE BRIDGE, NO PICK UP AND SET N, TURN RIGHT TO JOIN 80/3, GO STRAIGHT TO TOWN PASS	
12.8	FROM (NKANDL THE LEFT HAND TAXI RANK, PAS DOWN PASSEN) TO JOIN P16/3, PICK UP AND SET DOWN PASSENGE S MACHUWNINI CLINIC, UP TO SLUTSHANA PICK UP	RS, DRIVE ON T AND SET DOWN	WN GO ON THE Y-JUNCTION, WRITTEN QUDENI AND NQUTU, TAKE O PASS EKOMBE POLICE STATION AND HOSPITAL, PASS QUDENI I PASSENGERS, ON THE STOP SIGN TURN LEFT TO JOIN 108, SET HT TO SET DOWN PASSENGERS, TURN LEFT TO NQUTU TAXI RANI	
12.9	FROM (NKANDL			ET DOWN PASSENGERS TO JOHNSONS DRIFT, PICK UP AND SET ICK UP AND SET DOWN PASSENGERS, TILL TO KRANSKOP, AT THE	

		transport Department: Transport Province of KwaZulu-Natal		GAZETTE LGKZNG18-2022-AUG REGION: ALL
1)	Application Nur	nber: APP0142370	2)	Gazette Number: LGKZNG18-2022-AUG
3)	Applicant: TJ K ID NO. 6407115 Association: Ch		4)	Applicant Address: 71 SANGATE STREET MAYVILLE CATO MANOR KWAZULU-NATAL
5)	Existing Licenc ID NO. NOT APP	e Holder: NOT APPLICABLE PLICABLE	6)	4091 Existing Licence Holder Address: NOT APPLICABLE
7)	Type of applica	tion: NEW OPERATING LICENCE	8)	Operating Licence Number: LGKZN1303000874
9)	Vehicle Type: M	INIBUS	10)	1 X 15 (SEATED) + 0 (STANDING)
11)	Region: DURBA	N CENTRAL		
12.1	INWARD JOURN ROPAD, TURN F INTO N3 TURN I SRVICE ROAD E AVENUE, TURN TURN LEFT INTO INTOMAHLATHI	RIGHT INTO WIGGINS ROAD, LEFT INTO BELLAIR ROA LEFT INTO BEREA ROAD NORTH, PROCEED TO OLD D BEHIND ENGLISH MARKET) INTO TOMATO HALL TAXI F LEFT INTO CANONGATE ROAD, PROCEED THE WEST O BRICKFIELD, TURN RIGHT INTO JAN SMUTS HIGHW ROAD AND PROCEED ALONG MAHLATHI TO CHESTE	D, INTO JAN SM DUTCH ROAD, IN RANK AND RET TERN FREEWAY AY, TURN LEFT	ALONG MAHLATHI ROAD INTO NETLLETON ROAD, INTO WIGGINS IUTS HIGHWAY, TURN LEFT INTO BRICKFIELD ROAD, TURN LEFT ITO ALICE STREET (RIGHT INTO MARKET ROAD OR RIGHT INTO A URN AS FOLLOWS: FROM TOMATO HALL TAXI RANK INTO WARWICH (18), WESTBOUND, TURN LEFT INTO BRICKFIELD ROAD OFF-RAMP, INTO BELLAIR ROAD, TURN RIGHT INTO WIGGINS ROAD, HIP AND TO CHESERVILLE EXTENSION? TAXI RANK.
12.2	21004R21004R0	0047433 - CHESTERVILLE TO DURBAN		
	FROM CHESTERVILLE TOWNSHIP, CHESTERVILLE EXTENSION 1&2 TO DURBAN (TOMATOHALL TAXI RANK). INWARD ROUTE: FROM CHESTERVILLE, CHESTERVILLE EXTENSION 2, TURN INTO INGWENYA ROAD, INTO DENIS SHEPSTONE ROAD, INTO CHESTERVILLE EXTENSION 1, RETURN ALONG DENI SHEPTONE ROAD, TURN RIGHT INTO BOOTH ROAD, LEFT TO BELLAIR ROAD RIGHT INTO UMBILO RIGHT INTO FRANCOIS ROAD, TURN LEFT INTO UMBILO ROAD, TURN RIGHT INTO BORTH ROAD (LEFT TO BELLAIR ROAD RIGHT INTO ALICE STREET, RIGHT INTO SOLDIERS' WAY, RIGHT INTO PINE STREET) OR LEFT INTO WEST STREET, TURN LEFT INTO ALIWAL STREET, TURN LEFT INTO PINE STREET, RIGHT INTO RIGHT INTO RUSSELL STREET, TURN LEFT INTO LEOPOLD STREET, LEFT INTO MARKET ROAD RIGHT INTO SERVICE ROAD BEHIND THE ENGLISH MARKET, TO TOMATO HALL TAXI RANK AND RETURN AS FOLLOWS. RETURN. FROM WARWICK AVENUE (TOMATO HALL TAXI RANK) TURN LEFT INTO WEST STREET, TURN RIGHT INTO SYDNEY ROAD, TURN RIGHT INTO FRANC ALONG DENIS SHEPSTONE ROAD, INTO NGWENYA ROAD, TURN LEFT INTO DENIS SHEPSTONE INTO CHESTERVILLE EXTENSION AND RETURN ALONG DENIS SHEPSTONE ROAD, INTO NGWENYA ROAD, TURN LEFT INTO A ROAD LEADING TO CHESTERVILLE EXTENSION AND RETURN NB: NO PASSENGERS TO BE PICKED ALONG WEST STREET.			INTO DENIS SHEPSTONE ROAD, INTO CHESTERVILLE EXTENSION TO BELLAIR ROAD RIGHT INTO UMBILO RIGHT INTO FRANCOIS WARWICK AVENUE, RIGHT INTO ALICE STREET, RIGHT INTO FT INTO ALIWAL STREET, TURN LEFT INTO PINE STREET) TURN IKET ROAD RIGHT INTO SERVICE ROAD BEHIND THE ENGLISH ET, TURN RIGHT INTO SYDNEY ROAD, TURN RIGHT INTO FRANCOIS S SHEPSTONE INTO CHESTERVILLE EXTENSION AND RETURN
12.3	21004R21004R0	0047449 - DURBAN TO WESTVILLE PRISON.		
	INWARD JOURNEY: FROM UNIVERSITY AVENUE TAXI RANK INTO WARWICK AVENUE LEFT INTO CANONGATE ROAD INTO THE WESTERN FREEWAY (2) LEFT INTO AN OFF-RAMP INTO SPINE ROAD RIGHT INTO SPINE ROAD EXTENSION LEADING TO THE WESTVILLE PRISON TAXI RANK. RETURN. FROM WESTVILLE PRISON INTO SPINE ROAD LEFT INTO ON RAMP INTO THE WESTERN FREEWAY (N3)EASTBOUND, INTO OLD DUTCH ROAD, RIGHT INTO MARKET ROAD, RIGHT INTO SERVICE STATION ROAD BEHIND THE ENGLISH MARKET, RIGHT INTO AGAIN INTO SERVICE ROAD INTO UNIVERSIT AVENUE TAXI RANK.			
	CONDITION SPECIFIC TO ROUTE 4 IN TERM OF SECTION 25(1)(C) THE PERMITS OF MEMBERS OF CHASTERVILLE WESTVILLE TAXI ASSOCIATION WHO ARE PERMITTED TO OPERATE THE DURBAN PAVILLION/WESTVILLE PRISON ROUTE AS A 20/11/2003 ARE AMENDED AS FOLLOWS: 2.1 THE ROUTE TO BE USED IS THAT AS GIVEN AS PER THE RECOMMENDATION OF ETHEKWINI MUNICIPALITY AND 2.2 THAT NO PICKING UP OR DROPPING AT THE PAVILLION SHOPPING CENTRE OR ON SPINE ROAD, IS PERMITTED UNTIL SUCH TIME AS THE ASSOCIATION IS AUTHORIZED TO RANK ON THE PAVILLION PROPERTY BY THE OWNER OF THE PAVILION COMPLEX. 2.3 THAT THE ASSOCIATION UTILIZES THE UNIVERSITY AVENUE TAXI RANK. 3. THAT THIS DECISION IS REVIEWABLE BY THE BOARD AT THE STAGE WHEN THE ETHEKWINI MUNICIPALITY HAS MADE RECOMMENDATIONS ARE AS REGARDS THE NUMBERS OF VEHICLES NEEDED TO SATIFY THE COMMUTER DEMAND ON THE ROUTE.			



12.4

transport

Department: Transport Province of KwaZulu-Natal

GAZETTE LGKZNG18-2022-AUG **REGION: ALL**

2206KN2A6H1X00047435 - CHESTERVILLE TO INKOSI ALBERT LUTHULI.

FROM CHESTERVILLE EXTENSION 1, 2 & 3 TO INKOSI ALBERT LUTHULI (CATO MANOR) HOSPITAL

INWARD JOURNEY: FROM CHESTERVILLE EXTENSION 3 INTO CHESTERVILLE TOWNSHIP, INTO CHESTERVILLE EXTENSION2 INTO NGWENYA ROAD, INTO DENNIS SHEPSTONE ROAD, INTO CHESTERVILLE EXTENSION 1 RETURN ALONG DENNIS SHEPSTONE TURN RIGHT INTO BOOTH ROAD, RIGHT INTO BELLAIR ROAD TAXI RANK ON BELLAIR ROAD OPPOSITE INKOSI ALBERT LUTHULI(CATO MANOR) HOSPITAL.

RETURN JOURNEY FROM THE TAXI RANK ON BELLAIR ROAD OPPOSITE INKOSI ALBERT LUTHULI (CATO MANOR) HOSPITAL, RIGHT INTO BELLAIR ROAD, LEFT INTO BOOTH ROAD, LEFT INTO DENNIS SHEPSTONE ROAD INTO CHESTERVILLE EXTENSION RETURN ALONG DENNIS SHEPSTONE ROAD INTO NGWENYA ROAD, LEFT INTO ROAD LEADING TO CHESTERVILLE EXTENSION 2 INTO CHESTERVILLE TOWNSHIP THEN INTO CHESTERVILLE EXTENSION 3 TAXI RANK.

		transport Department: Transport Province of KwaZulu-Natal		GAZETTE LGKZNG18-2022-AUG REGION: ALL
1)	Application Nun	nber: APP0142414	2)	Gazette Number: LGKZNG18-2022-AUG
3)	Applicant: PB M ID NO. 64101057 Association: ZA		4)	Applicant Address: 8 ASTER PLACE ISIPINGO HILLS 4133
5)	Existing Licence ID NO. NOT APF	e Holder: NOT APPLICABLE °LICABLE	6)	Existing Licence Holder Address: NOT APPLICABLE
7)	Type of applicat	ion: NEW OPERATING LICENCE	8)	Operating Licence Number: LGKZN1403000123
9)	Vehicle Type: M	INIBUS TAXI	10)	1 X 9-16 (SEATED) + 0 (STANDING)
11)	Region: GREAT	ER NORTH		
12.1	2206U22206LS00	0047628 - NDWEDWE TO DURBAN		
	CANELANDS, TU TURN AROUND TURN LEFT INTC TURN RIGHT PR ALTERNATIVE FROM M41, TUR PRINCE EDWAR NDWEDWE COU TURN LEFT INTC RIGHT M4 AND F	JRN RIGHT INTO CEMETARY ROAD BECOMING SHALIMAR AT THE RANK AND PROCEED STRAIGHT ON IRELAND STR D N2 SOUTHBOUND, LEFT NORTH COAST ROAD BECOMINU INCE EDWARD STREET AND RANK N LEFT M4, JOINING STANGER STREET, TURN RIGHT INTO D STREET AND RANK3.2.FROM NDWEDWE MISSION ON D IRT, COTTONLANDS, CANELANDS, TURN RIGHT INTO CEM D IRELAND STREET, TURN AROUND AT THE RANK AND PR FROM M4 SAME AS 3.1.	ROAD, TU EET, TURI G UMGENI O ORDINAN 1514, TURI ETARY RC	T, PASS NDWEDWE TAXI RANK, NDWEDWE COURT, COTTONLANDS, RN LEFT, PASS MOSS STREET, TURN LEFT INTO IRELAND STREET, N RIGHT INTO INANDA ROAD, TURN LEFT RO2, JOINING M41 EITHER I ROAD, TURN RIGHT LEOPOLD STREET, TURN LEFT GREY STREET, NCE ROAD, TURN LEFT INTO GREY STREET, TURN RIGHT INTO N LEFT P100, PROCEED STRAIGHT TO NDWEDWE TAXI RANK, DAD BECOMING SHALIMAR ROAD, TURN LEFT INTO MOSS STREET, TRAIGHT ON IRELAND STREET, JOINING OLD MAIN ROAD (M27),
12.2	FROM IRELAND SHALIMAR BECO TONGAAT TAXI FROM IRELAND	DMING CEMETARY ROAD, TURN RIGHT INTO P100, TURN L RANK AND RETURN VIA THE SAME ROUTE.	EFT INTO N RIGHT II	N RIGHT INTO MOSS STREET AT FOUR WAY STOP, TURN RIGHT INTI R102, PROCEED TO TONGAAT, TURN LEFT TO MARKET LANE TO NTO INANDA ROAD, AT THE ROBOT, TURN RIGHT INTO R02 AND ETURN VIA THE SAME ROUTE.
12.3	5.1. FROM IRELA SHALIMAR ROAI RIGHT INTO BAL 5.2.FROM IRELA 5.1.5.3.FROM IRI	D, JOINING CEMETARY ROAD, TURN RIGHT INTO P100, TUF .COM STREET AND RANK AT MARKET PLAZA AND RETURN ND STREET TAXI RANK PROCEED TOWARDS BP GARAGE,	RN LEFT R N VIA THE , TURN RIG S BP GAR	GHT INTO INANDA ROAD, TURN RIGHT P102, FROM R102 SAME AS AGE, JOINING OLD MIAN ROAD (M27), TURN LEFT N2, TURN LEFT
12.4	FROM IRELAND SHALIMAR ROAI TURN AROUND FROM IRELAND	D JOINING CEMETARY ROAD, TURN RIGHT P100, STRAIGH AT D575 AND RETURN TO VERULAM TAXI RANK ON THE SA STREET TAXI RANK PROCEED STRAIGHT TO BP GARAGE,	T TO JOIN AME ROUT TURN RIC	RIGHT INTO MOSS STREET, AT FOUR WAY STOP, TURN RIGHT INTC WICK STREET (P99), PASSING BARRS FLAT, UMDLOTI SCHOOL, "E. 3HT INTO INANDA ROAD, TURN RIGHT INTO RI02, TURN RIGHT INTO 875 AND RETURN TO VERULAM TAXI RANK ON THE SAME ROUTE.
12.5	FROM IRELAND INTO SHALIMAR ROUTEFROM IR	ROAD, TURN LEFT INTO CEMETARY ROAD, TURN LEFT PI	00, TUẦN ARAGE, TI	URN RIGHT INTO MOSS STREET, AT FOUR WAY STOP TURN RIGHT LEFT L368 AND RETURN TO VERULAM TAXI RANK ON THE SAME JRN RIGHT INTO INANDA ROAD, TURN RIGHT RIO2, TURN LEFT E.

		transport Department: Transport Province of KwaZulu-Natal		GAZETTE LGKZNG18-2022-AUG REGION: ALL
1)	Application Nun	nber: APP0142417	2)	Gazette Number: LGKZNG18-2022-AUG
3)	Applicant: XC S ID NO. 82060668 Association: NC	366083	4)	Applicant Address: P O BOX 25 MAHLABATHINI 3865
5)	Existing Licence ID NO. NOT APP	e Holder: NOT APPLICABLE LICABLE	6)	Existing Licence Holder Address: NOT APPLICABLE
7)	Type of applicat	ion: NEW OPERATING LICENCE	8)	Operating Licence Number: NOTAVAILABLE
9)	Vehicle Type: M	OTORCAR	10)	1 X 4 (SEATED) + 0 (STANDING)
11)	Region: ZULULA	ND		
12.1	KZPRERC287582 AND RETURN.	22 - FROM ULUNDI PLAZA; ULUNDI CENTRAL BUIL	DING TO VARIOUS	DESTINATION POINTS WITHIN A FIFTY (50) KILOMETERS RADIUS

		transport Department: Transport		GAZETTE LGKZNG18-2022-AUG
	Allowing and a state	Province of KwaZulu-Natal		REGION: ALL
1)	Application Nur	nber: APP0142426	2)	Gazette Number: LGKZNG18-2022-AUG
3)	Applicant: ZS N ID NO. 55110755 Association: ILL		4)	Applicant Address: 90 CYRIL MDA AVENUE LOT 1762 KWA-MAKHUTHA 4126
5)	Existing Licence ID NO. 50120607	e Holder: MG KHABELA 778081	6)	Existing Licence Holder Address: PO BOX125 WINKLESPUIT 4145
7)	Type of applicat	tion: NORMAL TRANSFER	8)	Operating Licence Number: LGKZN1103001120
9)	Vehicle Type: M	INIBUS	10)	1 X 15 (SEATED) + 0 (STANDING)
11)	Region: NINGIZ	MU 1		
12.1	FROM APPROVE	200053551 - ILLOVU TOWNSHIP TO UMBUMBULU ED TAXI RANK IN ILLOVU TOWNSHIP PASS KWASHOZ H SCHOOL, AND TURN RIGHT INTO P725 ROAD LEAI		ADAM DIPPING TANK, PASS UMPUSHENI TRADING STORE PASS IMBULU RANK AND RETURN.
12.2	2209WC2206LS00053549 - ILLOVO TOWNSHIP TO PROSPECTION FROM APPROVED TAXI RANK SITUATED AT RAINBOW PARK ILLOVU TOWNSHIP, ALONG B 03 TURN LEFT INTO ROAD 10570 AND CROSS ILLOVU 7 (GRAVEL ROAD) AND TURN LEFT INTO ROAD 10160 AND TURN RIGHT INTO R03 PASS KWA SHOZI STORE TURN RIGHT INTO R07, PASS SHALENI ROAD (D995) PASS WOODHOUSE STORE INTO MOSS KOLNIK ROAD, CROSS N2 BRIDGE AND TURN LEFT INTO KINGSWAY ROAD, PASS KINGSWAY HOSPITAL AND CROSS UMBONGITWINI RIVER AND FIND PROSPECTION ROAD PASS HOME AFFAIRS OFFICES ON THE LEFT HAND SIDE CROSS THE ROBOTS AT THE CROSS SECTION OF JOINER ROAD AND PROSPECTION ROAD, TURN RIGHT INTO EAST THE AVE, PASS CALTEX GARAGE ON THE LEFT HAND SIDE AND TURN RIGHT INTO JOINER ROAD SUBROUNDING TOYOTA MANUFACTURING COUNTRY AND TURN LEFT INTO PROSPECTION ROAD AND TURN RIGHT INTO AN APPROVED TAXI RANK NEAR HOME AFFAIRS OFFICES AND RETURN			S KWA SHOZI STORE TURN RIGHT INTO M37, PASS SHALENI ROAD ID TURN LEFT INTO KINGSWAY ROAD, PASS KINGSWAY HOSPITAL FAIRS OFFICES ON THE LEFT HAND SIDE CROSS THE ROBOTS AT O EAST THE AVE, PASS CALTEX GARAGE ON THE LEFT HAND SIDE DUNTRY AND TURN LEFT INTO PROSPECTION ROAD AND TURN
12.3	FROM APPROVE TURN LEFT INTO INTO M37 AND F INTO MOORE RO TURN RIGHT IN	O ROAD 1045, AND TURN LEFT INTO R603. TURN RIGI FIND MOSS KOLNIK ROAD ALONG THE SAME ROAD. T	HT INTO D995(SH FURN LEFT INTO TO WEST STREE	JATED ALONG B 03 PASS ILLOVU PROJECT MUNICIPALITY OFFICES, IELENI ROAD), PASS OLD AGRICULTURAL OFFICES, TURN LEFT N2 FREEWAY TURN LEFT INTO M4 (NORTH BOUND), TURN LEFT TRIGHT INTO BROAD STREET AND RIGHT INTO SMITH STREET ADAMS TAXI RANK IS SITUATED AND RETURN.
12.4	2209WC20053545 - ILLOVO TOWISHIP - ISIPINGO FROM ILLOVU TAXI RANK SITUATED AT RAINBOW PARK IN ILLOVU TOWNSHIP ALONG 1803, TURN LEFT INTO ROAD 10570 AND CROSS ILLOVU 7 (GRAVEL ROAD) AND TURN LEFT INTO 10163 AND TURN RIGHT INTO 1803 AND TURN RIGHT INTO 10080 AND TURN LEFT INTO 10070 AND TURN RIGHT INTO M37, PASS SHELENI ROAD (D995) AND PASS WOODHOUSE STORE. TURN LEFT INTO M30N ROAD, TURN ILGHT INTO 10070 AND TURN RIGHT PASS KWA MBONGWA STORES, CROSS UMBONGITWINI BRIDGE AND CROSS ROBOTS AND THE INTERSECTION OF M35 AND OLD SOUTH COAST ROAD, CROSS THE ROBOTS AT PLAT DRIVE AND OLD SOUTH COAST ROAD AND TURN LEFT AT THE ROBOTS AT PARDY ROAD AND TURN RIGHT INTO HILLVIEW ROAD AND TURN LEFT INTO HILLVIEW PLACE WHERE AN APPOYED TAXI IS SITUATED AND RETURN.			
12.5	2209WC2206QO00053548 - ILLOVO TOWNSHIP TO AMANZIMTOTI. FROM APPROVED TAXI RANK AT RAINBOW PARK SITUATED ALONG 1603 IN ILLOVU TOWNSHIP, TURN LEFT INTO ROAD 10570 AND CROSS ILLOVO 7 ROAD AND TURN RIGHT INTO 10080 AND CONTINUE INTO ROAD 8303 AND UNNAMED GRAVEL ROAD AND TURN RIGHT INTO SEADONE ROAD PASS BHEKULWANDLE RESERVE AND TURN LEFT INTO SCHOOL ROAD, CROSS Nº FREEWAY BRIDGE AND LEFT INTO KINGSWAY ROAD AND TURN RIGHT INTO AN APPROVED TAXI RANK IN AMANZIMTOTI NEAR RAILWAY STATION AND RETURN.			
12.6	INTO AN APPROVED TAXI HANK IN AMARZINI OTT NEAH HAILWAY STATION AND HETURN. 2209WC2209WC00053550 - ILLOVO TOWNSHIP TO WINKLESPRUIT FROM APPROVED TAXI RANK SITUATED AT RAINBOW PARK IN ILLOVU TOWNSHIP ALONG R 03 TURN LEFT INTO THE ROAD 10570 AND CROSS ILLOVU 7 (GRAVEL ROAD) AND TURN LEFT INTO ROAD10163 AND TURN RIGHT INTO R603 AND TURN RIGHT INTO 10080 AND TURN LEFT INTO R603, PASS ILLOVU TOWNSHIP MUNICIPALITY OFFICES ON THE RIGHT HAND SIDE, PASS ENGEN GARAGE ON THE RIGHT HAND SIDE , PASS WINKLESPRUIT TESTING GROUNDS ON THE LEFT HAND SIDE AND TURN RIGHT INTO KINGSWAY ROAD ON THE ROBOTS, AND TURN RIGHT INTO AN APPROVED TAXI RANK OPPOSITE PICK 'N PAY SHOPPING CENTRE AND RETURN.			

LCKZNG18-2022-AUG BCPGIN: Transport Province of KwaZulu-Natal Construction Supplication Turbuscher Supplication Transport Province of KwaZulu-Natal Construction Construction Supplication The Support Transport	K.		transport		GAZETTE
Construction C	245				
Province of KwaZulu-Natal REGION: ALL 17) Application Number: LaRCADI & APPOL3440 2) Gazette Number: LaRCADI & AUX 31 Application Number: APPOL3440 2) Gazette Number: LaRCADI & AUX 32 Application: NKANDLATANI OWNERS ASSOCIATION 30 33 Association: NKANDLATANI OWNERS ASSOCIATION 30 34 Application: NKANDLATANI OWNERS ASSOCIATION 30 35 Existing Licence Molder: NOT APPLICABLE 9) Operating Licence Number: LGRZNOTOSO00822 30 Vehicle Type: MINBUS 10) 1 X 15 (SEATED) + 0 (STANDING) 110 Region: NKONDLATANIO OWNERS ASSOCIATION 10) 1 X 15 (SEATED) + 0 (STANDING) 121 PROMONENDE TANI DAMAGENE 10) 1 X 15 (SEATED) + 0 (STANDING) 122 SOVERDERVISION ANAMULA TO BARONENNI 10) 1 X 15 (SEATED) + 0 (STANDING) 123 SOVERDERVISION ANAMULA TO BARONENNI 100 1 X 15 (SEATED) + 0 (STANDING) 124 FROM APPROVED TANI ABARONEA ATO MORE DE ANNO REA, LEFT INTO REA, LEFT INTO REA, PROCEED TO DIARDE TANI ABARO AND RETURN. 125 SOVERPERVISION ANAMULA TO MARONE AND READ, TORN REA, LEFT INTO REA, LEFT INTO REA, PROSEED TO ANAMULA TO ANAMULA TO READ, LEFT INTO REA, LEFT INTO REA, PROSEED TO ANAMULA TO ANAMULA TO READ, TANING READ, PROCEED TO ANAMULA TO ANAMULA TO READ, TANING READ	1				LGKZNG18-2022-AUG
Applicant: T. MANDELE Applicant: Strandbard Applicant: Mandelet Applicant		ALL			REGION: ALL
ID PO BNO. 61/2315380059 PO PO BNO. 755 55 91 Existing Leence Holder: NOT APPLICABLE 6) Existing Leence Holder: Address: NOT APPLICABLE 6) Existing Leence Holder: Address: NOT APPLICABLE 6) Central Leance Holder: Address: NOT APPLICABLE Central Leance Holder: Address: NOT APPLICABLE Central Leance Holder: Address: NOT A	1)	Application Num	nber: APP0142440	2)	Gazette Number: LGKZNG18-2022-AUG
Association: NKANDLA TAXI OWNERS ASSOCIATION NKANDLA Sasociation: NKANDLA TAXI OWNERS ASSOCIATION NKANDLA Sasociation: NKANDLA TAXI OWNERS ASSOCIATION NKANDLA Sasociation: NKANDLA Sasociat				4)	
S) Existing Leence Holder: NOT APPLICABLE 6) Existing Leence Holder Address: NOT APPLICABLE 7) Type of application: NEW OPERATING LICENCE 6) Operating Licence Number: LGKZN0703000822 9) Vehicle Type: MINIBUS 10) 1 X 15 (SEATED) + 0 (STANDING) 11 Region: KINO CETSHWAYO 10) 1 X 15 (SEATED) + 0 (STANDING) 12 2007ED207TH005350 - MAXINA TO DUPANCENI 10 1 X 15 (SEATED) + 0 (STANDING) 13 2007ED207TH005350 - MAXINA TO DUPANCENI 10 1 X 15 (SEATED) + 0 (STANDING) 14 2007ED207TH005350 - MAXINA TO DUPANCENI 1 X 15 (SEATED) + 0 (STANDING) 14 2007ED207TH005351 - MAXINA TO DUPANCENI 1 X 15 (SEATED) + 0 (STANDING) 15 2007ED207TH005351 - MAXINA TO DUPANCENI THO DEAL OT DUPANCENI TAXI PANK AND RETURN. 16 2007ED207TH005351 - MAXINA TO ADUPANCENI THO DEAL OT DUPANCENI TAXI PANK AND RETURN. 17 2007ED207TH005351 - MAXINA TO MONTAPIC TAXI PANK AND RETURN. 1 DEAL APPROVEND TAXI PANK AND RADUNAL TO LOUND RUN RUN DEAL APPLICABLE NOT DUPANCENI TAXI PANK AND RETURN. 18 2007EP207TH0050515 - MAXINA TO MAXINA TO MODA, TURN LEPT TO P07, RIGHT INTO P82, PA3S VOLKRUST, STANDERTON, BULLTRICK, TAXI PANK AND RETURN. 18 2007EP207TH0050					NKANDLA
ID NO. NOT APPLICABLE NOT APPLICABLE 7) Type of application: NEW OPERATING LICENCE a) Operating Licence Number: LGKZN0703000822 9) Vehicle Type: MINIBUS 10 1 X 15 (SEATED) + 0 (STANDING) 111 Region: NIG CETSHWAYO 10 1 X 15 (SEATED) + 0 (STANDING) 122 2007EP2077P1003503- NAANDLA TO DUNCE 2007EP2077P1003503- NAANDLA TO DUNCE 123 2007EP2077P1003501 - NAANDLA TO DUNCE 2007EP2077P1003501 - NAANDLA TO DUNCE 124 2007EP2077P1003501 - NAANDLA TO DUNCE 2007EP2077P1003501 - NAANDLA TO DUNCE 125 2007EP2077P1003501 - NAANDLA TO DUNCE 2007EP2077EP0005515 - NAANDLA TO TURN LEFT INTO R84, REFT INTO R84, PROCEED TO NUTHUL TANI RAAK AND RETURN. 126 2007EP2077EP0005515 - NAANDLA TO DUNCE DUNCE REGT DUNCE DUNCE REGT DUNCE 127 2007EP2077EP0005515 - NAANDLA TO DUNCE REGT DUNCE DISTAND TO P078 AND PROCEED TO ENDUNCE AND REGT DUNCE REGT D	5)	Existing Licence	e Holder: NOT APPLICABLE	6)	
 9) Vehicle Type: KINBUS 10) 1 X 15 (SEATED) + 0 (STANDING) 11) Region: KINBUS 12) 120000000000000000000000000000000000					
 Pegion: KING GETSHWAYO SOTEPSYNLIDSSOF AN EXAMPLE TO ESIPANGENI SOTEPSYNLIDSSOF AN EXAMPLE TO ESIPANGENI SOTEPSYNLIDSSOF AN EXAMPLE AT DEMPANDENI SOTEPSYNLIDSSOF AN EXAMPLE AT DEMPANDENI SOTEPSYNLIDSSOF AND EXAMPLE AT DEMPANDENIE /ol>	7)	Type of applicat	ion: NEW OPERATING LICENCE	8)	Operating Licence Number: LGKZN0703000822
 2007EP2807XLIN0SS89 - WKANGLA TO EMPANDERIU 2007EP2807EP10VED TAXI RANK AT INAGINA, INTO B005 BRG, AND PROCEED TO EMPANGENI TAXI RANK AND RETURN. 2007EP2807EP10VED TAXI RANK AT INAGINAL INTO B005, LETI INTO B08, LETI INTO B08, PROCEED TO DUNDEE TAXI RANK AND RETURN. 12.3 2007EP2807ET10005511 - WKANDLA TO VUTHU 12.4 2007EP2807ET10005511 - WKANDLA TO VUTHU 12.6 2007EP2807ET10005511 - WKANDLA TO VUTHU 12.7 2007EP2807ET10005511 - WKANDLA TO VUTHU 12.8 2007EP2807ET10005511 - WKANDLA TO VUTHUED 12.8 2007EP2807ET10005511 - WKANDLA TO VUTHUED 12.8 2007EP2807ET10005511 - WKANDLA TO VUTHUED 12.8 2007EP2807ET10005511 - WKANDLA TO JOHANNESBURG: 12.8 2007EP2807ET10005511 - WKANDLA TO JOHANNESBURG: 12.8 2007EP12805L1005511 - WKANDLA TO JOHANNESBURG: 12.8 2007EP12805L1005555 - WKANDLA TO JOHANNESBURG: 12.8 2007EP12805L1005555 - WKANDLA TO JOHANNESBURG: 12.8 2007EP22805Y10055556 - WKANDLA TO JOHANNESBURG: 12.7 2007EP22805Y10055556 - WKANDLA TO MELHONI HINTO R003, INTO R94, INTO R940, ENCT TO JAN RANK DIRECT AND RETURN HINTO HINTO R003 INTO R940, INTO	9)	Vehicle Type: MI	NIBUS	10)	1 X 15 (SEATED) + 0 (STANDING)
 FROM APPROVED TAXI RANK AT INKANDLA. INTO B03 R66, AND PROCEED TO EMPANGENT TAXI RANK AND RETURN. 20207E2007F1005501 - NAKANDLA TO DUNDEE 20207E2007F1005511 - NAKANDLA TO DUNDEE 20207E207F1005511 - NAKANDLA TO MANDLA INTO B03, TURN LEFT INTO R94, PROCEED TO DUNDEE TAXI RANK AND RETURN. 20207E207F1005511 - NAKANDLA TO KWANDLA INTO B03, TURN LEFT INTO R94, RIGHT INTO R98, PROCEED TO NUTHI TAXI RANK AND RETURN. 20207E207E07005511 - NAKANDLA TO KWANDLA INTO B03, TURN LEFT INTO R94, RIGHT INTO P08, RDCEED TO AUTHOR AND PROCEED TO VRYHEID TAXI RANK 20207E207E07005511 - NAKANDLA TO KWANDLA INTO B03, TURN LEFT INTO R94, RASS NOUTHU, UTREOHT NUTHING R97, RANK AT INKANDLA, INTO B03, TURN LEFT TO P077, RIGHT INTO P08 AND PROCEED TO ENDUNGA STORECLINIC AXI RANK 20207E2120005511 - NAKANDLA TO KONANESBURG, TURN LEFT TO P077, RIGHT INTO P08 AND PROCEED TO ENDUNGA STORECLINIC AXI RANK 20207E2120005511 - INKANDLA TO KONANESBURG, TURN LEFT TO P077, RIGHT INTO P08 AND PROCEED TO ENDUNGA STORECLINIC AXI RANK 20207E212000511 - NAKANDA TO KONANESBURG, TITO STIRET FINO P084, AND PROCEED TO MARROW R020 AND THEN TURN LEFT TO P077, RIGHT INTO P078, AND PROCEED TO ENDUNGA STORECLINIC AXI RANK 20207E2207E2005311 - INKANDLA TO KONANESBURG, INTO SUB, RITO RUBA, RITO SUB, RITO RUBA, RITO R	11)	Region: KING CI	ETSHWAYO		
 FROM APPROVED TAXI RANK AT INKANDUA INTO ROS, LEFT INTO REA, PROCEED TO DUNDEE TAXI RANK AND RETURN. 2207EP207V1003511 - NKANDUA TO KUANDUA INTO ROS, TURN LEFT INTO REA, RIGHT INTO REA, PROCEED TO NOUTHU TAXI RANK AND RETURN. 2207EP207V1003511 - NKANDUA TO KWA-DUANO 2007EP207EP0005515 - NKANDUA TO KWA-DUANO FROM APPROVED TAXI RANK AT INKANDUA INTO ROS, TURN LEFT INTO REA, PASS NOUTHU, TURN RIGHT AND PROCEED TO VRIVHEID TAXI RANK AND RETURN. 2207EP207EP0005515 - NKANDUA TO KWA-DUANO FROM APPROVED TAXI RANK AT INKANDUA. INTO ROS, TURN LEFT TO P707, RIGHT INTO P708 AND PROCEED TO ENDUNGS STORE/CLINIC AXI RANK AT INKANDUA. INTO ROS, TURN LEFT TO P707, RIGHT INTO P708 AND PROCEED TO ENDUNGS STORE/CLINIC AXI RANK AT INKANDUA. INTO ROS, TURN LEFT TO P707, RIGHT INTO P708 AND PROCEED TO ENDUNGS STORE/CLINIC AXI RANK AT INKANDUA. INTO ROS, TURN LEFT TO P707, RIGHT TO APRC 1000 TAXI RANK AT INKANDUA. INTO ROS, TURN REAL PASS NOUTHU, UTRECHT, INTO N22, PASS VOLKEUST, STANDETTAN, BULTO TAXI RANK ROMENTIAN DETURN TO APRC 2000 TAXI RANK AT INKANDUA. INTO ROS, TINTO REAL PASS NOUTHU, UTRECHT, INTO N22, PASS VOLKEUST, STANDETTAN, BULTO TAXI RANK ROMENTIAN DETURN TO APRC 2000 TAXI RANK AT INKANDUA. INTO ROS, TINTO REAL PROVED TAXI RANK AND RETURN. NACHOLA INTO ROS, TINTO REAL PROVED TAXI RANK AND RETURN. 2207EP2007ED300105351 - NKANDUA TO KINALISMO TO ROS, TINTO REAL INTO REAL PROVED TAXI RANK AND RETURN. 2207EP2007ED300105351 - NKANDUA TO KORGIN TO REAL INTO REAL INTO REAL INTO ROS, TINTO REAL INTO ROS INTO REAL INTO ROS	12.1			CEED TO EMP	ANGENI TAXI RANK AND RETURN.
 FROM APPROVED TAXI RANK AT INCANDUA INTO R03, TURN LEFT INTO R04, RIGHT INTO R06, PROCEED TO NOUTHU TAXI RANK AND RETURN. 2207EP2207EP0053515 - NKANDLA TO KWA-DLOMO FROM APPROVED TAXI RANK AT INCANDUA INTO R03, TURN LEFT INTO R04, PASS NOUTHU, TURN RIGHT AND PROCEED TO VERVHEID TAXI RANK RETURN. 2207EP2207EP0053515 - NKANDLA TO KWA-DLOMO FROM APPROVED TAXI RANK AT NKANDLA, INTO R03, TURN LEFT TO P707, RIGHT INTO P708 AND PROCEED TO ENDUNGA STORE/CLINIC AXI RANK AND RETURN. 2207EP2207EP00531051 - NKANDLA TO KWA-DLOMO FROM APPROVED TAXI RANK AT NKANDLA, INTO R09, INTO R34, PASS NOUTHU, UTRECHT. INTO N2, PASS VOLKRUST, STANDERTON, BULTO, TRIGHT TINO TION SAN, PROCEED TO JOHANNESBURG; RIGHT TION SAND PROVED TAXI RANK AT NKANDLA, INTO R09, INTO R34, PASS NOUTHU, UTRECHT. INTO N2, PASS VOLKRUST, STANDERTON, BULTO, TRIGHT TION TURN LEFT TO HARDOW ROJA NOT THEN. TURN LEMANDERTON, BULTO, TAXI RANK DRIEGT TAND RETURN LEMANDER TON, PROCEED TO AND RETURN ALONG WITH M ROAD TURN NSISSI STREET THEN STREET. THEN STREET THEN STREET THEN STREET TANDER TON RETURN LEMANDER TON RETURN. 2207EP2208Y10053506 - NKANDLA TO ULINO! 2207EP2208Y10053506 - NKANDLA TO KELMOTH 2207EP2208Y10053508 - NKANDLA TO KELMOTH 2207EP2207EP0055359 - NKA	12.2			LEFT INTO R	34, PROCEED TO DUNDEE TAXI RANK AND RETURN.
 FROM APPROVED TAXI RANK AT INKANDLA INTO B0/3, TURN LEFT INTO R94, PASS NQUTHU, TURN RIGHT AND PROCEED TO VRYHEID TAXI RANK AT RKANDLA TO KWA – DLOMO FROM APPROVED TAXI RANK AT INKANDLA, INTO B0/3, TURN LEFT TO P707, RIGHT INTO P708 AND PROCEED TO ENDUNGA STORE/CLINIC AXI RA AND RETURN. 2027EF2207EF0005351F - NKANDLA, TO DOMANNESBURG, INTO R94, PASS NOUTHU, UTRECHT, INTO N22, PASS VOLKRUST, STANDERTON, BULTO, T. RIGHT INTO N3 AND PROCEED TO JOHANNESBURG, INTO R96, INTO R97, PASS NOUTHU, UTRECHT, INTO N22, PASS VOLKRUST, STANDERTON, BULTO, T. RIGHT INTO N3 AND PROCEED TO JOHANNESBURG, INTO R97, PASS NOUTHU, UTRECHT, INTO N22, PASS VOLKRUST, STANDERTON, BULTO, T. RIGHT INTO N3 AND PROCEED TO JOHANNESBURG, INTO R97, INTO TRAVE STREET THESE STRAGHT AD VIRING LEFT TO PARK CITY TAXI RANK AND INECT AND RETURN, ADDERTOR ADD THEN TURN LEFT TO HARROW R0AD AND THENT URN LEFT TO HUM TO RISKING STREET THEM STRAGHT AD VIRING LEFT ON PARK AND LEFT TO HARROW R0AD AND LINECT AND RETURN, ROAD THENT TORA THAN ANALIAL AND CRUTH PARK AND RETURN. 2027EF2208Y11005366 - NKANDLA TO ULUNDI 2027EF2208Y11005366 - NKANDLA TO CULUNDI 2027EF2208Y10053527 - NKANDLA TO CULUNDI 2027EF2208Y10053528 - NKANDLA TO CULUNDI AXI RANK AT NKANDA BETURN. 2027EF2208Y10053528	12.3			O R34, RIGHT	INTO R68, PROCEED TO NQUTHU TAXI RANK AND RETURN.
 12.5 207EP207EP00053515 - NKANDLA TO KWA – DLOMO FROM APPROVED TAXI RANK AT INKANDLA, INTO R0/3, TURN LEFT TO P707, RIGHT INTO P708 AND PROCEED TO ENDUNGA STORE/CLINIC AXI RA AND RETURN. 12.6 207EP1205G10053515 - NKANDLA TO JOHANNESBURG. 12.7 FROM APPROVED TAXI RANK AT INKANDLA, INTO R0/3, INTO R94, PASS NOUTHU, UTRECHT, INTO N2, PASS VOLKRUST, STANDERTON, BULTO, T RIGHT INTO NA JAD PROCEED TO JOHANNESBURG. 12.7 Z07EP2005710053561 - NKANDLA TO JOHANNESBURG. 12.7 Z07EP2005710053561 - NKANDLA TO HEIMOTH 12.7 Z07EP2005710053561 - NKANDLA TO HEIMOTH 12.7 Z07EP2005710053567 - NKANDLA TO HEIMOTH 12.8 Z07EP2005710053567 - NKANDLA TO HEIMOTH 12.8 Z07EP2005710053567 - NKANDLA TO ULUNDI 12.9 Z07EP2005710053567 - NKANDLA TO ULUNDI 12.9 Z07EP2005710053567 - NKANDLA TO ULUNDI 12.9 Z07EP2207F10053567 - NKANDLA TO ULUNDI 12.9 Z07EP2207F10053567 - NKANDLA TO ULUNDI 12.1 Z07EP2207F10053567 - NKANDLA TO ULUNDI 12.1 Z07EP2207F10053567 - NKANDLA TO ULUNDI 12.1 Z07EP2207F00053515 - NKANDLA TO DESHOWE 12.1 RANK AND RETURN. 12.1 Z07EP2207EP00053515 - NKANDLA TO CRISINO D803 INTO 866 AND PROCEED TO SHOWETAXI RANK AND RETURN. 12.1 Z07EP2207EP0005352 - NKANDLA TO CRISINO D803 INTO 869 AND PROCEED TO SHOWETAXI RANK AND RETURN. 12.1 Z07EP2207EP0005352 - NKANDLA TO CONT LOUIS 12.1 Z07EP2207EP0005352 - NKANDLA TO CIMAN AND RETURN. 12.1 Z07EP2207EP0005352 - NKANDLA TO CIMAN AND RETURN. 12.1 Z07EP2207EP0005352 - NKANDLA TO CIMAN-LAWU 12.1 Z07EP2207EP0005352 - NKANDLA TO KWA-LELE 12.1 RANK AT NKANT AT NKANDLA INTO B003, LEFT INTO P00 AND PROCEED TO VWA-LELE TAXI RANK AND RETURN. 12.1 Z07EP2207EP0005352 - NKANDLA TO KWA-LELE 12.1 RANK AT RANK AT NKANDLA RONG LEFT INTO P00 AND PROCEED TO	12.4	FROM APPROVE		O R34, PASS N	NOUTHU, TURN RIGHT AND PROCEED TO VRYHEID TAXI RANK AND
 AND RETURN. 22020 2020 2020 2020 2020 2020 2020 20	12.5		0053515 - NKANDLA TO KWA– DLOMO		
 12.6 PROM APPROVED TAXI RANK AT NANULA TO JOHANNESBURG. 12.7 PROM APPROVED TAXI RANK AT NANULA INTO BOIS, INTO B34, PASS NOUTHU, UTRECHT, INTO N2, PASS VOLKRUST, STANDERTON, BULTO, T RIGHT INTO N3 AND PROCEED TO JOHANNESBURG, INTO TURN LEFT TO MAIN ROAD AND TURN LEFT TO HARROW ROAD AND THEN TURN, BULTO, T AND PROVED TAXI RANK AT NANULA INTO TROY STREET. PROCEED STRAIGHT TO PARK CITY TAXI RANK MIRECT AND PRICE TURN ALONG WITH M ROAD TURN TO RISSIK STREET THEN STRAIGHT AND TURN RIGHT TO DEVILERS STREET STRAIGHT TO PARK CITY TAXI RANK DIRECT AND PRICE TAXI PROM APPROVED TAXI RANK AT NAKANDLA INTO RO3, INTO R34, INTO PS02 AND PROCEED TO MELMOTH TAXI RANK AND RETURN. 12.8 2072F2080H1003503 - NAKANDLA TO ULUNDI 12.9 2027F2080H1003503 - NAKANDLA TO LOUNDI PROM APPROVED TAXI RANK AT NAKANDLA INTO R03 R34, INTO R34, INTO PS02 AND PROCEED TO MELMOTH PROM APPROVED TAXI RANK AT NAKANDLA INTO R03 R34, INTO R34, INTO R36, INTO PS02, INTO PS02, INTO NS04, INTO R04, INTO PS02, INTO PS01, TURN LEFT AND PROCEED TO ESHC TAXI RANK AND RETURN. 12.10 2027F20257F00053519 - NKANDLA TO FORT LOUIS 12.10 PROVED TAXI RANK AT NKANDLA INTO R03, INTO R34, INTO R34, INTO PS01, TURN LEFT AND PROCEED TO ESHC TAXI RANK AND RETURN. 12.11 2027F20257F00005352 - NKANDLA TO VUMANHLAMVU 12.12 2027F20257F00005352 - NKANDLA TO VUMANHLAMVU 12.13 2027F20257F00005352 - NKANDLA TO VUMANHLAMVU 12.14 2027F20257F00005352 - NKANDLA TO VUMANHLAMVU 12.15 2027F20257F00005352 - NKANDLA TO VUMANHLAMVU 12.16 2027F20257F00005352 - NKANDLA TO VUMANHLAMVU 12.17 2027F20257F00005352 - NKANDLA TO VUMANHLAMVU 12.18 2027F20257F00005352 - NKANDLA TO VUMANHLAMVU 12.19 2027F20257F00005352 - NKANDLA TO VUMANHLAMVU 12.11 2027F20257F00005352 - NKANDLA TO VUMANHLAMVU 12.12 2027F20257F00005352 - NKANDLA TO VUMANHLAMVU 12.14 2027F20257F00005352 - NKANDLA			ED TAXI RANK AT NKANDLA, INTO F50/3, TURN LEFT TO	P707, RIGHT	INTO P708 AND PROCEED TO ENDUNGA STORE/CLINIC AXI RANK
 12.7 2075P2059/v1405350G - NKANDLA TO MELMOTH 12.8 2075P2059/v1405350G - NKANDLA TO ULUNDI 12.9 2075P2059/v14053507 - NKANDLA TO ULUNDI 12.9 2075P2057/v1053507 - NKANDLA TO ULUNDI 12.9 2075P2057/v1053507 - NKANDLA TO ESHOWE 12.9 2075P2057/v1053507 - NKANDLA TO ESHOWE 12.10 2075P2057/v1053507 - NKANDLA TO ULUNDI 12.11 22075P2057/v1053507 - NKANDLA TO ULUNDI 12.12 2075P2057/v1053507 - NKANDLA TO ESHOWE 12.10 2075P2057/v1053507 - NKANDLA TO FORT LOUIS 12.10 2075P2057/v1053519 - NKANDLA TO FORT LOUIS 12.11 22075P205720053529 - NKANDLA TO FORT LOUIS 12.12 2075P205720053522 - NKANDLA TO FORT LOUIS 12.12 2075P205720053522 - NKANDLA TO VUMANHLAMVU 12.12 2075P205720053522 - NKANDLA TO VUMANHLAMVU 12.12 2075P205720053522 - NKANDLA TO KWA-JELE 12.12 2075P20520520053523 - NKANDLA TO KWA-JELE 12.13 2075P205720053523 - NKANDLA TO KWA-JELE 12.14 2075P205720053523 - NKANDLA TO KWA-JELE 12.15 2075P20520520053523 - NKANDLA NO KWANDLA ND R00, LEFT INTO P00 AND PROCEED TO VUMANHLAMVU TAXI RANK AND RETURN. 12.12 2075P22057E0005352 - NKANDLA NO KWANDLA ND R00, LEFT INTO P00 AND PROCEED TO VUMANHLAMVU TAXI RANK AND RETURN. 12.13 2075P22051003532 - NKANDLA NO KWANDLA ND R00, ND R00 AND PROCEED TO VUMANHLAMVU TAXI RANK AND RETURN. 12.14 227575 - NKANDLA KI NUKANDLA ND R00, ND R00 AND PROCEED TO KWA-JELE TAXI RANK TAXI RANK AND RETURN. 12.14 2275725205700053524 - NKANDLA NO KWANDLA ND R00 PUR ND R00 AND PROCEED TO NUMANHLAMVU TAXI RANK AND RETURN. 12.16 2075P2052051003534 - NKANDLA NO KONDA ND R01 PUR ND R00 PUR N	12.6	2207EP1205GJ10053516 - NKANDLA TO JOHANNESBURG: FROM APPROVED TAXI RANK AT NKANDLA, INTO 750/3, INTO R34, PASS NQUTHU, UTRECHT, INTO N22, PASS VOLKRUST, STANDERTON, BULTO, TURN RIGHT INTO N3 AND PROCEED TO JOHANNESBURG, INTO TURN LEFT TO M2 MAIN ROAD AND TURN LEFT TO HARROW ROAD AND THEN TURN LEFT			
 12.8 2275F2205YH10053507 - NKANDLA TO ULUNDI FROM APPROVED TAXI RANK AT NKANDLA TO ESHOWE ROM APPROVED TAXI RANK AT NKANDLA TO ESHOWE TAXI RANK AND RETURN. 12.9 2275F2207E700053509 - NKANDLA TO FORT LOUIS TAXI RANK AND RETURN. 12.10 2207EP2207EP00053519 - NKANDLA TO FORT LOUIS FROM APPROVED TAXI RANK AT NKANDLA TO VUMANHLAMVU FROM APPROVED TAXI RANK AT NKANDLA TO VUMANHLAMVU FROM APPROVED TAXI RANK AT NKANDLA TO VUMANHLAMVU FROM APPROVED TAXI RANK AT NKANDLA TO KWA-JELE FROM APPROVED TAXI RANK AT NKANDLA TO DUBAN: AS PER ROUTE TO ESHOWE ABOVE AND PROCEED INTO R28, INTO R34, INTO R86, INTO R2 AND PROCEED TO APPROVED TAXI RANK AT NKANDLA TO DUBAN: AS PER ROUTE TO ESHOWE ABOVE AND PROCEED INTO R28, INTO R84, INTO R86, INTO R2 AND PROCEED TO APPROVED TAXI RANK AT NKANDLA TO DUBAN: AS PER ROUTE TO ESHOWE ABOVE AND PROCEED INTO R28, INTO R34, INTO R86, INTO R28, NOT R34, INTO R86, INTO R28, INTO R84, INTO R80, INTO R80, AND RETURN. 12.11 2207EP2205E TO STRAIGHT TO BHACKSE PROCEED INTO N2, PASS MANDENI, STANGER, TONGAAT AND PROCEED TO DUBAN TAXI RANK A ALTERNATIVE ROUTE: AS PER ROUTE ABOVE, PROCEED INTO N2, PASS MANDENI, ISTANGER, TONGAAT AND PROCEED STRAIGHT TURN RIGHT INTO R03, ALL PICK AND DROP TURN LEFT INTO PRO7 PROCEED STRAIGHT TURN RIGHT INTO R03, ALL PICK AND DROP TURN LEFT INTO PRO7 PROCEED STRAIGHT TURN RIGHT INTO R03 AT WADLOMON TO MABINI PROM SKANDLA TAXI RANK KUBU RUEL AND R04 AND RAVE ALL PICK AND DROP TURN LEFT TO R07 PROCEED STRAIGHT TURN RIGHT INTO PRO3 STRAIGHT TURN RIGHT INTO PRO8 STRAIGHT TURN RIGHT INTO PRO8 STRAIGHT TURN RIGHT INTO PRO8 STRAIG	12.7	2207EP2206Y410	0053506 - NKANDLA TO MELMOTH		
 12.9 F203/T11065308 - NKANDLA TO ESHOWE 12.9 F203/T11065309 - NKANDLA TO ESHOWE 12.10 2207EP223/T11065309 - NKANDLA TO FORT LOUIS 12.10 F207EP223/TE700053519 - NKANDLA TO FORT LOUIS 12.11 2207EP223/TE700053519 - NKANDLA TO FORT LOUIS 12.11 2207EP223/TE700053529 - NKANDLA TO FORT LOUIS 12.12 2207EP223/TE700053529 - NKANDLA TO FORT LOUIS 12.13 PROVED TAXI RANK AT NKANDLA TO FORT LOUIS 12.14 2207EP223/TE700053529 - NKANDLA TO VUMANHLAMVU 12.15 PROM APPROVED TAXI RANK AT NKANDLA R0/3, TURN RIGHT AND PROCEED TO FORT LOUIS TAXI RANK AND RETURN. 12.12 2207EP223/TE700053529 - NKANDLA TO VUMANHLAMVU 12.13 PROVED TAXI RANK AT NKANDLA R0/3, TURN RIGHT AND PROCEED TO VUMANHLAMVU TAXI RANK AND RETURN. 12.14 2207EP223/TE700053539 - NKANDLA TO KWA-JELE 13.15 PROVED TAXI RANK AT NKANDLA TO KWA-JELE 14.16 PROVED TAXI RANK AT NKANDLA TO KWA-JELE 15.17 PROVED TAXI RANK AT NKANDLA TO DUBEAN. AS PER ROUTE TO ESHOWE ABOVE AND PROCEED INTO R2/6, INTO R34, INTO R66, INTO R2 AND RETURN. 12.13 PROVED TAXI RANK AT NKANDLA TO DUBEAN. AS PER ROUTE TO ESHOWE ABOVE AND PROCEED INTO R2/6, INTO R34, INTO R66, INTO R2 AND RETURN. 12.14 KZPFERC2782575 - NKANDLA (KWADLOMO) TO MABHUOHINI TO R2, PASS MANDENI, STANGER, TONGAAT AND PROCEED TO DUBBAN TAXI RANK AND RETURN. 12.14 KZPFERC2782575 - NKANDLA (KWADLOMO) TO MABHUOHINI RETURN TO R0/3 MABHUOHINI NEXT TO KWAMQAPHELEN STORE AND RETURN V PASSENGERS USING THE SAME ROUTE HOCK AND DR07 UP TO NKANDLA TAXI RANK. 12.16 KZPFERC2782575 - NKANDLA (KWADLOMO) TO MAGIDINI NET TIND PR03 MABHUOHINI NEXT TO KWAMQAPHELEN STORE AND BETURN V PASSENGERS USING THE SAME ROUTE NO R0/70 PROCEED STRAIGHT TURN RIGHT INTO P003 STRAIGHT TURN LEFT I	12.8	2207EP2206YH1	0053507 - NKANDLA TO ULUNDI		
 ALTERNATIVE ROUTE: FROM APROVED TAXI RANK AT NKANDLA INTO B0/3 INTO R34, INTO P50/2, INTO P50/1, TURN LEFT AND PROCEED TO ESHO TAXI RANK AND RETURN. 12.10 2207EP2207EP00053519 - NKANDLA TO FORT LOUIS FROM APPROVED TAXI RANK AT NKANDLA INTO F0/3, AND PROCEED TO FORT LOUIS TAXI RANK AND RETURN. 12.11 2207EP2207EP00053522 - NKANDLA TO VUMANHLAMVU FROM APPROVED TAXI RANK AT NKANDLA B0/3, TURN RIGHT AND PROCEED TO VUMANHLAMVU TAXI RANK AND RETURN. 12.12 2207EP2207EP00053523 - NKANDLA TO KUMA-JELE FROM APPROVED TAXI RANK AT NKANDLA B0/3, TURN RIGHT AND PROCEED TO VUMANHLAMVU TAXI RANK AND RETURN. 12.12 2207EP2207EP0005352 - NKANDLA TO KWA-JELE FROM APPROVED TAXI RANK AT NKANDLA INTO B0/3, LEFT INTO P90 AND PROCEED TO KWA-JELE TAXI RANK TAXI RANK AND RETURN. 12.13 2207EP2206151005352 - NKANDLA TO KWA-JELE FROM APPROVED TAXI RANK AT NKANDLA INTO B0/3, LEFT INTO P90 AND PROCEED INTO R26, INTO R34, INTO R66, INTO N2 AND RETURN. 12.14 KZPRERC2782575 - NKANDLA KWADLOMO) TO MABIHUOHINI 12.14 KZPRERC2782575 - NKANDLA (KWADLOMO) TO MABIHUOHINI 12.14 KZPRERC2782575 - NKANDLA (KWADLOMO) TO MABIHUOHINI 12.15 KZPRERC2782575 - NKANDLA (KWADLOMO) TO MABIHUOHINI 12.16 KZPRERC2782575 - NKANDLA (KWADLOMO) TO MABIHUOHINI 12.17 KZPRERC2782575 - NKANDLA (KWADLOMO) TO MABIHUOHINI 12.16 KZPRERC278256 - NKANDLA (KWADLOMO) TO MABIHUOHINI 12.16 KZPRERC2782575 - NKANDLA (KWADLOMO) TO MABIHUOHINI 12.16 KZPRERC278256 - NKANDLA (KWADLOMO) TO MAGININI 12.16 KZPRERC278256 - NKANDLA TO KHOTHAMANI 12.16 KZPRERC278256 - NKANDLA TO KMADLA TAXI RANK 12.16 KZPRERC278256 - NKANDLA TO KWADLA TAXI RANK 12.16 KZPRERC278256 - NKANDLA TO KHOTHAMANI 12.16 KZPRERC278256 - NKANDLA TO KHOTHAMANI 12.17 KZPRERC278256 - NKANDLA TO KHOT	12.9	_		NTO R66 (P52	(1) AND PROCEEDTO ULUNDI TAXI RANK AND RETURN.
 FROM APPROVED TAXI RANK AT NKANDLA INTO 60/3, AND PROCEED TO FORT LOUIS TAXI RANK AND RETURN. 12.11 2207EP2207EP00053522 - NKANDLA TO VUMANHLAMVU FROM APPROVED TAXI RANK AT NKANDLA B0/3, TURN RIGHT AND PROCEED TO VUMANHLAMVU TAXI RANK AND RETURN. 12.12 2207EP2207EP00053523 - NKANDLA TO KWA-JELE FROM APPROVED TAXI RANK AT NKANDLA INTO 60/3, LEFT INTO P90 AND PROCEED TO KWA-JELE TAXI RANK TAXI RANK AND RETURN. 12.13 2207EP22015 TO APPROVED TAXI RANK IN DURBAN AND RETURN ALTERNATIVE ROUTE: AS PER ROUTE TO ESHOWE ABOVE AND PROCEED INTO 72/6, INTO R34, INTO R66, INTO N2 AND PROCEED TO APPROVED TAXI RANK IN DURBAN AND RETURN. ALTERNATIVE ROUTE: AS PER ROUTE ROUTE ROUTE PROCEED INTO N2, PASS MANDENI, STANGER, TONGAAT AND PROCEED TO DURBAN TAXI RANK AND RETURN. 12.14 KZPRERC2782575 - NKANDLA (KWADLOMO) TO MABHUQHINI FROM NKANDLA TAXI RANK TURN RIGHT INTO F0/3, ALL PICK AND DROP KWADLOMO TURN LEFT INTO P707 PROCEED STRAIGHT TURN RIGHT INTO R0/3, ALL PICK AND DROP TURN LEFT INTO P707 PROCEED STRAIGHT TURN RIGHT INTO R0/3, ALL PICK AND DROP TURN LEFT INTO P707 PROCEED STRAIGHT TURN RIGHT INTO R0/3, ALL PICK AND DROP TURN LEFT INTO P707 PROCEED STRAIGHT TURN RIGHT INTO R0/3, ALL PICK AND DROP TURN LEFT INTO P707 PROCEED STRAIGHT PICK AND DROP TURN LEFT INTO P707 PROCEED STRAIGHT TURN RIGHT INTO P0/3, ALL PICK AND DROP TURN LEFT INTO P707 PROCEED STRAIGHT PICK AND DROP TURN LEFT INTO P707 PROCEED STRAIGHT PICK AND DROP TURN LEFT INTO P707 PROCEED STRAIGHT PICK AND DROP TURN LEFT INTO P708 STRAIGHT INTO P708 STRAIGHT TURN RIGHT TURN RIGHT INTO P708 STRAIGHT TURN RIGHT INTO P709 STRAIGHT TURN RIGHT INTO P708 STRAIGHT TURN RIGHT INTO P709 STRAIGHT TURN RIGHT INTO P708 STRAIGHT TURN RIGHT TURN RIGHT INTO		FROM APPROVE ALTERNATIVE R	ED TAXI RANK AT NAKANDLA INTO F50/3 INTO R66 AND OUTE: FROM APROVED TAXI RANK AT NKANDLA INTO	PROCEEDTO B0/3 INTO R3	ESHOWETAXI RANK AND RETURN. 4, INTO P50/2, INTO P50/1, TURN LEFT AND PROCEED TO ESHOWE
 12.11 2207EP2207EP00053522 - NKANDLA TO VUMANHLAMVU FROM APPROVED TAXI RANK AT NKANDLA TO VUMANHLAMVU FROM APPROVED TAXI RANK AT NKANDLA TO KWA-JELE FROM APPROVED TAXI RANK AT NKANDLA TO KWA-JELE FROM APPROVED TAXI RANK AT NKANDLA INTO B03, LEFT INTO P90 AND PROCEED TO KWA-JELE TAXI RANK TAXI RANK AND RETURN. 12.12 2207EP2206L510053524 - NKANDLA TO DURBAN: AS PER ROUTE TO ESHOWE ABOVE AND PROCEED INTO R26, INTO R34, INTO R66, INTO N2 AND PROCEED TO APPROVED TAXI RANK AT NKANDLA INTO B03, LEFT INTO P90 AND PROCEED TO KWA-JELE TAXI RANK TAXI RANK AND RETURN. ALTERNATIVE ROUTE: AS PER ROUTE ABOVE, PROCEED INTO R2, PASS MANDENI, STANGER, TONGAAT AND PROCEED TO DURBAN TAXI RANK AND RETURN. ALTERNATIVE ROUTE: AS PER ROUTE ABOVE, PROCEED INTO R2, PASS MANDENI, STANGER, TONGAAT AND PROCEED TO DURBAN TAXI RANK AND RETURN. ALTERNATIVE ROUTE: AS PER ROUTE ABOVE, PROCEED INTO R2, PASS MANDENI, STANGER, TONGAAT AND PROCEED TO DURBAN TAXI RANK INFO F003, ALL PICK AND DROP KWADLOMO TURN LEFT INTO P707 PROCEED STRAIGHT TURN RIGHT INTO F003, TAXI RANK TURN RIGHT RING F000 NKANDLA TAXI RANK TURN RIGHT RING F003 AT KWADLOMO TURN LEFT INTO P707 PROCEED STRAIGHT TURN RIGHT INTO F003 AT KWADLOMO TURN LEFT INTO P707 PROCEED STRAIGHT PICK AND DROP TO NKANDLA TAXI RANK TURN RIGHT INTO P708 AT KWADLOMO) TO MAGIDINI FROM NKANDLA TAXI RANK TURN RIGHT INTO F003 AT KWADLOMO ALL PICK AND DROP TURN LEFT TO F707 PROCEED STRAIGHT PICK AND DROP TURN RIGHT INTO P708 THANT TURN LEFT INTO F003 STRAIGHT TURN LEFT INTO P707 PROCEED STRAIGHT TURN WITH PASSENGERS USING THE SAME ROUTE TO NKANDLA TAXI RANK. 12.16 KZPRERC2782477 - NKANDLA (KWADLOMO) TO MAGIDINI FROM NKANDLA TAXI RANK TURN LEFT INTO F003 STRAIGHT TURN LEFT INTO P707 PROCEED STRAIGHT TURN RIGHT INTO P708 STRAIGHT PICK AND DROP. 12.17 KZPRENC2782477 - NKANDLA TO FORTLOUIS FROM NKANDLA TAXI RANK TURN LEFT INTO F003 STRAIGHT TURN LEFT INTO P707 STRAIGHT TO NDIKWE A508 UP TO KHOTHAMANI TUCK SHOP A UMNDUNDUZEL AND RETURN WITH PASSENGERS TO NKANDLA TAXI RANK AL	12.10	2207EP2207EP00	0053519 - NKANDLA TO FORT LOUIS		
 FROM APPROVED TAXI RANK AT NKANDLA 50/3, TURN RIGHT AND PROCEED TO VUMANHLAMVU TAXI RANK AND RETURN. 12.12 2207EP2207EP00053523 - NKANDLA TO KWA-JELE FROM APPROVED TAXI RANK AT NKANDLA INTO 150/3, LEFT INTO P30 AND PROCEED TO KWA-JELE TAXI RANK TAXI RANK AND RETURN. 12.13 P207EP2206L510053523 - NKANDLA TO DURBAN. AS PER ROUTE TO ESHOWE ABOVE AND PROCEED INTO 1726, INTO 734, INTO R66, INTO N2 AND RETURN. 12.14 KZPRERC278257 - NKANDLA TO DURBAN. AS PER ROUTE TO ESHOWE ABOVE AND PROCEED INTO 1726, INTO 734, INTO R66, INTO N2 AND RETURN. 12.14 KZPRERC2782575 - NKANDLA (KWADLOMO) TO MABHUCHINI FROM NKANDLA TAXI RANK KI DURBAN AND RETURN. 12.14 KZPRERC2782575 - NKANDLA (KWADLOMO) TO MABHUCHINI FROM NKANDLA TAXI RANK TURN RIGHT INTO 760/3, ALL PICK AND DROP TWAN LEFT INTO P16/3 MABHUCHINI NEXT TO KWAMQAPHELENI STORE AND RETURN. 12.14 KZPRERC278256 - NKANDLA (KWADLOMO) TO MAGIDINI DET INTO 196/3 MABHUCHINI NEXT TO KWAMQAPHELENI STORE AND RETURN V PASSENGERS USING THE SAME ROUTE PICK AND DROP TURN LEFT INTO P16/3 MABHUCHINI NEXT TO KWAMQAPHELENI STORE AND RETURN V PASSENGERS USING THE SAME ROUTE PICK AND DROP UP TO NKANDLA TAXI RANK. 12.15 KZPRERC278256 - NKANDLA (KWADLOMO) TO MAGIDINI NEXT TO SBAHLE NGEMVELO SCHOOL AND RETURN WITH PASSENGERS USING THE SAME ROUTE TO NKANDLA TAXI RANK. 12.16 KZPRERC2782477 - NKANDLA TO FORTLOUIS 12.17 KZPRERC2782477 - NKANDLA TO FORTLOUIS 12.18 KZPRERC278243 - NKANDLA TO KHOTHAMAMI 12.10 KZPRERC2782477 - NKANDLA TO KHOTHAMAMI 12.10 KZPRERC2782477 - NKANDLA TO KHOTHAMAMI 12.11 KZPRERC278243 - NKANDLA TO KHOTHAMAMI 12.12 KZPRERC278243 - NKANDLA TO KHOTHAMAMI 12.13 KZPRERC278234 - NKANDLA TO KHOTHAMAMI 14.14 KZPRERC278233 - NKANDLA TO KHOTHAMAMI 15.16 KZPRERC278233 - NKANDLA TO KHOTHAMAMI 16.17 NK NADLA TAXI RANK TURN LEFT INTO P60/3 STRAIGHT TO NO NKANDLA TAXI RANK ALL PICK AND DROP. 12.18 KZPRERC2782333	12.11			TO FORT LOU	JIS TAXI RANK AND RETURN.
 FROM APPROVED TAXI RANK AT NKANDLA INTO 150/3, LEFT INTO P90 AND PROCEED TO KWA-JELE TAXI RANK TAXI RANK AND RETURN. 12.13 2207EP2206LS10053524 - NKANDLA TO DURBAN: AS PER ROUTE TO ESHOWE ABOVE AND PROCEED INTO 1226, INTO R34, INTO R66, INTO N2 AND PROCEED TO APPROVED TAXI RANK IN DURBAN AND RETURN. 12.14 KZPRERC2782575 - NKANDLA (KWADLOMO) TO MABHUQHINI FROM NKANDLA TAXI RANK TURN RIGHT INTO 150/3, ALL PICK AND DROP KWADLOMO TURN LEFT INTO 1707 PROCEED STRAIGHT TURN RIGHT INTO 160/3, ALL PICK AND DROP VURN LEFT INTO 1707 PROCEED STRAIGHT TOR AND RETURN. 12.15 KZPRERC2782575 - NKANDLA (KWADLOMO) TO MAGIDINI FROM NKANDLA TAXI RANK TURN RIGHT INTO 160/3, ALL PICK AND DROP VURN LEFT INTO 1707 PROCEED STRAIGHT STORE AND RETURN V PASSENGERS USING THE SAME ROUTE PICK AND DROP UP TO NKANDLA TAXI RANK. 12.15 KZPRERC2782526 - NKANDLA (KWADLOMO) TO MAGIDINI FROM NKANDLA TAXI RANK TURN RIGHT INTO 1007 AT KWADLOMO ALL PICK AND DROP UT TO NKANDLA TAXI RANK TURN RIGHT INTO 100229 UP TO MAGIDINI NEXT TO SBAHLE NGEMVELO SCHOOL AND RETURN WITH PASSENGERS USING THE SAME ROUTE TO NKANDLA TAXI RANK. 12.16 KZPRERC2782477 - NKANDLA TO FORTLOUIS FRAIGHT TURN LEFT INTO 1007 STRAIGHT TURN RIGHT INTO 7078 STRAIGHT TURN NETT INTO 1007 STRAIGHT TURN RIGHT INTO 7078 STRAIGHT TO NDIKWE A508 UP TO KHOTHAMANI FROM NKANDLA TAXI RANK AND RETURN WITH PASSENGERS USING THE SAME ROUTE TO NKANDLA TAXI RANK AND RETURN WITH PASSENGERS USING THE SAME ROUTE TO NKANDLA TAXI RANK AND RETURN WITH PASSENGERS USING THE SAME ROUTE TO NKANDLA TAXI RANK AND RETURN WITH PASSENGERS USING THE SAME ROUTE TO NKANDLA TAXI RANK AND RETURN WITH PASSENGERS USING THE SAME ROUTE TO NKANDLA TAXI RANK AND RETURN NO RHOTHAMANI TURN RIGHT TO NGANANE, SIGHUDE	12.11			OCEED TO VU	JMANHLAMVU TAXI RANK AND RETURN.
 12.13 2207EP2206LS10053524 - NKANDLA TO DURBAN: AS PER ROUTE TO ESHOWE ABOVE AND PROCEED INTO R26, INTO R34, INTO R66, INTO N2 AND PROCEED TO APPROVED TAXI RANK IN DURBAN AND RETURN. ALTERNATIVE ROUTE: AS PER ROUTE ABOVE, PROCEED INTO N2, PASS MANDENI, STANGER, TONGAAT AND PROCEED TO DURBAN TAXI RANK A RETURN. 12.14 KZPRERC2782575 - NKANDLA (KWADLOMO) TO MABHUQHINI P708 PROCEED STRAIGHT TO BHACANE PICK AND DROP TURN LEFT INTO P6/3 MABHUQHINI NEXT TO KWAMQAPHELENI STORE AND RETURN V PASSENGERS USING THE SAME ROUTE PICK AND DROP TURN LEFT INTO P6/3 MABHUQHINI NEXT TO KWAMQAPHELENI STORE AND RETURN V PASSENGERS USING THE SAME ROUTE PICK AND DROP UP TO NKANDLA TAXI RANK. 12.15 KZPRERC278256 - NKANDLA (KWADLOMO) TO MAGIDINI FROM NKANDLA TAXI RANK TURN RIGHT INTO P50/3 AT KWADLOMO ALL PICK AND DROP TURN LEFT TO 707 PROCEED STRAIGHT PICK AND DROP TURN RIGHT INTO P708 PROCEED STRAIGHT PICK AND DROP UP TO NKANDLA TAXI RANK. 12.16 KZPRERC278256 - NKANDLA (KWADLOMO) TO MAGIDINI NEXT TO SBAHLE NGEMVELO SCHOOL AND RETURN WITH PASSENGERS USING THE SAME ROUTE TO NKANDLA TAXI RANK TURN RIGHT INTO P50/3 STRAIGHT TURN LEFT INTO P707 PROCEED STRAIGHT PICK AND DROP TURN RIGHT INTO P708 STRAIGHT PICK AND DROP TURN RIGHT TURN RIGHT INTO P708 STRAIGHT INTO P707 STRAIGHT TO NDIKWE A508 UP TO KHOTHAMANI TUCK SHOP A UNNDUNDUZELI AREA AND RETURN WITH PASSENGERS USING THE SAME ROUTE TO NKANDLA TAXI RANK AND RETURN WITH PASSENGERS USING THE SAME ROUTE TO NKANDLA TAXI RANK AND RETURN WITH PASSENGERS ALL PICK AND DROP. 12.18 KZPRERC278239 - NKANDLA TO HOTHAMANI FTO TO P60/3 STRAIGHT TO NOAMANE, SIBHUDENI, CETSHWAYO, MAWANE ALONG ALL PICK AND DROP. THEN TURN RIGHT TO LINDELA TAXI RANK AND RETURN TO NKANDLA TAXI RANK USING THE SAME ROUTE WITH PASSENGERS ALL PICK AND DROP. THEN TURN RIGHT TO LINDELA TAXI RANK AND RETURN TO NKANDLA TAXI RANK USING THE	12.12	2207EP2207EP00	0053523 - NKANDLA TO KWA-JELE		
 PROCEED TO APPROVED TAXI RANK IN DUBBAN AND RETURN. ALTERNATIVE ROUTE: AS PER ROUTE ABOVE, PROCEED INTO Nº, PASS MANDENI, STANGER, TONGAAT AND PROCEED TO DURBAN TAXI RANK A RETURN. 12.14 KZPRERC2782575 - NKANDLA (KWADLOMO) TO MABHUQHINI PYOB PROCEED STRAIGHT TO BHACANE PICK AND DROP TURN LEFT INTO PI6/3 MABHUQHINI NEXT TO KWAMQAPHELENI STORE AND RETURN V PASSENGERS USING THE SAME ROUTE PICK AND DROP TURN LEFT INTO PI6/3 MABHUQHINI NEXT TO KWAMQAPHELENI STORE AND RETURN V PASSENGERS USING THE SAME ROUTE PICK AND DROP TURN LEFT INTO PI6/3 MABHUQHINI NEXT TO KWAMQAPHELENI STORE AND RETURN V PASSENGERS USING THE SAME ROUTE PICK AND DROP TURN LEFT INTO PI6/3 MABHUQHINI NEXT TO KWAMQAPHELENI STORE AND RETURN V PASSENGERS USING THE SAME ROUTE PICK AND DROP UP TO NKANDLA TAXI RANK. 12.15 KZPRERC2782526 - NKANDLA (KWADLOMO) TO MAGIDINI FROM NKANDLA TAXI RANK TURN RIGHT INTO F0/3 AT KWADLOMO ALL PICK AND DROP TURN LEFT TO F0/7 PROCEED STRAIGHT PICK AND DRC TURN RIGHT INTO P/08 THAN TURN LEFT INTO D2229 UP TO MAGIDINI NEXT TO SBAHLE NGEMVELO SCHOOL AND RETURN WITH PASSENGERS USING THE SAME ROUTE TO NKANDLA TAXI RANK. 12.16 KZPRERC2782477 - NKANDLA TO FORTLOUIS FROM NKANDLA TAXI RANK TURN LEFT INTO F0/3 STRAIGHT TURN LEFT INTO P707 PROCEED STRAIGHT TURN RIGHT INTO P708 STRAIGHT INTO FORTLOUIS AND RETURN WITH PASSENGERS TO NKANDLA TAXI RANK ALL PICK AND DROP. 12.16 KZPRERC278248 - NKANDLA TO KHOTHAMANI FROM NKANDLA TAXI RANK TURN LEFT INTO F0/3 STRAIGHT TO P707 STRAIGHT TO NDIKWE A508 UP TO KHOTHAMANI TUCK SHOP A UMNDUNDUZELI AREA AND RETURN WITH PASSENGERS USING THE SAME ROUTE TO NKANDLA TAXI RANK ALL PICK AND DROP. 12.18 KZPRERC278239 - NKANDLA TO LINDELA FROM NKANDLA TAXI RANK TURN LEFT TO F0/3 STRAIGHT TO NQAMANE, SIBHUDENI, CETSHWAYO, MAWANE ALONG ALL PICK AND DROP. 12.19 KZPRERC278230 - NKANDLA TO ULDELA FROM NKANDLA TAXI RANK TURN LEFT TO P0/3 STRAIGHT TO NQAMANE, SIBHUDENI, CETSHWAYO, MAWANE ALONG ALL PICK AND DROP. <			,		
 12.14 KZPRERC2782575 - NKANDLA (KWADLOMO) TO MABHUQHINI FROM NKANDLA TAXI RANK TURN RIGHT INTO F0/3, ALL PICK AND DROP KWADLOMO TURN LEFT INTO F/07 PROCEED STRAIGHT TURN RIGHT INTO PASSENGERS USING THE SAME ROUTE PICK AND DROP TURN LEFT INTO PI6/3 MABHUQHINI NEXT TO KWAMQAPHELENI STORE AND RETURN W PASSENGERS USING THE SAME ROUTE PICK AND DROP UP TO NKANDLA TAXI RANK. 12.15 KZPRERC2782526 - NKANDLA (KWADLOMO) TO MAGIDINI FROM NKANDLA TAXI RANK TURN RIGHT INTO F0/3 AT KWADLOMO ALL PICK AND DROP TURN LEFT TO F/07 PROCEED STRAIGHT PICK AND DRO TURN RIGHT INTO P703 THAN TURN LEFT INTO DZ/22 UP TO MAGIDINI NEXT TO SBAHLE NGEMVELO SCHOOL AND RETURN WITH PASSENGERS USING THE SAME ROUTE TO NKANDLA TAXI RANK. 12.16 KZPRERC2782477 - NKANDLA TO FORTLOUIS FROM NKANDLA TAXI RANK TURN LEFT INTO F0/3 STRAIGHT TURN LEFT INTO P707 PROCEED STRAIGHT INTO P708 STRAIGHT INTO FORTLOUIS AND RETURN WITH PASSENGERS TO NKANDLA TAXI RANK ALL PICK AND DROP. 12.17 KZPRERC2782428 - NKANDLA TO KHOTHAMANI FROM NKANDLA TAXI RANK TURN LEFT INTO F0/3 STRAIGHT TURN LEFT INTO P707 STRAIGHT TO NDIKWE A508 UP TO KHOTHAMANI TUCK SHOP A UMNDUNDUZELI AREA AND RETURN WITH PASSENGERS USING THE SAME ROUTE TO NKANDLA TAXI RANK ALL PICK AND DROP. 12.18 KZPRERC2782379 - NKANDLA TO LINDELA FROM NKANDLA TAXI RANK TURN LEFT INTO F0/3 STRAIGHT TO NQAMANE, SIBHUDENI, CETSHWAYO, MAWANE ALONG ALL PICK AND DROP. 12.18 KZPRERC2782330 - NKANDLA TO LINDELA FROM NKANDLA TAXI RANK TURN LEFT INTO F0/3 STRAIGHT TO NQAMANE, SIBHUDENI, CETSHWAYO, MAWANE ALONG ALL PICK AND DROP THEN TURN RIGHT TO LINDELA FROM NKANDLA TAXI RANK TURN LEFT INTO F0/3 STRAIGHT TO NQAMANE, SIBHUDENI, CETSHWAYO, MAWANE ALONG ALL PICK AND DROP. THEN TURN RIGHT TO LINDELA TAXI RANK AND RETURN TO NKANDLA TAXI RANK USING THE SAME ROUTE WITH PASSENGERS ALL PICK AND DROP. THEN TURN RIGHT TIO TO PICK AND DREDINI FROM NKANDLA TAXI RANK TURN LEFT INTO F50/3 AND PROCEED STRAIGHT, TURN LEFT INTO P707 PICK AND DROP AT MASANGWENI AMNYA	12.13	PROCEED TO AF	PPROVED TAXI RANK IN DURBAN AND RETURN.		
 FROM NKANDLA TAXI RANK TÜRN RIGHT INTO 750/3 AT KWADLOMO ALL PICK AND DROP TURN LEFT TO 707 PROCEED STRAIGHT PICK AND DROC TURN RIGHT INTO 708 THAN TURN LEFT INTO D2229 UP TO MAGIDINI NEXT TO SBAHLE NGEMVELO SCHOOL AND RETURN WITH PASSENGERS USING THE SAME ROUTE TO NKANDLA TAXI RANK. 12.16 KZPRERC2782477 - NKANDLA TO FORTLOUIS FROM NKANDLA TAXI RANK TURN LEFT INTO 50/3 STRAIGHT TURN LEFT INTO P707 PROCEED STRAIGHT TURN RIGHT INTO P708 STRAIGHT INTO FOR STRAIGHT TURN RIGHT INTO P708 STRAIGHT INTO FOR STRAIGHT TURN LEFT INTO P707 PROCEED STRAIGHT TURN RIGHT INTO P708 STRAIGHT INTO FOR STRAIGHT TURN LEFT INTO P707 PROCEED STRAIGHT TURN RIGHT INTO P708 STRAIGHT INTO FOR STRAIGHT TURN RIGHT AXI RANK ALL PICK AND DROP. 12.17 KZPRERC2782428 - NKANDLA TO KHOTHAMANI FROM NKANDLA TAXI RANK TURN LEFT INTO P50/3 PROCEED STRAIGHT TO P707 STRAIGHT TO NDIKWE A508 UP TO KHOTHAMANI TUCK SHOP A UMNDUNDUZELI AREA AND RETURN WITH PASSENGERS USING THE SAME ROUTE TO NKANDLA TAXI RANK ALL PICK AND DROP. 12.18 KZPRERC2782379 - NKANDLA TO LINDELA FROM NKANDLA TAXI RANK AND RETURN TO NKANDLA TAXI RANK AND RETURN WITH PASSENGERS USING THE SAME ROUTE TO NKANDLA TAXI RANK AND RETURN TO NKANDLA TAXI RANK USING THE SAME ROUTE WITH PASSENGERS ALL PICK AND DROP. 12.19 KZPRERC2782330 - NKANDLA TO LINDELIA FTO F0/3 STRAIGHT TO NQAMANE, SIBHUDENI, CETSHWAYO, MAWANE ALONG ALL PICK AND DROP. 12.19 KZPRERC2782330 - NKANDLA TO QHUDENI 12.19 KZPRERC2782330 - NKANDLA TO QHUDENI TO NKANDLA TAXI RANK USING THE SAME ROUTE WITH PASSENGERS ALL PICK AND DROP. 12.20 KZPRERC2782231 - NKANDLA TO THALENI 12.20 KZPRERC2782281 - NKANDLA TO THALENI 12.20 KZPRERC278228	12.14	KZPRERC278257 FROM NKANDLA P708 PROCEED	TAXI RANK TÙRN RIGHT INTO 750/3, ALL PICK AND DF STRAIGHT TO BHACANE PICK AND DROP TURN LEFT	INTO P16/3 MA	BHUQHINI NEXT TO KWAMQAPHELENI STORE AND RETURN WITH
 FROM NKANDLA TAXI RANK TURN LEFT INTO F50/3 STRAIGHT TURN LEFT INTO P707 PROCEED STRAIGHT TURN RIGHT INTO P708 STRAIGHT INTO FORTLOUIS AND RETURN WITH PASSENGERS TO NKANDLA TAXI RANK ALL PICK AND DROP. 12.17 KZPRERC2782428 - NKANDLA TO KHOTHAMANI FROM NKANDLA TAXI RANK TURN LEFT INTO F50/3 PROCEED STRAIGHT TO P707 STRAIGHT TO NDIKWE A508 UP TO KHOTHAMANI TUCK SHOP A UMNDUNDUZELI AREA AND RETURN WITH PASSENGERS USING THE SAME ROUTE TO NKANDLA TAXI RANK ALL PICK AND DROP. 12.18 KZPRERC2782379 - NKANDLA TO LINDELA FROM NKANDLA TAXI RANK TURN LEFT TO F50/3 STRAIGHT TO NOAMANE, SIBHUDENI, CETSHWAYO, MAWANE ALONG ALL PICK AND DROP. 12.19 KZPRERC2782330 - NKANDLA TAXI RANK AND RETURN TO NKANDLA TAXI RANK USING THE SAME ROUTE WITH PASSENGERS ALL PICK AND DROP. 12.19 KZPRERC2782330 - NKANDLA TO QHUDENI FROM NKANDLA TAXI RANK TURN LEFT INTO F50/3 AND PROCEED STRAIGHT, TURN LEFT INTO P707 PICK AND DROP AT MASANGWENI AMNYAMA TURN LEFT INTO P16/3 TOWARDS OHUDENI AND TURN RIGHT TO QHUDENI TAXI RANK DROP OFF AND RETURN USING THE SAME ROUTE WITH PASSENGERS TO NKANDLA TAXI RANK. 12.20 KZPRERC2782281 - NKANDLA TO THALENI FROM NKANDLA TAXI RANK TURN RIGHT INTO F50/3 ALL PICK AND DROP TURN LEFT TO P707 PROCEED STRAIGHT, TURN LEFT TO P707 PROCEED STRAIGHT THEN TURN RIGHT TO P707 PROCEED STRAIGHT, TURN LEFT TO P707 PROCEED STRAIGHT, TURN NICH TO DE309 THALENI AND RETURN WITH PASSENGERS	12.15	FROM NKANDLA TURN RIGHT INT	TAXI RANK TÙRN RIGHT IŃTO P50/3 AT KWADLOMO A O P708 THAN TURN LEFT INTO D2229 UP TO MAGIDIN		
 FROM NKANDLA TAXI RANK TURN LEFT INTO F50/3 PROCEED STRAIGHT TO P707 STRAIGHT TO NDIKWE A508 UP TO KHOTHAMANI TUCK SHOP A UMNDUNDUZELI AREA AND RETURN WITH PASSENGERS USING THE SAME ROUTE TO NKANDLA TAXI RANK ALL PICK AND DROP. 12.18 KZPRERC2782379 - NKANDLA TO LINDELA FROM NKANDLA TAXI RANK TURN LEFT TO F50/3 STRAIGHT TO NQAMANE, SIBHUDENI, CETSHWAYO, MAWANE ALONG ALL PICK AND DROP THEN TURN RIGHT TO LINDELA TAXI RANK AND RETURN TO NKANDLA TAXI RANK USING THE SAME ROUTE WITH PASSENGERS ALL PICK AND DROP THEN TURN RIGHT TO LINDELA TAXI RANK AND RETURN TO NKANDLA TAXI RANK USING THE SAME ROUTE WITH PASSENGERS ALL PICK AND DROP. 12.19 KZPRERC2782330 - NKANDLA TO QHUDENI FROM NKANDLA TAXI RANK TURN LEFT INTO P50/3 AND PROCEED STRAIGHT, TURN LEFT INTO P707 PICK AND DROP AT MASANGWENI AMNYAMA TURN LEFT INTO P16/3 TOWARDS QHUDENI AND TURN RIGHT TO QHUDENI TAXI RANK DROP OFF AND RETURN USING THE SAME ROUTE WITH PASSENGERS TO NKANDLA TAXI RANK. 12.20 KZPRERC2782281 - NKANDLA TO THALENI FROM NKANDLA TAXI RANK. 12.20 KZPRERC2782281 - NKANDLA TO THALENI FROM NKANDLA TAXI RANK TURN DEFT INTO P50/3 ALL PICK AND DROP TURN LEFT TO P707 PROCEED STRAIGHT, TURN LEFT TO P707 PROCEED STRAIGHT THEN TURN RIGHT TO D2309 THALENI AND RETURN WITH PASSENGERS 	12.16	FROM NKANDLA	TAXI RANK TURN LEFT INTO P50/3 STRAIGHT TURN L		
 FROM NKANDLA TAXI RANK TURN LEFT TO P50/3 STRAIGHT TO NQAMANE, SIBHUDENI, CETSHWAYO, MAWANE ALONG ALL PICK AND DROP THEN TURN RIGHT TO LINDELA TAXI RANK AND RETURN TO NKANDLA TAXI RANK USING THE SAME ROUTE WITH PASSENGERS ALL PICK AND DROP. 12.19 KZPRERC2782330 - NKANDLA TO QHUDENI FROM NKANDLA TAXI RANK TURN LEFT INTO P50/3 AND PROCEED STRAIGHT, TURN LEFT INTO P707 PICK AND DROP AT MASANGWENI AMNYAMA TURN LEFT INTO P16/3 TOWARDS QHUDENI AND TURN RIGHT TO QHUDENI TAXI RANK DROP OFF AND RETURN USING THE SAME ROUTE WITH PASSENGERS TO NKANDLA TAXI RANK. 12.20 KZPRERC2782281 - NKANDLA TO THALENI FROM NKANDLA TAXI RANK. 12.20 KZPRERC2782281 - NKANDLA TO THALENI FROM NKANDLA TAXI RANK TURN RIGHT INTO P50/3 ALL PICK AND DROP TURN LEFT TO P707 PROCEED STRAIGHT, TURN LEFT TO P707 PROCEED STRAIGHT, TURN LEFT TO P708 PICK AND DROP AND PROCEED STRAIGHT THEN TURN RIGHT TO D2309 THALENI AND RETURN WITH PASSENGEF 	12.17	FROM NKANDLA	TAXI RANK TURN LEFT INTO P50/3 PROCEED STRAIG		
FROM NKANDLA TAXI RANK TURN LEFT INTO P50/3 AND PROCEED STRAIGHT, TURN LEFT INTO P707 PICK AND DROP AT MASANGWENI AMNYAMA TURN LEFT INTO P16/3 TOWARDS CHUDENI AND TURN RIGHT TO QHUDENI TAXI RANK DROP OFF AND RETURN USING THE SAME ROUTE WITH PASSENGERS TO NKANDLA TAXI RANK. 12.20 KZPRERC2782281 - NKANDLA TO THALENI FROM NKANDLA TAXI RANK TURN RIGHT INTO P50/3 ALL PICK AND DROP TURN LEFT TO P707 PROCEED STRAIGHT, TURN LEFT TO P707 PROCEED STRAIGHT, TURN LEFT TO P708 PICK AND DROP AND PROCEED STRAIGHT THEN TURN RIGHT TO D2309 THALENI AND RETURN WITH PASSENGEF	12.18	FROM NKANDLA	TAXI RANK TURN LEFT TO P50/3 STRAIGHT TO NQAM		
FROM NKANDLA TAXI RANK TURN RIGHT INTO P50/3 ALL PICK AND DROP TURN LEFT TO P707 PROCEED STRAIGHT, TURN LEFT TO P707 PROCEED STRAIGHT, TURN LEFT TO P708 PICK AND DROP AND PROCEED STRAIGHT THEN TURN RIGHT TO D2309 THALENI AND RETURN WITH PASSENGEF	12.19	FROM NKANDLA TURN LEFT INTO	. TAXI RANK TURN LEFT INTO P50/3 AND PROCEED STI) P16/3 TOWARDS QHUDENI AND TURN RIGHT TO QHU		
	12.20	FROM NKANDLA STRAIGHT, TURI	TAXI RANK TURN RIGHT INTO P50/3 ALL PICK AND DR		

		transport Department:		GAZETTE LGKZNG18-2022-AUG
4	ALTERNAL CONTRACTOR	Transport Province of KwaZulu-Natal		REGION: ALL
1)	Application Nun	ber: APP0142464	2)	Gazette Number: LGKZNG18-2022-AUG
1	Applicant: SG N ID NO. 60022653 Association: ME		4)	Applicant Address: BOX 231 MELMOTH 3835
	Existing Licence ID NO. NOT APF	Holder: NOT APPLICABLE	6)	Existing Licence Holder Address: NOT APPLICABLE
7)	Type of applicat	ion: NEW OPERATING LICENCE	8)	Operating Licence Number: LGKZN0703000312
9)	Vehicle Type: M	NIBUS	10)	1 X 15 (SEATED) + 0 (STANDING)
	Region: KING C			
12.1		1049024 - MELMOTH TO BABANANGO 1 TAXI RANK TO VICTORIA STREET, TURN RIGHT TO R66	ELEFT INTO	R68 TO BABANANGO TAXI RANK, RETURN ALONG THE SAME
12.2	FROM MELMOTH			4 INTO MAIN ROAD, TURN LEFT IN BIYELA STREET DROP OFF AND KNUTLEN STREET TO EMPANGENI A RANK AND RETURN TO
12.3			LEFT TO R66	AND PROCEED RIGHT TO OSBORNE ROAD TO ESHOWE TAXI RANK
12.4	FROM MELMOTH		ED AND TUP	TURN RIGHT TO MNYAMANA ROAD, TURN RIGHT TO UMFOLOZI, N RIGHT TO PRINCE MAGOGO STREET, TO ULUNDI PLAZA TAXI
12.5	2100DG21004R10049030 - MELMOTH TO DURBAN FROM MELMOTH TAXI RANK AND TURN RIGHT TO VICTORIA STREET AND TURN LEFT TO 166, N2, TURN LEFT TO M41, PROCEED TO M4 AND TURN TO ARGYLE ROAD AND LEFT TO UMNGENI ROAD TO LEOPOLD STREET AND TURN RIGHT TO WARWICK AVENUE AND TURN RIGHT TO ALICE STREET AND TO ALBERT STREET, AND RIGHT TO UMNGENI ROAD INTO CRABBE STREET LEFT INTO OSBORNE STREET TAXI RANK DURBAN RETURN ALONG THE SAME ROUTE. RESTRICTION ROUTE NO 7 "NO PICKING UP OF PASSENGERS ON LEOPOLD STREET, WARWICK AVENUE AND ALICE STREET FROM MELMOTH TAXI RANK TURN RIGHT TO VICTORIA STREET AND TURN LEFT TO 166 PROCEED AND TURN TO R102 PROCEED AND TURN RIGHT TO M74 AND TURN LEFT TO KING SHAKA AND TURN LEFT TO QLEDHOW MILLING ROAD FOR DROP OFF.CONTINUE AND TURN LEFT TO 102AND TURN RIGHT TO R74 AND PROCEED AND TURN LEFT TO 02 PROCEED AND TURN OFF TO M4 TO AGYRLE ROAD AND PROCEED AND TURN LEFT TO UMNGEN AND TURN RIGHT TO LEOPOLD STREET TO UMNGEN RETURN TO MELMOTH TAXI RANK.			
	TO M74 AND TU		BULA ROAD) 166 & R34 PROCEED N2 DOKODWENI PROCEED AND TURN RIGHT TO KWAMASHU MENS HOSTEL DROP AND TURN AND TURN AND TURN RIGHT TO DURBAN STATION TAXI RANK.
12.6	FROM MELMOTH	0049032 - MELMOTH TO MANDENI H TAXI RANK TURN RIGHT TO VICTORIA STREET AND TU EED TO ROAD NO 459 TO MANDENI TAXI RANK AND RE		R66/R34 PROCEED AND TURN RIGHT TO R102 THEN RIGHT TO LMOTH TAXI RANK RETURN ALONG THE SAME ROAD.
12.7		0049028 - MELMOTH TO DENNY DALTON.		
	DROP AND RET	JRN TO MELMOTH RANK, RETURN ON THE SAME ROUT	ors6 proce E	ED TO R34 TURN RIGHT TO P514 DENNY DALTON RANK PICK AND
12.8	FROM MELMOTH	0049029 - MELMOTH TO NQUTHU † TAXI RANK AND RIGHT TO VICTORIA STREET PROCEE RN TO MELMOTH TAXI RANK, RETURN ON THE SAME R		N LEFT TO R88 AND PROCEED TO NQUTHU TAXI RANK PICK AND
12.9	FROM MELMOTH	1054621 - MELMOTH TO EKUTHULENI H TAXI RANK TURN RIGHT TO VICTORIA STREET TURN MISSION DIRECT AND RETURN	LEFT TO R66	PROCEED TO FONTEIN CAFÉ TURN TO R395 AND PROCEED TO
12.10				SSION TURN RIGHT TO ROAD D77 PROCEED TO KWAMAGWAZA MISSION
12.11	FROM MELMOTH	054623 - MELMOTH TO EMKHANDLWINI/ DEBE RESERV 1 TAXI RANK TURN RIGHT TO VICTORIA STREET TURN I 1ANDLINI /DEBE RESERVE VIA UPPER NSELENI STORE	LEFT TO R66	AND PROCEED VIA NDUNDULU STORE TURN LEFT TO P534 AND RETURN.
12.12		054624 - MELMOTH TO IMFULE MISSION: 1 TAXI RANK TURN RIGHT TO VICTORIA STREET TURN I	RIGHT TO R	3, R34 AND PROCEED TO IMFULE MISSION DIRECT AND RETURN.
12.13			LEFT TO R66	PROCEED TURN LEFT TO D477 TO MAKHASANENI /HLABATHINI
12.14	FROM MELMOTH	054626 - MELMOTH TO NJOMELWANA H TAXI RANK TURN RIGHT TO VICTORIA STREET TURN I NNI STORE DIRECT AND RETURN.	LEFT TO F66/	R34 PROCEED AND TURN RIGHT TO D256 PROCEED TO NDLOVU
12.15		054627 - MELMOTH TO NDUNDULU/ NKWALINI: H TAXI RANK TURN TO VICTORIA STREET TURN TO F66/	R34 PROCEE	D STRAIGHT TO NDUNDULU/ NKWALINI STORES DIRECT AND
12.16	FROM MELOTH	054628 - MELMOTH TO NKWENKWE MISSION / OHAWUL TAXI RANK TURN RIGHT TO VICTORIA STREET TURN LE D1577 AND PROCEED ST PAUL'S - NKWENKWE MISSIO	EFT TO R66/R	34 PROCEED AND TURN LEFT TO P534 VIA NDABAZENSANGU AND
12.17	FROM MELMOTH	054629 - MELMOTH TO BHONKOLO NOMPONJWANA H TAXI RANK TURN RIGHT TO VICTORIA STREET TURN I NI STORE DIRECT AND RETURN.	LEFT TO R66	P34 PROCEED AND TURN RIGHT TO D256 PROCEED TO NDLOVU



transport

Department: Transport **Province of KwaZulu-Natal**

GAZETTE LGKZNG18-2022-AUG

REGION: ALL

2206Y42207J510054633 - MELMOTH TO VRYHEID FROM MELMOTH TAXI RANK TO VRYHEID TAXI RANK:FROM MELMOTH TAXI RANK TURN RIGHT TO VICTORIA STREET AND TURN RIGHT TO **B**6 AND PROCEED TO R34 AND TURN RIGHT TO STRECH STREET AND PROCEED TO MASON STREET TO VRYHEID TAXI RANK. 12.18 2206Y41205GJ10054634 - MELMOTH TO JOHANNESBURG CBD FROM MELMOTH TAXI RANK TURN RIGHT INTO VICTORIA STREET TURN RIGHT 184 PROCEED WANDERERS STREET TO PARK CITY TAXI RANK IN 12.19 JOHANNESBURG DIRECT AND RETURN 2206Y42206Y400054636 - MELMOTH TO KWAMAGWAZA FROM MELMOTH TAXI RANK TURN RIGHT TO VICTORIA STREET TURN LEFT TO R66 TURN RIGHT TO ROAD D77 PROCEED TO KWAMAGWAZA MISSION AND TURN LEFT MFANEFILE DIRECT AND RETURN. 12.20 12.21 2206Y42206Y400054618 - MELMOTH TO KWA BOYIBOYI FROM MELMOTH TAXI RANK TURN RIGHT TO VICTORIA STREET, TURN LEFT TO B6/34 TURN RIGHT TO D779 KWA BOYIBOYI DIRECT AND RETURN. 12.22 2206Y42206Y400054619 - MELMOTH TO DUBENI FROM MELMOTH TAXI RANK TURN RIGHT TO VICTORIA STREET PROCEED TO FONTAIN CAFÉ TURN TO ROAD 1295 AND TURN LEFT TO 1255 TO DUBENI AREA DIRECT AND RETURN. 2206Y42206Y400054620 - MELMOTH TO EMBOMVINI 12.23 FROM MELMOTH TAXI RANK TURN RIGHT TO VICTORIA STREET TURN LEFT TO R66, TURN RIGHT TO ROAD D779 TO EMBOMVINI DIRECT AND RETURN. 2206Y42206Y400054635 - MELMOTH TO YANGUYE 12.24 FROM MELMOTH TAXI RANK TURN RIGHT TO VICTORIA STREET TURN RIGHT TO ROAD D31 PROCEED TO YANGUYE RESERVE, NTOMBOYI STORE DIRECT AND RETURN

1		transport		CAZETTE
25		transport Department:		GAZETTE
2		Transport		LGKZNG18-2022-AUG
4	Allowing - Mart	Province of KwaZulu-Natal		REGION: ALL
1)	Application Nur	nber: APP0142467	2)	Gazette Number: LGKZNG18-2022-AUG
3)	Applicant: CN L		4)	Applicant Address:
	ID NO. 58060652 Association: CL	259082 ERMONT AND KWADABEKA TAXI OWNERS AS	S.	1255 23RD AVENUE CLERMONT
				KWA-ZULU NATAL 3602
5)		e Holder: NOT APPLICABLE	6)	Existing Licence Holder Address:
	ID NO. NOT APP	LICABLE		NOT APPLICABLE
7)	Type of applicat	tion: NEW OPERATING LICENCE	8)	Operating Licence Number: LGKZN1503001316
9)	Vehicle Type: M		10)	1 X 15 (SEATED) + 0 (STANDING)
11)	Region: DURBA	N WEST		
12.1	21004R2206RK0	0048118 - CLERMONT TO DURBAN		
				ROAD, TURN LEFT INTO OTTO VOLEK ROAD JOIN STAPLETON
	ALIWAL STREET	T, TURN LEFT INTO PINE STREET, TURN RIGHT INTO I	RUSSELL STRE	EY STREET, TURN LEFT INTO WEST STREET, TURN LEFT INTO ET, TURN LEFT INTO LEOPOLD STREET, JOIN MARKET STREET,
		OFF RAMP AND USE SAME ROUTE TO CLERMONT TA		JRN WITH WARWICK AVENUE, TURN LEFT INTO CANNONGATE
12.2		0048121 - CONDITIONS DITIONS APPLICABLE TO ALL ROUTES:		
				XI RANKS OR TAXI STOPS, WHICH SHALL EXCLUDE BUS STOPS. UTE FROM ENTERING THE N8. UNTIL REACHING UNIVERSITY
	ÁVENUE TAXI R			
	4) ENTRY OR RA			WRITTEN PERMISSION OF THE LANDLORD, A COPY OF WHICH
	5) WITHOUT HAY			A COMMON ROUTE, AS CONTEMPLATED BY SECTION88(2) OF ACT
	6) AT RANKS, W	VEHICLES MUST HOLD ELSEWHERE.	XIS THAT CAN I	BE ACCOMADATED IN THE DEMARCATED AREA MAY OCCUPY THE
	7)RANK PERMIT	S OR LETTERS OF AUTHORITY MUST BE PRODUCED		F ALL RANKS IN MUNICIPAL AREAS, IN PARTICULAR MAJOR TOWNS
	8) THE ALLOCAT	D IN PARTICULAR INTER-PROVINCIAL DESTINATIONS FION OF ANY ROUTE OR PORTION OF ROUTE IS SUB	JECT TO THE C	ONDITION THAT IT HAS BEEN APPROVED AND ALLOCATED IN GOOD
	DUE TO IT HAVI	NG BEEN APPROVED BASED ON INCORRECT OR FAL	SE INFORMATI	ROUTE OR PORTION THERE OF WILL, OR HAS CAUSED CONFLICT ON SUPPLIED TO THE BOARD OR AS RESULT OF AN ERROR.IN
		E THE OPERATING LICENCE MUST BE RETURNED TO MUST BE COVERED BY MOTOR VEHICLE INSURANC		
12.3	2206PC2206LS0	0050241 - KWADABEKA D TO DURBAN		
	FROM KWADAB	EKA D TAXI RANK, PASSING KWADABEKA CLINIC TUP TO VOLEK BOAD, JOIN STAPLETON BOAD, TUBN LEF	RN RIGHT INTO	NORTH ROAD, TURN RIGHT INTO3RD AVENUE, JOIN DINKLEMAN N3, WESTERN FREE WAY, TURN RIGHT INTO GREY STREET, TURN
	LEFT INTO WES	T STREET, TURN LEFT INTO ALIWAL STREET, TURN I	LEFT INTO PINE	STREET, TURN RIGHT INTO RUSSEL STREET, TURN LEFT INTO IGHT INTO RANK NO231 WARWICK AVENUE AND RETURN WITH
	WARWICK AVEN			D USING THE SAME ROUTE IN THE OPPOSITE DIRECTION AND
12.4		0050243 - KK HOSTEL TO DURBAN		
				ET JOIN DINKELMAN ROAD JOIN OTTO VOLEK ROAD, JOIN
	STREET, TURN	LEFT INTO AILWAL STREET, TURN LEFT INTO PINE S	TREET, TURN R	REEWAY, TURN RIGHT INTO GREY STREET, TURN LEFT INTO WEST IGHT INTO RUSSEL STREET, TURN LEFT INTO LEOPOLD STREET, TI
		JNIVERSITY AVENUE, TURN RIGHT INTO RANK NO.23 ROAD ALONG N3 OFF RAMP AND USING THE SAME R		VENUE AND RETURN WITH WARWICK AVENUE TURNING LEFT INTO DING TO KK HOSTEL TAXI RANK.
12.5	2206PC2206RK0	0050246 - KK HOSTEL TO PINETOWN		
				DIN DINKELMAN ROAD, TURN RIGHT INTO SHEPSTONE ROAD, I INTO GLENUGIE ROAD, JOIN MOODIE STREET, TURN LEFT INTO
	HILL STREET IN	TO HILL STREET TAXI RANK AND RETURN WITH HILL	STREET, TURN	LEFT INTO MOODIE STREET, JOIN GLENUGIE ROAD, TURN RIGHT
		UE, TURN LEFT INTO CROMPTON STREET, TURN L UE, TURN LEFT INTO NORTH ROAD, TURN RIGHT INT		STONE ROAD, TURN RIGHT INTO DINKELMAN ROAD, TURN RIGHT TAXI RANK.
12.6	2206PC21004R0	0048109 - KWADABEKA A TO DURBAN		
)AD, TURN RIGHT INTORD AVENUE JOIN DINKELMAN ROAD, HT INTO WESTERN FREEWAY, TURN RIGHT INTO GREY STREET
	TURN LEFT INTO	D WEST STREET, TURN LEFT INTO ALIWAL STREET, 1	TURN LEFT INTO	D PINE STREET, TURN RIGHT INTO RUSSEL STREET, TURN LEFT RANK NO231 WARWICK AVENUE AND RETURN WITH WARWICK
	AVENUE TURN I KWA-DABEKA "/	LEFT INTO CANNONGATE ROAD ALONG NO OFF RAME	P AND USING TH	IE SAME ROUTE IN THE OPPOSITE DIRECTION AND PROCEED TO
12.7		0048119 - CLERMONT TO PINETOWN		
	FROM CLERMO	NT TAXI RANK TURN RIGHT INTO CLERMONT ROAD J	IOIN POSSELT F	ROAD JOIN SHEPSTONE ROAD, TURN RIGHT INTO CROMPTON
				OODIE STREET, TURN RIGHT INTO HILL STREET INTO HILL STREET
	RETURN			
		EET TURN LEFT INTO MOODIE STREET JOIN GLENUG	GIE ROAD, TURI	N RIGHT INTO LAUTH STREET, TURN LEFT INTO CROMPTON
				T ROAD TURN RIGHT INTO NORTH ROAD TO CLERMONT TAXI
L	1			

		transport		GAZETTE
Q2		Department:		LGKZNG18-2022-AUG
		Transport		
	And a state	Province of KwaZulu-Natal		REGION: ALL
12.8	21004R2206P900	0048120 - CLERMONT TO WESTMEAD		
	TURN RIGHT INT TRAFFORD ROA	NT TAXI RANK TURN INTO CLERMONT ROAD JOIN PO TO LAUGHT STREET, TURN LEFT INTO GLENUGIE RO, D JOIN GOODWOOD ROAD, TURN LEFT INTO MAHOG RMONT TAXI RANK.	AD, TURN LEFT INTO OLD MAIN ROA	AD, JOIN RICHMOND ROAD, TURN RIGHT INTO
	STREET, TURN F	NT TAXI RANK TURN RIGHT INTO CLERMONT ROAD J RIGHT INTO LAUTH STREET, TURN LEFT INTO GLENU NFFORD ROAD JOIN HILLCLIMB ROAD TO MONZA TO A	GIE ROAD, TURN RIGHT INTO OLD	MAIN ROAD JOIN RICHMOND ROAD, TURN
	TURN RIGHT INT ALEXANDER RO	NT TAXI RANK TURN RIGHT INTO CLERMONT ROAD JI TO LAUTH STREET, TURN LEFT INTO GLENUGIE ROAD AD, TURN LEFT TO MALCOLM ROAD, TURN RIGHT IN IGNATED TAXI STOP AND RETURN ALONG THE SAME) TURN RIGHT INTO OLD MAIN ROA TO CIRCUIT ROAD, TURN RIGHT INT	AD JOIN RICHMOND ROAD, TURN RIGHT INTO TO CLARK ROAD, TURN LEFT INTO ALEXANDER
12.9	2206PC2206RK0	0050236 - KWADABEKA A TO PINETOWN		
	TURN RIGHT INT JOINING MOODI STREET JOIN GI	EKA A TAXI RANK, PASSING KK HOSTEL TURN LEFT II TO SHEPSTONE ROAD, TURN RIGHT INTO CROMPTON E STREET, TURN LEFT INTO HILL STREET, INTO HILL ENUGIE ROAD TURN RIGHT INTO LAUTH STREET, TU KELMAN ROAD TURN LEFT INTO NORTH ROAD, AND	I STREET, TURN RIGHT INTO UNIO STREET TAXI RANK AND RETURN V IRN LEFT INTO CROMPTON STREE	N LANE, TURN LEFT INTO GLENUGIE ROAD WITH HILL STREET, TURN LEFT INTO MOODIE T, TURN LEFT INTO SHEPSTONE ROAD TURN
12.10	2206PC2206RK0	0050238 - KWADABEKA D TO PINETOWN		
	ROAD, TURN RIC ROAD JOIN MOO STREET JOIN GI	EKA, D TAXI RANK, PASSING KWA- DABEKA CLINIC TI 3HT INTO SHEPSTONE ROAD, TURN RIGHT INTO CRO DDIE STREET, TURN RIGHT INTO HILL STREET, INTO F ENUGIE ROAD, TURN RIGHT INTO LAUTH STREET, T KELMAN ROAD, TURN LEFT INTO 1ST AVENUE, LEFT	MPTON STREET, TURN RIGHT INTO IILL TAXI RANK AND RETURN WITH JRN LEFT INTO CROMPTON STREE	D UNION LANE, TURN LEFT INTO GLENUGIE I HILL STREET, TURN LEFT INTO MOODIE ET, TURN LEFT INTO SHEPSTONE ROAD, TURN
12.11	2206PC2206RK0	0050247 - KK HOSTEL TO WESTMEAD		
	TURN LEFT INTO RICHMOND ROA	BANK TURN LEFT INTO NORTH ROAD, TURN RIGHT IN D CROMPTON STREET, TURN RIGHT INTO LAUTH STF D, TURN RIGHT INTO TRAFFORD STREET, JOIN GOO LONG THE SAME ROUTE TO KK TAXI RANK.	EET, TURN LEFT INTO GLENUGIE F	ROAD, TURN RIGHT INTO OLD MAIN ROAD,
	ROAD, TURN RIC ROAD, TURN RIC	AANK TURN LEFT INTO NORTH ROAD, TURN RIGHT IN GHT INTO SHEPSTONE ROAD, TURN RIGHT INTO CRC GHT INTO OLD MAIN ROAD, RICHMOND ROAD, TURN IXI STOP, AND RETURN ALONG THE SAME ROUTE TO	MPTON STREET, TURN RIGHT INTO RIGHT INTO TRAFFORD STREET JC	O LAUGHT STREET, TURN LEFT INTO GLENUGIE
	ROAD, TURN RIC ROAD, TURN RIC INTO CIRCUIT R	NANK TURN LEFT INTO NORTH ROAD, TURN RIGHT IN GHT INTO SHEPSTONE ROAD, TURN RIGHT INTO CRC GHT INTO OLD MAIN ROAD, RICHMOND ROAD, TURN I OAD, TURN RIGHT INTO CLARK ROAD, TURN LEFT UN D KK TAXI RANK.	MPTON STREET, TURN RIGHT INTO RIGHT INTO ALEXANDER ROAD, TU	IRN LEFT INTO MALCOM ROAD, TURN RIGHT

		transport Department: Transport Province of KwaZulu-Natal		GAZETTE LGKZNG18-2022-AUG REGION: ALL
1)	Application Nur	mber: APP0142489	2)	Gazette Number: LGKZNG18-2022-AUG
3)	Applicant: TG M ID NO. 7609025 Association: UN		4)	Applicant Address: N 610 UMLAZI UMLAZI 4066
5)	Existing Licenc ID NO. 8611055	e Holder: DX GUMEDE 572081	6)	Existing Licence Holder Address: 29 PARK DRIVE ATHLONE PARK 4126
7)	Type of applica	tion: NORMAL TRANSFER	8)	Operating Licence Number: LGKZN1103000866
9)	Vehicle Type: M	IINIBUS	10)	1 X 15 (SEATED) + 0 (STANDING)
11)	Region: NINGIZ	MU 1		
	PROCEED NOR TURN LEFT P72 DROP, TURN RI PICK AND DROF DROP, BECOMI ON ALEXANDRA ROAD, TURN RI OFF LOADING, AT ALEXANDRA	THBOUND PICK AND DROP, EITHER TURN LEFT ON B7 OR IS PICK AND DROP, TURN AROUND AT AFRICA CHURCH PIC IGHT R102, TURN AROUND AT UMGABABA STATION PICK AN P, TURN LEFT B78 PICK AND DROP, TURN RIGHT N2, TURN I NG PROSPECTON ROAD, TURN LEFT OLD MAIN ROAD, TUR A AVENUE, TURN LEFT OLD MAIN ROAD, TURN AROUND AT GHT R102, TURN LEFT TO N2, TURN LEFT M4/ ALBERT LUTH TURN RIGHT WEST STREET, RIGHT INTO BROAD STREET, A STREET, LEFT M4 AND RETURN ON THE SAME ROUTE AS T	TURN LE K AND D ID DROP LEFT AD, N RIGHT THE ISIP IULI HIGH RIGHT IN	KOP, TURN AROUND ON AB331 PICK AND DROP, TURN LEFT RI02, FT ON D1062 PICK AND DROP, TURN RIGHT P197 PICK AND DROP, ROP, TURN LEFT B78 PICK AND DROP, TURN RIGHT F578 PICK AND , TURN LEFT B78 PICK AND DROP PROCEED R102 NORTHBOUND AMS ROAD, TURN RIGHT R102/ KINGSWAY ROAD AND PICK AND ALEXANDRA AVENUE, TURN AROUND AT THE ISIPINGO TAXI RANK 'INGO TAXI RANK ON ALEXANDRA AVENUE, TURN LEFT OLD MAIN 'INGO TAXI RANK ON ALEXANDRA AVENUE, TURN LEFT OLD MAIN 'INYA, TURN LEFT MOORE ROAD, TURN RIGHT WARWICK AVENUE TO SMITH STREET, TURN RIGHT INTO RUSSELL STREET, TURN LEFT WARD TRIP.
12.2	FROM TAXI RAN DROP, TURN RI			ON R102 NORTHBOUND PICK AND DROP, TURN LEFT 1578 PICK AND ROAD NORTHBOUND PICK AND DROP, TURN RIGHT ALEXANDRA
	KINGSBURGH C	CENTRE PICK AND DROP, PROCEED ON RI02 NORTHBOUND), PASS V SPECTO	TURN RIGHT ARAUCARIA ROAD PICK AND DROP, TURN AROUND AT WARNER BEACH PICK AND DROP, PASS DOONSIDE STATION PICK N ROAD PICK AND DROP, TURN LEFT OLD MAIN ROAD, TURN RIGHT
12.3	FROM TAXI RAN	00190582 - UMGABABA TO GALLERIA. NK AT UMGABABA RAILWAY STATION,TURN RIGHT 1802, PRC Y ROAD PROCEED TURN LEFT TO ROAD RI41 MOSS KOLNIK		N R102 NORTHBOUND TO TURN LEFT P578 PICK AND DROP RN RIGHT TO GALERIA TAXI RANK AND RETURN.
12.4	2209WC2209WC	C00054805 - ISIPINGO TO UMKOMAAS D'C' RANK ALEXANDER AVENUE, TURN LEFT THOMAS LANE	, TURN F	RIGHT CHURCH LANE, TURN LEFT OLD MAIN ROAD, TURN RIGHT TO
	ROAD BECOMIN LEFT INTO UMG SOUTHBOUND, ON D1062 OR T STATION PICK / MOODIE STREE	NG KINGSWAY ROAD/ R102, PICK AND DROP AT AMAZIMTOT SABABA RAILWAY STATION, PICK AND DROP, RETURN BACK TURN RIGHT P578 PICK AND DROP. TURN LEFT P197 PICK A URN RIGHT P97 PICK AND DROP ALONG BOTH ROADS AND AND DROP, TURN RIGHT & 33303, TURN RIGHT & 83307, TURN	TRAILWA (TO PRO2, ND DROI TURN RI LEFT A8	AD, RIGHT KINGSWAY ROAD, OR PROCEED ALONG PROSPECTON AY STATION, PROCEED ALONG #02 AND DROP AT WINKELSPRUIT, , PROCEED ALONG R102, PROCEED ALONG R102 P, TURN RIGHT P728, PICK AND DROP ON P197 EITHER TURN LEFT IGHT R102, PROCEED ALONG R102 PASS IIFRACOMBE RAILWAY 327, TURN AROUND ON A83272, TURN RIGHT R102, TURN LEFT JRN RIGHT BISSET STREET, TURN PATTERSON STREET AND RANK
12.5	FROM UMGABA	0054809 - CHARTER SERVICE BA TAXI RANK TO POINT WITHIN THE PROVINCE OF KZN OF 9 OR SETTING DOWN OF PASSENGERS EN ROUTES.	NLY.	

	transport		GAZETTE
2	Department: Transport		LGKZNG18-2022-AUG
	Province of KwaZulu-Natal		REGION: ALL
1)	Application Number: APP0142499	2)	Gazette Number: LGKZNG18-2022-AUG
3)	Applicant: BB SHOZI ID NO. 7811125561087 Association: UMZINTO TAXI OWNERS ASSOCIATION	4)	Applicant Address: P.O BOX 334 UMZINTO
5)	Existing Licence Holder: MM SHOZI ID NO. 4701305540089	6)	4200 Existing Licence Holder Address: PO BOX10692 UMZINTO KWA ZULU-NATAL KWA-ZULU NATAL 4200
7)	Type of application: DECEASED TRANSFER AND NEW OPERAT	ING 8)	Operating Licence Number: LKNKZN0129303
9) 11)	Vehicle Type: MINIBUS TAXI Region: UGU-OGWINI	10)	1 X 9-16 (SEATED) + 0 (STANDING)
12.1	2209WC21004R00053648 - UMZINTO TO DURBAN	,	
	DEPART FROM UMZINTO TAXI RANK, TURN LEFT INTO UMZINTO OLD R6129 (PARK RYNIE IXOPO ROAD), TURN LEFT INTO R104, THEN INTO INTO JEFFELS ROAD, DROP OFF POINT AT THE INTERSECTION OF PF INTO PRINCE MCWAYIZENI DRICE, DROP OFF POINT EZIMBUZINI TAX MANGOSUTHU HIGHWAY, DROP OFF POINT AT THE UMLAZI TEHUIS H S.J.SMITH HOSTEL ENTRANCE, PROCEED ALONG THE SOUTH COAST COAST ROAD, THEN TURN LEFT INTO EDWIN SWALES VC DRIVE, PRO PROCEED ALONG UMBILO ROAD THEN TURN RIGHT INTO GALE STRE 293 AND OFFLOAD PASSENGERS.	N2 FREEWAY ROSPECTION F I RANK, PROCI IOTEL ENTRAN T, DROP OFF P DCEED TO UME	NORTH BOUND, TURN LEFT INTO JOYNER ROAD, TURN RIGHT GOAD, TURN RIGHT INTO OLD SOUTH COAST ROAD, TURN LEFT EED ALONG PRINCE MCWAYIZENI DRIVE, TURN RIGHT INTO INTO PROCEED ALONG SOUTH COAST ROAD, DROP OFF POINT AT OINT AT MEREBANK RAILWAY STATION, PROCEED ALONG SOUTH SILO ROAD DROP OFF POINT AT KING EDWARD ENTRANCE,
	(RETURN JOURNEY)		
	DEPART FROM THE TAXI RANK290-293 WARWICK AVENUE, DURBAN, INTERSECTION WITH SMITH STREET, TURN RIGHT INTO SOUTHERN F LEFT INTO THE R100, TURN RIGHT INTO R120, DROP OFF POINT AT TH INTO R612, DROP OFF AND PICK UP AT UMZINTO PRISON ENTRANCE OLD MAIN ROAD, TURN RIGHT INTO UMZINTO TAXI RANK AND OFF LC	FREEWAY (M4), HE GJ CROOKE , TURN RIGHT	LEFT INTO THE N2 SOUTH BOUND, PROCEED STRAIGHT, TURN ES HOSPITAL ENTRANCE, PROCEED ALONG THE R02, TURN RIGHT INTO PARK RYNIE UMZINTO ROAD, TURN RIGHT INTO UMZINTO
12.2	2209WC2209WC00053649 - UMZINTO TO GHANDINAGER		
	FROM UMZINTO TAXI RANK, TURN RIGHT INTO UMZINTO OLD MAIN ROAD (P197/1), TURN LEFT INTO UNNAMED ROAD TO RIVERSIDE PARK. DROP OF AND PICK UP AT THE PARKING AREA ALONG THE UNNAMED ROAD AT RIVERSIDE PARK. TURN RIGHT BACK INTO UNNAMED ROAD AND TURN LEFT INTO OLD MAIN ROAD P197/1, DROP OFF AND PICK UP AT TEMPLE ROAD TURN OFF ALONG THE SAME OLD MAIN ROAD, DROP OFF AND PICK UP AT HAZELWOOD STORE PROCEED ALONG OLD MAIN ROAD, TURN RIGHT INTO FLAMINGO ROAD LEADING TO GHANDINAGER TOWNSHIP, DROP OFF PICK UP AT THE INTERSECTION OF NIGHTINGALE ROAD, DROP OFF AND PICK UP AT INTERSECTION OF NIGHTINGALE AND PELICAN ROAD, TURN RIGHT INTO FALCON ROAD DROP OFF AND PICK UP AT INTERSECTION OF FALCON ROAD, DROP OFF AND PICK UP AT THE INTERSECTION OF FLAMINGO AND P197/1 (UMZINTO OLD MAIN ROAD), TURN RIGHT INTO FLAMINGO ROAD, DROP OFF AND PICK AT THE INTERSECTION OF FLAMINGO AND P197/1 (UMZINTO OLD MAIN ROAD), TURN LEFT INTO P197/1 DROP OFF AND PICK UP AT THAZELWOOD STORE, DROP OFF AND PICK TEMPLE ROAD PROCEED ALONG OLD MAIN ROAD), TURN LEFT INTO P197/1 DROP OFF AND PICK UP AT THAZELWOOD STORE, DROP OFF AND PICK TEMPLE ROAD PROCEED ALONG OLD MAIN ROAD NORD OFF AND PICK UP AT TURN OFF TO RIVERSIDE PARK PROCEEI ALONG THE SAME ROAD AND TURN LEFT INTO VIGAL RAND DROP OFF AND PICK UP AT TURN OFF TO RIVERSIDE PARK PROCEEI		
12.3	2209WC31001F10053650 - UMZINTO TO BHIZANA AND RETURN:		
	DEPART FROM UMZINTO TAXI RANK, TURN LEFT AT UMZINTO OLD M/ FREEWAY SOUTHBOUND UNTIL THE END OF THE FREEWAY PROCEE		
	RETURN: DEPART FROM BHIZANA TAXI RANK AND TURN RIGHT INTO №1 FREE' BOUND AT SOUTHBROOM PROCEED ALONG THE № FREEWAY, TURN SEZELA ROAD, OFF LOAD AT BURTON AND OFF LOAD AT NYUSWA, O AND OFF LOAD AT MAHLUBI STORE, OFF LOAD AT BHINIVA, OFF LOAI AT ENGINE MOTOR GARAGE, OFF LOAD AT FNB BANK, OFF LOAD AT AT UMZINTO TAXI RANK AND RETURN.	I LEFT AT THE OFF LAOD AT K D AT EPULANG	SEZELA INTERSECTION, TURN LEFT AGAIN INTO ESPERANZA WA SHABALALA, OFF LOAD AT GILBHEN , OFF LOAD AT NDLOVIN WEN, OFF LOAD AT CHIBINI, OFF LOAD AT ESPERANZA , OFF LOAD
12.4	2209WC2209WC00053651 - 4. UMZINTO TO MALANGENI AREA (FORWARD JOURNEY)		
	DEPART FROM THE UMZINTO TAXI RANK, TURN LEFT INTO THE UMZII FIRST NATIONAL BANKS, TURN LEFT INTO ESPERANZA SEZELA ROAD SAME ROAD, DROP AND PICK UP PASSENGERS AT ESPERANZA OLD PICK UP PASSENGERS AT DRIFT STORE, PROCEED ALONG THE SAMI PROCEED ALONG THE SAME ROAD, DROP AND PICK UP PASSENGER INTERSECTION, DROP AND PICK UP PASSENGERS AT AMAHLUBI STO INTERSECTION, DROP AND PICK UP PASSENGERS AT AMAHLUBI STO PICK UP PASSENGERS AT SHABALALA POINT, PROCEED ALONG THE DROP OFF AT <u>22</u> SEZELA OFF-RAMP, PROCEED ALONG RIO2, DROP OF AND PICK UP PAT THE DI3 ROAD INTERSECTION, TURN LEFT INTO DI3 ROAD, DROP OFF AND PICK UP AT NKOMBO INTERSECTION THEN TI OFF AND PICK UP AT THE DI3 ROAD INTERSECTION, TURN LEFT INTO DI3 ROAD, DROP OFF AND PICK UP AT NKOMBO INTERSECTION THEN TI OFF AND PICK UP AT KWAMNGOMA TURN RIGHT INTO D3 ROAD. PRO SCHOOL. PROCEED ALONG DI3 ROAD UNTIL THE INTERSECTION WID AND PICK UP AT KWATHUSI, DROP OFF AND PICK UP AT MNGQUBUZ KWAMASITHELA, TURN LEFT INTO BENEVA COMPOUND, DROP OFF AN PROCEED ALONG THE UNNAMED ROAD UNTIL BENEVA ESPARANZA 3 DROP OFF AND PICK UP AT EZIMANGWENI, DROP OFF AND PICK UP AT DRI UP AT ESPERANZA LD SUGAR MILL, DROPP OFF AND PICK UP AT DRI UP AT ESPERANZA LD SUGAR MILL, DROPP OFF AND PICK UP AT STANDA TRADING STORE, DROP OFF AND PICK UP AT STANDA TRADING STORE, DROP OFF AND PICK UP AT CURRY BAR, DROP OFF RIGHT INTO UMZINTO TAXI RANK. (PICK UP AT CURRY BAR, DROP OFF RIGHT INTO UMZINTO TAXI RANK. (PICK UP AT SUBJECT TO CONDIT	D, DROP AND F MILL, DROP AI E ROAD, DROF SAT EZIMANG ORE (KWAHLAN OP OFF AND P SAME ROAD, D OFF AND PICK I D. DROP OFF AI JRN RIGHT INT JRN RIGHT INT OCEED ALONG FH ESPERANZ/ ENI CIRCLE, P ND PICK UP A' SEZELA ROAD AT PLANGWEN IFT STORE TUI WKHANDI HOS; RD BANK AND F AD PICK UP A	PICK UP PASSENGERS AT UMZINTO STATION, PROCEED ALONG THI ND AND PICK UP PASSENGERS AT ID3 INTERSECTION (PLANGWENI), SWENI, DROP OFF AND PICK UP PASSENGERS AT BENEVA ITI), DROP OFF AND PICK UP PASSENGERS AT BENEVA ITI), DROP OFF AND PICK UP PASSENGERS AT KAJJIJ ICK UP PASSENGERS AT GLIBENI INTERSECTION, DROP OFF AND DROP AND PICK UP AT BION RAMP, PROCEED INTO RIO2 ROAD, JP PASSENGERS AT OLD SEZELA ROAD INTERSECTION, DROP OFF ND PICK UP AT KWASHANGE LOADING ZONE, PROCEED ALONG D'S O AN UNNAMED ROAD, PROCEED ALONG THE SAME ROAD, DROP OFF THE SAME ROAD, PICK UP AND DROP OFF AT MHANGAMKHULU A SEZELA ROAD, CROSS OVER TO THE UNNAMED ROAD. DROP OFF ROCEED ALONG THE UNNAMED ROAD. DROP OFF AND PICK UP AT T MAGUNDENYANA, DROP OFF AND PICK UP AT KWAMTHIYANE. INTERSECTION, TURN LEFT INTO ESPERANZA SEZELA ROAD, I AND ESPERANZA SEZELA ROAD INTERSECTION (PLANGWENI), RN OFF. PROCEED ALONG THE SAME ROAD, DROP OFF AND PICK PITAL. DROP OFF AND PICK UP AT UMZINTO STATION, TURN RIGHT FIRST NATIONAL BANK. DROP OFF AND PICK UP AT KISMET

		transport		GAZETTE		
		Transport		REGION: ALL		
	ANAL ANAL	Province of KwaZulu-Natal		NEGION. ALL		
12.5	2.5 2209WC2009S3652 - UMZINTO TO KELSO DEPART FROM UMZINTO TAXI RANK, TURN LEFT UMZINTO OLD MAIN ROAD, TURN LEFT INTO ESPERANZA SEZELA ROAD PROCEED, TURN LEFT INT D13 ROAD, PROCEED, TURN LEFT INTO R102, DROP OFF AND PICK UP AT SELBOURNE HOTEL GOLF CLUB, DROP AND PICK UP AT UMDONI PARK ENTRANCE, PROCEED AT TEA GARDEN, DROP OFF AND PICK UP AT AIRES NURSERY TURN OFF, PROCEED ALONG R02, DROP OFF AND PICK UP AT KELSO CLINIC SHELTER, PROCEED AND TURN RIGHT INTO KELSO STATION ROAD, DROP OFF AND PICK UP AT THE STATION, PROCEED ALONG GTATION ROAD, TURN OFF AND PICK UP AT SAME ROAD AT HAPPY WANDERERS CARAVAN PARK CIRCLE, DROP OFF AND PICK UP PASSENGERS, TURN BACK ALONG STATION ROAD, TURN RI INTO R102, DROP OFF AND PICK UP AT ABRAMS FARM, TURN OFF, PROCEED ALONG R02, DROP OFF AND PICK UP AT ELLINGHAM ESTATE HOLIDA' RESORT, PROCEED, DROP OFF AND PICK UP AT HALFWAY SERVICE STATION, PROCEED RIGHT INTO 612, PROCEED STRAIGHT TO PARK RYNIE STATION, DROP OFF AND PICK UP PASSENGERS					
	INTO R102, DRO STATION ROAD, PASSENGERS A NKOMBO POINT	PARK RYNIE STATION, TURN LEFT INTO P OFF AND PICK UP PASSENGERS AT AI , TURN OFF PROCEED ALONG RI02, DRO T PENNINGTON TEA GARDENS, TURN O		OFF AND PICK UP PASSENGERS AT KELSO NIC SHELTER, DROP OFF AND PICK UP		
12.6	2209WC2209WC (FORWARD JOU	COO053653 - UMZINTO TO SHAYAMOYA IRNEY)				
		THE UMZINTO TAXI RANK, TURN LEFT AT 9, OFF LOAD AT THE TOWNSHIP AND RET		TOWN BOARD, PROCEED TO SHAYAMOYA ALON		
	(RETURN JOURI					
			SSENGERS, TURN LEFT TO TOWN BOARD, OFF ADAMS STORE, PROCEED TO UMZINTO AND O	F LOAD PASSENGERS, TURN RIGHT AND OFF IFF LOAD AT UMZINTO TAXI RANK AND OFF LOAI		
12.7		00053654 - UMZINTO TO LUSIKISIKI.				
	FORWARD JOUR					
			UMZINTO OLD MAIN ROAD, TURN LEFT INTO E WAY AND PROCEED ALONG 16 1 DIRECT TO LU	SPERANZA SEZELA ROAD, TURN RIGHT INTO ⊠ SIKISIKI MUNICIPALITY TAXI RANK.		
	RETURN JOURN	IEY.				
	AT SOUTH BRO	OM, PROCEED ALONG THE № FREEWAY SENGERS AT EPULANGWENI, OFF LOAD OAD KISMET STORE AND OFF LOAD AT (I LEFT AGAIN INTO ESPERANZA SEZELA ROAD, SENGERS AT ESPERANZA, OFF LOAD AT ENGINE		
12.8	2209WC2206LS0 (FORWARD JOU	00053655 - UMZINTO TO PORT ST. JOHNS IRNEY)				
			TO OLD MAIN ROAD, TURN LEFT INTO ESPERAI OCEED ALONG 16 1, DIRECT TO PORT ST. JOHN			
	(RETURN JOURI					
	SOUTH BROOM, OFF LOAD AT BI LOAD PASSENG PULANGWENI, C	, PROCEED ALONG THE N2 FREEWAY, TU URTON POINT AND OFF LOAD PASSENGI DERS AT NDLOVINI, OFF LOAD PASSENGI DFF LOAD PASSENGERS AT CHIBINI, OFF	ERS AT NYUSWA TURN OFF, OFF LOAD AT SHA ERS AT MAHLUBI STORE, OFF LOAD PASSENGI	N LEFT AGAIN INTO ESPERANZA SEZELA ROAD, IBALALA POINT, OFF LOAD AT GILIBHENI, OFF ERS, BENEVA OFF LOAD PASSENGERS AT AD AT ENGEN GARAGE, OFF LOAD AT FNB AND		
12.9	2209WC22067A1	10053656 - 9. UMZINTO TO PORT SHEPST	ONE			
	BOUNDARY, TUI MISSION UMZUN INTERSECTION	RN LEFT INTO R102, DROP OFF ONLY AT MBE ROAD, DROP OFF ONLY AT THE INTI AND R102, DROP OFF ONLY AT SOUTH P	ROAD, TURN LEFT INTO ESPERANZA TO SEZE HIBBERDENE ALONG RO2, DROP OFF ONLY, A ERSECTION OF RO2 AND UMZUMBE STATION F ORT, TURN OFF ALONG RO2, DROP OFF ONLY A DRIVE, TURN RIGHT INTO RYDER ROAD, PRO	T THE INTERSECTION OF R02 PAIRVIEW ROAD, DROP OFF MELVILLE ROAD		
	RETURN JOURN	IEY.				
	INTO COLLEY S INTO ESPERANZ SHABALALA, DR MAIN ROAD, TU	TREET, TURN LEFT INTO BAZLEY STREE ZA SEZELA RAOD, DROP OF AT BURTON IOP OFF AT GLIBHENI DROP OFF AT KW/ RN RIGHT INTO UMZINTO TAXI RANK ANI	T, LEFT AGAIN INTO R02, TURN RIGHT AGAIN II INTERSECTION OF ESPERANZA SEZELA AND R JIJI JUNCTION, TURN RIGHT INTO UMZINTO OL D OFF LOAD PASSENGERS.	N RIGHT INTO REYNOLD STREET, TURN RIGHT N N2 FREEWAY NORTH BOUNDARY, TURN LEFT 302, DROP OFF AT KWA NYUSWA AT LD MAIN ROAD, TURN RIGHT INTO UMZINTO OLD		
12.10		00053657 - UMZINTO TO SCOTTBURGH &				
	UP AT UMZINTO LEFT INTO R612 PROCEED PICK ALONG R612, PI LANE, PICK UP / UP AT RAILWAY STREET, BEACH DROP OFF AND	DECONDARY SCHOOL POINT, TURN LEF DROP OFF AND PICK UP AT UMZINTO PI UP AND DROP OFF AT KWA SMITH TURN CK UP AND DROP OFF AT PENNY ROAD AND DROP OFF AT HOME AFFAIRS TURN 'STATION, DROP OFF AND PICK UP AT C 4 ROAD, DROP OFF AND PICK AT THE PIL	TINTO COURT ROAD DROP OFF AND PICK UP RISON, PROCEED ALONG R012 PICK UP AND DF I OFF, PROCEED PICK UP AND DROP OFF AT E (PARK HILL GARAGE) PROCEED ALONG THE S/ OFF, DROP OFF AND PICK UP AT CAFÉ ERICA XONVENT ROAD TURN OFF, PROCEED ALONG LAY MARKET, PROCEED ALONG MAIN STREET ALONG R02 DROP OFF AT SCOTTBURGH MAL	ROP OFF AT KWAMELHLOENTOMBI POINT, LLINGHAM ESTATES TURN OFF, PROCEED AME ROAD PICK UP AND DROP OFF AT KARIMS AND TOTAL GARAGE POINT, DROP OFF AND PIC FIRST STREET PARK RYNIE TURN LEFT INTO MA AT THE INTERSECTION TURN RIGHT INTO R 02		

		transport Department: Transport Province of KwaZulu-Natal	GAZETTE LGKZNG18-2022-AUG REGION: ALL			
12.11	2209WC2209WC	00053658 - UMZINTO TO DUMISA.				
	FORWARD JOUI	RNEY.				
	PARKING AREA TEMPLE ROAD, PROCEED ALON PROCEED ALON DROP OFF AND ON THE SAME F	, PROCEED TO THE UMZINTO OLD MAIN ROAD DROP OFF AND PICK UP PASSENGERS AT HA IG THE D153 ROAD, THEN DROP OFF AND PIC IG THE D153 ROAD THEN DROP OFF AND PIC PICK UP PASSENGERS AT KWA MAKHANYA, F	MAIN, TURN LEFT INTO RIVERSIDE PARK, DROP OFF AND PICK UP PASSENGERS AT THE AND TURN LEFT, ALONG THE MAIN ROAD, DROP OFF AND PICK UP PASSENGERS AT ZELWOOD STORE, PROCEED ALONG THE OLD MAIN ROAD, TURN LEFT INTO D 53 ROAD, (UP AT KARIMS, PROCEED ALONG DI53 ROAD, DROP OFF AND PICK UP AT OQALWENI, UP PASSENGERS AT GODENI, DROP OFF AND PICK UP PASSENGERS AT MALUNGISA, ROCEED ALONG THE SAME D 53, DROP OFF AND PICK UP AT KWA NGCOBO, PROCEED LA STORE, DROP OFF AND PICK UP PASSENGERS AT KWAMVUBU ESIQIWINI, PROCEED LT KWADUMISA ERINGINI.			
	FORWARD JOURNEY.					
	PROCEED ALON PASSENGERS A ALONG THE SAI KWAMALUNGIS ROAD (D153), TU SAME ROAD, PIO	IG THE SAME ROAD, PICK UP AND DROP OFF IT KWANGCOBO STORE, PROCEED ALONG TH ME ROAD, PICK UP AND DROP OFF PASSENGE A, PROCEED PICK UP AND DROP OFF AT OQA JRN RIGHT INTO UMZINTO OLD MAIN ROAD, P CK UP AND DROP OFF PASSENGERS AT TEMF	INI, PROCEED ALONG D53 ROAD, PICK UP AND DROP AT KWAMBULU ESIQIWINI, PASSENGERS AT KWANTOBELA STORE PROCEED, PICK UP AND DROP OFF E SAME ROAD, PICK UP AND DROP OFF PASSENGERS AT EDIPHWINI RANK, PROCEED ISS AT KWAMAKHANYA, PROCEED PICK UP AND DROP OFF PASSENGERS AT WENI, PROCEED AND PICK PASSENGERS AT KARIMS, PROCEED ALONG THE SAME ICK UP AND DROP OFF PASSENGERS AT HAZELWOOD STORE, PROCEED ALONG THE LE ROAD, PROCEED ALONG THE OLD MAIN ROAD, TURN RIGHT INTO RIVERSIDE PARK &ETURN INTO UMZINTO OLD MAIN ROAD, TURN LEFT INTO UMZINTO TAXI RANK.			
12.12	2209WC2206LS0	00053659 - UMZINTO TO IFAFA BEACH				
	R102. DROP OF PROCEED ALON ROAD (BAZLEY	F OR PICK UP BURTON INTERSECTION, DROP IG R102 DROP OFF OR PICK UP KWA MAHLOK ROAD) DROP OFF OR PICK UP AT INTERSECT	UMZINTO. FROM INTERSECTION TURN LEFT ESPERANZA SEZELA ROAD TURN RIGHT TO OFF / PICK UP / DROP OFF ON PICK UP KWA MAGWAZA JIJI INTERSECTION AND R02 DHLOKO COMPOUND, PICK UP OR DROP OFF AT INTERSECTION OF R02 AND P560 ONF560 AND LAGOON DRIVE. TURN RIGHT INTO LAGOON DRIVE DROP OFF OR PICK UP TRANCE DROP OFF BAZLEY BEACH CARAVAN CAMPING RESORT.			
	P560 DROP OFF FARM ENTRANC UP KWA BURTO NDLOVINI, DROI OFF AND PICK U DROP OFF AT U MAIN ROAD PIC UP AT KISMET T PROCEED ALON	COR PICK UP AT THE INTERSECTION OF P560, E. RETURN ALONG R102 DROP OFF AND PICK INTERSECTION TURN LEFT TO ESPERANZA P OFF PICK UP KWA JIJI JUNCTION, DROP OFF JP ECHIBINI, DROP OFF AND PICK UP AT ESPE MZINTO MOTOR GARAGE AND PICK UP TURN K UP AND DROP OFF UMZINTO TOWN BOARD	TERWOOD COTTAGES, DROP OFF OR PICK UP 1560 LAGOON DRIVE TURN LEFT INTO IND R102 (KINGSDALE) TURN LEFT INTO R102 DROP OFF OR PICK UP AT THE BANANA UP AT KWA MAHLOKOHLOKO COMPOUND PROCEED ALONG R02, DROP OFF OR PICK SEZELA ROAD DROP OFF AND PICK UP KWA NYUSWA, DROP OFF AND PICK UP AT AND PICK UP KWAHLANTI, DROP OFF AND PICK UP AT BENEVA INTERSECTION, DROP RANZA DRIFT STORE TURN OFF DROP OFF AND PICK UP UMZINTO RAILWAY STATION, RIGHT TO UMZINTO OLD MAIN ROAD AT FNB DROP OFF AND PICK UP PROCEED ALONG PROCEED ALONG MAIN ROAD, DROP OFF AT QUICK FITT OR PICK UP DROP OFF OR PICK AMS DROP OFF, OR PICK UP AT CURRY BAR, DROP OFF OR PICK UP AT CHECKOUT INK.			

5		transport Department:		GAZETTE
Z		Transport Province of KwaZulu-Natal		REGION: ALL
1)	Application Nur	nber: APP0142540	2)	Gazette Number: LGKZNG18-2022-AUG
3)	Applicant: V MY ID NO. 76030554 Association: UN		4)	Applicant Address: P.O BOX 334 UMZINTO 4200
5)	Existing Licence ID NO. 54102050	e Holder: J BALKISHUN 039080	6)	Existing Licence Holder Address: PO BOX 10692 UMZINTO
7)	Type of applicat	tion: NORMAL TRANSFER	8)	4200 Operating Licence Number: LGKZN1003001510
9)	Vehicle Type: M		0) 10)	1 X 15 (SEATED) + 0 (STANDING)
11)	Region: UGU-O		,	
12.1	2209WC2206LS0	00053657 - UMZINTO TO SCOTTBURGH & RETURN.		
	UP AT UMZINTC LEFT INTO R612, PROCEED PICK ALONG R612, PI LANE, PICK UP / UP AT RAILWAY STREET, BEACH DROP OFF AND	I SECONDARY SCHOOL POINT, TURN LEFT INTO COURT DROP OFF AND PICK UP AT UMZINTO PRISON, PROCEI UP AND DROP OFF AT KWA SMITH TURN OFF, PROCEE CK UP AND DROP OFF AT PENNY ROAD (PARK HILL GAI AND DROP OFF AT HOME AFFAIRS TURN OFF, DROP OF STATION, DROP OFF AND PICK UP AT CONVENT ROAD 1 ROAD, DROP OFF AND PICK AT THE PILLAY MARKET, F	ROAD DRO ED ALONG R D PICK UP A RAGE) PROC F AND PICK TURN OFF, PROCEED AL ROP OFF AT	URN LEFT INTO UMZINTO PARK RYNIE ROAD, DROP OFF AND PICK P OFF AND PICK UP AT OK FOOD MARKET PROCEED AND TURN S12 PICK UP AND DROP OFF AT KWAMELHLOENTOMBI POINT, IND DROP OFF AT ELLINGHAM ESTATES TURN OFF, PROCEED SEED ALONG THE SAME ROAD PICK UP AND DROP OFF AT KARIMS UP AT CAFÉ ERICA AND TOTAL GARAGE POINT, DROP OFF AND PIC PROCEED ALONG FIRST STREET PARK RYNIE TURN LEFT INTO MA ONG MAIN STREET AT THE INTERSECTION TURN RIGHT INTO R2 SCOTTBURGH MALLTURN OFF, DROP OFF AND PICK UP AT GJ VK.
12.2	2209WC2209WC	00053649 - UMZINTO TO GHANDINAGER		
	AND PICK UP AT INTO OLD MAIN HAZELWOOD ST PICK UP AT THE RIGHT INTO FAL NIGHTINGALE A INTERSECTION DROP OFF AND	THE PARKING AREA ALONG THE UNNAMED ROAD AT F ROAD P197/1, DROP OFF AND PICK UP AT TEMPLE ROA TORE PROCEED ALONG OLD MAIN ROAD, TURN RIGHT I INTERSECTION OF NIGHTINGALE ROAD, DROP OFF AN CON ROAD DROP OFF AND PICK UP AT INTERSECTION ND FALCON ROAD, TURN LEFT INTO NIGHTINGALE ROA OF FLAMINGO AND P197/1 (UMZINTO OLD MAIN ROAD),	RIVÈRSIDÉ F D TURN OFF NTO FLAMIN ID PICK UP A OF FALCON ID, TURN RIO TURN LEFT P P197/1 DRC	TURN LEFT INTO UNNAMED ROAD TO RIVERSIDE PARK. DROP OF PARK. TURN RIGHT BACK INTO UNNAMED ROAD AND TURN LEFT F ALONG THE SAME OLD MAIN ROAD, DROP OFF AND PICK UP AT IGO ROAD LEADING TO GHANDINAGER TOWNSHIP, DROP OFF AND AT INTERSECTION OF NIGHTINGALE AND PELICAN ROAD, TURN I ROAD, DROP OFF AND PICK UP AT THE INTERSECTION OF BHT INTO FLAMINGO ROAD, DROP OFF AND PICK AT THE INTO P197/1 DROP OFF AND PICK UP AT HAZELWOOD STORE, P) OFF AND PICK UP AT TURN OFF TO RIVERSIDE PARK PROCEED SSENGERS.
12.3		0053650 - UMZINTO TO BHIZANA AND RETURN:		
	FREEWAY SOUT RETURN: DEPART FROM BOUND AT SOU SEZELA ROAD, AND OFF LOAD AT ENGINE MOT	THBOUND UNTIL THE END OF THE FREEWAY PROCEED BHIZANA TAXI RANK AND TURN RIGHT INTO 161 FREEW. THBROOM PROCEED ALONG THE Nº FREEWAY, TURN L OFF LOAD AT BURTON AND OFF LOAD AT NYUSWA, OFF AT MAHLUBI STORE, OFF LOAD AT BHINIVA, OFF LOAD.	ALONG R61 I AY PROCEE EFT AT THE LAOD AT K AT EPULANC	RN LEFT ESPERANZA SEZELA ROAD AND TURN RIGHT INTO DIRECT TO BHIZANA TAXI RANK. D STRAIGHT UNTIL BEGINNING OF THE Nº FREEWAY NORTH : SEZELA INTERSECTION, TURN LEFT AGAIN INTO ESPERANZA WA SHABALALA, OFF LOAD AT GILBHEN , OFF LOAD AT NDLOVIN 3WEN, OFF LOAD AT CHIBINI, OFF LOAD AT ESPERANZA , OFF LOAD RE AND OFF LOAD AT CHECKOUT STORE , PASS ROBOT TURN RIGH
12.4	2209WC2209WC (FORWARD JOU	00053651 - 4. UMZINTO TO MALANGENI AREA		
12.5	DEPART FROM THE UMZINTO TAXI RANK, TURN LEFT INTO THE UMZINTO OLD MAIN ROAD, DROP OFF AND PICK UP PASSENGERS AT STANDARD AND FIRST NATIONAL BANKS, TURN LEFT INTO ESPERANZA SEZELA ROAD, DROP AND PICK UP PASSENGERS AT UMZINTO STATION, PROCEED ALONG THI SAME ROAD, DROP AND PICK UP PASSENGERS AT ESPERANZA OLD MILL, DROP AND PICK UP PASSENGERS AT DRIFT STORE, PROCEED ALONG THE SAME ROAD, DROP AND PICK UP PASSENGERS AT B\$\"INTERSECTION (PLANGWENI), PROCEED ALONG THE SAME ROAD, DROP AND PICK UP PASSENGERS AT EZIMANGWENI, DROP OFF AND PICK UP PASSENGERS AT B\$\"INTERSECTION, DROP AND PICK UP PASSENGERS AT BABALALA POINT, PROCEED ALONG THE SAME ROAD, DROP OFF AND PICK UP PASSENGERS AT B\$\"INTERSECTION, DROP OND PICK UP PASSENGERS AT B\$\"INTERSECTION, DROP OFF AND PICK UP PASSENGERS AT B\$\"INTERSECTION, DROP OFF AND PICK UP PASSENGERS AT SHABALALA POINT, PROCEED ALONG THE SAME ROAD, DROP AND PICK UP PASSENGERS AT GOND INTERSECTION, DROP OFF AND PICK UP AT THE DI3 ROAD INTERSECTION, TURN LEFT INTO DI3. DROP OFF AND PICK UP PASSENGERS AT OLD SEZELA ROAD, INTERSECTION, DROP OFF AND PICK UP AT THE DI3 ROAD INTERSECTION, TURN LEFT INTO DI3. DROP OFF AND PICK UP AT KWASHANGE LOADING ZONE, PROCEED ALONG DI3 ROAD, DROP OFF AND PICK UP AT NKOMBO INTERSECTION THEN TURN RIGHT INTO AN UNNAMED ROAD, PROCEED ALONG THE SAME ROAD, DROP OFF AND PICK UP AT KWAMNGOMA TURN RIGHT INTO DI3 ROAD. PROCEED ALONG THE SAME ROAD, CROSS OVER TO THE UNNAMED ROAD. DROP OFF AND PICK UP AT KWAMNGOMA TURN RIGHT INTO DI3 ROAD. PROCEED ALONG THE SAME ROAD, DROP OFF AND PICK UP AT KWAMNED ROAD. DROP OFF AND PICK UP AT MAGUNDEXPINA, DROP OFF AND PICK UP AT KWAMTHIYANE. PROCEED ALONG THE UNNAMED ROAD UNTIL BENEYA ESPRARAZA SEZELA ROAD INTERSECTION, THEN UNAMED ROAD. DROP OFF AND PICK UP AT KWAMASITHELA, TURN LEFT INTO BENEYA COMPOUND, DROP OFF AND PICK UP AT MAGUNDENYANA, DROP OFF AND PICK UP AT KWAMTHIYANE. PROCEED			
12.3	PASSENGERS E			INCL OF INZIN ONE L. NO FICKING OF ON SETTING DOWN OF

		transport		GAZETTE
		Transport		LGKZNG18-2022-AUG REGION: ALL
		Province of KwaZulu-Natal		NEGION. ALL
12.6	FORWARD JOUI	200053658 - UMZINTO TO DUMISA.		
	FROM UMZINTO PARKING AREA TEMPLE ROAD, PROCEED ALON PROCEED ALON DROP OFF AND ON THE SAME F	TAXI RANK, TURN RIGHT INTO UMZINTO PROCEED TO THE UMZINTO OLD MAIN DROP OFF AND PICK UP PASSENGERS / IG THE D153 ROAD, THEN DROP OFF AN IG THE D153 ROAD THEN DROP OFF ANI PICK UP PASSENGERS AT KWA MAKHAI	ROAD AND TURN LEFT, ALONG THE MAIN R AT HAZELWOOD STORE, PROCEED ALONG D D PICK UP AT KARIMS, PROCEED ALONG D D PICK UP PASSENGERS AT GODENI, DROP NYA, PROCEED ALONG THE SAME D 53, DROI TOBELA STORE, DROP OFF AND PICK UP PA	ARK, DROP OFF AND PICK UP PASSENGERS AT THE DAD, DROP OFF AND PICK UP PASSENGERS AT THE OLD MAIN ROAD, TURN LEFT INTO D53 ROAD, 53 ROAD, DROP OFF AND PICK UP AT OQALWENI, OFF AND PICK UP PASSENGERS AT MALUNGISA, P OFF AND PICK UP AT KWA NGCOBO, PROCEED ASSENGERS AT KWAMVUBU ESIQIWINI, PROCEED
	FORWARD JOUI	RNEY.		
	PROCEED ALON PASSENGERS A ALONG THE SAI KWAMALUNGIS, ROAD (D153), TU SAME ROAD, PIO	IG THE SAME ROAD, PICK UP AND DROF IT KWANGCOBO STORE, PROCEED ALOI ME ROAD, PICK UP AND DROP OFF PASS A, PROCEED PICK UP AND DROP OFF AT JRN RIGHT INTO UMZINTO OLD MAIN RO CK UP AND DROP OFF PASSENGERS AT	ENGERS AT KWAMAKHANYA, PROCEED PIC OQALWENI, PROCEED AND PICK PASSENG AD, PICK UP AND DROP OFF PASSENGERS	IE PROCEED, PICK UP AND DROP OFF F PASSENGERS AT EDIPHWINI RANK, PROCEED X UP AND DROP OFF PASSENGERS AT IERS AT KARIMS, PROCEED ALONG THE SAME AT HAZELWOOD STORE, PROCEED ALONG THE MAIN ROAD, TURN RIGHT INTO RIVERSIDE PARK
12.7	2209WC22067A1	0053656 - 9. UMZINTO TO PORT SHEPST	ONE	
	BOUNDARY, TU MISSION UMZUI	RN LEFT INTO R102, DROP OFF ONLY AT MBE ROAD, DROP OFF ONLY AT THE INT AND R102, DROP OFF ONLY AT SOUTH F		(, AT THE INTERSECTION OF RO2 PAIRVIEW
	RETURN JOURN	IEY.		
	INTO COLLEY S INTO ESPERAN SHABALALA, DF	TREET, TURN LEFT INTO BAZLEY STREE ZA SEZELA RAOD, DROP OF AT BURTON	T, LEFT AGAIN INTO 1902, TURN RIGHT AGAI INTERSECTION OF ESPERANZA SEZELA AN AJIJI JUNCTION, TURN RIGHT INTO UMZINTO	URN RIGHT INTO REYNOLD STREET, TURN RIGHT N IN N2 FREEWAY NORTH BOUNDARY, TURN LEFT ID R02, DROP OFF AT KWA NYUSWA AT 0 OLD MAIN ROAD, TURN RIGHT INTO UMZINTO OLD
12.8	2209WC21004R0	00053648 - UMZINTO TO DURBAN		
	R6129 (PARK R) INTO JEFFELS F INTO PRINCE M MANGOSUTHU S.J.SMITH HOST COAST ROAD, T PROCEED ALON	(NIE IXOPO ROAD), TURN LEFT INTO RIO ROAD, DROP OFF POINT AT THE INTERSI CWAYIZENI DRICE, DROP OFF POINT EX HIGHWAY, DROP OFF POINT AT THE UMI TEL ENTRANCE, PROCEED ALONG THE S HEN TURN LEFT INTO EDWIN SWALES Y	4, THEN INTO N2 FREEWAY NORTH BOUND, COTION OF PROSPECTION ROAD, TURN RIGI IMBUZINI TAXI RANK, PROCEED ALONG PRIN AZI TEHUIS HOTEL ENTRANCE, PROCEED A OUTH COAST, DROP OFF POINT AT MEREBA C DRIVE. PROCEED TO UMBILO ROAD DROF	ALONG SOUTH COAST ROAD, DROP OFF POINT AT ANK RAILWAY STATION, PROCEED ALONG SOUTH
	(RETURN JOURI	NEY)		
	INTERSECTION LEFT INTO THE INTO R612, DRC	WITH SMITH STREET, TURN RIGHT INTO R100, TURN RIGHT INTO R120, DROP OF	F POINT AT THE GJ CROOKES HOSPITAL EN N ENTRANCE, TURN RIGHT INTO PARK RYNI	ET, TURN RIGHT INTO PARK STREET AT THE N2 SOUTH BOUND, PROCEED STRAIGHT, TURN ITRANCE, PROCEED ALONG THE R02, TURN RIGHT IE UMZINTO ROAD, TURN RIGHT INTO UMZINTO
12.9	DEPART FROM D13 ROAD, PRO ENTRANCE, PRO KELSO CLINIC S SAME ROAD AT INTO R102, DRC RESORT, PROC	CEED, TURN LEFT INTO R102, DROP OF CCEED AT TEA GARDEN, DROP OFF AND SHELTER, PROCEED AND TURN RIGHT IN HAPPY WANDERERS CARAVAN PARK C POFF AND PICK UP AT ABRAMS FARM,	FAND PICK UP AT SELBOURNE HOTEL GOLF PICK UP AT AIRES NURSERY TURN OFF, PP ITO KELSO STATION ROAD, DROP OFF AND IRCLE, DROP OFF AND PICK UP PASSENGEF TURN OFF, PROCEED ALONG R02, DROP OF	RANZA SEZELA ROAD PROCEED, TURN LEFT INTO E CLUB, DROP AND PICK UP AT UMDONI PARK ROCEED ALONG 102, DROP OFF AND PICK UP AT PICK UP AT THE STATION, PROCEED ALONG THE RS, TURN BACK ALONG STATION ROAD, TURN RIGH F AND PICK UP AT ELLINGHAM ESTATE HOLIDAY TO 612, PROCEED STRAIGHT TO PARK RYNIE
	INTO R102, DRC STATION ROAD, PASSENGERS A NKOMBO POINT ROAD UMZINTO	PARK RYNIE STATION, TURN LEFT INTO POFF AND PICK UP PASSENGERS AT A TURN OFF PROCEED ALONG RIO2, DRC IT PENNINGTON TEA GARDENS, TURN O , PROCEED ALONG DI3 ROAD, AT INTER AND TURN RIGHT INTO UMZINTO TAXI F	BRAMS FARMS, PROCEED ALONG R02, DRO P OFF AND PICK UP PASSENGERS AT THE C FF , PROCEED, TURN RIGHT INTO DIS ROAD, SECTION, TURN RIGHT INTO SEZELA ESPER	
12.10	2209WC2209WC (FORWARD JOU	00053653 - UMZINTO TO SHAYAMOYA IRNEY)		
		THE UMZINTO TAXI RANK, TURN LEFT A , OFF LOAD AT THE TOWNSHIP AND RET		O TOWN BOARD, PROCEED TO SHAYAMOYA ALON(
	(RETURN JOUR	NEY)		
				DFF LOAD PASSENGERS, TURN RIGHT AND OFF D OFF LOAD AT UMZINTO TAXI RANK AND OFF LOAI

		transport Department: Transport Province of KwaZulu-Natal	GAZETTE LGKZNG18-2022-AUG REGION: ALL
12.11	2209WC2206LS0	0053659 - UMZINTO TO IFAFA BEACH	
	R102. DROP OFF PROCEED ALON ROAD (BAZLEY F	OR PICK UP BURTON INTERSECTION, DROP OF G R102 DROP OFF OR PICK UP KWA MAHLOKOH ROAD) DROP OFF OR PICK UP AT INTERSECTION	IZINTO. FROM INTERSECTION TURN LEFT ESPERANZA SEZELA ROAD TURN RIGHT TO F / PICK UP / DROP OFF ON PICK UP KWA MAGWAZA JIJI INTERSECTION AND R02 .OKO COMPOUND, PICK UP OR DROP OFF AT INTERSECTION OF R02 AND P560 P560 AND LAGOON DRIVE. TURN RIGHT INTO LAGOON DRIVE DROP OFF OR PICK UP INCE DROP OFF BAZLEY BEACH CARAVAN CAMPING RESORT.
	P560 DROP OFF FARM ENTRANC UP KWA BURTOI NDLOVINI, DROF OFF AND PICK U DROP OFF AT UI MAIN ROAD PICH UP AT KISMET T PROCEED ALON	OR PICK UP AT THE INTERSECTION OF F560 ANI E. RETURN ALONG R102 DROP OFF AND PICK U INTERSECTION TURN LEFT TO ESPERANZA SE POFF PICK UP KWA JIJI JUNCTION, DROP OFF AT P ECHIBINI, DROP OFF AND PICK UP AT ESPERA VZINTO MOTOR GARAGE AND PICK UP TURN RIK (V IP AND DROP OFF UMZINTO TOWN BOARD PR	WOOD COTTAGES, DROP OFF OR PICK UP 860 LAGOON DRIVE TURN LEFT INTO P R102 (KINGSDALE) TURN LEFT INTO R102 DROP OFF OR PICK UP AT THE BANANA AT KWA MAHLOKOHLOKO COMPOUND PROCEED ALONG R02, DROP OFF OR PICK ZELA ROAD DROP OFF AND PICK UP KWA NYUSWA, DROP OFF AND PICK UP AT ID PICK UP KWAHLANTI, DROP OFF AND PICK UP AT BENEVA INTERSECTION, DROP NZA DRIFT STORE TURN OFF DROP OFF AND PICK UP UMZINTO RAILWAY STATION, SHT TO UMZINTO OLD MAIN ROAD AT FNB DROP OFF AND PICK UP PROCEED ALONG DCEED ALONG MAIN ROAD, DROP OFF AT QUICK FITT OR PICK UP DROP OFF OR PICK S DROP OFF, OR PICK UP AT CURRY BAR, DROP OFF OR PICK UP AT CHECKOUT
12.12	2209WC2209WC	00053654 - UMZINTO TO LUSIKISIKI.	
	FORWARD JOUF	NEY.	
			O OLD MAIN ROAD, TURN LEFT INTO ESPERANZA SEZELA ROAD, TURN RIGHT INTO B O PROCEED ALONG 16 1 DIRECT TO LUSIKISIKI MUNICIPALITY TAXI RANK.
	RETURN JOURN	EY.	
	AT SOUTH BROC OFF LOAD PASS	DM, PROCEED ALONG THE N2 FREEWAY, TURN L ENGERS AT EPULANGWENI, OFF LOAD PASSEN DAD KISMET STORE AND OFF LOAD AT CHECKO	EWAY, PROCEED STRAIGHT UNTIL THE BEGINNING OF № FREEWAY NORTH BOUND EFT AT SEZELA INTER CHANGE, TURN LEFT AGAIN INTO ESPERANZA SEZELA ROAD, GERS AT CHIBINI AND OFF LOAD PASSENGERS AT ESPERANZA, OFF LOAD AT ENGINE JT STORE UMZINTO, PASS ROBOTS, TURN RIGHT, OFF LOAD PASSENGERS AT
12.13	2209WC2206LS0 (FORWARD JOU	0053655 - UMZINTO TO PORT ST. JOHNS RNEY)	
			IAIN ROAD, TURN LEFT INTO ESPERANZA SEZELA ROAD, TURN RIGHT INTO 12 LONG 1631, DIRECT TO PORT ST. JOHNS MUNICIPALITY TAXI RANK.
	(RETURN JOURN	IEY)	
	SOUTH BROOM, OFF LOAD AT BU LOAD PASSENG PULANGWENI, O	PROCEED ALONG THE N2 FREEWAY, TURN LEF IRTON POINT AND OFF LOAD PASSENGERS AT N ERS AT NDLOVINI, OFF LOAD PASSENGERS AT M FF LOAD PASSENGERS AT CHIBINI, OFF LOAD P	№ 1, PROCEED STRAIGHT UNTIL THE BEGINNING OF № FREEWAY NORTH BOUND, AT AT THE SEZELA INTERCHANGE, TURN LEFT AGAIN INTO ESPERANZA SEZELA ROAD, IYUSWA TURN OFF, OFF LOAD AT SHABALALA POINT, OFF LOAD ASENGERS (AT IAHLUBI STORE, OFF LOAD PASSENGERS, BENEVA OFF LOAD PASSENGERS AT ASSENGERS AT ESPERANZA, OFF LOAD AT ENGEN GARAGE, OFF LOAD AT FNB AND URN RIGHT AT UMZINTO TAXI RANK, OFF LOAD PASSENGERS.

	transport Department: Transport Province of KwaZulu-Natal		GAZETTE LGKZNG18-2022-AUG REGION: ALL
1)	Application Number: APP0141957	2)	Gazette Number: LGKZNG18-2022-AUG
3)	Applicant: KG NGWENYA ID NO. 6008260309080 Association: NOT AVAILABLE	4)	Applicant Address: PO BOX 13 NONGOMA 3950
5)	Existing Licence Holder: NOT APPLICABLE ID NO. NOT APPLICABLE	6)	Existing Licence Holder Address: NOT APPLICABLE
7)	Type of application: NEW OPERATING LICENCE	8)	Operating Licence Number: NOTAVAILABLE
9)	Vehicle Type: OTHER	10)	1 X 0 (SEATED)
11)	Region: ZULULAND		
12.1	LEARNERS AT NGUBANE RESIDENCE PROCEED STRAI	DRHWA HIGH SCHOOL GWENYA RESIDENCE WITH GHT AND PASS THE TUCK SI TURN LEFT TO NOO ININ JOI DR SCHOOL DEPARTURE.	LEARNERS AND TURN LEFT, PASS TWO HOUSES AND PICK UP3 HOP AND PICK UP5 LEARNERS AT MHLONGO RESIDENCE N F616 AND REACH MLOKORHWA HIGH SCHOOL AND DROP OFF R HOMES.

		transport Department: Transport Province of KwaZulu-Natal		GAZETTE LGKZNG18-2022-AUG REGION: ALL
1)	Application Nun	1ber: APP0141956	2)	Gazette Number: LGKZNG18-2022-AUG
3)	Applicant: M XU ID NO. 66012053 Association: NC	302085	4)	Applicant Address: PO BOX 1635 MTUBATUBA 3935
5)	Existing Licence ID NO. NOT APF	• Holder: NOT APPLICABLE ·LICABLE	6)	Existing Licence Holder Address: NOT APPLICABLE
7)	Type of applicat	ion: NEW OPERATING LICENCE	8)	Operating Licence Number: NOTAVAILABLE
9)	Vehicle Type: O	THER	10)	1 X 0 (SEATED)
11)	Region: UMKHA	NYAKUDE		
12.1	XULU RESIDENC THE BUS START RESIDENCE THE ROAD TO PICK 4 MBATHA RESID RESIDENCE THE TO UNNAMED R RESIDENCE THE AND PICK UP 6 I PROCEED STRA AND DROP OFF	EU-TURN TO R618 TO PİCK UP 4 LEARNERS AT DUBAZAI LEARNERS AT MTHETHWA RESIDENCE THEN PROCEE ENCE THEN U-TURN TO R618 THEN PROCEED STRAIGHT EN U-TURN TO R618 PROCEED STRAIGHT THEN TURN RI OAD TO PICK UP 1 LEARNER AT MHLONGO RESIDENCE, EN U-TURN TO R618 PROCEED STRAIGHT AND TURN LEI LEARNERS AT DLAMINI RESIDENCE, U-TURN TO R618 AN	NE RESIDEN D STRAIGHT AND TURN I IGHT TO PIC U-TURN TO FT TO PICK U ID TURN LEF RN RIGHT A	PROCEED STRAIGHT PICK UP 6 LEARNERS AT NLANQELE CE THEN PROCEED STRAIGHT AND TURN LEFT TO UNNAMED THEN TURN LEFT TO UNNAMED ROAD TO PICK UP3 LEARNERS AT LEFT AND PASS THE TUCKSHOP TO PICK UP1 LEARNER AT LANGA K UP 3 LEARNERS AT MKHWANAZI RESIDENCE THEN TURN LEFT RB18 THEN TURN LEFT TO PICK UP 4 LEARNERS AT MHETHWA JP2 LEARNERS AT THETHWAYO RESIDENCE PROCEED STRAIGHT T TO PICK UP2 LEARNERS AT TLATHENJWA RESIDENCE THEN F HEATON NICHOLLS STREET THEN TURN LEFT AT SCHOOL LANE

		transport Department: Transport Province of KwaZulu-Natal		GAZETTE LGKZNG18-2022-AUG REGION: ALL
1)	Application Nur	nber: APP0142556	2)	Gazette Number: LGKZNG18-2022-AUG
3)	Applicant: SK N ID NO. 72012854 Association: ZA		4)	Applicant Address: PO BOX 12561 MURCHISTON KWAZULU-NATAL
5)	Existing Licence ID NO. NOT APF	e Holder: NOT APPLICABLE PLICABLE	6)	4250 Existing Licence Holder Address: NOT APPLICABLE
7)	Type of applicat	tion: NEW OPERATING LICENCE	8)	Operating Licence Number: LGKZN1003000654
9)	Vehicle Type: M	INIBUS	10)	1 X 15 (SEATED) + 0 (STANDING)
11)	Region: UGU-O	GWINI		
12.1	22067A22067A00051981 - PORT SHEPSTONE TO MBOTSHE FROM PORT SHEPSTONE APPROVED TAXI RANK INTO RYDER STREET TURN RIGHT INTO PORT SHEPSTONE OLD MAIN ROAD CR107 AND PROCEED TO MBOTSHE AREA. OFF LOAD AND RETURN ALONG FORWARD ROUTE IN REVERSE.			
12.2	22067A22067A00051983 - PORT SHEPSTONE TO MGANKA FROM PORT SHEPSTONE APPROVED TAXI RANK INTO RYDER STREET TURN RIGHT INTO PORT SHEPSTONE OLD MAIN ROAD CR107 PROCEED ALONG R107 AND PASS BHOBHOYI TURN LEFT INTO D1014 AND PROCEED TO MGANKA. OFF LOAD, LOAD AND RETURN ALONG FORWARD ROUTE IN REVERSE.			

		transport		GAZETTE
-9		Department:		LGKZNG18-2022-AUG
4	MANAGER MAN	Transport Province of KwaZulu-Natal		REGION: ALL
1)	Application Nur	mber: APP0142557	2)	Gazette Number: LGKZNG18-2022-AUG
3)	Applicant: SG N ID NO. 5404085 Association: MI		4)	Applicant Address: A 1813 MPUMALANGA TOWNSHIP HAMMARSDALE KWA-ZULU NATAL 3700
5)	Existing Licenc ID NO. NOT APP	e Holder: NOT APPLICABLE PLICABLE	6)	Existing Licence Holder Address: NOT APPLICABLE
7)	Type of applica	tion: NEW OPERATING LICENCE	8)	Operating Licence Number: LGKZN1503000775
9)	Vehicle Type: M	IINIBUS	10)	1 X 15 (SEATED) + 0 (STANDING)
11)	Region: DURBA	AN WEST		
12.1	22065P22065Q0	0052034 - MPUMALANGA TAXI RANK TO CATO RIDGE AND A	BBATOI	.
		ANGA TAXI RANK – MEYIWA MAIN ROAD, TURN LEFT 2011 ST 3 / EDDY HAGAN, DRIVE INTO CATO RIDGE ABBATTOIR TAX		URN RIGHT74095 STREET, TURN LEFT P385 BECOMING R103/P1-3, IND RETURN BACK ON THE SAME ROUTE.
12.2	22065P22065F1	0052033 - MPUMALANGA – CAMPERDOWN.		
	INBOUND: FROM ROUTE: P385, N	M MPUMALANGA. 13, P418, CHURCH STREET, VR PLANK SQUARE TO CAMPER	DOWN T	AXI RANK- ADJACENT TO CAMPERDOWN STATION (KPC0021).
		OUTBOUND: FROM CAMPERDOWN TAXI RANK – ADJACENT TO CAMPERDOWN STATION (KP00021) ROUTE: VR PLANK SQUARE, SHEPSTONE, BISHOP, P418, N3, P385 TO MPUMALANGA.		
12.3	22065P22065P0	22065P22065P00052035 - MPUMALANGA TAXI RANK TO UMLAAS ROAD.		
	P385, TURN LEF	M MPUMALANGA TAXI RANK, TURN RIGHT TO MEYIWA MAIN FT R603. GEDALE, CATO RIDGE, CAMPERDOWN DESTINATION UMLAA		TURN LEFT2011 STREET, TURN RIGHT 74095 STREET, TURN LEFT
	MEYIWA MAIN F			DGE OFF-RAMP- JOIN R103, TURN RIGHT GEORGEDALE ROAD,
12.4		0052040 - MPUMALANGA TAXI RANK TO MATATIELE.	ALANGA	TOWNSHIP (ALL SECTIONS INCLUDING LIVIALANGLINI).
	PIETERMARITZI	M MPUMALANGA TAXI RANK, TURN RIGHT TO MEYIWA ROAI BURG, AND TURN OFF TO R56 UMLAAS ROAD. OND, IXOPO, UMZIMKHULU, KOSTAD TO OFFLOAD MATATIE	,	, ,
		ROM MATATIELE TAXI RANK, STATION ROAD, MARKET ROAD S ROAD, CAMPERDOWN, CATO RIDGE GEORGEDALE TO M		
12.5	22065K2206R40	0052047 - MPUMALANGA TO WESTMEAD.		
	PASS MARIANH	IILL TOLL PLAZA, LEFT RICHMOND ROAD, LEFT WESTMEAD	ROAD, L	, TURN RIGHT 74095 STREET, TURN RIGHT P385, TURN RIGHT N3, EFT ALEXANDER ROAD, RIGHT TRAFFORD ROAD, LEFT RICHMOND AND RETURN BACK ON THE SAME ROUTE TO ALL UNITS WITHIN
12.6	22065K2206LS0	0052048 - MPUMALANGA TAXI RANK TO DURBAN.		
	FROM MPUMALANGA TAXI RANK ON MEYIWA MAIN ROAD, TURN LEFT2011 STREET, TURN RIGHT 74095 STREET, TURN RIGHT P385, TURN RIGHT N3, PASS MARRIANHILL TOLL PLAZA, OR N3, LEFT M13, LEFT OLD MAIN ROAD PINETOWN, RIGHT STAPLETON ROAD, LEFT M13, LEFT N3, TURN LEFT INTO BEREA ROAD NORTH, RIGHT INTO BEREA ROAD, INTO WEST STREET, LEFT TURN RUSSELL STREET AND RANK AT THE INTERSECTION OF RUSSELL STREET AND PINE STREET.			
	ALTERNATIVE F	ROUTE.		
	FROM BEREA ROAD NORTH, INTO OLD DUTCH ROAD, INTO ALICE STREET, TURN RIGHT INTO GREY STREET, BECOMING BROAD STREET, RIGHT TURI SMITH STREET, RIGHT TURN RUSSELL STREET AND PROCEED TO RANK AS ABOVE, RETURN TRIP- FROM RANK AT THE INTERSECTION OF PINE STREET, LEFT TURN INTO N3, FROM THE N3 DRIVE BACKWARDS ON THE SAME ROUTE AS THE FORWARD TRIP.			

		transport Department: Transport Province of KwaZulu-Natal	GAZETTE LGKZNG18-2022-AUG REGION: ALL
12.7	22065P22068T10	0052032 - MPUMALANGA - PIETERMARITZBURG (V	A CHURCH STREET).
		/I MPUMALANGA, P385, N3, N3/P338 (UMLAAS ROA IKWANA (EAST), BOOM STREET TO BOOM / RETIEI	D) INTERCHANGE, N3, MARKET ROAD INTERCHANGE, N3, BHAMBATHA (GREYTOWN), TAXI TERMINAL (KP@013).
		OM BOOM / TAXI TERMINAL (KPC0013), BOOM STR HANGE, N3, P385.	EET, MASUKWANA STREET (EAST), ECHO ROAD, ORTHMANN, NB, N3/P338 (UMLAAS
	ALTERNATIVE-	INBOUND	
			RDOWN TAXI RANK KPX0021, VR PLANK SQUARE, SHEPSTONE, BISHOP, P418, N3 / HANGE, N3, BHAMBATHA (GREYTOWN), CHURCH STREET, MASUKWANA (EAST),
	P338 (UMLAAS F		RDOWN TAXI RANK KPX0021), VR PLANK SQUARE, SHEPSTONE, BISHOP, P418, N3 / HANGE, N3, ARMITAGE, CHATTERTON, BOSHOFF, BOOM STREET, RETIEF STREET,
	ALTERNATIVE-	OUTBOUND,	
		ET, MASUKWANA (EAST), ECHO, ORTHMANN, NB, N STONE, BISHOP, P418, N3, P385.	I3 / P338 (UMLAAS ROAD) INTERCHANGE, P418, CHURCH STREET, VR PLANK
			ONLY OFFLOADING OF PASSENGERS IS PERMITTED. THE LOADING OF PASSENGERS
12.8	22065P22065P00	0052043 - MPUMALANGA TO HAMMERSDALE	
	TURN KELY RÓA		D, TURN LEFT2011 STREET, TURN RIGHT 74095 STREET, TURN RIGHT P385, RIGHT STRIES AND RETURN BACK ON THE SAME ROUTE TO ALL UNITS WITHIN
12.9	22065P2206RK0	0052046 - MPUMALANGA TAXI RANK TO PINETOW	N
	LEFT M13, PASS		N LEFT2011 STREET, TURN RIGHT 74095 STREET, TURN RIGHT P385, TURN RIGHT N3, N OLD MAIN ROAD, RIGHT ANDERSON ROAD, LEFT TURN STANFIELD LANE, RIGHT ROUTE TO ALL UNITS WITHIN MPUMALANGA.

	transport Department: Transport Province of KwaZulu-Natal		GAZETTE LGKZNG18-2022-AUG REGION: ALL
1)	Application Number: APP0142558	2)	Gazette Number: LGKZNG18-2022-AUG
3)	Applicant: SG NGUBENI ID NO. 5404085517083 Association: MPUMALANGA AND DISTRICT TAXI ASSOCIATION	4)	Applicant Address: A 1813 MPUMALANGA TOWNSHIP HAMMARSDALE KWA-ZULU NATAL 3700
5)	Existing Licence Holder: NOT APPLICABLE ID NO. NOT APPLICABLE	6)	Existing Licence Holder Address: NOT APPLICABLE
7)	Type of application: NEW OPERATING LICENCE	8)	Operating Licence Number: LGKZN1503001099
9)	Vehicle Type: MINIBUS	10)	1 X 15 (SEATED) + 0 (STANDING)
11)	Region: DURBAN WEST		
	INBOUND: FROM MPUMALANGA. ROUTE: P385, N3, P418, CHURCH STREET, VR PLANK SQUARE TO CAM OUTBOUND: FROM CAMPERDOWN TAXI RANK – ADJACENT TO CAMPER ROUTE: VR PLANK SQUARE, SHEPSTONE, BISHOP, P418, N3, P385 TO N	RDOWN STA	TION (KP@021)
12.2	 ROUTE: VR PLANK SQUARE, SHEPSTONE, BISHOP, P418, N3, P385 TO MPUMALANGA. 22065P22068T10052032 - MPUMALANGA - PIETERMARITZBURG (VIA CHURCH STREET). INBOUND: FROM MPUMALANGA, P385, N3, N3/P338 (UMLAAS ROAD) INTERCHANGE, N3, MARKET ROAD INTERCHANGE, N3, BHAMBATHA (GREYTOWN), CHURCH, MASUKWANA (EAST), BOOM STREET TO BOOM / RETIEF TAXI TERMINAL (KP@013). OUTBOUND: FROM BOOM / TAXI TERMINAL (KP@013), BOOM STREET, MASUKWANA STREET (EAST), ECHO ROAD, ORTHMANN, N8, N3/P338 (UMLAAS ROAD), INTERCHANGE, N3, P385. ALTERNATIVE - INBOUND (A) P385, N3, P418, CHURCH STREET, VR PLANK SQUARE (CAMPERDOWN TAXI RANK KPX0021, VR PLANK SQUARE, SHEPSTONE, BISHOP, P418, N3 / P338 (UMLAAS ROAD) INTERCHANGE, N3, MARKET ROAD INTERCHANGE, N3, BHAMBATHA (GREYTOWN), CHURCH STREET, MASUKWANA (EAST), BOOM. (B) P385, N3, P418, CHURCH STREET, VR PLANK SQUARE (CAMPERDOWN TAXI RANK KPX0021, VR PLANK SQUARE, SHEPSTONE, BISHOP, P418, N3 / P338 (UMLAAS ROAD) INTERCHANGE, N3, MARKET ROAD INTERCHANGE, N3, BHAMBATHA (GREYTOWN), CHURCH STREET, MASUKWANA (EAST), BOOM. (B) P385, N3, P418, CHURCH STREET, VR PLANK SQUARE (CAMPERDOWN TAXI RANK KPX0021), VR PLANK SQUARE, SHEPSTONE, BISHOP, P418, N3 / P338 (UMLAAS ROAD), INTERCHANGE, N3, MARKET ROAD INTERCHANGE, N3, ARMITAGE, CHATTERTON, BOSHOFF, BOOM STREET, RETIEF STREET, PIETERMARITZ STREET, PINE STREET, BOOM STREET. ALTERNATIVE - OUTBOUND, (A) BOOM STREET, MASUKWANA (EAST), ECHO, ORTHMANN, N8, N3 / P338 (UMLAAS ROAD) INTERCHANGE, P418, CHURCH STREET, VR PLANK SQUARE, SHEPSTONE, BISHOP, P418, N3, P385. RESTRICTIONS: ALONG MARKET ROAD, OFF-RAMP TO MARKET ROAD, ON-RAMP, ONLY OFFLOADING OF PASSENGERS IS PERMITTED. THE LOADING OF PASSENGERS 		

		transport		GAZETTE
2		Transport Province of KwaZulu-Natal		LGKZNG18-2022-AUG REGION: ALL
4	Application Nur	nber: APP0142564		Gazette Number: LGKZNG18-2022-AUG
1) 3)	Applicant: IZ SI ID NO. 69032504	MELANE	2) 4)	Applicant Address: P O BOX 718 EMPANGENI KWAZULU NATAL
5)	Existing Licenc ID NO. NOT APP	e Holder: NOT APPLICABLE PLICABLE	6)	3880 Existing Licence Holder Address: NOT APPLICABLE
7)	Type of application	tion: NEW OPERATING LICENCE	8)	Operating Licence Number: LGKZN0703000583
9)	Vehicle Type: M	INIBUS	10)	1 X 15 (SEATED) + 0 (STANDING)
11)	Region: KING C	ETSHWAYO		
12.1				IGENI TURN LEFT INTO TANNER ROAD AND PROCEED TO JOIN GE, AND RETURN WITH THE SAME ROUTES TO B-RANK.
12.2	2207XJ2207XJ00	0049005 - B-RANK TO LOT 63		
		AT EMPANGENI TURN RIGHT TO JOIN TANNER ROAD AN THEN LEFT TO FB4 TO A-RANK AND PROCEED TO LOT6		LEFT TO JOIN B4 TO CENTRAL PARK,LOFTHEIM AND TURN RIGHT
12.3		049006 - B-RANK TO MTUBATUBA		
	R102, JOIN N2 F			CEED AND TURN LEFT TO JOIN B 4 AT THE ROBOT, TURN RIGHT T TO INKOSI MTUBATUBA ROAD AND PROCEED TO MTUBATUBA
12.4	2207XJ2207WL1	0049013 - B-RANK TO PONGOLA		
	R102 PROCEED		GOGELA, TL	CEED AND TURN LEFT TO JOIN 184 AT THE ROBOT, TURN RIGHT TO IRN AROUND AND PROCEED ALONG THE №, RIGHT INTO R29 TO
12.5	2207XJ21007X10	0049014 - B-RANK TO HLABISA		
		AXI RANK IN EMPANGENI TURN RIGHT TO JOIN TANNE N N2 NORTH AND TURN LEFT AT NKOBIDE TO JOIN F618		PROCEED AND TURN LEFT TO JOIN B 4 AT THE ROBOT TURN TAXI RANK, AND RETURN WITH THE SAME ROUTE.
12.6	2207XJ22027Q1	0048996 - B-RANK TO STANGER		
	TURN RIGHT TO	R102, TURN RIGHT WITH R74 AND TURN LEFT TO KING	SHAKA ROA	2 UNTIL REACHING GINGINDLOVU, TURN LEFT INTO R66 AND D, TURN LEFT INTO LINK ROAD, TURN RIGHT TO BALCOMB ROAD, .COMB ROAD AND TURN RIGHT TO R02 AND RETURN WITH THE
12.7	2207XJ2206WA1	0048997 - B-RANK TO MANDINI		
	TURN RIGHT IN	TO SITHEBE AND PROCEED TO MANDINI. TURN INTO W ANK TURN RIGHT TO JOIN WHITE STREET AND TURN L	HITE STREET	D R02 AND TURN INTO R66 AND TURN RIGHT TO JOIN R102 AGAIN PASS SUNDUMBILI AND PROCEED TO MANDINI TAXI RANK, FROM 8 TO R102, TURN LEFT AT R102 AND RETURN ALONG THE SAME
12.8	2207XJ2206WA1	0049002 - B-RANK TO GINGINDLOVU		
	FROM B-RANK T AND TURN RIGH	AXI RANK IN EMPANGENI TO AND ALONG TANNER ROATI TO GINGINDLOVU TAXI RANK RETURN WITH THE SAI	AD AND PROC ME ROUTE TO	CEED TO R02 TURN LEFT AT R66 AND TURN RIGHT TO R102 AGAIN D B-RANK.
12.9		0049007 - B-RANK TO MBAZWANA		
				IN 18 4 AT ROBOT, TURN RIGHT TO 1 902, JOIN N2 FROM SOUTH AND IT TO MBAZWANA TAXI RANK RETURN ALONG THE SAME ROUTE TC
12.10	2207XJ2100DX1	0049008 - B-RANK TO MKHUZE		
		AXI RANK IN EMPANGENI TURN RIGHT TO TANNER RO ROM THE SOUTH AND PROCEED TO MKHUZE TAXI RAN		CEED AND TURN LEFT TO JOIN 184 AT THE ROBOT TURN RIGHT TO RN ALONG THE SAME ROUTE TO B-RANK.
12.11	2207XJ22076I10	049015 - B-RANK TO NONGOMA		
	PROCEED AND	JOIN N2 NORTH, AT NKADIBE TURN LEFT AND JOIN P618	8 THROUGH H	TURN LEFT TO JOIN 184 AT THE ROBOTS TURN RIGHT JOIN R102 HLABISA STRAIGHT TO NONGOMA, PROCEED ALONG 1866 TO EFT AT NKWALINE CONTINUE WITH 184 AND PROCEED TO B-RANK
12.12		049016 - B-RANK TO RICHARDS BAY		
	TURN LEFT TO A NORTH, AND RE	ALUMINA ALLEE PASS ALTON CAFÉ AND COME BACK JO TURN ALONG BULLION BOULEVARD TO R84 AND PROC	OINING BULLI	ROAD STRAIGHT TO B 4, TURN RIGHT INTO R34 AND PROCEED, ON BOULEVARD STRAIGHT AND TURN LEFT TO GO TOWARDS THE IE SAME ROUTES TO B-RANK
12.13		0049017 - B-RANK TO MEERENSEE		
	FROM B-RANK TAXI RANK IN EMPANGENI TURN RIGHT TO JOIN TANNER ROAD AND TURN RIGHT TO B4 STRAIGHT TO RICHARDS BAY TAXI RANK AND RETURN ALONG R34, PASS ALKANSTRAND BEACH AND ALBORETUM AND PROCEED STRAIGHT TO B-RANK AT EMPANGENI ALONG THE SAME ROUTE.			



transport

Department: Transport **Province of KwaZulu-Natal**

GAZETTE LGKZNG18-2022-AUG

REGION: ALL

12.14 2207XJ2206LS10049151 - B-RANK TO DURBAN

	FROM B-RANK IN EMPANGENI ALONG TANNER ROAD, TURN RIGHT INTO RIO2, AT MTUNZINI GARAGE TURN LEFT INTO ROAD297 AND TURN RIGHT INTO AND PROCEED WITH N2 TO JOIN M4 BALLITO OR MOUNT EDGECOMBE ON RAMP AND PROCEED TO DURBAN TURN RIGHT INTO ARGYLE ROAD AND TURN LEFT TO UMGENI ROAD (RIO2), TURN RIGHT INTO LEOPOLD STREET AND PROCEED TO WARWICK AVENUE AND OFF-LOAD, PROCEED WITH WARWICK AVENUE, RIGHT INTO ALICE STREET, TURN LEFT INTO OSBORNE ROAD O RANK35 RETURN FROM OSBORNE ROAD RANK AND TURN RIGHT FIRST AVENUE AND PROCEED WITH RIGHT HAND SIDE INTO STANFORD HILL ROAD, TURN RIGHT TO ARGYLE ROAD AND PROCEED, TURN LEFT AND JOIN M4 THEN LEFT M4 TO JOIN N2 AND RETURN TO B-RANK ALONG THE SAME ROUTES.
12.15	2207XJ2207XJ00146103 - B-RANK TO MANGUZA
	FROM B-RANK TAXI RANK IN EMPANGENI TURN RIGHT TO JOIN TANNER ROAD AND PROCEED AND TURN LEFT TO JOIN B4 AT THE ROBOT, TURN RIGHT TO JOIN R102 PROCEED STRAIGHT AND JOIN THE N2 FROM THE SOUTH PROCEED ALONG N2 AND TURN RIGHT TO JOIN P522/1 TO BHAMBANAN, TURN RIGHT TO JOIN P522/2 TO PHELANDABA ON THE CHELE TO JOIN R2 FROM MBAZWANA AND PROCEED ALONG R2 TO MANGUZA TAXI RANK WE RETURN WITH F22 VIA MBAZWANA, HLUHLUWE AND JOIN N2 STRAIGHT WITH THE SAME ROUTE.
12.16	2207XJ2207XJ00146104 - B-RANK TO MANGUZA
	FROM B-RANK TAXI RANK IN EMPANGENI TURN RIGHT TO JOIN TANNER ROAD AND PROCEED AND TURN LEFT TO JOIN B4 AT THE ROBOT, TURN RIGHT TO JOIN R102 PROCEED STRAIGHT AND JOIN THE N2 FROM THE SOUTH PROCEED ALONG N2 AND TURN RIGHT TO JOIN P522/1 TO BHAMBANANA, TURN RIGHT TO JOIN P522/2 TO PHELANDABA ON THE CHELE TO JOIN R2 FROM MBAZWANA AND PROCEED ALONG R2 TO MANGUZA TAXI RANK WE RETURN WITH R22 VIA MBAZWANA, HLUHLUWE AND JOIN N2 STRAIGHT WITH THE SAME ROUTE.

		transport Department: Transport Province of KwaZulu-Natal		GAZETTE LGKZNG18-2022-AUG REGION: ALL
1)	Application Nun	nber: APP0142571	2)	Gazette Number: LGKZNG18-2022-AUG
3)	Applicant: MM F ID NO. 43082703 Association: ZA		4)	Applicant Address: P.O BOX 942 MARGATE 4275
5)	Existing Licence ID NO. NOT APP	e Holder: NOT APPLICABLE PLICABLE	6)	Existing Licence Holder Address: NOT APPLICABLE
7)	Type of applicat	ion: NEW OPERATING LICENCE	8)	Operating Licence Number: LGKZN1003000611
9)	Vehicle Type: M	INIBUS	10)	1 X 15 (SEATED) + 0 (STANDING)
11)	Region: UGU-O	GWINI		
12.1	2100HE21004R1	0054976 - PORT SHEPSTONE TO DURBAN		
	ROAD TO OFF L			IBBERDENE, FAFA, UMKOMAAS, AMANZIMTOTI JOINING JOURNEY JRN TO PORT SHEPSTONE OFFLOAD, UMTHWALUME, HIBBERDENE
12.2	22067A22066O1	0054977 - 2. PORT SHEPSTONE TO UMZINTO		
	PORT SHEPSTONE TAXI RANK ALONG RYDER STREET JOINING RI02 TO HIBBERDEN JOINING SEZELA ROAD TO UMZINTO TAXI RANK RETURN TO PORT SHEPSTONE TAXI RANK.			
12.3	2100HE3202US1	0054979 - PORT SHEPSTONE TO MTATA		
	PORT SHEPSTONE TAXI RANK TO MANDELA DRIVE ALONG Nº IZINGOLWENI- HARDING- KOKSTAD OFF LOAD MT AYLIFF, QUMBU, TSOLO, MT FREE TO UMTATA TO MADERIA STREET, AND RETURN TO PORT SHEPSTONE. OFF LOAD PADDOCK, MURCHISON, BOBOYI, MARBURG BATES DIRECT TO PORT SHEPSTONE TAXI RANK.			
12.4	2100HE11008Z10	0054980 - 4. PORT SHEPSTONE TO JOHANNESBURG.		
				URN WINKELSPRUIT TO UMBUMBULU TO PIETERMARITZBURG TO TO WANDERERS STREET TAXI RANK JOHANNESBURG AND

1		transport		CAZETTE
2		Department:		
		Transport		LGKZNG18-2022-AUG
	AND AND AND AND AND AND AND AND AND AND	Province of KwaZulu-Natal		REGION: ALL
1)		nber: APP0142582	2)	Gazette Number: LGKZNG18-2022-AUG
3)	Applicant: S ME ID NO. 7411065 Association: IN		4)	Applicant Address: 25 DUNBAR RD MAYVILLE DURBAN 4091
5)	Existing Licenc ID NO. 7009145	e Holder: BW MTHEMBU 474080	6)	Existing Licence Holder Address: 18 WHIPTAIL AVE NEWLANDS EAST DURBAN KWA-ZULU NATAL 4001
7)	Type of applica	tion: NORMAL TRANSFER	8)	Operating Licence Number: LGKZN1403001613
9)	Vehicle Type: M		10)	1 X 15 (SEATED) + 0 (STANDING)
11) 12.1	Region: GREAT	ER NORTH 20054647 - EMTSHEBHENI TO KWA-MASHU CROSSROADS		
	FROM EMTSHE	BENI TAXI, RIGHT ALONG M25, RIGHT MALANDELA ROAD	RIGHT TO	CROSSROADS TAXI RANK.
12.2	FROM: EMTSHE PROCEED TO T	HE END POINT AT THE INTERSECTION OF JABULA ROAD	O MALANDE	ELA ROAD, LEFT INTO MUSA ROAD, LEFT INTO JABULA ROAD AND OZO ROAD.
12.3	EMTSHEBHENI MALANDELA RC R102, TURN RIG AT THE RANK A AND RETURN B RIGHT INTO M2	DAD, INTO HANSLET ROAD, RIGHT ABERDARE DRIVE, RIG HT PHOENIX HIGHWAY, LEFT RIO2, RIGHT INANDA ROAL ND PROCEED ON IRELAND STREET, RIGHT INANDA, RIG ACK ON THE SAME ROUTE TO VERULAM TAXI RANK PRO	GAAT TAXI R GHT PHOEN D, LEFT IREL HT R102, LEF DCEED ALON	ANK PROCEED ALONG NTOKOZO ROAD, RIGHT MUSA ROAD, RIGHT IX HIGHWAY, PASS MAHATMA GHANDI MEMORIAL HOSPITAL LEFT AND STREET, DROP OFF AT VERULAM TAXI RANK, TURN AROUND FT INTO MARKET LANE AND PROCEED TO TONGAAT TAXI RANK NG NTOKOZO ROAD, RIGHT MUSA ROAD, RIGHT MALANDELA ROAD, FT INTO R102, RIGHT INANDA ROAD, LEFT TURN IRELAND STREET
12.4	FROM EMTSHE			T TO RAILWAY ROAD,LEFT TO RAILWAY ROAD TO BRIDGE CITY OFF ND TAKE LEFT TO M25 BACK TO EMTSHEBHENI TAXI RANK.
12.5	220BGR220BGF	100194094 - EMTSHEBHENI PICK UP POINTS.		
	PICK UP POINT			
		BHENI TAXI RANK ON M25 PROCEED TO P138 LEFT TO KI)AD, JOIN P138, TURN RIGHT TO M25 AND BACK EMTSHE		ZULU ROAD, PROCEED TO NAMIBIA FROM NAMIBIA BACK TO RANK.
	PICK UP POINT	TWO.		
		BHENI TAXI RANK ON M25,STRAIGHT TO P138, LEFT TO C I ROAD TURN RIGHT TO P138 JOIN M25 BACK TO EMTSHE		AIN ROAD UNTIL EMEPHINI DAM, FROM EMEPHINI DAM BACK TO I RANK.
	PICK UP POINT			
		BHENI TAXI RANK ON M25, STRAIGHT TO P138 TURNING . 125 BACK TO EMTSHEBHENI TAXI RANK.	AT THE INTE	ERSECTION P138 AND MOLWENI ROAD AT GWALA'S HOUSE BACK
12.6	220BGR220BGR	800194096 - EMTSHEBHENI TO EMTSHEBHENI		
		BHENI TAXI RANK ON M25, STRAIGHT TO P138, TURN RIG RIGHT M27, LEFT M25 AND RIGHT INTO EMTSHEBHENI T		AMED ROAD, PASS OLD POST OFFICE UNTIL GOGO VUMA STORE,
	PICK UP POINT			
	FROM EMTSHE) CONGO AI	ND RETURN BACK UNNAMED ROAD TURN RIGHT TO M27 RIGHT TO
	PICK UP POINT	THREE.		
		BHENI TAXI RANK ON M25, RIGHT TO M27, LEFT ON UNN/ 25 BACK TO EMTSHEBHENI TAXI RANK.	AMED ROAD	UNTIL NYONITHWELENYE AND RETURN TO UNNAMED ROAD BACK
	PICK UP POINT	FOUR.		
				E EXTENSION, PASS MBONAMBI GENERAL DEALER UNTIL SS R, LEFT TO 1027 JOIN 1025 BACK TO EMTSHEBHENI TAXI RANK.
	PICK UP POINT	FIVE.		
	FROM EMTSHE		O ETAFULEI	NI/ EKUKHANYENI AND RETURN BACK TO M27 JOIN M25 BACK TO
	PICK UP POINT	SIX.		
	FROM NGOQOK	KAZI JOIN UNNAMED ROAD LEFT TO M27 JOIN M25 BACK	EMTSHEBH	
12.7	FROM EMTSHE ROUTE. FROM E		MEY MAIN F	USE ROAD UNTIL EMEPHINI DAM AND RETURN BACK ON THE SAME INTERSECTION P138 AND MOLWENI ROAD AT GWALAS HOUSE

		transport Department: Transport Province of KwaZulu-Nata	AI REGION: ALL		
12.8	KZPRERC27160	82 - EMTSHEBHENI TO KWAMASHU T	AXI RANK		
	FROM EMTSHEBHENI TAXI RANK INTO M25 (CURNICK NDLOVU HIGHWAY) PICK UPMPASSENGERS, LEFT TO 108818 PICK UP PASSENGERS, RIGHT TO 108466 PICK UP PASSENGERS, THEN LEFT TO CURNICK NDLOVU HIGHWAY PICK UP PASSENGERS, LEFT TO NTOMBI BIKO STREET PICK UP PASSENGERS, LEFT TO XOLANI MNGADI AVENUE PICK UP PASSENGERS, LEFT TO NTOMBI STREET, LEFT TO M5, LEFT TO INDUSTRIAL PARK ROAD SET DOWN PASSENGERS, RIGHT TO ABERDARE DRIVE SET DOWN PASSENGERS, INTO HUNSLET DRIVE, JOIN MALANDELA ROAD, RIGHT TO KWAMASHU CROSSROADS TAXI RANK AND RETURN ON THE SAME ROUTE.				
12.9	9 KZPRERC2716131 - EMTSHEBHENI TO KWA MASHU HOSTEL				
	108466 PICK UP LEFT TO XOLAN MALANDELA RC	PASSENGERS, LEFT TO CURNICK NI II MNGADI AVENUE PICK UP PASSEN	K NDLOVU HIGHWAY) PICK UP PASSENGERS, LEFT TO 108818 PICK UP PASSENGERS, RIGHT TO DLOVU HIGHWAY PICK UP PASSENGERS, LEFT TO NTOMBI BIKO STREET PICK UP PASSENGERS, GERS, LEFT TO NTOMBI STREET, LEFT TO M25 PICK UP AND SET DOWN PASSENGERS, LEFT TO MUSA ROAD SET DOWN PASSENGERS, LEFT TO JABULA ROAD, JOIN NTOKOZO ROAD INTO DUTE.		
12.10	KZPRERC27161	80 - EMTSHEBHENI TO MOUNT EDGE	СОМВЕ		
	FROM EMTSHEBHENI TAXI RANK INTO M25 (CURNICK NDLOVU HIGHWAY) PICK UP PASSENGERS LEFT TO108818 PICK UP PASSENGERS, RIGHT TO 108466 PICK UP PASSENGERS, LEFT TO CURNICK NDLOVU HIGHWAY PICK UP PASSENGERS, LEFT TO NTOMBI BIKO STREET PICK UP PASSENGERS, LEFT TO XOLANI MNGADI AVENUE PICK UP PASSENGERS, LEFT TO NTOMBI STREET, LEFT TO M25, TO R102, PASS WHITEHOUSE, RIGHT TO SIPHOSETHU ROAD SET DOWN PASSENGERS, LEFT TO HILLHEAD DRIVE SET DOWN PASSENGERS OGLF COURSE DRIVE, LEFT TO SIPHOSETHU ROAD SET DOWN PASSENGERS, BACK TO R102, INTO N103 ON STREET TAXI RANK AND RETURN ON THE SAME ROUTE.				
12.11	2.11 KZPRERC2716229 - EMTSHEBHENI TO PHOENIX PLAZA				
	108466 PICK UP LEFT TO XOLAN RIGHT TO FERN	PASSENGERS, LEFT TO CURNICK N II MNGADI AVENUE PICK UP PASSEN I DRIVE, RIGHT TO FARNHAM DRIVE S	K NDLOVU HIGHWAY) PICK UP PASSENGERS, LEFT TO108818 PICK UP PASSENGERS, RIGHT TO DLOVU HIGHWAY PICK UP PASSENGERS, LEFT TO NTOMBI BIKO STREET PICK UP PASSENGERS, GERS, RIGHT TO JUBA BLOSE STREET PICK UP PASSENGERS, RIGHT TO PAT MARSHALL STREET, SET DOWN PASSENGERS, LEFT TO LENHAM DRIVE, LEFT TO PHOENIX HIGHWAY, RIGHT TO O RANK470 – 479 AND RETURN ON THE SAME ROUTE.		

		transport Department: Transport Province of KwaZulu-Natal		GAZETTE LGKZNG18-2022-AUG REGION: ALL
1)	Application Nun	nber: APP0142590	2)	Gazette Number: LGKZNG18-2022-AUG
3)	Applicant: BT M ID NO. 85040954 Association: NC	140080	4)	Applicant Address: PO BOX 70639 PORT SHEPSTONE 4240
5)	Existing Licence ID NO. NOT APP	e Holder: NOT APPLICABLE PLICABLE	6)	Existing Licence Holder Address: NOT APPLICABLE
7)	Type of applicat	ion: NEW OPERATING LICENCE	8)	Operating Licence Number: NOTAVAILABLE
9) 11)	Vehicle Type: O Region: UGU-O0		10)	1 X 4 (SEATED) + 0 (STANDING)
12.1	KZPRERC284147	73 - FROM PORT SHEPSTONE CBD TO POINTS WIT	THIN THE RADIUS	OF 50KM AND RETURN.

		transport Department: Transport Province of KwaZulu-Natal		GAZETTE LGKZNG18-2022-AUG REGION: ALL
1)	Application Num	nber: APP0142591	2)	Gazette Number: LGKZNG18-2022-AUG
3)	Applicant: KS ZI ID NO. 00070952 Association: NC	263088	4)	Applicant Address: P.O BOX 45071 PORT SHEPSTONE 4240
5)	Existing Licence ID NO. NOT APP	e Holder: NOT APPLICABLE LICABLE	6)	Existing Licence Holder Address: NOT APPLICABLE
7)	Type of applicat	ion: NEW OPERATING LICENCE	8)	Operating Licence Number: NOTAVAILABLE
9)	Vehicle Type: M	OTORCAR	10)	1 X 4 (SEATED) + 0 (STANDING)
11)	Region: UGU-O	GWINI		
12.1	KZPRERC284147	73 - FROM PORT SHEPSTONE CBD TO POINTS WIT	THIN THE RADIUS	OF 50KM AND RETURN.

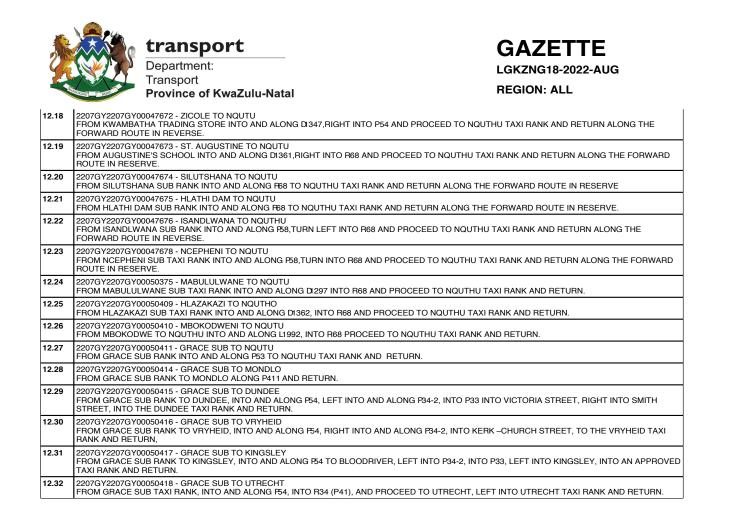
		transport Department: Transport		GAZETTE LGKZNG18-2022-AUG
4	AND AND A AN	Province of KwaZulu-Natal		REGION: ALL
1)	Application Nun	nber: APP0142593	2)	Gazette Number: LGKZNG18-2022-AUG
3)	Applicant: MG k ID NO. 50071457 Association: MA		4)	Applicant Address: P O BOX 3007 NEWCASTLE KWAZULU NATAL
5)	Existing Licence ID NO. NOT APF	e Holder: NOT APPLICABLE PLICABLE	6)	2940 Existing Licence Holder Address: NOT APPLICABLE
7)	Type of applicat	ion: NEW OPERATING LICENCE	8)	Operating Licence Number: LGKZN0103000701
9)	Vehicle Type: M		10)	1 X 15 (SEATED) + 0 (STANDING)
11)	Region: AMAJU			
12.1	FROM MDAKANI NTENDEKA, HAA		RM, KWAMATH	SHARPSTONE LAKE, KALVLAKTE, MBABANE, EMOYENI, IUKUZA JOIN N1 VIA EMMASOTSHENI ENTER ALLEN ST, TURN LEFT 'ER APPROVED NEWCASTLE TAXI RANK AND RETURN.
12.2	FROM NEWCAS AT ALLEN STRE BLAAUBOSCH C BLOODRIVER EI BEFORE ENTER	ET PROCEED STRAIGHT VIA ARBOR PARK SURBURB, 1 SIZWENI TO UTRECHT, TURN RIGHT AT UTRECHT ROA NTER R33 ROAD AND CROSS ROADS STRAIGHT VIA ST	TURN LEFT N AD INTERSEC ILWATER BP PROCEED STR	TREKKER STREET, TURN LEFT AT KIRKLAND STREET, TURN RIGHT 1 ROAD PROCEED STRAIGHT TURN RIGHT TO P483 ROAD, VIA TION ENTER RB4 ROAD PROCEED STRAIGHT, TURN LEFT AT GARAGE ON ROAD TO VRYHEID, TURN RIGHT ACROSS ROADS YAIGHT VIA ULUNDI, VIA MELMOTH, TURN LEFT AT ENKWALINI TURN SAME ROUTE TO NEWCASTLE.
12.3	FROM NEWCAS TURN RIGHT EN TURN RIGHT TO		D HELPMEKK	
12.4	2202BQ2202BQ0	0055682 - MDAKANE TO NEWCASTLE.		
	FARM, KWARAM JOIN P483, CAV ALBERT STREE	ILAN, MAFAHLAWANE, UBUHLEBOMZINYATHI, TOP RAN AN FARM PICK AND DROP PROCEED TO KWAMATHUKL T. TURN LEFT KIRKLAND STREET. TURN RIGHT VOORT	NK 1296, 42 CO JZA TURN RIG REKKER ST. 1	IFUNDWENI, FAIBREEZE JOIN P296 JOKIS, SPRINGBOK, NAAS IMPLEX OFFLOADING AND LOADING AT ALL POINTS, NINE MILES IHT ASIPHEPHE DRIVE. ENTER INDUSTRIAL AREA PASS M JOIN TURN LEFT TERMINUS ST ENTER TAXI RANK AND RETURN TO ITREET. RESCTRICTIONS ? NO RESTRICTION TO AND FROM.
12.5	2202BQ2206LS1	0055685 - NEWCASTLE TO DURBAN.		
	STREET, TURN TURN RIGHT CO	RIGHT ENTER ALLEN STREET PROCEED STRAIGHT, TU DLENSO ROAD, TURN LEFT TO R103, TURN LEFT TO N3,	IRN RIGHT TO PROCEED TO	N RIGHT AT VOORTREKKER STREET, TURN LEFT TO KIRKLAND N 1, TURN LEFT TO HELPMEKKAR, TURN RIGHT TO PETERS ROAD, O MOOIRIVER TOLLGATE, MARIANHILL TOLLGATE, VIA PINETOWN. DSBORN ROAD. RETURN WITH THE SAME ROUTE TO NEWCASTLE.
12.6	FROM NEWCAS TURN RIGHT AT TURN RIGHT IN AT BLOODRIVER REACHING VRY	ALLEN STREET (MAIN STREET) PROCEED STRAIGHT V TO R483 VIA OSIZWENI TO UTRECH, TURN RIGHT UTRE R ROAD INTERSECTION ENTER R33 AND R34 PROCEED HEID PROCEED ON R34 VIA BHEKUZULU TOWNSHIP EN	/IA ARBOR PA CHT ROAD IN STRAIGHT V NTER R69 ROA	NTO VOORTREKKER STREET, TURN LEFT AT KIRKLAND STREET NRK SURBURB, TURN LEFT ENTER N1 ROAD, PROCEED STRAIGHT ITERSECTION ENTER R34 ROAD PROCEED STRAIGHT, TURN LEFT IA STILWATER BP GARAGE, TURN RIGHT AT CROSS-ROAD BEFORE AD, LOUWSBURG, TURN LEFT AT ROAD INTERSECTION ENTER R66 GOLA TAXI RANK, RETURN SAME ROUTE TO NEWCASTLE.
12.7	FROM NEWCAS			ENTER VOORTREKKER STREET, TURN LEFT AT KIRKLAND STREET, TURN LEFT ENTERLADYSMITH APPROVED TAXI RANK RETURN
12.8	2202BQ2207WL1	0055708 - NEWCASTLE TAXI RANK TO PIET RETIEF.		
	STREET, TURN DE KOCK STREE WAKKERSTROC	LEFT INTO ALLEN STREET PROCEED STRAIGHT, TURN ET INTO R543, PROCEED STRAIGHT VIA VUKUZAKHE T(LEFT NEAR F OWNSHIP PRO REET PROCEE	REKKER STREET, PROCEED STRAIGHT TURN LEFT AT KIRKLAND 8 T L OFFICE INTO N1 ROAD PROCEED STRAIGHT, TURN RIGHT AT DCEED ALONG 1643 ENTER VAN REBEEK STREET AT D STRAIGHT TURN LEFT INTO WESTEND STREET ENTER
12.9	2202BQ1203D51	0055711 - NEWCASTLE TO SPRINGS.		
		TLE TAXI RANK LEFT VOORTREKKER STREET TURN LE PROCEED TO BULFOUR TURN LEFT NIGEL TO SPRINGS) STREET INTO ALLEN STREET LEFT N 1 INTO R23 LEFT TO AND RETURN.
12.10	,	0055826 - OSIZWENI TO KWA-MDAKANE.		
		II (TOP - RANK) P296 ROAD PASS UBUHLEBOMZINYATH FUNDWENI,KILKEEL TO APPROVED MDAKANE TAXI RAI		ANE,KWARMLAN,NAAS FARM,SPRINGBOK,JKIS JOIN 138 ROAD ND RETURN
12.11		0189204 - NEWCASTLE TO SPRINGS.		
12.12	STANDERTON, F	TLE TAXI RANK LEFT VOORTREKKER STREET TURN LE PROCEED TO BULFOUR TURN LEFT NIGEL TO SPRINGS)189205 - NEWCASTLE TO BLOEMFONTEIN.		STREET INTO ALLEN STREET LEFT N 1 INTO R23 LEFT TO AND RETURN.
12.12	FROM NEWCAS	TLE TAXI RANK IN TERMINUS STREET LEFT VOORTRE		EFT KIRKLAND STRET INTO ALLEN STREET LEFT INTO 184 TURN & GOLD STREET TO BETHLEHEM PROCEED TO WELKOM AND
<u> </u>				

		transport		GAZETTE
		Department:		LGKZNG18-2022-AUG
		Transport		REGION: ALL
	ASTRUKUNE SANK	Province of KwaZulu-Natal		REGION. ALL
12.13	2202BQ2202DH1	0189188 - NEWCASTLE TO LADYSMITH.		
	TURN RIGHT EN			KER STREET, TURN LEFT AT KIRKLAND STREET, R LADYSMITH APPROVED TAXI RANK RETURN
12.14	2202BQ2100H31	0189189 - NEWCASTLE TO PIETERMARITZ	BURG	
	TURN RIGHT EN TURN RIGHT TO	TER ALLEN STREET, TURN LEFT TO NI 1, T	URN LEFT TO HELPMEKKAR ROAD, TURN RIG DROAD, ROAD TURN RIGHT TO NB, TURN LEF	KER STREET, TURN LEFT TO KIRKLAND STREET HT TO PETERS ROAD THROUGH INDUSTRIAL, T TO EAST STREET ENTER
12.15	2202BQ7100OU1	0189198 - NEWCASTLE TO QWAQWA.		
	TURN RIGHT EN	TER ALLEN STREET PROCEED STRAIGHT N11 PASS LADYSMITH INTO N3 DROP OFF	, TURN RIGHT TO NI 1 PASS LADYSMITH INTO	R STREET, TURN LEFT TO KIRKLAND STREET, N3 DROP OFF HARRISMITH AND STRAIGHT, AXI RANK AND RETURN WITH PASSENGERS VIA
12.16	NEWCASTLE TO FROM NEWCAS TURN LEFT TO A JOHANNESBURG STREET, TURN F STREET TURN F	ALLEN STREET, TURN LEFT TO MEMEL RO G. PROCEED WITH N3 LEFT INTO M2 WEST RIGHT INTO END STREET INTO JEPPE STR	ROSS TERNINUS STREET INTO VOORTREKKE AD FROM MEMEL ROAD JOIN 184 AND THEN F ^ AND THEN OFF-RAMP LEFT INTO HARROW F IEET RIGHT INTO VONVEILEGH THEN LEFT IN WANDERERS STREET LEFT INTO PARK CITY `	ROAD AND THEN LEFT INTO MOSELEY ROAD,
12.17	2207B52202BQ0	0189217 - KWAMDAKANE TO NEWCASTLE.		
	FARM, KWARAM JOIN P483, CAVA ALBERT STREET SUTHERLAND S	ILAN, MAFAHLAWANE, UBUHLEBOMZINYA ⁻ AN FARM PICK AND DROP PROCEED TO K ¹	WAMATHUKUZA TURN RIGHT ASIPHEPHE DR IGHT VOORTREKKER ST, TURN LEFT TERMIN	IG AND LOADING AT ALL POINTS, NINE MILES IVE. ENTER INDUSTRIAL AREA PASS NI JOIN
12.18	2207B52202BQ00	0189222 - MDAKANE TO NEWCASTLE.		
	FARM, KWARAM JOIN P483, CAVA ALBERT STREET	ILAN, MAFAHLAWANE, UBUHLEBOMZINYA AN FARM PICK AND DROP PROCEED TO K I, TURN LEFT KIRKLAND STREET, TURN RI		IG AND LOADING AT ALL POINTS, NÍNE MILES RIVE. ENTER INDUSTRIAL AREA PASS N I JOIN US ST ENTER TAXI RANK AND RETURN TO
12.19	220BG82202BQ1	0192394 - MDAKANE TO NEWCASTLE.		
	NTENDEKA, HAA KIRKLAND STRE	LBOOM, JOIN P296 NINE MILES JOIN P283	N LEFT TERMINUS ST ENTER APPROVED NEV	A EMMASOTSHENI ENTER ALLEN ST, TURN LEFT

	transport Department: Transport Province of KwaZulu-Natal		GAZETTE LGKZNG18-2022-AUG REGION: ALL
1)	Application Number: APP0142594	2)	Gazette Number: LGKZNG18-2022-AUG
3)	Applicant: JN VILAKAZI ID NO. 7211295342089 Association: CALUZA TAXI ASSOCIATION	4)	Applicant Address: PO BOX 3476 PIETERMARITZBURG 3200
5)	Existing Licence Holder: GOLDENGO INVESTMENTS CC ID NO. 2000/034271/23	6)	Existing Licence Holder Address: P O BOX3476 PIETERMARITZBURG 3200
7)	Type of application: NORMAL TRANSFER	8)	Operating Licence Number: LGKZN0403001021
9)	Vehicle Type: MINIBUS	10)	1 X 14 (SEATED) + 0 (STANDING)
11)	Region: UMGUNGUNDLOVU		
12.1	2206962100H300047670 - MBANJWA TO PIETERMARITZBURG FROM CALUZA 7 DIRECT TO PIETERMARITZBURG		
12.2	22069B22069B00050846 - HAREWOOD / DAMBULA		
	INBOUND" ORIGIN: HAREWOOD TERMINUS (KPE0050) TO PROFESS FROM: C19, C9, CALUZA, MR7, MOSES MABHIDA (EDENDALE), LANC		
	OUTBOUND ORIGIN: PROFESSOR NYEMBEZI (SYMONS CENTRE) T/ FROM: PIETERMARITZ STREET, PINE STREET, EDENDALE, MP7, CA		(PC0093) TO HAREWOOD TERMINUS (KPE050).
	ALTERNATIVE ROUTINGS		
	INBOUND: C19, C9, CALUZA, MR7, MOSES MABHIDA (EDENDALE), L	ANGALIBALELE (LONGMARKET STREET), RETIEF STREET, CHURCH STREET.
	FROM: C19, C9, CALUZA, MR7, MOSES MABHIDA (EDENDALE), LANG BOURKE STREET, CHURCH STREET.	GALIBALELE (LOI	NGMARKET STREET), RETIEF STREET, PIETERMARITZ STREET,
	FROM: C19, C9, CALUZA, MR7, MOSES MABHIDA (EDENDALE), LANG SYMONS, CHURCH STREET, BOSHOFF STREET.	GALIBALELE (LOP	NGMARKET STREET), RETIEF STREET, PIETERMARITZ STREET,
	OUTBOUND		
	FROM : PIETERMARITZ STREET, WEST STREET BUS / TAXI STATION CALUZA, C9, C19.	N, WEST STREET	r, JABU NDLOVU STREET, MOSES MABHIDA (EDENDALE), M P ,
	FROM: PIETERMARITZ STREET, WEST STREET BUS / TAXI STATION C19.	I, WEST STREET	, BURGER STREET, MOSES MABHIDA (EDENDALE), MR, CALUZA, C9,
	FROM: PIETERMARITZ STREET, WEST STREET BUS / TAXI STATION (EDENDALE), MR7, CALUZA, C9, C19.	I, WEST STREET	, PRINCE ALFRED STREET, CAMPSDRIFT, MOSES MABHIDA
12.3	2100H32100H300050897 - CALUZA / KWA-RISHO		
	INBOUND ORIGIN: CALUZA RESERVOIR TERMINUS (KPE0043) TO PI		
	FROM: C1, CALUZA, MR7, MOSES MABHIDA (EDENDALE), LANGALIE	,	
	OUTBOUND"ORIGIN: PROFESSOR NYEMBEZI (SYMONS CENTRE) TA		
	FROM: PIETERMARITZ STREET, PINE STREET, MOSES MABHIDA (E	DENDALE), MP7,	CALUZA, C1.
	INBOUND FROM: C1, CALUZA, MR7, MOSES MABHIDA (EDENDALE),		
	FROM: C1, CALUZA, MR7, MOSES MABHIDA (EDENDALE), LANGALIE STREET, CHURCH STREET.	SALELE (LONGMA	ARKET STREET), RETIEF STREET, PIETERMARITZ STREET, BOURKE
	FROM: C1, CALUZA, MR7, MOSES MABHIDA (EDENDALE), LANGALIE CHURCH STREET, BOSHOFF STREET	BALELE (LONGMA	ARKET STREET), RETIEF STREET, PIETERMARITZ STREET, SYMONS,
	OUTBOUND		
	FROM: PIETERMARITZ STREET, WEST STREET BUS / TAXI STATION CALUZA, C1.	I, WEST STREET	, JABU NDLOVU STREET, MOSES MABHIDA (EDENDALE), MIR,
	FROM: PIETERMARITZ STREET, WEST STREET BUS / TAXI STATION	I, WEST STREET	, BURGER STREET, MOSES MABHIDA (EDENDALE), MR, CALUZA, C1.
	FROM: PIETERMARITZ STREET, WEST STREET BUS / TAXI STATION (EDENDALE), MR7, CALUZA, C1.	I, WEST STREET	, PRINCE ALFRED STREET, CAMPSDRIFT, MOSES MABHIDA



		transport Department: Transport Province of KwaZulu-Natal		GAZETTE LGKZNG18-2022-AUG REGION: ALL
1)	Application Num	ber: APP0142598	2)	Gazette Number: LGKZNG18-2022-AUG
- /	Applicant: DP N ID NO. 57020409 Association: NC		4)	Applicant Address: PO. BOX 436 NQUTHU 3135
	Existing Licence ID NO. 53122561	• Holder: TV NTULI 56088	6)	Existing Licence Holder Address: PO BOX 436 NQUTHU 3135
7)	Type of applicat	ion: DECEASED TRANSFER	8)	Operating Licence Number: LGKZN0203000010
.,	Vehicle Type: MI		10)	1 X 15 (SEATED) + 0 (STANDING)
,	Region: UMZINY			
12.1		0050412 - GRACE SUB TO NZIMANDE JB RANK, INTO AND ALONG P54, INTO R34, RIGHT INTO P	251 AND F	ROCEED TO NZIMANDE MINE AND RETURN.
12.2		0050413 - GRACE SUB TO NZIMANDE JB RANK, INTO AND ALONG P54, INTO R34, RIGHT INTO P	251 AND F	ROCEED TO NZIMANDE MINE AND RETURN.
12.3	FROM NQUTHU THROUGH ESHC STANGER AND T STATION AND PI STREET,RIGHT I	WE, PROCEED ALONG R66, RIGHT INTO R102 TO NGINGII O N2, RIGHT INTO R1020/N2 AND PROCEED DIRECT TO DI ROCEED ALONG UMNGENI ROAD INTO SOLDIERS WAY, F	NDLOVU A URBAN IN RIGHT INTO I RANK AN	,PASSING THROUGH MELMOTH, RIGHT INTO P66 PASSING ND PROCEED TO STANGER ALONG RI02,PASSING THROUGH FO RI02 INTO UMNGENI ROAD (R102) SETTING DOWN AT DURBAN D LEOPOLD STREET, LEFT INTO MARKET STREET,RIGHT INTO SMITH D RETURN ALONG WARWICK AVENUE, RIGHT INTO ALICE STREET, J ALONG THE FORWARD ROUTE IN REVERSE.
12.4	FROM NQUTHU	O ALLEN STREET AT THE LAST ROBOT TURN LEFT AND	.00d rive Right to	R,INTO R34(P41),INTO R37,LEFT INTO N11 AND PROCEED TO NEWCASTLE TAXI RANK RETURN TO NQUTHU ALONG THE
12.5	FROM NQUTHU	047669 - NQUTHU TO EMONDLO TO EMONDLO TAXI RANK ALONG ₱54,TURN OFF AT MASC 'URN ALONG THE FORWARD ROUTE IN REVERSE.	NDO CRC	SSING WHICH BECOMES R9 PICKING UP AND DROPPING OFF EN
12.6		047671 - NQUTHU TO VRYHEID		
	BECOMES R14 A	ND PROCEED TO JUNCTION OF VRYHEID AND MELMOTH	I ROADS V	BECOMES R9, PROCEED ALONG MONDLO/GOBINSIMBI WHICH VHICH BECOMES R43 AND PROCEED TO UTRECHT STREET IN IK AND RETURN ALONG THE FORWARD ROUTE IN REVERSE.
12.7	2207GY2207EP1	0047677 - NQUTHU TO NKANDLA		
	FROM NQUTHU		ND ALONG	i ₱50-3 STRAIGHT TO NKANDLA TAXI RANK AND RETURN ALONG THE
12.8	FROM NQUTHU LANDMAN, JOIN DAN PIENAAR S KROG STREET II VOSLOORUS TA	NG R68, RIGHT INTO AND LONG N11, BY PASS NEWCAST FREET (R543) INTO AND ALONG R23 TO STANDERTON, PA NTO R23 BY PASSING GREYLINGSTAD AND BALFOUR TO	LE AND PE SSING TH WARDS HI STON TAX	R3/R68 BYPASS DUNDEE ALONG VICTORIA STREET, INTO KAREL ROCEEDING THROUGH VOLKRUST ALONG JOUBERT STREET INTO ROUGH STANDERTON, ALONG BOTHA STREET, LOMBARD STREET, EIDELBERG, TURN RIGHT INTO №, PROCEED DIRECT INTO I RANK, OFF LOADING ONLY AND PROCEED DIRECT TO № INTO JTHU ALONG THE FORWARD ROUTE IN REVERSE.
12.9		0047655 - NQUTU TO JOHANNESBURG CBD XXI RANK INTO B34 TO BLOODRIVER, BYPASSING UTREC	HT.RIGHT	INTO NI 1 AND PROCEED AS IN ROUTE (JOHANNESBURG)
12.10	2207GY2207GY0 FROM NQUTHU	0047657 - NQUTU TO EMPANGENI	O NKWALI	NI ALONG R66 AT KWALINI TURN LEFT INTO AND ALONG R84, WHICH
12.11	FROM NQUTHU	047659 - NQUTU TO NONDWENI TAXI RANK TO NONDWENI TAXI RANK ALONG MAIN ROAL DWN PASSENGERS EN ROUTE.) (P36-2 AN	ID RETURN ALONG THE FORWARD ROUTE IN REVERSE.(PICKING UF
12.12	FROM NONDWE	ED INTO AND ALONG EAST STREET, LEFT INTO CHURCH		NDLO - VRYHEID ROAD CROSSING WHICH IS R17, TURN LEFT INTO IND TURN LEFT INTO VRYHEID TAXI RANK AND RETURN ALONG
12.13		0047661 - NQUTHU TO ULUNDI		
	T-JUNCTION FRO			ANGO ALONG R68, TURN LEFT TO GRAVEL ROAD P432 DOWN TO A IND ALONG R66 INTO ULUNDI TAXI RANK AND RETURN WITH SOME
12.14	2207GY22068T10	047663 - NQUTHU TO PIETERMARITZBURG		
	BECOMES R33/F BYPASSING COL	168 VIA GLENCOE R1YSMITH TURN LEFT AT THE FIRST TH ENSO INTO N3 AND PROCEED DIRECT TO PIETERMARIT. IT INTO CHURCH STREET AND PROCEEDS INTO THE APP	raffic Lio Zburg. Ei	TERING LAD TO PIETERMARITZBURG VIA DUNDEE VIA WHICH SHT INTO AND ALONG R4 INTO P325 BECOMING P544,INTO R103 VTERING PIETERMARITZBURG LEFT INTO THE CHURCH STREET AXI RANK OFF CHURCH STREET AND RETURN ALONG THE
12.15	FROM NQUTHU	0047664 - NQUTU TO QHUDENI FAXI RANK INTO AND ALONG F68 AND AND TURN RIGHT VARD ROUTE IN REVERSE.	INTO P16/3	3 TO P32 KWABALOYI QHUDENI AND RETURN TO NQUTHU WITH
12.16		0047665 - SIBONGILE TO NQUTU E ALONG L1993 INTO R68 AND PROCEED INTO NQUTHU 1		AND RETURN.
12.17	2207GY2207GY0	0047666 - MABULULWANE TO NQUTU		
	FROM MABULUL	WANE SUB TAXI RANK INTO AND ALONG DI297 INTO R68	AND PRO	CEED TO NQUIHU TAXI KANK AND RETURN.



		transport Department: Transport Province of KwaZulu-Natal		GAZETTE LGKZNG18-2022-AUG REGION: ALL
1)	Application Nur	nber: APP0142599	2)	Gazette Number: LGKZNG18-2022-AUG
3)	Applicant: C CE ID NO. 5707245 Association: M		4)	Applicant Address: PO BOX 289 PORT SHEPSTONE KWAZULU-NATAL 4240
5)	Existing Licenc ID NO. NOT APP	e Holder: NOT APPLICABLE PLICABLE	6)	Existing Licence Holder Address: NOT APPLICABLE
7)	Type of application	tion: NEW OPERATING LICENCE	8)	Operating Licence Number: NOTAVAILABLE
9)	Vehicle Type: M		10)	1 X 15 (SEATED) + 0 (STANDING)
11)	Region: UGU-O		,	
12.1	22064C21004R1	0049099 - MTWALUME TO DURBAN METRO		
	MOORE ROAD (NTO ETNA LANE A	G THE N2, INTO M4 (ALBERT LUTHULI FREEWAY), LEFT INTO ND PROCEED TO AN APPROVED TAXI RANK AT THE CORNER OF
	STREET, RIGHT			NGATE ROAD, LEFT INTO WARWICK AVENUE, RIGHT INTO ALICE JTHULI FREEWAY) ALONG THE M4, INTO THE M2 AND PROCEED AS
12.2	22064C2100HE0	0049100 - MTWALUME TO PORT SHEPSTONE		
	RANK (DROP AN		AIN ROAD, TURN R	IEPSTONE AND HIBBERDENE) LEFT INTO HIBBERDENE SPAR TAXI IGHT INTO BAISLY STREET, RIGHT INTO CONNOR STREET, LEFT SHEPSTONE TAXI RANK.
	ALONG MAIN RO	DAD, RIGHT INTO ANGLICAN CHURCH ROAD, LEFT	INTO NELSON MA	NDELA AVENUE, RIGHT INTO PORT SHEPSTONE TAXI RANK.
		RGH ROAD INTO INDUSTRIAL AREA, DROP AND PIC	CK AND RETURN IN	NTO PORT SHEPSTONE TAXI RANK ALONG THE SAME ROUTE.
	AND INTO ISIPC			EN STREET LEFT INTO DURBAN OLD MAIN ROAD TO HIBBERDENE AT TURTON INTO MTWALUME TAXI RANK.
		OFU ROAD TO MABHELENI SHAYA MOYA TAXI RAN	K, DROP AND PICH	(UP, AND RETURN TO MTWALUME TAXI RANK.
		NTO CONNOR STREET ALONG RIGHT INTO REYNO		GHT INTO PORT SHEPSTONE OLD MAIN ROAD, RIGHT INTO BAISLY PORT SHEPSTONE TAXI RANK AND RETURN ALONG SAME ROUTE
12.3	22064C22063U0	0047688 - 1.7 FROM MTWALUME TAXI RANK TO UM	ZUMBE	
		ID DROP BACK TO MORRISONS CLINIC TAXI RANK		TURN MSWILILI D946, ALONG RETURN FROM KWAHLONGWA NTO ETSHENI D950 PICK AND DROP ALONG KWAHLONGWA TRIBAL
	ALONG KWAHLO	O CONNOR STREET ALONG RIGHT TURN TO REYN		ONE OLD MAIN ROAD RIGHT TURN INTO BAISLY STREET ALONG NG LEFT TURN TO PORT SHEPSTONE TAXI RANK.
	RETURN JOURN USE THE SAME	NEY ROUTES AS ABOVE. ALL LOCAL ROUTES DROP AN	ND PICK UPS.	
12.4	22064C22063V0	0047687 - MTWALUME TO HIBBERDENE		
12.5	INTO N2 FREEW	JME TAXI RANK TO HIBBERDENE LEFT TURN INTO /AY ALONG LEFT TURN INTO HIBBERDENE SPAR T. 0049101 - MTWALUME TO UMZINTO		IN ROAD, RIGHT TURN INTO MTWALUME STATION79 RIGHT TURN
12.5				
	INTO IFAFA BEA		N2 FREEWAY, ALC	TINTO MTWALUME STATION, NO79, LEFT INTO N2 FREEWAY, LEFT ONG N2, LEFT INTO PARK RYNIE AND PROCEED TO UMZINTO
	UMZINTO MAIN OR	ROAD AND PROCEED RIGHT INTO UMZINTO TAXI F	RANK.	FT INTO ESPERANZA MAIN ROAD TO UMZINTO, RIGHT INTO
	PROCEED ALON	NG THE SAME ROUTE TO UMZINTO.	TTBURGH HOSPIT	AL, RIGHT TURN INTO SCOTTBURGH TAXI RANK, DROP OFF, AND
	INTO N2 FREEW	DAD, R104 FROM UMZINTO, LEFT INTO PARK RYNIE	WALUME WEST SI	O N2 FREEWAY, LEFT INTO IFAFA BEACH, 184 DROP AND RETURN DE OF MTWALUME 179 LEFT INTO PORT SHESPTONE OLD MAIN
		TAXI RANK ALONG MAIN ROAD RIGHT TURN INTO	HIBBERDENE OL	D MAIN RIGHT INTO MTWALUME TAXI RANK.

		transport Department: Transport Province of KwaZulu-Natal	GAZETTE LGKZNG18-2022-AUG REGION: ALL
12.6	2206LS22066V10	0047685 - MTWALUME TO UMZINTO	
	IFAFA BEACH N		IT TURN INTO MTWALUME STATION N079,LEFT TURN INTO N2 FREEWAY LEFT TURN INTO WAY ALONG LEFT TURN INTO PARK RYNIE UMZINTO104 ALONG WEST OF PARK RYNIE TO INTO UMZINTO TAXI RANK.
	-OR-		
	RIGHT INTO UM SCOTTBURGH H	ZINTO MAIN ROAD ALONG RIGHT TURN IN	OLD MAIN ROAD ALONG LEFT TURN INTO ESPERANZA MAIN ROAD TO UMZINTO ALONG O UMZINTO TAXI RANK OR RIGHT TURN INTO PARK RYNIE OLD MAIN ROAD ALONG I HOSPITAL RIGHT TURN INTO SCOTTBURGH TAXI RANK DROP OFF OR ALONG PENNINGTON ANK.
	BACK INTO N2 F	DAD UMZINTO LEFT TURN INTO PARK RYN	E ROAD RIGHT TURN INTO N2 FREEWAY ALONG LEFT TURN INTO IFAFA BEACH84 DROP IT TURN ALONG MTWALUME79 LEFT TURN INTO PORT SHEPSTONE OLD MAIN ROAD ALONG
	-OR-		
	RETURN FROM RANK.	UMZINTO TAXI RANK ALONG MAIN ROAD F	IGHT TURN INTO HIBBERDENE OLD MAIN ROAD ALONG RIGHT TURNS MTWALUME TAXI
12.7	2206LS22067A10	0047684 - MTWALUME TO PORT SHEPSTON	E
	DROP AND PICK	UP THEN TURN LEFT INTO PORT SHEPST	PORT SHEPSTONE AND HIBBERDENE TURN LEFT INTO HIBBERDENE SPAR TAXI RANK ONE OLD MAIN ROAD ALONG RIGHT TURN INTO BAISLY STREET RIGHT TURN INTO CONNOR G LEFT TURN INTO NELSON MANDELA AVENUE ALONG RIGHT TURN INTO PORT SHEPSTONI
	-OR-		
			JRCH ROAD ALONG LEFT TURN INTO NELSON MANDELA AVENUE ALONG RIGHT TURN INTO AD INTO FACTORIES DROP AND PICK BACK INTO PORT SHEPSTONETAXI RANK.

3		transport		GAZETTE
9		Department:		LGKZNG18-2022-AUG
4		Transport Province of KwaZulu-Natal		REGION: ALL
1)	Application Nur	nber: APP0142602	2)	Gazette Number: LGKZNG18-2022-AUG
3)	Applicant: DP N ID NO. 57020409 Association: NO		4)	Applicant Address: PO. BOX 436 NQUTHU 3135
5)	Existing Licenc ID NO. 5312256	e Holder: TV NTULI 156088	6)	Existing Licence Holder Address: P.O BOX 436 NQUTHU 3135
7)	Type of applica	tion: DECEASED TRANSFER	8)	Operating Licence Number: LGKZN0203000617
9)	Vehicle Type: M	INIBUS	10)	1 X 15 (SEATED) + 0 (STANDING)
11)	Region: UMZIN	YATHI		
12.1		00050412 - GRACE SUB TO NZIMANDE SUB RANK, INTO AND ALONG P54, INTO R34, RIGHT I	NTO P251 AND P	ROCEED TO NZIMANDE MINE AND RETURN.
12.2		00050413 - GRACE SUB TO NZIMANDE SUB RANK, INTO AND ALONG P54, INTO R34, RIGHT I	NTO P251 AND P	ROCEED TO NZIMANDE MINE AND RETURN.
12.3	FROM NQUTHU	00047657 - NQUTU TO EMPANGENI TAXI RANK ALONG THE SAME ROUTE AS IN3ABOVI I ROAD AND PROCEED DIRECT TO EMPANGENI TA>		NI ALONG R66 AT KWALINI TURN LEFT INTO AND ALONG R34,WHICH TURN THE FORWARD ROUTE IN REVERSE.
12.4	FROM NQUTHU	20047664 - NQUTU TO QHUDENI TAXI RANK INTO AND ALONG F68 AND AND TURN F WARD ROUTE IN REVERSE.	RIGHT INTO P16/3	TO P32 KWABALOYI QHUDENI AND RETURN TO NQUTHU WITH
12.5		00047665 - SIBONGILE TO NQUTU LE ALONG L1993 INTO R68 AND PROCEED INTO NQI	JTHU TAXI RANK	AND RETURN.
12.6		00047666 - MABULULWANE TO NQUTU LWANE SUB TAXI RANK INTO AND ALONG DI297 INT	O R68 AND PROC	CEED TO NQUTHU TAXI RANK AND RETURN.
12.7	FROM KWAMBA	00047672 - ZICOLE TO NQUTU .THA TRADING STORE INTO AND ALONG DI347,RIGH ITE IN REVERSE.	it into P54 and	PROCEED TO NQUTHU TAXI RANK AND RETURN ALONG THE
12.8			R68 AND PROCE	ED TO NQUTHU TAXI RANK AND RETURN ALONG THE FORWARD
12.9		00047674 - SILUTSHANA TO NQUTU ANA SUB RANK INTO AND ALONG F68 TO NQUTHU 1	TAXI RANK AND F	RETURN ALONG THE FORWARD ROUTE IN RESERVE
12.10		00047675 - HLATHI DAM TO NQUTU DAM SUB RANK INTO AND ALONG F68 TO NQUTHU T	AXI RANK AND R	ETURN ALONG THE FORWARD ROUTE IN RESERVE.
12.11	FROM ISANDLW	00047676 - ISANDLWANA TO NQUTHU /ANA SUB RANK INTO AND ALONG F58,TURN LEFT IN ITE IN REVERSE.	NTO R68 AND PR	OCEED TO NQUTHU TAXI RANK AND RETURN ALONG THE
12.12			R68 AND PROCI	EED TO NQUTHU TAXI RANK AND RETURN ALONG THE FORWARD
12.13		00050375 - MABULULWANE TO NQUTU LWANE SUB TAXI RANK INTO AND ALONG DI297 INT	O R68 AND PROC	CEED TO NOUTHU TAXI RANK AND RETURN.
12.14		00050409 - HLAZAKAZI TO NQUTHO IZI SUB TAXI RANK INTO AND ALONG DI362, INTO RI	68 AND PROCEE	D TO NQUTHU TAXI RANK AND RETURN.
12.15		00050410 - MBOKODWENI TO NQUTU WE TO NQUTHU INTO AND ALONG L1992, INTO R68	PROCEED TO NO	QUTHU TAXI RANK AND RETURN.
12.16		00050411 - GRACE SUB TO NQUTU SUB RANK INTO AND ALONG P53 TO NQUTHU TAXI F	ANK AND RETU	RN.
12.17		00050414 - GRACE SUB TO MONDLO SUB RANK TO MONDLO ALONG P411 AND RETURN.		
12.18			LOODRIVER, LEI	FT INTO P34-2, INTO P33, LEFT INTO KINGSLEY, INTO AN APPROVED

		transport		GAZETTE
- 7		Department:		LGKZNG18-2022-AUG
4		Transport Province of KwaZulu-Natal		REGION: ALL
1)	Application Nun	nber: APP0142607	2)	Gazette Number: LGKZNG18-2022-AUG
3)	Applicant: VB S ID NO. 52120457 Association: KV		4)	Applicant Address: SAPHUMELELA LP SCHOOL ADAMS MISSION KWAZULU-NATAL 4126
5)	Existing Licence ID NO. NOT APP	e Holder: NOT APPLICABLE PLICABLE	6)	Existing Licence Holder Address: NOT APPLICABLE
7)	Type of applicat	tion: NEW OPERATING LICENCE	8)	Operating Licence Number: NOTAVAILABLE
9)	Vehicle Type: M		10)	1 X 15 (SEATED) + 0 (STANDING)
11)	Region: NINGIZ	MU 1		
12.1	FROM KWAMAK KWAMAKHUTHA KWAMAKHUTHA TIOXIDE, EZIMB PRIMARY SCHO	NSPORTS GROUND PROCEED TO SECTION 19,20,21,22,23 PA OKODWENI PASSING KUSAKUSA PRIMARY SCHOOL, ZUZUM	IARKET ASSING IQHUEL	TO KWAMAKHUTHA COMPREHENSIVE HIGH SCHOOL PASSING GOSPEL CHURCH TURN RIGHT USING SOMPUKANE ROAD TO
12.2	FROM WADE RO			DODHOUSE SUPERMARKET THEN TURN RIGHT M85, PASSING ENT PRIMARY SCHOOL IN LOTUS PARK STRAIGHT TO ISIPINGO
12.3	FROM KWAMAK	TO MOSS KOLNICK ROAD TURN LEFT TO LAVENDER GATE D		D MAIN ROAD (M85), TURN TO AMANZIMTOTI ROAD TURN LEFT TO D INDUSTRIAL PARK AUNDE FACTORY AND RETURN ALONG THE
12.4	2209WC2206LS0	00148155 - FROM KWAMAKHUTHA TO DURBAN VIA ABOURTO	OWN.	
	THE RIGHT, PAS TO JOIN M37 PA TO JOIN KINGSV TAXI RANK IN AI FREEWAYNORT RIGHT INTO WA LEFT INTO ALEX	SS KWASHABALALA ON THE RIGHT, PASS KWAMAKHUTHA S SS SOUTHGATE INDUSTRIAL AREA, PROCEED TO CROSS T WAY ROAD, (PROCEED TO PASS KINGSWAY HOSPITAL) TUR BOURTOWN. FROM ABOURTOWN MALL TURN LEFT INTO AB BOUND, PROCEED AND TURN LEFT INTO JACOBS OFF RA RWICK AVENUE, RIGHT INTO ALICE STREET, RIGHT INTO GI (ANDRA STREET, AND PROCEED TO THE TAXI RANK IN NO1	ERVICE HE FREI N LEFT OUR RC MP (DR REY STF 08 AND	OP ONLY) BACK TO FREEWAY, TURN LEFT INTO MOORE ROAD, REET, RIGHT INTO SMITH STREET, RIGHT INTO RUSSEL STREET,
12.5	2209WC2206ME	00148160 - KWAMAKHUTHA TO ATHLONE PARK VIA ARBOUF	RTOWN.	
	GARAGE, PASS KINGSWAY ROA CENTRE IN RAN FREEWAY, TURI	ID, PASSKINGSWAY HOSPITAL ON THE LEFT. TURN LEFT IN IK 66.FROM ATHLONE PARK CENTRE RANK66, TURN LEFT IN N RIGHT INTO ABOUR ROAD AND PROCEED TO TAXI RANK I EDCONDITIONS:THE APPLICANTS ARE ALLOWED TO RANK/I	SIDE, TU TO KING ITO LINX N ARBO	IRN LEFT TO CROSS OVER THE FREEWAY AND TURN LEFT INTO ROAD TURN LEFT INTO WARNER ROAD, TO ATHLONE PARK (OUT ROAD, TURN RIGHT INTO DICKING ROAD, CROSS OVER THE
12.6	2209WC2209WC	00148158 - FROM KWAMAKHUTHA TO ISIPINGO VIA ARBOUF	RTOWN.	
	THE RIGHT, PAS TO THE FULL GG LEFT JOIN M37, RIGHT INTO OPI TOWN. FROM A GARAGE (GRAN OF HOME AFFAI KWAMAKHUTHA	SS KWASHABALALA, TURN LEFT INTO SOMPUKANE ROAD, P DSPEL CHURCH (KWAMAKHUTHA CEMETERY ON THE RIGH TURN RIGHT INTO PARKS BRIDGE INTO KYNOCHROAD, PAS PENHEIMER, PASS EZIMBOKODWENI RAILWAY STATION, TU IRBOUR TOWN TAXI RANK CROSS ARBOUR ROAD TO JOIN (ITS), ON THE LEFT, CROSS OVER THE FREEWAY, TURN LEF RS ON THE LEFT, PASS TRADE CENTRE ON THE LEFT, TURN	ASS KW T), PROC SS SIYAE RN RIGI PPENH T INTO F N INTO I	COASTAL COLLEGE ON THE LEFT PASS KWAMAKHUTHA CLINIC ON AMAKHUTHA SERVICE STATION ON THE RIGHT, TURN RIGHT NEXT SEED STRAIGHT TILL PASSING ZUZUMOHELE HIGH SCHOOL ON THE DUMA DEPOT ON THE RIGHT, TURN LEFT INTO DICKEN ROAD, TURN HT INTO ARBOUR ROAD, AND PROCEED TO TAXI RANK IN ARBOUR EIMER ROAD, PASS CHICKEN LICKEN ON THE RIGHT, PASS SHELL (INGS WAY ROAD, PROCEED TO PROSPECTOON ROAD, PASS DEPT SIPINGO OLD MAIN ROAD, TURN RIGHT TO PARDY ROAD INTO KING UP OF PASSENGERS BETWEEN PROSPECTON ROAD AND
12.7	2209WC2209WC	00148159 - ARBOURTOWN TO KWAMAKHUTHA.		
	PROCEED STRA			ACTORY PROCEED STRAIGHT, PASS WOODHOUSE USING M87 JRN LEFT TO MAIN ROAD AND PROCEED TO KWA MAKHUTHA TAXI

		transport Department: Transport Province of KwaZulu-Natal		GAZETTE LGKZNG18-2022-AUG REGION: ALL
1)	Application Num	ber: APP0142613	2)	Gazette Number: LGKZNG18-2022-AUG
3)	Applicant: TT ZU ID NO. 68080653 Association: RIC		4)	Applicant Address: P O BOX 726 RICHMOND
5)	Existing Licence ID NO. NOT APP	Holder: NOT APPLICABLE LICABLE	6)	3780 Existing Licence Holder Address: NOT APPLICABLE
7)	Type of applicat	ion: NEW OPERATING LICENCE	8)	Operating Licence Number: LGKZN0403000533
9) 11)	Vehicle Type: MI Region: UMGUN		10)	1 X 9-16 (SEATED) + 0 (STANDING)
12.1	INBOUND: FROM			O RICHMOND RANK NO.1 SHEPSTONE STREET (KPX0024).
	OUTBOUND: FRO	OM RICHMOND RANK NO.1 SHEPSTONE STREET (KF	PX0024) ROUTE	PASSING: SHEPSTONE STREET, DI229, DI231 TO MAGODA.

		transport Department: Transport Province of KwaZulu-Natal		GAZETTE LGKZNG18-2022-AUG REGION: ALL
1)	Application Nun	nber: APP0142614	2)	Gazette Number: LGKZNG18-2022-AUG
3)	Applicant: TS M ID NO. 58030654 Association: NC		4)	Applicant Address: P.O BOX 436 NQUTHU 3135
5)	Existing Licence ID NO. NOT APF	e Holder: NOT APPLICABLE PLICABLE	6)	Existing Licence Holder Address: NOT APPLICABLE
7)	Type of applicat	tion: NEW OPERATING LICENCE	8)	Operating Licence Number: LGKZN0203000529
9)	Vehicle Type: M	INIBUS	10)	1 X 15 (SEATED) + 0 (STANDING)
11)	Region: UMZIN	YATHI		
12.1	2207GY2207GY0 PASSENGERS E		THE PROVID	NCE OF KZN ONLY. NO PICKING UP OR SETTING DOWN OF
12.2	FROM NOUTHU THROUGH ESHO STANGER AND T STATION AND P STREET,RIGHT	DWE, PROCEED ALONG R66,RIGHT INTO R102 TO NGINGI TO №,RIGHT INTO R1020/N2 AND PROCEED DIRECT TO D ROCEED ALONG UMNGENI ROAD INTO SOLDIERS WAY, I	INDLOVU A DURBAN INT RIGHT INTC (I RANK AN	,PASSING THROUGH MELMOTH, RIGHT INTO R66 PASSING ND PROCEED TO STANGER ALONG RI02,PASSING THROUGH FO R102 INTO UMNGENI ROAD (R102) SETTING DOWN AT DURBAN D LEOPOLD STREET, LEFT INTO MARKET STREET,RIGHT INTO SMITH D RETURN ALONG WARWICK AVENUE, RIGHT INTO ALICE STREET, J ALONG THE FORWARD ROUTE IN REVERSE.
12.3	FROM NQUTHU	TO ALLEN STREET AT THE LAST ROBOT TURN LEFT AND		R,INTO R34(P41),INTO R37,LEFT INTO N11 AND PROCEED TO NEWCASTLE TAXI RANK RETURN TO NOUTHU ALONG THE
12.4	FROM NQUTHU	0047669 - NQUTHU TO EMONDLO TO EMONDLO TAXI RANK ALONG F54,TURN OFF AT MASI TURN ALONG THE FORWARD ROUTE IN REVERSE.	ONDO CRO	SSING WHICH BECOMES R9 PICKING UP AND DROPPING OFF EN
12.5	2207GY2207J510	0047671 - NQUTHU TO VRYHEID		
	BECOMES R14 A	AND PROCEED TO JUNCTION OF VRYHEID AND MELMOTI	H ROADS V	BECOMES R9, PROCEED ALONG MONDLO/GOBINSIMBI WHICH VHICH BECOMES R43 AND PROCEED TO UTRECHT STREET IN IK AND RETURN ALONG THE FORWARD ROUTE IN REVERSE.
12.6	2207GY2207EP1	0047677 - NQUTHU TO NKANDLA		
	FROM NQUTHU FORWARD ROU		ND ALONG	750-3 STRAIGHT TO NKANDLA TAXI RANK AND RETURN ALONG THE
12.7	FROM NQUTHU	00047657 - NQUTU TO EMPANGENI TAXI RANK ALONG THE SAME ROUTE AS IN3ABOVE,UP 1 ROAD AND PROCEED DIRECT TO EMPANGENI TAXI RAN		NI ALONG R66 AT KWALINI TURN LEFT INTO AND ALONG R84,WHICH FURN THE FORWARD ROUTE IN REVERSE.

		transport Department: Transport		GAZETTE LGKZNG18-2022-AUG
	ALL ALL ALL ALL ALL ALL ALL ALL ALL ALL	Province of KwaZulu-Natal		REGION: ALL
1) 3)	Applicant: ZR M ID NO. 78070154		2) 4)	Gazette Number: LGKZNG18-2022-AUG Applicant Address: PO BOX 436 NQUTHU 3135
5)	Existing Licence ID NO. 50092154	Holder: VG MABUYA 12087	6)	Existing Licence Holder Address: P O BOX 436 NQUTHU 3135
7)	Type of applicat	ion: DECEASED TRANSFER	8)	Operating Licence Number: LGKZN0203000722
9) 11)	Vehicle Type: M Region: UMZIN		10)	1 X 15 (SEATED) + 0 (STANDING)
12.1	1. PASSENGERS 2. ON THE INBOI PASSENGERS M 3. ON THE RETU 4. ENTRY OR RA BE SUPPLIED TO 5. WITHOUT HAN OF ACT 22 OF 22 SUPPLIED TO TH 6. AT RANKS, W RANK, EXCESS 7. RANK PERMIT PARTICULAR M/ 8. THE VEHICLE 9. THE ALLOCAT GOOD FAITH AN DUE TO IT HAVII	JND TRIP TO DURBAN, PIETERMARITZBURG, EM AY BE PICKED UP ON ROUTE FROM LEAVING TH RN TRIP TO NQUTHU, NO PASSENGERS MAY BE NKING ON PRIVATE PROPERTY IS NOT PERMITI. DI THE BOARD BEFORE UPLIFTING THE OPERATIN NING ENTERED INTO AN AGREEMENT WITH THE C 00, PICKING UP OR SETTING DOWN OF PASSENC IE BOARD. HETHER ON-STREET OR OFF-STREET, ONLY THE VEHICLES MUST HOLD ELSEWHERE AT DESIGNA S OR LETTERS OF AUTHORITY MUST BE PRODU JOR TOWNS AND CITIES AND IN PARTICULAR IN MUST BE COVERED BY MOTOR VEHICLE INSURA ION OF ANY ROUTE OR PORTION OF HE ROUTE I D SUCH ROUTE WILL BE INVALID SHOULD IT TRA	PANGENI, NEWCAS E MAGISTERIAL OF SET DOWN UNTIL ED WITHOUT THE I IG LICENCE DTHER OPERATOR GERS ON SUCH RC E TAXIS THAT CAN. TED HOLDING ARF CED WHEN UPLIFT RESPECT OF INTE INCE AS WELL ASI IS SUBJECT TO TH INSPIRE THAT THE FALSE INFORMATI	ING, IN RESPECT OF ALL RANKS IN MUNICIPAL ARREARS, IN IR-PROVINCIAL DESTINATIONS. PERSONAL LIABILITY INSURANCE. E CONDITION THAT HAS BEEN APPROVED AND ALLOCATED IN ROUTE OR PORTION THEREOF WILL, OR HAS CAUSED CONFLICT ON SUPPLIED TO THE BOARD, OR AS A RESULT OF AN ERROR. IN
12.2		0050412 - GRACE SUB TO NZIMANDE JB RANK, INTO AND ALONG P54, INTO R34, RIGHT	r into p251 and p	ROCEED TO NZIMANDE MINE AND RETURN.
12.3		0050413 - GRACE SUB TO NZIMANDE JB RANK, INTO AND ALONG P54, INTO R34, RIGHT	r into p251 and p	ROCEED TO NZIMANDE MINE AND RETURN.
12.4	FROM NQUTHU THROUGH ESHO STANGER AND T STATION AND P STREET,RIGHT	WE, PROCEED ALONG R66,RIGHT INTO R102 TO O N2,RIGHT INTO R1020/N2 AND PROCEED DIREC ROCEED ALONG UMNGENI ROAD INTO SOLDIERS	NGINGINDLOVU A CT TO DURBAN INT S WAY, RIGHT INTC IUE TAXI RANK AN	PASSING THROUGH MELMOTH, RIGHT INTO R66 PASSING ND PROCEED TO STANGER ALONG RI02,PASSING THROUGH O R102 INTO UMNGENI ROAD (R102) SETTING DOWN AT DURBAN I LEOPOLD STREET, LEFT INTO MARKET STREET,RIGHT INTO SMITH D RETURN ALONG WARWICK AVENUE, RIGHT INTO ALICE STREET, I ALONG THE FORWARD ROUTE IN REVERSE.
12.5	FROM NQUTHU	O ALLEN STREET AT THE LAST ROBOT TURN LE	54 TO BLOOD RIVE FT AND RIGHT TO	R,INTO R34(P41),INTO R37,LEFT INTO N11 AND PROCEED TO NEWCASTLE TAXI RANK RETURN TO NQUTHU ALONG THE
12.6	FROM NQUTHU	047669 - NQUTHU TO EMONDLO TO EMONDLO TAXI RANK ALONG ₱54,TURN OFF A 'URN ALONG THE FORWARD ROUTE IN REVERSE		SSING WHICH BECOMES PO PICKING UP AND DROPPING OFF EN
12.7	FROM NQUTHU BECOMES R14 A	ND PROCEED TO JUNCTION OF VRYHEID AND M	ELMOTH ROADS W	BECOMES R9, PROCEED ALONG MONDLO/GOBINSIMBI WHICH /HICH BECOMES R43 AND PROCEED TO UTRECHT STREET IN K AND RETURN ALONG THE FORWARD ROUTE IN REVERSE.
12.8	2207GY2207EP1	0047677 - NQUTHU TO NKANDLA TAXI RANK INTO AND ALONG F68 TO FORT LOUIS		P50-3 STRAIGHT TO NKANDLA TAXI RANK AND RETURN ALONG THE
12.9	FROM NQUTHU LANDMAN, JOIN DAN PIENAAR S KROG STREET I VOSLOORUS TA	NG R68, RIGHT INTO AND LONG N11, BY PASS NE TREET (R543) INTO AND ALONG R23 TO STANDEF NTO R23 BY PASSING GREYLINGSTAD AND BALF XI RANK AND PROCEED INTO AND ALONG N7 TC	EWCASTLE AND PR RTON, PASSING THF OUR TOWARDS HE GERMISTON TAXI	R3/R68 BYPASS DUNDEE ALONG VICTORIA STREET, INTO KAREL IOCEEDING THROUGH VOLKRUST ALONG JOUBERT STREET INTO ROUGH STANDERTON, ALONG BOTHA STREET, LOMBARD STREET, IDELBERG, TURN RIGHT INTO 1%, PROCEED DIRECT INTO RANK, OFF LOADING ONLY AND PROCEED DIRECT TO M2 INTO ITHU ALONG THE FORWARD ROUTE IN REVERSE.
12.10		0047655 - NQUTU TO JOHANNESBURG CBD AXI RANK INTO R34 TO BLOODRIVER, BYPASSING	UTRECHT, RIGHT	INTO NI 1 AND PROCEED AS IN ROUTE (JOHANNESBURG)
12.11	FROM NQUTHU	0047657 - NQUTU TO EMPANGENI TAXI RANK ALONG THE SAME ROUTE AS IN3ABO ROAD AND PROCEED DIRECT TO EMPANGENI T/		NI ALONG R66 AT KWALINI TURN LEFT INTO AND ALONG R84, WHICH URN THE FORWARD ROUTE IN REVERSE.
12.12		0047658 - NQUTHU TO DUNDEE		
		TAXI RANK, INTO P36/2 INTO R68, LEFT INTO R33 JTHU ALONG THE FORWARD ROUTE IN REVERSE		REET, RIGHT INTO SMITH STREET INTO DUNDEE TAXI RANK AND
12.13		047659 - NQUTU TO NONDWENI TAXI BANK TO NONDWENI TAXI BANK ALONG MA		D RETURN ALONG THE FORWARD ROUTE IN REVERSE.(PICKING UF

		transport	GAZETTE
4h		Department:	LGKZNG18-2022-AUG
Ę	And And And And And And And And And And	Transport Province of KwaZulu-Natal	REGION: ALL
2.14	FROM NONDWE R34 AND PROCI		ED TO MONDLO - VRYHEID ROAD CROSSING WHICH IS R17, TURN LEFT INTO STREET AND TURN LEFT INTO VRYHEID TAXI RANK AND RETURN ALONG
2.15	2207GY2206YH1	10047661 - NQUTHU TO ULUNDI	
	T-JUNCTION FR		TO BABANANGO ALONG R68, TURN LEFT TO GRAVEL ROAD R432 DOWN TO A FT INTO AND ALONG R66 INTO ULUNDI TAXI RANK AND RETURN WITH SOME
2.16	2207GY2202DH	10047662 - NQUTHU TO LADYSMITH	
	KAREL LANDMA	N STREET, JOINING R68 AND PROCEED ALONG R68, BYPA	TO DUNDEE, PASSING THROUGH DUNDEE ALONG VICTORIA STREET, INTO SSING GLENCOE, LEFT INTO ALONG N11-2 TO LADYSMITH. AT THE FIRST TAXI RANK AND RETURN ALONG THE FORWARDS ROUTE IN REVERSE
12.17	2207GY22068T1	0047663 - NQUTHU TO PIETERMARITZBURG	
	BECOMES R33/I BYPASSING CO OFF-RAMP, RIG	R68 VIA GLENCOE R1YSMITH TURN LEFT AT THE FIRST TF LENSO INTO N3 AND PROCEED DIRECT TO PIETERMARITZ	UPON ENTERING LAD TO PIETERMARITZBURG VIA DUNDEE VIA WHICH RAFFIC LIGHT INTO AND ALONG R4 INTO P325 BECOMING P544,INTO R103 ZBURG. ENTERING PIETERMARITZBURG LEFT INTO THE CHURCH STREET PROVED TAXI RANK OFF CHURCH STREET AND RETURN ALONG THE
12.18	FROM NQUTHU	00047664 - NQUTU TO QHUDENI TAXI RANK INTO AND ALONG F68 AND AND TURN RIGHT WARD ROUTE IN REVERSE.	INTO P16/3 TO P32 KWABALOYI QHUDENI AND RETURN TO NQUTHU WITH
12.19		00047665 - SIBONGILE TO NQUTU LE ALONG L1993 INTO R68 AND PROCEED INTO NQUTHU 1	FAXI RANK AND RETURN.
2.20		00047666 - MABULULWANE TO NQUTU LWANE SUB TAXI RANK INTO AND ALONG DI297 INTO R68	AND PROCEED TO NQUTHU TAXI RANK AND RETURN.
12.21	FROM KWAMBA	00047672 - ZICOLE TO NQUTU THA TRADING STORE INTO AND ALONG DI347,RIGHT INTO TE IN REVERSE.) P54 AND PROCEED TO NQUTHU TAXI RANK AND RETURN ALONG THE
12.22			ND PROCEED TO NQUTHU TAXI RANK AND RETURN ALONG THE FORWARD
12.23		00047674 - SILUTSHANA TO NQUTU ANA SUB RANK INTO AND ALONG F68 TO NQUTHU TAXI R/	ANK AND RETURN ALONG THE FORWARD ROUTE IN RESERVE
12.24)0047675 - HLATHI DAM TO NQUTU IAM SUB RANK INTO AND ALONG F68 TO NQUTHU TAXI RA	INK AND RETURN ALONG THE FORWARD ROUTE IN RESERVE.
12.25	FROM ISANDLW)0047676 - ISANDLWANA TO NQUTHU /ANA SUB RANK INTO AND ALONG F58,TURN LEFT INTO R6 TE IN REVERSE.	38 AND PROCEED TO NQUTHU TAXI RANK AND RETURN ALONG THE
12.26			ND PROCEED TO NQUTHU TAXI RANK AND RETURN ALONG THE FORWARD
12.27		00050409 - HLAZAKAZI TO NQUTHO IZI SUB TAXI RANK INTO AND ALONG DI 362, INTO R68 ANE) PROCEED TO NQUTHU TAXI RANK AND RETURN.
12.28		00050411 - GRACE SUB TO NQUTU SUB RANK INTO AND ALONG P53 TO NQUTHU TAXI RANK A	ND RETURN.
2.29		00050414 - GRACE SUB TO MONDLO SUB RANK TO MONDLO ALONG P411 AND RETURN.	
2.30	FROM GRACE S	00050415 - GRACE SUB TO DUNDEE IUB RANK TO DUNDEE, INTO AND ALONG P54, LEFT INTO / HE DUNDEE TAXI RANK AND RETURN.	AND ALONG P34-2, INTO P33 INTO VICTORIA STREET, RIGHT INTO SMITH
12.31) AND ALONG P34-2, INTO KERK –CHURCH STREET, TO THE VRYHEID TAXI
12.32			RIVER, LEFT INTO P34-2, INTO P33, LEFT INTO KINGSLEY, INTO AN APPROVED
12.33		00050418 - GRACE SUB TO UTRECHT IUB TAXI RANK, INTO AND ALONG F54, INTO R34 (P41), ANI	D PROCEED TO UTRECHT, LEFT INTO UTRECHT TAXI RANK AND RETURN.

	transport Department: Transport Province of KwaZulu-Natal		GAZETTE LGKZNG18-2022-AUG REGION: ALL
1)	Application Number: APP0142618	2)	Gazette Number: LGKZNG18-2022-AUG
3)	Applicant: MB CELE ID NO. 7103055723089 Association: UMLAZI A B C AND W TAXI OWNERS ASSOCIATION	4)	Applicant Address: G 1216 TSITSI MASHININI ROAD UMLAZI T/SHIP DURBAN KWA-ZULU NATAL 4066
5)	Existing Licence Holder: NOT APPLICABLE ID NO. NOT APPLICABLE	6)	Existing Licence Holder Address: NOT APPLICABLE
7)	Type of application: NEW OPERATING LICENCE	8)	Operating Licence Number: LGKZN1203000790
9)	Vehicle Type: MINIBUS	10)	1 X 15 (SEATED) + 0 (STANDING)
11)	Region: NINGIZMU 2		
12.1	2202IR21004R00049309 - EMAWELENI TO DURBAN METRO FROM EMAWELENI TAXI RANK ALONG ANY OF THE ROUTES TO MANGO HIMALAYAS ROAD OFF RAMP, RIGHT INTO HIMALAYAS ROAD, LEFT INTI INTO POINT ROAD, RIGHT INTO BAY TERRACE, RIGHT INTO SHEPSTON THE RANK IN RUSSELL STREET FROM EMAWELWENI TAXI RANK ALONG ANY OF THE ROUTES INTO ANE RETURN, TURNING RIGHT INTO MANGOSUTHU HIGHWAY, LEFT INTO SII EZIMBUZINI TAXI RANK AND RETURN TO EMAWELWENI TAXI RANK ALO DURBAN TO UMLAZI (A,B,C & W) "FROM THE TAXI RANK ON RUSSELL S ROAD, INTO CHIEF ALBERT LUTHULI FREEWAY (M#), INTO MANGOSUTHI SOLOMON MAHLANGU ROAD, AND PROCEED ALONG ANY OF ROUTES I FROM EZIMBUZINI TAXI RANK, RIGHT INTO PRINCE MCWAYIZENI ROAD, INTO SOLOMON MAHLANGU ROAD, LEFT INTO VENIYENI ROAD AND PRO	O CHIEF ALE E ROAD, LEF D ALONG MA BUSISO MD/ NG THE SAM TREET, ALO U HIGHWAY N REVERSE , INTO SIBUS	SERT LUTHULI FREEWAY (M), RIGHT INTO WEST STREET, RIGHT TINTO PINE STREET, INTO RUSSELL STREET, AND PROCEED TO INGOSUTHU HIGHWAY, LEFT INTO PRINCE MSHIYENI HOSPITAL ANI XKANE ROAD, INTO PRINCE MCWAYIZENI ROAD, PROCEED TO ME ROUTE IN REVERSE4. RETURN JOURNEY: NG RUSSELL STREET, LEFT INTO LEOPOLD STREET, INTO MARKET (M30) OFF RAMP, INTO MANGOSUTHU HIGHWAY, RIGHT INTO TO THE STARTING POINT. ISO MADAKANE ROAD, LEFT INTO MANGOSUTHU HIGHWAY, RIGHT
12.2	2202IR238ZQM00049307 - UMLAZI TO MANGOSUTHU HIGHWAY FROM EMAWELENI TAXI RANK (ON ROAD 2003), ALONG ROAD 2003, RIGI NO.304, RIGHT INTO VENIYENI, RIGHT INTO SOLOMON MAHLANGU, LEF		
12.3	2202IR238Z2U00049308 - EMAWELENI TO MANGOSUTHU HIGHWAY FROM EMAWELWENI TAXI RANK (ON ROAD2003) ALONG ROAD 2003, LEI SOLOMON MAHLANGU, LEFT INTO MANGOSUTHU HIGHWAY.		NYENI ROAD, RIGHT INTO ROAD NO.403 AND RETURN, RIGHT INTO
12.4	21004R2202IR00049310 - DURBAN TO UMLAZI (A,B,C & W) FROM THE TAXI RANK ON RUSSELL STREET, ALONG RUSSELL STREET, LUTHULI FREEWAY (M4), INTO MANGOSUTHU HIGHWAY (M30) OFF RAMF AND PROCEED ALONG ANY OF ROUTES (1) OR (2) IN REVERSE TO THE : EZINMBUZINI TO UMLAZI (A, B, C & W) FROM EZIMBUZINI TAXI RANK, RIGHT INTO PRINCE MCWAYIZENI ROAD, INTO SOLOMON MAHLANGU ROAD, LEFT INTO VENIYENI ROAD AND PRI	P, INTO MAN STARTING P , INTO SIBUS	GOSUTHU HIGHWAY, RIGHT INTO SOLOMON MAHLANGU ROAD, OINT. SISO MADAKANE ROAD, LEFT INTO MANGOSUTHU HIGHWAY, RIGHT

1)	transport Department: Transport Province of KwaZulu-Natal	2)	GAZETTE LGKZNG18-2022-AUG REGION: ALL Gazette Number: LGKZNG18-2022-AUG
1		2)	
3)	Applicant: ZR MABUYA ID NO. 7807015442081	4)	Applicant Address: PO BOX 436
	Association: NQUTHU DISTRICT PIONEERS TAXI ASSOC.		NQUTHU 3135
5)	Existing Licence Holder: VG MABUYA ID NO. 5009215412087	6)	Existing Licence Holder Address: P O BOX 436 NQUTHU 3135
7)	Type of application: DECEASED TRANSFER	8)	Operating Licence Number: LGKZN0203001047
9)	Vehicle Type: MINIBUS	10)	1 X 15 (SEATED) + 0 (STANDING)
11)	Region: UMZINYATHI	,	
	PASSENGERS MAY BE PICKED UP ON ROUTE FROM LEAVING THE M. 3. ON THE RETURN TRIP TO NQUTHU, NO PASSENGERS MAY BE SET 4. ENTRY OR RANKING ON PRIVATE PROPERTY IS NOT PERMITTED V BE SUPPLIED TO THE BOARD BEFORE UPLIFTING THE OPERATING L 5. WITHOUT HAVING ENTERED INTO AN AGREEMENT WITH THE OTH OF ACT 22 OF 2000, PICKING UP OR SETTING DOWN OF PASSENGER SUPPLIED TO THE BOARD. 6. AT RANKS, WHETHER ON-STREET OR OFF-STREET, ONLY THE TA RANK, EXCESS VEHICLES MUST HOLD ELSEWHERE AT DESIGNATED 7. RANK PERMITS OR LETTERS OF AUTHORITY MUST BE PRODUCED PARTICULAR MAJOR TOWNS AND CITIES AND IN PARTICULAR IN RES 8. THE VEHICLE MUST BE COVERED BY MOTOR VEHICLE INSURANCI 9. THE ALLOCATION OF ANY ROUTE OR PORTION OF HE ROUTE IS S GOOD FAITH AND SUCH ROUTE WILL BE INVALID SHOULD IT TRANSF DUE TO IT HAVING BEEN APPROVED BASED ON INCORRECT OR FAL	DOWN UNTIL WITHOUT THE ' ICENCE ER OPERATOR S ON SUCH RC XIS THAT CAN) HOLDING ARF WHEN UPLIFT BPECT OF INTE E AS WELL AS UBJECT TO TH PIRE THAT THE SE INFORMATI	REACHING THE MAGISTERIAL DISTRICT OF NOUTHU. WRITTENPERMISSION OF THE LANDLORD, A COPY OF WHICH MUST AS ON A COMMON ROUTE, AS CONTEMPLATED BY SECTION88 (2) (B) DUTE IS NOT PERMITTED. A COPY OF SUCH AGREEMENT MUST BE BE ACCOMMODATED IN THE DEMARCATED AREA MAY OCCUPY TH AEARS. 'ING, IN RESPECT OF ALL RANKS IN MUNICIPAL ARREARS, IN ER-PROVINCIAL DESTINATIONS. PERSONAL LIABILITY INSURANCE. IE CONDITION THAT HAS BEEN APPROVED AND ALLOCATED IN 'ROUTE OR PORTION THEREOF WILL, OR HAS CAUSED CONFLICT ION SUPPLIED TO THE BOARD, OR AS A RESULT OF AN ERROR. IN
12.2	2207GY2207GY00050420 - FROM NQUTHU TAXI RANK TO POINT WITH PASSENGERS EN ROUTE.	IN THE PROVID	NCE OF KZN ONLY. NO PICKING UP OR SETTING DOWN OF
12.3	2207GY2206KU10047656 - NQUTU TO DURBAN FROM NQUTHU TAXI RANK INTO AND ALONG F68 TO BABANANGO, RI THROUGH ESHOWE, PROCEED ALONG R66,RIGHT INTO R102 TO NGI STANGER AND TO N2,RIGHT INTO R1020/N2 AND PROCEED DIRECT T STATION AND PROCEED ALONG UMNGENI ROAD INTO SOLDIERS W/ STREET,RIGHT INTO WARWICK AVENUE, INTO UNIVERSITY AVENUE LEFT INTO ALBERT STREET,RIGHT INTO UMNGENI ROAD AND RETUF	NGINDLOVU A O DURBAN INT AY, RIGHT INTC TAXI RANK AN	ND PROCEED TO STANGER ALONG RI02,PASSING THROUGH TO RI02 INTO UMNGENI ROAD (R102) SETTING DOWN AT DURBAN D LEOPOLD STREET, LEFT INTO MARKET STREET,RIGHT INTO SMITH D RETURN ALONG WARWICK AVENUE, RIGHT INTO ALICE STREET,
12.4	2207GY2202BQ10047668 - NQUTU TO NEWCASTLE FROM NQUTHU TAXI RANK INTO AND ALONG INTO AND ALONG IB4 TU NEWCASTLE,INTO ALLEN STREET AT THE LAST ROBOT TURN LEFT A FORWARD ROUTE IN REVERSE.		
12.5	2207GY2207J510047669 - NQUTHU TO EMONDLO FROM NQUTHU TO EMONDLO TAXI RANK ALONG ₱54,TURN OFF AT N ROUTE AND RETURN ALONG THE FORWARD ROUTE IN REVERSE.	IASONDO CRO	SSING WHICH BECOMES P9 PICKING UP AND DROPPING OFF EN
12.6	2207GY2207J510047671 - NQUTHU TO VRYHEID		
	FROM NOUTHU INTO AND ALONG P54,TURN OFF AT MASONDO CROS BECOMES R14 AND PROCEED TO JUNCTION OF VRYHEID AND MELM VRYHEID.AT THE FIRST ROBOT, TURN RIGHT AND SHORT LEFT VRYH	IOTH ROADS W	VHICH BECOMES R43 AND PROCEED TO UTRECHT STREET IN
12.7	2207GY2207EP10047677 - NQUTHU TO NKANDLA		
	FROM NOUTHU TAXI RANK INTO AND ALONG P68 TO FORT LOUIS, INT FORWARD ROUTE IN REVERSE.	O AND ALONG	P50-3 STRAIGHT TO NKANDLA TAXI RANK AND RETURN ALONG THE
12.8	2207GY1205GJ10047654 - NQUTU TO JOHANNESBURG FROM NQUTHU TAXI RANK R66 PROCEED TO MNYANDU CROSSING T LANDMAN, JOINING R68, RIGHT INTO AND LONG N11, BY PASS NEWC DAN PIENAAR STREET (R543) INTO AND ALONG R23 TO STANDERTOI KROG STREET INTO R23 BY PASSING GREYLINGSTAD AND BALFOUF VOSLOORUS TAXI RANK AND PROCEED INTO AND ALONG N7 TO GE AND ALONG N12, PEASE ROAD INTO BARA CITY TAXI RANK AND RET	ASTLE AND PF N,PASSING THI TOWARDS HE RMISTON TAX	ROCEEDING THROUGH VOLKRUST ALONG JOUBERT STREET INTO ROUGH STANDERTON, ALONG BOTHA STREET, LOMBARD STREET, EIDELBERG, TURN RIGHT INTO NS, PROCEED DIRECT INTO I RANK, OFF LOADING ONLY AND PROCEED DIRECT TO M2 INTO
12.9	2207GY2207GY00047657 - NQUTU TO EMPANGENI FROM NQUTHU TAXI RANK ALONG THE SAME ROUTE AS IN3ABOVE, BECOMES MAIN ROAD AND PROCEED DIRECT TO EMPANGENI TAXI I		
12.10	2207GY2207J510047659 - NQUTU TO NONDWENI FROM NQUTHU TAXI RANK TO NONDWENI TAXI RANK ALONG MAIN F AND SETTING DOWN PASSENGERS EN ROUTE.	Road (P36-2 An	D RETURN ALONG THE FORWARD ROUTE IN REVERSE.(PICKING UF

		transport Department: Transport Province of KwaZulu-Natal		GAZETTE LGKZNG18-2022-AUG REGION: ALL
1)	Application Nun	nber: APP0142625	2)	Gazette Number: LGKZNG18-2022-AUG
3)	Applicant: SHAI ID NO. 78111653 Association: KV		4)	Applicant Address: 173BELLINGTON HALT QEENSBURGH KWA-ZULU NATAL 4093
5)	Existing Licence ID NO. NOT APF	e Holder: NOT APPLICABLE PLICABLE	6)	Existing Licence Holder Address: NOT APPLICABLE
7)	Type of applicat	ion: NEW OPERATING LICENCE	8)	Operating Licence Number: NOTAVAILABLE
9)	Vehicle Type: M	INIBUS	10)	1 X 15 (SEATED) + 0 (STANDING)
11)	Region: DURBA	N WEST		
12.1	FROM KWANDE HIGHWAY IN AN AVENUE, INTO A GENERALLY ALC 2.2 FROM KWAN LEFT INTO M1, F WESTERN FREE RUSSEL STREE ALONG THE SAM	EASTERLY DIRECTION AND PROCEED INTO GRIMSE LICE STREET, LEFT INTO LEOPOLD STREET AND PR DNG THE SAME ROOUTE IN THE OPPOSITE DIRECTIN IDENGEZI TAXI RANK IN TOM-TOM ROAD, RIGHT INTO ROCEED INTO AND ALONG RICHMOND ROAD TO TH WAY (EAST) INTO OLD DUTCH ROAD, INTO ALICE ST T, LEFT INTO LEOPOLD STREET AND PROCEED TO C ME ROUTE IN THE OPPOSITE DIRECTION.	BY ROAD, INTO ROCEED TO CAN ON. O AND ALONG (IE ON-RAMP TO TREET, INTO SO	MAIN ROAD, INTO THE M WHICH BEBOMCES HIGGINSON SOUTH COAST ROAD, INTO M, INTO UMBILO ROAD, INTO WARWICK INONGATE TAXI RANK, AND RETURN TO KWANDE-NGEZI TAXI RANK DLD RICHMOND ROAD (MB-18 WHICH BECOMES MR468), TURN THE NS, TURN RIGHT ONTO THE NS AND PROCEED ALONG THE LDIERS' WAY, RIGHT INTO QUEEN STREET, INTO PINE STREET, INT AXI RANK, AND RETURN TO KWANDE-NGEZI TAXI RANK GENERALL'
12.2	FROM KWANDE INTO THE M1, PI TURN RIGHT IN KWANDENGEZI ROAD, TURN LE SHEPSTONE RC	ROCEED INTO AND ALONG RICHMOND ROAD, INTO V TO ANDERSON STREET TAXI RANK IN PINETOWN, AN TO NEW GERMANY AND RETURN: FROM KWANDENG FT INTO THE M1, PROCEED INTO AND ALONG RICHM	VESTMEAD AND ND RETURN TO GEZI TAXI RANK IOND ROAD, INT DERSON STREE	RICHMOND ROAD (MI®18 WHICH BECOMES MR468), TURN LEFT D BACK INTO RICHMOND ROAD, INTO AND ALONG OLD MAIN ROAD, KWANDENGEZI TAXI RANK AND RETURN USING THE SAME ROUTE. IN TOM-TOM ROAD, RIGHT INTO AND ALONG OLD RICHMOND TO AND ALONG OLD MAIN ROAD, INTO CROMPTON STREET, INTO IT TAXI RANK ALONG CROMPTON STREET, LAUTH ROAD, GLENUGIE TAXI RANK USING THE SAME ROUTE.

		transport Department: Transport Province of KwaZulu-Natal		GAZETTE LGKZNG18-2022-AUG REGION: ALL
1)	Application Nun	1ber: APP0142629	2)	Gazette Number: LGKZNG18-2022-AUG
3)	Applicant: N SH ID NO. 64090155 Association: ZA		4)	Applicant Address: 173 CASTLEHILL DRIVE NEWLANDS WEST DURBAN
5)	Existing Licence ID NO. NOT APF	Holder: NOT APPLICABLE	6)	4037 Existing Licence Holder Address: NOT APPLICABLE
7)	Type of applicat	ion: NEW OPERATING LICENCE	8)	Operating Licence Number: LGKZN1003000247
9)	Vehicle Type: M	NIBUS	10)	1 X 15 (SEATED) + 0 (STANDING)
11)	Region: UGU-O	GWINI		
12.1	PORT SHEPSTO ROAD TO OFF L			IBBERDENE, FAFA, UMKOMAAS, AMANZIMTOTI JOINING JOURNEY JRN TO PORT SHEPSTONE OFFLOAD, UMTHWALUME, HIBBERDENE
12.2	PORT SHEPSTO	0054977 - 2. PORT SHEPSTONE TO UMZINTO NE TAXI RANK ALONG RYDER STREET JOINING RI02 TO I NE TAXI RANK OFF LOAD FAFA, HIBBERDENE DIRECT TO		N JOINING SEZELA ROAD TO UMZINTO TAXI RANK RETURN TO EPSTONE TAXI RANK.
12.3	PORT SHEPSTO	DERIA STREET, AND RETURN TO PORT SHEPSTONE. OFF		NG- KOKSTAD OFF LOAD MT AYLIFF, QUMBU, TSOLO, MT FREE TO DDOCK, MURCHISON, BOBOYI, MARBURG BATES DIRECT TO PORT
12.4	PORT SHEPSTO			URN WINKELSPRUIT TO UMBUMBULU TO PIETERMARITZBURG TO TO WANDERERS STREET TAXI RANK JOHANNESBURG AND

	transport Department: Transport Province of KwaZulu-Natal		GAZETTE LGKZNG18-2022-AUG REGION: ALL
1)	Application Number: APP0142630	2)	Gazette Number: LGKZNG18-2022-AUG
3)	Applicant: N SHUDE ID NO. 6409015535088 Association: ZAMOKUHLE TAXI ASSSOCIATION (PORT SHEPS)	4)	Applicant Address: 173 CASTLEHILL DRIVE NEWLANDS WEST DURBAN
			4037
5)	Existing Licence Holder: NOT APPLICABLE ID NO. NOT APPLICABLE	6)	Existing Licence Holder Address: NOT APPLICABLE
7)	Type of application: NEW OPERATING LICENCE	8)	Operating Licence Number: LGKZN1003000330
9)	Vehicle Type: MINIBUS	10)	1 X 15 (SEATED) + 0 (STANDING)
11)	Region: UGU-OGWINI		
12.1	2100HE21004R10054976 - PORT SHEPSTONE TO DURBAN PORT SHEPSTONE ALONG RYDER STREET JOINING R102 TO HIBBERDE ROAD TO OFF LOAD ISIPHINGO, REUNION, WEMA TO BROOK STREET 6 TO PORT SHEPSTONE TAXI RANK RYDER STREET.		
12.2	22067A22066O10054977 - 2. PORT SHEPSTONE TO UMZINTO		
	PORT SHEPSTONE TAXI RANK ALONG RYDER STREET JOINING RI02 TO PORT SHEPSTONE TAXI RANK OFF LOAD FAFA, HIBBERDENE DIRECT 1		
12.3	2100HE3202US10054979 - PORT SHEPSTONE TO MTATA		
	PORT SHEPSTONE TAXI RANK TO MANDELA DRIVE ALONG Nº IZINGOLV UMTATA TO MADERIA STREET, AND RETURN TO PORT SHEPSTONE. OI SHEPSTONE TAXI RANK.		
12.4	2100HE11008Z10054980 - 4. PORT SHEPSTONE TO JOHANNESBURG.		
	PORT SHEPSTONE TAXI RANK TO RYDER STREET JOINING R102 TO HIE N3 WEST JOHANNESBURG, INTO AND ALONG HARROW ROAD, ANDERS RETURN.		

		transport Department: Transport Province of KwaZulu-Natal		GAZETTE LGKZNG18-2022-AUG REGION: ALL
1)	Application Num	iber: APP0142643	2)	Gazette Number: LGKZNG18-2022-AUG
3)	Applicant: SL M ID NO. 72091557 Association: UN		4)	Applicant Address: 241 FASTRACK EAST 11 MPUNZIMOYA WALK MAYVILLE 4091
5)	Existing Licence ID NO. NOT APP	e Holder: NOT APPLICABLE LICABLE	6)	Existing Licence Holder Address: NOT APPLICABLE
7)	Type of applicat	ion: NEW OPERATING LICENCE	8)	Operating Licence Number: NOTAVAILABLE
9)	Vehicle Type: MI	NIBUS	10)	1 X 14 (SEATED) + 0 (STANDING)
11)	Region: DURBA	N CENTRAL		
12.1	FROM UNIVERSI CANNONGATE F PROCEED STRA OUTBOUND RETURN TO DUF DROPPING OFF THROUGH M4 TO MARKET ROAD, INTO UNIVERSIT	IGHT TO NKANDLA ON R226, TURN LEFT TO P50/3 TO NKANI RBAN, PASS MELMOTH, ESHOWE, PROCEED ON P66 TOWAF PASSENGERS, BACK TO R66, TURN RIGHT TO N2, TURN LEF O STANGER STREET INTO PRINCE ALFRED STREET, TURN F RIGHT INTO A SERVICE ROAD BEHIND ENGLISH MARKET, R Y PARK TAXI RANK IN DURBAN	KODWEN DLA TAX RDS DOM T P445, RIGHT T	NI ON R66, TURN LEFT TO MELMOTH ON R34, TURN TO R68 AND
12.2	FROM UNIVERSI GATE ROAD, PR ESTCOURT OFF ALEXANDER STF ALTERNATIVE AT MOOI-RIVER PASS ENGEN G/ AIRODROME, TU TAXI RANK AND OUTBOUND FROM ESTCOUF LEFT INTO LORN	OCEED TO N3, TOWARDS PIETERMARITZBURG, PASS MOOI RAMP SOUTH BOUND NO. 168, TURN RIGHT PASS MIDWAY REET IN ESTCOURT, TURN LEFT TO ESTCOURT TAXI RANK. TURN LEFT TO MOOI-RIVER OFF RAMP THROUGH OFF RAM ARAGE, OFFLOAD PASSENGERS AT MOOI-RIVER, PROCEED JRN RIGHT ON R103 TO ESTCOURT, LORNE STREET, HARDI RETURN TO DURBAN	RIVER TI ON AND RE IP TOLLO ON OLE NG STRI RIGHT II N8, TOW	GATE, TURN LEFT AND TURN RIGHT TOWARDS MOOI RIVER 1803, D MAIN ROAD TO ESTCOURT, PASS WILLOWGRANGE, PASS EET, TURN LEFT TO ALEXANDER STREET, TURN LEFT TO ESTCOUR NTO HARDING STREET, TURN LEFT INTO ALBERT STREET, TURN VARDS DURBAN, PASS HOWICK, DROPPING CAN BE DONE, LEFT TO
12.3	FROM UNIVERSI	0053388 - DURBAN TO BERGVILLE. ITY PARK, LEFT WARWICK AVENUE JOIN N8, PASS ULTRA C RGVILLE TAXI RANK.	ITY, TUF	RN LEFT F74 PASS WINTERTON STRAIGHT TO BERGVILLE, WEST
12.4	FROM UNIVERSI CANNONGATE F	0053385 - DURBAN TO NQUTU ITY PARK TAXI RANK NO.233 IN DURBAN, TURN RIGHT TO W ЮАD, RIGHT N3, RIGHT TO N2 STANGER, OFF RAMP TO DOP ROCEED TO NQUTU, OFFLOAD AT NQUTU TAXI RANK AND F	ODWEN	NI ON R66, TURN LEFT TO MELMOTH ON R34, TURN LEFT TO R68 TO
	R102, PASS MAN BALLITO TOWAF PROCEED TO LE	IDENÍ, STANGER, MAY DROP OFF PASSENGERS, BACK TO F RDS DURBAN NORTH, GO THROUGH M4 TO STANGER STREI	166, TUR ET INTO O A SEF	S, PROCEED ON F66 TOWARDS DOKODWENI, TURN RIGHT TO N RIGHT TO N2, PROCEED AND TURN LEFT P445, RIGHT M4, PASS PRINCE ALFRED STREET, TURN RIGHT TO ORDINANCE ROAD, WICE ROAD, BEHIND ENGLISH MARKET, RIGHT AGAIN INTO A AXI RANK IN DURBAN

		transport Department: Transport Province of KwaZulu-Natal		GAZETTE LGKZNG18-2022-AUG REGION: ALL
1) 3)	Applicant: ZC JI ID NO. 73101854		2) 4)	Gazette Number: LGKZNG18-2022-AUG Applicant Address: 461 DOUBLE QUATERS KOKSTAD
5)	Existing Licence ID NO. NOT APP	Holder: NOT APPLICABLE	6)	4700 Existing Licence Holder Address: NOT APPLICABLE
7) 9) 11)	Type of applicat Vehicle Type: M Region: HARRY		8) 10)	Operating Licence Number: NOTAVAILABLE 1 X 15 (SEATED) + 0 (STANDING)
12.1	FROM DOWER S UMZIMKULU, IXO INTO BEREA TAX	OPO, RICHMOND AND THORNVILLE JOIN UMLAAS ROAD	TO N3 TO G	STREET, AND JOIN HOPE STREET, JOIN B 6 DROP AND PASS REY/ BROAD STREET TO SMITH STREET TO M4 TO BROOK STREET ITRE LANE, JOIN WEST STREET INTO RUSSEL STREET INTO N AND
12.2	FROM DOWER S R56 TO UMZIMK HOWICK, MOOI I BREE STREET T	RIVER, HARRISMITH, WARDEN, VILLERS, HIELDELBERG	OAD TO CON , BOKSBURG	, HOPE STREET, MERCIAL ROAD IN PIETERMARITZBURG, JOIN N3 DROP AND PASS 5, SPRUIT AND ALBERTON STREET JOIN M2 TO RISSIK STREET TO 1 JOIN WOLMARANS STREET TO M2 HIGHWAY AND JOIN N3 AND USE
12.3	FROM DOWER S BOSTON, MPOP REJOIN THE N11 AND ALONG R54 TO RISSIK STRE	HOMENI, JOIN N3 AT HOWICK THEN DROP AND PASS M THEN DROP AND PASS LADYSMITH, DANHAUSER, NEV 6 DROP AND PASS EMBALENHLE SECUNDA TO LEANDF	OOIRIVER, E VCASTLE, VC RA,JOIN N17 K STATION 1	ANKLIN, TO SWARTBERG, DROP AND PASS UNDERBURG, BULWER, STCOURT, JOIN N1 TO LADYSMITH THROUGH MAIN STREET JUKRUST, JOIN P23 TO STANDERTON ALONG P23/R546/R547/R50 DROP AND PASS DEVON, SPRINGS, BRAKPAN, GERMISTON TO M2 FAXI RANK IN JOHANNESBURG AND ON RETURN JOIN WOLMARANS SE.
12.4	STREET TO ME HIGHWAY TO NS AND VIA THE SAME ROUTE TO KORSTAD IN REVERSE. 22024E1205GJ10052950 - KOKSTAD TO JOHANNESBURG FROM DOWER STREET (KOKSTAD TAXI RANK) INTO MAIN STREET, JOIN 1894 VIA FRANKLIN, SWARTBERG AND JOIN 1617 TO UNDERBERG, BULWER, BOSTON, MPOPHOMENI, JOIN NS AT HOWICK DROP AND PASS MOOI RIVER, HARRISMITH, WARDEN, VILLERS, HEILDBERG, BOKSBURG, SPRUIT, ALBERTON, JOIN M2 TO RISSIK STREET, INTO DE VILLERS STREET TO JOHANNESBURG TAXI RANK AT PARK STATION IN GAUTENG, AND ON RETURN JOIN WOLMARANS STREET TO M2 HIGHWAY TO NS AND USE SAME ROUTE TO KOKSTAD IN REVERSE.			
12.5	22024E1205GJ10127435 - KOKSTAD TO CARLTONVILLE. FROM DOWER STREET,MAIN STREET JOIN R394 TO FRANKLIN TO SWARTBERG,DROP OFF PASSENGERS AND PASS UNDERBERG, BULWER,BOSTON,MPHOPHOMENI,JOIN N3 AT HOWICK DROP OFF PASSENGERS AND PASS MOOI RIVER,ESTCOURT,PASS DEVON,SPRINGS,BRAKPAN,GERMISTON TO M2 TO RISSIK STREET TO BREE STREET TO WANDERERS STREET TO PARK STATION TAXI RANK IN JOHANNESBURG TO KRUGERSDORP TO WESTONORIA,BEKKERSDALE TO CARLTONVILLE TAXI RANK AND BACK THE SAME ROUTE TO JOHANNESBURG TO KRUGERSDORP TO WESTONORIA,BEKKERSDALE TO CARLTONVILLE TAXI RANK AND BACK THE SAME ROUTE TO JOHANNESBURG TO KRUGERSDORP TO WESTONORIA,BEKKERSDALE TO CARLTONVILLE TAXI RANK AND BACK THE SAME ROUTE TO			
12.6	FROM KOKSTAD	052941 - KOKSTAD TO LUSIKISIKI TAXI RANK IN DOWER STREET JOIN MAIN STREET, JOI I RANK IN MAIN STREET PASS R61 TO LUSIKISIKI TAXI R	IN HOPE STR ANK R61 TO	REET REJOIN F86 TO N2 DROP AND PASS PAKADE F61 TO PORT ST JOHNS AND ON RETURN SAME ROUTE TO KOKSTAD IN
12.7	FROM DOWER S STREET REJOIN ALEXANDRA STI	1052944 - KOKSTAD TO PIETERMARITZBURG. TREET (KOKSTAD TAXI RANK) JOIN MAIN STREET, GRC R56 DROP AND PASS UMZIMKULU, IXOPO, RICHMOND, REET / ROAD TO FRENCH ROAD TO EDENDALE ROAD/R ETERMARITZBURG AND ON RETURN SAME ROUTE TO I	THORNVILL 103/M70 TO 3	E, JOIN STATION ROAD
12.8	22024E2100H310 FROM DOWER S AND PASS UNDE JOIN M70/ EDEN	052945 - KOKSTAD TO PIETERMARITZBURG. ITREET (KOKSTAD TAXI RANK) ALONG MAIN STREET JO RBERG R617 BULWER AND BOSTON DALE ROAD TO STATION ROAD TO TAXI RANK IN PIETE	DIN F894 DRC	P AND PASS R617 FRANKLIN TO SWARTBERG JOIN R617 DROP
12.9	RETURN SAME ROUTE TO KOKSTAD 22024E22019010052934 - 1.KOKSTAD TO UMTATA FROM DOWER STREET (KOKSTAD TAXI RANK), JOIN MAIN STREET, TURN TO GROOM STREET JOIN HOPE STREET, REJOIN B6 TO N2 DROP AND PASS PAKADE STATION № TURN OFF TO NTSIZWE ROAD IN MOUNT AYLIFF TAXI RANK, JOIN B6 TO MOUNT FRERE TAXI RANK AT MAIN ROAD, № TO QUMBU, N2 TO TSOLO N2 UMTATA THROUGH MADERIA STREET TO YOLK STREET TO MAIN RANK IN UMTATA AND RETURN ALONG THE SAME ROUTE TO KOKSTAD.			
12.10	FROM DOWER S CEDARVILLE R5	6 TO MAIN STREET TAXI RANK IN MATATIELE AND ON R		REET, JOIN HOPE STREET TURN TO 13 6 DROP AND PASS NG THE SAME ROUTE TO KOKSTAD IN REVERSE.
12.11	FROM KOKSTAD PASS PAKADE S			STREET JOIN HOPE STREET 156 REJOIN R56 TO N2 DROP AND 56 TURN OFF PUTHI TO TABANKULU TAXI RANK AT MAIN STREET
12.12	FROM DOWER S	1052947 - 9.KOKSTAD TO MOUNT AYLIFF TREET (KOKSTAD TAXI RANK) ALONG MAIN STREET, JC PASS PAKADE STATION INTO NTSIZWA ROAD, INTO MO		STREET, AND JOIN HOPE STREET, JOIN B 6, INTO N2 (DROP OF TAXI RANK AND RETURN SAME ROUTE TO KOKSTAD.
12.13	FROM DOWER S RICHMOND, THO WARDEN TO R10	DRNVILLE JOIN ALEXANDRA ROAD TO COMMERCIAL RO	OIN HOPE S	AUTENG, CAPE, ETC. IREET, REJOIN 156 TO UMZIMKULU DROP AND PASS IXOPO, RMARITZBURG, JOIN Nº DROP AND PASS HOWICK, HARRISMITH, 16/R547/R25 AND ALONG 1547 TO EMBALENHLE TAXI RANK IN

GAZETTE

REGION: ALL

LGKZNG18-2022-AUG



	FROM DOWER STREET TAXI RANK INTO MURRAY STREET, INTO MAKAE ROAD, INTO STEMERE STREET, INTO MATHE STREET, INTO MASINYANE ROAL INTO MOYANA ROAD, INTO JULY ROAD, INTO SIWELA LANE, INTO NKOYNA ROAD, INTO GCADINJA ROAD AND RETURN.
12.15	22024E22024E00052956 - KOKSTAD TO FRANKLIN FROM (KOKSTAD TAXI RANK) DOWER STREET ALONG MAIN STREET, HOPE STREET, JOIN 186 TO PAKADE STATION, JOIN 161 TO FORT DONALD AND RETURN ALONG THE SAME ROUTE TO KOKSTAD. FROM KOKSTAD TAXI RANK DOWER STREET, JOIN MAIN STREET, JOIN 1894 TO FRANKLIN R617 AND BACK ON THE SAME ROUTE TO KOKSTAD.
12.16	22024E22024E00052957 - KOKSTAD TO GOGELA FROM KOKSTAD TAXI RANK DOWER STREET JOIN MAIN STREET JOIN F66 PASS THE MAXIMUM PRISION TO GOGELA TAXI RANK AND ON RETURN SAME ROUTE TO KOKSTAD.
	FROM KOKSTAD TAXI RANK DOWER STREET JOIN MAIN STREET TO HOPE STREET TO 756 TO PAKKIES TAXI RANK AND ON RETURN SAME ROUTE TO KOKSTAD.KOKSTAD - NTSIKENI.
	FROM KOKSTAD TAXI RANK DOWER STREET JOIN HOPE STREET TO F66 TO NTSIKENI TAXI RANK AND RETURN ALONG THE SAME ROUTE TO KOKSTAD.
12.17	22024E22024E20052958 - KOKSTAD TO PAKKIES FROM KOKSTAD TAXI RANK DOWER STREET JOIN MAIN STREET TO HOPE STREET TO F66 TO PAKKIES TAXI RANK AND ON RETURN SAME ROUTE TO KOKSTAD.
12.18	22024E22024E00052960 - KOKSTAD TO NTSIKENI.
	FROM KOKSTAD TAXI RANK DOWER STREET JOIN HOPE STREET TO F56 TO NTSIKENI TAXI RANK RETURN ALONG THE SAME ROUTE TO KOKSTAD.
12.19	22024E22024E00052962 - KOKSTAD TO UMZIMKULU FROM DOWER STREET (KOKSTAD TAXI RANK)MAIN STREET,GROOM STREET HOPE STREET JOIN F66 TO UMZIMKULU TAXI RANK AND BACK SAME ROUTE TO KOKSTAD.
12.20	22024E22024E00127316 - KOKSTAD TO MOUNT FLETCHER FROM DOWER STREET,MAIN STREET, JOIN BARKER STREET, JOIN HOPE STREET, TURN TO B 6, DROP OFF PASSWNGERS AND PASS CERDAVILLE B 6 TO MAIN STREET, DROP OFF PASSENGERS AND PASS STATION ROAD IN MATATIELE, JOIN MAIN STREET TO 56 TO MAIN STREET IN MOUNT FLETCHER AND BACK SAME ROUTE TO KOKSTAD.
12.21	22024E22024E00127317 - KOKSTAD TO CEDARVILLE FROM DOWER STREET, JOIN MAIN STREET, JOIN BARKER STREET, JOIN HOPE STREET, TURN TO 156 TO CEDARVILLE R56 TO MAIN STREET TAXI AND BACK SAME ROUTE TO KOKSTAD.
12.22	22024E22024E00127322 - KOKSTAD TO MT FRERE FROM DOWER STREET, MAIN STREET, TURN TO GROOM STREET, JOIN HOPE STREET.REJOIN 156 TO N2, DROP PASSENGERS AND PASS PAKADE STATION N2 TO MT AYLIFF, JOIN 156 TO MT FRERE TAXI RANK AND BACK SAME ROUTE TO KOKSTAD.
12.23	22024E22024E00127427 - KOKSTAD TO SWARTBERG FROM DOWER STREET, MAIN STREET,JOIN F394, DROP OFF PASSENGERS AND PASS F617, DROP OFF PASSENGERS AND PASS FRANKLIN TO SWARTBERG TAXI RANK AND BACK SAME ROUTE TO KOKSTAD.
12.24	22024E22024E00127428 - KOKSTAD TO TIGER HOEK FROM DOWER STREET, MAIN STREET JOIN GROOM STREET, JOIN HOPE STREET TO 156 TURN LEFT TO SINGISI ROAD, DROP OFF PASSENGERS AND PASS NGWINJINI TO TIGERHOEK TAXI RANK AND BACK SAME ROUTE TO KOKSTAD.
12.25	22024E22024E00127431 - KOKSTAD TO NGWINJINI FROM DOWER STREET, MAIN STREET, REJOIN HOPE STREET TO F66, TURN LEFT TO SINGISI ROAD TO NGWINJINI TAXI RANK AND BACK SAME ROUTE TO KOKSTAD.
12.26	22024E22026D10127323 - 26. KOKSTAD TO HARDING
	FROM DOWER STREET, MAIN STREET, TURN TO GROOM STREET, JOIN HOPE STREET, REJOIN 186 PASS STAFFORD'S POST, JOIN № TO HARDING RANK IN MAIN STREET AND ON RETURN SAME ROUTE TO KOKSTAD.
12.27	22024E22065P10052946 - 8.KOKSTAD TO HAMMERSDALE.
	FROM DOWER STREET (KOKSTAD TAXI RANK) ALONG MAIN STREET JOIN GROOM STREET AND JOIN HOPE STREET REJOIN R56 TO UMZIMKULU DROP AND PASS IXOPO, RICHMOND, THORNVILLE, JOIN UMLAAS ROAD TO N3 JOIN R103 TO NTSIMBINI ROAD TO GEORGEDALE/ OLD MAIN ROAD MEYIWA ROAD TO MCOYI RANK IN MPUMALANGA IN HAMMARSDALE AND ON RETURN SAME ROUTE TO KOKSTAD.
12.28	22024E22067A10127324 - KOKSTAD TO PORT SHEPSTONE FROM DOWER STREET, MAIN STREET, TURN TO GROOM STREET, JOIN HOPE STREET, REJOIN 186, PASS STAFFORD'S POST, JOIN 12, DROP OFF PASSENGERS AND PASS HARDING, PASS IZINGOLWENI TO MARBURG TO POST SHEPSTONE AND BACK SAME ROUTE TO KOKSTAD.
12.29	22024E31001F10052940 - 3.KOKSTAD TO BIZANA FROM DOWER STREET (KOKSTAD TAXI RANK) JOIN MAIN STREET, TURN TO GROOM STREET, JOIN HOPE STREET, REJOIN B 6 TO N2 DROP AND PASS R61 PAKADE STATION TURN MAGUSHENI R61 TO BIZANA TAXI RANK IN MAIN STREET AND ON RETURN SAME ROUTE TO KOKSTAD.
12.30	22024E3203JI10127314 - KOKSTAD TO FLAGSTAFF FROM DOWER STREET, MAIN STREET,TO GROOM STREET JOIN HOPE STREET, REJOIN 156 TO N2, DROP OFF PASSENGERS AND PASS 161 PAKADE STATION JOIN 161, PASS MAGUSHENI TO FLAGSTAFF TAXI RANK AND BACK SAME ROUTE TO KOKSTAD.
12.31	22024E7204W610052954 - KOKSTAD TO WELKOM FROM DOWER, STREET (KOKSTAD TAXI RANK) INTO MAIN STREET JOIN 7894 DROP AND PASS FRANKLIN TO SWARTBURG, JOIN 7617 VIA UNDERBURG, BULWER, BISTON, MPOPHOMENI JOIN N3 AT HOWICK DROP AND MOOI RIVER, ESTCOURT TO HARRISMITH JOIN N6 DROP AND PASS BETHLEHEM, SENEKAL TO R70 DROP AND PASS VENTERSBURG HENNEMMAN TO THABONG MOTHUSI TAXI RANK IN WELKOM IN THE FREE STATE PROVINCE AND ON RETURN USE THE SAME ROUTE TO KOKSTAD IN REVERSE.
12.32	2206WA2206WA00053271 - THEMBENI TO ISITHEBE FROM THEMBENI TAXI RANK PICK UP PASSENGERS AND PROCEED TO GRAVEL ROAD PICKING UP AND DROPPING PASSENGERS AT NGUBANDE, NSIMBINI, TSHENI, SINETHEMBA, MAPHATHA STORE, EZIHLABATHINI, MBOKAZI AND EPOSINI, TURN LEFT INTO NEMBE ROAD AND KWA-MANQELE AND FOLLOW THE SAME AS ON ROUTE NO.3, DROP-OFF PASSENGERS AT ISITHEBE DIRECT AND RETURN, ALTERNATIVELY, PICK UP PASSENGERS AT NSIMBINI, NGUBANDE, CORNER HOUSE, THEMBENI, MAGWAZA AND TURN RIGHT TO NDULINDE GRAVEL ROAD AND RIGHT ON MAIN ROAD R59 DROP- OFF AND PICK-UP PASSENGERS AT ISITHEBE DIRECT AND RETURN
12.33	KZPRERC2770668 - KOKSTAD TO EXTENSION 7 FROM KOKSTAD TAXI RANK IN DOWER STREET, TURN LEFT INTO MAIN STREET, LEFT INTO BARKER STREET, TURN RIGHT INTO HOPE STREET, TURN LEFT INTO WYLDE ROAD INTO ELLIOT STREET TO THE HOSPITAL, TURN LEFT TO F6 TOWARDS BONGWENI CMAX PRISON, BACK IN TO R56 TURN LEFT INTO ELLIOT STREET JOIN STRACHAN STREET, THEN TURN LEFT TO JOIN HOPE STREET, TURN LEFT TO EXTENSION? AND JOIN MT CURRIE DRIVE AND RETURN TO KOKSTAD TAXI RANK.



transport Department:

Department: Transport **Province of KwaZulu-Natal**

GAZETTE LGKZNG18-2022-AUG

REGION: ALL

12.34	KZPRERC2770717 - KOKSTAD TO SHAYAMOYA FROM KOKSTAD TAXI RANK IN DOWER STREET, TURN LEFT INTO MAIN STREET TURN LEFT TO BARKER STREET, JOIN HOPE STREET, TURN LEFT INTO AVENUE STREET TURN LEFT TO MURRAY STREET INTO MT CURRIE ROAD TURN LEFT TO NKOSI ALBERT LUTHULI ROAD JOIN JOE SLOVO, TURN RIGHT TO ROBERT SOBUKWE ROAD TURN RIGHT TO SOLOMON MAHLANGU ROAD TURN LEFT TO STEVE BIKO ROAD, TURN RIGHT TO CHRIS HANI JOIN THABO MBEKI ROAD, TURN RIGHT JOIN CHRIS HANI STREET AND TURN LEFT JOIN P617, JOIN HOPE STREET BACK TO KOKSTAD TAXI RANK.
12.35	KZPRERC2770766 - KOKSTAD TO KRANSDRAAI FROM KOKSTAD TAXI RANK IN DOWER STREET, MAIN STREET, JOIN HOPE STREET, 1617 PROCEED AND TURN RIGHT INTO D609, TURN LEFT INTO D631, TURN RIGHT INTO D644 (KRANSDRAAI) AND RETURN TO KOKSTAD TAXI RANK.
12.36	KZPRERC2770815 - KOKSTAD TO WYNSBURG FROM KOKSTAD TAXI RANK IN DOWER STREET, MAIN STREET, JOIN HOPE STREET, 18 17 PROCEED AND TURN RIGHT TO D609 TURN RIGHT INTO D662 TO WYNSBURG AND RETURN TO KOKSTAD TAXI RANK.
12.37	KZPRERC2770864 - KOKSTAD TO MAKHOBA FROM KOKSTAD TAXI RANK IN DOWER STREET, MAIN STREET JOIN HOPE STREET, F6 17 PROCEED AND TURN LEFT INTO P604 TO MAKHOBA AND RETURN TO KOKSTAD TAXI RANK.
12.38	KZPRERC2770913 - KOKSTAD TO MARAISKOP FROM KOKSTAD TAXI RANK IN DOWER STREET, MAIN STREET JOIN HOPE STREET, 16 17 PROCEED AND TURN LEFT INTO P604 TO MARIASKOP AND RETURN TO KOKSTAD TAXI RANK.
12.39	KZPRERC2770962 - KOKSTAD TO HORSE-SHOE LOCATION FROM DOWER TAXI RANK, TURN RIGHT INTO NQUBELA ROAD AND PROCEED TO HORSE-SHOE TAXI RANK AND RETURN.

		transport Department: Transport Province of KwaZulu-Natal		GAZETTE LGKZNG18-2022-AUG REGION: ALL
1)	Application Num	iber: APP0142673	2)	Gazette Number: LGKZNG18-2022-AUG
3)	Applicant: MV Z ID NO. 66041558 Association: UN		4)	Applicant Address: P.O.BOX 881 UMZIMKHULU
5)	Existing Licence ID NO. NOT APP	Holder: NOT APPLICABLE	6)	3297 Existing Licence Holder Address: NOT APPLICABLE
7)	Type of applicat	ion: NEW OPERATING LICENCE	8)	Operating Licence Number: LKNKZN0146573
9)	Vehicle Type: MI	NIBUS TAXI	10)	1 X 9-16 (SEATED) + 0 (STANDING)
11)	Region: HARRY	GWALA		
12.1	FROM UMZIMKH JOIN ALEXANDE JOIN BOSCHOF 3100LL21009Z10	3100LL22068T10047952 - UMZIMKULU - PIETERMARITZBURG FROM UMZIMKHULU TAXI RANK TURN LEFT JOIN F56 PASS IXOPO PROCEED AND PASS RICHMOND PROCEED AND PASS THORNVILLE PROCEED AND JOIN ALEXANDER PROCEED TURN LEFT JOIN CHIEF ALBERT STREET PROCEED TURN RIGHT JOIN LANGALIBALELE STREET PROCEED TURN LEFT JOIN BOSCHOF TURN LEFT TO SHOPRITE PIETERMARITZBURG TAXI RANK AND RETURN ON THE SAME ROUTE. 3100LL21009Z10047953 - UMZIMKULU TO KOKSTAD.		
	RIETVLEI LOCAT		OCEED AN	DALE J.S.S. PROCEED AND PASS IBIS/ISHIP PROCEED PASS OT TURN RIGHT JOIN #6, PASS WIMPY PROCEED AND JOIN HOPE D RETURN ON THE SAME ROUTE.
12.3	CLYDESDALE PF RIGHT TO RIETV LEFT AT MAGALI	3100LL21007710047955 - FROM UMZIMKULU TO DESTINATION :HARDING FROM UMZIMKULU TAXI RANK TURN RIGHT JOIN R56 PROCEED AND PASS CLYDESDALE PROCEED AND PASS IBISI TOWNSHIP PROCEED AND PASS RIETVLEI SECONDARY SENIOR SECONDARY SCHOOL PROCEED AND TURN RIGHT TO RIETVLEI TAXI RANK AND HOSPITAL THERE ARE DROP-OFF AND PICK-UPS RETURN BACK AND TURN RIGHT JOIN R56 PROCEED ABND TURN LEFT AT MAGALELA JOIN N2 DROP -OFF AND PICK-UPS PROCEED AND TURN RIGHT JOIN MARCHISON STREET AND CROSS MASGRAVE STREET PROCEED AND TURN LEFT JOIN FIELD STREET TO HARDING TAXI RANK AND RETURN ON THE SAME ROUTE.		
12.4	FROM UMZIMKH PICK-UPS PASS KWAZULU AND S MATUGULU BRIE & PICK-UPS) PR PICKUPS) PROC & PICK-UPS) PROC	STRAL HOEK BRANCH (DROP-OFF & PICK-UPS) PROCEED SLOVAS (DROP-OFFS & PICK-UPS) PROCESS TO DUZE & S OGE,TO MLOZANA (DROP-OFFS &PICK-UPS) PROCEED AN IOCEED & CROSS ELUCINGWENI BRIDGE TO KOKSHILL ST EED TO KWANKOSI STOP (DROP-OFFS & PICK-UPS) PROC	D TO ELUT S.DAMOYI ID CROSS TOP (DRO CESS & PA PROCEE	ESDALE PASS MABHOLIDI BRANCH AND THERE ARE DROP-OFFS & THUMENI THERE ARE (DROP-OFFS & PICK UPS) PROCESS TO THERE ARE (DROP-OFFS & PICK-UPS) PROCEED AND CROSS IBISI LOCATION TO ESIMPINTSHWENI & ESIHLAHLENI (DROP-OFFS P-OFF & PROCEED TO KWANKOSI STOP (DROP-OFF & ASS GRAVE YARD TO PHOLAPAKI & MAHOBE BRANCH (DROP-OFFS D AND CROSS DONKERHOEK BRIDGE & PASS BRIDGE PASS

		transport Department: Transport Province of KwaZulu-Natal		GAZETTE LGKZNG18-2022-AUG REGION: ALL
1)	Application Nun	nber: APP0142685	2)	Gazette Number: LGKZNG18-2022-AUG
3)	Applicant: HP N ID NO. 74021007 Association: OS		4)	Applicant Address: HOUSE NO 3186 OSIZWENI 2952
5)	Existing Licence ID NO. NOT APF	e Holder: NOT APPLICABLE PLICABLE	6)	Existing Licence Holder Address: NOT APPLICABLE
7)	Type of applicat	ion: NEW OPERATING LICENCE	8)	Operating Licence Number: LGKZN0103000593
9)	Vehicle Type: M	INIBUS	10)	1 X 13 (SEATED) + 0 (STANDING)
11)	Region: AMAJU	BA		
12.1	FROM NEWCAS		LAND STREET, T, LEFT INTO AQ	LEFT INTO ALLEN STREET, RIGHT INTO DRAKENSBERG, LEFT INTO UAMARINE STREET, RIGHT AMETHYST STREET, RIGHT
12.2		2100F52100GN10047396 - NEWCASTLE TO NQUTHU FROM NEWCASTLE TAXI RANK LEFT KIRKLAND RIGHT ALLEN STREET LEFT N11 RIGHT MR483 RIGHT R34 ONTO NKANDE ROAD TO NQUTHU TAXI RANK AND RETURN.		
12.3	FROM NEWCAS	2100F52100F500047404 - NEWCASTLE TO NEWCASTLE (TERMINUS STREET TAXI RANK) FROM NEWCASTLE TAXI RANK, RIGHT INTO SUTHERLAND STREET, RIGHT INTO KIRKLAND STREET, ONTO HATHORN STREET, LEFT PANORAMA DRIVE LEFT BOUNDRY ROAD (LENNOXTON), RIGHT INTO LINK STREET, INTO HOSPITAL STREET, LEFT INTO SUTHERLAND STREET, RIGHT INTO TERMINUS STREET TAXI RANK NEWCASTLE AND RETURN.		
12.4	2100F57100LX10047419 - OSIZWENI TO MADADENI FROM OSIZWENI TOWNSHIP ALL UNITS TO MADADENI TOWNSHIP ALL SECTIONS AND RETURN.			

		transport Department: Transport Province of KwaZulu-Natal		GAZETTE LGKZNG18-2022-AUG REGION: ALL		
1)	Application Nun	nber: APP0142691	2)	Gazette Number: LGKZNG18-2022-AUG		
3)	Applicant: ES N ID NO. 58020458 Association: IZI		4)	Applicant Address: PO BOX 302 IZINGOLWENI KWAZULU NATAL		
5)	Existing Licence ID NO. NOT APP	e Holder: NOT APPLICABLE PLICABLE	6)	4260 Existing Licence Holder Address: NOT APPLICABLE		
7)	Type of applicat	tion: NEW OPERATING LICENCE	8)	Operating Licence Number: LKNKZN0124117		
9)	Vehicle Type: M	INIBUS	10)	1 X 15 (SEATED) + 0 (STANDING)		
11)	Region: UGU-O	GWINI				
12.1	2209WC2209WC	00050609 - IZINGOLWENI TO GCILIMA BAMBULA				
		ED TAXI RANK IN IZINGOLWENI, INTO P284. PROCEED ALC GCILIMA TAXI RANK, OFFLOAD, LOAD AND RETURN ALON		NTO APPROVED TAXI RANK BAMBULA TAXI RANK, TURN LEFT TO		
12.2		0050681 - IZINGOLWENI TO CHIBINI				
		FROM APPROVED TAXI RANK IN IZINGOLWENI TURN RIGHT INTO 1284,INTO N2,TURN LEFT INTO P58, TO CHIBINI TAXI RANK. OFF LOAD, LOAD AND RETURN ALONG THE FORWARD ROUTE IN REVERSE.				
12.3	21008S21004R10	0050684 - IZINGOLWENI TO DURBAN				
	FROM APPROVED TAXI RANK IN IZINGOLWENI, TURN LEFT INTO №-22, AND TURN LEFT INTO M4. PROCEED ALONG M4 TO DURBAN APPROVED TAXI RANK. OFFLOAD, LOAD AND RETURN ALONG THE FORWARD ROUTE IN REVERSE.					
12.4	21008S21008S00	0050687 - IZINGOLWENI TO EDEN STORE				
	FROM IZINGOLV REVERSE.	VENI TAXI RANK TAKE P284 TO EDEN STORE APPROVED	TAXI RANK	. OFFLOAD, LOAD AND RETURN ALONG THE FORWARD ROUTE IN		
12.5	21008S21008S00	0050709 - IZINGOLWENI RURAL TO HARDING				
		FROM IZINGOLWENI TAXI RANK TURN LEFT TO N2-22.PROCEED ALONG N2-22 INTO HARDING TAXI RANK.OFFLOAD, LOAD AND RETURN ALONG THE FORWARD ROUTE IN REVERSE.				
12.6	21008S21008S00	21008S21008S00050719 - IZINGOLWENI TO MARGATE				
		FROM IZINGOLWENI TAXI RANK TAKE F284 AND TURN LEFT TO P732 AND STRAIGHT TO MARGATE TAXI RANK AND RETURN ALONG THE SAME ROUTE.				
12.7		21008S21008S00050732 - FROM IZINGOLWENI TAXI RANK TAKE P284, TURN LEFT TO P57 ROAD AND INTO BIZANA TAXI RANK. OFFLOAD, LOAD AND RETURN ALONG THE FORWARD ROUTE IN REVERSE.				
12.8	21008S21008S00	21008S21008S00050736 - IZINGOLWENI TO ORIBI FLATS				
	FROM IZINGOLV	FROM IZINGOLWENI TAXI RANK TURN TO N2-22 ORIBI FLATS AND RETURN ALONG THE SAME ROUTE.				
12.9	21008S2100HE1	0050765 - IZINGOLWENI TO PORT SHEPSTONE TAXI RANI	Κ.			
	FROM IZINGOLV		TRAIGHT T	HROUGH TO PORT SHEPSTONE TAXI RANK AND RETURN ALONG		
12.10	21008S21008S00	0050769 - IZINGOLWENI TO THONJENI / MAHLABATHINI.				
	FROM IZINGOLV	VENI TAXI RANK, TURN LEFT TO №-22, TURN RIGHT TO D	860 TO TH	DNJENI / MAHLABATHINI AND RETURN ALONG THE SAME ROUTE.		
12.11	21008S21008S00	0050773 - IZINGOLWENI TO THUNGWA TAXI RANK.				
		FROM IZINGOLWENI TAXI RANK TURN LEFT TO №-22, TURN RIGHT TO D1084 TO THUNGWA TAXI RANK. OFFLOAD, LOAD AND RETURN ALONG THE FORWARD ROUTE IN REVERSE.				

		transport Department: Transport Province of KwaZulu-Natal		GAZETTE LGKZNG18-2022-AUG REGION: ALL
1)	Application Nun	nber: APP0142698	2)	Gazette Number: LGKZNG18-2022-AUG
3) 5)	LOGISTICS (PT) ID NO. 2012/183 Association: NC	767/07 DT AVAILABLE 9 Holder: NOT APPLICABLE	4) 6)	Applicant Address: D642 OSIZWENI 2952 Existing Licence Holder Address: NOT APPLICABLE
7)	Type of applicat	ion: NEW OPERATING LICENCE	8)	Operating Licence Number: NOTAVAILABLE
9)	Vehicle Type: Bl	JS	10)	1 X 60 (SEATED) + 0 (STANDING)
11)	Region: UTHUK	ELA		
12.1	KZPRERC284985 RETURN.	52 - FROM NO.D642 OSIZWENI NEWCASTLE TO PRE-ARRA	NGED PIC	K UP POINTS WITHIN THE PROVINCE OF KWAZULU NATAL AND

		transport Department: Transport Province of KwaZulu-Natal		GAZETTE LGKZNG18-2022-AUG REGION: ALL
1)	Application Num	ber: APP0142699	2)	Gazette Number: LGKZNG18-2022-AUG
3) 5)	LOGISTICS (PTY ID NO. 2012/1837 Association: NO	, 767/07 T AVAILABLE Holder: NOT APPLICABLE	4) 6)	Applicant Address: D642 OSIZWENI 2952 Existing Licence Holder Address: NOT APPLICABLE
7) 9)	Type of applicati	on: NEW OPERATING LICENCE	8) 10)	Operating Licence Number: NOTAVAILABLE 1 X 60 (SEATED) + 0 (STANDING)
11)	Region: UTHUKE		.0)	
12.1	KZPRERC284985 RETURN.	2 - FROM NO.D642 OSIZWENI NEWCASTLE TO PRE-ARRA	NGED PIC	K UP POINTS WITHIN THE PROVINCE OF KWAZULU NATAL AND

		transport Department: Transport Province of KwaZulu-Natal		GAZETTE LGKZNG18-2022-AUG REGION: ALL
1)	Application Nun	nber: APP0142701	2)	Gazette Number: LGKZNG18-2022-AUG
3) 5)	ID NO. 2012/183 Association: NC	767/07 DT AVAILABLE 9 Holder: NOT APPLICABLE	4) 6)	Applicant Address: D642 OSIZWENI 2952 Existing Licence Holder Address: NOT APPLICABLE
7)	Type of applicat	ion: NEW OPERATING LICENCE	8)	Operating Licence Number: NOTAVAILABLE
9)	Vehicle Type: Bl	JS	10)	1 X 60 (SEATED) + 0 (STANDING)
11)	Region: UTHUK	ELA		
12.1	KZPRERC284985 RETURN.	52 - FROM NO.D642 OSIZWENI NEWCASTLE TO PRE-ARRA	NGED PIC	CK UP POINTS WITHIN THE PROVINCE OF KWAZULU NATAL AND

		transport Department: Transport Province of KwaZulu-Natal		GAZETTE LGKZNG18-2022-AUG REGION: ALL
1)	Application Nur	nber: APP0142711	2)	Gazette Number: LGKZNG18-2022-AUG
3)	Applicant: SG M ID NO. 81082304 Association: ML		4)	Applicant Address: P.O. BOX3401 CATO RIDGE 3680
5)	Existing Licence ID NO. 58020154	e Holder: BB MKHIZE 139080	6)	Existing Licence Holder Address: PO BOX 3634 CATO RIDGE 3680
7)	Type of applicat	tion: NORMAL TRANSFER	8)	Operating Licence Number: LGKZN1503002327
9)	Vehicle Type: M	INIBUS	10)	1 X 15 (SEATED) + 0 (STANDING)
11)	Region: DURBA	N WEST		
12.1	2206RK2206RK0	0050297 - NO 9 TAXI RANK TO PINETOWN.		
	MAYTIME STOR	FROM TAXI RANK ON D1002, TURN RIGHT D1002 BECOMING D1004, TURN LEFT R103 PASS BOTHAS HILL, HILLCREST, TURN LEFT M13, PASS GILLITS, MAYTIME STORES, FIELDS HILL, TURN LEFT OLD MAIN ROAD, TURN RIGHT ANDERSON ROAD, TURN LEFT STANFIELD LANE TURN HILL STREET TAXI RANK AND RETURN TO NO.9 ON THE SAME ROUTE.		
12.2	2206RK2206RK0	0050298 - NO 9 TAXI RANK TO PINETOWN		
	FROM TAXI RANK ON D1002, TURN LEFT D1002, TURN LEFT P423, TURN LEFT EDDY HA PROCEED ON EDDY HAGEN DRIVE, TURN LEFT P1-3 TURN RIGHT P245, TURN RIGHT P ANDERSON ROAD, TURN LEFT STANFIELD LANE, TURN RIGHT HILL STREET TAXI RANK			T P385, TURN LEFT N3, TURN LEFT OLD MAIN ROAD, TURN RIGHT

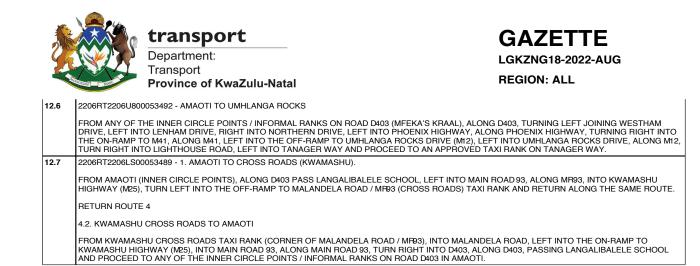
	transport Department: Transport Province of KwaZulu-Natal		GAZETTE LGKZNG18-2022-AUG REGION: ALL	
1)	Application Number: APP0142712	2)	Gazette Number: LGKZNG18-2022-AUG	
3)	Applicant: NK MZELEMU ID NO. 6806030451086 Association: THUTHUKANIMATHULI TAXI ASSOCIATION	4)	Applicant Address: P O BOX 1134 UMKOMAAS KWA-ZULU NATAL 4170	
5)	Existing Licence Holder: NOT APPLICABLE ID NO. NOT APPLICABLE	6)	Existing Licence Holder Address: NOT APPLICABLE	
7)	Type of application: NEW OPERATING LICENCE	8)	Operating Licence Number: LGKZN1103000344	
9)	Vehicle Type: MINIBUS	10)	1 X 15 (SEATED) + 0 (STANDING)	
11)	Region: NINGIZMU 1			
12.1	1 2206SV2206LS00055022 - MAGABHENI TO DURBAN FROM MAGABHENI TAXI RANK SIDIYA HIGHWAY TURN RIGHT PICK AND DROP IN THE TOWNSHIP TURN LEFT #97 PICK AND DROP. TURN FIRST RIGHT P97 PICK AND DROP, TURN LEFT RI02 AT EMAKETHE EBOMVU, DROP ONLY. TURN LEFT #78 DROP, TURN LIGHT N2 (128), LEFT M4 INKOSI ALBERT LUTHULI FREEWAY STRAIGHT TO BROK STREET. RANK68. PROCEED WITH R102 DROP TO WINKLESPRUIT, TURN LEFT #603, TURN RIGHT N2 FREEWAY, TURN M4 INKOSI ALBERT LUTHULI TO BROOK STREET RANK68. FROM P197, RIGHT TURN P578 DROP ONLY, TURN LEFT TO N2 (128), TURN LEFT M4 INKOSI ALBERT LUTHULI FREEWAY STRAIGHT TO BROOK STREET RANK68. FROM P197, RIGHT TURN P578 DROP ONLY, TURN LEFT TO N2 (128), TURN LEFT M4 INKOSI ALBERT LUTHULI FREEWAY STRAIGHT TO BROOK STREET RANK68. ALTERNATIVE ROUTE. FROM MAGABHENI TAXI RANK RIGHT SIDIYA HIGHWAY PICK AND DROP, TURN RIGHT #97 PICK AND DROP, TURN LEFT B00 TO IFRACOM RAILWAY STATION, TURN LEFT R102 DROP TURN, LEFT P97 DROP, TURN RIGHT P197 PICK AND DROP, RIGHT #578 OR R603 DROP LEFT N2 FREEWAY, TURN RIGHT ADAMS ROAD AMANZIMTOTI, TURN RIGHT #102 KINGSWAY ROAD, TURN AROUND AT AMANZIMTOTII RAILWAY STATION, PROCEED WITH F02 /KINGSWAYO, ROAD STRAIGHT TO PROSPECTON ROAD BECOMING R102, TURN LEFT DLMAIN ROAD, RIGHT INWABI ROAD, LEFT THOMAS LANE- ISIPHINGO RANK. BACK TO N2 NORTHBOUND, TURN LEFT TO M4/ INKOSI ALBERT LUTHUL, LEFT HIMALAYAS ROAD DROP OUT ONLY, TURN RIGHT SOUTH RIGHT SOUTH COAST ROAD, TURN LEFT DR M4/ INKOSI ALBERT LUTHUL, LEFT HIMALAYAS ROAD DROP OUT ONLY, TURN RIGHT BEREA ROAD. STRAIGHT TO WEST STREET. LEFT BROOK STREET RANK68.			
12.2	2206SV2209WC00055023 - MAGABHENI TO ISIPINGO THE ROUTES ARE SAME AS TO DURBAN BUT ISIPHINGO IS THE DESTINATION. ON Nº NORTHBOUND, TURN LEFT JOYNER ROAD BECOMING JEFFELS ROAD, LEFT JEFFELS ROAD, RIGHT OLD MAIN ROAD, LEFT INWABI ROAD, LEFT THOMAS LANE TO THE RANK. OR Nº NORTHBOUND, RURN RIGHT JOYNER ROAD, TURN LEFT PROSPECTION ROAD BECOMING R102, TURN LEFT OLD MAIN ROAD, TURN RIGHT INWABI ROAD, ROAD, TURN LEFT THOMAS LANE TO THE RANK AND RETURN ALONG THE SAME ROUTE			
12.3	THOMAS LANE TO THE RANK AND RETURN ALONG THE SAME ROUTE 2206SV2206SW00055024 - MAGABHENI TO UMKOMAAS FROM MAGABHENI TAXI RANK, TURN LEFT SIDIYA HIGHWAY, TURN RIGHT P97, TURN LEFT P541, TURN LEFT PP78 SHERPSTONE ROAD AND MACLEAN ROAD, RANK AT UMKOMAAS RAILWAY STATION AND RETURN ON THE SAME ROUTE.			

		transport Department: Transport Province of KwaZulu-Natal		GAZETTE LGKZNG18-2022-AUG REGION: ALL
1)	Application Nun	iber: APP0142714	2)	Gazette Number: LGKZNG18-2022-AUG
3)	Applicant: MM N ID NO. 69061355 Association: NC	521088	4)	Applicant Address: P.O BOX 1129 PORT SHEPSTONE 4250
5)	Existing Licence Holder: NOT APPLICABLE ID NO. NOT APPLICABLE		6)	Existing Licence Holder Address: NOT APPLICABLE
7)	Type of applicat	ion: NEW OPERATING LICENCE	8)	Operating Licence Number: NOTAVAILABLE
9)	Vehicle Type: M	ETERED TAXI	10)	1 X 0-8 (SEATED) + 0 (STANDING)
11)	Region: UGU-O	GWINI		
12.1	KZPRERC284147	73 - FROM PORT SHEPSTONE CBD TO POINTS WI	THIN THE RADIUS	OF 50KM AND RETURN.

		transport Department: Transport Province of KwaZulu-Natal		GAZETTE LGKZNG18-2022-AUG REGION: ALL
1)	Application Num	ber: APP0142715	2)	Gazette Number: LGKZNG18-2022-AUG
3)	Applicant: MM M ID NO. 69061355 Association: NO	21088	4)	Applicant Address: P.O BOX 1129 PORT SHEPSTONE 4250
5)	Existing Licence ID NO. NOT APP	• Holder: NOT APPLICABLE LICABLE	6)	Existing Licence Holder Address: NOT APPLICABLE
7)	Type of applicat	ion: NEW OPERATING LICENCE	8)	Operating Licence Number: NOTAVAILABLE
9)	Vehicle Type: M	ETERED TAXI	10)	1 X 0-8 (SEATED) + 0 (STANDING)
11)	Region: UGU-OC	<u>G</u> WINI		
12.1	KZPRERC284147	3 - FROM PORT SHEPSTONE CBD TO POINTS W	ITHIN THE RADIUS	DF 50KM AND RETURN.

K		transport		
2		transport		GAZETTE
5		Department: Transport		LGKZNG18-2022-AUG
4	STATE STATE	Province of KwaZulu-Natal		REGION: ALL
1)	Application Nun	nber: APP0142723	2)	Gazette Number: LGKZNG18-2022-AUG
3)	Applicant: PN M ID NO. 63010503 Association: ILL		4)	Applicant Address: P.O. BOX467 AMANZIMTOTI 4125
5)	Existing Licence ID NO. 63060355	e Holder: T MNGANGA 576086	6)	Existing Licence Holder Address: P O BOX 467 AMANZIMTOTI, DURBAN KWA-ZULU NATAL KWA-ZULU NATAL 4126
7)	Type of applicat	tion: DECEASED TRANSFER AND NEW OPERATING	8)	Operating Licence Number: LKNKZN0123561
9)	Vehicle Type: M	INIBUS TAXI	10)	1 X 9-16 (SEATED) + 0 (STANDING)
11)	Region: NINGIZ	MU 1		
12.1	2209WC2206LS0	00053543 - ILLOVU TOWNSHIP TO DURBAN.		
	FROM APPROVED TAXI RANK SITUATED AT RAINBOW PARK ILLOVU TOWNSHIP SITUATED ALONG B 03 PASS ILLOVU PROJECT MUNICIPALITY OFFICES TURN LEFT INTO ROAD 1045, AND TURN LEFT INTO B 03. TURN RIGHT INTO D995(SHELENI ROAD), PASS OLD AGRICULTURAL OFFICES, TURN LEFT INTO M37 AND FIND MOSS KOLNIK ROAD ALONG THE SAME ROAD. TURN LEFT INTO Nº FREEWAY TURN LEFT INTO M4 (NORTH BOUND), TURN LEFT INTO MOORE ROAD TURN RIGHT INTO WARWICK AVENUE RIGHT INTO WEST STREET RIGHT INTO BROAD STREET AND RIGHT INTO SMITH STREET TURN RIGHT INTO RUSSEL STREET, TURN LEFT INTO ALEXANDRA STREET WHERE ADAMS TAXI RANK IS SITUATED AND RETURN. (NO PICKING UP OF PASSENGERS ON WEST STREET).			
12.2	2 2209WC2209WC00053545 - ILLOVO TOWNSHIP - ISIPINGO FROM ILLOVU TAXI RANK SITUATED AT RAINBOW PARK IN ILLOVU TOWNSHIP ALONG 1803, TURN LEFT INTO ROAD 10570 AND CROSS ILLOVU 7 (GRAVEL ROAD) AND TURN LEFT INTO 10163 AND TURN RIGHT INTO 10603 AND TURN RIGHT INTO 10080 AND TURN LEFT INTO 10070 AND TURN RIGHT INTO 10070 AND TURN LEFT INTO 10163 AND TURN RIGHT INTO 10603 AND TURN RIGHT INTO 10080 AND TURN LEFT INTO 10070 AND TURN RIGHT INTO 10070 AND TURN LEFT INTO 10095) AND PASS WOODHOUSE STORE. TURN LEFT INTO MASON ROAD, TURN RIGHT INTO 0LD SOUTH COAST ROA PASS KWA MBONGWA STORES, CROSS UMBONGITWINI BRIDGE AND CROSS ROBOTS AND THE INTERSECTION OF 1055 AND OLD SOUTH COAST ROAD, CROSS THE ROBOTS AT PLAT DRIVE AND OLD SOUTH COAST ROAD AND TURN LEFT AT THE ROBOTS AT PARDY ROAD AND TURN RIGHT INT HILLVIEW ROAD AND TURN LEFT INTO HILLVIEW PLACE WHERE AN APPROVED TAXI IS SITUATED AND RETURN.			
12.3	FROM APPROVE ROAD AND TURI BHEKULWANDL	N RIGHT INTO 10080 AND CONTINUE INTO ROAD 83803 AND	UNNAME 2 FREEV	TOWNSHIP, TURN LEFT INTO ROAD 10570 AND CROSS ILLOVO 7 ED GRAVEL ROAD AND TURN RIGHT INTO SEADONE ROAD PASS VAY BRIDGE AND LEFT INTO KINGSWAY ROAD AND TURN RIGHT TURN.
12.4	2209WC2206LS00053549 - ILLOVO TOWNSHIP TO PROSPECTION FROM APPROVED TAXI RANK SITUATED AT RAINBOW PARK ILLOVU TOWNSHIP, ALONG B 03 TURN LEFT INTO ROAD 10570 AND CROSS ILLOVU 7 (GRAVEL ROAD) AND TURN LEFT INTO ROAD10160 AND TURN RIGHT INTO R603 PASS KWA SHOZI STORE TURN RIGHT INTO M7, PASS SHALENI ROAD (D995) PASS WOODHOUSE STORE INTO MOSS KOLNIK ROAD, CROSS N2 BRIDGE AND TURN LEFT INTO KINGSWAY ROAD, PASS KINGSWAY HOSPITAL AND CROSS UMBONGITWINI RIVER AND FIND PROSPECTION ROAD PASS HOME AFFAIRS OFFICES ON THE LEFT HAND SIDE CROSS THE ROBOTS AT THE CROSS SECTION OF JOINER ROAD AND PROSPECTION ROAD, TURN RIGHT INTO EAST THE AVE, PASS CALTEX GARAGE ON THE LEFT HAND SID AND TURN RIGHT INTO JOINER ROAD SURROUNDING TOYOTA MANUFACTURING COUNTRY AND TURN LEFT INTO PROSPECTION ROAD AND TURN RIGHT INTO AN APPROVED TAXI RANK NEAR HOME AFFAIRS OFFICES AND RETURN			
12.5	2209WC2009S3550 - ILLOVO TOWNSHIP TO WINKLESPRUIT FROM APPROVED TAXI RANK SITUATED AT RAINBOW PARK IN ILLOVU TOWNSHIP ALONG 1003 TURN LEFT INTO THE ROAD 10570 AND CROSS ILLOVU 7 (GRAVEL ROAD) AND TURN LEFT INTO ROAD10163 AND TURN RIGHT INTO R603 AND TURN RIGHT INTO 10080 AND TURN LEFT INTO R603, PASS ILLOVU TOWNSHIP MUNICIPALITY OFFICES ON THE RIGHT HAND SIDE, PASS ENGEN GARAGE ON THE RIGHT HAND SIDE, PASS WINKLESPRUIT TESTING GROUNDS ON THE LEFT HAND SIDE AND TURN RIGHT INTO KINGSWAY ROAD ON THE ROBOTS, AND TURN RIGHT INTO AN APPROVED TAXI RANK OPPOSITE PICK 'N PAY SHOPPING CENTRE AND RETURN.			
12.6	FROM APPROVE	:00053551 - ILLOVU TOWNSHIP TO UMBUMBULU ED TAXI RANK IN ILLOVU TOWNSHIP PASS KWASHOZI STOR H SCHOOL, AND TURN RIGHT INTO P725 ROAD LEADING IN		ADAM DIPPING TANK, PASS UMPUSHENI TRADING STORE PASS JMBULU RANK AND RETURN.

		transport		GAZETTE
22		Department:		LGKZNG18-2022-AUG
4		Transport Province of KwaZulu-Natal		REGION: ALL
	Star			
.,	Application Nun Applicant: TP SI	nber: APP0142741 BIYA	2) 4)	Gazette Number: LGKZNG18-2022-AUG Applicant Address:
- /	ID NO. 78031553		-)	53 TEAKWOOD CRESCENT TRENANCE PARK VERULAM 4339
	Existing Licence ID NO. 71101071	e Holder: M NGCOBO 58081	6)	Existing Licence Holder Address: 53 TEAKWOOD RD VERULAM 4340
7)	Type of applicat	ion: NORMAL TRANSFER	8)	Operating Licence Number: LGKZN1403002792
	Vehicle Type: M		10)	1 X 15 (SEATED) + 0 (STANDING)
<u> </u>	Region: GREAT			
12.1				
	HIGHWAY (M25),	INNER CIRCLE POINTS) ALONG DOO, PASS LANGALIB LEFT INTO THE OFF-RAMP TO INDUSTRIAL PARK RO. RETURN ALONG THE SAME ROUTE.	AD AND PROCE	L, LEFT INTO MAIN ROAD 93, ALONG MR93, INTO KWAMASHU EED ALONG THE ON-RAMP TO M25, TURN RIGHT INTO BESTER?S
	FROM BESTER'S ALONG MR93, T	AXI RANK TO AMAOTI S TAXI RANK (CORNER INDUSTRIAL PARK ROAD / MR9		TRIAL PARK ROAD, RIGHT INTO THE ON-RAMP TO MAIN ROAD93, CHOOL AND PROCEED TO ANY OF THE INNER CIRCLE POINTS /
	5.3. ALTERNATIV FROM BESTER'S DRIVE, RIGHT IN		EFT INTO FERN LE POINTS / IN	IHAM DRIVE, LEFT INTO LENHAM DRIVE, LEFT INTO WESTHAM FORMAL RANKS ON ROAD D403 IN AMAOTI.
12.2	FROM ANY OF T SCHOOL, LEFT I INTO UMGENI R TURN RIGHT INT STREET, RIGHT	NTO MAIN ROAD 93, ALONG MR93, INTO KWAMASHU I OAD, LEFT INTO ARGYLE ROAD, RIGHT INTO BRICKHI TO BAY TERRACE, RIGHT INTO STANGER STREET, LE	HIĜHWAY (M25) LL ROAD, INTO FT INTO ORDN WAY TAXI RANI	D403, (MFEKA'S KRAAL), ALONG D403, PASSING LANGALIBALELE), INTO NORTH COAST ROAD (R102), ALONG NORTH COAST ROAD POINT ROAD, OFF-LOADING PASSENGERS ALONG POINT ROAD, ANCE ROAD, LEFT INTO SOLDIERS WAY, RIGHT INTO QUEEN K, OR, LEFT INTO LEOPOLD STREET, RIGHT INTO WARWICK K). AND RETURN TO AMAOTI ALONG ROUTE 5 TO 1.8.
12.3	FROM ANY OF T LEFT INTO MR93 QUEEN STREET	3, INTO KWAMASHU HIGHWAY (M25), INTO NORTH COA	AST ROAD (R10 IERS WAY TAX	KA'S KRAAL), ALONG D403 PASSING LANGALIBALELE SCHOOL, 12), INTO UMGENI ROAD – (INTO SOLDIER'S WAY, RIGHT INTO I RANK), OR RIGHT INTO LEOPOLD STREET, RIGHT INTO WARWICK (.
	ALONG THE N3,	OVE ROUTE INTO KWAMASHU HIGHWAY (M25), TURN F	OAD AND PROC	E ON-RAMP TO THE N2, LEFT INTO THE ON-RAMP TO THE N3, CEED TO CENTENARY ROAD TAXI RANK), OR (INTO ALICE STREET,
	OFF-RAMP TO IN ROAD (M21), ALC	1) ABOVE, INTO KWAMASHU HIGHWAY (M25), TURN R JANDA ROAD (M21), INTO SEA COW LAKE ROAD, RIGH	IT INTO NORTH	E ON-RAMP TO THE N2, ALONG THE N2 – (TURN LEFT INTO THE I COAST ROAD, OR, TURN LEFT INTO THE OFF-RAMP TO INANDA INTO UMGENI ROAD (R102), AND PROCEED TO SOLDIERS WAY OR
	THE ROAD WHIC			NG TO D403, - (RIGHT ALONG AND LEFT INTO D403, OR, FOLLOW T INTO MR93, INTO KWAMASHU HIGHWAY (M25), AND ALONG ANY
	HIGHWAY (M25), PROCEED TO AI	AOTI S WAY TAXI RANK INTO FIELD STREET, INTO ALBERT ALONG M25, INTO MAIN ROAD 93, ALONG MR93, TURI	N RIGHT INTO I	UMGENI ROAD, INTO NORTH COAST ROAD, INTO KWAMASHU D403, ALONG D403 PASSING LANGALIBALELE SCHOOL, AND X403 (MFEKA'S KRAAL). RESTRICTED FROM PICKING UP AT KWA ON THE RETURN JOURNEY.
	N3 WESTERN FF HIGHWAY (MR25 RETURN ROUTE	S WAY TAXI RANK INTO FIELD STREET, LEFT INTO LE REEWAY, ALONG THE N3, LEFT INTO THE ON-RAMP TO), INTO MR93, AND CONTINUE AS PER THE RETURN F) THE N2, INTO ROUTE 1 ABOVE	
				STREET, LEFT INTO ALBERT STREET, INTO UMGENI ROAD, INTO AS PER THE RETURN ROUTE ALTERNATIVE RETURN ROUTE.
12.4	FROM ANY OF T LANGALIBALELE		AMÁSHU HIGHV	4403 (MFEKA'S KRAAL), ALONG ROAD D403, PASSING VAY (M25), LEFT INTO THE ON-RAMP TO THE N2, LEFT ALONG THE MOUNT EDGECOMBE, OUTSIDE THE HOTEL AND RETURN.
12.5	2206RT2206U20	0053491 - AMAOTI TO VERULAM		
	SCHOOL, LEFT I R102, RIGHT INT	NTO MAIN ROAD 92, ALONG MR93 INTO KWAMASHU H	IIGHWAY, LEFT	L, ON ROAD D403, ALONG D403 PASSING LANGALIBALELE INTO THE ON-TAMP TO THE PROVINCIAL ROAD (1802), ALONG LAND STREET AND PROCEED TO AN APPROVED TAXI RANK ON



		transport Department: Transport Province of KwaZulu-Natal		GAZETTE LGKZNG18-2022-AUG REGION: ALL
1)	Application Nun	nber: APP0142745	2)	Gazette Number: LGKZNG18-2022-AUG
3)	Applicant: TR M ID NO. 87031954 Association: NC	480083	4)	Applicant Address: 9 THANDIMFUNDO RD HAMBANATHI TONGAAT 4399
5)	Existing Licence ID NO. NOT APP	e Holder: NOT APPLICABLE PLICABLE	6)	Existing Licence Holder Address: NOT APPLICABLE
7)	Type of applicat	tion: NEW OPERATING LICENCE	8)	Operating Licence Number: NOTAVAILABLE
9)	Vehicle Type: M	INIBUS	10)	1 X 15 (SEATED) + 0 (STANDING)
11)	Region: ETHEK	WENI AND ILEMBE		
12.1	NO:09 THANDI M STARTING AT6I- MFUNDO ROAD, ZAMANI ROAD F PROCEED AND STRAIGHT DOW WITH CHILI ROA TURN RIGHT TO CHILDREN AT M HAMNBANATHI LEFT TO VICTOI SCHOOL, FINISI PARK CAR NEX	TURN RIGHT TO PEACE ROAD, TURN RIGHT TO THAI ICK THREE CHILDREN FROM ZAMANI ROAD AT HOUS TURN RIGHT TO THANDUKWAZI ROAD STRAIGHT DOV N PICK THREE CHILDREN AT HOUSE NO6266 HAMBAI D TURN RIGHT TO DOUGLAS SAUNDERS PICK THREE CHILL ROAD PROCEED WITH CHILI ROAD PICK UP ON BONISWENI PRIMARY SCHOOL CONTINUE WITH CHIL ROAD GO STRAIGHT TURN LEFT TO VANROVER ROAD IA EVE GO STRAIGHT AFTER THE ROBOT JOIN HIGH 1 AT 7:45AM. I TO THE SCHOOL WAIT UNTIL13H00 TAKE CHILDREN RIMARY SCHOOL CONTINUE WITH SAME ROUTE TO D	NDUKWMI ROA SE NO.1176, NO. WN TURN LEFT NATHT ROAD G E CHILDREN AT CHILD AT HOR NE CHILD AT HOR NO PICK O D, TURN RIGHT STREET STRAI I GO BACK STR.	HILDREN FROM NEIGHBOURS HOUSES NO.952 AND NO.982 THANDI D PROCEED WITH THANDUKWAZI ROAD AND TURN RIGHT TO 1178, NO.1185, ZAMANI ROAD, TURN BACK WITH ZAMANI ROAD TO HAMBANATHI ROAD PROCEED WITH HAMBANATHI ROAD GO STRAIGHT TURN LEFT TO CHILI ROAD STRAIGHT UP PROCEED HOUSE NO.1513, NO.5681, NO.1250 DOUGLAS SAUNDERS ROAD JOUSE NO.250 CHILI ROAD STRAIGHT UP AND DROP OFF FIVE NE CHILD AT HOUSE NO.7 CHILI ROAD TURN RIGHT TO TO HURBANS ROAD GO STRAIGHT APPROACH THE ROBOT TURN IGHT UP AND DROP OFF TEN (0) CHILDREN AT TONGAAT PRIMARY AIGHT USING SAME ROUTE AND PICK UP CHILDREN FROM HILDREN TO THEIR ADDRESSES STRAIGHT TO PARK THE CAR AT

× ·				0.4.75775
2		transport Department:		GAZETTE
2		Transport		LGKZNG18-2022-AUG
	AND AND AND A	Province of KwaZulu-Natal		REGION: ALL
1)	Application Nur	nber: APP0142747	2)	Gazette Number: LGKZNG18-2022-AUG
3)	Applicant: JV G ID NO. 59051006 Association: NT		4)	Applicant Address: 147 AVOCA HILLS DRIVE AVOCA HILLS DURBAN
5)	Existing Licence ID NO. 55052454	e Holder: VL GUMEDE 485084	6)	4051 Existing Licence Holder Address: 147 AVOCA HILLS DRIVE DURBAN KWA ZULU NATAL 4051
7)	Type of applicat	tion: DECEASED TRANSFER	8)	Operating Licence Number: LGKZN1403000257
9)	Vehicle Type: M		10)	1 X 15 (SEATED) + 0 (STANDING)
11)	Region: GREAT			
12.1		00049298 - NTUZUMA TO PHOENIX (UMHLANG)		
	WITHIN NTUZUI HIGHWAY RIGH RIGHT INTO LIG AND PROCEED	MA TOWNSHIP ALONG ITHENDELE DRIVE LEF T INTO INTO M41 LEFT INTO UMHLANGA ROCH HT HOUSE ROAD LEFT INTO AN ON RAMP TO	T INTO NTUZUMA ACC (S DRIVE INTO LIGHTH THE M4 RIGHT INTO A	DPPING CENTRE ALONG ANY OF THE INNER CIRCLE ROUTESI TO 4 ESS ROAD INTO INDUSTRIAL PARK ROAD LEFT INTO PHOENIX OUSE ROAD LEFT INTO TANAGER WAY RIGHT INTO LAGOON DRIVE RGYLE ROAD LEFT INTO UMGENI ROAD LEFT INTO UMGENI ROAD ATIVE ROUTE ALONG THE 125 LEFT INTO THE 12 RIGHT INTO THE
12.2	2206S92206MY0	0049300 - KWAMASHU TO NTUZUMA		
	THE INNER CIRC 6.1.1 ALTERNAT FROM KWAMAS DRIVE, RIGHT IN	CLE ROUTES WITHIN NTUZUMA AND TO THÉ F IVE ROUTE HU MAIN TAXI RANK ON MALANDELA ROAD, II	RANK ON ITHENDELE E NTO BHEJANE ROAD, I , RIGHT INTO IHOBHE J	EFT INTO NYALA ROAD, INTO UNDIYAZANA GROVE, INTO INGCEBO AVENUE, LEFT INTO ITHENDELE DRIVE AND PROCEED TO THE
	6.2. BESTER'S T FROM BESTER'S ROUTE(S) 1 TO 6.3. KWAMASHU FROM KWAMAS ROAD, RIGHT IN	AXI RANK TO NTUZUMA S TAXI RANK, LEFT INTO NTUZUMA ACCESS F 4 ABOVE, AND TO THE END POINT ON ITHENE 1 CROSSROADS TO NTUZUMA HU CROSSROADS TAXI RANK, LEFT INTO MAI	ROAD, RIGHT INTO ITHE DELE DRIVE AND BHEK LANDELA ROAD, LEFT	ENDELE DRIVE AND PROCEED TO ANY OF THE INNER CIRCLE
12.3	FROM ITHENDE RIGHT INTO KW	AMASHU HIGHWAY (M25) INTO NORTH COAST	ROAD INTO UMGENI F	G ANY OF ROUTES (S)1 TO 4 ABOVE INTO NTUZUMA ACESS ROAD ROAD (PROCEED TO SOLDIER'S WAY AND TO SOLDIER'S WAY TAXI TENARY ROAD AND PROCEED TO CENTENARY ROAD TAXI RANK.
	ROUTES 1 TO 4		HT INTO THE N2 LEFT	G ANY OF THE INNER CIRCLE ROUTES WITHIN NTUZUMA AS PER INTO INANDA ROAD (№1) INTO SEA COW LAKE ROAD RIGHT INTO
	UMGENI ROAD	(M19) ALONG UMGENI ROAD AND PROCEED T	O THE END POINTS AS	
	DUTCH ROAD (L			THE № ALONG THE № LEFT INTO THE № ALONG THE № INTO OLD) TAXI RANK OR INTO ALICE STREET RIGHT INTO SOLDIER'S WAY
	RIGHT INTO BRI SOLDIER'S WAY RIGHT INTO WA	CKHILL ROAD INTO POINT ROAD RIGHT INTO Y RIGHT INTO QUEEN STREET RIGHT INTO FIE RWICK AVENUE INTO CENTENARY ROAD AND	BAY TERRACE RIGHT	ORTH COAST ROAD INTO UMGENI ROAD LEFT INTO ARGYLE ROAD INTO STANGER STREET LEFT INTO ORDNANCE ROAD LEFT INTO EED TO SOLDIER'S WAY TAXI RANK OR INTO LEOPOLD STREET NARY ROAD TAXI RANK.
12.4		00049296 - NTUZUMA TO PINETOWN		
	NTUZUMA TOWI N2 ALONG THE LEFT INTO MOC AND	NSHIP ALONG ITHENDELE DRIVE LEFT INTO N N2 LEFT INTO INANDA ROAD (M21) OFF RAMP IDIE STREET RIGHT INTO HILL STREET AND P	ITUZUMA ACCEDD ROJ RIGHT INTO UMGENI I ROCEED TO THE END	
	INTO OLD MAIN AND	ROAD RIGHT INTO MOODIE STREET RIGHT IN	ITO HILL STREET AND	INTO THE NZ ALONG THE N2 INTO THE N3 INTO THE M13 RIGHT PROCEED TO THE END POINT ON HILL STREET.
	VOLEK ROAD LE ESCOM ROAD F LEFT INTO MAL	EFT INTO SHEPSTONE ROAD LEFT INTO REGE NIGHT INTO OLD MAIN ROAD RIGHT INTO TRAI COLM ROAD LEFT INTO ALBERT ROAD LEFT II ET AND PROCEED TO THE TAXI RANK ON HIL	ENT STREET RIGHT INT FFORD ROAD LEFT INT NTO ALEXANDER ROA	F INTO UMGENI ROAD (M9) ALONG THE M19 RIGHT INTO OTTO TO CHELSEA AVENUE LEFT INTO CHELSEA AVENUE LEFT INTO O HILLCLIMB ROAD LEFT INTO KYALAMI ROAD INTO CIRCUIT ROAD D LEFT INTO OLD MAIN ROAD RIGHT INTO MOODIE STREET RIGHT
12.5	2206MY2206U20	0049297 - NTUZUMA TO VERULAM		
	WITHIN NTUZUN LEFT INTO R102	A TOWNSHIP ALONG ITHENDELE DRIVE LEFT	T INTO NTUZUMA ACCI	OPPING CENTRE ALONG ANY OF THE INNER CIRCLE ROUTES ESS ROAD RIGHT INTO KWAMASHU HIGHWAY (1025) ALONG THE 1025 WICK STREET LEFT INTO IRELAND STREET AND PROCEED TO AN
			OAD INTO INDUSTRIAL	PARK ROAD LEFT INTO PHOENIX HIGHWAY LEFT INTO R02 AND
	RESTRICTION: N	NO PICKING UP OF PASSENGERS ON PHOENI	X HIGHWAY.	



		transport Department: Transport	_		GAZETTE LGKZNG18-2022-AUG
4	AND AND A SAME	Province of KwaZulu-Na	tal		REGION: ALL
1)	Application Nun	ber: APP0142752	2	2)	Gazette Number: LGKZNG18-2022-AUG
3)	Applicant: JV G ID NO. 59051006 Association: NT		4)	Applicant Address: 147 AVOCA HILLS DRIVE AVOCA HILLS DURBAN 4051
5)	Existing Licence ID NO. 55052454	e Holder: VL GUMEDE 85084	6	i)	Existing Licence Holder Address: 147 AVOCA HILLS DRIVE DURBAN KWA ZULU NATAL 4051
7)	Type of applicat	ion: DECEASED TRANSFER	8	5)	Operating Licence Number: LGKZN1403001702
9)	Vehicle Type: M		1	0)	1 X 15 (SEATED) + 0 (STANDING)
11)	Region: GREAT				
12.1		0049298 - NTUZUMA TO PHOENIX (,		
	WITHIN NTUZU HIGHWAY RIGH RIGHT INTO LIG AND PROCEED	/A TOWNSHIP ALONG ITHENDELE I INTO INTO M41 LEFT INTO UMHLA HT HOUSE ROAD LEFT INTO AN ON	DRIVE LEFT INTO NTUZUMA NGA ROCKS DRIVE INTO LIC I RAMP TO THE M4 RIGHT IN	ACCI GHTH TO AF	OPPING CENTRE ALONG ANY OF THE INNER CIRCLE ROUTESI TO 4 SESS ROAD INTO INDUSTRIAL PARK ROAD LEFT INTO PHOENIX HOUSE ROAD LEFT INTO TANAGER WAY RIGHT INTO LAGOON DRIVE RGYLE ROAD LEFT INTO UMGENI ROAD LEFT INTO UMGENI ROAD ATIVE ROUTE ALONG THE M25 LEFT INTO THE M2 RIGHT INTO THE
12.2	2206S92206MY0	0049300 - KWAMASHU TO NTUZUM	A		
	THE INNER CIRC 6.1.1 ALTERNAT FROM KWAMAS DRIVE, RIGHT IN INNER CIRCLE F 6.2. BESTER'S T FROM BESTER'S ROUTE(S) 1 TO 4 6.3. KWAMASHU	LE ROUTES WITHIN NTUZUMA ANI VE ROUTE 10 MAIN TAXI RANK ON MALANDEL ITO IBHUCU DRIVE, RIGHT INTO UM IOUTES WITHIN NTUZUMA TAKE-OI AXI RANK, TO NTUZUMA 5 TAXI RANK, LEFT INTO NTUZUMA 4 ABOVE, AND TO THE END POINT CROSSROADS TO NTUZUMA	D TO THÈ RANK ON ITHENDI LA ROAD, INTO BHEJANE RC IBHALANE, RIGHT INTO IHO UT AND TO THE END POINT ACCESS ROAD, RIGHT INTC DN ITHENDELE DRIVE AND F	ELE D AD, L BHE A ON IT ON ITHE BHEKI	LEFT INTO NYALA ROAD, INTO UNDIYAZANA GROVE, INTO INGCEBO AVENUE, LEFT INTO ITHENDELE DRIVE AND PROCEED TO THE THENDELE DRIVE NEAR BHEKUZULU DROVE. ENDELE DRIVE AND PROCEED TO ANY OF THE INNER CIRCLE
12.3	NEAR BHEKUZU 2206MY21004R0 FROM ITHENDE RIGHT INTO KW	LU DRIVE TAXI RANK. 0049295 - NTUZUMA TO DURBAN LE DRIVE TAXI RANK NEAR KWANC AMASHU HIGHWAY (M25) INTO NOR	ZAZA SHOPPING CENTRE A	LONG	LE ROUTE(S)1 TO 4 ABOVE, UNTIL THE END POINT ON ITHENDELE G ANY OF ROUTES (S)1 TO 4 ABOVE INTO NTUZUMA ACESS ROAD ROAD (PROCEED TO SOLDIER'S WAY AND TO SOLDIER'S WAY TAXI
	FROM ITHENDE ROUTES 1 TO 4	E DRIVE TAXI RANK NEAR KWANC	DZAZA SHOPPING CENTRE A Y(M25) RIGHT INTO THE N2 L	LONG	ITENARY ROAD AND PROCEED TO CENTENARY ROAD TAXI RANK. G ANY OF THE INNER CIRCLE ROUTES WITHIN NTUZUMA AS PER INTO INANDA ROAD (M21) INTO SEA COW LAKE ROAD RIGHT INTO
		ING POINT IN 1.1 ABOVE INTO KWA M19) ALONG UMGENI ROAD AND P			ITO THE N2 LEFT INTO INANDA ROAD (M21) OFF RAMP LEFT INTO S IN1.1
	DUTCH ROAD (L				THE Nº ALONG THE Nº LEFT INTO THE N3 ALONG THE N3 INTO OLD D TAXI RANK OR INTO ALICE STREET RIGHT INTO SOLDIER'S WAY
	RIGHT INTO BRI SOLDIER'S WAY RIGHT INTO WA	CKHILL ROAD INTO POINT ROAD RI RIGHT INTO QUEEN STREET RIGH RWICK AVENUE INTO CENTENARY	IGHT INTO BAY TERRACÉ RI T INTO FIELD STREET AND I ROAD AND PROCEED TO CI	GHT I PROC	IORTH COAST ROAD INTO UMGENI ROAD LEFT INTO ARGYLE ROAD INTO STANGER STREET LEFT INTO ORDNANCE ROAD LEFT INTO CEED TO SOLDIER'S WAY TAXI RANK OR INTO LEOPOLD STREET NARY ROAD TAXI RANK.
12.4	2206MY2206RK0	0049296 - NTUZUMA TO PINETOWN	l		
	NTUZUMA TOWI N2 ALONG THE I LEFT INTO MOO AND	NSHIP ALONG ITHENDELE DRIVE LE N2 LEFT INTO INANDA ROAD (M21) (DIE STREET RIGHT INTO HILL STRE	EFT INTO NTUZUMA ACCEDI OFF RAMP RIGHT INTO UMG EET AND PROCEED TO THE) ROA ENI F END I	CENTRE ALONG ANY OF THE INNER CIRCLE ROUTES1 TO 4 WITHIN AD RIGHT INTO KWAMASHU HIGHWAY (M5) TURN RIGHT INTO THE ROAD (M19) INTO ST JOHNS AVENUE RIGHT INTO OLD MAIN ROAD POINT ON HILL STREET. T INTO THE M2 ALONG THE N2 INTO THE N3 INTO THE M13 RIGHT
	AND FROM THE STAF	TING POINT ABOVE ALONG THE R	OUTES INDICATED ABOVE F	RIGHT	PROCEED TO THE END POINT ON HILL STREET. T INTO UMGENI ROAD (M9) ALONG THE M19 RIGHT INTO OTTO
	ESCOM ROAD R LEFT INTO MALC INTO HILL STRE	IGHT INTO OLD MAIN ROAD RIGHT COLM ROAD LEFT INTO ALBERT RO ET AND PROCEED TO THE TAXI RA	INTO TRAFFORD ROAD LEF AD LEFT INTO ALEXANDER	T INT	TO CHELSEA AVENUE LEFT INTO CHELSEA AVENUE LEFT INTO TO HILLCLIMB ROAD LEFT INTO KYALAMI ROAD INTO CIRCUIT ROAD D LEFT INTO OLD MAIN ROAD RIGHT INTO MOODIE STREET RIGHT
12.5	2206MY2206U20	0049297 - NTUZUMA TO VERULAM			
	WITHIN NTUZUM	IA TOWNSHIP ALONG ITHENDELE D	DRIVE LEFT INTO NTUZUMA	ACCE	HOPPING CENTRE ALONG ANY OF THE INNER CIRCLE ROUTES ESS ROAD RIGHT INTO KWAMASHU HIGHWAY (M25) ALONG THE M25) WICK STREET LEFT INTO IRELAND STREET AND PROCEED TO AN
				RIAL	PARK ROAD LEFT INTO PHOENIX HIGHWAY LEFT INTO R02 AND
	RESTRICTION: N	IO PICKING UP OF PASSENGERS O	N PHOENIX HIGHWAY.		



transport

Department: Transport **Province of KwaZulu-Natal**

GAZETTE LGKZNG18-2022-AUG REGION: ALL

12.6 21004R2206MY00049299 - DURBAN TO NTUZUMA

FROM SOLDIER'S WAY TAXI RANK RIGHT INTO FIELD STREET INTO ALBERT STREET INTO UMGENI ROAD INTO NORTH COAST ROAD INTO KWAMASHU HIGHWAY (M25) LEFT INTO NTUZUMA ACCESS ROAD ALONG NTUZUMA ACCESS ROAD RIGHT INTO ITHENDELE DRIVE AND PROCEED TO NTUZUMA ALONG ANY OF THE INNER CIRLE ROUTES WITHIN NTUZUMA.

FROM CENTENARY ROAD TAXI RANK RIGHT INTO MARKET ROAD LEFT INTO ALICE STREET LEFT INTO ALBERT STREET INTO UMGENI ROAD INTO NORTH COAST ROAD INTO KWAMASHU HIGHWAY (1925) AND PROCEED TO THE END POINT ALONG ROUTES IN5.1 ABOVE.

FROM SOLDIER'S WAY TAXI RANK RIGHT INTO FIELD STREET LEFT INTO LEOPOLD STREET INTO CANONGATE ROAD OR FROM CENTENARY ROAD TAXI RANK RIGHT INTO MARKET ROAD RIGHT INTO LEOPOLD STREET INTO CANONGATE ROAD INTO THE WESTERN FREEWAY (13) INTO THE N2 LEFT INTO KWAMASHU HIGHWAY (M25) AND PROCEED TO THE END POINT ALONG ROUTES IN5.1 ABOVE.

		transport Department: Transport Province of KwaZulu-Natal		GAZETTE LGKZNG18-2022-AUG REGION: ALL
1)	Application Num	iber: APP0142770	2)	Gazette Number: LGKZNG18-2022-AUG
3)	Applicant: S RAI ID NO. 59021357 Association: CA		4)	Applicant Address: CATO CREST MAYVILLE DURBAN 4091
5)	Existing Licence ID NO. 78062253	⊧ Holder: E MAKHAYE 69084	6)	Existing Licence Holder Address: PO BOX31090 MAYVILLE 4058
7)	Type of applicat LICENCE	ion: DECEASED TRANSFER AND NEW OPERATING	8)	Operating Licence Number: LGKZN1303000638
9)	Vehicle Type: MI	NIBUS	10)	1 X 15 (SEATED) + 0 (STANDING)
11)	Region: DURBA	N CENTRAL		
12.1	2206KW21004R0	0053666 - CATO CREST TO DURBAN.		
	MANOR, INTO OV ROAD, RIGHT INT AVENUE / OLD D OUTBOUND: FRO CANONGATE RC ROAD, INTO OWE	VEN AVENUE,INTO BIDSTONE ROAD,RIGHT INTO JAN SMUT O MARKET ROAD,RIGHT INTO LEOPOLD STREET,RIGHT IN UTCH ROAD TAXI RANK AND RETURN AS FOLLOWS. DM WARWICK AVENUE / OLD DUTCH ROAD TAXI RANK RIGH NAD,INTO THE WESTERN FREEWAY (NS) INTO BEREA ROAD	S HIGHV TO WAR IT INTO SOUTH,I	WICK AVENUE AND PROCEED TURNING LEFT INTO WARWICK

		transport Department: Transport Province of KwaZulu-Natal		GAZETTE LGKZNG18-2022-AUG REGION: ALL
1)	Application Nur	nber: APP0142771	2)	Gazette Number: LGKZNG18-2022-AUG
3)		742084 STCOURT DISTRICT TAXI ASSOCIATION	4)	Applicant Address: PO BOX 104 ESTCOURT 3310
5)	Existing Licenc ID NO. NOT APP	e Holder: NOT APPLICABLE PLICABLE	6)	Existing Licence Holder Address: NOT APPLICABLE
7)	Type of applica	tion: NEW OPERATING LICENCE	8)	Operating Licence Number: LGKZN0303000895
9)	Vehicle Type: M	INIBUS	10)	1 X 15 (SEATED) + 0 (STANDING)
11)	Region: UTHUK	ELA		
12.1	2202EN2206LS1	0050195 - ESCOURT TO DURBAN		
12.2	R103, INTO N3, MARKET COMP NO LOADING P/ RETURN JOURN ALTERNATIVE F ON LEAVING TH TURN LEFT TO RETURN JOURN DEPART FROM AND PROCEED	TURN LEFT INTO OLD DUTCH ROAD, TURN RIGHT INTO M. LEX, TO WARWICK AVENUE, INTO UNIVERSITY LANE, TUR ASSENGERS ALONG THE WAY, OFFLOADING PASSENGER NEY. ROUTE IE N3, TURN LEFT TO BEREA SOUTH, TURN RIGHT INTO B UNIVERSITY PARK TAXI RANK, OFFLOADING PASSENGER NEY	ARKET RO IN RIGHT T IS AT RANH OTANIC G S AT RANH FT TO WAF	K NO233 LOADING AND RETURN AS PER ALTERNATIVE ROUTE ARDENS, INTO BEREA ROAD, AND PROCEED ALONG BEREA ROAD, K NO233.
12.2	FROM APPROV R103 TURN RIG	ED TAXI RANK IN ESCOURT, ALEXANDRA STREET TO HAR	RETORIOU	EET, RIGHT INTO ALBERT STREET, INTO DRUMMOND STREET, INTO S STREET, INTO BELL STREET, JOIN VALLEY STREET, ENTER TAXI SE.
12.3	1. PASSENGER: 2. ON THE INBO JOHANNESBUR DESTINATION F 3. ON THE RETI 4. ENTRY OR R. MUST BE SUPP 5. WITHOUT HA (B) OF ACT 22 C BE SUPPLIED T 6. AT RANKS, W RANK, EXCESS 7. RANK PERMI PARTICULAR M. 8. THE VEHICLE 9. THE ALLOCA GOOD FAITH AN DUE TO IT HAVI	UND TRIP TO DURBAN, PIETERMARITZBURG, EMPANGEN G NO PASSENGERS MAY BE PICKED UP ENROUTE FROM IANK. JRN TRIP TO DUNDEE, NO PASSENGERS MAY BE SET DOV ANKING ON PRIVATE PROPERTY IS NOT PERMITTED WITH LIED TO THE BOARD BEFORE UPLIFTING THE OPERATING VING ENTERED INTO AN AGREEMENT WITH THE OTHER C IF 2000, PICKING UP OR SETTING DOWN OF PASSENGERS O THE BOARD. HETHER ON-STREET OR OFF-STREET, ONLY THE TAXIS T VEHICLES MUST HOLD ELSEWHERE AT DESIGNATED HOU TS OR LETTERS OF AUTHORITY MUST BE PRODUCED WH AJOR TOWNS AND CITIES AND IN PARTICULAR IN RESPEC IND OF ANY ROUTE OR PORTION OF HE ROUTE IS SUBJE TION OF ANY ROUTE OR PORTION OF HE ROUTE IS SUBJE	I, VEREEN LEAVING ⁻ WN UNTIL IOUT THE ⁻ à LICENCE PERATOF OPERATOF ON SUCH THAT CAN LDING ARF EN UPLIFT CT OF INTE WELL AS ECT TO TH THAT THE NFORMATI	REACHING THE MAGISTERIAL DISTRICT OF ESCOURT. WRITTEN PERMISSION OF THE LANDLORD, A COPY OF WHICH AS ON A COMMON ROUTE, AS CONTEMPLATED BY SECTION88 (2) I ROUTE IS NOT PERMITTED. A COPY OF SUCH AGREEMENT MUST BE ACCOMMODATED IN THE DEMARCATED AREA MAY OCCUPY THE REARS. TING, IN RESPECT OF ALL RANKS IN MUNICIPAL ARREARS, IN ER-PROVINCIAL DESTINATIONS. PERSONAL LIABILITY INSURANCE. IE CONDITION THAT HAS BEEN APPROVED AND ALLOCATED IN E ROUTE OR PORTION THEREOF WILL, OR HAS CAUSED CONFLICT ION SUPPLIED TO THE BOARD, OR AS A RESULT OF AN ERROR. IN

		transport Department: Transport Province of KwaZulu-Natal		GAZETTE LGKZNG18-2022-AUG REGION: ALL
1)	Application Num	iber: APP0142773	2)	Gazette Number: LGKZNG18-2022-AUG
3)	Applicant: S RAI ID NO. 59021357 Association: CA		4)	Applicant Address: CATOR CREST MAYVILLE DURBAN 4091
5)	Existing Licence ID NO. 78062253	∌ Holder: E MAKHAYE 69084	6)	Existing Licence Holder Address: PO BOX31090 MAYVILLE 4058
7)	Type of applicat LICENCE	ion: DECEASED TRANSFER AND NEW OPERATING	8)	Operating Licence Number: LGKZN1303000336
9)	Vehicle Type: MI	NIBUS	10)	1 X 15 (SEATED) + 0 (STANDING)
11)	Region: DURBA	N CENTRAL		
12.1	2206KW21004R0	0053666 - CATO CREST TO DURBAN.		
	MANOR, INTO OV ROAD, RIGHT INT AVENUE / OLD D OUTBOUND: FRO CANONGATE RC ROAD, INTO OWE	VEN AVENUE,INTO BIDSTONE ROAD,RIGHT INTO JAN SMUT TO MARKET ROAD,RIGHT INTO LEOPOLD STREET,RIGHT IN UTCH ROAD TAXI RANK AND RETURN AS FOLLOWS. DM WARWICK AVENUE / OLD DUTCH ROAD TAXI RANK RIGH VAD,INTO THE WESTERN FREEWAY (NS) INTO BEREA ROAD	S HIGHV TO WAR IT INTO SOUTH,I	WICK AVENUE AND PROCEED TURNING LEFT INTO WARWICK

		transport Department: Transport Province of KwaZulu-Natal		GAZETTE LGKZNG18-2022-AUG REGION: ALL
1)	Application Nun	nber: APP0142783	2)	Gazette Number: LGKZNG18-2022-AUG
3)	Applicant: SH ID NO. 2015/226 Association: NC		4)	Applicant Address: 147 MARCONY DRIVE INDUSTRIAL NEWCASTLE 2940
5)	Existing Licence ID NO. NOT APP	e Holder: NOT APPLICABLE PLICABLE	6)	Existing Licence Holder Address: NOT APPLICABLE
7)	Type of applicat	ion: NEW OPERATING LICENCE	8)	Operating Licence Number: NOTAVAILABLE
9)	Vehicle Type: Bl	s	10)	1 X 36+ (SEATED) + 0 (STANDING)
11)	Region: UTHUK	ELA		
12.1	KZPRERC28764	10 - FROM 147 MARCONY DRIVE TO PRE-ARRANG	ED PICK-UP POINT	S WITHIN THE PROVINCE OF KWAZULU NATAL AND RETURN.

		transport Department: Transport Province of KwaZulu-Natal		GAZETTE LGKZNG18-2022-AUG REGION: ALL
1)	Application Nun	nber: APP0142784	2)	Gazette Number: LGKZNG18-2022-AUG
3)	Applicant: SH ID NO. 2015/226 Association: NC		4)	Applicant Address: 147 MARCONY DRIVE INDUSTRIAL NEWCASTLE 2940
5)	Existing Licence ID NO. NOT APF	e Holder: NOT APPLICABLE PLICABLE	6)	Existing Licence Holder Address: NOT APPLICABLE
7)	Type of applicat	ion: NEW OPERATING LICENCE	8)	Operating Licence Number: NOTAVAILABLE
9)	Vehicle Type: Bl	s	10)	1 X 36+ (SEATED) + 0 (STANDING)
11)	Region: UTHUK	ELA		
12.1	KZPRERC28764	10 - FROM 147 MARCONY DRIVE TO PRE-ARRANG	ED PICK-UP POIN	TS WITHIN THE PROVINCE OF KWAZULU NATAL AND RETURN.

		transport		GAZETTE
2		Department:		
		Transport		
	AND AND ADDREED AN	Province of KwaZulu-Natal		REGION: ALL
1)	Application Nun	nber: APP0142789	2)	Gazette Number: LGKZNG18-2022-AUG
3)	Applicant: NN M ID NO. 73010106 Association: MT		4)	Applicant Address: P.O BOX 35343 HIBBERDENE
5)	Existing Licence ID NO. NOT APF	• Holder: NOT APPLICABLE 'LICABLE	6)	4220 Existing Licence Holder Address: NOT APPLICABLE
7)	Type of applicat	ion: NEW OPERATING LICENCE	8)	Operating Licence Number: LGKZN1003000812
9)	Vehicle Type: M	INIBUS TAXI	10)	1 X 9-16 (SEATED) + 0 (STANDING)
11)	Region: UGU-O	GWINI		
12.1		0047684 - MTWALUME TO PORT SHEPSTONE		
	DROP AND PICK	UP THEN TURN LEFT INTO PORT SHEPSTONE OLD MAIN F	ROAD ALC	HIBBERDENE TURN LEFT INTO HIBBERDENE SPAR TAXI RANK DNG RIGHT TURN INTO BAISLY STREET RIGHT TURN INTO CONNOR ON MANDELA AVENUE ALONG RIGHT TURN INTO PORT SHEPSTONI
	-OR-			
		N ROAD, RIGHT TURN INTO ANGLICAN CHURCH ROAD ALC NE TAXI RANK OR ALONG MARBURGH ROAD INTO FACTOI		TURN INTO NELSON MANDELA AVENUE ALONG RIGHT TURN INTO P AND PICK BACK INTO PORT SHEPSTONETAXI RANK.
12.2	2206LS22066V10	0047685 - MTWALUME TO UMZINTO		
	IFAFA BEACH NO		FT TURN I	E STATION NO79,LEFT TURN INTO N2 FREEWAY LEFT TURN INTO INTO PARK RYNIE UMZINTO104 ALONG WEST OF PARK RYNIE TO IK.
	-OR-			
	RIGHT INTO UM SCOTTBURGH H	ZINTO MAIN ROAD ALONG RIGHT TURN INTO UMZINTO TA)	KI RANK C	LEFT TURN INTO ESPERANZA MAIN ROAD TO UMZINTO ALONG OR RIGHT TURN INTO PARK RYNIE OLD MAIN ROAD ALONG INTO SCOTTBURGH TAXI RANK DROP OFF OR ALONG PENNINGTON
	BACK INTO N2 F	AD UMZINTO LEFT TURN INTO PARK RYNIE ROAD RIGHT		O Nº FREEWAY ALONG LEFT TURN INTO IFAFA BEACH84 DROP IME79 LEFT TURN INTO PORT SHEPSTONE OLD MAIN ROAD ALONG
	-OR-			
	RANK.) HIBBER	DENE OLD MAIN ROAD ALONG RIGHT TURNS MTWALUME TAXI
12.3		0047687 - MTWALUME TO HIBBERDENE		
		JME TAXI RANK TO HIBBERDENE LEFT TURN INTO UMZINT AY ALONG LEFT TURN INTO HIBBERDENE SPAR TAXI RANI		AIN ROAD, RIGHT TURN INTO MTWALUME STATION79 RIGHT TURN
12.4	22064C22063U00	0047688 - 1.7 FROM MTWALUME TAXI RANK TO UMZUMBE		
		D DROP BACK TO MORRISONS CLINIC TAXI RANK D949 LEF		T TURN MSWILILI D946, ALONG RETURN FROM KWAHLONGWA NTO ETSHENI D950 PICK AND DROP ALONG KWAHLONGWA TRIBAL
	ALONG KWAHLO	O CONNOR STREET ALONG RIGHT TURN TO REYNOLD STR		ONE OLD MAIN ROAD RIGHT TURN INTO BAISLY STREET ALONG NG LEFT TURN TO PORT SHEPSTONE TAXI RANK.
	RETURN JOURN USE THE SAME	IEY ROUTES AS ABOVE. ALL LOCAL ROUTES DROP AND PICK I	UPS.	
12.5	22064C21004R10	0049099 - MTWALUME TO DURBAN METRO		
	MOORE ROAD C			IG THE №, INTO M4 (ALBERT LUTHULI FREEWAY), LEFT INTO NND PROCEED TO AN APPROVED TAXI RANK AT THE CORNER OF
	STREET, RIGHT	OVED TAXI RANK AT THE CORNER OF WARWICK AVENUE / INTO MARKET ROAD, LEFT INTO MOORE ROAD, INTO M4 (# , TO THE MTWALUME TAXI RANK.	AND CAO	NGATE ROAD, LEFT INTO WARWICK AVENUE, RIGHT INTO ALICE UTHULI FREEWAY) ALONG THE M4, INTO THE M2 AND PROCEED AS

		transport Department: Transport Province of KwaZulu-Natal	GAZETTE LGKZNG18-2022-AUG REGION: ALL
12.6	22064C2100HE0	0049100 - MTWALUME TO PORT SHEPSTONE	
	RANK (DROP AN INTO REYNOLD OR ALONG MAIN RC OR	ID PICK UP) LÉFT INTO PORT SHEPSTONE OLD MAI STREET, LEFT INTO NELSON MANDELA AVENUE, F DAD, RIGHT INTO ANGLICAN CHURCH ROAD, LEFT I	INTO NELSON MANDELA AVENUE, RIGHT INTO PORT SHEPSTONE TAXI RANK.
		,	K AND RETURN INTO PORT SHEPSTONE TAXI RANK ALONG THE SAME ROUTE.
		MANDELA AVENUE RIGHT INTO REYNOLD STREET	T, LEFT INTO ACKEN STREET LEFT INTO DURBAN OLD MAIN ROAD TO HIBBERDENE DISTRICT COURT AT TURTON INTO MTWALUME TAXI RANK.
	LEFT INTO ISIPC	FU ROAD TO MABHELENI SHAYA MOYA TAXI RANK	K, DROP AND PICK UP, AND RETURN TO MTWALUME TAXI RANK.
	OR FROM MTWALUI STREET, LEFT II INTO REVERSE.	NTO CONNOR STREET ALONG RIGHT INTO REYNOL	HORITY ROAD, RIGHT INTO PORT SHEPSTONE OLD MAIN ROAD, RIGHT INTO BAISLY LD STREET INTO PORT SHEPSTONE TAXI RANK AND RETURN ALONG SAME ROUTE
2.7	22064C22066V10	0049101 - MTWALUME TO UMZINTO	
	INTO IFAFA BEA		0 UMZINTO, RIGHT INTO MTWALUME STATION, №79, LEFT INTO № FREEWAY, LEFT № FREEWAY, ALONG №, LEFT INTO PARK RYNIE AND PROCEED TO UMZINTO INTO TAXI RANK.
	FROM MTWALUI	ME TAXI RANK LEFT INTO AND ALONG UMZINTO OL ROAD AND PROCEED RIGHT INTO UMZINTO TAXI R	LD MAIN ROAD, LEFT INTO ESPERANZA MAIN ROAD TO UMZINTO, RIGHT INTO IANK.
	RIGHT INTO PAF	RK RYNIE OLD MAIN ROAD AND PROCEED TO SCOT IG THE SAME ROUTE TO UMZINTO.	TTBURGH HOSPITAL, RIGHT TURN INTO SCOTTBURGH TAXI RANK, DROP OFF, AND
	INTO N2 FREEW	AD, R104 FROM UMZINTO, LEFT INTO PARK RYNIE	ROAD RIGHT INTO N2 FREEWAY, LEFT INTO IFAFA BEACH, 184 DROP AND RETURN WALUME WEST SIDE OF MTWALUME 179 LEFT INTO PORT SHESPTONE OLD MAIN
		TAXI RANK ALONG MAIN ROAD RIGHT TURN INTO	HIBBERDENE OLD MAIN RIGHT INTO MTWALUME TAXI RANK.

		transport Department: Transport Province of KwaZulu-Natal		GAZETTE LGKZNG18-2022-AUG REGION: ALL
1)	Application Nun	ber: APP0142790	2)	Gazette Number: LGKZNG18-2022-AUG
3)	Applicant: S KW ID NO. 77061157 Association: ND		4)	Applicant Address: BOX 40797 RICHARSBAY 3900
5)	Existing Licence ID NO. NOT APP	Holder: NOT APPLICABLE LICABLE	6)	Existing Licence Holder Address: NOT APPLICABLE
7)	Type of applicat	ion: NEW OPERATING LICENCE	8)	Operating Licence Number: LGKZN1403000931
9)	Vehicle Type: M	NIBUS	10)	1 X 13 (SEATED) + 0 (STANDING)
11)	Region: GREAT	ER NORTH		
12.1	1.1 2206LS2206LS00053528 - EMKHABELA RANK TO DURBAN FROM EMKHABELA RANK TO DURBAN:EMKHABELA RANK TURN RIGHT INTO NEW ROAD(A3825), PROCEED TO ESKEBHENI AREA INTO OLD ROAD (P259), TURN RIGHT EMATABETULU ROAD (D1610) FROM EMATABETULU ROAD (D1610), TURN RIGHT INTO OLD ROAD (P259), TURN RIGHT INTO (P10 TURN RIGHT INTO INANDA ROAD (M25), INTO KWAMASHU HIGHWAY (R102), INTO NORTH COAST ROAD (R102), INTO UMGENI ROAD (R102), INTO SOLDIERS WAY TAXI RANK. 2. FROM SOLDIERS WAY TAXI RANK, TURN RIGHT INTO FIELD STREET INTO ALBERT STREET (R102),INTO OLD ROAD (P259),TURN NGHT INTO NORTH COAST ROAD (R102),INTO KWAMASHU HIGHWAY,INTO INANDA ROAD (M25),TURN LEFT INTO ALBERT STREET (R102),INTO OLD ROAD (P259),TURN LEFT INTO NORTH COAST ROAD (R102),INTO KWAMASHU HIGHWAY,INTO INANDA ROAD (M25),TURN LEFT INTO (P100),TURN LEFT INTO OLD ROAD (P259),TURN LEFT INTO NE ROAD (A3825) BACK INTO OLD ROAD (P259),TURN RIGHT INTO FIELD STREET,TURN LEFT INTO (LEOPOLD STREET INTO CAD ROAD (P259),TURN LEFT INTO NE ROAD (R102),INTO KWAMASHU HIGHWAY,INTO INANDA ROAD (M25),TURN LEFT INTO CANDACK TO EMKHABELA RANK.ALTERNATIVELY 3. FROM SOLDIERS WAY RANK TURN RIGHT INTO FIELD STREET,TURN LEFT INTO LEOPOLD STREET INTO CANDAGATE ROAD,INTO NS FREEWAY,TU RIGHT INTO N2 FREEWAY,TURN LEFT INTO FIELD STREET,TURN LEFT INTO LEOPOLD STREET INTO CANDAGATE ROAD,INTO NS FREEWAY,TU RIGHT INTO N2 FREEWAY,TURN LEFT INTO KWAMASHU HIGHWAY,INTO INANDA ROAD(M25),TURN LEFT INTO (P100),TURN LEFT INTO OLD ROAD (P259),TURN RIGHT INTO NEW ROAD (A3825),BACK INTO OLD ROAD(P259) TURN RIGHT INTO EMATABETHULU ROAD (D1610) TO EMKHABELA RANK.			

CONTINUES ON PAGE 130 OF BOOK 2

Printed by and obtainable from the Government Printer, Bosman Street, Private Bag X85, Pretoria, 0001. Contact Centre Tel: 012-748 6200. eMail: info.egazette@gpw.gov.za Publications: Tel: (012) 748 6053, 748 6061, 748 6065

This gazette is also available free online at www.gpwonline.co.za



KwaZulu-Natal Province KwaZulu-Natal Provinsie Isifundazwe saKwaZulu-Natali

Provincial Gazette • Provinsiale Koerant • Igazethi Yesifundazwe

(Registered at the post office as a newspaper) • (As 'n nuusblad by die poskantoor geregistreer) (Irejistiwee njengephephandaba eposihhovisi)

Vol: 16

PIETERMARITZBURG

1 SEPTEMBER 2022 1 SEPTEMBER 2022 No: 2447

PART 2 OF 2 We all have the power to prevent AIDS AIDS officiels us all Prevention is the cure PART 2 OF 2 AIDS AIDS AIDS HELPUNE 0800 012 322 DEPARTMENT OF HEALTH

N.B. The Government Printing Works will not be held responsible for the quality of "Hard Copies" or "Electronic Files" submitted for publication purposes



		transport Department: Transport Province of KwaZulu-Natal		GAZETTE LGKZNG18-2022-AUG REGION: ALL
1)	Application Nun	nber: APP0142801	2)	Gazette Number: LGKZNG18-2022-AUG
3)	Applicant: MB S ID NO. 83120953 Association: LO		4)	Applicant Address: PO. BOX 1548 LOUWSBURG 3150
5)	Existing Licence ID NO. 58050405	e Holder: SV SIBIYA 556083	6)	Existing Licence Holder Address: P O BOX 1548 LOUWSBURG 3170
7)	Type of applicat	ion: DECEASED TRANSFER	8)	Operating Licence Number: LGKZN0803001158
9)	Vehicle Type: M	INIBUS	10)	1 X 15 (SEATED) + 0 (STANDING)
11)) Region: ZULULAND			
	2207JG2100M100047926 - LOUSBURG TO VRYHEID FROM LOUSBURG TAXI RANK TO PLAZA RANK VRYHEID STARTING POINT LOUSBURG TAXI RANK TURN RIGHT TO 169 PROCEED ALONG THE SAME ROAD PICKING UP AT NHLANGWINI SCHOOL PROCEED TO XAMU STORE PICKING UP AND OFF LOADING, PICKING UP AGAIN AT GOBENI OFF LOADING AND PICKING UP AT CORONATION PROCEEDING TO NKONGOLWANE CONTINUE ALONG THE SAME ROUTE, TURN RIGHT TO STRETCH CRESCENT PASS VRYHEID STATION JOINING CHURCH STREET, TURN RIGHT INTO PLAZA TAXI RANK AND BACK WITH PASSENGERS ALONG THE SAME ROUTE.			
12.2	FROM LOUSBUF			G TAXI RANK TURN RIGHT INTO 169 PROCEED TO LWI DROPPING ALONG SDAKENI TURN LEFT INTO 1666,TURN LEFT INTO P678,AND
12.3	FROM LOUSBUF	PICKING UP AT THOLAKELE TO DLOMODLOMO DROPP		IK TURN LEFT TO 1899 PICKING UP LOWI TO P293 PASS MAKWABI KING UP AT NGOMANE LEFT TO NONGOMA TAXI RANK AND BACK
12.4	2100M12100M10	0047930 - LOUSBURG TO VRYHEID		
	FROM LOUSBUF RANK.	RG TAXI RANK TURN RIGHT TO P69 LEFT INTO UNNAME	D ROAD TO K	WAMBHELE PICKING UP PASSENGERS BACK TO LOUSBURG TAXI
12.5		0047932 - LOUSBURG TO VRYHEID I RANK RIGHT TO P69, PROCEEDING TO ITHALA HOTEL	BACK TO LO	USBURG TAXI RANK.
12.6		0047934 - LOUSBURG TAXI RANK RIGHT INTO R69, RIGH		
12.7	2100M12100M10	0047935 - LOUSBURG TO VRYHEID		
	FROM LOUSBUF	RG TAXI RANK RIGHT INTO R69 LEFT D579 AND RIGHT T	O SGUBUDU	AND BACK THE SAME WAY TO LOUSBURG TAXI RANK.

		transport Department: Transport Province of KwaZulu-Natal		GAZETTE LGKZNG18-2022-AUG REGION: ALL
1)	Application Nur	nber: APP0142802	2)	Gazette Number: LGKZNG18-2022-AUG
3)	Applicant: MB S ID NO. 8312095 Association: LC		4)	Applicant Address: PO. BOX 1548 LOUWSBURG 3150
5)	Existing Licenc ID NO. 58050409	e Holder: SV SIBIYA 556083	6)	Existing Licence Holder Address: PO BOX 1548 LOUWSBURG 3170
7)	Type of application	tion: DECEASED TRANSFER	8)	Operating Licence Number: LGKZN0803001372
9)	Vehicle Type: M	INIBUS	10)	1 X 15 (SEATED) + 0 (STANDING)
11)	Region: ZULULAND			
	2207JG2100M100047926 - LOUSBURG TO VRYHEID FROM LOUSBURG TAXI RANK TO PLAZA RANK VRYHEID STARTING POINT LOUSBURG TAXI RANK TURN RIGHT TO 189 PROCEED ALONG THE SAME ROAD PICKING UP AT NHLANGWINI SCHOOL PROCEED TO XAMU STORE PICKING UP AND OFF LOADING, PICKING UP AGAIN AT GOBENI OFF LOADING AND PICKING UP AT CORONATION PROCEEDING TO NKONGOLWANE CONTINUE ALONG THE SAME ROUTE, TURN RIGHT TO STRETCH CRESCENT PASS VRYHEID STATION JOINING CHURCH STREET, TURN RIGHT INTO PLAZA TAXI RANK AND BACK WITH PASSENGERS ALONG THE SAME ROUTE.			P AND OFF LOADING, PICKING UP AGAIN AT GOBENI OFF LOADING ONG THE SAME ROUTE, TURN RIGHT TO STRETCH CRESCENT
12.2	FROM LOUSBUI			G TAXI RANK TURN RIGHT INTO 189 PROCEED TO LWI DROPPING ALONG SDAKENI TURN LEFT INTO 1866,TURN LEFT INTO P678,AND
12.3	FROM LOUSBUR	PICKING UP AT THOLAKELE TO DLOMODLOMO DROPPI		IK TURN LEFT TO 1899 PICKING UP LOWI TO P293 PASS MAKWABI KING UP AT NGOMANE LEFT TO NONGOMA TAXI RANK AND BACK
12.4	2100M12100M10	00047930 - LOUSBURG TO VRYHEID		
	FROM LOUSBUE RANK.	RG TAXI RANK TURN RIGHT TO R69 LEFT INTO UNNAMED	D ROAD TO K	WAMBHELE PICKING UP PASSENGERS BACK TO LOUSBURG TAXI
12.5	2100M12100M10	00047932 - LOUSBURG TO VRYHEID		
	LOUSBURG TAX	(I RANK RIGHT TO P69, PROCEEDING TO ITHALA HOTEL	BACK TO LO	USBURG TAXI RANK.
12.6		00047934 - LOUSBURG TAXI RANK RIGHT INTO R69, RIGH		
12.7	2100M12100M10	00047935 - LOUSBURG TO VRYHEID		
	FROM LOUSBUR	RG TAXI RANK RIGHT INTO R69 LEFT D579 AND RIGHT TO	S SGUBUDU	AND BACK THE SAME WAY TO LOUSBURG TAXI BANK
L	1			

		transport Department: Transport Province of KwaZulu-Natal		GAZETTE LGKZNG18-2022-AUG REGION: ALL
1)	Application Nun	nber: APP0142819	2)	Gazette Number: LGKZNG18-2022-AUG
3)	Applicant: ZA M ID NO. 73051256 Association: MF		4)	Applicant Address: H777 SOFASONKE ROAD MPUMALANGA T/SHIP HAMMERSDALE 3700
5)	Existing Licence ID NO. 59031303	e Holder: N KHANYILE 326085	6)	Existing Licence Holder Address: C1382 MASHIMANE MPUMALANGA HAMMARSDALE 3699
7)	Type of applicat	tion: NORMAL TRANSFER	8)	Operating Licence Number: LGKZN1503002005
9)	Vehicle Type: M	INIBUS	10)	1 X 9 (SEATED) + 0 (STANDING)
11)	Region: DURBA	N WEST		
12.1	22065P22065F10	0052033 - MPUMALANGA – CAMPERDOWN.		
	ROUTE: P385, N OUTBOUND: FR	/I MPUMALANGA. 3, P418, CHURCH STREET, VR PLANK SQUARE TO CAMPE OM CAMPERDOWN TAXI RANK – ADJACENT TO CAMPERD NK SQUARE, SHEPSTONE, BISHOP, P418, N3, P385 TO MP	OWN STA	
12.2	INBOUND: FROM CHURCH, MASU OUTBOUND: FR ROAD), INTERCI (A) P385, N3, P4 P338 (UMLAAS F BOOM. (B) P385, N3, P4 P338 (UMLAAS F	KWANA (EAST), BOOM STREET TO BOOM / RETIEF TAXI T OM BOOM / TAXI TERMINAL (KPC0013), BOOM STREET, M/ HANGE, N3, P385. INBOUND 18, CHURCH STREET, VR PLANK SQUARE (CAMPERDOWN ROAD) INTERCHANGE, N3, MARKET ROAD INTERCHANGE, 18, CHURCH STREET, VR PLANK SQUARE (CAMPERDOWN	RCHANGE ERMINAL ASUKWAN, I TAXI RAN N3, BHAN	, N3, MARKET ROAD INTERCHANGE, N3, BHAMBATHA (GREYTOWN),

		transport		GAZETTE
9		Department: Transport		LGKZNG18-2022-AUG
4		Province of KwaZulu-Natal		REGION: ALL
1)	Application Nun	nber: APP0142824	2)	Gazette Number: LGKZNG18-2022-AUG
3)	Applicant: NJ M ID NO. 79100658 Association: FC		4)	Applicant Address: B 761 NDABEZITHA RD FOLWENI T/SHIP ISIPINGO 4133
5)	Existing Licence ID NO. 58110755	e Holder: B MTHIYANE 508080	6)	Existing Licence Holder Address: 22 STREET LOT 4398 CATO CRECST KWA-ZULU NATAL 3857
7)	Type of applicat	tion: NORMAL TRANSFER	8)	Operating Licence Number: LGKZN1103000864
9)	Vehicle Type: M	INIBUS	10)	1 X 15 (SEATED) + 0 (STANDING)
11)	Region: NINGIZ	MU 1		
12.1	2206PT2209WC00051018 - FOLWENI TO ISIPINGO FROM ISIPINGO RANK ON JADWAT STREET, RIGHT OLD MAIN ROAD, TURN RIGHT TO M85, PROCEED TOWARDS MALUKAZI TOWNSHIP. AFTER PASSING MBHOKODWENI BRIDGE, DROPPING AND PICKING OF PASSENGERS GOING TO FOLWENI, PASSING EMATSHENI AMHLOPHE, NSIMBINI, POLICE STATION, NKONKA RESERVE, DODOZA RESERVE, FOLWENI GARAGE, FOLWENI POLICE STATION, TURN LEFT NDABEZITHA ROAD, INTO FOLWENI TAXI RANK AND RETURN BACK ON THE SAME ROUTE.			
	FROM FOLWENI TAXI RANK ON NDABEZITHA ROAD, PROCEED ALONG NDABEZITHA ROAD, TURN RIGHT M\$5, TURN LEFT TO OLD MAIN ROAD, INTO JEFFELS ROAD, INTO WILCOX ROAD, PASS TRADE CENTRE, TURN RIGHT TO PROSPECTON ROAD, TURN LEFT INTO N, PASS DURBAN INTERNATIONAL AIRPORT, LEFT INTO INKOSI ALBERT LUTHULI HIGHWAY, TURN OFF MEREWENT, RIGHT DURANTA ROAD, TURN LEFT LANSDOWNE ROAD, RIGHT LERWICK ROAD, LEFT CHAMBERLAIN ROAD, LEFT BLUFF ROAD, TURN RIGHT BLAFOUR ROAD, PROCEED STRAIGHT THEN TURN LEFT INTO TEAKWOOD ROAD, INTO JACOBS ROAD, TURN AROUND AT THE M# INTERCHANGE, BACK ALONG BALFOUR ROAD, RIGHT INTO QUALITY STREET LEFT M4 / INKOSI ALBERT LUTHULI HIGHWAY, LEFT N2, RIGHT PROSPECTON ROAD, LEFT OLD MAIN ROAD, RIGHT TO JADWAT STREET, INTO ISIPINGO TAXI. RANK.			
12.3	FROM AN APPR ROAD, TURN RIG		OYOTA COMPANY	D, TURN RIGHT M35, PROCEED ALONG M35, LEFT INTO OLD MAIN TURN LEFT TO THE AVENUE EAST, TURN RIGHT PROSPECTON ISIPINGO.
12.4	2206PT2209WC0	00051021 - 4. FOLWENI TO WINKELSPRUIT.		
	ROAD, TURN RIG	GHT INTO KINGSWAY, OVER MBHOKODWENI BRID	OGE, PASS ATHLON HE WINKELSPRUIT	EFT OLD MAIN ROAD, TURN RIGHT JEFFELS ROAD, INTO JOYNER IE PARK, KINGSWAY HOSPITAL, PROCEED ALONG 1702, PASS TESTING CENTRE, ALONG R02, BECOMING KINGSWAY, INTO
12.5	2206PT2209WC0	00051022 - 5. GOLOKODO RESERVE TO ISIPINGO		
	M35, PASSING A SCHOOL, TURN	MATSHE AMHLOPHE RESERVE, NKONKA RESERV LEFT INTO ENHLE HIGH SCHOOL, TURN AROUND	/E, NSIMBINI POLIC	AN RIGHT MS5, PASSING MALUKAZI TOWNSHIP, PROCEED ALONG EE STATION, TURN LEFT GOLOKODO HIGHWAY, PASS GOLOKODO JRCH, RETURN TO ISIPINGO RANK ON THE SAME ROUTE.
12.6	2206PT21004R0	0051023 - FOLWENI TO DURBAN		
	NATHANIEN HP RIGHT R102/PR0	SCHOOL, TURN RIGHT R603, LEFT M35, LEFT OLD	MAIN ROAD, INTO	RE, ZAMAKAHLE STORE, CHARLES SABLEO HIGH SCHOOL, JEFFELS ROAD, INTO WILCOX ROAD, PASS TRADE CENTRE, I WARWICK AVENUE, INTO UNIVERSITY AVENUE AND PROCEED TC
	RETURN TRIP.			
	PARK STREET, I LEFT WILCOX R	INTO M4 / INKOSI ALBERT LUTHULI HIGHWAY, LEFT	TN2, PASS DURBAN MALUKAZI TOWNSI	SYRINGA ROAD, LEFT BEREA ROAD, INTO WEST STREET, RIGHT I INTERNATIONAL AIRPORT, TURN RIGHT PROSPECTON ROAD, HIP, AFTER MBHOKODWENI BRIDGE, PICK AND DROP OFF

		transport Department: Transport Province of KwaZulu-Natal		GAZETTE LGKZNG18-2022-AUG REGION: ALL
1)	Application Nur	nber: APP0142830	2)	Gazette Number: LGKZNG18-2022-AUG
3)	Applicant: A PA ID NO. 7909010	THARUTH	2) 4)	Applicant Address: 10 DEBONAIR PLACE MORTON CHARTSWORTH KWA-ZULU NATAL 4092
5)	Existing Licence ID NO. NOT APP	e Holder: NOT APPLICABLE PLICABLE	6)	Existing Licence Holder Address: NOT APPLICABLE
7)	Type of applicat	tion: NEW OPERATING LICENCE	8)	Operating Licence Number: NOTAVAILABLE
9)	Vehicle Type: M	INIBUS	10)	1 X 13 (SEATED) + 0 (STANDING)
11)	Region: NINGIZ	MU 2	-	
12.1	ROUTE 5 (FROM BY THE TAXI AS			DURBAN) IS LIMITED TO300 VEHICLES PER DAY TO BE IDENTIFIED ST BE SUBMITTED TO THE BOARD AND THE METRO POLICE ON A
12.2	22064S22064S00	0050291 - MONTFORD TO MONTFORD		
	RIGHT INTO NA MONTFORD SHO	TURE RESERVE ROAD, PROCEED TO SEVEN TANKS AND F OPPING COMPLEX.		INTO ROAD701, RIGHT INTO ROAD 702, RIGHT INTO ROAD 704, LONG THE FORWARD ROUTE IN REVERSE TO RANK NO.113 AT
12.3	22064X21004R00050283 - CHATSWORTH TO DURBAN METRO FROM PRIVATE RANKING FACILITIES : CHECKERS CENTRE IN JOYHURST STREET TO SHALLCROSS RIDGE CENTRE IN LINK ROAD, TURN RIGHT INTO JOYHURST STREET, TURN RIGHT INTO CHATSWORTH CIRCLE, LEFT INTO CROFTDENE DRIVE, RIGHT INTO MONTDENE DRIVE, LEFT INTO ROAD702, LEFT INTO ROAD 701, RIGHT INTO ROAD 751, RIGHT INTO MOORTON DRIVE, LEFT INTO ARENA PARK DRIVE, DIRECT TO MOORCROSS DRIVE, RIGHT INTO CROSSMOOR DRIVE, LEFT INTO MOORCROSS DRIVE, RIGHT INTO KLAARWATER ROAD, RIGHT INTO LINK ROAD, UP UNTIL SHALLCROSS RIDGE CENTRE AND RETURN ALONG THE SAME ROUTE TO CHECKERS CENTRE IN JOYHURST STREET.			
12.4		0050286 - CHECKERS CENTRE IN JOYHURST STREET IN CH		
	FROM CHECKERS CENTRE IN JOYHURST STREET, CHATSWORTH, RIGHT INTO MAIN STREET, LEFT INTO CHATSDENE STREET, RIGHT INTO FLOREN NIGHTINGALE DRIVE, LEFT INTO HIGGINSON HIGHWAY, RIGHT INTO CROSSMOOR DRIVE, LEFT INTO MOORCROSS DRIVE, LEFT INTO ROAD1124 UP UNTIL THE CORNER WITH KLAARWATER DRIVE, AND RETURN ALONG ROAD1124, LEFT INTO MOORCROSS DRIVE, INTO ARENA PARK DRIVE, RIGHT INTO MOORTON DRIVE, LEFT INTO ROAD 751, LEFT INTO ROAD 701, RIGHT INTO 702, RIGHT INTO MOORCROSS DRIVE, INTO ARENA PARK DRIVE, RIGHT INTO MOORTON DRIVE, LEFT INTO ROAD 751, LEFT INTO ROAD 701, RIGHT INTO 702, RIGHT INTO NOAD 502, LEFT INTO ROAD 501, RIGHT INTO ARENA PARK DRIVE, RIGHT INTO MOORTON DRIVE, LEFT INTO ROAD 751, LEFT INTO ROAD 701, RIGHT INTO 702, RIGHT INTO MOODEN DRIVE, INTO ROAD 501, RIGHT INTO ADAD 701, RIGHT INTO MOORTON DRIVE, LEFT INTO ROAD 501, RIGHT INTO MAIN STREET, INTO ROAD301, RIGHT INTO MOODENTDRIVE, RIGHT INTO CLLIER AVENUE RIGHT INTO CHATSWORTH MAIN ROAD, INTO PELICAN DRIVE, LEFT INTO HAVENSIDE DRIVE, RIGHT INTO MOORE ROAD, RIGHT INTO HIGGINSON HIGHWAY, INTO GRIMBYS ROAD, LEFT INTO SUDH COAST ROAD, RIGHT INTO SUDH COAST ROAD, RIGHT INTO SOLDH COAST ROAD, RIGHT INTO SOLTH RIGHT RIGHT INTO SOLTH COAST ROAD, RIGHT INTO SOLTH COAST ROAD, RIGHT INTO SOLTH RIGHT RIGHT INTO SOLTH RIGHT RIGHT INTO SOLTH RIGHT RITO ROAD STREET INTO RANK 116 AND RETURN ALONG PRINCE ALFRED, INT			DRIVE, LEFT INTO MOORCROSS DRIVE, LEFT INTO ROAD1124 UP EFT INTO MOORCROSS DRIVE, INTO ARENA PARK DRIVE, RIGHT 2, RIGHT INTO ROAD 502, LEFT INTO ROAD 501, RIGHT INTO ARENA DAD301, RIGHT INTO WOODHURST DRIVE, INTO COLLIER AVENUE, DE DRIVE, RIGHT INTO IMPALA DRIVE, RIGHT INTO HIGGINSON JTHERN FREEWAY, LEFT INTO MOORE ROAD, RIGHT INTO WARWICI 5 STREET RANK NO84 OR ALTERNATIVELY INTO ALBERT STREET,
12.5	22064X21004R0	0050287 - CHECKERS CENTRE IN JOYHURST STREET IN CH	ATSWOF	RTH, TO DURBAN:
	FROM CHECKERS CENTRE IN JOYHURST STREET, CHATSWORTH, RIGHT INTO MAIN STREET, LEFT INTO CHATSDENE STREET, RIGHT INTO FLORENC NIGHTINGALE DRIVE, LEFT INTO HIGGINSON HIGHWAY, RIGHT INTO CROSSMOOR DRIVE, LEFT INTO MOORCROSS DRIVE, LEFT INTO ROAD1124 UP UNTIL THE CORNER WITH KLAARWATER DRIVE, AND RETURN ALONG ROAD1124, LEFT INTO MOORCROSS DRIVE, INTO ARENA PARK DRIVE, RIGHT INTO MOORTON DRIVE, LEFT INTO ROAD 751, LEFT INTO ROAD 701, RIGHT INTO 72, RIGHT INTO ROAD 52, LEFT INTO ROAD 501, RIGHT INTO MOORTON DRIVE, LEFT INTO ROAD 751, LEFT INTO MOORCROSS DRIVE, INTO ARENA PARK DRIVE, RIGHT INTO MOORTON DRIVE, LEFT INTO ROAD 751, RIGHT INTO MAIN STREET, INTO ROAD301, RIGHT INTO WOODHURST DRIVE, INTO COLLIER AVENUE, RIGHT INTO CHATSWORTH CIRCLE, RIGHT INTO MAIN STREET, INTO ROAD301, RIGHT INTO WOODHURST DRIVE, INTO COLLIER AVENUE, RIGHT INTO CHATSWORTH MAIN ROAD, INTO PELICAN DRIVE, LEFT INTO HAVENSIDE DRIVE, RIGHT INTO IMPALA DRIVE, RIGHT INTO HIGGINSON HIGHWAY, INTO GRIMBYS ROAD, LEFT INTO SOLDIERS WAY, RIGHT INTO SUDTHERN FREEWAY, LEFT INTO MOORE ROAD, RIGHT INTO SOLDIERS WAY, RIGHT INTO PINE STREET RANK NO84 OR ALTERNATIVELY INTO ALBERT STREET, THEN LEFT INTO PRINCE EDWARD STREET, INTO RANK 116 AND RETURN ALONG PRINCE ALFRED, INTO SMITH STREET, INTO SOUTHERN FREEWAY AND RETURN ALONG THE FORWARD BOTTE IN REVERSE.			
12.6	FROM RANK NC CHATSWORTH HAVENSIDE DR	CIRCLE, RIGHT INTO FLORENCE NIGHTINGALE DRIVE, RIGI	HT INTO \	I HEIGHTS SHOPPING CENTRE IN IMPALA DRIVE, RIGHT INTO VESTCLIFF DRIVE, DIRECT INTO PELICAN DRIVE, RIGHT INTO CENTRE AND RETURN ALONG THE FORWARD ROUTE IN REVERSE
12.7	22064X22064X00	0050284 - CHATSWORTH TOWN CENTRE TO CHATSWORTH		
	INTO ERICA AVE ROAD, AND PRO	ENUE, RIGHT INTO SYRINGA AVENUE, LEFT INTO WOOHUF DCEED TO LOTUS GARAGE AND RETURN ALONG THE FOR	IST DRIVE	LORENCE NIGHTINGALE DRIVE, LEFT INTO SUNSET AVENUE, LEFT E, RIGHT INTO COLLIER AVENUE, LEFT INTO CHATSWORTH MAIN UTE IN REVERSE TO CHECKERS CENTRE IN JOYHURST STREET.
12.8	22064X22064X00	0050285 - CHATSWORTH TO CHATSWORTH.		
	BULL-BULL DRIV PROCEED INTO	/E, LEFT INTO HAVENSIDE DRIVE, LEFT INTO SUMMERFIEL SILVERGLEN SHOPPING MALL AND RETURN ALONG THE F	.D ROAD, FORWARI	NOFTDENE DRIVE, RIGHT INTO SILVERGLEN DRIVE, DIRECT INTO LEFT INTO PELICAN DRIVE, LEFT INTO SILVERGLEN DRIVE, AND D ROUTE IN REVERSE TO CHECKERS IN JOYHURST STREET.
12.9	22064X22064X00	0050290 - CHATSWORTH CIRCLE TO CHATSWORTH RIDGE	CENTRE.	
	CIRCLE, LEFT IN INTO MOORTON MOORCROSS D	NTO CROFTDENE DRIVE, RIGHT INTO MONTDENE DRIVE, L N DRIVE, LEFT INTO ARENA PARK DRIVE , DIRECT INTO MO	eft into orcros road, pr	OCEED TO CHATSWORTH RIDGE CENTRE AND RETURN ALONG

×		trancoat		0 A 7 E T T E
2		transport		GAZETTE
2		Department: Transport		LGKZNG18-2022-AUG
	ALL ALL ALL ALL ALL ALL ALL ALL ALL ALL	Province of KwaZulu-Natal		REGION: ALL
1)	Application Nur	nber: APP0142841	2)	Gazette Number: LGKZNG18-2022-AUG
3)	Applicant: VP X ID NO. 79032558		4)	Applicant Address: LA 853
		VA-MASHU TAXI OWNERS ASSOCIATION		SIBISI ROAD
				KWAZULU NATAL
5)	Existing Licence ID NO. 74020274	e Holder: SK MBATHA 478081	6)	4360 Existing Licence Holder Address: G670 FELAPHAKATHI ROAD KWAMASHU TOWNSHIP KWAMASHU KWA-ZULU NATAL 4360
7)	Type of applicat	tion: NORMAL TRANSFER	8)	Operating Licence Number: LGKZN1403001492
9)	Vehicle Type: M	INIBUS	10)	1 X 14 (SEATED) + 0 (STANDING)
11)	Region: GREAT			
12.1	2206LN2206RK0	0047573 - KWA-MASHU CAMP TO PINETOWN		
		DAD, INANDA ROAD, INANDA HIGHWAY, RIGHT INTO THE ROAD (M31), LEFT INTO CROMPTON STREET, RIGHT INT		M19, LEFT INTO SHEPSTONE ROAD, INTO BEVISS ROAD, RIGHT EET AND PROCEED TO THE TAXI RANK IN HILL STREET.
12.2	2206UW2206RK	00048170 - KWA-MASHU TO PINETOWN		
		AD, INANDA ROAD, INANDA HIGHWAY, RIGHT INTO THE ROAD (M31),LEFT INTO CROMPTON STREET, RIGHT INT(M19,LEFT INTO SHEPSTONE ROAD, INTO BEVISS ROAD, RIGHT
12.3		0048164 - FROM KWAMASHU SECTIONS C,D,& B,K & J AN		
	2.1 C, D & B:			
	ROAD, INTO INA		AY (NB) ALON	AMANZIMTOTI ROAD, LEFT INTO MALANDELA ROAD, INTO INANDA IG WESTERN FREEWAY (№), LEFT TO BEREA ROAD NORTH, OLD , LEFT INTO FIELD TO SOLDIER'S WAY TAXI RANK.
	ALTERNATIVEL	<i>Υ</i> .		
	FROM COMMER	ICIAL ROAD, RIGHT GARDNER STREET, RIGHT INTO PINE	E STREET IN	TO WESTERN FREEWAY.
	ALTERNATIVEL	Υ.		
	MALANDELA RC	DAD, M25, N2, INTO WESTERN FREEWAY (N3).		
	2.2 K & J			
	MKHIWANE ROA RIGHT INTO N2	AD, RIGHT INTO NYALA ROAD, INTO UNDLONDLO ROAD,	RIGHT INTO WESTERN	TINTO MPANGELE ROAD, LEFT INTO MCAKA ROAD, LEFT INTO MALANDELA ROAD, INANDA ROAD, INTO INDANDA HIGHWAY, FREEWAY (NB), LEFT TO BEREA ROAD NORTH,INTO OLD DUTCH NTO FIELD, TO SOLDIER'S WAY TAXI RANK.
	ALTERNATIVEL	4		
	FROM COMMER	CIAL ROAD, RIGHT INTO GARDNER STREET, RIGHT INTO	O PINE STRE	ET TO WESTERN FREEWAY.
	ALTERNATIVEL	Υ.		
	MALANDELA RC	DAD, M25, N2, INTO WESTERN FREEWAY (N3).		
	2.3. L & M:			
	MALANDELA RC FREEWAY (N3),	AD, INTO INANDA ROAD, INTO INANDA HIGHWAY, RIGHT	INTO Nº WE	TO ZULU ROAD, LEFT INTO NTOMBELA ROAD, RIGHT INTO STERN FREEWAY (N3) EAST BOUND, ALONG TO WESTERN HT INTO GREY STREET, LEFT INTO COMMERCIAL, LEFT INTO FIELD
	ALTERNATIVEL	Υ.		
	FROM COMMER	CIAL ROAD, RIGHT INTO GARDNER STREET, RIGHT INTO	O PINE STRE	ET TO WESTERN FREEWAY.
	ALTERNATIVEL	Υ.		
	MALANDELA RC	DAD, M25, N2, INTO WESTERN FREEWAY (N3).		
	ALTERNATIVEL	<i>イ.</i>		
	MAKHATHINI RO WESTERN FREE	DAD, LEFT INTO MLANGENI ROAD, LEFT INTO NTOMBELA	(NB), LEFT	D, RIGHT INTO SIBISI ROAD, INTO MKHWANAZI ROAD, LEFT INTO DINANDA ROAD, INTOINANDA HIGHWAY, RIGHT INTO № INTO TO BEREA ROAD NORTH, INTO OLD DUTCH ROAD, ALICE STREET, SOLDIER'S WAY TAXI RANK.
	ALTERNATIVEL	<i>(</i> .		
	FROM COMMER	CIAL ROAD, RIGHT INTO GARDNER STREET, RIGHT INTO	D PINE STRE	ET TO WESTERN FREEWAY.
	ALTERNATIVEL	<i>(</i> .		
	MALANDELA RC	AD, M25, N2 INTO WESTERN FREEWAY (N3).		

		transport	CA7ETTE		
2		Department:	GAZETTE		
		Transport	LGKZNG18-2022-AUG		
	And Andrew Market	Province of KwaZulu-Nata	I REGION: ALL		
12.4	2206UW21004R0	00048158 - KWA-MASHU TOWNSHIP TO	DURBAN		
	FROM KWA-MASHU TAXI RANK, INTO MALANDELA ROAD, INTO INANDA ROAD, INTO INANDA HIGHWAY, RIGHT INTO B , INTO WESTERN FREEWAY (NB) ALONG THE WESTERN FREEWAY (NB), LEFT INTO BEREA ROAD NORTH, INTO OLD DUTCH ROAD, ALICE STREET, RIGHT INTO GREY STREET, LEFT INT(COMMERCIAL, LEFT INTO FIELD STREET TO SOLDIER'S WAY TAXI RANK.				
	FROM COMMERCIAL ROAD, TURN RIGHT INTO GARDNER STREET, RIGHT INTO PINE STREET TO WESTERN FREEWAY.				
	INANDA ROAD C	OFF-RAMP, INANDA HIGHWAY, MALAN			
12.5		/00048169 - KWA-MASHU TO STANGEF			
	ALONG MALANE	DELA ROAD, RIGHT INTO M25, LEFT IN ET, RIGHT INTO WICK STREET, RIGHT	ROVED TAXI RANK IN STANGER TO VERULAM TO THE N2, ALONG THE N2 LEFT INTO M41, ALONG THE M41 RIGHT INTO WICK STREET, LEFT INTO INTO R102, PROCEED ALONG R102, PROCEED ALONG R102 TO STANGER DIRECT AND RETURN.		
12.6		00048173 - KWA-MASHU TO POINT			
	ROAD, RIGHT IN	ITO BRICKHILL ROAD, INTO POINT RO			
		OM POINT ROAD, RIGHT INTO BAY TE MALANDELA ROAD, INTO KWA-MASH	RRACE ROAD, RIGHT INTO STANGER STREET, INTO ARGYLE ROAD, INTO UMGENI ROAD, INTO U TAXI RANK.		
12.7	2206UW2206UD	00048176 - KWA-MASHU TOWNSHIP TO	D KWA-MASHU L & M		
		SHU TO CROSSROADS.			
			DELA ROAD, LEFT INTO BHEJANE ROAD, RIGHT INTO HLOBANE ROAD, LEFT INTO NDLONDLO ROAD, LEFT INTO NTOMBELA ROAD INTO MALANDELA ROAD (CROSSROAD TAXI RANK).		
		-MASHU TO M SECTION (NHLUNGWAN			
			D LEFT INTO BHEJANE ROAD, LEFT INTO NYALA ROAD LEFT INTO MPUKANE ROAD, RIGHT INTO D NTUZUMA ACCESS ROAD, RIGHT INTO M25, INTO BESTER TAXI RANK AND RETURN ALONG THE		
	10.3 FROM KWA	-MASHU TO BESTER			
			NDELA ROAD, INTO BHEJANE ROAD, LEFT INTO SIBISI ROAD, RIGHT INTO NYALA ROAD, RIGHT ROAD, TO BESTER RANK AND RETURN ALONG THE SAME ROUTE.		
	10.4 FROM KWA	-MASHU TO L SECTION			
		XXI RANK INTO MALANDELA ROAD, INT DNDWE ROAD, LEFT INTO PHITHI ROA	O BHEJANE ROAD, LEFT INTO NYALA ROAD, INTO MBONDWE ROAD,RIGHT INTO INGCEBO DRIVE, D,DIRECT AND RETURN.		
	10.5 FROM KWA	-MASHU TAXI RANK TO N SECTION.			
			AD, INTO BHEJANE ROAD, LEFT INTO NYALA ROAD, INTO UNDIYAZANA DRIVE, LEFT INTO T INTO UMATHINTA DRIVE, LEFT INTO IBOHLOLOLO DRIVE, AND RETURN ALONG THE SAME		
	10.6 KWA-MASH	IU TAXI RANK TO K & J.			
		E ROAD, LEFT INTO QOPHAMUTHI ROA	AD, RIGHT INTO MKHIWANE ROAD, LEFT INTO MCAKA ROAD, RIGHT INTO MPANGELE ROAD, LEFT D, LEFT INTO SAGWACA ROAD, RIGHT INTO NKONJANE ROAD LEFT INTO MALANDELA ROAD,		
12.8	2206UW2206RK	00048168 - KWA-MASHU TO PINETOWI	N		
	MALANDELA RC	DAD, LEFT INTO BHEJANE ROAD, ALON	APPROVED TAXI RANK IN PINETOWN VIA BESTER, CROSSROADS DIRECT AND RETURN.ALONG IG BHEJANE ROAD, LEFT INTO SIBISI ROAD, RIGHT INTO NYALA ROAD, RIGHT INTO BHUNGEZI 25 ON- RAMP AND PROCEED TO BESTER'S TAXI RANK.		
		DELA ROAD, LEFT INTO BHEJANE ROA ROSSROADS TAXI RANK.	D, RIGHT INTO ZULU ROAD, LEFT INTO NTOMBELA ROAD, LEFT INTO MALANDELA ROAD AND		
	THE N2, RIGHT		NY OF THE ROUTES ABOVE INTO AND ALONG MALANDELA ROAD, INTO INANDA ROAD, RIGHT INT(OHN AVENUE, RIGHT INTO OLD MAIN ROAD (M81), LEFT INTO CROMPTON ROAD, RIGHT INTO HILL		
12.9	2206UW2206U20	00048172 - KWA-MASHU TO VERULAM			
	ALONG R102, RI ALONG R102, RI	IGHT INTO WICKS STREET, LEFT INTO IGHT INTO NORTHERN DRIVE, RIGHT I	D HUNSLET ROAD, RIGHT INTO ABERDARE DRIVE, LEFT INTO PHOENIX HIGHWAY, LEFT INTO 1702, IRELAND STREET, RIGHT INTO MOSS STREET RIGHT INTO WICKS STREET, LEFT INTO 1702, NTO PHOENIX HIGHWAY, RIGHT INTO INDUSTRIAL PARK ROAD, INTO NTUZUMA ACCESS ROAD, T INTO BHEJANE ROAD AND PROCEED TO THE RANK ON MALANDELA ROAD AT KWA-MASHU		
12.10	2206UW2206UJ0	00048174 - KWA-MASHU TO KWA-MASH	iu B D		
	ROAD, LEFT INT PHEPHELO ROA	TO SIKHINDI ROAD, LEFT INTO GIYA RO AD, RIGHT INTO MQHINO ROAD, RIGHT D, INTO SIGWEGWE ROAD, INTO UMS	NK (UMSUNDUZI ROAD) INTO AMANZIMTOTI ROAD, UBUBANE ROAD, LEFT INTO ISIHLABELELO DAD, RIGHT INTO INTO THABATHA ROAD, RIGHT INTO SIKHINDI ROAD AND BACK TO ISIHLABELELO ROAD, VIA UNDUZI ROAD TO KWA-MASHU TAXI RANK (UMSUNDUZI RANK) AND BACK WITH THE SAME		

		transport	GAZETTE
2		Department:	
		Transport	
100	ANALISE BANK	Province of KwaZulu-Nata	I REGION: ALL
12.11		/00048175 - CROSSROADS TO KWA-MA	
			IDELA ROAD, INTO UBUBANE ROAD, RIGHT INTO SIGWEGWE ROAD, LEFT INTO INGOME ROAD, GO ROAD AND RETURN BACK ALONG THE SAME ROUTE.
	LUTHULI ROAD,		ATION VIA MALANDELA ROAD, RIGHT INTO NTOMBELA ROAD, RIGHT INTO ZULU ROAD, LEFT INTO T INTO HLOBANI ROAD, LEFT INTO BHEJANE ROAD INTO KWA-MASHU TAXI RANK (MALANDELA
12.12	2206LN21004S0	0047566 - KWA-MASHU TO DURBAN	
	ALONG THE WE		AD, INTO INANDA ROAD, INTO INANDA HIGHWAY, RIGHT INTO 🛛, INTO WESTERN FREEWAY (\B) IEA ROAD NORTH, INTO OLD DUTCH ROAD, ALICE STREET, RIGHT INTO GREY STREET, LEFT INTC 'S WAY TAXI RANK.
	FROM COMMER	CIAL ROAD RIGHT INTO GARDNER ST	REET, RIGHT INTO PINE STREET, TO WESTERN FREEWAY.
			N'S WAY TAXI RANK, TO FIELD STREET, LEFT INTO LEOPOLD STREET, TO CANNONGATE ROAD, AD OFF-RAMP, INANDA HIGHWAY, MALANDELA ROAD.
12.13	2206LN2206RK0	0047567 - KWA-MASHU CAMP TO PINE	TOWN
	BHUNGEZI ROA	D, RIGHT INTO NTUZUMA ACCESS, RIC	IE ROAD, ALONG BHEJANE ROAD, LEFT INTO SIBISI ROAD, RIGHT INTO NYALA ROAD, RIGHT INTO GHT INTO M25 ON-RAMP AND PROCEED TO BESTER'S TAXI RANK. * ALONG MALANDELA ROAD, LEFT INTO NTOMBELA ROAD, LEFT INTO MALANDELA ROAD AND PROCEED TO CROSSROADS
	N2, RIGHT INTC		IY OF THE ROUTES ABOVE INTO AND ALONG MALANDELA ROAD, INTO INANDA ROAD, RIGHT INTC I AVENUE, RIGHT INTO OLD MAIN ROAD (1/131), LEFT INTO CROMPTON ROAD, RIGHT INTO HILL
12.14	2206LN22027Q1	0047570 - KWA-MASHU CAMP TO STAN	NGER
	ALONG MALANE	DELA ROAD, RIGHT INTO M25 ,LEFT IN	ROVED TAXI RANK IN STANGER VIA VERULAM TO THE N2, ALONG THE N2, LEFT INTO M41, ALONG THE M41, RIGHT INTO WICK STREET, LEFT IGHT INTO RI02, PROCEED ALONG R102, PROCEED ALONG R102 TO STANGER DIRECT AND
12.15	2206LN2206U20	0047576 - KWA-MASHU CAMP TO VERU	JLAM
	INTO R102, ALO R102, ALONG R ¹	NG R102, RIGHT INTO WICKS STREET, 102, RIGHT INTO NORTHERN DRIVE, RI O BHUNGEZI ROAD, LEFT INTO NYALA	D, INTO HUNSLET ROAD, RIGTHT INTO ABERDARE DRIVE, LEFT INTO PHOENIX HIGHWAY, LEFT , LEFT INTO IRELAND STREET, RIGHT INTO MOSS STREET, RIGHT INTO WICKS STREET, LEFT INTC IGHT INTO PHOENIX HIGHWAY, RIGHT INTO INDUSTRIAL PARK ROAD, INTO NTUZUMA ACCESS A, RIGHT INTO BHEJANE ROAD AND PROCEED OT THE RANK ON MALANDELA ROAD AT
12.16	2206LN2206M10	0047580 - KWA-MASHU CAMP TO POIN	т
		HU TAXI RANK INTO MALANDELA ROA . ROAD, INTO POINT ROAD, DIRECT AN	ID, INTO M25 INTO NORTH COAST ROAD, INTO UMGENI ROAD, LEFT INTO ARGYLE ROAD, RIGHT ND RETURN.
		DAD, RIGHT INTO BAYTERRACE ROAD VAMASHU TAXI RANK.	, RIGHT INTO STANGER STREET, INTO ARGYLE ROAD, INTO UMGENI ROAD, INTO MALANDELA
12.17	2206LN2206LN0	0047583 - KWA-MASHU CAMP TO C,B 8	& D ROUTES
	ROAD, LEFT INT RIGHT INTO SIK	O SIKHINDI ROAD, LEFT INTO GIYA RO	K (UMSUNDUZI ROAD) INTO AMANZIMTOTI ROAD, UBUBANE ROAD, LEFT INTO ISIHLABELELO DAD, RIGHT INTO PHEPHELO ROAD, RIGHT INTO MOHINO ROAD, RIGHT INTO THABATHA ROAD, O ROAD, VIA UMBANDO ROAD, INTO SIGWEGWE ROAD, INTO UMSUNDUZI ROAD TO KWAMASHU SAME ROUTE TO C, B & D.
12.18	2206LN2206LN0	0047585 - CROSSROADS TAXI RANK TO	O KWAMASHU STATION VIA C & D.
			ANDELA ROAD, INTO UBUBANE ROAD, RIGHT INTO SIGWEGWE ROAD, LEFT INTO INGOME ROAD, GO ROAD AND RETURN BACK ALONG THE SAME ROUTE.
	INTO LUTHULI F		TATION VIA MALANDELA ROAD, RIGHT INTO NTOMBELA ROAD, RIGHT INTO ZULU ROAD, LEFT RIGHT INTO HLOBANI ROAD, LEFT INTO BHEJANE ROAD INTO KWAMASHU TAXI RANK ROUTE BACK.
12.19	2206LN2206LN0	0047586 - KWA-MASHU TO KWA-MASH	U L AND M SECTION
			D, LEFT INTO BHEJANE ROAD, RIGHT INTO NYALA ROAD, LEFT INTO MPUKANE ROAD, RIGHT INTO ACCESS ROAD, RIGHT INTO M25, INTO BESTER TAXI RANK AND RETURN ALONG THE SAME ROUTE
			IDELA ROAD, INTO BHEJANE ROAD, LEFT INTO SIBISI ROAD, RIGHT INTO NYALA ROAD, RIGHT S ROAD, TO BESTER RANK AND RETURN SAME ROUTE BACK.
	MBONDWE ROA	D, LEFT INTO INGCEBO DRIVE, LEFT I	, INTO BHEJANE ROAD, LEFT INTO MPUNZI ROAD, RIGHT INTO NYALA ROAD, LEFT INTO NTO IMBONDWE ROAD, LEFT INTO PHITHI ROAD, DIRECT RETURN.
12.20		0047587 - KWA-MASHU TO K & J	
		ROAD, LEFT INTO QOPHAMUTHI ROA	ND, RIGHT INTO MKHIWANE ROAD, LEFT INTO MCAKA ROAD, RIGHT INTO MPANGELE ROAD, LEFT ND, LEFT INTO SAGWACA ROAD, RIGHT INTO NKONJANE ROAD, LEFT INTO MALANDELA ROAD

		transport Department: Transport Province of KwaZulu-Natal	GAZETTE LGKZNG18-2022-AUG REGION: ALL	
12.21	2206LS21004R00048153 - KWA-MASHU SECTIONS TO DURBAN			
	2. FROM KWAMASHU SECTIONS C, D& B, K & J & L & M TO DURBAN.			
	2.1. C, D & B.			
	UBUBANE ROAD, RIGHT INTO ISIGWEGWE ROAD, INTO ISIPINGO ROAD, LEFT TO UMANZIMTOTI ROAD, LEFT INTO MALANDELA ROAD, INTO INANDA ROAD INTO INANDA HIGHWAY, RIGHT INTO №, INTO WESTERN FREEWAY (№) ALONG WESTERN FREEWAY (№), LEFT TO BEREA ROAD, OLD DUTCH ROAD, ALICE STREET, RIGHT INTO GREY STREET, LEFT INTO COMMERCIAL, LEFT INTO FIELD STREET TO SOLDIER'S WAY TAXI RANK.			
	ALTERNATIVELY. FROM COMMERCIAL ROAD, RIGHT GARDNER STREET, RIGHT INTO PINE STREET INTO WESTERN FREEWAY.			
			I INTO PINE STREET INTO WESTERN FREEWAY.	
	ALTERNATIVELY.			
	MALANDELA ROAD, M25, N2, INTO WESTERN FREEWAY (N8). 2.2 K & J			
MKHIWANE ROAD, RIGHT IN INTO N2 INTO WESTERN FR		D, RIGHT INTO NYALA ROAD, INTO UNDLONI ESTERN FREEWAY (N3) EAST BOUND, ALONI	T INTO SAGWACA ROAD, RIGHT INTO PHOTHWE ROAD, RIGHT INTO MPANGELE ROAD, LEFT INTO MCAKA ROAD, LEFT INTO GHT INTO NYALA ROAD, INTO UNDLONDLO ROAD,RIGHT INTO MALANDELA ROAD, INANDA ROAD, INTO INANDA HIGHWAY,RIGHT RN FREEWAY (N3) EAST BOUND, ALONG TO WESTERN FREEWAY (N8) LEFT TO BEREA ROAD NORTH, INTO OLD DUTCH ROAD, INTO GREY STREET, LEFT INTO COMMERCIAL,LEFT INTO FIELD STREET, TO SOLDIER'S WAY TAXI RANK.	
	ALTERNATIVELY. FROM COMMERCIAL ROAD, RIGHT INTO GARNER STREET, AND RIGHT INTO PINE STREET TO WESTERN FREEWAY. ALTERNATIVELY.			
			ND RIGHT INTO PINE STREET TO WESTERN FREEWAY.	
	MALANDELA RO	ALANDELA ROAD, M25, N2 INTO WESTERN FREEWAY (N3).		
	2.3 L & M.			
NTOMBELA ROAD, RIGHT INTO MA BOUND, ALONG TO WESTERNFRE		D, RIGHT INTO MALANDELA ROAD, INTO INA	LONDLO ROAD, LEFT INTO LUTHULI ROAD, RIGHT INTO ZULU ROAD, LEFT INTO NDA ROAD, INTO INANDA HIGHWAY, RIGHT INTO 🛚 INTO WESTERN FREEWAY (N3) EAST NOAD NORTH, INTO OLD DUTCH ROAD, ALICE STREET, RIGHT INTO GREY STREET, LEFT WAY TAXI RANK.	
	ALTERNATIVELY	_TERNATIVELY.		
	FROM COMMERCIAL ROAD, RIGHT INTO GARDNER STREET, RIGHT INTO PINE STREET TO WESTERN FREEWAY. ALTERNATIVELY. MALANDELA ROAD, M25, N2, INTO WESTERN FREEWAY (N3). ALTERNATIVELY.			
	NYALA ROAD, LEFT INTO PHITHI, INTO MDONI ROAD, NYALA INTO MBONDWE ROAD, RIGHT INTO SIBISI ROAD, INTO MKHWANAZI ROAD, LEFT INTO //LANGENI ROAD, LEFT INTO NTOMBELA ROAD INTO INANDA ROAD, INTO INANDA HIGHWAY, RIGHT INTO 12 INTO WESTERN FREEWAY (N3) EAST 30UND, ALONG TO WESTERN FREEWAY (N3), LEFT TO BEREA ROAD NORTH, INTO OLD DUTCH ROAD, ALICE STREET, RIGHT INTO GREY STREET, LEFT NTO COMMERCIAL, LEFT INTO FIELD STREET, TO SOLDIER'S WAY TAXI RANK.			
	ALTERNATIVELY	ALTERNATIVELY.		
	FROM COMMERCIAL ROAD, RIGHT INTO GARDNER STREET, RIGHT INTO PINE STREET TO WESTERN FREEWAY.			

Printed by and obtainable from the Government Printer, Bosman Street, Private Bag X85, Pretoria, 0001. Contact Centre Tel: 012-748 6200. eMail: info.egazette@gpw.gov.za Publications: Tel: (012) 748 6053, 748 6061, 748 6065

This gazette is also available free online at www.gpwonline.co.za