

KwaZulu-Natal Province KwaZulu-Natal Provinsie

Isifundazwe saKwaZulu-Natali

Provincial Gazette • Provinsiale Koerant • Igazethi Yesifundazwe

(Registered at the post office as a newspaper) • (As 'n nuusblad by die poskantoor geregistreer) (Irejistiwee njengephephandaba eposihhovisi)

Vol: 16


submitted for publication purposes

PIETERMARITZBURG 1 DECEMBER 2022

1 DESEMBER 2022

No: 2484

Part 1 of 2



a

IMPORTANT NOTICE:

THE GOVERNMENT PRINTING WORKS WILL NOT BE HELD RESPONSIBLE FOR ANY ERRORS THAT MIGHT OCCUR DUE TO THE SUBMISSION OF INCOMPLETE / INCORRECT / ILLEGIBLE COPY.

NO FUTURE QUERIES WILL BE HANDLED IN CONNECTION WITH THE ABOVE.

Contents

No.	G	azette No.	Page No.
	MUNICIPAL NOTICES • MUNISIPALE KENNISGEWINGS		
220	Business Act (71/1991): uMfolozi Municipality Business License By-Law	2484	3
	PROVINCIAL NOTICES • PROVINSIALE KENNISGEWINGS		
379	KwaZulu-Natal Gaming and Betting Act, 2010 (Act No. 08 of 2010): Notice of applications received for relocation of business operations of the licensee to other premises	2484	17
379	KwaZulu-Natal Speletjies en Weddery Wet, 2010 (Wet No. 08 van 2010): Kennisgewing van die aansoek is		
380	ontvang vir die hervestiging van 'n operateur site lisensie Road Carrier Permits: KwaZulu-Natal	2484 2484	18 20

MUNICIPAL NOTICE • MUNISIPALE KENNISGEWINGS MUNICIPAL NOTICE 220 OF 2022



BUSINESS LICENSE BYLAW

Business License By-Law
Final 1.0
30 March 2022
30 March 2022.
June 2022

Business License By-Law

Page 2 of 14

CONTENTS

PREAMBLE

- 1. INTRODUCTION
- 2. **DEFINITIONS**
- 3. BUSINESS IN RESPECT OF WHICH A LICENSE IS REQUIRED
 - 3.1. Item 1: Sales storage or supply of meals or perishable foodstuff
 - 3.2. Item 2: Provision of certain types of health facilities or entertainment
 - 3.3. Item 3: Hawking in meals or perishable foodstuffs
- 4. BUSINESS EXCLUDED FROM BUSINESS REFERRED TO IN SECTION 3
- 5. LICENSING OF A BUSINESS
- 6. APPEALS
- 7. APPLICATION FEE AND RENEWAL OF THE BUSINESS LICENSE
- 8. PENAL PROVISIONS
- 9. COMMENCEMENT OF BY-LAW
- 10. BY-LAW REVIEW

Records of Approval

Annexure: A (Tariffs)

Annexure: B (Offences And Fines)

Business License By-Law

Page 3 of 14

PREAMBLE

The Business License By-law prevents the conduct of a business without possession of a requisite license. Categories covered by the Act include mainly those engaged in food and perishable food trade, entertainment and health facilities. The rationale for the requirement of regulation of these trade activities is in order to maintain norms and standards on health and safety.

1. INTRODUCTION

It being imperative to comply with Business Act (Act 71 of 1991), a comprehensive Business License By-Law is crucial in providing the framework for issuing, refusing and renewal of business licenses.

The primary objective of the by-law is to afford the uMfolozi Local Municipality, an opportunity to fulfill its role in terms of promoting social and economic development within its area of jurisdiction.

2. DEFINITIONS

2.1	The Municipality	Refers to uMfolozi Local Municipality as established in terms of the prescription.
2.2	Approval	Means approved by an authorized official
2.3	Authorised official	Means an official of the Council to whom it has delegated a duty, a function or power under these By-laws, in relation to the exercise or performance of that duty, function or power and includes any employee acting under the control and direction of such official
2.4	Business Act	Means the Business Act, 71 of 1991, and includes the regulations made there under
2.5	Business premises	Means the premises upon, in or from which the business is or to be carried on
2.6	Carry on business	Means opening or keeping open of any premises for such purpose In relation to a license, means a condition imposed under Business
2.7	Condition	Act 71 of 1991, section 2 (6) or 2 (8) (a) and specified in the relevant licence.
2.8	Employee	Means any person employed by or working for any employer and

Business License By-Law

Page 4 of 14

No. 2484 7

		receiving or entitled to receive any remuneration and other person whomsoever who in any manner assists in the carrying on or conducting the business of the Employer
2.9	Employer	Means any person whomsoever who employs or provides work for any person and remunerates or expressly or tacitly undertakes to remunerate him / her for discharging work obligations.
2.10	Foodstuff	Means any foodstuff as defined in section 1 of the Foodstuff, cosmetics and disinfectants Act, 1972 (Act n0. 54 of 1972) Means any article or substance (except a drug as defined in the Drugs Control Act, 1965) ordinarily eaten or drunk by man or purporting to be suitable, or manufacture for human consumption, and includes any part or ingredient of any such article or"
2.11	License	Means a certificate or authorization given by the Council to a license holder to carry on a business in the Municipal jurisdiction
2.12	License holder	Means a person who is the holder of a license
2.13	Licensing authority	Means uMfolozi Local Municipality, or person or body designated or appointed under section 2 of the act as a licensing authority
2.14	Officer	Means an official appointed by the Council to undertake Municipal duties and functions
2.15	Premises	Means any land, building, structure, part of a building or of a structure; 'Sell' means to prepare, process, store, offer or display for sale

3. BUSINESS IN RESPECT OF WHICH A LICENSE IS REQUIRED

3.1 ITEM 1: SALES STORAGE OR SUPPLY OF MEALS OR PERISHABLE FOODSTUFF

- (1) The carrying on of business by the sale or supply to consumers of:
 - (a) any foodstuff in the form of meals for consumption on or off the business premises; or
 - (b) any perishable foodstuff

Business License By-Law

Page 5 of 14

(2) For the purpose of sub item (1) "perishable foodstuff" means any foodstuff or category of foodstuff declared by an Administrator by notice in the Official Gazette to be a perishable foodstuff in the province concerned for the purpose of this item.

3.2 ITEM 2: PROVISION OF CERTAIN TYPES OF HEALTH FACILITIES OR ENTERTAINMENT

- (1) The carry on of business by:
 - (a) **Providing Turkish baths**, saunas or other health baths
 - (b) Providing massage or infra- red treatment
 - (c) Making the services of an escort, whether male or female, available to any other person.
 - (d) Keeping three or more mechanical, electronic or electrical contrivance, instrument, apparatus or devices which are designed or used for the purpose of recreation or amusement, and the operation of which involves the payment of any valuable consideration, either by the insertion of a coin, or disc therein or in an appliance attached thereto or in any other manner.
 - (e) Keeping three or more snooker or billiard tables
 - (f) Keeping or conducting a night club or discotheque
 - (g) Keeping or conducting a cinema or theatre
 - (h) Conducting adult premises referred to in section 24 of the Films and Publication Act, 1996

3.3 ITEM 3: HAWKING IN MEALS OR PERISHABLE FOODSTUFFS

- (1) The carrying on of business, whether as principal, employee or agent, by selling any foodstuff in the form of meals or any perishable foodstuff
 - a) Which is conveyed from place to place, accessible to the public; or otherwise;
 - b) On a public road or at any other place accessible to the public; or
 - c) In, on or from a movable structure or stationery vehicle, unless the business is covered by a license for a business referred to in subsection 3.1 of this bylaw.
- (2) For the purposes of subsection 3.1 item (1) "perishable foodstuff" means any foodstuff or category of foodstuffs declared under subsection 3.1 item 1 (2) of this bylaw to be a perishable foodstuff.

4. BUSINESS EXCLUDED FROM BUSINESS REFERRED TO IN SECTION 3

- (1) A business which is carried on by the State or a Local Authority.
- (2) A business which is carried on by a charitable, religious, educational, cultural, association, organization or institution of a public nature, if all profit derived from the businesses are devoted entirely to purpose of that or any other such association, organization or institution.

Business License By-Law

Page 6 of 14

- (3) In the case of a businesses referred to in subsection 3.1, such a business which is carried on:
 - (a) by a social, sport or recreation club which is a non-propriety club and restricts the business to the sale or supply to its member and their guest of foodstuff for consumption on or in the business premises.
 - (b) by or on behalf of an employer for an employee as such of the employer.

5. LICENSING OF A BUSINESS

- (1) No person shall carry on any business in the area of licensing authority -
 - (a) Unless, in the case of a business referred to in subsection 3.1 or 3.2, he or she is the holder of an opposite license issued to him or her by the licensing authority in respect of the business premises concerned.
 - (b) Unless, in the case of a business referred to in subsection 3.3, he or she is the holder of a hawker's license issued to him or her by the licensing authority;
 - (c) Contrary to a condition.
- (2) A licensing authority shall, subject to the provisions of subsection (4), issue a license which is properly for unless
 - (a) In the case of a business referred to in subsection 3.1 or 3.2, the business premises do not comply with a requirement relating to town planning or the safety or health of the public of any law which applies to those premises;
 - (b) In the case of a business referred in subsection 3.1 or 3.3, any apparatus, equipment, storage space, working surface, structure, vehicle, conveyance or any other article or place used for or in connection with the preparation, handling or sale of foodstuffs, does not comply with requirement of a law relating to the health of the public;
 - (c) In the case of a business referred to in subsection 3.2, the licensing authority is satisfied that
 - i. The applicant, whether or not he is or will be actual and effective control of the business; or
 - ii. If another person is or will be so in control, that other person, is not a suitable person to carry on the business, whether by reason of his character, having regard to any conviction recorded against him, his previous conduct or for any other reason;
 - (d) In the case of an application for hawker's license, such a license of which the applicant concerned was the holder, was withdrawn under subsection (7) at any time during the preceding 12 months.
- (3) (a) For the purposes of subsection (2) (c), a licensing authority may ask the South African Police for a report stating particulars of all convictions (if any) recorded against an applicant concerned or against any person referred to in subsection (2) (c) (ii).

Business License By-Law

Page 7 of 14

- (b) For the purposes of such a report any member of the South African Police may require the applicant or person concerned to furnish such information and particulars (including and fingerprints, palm-print or footprint) as that member may consider necessary.
- (4) In considering an application for a license, a licensing authority may -
 - (a) Grant the application on condition that
 - i. The business premises concerned shall, before the license is issued, comply with a requirement contemplated in subsection (2) (a) stipulated by the licensing authority and made known in writing to the applicant;
 - ii. Any apparatus, equipment, storage space, working surface, structure, vehicle, conveyance, article or place referred to subsection (2) shall, before the license is issued, comply with the requirement contemplated in that subsection so stipulated and made known; or
 - (b) Issue the license subject to any conditions therein specified in terms of which the license holder shall in connection with the business premises or any such apparatus, equipment, storage space, working surface, structure, vehicle, conveyance, article or place –
 - i. Comply with a specific requirement contemplated in subsection (2) (a) as the case may be; or
 - ii. Within a specified period comply with such requirement.
- (5) A licensing authority may, on application by a license holder, by the way of endorsement on the license
 - (a) Amend a condition;
 - (b) Extend the period referred to in subsection (4) (b) (ii);
 - (c) Revoke a condition;
 - (d) Indicate that a condition specified in the license has been complied with.
- (6) (a) A licensing authority may at any time, after giving the license holder concerned a reasonable opportunity to be heard, if it considers it necessary on the ground of changed circumstances in relation to a business or relevant business premises, by way of endorsement on the license concerned amend a condition or impose a condition referred to in subsection (4) (b).
 - (c) For the purposes of paragraph (a), a licensing authority may require a license holder in writing to produce his license to the licensing authority.
- (7) A licensing authority may at any time, after giving the license holder concerned a reasonable opportunity to be heard, withdraw or suspend a license
 - (a) On the ground that the business premises do not comply with a requirement contemplated in subsection (2) (a);
 - (b) On the ground that the license holder failed to produce his license to the licensing authority within 14 days after the receipt of a written request referred to in subsection (6) (b);

Business License By-Law

Page 8 of 14

- (c) In the case of a business referred to in subsection 3.2, if the licensing authority is satisfied that, if application had been made at the time for the license concerned, the application could have been refused by virtue of subsection (2) (b);
- (d) In the case of a business referred to in section 3. 1 or 3.3, on the ground that
 - i. Any foodstuff sold by the license holder does not comply with a requirement of a law relating to the health of the public;
 - ii. Any apparatus, equipment, storage space, working surface, structure, vehicle, conveyance or any other article or place used for or in connection with the preparation, handling or sale of foodstuffs, does not comply with a requirement of a law relating to the health of the public.
- (8) When a licensing authority decides to refuse an application for a license, or grant such an application subject to a condition contemplated in subsection (4) (a), or to issue a license subject to a condition, or to amend or impose a condition under subsection (6),or to withdraw or suspend a license, it shall as soon as practicable
 - (a) Notify the applicant or license holder concerned in writing of its decision;
 - (b) Furnish the applicant or license holder concerned in writing with the reasons for its decision;
 - (c) Inform the applicant or license holder concerned in writing of his or her right of appeal under section 6.
- (9) The issue of a license shall not relieve the license holder of complying with any law or legal requirement in connection with the business or premises concerned.

6. APPEALS

- (1) Any person who feels aggrieved by the decision of a licensing authority may appeal against the decision to the appeal committee.
- (2) If a licensing authority fails to make a decision on any application in terms of this bylaw within 21 days after the receipt of the application or within such extended period as may be agreed upon between the licensing
- (3) authority and the applicant concerned, it shall for the purposes of this section be presumed that the application was refused by the licensing authority.
- (4) For the purposes of subsection (1) the licensing authority shall be the Executive Committee.

7. APPLICATION FEE AND RENEWAL OF THE BUSINESS LICENSE

(1) An annual application fee of R200 plus Vat as computed hereunder must be paid to Municipal Cashiers.

Business License By-Law

Page 9 of 14

Applicable rate = Inital fee x $\frac{\text{vat increase}}{100}$ = 200.00 x $\frac{115\%}{100}$

= 230.00

(2) Every Business License holder within uMfolozi Municipality is required to renew the business license in every year no later than the last day of December. Business License holders may apply 2 months before the last day of every December. Failing to renew your business license on the notification period will result on being suspended as a license holder and you will be required to reapply or applicable penal provisions will be effected.

8. PENAL PROVISIONS

- (1) Any person who contravenes a provision of section 5 (1) shall be guilty of an offence and liable on conviction
 - (a) To a fine not exceeding R 1 000.00 or imprisonment for a period not exceeding three months, or to both such fine and such imprisonment; and
 - (b) To an additional fine not exceeding R 10.00 for every day on which the offence continues.
- (2) (a) When a person in control of a business, or director, manager, employee or agent, of a license holder performs any act which it would be an offence under subsection 5 (1) (c), for that license holder to perform himself, the license holder shall be deemed to have performed the act himself, and shall be liable on conviction to the penalties mentioned in subsection (1), unless he proves to the satisfaction of the court that
 - i. In performing the act the person in control, or the director, manager, employee or agent, was acting without his knowledge or permission;
 - ii. All reasonable steps were taken by him to prevent the performance of any act of the kind in question; and
 - iii. It was not within the scope of the authority or the course of employment of the person in control, or the director, manager, employee or agent, to perform and act on the kind in question.

(b) The fact that a license holder issued instructions forbidding any act referred to in subsection (1), shall not by itself be accepted as sufficient proof that he took all steps referred to in paragraph (a) (ii).

(c) When a licence holder is by virtue of provisions of paragraph (a) liable for anything done by any other person, that other person shall also be liable as if he were the license holder.

(3) In any prosecution for an offence referred to in subsection (1), an allegation in the charge concerned that –

Business License By-Law

Page 10 of 14

- (a) Any goods with which a business was carried on or which were used in connection with a business were or were not of a particular kind, class, type or description;
- (b) Any place is situated in a particular area;
- (c) Any person was in control of a business or was a director, manager, employee or agent of a license holder, shall be presumed to be correct unless the contrary is proved.
- (4) A fine is imposed or bail entreated in respect of an offence under subsection (1), shall accrue -
 - (a) Where the offence was committed within the area of jurisdiction of a local authority, to that local authority;
 - (b) In any other case, to the administrator concerned.

9. COMMENCEMENT OF BY-LAW

This By-law be cited as uMfolozi Municipality Business Licensing By-law and commences on the date of promulgation and subsequent publication in the Government Gazette thereof.

10. BY-LAW REVIEW

This By-law will be reviewed at five-year intervals to ensure applicability and relevance.

RECORDS OF APPROVAL

Meeting	Date	Resolution
Extended MANCO		
Community Services Portfolio Committee	15 March 2022	
EXCO	23 March 2022	
Council	30 March 2022	MBM 0157

Business License By-Law

Page 11 of 14

ANNEXURE: A

THE BUSINESS LICENSING TARIFFS

SERVICE	RECOMMENDED TARIFF
1. Applications concerning:	
 Food supplied at fixed premises Informal Food vending Escort agencies, nightclubs, massage parlours and adult clubs Other licences in terms of Schedule 1 of the Act Mobile roving trailers 	R200.00 + vat R100.00 R200.00 + vat R200.00 + vat R150.00
2. Issuing of a duplicate licence	R100.00
3. The provision of reasons by the licensing authority	R145.00
4. Amendment of a licence issued	R100.00
5. Amendment of a condition on the endorsements to an issued licence	R100.00
6. Copies of a document per page (A4)	R1 .00
7. Re-inspection of a food premises for the removal of a prohibition	R150.00

Business License By-Law

Page 12 of 14

ANNEXURE: B

OFFENCES AND FINES THE BUSINESS ACT 71 OF 1991 SETS OUT A NUMBER OF OFFENCES CONCERNING BUSINESS LICENCES.

Number of Section or Regulation	Description of Offence	Fine
Section 2 (3)(a)	1 Carry of business by the sale or supply of foodstuffs in the form of meals without being the holder of an apposite licence for the business premises concerned	R1000
	 2 Carry on of a business of: 2.1 providing Turkish baths, saunas or other health baths without being the holder of an apposite licence for the business premises concerned 	R1000
	2.2 providing message or infra red treatment without being the holder of an apposite licence for the business premises concerned	R1000
	2.3 making the services of an escort available to another person without being the holder of an apposite licence for the business premises concerned	R1000
	2.4 keeping three or more coin/coin token/disc operated contrivances for the playing of any game, or for amusement or recreation purposes without being the holder of an apposite licence for the business premises concerned	R1000
	2.5 keeping three or more snooker or billiard tables without being the holder of an apposite licence for the business premises concerned	R1000
	2.6 keeping or conducting a night club or discotheque without being the holder of an apposite licence for the business premises concerned	
	2.7 keeping or conducting a cinema or theatre without being the holder of an apposite licence for the business premises concerned	R1000
	2.8 conducting adult premises referred to in section 24 of the films and publications Act, 1996 without being the holder of an apposite licence for the business premises concerned	R1000 R1000
Section 2(3)(b)	Carry on of a business in hawking of meals without being the holder of a hawkers licence	R1000
Section 2(3)(c)	Carry on of a business contrary to a condition	R1000
Regulation 32(a)	Fail to produce a licence on request by an authorized officer or inspector	R1000
Regulation 32(b)	Failure to comply with a condition imposed on the license	R1000
Regulation 32(c)	Wil fully disturbs the proceedings of a licensing authority or committee or willfully threatens, hinders or obstruct a licensing authority and its staff or a member or officer thereof in the performance of his/her duties or exercise of his/her powers.	R1000
Regulation 32(d)	Refuse or fail, without just course, to answer any question which an Inspector has put to him or her in the exercise of his powers	R1000
Regulation	Threatens or willfully hinders or obstruct an inspector or fails or refuses to	R1000

Business License By-Law

Page 13 of 14

32(e)	comply with lawful demand made by him.	
	Makes a statement to an Inspector, which is false or misleading, knowing it to be false or misleading	R1000
Regulation 32(g)	Falsely represent him/her as an inspector	R1000

Business License By-Law

Page 14 of 14 24–1

This gazette is also available free online at www.gpwonline.co.za

PROVINCIAL NOTICES • PROVINSIALE KENNISGEWINGS

PROVINCIAL NOTICE 379 OF 2022



KWAZULU-NATAL GAMING AND BETTING BOARD

NOTICE OF APPLICATIONS RECEIVED FOR

1. RELOCATION OF BUSINESS OPERATIONS OF THE LICENSEE TO OTHER PREMISES

In terms of Section 34 of the KZN Gaming and Betting Act No. 08 of 2010 as amended, read with Regulation 14 of the Regulations published under the KwaZulu-Natal Gaming and Betting Act, 2010 (Act No. 08 of 2010), notice is hereby given of the application in terms of Section 44 of the Act aforesaid to relocate the business operations to other premises received from the Type "A" Site Operator Licensee mentioned below:

LICENSEE / APPLICANT	CURRENT PREMISES	PROPOSED NEW PREMISES	ROUTE OPERATOR
Emmanual Jabulani Mkhize	Shop 1& 2, Dalton Road,	184 Magwaza Maphalala Street,	V Slots
T/A Felix Tavern	Umbilo, Durban	Durban	

4. Public inspection of application

The above-mentioned application will, subject to any ruling by the Board to the contrary in accordance with the provisions of section 34 of the KwaZulu-Natal Gaming and Betting Act, 2010 (Act No. 08 of 2010), be open for public inspection at the offices of the Board at the address mentioned below for the period from **01 December 2022 to 14 December 2022**.

The KZN Gaming & Betting Board Ground Floor (South Tower) Room G135 Natalia Building 330 Langalibalele Street PIETERMARITZBURG, 3201

5. Invitation to lodge representations

Interested persons are hereby invited to lodge any representations in respect of the application by no later than **16:00** on **1 December 2022.** Representations should be in writing and must contain at least the following information:

- (a) The name of the applicant to whom the representations relate
- (b) The ground(s) on which representations are made.
- (c) The name, address and telephone number of the person submitting the representations.
- (d) An indication as to whether the person making the representations wishes to make oral representations when the Board hears the application.

Any representations that do not contain all the information referred to in paragraph 3 above, will be deemed not to have been lodged with the Board and will not be considered by the Board. Representations should be addressed to:

The Chief Executive Officer KwaZulu-Natal Gaming and Betting Board Private Bag X9102 PIETERMARITZBURG 3200

or faxed to: (033) 3427853.

PROVINSIALE KENNISGEWING 379 VAN 2022



KWAZULU-NATAL DOBBELARY EN WEDDERY RAAD

1. KENNISGEWING VAN DIE AANSOEK ONTVANG IS VIR DIE HERVESTIGING VAN 'N OPERATEUR SITE LISENSIE

Ingevolge artikel 34 van die KZN speletjies en weddery Wet No. 08 van 2010 soos gewysig, gelees met regulasie 14 van die regulasies gepubliseer onder die KwaZulu-Natal speletjies en weddery Wet, 2010 (Wet No. 08 van 2010), word hiermee kennis gegee van die aansoek ingevolge artikel 44 van die Wet voornoem te verhuis die sakebedrywighede na 'n ander perseel ontvang vanaf die tipe "A" werf operateur lisensiehouer hieronder genoem:

LICENTIEHOUDER / APPLIKAANT	HUIDIGE GEBOU	VOORGESTELDE GEBOU	ROETE OPERATEUR
Emmanual Jabulani Mkhize	Shop 1& 2, Dalton Road, Umbilo,	184 Magwaza Maphalala	V Slots
T/A Felix Tavern	Durban	Street, Durban	

2. Openbare inspeksie van aansoek

Die aansoek lê, behoudens enige teenstrydige reëling deur die raad in ooreenstemming met die bepalings van artikel 34 van die KwaZulu-Natal Dobbelary en Weddery Wet, 2010 (Wet No. 08 van 2010), vir openbare inspeksie ter insae by die kantoor van die Raad by die ondergemelde adres vir die tydperk van **01 Desember 2022 tot 14 Desember 2022**.

KwaZulu-Natal Dobbelary en Weddery Raad Grondvloer (Suid Toring) Kamer G135 Natalia Gebou Langalibalele straat 330 Pietermaritzburg 3200

3. Uitnodiging om vertoë te rig

Belanghebbende persone word hierby uitgenooi om enige vertoë ten opsigte van die aansoeker te rig teen nie later as **16:00** op **14 Desember 2022.** Vertoë moet skriftelik geskied en moet minstens die volgende inligting bevat:

- (a) Die name van die aansoeker waarop die vertoë betrekking het;
- (b) Die grond(e) waarop die vertoë berus;
- (c) Die naam, adres en telefoonnommer van die persoon wat die vertoë rig en
- (d) 'n Aanduiding of die persoon wat die vertoë rig ook mondelikse vertoë wil rig, aldan nie, wanneer die raad die aansoek aanhoor.

Enige vertoë wat nie al die besonderhede bevat wat in paragraaf 3 vermeld word nie, sal geag word nie by die raad ingedien te wees nie en sal nie deur die raad oorweeg word nie.

Vertoë moet gerig word aan:

Die Hoof- Uitvoerende Beampte KwaZulu-Natal Dobbelary en Weddery Raad Private sak 9102 Pietermaritzburg 3200

Of per faks gestuur word na: (033) 342-7853



IBHODI YEZOKUGEMBULA YAKWAZULU-NATALI

ISAZISO NGEZICELO EZAMUKELIWE

1. NGOKUSHINTSHWA KWENDAWO YOKUSEBENZELA YOHLOBO "A" LWAMALAYISENSI

Ngokwesigaba 34 somthetho wezokuGembula nokuBheja waKwaZulu-Natali, (uMthetho No. 08 ka 2010 osuchitshiyelwe, sifundwa nesigaba 14 soMthethonqubo ngaphansi koMthetho wezokuGembula waKwaZulu-Natali, (uMthetho No. 08 ka 2010), ngalokhu lapha kunikezwa isaziso ngesicelo esitholwe kumqhubi wendawo engu "A" yohlobo lwelayisensi yogugembula ngaphansi kwesigaba 44 ngokushintshwa kwendawo yokusebenzela. Ngenzansi igama lenkampani efake isicelo:

UMNINI WELAYISENSI / UMFAKISICELO	INDAWO YOKUSEBENZELA YAMANJE	INDAWO OKUZOTHUTHELWA KUYONA	UMNIKAZI WEMISHINI OGUNYAZIWE	
Emmanual Jabulani Mkhize T/A	Shop 1& 2, Dalton Road,	184 Magwaza Maphalala	V Slots	
Felix Tavern	Umbilo, Durban	Street, Durban		

2. Ukuhlolwa kwezicelo ngumphakathi

Lezi zicelo ezibalulwe ngenhla, kuye ngokuhambisana nanoma yisiphi isinqumo seBhodi esiphikisayo ngokwezinhlinzeko zesigaba 34 soMthetho wezokuGembula waKwaZulu-Natali ka2010 (uMthetho No. 08 ka 2010), izicelo zizokwazi ukubonwa ngumphakathi emahhovisi eBhodi kuleli kheli elibhalwe ngezansi esikhathini esisukela kumhla zingu **01 Zibandlela 2022** kuya mhla zingu **14 Zibandlela 2022**.

KwaZulu-Natal Gaming and Betting Board Ground Floor (South Tower) Room G135 Natalia Building 330 Longalibalele Street PIETERMARITZBURG 3201

3. Isimemo sokwenza izethulo

Abantu abanentshisekelo bayamenywa ukuba benze izethulo lungakadluli mhla zinga **14 Zibandlela 2022** ngaphambi **kwehora lesine ntambama**. Izethulo kufanele zibhalwe futhi zibe nalemininingwane elandelayo:

- (a) Igama lomfakisicelo izethulo eziqondene naye;
- (b) Izizathu izethulo ezenziwa ngaphansi kwazo;
- (c) Igama, ikheli kanye nenombolo yocingo yomuntu oletha izethulo; kanye;
- (d) Nokubalula ukuthi umuntu owenza izethulo ufisa ukwenza izethulo ngomlomo uma iBhodi isilalela isicelo.

Noma iziphi izethulo ezingaluqukethe lonke lolu lwazi olubalulwe endimeni 3 ngenhla zizothathwa ngokuthi azikaze zethulwe kwiBhodi futhi iBhodi angeke izicubungule.

Izethulo kufanele zithunyelwe ku:

The Chief Executive Officer KwaZulu-Natal Gaming and Betting Board Private Bag X9102 PIETERMARITZBURG 3200 noma zithunyelwe ngesikhahlamezi kule nombolo: (033) 3427853

PROVINCIAL NOTICE 380 OF 2022

		transport Department: Transport Province of KwaZulu-Natal		GAZETTE LGKZNG31-2022-NOV REGION: ALL
1) 3)	Applicant: TM M. ID NO. 74032058		2) 4)	Gazette Number: LGKZNG31-2022-NOV Applicant Address: P O BOX 4493 MANDINI 4490
5)	Existing Licence ID NO. NOT APP	Holder: NOT APPLICABLE LICABLE	6)	Existing Licence Holder Address: NOT APPLICABLE
7) 9) 11)	Type of applicati Vehicle Type: MI Region: ILEMBE	on: ADD AUTHORISATIONS/ROUTES NIBUS	8) 10)	Operating Licence Number: LGKZN0903000079 1 X 15 (SEATED) + 0 (STANDING)
12.1	FROM MANDENI LEFT TO P459 AN NOTE: TO ALL RO	ID THEN TURN RIGHT AND IMMEDIATE LEFT TO MAND	DENI TAXI RAN	IL REACHING KHENANA, AND RETURN ON THE UNNAMED ROAD, K. N, THERE IS PICKING AND SETTING DOWN OF PASSENGERS
12.2	FROM MANDENI CLINIC .PASS NY NOTE: TO ALL RO	ONI UNTIL REACHING VUTHA AND RETURN BACK WIT	H P459 TO MA	ON AN UNNAMED ROAD, TURN RIGHT TO P459 PASS ISITHEBE NDENI TAXI RANK. N, THERE IS PICKING AND SETTING DOWN OF PASSENGERS
12.3	FROM MANDENI TAXI RANK IS LO NOTE: NO PICKIN ALTERNATIVE RO FROM MANDENI RANK AND RETU	CATED AND RETURN BACK TO MANDENI TAXI RANK C IG UP OF PASSENGERS ALONG THE ROUTE JUTE	ON THE SAME	ULU, LEFT TO R102, LEFT TO MAIN STREET WHERE GINGLNDLOVU ROUTE. 3E, LEFT TO R102, LEFT TO MAIN STREET TO GINGINDLOVU TAXI
12.4	FROM MANDENI UNNAMED ROAD	LEFT TO P458 LEFT TO P569 AND RETURN TO MAND DADS THATHAVE BEEN MENTIONED ABOVE ARE LOCA	ENI TAXI RANK	NAMED ROAD AND REACH INDIAN VILLAGE, RETURN TO (ON THE SAME ROUTE. N, THERE IS PICKING AND SETTING DOWN OF PASSENGERS UNTIL
12.5	196RCN8500T540 - MANDINI TO PMB/MSUNDUZI FROM MANDENI TAXI RANK LEFT TO P459, LEFT TO BROXWN STREET, RIGHT TO YELLOW STREET RIGHT TO UNNAMED ROAD PASS UMSUNDUZI RIVER AND RETURN TO UNNAMED STREET, TO YELLOW STREET RIGHT TO GREEN STREET, RIGHT TO P459 INTO MANDENI TAXI RANK. NOTE: TO ALL ROADS THAT HAVE BEEN MENTIONED ABOVE ARE LOCAL OPERATION, THERE IS PICKING AND SETTING DOWN OF PASSENGERS UNTIT REACHING MANDENI TAXI RANK.			
12.6	196RCN8500T548 - MANDINI TO MASOMONCO FROM MANDENI TAXI RANK LEFT TO P459, LEFT TO MASOMONCO ROAD, PASS ZITHULELE STORE RIGHT TO P459 AND RIGHT TO MANDENI TAXI RANK. NOTE: TO ALL ROADS THAT HAVE BEEN MENTIONED ABOVE ARE LOCAL OPERATION, THERE IS PICKING AND SETTING DOWN OF PASSENGERS			
12.7	196RCN8500T596 FROM MANDENI SALVESH ROAD, ROAD 61, LEFT T NOTE: TO ALL RO	LEFT TO UMVEMVE, RIGHT TO IMBILA ROAD , LEFT T O PHUMULA ROAD AND RETURN ON THE SAME ROUT JADS THAT HAVE BEEN MENTIONED ABOVE ARE LOC	O SIYAKHULA TE TO MANDEI	IAFUNDA STREET, LEFT TO BAMBANANI STREET, RIGHT TO ROAD, RIGHT TO ROAD 67, RIGHT TO NDUMO ROAD, LEFT TO NI TAXI RANK. N, THERE IS PICKING AND SETTING DOWN OF PASSENGERS
12.8	UNTIL REACHING MANDENI TAXI RANK. 196RCN8500T564 - MANDINI TO WHITE CITY FROM MANDENI TAXI RANK LEFT TO P459 LEFT TO LNKONJANE ROAD, RIGHT TO MAFUNDA ROAD, LEFT TO NEMBE ROAD, RIGHT TO PHUMULA ROAD, RIGHT TO MALANDELA ROAD INTO P459 AND TURN RIGHT TO MANDENI TAXI RANK. NOTE: TO ALL ROADS THAT HAVE BEEN MENTIONED ABOVE ARE LOCAL OPERATION, THERE IS PICKING AND SETTING DOWN OF PASSENGERS UNTIL REACHING MANDENITAXI RANK.			
12.9	FROM MANDENI ROAD LEFT TO F LEFT TO ROAD 9	OAD R116, LEFT TO, GCUMASHE ROAD, RIGHT TO INI 2, RIGHT TO EKUTHULENI ROAD. LEFT TO MASAKHAN DADS THAT HAVEBEEN MENTIONED ABOVE ARE LOC/	FSHE ROAD, R IE ROAD, INTC	FUNDA ROAD, LEFT TO NEMBE ROAD, LEFT TO MASAKHANE IIGHT TO MABHENGWANE ROAD, LEFT TO MASAKHANE ROAD,) P459 AND RIGHT TO MANDENI TAXI RANK N, THERE IS PICKING AND SETTING DOWN OF PASSENGERS UNTIL
12.10	KZNNRCBC601N FROM MANDENI ROAD, LEFT TO I NOTE: TO ALL RO	S110596 - MANDENI TO REDHILL TAXI RANK LEFT TO P459, RIGHT TO NKONJANE ROAI MVUBU ROAD, RIGHT TO ROAD 55, LEFT TO NEMBE R	IÓAD, INTO P4	IAFUNDA ROAD, LEFT TO BAMBANANI ROAD, LEFT TO INSIMBA 59, RIGHT TO MANDENI TAXI RANK. N, THERE IS PICKING AND SETTING DOWN OF PASSENGERS
12.11	FROM MANDENI TO WHITE STREE P459 AND TURN	8 - MANDENI TO ISITHEBE INDUSTRIAL TAXI RANK LEFT TO P49, LEFT TO GREEN STREET, LE ET, RIGHT TO BROWN WEST STREET, LEFT TO RED S' RIGHT TO MANDENI TAXI RANK. IND SETTING DOWN PASSENGERS ALONG THE ROUT	TREET, LEFT 1	W STREET, LEFT TO BROWN WEST STREET, LEFT TO P459, LEFT TO GREEN STREET, RIGHT TO WHITE STREET WHICH BECOMES CHING MANDENI TAXI RANK.
12.12	FROM MANDENI AND RETURN ON	7 - MANDENI TO BALLITO TAXI RANK, RIGHT TO P459, LEFT TO ROAD 258, RIGH THE SAME ROUTE TO MANDENI TAXI RANK. IG UP OF PASSENGERS ALONG THE ROUTE	T TO N2, LEFT	TO COMPENSATION DRIVE AND RIGHT TO BALLITO TAXI RANK
12.13	FROM MANDENI	6 - MANDENI TO MHLUBULWENI TAXI RANK LEFT TO P415, PICK UP PASSENGERS, CR ICK UP PASSENGERS AND RETURN ON THE SAME RC	OSS OVER N2 OUTE TO MANE	STRAIGHT TO UNNAMED ROAD, PICK UP PASSENGERS, TO JENI TAXI RANK.



Department: Transport **Province of KwaZulu-Natal**



12.14 KZPRERC2848235 - MANDENI TO ESILENGENI FROM MANDENI TAXI RANK, TURN RIGHT AND THEN IMMEDIATE RIGHT TO P415, PICK UP PASSENGERS AND LEFT TO R102, OPPOSITE GARAGE TO ESILENGENI PICK UP AND SET DOWN PASSENGERS AND RETURN TO MANDENI TAXI RANK ON THE SAME ROUTE. 12.15 KZPRERC2848284 - MANDENI TO LAMBOTHI FROM MANDENI TAXI RANK, TURN RIGHT THEN IMMEDIATE RIGHT TO P458, LEFT TO P415 STRAIGHT TO R102, RIGHT TO LAMBOTHI, PICK UP AND SET DOWN PASSENGERS, TO UNNAMED ROAD TO LAMBOTHI, PICK UP AND SET DOWN PASSENGERS AND RETURN ON THE SAME ROUTE. 12.16 KZPRERC2848333 - MANDENI TO TONGAAT

KZPRERC2848333 - MANDENI TO TONGAAT
 FROM MANDENI TAXI RANK, RIGHT TO P459, LEFT TO ROAD 258, RIGHT TO N2, OFF RAMP AND TURN RIGHT TO R102 (M43) BECOME WATSON
 HIGHWAY, LEFT TO GOPALAL HURBANS ROAD, RIGHT TO TONGAAT TAXI RANK AND RETURN ON THE SAME ROUTE TO MANDENI TAXI RANK.
 NOTE: NO PICKING UP OF PASSENGERS ALONG THE ROUTE TO TONGAAT.

		transport Department: Transport Province of KwaZulu-Natal		GAZETTE LGKZNG31-2022-NOV REGION: ALL
1)	Application Nun	nber: APP0047646	2)	Gazette Number: LGKZNG31-2022-NOV
3)	Applicant: SI M/ ID NO. 56042654 Association: M/		4)	Applicant Address: P.O. BOX 4419 SUNDUMBILI
5)	Existing Licence ID NO. NOT APF	e Holder: NOT APPLICABLE LICABLE	6)	4491 Existing Licence Holder Address: NOT APPLICABLE
7)	Type of applicat	ion: ADD AUTHORISATIONS/ROUTES	8)	Operating Licence Number: LGKZN0903000066
ý 9)	Vehicle Type: M	INIBUS	10)	1 X 15 (SEATED) + 0 (STANDING)
11)	Region: ILEMBE			
12.1	FROM MANDEN LEFT TO P459 A NOTE: TO ALL R	ND THEN TURN RIGHT AND IMMEDIATE LEFT TO MAN	IDENI TAXI RAN	'IL REACHING KHENANA, AND RETURN ON THE UNNAMED ROAD, IK. IN, THERE IS PICKING AND SETTING DOWN OF PASSENGERS
12.2	FROM MANDENI CLINIC .PASS N NOTE: TO ALL R	YONI UNTIL REACHING VUTHA AND RETURN BACK W	ITH P459 TO M	ON AN UNNAMED ROAD, TURN RIGHT TO P459 PASS ISITHEBE ANDENI TAXI RANK. IN, THERE IS PICKING AND SETTING DOWN OF PASSENGERS
12.3	FROM MANDEN TAXI RANK IS LO NOTE: NO PICKI ALTERNATIVE R FROM MANDEN RANK AND RET	DCATED AND RETURN BACK TO MANDENI TAXI RANK NG UP OF PASSENGERS ALONG THE ROUTE OUTE	ON THE SAME	GULU, LEFT TO R102, LEFT TO MAIN STREET WHERE GINGLNDLOVU ROUTE. GE, LEFT TO R102, LEFT TO MAIN STREET TO GINGINDLOVU TAXI
12.4	FROM MANDEN UNNAMED ROAL NOTE: TO ALL R	D LEFT TO P458 LEFT TO P569 AND RETURN TO MANI	DENI TAXI RAN	INAMED ROAD AND REACH INDIAN VILLAGE, RETURN TO K ON THE SAME ROUTE. N, THERE IS PICKING AND SETTING DOWN OF PASSENGERS UNTIL
12.5	FROM MANDEN RIVER AND RET NOTE: TO ALL R	URN TO UNNAMED STREET, TO YELLOW STREET RIC	HT TO GREEN	ELLOW STREET RIGHT TO UNNAMED ROAD PASS UMSUNDUZI STREET, RIGHT TO P459 INTO MANDENI TAXI RANK. IN, THERE IS PICKING AND SETTING DOWN OF PASSENGERS
12.6	FROM MANDEN RANK. NOTE: TO ALL R			HULELE STORE RIGHT TO P459 AND RIGHT TO MANDENI TAXI
12.7	FROM MANDEN SALVESH ROAD ROAD 61, LEFT NOTE: TO ALL R	, LEFT TO UMVEMVE, RIGHT TO IMBILA ROAD , LEFT TO PHUMULA ROAD AND RETURN ON THE SAME ROL	TO SIYAKHULA	MAFUNDA STREET, LEFT TO BAMBANANI STREET, RIGHT TO ROAD, RIGHT TO ROAD 67, RIGHT TO NDUMO ROAD, LEFT TO NI TAXI RANK. IN, THERE IS PICKING AND SETTING DOWN OF PASSENGERS
12.8	FROM MANDENI ROAD, RIGHT TO NOTE: TO ALL R	D MALANDELA ROAD INTO P459 AND TURN RIGHT TO	MANDENI TAX	AFUNDA ROAD, LEFT TO NEMBE ROAD, RIGHT TO PHUMULA I RANK. IN, THERE IS PICKING AND SETTING DOWN OF PASSENGERS
12.9	FROM MANDEN ROAD LEFT TO LEFT TO ROAD NOTE: TO ALL R	ROAD R116, LEFT TO, GCUMASHE ROAD, RIGHT TO I 92, RIGHT TO EKUTHULENI ROAD. LEFT TO MASAKHA	NTSHE ROAD, F	AFUNDA ROAD, LEFT TO NEMBE ROAD, LEFT TO MASAKHANE RIGHT TO MABHENGWANE ROAD, LEFT TO MASAKHANE ROAD, D P459 AND RIGHT TO MANDENI TAXI RANK N, THERE IS PICKING AND SETTING DOWN OF PASSENGERS UNTIL
12.10	FROM MANDEN ROAD, LEFT TO NOTE: TO ALL R	IMVUBU ROAD, RIGHT TO ROAD 55, LEFT TO NEMBE	ROAD, INTO P4	MAFUNDA ROAD, LEFT TO BAMBANANI ROAD, LEFT TO INSIMBA 159, RIGHT TO MANDENI TAXI RANK. IN, THERE IS PICKING AND SETTING DOWN OF PASSENGERS
12.11	FROM MANDENI TO WHITE STRE P459 AND TURN		STREET, LEFT	W STREET, LEFT TO BROWN WEST STREET, LEFT TO P459, LEFT TO GREEN STREET, RIGHT TO WHITE STREET WHICH BECOMES CHING MANDENI TAXI RANK.
12.12	FROM MANDEN	37 - MANDENI TO BALLITO TAXI RANK, RIGHT TO P459, LEFT TO ROAD 258, RIG N THE SAME ROUTE TO MANDENI TAXI RANK. NG UP OF PASSENGERS ALONG THE ROUTE	HT TO N2, LEF	T TO COMPENSATION DRIVE AND RIGHT TO BALLITO TAXI RANK



Department: Transport **Province of KwaZulu-Natal**



12.13 KZPRERC2848186 - MANDENI TO MHLUBULWENI FROM MANDENI TAXI RANK LEFT TO P415, PICK UP PASSENGERS, CROSS OVER N2 STRAIGHT TO UNNAMED ROAD, PICK UP PASSENGERS, TO MHLUBUIWENI PICK UP PASSENGERS AND RETURN ON THE SAME ROUTE TO MANDENI TAXI RANK. 12.14 KZPRERC2848235 - MANDENI TO ESILENGENI FROM MANDENI TAXI RANK, TURN RIGHT AND THEN IMMEDIATE RIGHT TO P415, PICK UP PASSENGERS AND LEFT TO R102, OPPOSITE GARAGE TO ESILENGENI PICK UP AND SET DOWN PASSENGERS AND RETURN TO MANDENI TAXI RANK ON THE SAME ROUTE. 12.15 KZPRERC2848284 - MANDENI TO LAMBOTHI FROM MANDENI TAXI RANK, TURN RIGHT THEN IMMEDIATE RIGHT TO P458, LEFT TO P415 STRAIGHT TO R102, RIGHT TO LAMBOTHI, PICK UP AND SET DOWN PASSENGERS, TO UNNAMED ROAD TO LAMBOTHI, PICK UP AND SET DOWN PASSENGERS AND RETURN ON THE SAME ROUTE. 12.16 KZPRERC2848233 - MANDENI TO TONGAAT FROM MANDENI TAXI RANK, RIGHT TO P459, LEFT TO ROAD 258, RIGHT TO N2, OFF RAMP AND TURN RIGHT TO R102 (M43) BECOME WATSON HIGHWAY, LEFT TO GOPALAL HURBANS ROAD, RIGHT TO TONGAAT TAXI RANK AND RETURN ON THE SAME ROUTE TO MANDENI TAXI RANK. NOTE: NO PICKING UP OF PASSENGERS ALONG THE ROUTE TO TONGAAT.

This gazette is also available free online at www.gpwonline.co.za

		transport Department: Transport Province of KwaZulu-Natal		GAZETTE LGKZNG31-2022-NOV REGION: ALL
1)	Application Nun	1ber: APP0048471	2)	Gazette Number: LGKZNG31-2022-NOV
3)	Applicant: NP N ID NO. 65111105	DLOVU	4)	Applicant Address: PO BOX 3480 SUNDUMBILI 4491
	Existing Licence ID NO. NOT APP	Holder: NOT APPLICABLE	6)	Existing Licence Holder Address: NOT APPLICABLE
7)	Type of applicat	ion: ADD AUTHORISATIONS/ROUTES	8)	Operating Licence Number: LGKZN0903000077
	Vehicle Type: M	INIBUS	10)	1 X 15 (SEATED) + 0 (STANDING)
,	Region: ILEMBE			
12.1	FROM MANDENI LEFT TO P459 A NOTE: TO ALL R	ND THEN TURN RIGHT AND IMMEDIATE LEFT TO N	ANDENI TAXI RA	TIL REACHING KHENANA, AND RETURN ON THE UNNAMED ROAD, NK. DN, THERE IS PICKING AND SETTING DOWN OF PASSENGERS
12.2	FROM MANDENI CLINIC .PASS N ^V NOTE: TO ALL R	ONI UNTIL REACHING VUTHA AND RETURN BACK	WITH P459 TO M	N ON AN UNNAMED ROAD, TURN RIGHT TO P459 PASS ISITHEBE IANDENI TAXI RANK. DN, THERE IS PICKING AND SETTING DOWN OF PASSENGERS
12.3	FROM MANDENI TAXI RANK IS LC NOTE: NO PICKI ALTERNATIVE R FROM MANDENI RANK AND RETU	CATED AND RETURN BACK TO MANDENI TAXI RA NG UP OF PASSENGERS ALONG THE ROUTE OUTE	NK ON THE SAME	GULU, LEFT TO R102, LEFT TO MAIN STREET WHERE GINGLNDLOV E ROUTE. GE, LEFT TO R102, LEFT TO MAIN STREET TO GINGINDLOVU TAXI
12.4	196RCN8500T53 FROM MANDENI UNNAMED ROAL NOTE: TO ALL R	2 - MANDENI TO KWATASI TAXI RANK RIGHT TO P459, AND RIGHT TO ROAD D LEFT TO P458 LEFT TO P569 AND RETURN TO M.	ANDENI TAXI RAN	NNAMED ROAD AND REACH INDIAN VILLAGE, RETURN TO IK ON THE SAME ROUTE. IN, THERE IS PICKING AND SETTING DOWN OF PASSENGERS UNTI
12.5	FROM MANDENI RIVER AND RET NOTE: TO ALL R	URN TO UNNAMED STREET, TO YELLOW STREET	RIGHT TO GREEN	ELLOW STREET RIGHT TO UNNAMED ROAD PASS UMSUNDUZI I STREET, RIGHT TO P459 INTO MANDENI TAXI RANK. DN, THERE IS PICKING AND SETTING DOWN OF PASSENGERS
12.6	FROM MANDENI RANK. NOTE: TO ALL R	OADS THAT HAVE BEEN MENTIONED ABOVE ARE	,	HULELE STORE RIGHT TO P459 AND RIGHT TO MANDENI TAXI ON, THERE IS PICKING AND SETTING DOWN OF PASSENGERS
12.7	196RCN8500T59 FROM MANDENI SALVESH ROAD ROAD 61, LEFT NOTE: TO ALL R	, LEFT TO UMVEMVE, RIGHT TO IMBILA ROAD , LE TO PHUMULA ROAD AND RETURN ON THE SAME F	FT TO SIYAKHULA ROUTE TO MANDE	MAFUNDA STREET, LEFT TO BAMBANANI STREET, RIGHT TO A ROAD, RIGHT TO ROAD 67, RIGHT TO NDUMO ROAD, LEFT TO ENI TAXI RANK. DN, THERE IS PICKING AND SETTING DOWN OF PASSENGERS
12.8	196RCN8500T56 FROM MANDENI ROAD, RIGHT TO NOTE: TO ALL R	4 - MANDINI TO WHITE CITY TAXI RANK LEFT TO P459 LEFT TO LNKONJANE R D MALANDELA ROAD INTO P459 AND TURN RIGHT	TO MANDENI TAX	MAFUNDA ROAD, LEFT TO NEMBE ROAD, RIGHT TO PHUMULA KI RANK. DN, THERE IS PICKING AND SETTING DOWN OF PASSENGERS
12.9	FROM MANDENI ROAD LEFT TO F LEFT TO ROAD S NOTE: TO ALL R	ROAD R116, LEFT TO, GCUMASHE ROAD, RIGHT TO 22, RIGHT TO EKUTHULENI ROAD. LEFT TO MASAM	O INTSHE ROAD, (HANE ROAD, INT	IAFUNDA ROAD, LEFT TO NEMBE ROAD, LEFT TO MASAKHANE RIGHT TO MABHENGWANE ROAD, LEFT TO MASAKHANE ROAD, O P459 AND RIGHT TO MANDENI TAXI RANK IN, THERE IS PICKING AND SETTING DOWN OF PASSENGERS UNTI
12.10	KZNNRCBC601N FROM MANDENI ROAD, LEFT TO	S110596 - MANDENI TO REDHILL TAXI RANK LEFT TO P459, RIGHT TO NKONJANE F IMVUBU ROAD, RIGHT TO ROAD 55, LEFT TO NEM	BE ROAD, INTO P	
2.11	UNTIL REACHING KZPRERC284808 FROM MANDENI TO WHITE STRE P459 AND TURN	G MANDENI TAXI RANK. 38 - MANDENI TO ISITHEBE INDUSTRIAL TAXI RANK LEFT TO P49, LEFT TO GREEN STREE	T, LEFT TO YELLO ED STREET, LEFT	DN, THERE IS PICKING AND SETTING DOWN OF PASSENGERS DW STREET, LEFT TO BROWN WEST STREET, LEFT TO P459, LEFT TO GREEN STREET, RIGHT TO WHITE STREET WHICH BECOMES CHING MANDENI TAXI RANK.
12.12	KZPRERC284813 FROM MANDENI AND RETURN O	87 - MANDENI TO BALLITO TAXI RANK, RIGHT TO P459, LEFT TO ROAD 258, F N THE SAME ROUTE TO MANDENI TAXI RANK.		T TO COMPENSATION DRIVE AND RIGHT TO BALLITO TAXI RANK
	NOTE: NO PICKI	NG UP OF PASSENGERS ALONG THE ROUTE		



Department: Transport **Province of KwaZulu-Natal**



12.14 KZPRERC2848235 - MANDENI TO ESILENGENI FROM MANDENI TAXI RANK, TURN RIGHT AND THEN IMMEDIATE RIGHT TO P415, PICK UP PASSENGERS AND LEFT TO R102, OPPOSITE GARAGE TO ESILENGENI PICK UP AND SET DOWN PASSENGERS AND RETURN TO MANDENI TAXI RANK ON THE SAME ROUTE. 12.15 KZPRERC2848284 - MANDENI TO LAMBOTHI FROM MANDENI TAXI RANK, TURN RIGHT THEN IMMEDIATE RIGHT TO P458, LEFT TO P415 STRAIGHT TO R102, RIGHT TO LAMBOTHI, PICK UP AND SET DOWN PASSENGERS, TO UNNAMED ROAD TO LAMBOTHI, PICK UP AND SET DOWN PASSENGERS AND RETURN ON THE SAME ROUTE. 12.16 KZPRERC2848333 - MANDENI TO TONGAAT FROM MANDENI TAXI RANK, RIGHT TO P459, LEFT TO ROAD 258, RIGHT TO N2, OFF RAMP AND TURN RIGHT TO R102 (M43) BECOME WATSON HIGHWAY, LEFT TO GOPALAL HURBANS ROAD, RIGHT TO TONGAAT TAXI RANK AND RETURN ON THE SAME ROUTE TO MANDENI TAXI RANK. NOTE: NO PICKING UP OF PASSENGERS ALONG THE ROUTE TO TONGAAT.

		transport Department: Transport Province of KwaZulu-Natal		GAZETTE LGKZNG31-2022-NOV REGION: ALL
1)	Application Nun	nber: APP0048500	2)	Gazette Number: LGKZNG31-2022-NOV
3)	Applicant: MB Z ID NO. 57010252 Association: MA		4)	Applicant Address: A271 BHIDLA SECTION SUNDUMBILI KWAZULU NATAL 4490
5)	Existing Licence ID NO. NOT APP	Holder: NOT APPLICABLE	6)	Existing Licence Holder Address: NOT APPLICABLE
7)	Type of applicat	ion: ADD AUTHORISATIONS/ROUTES	8)	Operating Licence Number: LGKZN0903000283
9) 11)	Vehicle Type: No Region: ILEMBE		10)	1 X 15 (SEATED) + 0 (STANDING)
12.1	FROM MANDENI LEFT TO P459 AI NOTE: TO ALL R	ND THEN TURN RIGHT AND IMMEDIATE LEFT TO MAN	NDENI TAXI RAN	IL REACHING KHENANA, AND RETURN ON THE UNNAMED ROAD, IK. N, THERE IS PICKING AND SETTING DOWN OF PASSENGERS
12.2	FROM MANDENI CLINIC .PASS NY NOTE: TO ALL R	ONI UNTIL REACHING VUTHA AND RETURN BACK W	ITH P459 TO M	ON AN UNNAMED ROAD, TURN RIGHT TO P459 PASS ISITHEBE NDENI TAXI RANK. N, THERE IS PICKING AND SETTING DOWN OF PASSENGERS
12.3	FROM MANDENI TAXI RANK IS LC NOTE: NO PICKI ALTERNATIVE R FROM MANDENI RANK AND RETU	ICATED AND RETURN BACK TO MANDENI TAXI RANK NG UP OF PASSENGERS ALONG THE ROUTE OUTE	ON THE SAME	ULU, LEFT TO R102, LEFT TO MAIN STREET WHERE GINGLNDLOVU ROUTE. GE, LEFT TO R102, LEFT TO MAIN STREET TO GINGINDLOVU TAXI
12.4				
12.5	5 196RCN8500T540 - MANDINI TO PMB/MSUNDUZI FROM MANDENI TAXI RANK LEFT TO P459, LEFT TO BROXWN STREET, RIGHT TO YELLOW STREET RIGHT TO UNNAMED ROAD PASS UMSUNDUZI RIVER AND RETURN TO UNNAMED STREET, TO YELLOW STREET RIGHT TO GREEN STREET, RIGHT TO P459 INTO MANDENI TAXI RANK. NOTE: TO ALL ROADS THAT HAVE BEEN MENTIONED ABOVE ARE LOCAL OPERATION, THERE IS PICKING AND SETTING DOWN OF PASSENGERS UNTIT REACHING MANDENI TAXI RANK.			
12.6	FROM MANDENI RANK. NOTE: TO ALL R	,	,	HULELE STORE RIGHT TO P459 AND RIGHT TO MANDENI TAXI
12.7	FROM MANDENI SALVESH ROAD ROAD 61, LEFT 1 NOTE: TO ALL R	, LEFT TO UMVEMVE, RIGHT TO IMBILA ROAD , LEFT TO PHUMULA ROAD AND RETURN ON THE SAME ROU	TO SIYAKHULA JTE TO MANDE	MAFUNDA STREET, LEFT TO BAMBANANI STREET, RIGHT TO ROAD, RIGHT TO ROAD 67, RIGHT TO NDUMO ROAD, LEFT TO NI TAXI RANK. N, THERE IS PICKING AND SETTING DOWN OF PASSENGERS
12.8	FROM MANDENI ROAD, RIGHT TO NOTE: TO ALL R) MALANDELA ROAD INTO P459 AND TURN RIGHT TO	MANDENI TAX	AFUNDA ROAD, LEFT TO NEMBE ROAD, RIGHT TO PHUMULA I RANK. IN, THERE IS PICKING AND SETTING DOWN OF PASSENGERS
12.9	FROM MANDENI ROAD LEFT TO F LEFT TO ROAD S	ROAD R116, LEFT TO, GCUMASHE ROAD, RIGHT TO II 02, RIGHT TO EKUTHULENI ROAD. LEFT TO MASAKHA OADS THAT HAVEBEEN MENTIONED ABOVE ARE LOO	NTSHE ROAD, F	AFUNDA ROAD, LEFT TO NEMBE ROAD, LEFT TO MASAKHANE RIGHT TO MABHENGWANE ROAD, LEFT TO MASAKHANE ROAD, D P459 AND RIGHT TO MANDENI TAXI RANK N, THERE IS PICKING AND SETTING DOWN OF PASSENGERS UNTIL
12.10	FROM MANDENI ROAD, LEFT TO NOTE: TO ALL R	IMVUBU ROAD, RIGHT TO ROAD 55, LEFT TO NEMBE	ROAD, INTO P4	MAFUNDA ROAD, LEFT TO BAMBANANI ROAD, LEFT TO INSIMBA 159, RIGHT TO MANDENI TAXI RANK. N, THERE IS PICKING AND SETTING DOWN OF PASSENGERS
12.11	FROM MANDENI TO WHITE STRE P459 AND TURN		STREET, LEFT	W STREET, LEFT TO BROWN WEST STREET, LEFT TO P459, LEFT TO GREEN STREET, RIGHT TO WHITE STREET WHICH BECOMES CHING MANDENI TAXI RANK.
12.12	FROM MANDENI AND RETURN OF	37 - MANDENI TO BALLITO TAXI RANK, RIGHT TO P459, LEFT TO ROAD 258, RIG N THE SAME ROUTE TO MANDENI TAXI RANK. NG UP OF PASSENGERS ALONG THE ROUTE	iht to N2, LEF	TO COMPENSATION DRIVE AND RIGHT TO BALLITO TAXI RANK



Department: Transport **Province of KwaZulu-Natal**



12.13 KZPRERC2848186 - MANDENI TO MHLUBULWENI FROM MANDENI TAXI RANK LEFT TO P415, PICK UP PASSENGERS, CROSS OVER N2 STRAIGHT TO UNNAMED ROAD, PICK UP PASSENGERS, TO MHLUBUIWENI PICK UP PASSENGERS AND RETURN ON THE SAME ROUTE TO MANDENI TAXI RANK. 12.14 KZPRERC2848235 - MANDENI TO ESILENGENI FROM MANDENI TAXI RANK, TURN RIGHT AND THEN IMMEDIATE RIGHT TO P415, PICK UP PASSENGERS AND LEFT TO R102, OPPOSITE GARAGE TO ESILENGENI PICK UP AND SET DOWN PASSENGERS AND RETURN TO MANDENI TAXI RANK ON THE SAME ROUTE. 12.15 KZPRERC2848284 - MANDENI TO LAMBOTHI FROM MANDENI TAXI RANK, TURN RIGHT THEN IMMEDIATE RIGHT TO P458, LEFT TO P415 STRAIGHT TO R102, RIGHT TO LAMBOTHI, PICK UP AND SET DOWN PASSENGERS, TO UNNAMED ROAD TO LAMBOTHI, PICK UP AND SET DOWN PASSENGERS AND RETURN ON THE SAME ROUTE. 12.16 KZPRERC2848233 - MANDENI TO TONGAAT FROM MANDENI TAXI RANK, RIGHT TO P459, LEFT TO ROAD 258, RIGHT TO N2, OFF RAMP AND TURN RIGHT TO R102 (M43) BECOME WATSON HIGHWAY, LEFT TO GOPALAL HURBANS ROAD, RIGHT TO TONGAAT TAXI RANK AND RETURN ON THE SAME ROUTE TO MANDENI TAXI RANK. NOTE: NO PICKING UP OF PASSENGERS ALONG THE ROUTE TO TONGAAT.

This gazette is also available free online at www.gpwonline.co.za

2	transport Department: Transport Province of KwaZulu-Natal		GAZETTE LGKZNG31-2022-NOV REGION: ALL		
1)	Application Number: APP0086488	2)	Gazette Number: LGKZNG31-2022-NOV		
3)	Applicant: MV MALEVU ID NO. 5503085332086 Association: MASIHAMBISANE BARA BUFFALO FLATS T.A	4)	Applicant Address: PO BOX 16682 OSIZWENI 2940		
5)	Existing Licence Holder: NOT APPLICABLE ID NO. NOT APPLICABLE	6)	Existing Licence Holder Address: NOT APPLICABLE		
7)	Type of application: ADD AUTHORISATIONS/ROUTES	8)	Operating Licence Number: LGKZN0103000528		
9)	Vehicle Type: MINIBUS	10)	1 X 13 (SEATED) + 0 (STANDING)		
11)	Region: AMAJUBA				
	FROM NEWCASTLE TAXI RANK ENTER TERMINUS STREET, TURN RIGHT AT VOORTREKKER STREET, PROCEED STRAIGHT TURN LEFT AT KIRKLAND STREET, TURN LEFT INTO ALLEN STREET PROCEED STRAIGHT, TURN LEFT NEAR R T L OFFICE INTO N11 ROAD PROCEED STRAIGHT, TURN RIGHT AT DE KOCK STREET INTO R543, PROCEED STRAIGHT VIA VUKUZAKHE TOWNSHIP PROCEED ALONG R543 ENTER VAN REBEEK STREET AT WAKKERSTROOM ENTER R543 PROCEED STRAIGHT VIA ZUIDEND STREET PROCEED STRAIGHT TURN LEFT INTO WESTEND STREET ENTER APPROVED PIET RETIEF TAXI RANK. RETURN WITH SAME ROUTE TO NEWCASTLE.				
12.2	2202BQ81005G10055709 - NEWCASTLE TO ERMELO. FROM NEWCASTLE TAXI RANK LEFT KIRKLAND LEFT ALLEN INTO N11 E UNTIL ERMELO TAXI TANK AND RETURN.	RMELO TAX	KI RANK AND RETURN. NO LOADING AND OFFLOADING ALONG N11		
12.3	2202BQ7203CE10055706 - NEWCASTLE TO QWAQWA FROM NEWCSTLE APPROVED TAXI RANK, PROCEED ACROSS TERMINU TURN RIGHT ENTER ALLEN STREET PROCEED STRAIGHT, TURN RIGHT TURN RIGHT TO N11 PASS LADYSMITH INTO N3 DROP OFF HARRISMITH VIA SAME ROUTE.	TO N11 PAS	SS LADYSMITH INTO N3 DROP OFF HARRISMITH AND STRAIGHT,		
12.4	2202BQ8203DN10055710 - NEWCASTLE TO STANDERTON. FROM NEWCASTLE TAXI RANK LEFT VOORTREKKER STREET TURN LEF STANDERTON TAXI RANK AND RETURN.	T KIRKLANI	D STREET INTO ALLEN STREET LEFT N11 INTO R23 LEFT TO		
12.5	2202BQ1203D510055711 - NEWCASTLE TO SPRINGS. FROM NEWCASTLE TAXI RANK LEFT VOORTREKKER STREET TURN LEFT KIRKLAND STREET INTO ALLEN STREET LEFT N11 INTO R23 LEFT TO STANDERTON, PROCEED TO BULFOUR TURN LEFT NIGEL TO SPRINGS TAXI RANK AND RETURN.				
12.6	2202BQ1205S210055712 - NEWCASTLE TO VREENIGING. FROM NEWCASTLE TAXI RANK IN TERMINUS STREET LEFT VOORTREK R34 RIGHT INTO R103 LEFT INTO N3 LEFT INTO R54 LEFT INTO GENERA RETURN.				
12.7	2202BQ7201BZ10055713 - NEWCASTLE TO BLOEMFONTEIN. FROM NEWCASTLE TAXI RANK IN TERMINUS STREET LEFT VOORTREK LEFT INTO R103 TURN RIGHT INTO R714 TURN LEFT INTO R26 CORNER TURN TO BLOEMFONTEIN TAXI RANK AND RETURN.				

		transport					
2		transport Department:					
		Transport		LGKZNG31-2022-NOV REGION: ALL			
	SUIT	Province of KwaZulu-Natal					
1)		nber: APP0088338	2)	Gazette Number: LGKZNG31-2022-NOV			
3)	Applicant: SB M ID NO. 64042656 Association: OS		4)	Applicant Address: P.O BOX 8178 NEWCASTLE 2940			
5)	Existing Licence ID NO. NOT APP	e Holder: NOT APPLICABLE PLICABLE	6)	Existing Licence Holder Address: NOT APPLICABLE			
7)	Type of applicat	tion: ADD AUTHORISATIONS/ROUTES	8)	Operating Licence Number: LGKZN0103000367			
9)	Vehicle Type: M		10)	1 X 15 (SEATED) + 0 (STANDING)			
11) 12.1	Region: AMAJU	DA 0047717 - NEWCASTLE SUBURBS (EMAKHISINI) TO NEWCA	STLE				
	POINT NEWCAS DRAKENSBERG TO VON ECK ST INTERSECTION	TLE TERMINUS FROM TERMINUS TURN LEFT TO VOORTR ROAD INTERSECTION AND TURN RIGHT TO DRAKENSBEF REET, TURN LEFT TO AQUA-MARINE STREET AND TURN F	EKKER RO RG ROAD, RIGHT TO A REET INTE	PROCEED AND TURN LEFT TO TUGELA DRIVE AND TURN RIGHT AMETHYS STREET TURN RIGHT TO DRAKENSBERG ROAD, ON THE RSECTION AND TURN RIGHT TO MURCHISON ON THE SECOND			
12.2	2100F52207J510	189161 - NEWCASTLE TO VRYHEID					
	ALONG LADYSM ALONG KERK S ⁻ TIME TABLE : AS TARIFF : AS PEF	IITH ROAD, LEFT INTO R23 RIGHT INTO UTRECHT ROAD R TREET TO THE STATION TAXI RANK IN VRYHEID AND RETU S AND WHEN REQUIRED	IGHT INTC JRN OVEF				
12.3	2202BS2202BQ0	0151425 - OSIZWENI TO KWA MADAKANE TERMINUS.					
	MAFAHLAWANE TO MOVE BETW	FROM TOP RANK MOVE BETWEEN OSIZWENI AND LEKKERWATER AREA TILL YOU CROSS NTENDEKA RIVER PROCEED TO MOVE BETWEEN MAFAHLAWANE AND KWA MHLABA AREA AND PROCEED TILL SKAAN AREA VIA RAMLAAN STORE TILL YOU CROSS MBABANE RIVER AND PROCEED TO MOVE BETWEEN SPOOKMILL AND SPRINGBOKLAAGTE PROCEED TILL BLACKBANL SCHOOL AREA, FAIRBREEZE EMFUNDWENI AREA PROCEED TILL ANNIEVALE AREA TILL KWA ? MADAKANE TERMINUS AND RETURN TO OSIZWENI.					
12.4	2202BS2202BR0	0151426 - OSIZWENI TO MADADENI.					
10.5	FROM SECTION C OSIZWENI (BOB?S SHOPPING COMPLEX) TURN LEFT TO KHUZANI SHOPPING COMPLEX ON THE INTERSECTIONB TURN LEFT TO MSOMI PROCEED AND TURN RIGHT TO KWA ? MAKHANYA ROAD PROCEED AND TURN RIGHT TO FVES STAR SHOPPING CENTRE TURN LEFT XOLANI HIGH SCHOL, PROCEED TULI INTERSECTIO AND TURN RIGHT TO FWE STAR SHOPPING CENTRE TURN LEFT XOLANI HIGH SCHOL, PROCEED TILL INTERSECTION AND PROCEED TILL ON THE INTERSECTION TURN RIGHT TO MADADENI INDUSTERIAL AREA ROAD PROCEED TILL INDUSTRIAL AREA SECTION AND PROCEED TILL ON THE INTERSECTION TURN RIGHT TO MADADENI INDUSTERIAL AREA ROAD PROCEED TILL INDUSTRIAL AREA SECTION AND PROCEED BETWEEN SECTION 6 AND DUSTRIAL AREA PROCEED TILL SECTION 6 AND SECTION 7 PROCEED TILL MADADENI HOSPITAL AND ZENZELS AND TURN LEFT TO AMAZULU HIGH SCHOOL ROAD AND ON THE INTERSECTION TURN RIGHT AND PROCEED TILL MADADENI HOSPITAL AND ZENZELS SHOPPING COMPLEX ON THE INTERSECTION AND TURN RIGHT AND PROCEED TILL INTERSECTION AND TURN LEFT TO MADADENI HOSPITAL AND ZENZELS SHOPPING COMPLEX ON THE INTERSECTION AND TURN LEFT TO MADADENI HOSPITAL AND ZENZELS SHOPPING COMPLEX ON THE INTERSECTION AND TURN LEFT TO MADADENI HOSPITAL AND PROCEED TILL LINIC INTERSECTION AND TURN LEFT TO MAGISTRATE ROAD AND PROCEED TILL MAGISTRATE RAFA AND RETURN TO OSIZWENI (B). ON MADADENI INDUSTRIAL AREA INTERSECTION TURN LEFT TO MADADENI BOUNDARY ROAD AND PROCEED TILL MADADENI HOSPITAL INTERSECTION AND TURN RIGHT TO MADADENI HOSPITAL AND PROCEED TILL ZENZELE COMPLEX INTERSECTION AND PROCEED TILL INTERSECTION AND TURN LEFT TO AMADADINI HOSPITAL AND PROCEED TILL CLINIC INTERSECTION AND TURN LEFT TO AMADADINI HOSPITAL AND PROCEED TILL CLINIC INTERSECTION AND TURN LEFT TO AMAZONI HOSPITAL AND PROCEED TILL CLINIC INTERSECTION AND TURN LEFT TO AMAZONI HOSPITAL INTERSECTION AND TURN RIGHT TO BLAAWBOSCH AREA AND PROCEED TILL CLINIC INTERSECTION AND PROCEED TILL INTERSECTION TURN RIGHT TO BLAAWBOSCH AREA AND PROCEED TILL CLIN						
12.5		0151427 - OSIZWENI TO KWA MHLABA.					
	INTERSECTION BETWEEN SECT	TION E AND D PROCEED VIA CJB SHOPPING COMPLEX PRO	AND MOV	TO POLICE STATION AND PROCEED TILL VALLEY CAFE E BETWEEN LONGHOMES TO OSIZWENI HIGH SCHOOL PROCEED ID TURN RIGHT TO FULATHELA AREA PROCEED VIA INVERNESS D PROCEED TILL KWA ? MHLABA AREA AND RETURN TO OSIZWENI.			
12.6	2202BQ2100F50	0189159 - NEWCASTLE TO NEWCASTLE SUBURBS (EMAKH	IISINI)				
	AND TURN RIGH AQUA-MARINE S ROAD, PROCEE	IT TO DRAKENSBERG ROAD, PROCEED AND TURN LEFT T STREET AND TURN RIGHT TO AMETHYS STREET TURN RIC	o Tugel/ Ght to df	STREET, PROCEED UNTIL DRAKENSBERG ROAD INTERSECTION DRIVE AND TURN RIGHT TO VON ECK STREET, TURN LEFT TO TAKENSBERG ROAD, ON THE INTERSECTION TURN TO VICTORIA RCHISON ON THE SECOND INTERSECTION TURN RIGHT TO			
	CONDITIONS: P	CONDITIONS: PASSENGERS ARE LOADED AND OFF-LOADED ANYWHERE AT THEIR REQUEST.					



		transport		GAZETTE		
4		Department:		LGKZNG31-2022-NOV		
		Transport		REGION: ALL		
	SULLE SULLE	Province of KwaZulu-Natal		REGION. ALL		
1)	Application Nun	nber: APP0099391	2)	Gazette Number: LGKZNG31-2022-NOV		
3)	Applicant: VJ NI ID NO. 68113004 Association: MA		4)	Applicant Address: PO BOX 11106 NEWCASTLE 2940		
5)	Existing Licence ID NO. NOT APP	e Holder: NOT APPLICABLE PLICABLE	6)	Existing Licence Holder Address: NOT APPLICABLE		
7)	Type of applicat	ion: ADD AUTHORISATIONS/ROUTES	8)	Operating Licence Number: LGKZN0103000495		
9)	Vehicle Type: M	INIBUS	10)	1 X 15 (SEATED) + 0 (STANDING)		
11)	Region: AMAJU	BA				
12.1	FROM NEWCSTI TURN RIGHT EN	ITER ALLEN STREET PROCEED STRAIGHT, TURN RIGHT TO N11 PASS LADYSMITH INTO N3 DROP OFF HARRISMITH AN	N11 PAS	NTO VOORTREKKER STREET, TURN LEFT TO KIRKLAND STREET, SS LADYSMITH INTO N3 DROP OFF HARRISMITH AND STRAIGHT, EED TO QWAQWA TAXI RANK AND RETURN WITH PASSENGERS		
12.2	2202BQ1205GJ1	0055707 - NEWCASTLE TO JOHANNESBURG				
	NEWCASTLE TO) JOHANNESBURG / BARAGWANATH.				
	FROM NEWCASTLE APPROVED TAXI RANK, PROCEED ACROSS TERNINUS STREET INTO VOORTREKKER STREET, TURN LEFT TO KIRKLAND STREET, TURN LEFT TO ALLEN STREET, TURN LEFT TO MEMEL ROAD FROM MEMEL ROAD JOIN R34 AND THEN PROCEED UP TO N3 AND THEN RIGHT TO JOHANNESBURG. PROCEED WITH N3 LEFT INTO M2 WEST AND THEN OFF-RAMP LEFT INTO HARROW ROAD AND THEN LEFT INTO MOSELEY ROAD, STREET, TURN RIGHT INTO END STREET INTO JEPPE STREET RIGHT INTO VONVEILEGH THEN LEFT INTO PLEIN STREET AND THEN TURN RISSIK STREET TURN RIGHT BEVIERS STREET TURN LEFT INTO WANDERERS STREET LEFT INTO PARK CITY TAXI RANK. FROM N3 TURN LEFT INTO N12 TURN LEFT INTO OLD POTCHESTROOM ROAD TURN LEFT INTO BARAGWANATH RANK.					
12.3	2202BQ2207WL1	0055708 - NEWCASTLE TAXI RANK TO PIET RETIEF.				
	STREET, TURN I DE KOCK STREE WAKKERSTROC	FROM NEWCASTLE TAXI RANK ENTER TERMINUS STREET, TURN RIGHT AT VOORTREKKER STREET, PROCEED STRAIGHT TURN LEFT AT KIRKLAND STREET, TURN LEFT INTO ALLEN STREET PROCEED STRAIGHT, TURN LEFT NEAR R T L OFFICE INTO N11 ROAD PROCEED STRAIGHT, TURN RIGHT AT DE KOCK STREET INTO R543, PROCEED STRAIGHT VIA VUKUZAKHE TOWNSHIP PROCEED ALONG R543 ENTER VAN REBEEK STREET AT WAKKERSTROOM ENTER R543 PROCEED STRAIGHT VIA ZUIDEND STREET PROCEED STRAIGHT TURN LEFT INTO WESTEND STREET ENTER APPROVED PIET RETIEF TAXI RANK. RETURN WITH SAME ROUTE TO NEWCASTLE.				
12.4	2202BQ81005G1	0055709 - NEWCASTLE TO ERMELO.				
		TLE TAXI RANK LEFT KIRKLAND LEFT ALLEN INTO N11 ERME TAXI TANK AND RETURN.	ELO TAX	KI RANK AND RETURN. NO LOADING AND OFFLOADING ALONG N11		
12.5	2202BQ1203D51	0055711 - NEWCASTLE TO SPRINGS.				
	STANDERTON, F	PROCEED TO BULFOUR TURN LEFT NIGEL TO SPRINGS TAX		D STREET INTO ALLEN STREET LEFT N11 INTO R23 LEFT TO AND RETURN.		
12.6	2202BQ1205S210055712 - NEWCASTLE TO VREENIGING. FROM NEWCASTLE TAXI RANK IN TERMINUS STREET LEFT VOORTREKKER STREET TURN LEFT KIRKLAND STREET INTO ALLEN STREET LEFT INTO R34 RIGHT INTO R103 LEFT INTO N3 LEFT INTO R54 LEFT INTO GENERAL HERTZORG ROAD LEFT INTO UNION LEFT TO VEREENING TAXI RANK AN RETURN.					
12.7	2202BQ7201BZ10055713 - NEWCASTLE TO BLOEMFONTEIN. FROM NEWCASTLE TAXI RANK IN TERMINUS STREET LEFT VOORTREKKER TURN LEFT KIRKLAND STRET INTO ALLEN STREET LEFT INTO R34 TURN LEFT INTO R103 TURN RIGHT INTO R714 TURN LEFT INTO R26 CORNER OF OXFORD & GOLD STREET TO BETHLEHEM PROCEED TO WELKOM AND TURN TO BLOEMFONTEIN TAXI RANK AND RETURN.					
12.8	2202BQ8203DN1	0055710 - NEWCASTLE TO STANDERTON.				
	FROM NEWCASTLE TAXI RANK LEFT VOORTREKKER STREET TURN LEFT KIRKLAND STREET INTO ALLEN STREET LEFT N11 INTO R23 LEFT TO STANDERTON TAXI RANK AND RETURN.					

K		transnart		0.4.75775		
25		transport Department:		GAZETTE		
2		Transport		LGKZNG31-2022-NOV		
	ALL	Province of KwaZulu-Natal		REGION: ALL		
1)	Application Nur	nber: APP0099396	2)	Gazette Number: LGKZNG31-2022-NOV		
3)	Applicant: VJ N		4)	Applicant Address: PO BOX 11106		
	ID NO. 68113004 Association: MA	ASIHAMBISANE BARA BUFFALO FLATS T.A		NEWCASTLE 2940		
5)	Existing Licence ID NO. NOT APP	e Holder: NOT APPLICABLE PLICABLE	6)	Existing Licence Holder Address: NOT APPLICABLE		
7)	Type of applicat	tion: ADD AUTHORISATIONS/ROUTES	8)	Operating Licence Number: LGKZN0103001000		
9)	Vehicle Type: M	IINIBUS	10)	1 X 15 (SEATED) + 7 (STANDING)		
11)	Region: AMAJU	ВА				
12.1	2202BQ2206LS1	0055685 - NEWCASTLE TO DURBAN.				
	STREET, TURN ROAD, TURN RI	RIGHT ENTER ALLEN STREET PROCEED STRAIGHT, TUR GHT COLENSO ROAD. TURN LEFT TO R103. TURN LEFT 1	RN RIGHT TO	N RIGHT AT VOORTREKKER STREET, TURN LEFT TO KIRKLAND) N11, TURN LEFT TO HELPMEKKAR, TURN RIGHT TO PETERS CEED TO MOOIRIVER TOLLGATE, MARIANHILL TOLLGATE, VIA ROAD AND OSBORN ROAD. RETURN WITH THE SAME ROUTE TO		
12.2	2202BQ2100HB10055687 - NEWCASTLE TO EMPANGENI FROM NEWCASTLE TAXI RANK PROCEED ACROOS TERMINUS STREET INTO VOORTREKKER STREET, TURN LEFT AT KIRKLAND STREET, TURN RIGHT AT ALLEN STREET PROCEED STRAIGHT VIA ARBOR PARK SURBURB, TURN LEFT N11 ROAD PROCEED STRAIGHT TURN RIGHT TO P483 ROAD, VIA BLAAUBOSCH OSIZWENI TO UTRECHT, TURN RIGHT AT UTRECHT ROAD INTERSECTION ENTER R34 ROAD PROCEED STRAIGHT, TURN LEFT AT BLOODRIVER ENTER R33 ROAD AND CROSS ROADS STRAIGHT VIA STILWATER BP GARAGE ON ROAD TO VRYHEID, TURN RIGHT ACROSS ROADS BEFORE ENTERING VRYHEID PROCEED ON R34 ROAD VIA VRYHEID. PROCEED STRAIGHT VIA MELMOTH, TURN LEFT AT ENKWALINI NDUNDULU AREA. PROCEED STRAIGHT ON R34 ENTER EMPANGENI TAXI RANK. RETURN SAME ROUTE TO NEWCASTLE.					
12.3	2202BQ2202DH1	10055702 - NEWCASTLE TO LADYSMITH.				
	STREET, TURN	FROM NEWCASTLE APPROVED TAXI RANK PROCEED ACROSS TERMINUS STREET ENTER VOORTREKKER STREET, TURN LEFT AT KIRKLAND STREET, TURN RIGHT ENTER ALLEN STREET TURN RIGHT TO N11 JOIN CRAWCHAW STREET, TURN LEFT ENTERLADYSMITH APPROVED TAXI RANK RETURN WITH THE SAME ROUTE TO NEWCASTLE.				
12.4	FROM NEWCST	ITER ALLEN STREET PROCEED STRAIGHT, TURN RIGHT N11 PASS LADYSMITH INTO N3 DROP OFF HARRISMITH	TO N11 PAS	NTO VOORTREKKER STREET, TURN LEFT TO KIRKLAND STREET, SS LADYSMITH INTO N3 DROP OFF HARRISMITH AND STRAIGHT, EED TO QWAQWA TAXI RANK AND RETURN WITH PASSENGERS		
12.5	FROM NEWCAS LEFT INTO R103			EFT KIRKLAND STRET INTO ALLEN STREET LEFT INTO R34 TURN 0 & GOLD STREET TO BETHLEHEM PROCEED TO WELKOM AND		
12.6	2202BQ2207WL1	10055708 - NEWCASTLE TAXI RANK TO PIET RETIEF.				
	STREET, TURN DE KOCK STREE WAKKERSTROO	LEFT INTO ALLEN STREET PROCEED STRAIGHT, TURN L ET INTO R543, PROCEED STRAIGHT VIA VUKUZAKHE TO'	EFT NEAR F WNSHIP PR ET PROCEE	REKKER STREET, PROCEED STRAIGHT TURN LEFT AT KIRKLAND 3 T L OFFICE INTO N11 ROAD PROCEED STRAIGHT, TURN RIGHT AT OCEED ALONG R543 ENTER VAN REBEEK STREET AT ED STRAIGHT TURN LEFT INTO WESTEND STREET ENTER		
12.7	2202BQ81005G1	0055709 - NEWCASTLE TO ERMELO.				
		TLE TAXI RANK LEFT KIRKLAND LEFT ALLEN INTO N11 E TAXI TANK AND RETURN.	RMELO TAX	I RANK AND RETURN. NO LOADING AND OFFLOADING ALONG N11		
12.8	2202BQ8203DN1	10055710 - NEWCASTLE TO STANDERTON.				
		TLE TAXI RANK LEFT VOORTREKKER STREET TURN LEF AXI RANK AND RETURN.	T KIRKLAN	O STREET INTO ALLEN STREET LEFT N11 INTO R23 LEFT TO		
12.9	2202BQ1203D51	0055711 - NEWCASTLE TO SPRINGS.				
		TLE TAXI RANK LEFT VOORTREKKER STREET TURN LEF PROCEED TO BULFOUR TURN LEFT NIGEL TO SPRINGS) STREET INTO ALLEN STREET LEFT N11 INTO R23 LEFT TO AND RETURN.		
12.10	2202BQ1205S210055712 - NEWCASTLE TO VREENIGING. FROM NEWCASTLE TAXI RANK IN TERMINUS STREET LEFT VOORTREKKER STREET TURN LEFT KIRKLAND STREET INTO ALLEN STREET LEFT INTO R34 RIGHT INTO R103 LEFT INTO N3 LEFT INTO R54 LEFT INTO GENERAL HERTZORG ROAD LEFT INTO UNION LEFT TO VEREENING TAXI RANK AN RETURN.					

		transport Department: Transport Province of KwaZulu-Natal		GAZETTE LGKZNG31-2022-NOV REGION: ALL
1)	Application Nun	nber: APP0103624	2)	Gazette Number: LGKZNG31-2022-NOV
3)	Applicant: JD M ID NO. 54111053 Association: MA		4)	Applicant Address: P O BOX 51472 OSIZWENI KWAZULU- NATAL
				2952
5)	Existing Licence ID NO. NOT APF	e Holder: NOT APPLICABLE PLICABLE	6)	Existing Licence Holder Address: NOT APPLICABLE
7)	Type of applicat	tion: ADD AUTHORISATIONS/ROUTES	8)	Operating Licence Number: LGKZN0103000068
9)	Vehicle Type: M	IDIBUS	10)	1 X 22 (SEATED) + 0 (STANDING)
11)	Region: AMAJU	BA		
12.1	FROM OSIZWEN	0055826 - OSIZWENI TO KWA-MDAKANE. II (TOP - RANK) P296 ROAD PASS UBUHLEBOMZINYAT UNDWENI,KILKEEL TO APPROVED MDAKANE TAXI RA		ANE,KWARMLAN,NAAS FARM,SPRINGBOK,JKIS JOIN P38 ROAD ND RETURN.
12.2	2202BQ2207WL1	10055708 - NEWCASTLE TAXI RANK TO PIET RETIEF.		
	STREET, TURN I DE KOCK STREE WAKKERSTROC	LEFT INTO ALLEN STREET PROCEED STRAÏGHT, TURI ET INTO R543, PROCEED STRAIGHT VIA VUKUZAKHE	N LEFT NEAR F TOWNSHIP PR REET PROCEE	REKKER STREET, PROCEED STRAIGHT TURN LEFT AT KIRKLAND R T L OFFICE INTO N11 ROAD PROCEED STRAIGHT, TURN RIGHT AT OCEED ALONG R543 ENTER VAN REBEEK STREET AT ED STRAIGHT TURN LEFT INTO WESTEND STREET ENTER
12.3	FROM NEWCAS LEFT INTO R103			EFT KIRKLAND STRET INTO ALLEN STREET LEFT INTO R34 TURN) & GOLD STREET TO BETHLEHEM PROCEED TO WELKOM AND
12.4	2202BQ81005G1	0055709 - NEWCASTLE TO ERMELO.		
		TLE TAXI RANK LEFT KIRKLAND LEFT ALLEN INTO N11 TAXI TANK AND RETURN.	I ERMELO TAX	I RANK AND RETURN. NO LOADING AND OFFLOADING ALONG N11
12.5	2202BQ8203DN1	0055710 - NEWCASTLE TO STANDERTON.		
		TLE TAXI RANK LEFT VOORTREKKER STREET TURN L AXI RANK AND RETURN.	EFT KIRKLAND	STREET INTO ALLEN STREET LEFT N11 INTO R23 LEFT TO

		transport		GAZETTE	
2		Transport Province of KwaZulu-Natal		LGKZNG31-2022-NOV REGION: ALL	
	and the State				
1) 3)	Applicant: WN I ID NO. 5206295		2) 4)	Gazette Number: LGKZNG31-2022-NOV Applicant Address: P O BOX 2066 NEWCASTLE KWAZULU-NATAL	
5)	Existing Licenc ID NO. NOT API	e Holder: NOT APPLICABLE PLICABLE	6)	2940 Existing Licence Holder Address: NOT APPLICABLE	
7)	Type of applica	tion: ADD AUTHORISATIONS/ROUTES	8)	Operating Licence Number: LGKZN0103000293	
9)	Vehicle Type: N		10)	1 X 15 (SEATED) + 0 (STANDING)	
11)	Region: AMAJU				
12.1	FROM NEWCAS AT ALLEN STRE BLAAUBOSCH (BLOODRIVER E BEFORE ENTER	ET PROCEED STRAIGHT VIA ARBOR PARK SURBURB, TUR DSIZWENI TO UTRECHT, TURN RIGHT AT UTRECHT ROAD I NTER R33 ROAD AND CROSS ROADS STRAIGHT VIA STILW	IN LEFT N NTERSEC /ATER BP CEED STF	TREKKER STREET, TURN LEFT AT KIRKLAND STREET, TURN RIGHT 11 ROAD PROCEED STRAIGHT TURN RIGHT TO P483 ROAD, VIA TION ENTER R34 ROAD PROCEED STRAIGHT, TURN LEFT AT GARAGE ON ROAD TO VRYHEID, TURN RIGHT ACROSS ROADS RAIGHT VIA ULUNDI, VIA MELMOTH, TURN LEFT AT ENKWALINI ETURN SAME ROUTE TO NEWCASTLE.	
12.2	FROM NEWCAS STREET, TURN INDUSTRIAL, TU	RIGHT ENTER ALLEN STREET, TURN LEFT TO N11, TURN L	EFT TO H	ENTER VOORTREKKER STREET, TURN LEFT TO KIRKLAND ELPMEKKAR ROAD, TURN RIGHT TO PETERS ROAD THROUGH AD TURN RIGHT TO N3, TURN LEFT TO EAST STREET ENTER NEWCASTLE.	
12.3	FROM NEWCST TURN RIGHT EN	NTER ALLEN STREET PROCEED STRAIGHT, TURN RIGHT TO N11 PASS LADYSMITH INTO N3 DROP OFF HARRISMITH A	O N11 PAS	NTO VOORTREKKER STREET, TURN LEFT TO KIRKLAND STREET, SS LADYSMITH INTO N3 DROP OFF HARRISMITH AND STRAIGHT, EED TO QWAQWA TAXI RANK AND RETURN WITH PASSENGERS	
12.4	FROM NEWCAS	0055712 - NEWCASTLE TO VREENIGING. TLE TAXI RANK IN TERMINUS STREET LEFT VOORTREKKE D R103 LEFT INTO N3 LEFT INTO R54 LEFT INTO GENERAL I	R STREET HERTZOR	T TURN LEFT KIRKLAND STREET INTO ALLEN STREET LEFT INTO G ROAD LEFT INTO UNION LEFT TO VEREENING TAXI RANK AN	
12.5	2202BQ2202BQ00055682 - MDAKANE TO NEWCASTLE.				
	FARM, KWARAN JOIN P483, CAV ALBERT STREE	/ILAN, MAFAHLAWANE, UBUHLEBOMZINYATHI, TOP RANK F AN FARM PICK AND DROP PROCEED TO KWAMATHUKUZA T, TURN LEFT KIRKLAND STREET, TURN RIGHT VOORTREF	296, 42 C TURN RIC KKER ST, 1	MFUNDWENI, FAIBREEZE JOIN P296 JOKIS, SPRINGBOK, NAAS OMPLEX OFFLOADING AND LOADING AT ALL POINTS, NINE MILES SHT ASIPHEPHE DRIVE. ENTER INDUSTRIAL AREA PASS N11 JOIN TURN LEFT TERMINUS ST ENTER TAXI RANK AND RETURN TO STREET. RESCTRICTIONS ? NO RESTRICTION TO AND FROM.	
12.6	2202BQ2206LS1	0055685 - NEWCASTLE TO DURBAN.			
	STREET, TURN ROAD, TURN RI	RIGHT ENTER ALLEN STREET PROCEED STRAIGHT, TURN GHT COLENSO ROAD, TURN LEFT TO R103, TURN LEFT TO	RIGHT TO N3, PRO	N RIGHT AT VOORTREKKER STREET, TURN LEFT TO KIRKLAND O N11, TURN LEFT TO HELPMEKKAR, TURN RIGHT TO PETERS CEED TO MOOIRIVER TOLLGATE, MARIANHILL TOLLGATE, VIA ROAD AND OSBORN ROAD. RETURN WITH THE SAME ROUTE TO	
12.7	2202BQ2207WL	10055701 - NEWCSATLE TO PONGOLA.			
	TURN RIGHT AT TURN RIGHT IN AT BLOODRIVE BEFORE REACH	TALLEN STREET (MAIN STREET) PROCEED STRAIGHT VIA A TO R483 VIA OSIZWENI TO UTRECH, TURN RIGHT UTRECH R ROAD INTERSECTION ENTER R33 AND R34 PROCEED ST	ARBOR PA T ROAD IN RAIGHT V HIP ENTEI	NTO VOORTREKKER STREET, TURN LEFT AT KIRKLAND STREET ARK SURBURB, TURN LEFT ENTER N11 ROAD, PROCEED STRAIGHT TIERSECTION ENTER R34 ROAD PROCEED STRAIGHT, TURN LEFT /IA STILWATER BP GARAGE, TURN RIGHT AT CROSS-ROAD R R69 ROAD, LOUWSBURG, TURN LEFT AT ROAD INTERSECTION ENTER PONGOLA TAXI RANK, RETURN SAME ROUTE TO	
12.8	2202BQ2202DH	10055702 - NEWCASTLE TO LADYSMITH.			
	STREET, TURN			ENTER VOORTREKKER STREET, TURN LEFT AT KIRKLAND N STREET, TURN LEFT ENTERLADYSMITH APPROVED TAXI RANK	
12.9	2202BQ1203D51	0055711 - NEWCASTLE TO SPRINGS.			
		TLE TAXI RANK LEFT VOORTREKKER STREET TURN LEFT PROCEED TO BULFOUR TURN LEFT NIGEL TO SPRINGS TA		D STREET INTO ALLEN STREET LEFT N11 INTO R23 LEFT TO AND RETURN.	
12.10		00055826 - OSIZWENI TO KWA-MDAKANE.			
10.11	FAIRBREEZE,M	FUNDWENI, KILKEEL TO APPROVED MDAKANE TAXI RANK.		ANE,KWARMLAN,NAAS FARM,SPRINGBOK,JKIS JOIN P38 ROAD ND RETURN.	
12.11	FROM NEWCAS			LEFT KIRKLAND STRET INTO ALLEN STREET LEFT INTO R34 TURN 0 & GOLD STREET TO BETHLEHEM PROCEED TO WELKOM AND	



transport Department: Transport Province of KwaZulu-Natal



12.12	2202BQ2207WL10055708 - NEWCASTLE TAXI RANK TO PIET RETIEF.
	FROM NEWCASTLE TAXI RANK ENTER TERMINUS STREET, TURN RIGHT AT VOORTREKKER STREET, PROCEED STRAIGHT TURN LEFT AT KIRKLAND STREET, TURN LEFT INTO ALLEN STREET PROCEED STRAIGHT, TURN LEFT NEAR R T L OFFICE INTO N11 ROAD PROCEED STRAIGHT, TURN RIGHT AT DE KOCK STREET INTO R543, PROCEED STRAIGHT VIA VUKUZAKHE TOWNSHIP PROCEED ALONG R543 ENTER VAN REBEEK STREET AT WAKKERSTROOM ENTER R543 PROCEED STRAIGHT VIA ZUIDEND STREET PROCEED STRAIGHT TURN LEFT INTO WESTEND STREET ENTER APPROVED PIET RETIEF TAXI RANK. RETURN WITH SAME ROUTE TO NEWCASTLE.
12.13	2202BQ81005G10055709 - NEWCASTLE TO ERMELO.
	FROM NEWCASTLE TAXI RANK LEFT KIRKLAND LEFT ALLEN INTO N11 ERMELO TAXI RANK AND RETURN. NO LOADING AND OFFLOADING ALONG N11 UNTIL ERMELO TAXI TANK AND RETURN.
12.14	2202BQ8203DN10055710 - NEWCASTLE TO STANDERTON.
	FROM NEWCASTLE TAXI RANK LEFT VOORTREKKER STREET TURN LEFT KIRKLAND STREET INTO ALLEN STREET LEFT N11 INTO R23 LEFT TO STANDERTON TAXI RANK AND RETURN.

		transport Department: Transport Province of KwaZulu-Natal		GAZETTE LGKZNG31-2022-NOV REGION: ALL	
1)	Application Nun	nber: APP0103923	2)	Gazette Number: LGKZNG31-2022-NOV	
3)	Applicant: SS T ID NO. 71112754 Association: OS		4)	Applicant Address: PO BOX 51245 OSIZWENI 2952	
5)	Existing Licence ID NO. NOT APP	e Holder: NOT APPLICABLE PLICABLE	6)	Existing Licence Holder Address: NOT APPLICABLE	
7)		tion: ADD AUTHORISATIONS/ROUTES	8)	Operating Licence Number: LGKZN0103000830	
9)	Vehicle Type: M		10)	1 X 15 (SEATED) + 0 (STANDING)	
11)	Region: AMAJU	ВА			
12.1	2100F52100F500	0047717 - NEWCASTLE SUBURBS (EMAKHISINI) TO NEWCAST	LE		
	POINT NEWCAS DRAKENSBERG TO VON ECK ST INTERSECTION	TLE TERMINUS FROM TERMINUS TURN LEFT TO VOORTREK ROAD INTERSECTION AND TURN RIGHT TO DRAKENSBERG REET, TURN LEFT TO AQUA-MARINE STREET AND TURN RIG	KER RO ROAD, HT TO A ET INTEI	PROCEED AND TURN LEFT TO TUGELA DRIVE AND TURN RIGHT METHYS STREET TURN RIGHT TO DRAKENSBERG ROAD, ON THE SECTION AND TURN RIGHT TO MURCHISON ON THE SECOND	
12.2	2202BS2202BQ0	0151425 - OSIZWENI TO KWA MADAKANE TERMINUS.			
	MAFAHLAWANE TO MOVE BETW		VIA RAN LACKBA	ILAAN STORE TILL YOU CROSS MBABANE RIVER AND PROCEED NL SCHOOL AREA, FAIRBREEZE EMFUNDWENI AREA PROCEED	
12.3	2202BS2202BR00151426 - OSIZWENI TO MADADENI. FROM SECTION C OSIZWENI (BOB?S SHOPPING COMPLEX) TURN LEFT TO KHUZANI SHOPPING COMPLEX ON THE INTERSECTIONB TURN LEFT TO MSOMI PROCEED AND TURN RIGHT TO KWA ? MAKHANYA ROAD PROCEED AND TURN RIGHT TO FIVES STAR SHOPPING CENTRE TURN LEFT XOLANI HIGH SCHOOL, PROCEED TILL INTERSECTIO AND TURN RIGHT TO EMPOMPINI CENTRE THEN TURN LEFT TO M34 ROAD TO NEWCASTLE PROCEED STRAIGHT TO SEVENTIEN, THEKU NINE MILES AND PROCEED TILL ON THE INTERSECTION TURN RIGHT TO MADADENI INDUSTRIAL AREA ROAD PROCEED TILL INDUSTRIAL AREA SECTION AND PROCEED BETWEEN SECTION 6 AND INDUSTRIAL AREA PROCEED TILL SECTION 6 AND SECTION 7 INTERSECTION AND TURN LEFT TO SECTION 6 BOUNDARY ROAD BETWEEN SECTION 10 AND SECTION 7 PROCEED TILL MADADENI HOSPITAL AND ZENZE SHOPPING COMPLEX ON THE INTERSECTION TURN RIGHT AND PROCEED TILL INTERSECTION TURN RIGHT AND PROCEED TILL MADADENI HOSPITAL AND ZENZE SHOPPING COMPLEX ON THE INTERSECTION TURN RIGHT AND PROCEED TILL INTERSECTION TURN LEFT TO MADADENI SHOPPING CHECKERS AREA AND PROCEED TILL CINIC INTERSECTION NUT NIGHT AND PROCEED TILL INTERSECTION AND SIGNATIE AND AND TURN LEFT TO MAGISTRATE ROAD AND PROCEED TILL CINIC INTERSECTION TURN RIGHT AND PROCEED TILL MADADENI HOSPITAL INTERSECTION AND TURN RIGHT TO MADADENI HOSPITAL AND PROCEED TILL ZENZELE COMPLEX INTERSECTION AND TURN RIGHT TO MAGISTRATE ROAD AND PROCEED TILL CINIC INTERSECTION TURN LEFT TO MADADENI BOUNDARY ROAD AND PROCEED TILL MADADENI HOSPITAL INTERSECTION AND TURN RIGHT TO GHADADENI HOSPITAL AND PROCEED TILL CLINIC INTERSECTION AND PROCEED TILL MADADENI HOSPITAL INTERSECTION AND TURN RIGHT TO CHACKERS ROAD AND PROCEED TILL CLINIC INTERSECTION AND PROCEED TILL INTERSECTION AND TURN LEFT TO CHACKERS ROAD AND PROCEED TILL CLINIC INTERSECTION AND PROCEED TILL INTERSECTION AND TURN LEFT TO CHACKERS ROAD AND PROCEED TILL CLINIC INTERSECTION AND TURN RIGHT TO BLAAWBOSCH AREA AND RETURN TO OSIZWENI. (C). AT THEKU INTERSECTION TURN RIGHT TO BLAAWBOSCH AREA AND PROCEED BETWEEN BLAAWBOSCH				
12.4		0189159 - NEWCASTLE TO NEWCASTLE SUBURBS (EMAKHIS			
	AND TURN RIGH AQUA-MARINE S ROAD, PROCEE VOORTREKKER	IT TO DRAKENSBERG ROAD, PROCEED AND TURN LEFT TO STREET AND TURN RIGHT TO AMETHYS STREET TURN RIGH D TILL HARDWICK STREET INTERSECTION AND TURN RIGHT STREET, PROCEED TILL NEWCASTLE TERMINUS.	TUGELA T TO DR TO MUI		
			THEIR	REQUEST.	
12.5	CONDITIONS: PASSENGERS ARE LOADED AND OFF-LOADED ANYWHERE AT THEIR REQUEST. 2100F51205LC10151428 - NEWCASTLE TO BENONI FROM TERMINUS TURN LEFT TO VOORTREKKER STREET AND TURN LEFT TO KIRKLAND STREET AND PROCEED TILL INTERSECTION AND TURN LEFT TO ALLEN STREET, PROCEED TILL OFF- RAMP TO VOLKSRUST AND JOIN N11 NATIONAL ROAD PROCEED TILL LANGSNEK STREET IN VOLKSRUST, PROCEED TILL JOUBERT STREET AND TURN LEFT TO DAN PIENAAR STREET AND TURN RIGHT TO R23 TO STANDERTON PROCEED TILL BOTHA STREET IN STANDERTON, PROCEED TILL HANDER STREET AND TURN LEFT TO CAN PROCEED AND TURN LEFT TO R23 TO HEILDBERG TURN TO KOC STREET AND TURN LEFT TO BOUMANN STREET AND TURN LEFT TO R50 TO LEANDRA. PROCEED AND TURN LEFT TO N17 AND TURN LEFT TO R29 TO SPRINGS AND TURN LEFT TO BOUMANN STREET AND TURN LEFT TO FOOD AVENUE AND TURN RIGHT TO TAXI ? RANK FROM THERE TURN RIGHT TO FIRST STREET AND TURN RIGHT TO SECOND STREET AND TURN LEFT TO FOURTH AVENUE. PROCEED TILL R29 AND PROCEED TILL STO BENONI AND TURN RIGHT TO PAUL KRUGER AND TURN LEFT TO MAIN REEF ROAD AND TURN RIGHT TO LITON ROAD AND TURN RIGHT TO LIVERPOOL ROAD AND TURN LEFT TO LANCHESTER ROAD, TURN RIGHT TO BIRMINGHAM ROAD AND TURN RIGHT TO AND TURN RIGHT TO LIVERPOOL ROAD AND TURN LEFT TO LANCHESTER ROAD, TURN RIGHT TO BIRMINGHAM ROAD AND TURN RIGHT TO RADA ND TURN RIGHT TO STO COMMISSIONER STREET, TURN LEFT TO N3 TO WARDEN. FROM WARDEN TURN RIGHT TO R103 AND TURN RIGHT TO R31 TO PROCEED AND TURN RIGHT TO R34 TO NEWCASTLE ON INTERSECTION TURN RIGHT TO AND TURN RIGHT TO KIRKLAND BOAD AND TURN RIGHT TO YOUR STREET AND TURN RIGHT TO N3 TO WARDEN. FROM WARDEN TURN RIGHT TO R103 AND TURN RIGHT TO KIRKLAND BOAD AND TURN RIGHT TO YORD TEREST AND TURN RIGHT TO N3 TO WARDEN. FROM WARDEN TURN RIGHT TO R103 AND TURN RIGHT TO KIRKLAND ROAD AND TURN RIGHT TO YORDTREKKER STREET AND TURN RIGHT TO NAME TO R100 WARDEN TURN RIGHT TO R103 AND TURN RIGHT TO KIRKLAND BOAD AND TURN RIGHT TO YORDTREKKER STREET AND TURN RIGHT TO NEWCASTLE CON INTERSECTION TURN RIGHT TO ALLEN STREET TURN RIGHT				

		transport Department: Transport Province of KwaZulu-Natal	GAZETTE LGKZNG31-2022-NOV REGION: ALL
12.6	2202BQ11001710	0189156 - NEWCASTLE TO BENONI	
	LONG DISTANCE	E NEWCASTLE TO BENONI AND BACK STARTING	i POINT
	LEFT TO ALLEN VOLKRUST). FRO AND TURN RIGH PROCEED TILL F IN HEIDELBERG ERMELO ROAD. TURN RIGHT TO R51 TO BENONI TO HARPUR EVE RIGHT TO LIVER LEFT TO COMMI HEIDELBERG, R	STREET. PROCEED TILL OFF-RAMP AND TURN. OM N11 PROCEED TILL LANGSNEK STREET, VO IT TO R23 TO STANDERTON (NO PICKING UP OF HANDEL STREET AND PROCEED TILL LOMBARD), R42 PAST NIGEL, R51 TO SPRINGS, PROCEEL PROCEED TILL SECOND AVENUE TURN RIGHT FIRST STREET AND TURN RIGHT TO SECOND AND TURN RIGHT TO PAUL KRUGER AND TURN E STREET AND TURN RIGHT TO BENONI STATIC POOL ROAD AND TURNLEFT TO LANCASTER R SSIONER STREET AND TURN LEFT TO VAN DY ETURN VIA SAME ROADS AS FORWARD JOURN	AN LEFT TO VOORTREKKER STREET AND TURN LEFT TO KIRKLAND STREET AND TURN LEFT TO N11 (NATIONAL ROAD) TO VOLKSRUST (NO PICKING UP OR DROPPING OFF IN LKSRUST. PROCEED TILL JOUBERT STREET AND TURN LEFT TO DAN PIENAAR STREET I DROPPING OFF IN STANDERTON). PROCEED TILL BOTHA STREET, STANDERTON. STREET AND TURN LEFT TO R23 TO HEIDELBERG (NO PICKING UP OR DROPPING OFF AND TURN LEFT TO N17 AND TURN LEFT TO 29 SPRINGS AND TURN LEFT TO TO SPRINGS TAXI RANK (DROP OFF ON FORWARD JOURNEY ONLY). FROM THERE STREET AND TURN LEFT TO FOURTH AVENUE AND PROCEED TILL APP. PROCEED TILL LEFT TO MAIN REEF ROAD AND TURN LEFT TO WISTEARD AVENUE AND TURN LEFT N TAXI RANK, FROM BENONI STATION TAXI RANK TURN TO LUTON ROAD AND TURN DAD, TURN RIGHT TO BIRMINGHAM ROAD TURN RIGHT TO LINCOLN STREET TURN ROAD. TURN RIGHT TO BARRY MARAIS ROAD AND TURN RIGHT TO R23 TO EY VIA HEIDELBERG, STANDERTON, VOLKSRUST.
12.7	2100F52207J510	189161 - NEWCASTLE TO VRYHEID	
	ALONG LADYSM ALONG KERK ST TIME TABLE : AS TARIFF : AS PER	IITH ROAD, LEFT INTO R23 RIGHT INTO UTRECH TREET TO THE STATION TAXI RANK IN VRYHEID 3 AND WHEN REQUIRED 3 AGREEMENT	STREET LEFT INTO MURCHISON STREET RIGHT INTO ALLEN STREET CONTINUE T ROAD RIGHT INTO R34 LEFT AT BLOOD RIVER TO R34 INTO VRYHEID CONTINUE AND RETURN OVER THE SAME ROUTE. ONS WILL BE PICKED UP AND ALSO BETWEEN VRYHEID AND NEWCASTLE.
12.8	2202BS2202BS00	0151427 - OSIZWENI TO KWA MHLABA.	
	INTERSECTION A	AND TUN TO TOP RANK AND PROCEED AND TU ION E AND D PROCEED VIA CJB SHOPPING CO	STORE) TURN LEFT TO POLICE STATION AND PROCEED TILL VALLEY CAFÉ RN RIGHT AND MOVE BETWEEN LONGHOMES TO OSIZWENI HIGH SCHOOL PROCEED MPLEX PROCEED AND TURN RIGHT TO FULATHELA AREA PROCEED VIA INVERNESS MHLABA ROAD AND PROCEED TILL KWA ? MHLABA AREA AND RETURN TO OSIZWENI.

		transport Department: Transport Province of KwaZulu-Natal		GAZETTE LGKZNG31-2022-NOV REGION: ALL
1)	Application Nun	nber: APP0108463	2)	Gazette Number: LGKZNG31-2022-NOV
3)	Applicant: L ZW ID NO. 70060664 Association: OS		4)	Applicant Address: P.O BOX 50130 OSIZWENI KWAZULU-NATAL 2952
5)	Existing Licence ID NO. NOT APP	e Holder: NOT APPLICABLE PLICABLE	6)	Existing Licence Holder Address: NOT APPLICABLE
7)	Type of applicat	ion: ADD AUTHORISATIONS/ROUTES	8)	Operating Licence Number: LGKZN0103000345
9)	Vehicle Type: M	INIBUS	10)	1 X 15 (SEATED) + 0 (STANDING)
11)	Region: AMAJUI	BA		
12.1	FROM SECTION MSOMI PROCEE HIGH SCHOOL, I STRAIGHT TO S PROCEED TILL I INTERSECTION. AND TURN LEFT SHOPPING COM AREA AND PROC MAGISTRATE RR (B). ON MADADE INTERSECTION INTERSECTION TILL INTERSECTION PROCEED VIA M INTERSECTION	D AND TURN RIGHT TO KWA ? MAKHANYA ROAD PI PROCEED TILL INTERSECTIO AND TURN RIGHT TO I EVENTIEN, THEKU NINE MILES AND PROCEED TILL NDUSTRIAL AREA SECTION AND PROCEED BETWEI AND TURN LEFT TO SECTION 6 BOUNDARY ROAD B TO AMAZULU HIGH SCHOOL ROAD AND ON THE IN IPLEX ON THE INTERSECTION TURN RIGHT AND PR CEED TILL CLINIC INTERSECTION AND TURN LEFT F DAD AND PROCEED TILL MAGISTRATE AREA AND R INI I9NDUSTRIAL AREA INTERSECTION TURN LEFT T AND TURN LEFT TO CHECKERS ROAD AND PROCEED TION AND TURN LEFT TO MAGISTRATE AREA AND R AND TURN LEFT TO CHECKERS ROAD AND PROCE ION AND TURN LEFT TO ANGISTRATE AREA AND R ITERSECTION TURN RIGHT TO BLAWBOSCH AREA TURN LEFT TO SECTION 7 ROAD PROCEED TILL SE IADODA SHOPPING COMPLEX AND TURN LEFT TO A TURN LEFT TO CHECKED AND TURN LEFT TO A TURN RIGHT AND PROCEED AND TURN LEFT TO A TURN RIGHT AND PROCEED AND TURN LEFT TO A TURN RIGHT AND PROCEED TILL INTERSECTION A	ROCEED AND TU EMPOMPINI CEN ON THE INTERSI EN SECTION 6 AU ETWEEN SECTION TU TERSECTION TU OCEED TILL INTT ETURN TO OSIZI TO MADADENI BO CCEED TILL ZEN ED TILL CLINIC IN ETURN TO OSIZI ETURN TO OSIZI AND PROEED E CTION 6 AND SE MA-ZULU HIGH 3 ECKERS ROAD	DUNDARY ROAD AND PROCEED TILL MADADENI HOSPITAL IZELE COMPLEX INTERSECTION AND PROCEED TILL ITERSECTION AND TURN LEFT BETWEEN SECTION 2 AND 3 ROAD

	2%			
2		transport Department:		GAZETTE
24		Transport		LGKZNG31-2022-NOV
	ASTACKANE SAUL	Province of KwaZulu-Natal		REGION: ALL
1)	Application Nun	nber: APP0109275	2)	Gazette Number: LGKZNG31-2022-NOV
	Applicant: MC S ID NO. 70110405		4)	Applicant Address: P.O BOX 5131
		SIZWENI TAXI ASSOCIATION		OSIZWENI 2952
	Existing Licence ID NO. NOT APP	Holder: NOT APPLICABLE	6)	Existing Licence Holder Address: NOT APPLICABLE
7)	Type of applicat	ion: ADD AUTHORISATIONS/ROUTES	8)	Operating Licence Number: LGKZN0103000547
	Vehicle Type: M		10)	1 X 15 (SEATED) + 0 (STANDING)
,	Region: AMAJUI			
12.1		0151425 - OSIZWENI TO KWA MADAKANE TERMINUS.		
	MAFAHLAWANE TO MOVE BETW TILL ANNIEVALE	EEN SPOOKMILL AND SPRINGBOKLAAGTE PROCEED TIL AREA TILL KWA ? MADAKANE TERMINUS AND RETURN T	EA VIA RAN L BLACKBA	ILAAN STORE TILL YOU CROSS MBABANE RIVER AND PROCEED INL SCHOOL AREA, FAIRBREEZE EMFUNDWENI AREA PROCEED
12.2	2202BS2202BR0	0151426 - OSIZWENI TO MADADENI.		
	MSOMI PROCEE HIGH SCHOOL, I STRAIGHT TO S PROCEED TILL I INTERSECTION AND TURN LEFT SHOPPING COM AREA AND PRO MAGISTRATE R (B). ON MADADE INTERSECTION TILL INTERSECTION TILL INTERSECTION INTERSECTION PROCEED VIA M INTERSECTION BETWEEN SECT RETURN TO OSI	D AND TURN RIGHT TO KWA ? MAKHANYA ROAD PROCE PROCEED TILL INTERSECTIO AND TURN RIGHT TO EMPO EVENTIEN, THEKU NINE MILES AND PROCEED TILL ON TH NDUSTRIAL AREA SECTION AND PROCEED BETWEEN SE AND TURN LEFT TO SECTION 6 BOUNDARY ROAD BETWE TO AMAZULU HIGH SCHOOL ROAD AND ON THE INTERS IPLEX ON THE INTERSECTION TURN RIGHT AND PROCEE CEED TILL CLINIC INTERSECTION AND TURN LEFT BETWE JAD AND PROCEED TILL MAGISTRATE AREA AND RETUR INI IPNDUSTRIAL AREA INTERSECTION TURN LEFT TO MA AND TURN LEFT TO CHECKERS ROAD AND PROCEED AND TURN LEFT TO CHECKERS ROAD AND PROCEED TURN LEFT TO CHECKERS ROAD AND PROCEED TURN LEFT TO CHECKERS ROAD AND PROCEED TURN LEFT TO ROAD PROCEED TIL ION AND TURN RIGHT TO BLAAWBOSCH AREA AND RETRSECTION TURN RIGHT TO BLAAWBOSCH AREA AND TURN LEFT TO SECTION 7 ROAD PROCEED TILL SECTION IADDDA SHOPPING COMPLEX AND TURN LEFT TO AMAZ TURN RIGHT AND PROCEED AND TURN LEFT TO CHECKE ION 2 AND 3 ROAD PROCEED TILL INTERSECTION AND THORE AND TURN SHOPPING COMPLEX AND TURN LEFT TO CHECKE ION 2 AND 3 ROAD PROCEED TILL INTERSECTION AND TICN ZWENI.	ED AND TU MPINI CEN EL INTERSI CTION 6 AI EEN SECTION TU D TILL INTI EEN SECTI N TO OSIZI D TILL ZEN L CLINICI ÎL N TO OSIZI PROEED E I 6 AND SE ULU HIGH S	DUNDARY ROAD AND PROCEED TILL MADADENI HOSPITAL IZELE COMPLEX INTERSECTION AND PROCEED TILL ITERSECTION AND TURN LEFT BETWEEN SECTION 2 AND 3 ROAD WENI.
12.3		0151427 - OSIZWENI TO KWA MHLABA.		
	INTERSECTION BETWEEN SECT PRIMARY SCHO	ION E AND D PROCEED VIA CJB SHOPPING COMPLEX PR OL, PROCEED BETWEEN FULATHELA VIA KWA ? MHLABA	AND MOV OCEED AN ROAD ANI	TO POLICE STATION AND PROCEED TILL VALLEY CAFÉ E BETWEEN LONGHOMES TO OSIZWENI HIGH SCHOOL PROCEED ID TURN RIGHT TO FULATHELA AREA PROCEED VIA INVERNESS D PROCEED TILL KWA ? MHLABA AREA AND RETURN TO OSIZWENI.
12.4		0189159 - NEWCASTLE TO NEWCASTLE SUBURBS (EMAKI	,	
	AND TURN RIGH AQUA-MARINE S ROAD, PROCEE	IT TO DRAKENSBERG ROAD, PROCEED AND TURN LEFT T STREET AND TURN RIGHT TO AMETHYS STREET TURN RI	FO TUGELA GHT TO DF	STREET, PROCEED UNTIL DRAKENSBERG ROAD INTERSECTION A DRIVE AND TURN RIGHT TO VON ECK STREET, TURN LEFT TO AKKENSBERG ROAD, ON THE INTERSECTION TURN TO VICTORIA RCHISON ON THE SECOND INTERSECTION TURN RIGHT TO
12.5		ASSENGERS ARE LOADED AND OFF-LOADED ANYWHERE	E AT THEIR	REQUEST.
	FROM TERMINUS TURN LEFT TO VOORTREKKER STREET AND TURN LEFT TO KIRKLAND STREET AND PROCEED TILL INTERSECTION AND TURN LEFT TO ALLEN STREET, PROCEED TILL OFF- RAMP TO VOLKSRUST AND JOIN N11 NATIONAL ROAD PROCEED TILL LANGSNEK STREET IN VOLKSRUST, PROCEED TILL JOUBERT STREET AND TURN LEFT TO DAN PIENAAR STREET AND TURN RIGHT TO R30 STANDERTON PROCEED TILL BOTHA STREET IN STANDERTON, PROCEED TILL HANDER STREET AND PROCEED TILL LOMBARD STREET AND TURN LEFT TO R33 TO HEILDBERG TURN TO KOC STREET AND TURN LEFT TO DOUMANN STREET AND TURN LEFT TO R50 TO LEANDRA. PROCEED AND TURN LEFT TO R33 TO HEILDBERG TURN TO KOC STREET AND TURN LEFT TO DOUMANN STREET AND TURN LEFT TO R50 TO LEANDRA. PROCEED AND TURN LEFT TO N17 AND TURN LEFT TO R39 TO SPRINGS AND TURN LEFT TO EMELLO ROAD, PROCEED TILL SCOND AVENUE AND TURN RIGHT TO TAXI 7 AANK FROM THERE TURN RIGHT TO FIRST STREET AND TURN RIGHT TO SECOND STREET AND TURN LEFT TO FOURTH AVENUE. PROCEED TILL 89 AND PROCEED TILL R51 TO BENONI AND TURN RIGHT TO PAUL KRUGER AND TURN LEFT TO MAIN REEF ROAD AND TURN RIGHT TO WILSTAERD AVENUE TURN LEFT TO HARPUREVA STREET AND TURN RIGHT TO BENONI RANK NEAR THE STATION FROM BENONI TURN RIGHT TO LINCOL AND TURN RIGHT TO LIVERPOOL ROAD AND TURN LEFT TO LANCHESTER ROAD, TURN RIGHT TO BIRMINGHAM ROAD AND TURN RIGHT TO LINCOLN STREET TURN LEFT TO COMMISSIONER STREET, TURN LEFT YAN DYK, TURN RIGHT TO BARNY MARIAS ROAD AND TURN RIGHT TO R103 AND TURN RIGHT R103 AND TURN RIGHT TO R34 TO NEWCASTLE ON INTERSECTION TURN RIGHT TO ALLEN STREET TURN RIGHT TO R34 TO NEWCASTLE ON INTERSECTION TURN RIGHT TO ALLEN STREET TURN RIGHT TO R34 TO NEWCASTLE ON INTERSECTION TURN RIGHT TO ALLEN STREET TURN RIGHT TO KIRKLAND ROAD AND TURN RIGHT TO VOORTREKKER STREET AND TURB RIGHT TO NERSECTION TURN RIGHT TO ALLEN STREET TURN RIGHT TO KIRKLAND ROAD AND TURN RIGHT TO VOORTREKKER STREET AND TURB RIGHT TO NEWCASTLE TERMINUS.			
12.6		189161 - NEWCASTLE TO VRYHEID		
	ALONG LADYSM ALONG KERK ST TIME TABLE : AS TARIFF : AS PEF	ITH ROAD, LEFT INTO R23 RIGHT INTO UTRECHT ROAD F TREET TO THE STATION TAXI RANK IN VRYHEID AND RET S AND WHEN REQUIRED	IGHT INTC URN OVER	

		transport Department: Transport Province of KwaZulu-Natal	GAZETTE LGKZNG31-2022-NOV REGION: ALL
12.7	2100F52100F500	0047717 - NEWCASTLE SUBURBS (EMAKHIS	INI) TO NEWCASTLE
	POINT NEWCAS DRAKENSBERG TO VON ECK ST INTERSECTION	TLE TERMINUS FROM TERMINUS TURN LEI ROAD INTERSECTION AND TURN RIGHT TO REET, TURN LEFT TO AQUA-MARINE STREI	S:PASSENGERS ARE LOADED AND OFF-LOADED ANYWHERE AT THEIR REQUEST.STARTING FT TO VOORTREKKER ROAD AND TURN LEFT TO ALLEN STREET, PROCEED UNTIL D DRAKENSBERG ROAD, PROCEED AND TURN LEFT TO TUGELA DRIVE AND TURN RIGHT ET AND TURN RIGHT TO AMETHYS STREET TURN RIGHT TO DRAKENSBERG ROAD, ON THE HARDWICK STREET INTERSECTION AND TURN RIGHT TO MURCHISON ON THE SECOND PROCEED TILL NEWCASTLE TERMINUS.
12.8	2202BQ11001710	0189156 - NEWCASTLE TO BENONI	
	LONG DISTANCE	E NEWCASTLE TO BENONI AND BACK STAF	ITING POINT
	LEFT TO ALLEN VOLKRUST). FR AND TURN RIGH PROCEED TILL I IN HEIDELBERG ERMELO ROAD. TURN RIGHT TO R51 TO BENONI TO HARPUR EVI RIGHT TO LIVEF LEFT TO COMMI	STREET. PROCEED TILL OFF-RAMP AND TI OM N11 PROCEED TILL LANGSNEK STREET IT TO R23 TO STANDERTON (NO PICKING U HANDEL STREET AND PROCEED TILL LOME), R42 PAST NIGEL, R51 TO SPRINGS, PROC PROCEED TILL SECOND AVENUE TURN RI) FIRST STREET AND TURN RIGHT TO SECC AND TURN RIGHT TO PAUL KRUGER AND T E STREET AND TURN RIGHT TO ENONI ST RPOOL ROAD AND TURNLEFT TO LANCAST IPSIONER STREET AND TURN LEFT TO VAN	S TURN LEFT TO VOORTREKKER STREET AND TURN LEFT TO KIRKLAND STREET AND TURN URN LEFT TO N11 (NATIONAL ROAD) TO VOLKSRUST (NO PICKING UP OR DROPPING OFF IN T, VOLKSRUST. PROCEED TILL JOUBERT STREET AND TURN LEFT TO DAN PIENAAR STREET IP OR DROPPING OFF IN STANDERTON). PROCEED TILL BOTHA STREET, STANDERTON. SARD STREET AND TURN LEFT TO R23 TO HEIDELBERG (NO PICKING UP OR DROPPING OFF CEED AND TURN LEFT TO N17 AND TURN LEFT TO R29 TO SPRINGS AND TURN LEFT TO GIT TO SPRINGS TAXI RANK (DROP OFF ON FORWARD JOURNEY ONLY). FROM THERE IND STREET AND TURN LEFT TO FOURTH AVENUE AND PROCEED TILL FURN LEFT TO MAIN REEF ROAD AND TURN LEFT TO WILSTEARD AVENUE AND TURN LEFT ATION TAXI RANK. FROM BENONI STATION TAXI RANK TURN TO LUTON ROAD AND TURN ER ROAD, TURN RIGHT TO BIRMINGHAM ROAD TURN RIGHT TO LINCOLN STREET TURN I DYK ROAD. TURN RIGHT TO BARRY MARAIS ROAD AND TURN RIGHT TO R23 TO URNEY VIA HEIDELBERG, STANDERTON, VOLKSRUST.

	transport Department: Transport Province of KwaZulu-Natal		GAZETTE LGKZNG31-2022-NOV REGION: ALL	
1)	Application Number: APP0109280	2)	Gazette Number: LGKZNG31-2022-NOV	
3)	Applicant: RE MTUBANE ID NO. 5204130712089 Association: OSIZWENI TAXI ASSOCIATION	4)	Applicant Address: P.O. BOX 2462 NEWCASTLE KWA-ZULU NATAL 2940	
5)	Existing Licence Holder: NOT APPLICABLE ID NO. NOT APPLICABLE	6)	Existing Licence Holder Address: NOT APPLICABLE	
7)	Type of application: ADD AUTHORISATIONS/ROUTES	8)	Operating Licence Number: LGKZN0103000341	
9)	Vehicle Type: MINIBUS	10)	1 X 15 (SEATED) + 0 (STANDING)	
11)	Region: AMAJUBA			
12.1	1 2100F52207J510189161 - NEWCASTLE TO VRYHEID FROM SIZWE TAXI RANK IN NEWCASTLE JOIN VOORTREKKER STREET LEFT INTO MURCHISON STREET RIGHT INTO ALLEN STREET CONTINUE ALONG LADYSMITH ROAD, LEFT INTO R23 RIGHT INTO UTRECHT ROAD RIGHT INTO R34 LEFT AT BLOOD RIVER TO R34 INTO VRYHEID CONTINUE ALONG KERK STREET TO THE STATION TAXI RANK IN VRYHEID AND RETURN OVER THE SAME ROUTE. TIME TABLE : AS AND WHEN REQUIRED TARIFF : AS PER AGREEMENT RESTRICTION : BETWEEN NEWCASTLE AND VRYHEID NO PERSONS WILL BE PICKED UP AND ALSO BETWEEN VRYHEID AND NEWCASTLE.			

		transport		GAZETTE
- 7		Department:		LGKZNG31-2022-NOV
4	All and a state	Transport Province of KwaZulu-Natal		REGION: ALL
1)	Application Nun	nber: APP0109282	2)	Gazette Number: LGKZNG31-2022-NOV
3)	Applicant: MP M ID NO. 52052153 Association: OS		4)	Applicant Address: P O BOX 1068 NEWCASTLE KWAZULU-NATAL 2940
5)	Existing Licence ID NO. NOT APF	e Holder: NOT APPLICABLE LICABLE	6)	Existing Licence Holder Address: NOT APPLICABLE
7)	Type of applicat	ion: ADD AUTHORISATIONS/ROUTES	8)	Operating Licence Number: LGKZN0103001107
9)	Vehicle Type: M	INIBUS	10)	1 X 15 (SEATED) + 0 (STANDING)
11)	Region: AMAJU	ВА		
12.1	2202BS2202BQ0	0151425 - OSIZWENI TO KWA MADAKANE TERMIN	US.	
	MAFAHLAWANE TO MOVE BETW	AND KWA MHLABA AREA AND PROCEED TILL SKA	AAN AREA VIA RAN EED TILL BLACKBA	ROSS NTENDEKA RIVER PROCEED TO MOVE BETWEEN ILAAN STORE TILL YOU CROSS MBABANE RIVER AND PROCEED NI SCHOOL AREA, FAIRBREEZE EMFUNDWENI AREA PROCEED NI.
12.2	2202BS2202BR0	0151426 - OSIZWENI TO MADADENI.		
12.3	 FROM SECTION C OSIZWENI (BOB?S SHOPPING COMPLEX) TURN LEFT TO KHUZANI SHOPPING COMPLEX ON THE INTERSECTIONB TURN LEFT TO MSOMI PROCEED AND TURN RIGHT TO KWA ? MAKHANYA ROAD PROCEED AND TURN RIGHT TO FIVES STAR SHOPPING CENTRE TURN LEFT TO AM MAKHANYA ROAD PROCEED AND TURN RIGHT TO RIVES STAR SHOPPING CENTRE TURN LEFT TO AND HILL ROAD TURN RIGHT TO STAR SHOPPING CENTRE TURN LEFT TO A MAXDADENI INDUSTERIAL AREA ROAD TO NEWCASTLE PROCEED STRAIGHT TO SEVENTIEN, THEKU NINE MILES AND PROCEED BETWEEN SECTION 6 AND INDUSTRIAL AREA PROCEED TILL SECTION 6 AND PROCEED TILL INDUSTRIAL AREA SECTION AND PROCEED BETWEEN SECTION 6 AND SECTION 7 PROCEED TILL SECTION 6 AND SECTION 7 PROCEED TILL SECTION 6 MOD SECTION 7 PROCEED TILL SECTION 6 MOD SECTION 7 PROCEED TILL MADDADS HIGH SCHOOL ROAD AND ON THE INTERSECTION TURN RIGHT AND PROCEED TILL INTERSECTION TURN LEFT TO MAADADI HIGH SCHOOL ROAD AND ON THE INTERSECTION TURN RIGHT AND PROCEED TILL INTERSECTION TURN LEFT TO MADADENI HOSPITAL AND ZENZE SHOPPING COMPLEX ON THE INTERSECTION TURN RIGHT AND PROCEED TILL INTERSECTION TURN LEFT TO MADADENI HIGH SCHOOL NURN RIGHT AND PROCEED TILL TRESSECTION TURN LEFT TO MADADENI HOSPITAL AND ZENZE SAREA AND PROCEED TILL CLINIC INTERSECTION AND TURN LEFT TO MAGISTRATE ROAD AND PROCEED TILL MAGISTRATE AREA AND RETURN TO OSIZWENI (B). OM MADADENI INSUTRIAL AREA INTERSECTION TURN LEFT TO MADADENI BOUNDARY ROAD AND PROCEED TILL MADADENI HOSPITAL INTERSECTION AND TURN RIGHT TO MADADENI HOSPITAL AND PROCEED TILL CLINIC INTERSECTION AND PROCEED TILL INTERSECTION AND TURN RIGHT TO MADADENI HOSPITAL AND PROCEED TILL CLINIC INTERSECTION AND TURN RIGHT OB DUNDARY ROAD AND TURN RIGHT TO MADADENI HOSPITAL AND PROCEED TILL CLINIC INTERSECTION AND TURN RIGHT TO MADADENI HOSPITAL AND PROCEED TILL CLINIC INTERSECTION AND TURN RIGHT TO MADADENI HOSPITAL AND PROCEED TILL CLINIC INTERSECTION AND TURN RIGHT TO BUANDADISTRATE AREA AND RETURN TO OSIZWENI. (C). AT THEKU INTERSECTION TURN RIGHT TO BLAAWBOSCH AREA AND PROCEED B			
12.5	21001 321001 300	047717 - NEWCASTLE SUBURBS (EMAKHISINI) TO	NEWGASTEL	
	NEWCASTLE SUBURBS (EMAKHISINI) ROUTES CONDITIONS:PASSENGERS ARE LOADED AND OFF-LOADED ANYWHERE AT THEIR REQUEST.STARTING POINT NEWCASTLE TERMINUS FROM TERMINUS TURN LEFT TO VOORTREKKER ROAD AND TURN LEFT TO ALLEN STREET, PROCEED UNTIL DRAKENSBERG ROAD INTERSECTION AND TURN RIGHT TO DRAKENSBERG ROAD, PROCEED AND TURN LEFT TO TUGELA DRIVE AND TURN RIGHT TO VON ECK STREET, TURN LEFT TO AQUA-MARINE STREET AND TURN RIGHT TO AMETHYS STREET TURN RIGHT TO DRAKENSBERG ROAD, ON THE INTERSECTION TURN TO VICTORIA ROAD, PROCEED TILL HARDWICK STREET INTERSECTION AND TURN RIGHT TO MURCHISON ON THE SECOND INTERSECTION TURN RIGHT TO VOORTREKKER STREET, PROCEED TILL NEWCASTLE TERMINUS.			
12.4	2100F51205LC10	0151428 - NEWCASTLE TO BENONI		
	TO ALLEN STRE PROCEED TILL . STREET IN STAIL KOC STREET AN R29 TO SPRING. TO FIRST STREI BENONI AND TU HARPUREVA ST LIVERPOOL ROV. TO COMMISSIOI R51 TO FRANKE TO R31 TOP VET	ET, PROCEED TILL OFF- RAMP TO VOLKSRUST AN JOUBERT STREET AND TURN LEFT TO DAN PIENA VOERTON, PROCEED TILL HANDER STREET AND IN ND TURN LEFT TO BOUMANN STREET AND TURN I S AND TURN RIGHT TO SECOND STREET AND TU TAND TURN RIGHT TO SECOND STREET AND TU RIN RIGHT TO PAUL KRUGER AND TURN LEFT TO REET AND TURN RIGHT TO BENONI RANK NEAR T AD AND TURN LEFT TO LANCHESTER ROAD, TURN VER STREET, TURN LEFT VAN DYK, TURN RIGHT VORD PROCEED AND TURN RIGHT TO NS TO WARI	ND JOIN N11 NATIO AR STREET AND T PROCEED TILL LON LEFT TO R50 TO LE TILL SECOND AVEN MAIN REEF TO FOUP MAIN REEF ROAD THE STATION FROI N RIGHT TO BIRMIN TO BARRY MARIAS DEN. FROM WARDI ERSECTION TURN	AND STREET AND PROCEED TILL INTERSECTION AND TURN LEFT INAL ROAD PROCEED TILL LANGSNEK STREET IN VOLKSRUST, URN RIGHT TO R23 TO STANDERTON PROCEED TILL BOTHA MBARD STREET AND TURN LEFT TO R23 TO HEILDBERG TURN TO ANDRA. PROCEED AND TURN LEFT TO N17 AND TURN LEFT TO JUE AND TURN RIGHT TO TAXI? RANK FROM THERE TURN RIGHT RTH AVENUE. PROCEED TILL R29 AND PROCEED TILL R51 TO AND TURN LFT TO WILSTAERD AVENUE TURN LEFT TO M BENONI TURN RIGHT TO LTON ROAD AND TURN RIGHT TO IGHAM ROAD AND TURN RIGHT TO UINCOLN STREET TURN LEFT ROAD AND TURN RIGHT TO R23 TO HEILDBERG PROCEED TILL R0 TURN RIGHT TO R33 AND TURN RIGHT RIGHT TO ALLEN STREET TURN RIGHT TO KIRKLAND ROAD AND URS.

		transport Department: Transport		GAZETTE LGKZNG31-2022-NOV
~	State South	Province of KwaZulu-Natal		REGION: ALL
1)	Application Nun	ber: APP0109283	2)	Gazette Number: LGKZNG31-2022-NOV
3)	Applicant: NP T ID NO. 50103006 Association: OS		4)	Applicant Address: P.O BOX 50137 OSIZWENI
5)	Existing Licence ID NO. NOT APP	Holder: NOT APPLICABLE LICABLE	6)	2952 Existing Licence Holder Address: NOT APPLICABLE
7) 9)	Type of applicat Vehicle Type: M	ion: ADD AUTHORISATIONS/ROUTES INIBUS	8) 10)	Operating Licence Number: LGKZN0103001014 1 X 15 (SEATED) + 0 (STANDING)
11)	Region: AMAJUE	ЗА		
12.1	FROM TOP RAN MAFAHLAWANE TO MOVE BETW TILL ANNIEVALE	AND KWA MHLABA AREA AND PROCEED TILL SKAAN AR EEN SPOOKMILL AND SPRINGBOKLAAGTE PROCEED TIL AREA TILL KWA ? MADAKANE TERMINUS AND RETURN	EA VIA RAN	CROSS NTENDEKA RIVER PROCEED TO MOVE BETWEEN MLAAN STORE TILL YOU CROSS MBABANE RIVER AND PROCEED ANL SCHOOL AREA, FAIRBREEZE EMFUNDWENI AREA PROCEED ENI.
12.2	FROM SECTION MSOMI PROCEE HIGH SCHOOL, F STRAIGHT TO SI PROCEED TILL I INTERSECTION, AND TURN LEFT SHOPPING COM AREA AND PROC MAGISTRATE RG (B). ON MADADE INTERSECTION, TILL INTERSECTION, TILL INTERSECTION INTERSECTION PROCEED VIA M INTERSECTION	D AND TURN RIGHT TO KWA ? MAKHANYA ROAD PROCE PROCEED TILL INTERSECTIO AND TURN RIGHT TO EMPC ZVENTIEN, THEKU NINE MILES AND PROCEED TILL ON TI NDUSTRIAL AREA SECTION AND PROCEED BETWEEN SE AND TURN LEFT TO SECTION 6 BOUNDARY ROAD BETWI TO AMAZULU HIGH SCHOOL ROAD AND ON THE INTERS PLEX ON THE INTERSECTION TURN RIGHT AND PROCEE ZEED TILL CLINIC INTERSECTION AND TURN LEFT BETW JAD AND PROCEED TILL MAGISTRATE AREA AND RETUR NI ISNDUSTRIAL AREA INTERSECTION TURN LEFT TO MA AND TURN LEFT TO CHECKERS ROAD AND PROCEED TIL ION AND TURN LEFT TO CHECKERS ROAD AND PROCEED TIL ION AND TURN LEFT TO CHECKERS ROAD AND PROCEED TIL IDN AND TURN LEFT TO CHECKERS ROAD AND PROCEED TIL IDN AND TURN LEFT TO CHECKERS ROAD AND PROCEED TIL IDN AND TURN LEFT TO AMAGISTRATE AREA AND RETUR ITERSECTION TURN RIGHT TO BLAAWBOSCH AREA AND ITURN LEFT TO SECTION 7 ROAD PROCEED TILL SECTIOI ADDDA SHOPPING COMPLEX AND TURN LEFT TO AMAZ IURN RIGHT AND PROCEED AND TURN LEFT TO CHECKER IURN RIGHT AND PROCEED AND TURN LEFT TO CHECKER IURN RIGHT AND PROCEED TILL INTERSECTION AND TURN AND ION 2 AND 3 ROAD PROCEED TILL INTERSECTION AND T	EED AND TU MPINI CEN HE INTERS ECTION 6 A EEN SECTION TU ED TILL INT ED TILL INT EN TO OSIZ ADADENI B ED TILL ZEI LL CLINIC II N TO OSIZ O PROEED I N 6 AND SE CULU HIGH ERS ROAD	OUNDARY ROAD AND PROCEED TILL MADADENI HOSPITAL VZELE COMPLEX INTERSECTION AND PROCEED TILL NTERSECTION AND TURN LEFT BETWEEN SECTION 2 AND 3 ROAD WENI.
12.3	FROM OSIZWEN	0151427 - OSIZWENI TO KWA MHLABA. I SHOPPING COMPLEX (SCORE AND SHOPRITE STORE) AND TUN TO TOP BANK AND PROCEED AND TURN BIGHT	TURN LEFT	TO POLICE STATION AND PROCEED TILL VALLEY CAFÉ TE BETWEEN LONGHOMES TO OSIZWENI HIGH SCHOOL PROCEED
	BETWEEN SECT	ION E AND D PROCEED VIA CJB SHOPPING COMPLEX PR	ROCEED AN	D TURN RIGHT TO FULATHELA AREA PROCEED VIA INVERNESS D PROCEED TILL KWA ? MHLABA AREA AND RETURN TO OSIZWENI.
12.4	FROM TERMINU AND TURN RIGH AQUA-MARINE S ROAD, PROCEEL	T TO DRAKENSBERG ROAD, PROCEED AND TURN LEFT TREET AND TURN RIGHT TO AMETHYS STREET TURN R	TO ALLEN TO TUGEL	STREET, PROCEED UNTIL DRAKENSBERG ROAD INTERSECTION A DRIVE AND TURN RIGHT TO VON ECK STREET, TURN LEFT TO RAKENSBERG ROAD, ON THE INTERSECTION TURN TO VICTORIA IRCHISON ON THE SECOND INTERSECTION TURN RIGHT TO
12.5		ASSENGERS ARE LOADED AND OFF-LOADED ANYWHER 151428 - NEWCASTLE TO BENONI	E AT THEIF	REQUEST.
	FROM TERMINU TO ALLEN STRE PROCEED TILL J STREET IN STAN KOC STREET AN R29 TO SPRING TO FIRST STREE BENONI AND TU HARPUREVA ST LIVERPOOL ROA TO COMMISSION R51 TO FRANKF TO R31 TOP VEF	S TURN LEFT TO VOORTREKKER STREET AND TURN LEF ET, PROCEED TILL OFF- RAMP TO VOLKSRUST AND JOIN OUBERT STREET AND TURN LEFT TO DAN PIENAAR STF IDERTON, PROCEED TILL HANDER STREET AND PROCEID ID TURN LEFT TO BOUMANN STREET AND TURN LEFT TO S AND TURN LEFT TO ERMELO ROAD, PROCEED TILL SE ET AND TURN RIGHT TO SECOND STREET AND TURN LEF RN RIGHT TO PAUL KRUGER AND TURN LEFT TO MAIN R REET AND TURN RIGHT TO LANCHESTER ROAD, TURN RIGH JER STREET, TURN LEFT TO LANCHESTER ROAD, TURN RIGH JER STREET, TURN LEFT TO LANCHESTER ROAD, TURN RIGHT ORD PROCEED AND TURN RIGHT TO NAT O WARDEN. FF	N N11 NATIO REET AND T ED TILL LO O R50 TO LI COND AVE FT TO FOUI REEF ROAD ATION FROI T TO BIRMII RY MARIAS ROM WARD TION TURN	M BENONI TURN RIGHT TO LITON ROAD AND TURN RIGHT TO NGHAM ROAD AND TURN RIGHT TOO LINCOLN STREET TURN LEFT S ROAD AND TURN RIGHT TO R23 TO HEILDBERG PROCEED TILL EN TURN RIGHT TO R103 AND TURN RIGHT R103 AND TURN RIGHT RIGHT TO ALLEN STREET TURN RIGHT TO KIRKLAND ROAD AND
12.6	FROM SIZWE TA ALONG LADYSM ALONG KERK ST TIME TABLE : AS TARIFF : AS PER	ITH ROAD, LEFT INTO R23 RIGHT INTO UTRECHT ROAD F REET TO THE STATION TAXI RANK IN VRYHEID AND RET AND WHEN REQUIRED	RIGHT INTO FURN OVEF	
L		SET WEEN NEW CASTLE AND VATAED NO FERSONS WIL		U OF AND ALSO DETWILLIN VITTILID AND NEWCASTLE.

			transport Department: Transport Province of KwaZulu-Natal	GAZETTE LGKZNG31-2022-NOV REGION: ALL
1	12.7	2100F52100F500	047717 - NEWCASTLE SUBURBS (EMAK	
		NEWCASTLE SU POINT NEWCAS DRAKENSBERG TO VON ECK ST INTERSECTION	IBURBS (EMAKHISINI) ROUTES CONDIT TLE TERMINUS FROM TERMINUS TURN ROAD INTERSECTION AND TURN RIGH REET, TURN LEFT TO AQUA-MARINE S' TURN TO VICTORIA ROAD, PROCEED T	IONS:PASSENGERS ARE LOADED AND OFF-LOADED ANYWHERE AT THEIR REQUEST.STARTING I LEFT TO VOORTREKKER ROAD AND TURN LEFT TO ALLEN STREET, PROCEED UNTIL IT TO DRAKENSBERG ROAD, PROCEED AND TURN LEFT TO TUGELA DRIVE AND TURN RIGHT TREET AND TURN RIGHT TO AMETHYS STREET TURN RIGHT TO DRAKENSBERG ROAD, ON THE ILL HARDWICK STREET INTERSECTION AND TURN RIGHT TO MURCHISON ON THE SECOND ET, PROCEED TILL NEWCASTLE TERMINUS.
	12.8	2202BQ11001710	0189156 - NEWCASTLE TO BENONI	
		LONG DISTANCE	E NEWCASTLE TO BENONI AND BACK S	TARTING POINT
		LEFT TO ALLEN VOLKRUST). FR AND TURN RIGH- PROCEED TILL I IN HEIDELBERG ERMELO ROAD. TURN RIGHT TO R51 TO BENONI TO HARPUR EVI RIGHT TO LIVEF LEFT TO COMMI	STREET. PROCEED TILL OFF-RAMP AN OM N11 PROCEED TILL LANGSNEK ST T TO R23 TO STANDERTON (NO PICKIN HANDEL STREET AND PROCEED TILL L), R42 PAST NIGEL, R51 TO SPRINGS, P PROCEED TILL SECOND AVENUE TUR FIRST STREET AND TURN RIGHT TO SAND TURN RIGHT TO PAUL KRUGER A S AND TURN RIGHT TO PAUL KRUGER A 5 STREET AND TURN RIGHT TO BENON IPOOL ROAD AND TURNLEFT TO LANC, SSIONER STREET AND TURN LEFT TO	IINUS TURN LEFT TO VOORTREKKER STREET AND TURN LEFT TO KIRKLAND STREET AND TURN ID TURN LEFT TO N11 (NATIONAL ROAD) TO VOLKSRUST (NO PICKING UP OR DROPPING OFF IN EET, VOLKSRUST. PROCEED TILL JOUBERT STREET AND TURN LEFT TO DAN PIENAAR STREET IG UP OR DROPPING OFF IN STANDERTON). PROCEED TILL BOTHA STREET, STANDERTON. OMBARD STREET AND TURN LEFT TO R23 TO HEIDELBERG (NO PICKING UP OR DROPPING OFF ROCEED AND TURN LEFT TO R23 TO HEIDELBERG (NO PICKING UP OR DROPPING OFF ROCEED AND TURN LEFT TO R17 AND TURN LEFT TO R29 TO SPRINGS AND TURN LEFT TO N RIGHT TO SPRINGS TAXI RANK (DROP OFF ON FORWARD JOURNEY ONLY). FROM THERE IECOND STREET AND TURN LEFT TO FOURTH AVENUE AND PROCEED TILL R29. PROCEED TILL IND TURN LEFT TO MAIN REF ROAD AND TURN LEFT TO WILSTEARD AVENUE AND TURN LEFT II STATION TAXI RANK. FROM BENONI STATION TAXI RANK TURN TO LUTON ROAD AND TURN ASTER ROAD, TURN RIGHT TO BIRMINGHAM ROAD TURN RIGHT TO LINCOLN STREET TURN VAN DYK ROAD. TURN RIGHT TO BARRY MARAIS ROAD AND TURN RIGHT TO R23 TO JOURNEY VIA HEIDELBERG, STANDERTON, VOLKSRUST.

		transport		GAZETTE
Q		Department:		LGKZNG31-2022-NOV
4		Transport Province of KwaZulu-Natal		REGION: ALL
4	Application Num	1ber: APP0109285		Gazette Number: LGKZNG31-2022-NOV
1)	Application Null		2) 4)	Applicant Address:
- /	ID NO. 53123051		4)	P O BOX 545 NEWCASTLE
	Existing Licence ID NO. NOT APP	B Holder: NOT APPLICABLE	6)	2940 Existing Licence Holder Address: NOT APPLICABLE
7)	Type of applicat	ion: ADD AUTHORISATIONS/ROUTES	8)	Operating Licence Number: LGKZN0103000307
9)	Vehicle Type: M	INIBUS	10)	1 X 14 (SEATED) + 0 (STANDING)
11)	Region: AMAJUE	ЗА		
12.1	2202BS2202BQ0	0151425 - OSIZWENI TO KWA MADAKANE TERMINUS.		
	MAFAHLAWANE TO MOVE BETW	AND KWA MHLABA AREA AND PROCEED TILL SKAAN A	REA VIA RAN	ROSS NTENDEKA RIVER PROCEED TO MOVE BETWEEN ILAAN STORE TILL YOU CROSS MBABANE RIVER AND PROCEED NL SCHOOL AREA, FAIRBREEZE EMFUNDWENI AREA PROCEED NI.
12.2	2202BS2202BS00	0151427 - OSIZWENI TO KWA MHLABA.		
	INTERSECTION A	AND TUN TO TOP RANK AND PROCEED AND TURN RIG ION E AND D PROCEED VIA CJB SHOPPING COMPLEX	HT AND MOVI PROCEED AN	TO POLICE STATION AND PROCEED TILL VALLEY CAFÉ E BETWEEN LONGHOMES TO OSIZWENI HIGH SCHOOL PROCEED D TURN RIGHT TO FULATHELA AREA PROCEED VIA INVERNESS PROCEED TILL KWA ? MHLABA AREA AND RETURN TO OSIZWENI.
12.3	2202BQ2100F500	0189159 - NEWCASTLE TO NEWCASTLE SUBURBS (EMA	AKHISINI)	
	FROM TERMINUS TURN LEFT TO VOORTREKKER ROAD AND TURN LEFT TO ALLEN STREET, PROCEED UNTIL DRAKENSBERG ROAD INTERSECTION AND TURN RIGHT TO DRAKENSBERG ROAD, PROCEED AND TURN LEFT TO TUGELA DRIVE AND TURN RIGHT TO VON ECK STREET, TURN LEFT TO AQUA-MARINE STREET AND TURN RIGHT TO AMETHYS STREET TURN RIGHT TO DRAKENSBERG ROAD, ON THE INTERSECTION TURN TO VICTORIA ROAD, PROCEED TILL HARDWICK STREET INTERSECTION AND TURN RIGHT TO MURCHISON ON THE SECOND INTERSECTION TURN RIGHT TO VOORTREKKER STREET, PROCEED TILL NEWCASTLE TERMINUS.			DRIVE AND TURN RIGHT TO VON ECK STREET, TURN LEFT TO AKENSBERG ROAD, ON THE INTERSECTION TURN TO VICTORIA
	CONDITIONS: P	ASSENGERS ARE LOADED AND OFF-LOADED ANYWHE	RE AT THEIR	REQUEST.
12.4	2100F51205LC10	151428 - NEWCASTLE TO BENONI		
	FROM TERMINUS TURN LEFT TO VOORTREKKER STREET AND TURN LEFT TO KIRKLAND STREET AND PROCEED TILL INTERSECTION AND TURN LEFT TO ALLEN STREET, PROCEED TILL OFF- RAMP TO VOLKSRUST AND JOIN N11 NATIONAL ROAD PROCEED TILL LANGSNEK STREET IN VOLKSRUST, PROCEED TILL JOUBERT STREET AND TURN LEFT TO DAN PIENAAR STREET AND TURN RIGHT TO R23 TO STANDERTON PROCEED TILL BOTHA STREET IN STANDERTON, PROCEED TILL HANDER STREET AND PROCEED TILL LOWBARD STREET AND TURN LEFT TO BAN PIENAAR STREET AND TURN RIGHT TO R23 TO STANDERTON PROCEED TILL BOTHA STREET IN STANDERTON, PROCEED TILL HANDER STREET AND PROCEED TILL LOWBARD STREET AND TURN LEFT TO R32 TO HEILDBERG TURN TO KOC STREET AND TURN LEFT TO BOMANN STREET AND TURN LEFT TO R50 TO LEANDRA. PROCEED AND TURN LEFT TO N17 AND TURN LEFT TO R29 TO SPRINGS AND TURN LEFT TO ERMELO ROAD, PROCEED TULL SECOND AVENUE AND TURN RIGHT TO TAXI ? RANK FROM THERE TURN RIGHT TO FIRST STREET AND TURN RIGHT TO SECOND STREET AND TURN LEFT TO FOURTH AVENUE. PROCEED TILL R29 AND PROCEED TILL R51 TO BENONI AND TURN RIGHT TO PAUL KRUGER AND TURN LEFT TO MAIN REEF ROAD AND TURN LEFT TO WILSTAERD AVENUE TURN LEFT TO HAPVERVA STREET AND TURN RIGHT TO BENONI RANK NEAR THE STATION FROM BENONI TURN RIGHT TO LITON ROAD AND TURN RIGHT TO LIVERPOOL ROAD AND TURN RIGHT TO BENONI RIGHT TO BANK NEAR THE STATION FROM BENONI TURN RIGHT TO AULON NTON RIGHT TO LINCOLN STREET TURN LEFT TO COMMISSIONER STREET, TURN LEFT TO HANK NEAR THE STATION FROM BENONI TURN RIGHT TO R23 TO HEILDBERG PROCEED TILL R51 TO FRANKFORD PROCEED AND TURN RIGHT TO BARRY MARIAS ROAD AND TURN RIGHT TO R31 TO HEAD TURN RIGHT TO R31 TO RAND TURN RIGHT TO R31 TO VERDET TURN RIGHT TO NEWCASTLE ON INTERSECTION TURN RIGHT TO ALLEN STREET TURN RIGHT TO KIRKLAND ROAD AND TURN RIGHT TO KIRKLAND ROAD A			
12.5		189161 - NEWCASTLE TO VRYHEID		
	ALONG LADYSM ALONG KERK ST TIME TABLE : AS TARIFF : AS PER	ITH ROAD, LEFT INTO R23 RIGHT INTO UTRECHT ROAE REET TO THE STATION TAXI RANK IN VRYHEID AND RI AND WHEN REQUIRED AGREEMENT) RIGHT INTO ETURN OVER	URCHISON STREET RIGHT INTO ALLEN STREET CONTINUE R34 LEFT AT BLOOD RIVER TO R34 INTO VRYHEID CONTINUE THE SAME ROUTE. D UP AND ALSO BETWEEN VRYHEID AND NEWCASTLE.
12.6	2100F52100F500	047717 - NEWCASTLE SUBURBS (EMAKHISINI) TO NEW	CASTLE	
	POINT NEWCAS DRAKENSBERG TO VON ECK STI INTERSECTION	TLE TERMINUS FROM TERMINUS TURN LEFT TO VOOR ROAD INTERSECTION AND TURN RIGHT TO DRAKENSI REET, TURN LEFT TO AQUA-MARINE STREET AND TUR	TREKKER RC BERG ROAD, N RIGHT TO A STREET INTEI	DED AND OFF-LOADED ANYWHERE AT THEIR REQUEST.STARTING IAD AND TURN LEFT TO ALLEN STREET, PROCEED UNTIL PROCEED AND TURN LEFT TO TUGELA DRIVE AND TURN RIGHT IMETHYS STREET TURN RIGHT TO DRAKENSBERG ROAD, ON THE SECTION AND TURN RIGHT TO MURCHISON ON THE SECOND LE TERMINUS.



transport

Department: Transport Province of KwaZulu-Natal

GAZETTE LGKZNG31-2022-NOV REGION: ALL

12.7 2202BQ11001710189156 - NEWCASTLE TO BENONI

LONG DISTANCE NEWCASTLE TO BENONI AND BACK STARTING POINT

STARTING POINT NEWCASTLE TERMINUS FROM TERMINUS TURN LEFT TO VOORTREKKER STREET AND TURN LEFT TO KIRKLAND STREET AND TURN LEFT TO ALLEN STREET, PROCEED TILL OFF-RAMP AND TURN LEFT TO N11 (NATIONAL ROAD) TO VOLKSRUST (NO PICKING UP OR DROPPING OFF IN VOLKRUST). FROM N11 PROCEED TILL LANGSNEK STREET, VOLKSRUST. PROCEED TILL JOUBERT STREET AND TURN LEFT TO DAN PIENAAR STREET AND TURN RIGHT TO R23 TO STANDERTON (NO PICKING UP OR DROPPING OFF IN STANDERTON). PROCEED TILL BOTHA STREET, STANDERTON. PROCEED TILL HANDEL STREET AND PROCEED TILL LOMBARD STREET AND TURN LEFT TO R23 TO HEIDEBERG (NO PICKING UP OR DROPPING OFF IN HEIDELBERG), R42 PAST NIGEL, R51 TO SPRINGS, PROCEED AND TURN LEFT TO N17 AND TURN LEFT TO R29 TO SPRINGS AND TURN LEFT TO ERMELO ROAD. PROCEED TILL SECOND AVENUE TURN RIGHT TO SPRINGS TAXI RANK (DROP OFF ON FORWARD JOURNEY ONLY). FROM THERE TURN RIGHT TO FIRST STREET AND TURN RIGHT TO SECOND STREET AND TURN LEFT TO R29 TO SPRINGS AND TURN LEFT TO EAGNO TO PROCEED TILL SECOND AVENUE TURN RIGHT TO SPRINGS TAXI RANK (DROP OFF ON FORWARD JOURNEY ONLY). FROM THERE TURN RIGHT TO FIRST STREET AND TURN RIGHT TO SECOND STREET AND TURN LEFT TO FUNTH AVENUE AND PROCEED TILL R51 TO BENONI AND TURN RIGHT TO PAUL KRUGER AND TURN LEFT TO MAIN REEF ROAD AND TURN LEFT TO WILSTEARD AVENUE AND TURN LEFT TO HARPUR EVE STREET AND TURN RIGHT TO BENONI STATION TAXI RANK. FROM BENONI STATION TAXI RANK TURN TO LUTON ROAD AND TURN LEFT TO LIVERPOOL ROAD AND TURN RIGHT TO BENONI STATION TAXI RANK. FROM BENONI STATION TAXI RANK TURN TO LUTON ROAD AND TURN LEFT TO COMMISSIONER STREET AND TURN LEFT TO VAN DYK ROAD. TURN RIGHT TO BRRINGHAM ROAD TURN RIGHT TO LINCOLN STREET TURN LEFT TO COMMISSIONER STREET AND TURN LEFT TO VAN DYK ROAD. TURN RIGHT TO BRRINGHAM ROAD TURN RIGHT TO R23 TO HEIDELBERG, RETURN VIA SAME ROADS AS FORWARD JOURNEY VIA HEIDELBERG, STANDERTON, VOLKSRUST.

		transport Department: Transport Province of KwaZulu-Natal		GAZETTE LGKZNG31-2022-NOV REGION: ALL
1)	Application Nun	nber: APP0109290	2)	Gazette Number: LGKZNG31-2022-NOV
3)	Applicant: JJ M/ ID NO. 63122058 Association: OS		4)	Applicant Address: P.O BOX 1848 NEWCASTLE 2940
5)	Existing Licence ID NO. NOT APF	• Holder: NOT APPLICABLE LICABLE	6)	Existing Licence Holder Address: NOT APPLICABLE
7)	Type of applicat	ion: ADD AUTHORISATIONS/ROUTES	8)	Operating Licence Number: LGKZN0103000801
9)	Vehicle Type: M	INIBUS	10)	1 X 15 (SEATED) + 0 (STANDING)
11)	Region: AMAJU			
12.1	2202BS2202BQ0	0151425 - OSIZWENI TO KWA MADAKANE TERMINUS.		
	MAFAHLAWANE TO MOVE BETW		A VIA RAN BLACKBA	ILAAN STORE TILL YOU CROSS MBABANE RIVER AND PROCEED INL SCHOOL AREA, FAIRBREEZE EMFUNDWENI AREA PROCEED
12.2	2202BS2202BR0	0151426 - OSIZWENI TO MADADENI.		
	MSOMI PROCEE HIGH SCHOOL, I STRAIGHT TO S PROCEED TILL I INTERSECTION AND TURN LEFT SHOPPING COM AREA AND PROO MAGISTRATE R (B). ON MADADE INTERSECTION INTERSECTION TILL INTERSECTION PROCEED VIA M INTERSECTION BETWEEN SECT RETURN TO OSI	D AND TURN RIGHT TO KWA ? MAKHANYA ROAD PROCEE PROCEED TILL INTERSECTIO AND TURN RIGHT TO EMPOM EVENTIEN, THEKU NINE MILES AND PROCEED BETWEEN SEC AND TURN LEFT TO SECTION 6 BOUNDARY ROAD BETWEE TO AMAZULU HIGH SCHOOL ROAD AND ON THE INTERSE PLEX ON THE INTERSECTION TURN RIGHT AND PROCEED EED TILL CLINIC INTERSECTION AND TURN LEFT TO END AND PROCEED TILL MAGISTRATE AREA AND RETURN IN ISNDUSTRIAL AREA INTERSECTION TURN LEFT TO MAD AND TURN LEFT TO CHECKERS ROAD AND PROCEED TIL MAGISTRATE AREA AND RETURN IN ISNDUSTRIAL AREA INTERSECTION TURN LEFT TO MAD AND TURN LEFT TO CHECKERS ROAD AND PROCEED TURN LEFT TO CHECKERS ROAD AND PROCEED TURN LEFT TO CHECKERS ROAD AND PROCEED TURN LEFT TO MADADENI HOSPITAL AND PROCEED TURN LEFT TO MADADENI HOSPITAL SECTION ADDDA SHOPPING COMPLEX AND TURN LEFT TO CAMAZU TURN RIGHT AND PROCEED AND TURN LEFT TO CAMAZU TURN RIGHT AND PROCEED TILL INTERSECTION AND TU TURN LEFT ON SROAD PROCEED TILL INTERSECTION AND PROCEED TURN LEFT TO SAMAZU	D AND TU PINI CEN E INTERSI TION 6 AI SN SECTIO TION TU TILL INTI TO OSIZI ADENI BU TILL ZEN CLINIC IN TO OSIZI ROEED E 6 AND SE LU HIGH - I S ROAD	DUNDARY ROAD AND PROCEED TILL MADADENI HOSPITAL IZELE COMPLEX INTERSECTION AND PROCEED TILL TIERSECTION AND TURN LEFT BETWEEN SECTION 2 AND 3 ROAD WENI. BETWEEN BLAAWBOSCH AND SECTION 7 ROAD ON THE VEN INTERSECTION ON AND TURN RIGHT TO BOUNDARY ROAD
12.3	2202BS2202BS0	0151427 - OSIZWENI TO KWA MHLABA.		
	INTERSECTION BETWEEN SECT	ION E AND D PROCEED VIA CJB SHOPPING COMPLEX PRO	AND MOV	TO POLICE STATION AND PROCEED TILL VALLEY CAFÉ E BETWEEN LONGHOMES TO OSIZWENI HIGH SCHOOL PROCEED ID TURN RIGHT TO FULATHELA AREA PROCEED VIA INVERNESS D PROCEED TILL KWA ? MHLABA AREA AND RETURN TO OSIZWENI.
12.4	2202BQ2100F50	0189159 - NEWCASTLE TO NEWCASTLE SUBURBS (EMAKH	SINI)	
	AND TURN RIGH AQUA-MARINE S ROAD, PROCEE	IT TO DRAKENSBERG ROAD, PROCEED AND TURN LEFT TO TREET AND TURN RIGHT TO AMETHYS STREET TURN RIG) TUGELA HT TO DF	STREET, PROCEED UNTIL DRAKENSBERG ROAD INTERSECTION DRIVE AND TURN RIGHT TO VON ECK STREET, TURN LEFT TO TAKENSBERG ROAD, ON THE INTERSECTION TURN TO VICTORIA RCHISON ON THE SECOND INTERSECTION TURN RIGHT TO
		ASSENGERS ARE LOADED AND OFF-LOADED ANYWHERE	AT THEIR	REQUEST.
12.5	FROM TERMINU TO ALLEN STRE PROCEED TILL S STREET IN STAI KOC STREET AN R29 TO SPRING TO FIRST STREI BENONI AND TU HARPUREVA ST LIVERPOOL ROV TO COMMISSIOI R51 TO FRANKE TO R31 TOP VEI	ET, PROCEED TILL OFF- RAMP TO VOLKSRUST AND JOIN IOUBERT STREET AND TURN LEFT TO DAN PIENAAR STRE IOERTON, PROCEED TILL HANDER STREET AND PROCEEL ID TURN LEFT TO BOUMANN STREET AND TURN LEFT TO I S AND TURN LEFT TO GEMELO ROAD, PROCEED TILL SECC ET AND TURN RIGHT TO SECOND STREET AND TURN LEFT RN RIGHT TO PAUL KRUGER AND TURN LEFT TO MAIN RE REET AND TURN RIGHT TO BENONI RANK NEAR THE STAT D AND TURN LEFT TO LANCHESTER ROAD, TURN RIGHT TO BANCH REST STREET, TURN LEFT VOLANCHESTER ROAD, TURN RIGHT TO BANCH ORD PROCEED AND TURN RIGHT TO NA TO WARDEN. FRC ORD PROCEED AND TURN RIGHT TO NA TO WARDEN. FRC	111 NATIO ET AND T) TILL LOI 750 TO LE DND AVEI TO FOUF EF ROAD ION FROI O BIRMIN Y MARIAS M WARDI DN TURN	M BENONI TURN RIGHT TO LITON ROAD AND TURN RIGHT TO IGHAM ROAD AND TURN RIGHT TOO LINCOLN STREET TURN LEFT ROAD AND TURN RIGHT TO R23 TO HEILDBERG PROCEED TILL RIGHT TO RIGHT TO R103 AND TURN RIGHT R103 AND TURN RIGHT RIGHT TO ALLEN STREET TURN RIGHT TO KIRKLAND ROAD AND
12.6	2100F52207J510	189161 - NEWCASTLE TO VRYHEID		
	ALONG LADYSM ALONG KERK ST TIME TABLE : AS TARIFF : AS PER	ITH ROAD, LEFT INTO R23 RIGHT INTO UTRECHT ROAD RI REET TO THE STATION TAXI RANK IN VRYHEID AND RETU AND WHEN REQUIRED	GHT INTC RN OVEF	

		transport Department: Transport Province of KwaZulu-Natal	GAZETTE LGKZNG31-2022-NOV REGION: ALL
12.7	2100F52100F500	0047717 - NEWCASTLE SUBURBS (EMAKHIS	INI) TO NEWCASTLE
	POINT NEWCAS DRAKENSBERG TO VON ECK ST INTERSECTION	TLE TERMINUS FROM TERMINUS TURN LEI ROAD INTERSECTION AND TURN RIGHT TO REET, TURN LEFT TO AQUA-MARINE STREI	S:PASSENGERS ARE LOADED AND OFF-LOADED ANYWHERE AT THEIR REQUEST.STARTING FT TO VOORTREKKER ROAD AND TURN LEFT TO ALLEN STREET, PROCEED UNTIL D DRAKENSBERG ROAD, PROCEED AND TURN LEFT TO TUGELA DRIVE AND TURN RIGHT ET AND TURN RIGHT TO AMETHYS STREET TURN RIGHT TO DRAKENSBERG ROAD, ON THE HARDWICK STREET INTERSECTION AND TURN RIGHT TO MURCHISON ON THE SECOND PROCEED TILL NEWCASTLE TERMINUS.
12.8	2202BQ11001710	0189156 - NEWCASTLE TO BENONI	
	LONG DISTANCE	E NEWCASTLE TO BENONI AND BACK STAF	ITING POINT
	LEFT TO ALLEN VOLKRUST). FR AND TURN RIGH PROCEED TILL I IN HEIDELBERG ERMELO ROAD. TURN RIGHT TO R51 TO BENONI TO HARPUR EVI RIGHT TO LIVEF LEFT TO COMMI	STREET. PROCEED TILL OFF-RAMP AND TI OM N11 PROCEED TILL LANGSNEK STREET IT TO R23 TO STANDERTON (NO PICKING U HANDEL STREET AND PROCEED TILL LOME), R42 PAST NIGEL, R51 TO SPRINGS, PROC PROCEED TILL SECOND AVENUE TURN RI) FIRST STREET AND TURN RIGHT TO SECC AND TURN RIGHT TO PAUL KRUGER AND T E STREET AND TURN RIGHT TO ENONI ST RPOOL ROAD AND TURNLEFT TO LANCAST IPSIONER STREET AND TURN LEFT TO VAN	S TURN LEFT TO VOORTREKKER STREET AND TURN LEFT TO KIRKLAND STREET AND TURN URN LEFT TO N11 (NATIONAL ROAD) TO VOLKSRUST (NO PICKING UP OR DROPPING OFF IN T, VOLKSRUST. PROCEED TILL JOUBERT STREET AND TURN LEFT TO DAN PIENAAR STREET IP OR DROPPING OFF IN STANDERTON). PROCEED TILL BOTHA STREET, STANDERTON. SARD STREET AND TURN LEFT TO R23 TO HEIDELBERG (NO PICKING UP OR DROPPING OFF CEED AND TURN LEFT TO N17 AND TURN LEFT TO R29 TO SPRINGS AND TURN LEFT TO GIT TO SPRINGS TAXI RANK (DROP OFF ON FORWARD JOURNEY ONLY). FROM THERE IND STREET AND TURN LEFT TO FOURTH AVENUE AND PROCEED TILL FURN LEFT TO MAIN REEF ROAD AND TURN LEFT TO WILSTEARD AVENUE AND TURN LEFT ATION TAXI RANK. FROM BENONI STATION TAXI RANK TURN TO LUTON ROAD AND TURN ER ROAD, TURN RIGHT TO BIRMINGHAM ROAD TURN RIGHT TO LINCOLN STREET TURN I DYK ROAD. TURN RIGHT TO BARRY MARAIS ROAD AND TURN RIGHT TO R23 TO URNEY VIA HEIDELBERG, STANDERTON, VOLKSRUST.

		transport		0 A 3 5 T T F
25		transport Department:		GAZETTE
1		Transport		LGKZNG31-2022-NOV
~	States and States	Province of KwaZulu-Natal		REGION: ALL
1)	Application Nun	nber: APP0109294	2)	Gazette Number: LGKZNG31-2022-NOV
	Applicant: J MO ID NO. 69042554		4)	Applicant Address: P.O. BOX 1068
		SIZWENI TAXI ASSOCIATION		OSIZWENI
				KWAZULU-NATAL
				2952
5)	ID NO. NOT APP	e Holder: NOT APPLICABLE PLICABLE	6)	Existing Licence Holder Address: NOT APPLICABLE
7)	Type of applicat	ion: ADD AUTHORISATIONS/ROUTES	8)	Operating Licence Number: LGKZN0103000368
	Vehicle Type: M		10)	1 X 14 (SEATED) + 0 (STANDING)
Ļ,	Region: AMAJU			
12.1		0151425 - OSIZWENI TO KWA MADAKANE TERMINUS.		
	MAFAHLAWANE TO MOVE BETW		A VIA RAN BLACKBA	MLAAN STORE TILL YOU CROSS MBABANE RIVER AND PROCEED ANL SCHOOL AREA, FAIRBREEZE EMFUNDWENI AREA PROCEED
12.2	2202BS2202BR0	0151426 - OSIZWENI TO MADADENI.		
	FROM SECTION C OSIZWENI (BOB'S SHOPPING COMPLEX) TURN LEFT TO KHUZANI SHOPPING COMPLEX ON THE INTERSECTIONB TURN LEFT TO MSOMI PROCEED AND TURN RIGHT TO KWA ? MAKHANYA ROAD PROCEED AND TURN RIGHT TO FIVES STAR SHOPPING CENTRE TURN LEFT XOLA MSOMI PROCEED TILL INTERSECTIO AND TURN RIGHT TO EMPOMPINI CENTRE THEN TURN LEFT TO R34 ROAD TO NEWCASTLE PROCEED STRAIGHT TO SEVENTIEN, THEKU NINE MILES AND PROCEED BETWEEN SECTION 6 AND INDUSTRIAL AREA PROCEED TILL SECTION AND TURN RIGHT TO SEVENTIEN, THEKU NINE MILES AND PROCEED BETWEEN SECTION 6 AND INDUSTRIAL AREA PROCEED TILL SECTION 6 AND PROCEED TILL NOTHE INTERSECTION TURN RIGHT TO MADADENI INDUSTERIAL AREA ROAD PROCEED TILL INDUSTRIAL AREA SECTION 6 BOUNDARY ROAD BETWEEN SECTION 6 AND SECTION 7 PROCEED TILL SECTION 6 AND SECTION 7 INTERSECTION AND TURN LEFT TO SECTION 6 BOUNDARY ROAD BETWEEN SECTION 100 STRIAL AREA PROCEED TILL MADADENI HOSPITAL AND ZENZE SHOPPING COMPLEX ON THE INTERSECTION TURN RIGHT AND PROCEED TILL INTERSECTION TURN LEFT TO MADADENI HOSPITAL AND ZENZE SHOPPING COMPLEX ON THE INTERSECTION AND TURN RIGHT AND PROCEED TILL INTERSECTION TURN LEFT TO MADADENI HOSPITAL AND ZENZE SHOPPING COMPLEX ON THE INTERSECTION AND TURN RIGHT AND PROCEED TILL INTERSECTION TURN LEFT TO MADADENI HOSPITAL AND ZENZE SHOPPING COMPLEX ON THE INTERSECTION AND TURN RIGHT AND PROCEED TILL CHIC INTERSECTION AND TURN LEFT TO MAGISTRATE AREA AND PROCEED TILL MADADENI HOSPITAL AND ZENZE SAREA AND PROCEED TILL MADADENI HOSPITAL AND TURN LEFT TO MADADENI BOUNDARY ROAD AND PROCEED TILL MADADENI HOSPITAL INTERSECTION AND TURN RIGHT TO MADADENI HOSPITAL AND PROCEED TILL CLINIC INTERSECTION AND PROCEED TILL INTERSECTION AND TURN RIGHT TO MADADENI HOSPITAL AND PROCEED TILL CLINIC INTERSECTION AND PROCEED TILL INTERSECTION AND TURN RIGHT TO MADADENI HOSPITAL AND PROCEED TILL ZENZELE COMPLEX INTERSECTION AND PROCEED TILL INTERSECTION AND TURN RIGHT TO MADADENI HOSPITAL AND PROCEED TILL CLINIC INTERSECTION AND PROCEED TILL INTERSECTION AND TURN RIGHT TO MADADENI HOSPITAL AND PROCEED TIL			
12.3	2202BS2202BS00	0151427 - OSIZWENI TO KWA MHLABA.		
	INTERSECTION A	ION E AND D PROCEED VIA CJB SHOPPING COMPLEX PRO	AND MOV	TO POLICE STATION AND PROCEED TILL VALLEY CAFÉ (E BETWEEN LONGHOMES TO OSIZWENI HIGH SCHOOL PROCEED NO TURN RIGHT TO FULATHELA AREA PROCEED VIA INVERNESS D PROCEED TILL KWA ? MHLABA AREA AND RETURN TO OSIZWENI.
12.4	2202BQ2100F500	0189159 - NEWCASTLE TO NEWCASTLE SUBURBS (EMAKH	ISINI)	
	AND TURN RIGH AQUA-MARINE S ROAD, PROCEEI VOORTREKKER	IT TO DRAKENSBERG ROAD, PROCEED AND TURN LEFT T STREET AND TURN RIGHT TO AMETHY'S STREET TURN RIG D TILL HARDWICK STREET INTERSECTION AND TURN RIG STREET, PROCEED TILL NEWCASTLE TERMINUS.	O TUGELA AHT TO DI HT TO MU	STREET, PROCEED UNTIL DRAKENSBERG ROAD INTERSECTION A DRIVE AND TURN RIGHT TO VON ECK STREET, TURN LEFT TO RAKENSBERG ROAD, ON THE INTERSECTION TURN TO VICTORIA IRCHISON ON THE SECOND INTERSECTION TURN RIGHT TO
12.5		ASSENGERS ARE LOADED AND OFF-LOADED ANYWHERE 047717 - NEWCASTLE SUBURBS (EMAKHISINI) TO NEWCA		(REQUEST.
12.5	2100-52100-500	UNEWCASTLE SUBURDS (EMARTISINI) TO NEWCA	JILE	
	POINT NEWCAS DRAKENSBERG TO VON ECK ST INTERSECTION	TLE TERMINUS FROM TERMINUS TURN LEFT TO VOORTRI ROAD INTERSECTION AND TURN RIGHT TO DRAKENSBEF REET, TURN LEFT TO AQUA-MARINE STREET AND TURN R	EKKER RO RG ROAD, IGHT TO EET INTE	PROCEED AND TURN LEFT TO TUGELA DRIVE AND TURN RIGHT AMETHYS STREET TURN RIGHT TO DRAKENSBERG ROAD, ON THE RSECTION AND TURN RIGHT TO MURCHISON ON THE SECOND

×.		transport		0 A 7 F T F
2		transport Department:		GAZETTE
1		Transport		LGKZNG31-2022-NOV
	ALGONIANE SAIL	Province of KwaZulu-Natal		REGION: ALL
1)	Application Nur	nber: APP0109297	2)	Gazette Number: LGKZNG31-2022-NOV
3)	Applicant: PA M ID NO. 50071305		4)	Applicant Address: PO BOX 5047
		SIZWENI TAXI ASSOCIATION		DANNHAUSER
5)	Existing Licence ID NO. NOT APP	e Holder: NOT APPLICABLE PLICABLE	6)	3080 Existing Licence Holder Address: NOT APPLICABLE
7)	Type of applicat	tion: ADD AUTHORISATIONS/ROUTES	8)	Operating Licence Number: LGKZN0103000556
9)	Vehicle Type: M	INIBUS	10)	1 X 15 (SEATED) + 0 (STANDING)
11)	Region: AMAJU			
12.1		0151425 - OSIZWENI TO KWA MADAKANE TERMINUS.		
	FROM TOP RANK MOVE BETWEEN OSIZWENI AND LEKKERWATER AREA TILL YOU CROSS NTENDEKA RIVER PROCEED TO MOVE BETWEEN MAFAHLAWANE AND KWA MHLABA AREA AND PROCEED TILL SKAAN AREA VIA RAMLAAN STORE TILL YOU CROSS MBABANE RIVER AND PROCEED TO MOVE BETWEEN SPOOKMILL AND SPRINGBOKLAAGTE PROCEED TILL BLACKBANL SCHOOL AREA, FAIRBREEZE EMFUNDWENI AREA PROCEED TILL ANNIEVALE AREA TILL KWA ? MADAKANE TERMINUS AND RETURN TO OSIZWENI.			
12.2	2202BS2202BR0	0151426 - OSIZWENI TO MADADENI.		
	FROM SECTION C OSIZWENI (BOB?S SHOPPING COMPLEX) TURN LEFT TO KHUZANI SHOPPING COMPLEX ON THE INTERSECTIONB TURN LEFT TO MSOMI PROCEED AND TURN RIGHT TO KWA ? MAKHANYA ROAD PROCEED AND TURN RIGHT TO FIVES STAR SHOPPING CENTRE TURN LEFT XOL HIGH SCHOOL, PROCEED TILL INTERSECTIO AND TURN RIGHT TO EMPOMPINI CENTRE THEN TURN LEFT TO R34 ROAD TO NEWCASTLE PROCEED STRAIGHT TO SEVENTIEN, THEKU NINE MILES AND PROCEED TILL ON THE INTERSECTION TURN RIGHT TO MADADENI INDUSTERIAL AREA ROAD PROCEED TILL INDUSTRIAL AREA SECTION AND PROCEED BETWEEN SECTION 6 AND INDUSTRIAL AREA PROCEED VIA MADDAS SHOPPING COMPLIA AREA ROAD PROCEED TILL INDUSTRIAL AREA SECTION 6 BOUNDARY ROAD BETWEEN SECTION 6 AND SECTION 7 PROCEED VIA MADDAS SHOPPING COMPLIA AND TURN LEFT TO SECTION A BOUNDARY ROAD BETWEEN SECTION TURN RIGHT AND PROCEED VIA MADDAS SHOPPING COMPLIA AND TURN LEFT TO SECTION ADD ON THE INTERSECTION TURN RIGHT AND PROCEED TILL MADADENI HOSPITAL AND ZENZ SHOPPING COMPLEX ON THE INTERSECTION AND TURN RIGHT AND PROCEED TILL INTERSECTION AND TURN LEFT TO MADADENI SHOPPING CHECKERS AREA AND RROCEED TILL CLINIC INTERSECTION AND TURN LEFT BETWEEN SECTION 2 AND 3 ROAD TILL INTERSECTION AND TURN LEFT TO MADADENI HOSPITAL AND PROCEED TILL SUBJECTION AND TURN LEFT TO MADADENI HOSPITAL AND PROCEED TILL SUBJECTION AND TURN LEFT TO MADADENI HOSPITAL AND PROCEED TILL SUBJECTION AND TURN LEFT TO MADADENI HOSPITAL AND PROCEED TILL SUBJECTION AND TURN LEFT TO MADADENI HOSPITAL AND PROCEED TILL ZEVELE COMPLEX INTERSECTION AND TURN LEFT TO HADADENI HOSPITAL AND PROCEED TILL ZEVELE COMPLEX INTERSECTION AND PROCEED TILL INTERSECTION AND TURN LEFT TO MADADENI HOSPITAL AND PROCEED TILL SUBJECTION AND TURN LEFT TO CHECKERS ROAD AND PROCEED TILL ZEVZELE COMPLEX INTERSECTION AND PROCEED TILL INTERSECTION AND TURN RIGHT TO BLAAWBOSCH AND PROCEED TILL ZEVZELE COMPLEX INTERSECTION AND PROCEED TILL INTERSECTION AND TURN RIGHT TO BLAAWBOSCH AND PROCEED TILL SUBJECTION AND TURN RIGHT TO BLAAWBOSCH AND PROCEED TILL SUBJECTION AND TURN RIGHT TO BLAAWBOSCH AND PROC			RN RIGHT TO FIVES STAR SHOPPING CENTRE TURN LEFT XOLANI TRE THEN TURN LEFT TO R34 ROAD TO NEWCASTLE PROCEED COTION TURN RIGHT TO MADADENI INDUSTERIAL AREA ROAD ND INDUSTRIAL AREA PROCEED TILL SECTION 6 AND SECTION 7 NO 6 AND SECTION 7 PROCEED VIA MADODA SHOPPING COMPLEX RN RIGHT AND PROCEED TILL MADADENI HOSPITAL AND ZENZELE ERSECTION TURN LEFT TO MADADENI SHOPPING CHECKERS DN 2 AND 3 ROAD TILL INTERSECTION AND TURN LEFT TO WENI JUNDARY ROAD AND PROCEED TILL MADADENI HOSPITAL ZELE COMPLEX INTERSECTION AND PROCEED TILL ITERSECTION AND TURN LEFT BETWEEN SECTION 2 AND 3 ROAD WENI. ITERSECTION AND TURN LEFT BETWEEN SECTION 2 AND 3 ROAD WENI. ISTWEEN BLAAWBOSCH AND SECTION 7 ROAD ON THE VEN INTERSECTION ON AND TURN RIGHT TO BOUNDARY ROAD AND PROCEED TILL CLINIC INTERSECTION TURN RIGHT TILL AND PROCEED TILL CLINIC INTERSECTION AND TURN LEFT
12.3	2202BS2202BS0	0151427 - OSIZWENI TO KWA MHLABA.		
	INTERSECTION BETWEEN SECT	AND TUN TO TOP RANK AND PROCEED AND TURN RIG	GHT AND MOV (PROCEED AN	TO POLICE STATION AND PROCEED TILL VALLEY CAFÉ E BETWEEN LONGHOMES TO OSIZWENI HIGH SCHOOL PROCEED ID TURN RIGHT TO FULATHELA AREA PROCEED VIA INVERNESS PROCEED TILL KWA ? MHLABA AREA AND RETURN TO OSIZWENI.
12.4	2202BQ2100F50	0189159 - NEWCASTLE TO NEWCASTLE SUBURBS (EN	1AKHISINI)	
	AND TURN RIGH AQUA-MARINE S ROAD, PROCEE	IT TO DRAKENSBERG ROAD, PROCEED AND TURN LE STREET AND TURN RIGHT TO AMETHYS STREET TURN	FT TO TUGELA N RIGHT TO DF	STREET, PROCEED UNTIL DRAKENSBERG ROAD INTERSECTION DRIVE AND TURN RIGHT TO VON ECK STREET, TURN LEFT TO IAKENSBERG ROAD, ON THE INTERSECTION TURN TO VICTORIA RCHISON ON THE SECOND INTERSECTION TURN RIGHT TO
10.5		ASSENGERS ARE LOADED AND OFF-LOADED ANYWH	ERE AT THEIR	REQUEST.
12.5	FROM TERMINUS TURN LEFT TO VOORTREKKER STREET AND TURN LEFT TO KIRKLAND STREET AND PROCEED TILL INTERSECTION AND TURN LEFT TO ALLEN STREET, PROCEED TILL OFF- RAMP TO VOLKSRUST AND JOIN N11 NATIONAL ROAD PROCEED TILL ANGSNEK STREET IN VOLKSRUST, PROCEED TILL JOUBERT STREET AND TURN LEFT TO DAN PIENAAR STREET AND TURN RIGHT TO R23 TO STANDERTON PROCEED TILL BOTHA STREET IN STANDERTON, PROCEED TILL HANDER STREET AND PROCEED TILL LOMBARD STREET AND TURN RIGHT TO R23 TO STANDERTON PROCEED TILL BOTHA STREET IN STANDERTON, PROCEED TILL HANDER STREET AND PROCEED TILL LOMBARD STREET AND TURN LEFT TO R33 TO HEILDBERG TURN TO KOC STREET AND TURN LEFT TO BOUMANN STREET AND TURN LEFT TO R50 TO LEANDRA. PROCEED AND TURN LEFT TO N17 AND TURN LEFT TO R29 TO SPRINGS AND TURN LEFT TO BEMELO ROAD, PROCEED TILL SECOND AVENUE AND TURN RIGHT TO TAI? PANK FROM THERE TURN RIGH TO FIRST STREET AND TURN RIGHT TO SECOND STREET AND TURN LEFT TO FOURTH AVENUE. PROCEED TILL R29 AND PROCEED TILL R51 TO BENONI AND TURN RIGHT TO PAUL KRUGER AND TURN LEFT TO MAIN REEF ROAD AND TURN RIGHT TO WILSTAERD AVENUE TURN LEFT TO HARPUREVA STREET AND TURN RIGHT TO BENONI RANK NEAR THE STATION FROM BENONI TURN RIGHT TO LINCOLN STREET TOR I UVERPOOL ROAD AND TURN LEFT TO LANCHESTER ROAD, TURN RIGHT TO BIRMINGHAM ROAD AND TURN RIGHT TO LINCOLN STREET TURN LEFT TO COMMISSIONER STREET, TURN LEFT TO LANCHESTER ROAD, TURN RIGHT TO BIRMINGHAM ROAD AND TURN RIGHT TO S3 TO HEILDBERG PROCEED TILL R51 TO FRANKFORD PROCEED AND TURN RIGHT TO N3 TO WARDEN. FROM WARDEN TURN RIGHT TO R103 AND TURN RIGHT TO KIRKLAND ROAD AND TURN RIGHT TO VOORTREKKER STREET AND TURB RIGHT TO NEWCASTLE TERMINUS.			
12.6		189161 - NEWCASTLE TO VRYHEID		
	ALONG LADYSM ALONG KERK ST TIME TABLE : AS TARIFF : AS PEF	IITH ROAD, LEFT INTO R23 RIGHT INTO UTRECHT ROA TREET TO THE STATION TAXI RANK IN VRYHEID AND F S AND WHEN REQUIRED 8 AGREEMENT	AD RIGHT INTO RETURN OVER	URCHISON STREET RIGHT INTO ALLEN STREET CONTINUE R34 LEFT AT BLOOD RIVER TO R34 INTO VRYHEID CONTINUE THE SAME ROUTE. D UP AND ALSO BETWEEN VRYHEID AND NEWCASTLE.

		transport Department: Transport Province of KwaZulu-Nata	GAZETTE LGKZNG31-2022-NOV REGION: ALL
12.7	2100F52100F500	047717 - NEWCASTLE SUBURBS (EM	AKHISINI) TO NEWCASTLE
	POINT NEWCAS DRAKENSBERG TO VON ECK STI INTERSECTION	ILE TERMINUS FROM TERMINUS TUP ROAD INTERSECTION AND TURN RIC REET, TURN LEFT TO AQUA-MARINE IURN TO VICTORIA ROAD, PROCEED	ITIONS:PASSENGERS ARE LOADED AND OFF-LOADED ANYWHERE AT THEIR REQUEST.STARTING IN LEFT TO VOORTREKKER ROAD AND TURN LEFT TO ALLEN STREET, PROCEED UNTIL INT TO DRAKENSBERG ROAD, PROCEED AND TURN LEFT TO TUGELA DRIVE AND TURN RIGHT STREET AND TURN RIGHT TO AMETHYS STREET TURN RIGHT TO DRAKENSBERG ROAD, ON THE TILL HARDWICK STREET INTERSECTION AND TURN RIGHT TO MURCHISON ON THE SECOND EET, PROCEED TILL NEWCASTLE TERMINUS.
12.8	2202BQ11001710	189156 - NEWCASTLE TO BENONI	
	LONG DISTANCE	NEWCASTLE TO BENONI AND BACK	STARTING POINT
	LEFT TO ALLEN VOLKRUST). FRO AND TURN RIGH PROCEED TILL + IN HEIDELBERG; ERMELO ROAD. TURN RIGHT TO R51 TO BENONI TO HARPUR EVE RIGHT TO LIVER LEFT TO COMMI	STREET. PROCEED TILL OFF-RAMP A OM N11 PROCEED TILL LANGSNEK S T TO R23 TO STANDERTON (NO PICK IANDEL STREET AND PROCEED TILL , R42 PAST NIGEL, R51 TO SPRINGS, PROCEED TILL SECOND AVENUE TU FIRST STREET AND TURN RIGHT TO AND TURN RIGHT TO PAUL KRUGER : STREET AND TURN RIGHT TO BENC SOINCE STREET AND TURN LEFT TO SSIONER STREET AND TURN LEFT T	MINUS TURN LEFT TO VOORTREKKER STREET AND TURN LEFT TO KIRKLAND STREET AND TURN ND TURN LEFT TO N11 (NATIONAL ROAD) TO VOLKSRUST (NO PICKING UP OR DROPPING OFF IN TREET, VOLKSRUST. PROCEED TILL JOUBERT STREET AND TURN LEFT TO DAN PIENAAR STREET ING UP OR DROPPING OFF IN STANDERTON). PROCEED TILL BOTHA STREET, STANDERTON. LOMBARD STREET AND TURN LEFT TO R23 TO HEIDELBERG (NO PICKING UP OR DROPPING OFF PROCEED AND TURN LEFT TO N23 TO HEIDELBERG (NO PICKING UP OR DROPPING OFF PROCEED AND TURN LEFT TO N17 AND TURN LEFT TO R29 TO SPRINGS AND TURN LEFT TO RN RIGHT TO SPRINGS TAXI RANK (DROP OFF ON FORWARD JOURNEY ONLY). FROM THERE SECOND STREET AND TURN LEFT TO FOURTH AVENUE AND PROCEED TILL R29. PROCEED TILL AND TURN LEFT TO MIN REEF ROAD AND TURN LEFT TO WILSTEARD AVENUE AND TURN LEFT INI STATION TAXI RANK. FROM BENONI STATION TAXI RANK TURN TO LUTON ROAD AND TURN CASTER ROAD, TURN RIGHT TO BIRNINGHAM ROAD TURN RIGHT TO LINCOLN STREET TURN O VAN DYK ROAD. TURN RIGHT TO BARRY MARAIS ROAD AND TURN RIGHT TO R23 TO RD JOURNEY VIA HEIDELBERG, STANDERTON, VOLKSRUST.

2		transport		GAZETTE
2		Department: Transport		LGKZNG31-2022-NOV
	Alternative State	Province of KwaZulu-Natal		REGION: ALL
1)	Application Nu	mber: APP0109302	2)	Gazette Number: LGKZNG31-2022-NOV
3)	Applicant: FB G ID NO. 6809080		4)	Applicant Address: P.O BOX50130
		SIZWENI TAXI ASSOCIATION		OSIZWENI
5)	Existing Licenc	e Holder: NOT APPLICABLE	6)	2950 Existing Licence Holder Address:
	ID NO. NOT API	PLICABLE	.,	NOT APPLICABLE
7)	Type of applica	tion: ADD AUTHORISATIONS/ROUTES	0)	Operating Licence Number: LGKZN0103001027
7) 9)	Vehicle Type: N		8) 10)	1 X 13 (SEATED) + 0 (STANDING)
11)	Region: AMAJU		10)	
12.1	2202BS2202BQ	00151425 - OSIZWENI TO KWA MADAKANE TERMINUS.		
	FROM TOP RANK MOVE BETWEEN OSIZWENI AND LEKKERWATER AREA TILL YOU CROSS NTENDEKA RIVER PROCEED TO MOVE BETWEEN MAFAHLAWANE AND KWA MHLABA AREA AND PROCEED TILL SKAAN AREA VIA RAMLAAN STORE TILL YOU CROSS MBABANE RIVER AND PROCEED TO MOVE BETWEEN SPOKMILL AND SPRINGBOKLAAGTE PROCEED TILL BLACKBANL SCHOOL AREA, FAIRBREEZE EMFUNDWENI AREA PROCEED TILL ANNIEVALE AREA TILL KWA ? MADAKANE TERMINUS AND RETURN TO OSIZWENI.			
12.2	2202BS2202BR0	00151426 - OSIZWENI TO MADADENI.		
	FROM SECTION C OSIZWENI (BOB?S SHOPPING COMPLEX) TURN LEFT TO KHUZANI SHOPPING COMPLEX ON THE INTERSECTIONB TURN LEFT TO MSOMI PROCEED AND TURN NIGHT TO KWA ? MAKHANYA ROAD PROCEED AND TURN RIGHT TO KHUZANI SHOPPING COMPLEX ON THE INTERSECTIONB TURN LEFT TO MSOMI PROCEED AND TURN NIGHT TO AND TURN NIGHT TO AND DAD PROCEED AND TURN RIGHT TO TILL INTERSECTION TURN RIGHT TO SEVENTIEN, THEKU NINE MILES AND PROCEED BETWEEN SECTION TURN RIGHT TO MADADENI INDUSTERIAL AREA ROAD PROCEED TILL INDUSTRIAL AREA SECTION AND PROCEED BETWEEN SECTION 6 AND SECTION 7 DROCEED TILL SECTION 6 AND SECTION PROCEED TILL SECTION 6 AND SECTION FOR AND SECTION 7 PROCEED TILL SECTION 6 AND SECTION 6 AND SECTION AND TURN LEFT TO SEVENTIEN SECTION AND TURN LEFT TO SECTION 6 BOUNDARY ROAD BETWEEN SECTION 6 AND SECTION 7 PROCEED TILL MADADENI HOSPITAL AND ZENZ SHOPPING COMPLEX ON THE INTERSECTION TURN RIGHT AND PROCEED TILL MADADENI HOSPITAL AND ZENZ SHOPPING COMPLEX ON THE INTERSECTION TURN RIGHT AND PROCEED TILL SHOPPING CHECKERS AREA AND PROCEED TILL CINIC INTERSECTION AND TURN LEFT TO MADADENI SHOPPING CHECKERS AREA AND PROCEED TILL CINIC INTERSECTION AND TURN LEFT TO MADADENI SHOPPING CHECKERS (SAREA AND PROCEED TILL CINIC INTERSECTION AND TURN LEFT TO MADADENI SHOPPING CHECKERS (SAREA AND PROCEED TILL CINIC INTERSECTION AND TURN LEFT TO MADADENI SHOPPING CHECKERS (SAREA AND PROCEED TILL CINIC INTERSECTION AND TURN LEFT TO MADADENI SHOPPING CHECKERS (SAREA AND PROCEED TILL MAGISTRATE AREA AND RETURN TO OSIZWENI (B). OMADADENI JUND STRIAL AREA INTERSECTION TURN LEFT TO MADADENI HOSPITAL AND LEFT TO MADADENI HOSPITAL AND TURN LEFT TO MADADENI HOSPITAL AND PROCEED TILL MAGISTRATE AREA AND PROCEED TILL MADADENI HOSPITAL AND TURN LEFT TO MADADENI HODADANY POOL AND TURN LEFT TO MADADENI HOSPITAL AND TURN LEFT TO MADADENI HODADANY POOL AND TURN LEFT TO MADADENI HOSPITAL AND TURN LEFT TO MADADENI HOSPITAL AND TURN LEFT TO MADADENI HOSPITAL AN			JRN RIGHT TO FIVES STAR SHOPPING CENTRE TURN LEFT XOLANI ITRE THEN TURN LEFT TO R34 ROAD TO NEWCASTLE PROCEED ECTION TURN RIGHT TO MADADENI INDUSTERIAL AREA ROAD ND INDUSTRIAL AREA PROCEED TILL SECTION 6 AND SECTION 7 ON 6 AND SECTION 7 PROCEED VIA MADDDA SHOPPING COMPLEX JRN RIGHT AND PROCEED TILL MADADENI HOSPITAL AND ZENZELE ERSECTION TURN LEFT TO MADADENI SHOPPING CHECKERS ON 2 AND 3 ROAD TILL INTERSECTION AND TURN LEFT TO WENI OUNDARY ROAD AND PROCEED TILL MADADENI HOSPITAL
	INTERSECTION AND TURN RIGHT TO MADADENI HOSPITAL AND PROCEED TILL ZENZELE COMPLEX INTERSECTION AND PROCEED TILL INTERSECTION AND TURN LEFT TO CHECKERS ROAD AND PROCEED TILL ZENZELE COMPLEX INTERSECTION AND PROCEED TILL INTERSECTION AND TURN LEFT TO CHECKERS ROAD AND PROCEED TILL CLINIC INTERSECTION AND TURN LEFT BETWEEN SECTION 2 AND 3 RO. TILL INTERSECTION AND TURN LEFT TO MAGISTRATE AREA AND RETURN TO OSIZWENI. (C). AT THEKU INTERSECTION TURN RIGHT TO BLAAWBOSCH AREA AND PROEED BETWEEN BLAAWBOSCH AND SECTION 7 ROAD ON THE INTERSECTION TURN LEFT TO SECTION 7 ROAD PROCEED TILL SECTION 6 AND SEVEN INTERSECTION ON AND TURN RIGHT TO BOUNDARY ROAD PROCEED VIA MADODA SHOPPING COMPLEX AND TURN LEFT TO AMA-ZULU HIGH SCHOOL ROAD AND ON INTERSECTION AND TURN RIGHT TILL INTERSECTION TURN RIGHT AND PROCEED AND TURN LEFT TO CHECKERS ROAD AND PROCEED TILL CLINIC INTERSECTION AND TURN RIGHT TILL INTERSECTION 2 AND 3 ROAD PROCEED TILL INTERSECTION AND TURN LEFT TO MAGISTRATE ROAD PROCEED TILL MAGISTRATE AREA AND RETURN TO OSIZWENI.			NTERSECTION AND TURN LEFT BETWEEN SECTION 2 AND 3 ROAD WENI. BETWEEN BLAAWBOSCH AND SECTION 7 ROAD ON THE EVEN INTERSECTION ON AND TURN RIGHT TO BOUNDARY ROAD SCHOOL ROAD AND ON INTERSECTION TURN RIGHT TILL AND PROCEED TILL CLINIC INTERSECTION AND TURN LEFT
12.3	2202BS2202BS0	00151427 - OSIZWENI TO KWA MHLABA.		
	INTERSECTION BETWEEN SEC	AND TUN TO TOP RANK AND PROCEED AND TURN RIG TION E AND D PROCEED VIA CJB SHOPPING COMPLEX	HT AND MOV	TO POLICE STATION AND PROCEED TILL VALLEY CAFÉ TE BETWEEN LONGHOMES TO OSIZWENI HIGH SCHOOL PROCEED ND TURN RIGHT TO FULATHELA AREA PROCEED VIA INVERNESS D PROCEED TILL KWA ? MHLABA AREA AND RETURN TO OSIZWENI.
12.4	2202BQ2100F50	0189159 - NEWCASTLE TO NEWCASTLE SUBURBS (EMA	AKHISINI)	
	AND TURN RIGH AQUA-MARINE ROAD, PROCEE VOORTREKKEF	HT TO DRAKENSBERG ROAD, PROCEED AND TURN LEF STREET AND TURN RIGHT TO AMETHYS STREET TURN ID TILL HARDWICK STREET INTERSECTION AND TURN F IS STREET, PROCEED TILL NEWCASTLE TERMINUS.	T TO TUGEL/ RIGHT TO DE RIGHT TO MU	STREET, PROCEED UNTIL DRAKENSBERG ROAD INTERSECTION A DRIVE AND TURN RIGHT TO VON ECK STREET, TURN LEFT TO RAKENSBERG ROAD, ON THE INTERSECTION TURN TO VICTORIA JRCHISON ON THE SECOND INTERSECTION TURN RIGHT TO
12.5		PASSENGERS ARE LOADED AND OFF-LOADED ANYWHE	ERE AT THEIF	REQUEST.
12.3	2100F51205LC10151428 - NEWCASTLE TO BENONI FROM TERMINUS TURN LEFT TO VOORTREKKER STREET AND TURN LEFT TO KIRKLAND STREET AND PROCEED TILL INTERSECTION AND TURN LEFT TO ALLEN STREET, PROCEED TILL OFF- RAMP TO VOLKSRUST AND JOIN N11 NATIONAL ROAD PROCEED TILL LANGSNEK STREET IN VOLKSRUST, PROCEED TILL JOUBERT STREET AND TURN LEFT TO DAN PIENAAR STREET AND TURN RIGHT TO R23 TO STANDERTON PROCEED TILL BOTHA STREET IN STANDERTON, PROCEED TILL HANDER STREET AND PROCEED TILL LOMBARD STREET AND TURN LEFT TO R23 TO HEILDBERG TURN TO KOC STREET AND TURN LEFT TO BOUMANN STREET AND TURN LEFT TO RADRAW STREET AND TURN RIGHT TO R33 TO HEILDBERG TURN TO KOC STREET AND TURN LEFT TO EMMELO ROAD, PROCEED TILL SECOND AVENUE AND TURN RIGHT TO TAXI ? RANK FROM THERE TURN RIGHT TO FIRST STREET AND TURN LEFT TO EMMELO ROAD, PROCEED TILL SECOND AVENUE AND TURN RIGHT TO TAXI ? RANK FROM THERE TURN RIGHT TO FIRST STREET AND TURN LEFT TO EMMELO ROAD, PROCEED TILL SECOND AVENUE AND TURN RIGHT TO TAXI ? RANK FROM THERE TURN RIGHT TO FIRST STREET AND TURN RIGHT TO SECOND STREET AND TURN LEFT TO FOURTH AVENUE. PROCEED TILL R29 AND PROCEED TILL R51 TO BENONI AND TURN RIGHT TO PAUL KRUGER AND TURN LEFT TO MAIN REEF ROAD AND TURN RIGHT TO LIXESTARED AVENUE TURN LEFT TO HARPUREVA STREET AND TURN RIGHT TO BENONI RANK NEAR THE STATION FROM BENONI TURN RIGHT TO LITON ROAD AND TURN RIGHT TO LIVERPOOL ROAD AND TURN LEFT TO LANCHESTER ROAD, TURN RIGHT TO BIRMINGHAM ROAD AND TURN RIGHT TO LINCOLN STREET TURN LEFT TO COMMISSIONER STREET, TURN LEFT AND DYK, TURN RIGHT TO BARPY MARIAS ROAD AND TURN RIGHT TO R103 AND TURN RIGHT TO R3 TO WARDEN, FROM WARDEN TURN RIGHT TO R103 AND TURN RIGHT TO R3 TO HEILDBERG PROCEED TURN RIGHT TO VOORTREKKER STREET AND TURN RIGHT TO NEWCASTLE ON INTERSECTION TURN RIGHT TO R103 AND TURN RIGHT TO KIRKLAND ROAD AND TURN RIGHT TO VOORTREKKER STREET AND TURB RIGHT TO NEWCASTLE ON INTERSECTION TURN RIGHT TO ALLEN STREET TURN RIGHT TO AND TURN RIGHT TO R3 AND TURN RIGHT TO RAD AND TURN RIGHT TO NEWCASTLE ON INTERS			
12.6	2100F52207J510	0189161 - NEWCASTLE TO VRYHEID		
	ALONG LADYSM ALONG KERK S TIME TABLE : A TARIFF : AS PEI	/IITH ROAD, LEFT INTO R23 RIGHT INTO UTRECHT ROAL TREET TO THE STATION TAXI RANK IN VRYHEID AND RI S AND WHEN REQUIRED R AGREEMENT	D RIGHT INTO ETURN OVEF	MURCHISON STREET RIGHT INTO ALLEN STREET CONTINUE D R34 LEFT AT BLOOD RIVER TO R34 INTO VRYHEID CONTINUE R THE SAME ROUTE. D UP AND ALSO BETWEEN VRYHEID AND NEWCASTLE.

		transport Department: Transport Province of KwaZulu-Nata	GAZETTE LGKZNG31-2022-NOV REGION: ALL
12.7	2100F52100F500	047717 - NEWCASTLE SUBURBS (EM	AKHISINI) TO NEWCASTLE
	POINT NEWCAS DRAKENSBERG TO VON ECK ST INTERSECTION	TLE TERMINUS FROM TERMINUS TUI ROAD INTERSECTION AND TURN RIC REET, TURN LEFT TO AQUA-MARINE TURN TO VICTORIA ROAD, PROCEEL	TIONS:PASSENGERS ARE LOADED AND OFF-LOADED ANYWHERE AT THEIR REQUEST.STARTING IN LEFT TO VOORTREKKER ROAD AND TURN LEFT TO ALLEN STREET, PROCEED UNTIL HIT TO DRAKENSBERG ROAD, PROCEED AND TURN LEFT TO TUGELA DRIVE AND TURN RIGHT STREET AND TURN RIGHT TO AMETHYS STREET TURN RIGHT TO DRAKENSBERG ROAD, ON THE TILL HARDWICK STREET INTERSECTION AND TURN RIGHT TO MURCHISON ON THE SECOND EET, PROCEED TILL NEWCASTLE TERMINUS.
12.8	2202BQ11001710	189156 - NEWCASTLE TO BENONI	
	LONG DISTANCE	E NEWCASTLE TO BENONI AND BACK	STARTING POINT
	LEFT TO ALLEN VOLKRUST). FR AND TURN RIGH PROCEED TILL F IN HEIDELBERG ERMELO ROAD. TURN RIGHT TO R51 TO BENONI TO HARPUR EVI RIGHT TO LIVER LEFT TO COMMI	STREET. PROCEED TILL OFF-RAMP / DM N11 PROCEED TILL LANGSNEK S' IT TO R23 TO STANDERTON (NO PICH JANDEL STREET AND PROCEED TILL N, R42 PAST NIGEL, R51 TO SPRINGS, PROCEED TILL SECOND AVENUE TU FIRST STREET AND TURN RIGHT TO AND TURN RIGHT TO PAUL KRUGER 5 STREET AND TURN RIGHT TO BENC POOL ROAD AND TURNLEFT TO LAN SSIONER STREET AND TURN LEFT T	MINUS TURN LEFT TO VOORTREKKER STREET AND TURN LEFT TO KIRKLAND STREET AND TURN IND TURN LEFT TO N11 (NATIONAL ROAD) TO VOLKSRUST (NO PICKING UP OR DROPPING OFF IN REET, VOLKSRUST. PROCEED TILL JOUBERT STREET AND TURN LEFT TO DAN PIENAAR STREET ING UP OR DROPPING OFF IN STANDERTON). PROCEED TILL BOTHA STREET, STANDERTON. LOMBARD STREET AND TURN LEFT TO R23 TO HEIDELBERG (NO PICKING UP OR DROPPING OFF PROCEED AND TURN LEFT TO N17 AND TURN LEFT TO R29 TO SPRINGS AND TURN LEFT TO RN RIGHT TO SPRINGS TAXI RANK (DROP OFF ON FORWARD JOURNEY ONLY). FROM THERE SECOND STREET AND TURN LEFT TO FOURTH AVENUE AND PROCEED TILL R29. PROCEED TILL AND TURN LEFT TO MAIN REEF ROAD AND TURN LEFT TO WILSTEARD AVENUE AND TURN LEFT INI STATION TAXI, RANK, FROM BENONI STATION TAXI RANK TURN TO LUTON ROAD AND TURN CASTER ROAD, TURN RIGHT TO BIRMINGHAM ROAD TURN RIGHT TO LINCOLN STREET TURN O VAN DYK ROAD. TURN RIGHT TO BARRY MARAIS ROAD AND TURN RIGHT TO R23 TO RD JOURNEY VIA HEIDELBERG, STANDERTON, VOLKSRUST.

				0 A 7 F T F
25		transport Department:		GAZETTE
2		Transport		LGKZNG31-2022-NOV
	ANSING SAUL	Province of KwaZulu-Natal		REGION: ALL
1)	Application Nur	nber: APP0109304	2)	Gazette Number: LGKZNG31-2022-NOV
3)	Applicant: LM K ID NO. 65022254		4)	Applicant Address: PO BOX 1848
		SIZWENI TAXI ASSOCIATION		NEWCASTLE 2940
5)	Existing Licenc ID NO. NOT APP	e Holder: NOT APPLICABLE PLICABLE	6)	Existing Licence Holder Address: NOT APPLICABLE
7)	Type of applicat	tion: ADD AUTHORISATIONS/ROUTES	8)	Operating Licence Number: LGKZN0103001089
9)	Vehicle Type: M	IINIBUS	10)	1 X 15 (SEATED) + 0 (STANDING)
11)	Region: AMAJU			
12.1	2202BS2202BQ0	00151425 - OSIZWENI TO KWA MADAKANE TERMINUS	5.	
	MAFAHLAWANE TO MOVE BETW TILL ANNIEVALE	AND KWA MHLABA AREA AND PROCEED TILL SKAA IZEN SPOOKMILL AND SPRINGBOKLAAGTE PROCEE AREA TILL KWA ? MADAKANE TERMINUS AND RETU	N AREA VIA RAN D TILL BLACKBA	ROSS NTENDEKA RIVER PROCEED TO MOVE BETWEEN ALAAN STORE TILL YOU CROSS MBABANE RIVER AND PROCEED INL SCHOOL AREA, FAIRBREEZE EMFUNDWENI AREA PROCEED NI.
12.2		0151426 - OSIZWENI TO MADADENI.		
	MSOMI PROCEE HIGH SCHOOL, STRAIGHT TO S PROCEED TILL INTERSECTION AND TURN LEFT SHOPPING COM AREA AND PRO MAGISTRATE R (B). ON MADADE INTERSECTION TILL INTERSECTION TILL INTERSECTION PROCEED VIA M INTERSECTION	ED AND TURN RIGHT TO KWA ? MAKHANYA ROAD PF PROCEED TILL INTERSECTIO AND TURN RIGHT TO E EVENTIEN, THEKU NINE MILES AND PROCEED TILL (INDUSTRIAL AREA SECTION AND PROCEED BETWEE AND TURN LEFT TO SECTION 6 BOUNDARY ROAD BI TO AMAZULU HIGH SCHOOL ROAD AND ON THE IN' IPLEX ON THE INTERSECTION TURN RIGHT AND PR CEED TILL CLINIC INTERSECTION AND TURN LEFT B OAD AND PROCEED TILL MAGISTRATE AREA AND RE ENI IPNDUSTRIAL AREA INTERSECTION TURN LEFT T AND TURN RIGHT TO MADADENI HOSPITAL AND PR CID AND TURN LEFT TO CHECKERS ROAD AND PROCEED TION AND TURN LEFT TO CHECKERS ROAD AND PROCEED TURN LEFT TO CHECKERS ROAD AND PROCEED TURN LEFT TO SECTION 7 ROAD PROCEED TILL SEC AND DURN TURN RIGHT TO BLAAWBOSCH AREA TURN LEFT TO SECTION 7 ROAD PROCEED TILL SEC ADDODA SHOPPING COMPLEX AND TURN LEFT TO A TURN RIGHT AND PROCEED AND TURN LEFT TO CH TION 2 AND 3 ROAD PROCEED TILL INTERSECTION A	ACCEED AND TU EMPOMPINI CEN DN THE INTERSI EN SECTION 6 AI ETWEEN SECTION TERSECTION TU DCEED TILL INTI ETURN TO OSIZI O MADADENI BU CCEED TILL CLINIC IN ETURN TO OSIZI O TILL CLINIC IN ETURN TO OSIZI CAND PROEED E CTION 6 AND SE MA-ZULU HIGH ECKERS ROAD	DUNDARY ROAD AND PROCEED TILL MADADENI HOSPITAL IZELE COMPLEX INTERSECTION AND PROCEED TILL ITERSECTION AND TURN LEFT BETWEEN SECTION 2 AND 3 ROAD
12.3		0151427 - OSIZWENI TO KWA MHLABA.		
	INTERSECTION BETWEEN SECT PRIMARY SCHO	AND TUN TO TOP RANK AND PROCEED AND TURN F FION E AND D PROCEED VIA CJB SHOPPING COMPLE IOL, PROCEED BETWEEN FULATHELA VIA KWA ? MH	RIGHT AND MOV EX PROCEED AN	TO POLICE STATION AND PROCEED TILL VALLEY CAFÉ E BETWEEN LONGHOMES TO OSIZWENI HIGH SCHOOL PROCEED ID TURN RIGHT TO FULATHELA AREA PROCEED VIA INVERNESS D PROCEED TILL KWA ? MHLABA AREA AND RETURN TO OSIZWENI.
12.4		0151428 - NEWCASTLE TO BENONI		
	FROM TERMINUS TURN LEFT TO VOORTREKKER STREET AND TURN LEFT TO KIRKLAND STREET AND PROCEED TILL INTERSECTION AND TURN LEFT TO ALLEN STREET, PROCEED TILL OFF- RAMP TO VOLKSRUST, AND JOIN N11 NATIONAL ROAD PROCEED TILL LANGSNEK STREET IN VOLKSRUST, PROCEED TILL JOUBERT STREET AND TURN LEFT TO DAN PIENAAR STREET AND TURN LEFT TO AND TURN NEMT TO ROCED TILL BOTHA STREET AND TURN LEFT TO DAN PIENAAR STREET AND TURN RIGHT TO R23 TO STANDERTON PROCEED TILL BOTHA STREET AND TURN LEFT TO DAN PIENAAR STREET AND TURN NEMT TO ROCEED TILL BOTHA STREET AND TURN LEFT TO BOUMANN STREET AND PROCEED TILL LOMBARD STREET AND TURN LEFT TO AND TURN LEFT TO ROCED TILL BOTHA STREET AND TURN LEFT TO BOUMANN STREET AND TURN LEFT TO ROCED TILL SCOND AVENUE AND TURN RIGHT TO RA3 TO STANDERTON PROCEED TILL BOTHA STREET AND TURN LEFT TO BOUMANN STREET AND TURN LEFT TO ROCED TILL SCOND AVENUE AND TURN RIGHT TO TAI? ANNK FORM THERE TURN TO SPRINGS AND TURN LEFT TO BENON BOOCED TILL SCOND AVENUE AND TURN RIGHT TO TAI? ANNK FORM THERE TAND TURN LEFT TO FOURTH AVENUE. PROCEED TILL R29 AND PROCEED TILL R51 TO BENONI AND TURN RIGHT TO PAUL KRUGER AND TURN LEFT TO MAIN REEF ROAD AND TURN RIGHT TO WILSTARED AVENUE TURN LEFT TO LANCHESTER ROAD, TURN RIGHT FO MAIN REEF ROAD AND TURN RIGHT TO LINCOLN STREET TO LIVERPOOL ROAD AND TURN RIGHT TO BANK NEAR THE STATION FROM BENONI TURN RIGHT TO LINCOLN STREET TURN LEFT TO COMMISSIONER STREET, TURN LEFT TO ANGLESTER ROAD, TURN RIGHT TO BIRMINGHAM ROAD AND TURN RIGHT TO LINCOLN STREET TURN LEFT TO COMMISSIONER STREET, TURN LEFT NO N3 TO WARDEN. FROM WARDEN TURN RIGHT TO R30 AND TURN RIGHT TO KIRKLAND BOOL ROAD AND TURN RIGHT TO KIRKLAND ROAD AND TURN RIGHT TO KARNA AND TURN RIGHT TO KARNA AND TURN RIGHT TO NATO WARDEN. FROM WARDEN TURN RIGHT TO R30 AND TURN RIGHT TO KIRKLAND ROAD AND TURN			NAL ROAD PROCEED TILL LANGSNEK STREET IN VOLKSRUST, 'URN RIGHT TO R23 TO STANDERTON PROCEED TILL BOTHA MBARD STREET AND TURN LEFT TO R23 TO HEILDBERG TURN TO SANDRA. PROCEED AND TURN LEFT TO N17 AND TURN LEFT TO NUE AND TURN RIGHT TO TAXI ? RANK FROM THERE TURN RIGHT TTH AVENUE. PROCEED TILL R29 AND PROCEED TILL R51 TO AND TURN LFT TO WILSTAERD AVENUE TURN LEFT TO M BENONI TURN RIGHT TO LITON ROAD AND TURN RIGHT TO GGHAM ROAD AND TURN RIGHT TO ALINCOLN STREET TURN LEFT IF ROAD AND TURN RIGHT TO R23 TO HEILDBERG PROCEED TILL EN TURN RIGHT TO R103 AND TURN RIGHT RIGHT TO ALLEN STREET TURN RIGHT TO KIRKLAND ROAD AND
12.5	2202BQ2100F50	0189159 - NEWCASTLE TO NEWCASTLE SUBURBS (E	MAKHISINI)	
	AND TURN RIGH AQUA-MARINE S ROAD, PROCEE VOORTREKKER	IT TO DRAKENSBERG ROAD, PROCEED AND TURN L STREET AND TURN RIGHT TO AMETHYS STREET TUP D TILL HARDWICK STREET INTERSECTION AND TUR STREET, PROCEED TILL NEWCASTLE TERMINUS.	EFT TO TUGELA RN RIGHT TO DF IN RIGHT TO MU	STREET, PROCEED UNTIL DRAKENSBERG ROAD INTERSECTION A DRIVE AND TURN RIGHT TO VON ECK STREET, TURN LEFT TO AKKENSBERG ROAD, ON THE INTERSECTION TURN TO VICTORIA RCHISON ON THE SECOND INTERSECTION TURN RIGHT TO
12.6		2ASSENGERS ARE LOADED AND OFF-LOADED ANYW 1189161 - NEWCASTLE TO VRYHEID	HERE AT THEIR	REQUEST.
	ALONG LADYSM ALONG KERK S TIME TABLE : AS TARIFF : AS PER	IITH ROAD, LEFT INTO R23 RIGHT INTO UTRECHT RC TREET TO THE STATION TAXI RANK IN VRYHEID ANE S AND WHEN REQUIRED R AGREEMENT)AD RIGHT INTC) RETURN OVER	AURCHISON STREET RIGHT INTO ALLEN STREET CONTINUE R34 LEFT AT BLOOD RIVER TO R34 INTO VRYHEID CONTINUE I THE SAME ROUTE. D UP AND ALSO BETWEEN VRYHEID AND NEWCASTLE.

		transport Department: Transport Province of KwaZulu-Nata	GAZETTE LGKZNG31-2022-NOV REGION: ALL
12.7	NEWCASTLE SU POINT NEWCAS DRAKENSBERG TO VON ECK ST INTERSECTION	TLE TERMINUS FROM TERMINUS TUR ROAD INTERSECTION AND TURN RIG REET, TURN LEFT TO AQUA-MARINE 3 TURN TO VICTORIA ROAD, PROCEED	AKHISINI) TO NEWCASTLE ITIONS:PASSENGERS ARE LOADED AND OFF-LOADED ANYWHERE AT THEIR REQUEST.STARTING IN LEFT TO VOORTREKKER ROAD AND TURN LEFT TO ALLEN STREET, PROCEED UNTIL HIT TO DRAKENSBERG ROAD, PROCEED AND TURN LEFT TO TUGELA DRIVE AND TURN RIGHT STREET AND TURN RIGHT TO AMETHYS STREET TURN RIGHT TO DRAKENSBERG ROAD, ON THE TILL HARDWICK STREET INTERSECTION AND TURN RIGHT TO MURCHISON ON THE SECOND EET, PROCEED TILL NEWCASTLE TERMINUS.
12.8	LONG DISTANCE STARTING POIN LEFT TO ALLEN VOLKRUST). FR AND TURN RIGH PROCEED TILL F IN HEIDELBERG ERMELO ROAD. TURN RIGHT TO R51 TO BENONI TO HARPUR EVE RIGHT TO LIVEF LEFT TO COMMI	STREET. PROCEED TILL OFF-RAMP A OM N11 PROCEED TILL LANGSNEK ST IT TO R23 TO STANDERTON (NO PICK HANDEL STREET AND PROCEED TILL), R42 PAST NIGEL, R51 TO SPRINGS, PROCEED TILL SECOND AVENUE TUI OFIRST STREET AND TURN RIGHT TO AND TURN RIGHT TO PAUL KRUGER E STREET AND TURN RIGHT TO BENO APOOL ROAD AND TURNLEFT TO LANG ISSIONER STREET AND TURN LEFT TO	STARTING POINT MINUS TURN LEFT TO VOORTREKKER STREET AND TURN LEFT TO KIRKLAND STREET AND TURN ND TURN LEFT TO N11 (NATIONAL ROAD) TO VOLKSRUST (NO PICKING UP OR DROPPING OFF IN TREET, VOLKSRUST. PROCEED TILL JOUBERT STREET AND TURN LEFT TO DAN PIENAAR STREET ING UP OR DROPPING OFF IN STANDERTON). PROCEED TILL BOTHA STREET, STANDERTON. LOMBARD STREET AND TURN LEFT TO R23 TO HEIDELBERG (NO PICKING UP OR DROPPING OFF PROCEED AND TURN LEFT TO N17 AND TURN LEFT TO R29 TO SPRINGS AND TURN LEFT TO RN RIGHT TO SPRINGS TAXI RANK (DROP OFF ON FORWARD JOURNEY ONLY). FROM THERE SECOND STREET AND TURN LEFT TO FOURTH AVENUE AND PROCEED TILL R29. PROCEED TILL AND TURN LEFT TO MAIN REEF ROAD AND TURN LEFT TO WILSTEARD AVENUE AND TURN LEFT INI STATION TAXI RANK. FROM BENONI STATION TAXI RANK TURN TO LUTON ROAD AND TURN CASTER ROAD, TURN RIGHT TO BIRMINGHAM ROAD TURN RIGHT TO LINCOLN STREET TURN O VAN DYK ROAD. TURN RIGHT TO BARRY MARAIS ROAD AND TURN RIGHT TO R23 TO RD JOURNEY VIA HEIDELBERG, STANDERTON, VOLKSRUST.

		transport Department: Transport Province of KwaZulu-Natal		GAZETTE LGKZNG31-2022-NOV REGION: ALL
1)	Application Nun	nber: APP0109305	2)	Gazette Number: LGKZNG31-2022-NOV
3)	Applicant: RE M ID NO. 52041307 Association: OS		4)	Applicant Address: P.O. BOX 2462 NEWCASTLE KWA-ZULU NATAL 2940
5)	Existing Licence ID NO. NOT APF	e Holder: NOT APPLICABLE PLICABLE	6)	Existing Licence Holder Address: NOT APPLICABLE
7)	Type of applicat	tion: ADD AUTHORISATIONS/ROUTES	8)	Operating Licence Number: LGKZN0103000308
9)	Vehicle Type: M	INIBUS	10)	1 X 14 (SEATED) + 0 (STANDING)
11)	Region: AMAJU	BA		
	FROM TERMINUS TURN LEFT TO VOORTREKKER STREET AND TURN LEFT TO KIRKLAND STREET AND PROCEED TILL INTERSECTION AND TURN LEFT TO ALLEN STREET, PROCEED TILL OFF- RAMP TO VOLKSRUST AND JOIN N11 NATIONAL ROAD PROCEED TILL LANGSNEK STREET IN VOLKSRUST, PROCEED TILL JOUBERT STREET AND TURN LEFT TO DAN PIENAAR STREET AND TURN RIGHT TO R23 TO STANDERTON PROCEED TILL BOTHA STREET IN STANDERTON, PROCEED TILL HANDER STREET AND PROCEED TILL LOMBARD STREET AND TURN LEFT TO R23 TO STANDERTON PROCEED TILL DOTHA STREET IN STANDERTON, PROCEED TILL HANDER STREET AND TURN LEFT TO R50 TO LEANDRA. PROCEED AND TURN LEFT TO N7 AND TURN LEFT TO KOC STREET AND TURN LEFT TO BOUMANN STREET AND TURN LEFT TO R50 TO LEANDRA. PROCEED AND TURN LEFT TO N7 AND TURN LEFT TO R29 TO SPRINGS AND TURN LEFT TO ERMELO ROAD, PROCEED TILL SECOND AVENUE AND TURN RIGHT TO TAX ? RANK FROM THERE TURN RIGHT TO FIRST STREET AND TURN RIGHT TO SECOND STREET AND TURN LEFT TO FOURTH AVENUE. PROCEED TILL R29 AND PROCEED TILL R51 TO BENONI AND TURN RIGHT TO PAUL KRUGER AND TURN LEFT TO MAIN REEF ROAD AND TURN RIGHT TO LINC DAND PROCEED TILL R51 TO HARPUREVA STREET AND TURN RIGHT TO BENONI RANK NEAR THE STATION FROM BENONI TURN RIGHT TO LINC NOAD AND TURN RIGHT TO LIVERPOOL ROAD AND TURN LEFT TO LANCHESTER ROAD, TURN RIGHT TO BIRMINGHAM ROAD AND TURN RIGHT TO LINCOLN STREET TURN LEFT TO COMMISSIONER STREET, TURN LEFT VAN RIGHT TO BARNY MARIAS ROAD AND TURN RIGHT TO R103 AND TURN RIGHT TO N3 TO WARDEN. FROM WARDEN TURN RIGHT TO R103 AND TURN RIGHT R103 AND TURN RIGHT TO R34 TO NEWCASTLE ON INTERSECTION TURN RIGHT TO ALLEN STREET TURN RIGHT TO R34 TO NEWCASTLE ON INTERSECTION TURN RIGHT TO ALLEN STREET TURN RIGHT TO R34 TO NEWCASTLE ON INTERSECTION TURN RIGHT TO ALLEN STREET TURN RIGHT TO R34 TO NEWCASTLE ON INTERSECTION TURN RIGHT TO ALLEN STREET TURN RIGHT TO R34 TO NEWCASTLE ON INTERSECTION TURN RIGHT TO ALLEN STREET TURN RIGHT TO KIRKLAND ROAD AND TURN RIGHT TO VOORTREKKER STREET AND TURB RIGHT TO NEWCASTLE TERMINUS.			TURN RIGHT TO R23 TO STANDERTON PROCEED TILL BOTHA MBARD STREET AND TURN LEFT TO R23 TO HEILDBERG TURN TO EANDRA. PROCEED AND TURN LEFT TO N17 AND TURN LEFT TO INUE AND TURN RIGHT TO TAXI ? RANK FROM THERE TURN RIGHT RTH AVENUE. PROCEED TILL R29 AND PROCEED TILL R51 TO AND TURN LFT TO WILSTAERD AVENUE TURN LEFT TO M BENONI TURN RIGHT TO LITON ROAD AND TURN RIGHT TO NGHAM ROAD AND TURN RIGHT TOO LINCOLN STREET TURN LEFT S ROAD AND TURN RIGHT TO R23 TO HEILDBERG PROCEED TILL VENTURN RIGHT TO R103 AND TURN RIGHT I RIGHT TO ALLEN STREET TURN RIGHT R103 AND TURN RIGHT I RIGHT TO ALLEN STREET TURN RIGHT TO KIRKLAND ROAD AND
12.2	 2202BQ11001710189156 - NEWCASTLE TO BENONI LONG DISTANCE NEWCASTLE TO BENONI AND BACK STARTING POINT STARTING POINT NEWCASTLE TERMINUS FROM TERMINUS TURN LEFT TO VOORTREKKER STREET AND TURN LEFT TO KIRKLAND STREET AND TURN LEFT TO ALLEN STREET. PROCEED TILL OFF-RAMP AND TURN LEFT TO N11 (NATIONAL ROAD) TO VOLKSRUST (NO PICKING UP OR DROPPING OFF IN VOLKRUST). FROM N11 PROCEED TILL OFF-RAMP AND TURN LEFT TO N11 (NATIONAL ROAD) TO VOLKSRUST (NO PICKING UP OR DROPPING OFF IN VOLKRUST). FROM N11 PROCEED TILL LANGSNEK STREET, VOLKSRUST. PROCEED TILL JOUBERT STREET AND TURN LEFT TO DAN PIENAAR STREET AND TURN RIGHT TO R23 TO STANDERTON (NO PICKING UP OR DROPPING OFF IN STANDERTON). PROCEED TILL BOTHA STREET, STANDERTON. PROCEED TILL HANDEL STREET AND PROCEED TILL LOMBARD STREET AND TURN LEFT TO R23 TO HEIDELBERG (NO PICKING UP OR DROPPING OFF IN HEIDELBERG), R42 PAST NIGEL, R51 TO SPRINGS, PROCEED AND TURN LEFT TO N17 AND TURN LEFT TO R29 TO SPRINGS AND TURN LEFT TO ERMELO ROAD. PROCEED TILL SECOND AVENUE TURN RIGHT TO SPRINGS TAXI RANK (DROP OFF ON FORWARD JOURNEY ONLY). FROM THERE TURN RIGHT TO FIRST STREET AND TURN RIGHT TO SECOND STREET AND TURN LEFT TO FOURTH AVENUE AND PROCEED TILL R29. PROCEED TILL R51 TO BENONI AND TURN RIGHT TO PAUL KRUGER AND TURN LEFT TO MAIN REEF ROAD AND TURN LEFT TO WILSTEARD AVENUE AND TURN LEFT TO HARPUR EVE STREET AND TURN RIGHT TO DENONI STATION TAXI RANK. FROM BENONI STATION TAXI RANK TURN TO LIVON ROAD AND TURN LEFT TO LIVERPOOL ROAD AND TURN LEFT TO LANCASTER ROAD, TURN RIGHT TO BIRMINGHAM ROAD TURN RIGHT TO LINCOLN STREET TURN RIGHT TO LIVERPOOL ROAD AND TURN LEFT TO VAN DYK ROAD. TURN RIGHT TO BIRMINGHAM ROAD AND TURN RIGHT TO LINCOLN STREET TURN LEFT TO COMMISSIONER STREET AND TURN LEFT TO VAN DYK NOAD. TURN RIGHT TO BIRMINGHAM ROAD AND TURN RIGHT TO R32 TO HEIDELBERG, RTURN VIA SAME ROADS AS FORWARD JOURNEY VIA HEIDELBERG, STANDETON, VOLKSRUST. 			
12.3	FROM SIZWE TA ALONG LADYSM ALONG KERK ST TIME TABLE : AS TARIFF : AS PEF	IITH ROAD, LEFT INTO R23 RIGHT INTO UTRECHT ROAD RIG TREET TO THE STATION TAXI RANK IN VRYHEID AND RETU S AND WHEN REQUIRED	GHT INTO RN OVEF	

		transport Department:		GAZETTE LGKZNG31-2022-NOV	
4		Transport Province of KwaZulu-Natal		REGION: ALL	
1)	Application Nun	nber: APP0109323	2)	Gazette Number: LGKZNG31-2022-NOV	
3)	Applicant: TL NI ID NO. 67082302 Association: OS		4)	Applicant Address: P.O BOX 50130 OSIZWENI	
5)	Existing Licence ID NO. NOT APP	Holder: NOT APPLICABLE LICABLE	6)	2952 Existing Licence Holder Address: NOT APPLICABLE	
7) 9)	Type of applicat Vehicle Type: M	ion: ADD AUTHORISATIONS/ROUTES INIBUS	8) 10)	Operating Licence Number: LGKZN0103000282 1 X 15 (SEATED) + 0 (STANDING)	
11)	Region: AMAJU	ЗА			
12.1	FROM TOP RAN MAFAHLAWANE TO MOVE BETW TILL ANNIEVALE	AND KWA MHLABA AREA AND PROCEED TILL SKAAN AF	REA VIA RAN LL BLACKBA	CROSS NTENDEKA RIVER PROCEED TO MOVE BETWEEN MLAAN STORE TILL YOU CROSS MBABANE RIVER AND PROCEED ANL SCHOOL AREA, FAIRBREEZE EMFUNDWENI AREA PROCEED ENI.	
12.2	FROM SECTION MSOMI PROCEE HIGH SCHOOL, F STRAIGHT TO SI PROCEED TILL I INTERSECTION, AND TURN LEFT SHOPPING COM AREA AND PROC MAGISTRATE RG (B). ON MADADE INTERSECTION, TILL INTERSECTION, TILL INTERSECTION INTERSECTION PROCEED VIA M INTERSECTION	C OSIZWENI (BOB?S SHOPPING COMPLEX) TURN LEFT D AND TURN RIGHT TO KWA ? MAKHANYA ROAD PROCI PROCEED TILL INTERSECTIO AND TURN RIGHT TO EMP EVENTIEN, THEKU NINE MILES AND PROCEED TILL ON T NDUSTRIAL AREA SECTION AND PROCEED BETWEEN S AND TURN LEFT TO SECTION 6 BOUNDARY ROAD BETW TO AMAZULU HIGH SCHOOL ROAD AND ON THE INTER: PLEX ON THE INTERSECTION TURN RIGHT AND PROCE SEED TILL CLINIC INTERSECTION AND TURN LEFT BETW AND TURN RIGHT TO MADADENI HOSPITAL AND PROCE DAD AND PROCEED TILL MAGISTRATE AREA AND RETUI NI I9NDUSTRIAL AREA INTERSECTION TURN LEFT TO M AND TURN RIGHT TO MADADENI HOSPITAL AND PROCE DAD TURN RIGHT TO MADADENI HOSPITAL AND PROCE ION AND TURN LEFT TO MAGISTRATE AREA AND RETUI ITERSECTION TURN RIGHT TO BLAAWBOSCH AREA AND RETUI TURN LEFT TO SECTION 7 ROAD PROCEED TILL SECTIO ADDDA SHOPPING COMPLEX AND TURN LEFT TO AMAC TURN RIGHT AND PROCEED AND TURN LEFT TO CHECK	EED AND TU OMPINI CEN HE INTERS ECTION 6 A VEEN SECTION TU SECTION TU ED TILL INT VEEN SECTI RN TO OSIZ IADADENI B ED TILL ZEN ILL CLINIC II RN TO OSIZ ULL CLINIC II PROEED E DN 6 AND SE ZULU HIGH CERS ROAD	OUNDARY ROAD AND PROCEED TILL MADADENI HOSPITAL VZELE COMPLEX INTERSECTION AND PROCEED TILL VTERSECTION AND TURN LEFT BETWEEN SECTION 2 AND 3 ROAD	
12.3	2202BS2202BS00	0151427 - OSIZWENI TO KWA MHLABA.			
	INTERSECTION BETWEEN SECT PRIMARY SCHO	AND TUN TO TOP RANK AND PROCEED AND TURN RIGH ION E AND D PROCEED VIA CJB SHOPPING COMPLEX P DL, PROCEED BETWEEN FULATHELA VIA KWA ? MHLAB	IT AND MOV PROCEED AN A ROAD ANI	TO POLICE STATION AND PROCEED TILL VALLEY CAFÉ E BETWEEN LONGHOMES TO OSIZWENI HIGH SCHOOL PROCEED NO TURN RIGHT TO FULATHELA AREA PROCEED VIA INVERNESS D PROCEED TILL KWA ? MHLABA AREA AND RETURN TO OSIZWENI.	
12.4	FROM TERMINU AND TURN RIGH AQUA-MARINE S ROAD, PROCEEI VOORTREKKER	T TO DRAKENSBERG ROAD, PROCEED AND TURN LEFT TREET AND TURN RIGHT TO AMETHYS STREET TURN F D TILL HARDWICK STREET INTERSECTION AND TURN RI STREET, PROCEED TILL NEWCASTLE TERMINUS.	T TO ALLEN TO TUGEL/ RIGHT TO DE IGHT TO MU	STREET, PROCEED UNTIL DRAKENSBERG ROAD INTERSECTION A DRIVE AND TURN RIGHT TO VON ECK STREET, TURN LEFT TO RAKENSBERG ROAD, ON THE INTERSECTION TURN TO VICTORIA IRCHISON ON THE SECOND INTERSECTION TURN RIGHT TO	
12.5		ASSENGERS ARE LOADED AND OFF-LOADED ANYWHEF 151428 - NEWCASTLE TO BENONI	RE AT THEIF	REQUEST.	
12.0	FROM TERMINU TO ALLEN STRE PROCEED TILL J STREET IN STAN KOC STREET AN R29 TO SPRING TO FIRST STREE BENONI AND TU HARPUREVA ST LIVERPOOL ROA TO COMMISSION R51 TO FRANKF TO R31 TOP VEF	S TURN LEFT TO VOORTREKKER STREET AND TURN LE ET, PROCEED TILL OFF- RAMP TO VOLKSRUST AND JOI OUBERT STREET AND TURN LEFT TO DAN PIENAAR ST IDERTON, PROCEED TILL HANDER STREET AND PROCE ID TURN LEFT TO BOUMANN STREET AND TURN LEFT T S AND TURN LEFT TO ERMELO ROAD, PROCEED TILL SE ET AND TURN LEFT TO ERMELO ROAD, PROCEED TILL SE ET AND TURN LEFT TO ERMELO ROAD, PROCEED TILL SE RN RIGHT TO PAUL KRUGER AND TURN LEFT TO MAIN I REET AND TURN RIGHT TO BENONI RANK NEAR THE ST DD AND TURN LEFT TO LANCHESTER ROAD, TURN RIGH FER STREET, TURN LEFT VAN DYK, TURN RIGHT TO BAI PROCEED AND TURN RIGHT TO NAT TO MARDEN. F	N N11 NATIO REET AND T EED TILL LO O R50 TO LO ECOND AVE FT TO FOU REEF ROAD ATION FRO IT TO BIRMII RRY MARIAS ROM WARD CTION TURN	LAND STREET AND PROCEED TILL INTERSECTION AND TURN LEFT DNAL ROAD PROCEED TILL LANGSNEK STREET IN VOLKSRUST, FURN RIGHT TO R23 TO STANDERTON PROCEED TILL BOTHA MBARD STREET AND TURN LEFT TO R23 TO HEILDBERG TURN TO EANDRA. PROCEED AND TURN LEFT TO 17 AND TURN LEFT TO NUE AND TURN RIGHT TO TAXI ? RANK FROM THERE TURN RIGHT RTH AVENUE. PROCEED TILL R29 AND PROCEED TILL R51 TO AND TURN LFT TO WILSTAERD AVENUE TURN LEFT TO M BENONI TURN RIGHT TO LITON ROAD AND TURN LIGHT TO NGHAM ROAD AND TURN RIGHT TO LITON ROAD AND TURN LEFT TO R GHAM ROAD AND TURN RIGHT TO READ AVENUE TURN LEFT TO R RIGHT TO RIGHT TO R23 TO HEILDBERG PROCEED TILL EN TURN RIGHT TO R103 AND TURN RIGHT R103 AND TURN RIGHT RIGHT TO ALLEN STREET TURN RIGHT TO KIRKLAND ROAD AND NUS.	
12.6	FROM SIZWE TA ALONG LADYSM ALONG KERK ST TIME TABLE : AS TARIFF : AS PER	ITH ROAD, LEFT INTO R23 RIGHT INTO UTRECHT ROAD REET TO THE STATION TAXI RANK IN VRYHEID AND RE AND WHEN REQUIRED AGREEMENT	RIGHT INTO	MURCHISON STREET RIGHT INTO ALLEN STREET CONTINUE D R34 LEFT AT BLOOD RIVER TO R34 INTO VRYHEID CONTINUE R THE SAME ROUTE. ED UP AND ALSO BETWEEN VRYHEID AND NEWCASTLE.	

		transport Department: Transport Province of KwaZulu-Natal	GAZETTE LGKZNG31-2022-NOV REGION: ALL
12.7	2100F52100F500	0047717 - NEWCASTLE SUBURBS (EMAKHIS	NI) TO NEWCASTLE
	POINT NEWCAS DRAKENSBERG TO VON ECK ST INTERSECTION	TLE TERMINUS FROM TERMINUS TURN LEF ROAD INTERSECTION AND TURN RIGHT TO REET, TURN LEFT TO AQUA-MARINE STREE	S:PASSENGERS ARE LOADED AND OFF-LOADED ANYWHERE AT THEIR REQUEST.STARTING TO VOORTREKKER ROAD AND TURN LEFT TO ALLEN STREET, PROCEED UNTIL D DRAKENSBERG ROAD, PROCEED AND TURN LEFT TO TUGELA DRIVE AND TURN RIGHT TT AND TURN RIGHT TO AMETHYS STREET TURN RIGHT TO DRAKENSBERG ROAD, ON THE ARDWICK STREET INTERSECTION AND TURN RIGHT TO MURCHISON ON THE SECOND PROCEED TILL NEWCASTLE TERMINUS.
12.8	2202BQ11001710	0189156 - NEWCASTLE TO BENONI	
	LONG DISTANCE	E NEWCASTLE TO BENONI AND BACK STAR	TING POINT
	LEFT TO ALLEN VOLKRUST). FR AND TURN RIGH PROCEED TILL I IN HEIDELBERG ERMELO ROAD. TURN RIGHT TO R51 TO BENONI TO HARPUR EVI RIGHT TO LIVEF LEFT TO COMMI	STREET. PROCEED TILL OFF-RAMP AND TI OM N11 PROCEED TILL LANGSNEK STREET IT TO R23 TO STANDERTON (NO PICKING U HANDEL STREET AND PROCEED TILL LOME), R42 PAST NIGEL, R51 TO SPRINGS, PROC PROCEED TILL SECOND AVENUE TURN RIG PRRST STREET AND TURN RIGHT TO SECC AND TURN RIGHT TO PAUL KRUGER AND T E STREET AND TURN RIGHT TO BENONI ST. RPOOL ROAD AND TURNLEFT TO LANCASTE RSIONER STREET AND TURN LEFT TO VAN	S TURN LEFT TO VOORTREKKER STREET AND TURN LEFT TO KIRKLAND STREET AND TURN JRN LEFT TO N11 (NATIONAL ROAD) TO VOLKSRUST (NO PICKING UP OR DROPPING OFF IN , VOLKSRUST. PROCEED TILL JOUBERT STREET AND TURN LEFT TO DAN PIENAAR STREET P OR DROPPING OFF IN STANDERTON). PROCEED TILL BOTHA STREET, STANDERTON. ARD STREET AND TURN LEFT TO R23 TO HEIDELBERG (NO PICKING UP OR DROPPING OFF EED AND TURN LEFT TO N17 AND TURN LEFT TO R29 TO SPRINGS AND TURN LEFT TO AND STREET AND TURN LEFT TO FOURTH AVENUE AND PROCEED TILL R29. PROCEED TILL URN LEFT TO M17 AND TURN LEFT TO WILSTEARD AVENUE AND TURN LEFT TO MAIN REFT ROAD AND TURN LEFT TO WILSTEARD AVENUE AND TURN LEFT TION TAXI RANK, FROM BENONI STATION TAXI RANK TURN TO LUTON ROAD AND TURN FR ROAD, TURN RIGHT TO BIRMINGHAM ROAD TURN RIGHT TO LINCOLN STREET TURN DYK ROAD. TURN RIGHT TO BARRY MARAIS ROAD AND TURN RIGHT TO R23 TO URNEY VIA HEIDELBERG, STANDERTON, VOLKSRUST.

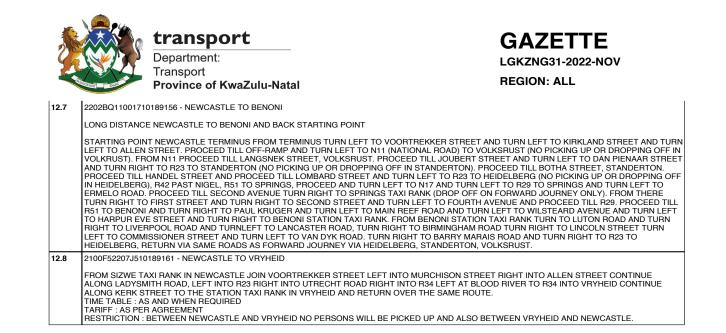
×				A A B B B B B B B B B B
2		transport Department:		GAZETTE
2		Transport		LGKZNG31-2022-NOV
	AND SAUL SAUL	Province of KwaZulu-Natal		REGION: ALL
1)	Application Nun	nber: APP0111357	2)	Gazette Number: LGKZNG31-2022-NOV
3)	Applicant: KT K ID NO. 72062104		4)	Applicant Address: P O BOX 1848
	Association: OS	SIZWENI TAXI ASSOCIATION		OSIZWENI KWAZULU-NATAL
5	Evicting Licono		0	2940 Existing Licence Holder Address:
5)	ID NO. NOT APP	e Holder: NOT APPLICABLE LICABLE	6)	NOT APPLICABLE
_	Tumo of omnitors			One watting Linear on Numbers 1 OKZN0102001111
7) 9)	Vehicle Type: M	ion: ADD AUTHORISATIONS/ROUTES	8) 10)	Operating Licence Number: LGKZN0103001111 1 X 15 (SEATED) + 0 (STANDING)
11)	Region: AMAJU		10,	
12.1	2202BS2202BR0	0151426 - OSIZWENI TO MADADENI.		
12.2	MSOMI PROCEE HIGH SCHOOL, I STRAIGHT TO S PROCEED TILL I INTERSECTION AND TURN LEFT SHOPPING COM AREA AND PRO MAGISTRATE R (B). ON MADADE INTERSECTION TILL INTERSECTION TILL INTERSECTION PROCEED VIA M INTERSECTION BETWEEN SECT RETURN TO OSI	D AND TURN RIGHT TO KWA ? MAKHANYA ROAD PROC PROCEED TILL INTERSECTIO AND TURN RIGHT TO EMP EVENTIEN, THEKU NINE MILES AND PROCEED TILL ON NDUSTRIAL AREA SECTION AND PROCEED BETWEEN. AND TURN LEFT TO SECTION 6 BOUNDARY ROAD BET TO AMAZULU HIGH SCHOOL ROAD AND ON THE INTER IPLEX ON THE INTERSECTION TURN RIGHT AND PROC. CEED TILL CLINIC INTERSECTION AND TURN LEFT BET DAD AND PROCEED TILL MAGISTRATE AREA AND RETI. INI IPNDUSTRIAL AREA INTERSECTION TURN LEFT TO T AND TURN RIGHT TO MADADENI HOSPITAL AND PROC. AND TURN LEFT TO CHECKERS ROAD AND PROCEED TION AND TURN LEFT TO CHECKERS ROAD AND PROCEED TION AND TURN LEFT TO MAGISTRATE AREA AND RETO. YTERSECTION TURN RIGHT TO BLAAWBOSCH AREA AND TURN LEFT TO SECTION 7 ROAD PROCEED TILL SECTI IADODA SHOPPING COMPLEX AND TURN LEFT TO AMA TURN RIGHT AND PROCEED AND TURN LEFT TO CHEC ION 2 AND 3 ROAD PROCEED TILL INTERSECTION AND ZWENI.	CEED AND TU POMPINI CEN THE INTERSI SECTION 6 AI WEEN SECTIO RSECTION TU EED TILL INTE WEEN SECTIO URN TO OSIZI MADADENI BC EED TILL ZEN TILL CLINIC IN URN TO OSIZI MADADENI BC MADADENI	JUNDARY ROAD AND PROCEED TILL MADADENI HOSPITAL ZELE COMPLEX INTERSECTION AND PROCEED TILL TERSECTION AND TURN LEFT BETWEEN SECTION 2 AND 3 ROAD
12.2	2202BS2202BS0	0151427 - OSIZWENI TO KWA MHLABA.		
	INTERSECTION BETWEEN SECT	AND TUN TO TOP RANK AND PROCEED AND TURN RIG TON E AND D PROCEED VIA CJB SHOPPING COMPLEX	HT AND MOV	TO POLICE STATION AND PROCEED TILL VALLEY CAFÉ EBETWEEN LONGHOMES TO OSIZWENI HIGH SCHOOL PROCEED D TURN RIGHT TO FULATHELA AREA PROCEED VIA INVERNESS PROCEED TILL KWA ? MHLABA AREA AND RETURN TO OSIZWENI.
12.3	2100F52100F500	047717 - NEWCASTLE SUBURBS (EMAKHISINI) TO NEW	/CASTLE	
	POINT NEWCAS DRAKENSBERG TO VON ECK ST INTERSECTION INTERSECTION	TLE TERMINUS FROM TERMINUS TURN LEFT TO VOOR ROAD INTERSECTION AND TURN RIGHT TO DRAKENSI REET, TURN LEFT TO AQUA-MARINE STREET AND TUR TURN TO VICTORIA ROAD, PROCEED TILL HARDWICK S TURN RIGHT TO VOORTREKKER STREET, PROCEED TI	RTREKKER RC BERG ROAD, IN RIGHT TO A STREET INTE	DED AND OFF-LOADED ANYWHERE AT THEIR REQUEST.STARTING AD AND TURN LEFT TO ALLEN STREET, PROCEED UNTIL PROCEED AND TURN LEFT TO TUGELA DRIVE AND TURN RIGHT METHYS STREET TURN RIGHT TO DRAKENSBERG ROAD, ON THE SECTION AND TURN RIGHT TO MURCHISON ON THE SECOND LE TERMINUS.
12.4		0151425 - OSIZWENI TO KWA MADAKANE TERMINUS.		
	MAFAHLAWANE TO MOVE BETW	AND KWA MHLABA AREA AND PROCEED TILL SKAAN A	AREA VIA RAM FILL BLACKBA	ROSS NTENDEKA RIVER PROCEED TO MOVE BETWEEN IAAN STORE TILL YOU CROSS MBABANE RIVER AND PROCEED NL SCHOOL AREA, FAIRBREEZE EMFUNDWENI AREA PROCEED NI.
12.5	2202BQ2100F50	0189159 - NEWCASTLE TO NEWCASTLE SUBURBS (EMA	AKHISINI)	
	AND TURN RIGH AQUA-MARINE S ROAD, PROCEE VOORTREKKER	IT TO DRAKENSBERG ROAD, PROCEED AND TURN LEF STREET AND TURN RIGHT TO AMETHY'S STREET TURN D TILL HARDWICK STREET INTERSECTION AND TURN F STREET, PROCEED TILL NEWCASTLE TERMINUS.	T TO TUGELA RIGHT TO DF RIGHT TO MU	STREET, PROCEED UNTIL DRAKENSBERG ROAD INTERSECTION DRIVE AND TURN RIGHT TO VON ECK STREET, TURN LEFT TO AKENSBERG ROAD, ON THE INTERSECTION TURN TO VICTORIA RCHISON ON THE SECOND INTERSECTION TURN RIGHT TO
12.6		ASSENGERS ARE LOADED AND OFF-LOADED ANYWHE 0151428 - NEWCASTLE TO BENONI	INE AT THEIR	NEQUESI.
	TO ALLEN STRE PROCEED TILL . STREET IN STAIL KOC STREET AN R29 TO SPRING: TO FIRST STREI BENONI AND TU HARPUREVA ST LIVERPOOL RO/ TO COMMISSIOI R51 TO FRANKE TO R31 TOP VEE	ET, PROCEED TILL OFF- RAMP TO VOLKSRUST AND JC JOUBERT STREET AND TURN LEFT TO DAN PIENAAR S VDERTON, PROCEED TILL HANDER STREET AND PROC ND TURN LEFT TO BOUMANN STREET AND TURN LEFT S AND TURN LEFT TO ERMELO ROAD, PROCEED TILL S ET AND TURN RIGHT TO SECOND STREET AND TURN L IRN RIGHT TO PAUL KRUGER AND TURN LEFT TO MAIN REET AND TURN RIGHT TO BENONI RANK NEAR THE S AD AND TURN LEFT TO LANCHESTER ROAD, TURN RIG VER STREET, TURN LEFT VAN DYK, TURN RIGHT TO BA NED AND TURN RIGHT TO BROW, TURN RIGHT TO BA	DIN N11 NATIO TREET AND T ZEED TILL LON TO R50 TO LE SECOND AVEN LEFT TO FOUF I REEF ROAD STATION FROM HT TO BIRMIN ARRY MARIAS FROM WARDI CCTION TURN	AND STREET AND PROCEED TILL INTERSECTION AND TURN LEFT INAL ROAD PROCEED TILL LANGSNEK STREET IN VOLKSRUST, URN RIGHT TO R23 TO STANDERTON PROCEED TILL BOTHA IBARD STREET AND TURN LEFT TO R23 TO HEILDBERG TURN TO ANDRA. PROCEED AND TURN LEFT TO N17 AND TURN LEFT TO IUE AND TURN RIGHT TO TAXI ? RANK FROM THERE TURN RIGHT ITH AVENUE. PROCEED TILL R29 AND PROCEED TILL R51 TO AND TURN RIGHT TO LITON ROAD AND TURN LEFT TO I BENONI TURN RIGHT TO LITON ROAD AND TURN LEFT TO I BENONI TURN RIGHT TO R23 TO HEILDBERG PROCEED TILL R0AD AND TURN RIGHT TO R23 TO HEILDBERG PROCEED TILL IN TURN RIGHT TO R103 AND TURN RIGHT RIGHT TO ALLEN STREET TURN RIGHT TO KIRKLAND ROAD AND IUS.



		transport Department: Transport		GAZETTE LGKZNG31-2022-NOV
~	AND	Province of KwaZulu-Natal		REGION: ALL
1)	Application Nun	nber: APP0112006	2)	Gazette Number: LGKZNG31-2022-NOV
3)	Applicant: SW M ID NO. 84110955 Association: OS		4)	Applicant Address: P.O BOX 50130 OSIZWENI 2952
5)	Existing Licence ID NO. NOT APP	e Holder: NOT APPLICABLE PLICABLE	6)	Existing Licence Holder Address: NOT APPLICABLE
7)	Type of applicat	tion: ADD AUTHORISATIONS/ROUTES	8)	Operating Licence Number: LGKZN0103000518
9)	Vehicle Type: M		10)	1 X 15 (SEATED) + 0 (STANDING)
11)	Region: AMAJU			
12.1		0151425 - OSIZWENI TO KWA MADAKANE TERMINUS.		
	FROM TOP RANK MOVE BETWEEN OSIZWENI AND LEKKERWATER AREA TILL YOU CROSS NTENDEKA RIVER PROCEED TO MOVE BETWEEN MAFAHLAWANE AND KWA MHLABA AREA AND PROCEED TILL SKAAN AREA VIA RAMLAAN STORE TILL YOU CROSS MBABANE RIVER AND PROCEED TO MOVE BETWEEN SPOOKMILL AND SPRINGBOKLAAGTE PROCEED TILL BLACKBANL SCHOOL AREA, FAIRBREEZE EMFUNDWENI AREA PROCEED TILL ANNIEVALE AREA TILL KWA ? MADAKANE TERMINUS AND RETURN TO OSIZWENI.			
12.2	2202BS2202BR0	0151426 - OSIZWENI TO MADADENI.		
12.3	 FROM SECTION C OSIZWENI (BOB?S SHOPPING COMPLEX) TURN LEFT TO KHUZANI SHOPPING COMPLEX ON THE INTERSECTIONE TURN LEFT TO MSOMI PROCEED AND TURN RIGHT TO KWA ? MAKHANYA ROAD PROCEED AND TURN RIGHT TO FIVES STAR SHOPPING CENTRE TURN LEFT TO LA HIGH SCHOOL, PROCEED TILL INTERSECTIO AND TURN RIGHT TO EMPOMPINI CENTRE THEN TURN LEFT TO R34 ROAD TO NEWCASTLE PROCEED STRAIGHT TO SEVENTIEN, THEKU NINE MILES AND PROCEED BETWEEN SECTION 6 AND INDUSTRIAL AREA ROAD TO NEWCASTLE PROCEED STRAIGHT TO SEVENTIEN, THEKU NINE MILES AND PROCEED BETWEEN SECTION 6 AND SECTION 7 PROCEED TILL SECTION 6 AND SECTION AND TURN LEFT TO MADADENI INDUSTERIAL AREA ROAD PROCEED TILL SECTION 6 AND SECTION 6 AND SECTION 7 PROCEED TILL SECTION 6 AND SECTION 6 AND SECTION 7 PROCEED TILL MADADENI HOSPITAL AND ZENZI SHOPPING COMPLEX ON THE INTERSECTION TURN RIGHT AND PROCEED TILL MADADENI HOSPITAL AND ZENZI SHOPPING COMPLEX ON THE INTERSECTION TURN RIGHT AND PROCEED TILL MADADENI HOSPITAL AND ZENZI SHOPPING COMPLEX ON THE INTERSECTION TURN RIGHT AND PROCEED TILL INTERSECTION AND TURN LEFT TO MAGISTRATE ROAD AND PROCEED TILL MAGISTRATE AREA AND PROCEED TILL CINIC INTERSECTION TURN RIGHT AND PROCEED TILL INTERSECTION TURN RIGHT TO SUZVENI (B). OM MADADENI BINDUSTRIAL AREA INTERSECTION TURN LEFT TO MADADENI BOUNDARY ROAD AND PROCEED TILL MADADENI HOSPITAL INTERSECTION AND TURN RIGHT TO MADADENI HOSPITAL AND PROCEED TILL ZENZELE COMPLEX INTERSECTION AND PROCEED TILL INTERSECTION AND TURN RIGHT TO BLAAWBOSCH AREA AND PROCEED BETWEEN BLAAWBOSCH AND SECTION 2 AND 3 ROAT TILL INTERSECTION AND TURN RIGHT TO MADADENI HOSPITAL AND PROCEED TILL CLINIC INTERSECTION AND PROCEED TILL INTERSECTION AND PROCEED TILL INTERSECTION AND TURN RIGHT TO ALAAWBOSCH AND SECTION 2 AND 3 ROAT TILL INTERSECTION AND TURN RIGHT TO BLAAWBOSCH AREA AND PROCEED BETWEEN BLAAWBOSCH AND SECTION 2 AND 3 ROAT TILL INTERSECTION AND TURN RIGHT TO			TRE THEN TURN LEFT TO R34 ROAD TO NEWCASTLE PROCEED ECTION TURN RIGHT TO MADADENI INDUSTERIAL AREA ROAD ND INDUSTRIAL AREA PROCEED TILL SECTION 6 AND SECTION 7 ON 6 AND SECTION 7 PROCEED TILL SECTION 6 AND SECTION 7 INN RIGHT AND PROCEED TILL MADADENI HOSPITAL AND ZENZELE ERSECTION TURN LEFT TO MADADENI SHOPPING CHECKERS ON 2 AND 3 ROAD TILL INTERSECTION AND TURN LEFT TO WENI JUNDARY ROAD AND PROCEED TILL MADADENI HOSPITAL IZELE COMPLEX INTERSECTION AND PROCEED TILL UTERSECTION AND TURN LEFT BETWEEN SECTION 2 AND 3 ROAD WENI. 3ETWEEN BLAAWBOSCH AND SECTION 7 ROAD ON THE VEN INTERSECTION ON AND TURN RIGHT TO BOUNDARY ROAD SCHOOL ROAD AND ON INTERSECTION TURN RIGHT TILL AND PROCEED TILL CLINIC INTERSECTION AND TURN LEFT
-		0151427 - OSIZWENI TO KWA MHLABA. II SHOPPING COMPLEX (SCORE AND SHOPRITE STORE) TU	IRN I FFT	TO POLICE STATION AND PROCEED THE VALLEY CAFÉ
	INTERSECTION BETWEEN SECT	AND TUN TO TOP RANK AND PROCEED AND TURN RIGHT A TON E AND D PROCEED VIA CJB SHOPPING COMPLEX PRO	ND MOV	E BETWEEN LONGHOMES TO OSIZWENI HIGH SCHOOL PROCEED ID TURN RIGHT TO FULATHELA AREA PROCEED VIA INVERNESS D PROCEED TILL KWA ? MHLABA AREA AND RETURN TO OSIZWENI.
12.4	2202BQ2100F50	0189159 - NEWCASTLE TO NEWCASTLE SUBURBS (EMAKHI	SINI)	
	AND TURN RIGH AQUA-MARINE S ROAD, PROCEE VOORTREKKER	IT TO DRAKENSBERG ROAD, PROCEED AND TURN LEFT TO STREET AND TURN RIGHT TO AMETHYS STREET TURN RIG D TILL HARDWICK STREET INTERSECTION AND TURN RIGH STREET, PROCEED TILL NEWCASTLE TERMINUS.) TUGEL/ HT TO DF IT TO MU	STREET, PROCEED UNTIL DRAKENSBERG ROAD INTERSECTION A DRIVE AND TURN RIGHT TO VON ECK STREET, TURN LEFT TO TAKENSBERG ROAD, ON THE INTERSECTION TURN TO VICTORIA IRCHISON ON THE SECOND INTERSECTION TURN RIGHT TO
		ASSENGERS ARE LOADED AND OFF-LOADED ANYWHERE	AT THEIF	REQUEST.
12.5	FROM SIZWE TA ALONG LADYSM ALONG KERK ST TIME TABLE : AS TARIFF : AS PEF	IITH ROAD, LEFT INTO R23 RIGHT INTO UTRECHT ROAD RIC TREET TO THE STATION TAXI RANK IN VRYHEID AND RETU S AND WHEN REQUIRED	GHT INTC RN OVEF	
12.6	2100F52100F500	0047717 - NEWCASTLE SUBURBS (EMAKHISINI) TO NEWCAS	TLE	
	POINT NEWCAS DRAKENSBERG TO VON ECK ST INTERSECTION	TLE TERMINUS FROM TERMINUS TURN LEFT TO VOORTRE ROAD INTERSECTION AND TURN RIGHT TO DRAKENSBER REET, TURN LEFT TO AQUA-MARINE STREET AND TURN RI	KKER RO G ROAD, GHT TO EET INTE	PROCEED AND TURN LEFT TO TUGELA DRIVE AND TURN RIGHT AMETHYS STREET TURN RIGHT TO DRAKENSBERG ROAD, ON THE RSECTION AND TURN RIGHT TO MURCHISON ON THE SECOND



		transport		GAZETTE
9		Department: Transport		LGKZNG31-2022-NOV
~	AND AND SUIT	Province of KwaZulu-Natal		REGION: ALL
1)	Application Num	ber: APP0117009	2)	Gazette Number: LGKZNG31-2022-NOV
3)	Applicant: FJ MA ID NO. 58082755 Association: OSI		4)	Applicant Address: PO BOX 80220 OSIZWENI NEWCASTLE
5)	Existing Licence ID NO. NOT APPI	Holder: NOT APPLICABLE LICABLE	6)	2952 Existing Licence Holder Address: NOT APPLICABLE
7)	Type of applicati	on: ADD AUTHORISATIONS/ROUTES	6 8)	Operating Licence Number: LGKZN0103000560
9)	Vehicle Type: MI		10)	1 X 15 (SEATED) + 0 (STANDING)
11)	Region: AMAJUB			
12.1	FROM SECTION (MSOMI PROCEEL HIGH SCHOOL, P STRAIGHT TO SE PROCEED TILL IN INTERSECTION A AND TURN LEFT SHOPPING COMF AREA AND PROC MAGISTRATE RO (B). ON MADADEI INTERSECTION A TILL INTERSECTION A TILL INTERSECTION T PROCEED VIA M/ INTERSECTION T BETWEEN SECTI BETWEEN SECTION) AND TURN RIGHT TO KWA ? MAKHANY, ROCEED TILL INTERSECTIO AND TURN F VENTIEN, THEKU NINE MILES AND PROCEE ND TURN LEFT TO SECTION AND PROCEE ND TURN LEFT TO SECTION 6 BOUNDAR TO AMAZULU HIGH SCHOOL ROAD AND C 'LEX ON THE INTERSECTION TURN RIGH EED TILL CLINIC INTERSECTION TURN RIGH AD AND PROCEED TILL MAGISTRATE AR II I9NDUSTRIAL AREA INTERSECTION TU ND TURN RIGHT TO MADADENI HOSPITA ND TURN LEFT TO CHECKERS ROAD AN ON AND TURN LEFT TO CHECKERS ROAD AND NAND TURN LEFT TO MAGISTRATE AR TERSECTION TURN RIGHT TO BLAAWBO URN LEFT TO SECTION 7 ROAD PROCEED DODA SHOPPING COMPLEX AND TURN URN RIGHT AND PROCEED AND TURN LI DN 2 AND 3 ROAD PROCEED TILL INTERS	A ROAD PROCEED AND TI RIGHT TO EMPOMPINI CEN EED TILL ON THE INTERS ED BETWEEN SECTION 6 A Y ROAD BETWEEN SECTI ON THE INTERSECTION TI TAND PROCEED TILL INT RN LEFT BETWEEN SECT EA AND RETURN TO OSIZ IRN LEFT TO MADADENI B A AND PROCEED TILL ZEI D PROCEED TILL CLINIC I IEA AND RETURN TO OSIZ SCH AREA AND PROEED ED TILL SECTION 6 AND SE LEFT TO AMA-ZULU HIGH EFT TO CHECKERS ROAD	OUNDARY ROAD AND PROCEED TILL MADADENI HOSPITAL NZELE COMPLEX INTERSECTION AND PROCEED TILL NTERSECTION AND TURN LEFT BETWEEN SECTION 2 AND 3 ROAD
12.2	FROM OSIZWENI INTERSECTION A BETWEEN SECTI PRIMARY SCHOO	SHOPPING COMPLEX (SCORE AND SHO ND TUN TO TOP RANK AND PROCEED AI ON E AND D PROCEED VIA CJB SHOPPIN IL, PROCEED BETWEEN FULATHELA VIA	ND TURN RIGHT AND MON IG COMPLEX PROCEED A	T TO POLICE STATION AND PROCEED TILL VALLEY CAFÉ VE BETWEEN LONGHOMES TO OSIZWENI HIGH SCHOOL PROCEED ND TURN RIGHT TO FULATHELA AREA PROCEED VIA INVERNESS D PROCEED TILL KWA ? MHLABA AREA AND RETURN TO OSIZWENI.
12.3	2100F51205LC10151428 - NEWCASTLE TO BENONI FROM TERMINUS TURN LEFT TO VOORTREKKER STREET AND TURN LEFT TO KIRKLAND STREET AND PROCEED TILL INTERSECTION AND TURN LEFT TO ALLEN STREET, PROCEED TILL OFF- RAMP TO VOLKSRUST AND JOIN N11 NATIONAL ROAD PROCEED TILL LANGSNEK STREET IN VOLKSRUST, PROCEED TILL JOUBERT STREET AND TURN LEFT TO DAN PIENAAR STREET AND TURN RIGHT TO R23 TO STANDERTON PROCEED TILL BOTHA STREET IN STANDERTON, PROCEED TILL HANDER STREET AND PROCEED TILL LOMBARD STREET AND TURN LEFT TO R23 TO HEILDBERG TURN TO KOC STREET AND TURN LEFT TO BOUMANN STREET AND TURN LEFT TO R50 TO LEANDRA. PROCEED AND TURN LEFT TO 71 AND TURN LEFT TO R29 TO SPRINGS AND TURN LEFT TO ERMELO ROAD, PROCEED TILL SECOND AVENUE AND TURN RIGHT TO TAXI ? RANK FROM THERE TURN RIGHT TO FIRST STREET AND TURN RIGHT TO SECOND STREET AND TURN LEFT TO FOURTH AVENUE. PROCEED TILL R29 AND PROCEED TILL R51 TO FIRST STREET AND TURN RIGHT TO SECOND STREET AND TURN LEFT TO FOURTH AVENUE. PROCEED TILL R29 AND PROCEED TILL R51 TO FIRST STREET AND TURN RIGHT TO SECOND STREET AND TURN LEFT TO AND TURN RIGHT TO TAXI ? RANK FROM THERE TURN RIGHT TO FIRST STREET AND TURN RIGHT TO BENONI BANK NEAR THE STATION FROM BENONI TURN RIGHT TO LINC NOAD AND TURN RIGHT TO HARPUREVA STREET AND TURN RIGHT TO BENONI RANK NEAR THE STATION FROM BENONI TURN RIGHT TO LITON ROAD AND TURN RIGHT TO LIVERPOOL ROAD AND TURN LEFT TO LANCHESTER ROAD, TURN RIGHT TO BIRMINGHAM ROAD AND TURN RIGHT TO R23 TO HEILDBERG PROCEED TILL R51 TO FRANKFORD PROCEED AND TURN RIGHT TO N3 TO WARDEN. FROM WARDEN TURN RIGHT TO R103 AND TURN RIGHT TO KIRKLAND ROAD AND TURN RIGHT TO VORDET TO NEWCASTLE ON INTERSECTION TURN RIGHT TO ALLEN STREET TURN RIGHT TO KIRKLAND ROAD AND TURN RIGHT TO VOORTREKKER STREET AND TURB RIGHT TO NEWCASTLE TERMINUS.			
12.4				
12.5	POINT NEWCAST DRAKENSBERG F TO VON ECK STF INTERSECTION T 2202BS2202BQ00 FROM TOP RANK MAFAHLAWANE /	LE TERIVINUS FROM TERMINUS TURN LE ROAD INTERSECTION AND TURN RIGHT IEET, TURN LEFT TO AQUA-MARINE STRI URN TO VICTORIA ROAD, PROCEED TILL URN RIGHT TO VOORTREKKER STREET, 151425 - OSIZWENI TO KWA MADAKANE MOVE BETWEEN OSIZWENI AND LEKKE ND KWA MHLABA AREA AND PROCEED	EFT TO VOORTREKKER R TO DRAKENSBERG ROAD, EET AND TURN RIGHT TO . HARDWICK STREET INTF . PROCEED TILL NEWCAS' TERMINUS. RWATER AREA TILL YOU TILL SKAAN AREA VIA RAI	CROSS NTENDEKA RIVER PROCEED TO MOVE BETWEEN MLAAN STORE TILL YOU CROSS MBABANE RIVER AND PROCEED
12.6	TILL ANNIEVALE	EN SPOOKMILL AND SPRINGBOKLAAGTI AREA TILL KWA ? MADAKANE TERMINUS 189159 - NEWCASTLE TO NEWCASTLE SI	AND RETURN TO OSIZWE	ANL SCHOOL AREA, FAIRBREEZE EMFUNDWENI AREA PROCEED NI.
	AND TURN RIGHT AQUA-MARINE S ROAD, PROCEED VOORTREKKER S	TO DRAKENSBERG ROAD, PROCEED AI REET AND TURN RIGHT TO AMETHYS S TILL HARDWICK STREET INTERSECTION STREET, PROCEED TILL NEWCASTLE TER	ND TURN LEFT TO TUGEL TREET TURN RIGHT TO D N AND TURN RIGHT TO MU RMINUS.	STREET, PROCEED UNTIL DRAKENSBERG ROAD INTERSECTION A DRIVE AND TURN RIGHT TO VON ECK STREET, TURN LEFT TO RAKENSBERG ROAD, ON THE INTERSECTION TURN TO VICTORIA JRCHISON ON THE SECOND INTERSECTION TURN RIGHT TO
L	CONDITIONS: PASSENGERS ARE LOADED AND OFF-LOADED ANYWHERE AT THEIR REQUEST.			



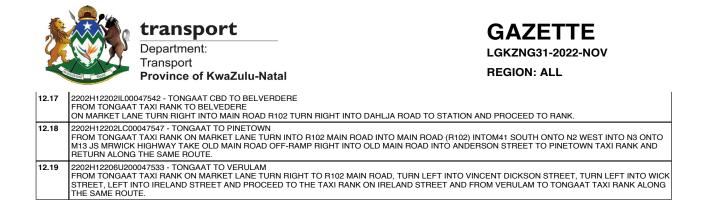
		transport Department: Transport Province of KwaZulu-Natal		GAZETTE LGKZNG31-2022-NOV REGION: ALL
1)	Application Num	nber: APP0136687	2)	Gazette Number: LGKZNG31-2022-NOV
3)	Applicant: BN M ID NO. 82102357 Association: NC	92089	4)	Applicant Address: PO BOX 2402 TUGELA FERRY KWA ZULU NATAL 3010
5)	Existing Licence ID NO. NOT APP	Binder: NOT APPLICABLE LICABLE	6)	Existing Licence Holder Address: NOT APPLICABLE
7)	Type of applicat	ion: NEW OPERATING LICENCE	8)	Operating Licence Number: NOTAVAILABLE
9) 11)	Vehicle Type: M Region: UMGUN		10)	1 X 15 (SEATED) + 0 (STANDING)

	transport Department: Transport Province of KwaZulu-Natal		GAZETTE LGKZNG31-2022-NOV REGION: ALL
1)	Application Number: APP0139665	2)	Gazette Number: LGKZNG31-2022-NOV
3)	Applicant: SA ZWANE ID NO. 6604045561084 Association: MONDLO & DISTRICT TAXI OWNERS ASSOCIATION	4)	Applicant Address: PO BOX 512 EMONDLO
5)	Existing Licence Holder: NOT APPLICABLE ID NO. NOT APPLICABLE	6)	3105 Existing Licence Holder Address: NOT APPLICABLE
7)	Type of application: ADD AUTHORISATIONS/ROUTES	8)	Operating Licence Number: LGKZN0803001001
9) 11)	Vehicle Type: MINIBUS Region: ZULULAND	10)	1 X 15 (SEATED) + 0 (STANDING)
12.1	KZPRERC2836573 - MONDLO TO JOHANNESBURG – (AMENDED ROUTE) FROM MONDLO TAXI RANK SITUATED AT STAND 969 MGOZI STREET, TUF MONDLO POLICE STATION, PROCEED TO P411 AND PROCEED TO GRACE RIGHT TO N11, PROCEED TO AMAJUBA PASS, PASS CHARLESTOWN, PAS PASS STANDERTON, PROCEED WITH R23 TO GREVLINGSTAD, PROCEED HEIDELBERG, PASS VOSLOORUS, PROCEED TO M2, TURN TO COMMISSIC STREET AND PROCEED TO PARK CITY TAXI RANK. (OFFLOAD PASSENGEI	AND TUR S VOLKRI AND PASS ONER STF	N RIGHT TO P54 TO BLOOD RIVER, JOIN R34 PASS UTRECHT, TURN IST, TURN RIGHT TO R23, TO PERDEKOP, PASS PLATRAND AND 5 BALFOUR, PROCEED AND TURN RIGHT TO JOIN N3 IN EET, JEPPE STREET, RISSIK STREET, ELOFF STREET, DE VILLIERS

		transport Department: Transport Province of KwaZulu-Natal		GAZETTE LGKZNG31-2022-NOV REGION: ALL
1)	Application Nun	nber: APP0139950	2)	Gazette Number: LGKZNG31-2022-NOV
3)	Applicant: TA M ID NO. 47101604 Association: MC		4)	Applicant Address: P.O BOX 582 EMONDLO 3105
5)	Existing Licence ID NO. NOT APP	• Holder: NOT APPLICABLE LICABLE	6)	Existing Licence Holder Address: NOT APPLICABLE
7)	Type of applicat	ion: ADD AUTHORISATIONS/ROUTES	8)	Operating Licence Number: LGKZN0803000974
9) 11)	Vehicle Type: M Region: ZULULA		10)	1 X 14 (SEATED) + 0 (STANDING)
12.1	FROM MONDLO MONDLO POLICI RIGHT TO N11, F PASS STANDER HEIDELBERG, P/	E STATION, PROCEED TO P411 AND PROCEED TO GRACE / PROCEED TO AMAJUBA PASS, PASS CHARLESTOWN, PASS FON, PROCEED WITH R23 TO GREYLINGSTAD, PROCEED A	AND TURI VOLKRU ND PASS NER STRI	EET, JEPPÉ STREET, RISSIK STREET, ELOFF STREET, DE VILLIERS

	transport Department: Transport Province of KwaZulu-Natal		GAZETTE LGKZNG31-2022-NOV REGION: ALL
1)	Application Number: APP0140343	2)	Gazette Number: LGKZNG31-2022-NOV
3)	Applicant: MS BUTHELEZI ID NO. 6910285562082 Association: MONDLO & DISTRICT TAXI OWNERS ASSOCIATION	4)	Applicant Address: P O BOX 634 EMONDLO KWA-ZULU NATAL 3105
5)	Existing Licence Holder: NOT APPLICABLE ID NO. NOT APPLICABLE	6)	Existing Licence Holder Address: NOT APPLICABLE
7)	Type of application: ADD AUTHORISATIONS/ROUTES	8)	Operating Licence Number: LGKZN0803000911
9)	Vehicle Type: MINIBUS	10)	1 X 13 (SEATED) + 0 (STANDING)
11)	Region: ZULULAND		
12.1	KZPRERC2836573 - MONDLO TO JOHANNESBURG – (AMENDED ROUTE FROM MONDLO TAXI RANK SITUATED AT STAND 969 MGOZI STREET, 1 MONDLO POLICE STATION, PROCEED TO P411 AND PROCEED TO GRA- RIGHT TO N11, PROCEED TO AMAJUBA PASS, PASS CHARLESTOWN, P PASS STANDERTON, PROCEED WITH R23 TO GREVLINGSTAD, PROCEE HEIDELBERG, PASS VOSLOORUS, PROCEED TO M2, TURN TO COMMIS STREET AND PROCEED TO PARK CITY TAXI RANK. (OFFLOAD PASSENC	URN LEFT T CE AND TUR ASS VOLKRU D AND PASS SIONER STR	N RIGHT TO P54 TO BLOOD RIVER, JOIN R34 PASS UTRECHT, TURN IST, TURN RIGHT TO R23, TO PERDEKOP, PASS PLATRAND AND 3 BALFOUR, PROCEED AND TURN RIGHT TO JOIN N3 IN EET, JEPPE STREET, RISSIK STREET, ELOFF STREET, DE VILLIERS

		transport		GAZETTE
2		Transport		LGKZNG31-2022-NOV
	SWIE SWIE	Province of KwaZulu-Natal		REGION: ALL
1)	Application Nun	nber: APP0142333	2)	Gazette Number: LGKZNG31-2022-NOV
3)	Applicant: NA TI ID NO. 70031504 Association: SIC		4)	Applicant Address: 15 THAMES STREET DURBAN NORTH KWA ZULU NATAL KWA-ZULU NATAL 4051
5)	Existing Licence ID NO. 65121456	e Holder: MM THABETHE 321080	6)	Existing Licence Holder Address: 13 RESERVOR AVENUE METCALFE PARK TONGAAT 4399
7)	Type of applicat	ION: DECEASED TRANSFER AND NEW OPERATING	8)	Operating Licence Number: 1354683
9) 11)	Vehicle Type: M Region: ILEMBE	INIBUS TAXI	10)	1 X 9-16 (SEATED) + 0 (STANDING)
, 12.1		0047549 - TONGAAT AT EMPANGENI		
	TONGAAT TAXI I TO THE EMPANO	GENI TAXI RANK NEAR BOXER SUPERMARKET AND RETURN	PASS G ALONO	INGINDLOVU PASS FELIXTON TO R34 TURN LEFT AND PROCEED 3 THE SAME ROUTE.
12.2	FROM TONGAAT	SCHOOL PROCEED INTO CROSS THE BRIDGE PASS UMVOTI	EFT TO AND PI	NOODSBURG ROAD R614,TURN RIGHT INTO KWAMAZIBUKO, PASS ROCEED TO KWA-MAPHUMULO TAXI RANK AND RETURN ALONG
12.3	FROM TONGAAT CHURCH STREE		TREÈT	02)INTO M41 TURN SOUTH ON THE N2 TURN WEST ON N3 TAKE RIGHT INTO EAST STREET, LEFT INTO PIETERMARITZ STREET ETURN ALONG THE SAME ROUTE.
12.4	FROM TAXI RAN	0047528 - BHAMSHELA TO TONGAAT IK TO R614,PASS NSUZE POLICE STATION PICKING UP AND IGHT INTO R102 PROCEED TO TONGAAT WITH MAIN ROAD,		
12.5	2202H12202H100047532 - TONGAAT TO STANGER FROM TONGAAT TAXI RANK ON MARKET LANE, TURN LEFT INTO R102 MAIN ROAD, TURN LEFT INTO CHIEF ALBERT LUTHULI STREET, TURN RIGHT INTO BALCOM STREET AND PROCEED TO STANGER TAXI RANK NEAR CHECKERS SHOPPING CENTRE AND FROM STANGER TO TONGAAT TAXI RAN ALONG THE SAME ROUTE.			
12.6	FROM TONGAAT	2202H12202H100047534 - TONGAAT TO WEWE FROM TONGAAT TAXI RANK ON MARKET LANE TURN LEFT TO R102 MAIN ROAD, TURN LEFT AT NOORDSBURG ROAD,R614,PASS NEWTOWN, SBHUD FLYING LOTUS DEPOT, MAZIBUKO, MARY GREY, MSENGENI TO WEWE TAXI RANK, RETURN TO TONGAAT TAXI RANK ALONG THE SAME ROUTE.		
12.7	2202H12202H100047539 - TONGAAT TO BALLITO FROM TONGAAT TAXI RANK ON MARKET LANE TURN LEFT TO THE MAIN ROAD R102 TURN LEFT ONTO WATSON HIGHWAY (M43) TURN LEFT ON LEO BOYD HIGHWAY (M4) TURN RIGHT INTO BALLITO DRIVE (M4),LEFT INTO COMPENSATION BEACH ROAD TO DRIEFONTEIN TAXI RANK .FROM DRIEFONTEIN TAXI RANK ALONG COMPENSATION BEACH ROAD RIGHT INTO HAWKINS ROAD BALLITO DRIVE (M4) ACROSS N2 LEFT INTO R102 TO MAIN ROAD TONGGAT, RIGHT INTO MARKET ROAD TO TONGAAT TAXI RANK			
12.8	2202H12202H100047541 - TONGAAT TO LA MERCY FROM TONGAAT TAXI RANK ON MARKET LANE TURN LEFT AT MAIN ROAD (R102) RIGHT AT WATSON HIGHWAY (M43)RIGHT AT GENAZZANO ROAD, LEFT AT DOLPHIN AVENUE, LEFT AT SOUTH BEACH ROAD TO RANK AT LA MERCY, RETURN ALONG THE SAME ROUTE.			
12.9	2202H12202H100047543 - TONGAAT CBD TO BHAMSHELA FROM TONGAAT TO BHAMSHELA ON MARKET LANE TURN LEFT AT ROBOT TO R102 MAIN ROAD TURN LEFT R614 TAKE NOORDSBURG ROAD AND PROCEED TO BHAMSHELA TAXI RANK.			
12.10	FROM TONGAAT	2202H12202H100047544 - TONGAAT TO CHIBINI FROM TONGAAT TAXI RANK ON MARKET LANE TURN LEFT INTO R102 MAIN ROAD TURN LEFT INTO NOODSBURG ROAD (R614),PASS BHAMSHELA TAX RANK TURN RIGHT PASS DEDA SCHOOL AND PROCEED TO THE CHIBINI TAXI RANK AND RETURN ALONG THE SAME ROUTE.		
12.11	FROM CHIBINI T	2202H12202H100047551 - CHIBINI TO TONGAAT FROM CHIBINI TAXI RANK PASS QALAKAHLE HIGH SCHOOL VIA NAMBITHANE PASS BHAMSHELA PASS NSUZE POLICE STATION PASS KWAMAZIBUKO PROCEEDING WITH R614 TO FAIRBREEZE TURN RIGHT TO R102 MAIN ROAD TO TONGAAT TAXI RANK AND RETURN ALONG THE SAME ROUTE.		
12.12	FROM BHAMSHE	2202H12202H100047554 - BHAMSHELA TO KWA-MAPHUMULO FROM BHAMSHELA TAXI RANK ROAD R614 PASS NSUZE POLICE STATION LEFT TURN TO QINISANI SCHOOL CROSS THE BRIDGE TO UMVOTI T JUCTION AND TURN TOWARDS KWA-MAPHUMULO TAXI.		
12.13	2202H12202H100	0047555 - CHARTER SERVICE :		
	EN ROUTE.		AZULU-I	NATAL ONLY. NO PICKING UP OR SETTING DOWN OF PASSENGERS
12.14	FROM R614 ROA THE SAME ROUT	2202H12202H100047556 - BHAMSHELA TO DALTON FROM R614 ROAD PASS GLENSIDE FAWN LEAS STRAIGHT TO DALTON TAXI RANK AND RETURN ALONG THE SAME ROUTE. RANK RETURN ALONG THE SAME ROUTE.		
12.15	1.PASSENGERS 2. ENTRY OR RA			XI RANKS OR TAXI STOPS, WHICH SHALL EXCLUDE BUS STOPS. WRITTEN PERMISSION OF THE LANDLORD, A COPY OF WHICH
	3. WITHOUT HAV ACT22 OF 2000 T SUPPLIED TO TH	/ING ENTERED INTO AN AGREEMENT WITH OTHER OPERAT THE PICKING UP OR SETTING DOWN OF PASSENGERS ON S HE BOARD.	SUCH RO	A COMMON ROUTE AS CONTEMPLATED BY SECTION 88(2)(B) OF DUTE IS NOT PERMITTED. A COPY OF SUCH AGREEMENT MUST BE
40.15	4. AT RANKS WHETHER ON-STREET OR OFF-STREET ONLY THE TAXIS THAT CAN BE ACCOMMODATED IN THE DEMARCATED AREA MAY OCCUPY THE RANK. EXCESS VEHICLES MUST HOLD ELSEWHERE.			
12.16	2202H12202H100047562 - TONGAAT TO UMVOTI FROM TONGAAT TAXI RANK ON MARKET LANE TURN LEFT INTO R102 MAIN ROAD TURN LEFT NOODSBURG ROAD R614 TURN RIGHT KWAMAZIBUKO PASS QINISANI HIGH SCHOOL STRAIGHT AND CROSS THE BRIDGE PROCEED TO UMVOTI TAXI RANK RETURN ALONG THE SAME ROUTE.			



		transport Department: Transport		GAZETTE LGKZNG31-2022-NOV
	ASSAULT SAUL	Province of KwaZulu-Natal		REGION: ALL
3)	Applicant: CP S ID NO. 78082204		2) 4)	Gazette Number: LGKZNG31-2022-NOV Applicant Address: A 1079 NKOMO RD NTUZUMA 4359
	Existing Licence ID NO. 87120960	e Holder: MLH DLAMINI 076080	6)	Existing Licence Holder Address: A1148 NTUZUMA TOWNSHIP KWAMASHU KWA-ZULU NATAL 4359
7)	Type of applicat	ion: NORMAL TRANSFER	8)	Operating Licence Number: LGKZN1403001820
	Vehicle Type: M		10)	1 X 15 (SEATED) + 0 (STANDING)
11)	Region: GREAT			
12.1	FROM INANDA F ROAD (M19), AL ESCOM ROAD, F TO THE END PO 2.2 ALONG THE	ONG M19,, ŤURN RIGHT INTO BLAIR ÁTHOLL ROAD (M32), RIGHT INTO ST. JOHN'S AVENUE, RIGHT INTO OLD MAIN R INT DIRECT AND RETURN. ABOVE ROUTES, INTO OLD MAIN ROAD, INTO RICHMOND	INTO SHEI ROAD, LEFT	21), RIGHT INTO THE ON-RAMP TO THE N2, RIGHT INTO UMGENI PSTONE ROAD (M32), OR LEFT INTO CHELSEA AVENUE. LEFT INTO INTO CROMPTON ROAD, RIGHT INTO HILL STREET AND PROCEED CHT INTO ALEXANDER ROAD, LEFT INTO ALBERT STREET, RIGHT
12.2	ALEXANDER RO	ROAD, RIGHT INTO CIRCUIT ROAD, INTO KYALAMI ROAD, AD, TO THE END POINT ON ALEXANDER ROAD DIRECT AI 0049178 - LINDELANI TO DURBAN.		TO HILLCLIMB ROAD, LEFT INTO TRAFFORD ROAD, RIGHT INTO
	1.1 FROM AN INF STREET, LEFT IN STREET NO.1065	FORMAL RANK (KWANDLANZI), LINDELANI ON NEW ROAD NTO STREET NO.106604), RIGHT INTO STREET NO.106487 583, RIGHT INTO INGCEBO DRIVE, LEFT INTO NEWLANDS INTO NEWLANDS EXPRESS WAY, LEFT INTO CASTLEHILL	, ALONG S EXPRESS	EW ROAD, LEFT INTO VXAMU AVENUE, OR, (RIGHT INTO DUKUZA TREET NO.106487, TURN RIGHT INTO STREET NO.106585, INTO WAY, RIGHT INTO KHANGELA STREET, ALONG KHANGELA FT INTO HILLDALE DRIVE, RIGHT INTO BRIARDALE DRIVE, RIGHT
	INTO AN UNNAM RETURN ALONG TURN RIGHT INT	IED ROAD TO THE QUARRY, ALONG THIS ROAD PASSING I THE SAME ROUTE TO NEWLANDS EXPRESS WAY, TURN	THE ROAL RIGHT IN REET, ALO	IEW ROAD, LEFT INTO NEWLANDS EXPRESS WAY, TURN RIGHT D TO EMOLWENI CEMETRY, CONTINUE UNTIL THE QUARRY AND TO NEWLANDS EXPRESS WAY, TURN RIGHT INTO DUKUZA ROAD, NG KHANGELA STREET, RIGHT INTO NEWLANDS EXPRESS WAY, E DRIVE, RIGHT INTO INANDA ROAD (M21).
	VXAMU AVENUE INTO INGCEBO I	E, RIGHT INTO STREET NO.106487. ALONG STREET NO.106 DRIVE, LEFT INTO NEWLANDS EXPRESS WAY, RIGHT INTO	6487, TURN O KHANGE	DS EXPRESS WAY (DIRT ROAD), ALONG DUKUZA STREET, INTO I RIGHT INTO STREET NO.106585, INTO STREET NO.106583, RIGHT LA STREET, ALONG KHANGELA STREET, RIGHT INTO NEWLANDS INTO BRIARDALE DRIVE, RIGHT INTO INANDA ROAD (M21).
	N.B. ALL THE RO	OUTES BELOW ORIGINATE FROM THE ABOVE STARTING	POINTS.	
	RIGHT INTO NOF	UTE: 1.4 FORWARD ROUTE INANDA ROAD (M21), INTO INA RTH COAST ROAD, INTO UMGENI ROAD (R102), INTO SOL YAY TAXI RANK, OR FIELD STREET, LEFT INTO LEOPOLD S O WARWICK AVENUE/CANONGATE ROAD TAXI RANK.	DIERS WA	WAY, BACK INTO INANDA ROAD (M21), INTO SEA COW LAKE ROAD, Y, RIGHT INTO PINE STREET INTO FIELD STREET AND PROCEED GHT INTO WARWICK AVENUE, LEFT INTO ETNA LANE
				M21), RIGHT INTO AN ON-RAMP TO THE N2, LEFT INTO NEW LD ROAD, RIGHT INTO RANDLES ROAD, LEFT INTO AN ON-RAMP.
12.3	2206MK2206M10	0049179 - LINDELANI TO POINT		
	INTO UMGENI R STREET, LEFT IN SOLDIERS WAY	OAD, LEFT INTO ARGYLE ROAD, RIGHT INTO BRICKHILL F NTO ORDINANCE ROAD, LEFT INTO SOLDIERS WAY, RIGH	ROAD, ÎNTC IT INTO QU), INTO SEA COW LAKE ROAD, RIGHT ITNO NORTH COAST ROAD,) POINT ROAD, RIGHT INTO BAY TERRACE, RIGHT INTO STANGER IEEN STREET, RIGHT INTO FIELD STREET, AND PROCEED TO CK AVENUE, LEFT INTO ETNA LANE AND PROCEED TO WARWICK
12.4	2206MK2206U80	0049183 - LINDELANI TO UMHLANGA ROCKS		
	LEFT INTO MALA	ANDELA ROAD, ALONG MALANDELA ROAD, RIGHT INTO T	HE ON-RAI	S WAY, LEFT INTO MPANGELE ROAD, ALONG MPANGELE ROAD, MP TO KWAMASHU HIGHWAY (M25), ALONG M25 INTO R102, LEFT SE ROAD TO AN APPROVED TAXI RANK ON TANAGER WAY.
	ALTERNATIVE R	OUTE.		
	RIGHT ITNO M41 ROCKS DRIVE, T RETURN ALONG	I, ALONG M41, LEFT INTO UMHLANGA ROCKS DRIVE OFF- TURN RIGHT INTO LIGHTHOUSE ROAD, LEFT INTO TANAG THE SAME ROUTE IN REVERSE.	-RAMP, TU	DUTE (N2), ALONG THE N2, LEFT INTO THE OFF-RAMP TO M41, RN LEFT INTO UMHLANGA ROCKS DRIVE, ALONG UMHLANGA IND PROCEED TO THE END POINT ON TANAGER WAY DIRECT AND
12.5	3. LINDELANI TO FROM LINDELAN ITHENDELE DRIV	0049192 - FORWARD ROUTE I PHOENIX TAXI RANK II TAXI RANK ON DUKUZA STREET, ALONG DUKUZA STRE VE, LEFT INTO NTUZUMA ACCESS ROAD, INTO INDUSTRI/ IND PROCEED TO PHOENIX TAXI RANK DIRECT AND RETU	AL PARK R	OAD, LEFT ONTO PHOENIX HIGHWAY, RIGHT INTO PARTHENON

		transport Department: Transport Province of KwaZulu-Natal		GAZETTE LGKZNG31-2022-NOV REGION: ALL	
1)	Application Num	nber: APP0144420	2)	Gazette Number: LGKZNG31-2022-NOV	
3)	Applicant: HM M ID NO. 78072357 Association: MS		4)	Applicant Address: C701 NTOMBI MBIKO ROAD BHAMBAYI INANDA 4309	
5)	Existing Licence ID NO. NOT APP	• Holder: NOT APPLICABLE LICABLE	6)	Existing Licence Holder Address: NOT APPLICABLE	
7)	Type of applicat	ion: NEW OPERATING LICENCE	8)	Operating Licence Number: NOTAVAILABLE	
9)	Vehicle Type: M	INIBUS	10)	1 X 15 (SEATED) + 0 (STANDING)	
11)	Region: NINGIZMU 1				
12.1	1 2209WC2206LS00053711 - ISIPINGO B RANK TO PRINCE MSHIYENI HOSPITAL: 1. ISIPINGO FROM B RANK OPPOSITE PICK & WIN SUPERMARKET TO JOIN ALEXANDER AVENUE WHICH IS ONE WAY TRAFFIC, 1ST TURN RIGHT WHICH IS THOMAS AVENUE, 1ST TURN RIGHT WHICH IS THOMAS AVENUE, 1ST TURN RIGHT WHICH IS CHURCH LANE, LEFT INTO ISIPINGO OLD MAIN ROAD TO T JUNCTION, AND TURN RIGHT INTO PRINCE MCWAYIZENI DRIVE AND LEFT INTO MANGOSUTHU HIGHWAY. START TO DROP OFFF AND ALL STOPS TO MSHIYENI HOSPITAL AND TURN LEFT INTO ACCESS ROAD TO PRINCE MSHIYENI HOSPITAL, AND DROP OFF AT HOSPITAL AT RANK OUTSIDE OF THE GATE, AND LOAD AND RETURN TO ISIPINGO ALONG THE FORWARD ROUTE IN REVERSE, AND DROP OFF AT ALL STOPS TO ISIPINGO INCLUDING REUNION TAXI RANK.				

5		artment:		
Z	Trans Prov	sport ince of KwaZulu-Natal		REGION: ALL
1)	Application Number: Al	PP0144473	2)	Gazette Number: LGKZNG31-2022-NOV
3)	Applicant: SDB NDIMAN ID NO. 4701235554085 Association: GINGINDL	NDE LOVU TAXI ASSOCIATION	4)	Applicant Address: P O BOX 266 GINGINDLOVU 3800
5)	Existing Licence Holde ID NO. NOT APPLICABL		6)	Existing Licence Holder Address: NOT APPLICABLE
7)	Type of application: NE	W OPERATING LICENCE	8)	Operating Licence Number: LGKZN0703000540
9)	Vehicle Type: MINIBUS		10)	1 X 15 (SEATED) + 0 (STANDING)
11)	Region: KING CETSHW	ΑΥΟ		
12.1	2206WA2100CQ00048955	5 - GINGINDLOVU TO MANDINI		
	PROCEED TURN RIGHT			ULU SUGAR MILL UNTIL P224 PROCEED PASS ISITHEBE INDUSTF ANDINI SUNDUMBILI TAXI RANK OFF LOAD AND LOAD THE
12.2	21005H2100JU10048956	- GINGINDLOVU TO STANGER		
	TUGELA RIVER, TAKE GI		CH KING SHAKA RO	AOUTH, MANDINI 25, TURN LEFT, TURN RIGHT, R102, CROSS AD, TURN LEFT REACH STANGER TAXI RANK, OFF LOAD AND
12.3	21005H21004R10048957	- GINGINDLOVU TO DURBAN		
	NORTH COAST, N3 DURI KOLLING STREET, TURN	BAN, TURN LEFT REACH DURBAN CITY TA I LEFT, TAKE R102, TURN RIGHT TO FIRST	AKE M4 REACH TAK T AVENUE, LOAD, T	TAKE M41 GATEWAY, TURN LEFT, REACH M25 INANDA R102 KE LEFT, ALBERT STREET, PROCEED REACH R102 MNGENI ROAD AKE RIGHT ARGLE ROAD, READ ROAD, M17, M4 NORTH COAST T, PROCEED UNTIL YOU REACH DURBAN STATION DIRECT AND
12.4	22071T21005B10048960 -	- GINGINDLOVU TO EMPANGENI		
12.5	TAKE R102, TAKE RIGHT	XI RANK, R102 TAKE LEFT R66, REACH T REACH EMPANGENI TAXI RANK OFF LOA	JUNCTION, TURN R AD AND LOAD THE F	RIGHT PROCEED, CROSS UMLALAZI BRIDGE, GO STRAIGHT TO PASSENGERS DIRECT AND RETURN ALONG THE SAME ROUTE.
12.5			TO STOP STREET	TAKE LEFT TO R66 PROCEED REACH INCINYANE, TURN RIGHT
	INTO D1656, PROCEED T	TO EMABHOKWENI OFF LOAD AND LOAD		DIRECT AND RETURN ALONG THE SAME ROUTE.
12.6		GINGINDLOVU TO OBANJENI		
	RIGHT TO R102 PROCEE		IDWINI PROCEED R	ET, TURN LEFT TO R66 PROCEED REACH T JUNCTION TURN EACH P240 PROCEED TURN LEFT REACH D1659 TO OBANJENI OUTE.
12.7	21005H2206XI00048967 -	GINGINDLOVU TO SALVESHE		
	FROM GINGINDLOVU TA RIGHT TO D134 TO SALV	XI RANK TURN RIGHT TO R102 PROCEED /ESHE OFF LOAD AND LOAD THE PASSEN) TURN RIGHT PRO	CEED TO AMATIKULU SUBURBS REACH THE CROSSING TURN
12.8	21005H2206XI00048968 -	GINGINDLOVU TO EMHLUBULWENI		
		JRN LEFT REACH 0719 PROCEED REACH		GE TURN LEFT REACH P23 GO UP STRAIGHT REACH 3ULWENI OFF LOAD THE PASSENGERS DIRECT AND RETURN
12.9	21005H22071T00048969 ·	- GINGINDLOVU TO DOKODWENI NQUTSH	HININGULULE MBIZI	IBELWE
		XI RANK MAIN STREET TURN LEFT TO R1 AND LOAD PASSENGERS DIRECT AND RE		DP STREET TURN RIGHT ROAD R66 PROCEED TO DOKODWENI SAME ROUTE.
12.10	2. ON THE INBOUND TRI TAXI RANKS. 3. ON THE TRIP TO GING	E PICKED UP OR SET DOWN ONLY AT DES P TO DURBAN, NO PASSENGERS MAY BE SINDLOVU, NO PASSENGERS MAY BE SET	E PICKED UP EN RO	
	MUST BE SUPPLIED TO 5. WITHOUT HAVING EN	THE BOARD. TERED INTO AN AGREEMENT WITH OTHE	R OPERATORS ON	WRITTEN PERMISSION OF THE LANDLORD, A COPY OF WHICH I A COMMON ROUTE, AS CONTEMPLATED BY SECTION 88(2) (B) C 3 NOT PERMITTED. A COPY OF SUCH AGREEMENT MUST BE
	SUPPLIED TO THE BOAF	RD.		BE ACCOMMODATED IN THE DEMARCATED AREA MAY OCCUPY
	THE RANK. EXCESS VEH 7. RANK PERMIT ISSUED	IICLES MUST HOLD ELSEWHERE.		BEACCOMMODATED IN THE DEMANDATED ANEA WAT OCCUPT
12.11	21005H21005H00048958	- GINGINDLOVU TO ESHOWE		
				A STREET, BUSINESS CENTRE OSBORN ROAD, TURN LEFT, K OFF LOAD AND LOAD DIRECT AND RETURN ALONG THE SAME
12.12	2206YH2206Y410048959	- GINGINDLOVU TAXI RANK TO MTUNZINI		
		XI RANK, TAKE LEFT R102, TAKE LEFT R6 IE PASSENGERS DIRECT AND RETURN A		'ION, TURN RIGHT R102, TURN RIGHT REACH MTUNZINI TAXI RAN IOUTE.

		transport		GAZETTE		
-9		Department:		LGKZNG31-2022-NOV		
4	All and a state	Transport Province of KwaZulu-Natal		REGION: ALL		
1)	Application Nur	mber: APP0144990	2)	Gazette Number: LGKZNG31-2022-NOV		
3)	Applicant: SS Z ID NO. 6411120 Association: NO		4)	Applicant Address: P O BOX 1851 NONGOMA		
5)	Existing Licenc ID NO. NOT APP	e Holder: NOT APPLICABLE PLICABLE	6)	3950 Existing Licence Holder Address: NOT APPLICABLE		
7)		tion: NEW OPERATING LICENCE	8)	Operating Licence Number: LKNKZN0120172		
9)	Vehicle Type: N		10)	1 X 14 (SEATED) + 0 (STANDING)		
11)	Region: ZULUL					
12.1		0050355 - NONGOMA TO DURBAN				
	FROM AN APPROVED NONGOMA TAXI RANK, TURN RIGHT TO NONGOMA MAIN ROAD INTO R66, PROCEED ALONG R66 AND PASS ULUNDI AND MELMOTH (NO DROP OR PICK UP WILL BE MADE). PROCEED INTO R34 AND PASS NDUNDULU AND TURN RIGHT INTO R66 AND PASS ESHOWE. FROM ESHOWE TOWN TURN LEFT TO TOTAL GARAGE (WHICH IS REFRESHMENT AREA. NO DROP OR PICK UP WILL BE MADE). PROCEED ALONG R66 AND PASS GINGINDLOVU (NO DROP OR PICK UP WILL BE MADE), AND PROCEED TO DOKODWENI N2 ON-RAMP TURN RIGHT AND JOIN N2 TOLL ROAD, PASS THROUGH UMVOTI PLAZA AND PASS BALLITO AND TURN INTO RIGHT INTO M4 (DROP MAY BE MADE, NO PICK UPS), AND PROCEED ALONG M4 TO DURBAN INTO ORDINANCE ROAD, TURN LEFT INTO SOLDIERS WAY (DROP OFF AT THE KINGS GATE), TURN RIGHT INTO LEOPOLD ROAD REACHING WARWICK AVENUE, TURN RIGHT AND (DROP CAN BE MADE AT MARKET, NO PICK-UPS. PROCEED TO ALBERT ROAD AND TURN RIGHT TO UMNGENI ROAD, AND EXIT LEFT TO OSBORNE STREET AT THE APPROVED TAXI RANK. OFF LOAD, LOAD AND RETURN ALONG THE FORWARD ROUTE IN REVERSE.					
	ALTERANTIVE ROUTE FROM APPROVED TAXI RANK IN NONGOMA FOLLOW ROUTE AS PER NO.1 ABOVE UP TO BALLITO, PROCEED ALONG N2 TOLL ROAD THROUGH UMVOTI PLAZA AND EXIT TO R102 AT THE GATEWAY MALL TO UMNGENI ROAD, TURN LEFT AND DROP OFF AT THE DURBAN STATION, PROCEED TO LEOPOLD ROAD AND DROP OFF AT KING'S GATE AND PROCEED ALONG AS DETAILED ABOVE.					
	ENGEN GARAG	ED TAXI RANK IN NONGOMA, PROCEED TO N2 TOLL ROAD	(DROP W	LEFT INTO N3. PROCEED ALONG N3, EXIT TO M13. DROP-OFF AT ILL BE MADE AT GREY STREET), PROCEED TO AN APPROVED		
12.2	22076l2202BQ10	0050359 - NONGOMA TO NEWCASTLE				
	TO R33 ALONG CAN BE MADE (NCTION T ADADENI			
12.3	22076l2207J510	050360 - NONGOMA TO VRYHEID				
	TURN LEFT INT	O R69, PROCEED ALONG TO VRYHEID TAXI RANK. OFFLOA	618 TO NO	GOME (DROP CAN BE MADE ONLY), PROCEED ALONG R618 AND AND RETURN ALONG FORWARD ROUTE IN REVERSE.		
12.4	220761220761000	050361 - NONGOMA TO PONGOLA				
	MAGUDU ALON	1A TAXI RANK, TURN RIGHT INTO R66, PROCEED ALONG R G R66, AT THE T JUNCTION TURN LEFT ALONG N2 ROAD, E -LOAD, LOAD AND RETURN ALONG FORWARD ROUTE IN R	ENTERING	ASS MAHLANGASI (DROP CAN BE MADE), AND PROCEED TO TOWN, AND TURN RIGHT TO THE APPROVED TAXI RANK IN		
12.5	22076l22077Z10	050362 - NONGOMA TO MKHUZE				
	LEFT ALONG P2 OVER TO N2 TO	FROM NONGOMA TAXI RANK, TURN LEFT TO MAIN ROAD AND PROCEED TO THE JUNCTION AND TAKE RIGHT ALONG R618 AT SIPHAMBANWENI, TURN LEFT ALONG P234, AND PASS EKUTHOKOZENI (PICK-UPS IS MADE SUBJECT TO CONDITION 5 BELOW), PROCEED ALONG P234 TO N2 AND CROSS OVER TO N2 TO MKHUZE MAIN ROAD AND TURN LEFT TO APPROVED TAXI RANK AT MKHUZE. OFFLOAD AND LOAD RETURN ALONG THE FORWARD ROUTE IN REVERSE.				
12.6	22076l2207XJ10	050363 - NONGOMA TO EMPANGENI				
	FROM NONGOMA TAXI RANK TURN LEFT TO THE MAIN ROAD AT THE JUNCTION TURN RIGHT ALONG R618, AND PASS ALONG BUXEDEN AND HLABISA (NO PICK AND DROP MADE), PROCEED TO MATUBATUBA, AT THE N2 JUNCTION, TURN RIGHT INTO N2 AND PROCEED TO RICHARDS BAY (DROP IS MADE, NO PICK UPS). PROCEED ALONG R34 TO EMPANGENI AND DROP OFF ONLY PASSENGERS AT 'B' RANK AND PROCEED TO 'A' RANK. OFF-LOAD, LOAD AND RETURN ALONG THE FORWARD ROUTE IN REVERSE.					
	FROM NONGON WILL BE MADE	ALTERNATIVE ROUTE FROM NONGOMA TAXI RANK, TURN RIGHT ALONG R66 AND PASS ULUNDI (NO PICK OR DROP) AND PROCEED TO MELMOTH ALONG R66 AND DROP WILL BE MADE ONLY. PROCEED ALONG R34 TO NDUNDULU (DROP ONLY), AND PROCEED ALONG R34 TO EMPANGENI. OFFLOAD AND LOAD AT EMPANGENI 'A' RANK AND RETURN ALONG THE FORWARD ROUTE IN REVERSE.				
12.7	22076I11008Z10	050364 - NONGOMA TO JOHANNESBURG				
	AND PASS VRY PICK UP OR DR PICK), TURN LE INTO N3 SUBWA AND TURN LEF	HEID AND CROSS OVER INTO R33; AT BLOOD RIVIER T JUN OP WILL BE MADE). AT NEWCASTLE TURN RIGHT INTO N1 FT INTO R23 AND PROCEED TO STANDERTON, HEIDELBEF AY AND TURN RIGHT INTO N3. PROCEED ALONG N3 TO JOI	NCTION TI 1. PROCE RG AND B HANNESB SIK STRE	ITO R618, PROCEED ALONG R618 INTO R69. PROCEED ALONG R69 JRN RIGHT INTO R34, AND PASS UTRECHT AND NEWCASTLE (NO ED ALONG N11 TO VOLKRUST (REFRESHMENT POINT) (NO PICK UP ALFOUR (DROP CAN BE MADE, NO PICKS UPS), AND PROCEED URG, AND PASS BOKSBURG, VOSLOORUS (NO PICK OR DROP) ET, INTO WOLMARANS STREET, TURN RIGHT INTO WANDERERS D RETURN ALONG THE FORWARD ROUTE IN REVERSE.		

×.	× 14		
		transport	GAZETTE
Q2		Department:	LGKZNG31-2022-NOV
		Transport	REGION: ALL
	ASIAIRUNE SAMIE	Province of KwaZulu-Natal	REGION: ALL
12.8	220761220761000	50365 - NONGOMA TO UMFOLOZI	
	L428 TO EZIMPIS D1819 TO KWA-I D1818 AND PRO PHANGODE AND	SINI AREA (DROPPING ONLY) AND RET MINYA AREA, INTO R618, TURN RIGHT I CEED TO KWAMPUNZA AREA AND RET D RETURN TO R66. PROCEED ALONG R	HT INTO R66, PROCEED ALONG R66 AND PASS HOLINYOKA (DROPPING ONLY), TURN LEFT TO JRN TO R66, PROCEEDING ALONG R66 TO DENGE AREA (DROP ONLY), TURN RIGHT INTO TO NONGOMA TOWN 2 INTO R66 AND PROCEED TO KWA-GOMONDO AREA, TURN LEFT ALONG URN TO R66. PROCEED ALONG R66 TO ESIGANGENI AREA AND TURN RIGHT INTO D1821 TO 66 TO MFEMFENI AREA, TURN LEFT INTO P703 TO MATHENI AREA AND UKHUKHO AND RETURN D TO MFOLOZI APPROVED TAXI RANK AND RETURN ALONG THE FORWARD ROUTE IN
12.9	220761220761000	50366 - NONGOMA TO MAPHOPHOMA	
	LEFT INTO D185 PASS MPUMALA BACK INTO D18	5 TO EKUVUKENI AREA AND RETURN E NGA AREA AND RETURN BACK INTO D 10. PROCEED ALONG D1810 AND PASS	T INTO MAIN ROAD, INTO ESIKHALENI AREAS TURN LEFT INTO D1810 TO MAPHOPHOMA. TURN JACK INTO D1810, PROCEED ALONG D1810 AND TURN RIGHT INTO D1883 TO SHELEZA AND 1810, PROCEED ALONG D1810 AND TURN LEFT INTO D1903 TO DABHAZI AREA AND RETURN HLAMBANYATHI AREA , INTO R618 AND PASS HLABISA AND PROCEED TO MAPHOPHOMA ALONG THE FORWARD ROUTE IN REVERSE.
12.10	220761220761000	50367 - NONGOMA TO BUXEDEN	
			9, AT ESIPHAMBANWENI TURN RIGHT INTO D1801 TO ESIKHOKHWANENI, TURN RIGHT INTO O ESIDINSINI AND PASS NJAMPELA AREA INTO D1810, TURN RIGHT INTO R66 INTO NONGOMA
	TO R618 AND PF	ED TAXI RANK IN NONGOMA UP TO R61	8 PROCEED TO DUSHWINI, TURN LEFT INTO D1857 TO DONGOTHULI AREA, AND RETURN BACK RN LEFT INTO D2032 TO MTHWADLANA AREA AND RETURN BACK INTO R618 TO BUXEDEN TAXI WARD ROUTE IN REVERSE.
12.11	220761220761000	50368 - NONGOMA TO USUTHU	
	FROM APPROVE D1820 TO USUT	ED TAXI RANK IN NONGOMA TURN LEF HU APPROVED TAXI RANK. OFFLOAD, I	I INTO R66, AT ESIGANGENI AREA TURN RIGHT TO D1821 TO PHANGODE, TURN RIGHT INTO .OAD AND RETURN ALONG THE FORWARD ROUTE IN REVERSE.
12.12	220761220761000	50373 - CONDITIONS/RESTRICTIONS	
	1. PASSENGERS	S MAY BE PICKED UP AND/OR SET DOW	IN ONLY AT DESIGNATED TAXI RANK OR TAXI STOP, WHICH SHALL EXCLUDE BUS STOPS.
			EWCASTLE, LADYSMITH, EMPANGENI, MANDINI AND ULUNDI, NO PASSENGERS MAY BE PICKED NONGOMA UNTIL REACHING THE DESTINATION RANK.
	3. ON THE RETU	IRN TRIP TO NONGOMA, NO PASSENGE	ERS MAY BE SET DOWN UNTIL REACHING THE MAGISTERIAL DISTRICT OF NONGOMA.
		NKING ON PRIVATE PROPERTY IS NOT HE BOARD BEFORE ISSUE OPERATING	PERMITTED WITHOUT PERMISSION OF THE LANDLORD, A COPY OF WHICH MUST BE LICENCE.
		, THE PICKING UP OR SETTING DOWN (VITH OTHER OPERATORS ON A COMMON ROUTE, AS CONTEMPLATED BY SECTION 88 (2) (B) OF DF PASSENGERS ON SUCH ROUTE IS NOT PERMITTED. A COPY OF SUCH AGREEMENT MUST
		HETHER ON -STREET OR OFF-STREET, ESS VEHICLES MUST HOLD ELSEWHEF	ONLY THE TAXIS THAT CAN BE ACCOMMODATED IN THE DEMARCATED AREA MAY OCCUPY RE AT DESIGNATED HOLDING AREAS.
	7. RANK PERMIT TOWNS AND CIT		BE PRODUCED IN RESPECT OF ALL RANKS IN MUNICIPAL ARREARS, IN PARTICULAR MAJOR
	GOOD FAITH AN CONFLICT DUE	ID THAT SUCH ROUTE WILL BE INVALID TO IT HAVING BEEN APPROVED BASED	ROUTE IS SUBJECT TO THE CONDITION THAT IT HAS BEEN APPROVED AND ALLOCATED IN SHOULD IT TRANSPIRE THAT THE ROUTE OR PORTION THEREOF WILL, OR HAS CAUSED ON INCORRECT OR FALSE INFORMATION SUPPLIED TO THE BOARD OR AS A RESULT OF AN MUST BE RETURNED TO THE BOARD FOR CORRECTION.
	9. THE VEHICLE	MUST BE COVERED BY MOTOR VEHIC	LE INSURANCE AS WELL AS PERSONAL LIABILITY INSURANCE.

	De Tra	partment: nsport ovince of KwaZulu-Natal		GAZETTE LGKZNG31-2022-NOV REGION: ALL	
1)	Application Number:	APP0145014	2)	Gazette Number: LGKZNG31-2022-NOV	
3)	Applicant: BJ KHUM/ ID NO. 730404539008 Association: MTUBA		4)	Applicant Address: P O BOX 796 MTUBATUBA	
5)	Existing Licence Hole ID NO. NOT APPLICA	der: NOT APPLICABLE BLE	6)	3935 Existing Licence Holder Address: NOT APPLICABLE	
7)	Type of application:	NEW OPERATING LICENCE	8)	Operating Licence Number: NOTAVAILABLE	
9)	Vehicle Type: MINIBU	JS	10)	1 X 15 (SEATED) + 0 (STANDING)	
11)	Region: UMKHANYA	KUDE			
12.1	2100DX220744100534	20 - FROM MTUBATUBA TAXI RANK TO MKHUZE TA	AXI RANK.		
		XI RANK IN MTUBATUBA TO APPROVED TAXI RANK N2 ROAD THEN TURN RIGHT ON THE ROAD P234. I		TURN INTO JOHN ROSS HIGHWAY JOIN P237 ROAD AND JOIN TRAIGHT TO MKHUZE TAXI RANK AND RETURN.	
12.2		2 - FROM APPROVED TAXI RAN IN ST LUCIA TO AF AND RETURN (NO INTERMIEDIATE PASSENGERS		XI RANK IN MTUBATUBA GO STRAIGHT ON ROAD P237 STRAIGHT VEYED)	
12.3		8 - MTUBATUBATO DURBAN.	2.32.001	·	
	STREET, TURN LEFT PROCEED TO UMNGE RESTRICTIONS: NO P ALTERNATIVE ROUTE FROM APPROVED TA PROCEED STRAIGHT STRAIGHT TO DURBA AVENUE, TURN RIGHT AND RETURN. ALTERNATIVE ROUTE FROM APPROVED TA LEFT, PROCEED STR.	DN UMNGENI ROAD, PROCEED TO LEOPARD ROAD NI ROAD, STRAIGHT TO DURBAN STATION AND RE ICKING UP ALONG THE ROUTE. KI RANK IN MTUBATUBA, TURN LEFT IN INYATHI RO ON FREEWAY, PASS MTHUNZINI TOLLGATE, MVOT N, JOIN ARGYLE STREET, TURN LEFT UMNGENI RO r ALICE STREET, STRAIGHT TO UMNGENI ROAD, TI	D, TURN RIG ETURN NO IN DAD, TURN L TI PLAZA, TU DAD, PROCE URN LEFT, P ROAD, TURN A, TONGATH	IN M4, PROCEED STRAIGHT TO DURBAN, TURN RIGHT ON ARGYLE HT TO ALICE STREET STRAIGHT TO UMNGENI, TURN LEFT, IMEDIATE PASSENGERS BETWEEN THE TWO POINTS. LEFT ON RIVERVIEW ROAD, TURN RIGHT ON P237 ROAD, JOIN N2, RN LEFT ON M4 ROAD, PASS BALLITO, MHLANGA, LALUCIA, ED LEOPARD ROAD, TURN RIGHT PROCEED TO WARWICK ROCEED ON UMNGENI ROAD, STRAIGHT TO DURBAN STATION LEFT ON RIVERVIEW, TURN RIGHT ON P237 ROAD, JOIN N2, TURN I TOLLGATE PROCEED STRAIGHT, TURN LEFT ON ROAD R102, ENI ROAD, STRAIGHT TO DURBAN STATION AND RETURN.	
	ONLY DROPPING OF	PASSENGERS IS ALLOWED.			
12.4	2207442206L510053395 - MTUBATUBA TO DURBAN. FROM APPROVED TAXI RANK IN MTUBATUBA, TURN LEFT ON INYATHI ROAD, LEFT ON RIVERVIEW ROAD, TURN RIGHT ON P237 ROAD, JOIN N2 ROAD, TURN LEFT, STRAIGHT EMPANGENI, TURN RIGHT TO ROAD R102, PASS EMPANGENI, STANGER, TONGAAT, VERULAM (DROPPING OFF PASSENGERS CAN ONLY BE DONE) THEN JOIN M41 ROAD, PASS GATEWAY AND JOIN M4, PROCEED STRAIGHT TO DURBAN, TURN RIGHT ON ARGYLE STREET, TURN LEFT ON UMNGENI ROAD, PROCEED TO LEOPARD ROAD, TURN RIGHT TO ALICE STREET STRAIGHT TO UMNGENI, TURN LEFT, PROCEED TO UMNGENI ROAD, STRAIGHT TO DURBAN STATION AND RETURN NO IMMEDIATE PASSENGERS BETWEEN THE TWO POINTS. RESTRICTION-NO PICKING UP ALONG THE ROUTE. ALTERNATIVE ROUTE.				
	PROCEED STRAIGHT STRAIGHT TO DURBA	ON FREEWAY, PASS MTHUNZINI TOLLGATE, MVOT N, JOIN ARGYLE STREET, TURN LEFT UMNGENI RO	TI PLAZA, TU DAD, PROCE	LEFT ON RIVERVIEW ROAD, TURN RIGHT ON P237 ROAD, JOIN N2, RN LEFT ON M4 ROAD, PASS BALLITO, MHLANGA, LA LUCIA, ED LEOPARD ROAD, TURN RIGHT PROCEED TO WARWICK ROCEED ON UMNGENI ROAD, STRAIGHT TO DURBAN STATION	
	ALTERNATIVE ROUTE				
	LEFT, PROCEED STR	AIGHT PASS MTHUNZINI TOLLGATE, UMVOTI PLAZA	A, TONGAAT	LEFT ON RIVERVIEW, TURN RIGHT ON P237 ROAD, JOIN N2, TURN TOLLGATE PROCEED STRAIGHT, TURN LEFT ON ROAD R102, ENI ROAD, STRAIGHT TO DURBAN STATION AND RETURN.	
12.5	2207442207440005339	9 - MTUBATUBA TO HLABISA			
		XI RANK IN MTUBATUBA TO APPROVED TAXI RANK I JOIN ROAD P237,TURN RIGHT, JOIN ROAD P235-1		, FROM MTUBA TAXI RANK GO STRAIGHT, JOIN JOHN ROSS STRAIGHT TO HLABISA AND RETURN.	
12.6		2 - 8. FROM KWAMAZIBUKO TAXI RANK TO MTUBA			
	FROM APPROVED TA PASS MPUKUNYONI, I	KI RANK IN KWAMAZIBUKO TO APPROVED TAXI RA MADIDA, EKUPHELENI, NKODIBE N2 INTERSECTION	NK IN MTUB N, ESKOM DI	ATUBA, PASS ECHIBINI, PROCEED STRAIGHT ON P235/1, AND	
12.7	2207442207440005340	3 - SOMKHELE TAXI RANK TO MTUBATUBA TAXI R/	ANK.		
	FROM APPROVED TAXI RANK IN SOMKHELE TO APPROVED TAXI RANK IN MTUBATUBA, PROCEED STRAIGHT TO ROAD P235/1, PASS MGWAZENI SCHOOL, MGEZA, NKWALINI, MDOLOMBA, NINELA MANYAMFO, THANDANANI STORE, ZAKHE BOTTLE STORE, MASUKU DIRECT TO MTUBATUBA TAXI RANK AND RETURN.				

		transport	GAZETTE
235		Department:	
		Transport	LGKZNG31-2022-NOV
	Source State	Province of KwaZulu-Natal	REGION: ALL
12.8	22074422074400	053404 - PHAPHASI TAXI RANK TO MTUBATUBA	TAXI RANK.
	KWASHANDU ST	FORE, JOIN ROAD P484, VIA SWELIHLE STORE, I ATION, CROSS N2 ROAD, JOIN P237, TURN LEFT	RANK IN MTUBATUBA, PASS BONGANI STORE, DUTCH REFORM CHURCH, ESIGQOKWENI, NKOMBOSE, MNYAKAZI, MDUNGE BUTCHERY, EMNGAMAZINI, FOUR OF ON RIVERVIEW ROAD, TURN RIGHT ON INYATHI ROAD, STRAIGHT TO MTUBATUBA
	ALTERNATIVE R	OUTE	
	CROSS N2 AND		RANK IN MTUBATUBA. FROM P484 ROAD VIA MYAKAZA, NKOMBOSE, BHOBOZA, IAD AND TURN RIGHT TO JOIN INYATHI ROAD, AND TURN RIGHT AGAIN TO JOIN RANK AND RETURN.
12.9	22074422074400	053405 - RIVERVIEW TAXI RANK TO MTUBATUB/	TAXI RANK.
		ED TAXI RANK IN RIVERVIEW TO APPROVED TA) T TO MTUBATUBA TAXI RANK AND RETURN.	KI RANK IN MTUBATUBA, PROCEED ON RIVERVIEW ROAD, PASS MTUBATUBA PRIMARY
12.10	22074422074400	053406 - VULAMEHLO TAXI RANK TO MTUBATUE	IA TAXI RANK.
		ED TAXI RANK IN VULAMEHLO, PASS EMALANDA TUBATUBA TAXI RANK AND RETURN.	H.P.SCHOOL, EMAJUBENI, BHEKANI EZINGQAWENI, KWANSISANDE JOIN ROAD P235,
12.11	22074422074400	053407 - KWAMSANE TAXI RANK TO MTUBATUE	A TAXI RANK
	INYATHI ROAD,	TURN LEFT ON RIVERVIEW ROAD, THEN TURN F	XI RANK IN KWAMSANE TOWNSHIP FROM MTUBATUBA TAXI RANK, TURN LEFT ON RIGHT ON ROAD P237, TURN LEFT ON N2 ROAD PASS FOUR OF US, MKHONZA, IXI RANK AND RETURN NO RESTRICTION ON PICK UP AND DROP PASSENGERS.
12.12	22074422074400	053410 - FROM TAXI RANK IN BHEKUZULU TO N	ITUBATUBA TAXI RANK.
			XI RANK IN MTUBATUBA, PASS ENKOSI, THABETHE STORE, ESIBHAYI, TURN LEFT ON , STRAIGHT TO MTUBATUBA TAXI RANK AND RETURN.
12.13	22074422074400	053411 - FROM TAXI RANK IN NKUNDUSI TO MTI	JBATUBA TAXI RANK.
	EMPANGENI, JO		TO APPROVED TAXI RANK IN MTUBATUBA, PASS NKUNDUSI, QAKWINI, MFEKAYI, IND TURN LEFT ON ROAD P237, NQIMULANE, TURN RIGHT ON JOHN ROSS HIGHWAY,
12.14	22074422074400	053413 - MACHIBINI TO MTUBATUBA TAXI RANK	
	STORE, GUGULE	ETHU STORE, MLAMULI L.P. SCHOOL, GO STRAI	II RANK IN MTUBATUBA, ROAD D857 PASS NKONYANE H.P.SCHOOL, EMANDLENI GHT AND JOIN P235/1 ROAD AND TURN RIGHT VIA BHEDANGAYE, QUBUKA, BA, TURN RIGHT ON JOHN ROSS HIGHWAY, DIRECT TO MTUBATUBA TAXI RANK AND
12.15	22074422074400	053414 - GUNJANENI TAXI RANK TO MTUBATUB	A TAXI RANK
	KWAMANQELE, VIA EGEDENI ES KWAMANQELE,	KWANKANYEZI, EGOSPEL, KWAMAKOTI NGENZ SIQIWINI, GUNJANENI H.P.SCHOOL, KWAHLUMIZ KWAFUKULA, EPARADAYISI, KWAZONDI, EPHAY	XI RANK IN MTUBATUBA, FROM MTSHENGWANA, PASS KWADLAMINI, KWAMBUYISA, ENI, KWAGUMBI, KWAMABHALANE, KWASHOZI, KWAMAFELENTWENI, JOIN ROAD P348 INQ, EMBENGENI, KWANKOSI, ESHESHEVENI, KWAXULU, KWADINGA, KWASHANGASE, INDINI, KWAQUBUKA, JOIN ROAD P235/1 PASS EMGXANYINI, ESIGQOGQOGQOWENI, NAY DIRECT TO MTUBA TAXI RANK AND RETURN
12.16	22074422074400	053415 - MANANDINI TAXI RANK TO MTUBATUB/	TAXI RANK
	KWILIZA, JOIN N	ED TAXI RANK IN MANANDI TO APPROVED TAXI 12 ROAD, TURN RIGHT PASS EMATSHALINI, KWA 14WAY, GO STRAIGHT TO MTUBATUBA TAXI RAI	RANK IN MTUBATUBA, ROAD D759 VIA KWANDODA, MTHIYANE, VUMASE, MNTAMBO, ZULU, TURN LEFT ON ROAD P235/1, TURN LEFT ON ROAD P237 AND TURN RIGHT ON VK AND RETURN
12.17	22074422074400	053416 - KWAMSHAYA TAXI RANK TO MTUBATU	JA TAXI RANK
	MTHIYANE, ESIF	PHEKEPHEKENI, GEZINHLINIZIYO TRADING STO	ENGE, GUMEDE, MPINGO, MDLETSHE, MKHIZE, SAGM CHURCH, NDLOVU MAJAMISA, RE, PASS BHOBOZA CROSS ROADS, GO STRAIGHT JOINING RIVERVIEW ROAD, TURN HN ROSS HIGHWAY, STRAIGHT TO MTUBATUBA TAXI RANK AND RETURN.
12.18	22074422074400	053417 - MGASELA TAXI RANK TO MTUBATUBA	TAXI RANK
	ETHAYINI, KWAN	NDABANDABA AND JOIN RAOD D495 TURN RIGH	RANK IN MTUBATUBA PASS MCHAKNWINI SCHOOL, KWAJUBISA STORE, ZENZELE, T PASS KWAMAFULEKA CROSS ROAD, MNGOMEZULU, MCHAKWINI MARKET, KET THEN TURN LEFT AND JOIN RAOD P235/1 DIRECT TO MTUBATUBA TAXI RANK AND
12.19	22074422074400	053418 - NTONDWENI TAXI RANK TO MTUBATUE	A TAXI RANK.
	BUTHELEZI, HLA KHULEKANI STO SEBENZANATHI EMKHUHLWINI,	AZANE, SIKOTHINI STORE, NDIMANDE HIGH SCH DRE, NDIMANDE BRIDGE, SEBENZANATHI TEA R TEA ROOM, MANZAMNANDI SCHOOL, MBONGW	RANK IN MTUBTUBA PASS ZAMANI STORE ON ROAD D495, DUMA SCHOOL, MEYIWA, OOL, WOZA STORE, EMBONGOLWENI AND KOIN RAOD D1913 TURN RIGHT PASS OOM, MANZAMNANDI SCHOOL, KHULEKANI STORE, NDIMANDE BRIDGE, 'ENI SCHOOL, BHEKUMUSA CHURCH, QEDUMONA STORE, EZAGILENI, EMGANWINI IOAD AND TURN RIGHT AT KWASQUMBE INTERSECTION THEN LEFT AT NKODIBE 'AXI RANK.
12.20	22074422074400	053421 - 25. FROM TAXI RANK IN BHEKAMANDL/	TO TAXI RANK IN MTUBATUBA.
	KWANQIMULANI		TAXI RANK IN MTUBATUBA, PASS MDUNGANDLOVU, ZAMOKUHLE BAR, GENEHLATHINI, KWAMKHONO, GO STRAIGHT AND TURN LEFT TO JOIN ROAD P235/1, AND RETURN.
12.21	22074422074400	053422 - 26. FROM TAXI RANK IN SHIKISHELA TO) MTUBATUBA TAXI RANK.
	KWAMADABULI,	SPHONGO, TURN LEFT TO JOIN ROAD P235/1, D	XI RANK IN MTUBATUBA, PASS SQUMBE STORE, TURN RIGHT ON N2 ROAD, PASS JIRECT TO MTUBATUBA TAXI RANK AND RETURN.
12.22			ZALA TO APPROVED TAXI RANK IN MTUBATUBA.
			ANK IN MTUBATUBA, PASS MQELANEMARKET, JOIN N2 ROAD, TURN RIGHT, PASS ERSECTION, JOIN ROAD P235/1 HEADING TO MTUBATUBA TAXI RANK AND RETURN.



12.39 2207442207XJ10053397 - MTUBATUBA TO EMPANGENI.

3. FROM APPROVED TAXI RANK IN MTUBATUBA, TURN LEFT ON INYATHI ROAD, TURN LEFT ON RIVERVIEW ROAD, TURN RIGHT ON P237 ROAD, JOIN N2, TURN LEFT AND PROCEED STRAIGHT, TURN RIGHT TO JOIN ROAD R102, PROCEED STRAIGHT TO EMPANGENI, TAKE TURNER ROAD, STRAIGHT TO B-RANK RETURN BACK ON TURNER ROAD, TURN LEFT ON R34, TURN RIGHT TO A-RANK AND RETURN.

	transport Department: Transport Province of KwaZulu-Natal	GAZETTE LGKZNG31-2022-NOV REGION: ALL
12.40	2207442209QU10053396 - MTUBATUBA TO MANDENI	
	FROM APPROVED TAXI RANK IN MTUBATUBA, TURN LEFT ON INYATHI ROAD, TURN LEFT O BEFORE EMPANGENI, TURN RIGHT, JOIN ROAD R102, PASS EMPANGENI, PASS GINGINDLO TAXI RANK AND RETURN.	
	RESTRICTION: ONLY DROPPING OF PASSENGERS IS ALLOWED.	
12.41	22074I22074400147457 - ST LUCIA TO MTUBATUBA TAXI RANK	
	FROM APPROVED TAXI RANK IN ST LUCIA TO APPROVED TAXI RANK IN MTUBATUBA GO ST AND RETURN (NO INTERMIEDIATE PASSENGERS TO BE CONVEYED).	TRAIGHT ON ROAD P237 STRAIGHT TO MTUBA TAXI RANK
12.42	2207TM22074410053419 - HLUHLUWE DAM.	
	FROM APPROVED TAXI RANK IN HLUHLUWE DAM TO APPROVED TAXI RANK IN MTUBATUB/ TANK, ETHEMPELINI, KWAMTHOLO SCHOOL,NIJIKIJELA, MPUKANE, GWABALANDA, DUTCH SCHOOL,MADANISHINI THEN JOIN ROAD P495 VIA OPHONDWENI, MGINIDI TEA ROOM, LIND 1, GO STRAIGHT TO MTUBATUBA AND RETURN.	CHURCH, HLAZANE, THULASIBONE HIGH
12.43	2207TM22074410146169 - HLUHLUWE TO MTUBATUBA	
	FROM APPROVED TAXI RANK IN HLUHLUWE DAM TO APPROVED TAXI RANK IN MTUBATUB/ TANK, ETHEMPELINI, KWAMTHOLO SCHOOL, NIJIKIJELA, MPUKANE, GWABALANDA, DUTCH MADANISHINI THEN JOIN ROAD P495 VIA OPHONDWENI, MGINIDI TEA ROOM, LINDOKUHLE STRAIGHT TO MTUBATUBA AND RETURN.	CHURCH, HLAZANE, THULASIBONE HIGH SCHOOL,

		transport		GAZETTE
2		Department:		
		Transport		
	AND AND A SAULE	Province of KwaZulu-Natal		REGION: ALL
1)	Application Nur	nber: APP0145017	2)	Gazette Number: LGKZNG31-2022-NOV
3)	Applicant: NC M ID NO. 80092053 Association: UN		4)	Applicant Address: BB1371 MAFUKUZELA ROAD UMLAZI
5)	Existing Licence ID NO. NOT APP	e Holder: NOT APPLICABLE °LICABLE	6)	4066 Existing Licence Holder Address: NOT APPLICABLE
7)	Type of applicat	tion: NEW OPERATING LICENCE	8)	Operating Licence Number: LGKZN1203000491
9)	Vehicle Type: M	INIBUS TAXI	10)	1 X 9-16 (SEATED) + 0 (STANDING)
11)	Region: NINGIZ	MU 2		
12.1	FROM APPROVE MDAKANE ROAD	D BECOMING ROAD R1902, PICK AND 'DROP, TURN LEFT INT	O PRINO	ROAD, TURN LEFT INTO KING DINGANE LEFT INTO SIBUSISO E MCWAYIZENI AND TURN LEFT INTO ISIPINGO OLD MAIN ROAD URN RIGHT INTO NWABI ROAD BACK TO ISIPINGO OLD MAIN E.
12.2	2202IR2202IR00048886 - CONDITIONS 1. ALL PASSENGERS WILL BE PICKED UP AND DROPPED OFF IN AREAS DESIGNATED BY THE MUNICIPALITY SUCH PURPOSES2. NO PICK UP OF PASSENGERS WILL BE EFFECTED IN AREAS WHICH DO NOT FALL UNDER THE JURISDICTION OF THE ASSOCIATION SAVE PASSENGERS WHO ARE BEING CONVEYED DIRECTLY TO THE STARTING POINT3. ENTRY OR RANKING ON PRIVATE PROPER IS NOT PERMITTED WITHOUT THE WRITTEN PERMISSION OF THE LANDLORD, A COPY OF WHICH MUST BE SUPPLIED TO THE BOARD.4. WITHOUT HAVING ENTERED INTO AN AGREEMENT WITH OTHER OPERATORS ON A COMMON ROUTE AS CONTEMPLATED SECTION 88(2)(8) OF ACT 22 OF 3 THE PICKING UP OR SETTING DOWN OF PASSENGERS ON SUCH ROUTE IS NOT PERMITTED. A COPY OF SUCH AGREEMENT MUST BE SUPPLIED TO THE BOARD.4. WITHOUT HE PICKING UP OR SETTING DOWN OF PASSENGERS ON SUCH ROUTE IS NOT PERMITTED. A COPY OF SUCH AGREEMENT MUST BE SUPPLIED TO THE BUPPLIED TO THE BOARD.5. AT RANKS, WHETHER ON STREET OR OFF STREET, ONLY THE TAXIS THAT CAN BE ACCOMMODATED IN THE DEMARCATED AREA OCCUPY THE RANK, EXCESS VEHICLES MUST HOLD ELSEWHERE.6. NO PICKING UP OR SETTING DOWN OF PASSENGERS PERMITTED ON ROUTE 5 ALONG THE WAY.			IICH DO NOT FALL UNDER THE JURISDICTION OF THE STARTING POINT3. ENTRY OR RANKING ON PRIVATE PROPERTY PY OF WHICH MUST BE SUPPLIED TO THE BOARD.4. WITHOUT ROUTE AS CONTEMPLATED SECTION 88(2)(B) OF ACT 22 OF 2000, RMITTED. A COPY OF SUCH AGREEMENT MUST BE SUPPLIED TO THAT CAN BE ACCOMMODATED IN THE DEMARCATED AREA MAY
12.3	2202IR239IVY00	048878 - UMLAZI TO QUEEN STREET		
	FROM APPROVED TAXI RANK UMLAZI STATION NORTH SIDE INTO SOKESIMBONE ROAD LEFT INTO KING DINGANE BORABORA TURN AROUND TO KING DINGANE, LEFT INTO SIBUSISO MDAKANE ROAD R1902 PICK N' DROP LEFT INTO MANGOSUTHU HIGH WAY PICK 'N DROP LEFT INTO PRINCE MSHIYENI MEMORIAL HOSPITAL, BACK TO MANGOSUTHU HIGHWAY, LEFT INTO R102, RIGHT INTO M4, LEFT INTO MOORE ROAD RIGHT INTO WARWICK AVENUE, TURN RIGHT TO WEST STREET DROP PASSENGERS ALONG WEST STREET RIGHT INTO POINT ROAD RIGHT INTO FISHER STREET, RIGHT INTO SHEPSTONE STREET, LEFT INTO PINE STREET, RIGHT INTO FIELD STREET, LEFT INTO QUEEN STREET TAXI RANK AND PROCEED TO QUEEN STREET RANK.			
	OR			
		TREET, RIGHT INTO RUSSELL STREET, LEFT INTO LEOPOLE IARKET, AND PROCEED TO THE TAXI RANK.) STREE	T, LEFT INTO MARKET ROAD, INTO THE SERVICE ROAD BEHIND
	RETURN			
	LEFT INTO MOO	RE ROAD, INTO INKOSI ALBERT LÜTHULI FREEWAY (M4), AN	ND PROC	OLD STREET, LEFT INTO MARKET ROAD, INTO WILLIAMS ROAD, EED TO UMLAZI ALONG THE FORWARD ROUTE IN REVERSE.
	LUTHULI FREEV	K AVENUE TAXI RANK, LEFT INTO WEST STREET, RIGHT INT VAY (M4), AND PROCEED TO UMLAZI ALONG THE FORWARD JURNEY AND NO DROPPING OFF ON THE OUTWARD JOURN	ROUTE	AMS ROAD, LEFT INTO MOORE ROAD, INTO INKOSI ALBERT IN REVERSE NB:NO PICKING UP OF PASSENGERS IN THE CBD ON
12.4	2202IR239QA300	0048879 - UMLAZI- DALTON ROAD (INANDA NU).		
	FROM APPROVED TAXI RANK UMLAZI STATION NORTH SIDE SOKESIMBONE ROAD, LEFT INTO KING DINGANE, BORABORA TURN TO KING DINGANE INTO SIBUSISO MDAKANE ROAD BECOMING ROAD R1902, PICK 'N DROP, JOINING SOUTH COAST ROAD, EDWIN SWALES VC DRIVE, M7 RIGHT INTO SARNIA ROAD PASS ROSSBURGH, RIGHT TURN UMBILO ROAD RIGHT TURN GALE STREET TURN RIGHT INTO DALTON ROAD TO APPROVED TAXI STOP IN DALTON ROAD. RETURN.			OUTH COAST ROAD, EDWIN SWALES VC DRIVE, M7 RIGHT INTO
	RIGHT INTO SO FORWARD ROU	UTH COAST ROAD, INTO MANGOSUTHU HÍGHWAY (M30), RIC TE IN REVERSE TO UMLAZI TAXI RANK AT UMLAZI STATION	GHT INTO NORTH	D ROAD 1902 INTO SIBUSISO MDAKANE AND PROCEED AS PER SIDE.
12.5	2202IR239BKG00048881 - UMLAZI - R102 DURBAN INT. M30 UMLAZI OFF RAMP (MEREWENT) FROM APPROVED TAXI RANK UMLAZI STATION NORTH SIDE SOKESIMBONE ROAD TURN LEFT KING DINGANE, BORABORA ROAD TURN AROUND BACK INTO KING DINGANE LEFT INTO SIBUSISO MDAKANE ROAD BECOMING ROAD R1902 PICK 'N DROP, TURN LEFT INTO PRINCE MCWAHYENZI AND TURN LEFT INTO ISIPINGO OLD MAIN ROAD, TURN RIGHT INTO RANA ROAD, TURN RIGHT INTO R102 TURN LEFT INTO PRINCE MCWAHYENZI AND AREA, PICK - UP AND SET DOWN AND RETURN TO UMLAZI NORTH TAXI RANK ALONG THE SAME ROUTE IN REVERSE.			
12.6	2202IR2395FB00	048882 - UMLAZI - SWANFIELD ROAD (ASHLEY).		
	DINGANE LEFT MSHIYENI MEMO TURN LEFT INTO	SIBUSISO MDAKANE ROAD BECOMING ROAD R1902 PICK 'N DRIAL HOSPITAL TURN LEFT TO R102 UMBILO ROAD, BEREA D M13 AND TURN LEFT INTO RICHMOND ROAD, TURN RIGHT RA ROAD TO APPROVED TAXI STOP IN SWANFIELD ROAD, W	DROP T A ROAD	LEFT KING DINGANE BORABORA TURN AROUND BACK TO KING URN LEFT MANGOSUTHU HIGHWAY PICK 'N DROP PRINCE AND PROCEED INTO AND ALONG THE WESTERN FREEWAY (N3) LEXANDRA ROAD, CLARK ROAD RIGHT INTO MOSS ROAD RIGHT), AND RETURN ALONG THE SAME ROUTE TO UMLAZI NORTH TAXI

		transport Department: Transport Province of KwaZulu-Natal		GAZETTE LGKZNG31-2022-NOV REGION: ALL	
1)	Application Nun	nber: APP0145096	2)	Gazette Number: LGKZNG31-2022-NOV	
3)	Applicant: MA Z ID NO. 83032157 Association: IKH		4)	Applicant Address: P O BOX 520 PONGOLA 3170	
5)	Existing Licence ID NO. 54102907	e Holder: NG ZULU 759089	6)	Existing Licence Holder Address: P.O. BOX 1704 PONGOLA	
				3170	
7)		tion: NORMAL TRANSFER	8)	Operating Licence Number: LGKZN0803000360	
9)	Vehicle Type: M Region: ZULULA		10)	1 X 15 (SEATED) + 0 (STANDING)	
11)		10052390 - PONGOLA TO ONVERWACHT			
12.1					
12.2	_	A TAXI RANK, TURN LEFT JOIN NAUDE STREET, TURN RIGHT 20052391 - PONGOLA TO PONGOLA SUGAR MILL	TOON	VERWACHT AND RETURN.	
12.2					
12.3		A TAXI RANK, TURN LEFT JOIN N2, PROCEED AND TURN RIG 0052392 - PONGOLA TO KWANGWANASE	HIIOF	ONGOLA SUGAR MILL AND REIORN.	
	FROM PONGOLA TAXI RANK, JOIN N2 TO GOLELA CROSSING, TURN LEFT PROCEED TO GOLELA BOARDER POST AND RETURN TO THE CROSSING TURN LEFT JOIN N2, PROCEED TO INKONKONI CROSSING (JOZINI TURN OFF), TURN LEFT JOINING JOZINI ROAD AND PROCEED TO JOZINI TOWN, PROCEED TO KWASKIIEMELELE CROSS, TURN RIGHT INTO MANGUZI ROAD AND PROCEED INTO KWANGANASE TAXI RANK AND RETURN.			N LEFT JOINING JOZINI ROAD AND PROCEED TO JOZINI TOWN,	
12.4	2100HB22076I10	052393 - PONGOLA TO NONGOMA			
	PROCEED INTO	ULUNDI CITY COMPLEX TAXI RANK AND RETURN.	OCEED .	TO MAGUDU TOWN AND PROCEED TO NONGOMA TOWN AND	
12.5	2100HB2100M11	0052394 - PONGOLA TO VRYHEID			
	VRYHEID, R69, 1			MAGUDU TOWN AND TURN RIGHT TO R60 AND PROCEED TO MME STREET, TURN LEFT INTO UTRECHT STREET AND PROCEED	
12.6	2100HB2100F510	0052396 - PONGOLA TO NEWCASTLE			
	PAULPIETTERS	A TAXI RANK, TURN RIGHT INTO N2, PROCEED AND TURN LE BURG, MPEVANE, BLOEDRIVER, TURN RIGHT INTO R34, PRO NGHT INTO NEWCASTLE TAXI RANK AND RETURN.		N COMMONDALE ROAD, TURN LEFT INTO R33 TO AND TURN LEFT TO UTRECHT, JOIN MADADENI ROAD, PROCEED	
12.7	2100HB2100H31	0052397 - PONGOLA TO PIETERMARITZBURG			
	BLOODRIVER, D N3, PROCEED T		FIRST R	URN LEFT INTO R33, TO PAULPIETTERSBURG, VRYHEID, OBOTS AND PROCEED, TURN RIGHT INTO R74, TURN LEFT INTO GREYTOWN ROAD, TURN RIGHT TO THE FIRST ROBOTS INTO	
12.8	2207WK2100HB0	00052389 - NCONTSHANE TO PONGOLA.			
		ANE TAXI RANK B TURN RIGHT TO P343, PROCEED TO ONVE NGOLA TAXI RANK AND RETURN.	RWACH	IT ROAD, AND TURN RIGHT PROCEED TO NAUDE STREET; TURN	
12.9	2100HB11008Z10	0052399 - PONGOLA TO JOHANNESBURG			
	LEANDRA, DEVO		I LEFT II	IELO, JOIN N17,PROCEED TO BETHAL, TRICHARDT, KINROSS, NTO RISSIK STREET , TURN RIGHT INTO DEVILARS STREET AND	
12.10	2100HB21004R1	0052395 - PONGOLA TO DURBAN			
	THE N2 AT MOU	FROM PONGOLA TAXI RANK, TURN RIGHT INTO AND ALONG N2, TO GOGELA, PROCEED TO HLUHLUWE , MTUBATUBA, EMPANGENI ON N2, LEAVING THE N2 AT MOUNT EDGECOMBE, JOIN AND PROCEED ALONG R67, TURN RIGHT AT THE FIRST INTERSECTION TO ARGYLE ROAD, TURN RIGHT AT THE FIRST ROBOTS, PROCEED TO UMGENI ROAD AND TURN RIGHT TO DURBAN TAXI RANK AND RETURN.			
12.11	2100HB2100HB0	0052398 - PONGOLA TO PIET RETIEF.			
	_	A TAXI RANK, TURN RIGHT INTO N2, PROCEED TO PIET RETI	IEF, TUF	IN LEFT INTO PIET RETIEF TAXI RANK AND RETURN.	
12.12	FROM PONGOL/ KWALUBISI PIC/ ITSHELEJUBA P PASSENGERS, (PASSENGERS, F		_WAYO E N2 AN OP PAS:	PICK UP AND DROP PASSENGERS, PROCEED WITH N2 TO	

		transport Department: Transport Province of KwaZulu-Natal		GAZETTE LGKZNG31-2022-NOV REGION: ALL
1)	Application Nur	nber: APP0145156	2)	Gazette Number: LGKZNG31-2022-NOV
3)	Applicant: JT M ID NO. 58061459 Association: DA		4)	Applicant Address: P.O BOX11355 ASHWOOD 3605
5)	Existing Licence ID NO. NOT APP	e Holder: NOT APPLICABLE PLICABLE	6)	Existing Licence Holder Address: NOT APPLICABLE
7)	Type of applicat	tion: NEW OPERATING LICENCE	8)	Operating Licence Number: LGKZN1503001369
9) 11)	Vehicle Type: M Region: DURBA		10)	1 X 9-16 (SEATED) + 0 (STANDING)
12.1	2206NB2206RK00047938 - DASSENHOEK TO PINETOWN VIA GERMANY. FROM DASSENHOEK TAXI RANK TURN LEFT INTO MILKY WAY, PROCEED AND TURN LEFT INTO OLD RICHMOND ROAD M1 WHICH BECOMES RICHMOND ROAD THEN TURN LEFT INTO GLENUEGIE ROAD, TURN RIGHT INTO LAUTH AND THEN LEFT INTO CROMPTON STREET, TURN LEFT INTO SHEPSTONE ROAD, RIGHT INTO ESCOMBE ROAD AND LEFT INTO CHELSEA AVENUE AND LEFT INTO NEW GERMANY SHOPPING CENTRE. RETURN: FROM NEW GERMANY DROP OFF/PICK UP POINT TURN RIGHT INTO CHELASEA AVENUE AND THEN RIGHT INTO ESCOMBE ROAD, LEFT INTO SHEPSTONE ROAD AND RIGHT INTO CROMPTON PROCEED AND TURN RIGHT INTO OLD MAIN ROAD THEN LEFT INTO ANDERSON STREET TAXI RANK IN PINETOWN, TURN LEFT INTO OLD MAIN ROAD WHICH BECOME RICHMOND ROAD M1 THEN THE REST IS THE SAME AS FORWARD ROUTE.			
12.2	FROM DASSEN RICHMOND ROA STREET THEN F FROM RANK NO PROCEED ONTO	ND, TURN RIGHT ONTO THE N3 FRÉE WAY RAMP TON NGHT INTO MARKET ROAD AND RIGHT AGAIN INTO \$ 9.98 UNIVERSITY AVENUE TURN RIGHT INTO LANCEF	WARDS DURBAN SERVICE ROAD RS ROAD AND RI EE WAY AND TU	LEFT INTO OLD RICHMOND ROAD M1 WHICH BECOMES I, PROCEED ALONG OLD DUTCH ROAD WHICH BECOMES ALICE THEN PROCEED TO UNIVERSITY AVENUE RANK NO.98 GHT INTO ALIWAL ROAD THEN INTO CANON GATE ROAD AND JRN LEFT INTO RICHMOND ROAD M1 WHICH BECOMES OLD FORWARD ROUTE.
12.3	FROM: DASSEI SWANFIELD RO RETURN. FROM: WESTM	AD, LEFT INTO AUBREY ROAD THEN LEFT INTO GILI	JRN LEFT INTO TS ROAD AND LE	M1 WHICH BECOMES RICHMOND ROAD, TURN LEFT INTO
12.4	1. PASSENGERS 2. ON INBOUND TAXI RANK. 3. ON THE RETU 4. ENTRY OR RA MUST BE SUPPI 5. WITHOUT HA' ACT 22 OF 2000 BE SUPPLIED TO 6. AT RANKS, W	TRIP TO DURBAN, NO PASSENGERS MAY BE PICKEI JRN TRIP TO DASSENHOEK, NO PASSENGERS MAY E INKING ON PRIVATE PROPERTY IS NOT PERMITTED LIED TO THE BOARD. VING ENTERED INTO AN AGREEMENT WITH OTHER (THE PICKING UP OR SETTING DOWN OF PASSENGE O THE BOARD.	D UP END ROUT BE SET DOWN U WITHOUT THE N DPERATORS ON ERS ON SUCH R	KI RANKS OR TAXI STOPS, WHICH EXCLUDE BUS STOPS. E FROM ENTERING N3, UNTIL REACHING UNIVERSITY AVENUE NTIL REACHING MILKY WAY. WRITTEN PERMISSION OF THE LANDLORD, A COPY OF WHICH I A COMMON ROUTE AS CONTEMPLATED BY SECTION 88(2)(B) OF OUTE IS NOT PERMITTED. A COPY OF SUCH AGREEMENT MUST BE ACCOMMODATED IN THE DEMARCATED AREA MAY OCCUPY

		transport Department: Transport Province of KwaZulu-Natal		GAZETTE LGKZNG31-2022-NOV REGION: ALL
1)	Application Nun	nber: APP0145168	2)	Gazette Number: LGKZNG31-2022-NOV
· /	Applicant: IM NI ID NO. 72031853 Association: ILL		4)	Applicant Address: C4198 ILOVU T/SHIP AMANZIMTOTI DURBAN KWA-ZULU NATAL 4125
	Existing Licence ID NO. NOT APP	e Holder: NOT APPLICABLE LICABLE	6)	Existing Licence Holder Address: NOT APPLICABLE
7)	Type of applicat	ion: NEW OPERATING LICENCE	8)	Operating Licence Number: NOTAVAILABLE
	Vehicle Type: M	IDIBUS	10)	1 X 22 (SEATED) + 0 (STANDING)
11)	Region: NINGIZI	MU 1		
12.2	 2209WC2206LS00053543 - ILLOVU TOWNSHIP TO DURBAN. FROM APPROVED TAXI RANK SITUATED AT RAINBOW PARK ILLOVU TOWNSHIP SITUATED ALONG R603 PASS ILLOVU PROJECT MUNICIPALITY OFFICES, TURN LEFT INTO ROAD 1045, AND TURN LEFT INTO R603. TURN RIGHT INTO 0995(SHELENI ROAD), PASS OLD AGRICULTURAL OFFICES, TURN LEFT INTO M37 AND FIND MOSS KOLNIK ROAD ALONG THE SAME ROAD. TURN LEFT INTO N2 FREEWAY TURN LEFT INTO M4 (NOTH BOUND), TURN LEFT INTO M37 AND FIND MOSS KOLNIK ROAD ALONG THE SAME ROAD. TURN LEFT INTO N2 FREEWAY TURN LEFT INTO M4 (NOTH BOUND), TURN LEFT INTO MOORE ROAD TURN RIGHT INTO WARWICK AVENUE RIGHT INTO WEST STREET RIGHT INTO BROAD STREET AND RIGHT INTO SMIT STREET TURN RIGHT INTO RUSSEL STREET, TURN LEFT INTO ALEXANDRA STREET WHERE ADAMS TAXI RANK IS SITUATED AND RETURN. (NO PICKING UP OF PASSENGERS ON WEST STREET). 2209WC2206LS00053549 - ILLOVO TOWNSHIP TO PROSPECTION FROM APPROVED TAXI RANK SITUATED AT RAINBOW PARK ILLOVU TOWNSHIP, ALONG R603 TURN LEFT INTO ROAD 10570 AND CROSS ILLOVU 7 (GRAVEL ROAD) AND TURN LEFT INTO ROAD 10160 AND TURN RIGHT INTO R603 PASS KWA SHOZI STORE TURN RIGHT INTO M37, PASS SHALENI ROAD (DB95) PASS WOODHOUSE STORE INTO MOSS KOLNIK ROAD, CROSS N2 BRIDGE AND TURN LEFT INTO KINGSWAY ROAD, PASS KINGSWAY HOSPITAL AND CROSS UMBONGITWINI RIVER AND FIND PROSPECTION ROAD PASS HOME AFFAIRS OFFICES ON THE LEFT HAND SIDE CROSS THE ROBOTS AT THE CROSS SECTION OF JOINER ROAD AND PROSPECTION ROAD PASS HOME AFFAIRS OFFICES ON THE LEFT HAND SIDE CROSS THE ROBOTS AT THE CROSS SECTION OF JOINER ROAD AND PROSPECTION ROAD, TURN RIGHT INTO EAST THE AVE, PASS CALTEX GARAGE ON THE LEFT HAND SIDE AND TURN RIGHT INTO JOINER ROAD AND PROSPECTION ROAD, TURN RIGHT INTO EAST THE AVE, PASS CALTEX GARAGE ON THE LEFT HAND SIDE AND TURN RIGHT INTO JOINER ROAD SURROUNDING TOYOTA MANUFACTURING COUNTRY AND TURN LEFT INTO PROSPECTION ROAD AND TURN RIGHT INTO AN APPROVED TAXI RANK NEAR HOME AFFAIRS OFFICES AND RETURN 			
12.3	2209WC2206Q00053548 - ILLOVO TOWNSHIP TO AMANZIMTOTI. FROM APPROVED TAXI RANK AT RAINBOW PARK SITUATED ALONG R603 IN ILLOVU TOWNSHIP, TURN LEFT INTO ROAD 10570 AND CROSS ILLOVO 7 ROAD AND TURN RIGHT INTO 10080 AND CONTINUE INTO ROAD 83803 AND UNNAMED GRAVEL ROAD AND TURN RIGHT INTO SEADONE ROAD PASS BHEKULWANDLE RESERVE AND TURN LEFT INTO SCHOOL ROAD, CROSS N2 FREEWAY BRIDGE AND LEFT INTO KINGSWAY ROAD AND TURN RIGHT INTO AN APPROVED TAXI RANK IN AMANZIMTOTI NEAR RAILWAY STATION AND RETURN.			
12.4	2209WC2209WC00053545 - ILLOVO TOWNSHIP - ISIPINGO FROM ILLOVU TAXI RANK SITUATED AT RAINBOW PARK IN ILLOVU TOWNSHIP ALONG R603, TURN LEFT INTO ROAD 10570 AND CROSS ILLOVU 7 (GRAVEL ROAD) AND TURN LEFT INTO 10163 AND TURN RIGHT INTO R603 AND TURN RIGHT INTO 10080 AND TURN LEFT INTO 10070 AND TURN RIGHT INTO M37, PASS SHELENI ROAD (D995) AND PASS WOODHOUSE STORE. TURN LEFT INTO MASON ROAD, TURN RIGHT INTO 0LD SOUTH COAST ROAD, PASS KWA MBONGWA STORES, CROSS UMBONGITWINI BRIDGE AND CROSS ROBOTS AND THE INTERSECTION OF M35 AND OLD SOUTH COAST ROAD, CROSS THE ROBOTS AT PLAT DRIVE AND OLD SOUTH COAST ROAD AND TURN LEFT AT THE ROBOTS AT PARDY ROAD AND TURN RIGHT INTO HILLVIEW ROAD AND TURN LEFT INTO HILLVIEW PLACE WHERE AN APPROVED TAXI IS SITUATED AND RETURN.			
12.5	FROM APPROVE 7 (GRAVEL ROA ILLOVU TOWNSI TESTING GROU RANK OPPOSITE	D) AND TURN LEFT INTO ROAD 10163 AND TURN RIGHT INTO HIP MUNICIPALITY OFFICES ON THE RIGHT HAND SIDE, PAS NDS ON THE LEFT HAND SIDE AND TURN RIGHT INTO KINGS E PICK 'N PAY SHOPPING CENTRE AND RETURN.) R603 A S ENGE	ALONG R603 TURN LEFT INTO THE ROAD 10570 AND CROSS ILLOVU IND TURN RIGHT INTO 10080 AND TURN LEFT INTO R603, PASS N GARAGE ON THE RIGHT HAND SIDE , PASS WINKLESPRUIT DAD ON THE ROBOTS, AND TURN RIGHT INTO AN APPROVED TAXI
12.6	FROM APPROVE	00053551 - ILLOVU TOWNSHIP TO UMBUMBULU ED TAXI RANK IN ILLOVU TOWNSHIP PASS KWASHOZI STOR H SCHOOL, AND TURN RIGHT INTO P725 ROAD LEADING IN ⁻		ADAM DIPPING TANK, PASS UMPUSHENI TRADING STORE PASS JMBULU RANK AND RETURN.

		transport		GAZETTE	
2		Department:			
		Transport		REGION: ALL	
	SAUE SAUE	Province of KwaZulu-Natal			
1)		nber: APP0145213	2)	Gazette Number: LGKZNG31-2022-NOV	
3)	Applicant: M M ID NO. 8010035	924084	4)	Applicant Address: P O BOX 138	
	Association: M	FUBATUBA TAXI OWNERS L&L DISTANCE ASS.		MTUBATUBA 3935	
5)	Existing Licenc ID NO. 5609285	e Holder: MM MKHWANAZI 774082	6)	Existing Licence Holder Address: P.O BOX 3309	
				MTUBATUBA KWAZULU - NATAL	
				3935	
7)	Type of applica	tion: NORMAL TRANSFER	8)	Operating Licence Number: LGKZN0603000771	
9)	Vehicle Type: N Region: UMKHA		10)	1 X 15 (SEATED) + 0 (STANDING)	
11)				DVINCE OF KWAZULU-NATAL ONLY. NO PICKING UP OR SETTING	
12.2	DOWN OF PASS	ENGERS EN ROUTE. 0146169 - HLUHLUWE TO MTUBATUBA			
12.2			RANK IN MTU	IBATUBA VIA MVUTSHINI ON ROAD D856 VIA MVUTSHINI DEEP	
	TANK, ETHEMP MADANISHINI T	ELINI, KWAMTHOLO SCHOOL, NIJIKIJELA, MPUKANE, GV	VABALANDA,	DUTCH CHURCH, HLAZANE, THULASIBONE HIGH SCHOOL, KUHLE STORE MSIZI LP SCHOOL THEN JOIN ROAD P235-1, GO	
12.3	22074422077Z10	0146175 - 29. MTUBATUBA TAXI RANK TO MKHUZE TAXI	RANK.		
		ED TAXI RANK IN MTUBATUBA TO APPROVED TAXI RAN IT TO N2 ROAD THEN TURN RIGHT ON THE ROAD P234.		E TURN INTO JOHN ROSS HIGHWAY JOIN P237 ROAD AND JOIN TRAIGHT TO MKHUZE TAXI RANK AND RETURN	
12.4	22074422074400	146082 - BHEKUZULU TO MTUBATUBA			
		ED TAXI RANK IN BHEKUZULU TO APPROVED TAXI RANI A KWANINELA MANYAMFU,THANDANANI STORE STAIGH		TUBA, PASS ENKOSI THABETHE STORE, ESIBHAYI, TURN LEFT ON TUBA.	
12.5	22074422074400	146170 - MONZI TO MTUBATUBA			
	AND JOIN ROAD) P237AND TURN LEFT VIA PINE CAM SAFCOL, 121 BATT		ITUBATUBA VIA EGALOFINI, ESILENGENI, EMBANGWENI, E ONE DAZE DIRECT AND RETURN.	
12.6		146171 - MTUBATUBA TO KWANGWANASE			
	IN N2 ROAD THE SIKHEMELELE,	EN TURN RIGHT ON ROAD P522-1 VIA JOZINI PROCEED PHELANDABA DIRECT TO MANGUZI TAXI RANK AND RE	STRAIGHT O	D AND JOIN P235 - 1 STRAIGHT TO N2 ROAD PROCEED STRAIGHT N N2 ROAD THEN TURN RIGHT ON ROAD P522-1 VIA BHAMBANANA,	
12.7					
	PROCEED STRA	AIGHT AND JOIN P453 VIA HLUHLUWE PROCEED TO JOII AIGHT VIA LOWER MKHUZE AND PROCEED STRAIGHT T	N ROAD P2-8	D AND JOIN P 235-1 STRAIGHT TO N2 ROAD AND TURN RIGHT AND TURN LEFT THEN TURN RIGHT TO JOIN ROAD P466-1 AD PROCEED STRAIGHT TO MBAZWANE TAXI RANK AND RETURN.	
12.8		0146174 - NTAMU TO MTUBATUBA			
	FROM APPROVI ETHANDENI, EK RETURN.	ED TAXI RANK IN NTAMU STORE TO APPROVED TAXI R/ WAKHENI SCHOOL AND TURN LEFT ON ROAD P235-1 TI	ANK IN MTUB HEN JOIN JO	ATUBA TAXI RANK VIA NKONYANA SCHOOL, MASANGO, KWANTULI, HN ROSS HIGHWAY DIRECT TO MTUBATUBA TAXI RANK AND	
12.9	22074422074400	146177 - PHAPHASI TO MTUBATUBA			
	CROSS N2 ROA		AD AND TURI	3A. FROM P484 ROAD VIA MYAKAZA, NKOMBOSE, BHOBOZA, N RIGHT TO JOIN INYATHI ROAD AND TURN RIGHT AGAIN TO JOIN	
12.10	22074422074400	146178 - 31. FROM TAXI RANK IN BHEKAMANDLA TO TA	XI RANK IN M	ITUBATUBA.	
	KWANQIMULAN	ED TAXI RANK IN BHEKAMANDLA TO APPROVED TAXI R E, TURN RIGHT ON N2, VIA EMASUNDWINI, MANGENEHI IUBATUBA DIRECT TO MTUBATUBA TAXI RANK AND RE	LATHINI, KWA	3ATUBA, PASS MDUNGANDLOVU, ZAMOKUHLE BAR, MIKHONO, GO STRAIGHT AND TURN LEFT TO JOIN ROAD P235/1,	
12.11	22074422074400	146179 - 32. FROM TAXI RANK IN SHIKISHELA TO MTUB	ATUBA TAXI	RANK.	
	KWAMADABULI	SPHONGO, TURN LEFT TO JOIN ROAD P235/1, DIRECT	ΤΟ ΜΤUBATI		
12.12		1146180 - 33. FROM APPROVED TAXI RANK IN MAZALA T			
12.13	EMASUNDWINI,		FION, JOIN RO	, PASS MQELANE MARKET, JOIN N2 ROAD, TURN RIGHT, PASS DAD P235/1 HEADING TO MTUBATUBA TAXI RANK AND RETURN. VED TAXI RANK IN MTUBATUBA.	
				JBA, PASS ENKASENI, MDLETSHE, MGEZA, THANDANANI STORE,	
12.14	PHUMLANI, SOL			PROCEED STRAIGHT TO MTUBATUBA TAX RANK AND RETURN.	
12.14			HI ROAD, TUF	RN LEFT ON RIVERVIEW ROAD, TURN RIGHT ON P237 ROAD. JOIN	
	3. FROM APPROVED TAXI RANK IN MTUBATUBA, TURN LEFT ON INYATHI ROAD, TURN LEFT ON RIVERVIEW ROAD, TURN RIGHT ON P237 ROAD, JOIN N2, TURN LEFT AND PROCEED STRAIGHT, TURN RIGHT TO JOIN ROAD R102, PROCEED STRAIGHT TO EMPANGENI, TAKE TURNER ROAD, STRAIGHT TO B-RANK RETURN BACK ON TURNER ROAD, TURN LEFT ON R34, TURN RIGHT TO A-RANK AND RETURN.				

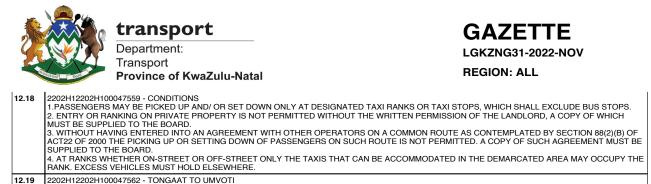
		transport	GAZETTE
235		Department:	
24		Transport	LGKZNG31-2022-NOV
	NUMBER SAIL	Province of KwaZulu-Natal	REGION: ALL
12.15	2207442209QU10	0053396 - MTUBATUBA TO MANDENI	
		GENI, TURN RIGHT, JOIN ROAD R102, PASS EMPA	ATHI ROAD, TURN LEFT ON RIVERVIEW ROAD, TURN RIGHT ON P237 ROAD, JOIN N2, NGENI, PASS GINGINDLOVU, TURN RIGHT ON ROAD P459, STRAIGHT TO MANDENI
	RESTRICTION: O	NLY DROPPING OF PASSENGERS IS ALLOWED.	
12.16		053408 - MTUBATUBATO DURBAN.	
	ROAD, TURN LEF PASSENGERS C. STREET, TURN L	FT, STRAIGHT EMPANGENI, TURN RIGHT TO ROAL AN ONLY BE DONE) THAN JOIN M41 ROAD, PASS (.EFT ON UMNGENI ROAD, PROCEED TO LEOPARD	YATHI ROAD, LEFT ON RIVERVIEW ROAD, TURN RIGHT ON P237 ROAD, JOIN N2) R102, PASS EMPANGENI, STANGER, TONGAAT, VERULAM (DROPPING OFF GATEWAY AND JOIN M4, PROCEED STRAIGHT TO DURBAN, TURN RIGHT ON ARGYLE ROAD, TURN RIGHT TO ALICE STREET STRAIGHT TO UMNGENI, TURN LEFT, ND RETURN NO IMMEDIATE PASSENGERS BETWEEN THE TWO POINTS.
	RESTRICTIONS:	NO PICKING UP ALONG THE ROUTE.	
	ALTERNATIVE R	DUTE.	
	PROCEED STRA	IGHT ON FREEWAY, PASS MTHUNZINI TOLLGATE, JRBAN, JOIN ARGYLE STREET, TURN LEFT UMNG	THI ROAD, TURN LEFT ON RIVERVIEW ROAD, TURN RIGHT ON P237 ROAD, JOIN N2, MVOTI PLAZA, TURN LEFT ON M4 ROAD, PASS BALLITO, MHLANGA, LALUCIA, ENI ROAD, PROCEED LEOPARD ROAD, TURN RIGHT PROCEED TO WARWICK IAD, TURN LEFT, PROCEED ON UMNGENI ROAD, STRAIGHT TO DURBAN STATION
	ALTERNATIVE R	OUTE.	
	LEFT, PROCEED	STRAIGHT PASS MTHUNZINI TOLLGATE, UMVOTI	ATHI ROAD, TURN LEFT ON RIVERVIEW, TURN RIGHT ON P237 ROAD, JOIN N2, TURN PLAZA, TONGATHI TOLLGATE PROCEED STRAIGHT, TURN LEFT ON ROAD R102, CEED AND UMNGENI ROAD, STRAIGHT TO DURBAN STATION AND RETURN.
	ONLY DROPPING	G OF PASSENGERS IS ALLOWED.	
12.17	2207442207W310	0053398 - MTUBATUBA TO RICHARDS BAY	
	LEFT, PROCEED		I ROAD, LEFT ON RIVERVIEW ROAD, TURN RIGHT ON P237 ROAD,JOIN N2, TURN ENSELENI, DROP AND PROCEED ON ROAD P517,CROSS N2, JOIN P231, STRAIGHT
12.18	220744220761100	53400 - MTUBATUBA TO NONGOMA.	
	RIGHT ON RIVEF		RANK IN NONGOMA, FROM MTUBATUBA TAXI RANK, JOIN INYATHI ROAD, TURN SS HLABISA, NO PICKING UP ANDDROPPING OFF OF PASSENGERS, PROCEED AXI RANK AND RETURN.
12.19	220744220744000	053418 - NTONDWENI TAXI RANK TO MTUBATUBA	TAXI RANK.
	BUTHELEZI, HLA KHULEKANI STO SEBENZANATHI EMKHUHLWINI, (ZANE, SIKOTHINI STORE, NDIMANDE HIGH SCHOO RE, NDIMANDE BRIDGE, SEBENZANATHI TEA ROO TEA ROOM, MANZAMNANDI SCHOOL, MBONGWEN	ANK IN MTUBTUBA PASS ZAMANI STORE ON ROAD D495, DUMA SCHOOL, MEYIWA, DL, WOZA STORE, EMBONGOLWENI AND KOIN RAOD D1913 TURN RIGHT PASS IM, MANZAMNANDI SCHOOL, KHULEKANI STORE, NDIMANDE BRIDGE, II SCHOOL, BHEKUMUSA CHURCH, QEDUMONA STORE, EZAGILENI, EMGANWINI AD AND TURN RIGHT AT KWASQUMBE INTERSECTION THEN LEFT AT NKODIBE II RANK.
12.20	220744220744000	053407 - KWAMSANE TAXI RANK TO MTUBATUBA	TAXI RANK
	INYATHI ROAD, 1	FURN LEFT ON RIVERVIEW ROAD, THEN TURN RIG	RANK IN KWAMSANE TOWNSHIP FROM MTUBATUBA TAXI RANK, TURN LEFT ON 3HT ON ROAD P237, TURN LEFT ON N2 ROAD PASS FOUR OF US, MKHONZA, RANK AND RETURN NO RESTRICTION ON PICK UP AND DROP PASSENGERS.
12.21	220744220744000	053406 - VULAMEHLO TAXI RANK TO MTUBATUBA	TAXI RANK.
		D TAXI RANK IN VULAMEHLO, PASS EMALANDA H TUBATUBA TAXI RANK AND RETURN.	P.SCHOOL, EMAJUBENI, BHEKANI EZINGQAWENI, KWANSISANDE JOIN ROAD P235,
12.22	220744220744000	053405 - RIVERVIEW TAXI RANK TO MTUBATUBA T	AXI RANK.
		D TAXI RANK IN RIVERVIEW TO APPROVED TAXI F T TO MTUBATUBA TAXI RANK AND RETURN.	ANK IN MTUBATUBA, PROCEED ON RIVERVIEW ROAD, PASS MTUBATUBA PRIMARY
12.23		053404 - PHAPHASI TAXI RANK TO MTUBATUBA TA	XI RANK.
	KWASHANDU ST	ORE, JOIN ROAD P484, VIA SWELIHLE STORE, ESI ATION, CROSS N2 ROAD, JOIN P237, TURN LEFT O	ANK IN MTUBATUBA, PASS BONGANI STORE, DUTCH REFORM CHURCH, GQOKWENI, NKOMBOSE, MNYAKAZI, MDUNGE BUTCHERY, EMNGAMAZINI, FOUR OF N RIVERVIEW ROAD, TURN RIGHT ON INYATHI ROAD, STRAIGHT TO MTUBATUBA
	ALTERNATIVE R	OUTE	
	CROSS N2 AND		ANK IN MTUBATUBA. FROM P484 ROAD VIA MYAKAZA, NKOMBOSE, BHOBOZA,) AND TURN RIGHT TO JOIN INYATHI ROAD, AND TURN RIGHT AGAIN TO JOIN)NK AND RETURN.
12.24		053403 - SOMKHELE TAXI RANK TO MTUBATUBA T	
		A, NKWALINI, MDOLOMBA, NINELA MANYAMFO, TH	RANK IN MTUBATUBA, PROCEED STRAIGHT TO ROAD P235/1, PASS MGWAZENI ANDANANI STORE, ZAKHE BOTTLE STORE, MASUKU DIRECT TO MTUBATUBA TAXI
12.25	220744220744000	053402 - 8. FROM KWAMAZIBUKO TAXI RANK TO M	TUBATUBA TAXI RANK.
			AXI RANK IN MTUBATUBA, PASS ECHIBINI, PROCEED STRAIGHT ON P235/1, AND CTION, ESKOM DIRECT TO MTUBATUBA TAXI RANK.

		transport	GAZETTE
4h		Department:	LGKZNG31-2022-NOV
		Transport	
	SALK SALK	Province of KwaZulu-Natal	REGION: ALL
12.26	2207442207TM10	0053401 - 7. MTUBATUBA TO HLUHLUWE.	
	HIGHWAY, JOIN		ED TAXI RANK IN HLUHLUWE, FROM MTUBATUBA TAXI RANK, STRAIGHT TO JOHN ROSS EW ROAD, TURN RIGHT AND PROCEED STRAIGHT JOINING N2 ROAD, PROCEED STRAIGHT RETURN.
12.27	22074422074400	053399 - MTUBATUBA TO HLABISA	
			ED TAXI RANK IN HLABISA, FROM MTUBA TAXI RANK GO STRAIGHT, JOIN JOHN ROSS ROAD P235-1, PROCEED STRAIGHT TO HLABISA AND RETURN.
2.28	22074422074400	147455 - NKUNDUSI TAXI RANK TO MTUBA	TUBA TAXI RANK
	EMPANGENI, JO		992 TO APPROVED TAXI RANK IN MTUBATUBA, PASS NKUNDUSI, QAKWINI, MFEKAYI, DAD AND TURN LEFT ON ROAD P237, NQIMULANE, TURN RIGHT ON JOHN ROSS HIGHWAY,
2.29	22074422074400	053413 - MACHIBINI TO MTUBATUBA TAXI F	ANK
	STORE, GUGULE	ETHU STORE, MLAMULI L.P. SCHOOL, GO S	D TAXI RANK IN MTUBATUBA, ROAD D857 PASS NKONYANE H.P.SCHOOL, EMANDLENI TRAIGHT AND JOIN P235/1 ROAD AND TURN RIGHT VIA BHEDANGAYE, QUBUKA, BATUBA, TURN RIGHT ON JOHN ROSS HIGHWAY, DIRECT TO MTUBATUBA TAXI RANK AND
12.30	22074422074400	053414 - GUNJANENI TAXI RANK TO MTUBA	TUBA TAXI RANK
	KWAMANQELE, VIA EGEDENI ES KWAMANQELE,	KWANKANYEZI, EGOSPEL, KWAMAKOTI NG SIQIWINI, GUNJANENI H.P.SCHOOL, KWAHL KWAFUKULA, EPARADAYISI, KWAZONDI, E	D TAXI RANK IN MTUBATUBA, FROM MTSHENGWANA, PASS KWADLAMINI, KWAMBUYISA, ENZENI, KWAGUMBI, KWAMABHALANE, KWASHOZI, KWAMAFELENTWENI, JOIN ROAD P348 UMIZINQ, EMBENGENI, KWANKOSI, ESHESHEVENI, KWAXULU, KWADINGA, KWASHANGASE, PHAYINDINI, KWAQUBUKA, JOIN ROAD P235/1 PASS EMGXANYINI, ESIGQOGQOGQOWENI, IIGHWAY DIRECT TO MTUBA TAXI RANK AND RETURN
12.31	22074422074400	053415 - MANANDINI TAXI RANK TO MTUBA	TUBA TAXI RANK
	KWILIZA, JOIN N		TAXI RANK IN MTUBATUBA, ROAD D759 VIA KWANDODA, MTHIYANE, VUMASE, MNTAMBO, KWAZULU, TURN LEFT ON ROAD P235/1, TURN LEFT ON ROAD P237 AND TURN RIGHT ON I RANK AND RETURN
12.32	22074422074400	053416 - KWAMSHAYA TAXI RANK TO MTU	BATUBA TAXI RANK
	MTHIYANE, ESIF	HEKEPHEKENI, GEZINHLINIZIYO TRADING	, MGENGE, GUMEDE, MPINGO, MDLETSHE, MKHIZE, SAGM CHURCH, NDLOVU MAJAMISA, STORE, PASS BHOBOZA CROSS ROADS, GO STRAIGHT JOINING RIVERVIEW ROAD, TURN IN JOHN ROSS HIGHWAY, STRAIGHT TO MTUBATUBA TAXI RANK AND RETURN.
12.33	22074422074400	053417 - MGASELA TAXI RANK TO MTUBAT	UBA TAXI RANK
	ETHAYINI, KWAN	DABANDABA AND JOIN RAOD D495 TURN	TAXI RANK IN MTUBATUBA PASS MCHAKNWINI SCHOOL, KWAJUBISA STORE, ZENZELE, RIGHT PASS KWAMAFULEKA CROSS ROAD, MNGOMEZULU, MCHAKWINI MARKET, MARKET THEN TURN LEFT AND JOIN RAOD P235/1 DIRECT TO MTUBATUBA TAXI RANK AND

		transport Department: Transport Province of KwaZulu-Natal		GAZETTE LGKZNG31-2022-NOV REGION: ALL
1)	Application Nun	nber: APP0145260	2)	Gazette Number: LGKZNG31-2022-NOV
3)	Applicant: S SH ID NO. 85031860 Association: DA		4)	Applicant Address: ROOM 27 DALTON MENS HOSTEL DURBAN 4001
5)	Existing Licence ID NO. 45040154	e Holder: HM SHEZI 148084	6)	Existing Licence Holder Address: P O BOX 1116 NKANDLA KWAZULU-NATAL KWA-ZULU NATAL 3855
7)	Type of applicat	tion: DECEASED TRANSFER AND NEW OPERATING	8)	Operating Licence Number: LKNKZN0115923
9)	Vehicle Type: M	INIBUS TAXI	10)	1 X 9-16 (SEATED) + 0 (STANDING)
11)	Region: DURBA	N CENTRAL		
12.1	FROM RANK NU WESTERN FREE RIVER, PASS DC NTUMENI, INTO	WAY (N3), INTO THE N2 AND PROCEED ALONG THE N2, PAS	SS TONO AD, FRO	TT INTO GALE STREET, TURN LEFT INTO BEREA ROAD, INTO THE GAAT TOLLGATE, PASS MVOTI TOLLGATE AND ACROSS TUGELA M ESHOWE STRAIGHT TO OSBORNE ROAD, TURN LEFT TO 9 OFF PASSENGERS, GO THROUGH TO LINDELA, PASS
12.2	FROM RANK NU THE N3, INTO TH	IE N2 NORTH COAST AND ALONG THE N2, PASS TONGAAT	TOLLGA	N RIGHT INTO GALE STREET, TURN LEFT INTO BEREA ROAD, INTO ITE, PASS MVOTI TOLLGATE, KEEP LEFT TO TAKE KWADUKUZA OFF ASS JAMESON DRIFT, PASS DOLWANE MFONGOSI, DIRECT AND
12.3	FROM LINDELA	BACK TO LINDELA DOING THE SAME.	ULWAN	E RIVER PASS MANYANE RIVER STRAIGHT TO JAMESON DRIFT
12.4	FROM RANK IN I)054040 - LINDELA TO KRANSKOP LINDELA ROAD RANK STRAIGHT TO NDDONDO NDWANE PA RETURN TO LINDELA	SS TUG	ELA RIVER, PASS NTUNJAMBILI STRAIGHT TO KRANSKOP PICK
12.5			ND DRO	P PASSENGERS STRAIGHT TO INKANDAL DIRECT AND RETURN
12.6	FROM LINDELA	0054042 - LINDELA TO ESHOWE & NKOSINI RANK LEFT TOP NKOSINI BACK TO LINDELA TURN RIGHT TO TURN DOING THE SAME) SUNGI	ULWENI NTUMEIN PICK AND DROP ALL THE WAY TO ESHOWE
12.7	2206LS2206LS00 PASSENGERS E		THIN TH	E PROVINCE OF KZN ONLY.NO PICKING UP OR SETTING DOWN OF

		transport Department: Transport Province of KwaZulu-Natal		GAZETTE LGKZNG31-2022-NOV REGION: ALL
1)	Application Nun	nber: APP0145267	2)	Gazette Number: LGKZNG31-2022-NOV
3)	Applicant: WS M ID NO. 68112057 Association: INS	ITHEMBU '94088 SELENI TAXI ASSOCIATION	4)	Applicant Address: PO BOX 3120 RICHARDS BAY 3120
5)	Existing Licence ID NO. NOT APP	e Holder: NOT APPLICABLE PLICABLE	6)	Existing Licence Holder Address: NOT APPLICABLE
7)	Type of applicat	ion: NEW OPERATING LICENCE	8)	Operating Licence Number: LGKZN0703000953
)	Vehicle Type: M	INIBUS	10)	1 X 15 (SEATED) + 0 (STANDING)
1)	Region: KING C	ETSHWAYO	-	
2.2	INDUSTRIES, IN 2207W322074410 NSELENI TAXI R	TO HABOUR, AND INTO RICHARDS BAY TAXI RANK 2053135 - NSELENI TO MTUBATUBA	AND RETURN.	AND INTO BRACKEHAM ROAD, INTO ALTON ROAD, INTO BUSINES
2.3		12, PROCEED ALONG N2, TURN LEFT INTO MKHUZE	TAXI RANK AND	RETURN.
12.4	NSELENI TAXI R EMPANGENI RA EMPANGENI RA	IL, TURN LEFT TO MAIN ROAD THEN TURN RIGHT E	BY USING TANNER	EMPANGENI RAIL, TURN RIGHT LEAVING N2 TO R34 ROAD TO R ROAD, LEAVE TANNER ROAD STRAIGHT TO THE TAXI RANK AT , TURN LEFT JOINING MAXWELL STREET, TURN LEFT TO
12.5		0053142 - NSELENI TO MKHOMA TAXI RANK INTO BHEJANE ROAD, PROCEED ALON	G BHEJANE, PAS	S MKHOMA (PICK UP PASSENGERS), MKHOMA TAXI RANK AND
12.6		0053143 - NSELENI TO MABHUYENI TAXI RANK USING BHEJANE ROAD TO MABHUYEN	I (PICK UP PASSE	NGER), RETURN OR PROCEED TO EMPANGENI AS PER ROUTE 4
12.7		0053144 - NSELENI TO KWANGWANASE INTO N2, PROCEED ALONG N2 PASS MKHUZE & TL	JRN LEFT INTO P	522/1 AND PROCEED INTO KWANGWANASE TAXI RANK AND

		transport Department: Transport Province of KwaZulu-Natal		GAZETTE LGKZNG31-2022-NOV REGION: ALL
1)	Application Nur	nber: APP0145279	2)	Gazette Number: LGKZNG31-2022-NOV
3)	Applicant: NE N ID NO. 44030309 Association: SIG		4)	Applicant Address: HOUSE NO 100403 CHIBINI AREA
5)	Existing Licenc ID NO. NOT APP	e Holder: NOT APPLICABLE PLICABLE	6)	3242 Existing Licence Holder Address: NOT APPLICABLE
7)	Type of application	tion: NEW OPERATING LICENCE	8)	Operating Licence Number: LGKZN0903000320
9)	Vehicle Type: M		10)	1 X 15 (SEATED) + 0 (STANDING)
11)	Region: ILEMBE			
12.1	FROM TONGAA	1047542 - TONGAAT CBD TO BELVERDERE T TAXI RANK TO BELVEDERE NE TURN RIGHT INTO MAIN ROAD R102 TURI	N RIGHT INTO DAHLJA F	OAD TO STATION AND PROCEED TO RANK.
12.2	FROM TONGAA	0047543 - TONGAAT CBD TO BHAMSHELA T TO BHAMSHELA NE TURN LEFT AT ROBOT TO R102 MAIN RO/	AD TURN LEFT R614 TAK	KE NOORDSBURG ROAD AND PROCEED TO BHAMSHELA TAXI
12.3	FROM TONGAA	0047544 - TONGAAT TO CHIBINI T TAXI RANK ON MARKET LANE TURN LEFT II GHT PASS DEDA SCHOOL AND PROCEED TO		URN LEFT INTO NOODSBURG ROAD (R614),PASS BHAMSHELA TAX AND RETURN ALONG THE SAME ROUTE.
12.4	FROM TONGAA M13 JS MRWICK			IAIN ROAD (R102) INTOM41 SOUTH ONTO N2 WEST INTO N3 ONTO ROAD INTO ANDERSON STREET TO PINETOWN TAXI RANK AND
12.5	TONGAAT TAXI TONGAAT TAXI	0047549 - TONGAAT AT EMPANGENI RANK TO EMPANGENI RANK ON MARKET LANE TURN LEFT INTO R: GENI TAXI RANK NEAR BOXER SUPERMARKI		INGINDLOVU PASS FELIXTON TO R34 TURN LEFT AND PROCEED THE SAME ROUTE.
12.6	FROM CHIBINI T			BHAMSHELA PASS NSUZE POLICE STATION PASS KWAMAZIBUKO NGAAT TAXI RANK AND RETURN ALONG THE SAME ROUTE.
12.7	FROM BHAMSH	0047554 - BHAMSHELA TO KWA-MAPHUMULC ELA TAXI RANK ROAD R614 PASS NSUZE PO URN TOWARDS KWA-MAPHUMULO TAXI.		RN TO QINISANI SCHOOL CROSS THE BRIDGE TO UMVOTI T
12.8	2202H12202H10	0047555 - CHARTER SERVICE :		
	FROM SIQALOK EN ROUTE.	UHLE TAXI RANK TO POINTS WITHIN THE PR	OVINCE OF KWAZULU-I	NATAL ONLY. NO PICKING UP OR SETTING DOWN OF PASSENGERS
12.9			O DALTON TAXI RANK	AND RETURN ALONG THE SAME ROUTE. RANK RETURN ALONG
12.10	FROM TAXI RAN			NG OFF, PASS QINISANI SCHOOL UP TO FAIRBREEZE GHT INTO MARKET LANE TO TONGAAT TAXI RANK.
12.11	FROM TONGAA	STREET AND PROCEED TO STANGER TAXI R	NTO R102 MAIN ROAD,T ANK NEAR CHECKERS \$	URN LEFT INTO CHIEF ALBERT LUTHULI STREET, TURN RIGHT SHOPPING CENTRE AND FROM STANGER TO TONGAAT TAXI RANK
12.12	FROM TONGAA	NTO IRELAND STREET AND PROCEED TO TH		URN LEFT INTO VINCENT DICKSON STREET, TURN LEFT INTO WIC ND STREET AND FROM VERULAM TO TONGAAT TAXI RANK ALONG
12.13	FROM TONGAA			RN LEFT AT NOORDSBURG ROAD,R614,PASS NEWTOWN, SBHUDL RETURN TO TONGAAT TAXI RANK ALONG THE SAME ROUTE.
12.14	FROM TONGAA BOYD HIGHWAY DRIEFONTEIN T	(M4) TURN RIGHT INTO BALLITO DRIVE (M4)),LEFT INTO COMPENSA OAD RIGHT INTO HAWK	2 TURN LEFT ONTO WATSON HIGHWAY (M43) TURN LEFT ON LEO TION BEACH ROAD TO DRIEFONTEIN TAXI RANK .FROM INS ROAD BALLITO DRIVE (M4) ACROSS N2 LEFT INTO R102 TO
12.15	FROM TONGAA	0047541 - TONGAAT TO LA MERCY T TAXI RANK ON MARKET LANE TURN LEFT A IIN AVENUE, LEFT AT SOUTH BEACH ROAD T		GHT AT WATSON HIGHWAY (M43)RIGHT AT GENAZZANO ROAD, RETURN ALONG THE SAME ROUTE.
12.16	FROM TONGAA	SCHOOL PROCEED INTO CROSS THE BRIDG		NOODSBURG ROAD R614, TURN RIGHT INTO KWAMAZIBUKO, PASS SOCEED TO KWA-MAPHUMULO TAXI RANK AND RETURN ALONG
	2202H12100H31			



2.19 2202H12202H100047562 - TONGAAT TO UMVOTI FROM TONGAAT TAXI RANK ON MARKET LANE TURN LEFT INTO R102 MAIN ROAD TURN LEFT NOODSBURG ROAD R614 TURN RIGHT KWAMAZIBUKO PASS QINISANI HIGH SCHOOL STRAIGHT AND CROSS THE BRIDGE PROCEED TO UMVOTI TAXI RANK RETURN ALONG THE SAME ROUTE.

×.		transport		C A ZETTE
23		transport Department:		GAZETTE
		Transport		LGKZNG31-2022-NOV
	ALSIALKUNE SAULE	Province of KwaZulu-Natal		REGION: ALL
1)	Application Nu	mber: APP0145288	2)	Gazette Number: LGKZNG31-2022-NOV
3)	Applicant: TT K ID NO. 6905210 Association: VF		4)	Applicant Address: P.O BOX 1168 VRYHEID
5)	Existing Licenc ID NO. 6705085	e Holder: SM KHANYI 331088	6)	3100 Existing Licence Holder Address: P O BOX 1168 VRYHEID KWAZULU NATAL
				3100
7)	Type of applica	tion: RENEWAL AND DECEASED TRANSFER	8)	Operating Licence Number: LGKZN0803000973
9)	Vehicle Type: N	IINIBUS	10)	1 X 15 (SEATED) + 0 (STANDING)
11)	Region: ZULUL	AND		
12.1	2100M12206KG	10047701 - VRYHEID PLAZA TAXI RANK TO MSAHWENI TAX	I RANK	
	FROM VRYHEID LEFT INTO R69, RANK AND RET	CONTINUE AND TURN RIGHT INTO P274, CONTINUE AND	IEID PLAZ PASS MN	A TAXI RANK IN VRYHEID INTO STRETCH CRESCENT ROAD, TURN YATHI POST OFFICE AND CONTINUE TO MSAHWENI STORE TAXI
12.2	2100M12100M10	00047987 - VRYHEID PLAZA TO SKOLBERG		
) PLAZA TAXI RANK INTO CHURCH STREET, TURN RIGHT I I BERG TAXI RANK AND RETURN.	NTO EMME	ET STREET, JOIN R33, CONTINUE WITH THE SAME ROAD AND TURN
12.3	2207J62207J500	0047989 - BHEKUZULU TO VRYHEID		
	THE SAME ROA	AD AND JOIN CHURCH STREET,CONTINUE WITH SAME ROA T INTO SOUTH STREET, CONTINUE WITH THE SAME ROAD	D AND TU	NTO R69, TURN RIGHT INTO STRETCH CRESCENT , CONTINUE WITH IRN LEFT INTO WEST STREET, CONTINUE WITH THE SAME ROAD N RIGHT INTO STRETCH CRESCENT AND TURN LEFT INTO
12.4	2207J52209R30	0047990 - VRYHEID PLAZA TO ZUNGWINI		
	TURN LEFT INT CONDITION:) PLAZA TAXI RANK, INTO UTRECHT STREET, CONTINUE W O D349 TO ZUNGWINI TAXI RANK AND RETURN. I SETTING DOWN OF PASSENGERS ONLY PERMITTED AT		SAME ROAD AND JOIN P34/4 CONTINUE WITH THE SAME ROAD AND
12.5		0047986 - VRYHEID PLAZA TO DANNY DALTON	HANKS AP	D AUTIONISED TAXI STOPS.
) PLAZA TAXI RANK INTO CHURCH STREET, CONTINUE WI ETURN ALONG THE SAME ROUTE.	TH THE SA	ME ROAD, JOIN R34, CONTINUE WITH THE SAME ROAD, TO DANNY
12.6	2100M11000FT1	0047692 - VRYHEID TO WANDERERS & WOLMARANS (WAN	DERERS	& WOLMARANS)
	STREET, LEFT I PASSING GREY	NTO JOUBERT STREET, THEN RIGHT AGAIN INTO PIENAAF	R STREET IN N3 PAS	REET, INTO R34 AND TURN RIGHT INTO N11 INTO LAINGSNEK , IN VOLKRUST, THEN CONTINUE WITH R23 PAST STANDERTON, SING HEIDELBERG TURN LEFT TO M2 WEST,TURN INTO RISSIK URG, AND RETURN USING THE SAME ROUTE
12.7	2207J52100FK1	0047693 - VRYHEID PLAZA TAXI RANK TO NONGOMA		
				ITO R66, CONTINUE WITH THE SAME ROAD, TURN RIGHT INTO NG R66 INTO NONGOMA TAXI RANK AND RETURN USING THE SAME
12.8	2100M12206YW	10047695 - VRYHEID PLAZA TAXI RANK TO MAHLABATHINI		
		AXI RANK INTO CHURCH STREET, INTO R34 CONTINUE WI TO MAHLABATHINI THEN PROCEED TO MASHONA TAXI RA		ME ROAD TURN LEFT INTO R66 AND CONTINUE WITH R66, THEN RETURN USING THE SAME ROUTE
12.9	2100M121005B1	0047696 - VRYHEID PLAZA TAXI RANK TO EMPANGENI		
	ROAD, PASS ME			EFT INTO EAST STREET INTO R34 AND CONTINUE WITH THE SAME TURN RIGHT INTO EMPANGENI TAXI RANK AND RETURN.
12.10	2100M12206LS1	0047697 - VRYHEID PLAZA TAXI RANK TO DURBAN		
	PASS GINGINDI AND TURN RIGH INTO UMGENI F	LOVU TILL JOIN N2 PROCEED ALONG N2, PASS BALLITO TH	IEN CONT	UE ALONG R34, PASS MELMOTH JOINING R66, PASS ESHOWE, INUE ALONG THE COAST THEN TURN LEFT INTO UMGENI ROAD O NEW MARKET TURN INTO OLD FORT ROAD THEN TURN LEFT
12.11	2100M12100HB	10047698 - VRYHEID PLAZA TO PONGOLA		
) PLAZA TAXI RANK INTO STRETCH CRESCENT, TURN LEF N LEFT INTO N2 AND PROCEED UNTIL REACHING PONGOL		9, CONTINUE ALONG R69, PASS LOUWSBURG, CONTINUE ALONG NK, AND RETURN.
	RETURN JOURN	NEY: SAME AS FORWARD.		

		transport Department: Transport Province of KwaZulu-Natal	GAZETTE LGKZNG31-2022-NOV REGION: ALL
12.12	2100M12207J810	0047699 - VRYHEID PLAZA TO PAULPIETTER	SBURG.
		PLAZA TAXI RANK INTO STRETCH CRESCEI IT INTO PAULPIETTERSBURG TAXI RANK.	NT ROAD, TURN LEFT INTO R69, TURN LEFT INTO P34/4, CONTINUE WITH THE SAME ROAD
	RETURN.		
	TURN RIGHT IN	PLAZA TAXI RANK, INTO CHURCH STREET, TO PAULPIETTERSBURG TAXI RANK AND RI IEY: SAME AS FORWARD JOURNEY.	TURN RIGHT INTO EMMET STREET, JOIN R33, CONTINUE WITH THE SAME ROAD AND ETURN.
12.13	2100M121004P1	0047700 - VRYHEID PLAZA TAXI RANK TO D	UNDEE.
		PLAZA TAXI RANK, TURN RIGHT INTO CHUF RN RIGHT INTO DUNDEE TAXI RANK AND RE	ACH STREET, CONTINUE ALONG CHURCH STREET, JOIN R34 BECOMING R33, INTO AND TURN.
	RETURN JOURN	IEY: SAME AS FORWARD JOURNEY.	
12.14	2207J52100M100	0047988 - VRYHEID PLAZA TO HLOBANE.	
	FROM VRYHEID TAXI RANK.	PLAZA TAXI RANK INTO STRETCH CRESCE	NT ROAD, TURN LEFT INTO R69 AND TURN RIGHT INTO P49 AND PROCEED TO HLOBANE
12.15	2100M12100F510	0047694 - VRYHEID PLAZA TAXI RANK TO NE	WCASTLE.
		TAXI RANK INTO CHURCH STREET, INTO R3 JING ALLEN STREET, PROCEED INTO NEWC	3 TURN RIGHT AT BLOOD RIVER, PASS UTRCHT, THEN TURN LEFT INTO R23 THEN TURN ASTLE TAXI RANK AND RETURN.
	RETURN JOURN	IEY: SAME AS FORWARD JOURNEY.	
12.16	1. PASSENGERS 2.ON THE IN BO STATION TAXI R	UND TRIP DURBAN, NO PASSENGERS MAY I ANK.	NLY AT DESIGNATED TAXI RANK OR TAXI STOP, WHICH SHALL EXCLUDE BUS STOPS. BE PICKED UP EN ROUTE FROM LEAVING VRYHEID, UNTIL REACHING THE DURBAN
3.ON THE RETURN TRIP TO VRYHEID, NO PASSENGERS MAY BE SET DOWN UNTIL REACHING VRYHEID. 4.ENTRY OR RANKING ON PRIVATE PROPERTY IS NOT PERMITTED WITHOUT WRITTEN PERMISSION OF THE LANDLORD, A COPY O SUPPLIED TO THE BOARD.			
	5.WITHOUT HAV	ING ENTERED INTO AN AGREEMENT WITH (THE PICKING UP OR SETTING DOWN OF PA	OTHER OPERATOR ON A COMMON ROUTE, AS CONTEMPLATED BY SECTION 88 (2)(B) OF ASSENGERS ON SUCH ROUTE IS NOT PERMITTED. A COPY OF SUCH AGREEMENT MUST
	6. RANK PERMIT 7.PICKING UP O	S ARE REQUIRED FOR ALL RANKS, IN PART	ICULAR FOR: DURBAN, JOHANNESBURG, EMPANGENI, NEWCASTLE AND PONGOLA. PERMITTED AT RANKS AND AUTHORISED TAXI STOPS. ITE OPERATING LICENCES.

		transport		GAZETTE
0		Department:		LGKZNG31-2022-NOV
3		Transport		
	Statute Suit	Province of KwaZulu-Natal		REGION: ALL
1)	Application Nun	nber: APP0145340	2)	Gazette Number: LGKZNG31-2022-NOV
· /	Applicant: FT M ID NO. 75120306 Association: NG		4)	Applicant Address: 030435 SHUNGWINI ROAD KWANGCOLOSI HILLCREST 3650
	Existing Licence ID NO. 28051702	e Holder: F MSOMI 204085	6)	Existing Licence Holder Address: 12359 PO BOX HILLCREST 3650
7)	Type of applicat	ion: DECEASED TRANSFER	8)	Operating Licence Number: LGKZN1503002593
	Vehicle Type: M		10)	1 X 15 (SEATED) + 0 (STANDING)
11)	Region: DURBA	N WEST		
12.1	2206RK2206RK0	0052162 - TWIN TO PINETOWN.		
	R103 OLD MAIN		, KLOOF	D TOWARDS HILLCREST TAXI RANK AND DROP, TURN LEFT TO , LEFT INTO OLD MAIN ROAD, TURN RIGHT TO ANDERSON ROAD
12.2	2206RK2206RK0	0052163 - KWANGCOLOSI TO DURBAN		
	LEFT TO R103 O	LD MAIN ROAD, LEFT INTO M13,LEFT INTO N3, LEFT INTO SF TRE, BACK INTO N3, LEFT INTO BEREA ROAD NORTH, INTO	PINE RO	INANDA ROAD TOWARDS HILLCREST TAXI RANK AND DROP, TURN AD,DROP OFF ONLY AT CALTEX GARAGE OPPOSITE PAVILLION TCH ROAD DROP AND PICK UP, AND RETURN ALONG THE SAME
	CONDITION/RES	TRICTION:-RANK PERMITS FOR THE ABOVE ROUTE TO BE	SUBMITT	ED BY EACH MEMBER.
12.3	2206RK2206RK0	0052164 - KWANGCOLOSI/NQETHO TO DURBAN.		
	TURN LEFT TO F	R103 OLD MAIN LEFT INTO M13,LEFT INTO N3, LEFT INTO SP TRE, BACK INTO N3, LEFT INTO BEREA ROAD NORTH, INTO	INE ROA	D INANDA ROAD TOWARDS HILLCREST TAXI RANK AND DROP, ID, DROP OFF ONLY AT CALTEX GARAGE OPPOSITE PAVILLION TCH ROAD, DROP AND PICK UP, AND RETURN ALONG THE SAME
	CONDITION/RES	STRICTION:-RANK PERMITS FOR THE ABOVE ROUTE TO BE S	SUBMITT	ED BY EACH MEMBER.
12.4	21004R2206RK0	0049725 - KWANGCOLISI/NQETHO TO PINETOWN		
	R103 OLD MAIN			OAD TOWARDS HILLCREST TAXI RANK AND DROP, TURN LEFT TO DF, LEFT INTO OLD MAIN ROAD, TURN RIGHT TO ANDERSON ROAD
12.5	2206RK2206RK0	0052165 - KWANGCOLISI/NQETHO TO DURRBAN VIA INANDA	١	
		ROAD TAXI RANK, INTO P259,RIGHT INTO P100,RIGHT INTO H ROAD, DROP AND PICK UP, AND RETURN ALONG THE SAI		T INTO P93/M25,INTO NORTH COAST, JOINING UMGENI ROAD, TE IN REVERSE
12.6	2206NE22068T10	0052784 - HILLCREST TO PIETERMARITZBURG		
		ST TAXI RANK TURN TO N3 R103 TO LEFT MPUMALANGA RO RN TO N3 TO PIETERMARITZBURG AND RETURN.	AD THE	N TURN RIGHT INCHANGA ROAD TO JOIN OLD MAIN REDMOR
12.7	21004R2206PE00	0049726 - NQETHO TO WATERFALL		
		ROAD BECOMING FISHER ROAD, TURN RIGHT INTO BRAKEI XI RANK ON INANDA ROAD, DROP AND PICK UP, AND RETUR		OAD PICK AND DROP, TURN RIGHT AGAIN INTO INANDA ROAD TO G THE SAME ROUTE IN REVERSE.

		transport		GAZETTE
2		Department:		LGKZNG31-2022-NOV
4		Transport Province of KwaZulu-Natal		REGION: ALL
1)	Application Nur	nber: APP0145380	2)	Gazette Number: LGKZNG31-2022-NOV
3)	Applicant: PB M ID NO. 6410105 Association: ZA		4)	Applicant Address: P O BOX 1397 VERULAM 4339
5)	Existing Licenc ID NO. NOT APP	e Holder: NOT APPLICABLE PLICABLE	6)	Existing Licence Holder Address: NOT APPLICABLE
7)			8)	Operating Licence Number: LGKZN1403001686
9) 11)	Vehicle Type: M Region: GREAT		10)	1 X 15 (SEATED) + 0 (STANDING)
12.1	FROM IRELAND		MING EST	I RIGHT INTO MOSS STREET, TURN RIGHT INTO RUSSOM STREET, UARY DRIVE, TURN LEFT INTO RUSSOM STREET, TURN LEFT INTO AXI RANK.
12.2	FROM IRELAND SHALIMAR ROA TO JOIN D1515, RIGHT INTO CEI VERULAM TAXI FROM IRELAND TURN LEFT EITH	D, TURN LEFT INTO CEMETARY ROAD, TURN LEFT P100, TURN RIGHT INTO P713, TURN LEFT P100, TURN AROUNI METARY ROAD, JOINING SHALIMAR ROAD, TURN LEFT IN RANK. STREET TAXI RANK PROCEED STRAIGHT UP TO BP GAR HER AT D1601, D1574, ANOTHER LEFT AT D1600 AND D16	EET, TURN TURN LEF D AT THE N TO MOSS : AGE, TURN 20 TO JOIN	I RIGHT INTO MOSS STREET, AT FOUR WAY STOP TURN RIGHT INTO TEITHER AT D1601, D1574 (ANOTHER LEFT AT D1600) AND D1600 NDWEDWE TAXI RANK ON P100, PROCEED ON P100 AND TURN STREET, TURN LEFT INTO IRELAND STREET AND RANK AT THE N RIGHT INTO INANDA ROAD, TURN RIGHT R102, TURN LEFT P100, I D1515, TURN RIGHT P713, TURN AROUND AT THE NDWEDWE TAXI
12.3	AT THE VERULA 2206U22206U20 FROM IRELAND	M TAXI RANK. 0047626 - VERULAM TO CANELANDS STREET TAXI RANK, PROCEED TO ROBOT AT MOSS STR	EET, TURN	DA ROAD, TURN LEFT INTO IRELAND STREET TAXI RANK AND RANK
	DUIKER ROAD, TURN AROUND, OR FROM IRELAND P100, TURN LEF RIGHT INTO LAF	LEFT INTO NYÂLA ROAD, RIGHT INTO LARSON ROÂD, BEI AND BACK TO P100 AND RETURN TO VERULAM TAXI RAI STREET TAXI RANK PROCEED TO BP GARAGE, TURN RIG TINTO NEW GLASGLOW ROAD BECOMING LARSON ROA	COMÍNG N NK ON THE GHT INTO I D, TURN L EFT P100, 1	NANDA ROAD, AT ROBOT TURN RIGHT INTO R102, TURN LEFT INTO EFT INTO DUIKER ROAD, TURN LEFT INTO NYALA ROAD, TURN TURN LEFT INTO PARK STATION ROAD, TURN AROUND ON STATION
12.4		0047627 - VERULAM - NDWEDWE MISSION		
	ROAD, TURN LE LEFT D1514, TU OR FROM IRELAND PASS CANELAN	FT AT CEMETARY ROAD, TURN LEFT AT P100, PASS CAN RN AROUND AT D1570 AND RETURN TO VERLAM ON THE STREET TAXI RANK PROCEED TOWARDS BP GARAGE, T IDS, COTTONLANDS, NDWEDWE COURT, NDWEDWE TAXI	ELANDS, C SAME RO URN RIGH	S STREET, AT THE FOURWAY STOP TURN RIGHT INTO SHALIMAR COTTONLANDS, NDWEDWE COURT, NDWEDWE TAXI RANK, TURN UTE. T INTO INANDA ROAD, TURN RIGHT INTO R102, TURN LEFT AT P100, RN LEFT D1514, TURN AROUND AT D1570, AND RETURN TO
12.5		RANK ON THE SAME ROUTE. 0047628 - NDWEDWE TO DURBAN		
12.5	FROM NDWEDW COTTONLANDS IRELAND STREE JOINING M41 ET TURN LEFT GRE ALTERNATIVE FROM M41, TUP PRINCE EDWAF NDWEDWE COL TURN LEFT INT	VE MISSION ON D1514, TURN RIGHT INTO P100, PROCEED , CANELANDS, TURN RIGHT INTO CEMETARY ROAD BECC ET, TURN AROUND AT THE RANK AND PROCEED STRAIG THER TURN LEFT INTO N2 SOUTHBOUND, LEFT NORTH C SY STREET, TURN RIGHT PRINCE EDWARD STREET AND RN LEFT M4, JOINING STANGER STREET, TURN RIGHT INT RD STREET AND RANK3.2.FROM NDWEDWE MISSION ON I URT, COTTONLANDS, CANELANDS, TURN RIGHT INTO CEI D IRELAND STREET, TURN AROUND AT THE RANK AND P	DMING SHA IT ON IREL OAST ROA RANK O ORDINA D1514, TUF METARY R	T, PASS NDWEDWE TAXI RANK, NDWEDWE COURT, ALIMAR ROAD, TURN LEFT, PASS MOSS STREET, TURN LEFT INTO LAND STREET, TURN RIGHT INTO INANDA ROAD, TURN LEFT R102, AD BECOMING UMGENI ROAD, TURN RIGHT LEOPOLD STREET, INCE ROAD, TURN LEFT INTO GREY STREET, TURN RIGHT INTO IN LEFT P100, PROCEED STRAIGHT TO NDWEDWE TAXI RANK, OAD BECOMING SHALIMAR ROAD, TURN LEFT INTO MOSS STREET, ITRAIGHT ON IRELAND STREET, JOINING OLD MAIN ROAD (M27),
12.6	2206U22202H10 FROM IRELAND INTO SHALIMAF TO TONGAAT TA FROM IRELAND	R BECOMING CEMETARY ROAD, TURN RIGHT INTO P100, 7 AXI RANK AND RETURN VIA THE SAME ROUTE.	TURN LEFT	N RIGHT INTO MOSS STREET AT FOUR WAY STOP, TURN RIGHT FINTO R102, PROCEED TO TONGAAT, TURN LEFT TO MARKET LANE INTO INANDA ROAD, AT THE ROBOT, TURN RIGHT INTO R102 AND IETURN VIA THE SAME ROUTE.
12.7	2206U222027Q1 5.1. FROM IREL/ SHALIMAR ROA RIGHT INTO BAI 5.2.FROM IRELA 5.1.5.3.FROM IR	0047630 - VERULAM TO STANGER AND STREET TAXI RANK PROCEED TO ROBOTS AT MOSS D, JOINING CEMETARY ROAD, TURN RIGHT INTO P100, TI LCOM STREET AND RANK AT MARKET PLAZA AND RETUF ND STREET TAXI RANK PROCEED TOWARDS BP GARAGI	STREET, JRN LEFT N VIA THE E, TURN RI DS BP GAF	TURN RIGHT INTO MOSS STREET AT FOUR WAY STOP, TURN RIGHT R102, TURN LEFT INTO CHIEF ALBERT LUTHULI STREET, TURN SAME AS ABOVE GHT INTO INANDA ROAD, TURN RIGHT R102, FROM R102 SAME AS RAGE, JOINING OLD MIAN ROAD (M27), TURN LEFT N2, TURN LEFT
12.8	FROM IRELAND SHALIMAR ROA (P530), JOINING FROM IRELAND INTO P100, TUR	D, TURN LEFT INTO CEMETARY ROAD, TURN LEFT INTO F P239, TURN AROUND AT THE DAM'S GATE AND RETURN STREET TAXI RANK PROCEED TO BP GARAGE, TURN RIG	P100, TURN TO VERUL GHT INTO I	I RIGHT INTO MOSS STREET, AT FOURWAY STOP, TURN RIGHT INTO N LEFT INTO NEW GLASGOW ROAD BECOMING LARSON ROAD AM TAXI RANK ON THE SAME ROUTE.OR NANDA ROAD, AT THE ROBOT TURN RIGHT INTO R102, TURN LEFT 30), JOINING P239, TURN AROUND AT THE DAM'S GATE AND

		transport Department: Transport Province of KwaZulu-Natal	GAZETTE LGKZNG31-2022-NOV REGION: ALL
12.9	FROM IRELAND INTO SHALIMAR SCHOOL, TURN FROM IRELAND	ROAD JOINING CEMETARY ROAD, TURN AROUND AT D575 AND RETURN TO VERU STREET TAXI RANK PROCEED STRAIGH	T AT MOSS STREET, TURN RIGHT INTO MOSS STREET, AT FOUR WAY STOP, TURN RIGHT RIGHT P100, STRAIGHT TO JOIN WICK STREET (P99), PASSING BARRS FLAT, UMDLOTI JLAM TAXI RANK ON THE SAME ROUTE. I TO BP GARAGE, TURN RIGHT INTO INANDA ROAD, TURN RIGHT INTO R102, TURN RIGHT INT SCHOOL, TURN AROUND AT D575 AND RETURN TO VERULAM TAXI RANK ON THE SAME
12.10	FROM IRELAND INTO SHALIMAR ROUTEFROM IR	ROAD, TURN LEFT INTO CEMETARY ROAD	OBOT AT MOSS STREET, TURN RIGHT INTO MOSS STREET, AT FOUR WAY STOP TURN RIGHT AD, TURN LEFT P100, TURN LEFT L368 AND RETURN TO VERULAM TAXI RANK ON THE SAME RAIGHT TO BP GARAGE, TURN RIGHT INTO INANDA ROAD, TURN RIGHT R102, TURN LEFT RANK ON THE SAME ROUTE.
12.11	FROM IRELAND LEFT N2 SOUTH	BOUND, LEFT INTO INANDA ROAD / UMG	T UP TO BP GARAGE, TURN RIGHT INTO INANDA ROAD, TURN LEFT R102, JOINING M41, TURN ENI ROAD, OFF-RAMP, STRAIGHT INTO UMGENI SERVICE ROAD, TURN RIGHT INTO UMGENI EFT INTO ANDERSON ROAD AND RANK, RETURN BACK TO VERULAM TAXI RANK ON THE
12.12	FROM NDWEDW JOINING SHALIN TURN LEFT M41 SAME ROUTE. FROM NDWEDW	IAR ROAD, TURN LEFT INTO MOSS STRE , TURN LEFT AT UMHLANGA ROCKS DRIV /E TAXI RANK PROCEED STRAIGHT ON P	CKS 100, PASSING MAVELA, COTTONLANDS, CANELANDS, TURN RIGHT CEMETARY ROAD, ET, TURN RIGHT INTO IRELAND STREET, JOINING OLD MAIN ROAD (M27), TURN RIGHT N2, 'E, TURN LEFT AT RIDGE ROAD, INTO UMHLANGA ROCKS TAXI RANK AND RETURN VIA THE 100, PASSING MAVELA, COTTONLANDS, CANELANDS, TURN RIGHT R102, JOINING M41, TURN E ROAD INTO UMHLANGA ROCKS TAXI RANK AND RETURN VIA THE SAME ROUTE.
12.13	FROM IRELAND RUSSOM STREE NEAR UMDLOTI STREET TAXI RA	T, TURN RIGHT INTO TODD STREET, BEC RIVER BRIDGE, TURN AROUND AT THE S ANK, PROCEED STRAIGHT, TURN RIGHT	OT AT MOSS STREET, TURN RIGHT INTO MOSS STREET, AT FOURWAY STOP, TURN LEFT INTO COMING P88, TURN RIGHT P521, TURN LEFT INTO UMFOLOSI SETTLEMENT, ACCESS ROAD SETTLEMENT AND RETURN TO VERLAM TAXI RANK ON THE SAME ROUTE. FROM IRELAND NTO TODD STREET, BECOMING P98, TURN RIGHT P521, TURN LEFT INTO UMFOLOSI URN AROUND AT THE SETTLEMENT AND RETURN TO VERULAM TAXI RANK ON THE SAME
12.14	FROM IRELAND SHALIMAR ROAI TO VERULAM TA INANDA ROAD,	D, TURN LEFT AT CEMETARY ROAD, TUR AXI RANK ON THE SAME ROUTE. FROM IF	DT AT MOSS STREET, TURN RIGHT INTO MOSS STREET, AT FOURWAY STOP, TURN RIGHT AT N LEFT AT P100, TURN RIGHT D1653, TURN LEFT D865, TURN AROUND AT D864 AND RETURN IELAND STREET TAXI RANK, PROCEED STRAIGHT UP TO BP GARAGE, TURN RIGHT INTO 'URN RIGHT D1653, TURN LEFT D865, TURN AROUND AT D864 AND RETURN TO VERULAM

		transport		GAZETTE
5		Department:		LGKZNG31-2022-NOV
4	AND	Transport Province of KwaZulu-Natal		REGION: ALL
1)	Application Nu	mber: APP0145395	2)	Gazette Number: LGKZNG31-2022-NOV
3)	Applicant: MJ M ID NO. 4902285 Association: KV		4)	Applicant Address: Z 1858 UMLAZI PO UMLAZI T/SHIP DURBAN KWA-ZULU NATAL 4031
5)	Existing Licenc ID NO. NOT API	e Holder: NOT APPLICABLE PLICABLE	6)	Existing Licence Holder Address: NOT APPLICABLE
7)	Type of applica	tion: NEW OPERATING LICENCE	8)	Operating Licence Number: LGKZN1203000605
9)	Vehicle Type: N	IINIBUS TAXI	10)	1 X 9-16 (SEATED) + 0 (STANDING)
11)	Region: NINGIZ	MU 2		
12.1	2206QB21004R0	00049767 - UMLAZI SECTION Z TO DURBAN METRO		
	RIGHT INTO 107 LEFT INTO MR6	159, RIGHT INTO SOUTH SPINAL ROAD, TURN INTO (MR60)	, UMBUM	AD 2474 AND RETURN ALONG ROAD 2456, RIGHT INTO ROAD 2403, BULU ROAD TO Y SECTION PHILANI AREA AND RETURN, TURN RIGHT INTO MAYIBUYE DRIVE, TURN LEFT INTO GUM TREE
12.2	2206QB21004R0	00049768 - UMLAZI SECTION Z TO DURBAN METRO		
		LEFT JOIN UMDLEBE ROAD, RIGHT INTO ROAD 1603 INTO I		INTO ROAD 1603, TURN RIGHT INTO UMDLEBE ROAD, RIGHT INTO 03, 1702, UNIT 17, TURN RIGHT, JOIN MANGOSUTHU HIGHWAY AND
12.3	FROM Z RANK,	TO NGWENYA GROVE, TURN RIGHT INTO BOYI SIMELANE A	TURN RIG AVENUE,	HT INTO DINIZULU GROVE, TURN RIGHT INTO BHUBESI PLACE AA, LEFT INTO MUGABE ROAD, LEFT INTO SOUTH SPINAL ROAD AND
12.4	2206QB21004R0	00049766 - UMLAZI SECTION Z TO DURBAN METRO		
	SECTION, SOUT	ΓΗ SPINAL ROAD, TURN INTO BHAMBATHA STREET, TURN Ι E LN, TURN RIGHT INTO MAFUKUZELA STREET, TURN LEFT	NTO SHA INTO MS	AA AND RETURN RIGHT INTO SOUTH SPINAL ROAD TO CC KA CIRCLE (BB). TURN RIGHT INTO BHAMBATHA STREET, TURN QHOBOZA CRESCENT, TURN LEFT INTO MNYANDU ROAD, TURN LEFT INTO SOUTH SPINAL ROAD AND PROCEED AND PROCEED AS
12.5	2206QB21004R0	00049769 - UMLAZI SECTION Z TO DURBAN METRO		
	ROAD, TURN RI TURN LEFT INT JOIN M4 FREEV	GHT INTO ROAD 2403, INTO MAYIBUYE STREET, TURN LEF O ROAD 421 AND JOIN MANGOSUTHU HIGHWAY, V ROBOT,	T INTO PH PASS EZ N LEFT II	ENZANGAKHONA CLOSE AND RETURN RIGHT INTO SOUTH SPINAL HAMBILI ROAD, P SECTION, TURN RIGHT INTO MAYIBUYE DRIVE, IMBUZINI, PASS MSHIYENI HOSPITAL, PASS REUNION, JOIN M30, VTO FIELD STREET, TURN LEFT INTO PINE STREET, ALONG N REVERSE.
	ROAD, RIGHT IN INTO SARNIA R	TOMANGOSUTHU HIGHWAY TO SOUTH COAST ROAD PAS	S WEMA,	GHT INTO ROAD 1603, INTOEPHRAIM MDALA INTO MAPHUMULO MOBENI, CLAIRWOOD, LEFT INTO EDWIN SWALES VCDRIVE RIGHT WICK AVENUE, RIGHT INTO ALICE STREET, RIGHT INTO MARKET
				IING LEFT INTO EZIMBUZINI TAXI RANK OR PROCEED JOINING OLD OSI ALBERTLUTHULI FREEWAY AND PROCEED TO RANK 101/50.
	HIGHWAY INTO		LBERT LU	SPITAL AND TURNING LEFT INTO AN ONRAMP TO MANGOSUTHU JTHULI FREEWAY). LEFT INTO MOORE ROAD OFF RAMP INTO ROCEED TO RANK 101/50 ON MARKET ROAD.
	ALTERNATIVE			
	ROAD, INTO LE		CE STREE	RACE, RIGHT INTO STANGER STREET, LEFT INTO ORDNANCE T, RIGHT INTO MARKET ROAD AND PROCEED TO RANK 101/50 ON SE.
				TINTO ALICE STREET, RIGHT INTO GREYSTREET, RIGHT INTO ANK 101 AND RETURN SUBSTANTIALLY ALONG THE SAME ROUTE

		transport Department: Transport Province of KwaZulu-Natal		GAZETTE LGKZNG31-2022-NOV REGION: ALL
1)	Application Nur	mber: APP0145400	2)	Gazette Number: LGKZNG31-2022-NOV
3)	Applicant: BR H ID NO. 6703015 Association: NE		4)	Applicant Address: PO BOX 1936 NEWLAND WEST KWA ZULU NATAL
5)	Existing Licenc ID NO. NOT APP	e Holder: NOT APPLICABLE PLICABLE	6)	4037 Existing Licence Holder Address: NOT APPLICABLE
7) 9) 11)	Type of applica Vehicle Type: M Region: GREAT		8) 10)	Operating Licence Number: LGKZN1403001417 1 X 12 (SEATED) + 0 (STANDING)
12.1	2206UG2206S90	00049225 - BESTER TO KWA-MASHU		
	FROM ANY OF 1	THE ABOVE ROUTES TO THE FOLLWING DESTINATIONS E	ESTER'S T	AXI RANK.
		ZUMA ACCESS ROAD, RIGHT INTO THE ON-RAMP TO THE		ALONG KING BHEKUZULU ROAD, LEFT INTO ITHENDELE DRIVE, IT INTO BESTER'S TAXI RANK AND RETURN ALONG THE SAME
	2.2. KWAMASHU	J CROSS ROADS		
		HT INTO MALANDELA ROAD, AND PROCEED TURNING RIG		ALONG M25 ON-RAMP, INTO M25, LEFT INTO MALANDELA ROAD WAMASHU CROSSROADS TAXI RANK AND RETURN ALONG THE
	2.3.KWAMASHU	STATION		
	FROM ANY OF 1	THE INNER CIRCLE ROUTES ABOVE INTO ITHENDELE ROA	AD INTO:	
		AD, PROCEED ALONG NYALA ROAD, RIGHT INTO BHEJAN WAMASHU TAXI RANK AND RETURN ALONG THE SAME R		
	2.3.2. NYALA RO ROUTE IN REVE		AND PRO	CEED TO KWAMASHU TAXI RANK AND RETURN ALONG THE SAME
12.2		00049229 - DURBAN METRO TO INANDA		
	5.1.SOLDIER'S	NAY TAXI RANK		
		HE M25, INTO NTUZUMA ACCESS ROAD OFF-RAMP, LEFT		ENI ROAD, ACROSS CONNAUGHT BRIDGE, INTO NORTH COAST UMA ACCESS ROAD AND PROCEED ALONG ANY OF THE INNER
	5.2. SOLDIER'S	WAY TAXI RANK		
	ONTO THE N2, /			ET, INTO CANONGATE ROAD, INTO THE WESTERN FREEWAY (N3), IOAD OFF-RAMP, LEFT INTO NTUZUMA ACCESS ROAD AND
	5.3. CENTENAR	Y ROAD TAXI RANK		
	COAST ROAD, I			ET, LEFT INTO ALBERT STREET, INTO UMGENI ROAD, INTO NORTH) NTUZUMA ACCESS ROAD, AND PROCEED ALONG ANY OF THE
	5.4. CENTENAR	Y ROAD TAXI RANK		
	INTO THE N2, A			T, INTO CANONGATE ROAD, INTO THE WESTERN FREEWAY (N3), CCESS ROAD OFF-RAMP, LEFT INTO NTUZUMA ACCESS ROAD AND
12.3	2202HT2206OB0	00049224 - INANDA NU TO INANDA-GLEBE		
	C, SOWETO & IN BHEKUZULU RC PARALLEL TO S ROAD AND THE KING BHEKUZU UNNAMED ROA SANDLWANA DI PROCEED TURI ACCESS ROAD LEFT INTO SO M25 "D. FRO INTO ACCESS F	VANDA GLEBE A. FROM A TAXI RANK CORNER OF KING B AD, TURN RIGHT PROCEEDING ALONG KING BHEKUZULI SOWETO, PROCEED UNTIL INTERSECTION WITH KING BHI ROAD TO INANDA NEWTOWN "A". "B. FROM THE RANK IN LU ROAD, RIGHT INTO KING BHEKUZULU ROAD, LEFT INT D UNTIL INTERSECTION WITH SOWETO GROVE, LEFT INT RIVE INTO SIYAYA ROAD, LEFT INTO KING BHEKUZULU R NING LEFT INTO PHAPHAMA AVENUE, TURN RIGHT INTO I TO "NEWTOWN "A". TURN RIGHT INTO KING BHEKUZULU DLWANA DRIVE, ALONG SANDLWANA DRIVE, INTO SIYAY MLANDELA DRIVE, RIGHT INTO AN UNNAMED ROAD, LEFT M A TAXI RANK CORNER OF KING BHEKUZULU ROAD ANI	HEKUZULU J ROAD, TI EKUZULU F O UNNAME O SOWETO OAD, RIGH M25"C. ROAD, RIG A ROAD, R T INTO ITH I NTO ITH D ACCESS WALK, RIGI	TION ROUTE 1 1. INNER CIRCLE ROUTES WITHIN NEWTOWN A, B, & ROAD AND AN ACCESS ROAD TO NEWTOWN "A", LEFT INTO KING JIN LEFT BEFORE THE MARKET, PROCEED ALONG THIS ROAD IOAD, PROCEED TO THE RANK CORNER OF KING BHEKUZULU IO, DEFT INTO KING BHEKUZULU ROAD, PROCEED TURN LEFT "INTO DO ROAD TO INANDA GLEBE. TURN LEFT AND PROCEED ALONG AN O GROVE, TURN RIGHT INTO KING BHEKUZULU DRIVE, ALONG T INTO KHUGHT KORNER OF KING BHEKUZULU DRIVE, ALONG FINTO KHUGHENGVE, LEFT INTO PHAPHAMA AVENUE, FROM THE RANK CORNER OF KING BHEKUZULU ROAD AND THE HT INTO AN ACCESS ROAD, LEFT INTO KING BHEKUZULU ROAD, GHT INTO KING BHEKUZULU ROAD, LEFT INTO SINAMUVA DRIVE, SINDELE DRIVE, LEFT INTO NTUZUMA ACCESS ROAD, RIGHT INTO ROAD TO "NEWTOWN "A", RIGHT INTO KING BHEKUZULU ROAD, IT INTO MASICEBE WAY AND PROCEED TURNING LEFT INTO INA DRIVE AND PROCEED AND THE

		transport Department: Transport Province of KwaZulu-Natal		GAZETTE LGKZNG31-2022-NOV REGION: ALL
12.4	2206OA21004R00	0049226 - NEWTOWN TO DURBAN METRO		
	3. FROM ANY OF 3.1. OLD NORTH	F THE INNER CIRCLE ROUTE ABOVE TO DURBA I COAST ROAD"	N (AND RETURN AS PER ROUTES IN 5).	
		ROAD PASS CONNAUGHT BRIDGE INTO UMGEI LEOPOLD STREET, WARWICK AVENUE INTO CI		LDIERS WAY, SOLDIERS WAY TAXI RANK INTO
	3.2. VIA SPAGHE	ETTI JUNCTION.		
	N2 ON RAMP TO RANK.	SPAGHETTI JUNCTION ALONG N3, INTO OLD I	DUTCH ROAD, LEFT INTO CENTENARY RC	DAD AND PROCEED TO CENTENARY ROAD TAXI
	3.3. VIA POINT.			
		I ROAD, ARGYLE ROAD, BRICKHILL ROAD, POIN O QUEENS STREET, RIGHT INTO FIELD STREE		
		ROM PICKING UP OR SETTING DOWN INTERME IANCE ROAD ON FORWARD AND RETURN JOUF		
12.5	2206OA21004R00	0049228 - INANDA NEWTOWN TO DURBAN MET	RO	
	M19, INTO SHEP	THE INNER CIRCLE ROUTES ABOVE, INTO ANE PSTONE ROAD, OLD MAIN ROAD, ESCOM ROAD ERSON ROAD AND PROCEED TO HILL STREET	, SHEPSTONE ROAD, RIGHT INTO CROMP	
	OR			
	ROAD, ALEXAND	D, INTO RICHMOND ROAD, INTO TRAFFORD RO DER ROAD TO WESTMED AND RETURN ALONG AD AND PROCEED TO HILL STREET TAXI RANK	ALEXANDER ROAD, LEFT INTO RICHMON	ID ROAD, INTO OLD MAIN ROAD, RIGHT INTO

		transport Department: Transport Province of KwaZulu-Natal		GAZETTE LGKZNG31-2022-NOV REGION: ALL	
1)	Application Nur	nber: APP0145401	2)	Gazette Number: LGKZNG31-2022-NOV	
3)	Applicant: BR H ID NO. 67030156 Association: NE		4)	Applicant Address: PO BOX 1936 NEWLAND WEST KWA ZULU NATAL	
5)	Existing Licence ID NO. NOT APP	e Holder: NOT APPLICABLE PLICABLE	6)	4037 Existing Licence Holder Address: NOT APPLICABLE	
7)	Type of applicat	tion: NEW OPERATING LICENCE	8)	Operating Licence Number: LGKZN1403001428	
9)	Vehicle Type: M		10)	1 X 15 (SEATED) + 0 (STANDING)	
11)	Region: GREAT	ER NORTH	- 7		
12.1	2206UG2206S90	0049225 - BESTER TO KWA-MASHU			
	FROM ANY OF T	THE ABOVE ROUTES TO THE FOLLWING DESTINATIONS BE	STER'S T	AXI RANK.	
		ZUMA ACCESS ROAD, RIGHT INTO THE ON-RAMP TO THE		ALONG KING BHEKUZULU ROAD, LEFT INTO ITHENDELE DRIVE, HT INTO BESTER'S TAXI RANK AND RETURN ALONG THE SAME	
	2.2. KWAMASHU	I CROSS ROADS			
		HT INTO MALANDELA ROAD, AND PROCEED TURNING RIGH		ALONG M25 ON-RAMP, INTO M25, LEFT INTO MALANDELA ROAD WAMASHU CROSSROADS TAXI RANK AND RETURN ALONG THE	
	2.3.KWAMASHU	STATION			
	FROM ANY OF T	THE INNER CIRCLE ROUTES ABOVE INTO ITHENDELE ROAD	D INTO:		
	2.3.1NYALA ROAD, PROCEED ALONG NYALA ROAD, RIGHT INTO BHEJANE ROAD AND				
	PROCEED TO K	WAMASHU TAXI RANK AND RETURN ALONG THE SAME RO DAD, LEFT INTO SIBISI ROAD, RIGHT INTO BHEJANE ROAD /	UTE IN R		
12.2	ROUTE IN REVE	RSE. 10049229 - DURBAN METRO TO INANDA			
	5.1.SOLDIER'S V				
	SOLDIER'S WAY	Y TAXI RANK, INTO FIELD STREET, INTO ALBERT STREET, II IE M25, INTO NTUZUMA ACCESS ROAD OFF-RAMP, LEFT IN	NTO UMG ITO NTUZ	ENI ROAD, ACROSS CONNAUGHT BRIDGE, INTO NORTH COAST 20MA ACCESS ROAD AND PROCEED ALONG ANY OF THE INNER	
	5.2. SOLDIER'S	WAY TAXI RANK			
	ONTO THE N2, A			ET, INTO CANONGATE ROAD, INTO THE WESTERN FREEWAY (N3), IOAD OFF-RAMP, LEFT INTO NTUZUMA ACCESS ROAD AND	
	5.3. CENTENAR	Y ROAD TAXI RANK			
	COAST ROAD, II			ET, LEFT INTO ALBERT STREET, INTO UMGENI ROAD, INTO NORTH D NTUZUMA ACCESS ROAD, AND PROCEED ALONG ANY OF THE	
	5.4. CENTENAR	Y ROAD TAXI RANK			
	INTO THE N2, AI			T, INTO CANONGATE ROAD, INTO THE WESTERN FREEWAY (N3), CCESS ROAD OFF-RAMP, LEFT INTO NTUZUMA ACCESS ROAD AND	
12.3		00049224 - INANDA NU TO INANDA-GLEBE			
	APPROVED ROUTES 1, 2, 3, 4,5 NEWTOWN ABC TRANS MINIBUS OWNERS ASSOCIATION ROUTE 1 1. INNER CIRCLE ROUTES WITHIN NEWTOWN A, C, SOWETO & INANDA GLEBE A.FROM A TAXI RANK CORNER OF KING BHEKUZULU ROAD AND AN ACCESS ROAD TO NEWTOWN "A", LEFT INTO KIN BHEKUZULU ROAD, TURN RIGHT PROCEEDING ALONG KING BHEKUZULU ROAD, TURN LEFT BEFORE THE MARKET, PROCEED ALONG THIS ROAD PARALLEL TO SOWETO, PROCEED UNTIL INTERSECTION WITH KING BHEKUZULU ROAD, PROCEED TO THE RANK CORNER OF KING BHEKUZULU ROAD AND THE ROAD TO INANDA NEWTOWN "A". "B .FROM THE RANK IN (1) ABOVE, LEFT INTO KING BHEKUZULU ROAD, PROCEED TO THE RANK CORNER OF KING BHEKUZULU ROAD AND THE ROAD TO INANDA NEWTOWN "A". "B .FROM THE RANK IN (1) ABOVE, LEFT INTO KING BHEKUZULU ROAD, PROCEED TURN LEFT " IN KING BHEKUZULU ROAD, RIGHT INTO KING BHEKUZULU ROAD, LEFT INTO UNNAMED ROAD TO INANDA GLEBE. TURN LEFT AND PROCEED ALONG UNNAMED ROAD UNTIL INTERSECTION WITH SOWETO GROVE, LEFT INTO SOWETO GROVE, TURN RIGHT INTO KING BHEKUZULU DRIVE, ALONG SANDLWANA DRIVE INTO SIYAYA ROAD, LEFT INTO KING BHEKUZULU ROAD, RIGHT INTO KHUPHUKA GROVE, LEFT INTO PHAPHAMA AVENUE, PROCEED TURNING LEFT INTO PHAPHAMA AVENUE, TURN RIGHT INTO M25 "C. FROM THE RANK CORNER OF KING BHEKUZULU DA AD AND TH ACCESS ROAD TO "NEWTOWN "A", TURN RIGHT INTO KING BHEKUZULU ROAD, RIGHT INTO AN ACCESS ROAD, LEFT INTO KING BHEKUZULU ROAD LEFT INTO SANDLWANA DRIVE, ALONG SANDLWANA DRIVE, INTO SIYAYA ROAD, RIGHT INTO AN ACCESS ROAD, LEFT INTO KING BHEKUZULU ROAD, RIGHT INTO SANDLANDELA DRIVE, RIGHT INTO AN UNNAMED ROAD, LEFT INTO TITO HINTO KING BHEKUZULU ROAD, RIGHT INTO KING BHEKUZULU ROAD, LEFT INTO SINAMUVA DRIVE RIGHT INTO SOMLANDELA DRIVE, RIGHT INTO AN UNNAMED ROAD, LEFT INTO TITO HINTO KING BHEKUZULU ROAD, RIGHT INTO KING BHEKUZULU ROAD, LEFT INTO SINAMUVA DRIVE, RIGHT INTO KING BHEKUZULU ROAD, LEFT INTO TITO HINTO KING BHEKUZULU ROAD, RIGHT INTO KING BHEKUZULU ROAD, LEFT INTO SINAMUVA DRIVE, RIGHT INTO KING BHEKUZULU ROAD, DA ACCESS ROAD TO "NEWTOWN "A", RIGHT INTO KING BHEKUZULU ROAD, INTO ACCESS RO				

		transport Department: Transport Province of KwaZulu-Natal		GAZETTE LGKZNG31-2022-NOV REGION: ALL
12.4	2206OA21004R00	0049226 - NEWTOWN TO DURBAN METRO		
	3. FROM ANY OF 3.1. OLD NORTH	F THE INNER CIRCLE ROUTE ABOVE TO DURB I COAST ROAD"	AN (AND RETURN AS PER ROUTES IN 5).	
		ROAD PASS CONNAUGHT BRIDGE INTO UMGE LEOPOLD STREET, WARWICK AVENUE INTO C		LDIERS WAY, SOLDIERS WAY TAXI RANK INTO
	3.2. VIA SPAGHE	ETTI JUNCTION.		
	N2 ON RAMP TO RANK.) SPAGHETTI JUNCTION ALONG N3, INTO OLD	DUTCH ROAD, LEFT INTO CENTENARY RC	DAD AND PROCEED TO CENTENARY ROAD TAXI
	3.3. VIA POINT.			
		I ROAD, ARGYLE ROAD, BRICKHILL ROAD, POI O QUEENS STREET, RIGHT INTO FIELD STREE		
		ROM PICKING UP OR SETTING DOWN INTERM IANCE ROAD ON FORWARD AND RETURN JOU		
12.5	2206OA21004R00	0049228 - INANDA NEWTOWN TO DURBAN ME	TRO	
	M19, INTO SHEP	THE INNER CIRCLE ROUTES ABOVE, INTO AN PSTONE ROAD, OLD MAIN ROAD, ESCOM ROAD ERSON ROAD AND PROCEED TO HILL STREET	, SHEPSTONE ROAD, RIGHT INTO CROMP	
	OR			
	ROAD, ALEXAND	D, INTO RICHMOND ROAD, INTO TRAFFORD RC DER ROAD TO WESTMED AND RETURN ALONG AD AND PROCEED TO HILL STREET TAXI RANK	ALEXANDER ROAD, LEFT INTO RICHMON	ID ROAD, INTO OLD MAIN ROAD, RIGHT INTO

	transport Department: Transport Province of KwaZulu-Natal		GAZETTE LGKZNG31-2022-NOV REGION: ALL
1)	Application Number: APP0145408	2)	Gazette Number: LGKZNG31-2022-NOV
3)	Applicant: GJOBEZZ TRADING ID NO. 2013/075078/07 Association: NOT AVAILABLE	4)	Applicant Address: P.O BOX 6 GAMALAKHE 4249
5)	Existing Licence Holder: NOT APPLICABLE ID NO. NOT APPLICABLE	6)	Existing Licence Holder Address: NOT APPLICABLE
7)	Type of application: NEW OPERATING LICENCE	8)	Operating Licence Number: NOTAVAILABLE
9)	Vehicle Type: MINIBUS	10)	1 X 10 (SEATED) + 0 (STANDING)
11)	Region: UGU-OGWINI	-	
12.1	KZPRERC2885769 - SCHOLARS AND THEIR PERSONAL EFFECTS: LOT 1751 NELSON MANDELA ROAD TO MARBURG HEAVEN CRECHE STARTING POINT FROM MY RESIDENCE LOT 1751 NELSON MANDELA ROA 1839 NELSON MANDELA ROAD TO PICK UP PHILASANDE NKABANE AND I 1 RIGHT TO TOTO NGWAZI ROAD TO PICK UP PHILASANDE NKABANE AND I 1 RIGHT TO TOTO NGWAZI ROAD TO PICK UP VAMVA MAKHAWINI AND I PRO I PROCEED UP UNTIL I REACH THE STOP SIGN AND TURN RIGHT TO GEOR NKONYENI ROAD AND I PROCEED UP UNTIL I STOP AT LOT 3732 TO PICK UP LKAMVALETHU MKHW ANAZI FROM THER NKONYENI ROAD AND I PROCEED UP UNTIL I STOP AT LOT 2125 RAY NKO TURN TO GEORGE MADLALA ROAD AND I STOP AT LOT 2088 GEORGE MA THE STOP SIGN AND TURN RIGHT TO JABULANI DLAMINI ROAD AND I STO PROCEED UP UNTIL I REACH STOP SIGN AND I TURN LEFT TO FAY NKON' MADIBA ROAD I PROCEED UNTIL I REACH A CIRCLE AND I TURN NGHT AN PRINCESS MADIBA ROAD AND LASO PICK UP LUTHANDO KHUBONI AT LO TURN TO RAY NKONYENI ROAD AND PROCEED UP UNTIL I HEACH A RIGH UP ANELE JALI AND FROM THERE I TURN LEFT TO GET BACK TO RAY NKO TURN RIGHT TO PROTER ASI PROCEED TO PORT SHEPSTONE, I GO I ROAD UNTIL I REACH TASFIC ROBOTS TO MAIN HARDING ROAD, I CROS TURN RIGHT TO PROTEA ROAD AND I PROCEED UP UNTIL I TURN LEFT TO TO DROP OFF 1. CHAWE BHENGU 2. LUTHANDO KHUBONI I TURCEED USING JOINING MAIN HARDING ROAD AND I PROCEED UP UNTIL I TURN LEFT TO TO DROP OFF 1. MAWA BKHAWINI 2. APHIWE DLAMINI 3. APHIWE LET TO TO TO ROP OFF 1. KAMVA MAKHAWINI 2. APHIWE DAMINI 3. APHIWE LET TO TO TO ROP OFF 1. CHAWE BHENGU 2. LUTHANDO KHUBONI I TROCEED USING JOINING MAIN HARDING ROAD AND I PROCEED UP UNTIL I TURN LEFT TO TO TO ROP OFF 1. CHAWCE BHENGU 2. LUTHANDO KHUBONI I TURCEED USING JOINING MAIN HARDING ROAD AND I PROCEED UP UNTIL I TURN LEFT TO TO ROP OFF 1. CHAWCE BHENGU 2. LUTHANDO KHUBONI I TURCEED USING JOINING MAIN HARDING ROAD AND I PROCEED UP UNTIL I TURN LEFT TO TO DROP OFF 1. LICHE TO TO THE SAME ROAD ANDREASON ROAD REYNOLD STREET CROSSING TRAFFIC ROBOTS UP UNTIL I REACCH COLL I TURN RIGHT TO GEORGE STREET AND I STOP AT JOHN PAUL II CHILDRE MKH	PROCEED OCEED OF AGE MADD E I PROC NYENI RO DIALA RC IP AT LOT YENI ROA DIALA TO YENI ROA DI J. JA7 PF T J. JA7 PF	D ON THE SAME ROAD UP UNTIL I REACH STOP SIGN AND I TURN N THE SAME ROAD TO LOT 1770 TO PICK UP AYANDA GUMEDE AND LALA ROAD AND I TURN LEFT TO THULASIZWE HLOPHE ROAD AND EED UP UNTIL I REACH STOP SIGN AND TURN RIGHT TO RAY DAD TO PICK UP EHAWE BHENGU AND I PROCEED AND TAKE LEFT DAD TO PICK UP APHIWE DLAMINI, I PROCEED UP UNTIL I REACH 2047 JABULANI DLAMINI ROAD TO PICK UP THANDO CHIYA AND I D AND I PROCEED UP UNTIL I TAKE A RIGHT TURN TO PRINCESS TO PICK UP APHIWE LWACA AND WANDILE LWACA AT LOT J.46 RINCESS MADIBA ROAD AND I STOP AT LOT 1136 RAMBO ROAD TO PICK OAD AND I PROCEED UP UNTIL I REACH A RIGHT O RAMBO ROAD AND I STOP AT LOT 1136 RAMBO ROAD TO PICK OAD AND I PROCEED UP UNTIL I REACH A TRAFFIC CIRCLE AND I I REACH TRAFFIC ROBOTS AND I TURN LEFT USING P200 IZOTSHA IOINING SUGAR MILL ROAD UNTIL I REACH TAFFIC ROBOTS AND I HMA GHANDI ROAD AND I STOP AT MARBURG HAVEN CRECHE TO MA GHANDI ROAD AND I STOP AT MARBURG HAVEN CRECHE TO MA GHANDI ROAD AND I STOP AT MARBURG HAVEN CRECHE TO MA GHANDI ROAD AND I STOP AT MARBURG HAVEN CRECHE TO MA GHANDI ROAD AND I STOP AT MARBURG HAVEN CRECHE TO MA GHANDI ROAD AND I STOP AT MARBURG HAVEN CRECHE TO MA GHANDI ROAD AND I STOP AT PORT SHEPSTONE PRIMARY SCHOOL DILE LWACA 5. PHILASANDA MKABANE 6. ANELE JALI 7. THANDO URN RIGHT TO MEMORIAL ROAD I PROCEED TILL I GET TO T AND I TURN LEFT PROCEED SILL I REACH TRAFFIC ROBOTS AND I TAND I TURN LEFT PROCEED SILL I REACH TRAFFIC ROBOTS AND WE TO DROP OFF 1. AYANDA GUMEDE 2. LKAMVALETHU VFTERNOON AT 12400 I STARTS PICKING UP CHILDREN FROM AND PROCEED TO MARBURG HEAVEN CRECHE AND FROM THERE I

		transport Department: Transport Province of KwaZulu-Natal		GAZETTE LGKZNG31-2022-NOV REGION: ALL
1)	Application Nun	nber: APP0145459	2)	Gazette Number: LGKZNG31-2022-NOV
3)	Applicant: VW E ID NO. 72040852 Association: NC	287085	4)	Applicant Address: QUEENSHAVEN FLAT 23 58 RONALD ROAD MONTCLAIR DURBAN 4064
5)	Existing Licence ID NO. NOT APF	e Holder: NOT APPLICABLE PLICABLE	6)	Existing Licence Holder Address: NOT APPLICABLE
7)	Type of applicat	tion: NEW OPERATING LICENCE	8)	Operating Licence Number: 1311853
9)	Vehicle Type: O	THER	10)	1 X 6 (SEATED) + 0 (STANDING)
11)	Region: ETHEK	WENI AND ILEMBE		
12.1	KZPRERC288719 RETURN.	90 - FROM 23 QUEENS HAVEN 58 RONALD ROAD,	MONTCLAIR TO PO	DINTS WITHIN A 50 (FIFTY) KILOMETRES RADIUS THEREFROM AND

		transport Department: Transport Province of KwaZulu-Natal		GAZETTE LGKZNG31-2022-NOV REGION: ALL	
1)	Application Nun	nber: APP0145469	2)	Gazette Number: LGKZNG31-2022-NOV	
3)	Applicant: SJ SI ID NO. 65010164 Association: INS		4)	Applicant Address: PO BOX 40864 RICHARDS BAY 3900	
5)	Existing Licence ID NO. NOT APP	e Holder: NOT APPLICABLE PLICABLE	6)	Existing Licence Holder Address: NOT APPLICABLE	
7)	Type of applicat	ion: NEW OPERATING LICENCE	8)	Operating Licence Number: LGKZN0703000942	
9)	Vehicle Type: M	INIBUS	10)	1 X 15 (SEATED) + 0 (STANDING)	
11)	Region: KING C	ETSHWAYO			
12.1	2207W32207W30	00053133 - NSELENI TO RICHARDS BAY.			
		TAXI RANK INTO N2, INTO R34 AND PROCEED IN TO HABOUR, AND INTO RICHARDS BAY TAXI RA		AND INTO BRACKEHAM ROAD, INTO ALTON ROAD, INTO BUSINESS	
12.2	2207W32207441	0053135 - NSELENI TO MTUBATUBA			
	NSELENI TAXI R	ANK TURN LEFT INTO N2, PROCEED ALONG N2	AND TURN RIGHT IN	TO R102 & PROCEED TO MTUBATUBA TAXI RANK AND RETURN.	
12.3	2207W32100DX1	0053137 - NSELENI TO MKUZE			
	NSELENI INTO N	12, PROCEED ALONG N2, TURN LEFT INTO MKHU	JZE TAXI RANK AND	RETURN.	
12.4		0053139 - NSELENI TO EMPANGENI	-		
	NSELENI TAXI RANK TO EMPANGENI TURN RIGHT JOINING N2 SOUTH DRIVING TO EMPANGENI RAIL, TURN RIGHT LEAVING N2 TO R34 ROAD TO EMPANGENI RAIL, TURN LEFT TO MAIN ROAD THEN TURN RIGHT BY USING TANNER ROAD, LEAVE TANNER ROAD STRAIGHT TO THE TAXI RANK AT EMPANGENI RAIL, THEN DRIVE TO EMPANGENI UP TOWN BY USING TANNER ROAD, TURN LEFT JOINING MAXWELL STREET, TURN LEFT TO EMPANGENI RAXI RANK AND RETURN.				
12.5	2207W32100DX1	0053142 - NSELENI TO MKHOMA			
	FROM NSELENI RETURN.	TAXI RANK INTO BHEJANE ROAD, PROCEED ALC	ONG BHEJANE, PAS	S MKHOMA (PICK UP PASSENGERS), MKHOMA TAXI RANK AND	
12.6	2207W32100DX1	0053143 - NSELENI TO MABHUYENI			
	FROM NSELENI ABOVE.	TAXI RANK USING BHEJANE ROAD TO MABHUYI	ENI (PICK UP PASSE	NGER), RETURN OR PROCEED TO EMPANGENI AS PER ROUTE 4	
12.7	2207W32100DX1	0053144 - NSELENI TO KWANGWANASE			
	FROM NESLENI	INTO N2. PROCEED ALONG N2 PASS MKHUZE &			

		transport		GAZETTE	
		Department:		LGKZNG31-2022-NOV	
4	State State	Transport Province of KwaZulu-Natal		REGION: ALL	
1)	Application Nur	nber: APP0145529	2)	Gazette Number: LGKZNG31-2022-NOV	
3)	Applicant: V MT ID NO. 5605025	THEMBU	4)	Applicant Address: PO BOX 237 MARGATE KWA-ZULU NATAL	
5)	Existing Licenc ID NO. NOT APP	e Holder: NOT APPLICABLE PLICABLE	6)	4275 Existing Licence Holder Address: NOT APPLICABLE	
7)		tion: NEW OPERATING LICENCE	8)	Operating Licence Number: LKNKZN0116896	
9)	Vehicle Type: M		10)	1 X 9-16 (SEATED) + 0 (STANDING)	
11)	Region: UGU-O				
12.1	2206FG2206EZ0	0055162 - MARGATE TO PORT EDWARD			
	ROAD,PROCEE EDWARD,PICK THE R620 TOW	D WITH TOLL THROUGH SOUTHBHROOM,PICK UP A JP AND DROPOFF AT SAN LAMEER,PROCEED ON T	ND DROP OFF SC THE R620 TOWARD TER,PROCEED ON	OL,TURN RIGHT ALFORD AVENUE 61 - TURN LEFT R61 TOLL)UTHBROOM,PROCEED ALONG R620 TOWARDS PORT DS TRAFALGAR,PICK AND DROP OFF AT TRAFALGAR PROCEED ON N THE R620 PICK UP AND DROP OFF AT IZINGOLWENI TURN	
12.2	2206FG2206FK0	0055163 - 2. PORT EDWARD /IZINGOLWENI/BRAEME	ER/MARGATE ROL	JTE.	
	FROM BRAEMAR ROAD, IZINGOLWENI, PORT EDWARD, TURN LEFT INTO BRAEMAR ROAD, PROCEED ALONG BRAEMAR ROAD TOWARDS IZINGOLWENI, TURN RIGHT - GRAVEL ROAD BRAEMAR/ NZIMANDE ROAD, ENKONENI STORE-DROP OFF AND PICK UP, PROCEED ALONG GRAVEL ROAD- ENKOMENI TOWARDS NZIMANDE, PROCEED ALONG PASS ENTABENI SCHOOL, PROCEED SOMBISI STORE, TURN LEFT D861 TO WOZA PROCEED TO BAMBULA TAXI RANK TONGAAT ROAD TOWARDS PORT EDWARD PROCEED PAST TONGASI SCHOOL, TONGASI TAXI RANK,BALUNA ROAD TURN RIGHT TOWARDS PORT EDWARD TAXI RANK SAME ROUTE BACK.				
12.3	2206FG2206FQ0	00055164 - 3 PORT EDWARD TO WOZA /NZIMAKWE F	ROUTE		
	Port Edward Taxi rank turn right into Main Road robots proceed R61 toll towards Margate, proceed R61 pas Palm Beach, turn left towards Izingolweni, Nzimakwe Road - Tarr Road proceed to the Old Munster Road - Munster Shopping Centre, turn right into Izingolweni gravel Road pass Jerico Store, pick up and drop off at Gate Store, Tongasi Road D1097, turn right D0861 - Woza Road proceed straight along Woza Road, turn left to Port Edward Taxi Rank.				
	DECISION: APP	ROVED			
12.4	PORT EDWARD GCILIMA AND TO STORE D1095 G LEFT TO D1092	OWARDS MARGATE TAXI RANK PROCEED WITH GR RAVEL XOLO SERVICE GRAVEL ROAD PROCEED A	, PORT EDWARD / AVEL ROAD -PEN LONG TOWARDS AXI RANK, TURN F	/ IZINGOLWENI TAR ROAD, TURN RIGHT PENDUKA TOWARDS DUKA MANZAMHLOPHE GRAVEL ROAD PROCEED PASS JABULANI GDILIMA, KWAMKHIZA STORE - DROP OFF AND PICK UP TURN RIGHT - OKHUSHWINI GRAVEL ROAD - THOKOTHE ROAD - SERVICE	
12.5	2206EV2206EZ0	0055166 - GCILIMA TO MARGATE			
	ZONE, TURN RI D203, TURN LEF	GHT D203 - BHODISA, STOP AT MHLABULUNGILE SC	CHOOL, THANDON GATE TURN OFF, 1	IBAMBI HIGH SCHOOL PICK UP AND DROP OFF, MQADI STOPPING (UHLE / SHAKA STORE DROP OFF AND PICK UP PROCEED ALONG FURN RIGHT AT ALFORD AVENUE, TURN LEFT IN MARINE DRIVE,	
12.6	FROM MARGAT SOUTHBROOM, AT GCILIMA PH	TURN RIGHT INTO BUSHY VALE NO.1 PROCEED OF ATHWA HIGH SCHOOL, TURN ON THE R102MARINA KE RAMSGATE TURN OFF ON TOLL ROAD, TURN RI	N GRAVEL ROAD (BEACH, PICK AND	61 TOWARDS RAMSGATE, USE OLD RAMSGATE ROAD - ROAD AT COME OUT AT BUSHY VALE NO.3 D337 - MARINA BEACH, PICK UP D DROP OFF ZONE AT SOUTHBROOM, TURN LEFT ON THE R102 TO AVENUE, TURN LEFT IN R61 MARINE DRIVE TURN RIGHT INTO	
12.7	2206EZ22067A0	0055168 - MVUSHINI TO MARGATE			
	GRAVEL ROAD INTO GRAVEL F STOP AT MBHE	- OATSLANDS - TOWARDS GAMALAKHE, TURN RIGH OAD, PICK UP AND DROP OFF AT THE STAR POINT	HT INTO D1097,TU S RANK, MVUTSH	NE DRIVE ,TURN RIGHT INTO FASCADALE ROAD TURN RIGHT INTO RN LEFT INTO D1091 AT BUNGANI STORE PROCEED STRAIGHT INI STOP - OFF AND PICK UP, WILTON ROAD - PROCEED LEFT IANE ROAD GRAVEL ,TURN AROUND AT MANKUTSHANE RANK	
12.8	2206FG2206LS1	0055170 - 8. LAMONT ROUTE - MARGATE.			
	PICK AND DROP STOP - STOP O	OFF,MTHOMBOTHI SCHOOL STOPPING ZONE PRO FF AND PICK UP - DIP TANK, TURN OFF TO SERVICE	CEED ALONG TO E ROAD NQMWEM	H SCHOOL PROCEED ALONG D1091 GRAVEL ROAD, DLAMINI STOP LUDIMOLA CLINIC – PICK AND DROP OFF ZONE, LAMONG BIG ABALA, TURN RIGHT TOWARDS SUNDUZA ROAD PROCEED IK USE THE SAME ROUTE BACK TO MARGATE TAXI RANK AND	
12.9	2206FG21008S1	0055171 - PORT EDWARD TO PORT SHEPSTONE			
	DRIVE - GOLDE SEA PROCEED WITH MARINE D MCDONALDS F/ INTERSECTION	N MOON, DROP OFF IN MARINE DRIVE - UVONGO B MARINE DRIVE R61 TOWARDS SHELLY BEACH, STC PRIVE, STOP AND PICK UP IN MARINE DRIVE (OLD D ARM, STOP AND DROP OFF AT PORT SHEPSTONE T , TURN LEFT IN BAZELY ROAD, TURN LEFT IN CONN	US STOP UVONG DP AT ABRIE SPIE PRIVE-IN), PROCE FECHNIKON PROC NER STREET, TUR	VE TOWARDS SHELLEY BEACH, MANABA PICK UP ON MARINE O - MARINE DRIVE PICK UP AND DROP OFF AT ST. MICHAEL-ON- S MARINE DRIVE AT PICK UP AND DROP OFF ZONE PROCEED ED WITH MARINE DRIVE-PICK UP AND DROP OFF AT OLD EED WITH THE R61 - TURN RIGHT AT QUARRY ROAD N RIGHT IN MCARTHUR STREET, TURN RIGHT IN DENNIS O PORT SHEPSTONE TAXI RANK SAME ROUTE BACK.	

1		transport		0 A 7 F T F
2		transport		GAZETTE
24		Department: Transport		LGKZNG31-2022-NOV
	AND ALLE SUIT	Province of KwaZulu-Natal		REGION: ALL
1)	Application Num	iber: APP0145618	2)	Gazette Number: LGKZNG31-2022-NOV
-,	Applicant: JH MI ID NO. 59120407 Association: ST		4)	Applicant Address: 728 ST WENDOLINS ROAD MARIANHILL 3609
	Existing Licence ID NO. NOT APP	• Holder: NOT APPLICABLE LICABLE	6)	Existing Licence Holder Address: NOT APPLICABLE
7)	Type of applicat	ion: NEW OPERATING LICENCE	8)	Operating Licence Number: LGKZN1503000993
9)	Vehicle Type: M	INIBUS	10)	1 X 15 (SEATED) + 0 (STANDING)
11)	Region: DURBA	N WEST		
12.1	2206R62206RK00	0051171 - ST WENDOLINS TO PINETOWN		
	HOSPITAL ROAD LEFT INTO M1 (R RIGHT INTO ALE), LEFT INTO MARIANHILL HOSPITAL TAXI RANK AND BACK I RICHMOND ROAD) TURN LEFT INTO WESTMEAD ROAD, TURI	NTO HO N RIGHT	ROAD) TURN LEFT INTO ABBOT FRANCIS ROAD, TURN RIGHT INTO SPITAL ROAD, TURN LEFT INTO ABBOT FRANCIS ROAD, TURN INTO CIRCUIT ROAD, TURN RIGHT INTO CLARK ROAD, TURN GOLD MAIN ROAD, TURN RIGHT INTO ANDERSON ROAD STRAIGHT
	ROAD), TURN LE HOSPITAL ROAD INTO CIRCUIT RO	FT INTO ABBOT FRANCIS ROAD, TURN RIGHT INTO HOSPIT , TURN LEFT INTO ABBOT FRANCIS ROAD, TURN LEFT INTO DAD, TURN RIGHT INTO CLARK ROAD, TURN RIGHT INTO AL NR RIGHT INTO ANDERSON ROAD STRAIGHT INTO ANDERSO	al Ròai 0 M1 (Ric Exande	JRN RIGHT INTO INTAKE ROAD, TURN LEFT INTO M1 (RICHMOND D, LEFT INTO MARIANHILL HOSPITAL TAXI RANK AND BACK INTO HMOND ROAD) TURN LEFT INTO WESTMEAD ROAD, TURN RIGHT ER ROAD, TURN LEFT INTO M1 (RICHMOND ROAD) BECOMING OLD RANK AND BACK TO KLAARWATER TAXI RANK AND ST
	INTO M1 (RICHM RANK AND BACK WESTMEAD ROA (RICHMOND ROA	OND ROAD), TURN LEFT INTO ABBOT FRANCIS ROAD, TURN (INTO HOSPITAL ROAD, TURN LEFT INTO ABBOT FRANCIS F	N RIGHT ROAD, T ARK RO SON RO/	AD, TURN RIGHT INTO ALEXANDER RÓAD, TURN LEFT INTO M1
	TURN LEFT INTO HOSPITAL TAXI I INTO WESTMEAU) M1 (RICHMOND ROAD) TURN LEFT INTO ABBOT FRANCIS F RANK AND BACK INTO HOSPITAL ROAD, TURN LEFT INTO AI	ROAD, T BBOT FF	AN RIGHT TO THORNTREE AVENUE JOINING SAVANNA DRIVE, JRN RIGHT INTO HOSPITAL ROAD, LEFT INTO MARIANHILL IANCIS ROAD, TURN LEFT INTO M1 (RICHMOND ROAD) TURN LEFT K ROAD, TURN RIGHT INTO ALEXANDER ROAD, TURN LEFT INTO
12.2	2206R621004R00	048151 - ST WENDOLINS - DURBAN VIA JACOBS		
	TURN RIGHT INT QUALITY STREE	O M1 (HIGGINSON HIGHWAY), TURN LEFT INTO SOUTH COA	AST ROA	RN RIGHT INTO THORNTREE AVENUE JOINING SAVANNA DRIVE, D (R102) TURN LEFT INTO BARRIER LANE, TURN LEFT INTO MITH STREET, TURN RIGHT INTO WARWICK AVENUE TAXI RANK
12.3	2206R62209WC0	0048152 - ST WENDOLINS TO ISIPINGO		
	TURN RIGHT INT		AST ROA	AN RIGHT INTO THORNTREE AVENUE JOINING SAVANNA DRIVE, D (R102) TURN LEFT INTO PRINCE MCWAYIZENI DRIVE, LEFT INTO WELBEDATCH WEST AND ST WENDOLINS TAXI RANK.
12.4	2206R621004R00	0048150 - ST WENDOLINS TO DURBAN		
				ND ROAD) TURN RIGHT INTO N3 TURN LEFT INTO OLD DUCHT LISH MARKET, RIGHT INTO WARWICK AVENUE RANK NO.107 AND
	TURN LEFT INTO STREET, TURN L	OLD DUTCH ROAD, JOINING ALICE STREET TURN RIGHT IN	NTO SOL	R, TURN LEFT INTO M1 (RICHMOND ROAD) TURN RIGHT INTO N3 DIERS WAY, RIGHT INTO PINE STREET, TURN RIGHT INTO RUSSEL ROAD TO ENGLISH MARKET, RIGHT INTO WARWICK AVENUE
	RIGHT INTO N3,		RIGHT	O LUGANDA, TURN LEFT INTO INTAKE ROAD, TURN LEFT M1 TURN SERVICE ROAD BEHIND ENGLISH MARKET, TURN LEFT INTO WENDOLINS TAXI RANK.
	SAVANNA DRIVE TURN RIGHT INT	E, TURN RIGHT INTO M1, TURN LEFT INTO HANS DETTMAN H O STAPLETON ROAD, TURN RIGHT M13, TURN LEFT INTO N BEHIND ENGLISH MARKET, RIGHT INTO WARWICK AVENUE	IGHWA` 3, TURN	TO LUGANDA TURN RIGHT INTO THORNTREE AVENUE JOINING ((M34) INTO LIMPUS ROAD, LEFT INTO (M5) UNDERWOOD ROAD, LEFT INTO OLD DUTCH ROAD, RIGHT MARKET ROAD, RIGHT NK NO.107 AND BACK TO WELBEDATCH WEST AND ST

		transport		CAZETTE	
25				GAZETTE	
2		Department: Transport		LGKZNG31-2022-NOV	
~	State State	Province of KwaZulu-Natal		REGION: ALL	
1)	Application Nun	nber: APP0145781	2)	Gazette Number: LGKZNG31-2022-NOV	
3)	Applicant: BG K ID NO. 81090603 Association: UN		4)	Applicant Address: 57 STAGCASTLE PLACE NEWLANDS WEST 4037	
5)	Existing Licence ID NO. 57050903	e Holder: ZB KHUMALO 365080	6)	Existing Licence Holder Address: P.O BOX 605 BERGVILLE 3350	
7)	Type of applicat	ion: DECEASED TRANSFER AND NEW OPERATING	8)	Operating Licence Number: LGKZN1303000583	
9)	Vehicle Type: M	INIBUS TAXI	10)	1 X 9-16 (SEATED) + 0 (STANDING)	
11)	Region: DURBA	N CENTRAL			
12.1	FROM UNIVERS	0053388 - DURBAN TO BERGVILLE. ITY PARK, LEFT WARWICK AVENUE JOIN N3, PASS ULTRA C RGVILLE TAXI RANK.	VITY, TUI	RN LEFT R74 PASS WINTERTON STRAIGHT TO BERGVILLE, WEST	
12.2	FROM UNIVERS	0053384 - DURBAN TO NKANDLA ITY PARK TAXI RANK NO. 233 IN DURBAN, TURN RIGHT TO V GOAD, RIGHT N3, RIGHT TO N2 STANGER, OFF RAMP TO DOI IGHT TO NKANDLA ON R226, TURN LEFT TO P50/3 TO NKAN	KODWEI	NI ON R66, TURN LEFT TO MELMOTH ON R34, TURN TO R68 AND	
	DROPPING OFF THROUGH M4 TO MARKET ROAD,	PASSENGERS, BACK TO R66,TURN RIGHT TO N2, TURN LEF O STANGER STREET INTO PRINCE ALFRED STREET, TURN F	T P445, RIGHT T	KODWENI, TURN RIGHT TO R102, PASS MANDENI, STANGER, RIGHT TO M4, PASS BALLITO TOWARDS DURBAN NORTH, GO O ORDINANCE ROAD, PROCEED TO LEOPOLD STREET, LEFT TO GAIN INTO SERVICE ROAD, INTO UNIVERSITY AVENUE, TURN	
12.3	2206LS2207GY10053385 - DURBAN TO NQUTU FROM UNIVERSITY PARK TAXI RANK NO. 233 IN DURBAN, TURN RIGHT TO WILLS ROAD, TURN LEFT TO WARWICK AVENUE, TURN LEFT TO CANNONGATE ROAD, RIGHT N3, RIGHT TO N2 STANGER, OFF RAMP TO DOKODWENI ON R66, TURN LEFT TO MELMOTH ON R34, TURN LEFT TO R68 TO BABANANGO, PROCEED TO NQUTU, OFFLOAD AT NQUTU TAXI RANK AND RETURN TO				
	OUTBOUND RETURN TO DURBAN, PASS MELMOTH AND ESHOWE, DROPPING OFF PASSENGERS, PROCEED ON R66 TOWARDS DOKODWENI, TURN RIGHT TO R102, PASS MANDENI, STANGER, MAY DROP OFF PASSENGERS, BACK TO R66, TURN RIGHT TO N2, PROCEED AND TURN LEFT P445, RIGHT M4, PASS BALLITO TOWARDS DURBAN NORTH, GO THROUGH M4 TO STANGER STREET INTO PRINCE ALFRED STREET, TURN RIGHT TO ORDINANCE ROAD, PROCEED TO LEOPOLD STREET, TURN LEFT TO MARKET ROAD, RIGHT INTO A SERVICE ROAD, BEHIND ENGLISH MARKET, RIGHT AGAIN INTO A SERVICE ROAD INTO UNIVERSITY AVENUE, TURN RIGHT INTO UNIVERSITY PARK TAXI RANK IN DURBAN				
12.4	2206LS2202EN10	0053386 - DURBAN TO ESTCOURT			
	FROM UNIVERSITY PARK TAXI RANK NO. 233 IN DURBAN, TURN RIGHT TO WILLS ROAD, TURN LEFT TO WARWICK AVENUE, TURN LEFT TO CANNON GATE ROAD, PROCEED TO N3, TOWARDS PIETERMARITZBURG, PASS MOOI RIVER TOLL PLAZA, PROCEED TO ESTCOURT ON N3, TURN LEFT ON ESTCOURT OFF RAMP SOUTH BOUND NO. 168, TURN RIGHT PASS MIDWAY RTI ON R103 TO LORNE STREET, HARDING STREET, TURN LEFT TO ALEXANDER STREET IN ESTCOURT, TURN LEFT TO ESTCOURT TAXI RANK AND RETURN TO DURBAN.				
	ALTERNATIVE AT MOOI-RIVER TURN LEFT TO MOOI-RIVER OFF RAMP THROUGH OFF RAMP TOLLGATE, TURN LEFT AND TURN RIGHT TOWARDS MOOI RIVER R103, PASS ENGEN GARAGE, OFFLOAD PASSENGERS AT MOOI-RIVER, PROCEED ON OLD MAIN ROAD TO ESTCOURT, PASS WILLOWGRANGE, PASS AIRODROME, TURN RIGHT ON R103 TO ESTCOURT, LORNE STREET, HARDING STREET, TURN LEFT TO ALEXANDER STREET, TURN LEFT TO ESTCOURT TAXI RANK AND RETURN TO DURBAN				
	LEFT INTO LORM		N3, TOV	NTO HARDING STREET, TURN LEFT INTO ALBERT STREET, TURN VARDS DURBAN, PASS HOWICK, DROPPING CAN BE DONE, LEFT ROCEED ON TO DURBAN	

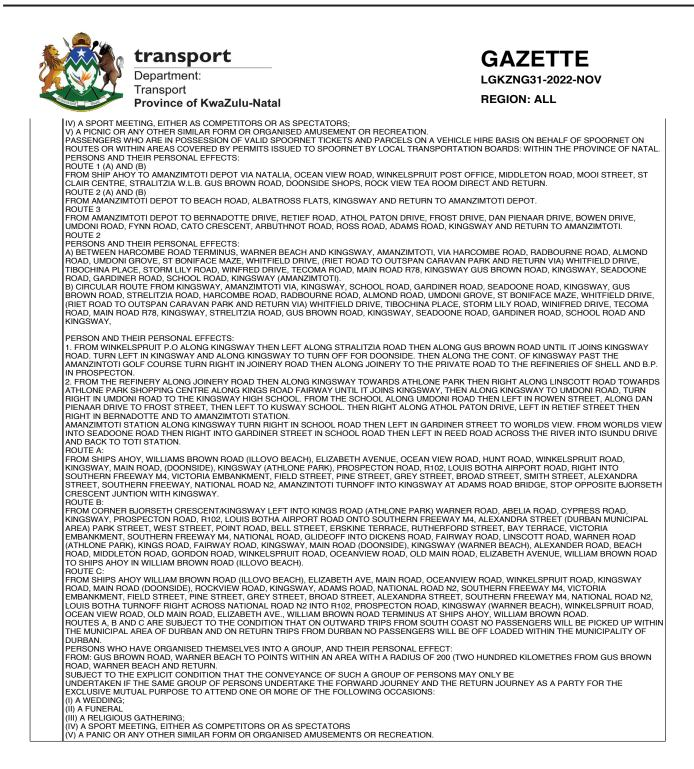
No. 2484 107

		transport		GAZETTE	
0		Department:		LGKZNG31-2022-NOV	
- 4		Transport Province of KwaZulu-Natal		REGION: ALL	
	and a second sec				
1)	••	nber: APP0145782	2)	Gazette Number: LGKZNG31-2022-NOV	
3)	ID NO. 2013/597	HLA SENYUKA INVESTMENTS 062/07 IWALUME TAXI ASSOCIATION	4)	Applicant Address: 20 PIGEON DRIVE YELLOW PARK DURBAN KWAZULU -NATAL 4004	
5)	Existing Licence ID NO. 68010563	e Holder: B MADLALA 362085	6)	Existing Licence Holder Address: PO BOX 60063 HIBBERDENE KWA ZULU NATAL	
7)	Type of applicat	tion: NORMAL TRANSFER	8)	4220 Operating Licence Number: LGKZN1003000041	
9)	Vehicle Type: M	INIBUS	10)	1 X 15 (SEATED) + 0 (STANDING)	
11)	Region: UGU-O	GWINI			
12.1	2206LS22067A10	0047684 - MTWALUME TO PORT SHEPSTONE			
	DROP AND PICK	CUP THEN TURN LEFT INTO PORT SHEPSTONE OLD MAIN F	ROAD ALC	HIBBERDENE TURN LEFT INTO HIBBERDENE SPAR TAXI RANK ONG RIGHT TURN INTO BAISLY STREET RIGHT TURN INTO CONNOR ON MANDELA AVENUE ALONG RIGHT TURN INTO PORT	
		IN ROAD, RIGHT TURN INTO ANGLICAN CHURCH ROAD ALC NE TAXI RANK OR ALONG MARBURGH ROAD INTO FACTOR		TURN INTO NELSON MANDELA AVENUE ALONG RIGHT TURN INTO P AND PICK BACK INTO PORT SHEPSTONETAXI RANK.	
12.2	2206LS22066V10	0047685 - MTWALUME TO UMZINTO			
	FROM MTWALUME ALONG OLD MAIN ROAD UMZINTO RIGHT TURN INTO MTWALUME STATION NO.79,LEFT TURN INTO N2 FREEWAY LEFT TURN INTO IFAFA BEACH NO.84 DROP AND PICK UP BACK TO N2 FREEWAY ALONG LEFT TURN INTO PARK RYNIE UMZINTO 104 ALONG WEST OF PARK RYNIE TO UMZINTO, RIGHT TURN INTO UMZINTO ALONG LEFT TURN INTO UMZINTO TAXI RANK.				
	-OR-				
	RIGHT INTO UM SCOTTBURGH H		(I RANK C IT TURN	LEFT TURN INTO ESPERANZA MAIN ROAD TO UMZINTO ALONG R RIGHT TURN INTO PARK RYNIE OLD MAIN ROAD ALONG INTO SCOTTBURGH TAXI RANK DROP OFF OR ALONG	
	BACK INTO N2 F	DAD UMZINTO LEFT TURN INTO PARK RYNIE ROAD RIGHT 1		O N2 FREEWAY ALONG LEFT TURN INTO IFAFA BEACH 84 DROP IME 79 LEFT TURN INTO PORT SHEPSTONE OLD MAIN ROAD	
	-OR-				
	RETURN FROM RANK.	UMZINTO TAXI RANK ALONG MAIN ROAD RIGHT TURN INTO) HIBBER	DENE OLD MAIN ROAD ALONG RIGHT TURNS MTWALUME TAXI	
12.3		0047687 - MTWALUME TO HIBBERDENE			
		JME TAXI RANK TO HIBBERDENE LEFT TURN INTO UMZINTI AY ALONG LEFT TURN INTO HIBBERDENE SPAR TAXI RANI		AIN ROAD, RIGHT TURN INTO MTWALUME STATION 79 RIGHT TURN	
12.4		0047688 - 1.7 FROM MTWALUME TAXI RANK TO UMZUMBE			
	ALONG ISIPOFU ROAD P73 ALONG LEFT TURN INTO PEAKSTONE D895, ALONG LEFT TURN MSWILILI D946, ALONG RETURN FROM KWAHLONGWA STORE PICK AND DROP BACK TO MORRISONS CLINIC TAXI RANK D949 LEFT TURN INTO ETSHENI D950 PICK AND DROP ALONG KWAHLONGWA TRIBAL AUTHORITY TO HIBBERDENE. -OR-				
		DNGWA TRIBAL AUTHORITY ROAD RIGHT TURN INTO PORT D CONNOR STREET ALONG RIGHT TURN TO REYNOLD STR		ONE OLD MAIN ROAD RIGHT TURN INTO BAISLY STREET ALONG NG LEFT TURN TO PORT SHEPSTONE TAXI RANK.	
	RETURN JOURN USE THE SAME	IEY ROUTES AS ABOVE. ALL LOCAL ROUTES DROP AND PICK (JPS.		
12.5	22064C21004R1	0049099 - MTWALUME TO DURBAN METRO			
	MOORE ROAD C			NG THE N2, INTO M4 (ALBERT LUTHULI FREEWAY), LEFT INTO ND PROCEED TO AN APPROVED TAXI RANK AT THE CORNER OF	
	FROM AN APPROVED TAXI RANK AT THE CORNER OF WARWICK AVENUE AND CAONGATE ROAD, LEFT INTO WARWICK AVENUE, RIGHT INTO ALICE STREET, RIGHT INTO MARKET ROAD, LEFT INTO MOORE ROAD, INTO M4 (ALBERT LUTHULI FREEWAY) ALONG THE M4, INTO THE M2 AND PROCEED AS DESCRIBED IN 1, TO THE MTWALUME TAXI RANK.				

		transport Department: Transport Province of KwaZulu-Nata	I	GAZETTE LGKZNG31-2022-NOV REGION: ALL
12.6	22064C2100HE0	0049100 - MTWALUME TO PORT SHEP	STONE	
	RANK (DROP AN INTO REYNOLD OR ALONG MAIN RC OR ALONG MARBUI RETURN JOURN ALONG NELSON AND INTO ISIPC OR LEFT INTO ISIPC OR FROM MTWALU	ND PICK UP) LÉFT INTO PORT SHEPST STREET, LEFT INTO NELSON MANDEL DAD, RIGHT INTO ANGLICAN CHURCH RGH ROAD INTO INDUSTRIAL AREA, DI IEY I MANDELA AVENUE RIGHT INTO REYI IFU OLD MAIN ROAD TO UMZUMBE MA DFU ROAD TO MABHELENI SHAYA MO' ME TAXI RANK ALONG KWAHLONGWA , LEFT INTO CONNOR STREET ALONG	TO OLD MAIN ROAD (PORT SHEPSTONE AND HII DNE OLD MAIN ROAD, TURN RIGHT INTO BAISLY A AVENUE, RIGHT INTO PORT SHEPSTONE TAXI ROAD, LEFT INTO NELSON MANDELA AVENUE, R ROP AND PICK AND RETURN INTO PORT SHEPST NOLD STREET, LEFT INTO ACKEN STREET LEFT I GESTERIAL DISTRICT COURT AT TURTON INTO N (A TAXI RANK, DROP AND PICK UP, AND RETURN TRIBAL AUTHORITY ROAD, RIGHT INTO PORT SH RIGHT INTO REYNOLD STREET INTO PORT SH	STREET, RÍGHT INTO CONNOR STREET, LEFT RANK. IIGHT INTO PORT SHEPSTONE TAXI RANK. TONE TAXI RANK ALONG THE SAME ROUTE. NTO DURBAN OLD MAIN ROAD TO HIBBERDENE WTWALUME TAXI RANK. I TO MTWALUME TAXI RANK. HEPSTONE OLD MAIN ROAD, RIGHT INTO
12.7	22064C22066V1	0049101 - MTWALUME TO UMZINTO		
	INTO IFAFA BEA		RETURN TO N2 FREEWAY, ALONG N2, LEFT INT	ESTATION, NO 79, LEFT INTO N2 FREEWAY, LEFT O PARK RYNIE AND PROCEED TO UMZINTO
	FROM MTWALU	ME TAXI RANK LEFT INTO AND ALONG ROAD AND PROCEED RIGHT INTO UM	UMZINTO OLD MAIN ROAD, LEFT INTO ESPERAN ZINTO TAXI RANK.	IZA MAIN ROAD TO UMZINTO, RIGHT INTO
	RIGHT INTO PAI	RK RYNIE OLD MAIN ROAD AND PROC NG THE SAME ROUTE TO UMZINTO.	EED TO SCOTTBURGH HOSPITAL, RIGHT TURN IN	NTO SCOTTBURGH TAXI RANK, DROP OFF, AND
	INTO N2 FREEW	DAD, R104 FROM UMZINTO, LEFT INTO	ALONG MTWALUME WEST SIDE OF MTWALUME	EFT INTO IFAFA BEACH, R84 DROP AND RETURN E R79 LEFT INTO PORT SHESPTONE OLD MAIN
		TAXI RANK ALONG MAIN ROAD RIGH	TURN INTO HIBBERDENE OLD MAIN RIGHT INTO	D MTWALUME TAXI RANK.

		transport Department: Transport Province of KwaZulu-Natal			GAZETTE LGKZNG31-2022-NOV REGION: ALL
1)	Application Nun	nber: APP0146014	2))	Gazette Number: LGKZNG31-2022-NOV
3)	Applicant: D M S ID NO. 1997/042 Association: NC		4))	Applicant Address: P O BOX 78 UMKOMAAS KWAZULU NATAL 4170
5)	Existing Licence ID NO. NOT APP	e Holder: NOT APPLICABLE PLICABLE	6)		Existing Licence Holder Address: NOT APPLICABLE
7)	Type of applicat	tion: NEW OPERATING LICENCE	8))	Operating Licence Number: 1279917
ý 9)	Vehicle Type: B	US	10	D)	1 X 36+ (SEATED) + 0 (STANDING)
11)	Region: ETHEK	WENI AND ILEMBE			
12.1	KZPRERC279178	87 - VARIOUS BUS ROUTES M SINGH'S TOURS			
	1. PERSONS ANI 2. PERSONS ANI GRAVESEND FA AND ROSENEAT 3. S.A.I.C.C.O.R I MOODIE STREE' AND RETURN. 4. PERSONS ANI 5. PERSONS ANI FROM DELOS ES A) SHEZI'S KRAA B) UMKOMAAS V 7. VIMBENDHLEI 8. PERSONS ANI STREETS. 9. PERSONS ANI EAN / PATTERS 10. PERSONS ANI LEAN / PATTERS 10. PERSONS ANI (2) FROM UMBEI (2) FROM UMBEI (3) CHIEF MANE' AND CF 11. PERSONS AN DELOS ESTATE STREETS. 13. PERSONS AN DELOS ESTATE STREETS.	D THEIR PERSONAL AFFECTS FROM AMAHLON D THEIR PERSONAL EFFECTS FROM UMKOMA/ RM VIA WINDY RIDGE TERMINAL, HALF A KILON H. EMPLOYEES AND THEIR PERSONAL EFFECTS F T, ROBINSON STREET, EMOYENI STREET, AQU D THEIR PERSONAL EFFECTS FROM FOUNTAIN IN, ROSENEATH, HULL VALLEY AND RETURN. IO HAS ORGANISED THEMSELVES INTO A GRO RES FROM UMKOMAAS RAILWAY STATION SUB D THEIR PERSONAL EFFECTS: STATE TO: AL IO UMKOMAAS RAILWAY STATION VIA DELC D THEIR PERSONAL EFFECTS; FROM AMAHLON SON STREETS, UMKOMAAS AND RETURN. (AMA ND THEIR PERSONAL EFFECTS; FROM AMAHLON SON STREETS, UMKOMAAS AND RETURN VIA CR REET. NDHELELA TO UMKOMAAS RAILWAY STATION VIA CROWDERS AND PATTERSON / MCLEAN ST LA TO UMKOMAAS RAILWAY STATION VIA DELC D THEIR PERSONAL EFFECTS; FROM AMAHLON SON STREETS, UMKOMAAS AND RETURN VIA CR REET. NDHELELA TO UMKOMAAS RAILWAY STATION / YEZE'S KRAAL TO UMKOMAAS RAILWAY STATION / YEZE'S KRAAL TO UMKOMAAS AND RETURN VIA AGIEBURN. ND THEIR PERSONAL EFFECTS: FROM UMKOMA. ND THEIR PERSONAL EFFECTS: FROM A POINT ROAD TO UMKOMAAS RAILWAY STATION / YEZE'S KRAAL TO UMKOMAAS RAILWAY STATION / YEZE'S KRAAL TO UMKOMAAS RAILWAY STATION / ND THEIR PERSONAL EFFECTS: FROM A POINT ROAD TO UMKOMAAS RAILWAY STATION AND ND THEIR PERSONAL EFFECTS: FROM A POINT ROAD TO UMKOMAAS RAILWAY STATION AND ND THEIR PERSONAL EFFECTS: FROM AND AND ND THEIR PERSONAL EFFECTS: FROM ANALCO	AS RAILWAY STA METRE BEYOND (FROM UMKOMAZ ILERA AVENUE, M N HEAD (TERMINA UP AND THEIR PI BJECT TO PRO F(BJECT TO PRO F(CALLEY AS TO ELLINGHA NGWA RIVER BRI NGWA RIVER BRI NGWA RIVER BRI AND RETURN. IA DELOS, HULL V AAS RAILWAY ST - 1,6 KILOMETRES RETURN, VIA HU DNGWA RIVER SC MC LEAN / PATT	TION OLD II MAI MC LE ERSCORM. C, CR/MAN DGE ING I AND I VALLE CATIO S BEY DURCC	TO: TERMINUS AND RETURN VIA MC LEAN/ PATTERSON STREETS NSION VIA BRAD STREET, BISSET STREET, REYNOLD STREET, CAN STREET TO S.A.I.C.C.O.R FACTORY VIA SHEPSTONE STREET DINT FOUNTAIN HEAD STORE) TO UMKOMAAS RAILWAY STATION DNAL EFFECTS. WITHIN A RADIUS OF 160 (ONE HUNDRED AND A RESTRICTIONS. AGIEBURN AND RETURN. ID RETURN VIA CROWDERS AND MC LEAN / PATTERSON TO UMKOMAAS RAILWAY STATION VIA OLD MAIN ROAD TO MC CANK). MC LEAN EY, ROSENEATH IN TO ELLINGHAM (BAYAT'S STORE) AND RETURN, VIA MC LEAN / YOND THE JUNCTION OF CROWDER'S FARM ROAD WITH THE ALLEY, ROSENEATH, CRAGIEBURN AND MC LEAN / PATTERSON EE BRIDGE TO UMKOMAAS RAILWAY STATION VIA DELOS ESTATE,
	FROM AMAHLON PERSONS AND 1 1. FROM DELOS A) SHEZI'S KRAA B) UMKOMAAS V	NGWA STORE TO SCOTTBURGH VIA PLANGWEI THEIR PERSONAL EFFECTS: ESTATE TO	TREETS.		AGIEBURN AND RETURN
	PERSONS AND 1 FROM UMKOMA PERSONS AND 1 1. FROM DELOS 2. FROM VIMBEN	THEIR PERSONAL EFFECTS: AS TO ELLINGHAM AND RETURN VIA CROWDEI THEIR PERSON EFFECTS: ESTATE TO UMKOMAAS AND RETURN VIA CRO VDLELA TO UMKOMAAS AND RETURN VIA CRO VDLELA TO UMKOMAAS AND RETURN VIA	RS AND MC LEAN DWDERS FARM A D RETURN.	I / PA	TTERSON STREETS. IC LEAN / PATTERSON STREETS.
	PERSONS AND 1	THEIR PERSONAL EFFECTS:	,		IN VIA MC LEAN / PATTERSON STREETS AND NAIDOO'S STORE
	PERSONS AND T FROM AMAHLON RETURN. (AMAH PERSONS AND T FROM A POINT 1 STATION AND R PERSONS AND T	ILONGWA DIPPING TANK) THEIR PERSONAL EFFECTS: 1,6 KILOMETRES BEYOND THE JUNCTION OF CI ETURN VIA HULL VALLEY, ROSENEATH, CRAGI THEIR EFFECTS:	ROWDERS FARM EBURN AND MC I	I ROA LEAN	
	ROSENEATH, CF FROM KWA SHE ROAD TO THE JI TERMINATE AT I PERSONS WHO WITHIN A RADIU SUBJECT TO TH	RAGIEBURN, MC LEAN / PATTERSON STREETS IZI STORE TO UMKOMAAS RAILWAY STATION A UNCTION WITH ROAD MR 78, TO ROSENEATH, UMKOMAAS RAILWAY STATION AND RETURN V HAVE ORGANISED THEMSELVES INTO A GROU IS OF 160 (ONE HUNDRED AND SIXTY) KILOMETI IE EXPLICIT CONDITION THAT THE CONVEYANC	AND RETURN. LONG UNNAMED THEN ALONG RO. /ICE VERSA. JP, AND THEIR PE IRES FROM UMK CE OF SUCH A GF	ERSC OMA	





		transport			GAZETTE
Q		Department:			LGKZNG31-2022-NOV
4	NUMBER SUIT	Transport Province of KwaZulu-Natal			REGION: ALL
1)	Application Nur	nber: APP0146025	2)		Gazette Number: LGKZNG31-2022-NOV
3)	Applicant: D M ID NO. 1997/042 Association: NO		4)		Applicant Address: P O BOX 78 UMKOMAAS KWAZULU NATAL 4170
5)	Existing Licence ID NO. NOT APP	e Holder: NOT APPLICABLE PLICABLE	6)		Existing Licence Holder Address: NOT APPLICABLE
7)	Type of applicat	tion: NEW OPERATING LICENCE	8)		Operating Licence Number: 1261763
))	Vehicle Type: B		10)		1 X 66 (SEATED) + 0 (STANDING)
11) 12.1		WENI AND ILEMBE 87 - VARIOUS BUS ROUTES M SINGH'S 1			
	2. PERSONS AN GRAVESEND FA AND ROSENEAT 3. S.A.I.C.C.O.R MOODIE STREE AND RETURN. 4. PERSONS AN VIA CRAGIEBUP 5. PERSONS AN FROM DELOS E A) SHEZI'S KRAA. B) UMKOMAAS I B) UMKOMAAS I B) UMKOMAAS I B) UMKOMAAS I B) UMKOMAAS I B) UMKOMAAS I B) PERSONS AN CROWDERS FA I CHIEF MANE AND CF 11. PERSONS AI PATTERSON ST 12. PERSONS AI DELOS ESTATE STREETS. 13. PERSONS AI DELOS ESTATE STREETS. 13. PERSONS AI CROWDERS FA 14. PERSONS AI CROWDERS FA	ID THEIR PERSONAL EFFECTS FROM UN VRM VIA WINDY RIDGE TERMINAL, HALF TH. EMPLOYEES AND THEIR PERSONAL EFF T, ROBINSON STREET, EMOYENI STREE ID THEIR PERSONAL EFFECTS FROM FC NN, ROSENEATH, HULL VALLEY AND RET TO THEIR PERSONAL EFFECTS: INTO TRES FROM UMKOMAAS RAILWAY STAT ID THEIR PERSONAL EFFECTS: STATE TO: AL VIA CROWDERS AND PATTERSON / MCL LA TO UMKOMAAS RAILWAY STATION V ID THEIR PERSONAL EFFECTS; FROM UN SON STREETS, UMKOMAAS AND RETURN ND THEIR PERSONAL EFFECTS; S ESTATE TO UMKOMAAS AND RETURN NETTE TO UMKOMAAS AND RETURN ND THEIR PERSONAL EFFECTS; S ESTATE TO UMKOMAAS AND RETURN NETT. NDHELELA TO UMKOMAAS RAILWAY ST YEZE'S KRAAL TO UMKOMAAS AND RETURN REET. ND THEIR PERSONAL EFFECTS; FROM A ROAD TO UMKOMAAS RAILWAY ST YEZE'S KRAAL TO UMKOMAAS AND RETURN TREETS AND NAIDOO'S STORE AMAHLOI ND THEIR PERSONAL EFFECTS: FROM A ROAD TO UMKOMAAS RAILWAY STATIC ND THEIR PERSONAL EFFECTS: FROM A ROAD TO UMKOMAAS RAILWAY STATIC ND THEIR PERSONAL EFFECTS: FROM A ROAD TO UMKOMAAS RAILWAY STATIC ND THEIR PERSONAL EFFECTS: FROM A ROAD TO UMKOMAAS RAILWAY STATIC ND THEIR PERSONAL EFFECTS: FROM A ROAD TO UMKOMAAS RAILWAY STATIC ND THEIR PERSONAL EFFECTS: FROM A RM, HULL VALLEY, ROSENEATH, CRAGII ND THEIR PERSONAL EFFECTS: FROM A RM, HULL VALLEY, ROSENEATH, CRAGII ND THEIR PERSONAL EFFECTS: FROM A RM, HULL VALLEY, ROSENEATH, CRAGII ND THEIR PERSONAL EFFECTS: FROM A RM, HULL VALLEY, ROSENEATH, CRAGII ND THEIR PERSONAL EFFECTS: FROM A I ROAD M. 78 AT TROSENEATH, THEN A ILWAY STATION AND RETURN VICE VER THEIR PERSONAL EFFECTS:	IKOMAAS RAILWAY STATI(A KILOMETRE BEYOND OL FECTS FROM UMKOMAZI N ET, AQULERA AVENUE, MC DUNTAIN HEAD (TERMINAL TURN. A GROUP AND THEIR PEF ION SUBJECT TO PRO FOF EAN STREETS. IA DELOS, HULL VALLEY, C MKOMAAS TO ELLINGHAM WAHLONGWA RIVER BRIDO N. (AMAHLONGWA RIVER BRIDO N. (AMAHLONGWA RIVER BRIDO N. (AMAHLONGWA RIVER BRIDO NIA DELOS, HULL VAI VIA CROWDERS FARM AN FATION AND RETURN. TURN VIA DELOS, HULL VAI UMKOMAAS RAILWAY STAT NGWA. A POINT 1,6 KILOMETRES E IN AND RETURN, VIA HULL MAHLONGWA RIVER SOU EBURN, MC LEAN / PATTEF WA SHEZI STORE TO UMH LONG ROAD M.R 78 INTO N ISA.	ON 1 LD T MAN: LEA POI RMA CRAA CRAA CRAA CRAA CRAA CRAA CRAA	ERMINUS AND RETURN VIA MC LEAN/ PATTERSON STREETS SION VIA BRAD STREET, BISSET STREET, REYNOLD STREET, AN STREET TO S.A.I.C.C.O.R FACTORY VIA SHEPSTONE STREET INT FOUNTAIN HEAD STORE) TO UMKOMAAS RAILWAY STATION NAL EFFECTS. WITHIN A RADIUS OF 160 (ONE HUNDRED AND RESTRICTIONS. GIEBURN AND RETURN. D RETURN VIA CROWDERS AND MC LEAN / PATTERSON TO UMKOMAAS RAILWAY STATION VIA OLD MAIN ROAD TO MC ANK). IC LEAN Y, ROSENEATH N TO ELLINGHAM (BAYAT'S STORE) AND RETURN, VIA MC LEAN / OND THE JUNCTION OF CROWDER'S FARM ROAD WITH THE LLEY, ROSENEATH, CRAGIEBURN AND MC LEAN / PATTERSON E BRIDGE TO UMKOMAAS RAILWAY STATION VIA DELOS ESTATE,
	FROM AMAHLONGWA STORE TO SCOTTBURGH VIA PLANGWENI AND RETURN. PERSONS AND THEIR PERSONAL EFFECTS: 1. FROM DELOS ESTATE TO A) SHEZI'S KRAAL B) UMKOMAAS VIA CROWDERS AND PATTERSON / MC LEAN STREETS. 2. VIMBENDHLELA TO UMKOMAAS RAILWAY STATION VIA DELOS, HULL VALLEY, CRAGIEBURN AND RETURN.				
	FROM UMKOMA PERSONS AND 1. FROM DELOS 2. FROM VIMBEI 3. CHIEF MANEY		VIA CROWDERS FARM AND ON AND RETURN.	D M(C LEAN / PATTERSON STREETS.
	3. CHIEF MANEYEZA'S KRAAL TO UMKOMAAS AND RETURN VIA DELOS, HULL VALLEY AND ROSENEATH AND CRAGIEBURN. PERSONS AND THEIR PERSONAL EFFECTS: FROM UMKOMAAS RAILWAY STATION TO ELLINGHAM (BAYAT'S STORE) AND RETURN VIA MC LEAN / PATTERSON STREETS AND NAIDOO'S STORE AMAHLONGWA. PERSONS AND THEIR PERSONAL EFFECTS: FROM AMAHLONGWA RIVER BRIDGE TO UMKOMAAS RAILWAY STATION VIA OLD MAIN ROAD TO MC LEAN / PATTERSON STREETS, UMKOMAAS AND RETURN, (AMAHLONGWA DIPPING TANK) PERSONS AND THEIR PERSONAL EFFECTS: FROM A MONTHEIR PERSONAL EFFECTS: FROM A POINT 1,6 KILOMETRES BEVOND THE JUNCTION OF CROWDERS FARM ROAD WITH THE DELOS ESTATE ROAD TO UMKOMAAS RAILWAY STATION AND RETURN VIA HULL VALLEY, ROSENEATH, CRAGIEBURN AND MC LEAN / PATTERSON STREETS. PERSONS AND THEIR EFFECTS: FROM AMAHLONGWA RIVER SOURCE BRIDGE TO UMKOMAAS RAILWAY STATION VIA DELOS ESTATES, CROWDERS FARM, HULL VALLEY, ROSENEATH, CRAGIEBURN, MC LEAN / PATTERSON STREETS AND RETURN. FROM AMAHLONGWA RIVER SOURCE BRIDGE TO UMKOMAAS RAILWAY STATION VIA DELOS ESTATES, CROWDERS FARM, HULL VALLEY, ROSENEATH, CRAGIEBURN, MC LEAN / PATTERSON STREETS AND RETURN. FROM KWA SHEZI STORE TO UMKOMAAS RAILWAY STATION ALONG UNNAMED ROAD TO JUNCTION WITH OLD MAIN ROAD THEN ALONG UNNAMED ROAD TO THE JUNCTION WITH ROAD MR 78, TO ROSENEATH, THEN ALONG ROAD MR 78 INTO MC LEAN STREET, INTO PATTERSON STREET TO TERMINATE AT UMKOMAAS RAILWAY STATION AND RETURN VICE VERSA. PERSONS WHO HAVE ORGANISED THEMSELVES INTO A GROUP, AND THEIR PERSONAL EFFECTS: WITHIN A RADIUS OF 160 (ONE HUNDRED AND DETURN VICE VERSA. PERSONS UNDERTAKE THE FORWARD AND RETURN JOURNEY SUCH AS A PARTY FOR THE EXCLUSIVE MUTUAL PURPOSE TO ATTEND ONE OR OF PERSONS UNDERTAKE THE FORWARD AND RETURN JOURNEY SUCH AS A PARTY FOR THE EXCLUSIVE MUTUAL PURPOSE TO ATTEND ONE OR				





		transport Department: Transport Province of KwaZulu-Natal		GAZETTE LGKZNG31-2022-NOV REGION: ALL
	SUL			
1) 3)	Applicant: ZP M ID NO. 57021204		2) 4)	Gazette Number: LGKZNG31-2022-NOV Applicant Address: P.O. BOX1040 MARGATE 4275
5)	Existing Licence ID NO. 56032556	e Holder: SS MTSHALI 346081	6)	Existing Licence Holder Address: P O BOX133 IZINGOLWENI KWAZULU-NATAL
7)	Type of applicat	tion: DECEASED TRANSFER AND NEW OPERATING	8)	4680 Operating Licence Number: LGKZN1203000611
9) 11)	Vehicle Type: M Region: NINGIZ		10)	1 X 9-16 (SEATED) + 0 (STANDING)
12.1	2206LS31001F10	0054814 - MARKET ROAD RANK 59 TO BIZANA.		
	AIRPORT, AMAN AIRPORT, MARG (DROP PASSEN	IZIMTOTI, UMKOMAAS, SCOTTBURGH, SEZELA, HIBBERDENI GATE, PORT EDWARD, UMTAMVUMA RIVER, MITCHEL BRIDG	E AND P iE, WILD .0 (DRO	IE N2 SOUTH COAST BOUND FREEWAY. TRAVEL PAST DURBAN ORT SHEPSTONE TURN INTO R61. TRAVEL PAST MARGATE COAST INTERNATIONAL HOLIDAY RESORT, SEA VIEW STORE P PASSENGERS), NEDOUBT (DROP PASSENGERS), NTLAKWE O BIZANA TAXI RANK (DROP PASSENGERS).
	POINTS QOTYAN BRIDGE PORT E SCOTTBURGH, I ROAD (ISIPINGC INTERSECTION ROAD TO REUN	NA, NTLAKWE, REDOUBT, LUKHOLO, GUMZANA OFF RAMP, DWARD, MARGATE, MARGATE AIRPORT AND PORT SHEPS3 UMKOMAAS, AMANZIMTOTI, DURBAN AIRPORT TURN LEFT / V WEST) AT THE JUNCTION TURN LEFT INTO JEFFELS AND T WITH BALTEX AND PROCEED PAST ROBOT INTERSECTION	SEA VIE FONE TU AND DRI TURN RIG WITH ST SOUT 100	ROUDE INTO R102 ISIPINGO RAIL. TURN LEFT INTO OLD MAIN METRES AND DROP PASSENGERS. TURN BACK INTO M30 AND
12.2	FROM DURBAN: AIRPORT, AMAN AIRPORT, MARG (DROP PASSENG LUDEKEHALT, W (DROP PASSENG FLAGSTAFF RAM TRAINING, MAR/ BRIDGE, PORT E SCOTTBURGH, I RIGHT INTO WIL INTO OR102 ISIF PASSENGERS. AND PROCEED	IZIMTOTI, UMKOMAAS, SCOTTBURGH, SEZELA, HIBBERDENI SATE, PORT EDWARD, UMTAMVUNA RIVER, MITCHEL BRIDG GERS) GUMZANA OFF RAMP (DROP PASSENGERS), LUKHOL GERS), QOTYANA (DROP PASSENGERS), AND TURN LEFT/RIH AGUSHENI (DROP PASSENGERS), NTLEZI HALT (DROP PAS GERS), ESIPHAOENI (DROP PASSENGERS), PROCEED AND T VK PICK UP PASSENGERS AND TURN INTO R61. PROCEED ASH, NTLENZI HALT. TRAVEL PAST BIZANA, REDOUBT STOP EDWARD, MARGATE, MARGATE AIRPORT AND PORT SHEPS UMKOMAAS, AMAZIMTOTI. TURN INTO JOYNER ROAD (ISIP LOCX. AT THE NEXT ROBOT DRIVE PAST INTERSECTION WI PINGO RAIL. TURN INTO JOYNER ROAD (ISIP LOGX. AT THE NEXT ROBOT DRIVE PAST INTERSECTION WI PINGO RAL. TURN INTO JOLD MAIN ROAD TO REUNION. DRIV TURN BACK INTO M30 AND PROCEED TO ROBOT NEXT TO (TO MARKET ROAD.	E AND P E, WILD O (DRO GHT INT SENGER TURN IN TO DURI RE, GUM TONE TI TONE TI TONE TI TONE TI TONE TO M TH BALT /E TO M	N2 SOUTH COAST BOUND FREEWAY. TRAVEL PAST DURBAN ORT SHEPSTONE TURN INTO R61. TRAVEL PAST MARGATE COAST INTERNATIONAL HOLIDAY RESORT, SEA VIEW STORE P PASSENGERS), REDOUBT (DROP PASSENGERS), NTLAKWE O BIZANA TAXI RANK AND DROP PASSENGERS. VIA NOMLACU AND 30), MARASHU (DROP PASSENGERS) SIGCAU TRAINING SCHOOL TO FLAGSTAFF TAXI RANK AND DROP PASSENGERS. FROM BAN TRAVELLING PAST THE FOLLOWING ESIPHANOENI, SIGCAU ZANA OFF RAMP, WILD COAST SUN, UMTAMVUNA'S MITCHELS JRN INTO N2 FREEWAY. TRAVEL PAST HIBBERDENE, SEZELA, EST) AT THE JUNCTION TURN LEFT INTO JEFFELS AND TURN TX AND PROCEED PAST ROBOT INTERSECTION WITH STROUD 30 UMLAZI AND TURN LEFT FOR ABOUT 100 METRES AND DROP VDS HOSTELS (R102). DRIVE INTO M4 SOUTH COAST FREEWAY
12.3	21004R22026D10	0054816 - MARKET ROAD RANK 59 TO HARDING.		
		IZIMTOTI, UMKOMAAS, SCOTTBURGH, SEZELA, HIBBERDEN		N2 SOUTH COAST BOUND FREEWAY. TRAVEL PAST DURBAN ORT SHEPSTONE TURN INTO N2 PASS MARBURG, PADDOCK AND
	RETURN.			
	ROAD (ISIPINGC INTERSECTION TO REUNION. DI PROCEED TO RO EDWARD HOSPI) WEST) AT THE JUNCTION TURN LEFT INTO JEFFELS AND T WITH BALTEX AND PROCEED PAST ROBOT INTERSECTION RIVE TO ROBOT M30 UMLAZI AND TURN LEFT FOR ABOUT 11 OBOT NEXT TO GLEBLANDS HOSTELS (R102) DRIVE INTO SO ITAL, DALBRIDGE TURN INTO GALE STREET AND PROCEED	URN RIG WITH ST 00 METF OUTH CO TO WES	ROUD INTO R102 ISIPINGO RAIL TURN LEFT INTO OLD MAIN ROAD RES AND DROP PASSENGERS. TURN BACK INTO M30 AND
12.4	2206RK31005O1	0054836 - PINETOWN TO FLAGSTAFF.		
	STREET AT THE STREET. DRIVE TURN INTO M4, 1 SCOTTBURGH, 5 RIVER, MITCHEL PASSENGERS), AND TURN LEFT NTLEZI HALT (D) PASSENGERS) F PROCEED TO AI RIGHT INTO WILL INTO R102 ISIPII AND DROP PASS FREEWAY AND	EROBOT TURN'LEFT INTO MOODIE STREET AT THE NEXT RG INTO M13 TOWARDS N3 FREEWAY TO DURBAN. TRAVEL P/ PROCEED TO THE N2 SOUTH COAST BOUND FREEWAY. TR. SEZELA, HIBBERDENE AND PORT SHEPSTONE TURN INTO F BRIDGE, WILD COAST INTERNATIONAL HOLIDAY RESORT, LUKHOLO (DROP PASSENGERS), REDOUBT (DROP PASSEN FRIGHT INTO BIZANA TAXI RANK AND DROP PASSENGERS). ROP PASSENGERS), MARASHU (DROP PASSENGERS) SIGC, PROCEED AND TURN INTO FLAGSTAFF TAXI RANK AND DRO COM SAME ROAD TO ISIPINGO. TURN INTO JOYNER ROAD LONG SAME ROAD TO ISIPINGO. TURN INTERSECTION WIT NGO RAIL. TURN LEFT INTO OLD MAIN ROAD TO REUNION. L SENGERS. TURN BACK INTO M30 AND PROCEED TO ROBOT PROCEED TO ISIPINGO M4 SOUTH COAST TURN INTO N3, TI	DBOT TU ASS BRI AVEL PA R61. TRA SEA VIE IGERS), VIA NOM AU TRAI DP PASS (ISIPING TH BALT DRIVE TO NEXT T URN LEF	VEL PASS MARGATE AIRPORT, PORT EDWARD, UMTÁMVUNA W STORE (DROP PASSENGERS) GUMZANA OFF RAMP (DROP NTLAKWE (DROP PASSENGERS), QOTYANA (DROP PASSENGERS) ILACU AND LUDEKEHALT, MAGUSHENI (DROP PASSENGERS),

		transport Department: Transport Province of KwaZulu-Nata	I	GAZETTE LGKZNG31-2022-NOV REGION: ALL
12.5	FROM PINETOV STREET AT THE STREET. DRIVE TURN INTO M4,	ROBOT TURN LEFT INTO MOODIE ST INTO M13 TOWARDS N3 FREEWAY TO PROCEED TO THE N2 SOUTH COAST E	DURBAN. TRAVEL PASS BRISTON ROAD AND PR	LD MAIN ROAD AND PROCEED INTO CROMPTON ROCEED ALONG N3 TO DURBANS CITY CENTER DRT, AMANZIMTOTI, UMKOMAAS, SCOTTBURGH,
	TURN INTO JOY DRIVE PAST INT OLD MAIN ROAE M30 AND PROCE	NER ROAD (ISIPINGO WEST) AT THE J TERSECTION WITH BALTEX AND PROC 0 TO REUNION. DRIVE TO ROBOT M30 EED TO ROBOT NEXT TO GLEBLANDS	FTER KOKSTAD TURN INTO N2 TO DURBAN INTE JNCTION TURN LEFT INTO JEFFELS AND TURN F EED PAST ROBOT INTERSECTION WITH STROUE UMLAZI AND TURN LEFT FOR ABOUT 100 METRE HOSTELS (R102) DRIVE INTO M4 SOUTH COAST MOODIE STREET AND TURN RIGHT INTO HILL ST	D INTO R102 ISIPINGO RAIL. TURN LEFT INTO ES AND DROP PASSENGERS. TURN BACK INTO FREEWAY AND PROCEED TO ISIPINGO M4
12.6	2206RK22022210	0054852 - PINETOWN TO MT AYLIFF.		
	STREET AT THE STREET. DRIVE TURN INTO M4,	ROBOT TURN LEFT INTO MOODIE ST INTO M13 TOWARDS N3 FREEWAY TO PROCEED TO THE N2 SOUTH COAST E	DURBAN. TRAVEL PASS BRISTON ROAD AND PR	LD MAIN ROAD AND PROCEED INTO CROMPTON ROCEED ALONG N3 TO DURBANS CITY CENTER DRT, AMANZIMTOTI, UMKOMAAS, SCOTTBURGH,
	RETURN.			
	WEST) AT THE J AND PROCEED ROBOT M30 UM GLEBLANDS HO	IUNCTION TURN LEFT INTO JEFFELS A PAST ROBOT INTERSECTION WITH ST LAZI AND TURN LEFT FOR ABOUT 100 STELS (R102) DRIVE INTO M4 SOUTH (IND RETURN ALONG SAME ROUTE TO ISIPINGO. ND TURN RIGHT INTO WILCOX. AT THE NEXT RO ROUD INTO R102 ISIPINGO RAIL. TURN LEFT INT METRES AND DROP PASSENGERS. TURN BACK COAST FREEWAY AND PROCEED TO ISIPINGO M IILL STREET AND DROP PASSENGERS AT PINET	DBOT DRIVE PAST INTERSECTION WITH BALTEX O OLD MAIN ROAD TO REUNION. DRIVE TO INTO M30 AND PROCEED TO ROBOT NEXT TO 14 SOUTH CO LEFT TO OLD MAIN ROAD AND
12.7	2206RK3202US1	0054857 - PINETOWN TO UMTATA.		
	STREET AT THE STREET. DRIVE TURN INTO M4, SEZELA, HIBBEF	ROBOT TURN LEFT INTO MOODIE ST INTO M13 TOWARDS N3 FREEWAY TO PROCEED TO THE N2 SOUTH COAST E	DURBAN. TRAVEL PASS BRISTON ROAD AND PA BOUND FREEWAY. TRAVEL PASS DURBAN AIRPO EL PAST IZINGOLWENI, HARDING, KOKSTAD, PHA	LD MAIN ROAD AND PROCEED INTO CROMPTON ROCEED ALONG N3 TO DURBANS CITY CENTER DRT, AMANZIMTOTI, UMKOMAAS, SCOTTBURGH,
	ISIPINGO TURN NEXT ROBOT DI LEFT INTO OLD BACK INTO M30	LEFT INTO JOYNER ROAD (ISIPINGO V RIVE PAST INTERSECTION WITH BALTI MAIN ROAD TO REUNION. DRIVE TO R AND PROCEED TO ROBOT NEXT TO G PUTH CO LEFT TO OLD MAIN ROAD ANI	D TURN BACK INTO N2 TRAVEL ALONG SAME RC VEST) AT THE JUNCTION TURN LEFT INTO JEFFE EX AND PROCEED PAST ROBOT INTERSECTION OBOT M30 UMLAZI AND TURN LEFT FOR ABOUT LEBLANDS HOSTELS (R102) DRIVE INTO M4 SOL D TURN INTO MOODIE STREET AND TURN RIGHT	ELS AND TURN RIGHT INTO WILCOX. AT THE WITH STROUD INTO R102 ISIPINGO RAIL. TURN 100 METRES AND DROP PASSENGERS. TURN
12.8	2206RK31001F1	0054858 - PINETOWN TO MZAMBA.		
	STREET AT THE STREET. DRIVE TURN INTO M4, SEZELA, HIBBEF MITCHEL BRIDG PASSENGERS),	ROBOT TURN LEFT INTO MOODIE STF INTO M13 TOWARDS N3 FREEWAY TO PROCEED TO THE N2 SOUTH COAST E ROENE AND PORT SHEPSTONE TURN I RE, WILD COAST SUN INTERNATIONAL	DURBAN. TRAVEL PASS BRISTON ROAD AND PI SOUND FREEWAY. TRAVEL PASS DURBAN AIRPO NTO R61. TRAVEL PASS MARGATE AIRPORT, M/ HOLIDAY RESORT, SEA VIEW STORE (DROP PAS OUBT (DROP PASSENGERS), NTLAKWE (DROP F	LD MAIN ROAD AND PROCEED INTO CROMPTON ROCEED ALONG N3 TO DURBANS CITY CENTER DRT, AMANZIMTOTI, UMKOMAAS, SCOTTBURGH, ARGATE, PORT EDWARD, UMTAMVUMA RIVER, SSENGERS) GUMZANA OFF RAMP (DROP
	RETURN.			
	WEST) AT THE J AND PROCEED ROBOT M30 UM GLEBLANDS HO TURN INTO MOO	IUNCTION TURN LEFT INTO JEFFELS A PAST ROBOT INTERSECTION WITH S LAZI AND TURN LEFT FOR ABOUT 100 STELS (R102) DRIVE INTO M4 SOUTH (DDIE STREET AND TURN RIGHT INTO H	ROUD INTO R102 ISIPINGO RAIL. TURN LEFT INT METRES AND DROP PASSENGERS. TURN BACK COAST FREEWAY AND PROCEED TO ISIPINGO M IILL STREET AND DROP PASSENGERS AT PINET	DBOT DRIVE PAST INTERSECTION WITH BALTEX O OLD MAIN ROAD TO REUNION. DRIVE TO INTO M30 AND PROCEED TO ROBOT NEXT TO 14 SOUTH CO LEFT TO OLD MAIN ROAD AND
12.9	2206RK22067A1	0054860 - 25. PINETOWN TO PORT SHE	PSTONE.	
	STREET AT THE STREET. DRIVE TURN INTO M4, SEZELA, HIBBEF	ROBOT TURN LEFT INTO MOODIE STR INTO M13 TOWARDS N3 FREEWAY TO PROCEED TO THE N2 SOUTH COAST E	DURBAN. TRAVEL PASS BRISTON ROAD AND P BOUND FREEWAY. TRAVEL PASS DURBAN AIRPO ED PASS UMZUMBE, PUMULA, MELVILLE, BANAI	LD MAIN ROAD AND PROCEED INTO CROMPTON ROCEED ALONG N3 TO DURBAN?S CITY CENTER DRT, AMANZIMTOTI, UMKOMAAS, SCOTTBURGH,
	RETURN.			
	FROM PORT SH LEFT INTO JOYN PAST INTERSEC ROAD TO REUN TO GLEBLANDS	NER ROAD (ISIPINGO WEST) AT THE JU TTION WITH BALTEX AND PROCEED PA ION. DRIVE TO ROBOT M30 UMLAZI AN HOSTELS (R102) DRIVE INTO M4 SOU		RIGHT INTO WILCOX. AT THE NEXT ROBOT DRIVE R102 ISIPINGO RAIL. TURN LEFT INTO OLD MAIN ACK INTO M30 AND PROCEED TO ROBOT NEXT O M4 SOUTH CO LEFT TO OLD MAIN ROAD AND

		transport		GAZETTE
235		Department:		
		Transport		LGKZNG31-2022-NOV
	Source Stuff	Province of KwaZulu-Natal		REGION: ALL
12.10	2206LS31001F10	0054951 - 28. WEMA TO BIZANA.		
	AIRPORT, AMAN AIRPORT, PORT PASSENGERS)	IZIMTOTI, UMKOMAAS, SCOTTBURGH, S EDWARD, UMTAMVUNA RIVER, MITCHI GUMZANA OFF RAMP (DROP PASSENGI	I COAST, PROCEED TO THE N2 SOUTH COAST BO SEZELA, HIBBERDENE AND PORT SHEPSTONE TI EL BRIDGE, WILD COAST INTERNATIONAL HOLID ERS), LUKHOLO (DROP PASSENGERS), REDOUB TURN LEFT/RIGHT INTO BIZANA TAXI RANK AND I	URN INTO R61. TRAVEL PASS MARGATE AY RESORT, SEA VIEW STORE (DROP T (DROP PASSENGERS), NTLAKWE (DROP
	RETURN.			
	UP PASSENGER STORE, WILD C MARGATE AIRP AMANZIMTOTI, I TURN LEFT INTO ROBOT INTERSI TURN LEFT FOR	IS TRAVELING TO DURBAN AT THE FOL OAST SUN AND CROSSS UMTAMVUNAS ORT AND PORT SHEPSTONE TURN INTT DURBAN AIRPORT. DRIVE ALONG THE F D JEFFELS AND TURN RIGHT INTO WILC ECTION WITH STROUD INTO R102 ISIPIL	JRBANS MARKET ROAD VIA BROOK STREET. TU LOWING POINTS: QOTYANA, NTLAKWE, REDOUE S MITCHEL BRIDGE, TRAVEL PAST THE FOLLOWII D N2 FREEWAY. TRAVEL PAST HIBBERDENE, SE FOLLOWING DROP UP POINTS. TURN INTO JOYUN OX. AT THE NEXT ROBOT DRIVE PAST INTERSE NGO RAIL. TURN LEFT INTO OLD MAIN ROAD TO I ERS. TURN BACK INTO M30 AND PROCEED TO RC AXI RANK (WEMA).	ST, LUKHOLO, GUMZANA OFF RAMP, SEA VIEW NG PLACES PORT EDWARD, MARGATE, ZELA, SCOTTBUGH, UMKOMAAS, ER ROAD (ISIPINGO WEST) AT THE JUNCTION CTION WITH BALTEX AND PROCEED PAST REUNION. DRIVE TO ROBOT M30 UMLAZI AND
12.11	2206LS31005O1	0054952 - WAMA TO FLAGSTAFF.		
	AIRPORT, AMAN AIRPORT, PORT PASSENGERS) LUDEKE HALT, M	IZIMTOTI, UMKOMAAS, SCOTTBURGH, S EDWARD, UMTAMVUNA RIVER, MITCH GUMZANA OFF RAMP (DROP PASSENGI QOYTYNA (DROP PASSENGERS) AND MAGUSHENI (DROP PASSENGERS), NTL	H COAST, PROCEED TO THE N2 SOUTH COAST B SEZELA, HIBBERDENE AND PORT SHEPSTONE TT EL BRIDGE, WILD COAST INTERNATIONAL HOLID ERS), LUKHOLO (DROP PASSENGERS), REDOUB TURN LEFT/RIGHT INTO BIZANA TAXI RANK AND I LENZI HALT (DROP PASSENGERS), MARASHU (DP SSENGERS) PROCEED AND TURN INTO FLAGST	URN INTO R61. TRAVEL PASS MARGATE AY RESORT, SEA VIEW STORE (DROP T (DROP PASSENGERS), NTLAKWE (DROP DROP PASSENGERS VIA NOMLACU AND ROP PASSENGERS), SIGCAU TRAINING
	RETURN.			
	UP PASSENGEF PASSES BIZANA MARGATE, MAR UMKOMAAS, AM AT THE NEXT R TURN LEFT INT	KS), SIGCAU TRAINING (PICK UP PASSEI A, REDOUBT STORE, GUMZANA OFF RAI (GATE AIRPORT AND PORT SHEPSTONE IANZIMTOTI. TURN INTO JOYNER ROAD OBOT DRIVE PAST INTERSECTION WITH O CLD MAIN ROAD TO REUNION. DRIVE	URN INTO R61, PROCEED TO DURBAN TRAVELIN NGERS), MARASHU (PICK UP PASSENGERS), NTI MP, WILD COAST SUN INTERNATIONAL, UMTAMV E TURN INTO N2 FREEWAY. TRAVELING PASS HII (ISIPINGO WEST) AT THE JUNCTION TURN LEFT 4 BALTEX AND PROCEED PAST ROBOT INTERSE TO ROBOT M30 UMLAZI AND TURN LEFT FOR AE LEBLANDS HOSTELS (R102) AND PROCEED ALON	LEZI HALT (PICK UP PASSENGERS). TRAVEL (UNAS MITCHEL BRIDGE, PORT EDWARD, BBERDEDNE, SEZELA, SCOTTBURGH, INTO JEFFELS AND TURN RIGHT INTO WILCOX. CTION WITH STROUD INTO R102 ISIPINGO RAIL. SOUT 100 METRES DROP PASSENGERS. TURN
12.12	2206LS22035T10	0054964 - WEMA TO MT FRERE.		
	AIRPORT, AMAN		I COAST, PROCEED TO THE N2 SOUTH COAST B SEZELA, HIBBERDENE AND PORT SHEPSTONE TO DUNT AYLIFF, MOUNT FRERE.	
	RETURN.			
	LEFT INTO JEFF INTERSECTION LEFT FOR ABOU	ELS AND TURN RIGHT INTO WILCOX. A WITH STROUD INTO R102 ISIPINGO RAI	J. AT ISIPINGO TURN LEFT TURN INTO JOYNER R T THE NEXT ROBOT DRIVE PAST INTERSECTION L. TURN LEFT INTO OLD MAIN ROAD TO REUNIOJ JRN BACK INTO M30 AND PROCEED TO ROBOT N AXI RANK (WEMA).	WITH BALTEX AND PROCEED PAST ROBOT N. DRIVE TO ROBOT M30 UMLAZI AND TURN
12.13	2206LS3100LI10	054965 - 37. WEMA TO UMTATA.		
	AIRPORT, AMAN IZINGOLWENI, H PASSENGERS.	ZIMTOTI, UMKOMAAS, SCOTTBURGH, S	I COAST, PROCEED TO THE N2 SOUTH COAST BO SEZELA, HIBBERDENE AND PORT SHEPSTONE TI DUNT AYLIFF, MOUNT FRERE, QUMBU, TSOLO AN	URN INTO N2 PASS MARBURG, PADDOCK,
	RETURN.			
	TURN INTO JOY DRIVE PAST INT OLD MAIN ROAD AND PROCEED	NER ROAD (ISIPINGO WEST) AT THE JU TERSECTION WITH BALTEX AND PROCE D TO REUNION. DRIVE TO ROBOT M30 U TO ROBOT NEXT TO GLEBLANDS HOST	TURN BACK INTO N2 TRAVEL ALONG SAME ROU INCTION TURN LEFT INTO JEFFELS AND TURN RI IED PAST ROBOT INTERSECTION WITH STROUD IMLAZI AND TURN LEFT FOR ABOUT 100 METRES ELS (R102) AND PROCEED ALONG PENDLEBURY	IGHT INTO WILCOX. AT THE NEXT ROBOT INTO R102 ISIPINGO RAIL. TURN LEFT INTO S DROP PASSENGERS. TURN BACK INTO M30
12.14		0054966 - WEMA TO MZAMBA		
	AIRPORT, AMAN	IZIMTOTI, UMKOMAAS, SCOTTBURGH, S GATE, PORT EDWARD, UMTAMVUNA RIV	H COAST, PROCEED TO THE N2 SOUTH COAST B SEZELA, HIBBERDENE AND PORT SHEPSTONE TI VER, MITCHEL BRIDGE, WILD COAST SUN INTERN , QOTYANA (DROP PASSENGERS) AND TURN LE	URN INTO R61. TRAVEL PAST MARGATE JATIONAL HOLIDAY RESORT, SEA VIEW STORE
	RETURN			
	QOTYANA, NTLA TRAVEL PAST T PASS HIBBERDE JUNCTION TURE PAST ROBOT IN AND TURN LEFT	AKWE, REDOUBT, LUKHOLO, GUMZANA HE FOLLOWING PLACES PORT EDWARI ENE, SEZELA, SCOTTBURGH, UMKOMA/ N LEFT INTO JEFFELS AND TURN RIGHT ITERSECTION WITH STROUD INTO R102	EDWARD. PICK UP PASSENGERS TRAVELING TO OFF RAMP, SEA VIEW STORE, WILD COAST SUN D, MARGATE, MARGATE AIRPORT AND PORT SH AS, AMAAZIMTOTI, DURBAN AIRPORT. TURN INT(INTO WILCOX. AT THE NEXT ROBOT DRIVE PAS I SIPINGO RAIL. TURN LEFT INTO OLD MAIN ROA ENGERS. TURN BACK INTO M30 AND PROCEED T ON ROAD TAXI RANK (WEMA).	AND CROSS UMTAMVUNAS MITCHEL BRIDGE, EPSTONE TURN INTO N2 FREEWAY. TRAVEL D JOYNER ROAD (ISIPINGO WEST) AT THE T INTERSECTION WITH BALTEX AND PROCEED D TO REUNION. DRIVE TO ROBOT M30 UMLAZI

		transport		GAZETTE
2		Department:		-
		Transport		LGKZNG31-2022-NOV
	Malking Sull	Province of KwaZulu-Nata	I	REGION: ALL
12.15	2206LS2100EI10	0054820 - DURBAN CBD TO MOUNT FRE	ERE	
	AIRPORT, AMAN	VZIMTOTI, UMKOMAAS, SCOTTBURGH,	H COAST, PROCEED TO THE N2 SOUTH COAST E SEZELA, HIBBERDENE AND PORT SHEPSTONE T JNT AYLIFF. PAST SUGAR BUSH PAST RHODE TH	TURN INTO N2 PAST MARBURG, PADDOCK,
	RETURN.			
	ROAD (ISIPINGO INTERSECTION TO REUNION. D	D WEST) AT THE JUNCTION TURN LEFT WITH BALTEX AND PROCEED PAST RC RIVE TO ROBOT M30 UMLAZI AND TUR	RS AND TURN INTO N2 AND PROCEED ALONG S/ INTO JEFFELS AND TURN RIGHT INTO WILCOX. DBOT INTERSECTION WITH STROUD INTO R102 IS IN LEFT FOR ABOUT 100 METRES AND DROP PAS IN (R102) DRIVE INTO M4 SOUTH COAST FREEWAY	AT THE NEXT ROBOT DRIVE PAST SIPINGO RAIL. TURN LEFT INTO OLD MAIN ROAD SENGERS. TURN BACK INTO M30 AND
12.16	FROM DURBAN		TH COAST, PROCEED TO THE N2 SOUTH COAST SEZELA, HIBBERDENE AND PORT SHEPSTONE 1	
	JOYNER ROAD INTERSECTION TO REUNION.	(ISIPINGO WEST) AT THE JUNCTION TU WITH BALTEX AND PROCEED PAST RO DRIVE TO ROBOT M30 UMLAZI AND TUF	ERS AND TURN INTO N2 AND PROCEED ALONG S JRN LEFT INTO JEFFELS AND TURN RIGHT INTO J DBOT INTERSECTION WITH STROUD INTO R102 IS RN LEFT FOR ABOUT 100 METRES AND DROP PA3 (R102) DRIVE INTO M4 SOUTH COAST FREEWAY	WILCOX. AT THE NEXT ROBOT DRIVE PAST SIPINGO RAIL. TURN LEFT INTO OLD MAIN ROAD SSENGERS. TURN BACK INTO M30 AND
12.17		054824 - DURBAN CBD TO UMTATA	(
	AIRPORT, AMAN	VZIMTOTI, UMKOMAAS, SCOTTBURGH,	H COAST, PROCEED TO THE N2 SOUTH COAST E SEZELA, HIBBERDENE AND PORT SHEPSTONE T IOUNT AYLIFF, MOUNT FRERE, QUMBU, TSOLO, /	TURN INTO N2 PASS MARBURG, PADDOCK,
	RETURN.			
	NEXT ROBOT T. WITH BALTEX A DRIVE TO ROBO	AXI RANK PICK UP PASSENGERS AND ND PROCEED PAST ROBOT INTERSEC DT M30 UMLAZI AND TURN LEFT FOR A	WEST) AT THE JUNCTION TURN LEFT INTO JEFFE TURN INTO N2 PROCEEDS ALONG SAME ROAD U TION WITH STROUD INTO R102 ISIPINGO RAIL. T BOUT 100 METRES AND DROP PASSENGERS. TU 4 SOUTH COAST FREEWAY AND PROCEED TO M.	JP TO ISIPINGO. DRIVE PAST INTERSECTION URN LEFT INTO OLD MAIN ROAD TO REUNION. JRN BACK INTO M30 AND PROCEED TO ROBOT
12.18	2206LS3100FS1	0054826 - 10. MARKET ROAD 59 TO NTA	ABANKULU RURAL.	
	AIRPORT, AMAN	VZIMTOTI, UMKOMAAS, SCOTTBURGH,	H COAST, PROCEED TO THE N2 SOUTH COAST. SEZELA, HIBBERDENE AND PORT SHEPSTONE T IOUNT AYLIFF, TURN LEFT AT SUGAR BUSH AND	TURN INTO N2 PASS MARBURG, PADDOCK,
	RETURN.			
	JUNCTION TUR PAST ROBOT IN AND TURN LEF (R102) DRIVE IN	N LEFT INTO JEFFELS AND TURN RIGH ITERSECTION WITH STROUD INTO R10 I FOR ABOUT 100 METRES AND DROP ITO M4 SOUTH COAST FREEWAY AND I		ST INTERSECTION WITH BALTEX AND PROCEED AD TO REUNION. DRIVE TO ROBOT M30 UMLAZI
12.19		0054829 - 11. MARKET ROAD 59 TO MZA		
	AIRPORT, AMAN AIRPORT, PORT	VZIMTOTI, UMKOMAAS, SCOTTBURGH, FEDWARD, UMTAMVUNA RIVER, MITCH GUMZANA OFF RAMP (DROP PASSENG	H COAST, PROCEED TO THE N2 SOUTH COAST E SEZELA, HIBBERDENE AND PORT SHEPSTONE T IEL BRIDGE, WILD COAST INTERNATIONAL HOLII SERS), QOTYANA (DROP PASSENGERS) A AND TI	TURN INTO R61. TRAVEL PASS MARGATE DAY RESORT, SEA VIEW STORE (DROP
	RETURN.			
	UP PASSENGER STORE, WILD C AIRPORT AND F DURBAN AIRPC JEFFELS AND T INTERSECTION LEFT FOR ABOU	AS TRAVELING TO DURBAN AT THE FO OAST AND CROSS UMTAMVUMAS, MIC ORT SHEPSTONE TURN INTO N2 FREE IRT. DRIVE ALONG THE FOLLOWING DP URN RIGHT INTO WILCOX. AT THE NEX WITH STROUD INTO R102 ISIPINGO RA	KT ROBOT DRIVE PAST INTERSECTION WITH BAL AIL. TURN LEFT INTO OLD MAIN ROAD TO REUNIC IRS. TURN BACK INTO M30 AND PROCEED TO RO	T, LUKHOLO, GUMZANA OFF RAMP, SEA VIEW ACES PORT EDWARD, MARGATE, MARGATE DITBURGH, UMKOMAAS, AMANZINTOTI, INGO WEST) AT THE JUNCTION TURN LEFT INTO TEX AND PROCEED PAST ROBOT NJ. DRIVE TO ROBOT M30 UMLAZI AND TURN
12.20	21004R3100HF1	0054832 - MARKET ROAD RANK 59 TO	PORT ST JOHNS.	
	AIRPORT, AMAN AIRPORT, PORT PASSENGERS) DROP PASSENG PASSENGERS),	NZIMTOTI, UMKOMAAS, SCOTTBURGH, FEDWARD, UMTAMVUNA RIVER, MITCH GUMZANA OFF RAMP (DROP PASSENG GERS VIA NOMLACU AND LUDEKEHALT	H COAST, PROCEED TO THE N2 SOUTH COAST E SEZELA, HIBBERDENE AND PORT SHEPSTONE T HEL BRIDGE, WILD COAST INTERNATIONAL HOLI SERS), QOTYANA (DROP PASSENGERS) A AND TI F, MAGUSHENI (DROP PASSENGERS). NTLENZI H SSENGERS), ESIPHAQENI (DROP PASSENGERS)	TURN INTO R61. TRAVEL PASS MARGATE DAY RESORT, SEA VIEW STORE (DROP URN LEFT/RIGHT INTO BIZANA TAXI RANK AND ALT (DROP PASSENGERS MARASHU (DROP
	RETURN.			
	JUNCTION TUR PAST ROBOT IN AND TURN LEF	N LEFT INTO JEFFELS AND TURN RIGH ITERSECTION WITH STROUD INTO R10	S DURBAN. TRAVEL UP TO ISIPINGO AND TURN I IT INTO WILCOX. AT THE NEXT ROBOT DRIVE PAS 2 ISIPINGO RAIL. TURN LEFT INTO OLD MAIN RO. PASSENGERS. TURN BACK INTO M30 AND PROC PROCEED TO MARKET ROAD.	ST INTERSECTION WITH BALTEX AND PROCEED AD TO REUNION. DRIVE TO ROBOT M30 UMLAZI

				~ ~
M		transport		GAZETTE
Sh		Department:		LGKZNG31-2022-NOV
	Sources Source	Transport Province of KwaZulu-Natal		REGION: ALL
12.21	2206RK31001F1	0054834 - 14. PINETOWN TO BIZANA.		
	STREET AT THE STREET. DRIVE TURN INTO M4, SCOTTBURGH, S RIVER, MITCHEL PASSENGERS),	ROBOT TURN LEFT INTO MOODIE STF INTO M13 TOWARDS N3 FREEWAY TO PROCEED TO THE N2 SOUTH COAST E SEZELA, HIBBERDENE AND PORT SHE BRIDGE, WILD COAST INTERNATION	ATE TAKE AWAY AND MALLS PHARMACY) PICK UP REET AT THE NEXT ROBOT TURN RIGHT INTO OLD DURBAN. TRAVEL PASS BRISTON ROAD AND PRO JOUND FREEWAY. TRAVEL PASSES DURBAN AIRP PSTONE TURN INTO R61. TRAVEL PASS MARGATE AL HOLIDAY RESORT, SEA VIEW STORE (DROP PA OUBT (DROP PASSENGERS), NTLAKWE (DROP PA DROP PASSENGERS.	MAIN ROAD AND PROCEED INTO CROMPTON DCEED ALONG N3 TO DURBANS CITY CENTER ORT, AMANZIMTOTI, UMKOMAAS, E AIRPORT, PORT EDWARD, UMTAMVUNA SSENGERS) GUMZANA OFF RAMP (DROP
	RETURN.			
	(ISIPINGO WEST WITH BALTEX AI DRIVE TO ROBO NEXT TO GLEBL	T) AT THE JUNCTION TURN LEFT INTO ND PROCEED PAST ROBOT INTERSEC TM30 UMLAZI AND TURN LEFT FOR AI ANDS HOSTELS (R102) DRIVE INTO M4	TURN INTO R61. TRAVEL ALONG SAME ROAD TO JEFFELS AND TURN RIGHT INTO WILCOX. AT THE TION WITH STROUD INTO R102 ISIPINGO RAIL. TU BOUT 100 METRES AND DROP PASSENGERS. TUP I SOUTH COAST FREEWAY AND PROCEED TO MA	NEXT ROBOT DRIVE PAST INTERSECTION IRN LEFT INTO OLD MAIN ROAD TO REUNION. RN BACK INTO M30 AND PROCEED TO ROBOT
12.22		0054844 - 16. PINETOWN TO HARDING.		
	STREET AT THE STREET. DRIVE TURN INTO M4, SEZELA, HIBBEF	ROBOT TURN LEFT INTO MOODIE STF INTO M13 TOWARDS N3 FREEWAY TO PROCEED TO THE N2 SOUTH COAST E	ITE TAKE AWAY AND MALLS PHARMACY) PICK UP REET AT THE NEXT ROBOT TURN RIGHT INTO OLD DURBAN. TRAVEL PASS BRISTON ROAD AND PR OUND FREEWAY. TRAVEL PASS DURBAN AIRPOF DUWENI AND AT HARDING DROP PASSENGERS.) MAIN ROAD AND PROCEED INTO CROMPTON DCEED ALONG N3 TO DURBANS CITY CENTER
	RETURN.			
	JUNCTION TURN PAST ROBOT IN AND TURN LEFT (R102) DRIVE IN INTO ST. JOHNS	N LEFT INTO JEFFELS AND TURN RIGH TERSECTION WITH STROUD INTO R10 FOR ABOUT 100 METRES AND DROP I TO M4 SOUTH COAST FREEWAY AND F	ND PROCEED UP TO ISIPINGO AND TURN INTO JO T INTO WILCOX. AT THE NEXT ROBOT DRIVE PAS' 2 ISIPINGO RAIL. TURN LEFT INTO OLD MAIN ROA PASSENGERS. TURN BACK INTO M30 AND PROCE PROCEED TO ISIPINGO M4 SOUTH COAST TURN II 0 OLD MAIN ROAD AND TURN INTO MOODIE STREE	T INTERSECTION WITH BALTÉX AND PROCEED D TO REUNION. DRIVE TO ROBOT M30 UMLAZI EED TO ROBOT NEXT TO GLEBLANDS HOSTELS VTO N3, TURN LEFT INTO M7 QUEENSBURG
12.23	21004R21008S10	0054847 - 17. PINETOWN TO IZINGOLW	ENI.	
	STREET AT THE STREET. DRIVE TURN INTO M4,	ROBOT TURN LEFT INTO MOODIE STF INTO M13 TOWARDS N3 FREEWAY TO PROCEED TO THE N2 SOUTH COAST E	ATE TAKE AWAY AND MALLS PHARMACY) PICK UP REET AT THE NEXT ROBOT TURN RIGHT INTO OLD DURBAN. TRAVEL PASS BRISTON ROAD AND PRO SOUND FREEWAY. TRAVEL PASS DURBAN AIRPOP PASSENGERS. TRAVEL TOWARDS PADDOCK TO I	MAIN ROAD AND PROCEED INTO CROMPTON DCEED ALONG N3 TO DURBANS CITY CENTER RT, AMANZIMTOTI, UMKOMAAS, SCOTTBURGH,
	RETURN.			
	(ISIPINGO WEST WITH BALTEX A DRIVE TO ROBO NEXT TO GLEBL LEFT INTO M7 G	") AT THE JUNCTION TURN LEFT INTO ND PROCEED PAST ROBOT INTERSEC DT M30 UMLAZI AND TURN LEFT FOR AI ANDS HOSTELS (R102) DRIVE INTO M4	S AND TURN BACK ALONG N2 TO DURBAN. DRIVE JEFFELS AND TURN RIGHT INTO WILCOX. AT THE TION WITH STROUD INTO RIO2 ISIPINGO RAIL. TU BOUT 100 METRES AND DROP PASSENGERS. TUF 3 SOUTH COAST FREEWAY AND PROCEED TO ISIF 5 NEXT ROBOT TURN LEFT TO OLD MAIN ROAD AN F PINETOWN TAXI RANK.	NEXT ROBOT DRIVE PAST INTERSECTION RN LEFT INTO OLD MAIN ROAD TO REUNION. RN BACK INTO M30 AND PROCEED TO ROBOT DIAGO M4 SOUTH COAST TURN INTO N3, TURN
12.24	2206RK3203IY10	0054850 - 19. PINETOWN TO LUSIKISIKI.		
	STREET AT THE STREET. DRIVE TURN INTO M4, SEZELA, HIBBEF	ROBOT TURN LEFT INTO MOODIE STF INTO M13 TOWARDS N3 FREEWAY TO PROCEED TO THE N2 SOUTH COAST E ROENE AND PORT SHEPSTONE TURN I	NE TAKE AWAY AND MALLS PHARMACY) PICK UP REET AT THE NEXT ROBOT TURN RIGHT INTO OLD DURBAN. TRAVEL PASS BRISTON ROAD AND PRO SOUND FREEWAY. TRAVEL PASS DURBAN AIRPOR NTO R61. TRAVEL PASS MARGATE AIRPORT, MAF D TO LUSIKISIKI (DROP PASSENGERS).	MAIN ROAD AND PROCEED INTO CROMPTON DCEED ALONG N3 TO DURBANS CITY CENTER RT, AMANZIMTOTI, UMKOMAAS, SCOTTBURGH,
	RETURN.			
	(ISIPINGO WEST WITH BALTEX A DRIVE TO ROBO NEXT TO GLEBL LEFT INTO M7 G) AT THE JUNCTION TURN LEFT INTO ND PROCEED PAST ROBOT INTERSEC IT M30 UMLAZI AND TURN LEFT FOR AI ANDS HOSTELS (R102) DRIVE INTO M4	CEED TOWARDS DURBAN TO ISIPINGO (M4 SOUT JEFFELS AND TURN RIGHT INTO WILCOX. AT THE TION WITH STROUD INTO RIGL SISPINGO RAIL. TU BOUT 100 METRES AND DROP PASSENGERS. TUF 3 SOUTH COAST FREEWAY AND PROCEED TO ISIF 5 NEXT ROBOT TURN LEFT TO OLD MAIN ROAD AN F PINETOWN TAXI RANK.	NEXT ROBOT DRIVE PAST INTERSECTION RN LEFT INTO OLD MAIN ROAD TO REUNION. RN BACK INTO M30 AND PROCEED TO ROBOT DINGO M4 SOUTH COAST TURN INTO N3, TURN
12.25	2206RK2100EI10	0054856 - 22. PINETOWN TO MT FRERE		
	STREET AT THE STREET. DRIVE TURN INTO M4, SEZELA, HIBBEF FRERE TAXI RAI	ROBOT TURN LEFT INTO MOODIE STF INTO M13 TOWARDS N3 FREEWAY TO PROCEED TO THE N2 SOUTH COAST E	ATE TAKE AWAY AND MALLS PHARMACY) PICK UP REET AT THE NEXT ROBOT TURN RIGHT INTO OLD DURBAN. TRAVEL PASS BRISTON ROAD AND PR SOUND FREEWAY. TRAVEL PASS DURBAN AIRPOF EL PAST IZINGOLWENI, HARDING, KOKSTAD, PHAP	MAIN ROAD AND PROCEED INTO CROMPTON DCEED ALONG N3 TO DURBANS CITY CENTER RT, AMANZIMTOTI, UMKOMAAS, SCOTTBURGH,
	RETURN.			
	LEFT INTO JOYN PAST INTERSEC ROAD TO REUN PROCEED TO R	IER ROAD (ISIPINGO WEST) AT THE JU TION WITH BALTEX AND PROCEED PA ION. DRIVE TO ROBOT M30 UMLAZI AN OBOT NEXT TO GLEBLANDS HOSTELS	RS TURN BACK TO N2 AND PROCEED TO DURBAN INCTION TURN LEFT INTO JEFFELS AND TURN RIC IST ROBOT INTERSECTION WITH STROUD INTO R D TURN LEFT FOR ABOUT 100 METRES AND DROI (R102) DRIVE INTO M4 SOUTH COAST FREEWAY REET AND TURN RIGHT INTO HILL STREET AND D	3HT INTO WILCOX. AT THE NEXT ROBOT DRIVE 102 ISIPINGO RAIL. TURN LEFT INTO OLD MAIN P PASSENGERS. TURN BACK INTO M30 AND AND PROCEED TO ISIPINGO M4 SOUTH CO

		transport Department:		GAZETTE LGKZNG31-2022-NOV
	Sources State	Transport Province of KwaZulu-Nata	1	REGION: ALL
12.26	2206RK22067A1	0054862 - 25. PINETOWN TO PORT SHE	EPSTONE.	
	STREET AT THE STREET. DRIVE TURN INTO M4, SEZELA, HIBBE	EROBOT TURN LEFT INTO MOODIE STR INTO M13 TOWARDS N3 FREEWAY TO PROCEED TO THE N2 SOUTH COAST E	DURBAN. TRAVEL PASS BRISTON ROAD AND F 30UND FREEWAY. TRAVEL PASS DURBAN AIRP ED PASS UMZUMBE, PUMULA, MELVILLE, BANA	UP PASSENGERS AND PROCCED ALONG HILL DLD MAIN ROAD AND PROCEED INTO CROMPTON PROCEED ALONG N3 TO DURBANS CITY CENTER PORT, AMANZIMTOTI, UMKOMAAS, SCOTTBURGH, ANA BEACH, SUNWICH PORT, ANERLEY, SOUTH
	RETURN.			
12.27	LEFT INTO JOYI PAST INTERSEC ROAD TO REUN TO GLEBLANDS TURN INTO MOO	NER ROAD (ISIPINGO WEST) AT THE JL TTION WITH BALTEX AND PROCEED PÅ ION. DRIVE TO ROBOT M30 UMLAZI AN HOSTELS (R102) DRIVE INTO M4 SOU	JNCTION TURN LEFT INTO JEFFELS AND TURN IST ROBOT INTERSECTION WITH STROUD INTN ID TURN LEFT FOR ABOUT 100 METRES. TURN TH COAST FREEWAY AND PROCEED TO ISIPINO IILL STREET AND DROP PASSENGERS AT PINE	VAL AIRPORT TURN LEFT INTO ISIPINGO. TURN RIGHT INTO WILCOX. AT THE NEXT ROBOT DRIVE D R102 ISIPINGO RAIL. TURN LEFT INTO OLD MAIN BACK INTO M30 AND PROCEED TO ROBOT NEXT GO M4 SOUTH CO LEFT TO OLD MAIN ROAD AND TOWN TAXI RANK.
12.27			ATE TAKE AWAY AND MALLS PHARMACY) PICK	LIP PASSENGERS AND PROCEED ALONG HILL
	STREET AT THE STREET. DRIVE AMANZIMTOTI, MARGATE, POR	EROBOT TURN LEFT INTO MOODIE STR TURN INTO M4 PROCEED TO THE N2 S UMKOMAAS, SCOTTBURGH, SEZELA, F		OLD MAIN ROAD AND PROCEED INTO CROMPTON T DURBAN INTERNATIONAL AIRPORT, O R61. TRAVEL PAST MARGATE AIRPORT,
	RETURN.			
			ERS AND TURN INTO M7 QUEENSBURG TURN REET AND TURN INTO HILL STREET AND DROF	
12.28	2206RK3100KI10	0054868 - 27. PINETOWN TO TABANKUL	.U.	
	STREET AT THE STREET. DRIVE TURN INTO M4,	EROBOT TURN LEFT INTO MOODIE STE INTO M13 TOWARDS N3 FREEWAY TO PROCEED TO THE N2 SOUTH COAST E RDENE AND PORT SHEPSTONE. TRAVI	DURBAN. TRAVEL PASS BRISTON ROAD AND F BOUND FREEWAY. TRAVEL PASS DURBAN AIRP	UP PASSENGERS AND PROCCED ALONG HILL DLD MAIN ROAD AND PROCEED INTO CROMPTON PROCEED ALONG N3 TO DURBANS CITY CENTER YORT, AMANZIMTOTI, UMKOMAAS, SCOTTBURGH, T AYLIFF AND NEAR SUGAR BUSH TURN LEFT TO
	RETURN.			
	JUNCTION TURI PAST ROBOT IN AND TURN LEF	N LEFT INTO JEFFELS AND TURN RIGH ITERSECTION WITH STROUD INTO R10	T INTO WILCOX. AT THE NEXT ROBOT DRIVE PA	EFT INTO JOYNER ROAD (ISIPINGO WEST) AT THE AST INTERSECTION WITH BALTEX AND PROCEED OAD TO REUNION. DRIVE TO ROBOT M30 UMLAZI D TO ROBOT NEXT TO GLEBLANDS HOSTELS
12.29	2206LS21007710	0054953 - 30. WEMA TO HARDING.		
		ZIMTOTI, UMKOMAAS, SCOTTBURGH,	H COAST, PROCEED TO THE N2 SOUTH COAST SEZELA, HIBBERDENE AND PORT SHEPSTONE	BOUND FREEWAY. TRAVEL PAST DURBAN TURN INTO N2 PASS MARBURG, PADDOCK AND
	RETURN.			
	DRIVE PAST INT OLD MAIN ROAD	ERSECTION WITH BALTEX AND PROC TO REUNION. DRIVE TO ROBOT M30	UNCTION TURN LEFT INTO JEFFELS AND TURN EED PAST ROBOT INTERSECTION WITH STROU UMLAZI AND TURN LEFT FOR ABOUT 100 METR TELS (R102) AND PROCEED ALONG PENDLEBU	JD INTO R102 ISIPINGO RAIL. TURN LEFT INTO RES DROP PASSENGERS. TURN BACK INTO M30
12.30	2206LS21008S1	0054954 - 31. WEMA TO IZINGOLWENI.		
	AIRPORT, AMAN		H COAST, PROCEED TO THE N2 SOUTH COAST SEZELA, HIBBERDENE AND PORT SHEPSTONE	BOUND FREEWAY. TRAVEL PAST DURBAN TURN INTO N2 PASS MARBURG, PADDOCK AND
	RETURN.			
	DRIVE PAST INT OLD MAIN ROAD	ERSECTION WITH BALTEX AND PROC TO REUNION. DRIVE TO ROBOT M30	UNCTION TURN LEFT INTO JEFFELS AND TURN EED PAST ROBOT INTERSECTION WITH STROU UMLAZI AND TURN LEFT FOR ABOUT 100 METR TELS (R102) AND PROCEED ALONG PENDLEBU	JD INTO R102 ISIPINGO RAIL. TURN LEFT INTO RES DROP PASSENGERS. TURN BACK INTO M30
12.31	2206LS21009Z10	0054955 - 32. WEMA TO KOKSTAD.		
	AIRPORT, AMAN		H COAST, PROCEED TO THE N2 SOUTH COAST SEZELA, HIBBERDENE AND PORT SHEPSTONE ITAD.	
	RETURN.			
	DRIVE PAST INT OLD MAIN ROAD	ERSECTION WITH BALTEX AND PROC TO REUNION. DRIVE TO ROBOT M30	UNCTION TURN LEFT INTO JEFFELS AND TURN EED PAST ROBOT INTERSECTION WITH STROU UMLAZI AND TURN LEFT FOR ABOUT 100 METF TELS (R102) AND PROCEED ALONG PENDLEBU	JD INTO R102 ISIPINGO RAIL. TURN LEFT INTO RES DROP PASSENGERS. TURN BACK INTO M30

		transport	GAZETTE		
22		Department:			
		Transport	LGKZNG31-2022-NOV		
	Staticune SAUL	Province of KwaZulu-Natal	REGION: ALL		
12.32	2206LS3203IY10	054961 - 33. WEMA TO LISIKISIKI.			
	AIRPORT, AMAN THE JUNCTION PROCEED PAST M30 UMLAZI AN	IZIMTOTI, UMKOMAAS, SCOTTBURGH, S TURN LEFT INTO JEFFELS AND TURN RI TROBOT INTERSECTION WITH STROUD	COAST, PROCEED TO THE N2 SOUTH COAST BOUND FREEWAY. TRAVEL PAST DURBAN EZELA, HIBBENDENE AND PORT SHEPSTONE.TURN INTO JOYNER ROAD (ISIPINGO WEST) AT GHT INTO WILCOX. AT THE NEXT ROBOT DRIVE PAST INTERSECTION WITH BALTEX AND INTO R102 ISIPINGO RAIL. TURN LEFT INTO OLD MAIN ROAD TO REUNION. DRIVE TO ROBOT DROP PASSENGERS. TURN BACK INTO M30 AND PROCEED TO ROBOT NEXT TO GLEBLANDS TO SWINTON ROAD TAXI RANK (WEMA).		
12.33	2206LS22019O1	0054962 - WEMA TO MATATIELE.			
	FROM DURBANS MARKET ROAD TURN INTO M4 SOUTH COAST, PROCEED TO THE N2 SOUTH COAST BOUND FREEWAY. TRAVEL PAST DURBAN AIRPORT, AMANZIMTOTI, UMKOMAAS, SCOTTBURGH, SEZELA, HIBBERDENE AND PORT SHEPSTONE TURN INTO N2 PASS MARBURG, PADDOCK, IZINGOLWENI, HARDING PROCEED ALONG N2 TO MOUNT AYLIFF. PAST SUGAR BUSH, PAST RHODE THEN TO RANK.TURN INTO JOYNER ROAD (ISIPINGO WEST) AT THE JUNCTION TURN LEFT INTO JEFFELS AND TURN RIGHT INTO WILCOX. AT THE NEXT ROBOT DRIVE PAST INTERSECTION WITH BALTEX AND PROCEED PAST ROBOT INTERSECTION WITH STROUD INTO R102 ISIPINGO RAIL. TURN LEFT INTO OLD MAIN ROAD TO REUNION. DRIVE TO ROBOT M30 UMLAZI AND TURN LEFT FOR ABOUT 100 METRES DROP PASSENGERS. TURN BACK INTO M30 AND PROCEED TO ROBOT NEXT TO GLEBLANDS HOSTELS (R102) AND PROCEED ALONG PENDLEBURY TO SWINTON ROAD TAXI RANK (WEMA).				
12.34	2206LS22022210	0054963 - 35.WEMA TO MOUNT AYLIFF.			
	AIRPORT, AMAN IZINGOLWENI, H		COAST, PROCEED TO THE N2 SOUTH COAST BOUND FREEWAY. TRAVEL PAST DURBAN EZELA, HIBBERDENE AND PORT SHEPSTONE TURN INTO N2 PASS MARBURG, PADDOCK, IT AYLIFF.		
	RETURN.				
	DRIVE PAST INT OLD MAIN ROAD	ERSECTION WITH BALTEX AND PROCE	NCTION TURN LEFT INTO JEFFELS AND TURN RIGHT INTO WILCOX. AT THE NEXT ROBOT ED PAST ROBOT INTERSECTION WITH STROUD INTO R102 ISIPINGO RAIL. TURN LEFT INTO WILAZI AND TURN LEFT FOR ABOUT 100 METRES DROP PASSENGERS. TURN BACK INTO M30 ELS (R102) AND PROCEED ALONG PENDLEBURY TO SWINTON ROAD TAXI RANK (WEMA).		
12.35	21004R2100HE1	0054967 - WEMA TO PORT SHEPSTONE.			
	AIRPORT, AMAN BANANA BEACH ST. MITCHEALS BRAEMER STOF AND RETURN TO WEST) AT THE J AND PROCEED ROBOT M30 UM	IZIMTOTI, UMKOMAAS, SCOTTBURGH, S I, SUNWICH PORT, ANERLEY, SOUTH PC, UVUNGO. MANABA (MARINE DRIVE), AF RE, MUNSTER, GLENMORE BEACH, LEIS O PORT SHEPSTONE (TAXIRYDER STRE UNCTION TURN LEFT INTO JEFFELS AN PAST ROBOT INTERSECTION WITH STR LAZI AND TURN LEFT FOR ABOUT 100 M	COAST, PROCEED TO THE N2 SOUTH COAST BOUND FREEWAY. TRAVEL PAST DURBAN EZELA, HIBBERDENE. TURN INTO R102 A AND PROCEED PAST UMZUMBE, PUMULA, MELVILLE, INT, SEA PARK, UMTENTWENI. TRAVEL ALONG MARINE DRIVE, OLSO BEACH, SHELLY BEACH, AMSGATE, SANLAMEER, TRAFALGAR, PALM BEACH, PROCEED ALONG IZINGOLWENI ROAD TO URE BAY, PORT EDWARD, WILD COAST SUN, CARRIBEAN ESTATE, MZAMBA CRAFT VILLAGE EET RANK). PROCEED INTO N2 TOLL ROAD TO DURBAN. TURN INTO JOYNER ROAD (ISIPINGO D TURN RIGHT INTO WILCOX. AT THE NEXT ROBOT DRIVE PAST INTERSECTION WITH BALTEX OUD INTO R102 ISIPINGO RAIL. TURN LEFT INTO OLD MAIN ROAD TO REUNION. DRIVE TO ETRES DROP PASSENGERS. TURN BACK INTO M30 AND PROCEED TO ROBOT NEXT TO ENDLEBURY TO SWINTON ROAD TAXI RANK (WEMA).		
12.36	2206LS3203GK1	0054968 - WEMA TO PORT ST JOHNS.			
	AIRPORT, AMAN AIRPORT, MARG (DROP PASSEN (DROP PASSEN LUDEKE HALT, N	IZIMTOTI, UMKOMAAS, SCOTTBURGH, S SATE, PORT EDWARD, UMTAMVUNA RIV GERS) GUMZANA OFF RAMP (DROP PAS GERS), QOTYNA (DROP PASSENGERS) / MAGUSHENI (DROP PASSENGERS), NTLI	COAST, PROCEED TO THE N2 SOUTH COAST BOUND FREEWAY. TRAVEL PAST DURBAN EZELA, HIBBERDENE AND PORT SHEPSTONE TURN INTO R61. TRAVEL PAST MARGATE ER, MITCHEL BRIDGE, WILD COAST INTERNATIONAL HOLIDAY RESORT, SEA VIEW STORE ISENGERS), LUKHOLO (DROP PASSENGERS), REDOUBT (DROP PASSENGERS), NTLAKWE AND TURN LEFT/RIGHT INTO BIZANA TAXI RANK AND DROP PASSENGERS VIA NOMLACU AND ENZI HALT (DROP PASSENGERS), MARASHU (DROP PASSENGERS), SIGCAU TRAINING SSENGERS) PROCEED AND TURN INTO FLAGSTAFF TAXI RANK AND DROP PASSENGERS.		
	RETURN.				
	DRIVE PAST INT OLD MAIN ROAD	ERSECTION WITH BALTEX AND PROCEI TO REUNION. DRIVE TO ROBOT M30 UI	NCTION TURN LEFT INTO JEFFELS AND TURN RIGHT INTO WILCOX. AT THE NEXT ROBOT ED PAST ROBOT INTERSECTION WITH STROUD INTO R102 ISIPINGO RAIL. TURN LEFT INTO MLAZI AND TURN LEFT FOR ABOUT 100 METRES DROP PASSENGERS. TURN BACK INTO M30 ELS (R102) AND PROCEED ALONG PENDLEBURY TO SWINTON ROAD TAXI RANK (WEMA).		
12.37	2206LS3100KI10	054970 - WEMA TO TABANKULU.			
	AIRPORT, AMAN		COAST, PROCEED TO THE N2 SOUTH COAST BOUND FREEWAY. TRAVEL PAST DURBAN EZELA, HIBBERDENE AND PORT SHEPSTONE. TRAVEL PAST IZINGOLWENI, HARDING, EFT TO TABANKULU TAXI RANK.		
	JUNCTION TUR PAST ROBOT IN AND TURN LEFT	N LEFT INTO JEFFELS AND TURN RIGHT ITERSECTION WITH STROUD INTO R102	O DURBAN. PROCEED TO ISIPINGO. TURN INTO JOYNER ROAD (ISIPINGO WEST) AT THE INTO WILCOX. AT THE NEXT ROBOT DRIVE PAST INTERSECTION WITH BALTEX AND PROCEED ISIPINGO RAIL. TURN LEFT INTO OLD MAIN ROAD TO REUNION. DRIVE TO ROBOT M30 UMLAZI INGERS. TURN BACK INTO M30 AND PROCEED TO ROBOT NEXT TO GLEBLANDS HOSTELS ON ROAD TAXI RANK (WEMA).		
12.38	2206LS21008S10	0054817 - 4. MARKET ROAD RANK 59 TO	IZINGOLWENI.		
	AIRPORT, AMAN TURN LEFT TO I UP TO ISIPINGO NEXT ROBOT DI LEFT INTO OLD BACK INTO M30 CONGELA, KING	IZIMTOTI, UMKOMAAS, SCOTTBURGH, S ZINGOLWENI RANK. FROM IZINGOLWEI). TURN INTO JOYNER ROAD (ISIPINGO V RIVE PAST INTERSECTION WITH BALTE) MAIN ROAD TO REUNION. DRIVE TO RC AND PROCEED TO ROBOT NEXT TO GLI 3 EDWARD HOSPITAL, DALBRIDGE TURN CE STREET, TURN LEFT INTO ALBERT, T	COAST, PROCEED TO THE N2 SOUTH COAST BOUND FREEWAY. TRAVEL PAST DURBAN EZELA, HIBBERDENE AND PORT SHEPSTONE TURN INTO N2 PASS MARBURG, PADDOCK AND NI TAXI RANK PICK UP PASSENGERS AND TURN INTO N2 AND PROCEED ALONG SAME ROAD VEST) AT THE JUNCTION TURN LEFT INTO JEFFELS AND TURN RIGHT INTO WILCOX. AT THE (AND PROCEED PAST ROBOT INTERSECTION WITH STROUD INTO RID2 ISIPINGO RAIL. TURN NBOT M30 UMLAZI AND TURN LEFT FOR ABOUT 100 METRES AND DROP PASSENGERS. TURN EBLANDS HOSTELS (R102) DRIVE INTO SOUTH COAST ROAD, UMBILO R102, ROSSBURGH, I INTO GALE STREET AND PROCEED TO WEST STREET, TURN INTO WARWICK AVENUE, TURN 'URN RIGHT INTO UMNGENI, TURN INTO SOLDIERS WAY, TURN INTO LEOPOLD STREET AND		

		transport	GAZETTE
-QZ		Department:	LGKZNG31-2022-NOV
		Transport	REGION: ALL
	Staticute Static	Province of KwaZulu-Nata	REGION: ALL
12.39	2206LS22024E10	0054818 - 5. MARKET ROAD 59 TO KOK	STAD.
	AIRPORT, AMAN		H COAST, PROCEED TO THE N2 SOUTH COAST BOUND FREEWAY. TRAVEL PAST DURBAN SEZELA, HIBBERDENE AND PORT SHEPSTONE TURN INTO N2 PASS MARBURG, PADDOCK, TAD.
	RETURN		
	ROAD (ISIPINGO INTERSECTION TO REUNION. D) WEST) AT THE JUNCTION TURN LEFT WITH BALTEX AND PROCEED PAST R PRIVE TO ROBOT M30 UMLAZI AND TUR	ND TURN INTO N2 AND PROCEED ALONG SAME ROAD UP TO ISIPINGO. TURN INTO JOYNER INTO JEFFELS AND TURN RIGHT INTO WILCOX. AT THE NEXT ROBOT DRIVE PAST DBOT INTERSECTION WITH STROUD INTO R102 ISIPINGO RAIL. TURN LEFT INTO OLD MAIN ROAD IN LEFT FOR ABOUT 100 METRES AND DROP PASSENGERS. TURN BACK INTO M30 AND (R102) DRIVE INTO M4 SOUTH COAST FREEWAY AND PROCEED TO MARKET ROAD.
12.40	FROM DURBAN' AIRPORT, AMAN	IZIMTOTI, UMKOMAAS, SCOTTBURGH,	ELE H COAST, PROCEED TO THE N2 SOUTH COAST BOUND FREEWAY. TRAVEL PAST DURBAN SEZELA, HIBBERDENE AND PORT SHEPSTONE TURN INTO N2 PASS MARBURG, PADDOCK, TAD AND PROCEED TO MATATIELE TAXI RANK PICK UP PASSENGERS.
	RETURN		
	JEFFELS AND TO INTERSECTION LEFT FOR ABOL	URN RIGHT INTO WILCOX. AT THE NEX WITH STROUD INTO R102 ISIPINGO R/	TO ISIPINGO. TURN INTO JOYNER ROAD (ISIPINGO WEST) AT THE JUNCTION TURN LEFT INTO TROBOT DRIVE PAST INTERSECTION WITH BALTEX AND PROCEED PAST ROBOT IL.TURN LEFT INTO OLD MAIN ROAD TO REUNION. DRIVE TO ROBOT M30 UMLAZI AND TURN RS.TURN BACK INTO M30 AND PROCEED TO ROBOT NEXT TO GLEBLANDS HOSTELS (R102) ED TO MARKET ROAD.
12.41	2206LS22067A10	0054830 - 12. MARKET ROAD RANK 59	O PORT SHEPSTONE.
	AIRPORT, AMAN	IZIMTOTI, UMKOMAAS, SCOTTBURGH,	H COAST, PROCEED TO THE N2 SOUTH COAST BOUND FREEWAY. TRAVEL PAST DURBAN SEZELA, HIBBERDENE. TURN INTO R102 A AND PROCEED PASS UMZUMBE, PUMULA, MELVILLE, ORT, SEA PARK, UMTENTWENI, PORT SHEPSTONE (TAXI CITY/RYDER STREET RANK).
	JOYNER ROAD (INTERSECTION ROAD TO REUN TO GLEBLANDS TURN INTO GAL	(ISIPINGO WEST) AT THE JUNCTION TO WITH BALTEX AND PROCEED PAST R ION. DRIVE TO ROBOT M30 UMLAZI A HOSTELS (R102) DRIVE INTO SOUTH E STREET AND PROCEED TO WEST S	IG SAME ROAD TO DURBAN'S INTERNATIONAL AIRPORT TURN LEFT AT ISIPINGO. TURN INTO JRN LEFT INTO JEFFELS AND TURN RIGHT INTO WILCOX. AT THE NEXT ROBOT DRIVE PAST DBOT INTERSECTION WITH STROUD INTO R102 ISIPINGO RAIL. TURN LEFT INTO OLD MAIN ND TURN LEFT FOR ABOUT 100 METRES. TURN BACK INTO M30 AND PROCEED TO ROBOT NEXT COAST ROAD, UMBILO R102, ROSSBURGH, CONGELA, KING EDWARD HOSPITAL, DALBRIDGE FREET, TURN INTO WARWICK AVENUE, TURN RIGHT INTO ALLOE STREET, TURN LEFT INTO LDIERS WAY, TURN INTO LEOPOLD STREET AND INTO MARKET ROAD.
12.42	2206RK21009Z10	0054848 - PINETOWN TO KOKSTAD	
	STREET AT THE STREET. DRIVE CENTER TURN I SCOTTBURGH, 3 KOKSTAD AND I TURN INTO JOY DRIVE PAST INT OLD MAIN ROAE M30 AND PROCI SOUTH COAST	EROBOT TURN LEFT INTO MOODIE STI INTO M13 TOWARDS N3 FREEWAY TO NTO M4, PROCEED TO THE N2 SOUTH SEZELA, HIBBERDENE AND PORT SHE DROP PASSENGERS. FROM KOKSTAL NER ROAD (ISIPINGO WEST) AT THE J TERSECTION WITH BALTEX AND PROC D TO REUNION. DRIVE TO ROBOT M33 EED TO ROBOT NEXT TO GLEBLANDS TURN INTO N3, TURN LEFT INTO M7 Q	ATE TAKE AWAY AND MALLS PHARMACY) PICK UP PASSENGERS AND PROCCED ALONG HILL REET AT THE NEXT ROBOT TURN RIGHT INTO OLD MAIN ROAD AND PROCCED INTO CROMPTON D DURBAN. TRAVEL PASS BRISTON ROAD AND PROCEED ALONG N3 TO DURBAN'S CITY COAST BOUND FREEWAY. TRAVEL PASS OLD DURBAN AIRPORT, AMANZIMTOTI, UMKOMAAS, PSTONE DROP PASSENGERS. DRIVE PASS IZINGOLWENI, HARDING AND TURN INTO R166 TO TAXI RANK PICK UP PASSENGERS AND TRAVEL ALONG THE SAME ROUTE TO ISIPINGO AND UNCTION TURN LEFT INTO JEFFELS AND TURN RIGHT INTO WILCOX. AT THE NEXT ROBOT EED PAST ROBOT INTERSECTION WITH STROUD INTO R102 ISIPINGO RAIL. TURN LEFT INTO UMLAZI AND TURN LEFT FOR ABOUT1 00 METRES AND DROP PASSENGERS. TURN BACK INTO HOSTELS (R102) DRIVE INTO M4 SOUTH COAST FREEWAY AND PROCEED TO ISIPINGO M4 JEENSBURG INTO ST. JOHNS AVENUE NEXT ROBOT TURN LEFT TO OLD MAIN ROAD AND TURN REET AND DROP PASSENGERS AT PINETOWN TAXI RANK.

ð		transport Department:		GAZETTE LGKZNG31-2022-NOV
4	Alabertung Statis	Transport Province of KwaZulu-Natal		REGION: ALL
1)	Application Nur	nber: APP0146044	2)	Gazette Number: LGKZNG31-2022-NOV
3)	Applicant: P T 1 ID NO. 6105165 Association: IN		4) ION	Applicant Address: C1849 UMSUNDUZI ROAD KWAMASHU
5)	Existing Licenc ID NO. NOT APP	e Holder: NOT APPLICABLE PLICABLE	6)	4359 Existing Licence Holder Address: NOT APPLICABLE
7)	Type of applica	tion: NEW OPERATING LICENCE	8)	Operating Licence Number: LGKZN1303000925
9) 11)	Vehicle Type: N Region: DURBA		10)	1 X 15 (SEATED) + 0 (STANDING)
12.1	FROM RANK NO	0053080 - DURBAN ALICE STREET AND MAF D. 44B, SOUTH SIDE OF ALICE STREET AND POINT ROAD AT SOUTHAMPTON STREET.	RKET TO DURBAN 44 C&D MARKET ROAD CORNER	POINT ROAD TO RANK NO. 44D IN POINT ROAD AT FISHER STREET OR TO
	ROAD/PLAYFAI	TREET, INTO OLD FORT ROAD, LEFT INTO R ROAD, RIGHT INTO OLD FORT ROAD, LEF DCEED TO RANK 44C ONTO POINT ROAD A	T INTO BRICKHILL ROAD,	SER STREET, RIGHT INTO SOMTSEU ROAD, RIGHT INTO BRICKHILL INTO POINT ROAD, INTO RANK 44D ON POINT ROAD AT FISHER T.
		A, SOUTH SIDE OF LEOPOLD STREET BEFC AD AT SOUTHAMPTON STREET.	ORE MARKET ROAD TO RA	NK 44D INTO POINT ROAD AT FISHER STREET OR TO RANK 44C
		ROAD, LEFT INTO WEST STREET, RIGHT INT ⁻ ROAD AT SOUTHAMPTON STREET.	O POINT ROAD INTO RAN	IK 44D ON POINT ROAD AT FISHER STREET OR PROCEED TO RANK
	ROAD/PLAYFAI		T INTO BRICKHILL ROAD,	KHILL ROAD, RIGHT INTO SOMTSEU ROAD, RIGHT INTO BRICKHILL INTO POINT ROAD, INTO RANK 44D ON POINT ROAD AT FISHER
12.2	FROM RANK 44	0053081 - DURBAN RANK 44D POINT ROAD D IN POINT ROAD AT FISHER STREET TO R. NTO LEOPOLD STREET, [TO RANK 44A ON,	ANKS 44A AND 44B, ALON	& 44B G POINT ROAD, LEFT INTO PINE STREET, RIGHT INTO RUSSELL
	OR			
		TE ROAD, RIGHT INTO WARWICK AVENUE, DRNER OF ALICE STREET AND MARKET RC		, INTO MARKET ROAD, LEFT INTO ALICE STREET, TO RANK 44B ON
	INTO ORDINANO	ROAD, INTO BRICKHILL ROAD, LEFT INTO S CE ROAD INTO LEOPOLD STREET TO RANK		D – STANGER STREET, INTO PRINCE ALFRED STREET, RIGHT T.
	OR FROM SOMTSU	E ROAD LEFT INTO NMR AVENUE INTO WAI	LNUT BOAD BIGHT INTO (DRDINANCE ROAD - INTO LEOPOLD STREET - TO RANK 44A ON
	LEOPOLD STRE	ET NEAR BEREA STATION		
				JRN BEFORE SYDENHAM ROAD BACK INTO CENTENARY ROAD, INER OF ALICE STREET AND MARKET ROAD.
	ALONG POINT F	C IN POINT ROAD AT SOUTHAMPTON STRE ROAD, INTO SHEPSTONE STREET, RIGHT IN FAREWELL STREET, RIGHT INTO SMITH ST	ITO BELL STREET, LEFT IN	NTO PRINCE STREET, INTO GILLESPIE STREET, LEFT INTO WEST
	OR RIGHT INTO PO	INT ROAD, INTO BRICKHILL ROAD, LEFT IN	TO SOMTSEU ROAD, LEFT	INTO - STANGER STREET, INTO PRINCE ALFRED STREET.
		ITO WALNUT ROAD – RIGHT INTO ORDINAN	NCE ROAD, INTO LEOPOLI	D STREET – TO RANK 44A ON LEOPOLD STREET NEAR BEREA
	STATION. OR			
	RIGHT INTO WA ROAD, LEFT INT	RWICK AVENUE, INTO CENTENARY ROAD, O ALICE STREET, TO RANK 44B ON SOUTH		DENHAM ROAD BACK INTO CENTENARY ROAD, INTO MARKET STREET AND MARKET ROAD.
	RIGHT INTO RU	ROAD, INTO SHEPSTONE STREET INTO MAZ SSELL STREET, LEFT INTO LEOPOLD STRE		NDER STREET, LEFT INTO POINT ROAD, LEFT INTO PINE STREET, POLD STREET NEAR BEREA STATION -
	LEFT INTO ALIC	RWICK AVENUE, INTO CENTENARY ROAD, E STREET, TO RANK 44B ON SOUTH EAST RS TO BE PICKED UP/DROPPED OFF ALON	CORNER OF ALICE STREE	



		transport		GAZETTE
SA		Department:		LGKZNG31-2022-NOV
<		Transport Province of KwaZulu-Natal		REGION: ALL
1)	Application Num	ber: APP0146057	2)	Gazette Number: LGKZNG31-2022-NOV
-,	Applicant: ZR Cl ID NO. 73102056 Association: LA		4)	Applicant Address: 6096 MSIMBITHI ROAD LAMONTVILLE 4027
	Existing Licence ID NO. NOT APP	Holder: NOT APPLICABLE	6)	Existing Licence Holder Address: NOT APPLICABLE
7)	Type of applicat	ion: NEW OPERATING LICENCE	8)	Operating Licence Number: LGKZN1203000512
9)	Vehicle Type: M	INIBUS	10)	1 X 15 (SEATED) + 0 (STANDING)
11)	Region: NINGIZ	MU 2		
12.1	2202IW2206LS00	053719 - LAMONTVILLE TO DURBAN		
	KULU STREET, C INKOSI ALBERT TURNING RIGHT 2 SAME AS ABO ALTERNATIVE (1 INTO PINE STRE LEFT INTO LEOP TAXI RANK IN W. 3. SWINTON RO/ JOIN SOUTH CO RIGHT BEREA R. WALNUT ROAD, USING ALTERNA STREET, RIGHT	WALA STREET, RIGHT INTO HULL ROAD, INTO PENDLEBUP LUTHULI FREEWAY (M4), LEFT INTO MOORE ROAD OFF-RAI INTO TOMATO HALL TAXI RANK IN WARWICK AVENUE. VE, WARWICK AVENUE, RIGHT INTO ALICE STREET, RIGHT) (M4), RIGHT INTO WEST STREET, RIGHT INTO POINT ROA ET, RIGHT INTO FIELD STREET AND PROCEED TO SOLDIE OLD STREET, LEFT INTO MARKET ROAD, RIGHT INTO A SE ARWICK AVENUE. RESTRICTION: NO PICKING UP OF PASSE ARWICK AVENUE. RESTRICTION: NO PICKING UP OF PASSE AD (S.J. SMITH HOSTEL) TO DURBAN FROM SWINTON ROAL AST ROAD, OR RIGHT PENDLEBURY ROAD, LEFT TO SOUTI RIGHT INTO PINE STREET, RIGHT ALCE STREET, RIGH RIGHT INTO PINE STREET, RIGHT INTO FIELD STREET, AND ITVE ROUTE (1) ABOVE. RETURN JOURNEY. DURBAN TO LINTO WINTO MICH	Ry Roae MP, Alo Into SC D, Right Ryice R Engers D Rank E H Coast T Soldi D Proce Amonty DSI Alb	EITHER ACROSS TO LEICESTER ROAD, RIGHT GRIMSBY ROAD TO ROAD, LEFT M7, RIGHT SARNIA ROAD, RIGHT UMBILO ROAD, ERS WAY, TURN LEFT TO COMMERCIAL ROAD, RIGHT INTO ED TO SOLDIERS WAY TAXI RANK OR TOMATO HALL TAXI RANK
12.2	FROM LAMONTW MHLONGO ROAI AND INTO PEND PENDLEBURY R SOUTH COAST F RETURN JOURN INTO MOORE RC PENDLEBURY R SOLDIERS WAY, FIELD STREET, I	D, LEFT INTO HULL ROAD OR RIGHT INTO KAULA ROAD, LEI LEBURY ROAD, TURN LEFT INTO LEICESTER ROAD, LEFT INTO OAD, LEFT INTO SOUTH COAST ROAD, LEFT INTO GRIMSB ROAD AND PROCEED TO AN APPROVED TAXI RANK ON SOU EY - DURBAN TO LAMONTVILLE TAMATO HALL TAXI RANK (DAD, INTO INKOSI ALBERT LUTHULI FREEWAY (M4), LEFT IN OAD, INTO HULL ROAD AND PROCEED TO LAMONTVILLE OI RIGHT INTO PINE STREET, LEFT INTO BROAD STREET, RIG LEFT INTO LEOPOLD STREET, LEFT INTO MARKET ROAD, IN	FT INTO NTO CRE (ROAD, JTH COA WARWIC ITO HIMA R IN REV GHT INTC ITO WILI	CK AVENUE) WEST STREET, RIGHT INTO WILLIAMS ROAD, LEFT ALAYAS ROAD, OFF RAMP, RIGHT INTO HIMALAYAS ROAD, INTO YERSE D SMITH STREET INTO INKOSI ALBERT LUTHULI FREEWAY (M4) LIAMS ROAD, LEFT INTO MOORE ROAD, INTO INKOSI ALBERT
				AD, PENDLEBURY ROAD, INTO HULL ROAD AND PROCEED TO
12.3	2206LS2202IW00	053721 - SOLDIER'S WAY TAXI RANK TO LAMONTVILLE.		
	(M4) FIELD STRE LUTHULI (M4) LE		AD, INTO	IT INTO SMITH STREET INTO INKOSI ALBERT LUTHULI FREEWAY WILLIAMS ROAD, LEFT INTO MOORE ROAD INTO INKOSI ALBERT D, PENDLEBURY ROAD INTO HULL ROAD AND PROCEED TO

		transport Department: Transport Province of KwaZulu-Natal		GAZETTE LGKZNG31-2022-NOV REGION: ALL
1)	Application Nun	nber: APP0146082	2)	Gazette Number: LGKZNG31-2022-NOV
3)	Applicant: BB S ID NO. 67080152 Association: BA		4)	Applicant Address: PO BOX1407 PORT SHEPSTONE
5)	Existing Licence ID NO. NOT APF	e Holder: NOT APPLICABLE PLICABLE	6)	4240 Existing Licence Holder Address: NOT APPLICABLE
7)	Type of applicat	tion: NEW OPERATING LICENCE	8)	Operating Licence Number: NOTAVAILABLE
9)	Vehicle Type: M	INIBUS	10)	1 X 15 (SEATED) + 0 (STANDING)
11)	Region: UGU-O	GWINI		
12.1	PORT EDWARD GCILIMA AND TO STORE D1095 G LEFT TO D1092 ROAD, DELIHLA	DWARDS MARGATE TAXI RANK PROCEED WITH G RAVEL XOLO SERVICE GRAVEL ROAD PROCEED / NKONENI, TURN AROUND AT NKONENI / TUTUKA T ZO TAXI RANK, TURN AROUND SAME ROUTE BACI	A, PORT EDWARD / RAVEL ROAD -PEN ALONG TOWARDS FAXI RANK, TURN F K.	IZINGOLWENI TAR ROAD, TURN RIGHT PENDUKA TOWARDS DUKA MANZAMHLOPHE GRAVEL ROAD PROCEED PASS JABULANI GDILIMA, KWAMKHIZA STORE - DROP OFF AND PICK UP TURN RIGHT - OKHUSHWINI GRAVEL ROAD - THOKOTHE ROAD - SERVICE
12.2	2206EO2206EZ0	0194263 - GCILIMA TO MARGATE GCILIMA TAXI RA	NK.	
	FROM GCILIMA R-D MARGATE, SERVICE TURN LEFT NKAMPINI-MBAMBI HIGH SCHOOL PICK UP DROP OFF MQADI STOPPING ZONE, TURN RIGHT D203- BHOKODISA, STOP AT MHLABULUNGILE SCHOOL, THANDOKUHLE STORE/SHAKA STORE DROP OFF AND PICK UP, PROCEED ALONG D203, TURN LEFT R61 TOWARDS MARGATE, TURN LEFT AT RAMSGATE TURN OFF, TURN RIGHT AT ALFORD AVENUE, TURN LEFT IN MARINE DRIVE, TURN INTO EMOYENI TAXI RANK, RETURN SAME BACK TO GCILIMA.			
12.3	2206EO2206EZ0	0194265 - 8.GCILIMA ROUTE TO MARGATE.		
	FROM GCILIMA TAXI RANK, GCILIMA ROAD, MARGATE SERVICE TURN LEFT NKAMPINI MBAMBI HIGH SCHOOL PICK UP AND DROP OFF, MOADI STOPPING ZONE TURN RIGHT D203 BHOKODISA, STOP AT MHLABULUNGILE SCHOOL, THANDOKUHLE / SHAKA STORE DROP OFF AND PICK UP, PROCEED ALONG D203, TURN LEFT AT R61 TOWARDS MARGATE, TURN LEFT AT RAMSGATE TURN OFF, TURN LEFT IN MARINE DRIVE, TURN RIGHT INTO EMOYENI TAXI RANK, AND RETURN OPPOSITE ROUTE BACK.			
12.4	2206EV2206EZ0	0055166 - GCILIMA TO MARGATE		
	ZONE, TURN RIC D203, TURN LEF	GHT D203 - BHODISA, STOP AT MHLABULUNGILE S	CHOOL, THANDOK GATE TURN OFF, 1	IBAMBI HIGH SCHOOL PICK UP AND DROP OFF, MQADI STOPPING UHLE / SHAKA STORE DROP OFF AND PICK UP PROCEED ALONG "URN RIGHT AT ALFORD AVENUE, TURN LEFT IN MARINE DRIVE,
12.5	2206EV2206EZ0	0194264 - MVUTSHINI TO MARGATE.		
	D1091 AT BANG RIGHT INTO FAS	UNI STORE PICK UP BANGUNI STORE, PROCEED	THEN TURN LEFT II P OFF RAMSGATE	NKUNTSHANE PICK UP AT MBHELE BUS STOP, TURN RIGHT TO NTO GRAVEL ROAD OATLANDS TOWARDS GAMALAKHE, TURN TURN LEFT WITH R620 TO MARGATE-PROCEED WITH MARINE
12.6	FROM MARGATE SOUTHBROOM, AT GCILIMA PHA	TURN RIGHT INTO BUSHY VALE NO.1 PROCEED C ATHWA HIGH SCHOOL, TURN ON THE R102MARINA KE RAMSGATE TURN OFF ON TOLL ROAD, TURN R	ON GRAVEL ROAD (A BEACH, PICK AND	51 TOWARDS RAMSGATE, USE OLD RAMSGATE ROAD - ROAD AT COME OUT AT BUSHY VALE NO.3 D337 - MARINA BEACH, PICK UP 0 DROP OFF ZONE AT SOUTHBROOM, TURN LEFT ON THE R102 TO AVENUE, TURN LEFT IN R61 MARINE DRIVE TURN RIGHT INTO
12.7	2206EZ22067A00	0055168 - MVUSHINI TO MARGATE		
	GRAVEL ROAD - INTO GRAVEL R STOP AT MBHEL	• OATSLANDS - TOWARDS GAMALAKHE, TURN RIG OAD, PICK UP AND DROP OFF AT THE STAR POIN	HT INTO D1097,TU TS RANK, MVUTSH	NE DRIVE ,TURN RIGHT INTO FASCADALE ROAD TURN RIGHT INTO RN LEFT INTO D1091 AT BUNGANI STORE PROCEED STRAIGHT INI STOP - OFF AND PICK UP, WILTON ROAD - PROCEED LEFT ANE ROAD GRAVEL ,TURN AROUND AT MANKUTSHANE RANK
12.8	2206FG21008S1	0055171 - PORT EDWARD TO PORT SHEPSTONE		
	DRIVE - GOLDEN SEA PROCEED I WITH MARINE D MCDONALDS FA INTERSECTION,	N MOON, DROP OFF IN MARINE DRIVE - UVONGO I MARINE DRIVE R61 TOWARDS SHELLY BEACH, ST RIVE, STOP AND PICK UP IN MARINE DRIVE (OLD I RM, STOP AND DROP OFF AT PORT SHEPSTONE TURN LEFT IN BAZELY ROAD, TURN LEFT IN CON	BUS STOP UVONG OP AT ABRIE SPIE DRIVE-IN), PROCEE TECHNIKON PROC NER STREET, TUR	VE TOWARDS SHELLEY BEACH, MANABA PICK UP ON MARINE D - MARINE DRIVE PICK UP AND DROP OFF AT ST. MICHAEL-ON- 5 MARINE DRIVE AT PICK UP AND DROP OFF ZONE PROCEED ED WITH MARINE DRIVE-PICK UP AND DROP OFF AT OLD EED WITH THE R61 - TURN RIGHT AT QUARRY ROAD N RIGHT IN MCARTHUR STREET, TURN RIGHT IN DENNIS D PORT SHEPSTONE TAXI RANK SAME ROUTE BACK.
12.9	2206FG22067A0	0194261 - PORT EDWARD TO PORT SHEPSTONE		
	PICK UP AND DE DROP OFF MAR ALFORD ROAD / STOP, PROCEEI AT ST MICHAELS DONALDS FARM LEFT IN BAZLEY RYDER STREET	ROP OFF AT MUNSTER, PROCEED TO TRAFALGAR INA BEACH PROCEED TOWARDS SOUTHBROOM E AND TURN RIGHT WITH ALFORD TO REGO, PROCE D WITH MARINE DRIVE UVONGO PICK UP AND DR S, PROCEED TO SHELLY BEACH STOP AT ABRI SP I STOP AND DROP OFF PORT SHEPSTONE TECHN ROAD TURN LEFT INTO CORNNER ROAD TURN R	R PICK UP AND DRC BUS STOP PICK UP ED WITH R620 MAR OP OFF UVONGO IIES PICK UP AND L IIKON PROCEED W	N LEFT TO R61 AND PROCEED WITH R61 TOWARDS MUNSTER PP OFF AND PROCEED TOWARDS SAN LAMEER PICK UP AND AND DROP. PROCEED STRAIGHT WITH R61, TURN LEFT TO INE DRIVE TO MANABA PICK UP AND DROP OFF AT MANABA BUS BUS STOP, PROCEED TO ST MICHAELS PICK UP AND DROP OFF DROP OFF, PROCEED WITH MARINE DRIVE TOWARDS MC ITH R61TURN RIGHT AT QUARRY ROAD INTERSECTION TURN IR STREET TURN RIGHT IN DENNIS SHEPSTONE TURN LEFT IN ME ROUTE BACK TO PORT EDWARD.(CHANGE OF STARTING

		transport	GAZETTE
22		Department:	
		Transport	
	Source Sunt	Province of KwaZulu-Natal	REGION: ALL
12.10	2206FG2206EZ0	0055162 - MARGATE TO PORT EDWARD	
	ROAD, PROCEEL EDWARD, PICK U THE R620 TOWA	D WITH TOLL THROUGH SOUTHBHROOM, PICK UF JP AND DROPOFF AT SAN LAMEER, PROCEED ON	UP AT VILLA DEL SOL,TURN RIGHT ALFORD AVENUE 61 - TURN LEFT R61 TOLL AND DROP OFF SOUTHBROOM,PROCEED ALONG R620 TOWARDS PORT THE R620 TOWARDS TRAFALGAR,PICK AND DROP OFF AT TRAFALGAR PROCEED ON STER,PROCEED ON THE R620 PICK UP AND DROP OFF AT IZINGOLWENI TURN ACK TO MARGATE.
12.11	2206FG2206FK0	0055163 - 2. PORT EDWARD /IZINGOLWENI/BRAE	IER/MARGATE ROUTE.
	IZINGOLWENI, T ROAD- ENKOME PROCEED TO B/	URN RIGHT - GRAVEL ROAD BRAEMAR/ NZIMANI NI TOWARDS NZIMANDE, PROCEED ALONG PAS	T INTO BRAEMAR ROAD, PROCEED ALONG BRAEMAR ROAD TOWARDS IE ROAD, ENKONENI STORE-DROP OFF AND PICK UP, PROCEED ALONG GRAVEL S ENTABENI SCHOOL, PROCEED SOMBISI STORE, TURN LEFT D861 TO WOZA 'ORT EDWARD PROCEED PAST TONGASI SCHOOL, TONGASI TAXI RANK,BALUNA ROUTE BACK.
12.12	FROM PORT ED BEACH, TURN LI TURN RIGHT INT D0861 - WOZA R	EFT TOWARDS IZINGOLWENI, NZIMAKWE ROAD TO IZINGOLWENI GRAVEL ROAD PASS JERICO S IOAD PROCEED STRAIGHT ALONG WOZA ROAD,	ROBOTS PROCEED R61 TOLL TOWARDS MARGATE, PROCEED R61 PAST PALM TAR ROAD PROCEED TO THE OLD MUNSTER ROAD – MUNSTER SHOPPING CENTRE, ORE, PICK UP AND DROP OFF AT GATE STORE, TONGASI ROAD D1097,TURN RIGHT TURN LEFT TO PORT EDWARD TAXI RANK.
12.13		0055170 - 8. LAMONT ROUTE - MARGATE.	
	PICK AND DROP STOP - STOP OF STRAIGHT WITH RETURN.	2 OFF,MTHOMBOTHI SCHOOL STOPPING ZONE P FF AND PICK UP - DIP TANK, TURN OFF TO SERVI I DINGSTONE GRAVEL ROAD, TURN AROUND AT	STOP MONDE HIGH SCHOOL PROCEED ALONG D1091 GRAVEL ROAD, DLAMINI STOP ROCEED ALONG TO LUDIMOLA CLINIC – PICK AND DROP OFF ZONE, LAMONG BIG DE ROAD NOMWEMABALA, TURN RIGHT TOWARDS SUNDUZA ROAD PROCEED SUNDUZA TAXI RANK USE THE SAME ROUTE BACK TO MARGATE TAXI RANK AND
12.14	2206FG220BGG0	00194259 - PORT EDWARD TO WOZA / NZIMAKWE	ROUTE.
	TURN LEFT TOW	VARDS IZINGOLWENI, NZIMAKWE ROAD TARR I	ROBOT, PROCEED R61 TOLL TOWARDS MARGATE , PROCEED R61 PALM BEACH, IOAD, PROCEED TO MUNSTER ROAD ?MUNSTER SHOPPING CENTRE, TURN RIGHT P AND DROP OFF AT GATE STORE, THONGASI ROAD D1097, TURN RIGHT D0861- LEFT TO PORT EDWARD TAXI RANK.
12.15	2206FG220BGG0	00194260 - PORT EDWARD - XOLO/ GCILIMA ROU	E
	ROAD, TURN RIG ROAD, PROCEE DROP OFF AND	GHT PENDUKA TOWARDS GCILIMA AND MARGAT D PASS JABULANI STORE D1095 GRAVEL XOLO S	XI RANK TOWARDS XOLO ROUTE TRIBAL AREA, PORT EDWARD/ IZINGOLWENI TARR E TAXI RANK, PROCEED WITH GRAVEL ROAD PENDUKA MANZAMHLOPHE GRAVEL ERVICE GRAVEL ROAD, PROCEED ALONG TOWARDS GCILIMA, KWA MKHIZE STORE ? RN AROUND AT NKOTHANENI/THUTHUKA TAXI RANK, TURN RIGHT OKHUSHWINI IK, TURN AROUND SAME BACK.
12.16	220BGG2206EZ0	00194262 - PORT EDWARD TO MARGATE.	
	PICK UP AND DF DROP OFF MAR	ROP OFF AT MUNSTER, PROCEED TO TRAFALGA INA BEACH PROCEED TOWARDS SOUTHBROOM	T THE ROBOT TURN LEFT TO R61 AND PROCEED WITH R61 TOWARDS MUNSTER R PICK UP AND DROP OFF AND PROCEED TOWARDS SAN LAMEER PICK UP AND BUS STOP PICK UP AND DROP OFF, PROCEED STRAIGHT WITH R61, TURN LEFT TO ED WITH R620 TO EMOYENI TAXI RANK, SAME ROUTE BACK TO THE RANK.
12.17	220BGG2206FG0	00194258 - PORT EDWARD / BRAEMAR/IZINGOLW	ENI/ MARGATE ROUTE
	IZINGOLWENI, T ROAD – ENKONI PROCEED TO BI	URN RIGHT- GRAVEL ROAD BREAMER /NZIMAKW ENI TOWARDS NZIMAKWE, PROCEED ALONG, P/	RD TURN LEFT INTO BREAMER ROAD. PROCEED ALONG BREAMER ROAD TOWARDS E ROAD, ENKONENI STORE- DROP OFF AND PICK UP, PROCEED ALONG GRAVEL SS ENTABENI SCHOOL, PROCEED SOMPISI STORE, TURN LEFT D861 TO WOZA, S PORT EDWARD, PROCEED PASS THONGASI SCHOOL, THONGASI TAXI RANK, IK, SAME ROUTINE BACK.
12.18		00194266LAMONT ROUTE- MARGATE .	
	STOP PICK UP A LAMONT BIG ST	AND DROP OFF, MTHOMBOTHI SCHOOL STOPPIN	1, STOP MLONDE HIGH SCHOOL, PROCEED ALONG D1091 GRAVEL ROAD, DLAMINI G ZONE, PROCEED ALONG TO LUDIMALA CLINIC PICK UP AND DROP OFF ZONE, DFF TO SERVICE ROAD NGWEMABALA, TURN TOWARDS SUNDUZA TAXI RANK. USE
12.19	FROM WOZA NK ALONG D0861 TI RIGHT INTO R61	URN LEFT P69 DROP OFF KWAMHAMBULA, TURN	AND DROP OFF, KWANDELU, PROCEED TO MSINSINI PICK AND DROP OFF, PROCEED RIGHT D1097, PROCEED ALONG PICK AND DROP AT THONGATHI BUS STOP, TURN IEN PROCEED TO PORT EDWARD AT THE ROBOT TURN RIGHT TO IZINGOLWENI AND
12.20	FROM PHENDUR DROP AT THOK PICK AND DROP	OTHE, PROCEED PASS OKHUSHWINI, PROCEED	ING WITH P732 PICK AND DROP AT MANZAMHLOPHE MPCC, PROCEED PICK AND PICK AND DROP THOLOTHE, PROCEED PICK AND DROP OFF JABULA INN, PROCEED UP AND DROP OFF AT PISTOL SALOON, PROCEED TO RAMSGATE BUS STOP PICK RETURN BACK USING THE SAME ROUTE.
12.21	FROM BRAEMAR MUNSTER ROAL BOTH JOIN R61, WITH R61 PICK / STOP, PROCEEL	D, T JUNCTION TURN LEFT OR RIGHT TO MUNİTT PROCEED PICK AND DROP PASS TRAFALGAR, S AND DROP, RAMSGATE NORTH OFF RAMP PASS D AND TURN RIGHT EMOYENI CENTRE TAXI RAN	JRN LEFT INTO P69 PICK UP AND DROP OFF AT GATE STORE, PROCEED TO R PICK AND DROP AT MUNSTER SHOPPING CENTER, THEN TURN LEFT INTO R61 AN-LAMEER, PROCEED PICK AND DROP MARINA BEACH, SOUTHBROOM, PROCEED ALFORD ROAD, TURN LEFT INTO R620 PICK AND DROP AT RAMSGATE NORTH BUS (AND RETURN BACK USING THE SAME ROUTE.
12.22	FROM NKONENI DROP OFF BHAI PROCEED PICK DROP OFF SOU	MBULA TAXI RANK, PROCEED PICK AND DROP A AND DROP TRAFALGAR, PROCEED PICK AND DF TH BROOM, TURN LEFT R620 PICK AND DROP PIS	TH D0861 PICK AND DROP KWANDELU, PROCEED MSINSINI TURN LEFT INTO P69 GATE STORE, PROCEED TO MUNSTER SHOPPING CENTRE, TURN LEFT INTO R61 OP SAN-LAMEER, PROCEED PICK AND DROP MARINA BEACH, PROCEED PICK AND TOL SALOON, THEN PROCEED PICK AND DROP AT RAMSGATE BUS STOP, THEN TAXI RANK AND RETURN BACK USING THE SAME ROUTE.
12.23	FROM KWALATS MARINA BEACH	, PROCEED PASS SOUTHBROOM, TURN LEFT INT	TO R61 PICK AND DROP MUNSTER, TRAFALGAR, SAN-LAMEER, PICK AND DROP O R620 PICK AND DROP PASS PISTOL SALOON, PROCEED PICK AND DROP PASS IOYENI CENTRE TAXI RANK AND RETURN BACK USING THE SAME ROUTE.

CONTINUES ON PAGE 130 OF BOOK 2

Printed by and obtainable from the Government Printer, Bosman Street, Private Bag X85, Pretoria, 0001. Contact Centre Tel: 012-748 6200. eMail: info.egazette@gpw.gov.za Publications: Tel: (012) 748 6053, 748 6061, 748 6065

This gazette is also available free online at www.gpwonline.co.za



KwaZulu-Natal Province KwaZulu-Natal Provinsie Isifundazwe saKwaZulu-Natali

Provincial Gazette • Provinsiale Koerant • Igazethi Yesifundazwe


(Registered at the post office as a newspaper) • (As 'n nuusblad by die poskantoor geregistreer) (Irejistiwee njengephephandaba eposihhovisi)

Vol: 16

PIETERMARITZBURG 1 DECEMBER 2022 1 DESEMBER 2022

No: 2484

PART 2 OF 2



a





12.24 KZPRERC2807565 - KWALATSHODA TO PORT EDWARD FROM KWALATSHODA PROCEED TO KWALATSHODA PROCEED TO KWALATSHODA ROAD, TURN RIGHT R61, PROCEED PICK AND DROP PASS MATIRSON SQUARE, PICK AND DROP ESTUARY HOTEL, PROCEED AND TURN RIGHT AT THE ROBOT TO IZINGOLWENI ROAD, PROCEED AND TURN LEFT INTO PORT EDWARD TAXI RANK AND RETURN BACK USING THE SAME ROUTE.

	tr	ansport		C A ZETTE	
23		ansport partment:		GAZETTE	
S.		nsport		LGKZNG31-2022-NOV	
		vince of KwaZulu-Natal		REGION: ALL	
1)	Application Number:	APP0146083	2)	Gazette Number: LGKZNG31-2022-NOV	
· /	Applicant: S ZULU ID NO. 6303100463084 Association: CLERMC	4 DNT AND KWADABEKA TAXI OWNERS ASS.	4)	Applicant Address: B78 KWADABEKA TOWNSHIP CLERMONT 3610	
	Existing Licence Hold ID NO. NOT APPLICAE	ler: NOT APPLICABLE BLE	6)	Existing Licence Holder Address: NOT APPLICABLE	
7)	Type of application: N	IEW OPERATING LICENCE	8)	Operating Licence Number: LGKZN1503001304	
9)	Vehicle Type: MINIBU	S	10)	1 X 15 (SEATED) + 0 (STANDING)	
,	Region: DURBAN WE				
12.1	2206PC2206RK0004811	13 - KWADABEKA KK HOSTEL TO PINETOWN			
	RIGHT INTO CROMPTO STREET INTO HILL STR LAUTH STREET TURN 1ST AVENUE TURN LE	NN STREET TURN RIGHT INTO UNION LANE TURN LEFT REET TAXI RANK AND RETURN WITH HILL STREET TUR LEFT INTO CROMPTON STREET TURN LEFT INTO SHE FT INTO NORTH ROAD TURN RIGHT INTO AND INTO KK	INTO GI N LEFT PSTONE	N DINKELMAN ROAD TURN RIGHT INTO SHEPSTONE ROAD TURN ENUGIE ROAD JOIN MOODIE STREET TURN LEFT INTO HILL NTO MOODIE STREET JOIN GLENUGIE ROAD TURN RIGHT INTO ROAD TURN RIGHT INTO DUNKELMAN ROAD TURN RIGHT INTO NK.	
12.2	2206PC2206R40004811	4 - KWADABEKA KK TO WESTMEAD			
	FROM KK TAXI RANK TURN LEFT INTO NORTH ROAD, TURN RIGHT INTO 12TH STREET, JOIN DINKELMAN ROAD TURN RIGHT INTO SHEPSTONE ROAD TURN LEFT INTO CROMPTON STREET TURN RIGHT INTO LAUTH STREET TURN LEFT INTO GLENUGIE ROAD TURN RIGHT INTO OLD MAIN ROAD, RICHMOND ROAD TURN RIGHT INTO TRAFFORD STREET JOIN GOODWOOD ROAD TURN LEFT INTO MAHOGANY ROAD TO A DESIGNATED TAXI STOP AND RETURN ALONG THE SAME ROUTE TO KK TAXI RANK. (11) KK TO WESTMEAD / METROFILE FROM KK TAXI RANK TURN LEFT INTO NORTH ROAD TURN RIGHT INTO 12TH STREET JOIN DINKELMAN ROAD TURN RIGHT INTO SHEPSTONE ROAD TURN RIGHT INTO CROMPTON STREET TURN RIGHT INTO LAUGHT STREET TURN LEFT INTO GLENUGIE ROAD TURN RIGHT INTO SHEPSTONE ROAD TURN RIGHT INTO CROMPTON STREET TURN RIGHT INTO LAUGHT STREET TURN LEFT INTO GLENUGIE ROAD TURN RIGHT INTO SHEPSTONE ROAD TICHNOND ROAD TURN RIGHT INTO TAFFORD STREET JOIN HILLCLIMB ROAD TO MONZA ROAD TO A DESIGNATED TAXI STOP AND RETURN ALONG THE SAME ROUTE TO KK TAXI RANK. (111) KK TO WESTMEAD / BAKERYFROM KK TAXI RANK TURN LEFT INTO NORTH ROAD, TURN RIGHT INTO 3DD AVENUE JOIN DINKELMAN ROAD TURN RIGHT INTO SHEPSTONE ROAD TURN RIGHT INTO CROMPTON STREET TURN RIGHT INTO LEFT INTO MALCOM ROAD TURN RIGHT INTO OLD MAIN ROAD RICHMOND ROAD TURN RIGHT INTO ALEXANDE ROAD, TURN RIGHT INTO MALCOM ROAD TURN RIGHT INTO CIRCUIT ROAD TURN RIGHT INTO CLARK ROAD TURN RIGHT INTO ALEXANDER ROAD TO A DESIGNATED TAXI STOP AND RETURN ALONG ROAD TURN RIGHT INTO CIRCUIT ROAD TURN RIGHT INTO CLARK ROAD TURN RIGHT INTO ALEXANDER ROAD, TURN LEFT INTO MALCOM ROAD TURN RIGHT INTO CIRCUIT ROAD TURN RIGHT INTO CLARK ROAD TURN LEFT INTO ALEXANDER ROAD TO A DESIGNATED TAXI STOP AND RETURN ALONG THE SAME ROUTE TO KK TAXI RANK.				
12.3	2206PB2206RK0004811	6 - CLERMONT TO PINETOWN			
	FROM CLERMONT TAXI RANK TURN RIGHT INTO CLERMONT ROAD JOIN POSSELT ROAD JOIN SHEPSTONE ROAD, TURN RIGHT INTO CROMPTON STREET, TURN RIGHT INTO UNION LANE, TURN LEFT INTO GLENUGIE ROAD JOIN MOODIE, TURN RIGHT INTO HILL STREET INTO HILL STREET TAXI RANK AND RETURN WITH HILL STREET TURN LEFT INTO MOODIE STREET JOIN GLENUGIE ROAD TURN RIGHT INTO LAUGHT STREET, TURN LEFT INTO CROMPTON STREET, TURN LEFT INTO SHEPSTONE ROAD JOIN POLSSELT ROAD CLERMONT ROAD JOIN CLERMONT ROAD TURN RIGHT INTO NORTH TO CLERMONT TAXI RANK.				
12.4	2206PB2206R40004811	7 - CLERMONT TO WESTMEAD			
	TURN RIGHT INTO LAU TRAFFORD ROAD JOIN ROUTE TO CLERMONT CLERMONT ROAD JOIN LEFT INTO GLENUGIE MONZA ROAD TO A DE WESTMEAD/BAKERY A TURN RIGHT INTO CRO JOIN RICHMOND ROAD	JGHT STREET TURN LEFT INTO GLENUGIE ROAD, TURN & GOODWOOD ROAD, TURN LEFT INTO MAHOGANY RC TAXI RANK. (II)CLERMONT TO WESTMEAD/ METROFII N POSSELT ROAD JOIN SHEPSTONE ROAD TURN RIGH ROAD TURN RIGHT INTO OLD MAIN ROAD JOIN RICHM SIGNATED TAXI STOP AND RETURN TO CLERMONT TA IND RETURN FROM CLERMONT TAXI RANK TURN RIGH DMPTON STREET TURN RIGHT INTO LAUGHT STREET D TURN RIGHT INTO ALEXANDER ROAD TURN LEFT TO	N LEFT II PAD A TC E AND F T INTO (OND RO XI RANH T INTO (FURN LE MALCO	DAD SHEPSTONE ROAD, TURN RIGHT INTO CROMPTON STREET NTO OLD MAIN ROAD, JOIN RICHMOND ROAD, TURN RIGHT INTO A DESIGNATED TAXI STOP AND RETURN ALONG THE SAME RETURN FROM CLERMONT TAXI RANK TURN RIGHT INTO CROMPTON STREET TURN RIGHT INTO LAUGHT STREET TURN AD TURN RIGHT INTO TRAFFORD ROAD JOIN HILLCLIMB ROAD TO (ALONG THE SAME ROUTE. (III) CLERMONT TO CLERMONT ROAD JOIN POSSELT ROAD JOIN SHEPSTONE ROAD FT INTO GLENUGIE ROAD TURN RIGHT INTO OLD MAIN ROAD M ROAD TURN RIGHT INTO CIRCUIT ROAD TURN RIGHT INTO O RETURN ALONG THE SAME ROUTE TO CLERMONT TAXI RANK.	
12.5	21004R2206RK0004811	8 - CLERMONT TO DURBAN			
	ROAD, TURN RIGHT IN ALIWAL STREET, TURN UNIVERSITY AVENUE	TO M13 JOIN N3, WESTERN FREE WAY, TURN RIGHT IN N LEFT INTO PINE STREET, TURN RIGHT INTO RUSSELI	ITO GRE STREE	OAD, TURN LEFT INTO OTTO VOLEK ROAD JOIN STAPLETON Y STREET, TURN LEFT INTO WEST STREET, TURN LEFT INTO T, TURN LEFT INTO LEOPOLD STREET, JOIN MARKET STREET, RN WITH WARWICK AVENUE, TURN LEFT INTO CANNONGATE	
12.6	2206PC2206RK0004810	07 - KWADABEKA TO PINETOWN			
	FROM KWADABEKA A TAXI RANK, PASSING KK HOSTEL TURN LEFT INTO NORTH ROAD, TURN LEFT INTO 3RD AVENUE, JOINING DINKELMAN ROAD, TURN RIGHT INTO SHEPSTONE ROAD, TURN RIGHT INTO CROMPTON STREET, TURN RIGHT INTO UNION LANE, TURN LEFT INTO GLENUGIE ROAD JOINING MOODIE STREET, TURN LEFT INTO HILL STREET, INTO HILL STREET TAXI RANK AND RETURN WITH HILL STREET, TURN LEFT INTO MOODIE STREET JOIN STREET JOIN GLENUGIE ROAD TURN RIGHT INTO LAUTH STREET, TURN LEFT INTO CROMPTON STREET, TURN LEFT INTO SHEPSTONE ROAD TURN RIGHT INTO DINKELMAN ROAD TURN LEFT INTO NORTH ROAD, AND PROCEED TO KWA-DABEKA "A" TAXI RANK.				
12.7	2206PC21004R0004811	1 - KWADABEKA D TO DURBAN			
	ROAD, JOIN OTTO VOL INTO WEST STREET TI STREET TURN RIGHT I	LEK ROAD JOIN STAPLETON ROAD, TURN LEFT TO M13 URN LEFT INTO ALIWAL STREET TURN LEFT INTO PINE INTO CITY MARKET UNIVERSITY AVENUE TURN RIGHT ITO CANNONGATE ROAD ALONG N3 OFF RAMP AND U	JOIN W STREE	NORTH ROAD TURN RIGHT INTO 3RD AVENUE JOIN DINKELMAN ESTERN FREE WAY, TURN RIGHT INTO GREY STREET TURN LEFT T, TURN RIGHT INTO RUSSEL STREET TURN LEFT INTO LEOPOLD INK NO.231 WARWICK AVENUE AND RETURN WITH WARWICK E SAME ROUTE IN THE OPPOSITE DIRECTION AND PROCEED TO	
12.8	2206PC21004R0004811	2 - KWADABEKA KK HOSTEL TO DURBAN			
	ROAD TURN RIGHT IN TURN LEFT INTO ALIW MARKET, UNIVERSITY	TO M13 JOIN N3 TURN RIGHT INTO WESTERN FREEWA AY STREET TURN LEFT INTO PINE STREET, TURN RIGI	Y, TURN HT INTO VENUE	I JOIN DINKELMAN ROAD OTTO VOLEK ROAD JOIN STAPLETON RIGHT INTO GREY STREET TURN LEFT INTO WEST STREET RUSSEL STREET, TURN LEFT INTO LEOPOLD STREET, TO CITY AND RETURN AND RETURN WITH WARWICK AVENUE TURNING PROCEEDING TO KK HOSTEL TAXI RANK.	

		transport	GAZETTE
1		Transport	LGKZNG31-2022-NOV
	Sourcase Source	Province of KwaZulu-Nata	I REGION: ALL
12.9	2206PB21004R0	0048115 - CLERMONT TO DURBAN	
	M13 JOIN N3, W INTO PINE STRE RANK NO. 231 V	ESTERN FREE WAY TURN RIGHT INTO EET, TURN RIGHT INTO RUSSEL STRE	RMONT ROAD TURN LEFT INTO OTTO VOLEK ROAD JOIN STAPLETON ROAD, TURN RIGHT INTO O GREY STREET TURN LEFT INTO WEST STREET TURN LEFT INTO ALIWAL STREET TURN LEFT ET, TURN LEFT INTO LEOPOLD, JOIN MARKET STREET, UNIVERSITY AVENUE TURN RIGHT INTO WARWICK AVENUE TURN LEFT INTO CANNONGATE ROAD INTO N3 OFF RAMP AND USE SAME
12.10	2206PC2206LS0	0050241 - KWADABEKA D TO DURBAN	
	ROAD, JOIN OT LEFT INTO WES LEOPOLD STRE WARWICK AVEN	TO VOLEK ROAD, JOIN STAPLETON R ST STREET, TURN LEFT INTO ALIWAL S ET, TURN RIGHT INTO CITY MARKET,	EKA CLINIC TURN RIGHT INTO NORTH ROAD, TURN RIGHT INTO 3RD AVENUE, JOIN DINKLEMAN DAD, TURN LEFT TO M13, JOIN N3, WESTERN FREE WAY, TURN RIGHT INTO GREY STREET, TURN ITREET, TURN LEFT INTO PINE STREET, TURN RIGHT INTO RUSSEL STREET, TURN LEFT INTO UNIVERSITY AVENUE, TURN RIGHT INTO RANK NO. 231 WARWICK AVENUE AND RETURN WITH ROAD ALONG N3 OFF RAMP AND USING THE SAME ROUTE IN THE OPPOSITE DIRECTION AND
12.11	2206PC2206LS0	0050243 - KK HOSTEL TO DURBAN	
	STAPLETON RC STREET, TURN TO CITY MARKE	DAD, TURN RIGHT INTO M13 JOIN N3, Í LEFT INTO AILWAL STREET, TURN LE ET, UNIVERSITY AVENUE, TURN RIGHT	TURN RIGHT INTO 12TH STREET JOIN DINKELMAN ROAD JOIN OTTO VOLEK ROAD, JOIN URN RIGHT INTO WESTERN FREEWAY, TURN RIGHT INTO GREY STREET, TURN LEFT INTO WEST TI NTO PINE STREET, TURN RIGHT INTO RUSSEL STREET, TURN LEFT INTO LEOPOLD STREET, INTO RANK NO. 231/ WARWICK AVENUE AND RETURN WITH WARWICK AVENUE TURNING LEFT USING THE SAME ROUTE PROCEEDING TO KK HOSTEL TAXI RANK.
12.12	2206PC2206RK0	00050246 - KK HOSTEL TO PINETOWN	
	TURN RIGHT IN HILL STREET IN INTO LAUTH ST	TO CROMPTON STREET, TURN RIGHT ITO HILL STREET TAXI RANK AND RET REET, TURN LEFT INTO CROMPTON S	N RIGHT INTO 12TH STREET, JOIN DINKELMAN ROAD, TURN RIGHT INTO SHEPSTONE ROAD, INTO UNION LANE, TURN LEFT INTO GLENUGIE ROAD, JOIN MOODIE STREET, TURN LEFT INTO URN WITH HILL STREET, TURN LEFT INTO MOODIE STREET, JOIN GLENUGIE ROAD, TURN RIGHT TREET, TURN LEFT INTO SHEPSTONE ROAD, TURN RIGHT INTO DINKELMAN ROAD, TURN RIGHT URN RIGHT INTO AND INTO KK TAXI RANK.
12.13	2206LS2206RK0	0050252 - DURBAN TO PINETOWN	
			F-RAMP, JOIN N3, TO JOIN M13 TO JOIN UNDERWOOD ROAD TURN INTO CAVERSHAME TURN TREET AND INTO HILL STREET TAXI RANK AND RETURN ALONG THE SAME ROUTE IN REVERSE
12.14		0050254 - DURBAN TO WESTVILLE PR	
	RAMP TO SPINE	E ROAD ALONG SPINE ROAD, RIGHT IN IE ROAD, TURN TO N3, JOIN WESTER!	CK AVENUE, LEFT INTO CANNONGATE ROAD, INTO WESTERN FREEWAY (N3) LEFT INTO OFF- ITO SPINE ROAD EXT. LEADING TO THE WESTVILLE PRISON. FROM WESTVILLE PRISON TURN I FREE WAY, TURN RIGHT TO MARKET STREET, UNIVERSITY AVENUE TURN RIGHT TO RANK
12.15	2206PC21004R0	00048109 - KWADABEKA A TO DURBAN	
	JOINING OTTO TURN LEFT INTO INTO LEOPOLD	VOLEK ROAD, JOIN STAPLETON ROAD O WEST STREET, TURN LEFT INTO AL STREET, TO CITY MARKET, UNIVERSI LEFT INTO CANNONGATE ROAD ALON	EL TURN LEFT INTO NORTH ROAD, TURN RIGHT INTO 3RD AVENUE JOIN DINKELMAN ROAD, , JOIN M13, JOIN N3 TURN RIGHT INTO WESTERN FREEWAY, TURN RIGHT INTO GREY STREET WAL STREET, TURN LEFT INTO PINE STREET, TURN RIGHT INTO RUSSEL STREET, TURN LEFT TY AVENUE TURN RIGHT INTO RANK NO. 231 WARWICK AVENUE AND RETURN WITH WARWICK G N3 OFF RAMP AND USING THE SAME ROUTE IN THE OPPOSITE DIRECTION AND PROCEED TO
12.16	21004R2206RK0	00048119 - CLERMONT TO PINETOWN	
			RMONT ROAD JOIN POSSELT ROAD JOIN SHEPSTONE ROAD, TURN RIGHT INTO CROMPTON INTO GLENUGIE ROAD JOIN MOODIE STREET, TURN RIGHT INTO HILL STREET INTO HILL STREET
	RETURN		
			T JOIN GLENUGIE ROAD, TURN RIGHT INTO LAUTH STREET, TURN LEFT INTO CROMPTON DSSELT ROAD JOIN CLERMONT ROAD TURN RIGHT INTO NORTH ROAD TO CLERMONT TAXI
12.17		0048120 - CLERMONT TO WESTMEAD	
	TURN RIGHT IN TRAFFORD ROA	TO LAUGHT STREET, TURN LEFT INTO	ROAD JOIN POSSELT ROAD JOIN SHEPSTONE ROAD, TURN RIGHT INTO CROMPTON STREET, O GLENUGIE ROAD, TURN LEFT INTO OLD MAIN ROAD, JOIN RICHMOND ROAD, TURN RIGHT INTO TINTO MAHOGANY ROAD A TO A DESIGNATED TAXI STOP AND RETURN ALONG THE SAME
	STREET, TURN	RIGHT INTO LAUTH STREET, TURN LE	RMONT ROAD JOIN POSSELT ROAD JOIN SHEPSTONE ROAD, TURN RIGHT INTO CROMPTON FT INTO GLENUGIE ROAD, TURN RIGHT INTO OLD MAIN ROAD JOIN RICHMOND ROAD, TURN TO MONZA TO A DESIGNATED TAXI STOP AND RETURN TO CLERMONT TAXI RANK ALONG THE
	TURN RIGHT IN ALEXANDER RC	TO LAUTH STREET, TURN LEFT INTO (DAD, TURN LEFT TO MALCOLM ROAD,	RMONT ROAD JOIN POSSELT ROAD SHEPSTONE ROAD, TURN RIGHT INTO CROMPTON STREET, SLENUGIE ROAD TURN RIGHT INTO OLD MAIN ROAD JOIN RICHMOND ROAD, TURN RIGHT INTO TURN RIGHT INTO CIRCUIT ROAD, TURN RIGHT INTO CLARK ROAD, TURN LEFT INTO ALEXANDER ONG THE SAME ROUTE TO CLERMONT TAXI RANK.
12.18	2206PC2206RK0	00050236 - KWADABEKA A TO PINETO	VN
	TURN RIGHT IN JOINING MOOD STREET JOIN G	TO SHEPSTONE ROAD, TURN RIGHT I IE STREET, TURN LEFT INTO HILL STF LENUGIE ROAD TURN RIGHT INTO LA	EL TURN LEFT INTO NORTH ROAD, TURN LEFT INTO 3RD AVENUE JOINING DINKELMAN ROAD, NTO CROMPTON STREET, TURN RIGHT INTO UNION LANE, TURN LEFT INTO GLENUGIE ROAD EET, INTO HILL STREET TAXI RANK AND RETURN WITH HILL STREET, TURN LEFT INTO MOODIE JTH STREET, TURN LEFT INTO CROMPTON STREET, TURN LEFT INTO SHEPSTONE ROAD TURN TH ROAD, AND PROCEED TO KWA-DABEKA A TAXI RANK.

		transport Department: Transport Province of KwaZulu-Natal	GAZETTE LGKZNG31-2022-NOV REGION: ALL
12.19	2206PC2206RK0	0050238 - KWADABEKA D TO PINETOWN	
	ROAD, TURN RIG ROAD JOIN MOO STREET JOIN GI	GHT INTO SHEPSTONE ROAD, TURN RIGHT INT DDIE STREET, TURN RIGHT INTO HILL STREET, ENUGIE ROAD, TURN RIGHT INTO LAUTH STR	NIC TURN RIGHT INTO NORTH ROAD, TURN RIGHT INTO 3RD AVENUE JOIN DINKELMAN D CROMPTON STREET, TURN RIGHT INTO UNION LANE, TURN LEFT INTO GLENUGIE NTO HILL TAXI RANK AND RETURN WITH HILL STREET, TURN LEFT INTO MOODIE 'ET, TURN LEFT INTO CROMPTON STREET, TURN LEFT INTO SHEPSTONE ROAD, TURN LEFT INTO NORTH ROAD AND PROCEED TO KWA DABEKA "D" TAXI RANK.
12.20	2206PC2206RK0	0050247 - KK HOSTEL TO WESTMEAD	
	TURN LEFT INTO RICHMOND ROA	CROMPTON STREET, TURN RIGHT INTO LAUT	IHT INTO 12TH STREET, JOIN DINKELMAN ROAD, TURN RIGHT INTO SHEPSTONE ROAD, H STREET, TURN LEFT INTO GLENUGIE ROAD, TURN RIGHT INTO OLD MAIN ROAD, GOODWOOD ROAD, TURN LEFT INTO MAHOGANY ROAD TO A DESIGNATED TAXI STOP
	ROAD, TURN RIG		D CROMPTON STREET, TURN RIGHT INTO LAUGHT STREET, TURN LEFT INTO ND ROAD, TURN RIGHT INTO TRAFFORD STREET JOIN HILLCLIMB ROAD, TO MONZA
	ROAD, TURN RIG ROAD, TURN RIG	GHT INTO OLD MAIN ROAD, RÍCHMOND ROAD, OAD, TURN RIGHT INTO CLARK ROAD, TURN LI	AHT INTO 3RD AVENUE JOIN DINKELMAN D CROMPTON STREET, TURN RIGHT INTO LAUGHT ROAD, TURN LEFT INTO GLENUGIE 'URN RIGHT INTO ALEXANDER ROAD, TURN LEFT INTO MALCOM ROAD, TURN RIGHT 'FT UNTO ALEXANDER ROAD TO A DESIGNATED TAXI STOP, AND RETURN ALONG THE

		transport Department: Transport Province of KwaZulu-Natal		GAZETTE LGKZNG31-2022-NOV REGION: ALL
1)	Application Nun	nber: APP0146092	2)	Gazette Number: LGKZNG31-2022-NOV
3)	ID NO. IT000112	ATB NDLOVU TRUST //2017N HDOWN TAXI ASSOCIATION	4)	Applicant Address: N.19 NABA ROAD ASHDOWN PLESSISLAER 3216
5)	Existing Licence ID NO. 49071152	e Holder: PJ MKHIZE 297089	6)	Existing Licence Holder Address: PO BOX 109 PLESISSLEAR, PMBURG
				3216
7)			8)	Operating Licence Number: LKNKZN0119006
9)	Vehicle Type: N Region: UMGUN		10)	1 X 15 (SEATED) + 0 (STANDING)
11)				
12.1				
12.2	FROM ASHDOWN TAXI RANK TO POINT WITHIN THE PROVINCE OF KZN ONLY. NO PICKING UP OR SETTING DOWN OF PASSENGERS EN ROUTE.			
	 2100GG2100GG00047288 - ASHDOWN TERMINUS - DINGANE / DR DUBE (KPE0070) TO FREEDOM SQUARE TERMINAL NO.1 OFF CHURCH (KPC0007). FROM DR DUBE, B18 MSIMANG, DABULAMANZI, MKHIZE'S HILL, OLD EDENDALE, MR7, MOSES MABHIDA (EDENDALE), LANGALIBALELE(LONGMARKET), RETIEF, PIETERMARITZ, BOSHOFF, CHURCH, OLD MARKET. OUTBOUND 			
	FROM FREEDOM	M SQUARE TERMINAL NO.1 - OFF (KPC0007) TO ASHDOWN	N TERMINU	JS'S/DR. DUBE (KPE007).
	FROM: ARCHBE		/IR7,OLD E	DENDALE, MKHIZES HILL DABULAMANZI,MSIMANG,B18,DR.DUBE.
	OUTBOUND: A.		D, CAMPSI	DRIFT, MOSES OLD EDENDALE, MR7 OLD EDENDALE, MKHIZES
	RESTRICTIONS: NONE DISPUTES AGAI	NST ASHDOWN TAXI ASSOCIATION		
	ALTERNATE RO	UTINGS:		
	OUTBOUND:			
	A.1 RETIEF, PIETERMARITZ, WEST STREET BUS/TAXI STATION, WEST, LOOP, MOSES MABHIDA (EDENDALE), MR7 OLD EDENDALE, HERCHENSOHN. A.2 RETIEF, PIETERMARITZ, WEST STREET BUS/TAXI STATION, WEST, BURGER MOSES MABHIDA EDENDALE, MR7, OLD EDENDALE, HERCHENSOHN. A.3 RETIEF, PIETERMARITZ, WEST STREET BUS/TAXI STATION, WEST, PRINCE ALFRED, CAMPSDRIFT, MOSES MABHIDA (EDENDALE) LOOP, MOSES MABHIDA (EDENDALE), MR7 OLD EDENDALE, HERCHENSON. B1: RETIEF, BOOM, PINE, MOSES MABHIDA (EDENDALE), MR7, OLD EDENDALE, HERCHENSON.			
	RESTRICTIONS:			
	NONE SPECIAL CONDI NONE DISPUTES AGAI NONE.	TIONS: NST ASHDOWN TAXI ASSOCIATION		

		transport		GAZETTE	
5		Transport		LGKZNG31-2022-NOV	
4	Statement South	Province of KwaZulu-Natal		REGION: ALL	
1)	Application Nur	nber: APP0146100	2)	Gazette Number: LGKZNG31-2022-NOV	
3)	Applicant: S MS ID NO. 8212055 Association: NE		4)	Applicant Address: 1977 QUARRY HEIGHT 10TH STREET DURBAN CENTRAL 4001	
5)	Existing Licenc ID NO. 6912090	e Holder: PB SITHOLE 369083	6)	Existing Licence Holder Address: J770 SIBHUBHU ROAD KWAMASHU 4359	
7)	Type of applica	tion: NORMAL TRANSFER	8)	Operating Licence Number: LGKZN1403000113	
9)	Vehicle Type: N	IINIBUS	10)	1 X 15 (SEATED) + 0 (STANDING)	
11)	Region: GREAT	ER NORTH			
12.1	FROM NEWLAN WEST DRIVE RI INTO ALPINE RG AND PROCEED FIELD STREET , (RESTRICTED F RETURN LEG BI II. RIGHT INTO T UMGENI ROAD, PROCEED ALOP NO.69 ON ALICE (RESTRICTED F ROAD). ON THE RETUR	GHT INTO INANDA ROÀD (M21)AND ALONG ANY OF DAD INTO BRICKFIELD ROAD LEFT INTO RAMSAY AN TO RANK NO.69 ON ALICE STREET OR ALONG ALIC AND PROCEED TO THE TAXI STOP ON FIELD STREE ROM PICKING UP ON FORWARD LEG BETWEEN ALF ETWEEN ALPINE AND BRICKFIELD ROAD). THE N2 LEFT INTO UMGENI ROAD (M19) OR ALONG I SOLDIERS WAY, RIGHT INTO PINE STREET, RIGHT NG FIELD STREET, LEFT INTO QUEEN STREET, RIGH E STREET. ROM PICKING UP ON FORWARD LEG ALONG UMGE	THE FOLLOWING VENUE, INTO BEF E STREET RIGHT T. PINE ROAD AND I NANDA ROAD, IN INTO FIELD STRE IT INTO RUSSEL NI ROAD. RE RES	AUTES WITHIN THE NEWLANDS WEST AREA INTO NEWLANDS A ROUTES: I. RIGHT INTO THE N2 LEFT INTO UMGENI ROAD, RIGHT REA ROAD NORTH INTO OLD DUTCH ROAD INTO ALICE STREET INTO SOLDIERS WAY, RIGHT INTO PINE STREET, RIGHT INTO BRICKFIELD ROAD) (RE RESTRICTED FROM SETTING DOWN ON AUTO SEA COW ROAD, RIGHT INTO NORTH COAST ROAD, INTO EET, AND PROCEED TO THE TAXI STOP ON FIELD STREET OR STREET, RIGHT INTO ALICE STREET AND PROCEED TO RANK STRICTED FROM SETTING DOWN ON RETURN LEG ALONG UMGENI UNTIL REACHING NEWLANDS WEST DRIVE OR BRIARDALE DRIVE.	
	2206L321004H00049136 - DURBAN TO NEWLANDS. FROM RANK NO.69 ALICE STREET, RIGHT INTO SOLDIERS WAY, RIGHT INTO LEOPOLD STREET, INTO CANONGATE ROAD, INTO THE N3,INTO THE N2,LEFT INTO THE M19 OFF RAMP, LEFT INTO INANDA ROAD, LEFT INTO NEWLANDS WEST DRIVE OR BRIARDALE DRIVE AND CONTINUE ALONG ANY OF THE NEWLANDS WEST ROUTE TO NEWLANDS/WESTRIDGE. ALTERNATIVE				
	N2LEFT INTO TH			ID STREET, INTO CANONGATE ROAD, INTO THE N3INTO THE WEST DRIVE OR BRIARDALE DRIVE AND CONTINUE ALONG ANY	
	ALTERNATIVEL	Υ.			
	INTO THE M19 C OR	DFF – RAMP, LEFT INTO INANDA ROAD, LEFT INTO N	IEWLANDS WEST		
		VE AND CONTINUE ALONG ANY OF THE NEWLANDS	S WEST ROUTES	TO NEWLANDS WEST /WESTRIDGE.	
	ALTERNATIVEL	Y			
		XI STOP ON FIELD STREET, ALONG FIELD STREET IN (M19), RIGHT INTO THE N2 OFF – RAMP	ITO ALBERT STR	EET, INTO UMGENI ROAD INTO NORTH COAST ROAD [INTO	
		DAST BOAD, BIGHT INTO SEA COW LAKE BOAD, INT		AND PROCEED AS IN (1.3)	

		transport Department: Transport Province of KwaZulu-Natal		GAZETTE LGKZNG31-2022-NOV REGION: ALL
1)	Application Nun	ber: APP0146108	2)	Gazette Number: LGKZNG31-2022-NOV
3)	Applicant: MJ N ID NO. 63053058 Association: NC	10084	4)	Applicant Address: 2373 UNIT BB IMBALI PIETERMARITZBURG 3201
5)	Existing Licence ID NO. NOT APP	Holder: NOT APPLICABLE LICABLE	6)	Existing Licence Holder Address: NOT APPLICABLE
7)	Type of applicat	ion: NEW OPERATING LICENCE	8)	Operating Licence Number: NOTAVAILABLE
9)	Vehicle Type: M	INIBUS	10)	1 X 15 (SEATED) + 0 (STANDING)
11)	Region: UMGUN	IGUNDLOVU		
12.1	NO.2373 UNIT BE I START FROM M LESIZWE PRIMA TURN INTO THE STRAIGHT PASS INTO 10 ROAD F INTO WILLOWFO JUNCTION TURN TURN LEFT INTO PASS ZAMAZULI JOIN SKHUMBUZ TURN INTO TUR JUNCTION LEFT HADEBE AND TL ALEXANDRA HIG EDWARD AVENU PICK UP HOUR I USED IN THE MC	RY SCHOOL STRAIGHT UP PASS LKUSASA ELIHLE PIC MAIN ROAD AND PICK UP 2 CHILDREN AND TAKE RIG IKUSASA ELIHLE HIGH SCHOOL AGAIN AND PASS IZU URTHER DOWN THE ROAD PICK UP 1 CHILD ON THE T INTEIN AT THE T-JUNCTION PASS MAPHUMY'S KITCHI I RIGHT INTO TZ? PICK UP 1 CHILD AND GO STRAIGHT D EKUTHULENI ROAD AT THE T-JUNCTION TURN LEFT J SECONDARY SCHOOL AND JOIN MPALA ROAD THEN J SECONDARY SCHOOL AND JOIN MPALA ROAD THET JO NGWENYA ROAD PASSING MAGEZA SERVICES ST NBALL ROAD AND DROP THREE CHILDREN AT GRANG TRELAWNEY ROAD PASS OMNIOIL AT THE T-JUNCTIO INR RIGHT INTO TOPHAM ROAD AND CROSS COLLAG INS ROOL, AT THE ROBOT TURN RIGHT INTO ALAN F JE, I THEN DROP 7 CHILDREN AT SCOTTVILLE PRIMAF N THE AFTERNOON STARTS AROUND 14400 STARTIN	CK UP 1 CHILD HT TURN INTO VI LESIZWE PF T-JUNCTION DF EN AND TURN DOWN INTO V INTO NGCWE NONTO THE T- ATION TAKE TH E POAD AT TH PATON ROAD, AY SCHOOL. G AT SCOTTS)	1 ROAD STRAIGHT UP PICK UP TWO CHILDREN AND PASS LZWE THEN TAKE A RIGHT TURN INTO THE T-JUNCTION TAKE A RIGHT THEM AND ROAD AND TAKE ANOTHER RIGHT TURN GO UP RIMARY AGAIN PASS 2373 UNIT BB DOWN ROAD AND TURN LEFT RIVE DOWN 1 ROAD PASS WARD 17 COUNCILORS OFFICE RIGHT LEFT INTO F6, GO STRAIGHT UP AND JOIN T22 AT THE AT T- WILLOWFONTEIN ROAD AND TURN LEFT, DRIVE STRAIGHT AND ROAD PASS CHRIST THE KING FAMILY WORSHIP CHURCH AND JUNCTION TURN LEFT INTO SINKWAZI ROAD GO STRAIGHT AND HE LEFT TURN INTO BAKEWELL GO STRAIGHT UP AND TAKE LEFT CHOOL, TAKE A LEFT INTO WHITE ROAD GO STRAIGHT AT THE T- T INTO SKHUMBUZO NGWENYA ROAD, TURN LEFT INTO REGGIE E ROBOT PASS AND TURN LEFT INTO ALEXANDRA ROAD PASS DRIVE STRAIGHT UP THE ROAD AND TURN LEFT INTO KING VILLE PRIMARY SCHOOL USING THE SAME ROUTE WHICH WAS NSHIP TO DROP OFF THE SCHOLARS IN THEIR DESTINATIONS IN

		transport		GAZETTE
		Department:		LGKZNG31-2022-NOV
4		Transport Province of KwaZulu-Natal		REGION: ALL
1)	Application Nun	nber: APP0146119	2)	Gazette Number: LGKZNG31-2022-NOV
3)	Applicant: PV M ID NO. 62072706 Association: YE	KHIZE 333089 LLOW-WOOD PARK TAXI ASSOCIATION	4)	Applicant Address: 66 WARBNER WAY YELLOW WOODPARK DURBAN 4004
5)	Existing Licence ID NO. NOT APF	e Holder: NOT APPLICABLE PLICABLE	6)	Existing Licence Holder Address: NOT APPLICABLE
7)	Type of applicat	ion: NEW OPERATING LICENCE	8)	Operating Licence Number: LGKZN1303000761
9)	Vehicle Type: M		10)	1 X 15 (SEATED) + 0 (STANDING)
11)	Region: DURBA	N CENTRAL		
	1.1. FROM PELI HOWDEN ROAD VERITY AVENUE ROAD, LEFT INT INTO WARWICK 1.2. ALONG THE ROAD, RIGHT IN AND PROCEED 1.3. ALONG THE HALIFAX ROAD, EDWIN SWALES STREET AND PF 1.3.1. ALONG TH WAY, LEFT INTO RUSSELL STREET 1.3.2. ALONG AM PINE STREET TI ALICE STREET, 1.3.3. ALONG AN PINE STREET TI ALICE STREET, 1.3.3. ALONG TH OFF- RAMP INTO 3.0. RETURN JO 3.1. FROM ALICE STREET, INTO PROAD, PROCEED TO YI 3.2. FROM ALICE STREET, INTO SAF YELLOWWODD 3.3. FROM ALICE BALMEY ROAD	, RIGHT INTO TERNWAY AVENUE, INTO LINNET ROAD, RIGH E, INTO LANGTON ROAD, RIGHT INTO WINGATE ROAD, INTO O SOUTH COAST ROAD, LEFT INTO EDWIN SWALES DRIVE, AVENUE, RIGHT INTO ALICE STREET AND PROCEED TO THI SAME ROUTE AS ABOVE, INTO ALICE STREET, RIGHT INTO ITO PINE STREET, AND PROCEED TO THE TAXI STOP, ALON TO THE TAXI RANK ON ALICE STREET AND RETURN AS PEF SAME ROUTE AS ABOVE, INTO ROLAND CHAPMAN DRI DITUE, TINTO LEICESTER ROAD, INTO ROLAND CHAPMAN DRI DRIVE, INTO SARNIA ROAD, INTO MOLLO ROAD, RIGHT INT ORCED TO THE TAXI RANK ON ALICE STREET AND RETURN CEED TO THE TAXI RANK ON ALICE STREET AND RETURN E SAME ROUTE AS IN (1.3)ABOVE, INTO BEREA ROAD, LEFT INTO LEICESTER ROAD, INTO ROLAND CHAPMAN DRI DRIVE, INTO SARNIA ROAD, INTO MBILO ROAD, RIGHT INT OCCEED TO THE TAXI RANK ON ALICE STREET AND RETURN 4E SAME ROUTE AS IN (1.3)ABOVE, INTO BEREA ROAD, LEFT OCOMMERCIAL ROAD, RIGHT INTO WALNUT ROAD, RIGHT IN 7, RIGHT INTO ALICE STREET, AND PROCEED TO THE TAXI Y OF ROUTES 1.2 TO 1.3 ABOVE, INTO BLAMEY ROAD, AL STREET, LEFT INTO PINE STREET, RIGHT INTO RUSSELL STRE TY OF THE ROUTES 1.1 TO 1.3 ABOVE, INTO BLAMEY ROAD, AL STREET, LEFT INTO PINE STREET, INTO PINE STREET TAXI NK IN ALICE STREET. D MOORE ROAD, RIGHT INTO WARWICK AVENUE, RIGHT INT UNREY: DUBBAN TO YELLOWWODD PARK E STREET TAXI RANK, RIGHT INTO GREY STREET, RIGHT INT INTO SARINA /UMBILO ROAD, INTO EDWIN SWALES DRIVE, INTO BANLES STREET TAXI RANK, RIGHT INTO SOLDIERS' WAY, LEFT INTO INE STREET TAXI RANK, RIGHT INTO SOLDIERS' WAY, LEFT INTO IN AUBILO ROAD, INTO EDWIN SWALES DRIVE, RIGHT INT ORINA /UMBILO ROAD, INTO EDWIN SWALES DRIVE, RIGHT INT ORINA /UMBILO ROAD, INTO EDWIN SWALES DRIVE, RIGHT INT OR STREET TAXI RANK, RIGHT INTO SOLDIERS' WAY, LEFT INTO INE STREET TAXI RANK, RIGHT INTO GREY STREET, RIGHT INT OR STREET TAXI RANK, RIGHT INTO GREY STREET, RIGHT INT OR STREET TAXI RANK, RIGHT INTO GREY STREET, RIGHT INTO SANNA /UMBILO ROAD, INTO EDWIN SWALES DRIVE, RIGHT INTO SANNA /UMBILO ROAD, INTO EDWIN SWALES DRIVE, RIGHT INTO STREET TAXI RANK, RIGHT INTO GREY S	T INTO I WOOD INTO S SOLDIE GODE CONT INTO S SOLDIE GODE CONT IGHT IN SOLDIE CONT IGHT IN SOLDIE TO SOL CONT CONT CONT CONT CONT CONT CONT CONT	IRS WAY, LEFT INTO COMMERCIAL ROAD, RIGHT INTO WALNUT STREET, RIGHT INTO RUSSELL STREET, RIGHT INTO ALICE STREET 5. ITO RADCLIFF, RIGHT INTO GLANNVILLE ROAD, RIGHT INTO ALICE STREET, INTO MARWICK AVENUE, RIGHT INTO ALICE R ROAD, LEFT INTO WARWICK AVENUE, RIGHT INTO ALICE R ROUTE 3. WARWICK AVENUE, RIGHT INTO ALICE STREET, INTO SOLDIERS' E STREET, INTO TAXI STOP, ALONG PINE STREET, RIGHT INTO DN ALICE STREET. REET, LEFT INTO ALIWAL STREET, LEFT INTO PINE STREET, INTO ALICE STREET. REET, LEFT INTO ALIWAL STREET, LEFT INTO PINE STREET, INTO HIT INTO ALICE STREET AND PROCEED TO THE TAXI RANK IN KOSI ALBERT LUTHULI FREEWAY (M4), RIGHT INTO WEST STREET, P, ALONG PINE STREET, RIGHT INTO ALICE STREET AND PROCEED TO INKOSI ALBERT LUTHUIL FREEWAY (M4), INTO MOORE ROAD E STREET AND PROCEED TO ALICE STREET AND ROCEED TO INKOSI ALBERT LUTHUIL FREEWAY (M4), INTO MOORE ROAD E STREET AND PROCEED TO ALICE STREET TAXI RANK. POLD STREET, LEFT INTO MARKET STREET, INTO WILLAMS ROAD/ NTO SOUTH COAST ROAD, RIGHT INTO BALMEY ROAD AND
12.2		053703 - YELLOWWOOD PARK TO CLAIRWOOD		
	YELLOWWOOD	PARK TO CLAIRWOOD (TRENT ROAD) TAXI RANK		
	RADCLIFF ROAD), RIGHT INTO GLANVILLE ROAD, LEFT INTO ALAMEIN AVENI	JE, RIG	SHER ROAD, RIGHT INTO KENYON HOWDEN ROAD, RIGHT INTO HT INTO NORWICH CRESCENT, RIGHT INTO ATHERSTONE PLACE, ST ROAD, LEFT INTO TRENT ROAD AND PROCEED TO THE TAXI
	RETURN JOURN	IEY : CLAIRWOOD (TRENT ROAD) TO YELLOWWOOD PARK.		
		OAD TAXI RANK, RIGHT INTO SOUTH COAST ROAD, RIGHT IN THE FORWARD ROUTES IN REVERSE.	NTO BLA	MEY ROAD, AND PROCEED TO YELLOWWOOD PARK TAXI RANK

		transport		GAZETTE	
5		Department: Transport		LGKZNG31-2022-NOV	
~	AND AND AND	Province of KwaZulu-Natal		REGION: ALL	
1)	Application Nur	nber: APP0146130	2)	Gazette Number: LGKZNG31-2022-NOV	
3)	Applicant: AK X ID NO. 7505255		4)	Applicant Address: P.O BOX 71	
		ANGWE-BHEKUZULU TAXI ASSOCIATION		LOSKOP	
				KWA-ZULU NATAL 3330	
5)	Existing Licenc ID NO. NOT APP	e Holder: NOT APPLICABLE PLICABLE	6)	Existing Licence Holder Address: NOT APPLICABLE	
7)	Type of applica	tion: NEW OPERATING LICENCE	8)	Operating Licence Number: LGKZN0303000067	
9)	Vehicle Type: N		10)	1 X 15 (SEATED) + 0 (STANDING)	
11)	Region: UTHUK				
12.1	1 2001A12202EN10053929 - LOSKOP - ESTCOURT FROM AMANGWE TAXI RANK, LOSKOP ROAD P10 VIA VOVAY ROAD A1308, GONGO ROADA1307, EMANGWENI ROAD L468, NKOMOKAZINI ROAD D1252. MOTEL A1310 NKOMAKAZINI VIA BLOSE D1252, MJWAELI & MOYENI D214, DLANGALAIA STORE, CHOTHWANE PRIMARY SCHOOL, MDUNTSHINI, BONKUHLE HIGH SCHOOL, BATA CO GO TO KWAMDAKANE, LINDOKUHLE STORE, JAFTA STORE, MAYISELA BOTTLE STORE GO TO P10 TOBROOMCLIFFE TO ALEXANDR STREET INTO TAXI RANK. FROM ESTCOURT TOWN PICK UP AT TAXI RANK, ALEXANDRA STREET, JOIN P10 TO MAYISEIA BOTTLE STORE OFF LOADING AND PICKING UP AT JAFTA STORE, LINDOKUHLE, BATA CO, JOINP214 MOYENI, BONOKUHLE, MJWAYELI, DLANGALALA STORE, CHOTHWANE PRIMARY SCHOOL TO AMANGWE TAXI RANK				
12.2	2202EN2202EN0	00053909 - LOSKOP TO EMMAUS			
	TO EMMAUS HO	/E TRIBAL COURT (TAXI RANK), TAKE LEFT TO P10, LO DSPITAL, OFFLOADING ONLY, TAKE RIGHT TO EMMAUS P1752, TURN RIGHT TO P10, STRAIGHT TO AMANGWE	S TAXI RANK, C	FLOADING PASSENGERS, PROCEED STRAIGHT UNTIL TAKE LEFT DFFLOADING, LOADING PASSENGERS AND RETURN, FROM T TAXI RANK.	
12.3	2202EN2202EN0	00053916 - MNGONYANE TO ESTCOURT			
	FROM MNGONYAMENI PASS KWAMAQWE TURN RIGHT TO JOIN D1282, PICK UP AT MADIPHIRI, BUTHELEZI GARAGE, MGANGENI AND OFF LOAD AT BATA SHOE COMPANY, LINDOHUHLE STORE, JAFTER STORE, ROSEDALE DRYCOAT , TESION, MERLY JOIN BROOMDIFF ROAD TO ALEXANDRA STREET AND ENTER ESTCOURT TAXI RANK AND RETURN ALONG THE SAME ROUTE.				
12.4	2001A12202EN1	0053928 - LOSKOP TO DRAKENSBURG SUN			
	MJUREYELI PRI			GHT TO CHURIC, SAVEMORE, BONKHULE HIGH SCHOOL, ADING AND OFF LOADING AT NESS HOTEL, CHAMPAGNE SPORT,	
12.5	2202EN2202EN0	00053917 - NGONYAMENI TO ESTCOURT			
	BOTTLE STORE DRYCOTT, TEN	, TURN RIGHT TO P10, OFFLOADING PASSENGERS, PA	ASS BATA SHO	GERS AT KWAMTHEMBU STORE, MNGUNI STORE, PASS MAYISELA E COMPANY, LINDOKUHLE STORE, JAFTER STORE, ROSEDALE, TOWARDS TAXI RANK, OFFLOADING, LOADING PASSENGERS AND	
12.6	2001A12202EN1	0053912 - DRYCOTT TO ESTCOURT			
	SCHOOL, CLINIC KWAMKHWANA TURN RIGHT TC EPHANGWENI A PASSENGERS,	C, TURN RIGHT JOIN P28, SKHAKHANE STORE, BHEKU ZI STORE, NEW CANAAN SCHOOL, PASS ROSEDALE, T) MAHLUBI HIGH SCHOOL, LOADING AND OFF-LOADING ND BACK JOIN P10, AGAIN LOADING AT ENNERSDALE	ZULU PRIMAR TURN LEFT JOI G PASSENGER TURN RIGHT TONGAAT MA	SONITE, TURN RIGHT , JOIN ALEXANDRA STREET, TURN RIGHT TO	
		RT TAXI RANK TURN LEFT TO ALEXANDRA STREET, JC AT MOERIGH, TENSION, DRYCOTT (CONDITION 3 TO AR		FFE ROAD, TURN RIGHT TO JOIN P10, NO PICKING UP	
12.7	2001A12202DH1	0053910 - LOSKOP TO LADYSMITH			
	(WINTERTON),	FURN RIGHT STRAIGHT TO LADYSMITH, OFFLOADING	PASSENGERS	AIGHT, TAKE RIGHT JOIN R600, STRAIGHT TO SPRINGFIELD , LOADING AND RETURN, STRAIGHT TO WINTERTON, TAKE ,URT TAXI RANK, PICK UP PASSENGERS AND OFFLOADING	
12.8		0053911 - LOSKOP TO BERGVILLE			
		/E TRIBAL COURT (TAXI RANK), TAKE LEFT JOIN P10, L STRAIGHT TO BERGVILLE TAXI RANK, OFFLOADING P/		TURN RIGHT TO R600, STRAIGHT PASS WINTERTON, NO LOADING	
	RESTRICTION.				
	FROM BERGVIL TRIBAL COURT		OAD TO WINTI	ERTON, BACK TO R600, TURN LEFT TO P10 BACK TO AMANGWE	
12.9	2202EN2202EN0	00053913 - WHITE MOUNTAIN POLICE STATION TO ESC	OURT		
		RIGHT TO P10 TENSION, MORLEGH, JOIN BROOM CLI		RE, DRIVE THROUGH BHEKUZULU AREA, PASS TATAZELA HIGH LEXANDRA STREET, TOWARDS TAXI RANK, LOADING	
12.10	2001A12202EF0	0053914 - LOSKOP TO WINTERTON			
		FROM AMANGWE TRIBAL COURT (TAXI RANK), TAKE LEFT JOIN P10, LOADING AND OFF LOADING, TURN RIGHT TO R600, STRAIGHT TO WINTERTON, LOADING AND OFFLOADING, LOADING AT WINTERTON AND RETURN ALONG THE SAME ROUTE.			

		transport	CAZETTE
2		Department:	
		Transport	LGKZNG31-2022-NOV
10	Staticune Static	Province of KwaZulu-Na	tal REGION: ALL
12.11	2202EN2202EN0	00053915 - NKOMOKAZINI TO ESCOU	JRT
	STORE, ROSED		EFT TO P10, OFFLOADING PASSENGERS, BATA SHOE COMPANY, LINDOKUHLE STORE, JAFTER H, JOIN BROOMCLIFF ROAD TO ALEXANDRA STREET TOWARDS TAXI RANK, OFFLOADING, SAME ROUTE.
12.12		0053918 - ROSEDALE TO ESTCOUR	
			RIGHT TO P10, PASS DRYCOTT, TENSION, MORLEGH, JOIN BROOMCLIFF ROAD TO ALEXANDRA DING PASSENGERS AND RETURN ALONG THE SAME ROUTE.
12.13	2202EN2202EN	00053919 - KWAVALA TO ESTCOURT	
	P10, OFFLOADI	NG PASSENGERS, NO LOADING PAS LEGH, JOIN BROOMCLIFF ROAD TO	IGHT TO JOIN D1252, BUTHELEZI GARAGE, PICK UP PASSENGERS AND LOADING TURN RIGHT JOIN SSENGERS AT BATA SHOE COMPANY, LINDOKUHLE STORE, JAFTER STORE, ROSEDALE, DRYCOTT, ALEXANDRA STREET TOWARDS TAXI RANK, OFFLOADING, LOADING PASSENGERS AND RETURN
12.14	2202EN2202EN0	00053920 - MADOLOBHENI TO ESTC	OURT
	MYANGWENI, E LOADING TURN STORE, ROSED	MADOLOBHENI, KWAVAL, MANDABI RIGHT JOIN P10, OFFLOADING PAS	ZONZWQANE, SIMANGAMEHLO, LOADING PASSENGERS THERE, PASS HADEBE STORE, MAGQAWE, SNI, MADIPHINI, TURN RIGHT TO JOIN D1252, BUTHELEZI GARAGE, PICK UP PASSENGERS AND SENGERS, NO LOADING P[ASSENGERS AT BATA SHOE COMPANY, LINDOKUHLE STORE, JAFTEER H, JOIN BROOMCLIFF ROAD TO ALEXANDRA STREET TOWARDS TAXI RANK, OFFLOADING, SAME ROUTE.
12.15	2202EN2202EN0	00053921 - MANDEBENI TO ESTCOU	RT
	OFFLOADING P TENSION, MERI	ASSENGERS, NO LOADING PASSEN	IIN D1252, BUTHELEZI GARAGE, PICK UP AND LOADING PASSENGERS, TURN RIGHT JOIN P10, IGERS AT BATA SHOE COMPANY, LINDOKUHLE STORE, JAFTER STORE, ROSEDALE, DRYCOTT, ALEXANDRA STREET TOWARDS TAXI RANK OFFLOADING, LOADING PASSENGERS AND RETURN
12.16	2202EN2202EN	00053922 - MAKEKENI TO ESTCOUR	Т
	JOIN P10, OFFL DRYCOTT, TEN	OADING PASSENGERS, NO LOADIN	OIN D1252, BUTHELEZI GARAGE, PICK UP PASSENGERS AND LOADING PASSENGERS, TURN RIGHT G PASSENGERS AT BATA SHOE COMPANY, LINDOKUHLE STORE, JAFTER STORE, ROSEDALE, F ROAD TO ALEXANDRA STREET TOWARDS TAXI RANK, OFFLOADING, LOADING PASSENGERS AND
12.17	2202EN2202EN0	00053923 - NGODINI TO ESTCOURT	
	TURN RIGHT JC	VIN P10, OFFLOADING PASSENGERS YCOTT, TENSION, MORLEGH, JOIN	N RIGHT TO JOIN D1252, BUTHELEZI GARAGE, PICK UP PASSENGERS AND LOADING PASSENGERS, S, NO LOADING PASSENGERS AT BATA SHOE COMPANY, LINDOKUHLE STORE, JAFTER STORE, BROOMCLIFF ROAD TO ALEXANDRA STREET TOWARDS TAXI RANK, OFFLOADING, LOADING
	MOERIGH, TEN	SION, DRYCOTT, ROSEDALE, JAPHT	XANDRA STREET, JOIN BROOMCLIFF ROAD, TURN RIGHT JOIN P10, NO PICKING PASSENGERS AT TAR STORE, BATA SHOE COMPANY, TURN LEFT JOIN D1252, PICK UP PASSENGERS AND TORE, MADIPHINI TO NGODINI. (TO PROVIDE A RANK PERMIT)
12.18		00053924 - NYEZANE TO ESTCOURT	
	OFFLOADING P	ASSENGERS, NO LOADING PASSEN LEGH, JOIN BROOMCLIFF ROAD TO	RIGHT TO JOIN D1252, BUTHELEZI GARAGE, LOADING PASSENGERS, TURN RIGHT JOIN P10, IGERS AT BATA SHOE COMPANY, LINDOKUHLE STORE, JAFTER, STORE, ROSEDALE, DRYCOTT, ALEXANDRA STREET TOWARDS TAXI RANK OFFLOADING, LOADING PASSENGERS AND RETURN
12.19	2202EN2202EN	00053925 - MQEDANDABA TO ESTCO	DURT
	STORE, SAVEM	ORE, CLINIC, BATA SHOE COMPAN' SION, MORLEGH JOIN BROOMCLIFF	G PASSENGERS THERE, JOIN P10, PASS DLANGALALA STORE, MDUNTSHINI, MJWAYELI, BHENGU Y, KWAMDAKANE, LOSKOP POLICE STATION, LINDOKUHLE STORE, JAFTER STORE, ROSEDALE, ROAD TO ALEXANDRA STREET TOWARDS TAXI RANK, OFFLOADING, LOADING AND RETURN
	RETURN.		
			ANDRA STREET, JOIN BROOMCLIFFE ROAD, TURN RIGHT P10, NO PICKING PASSENGERS AT ERS AT ROSEDALE, JAPHTAR STORE, TURN RIGHT TO MQEDANDABA.
12.20	2202EN2202EN0	00053926 - TATANE TO ESTCOURT	
	PASS LINDOKU		ADING PASSENGERS AT AMANGWE TAXI RANK, PASS BATA SHOE COMPANY, ALONG THE WAY, DALE, NO LOADING PASSENGERS AT DRYCOTT, TENSION, MORLEGH, JOIN BROOMCLIFF ROAD TO DADING, LOADING PASSENGERS.
	RETURN.		
		TENSION, DRYCOTT, PICK UP PASS	XANDRA STREET, JOIN BROOMCLIFFE ROAD, TURN RIGHT JOIN P10, NO PICKING UP PASSENGERS ENGERS AT ROSEDALE, JAPTHAR STORE, BATA SHOE COMPANY, STRAIGHT TO AMANGWE TRIBAL
12.21	2001A12202EN1	0053927 - LOSKOP TO ESTCOURT	
	LOADING, BATA	SHOE CO. KWAMDAKANE, LOSKOF	DIN D214 MJWAYELI PRIMARY SCHOOL BHENGU STORE. SAVE MOR STORE, CLINIC JOIN P10 POLICE STATION, LINDOKUHLE DRYCOTT STORE OFF – LOADING TENISIN MOONILIEGH TURN ITE TURN RIGHT JOIN ALEXANDRA STREET TURN RIGHT COME TO ESTCOURT.
			P STREET AND TURN RIGHT TO LOSKOP ROAD P10 TO AMANGWE TAXI RANK AND RETURN.
12.22		00053930 - MYANGWENI TO ESTCOL	
			NI, SLIMANGAMEHLO, EMADOLOBHENI, MFOLOMA, NYAMAMBI, MANDABENI, NGODINI OFF TO ESTCOURT TAXI RANK VIA BROOMCLIFF ROAD TO ALEXANDRA STREET INTO TAXI RANK.

		transport Department: Transport Province of KwaZulu-Natal		GAZETTE LGKZNG31-2022-NOV REGION: ALL
1)	Application Nur	nber: APP0146133	2)	Gazette Number: LGKZNG31-2022-NOV
3)	Applicant: MF S ID NO. 53092807 Association: NO	747080	4)	Applicant Address: P.O BOX 986 VRYHEID 3100
5)	Existing Licence ID NO. NOT APP	e Holder: NOT APPLICABLE PLICABLE	6)	Existing Licence Holder Address: NOT APPLICABLE
7)	Type of applicat	tion: NEW OPERATING LICENCE	8)	Operating Licence Number: NOTAVAILABLE
9)	Vehicle Type: O	THER	10)	1 X 0 (SEATED)
11)	Region: UTHUK	ELA		
12.1	196 HEREEN ST STARTING POIN TO OAK STREET STREET, TURN I THEN TURN LEF STREET HOUSE PROCEED TO TI STREET PICK U STREET PICK U STREET PICK U CHILD THEN TU TURN LEFT TO I TURN RIGHT ON PRIMARY SCHO	I ON B120 PICK UP ONE CHILD TURN LEFT TO CHES LEFT TO NEW LAKESIDE PARK, TURN RIGHT ON THI T AND PROCEED TO HOUSE NO.5089 AND PICK ON NO.1046 PICK UP ONE CHILD THEN TO HOUSE NO. URN RIGHT ON KORT STREET HOUSE NO.242 PICK N P ONE CHILD AT NO.248 THEN PROCEED TO TURN F TO CARE BEAR PRE-PRIMARY SCHOOL, DROP OFF HILD AT HOUSE NO.72 THEN TURN RIGHT ON AFRIK RN AROUND AND TURN LEFT TO AFRIKANER STREET HEREEN STREET THEN PROCEED TO PRESIDENT S I TO HLOBANE STREET, PROCEED TO TORN LEFT S	IOIN EAST STREET, TTNUT STREET, F MAIN ROAD TH E CHILD THEN TU 1057 AND PICK U UP ONE CHILD TU BIGHT ON LANDP F FIVE CHILDREN ANER STREET, G TT, TURN RIGHT TREET AND TURI IN REPUBLIC STF	ET HEADING TO LAKESIDE PARK, TURN RIGHT THEN TURN RIGHT PICK UP ONE CHILD THEN TURN AROUND AND RE-JOIN OAK EN PROCEED TO HOUSE NO.5764 AND PICK UP ONE LEARNER JRN AROUND, TURN TO MAIN ROAD AND PROCEED TO HLOPHE P ONE CHILD THEN TURN LEFT RE-JOIN R34 TO VRYHEID THEN JRN AROUND, TURN ON EAST STREET THEN LEFT ON SOUTH IOST STREET AND THEN PICK UP ONE CHILD AT HOUSE NO.167 I, TURN LEFT ON MARKET STREET THEN RIGHT ON HIGH STREET, GO STRAIGHT UNTIL NYALA STREET HOUSE NO.10, PICK UP ONE ON WEST STREET, HOUSE NO.104 PICK ONE CHILD AND THEN N LEFT, PROCEED TO HOUSE NO.224 AND PICK UP ONE CHILD, REET AND DROP OFF SEVEN CHILDREN AT VRYHEID PUBLIC LDREN AT THEIR HOMES.

	transport Department: Transport Province of KwaZulu-Natal		GAZETTE LGKZNG31-2022-NOV REGION: ALL	
1)	Application Number: APP0146134	2)	Gazette Number: LGKZNG31-2022-NOV	
3)	Applicant: VP BUTHELEZI ID NO. 7205045689088 Association: NOT AVAILABLE	4)	Applicant Address: P.O BOX 3182 EMONDLO 3105	
5)	Existing Licence Holder: NOT APPLICABLE ID NO. NOT APPLICABLE	6)	Existing Licence Holder Address: NOT APPLICABLE	
7)	Type of application: NEW OPERATING LICENCE	8)	Operating Licence Number: NOTAVAILABLE	
9) 11)	Vehicle Type: MINIBUS Region: UTHUKELA	10)	1 X 15 (SEATED) + 0 (STANDING)	
12.1	KZPRERC2886896 - SCHOLARS AND PERSONAL EFFECTS: ESIGODINI AREA, EMONDLO TO NGALI SECONDARY SCHOOL FROM HOME ESIGODINI AREA, EMONDLO TO PICK UP 3 LEARNERS AT MLAMBO HOUSE NO.01101 AT 6:30AM AND PROCEED TO PICK UP 2 LEARNERS AT MOLOI HOUSE NO.1121 PROCEED TO PICK UP 5 LEARNERS AT MDLALOSE HOUSE NO.92 THEN GO TO PICK UP 3 LEARNERS AT SIBIYA HOUSE NO.512 THEN LAST PICK-UP POINT AT MAPHISA HOUSE NO.1505 PICK UP 2 LEARNERS THEN GO TO THE MAIN ROAD STRAIGHT TO NGALI SECONDARY SCHOOL TO DROP ALL LEARNERS. IN THE AFTERNOON AT 14:30PM PICK UP AT NGALI SECONDARY SCHOOL RETURN THE SAME ROUTE IN REVERSE.			

		transport Department: Transport Province of KwaZulu-Natal		GAZETTE LGKZNG31-2022-NOV REGION: ALL
1)	Application Nur	nber: APP0146139	2)	Gazette Number: LGKZNG31-2022-NOV
3)	Applicant: NA R ID NO. 7904105 Association: TF		4)	Applicant Address: 17 EMERALD ROAD EVEREST HEIGHTS VERULAM
5)	Existing Licence ID NO. 4312095	e Holder: A RANGILA 112087	6)	4339 Existing Licence Holder Address: 17 EMERALD ROAD EVEREST HEIGHTS VERULAM KWA-ZULU NATAL 4300
7)	Type of applicat	tion: DECEASED TRANSFER	8)	Operating Licence Number: LGKZN1403000513
9)	Vehicle Type: M		10)	1 X 12 (SEATED) + 0 (STANDING)
11)	Region: GREAT	ER NORTH 0142101 - VERULAM TO TRENANCE PARK.		
	FROM RANK NO 126 MOSS STREET TURN RIGHT INTO WICK STREET PROCEED STRAIGHT INTO INANDA ROAD, PICK AND DROP TURN LEFT INTO COTTONWOOD DRIVE PICK AND DROP AT CIRCLE TURN LEFT ONTO MADRONA DRIVE, PICK AND DROP TURN LEFT INTO SOFTWOOD DRIVE, PICK AND DROP TURN RIGHT INTO TEAKWOOD DRIVE, PICK AND DROP TURN RIGHT INTO TANGERINE STREET, PICK AND DROP TURN LEFT INTO MADRONA DRIVE, PICK AND DROP LEFT INTO COTTONWOOD DRIVE, PICK AND DROP TURN RIGHT INTO CEDAR STREET, PICK UP AND DROP, TURN RIGHT INTO TASMAN STREET, PICK AND DROP, TURN LEFT INTO COTTONWOOD DRIVE, PICK AND DROP, TURN RIGHT INTO INANDA ROAD PICK AND DROP, TURN RIGHT INTO TRENANCE DRIVE, PICK AND DROP ACROSS INANDA ROAD(PICK AND DROP) INTO OCEANWAVE ROAD (PICK AND DROP) TURN LEFT INTO OCEAN OYSTER ROAD (PICK AND DROP) TURN AROUND THE OCEAN OYSTER ROAD (PICK AND DROP) TURN LEFT INTO OCEANWAVE (PICK AND DROP) TURN LEFT INTO SUNLARK DRIVE (PICK AND DROP) TURN RIGHT INTO OAKLANDS DRIVE (PICK AND DROP) TURN LEFT INTO INANDA ROAD (PICK AND DROP) INANDA ROAD BECOMING WICK STREET TURN LEFT INTO OMSS STREET TAXI RANK.			
12.2	2206U22206U300142103 - VERULAM TO MOUNTVIEW TOWNSHIPS VIA GLENHAVEN SCHOOL, MOUNTVIEW SECONDARY & VERULAM INDUSTRIAL SITES AND RETURN. FROM TAXI RANK NO.126 MOSS STREET TURN RIGHT INTO WICK STREET PROCEED STRAIGHT INTO INANDA ROAD (PICK AND DROP) LEFT INTO			
	AMORA DRIVE (PICK AND DROP) TURN LEFT INTO BRIDGEFORD DRIVE (PICK AND DRIVE) TURN AROUND ON BRIDGEFORD DRIVE (PICK AND DROP) TURN AROUND BRIDGEFORD DRIVE (PICK AND DROP) CIRCLE INTO JACARANDA AVENUE (PICK AND DROP) TURN LEFT INTO MOUNTVIEW DRIVE (PICK AND DROP) TURN LEFT INTO ACARANDA AVENUE, (PICK AND DROP) TURN LEFT INTO MOUNTVIEW DRIVE (PICK AND DROP) TURN LEFT INTO CARANDA AVENUE, (PICK AND DROP) TURN LEFT INTO ACARANDA AVENUE, ACROSS INTO INANDA ROAD (PICK AND DROP) TURN LEFT INTO MOUNTVIEW DRIVE (PICK AND DROP) TURN RIGHT INTO CANNA PLACE (PICK AND DROP) TURN RIGHT INTO CANNA PLACE (PICK AND DROP) TURN RIGHT INTO RUSSOM STREET (PICK AND DROP) TURN LEFT INTO CARKSPUR DRIVE (PICK AND DROP) TURN RIGHT INTO GLENHAVEN DRIVE (PICK AND DROP) TURN RIGHT INTO TOD DATHUS ROAD (PICK AND DROP) TURN RIGHT INTO GLENHAVEN DRIVE (PICK AND DROP) TURN RIGHT INTO TODD STREET (PICK AND DROP) TURN RIGHT INTO APOLLO STREET (PICK AND DROP) TURN LEFT INTO EAGLE ROAD (PICK AND DROP) TURN RIGHT INTO APOLLO STREET (PICK AND DROP) TURN LEFT INTO EAGLE ROAD (PICK AND DROP) TURN RIGHT INTO CALOMBUS ROAD (PICK AND DROP) TURN RIGHT INTO CALOMBUS ROAD (PICK AND DROP) TURN RIGHT INTO CALOMBUS ROAD (PICK AND DROP) TURN RIGHT INTO COLOMBUS ROAD (PICK AND DROP) TURN ARGHT (PICK AND DROP) TURN RIGHT INTO CALOMBUS ROAD (PICK AND DROP) TURN RIGHT INTO CALOMBUS ROAD (PICK AND DROP) TURN RIGHT (PICK AND DROP) TURN RIGHT INTO CALOMBUS ROAD (PICK AND DROP) TURN RIGHT (PICK AND DROP) TURN RIGHT INTO CALOMBUS ROAD (PICK AND DROP) TURN RIGHT (PICK AND DROP) TURN RIGHT INTO CALOMBUS ROAD (PICK AND DROP) TURN RIGHT (PICK AND DROP) TURN RIGHT			
12.3	2206U22206U000142104 - VERULAM TO REDCLIFFE FROM MOSS STREET TAXI RANK NO.126 TURN LEFT INTO IRELAND STREET (PICK AND DROP) TURN RIGHT INTO TODD STREET (PICK AND DROP), TURN LEFT INTO OAKLANDS DRIVE (PICK AND DROP), TURN LEFT INTO WESTBROOK DRIVE (PICK AND DROP) BECOMING FIRWOOD ROAD (PICK AND DROP), TURN LEFT SPORTWAY (PICK AND DROP), TURN RIGHT INTO OAKDRIVE (PICK AND DROP), TURN LEFT INTO ORCHID DRIVE (PICK AND DROP), TURN LEFT INTO VALLEYVIEW (PICK AND DROP), TURN RIGHT INTO OAKDRIVE (PICK AND DROP), TURN RIGHT INTO ORCHID DRIVE (PICK AND DROP), TURN LEFT INTO VALLEYVIEW (PICK AND DROP), TURN LEFT INTO REDCLIFF DRIVE (PICK AND DROP), TURN RIGHT INTO OAKFORD PRIORY STREET (PICK AND DROP) BECOMING TODD STREET (PICK AND DROP), TURN LEFT INTO IRELAND STREET (PICK AND DROP), TURN RIGHT INTO MOSS STREET TAXI RANK NO.126.			
12.4	2206U22206U200142109 - VERULAM TO EVEREST HEIGHTS FROM MOSS STREET TAXI RANK NO.126 TURN LEFT INTO IRELAND STREET (PICK AND DROP), TURN RIGHT INTO TODD STREET (PICK AND DROP), TURN RIGHT INTO HIMALAYA DRIVE (PICK AND DROP) CROSS THE FOUR WAD INTO INZA DRIVE (PICK AND DROP), TURN AROUND ON INCA DRIVE (PICK AND DROP), TURN LEFT INTO HIMALAYA DRIVE (PICK AND DROP) PROCEED TO INFORMAL SETTLEMENTS ON HIMALAYA DRIVE (PICK AND DROP), TURN LEFT INTO TODD STREET (PICK AND DROP) TURN RIGHT INTO MOSS STREET TO RANK NO.126.			

2		transport Department: Transport Province of KwaZulu-Natal		GAZETTE LGKZNG31-2022-NOV REGION: ALL
1)	Application Nur	nber: APP0146143	2)	Gazette Number: LGKZNG31-2022-NOV
3)	Applicant: NH M ID NO. 65101553 Association: NC	383088	4)	Applicant Address: 2911 SINKWAZI ROAD IMBALI UNIT 2
5)	Existing Licenc ID NO. NOT APF	e Holder: NOT APPLICABLE PLICABLE	6)	3201 Existing Licence Holder Address: NOT APPLICABLE
7)	Type of applicat	tion: NEW OPERATING LICENCE	8)	Operating Licence Number: 1326096
9) 11)	Vehicle Type: M Region: UMGUN		10)	1 X 15 (SEATED) + 0 (STANDING)
12.1	KZPRERC2887239 - 2911 SINKWAZI ROAD IMBALI IN PIETERMARITZBURG TO PRE-ARRANGED PICK-UP POINTS WITHIN THE PROVINCE OF KWAZULU NATAL AND FROM SUCH POINTS TO POINTS WITHIN THE RSA AND RETURN.			

		transport Department: Transport Province of KwaZulu-Natal		GAZETTE LGKZNG31-2022-NOV REGION: ALL
1) 3)	Applicant: MP N ID NO. 4710165		2) 4)	Gazette Number: LGKZNG31-2022-NOV Applicant Address: P.O BOX 14504 MADADENI
5)	Existing Licenc ID NO. NOT APF	e Holder: NOT APPLICABLE PLICABLE	6)	2951 Existing Licence Holder Address: NOT APPLICABLE
7)	Type of application	tion: NEW OPERATING LICENCE	8)	Operating Licence Number: LGKZN0103000877
9) 11)	Vehicle Type: M Region: AMAJU		10)	1 X 15 (SEATED) + 0 (STANDING)
12.1	FROM KWAHOF RIVERSIDE HOL SECTION 1 RAN PROCEED STRA STATION MADA NEW TOWNSHII AND TURN RIGH LEFT AT KIRKLA SAME ROUTE T TEXTILE INDUS RIGHT AT ROBC PROCEED STRA STREET, TURN F	ISING AT FOUR WAY STOP PROCEED STRAIGHT VIA METHC K PROCEED STRAIGHT TURN LEFT AT KWAMAVUSO CORNE NGHT TURN RIGHT AT EMBONGOLWENI CHURCH, VIA BP GA DENI AT ROBOT TURN RIGHT TO INGAGANE INTERSECTION 7 AT KEYWAY MOTORS (MASTUKUSA) ROBOT PROCEED ST IT INTO ALLEN STREET TO NEWCASTLE, VIA ARBOR PARK T ND STREET, TURN RIGHT AT VOORTHEKKER STREET PROC 0 MADADENI TOWNSHIP. TURN RIGHT AT KEYWAY MOTORS TRIES AND HEAVY ENGINEERING INDUSTRY), PROCEED STF JT VIA KARDBRO TESTING STATION, TURN RIGHT ENTER HAT NGHT, TURN RIGHT AT BP GARAGE AND BRADROWS FURTH	ERIVERS DIST CH RAGE V TURN R RAIGHT OWN HC EED STI ROBOT ROBOT ROBOT ROWICK ERS,INT	SIDE PROCEED STRAIGHT ON ROAD BETWEEN SECTION 3 AND IURCH VIA SECTION 1 CLINIC AND TAXI RANK, TURN RIGHT AT SE PROCEED STRAIGHT TURN LEFT AT LUTHERAN CHURCH IA AMAJUBA DISTRICT OFFICE IKHWEZI SECTION AND VIA SAPS IGHT AT THE ROBOT CROSSING INAGAANE RIVER VIA MATUKUSA VIA RAILWAY STATION KARBOCHEM, TURN LEFT ENTER ROAD N11 JUSES, PROCEED ON ALLEN STREET ENTER NEWCASTLE, TURN RAIGHT ACOSS TERMINUS STREET TAXI RANK RETURN WITH INTO ALBERT WESSWLS ROAD VIA EMABHODINI(NEWCASLE ENGEN GARAGE VIA FOUR WAY STOP PROCEED STRAIGHT, TURN S STREET, TURN LEFT AT KINGS HOTEL INTO HARDING STREET O ALLEN STREET PROCEED STRAIGHT, TURN LEFT AT KIRKLANDS ERMINUS STREET ENTER NEWCASTLE APPROVED TAXI RANK
12.2	2202BR2100F500057617 - MADADENI (KWANYEMBE) TO NEWCASTLE FROM N SECTION TAXI RANK KWANYEMBE, TURN RIGHT ENTER P SECTION ENTER ROAD FROM P1 STOP, VIA POST BOX, TURN LEFT AT STAFFORD CLINIC OR RIGHT. TURN RIGHT ENTER M SECTION. TURN RIGHT AT ROAD INTERSECTION VIA DEDANGIFUNDE HIGH SCHOOL, TURN LEFT MUZIKAYISE JUNIOR PRIMARY, TURN RIGHT ENTER L SECTION STRAIGHT TURN LEFT ON ROAD BETWEEN SECTION 7 AND SECTION 6 TO MADADENI BREWERY VIA VIRGINIA SUPERMARKET, VIA MADADENI LIGHT INDUSTRIES, VIA BINDA HARDWARE MOYOMUHLE TAXI RANK AND COMMUNITY CENTRE. AT ROBOT TURN RIGHT ENTER MAIN ROAD P483 FROM NEWCASTLE TO OSIZWENI, BUFFALO FLATS AND UTRECHT TO NEWCASTLE AT INGAGANE ROBOT CROSS-OVER INGAGANE RIVER TURN LEFT AT KEYWAY MOTORS ROBOT INTO ASIPHEPHE ROAD ENTER ALBERT WESSELS ROAD. VIA LIGHT AND TEXTILE INDUSTRIES EMABHODINI TO NEWCASTLE VIA PROTECTION SERVICE TURN RIGHT ALLEN STREET PROCEED TURN LEFT AT KIRKLAND STREET, TURN RIGHT AT VOORTREKKER STREET PROCEED ACROSS TERMINUS STREET, ENTER APPROVED NEWCASTLE TAXI RANK. RETURN WITH SAME ROUTE TO MADADAENI TOWNSHIP.			
12.3	2202BR2100F500057619 - MADADENI (LISTER FARM) TO NEWCASTLE LISTER FARM/SIZANANI SCHOOL GRAVEL ROAD, VIA SIZAMOKUHLE PRIMARY, VIA FAMILY PACK STORE, TURN RIGHT STRAIGHT, ACROSS THE THEKU RIVER/BUTHELEZI SHOP 1087, VIA HLONIPHANI REST ON THE RIGHT, ENTER P 1 SECTION (MTN ARIAL) BUHLEBOMSHADO SHOP, TURN LEFT AT MKHULUKHULU STORE, TURN RIGHT AT KUSAKUSA/SOMETHING XM SECTION, VIA EYAKHO COMPLEX GO STRAIGHT VIA EKUPHAKAMENI STORE, TURN LEFT AT LOKOTHWAYO BRICK BLOCKS, TURN RIGHT AT EKHAMDUZE LIQUOR STORE L SECTION, VIA MADODA BUTCHERY AND CAFÉ ENTERPRISE, TURN RIGHT AT MADADENI BREWERY VIA VIRGINIA SUPERMARKET, VIA MADADENI LIGHT TEXTILE INDUSTRIES, VIA BINDA BUILDING MATERIAL SUPPLY STORE, STRAIGHT MOYOMUHLE TAXI RANK VIA COMMUNITY CENTRE. AT ROBOT TURN RIGHT ENTER MAIN ROAD FROM NEWCASTLE TO OSIZWENI UTRECHT- STRAIGHT ACROSS INGAGANE RIVER ROBOT TO THE NEXT ROBOT VIA KEYWAY MOTORS, RETURN RIGHT TO ALBERT WESSELS DRIVE OR STRAIGHT, VIA RAILWAY STATION KARBOCHEM OFF-RAMP, TURN LEFT ENTER N11 ABOUT 1 KILOMETER DRIVE TURN RIGHT INTO ALLEN STREET, VIA ARBOR PARK STRAIGHT INTO TOWN (ALLEN STREET) TURN LEFT AT KIRKLAND STREET, TURN RIGHT AND DRIVE TURN DARDY TO NOW ARBOR PARK STRAIGHT NOT OWN (ALLEN STREET) TURN LEFT AT KIRKLAND STREET, TURN RIGHT AND DRIVE			
12.4	FROM NEWCAS ACROSS TERMI PROCEED STRA TURN LEFT AT (NUS STREET, INTO VOORTREKKER STREET, TURN LEFT AT NGHT VIA ARBOR PARK SUBURBS, TURN LEFT ENTER N11 F	KIRKLA OAD PR	M NEWCASTLE TAXI RANK IN NEWCASTLE PROCEED STRAIGHT ND STREET, TURN RIGHT AT ALLAN STREET (MAIN STREET) IOCEED STRAIGHT, TURN RIGHT INTO P483 PROCEED STRAIGHT ROAD TO CAVERN ROBOT, TURN LEFT AT ROBOT, ENTER P483 N ENTER R34 ROAD PROCEED.
12.5	FROM NEWCAS	N11, TURN LEFT TO HELPMEKKAR, TURN TO PETERS ROAI	Ó, TURN	LEFT TO KIRKLAND STREET, TURN RIGHT ENTER ALLEN STREET, RIGHT TO COLENSE ROAD, TURN LEFT TO R103, ENTER RT TAXI RANK. RETURN WITH THE SAME ROUTE TO NEWCASTLE.
12.6	FROM NEWCAS TURN RIGHT EN			ENTER VOORTREKKER STREET TURN LEFT AT KIRKLAND STREET, T, TURN LEFT ENTER LADYSMITH APPROVED TAXI RANK RETURN
12.7	FROM NEWCAS STREET, TURN INDUSTRIAL, TU	0057628 - NEWCASTLE TO PITERMARITZBURG. TLE APPROVED TAXI RANK PROCEED ACROSS TERMINUS 3 RIGHT ENTER ALLEN STREET, TURN LEFT TO N11, TURN LE IRN RIGHT TO COLENSO ROAD, TURN RIGHT TON3, TURN LI BURG APPROVED TAXI RANK. RETURN WITH THE SAME ROL	FT TO H	ELPMEKKAR ROAD, TURN RIGHT TO PETERS ROAD THROUGH CHURCH STREET, TURN LEFT TO EAST STREET ENTER
12.8	FROM NEWCAS KIRKLAND STRE PETERS ROAD,	EET, TURN RIGHT ENTER ALLEN STREET PROCEED STRAIGI TURN RIGHT TO COLENSO ROAD, TURN LEFT TO R103, TUF GHT TO MNGENI ROAD ENTER APPROVED DURBAN TAXI RA	HT, TURI	, TURN RIGHT AT VOORTREKKER STREET, TURN LEFT INTO N RIGHT TO N11, TURN LEFT TO HELPMEKKAR, TURN RIGHT TO TO N3, TURN LEFT TO ALICE STREET, TURN LEFT TO ALBERT INER OF UMNGENI ROAD AND OSBORN ROAD. RETURN WITH THE
12.9	FROM MADADE	0057631 - MADADENI TO ALL SECTIONS NI SHOPRITE SHOPPING CENTRE TO ALL SECTIONS WITHIN IPRITE SHOPPING CENTRE.	MADAD	ENI TOWNSHIP. PICK AND DROP TO AND FROM AND TURN TO

2		transport Department: Transport	GAZETTE LGKZNG31-2022-NOV
	Statute Suit	Province of KwaZulu-Natal	REGION: ALL
2.10	FROM TAXI RAN STREET, PROCE TURN RIGHT INT STRAIGHT VIA A	EED STRAIGHT TURN RIGHT AT DRAKENSBURG TO AMETHYST ROAD PROCEED STRAIGHT TUR	STLE TOWNLANDS DRTREKKER STREET TURN LEFT INTO KIRKLAND STREET, TURN LEFT INTO ALLEN 3 DRIVE PROCEED STRAIGHT, VIA MONTE VISTA, TURN LEFT INTO AQUAMARINE DRIVE IN RIGHT AT DRAKENSBURG DRIVE, TURN LEFT INTO VICTORIA ROAD PROCEED RE, TURN RIGHT AT ROBOT INTO ALLEN STREET PICK AND DROP TO AND FROM.
2.11	MADADENI TO S FROM MADADEN UTRECHT, TURN RIVER ENTER R STRAIGHT VIA B ENTER R618 RO	N RIGHT AT UTRECHT ROAD INTERSECTION EN 33 AND R34 TO VRYHEID PROCEED STRAIGHT HEKUZULU TOWNSHIP ENTER R69 ROAD LOUV	FARM ROBOT, TURN LEFT ROAD INTERSECTION ENTER P483 ROAD, VIA OSIZWENI TO ITER R34 ROAD PROCEED STRAIGHT VIA NHLAZADELO SCHOOL, TURN LEFT AT BLOOE AT CROSS ROADS BEFORE REACHING VRYHEID ON REACHING R34 ROAD PROCEED WSBURG, PROCEED STRAIGHT VIA DRIEFONTEIN, VIA CORONATION, TURN RIGHT ITAL TO NONGOMA TOWN PROCEED STRAIGHT ENTER NONGOMA TAXI RANK, RETURI
2.12	FROM MADADER VOORTREKKER LEFT INTO N11 F INTERSECTION BP GARAGE ON STRAIGHT VIA M	STREET, TURN LEFT AT KIRKLAND STREET, TU ROAD PROCEED STRAIGHT TURN RIGHT TO P4 ENTER R34 ROAD PROCEED STRAIGHT TURN I ROAD TO VRYHEID, TURN RIGHT AT CROSS R IELMOTH, TURN LEFT AT ENKWALINI NDUNDUI	OM NEWCASTLE TAXI RANK PROCEED ACROSS TERMINUS STREET INTO JRN RIGHT AT ALLEN STREET PROCEED STRAIGHT VIA ARBOR PARK SUBURB, TURN 83 ROAD VIA BLAAUBOSCH OSIZWENI TO UTRECHT, TURN RIGHT AT UTRECHT ROAD LEFT AT BLOODRIVER ENTER R33 ROAD AND R34 PROCEED STRAIGHT VIA STILWATER OADS BEFORE ENTERING VRYHEID PROCEED ON R34 ROAD VIA VRYHEID PROCEED JU AREA PROCEED STRAIGHT ON R34 ENTER EMPANGENI MAIN ROAD TURN RIGHT AT II, RETURN SAME ROUTE TO MADADENI SECTION 6 NEWCASTLE.
2.13	2100F571005R10	0057656 - NEWCASTLE TO FRANKFORT	
	AND TURN LEFT	TO ROAD R34 TURN RIGHT TO R103 AND TUR	EET AND TURN LEFT TO 34 KIRKLAND STREET AND TURN LEFT TO 31 ALLEN STREET N LEFT TO R34 ENTER WITH BACK STREET FRANKFORT WITH RIGHT AND TURN RIGHT NKFORT AND RETURN USING THE SAME ROUTE.
2.14	2100F52202BQ0	0057662 - NEWCASTLE TO NORMANDEEN	
		TLE TAXI RANK EXIT WITH TERMINUS STREET TH ROAD P39 TO NORMANDIEN PICK AND DRC	TURN LEFT WITH SUTHERLAND STREET TURN RIGHT WITH SCOTT STREET TO
2.15		0057663 - NEWCASTLE TO UTRECHT	
			TURN LEFT TO 34 KIRKLAND STREET AND TURN LEFT TO 31 ALLEN STREET AND TURN) TURN LEFT TO UTRECHT INTO APPROVED TAXI RANK AND RETURN BACK USING THE
2.16	2100F521004P10	057664 - NEWCASTLE TO DUNDEE.	
	STREET, TURN I	RIGHT ENTER ALLEN STREET, PROCEED TURN IUTTERNSPRUT TURN LEFT TO DUNDEE ENTEI	TERMINUS STREET, ENTER VOORTREKKER STREET TURN LEFT TO KIRKLAND I LEFT TO N11 PROCEED STRAIGHT TURN LEFT TO R621 VIA NDH ENTER PROCEED R LANDMAN STREET TURN LEFT ENTER DUNDEE APPROVED TAXI RANK RETURN WITH
12.17	FROM MADADER COLLEGE, MAGI KWASBALI TAVE STRAIGHT TO B INGAGANE ROA (MATUKUSA) RC NEWCASTLE IN	STRATE OFFICE. OR FROM MADADENI LIBRAR IRN (BETWEEN 2 AND 3), TURN LEFT METHODI: P GARAGE, AMAJUBA DISTRICT MUNICIPALITY D INTERSECTION. TURN RIGHT AT THE ROBOT IBOT PROCEED STRAIGHT TO RAILWAY STATI (O ARBOR PARK TOWN HOUSES, PROCEED ON ER STREET PROCEED ACROSS TERMINUS STI	E I INTO BEER WHOLESALE, TURN RIGHT AT ROBOT, AND PROCEED TO AMAJUBA Y, TURN RIGHT TO ROAD INTERSECTION BETWEEN SECTION 2 AND 3, TURN LEFT TO ST CHURCH, PROCEED TO SECTION 1 CLINIC, KHUZANI SHOPPING CENTRE, PROCEED OFFICE, IKHWEZI SECTION/POLICE STATION, TURN RIGHT AT ROBOT, TURN RIGHT COROSSING INGAGANER RIVER TO MATUKUSA NEW TOWNSHIP AT KEYWAY MOTORS DN KARBOCHEM. TURN LEFT ENTER ROAD N11 AND RIGHT INTO ALLEN STREET TO V ALLEN STREET ENTER NEWCASTLE. TURN LEFT AT KIRKLAND STREET, TURN RIGHT REET ENTER APPROVED NEWCASTLE TAXI RANK. RETURN WITH THE SAME ROUTE TO
2.18	FROM MADADEN BHEKUKUPHIWA TO KWASBALI T. MUNICIPALITY C ROBOT, ENTER TURN ENTER RI N11, TURN RIGH	A RESTAURANT, LEFT AT EHASHINI STOP TO S AVERN, TURN LEFT AT METHODIST CHURCH, T PFICE, INTO IKHWEZI SECTION, TO MADADENI ROAD 0483 FROM UTRECHT, OSIZWENI TO NEI GHT ALLEN STREET AT KEYWAY MOTORS PRO IT AT ALLEN STREET TO NEWCASTLE, PROCEE STREET, PROCEED ACROSS TERMINUS STRE	ASTLE AMHLOPHE TO ENYOKENI SECTION 3, TURN LEFT VODACOM CONTAINERS TO TJOHN CHURCH, TURN RIGHT TOWARDS SHOPRITE CENTRE, RIGHT AT CLINIC NO.7, O CLINIC NO.1 AT SECTION 1 TO SECTION1, TURN LEFT AT BP GARAGE, TO AMAJUBA POLICE STATION, TURN RIGHT AT ROBOT, RIGHT AT INGAGANE INTERSECTION WCASTLE, TURN RIGHT AT KEYWAY MOTORS TO EMABHODI, PROTECTION SERVICE DCEED STRAIGHT, INTO RAILWAY STATION, KARBOCHEM OFF-RAMP TURN LEFT ENTEF D ON ALLEN STREET, TURN LEFT AT KIRKLAND STREET, TURN RIGHT AT ET ENTER APPROVED NEWCASTLE TAXI RANK. RETURN WITH SAME ROUTE TO
	ENTER N11, TUP	T SAME AS ABOVE BUT AT KEYWAY MOTORS F	PROCEED STRAIGHT, TO RAILWAY STATION, TO KARBOCHEM OFF-RAMP, TURN LEFT PROCEED STRAIGHT INTO ARBOR PARK SUBURBS PROCEED ALONG TERMINUS SAME ROUTE TO MADADENI TOWNSHIP.
2.19	FROM ZENZELE FOR DEAF, TURI POLICE STATIO TOWNSHIP. AT I AT ROBOT, PRO OFFICE, VIA KHI MADADENI POLI PROCEED STRA TEXTILE INDUST PROCEED TURN	N LEFT CLINIC NO.5, SECTION5, VIA NTOBEKO N, TURN RIGHT TO INGAGANE INTERSECTION, KEWAY MOTORS (MATUKUSA) ROBOT TURN RI CEED. TURN LEFT AT CLINIC 3 SECTION 3 VIA JZANI SHOPPING CENTER, LEFT AT BP GARAG CE STATION ROBOT, PROCEED STRAIGHT TUF JIGHT, TURN AT KEWAY MOTORS INTO ASIPHE IRIES OFFLOAD AND LOAD ALL AROUND TEXTI I LEFT AT CLINIC 3 SECTION 3 VIA KWASBALI T	INDUSTRY) NI HOSPITAL, TURN LEFT AT THOKOZA SHOPPING CENTRE, TURN RIGHT AT SCHOOL L.P. SCHOOL, TURN LEFT OR RIGHT AMAJUBA COLLEGE, VIA MAGISTRATE OFFICE, VI. TURN RIGHT AT THE ROBOT CROSSING INGAGANE RIVER, VIA MATUKUSA NEW GHT AT INTERSECTION BETWEEN 5 AND 2 TOWARDS BEER WHOLESALE, TURN LEFT KWASIBALI TAVERN, TURN LEFT AT METHODIST, VIA SECTION I, VIA AMAJUBA DISTRIC E, VIA MAGISTRATE VIA AMAJUBA DISTRICT, VIA IKHWEZI SECTION, TURN RIGHT AT TN RIGHT INTO P483 ROAD TO MATUKUSA NEW SETTLEMENT (PICK AND DROP) PHE ROAD PROCEED STRAIGHT ENTER ALBERT WESSELS DRIVE TO NEWCASTLE LE INDUSTRIES OR RETURN WITH SAME ROUTE TO MADADENI APPROVED TAXI RANK AVERN, LEFT AT METHODIST, VIA SECTION I, VIA AMAJUBA DISTRICT OFFICE, VIA TRATES OFFICE VIA AMAJUBA DISTRICT VIA IKHWEZI SECTION, RIGHT AT MADADENI

		transport Department: Transport		GAZETTE LGKZNG31-2022-NOV
	ADRUKUME SAUTE	Province of KwaZulu-Natal		REGION: ALL
12.20	FROM BREWER TURN RIGHT AC STRAIGHT, TUR ROAD INTERSE VIA AMAJUBA TI OFFICE PROCEI VIA RAILWAY ST TOWN HOUSES PROCEED ACRC	ROSS ROAD MOYOMUHLE TAXI RANK, N LEFT ZENZELE SHOPPING CENTER A CTION SHORT HOMES. VIA CRIPPLE CE ECHNOLOGY CENTRE, LEFT ENTER RC ED STRAIGHT TO INGAGANE RIVER, VU TATION, KARBOCHEM, TURN LEFT ENTI PROCEED ON ALLEN STREET ENTER	ERN (KWAMSIMANGO), TURN LEFT AT BREWERY, TURN RIGHT AT KWADLAMINI CORNER HOUSE E IN SECTION 5, PROCEED BETWEEN SECTIONS AN INTRE VIA EDUCATION (OFFICE CIRCUIT OFFICE) JAD FROM OLD KZT DEPOT, BEER WHOLESALER, A MATUKUSA NEW TOWNSHIP. AT KEWAY MOTOI ER ROAD N11 AND RETURN RIGHT INTO ALLEN S NEWCASTLE, TURN LEFT AT KIRKLAND STREET, VCASTLE TAXI RANK. RETURN WITH SAME ROUT	BETWEEN HOSPITAL AND SECTION 6, PROCEED ND MADADENI HOSPITAL. TURN RIGHT AT NOAD BETWEEN SECTION 5 OPENING VELD, VIA AMAJUBA COLLEGE, VIA MAGISTRATE RS (MATUKUSA) ROBOT PROCEED STRAIGHT TREET TO NEWCASTLE, VIA ARBOR PARK TURN RIGHT AT VOORTREKKER STREET,
12.21		(,	
	PRIMARY SCHO VIA ISCOR HOS PROCEED STRA MASONDEZA. AI CLINIC, TURN R SECTION 1 TAXI	OL, PROCEED ACROSS THEKU RIVIA M TEL (INGQAYI HOSTEL) PROCEED STR/ IGHT TURN LEFT SHOPRITE CHECKER LTERNAIVE ROUTE FROM KWAMDLALC IGHT AT ROAD INTERSECTION PROCEI I RANK VIA EKHUZANI, VIA EMBONGOLI OCEED STRAIGHT ENTER MAGISTRATE	N ROAD D1335, VIA ZUKA TRUST FARM, TURN LEI IASKRAAL PROCEED STRAIGHT, ENTER SECTION AIGHT TURN LEFT AT EMATSHENI AMHLOPHE, TL IS ENTER CHECKERS APPROVED TAXI RANK OFF ISE CORNER HOUSE PROCEED STRAIGHT VIA C ED STRAIGHT VIA KWASIBALI TURN LEFT AT MET WENI, VIA BP GARAGE, VIA IKHWEZI SECTION, VIA AND WELFARE OFFICE PARKING AND LOAD / OF	I MADADENI, TURN RIGHT AT ISCOR HOSTEL, JRN RIGHT AT CORNER HOUSE KWAMDLALOSE -LOAD AND RETURN WITH SAME ROUTE TO HECKERS SHOPPING CENTER, VIA SECTION 3 HODIST CHURCH PROCEED STRAIGHT VIA A MADADENI POLICE STATION AT THE ROBOT
12.22	2202BR2202BR0	0057621 - MADADENI TO MADADENI (S	BHASHA KILBARCHAN)	
		STLE TAXI RANK, TURN LEFT INTO TERI IT AT ALLEN STREET.	MINUS STREET, TURN RIGHT AT VOORTREKKER	STREET, TURN LEFT AT KIRKLAND STREET,
	HOSPITAL NEW VILLAGE RETUF INGAGANE ROA PROCEED STRA	CASTLE PRISON TURN RIGHT INTO ALL RN SAME ROUTE ACROSS N11, LEFT IN D, TURN LEFT TO KILBARCHEN GOLF (IINUS STREET, TURN LEFT AT SUTHERLAND STR LEN STREET, PROCEED TURN RIGHT INTON11 LA TO KILBARCHEN VILLAGE, TURN LEFT AT 4TH AV CLUB RETURN SAME ROUTE TURN LEFT, AT BUTH N LEFT INTO INGAGANE CLUB INTO 3RD AVENUE	DYSMITH ROAD, TURN RIGHT TO INDIAN ENUE RETURN SAME ROUTE TURN LEFT INTO HELEZI STREET VIA OLD POWERSTATION.
	ALTERNATIVE.			
	STREET, PROCE HOSPITAL STRE ROAD TO MADA PROCEED STRA	EED STRAIGHT TURN LEFT AT SUTHER EET PROCEED STRAIGHT TURN RIGHT. DENI, OSIZWENI AND UTRECHT, TURN IGHT ENTER VEZIBUHLE SETTLEMENT	OSS TERMINUS STREET, TURN LEFT AT VOORTF LAND STREET VIA PICK N PAY SHOPPING CENTE ALLEN STREET VIA ARBOR PARK SUBURB, TURN RIGHT KARBOCHEM VIA KARBOCHEM PROCEED (KNOWN AS EMPONGPONGWENI) RETURN WITH RN RIGHT TO BALLANGEIGCH AND RETURN AND	R VIA TECHNIKON SA. TURN LEFT AT I LEFT ENTER N11 TURN RIGHT INTO P483 I STRAIGHT VIA ROY POINT CEMETERY, I THE SAME ROUTE TO NEWCASTLE
12.23	FROM MADADE MUNICIPALITY (METHODIST CH AT KWAMABOY, CLINIC, AND PY ZENZELE SHOP LEFT AT AMAZU ENTERPRISE, T UTRECHT VIA N STRAIGHT VIA (RESTAURANT A POST OFFICE ((VIA LONG HOME DEPOT. ON THE VILAKAZI CORN	DFFICES. TURN RIGHT AT BP GARAGE L URCH. SECTIONS 1 PROCEED STRAIGH A. VIA EHASHINI STOP. VIA ST HOHN CI OCEED VIA MADADENI LIBRARY, VIA BI PING CENTER, TURN RIGHT AND TURN LU HIGH SCHOOL, TURN RIGHT AT RO. URN RIGHT AT MADADENI BREWERY V INE MILE STOP, VIA BLAAUBOSCH ARE DHUBIMFUNDO S. P. SCHOOL AND VIA 3 ND HLANGANANI SHOPPING CENTRE, SIZWENI) AND S.A.P. S. STATION, TUR 35 HOUSING, TURN RIGHT AT MATSHE I THIRD ROAD FROM KHUZANI SHOPPI ER HOUSE, VIA 5 STAR CENTRE AND F	GISTRATE OFFICE, MADADENI TOWNSHIP, TURN I PROCEED STRAIGHT VIA IMBONGOLWENI CHURC TT AT FOUR WAY STOP ON ROAD BETWEEN RIVE URCH, TURN RIGHT AT CHECKERS SHOPPING C EER WHOLESALE DEPORT, VIA MAZIBUYE TESTII ILEFT VIA MADADENI HOSPITAL ROAD BETWEEN AD INTERSECTION (ROAD BETWEEN SECTION 6 AD INTERSECTION (ROAD BETWEEN AD INTERSECTION (ROAD BETWEEN COLANI HIGH SCHOOL. TURN RIGHT AT KWAMAS PROCEED STRAIGHT, TURN RIGHT AT ROAD INT ILEFT PROCEED STRAIGHT TO TOP TANK, TURN KETSHENI SECTION, VIA KWA BOB SHOPPING CE NG CENTRE, TURN RIGHT VIA KWAMAKHANYA SJ IRE STATION OSIZWENI, AND TURN RIGHT AT T.VA	CH, VIA KHUZANI SHOPPING CENTRE VIA ERSIDE HOUSES AND SECTION 3 TURN RIGHT EENTER VIA CLINIC SECTION 3, TURN LEFT AT NG STATION. PROCEED STRAIGHT, AT I SECTION 6 AND MADADENI HOSPITAL, TURN AND SECTION7), VIA MADODA SHOPPING ROBOT ENTER ROAD TO OSIZWENI AND ER OSIZWENI TOWNSHIP (SOUTH), PROCEED HU STOP. TURN LEFT AT MPHAZIMA ERSECTION VIA OSIZWENI BUSINESS ARE, VIA I LEFT KWAMBHOKO (SAND SUPPLY DEPORT) INTRE, AND MASKOPHASINI, TURN LEFT AT HOPPING CENTER, TURN RIGHT AT KWA / LIQUOR STORE. PROCEED STRAIGHT VIA
12.24	2100F52202BQ0	0057623 - NEWCASTLE TO NEWCASTLE	(IMPONDO/BAHLOKAZI)	
	STREET, VIA PIO PROCEED VIA C CHEMSFORD RO CHEMPSFORD F SAME ROAD RO	CK N PAY SHOPPING CENTRE, PROCEE CALTEX GARAGE (PETROL), VIA RICHVII DAD, VIA FARMERS ASSOCIATION AUC ROAD, PROCEED STRAIGHT. AT CHEMF 21 FROM HAIGH SCHOOL VIA CHEMSF	HT AT TERMINUS STREET, TURN LEFT AT GURTH ED STRAIGHT VIA CAPRICORNA HOTEL, ENTER B EW CIVIC HALL, VIA BABS SCRAP YARD, VIA NCAI TION SALE, TURN RIGHT TO ROAD D502 TO EKUS '95FORD DAM, TURN RIGHT INTO ROAD R621 TO I ORD WATER WORKS. RETURN WITH THE SAME R IE ROUTE TO NEWCASTLE APPROVED TAXI RANI	OUNDARY STREET AT LENOXTON TOWNSHIP, NDU COMBINED SCHOOL, TURN LEFT AT SENI YOUTH DEVELOPMENT CENTRE, ENTER BAHLOKAZI HIGH SCHOOL, RETURN WITH THE IOUTE FROM GIJIMA SCHOOL R621, TURN
12.25	FROM APPROVE KIRKLAND STRE INTO P483 ROAI BLOOD RIVER P STRAIGHT ON T	ET, TURN RIGHT AT ALLEN STREET PF D VIA OSIZWENI TO UTRECHT, TURN RI ROCEED STRAIGHT ACROSS R33 ROA HAT ROAD ENTER MONDLO. TURN LEF	D STRAIGHT ACROSS TERMINUS STREET INTO V ROCEED STRAIGHT, VIA ARBOR PARK SUBURB. T GHT AT UTRECHT ROAD INTERSECTION ENTER D ENTER P54 ROAD TO NQUTHU, TURN LEFT AT T TO MONDLO TAXI RANK. RETURN SAME ROUTI	URN LEFT ENTER N11 ROAD, TURN RIGHT ROAD R34 ROAD. PROCEED STRAIGHT AT KWAGRACE SHOPPING CENTRE PROCEED
12.26	FROM APPROVE KIRKLAND STRE RIGHT INTO P48	EET, TURN RIGHT AT ALLEN STREET PF 33 ROAD VIA OSIZWENI ROAD TO UTRE R CROSSROAD PROCEED ACROSS R33	D STRAIGHT ACROSS TERMINUS STREET INTO V ROCEED STRAIGHT, VIA ARBOR PARK SUBURB, T CHT, TURN RIGHT AT UTRECHT ROAD INTERSEC 3 ROAD ENTER P54 ROAD TO NQUTHU APPROVE	URN LEFT ENTER N11 ROAD THEN TURN TION ENTER R34 ROAD. PROCEED STRAIGHT
12.27	FROM NEWCAS KIRKLAND STRE STRAIGHT, TUR STRAIGHT, TUR PROCEED STRA	EET, TURN RIGHT AT ALLEN STREET PF N RIGHT INTO P483 VIA OSIZWENI TO U N LEFT AT BLOOD RIVER ENTER R33 R	ISBURG ICROSS TERMINUS STREET INTO VOORTREKKEF JOCEED STRAIGHT VIA ARBOR PARK SUBURB, TI JTRECHT, TURN RIGHT AT UTRECHT ROAD INTEF OAD AND R34 PROCEED STRAIGHT TO VRYHEID IRSBURG TURN RIGHT AT KRUGER STREET PRO	URN LEFT ENTER N11 ROAD PROCEED RSECTION ENTER R34 ROAD PROCEED , TURN LEFT AT STILWATER BP GARAGE



		transport Department: Transport Province of KwaZulu-Natal		GAZETTE LGKZNG31-2022-NOV REGION: ALL
1)	Application Num	ber: APP0146152	2)	Gazette Number: LGKZNG31-2022-NOV
3)	Applicant: NP BL ID NO. 67121106 Association: NO	04083	4)	Applicant Address: PO. BOX 1537 EMONDLO 3105
5)	Existing Licence ID NO. NOT APPI	Holder: NOT APPLICABLE LICABLE	6)	Existing Licence Holder Address: NOT APPLICABLE
7)	Type of applicati	on: NEW OPERATING LICENCE	8)	Operating Licence Number: NOTAVAILABLE
9)	Vehicle Type: MI	DIBUS	10)	1 X 32 (SEATED) + 4 (STANDING)
11)	Region: UTHUKE	ELA		
12.1	NO.A59 SHENGE STARTING POINT THEN PICK UP 1 THEN PICK UP 1 THEN PROCEED THE SAME STRE HOME NO.A77 TH ZONDO HOME NI JUNCTION TAKE AND TURN LEFT CHILD AT MHLON MADINGA HOME ANOTHER CHILD PROCEEDING WI THE LAST CHILD TO JOIN R34 HEÆ LAKESIDE PRIMA TURN BACK AND PROCEED WITH	CHILD MASEKO NO.A26 SHENGE STREET PROCE WITH THE SAME ROUTE TO PICK 1 CHILD AT VILA ET TO PICK 1 CHILD AT VILAKAZI HOME NO.A72 P IEN TURN RIGHT ONTO THE DIRT ROAD AND SHG D.A447 PROCEED TO MAKHANYA HOME NO.A446 LEFT TO JOIN MGOZI STREET TO PICK 1 CHILD A THEN JOIN SHANDU STREET PROCEEDING TO H IGO HOME NO.D71 AND ANOTHER AT MDLETSHE NO.D86 TURN AROUND TURN LEFT ONTO MALAM AT NJOKO HOME NO.D11 AND 1 FROM DLOZI HO TH THE SAME ROUTE TO PICK 1 CHILD FROM MB AT NENE HOME NO.D41 AND TURN RIGHT TO JOI DING TO VRYHEID THEN PROCEED AND TURN L RY SCHOOL AND DROP 8 CHILDREN PROCEED Y	KEET EMONDLO, T ED THEN TURN R KAZI HOME NO.A ROCEEDING WITH DIT RIGHT TO JOI TO PICK UP 1 CHI T DUBE HOME NO.D VA8 HOME NO.D VA8 MA2 HOME NO.D VA8 MA2 HOME NO.D VA8 MA2 HOME NO.D VA8 ME NO.D 12 PROC ATHA HOME NO.D RE NO.D 12 PROC ATHA HOME NO.D FT TO ENTER LA VITH THE SAME R ZEED TO DROP 8 I REET THEN TURN	HEN TURN RIGHT THEN PROCEED ON THE DIRT ROAD TURN LEFT IGHT THEN PROCEED TO MKHIZE HOME NO.432 PICK UP 1 CHILD 43 THEN TURN LEFT TO JOIN NZIMA STREET PROCEEDING WITH 1 THE SAME STREET AGAIN AND PICK UP 1 CHILD AT NHLEKO N DUMO STREET THEN PROCEED TO PICK UP 1 CHILD FROM LD THEN PROCEED 700 METERS IN THE SAME ROUTE AT THE T- 0.4500 THEN TURN RIGHT HEADING TO BLOCK D THEN PROCEED ZIBUKO HOME PICK UP 1 CHILD HEADING STRAIGHT TO PICK 1 ND PROCEED WITH THE SAME ROUTE TO PICK 1 CHILD AT ROCEED TO PICK CHILD AT SIBISI HOME NO.D09 AND PICK 1 CHILD EEDING TO PICK 1 CHILD FROM MHLONGO HOME NO.D19 STILL 329 AND ANOTHER CHILD FROM BUTHELEZI HOME NO.D32 AND REET, LEAVING EMONDLO, THEN AT THE T-JUNCTION TURN LEFT KESIDE THEN TURN RIGHT AT OAK STREET AND PROCEED TO OUTE TO DROP OF 7 CHILDREN AT HARPO PRIMARY SCHOOL KIDS AT VRYHEID COMPREHENSIVE SECONDARY SCHOOL N RIGHT ON HIGH STREET THEN LEFT TO UTRECHT STREET THEN OOL

IN THE AFTERNOON RETURN THE SAME ROUTE TO PICK UP CHILDREN FROM SCHOOL AND DROP THEM OFF AT THEIR HOMES.

	transport Department: Transport Province of KwaZulu-Natal		GAZETTE LGKZNG31-2022-NOV REGION: ALL
1)	Application Number: APP0146163	2)	Gazette Number: LGKZNG31-2022-NOV
3)	Applicant: SH SHELEMBE ID NO. 8206015617082 Association: NOT AVAILABLE	4)	Applicant Address: WARD 19 UMNAMFU AREA MTHWALUME 4186
5)	Existing Licence Holder: NOT APPLICABLE ID NO. NOT APPLICABLE	6)	Existing Licence Holder Address: NOT APPLICABLE
7)	Type of application: NEW OPERATING LICENCE	8)	Operating Licence Number: NOTAVAILABLE
9)	Vehicle Type: MINIBUS	10)	1 X 15 (SEATED) + 0 (STANDING)
11)	Region: UGU-OGWINI		
12.1	THOBILE SITHOLE AT HER PLACE OF RESIDENCE BY THE GATE THROUGH D594 TO PICK UP LUYANDA MPISANE, SKHUMBUZO I FROM ENKAMBENI, I DRIVE BACK TOWARDS R102, TURTON, I D HOME I CARRY ON WITH R102 AND TURN LEFT ON D1094 GRAV THE GATE, NEAR LALAPHANSI TARVEN I U-TURN BACK AND TA RESIDENCE BY THE GATE FROM MATHULINI, DRIVE BACK TOW STOP AFTER PICKING HER UP, I PROCEED STRAIGHT ON THE F GATE NEAR ESIKHALENI TUCK SHOP FROM THERE, I PROCEED BIYASE AT THEIR PLACE OF RESIDENCE GATE AT UMHLUNGW. THE GATE IN THE AFTERNOON, I PICK THEM UP BY THE SCHOOL GATE, AI AT THEIR PLACE OF RESIDENCE BY THE GATE, I CARRY ON WI GATE FOLLOWING BY SANELISIWE MADLALA AT HER PLACE OF ROAD TO DROP OF LETABO AT HER PLACE OF RESIDENCE BY THE ULWANDA SHOZI AT HER PLACE OF RESIDENCE BY THE GATE, DROP OFF BULELANI DIMBA AT HIS PLACE OF RESIDENCE BY THE LUVANDA MPISANE, SKHUMBUZO LANGA, ANDISWA LANGA AT R102 AND JOIN SUPFU ROAD PROCEEDING TOWARDS NYANG	GEORGE MBHELE H ALUME, WARD 19, UN E NO.10. THEN PRO THEN AFTER I JOIN LANGA, NTANDO MS RIVE ON THE R102 P EL ROAD TO MFAZA: KE THE GRAVEL RO/ VARDS R102 TO PICK R102 AND PICK UP LL 3 STRAIGHT ON R102 A AND CARRY ON R1 FTER PICKING THEM TH R102 ROAD DROF F RESIDEDNCE AT 26 S THE GATE AND TURI I THEN DRIVE BACK FHE GATE, I CARRY O THEIR PLACE OF RE WINI TO DROP OFF T	INAFU LOCATION JOIN SIPOFU ROAD TO PICK UP NOTHANI CEED STRAIGHT TO NYANGWINI NEAR KEMBALI FARM TO PICK UP SIPOFU ROAD AND CARRY ON TO ENKAMBENI LOCATION DRIVING OMI, ANDISWA LANGA BY THEIR PLACE OF RESIDENCE GATE PROCEEDING TO MAKHOSO TO PICK UP BULELANI DIMBA ON HIS ZANE TO PICK UP LUWANFLA AT HER PLACE OF RESIDENCE BY AD D1094 TO MATHULINI TO PICK LETABO AT HER PLACE OF UP SANELISIVE MPANZA AT HER PLACE OF RESIDENCE NEAR 26 JYANDA AND MLUNGISI NGCOBO AT HER PLACE OF RESIDENCE TO PICK UP THE LAST TWO KWANELE BIYASE AND AMAHLE 02 TO DROP THEM OFF AT GEORGE MBHELE HIGH SCHOOL BY I UP I JOIN R102 AND DROP THE FIRST TWO KIDS AT UMHLUNGWA PPING LUYANDA NGCOBO AT THEIR PLACE OF RESIDENCE BY THE STOP, BY HER GATE FROM THERE I TAKE MATHULINI GRAVEL N BACK TO MFAZAZANE I CARRY ON TO MFAZAZANE TO DROP OFF TOWARDS R102 I JOIN R302 AND PROCEED TO MAKHOSO TO

		transport Department:		GAZETTE LGKZNG31-2022-NOV	
4		Transport Province of KwaZulu-Natal		REGION: ALL	
1)	Application Nur	nber: APP0146166	2)	Gazette Number: LGKZNG31-2022-NOV	
3)	Applicant: SR C ID NO. 90052955 Association: BE		4)	Applicant Address: P.O BOX 49746 UMZUMBE 4246	
5)	Existing Licenc ID NO. 5201016	e Holder: I CELE 826082	6)	Existing Licence Holder Address: 56 GRACE STREET FAIRVIEW JOHANNESBURG KWA-ZULU NATAL 2001	
7)	Type of applica	tion: DECEASED TRANSFER	8)	Operating Licence Number: LGKZN1003001556	
9)	Vehicle Type: N	IINIBUS	10)	1 X 15 (SEATED) + 0 (STANDING)	
11)	Region: UGU-O	GWINI			
12.1	22067A22067A0	0052420 - MAHLOMENYAMA TO PORT SHEPSTONE			
		ED TAXI RANK IN MAHLOMENYAMA INTO A2384 INTO, URN ALONG THE FORWARD ROUTE IN REVERSE.	P68/2, INTO P3	1, INTO APPROVED TAXI RANK IN PORT SHEPSTONE. OFFLOAD,	
12.2	22067A22067A0	0052421 - NQCAZOLO TO PORT SHEPSTONE			
	APPROVED TAXI RANK IN NQCAZOLO PROCEED ALONG D933 ROAD A2338 ROAD, INTO D923 AT THE T-JUNCTION TURN LEFT INTO P68/1, PROCEED ALONG P68/1 INTO P68/2, INTO P3-1, INTO APPROVED TAXI RANK TAXI RANK IN PORT SHEPSTONE. OFFLOAD, LOAD AND RETURN ALONG FORWARD ROUTE IN REVERSE.				
12.3	22067A22067A0	0052422 - EMABHELENI TO PORT SHEPSTONE			
				NTO A2340 AND AT THE T-JUNCTION, TURN LEFT INTO P68/1, INTO AD AND RETURN ALONG FORWARD ROUTE IN REVERSE.	
12.4	2206LS22067A1	0052412 - ST WILLIAMS TO PORT SHEPSTONE			
	INTO P68/2, INT	O P3-1, INTO APPROVED TAXI RANK IN PORT SHEPST		D923. PROCEED ALONG D923 INTO P68/1. PROCEED ALONG P68/1), LOAD AND RETURN ALONG THE FORWARD ROUTE IN REVERSE	
12.5	22067A22067A0	0052413 - ST FAITHS TO PORT SHEPSTONE			
	PORT SHEPSTO	DNE. OFFLOAD, LOAD AND RETURN ALONG THE FOR		CEED ALONG P68/2, INTO P3-1, INTO APPROVED TAXI RANK IN N REVERSE.	
12.6	22067A22067A0	0052414 - ENQANQALA TO PORT SHEPSTONE			
	ALONG P68/1, IN			921 AND AT THE T-JUNCTION, TURN RIGHT INTO P68/1. PROCEED RANK IN PORT SHEPSTONE. OFFLOAD, LOAD AND RETURN	
12.7	22067A22067A0	0052415 - EMVUZANA TO PORT SHEPSTONE			
	INTO P68/2. PR	ED TAXI RANK IN EMVUZANA INTO A2366 AT THE T-JU OCEED ALONG INTO P68/2, INTO P3-1, INTO AN APPR ROUTE IN REVERSE.	INCTION TURN OVED TAXI RAM	RIGHT INTO D1115 OR INTO D945 AND / OR PROCEED WITH D1115, IK IN PORT SHEPSTONE. OFFLOAD, LOAD AND RETURN ALONG	
12.8	22067A22067A0	0052418 - NYAMANDE TO PORT SHEPSTONE			
	JUNCTION TUR			INTO A2899. PROCEED ALONG A2899 INTO A2900 AND AT THE T- DVED TAX RANK IN PORT SHEPSTONE. OFFLOAD, LOAD AND	
12.9	22067A22067A0	0052419 - ST. FAITHS MISSION TO PORT SHEPSTONE			
		ED TAXI RANK IN ST. FAITHS MISSION TURN RIGHT IN D TAXI RANK IN PORT SHEPSTONE. OFFLOAD, LOAD		A2337, INTO A2337, INTO D1054, INTO A2331, INTO P68/2 INTO P3-1 ALONG THE FORWARD ROUTE IN REVERSE.	
12.10	22067A22067A0	0052423 - MAWULENI TO PORT SHEPSTONE			
	THE T-JUNCTIO		_ONG P68/2 INT	NI, INTO D859. PROCEED ALONG D859 AND PASS DWESHULU, AT O P3-1, INTO APPROVED TAXI RANK IN PORT SHEPSTONE.	
12.11	2206F12206LS1	0119263 - GUBHUZA TO DURBAN.			
	WITH N2 (TOLL		ULI FREEWAY)	ITS JUNCTION WITH P68/1 BECOMING P68/2 TO ITS JUNCTION LEFT TO MOORE ROAD OFF RAMP, ALONG MOORE ROAD RIGHT 'NA LANE AND RETURN.	
	DURBAN AND R	RESTRICTION: RESTRICTED FROM PICKINGUP ON THE INRWARD JOURNEY AFTER RECEIVING THE UMTENTWENI INTERSECTION UNTIL DURBAN AND RESTRICTEDE FROM SETTING DOWN ON THE OUTWARD JOURNEY AFTER LEAVING DURBAN UNTIL PASSING UMTETWENI INTERSECTION.			

×.		4 4 9 9 9 9 9 4 4			
2		transport Department:		GAZETTE	
2		Transport		LGKZNG31-2022-NOV	
	AND	Province of KwaZulu-Natal		REGION: ALL	
1)	Application Num	nber: APP0146194	2)	Gazette Number: LGKZNG31-2022-NOV	
3)	Applicant: TR Z ID NO. 87090855 Association: CL		4)	Applicant Address: 61 WYEBANK ROAD KLOOF ZAMOKHUNE 3610	
5)	Existing Licence ID NO. 52041257	e Holder: JR ZONDI 729080	6)	Existing Licence Holder Address: P O BOX 117 CLERNAVILLE KWAZULU-NATAL KWA-ZULU NATAL 3602	
7)	Type of applicat	tion: DECEASED TRANSFER AND NEW OPERATING	8)	Operating Licence Number: LGKZN1503000943	
9) 11)	Vehicle Type: M Region: DURBA		10)	1 X 15 (SEATED) + 0 (STANDING)	
12.1		0048118 - CLERMONT TO DURBAN			
	FROM CLERMOI ROAD, TURN RIG ALIWAL STREET UNIVERSITY AV	NT TAXI RANK TURN RIGHT INTO CLERMONT ROAD, JOIN PO GHT INTO M13 JOIN N3, WESTERN FREE WAY, TURN RIGHT T, TURN LEFT INTO PINE STREET, TURN RIGHT INTO RUSSEI	INTO GF LL STRE .ND RET	ROAD, TURN LEFT INTO OTTO VOLEK ROAD JOIN STAPLETON REY STREET, TURN LEFT INTO WEST STREET, TURN LEFT INTO ET, TURN LEFT INTO LEOPOLD STREET, JOIN MARKET STREET, URN WITH WARWICK AVENUE, TURN LEFT INTO CANNONGATE	
12.2	2206PC2206LS0	0050241 - KWADABEKA D TO DURBAN			
	ROAD, JOIN OTT LEFT INTO WES LEOPOLD STRE WARWICK AVEN	TO VOLEK ROAD, JOIN STAPLETON ROAD, TURN LEFT TO M T STREET, TURN LEFT INTO ALIWAL STREET, TURN LEFT IN ET, TURN RIGHT INTO CITY MARKET, UNIVERSITY AVENUE,	13, JOIN TO PINE TURN R	NORTH ROAD, TURN RIGHT INTO 3RD AVENUE, JOIN DINKLEMAN N3, WESTERN FREE WAY, TURN RIGHT INTO GREY STREET, TURN STREET, TURN RIGHT INTO RUSSEL STREET, TURN LEFT INTO IGHT INTO RANK NO. 231 WARWICK AVENUE AND RETURN WITH ID USING THE SAME ROUTE IN THE OPPOSITE DIRECTION AND	
12.3	2206PC2206LS0	0050243 - KK HOSTEL TO DURBAN			
	STAPLETON RO STREET, TURN I TO CITY MARKE	LEFT INTO AILWAL STREET, TURN LEFT INTO PINE STREET,	TERN FI TURN F VARWIC	REEWAY, TURN RIGHT INTO GREY STREET, TURN LEFT INTO WEST IGHT INTO RUSSEL STREET, TURN LEFT INTO LEOPOLD STREET, K AVENUE AND RETURN WITH WARWICK AVENUE TURNING LEFT	
12.4	2206PC2206RK0	0050246 - KK HOSTEL TO PINETOWN			
	FROM KK RANK TURN LEFT INTO NORTH ROAD, TURN RIGHT INTO 12TH STREET, JOIN DINKELMAN ROAD, TURN RIGHT INTO SHEPSTONE ROAD, TURN RIGHT INTO CROMPTON STREET, TURN RIGHT INTO UNION LANE, TURN LEFT INTO GLENUGIE ROAD, JOIN MOODIE STREET, TURN LEFT INTO HILL STREET INTO HILL STREET TAXI RANK AND RETURN WITH HILL STREET, TURN LEFT INTO MOODIE STREET, JOIN GLENUGIE ROAD, TURN RIGHT INTO LAUTH STREET, TURN LEFT INTO CROMPTON STREET, TURN LEFT INTO SHEPSTONE ROAD, TURN RIGHT INTO DINKELMAN ROAD, TURN RIGHT INTO STA VENUE, TURN LEFT INTO NORTH ROAD, TURN RIGHT INTO AND INTO KK TAXI RANK.				
12.5	2206LS2206RK0	0050252 - DURBAN TO PINETOWN			
	FROM RANK NO LEFT INTO RAIL). 231 TAKING CANNONGATE ROAD OFF-RAMP, JOIN N3, TO WAY STREET TURN LEFT INTO HILL STREET AND INTO HILL	JOIN M1 STREET	3 TO JOIN UNDERWOOD ROAD TURN INTO CAVERSHAME TURN TAXI RANK AND RETURN ALONG THE SAME ROUTE IN REVERSE	
12.6	2206PC21004R0	0048109 - KWADABEKA A TO DURBAN			
	JOINING OTTO N TURN LEFT INTO INTO LEOPOLD AVENUE TURN I KWA-DABEKA "A	VOLEK ROAD, JOIN STAPLETON ROAD, JOIN M13, JOIN N3 TI O WEST STREET, TURN LEFT INTO ALIWAL STREET, TURN L STREET, TO CITY MARKET, UNIVERSITY AVENUE TURN RIG LEFT INTO CANNONGATE ROAD ALONG N3 OFF RAMP AND I N" TAXI RANK.	JRN RIG EFT INT(HT INTO	DAD, TURN RIGHT INTO 3RD AVENUE JOIN DINKELMAN ROAD, HT INTO WESTERN FREEWAY, TURN RIGHT INTO GREY STREET D PINE STREET, TURN RIGHT INTO RUSSEL STREET, TURN LEFT RANK NO. 231 WARWICK AVENUE AND RETURN WITH WARWICK HE SAME ROUTE IN THE OPPOSITE DIRECTION AND PROCEED TO	
12.7	21004R2206RK0	0048119 - CLERMONT TO PINETOWN			
				ROAD JOIN SHEPSTONE ROAD, TURN RIGHT INTO CROMPTON OODIE STREET, TURN RIGHT INTO HILL STREET INTO HILL STREET	
	RETURN				
				N RIGHT INTO LAUTH STREET, TURN LEFT INTO CROMPTON IT ROAD TURN RIGHT INTO NORTH ROAD TO CLERMONT TAXI	

		transport	GAZETTE
- QZ		Department:	LGKZNG31-2022-NOV
		Transport	
10	Stollaune State	Province of KwaZulu-Natal	REGION: ALL
12.8	21004R2206P900	048120 - CLERMONT TO WESTMEAD	
	TURN RIGHT INT TRAFFORD ROA	O LAUGHT STREET, TURN LEFT INTO G	DAD JOIN POSSELT ROAD JOIN SHEPSTONE ROAD, TURN RIGHT INTO CROMPTON STREET, ENUGIE ROAD, TURN LEFT INTO OLD MAIN ROAD, JOIN RICHMOND ROAD, TURN RIGHT INTO NTO MAHOGANY ROAD A TO A DESIGNATED TAXI STOP AND RETURN ALONG THE SAME
	STREET, TURN F	RIGHT INTO LAUTH STREET, TURN LEFT	ONT ROAD JOIN POSSELT ROAD JOIN SHEPSTONE ROAD, TURN RIGHT INTO CROMPTON INTO GLENUGIE ROAD, TURN RIGHT INTO OLD MAIN ROAD JOIN RICHMOND ROAD, TURN MONZA TO A DESIGNATED TAXI STOP AND RETURN TO CLERMONT TAXI RANK ALONG THE
	TURN RIGHT INT ALEXANDER RO	O LAUTH STREET, TURN LEFT INTO GLE AD, TURN LEFT TO MALCOLM ROAD, TU	ONT ROAD JOIN POSSELT ROAD SHEPSTONE ROAD, TURN RIGHT INTO CROMPTON STREET, NUGIE ROAD TURN RIGHT INTO OLD MAIN ROAD JOIN RICHMOND ROAD, TURN RIGHT INTO RIGHT INTO CIRCUIT ROAD, TURN RIGHT INTO CLARK ROAD, TURN LEFT INTO ALEXANDER G THE SAME ROUTE TO CLERMONT TAXI RANK.
12.9	2206PC2206RK0	0050236 - KWADABEKA A TO PINETOWN	
	TURN RIGHT INT JOINING MOODI STREET JOIN GL	O SHEPSTONE ROAD, TURN RIGHT INT(E STREET, TURN LEFT INTO HILL STREE ENUGIE ROAD TURN RIGHT INTO LAUTI	TURN LEFT INTO NORTH ROAD, TURN LEFT INTO 3RD AVENUE JOINING DINKELMAN ROAD, O CROMPTON STREET, TURN RIGHT INTO UNION LANE, TURN LEFT INTO GLENUGIE ROAD T, INTO HILL STREET TAXI RANK AND RETURN WITH HILL STREET, TURN LEFT INTO MOODIE I STREET, TURN LEFT INTO CROMPTON STREET, TURN LEFT INTO SHEPSTONE ROAD TURN ROAD, AND PROCEED TO KWA-DABEKA A TAXI RANK.
12.10	2206PC2206RK0	0050238 - KWADABEKA D TO PINETOWN	
	ROAD, TURN RIC ROAD JOIN MOO STREET JOIN GL	GHT INTO SHEPSTONE ROAD, TURN RIG DDIE STREET, TURN RIGHT INTO HILL ST LENUGIE ROAD, TURN RIGHT INTO LAUT	KA CLINIC TURN RIGHT INTO NORTH ROAD, TURN RIGHT INTO 3RD AVENUE JOIN DINKELMAN HT INTO CROMPTON STREET, TURN RIGHT INTO UNION LANE, TURN LEFT INTO GLENUGIE REET, INTO HILL TAXI RANK AND RETURN WITH HILL STREET, TURN LEFT INTO MOODIE H STREET, TURN LEFT INTO CROMPTON STREET, TURN LEFT INTO SHEPSTONE ROAD, TURN ENUE, LEFT INTO NORTH ROAD AND PROCEED TO KWA DABEKA "D" TAXI RANK.
12.11	2206PC2206RK0	0050247 - KK HOSTEL TO WESTMEAD	
	TURN LEFT INTO RICHMOND ROA	CROMPTON STREET, TURN RIGHT INT	RN RIGHT INTO 12TH STREET, JOIN DINKELMAN ROAD, TURN RIGHT INTO SHEPSTONE ROAD, D LAUTH STREET, TURN LEFT INTO GLENUGIE ROAD, TURN RIGHT INTO OLD MAIN ROAD, T, JOIN GOODWOOD ROAD, TURN LEFT INTO MAHOGANY ROAD TO A DESIGNATED TAXI STOP K.
	ROAD, TURN RIC GLENUGIE ROAI	GHT INTO SHEPSTONE ROAD, TURN RIG D, TURN RIGHT INTO OLD MAIN ROAD, R	RN RIGHT INTO 12TH STREET JOIN DINKELMAN IT INTO CROMPTON STREET, TURN RIGHT INTO LAUGHT STREET, TURN LEFT INTO CHMOND ROAD, TURN RIGHT INTO TRAFFORD STREET JOIN HILLCLIMB ROAD, TO MONZA IG THE SAME ROUTE TO KK TAXI RANK.
	ROAD, TURN RIC ROAD, TURN RIC	GHT INTO SHEPSTONE ROAD, TURN RIG GHT INTO OLD MAIN ROAD, RICHMOND F DAD, TURN RIGHT INTO CLARK ROAD, T	RN RIGHT INTO 3RD AVENUE JOIN DINKELMAN HT INTO CROMPTON STREET, TURN RIGHT INTO LAUGHT ROAD, TURN LEFT INTO GLENUGIE OAD, TURN RIGHT INTO ALEXANDER ROAD, TURN LEFT INTO MALCOM ROAD, TURN RIGHT JRN LEFT UNTO ALEXANDER ROAD TO A DESIGNATED TAXI STOP, AND RETURN ALONG THE

		transport		GAZETTE
2		Department:		LGKZNG31-2022-NOV
<	ALSO BALLER SULL	Transport Province of KwaZulu-Natal		REGION: ALL
1)	Application Nun	nber: APP0146197	2)	Gazette Number: LGKZNG31-2022-NOV
- /	Applicant: MI KU ID NO. 50072001 Association: MA		4)	Applicant Address: P O BOX 14855 MADADENI KWA-ZULU NATAL 2951
	Existing Licence ID NO. NOT APP	Bilder: NOT APPLICABLE	6)	Existing Licence Holder Address: NOT APPLICABLE
7)	Type of applicat	ion: NEW OPERATING LICENCE	8)	Operating Licence Number: LGKZN0103000112
	Vehicle Type: M		10)	1 X 13 (SEATED) + 0 (STANDING)
11) 12.1	Region: AMAJUI	3A 0047653 - KWAHOFINA ECANAN SECTION TO MADADI		
12.2	FROM KWAHOFI RIVERSIDE HOU SECTION 1 RANN PROCEED STRA STATION MADAI NEW TOWNSHIF AND TURN RIGH LEFT AT KIRKLA SAME ROUTE TT TEXTILE INDUST RIGHT AT ROBC PROCEED STRA STREET.TURN F RETURN WITH S	NA CANAN SECTION NEW SETTLEMENT HOUSING AN SING AT FOUR WAY STOP PROCEED STRAIGHT VIA I K PROCEED STRAIGHT TURN LEFT AT KWAMAVUSO IGHT TURN RIGHT AT EMBONGOLWENI CHURCH, VIA DENI AT ROBOT TURN RIGHT TO INGAGANE INTERSE AT KEYWAY MOTORS (MASTUKUSA) ROBOT PROCE IT INTO ALLEN STREET TO NEWCASTLE, VIA ARBOR F ND STREET, TURN RIGHT AT VOORTREKKER STREET O MADADENI TOWNSHIP. TURN RIGHT AT KEYWAY M RIES AND HEAVY ENGINEERING INDUSTRY), PROCEI T VIA KARDBRO TESTING STATION, TURN RIGHT ENT IGHT, TURN RIGHT AT BP GARAGE AND BRADROWS I	ND THE RIVERS METHODIST CH CORNER HOUS BP GARAGE VI CTION,TURN R ED STRAIGHT ' YARK TOWN HO PROCEED STF DTORS ROBOT ED STRAIGHT E ER HARDWICK CURTHERS,INT	IDE PROCEED STRAIGHT ON ROAD BETWEEN SECTION 3 AND URCH VIA SECTION 1 CLINIC AND TAXI RANK, TURN RIGHT AT E PROCEED STRAIGHT TURN LEFT AT LUTHERAN CHURCH A AMAJUBA DISTRICT OFFICE IKHWEZI SECTION AND VIA SAPS IGHT AT THE ROBOT CROSSING INGAGANE RIVER VIA MATUKUSA VIA RAILWAY STATION KARBOCHEM, TURN LEFT ENTER ROAD N11 USES, PROCEED ON ALLEN STREET ENTER NEWCASTLE, TURN RAIGHT ACROSS TERMINUS STREET TAXI RANK RETURN WITH INTO ALBERT WESSWLS ROAD VIA EMABHODINI(NEWCASLE INGEN GARAGE VIA FOUR WAY STOP PROCEED STRAIGHT, TURN STREET, TURN LEFT AT KINGS HOTEL INTO HARDING STREET O ALLEN STREET PROCEED STRAIGHT, TURN LEFT AT KIRKLANDS ERMINUS STREET ENTER NEWCASTLE APPROVED TAXI RANK
	FROM KWABEST AND 5), VIA WAL MAGISTRATES (RAILWAY STATI STATION/NEWC, STREET ENTER (ISCOR PTY LTD TURN RIGHT AT RIGHT PROCEEI TURN RIGHT TO TURN LEFT ENT ENTER NEWCAS APPROVED NEW	TER (TURN OFF TO ISCOR), VIA HOSTEL, VIA EGESINI, L TO WALL SHOP, VIA SURGERY, VIA EZINCWADINI, N PFFICE, VIA POLICE STATION, TURN RIGHT AT INGAG ON, VIA KARBOCHEM, TURN LEFT OR ENTER NI11 RO, ASTLE HIGH SCHOOL, TURN LEFT AT KIRKLAND STRI APPROVED NEWCASTLE TAXI RANK. RETURN WITH :), TURN OFF. TURN LEFT AT EMATSHENI AMHLOPHE T-JUNCTION, TURN LEFT AT ROBOT BEER WHOLESA D ON ROAD, VIA SECTION 5, AMAJUBA COLLEGE, MA INGAGANE INTERSECTION. AT KEWWAY MOTORS (N ER ROAD 11 AND TURN RIGHT INTO ALLEN STREET 1 STLE, TURN LEFT AT KIRKLAND STREET, TURN RIGHT I/CASTLE TAXI RANK. RETURN WITH SAME ROUTE TO	/IA MAZIBUYE 1 /ANE INTERSEC AD, TURN RIGH SAME ROUTE T PROCEED STF ILE, ENTER RO. GISTRATES OF IATUKUSA) RO FO NEWCASTLE AT VOORTREF	HT AT VOORTREKKER STREET PROCEED ACROSS TERMINUS O MADADENI TOWNSHIP OR FROM BESTER STOP T-DISJUNCTION VAIGHT VIA OLD KZT DEPOT, VIA WORLD OF PRAISE CHURCH, AD BETWEEN SECTION 2 EAST AND SECTION 5 WEST, TURN FICE AND POLICE STATION PROCEED TO INGAGANE T-JUNCTION, BOT PROCEED STRAIGHT VIA RAILWAY STATION KARBOCHEM, É. VIA ARBOR PARK TOWN HOUSES, PROCEED ON ALLEN STREET KER STREET PROCEED ACROSS TERMINUS STREET ENTER
12.3	FROM N SECTIC CLINIC OR RIGH MUZIKAYISE JUI BREWERY VIA V CENTRE. AT RO INGAGANE ROB ROAD. VIA LIGH LEFT AT KIRKLA	T. TURN RIGHT ENTER M SECTION, TURN RIGHT AT F NIOR PRIMARY, TURN RIGHT ENTER L SECTION STRA IRGINIA SUPERMARKET, VIA MADADENI LIGHT INDUS BOT TURN RIGHT ENTER MAIN ROAD P483 FROM NE' OT CROSS-OVER INGAGANE RIVER TURN LEFT AT KI T AND TEXTILE INDUSTRIES EMABHODINI TO NEWCA	ROAD INTERSE NIGHT TURN LE STRIES, VIA BIN WCASTLE TO O EYWAY MOTOR STLE VIA PROT	ROAD FROM P1 STOP, VIA POST BOX, TURN LEFT AT STAFFORD CTION VIA DEDANGIFUNDE HIGH SCHOOL, TURN LEFT FT ON ROAD BETWEEN SECTION 7 AND SECTION 6 TO MADADENI DA HARDWARE MOYOMUHLE TAXI RANK AND COMMUNITY SIZWENI, BUFFALO FLATS AND UTRECHT TO NEWCASTLE AT S ROBOT INTO ASIPHEPHE ROAD ENTER ALBERT WESSELS TECTION SERVICE TURN RIGHT ALLEN STREET PROCEED TURN ROSS TERMINUS STREET, ENTER APPROVED NEWCASTLE TAXI
12.4	FROM R-SECTIC VIA ZENZELE SI- AMAJUBA TECH SERVICE, TURN ASIPHEPHE RO/ ALTERNATIVE R FROM EGESINI S SCHOOL, TURN SUPERMARKET, AMAJUBA TECH STRAIGHT, VIA I PROTECTION SI	IOPPING COMPLEX, VIA MADADENI HOSPITAL, TURN NOLOGY CENTRE, TURN LEFT ENTER SECTION 2, VI/ LEFT AT INGAGANE INTERSECTION ROBOT ROAD 44 AD, PROCEED STRAIGHT ENTER ALBERT WESSELS F OUTE SECTION 7 R VIA KHULAKAHLE CRÈCHE, VIA MCEBOI LEFT AT L POST OFFICE BOX, TURN LEFT AT HOUSE VIA MADADENI HOSPITAL, TURN RIGHT AT ROAD IN NOLOGY, TURN LEFT, ENTER SECTION 2 ROAD, VIA / KHWEZI STATION, TURN RIGHT AT ASIPHEPHE ROAD ERVICES, TURN RIGHT, ENTER ALLEN STREET, PROC STREET, PROCEED ACROSS TERMINAL STREET, PRO	RIGHT AT INTE A AMAJUBA COI 33, VIA MATUKU (OAD, VIA EMAE NOLWAZI PRIM L597, TURN RIG FERSECTION, V MAJUBA COLL 0, ENTER ALBEF EED STRAIGHT	ON AND SECTION 6, TURN LEFT RASTA PAZZA SHOP, STRAIGHT, RSECTION, VIA CRIPPLE CENTRE AND VIA CIRCUIT OFFICE, VIA LEGE, VIA MAGISTRATES OFFICES AND MADADENI POLICE SA NEW SETTLEMENT, AT AMATUKUSA ROBOT, TURN RIGHT INTO SHODINI TEXTILE AND LIGHT INDUSTRIES. ARY SCHOOL, TURN RIGHT AT MCEBOWOLWAZI PRIMARY GHT AT MAZULU HIGH SCHOOL, TURN LEFT AT ZENZELE IA CRIPPLE CENTRE, VIA EDUCATION CIRCUIT OFFICE, VIA EGE, VIA MAGISTRATES OFFICE AND SAPS STATION, PROCEED AT WESSELS ROAD, VIA AMABHODINI PROCEED STRAIGHT, VIA , TURN LEFT AT KIRKLAND STREET, TURN RIGHT AT LE APPROVED TAXI RANK AND RETURN WITH SAME ROUTE TO
12.5	LISTER FARM/SI THEKU RIVER/B AT MKHULKHU TURN LEFT AT L ENTERPRISE, TI MATERIAL SUPP NEWCASTLE TO ALBERT WESSE RIGHT INTO ALL ACROSS STREE 2100F52207J510	UTHELEZI SHOP 1087, VIA HLONIPHANI REST ON THE LU STORE, TURN RIGHT AT KUSAKUSA/SOMETHING OKOTHWAYO BRICK BLOCKS, TURN RIGHT AT EKHA JRN RIGHT AT MADADENI BREWERY VIA VIRGINIA SU 'LY STORE, STRAIGHT MOYOMUHLE TAXI RANK VIA (OSIZWENI UTRECHT- STRAIGHT ACROSS INGAGANE LS DRIVE OR STRAIGHT, VIA RAILWAY STATION KARI EN STREET, VIA ARBOR PARK STRAIGHT INTO TOWN T ENTER APPROVED NEWCASTLE TAXI RANK. 057625 - NEWCASTLE (MADADENI 6) TO VRYHEID	: RIGHT, ENTEF XM SECTION, V MDUZE LIQUOF JPERMARKET, 1 COMMUNITY CE E RIVER ROBOT BOCHEM OFF-F I (ALLEN STREE	AMILY PACK STORE, TURN RIGHT STRAIGHT, ACROSS THE P 1 SECTION (MTN ARIAL) BUHLEBOMSHADO SHOP, TURN LEFT IA EYAKHO COMPLEX GO STRAIGHT VIA EKUPHAKAMENI STORE, STORE L SECTION, VIA MADODA BUTCHERY AND CAFÉ VIA MADADENI LIGHT TEXTILE INDUSTRIES, VIA BINDA BUILDING INTRE. AT ROBOT TURN RIGHT ENTER MAIN ROAD FROM TO THE NEXT ROBOT VIA KEYWAY MOTORS, RETURN RIGHT TO BAMP, TURN LEFT ENTER N11 ABOUT 1 KILOMETER DRIVE TURN ET) TURN LEFT AT KIRKLAND STREET, TURN RIGHT AND DRIVE
	ACROSS TERMI PROCEED STRA TURN LEFT AT C	NUS STREET, INTO VOORTREKKER STREET, TURN LE IGHT VIA ARBOR PARK SUBURBS, TURN LEFT ENTEF	EFT AT KIRKLAN R N11 ROAD PR JRN THE SAME	M NEWCASTLE TAXI RANK IN NEWCASTLE PROCEED STRAIGHT ND STREET, TURN RIGHT AT ALLAN STREET (MAIN STREET) OCEED STRAIGHT, TURN RIGHT INTO P483 PROCEED STRAIGHT ROAD TO CAVERN ROBOT, TURN LEFT AT ROBOT, ENTER P483 N ENTER R34 ROAD PROCEED.

transport GAZETTE Department: LGKZNG31-2022-NOV Transport **REGION: ALL** Province of KwaZulu-Natal 2100F52202EN10057626 - NEWCASTLE TO ESTCOURT 12.7 FROM NEWCASTLE APPROVED TAXI RANK, TURN RIGHT AT VOORTREKKER, TURN LEFT TO KIRKLAND STREET, TURN RIGHT ENTER ALLEN STREET, TURN RIGHT TO N11, TURN LEFT TO HELPMEKKAR, TURN TO PETERS ROAD, TURN RIGHT TO COLENSE ROAD, TURN LEFT TO R103, ENTER ALEXANDRA ROAD, TURN RIGHT TO HARDING STREET ENTER APPROVED ESTCOURT TAXI RANK. RETURN WITH THE SAME ROUTE TO NEWCASTLE. 2100F52100BF10057627 - NEWCASTLE TO LADYSMITH. FROM NEWCASTLE APPROVED TAXI RANK PROCEED ACROSS TERMINUS STREET ENTER VOORTREKKER STREET TURN LEFT AT KIRKLAND STREET, TURN RIGHT ENTER ALLEN STREET, TURN RIGHT TO N11 JOIN CRAWCHAW STREET, TURN LEFT ENTER LADYSMITH APPROVED TAXI RANK RETURN 12.8 WITH THE SAME ROUTE TO NEWCASTLE. 2100F522068T10057628 - NEWCASTLE TO PITERMARITZBURG. 12.9 FROM NEWCASTLE APPROVED TAXI RANK PROCEED ACROSS TERMINUS STREET, ENTER VOORTREKKER STREET, TURN LEFT TO KIRKLAND STREET, TURN RIGHT ENTER ALLEN STREET, TURN LEFT TO N11, TURN LEFT TO HELPMEKKAR ROAD, TURN RIGHT TO PETERS ROAD THROUGH INDUSTRIAL, TURN RIGHT TO COLENSO ROAD, TURN RIGHT TON3, TURN LEFT TO CHURCH STREET, TURN LEFT TO EAST STREET ENTER PIETERMARITZBURG APPROVED TAXI RANK. RETURN WITH THE SAME ROUTE TO NEWCASTLE. 2100F52206LS10057629 - NEWCASTLE TO DURBAN FROM NEWCASTLE APPROVED TAXI RANK, PROCEED ACROSS TERMINUS STREET, TURN RIGHT AT VOORTREKKER STREET, TURN LEFT INTO KIRKLAND STREET, TURN RIGHT ENTER ALLEN STREET PROCEED STRAIGHT, TURN RIGHT TO N11, TURN LEFT TO HELPMEKKAR, TURN RIGHT TO PETERS ROAD, TURN RIGHT TO COLENSO ROAD, TURN LEFT TO R103, TURN LEFT TO N3, TURN LEFT TO ALLES STREET, TURN LEFT TO ALBERT ROAD, TURN RIGHT TO MIGENI ROAD ENTER APPROVED DURBAN TAXI RANK CORNER OF UMNGENI ROAD AND OSBORN ROAD. RETURN WITH THE ROAME DOUTE TO MUNDADTLE 12.10 SAME ROUTE TO NEWCASTLE. 2202BR2202BR00057631 - MADADENI TO ALL SECTIONS FROM MADADENI SHOPRITE SHOPPING CENTRE TO ALL SECTIONS WITHIN MADADENI TOWNSHIP. PICK AND DROP TO AND FROM AND TURN TO 12.11 MADADENI SHOPRITE SHOPPING CENTRE. 2202BQ2100F500057632 - NEWCASTLE TAXI RANK TO NEWCASTLE TOWNLANDS FROM TAXI RANK INTO TERMINUS STREET TURN LEFT AT VOORTREKKER STREET TURN LEFT INTO KIRKLAND STREET, TURN LEFT INTO ALLEN STREET, PROCEED STRAIGHT TURN RIGHT AT DRAKENSBURG DRIVE PROCEED STRAIGHT, VIA MONTE VISTA, TURN LEFT INTO AQUAMARINE DRIVE, TURN RIGHT INTO AMETHYST ROAD PROCEED STRAIGHT TURN RIGHT AT DRAKENSBURG DRIVE, TURN LEFT INTO VICTORIA ROAD PROCEED STRAIGHT VIA AMAJUBA LODGE, CHECKERS SHOPPING CENTRE, TURN RIGHT AT ROBOT INTO ALLEN STREET PICK AND DROP TO AND FROM. RETURN WITH SAME ROUTE TO NEWCASTLE TAXI RANK. 12.12 2100F52207610057639 - NEWCASTLE TO NONGOMA MADADENI TO SECTION 6 IN NEWCASTLE TO NONGOMA. FROM MADADENI SECTION 6 PROCEED STRAIGHT TO CAVAN FARM ROBOT, TURN LEFT ROAD INTERSECTION ENTER P483 ROAD, VIA OSIZWENI TO UTRECHT, TURN RIGHT AT UTRECHT ROAD INTERSECTION ENTER R34 ROAD PROCEED STRAIGHT VIA NHLAZADELO SCHOOL, TURN LEFT AT BLOOD RIVER ENTER R33 AND R34 TO VRYHEID PROCEED STRAIGHT AT CROSS ROADS BEFORE REACHING VRYHEID ON REACHING R34 ROAD PROCEED STRAIGHT VIA BHEKUZULU TOWNSHIP ENTER R69 ROAD LOUWSBURG, PROCEED STRAIGHT VIA DRIEFONTEIN, VIA CORONATION, TURN RIGHT ENTER BCG ROAD VIA NOONT (VA DENTER R69 ROAD LOUWSBURG, PROCEED STRAIGHT VIA DRIEFONTEIN, VIA CORONATION, TURN RIGHT CHITE DEGE ROAD VIA NOONT (VA DENTER R69 ROAD LOUWSBURG, PROCEED STRAIGHT VIA DRIEFONTEIN, VIA CORONATION, TURN RIGHT CHITE DEGE ROAD VIA NOONT (VA DENTER R69 ROAD LOUWSBURG, PROCEED STRAIGHT VIA DRIEFONTEIN, VIA CORONATION, TURN RIGHT CHITE DEGE ROAD VIA NOONT (VA DENTER R69 ROAD LOUWSBURG, PROCEED STRAIGHT VIA DRIEFONTEIN, TAT CONONATION, TURN RIGHT 12.13 ENTER R618 ROAD VIA NGOME FOREST, VIA BENEDICT HOSPITAL TO NONGOMA TOWN PROCEED STRAIGHT ENTER NONGOMA TAXI RANK, RETURN SAME ROUTE TO MADADENI SECTION 6 AND NEWCASTLE. 2100E521005B10057640 - NEWCASTLE TO EMPANGENI 12.14 2100F521005B10057640 - NEWCASTLE TO EMPANGENI. FROM MADADENI SECTION 6 AND NEWCASTLE TAXI RANK. FROM NEWCASTLE TAXI RANK PROCEED ACROSS TERMINUS STREET INTO VOORTREKKER STREET, TURN LEFT AT KIRKLAND STREET, TURN RIGHT AT ALLEN STREET PROCEED STRAIGHT VIA ARBOR PARK SUBURB, TURN LEFT INTO N11 ROAD PROCEED STRAIGHT TURN RIGHT TO P483 ROAD VIA BLAAUBOSCH OSIZWENI TO UTRECHT, TURN RIGHT AT UTRECHT ROAD INTERSECTION ENTER R34 ROAD PROCEED STRAIGHT TURN LEFT AT BLOODRIVER ENTER R33 ROAD AND R34 PROCEED STRAIGHT VIA STILWATER BP GARAGE ON ROAD TO VRYHEID, TURN RIGHT AT CROSS ROADS BEFORE ENTERING VRYHEID PROCEED ON R34 ROAD VIA VHEID PROCEED STRAIGHT VIA MELMOTH, TURN LEFT AT ENKWALINI NDUNDULU AREA PROCEED STRAIGHT ON R34 ENTER EMPANGENI MAIN ROAD TURN RIGHT AT BOXER SHOPPING CENTER ENTER ?A? TAXI RANK EMPANGENI, RETURN SAME ROUTE TO MADADENI SECTION 6 NEWCASTLE. 12.15 2100E52202BQ00057662 - NEWCASTLE TO NORMANDEEN FROM NEWCASTLE TAXI RANK EXIT WITH TERMINUS STREET TURN LEFT WITH SUTHERLAND STREET TURN RIGHT WITH SCOTT STREET TO LENNOXTON WITH ROAD P39 TO NORMANDIEN PICK AND DROP RETURNING USING SAME ROUTE. 12.16 2100F521004P10057664 - NEWCASTLE TO DUNDEE FROM NEWCASTLE APPROVED TAXI RANK PROCEED ACROSS TERMINUS STREET, ENTER VOORTREKKER STREET TURN LEFT TO KIRKLAND STREET, TURN RIGHT ENTER ALLEN STREET, PROCEED TURN LEFT TO N11 PROCEED STRAIGHT TURN LEFT TO R621 VIA NDH ENTER PROCEED STRAIGHT VIA HUTTERNSPRUT TURN LEFT TO DUNDEE ENTER LANDMAN STREET TURN LEFT ENTER DUNDEE APPROVED TAXI RANK RETURN WITH SAME ROUTE TO NEWCASTLE. 2202BR2100F500057612 - MADADENI (LIBRARY) TO NEWCASTLE FROM MADADENI LIBRARY AND COMMUNITY HALL, TURN LEFT INTO BEER WHOLESALE, TURN RIGHT AT ROBOT, AND PROCEED TO AMAJUBA COLLEGE, MAGISTRATE OFFICE. OR FROM MADADENI LIBRARY, TURN RIGHT TO ROAD INTERSECTION BETWEEN SECTION 2 AND 3, TURN LEFT TO KWASBALL TAVERN (BETWEEN 2 AND 3), TURN LEFT METHODIST CHURCH, PROCEED TO SECTION 1 CLINIC, KHUZANI SHOPPING CENTRE, PROCEED STRAIGHT TO BP GARAGE, AMAJUBA DISTRICT MUNICIPALITY OFFICE, IKHWEZI SECTION/POLICE STATION, TURN RIGHT AT ROBOT, TURN RIGHT TO INGAGANE ROAD INTERSECTION. TURN RIGHT AT THE ROBOT CROSSING INGAGANE RIVER TO MATUKUSA NEW TOWNSHIP AT KEYWAY MOTORS (MATUKUSA) ROBOT PROCEED STRAIGHT TO RAILWAY STATION KARBOCHEM. TURN LEFT TOTER ROAD NI1 AND RIGHT ITO ALLEN STREET TO NEWCASTLE INTO ARBOR PARK TOWN HOUSES, PROCEED ON ALLEN STREET ENTER NEWCASTLE. TURN LEFT AT KIRKLAND STREET, TURN RIGHT AT VOORTREKKER STREET PROCEED ACROSS TERMINUS STREET ENTER APPROVED NEWCASTLE TAXI RANK. RETURN WITH THE SAME ROUTE TO MADADENI TOWNSHIP 12.17 MADADENI TOWNSHIP 2202BR2100F500057613 - MADADENI (HIGH SCHOOL) TO NEWCASTLE FROM MADADENI HIGH SCHOOL, TURN RIGHT AT EMATSHENI AMHLOPHE TO ENYOKENI SECTION 3, TURN LEFT VODACOM CONTAINERS TO BHEKUKUPHIWA RESTAURANT, LEFT AT EHASHINI STOP TO ST JOHN CHURCH, TURN RIGHT TOWARDS SHOPRITE CENTRE, RIGHT AT CLINIC NO.7, TO KWASBALI TAVERN, TURN LEFT AT METHODIST CHURCH, TO CLINIC NO.1 AT SECTION 1 TO SECTIONI, TURN LEFT AT BE GARAGE, TO AMAJUBA MUNICIPALITY OFFICE, INTO IKHWEZI SECTION, TO MADADENI POLICE STATION, TURN RIGHT AT ROBOT, RIGHT AT INGAGANE INTERSECTION ROBOT, ENTER ROAD 0483 FROM UTRECHT, OSIZWENI TO NEWCASTLE, TURN RIGHT AT KEYWAY MOTORS TO EMABHODI, PROTECTION SERVICE TURN ENTER RIGHT ALLEN STREET AT KEYWAY MOTORS PROCEED STRAIGHT, INTO RALWAY STATION, KABBOCHEM OFF-RAMP TURN LEFT ENTER N11, TURN RIGHT AT ALLEN STREET TO NEWCASTLE, PROCEED ON ALLEN STREET, TURN LEFT AT KIRKLAND STREET, TURN RIGHT AT VOORTREKKER STREET, PROCEED ACROSS TERMINUS STREET ENTER APPROVED NEWCASTLE TAXI RANK. RETURN WITH SAME ROUTE TO MADADADENI TOWNSHIP 12.18 MADADENI TOWNSHIP ALTERNATE: ROUTE STARTING POINT SAME AS ABOVE BUT AT KEYWAY MOTORS PROCEED STRAIGHT, TO RAILWAY STATION, TO KARBOCHEM OFF-RAMP, TURN LEFT ENTER N11, TURN RIGHT AT ALLEN STREET TO NEWCASTLE, PROCEED STRAIGHT INTO ARBOR PARK SUBURBS PROCEED ALONG TERMINUS STREET ENTER NEWCASTLE APPROVED TAXI RANK. RETURN SAME ROUTE TO MADADENI TOWNSHIP.

		transport	GAZETTE
22		Department:	
R		Transport	LGKZNG31-2022-NOV
	STATUTE STATE	Province of KwaZulu-Na	atal REGION: ALL
12.19	FROM ZENZELE FOR DEAF, TUR POLICE STATIO TOWNSHIP. AT I AT ROBOT, PRC OFFICE, VIA KHI MADADENI POL PROCEED STRA TEXTILE INDUS PROCEED TURN KHUZANI SHOPI	IN LEFT CLINIC NO.5, SECTIONS, VI, N, TURN RIGHT TO INGAGANE INTE KEWAY MOTORS (MATUKUSA) ROB OCEED. TURN LEFT AT CLINIC 3 SEC UZANI SHOPPING CENTER, LEFT A ICE STATION ROBOT, PROCEED ST AIGHT, TURN AT KEWAY MOTORS II TRIES OFFLOAD AND LOAD ALL AR V LEFT AT CLINIC 3 SECTION 3 VIA PING CENTER, LEFT AT BP GARAG	LE (TEXTILE INDUSTRY) AT MADADENI HOSPITAL, TURN LEFT AT THOKOZA SHOPPING CENTRE, TURN RIGHT AT SCHOOL A NTOBEKO L. P. SCHOOL, TURN LEFT OR RIGHT AMAJUBA COLLEGE, VIA MAGISTRATE OFFICE, VIA ERSECTION, TURN RIGHT AT THE ROBOT CROSSING INGAGANE RIVER, VIA MATUKUSA NEW 30T TURN RIGHT AT INTERSECTION BETWEEN 5 AND 2 TOWARDS BEER WHOLESALE, TURN LEFT CTION 3 VIA KWASIBALI TAVERN, TURN LEFT AT METHODIST, VIA SECTION 1, VIA AMAJUBA DISTRICT TB GARAGE, VIA MAGISTRATE VIA AMAJUBA DISTRICT, VIA IKHWEZI SECTION, TURN RIGHT AT TRAIGHT TURN RIGHT INTO P483 ROAD TO MATUKUSA NEW SETTLEMENT (PICK AND DROP) NTO ASIPHEPHE ROAD PROCEED STRAIGHT ENTER ALBERT WESSELS DRIVE TO NEWCASTLE IOUND TEXTILE INDUSTRIES OR RETURN WITH SAME ROUTE TO MADADENI APPROVED TAXI RANK. KWASBALI TAVERN, LEFT AT METHODIST, VIA SECTION 1, VIA AMAJUBA DISTRICT OFFICE, VIA E VIA MAGISTRATES OFFICE VIA AMAJUBA DISTRICT VIA IKHWEZI SECTION, RIGHT AT RAIGHT AT METHODIST, VIA SECTION 1, VIA AMAJUBA DISTRICT OFFICE, VIA E VIA MAGISTRATES OFFICE VIA AMAJUBA DISTRICT VIA IKHWEZI SECTION, AND ADDENI 2 VIA MAGISTRATES OFFICE VIA AMAJUBA DISTRICT VIA IKHWEZI SECTION, RIGHT AT MADADENI 1 E OR RETURN WITH SAME ROUTE TO APPROVED CHECKERS TAXI RANK.
12.20	FROM BREWER TURN RIGHT AC STRAIGHT, TUR ROAD INTERSE VIA AMAJUBA TI OFFICE PROCEI VIA RAILWAY ST TOWN HOUSES.	CROSS ROAD MOYOMUHLE TAXI R. N LEFT ZENZELE SHOPPING CENT CTION SHORT HOMES. VIA CRIPPL ECHNOLOGY CENTRE, LEFT ENTEI ED STRAIGHT TO INGAGANE RIVEF TATION, KARBOCHEM, TURN LEFT PROCEED ON ALLEN STREET EN	IGO) TO NEWCASTLE TAVERN (KWAMSIMANGO), TURN LEFT AT BREWERY, VIA ITHALA INDUSTRIAL SITE AT SECTION 6, ANK, TURN RIGHT AT KWADLAMINI CORNER HOUSE BETWEEN HOSPITAL AND SECTION 6, PROCEED ER AT SECTION 5, PROCEED BETWEEN SECTIONS AND MADADENI HOSPITAL. TURN RIGHT AT E CENTRE VIA EDUCATION (OFFICE CIRCUIT OFFICE) ROAD BETWEEN SECTION 5 OPENING VELD, R ROAD FROM OLD KZT DEPOT, BEER WHOLESALER, VIA AMAJUBA COLLEGE, VIA MAGISTRATE R, VIA MATUKUSA NEW TOWNSHIP. AT KEWAY MOTORS (MATUKUSA) ROBOT PROCEED STRAIGHT ENTER ROAD NI1 AND RETURN RIGHT INTO ALLEN STREET TO NEWCASTLE, VIA ARBOR PARK TER NEWCASTLE, TURN LEFT AT KIRKLAND STREET, TURN RIGHT AT VOORTREKKER STREET, NEWCASTLE TAXI RANK. RETURN WITH SAME ROUTE TO MADADENI TOWNSHIP.
12.21	2202BR2202BR0	00057620 - MADADENI (JOBSTOWN	/ EMASONDEZA) TO MADADENI
	PRIMARY SCHO VIA ISCOR HOS PROCEED STRA MASONDEZA. AI CLINIC, TURN R SECTION 1 TAXI	IOL, PROCEED ACROSS THEKU RIV TEL (INGQA'YI HOSTEL) PROCEDO 3 IGHT TURN LEFT SHOPRITE CHEC LTERNAIVE ROUTE FROM KWAMDI IGHT AT ROAD INTERSECTION PR I RANK VIA EKHUZANI, VIA EMBONI CCEED STRAIGHT ENTER MAGISTR	IT ON ROAD D1335, VIA ZUKA TRUST FARM, TURN LEFT JOBSTOWN SCHOOL AND ISIKHALISEZWE S. /IA MASKRAAL PROCEED STRAIGHT, ENTER SECTION MADADENI, TURN RIGHT AT ISCOR HOSTEL, STRAIGHT TURN LEFT AT EMATSHENI AMHLOPHE, TURN RIGHT AT CORNER HOUSE KWAMDLALOSE KERS ENTER CHECKERS APPROVED TAXI RANK OFF-LOAD AND RETURN WITH SAME ROUTE TO LALOSE CORNER HOUSE PROCEED STRAIGHT VIA CHECKERS SHOPPING CENTER, VIA SECTION 3 DCEED STRAIGHT VIA KWASIBALI TURN LEFT AT METHODIST CHURCH PROCEED STRAIGHT VIA GOLWENI, VIA BP GARAGE, VIA IKHWEZI SECTION, VIA MADADENI POLICE STATION AT THE ROBOT IATE AND WELFARE OFFICE PARKING AND LOAD / OFFLOAD. RETURN THE SAME ROUTE TO
12.22	2202BR2202BR0	00057621 - MADADENI TO MADADEN	NI (SIBHASHA KILBARCHAN)
		STLE TAXI RANK, TURN LEFT INTO TAT ALLEN STREET.	TERMINUS STREET, TURN RIGHT AT VOORTREKKER STREET, TURN LEFT AT KIRKLAND STREET,
	ALTERNATIVE.		
	HOSPITAL NEW VILLAGE RETUR INGAGANE ROA PROCEED STRA	CASTLE PRISON TURN RIGHT INTO RN SAME ROUTE ACROSS N11, LEF ID, TURN LEFT TO KILBARCHEN GO	ERMINUS STREET, TURN LEFT AT SUTHERLAND STREET, TURN LEFT AT HOSPITAL VIA PROVINCIAL) ALLEN STREET, PROCEED TURN RIGHT INTON11 LADYSMITH ROAD, TURN RIGHT TO INDIAN TINTO KILBARCHEN VILLAGE, TURN LEFT AT 4TH AVENUE RETURN SAME ROUTE TURN LEFT INTO DLF CLUB RETURN SAME ROUTE TURN LEFT, AT BUTHLEZI STREET VIA OLD POWERSTATION. TURN LEFT INTO INGAGANE CLUB INTO 3RD AVENUE AT INGAGANE TOWNSHIP OFFICE RETURN
	ALTERNATIVE.		
	STREET, PROCE HOSPITAL STRE ROAD TO MADA PROCEED STRA	EED STRAIGHT TURN LEFT AT SUT EET PROCEED STRAIGHT TURN RIO DENI, OSIZWENI AND UTRECHT, TI AIGHT ENTER VEZIBUHLE SETTLEM	ACROSS TERMINUS STREET, TURN LEFT AT VOORTREKKER STREET, TURN RIGHT AT KIRKLAND HERLAND STREET VIA PICK N PAY SHOPPING CENTER VIA TECHNIKON SA. TURN LEFT AT 3HT ALLEN STREET VIA ARBOR PARK SUBURB, TURN LEFT ENTER NI IT URN RIGHT INTO P483 URN RIGHT KARBOCHEM VIA KARBOCHEM PROCEED STRAIGHT VIA ROY POINT CEMETERY, MENT (KNOWN AS EMPONGPONGWENI) NETURN WITH THE SAME ROUTE TO NEWCASTLE 11TURN RIGHT TO BALLANGEIGCH AND RETURN AND TURN LEFT TO VEZIBUHLE.
12.23	FROM MADADEI MUNICIPALITY C METHODIST CH AT KWAMABOY, CLINIC, AND PA ZENZELE. SHOP LEFT AT AMAZU ENTERPRISE, T UTRECHT VIA N STRAIGHT VIA C RESTAURANT A POST OFFICE (C VIA LONG HOME DEPOT. ON THE VILAKAZI CORN KAKALASPAN A	DFFICES. TURN RIGHT AT BP GARA URCH. SECTIONS 1 PROCEED STR A. VIA EHASHINI STOP. VIA ST HOH OCEED VIA MADADENI LIBRARY, V PING CENTER, TURN RIGHT AND T JLU HIGH SCHOOL, TURN RIGHT AND URN RIGHT AT MADADENI BREWEI INE MILE STOP, VIA BLAAUBOSCH QHUBIMFUNDO S. P. SCHOOL AND IND HLANGANANI SHOPPING CENT DSIZWENI) AND S.A.P.S. STATION, ES HOUSING, TURN RIGHT AT MAT. E THIRD ROAD FROM KHUZANI SHO ER HOUSE, VIA 5 STAR CENTRE AT REA (RURAL AREA) VIA MILLENNIU	MAGISTRATE OFFICE, MADADENI TOWNSHIP, TURN LEFT ENTER ROAD BETWEEN SECTION 2 AND GE PROCEED STRAIGHT VIA IMBONGOLWENI CHURCH, VIA KHUZANI SHOPPING CENTRE VIA IAIGHT AT FOUR WAY STOP ON ROAD BETWEEN RIVERSIDE HOUSES AND SECTION 3 TURN RIGHT IN CHURCH, TURN RIGHT AT CHECKERS SHOPPING CENTER VIA CLINIC SECTION 3, TURN LEFT AT IA BEER WHOLESALE DEPORT, VIA MAZIBUYE TESTING STATION. PROCEED STRAIGHT, AT URN LEFT VIA MADADENI HOSPITAL ROAD BETWEEN SECTION 6 AND MADADENI HOSPITAL, TURN TROAD INTERSECTION (ROAD BETWEEN SECTION 6 AND MADADENI HOSPITAL, TURN TROAD INTERSECTION (ROAD BETWEEN SECTION 6 AND MADADENI HOSPITAL, TURN TROAD INTERSECTION (ROAD BETWEEN SECTION 6 AND MADADENI HOSPITAL, TURN TROAD INTERSECTION (ROAD BETWEEN SECTION 6 AND SECTION?) VIA MADODA SHOPPING RY VIA MOYOMUHLE TAXI RANK, TURN LEFT AT THE ROBOT ENTER ROAD TO OSIZWENI AND AREA, TURN RIGHT AT EMPANGENI, TURN LEFT AT THE ROBOT ENTER ROAD TO OSIZWENI AND AREA, TURN RIGHT AT EMPANGENI, TURN LEFT AT THE ROBOT ENTER NOAD TO OSIZWENI AND AREA, TURN LEFT PROCEED STRAIGHT, TURN RIGHT AT KWAMASHU STOP, TURN LEFT AT MPHAZIMA 'RE, PROCEED STRAIGHT, TURN RIGHT AT ROAD INTERSECTION VIA OSIZWENI BUSINESS ARE, VIA TURN LEFT PROCEED STRAIGHT TO TOP TANK, TURN LEFT KWAMBHOKO (SAND SUPPLY DEPORT) SHEKETSHENI SECTION, VIA KWA BOB SHOPPING CENTRE, AND MASKOPHASINI, TURN LEFT AT 'PPING CENTRE, TURN RIGHT VIA KWAMAKHANYA SHOPPING CENTER, TURN RIGHT AT KWA NO FIRE STATION OSIZWENI, AND TURN RIGHT AT T.V. LIQUOR STORE. PROCEED STRAIGHT VIA M CASH STORE. EMPOMPINI RETURN SAME ROUTE TO MADADENI TOWNSHIP.
12.24	2100F52202BQ0	0057623 - NEWCASTLE TO NEWCA	STLE (IMPONDO/BAHLOKAZI)
	STREET, VIA PIO PROCEED VIA C CHEMSFORD RO CHEMPSFORD R SAME ROAD R6	CK N PAY SHOPPING CENTRE, PRO SALTEX GARAGE (PETROL), VIA RIC OAD, VIA FARMERS ASSOCIATION ROAD, PROCEED STRAIGHT. AT CH 21 FROM HAIGH SCHOOL VIA CHEM	RIGHT AT TERMINUS STREET, TURN LEFT AT GURTHERLAND STREET, TURN RIGHT AT SCOTTS CCEED STRAIGHT VIA CAPRICORNA HOTEL, ENTER BOUNDARY STREET AT LENOXTON TOWNSHIP, HVIEW CIVIC HALL, VIA BABS SCRAP YARD, VIA NCANDU COMBINED SCHOOL, TURN LEFT AT AUCTION SALE, TURN RIGHT TO ROAD D502 TO EKUSENI YOUTH DEVELOPMENT CENTRE, ENTER IEMPSFORD DAM, TURN RIGHT INTO ROAD R621 TO BAHLOKAZI HIGH SCHOOL. RETURN WITH THE WSFORD WATER WORKS. RETURN WITH THE SAME ROUTE FROM GIJIMA SCHOOL R621, TURN SAME ROUTE TO NEWCASTLE APPROVED TAXI RANK.

		transport	GAZETTE
235		Department:	
54		Transport	LGKZNG31-2022-NOV
~	Sum	Province of KwaZulu-Natal	REGION: ALL
12.25	2202BR2100F50	0057624 - MADADENI TO NEWCASTLE	
	RIGHT ENGULU LEFT AT LOKOT INTERSECTION, AT EVETHU MOO CENTRE ENTEF CRIPPLE CENTE MATUKUSA NEV EMABHODINI PP VIA KADBRO VE PROCEED STRA TURN LEFT AT A	BENI OR KUSAKUSA ENTER M-SECTION 7, VIA EYAKH HWAYO BRICK & TILE SUPPLY, TURN RIGHT AT EKHA ENTER ROAD BETWEEN SECTION 7 (LO AND SECTIO TORS SPARES. PROCEED STRAIGHT ON ROAD BETW I ROAD BETWEEN SECTION 5 MADADENI HOSPITAL, F RE, VIA CIRCUIT OFFICE, VIA AMAJUBA TECHNOLOGY DFFICE, VIA MADADENI POLICE STATION PROCEED S V SETTLEMENT, TURN RIGHT KEYWAY ROBOT ENTER ROCEED STRAIGHT VIA ENGINE GARAGE, PROCEED S HICLE TESTING ENTER HARDWICK STREET, TURN OI NGHT, TURN LEFT KINGS HOTEL ENTER HARDING ST	U SUPERMARKET, TURN LEFT AT THE CORNER PROCEED STRAIGHT, TURN IO SHOPPING COMPLEX PROCEED STRAIGHT VIA EKHAMDUZE STORE, TURN MDUZELIQUOR STORE ENTER L SECTION PROCEED, STRAIGHT TURN RIGHT, AT N 6, TURN LEFT PROCEED STRAIGHT, VIA AMAZULU HIGH SCHOOL, TURN LEFT EEN MADADENI HOSPITAL AND SECTION 6, TURN LEFT AT ZENZELE SHOPPING PROCEED STRAIGHT TURN RIGHT ENTER ROAD SECTION 5 AND OPEN VELD, VIA CENTRE PROCEED STRAIGHT TURN LEFT, VIA AMAJUBA COLLEGE, VIA TRAIGHT ACROSS ROBOT, TURN RIGHT ON P483 ROAD, TO NEWCASTLE, VIA 8 ASIPHEPHE ROAD PROCEED STRAIGHT ENTER ALBERT WESSELS DRIVE, VIA STRAIGHT ACROSS 4 WAY STOP TURN RIGHT AT ROBOT INTO FARADAY STREET, REET PROCEED STRAIGHT, TURN LEFT, ALLEN STREET PROCEED STRAIGHT, REET PROCEED STRAIGHT TURN LEFT. ALLEN STREET PROCEED STRAIGHT, STRAIGHT ACROSS 4 WAY STOP TURN RIGHT AT HARDWICK STREET REET PROCEED STRAIGHT TERMINUS ENTER APPROVED NEWCASTLE TAXI
12.26	FROM APPROVI KIRKLAND STRE INTO P483 ROAI BLOOD RIVER F	EET, TURN RIGHT AT ALLEN STREET PROCEED STRA D VIA OSIZWENI TO UTRECHT, TURN RIGHT AT UTRE	CROSS TERMINUS STREET INTO VOORTREKKER STREET, TURN LEFT AT GHT, VIA ARBOR PARK SUBURB. TURN LEFT ENTER N11 ROAD, TURN RIGHT CHT ROAD INTERSECTION ENTER ROAD R34 ROAD. PROCEED STRAIGHT AT ROAD TO NQUTHU, TURN LEFT AT KWAGRACE SHOPPING CENTRE PROCEED TAXI RANK. RETURN SAME ROUTE TO NEWCASTLE.
12.27	FROM APPROVI KIRKLAND STRE RIGHT INTO P48	EET, TURN RIGHT AT ALLEN STREET PROCEED STRA 33 ROAD VIA OSIZWENI ROAD TO UTRECHT, TURN RIG R CROSSROAD PROCEED ACROSS R33 ROAD ENTER	CROSS TERMINUS STREET INTO VOORTREKKER STREET, TURN LEFT AT GHT, VIA ARBOR PARK SUBURB, TURN LEFT ENTER N11 ROAD THEN TURN SHT AT UTRECHT ROAD INTERSECTION ENTER R34 ROAD. PROCEED STRAIGHT 1 P54 ROAD TO NQUTHU APPROVED TAXI RANK DESTINATION, RETURN SAME
12.28	FROM NEWCAS KIRKLAND STRE STRAIGHT, TUR STRAIGHT, TUR PROCEED STRA	EET, TURN RIGHT AT ALLEN STREET PROCEED STRA N RIGHT INTO P483 VIA OSIZWENI TO UTRECHT, TUR N LEFT AT BLOOD RIVER ENTER R33 ROAD AND R34	INUS STREET INTO VOORTREKKER STREET PROCEED STRAIGHT, TURN LEFT AT GHT VIA ARBOR PARK SUBURB, TURN LEFT ENTER N11 ROAD PROCEED N RIGHT AT UTRECHT ROAD INTERSECTION ENTER R34 ROAD PROCEED PROCEED STRAIGHT TO VRYHEID, TURN LEFT AT STILWATER BP GARAGE N RIGHT AT KRUGER STREET PROCEED STRAIGHT ENTER PAULPIETERSBURG
12.29	STRAIGHT, TUR N11 ROAD PROC ROAD PROCEEL BP GARAGE PR	N LEFT AT KIRKLAND STREET, TURN RIGHT AT ALLEI CEED STRAIGHT, TURN RIGHT INTO P483 VIA OSIZWE D STRAIGHT, TURN LEFT AT BLOOD RIVER ENTER R3	STRAIGHT ACROSS TERMINUS STREET INTO VOORTREKKER STREET PROCEED N STREET PROCEED STRAIGHT VIA ARBOR PARK SUBURB, TURN LEFT ENTER NI TO UTRECHT, TURN RIGHT AT UTRECHT ROAD INTERSECTION ENTER R34 3 ROAD AND R34 PROCEED STRAIGHT TO VRYHEID, TURN LEFT AT STILWATER SBURG TURN RIGHT AT KRUGER STREET PROCEED STRAIGHT ENTER TLE.
12.30	FROM NEWCAS (MAIN STREET) OSIZWENI, UTR INTERSECTION PROCEED ON R	PROCEED STRAIGHT TO ARBOR PARK SUBURB TURI ECHT TURN RIGHT AT UTRECHT ROAD INTERSECTIO ENTER R33 AND R34 PROCEED STRAIGHT TO STILW.	NUS STREET TURN LEFT AT KIRKLAND STREET TURN RIGHT AT ALLEN STREET N LEFT ENTER N11 ROAD, PROCEED STRAIGHT TURN RIGHT INTO R483 TO N ENTER R34 ROAD PROCEED STRAIGHT TURN LEFT AT BLOODRIVER ROAD ATER BP GARAGE TURN RIGHT AT CROSS ROAD BEFORE REACHING VRYHEID OUWSBURG TURN LEFT AT ROAD INTERSECTION ENTER R66 ROAD TO MAGUDU, TAXI RANK RETURN SAME ROUTE TO NEWCASTLE.
12.31	2202BR2100F50	0057611 - MADADENI TO NEWCASTLE	
	RIVERSIDE HOU SECTION 1 RAN PROCEED STRA STATION MADA STATION MATUI LEFT ENTER RC ENTER NEWCAS	JSING AT FOUR WAY STOP PROCEED STRAIGHT VIA I K PROCEED STRAIGHT, TURN LEFT AT KWAMAVUSO NGHT, TURN RIGHT EMBONGOLWENI CHURCH, VIA B DENI AT ROBOT, TURN RIGHT TO INGAGANE INTERSI KUSA NEW TOWNSHIP AT KEYWAY MOTORS (MATUK AD N11 AND TURN RIGHT INTO ALLEN STREET TO NI	AND THE RIVERSIDE PROCEED STRAIGHT ON ROAD BETWEEN SECTION 3 AND METHODIST CHURCH VIA SECTION 1 CLINIC AND TAXI RANK, TURN RIGHT AT CORNER HOUSE PROCEED STRAIGHT, TURN LEFT AT LUTHERAN CHURCH P GARAGE, VIA AMAJUBA DISTRICT OFFICE IKHWEZI SECTION AND VIA SAPS ECTION, TURN RIGHT AT THE ROBOT CROSSING INGAGANE RIVER VIA RAILWAY USA) ROBOT PROCEED STRAIGHT VIA RAILWAY STATION KARBOCHEM, TURN EWCASTLE, VIA ARBOR PARK TOWN HOUSES, PROCEED ON ALLEN STREET AT VOORTREKKER STREET PROCEED STRAIGHT ACROSS TERMINUS STREET IP.
	OR		
	ENGINEERING I KARDBRO TEST TURN RIGHT AT RIGHT INTO VO	NDUSTRY. PROCEED STRAIGHT VIA ENGINE GARAGE ING STATION, TURN RIGHT ENTER HARDWICK STREI BP GARAGE AND BRAD LOWS FURNISHERS, INTO AI	COAD VIA EMABHODINI NEWCASTLE TEXTILE INDUSTRIES AND HEAVY E. VIA FOUR WAY STOP PROCEED STRAIGHT, TURN RIGHT AT ROBOT VIA ET, TURN LEFT AT KINGS HOTEL INTO HARDING STREET PROCEED STRAIGHT, LEN STREET PROCEED STRAIGHT, TURN LEFT AT KIRKLAND STREET, TURN TERMINUS STREET ENTER NEWCASTLE APPROVED TAXI RANK. RETURN WITH

		transport Department: Transport Province of KwaZulu-Natal		GAZETTE LGKZNG31-2022-NOV REGION: ALL
1)	Application Nun	nber: APP0146198	2)	Gazette Number: LGKZNG31-2022-NOV
3)	Applicant: TRAN ID NO. 2015/316 Association: NC		4)	Applicant Address: 14 COVENTRY PLACE WILLOWTON PIETERMARITZBURG 3201
5)	Existing Licence ID NO. NOT APF	e Holder : NOT APPLICABLE ² LICABLE	6)	Existing Licence Holder Address: NOT APPLICABLE
7)	Type of applicat	ion: NEW OPERATING LICENCE	8)	Operating Licence Number: NOTAVAILABLE
9)	Vehicle Type: M	IDIBUS	10)	1 X 22 (SEATED) + 0 (STANDING)
11)	Region: UMGUN	IGUNDLOVU		
12.1				RANGED PICK-UP POINTS WITHIN THE PROVINCE OF KWAZULU

2		transport		GAZETTE
Z	ALL	Transport Province of KwaZulu-Natal		REGION: ALL
1)	Application Nur	nber: APP0146200	2)	Gazette Number: LGKZNG31-2022-NOV
3)	Applicant: TR Z ID NO. 87090855 Association: CL		4)	Applicant Address: 61 WYEBANK ROAD KLOOF ZAMOKUHLE 3610
5)	Existing Licenc ID NO. 5204125	e Holder: JR ZONDI 729080	6)	Existing Licence Holder Address: P O BOX 117 CLERNAVILLE KWAZULU-NATAL KWA-ZULU NATAL 3602
7)	Type of applicat	tion: DECEASED TRANSFER AND NEW OPERATING	8)	Operating Licence Number: LGKZN1503000942
9) 11)	Vehicle Type: M Region: DURBA		10)	1 X 15 (SEATED) + 0 (STANDING)
12.1	21004R2206RK0	0048118 - CLERMONT TO DURBAN		
	ROAD, TURN RI ALIWAL STREET UNIVERSITY AV	GHT INTO M13 JOIN N3, WESTERN FREE WAY, TURN RIGHT T, TURN LEFT INTO PINE STREET, TURN RIGHT INTO RUSSE	INTO GF LL STRE	ROAD, TURN LEFT INTO OTTO VOLEK ROAD JOIN STAPLETON REY STREET, TURN LEFT INTO WEST STREET, TURN LEFT INTO ET, TURN LEFT INTO LEOPOLD STREET, JOIN MARKET STREET, URN WITH WARWICK AVENUE, TURN LEFT INTO CANNONGATE
12.2	 21004R2208P90048121 - CONDITIONS GENERAL CONDITIONS APPLICABLE TO ALL ROUTES: GENERAL CONDITIONS APPLICABLE TO ALL ROUTES: I).PASSENGERS MAY BE PICKED UP AND/OR SET DOWN ONLY AT DESIGNATED TAXI RANKS OR TAXI STOPS, WHICH SHALL EXCLUDE BUS STOPS. ON THE INBOUND TRIP TO DURBAN, NO PASSENGERS MAY BE PICKED UPEN ROUTE FROM ENTERING THE N3, UNTIL REACHING UNIVERSITY AVENUE TAXI RANK NO.231 ON THE TRIP TO MOLWENI WYEBANK, NO PASSENGERS MAY BE SET DOWN UNTIL REACHING M13. IPTRY OR RANKING ON PRIVATE PROPERTY IS NOT PERMITTED WITHOUT THE WRITTEN PERMISSION OF THE LANDLORD, A COPY OF WHICH MUST BE SUPPLIED TO THE BOARD. WITHOUT HAVING ENTERED INTO AN AGREEMENT WITH OTHER OPERATORS ON A COMMON ROUTE, AS CONTEMPLATED BY SECTION 88(2) OF ACT 2000, THE PICKING UP OR SETTING OF PASSENGERS ON SUCH AGREEMENT MUST BE SUPPLIED TO THE BOARD. AT RANKS, WHETHER ON-STREET OR OFF-STREET, ONLY THE TAXIS THAT CAN BE ACCOMADATED IN THE DEMARCATED AREA MAY OCCUPY THE RANK. EXCESS VEHICLES MUST HOLD ELSEWHERE. TRANK PERMITS OR LETTERS OF AUTHORITY MUST BE PRODUCED IN RESPECT OF ALL RANKS IN MUNICIPAL AREAS, IN PARTICULAR MAJOR TOWNS AND CITIES AND IN PARTICULAR INTER-PROVINCIAL DESTINATIONS. THE ALLOCATION OF ANY ROUTE OR PORTION OF ROUTE IS SUBJECT TO THE CONDITION THAT IT HAS BEEN APPROVED AND ALLOCATED IN GOOD FAITH AND THAT SUCH ROUTE OR PORTION OF ROUTE IS BUBJECT TO THE CONDITION THAT IT HAS BEEN APPROVED AND ALLOCATED IN GOOD FAITH AND THAT SUCH ROUTE OR PORTION OF ROUTE IS SUBJECT TO THE CONDITION THAT IT HAS BEEN APPROVED AND ALLOCATED IN GOOD FAITH AND THAT SUCH ROUTE OR PORTION OF ROUTE IS SUBJECT TO THE CONDITION THAT IT HAS BEEN APPROVED AND ALLOCATED IN GOOD FAITH AND THAT SUCH ROUTE OR PORTION OF ROUTE IS SUBJECT TO			
12.3	FROM KWADAB ROAD, JOIN OT LEFT INTO WES LEOPOLD STRE WARWICK AVEN	TO VOLEK ROAD, JOIN STAPLETON ROAD, TURN LEFT TO M IT STREET, TURN LEFT INTO ALIWAL STREET, TURN LEFT IN IET, TURN RIGHT INTO CITY MARKET, UNIVERSITY AVENUE,	13, JOIN TO PINE TURN R	NORTH ROAD, TURN RIGHT INTO 3RD AVENUE, JOIN DINKLEMAN N3, WESTERN FREE WAY, TURN RIGHT INTO GREY STREET, TURN : STREET, TURN RIGHT INTO RUSSEL STREET, TURN LEFT INTO IGHT INTO RANK NO. 231 WARWICK AVENUE AND RETURN WITH ND USING THE SAME ROUTE IN THE OPPOSITE DIRECTION AND
12.4	2206PC2206LS0	0050243 - KK HOSTEL TO DURBAN		
	STAPLETON RC STREET, TURN TO CITY MARKE	LEFT INTO AILWAL STREET, TURN LEFT INTO PINE STREET,	TERN F TURN F WARWIC	REEWAY, TURN RIGHT INTO GREY STREET, TURN LEFT INTO WEST IIGHT INTO RUSSEL STREET, TURN LEFT INTO LEOPOLD STREET, K AVENUE AND RETURN WITH WARWICK AVENUE TURNING LEFT
12.5	2206PC2206RK0	00050246 - KK HOSTEL TO PINETOWN		
	TURN RIGHT IN HILL STREET IN INTO LAUTH ST	TO CROMPTON STREET, TURN RIGHT INTO UNION LANE, TU ITO HILL STREET TAXI RANK AND RETURN WITH HILL STREE	IRN LEF T, TURN TO SHE	OIN DINKELMAN ROAD, TURN RIGHT INTO SHEPSTONE ROAD, T INTO GLENUGIE ROAD, JOIN MOODIE STREET, TURN LEFT INTO I LEFT INTO MOODIE STREET, JOIN GLENUGIE ROAD, TURN RIGHT 'STONE ROAD, TURN RIGHT INTO DINKELMAN ROAD, TURN RIGHT 'TAXI RANK.
12.6	2206PC21004R0	0048109 - KWADABEKA A TO DURBAN		
	JOINING OTTO TURN LEFT INTO INTO LEOPOLD	VOLEK ROAD, JOIN STAPLETON ROAD, JOIN M13, JOIN N3 TU O WEST STREET, TURN LEFT INTO ALIWAL STREET, TURN L STREET, TO CITY MARKET, UNIVERSITY AVENUE TURN RIG LEFT INTO CANNONGATE ROAD ALONG N3 OFF RAMP AND I	JRN RIG EFT INT HT INTO	DAD, TURN RIGHT INTO 3RD AVENUE JOIN DINKELMAN ROAD, HT INTO WESTERN FREEWAY, TURN RIGHT INTO GREY STREET D PINE STREET, TURN RIGHT INTO RUSSEL STREET, TURN LEFT RANK NO. 231 WARWICK AVENUE AND RETURN WITH WARWICK HE SAME ROUTE IN THE OPPOSITE DIRECTION AND PROCEED TO
12.7	21004R2206RK0	00048119 - CLERMONT TO PINETOWN		
	STREET, TURN TAXI RANK.			ROAD JOIN SHEPSTONE ROAD, TURN RIGHT INTO CROMPTON IOODIE STREET, TURN RIGHT INTO HILL STREET INTO HILL STREET
				N RIGHT INTO LAUTH STREET, TURN LEFT INTO CROMPTON IT ROAD TURN RIGHT INTO NORTH ROAD TO CLERMONT TAXI

		transport	GAZETTE
- Yh		Department:	LGKZNG31-2022-NOV
		Transport	REGION: ALL
	Sulle Sulle	Province of KwaZulu-Natal	
12.8	21004R2206P900	048120 - CLERMONT TO WESTMEAD	
	TURN RIGHT INT TRAFFORD ROA	O LAUGHT STREET, TURN LEFT INTO GLENUGIE ROAD, TURN	DAD JOIN SHEPSTONE ROAD, TURN RIGHT INTO CROMPTON STREET, LEFT INTO OLD MAIN ROAD, JOIN RICHMOND ROAD, TURN RIGHT INTO D A TO A DESIGNATED TAXI STOP AND RETURN ALONG THE SAME
	STREET, TURN F	RIGHT INTO LAUTH STREET, TURN LEFT INTO GLENUGIE ROAI	SELT ROAD JOIN SHEPSTONE ROAD, TURN RIGHT INTO CROMPTON D, TURN RIGHT INTO OLD MAIN ROAD JOIN RICHMOND ROAD, TURN IATED TAXI STOP AND RETURN TO CLERMONT TAXI RANK ALONG THE
	TURN RIGHT INT ALEXANDER RO	O LAUTH STREET, TURN LEFT INTO GLENUGIE ROAD TURN R	SELT ROAD SHEPSTONE ROAD, TURN RIGHT INTO CROMPTON STREET, IGHT INTO OLD MAIN ROAD JOIN RICHMOND ROAD, TURN RIGHT INTO IT ROAD, TURN RIGHT INTO CLARK ROAD, TURN LEFT INTO ALEXANDER TO CLERMONT TAXI RANK.
12.9	2206PC2206RK0	0050236 - KWADABEKA A TO PINETOWN	
	TURN RIGHT INT JOINING MOODI STREET JOIN GL	O SHEPSTONE ROAD, TURN RIGHT INTO CROMPTON STREET E STREET, TURN LEFT INTO HILL STREET, INTO HILL STREET	TH ROAD, TURN LEFT INTO 3RD AVENUE JOINING DINKELMAN ROAD, , TURN RIGHT INTO UNION LANE, TURN LEFT INTO GLENUGIE ROAD TAXI RANK AND RETURN WITH HILL STREET, TURN LEFT INTO MOODIE INTO CROMPTON STREET, TURN LEFT INTO SHEPSTONE ROAD TURN) TO KWA-DABEKA A TAXI RANK.
12.10	2206PC2206RK0	0050238 - KWADABEKA D TO PINETOWN	
	ROAD, TURN RIC ROAD JOIN MOO STREET JOIN GL	GHT INTO SHEPSTONE ROAD, TURN RIGHT INTO CROMPTON S IDIE STREET, TURN RIGHT INTO HILL STREET, INTO HILL TAXI	IT INTO NORTH ROAD, TURN RIGHT INTO 3RD AVENUE JOIN DINKELMAN STREET, TURN RIGHT INTO UNION LANE, TURN LEFT INTO GLENUGIE RANK AND RETURN WITH HILL STREET, TURN LEFT INTO MOODIE I INTO CROMPTON STREET, TURN LEFT INTO SHEPSTONE ROAD, TURN RTH ROAD AND PROCEED TO KWA DABEKA "D" TAXI RANK.
12.11	2206PC2206RK0	0050247 - KK HOSTEL TO WESTMEAD	
	TURN LEFT INTO RICHMOND ROA	CROMPTON STREET, TURN RIGHT INTO LAUTH STREET, TUR	STREET, JOIN DINKELMAN ROAD, TURN RIGHT INTO SHEPSTONE ROAD, RN LEFT INTO GLENUGIE ROAD, TURN RIGHT INTO OLD MAIN ROAD, ROAD, TURN LEFT INTO MAHOGANY ROAD TO A DESIGNATED TAXI STOP
	ROAD, TURN RIG		STREET, TURN RIGHT INTO LAUGHT STREET, TURN LEFT INTO N RIGHT INTO TRAFFORD STREET JOIN HILLCLIMB ROAD, TO MONZA
	ROAD, TURN RIC ROAD, TURN RIC	GHT INTO OLD MAIN ROAD, RÌCHMOND ROAD, TURN RIGHT IN DAD, TURN RIGHT INTO CLARK ROAD, TURN LEFT UNTO ALEX	VENUE JOIN DINKELMAN STREET, TURN RIGHT INTO LAUGHT ROAD, TURN LEFT INTO GLENUGIE TO ALEXANDER ROAD, TURN LEFT INTO MALCOM ROAD, TURN RIGHT ANDER ROAD TO A DESIGNATED TAXI STOP, AND RETURN ALONG THE

		transport Department: Transport Province of KwaZulu-Natal		GAZETTE LGKZNG31-2022-NOV REGION: ALL
1)	Application Nun	nber: APP0146204	2)	Gazette Number: LGKZNG31-2022-NOV
3)	Applicant: SI M/ ID NO. 87042811 Association: NC	140086	4)	Applicant Address: P.O BOX 4133 MADADENI 2951
5)	Existing Licence ID NO. NOT APF	e Holder: NOT APPLICABLE PLICABLE	6)	Existing Licence Holder Address: NOT APPLICABLE
7)	Type of applicat	ion: NEW OPERATING LICENCE	8)	Operating Licence Number: NOTAVAILABLE
9)	Vehicle Type: M	INIBUS	10)	1 X 6 (SEATED) + 0 (STANDING)
11)	Region: AMAJU	BA		
12.1	 KZPRERC2887092 - SCHOLARS AND THEIR PERSONAL EFFECTS: HOUSE A572 SECTION 1 MADADENI TO S.E VAWDA PRIMARY SCHOOL STARTING FROM HOUSE A572 SECTION 1 MADADENI WITH 3 LEARNERS, DRIVE STRAIGHT AND TURN RIGHT, DRIVE STRAIGHT THEN TURN LEFT TO SECTION B MADADENI, DRIVE STRAIGHT AND TURN LEFT TO LOCAL STREET, TURN LEFT AGAIN TO HOUSE B1121 SECTION 2 MADADENI TO PICK UP 2 LEARNERS, DRIVE STRAIGHT AND TURN RIGHT TO LOCAL STREET DRIVE STRAIGHT TO HOUSE B2388 SECTION 2 MADADADI TO PICK UP 1 LEARNER, DRIVE STRAIGHT THEN TURN RIGHT TO LOCAL STREET DRIVE STRAIGHT TO HOUSE B2388 SECTION 2 MADADADI TO PICK UP 1 LEARNER, DRIVE STRAIGHT THEN TURN RIGHT TO LOCAL STREET DRIVE STRAIGHT TO HOUSE B2388 SECTION 2 MADADADI TO PICK UP 1 LEARNER, DRIVE STRAIGHT THEN TURN RIGHT TO LOCAL STREET DRIVE STRAIGHT TO HOUSE B2388 SECTION 2 MADADADIN TO PICK UP 1 LOCAL STREET TURN RIGHT TO JOIN MAIN ROAD AND DRIVE STRAIGHT TURN RIGHT ON THE ROBOT TO JOIN ALBERT WESSELS ROAD TO NEWCASTLE TOWN, DRIVE STRAIGHT AND CROSS N11DRIVE STRAIGHT TURN RIGHT ON THE ROBOT TO JOIN ALBERT WESSELS ROAD TO NEWCASTLE TOWN, DRIVE STRAIGHT AND CROSS N11DRIVE STRAIGHT THEN TURN RIGHT TO JOIN ALLEN STREET, DRIVE STRAIGHT AND PASS NEWCASTLE SAPS DRIVE STRAIGHT AND TURN LEFT TO YORK ROAD AND DRIVE STRAIGHT THEN TURN RIGHT TO SUTHERLANDS STREET, DRIVE STRAIGHT TURN LEFT TO KIRKLANDS STREET, DRIVE STRAIGHT TURN LEFT TO BIRD STREET AND DRIVE STRAIGHT THEN TURN RIGHT TO OLYMPIC STREET DRIVE STRAIGHT TO DROPPING ZONE AT S.E VAWDA PRIMARY SCHOOL AND DROP OFF ALL THE LEARNERS. IN THE AFTERNOON USE THE SAME ROUTE IN REVERSE PICK-UP LEARNERS AT THE SCHOOL PICK UP ZONE AND DROP LEARNERS AT HOMES. 			

		transport Department: Transport Province of KwaZulu-Natal		GAZETTE LGKZNG31-2022-NOV REGION: ALL
1)	Application Nun	nber: APP0146208	2)	Gazette Number: LGKZNG31-2022-NOV
3)	Applicant: TC N ID NO. 51091356 Association: MA		4)	Applicant Address: P O BOX 141971 MADADENI MEWCASTLE 2951
5)	Existing Licence ID NO. NOT APP	e Holder: NOT APPLICABLE PLICABLE	6)	Existing Licence Holder Address: NOT APPLICABLE
7)	Type of applicat	ion: NEW OPERATING LICENCE	8)	Operating Licence Number: LGKZN0103000868
9)	Vehicle Type: M	INIBUS	10)	1 X 15 (SEATED) + 0 (STANDING)
11)	Region: AMAJU	BA	-	
	FROM N SECTION TAXI RANK KWANYEMBE, TURN RIGHT ENTER P SECTION ENTER ROAD FROM P1 STOP, VIA POST BOX, TURN LEFT AT STAFFORD CLINIC OR RIGHT. TURN RIGHT ENTER M SECTION. TURN RIGHT AT ROAD INTERSECTION VIA DEDANGIFUNDE HIGH SCHOOL, TURN LEFT MUZIKAYISE JUNIOR PRIMARY, TURN RIGHT ENTER L SECTION STRAIGHT TURN LEFT ON ROAD BETWEEN SECTION 7 AND SECTION 6 TO MADADENI BREWERY VIA VIRGINIA SUPERMARKET, VIA MADADENI LIGHT INDUSTRIES, VIA BINDA HARDWARE MOYOMUHLE TAXI RANK AND COMMUNITY CENTRE. AT ROBOT TURN RIGHT ENTER MAIN ROAD P483 FROM NEWCASTLE TO OSIZWENI, BUFFALO FLATS AND UTRECHT TO NEWCASTLE AT INGAGANE ROBOT CROSS-OVER INGAGANE RIVER TURN LEFT AT KEYWAY MOTORS ROBOT INTO ASIPHEPHE ROAD ENTER ALBERT WESSELS ROAD. VIA LIGHT AND TEXTILE INDUSTRIES EMABHODINI TO NEWCASTLE VIA PROTECTION SERVICE TURN RIGHT ALLEN STREET PROCEED TURN LEFT AT KIRKLAND STREET, TURN RIGHT AT VOORTHEKKER STREET PROCEED ACROSS TERMINUS STREET, ENTER APPROVED NEWCASTLE TAXI RANK. RETURN WITH SAME ROUTE TO MADADAENI TOWNSHIP.			
12.2	2202BQ2100F500057632 - NEWCASTLE TAXI RANK TO NEWCASTLE TOWNLANDS FROM TAXI RANK INTO TERMINUS STREET TURN LEFT AT VOORTREKKER STREET TURN LEFT INTO KIRKLAND STREET, TURN LEFT INTO ALLEN STREET, PROCEED STRAIGHT TURN RIGHT AT DRAKENSBURG DRIVE PROCEED STRAIGHT, VIA MONTE VISTA, TURN LEFT INTO AQUAMARINE DRIVE TURN RIGHT INTO AMETHYST ROAD PROCEED STRAIGHT TURN RIGHT AT DRAKENSBURG DRIVE, TURN LEFT INTO VICTORIA ROAD PROCEED STRAIGHT VIA AMAJUBA LODGE, CHECKERS SHOPPING CENTRE, TURN RIGHT AT ROBOT INTO ALLEN STREET PICK AND DROP TO AND FROM. RETURN WITH SAME ROUTE TO NEWCASTLE TAXI RANK.			
12.3	2100F52202BQ0	0057662 - NEWCASTLE TO NORMANDEEN		
		TLE TAXI RANK EXIT WITH TERMINUS STREET TURN TH ROAD P39 TO NORMANDIEN PICK AND DROP RE		THERLAND STREET TURN RIGHT WITH SCOTT STREET TO a SAME ROUTE.
12.4	2202BR2202BS00057622 - MADADENI TO OSIZWENI FROM MADADENI TO OSIZWENI TOWNSHIP FROM MAGISTRATE OFFICE, MADADENI TOWNSHIP, TURN LEFT ENTER ROAD BETWEEN SECTION 2 AND MUNICIPALITY OFFICES. TURN RIGHT AT BP GARAGE PROCEED STRAIGHT VIA IMBONGOLWENI CHURCH, VIA KHUZANI SHOPPING CENTRE VIA METHODIST CHURCH. SECTIONS 1 PROCEED STRAIGHT AT FOUR WAY STOP ON ROAD BETWEEN RIVERSIDE HOUSES AND SECTION 3 TURN RIGHT AT KWAMABOYA. VIA EHASHINI STOP. VIA ST HOHN CHURCH, TURN RIGHT AT CHECKERS SHOPPING CENTRE VIA CLINIC SECTION 3, TURN RIGHT AT KWAMABOYA. VIA EHASHINI STOP. VIA ST HOHN CHURCH, TURN RIGHT AT CHECKERS SHOPPING CENTER VIA CLINIC SECTION 3, TURN LEFT AT CLINIC, AND PROCEED VIA MADADENI LIBRARY, VIA BEER WHOLESALE DEPORT, VIA MAZIBUYE TESTING STATION. PROCEED STRAIGHT, AT ZENZELE SHOPPING CENTER, TURN RIGHT AND TURN LEFT VIA MADADENI HOSPITAL ROAD BETWEEN SECTION 6 AND MADADENI HOSPITAL, TURN LEFT AT AMAZULU HIGH SCHOOL, TURN RIGHT AT ROAD INTERSECTION (ROAD BETWEEN SECTION 6 AND MADADENI HOSPITAL, TURN UTRECHT VIA NINE MILE STOP, VIA BLAAUBOSCH AREA, TURN RIGHT AT EMPANGENI, TURN LEFT AT THE ROBOT ENTER ROAD TO OSIZWENI AND UTRECHT VIA NINE MILE STOP, VIA BLAAUBOSCH AREA, TURN RIGHT AT EMPANGENI, TURN LEFT AT THER OSIZWENI TOWNSHIP (SOUTH), PROCEED STRAIGHT VIA QHUBIMFUNDO S. P. SCHOOL AND VIA XOLANI HIGH SCHOOL. TURN RIGHT AT ROAD INTERSECTION VIA OSIZWENI BUSINESS ARE, VIA RESTAURANT AND HLANGANANI SHOPPING CENTRE, PROCEED STRAIGHT, TURN RIGHT AT ROAD INTERSECTION VIA OSIZWENI BUSINESS ARE, VIA POST OFFICE (OSIZWENI) AND S.A.P.S. STATION, TURN LEFT PROCEED STRAIGHT VIA KWA BOB SHOPPING CENTRE, AND MASKOPPLASINI, TURN LEFT AT DEPOT. ON THE THIRD ROAD FROM KHUZANI SHOPPING CENTRE, LURN RIGHT AT MODE DORTINE, WAM MABHOKO (SAND SUPPLY DEPORT) VIA LONG HOMES HOUSING, TURN RIGHT AT MASHEKETSHENI SECTION, VIA KWA BOB SHOPPING CENTRE, AND MASKOPHASINI, TURN LEFT AT DEPOT. ON THE THIRD ROAD FROM KHUZANI SHOPPING CENTRE, LURN RIGHT AT VIA KWAAKHANYA SHOPPING CENTRE, TURN RIGHT AT KWA VILAKAZI CORNER HOUSE, VIA S STAR CENTR			
12.5	FROM NEWCAS ALLEN STREET R621 ROAD TO S	PROCEED STRAIGHT TO ARBOR PARK SUBURB, TU	RN RIGHT INTO	EKKER STREET TURN LEFT KIRKLAND STREET, TURN RIGHT INTO N11 ROAD PROCEED STRAIGHT TO BALLENGICH TURN LEFT INTO DANNHAUSER TOWN TURN LEFT TO DANNHAUSER APPROVED

2		transport Department:		GAZETTE
2				LGKZNG31-2022-NOV
-	ALANDARE SUIT	Transport Province of KwaZulu-Natal		REGION: ALL
I)	Application Nun	nber: APP0146224	2)	Gazette Number: LGKZNG31-2022-NOV
3)	Applicant: MJ M ID NO. 83102860 Association: NC	079087	4)	Applicant Address: P.O BOX 3670 SHAYAMOYA KOKSTAD 4700
5)	Existing Licence ID NO. NOT APF	e Holder: NOT APPLICABLE LICABLE	6)	Existing Licence Holder Address: NOT APPLICABLE
7)	Type of applicat	ion: NEW OPERATING LICENCE	8)	Operating Licence Number: NOTAVAILABLE
9)	Vehicle Type: M	OTORCAR	10)	1 X 4 (SEATED) + 0 (STANDING)
11)	Region: HARRY	GWALA		

		transport Department: Transport		GAZETTE LGKZNG31-2022-NOV
	STATE STATE	Province of KwaZulu-Natal		REGION: ALL
1)	Application Nun	nber: APP0146228	2)	Gazette Number: LGKZNG31-2022-NOV
· /	Applicant: SM M ID NO. 86040153 Association: UN		4)	Applicant Address: E 296 UMLAZI DUBAN 4001
	Existing Licence ID NO. NOT APF	e Holder: NOT APPLICABLE PLICABLE	6)	Existing Licence Holder Address: NOT APPLICABLE
7)	Type of applicat	ion: NEW OPERATING LICENCE	8)	Operating Licence Number: LGKZN1203000203
	Vehicle Type: M		10)	1 X 15 (SEATED) + 0 (STANDING)
11)	Region: NINGIZ	MU 2		
12.1	FROM APPROVE MDAKANE ROAD LEFT TO APPRO	D BECOMING ROAD R1902, PICK AND 'DROP, TURN LEFT INT() PRINC LANE, 1	ROAD, TURN LEFT INTO KING DINGANE LEFT INTO SIBUSISO E MCWAYIZENI AND TURN LEFT INTO ISIPINGO OLD MAIN ROAD URN RIGHT INTO NWABI ROAD BACK TO ISIPINGO OLD MAIN
12.2	2 2202IR2202IR00048886 - CONDITIONS 1. ALL PASSENGERS WILL BE PICKED UP AND DROPPED OFF IN AREAS DESIGNATED BY THE MUNICIPALITY FI SUCH PURPOSES2. NO PICK UP OF PASSENGERS WILL BE EFFECTED IN AREAS WHICH DO NOT FALL UNDER THE JURISDICTION OF THE ASSOCIATION SAVE PASSENGERS WHO ARE BEING CONVEYED DIRECTLY TO THE STARTING POINT3. ENTRY OR RANKING ON PRIVATE PROPERTY IS NOT PERMITTED WITHOUT THE WRITTEN PERMISSION OF THE LANDLORD, A COPY OF WHICH MUST BE SUPPLIED TO THE BOARD.4. WITHOUT HAVING ENTERED INTO AN AGREEMENT WITH OTHER OPERATORS ON A COMMON ROUTE AS CONTEMPLATED SECTION 88(2)(B) OF ACT 22 OF 200 THE PICKING UP OR SETTING DOWN OF PASSENGERS ON SUCH ROUTE IS NOT PERMITTED. A COPY OF SUCH AGREEMENT MUST BE SUPPLIED TO THE BOARD.5. AT RANKS, WHETHER ON STREET OR OFF STREET, ONLY THE TAXIS THAT CAN BE ACCOMMODATED IN THE DEMARCATED AREA MA OCCUPY THE RANK. EXCESS VEHICLES MUST HOLD ELSEWHERE.6. NO PICKING UP OR SETTING DOWN OF PASSENGERS PERMITTED ON ROUTE 5 ALONG THE WESTERN FREEWAY (N3) AND THE M13 EITHER WAY.			
	2202IR239IVY00048878 - UMLAZI TO QUEEN STREET FROM APPROVED TAXI RANK UMLAZI STATION NORTH SIDE INTO SOKESIMBONE ROAD LEFT INTO KING DINGANE BORABORA TURN AROUND TO KING DINGANE, LEFT INTO SIBUSISO MDAKANE ROAD R1902 PICK N' DROP LEFT INTO MANGOSUTHU HIGH WAY PICK 'N DROP LEFT INTO PRINCE MSHIYENI MEMORIAL HOSPITAL, BACK TO MANGOSUTHU HIGHWAY, LEFT INTO R102, RIGHT INTO M4, LEFT INTO MOORE ROAD RIGHT INTO WARWICK AVENUE, TURN RIGHT TO WEST STREET DROP PASSENGERS ALONG WEST STREET RIGHT INTO POINT ROAD RIGHT INTO STREET, RIGHT INTO SHEPSTONE STREET, LEFT INTO PINE STREET, RIGHT INTO FIELD STREET, LEFT INTO QUEEN STREET TAXI RANK AND PROCEED TO QUEEN STREET RANK.			
	THE ENGLISH M	TREET, RIGHT INTO RUSSELL STREET, LEFT INTO LEOPOLD ARKET, AND PROCEED TO THE TAXI RANK.	STREE	T, LEFT INTO MARKET ROAD, INTO THE SERVICE ROAD BEHIND
	RETURN			
				DLD STREET, LEFT INTO MARKET ROAD, INTO WILLIAMS ROAD, EED TO UMLAZI ALONG THE FORWARD ROUTE IN REVERSE.
	LUTHULI FREEW	X AVENUE TAXI RANK, LEFT INTO WEST STREET, RIGHT INTO /AY (M4), AND PROCEED TO UMLAZI ALONG THE FORWARD /URNEY AND NO DROPPING OFF ON THE OUTWARD JOURNE	ROUTE	MS ROAD, LEFT INTO MOORE ROAD, INTO INKOSI ALBERT IN REVERSE NB:NO PICKING UP OF PASSENGERS IN THE CBD ON
12.4	2202IR239QA300	0048879 - UMLAZI- DALTON ROAD (INANDA NU).		
	INTO SIBUSISO SARNIA ROAD P STOP IN DALTO RETURN. FROM DALTON I RIGHT INTO SO	MDAKANE ROAD BECOMING ROAD R1902, PICK 'N DROP, JO ASS ROSSBURGH, RIGHT TURN UMBILO ROAD RIGHT TURN N ROAD. ROAD, TURN RIGHT INTO WILLIAMS ROAD, INTO SYDNEY RC	INING S GALE S AD, INT	LEFT INTO KING DINGANE, BORABORA TURN TO KING DINGANE OUTH COAST ROAD, EDWIN SWALES VC DRIVE, M7 RIGHT INTO ITREET TURN RIGHT INTO DALTON ROAD TO APPROVED TAXI O SARNIA, UMBILO ROAD, INTO EDWIN SWALES VC DRIVE (M7), O ROAD 1902 INTO SIBUSISO MDAKANE AND PROCEED AS PER SIDE.
12.5	FROM APPROVE BACK INTO KING TURN LEFT INTO	G DINGANE LEFT INTO SIBUSISO MDAKANE ROAD BECOMING	ROAD ROAD TURN F	FURN LEFT KING DINGANE, BORABORA ROAD TURN AROUND R1902 PICK 'N DROP, TURN LEFT INTO PRINCE MCWAHYENZI AND RIGHT INTO R102 TURN LEFT INTO PROSPECTION INDUSTRIAL
12.6	2202IR2395FB00	048882 - UMLAZI - SWANFIELD ROAD (ASHLEY).		
	DINGANE LEFT : MSHIYENI MEMO TURN LEFT INTO	SIBUSISO MDAKANE ROAD BECOMING ROAD R1902 PICK 'N I DRIAL HOSPITAL TURN LEFT TO R102 UMBILO ROAD, BEREA D M13 AND TURN LEFT INTO RICHMOND ROAD, TURN RIGHT TA ROAD TO APPROVED TAXI STOP IN SWANFIELD ROAD, W	DROP T ROAD / INTO AI	EFT KING DINGANE BORABORA TURN AROUND BACK TO KING URN LEFT MANGOSUTHU HIGHWAY PICK 'N DROP PRINCE IND PROCEED INTO AND ALONG THE WESTERN FREEWAY (N3) LEXANDRA ROAD, CLARK ROAD RIGHT INTO MOSS ROAD RIGHT D, AND RETURN ALONG THE SAME ROUTE TO UMLAZI NORTH TAXI

		transport Department: Transport Province of KwaZulu-Natal		GAZETTE LGKZNG31-2022-NOV REGION: ALL
1)	Application Nun	nber: APP0146213	2)	Gazette Number: LGKZNG31-2022-NOV
3)	Applicant: BB Z ID NO. 64071902 Association: NC	285081	4)	Applicant Address: NO 201 VICTORIA STREET CHARLES TOWN 2473
5)	Existing Licence ID NO. NOT APF	e Holder: NOT APPLICABLE PLICABLE	6)	Existing Licence Holder Address: NOT APPLICABLE
7)	Type of applicat	ion: NEW OPERATING LICENCE	8)	Operating Licence Number: NOTAVAILABLE
9)	Vehicle Type: M		10)	1 X 15 (SEATED) + 0 (STANDING)
11)	Region: AMAJU	ВА		
12.1	1 KZPRERC2887043 - SCHOLARS AND THEIR PERSONAL EFFECTS: NO.201 VICTORIA STREET, CHARLESTOWN TO VOLKSRUST PRIMARY SCHOOL STARTING AT HOUSE NO.201 VICTORIA STREET, CHARLESTOWN TURN LEFT TO JOIN VICTORIA STREET CHARLESTOWN DRIVE STRAIGHT NO.202 VICTORIA STREET CHARLESTOWN PICK-UP 1 LEARNER, DRIVE STRAIGHT TO NO.208 VICTORIA STREET CHARLESTOWN PICK-UP 1 LEARNER, DRIVE STRAIGHT TO NO.575 VICTORIA STREET CHARLESTOWN PICK-UP 2 LEARNERS, DRIVE STRAIGHT TURN RIGHT TO JOIN ALBERT STREET CHARLESTOWN DRIVE STRAIGHT TO HOUSE NO.221 ALBERT STREET CHARLESTOWN PICK-UP 1 LEARNER, DRIVE STRAIGHT TO NO.575 VICTORIA STREET CHARLESTOWN PICK-UP 2 LEARNERS, DRIVE STRAIGHT TURN RIGHT TO JOIN ALBERT STREET CHARLESTOWN DRIVE STRAIGHT TO HOUSE NO.221 ALBERT STREET CHARLESTOWN PICK-UP 1 LEARNER, DRIVE STRAIGHT TURN LEFT TO JOIN CARRY STREET STRAIGHT TO HOUSE NO.575 CARRY STREET CHARLESTOWN PICK-UP 1 LEARNER AND DRIVE STRAIGHT AND JOIN LOCAL STREET PICK-UP 1 LEARNER AND DRIVE STRAIGHT TO HOUSE NO.216 CARRY STREET PICK-UP 2 LEARNERS DRIVE STRAIGHT AND JOIN LOCAL STREET AND TURN RIGHT TO HOUSE ESK 231 COLD STREAM AREA CHARLESTOWN PICK-UP 1 LEARNER, DRIVE STRAIGHT ON LOCAL STREET AND TURN RIGHT TO DUDUZA AREA TO ESK 1304 CHARLESTOWN PICK-UP 1 LEARNER AND DRIVE STRAIGHT ON LOCAL STREET AND TURN RIGHT TO DUDUZA AREA TO ESK 1304 CHARLESTOWN PICK-UP 1 LEARNER AND DRIVE STRAIGHT TO HOUSE NO.ESK 1311 CHARLESTOWN PICK-UP 1 LEARNER DRIVE STRAIGHT ON LOCAL STREET AND TURN LEFT TO HOUSE NO.ESK 1821 CHARLESTOWN PICK-UP 1 LEARNER, DRIVE STRAIGHT TO NLOCAL STREET AND TURN RIGHT TO MAIN ROAD DRIVE STRAIGHT TURN RIGHT DRIVE STRAIGHT AND TURN LEFT TO JOIN CHURCH STRAIGHT ON LOCAL STREET AND TURN RIGHT TO MAIN ROAD DRIVE STRAIGHT TURN RIGHT DRIVE STRAIGHT TURN LEFT TO JOIN CHURCH STRAIGHT TO NLOCAL STREET AND TURN RIGHT TO PASS CHARLESTOWN NICK-UP 1 LEARNER, DRIVE STRAIGHT TURN LEFT ON LOCAL STREET TORN RIGHT TO MAIN ROAD DRIVE STRAIGHT TURN RIGHT DRIVE STRAIGHT TURN LEFT TO JOIN CHURCH STREET TURN RIGHT TO MAIN ROAD DRIVE STRAIGHT TURN RIGHT DRIVE STRAIGHT T			

		transport Department: Transport Province of KwaZulu-Natal		GAZETTE LGKZNG31-2022-NOV REGION: ALL
1)	Application Nun	nber: APP0146271	2)	Gazette Number: LGKZNG31-2022-NOV
3)	Applicant: PD S ID NO. 4812050 Association: CC		4)	Applicant Address: 41 GARNET CRESCENT COPESVILLE, PIETERMARITZBURG
5)	Existing Licence ID NO. NOT APF	e Holder: NOT APPLICABLE PLICABLE	6)	3201 Existing Licence Holder Address: NOT APPLICABLE
7)	Type of applicat	tion: NEW OPERATING LICENCE	8)	Operating Licence Number: LGKZN0403000417
9)	Vehicle Type: M	IINIBUS TAXI	10)	1 X 9-16 (SEATED) + 0 (STANDING)
11)	Region: UMGUN	IGUNDLOVU		
12.1	22068T22068T00	0053121 - CHARTER SERVICE		
	FROM COPESVI EN ROUTE.	LLE TAXI RANK TO POINTS WITHIN THE PROVINCE OF KWA	ZULU-NA	ATAL ONLY. NO PICKING UP OR SETTING DOWN OF PASSENGERS
12.2	2202KO2202KO0	00135972 - EZAKETHENI		
		1: EZINKETHENI TERMINUS (KPR0196) TO FREEDOM SQUAF D ROAD, MR6,BHAMBATHA (GREYTOWN),CHURCH	E TERM	INAL NO2 - OFF CHURCH (KPC001).
	FROM OLD MAR	DM: FREEDOM SQUARE TERMINAL NO2 -OFF CHURCH (KPC IKET,LANGALIBALELE (LONGMARKET),MURPHY,CHURCH,BH		
	ALTERNATIVE ROUTINGS INBOUND: A. UNNAMED ROAD, HANNIVILLE,COPESVILLE,LAZARUS,TRIUMPH,ALABASTER,AMETHYST,SATINSPAR,AMETHYST,COPESVILLE,BHAMBATHA, (GREYTOWN),CHURCH B. UNNAMED ROAD,P25,BAYNES DRIFT (CHIEF MHLABUNZIMA, MANNING,LOOP,RETIEF,CHURCH C. UNNAMED ROAD,P25,BAYYNES DRIFT (CHIEF MHLABUNZIMA),MANNING,LOOP,BOSHOFF,CHURCH D. UNNAMED ROAD,P25,BAYNES DRIFT (CHIEF MHLABUNZIMA),MANNING,LOOP,BOSHOFF,CHURCH UTBOUND:			URCH ETIEF,CHURCH
	AMETHYST, ALA B. OLD MARKET C. OLD MARKET	,LANGALIBALELE.MURPHY,CHURCH,RETIEF,MANNING,BAYI	JNNAMN IANNING NES DRI	IED ROAD
	OFF-LOADING C	ALONG BAYNES DRIFT (CHIEF MHLABUNZIMA) ROAD AND / DF PASSENGERS IS PERMITTED. ALONG THIS SECTION OF T TIONSDISPUTES AGAINTS COPESVILLE/ALLANDALE TAXI A:	HE ROU	
12.3	2202KO22068T0	0053119 - COPSVILLE TO CITY SQUARE.		
	FROM COPESVI	LLE, GREYTOWN, AQUARIUS, BRIXHAM, MANUEL, KHAN RO	AD, OLD	GREYTOWN, GREYTOWN ROAD, INTO CHURCH, TO CITY SQUARE.
	RETURN AS ABO	OVE.		
12.4	22068T22068T00	0053118 - HANVILLE TO CITY SQUARE (VIA ORIENT HEIGHTS	6)	
	AMETHYST, CO	M HANIVILLE TERMINUS (KPR0150) VIA HANIVILLE, COPESV PESVILLE, GREYTOWN, AQUARIUS, BRIXHAM, MANUEL, KH4 – OFF CHURCH (KPC0001).	ille, la: N, old	ZARUS, TRIUMPH, ALABASTER, AMETHYST, SATINSPAR, GREYTOWN, GREYTOWN, CHURCH TO FREEDOM SQUARE
	GREYTOWN, KH	DM: FREEDOM SQUARE TERMINAL NO. 2 – OFF CHURCH (KF IAN, MANUEL, BRIXHAM, AQUARIUS, GREYTOWN, COPESVIL ANIVILLE TO HANIVILLE TERMINUS (KPR0150).		/IA OLD MARKET, MURPHY, CHURCH, GREYTOWN, OLD THYST, SATINSPAR, AMETHYST, ALABASTER, TRIUMPH, LAZARUS,
	ALTERNATIVE R	ROUTE		
	COPESVILLE, GI	I: HANIVILLE TERMINUS (KPR0150) VIA HANIVILLE, COPESVI REYTOWN, AQUARIUS, BRIXHAM, PLYMOUTH, ALLANDALE, URCH (KPC0001).		ARUS, ALABASTER, AMETHYST, SATINSPAR, AMETHYST, EYTOWN, GREYTOWN, CHURCH TO FREEDOM SQUARE TERMINAL
	OLD, GREYTOW		WN, COI	/IA OLD MARKET, LONGMARKET, MURPHY, CHURCH, GREYTOWN, PESVILLE, AMETHYST, SATINSPAR, AMETHYST, ALABASTER,

1		transport		GAZETTE
2		Department:		
		Transport		
	ALSONAUME SUIT	Province of KwaZulu-Natal		REGION: ALL
1)	Application Nun	nber: APP0146272	2)	Gazette Number: LGKZNG31-2022-NOV
3)	Applicant: TF M		4)	Applicant Address:
	ID NO. 47020303 Association: ST	996086 WENDOLINS KLAARWATER TAXI OWNERS ASS.		19613 MBEMBESI RD MBHEDULA KLAAEWATER 3610
5)	Existing Licence ID NO. NOT APF	e Holder: NOT APPLICABLE °LICABLE	6)	Existing Licence Holder Address: NOT APPLICABLE
7)	Type of applicat	tion: NEW OPERATING LICENCE	8)	Operating Licence Number: LGKZN1503001321
9)	Vehicle Type: M	INIBUS	10)	1 X 14 (SEATED) + 0 (STANDING)
11)	Region: DURBA	N WEST		
12.1		0051171 - ST WENDOLINS TO PINETOWN		
	HOSPITAL ROAD LEFT INTO M1 (F RIGHT INTO ALE	D, LEFT INTO MARIANHILL HOSPITAL TAXI RANK AND BACH RICHMOND ROAD) TURN LEFT INTO WESTMEAD ROAD, TU	(INTO HC RN RIGH1	ROAD) TURN LEFT INTO ABBOT FRANCIS ROAD, TURN RIGHT INTO SPITAL ROAD, TURN LEFT INTO ABBOT FRANCIS ROAD, TURN INTO CIRCUIT ROAD, TURN RIGHT INTO CLARK ROAD, TURN G OLD MAIN ROAD, TURN RIGHT INTO ANDERSON ROAD STRAIGHT
	ROAD), TURN LE HOSPITAL ROAD	EFT INTO ABBOT FRANCIS ROAD, TURN RIGHT INTO HOSP), TURN LEFT INTO ABBOT FRANCIS ROAD, TURN LEFT INT OAD, TURN RIGHT INTO CLARK ROAD, TURN RIGHT INTO / RN RIGHT INTO ANDERSON ROAD STRAIGHT INTO ANDER	ITAL ROA FO M1 (RI ALEXAND	URN RIGHT INTO INTAKE ROAD, TURN LEFT INTO M1 (RICHMOND D, LEFT INTO MARIANHILL HOSPITAL TAXI RANK AND BACK INTO CHMOND ROAD) TURN LEFT INTO WESTMEAD ROAD, TURN RIGHT ER ROAD, TURN LEFT INTO M1 (RICHMOND ROAD) BECOMING OLD RANK AND BACK TO KLAARWATER TAXI RANK AND ST
	INTO M1 (RICHM RANK AND BACK WESTMEAD ROA (RICHMOND ROA	IOND ROAD), TURN LEFT INTO ABBOT FRANCIS ROAD, TUI K INTO HOSPITAL ROAD, TURN LEFT INTO ABBOT FRANCIS AD, TURN RIGHT INTO CIRCUIT ROAD, TURN RIGHT INTO C	RN RIGHT 5 ROAD, T CLARK RO RSON RO	ROAD TO LUGANDA, TURN LEFT INTO INTAKE ROAD, TURN LEFT INTO HOSPITAL ROAD, LEFT INTO MARIANHILL HOSPITAL TAXI URN LEFT INTO M1 (RICHMOND ROAD) TURN LEFT INTO AD, TURN RIGHT INTO ALEXANDER ROAD, TURN LEFT INTO M1 AD STRAIGHT INTO ANDERSON TAXI RANK AND BACK INTO
	TURN LEFT INTO HOSPITAL TAXI INTO WESTMEA	D M1 (RICHMOND ROAD) TURN LEFT INTO ABBOT FRANCIS RANK AND BACK INTO HOSPITAL ROAD, TURN LEFT INTO	S ROAD, T ABBOT FF	RN RIGHT TO THORNTREE AVENUE JOINING SAVANNA DRIVE, URN RIGHT INTO HOSPITAL ROAD, LEFT INTO MARIANHILL RANCIS ROAD, TURN LEFT INTO M1 (RICHMOND ROAD) TURN LEFT IX ROAD, TURN RIGHT INTO ALEXANDER ROAD, TURN LEFT INTO
12.2	2206R621004R0	0048151 - ST WENDOLINS - DURBAN VIA JACOBS		
	TURN RIGHT IN QUALITY STREE	TO M1 (HIGGINSON HIGHWAY), TURN LEFT INTO SOUTH CO	DAST ROA	RN RIGHT INTO THORNTREE AVENUE JOINING SAVANNA DRIVE, D (R102) TURN LEFT INTO BARRIER LANE, TURN LEFT INTO MITH STREET, TURN RIGHT INTO WARWICK AVENUE TAXI RANK
12.3	2206R62209WC0	00048152 - ST WENDOLINS TO ISIPINGO		
	TURN RIGHT IN		DAST ROA	RN RIGHT INTO THORNTREE AVENUE JOINING SAVANNA DRIVE, AD (R102) TURN LEFT INTO PRINCE MCWAYIZENI DRIVE, LEFT INTO WELBEDATCH WEST AND ST WENDOLINS TAXI RANK.
12.4	2206R621004R0	0048150 - ST WENDOLINS TO DURBAN		
				OND ROAD) TURN RIGHT INTO N3 TURN LEFT INTO OLD DUCHT LISH MARKET, RIGHT INTO WARWICK AVENUE RANK NO.107 AND
	TURN LEFT INTO STREET, TURN I	O OLD DUTCH ROAD, JOINING ALICE STREET TURN RIGHT	INTO SOL	R, TURN LEFT INTO M1 (RICHMOND ROAD) TURN RIGHT INTO N3 DIERS WAY, RIGHT INTO PINE STREET, TURN RIGHT INTO RUSSEL E ROAD TO ENGLISH MARKET, RIGHT INTO WARWICK AVENUE
	RIGHT INTO N3,		D, RIGHT	TO LUGANDA, TURN LEFT INTO INTAKE ROAD, TURN LEFT M1 TURN SERVICE ROAD BEHIND ENGLISH MARKET, TURN LEFT INTO "WENDOLINS TAXI RANK.
	SAVANNA DRIVE	E, TURN RIGHT INTO M1, TURN LEFT INTO HANS DETTMAN TO STAPLETON ROAD, TURN RIGHT M13, TURN LEFT INTO BEHIND ENGLISH MARKET, RIGHT INTO WARWICK AVENU	I HIGHWA N3, TURN	TO LUGANDA TURN RIGHT INTO THORNTREE AVENUE JOINING Y (M34) INTO LIMPUS ROAD, LEFT INTO (M5) UNDERWOOD ROAD, I LEFT INTO OLD DUTCH ROAD, RIGHT MARKET ROAD, RIGHT INK NO.107 AND BACK TO WELBEDATCH WEST AND ST

1		transport		0 A 7 F T T F
25		transport Department:		GAZETTE
		Transport		LGKZNG31-2022-NOV
	ANNALME SHIT	Province of KwaZulu-Natal		REGION: ALL
1)	Application Nun	nber: APP0146274	2)	Gazette Number: LGKZNG31-2022-NOV
-	Applicant: TF M ID NO. 47020303 Association: ST		4)	Applicant Address: 19613 MBEMBESI RD MBHEDULA KLAARWATER 3610
	Existing Licence ID NO. NOT APP	e Holder: NOT APPLICABLE PLICABLE	6)	Existing Licence Holder Address: NOT APPLICABLE
7)	Type of applicat	ion: NEW OPERATING LICENCE	8)	Operating Licence Number: LGKZN1503000786
9)	Vehicle Type: M	INIBUS	10)	1 X 15 (SEATED) + 0 (STANDING)
11)	Region: DURBA	N WEST		
12.1	2206R62206RK00	0051171 - ST WENDOLINS TO PINETOWN		
	HOSPITAL ROAD LEFT INTO M1 (F RIGHT INTO ALE), LEFT INTO MARIANHILL HOSPITAL TAXI RANK AND BACK II RICHMOND ROAD) TURN LEFT INTO WESTMEAD ROAD, TURN	NTO HO	ROAD) TURN LEFT INTO ABBOT FRANCIS ROAD, TURN RIGHT INTO SPITAL ROAD, TURN LEFT INTO ABBOT FRANCIS ROAD, TURN INTO CIRCUIT ROAD, TURN RIGHT INTO CLARK ROAD, TURN OLD MAIN ROAD, TURN RIGHT INTO ANDERSON ROAD STRAIGHT
	ROAD), TURN LE HOSPITAL ROAD INTO CIRCUIT R	EFT INTO ABBOT FRANCIS ROAD, TURN RIGHT INTO HOSPIT,), TURN LEFT INTO ABBOT FRANCIS ROAD, TURN LEFT INTO OAD, TURN RIGHT INTO CLARK ROAD, TURN RIGHT INTO AL RN RIGHT INTO ANDERSON ROAD STRAIGHT INTO ANDERSC	AL RÓAI M1 (RIC EXANDE	URN RIGHT INTO INTAKE ROAD, TURN LEFT INTO M1 (RICHMOND D, LEFT INTO MARIANHILL HOSPITAL TAXI RANK AND BACK INTO HMOND ROAD) TURN LEFT INTO WESTMEAD ROAD, TURN RIGHT ER ROAD, TURN LEFT INTO M1 (RICHMOND ROAD) BECOMING OLD RANK AND BACK TO KLAARWATER TAXI RANK AND ST
	INTO M1 (RICHM RANK AND BACK WESTMEAD ROA (RICHMOND ROA	IOND ROAD), TURN LEFT INTO ABBOT FRANCIS ROAD, TURN < INTO HOSPITAL ROAD, TURN LEFT INTO ABBOT FRANCIS F	I RIGHT ROAD, TI ARK RO/ SON RO/	AD, TURN RIGHT INTO ALEXANDER ROAD, TURN LEFT INTO M1
	TURN LEFT INTO HOSPITAL TAXI INTO WESTMEA) M1 (RICHMOND ROAD) TURN LEFT INTO ABBOT FRANCIS F RANK AND BACK INTO HOSPITAL ROAD, TURN LEFT INTO AE	ROAD, TU BBOT FR	AN RIGHT TO THORNTREE AVENUE JOINING SAVANNA DRIVE, JRN RIGHT INTO HOSPITAL ROAD, LEFT INTO MARIANHILL IANCIS ROAD, TURN LEFT INTO M1 (RICHMOND ROAD) TURN LEFT K ROAD, TURN RIGHT INTO ALEXANDER ROAD, TURN LEFT INTO
12.2	2206R621004R00	0048151 - ST WENDOLINS - DURBAN VIA JACOBS		
	TURN RIGHT INT QUALITY STREE	TO M1 (HIGGINSON HIGHWAY), TURN LEFT INTO SOUTH COA	ST ROA	RN RIGHT INTO THORNTREE AVENUE JOINING SAVANNA DRIVE, D (R102) TURN LEFT INTO BARRIER LANE, TURN LEFT INTO MITH STREET, TURN RIGHT INTO WARWICK AVENUE TAXI RANK
12.3	2206R62209WC0	0048152 - ST WENDOLINS TO ISIPINGO		
	TURN RIGHT INT	OLINS TAXI RANK TO WELBEDACTH WEST INTO DERMAT RC TO M1 (HIGGINSON HIGHWAY), TURN LEFT INTO SOUTH COA 9 (M35), RIGHT ALEXANDER AVENUE INTO TAXI RANK AND BA	ST ROA	RN RIGHT INTO THORNTREE AVENUE JOINING SAVANNA DRIVE, D (R102) TURN LEFT INTO PRINCE MCWAYIZENI DRIVE, LEFT INTO WELBEDATCH WEST AND ST WENDOLINS TAXI RANK.
12.4	2206R621004R00	0048150 - ST WENDOLINS TO DURBAN		
				ND ROAD) TURN RIGHT INTO N3 TURN LEFT INTO OLD DUCHT LISH MARKET, RIGHT INTO WARWICK AVENUE RANK NO.107 AND
	TURN LEFT INTO STREET, TURN L) OLD DUTCH ROAD, JOINING ALICE STREET TURN RIGHT IN	ITO SOL	R, TURN LEFT INTO M1 (RICHMOND ROAD) TURN RIGHT INTO N3 DIERS WAY, RIGHT INTO PINE STREET, TURN RIGHT INTO RUSSEL ROAD TO ENGLISH MARKET, RIGHT INTO WARWICK AVENUE
	RIGHT INTO N3,	ENDOLINS TAXI RANK ALONG KLAARWATER ROAD, DERMAT TURN LEFT INTO OLD DUTCH ROAD, RIGHT MARKET ROAD, E PROCEED TO TAXI RANK NO.107 AND BACK TO LUGANDA	RIGHT	
	SAVANNA DRIVE TURN RIGHT INT	E, TURN RIGHT INTO M1, TURN LEFT INTO HANS DETTMAN H TO STAPLETON ROAD, TURN RIGHT M13, TURN LEFT INTO N: BEHIND ENGLISH MARKET, RIGHT INTO WARWICK AVENUE	IGHWA\ 3, TURN	TO LUGANDA TURN RIGHT INTO THORNTREE AVENUE JOINING ((M34) INTO LIMPUS ROAD, LEFT INTO (M5) UNDERWOOD ROAD, LEFT INTO OLD DUTCH ROAD, RIGHT MARKET ROAD, RIGHT NK NO.107 AND BACK TO WELBEDATCH WEST AND ST

		transport Department: Transport Province of KwaZulu-Natal		GAZETTE LGKZNG31-2022-NOV REGION: ALL
1)	Application Nur	nber: APP0146278	2)	Gazette Number: LGKZNG31-2022-NOV
3)	Applicant: PB G ID NO. 65020809 Association: MF		4)	Applicant Address: 72 CORBETT CRESCENT WESTGATE PIETERMARITZBURG 3201
5)	Existing Licenc ID NO. 66030554	e Holder: VW GWALA 426089	6)	Existing Licence Holder Address: 72 CORBETT CRESCENT WESTGATE PMB 3201
7)	Type of application	tion: DECEASED TRANSFER	8)	Operating Licence Number: LGKZN1503002318
9)	Vehicle Type: N	IINIBUS	10)	1 X 15 (SEATED) + 0 (STANDING)
11)	Region: DURBA	N WEST		
12.1	22065P22065F10	0052033 - MPUMALANGA – CAMPERDOWN.		
		// MPUMALANGA. 3, P418, CHURCH STREET, VR PLANK SQUARE TO CAMPE	ERDOWN T	AXI RANK – ADJACENT TO CAMPERDOWN STATION (KPC 0021).
		OM CAMPERDOWN TAXI RANK – ADJACENT TO CAMPERI NK SQUARE, SHEPSTONE, BISHOP, P418, N3, P385 TO MF		
12.2	22065K22065K0	0052050 - CHARTER SERVICE.		
	FROM MPUMAL	ANGA TAXI RANK TO POINT WITHIN THE PROVINCE OF K	ZN ONLY.N	O PICKING UP OR SETTING DOWN OF PASSENGERS EN ROUTE.
12.3	22065P22068T10	0052032 - MPUMALANGA - PIETERMARITZBURG (VIA CHUR	RCH STREE	ET).
		M MPUMALANGA, P385, N3, N3/P338 (UMLAAS ROAD) INTE IKWANA (EAST), BOOM STREET TO BOOM / RETIEF TAXI 1		, N3, MARKET ROAD INTERCHANGE, N3, BHAMBATHA (GREYTOWN), (KPC0013).
		OM BOOM / TAXI TERMINAL (KPC0013), BOOM STREET, M HANGE, N3, P385.	IASUKWAN	A STREET (EAST), ECHO ROAD, ORTHMANN, N3, N3/P338 (UMLAAS
	ALTERNATIVE -	INBOUND		
	P338 (UMLAAS F BOOM.	ROAD) INTERCHANGÉ, N3, MARKET ROAD ÌNTERCHANGE	, N3, BHAN	IK KPX0021, VR PLANK SQUARE, SHEPSTONE, BISHOP, P418, N3 / IBATHA (GREYTOWN), CHURCH STREET, MASUKWANA (EAST),
	P338 (UMLAAS F			IK KPX 0021), VR PLANK SQUARE, SHEPSTONE, BISHOP, P418, N3 / TAGE, CHATTERTON, BOSHOFF, BOOM STREET, RETIEF STREET,
	ALTERNATIVE -	OUTBOUND,		
		ET, MASUKWANA (EAST), ECHO, ORTHMANN, N3, N3 / P33 STONE, BISHOP, P418, N3, P385.	38 (UMLAAS	S ROAD) INTERCHANGE, P418, CHURCH STREET, VR PLANK
		: TROAD, OFF-RAMP TO MARKET ROAD, ON-RAMP, ONLY (ALONG THIS SECTION OF THE ROUTE IS NOT PERMITTED		IG OF PASSENGERS IS PERMITTED. THE LOADING OF

		transport		GAZETTE
Q		Department:		LGKZNG31-2022-NOV
-		Transport		REGION: ALL
	MARKAGE SAUR	Province of KwaZulu-Natal		HEGION: ALL
1)	Application Nun	nber: APP0146283	2)	Gazette Number: LGKZNG31-2022-NOV
3)	Applicant: C CE		4)	Applicant Address: PO BOX 289
	ID NO. 57072457 Association: MT	WALUME TAXI ASSOCIATION		PORT SHEPSTONE
				4240
5)	Existing Licence ID NO. NOT APF	e Holder: NOT APPLICABLE PLICABLE	6)	Existing Licence Holder Address: NOT APPLICABLE
7)	Type of applicat	tion: NEW OPERATING LICENCE	8)	Operating Licence Number: NOTAVAILABLE
9)	Vehicle Type: M	INIBUS	10)	1 X 15 (SEATED) + 0 (STANDING)
11)	Region: UGU-O	GWINI		
12.1	22064C2100HE0	0049100 - MTWALUME TO PORT SHEPSTONE		
	RANK (DROP AN		ROAD, TURN R	HEPSTONE AND HIBBERDENE) LEFT INTO HIBBERDENE SPAR TAXI IIGHT INTO BAISLY STREET, RIGHT INTO CONNOR STREET, LEFT SHEPSTONE TAXI RANK.
		DAD, RIGHT INTO ANGLICAN CHURCH ROAD, LEFT INT	O NELSON MA	NDELA AVENUE, RIGHT INTO PORT SHEPSTONE TAXI RANK.
		RGH ROAD INTO INDUSTRIAL AREA, DROP AND PICK A	AND RETURN II	NTO PORT SHEPSTONE TAXI RANK ALONG THE SAME ROUTE.
				EN STREET LEFT INTO DURBAN OLD MAIN ROAD TO HIBBERDENE AT TURTON INTO MTWALUME TAXI RANK.
	LEFT INTO ISIPO	DFU ROAD TO MABHELENI SHAYA MOYA TAXI RANK, D	ROP AND PICI	K UP, AND RETURN TO MTWALUME TAXI RANK.
	FROM MTWALU	, LEFT INTO CONNOR STREET ALONG RIGHT INTO RE		GHT INTO PORT SHEPSTONE OLD MAIN ROAD, RIGHT INTO TINTO PORT SHEPSTONE TAXI RANK AND RETURN ALONG SAME
12.2	22064C22063U0	0047688 - 1.7 FROM MTWALUME TAXI RANK TO UMZUM	ИВЕ	
	STORE PICK AN			T TURN MSWILILI D946, ALONG RETURN FROM KWAHLONGWA INTO ETSHENI D950 PICK AND DROP ALONG KWAHLONGWA
	ALONG KWAHLO	DNGWA TRIBAL AUTHORITY ROAD RIGHT TURN INTO I D CONNOR STREET ALONG RIGHT TURN TO REYNOLD		ONE OLD MAIN ROAD RIGHT TURN INTO BAISLY STREET ALONG NG LEFT TURN TO PORT SHEPSTONE TAXI RANK.
	RETURN JOURN USE THE SAME	IEY ROUTES AS ABOVE. ALL LOCAL ROUTES DROP AND F	PICK UPS.	
12.3	22064C22063V00	0047687 - MTWALUME TO HIBBERDENE		
	INTO N2 FREEW	AY ALONG LEFT TURN INTO HIBBERDENE SPAR TAXI	IZINTO OLD MA RANK.	AIN ROAD, RIGHT TURN INTO MTWALUME STATION 79 RIGHT TURN
12.4	22064C22066V10	0049101 - MTWALUME TO UMZINTO		
	INTO IFAFA BEA		2 FREEWAY, AL	T INTO MTWALUME STATION, NO 79, LEFT INTO N2 FREEWAY, LEFT .ONG N2, LEFT INTO PARK RYNIE AND PROCEED TO UMZINTO
	FROM MTWALU	ME TAXI RANK LEFT INTO AND ALONG UMZINTO OLD I ROAD AND PROCEED RIGHT INTO UMZINTO TAXI RAN		EFT INTO ESPERANZA MAIN ROAD TO UMZINTO, RIGHT INTO
	RIGHT INTO PAP	RK RYNIE OLD MAIN ROAD AND PROCEED TO SCOTTE IG THE SAME ROUTE TO UMZINTO.	BURGH HOSPIT	TAL, RIGHT TURN INTO SCOTTBURGH TAXI RANK, DROP OFF, AND
	INTO N2 FREEW	DAD, R104 FROM UMZINTO, LEFT INTO PARK RYNIE RO		TO N2 FREEWAY, LEFT INTO IFAFA BEACH, R84 DROP AND RETURN IDE OF MTWALUME R79 LEFT INTO PORT SHESPTONE OLD MAIN
		TAXI RANK ALONG MAIN ROAD RIGHT TURN INTO HIE	BERDENE OL	D MAIN RIGHT INTO MTWALUME TAXI RANK.

		transport Department: Transport Province of KwaZulu-Nata	GAZETTE LGKZNG31-2022-NOV REGION: ALL
12.5	2206LS22066V1	0047685 - MTWALUME TO UMZINTO	
	IFAFA BEACH N UMZINTO, RIGH		RIGHT TURN INTO MTWALUME STATION NO.79,LEFT TURN INTO N2 FREEWAY LEFT TURN INTO FREEWAY ALONG LEFT TURN INTO PARK RYNIE UMZINTO 104 ALONG WEST OF PARK RYNIE TO JRN INTO UMZINTO TAXI RANK.
	-OR-		
	RIGHT INTO UM SCOTTBURGH H	ZINTO MAIN ROAD ALONG RIGHT TURI	ITO OLD MAIN ROAD ALONG LEFT TURN INTO ESPERANZA MAIN ROAD TO UMZINTO ALONG N INTO UMZINTO TAXI RANK OR RIGHT TURN INTO PARK RYNIE OLD MAIN ROAD ALONG RGH HOSPITAL RIGHT TURN INTO SCOTTBURGH TAXI RANK DROP OFF OR ALONG O UMZINTO TAXI RANK.
	BACK INTO N2 F	DAD UMZINTO LEFT TURN INTO PARK I	RYNIE ROAD RIGHT TURN INTO N2 FREEWAY ALONG LEFT TURN INTO IFAFA BEACH 84 DROP RIGHT TURN ALONG MTWALUME 79 LEFT TURN INTO PORT SHEPSTONE OLD MAIN ROAD
	-OR-		
	RETURN FROM RANK.	UMZINTO TAXI RANK ALONG MAIN RO	AD RIGHT TURN INTO HIBBERDENE OLD MAIN ROAD ALONG RIGHT TURNS MTWALUME TAXI
12.6	2206LS22067A1	0047684 - MTWALUME TO PORT SHEPS	TONE
	DROP AND PICK	UP THEN TURN LEFT INTO PORT SHE LEFT TURN INTO REYNOLD STREET A	OAD PORT SHEPSTONE AND HIBBERDENE TURN LEFT INTO HIBBERDENE SPAR TAXI RANK PSTONE OLD MAIN ROAD ALONG RIGHT TURN INTO BAISLY STREET RIGHT TURN INTO CONNOR LONG LEFT TURN INTO NELSON MANDELA AVENUE ALONG RIGHT TURN INTO PORT
	-OR-		
			I CHURCH ROAD ALONG LEFT TURN INTO NELSON MANDELA AVENUE ALONG RIGHT TURN INTO ROAD INTO FACTORIES DROP AND PICK BACK INTO PORT SHEPSTONETAXI RANK.

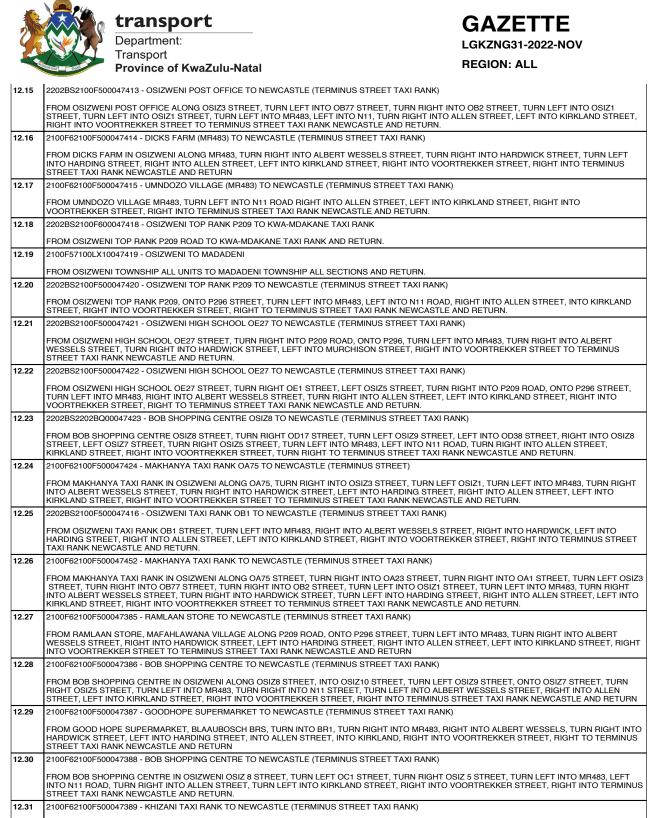
<u> </u>		transport			
25		transport Department:		GAZETTE	
24		Transport		LGKZNG31-2022-NOV	
	State State	Province of KwaZulu-Natal		REGION: ALL	
1)	Application Nun	nber: APP0146284	2)	Gazette Number: LGKZNG31-2022-NOV	
3)	Applicant: NX M ID NO. 80080101		4)	Applicant Address: 1153 FJ SITHOLE ROAD	
		BALI UNIT 13 AND 15 TAXI ASSOCIATION		IMBALI UNIT 2 PIETERMARITZBURG 3201	
5)	Existing Licence ID NO. 78021952	e Holder: MBM MNCULWANE 284080	6)	Existing Licence Holder Address: 1153 FJ SITHOLE ROAD IMBALI 3219	
7)	Type of applicat	tion: NORMAL TRANSFER	8)	Operating Licence Number: LGKZN0403002894	
9)	Vehicle Type: M	INIBUS	10)	1 X 14 (SEATED) + 0 (STANDING)	
11)	Region: UMGUN				
12.1		052428 - IMBALI 13 & 15 TO PIETERMARITZBURG			
	PHASE 1 INBOUND: FROM	A EKUTHULENI ROAD TERMINUS (KPE0195) TO SLAT	TER STREET TA	XI TERMINAL (KPC0023).	
		LENI, SAMELA, PHEZULU, NOZULU, SAMELA, EKUTHI INGALIBALELE (LONGMARKET), RETIEF, PIETERMAR		WILLOWFONTEIN, F.J. SITHOLE, SUTHERLAND, MOSES MABHIDA TREET.	
	OUTBOUND: FR	OM SLATTER STREET TAXI TERMINAL (KPC0023) TO	EKUTHULENI R	OAD TERMINUS (KPE0195).	
	FROM: PIETERM	IARITZ, PINE, MOSES MABHIDA (EDENDALE), SUTHE	RLAND, F.J. SIT	HOLE, WILLOWFONTEIN, ROUTE 9, EKUTHULENI.	
	ALTERNATE RO	UTINGS			
	OUTBOUND:				
	A. FROM PIETERMARITZ, WEST STREET BUS / TAXI STATION, WEST, JABU NDLOVU (LOOP), MOSES MABHIDA (EDENDALE), SUTHERLAND, F.J. SITHOLE, WILLOWFONTEIN ROUTE 9, EKUTHULENI. B. FROM. PIETERMARITZ, WEST STREET BUS / TAXI STATION, WEST, BURGER, MOSES MABHIDA (EDENDALE), SUTHERLAND, F.J. SITHOLE, WILLOWFONTEIN, ROUTE 9, EKUTHULENI. C. FROM PIETERMARITZ, WEST STREET BUS / TAXI STATION, WEST, PRINCE ALFRED, CAMPSDRIFT, MOSES MABHIDA (EDENDALE), SUTHERLAND, SITHOLE, WILLOWFONTEIN, ROUTE 9, EKUTHULENI.				
12.2		052426 - IMBALI TO PIETERMARITZBURG			
	PHASE 4 INBOUND. PHEZULU / NOZULU ROAD TERMINUS (KPE0006) TO SLATTER STREET TAXI TERMINAL (KPC0023).			IAL (KPC0023).	
		FROM PHEZULU, N30, UNNAMED ROAD, N20, RETURN N30, PHEZULU, NOZULU, WILLOWFONTEIN, F.J. SITHOLE, SUTHERLAND, MOSES MABHIDA (EDENDALE), LANGALIBALELE (LONGMARKET), RETIEF, PIETERMARITZ, SLATTER STREET TAXI TERMINAL.			
	OUTBOUND. SLATTER STREE	ET TAXI TERMINAL (KPC0023) TO PHEZULU / NOZULU	J ROAD TERMIN	US. (KPE0006)	
	FROM SLATTER	STREET, PIETERMARITZ, PINE, MOSES MABHIDA (E	DENDALE), SUT	HERLAND, F.J. SITHOLE, WILLOWFONTEIN, NOZULU, PHEZULU	
ALTERNATE ROUTINGS. OUTBOUND. A. PIETERMARITZ, WEST STREET BUS / TAXI STATION, WEST, JABU NDLOVU (LOOP), MOSES MABHIDA (EDENDALE), SUTHE WILLOWFONTEIN, ROUTE 9, ROUTE 6, N30, UNNAMED, N30, PHEZULU.					
), MOSES MABHIDA (EDENDALE), SUTHERLAND, F.J. SITHOLE,			
	B. PIETERMARITZ, WEST STREET BUS / TAXI STATION, WEST, BURGER, MOSES MABHIDA (EDENDALE), SUTHERLAND, F.J. SITHOLI ROUTE 9, ROUTE 6, N30, UNNAMED, PHEZULU.				
12.3	SITHOLE, WILLC	IZ, WEST STREET BUS / TAXI STATION, WEST, PRINC WFONTEIN, ROUTE 9, ROUTE 6, N30, UNNAMED, N30 1052427 - IMBALI 13 & 15 TO PIETERMARITZBURG		MPSDRIFT, MOSES MABHIDA (EDENDALE), SUTHERLAND, F.J.	
12.5	STOCKS PHASE) SLATTER STR	EET TAXI TERMINAL (KPC0023)	
	FROM: PHEZULU	J, N42, UNNAMED ROAD, UNNAMED ROAD, RETURN	UNNAMEND RO	AD, N43, PHEZULU, NOZULU, WILLOFONTEIN F.J. SITHOLE,	
		MOSES MABHIDA (EDENDALE), LANGALIBALELE (LON			
		OM SLATTER STREET TAXI TERMINAL (KPC0023) TO			
		IARITZ, PINE, MOSES MABHIDA (EDENDALE), SUTHE	RLAND, F.J. SIT	HOLE, WILLOWFONTEIN, NOZULU, PHEZULU.	
	ALTERNATE RO				
	SUTHERLAND, F	F.J. SITHOLE, WILLOWFONTEIN, NOZULU.		JABU NDLOVU (LOOP), MOSES MABHIDA (EDENDALE),	
	B. FROM: PIETE NOZULU.	HIMAHILZ, WEST STREET BUS/TAXI STATION, BURGE	R, MUSES MAB	HIDA (EDENDALE), SUTHERLAND, F. J. SITHOLE, WILLOWFONTEIN,	
		C. FROM: PIETERMARITZ, WEST STREET BUS/TAXI STATION, WEST, PRINCE ALFRED, CAMPSDRIFT, MOSES MABHIDA (EDENDALE), SUTHERLAND, F SITHOLE, WILLOWFONTEIN, NOZULU.			

		transport Department: Transport Province of KwaZulu-Natal	GAZETTE LGKZNG31-2022-NOV REGION: ALL
12.4	22069J22068T00	052429 - IMBALI 13 & 15 TO PIETERMARITZBURG	
	ROUTE: EKUTHU WILLOFONTEIN, OUTBOUND: FR		Q7,Q5,Q4, CEDAR, RETURN CEDAR, YELLOWOOD, CEDAR, Q7, ROUTE 9, , LANGALIBALELE (LONGMARKET), RETIEF, PIETERMARITZ, SLATTER JLENI ROAD TERMINUS (KPE0195)
	WILLOWFONTEI B. PIETERMARIT ROUTE 9, EKUTI C. PIETERMARIT	Z, WEST STREET BUS / TAXI STATION, WEST, JABU NDLOVL N, ROUTE 9, EKUTHULENI. Z, WEST STREET BUS/TAXI STATION, WEST, BURGER, MOSI HULENI.	(LOOP), MOSES MABHIDA (EDENDALE), SUTHERLAND, F.J. SITHOLE, ES MABHIDA (EDENDALE), SUTHERLAND, F.J. SITHOLE, WILLOWFONTEIN, D, CAMPSDRIFT, MOSES MABHIDA (EDENDALE), SUTHERLAND, F.J.
12.5	22069J22068T00	052430 - IMBALI 13 & 15 TO PIETERMARITZBURG	
	ROUTE: PHEZUL PIETERMARITZ, OUTBOUND: FR		EIN, F.J. SITHOLE, SUTHERLAND, EDÉNDALE, LONGMARKET, RETIEF,
	ALTERNATE RO	UTINGS.	
	WILLOFONTEIN, B. PIETERMARIT SITHOLE, WILLC C. PIETERMARIT	NOZULU. Z, WEST STREET BUS / TAXI STATION, WEST, PRINCE ALFR WFONTEIN, NOZULU.	(LOOP), MOSES MABHIDA (EDENDALE), SUTHERLAND, F.J. SITHOLE, ED, CAMSDRIFT, MOESES MABHIDA (EDENDALE), SUTHERLAND, F.J. ED, CAMPSDRIFT, MOSES MABHIDA (EDENDALE), SUTHERLAND, F.J.

K		transport		0 A 7FTTF
2		transport Department:		GAZETTE
		Transport		LGKZNG31-2022-NOV
	Additione Suit	Province of KwaZulu-Natal		REGION: ALL
1)	Application Nur	nber: APP0146285	2)	Gazette Number: LGKZNG31-2022-NOV
3)	Applicant: JB N ID NO. 5805285 Association: UN		4)	Applicant Address: PO BOX 10722 UMZINTO KWA ZULU-NATAL
5)	Existing Licenc ID NO. NOT APP	e Holder: NOT APPLICABLE PLICABLE	6)	4200 Existing Licence Holder Address: NOT APPLICABLE
7)	Type of applica	tion: NEW OPERATING LICENCE	8)	Operating Licence Number: LGKZN1003000332
9)	Vehicle Type: N		10)	1 X 15 (SEATED) + 0 (STANDING)
11)	Region: UGU-O	GWINI		
12.1	2209WC2206LS0	00053657 - UMZINTO TO SCOTTBURGH & RETURN.		
12.2	DEPART FROM UMZINTO TAXI RANK, TURN LEFT INTO UMZINTO OLD MAIN ROAD, TURN LEFT INTO UMZINTO PARK RYNIE ROAD, DROP OFF AND PIC UP AT UMZINTO SECONDARY SCHOOL POINT, TURN LEFT INTO COURT ROAD DROP OFF AND PICK UP AN KFOOD MARKET PROCEED AND TURN LEFT INTO R612 DROP OFF AND PICK UP AT UMZINTO PRISON, PROCEED ALONG R612 PICK UP AND DROP OFF AT KWAMELHLOENTOMBI POINT, PROCEED PICK UP AND DROP OFF AT KWA SMITH TURN OFF, PROCEED PICK UP AND DROP OFF AT ELLINGHAM ESTATES TURN OFF, PROCEED ALONG R612, PICK UP AND DROP OFF AT FWA SMITH TURN OFF, PROCEED PICK UP AND DROP OFF AT ELLINGHAM ESTATES TURN OFF, PROCEED ALONG R612, PICK UP AND DROP OFF AT PENNY ROAD (PARK HILL GARAGE) PROCEED ALONG THE SAME ROAD PICK UP AND DROP OFF AT KARIM LANE, PICK UP AND DROP OFF AT HOME AFFAIRS TURN OFF, DROP OFF AND PICK UP AT CAFÉ ERICA AND TOTAL GARAGE POINT, DROP OFF AND PICK UP AND DROP OFF AT HOME AFFAIRS TURN OFF, DROP OFF AND TURN OFF, PROCEED ALONG THRS STREET PARK RYNIE TURN LEFT INTO MAIN STREET, BEACH ROAD, DROP OFF AND PICK UP AT CONVENT ROAD TURN OFF, PROCEED ALONG MAIN STREET AT THE INTERSECTION TURN RIG INTO R102 DROP OFF AND PICK UP AT MONTANA POINT, PROCEED ALONG R102 DROP OFF AT SCOTTBURGH MALLTURN OFF, DROP OFF AND PICK UP AT GJ CROOKES HOSPITAL, PROCEED ON THE SAME ROAD INTO SCOTTBURGH TAXI RANK.			
12.2	(FORWARD JOL	:00053651 - 4. UMZINTO TO MALANGENI AREA JRNEY)		
12.3	FIRST NATIONA THE SAME ROA PICK UP PASSE PROCEED ALOI INTERSECTION INTERSECTION DICK UP PASSE DROP OFF AT N OFF AND PICK U ALONG D13 RO. ROAD, DROP OI MHANGAMKHUI UNNAMED ROA ROAD, DROP OI AND PICK UP AT INTO ESPERAN. ROAD INTERSE THE SAME ROA PICK UP AT UM. BANK. DROP OF PROCEED ALOI	L BANKS, TURN LEFT INTÖ ESPERANZA SEZELA ROAD, DRO D, DROP AND PICK UP PASSENGERS AT ESPERANZA OLD NGERS AT DRIFT STORE, PROCEED ALONG THE SAME ROA NG THE SAME ROAD, DROP AND PICK UP PASSENGERS AT I , DROP AND PICK UP PASSENGERS AT MAHLUBI STORE (K DROP AND PICK UP PASSENGERS AT MALUUBI STORE (K DROP AND PICK UP PASSENGERS AT NALOVINI, DROP OF NGERS AT SHABALALA POINT, PROCEED ALONG THE SAME I2 SEZELA OFF-RAMP, PROCED ALONG R102, DROP OFF AND PICK UP AT NKOMBO INTERSECTION, TURN LEFT INTO D13. AD, DROP OFF AND PICK UP AT NKOMBO INTERSECTION TH FF AND PICK UP AT KWAMNGOMA TURN RIGHT INTO D13 RO U SCHOOL. PROCEED ALONG D13 ROAD UNTIL THE INTERE D, DROP OFF AND PICK UP AT KWATHUSI, DROP OFF AND F FF AND PICK UP AT KWATHUSI, DROP OFF AND P FF AND PICK UP AT KWATHUSI, DROP OFF AND P FF AND PICK UP AT KWATHUSI, DROP OFF AND P CHON CHANGWENI), DROP OFF AND PICK UP AT EZIMANGWEI CTION (PLANGWENI), DROP OFF AND PICK UP AT EZIMANGWEI CTION (PLANGWENI), DROP OFF AND PICK UP AT ECHIBINI, D, DROP OFF AND PICK UP AT ESPERANZA LD SUGAR MILL,	DP AND I MILL, DR MILL, DR D, DROD EZIMANC WAHLAN F AND P E ROAD, ND PICK DROP C EN TUR DROP C MIL DROP C NI, DROP C DROP C DROP C DROP C DROP C DROP C DROP C DROP C DROP C DROP C D PICK UP	P AND PICK UP PASSENGERS AT D13 INTERSECTION (PLANGWENI), GWENI, DROP OFF AND PICK UP PASSENGERS AT BENEVA VITI), DROP OFF AND PICK UP PASSENGERS AT KWAJIJI VICK UP PASSENGERS AT GLIBENI INTERSECTION, DROP OFF AND DROP AND PICK UP AT N2 ON RAMP, PROCEED INTO R102 ROAD, UP PASSENGERS AT OLD SEZELA ROAD INTERSECTION, DROP OFF AND PICK UP AT KWASHANGE LOADING ZONE, PROCEED N RIGHT INTO AN UNNAMED ROAD, PROCEED ALONG THE SAME IOCEED ALONG THE SAME ROAD, PICK UP AND DROP OFF AT N WITH ESPERANZA SEZELA ROAD, CROSS OVER TO THE AT MNGQUBUZENI CIRCLE, PROCEED ALONG THE UNNAMED IPOUND, DROP OFF AND PICK UP AT MAGUNDENYANA, DROP OFF SNEVA ESPARANZA SEZELA ROAD INTERSECTION, TURN LEFT OFF AND PICK UP AT PLANGWENI AND ESPERANZA SEZELA POFF AND PICK UP AT DRIFT STORE TURN OFF. PROCEED ALONG 'OFF AND PICK UP AT SOMKHANDI HOSPITAL. DROP OFF AND P OFF AND PICK UP AT SANDARD BANK AND FIRST NATIONAL P AT CURRY BAR, DROP OFF AD PICK UP AT CHECKOUT.
	FORWARD JOU			
	FROM UMZINTC PARKING AREA TEMPLE ROAD, PROCEED ALON PROCEED ALON DROP OFF AND ON THE SAME F	TAXI RANK, TURN RIGHT INTO UMZINTO OLD MAIN, TURN L , PROCEED TO THE UMZINTO OLD MAIN ROAD AND TURN L DROP OFF AND PICK UP PASSENGERS AT HAZELWOOD ST NG THE D153 ROAD, THEN DROP OFF AND PICK UP AT KARII NG THE D153 ROAD THEN DROP OFF AND PICK UP PASSENC PICK UP PASSENGERS AT KWA MAKHANYA, PROCEED ALC	eft, alc Ore, pr MS, pro Gers at Ng the Rop off	O RIVERSIDE PARK, DROP OFF AND PICK UP PASSENGERS AT THE ONG THE MAIN ROAD, DROP OFF AND PICK UP PASSENGERS AT ROCEED ALONG THE OLD MAIN ROAD, TURN LEFT INTO D153 ROAD, ICEED ALONG D153 ROAD, DROP OFF AND PICK UP AT OQALWENI, GODENI, DROP OFF AND PICK UP PASSENGERS AT MALUNGISA, SAME D153, DROP OFF AND PICK UP AT KWA NGCOBO, PROCEED AND PICK UP PASSENGERS AT KWAMVUBU ESIQIWINI, PROCEED BINI.
	FORWARD JOU	RNEY.		
	PROCEED ALON PASSENGERS A ALONG THE SA KWAMALUNGIS ROAD (D153), T SAME ROAD, PI	NG THE SAME ROAD, PICK UP AND DROP OFF PASSENGERS NT KWANGCOBO STORE, PROCEED ALONG THE SAME ROAD ME ROAD, PICK UP AND DROP OFF PASSENGERS AT KWAM A, PROCEED PICK UP AND DROP OFF AT OQALWENI, PROCI URN RIGHT INTO UMZINTO OLD MAIN ROAD, PICK UP AND D	S AT KW/ D, PICK U AKHANY EED ANI PROP OF OCEED	JP AND DROP OFF PASSENGERS AT EDIPHWINI RANK, PROCEED (A, PROCEED PICK UP AND DROP OFF PASSENGERS AT D PICK PASSENGERS AT KARIMS, PROCEED ALONG THE SAME F PASSENGERS AT HAZELWOOD STORE, PROCEED ALONG THE ALONG THE OLD MAIN ROAD, TURN RIGHT INTO RIVERSIDE PARK

		transport Department: Transport Province of KwaZulu-Natal	GAZETTE LGKZNG31-2022-NOV REGION: ALL
12.4		0053656 - 9. UMZINTO TO PORT SHEPSTONE	
	BOUNDARY, TUI MISSION UMZUM INTERSECTION	RN LEFT INTO R102, DROP OFF ONLY AT HIB MBE ROAD, DROP OFF ONLY AT THE INTERS AND R102, DROP OFF ONLY AT SOUTH POR	D, TURN LEFT INTO ESPERANZA TO SEZELA ROAD, TURN RIGHT TO (N2) SOUTH BERDENE ALONG R102, DROP OFF ONLY, AT THE INTERSECTION OF R102 PAIRVIEW ECTION OF R102 AND UMZUMBE STATION ROAD, DROP OFF MELVILLE ROAD , TURN OFF ALONG R102, DROP OFF ONLY AT THE SEA PARK ALONG R102, TURN RIGHT RIVE, TURN RIGHT INTO RYDER ROAD, PROCEED INTO THE RANK, OFFLOAD AND PICK UP.
	RETURN JOURN	EY.	
	INTO COLLEY ST LEFT INTO ESPE SHABALALA, DR	TREET, TURN LEFT INTO BAZLEY STREET, LI ERANZA SEZELA RAOD, DROP OF AT BURTO	URN LEFT INTO SHEPSTONE STREET, TURN RIGHT INTO REYNOLD STREET, TURN RIGHT IFT AGAIN INTO R102, TURN RIGHT AGAIN IN N2 FREEWAY NORTH BOUNDARY, TURN N INTERSECTION OF ESPERANZA SEZELA AND R102, DROP OFF AT KWA NYUSWA AT JUNCTION, TURN RIGHT INTO UMZINTO OLD MAIN ROAD, TURN RIGHT INTO UMZINTO D OFF LOAD PASSENGERS.
12.5	2209WC21004R0	0053648 - UMZINTO TO DURBAN	
	R6129 (PARK RY INTO JEFFELS F INTO PRINCE MU MANGOSUTHU H S.J.SMITH HOST COAST ROAD, T PROCEED ALON	INIE IXOPO ROAD), TÜRN LEFT INTO R104, T IOAD, DROP OFF POINT AT THE INTERSECTI CWAYIZENI DRICE, DROP OFF POINT EZIMBU IIGHWAY, DROP OFF POINT AT THE UMLAZI 'EL ENTRANCE, PROCEED ALONG THE SOUT HEN TURN LEFT INTO EDWIN SWALES VC DI	ITO OLD MAIN ROAD, TURN LEFT INTO PARK RYNIE – UMZINTO ROAD, TURN LEFT INTO IEN INTO N2 FREEWAY NORTH BOUND, TURN LEFT INTO JOYNER ROAD, TURN RIGHT DN OF PROSPECTION ROAD, TURN RIGHT INTO OLD SOUTH COAST ROAD, TURN LEFT IZINI TAXI RANK, PROCEED ALONG PRINCE MCWAYIZENI DRIVE, TURN RIGHT INTO TEHUIS HOTEL ENTRANCE, PROCEED ALONG SOUTH COAST ROAD, DROP OFF POINT AT H COAST, DROP OFF POINT AT MEREBANK RAILWAY STATION, PROCEED ALONG SOUTH RIVE, PROCEED TO UMBILO ROAD DROP OFF POINT AT KING EDWARD ENTRANCE, ALE STREET, TURN LEFT INTO WARWICK AVENUE, TURN RIGHT INTO THE RANK NO 2900-
	(RETURN JOUR	NEY)	
	INTERSECTION LEFT INTO THE RIGHT INTO R61	WITH SMITH STREET, TURN RIGHT INTO SOU R100, TURN RIGHT INTO R120, DROP OFF PC	DURBAN, TURN LEFT INTO WEST STREET, TURN RIGHT INTO PARK STREET AT THE JTHERN FREEWAY (M4), LEFT INTO THE N2 SOUTH BOUND, PROCEED STRAIGHT, TURN INT AT THE GJ CROOKES HOSPITAL ENTRANCE, PROCEED ALONG THE R102, TURN SON ENTRANCE, TURN RIGHT INTO PARK RYNIE UMZINTO ROAD, TURN RIGHT INTO RANK AND OFF LOAD THE PASSENGERS.
12.6	DEPART FROM U D13 ROAD, PRO ENTRANCE, PRO KELSO CLINIC S SAME ROAD AT RIGHT INTO R10 HOLIDAY RESOR	CEED, TURN LEFT INTO R102, DROP OFF AN OCEED AT TEA GARDEN, DROP OFF AND PIC HELTER, PROCEED AND TURN RIGHT INTO I HAPPY WANDERERS CARAVAN PARK CIRCL 2, DROP OFF AND PICK UP AT ABRAMS FAR	DLD MAIN ROAD, TURN LEFT INTO ESPERANZA SEZELA ROAD PROCEED, TURN LEFT INTO D PICK UP AT SELBOURNE HOTEL GOLF CLUB, DROP AND PICK UP AT UMDONI PARK K UP AT AIRES NURSERY TURN OFF, PROCEED ALONG R102, DROP OFF AND PICK UP AT GELSO STATION ROAD, DROP OFF AND PICK UP AT THE STATION, PROCEED ALONG THE E, DROP OFF AND PICK UP PASSENGERS, TURN BACK ALONG STATION ROAD, TURN M, TURN OFF, PROCEED ALONG R102, DROP OFF AND PICK UP AT ELLINGHAM ESTATE ALFWAY SERVICE STATION, PROCEED RIGHT INTO R612, PROCEED STRAIGHT TO PARK
	INTO R102, DRO STATION ROAD, PASSENGERS A NKOMBO POINT	PARK RYNIE STATION, TURN LEFT INTO R612 P OFF AND PICK UP PASSENGERS AT ABRA TURN OFF PROCEED ALONG R102, DROP O T PENNINGTON TEA GARDENS, TURN OFF,	R, DROP OFF AND PICK UP PASSENGERS, AT PARK RYNIE SERVICE STATION, TURN LEFT MS FARMS, PROCEED ALONG R102, DROP OFF AND PICK UP PASSENGERS AT KELSO FF AND PICK UP PASSENGERS AT THE CLINIC SHELTER, DROP OFF AND PICK UP PROCEED, TURN RIGHT INTO D13 ROAD, DROP OFF AND PICK UP PASSENGERS AT TION, TURN RIGHT INTO SEZELA ESPERANZA ROAD, TURN RIGHT AGAIN INTO OLD MAIN

		transport Department:		GAZETTE LGKZNG31-2022-NOV	
~	ALSONE SHOP	Transport Province of KwaZulu-Natal		REGION: ALL	
1)	Application Number: APP0146301			Gazette Number: LGKZNG31-2022-NOV	
3)	Applicant: TW Z ID NO. 70112109 Association: OS		4)	Applicant Address: P.O BOX 621 NEWCASTLE	
5)	Existing Licence ID NO. 55073154	e Holder: MS MHLAMBI 494087	6)	2940 Existing Licence Holder Address: PO BOX 50130 OSIZWENI	
				2952	
7)		tion: NORMAL TRANSFER	8)	Operating Licence Number: LGKZN0103001141	
9)	Vehicle Type: M		10)	1 X 15 (SEATED) + 0 (STANDING)	
11)	Region: AMAJU				
12.1		0047405 - NEWCASTLE (TERMINUS STREET) TO NEWCASTLE		,	
	TUGELA STREE	TLE TAXI HANK, TEHMINUS STHEET, LEFT INTO KIHKLAND S T (INCANDU PARK), RIGHT INTO HJ VAN ECK STREET, LEFT STREET, LEFT INTO VICTORIA ROAD, RIGHT INTO ALLEN S	INTO AC		
12.2	2100F62100F500	0047390 - KHUZANI TAXI RANK TO NEWCASTLE (TERMINUS \$	STREET	TAXI RANK) ALTERNATIVE	
	STREET, TURN		FT INTO	STREET, TURN LEFT INTO OSIZ5 STREET, TURN RIGHT INTO OSIZ 2 N11 ROAD, TURN RIGHT INTO ALLEN STREET, TURN LEFT INTO IREET TAXI RANK NEWCASTLE AND RETURN.	
12.3	2100F62100F500	0047391 - ENHLOKWENI SCHOOL TO NEWCASTLE (TERMINU	S STREE	T TAXI RANK)	
	LEFT INTO MR48	83, TURN RIGHT INTO ALBERT WESSELS STREET, RIGHT IN	TÓ HARE	RIGHT INTO OSIZ 2 STREET, TURN LEFT INTO P296 STREET, TURN WICK STREET, LEFT INTO HARDING STREET, RIGHT INTO ALLEN TO TERMINUS STREET TAXI RANK NEWCASTLE AND RETURN.	
12.4	2100F62100F500	0047392 - OSIZWENI POST OFFICE TO NEWCASTLE (TERMIN	US STRE	ET TAXI RANK)	
	LEFT INTO MR48	FROM OSIZWENI POST OFFICE OSIZ3 STREET, TURN RIGHT INTO OSIZ 2 STREET, TURN RIGHT INTO OB 2 STREET, TURN LEFT OSIZ 1 STREET, TURN LEFT INTO MR483, TURN LEFT INTO N11 ROAD, RIGHT INTO ALLEN STREET, LEFT INTO KIRKLAND STREET, TURN RIGHT INTO VOORTREKKER STREET TO TERMINUS STREET TAXI RANK NEWCASTLE AND RETURN			
12.5	2202BQ2207BP1	2202BQ2207BP10189241 - NEWCASTLE TO DUNDEE			
	FROM NEWCAS	FROM NEWCASTLE TAXI RANK, LEFT KIRKLAND, RIGHT ALLEN STREET, RIGHT N11, LEFT R621 LEFT R68 TO DUNDEE TAXI RANK AND RETURN			
12.6	2100F52100F500047403 - NEWCASTLE (TERMINUS STREET TAXI RANK) TO NEWCASTLE (KIRKLAND STREET)				
	WESSELS, RIGH	FROM NEWCASTLE TAXI RANK TERMINUS STREET, LEFT KIRKLAND STREET, RIGHT ALLEN STREET, LEFT OAK STREET (ARBOR PARK), LEFT ALBER WESSELS, RIGHT HARDWICK, LEFT ALLEN, LEFT KIRKLAND TO TAXI RANK.			
12.7		2100F52100F500047404 - NEWCASTLE TO NEWCASTLE (TERMINUS STREET TAXI RANK)			
	DRIVE, LEFT BO	FROM NEWCASTLE TAXI RANK, RIGHT INTO SUTHERLAND STREET, RIGHT INTO KIRKLAND STREET, ONTO HATHORN STREET, LEFT PANORAMA DRIVE, LEFT BOUNDRY ROAD (LENNOXTON), RIGHT INTO LINK STREET, INTO HOSPITAL STREET, LEFT INTO SUTHERLAND STREET, RIGHT INTO TERMINUS STREET TAXI RANK NEWCASTLE AND RETURN.			
12.8	2100F62100F500	0047417 - GROOTGELUK SCHOOL TO NEWCASTLE (TERMINU	JS STRE	ET TAXI RANK)	
				TURN LEFT INTO MR483, LEFT INTO N11 ROAD, RIGHT INTO ALLEN T TO TERMINUS STREET TAXI RANK NEWCASTLE AND RETURN.	
12.9		0047406 - MANZANA SCHOOL TO NEWCASTLE (TERMINUS S			
12.10	STREET, RIGHT	FROM MANZANA SCHOOL ONTO OSIZ 5, LEFT INTO MR483, RIGHT INTO ALBERT WESSELS STREET, RIGHT INTO ALLEN STREET, LEFT INTO KIRKLANE STREET, RIGHT INTO VOORTREKKER STREET TO TERMINUS STREET TAXI RANK NEWCASTLE AND RETURN. 2100F62100F500047407 - KOBANE SCHOOL TO NEWCASTLE (TERMINUS STREET TAXI RANK)			
12.10	FROM KABANE	SCHOOL, BLAAUBOSCH ONTO P209, LEFT INTO P296, LEFT	MR483, L	.EFT INTO N11, RIGHT INTO ALLEN STREET, LEFT INTO KIRKLAND,	
12.11		RIGHT INTO VOORTREKKER STREET TO TERMINUS STREET TAXI RANK NEWCASTLE AND RETURN. 2202BS2100F600047408 - OSIZWENI TAXI RANK TO UTRECHT TAXI RANK			
	FROM OSIZWEN	FROM OSIZWENI TAXI RANK, RIGHT INTO MR483, LEFT R34, RIGHT TO UTRECHT TAXI RANK AND RETURN.			
12.12	2100F62100F500	2100F62100F500047410 - DLANGALALA SHOPPING CENTRE TO NEWCASTLE (TERMINUS STREET TAXI RANK)			
	TURN RIGHT IN HARDWICK STR	FROM DLANGALALA SHOPPING CENTRE, INVERNESS FARM, ONTO OSIZ9 STREET, TURN LEFT INTO OD38 STREET, TURN LEFT INTO OSIZ5 STREET, TURN RIGHT INTO OSIZ2 STREET, TURN LEFT INTO P296 STREET, TURN LEFT INTO MR483, RIGHT INTO ALBERT WESSELS STREET, TURN RIGHT INTO HARDWICK STREET, LEFT INTO HARDING STREET, RIGHT INTO ALLEN STREET, LEFT INTO KIRKLAND STREET, RIGHT INTO VOORTREKKER STREET TO TERMINUS STREET TAXI RANK NEWCASTLE AND RETURN.			
12.13	2100F62100F500	0047411 - MEMEZANI STORE TO NEWCASTLE (TERMINUS ST	REET TA	XI RANK)	
	STREET, LEFT II			HT INTO ALBERT WESSELS STREET, RIGHT INTO HARDWICK KLAND STREET, RIGHT INTO VOORTREKKER STREET, RIGHT INTO	
12.14	2100F62100F500	0047412 - JAKALASPAN TO NEWCASTLE (TERMINUS STREET	TAXI RA	NK)	
	FROM JAKALASPAN, ENYONINI CHURCH ALONG MR483, LEFT INTO N11 ROAD, RIGHT INTO ALLEN STREET, INTO KIRKLAND STREET, RIGHT INTO VOORTREKKER STREET, RIGHT INTO TERMINUS STREET TAXI RANK NEWCASTLE AND RETURN.				



FROM KHIZANI TAXI RANK IN OSIZWENI OSIZ 5 STREET, TURN RIGHT INTO A 075 STREET, TURN RIGHT INTO OSIZ 3 STREET, TURN LEFT OSIZ 1 STREET, TURN LEFT INTO MR483, TURN RIGHT INTO ALBERT WESSELS STREET, TURN RIGHT INTO HARDWICK STREET, LEFT INTO HARDING STREET, RIGHT INTO ALLEN STREET, TURN LEFT INTO KIRKLAND STREET, INTO VOORTREKKER STREET, RIGHT TO TERMINUS STREET TAXI RANK NEWCASTLE AND RETURN.



transport

Department: Transport **Province of KwaZulu-Natal**



2202BQ2206LS10189243 - NEWCASTLE TO DURBAN 12.32 FROM NEWCASTLE TAXI RANK TURN LEFT INTO KIRKLAND THEN TURNS RIGHT INTO ALLEN STREET THEN TURNS RIGHT INTO N11 THEN TURNS LEFT INTO N3 THEN TURNS LEFT INTO ALICE STREET THEN TURNS LEFT INTO ALBERT STREET THEN TURNS RIGHT INTO UMGENI ROAD DURBAN TAXI DANK NUR DETUNN TAXI RANK AND RETURN. 12.33 2202BQ22076I10189247 - NEWCASTLE TO NONGOMA FROM NEWCASTLE TAXI RANK TURN LEFT INTO KIRKLAND THEN TURNS RIGHT INTO ALLEN STREET THEN TURNS LEFT INTO N11 THEN TURNS RIGHT INTO MR483 THEN TURNS RIGHT INTO R34 THEN TURNS LEFT INTO R33 THEN ONTO R69 THEN TURNS RIGHT INTO R618 TO NONGOMA TAXI RANK AND RETURN. 12.34 2202BQ2207J810189248 - NEWCASTLE TO PAULPIETERSBURG FROM NEWCASTLE TAXI RANK TURN LEFT INTO KIRKLAND THEN TURNS RIGHT INTO ALLEN THEN TURNS LEFT INTO N11 THEN TURN LEFT INTO MR483 THEN TURN RIGHT INTO R34 THEN TURN LEFT INTO R33 THEN TURN RIGHT INTO DUMBE TAXI RANK IN PAUL PIETERSBURG AND RETURN. 12.35 2202BQ2202BQ00189240 - UTRECHT TO NEWCASTLE FROM UTRECHT TAXI RANK INTO R34 THEN INTO MR483 THEN INTO N11 THEN INTO ALLEN STREET THEN RIGHT INTO VOORTREKKER STREET THEN TO TERMINAS STREET TAXI RANK IN NEWCASTLE. 12.36 2202BQ2207GY10189245 - NEWCASTLE TO NQUTHU FROM NEWCASTLE TAXI RANK TURN LEFT INTO KIRKLAND THEN TURNS RIGHT INTO ALLEN STREET THEN TURNS LEFT INTO N11 THEN TURNS RIGHT INTO MR483 THEN TURNS RIGHT INTO R34 ONTO NKANDE ROAD TO NQUTHU TAXI RANK AND RETURN. 12.37 2202BQ2207XJ10189246 - NEWCASTLE TO EMPANGENI FROM NEWCASTLE TAXI RANK, TURN LEFT INTO KIRKLAND STREET THEN TURN RIGHT INTO ALLEN STREET THEN TURN LEFT INTO N11 THEN TURN RIGHT INTO MR483 THEN TURN RIGHT INTO R34 THEN TO THE TAXI RANK IN EMPANGENI AND RETURN.

		transport Department: Transport Province of KwaZulu-Natal		GAZETTE LGKZNG31-2022-NOV REGION: ALL
1)	Application Num	ber: APP0146311	2)	Gazette Number: LGKZNG31-2022-NOV
3)	Applicant: BW K ID NO. 72011555 Association: MA		4)	Applicant Address: P O BOX 436 NQUTHU 1335
5)	Existing Licence Holder: NOT APPLICABLE 6) Existing Licence Holder Address: ID NO. NOT APPLICABLE NOT APPLICABLE			
	Type of applicat Vehicle Type: M Region: AMAJUE		8) 10)	Operating Licence Number: LGKZN0103000285 1 X 15 (SEATED) + 0 (STANDING)
12.1	2100F52207J5100 FROM NEWCAST ACROSS TERMIN PROCEED STRA TURN LEFT AT C	957625 - NEWCASTLE (MADADENI 6) TO VRYHEID TLE TAXI RANK AND FROM MADADENI SECTION 6 TO NUS STREET, INTO VOORTREKKER STREET, TURN I IGHT VIA ARBOR PARK SUBURBS, TURN LEFT ENTE	LEFT AT KIRKLAN ER N11 ROAD PR TURN THE SAME	M NEWCASTLE TAXI RANK IN NEWCASTLE PROCEED STRAIGHT ND STREET, TURN RIGHT AT ALLAN STREET (MAIN STREET) OCEED STRAIGHT, TURN RIGHT INTO P483 PROCEED STRAIGHT ROAD TO CAVERN ROBOT, TURN LEFT AT ROBOT, ENTER P483 N ENTER R34 ROAD PROCEED.
12.2	FROM NEWCAST TURN RIGHT TO	N11, TURN LEFT TO HELPMEKKAR, TURN TO PETE	RS ROAD, TURN	LEFT TO KIRKLAND STREET, TURN RIGHT ENTER ALLEN STREET, RIGHT TO COLENSE ROAD, TURN LEFT TO R103, ENTER RT TAXI RANK. RETURN WITH THE SAME ROUTE TO NEWCASTLE.
12.3	FROM NEWCAST			ENTER VOORTREKKER STREET TURN LEFT AT KIRKLAND STREET T, TURN LEFT ENTER LADYSMITH APPROVED TAXI RANK RETURN
2.4	2100F522068T10 FROM NEWCAST STREET, TURN F INDUSTRIAL, TU	057628 - NEWCASTLE TO PITERMARITZBURG. TLE APPROVED TAXI RANK PROCEED ACROSS TER RIGHT ENTER ALLEN STREET, TURN LEFT TO N11, T	URN LEFT TO HE	ENTER VOORTREKKER STREET, TURN LEFT TO KIRKLAND ELPMEKKAR ROAD, TURN RIGHT TO PETERS ROAD THROUGH HURCH STREET, TURN LEFT TO EAST STREET ENTER IEWCASTLE.
12.5	2100F52206LS10057629 - NEWCASTLE TO DURBAN FROM NEWCASTLE APPROVED TAXI RANK, PROCEED ACROSS TERMINUS STREET, TURN RIGHT AT VOORTREKKER STREET, TURN LEFT INTO KIRKLAND STREET, TURN RIGHT ENTER ALLEN STREET PROCEED STRAIGHT, TURN RIGHT TO N11, TURN LEFT TO HELPMEKKAR, TURN RIGHT TO PETERS ROAD, TURN RIGHT TO COLENSO ROAD, TURN LEFT TO R103, TURN LEFT TO N3, TURN LEFT TO ALICE STREET, TURN LEFT TO ALBERT ROAD, TURN RIGHT TO MNGENI ROAD ENTER APPROVED DURBAN TAXI RANK CORNER OF UMNGENI ROAD AND OSBORN ROAD. RETURN WITH THE SAME ROUTE TO NEWCASTLE.			
12.6	 2202BR2202BR00057631 - MADADENI TO ALL SECTIONS FROM MADADENI SHOPPINE SHOPPING CENTRE TO ALL SECTIONS WITHIN MADADENI TOWNSHIP. PICK AND DROP TO AND FROM AND TURN TO MADADENI SHOPPINE SHOPPING CENTRE. 			ENI TOWNSHIP. PICK AND DROP TO AND FROM AND TURN TO
12.7	2202BQ2100F500057632 - NEWCASTLE TAXI RANK TO NEWCASTLE TOWNLANDS FROM TAXI RANK INTO TERMINUS STREET TURN LEFT AT VOORTREKKER STREET TURN LEFT INTO KIRKLAND STREET, TURN LEFT INTO ALLEN STREET, PROCEED STRAIGHT TURN RIGHT AT DRAKENSBURG DRIVE PROCEED STRAIGHT, VIA MONTE VISTA, TURN LEFT INTO AQUAMARINE DRIV TURN RIGHT INTO AMETHYST ROAD PROCEED STRAIGHT TURN RIGHT AT DRAKENSBURG DRIVE, TURN LEFT INTO VICTORIA ROAD PROCEED STRAIGHT VIA AMAJUBA LODGE, CHECKERS SHOPPING CENTRE, TURN RIGHT AT ROBOT INTO ALLEN STREET PICK AND DROP TO AND FROM. RETURN WITH SAME ROUTE TO NEWCASTLE TAXI RANK.			
12.8	2100F52207610057639 - NEWCASTLE TO NONGOMA MADADENI TO SECTION 6 IN NEWCASTLE TO NONGOMA. FROM MADADENI SECTION 6 IN NEWCASTLE TO NONGOMA. FROM MADADENI SECTION 6 PROCEED STRAIGHT TO CAVAN FARM ROBOT, TURN LEFT ROAD INTERSECTION ENTER P483 ROAD, VIA OSIZWENI TO UTRECHT, TURN RIGHT AT UTRECHT ROAD INTERSECTION ENTER R34 ROAD PROCEED STRAIGHT VIA NHLAZADELO SCHOOL, TURN LEFT AT BLOOI RIVER ENTER R33 AND R34 TO VRYHEID PROCEED STRAIGHT AT CROSS ROADS BEFORE REACHING VRYHEID ON REACHING R34 ROAD PROCEED STRAIGHT VIA BHEKUZULU TOWNSHIP ENTER R69 ROAD LOUWSBURG, PROCEED STRAIGHT VIA DRIEFONTEIN, VIA CORONATION, TURN RIGHT ENTER R618 ROAD VIA NGOME FOREST, VIA BENEDICT HOSPITAL TO NONGOMA TOWN PROCEED STRAIGHT ENTER NONGOMA TAXI RANK, RETUR SAME ROUTE TO MADADENI SECTION 6 AND NEWCASTLE.			
12.9	2100F521005B10057640 - NEWCASTLE TO EMPANGENI. FROM MADADENI SECTION 6 AND NEWCASTLE TAXI RANK. FROM NEWCASTLE TAXI RANK PROCEED ACROSS TERMINUS STREET INTO VOORTREKKER STREET, TURN LEFT AT KIRKLAND STREET, TURN RIGHT AT ALLEN STREET PROCEED STRAIGHT VIA ARBOR PARK SUBURB, TURN LEFT INTO N11 ROAD PROCEED STRAIGHT TURN RIGHT TO P483 ROAD VIA BLAAUBOSCH OSIZWENI TO UTRECHT, TURN RIGHT AT UTRECHT ROAD INTERSECTION ENTER R34 ROAD PROCEED STRAIGHT TURN LEFT AT BLOODRIVER ENTER R33 ROAD AND R34 PROCEED STRAIGHT VIA STILWATER BP GARAGE ON ROAD TO VRYHEID, TURN RIGHT AT CROSS ROADS BEFORE ENTERING VRYHEID PROCEED ON R34 ROAD VIA VRYHEID PROCEED STRAIGHT VIA MELMOTH, TURN LEFT AT ENKWALINI NDUNDULU AREA PROCEED STRAIGHT ON R34 ENTER EMPANGENI MAIN ROAD TURN RIGHT AT BOXER SHOPPING CENTER ENTER ?A? TAXI RANK EMPANGENI, RETURN SAME ROUTE TO MADADENI SECTION 6 NEWCASTLE.			
12.10				
2.11	NAMAHADI STREET ENTER INTO APPROVED TAXI RANK IN FRANKFORT AND RETURN USING THE SAME ROUTE.			
0.10	LENNOXTON WI	TH ROAD P39 TO NORMANDIEN PICK AND DROP RE		HERLAND STREET TURN RIGHT WITH SCOTT STREET TO SAME ROUTE.
12.12	2 2202BQ2207B500057663 - NEWCASTLE TO UTRECHT FROM NEWCASTLE TAXI RANK WITH VOORTREKKER STREET TURN LEFT TO 34 KIRKLAND STREET AND TURN LEFT TO 31 ALLEN STREET AND TURN LEFT TO JOIN N11 ROAD TURN RIGHT TO UTRECHT ROAD AND TURN LEFT TO UTRECHT INTO APPROVED TAXI RANK AND RETURN BACK USING THE			

		transport	CAZETTE
235		Department:	GAZETTE
		Transport	LGKZNG31-2022-NOV
	Sisterune Stuff	Province of KwaZulu-Natal	REGION: ALL
12.13	2202BR2202BR0	0057620 - MADADENI (JOBSTOWN / EN	ASONDEZA) TO MADADENI
	PRIMARY SCHO VIA ISCOR HOS PROCEED STRA MASONDEZA. AI CLINIC, TURN R SECTION 1 TAXI	OL, PROCEED ACROSS THEKU RIVIA M TEL (INGQAYI HOSTEL) PROCEED STRA IGHT TURN LEFT SHOPRITE CHECKER LTERNAIVE ROUTE FROM KWAMDLALC IGHT AT ROAD INTERSECTION PROCEE I RANK VIA EKHUZANI, VIA EMBONGOLI OCEED STRAIGHT ENTER MAGISTRATE	I ROAD D1335, VIA ZUKA TRUST FARM, TURN LEFT JOBSTOWN SCHOOL AND ISIKHALISEZWE S. ASKRAAL PROCEED STRAIGHT, ENTER SECTION MADADENI, TURN RIGHT AT ISCOR HOSTEL, JIGHT TURN LEFT AT EMATSHENI AMHLOPHE, TURN RIGHT AT CORNER HOUSE KWAMDLALOSE S ENTER CHECKERS APPROVED TAXI RANK OFF-LOAD AND RETURN WITH SAME ROUTE TO SE CORNER HOUSE PROCEED STRAIGHT VIA CHECKERS SHOPPING CENTER, VIA SECTION 3 D STRAIGHT VIA KWASIBALI TURN LEFT AT METHODIST CHURCH PROCEED STRAIGHT VIA VENI, VIA BP GARAGE, VIA IKHWEZI SECTION, VIA MADADENI POLICE STATION AT THE ROBOT AND WELFARE OFFICE PARKING AND LOAD / OFFLOAD. RETURN THE SAME ROUTE TO
12.14	2202BR2202BR0	0057621 - MADADENI TO MADADENI (SI	BHASHA KILBARCHAN)
		STLE TAXI RANK, TURN LEFT INTO TERI IT AT ALLEN STREET.	IINUS STREET, TURN RIGHT AT VOORTREKKER STREET, TURN LEFT AT KIRKLAND STREET,
	ALTERNATIVE.		
	HOSPITAL NEW VILLAGE RETUR INGAGANE ROA PROCEED STRA	CASTLE PRISON TURN RIGHT INTO ALL RN SAME ROUTE ACROSS N11, LEFT IN D, TURN LEFT TO KILBARCHEN GOLF C	INUS STREET, TURN LEFT AT SUTHERLAND STREET, TURN LEFT AT HOSPITAL VIA PROVINCIAL EN STREET, PROCEED TURN RIGHT INTON11 LADYSMITH ROAD, TURN RIGHT TO INDIAN TO KILBARCHEN VILLAGE, TURN LEFT AT 4TH AVENUE RETURN SAME ROUTE TURN LEFT INTO LUB RETURN SAME ROUTE TURN LEFT, AT BUTHELEZI STREET VIA OLD POWERSTATION. N LEFT INTO INGAGANE CLUB INTO 3RD AVENUE AT INGAGANE TOWNSHIP OFFICE RETURN
	ALTERNATIVE.		
	STREET, PROCE HOSPITAL STRE ROAD TO MADA PROCEED STRA	EED STRAIGHT TURN LEFT AT SUTHER EET PROCEED STRAIGHT TURN RIGHT J DENI, OSIZWENI AND UTRECHT, TURN NIGHT ENTER VEZIBUHLE SETTLEMENT	OSS TERMINUS STREET, TURN LEFT AT VOORTREKKER STREET, TURN RIGHT AT KIRKLAND AND STREET VIA PICK N PAY SHOPPING CENTER VIA TECHNIKON SA. TURN LEFT AT ALLEN STREET VIA ARBOR PARK SUBURB, TURN LEFT ENTER N11 TURN RIGHT INTO P483 RIGHT KARBOCHEM VIA KARBOCHEM PROCEED STRAIGHT VIA ROY POINT CEMETERY, (KNOWN AS EMPONGPONGWENI) RETURN WITH THE SAME ROUTE TO NEWCASTLE RN RIGHT TO BALLANGEIGCH AND RETURN AND TURN LEFT TO VEZIBUHLE.
12.15	FROM MADADEL MUNICIPALITY C METHODIST CH AT KWAMABOY/ CLINIC, AND PH ZENZELE SHOP LEFT AT AMAZU ENTERPRISE, TI UTRECHT VIA N STRAIGHT VIA C RESTAURANT A POST OFFICE (C VIA LONG HOME DEPOT. ON THE DEPOT. ON THE	DFFICES. TURN RIGHT AT BP GARAGE I URCH. SECTIONS 1 PROCEED STRAIGH A. VIA EHASHINI STOP. VIA ST HOHN C OCEED VIA MADADENI LIBRARY, VIA B PING CENTER, TURN RIGHT AND TURN LU HIGH SCHOOL, TURN RIGHT AT RO. URN RIGHT AT MADADENI BREWERY V INE MILE STOP, VIA BLAAUBOSCH ARE DHUBIMFUNDO S. P. SCHOOL AND VIA 3 ND HLANGANANI SHOPPING CENTRE, JSIZWENI) AND S.A.P. S. STATION, TURN ES HOUSING, TURN RIGHT AT MATSHEI THIRD ROAD FROM KHUZANI SHOPPIN ER HOUSE, VIA 5 STAR CENTRE AND F	ISTRATE OFFICE, MADADENI TOWNSHIP, TURN LEFT ENTER ROAD BETWEEN SECTION 2 AND PROCEED STRAIGHT VIA IMBONGOLWENI CHURCH, VIA KHUZANI SHOPPING CENTRE VIA IT AT FOUR WAY STOP ON ROAD BETWEEN RIVERSIDE HOUSES AND SECTION 3 TURN RIGHT IURCH, TURN RIGHT AT CHECKERS SHOPPING CENTER VIA CLINIC SECTION 3, TURN LEFT AT ER WHOLESALE DEPORT, VIA MAZIBUYE TESTING STATION. PROCEED STRAIGHT, AT LEFT VIA MADADENI HOSPITAL ROAD BETWEEN SECTION 6 AND MADADENI HOSPITAL, TURN NO INTERSECTION (ROAD BETWEEN SECTION 6 AND SECTION 7), VIA MADODA SHOPPING A MOYOMUHLE TAXI RANK, TURN LEFT AT THE ROBOT ENTER ROAD TO OSIZWENI AND A, TURN RIGHT AT EMPANGENI, TURN LEFT AT THE ROBOT ENTER ROAD TO OSIZWENI AND A, TURN RIGHT AT EMPANGENI, TURN LEFT ENTER OSIZWENI TOWNSHIP (SOUTH), PROCEED OLANI HIGH SCHOOL. TURN RIGHT AT KWAMASHU STOP. TURN LEFT AT MPHAZIMA PROCEED STRAIGHT, TURN RIGHT AT ROAD INTERSECTION VIA OSIZWENI BUSINESS ARE, VIA LEFT PROCEED STRAIGHT TO TOP TANK, TURN LEFT KWAMBHOKO (SAND SUPPLY DEPORT) (ETSHENI SECTION, VIA KWA BOB SHOPPING CENTRE, AND MASKOPHASINI, TURN LEFT AT G CENTRE, TURN RIGHT VIA KWAMAKHANYA SHOPPING CENTER, TUNN RIGHT AT KWA RE STATION OSIZWENI, AND TURN RIGHT AT T.V. LIQUOR STORE. PROCEED STRAIGHT VIA SANGEN AND AND AND AND AND AND AND AND AND AN
12.16	2100F52202BQ0	0057623 - NEWCASTLE TO NEWCASTLE	(IMPONDO/BAHLOKAZI)
	STREET, VIA PIO PROCEED VIA C CHEMSFORD R CHEMPSFORD F SAME ROAD R63 RIGHT AT CHEL	CK N PAY SHOPPING CENTRE, PROCEE IALTEX GARAGE (PETROL), VIA RICHVII DAD, VIA FARMERS ASSOCIATION AUC GOAD, PROCEED STRAIGHT. AT CHEMF 21 FROM HAIGH SCHOOL VIA CHEMSF(MSFORD DAM. RETURN WITH THE SAM	HT AT TERMINUS STREET, TURN LEFT AT GURTHERLAND STREET, TURN RIGHT AT SCOTTS D STRAIGHT VIA CAPRICORNA HOTEL, ENTER BOUNDARY STREET AT LENOXTON TOWNSHIP, WC CIVIC HALL, VIA BABS SCRAP YARD, VIA NCANDU COMBINED SCHOOL, TURN LEFT AT TION SALE, TURN RIGHT TO ROAD D502 TO EKUSENI YOUTH DEVELOPMENT CENTRE, ENTER SFORD DAM, TURN RIGHT INTO ROAD R621 TO BAHLOKAZI HIGH SCHOOL. RETURN WITH THE SPORD DAMER WORKS. RETURN WITH THE SAME ROUTE FROM GIJIMA SCHOOL R621, TURN E ROUTE TO NEWCASTLE APPROVED TAXI RANK.
12.17		0057624 - MADADENI TO NEWCASTLE	
	RIGHT ENGULU LEFT AT LOKOT INTERSECTION, AT EYETHU MOO CENTRE ENTER CRIPPLE CENTE MAGISTRATES (MATUKUSA NEV EMABHODINI PF VIA KADBRO VE PROCEED STRA TURN LEFT AT F	BENI ÖR KUSAKUSA ENTER M-SECTION HWAYO BRICK & TILE SUPPLY, TURN R ENTER ROAD BETWEEN SECTION 7 (L TORS SPARES. PROCEED STRAIGHT O I ROAD BETWEEN SECTION 5 MADADER RE, VIA CIRCUIT OFFICE, VIA AMAJUBA DFFICE, VIA MADADENI POLICE STATIO V SETTLEMENT, TURN RIGHT KEYWAY ROCEED STRAIGHT VIA ENGINE GARAG HICLE TESTING ENTER HARDWICK STT HICHT, TURN LEFT KINGS HOTEL ENTER	IAKHULUKHULU SUPERMARKET, TURN LEFT AT THE CORNER PROCEED STRAIGHT, TURN 17, VIA EYAKHO SHOPPING COMPLEX PROCEED STRAIGHT VIA EKHAMDUZE STORE, TURN IGHT AT EKHAMDUZELIQUOR STORE ENTER L SECTION PROCEED, STRAIGHT TURN RIGHT, AT 0 AND SECTION 6, TURN LEFT PROCEED STRAIGHT, VIA AMAZULU HIGH SCHOOL, TURN LEFT N ROAD BETWEEN MADADENI HOSPITAL AND SECTION 6, TURN LEFT AT ZENZELE SHOPPING 11 HOSPITAL, PROCEED STRAIGHT TURN RIGHT ENTER ROAD SECTION 5 AND OPEN VELD, VIA 12 FECHNOLOGY CENTRE PROCEED STRAIGHT TURN LEFT, VIA AMAJUBA COLLEGE, VIA N PROCEED STRAIGHT ACROSS ROBOT, TURN RIGHT ON P443 ROAD, TO NEWCASTLE, VIA ROBOT ENTER ASIPHEPHE ROAD PROCEED STRAIGHT ENTER ALBERT WESSELS DRIVE, VIA E, PROCEED STRAIGHT ACROSS AWS YTOP TURN RIGHT AT ROBOT INTO FARADAY STREET, 14 FECH, TURN OR PROCEED STRAIGHT, VIA VLAM CRESCENT TURN RIGHT AT HARDWICK STREET 14 HARDING STREET PROCEED STRAIGHT, TURN LEFT. ALLEN STREET PROCEED STRAIGHT, DRTREKKER STREET PROCEED STRAIGHT TERMINUS ENTER APPROVED NEWCASTLE TAXI
12.18	FROM APPROVE KIRKLAND STRE INTO P483 ROAL BLOOD RIVER P	EET, TURN RIGHT AT ALLEN STREET PF D VIA OSIZWENI TO UTRECHT, TURN RI 'ROCEED STRAIGHT ACROSS R33 ROA	D STRAIGHT ACROSS TERMINUS STREET INTO VOORTREKKER STREET, TURN LEFT AT OCEED STRAIGHT, VIA ARBOR PARK SUBURB. TURN LEFT ENTER N11 ROAD, TURN RIGHT GHT AT UTRECHT ROAD INTERSECTION ENTER ROAD R34 ROAD. PROCEED STRAIGHT AT D ENTER P54 ROAD TO NQUTHU, TURN LEFT AT KWAGRACE SHOPPING CENTRE PROCEED T TO MONDLO TAXI RANK. RETURN SAME ROUTE TO NEWCASTLE.
12.19	FROM APPROVE KIRKLAND STRE RIGHT INTO P48	EET, TURN RIGHT AT ALLEN STREET PF 33 ROAD VIA OSIZWENI ROAD TO UTRE R CROSSROAD PROCEED ACROSS R33	D STRAIGHT ACROSS TERMINUS STREET INTO VOORTREKKER STREET, TURN LEFT AT OCEED STRAIGHT, VIA ARBOR PARK SUBURB, TURN LEFT ENTER N11 ROAD THEN TURN CHT, TURN RIGHT AT UTRECHT ROAD INTERSECTION ENTER R34 ROAD. PROCEED STRAIGHT 8 ROAD ENTER P54 ROAD TO NQUTHU APPROVED TAXI RANK DESTINATION, RETURN SAME



×.				
3		transport		GAZETTE
5		Department: Transport		LGKZNG31-2022-NOV
~	AND	Province of KwaZulu-Natal		REGION: ALL
1)	Application Nun	nber: APP0146313	2)	Gazette Number: LGKZNG31-2022-NOV
3)	Applicant: JS NJ ID NO. 61060156		4)	Applicant Address: P O BOX 23
		PENDLE TAXI ASSOCIATION		IMPENDLE
-	Evicting Licono	e Holder: NOT APPLICABLE	•	3227 Existing License Holder Address
5)	ID NO. NOT APP		6)	Existing Licence Holder Address: NOT APPLICABLE
7)			8)	Operating Licence Number: LGKZN0403001645
9) 11)	Vehicle Type: M Region: UMGUN		10)	1 X 9-16 (SEATED) + 0 (STANDING)
12.1		0051024 - 1. INGUGA TO PIETERMARITZBURG		
	FORWARD ROU	TE.		
			VAXABA S	STORE FROM THERE PROCEED INTO (D1227) PASS INGUGA
	PRIMARY SCHO PASS EQUTSHIN EQUTSHINI BRID	OL, OKHALWENI THEN PROCEED TO EBHALEKISI FROM OK NI LOCATION CROSS KWA-NGIVI RIVER AND THEN PASS KV	(HALWEN VA-K.ZUL (D1227)	II TURN RIGHT INTO (A1881) CROSS EQUTSHINI RIVER AND THEN U THEN TURN LEFT INTO (D1226) THEN PROCEED TILL CROSS AT EBHALEKISI AND THEN PROCEED PASS KWAMHLAKUVANA
	RETURN.			
	LEADING TO SH PROCEED UNTIL LOCATIONS: EP BRIDGE, ENTOK	ALLFISH TO PICK UP AND SETTING DOWN AND THEN RETU L TURN LEFT INTO (P127) AT THE INTERSECTION OF (D1226 AYIPINI AND (D1234),EMBALIYEZWE STORE, KWA-BHENCE,	JRN ALOI 6) AND (P KWAQWI	IN LEFT TO REJOIN (D1226) AND THEN PROCEED INTO (A1880) NG THE SAME ROAD TILL TURN LEFT TO REJOIN (D1226) THEN 127)THEN PROCEED TILL PASS THE FOLLOWING DISTRICTS OR EBEDE, BRINGTON, STHUNJWANA, MOABULAGUDU, KWA-KHETHA FT INTO MAFAHLENI STREET AND THEN LEFT INTO IMPENDLE TAXI
	ALTERNATIVE.			
	AND (P127), THE ROAD, TURN LE GEBHASI STORI FOLLOWING LO EDENDALE ROA HAVELOCK TAX TAXI RANK TO E DROP OFF PASS	EN PROCEED STRAIGHT INTO (P127), PASS KWA-GOMANE, FT INTO (R617) BULWER ROAD, THEN PROCEED PASS THE E, BOSTON FARMERS EXCHANGE AND BOSTON POLICE ST CATIONS: KWASANTI CLINIC, ELANDSKOP, TAYLORS HALL, D, DAMBUZA, EDENDALE HOSPITAL, PLESSISLAER AND PL I RANK TO DROP OFF AND THEN PROCEED INTO PINE STR JROP OFF AND THEN TURN RIGHT INTO HAVELOCK STREE SENGERS ALONG THE ROUTE, TURN RIGHT INTO CHAPEL 3	(D14), PF FOLLOV ATION, T KWA-GE ESSISLA EET, TUF T, TURN STREET,	AIGHT INTO (P130), PROCEED TILL THE INTERSECTION OF (P130) NOCEED TILL THE INTERSECTION OF (P127) AND (R617) BULWER VING LOCATIONS: BOSTON CALTEX SERVICE STATION, KWA- UINN RIGHT INTO (P7), ELANDSKOP, ELANDSKOP ROAD, PASS THE IZUBUSO, KWA-VULISAKA, HENLY DAM, PROCEEED INTO (M70), ER INDUSTRIAL, MASONS MILL, CAMPS DRIFT, TURN INTO RN LEFT INTO HAVELOCK STREET, TURN LEFT INTO HAVELOCK RIGHT INTO PINE STREET, TURN LEFT INTO CHURCH STREET, TO LEFT INTO (M70) LONGMARKET STREET, PROCEED TILL TURN TO HAVELOCK STREET, TURN LEFT INTO CHURCH STREET, TO LEFT INTO (M70) LONGMARKET STREET, PROCEED TILL TURN TO HAVELOCK STREET, TURN LEFT INTO HAVELOCK TAXI RANK TO
	RETURN ROUTE	<u>.</u>		
	STREET, TURN	RIGHT INTO (M70), EDENDALE ROAD, THEN OPERATE AS P		N LEFT INTO BAVERSTOCK STREET, TURN LEFT ITO RAILWAY VARD ROUTE ALL THE WAY BACK TO IMPENDLE TAXI RANK.
12.2	22068T21004R10	0051026 - INGUGA TO DURBAN.		
	FROM (M70) EDI INTO MARKET R CAMPERDOWN, KLOOF, DROP C CROMPTON STF PAVILLION, SHE ROAD, OFFLOAI	ENDALE ROAD, THE PROCEED INTO RING ROAD, PROCEED IOAD, PROCEED INTO (N3) FREEWAY (EAST BOUND) AND P CATO-RIDGE, PEACE VALLEY, TURN LEFT INTO (M13) FREI OFF PASSENGERS ONLY, TURN LEFT INTO (M31) OLD MAIN REET, TURN LEFT TO REJOIN (M13) FREEWAY TOWARDS E, RWOOD, TURN LEFT INTO (M13) BEREA ROAD NORTH TO () to muf Pass the Eway, pi Road in Ast the Dff-loai T into m	ROCEED TILL PASS POLO PONY, HILLCREST TURN OFF, GILLITS, PINETOWN, DROP OFF PASSENGERS ONLY, TURN RIGHT INTO N PROCEED LEFT INTO (N3) DURBAN, PROCEED, PASS WESTVILLE, J ONLY ALONG THE ROUTE, PROCEED INTO (M13), OLD DUTCH ARKET ROAD, TURN RIGHT INTO SMITH STREET, LEFT INTO
	RETURN.			
	AND PROCEED		NTO CAN	VILLIAMS ROAD, TURN RIGHT INTO MOORE ROAD, TURN RIGHT NONGATE ROAD, PROCEED INTO (N3) FREEWAY (WEST BOUND), O IMPENDLE TAXI RANK TO INGUGA LOCATION.

		transport Department: Transport Province of KwaZulu-Natal	GAZETTE LGKZNG31-2022-NOV REGION: ALL
12.3	22068T22068T00	051029 - IMPENDLE AND DISTRICTS TO UNDERBERG	
	FORWARD ROU	TE.	
	ROUTE (29), TILI MKHOMAZANA,	L CROSS INZINGA BRIDGE, TURN RIGHT AND OPERATE AS F	RIGHT INTO (R130), TURN RIGHT INTO (P127), THE OPERATE AS PER PER ROUTE (31) TILL PASS (P247), BROTENI STORE, BUSHSIDE, NGQIYA, DCEED INTO (P126) SANI ROAD, PASS HIMEVILLE, TURN LEFT INTO (R617), N RIGHT INTO OLD MAIN ROAD TAXI RANK IN UNDERBERG.
	ALTERNATIVE R	OUTE.	
			NG TO (IMBALIYEZWEIN), TURN LEFT INTO (D1234), LEADING TO SWAMP, EJOIN (P127), THEN OPERATE AS PER ROUTE (33) ALL THE WAY TO
			NTO OLD MAIN ROAD, PROCEED STRAIGHT INTO (R617), TURN RIGHT INTO TO IMPENDLE DISTRICTS AND IMPENDLE TAXI RANK.
12.4	22068T22068T00	051032 - SWAMP TO IMPENDLE	
	RIGHT INTO (P1:		ROCEED STRAIGHT ALONG THIS ROAD, TURN RIGHT INTO (P127), OR TURN WE – IN), TURN RIGHT INTO (P127), THEN OPERATE AS PER ROUTE (34)
		E TAXI RANK, TURN RIGHT INTO MAFAHLENI STREET, TURN TE BACK TO SWAMP	RIGHT INTO (P130), TURN RIGHT INTO (P127), THEN OPERATE AS PER

		transport		GAZETTE		
2		Department:				
		Transport				
	ALISTIKUME SAULE	Province of KwaZulu-Natal		REGION: ALL		
1)	Application Nun	nber: APP0146315	2)	Gazette Number: LGKZNG31-2022-NOV		
	Applicant: TP Z ID NO. 75061513		4)	Applicant Address: 1857 MSHAYAZAFE		
		ANDA TAXI OWNERS ASSOCIATION		INANDA 4310		
	Existing Licence ID NO. NOT APP	Holder: NOT APPLICABLE	6)	Existing Licence Holder Address: NOT APPLICABLE		
7)	Type of application: NEW OPERATING LICENCE 8) Operating Licence Number: LGKZN1403000524					
	Vehicle Type: M		10)	1 X 15 (SEATED) + 0 (STANDING)		
,	Region: GREAT					
12.1	CONGO TO DUF FROM THE STAF TURNING RIGHT TURN LEFT INTO AND PROCEED TO C ALTERNATIVELY UMGENI ROAD,- STREET, LEFT II SOLDIER'S WAY WARWICK AVEN RUSSEL STREE	TING POINT AT EMSTHEBHENI TAXI RANK ON M25/MR93 'INTO UN-NAMED ROAD AND PROCEED TO CONGO AND D MR93, ALONG MR93, INTO KWAMASHU HIGHWAY (M25), TO SOLDIER'S WAY TAXI RANK), OR (RIGHT INTO LEOPOL ENTENARY ROAD TAXI RANK), OR (RIGHT INTO LEOPOL (LEFT INTO ARGYLE ROAD, RIGHT INTO BRICKHILL ROAD NTO ORDNANCE ROAD, LEFT INTO SOLDIER'S WAY, RIGH TAXI RANK).SOLDIER'S WAY, RIGHT INTO QUEEN STREE IUE, INTO CENTENARY ROAD AND PROCEED TO CENTER IUE, INTO LEOPOLD SREET, RIGHT INTO WARWICK AV	, ALONG MI RETURN AI INTO NOR' D STREET D, INTO POI IT INTO POI T, INTO RU ARY ROAD /ENUE, INTO	R93 AROUND THE CIRCLE, TURNING RIGHT INTO M27, ALONG M27, ONG THE SAME ROUTE TURNING LEFT INTO M27, ALONG M27, IFL COAST ROAD (R12), INTO UMGENI ROAD,-(INTO SOLDIER'S WAY RIGHT INTO WARWICK AVENUE, INTO CENTENARY ROAD, AND NT ROAD, RIGHT INTO BAY TERRACE, RIGHT INTO STANGER EEN STREET, RIGHT INTO FIELD STREET AND PROCEED TO SSEL STREET, LEFT INTO LEOPOLD STREET, RIGHT INTO TAXI RANK. SOLDIER'S WAY, RIGHT INTO PINE STREET, INTO D CENTENARY ROAD AND PROCEED TO CENTENARY ROAD TAXI ALICE STREET, RIGHT INTO SOLDIER'S WAY AND PROCEED TO		
	SOLDIER'S WAY			ALICE STREET, RIGHT INTO SOLDIER'S WAY AND PROCEED TO		
12.2	NAMIBIA TO DUI FROM THE STAF POLICE STATIO ROAD TO NAMIE NEWLANDS EXF M21 OFF-RAMP, ALONG UMGENI	RTING POINT AT EMTSHEBHENI TAXI RANK ON M25/MR93 V, ALONG NEWLANDS EXPRESS WAY, TURNING INTO F16 BIA, CONTINUE ALONG AN UN-NAMED ROAD, TURN RIGHT RESS WAY, INTO MR93, ALONG MR93, INTO KWAMASHU CONTINUE ALONG THE OFF-RAMP TO THE INTERSECTIC ROAD AND CONTINUE AS PER (1.4) OR (1.5) ABOVE.	, ALONG M TREE ROA INTO F16 HIGHWAY (R93 AROUND THE CIRCLE, PROCEED STRAIGHT PASSING INANDA D, ALONG F16 TREE ROAD, TURNING LEFT INTO AN UN-NAMED TREE ROAD, RIGHT INTO NEWLANDS EXPRESS WAY, ALONG M25), ALONG M25, TURN RIGHT INTO N2, ALONG N2, LEFT INTO 9 (UMGENI ROAD), LEFT INTO M19, INTO UMGENI ROAD (R102),		
12.3	INANDA GLEBE/ TRAFFIC CIRCLI DRIVE, ALONG INTO ITHENDE D	E, INTO NEWLANDS EXPRESS WAY (P138), PASSING INAN BHEKUZULU DRIVE, TURN LEFT INTO A ROAD LEADING T PRIVE PASSING THE FIRST LEFT, TURNING LEFT JUST BE	DA POLICE O NAMIBIA FORE ETHI	I TAXI RANK ON M25/MR93, ALONG THE M25, PASSING THE STATION-(INTO EMASTEBHISINI OR TURN LEFT INTO BHEKUZULU AND RETURN TURNING TO BHEKUZULU DRIVE OR TURNING LEFT BMBENI BUTCHERY, ALONG THIS ROAD UNTIL THE T-JUNCTION ND PROCEED TO TAXI RANK IN EMTSHEBHENI ON M25/MR93.		
12.4	FROM EMTSHEE	0049217 - EMTSHEBHENI TO UMHLANGA ROCKS : HENI TAXI RANK ON M25/MR93, ALONG MR93, INTO KWA FF-RAMP TO THE M41, RIGHT INTO THE M41, ALONG THE XKS DRIVE, INTO LIGHTHOUSE ROAD, LEFT INTO TANAGE	M41, LEFT	HWAY (M25), ALONG THE M25, LEFT INTO THE N2, ALONG THE N2, INTO AN OFF-RAMP TO UMHLANGA ROCKS DRIVE, LEFT INTO AN APPROVED TAXI RANK ON TANAGER WAY.		
12.5	FROM ANY OF T INTO MR93, ALC ALONG THE N3, RIGHT INTO SOI RETURN ROUTE 4.1. FROM CENT REVERSE. 4.2. FROM SOLD IN 4.1 5. FROM ANY OF	INTO OLD DUTCH ROAD ? (LEFT INTO CENTENARY ROAD LDIERS WAY AND PROCEED TO SOLDIERS WAY TAXI RAN S: ENARY ROAD TAXI RANK RETURN TO WESTERN FREEW, IERS WAY TAXI RANK INTO PINE STREET AND PROCEED THE ABOVE STARTING POINTS TO DURBAN : VIA NORTH NG THE MR93, INTO KWAMASHU HIGHWAY (M25), ALONG	5 TURN RIG O AND PROO IK AND RET AY, M3 ANE TO THE WI I COAST RO	RETURN TO STARTING POINT ALONG THE SAME ROUTE IN ESTERN FREEWAY (N3) AND RETURN TO THE STARTING POINT AS		
12.6	FROM EMTSHEE LEFT INTO AN C UMHLANGA ROUTE UMHLANGA ROUTE UMHLANGA ROU ALTERNATE 1 RIGHT INTO THE (M25), RIGHT IN ALTERNATE 2 UMHLANGA ROU INTO MR93 AND RESTRICTION	FF-RAMP TO THE M41, RIGHT INTO THE M41, ÅLONG THE CKS DRIVE, INTO LIGHTHOUSE ROAD, LEFT INTO TANAGE EXS TO EMTSHEBHENI DVED TAXI RANK IN TANAGER WAY, ALONG TANAGER WA XS DRIVE, E ON-RAMP TO THE M41, ALONG THE M41, LEFT INTO THE TO KWAMASHU HIGHWAY, ALONG M25, INTO MR93, AND F CKS DRIVE, RIGHT INTO BLACKBURN ROAD, RIGHT INTO I PROCEED TO EMTSHEBHENI TAXI RANK ON M25/MR93. WN OF PASSENGERS ON UMHLANGA ROCKS DRIVE AND	E M41, LEFT ER WAY TO AY, RIGHT I E N2, ALONI PROCEED T NORTH CO.	NTO LAGOON DRIVE, RIGHT INTO LIGHTHOUSE ROAD, INTO		
12.7		0049220 - PUTCO DEPORT TO DURBAN VIA MSHAYAZAFE				
		RIGHT BEFORE DEPART, PROCEED ALONG THE NARRO		AMSHAYAZAFE (OLD CASSIM STORE), PROCEED ALONG THAT ND RETURN TURNING RIGHT INTO M25 AND PROCEED AS IN (1.4)		

	transport Department: Transport	GAZETTE LGKZNG31-2022-NOV
4	Province of KwaZulu-Natal	REGION: ALL
12.8		OAD LEADING TO THE OLD PUTCO DEPORT, ALONG THIS ROAD TURNING LEFT , AT THE T-JUNCTION TURN RIGHT PROCEEDING UNTIL THE T-JUNCTION
12.9	AMATIKWE(SS), AND RETURN ALONG M27, TURN LEFT INTO MR93, ALC	ND THE CIRCLE, PROCEED TURNING RIGHT INTO M27, AND PROCEED TO NG MR93, INTO KWAMASHU HIGHWAY(M25), ALONG M25, RIGHT INTO N2, NANDA ROAD, ALONG INANDA ROAD, INTO SEA COW LAKE ROAD, RIGHT INTO
12.10	2206OA21004R00049210 - NYONI THWELENYE TO DURBAN	
		TO M27, ALONG M27, LEFT INTO MR93, ALONG MR93, INTO MR936, INTO TO INANDA ROAD(M21) OFF-RAMP, LEFT INTO INANDA ROAD, ALONG INANDA
12.11	2206OA21004R00049213 - EMSTHEBHENI TO DURBAN VIA EMACHOBEN	I (INANDA) / GWALA'S HOUSE
		93, ALONG MR93,AROUND THE CIRCLE, PROCEED STRAIGHT PASSING INANDA WLANDS EXPRESS WAY, TURNING LEFT INTO DALMENY ROAD, CONTINUE
	RETURN.	
	RETURN ALONG NEWLANDS EXPRESS WAY, INTO MR93, ALONG MR93 N2,LEFT INTO M25 OFF-RAMP, (LEFT INTO M21 (INANDA ROAD), ALONG	WAY, PROCEED ALONG NEWLANDS EXPRESS WAY TO GWALA'S HOUSE AND , INTO KWAMASHU HIGHWAY (M25), ALONG M25, RIGHT INTO N2, ALONG M21, INTO SEA COW LAKE ROAD, RIGHT INTO NORTH COAST ROAD, RIGHT N LEFT INTO M19 (UMGENI ROAD) INTO UMGENI ROAD (R102), ALONG UMGENI
12.12	2206OA21004R00049214 - NGONGWENI TO DURBAN	
	P138, TURING RIGHT AFTER PASSING EMASTEBHENI, CONTINUE ALON CONTINUE ALONG THE ROAD TURNING RIGHT INTO OLD MACHOBENI	ROAD, ALONG OLD MACHOBENI ROAD, TURN LEFT NEAR THE OLD POST JE PASSING VUSUKUKHANYA PRIMARY SCHOOL. AT THE T-JUNCTION WITH M27
12.13	2206LS2206OA00049231 - RETURN ROUTES: DURBAN TO INANDA (EMT	SHEBHENI TAXI RANK)
		D ALBERT STREET, INTO UMGENI ROAD (R102) INTO NORTH COAST ROAD, SHEBHENI TAXI RANK AND TO ANY OF THE STARTING POINTS MENTIONED IN
	OR	
		NNONGATE ROAD INTO THE N3, ALONG THE N3 (WEST BOUND), INTO THE N2, 125AND PROCEED AS IN (1.4.) ABOVE IN REVERSE TO THE STARTING POINT.
12.14	2206LS2206OA00049232 - FROM CENTENARY ROAD TAXI RANK.	
		ERT STREET INTO UMGENI ROAD, INTO NORTH COAST ROAD, INTO KWAMASHU D TO ANY OF THE STARTING POINTS MENTIONED ON THE FORWARD JOURNEY
	OR	
		POLD STREET, INTO CANONGATE ROAD, INTO THE N3 ALONG THE N3 (WEST Y (M25), ALONG THE M25 AND PROCEED A IN (1.5) ABOVE IN REVERSE TO THE
12.15	2206O52206LS00049239 - CENTENARY TO SOLDIERS WAY FROM ANY OF THE ABOVE STARTING POINTS TO DURBAN:VIA NORTH ALONG M25,INTO NORTH COAST ROAD, INTO UMGENI ROAD AND CON	COAST ROAD:INTO MR93,ALONG THE MR93, INTO KWAMASUH HIGHWAY (M25) TINUE AS PER (1.4)OR(1.5).
12.16	2206OA21004R00049208 - 1. MTSEBHENI TO DURBAN VIA EKUKHANYEN	И.
	ALONG M27 AND PROCEED INTO EKUKHANYENI, RETURN ALONG M27, ALONG M25, RIGHT INTO N2, ALONG THE N2, TURNING LEFT AT THE O	ALONG MR93, AROUND THA CIRCLE, PROCEED AND TURNING RIGHT INTO M27, TURNING LEFT INTO MR93, ALONG MR93, INTO KWAMASHU HIGHWAY(M25), FF-RAMP TO M21(INANDA ROAD), LEFT INTO INANDA ROAD, INTO SEA COW ND CONTINUE AS PER(1.4) OR (1.5)BELOW, PICKING UP AND DROPPING OFF EN
12.17	2206OA2206LS00049211 - 1.4 MTSHEBHENI TO DURBAN VIA NGOQOKA	ΖΙ.
	M27, LEFT INTO MR93/M25, ALONG M25, INTO KWA-MASHU HIGHWAY(N ROAD)OFF-RAMP, LEFT INTO M21, INTO SEA COW LAKE ROAD, RIGHT	R93,ALONG MR93 AROUND THE CIRCLE, TURNING RIGHT INTO M27, ALONG 125), TURN RIGHT INTO N2, ALONG THE N2, TURN LEFT INTO THE M21 (INANDA NTO NORTH COAST ROAD, INTO SOLDIER'S WAY AND PROCEED TO SOLDIER'S WICK AVENUE, INTO CENTENARY ROAD AND PROCEED TO CENTENARY ROAD

		transport Department: Transport Province of KwaZulu-Natal		GAZETTE LGKZNG31-2022-NOV REGION: ALL
1)	Application Nun	nber: APP0146319	2)	Gazette Number: LGKZNG31-2022-NOV
3)	Applicant: NP M ID NO. 55020408 Association: KL		4)	Applicant Address: P.O BOX 1193 EZAKHENI 3381
5)	Existing Licence ID NO. 50111655	e Holder: ALBERT MKHESHENI MTHABELA 595085	6)	Existing Licence Holder Address: P O BOX 1193 EZAKHENI KWAZULU-NATAL
				3381
7)	Type of applicat LICENCE	ion: DECEASED TRANSFER AND NEW OPERATING	8)	Operating Licence Number: LGKZN0303000760
9)	Vehicle Type: M	INIBUS	10)	1 X 14 (SEATED) + 0 (STANDING)
11)	Region: UTHUK	ELA		
12.1	2202DH2100BF0	0051129 - UMBULWANE TO LADYSMITH / LYELL STREET TA)	KI RANK	
				TURN RIGHT INTO MADIBA ROAD INTO CEMETRY ROAD, TURN JRN LEFT INTO CRAWSHAW ROAD AND TURN INTO LYLL STREET
	ALTERNATIVELY RANK.	7, FROM ALFRED STREET TURN LEFT INTO MURCHISON STI	REET, T	URN LEFT INTO KING STREET TURN INTO LYELL STREET TAXI
		TAXI RANK COMMUNITY HALL, TURN LEFT INTO TSAKANE EA IN PIETERS, TURN LEFT INTO BLUE STREET, TURN RIGH		TURN LEFT INTO PIETERS, TURN LEFT INTO WESTERN GATE PIETERS TAXI RANK.
		Y, FROM PIETERS ROAD TURN LEFT INTO P333 ROAD, TURN URN LEFT INTO PIERTERS TAXI RANK.	I RIGHT	INTO PIETERS INDISTRIAL AREAS IN PIETERS, TURN LEFT INTO

		transport Department: Transport Province of KwaZulu-Natal		GAZETTE LGKZNG31-2022-NOV REGION: ALL
1)	Application Num	iber: APP0146320	2)	Gazette Number: LGKZNG31-2022-NOV
3)	Applicant: NP M ID NO. 55020408 Association: KL		4)	Applicant Address: P.O BOX 1193 EZAKHENI 3381
5)	Existing Licence ID NO. 50111655	95085 Holder: ALBERT MKHESHENI MTHABELA	6)	Existing Licence Holder Address: P O BOX 1193 EZAKHENI KWAZULU-NATAL
				3381
7)	Type of applicat LICENCE	ion: DECEASED TRANSFER AND NEW OPERATING	8)	Operating Licence Number: LGKZN0303000764
9)	Vehicle Type: M	NIBUS	10)	1 X 15 (SEATED) + 0 (STANDING)
11)	Region: UTHUK	ELA		
12.1	A INBOUND: FRO INTO HELPMEKA ROAD, TURN LEF LEFT INTO CRAV	AR ROAD LOAD AND OFFLOAD INTO DANSKRAAL LOAD ANI T INTO THOMPSON ROAD INTO ILLING ROAD LOAD AND VSHAW ROAD INTO LYEEL STREET,TURNRIGHT INTO LYELL N STREET OFFLOAD ALONG MURCHISON TURN LEFT INTO	STREET O OFFLC FLOAD A STREET	ITE ONE TURN INTO P325 LOAD AND OFFLOAD, ALONG P325 TURN LEFT JAD, ALONG HELPMEKAAR ROAD TURN LEFT INTO NEWCASTLE ALONG ILLING ROAD TURN RIGHT INTO ALFRED STREET TURN T TAXI RANK.OR PROCEED ALONG ALFRED STREET, TURN LEFT TREET TURN LEFT INTO LYELL STREET AND TURN RIGHT INTO
	CRASHSHAW RC		ONG NÉ	TURN RIGHT INTO LYELL STREET ALONG LYEEL STREET INTO WCASTLE ROAD TURN RIGHT INTO HELPMEKAAR ROAD ALONG INTO SHAKA STREET IN EZAKHENI TAXI RANK
	ROUTE TWO A. INBOUND : FR INDUSTRIAL ARE		LONG S	TIMELA ROAD TURN LEFT INTO P333 TURN LEFT INTO EZAKHENI
	B. OUTBOUND:U	SE THE SAME ROUTE AS PER FORWARD ROUTE.		

		transport Department: Transport		GAZETTE LGKZNG31-2022-NOV
~	State State	Province of KwaZulu-Natal		REGION: ALL
1)	Application Nun	nber: APP0146323	2)	Gazette Number: LGKZNG31-2022-NOV
3)	Applicant: NP M ID NO. 55020408 Association: KL		4)	Applicant Address: P.O BOX 1193 EZAKHENI 3381
5)	Existing Licence ID NO. 50111655	e Holder: ALBERT MKHESHENI MTHABELA 595085	6)	Existing Licence Holder Address: P O BOX 1193 EZAKHENI KWAZULU-NATAL
7)	Type of applicat	ion: DECEASED TRANSFER AND NEW OPERATING	8)	3381 Operating Licence Number: LGKZN0303000004
9) 11)	Vehicle Type: M Region: UTHUK		10)	1 X 15 (SEATED) + 0 (STANDING)
12.1	2202DH2202DH0	0051110 - LADYSMITH TO WEENEN.		
	INBOUND.			
	ALONG N11, INT		CEED A	O LYELL STREET, ALONG LYELL STREET, TURN LEFT INTO N11, LONG R74, TURN LEFT INTO ANDRIES PRETORIUS STREET, TURN EN.
	OUTBOUND.			
		EED AND TURN RIGHT INTO R103, PROCEED INTO R103, TU		T, TURN LEFT INTO ANDRIES PRETORIOUS STREET, TURN RIGHT T INTO N11, INTO LYELL STREET, TURN EIGHT INTO LYELL STREET
12.2	FROM LYELL ST	TO R616 PROCEED ALONG R616 TURN LEFT INTO WINTERT(O LYELL STREET, TURN LEFT INTO N11 AND PROCEED ALONG N11, D R616 PROCEED AND TURN LEFT INTO R74 AND TURN RIGHT
		ON TAXI RANK TURN LEFT INTO R74, TURN RIGHT INTO R60) N11 AND PROCEED ALONG N11 AND TURN INTO LYELL ST		EED ALONG R600 TURN RIGHT INTO R616 TURN LEFT INTO R103 NTIL THE TAXI RANK.
12.3		0051117 - LADYSMITH TO GREYTOWN.		
	INBOUND.			
	FROM LYELL ST INTO R103 AND	REET TAXI RANK TURN LEFT INTO QUEEN STREET, TURN IN TURN LEFT INTO R74 INTO MUDEN ROAD AND TURN RIGHT	INTO LYE	LL STREET, TURN LEFT INTO N11 AND PROCEED ALONG N11 AND LL STREET, TURN INTO UMHLANGEINI TAXI RANK IN GREYTOWN.
	OUTBOUND.			
				MUDEN ROAD AND PROCEED ALONG MUDEN ROAD AND TURN I AND PROCEED ALONG N11, TURN INTO LYELL STREET TAXI
12.4		0051118 - LADYSMITH TO NEWCASTLE.		
	INBOUND.			
	ROAD TURN INT		/CASTLI	LL STREET, TURN LEFT INTO CRAWSHAW ROAD, CRAWSHAW E ROAD N11 AND TURN LEFT INTO ATTEN STREET AND TURN INTO
	OUTBOUND.			
	NEWCASTLE RC		GHT IN	ND STREET, TURN RIGHT INTO ATTEN STREET, TURN RIGHT INTO TO THOMPSON ROAD ALONG THOMPSON ROAD INTO ILLING ROAD IAW ROAD INTO LYELL STREET TAXI RANK.
12.5		0051119 - LADYSMITH TO DUNDEE.		
	INBOUND.			
	ROAD N11 PROC AND TURN RIGH	CEED ALONG NEWCASTLE ROAD N11 AND TURN RIGHT INTO	D R602 F	LL STREET, TURN INTO CRAWSHAW ROAD INTO NEWCASTLE ROAD ELANDSLAAGTE ALONG R602 ROAD TURN RIGHT INTO R614 REET, TURN LEFT INTO SMITH STREET AND PROCEED ALONG
	OUTBOUND.			
	R68 TURN RIGH	T INTO KARILANDMAN STREET R68 TURN LEFT INTO R614 A DAD N11 AND PROCEED ALONG NEWCASTLE ROAD N11 TUF ID DROP OFF AND TURN RIGHT INTO ALFRED STREET PRO	ND PRC	REET, AND RIGHT INTO VICTORIA STREET R68. VICTORIA STREET ICEED ALONG R614 TURN LEFT INTO R602. TURN LEFT INTO INTO THOMPSON ROAD. FROM THOMPSON ROAD TURN INTO .ONG ALFRED STREET AND TURN LEFT INTO CRAWSHAW ROAD
12.6	2202DH2202DH0		THE PRO	OVINCE OF KWAZULU-NATAL ONLY. NO PICKING UP OR SETTING
L	DOMINOL FROD			

		transport	GAZETTE
235		Department:	
1		Transport	LGKZNG31-2022-NOV
	Staticure Static	Province of KwaZulu-Natal	REGION: ALL
12.7	2202DH2202EN1	0051257 - LADYSMITH TO ESTCOURT.	
	INBOUND.		
		REET TAXI RANK, TURN LEFT INTO QUEEN S ET, TURN LEFT INTO ESTCOURT TAXI RANK.	TREET, TURN LEFT INTO LYELL STREET, TURN LEFT INTO R103, PROCEED R103 INTO
	OUTBOUND.		
		RT TAXI RANK, TURN LEFT INTO ALEXANDRA INTO LYELL STREET, ALONG LYELL STREET,	STREET, TURN LEFT INTO HARDING STREET, INTO R103, PROCEED ALONG R103, TURN AND TURN RIGHT INTO LYELL STREET.
12.8	FROM LYELL ST INTO R103, PRO TURN LEFT INTO	CEED ALONG R103, TURN LEFT INTO N3, PR DBOOM STREET, LEFT INTO RETIEF STREET	IG TREET, TURN LEFT INTO LYELL STREET, ALONG LYELL STREET, TURN LEFT INTO N11, DCEED ALONG N3, TURN RIGHT INTO CHURCH STREET, TURN RIGHT INTO EAST STREET, TURN RIGHT INTO PIETERMARITZ STREET, TURN LEFT INTO BOSHOFF STREET, TURN E, TURN LEFT INTO PIETERMARITZ STREET, TURN LEFT INTO PINE STREET TAXI RANK
	LEFT INTO BOSH	HOFF STREET, INTO THE CIRCLE, PROCEED	TREET, TURN LEFT INTO WEST STREET, TURN RIGHT INTO VICTORIA STREET, TURN ALONG, TURN LEFT INTO N3 FREEWAY, PROCEED ALONG N3 FREEWAY, TURN LEFT INTO L STREET, ALONG LYELL STREET, TURN RIGHT INTO LYELL STREET TAXI RANK
12.9		0051113 - LADYSMITH TO HARRISMITH.	
	INBOUND.		
	FROM LYELL ST LYELL STREET T INTO PORT ROA	TAXI RANK, TURN LEFT INTO QUEEN STREET	TREET, TURN LEFT INTO KEATES STREET, TURN RIGHT INTO PORT ROAD, OR FROM , TURN LEFT INTO LYELL STREET, TURN RIGHT INTO KING STREET, ALONG KING STREET, ALONG HARRISMITH ROAD R103 INTO HARRISMITH ROAD R103, INTO HARRISMITH TAXI
	OUTBOUND.		
			ORNER, GARVODE STREET, INTO HARRISMITH STREET ROAD R103, PROCEED ALONG EET, ALONG KING STREET, TURN RIGHT INTO LYELL STREET RANK.
12.10	INBOUND FROM INTO HARRISMI ALONG MAMLOO APPROVED TAX ROAD, PROCEE	I'H R103, ALONG HARRISMITH R103 ROAD, IN D'I STREET INTO PHUTHADITSHABA CORNEF I RANK IN PHUTHADITSHABA, CORNER MAM D ALONG R527 ROAD, INTO MARCKECHNIA S	D QUEEN STREET, TURN LEFT INTO DEATE STREET, INTO HARRISMITH ROAD, TURN LEFT TO R527 PROCEED R527, TURN LEFT INTO MOMLOOT STREET QWAQWA, PROCEED & MAMDOI STREET AND MOTEBANG STREET TAXI RANK IN QWAQWA OUTBOUND FROM DOI STREET AND MOTEGANG STREET, INTO MAMPOI STREET, TURN RIGHT INTO R527 TREET, INTO HARRISMITH ROAD R103, PROCEED ALONG HARRISMITH R103, INTO PORT TURN RIGHT INTO LYELL STREET TAXI RANK
12.11	FROM LYELL ST PROCEED ALON STREET, ALONG INTO HIGH STRE	IG R616, TURN LEFT INTO R74, TURN LEFT IN WEST STREET, TURN LEFT INTO APPROVEI EET, TURN RIGHT INTO SHAWATT STREET, T IT INTO R616, PROCEED ALONG R616, TURN	D: REET, ALONG LYELL STREET, TURN LEFT INTO N11, ALONG N11, TURN RIGHT INTO R616, TO KINGSWAY STREET, TURN RIGHT INTO SOUTH STREET, TURN LEFT INTO WEST D TAXI RANK IN BERGVILLE OUTBOUND: FROM APPROVED TAXI RANK IN BERGVILLE, JRN RIGHT INTO SOUTH STREET, TURN LEFT INTO KINGSWAY STREET, TURN RIGHT INTO LEFT INTO R103, TURN LEFT INTO N11, INTO LYELL STREET, TURN RIGHT INTO LYELL
12.12	INBOUND: FROM LYELL ST R103 TURN LEF ALONG CROMP AND PROCEED OUTBOUND:	F INTO N3 AND PROCEED ALONG AND TURN FON ROAD BACK INTO N3 PROCEED ALONG I AND TURN LEFT INTO OSBORNE STREET TA:	
	LEOPOLD STRE	E STREET TAXTRANK TURN LEFT INTO FIRST ET, JOIN N3 AND PROCEED ALONG N3 AND T	AVENUE AND JOIN EPSOME ROAD INTO UMNGENI ROAD AND TURN RIGHT INTO URN RIGHT INTO N11 TURN INTO LYELL STREET TAXI RANK.
12.13		0051121 - LADYSMITH TO COLENSO.	
	INBOUND.		
	ALONG N11, INT		TREET, TURN LEFT INTO LYELL STREET, ALONG LYELL STREET, TURN LEFT INTO N11, INTO R74, PROCEED ALONG R74, TURN LEFT INTO RETIEF STREET, TURN LEFT INTO
	OUTBOUND.		
		S STREET, TURN INTO R74, TURN RIGHT INT	ET, TURN RIGHT INTO BELL STREET, TURN RIGHT INTO RETIEF STREET, TURN RIGHT O R103, PROCEED ALONG R103, TURN LEFT INTO N11, INTO LYELL STREET, TURN RIGHT
12.14	2100BF2202EN1	0051111 - LYELL STREET TO ESTCOURT	
		REET TAXI RANK, TURN LEFT INTO QUEEN S ET, TURN LEFT INTO ESTCOURT TAXI RANK.	TREET, TURN LEFT INTO LYELL STREET, TURN LEFT INTO R103, PROCEED R103 INTO
			STREET, TURN LEFT INTO HARDING STREET, INTO R103, PROCEED ALONG R103, TURN AND TURN RIGHT INTO LYELL STREET TAXI RANK.

×.	× 294			
		transport		GAZETTE
- 4		Department:		LGKZNG31-2022-NOV
4	AUGULAUM SAUL	Transport Province of KwaZulu-Natal		REGION: ALL
	Application Num	nber: APP0146324	•	Gazette Number: LGKZNG31-2022-NOV
1)	Applicant: NP M		2)	
3)	ID NO. 55020408		4)	Applicant Address: P.O BOX 1193 EZAKHENI 3381
5)	Existing Licence ID NO. 50111655	e Holder: ALBERT MKHESHENI MTHABELA 595085	6)	Existing Licence Holder Address: P O BOX 1193 EZAKHENI KWAZULU-NATAL
				3381
7)	Type of applicat	ion: DECEASED TRANSFER AND NEW OPERATING	8)	Operating Licence Number: LGKZN0303000872
9)	Vehicle Type: M	INIBUS	10)	1 X 15 (SEATED) + 0 (STANDING)
11)	Region: UTHUK	ELA		
12.1	2202DH2202DH0 DOWN OF PASS	0051140 - FROM KLIPRIVER TAXI RANK TO POINTS WITHIN 1 ENGERS EN ROUTE.	THE PRC	VINCE OF KWAZULU-NATAL ONLY. NO PICKING UP OR SETTING
12.2	2202DH20202DH00053442 - EZAKHENI TO LADYSMITH/LYELL STREET TAXI RANK ROUTE ONE A INBOUND: FROM EZAKHENI TAXI RANK AT SHAKA STREET, ALONG SHAKA STREET TURN INTO P325 LOAD AND OFFLOAD, ALONG P325 TURN LEFT INTO HELPMEKAAR ROAD LOAD AND OFFLOAD INTO DANSKRAAL LOAD AND OFFLOAD, ALONG HELPMEKAAR ROAD TURN LEFT INTO NEWCASTLE ROAD, TURN LEFT INTO THOMPSON ROAD INTO ILLING ROAD LOAD AND OFFLOAD ALONG ILLING ROAD TURN RIGHT INTO ALFRED STREET TURN LEFT INTO CRAWSHAW ROAD INTO LYEEL STREET, TURNRIGHT INTO LYELL STREET TAXI RANK.OR PROCEED ALONG ALFRED STREET, TURN LEFT INTO MURCHISON STREET OFFLOAD ALONG MURCHISON TURN LEFT INTO KING STREET TURN LEFT INTO LYELL STREET AND TURN RIGHT INTO LYELL STREET TAXI RANK. B. OUTBOUND: FROM LYELL STREET TAXI RANK TURN LEFT INTO QUEEN STREET, TURN RIGHT INTO LYELL STREET ALONG LYEEL STREET INTO CRASHSHAW ROAD JONG CRAWSHAW ROAD INTO NEWCASTLE ROAD TURN RIGHT INTO HELPMEKAAR ROAD TURN LEFT INTO CRASHSHAW ROAD TURD RIGHT INTO P323 ROAD ALONG P325 ROAD TURN RIGHT INTO SHAKA STREET IN EFT IN ELAKAR ROAD ALONG HELPMEKAAR ROAD TURN RIGHT INTO P325 ROAD ALONG P325 ROAD TURN RIGHT INTO SHAKA STREET IN EACH TURN RIGHT INTO ALFRENZAK ROAD ALONG			
	ROUTE TWO A. INBOUND : FF INDUSTRIAL AR		ALONG S	STIMELA ROAD TURN LEFT INTO P333 TURN LEFT INTO EZAKHENI
		ISE THE SAME ROUTE AS PER FORWARD ROUTE.		
12.3	2202DH2202DH0	0051141 - CONDITIONS/RESTRICTIONS		
	PASSENGERS M	IAY BE PICKED UP AND/OR SET DOWN ONLY AT DESIGNATE	D TAXI I	RANK OR TAXI STOP, WHICH SHALL EXCLUDE BUS STOPS.
		ID TRIP TO DURBAN, NEWCASTLE, DUNDEE, COLENSO, GRE AL OF KLIPRIVER UNTIL REACHING THE DESTINATION RANI		NO PASSENGERS MAY BE PICKED UP ENROUTE FROM LEAVING
	ON THE RETURI	N TRIP TO KKLIPRIVER, NO PASSENGERS MAY BE SET DOW	N UNTIL	REACHING THE MAGISTERIAL DISTRICT OF KLIPRIVER.
		KING ON PRIVATE PROPERTY IS NOT PERMITTED WITHOUT BEFORE ISSUE OPERATING LICENCE.	PERMIS	SION OF THE LANDLORD, A COPY OF WHICH MUST BE SUPPLIED
		THE PICKING UP OR SETTING DOWN OF PASSENGERS ON		COMMON ROUTE, AS CONTEMPLATED BY SECTION 88 (2) (B) OF OUTE IS NOT PERMITTED. A COPY OF SUCH AGREEMENT MUST
		THER ON -STREET OR OFF-STREET, ONLY THE TAXIS THAT VEHICLES MUST HOLD ELSEWHERE AT DESIGNATED HOLD		ACCOMMODATED IN THE DEMARCATED AREA MAY OCCUPY THE AS.
	RANK PERMITS TOWNS AND CIT	OR LETTERS OF AUTHORITY MUST BE PRODUCED IN RESP TIES.	ECT OF	ALL RANKS IN MUNICIPAL ARREARS, IN PARTICULAR MAJOR
	GOOD FAITH AN CONFLICT DUE ERROR. IN SUCI	ID THAT SUCH ROUTE WILL BE INVALID SHOULD IT TRANSP TO IT HAVING BEEN APPROVED BASED ON INCORRECT OR H INSTANCE THE OPERATING LICENCE MUST BE RETURNED	IRE THA FALSE II D TO THE	
	THE VEHICLE M	UST BE COVERED BY MOTOR VEHICLE INSURANCE AS WEL	L AS PE	RSONAL LIABILITY INSURANCE.

		transport		GAZETTE	
9		Department: Transport		LGKZNG31-2022-NOV	
~	California and a summer of	Province of KwaZulu-Natal		REGION: ALL	
1)	Application Nu	mber: APP0146325	2)	Gazette Number: LGKZNG31-2022-NOV	
3)	Applicant: ME I ID NO. 7304035 Association: U		4)	Applicant Address: P O BOX 4414 BERGILLE 3350	
5)	Existing Licence ID NO. NOT AP	e Holder: NOT APPLICABLE PLICABLE	6)	Existing Licence Holder Address: NOT APPLICABLE	
7)	Type of applica	tion: NEW OPERATING LICENCE	8)	Operating Licence Number: LGKZN1303000863	
9)	Vehicle Type: N	/INIBUS	10)	1 X 15 (SEATED) + 0 (STANDING)	
11)	Region: DURBA	AN CENTRAL			
12.1	FROM UNIVERS	0053387 - DURBAN TO DANHAUSER. SITY PARK TAXI RANK , WARWICK , JOIN N3, TURN R103 VAMDA LANE TAXI RANK.	3, JOIN PIETEF	R ROAD, HELPMEKAAR, NEWCASTLE ROAD, ENTER DANHAUSER	
12.2	2206LS2202ER10053388 - DURBAN TO BERGVILLE. FROM UNIVERSITY PARK, LEFT WARWICK AVENUE JOIN N3, PASS ULTRA CITY, TURN LEFT R74 PASS WINTERTON STRAIGHT TO BERGVILLE, WEST STREET AND BERGVILLE TAXI RANK.				
12.3	21004R2207EP10053384 - DURBAN TO NKANDLA FROM UNIVERSITY PARK TAXI RANK NO. 233 IN DURBAN, TURN RIGHT TO WILLS ROAD, TURN LEFT TO WARWICK AVENUE, TURN LEFT TO CANNONGATE ROAD, RIGHT N3, RIGHT TO N2 STANGER, OFF RAMP TO DOKODWENI ON R66, TURN LEFT TO MELMOTH ON R34, TURN TO R68 AND PROCEED STRAIGHT TO NKANDLA ON R226, TURN LEFT TO P50/3 TO NKANDLA TAXI RANK				
	OUTBOUND RETURN TO DURBAN, PASS MELMOTH, ESHOWE, PROCEED ON R66 TOWARDS DOKODWENI, TURN RIGHT TO R102, PASS MANDENI, STANGER, DROPPING OFF PASSENGERS, BACK TO R66,TURN RIGHT TO N2, TURN LEFT P445, RIGHT TO M4, PASS BALLITO TOWARDS DURBAN NORTH, GO THROUGH M4 TO STANGER STREET INTO PRINCE ALFRED STREET, TURN RIGHT TO ORDINANCE ROAD, PROCEED TO LEOPOLD STREET, LEFT TO MARKET ROAD, RIGHT INTO A SERVICE ROAD BEHIND ENGLISH MARKET, RIGHT AGAIN INTO SERVICE ROAD, INTO UNIVERSITY AVENUE, TURN RIGHT INTO UNIVERSITY PARK TAXI RANK IN DURBAN				
12.4	FROM UNIVERS		O DOKODWE	DAD, TURN LEFT TO WARWICK AVENUE, TURN LEFT TO NI ON R66, TURN LEFT TO MELMOTH ON R34, TURN LEFT TO R68 RN TO	
	OUTBOUND RETURN TO DURBAN, PASS MELMOTH AND ESHOWE, DROPPING OFF PASSENGERS, PROCEED ON R66 TOWARDS DOKODWENI, TURN RIGHT TO R102, PASS MANDENI, STANGER, MAY DROP OFF PASSENGERS, BACK TO R66, TURN RIGHT TO N2, PROCEED AND TURN LEFT P445, RIGHT M4, PASS BALLITO TOWARDS DURBAN NORTH, GO THROUGH M4 TO STANGER STREET INTO PRINCE ALFRED STREET, TURN RIGHT TO ORDINANCE ROAD, PROCEED TO LEOPOLD STREET, TURN LEFT TO MARKET ROAD, RIGHT INTO A SERVICE ROAD INTO UNIVERSITY AVENUE, TURN RIGHT INTO A SERVICE ROAD INTO UNIVERSITY AVENUE, TURN RIGHT INTO UNIVERSITY PARK TAXI RANK IN DURBAN				
12.5	2206LS2202EN	0053386 - DURBAN TO ESTCOURT			
	GATE ROAD, PI ESTCOURT OF	ROCEED TO N3, TOWARDS PIETERMARITZBURG, PASS	MOOI RIVER	DAD, TURN LEFT TO WARWICK AVENUE, TURN LEFT TO CANNON TOLL PLAZA, PROCEED TO ESTCOURT ON N3, TURN LEFT ON R103 TO LORNE STREET, HARDING STREET, TURN LEFT TO TURN TO DURBAN.	
	ALTERNATIVE AT MOOI-RIVER TURN LEFT TO MOOI-RIVER OFF RAMP THROUGH OFF RAMP TOLLGATE, TURN LEFT AND TURN RIGHT TOWARDS MOOI RIVER R103, PASS ENGEN GARAGE, OFFLOAD PASSENGERS AT MOOI-RIVER, PROCEED ON OLD MAIN ROAD TO ESTCOURT, PASS WILLOWGRANGE, PASS AIRODROME, TURN RIGHT ON R103 TO ESTCOURT, LORNE STREET, HARDING STREET, TURN LEFT TO ALEXANDER STREET, TURN LEFT TO ESTCOURT TAXI RANK AND RETURN TO DURBAN				
	LEFT INTO LOF	RT TAXI RANK, TURN RIGHT TO ALEXANDER STREET, NE STREET, PROCEED ON R103, TURN LEFT AT MIDW, AIN ROAD, PROCEED TO PINETOWN AND OFFLOAD PA	AY ON N3, TO	NTO HARDING STREET, TURN LEFT INTO ALBERT STREET, TURN WARDS DURBAN, PASS HOWICK, DROPPING CAN BE DONE, LEFT 'ROCEED ON TO DURBAN	

		transport Department: Transport Province of KwaZulu-Natal		GAZETTE LGKZNG31-2022-NOV REGION: ALL
1)	Application Nur	nber: APP0146330	2)	Gazette Number: LGKZNG31-2022-NOV
3)	Applicant: SL N ID NO. 76022455 Association: ML		4)	Applicant Address: 2161 ZIBUSE VILLAGE HAMMERSDALE 3700
5)	Existing Licenc ID NO. 75082654	e Holder: ZW MAGUTSHWA 438080	6)	Existing Licence Holder Address: P.O BOX 26 CATO RIDGE KWAZULU-NATAL KWA-ZULU NATAL 3680
7)	Type of applicat	ion: NORMAL TRANSFER	8)	Operating Licence Number: LGKZN1503002814
9)	Vehicle Type: M	INIBUS	10)	1 X 13 (SEATED) + 0 (STANDING)
11)	Region: DURBA	N WEST		
12.1	2206RK2206RK00050297 - NO 9 TAXI RANK TO PINETOWN. FROM TAXI RANK ON D1002, TURN RIGHT D1002 BECOMING D1004, TURN LEFT R103 PASS BOTHAS HILL, HILLCREST, TURN LEFT M13, PASS GILLITS, MAYTIME STORES, FIELDS HILL, TURN LEFT OLD MAIN ROAD, TURN RIGHT ANDERSON ROAD, TURN LEFT STANFIELD LANE TURN HILL STREET TAXI RANK AND RETURN TO NO. 9 ON THE SAME ROUTE.			
12.2	FROM TAXI RAN PROCEED ON E		15, TURN RIGH	HAGEN DRIVE, TURN AROUND AT CATO RIDGE ABATTOIR, T P385, TURN LEFT N3, TURN LEFT OLD MAIN ROAD, TURN RIGHT NK AND RETURN TO NO. 9 ON THE SAME ROUTE.

		transport Department: Transport Province of KwaZulu-Natal		GAZETTE LGKZNG31-2022-NOV REGION: ALL
1)	Application Nun	nber: APP0146332	2)	Gazette Number: LGKZNG31-2022-NOV
3)	Applicant: PJ JII ID NO. 48082653 Association: NC	386088	4)	Applicant Address: KWATHATHANE LOCATION NEWTOW C 15 HIGHFLATS 3306
5)	Existing Licence ID NO. NOT APF	• Holder: NOT APPLICABLE LICABLE	6)	Existing Licence Holder Address: NOT APPLICABLE
7)	Type of applicat	ion: NEW OPERATING LICENCE	8)	Operating Licence Number: NOTAVAILABLE
9)	Vehicle Type: M	INIBUS	10)	1 X 15 (SEATED) + 0 (STANDING)
11)	Region: UMGUN	IGUNDLOVU		
12.1	KWATHATHANE KWATHATHANE RIGHT TO JOINI LEARNERS PRO PROCEED STRA HIGHFLATS POL STRAIGHT AT LI	268 ST FAITH ROAD AT NZIMANDE RESIDENCE PICK UP O CEED STRAIGHT AT JACA RESIDENCE PICK UP 2 LEARNE IGHT AT MNGOMEZULU RESIDENCE PICK UP 3 LEANERS ICE STATION PROCEED STRAIGHT TURN LEFT TO JOIN D	NE LEARN RS PROC PROCEED 3840 PRO	CK UP 5 LEARNERS AT JILI RESIDENCE PROCEED STRAIGHT TURN VER PROCEED STRAIGHT AT TENZA RESIDENCE PICK UP 3 EED STRAIGHT AT MBANJWA RESIDENCE PICK UP 2 LEARNERS 9 STRAIGHT TURN LEFT TO JOIN R612 PROCEED STRAIGHT PASS CEED STRAIGHT TO PASS CHRIST THE KING HOSPITAL PROCEED VAIGHT TURN RIGHT TO JOIN MARGARET STREET PROCEED

		transport Department: Transport Province of KwaZulu-Natal		GAZETTE LGKZNG31-2022-NOV REGION: ALL
1)	Application Nun	nber: APP0146336	2)	Gazette Number: LGKZNG31-2022-NOV
3)	Applicant: WT V ID NO. 87052853 Association: NC	378085	4)	Applicant Address: JOLIVET LOCATION WARD 07 P O BOX 27717 UMZINTO 4200
5)	Existing Licence ID NO. NOT APF	e Holder: NOT APPLICABLE LICABLE	6)	Existing Licence Holder Address: NOT APPLICABLE
7)	Type of applicat	ion: NEW OPERATING LICENCE	8)	Operating Licence Number: NOTAVAILABLE
9)	Vehicle Type: M	INIBUS	10)	1 X 15 (SEATED) + 0 (STANDING)
11)	Region: UMGUN	IGUNDLOVU		
12.1	HOUSE NO.0209 UFAFA HOUSE N STRAIGHT PASS 3 LEARNERS PR AT MSANI RESIE RESIDENCE PIC STRAIGHT TO K AT ZONDI RESIE PROCEED STRA LITTLE FLOWER	SUFAFA RIVER PROCEED STRAIGHT AT SHINGA RESIL OCEED STRAIGHT AT NGIDI RESIDENCE PICK UP 2 LE DENCE PICK UP 2 LEARNERS PROCEED STRAIGHT AT K UP 2 LEANERS PROCEED STRAIGHT TURN LEFT TO HUBONI RESIDENCE PICK UP 2 LEARNERS PROCEED DENCE PICK UP 1 LEARNER PROCEED STRAIGHT PASS JIGHT TURN LEFT TO JOIN PETER HOOF ROAD PROCE	DENCE PICK U ARNERS PRO MAZIBUKO RE JOIN R612 PRI STRAIGHT TO S EXPRESS FU ED STRAIGHT RAIGHT TURN	AT AT TENZA RESIDENCE PICK UP 2 LEARNERS PROCEED P 2 LEARNERS PROCEED STRAIGHT AT VEZI RESIDENCE PICK UP CEED STRAIGHT TURN LEFT TO JOIN D1029 PROCEED STRAIGHT SIDENCE PICK UP 1 LEARNER PROCEED STRAIGHT AT NGCOBO OCEED STRAIGHT PASS MOUNT ZION CHURCH PROCEED NDIMANDE RESIDENCE PICK UP 1 LEARNER PROCEED STRAIGHT LEL STATION PROCEED STRAIGHT PASS HIGHFLATS MALL PASS CHRIST THE KING HOSPITAL PROCEED STRAIGHT AT TO JOIN R56 PROCEED STRAIGHT TURN RIGHT TO JOIN KRNERS.

~		transport		C A ZETTE
2		Department:		GAZETTE
2		Transport		LGKZNG31-2022-NOV REGION: ALL
	Sull Sull	Province of KwaZulu-Natal		REGION: ALL
1)		nber: APP0146337	2)	Gazette Number: LGKZNG31-2022-NOV
3)	Applicant: V LE ID NO. 9106195		4)	Applicant Address: 3 UNION LANE 18 LINDEN LEA
	Association: Ci	LERMONT AND KWADABEKA TAXI OWNERS ASS.		PINETOWN
				3610
5)	Existing Licence ID NO. 6106140	e Holder: L LEOTO 842088	6)	Existing Licence Holder Address: PO BOX416
				CLENAVILLE 3602
7)		tion: RENEWAL AND DECEASED TRANSFER	8)	Operating Licence Number: LGKZN1503001550
9) 11)	Vehicle Type: M Region: DURBA		10)	1 X 15 (SEATED) + 0 (STANDING)
, 12.1	21004R2206RK0	0048118 - CLERMONT TO DURBAN		
	FROM CLERMONT TAXI RANK TURN RIGHT INTO CLERMONT ROAD, JOIN POSSELT ROAD, TURN LEFT INTO OTTO VOLEK ROAD JOIN STAPLETON ROAD, TURN RIGHT INTO M13 JOIN N3, WESTERN FREE WAY, TURN RIGHT INTO GREY STREET, TURN LEFT INTO WEST STREET, TURN LEFT INTO ALIWAL STREET, TURN LEFT INTO PINE STREET, TURN RIGHT INTO RUSSELL STREET, TURN LEFT INTO LEOPOLD STREET, JOIN MARKET STREET, UNIVERSITY AVENUE TURN RIGHT INTO RANK NO.231 WARWICK AVENUE AND RETURN WITH WARWICK AVENUE, TURN LEFT INTO CANNONGATE ROAD ONTO N3 OFF RAMP AND USE SAME ROUTE TO CLEMMONT TAXI RANK.			
12.2	GENERAL CON 1).PASSENGER 2) ON THE INBC	OUND TRIP TO DURBAN, NO PASSENGERS MAY BE PICKED		XI RANKS OR TAXI STOPS, WHICH SHALL EXCLUDE BUS STOPS. UTE FROM ENTERING THE N3, UNTIL REACHING UNIVERSITY
	AVENUE TAXI RANK NO.231 3) ON THE TRIP TO MOLWENI WYEBANK, NO PASSENGERS MAY BE SET DOWN UNTIL REACHING M13. 4) ENTRY OR RANKING ON PRIVATE PROPERTY IS NOT PERMITTED WITHOUT THE WRITTEN PERMISSION OF THE LANDLORD, A COPY OF W MUST BE SUPPLIED TO THE BOARD. 5) WITHOUT HAVING ENTERED INTO AN AGREEMENT WITH OTHER OPERATORS ON A COMMON ROUTE, AS CONTEMPLATED BY SECTION 8 ACT 2000, THE PICKING UP OR SETTING OF PASSENGERS ON SUCH AGREEMENT MUST BE SUPPLIED TO THE BOARD. 6) AT RANKS, WHETHER ON-STREET OR OFF-STREET, ONLY THE TAXIS THAT CAN BE ACCOMADATED IN THE DEMARCATED AREA MAY OCC			
	 RANK. EXCESS VEHICLES MUST HOLD ELSEWHERE. 7)RANK PERMITS OR LETTERS OF AUTHORITY MUST BE PRODUCED IN RESPECT OF ALL RANKS IN MUNICIPAL AREAS, IN PARTICULAR MAJOR TOWNS AND CITIES AND IN PARTICULAR INTER-PROVINCIAL DESTINATIONS. 8) THE ALLOCATION OF ANY ROUTE OR PORTION OF ROUTE IS SUBJECT TO THE CONDITION THAT IT HAS BEEN APPROVED AND ALLOCATED IN GOOD FAITH AND THAT SUCH ROUTE WILL BE INVALID SHOULD IT TRANSPIRE THAT THE ROUTE OR PORTION THERE OF WILL, OR HAS CAUSED CONFLICT DUE TO IT HAVING BEEN APPROVED BASED ON INCORRECT OR FALSE INFORMATION SUPPLIED TO THE BOARD OR AS RESULT OF A ERROR.IN SUCH INSTANCE THE OPERATING LICENCE MUST BE RETURNED TO THE BOARD FOR CORRECTION. 9) THE VEHICLE MUST BE COVERED BY MOTOR VEHICLE INSURANCE AS WELL AS PERSONAL LIABILITY INSURANCE. 			ONDITION THAT IT HAS BEEN APPROVED AND ALLOCATED IN T THE ROUTE OR PORTION THERE OF WILL, OR HAS CAUSED NFORMATION SUPPLIED TO THE BOARD OR AS RESULT OF AN E BOARD FOR CORRECTION.
12.3	2206PC2206LS0	0050241 - KWADABEKA D TO DURBAN		
	ROAD, JOIN OT LEFT INTO WES LEOPOLD STRE WARWICK AVEI	TO VOLEK ROAD, JOIN STAPLETON ROAD, TURN LEFT TO N ST STREET, TURN LEFT INTO ALIWAL STREET, TURN LEFT IN ET, TURN RIGHT INTO CITY MARKET, UNIVERSITY AVENUE	113, JOIN NTO PINE , TURN R	NORTH ROAD, TURN RIGHT INTO 3RD AVENUE, JOIN DINKLEMAN N3, WESTERN FREE WAY, TURN RIGHT INTO GREY STREET, TURN STREET, TURN RIGHT INTO RUSSEL STREET, TURN LEFT INTO IGHT INTO RANK NO. 231 WARWICK AVENUE AND RETURN WITH ND USING THE SAME ROUTE IN THE OPPOSITE DIRECTION AND
12.4	2206PC2206LS0	0050243 - KK HOSTEL TO DURBAN		
	STAPLETON RC STREET, TURN TO CITY MARKE	LEFT INTO AILWAL STREET, TURN LEFT INTO PINE STREET	stern fi , turn f warwic	REEWAY, TURN RIGHT INTO GREY STREET, TURN LEFT INTO WEST IIGHT INTO RUSSEL STREET, TURN LEFT INTO LEOPOLD STREET, K AVENUE AND RETURN WITH WARWICK AVENUE TURNING LEFT
12.5	2206PC2206RK	00050246 - KK HOSTEL TO PINETOWN		
	TURN RIGHT IN HILL STREET IN INTO LAUTH ST	TO CROMPTON STREET, TURN RIGHT INTO UNION LANE, TI ITO HILL STREET TAXI RANK AND RETURN WITH HILL STREI	URN LÉF ET, TURN ITO SHEF	OIN DINKELMAN ROAD, TURN RIGHT INTO SHEPSTONE ROAD, T INTO GLENUGIE ROAD, JOIN MOODIE STREET, TURN LEFT INTO I LEFT INTO MOODIE STREET, JOIN GLENUGIE ROAD, TURN RIGHT SSTONE ROAD, TURN RIGHT INTO DINKELMAN ROAD, TURN RIGHT TAXI RANK.
12.6	2206PC21004R0	0048109 - KWADABEKA A TO DURBAN		
	JOINING OTTO TURN LEFT INT INTO LEOPOLD	VOLEK ROAD, JOIN STAPLETON ROAD, JOIN M13, JOIN N3 T O WEST STREET, TURN LEFT INTO ALIWAL STREET, TURN I STREET, TO CITY MARKET, UNIVERSITY AVENUE TURN RIG LEFT INTO CANNONGATE ROAD ALONG N3 OFF RAMP AND	URN RIG LEFT INT GHT INTO	DAD, TURN RIGHT INTO 3RD AVENUE JOIN DINKELMAN ROAD, HT INTO WESTERN FREEWAY, TURN RIGHT INTO GREY STREET O PINE STREET, TURN RIGHT INTO RUSSEL STREET, TURN LEFT RANK NO. 231 WARWICK AVENUE AND RETURN WITH WARWICK HE SAME ROUTE IN THE OPPOSITE DIRECTION AND PROCEED TO
12.7		00048119 - CLERMONT TO PINETOWN		
	STREET, TURN TAXI RANK.			ROAD JOIN SHEPSTONE ROAD, TURN RIGHT INTO CROMPTON IOODIE STREET, TURN RIGHT INTO HILL STREET INTO HILL STREET
	RETURN			
				N RIGHT INTO LAUTH STREET, TURN LEFT INTO CROMPTON IT ROAD TURN RIGHT INTO NORTH ROAD TO CLERMONT TAXI

		transport	GAZETTE
- Ch		Department:	LGKZNG31-2022-NOV
		Transport	REGION: ALL
	SAME SAME	Province of KwaZulu-Natal	
12.8	21004R2206P900	048120 - CLERMONT TO WESTMEAD	
	TURN RIGHT INT TRAFFORD ROA	O LAUGHT STREET, TURN LEFT INTO GLENUGIE ROAD, TURN	OAD JOIN SHEPSTONE ROAD, TURN RIGHT INTO CROMPTON STREET, I LEFT INTO OLD MAIN ROAD, JOIN RICHMOND ROAD, TURN RIGHT INTO AD A TO A DESIGNATED TAXI STOP AND RETURN ALONG THE SAME
	STREET, TURN F	RIGHT INTO LAUTH STREET, TURN LEFT INTO GLENUGIE ROA	SELT ROAD JOIN SHEPSTONE ROAD, TURN RIGHT INTO CROMPTON D, TURN RIGHT INTO OLD MAIN ROAD JOIN RICHMOND ROAD, TURN JATED TAXI STOP AND RETURN TO CLERMONT TAXI RANK ALONG THE
	TURN RIGHT INT ALEXANDER RO	O LAUTH STREET, TURN LEFT INTO GLENUGIE ROAD TURN F	SELT ROAD SHEPSTONE ROAD, TURN RIGHT INTO CROMPTON STREET, RIGHT INTO OLD MAIN ROAD JOIN RICHMOND ROAD, TURN RIGHT INTO JIT ROAD, TURN RIGHT INTO CLARK ROAD, TURN LEFT INTO ALEXANDER TO CLERMONT TAXI RANK.
12.9	2206PC2206RK0	0050236 - KWADABEKA A TO PINETOWN	
	TURN RIGHT INT JOINING MOODI STREET JOIN GL	O SHEPSTONE ROAD, TURN RIGHT INTO CROMPTON STREET E STREET, TURN LEFT INTO HILL STREET, INTO HILL STREET	ITH ROAD, TURN LEFT INTO 3RD AVENUE JOINING DINKELMAN ROAD, T, TURN RIGHT INTO UNION LANE, TURN LEFT INTO GLENUGIE ROAD TAXI RANK AND RETURN WITH HILL STREET, TURN LEFT INTO MOODIE I INTO CROMPTON STREET, TURN LEFT INTO SHEPSTONE ROAD TURN D TO KWA-DABEKA A TAXI RANK.
12.10	2206PC2206RK0	0050238 - KWADABEKA D TO PINETOWN	
	ROAD, TURN RIC ROAD JOIN MOC STREET JOIN GL	GHT INTO SHEPSTONE ROAD, TURN RIGHT INTO CROMPTON IDIE STREET, TURN RIGHT INTO HILL STREET, INTO HILL TAXI	HT INTO NORTH ROAD, TURN RIGHT INTO 3RD AVENUE JOIN DINKELMAN STREET, TURN RIGHT INTO UNION LANE, TURN LEFT INTO GLENUGIE RANK AND RETURN WITH HILL STREET, TURN LEFT INTO MOODIE I INTO CROMPTON STREET, TURN LEFT INTO SHEPSTONE ROAD, TURN RTH ROAD AND PROCEED TO KWA DABEKA "D" TAXI RANK.
12.11	2206PC2206RK0	0050247 - KK HOSTEL TO WESTMEAD	
	TURN LEFT INTO RICHMOND ROA	CROMPTON STREET, TURN RIGHT INTO LAUTH STREET, TUR	STREET, JOIN DINKELMAN ROAD, TURN RIGHT INTO SHEPSTONE ROAD, RN LEFT INTO GLENUGIE ROAD, TURN RIGHT INTO OLD MAIN ROAD, ROAD, TURN LEFT INTO MAHOGANY ROAD TO A DESIGNATED TAXI STOP
	ROAD, TURN RIC GLENUGIE ROAI		STREET, TURN RIGHT INTO LAUGHT STREET, TURN LEFT INTO IN RIGHT INTO TRAFFORD STREET JOIN HILLCLIMB ROAD, TO MONZA
	ROAD, TURN RIC ROAD, TURN RIC	GHT INTO OLD MAIN ROAD, RÌCHMOND ROAD, TURN RIGHT IN DAD, TURN RIGHT INTO CLARK ROAD, TURN LEFT UNTO ALE>	AVENUE JOIN DINKELMAN STREET, TURN RIGHT INTO LAUGHT ROAD, TURN LEFT INTO GLENUGIE TO ALEXANDER ROAD, TURN LEFT INTO MALCOM ROAD, TURN RIGHT KANDER ROAD TO A DESIGNATED TAXI STOP, AND RETURN ALONG THE

		transport Department: Transport Province of KwaZulu-Natal		GAZETTE LGKZNG31-2022-NOV REGION: ALL
1)	Application Nur	nber: APP0146343	2)	Gazette Number: LGKZNG31-2022-NOV
3)	Applicant: MS N ID NO. 9109116 Association: NC	172081	4)	Applicant Address: MARIATHAL LOCATION WARD 04 IXOPO 3276
5)	Existing Licence ID NO. NOT APP	e Holder: NOT APPLICABLE PLICABLE	6)	Existing Licence Holder Address: NOT APPLICABLE
7)	Type of applicat	tion: NEW OPERATING LICENCE	8)	Operating Licence Number: NOTAVAILABLE
9)	Vehicle Type: M	INIBUS	10)	1 X 14 (SEATED) + 0 (STANDING)
11)	Region: UMGUN	IGUNDLOVU		
12.1	MAKHOLWA LO MAKHOLWA LO STRAIGHT PICK TENZA RESIDEN RESIDENCE PR PROCEED STRA AT ZULU RESIDI STRAIGHT TURT R56 PROCEED S PRIMARY SCHO SCHOOL DROP	UP 1 LEARNER AT MZIZI RESIDENCE PROCEED ST ICE PROCEED STRAIGHT PICK UP 1 LEARNER AT M DCEED STRAIGHT TURN RIGHT TO JOIN BENMORE IGHT PASS MARIATHAL COMMUNITY HALL PROCEE ENCE PROCEED STARIGHT PICK UP 2 LEARNERS A I LEFT TO JOIN NEW CITY ROAD AT MARIATHAL CO STRAIGHT TURN RIGHT TO JOIN R612 PROCEED ST OL DROP OFF 4 LEARNERS STRAIGHT TURN RIGHT	PROCEED STRAIG RAIGHT TURN LE IADONDO RESIDE ROAD PROCEED ED STRAIGHT PIC T MBANJWA RES MBINED SCHOOI RAIGHT TURN LE T TO JOIN FAIRVIE T TO JOIN R612 F	GHT PICK UP 3 LEARNERS AT SIHLANGU RESIDENCE PROCEED FT TO JOIN P83 PROCEED STRAIGHT PICK UP 2 LEARNERS AT INCE PROCEED STRAIGHT PICK UP 2 LEARNERS AT PHUNGULA STRAIGHT PICK UP 1 LEARNER AT NGCOBO RESIDENCE K UP 2 LEARNERS AT KHANYILE RESIDENCE PICK UP 2 LEARNERS IDENCE PROCEED STRAIGHT TURN RIGHT TO JOIN R56 PROCEED DROP OF 6 LEARNERS PROCEED STRAIGHT TURN LEFT TO JOIN FT TO JOIN MARGARET STREET PEOCEED STRAIGHT TO IXOPO EW ROAD PROCEED STRAIGHT AT IXOPO VILLAGE INTERMEDIATE ROCEED SRAIGHT TURN RIGHT TO JOIN D383 PROCEED FROCEED SRAIGHT TURN RIGHT TO JOIN D383 PROCEED FER COMBINED SCHOOL DROP OF 4 LEARNERS.

		transport		GAZETTE
22		Department:		LGKZNG31-2022-NOV
		Transport Province of KwaZulu-Natal		REGION: ALL
	SAME SAME			
'	Application Nun Applicant: V LE0	nber: APP0146346	2) 4)	Gazette Number: LGKZNG31-2022-NOV Applicant Address:
' I	I D NO . 91061954		4)	3 UNION LANE 18 LINDEN LEA PINETOWN 3610
	Existing Licence D NO. 61061408	e Holder: L LEOTO 342088	6)	Existing Licence Holder Address: PO BOX416 CLENAVILLE 3602
7) .	Type of applicat	ion: RENEWAL AND DECEASED TRANSFER	8)	Operating Licence Number: LGKZN1503001551
	Vehicle Type: M		10)	1 X 15 (SEATED) + 0 (STANDING)
	Region: DURBA			
12.1		0048118 - CLERMONT TO DURBAN		
	ROAD, TURN RIC ALIWAL STREET UNIVERSITY AVE	GHT INTO M13 JOIN N3, WESTERN FREE WAY, TURN RIGHT TURN LEFT INTO PINE STREET, TURN RIGHT INTO RUSSI	TINTO GF ELL STRE AND RET	ROAD, TURN LEFT INTO OTTO VOLEK ROAD JOIN STAPLETON REY STREET, TURN LEFT INTO WEST STREET, TURN LEFT INTO ET, TURN LEFT INTO LEOPOLD STREET, JOIN MARKET STREET, URN WITH WARWICK AVENUE, TURN LEFT INTO CANNONGATE
12.2	GENERAL COND 1).PASSENGERS 2) ON THE INBO AVENUE TAXI R/	UND TRIP TO DURBAN, NO PASSENGERS MAY BE PICKED ANK NO.231	UPEN RO	XI RANKS OR TAXI STOPS, WHICH SHALL EXCLUDE BUS STOPS. UTE FROM ENTERING THE N3, UNTIL REACHING UNIVERSITY
	4) ENTRY OR RA	TO MOLWENI WYEBANK, NO PASSENGERS MAY BE SET D INKING ON PRIVATE PROPERTY IS NOT PERMITTED WITHO JED TO THE BOARD.	OWN UNI	IL REACHING M13. WRITTEN PERMISSION OF THE LANDLORD, A COPY OF WHICH
	5) WITHOUT HAV			A COMMON ROUTE, AS CONTEMPLATED BY SECTION 88(2) OF
	6) AT RANKS, WI			BE ACCOMADATED IN THE DEMARCATED AREA MAY OCCUPY THE
	7)RANK PERMIT			F ALL RANKS IN MUNICIPAL AREAS, IN PARTICULAR MAJOR
	8) THE ALLOCAT GOOD FAITH AN CONFLICT DUE ERROR.IN SUCH	ION OF ANY ROUTE OR PORTION OF ROUTE IS SUBJECT ID THAT SUCH ROUTE WILL BE INVALID SHOULD IT TRANS	TO THE C PIRE THA R FALSE I D TO THE	
12.3	2206PC2206LS00	0050241 - KWADABEKA D TO DURBAN		
	ROAD, JOIN OTT LEFT INTO WES LEOPOLD STREI WARWICK AVEN	'O VOLEK ROAD, JOIN STAPLETON ROAD, TURN LEFT TO N T STREET, TURN LEFT INTO ALIWAL STREET, TURN LEFT II ET, TURN RIGHT INTO CITY MARKET, UNIVERSITY AVENUE	A13, JOIN NTO PINE , TURN R	NORTH ROAD, TURN RIGHT INTO 3RD AVENUE, JOIN DINKLEMAN N3, WESTERN FREE WAY, TURN RIGHT INTO GREY STREET, TURN : STREET, TURN RIGHT INTO RUSSEL STREET, TURN LEFT INTO IGHT INTO RANK NO. 231 WARWICK AVENUE AND RETURN WITH ND USING THE SAME ROUTE IN THE OPPOSITE DIRECTION AND
12.4	2206PC2206LS00	0050243 - KK HOSTEL TO DURBAN		
	STAPLETON RO. STREET, TURN L TO CITY MARKE	AD, TURN RIGHT INTO M13 JOIN N3, TURN RIGHT INTO WE LEFT INTO AILWAL STREET, TURN LEFT INTO PINE STREET	stern fi , turn r Warwic	ET JOIN DINKELMAN ROAD JOIN OTTO VOLEK ROAD, JOIN REEWAY, TURN RIGHT INTO GREY STREET, TURN LEFT INTO WEST IIGHT INTO RUSSEL STREET, TURN LEFT INTO LEOPOLD STREET, K AVENUE AND RETURN WITH WARWICK AVENUE TURNING LEFT DCEEDING TO KK HOSTEL TAXI RANK.
12.5	2206PC2206RK0	0050246 - KK HOSTEL TO PINETOWN		
	TURN RIGHT INT HILL STREET IN INTO LAUTH STR	TO CROMPTON STREET, TURN RIGHT INTO UNION LANE, T TO HILL STREET TAXI RANK AND RETURN WITH HILL STRE	URN LÉF ET, TURN NTO SHEF	OIN DINKELMAN ROAD, TURN RIGHT INTO SHEPSTONE ROAD, T INTO GLENUGIE ROAD, JOIN MOODIE STREET, TURN LEFT INTO I LEFT INTO MOODIE STREET, JOIN GLENUGIE ROAD, TURN RIGHT SSTONE ROAD, TURN RIGHT INTO DINKELMAN ROAD, TURN RIGHT TAXI RANK.
12.6	2206PC21004R0	0048109 - KWADABEKA A TO DURBAN		
	JOINING OTTO V TURN LEFT INTO INTO LEOPOLD	/OLEK ROAD, JOIN STAPLETON ROAD, JOIN M13, JOIN N3 1) WEST STREET, TURN LEFT INTO ALIWAL STREET, TURN STREET, TO CITY MARKET, UNIVERSITY AVENUE TURN RIG LEFT INTO CANNONGATE ROAD ALONG N3 OFF RAMP AND	TURN RIG LEFT INTO GHT INTO	DAD, TURN RIGHT INTO 3RD AVENUE JOIN DINKELMAN ROAD, HT INTO WESTERN FREEWAY, TURN RIGHT INTO GREY STREET O PINE STREET, TURN RIGHT INTO RUSSEL STREET, TURN LEFT RANK NO. 231 WARWICK AVENUE AND RETURN WITH WARWICK HE SAME ROUTE IN THE OPPOSITE DIRECTION AND PROCEED TO
12.7	21004R2206RK0	0048119 - CLERMONT TO PINETOWN		
				ROAD JOIN SHEPSTONE ROAD, TURN RIGHT INTO CROMPTON IOODIE STREET, TURN RIGHT INTO HILL STREET INTO HILL STREET
	RETURN			
				N RIGHT INTO LAUTH STREET, TURN LEFT INTO CROMPTON IT ROAD TURN RIGHT INTO NORTH ROAD TO CLERMONT TAXI

		transport	GAZETTE
4		Department:	LGKZNG31-2022-NOV
		Transport	REGION: ALL
	Staticume Static	Province of KwaZulu-Natal	REGION: ALL
12.8	21004R2206P900	048120 - CLERMONT TO WESTMEAD	
	TURN RIGHT INT TRAFFORD ROA	O LAUGHT STREET, TURN LEFT INTO	ROAD JOIN POSSELT ROAD JOIN SHEPSTONE ROAD, TURN RIGHT INTO CROMPTON STREET, GLENUGIE ROAD, TURN LEFT INTO OLD MAIN ROAD, JOIN RICHMOND ROAD, TURN RIGHT INTO I INTO MAHOGANY ROAD A TO A DESIGNATED TAXI STOP AND RETURN ALONG THE SAME
	STREET, TURN F	RIGHT INTO LAUTH STREET, TURN LEF	WONT ROAD JOIN POSSELT ROAD JOIN SHEPSTONE ROAD, TURN RIGHT INTO CROMPTON T INTO GLENUGIE ROAD, TURN RIGHT INTO OLD MAIN ROAD JOIN RICHMOND ROAD, TURN O MONZA TO A DESIGNATED TAXI STOP AND RETURN TO CLERMONT TAXI RANK ALONG THE
	TURN RIGHT INT ALEXANDER RO	O LAUTH STREET, TURN LEFT INTO G AD, TURN LEFT TO MALCOLM ROAD, T	MONT ROAD JOIN POSSELT ROAD SHEPSTONE ROAD, TURN RIGHT INTO CROMPTON STREET, LENUGIE ROAD TURN RIGHT INTO OLD MAIN ROAD JOIN RICHMOND ROAD, TURN RIGHT INTO URN RIGHT INTO CIRCUIT ROAD, TURN RIGHT INTO CLARK ROAD, TURN LEFT INTO ALEXANDER DNG THE SAME ROUTE TO CLERMONT TAXI RANK.
12.9	2206PC2206RK00	0050236 - KWADABEKA A TO PINETOW	N
	TURN RIGHT INT JOINING MOODIE STREET JOIN GL	O SHEPSTONE ROAD, TURN RIGHT IN E STREET, TURN LEFT INTO HILL STRE ENUGIE ROAD TURN RIGHT INTO LAU	L TURN LEFT INTO NORTH ROAD, TURN LEFT INTO 3RD AVENUE JOINING DINKELMAN ROAD, TO CROMPTON STREET, TURN RIGHT INTO UNION LANE, TURN LEFT INTO GLENUGIE ROAD ET, INTO HILL STREET TAXI RANK AND RETURN WITH HILL STREET, TURN LEFT INTO MOODIE TH STREET, TURN LEFT INTO CROMPTON STREET, TURN LEFT INTO SHEPSTONE ROAD TURN H ROAD, AND PROCEED TO KWA-DABEKA A TAXI RANK.
12.10	2206PC2206RK00	0050238 - KWADABEKA D TO PINETOW	N
	ROAD, TURN RIG ROAD JOIN MOO STREET JOIN GL	AHT INTO SHEPSTONE ROAD, TURN RI DIE STREET, TURN RIGHT INTO HILL S ENUGIE ROAD, TURN RIGHT INTO LAU	SEKA CLINIC TURN RIGHT INTO NORTH ROAD, TURN RIGHT INTO 3RD AVENUE JOIN DINKELMAN GHT INTO CROMPTON STREET, TURN RIGHT INTO UNION LANE, TURN LEFT INTO GLENUGIE TREET, INTO HILL TAXI RANK AND RETURN WITH HILL STREET, TURN LEFT INTO MOODIE TH STREET, TURN LEFT INTO CROMPTON STREET, TURN LEFT INTO SHEPSTONE ROAD, TURN VENUE, LEFT INTO NORTH ROAD AND PROCEED TO KWA DABEKA "D" TAXI RANK.
12.11	2206PC2206RK00	0050247 - KK HOSTEL TO WESTMEAD	
	TURN LEFT INTO RICHMOND ROA	CROMPTON STREET, TURN RIGHT IN	URN RIGHT INTO 12TH STREET, JOIN DINKELMAN ROAD, TURN RIGHT INTO SHEPSTONE ROAD, TO LAUTH STREET, TURN LEFT INTO GLENUGIE ROAD, TURN RIGHT INTO OLD MAIN ROAD, ET, JOIN GOODWOOD ROAD, TURN LEFT INTO MAHOGANY ROAD TO A DESIGNATED TAXI STOP INK.
	ROAD, TURN RIG	TURN RIGHT INTO SHEPSTONE ROAD, TURN RI D, TURN RIGHT INTO OLD MAIN ROAD,	URN RIGHT INTO 12TH STREET JOIN DINKELMAN GHT INTO CROMPTON STREET, TURN RIGHT INTO LAUGHT STREET, TURN LEFT INTO RICHMOND ROAD, TURN RIGHT INTO TRAFFORD STREET JOIN HILLCLIMB ROAD, TO MONZA ONG THE SAME ROUTE TO KK TAXI RANK.
	ROAD, TURN RIG ROAD, TURN RIG	GHT INTO SHEPSTONE ROAD, TURN RI GHT INTO OLD MAIN ROAD, RICHMOND DAD, TURN RIGHT INTO CLARK ROAD,	URN RIGHT INTO 3RD AVENUE JOIN DINKELMAN GHT INTO CROMPTON STREET, TURN RIGHT INTO LAUGHT ROAD, TURN LEFT INTO GLENUGIE ROAD, TURN RIGHT INTO ALEXANDER ROAD, TURN LEFT INTO MALCOM ROAD, TURN RIGHT TURN LEFT UNTO ALEXANDER ROAD TO A DESIGNATED TAXI STOP, AND RETURN ALONG THE

		transport Department: Transport Province of KwaZulu-Natal		GAZETTE LGKZNG31-2022-NOV REGION: ALL
1)	Application Nun	nber: APP0146354	2)	Gazette Number: LGKZNG31-2022-NOV
3)	Applicant: S RA ID NO. 97021457 Association: NC	17080	4)	Applicant Address: JOLIVET LOCATION WARD 07 HOUSE NUMBER 020281 HIGHFLATS 3306
5)	Existing Licence ID NO. NOT APF	• Holder: NOT APPLICABLE LICABLE	6)	Existing Licence Holder Address: NOT APPLICABLE
7)	Type of applicat	ion: NEW OPERATING LICENCE	8)	Operating Licence Number: NOTAVAILABLE
9)	Vehicle Type: M	INIBUS	10)	1 X 15 (SEATED) + 0 (STANDING)
11)	Region: UMGUN	IGUNDLOVU		
12.1	020281 JOLIVET HOUSE NUMBER PROCEED STRA PICK UP 2 LEAR LEARNERS PRO LEFT TO JOIN D	IGHT TURN LEFT TO JOIN D1050 ROAD AT DLAMINI RE NERS PROCEED STRAIGHT TO VEZI RESIDENCE PICK CEDD STRAIGHT TURN RIGHT TO JOIN R612 PROCEEL 8440 PROCEED STRAIGHT PASS CHRIST THE KING HO CEED STRAIGHT TURN LEFT TO JOIN R56 PROCEED S	SIDENCE PICI UP 3 LEARNE D STRAIGHT P SPITAL PROC	D STRAIGHT PICK UP 4 LEARNERS AT MKHIZE RESIDENCE K UP 3 LEARNERS PROCEED STRAIGHT TO TENZA RESIDENCE RS PROCEED STRAIGHT AT SHINGA RESIDENCE PICK UP 4 ASS HIGHFLATS POLICE STATION PROCEED STRAIGHT TURN EED STRAIGHT AT LITTLE FLOWER SCHOOL DROP OF 2 IN RIGHT TO JOIN MARGARET STREET PROCEED STRAIGHT AT

		transport Department: Transport Province of KwaZulu-Natal		GAZETTE LGKZNG31-2022-NOV REGION: ALL
1)	Application Nur	nber: APP0146369	2)	Gazette Number: LGKZNG31-2022-NOV
3)	Applicant: N CE ID NO. 87051903 Association: BA		4)	Applicant Address: P.O BOX 172 IZINGOLWENI 4260
5)	Existing Licenc ID NO. 62061200	e Holder: TG XOLO 518084	6)	Existing Licence Holder Address: P.O BOX 48505 MUNSTER 4278
7)	Type of application	tion: NORMAL TRANSFER	8)	Operating Licence Number: LGKZN1003001744
9)	Vehicle Type: N	INIBUS	10)	1 X 15 (SEATED) + 0 (STANDING)
11)	Region: UGU-O	GWINI		
12.1	2206FG220BGG	00194259 - PORT EDWARD TO WOZA / NZIMAKWE ROUTE.		
	TURN LEFT TOV INTO IZINGOLW WOZA ROAD, PI	VARDS IZINGOLWENI. NZIMAKWE ROADTARR ROAD, PR ENI GRAVEL ROAD PASS JERICHO STORE PICK UP AND DI ROCEED STRAIGHT ALONG WOZA ROADD, TURN LEFT TO	ROP OFF	0 R61 TOLL TOWARDS MARGATE , PROCEED R61 PALM BEACH, O MUNSTER ROAD ?MUNSTER SHOPPING CENTRE, TURN RIGHT AT GATE STORE, THONGASI ROAD D1097, TURN RIGHT D0861- WARD TAXI RANK.
12.2	2206FG220BGG	00194260 - PORT EDWARD - XOLO/ GCILIMA ROUTE		
	ROAD, TURN RI ROAD, PROCEE DROP OFF AND	GHT PENDUKA TOWARDS GCILIMA AND MARGATE TAXI RA D PASS JABULANI STORE D1095 GRAVEL XOLO SERVICE (ANK, PROG GRAVEL R JND AT NK	IS XOLO ROUTE TRIBAL AREA, PORT EDWARD/ IZINGOLWENI TARR CEED WITH GRAVEL ROAD PENDUKA MANZAMHLOPHE GRAVEL ROAD, PROCEED ALONG TOWARDS GCILIMA, KWA MKHIZE STORE ? (OTHANENI/THUTHUKA TAXI RANK, TURN RIGHT OKHUSHWINI SAME BACK.
12.3	2206FG22067A0	0194261 - PORT EDWARD TO PORT SHEPSTONE		
	PICK UP AND DI DROP OFF MAR ALFORD ROAD STOP, PROCEE AT ST MICHAEL DONALDS FARM LEFT IN BAZLEY RYDER STREET	ROP OFF AT MUNSTER, PROCEED TO TRAFALGAR PICK UF INA BEACH PROCEED TOWARDS SOUTHBROOM BUS STO AND TURN RIGHT WITH ALFORD TO R620, PROCEED WITH D WITH MARINE DRIVE UVONGO PICK UP AND DROP OFF S, PROCEED TO SHELLY BEACH STOP AT ABRI SPIES PICK I STOP AND DROP OFF PORT SHEPSTONE TECHNIKON PR ROAD TURN LEFT INTO CORNNER ROAD TURN RIGHT IN	P AND DR P PICK UF R620 MAF UVONGO (UP AND ROCEED W MC ARTH	IN LEFT TO R61 AND PROCEED WITH R61 TOWARDS MUNSTER OP OFF AND PROCEED TOWARDS SAN LAMEER PICK UP AND > AND DROP. PROCEED STRAIGHT WITH R61, TURN LEFT TO RINE DRIVE TO MANABA PICK UP AND DROP OFF AT MANABA BUS D BUS STOP, PROCEED TO ST MICHAELS PICK UP AND DROP OFF DROP OFF, PROCEED WITH MARINE DRIVE TOWARDS MC VITH R61TURN RIGHT AT QUARRY ROAD INTERSECTION TURN IUR STREET TURN RIGHT IN DENNIS SHEPSTONE TURN LEFT IN AME ROUTE BACK TO PORT EDWARD.(CHANGE OF STARTING
12.4	2206EV2206EZ0	0194264 - MVUTSHINI TO MARGATE.		
	D1091 AT BANG RIGHT INTO FAS	UNI STORE PICK UP BANGUNI STORE, PROCEED THEN TU	IRN LEFT I AMSGATE	ANKUNTSHANE PICK UP AT MBHELE BUS STOP, TURN RIGHT TO INTO GRAVEL ROAD OATLANDS TOWARDS GAMALAKHE, TURN E TURN LEFT WITH R620 TO MARGATE-PROCEED WITH MARINE
12.5	2206EO2206EZ0	0194265 - 8.GCILIMA ROUTE TO MARGATE.		
	STOPPING ZON PROCEED ALON	E TURN RIGHT D203 BHOKODISA, STOP AT MHLABULUNGI	LE SCHOO	PINI MBAMBI HIGH SCHOOL PICK UP AND DROP OFF, MQADI OL, THANDOKUHLE / SHAKA STORE DROP OFF AND PICK UP, AMSGATE TURN OFF, TURN LEFT IN MARINE DRIVE, TURN RIGHT
12.6	220BGY2206EZ0	0194266LAMONT ROUTE- MARGATE .		
	STOP PICK UP A LAMONT BIG ST	AND DROP OFF, MTHOMBOTHI SCHOOL STOPPING ZONE, F	PROCEED	HIGH SCHOOL, PROCEED ALONG D1091 GRAVEL ROAD, DLAMINI O ALONG TO LUDIMALA CLINIC PICK UP AND DROP OFF ZONE, ROAD NGWEMABALA, TURN TOWARDS SUNDUZA TAXI RANK. USE
12.7	220BGG2206EZ	00194262 - PORT EDWARD TO MARGATE.		
	PICK UP AND DI DROP OFF MAR ALFORD ROAD	ROP OFF AT MUNSTER, PROCEED TO TRAFALGAR PICK UP INA BEACH PROCEED TOWARDS SOUTHBROOM BUS STC AND TURN RIGHT WITH ALFORD TO R620, PROCEED WITH	P AND DRO P PICK UI	RN LEFT TO R61 AND PROCEED WITH R61 TOWARDS MUNSTER OP OFF AND PROCEED TOWARDS SAN LAMEER PICK UP AND P AND DROP OFF, PROCEED STRAIGHT WITH R61, TURN LEFT TO EMOYENI TAXI RANK, SAME ROUTE BACK TO THE RANK.
12.8	2206EO2206EZ0	0194263 - GCILIMA TO MARGATE GCILIMA TAXI RANK.		
	D203- BHOKODI TURN LEFT R61 INTO EMOYENI	SA, STOP AT MHLABULUNGILE SCHOOL, THANDOKUHLE S TOWARDS MARGATE, TURN LEFT AT RAMSGATE TURN OI TAXI RANK, RETURN SAME BACK TO GCILIMA.	FF, TURN	OOL PICK UP DROP OFF MQADI STOPPING ZONE, TURN RIGHT AKA STORE DROP OFF AND PICK UP, PROCEED ALONG D203, I RIGHT AT ALFORD AVENUE, TURN LEFT IN MARINE DRIVE, TURN
12.9	220BGG2206FG	00194258 - PORT EDWARD / BRAEMAR/IZINGOLWENI/ MAR	GATE ROU	UTE
	IZINGOLWENI, T ROAD – ENKON PROCEED TO B	URN RIGHT- GRAVEL ROAD BREAMER /NZIMAKWE ROAD, ENI TOWARDS NZIMAKWE, PROCEED ALONG, PASS ENTA	ENKONEN BENI SCH EDWARD,	TO BREAMER ROAD. PROCEED ALONG BREAMER ROAD TOWARDS NI STORE- DROP OFF AND PICK UP, PROCEED ALONG GRAVEL IOOL, PROCEED SOMPISI STORE, TURN LEFT D861 TO WOZA, PROCEED PASS THONGASI SCHOOL, THONGASI TAXI RANK, E BACK.

		transport Department: Transport Province of KwaZulu-Natal		GAZETTE LGKZNG31-2022-NOV REGION: ALL
1)	Application Nun	ber: APP0146376	2)	Gazette Number: LGKZNG31-2022-NOV
3)	Applicant: SG M ID NO. 72121157 Association: NC	15082	4)	Applicant Address: 4935 SHAYAMOYA KOKSTAD 4700
5)	Existing Licence ID NO. NOT APP	• Holder: NOT APPLICABLE LICABLE	6)	Existing Licence Holder Address: NOT APPLICABLE
7)	Type of applicat	ion: NEW OPERATING LICENCE	8)	Operating Licence Number: NOTAVAILABLE
9) 11)	Vehicle Type: M Region: HARRY		10)	1 X 6 (SEATED) + 0 (STANDING)
12.1	KZPRERC283284	9 - 45 HOPE STREET OPPOSITE THE SPAR SUPE	ER MARKET TO POI	NTS WITHIN THE RADUIS OF 50 KILOMETRES AND RETURN.

		transport Department:			
4	and a state of the	Transport Province of KwaZulu-Natal		REGION: ALL	
1)	Application Num	ber: APP0146378	2)	Gazette Number: LGKZNG31-2022-NOV	
3)	Applicant: NB MI ID NO. 92122457 Association: MA		4)	Applicant Address: P O BOX 275 MANDENI 4490	
5)	Existing Licence ID NO. 60051056	Holder: J MKHIZE 63085	6)	Existing Licence Holder Address: P O BOX 275 SUNDUMBILI KWAZULU NATAL 4490	
7)	Type of applicati	on: NORMAL TRANSFER	8)	Operating Licence Number: LGKZN0903000164	
9)	Vehicle Type: MI	NIBUS	10)	1 X 15 (SEATED) + 0 (STANDING)	
11)	Region: ILEMBE				
12.1	FROM MANDINI 1 BECOMING KING	0047517 - MANDINI TAXI RANK TO NONGOMA AXI RANK USE THE OUTWARDS ROUTES AS STATED DINIZULU HIGHWAY IN ULUNDI WHICH CHANGES BA MA STILL ALONG THE SAME ROUTE TURN LEFT INTO =	CK TO R66 AF	TER PASSING ULUNDI,	
				THE STARTING POINT USING THE SAME FORWARD ROUTE.	
12.2		0047518 - MANDINI TO EMPANGENI	STRAIGHT TO	THE STANTING FOUNT USING THE SAME FORWARD ROUTE.	
	FROM MANDINI TAXI RANK EITHER DRIVE ALONG ROAD NO.P459 THEN JOIN ROAD NO.258 TOWARDS R102 NORTHWARDS OR DRIVE ALONG ROAD NO.P459 BECOMING WHITE STREET AT ISITHEBE AND PROCEED ALONG AS DETAILED ABOVE IN ROUTE 2 TOWARDS R102,AT EMPANGENI R102 BECOMES GRANTHAM HIGHWAY THEN TURN RIGHT TOWARDS FOURTH AVENUE CIRCLE THEN LEFT AND DRIVE ALONG TANNER ROAD THEN RIGHT INTO A DRIVE-WAY WHICH LEADS TO EMPANGENI TAXI RANK A AND FINALLY LEFT INTO A LONG DISTANCE TAXI RANK.				
	REVERSE ROUTE.				
		NI TAXI RANK JOIN TANNER ROAD THEN TURN LEFT JARD ROUTE TO DRIVE BACK TO THE STARTING POIL		TO FOURTH AVENUE CIRCLE AND PROCEED ALONG R102, USE	
12.3	FROM MANDINI 1 BLYTHEDALE BE			TE 1 ABOVE THEN AT AN INTERSECTION OF R102 AND IN JOINING BALCOMB STREET THEN LEFT INTO STANGER TAXI	
12.4	FROM MANDINI T TURN LEFT INTO BLYTHEDALE BE LEFT INTO M4, T ROAD. PROCEEL SMITH STREET T	ROAD NO.258 THEN PROCEED ONTO AN ON RAMP T ACH DRIVE ALONG R74 AND THEN JOIN INTO N2 FRE HEN PROCEED TOWARDS THE CITY CENTRE ALONG ALONG AND TURN RIGHT INTO LEOPOLD STREET T	OM THE RANK O R102, TURN EWAY. PROCE M4 AND TURN HEN LEFT MAI	THEN TURN RIGHT INTO ROAD NO.P459, DRIVE ALONG THEN LEFT SOUTHWARDS ALONG R102.AT STANGER TURN LEFT INTO EED ALONG N2 FREEWAY AND TURN LEFT AT UMHLANGA INTO M41 N RIGHT INTO M17W ARGYLE ROAD THEN LEFT INTO R102 UMGENI RKET ROAD AND THEN JOIN WILLIAMS ROAD. TURN RIGHT INTO ND THEN LEFT INTO ALBERT STREET AND PARK ON THE RIGHT	
	CLOETE JUNCTION PROCEED ALON	AXI RANK PROCEED AS STATED ABOVE IN ROUTE 1. ON TURN LEFT INTO N3 TOWARDS EAST THEN JOIN (OLD DUTCH RO	NO.258 TURN RIGHT INTO N2 FREEWAY DRIVE ALONG AND AT E.B. DAD BECOMING ALICE STREET THEN RIGHT INTO MARKET ROAD ED ALONG WILLIAMS ROAD AND TURN RIGHT INTO SMIT STREET	
	PROCEED STRA			GHT INTO LEOPOLD STREET AND JOIN CANONGATE ROAD THEN FORWARD ROUTE AS STATED ABOVE OR DRIVE ALONG UMGENI	
12.5	FROM MANDINI 1	0047487 - MANDINI TAXI RANK TO MELMOTH TAXI RA AXI RANK USE THE OUTWARD ROUTES AS STATED I GHT INTO VICTORIA STREET AND THEN TURN LEFT	N ROUTE 2 AE	OVE THEN ALONG R66/ R34 MELMOTH BECOMING PIET RETIEF H TAXI RANK.	
		TAXI RANK TURN RIGHT INTO VICTORIA STREET AN THE STARTING POINT USING THE SAME FORWARD I		IET RETIEF STREET BECOMING R66 PROCEED ALONG	
12.6	FROM MANDINI 1	047489 - MANDINI TAXI RANK TO ULUNDI TAXI RANK AXI RANK USE THE OUTWARD ROUTES AS STATED I ULU HIGHWAY IN ULUNDI TURN RIGHT INTO PRINCES		OVE THEN ALONG R66/ R34 BECOMING R66 WHICH CHANGES TREET THEN LEFT INTO ULUNDI TAXI RANK.	
			REET THEN LE	FT INTO KING DINIZULU HIGHWAY BECOMING R66 THEN DRIVE	
12.7	FROM MANDINI T ALONG N2 FREE	WAY. DRIVE ALONG N2 AND AFTER PASSING KWAMS I INTO RIVERVIEW ROAD AND THEN RIGHT INTO INYA	IN ROUTE 2 A SANE TOWNSH	BOVE THEN ALONG ROAD NO. 258 TURN LEFT AND PROCEED HIP TURN RIGHT INTO ROAD NO.P237/ R618 PROCEED ALONG GHT AGAIN INTO INKOSI MTUBATUBA ROAD THEN PROCEED	
	RETURN ROUTE FROM MTUBATU THE SAME FORM		AD THE TURN	LEFT INTO INYATHI ROAD AND THEN DRIVE BACKWARDS USING	

 Image: system system
 Example to the system
 <thefter to the system</th>
 Example to the system

 12.9
 2206WA2207XJ10047520 - MANDINI TAXI RANK TO EMPANGENI TAXI RANK FROM MANDINI TAXI RANK TO EMPANGENI TAXI RANK, TURN RIGHT FROM MANDINI ROBOT, TURN LEFT INTO R102 (N2), TURN RIGHT USING TANNER ROAD TO EMPANGENI TAXI RANK DOP OFF AND PICK UP AT THE RANK, BACK TO MANDINI USING THE SAME ROUTE

 12.10
 2206WA22074410047527 - MANDINI TAXI RANK TO MKUZE TAXI RANK FROM MANDINI TAXI RANK MANDE USE OF OUTWARDS ROUTES AS DETAILED IN ROUTES 8 & 9 ABOVE, THEN ALONG R102 PROCEED ALONG AS STATED IN ROUTE 14 ABOVE AND ARRIVE AT MKUZE TAXI RANK.

		transport Department: Transport Province of KwaZulu-Natal		GAZETTE LGKZNG31-2022-NOV REGION: ALL	
1)	Application Nun	nber: APP0146380	2)	Gazette Number: LGKZNG31-2022-NOV	
3)	Applicant: PW Z ID NO. 86042553	IKHALI	4)	Applicant Address: P O BOX 90 NYONI	
5)	Existing Licence ID NO. 58051308	e Holder: BT ZIKHALI 118088	6)	3802 Existing Licence Holder Address: P O BOX 90 NYONI	
				3202	
7)		ion: RENEWAL AND NORMAL TRANSFER	8)	Operating Licence Number: LGKZN0903000430	
9)	Vehicle Type: M		10)	1 X 15 (SEATED) + 0 (STANDING)	
11)	Region: ILEMBE				
12.1	1 2206WA2206W900047517 - MANDINI TAXI RANK TO NONGOMA FROM MANDINI TAXI RANK USE THE OUTWARDS ROUTES AS STATED IN ROUTE 2 ABOVE THEN ALONG R66 BECOMING KING DINIZULU HIGHWAY IN ULUNDI WHICH CHANGES BACK TO R66 AFTER PASSING ULUNDI, THEN IN NONGOMA STILL ALONG THE SAME ROUTE TURN LEFT INTO NONGOMA TAXI RANK. REVERSE ROUTE.				
			AIGHT TO	THE STARTING POINT USING THE SAME FORWARD ROUTE.	
12.2	2206WA2202H110047518 - MANDINI TO EMPANGENI FROM MANDINI TAXI RANK EITHER DRIVE ALONG ROAD NO.P459 THEN JOIN ROAD NO.258 TOWARDS R102 NORTHWARDS OR DRIVE ALONG ROAD NO.P459 BECOMING WHITE STREET AT ISITHEBE AND PROCEED ALONG AS DETAILED ABOVE IN ROUTE 2 TOWARDS R102,AT EMPANGENI R102 BECOMES GRANTHAM HIGHWAY THEN TURN RIGHT TOWARDS FOURTH AVENUE CIRCLE THEN LEFT AND DRIVE ALONG TANNER ROAD THEN RIGHT INTO A DRIVE-WAY WHICH LEADS TO EMPANGENI TAXI RANK A AND FINALLY LEFT INTO A LONG DISTANCE TAXI RANK. REVERSE ROUTE. FROM EMPANGENI TAXI RANK JOIN TANNER ROAD THEN TURN LEFT AND DRIVE INTO FOURTH AVENUE CIRCLE AND PROCEED ALONG R102, USE THE SAME FORWARD ROUTE TO DRIVE BACK TO THE STARTING POINT.				
12.3	2206WA1205GJ1	0047523 - MANDINI TO STANGER			
	BLYTHEDALE BE	TAXI RANK MAKE USE OF OUTWARD ROUTES AS DETAILE EACH IN STANGER TURN RIGHT INTO LINK STREET AND F USING THE SAME ROUTE		TE 1 ABOVE THEN AT AN INTERSECTION OF R102 AND NIN JOINING BALCOMB STREET THEN LEFT INTO STANGER TAXI	
12.4	2206WA2206LS10047529 - MANDINI TAXI RANK TO DURBAN TAXI RANK FROM MANDINI TAXI RANK PROCEED ALONG AN OUTWARD ROAD FROM THE RANK THEN TURN RIGHT INTO ROAD NO.P459, DRIVE ALONG THEN TURN LEFT INTO ROAD NO.258 THEN PROCEED ONTO AN ON RAMP TO R102, TURN LEFT SOUTHWARDS ALONG R102.AT STANGER TURN LEFT INTO BLYTHEDALE BEACH DRIVE ALONG R74 AND THEN JOIN INTO N2 FREEWAY. PROCEED ALONG N2 FREEWAY AND TURN LEFT AT UMHLANGA INTO M41 LEFT INTO M4, THEN PROCEED TOWARDS THE CITY CENTRE ALONG M4 AND TURN RIGHT INTO M17W ARGYLE ROAD THEN LEFT INTO R102 UMGENI ROAD, PROCEED ALONG AND TURN RIGHT INTO LEOPOLD STREET THEN LEFT MARKET ROAD AND THEN JOIN WILLIAMS ROAD. TURN RIGHT INTO SMITH STREET THEN RIGHT INTO WARWICK AVENUE. RIGHT INTO ALICE STREET AND THEN LEFT INTO ALBERT STREET AND PARK ON THE RIGHT INTO THE TEACHER'S CENTRE TAXI RANK.				
	CLOETE JUNCT	TAXI RANK PROCEED AS STATED ABOVE IN ROUTE 1.ALC ON TURN LEFT INTO N3 TOWARDS EAST THEN JOIN OLD	DUTCH RO	NO.258 TURN RIGHT INTO N2 FREEWAY DRIVE ALONG AND AT E.B. DAD BECOMING ALICE STREET THEN RIGHT INTO MARKET ROAD ED ALONG WILLIAMS ROAD AND TURN RIGHT INTO SMIT STREET	
	PROCEED STRA	'S CENTRE TAXI RANK EITHER RIGHT INTO UMGENI ROAI		GHT INTO LEOPOLD STREET AND JOIN CANONGATE ROAD THEN E FORWARD ROUTE AS STATED ABOVE OR DRIVE ALONG UMGENI	
12.5	FROM MANDINI	0047487 - MANDINI TAXI RANK TO MELMOTH TAXI RANK TAXI RANK USE THE OUTWARD ROUTES AS STATED IN R RIGHT INTO VICTORIA STREET AND THEN TURN LEFT INTO		BOVE THEN ALONG R66/ R34 MELMOTH BECOMING PIET RETIEF H TAXI RANK.	
	BACKWARDS TO	H TAXI RANK TURN RIGHT INTO VICTORIA STREET AND LE) THE STARTING POINT USING THE SAME FORWARD ROU		IET RETIEF STREET BECOMING R66 PROCEED ALONG	
12.6	FROM MANDINI	0047489 - MANDINI TAXI RANK TO ULUNDI TAXI RANK TAXI RANK USE THE OUTWARD ROUTES AS STATED IN R 2ULU HIGHWAY IN ULUNDI TURN RIGHT INTO PRINCESS N		BOVE THEN ALONG R66/ R34 BECOMING R66 WHICH CHANGES TREET THEN LEFT INTO ULUNDI TAXI RANK.	
	FROM ULUNDI T	REVERSE ROUTE. FROM ULUNDI TAXI RANK TURN RIGHT INTO PRINCESS MAGOGO STREET THEN LEFT INTO KING DINIZULU HIGHWAY BECOMING R66 THEN DRIVE BACKWARDS ALONG THE SAME FORWARD ROUTE.			

		transport Department: Transport Province of KwaZulu-Natal		GAZETTE LGKZNG31-2022-NOV REGION: ALL
12.7		0047514 - MANDINI TO ESHOWE		
	ALSO CHANGES PROCEED ALON	INTO ROAD NO.P265, PROCEED ALONG AN	BECOMING WHITE STREET AT ISITHEBE W ID TURN LEFT AND JOIN R102.TURN LEFT AN COMING JOHN ROSS HIGHWAY THEN RIGHT DWE TAXI RANK.	ND
		TAXI RANK TURN RIGHT INTO ROAD NO.459	TURN LEFT INTO ROAD NO. 258 PROCEED AS STATED ABOVE TO THE FINAL DESTINAT	TION.
	AND PROCEED	OAD NO.258 AND TURN LEFT INTO N2 FREE ALONG R66 THEN LEFT TURN INTO KANGEL	WAY THEN LEFT INTO R66 ESHOWE DIREC A ROAD AND LEFT TURN IN TO MANGOSUTI IGHT INTO A ROAD WHICH LEADS TO ESHO	HU
	BACKWARDS US	TAXI RANK TURN LEFT INTO MAIN ROAD TH SING THE SAME FORWARD ROUTE OR FROI	IEN RIGHT INTO JOHN ROSS HIGHWAY BEC M JOHN ROSS HIGHWAY PROCEED INTO OS A ROAD THEN RIGHT INTO R66 AND DRIVE	BORNE ROAD, THEN RIGHT INTO
12.8	FROM MANDINI ALONG N2 FREE	E WAY. DRIVE ALONG N2 AND AFTER PASSI T INTO RIVERVIEW ROAD AND THEN RIGHT	JBA TAXI RANK ENTIONED IN ROUTE 2 ABOVE THEN ALONG NG KWAMSANE TOWNSHIP TURN RIGHT INT INTO INYATHI ROAD RIGHT AGAIN INTO INM	O ROAD NO.P237/ R618 PROCEED ALONG
	RETURN ROUTE FROM MTUBATU THE SAME FORM	JBA TAXI RANK DRIVE ALONG INKOSI MTUB	ATUBA ROAD THE TURN LEFT INTO INYATH	I ROAD AND THEN DRIVE BACKWARDS USING
12.9	FROM MANDINI	0047527 - MANDINI TAXI RANK TO MKUZE TA TAXI RANK MAKE USE OF OUTWARDS ROU TE 14 ABOVE AND ARRIVE AT MKUZE TAXI I	TES AS DETAILED IN ROUTES 8 & 9 ABOVE,	THEN ALONG R102 PROCEED ALONG AS

		transport Department: Transport Province of KwaZulu-Natal		GAZETTE LGKZNG31-2022-NOV REGION: ALL
1)	Application Nur	nber: APP0146382	2)	Gazette Number: LGKZNG31-2022-NOV
3)	Applicant: A XU ID NO. 59090702 Association: NC	237083	4)	Applicant Address: HOUSE NO 12 PINE STREET LAKESIDE PARK VRYHEID 3100
5)	Existing Licence ID NO. NOT APP	e Holder: NOT APPLICABLE °LICABLE	6)	Existing Licence Holder Address: NOT APPLICABLE
7)	Type of applicat	ion: NEW OPERATING LICENCE	8)	Operating Licence Number: NOTAVAILABLE
9)	Vehicle Type: M	INIBUS	10)	1 X 15 (SEATED) + 0 (STANDING)
11)	Region: UTHUK	ELA		
12.1	12 PINE STREET STARTING POIN ROAD LEADING REPUBIEK STRE STREET AND PI THEN RIGHT ON ONE CHILD AND NYALA DRIVE, F AFRIKANER STF LEAVING VRYHH	TO VRYHEID TOWN, TURN RIGHT ON SOUTH STREET, PRO EET, PROCEED TO 49 REPUBLIEK STREET, PICK UP TWO C CK UP ONE CHILD, TURN RIGHT ON PARK STREET, PICK UI I TO SPOOR STREET PICK UP TWO CHILDREN AT 13 SPOO PROCEED TO HOUSE NO.104, PICK UP ONE CHILD TURN / ICK UP ONE CHILD PROCEED TO 10 NYALA DRIVE PICK UP	, THEN R DCEED TO HILDREN P TWO CH R STREE AROUND P ONE CH K UP ONE I 5 CHILDF	

		transport Department: Transport Province of KwaZulu-Natal		GAZETTE LGKZNG31-2022-NOV REGION: ALL
1)	Application Nun	nber: APP0146384	2)	Gazette Number: LGKZNG31-2022-NOV
3)	Applicant: LW B ID NO. 85070357 Association: NC	710082	4)	Applicant Address: P.O BOX 2480 VRYHEID 3100
5)	Existing Licence ID NO. NOT APF	e Holder: NOT APPLICABLE PLICABLE	6)	Existing Licence Holder Address: NOT APPLICABLE
7)	Type of applicat	ion: NEW OPERATING LICENCE	8)	Operating Licence Number: NOTAVAILABLE
9)	Vehicle Type: M	INIBUS	10)	1 X 15 (SEATED) + 0 (STANDING)
11)	Region: UTHUK	ELA		
12.1	BUTHELEZI HON STARTING POIN OLD LOCATION LEFT ON 8TH AN NO.1243 AND PI LEFT ON HLOPH AROUND PROCI UP ONE CHILD STRETCH CRES ONE CHILD THE CRECHE AND TH	ON GAMA AVENUE THEN TURN RIGHT ON NTUSI S /ENUE, PICK UP ONE CHILD AT HOUSE NO.05 AND CK UP TWO CHILDREN, TURN AROUND AND THEN IE STREET AND PICK UP ONE CHILD AT HOUSE NO EED TO TURN RIGHT ON GAMA AVENUE, HOUSE N THOUSE NO.1336 THEN PROCEED ON THE SAME CENT AND THEN LEFT ON SOUTH STREET, PROC	RN RIGHT ONTO PA STREET THEN PRC THEN TURN AROU I PROCEED ON 8TH D. 1065 THEN PROC 0.676 AND PICK U E ROAD AND THEN EED DOWN TO TUF IN LEFT ON LANDD HOOL.	46/1 ROAD TO VRYHEID AND TURN RIGHT TO ENTER BHEKUZULU DECED TO PICK UP TWO CHILDREN AT HOUSE NO.1507 THEN TURN IND AND THEN TURN RIGHT ON MAKHANDA STREET HOUSE 1 AVENUE THEN PROCEED DOWN THE STREET AND THEN TURN EED TO HOUSE NO.1053 AND PICK UP ONE CHILD THEN TURN P TWO CHILDREN TURN RIGHT ON PHENYANE STREET AND PICK TURN RIGHT ON HLABANGANE STREET AND THEN RIGHT ON RIGHT ON ANDERSON STREET HOUSE NO.69 AND PICK UP ROST STREET AND DROP OFF 11 CHILDREN AT CAREBEAR DROP THEM OFF AT THEIR HOMES.

1		transport		GAZETTE
2		Department:		
4		Transport Province of KwaZulu-Natal		REGION: ALL
	Application Num			Gazette Number: LGKZNG31-2022-NOV
1) 3)	Application Nun	nber: APP0146387 ILATSHWAYO	2) 4)	Gazette Number: LGKZNG31-2022-NOV
,	ID NO. 71071304		.,	P.O BOX 397 BERGVILLE 3350
5)	Existing Licence ID NO. 75090962	e Holder: PHUMLANI GODFREY HLATSHWAYO 261089	6)	Existing Licence Holder Address: P O BOX 667 BERGVILLE KWAZULU-NATAL KWA-ZULU NATAL 3350
7)	Type of applicat	ion: DECEASED TRANSFER AND NEW OPERATING	8)	Operating Licence Number: LGKZN0303000085
9) 11)	Vehicle Type: M Region: UTHUK		10)	1 X 14 (SEATED) + 0 (STANDING)
11)	2202F721001900	047611 - EMMAUSE- BERGVILLE		
	BERVILLE TAXI F	ERGVILLE, STRAIGHT WITH P394, TURN LEFT TO P10-2, TU RANK AND RETURN TO THE SAME ROUTE.	RN LEFT	TO P11-1, TURN RIGHT TO WEST STREET, TURN LEFT TO
12.2	FROM ROCKDAL	047613 - ROCKDALE TO BERGVILLE LE TAXI RANK, STRAIGHT WITH P722, TURN LEFT TO P288, TURN LEFT TO WEST STREET, TURN LEFT TO BERGVILLE		RN RIGHT TO P304, TURN RIGHT TO KINGSWAY, TURN RIGHT TO NK AND RETURN.
12.3	FROM WOODFO	1047616 - BERGVILLE NU TO BERGVILLE IRT TAXI RANK, TURN LEFT TO D118, ACROSS P304, TURN I IN RIGHT TO TATHAM ROAD, TURN LEFT TO WEST STREET	right to , turn i	D A1468 TO P34, TURN LEFT STRAIGHT WITH P304, TURN LEFT INTO LEFT TO BERGVILLE TAXI RANK AND RETURN ON THE SAME
12.4	2202F721001900 FROM SANDLWA	1047620 - SANDLWANA - BERGVILLE ANA TAXI RANK, STRAIGHT WITH P1359, RETURN ON THE S	AME RC	UTE
12.5	FROM BERGVILL -1, TURN RIGHT			RAT STREET, TURN LEFT INTO WEST STREET, TURN LEFT INTO P11 TURN RIGHT INTO ALBERT STREET, TURN RIGHT INTO ESTCOURT
12.6	FROM EMMAUSE	0047637 - EMMAUSE- ESTCOURT E TAXI RANK STRAIGHT WITH P394, TURN RIGHT INTO R13, ICOURT TAXI RANK AND RETURN INTO THE SAME ROUTE.	TURN L	EFT INTO SHEPSTONE AVENUE, TURN RIGHT INTO LABERT, TURN
12.7	FROM OKHOMB	047650 - OKHOMBE - BERGVILLE E TAXI RANK STRAIGHT WITH D1264, TURN RIGHT TO P288 TURN LEFT TO WEST STREET, TURN LEFT TO BERGVILLE		RIGHT TO P340, TURN RIGHT TO KINGSWAY, TURN RIGHT TO NK AND RETURN TO THE SAME ROUTE.
12.8		0047772 - SANDLWANA - DUKUZA) DUKUZA TO DUKUZA MAGISTRATE AND RETURN SANDLW	/ANA TA	XI RANK.
12.9	FROM STULWAN	0047773 - STULWANE - BERGVILLE NE TAXI RANK STRAIGHT WITH D1355, TURN RIGHT TO P39 BERGVILLE TAXI RANK AND RETURN ON THE SAME ROUTE		LEFT TO P10-2, TURN TO P11-1, TURN RIGHT TO WEST STREET,
12.10	2202ER2202ER0 FROM OGADE TA INTO BERGVILLE		IRN LEF	T INTO KINGSWAY, TURN LEFT INTO WEST STREET, TURN LEFT
12.11	FROM BERGVILL	0047775 - BERGVILLE TO PIETERMARITZBURG LE TAXI RANK STRAIGHT WITH HIGH STREET, TURN RIGHT N3, TURN LEFT TO CHURCH STREET, TURN LEFT TO PIETI		RRAT STREET, RIGHT TO SOUTH STREET, TURN LEFT TO P11-1, IZBURG TAXI RANK.
12.12	FROM ROOIHOE	0047622 - ROOIHOEK TO BERGVILLE EK TAXI RANK, STRAIGHT WITH D384, TURN RIGHT TO D282 TURN LEFT TO WEST STREET AND TURN LEFT TO BERGVI		ETURN RIGHT TO P30, LEFT TO KINGSWAY, TURN RIGHT TO I RANK.
12.13	FROM GREENPO	047624 - GREENPOINT - BERGVILLE DINT TAXI RANK, STRAIGHT WITH D282, TURN RIGHT TO P3 ET, TURN LEFT TO BERGVILLE TAXI RANK AND RETURN TO		LEFT TO KINGSWAY, TURN RIGHT TO TATHAM ROAD, TURN LEFT ME ROUTE.
12.14	FROM HAMBROO	0047625 - HAMBROOK TO BERGVILLE OK TAXI RANK, STRAIGHT WITH D564, TURN LEFT TO P30, T ET, TURN LEFT TO BERGVILLE TAXI RANK AND RETURN TO		FT TO KINGSWAY, TURN RIGHT INTO TATHAM ROAD, TURN LEFT ME ROUTE.
12.15	FROM BERGVILL KINGSWAY, TUR			RRAT STREET, TURN RIGHT TO TATHAM ROAD, TURN LEFT TO LEFT TO PHUTHADITJABA, TURN LEFT TO MONOR STREET, TURN
12.16	FROM BERGVILL RIGHT INTO KIN		T INTO	INTO SHARRAT STREET, TURN RIGHT INTO TATHAM ROAD, TURN P110, TURN RIGHT INTO N11-1, TURN LEFT INTO MURCHISON JRN RIGHT INTO LADYSMITH TAXI RANK.
12.17	FROM ACTON H	0047645 - ACTON HOMES TO BERGVILLE OMES TAXI RANK STRAIGHT WITH P30, TURN RIGHT TO KII BERGVILLE TAXI RANK AND RETURN TO THE SAME ROUTE		Y, TURN RIGHT TO TATHAM ROAD, TURN LEFT TO WEST STREET,
12.18				
12.19	MASWAZNIN TA	0047649 - MASWAZINI TO BERGVILLE XI RANK STRAIGHT WITH P1359, TURN RIGHT TO P340, LEF LEFT TO BERGVILLE TAXI RANK AND RETURN TO THE SAM		IGSWAY, TURN RIGHT TO TATHAM ROAD, TURN LEFT TO WEST E.

2		transport Department:	GAZETTE
1h		Transport	LGKZNG31-2022-NOV
~	ADDRIGUNE SAUL	Province of KwaZulu-Natal	REGION: ALL
12.20	FROM BERGVILL	0047651 - BERGVILLE TO DURBAN LE TAXI RANK STRAIGHT WITH HIGH STREET, TURN LI N3, TURN LEFT TO HOWICK AVENUE, STRAIGHT TO L	EFT TO SHARRAT STREET, TURN LEFT TO WEST STREET, TURN LEFT TO P11-1, INIVERSITY PARK TAXI RANK TO DURBAN AND RETURN ON THE SAME ROUTE.
12.21	FROM TAXI RAN	047766 - MAZIZINI TO BERGVILLE K PROCEED STRAIGHT WITH P304 AND TURN RIGHT ALE SCHOOL, THEN TURN RIGHT INTO P340, THEN LE RANK AND RETURN USING THE SAME ROUTE.	INTO D1264 AND RETURN TO P304. TURN RIGHT INTO P288 TO FT INTO KINGSWAY AND TURN RIGHT INTO TARTHAM ROAD, TURN LEFT INTO
12.22	FROM LANGKLO	047768 - LANGKLOOF TO BERGVILLE OF TAXI RANK PROCEED STRAIGHT WITH P340 AND T WILLE TAXI RANK AND RETURN USING THE SAME RC	TURN LEFT INTO KINGSWAY AND TURN RIGHT INTO TARTHAM ROAD AND TURN UTE.
12.23	FROM NGOBA TA	0047770 - NGOBA TO BERGVILLE AXI RANK PROCEED STRAIGHT WITH P388 AND TURN T AND TURN LEFT INTO BERGVILLE TAXI RANK AND I	INTO P394 AND TURN LRFT INTO P10-2 TURN LEFT TO P11-1 AND TURN RIGHT RETURN USING THE SAME ROUTE.
12.24	FROM BERGVILL KINGSWAY, TUR ALEXANDER STR VOORTREKKER	N RIGHT TO P340, TURN RIGHT TO N5, TURN LEFT TN REET, TURN TO WARDEN STREET, JOIN N3, TURN LEF	EFT TO SHARRAT STREET, TURN RIGHT TO TATHAM ROAD, TURN RIGHT TO IC KECHEN STREET, TURN LEFT TO PERCY STREET, TURN RIGHT TO T TO R54, STRAIGHT TO R42, JOIN HOUTKOP STREET, TURN TO R86, JOIN RN RIGHT TO UNION STREET, LEFT TO STANLEY STREET STRAIGHT TO
12.25	FROM GREENPC	REET, TURN RIGHT INTO KING STREET, TURN LEFT IN	ITO P30, TURN LEFT INTO P110, TURN RIGHT INTO N11-1, TURN LEFT INTO ITO LYELL STREET, TURN RIGHT INTO LADYSMITH TAXI RANK AND RETURN TO
12.26	FROM NEWCAST KINGSWAY, TUR CROWSHAW STI	N RIGHT TO P340, TURN RIGHT TO P30, TURN LEFT T	RIGHT TO SHARRAT STREET, TURN RIGHT TO SOUTH STREET, TURN LEFT TO O P11-1, TURN RIGHT TO KING STREET, TURN LEFT TO LYLLEL STREET, JOIN SHT, TURN RIGHT INTO ALLEN STREET, TURN LEFT TO NEWCASTLE TAXI RANK
12.27	FROM MAMFEM	0047776 - MAMFEMFETHENI TO BERGVILLE FETHENI TAXI RANK STRAIGHT WITH P394, TURN RIGI IRN ON THE SAME ROUTE.	HT TO P11-1, TURN RIGHT TO WEST STREET, TURN LEFT TO BERGVILLE TAXI
12.28	2202DH2202DH0	0047598 - MAZIZINI- BERGVILLE	
	SCHOOL, ON TH	TAXI RANK STRAIGHT WITH P304, TURN RIGHT INTO [E SAME ROUTE, TURN RIGHT TO P340, TURN LEFT TO AXI RANK, DIRECT AND RETURN WITH THE SAME RO	01264, RETURN TO P304, TURN RIGHT TO P288, RETURN AT NTSHUKANGIHLALE KINGSWAY, TURN RIGHT TO TATHAM ROAD, TURN LEFT INTO WEST STREET, UTE.
12.29	FROM ZWELISH	1047602 - ZWELISHA- BERGVILLE A TAXI RANK, STRAIGHT WITH P288, TURN RIGHT TO / I RIGHT TO P340, TURN LEFT TO KINGSWAY, TURN RI TURN ON THE SAME ROUTE.	A32886 TO RESERVE B AND RETURN, JOIN D1378, TURN RIGHT TO D1379 AND GHT TO TATHAM, TURN LEFT TO WEST STREET, LEFT TO BERGVILLE TAXI RANK,
12.30	FROM MOYENI T	1047603 - MOYENI TO BERGVILLE AXI RANK, STRAIGHT WITH P288, TURN RIGHT TO KIN N THE SAME ROUTE.	IGSWAY, TURN RIGHT TO TATHAM ROAD, TURN LEFT TO BERGVILLE TAXI RANK
12.31	2203BI210019000	47607 - DUKUZA TO BERGVILLE	
		AXI RANK, TURN LEFT TO D1377, TURN RIGHT TO P2: TATHAM ROAD, LEFT TO WEST STREET, LEFT TO BE	38, TURN LEFT TO D1375, TURN RIGHT TO P304, TURN LEFT TO KINGSWAY, AND RGVILLE TAXI RANK AND RETURN.
12.32	FROM MHLAWAZ	0047648 - MHLWAZINI TO BERGVILLE INI TAXI RANK STRAIGHT WITH P394, TURN LEFT TO RANK AND RETURN TO THE SAME ROUTE.	P10-2, TURN LEFT TO P11-1, TURN RIGHT TO WEST STREET, TURN LEFT TO
12.33	FROM BERGVILL KINGSWAY, AND TO UNDERSON	TURN RIGHT TO P340. TURN RIGHT TO R74, TURN RI	EFT TO SHARRAT STREET, TURN RIGHT TO TATHAM ROAD, TURN TO GHT TO N5, TURN LEFT N3, STRAIGHT JOIN M2, LEFT TO HORROW ROAD, LEFT E STREET,RIGHT INTO RISSIK STREET, TURN RIGHT TO DEVILLIERS STREET, AND RETURN TO THE SAME ROUTE

		transport			
2		transport Department:			GAZETTE
		Transport			LGKZNG31-2022-NOV
	ALSIANKUNE SAUR	Province of KwaZulu-Nat	al		REGION: ALL
1)	Application Nur	nber: APP0146389	2)	Gaz	ette Number: LGKZNG31-2022-NOV
3)	Applicant: KJ N ID NO. 6212315		4)		blicant Address: 6 UMLAZI
		N.R (UMLAZI WEST) TAXI ASSOC	CIATION		LAZI
5)	Existing Licenc ID NO. NOT APF	e Holder: NOT APPLICABLE PLICABLE	6)	Exis	s sting Licence Holder Address: TAPPLICABLE
7)	Type of applica	tion: NEW OPERATING LICENCE	8)	Оре	erating Licence Number: LGKZN1203000958
9)	Vehicle Type: N	IINIBUS	10)	1 X	15 (SEATED) + 0 (STANDING)
11)	Region: NINGIZ				
12.1		0192412 - CORNER OF NGQWELE RC			
	INTO ROAD 140 HIGHWAY INTO	3, INTO ROAD 1203, RIGHT INTO ROA	D NO 1204 AND PROCEED TO TO POINT ROAD, RIGHT INTO	EZINDO BAY TE	QWELE ROAD LEFT INTO MANGOSUTHU HIGHWAY RIGHTR INGENI OFF LOAD AND LOAD LEFT INTO MANGOSUTHU RRACE, RIGHT INTO SHEPTONE STREET, LEFT INTO PINE VERSE.
12.2	220BG9220BGB	00192413 - CORNER OF NQWELE ROA	AD AND UKHOZI ROAD UMLAZ	I STATIC	DN - DALTON ROAD TAXI RANK.
	INOT ROAD 120 TO EZINDONGE INTO SOUTH CO ROAD TO DALTO	4, LEFT INTO ROAD 1203, INTO ROAD NI OFF LOAD AND LOAD, LEFT INTO I DAST ROAD INTO EDWIN SWALES VC) 1403, LÈFT INTO PHILA NƊW. MANGOSUTHU HIGHWAY INT() DRIVE, INTO UMBILO ROAD, TH COAST ROAD, WISLEY RO	ANDWE D M4(SO GALE ST	QWELE ROAD LEFT INTO MANGOSUTHU HIGHWAY, RIGHT ROAD, LEFT INTO MANGOSUTHU HIGHWAY AND PROCEED UTHERN FREEWAY) LEFT INTO EDWIN SWALES OFF RAMP, REET, MOORE ROAD, RIGHT INTO SYNEY ROAD/WILLIAMS DON ROAD, LEFT INTO MOORE ROAD INTO WILLAMS
12.3	220BG92202JH0	0192415 - CORNER OF NQWELE ROA	D AND UKHOZI ROAD UMLAZ	STATIO	N - CLAIRWOOD.
		NER OF NGWELE ROAD AND UKHOZ GABE ROAD, RIGHT INTO SOUTH SPI			QWELE ROAD INTO ROAD 1103, RIGHT INTO SIMELANE
	INTO ROAD 120 INTO PENDLEB	4 AND PROCEED TO EZINDONGENI C	OFF LOAD AND LOAD. INTO MA ROAD, LEFT INTO KENYON H	NGOSU	RIGHT INTO ROAD NO 1103, LEFT INTO ROAD NO 1103, LEFT THU HIGHWAY, LEFT INTO OLD SOUTH COAST ROAD, LEFT ROAD, RIGHT IONTO MONCLAIR ROAD, RIGHT INTO WOOD
12.4	220BG9220BGC	00192418 - CORNER OF NGQWELE R	OAD AND UKHOZI ROAD UML	AZI STAT	ION - BLUFF.
	INTO ROAD NO HIGHWAY M4(S INN ROAD AND PROCEED TO S	403 RIGHT INTO VENI YENI ROAD, RII OUTHERN FREEWAY), HIMALAYS OFI PROCEED RIGHT INTO TARA ROAD II OUTH COAST ROAD, LEFT INTO SOU	GHT INTO SOLOMON MAHLAN F RAMP INTO SERVICES ROA NTO WESLEY ROAD, LEFT INT TH COAST ROAD RIGHT INTO	igu Roa D Right O Light Mango	QWELE ROAD LEFT INTO MANGOSUTHU HIGHWAY,LEFT ID, LEFT INTO MANGOSUTHU HIGHWAY, MANGOSUTHU INTO DURANTA ROAD, LEFT INTO TARA ROAD, INTO GRAY'S 'HOUSE ROAD, LEFT INTO BLUFF ROAD (M16), AND SUTHU HIGHWAY AND PROCEED TO THE STARING POINT AS 3 THE ROUTE OTHER THEN THOSE DESTINED FOR UMLAZI.
12.5	220BG92202JB0	0192419 - CORNER OF NQWELE ROA	D AND UKHOZI ROAD UMLAZ	STATIO	N – JACOBS.
	ROAD, RIGHT IN (EZINDONGENI) ROAD, LEFT INT COAST ROAD A	ITO UKHOZI ROAD, LEFT INTO MANG OFFLOAD AND LOAD, INTO MANGOS O LANSDOWNE ROAD, RIGHT INTO L ND RETURN ALONG THE SAME ROUT	OSUTHU HIGHWAY AND PRO SUTHU HIGHWAY, M4(SOUTHE LERWICK ROAD, LEFT INTO CI FE.	CEED TO RN FRE HAMBER	QWELE ROAD LEFT INTO ROAD NO 804, INTO ZIHLAHLA) CORNER OF ROAD NO 1202 AND MANGOSUTHU HIGHWAY EWAY), HIMALAYAS ROAD OFF RAMP, RIGHT INTO DURANTA LAIN ROAD, LEFT INTO BLUFF ROAD, LEFT INTO SOUTH IMALAYAS ROAD AND CONTINUE AS PER ROUTE (A) ABOVE.
12.6		00192420 - CORNER OF NQWELE ROA			
	PROCEED TO C N3 (WESTERN F ROAD, LEFT INT	ORNER OF ROAD 1202 AND MANGOS REEWAY), M13, LEFT INTO EDEN RO	SUTHU HIGHWAY (EZINDONGE AD OFF RAMP, RIGHT INTO S	NI) OFF	HOZI ROAD, LEFT INTO MAGOSUTHU HIGHWAY AND LOAD AND LOAD, MANGOSUTHU HIGHWAY, N2 FREEWAY, ON ROAD, LEFT INTO OLD MAIN ROAD, RIGHT INTO ESCOM IREET AND PROCEED TO TAXI RANK AND RETURN ALONG
12.7	220BG92206L70	0192421 - CORNER OF NQWELE ROA	D AND UKHOZI ROAD UMLAZI	STATIO	N, SPRINGFIELD PARK.
	INTO JOSIAH DI OFFLOAD AND I AREA, DROPPIN SEACOW LAKE UMLAZI ALONG	AMINI ROAD, INTO ROAD 1102, LEFT OAD PROCEED FROM MANGOSUTHI IG OFF PASSENGERS AND PICKING U TO INANDA ROAD (M21) AT ROCHDAI THE SAME ROUTE IN REVERSE. O PASSENGER MAY BE PICKED UP A	INTO RÒAD 1103, RIGHT ÍNTO U HIGHWAY INTO ANS ALONO JP AT DESIGNATED TAXI STO LE PARK INTERSECTION TUR) Mango N2, Rig PS And N Right	QWELE ROAD, RIGHT INTO MANGOSUTHU HIGHWAY, LEFT DSUTHU HIGHWAY AND PROCEED TO EZINDONGENI, IHT INTO INANDA ROAD (M21) TO SPRINGFIELD INDUSTERIAL TURN LEFT INTO SEACOW LAKE ROAD AND RETURN ALONG INTO INANDA ROAD, LEFT ONTO N2 AND RETURN TO NDA ROAD AND SEACOW LAKE ROAD OTHER THAN THOSE
12.8		00192422 - CORNER OF NGQWELE RC	DAD AND UKHOZI ROAD UMLA	ZI STAT	ION - ALTERNATIVE PINETOWN.
	JASIAH DLAMIN INTO SINQANDU INTO ROAD 110 FREEWAY), M13	I ROAD, RIGHT INTO MPEVU ROAD , I J ROAD AND RETURN ALONG ISINQA 3, RIGHT INTO MANGOSUTHU HIGHW	LEFT INTO ROAD 108075 AND NDU ROAD INTO SOQALABA /AY AND PROCEED TO EZIND IT INTO STAPLETON ROAD, LE	RETURN AVENUE, ONGENI, EFT INTC	I ROADRIGHT INTO MANGOSUTHU HIGHWAY, LEFT INTO I, LEFT INTO MPEVU ROAD, LEFT INTO SOQALABA AVENUE RIGHT INTO MPEVU ROAD, RIGHT INTO ROAD 1002, LEFT OFFLOAD AND LOAD, N2 FREEWAY, N3(WESTERN OLD MAIN ROAD, LEFT INTO CROMPTON STREET, RIGHT DUTE IN REVERSE.

		transport Department:	GAZETTE LGKZNG31-2022-NOV
Ę	ANNUAL SAUL	Transport Province of KwaZulu-Natal	REGION: ALL
12.9	220BG92206R40	0192423 - CORNER OF NGQWELE ROAD AND UKHOZI ROAD UMLAZI STATION - WESTM	EAD (PINETOWN).
	PROCEED TO EZ ROAD, RIGHT IN ROAD, INTO OLE	NER OF NGWELE ROAD AND UKHOZI ROAD (UMLAZI STATION) ALONG NGQWELE ROA ZINDONGENI OFFLOAD AND LOAD. N2 FREEWAY, N3 (WESTERN FREEWAY), RIGHT INT TO ALBERT ROAD, LEFT INTO ALEXANDRA ROAD, LEFT INTO TRAFFORD ROAD, RIGHT J MAIN ROAD, RIGHT INTO CROMPTON STREET, RIGHT INTO HILL STREET AND PROCE ONG THE SAME ROUTE IN REVERSE	O RICHMOND ROAD, LEFT INTO WESTMEAD
12.10	220BG9220BG50	0192407 - CORNER OF NGQWELE ROAD AND UKHOZI ROAD UMLAZI STATION - EMAWE	ELENI.
	RIGHT INTO UKH	OF NGQWELE ROAD AND UKHOZI ROAD (UMLAZI STATION) ALONG NGQWELE ROAD L IOZI ROAD LEFT INTO MANGOSUTHU HIGHWAY AND PROCEED TO CORNER OF ROAD OFF LOAD AND LOAD TURN LEFT INTO ROAD NO 2003 AND PROCEED TO EMAWELENI LOW.	1202 AND MANGOSUTHU HIGHWAY
12.11	220BG9220BGA0	0192408 - CORNER OF NQWELE ROAD AND UKHOZI ROAD UMLAZI STATION - EMSHIYE	ENI HOSPITAL.
	PROCEED TO CO	NER OF NGWELE ROAD AND UKHOZI ROAD (UMLAZI STATION) ALONG UKHOZI ROAD 1 DRNER OF ROAD NO 1202 AND MANGOSUTHU HIGHWAY (EZINDONGENI) OFF LOAD AN DSPITAL DROPPING OFF AND PICKING UP PASSENGERS AND RETURN TO UMLAZI STA	ID LOADTURN LEFT INTO THE ROAD LEADING
12.12	220BG9220BG60	0192409 - CORNER OF NGQWELE ROAD AND UKHOZI ROAD UMLAZI STATION - EZIMB	JZINI.
	INTO JOSAIH DL OFF LOAD AND I	NER OF NGWELE ROAD AND UKHOZI ROAD (UMLAZI STATION) ALONG NGQWELE ROA AMINI ROAD, INTO ROAD NO 1102 LEFT INTO ROAD NO 1103 RIGHT INTO MANGOSUTH JOAD TURN RIGHT INTO VENI YENI ROAD INTO ROAD NO 12 INTO OLD SOUTH COAST ND RETURN ALONG OLD SOUTH COAST ROAD INTO ROAD NO 12 AND PROCEED TO E	U HIGHWAY AND PROCEED TO EZINDONGENI ROAD TO REUNION STATION TO DROP OFF
12.13	220BG921004R0	0192410 - CORNER OF NQWELE ROAD AND UKHOZI ROAD UMLAZI STATION - DURBAN	(PINE STREET TAXI RANK).
	JOSIAH DLAMINI INTO SIQANDU F ROAD 1103 RIGH	NER OF NGWELE ROAD AND UKHOZI ROAD (UMLAZI STATION) ALONG UKHOZI ROAD F ROAD RIGHT INTO MPEVU ROAD LEFT INTO ROAD NO 108075 AND RETURN LEFT TO I ROAD AND RETURN ALONG SINQANDU INTO SOQALABA AVENUE RIGHT INTO MPEVU F IT INTO MANGOSUTHU HIGHWAY AND PROCEED TO EZINDONDENI OFF LOAD AND LO STREET TO PINE TAXI RANK.	MPEVU ROAD LEFT INTO SOQALABA AVENUE ROAD RIGHT INTO ROAD NO 1002 LEFT INTO
12.14	220BG921004R0	0192411 - CORNER OF NGQWELE ROAD AND UKHOZI ROAD UMLAZI STATION - DURBAI	N (UNIVERSITY AVENUE TAXI RANK)
	EZINDONGENI C	NER OF NGWELE ROAD AND UKHOZI ROAD (UMLAZI STATION) ALONG NGQWELE ROA IFFLOAD AND LOAD TURN INTO M4 LEFT INTO MOORE ROAD WARWICK AVENUE, ALIC IL ROAD, LOPOLD ROAD, MARKET, SERVICE ROAD, UNIVERSITY AVENUE TAXI RANK.	
12.15	220BG9239BJZ00	0192416 - CORNER OF NQWELE ROAD AND UKHOZI ROAD UMLAZI STATION - SOUTH C	OAST ROAD
	ROAD, LEFT INT INTO MAPHUTH/ AND PROCEED SIRDAR ROAD A	NER OF NGWELE ROAD AND UKHOZI ROAD (UMLAZI STATION) ALONG NGQWELE ROA O MQANGALA ROAD, RIGHT INTO MAPHUTHA ROAD AND RETURN ALONG MAPHUTHA A ROAD AND RETURN ALONG NAPHUTHA ROAD, RIGHT INTO MABHUDA ROAD, RIGHT TO EZINDONGENI OFFLOAD AND LOAD INTO MANGOSUTHU HIGHWAY, OLD SOUTH CC ND RETURN ALONG SOUTH COAST ROAD, RIGHT INTO MANGOSUTHU HIGHWAY TO U IO PICKING UP OF PASSENGERS WITHIN THE MONTCLAIR AREA FROM ENTERING PEN	ROAD, LEFT INTO MQANGALA ROAD, RIGHT INTO ROAD NO 1103, LEFT INTO ROAD NO 1204 DAST ROAD, SOUTH COAST ROAD, RIGHT INTO MLAZI,RETURN IN REVERSE.
	COAST ROAD.	IC FIGHING OF OF FASSENGERS WITHIN THE MONTCLAIR AREA FROM ENTERING PEN	IDLEDUNT NOAD UNTIL REACHING SOUTH

		transport Department: Transport Province of KwaZulu-Natal		GAZETTE LGKZNG31-2022-NOV REGION: ALL
1)	Application Nun	nber: APP0146390	2)	Gazette Number: LGKZNG31-2022-NOV
3)	Applicant: VE ZI ID NO. 93032557 Association: NC	759085	4)	Applicant Address: P.O BOX 1379 VRYHEID 3100
5)	Existing Licence ID NO. NOT APF	e Holder: NOT APPLICABLE LICABLE	6)	Existing Licence Holder Address: NOT APPLICABLE
7)	Type of applicat	ion: NEW OPERATING LICENCE	8)	Operating Licence Number: NOTAVAILABLE
9)	Vehicle Type: O	THER	10)	1 X 0 (SEATED)
11)	Region: UTHUK	ELA		
12.1	1379 MSABATHA STARTINGT POIL ON TO STRETCH UP ONE CHILD T CHILD, TURN AF PROCEED TO US UP TWO CHILDF PICK UP TWO CI	4 CRESCENT THEN CROSS R34 ENTERING LAKESIDE THEN TURN RIGHT INTO 14 OAK STREET AND PICK U IOUND AND RE-JOIN OAK STREET, TURN RIGHT ON I SE THE DIRT ROAD CROSSING TO NEW LAKESIDE S IEN AND THEN TURN LEFT AND PROCEED TO HOUSI HILDREN THEN TURN LEFT ONTO R34 PROCEED TO	ATION, VRYHEID E, TURN LEFT TO IP ONE CONTINI RETIEF STREET TANDS, TURN LI E NO.5062 AND TOWN USING E	DOL D TURN LEFT ON TURN RIGHT ON HLABANGANI STREET THEN LEFT D BELLA STREET THEN PROCEED TO HOUSE NO.1223 AND PICK JE ON AND TURN LEFT ONTO 7 CHESTNUT STREET PICK UP ONE AND PICK UP THREE CHILDREN THEN TURN AROUND AND EFT ON THE MAIN ROAD, PROCEED TO HOUSE NO.2850 AND PICK PICK UP ONE CHILD THEN ON THE SAME STREET HOUSE NO.5853 AST STREET, TURN LEFT ON SOUTH STREET THEN RIGHT ON CEED TO NARDINI CONVENT SCHOOL AND DROP OFF ONE CHILD.

		transport Department: Transport Province of KwaZulu-Natal		GAZETTE LGKZNG31-2022-NOV REGION: ALL
1)	Application Nun	nber: APP0146391	2)	Gazette Number: LGKZNG31-2022-NOV
3)	Applicant: MD H ID NO. 75051659 Association: NC	930083	4)	Applicant Address: P.O BOX 10237 VRYHEID 3100
5)	Existing Licence ID NO. NOT APF	e Holder: NOT APPLICABLE LICABLE	6)	Existing Licence Holder Address: NOT APPLICABLE
7)	Type of applicat	ion: NEW OPERATING LICENCE	8)	Operating Licence Number: NOTAVAILABLE
9)	Vehicle Type: M	INIBUS	10)	1 X 14 (SEATED) + 0 (STANDING)
11)	Region: UTHUK	ELA		
12.1	KHUMALO HOM STARTING POIN UP FOUR CHILD ON THE SAME R TURN LEFT, PR PROCEED TO TI HLABANGANI ST PRIMARY SCHO PROCEED ON TI ENTER NEW LAM	REN PROCEED TO ŻONDO HOME PICK UP THREE CH OAD PROCEED TO KHUMALO HOME AND PICK UP ON OCEED TO SIBIYA HOM AND PICK UP ONE CHILD THE JRN LEFT TO JOIN R69 HEADING TO VRYHEID TOWN, 'REE AND PROCEED TO DROP OFF TWO CHILDREN A OL, TURN AROUND AND TURN LEFT ON STRETCH CF	EFT ON THE DIF IILDREN, TURN NE CHILD, TURN N ON THE SAME TURN LEFT TO TENERT TO TENERT DROP MELMOTH, TURN N AT HARPO PR	

		transport Department: Transport Province of KwaZulu-Natal		GAZETTE LGKZNG31-2022-NOV REGION: ALL
1)	Application Nun	nber: APP0146393	2)	Gazette Number: LGKZNG31-2022-NOV
3)	Applicant: SJ KH ID NO. 84020152 Association: NC	297088	4)	Applicant Address: P.O BOX 10771 BHEKUZULU
5)	Existing Licence ID NO. NOT APF	e Holder: NOT APPLICABLE LICABLE	6)	3100 Existing Licence Holder Address: NOT APPLICABLE
7)	Type of applicat	ion: NEW OPERATING LICENCE	8)	Operating Licence Number: NOTAVAILABLE
9)	Vehicle Type: M	INIBUS	10)	1 X 15 (SEATED) + 0 (STANDING)
11)	Region: UTHUK	ELA		
12.1	148 KHANYI STF 148 KHANYI STF THEN CROSS R: CHILD THEN TUI CHILD, TURN AF AROUND BACK : HOUSE NO.2850 PROCEED ON TI EAST STREET T THEN PROCEED	34 ROAD TO MELMOTH ENTERING LAKESIDE PARK / RN RIGHT INTO 14 OAK STREET AND PICK UP ONE C KOUND AND RE-JOIN OAK STREET, CONTINUE AND T TO OAK STREET AND TURN LEFT ON THE DIRT ROA AND PICK UP TWO CHILDREN AND THEN TURN LEF HE SAME STREET TO HOUSE NO.5853 AND PICK UP	EFT ON HLABAN AREA THEN TUR CHILD, CONTINUE TURN RIGHT TO D CROSSING TO T AND PROCEEL TWO CHILDREN TONTO LANDDR CHILDREN.	GANI STREET, PROCEED TO TURN LEFT USING THE DIRT ROAD N RIGHT ONTO BELLA STREET HOUSE NO.7223 PICK UP ONE E AND TURN LEFT ONTO 7 CHESTNUT STREET PICK UP ONE RETIEF STREET AND PICK UP THREE CHILDREN THEN TURN NEW LAKESIDE STANDS AND THEN LEFT ON THE MAIN ROAD TO O TO HOUSE NO.5062 AND PICK UP ONE CHILD AND THEN THEN TURN LEFT ONTO R34 AND PROCEED TO TOWN USING OST STREET TO CARE BEAR CRECHE AND DROP OFF 7 CHILDREN

		transport Department: Transport Province of KwaZulu-Natal		GAZETTE LGKZNG31-2022-NOV REGION: ALL
1)	Application Nun	iber: APP0146395	2)	Gazette Number: LGKZNG31-2022-NOV
3)	Applicant: NM N ID NO. 81091560 Association: NC	01084	4)	Applicant Address: SHOBA AREA VRYHEID 3100
5)	Existing Licence ID NO. NOT APF	• Holder: NOT APPLICABLE ·LICABLE	6)	Existing Licence Holder Address: NOT APPLICABLE
7)	Type of applicat	ion: NEW OPERATING LICENCE	8)	Operating Licence Number: NOTAVAILABLE
9)	Vehicle Type: O	THER	10)	1 X 0 (SEATED)
11)	Region: UTHUK	ELA		
12.1	MNGOMEZULU H STARTING POIN PROCEED TO M TURN LEFT ON T CHILD PROCEED PROCEED TO VI LAKESIDE PARK RIGHT ON LAND TURN LEFT ON I	THETHWA HOME AND PICK UP ONE CHILD ON THE S. THE GRAVEL ROAD GO TO SHIKHANGU HOME PICK U D TO NKWANYANA HOME THEN PROCEED TO MSELE 3YHEID THEN LEFT TO JOIN STRETCH CRESCENT TH PRIMARY SCHOOL TURN AROUND TURN LEFT ON R	DME WITH ONE AME STREET PI JP ONE CHILD T KU HOME PICK IEN PROCEED T 34 MELMOTH R -PRIMARY SCH T VRYHEID REF	

		transport		CAZETTE
2		transport Department:		GAZETTE
		Transport		LGKZNG31-2022-NOV
	Subsection in the subsection of the subsection o	Province of KwaZulu-Natal		REGION: ALL
1)	Application Nur	nber: APP0146422	2)	Gazette Number: LGKZNG31-2022-NOV
3)	Applicant: JSK 2 ID NO. 57050452		4)	Applicant Address: P.O BOX 141065
		ADADENI TAXI OWNERS ASSOCIATION		MADADENI 2951
5)	Existing Licence ID NO. NOT APP	e Holder: NOT APPLICABLE 'LICABLE	6)	Existing Licence Holder Address: NOT APPLICABLE
7)	Type of applicat	tion: NEW OPERATING LICENCE	8)	Operating Licence Number: LGKZN0103000157
9)	Vehicle Type: M	INIBUS	10)	1 X 15 (SEATED) + 0 (STANDING)
11)	Region: AMAJU	ВА		
	RIVERSIDE HOU SECTION 1 RAN PROCEED STRA STATION MADAI NEW TOWNSHIF AND TURN RIGH LEFT AT KIRKLA SAME ROUTE TO TEXTILE INDUS RIGHT AT ROBC PROCEED STRA STREET, TURN F	ISING AT FOUR WAY STOP PROCEED STRAIGHT K PROCEED STRAIGHT TURN LEFT AT KWAMAV NGHT TURN RIGHT AT EMBONGOLWENI CHURC DENI AT ROBOT TURN RIGHT TO INGAGANE INT AT KEYWAY MOTORS (MASTUKUSA) ROBOT PI IT INTO ALLEN STREET TO NEWCASTLE, VIA ARE IND STREET, TURN RIGHT AT VOORTREKKER ST O MADADENI TOWNSHIP. TURN RIGHT AT KEYW. TRIES AND HEAVY ENGINEERING INDUSTRY), PP IT VIA KARDBRO TESTING STATION, TURN RIGHT AT BP GARAGE AND BRADRI	T VIA METHODIST CH (USO CORNER HOUS H, VIA BP GARAGE VI ERSECTION, TURN R ROCEED STRAIGHT T BOR PARK TOWN HO (REET PROCEED STRAIGHT E AY MOTORS ROBOT ROCEED STRAIGHT E T ENTER HARDWICK DWS FURTHERS, INT	IDE PROCEED STRAIGHT ON ROAD BETWEEN SECTION 3 AND URCH VIA SECTION 1 CLINIC AND TAXI RANK, TURN RIGHT AT E PROCEED STRAIGHT TURN LEFT AT LUTHERAN CHURCH A AMAJUBA DISTRICT OFFICE IKHWEZI SECTION AND VIA SAPS (GHT AT THE ROBOT CROSSING INGAGANE RIVER VIA MATUKUSA VIA RAILWAY STATION KARBOCHEM, TURN LEFT ENTER ROAD N11 USES, PROCEED ON ALLEN STREET TAXI RANK RETURN WITH INTO ALBERT WESSWLS ROAD VIA EMABHODINI(NEWCASLE INGEN GARAGE VIA FOUR WAY STOP PROCEED STRAIGHT, TURN STREET, TURN LEFT AT KINGS HOTEL INTO HARDING STREET D ALLEN STREET PROCEED STRAIGHT, TURN LEFT AT KIRKLANDS ERMINUS STREET PROCEED STRAIGHT, TURN LEFT AT KIRKLANDS ERMINUS STREET ENTER NEWCASTLE APPROVED TAXI RANK
12.2	FROM KWABES AND 5), VIA WAL MAGISTRATES (RAILWAY STATI STATION/NEWC STREET ENTER (ISCOR PTY LTE TURN RIGHT AT RIGHT PROCEE TURN RIGHT TO TURN LEFT ENT ENTER NEWCAS	LI TO WALL SHOP, VIA SURGERY, VIA EZINCWAI DFFICE, VIA POLICE STATION, TURN RIGHT AT II ON, VIA KARBOCHEM, TURN LEFT OR ENTER NI ASTLE HIGH SCHOOL, TURN LEFT AT KIRKLAND APPROVED NEWCASTLE TAXI RANK. RETURN V I), TURN OFF. TURN LEFT AT EMATSHENI AMHLU T-JUNCTION, TURN LEFT AT ROBOT BEER WHO D ON ROAD, VIA SECTION 5, AMAJUBA COLLEG I) INGAGANE INTERSECTION. AT KEWWAY MOTO ER ROAD 11 AND TURN RIGHT INTO ALLEN STR	ESINI, RIGHT AT RO, DINI, VIA MAZIBUYE T NGAGANE INTERSEC 11 ROAD, TURN RIGH 9 STREET, TURN RIGH WITH SAME ROUTE T DPHE PROCEED STR DOLESALE, ENTER RO, E, MAGISTRATES OFI DRS (MATUKUSA) RO IEET TO NEWCASTLE RIGHT AT VOORTREF	AD INTERSECTION, RIGHT AT ZENZELE T-JUNCTION (BETWEEN 4 TESTING STATION, LEFT OF RIGHT VIA AMAJUBA COLLEGE, VIA TION AND ROBOT. AT KEYWAY MOORS PROCEED STRAIGHT VIA T AT ALLEN STREET, VIA ARBOR PARK, POLICE HT AT VOORTREKKER STREET PROCEED ACROSS TERMINUS O MADADENI TOWNSHIP OR FROM BESTER STOP T-DISJUNCTION VIA OLD KZT DEPOT, VIA WORLD OF PRAISE CHURCH, AD BETWEEN SECTION 2 EAST AND SECTION 5 WEST, TURN FICE AND POLICE STATION PROCEED TO INGAGANE T-JUNCTION, BOT PROCEED STRAIGHT VIA RAILWAY STATION KARBOCHEM, VIA ARBOR PARK TOWN HOUSES, PROCEED ON ALLEN STREET KERE TPROCEED ACROSS TERMINUS STREET ENTER WNSHIP.
12.3	FROM N SECTIC CLINIC OR RIGH MUZIKAYISE JUJ BREWERY VIA V CENTRE. AT RO INGAGANE ROB ROAD. VIA LIGH LEFT AT KIRKLA RANK. RETURN	IT. TURN RIGHT ENTER M SECTION. TURN RIGH NIOR PRIMARY, TURN RIGHT ENTER L SECTION IRGINIA SUPERMARKET, VIA MADADENI LIGHT BOT TURN RIGHT ENTER MAIN ROAD P483 FRO OT CROSS-OVER INGAGANE RIVER TURN LEFT AND TEXTILE INDUSTRIES EMABHODINI TO NI ND STREET, TURN RIGHT AT VOORTREKKER S WITH SAME ROUTE TO MADADAENI TOWNSHIP	R P SECTION ENTER T AT ROAD INTERSE: I STRAIGHT TURN LE INDUSTRIES, VIA BIN M NEWCASTLE TO O AT KEYWAY MOTOR EWCASTLE VIA PROT TREET PROCEED AC	ROAD FROM P1 STOP, VIA POST BOX, TURN LEFT AT STAFFORD CTION VIA DEDANGIFUNDE HIGH SCHOOL, TURN LEFT FT ON ROAD BETWEEN SECTION 7 AND SECTION 6 TO MADADENI DA HARDWARE MOYOMUHLE TAXI RANK AND COMMUNITY SIZWENI, BUFFALO FLATS AND UTRECHT TO NEWCASTLE AT S ROBOT INTO ASIPHEPHE ROAD ENTER ALBERT WESSELS TECTION SERVICE TURN RIGHT ALLEN STREET PROCEED TURN ROSS TERMINUS STREET, ENTER APPROVED NEWCASTLE TAXI
12.4	FROM R-SECTIC VIA ZENZELE SI AMAJUBA TECH SERVICE, TURN ASIPHEPHE RO, ALTERNATIVE F FROM EGESINI SCHOOL, TURN SUPERMARKET AMAJUBA TECH STRAIGHT, VIA I PROTECTION SI	HOPPING COMPLEX, VIA MADADENI HOSPITAL, NOLOGY CENTRE, TURN LEFT ENTER SECTION LEFT AT INGAGANE INTERSECTION ROBOT RO AD, PROCEED STRAIGHT ENTER ALBERT WESS IOUTE SECTION 7 R VIA KHULAKAHLE CRÈCHE, VIA MC LEFT AT L POST OFFICE BOX, TURN LEFT AT H, VIA MADADENI HOSPITAL, TURN RIGHT AT RO/ NOLOGY, TURN LEFT, ENTER SECTION 2 ROAD, KHWEZI STATION, TURN RIGHT AT ASIPHEPHE ERVICES, TURN RIGHT, ENTER ALLEN STREET, STREET, PROCEED ACROSS TERMINAL STREE	TURN RIGHT AT INTE (2, VIA AMAJUBA COI NAD 483, VIA MATUKU ELS ROAD, VIA EMAE CEBOWOLWAZI PRIM OUSE L597, TURN RI AD INTERSECTION, V , VIA AMAJUBA COLL ROAD, ENTER ALBEF PROCEED STRAIGHT	ON AND SECTION 6, TURN LEFT RASTA PAZZA SHOP, STRAIGHT, RSECTION, VIA CRIPPLE CENTRE AND VIA CIRCUIT OFFICE, VIA LEGE, VIA MAGISTRATES OFFICES AND MADADENI POLICE SA NEW SETTLEMENT, AT AMATUKUSA ROBOT, TURN RIGHT INTO SHODINI TEXTILE AND LIGHT INDUSTRIES. ARY SCHOOL, TURN RIGHT AT MCEBOWOLWAZI PRIMARY GHT AT MAZULU HIGH SCHOOL, TURN LEFT AT ZENZELE IA CRIPPLE CENTRE, VIA EDUCATION CIRCUIT OFFICE, VIA EGE, VIA MAGISTRATES OFFICE AND SAPS STATION, PROCEED AT WESSELS ROAD, VIA AMABHODINI PROCEED STRAIGHT, VIA ", TURN LEFT AT KIRKLAND STREET, TURN RIGHT AT LE APPROVED TAXI RANK AND RETURN WITH SAME ROUTE TO
12.5	LISTER FARM/S THEKU RIVER/B AT MKHULUKHU TURN LEFT AT L ENTERPRISE, T MATERIAL SUPF NEWCASTLE TC ALBERT WESSE RIGHT INTO ALL ACROSS STREE 2100F52207J510 FROM NEWCAS	UTHELEZI SHOP 1087, VIA HLONIPHANI REST OI JILU STORE, TURN RIGHT AT KUSAKUSA/SOMETI OKOTHWAYO BRICK BLOCKS, TURN RIGHT AT I URN RIGHT AT MADADENI BREWERY VIA VIRGIN 'LY STORE, STRAIGHT MOYOMUHLE TAXI RANK O SIZWENI UTRECHT- STRAIGHT ACROSS INGA LS DRIVE OR STRAIGHT, VIA RAILWAY STATION LEN STREET, VIA ARBOR PARK STRAIGHT INTO 'T ENTER APPROVED NEWCASTLE TAXI RANK. 1057625 - NEWCASTLE (MADADENI 6) TO VRYHEI TLE TAXI RANK AND FROM MADADENI SECTION	JHLE PRIMARY, VIA F N THE RIGHT, ENTER HING XM SECTION, V EKHAMDUZE LIQUOF VIA SUPERMARKET, V VIA COMMUNITY CE GANE RIVER NOBOT I KARBOCHEM OFF-F TOWN (ALLEN STREE D I 6 TO VRYHEID FROM	AMILY PACK STORE, TURN RIGHT STRAIGHT, ACROSS THE P 1 SECTION (MTN ARIAL) BUHLEBOMSHADO SHOP, TURN LEFT 1A EYAKHO COMPLEX GO STRAIGHT VIA EKUPHAKAMENI STORE, STORE L SECTION, VIA MADODA BUTCHERY AND CAFÉ VIA MADADENI LIGHT TEXTILE INDUSTRIES, VIA BINDA BUILDING INTRE. AT ROBOT TURN RIGHT ENTER MAIN ROAD FROM TO THE NEXT ROBOT VIA KEYWAY MOTORS, RETURN RIGHT TO IAMP, TURN LEFT ENTER N11 ABOUT 1 KILOMETER DRIVE TURN ET) TURN LEFT AT KIRKLAND STREET, TURN RIGHT AND DRIVE M NEWCASTLE TAXI RANK IN NEWCASTLE PROCEED STRAIGHT ND STREET, TURN RIGHT AT ALLAN STREET (MAIN STREET)
	PROCEED STRA TURN LEFT AT (IGHT VIA ARBOR PARK SUBURBS, TURN LEFT E	ENTER N11 ROAD PR	OCEED STRAIGHT, TURN RIGHT INTO P483 PROCEED STRAIGHT ROAD TO CAVERN ROBOT, TURN LEFT AT ROBOT, ENTER P483

		sport	GAZETTE	
	Departm Transpo		LGKZNG31-2022-NOV	
	Provinc	e of KwaZulu-Natal	REGION: ALL	
12.7	TURN RIGHT TO N11, TURN	'ED TAXI RANK, TURN RIGHT AT VOORT LEFT TO HELPMEKKAR, TURN TO PETE	REKKER, TURN LEFT TO KIRKLAND STREET, TURN RIGHT ENTER ALLEN STREE RS ROAD, TURN RIGHT TO COLENSE ROAD, TURN LEFT TO R103, ENTER ROVED ESTCOURT TAXI RANK. RETURN WITH THE SAME ROUTE TO NEWCASTI	
12.8		ED TAXI RANK PROCEED ACROSS TER STREET, TURN RIGHT TO N11 JOIN CRA	MINUS STREET ENTER VOORTREKKER STREET TURN LEFT AT KIRKLAND STRE WCHAW STREET, TURN LEFT ENTER LADYSMITH APPROVED TAXI RANK RETUI	
12.9	FROM NEWCASTLE APPRON STREET, TURN RIGHT ENTE INDUSTRIAL, TURN RIGHT T	R ALLEN STREET, TURN LEFT TO N11, T	MINUS STREET, ENTER VOORTREKKER STREET, TURN LEFT TO KIRKLAND TURN LEFT TO HELPMEKKAR ROAD, TURN RIGHT TO PETERS ROAD THROUGH TURN LEFT TO CHURCH STREET, TURN LEFT TO EAST STREET ENTER IME ROUTE TO NEWCASTLE.	
12.10	KIRKLAND STREET, TURN R PETERS ROAD, TURN RIGHT	YED TAXI RANK, PROCEED ACROSS TEF IGHT ENTER ALLEN STREET PROCEED TO COLENSO ROAD, TURN LEFT TO R ENI ROAD ENTER APPROVED DURBAN	RMINUS STREET, TURN RIGHT AT VOORTREKKER STREET, TURN LEFT INTO STRAIGHT, TURN RIGHT TO N11, TURN LEFT TO HELPMEKKAR, TURN RIGHT TO 103, TURN LEFT TO N3, TURN LEFT TO ALICE STREET, TURN LEFT TO ALBERT TAXI RANK CORNER OF UMNGENI ROAD AND OSBORN ROAD. RETURN WITH TI	
12.11	2202BR2202BR00057631 - M/ FROM MADADENI SHOPRITE MADADENI SHOPRITE SHOP	SHOPPING CENTRE TO ALL SECTIONS	WITHIN MADADENI TOWNSHIP. PICK AND DROP TO AND FROM AND TURN TO	
12.12	FROM TAXI RANK INTO TER STREET, PROCEED STRAIGI TURN RIGHT INTO AMETHYS STRAIGHT VIA AMAJUBA LO	HT TURN RIGHT AT DRAKENSBURG DRI ST ROAD PROCEED STRAIGHT TURN RIG	TOWNLANDS REKKER STREET TURN LEFT INTO KIRKLAND STREET, TURN LEFT INTO ALLEN VE PROCEED STRAIGHT, VIA MONTE VISTA, TURN LEFT INTO AQUAMARINE DRI GHT AT DRAKENSBURG DRIVE, TURN LEFT INTO VICTORIA ROAD PROCEED URN RIGHT AT ROBOT INTO ALLEN STREET PICK AND DROP TO AND FROM.	VE,
12.13	FROM MADADENI SECTION UTRECHT, TURN RIGHT AT U RIVER ENTER R33 AND R34 STRAIGHT VIA BHEKUZULU ENTER R618 ROAD VIA NGO	NEWCASTLE TO NONGOMA. 5 PROCEED STRAIGHT TO CAVAN FARM JTRECHT ROAD INTERSECTION ENTER TO VRYHEID PROCEED STRAIGHT AT C TOWNSHIP ENTER R69 ROAD LOUWSBU	I ROBOT, TURN LEFT ROAD INTERSECTION ENTER P483 ROAD, VIA OSIZWENI T R34 ROAD PROCEED STRAIGHT VIA NHLAZADELO SCHOOL, TURN LEFT AT BLC ROSS ROADS BEFORE REACHING VRYHEID ON REACHING R34 ROAD PROCEEI JRG, PROCEED STRAIGHT VIA DRIEFONTEIN, VIA CORONATION, TURN RIGHT TO NONGOMA TOWN PROCEED STRAIGHT ENTER NONGOMA TAXI RANK, RETU	
12.14	VOORTREKKER STREET, TU LEFT INTO N11 ROAD PROC INTERSECTION ENTER R34 BP GARAGE ON ROAD TO VI STRAIGHT VIA MELMOTH, TU	3 AND NEWCASTLE TAXI RANK. FROM N RN LEFT AT KIRKLAND STREET, TURN I EED STRAIGHT TURN RIGHT TO P483 R ROAD PROCEED STRAIGHT TURN LEFT RYHEID, TURN RIGHT AT CROSS ROADS JRN LEFT AT ENKWALINI NDUNDULU AF	IEWCASTLE TAXI RANK PROCEED ACROSS TERMINUS STREET INTO RIGHT AT ALLEN STREET PROCEED STRAIGHT VIA ARBOR PARK SUBURB, TURI OAD VIA BLAAUBOSCH OSIZWENI TO UTRECHT, TURN RIGHT AT UTRECHT ROA AT BLOODRIVER ENTER R33 ROAD AND R34 PROCEED STRAIGHT VIA STILWAT S BEFORE ENTERING VRYHEID PROCEED ON R34 ROAD VIA VRYHEID PROCEED REA PROCEED STRAIGHT ON R34 ENTER EMPANGENI MAIN ROAD TURN RIGHT TURN SAME ROUTE TO MADADENI SECTION 6 NEWCASTLE.	D ER
12.15	AND TURN LEFT TO ROAD R	NK EXIT WITH VOORTREKKER STREET 34 TURN RIGHT TO R103 AND TURN LEF	AND TURN LEFT TO 34 KIRKLAND STREET AND TURN LEFT TO 31 ALLEN STREE FT TO R34 ENTER WITH BACK STREET FRANKFORT WITH RIGHT AND TURN RIGI	
12.16		NTO APPROVED TAXI RANK IN FRANKF	ORT AND RETURN USING THE SAME ROUTE.	_
	FROM NEWCASTLE TAXI RA	NK EXIT WITH TERMINUS STREET TURN	N LEFT WITH SUTHERLAND STREET TURN RIGHT WITH SCOTT STREET TO	
12.17	2202BQ2207B500057663 - NE	9 TO NORMANDIEN PICK AND DROP RE WCASTLE TO UTRECHT		\neg
			I LEFT TO 34 KIRKLAND STREET AND TURN LEFT TO 31 ALLEN STREET AND TUR IN LEFT TO UTRECHT INTO APPROVED TAXI RANK AND RETURN BACK USING T	
12.18	2100F521004P10057664 - NE	WCASTLE TO DUNDEE.		
	STREET, TURN RIGHT ENTE	R ALLEN STREET, PROCEED TURN LEF RUT TURN LEFT TO DUNDEE ENTER LAN	MINUS STREET, ENTER VOORTREKKER STREET TURN LEFT TO KIRKLAND T TO N11 PROCEED STRAIGHT TURN LEFT TO R621 VIA NDH ENTER PROCEED NDMAN STREET TURN LEFT ENTER DUNDEE APPROVED TAXI RANK RETURN W	тн
12.19	FROM MADADENI LIBRARY / COLLEGE, MAGISTRATE OFI KWASBALI TAVERN (BETWE STRAIGHT TO BP GARAGE, INGAGANE ROAD INTERSEC (MATUKUSA) ROBOT PROCE NEWCASTLE INTO ARBOR P	FICE. OR FROM MADADENI LIBRARY, TU EN 2 AND 3), TURN LEFT METHODIST CI AMAJUBA DISTRICT MUNICIPALITY OFF TION. TURN RIGHT AT THE ROBOT CRC 3ED STRAIGHT TO RAILWAY STATION K ARK TOWN HOUSES, PROCEED ON ALL	D BEER WHOLESALE, TURN RIGHT AT ROBOT, AND PROCEED TO AMAJUBA JRN RIGHT TO ROAD INTERSECTION BETWEEN SECTION 2 AND 3, TURN LEFT TI HURCH, PROCEED TO SECTION 1 CLINIC, KHUZANI SHOPPING CENTRE, PROCE ICE, IKHWEZI SECTION/POLICE STATION, TURN RIGHT AT ROBOT, TURN RIGHT SISING INGAGANE RIVER TO MATUKUSA NEW TOWNSHIP AT KEYWAY MOTORS ARBOCHEM. TURN LEFT ENTER ROAD N11 AND RIGHT INTO ALLEN STREET TO EN STREET ENTER NEWCASTLE. TURN LEFT AT KIRKLAND STREET, TURN RIGH ENTER APPROVED NEWCASTLE TAXI RANK. RETURN WITH THE SAME ROUTE	ED TO

		transport		GAZETTE
		Transport		LGKZNG31-2022-NOV REGION: ALL
	South South	Province of KwaZulu-Natal		
12.20	FROM MADADER BHEKUKUPHIWA TO KWASBALI T MUNICIPALITY C ROBOT, ENTER TURN ENTER RI N11, TURN RIGH	A RESTAURANT, LEFT AT EHASHINI STO AVERN, TURN LEFT AT METHODIST CHU DFFICE, INTO IKHWEZI SECTION, TO MAL ROAD 0483 FROM UTRECHT, OSIZWENI IGHT ALLEN STREET AT KEYWAY MOTOF IT AT ALLEN STREET TO NEWCASTLE, P STREET, PROCEED ACROSS TERMINUS	SHENI AMHLOPHE TO ENYOKENI SECTION 3, TI P TO ST JOHN CHURCH, TURN RIGHT TOWARD IRCH, TO CLINIC NO.1 AT SECTION 1 TO SECTIC JADENI POLICE STATION, TURN RIGHT AT ROB TO NEWCASTLE, TURN RIGHT AT KEYWAY MO	S SHOPRITE CENTRE, RIGHT AT CLINIC NO.7, DN1, TURN LEFT AT BP GARAGE, TO AMAJUBA OT, RIGHT AT INGAGANE INTERSECTION TORS TO EMABHODI, PROTECTION SERVICE DN, KARBOCHEM OFF-RAMP TURN LEFT ENTER RKLAND STREET, TURN RIGHT AT
	ENTER N11, TUP	IT SAME AS ABOVE BUT AT KEYWAY MO RN RIGHT AT ALLEN STREET TO NEWCA	TORS PROCEED STRAIGHT, TO RAILWAY STAT STLE, PROCEED STRAIGHT INTO ARBOR PARK ETURN SAME ROUTE TO MADADENI TOWNSHIP	SUBURBS PROCEED ALONG TERMINUS
12.21	FROM ZENZELE FOR DEAF, TUR POLICE STATIO TOWNSHIP. AT I AT ROBOT, PRO OFFICE, VIA KHI MADADENI POLI PROCEED STRA TEXTILE INDUST PROCEED TURN KHUZANI SHOPI	IN LEFT CLINIC NO.5, SECTION5, VIA NTC N, TURN RIGHT TO INGAGANE INTERSEC KEWAY MOTORS (MATUKUSA) ROBOT TI OCEED. TURN LEFT AT CLINIC 3 SECTION UZANI SHOPPING CENTER, LEFT AT BP (ICE STATION ROBOT, PROCEED STRAIG AIGHT, TURN AT KEWAY MOTORS INTO A TRIES OFFLOAD AND LOAD ALL AROUNE V LEFT AT CLINIC 3 SECTION 3 VIA KWAS PING CENTER, LEFT AT BP GARAGE VIA	ADADENI HOSPITÁL, TURN LEFT AT THOKOZA S IOBEKO L. P. SCHOOL, TURN LEFT OR RIGHT AM CTION, TURN RIGHT AT THE ROBOT CROSSING URN RIGHT AT INTERSECTION BETWEEN 5 ANL 13 VIA KWASIBALI TAVERN, TURN LEFT AT MET GARAGE, VIA MAGISTRATE VIA AMAJUBA DISTF HT TURN RIGHT INTO P483 ROAD TO MATUKUS SIPHEPHE ROAD PROCEED STRAIGHT ENTER	AJUBA COLLEGE, VIA MAGISTRATE OFFICE, VIA INGAGANE RIVER, VIA MATUKUSA NEW 2 TOWARDS BEER WHOLESALE, TURN LEFT HODIST, VIA SECTION I, VIA AMAJUBA DISTRICT RICT, VIA IKHWEZI SECTION, TURN RIGHT AT SA NEW SETTLEMENT (PICK AND DROP) ALBERT WESSELS DRIVE TO NEWCASTLE E ROUTE TO MADADENI APPROVED TAXI RANK. ON 1, VIA AMAJUBA DISTRICT OFFICE, VIA VIA IKHWEZI SECTION, RIGHT AT MADADENI
12.22	FROM BREWER TURN RIGHT AC STRAIGHT, TUR ROAD INTERSE VIA AMAJUBA TI OFFICE PROCEI VIA RAILWAY ST TOWN HOUSES,	CROSS ROAD MOYOMUHLE TAXI RANK, T IN LEFT ZENZELE SHOPPING CENTER AT CTION SHORT HOMES. VIA CRIPPLE CED ECHNOLOGY CENTRE, LEFT ENTER ROA ED STRAIGHT TO INGAGANE RIVER, VIA TATION, KARBOCHEM, TURN LEFT ENTER PROCEED ON ALLEN STREET ENTER N	RN (KWAMSIMANGO), TURN LEFT AT BREWERY	BETWEEN HOSPITAL AND SECTION 6, PROCEED ND MADADENI HOSPITAL. TURN RIGHT AT) ROAD BETWEEN SECTION 5 OPENING VELD, , VIA AMAJUBA COLLEGE, VIA MAGISTRATE IRS (MATUKUSA) ROBOT PROCEED STRAIGHT STREET TO NEWCASTLE, VIA ARBOR PARK TURN RIGHT AT VOORTREKKER STREET,
12.23	2202BR2202BR0	00057620 - MADADENI (JOBSTOWN / EMA	SONDEZA) TO MADADENI	
	PRIMARY SCHO VIA ISCOR HOS PROCEED STRA MASONDEZA. AI CLINIC, TURN R SECTION 1 TAXI	IOL, PROCEED ACROSS THEKU RIVIA MA TEL (INGQAYI HOSTEL) PROCEED STRAI AIGHT TURN LEFT SHOPRITE CHECKERS LTERNAIVE ROUTE FROM KWAMDLALOS IGHT AT ROAD INTERSECTION PROCEEI I RANK VIA EKHUZANI, VIA EMBONGOLW JCEED STRAIGHT ENTER MAGISTRATE A	SKRAAL PROCEED STRAIGHT, ENTER SECTION	JRN RIGHT AT CORNER HOUSE KWAMDLALOSE F-LOAD AND RETURN WITH SAME ROUTE TO HECKERS SHOPPING CENTER, VIA SECTION 3 FHODIST CHURCH PROCEED STRAIGHT VIA A MADADENI POLICE STATION AT THE ROBOT
12.24	2202BR2202BR0	00057621 - MADADENI TO MADADENI (SIB	BHASHA KILBARCHAN)	
		STLE TAXI RANK, TURN LEFT INTO TERM IT AT ALLEN STREET.	INUS STREET, TURN RIGHT AT VOORTREKKER	STREET, TURN LEFT AT KIRKLAND STREET,
	ALTERNATIVE.			
	HOSPITAL NEW VILLAGE RETUR INGAGANE ROA PROCEED STRA	CASTLE PRISON TURN RIGHT INTO ALLE RN SAME ROUTE ACROSS N11, LEFT INTO ND, TURN LEFT TO KILBARCHEN GOLF CL	EN STREET, PROCEED TURN RIGHT INTON11 LA	/ENUE RETURN SAME ROUTE TURN LEFT INTO HELEZI STREET VIA OLD POWERSTATION.
	ALTERNATIVE.			
	STREET, PROCE HOSPITAL STRE ROAD TO MADA PROCEED STRA APPROVED TAX	EED STRAIGHT TURN LEFT AT SUTHERL EET PROCEED STRAIGHT TURN RIGHT A DENI, OSIZWENI AND UTRECHT, TURN F AIGHT ENTER VEZIBUHLE SETTLEMENT ((I RANK. ALTERNATIVE TO ROUTE 11TUF	DSS TERMINUS STREET, TURN LEFT AT VOORT AND STREET VIA PICK N PAY SHOPPING CENTE LLEN STREET VIA ARBOR PARK SUBURB, TURN IGHT KARBOCHEM VIA KARBOCHEM PROCEEL (KNOWN AS EMPONGPONGWENI) RETURN WITI IN RIGHT TO BALLANGEIGCH AND RETURN AND	ER VIA TECHNIKON SA. TURN LEFT AT N LEFT ENTER N11 TURN RIGHT INTO P483 O STRAIGHT VIA ROY POINT CEMETERY, H THE SAME ROUTE TO NEWCASTLE
12.25	FROM MADADEL MUNICIPALITY C METHODIST CH AT KWAMABOY, CLINIC, AND PRI ZENZELE SHOP LEFT AT AMAZU ENTERPRISE, TI UTRECHT VIA N STRAIGHT VIA C RESTAURANT A POST OFFICE (C VIA LONG HOME DEPOT. ON THE VILAKAZI CORN	DFFICES. TURN RIGHT AT BP GARAGE PI URCH. SECTIONS 1 PROCEED STRAIGHT A. VIA EHASHINI STOP. VIA ST HOHN CHI OCEED VIA MADADENI LIBRARY, VIA BEI PING CENTER, TURN RIGHT AND TURN I ILU HIGH SCHOOL, TURN RIGHT AT ROAI URN RIGHT AT MADADENI BREWERY VIA INE MILE STOP, VIA BLAAUBOSCH AREA 2HUBIMFUNDO S. P. SCHOOL AND VIA XC ND HLANGANANI SHOPPING CENTER, P DSIZWENI) AND S.A.P.S. STATION, TURN ES HOUSING, TURN RIGHT AT MATSHEKI E THIRD ROAD FROM KHUZANI SHOPPING	STRATE OFFICE, MADADENI TOWNSHIP, TURN ROCEED STRAIGHT VIA IMBONGOLWENI CHUR T AT FOUR WAY STOP ON ROAD BETWEEN RIV URCH, TURN RIGHT AT CHECKERS SHOPPING (ER WHOLESALE DEPORT, VIA MAZIBUYE TESTI LEFT VIA MADADENI HOSPITAL ROAD BETWEEN INTERSECTION (ROAD BETWEEN SECTION 6 A MOYOMUHLE TAXI RANK, TURN LEFT AT THE JUANI RIGHT AT EMPANGENI, TURN LEFT AT THE DLANI HIGH SCHOOL. TURN RIGHT AT KWAMAS ROCEED STRAIGHT, TURN RIGHT AT ROAD INT LEFT PROCEED STRAIGHT TO TOP TANK, TURR ETSHENI SECTION, VIA KWA BOB SHOPPING CE G CENTRE, TURN RIGHT AT T. SH STORE, EMPOMPINI RETURN SAME ROUTE	CH, VIA KHUZANI SHOPPING CENTRE VIA ERSIDE HOUSES AND SECTION 3 TURN RIGHT CENTER VIA CLINIC SECTION 3, TURN LEFT AT NG STATION. PROCEED STRAIGHT, AT N SECTION 6 AND MADADENI HOSPITAL, TURN AND SECTION7), VIA MADODA SHOPPING ROBOT ENTER ROAD TO OSIZWENI AND ER OSIZWENI TOWNSHIP (SOUTH), PROCEED SHU STOP. TURN LEFT AT MPHAZIMA ERSECTION VIA OSIZWENI BUSINESS ARE, VIA N LEFT KWAMBHOKO (SAND SUPPLY DEPORT) ENTRE, AND MASKOPHASINI, TURN LEFT AT HOPPING CENTER, TURN RIGHT AT KWA V. LIQUOR STORE. PROCEED STRAIGHT VIA

-	\ @ 946			
		transport		GAZETTE
Q'		Department:		LGKZNG31-2022-NOV
		Transport		REGION: ALL
	Sulle Sulle	Province of KwaZulu-Natal		
12.26	2100F52202BQ00	0057623 - NEWCASTLE TO NEWCASTLE (IMF	ONDO/BAHLOKAZI)	
	STREET, VIA PIC PROCEED VIA C. CHEMSFORD RC CHEMPSFORD F SAME ROAD R62	K N PAY SHOPPING CENTRE, PROCEED ST ALTEX GARAGE (PETROL), VIA RICHVIEW C DAD, VIA FARMERS ASSOCIATION AUCTION	RAIGHT VIA CAPRICORNA HOTEL, ENTER B IVIC HALL, VIA BABS SCRAP YARD, VIA NCA SALE, TURN RIGHT TO ROAD D502 TO EKUS RD DAM, TURN RIGHT INTO ROAD R621 TO I VATER WORKS. RETURN WITH THE SAME R	SENI YOUTH DEVELOPMENT CENTRE, ENTER BAHLOKAZI HIGH SCHOOL. RETURN WITH THE ROUTE FROM GIJIMA SCHOOL R621, TURN
12.27	FROM APPROVE KIRKLAND STRE INTO P483 ROAD BLOOD RIVER P	157635 - NEWCASTLE TO MONDLO ID TAXI RANK IN NEWCASTLE PROCEED ST ET, TURN RIGHT AT ALLEN STREET PROCE D VIA OSIZWENI TO UTRECHT, TURN RIGHT ROCEED STRAIGHT ACROSS R33 ROAD EN HAT ROAD ENTER MONDLO. TURN LEFT TO	ED STRAIGHT, VIA ARBOR PARK SUBURB. T AT UTRECHT ROAD INTERSECTION ENTER FER P54 ROAD TO NQUTHU, TURN LEFT AT	URN LEFT ENTER N11 ROAD, TURN RIGHT ROAD R34 ROAD. PROCEED STRAIGHT AT KWAGRACE SHOPPING CENTRE PROCEED
12.28	FROM APPROVE KIRKLAND STRE RIGHT INTO P48	R CROSSROAD PROCEED ACROSS R33 RO	ED STRAIGHT, VIA ARBOR PARK SUBURB, T TURN RIGHT AT UTRECHT ROAD INTERSEC	/OORTREKKER STREET, TURN LEFT AT URN LEFT ENTER N11 ROAD THEN TURN ITION ENTER R34 ROAD. PROCEED STRAIGHT ID TAXI RANK DESTINATION, RETURN SAME
12.29	FROM NEWCAST KIRKLAND STRE STRAIGHT, TURI STRAIGHT, TURI PROCEED STRA	ET, TURN RIGHT AT ALLEN STREET PROCE N RIGHT INTO P483 VIA OSIZWENI TO UTRE N LEFT AT BLOOD RIVER ENTER R33 ROAD	SS TERMINUS STREET INTO VOORTREKKEI ED STRAIGHT VIA ARBOR PARK SUBURB, TI CHT, TURN RIGHT AT UTRECHT ROAD INTEI AND R34 PROCEED STRAIGHT TO VRYHEID	RSECTION ENTER R34 ROAD PROCEED
12.30	STRAIGHT, TURI N11 ROAD PROC ROAD PROCEED BP GARAGE PRO	N LEFT AT KIRKLAND STREET, TURN RIGHT CEED STRAIGHT, TURN RIGHT INTO P483 VI/	AT ALLEN STREET PROCEED STRAIGHT VIA A OSIZWENI TO UTRECHT, TURN RIGHT AT NTER R33 ROAD AND R34 PROCEED STRAIN JLPIETERSBURG TURN RIGHT AT KRUGER S	IEET INTO VOORTREKKER STREET PROCEED A ARBOR PARK SUBURB, TURN LEFT ENTER JTRECHT ROAD INTERSECTION ENTER R34 GHT TO VRYHEID, TURN LEFT AT STILWATER STREET PROCEED STRAIGHT ENTER
12.31	FROM NEWCAST (MAIN STREET) F OSIZWENI, UTRE INTERSECTION I PROCEED ON R	PROCEED STRAIGHT TO ARBOR PARK SUBI ECHT TURN RIGHT AT UTRECHT ROAD INTE ENTER R33 AND R34 PROCEED STRAIGHT T	JRB TURN LEFT ENTER N11 ROAD, PROCEE RSECTION ENTER R34 ROAD PROCEED STI O STILWATER BP GARAGE TURN RIGHT AT JAD TO LOUWSBURG TURN LEFT AT ROAD	RAIGHT TURN LEFT AT BLOODRIVER ROAD CROSS ROAD BEFORE REACHING VRYHEID INTERSECTION ENTER R66 ROAD TO MAGUDU,
12.32	2202BR2100F500	0057611 - MADADENI TO NEWCASTLE		
	RIVERSIDE HOU SECTION 1 RANI PROCEED STRA STATION MADAE STATION MATUK LEFT ENTER RO ENTER NEWCAS TAXI RANK. RET	SING AT FOUR WAY STOP PROCEED STRAI < PROCEED STRAIGHT, TURN LEFT AT KWA IGHT, TURN RIGHT EMBONGOLWENI CHUR DENI AT ROBOT, TURN RIGHT TO INGAGANE USA NEW TOWNSHIP AT KEYWAY MOTORS AD N11 AND TURN RIGHT INTO ALLEN STRE	GHT VIA METHODIST CHURCH VIA SECTION MAVUSO CORNER HOUSE PROCEED STRAI CH, VIA BP GARAGE, VIA AMAJUBA DISTRIC INTERSECTION, TURN RIGHT AT THE ROB((MATUKUSA) ROBOT PROCEED STRAIGHT TET TO NEWCASTLE, VIA ARBOR PARK TOW RN RIGHT AT VOORTREKKER STREET PRO(IGHT, TURN LEFT AT LUTHERAN CHURCH T OFFICE IKHWEZI SECTION AND VIA SAPS DT CROSSING INGAGANE RIVER VIA RAILWAY VIA RAILWAY STATION KARBOCHEM, TURN
	OR			
	ENGINEERING IN KARDBRO TEST TURN RIGHT AT RIGHT INTO VOO	BP GARAGE AND BRAD LOWS FURNISHERS	GARAGE. VIA FOUR WAY STOP PROCEED CK STREET, TURN LEFT AT KINGS HOTEL IN 5, INTO ALLEN STREET PROCEED STRAIGHT	STRAIGHT, TURN RIGHT AT ROBOT VIA ITO HARDING STREET PROCEED STRAIGHT,

		transport Department: Transport Province of KwaZulu-Natal		GAZETTE LGKZNG31-2022-NOV REGION: ALL
1)	Application Nun	iber: APP0146428	2)	Gazette Number: LGKZNG31-2022-NOV
3)	Applicant: S NS ID NO. 56022055 Association: NC	62083	4)	Applicant Address: P O BOX 41453 ELANDSKOP 3226
5)	Existing Licence ID NO. NOT APF	• Holder: NOT APPLICABLE 'LICABLE	6)	Existing Licence Holder Address: NOT APPLICABLE
7)	Type of applicat	ion: NEW OPERATING LICENCE	8)	Operating Licence Number: NOTAVAILABLE
9) 11)	Vehicle Type: M Region: UMGUN		10)	1 X 15 (SEATED) + 0 (STANDING)
12.1	320110 SONGON 320110 SONGON MTHEMBU'S HO AND REACH SE' ACROSSS GO S SOMBONGANG/ I RETURN TO PI STRAIGHT ACR I REACH NENE T DIRECTION AS A	USE WITH A SILVER GATE AND GO STRAIGHT UN /ONTEIN ROAD NEAR JIKA MAJIKA TAVREN AND T FRAIGHT AND CROSS BULWER ROAD, I GO STRA INI PRIMARY SCHOOL AND DROP LEARNERS AT CK OTHER LEARNERS, I GO STRAIGHT TILL I REA SSS THE ROAD AND REACH SEVONTEIN ROAD, G UCKSHOP AND PICK UP 15 LEARNERS THERE, I T	SCHOOL , TAKE LEFT AND G TIL I REACH ZONDI FURN RIGHT THEN IGHT UNTIL I REAC THE SCHOOL GATE CH LAMULA HOUSE O STRAIGHT AS SC FHEN GO BACK TO NOTHER 15 LEARM	E THEN TURN RIGHT THEN REACH BULWER ROAD AND GO JON AS I PASS THE BRIDGE I TURN LEFT AND GO STRAIGHT UNTIL DROP THEM AT SOMBONGANGANI PRIMARY SCHOOL SAME IERS AT NGUBANE TURCKSHOP AND GO BACK TO SCHOOL

		transport		GAZETTE	
2		Department:		LGKZNG31-2022-NOV	
		Transport			
	Automaticane Studie	Province of KwaZulu-Natal		REGION: ALL	
1)	Application Nun	nber: APP0146440	2)	Gazette Number: LGKZNG31-2022-NOV	
	Applicant: BA	PHATHEMVUSENI	4)	Applicant Address: P O BOX852	
		ANGE AND WESTGATE TAXI ASSOCIATION		PIETERMARITZBURG	
	Existing Licence ID NO. 58020457	e Holder: BT KHUMALO 718081	6)	3201 Existing Licence Holder Address: P O BOX 852 PIETERMARITZBURG 3201	
7)	Type of applicat	ion: NORMAL TRANSFER	8)	Operating Licence Number: LGKZN0403003156	
	Vehicle Type: M		10)	1 X 15 (SEATED) + 0 (STANDING)	
	Region: UMGUN				
12.1		0049291 - GRANGE / WESTGATE TO CITY TERMINAL - PME			
	JEFFRIES ROAD	, LEFT INTO WHITE ROAD, RIGHT INTO TRELAWNEY ROA	D, LEFT IN	IIGHT INTO JORDAN ROAD, RIGHT INTO CORBETT, LEFT INTO ITO RICHMOND ROAD, INTO ALEXANDRA ROAD, LEFT INTO TO RETIEF STREET, LEFT INTO CHURCH STREET, LEFT INTO OLD	
		MINUS INTO CEMMERICIAL ROAD, RIGHT INTO LOOP STF HMOND ROAD, RIGHT INTO TRELAWNEY ROAD, RIGHT IN		TINTO WEST STREET, INTO COLLEGE, RIGHT INTO ALEXANDRA E ROAD TO GRANGE TERMINUS.	
12.2	22069M22068T0	0049293 - GRANGE TERMINUS TO CITY TERMINUS (PMB)	IA CAMPS	S DRIFT	
	INTO PENTRITC	H ROAD, LEFT INTO CAMPS DRIFT ROAD, LEFT INTO BAR	NSLEY RE	LEFT INTO HARTFORD ROAD, RIGHT INTO SLANGSPRUIT ROAD, TURN TO CAMPS DRIFT, RIGHT INTO EDENDALE ROAD, RIGHT INTO ET, LEFT INTO BOSHOFF STREET, RIGHT INTO CHURCH STREET,	
	FROM CITY TERMINUS INTO COMMERCIAL ROAD, RIGHT INTO LOOP STREET, LEFT INTO EDENDALE, LEFT INTO CAMPS DRIFT ROAD, RIGHT INTO BARNSLEY ROAD, RETURN TO CAMPS DRIFT ROAD, RIGHT INTO PENTRITCH ROAD INTO SLANGSPRUIT, LEFT INTO HARTFORD, RIGHT INTO WHITE ROAD TO TERMINUS AT WHITE / TURNBULL ROAD. TO WHITE ROAD, LEFT INTO HARTFORD ROAD, RIGHT INTO SLANGSPRUIT ROAD, INTO PENTRITCH ROAD, LEFT INTO CAMPS DRIFT ROAD, LEFT INTO BARNSLEY RETURN TO CAMPS DRIFT, RIGHT INTO SLANGSPRUIT ROAD, INTO PENTRITCH ROAD, LEFT INTO CAMPS DRIFT ROAD, LEFT INTO BARNSLEY RETURN TO CAMPS DRIFT, RIGHT INTO EDENDALE ROAD, RIGHT INTO LONGMARKET STREET, LEFT TO RITIEF STREET, LEFT INTO PIETERMARITZ STREET, LEFT INTO BOSHOFF STREET, RIGHT INTO CHURCH STREET, LEFT INTO OLD MARKET ROAD TO CITY TERMINUS.				
	FROM CITY TERMINUS INTO COMMERCIAL ROAD, RIGHT INTO LOOP STREET, LEFT INTO EDENDALE, LEFT INTO CAMPS DRIFT ROAD, RIGHT INTO BARNSLEY ROAD, RETURN TO CAMPS DRIFT ROAD, RIGHT INTO PENTRITCH ROAD INTO SLANGSPRUIT, LEFT INTO HARTFORD, RIGHT INTO WHITE ROAD TO TERMINUS AT WHITE / TURNBULL ROAD.				
12.3	22068O22068T0	0049294 - NAPIERVILLE TO CITY TERMINUS PMB (VIA EDE	NDALE RC	AD)	
	ARUM ROAD, RI	GHT INTO ROY CAMPBELL DR, RIGHT INTO EUGENE MAR NDALE ROAD, RIGHT INTO LONGMARKET STREET, LEFT II	AIS ROAD	OY CAMPBELL DR, LEFT INTO LANGENHOVEN ROAD, RIGHT INTO , RIGHT INTO SHERWOOD ROAD, RIGHT INTO DEVONSHIRE ROAD, EF STREET, LEFT INTO CHURCH STREET, LEFT INTO OLD MARKET	
	FROM CITY TER MARAIS TO TER	MINUS INTO COMMERCIAL ROAD, RIGHT INTO LOOP STR MINUS AT NEW PRISON PMB.	EET, LEFT	INTO EDENDALE ROAD, RIGHT INTO DEVONSHIRE, INTO EUGENE	
12.4	22069M22069M0	0052173 - NAPIERVILLE TO CITY TERMINUS (VIA MAYOR'S	WALK).		
	INBOUND ROUTE: FROM TERMINUS AT NEW PRISON PMB INTO EUGENE MARAIS ROAD, LEFT INTO ROY CAMPBELL DR, LEFT INTO LANGENHOVEN ROAD, RIGHT INTO ARUM ROAD LEFT INTO ROY CAMPBELL DR, LEFT INTO NEVILLE ROAD, RIGHT INTO NENABER ROAD, LEFT INTO NEVILLE ROAD, LEFT INTO GARDENS ROAD, RIGHT INTO BEVERLEY ROAD, RIGHT INTO LAFFAN ROAD, LEFT INTO NEVILLE ROAD, RIGHT INTO MAYOR'S WALK, INTO BERG STREET, RIGHT INTO RETIEF STREET, RIGHT INTO PIETERMARITZ STREET, LEFT INTO BOSHOFF, RIGHT INTO CHURCH STREET, LEFT INTO MARKET TO CITY TERMINUS.				
	OUTBOUND ROU	JTE:			
		MINUS INTO COMMERCIAL ROAD, RIGHT INTO LOOP STR S ROAD TO TERMINUS AT NEW PRISON PMB.	EET LEFT	INTO EDENDALE ROAD, RIGHT INTO DEVONSHIRE ROAD, INTO	
12.5		0052174 - 5. SLANGSPRUIT TO CITY TERMINUS (PMB).			
	INBOUND ROUTE:FROM SLANGSPRUIT TERMINUS AT MATHUNGA ROAD, INTO SLANGSPRUIT ROAD, INTO BAKEWELL ROAD, LEFT INTO TURNBULL ROAD, INTO WHITE ROAD, TO GRANGE SCHOOL, RETURN TO TURNBULL ROAD, RIGHT INTO BAKEWELL ROAD, RIGHT INTO SLANGSPRUIT ROAD, INTO PENTRICH ROAD LEFT INTO CAMPS DRIFT ROAD, RIGHT INTO EDENDALE, RIGHT INTO LONGMARKET STREET, LEFT INTO RETIEF STREET, LEFT INTO CHURCH STREET, LEFT INTO OLD MARKET ROAD TO CITY TERMINUS.				
	DRIFT ROAD, RI		EFT INTO	LOOP STREET, LEFT INTO EDENDALE ROAD, LEFT INTO CAMPS BAKEWELL, INTO TURNBULL ROAD, INTO WHITE ROAD, TO RUIT ROAD TO TERMINUS AT MATHUNGA ROAD.	
12.6	22069M22069M0	0052175 - 6. RICHMOND CREST TO CITY TERMINUS (PMB)).		
) ALEXANDRA ROAD, LEFT INTO COLLEGE ROAD, INTO WEST CHURCH STREET, LEFT INTO OLD MARKET ROAD TO CITY	
	OUTBOUND ROUTE: FROM CITY TERMINUS INTO COMMERCIAL ROAD, RIGHT INTO LOOP STREET LEFT INTO WEST STREET, INTO COLLEGE ROAD, RIGHT INTO ALEXANDRA ROAD, INTO RICHMOND ROAD TO CORNER MURRAY ROAD AND RETURN TO SOUTHGATE SHOPPING CENTRE / RICHMOND ROAD TERMINUS.				



No. 2484 223

K		transport			
25		transport Department:		GAZETTE	
2		Transport		LGKZNG31-2022-NOV	
	AND THE REAL PROPERTY OF	Province of KwaZulu-Natal		REGION: ALL	
1)	Application Nun	nber: APP0146441	2)	Gazette Number: LGKZNG31-2022-NOV	
3)	Applicant: NP M ID NO. 55020408		4)	Applicant Address: P.O BOX 1193	
		IPRIVER TAXI ASSOCIATION		EZAKHENI	
5)	Existing Licence ID NO. 50111655	e Holder: ALBERT MKHESHENI MTHABELA 595085	6)	3381 Existing Licence Holder Address: P O BOX 1193 EZAKHENI KWAZULU-NATAL	
7)	Type of applicat	tion: DECEASED TRANSFER AND NEW OPERATING	8)	3381 Operating Licence Number: LGKZN0303000873	
9)	Vehicle Type: M	IINIBUS	10)	1 X 13 (SEATED) + 0 (STANDING)	
11)	Region: UTHUK	ELA			
12.1		0051106 - EZAKHENI TO LADYSMITH/EMNAMBITHI			
	P333 ROAD, TUF ROAD, TURN LE STREET, TURN I STREET TURN L TURN RIGHT IN OUTBOUND.	RN RIGHT INTO PIETERS ROAD, TURN LEFT TO HELPMEKAAI IFT INTO NEWCASTLE ROAD AND TURN LEFT INTO THOMPS(LEFT INTO CRAWSHAW ROAD INTO LYELL STREET TURN LE LEFT INTO MURCHISON STREET OFF LOAD ALONG MURCHIS TO LYELL STREET TAXI RANK.	R ROAD ON ROA FT INTC SON ANI	ET TURN RIGHT INTO MOSES MABIDA STREET, TURN LEFT INTO , DANSKRAAL LOAD AND OFFLOAD, PROCEED TO HELPMEKAAR ,D, ILLING ROAD LOAD AND OFF LOAD, TURN RIGHT INTO ALFRED D LYELL STREET, ALTERNATIVELY, PROCEED ALONG ALFRED D TURN LEFT INTO KING STEED AND LEFT INTO LYELL STREET AND	
	TURN LEFT INTO	O D287 ROAD ALONG D287 OFFLOAD AND LOAD, TURN LEFT		NTO NEWCASTLE ROAD N11, TURN LEFT INTO DRIEFONTEIN ROAD, IHT INTO ESIDAKENI BURFORD TAXI RANK.	
12.2		DFFLOAD AT APPROVED AREAS ONLY. 10051107 - EZAKHENI E SECTION TO PIETERS INDUSTRIAL AF	RFA		
	INBOUND. FROM SECTION E SUPERMARKET, CHIEF LUTHULI STREET TURN LEFT INTO MOSES MABIDA STREET ALONG MOSES MABIDA STREET, ALONG MOSES MADIBA, TURN RIGHT INTO RHOLIHLANHLA ROAD, ALONG RHOLIHLANHLA INTO PIETERS INDUSTRIAL AREA. OR FROM SECTION E SUPERMARKET, CHIEF ALBERT LUTHULI STREET, TURN RIGHT INTO MOSES MADIBA STREET, ALONG MOSES MADIBA STREET, TURN LEFT INTO P333 ROAD, ALONG P333 ROAD, INTO PIETERS INDUSTRIAL AREA.				
12.3	2202DH2202DH00054941 - QINISA TO LADYSMITH/LYELL STREET TAXI RANK.				
	INBOUND. FROM QINISA TAXI RANK ,ALONG QINISA ROAD INTO PIETERS INDUSTRIAL AREA PICK UP OR OFFLOAD PASSENGERS AND PROCEED ALONG QINISA ROAD TURN RIGHT INTO PIETERS ROAD ALONG PIETERS ROAD TURN LEFT INTO HELPMEKAAR ROAD,ALONG HELPMEKAAR ROAD TURN LEFT INTO NEWCASTLE N11 ALONG NEWCASTLE ROAD N11 TURN LEFT INTO THOMPSON ROAD INTO ILLING ROAD OALONG ILLING ROAD TURN NET INTO ALFRED STREET ALONG ALFRED STREET TURN LEFT INTO CRAWSHAW ROAD ALONG CRAWSHAW ROAD INTO LYELL STREET ALONG LYELL STREET TURN LEFT INTO LYELL STREET TAXI RANK. OR FROM ALFRED STREET TURN LEFT INTO MURCHISON STREET ALONG MURCHISON STREET TURN LEFT INTO KING STREET,ALONG KING STREET				
	OUTBOUND. FROM LYELL ST ALONG CRAWSI		QUEEN _E N11 T	STREET TURN RIGHT INTO LYELL STREET INTO CRAWSHAW ROAD TURN RIGHT INTO HELPMEKAAR ROAD ALONG HELPMEKAAR ROAD	
12.4		00051141 - CONDITIONS/RESTRICTIONS	ACINIDA		
	PASSENGERS N	AY BE PICKED UP AND/OR SET DOWN ONLY AT DESIGNATE	ED TAXI	RANK OR TAXI STOP, WHICH SHALL EXCLUDE BUS STOPS.	
	ON THE INBOUN	ND TRIP TO DURBAN, NEWCASTLE, DUNDEE, COLENSO, GRE IAL OF KLIPRIVER UNTIL REACHING THE DESTINATION RANY	EYTOWN K.	NO PASSENGERS MAY BE PICKED UP ENROUTE FROM LEAVING	
	ON THE RETURI	N TRIP TO KKLIPRIVER, NO PASSENGERS MAY BE SET DOW	'N UNTIL	REACHING THE MAGISTERIAL DISTRICT OF KLIPRIVER.	
		ENTRY OR RANKING ON PRIVATE PROPERTY IS NOT PERMITTED WITHOUT PERMISSION OF THE LANDLORD, A COPY OF WHICH MUST BE SUPPLIED TO THE BOARD BEFORE ISSUE OPERATING LICENCE.			
	ACT 22 OF 2000,	WITHOUT HAVING ENTERED INTO AN AGREEMENT WITH OTHER OPERATORS ON A COMMON ROUTE, AS CONTEMPLATED BY SECTION 88 (2) (B) OF ACT 22 OF 2000, THE PICKING UP OR SETTING DOWN OF PASSENGERS ON SUCH ROUTE IS NOT PERMITTED. A COPY OF SUCH AGREEMENT MUST BE SUPPLIED TO THE BOARD.			
		THER ON -STREET OR OFF-STREET, ONLY THE TAXIS THAT VEHICLES MUST HOLD ELSEWHERE AT DESIGNATED HOLD		E ACCOMMODATED IN THE DEMARCATED AREA MAY OCCUPY THE AS.	
	RANK PERMITS TOWNS AND CIT		ECT OF	ALL RANKS IN MUNICIPAL ARREARS, IN PARTICULAR MAJOR	
	THE ALLOCATION OF ANY ROUTE OR PORTION OF A ROUTE IS SUBJECT TO THE CONDITION THAT IT HAS BEEN APPROVED AND ALLOCATED IN GOOD FAITH AND THAT SUCH ROUTE WILL BE INVALID SHOULD IT TRANSPIRE THAT THE ROUTE OR PORTION THEREOF WILL, OR HAS CAUSED CONFLICT DUE TO IT HAVING BEEN APPROVED BASED ON INCORRECT OR FALSE INFORMATION SUPPLIED TO THE BOARD OR AS A RESULT OF AN ERROR. IN SUCH INSTANCE THE OPERATING LICENCE MUST BE RETURNED TO THE BOARD FOR CORRECTION.				
	THE VEHICLE MUST BE COVERED BY MOTOR VEHICLE INSURANCE AS WELL AS PERSONAL LIABILITY INSURANCE.				

		transport Department: Transport Province of KwaZulu-Natal		GAZETTE LGKZNG31-2022-NOV REGION: ALL
1)	Application Nun	nber: APP0146442	2)	Gazette Number: LGKZNG31-2022-NOV
3)	Applicant: NP M ID NO. 55020408 Association: KL		4)	Applicant Address: P.O BOX 1193 EZAKHENI 3381
5)	Existing Licence ID NO. 50111655	e Holder: ALBERT MKHESHENI MTHABELA 595085	6)	Existing Licence Holder Address: P O BOX 1193 EZAKHENI KWAZULU-NATAL
				3381
7)	Type of applicat LICENCE	tion: DECEASED TRANSFER AND NEW OPERATING	8)	Operating Licence Number: LGKZN0303000520
9)	Vehicle Type: M	INIBUS	10)	1 X 15 (SEATED) + 0 (STANDING)
11)	Region: UTHUK	ELA		
12.1	2202DI2202DH00	0051075 - STEADVILLE TO LADYSMITH / LYELL STREET TAXI	RANK	
	INBOUND.			
	FROM STEADVILLE TAXI RANK AT MADIBA STREET, JOIN CEMETRY ROAD, TURN LEFT TO ILIING ROAD, OFF AND LOAD PASSENGERS, TURN RIGHT TO ALFRED STREET, TURN LEFT TO CRAWSHAW ROAD, JOIN LYELL STREET, TURN LEFT TO LYELL STREET TAXI RANK.			
	OUTBOUND.			
				YELL STREET, JOIN CRAWSHAW ROAD, TURN RIGHT TO ALFRED IGHT TO CEMETERY ROAD, JOIN MADIBA ROAD AT STEADVILLE
12.2	2202DI2202DH00	0051076 - STEADVILLE TO PIETERS INDUSTRIAL AREA.		
	FROM STEADVILLE TAXI RANK, JOIN MADIBA ROAD, TURN LEFT TO TSAKANE ROAD, TURN RIGHT TO PIETERS ROAD, AND PROCEED TO PIETERS INDUSTRIAL AREA, RETURN USING THE SAME ROUTE			

		transport Department: Transport Province of KwaZulu-Natal		GAZETTE LGKZNG31-2022-NOV REGION: ALL
1)	Application Num	ber: APP0146474	2)	Gazette Number: LGKZNG31-2022-NOV
3)	Applicant: JV DL ID NO. 59032655 Association: NQ		4)	Applicant Address: P.O BOX 436 NQUTHU 3135
5)	Existing Licence ID NO. NOT APPI	Holder: NOT APPLICABLE LICABLE	6)	Existing Licence Holder Address: NOT APPLICABLE
7)	Type of applicati	ion: NEW OPERATING LICENCE	8)	Operating Licence Number: LGKZN0203000368
9)	Vehicle Type: MI	NIBUS	10)	1 X 15 (SEATED) + 0 (STANDING)
11)	Region: UMZINY	ATHI		
12.1	2207GY2207GY00050419 - CONDITIONS/RESTRICTIONS 1. PASSENGERS MAY BE PICKED UP AND / OR SET DOWN ONLY DESIGNATED TAXI RANKS OR TAXI STOPS, WHICH SHALL EXCLUDE BUS STOPS. 2. ON THE INBOUND TRIP TO DURBAN, PIETERMARITZBURG, EMPANGENI, NEWCASTLE, VRYHEID, DUNDEE, LADYSMITH, AND JOHANNESBURG NO PASSENGERS MAY BE PICKED UP ON ROUTE FROM LEAVING THE MAGISTERIAL OF NOUTHU UNTIL REACHING THE DESTINATION RANK. 3. ON THE RETURN TRIP TO NOUTHU, NO PASSENGERS MAY BE SET DOWN UNTIL REACHING THE MAGISTERIAL DISTRICT OF NOUTHU. 4. ENTRY OR RANKING ON PRIVATE PROPERTY IS NOT PERMITTED WITHOUT THE WRITTENPERMISSION OF THE LANDLORD, A COPY OF WHICH MUST BE SUPPLIED TO THE BOARD BEFORE UPLIFTING THE OPERATING LICENCE 5. WITHOUT HAVING ENTERED INTO AN AGREEMENT WITH THE OTHER OPERATORS ON A COMMON ROUTE, AS CONTEMPLATED BY SECTION 88 (2) (B) OF ACT 22 OF 2000, PICKING UP OR SETTING DOWN OF PASSENGERS ON SUCH ROUTE IS NOT PERMITTED. A COPY OF SUCH AGREEMENT MUST BE SUPPLIED TO THE BOARD. 6. AT RANKS, WHETHER ON-STREET OR OFF-STREET, ONLY THE TAXIS THAT CAN BE ACCOMMODATED IN THE DEMARCATED AREA MAY OCCUPY THE RANK, EXCESS VEHICLES MUST HOLD ELSEWHERE AT DESIGNATED HOLDING ARREARS. 7. RANK PERMITS OR LETTERS OF AUTHORITY MUST BE PRODUCED WHEN UPLIFTING, IN RESPECT OF ALL RANKS IN MUNICIPAL ARREARS, IN PARTICULAR MAJOR TOWNS AND CITIES AND IN PARTICULAR IN RESPECT OF INTER-PROVINCIAL DESTINATIONS. 8. THE VEHICLE MUST BE COVERED BY MOTOR VEHICLE INSURANCE AS WELL AS PERSONAL LIABILITY INSURANCE. 9. THE ALLOCATION OF ANY ROUTE OR PORTION OF HE ROUTE IS SUBJECT TO THE CONDITION THAT HAS BEEN APPROVED AND ALLOCATED IN GOOD FAITH AND SUCH ROUTE WILL BE INVALID SHOULD IT TRANSPIRE THAT THE ROUTE OR PORTION THEREOF WILL, OR HAS CAUSED CONFLICT DUE TO IT HAVING BEEN APPROVED AND ALLOCATED IN TRANSPIRE THAT THE ROUTE OR PORTION THEREOF WILL, OR HAS CAUSED CONFLICT DUE TO IT HAVING BEEN APPROVED AND ALLOCATED TO THE BOARD FOR CORRECTION.			
12.2	2207GY2206KU10047656 - NQUTU TO DURBAN FROM NQUTHU TAXI RANK INTO AND ALONG R68 TO BABANANGO, RIGHT INTO R34,PASSING THROUGH MELMOTH, RIGHT INTO R66 PASSING THROUGH ESHOWE, PROCEED ALONG R66,RIGHT INTO R102 TO NGINGINDLOVU AND PROCEED TO STANGER ALONG R102,PASSING THROUGH STANGER AND TO N2,RIGHT INTO R1020/N2 AND PROCEED DIRECT TO DURBAN INTO R102 INTO UMNGENI ROAD (R102) SETTING DOWN AT DURBAN STATION AND PROCEED ALONG UMNGENI ROAD INTO SOLDIERS WAY, RIGHT INTO LEOPOLD STREET, LEFT INTO MARKET STREET,RIGHT INTO SMITH STREET,RIGHT INTO WARWICK AVENUE, INTO UNIVERSITY AVENUE TAXI RANK AND RETURN ALONG WARWICK AVENUE, RIGHT INTO UNNGENI ROAD AND RETURN TO AUGUNAL TO UNIVERSI.			
12.3	FROM NQUTHU T NEWCASTLE,INT	2207GY2202BQ10047668 - NQUTU TO NEWCASTLE FROM NOUTHU TAXI RANK INTO AND ALONG INTO AND ALONG P54 TO BLOOD RIVER,INTO R34(P41),INTO R37,LEFT INTO N11 AND PROCEED TO NEWCASTLE,INTO ALLEN STREET AT THE LAST ROBOT TURN LEFT AND RIGHT TO NEWCASTLE TAXI RANK RETURN TO NQUTHU ALONG THE FORWARD ROUTE IN REVERSE.		
12.4	FROM NQUTHU 1	2207GY2207J510047669 - NQUTHU TO EMONDLO FROM NQUTHU TO EMONDLO TAXI RANK ALONG P54, TURN OFF AT MASONDO CROSSING WHICH BECOMES R9 PICKING UP AND DROPPING OFF EN ROUTE AND RETURN ALONG THE FORWARD ROUTE IN REVERSE.		
12.5	2207GY2207J510	047671 - NQUTHU TO VRYHEID		
	BECOMES R14 A VRYHEID.AT THE	FROM NQUTHU INTO AND ALONG P54,TURN OFF AT MASONDO CROSSING WHICH BECOMES R9,PROCEED ALONG MONDLO/GOBINSIMBI WHICH BECOMES R14 AND PROCEED TO JUNCTION OF VRYHEID AND MELMOTH ROADS WHICH BECOMES R43 AND PROCEED TO UTRECHT STREET IN VRYHEID.AT THE FIRST ROBOT, TURN RIGHT AND SHORT LEFT VRYHEID TAXI RANK AND RETURN ALONG THE FORWARD ROUTE IN REVERSE.		
12.6	FROM NQUTHU 1)047677 - NQUTHU TO NKANDLA FAXI RANK INTO AND ALONG R68 TO FORT LOUIS,INTO ANI ROUTE IN REVERSE.	D ALONG	G P50-3 STRAIGHT TO NKANDLA TAXI RANK AND RETURN ALONG
12.7	2207GY2207GY00 FROM NQUTHU T	0047657 - NQUTU TO EMPANGENI 7AXI RANK ALONG THE SAME ROUTE AS IN 3ABOVE,UP TO DMES MAIN ROAD AND PROCEED DIRECT TO EMPANGENI	NKWALI TAXI RA	INI ALONG R66 AT KWALINI TURN LEFT INTO AND ALONG NK AND RETURN THE FORWARD ROUTE IN REVERSE.

This gazette is also available free online at www.gpwonline.co.za

Printed by and obtainable from the Government Printer, Bosman Street, Private Bag X85, Pretoria, 0001. Contact Centre Tel: 012-748 6200. eMail: info.egazette@gpw.gov.za Publications: Tel: (012) 748 6053, 748 6061, 748 6065

This gazette is also available free online at www.gpwonline.co.za