

Vol: 17

# KwaZulu-Natal Province KwaZulu-Natal Provinsie Isifundazwe saKwaZulu-Natali

### Provincial Gazette • Provinsiale Koerant • Igazethi Yesifundazwe

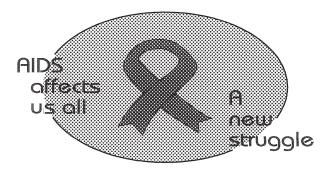
(Registered at the post office as a newspaper) • (As 'n nuusblad by die poskantoor geregistreer) (Irejistiwee njengephephandaba eposihhovisi)

**PIETERMARITZBURG** 

13 JULY 2023 13 JULIE 2023

## Part 1 of 3

### We all have the power to prevent AIDS



Prevention is the cure

AIDS HEWUNE

No: 2571

0800 012 322

DEPARTMENT OF HEALTH

N.B. The Government Printing Works will not be held responsible for the quality of "Hard Copies" or "Electronic Files" submitted for publication purposes





#### **IMPORTANT NOTICE:**

THE GOVERNMENT PRINTING WORKS WILL NOT BE HELD RESPONSIBLE FOR ANY ERRORS THAT MIGHT OCCUR DUE TO THE SUBMISSION OF INCOMPLETE / INCORRECT / ILLEGIBLE COPY.

No future queries will be handled in connection with the above.

#### **Contents**

|            | Ga   | zette | Page |
|------------|--|-------|------|
| No.        | Λ  | Vo.   | No.  |
|            | MUNICIPAL NOTICES • MUNISIPALE KENNISGEWINGS   |       |      |
| 325        | Local Government Property Rates Act 2004 (Act No.6 of 2004): Abaqulusi Municipality: Public notice calling for inspection of the Fourth Supplementary Valuation Roll and lodging of objections                 | 2571  | 3    |
| 326        | Local Government Municipal Property Rates Act 2004 (Act No.6 of 2004): Abaqulusi Municipality: Assessment of General Rates for 2023/2024 Financial Year  | 2571  | 4    |
| 327        | Local Government: Municipal Systems Act (32/2000): Umzimkhulu Local Municipality: Formal Trade  Commerce By-Laws   | 2571  | 5    |
| 328<br>329 | Local Government: Municipal Systems Act (32/2000): Umzimkhulu Local Municipality: Encroachment By-Laws Local Government: Municipal Systems Act (32/2000): Umzimkhulu Local Municipality: Informal Trading By-  | 2571  | 15   |
|            | Laws   | 2571  | 28   |
| 330        | Local Government: Municipal Systems Act (32/2000): Umzimkhulu Local Council: Outdoor Advertising and Signage By-Law  | 2571  | 40   |
| 331        | Local Government: Municipal Property Rates Act, 2004: Emadlangeni Local Municipality (KZ253): Resolution on levying property rates for the Financial Year 1 July 2023 – 30 June 2024                           | 2571  | 80   |
| 332        | Local Government Municipal Property Rates Act, 2004: Umshwathi Local Municipality: Resolution levying property rates for the Financial Year 1 July 2023 to 30 June 2024  | 2571  | 81   |
| 333        | Municipal Systems Act, No 32 of 2000: Mkhambathini Municipality: Annual Budget 2023/2024; and refuse removal   | 2571  | 82   |
| 334        | Local Government: Municipal Property Rates Act, 2004: Ndwedwe Local Municipality: Municipal Property Rates By-Laws; and Ndwedwe Local Municipality KZN293: Resolution levying property rates for the Financial |       |      |
| 005        | Year 1 July 2023 to 30 June 2024   | 2571  | 84   |
| 335        | Spatial Planning and Land Use Management Act (SPLUMA) 2013 (Act 16 of 2013): Harry Gwala District Draft Spatial Development Framework (SDF)  | 2571  | 89   |
|            | PROVINCIAL NOTICES • PROVINSIALE KENNISGEWINGS   |       |      |
| 521        | Road Carrier Permits: KwaZulu-Natal  | 2571  | 90   |

#### MUNICIPAL NOTICES • MUNISIPALE KENNISGEWINGS

#### **MUNICIPAL NOTICE 325 OF 2023**



 $\searrow <$ 

57, VRYHEID 3100

c/o, Mark & High Street



(034) 982 2133

Fax: (034) 980 9637

Email: finance@abaqulusi.gov.za

### **NOTICE**

## PUBLIC NOTICE CALLING FOR INSPECTION OF THE FOURTH SUPPLEMENTARY VALUATION ROLL AND LODGING OF OBJECTIONS

Notice is hereby given in terms of Section 49(1) (a) (i) of the Local Government Property Rates Act 2004 (Act No.6 of 2004) hereinafter referred to as the "Act" that the FOURTH supplementary valuation roll prepared in terms of Section 78 of the Act for the financial year 1 July 2022 to 30 June 2023 will be open for public inspection at the municipal offices.

An invitation is hereby made in terms of Section 49(1) (a) (ii) of the Act that any owner of property or other person who so desires should lodge an objection with the Municipal Manager in respect of any matter reflected in, or omitted from the supplementary valuation roll.

The roll will be open for inspection from 01 JULY 2023. The closing date for objections is 13h00 on Monday, 30 JULY 2023.

Attention is specifically drawn to the fact that in terms of Section 50(2) of the Act an objection must be in relation to specific individual property and not against the supplementary roll as such.

Objection forms are obtainable from the municipal offices (Room 11), forms must be completed and returned on or before the closing date to P O Box 57, VRYHEID 3100.

For enquiries please phone Mr Khulekani Xhakaza on 034-982 2133 ext. 2246

Z G DHLAMINI MUNICIPAL MANAGER

Notice No: 17/2023

Enquiries: K Xhakaza

Dept: Finance

Ref: 5/2/4

13-20

\_\_\_\_\_

#### "LEADERSHIP AND SERVICE EXCELLENCE"

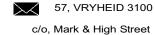
EXECUTIVE COMMITTEE CIIr SE Mkhwanazi (Mayor), CIIr NP Ndlela (Speaker – Ex officio), Mr. ZG Dhlamini (Municipal Manager), CIIr LWC Mtshali, CIIr L Dube, CIIr HB Khumalo, CIIr ML Mtshali, CIIr LN Khan

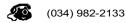
#### **MUNICIPAL NOTICE 326 OF 2023**

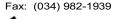
Our Ref.: 10/1/4/2 Your Ref.

Enquiries: K Xhakaza Dept.: Finance









086 645 2165

E-mail: finance@abaqulusi.gov.za

### **NOTICE**

# ASSESSMENT OF GENERAL RATES FOR 2023/2024 FINANCIAL YEAR

Notice is hereby given in terms of Section 14 of the Local Government Municipal Property Rates Act (No 6 of 2004) that by resolution taken on 30 May 2022, the Council of AbaQulusi Municipality has resolved to determine the rates payable on all rateable property within the area of AbaQulusi Municipality for the financial year 1 July 2023 to 30 June 2024 on the market value of the property as stated in the valuation roll as follows:

| (a)<br>(b)<br>(c)<br>(d)<br>(e)<br>(f)<br>(g)<br>(h)<br>(i)<br>(j)<br>(k)<br>(l) | Residential Municipal Property Businesses and Commercial Industrial Property Vacant Land Agricultural Property Mining Property Public Service Infrastructure Public Benefit Organization Property Public Service Purpose Property Place of Public Worship Privately Owned Cemetery | R0.0103672<br>R Nil<br>R0.0259181<br>R0.0259181<br>R0.0259181<br>R0.0025920<br>R0.0259181<br>R Nil<br>R0.0025920<br>R0.0259181<br>R Nil<br>R Nil<br>R Nil<br>R Nil |
|--|--|--|
| Reductions on residential property value R15 000.00                              |  |  |

Rebates on indigents, pensioners, persons with disability grants and child headed households R 881.21 p.a

Pensioners on application General:

- 1. Rates will be due and payable in 12 equal or near equal installments on the 9<sup>th</sup> of each month, when the 9<sup>th</sup> is a public holiday or weekend, the first working day thereafter.
- 2. The date on which the determination of rates came into operation is 1 July 2023.
- Any rates that are not paid on the due dates will be subject to interest at the rate of prime plus one per centum per annum.
- 4. This notice is also available on AbaQulusi Municipality's website www. Abaqulusi.gov.za.

ZG DHLAMINI MUNICIPAL MANAGER P O Box 57 Vryheid 3100

Notice No: 14/2023

#### **MUNICIPAL NOTICE 327 OF 2023**

# UMZIMKHULU LOCAL MUNICIPALITY FORMAL TRADE COMMERCE BY-LAWS

To provide for the regulation of informal trading within the Municipality's area of jurisdiction; and to provide for matters incidental thereto.

#### **PREAMBLE**

**WHEREAS** there is a need for the Municipality to regulate informal trading within its jurisdiction in a manner that recognises and enhances the Municipality's constitutional and other statutory obligations;

**NOW THEREFORE** the Municipal Council of the Umzimkhulu local Municipality, acting in terms of section 156(1)(a), read with Schedule 5 Part B of the Constitution of the Republic of South Africa, and read with section 11(3)(e) of the Local Government: Municipal Systems Act No. 32 of 2000, hereby makes the following by-law:

[FORMAL TRADE COMMERCE TRADING BY-LAWS]

#### INTERPRETATION AND DEFINITIONS

- (a) In these by-laws, any word or expression to which a meaning has been ascribed in in terms of the Business Act 71 of 1991, shall have such meaning, unless the context indicates otherwise; and
- (b) The following words or expressions will have the following meanings, unless the context indicates otherwise:
  - (i) "business" means the offering of goods or services for sale to the public;
  - (ii) "by-law" means these by-laws.
  - (iii) **"business premises"** refers to the property from which the business or commercial enterprise operates.
  - (iv) "business register" means the register of all licensed business compiled by the Municipality.
  - (v) "Constitution" means the Constitution of the Republic of South Africa, 1996;
  - (vi) "inspector" means.
    - (a) Any member contemplated in Section 1 of the South African Police Service Act, 1995 or above the rank of sergeant.
    - (b) A traffic officer appointed in terms of the National Road Traffic Act, 1996;
    - (c) A peace officer contemplated in Section 334 of the Criminal Procedure Act, 1977.
  - (vii) "licensing authority" refers to the Municipality;
  - (viii) "Municipality" refers to the Umzimkhulu Local Municipality;
  - (ix) "municipal area of jurisdiction" means the area and boundary of jurisdiction within which the Municipality is lawfully entitled to exercise its powers, functions and duties as an organ of State in the sphere of local government;
  - (x) "operating a business or commercial enterprise" means the opening or keeping open of any business premises for the purpose of operating the business or commercial enterprise therefrom; and
  - (xi) "person" refers to a natural or juristic person, whether incorporated or uncincorporated and includes organs of State;
  - (xii) "prescribe" means that which is prescribed by any laws, regulations or government policy having the force of law that currently apply in the Republic of South Africa;

- (xiii) "renewal" means an application for the renewal of any existing consent, permission or authorization to operate a business or commercial enterprise with or without the imposition of conditions; and
- (xiv) "sell" includes expose for sale or have in one's possession for the purposes of sale or for any purpose associated with trade of manufacture, or to offer, advertise, keep, display, transmit, consign, convey or deliver, for sale or to exchange or dispose of to any person whether for consideration or otherwise and "sold", "selling" and "sale" shall have corresponding meanings.

#### 1. APPLICATION

1.1 These by-laws apply to all areas forming part of the municipal area of jurisdiction and is binding to all persons to the extent applicable and in all instances where the Municipality is designated as a licensing authority in terms of the provision of any law.

#### 2. GENERAL PROHIBITION

2.1 No person may operate any business or commercial enterprise if the operation of that business or commercial enterprise is contrary to the provisions of these by-laws, or any other law.

#### 3. SPECIFIC PROHIBITIONS

- 3.1 No person shall carry operate any business or commercial enterprise:
- 3.1.1 in a public place or road; or
- 3.1.2 in a garden or park to which the public has a right of access except where special permission has been granted by an authorized officer; or
- in or at places that have not zoned for commercial purposes in terms of the Municipality's zoning scheme and SPLUMA; or
- in or at places in respect of which any form of business or commercial enterprise is prohibited for any reason by law; or

3.1.5 in an area declared by the Municipality as a prohibited or restricted area in terms of section 6A(2) of the Act; or 3.1.6 in a manner that would constitutes a nuisance or danger to any person, or property, or is it likely to injure any person or cause damage to property. 3.3 At or on a place where the operation of that business or commercial enterprise: 3.3.1 obstructs or may obstruct access to a fire hydrant; or 3.3.2 obstructs or may obstruct the entrance or exit of any building; or 3.3.3 obstructs or may obstruct vehicular traffic; or 3.3.4 obstructs or may obstruct pedestrians in their use of a sidewalk; or 3.3.5 that is within 5 metres of any intersection as defined in Regulation 322 of the National Road Traffic Act 93 of 1996. 3.4 No person who operates a business or commercial enterprise may: 3.4.1 attach any object by any means to a building, structure, sidewalk, tree, parking meter, lamp-pole, electricity pole, telephone pole, telephone booth, post box, traffic sign, bench or any other street furniture in or on a public road or place; or 3.4.2 permit the operation of his/her/its business or commercial enterprise from any property in a manner that that contravenes the provisions of the Municipality's zoning scheme, SPLUMA, or any other law including the use of any building any such property for residential purposes, without the express written consent of the Municipality; or 3.4.3 display his/her property on or in a building, without the consent of the owner, lawful occupier or person in control of such building or property; or 3.4.4 obstruct access to pedestrian crossings, parking or loading bays or other facilities for vehicular or pedestrians; or

3.4.5 create a traffic and / or health hazard or health risk or both.

# 4. GENERAL OBLIGATIONS OF PERSONS OPERATING BUSINESS OR COMMERCIAL ENTERPRISES

- 4.1 Any person who is required, in terms of any law or existing by-law, to apply to the Municipality for permission, consent or authorization to operate a particular business or commercial enterprise shall apply to the Municipality for permission to operate that business or commercial enterprise in the prescribed manner and form and after paying the prescribed fee, and in any event in compliance with any law regulating the manner and form in which such an application should be made.
- 4.2 The Municipality must either grant such the application, refuse it or grant the application subject to the imposition of any reasonable conditions or other conditions which it must impose by virtue of any law or by-law, within 21 days from the date that such application is submitted to the Municipality, or within such extended or reduced period as may otherwise be prescribed by such law or by-law.
- 4.3 The Municipality may revoke or suspend any permission, consent or authorization granted to any person in terms of these by-laws, after having due regard to any representations made by that person, if that person contravenes or has contravened:
- 4.3.1 the conditions of grant of such permission, consent or authorization;
- 4.3.2 the provisions of these by-laws and is convicted of an offence in terms hereof; or
- 4.3.3 is convicted or any other offence in terms of any other law that applies to the operation of the business or commercial enterprise.
- 4.4 Any person to whom permission, consent or authorization to operate a business or commercial enterprise has been granted must ensure that such business or enterprise complies with all laws governing its lawful operation and that all licenses, permits, consents, authorizations and the like that are required to remain in place to ensure its lawful operation remain in place for as long as the business or enterprise is trading and

during any period in which an existing permission, consent or authorization holder is attempting to renew such permission, consent or authorization.

- 4.5 Any person operating a business or commercial enterprise is required, on reasonable or adequate notice given by an employee or authorized official of the Municipality, or the supplier of electricity, telecommunications, or other services, and acting in terms of any law, permit reasonable access to his/her/its place of business so as to enable the carrying out of any work or services in relation to a public road or public place or that is otherwise authorized in terms of any other law.
- 4.6 All applications for renewal shall be made in the prescribed manner and form, within the prescribed time, if any, and after paying the prescribed fee and in any event, shall be made in compliance with any law or by-laws that prescribes the manner and form in which it is to be made to the Municipality who shall approve, reject or approve the renewal subject to the imposition of any reasonable conditions or other conditions which is must impose by virtue of any law or by-law within 21 days or within such extended or reduced period as may otherwise be prescribed by such law or by-law.
- 4.7 The Municipality may, on justifiable grounds, extend any period during which is it required to make any decision concerning any application, contemplated in these bylaws, including any renewal, provided that it may not extend this period for longer than thirty (30) days.
- 4.8 An application will be deemed to have been abandoned in the event that any person who is required to submit any information in support of that application fails to do so within the prescribed time.
- 4.9 Any license issued by the Municipality in terms of these by-laws shall be valid for the period prescribed in any other law or by-law, and if not so provided, then for one (1) from the date of issue, and this includes any renewal.

#### 5. INSPECTORS

- 5.1 An inspector shall:
- 5.1.1 have the powers prescribed in these by-laws or any other law;

- 5.1.2 Conduct inspections, monitor and enforce compliance with these by-laws and any other law that authorizes him or her to conduct an inspection;
- 5.1.3 investigate complaints submitted to the licensing authority;
- 5.1.4 question any person on any premises relevant to any mattr pertaining to an inspection;
- 5.1.5 question any person that he or she believes has any information relevant to any inspection;
- 5.1.6 order any person to appear before him at a reasonable place and time determined by the inspector concerning any matter to be investigated; and
- 5.1.7 inspect or copy any document, take any photographs, or make audio visual recordings of any person or process, action or condition on any premises from which a business or commercial enterprise operating from any premises and that is relevant to any inspection.
- 5.2 An inspector must exercise his or powers in the presence of any person affected thereby.

# 6. POWER OF INSPECTORS TO INSPECT PREMISES, REQUEST DOCUMENTS AND QUESTION

- 6.1 An inspector may:
- 6.1.1 enter any premises where the inspector reasonably suspects that a business is being conducted; and/or
- 6.1.2 request the owner or person in charge of the business or commercial enterprise to produce a business license for that business or enterprise if a license for the operation of that business or enterprise is required in terms of these by-laws or any other law.

#### 7. POWER OF INSPECTORS TO REMOVE OR CONFISCATE GOODS

- 7.1 An inspector may remove, or confiscate goods found on premises from which a business or commercial enterprise is operating in the event that it is found that a business or commercial enterprise is operating in contravention of any permission, consent or authorization from any premises.
- 7.2 The inspector who removes or confiscates any goods shall issue the owner thereof with an inventory of any goods so removed or confiscated.

#### 8. POWER TO ISSUE FINES

- 8.1 An inspector may issue a fine in terms of these by-laws to any owner or person in charge of a business or commercial enterprise who is required to be licensed by the Municipality in order to operate and it unable to produce such a license on request by an inspector.
- 8.2 An inspector may issue a fine in terms of these by-laws to any owner or person in charge of a business or commercial enterprise who is required to be licensed by the Municipality in order to operate, and it is unable to produce such a license on request by an inspector.

#### 9. POWER TO ISSUE A COMPLIANCE NOTICE

- 9.1 An inspector may issue a compliance notice in the prescribed form to an owner or person in charge of a business or commercial enterprise whom the inspector reasonably uspects is carrying on business in contravention of the conditions of any license issued by the Municipality or without a license in circumstances where it ought to be operating with a license.
- 9.2 A compliance notice must at least state the following:
- 9.2.1 the full names, contact details and residential address of the owner or of a person charged with operating the business;
- 9.2.2 the provision of these by-laws that have not been complied with;

| 9.2.3  | details of the nature and extent of non-compliance;  |
|--------|--|
| 9.2.4  | details of the steps that need to be taken and the time period within which they must be taken; and                    |
| 9.2.5  | details of any fine or penalty that may be imposed for non-compliance.   |
| 9.3    | An issued compliance notice remains valid:   |
| 9.3.1  | until such time as it is set aside by a competent court;   |
| 9.3.2  | any dispute resolution body authorized by any law issues a compliance certificate; or                                  |
| 9.3.3  | there is compliance with the terms of the notice.  |
| 10.    | BUSINESS REGISTRY  |
| 10.1   | The Municipality shall keep a register of all licensed businesses operating within the municipal area of jurisdiction. |
| 10.2   | The business register shall, at a minimum, include the following information:  |
| 10.2.1 | full names and residential and postal address of the owner of the registered   |
|        | business;  |
| 10.2.2 | business; the number of the certificate of licensing;  |
| 10.2.2 |  |
|        | the number of the certificate of licensing;  |
| 10.2.3 | the number of the certificate of licensing; the registered name of the business;                                       |

#### 11. OFFENCES AND PENALTIES

- 11.1 Any person who contravenes a provision of these by-laws or fails to comply with any condition or restriction imposed under these by-laws, or by any authorized official, shall be guilty of an offence.
- 11.2 Any person who is guilty of an offence in terms of these by-laws shall on conviction be liable to a fine not exceeding R 2500 or to imprisonment not exceeding 6 months.

#### 13. SHORT TITLE

These by-laws are called the Umzimkhulu Local Municipality Encroachment on Property by-laws, 2023.

#### 14. EFFECTIVE DATE

These by-laws shall come into operation on the date of its publication in the official gazette.

#### **MUNICIPAL NOTICE 328 OF 2023**

#### **UMZIMKHULU LOCAL MUNICIPALITY**

#### **ENCROACHMENT BY-LAWS**

To provide for the regulation of encroachment of properties; and to provide for matters incidental thereto.

#### **PREAMBLE**

**WHEREAS** there is a need for the Municipality to regulate the encroachment of property;

**NOW THEREFORE** the Municipal Council of the Umzimkhulu local Municipality, acting in terms of section 156(1)(a), read with Schedule 5 Part B of **the Constitution** of the Republic of South Africa, and read with section 11(3)(e) of **the Local Government: Municipal Systems Act** No. 32 of 2000, hereby makes the following by-law:

[ENCROACHMENT BY-LAWS]

#### **TABLE OF CONTENTS**

- 1. Definitions
- 2. Council permission required
- 3. Rules for [the] construction of encroachments
- 4. Columns
- 5. Balconies and bay windows
- 6. Plinths, pilasters, corbels and cornices
- 7. Verands around corners
- 8. Pavement openings
- 9. Maintenance, removal and tenancy of projections
- 10. Encroachement erected in front of building
- 11. Encroachments
- 12. Prescribed fee for special services
- 13. Offence and penalties
- Conflict of laws
- 15. Enforcement
- 16. Presumption
- 17. Proof of claim
- 18. Delegation of Council's powers
- 19. Short title
- 20. Effective date

#### 1. **DEFINITIONS**

- 1.1 In these by-laws, any word or expression that has been defined in the National Building Regulations and Building Standards Act, 1977 (Act No. 103 of 1977), has that meaning, unless the context otherwise indicates—
- 1.1.1 "Building Control Officer" means any person appointed or deemed to be appointed as a building control officer by a local authority in terms of section 5 of the National Building Regulations and Building Standards
  Act No. 103 of 1977;

- 1.1.2 "Council" means the Umzimkhulu Municipality and its successors in law, and includes the Council of that Municipality, or its Executive Committee, or any other body acting by virtue of any power delegated to it in terms of legislation, as well as any officer to whom the Council has delegated any powers and duties with regard to these by-laws;
- 1.1.3 **"Encroachment"** means any physical object which wrongly intrudes on municipal property, or which property the Council has control over or other property in respect of which a servitude property right has been registered in favour of the Council;
- 1.1.4 **"m"** means metre;
- 1.1.5 "mm" means millimetre;
- 1.1.6 "Municipality" means the Umzimkhulu local Municipality;
- 1.1.7 **"Prescribed"** means determined by resolution of the Council made from time to time:
- 1.1.8 **"Prescribed fee"** means a fee determined by the Council by resolution in terms of section 10G(7)(a)(ii) of the **Local Government Transition Act**, No 209 of 1993, or any other applicable legislation;
- 1.1.9 **"Public Road"** means any road, street or thoroughfare or any other place (whether a thoroughfare or not) which is commonly used by the public or any section thereof or to which the public or any section thereof has a right of access, and includes
  - (a) the verge of any such road, street or thoroughfare;
  - (b) any bridge, ferry or drift traversed by any such road, street or thoroughfare; and
  - (c) any other work or object forming part of or connected with or belonging to such road, street or thoroughfare;

#### 2. COUNCIL PERMISSION REQUIRED

- (1) No person may, without prior written permission, make or construct any colonnades, verandas, balconies, bay windows, pavement lights, showcases or other projections into or over any part of a public road, and pavement opening in or under any public road.
- (2) The Council may refuse the permission required in terms of subsection (1) or may grant such permission either unconditionally, or upon the conditions and subject to the payment of the prescribed fee annually, or the performance of the works or services determined by the Council in each case and subject to payment of the prescribed fee.
- (3) The prescribed fees mentioned in subsection (2) are payable in advance at the beginning of each year which is calculated from date of approval or the period determined by the Council, and the owner is liable for the payment of prescribed fees in terms of these by-laws for each encroachment.
- (4) The owner of any existing encroachment must within three (3) months after the date of commencement of these by-laws notify the Council the Council in writing of-
  - (a) the existence of the encroachment; and
  - (b) the horizontal dimensions of every encroachment measured-parallel to a road boundary on or over which the encroachment exists.
- (5) The notification must be accompanied by the following details:
  - (a) personal particulars of the applicant—
    - (i) name
    - (ii) address
    - (iii) telephone number
  - (b) encroachment particulars—
    - (i) address of the premises from which encroachment encroaches
    - (ii) property on, onto, over which the encroachment encroaches
    - (iii) dimensions of encroachment (specify size, height, width and length)
    - (iv) reason why the encroachment is necessary

- (6) The notification must be signed by the applicant or someone acting on behalf of the applicant.
- (7) Upon receipt of the notification, the Council must direct the owner of the existing encroachment to take necessary steps to remedy the encroachment, which may include the removal or modification of the encroachment.

#### 3. RULES FOR THE CONSTRUCTION OF ENCROACHMENTS

- (1) The design, arrangement and construction of verandas, balconies, bay windows and other encroachments over public roads, as well as the paving, kerb and gutter thereof must be to the satisfaction of and to the levels approved by the Council.
- (2) If corrugated iron is used for covering a veranda, its exposed surfaces must be painted.
- (3) A veranda over a public road must correspond in line, height and detail with existing adjoining verandas.

#### 4. COLUMNS

- (1) The Council may determine areas within the municipal boundary where no person is permitted to place veranda columns over any public road or pavement.
- (2) No person is permitted to place any veranda column over any pavement where such pavement is less than 2,6 m wide.
- (3) No person may place any veranda column more than 3 m from the building line measured to the outside of the column or at less than 3 m centre to centre.
- (4) No person may place any veranda column over any pavement at the corner of a public road that is beyond the alignment of the building lines.

- (5) No person may place a portion of any veranda column at a distance lesser than 600 mm back from the front edge of any kerb.
- (6) No person may place a twin or double veranda column over any public road or pavement.
- (7) Where verandas are supported on columns, the columns may not have square arris, no base may project more than 50 mm beyond the bottom diameter of the column and the maximum horizontal axial dimensions of such base may not exceed 350 mm.
- (8) Where the form of a column is classic in character, the shaft must have suitable entasis and cap and base in due proportions.
- (9) Columns, including cap and base, may not be less than 3 m or more than 3,6 m in height and not more than 4,5 m including plinth.
- (10) No person may place a column on a public road where the footway or sidewalk is, or is likely to be occupied by cables, pipes or other municipal services, without the permission of the Council.
- (11) The minimum height from the footway or sidewalk to the underside of each cantilever or fascia girder is 3 m.
- (12) The cost of the notarial deed of servitude mentioned in these by-laws is payable by the owner of the abutting property.
- (13) Plain piping or tubing must not be used for columns over or on public road verandas and balconies unless architecturally treated for aesthetic purposes.
- (14) The coping, blocking course or balustrade, if any, may not extend less than 750 mm nor-more than 1,05 m above the floor of a balcony.
- (15) Nothing in these by-laws prohibits —

- (a) The erection and use of a party column common to two adjoining verandas if the column stands partly on the extended boundary lines of two properties or adjoins the same; or
- (b) In the case of adjoining verandas, the placement of any column upon a plinth if this is necessary for alignment and all the other provisions of these by-laws are observed.

#### 5. BALCONIES AND BAY WINDOWS

- (1) Balconies, bay windows or encroachments may not overhang a public road if they are at a height of less than 3 m above the pavement.
- (2) Balconies may not encroach more than 1,35 m over any public road.
- (3) Bay windows may not encroach more than 900 mm over any public road.
- (4) The aggregate horizontal length of bay windows at any level over a public road may not exceed one-third of the length of the building frontage to that road.
- (5) Any balcony superimposed upon any veranda must be set back at least 1,2 m in from the line of such veranda.
- (6) No part of any balcony that is attached to any veranda, may be carried up to a height greater than two (2) storeys above the pavement level except that, where the top portion of the balcony is roofed with a concrete flat roof forming a floor, a balustrade not exceeding 1 m in height is allowed above the level of the floor.
- (7) Any dividing wall across a balcony over a public road may not exceed 1 m in height or 225 mm in thickness.
- (8) A balcony over any public road may not be the sole means of access to any room or apartment.

- (9) No person may place or permit or cause to be placed any article upon any balcony over a public road, except ornamental plants, tables, chairs, canvas blinds and awnings not used for signs or advertisements.
- (10) Where any floor of a building is used solely for the parking of a motor vehicle, bay windows at the level of the floor may not project over any public road for more than 1,35 m for the full length of the building frontage to that road.

#### 6. PLINTHS, PILASTERS, CORBELS AND CORNICES

- (1) No plinths, pilasters or other encroachments beyond building lines carried up from ground level are permitted to encroach on a public road.
- (2) Any pilaster, cornice, corbel or similar architectural feature that is at least 3 m above the ground may not exceed the following encroachment over a public road:
  - (a) A pilaster: 450 mm the total aggregate frontage length of the pilaster may not exceed one-fifth of the building frontage and bay windows in the same storey must be included in the calculation of the maximum aggregate length for bay windows;
  - (b) A fire-resisting ornamental hood or pediment over a door : 600 mm and in any part not less than 2,75 m in height above the footway or pavement;
  - (c) A cornice: 1,05 m where not exceeding 10,5 m above the footway or pavement and one-tenth of the height from the footway or pavement if exceeding 10,5 m with a maximum of 1,8 m.

#### 7. VERANDAS AROUND CORNERS

Where verandas are built around corners of public roads they must be properly splayed or rounded to follow the curves of the kerb.

#### 8. PAVEMENT OPENINGS

(1) No pavement opening may be the sole means of access to any vault or cellar.

- (2) No pavement opening on any public road may extend more than 1,2 m beyond the building line.
- (3) Where flaps are permitted in pavement openings each flap may not exceed 0,75 square metres in area and must open upwards and while open, must be provided with stout iron guard rails and stanchions.
- (4) Flap openings may be opened and used only for the purpose of lowering and raising goods and must be kept closed except when lowering and raising operations are in progress.
- (5) The front wall or wall parallel to the kerb in every opening must be built with a suitable batter to the satisfaction of the Council.
- (6) No pavement opening may be covered with metal bar gratings or with metal plates or with wood.

#### 9. MAINTENANCE, REMOVAL AND TENANCY OF PROJECTIONS

- (1) The owner of any encroachment must maintain the encroachment in good order and repair.
- (2) Pavement openings, pavement lights, walls thereof and basement walls must be made and kept water-tight by the owner.
- (3) The owner of any encroachment on, under or over any public road or pavement, or sign or other fixture on or over any public road, is regarded a tenant in respect of the encroachment, sign or fixture and if called upon by the Council to remove any or all of them, must do so within reasonable time.

#### 10. ENCROACHMENT ERECTED IN FRONT OF BUILDING

(1) Where any encroachment has been erected or constructed in front of any building, the owner must at his, her or its own expense –

- (a) Pave the whole of the footway or pavement under the encroachment or in front of the building in which the pavement opening is fixed; and
- (b) Lay the road kerbing and guttering and paving in front of the building for the full width of the footway or pavement.

#### 11. ENCROACHMENTS

- (1) (a) Any person other than the owner wishing to erect or construct an encroachment or any other fixture on, under or over any public road, or any immovable property owned by or vested in the Council, must apply to the Building Control Officer on a form provided by the Council for that purpose.
  - (b) Where in the opinion of the Building Control Officer drawings are required for the conclusion of an encroachment agreement, the prescribed fee, in addition to any other prescribed charge, is payable to the Council.
- (2) Any person erecting, constructing or possessing any encroachment or fixtures on, under or over any public road, is regarded as a tenant in respect of the encroachment or fixture, and, if notified in writing by the Council under the hand of the Building Control Officer to remove any such encroachment or fixture, must do so within the period stated in the notice.
- (3) The owner of the building in connection with which any encroachment or fixture exists, or is proposed
  - (a) Must defray any cost incurred in connection with wires or property of the Council; and
  - (b) Must allow the Council to erect on, or attach, to the encroachment or fixture or anything required in connection with electrical or other activities.

#### 12. PRESCRIBED FEE FOR SPECIAL SERVICES

Any person who requires any special service from the Council, including the attendance necessary in respect of a dangerous building, must pay to the Council the prescribed fee with regard to the special service as well as a prepaid prescribed fee for the Council to attend at a building on request or for the Council to give

advice as to the effect of these by-laws on proposals put forward by architects, builders or owners.

#### 13. GENERAL OFFENCES AND PENALTIES

Any person who-

- (a) contravenes or fails to comply with any provisions of these by-laws; or
- (b) fails to comply with any notice issued in terms of these by-laws; or
- (c) ignores, disregards or disobeys any notice, sign or marking displayed or erected for the purpose of these by-laws; or
- (d) contravenes or fails to comply with any approval or condition granted or imposed in terms of these by-laws; or
- (e) for the purposes of these by-laws knowingly makes a false statement or deliberately furnishes false or misleading information to an authorized official or officer; or
- (f) fails to comply with any lawful instruction given in terms of these by-laws; or
- (g) who obstructs or hinders any authorised representative or employee of the Council in the execution of his or her duties under these by-laws; or
- (h) threatens, resists, interferes with or obstructs an authorized official, officer or employee of the Council in the performance of his powers, duties or functions under these by-laws;

shall be guilty of an offence and on conviction be liable to a fine or imprisonment for a period not exceeding six (6) months, or to both such fine and imprisonment.

#### 14. CONFLICT OF LAWS

If there is any conflict between these by-laws and any other bylaws of the Council, these by-laws will prevail.

#### 15. ENFORCEMENT

(1) The Municipality through its officials shall be responsible for the enforcement of the by-laws.

- (2) The Municipality may designate any official to be responsible for the enforcement of the by-laws, who shall be known as the "authorized officer".
- (3) The authorized officer may issue a notice in writing directing a person to remove or effect alterations as may be prescribed in the notice in terms of by-law 15.
- (4) If the person fails to comply with the directive issued by the authorized official, the person will be charged a fee of R150.00 per day up to the maximum amount of R2500.00 which amount may be increased by the Municipality from time to time, up until such time that the person has complied with the directive.
- (5) The Municipality may institute legal proceedings to recover the amount owed by the person.
- (6) A spot fine may be issued by an authorized officer up to the maximum amount of R2500.00 which amount may be increased by the Municipality from time to time.
- (7) The decision of the authorized officer may be appealed to the Municipality, the Municipality's decision shall be final.
- (8) (a) The authorized officer may, on behalf of the Municipality, issue summons in terms of these by-laws calling upon the person to appear before a court for prosecution.
  - (b) The summons may be served by the messenger of the court or a member of the South African Police Service or the Municipality's Chief Traffic and Security Officer.
  - (c) The person serving the summons shall state in his or her report the manner of service or document.
- (9) The Chief Traffic and Security Officer shall set up a special team in his/her department to deal with the demolition and/ or removal of unlawfully erected encroachments or structures or fixtures on Council owned land which are not occupied, in accordance with a demolition order.

#### 16. PRESUMPTION

In any prosecution of a person for a contravention of these by-laws, the accused shall be deemed to know the provision of these by-laws and to know that the offence with which he is charged is a contravention thereof.

#### 17. PROOF OF CLAIM

A certificate issued under the signature of any designated official of the Municipality shall be *prima facie* proof of the amount owing by the person under these by-laws.

#### 18. DELEGATION OF COUNCIL'S POWERS

- (1) The Council may, by resolution, delegate to the municipal manager any power or duty conferred upon it by these by-laws.
- (2) A delegation contemplated in subsection (1) -
  - (a) must be in writing;
  - (b) does not prevent the Council from exercising such power or performing such duty itself; and
  - (c) may at any time be withdrawn in writing by the Council.

#### 19. SHORT TITLE

These by-laws are called the Umzimkhulu Local Municipality Encroachment on Property by-laws, 2023.

#### 20. EFFECTIVE DATE

These by-laws shall come into operation on the date of its pubilcation in the official gazette.

#### **MUNICIPAL NOTICE 329 OF 2023**

# INFORMAL TRADING BY-LAWS

To provide for the regulation of informal trading within the Municipality's area of jurisdiction; and to provide for matters incidental thereto.

#### **PREAMBLE**

**WHEREAS** there is a need for the Municipality to regulate informal trading within its jurisdiction in a manner that recognises and enhances the Municipality's constitutional and other statutory obligations;

**NOW THEREFORE** the Municipal Council of the Umzimkhulu local Municipality, acting in terms of section 156(1)(a), read with Schedule 5 Part B of **the Constitution** of the Republic of South Africa, and read with section 11(3)(e) of **the Local Government: Municipal Systems Act** No. 32 of 2000, hereby makes the following by-law:

[INFORMAL TRADING BY-LAWS]

#### **TABLE OF CONTENTS**

#### Interpretation

- 1. Application
- 2. Single act constitutes street trading
- 3. Trading areas and sites
- 4. Trading hours and conditions
- 5. General prohibition on carrying on business
- 6. Restricted or prohibited areas
- 7. General conduct
- 8. Cleanliness
- 9. Restricted and prohibited trading areas
- 10. Lease or allocation of stands
- 11. Impoundment and removal
- 12. Vicarious liability of persons trading
- 13. Minors not permitted to trade
- 14. Offence and penalties
- 15. Short title
- 16. Effective date

#### **INTERPRETATION**

In these by-laws, any word or expression to which a meaning has been ascribed in in terms of **the Business Act** 71 of 1991, shall have such meaning, unless the context indicates otherwise.

- (a) In these by-laws, any word or expression to which a meaning has been ascribed in in terms of **the Business Act** 71 of 1991, shall have such meaning, unless the context indicates otherwise; and
- (b) The following words or expressions will have the following meanings, unless the context indicates otherwise:
  - (i) "business" means the offering of goods or services for sale to the public;
  - (ii) "by-law" means the Umzimkhulu Informal Trading by-laws;
  - (iii) "Constitution" means the Constitution of the Republic of South Africa, 1996;
  - (iv) "inspector" means:
    - (a) Any member contemplated in Section 1 of the **South African Police Service Act**, 1995 or above the rank of sergeant;
    - (b) A traffic officer appointed in terms of the National Road Traffic Act, 1996.
    - (c) A peace officer contemplated in Section 334 of the Criminal Procedure Act. 1977.
  - (v) "informal trader" means a person who is lawfully selling goods or services from a public place
  - (vi) "Municipality" refers to the Umzimkhulu Local Municipality.
  - (vii) "Municipal area of jurisdiction" means the area and boundary of jurisdiction within which the Municipality is lawfully entitled to exercise its powers, functions and duties as an organ of State in the sphere of local government.
  - (viii) "prescribe" means that which is prescribed by any laws, regulations or government policy having the force of law that currently applies in the Republic of South Africa.
  - (ix) "renewal" means an application for the renewal of any existing consent, permission or authorization to operate a business or commercial enterprise with or without the imposition of conditions.
  - (x) "sell" includes expose for sale or have in one's possession for the purposes of sale or for any purpose associated with trade of manufacture, or to offer,

advertise, keep, display, transmit, consign, convey or deliver, for sale or to exchange or dispose of to any person whether for consideration or otherwise and "sold", "selling" and "sale" shall have corresponding meanings.

#### 1. APPLICATION

These by-laws apply to all areas which fall under the jurisdiction of the Umzimkhulu Municipality and is binding to all persons to the extent applicable.

#### 2. SINGLE ACT CONSTITUTES STREET TRADING

For the purposes of these by-laws, a single act of selling or offering for sale or rendering or performance of services in or on a public road, or public place, constitutes street trading.

#### 3. TRADING AREAS AND SITES

- 3.1 The Municipality's Council may, by resolution
- 3.1.1 Designate informal trading areas on municipal property within any area designated as an informal trading area in terms of the Municipality's informal trading policy.
- 3.1.2 Demarcate informal trading sites within informal trading areas.
- 3.1.3 The Municipality's council may, by resolution –
- 3.1.3.1 Extend, reduce or disestablish any informal trading or informal trading site; or
- 3.1.3.2 Lease any verge or any portion of a verge to the owner or occupier of any contiguous land on condition that the owner or occupier must allow a specified number of informal traders to trade on sites of such verge on such terms and conditions that the Municipality's Council may determine.

#### 4. TRADING HOURS AND CONDITIONS

- 4.1 The Municipality may when designating informal trading areas, or at any time thereafter on reasonable notice, impose:
- 4.1.1. Trading days and hours; and
- 4.1.2 Any other conditions.

#### 5. GENERAL PROHIBITION ON CARRYING ON BUSINESS

No person shall, within the municipal area of the Municipality, carry on the business of an informal trader or vendor:

- 5.1. In a public place or road; or
- 5.2 In a garden or park to which the public has a right of access except where special permission has been granted by an authorized officer; or
- 5.3 On a verge contiguous to:
- 5.3.1 a building belonging to or occupied solely by an organ of State or the Municipality except at institutions of learning subject to any health regulations that may be imposed
- 5.3.2 a church or other place of worship; or
- 5.3.3 a building declared to be a heritage resource in terms of **the National Heritage Resources Act** 25 of 1999, except where special permission has been granted in terms of the same legislation; or
- 5.3.4 an automated banking teller machine and except to the extent that the carrying on of such business is permitted by a sign erected or displayed by the Municipality and in compliance therewith; and

- 5.3.5 in an area declared by the Municipality as a prohibited or restricted area in terms of section 6A (2) of the Act, except on a stand leased by virtue of a lease agreement as contemplated in section 8 of these by-laws.
- 5.4 At a place where:
- 5.4.1 it obstructs or may obstruct access to a fire hydrant;
- 5.4.2 it obstructs or may obstruct the entrance or exit of any building;
- 5.4.3 it obstructs or may obstruct vehicular traffic;
- 5.4.4 it obstructs or may obstruct pedestrians in their use of a sidewalk;
- 5.4.5 on that half of a public road contiguous to a building used for residential purposes, if the owner or person in control or any occupier of the building objects to it;
- on that half of a public road contiguous to a shop or that part of a building in which a business is being carried on by a person who sells goods of the same nature as, or of a similar nature to the goods being sold by the informal trader if that person objects to it;
- on a stand or in any area demarcated by Municipality in terms of section 6A(3)(b) of the Act, if he/she is not in possession of written proof that he / she has leased such stand or area from the Municipality or that such stand has been allocated to him/her nor shall he/she trade in contravention of the terms and conditions of such lease or allocation; and
- 5.4.8 within 5 metres of any intersection as defined in Regulation 322 of **the National Road Traffic Act** 93 of 1996.

#### 6. RESTRICTED OR PROHIBITED AREAS

6.1 The Municipality's Council may, by resolution, and from time to time declare any place in its area of jurisdiction to be an area in which informal trading is restricted or prohibited.

- 6.2 The Municipality's Council may, in restricting or prohibiting informal trade, indicate places where:
- 6.2.1 informal trading is prohibited; or
- 6.2.2 informal trade involving specific goods or services are prohibited.
- 6.3 The Municipality must erect signs, markings or other devices to indicate the boundaries of:
- 6.3.1 areas where informal trading is restricted or prohibited (and the nature of any restriction); and
- 6.3.2 informal trading areas and informal trading sites.
- Any sign erected in terms of these by-laws or any other law, shall serve as sufficient notice to an informal trader that informal trading is prohibited or restricted in that area.
- An informal trader must not trade in any place or area where informal trading is restricted or prohibited in terms of these by-laws.

#### 7. GENERAL CONDUCT

- 7.1 An informal trader must:
- 7.1.1 Not place his/her property or goods on a verge or public place except for the purpose of commencing trade;
- 7.1.2 Ensure that his/her property or goods do not cover an area of a public road or public place in excess of 3 square metres without the written consent of the Municipality;
- 7.1.3 Not place or stack his/her property or goods in such a manner that it constitutes a nuisance or danger to any person, or property, or is it likely to injure any person or cause damage to property;

- 7.1.4 On concluding his/her business activities for the day, remove all his/her property and goods except any structures allowed by the Municipality to a place which is not part of a public place or public road;
- 7.1.5 On request by an employee or authorized official of the Municipality or supplier of electricity, telecommunication, or other services, remove his/her property and goods so as to permit the carrying out of any work or service in relation to a public road or public place;
- 7.1.6 Not attach any object by any means to a building, structure, sidewalk, tree, parking meter, lamp-pole, electricity pole, telephone pole, telephone booth, post box, traffic sign, bench or any other street furniture in or on a public road or place;
- 7.1.7 Not make a fire in any place, unless with the express written permission of the Municipality, and in any event, not make a fire in circumstances where it could cause injury or loss to a person, building, vehicle or street furniture;
- 7.1.8 Not store his/her property and goods in a manhole, storm water drain or a public toilet, bus or taxi shelter or tree;
- 7.1.9 Not sleep overnight at the place of such business;
- 7.1.10 Not erect any structure for the purpose of providing shelter, other than a structure approved by Municipality;
- 7.1.11 Not display his/her property on or in a building, without the consent of the owner, lawful occupier or person in control of such building or property;
- 7.1.12 Not obstruct access to pedestrian crossings, parking or loading bays or other facilities for vehicular or pedestrians;
- 7.1.13 Not carry on business in such a manner as to:
- 7.1.13.1 Create a nuisance;

- 7.1.13.2 Damage or deface the surface of a public road or public place or any public or private property; or
- 7.1.13.3 Create a traffic and / or health hazard or health risk or both.
- 7.1.14 Not interfere with the ability of a person using a sidewalk to review the goods displayed behind a shop display window or obscure such goods from view; and
- 7.1.15 Not carry on business, or take up a position, or place his or her property on a portion of a sidewalk or public place, in contravention of a sign or notice erected by the Council for the purpose of these by-laws.

#### 8. CLEANLINESS

- 8.1 An informal trader must:
- 8.1.1 Keep his/her stand, property and goods, for the purposes of street trading in a clean and sanitary condition;
- 8.1.2 Not dispose of any litter and refuse by placing it in a manhole, storm water drain or any other place not intended for the disposal of litter;
- 8.1.3 Ensure that on completion of business for the day the area or stand occupied by him/her is clean and free of litter and refuse;
- 8.1.4 Not cause any harm or damage to any existing municipal owned or third-party infrastructure during the course of conducting its trading activities;
- 8.1.5 Take the necessary precautions to prevent the spilling onto a public road or public place of any fat, oil or grease, flammable, hazardous substances in the course of conducting his/her business and must further prevent smoke, fumes and odours emanating from his/her activities; and
- 8.1.6 On request by an authorized official remove his/her goods and property to permit the cleaning of the stand if necessary.

## 9. RESTRICTED AND PROHIBITED TRADING AREAS

- 9.1 The Municipality may, in terms of section 6(A)(2) of the Act, declare any area within its jurisdiction as an area where the carrying on of business as a street trader is restricted or prohibited with reference to:
- 9.1.1. A specific category or categories of goods or services; and/or
- 9.1.2 Specific times or days, or both.
- 9.2 The Municipality may identify and demarcate any such restricted and/or prohibited trading area in any manner it deems appropriate and fit.

#### 10. LEASE OR ALLOCATION OF STANDS

- 10.1 Any person who intends to carry on a business as an informal trader in terms of the provisions of the Act may apply to the Municipality in the prescribed manner for the lease or allocation of a stand in terms of section 6(A)(3)(c) of the Act.
- 10.2 The Council may grant, subject to conditions, or refuse an application.
- 10.3 In the event that such an application is successful, the informal trader must, in respect of the lease of such stand, enter into a lease agreement with the Municipality which lease agreement must be produced on the request of an authorized officer.
- 10.4 In respect of the allocation, as well as the lease of a stand, a token shall be issued to the informal trader as proof of the person's right to occupy the stand for the purpose of carrying on business as contemplated in these by-laws. Informal traders must, while carrying on business from the stand, retain such tokens on their person ready for display to any authorized officer who requests it; and
- 10.5 The Municipality may, on the written request of informal trader, issue a token to one bona fide employee of the street trader and the provisions of subsection shall *mutatis* mutandis apply to such employee.

- 10.6 A person who carries on the business of a street trader on a stand and who is unable to produce a valid lease agreement or token, as contemplated in section 10.4, shall be guilty of an offence.
- 10.7 A person who carries on the business of street trader on a stand and who fails to comply with the conditions of the lease agreement shall also be guilty of an offence.

#### 11. IMPOUNDMENT AND REMOVAL

- 11.1 Subject to any applicable legislation an authorized official of the Municipality may impound and remove any goods or property:
- 11.1.1 Which he/she reasonably suspects of being used or are intended to be used or have been used in or in connection with the business of street trading, and
- 11.1.2 Which he/she finds at a place where the carrying on of such business constitutes an offence in terms of these by-laws, irrespective of whether such goods or property are in the possession or control of any person at the time of such impoundment and/or removal.
- 11.1.3 An authorized officer acting by virtue of section 12 must comply with the SAPS Act, Act 68 of 1995 and Criminal Procedure Act, Act 51 of 1977.
- 11.1.4 Any goods of a perishable nature, including plants and flowers will be kept for Twenty-Four (24) hours after confiscation and if no value they shall be disposed of, otherwise sold to the best advantage by the authorized officer or person designation by him/her, the proceeds to accrue to the Municipality to defray its costs.
- 11.2 Goods will be disposed of in accordance with the **Criminal Procedure Act**, Act 51 of 1977.

#### 12. VICARIOUS LIABILITY OF PERSONS TRADING

Am informal trader is liable for the acts or omissions of its employees if such acts or omissions were performed in the course and scope of their employment with the trader and such acts or omissions are in contravention of these by-laws.

#### 13. MINORS NOT PERMITTED TO TRADE

- 13.1 No person who is a minor shall be permitted to trade as a street trader.
- 13.2 Any person who employs a minor shall be guilty of an offence and upon conviction, be liable to a fine or imprisonment for a period not exceeding three (3) months.

## 14. OFFENCES AND PENALTIES

- 14.1 Any person who contravenes a provision of these by-laws or fails to comply with any condition or restriction imposed under these by-laws, or by any authorized official, shall be guilty of an offence.
- 14.2 Any person who is guilty of an offence in terms of these by-laws shall on conviction be liable to a fine not exceeding R 500 or to imprisonment not exceeding three (3) months.

#### 15. SHORT TITLE

These by-laws are called the Umzimkhulu Local Municipality Informal Trading by-laws, 2023

#### 16. EFFECTIVE DATE

These by-laws shall come into operation on the date of its publication in the official gazette.

# **MUNICIPAL NOTICE 330 OF 2023**

# UMZIMKHULU LOCAL COUNCIL OUTDOOR ADVERTISING AND SIGNAGE BY-LAW

The Municipal Manager hereby, publishes in terms of section 162 of the Constitution of the Republic of South Africa Act [Act No. 108 of 1996], read with section 13 of the Local Government: Municipal Systems Act [Act No. 32 of 2000], the Outdoor Advertising and Signage By-law.

## **PURPOSE OF BY-LAW**

The purpose of this by-law is to:

- (1) regulate all signage, advertisements displayed or to be displayed within the area of jurisdiction of the Council; and
- (2) provide for procedures, methods and practices to regulate signage, advertisements displayed or to be displayed within the area of jurisdiction of the Council.

## **ARRANGEMENT OF SECTIONS**

#### **CHAPTER 1: DEFINITIONS**

Definitions

## **CHAPTER 2: APPLICATION**

2. Application of By-laws

#### **CHAPTER 3: TYPES OF ADVERTISEMENTS**

- 3. Temporary and portable advertisements
- 4. Display of permanent advertisements prohibited
- 5. Application for display of permanent advertisements
- 6. Indemnity
- 7. Application fees and levies
- 8. Display of approved outdoor advertising signs
- 9. Amendment of conditions and suspension or withdrawal of permits
- 10. Permit is non-transferable
- 11. Lapsing of permits
- 12. Advertising Advisory Committee
- 13. Signboards affixed to buildings Flat signs

- 14. Projecting signs
- 15. Advertisement painted on buildings
- 16. Roof signs
- 17. Ground signboards
- 18. Development boards
- 19. Flashing advertisements
- 20. Prohibited outdoor advertising signs
- 21. Alterations of and additions to permanent advertisements
- 22. Removal of permanent advertisements
- 23. Removal of signs and impoundment
- 24. Delegation of Council's powers
- 25. Amenity
- 26. Aesthetics
- 27. Safety
- 28. Illumination
- 29. Environmental impact
- 30. Position of outdoor advertising signs
- 31. Temporary outdoor advertising signs
- 32. Maintenance
- 33. Electrical and fire prevention requirements
- 34. Structural requirements
- 35. Signs on Municipal property
- 36. Types of signs
- 37. Architecturally Significant Buildings
- 38. Designated areas

## **CHAPTER 4: GENERAL PROVISIONS**

- 39. Lawful instructions
- 40. Notice to rectify or remove a sign
- 41. Recovery of costs
- 42. Vicarious liability
- 43. Service of notices
- 44. Offences

- 45. Penalties
- 46. Presumptions
- 47 Regulations
- 48. Repeal of by—laws
- 49 Short title and commencement

#### **CHAPTER 1: DEFINITIONS**

#### 1. Definitions

In this by-law, unless the context otherwise indicates

- **1.1** "advertisement" means any visible representation of a word, name, object or of an abbreviation of a word or name, or of any sign or symbol which is not intended solely for illumination or as a warning against any danger;
- 1.2 "advertising" means the act or process of displaying an advertisement and "advertise" has a corresponding meaning;
- **1.3** "authorised official" means any official of the Council who has been authorised by the Council to administer, implement or enforce the provisions of these by-laws;
- 1.4 "building control officer" means any person appointed or deemed to be appointed as a building control officer by the Council in terms of section 5 of the National Building Regulations and Building Standards Act, 1977 (Act 103 of 1977);
- 1.5 "Council" means the council of the UMzimkhulu Local Council and its Executive Committee or any other body acting by virtue of any power delegated to it in terms of legislation, as well as any officer to whom the Council has delegated any powers and duties with regard to these By-laws;
- **1.6** "display" means, in relation to an advertisement, to display the advertisement within public view:
- **1.7 "flat signboard-board"** means any signboard affixed to a wall and which at no point projects more than 230mm from the surface of the wall;
- **1.8** "ground signboard" means any sign which is affixed to the ground and is not attached to a building;

- **1.9** "Head" means the head of the relevant unit in the Council who is responsible for the regulation of outdoor advertising;
- **1.10** "projecting sign-board" means any signboard affixed to a wall and which at any point projects more than 230mm from the surface of the wall;
- **1.11** "roof" means any roof of a building but does not include that portion of a roof which is the roof of a verandah or balcony;
- **1.12** "signboard" means any structure or device used or intended or adapted for the display thereon of an advertisement;
- 1.13 "sky sign-board" means any signboard affixed to a roof or the top of a parapet of a roof; and
- **1.14** "wall" means any external wall of a building, but does not include a parapet balustrade or railing of a verandah or balcony.

#### **CHAPTER: 2 APPLICATION**

# 2. Application of by-law

This by-law shall apply to all billboards and advertisements displayed or to be displayed within the area of jurisdiction of the Council and is binding on all persons to the extent applicable.

## **CHAPTER: 3 TYPES OF ADVERTISEMENTS**

## 3. Temporary and portable advertisements

- (1) Any advertisement
  - (a) intended to be displayed solely for or in connection with a particular event including but not limited to an election or referendum; or
  - (b) displayed on any signboard intended or adapted to be carried or conveyed, shall only be displayed with the prior written consent of the authorised official and

subject to the requirements of subsection (2) and any other conditions which the authorised official may impose.

- (2) Any advertisement displayed in terms of subsection (1) shall
  - (a) not exceed 0,8m2 in area; and
  - (b) not be displayed for longer than 14 days before or after the event.
- (3) Every application for permission in terms of subsection (1) shall be accompanied by a fee and a deposit prescribed by the Council, the deposit being refundable when all advertisements concerned have been removed to the satisfaction of the authorised official.
- (4) Any person who, having displayed or caused to be displayed any advertisement in respect of which approval has been given under subsection (1), fails to remove it or cause it to be removed within the relevant time, shall be guilty of an offence and the authorised official shall be entitled to remove any such advertisement and deduct from any deposit made in terms of subsection (3) the sum of R5000 in respect of each and every advertisement so removed; provided that any excess shall be a civil debt due to the Council; provided further that when any advertisement is so removed in terms of these by-laws, the Council shall be entitled to destroy any such advertisement without giving notice to anyone, after a period of 14 days from the date of such removal.
- (5) Any person who displays or causes, permits or suffers to be displayed any advertisement referred to in subsection (1) shall be presumed to be the displayer until it is proved to the contrary.

# 4. Display of permanent advertisements prohibited

No person shall display or cause to be displayed any permanent advertisement in the area of jurisdiction of the Council unless any such advertisement was approved in writing by the Council and is displayed in accordance with this by-law.

# 5. Application for display of permanent advertisements

- (1) Any person who wishes to-
  - (a) display an outdoor advertising sign; or
  - (b) alter an existing outdoor advertising sign, other than an exempted outdoor advertising sign, must make written application to the Council for a permit to display or alter the sign.
- (2) A written application for a permit contemplated in subsection (1) must
  - (a) be lodged in duplicate on the prescribed form;
  - (b) contain the requirements for the type of outdoor advertising sign applied for;
  - (c) include payment of the prescribed fee and where applicable, a deposit;
  - (d) include a locality plan indicating the proposed position of the outdoor advertising sign;
  - (e) include additional drawings, diagram, environmental impact assessments, photographs and approved building plans which are necessary in the opinion of the Council to reflect the true nature and scope of the application;
  - (f) include any assessment, consent or approval which may be required by the Council in respect of the application;
  - (g) include any further documents, certificates or information which may be required for that particular outdoor advertising sign;
  - (h) proof of compliance with any other applicable legislation;
  - (i) include authorisation from an organ of state or state owned enterprise if required for that type of sign;
  - (j) where applicable, include a copy of the Title Deed of the premises on which the sign is to be displayed;
  - (k) provide a copy of the applicant's latest municipal consolidated billing account;
  - (I) copy of any applicable lease agreement; and
  - (m) an address at which notification or service of a document may be delivered, including a physical address, facsimile address or e-mail address.
- (3) Every application must where applicable include the written consent of the owner of the premises on which an outdoor advertising sign is to be displayed, as well as the owner's written undertaking to be bound by this by-law and to indemnify the Council in the event of non-compliance with this by-law.

- (4) The Council must take into account the following factors when considering an application for a permit—
  - (a) the type of outdoor advertising sign to be displayed;
  - (b) the provisions of this by-law;
  - (c) any advertising control map, and accompanying schedule of conditions, issued by the Council in terms of this by-law;
  - (d) any other applicable law;
  - (e) any other consent or authorisation which may be required by an organ of state, state owned enterprise or line department of the Council; and
  - (f) whether the sign will impact the health and safety of any occupants of a building.
- (5) The Council must consider an application for a permit to display or alter an outdoor advertising sign and may-
  - (a) approve it subject to any conditions including, but not limited to, the period of validity of the permit;
  - (b) request that additional information or required amendments be furnished within a specified time frame; or
  - (c) reject the application.
- (6) Where the Council has requested additional information or required amendments, the Council must within sixty (60) days of receipt of additional information or amendments make a decision.
- (7) An application for a permit in respect of which the Council has requested additional information or required amendments must be deemed to have been refused if—
  - (a) such additional information has not been submitted; or
  - (b) the required amendments have not been effected to the satisfaction of the Council, within ninety (90) days after the date of request for additional information or required amendments was made.
- (8) The applicant may re-submit an application within twelve (12) months of the date of the initial application.

- (9) The Council must within twenty-one (21) days from the date of a decision in terms of subsection (5) in writing, notify the applicant of its decision and must provide written reasons for its decision on receipt of a written request by the applicant.
- (10) The Council must for its record purposes retain every application, plans, drawings and other documentation submitted in terms of subsection (2) in accordance with the National Archives and Records Service of South Africa Act, 1996 (Act No. 43 of 1996) and any other applicable legislation or policies regulating the retention of records.
- (11) Subject to subsection 5(b), the Council may approve minor alterations, which include but are not limited to any amendments to the wording, product or position of the sign in a form of an endorsement on the original permit where the alteration does not change the nature and content of the original application.

# 6. Indemnity

- (1) A person who applies for a permit to display or alter an outdoor advertising sign must—
  - (a) indemnify the Council against any claim arising from the display of the outdoor advertising sign; and
  - (b) where application has been made for an outdoor advertising sign to extend beyond the boundary of any street or public place, in addition indemnify the Council in respect of any claim arising from such encroachment.

## 7. Application fees and levies

- (1) The Council is entitled to charge any person who applies for a permit to display or alter an outdoor advertising sign an application fee on submission of each application as may be prescribed.
- (2) The Council may provide for a pre-assessment process in term of which the balance of the application fee is only payable after a non-locality advertising sign has been pre-approved by the Council.

- (3) All approved signs on private property will be charged an annual levy in accordance with the tariff which amount shall be determined in terms of a Council resolution.
- (4) Approved signs on municipal property will be charged a prescribed levy in accordance with the tariff, and where applicable, in terms of written agreements or contracts entered into by the Council and the contracting party.

# 8. Display of approved outdoor advertising signs

- (1) A person may not display or alter an outdoor advertising sign except in accordance with this by-law and any conditions imposed by the Council as contained in the permit.
- (2) The owner and permit holder are jointly responsible for undertaking and completing, within the time limits specified in the permit, the display of an approved outdoor advertising sign and its supporting framework.
- (3) Any person who displays an approved sign must notify the Council within fourteen (14) days of such sign being erected.
- (4) If an approved sign in term of subsection (2) is not erected within the specified time limits in terms of the permit, or any further period which the Council on good cause shown allows in writing, the approval lapses and a new application must be submitted.

## 9. Amendment of conditions and suspension or withdrawal of permits

- (1) The Council may withdraw a permit, or impose additional conditions on the display of an outdoor advertising sign, if the sign has become a nuisance, is offensive or is a threat to the safety of persons or property.
- (2) If the Council is of the opinion that there are reasonable grounds, including any contravention of the conditions imposed in terms of a permit, for suspending or withdrawing a permit to display an outdoor advertising sign, or imposing additional conditions on the display of an outdoor advertising sign, the following procedure must be followed;

- (a) the Council must give the permit holder and the owner at least twenty-one (21) days written notice of the Council's intention to suspend or withdraw the permit;
- (b) the notice referred to in paragraph (a) must include—
  - (i) a statement setting out the nature of the proposed action;
  - (ii) the reasons for the proposed action;
  - (iii) an invitation to make written representations on the matter within a prescribed period;
  - (iv) an address at which representations may be submitted; and
  - (v) the date, time and place of a hearing, which may not be less than fifteen (15) days from the date of the notice, to consider the suspension or withdrawal, and an indication that the permit holder and the owner may submit representations and appear at the hearing.
- (3) The permit holder and the owner must be given an opportunity, either personally or through his or her duly authorised representative, to appear at a hearing and make representations.
- (4) If the permit holder and owner wish to appear at a hearing and to oppose the proposed action, he or she must, within seven (7) days of receiving the notice or within a further period that the Council may allow, submit representations in writing to the address indicated in the notice.
- (5) The Council must give a ruling on whether or not to suspend or withdraw the permit, or impose additional conditions, and must give the permit holder and the owner reasons for the ruling in writing not later than fourteen (14) days after the date of the conclusion of the hearing.

#### 10. Permit is non-transferable

(1) A permit to display or alter an outdoor advertising sign is non-transferable and may not be leased, sold, exchanged or otherwise disposed of.

- (2) Notwithstanding the period of validity for such permit, the permit shall lapse when the permit holder ceases to occupy the premises or conduct the business or undertaking to which the sign relates.
- (3) The permit holder and the owner must be given an opportunity, either personally or through his or her duly authorised representative, to appear at a hearing and make representations before the Council, and where applicable, must notify the Council within fourteen (14) days from the date he or she ceases to occupy or own the premises or to conduct the business or undertaking to which the sign relates.

## 11. Lapsing of permits

A permit to display or alter an outdoor advertising sign lapses if an approved outdoor advertising sign is-

- (1) not displayed within six (6) months from the date of approval, unless the permit holder makes written application for an extension, which may only be granted for an additional period of six months; or
- (2) altered or added to without the further approval of the Council, provided that the Council may approve minor alterations by means of an endorsement on the original application.

# 12. Advertising Advisory Committee

- (1) The Municipal Manager may establish an Advertising Advisory Committee comprised of municipal officials to consider and make recommendations on identified applications for the display of signs.
- (2) The Municipal Manager shall appoint a Chairperson and Deputy Chairperson for the Committee.

- (3) Three members of the Advertising Advisory Committee constitute a *quorum* and must be present in order for a meeting to proceed.
- (4) The Advertising Advisory Committee must meet as often as required in order to perform their duties and functions.
- (5) The Head shall determine the Terms of Reference for the Committee.

## 13. Signboards affixed to buildings - Flat signs

- (1) Flat signs are permitted in all areas of control.
- (2) Environmental impact assessment applications for remote flat signs which exceed 36m² must be accompanied by an environmental impact assessment and an approved building plan for the structure.
- (3) Size and Height;
  - (a) The maximum projection of any part of a flat sign shall be 180mm where the underside of such sign measures less than 2,4m from a footway or pathway immediately below it, and the maximum projection shall be 300mm where the underside of such sign measures more than 2,4m above such footway or ground level.
  - (b) A flat sign may not exceed 54m² in total area or exceed 50% of the visible wall surface area to which they are attached, affixed or painted, whichever is the lesser position.
- (4) On-site, locality bound flat signs shall be permitted to be attached to the front, side and back walls of a building:
  - (a) On site, non-locality bound flat signs shall only be permitted to be attached to the side and back walls of buildings which do not fulfil the function of a building facade.
  - (b) A non-locality bound flat sign may only be permitted on blank return and back walls that have no sections which may be opened or that compromise any architectural features of the building.

- (c) A flat sign shall not extend beyond the ends of the wall to which it is attached in any direction.
- (d) A flat sign may not cover any windows or other external openings of a building or obstruct the view from such openings.
- (5) Only one flat sign per enterprise per wall may be permitted by the Council.

## (6) Duration of Permit:

- (a) A non-locality sign which is considered in the assessment thereof to be a billboard may be displayed for a maximum of five (5) years.
- (b) A locality bound sign may be displayed for a period as specified in the permit.
- (7) A locality bound flat sign may not contain advertising matter other than exclusively directional on more than 50% of the area of any face thereof.
- (8) A flat sign displayed in urban landscapes of partial to maximum control may not exceed 50% of the visible wall surface area.

# 14. Projecting signs

- (1) Area of Control
  - (a) Projecting signs may be permitted in areas of partial and minimum control.
- (2) Size and Height
  - (a) Projecting signs may have a maximum thickness of 300mm.
  - (b) The minimum clear height of a projecting sign shall be 2,4m.
- (3) Position
  - (a) Projecting signs may not extend beyond the ends of the wall to which it is attached.
  - (b) Projecting signs must have a minimum clearance of 450mm from the edge of a roadway and 1,5m from any overhead electricity wires or cables.
  - (c) The maximum projection of a sign may be-

- (i) 1,5m in the case of a projecting sign which has a clear height of more than 7,5m; or
- (ii) 1m where the sign has a clear height of less than 7,5m.
- (d) Projecting signs must be installed at right angles to the street facade or to the direction of oncoming traffic.
- (e) A projecting sign may not be displayed within 5m of any other projecting sign displayed on the same building.

## (4) Number

Only one (1) projecting sign per enterprise per street-facing is permitted.

#### (5) Duration of Permit

- (a) A projecting sign shall be permitted for the duration of the business.
- (b) A projecting sign may not be displayed where a business is no longer in operation.

#### (6) General

- (a) All projecting signs must be locality bound.
- (b) Projecting signs may not contain advertising matter other than exclusively directional on more than 50% of the area of any face thereof.
- (c) Letters on a projecting sign must be written horizontally.

## 15. Advertisement painted on buildings

- (1) Only the following types of advertisements may be painted on buildings;
  - (a) Advertisements painted on the walls of buildings; and
  - (b) Advertisements painted on the roofs of buildings used in connection with industry or a manufacturing process.
- (2) No advertisement painted on a wall of a building shall exceed 15% of the height of the building from the ground to the eaves or 15% of the area of the wall on which it is painted.

(3) An advertisement painted on the roof of a building shall contain only the name (or an abbreviation thereof) of the person, firm, company, society or association occupying such building.

## 16. Roof signs.

#### (1) Area of Control

Roof signs may only be permitted in industrial zones and in commercial zones below road level.

# (2) Size and Height

The maximum permitted size of a roof sign shall depend on the area of the specific roof, the character of the building and a consideration of the urban- and streetscape as a whole.

#### (3) Position

Roof signs must be placed in such a manner so as not to interfere with the run-off ofrainwater from the roof of the building.

#### (4) Design and Construction

- (a) Roof signs must be thoroughly secured and anchored to the building on or over which they are to be erected and all structural loads shall be safely distributed to the structural members of the building without the use of guys, stays or other restraining devices.
- (b) A roof or sky sign, including all its supports and framework, shall be constructed entirely of non-combustible materials approved by the Council and if illuminated, shall not be placed on or over the roof of any building unless such sign, as well as the entire roof construction, is constructed of non-combustible material.

# (5) General

- (a) Locality bound roof signs may be permitted with the consent of the Council.
- (b) Roof signs may not obstruct the view or affect the amenity of any other building.
- Roof signs shall not contain advertising matter other than locality bound roof signs.
   A locality bound roof sign may not have more than 50% of the area of the face of the sign containing advertising matter.

(d) A roof sign may not be used for third party advertising.

# 17. Ground signboards

#### (1) Area of Control

Ground signs may be permitted in all areas of control.

## (2) Size and Height

A remote, non-locality bound ground sign which does not have an overall height in excess of 7m above the ground at any point nor dimensions which exceed 6m in length and 3m in height, and a total area of 18m² per face, shall be deemed to be of appropriate dimensions.

## (3) Position and number of signs

- (a) Only one (1) on-site, locality bound, freestanding ground sign per premises may be permitted where—
  - it is necessary to facilitate the location of the entrance or access to a business premises;
  - (ii) it is not reasonably possible to affix appropriate signs to the building;
  - (iii) the business premises is so set back as to make proper visibility of signs on the building not feasible; or
  - (v) the existence of a freestanding composite sign may prevent the proliferation of signage.
- (b) An on-site, locality bound freestanding ground sign in the form of a business sign and tower structure may be permitted in terms of the National Building Regulations and applicable laws, provided that no such sign may—
  - (i) exceed 7m in overall height;
  - (ii) have a clear height of less than 2,4m, excluding service facility signs and free standing composite signs;
  - (iii) exceed 12m² (measured as total height x total width of the advertising structure) when such sign is a combination sign;
  - (v) be restricted to one such sign per site per street frontage or as otherwise permitted at the Council's discretion; and

- (vi) contain advertising matter other than exclusively directional on more than 50% of the area of any face thereof.
- (c) A ground sign with dimensions which exceed those contemplated in subsection (2) shall not be erected unless, in the opinion of the Council, such sign screens premises which detract or are likely to detract from the amenities of the neighbourhood by reason of their appearance or the use to which they are put.

## (4) Duration of Permit

- (a) A non-locality sign which is a billboard may be displayed for a maximum of five (5) years.
- (b) A locality bound sign may be displayed for a period as specified in the permit.

## (5) General

- (a) This class of sign includes service facility signs, such as those displayed at filling stations.
- (b) Any area between a ground sign and the street line shall be grassed or otherwise ornamented at the expense of the applicant and to the satisfaction of the Council.
- (c) Ground signs shall include project boards and development boards.

## 18. Development boards.

- (1) Development boards may—
  - (a) be a maximum of 18m2 in size; and
  - (b) be displayed for a maximum of twenty-four (24) months.
- (2) If a development takes longer than twenty-four (24) months to complete, a new application for the display of a development board must be submitted.
- (3) The following information must be displayed on a minimum of 50% of development boards while the picture of the development shall take up the rest of the space-
  - (a) name and type of development;
  - (b) developer's details;
  - (c) opening date;

- (d) estate agents' details; and
- (e) on-show details.

# 19. Flashing advertisements.

The Council shall only approve flashing illuminated advertisements if it is of the opinion that, having regard to the proposed position and characteristic of the advertisement, the display of the advertisement will not be likely to distract or disturb persons using any public road or to create the conditions contemplated in section 20 (1).

# 20. Prohibited outdoor advertising signs

- (1) The following outdoor advertising signs may not be displayed:
  - (a) any outdoor advertising sign which-
    - (i) does not comply with the requirements of the permit, this by-law, any applicable law or the land use scheme of the Council;
    - (ii) obscures, obstructs or interferes with any traffic sign or signal for traffic control;
    - (iii) inhibits, obstructs or interferes with road traffic safety, pedestrian safety, aircraft safety or the safety of the public in general;
    - (iv) obstructs any street, fire escape, exit way, window, door or other opening used as a means of entering or exiting or for ventilation or firefighting purposes, or which constitutes a fire risk in the opinion of the Council;
    - (v) in the opinion of the Council, is indecent, obscene, offensive or otherwise objectionable;
    - (vi) is painted onto or attached in any manner to any tree, plant, rock or to any other natural feature;
    - (vii) is displayed on posters, banners or flags on Municipal property that is of a purely commercial nature, without the Council's approval;
    - (viii) moves or which has moving components;
    - (ix) obscures, whether partially or wholly, any other approved outdoor advertising sign which is being lawfully displayed;
    - (x) constitutes a danger or imminent danger to any person or property as contained in the National Building Regulations;

- (xi) encroaches over the boundary line of the property on which it is erected; or
- (xii) is detrimental to the environment in which it is located by reason of scale, intensity of illumination or design;
- (b) outdoor advertising signs on top of a canopy or veranda unless the outdoor advertising sign consists of—
  - (i) individually cut-out fabricated or boxed letters not exceeding the prescribed height; and
  - (ii) not more than two (2) symbols not exceeding 1m in height, which must be mounted separately to the letters.
- (c) any illuminated outdoor advertising sign which causes a nuisance.
- (d) any handbills or promotional item.
- (e) any fly posters.
- (f) any flag unless the flag has been approved by the Council which-
  - relates to a current or forthcoming event and is displayed on or within the curtilage of premises used for public entertainment;
  - (ii) is displayed during public celebrations or festive occasions and relates to those celebrations or occasions;
  - (iii) is a national flag which does not carry any advertisement.
  - (iv) is a flag carried as part of a procession; or
  - (v) is on-site and displays the name of a business conducted on that site.
- (g) any advertisement on a portable board displayed in a public place or visible from a public place;
- (h) any roof sign in an area other than in an industrial, harbour or airport zone: provided that the Council may approve an appropriate roof sign in any area where a building is situated below street level;
- (i) any flashing outdoor advertising sign;
- (j) any animated advertisement;
- (k) any third-party advertising on a container;
- (I) any teardrop flags;
- (m) any unauthorised attachment on an advertising vehicle;
- (n) walking advertisements or sandwich boards; and
- (o) directional signs: provided that an estate agents board displaying the words "on show" and other temporary signs in respect of an event may be permitted.

## 21. Alterations of and additions to permanent advertisements

- (1) Any person wishing to alter or add to any permanent advertisement, including any signboard on which it is displayed, shall first apply to the Council in writing for its approval.
- (2) An application referred to in subsection (1) shall specify the nature and extent of the proposed alteration or addition.
- (3) A person who has applied in terms of subsection (2) for the Council's approval shall furnish such additional particulars in connection with his application as the Council may require.

# 22. Removal of permanent advertisements

- (1) Where there is displayed a permanent advertisement
  - (a) for which no approval was granted under section 4; or
  - (b) which is displayed in contravention of this by-law, the Council may, by notice in writing, direct the person having possession or control of the advertisement to remove it or to effect such alterations as may be prescribed in the notice and to effect such removal or alteration within such period, not less than fourteen (14) days from the date of the notice, as may be specified in the notice.
- (2) If a person to whom a notice has been given in terms of subsection (1) fails to comply with a direction contained in that notice within the period therein specified, the Council may, at any time after the expiration of that period, through the agency of any person authorised thereto by the Council, enter upon the land upon which the advertisement to which the notice relates and remove the advertisement or effect the alterations prescribed in the notice.
- (3) The Council may recover the expenses which it incurred by any action taken under subsection (2) from any person to whom the notice in question was given.

# 23. Removal of signs and impoundment

- (1) An authorised official may remove and impound an unlawful outdoor advertising sign as provided for in section 22 of this by-law or in terms of a court order.
- (2) The removal and impoundment of any outdoor advertising sign in terms of subsection (1) may be effected irrespective of whether or not such sign is in the possession or under the control of any third party at the time.
- (3) In the event that any goods to be impounded are attached to immovable property or a structure, an authorised official may order any person who appears to be in control of the immovable property or structure to remove the goods to be impounded.
- (4) If the person contemplated in subsection (3) refuses or fails to comply–
  - (a) such person is guilty of an offence; and
  - (b) the authorised official may remove the goods him or herself.
- (5) Any authorised official who removes and impounds goods in term of subsection (1) must issue the permit holder or owner of premises with a receipt which—
  - (a) captures the full name, identity number and contact details of the person;
  - (b) states the relevant section of the by-law contravened;
  - (c) itemises and describes the goods to be removed and impounded;
  - (d) provides the address where the impounded goods will be kept;
  - (e) states the period of impoundment;
  - (f) states the term and conditions which must be met to secure the release of the impounded goods;
  - (g) states the impoundment fee to be paid to secure release of the impounded goods;
  - (h) states the terms and conditions on which unclaimed goods will be sold or otherwise disposed of;
  - provides the name and address of a municipal official to whom any representations regarding the impoundment may be made and the date and time by which representations must be made;
  - (j) contains an acknowledgement signed or marked by the person confirming that-
    - (i) the contents of the receipt are correct;
    - (ii) the contents of the receipt have been explained to him or her; and

- (iii) he or she understands the consequences of impoundment and the requirements for the release of such impounded goods; and
- (k) contains the name of the authorised official concerned and the date and time of impoundment.
- (6) An authorised official must, immediately upon removing the goods, transport such goods to the place of impoundment stated on the receipt issued to the person in terms of subsection (5).
- (7) The Council must keep a register of impounded goods at all places of impoundment and immediately enter in the register the-
  - (i) details of the permit holder or owner of premises;
  - (ii) details of the goods removed and impounded, including the condition of such goods;
  - (iii) place and area where such goods were removed from;
  - (iv) name of the authorised official who attended to the removal and impoundment of the goods; and
  - (v) time and date of such removal and impoundment, upon the presentation of such goods at the place of impoundment.
- (8) Items which have been impounded may be released after payment of the prescribed impoundment and storage fees.
- (9) Impounded goods may be disposed of by the Council if the owner of the outdoor advertising sign does not, or is unable to, pay the impoundment fee within thirty (30) days from the date of impoundment of those goods.
- (10) If impounded goods are disposed of by the Council in terms of subsection (9), the Council may, if the goods are claimed by the rightful owner, pay such person the proceeds of the sale less the prescribed impoundment and storage fees.
- (11) After the thirty (30) day period mentioned in subsection (9) has lapsed, the Council must serve a notice on such person concerned advising him or her-

- (a) that the Council intends selling his or her impounded goods as a result of his or her failure to secure the release of such goods within the specified time;
- (b) of the date, time and place where representations may be made by the person as to why the Council should not sell his or her goods; and
- (c) of the date, time and place of such sale should the person prove to be unsuccessful in his or her attempt to have such goods released as per paragraph (b).

# 24. Delegation of Council's powers

- (1) Subject to the Constitution and applicable national and provincial laws, any-
  - (a) power, excluding a power referred to in section 160(2) of the Constitution;
  - (b) function; or
  - (c) duty

conferred, in terms of this By-law, upon the Council, or on any of the Council's other political structures, political office bearers, councillors or staff members, may be delegated or sub-delegated by such political structure, political office bearer, councillor, or staff member to an entity within, or a staff member employed by, the Council.

- (2) A delegation contemplated in subsection (1) must be effected in accordance with the system of delegation adopted by the Council in line with section 59(1) of the Local Government: Municipal System Act, 2000 (Act No.32 of 2000), subject to the criteria set out in section 59(2) of said Act.
- (3) Any delegation contemplated in this section must be recorded in the Register of Delegations, which must contain information on the—
  - (a) entity or person issuing the delegation or sub-delegation;
  - (b) recipient of the delegation or sub-delegation; and
  - (c) conditions attached to the delegation or sub-delegation.

## 25. Amenity

An outdoor advertising sign may not be detrimental to the environment or to the amenity of the human living environment by reason of size, shape, colour, texture, intensity of illumination, quality of design or materials or for any other reason.

#### 26. Aesthetics

- (1) An outdoor advertising sign may not be detrimental to the built or natural environment, detract from buildings or natural features, conflict with the harmony of any existing environment or detract from the general amenity of the neighbourhood.
- (2) An outdoor advertising sign must-
  - (a) be suitable for the environment in which it is to be displayed;
  - (b) be suitably placed so as to achieve an uncluttered effect;
  - (c) be constructed, executed and finished in an appropriate manner so that the structure and content of the sign is neat; and
  - (d) consist of durable materials suitable for the function, nature and permanence of the outdoor advertising sign.

## 27. Safety

- (1) An outdoor advertising sign must comply with the provisions of the National Road Traffic Act and any other applicable law.
- (2) An outdoor advertising sign may not be displayed in a position where it may cause danger, obstruction or a nuisance to any person, or damage to any property or the environment, including roads and pedestrian traffic ways.
- (3) The prohibitions contemplated in subsection (2) include but are not limited to-
  - (a) obscuring any traffic signs or signals;
  - (b) inhibiting any pedestrian's or drivers' visibility;
  - (c) obstructing any road or access; and
  - (d) any nuisance caused by light.
- (4) An outdoor advertising sign positioned along a road and which targets road users, must-

- (a) be concise and legible;
- (b) contain the minimal text; and
- (c) comply with the guidelines for control of bits and the size of information set out in this by-law.
- (5) An outdoor advertising sign must comply with the safety conditions and principles contained in this by-law.

#### 28. Illumination

(1) An outdoor advertising sign may not exceed the maximum luminance levels per square m as set out below:

(Illuminated Area Maximum Luminance):

- (a) Less than 0,5 m<sup>2</sup> 1000 candela per m<sup>2</sup>
- (b) 0,5 to 2,0 m<sup>2</sup> 800 candela per m<sup>2</sup>
- (c) 2,0 to 10 m<sup>2</sup> 600 candela per m<sup>2</sup>
- (d) 10 or more m<sup>2</sup> in visual zones 350 candela per m<sup>2</sup>
- (e) 10 or more m<sup>2</sup> in other areas 400 candela per m<sup>2</sup>
- (2) An electronic and illuminated outdoor advertising sign may not be so placed or contain an element which distracts or hinders the attention of drivers in a manner likely to lead to unsafe driving conditions.
- (3) An electronic and illuminated outdoor advertising sign must be positioned in such a manner to ensure effective distribution of light and to minimise light wastage or spill.
- (4) An outdoor advertising sign may not be illuminated on a freeway, irrespective of the area of control, unless the freeway is lit by overhead lighting over the full distance within which the advertisement sign is visible from the freeway.
- (5) The extent of illumination of an outdoor advertising sign may not cause discomfort, harm or danger to any person.

- (6) The light source emanating from floodlights shall not be visible to traffic travelling in either direction.
- (7) Floodlighting shall be positioned to ensure effective distribution and to minimise light wastage or spill.
- (8) In respect of urban freeways, irrespective of the area of control, billboards, temporary advertisements, product replicas and three-dimensional signs, roof signs, flat signs, signs painted on walls and roofs, signs incorporated in the fabric of a building, advertising on towers, bridges and pylons, advertisements on construction site boundary walls and fences, aerial signs, and trailer advertising may not be illuminated in any way unless the freeway is lit by overhead lighting over the full distance within which the advertisement sign is visible from the freeway.

# 29. Environmental impact

- (1) An outdoor advertising sign must be satisfactorily integrated into the environment to ensure that the Council's tourism and development potential is characterised by a high standard of user-friendly signage.
- (2) The position, size, design, construction and content of all signs must take cognisance of high quality, historically and environmentally sensitive green belts and open space areas.
- (3) An outdoor advertising sign may not cause harm to the environment.

## 30. Position of outdoor advertising signs

- (1) The position of an outdoor advertising sign must be in accordance with the provisions of the National Road Traffic Act, this By-law and any other applicable law.
- (2) Advertising signs may not be-
  - (a) positioned on a road island or road median unless they are street name advertisements:

- (b) suspended across a road with the exception of signs permitted on bridges across certain urban roads other than freeways or highways, advertising on towers, bridges and pylons as well as banners suspended across urban roads other than freeways and as part of a street-scaping project; or
- (c) erected within or suspended above a road reserve or within the limited use area outside the road reserve boundary or freeways.
- (3) Sponsored road traffic projects, tourism signs, vehicular advertising and citi-lites may be allowed within all road reserves subject to approval by the Council.
- (4) Temporary advertisements such as project boards which concern road construction may be allowed within all roads reserves.
- (5) Posters and advertisements on street furniture, banners and flags, suburb-name advertisements, projecting signs, veranda, balcony, canopy and under awning signs and functional advertisements by organs of state or state owned enterprises may be allowed within all urban road reserves other than freeways.
- (6) Temporary advertisements such as pavement posters and notices, street name advertisements, and signs on bridges may be allowed within urban road reserves other than freeways, but only in urban areas of minimum and partial control.
- (7) Neighbourhood watch and similar schemes signs may be allowed within road reserves other than on freeways in urban, rural, and natural environments subject to approval by the Council.
- (8) Flat signs, projecting signs, and veranda, balcony and under awning signs, may be allowed within the limited use area along freeways if the main building housing an enterprise is within 50m from the road reserve boundary of a freeway and if there is no other appropriate means of indicating that particular enterprise facing another public road carrying through passing traffic.
- (9) The Council may within vision zones, with regards to advertising restrictions on urban freeways, identify areas in which relaxation may be allowed to change the area of control of

such visual zone, and in such instances, the Council may also stipulate any term and conditions it deem fit.

(10) Advertising signs may not be permitted within a restricted area at urban street corners, with the exception of temporary window signs, street name advertisement, flat signs, projecting signs, veranda, balcony and under awning signs, window signs, signs incorporated in the fabric of a building and illuminated signs within restricted areas at signalised street corners which signs have a clear height of at least 6m if such signs contain the colours red, green or amber.

# 31. Temporary outdoor advertising signs

- (1) Any person who wishes to display a temporary outdoor advertising sign must apply to the Council for a permit to display the temporary sign.
- (2) A temporary outdoor advertising sign may only be used in connection with an event.
- (3) A temporary outdoor advertising sign may be displayed for a prescribed period of time as determined by the Council in the permit and must be removed within the prescribed period of time after the event has taken place.
- (4) A directional sign may not be misunderstood to represent a road traffic sign due to any factor, including the following-
  - (a) any form of arrow or other directional device;
  - (b) any symbol, logo or other devised as used on a road traffic sign;
  - (c) use of combination of colours specified for road traffic signs; or
  - (d) statements call for a driver to turn off the route on which he or she is travelling or to make a U-turn.

# 32. Maintenance

(1) The owner and the permit holder are jointly responsible for maintaining an outdoor advertising sign, as well as its supporting structure, in a state of good repair, both structurally and aesthetically.

- (2) An outdoor advertising sign, as well as its supporting structure, must be-
  - (a) treated against corrosion and painted;
  - (b) cleaned on a regular basis;
  - (c) regularly maintained in good repair and in a safe condition, and according to the highest standard as regards quality of structures, posting and content in terms of the National Building Regulations and any other applicable law; and
  - (d) designed and positioned, where possible, to discourage vandalism.

# 33. Electrical and fire prevention requirements

- (1) An electronic and illuminated outdoor advertising sign, including its supporting structure must be constructed entirely of non-combustible materials and must be installed in accordance with the provisions of the Council's By-laws dealing with electricity and electricity supply, the Code of Practice for the wiring of premises in accordance with the South African Bureau of Standards (SABS), any applicable legislation and any policy adopted by Council regulating electricity requirements for illuminated signage.
- (2) An electronic and illuminated outdoor advertising sign must-
  - (a) have power cables, and conduits containing electrical conductors, positioned and fixed so that they are not unsightly;
  - (b) be provided with an external weather proof isolator in an accessible position and at a height of at least 3m from the ground where the electricity supply to the advertisement may be switched off;
  - (c) contain a maximum of six bits of information displayed at any instant in time;
  - (d) contain a maximum height of text of 500mm; and
  - (e) have a clearance to the underside of the sign of 2.2m where such sign is over a pedestrian path.
- (3) The installation and maintenance of an electronic or illuminated advertising sign may only be conducted by a registered electrician who shall at the request of the owner or Council issues a certificate confirming he or she is satisfied that the wiring and installation is in accordance with the provisions of all applicable laws.

- (4) If an outdoor advertising sign is to be displayed on premises in a hazardous location as contemplated in SANS 10108 or on premises where flammable liquids and flammable gases are manufactured or stored in an outdoor location, the owner and the permit holder must ensure compliance with SANS 10108.
- (5) No movement of the electronic sign face is permitted except for the instant change from one message to another and the duration of the continuous display of each message shall not be less than thirty (30) seconds.

## 34. Structural requirements

- (1) An outdoor advertising sign must be properly-
  - (a) constructed and erected; and
  - (b) secured, fixed and anchored,to the satisfaction of an engineer who is responsible for the design, supervision and certification of the display of the sign.
- (2) A sign, including its supports and frameworks, must be constructed of non-combustible, durable and safe materials, suitable for the particular design of the sign in accordance with the applicable laws.
- (3) Adequate provision must be made for the drainage of all outdoor advertising signs.
- (4) The supporting structure of any sign must be neatly constructed, designed and supervised by an engineer as an integral part of the design of the sign, or be otherwise concealed from view to the satisfaction of the Council.
- (5) No free-standing outdoor advertising sign exceeding 3.4m in height may be built without a certificate from an engineer confirming that the sign is structurally stable and safe.
- (6) The Council may at any time require that an engineer certify that the-
  - (a) design of an advertising sign and supporting structure is structurally stable and safe; and
  - (b) completed advertising sign and supporting structure is structurally stable and safe.

(7) The supporting structure may only be erected once the Council has granted its approval for the erection of the sign in term of the National Building Regulations.

## 35. Signs on Municipal property

- (1) A person may not display or alter an outdoor advertising sign or cause or permit any outdoor advertising sign to be displayed or altered on municipal property, without the prior written permission of the Council.
- (2) Where a person makes application for the display of a billboard on municipal property the Council shall only consider applications for the display or altering of a billboard not exceeding 36m2 in size.
- (3) The display or altering of any outdoor advertising sign, other than a billboard contemplated in subsection (2), on municipal property shall be regulated in terms of the Council's Supply Chain Management Policy and procurement processes.
- (4) A person who wishes to display an outdoor advertising sign on municipal property must—
  - (a) make an application in writing to the Council for permission; and
  - (b) pay the prescribed fee as may be imposed by the Council.

## 36. Types of signs

The approval and display of an outdoor advertisement for a specific type of sign must be in accordance with this by-law and any other applicable law.

# 37. Architecturally Significant Buildings

- (1) The Council may from time to time identify buildings which are considered architecturally significant due to their architecture, location, age and any other relevant factors.
- (2) Any application for a permit for outdoor advertising which affects an architecturally significant building must be accompanied by written approval from the Council.

(3) A building may only be declared an Architecturally Significant building through a Council resolution and after following a public participation process.

### 38. Designated areas

- (1) The Council may identify and designate areas where outdoor advertising is prohibited or restricted and such designated areas may only be declared as such in terms of a Council Resolution.
- (2) Any outdoor advertising in designated areas may be restricted in terms of-
  - (a) the type of sign displayed;
  - (b) the time period permitted for the display of the sign;
  - (c) the content of the sign; and
  - (d) any other condition which may be prescribed by the Council.
- (3) Any outdoor advertising sign in a designated area may only advertise an event which will take place in the designated area.

#### **CHAPTER 4: GENERAL PROVISIONS**

#### 39. Lawful instructions

- (1) Failure to comply with a lawful request by an authorised official in accordance with the provisions of this by-law constitutes a contravention of this by-law.
- (2) An authorised official may enter onto any premises after reasonable notice has been given and at a reasonable time in order to conduct an inspection necessary for the proper enforcement and administration of this by-law.
- (3) In the event of the display of an unauthorised advertisement for an event held on private premises, the owner or person in charge of the premises must upon request by an authorised official provide the following information:
  - (a) name of event organiser; and

- (b) any contact details of the event organiser.
- (4) Failure by the owner or person in charge to provide the information contemplated in subsection (3) will result in the owner or person in charge being guilty of an offence.

# 40. Notice to rectify or remove a sign

- (1) If an outdoor advertising sign contravenes-
  - (a) a provision of this by-law;
  - (b) any condition of a permit to display or alter an outdoor advertising sign;
  - (c) an advertising control map or the accompanying schedule of conditions which maybe issued in terms of this by-law,

the Council must serve a contravention notice on the owner or permit holder.

- (2) The contravention notice must direct the owner or permit holder within the time period determined by the Council to cease with the unlawful display of the sign, and may include an instruction to-
  - (a) demolish or remove any unauthorised structure or sign and where necessary to rehabilitate the land to its original form; or
  - (b) submit an application for a permit in terms of this by-law within thirty (30) days of the service of the contravention notice and pay the contravention penalty.
- (3) In the event that an application lodged in terms of sub-section 2(b) is refused, the owner or permit holder must demolish or remove the unauthorised structure or sign within a prescribed period.
- (4) The contravention notice contemplated in subsection (1) must-
  - (a) identify the person to whom it is addressed to;
  - (b) provide a description of the immovable property on which the sign is located;
  - (c) indicate whether an approval has or has not been granted for the display of the sign;
  - (d) state that the display of the sign is illegal and indicate which provision of the bylaw, condition or other provision the display of the sign contravenes;

- (e) indicate the steps the person must take and the period within which such person must do so:
- (f) direct the person's attention to the following:
  - (i) that the person could be prosecuted for and convicted of an offence;
  - (ii) that on conviction, the person will be liable for the penalties as provided for; and
  - (iii) that in addition to the conviction and imposition of a penalty, the person could be required by an order of the court to demolish or remove the unauthorised structure or sign and where applicable, allow the Council to enter the property to demolish or remove the unauthorised structure or sign; and
- (g) in the case of an application for the authorisation of the sign as contemplated in section 2(b), that a contravention penalty including any costs incurred by the Council shall be imposed.
- (5) Where the court convicts a person of an offence contemplated in section 44 of this by-law, it may—
  - (a) at the written request of the Council summarily enquire into and determine the monetary value of any advantage which that person may have gathered as a result of that offence; and
  - (b) in addition to the fine or imprisonment contemplated in section 45 of this by-law, order an award of damages, compensation or a fine not exceeding the monetary value of any advantage which the person may have gained as a result of that offence in favour of the Council.
- (6) Notwithstanding the provisions of section 40(1), in the event that an outdoor advertising sign-
  - (a) constitutes an imminent or irreversible threat or danger to the environment or the health, safety or well-being of any person, property or the public;
  - (b) in the opinion of the Council, is indecent, obscene, offensive or otherwise objectionable; or
  - (c) is displayed on Municipal property and has not been approved, the Council may immediately and without notice to any person remove or rectify the sign.

- (7) The remedies provided for in this by-law are in addition to any other statutory or common law criminal or civil remedies that a Council may have at its disposal.
- (8) The Council may implement a property rates adjustment in accordance with the use of the property where it has confirmed a contravention of this by-law.

# 41. Recovery of costs

- (1) Where the Council removes or rectifies a sign or undertakes any remedial action, the owner and the permit holder shall be liable jointly and severally for the costs incurred by the Council in taking such action.
- (2) The recovery of costs contemplated in subsection (1) is in addition to any fine which may be imposed on those persons.
- (3) No person shall be entitled to compensation for any loss or damage arising out of any *bona fide* action or decision taken by the Council or any authorised official in terms of this by-law.

#### 42. Vicarious liability

- (1) Where there has been a contravention of this by-law or a condition of a permit to display or alter an outdoor advertising sign, the owner of the premises on which an outdoor advertising sign is displayed, the permit holder or owner of the sign is deemed to have committed such contravention unless he or she satisfies the court that he or she took reasonable steps to prevent such contravention.
- (2) The fact that the owner, permit holder or owner of the sign contemplated in subsection (1) issued instructions to the employee or agent, prohibiting such contravention, must not in itself constitute sufficient proof of such reasonable steps.

#### 43. Service of notices

- (1) Whenever a notice is required to be served on a person in terms of this by-law, it is deemed to have been effectively and sufficiently served on such person
  - (a) when it has been delivered to him or her personally;
  - (b) when it has been left at his or her place of residence or business in the Republic of South Africa with a person apparently over the age of sixteen (16) years;
  - (c) when it has been posted by registered or certified mail to his or her last known residential or business address in the Republic of South Africa and an acknowledgement of the posting thereof is produced;
  - (d) if his or her address in the Republic of South Africa is unknown, when it has been served on his or her agent or representative in the Republic of South Africa in the manner contemplated in paragraphs (a), (b) or (c); or
  - (e) if his or her address and agent in the Republic of South Africa are unknown, when it has been affixed to a conspicuous place on the building.
- (2) The date of notification in respect of any notice served in terms of this by-law is-
  - (a) on the fourth day after the postmarked date upon the receipt for registration, when it is served by registered mail;
  - (b) the date of delivery, when it is served on the person personally;
  - (c) the date that the notice was left at a person's place of residence or place business in the Republic with a person apparently over the age of sixteen years;
  - (d) the date on which the notice was successfully transmitted, if the document is served by electronic transmission to the e-mail address or facsimile address;
  - (e) the date on which the notice was displayed in a conspicuous place on the property or premises to which it relates, is the date on which the notice was posted or affixed to such place; or
  - (f) in the case of a juristic person, to its registered address or principal place of business.

## 44. Offences

- (1) A person commits an offence if he or she-
  - (a) contravenes any-
    - (i) provision of this by-law;

- (ii) condition of a permit which has been issued to him or her; or
- (iii) provision of an advertising control map issued by the Council in terms of this by-law;
- (b) fails to comply with any lawful instruction or notice given in terms of this by-law;
- (c) threatens, resists, interferes with or obstructs any authorised official in the performance of official duties or functions in terms of or under this by-law; or
- (d) deliberately furnishes false or misleading information to an authorised official.
- (2) A person commits a continuing offence if he or she continues with an offence
  - (a) after the notice has been served on him or her in term of this by-law requiring him or her to cease committing such offence; or
  - (b) continues with an offence after he or she has been convicted of such offence.

#### 45. Penalties

- (1) Any person who is convicted of an offence under this by-law is liable to a fine or imprisonment not exceeding two (2) years, or both such fine and imprisonment.
- (2) In the case of a continuing offence, an additional fine or imprisonment for a period not exceeding three (3) months, for each day on which such offence continues or both such fine and imprisonment, will be imposed.

#### 46. Presumptions

Any person charged with an offence in terms of this by-law who is-

- (1) alone, or jointly with any other person, responsible for organising, or in control of any meeting, function or event, to which an outdoor advertising sign relates, is deemed, until the contrary is proved, to have knowingly displayed every unlawful sign displayed in connection with such meeting, function or event or to have caused or allowed it to be so displayed;
- (2) the person whose name appears on an unlawful outdoor advertising sign, or whose product or services are advertised on such sign, is deemed, until the contrary is proved, to have displayed such sign, or to have caused or allowed it to be displayed;

- (3) the owner of any land or building on which any unlawful outdoor advertising sign was or is displayed, is deemed, until the contrary is proved, to have knowingly displayed such sign, or caused or allowed it to be displayed;
- (4) in possession of ten (10) or more identical handbills in a public place is deemed, until the contrary is proved, to be handing out such handbills; and
- (5) the owner of an advertising vehicle parked on private property but in view of a public place is deemed, until the contrary is proved, to have knowingly displayed the outdoor advertising sign on the advertising vehicle.

### 47. Regulations

The Council may make regulations not inconsistent with this by-law, prescribing -

- (a) any matter that may or must be prescribed in terms of this by-law; and
- (b) any matter that may facilitate the application of this by-law.

# 48. Repeal of by-laws

Any by-laws promulgated by the Council pertaining to any matter regulated in this by-law, shall be repealed from the date of promulgation of this by-law.

#### 49. Short title

This by-law is called the Outdoor Advertising and Signage by-law, 2023, and takes effect on the date of publication in the Official Gazette.

#### **MUNICIPAL NOTICE 331 OF 2023**



#### **EMADLANGENI LOCAL MUNICIPALITY (KZ253)**

#### **PUBLIC NOTICE**

#### RESOLUTION ON LEVYING PROPERTY RATES FOR THE FINANCIAL YEAR 1 JULY 2023 – 30 JUNE 2024

Notice is hereby given in terms of section 14(1) and (2) of the local government: Municipal Property Rates Act 2004 that the council resolved by way of council resolution no: A162/2023 meeting held of the 30 May 2023 to levy the rates on properties reflected in the schedule below with effect from 01 July 2023

| CODE | CATERGORY OF PROPERTY (Based on actual use of the property) | CENT AMOUNT IN THE RAND RATE |
|------|---|------------------------------|
| AGA  | Agriculture properties used for agricultural purposes       | 0.00171                      |
| BUS  | Business and commercial properties                          | 0.04307                      |
| IND  | Industrial properties                                       | 0.04307                      |
| MIN  | Mining properties   | 0.54767                      |
| MUN  | Municipal properties  | -                            |
| PBO  | Public benefit organization                                 | -                            |
| PSI  | Public service infrastructure                               | -                            |
| RES  | Residential properties                                      | 0.01600                      |
| PSP  | Public Service Purpose                                      | 0.06200                      |
| VL   | Vacant land (other than residential)                        | 0.12585                      |
| VR   | Vacant land zoned residential                               | 0.09874                      |
| WOO  | Public worship  | -                            |

| Category of Property                    | Reduction/Exemptions | Rebates |
|---|----------------------|---------|
| Residential & Churches                  | R 125 000.00         | 20%     |
| Business, Industrial & State Properties | R 45 000.00          | 10%     |
| Agricultural                            | R 45 000.00          | 50%     |
| Category of Owner                       |                      |         |
| Unemployed/Grant Dependent/Child headed |                      | 100%    |
| Pensioners/Disabled Persons             |                      | 50%     |

The Final Tafiffs are available at <a href="www.emadlangeni.gov.za">www.emadlangeni.gov.za</a> as well as on municipal offices reception 34 Voor Street and municipal library 55 Voor Street for public viewing.

Mrs GN Mavundla



Municipal Manager

# **MUNICIPAL NOTICE 332 OF 2023**



# UMSHWATHI LOCAL MUNICIPALITY RESOLUTION LEVYING PROPERTY RATES FOR THE FINANCIAL YEAR 1 JULY 2023 TO 30 JUNE 2024

Notice is hereby given in terms of Section 14(1) of the Local Government Municipal Property Rates Act, of 2004 hereinafter that UMshwathi council at its meeting held on the **25 May 2023**, the Council resolved by way of council resolution number **C2047**, to levy the rates on properties reflected in the schedule below with effect from **01 July 2023**.

| Category of Property          | Rate Ratio | Cent amount in the Rand rate determined for the relevant property category |
|-------------------------------|------------|--|
| Residential                   | 1.00       | 0.021635038  |
| Business and Commercial       | 1.00       | 0.021635038  |
| Industrial                    | 1.00       | 0.021635038  |
| Agricultural                  | 0.25       | 0.005408758  |
| Agricultural Smallholding     | 0.25       | 0.005408758  |
| Public Service Infrastructure | 0.25       | 0.005408758  |
| Municipal                     | 1.00       | 0.021635038  |
| Public Benefit Organization   | 1.00       | 0.021635038  |
| Communal Property             | 0.25       | 0.005408758  |
| Place of Worship              | 1.00       | 0.021635038  |
| Public Service Purposes       | 1.00       | 0.021635038  |

#### **EXEMPTIONS, REDUCTIONS AND REBATES**

**Residential Properties:** For all residential properties, the municipality will not levy a rate on the first R 15 000 of the property's market value. The R 15 000 is inclusive of the R 15 000 statutory impermissible rate as per section 17(1)(h) of the Municipal Property Rates Act.

#### Rebates in respect of a category of owners of property are as follows:

Indigent owners as per the Indigent Policy

Child headed households as per the Indigent Policy

Owners who are dependent on Pension or Social Grants for their livelihood as per Indigent Policy

Agricultural property owners are granted a rebate of 52%

Agricultural Smallholding a rebate of 52%

Public Service Infrastructure a rebate of 100%

Public Benefit Organization a rebate of 100%

Municipal Properties a rebate of 100%

Communal Properties a rebate of 30% (Residential) 52% (Agricultural)

Place of Worship a rebate of 100%

Residential 30%

Rural Residential is 63%

Full details of the Council resolution and rebates, reductions and exemptions specific to each category of owners of properties or owners of a specific category of properties as determined through criteria in the municipality's rates policy are available for inspections on the municipality's offices, website <a href="https://www.umshwathi.gov.za">www.umshwathi.gov.za</a> and public libraries within the municipality's jurisdiction.

Mr. NM MABASO MUNICIPAL MANAGER Private Bag X29 Wartburg, 3250

NOTICE NO. P2022/23/30

#### **MUNICIPAL NOTICE 333 OF 2023**



# MUNICIPAL NOTICE

#### **ANNUAL BUDGET 2023/2024**

Notice is hereby given in accordance with Section 21A of the Municipal Systems Act, No 32 of 2000, Section 24 of the Finance Management Act, No 56 of 2003 and Regulation 18(1) of the Municipal Budget and Reporting Regulations that the Mayor of Mkhambathini Municipality had tabled the annual budget for the 2023/2024 financial year at a Council meeting held on 31 May 2023. The annual budget is available for inspection at the municipal offices during normal working hours and on the municipal website: <a href="https://www.mkhambathini.gov.za">www.mkhambathini.gov.za</a>

#### **AMENDMENT TO TARIFFS:2023/2024 FINANCIAL YEAR**

Notice is hereby given in terms of section 14(1) and (2) of the Municipal Property Rates Act No 6 of 2004, that by resolution taken on 31 May 2023, the Council of Mkhambathini Municipality has resolved to determine the rates payable on all rateable property within the area of Mkhambathini Municipality for the financial year 1 July 2023 to 30 June 2024 as listed below on the value of the property stated in the valuation roll.

#### Rates Tariffs for 2023/2024

| Dranarty Catagony      | Budget 2023/2024 |         |  |
|------------------------|------------------|---------|--|
| Property Category      | Tariff           | Rebate  |  |
| Agricultural           | 0.00262          | 50%     |  |
| Commercial             | 0.01332          |         |  |
| Industrial             | 0.01058          |         |  |
| Public Service Purpose | 0.02014          |         |  |
| Residential            | 0.01058          |         |  |
| Vacant Land            | 0.01593          |         |  |
| Illegal Use            | 0.01593          |         |  |
| State and Trust Land   | -                |         |  |
| Municipal              |                  |         |  |
| Communal Land          | EXEMPT           | ED 100% |  |
| Place of Worship       |                  |         |  |

In addition to the statutory R15 000 reduction in the value on residential properties a further reduction of R285 000 is made on all developed residential properties.

All other categories of properties will get reduction of R15000 in the value except for commercial and vacant land properties.

### Refuse removal

| Wests removed prepared toxiffs             | 2023/2024 |
|--|-----------|
| Waste removal proposed tariffs             | Incl. VAT |
| Domestic removal - Refuse                  | R 129,06  |
| 2. Industrial removal - Refuse             | R 271,01  |
| 3. Commercial/ Government removal - Refuse | R 162,33  |
| 4. Out of Town Planning - Refuse           | R 203,21  |

Full details of the Council resolution and rebates, reductions and exclusions specific to each category of owners of properties or owners of a specific category of properties as determined through criteria in the municipality's rates policy are available for inspection on the municipality's offices, website (<a href="www.mkhambathini.gov.za">www.mkhambathini.gov.za</a>) and all public libraries.

#### General:

- 1. Rates will be payable monthly in (12) equal installments.
- 2. The date on which the determination of rates came into operation is on 01 July 2023.
- 3. Any rates remaining unpaid for a period longer than 3 months may be subject to legal action to be instituted in certain instances to recover the arrear amount.
- 4. The date on which the notice was first displayed on the Municipal Notice Board is 01 June 2023
- 5. This notice is also available on Mkhambathini Municipality's website www.mkhambathini.gov.za.

Mr S Mngwengwe Municipal Manager

Mkhambathini Municipality Private Bag X04 Camperdown 3720

#### **MUNICIPAL NOTICE 334 OF 2023**



# NDWEDWE LOCAL MUNICIPALITY MUNICIPAL PROPERY RATES BY-LAWS

#### **PREAMBLE**

WHEREAS section 229(1) of the Constitution requires a municipality to impose rates on property and surcharges on fees for the services provided by or on behalf of the municipality.

AND WHEREAS section 13 of the Municipal Systems Act read with section 162 of the Constitution require a municipality to promulgate municipal by-laws by publishing them in the gazette of the relevant province.

AND WHEREAS section 6 of the Local Government: Municipal Property Rates Act, 2004 requires a municipality to adopt by-laws to give effect to the implementation of its property rates policy; the by-laws may differentiate between the different categories of properties and different categories of owners of properties liable for the payment of rates;

NOW THEREFORE BE IT ENACTED by the Council of the Ndwedwe Municipality as follows:

#### 1. **DEFINITIONS**

In this by-law, any word of expression to which a meaning has been assigned in the Local Government: Municipal Property Rates Act, 2004 (Act No. 6 of 2004), shall bear the same meaning unless the context indicates otherwise.

"Municipality" means Ndwedwe Municipality;

"Property Rates Act" means the Local Government: Municipal Property Rates Act, 2004 (Act No. 6 of 2004);

"Rates Policy" means the Ndwedwe Local Municipality's property rates policy adopted by the Council in terms of section 3(1) of the Local Government: Municipal Property Rates Act 2004.

### 2. OBJECTS

The object of this by-law is to give effect to the implementation of the Rates Policy as contemplated in section 6 of the Municipal Property Rates Act.

#### 3. THE RATES POLICY

The municipality prepared and adopted da Rates policy as contemplated in terms of the provisions of section 3(1) of the Municipal Property Rates Act. The Rates Policy outlines the municipality's rating practices; therefore, it is not necessary for this By-law to restate and repeat same.

The Rates Policy is hereby incorporated by reference in this By-laws. All amendments to the Rates Policy as the Council may approve from time to time ,shall be deemed to be likewise incorporated.

The Municipality does not levy rates other than in terms of its Rates Policy and the annually promulgated resolution levying rates which reflects the cent amount in the Rand rate for each category of rateable property.

The Rates Policy is available at the Ndwedwe Municipal offices ,Ndwedwe Library and the municipal website: <a href="https://www.ndwedwe.gov.za">www.ndwedwe.gov.za</a>.

# 4. CATEGORIES OF RATEABLE PROPERTIES

The Rates Policy provides for categories of rateable properties determined in terms of section 8 of the Act.

# 5. CATEGORIES OF PROPERTIES AND CATEGORIES OF OWNERS OF PROPERTIES

The Rates Policy provides for categories of properties and categories of owner's properties for the purposes of granting relief measures (exemptions, reductions and rebates) in terms of section 15 of the Act.

#### 6. ENFORCEMENT OF THE RATES POLICY

The Municipality's Rates Policy shall be enforced through the Credit Control and Debt Collection Policy and any further enforcement mechanisms stipulated in the Act and the Municipality's Rates Policy.

## 7. SHORT TITLE AND COMMENCEMENT

This By-law is called the Ndwedwe Local Municipality Municipal Property Rates By-law, and takes effect on 1 July 2023.

20 June 2023

# **NDWEDWE LOCAL MUNICIPALITY KZN293**



# RESOLUTION LEVYING PROPERTY RATES FOR THE FINANCIAL YEAR 1 JULY 2023 TO 30 JUNE 2024

Notice is hereby given in terms of section 14(1) and (2) of the Local Government: Municipal Property Rates Act, 2004; that at its meeting of 30 May 2023, the Council resolved by way of council NDW 45/05/23, to levy the rates on property reflected in the schedule below with effect from 1 July 2023.

| Category of property          | Rate Ratio | Cent amount in the Rand rate determined for the relevant property category |
|-------------------------------|------------|--|
| Residential properties        | 1:1        | 0.01121 cents in a rand  |
| Place of Worship              |            | 0.cents in rand  |
| Public Service Purposes       | 1:2        | 0.02235 cents in rand  |
| Public Benefit Organisation   | 1:0,25     | 0.00281 cents in rand  |
| Vacant Land                   | 1:1        | 0.01121 cents in land  |
| Commercial                    | 1:3,74     | 0.04194 cents in rand  |
| Industrial                    | 1:3,74     | 0.04194 cents in rand  |
| Agricultural                  | 1:0,25     | 0.00281 cents in rand  |
| Public Service Infrastructure |            | 0 cents in rand  |

88 No. 2571

**EXEMPTIONS, REDUCTIONS AND REBATES** 

"In terms of section 15 of the Local Government: Municipal Property Rates Act, 2004"

Residential Properties: For all residential properties, the municipality will not levy a rate on the first R60 000 of the property's market value. The R60 000 is inclusive of the R15 000 statutory impermissible rate as per section 17(1)(h) of the Municipal Property Rates

Act.

Agricultural properties: will get rebate of 50%

Rates relief in respect of a category of owners of property are as follows:

Indigent owners: 100% Rebate

Child headed households:

100% Rebate

Owners who are dependent on Pension or Social Grants for their livelihood: 50%

Rebate

Full details of the Council resolution and rebates, reductions and exemptions specific to each category of owners of properties or owners of a specific category of properties as determined through criteria in the municipality's rates policy are available for inspection on the municipality's offices, website (www.municipality.gov.za) and public libraries within the municipality's jurisdiction.

NDWEDWE LOCAL MUNICIPALITY KZN293

NAME: SDG KHUZWAYO

**DESIGNATION: MUNICIPAL MANAGER** 

Private Bag x 503

Ndwedwe, 4342

Kwazulu-Natal

Republic of South Africa

Tel: (032) 532 5000

Fax: (032) 532 5031

E-mail: mm@ndwedwe.gov.za

#### **MUNICIPAL NOTICE 335 OF 2023**



#### HARRY GWALA DISTRICT DRAFT SPATIAL DEVELOPMENT FRAMEWORK (SDF)

Notice is hereby given in terms of Section 20 (3) (a) and (b) of the Spatial Planning and Land Use Management Act (SPLUMA) 2013 (Act 16 of 2013) known as SPLUMA and read together with Section 28 (3) of the Municipal Systems Act of 2000, that the Harry Gwala District Municipality has prepared a draft Spatial Development Framework (SDF).

The Spatial Development Framework is a long-term forward planning strategic and policy framework which spatially provides the direction regarding the growth and development path of the municipality. The SDF is the key component of the Integrated Development Plan (IDP) as stated in section 26 (e) of the Municipal Systems Act of 2000 which the municipality is obliged to adopt. It will also be used as a policy framework tool to guide decision-making, aimed at the creation of sustainable, integrated and economically viable settlements.

Copies of the Draft SDF can be accessed as identified below.

Any comment/representation/objection/input in respect of the Draft SDF may be submitted in writing for the attention of the below-mentioned person on or before 28 August 2023. Should you fail to lodge comments/ representation/ objections to the above persons by the said date, it will not be considered.

#### **Harry Gwala District Municipality**

Hard copy available at 40 Main Street, Ixopo, 3276, as well as at all Local Municipal Offices and Libraries

Soft copy available at: https://www.harrygwaladm.gov.za/

Luck Zondi: zondil@harrygwaladm.gov.za or 039 834 8700 ext. 8789

#### UHLAKA LOKUTHUTHUKISWA KWESIFUNDA SASE-HARRY GWALA (SDF)

Isaziso sinikeziwe ngokweSigaba 20(3)(a) kanye(b) soMthetho WokuHlelwa Kwezindawo kanye nokuphathwa kokusetshenziswa komhlaba (SPLUMA) 2013 (uMthetho we-16 wezi-2013) owaziwa nge-SPLUMA futhi ufundwe kanye nesigaba 28(3) we-Municipal Systems Act ka-2000, wokuthi uMasipala wesifunda saseMajuba ulungise uhlaka lweSpatial Development Framework (SDF).

Uhlaka lokuthuthukiswa kwendawo luwuhlaka lwesu lokuhlela phambili lwesikhathi eside kanye nohlaka lwenqubomgomo oluhlinzeka ngomkhombandlela mayelana nendlela yokukhula kanye nentuthuko kamasipala. I-SDF iyingxenye esemqoka yohlelo lwentuthuko edidiyelwe (IDP) njengoba kushiwo esigabeni 26 (e) soMthetho wezinhlelo zomasipala wezi-2000 umasipala okuphoqeleke ukuthi uwamukele. Izophinde isetshenziswe njengethuluzi lohlaka lwenqubomgomo lokukhomba indlela ekuthathweni kwezinqumo, okuhloswe ngayo ukwakhiwa kwezindawo zokuhlala ezisimeme, ezididiyelwe nezinomnotho.

Amakhophi ohlaka lwe-SDF angatholakala njengoba kukhonjwe ngezansi.

Noma yikuphi ukuphawula/ukumelela/ukuphikisa/okufakiwe mayelana nohlaka lwe-SDF lungathunyelwa ngokubhaliwe ukuze kuqashelwe umuntu obalulwe ngezansi ngaphambi noma ngomhla zingama-28 kuNcwaba wezi-2023. Uma wehluleka ukufaka imibono/ukwethulwa/ukuphikisana nalaba bantu abangenhla usuku olushiwo, ngeke lucatshangelwe.

#### **Harry Gwala District Municipality**

Ikhophi eqinile iyatholakala kwa-40 Main Street, Ixopo, 3276, kanye nakuwo wonke amaHhovisi Omasipala Bendawo kanye Nemitapo yolwazi

Ikhophi ethambile iyatholakala ku: https://www.harrygwaladm.gov.za/ Luck Zondi :zondil@harrygwaladm.gov.za noma 039 834 8700 ext. 8789

# Provincial Notices • Provinsiale Kennisgewings

# **PROVINCIAL NOTICE 521 OF 2023**



GAZETTE LGKZNG11-2023-JUN REGION: ALL

| 1)    | Application Number: APP0153547  | 2)  | Gazette Number: LGKZNG11-2023-JUN   |
|-------|---|---|---|
| 3)    | Applicant: ND MDLETSHE ID NO. 7704241105089 Association: RICHARDS BAY TAXI ASSOCIATION  | 4)  | Applicant Address:<br>PO BOX 714<br>RICHARDS BAY  |
| 5)    | Existing Licence Holder: NOT APPLICABLE ID NO. NOT APPLICABLE   | 6)  | 3900 Existing Licence Holder Address: NOT APPLICABLE  |
| 7)    | Type of application: NEW OPERATING LICENCE  | 8)  | Operating Licence Number: LGKZN0703001121   |
| 9)    | Vehicle Type: MINIBUS   | 10)                                       | 1 X 15 (SEATED) + 0 (STANDING)  |
| 11)   | Region: KING CETSHWAYO  |   |   |
| 12.1  | 2207W32207W000051543 - RICHARDS BAY TO BRACKENHAM<br>FROM RICHARDSBAY TAXI RANK, JOIN WEST CENTRAL ARTERIAL, PROCEE<br>OFFLOAD PASSENGERS, PASSING WILDENWEIDE, USING ANTELOPE ALLEY<br>AND LOAD PASSENGERS THEN BACK TO THE RICHARDSBAY TAXI RANK.   | D TO TH<br>, OFFLO                        | E LEFT, JOINING R34, ENTERING VELDENVLEI, PASS VERBAN,<br>AD PASSENGERS, ENTER BRACKENHAM, VIA FIBROS, OFFLOAD                                      |
| 12.2  | 2207W32207XJ00051536 - RICHARDSBAY TO EMPANGENI FROM RICHARDSBAY TAXI RANK, ENTERING WEST CENTRAL ARTERIAL, PROCEEDING TO THE JOHN ROSS PARKWAY UNTIL TURNING ON THE LEFT OF THE ROBOT USING TURNER ROAD UNTIL ENTERING EMPANGENI STATION TAXI RANK, OFFLOAD AND LOAD PASSENGERS, TAKE UP TURNER ROAD, GOING TO EMPANGENI A RANK USING R34 IF GOING TO THE RANK AT OK BAZAAR AND LOAD, THEN GO BACK TO THE RICHARDSBAY RANK.  |   |   |
| 12.3  | 2207W32206LS10051537 - RICHARDSBAY TO DURBAN<br>FROM RICHARDSBAY RANK JOIN WEST ARTERIAL, PROCEED WITH THE SAN<br>STRAIGHT, TURN LEFT, AT THE ROBOT ENTER NZ, PROCEED ALONG N2 ANI<br>AND PROCEED TO DURBAN STATION RANK, OFFLOAD PASSENGERS AND R  | D PASS I                                  | BALLITO. PROCEED TO DURBAN. TURN LEFT TO UMNGENI ROAD   |
| 12.4  | 2207W32206YH10051538 - RICHARDSBAY TO NONGOMA VIA ULUNDI<br>FROM RICHARDSBAY RANK JOINING WEST CENTRAL ARTERIAL, CARRY ON<br>JOINING WITH R34, JOIN R66 AT NDUNDULU MOUNTAIN, TURN RIGHT AT R66<br>UNTIL REACHING MASHONA TURN-OFF, ARRIVING AT NONGOMA TOWN / VII<br>RANK.   | 6, PROC                                   | EED STRAIGHT UNTIL REACHING ULUNDI TURN OFF, STRAIGHT   |
| 12.5  | 2207W322074410051539 - RICHARDSBAY TO MTUBATUBA<br>FROM RICHARDSBAY RANK ENTERING AT WEST CENTRAL ARTERIAL, TAKE<br>CARRY ON WITH N2, TURNING TO R618 TO R618 TO MTUBATUBA TAXI RANK<br>REVERSE.  |   |   |
| 12.6  | 2207W322077Z10051540 - RICHARDS BAY TO MKUZE<br>FROM RICHARDSBAY RANK ENTERING WEST CENTRAL ARTERIAL, TURNING<br>ENTERING N2, PROCEED STRAIGHT TO MKUZE TAXI RANK OFF LOAD, LOAD  | S LEFT M                                  | IR2-31, STRAIGHT UNTIL TURNING TO THE RIGHT HAND SIDE,<br>ETURN ALONG THE FORWARD ROUTE IN REVERSE.   |
| 12.7  | 2207W32207W200051541 - RICHARDS BAY TO MEERENSEE<br>FROM RICHARDSBAY RANK, ENTER WEST CENTRAL ARTERIAL, TURN RIGH<br>THE JOHN ROSS PARKWAY, PROCEED WITH THE SAME ROAD, PASS SMALL<br>MEERENSEE SUBURB, PASS ROAD LIKE PIENKIE POOL, CRAYFISH CREEK, I<br>MEERENSEE STOP & RETURN   | ROADS,                                    | E.G. BAYVIEW, BOULEVARD ENTERING THE BEACH, THEN ENTER  |
| 12.8  | 2207W32207W100051542 - RICHARDS BAY TO AQUADENE<br>RICHARDSBAY TAXI RANK TO WEST CENTRAL ARTERIAL, PROCEED LEFT TO<br>ARCURUS ANCHOR STREET, ENTER INSIDE AQUADENE SUBURB, OFFLOAD  | O R34, T<br>AND LO                        | URN RIGHT AT THE ROBOT, PASS MAMALIA PROCEED RIGHT OF<br>AD PASSENGERS, RETURN TO RICHARDSBAY RANK  |
| 12.9  | K2NPR320008820L98577 - RICHARDS BAY TO NONGOMA (ALTERNATIVE) FROM RICHARDSBAY TAXI RANK ENTER KRUGER RAND ON THE ROBOT TURN LEFT JOINING BULLION BOULEVARD TURN LEFT JOINING NORTH CENTRAL ARTERI AL AND PROCEED OVER THE BRIDGE TURN RIGHT ENTER N2 PROCEED PASS MTUBATUBA AND TAKE OFF RAMP HLABISA AND NONGOMA AND TURN LEFT JOINING R6B PROCEED AND PASS GAME RESERVE ENTER CIRCLE TURN LEFT PROCEED ON R6B TO NONGOMA ENTER CIRCLE BEFORE HLABISA THEN PASS HLABISA, ENTER ANOTHER CIRCLE TURN LEFT PROCEED ON R6B TO NONGOMA AND ENTER TAXI RANK OFFLOAD AND LOAD PASSENGERS AND THEN RETURN BACK TO RICHARDS BAY |   |   |
| 12.10 | K2NPR320008820L98593 - RICHARDSBAY TO KWANGWANASE/MANGUZI<br>FROM RICHARDS TAXI RANK ENTER KRUGER RAND ON THE ROBOT TURN L<br>ARTERIAL AND PROCEED OVER THE BRIDGE TO NSELENI, TURN RIGHT JOII<br>JOIN R22 PROCEED TO HLUHLUWE PASS FIRST, SECOND AND THIRD AND T<br>RATLWAY LINE AND PROCEED WITH R22 ENTER CIRCLE BEFORE MBAZWAM<br>PROCEED PASS PHELANDABA, ENTER CIRCLE PROCEED AND ENTER THE S<br>PASSENGERS AND RETURN BACK ON THE SAME ROUTE TO RICHARDS BAY   | N N2 PRO<br>THE FOR<br>NA AND F<br>SECOND | OCEED WITH N2 AND TAKE HLUHLUWE OFF RAMP TURN RIGHT TH CIRCLE TURN LEFT PROCEED AND TURN RIGHT CROSS PROCEED PASS MBAZWANA ENTER ANOTHER CIRCLE AND |
| 12.11 | K2NPR320008820L98601 - RICHARDSBAY TO KWA-DLANGEZWA<br>FROM RICHARDSBAY TAXI ASSOCIATION JOIN KRUGER RAND TURN LEFT J<br>JOHN ROSS HIGHWAY PROCEED TO THE ROBOT BEFORE THE BRIDGE TUR<br>UNIVERSITY OFF RAMP AND TURN RIGHT PROCEEDS TO ZULULAND UNIVER<br>KWA DLANGEZWA TAXI RANK OFFLOAD AND LOAD PASSENGERS AND RETU   | N LEFT .                                  | JOINING N2 AND PROCEEDS TAKE ESIKHAWINI AND ZULULAND NTER THE TRAFFIC CIRCLE ON THE OLD N2 AND PROCEED TO   |
| 12.12 | K2NPR320008820L98609 - RICHARDSBAY TO ALTON<br>FROM RICHARDS BAY TAXI ASSOCIATION JOIN KRUGER RAND TURN LEFT J<br>GULDENGRACHT AND PROCEED TO ALTON TURN RIGHT JOINING CHALK LII<br>PASSENGERS AND RETURN BACK ON THE SAME ROUTE TO RICHARDSBAY   | NE AND                                    | TURN RIGHT JOINING GELEIRGANG OFFLOAD AND LOAD  |
| 12.13 | K2NPR320008820L98617 - RICHARDSBAY TO JUNCTION BUSINESS PARK<br>FROM RICHARDSBAY TAXI RANK JOINING KRUGER RAND ON THE ROBOT TI<br>RIGHT TO JOIN JOHN ROSS HIGHWAY (R34), TURN RIGHT ENTER TO JOHN F<br>AND RETURN BACK ON THE SAME ROUTE TO RICHARDSBAY   | JRN RIG                                   | HT JOINING BULLION BOULEVARD PROCEED TO R34 THEN TURN<br>TERCHANGE BUSINESS PARK OFFLOAD AND LOAD PASSENGERS  |



LGKZNG11-2023-JUN

**REGION: ALL** 

K2NPR320008820L98585 - RICHARDSBAY TO GERMISTON
FROM RICHARDSBAY RANK ENTER KRUGERRAND ON THE ROBOT TURN LEFT JOINING BULLION BOULEVARD AND TURN LEFT JOINING NORTH
CENTRAL ARTERIAL AND PROCEED OVER THE BRIDGE TURN ENTER N2 PROCECED PASS PONGOLA PROCEED ON N2 PASS PIET RETIEF TO ERMELO,
ENTER ERMELO ON VOORTREKKER STREET ON THE ROBOT TURN RIGHT JOINING CHURCH STREET ON THE THIRD ROBOT TURN LEFT JOIN
JOUBERT STREET PROCEED ON N17 PROCEED PASS ERMELO PLAZA AND PROCEED ON N17 PASS LEANDRA PLAZA AND PROCEED ON N17 PASS
GOSFORTH PLAZA, KEEP LEFT AND TAKE N3 GERMISTON AND PRETORIA PROCEED ON W3 GERMISTON JOIN JACK STREET AND TURN RIGHT ON
TAXI RANK ON PARK ROAD THEN TURN LEFT JOIN RANK ROAD AND PROCEED JOIN JACK STREET THEN BACK ON THE SAME ROUTE TO RICHARDS BAY TAXI RANK

KZNNRCBC601NS121601 - FROM RICHARDS BAY TAXI RANK JOIN IN KRUGER RAND PASS ROBOT CROSSING BULLION BOULEVARD AT THE ROBOT TURN LEFT JOINING PREMIUM PROMENADE PASS ROBOT PROCEED AND TURN LEFT ON THE ROBOT AND JOINING EAST CENTRAL ARTERIAL PROCEED PASS ROBOT AND ON THE ROBOT TURN RIGHT JOINING KONINGA ROAD PROCEED PASS ROBOT AND PASS 4 WAY STOP PROCEED ENTER AGRI-VILLAGE ENTER UNIT 1, 2, 3, 4, 5 AND 6 DROP OFFLOAD PASSENGERS AND LOAD PASSENGERS THEN RETURN BACK. ALTERNATIVELY, WITH KONINGA ROAD PASS 3 WAY STOP PROCEED ON THE 3 WAY STOP TURN RIGHT JOINING VIA VERBENA PROCEED PASS 3 WAY STOP PROCEED PASS 4 WAY STOP PROCEED AT THE ROBOT JOINING KRUGER RAND AND TURN LEFT ENTER THE TAXI RANK AND LOAD.



LGKZNG11-2023-JUN

**REGION: ALL** 

1) Application Number: APP0153561

3) Applicant: GM NTANZA ID NO. 8502255419084

Association: BAMBANANI TAXI ASSOCIATION(KZN)

5) Existing Licence Holder: NOT APPLICABLE

ID NO. NOT APPLICABLE

7) Type of application: NEW OPERATING LICENCE 8)

9) Vehicle Type: MINIBUS

11) Region: UGU-OGWINI

2) Gazette Number: LGKZNG11-2023-JUN

4) Applicant Address: P.O BOX 2303 MARGATE

6) Existing Licence Holder Address: NOT APPLICABLE

8) Operating Licence Number: NOTAVAILABLE10) 1 X 15 (SEATED) + 0 (STANDING)

12.1 22067A22067A00055173 - FROM BAMBANANI TAXI RANK TO POINT WITHIN THE PROVINCE OF KZN ONLY. NO PICKING UP OR SETTING DOWN OF

PASSENGERS EN ROUTE.

12.2 2206EO2206EZ00055165 - 4 PORT EDWARD / XOLO / GCILIMA ROUTE

2206E-02206E-200055165 - 4 POHT EDWARD / XOLO / GCILIMA HOUTE
PORT EDWARD TAXI RANK TOWARDS XOLO ROUTE TRIBAL AREA, PORT EDWARD / IZINGOLWENI TAR ROAD, TURN RIGHT PENDUKA TOWARDS
GCILIMA AND TOWARDS MARGATE TAXI RANK PROCEED WITH GRAVEL ROAD -PENDUKA MANZAMHLOPHE GRAVEL ROAD PROCEED PASS JABULANI
STORE D1095 GRAVEL XOLO SERVICE GRAVEL ROAD PROCEED ALONG TOWARDS GDILIMA, KWAMKHIZA STORE - DROP OFF AND PICK UP TURN
LEFT TO D1092 NKONENI, TURN AROUND AT NKONENI / TUTUKA TAXI RANK, TURN RIGHT - OKHUSHWINI GRAVEL ROAD - THOKOTHE ROAD - SERVICE
ROAD, DELIHLAZO TAXI RANK, TURN AROUND SAME ROUTE BACK.

12.3 2206EO2206EZ00194263 - GCILIMA TO MARGATE GCILIMA TAXI RANK.

FROM GCILIMA R-D MARGATE, SERVICE TURN LEFT NKAMPINI-MBAMBI HIGH SCHOOL PICK UP DROP OFF MQADI STOPPING ZONE, TURN RIGHT D203- BHOKODISA, STOP AT MHLABULUNGILE SCHOOL, THANDOKUHLE STORE/SHAKA STORE DROP OFF AND PICK UP, PROCEED ALONG D203, TURN LEFT R61 TOWARDS MARGATE, TURN LEFT AT RAMSGATE TURN OFF, TURN RIGHT AT ALFORD AVENUE, TURN LEFT IN MARINE DRIVE, TURN INTO EMOYENI TAXI RANK, RETURN SAME BACK TO GCILIMA.

12.4 2206EO2206EZ00194265 - 8.GCILIMA ROUTE TO MARGATE.

FROM GCILIMA TAXI RANK, GCILIMA ROAD, MARGATE SERVICE TURN LEFT NKAMPINI MBAMBI HIGH SCHOOL PICK UP AND DROP OFF, MQADI STOPPING ZONE TURN RIGHT D203 BHOKODISA, STOP AT MHLABULUNGILE SCHOOL, THANDOKUHLE / SHAKA STORE DROP OFF AND PICK UP, PROCEED ALONG D203, TURN LEFT AT R61 TOWARDS MARGATE, TURN LEFT AT RAMSGATE TURN OFF, TURN LEFT IN MARINE DRIVE, TURN RIGHT INTO EMOYENI TAXI RANK, AND RETURN OPPOSITE ROUTE BACK.

12.5 2206EV2206EZ00055166 - GCILIMA TO MARGATE

GCILIMA TAXI RANK, GCILIMA ROAD, MARGATE, SERVICE - TURN LEFT NKAMPINI - MBAMBI HIGH SCHOOL PICK UP AND DROP OFF, MQADI STOPPING ZONE, TURN RIGHT D203 - BHODISA, STOP AT MHLABULUNGILE SCHOOL, THANDOKUHLE / SHAKA STORE DROP OFF AND PICK UP PROCEED ALONG D203, TURN LEFT R61 TOWARDS MARGATE, TURN LEFT AT RAMSGATE TURN OFF, TURN RIGHT AT ALFORD AVENUE, TURN LEFT IN MARINE DRIVE, TURN RIGHT INTO EMOYENI TAXI RANK, RETURN OPPOSITE ROUTE BACK.

12.6 2206EV2206EZ00194264 - MVUTSHINI TO MARGATE

FROM MVUTSHINI STAR POINTS TAXI RANK, PROCEED WITH GRAVEL ROAD TO MANKUNTSHANE PICK UP AT MBHELE BUS STOP, TURN RIGHT TO D1091 AT BANGUNI STORE PICK UP BANGUNI STORE, PROCEED THEN TURN LEFT INTO GRAVEL ROAD OATLANDS TOWARDS GAMALAKHE, TURN RIGHT INTO FASCADALE ROAD TO RAMSGATE PICK UP AND DROP OFF RAMSGATE TURN LEFT WITH R620 TO MARGATE-PROCEED WITH MARINE DRIVE TURN RIGHT TO MARGATE TAXI RANK, SAME ROUTE BACK TO MVUTSHINI.

12.7 2206EZ2100CY00055167 - GCILIMA TO MARGATE TAXI RANK

FROM MARGATE TAXI RANK TURN LEFT IN R61 MARINE DRIVE PROCEED ON THE R61 TOWARDS RAMSGATE, USE OLD RAMSGATE ROAD - ROAD AT SOUTHBROOM, TURN RIGHT INTO BUSHY VALE NO.1 PROCEED ON GRAVEL ROAD COME OUT AT BUSHY VALE NO.3 D337 - MARINA BEACH, PICK UP AT GCILIMA PHATHWA HIGH SCHOOL, TURN ON THE R102MARINA BEACH, PICK AND DROP OFF ZONE AT SOUTHBROOM, TURN LEFT ON THE R102 TO RAMSGATE, TAKE RAMSGATE TURN OFF ON TOLL ROAD, TURN RIGHT AT ALFORD AVENUE, TURN LEFT IN R61 MARINE DRIVE TURN RIGHT INTO EMOYEN! TAXI RANK.

12.8 2206EZ22067A00055168 - MVUSHINI TO MARGATE

MVUSHINI ROUTE TURN LEFT INTO MARINE DRIVE, PROCEED STRAIGHT INTO MARINE DRIVE ,TURN RIGHT INTO FASCADALE ROAD TURN RIGHT INTO GRAVEL ROAD - OATSLANDS - TOWARDS GAMALAKHE, TURN RIGHT INTO D1097,TURN LEFT INTO D1091 AT BUNGANI STORE PROCEED STRAIGHT INTO GRAVEL ROAD, PICK UP AND DROP OFF AT THE STAR POINTS RANK, MVUTSHINI STOP - OFF AND PICK UP, WILTON ROAD - PROCEED LEFT STOP AT MBHELE STOP - PICK UP AND DROP OFF POINTS, TURN RIGHT MANKUTSHANE ROAD GRAVEL ,TURN AROUND AT MANKUTSHANE RANK SAME ROUTE BACK TO MARGATE.

12.9 | 2206FG21008S10055171 - PORT EDWARD TO PORT SHEPSTONE

FROM TAXI RANK TURN RIGHT IN MARINE DRIVE - R61, PROCEED WITH MARINE DRIVE TOWARDS SHELLEY BEACH, MANABA PICK UP ON MARINE DRIVE - GOLDEN MOON, DROP OFF IN MARINE DRIVE - UVONGO BUS STOP UVONGO - MARINE DRIVE PICK UP AND DROP OFF AT ST. MICHAEL-ON-SEA PROCEED MARINE DRIVE R61 TOWARDS SHELLY BEACH, STOP AT A BRIE SPIES MARINE DRIVE AT PICK UP AND DROP OFF ZONE PROCEED WITH MARINE DRIVE, STOP AND PICK UP IN MARINE DRIVE (OLD DRIVE-IN), PROCEED WITH MARINE DRIVE-PICK UP AND DROP OFF AT OLD MCDONALDS FARM, STOP AND DROP OFF AT PORT SHEPSTONE TECHNIKON PROCEED WITH THE R61 - TURN RIGHT AT QUARRY ROAD INTERSECTION, TURN LEFT IN BAZELY ROAD, TURN LEFT IN CONNER STREET, TURN RIGHT IN MCARTHUR STREET, TURN RIGHT STREET, TURN RIGHT STREET, TURN RIGHT STREET, TURN RIGHT STREET ACROSS NELSON MANDELA DRIVE INTO PORT SHEPSTONE TAXI RANK SAME ROUTE BACK.

12.10 | 2206FG22067A00194261 - PORT EDWARD TO PORT SHEPSTONE

FROM PORT EDWARD TAXI RANK TURN RIGHT TO THE ROBOT, AT THE ROBOT TURN LEFT TO R61 AND PROCEED WITH R61 TOWARDS MUNSTER PICK UP AND DROP OFF AT MUNSTER, PROCEED TO TRAFALGAR PICK UP AND DROP OFF AND PROCEED TOWARDS SAN LAMEER PICK UP AND DROP OFF MARINA BEACH PROCEED TOWARDS SOUTHBROOM BUS STOP PICK UP AND DROP. PROCEED STRAIGHT WITH R61, TURN LEFT TO ALFORD TO ROAD AND TURN RIGHT WITH ALFORD TO R620, PROCEED WITH R620 MARINE DRIVE TO MANDARA PICK UP AND DROP OFF AT MANABA BUS STOP, PROCEED WITH MARINE DRIVE UVONGO PICK UP AND DROP OFF UVONGO BUS STOP, PROCEED TO ST MICHAELS PICK UP AND DROP OFF AT ST MICHAELS, PROCEED TO SHELLY BEACH STOP AT ABRI SPIES PICK UP AND DROP OFF, PROCEED WITH MARINE DRIVE TOWARDS MC DONALDS FARM STOP AND DROP OFF PORT SHEPSTONE TECHNIKON PROCEED WITH R61 TURN RIGHT AT QUARRY ROAD INTERSECTION TURN LEFT IN BAZLEY ROAD TURN LEFT INTO CORNNER ROAD TURN RIGHT IN MC ARTHUR STREET TURN RIGHT IN DENNIS SHEPSTONE TURN LEFT IN RYDER STREET ACROSS NELSON MANDELA INTO PORT SHEPSTONE TAXI RANK SAME ROUTE BACK TO PORT EDWARD. (CHANGE OF STARTING POINT) AS PER THE DECISION OF THE BOARD.



LGKZNG11-2023-JUN

**REGION: ALL** 

12.11 2206FG2206EZ00055162 - MARGATE TO PORT EDWARD

> FROM MARGATE TAXI RANK TURN LEFT TO MARINE DRIVE, PICK UP AT VILLA DEL SOL, TURN RIGHT ALFORD AVENUE 61 - TURN LEFT R61 TOLL ROAD, PROCEED WITH TOLL THROUGH SOUTHBROOM, PICK UP AND DROP OFF SOUTHBROOM, PROCEED ALONG R620 TOWARDS PORT EDWARD, PICK UP AND DROPOFF AT SAN LAMEER, PROCEED ON THE R620 TOWARDS TRAFALGAR, PICK AND DROP OFF AT TRAFALGAR PROCEED ON THE R620 TOWARDS MUNSTER, PICK UP AND DROP OFF AT MUNSTER, PROCEED ON THE R620 PICK UP AND DROP OFF AT IZINGOLWENI TURN OFF,PROCEED R620 TOWARDS PORT EDWARDS SAME ROUTE BACK TO MARGATE.

12.12 2206FG2206FK00055163 - 2. PORT EDWARD /IZINGOLWENI/BRAEMER/MARGATE ROUTE

FROM BRAEMAR ROAD, IZINGOLWENI, PORT EDWARD, TURN LEFT INTO BRAEMAR ROAD, PROCEED ALONG BRAEMAR ROAD TOWARDS IZINGOLWENI, TURN RIGHT - GRAVEL ROAD BRAEMAR/ NZIMANDE ROAD, ENKONENI STORE-DROP OFF AND PICK UP, PROCEED ALONG GRAVEL ROAD- ENKOMENI TOWARDS NZIMANDE, PROCEED LONG PASS ENTABENI SCHOOL, PROCEED SOMBISI STORE, TURN LEFT D861 TO WOZA PROCEED TO BAMBULA TAXI RANK TONGAAT ROAD TOWARDS PORT EDWARD PROCEED PAST TONGASI SCHOOL, TONGASI TAXI RANK,BALUNA ROAD TURN RIGHT TOWARDS PORT EDWARD TAXI RANK SAME ROUTE BACK.

12.13

2206FG2206FQ00055164 - PORT EDWARD TO WOZA
FROM PORT EDWARD TAXI RANK TURN RIGHT INTO MAIN ROAD ROBOTS PROCEED R61 TOLL TOWARDS MARGATE, PROCEED R61 PAST PALM
BEACH, TURN LEFT TOWARDS IZINGOLWENI, NZIMAKWE ROAD - TAR ROAD PROCEED TO THE OLD MUNSTER ROAD – MUNSTER SHOPPING CENTRE,
TURN RIGHT INTO IZINGOLWENI GRAVEL ROAD PASS JERICO STORE, PICK UP AND DROP OFF AT GATE STORE, TONGASI ROAD D1097, TURN RIGHT
D0861 - WOZA ROAD PROCEED STRAIGHT ALONG WOZA ROAD, TURN LEFT TO PORT EDWARD TAXI RANK.

12.14 2206FG2206LS10055170 - 8, LAMONT ROUTE - MARGATE.

FROM MANKUTSHANE RANK, TURN RIGHT GRAVEL ROAD D1091, STOP MONDE HIGH SCHOOL PROCEED ALONG D1091 GRAVEL ROAD, DLAMINI STOP PICK AND DROP OFF,MTHOMBOTHI SCHOOL STOPPING ZONE PROCEED ALONG TO LUDIMOLA CLINIC – PICK AND DROP OFF ZONE, LAMONG BIG STOP - STOP OFF AND PICK UP - DIP TANK, TURN OFF TO SERVICE ROAD NOMWEMABALA, TURN RIGHT TOWARDS SUNDUZA ROAD PROCEED STRAIGHT WITH DINGSTONE GRAVEL ROAD, TURN AROUND AT SUNDUZA TAXI RANK USE THE SAME ROUTE BACK TO MARGATE TAXI RANK AND

12.15 2206FG220BGG00194259 - PORT EDWARD TO WOZA / NZIMAKWE ROUTE

> FROM PORT EDWARD TAXI RANK TURN RIGHT INTO MAIN ROAD ROBOT, PROCEED R61 TOLL TOWARDS MARGATE, PROCEED R61 PALM BEACH, TURN LEFT TOWARDS IZINGOLWENI. NZIMAKWE ROAD ---TARR ROAD, PROCEED TO MUNSTER ROAD ?MUNSTER SHOPPING CENTRE, TURN RIGHT INTO IZINGOLWENI GRAVEL ROAD PASS JERICHO STORE PICK UP AND DROP OFF AT GATE STORE, THONGASI ROAD D1097, TURN RIGHT D0861-WOZA ROAD, PROCEED STRAIGHT ALONG WOZA ROADD, TURN LEFT TO PORT EDWARD TAXI RANK

2206FG220BGG00194260 - PORT EDWARD - XOLO/ GCILIMA ROUTE 12.16

FROM PORT EDWARD / XOLO/ GCILIMA ROUTEPORT EDWARD TAXI RANK TOWARDS XOLO ROUTE TRIBAL AREA, PORT EDWARD/ IZINGOLWENI TARR ROAD, TURN RIGHT PENDUKA TOWARDS GCILIMA AND MARGATE TAXI RANK, PROCEED WITH GRAVEL ROAD --- PENDUKA MANZAMHLOPHE GRAVEL ROAD, PROCEED PASS JABULANI STORE D1095 GRAVEL XOLO SERVICE GRAVEL ROAD, PROCEED ALONG TOWARDS GCILIMA, KWA MKHIZE STORE? DROP OFF AND PICK UP, TURN LEFT TO D1092 NKOTHANENI, TURN AROUND AT NKOTHANENI/THUTHUKA TAXI RANK, TURN RIGHT OKHUSHWINI GRAVEL ROAD, THOKOTHE ROAD SERVICE DELIHLAZO TAXI RANK, TURN AROUND SAME BACK.

12.17 220BGG2206EZ00194262 - PORT EDWARD TO MARGATE.

> FROM PORT EDWARD TAXI RANK TURN RIGHT TO THE ROBOT. AT THE ROBOT. TURN LEFT TO R61 AND PROCEED WITH R61 TOWARDS MUNSTER PICK UP AND DROP OFF AT MUNSTER, PROCEED TO TRAFALGAR PICK UP AND DROP OFF AND PROCEED TOWARDS SAN LAMEER PICK UP AND DROP OFF AND PROCEED TOWARDS SAN LAMEER PICK UP AND DROP OFF, PROCEED STRAIGHT WITH R61, TURN LEFT TO ALFORD ROAD AND TURN RIGHT WITH ALFORD TO R620, PROCEED WITH R620 TO EMOYENI TAXI RANK, SAME ROUTE BACK TO THE RANK.

12.18 220BGG2206FG00194258 - PORT EDWARD / BRAEMAR/IZINGOLWENI/ MARGATE ROUTE

STARTING POINT – BREAMER ROAD, IZINGOLWENI, PORT EDWARD TURN LEFT INTO BREAMER ROAD. PROCEED ALONG BREAMER ROAD TOWARDS IZINGOLWENI, TURN RIGHT- GRAVEL ROAD BREAMER /NZIMAKWE ROAD, ENKONENI STORE- DROP OFF AND PICK UP, PROCEED ALONG GRAVEL ROAD – ENKONENI TOWARDS NZIMAKWE, PROCEED ALONG, PASS ENTABENI SCHOOL, PROCEED SOMPISI STORE, TURN LEFT D861 TO WOZA, PROCEED TO BHAMBULA TAXI RANK, THONGASI ROAD TOWARDS PORT EDWARD, PROCEED PASS THONGASI SCHOOL, THONGASI TAXI RANK, BALULA ROAD, TURN RIGHT TOWARDS PORT EDWARD TAXI RANK, SAME ROUTINE BACK

12.19 220BGY2206EZ00194266 - LAMONT ROUTE- MARGATE

FROM MANKUNTSHANE RANK, TURN RIGHT GRAVEL ROAD D1091, STOP MLONDE HIGH SCHOOL, PROCEED ALONG D1091 GRAVEL ROAD, DLAMINI STOP PICK UP AND DROP OFF, MTHOMBOTHI SCHOOL STOPPING ZONE, PROCEED ALONG TO LUDIMALA CLINIC --- PICK UP AND DROP OFF ZONE, LAMONT BIG STOP ? DROP OFF AND PICK UP ? DIP TANK, TURN OFF TO SERVICE ROAD NGWEMABALA, TURN TOWARDS SUNDUZA TAXI RANK. USE THE SAME ROUTE BACK TO MARGATE TAXI RANK AND RETURN.

12.20

KZPRERC2807320 - PORT EDWARD TO WOZA (ALTERNATIVE ROUTE)
FROM WOZA NKONENI SPORTS FIELD PROCEED TO WOZA PICK AND DROP OFF KWANDELU, PROCEED TO MSINSINI PICK AND DROP OFF, PROCEED ALONG D0861 TURN LEFT P69 DROP OFF KWAMHAMBULA, TURN RIGHT D1097, PROCEED ALONG PICK AND DROP AT THONGATHI BUS STOP, TURN RIGHT INTO R61, PROCEED TO LEISURE BAY PICK AND DROP, THEN PROCEED TO PORT EDWARD AT THE ROBOT TURN RIGHT TO IZINGOLWENI AND TURN LEFT TO PORT EDWARD TAXI RANK AND RETURN BACK USING THE SAME ROUTE.

12.21 KZPRERC2807369 - PHENDUKA TO MARGATE

NZPHERCZBUZGG - PHENDUKA TO MARGATE
FROM PHENDUKA PICK AND DROP ESIDODANENI, PROCEED ALONG WITH P732 PICK AND DROP AT MANZAMHLOPHE MPCC, PROCEED PICK AND
DROP AT THOKOTHE, PROCEED PASS OKHUSHWINI, PROCEED PICK AND DROP THOLOTHE, PROCEED PICK AND DROP OFF JABULA INN, PROCEEI
PICK AND DROP TO SOUTHBROOM, TURN LEFT WITH R620 PICK UP AND DROP OFF AT PISTOL SALOON, PROCEED TO RAMSGATE BUS STOP PICK
AND DROP, TURN RIGHT TO EMOYENI CENTRE TAXI RANK AND RETURN BACK USING THE SAME ROUTE.

12.22 KZPRERC2807418 - BRAEMAR TO MARGATE

KZPHEHC280/418 - BHAEMAR I IO MARGATIE
FROM BRAEMAR STORE TURN RIGHT TO IZINGOLWENI ROAD, TURN LEFT INTO P69 PICK UP AND DROP OFF AT GATE STORE, PROCEED TO
MUNSTER ROAD, T JUNCTION TURN LEFT OR RIGHT TO MUNSTER PICK AND DROP AT MUNSTER SHOPPING CENTER, THEN TURN LEFT INTO R61
BOTH JOIN R61, PROCEED PICK AND DROP PASS TRAFALGAR, SAN-LAMEER, PROCEED PICK AND DROP MARINA BEACH, SOUTHBROOM, PROCEED
WITH R61 PICK AND DROP, RAMSGATE NORTH OFF RAMP PASS ALFORD ROAD, TURN LEFT INTO R620 PICK AND DROP AT RAMSGATE NORTH BUS STOP, PROCEED AND TURN RIGHT EMOYENI CENTRE TAXI RANK AND RETURN BACK USING THE SAME ROUTE

KZPRERC2807467 - NKONENI TO MARGATE 12.23

FROM NKONENI OPPOSITE NKONENI SPORT FIELD PROCEED WITH D0861 PICK AND DROP KWANDELU, PROCEED MSINSINI TURN LEFT INTO P69
DROP OFF BHAMBULA TAXI RANK, PROCEED PICK AND DROP AT GATE STORE, PROCEED TO MUNSTER SHOPPING CENTRE, TURN LEFT INTO R61
PROCEED PICK AND DROP TRAFALGAR, PROCEED PICK AND DROP SAN-LAMEER, PROCEED PICK AND DROP MARINA BEACH, PROCEED PICK AND DROP OFF SOUTH BROOM, TURN LEFT R620 PICK AND DROP PISTOL SALOON, THEN PROCEED PICK AND DROP AT RAMSGATE BUS STOP, THEN PROCEED AND TURN RIGHT INTO EMOYENI CENTRE (MARGATE) TAXI RANK AND RETURN BACK USING THE SAME ROUTE.

KZPRERC2807516 - KWALATSHODA TO MARGATE 12.24

REPRENZEOTS - NWALATSHOUD IN MARGATE
FROM KWALATSHOUD PROCEED WITH LATSHOUD TURN LEFT INTO R61 PICK AND DROP MUNSTER, TRAFALGAR, SAN-LAMEER, PICK AND DROP
MARINA BEACH, PROCEED PASS SOUTHBROOM, TURN LEFT INTO R620 PICK AND DROP PASS PISTOL SALOON, PROCEED PICK AND DROP PASS
RAMSGATE BUS STOP PROCEED AND TURN RIGHT MARGATE/EMOYENI CENTRE TAXI RANK AND RETURN BACK USING THE SAME ROUTE.



LGKZNG11-2023-JUN

**REGION: ALL** 

12.25

KZPRERC2807565 - KWALATSHODA TO PORT EDWARD FROM KWALATSHODA PROCEED TO KWALATSHODA ROAD, TURN RIGHT R61, PROCEED PICK AND DROP PASS MATIRSON SQUARE, PICK AND DROP ESTUARY HOTEL, PROCEED AND TURN RIGHT AT THE ROBOT TO IZINGOLWENI ROAD, PROCEED AND TURN LEFT INTO PORT EDWARD TAXI RANK AND RETURN BACK USING THE SAME ROUTE.

KZPRERC2807810 - NOSITHE TO MARGATE 12.26

RZPHEHC28U/310 - NOSTI HE TO MARGATE
FROM EMBHOSHONGWENI (NOSTITA) PROCEED WITH D337, THEN TURN LEFT INTO OATLANDS ROAD, PROCEED TURN RIGHT TO WINGATE PICK AND
DROP, GAYRDGE CHICKEN FARM, THEN PROCEED PASS KWAMASINENGE, TURN RIGHT MARINE DRIVE PICK AND DROP, PASS MANABA PICK AND
DROP, PASS MARGATE HOTEL, PROCEED PICK AND DROP PASS KINGS VIEW, THEN TURN RIGHT INTO ERASMUS ROAD, PROCEED PASS MARGATE
POLICE STATION DROP OFF, THEN TURN LEFT INTO MARGATE /EMOYENI CENTRE TAXI RANK AND RETURN BACK USING THE SAME ROUTE.



LGKZNG11-2023-JUN

**REGION: ALL** 

Application Number: APP0153562 1)

3) Applicant: GM NTANZA ID NO. 8502255419084

Association: ZAMOKUHLE TAXI ASSSOCIATION (PORT SHEPS)

Existing Licence Holder: NOT APPLICABLE 5)

**ID NO.** NOT APPLICABLE

Gazette Number: LGKZNG11-2023-JUN 2)

4) Applicant Address: O BOX 2303 MARGATE

**Existing Licence Holder Address:** 6)

NOT APPLICABLE

Type of application: NEW OPERATING LICENCE 7)

9) Vehicle Type: MINIBUS Region: UGU-OGWINI

11)

8) **Operating Licence Number: NOTAVAILABLE** 

1 X 15 (SEATED) + 0 (STANDING) 10)

12.1 2100HE11008Z10054980 - 4. PORT SHEPSTONE TO JOHANNESBURG.

> PORT SHEPSTONE TAXI RANK TO RYDER STREET JOINING R102 TO HIBBERDENE TURN WINKELSPRUIT TO UMBUMBULU TO PIETERMARITZBURG TO N3 WEST JOHANNESBURG, INTO AND ALONG HARROW ROAD, ANDERSON STREET TO WANDERERS STREET TAXI RANK JOHANNESBURG AND

12.2 2100HE21004B10054976 - PORT SHEPSTONE TO DURBAN

> PORT SHEPSTONE ALONG RYDER STREET JOINING R102 TO HIBBERDENE LOAD HIBBERDENE, FAFA, UMKOMAAS, AMANZIMTOTI JOINING JOURNEY ROAD TO OFF LOAD ISIPHINGO, REUNION, WEMA TO BROOK STREET 61, AND RETURN TO PORT SHEPSTONE OFFLOAD, UMTHWALUME, HIBBERDENE TO PORT SHEPSTONE TAXI RANK RYDER STREET.

12.3 2100HE3202US10054979 - PORT SHEPSTONE TO MTATA

> PORT SHEPSTONE TAXI RANK TO MANDELA DRIVE ALONG N2 IZINGOLWENI- HARDING- KOKSTAD OFF LOAD MT AYLIFF, QUMBU, TSOLO, MT FREE TO UMTATA TO MADERIA STREET, AND RETURN TO PORT SHEPSTONE. OFF LOAD PADDOCK, MURCHISON, BOBOYI, MARBURG BATES DIRECT TO PORT SHEPSTONE TAXI RANK

12.4 22067A22066O10054977 - 2. PORT SHEPSTONE TO UMZINTO

PORT SHEPSTONE TAXI RANK ALONG RYDER STREET JOINING R102 TO HIBBERDEN JOINING SEZELA ROAD TO UMZINTO TAXI RANK RETURN TO PORT SHEPSTONE TAXI RANK OFF LOAD FAFA, HIBBERDENE DIRECT TO PORT SHEPSTONE TAXI RANK.

22067A22067A00054982 - FROM ZAMOKUHLE TAXI RANK TO POINT WITHIN THE PROVINCE OF KZN ONLY. NO PICKING UP OR SETTING DOWN OF 12.5

12.6 K2NPR32000882OL98009 - PORT SHEPSTONE TO KOKSTAD.

FROM APPROVED TAXI RANK PORT SHEPSTONE INTO RYDER STREET TURN RIGHT INTO NELSON MANDELA DRIVE PROCEED, TURN RIGHT INTO N2 NO PICK UP ON N2 PROCEED AND TURN INTO R56 PROCEED AND JOIN KOKSTAD MAIN ROAD RIGHT INTO HOPE STREET PROCEED TURN RIGHT INTO APPROVED TAXI RANK KOKSTAD AND OFFLOAD PASSENGERS.

RETURN ROUTE

FROM APPROVED TAXI RANK KOKSTAD LEFT INTO HOPE STREET LEFT INTO MAIN ROAD JOIN R56, NO PICK UP ON THE ROAD TURN LEFT INTO N2, PROCEED PASS MURCHISON, BHOBHOYI, MARBURG TURN LEFT INTO NELSON MANDELA DRIVE TURN LEFT INTO RYDER STREET AND INTO APPROVED TAXI RANK PORT SHEPSTONE AND OFFLOAD PASSENGERS.

12.7 K2NPR32000882OL98017 - PORT SHEPSTONE TO BIZANA

FORWARD BOLITE

FROM APPROVED TAXI RANK PORT SHEPSTONE INTO RYDER STREET TURN RIGHT INTO NELSON MANDELA DRIVE PROCEED TURN LEFT INTO QUALITY STREET AND RIGHT INTO OSCAR NERO STREET, TURN LEFT INTO N2 PROCEED AND TURN RIGHT INTO R61 NO PICKING UP OF PASSENGERS ON THE ROUTE PROCEED ALONG R61 PASS SEA VIEW, REDOUBT, PELEPELE PROCEED ALONG R61 AND LEFT INTO APPROVED TAXI RANK IN BIZANA AND OFF LOAD.

RETURN ROUTE

FROM APPROVED TAXI RANK BIZANA TURN INTO R61 PROCEED ALONG R61 NO PICKING UP PASSENGERS BEFORE REACHING PORT SHEPSTONE TAXI RANK TURN LEFT INTO N2 PROCEED TURN RIGHT INTO OSCAR NERO STREET AND TURN LEFT INTO QUALITY STREET, PROCEED TURN RIGHT INTO NELSON MANDELA DRIVE AND TURN LEFT INTO RYDER STREET AND INTO APPROVED TAXI RANK PORT SHEPSTONE AND OFF LOAD.

12.8 K2NPR32000882OL98041 - PORT SHEPSTONE TO PIETERMARITZBURG.

FORWARD ROUTE.

FROM APPROVED TAXI RANK PORT SHEPSTONE PROCEED ALONG RYDER STREET TURN LEFT INTO DENIS SHEPSTONE STREET PROCEED TURN RIGHT WOOLLY STREET PROCEED AND TURN INTO AIKEN STREET PROCEED TURN LEFT INTO R102 PROCEED TURN RIGHT INTO N2 PROCEED AND TURN LEFT INTO R603 PROCEED AND TURN RIGHT INTO N3, NO PICK UP ON ROUTE TO PIETERMARITZBURG TAKE OFF RAMP AT BHAMBATHA ROAD (OLD GREY TOWN ROAD) TURN LEFT CHURCH STREET, LEFT INTO OLD MARKET TAXI RANK, DROP PASSENGERS.

FROM CHURCH STREET NO3 INTO OLD MARKET STREET TURN INTO HENRIETTA STREET, TURN RIGHT INTO JABU NDLOVU STREET TURN LEFT INTO CHIEF ALBERT LUTHULI STREET INTO ALLEN PATON STREET, PROCEED TO N3 TURN LEFT TO UMLAAZ RD AND RIGHT TO R603 AND PROCEED WINKELSPRUIT TURN LEFT INTO N2 ON RAMP PROCEED ON N2 PASS SEZELA, IFAFA,UMTHWALUME, TURN LEFT INTO R102 PASS AT HIBBERDENE, PASS MELVILLE, UMTENTWENI AND TURN RIGHT INTO AIKEN STREET AND TURN LEFT INTO CONNOR STREET AND TURN RIGHT INTO REYNOLDS STREET AND TURN LEFT INTO DENIS SHEPSTONE STREET TURN RIGHT INTO RYDER STREET PROCEED TO APPROVED TAXI RANK IN PORT SHEPSTONE.



LGKZNG11-2023-JUN

**REGION: ALL** 

12.9 K2NPR32000882OL98049 - PORT SHEPSTONE TO LUSIKISIKI.

#### FORWARD ROUTE.

FROM APPROVED TAXI RANK PORT SHEPSTONE ALONG RYDER STREET TURN RIGHT INTO NELSON MANDELA DRIVE, PROCEED TURN LEFT INTO QUALITY STREET PROCEED TURN RIGHT INTO OSCAR NERO STREET AND TURN LEFT N2, PROCEED ALONG R61 NO PICK UP ON THE ROAD, PASS AT BHUKUZINI PROCEED AND PASS AT NHLEZI, FLAGSTAFF, PLANGWENI, NKONZO, MAGWAMBU, PHAMATHOU, THANDATHO, SAINT ELIZABETH HOSPITAL PROCEED TURN LEFT INTO APPROVED TAXI RANK LUSIKISIKI.

FROM APPROVED TAXI RANK LUSIKISIKI TURN LEFT INTO R61 NO PICK UP ON THE ROAD, PROCEED ALONG R61 NO PICK UP AT FLAGSTAFF, BIZANA PROCEED AND PASS AT REDOUBT, LUKHOLO, PELEPELE, SEA VIEW, PORT EDWARD, TONGASI, SOUTH BROOM TURN RIGHT INTO ALFODAVE TURN LEFT INTO R620, PASS MARGATE PASS SHELLY BEACH TURN LEFT INTO R103 IZOTSHA ROAD TURN RIGHT INTO R61 PROCEED AND TURN LEFT INTO N2 PROCEED, TURN RIGHT INTO OSCAR NERO STREET TURN LEFT INTO QUALITY STREET TURN RIGHT INTO NELSON MANDELA DRIVE, PROCEED AND TURN LEFT INTO RYDER STREET INTO APPROVED TAXI RANK PORT SHEPSTONE AND OFF LOAD.

K2NPR32000882OL98065 - PORT SHEPSTONE TO UMZIMKHULU. 12.10

#### FORWARD ROUTE.

FROM APPROVED TAXI RANK PORT SHEPSTONE INTO RYDER STREET TURN RIGHT INTO NELSON MANDELA DRIVE PROCEED TURN RIGHT INTO N2 AND PROCEED ALONG NO PICKING UP PASSENGERS, TURN RIGHT INTO R56 PROCEED AND PASS AT MBIZWENI HOSPITAL, PASS AT RIETVLEI PROCEED TO APPROVED TAXI RANK UMZIMKHULU AND OFF LOAD PASSENGERS.

FROM APPROVED TAXI BANK UMZIMKHULU TURN INTO R56 PROCEED ALONG R56 TURN LEFT INTO N2 PROCEED PASS HARDING PROCEED PASS AT IZINGOLWENI, MURCHISON, BHOBHOYI, MARBURG, PROCEED AND TURN LEFT INTO NELSON MANDELA DRIVE TURN LEFT INTO RYDER STREET AND INTO APPROVED TAXI RANK PORT SHEPSTONE NO PICKING UP OF PASSENGERS ON THE ROUTE TO PORT SHEPSTONE.

- KZPRERC2710153 FROM APPROVED TAXI RANK PORT SHEPSTONE INTO RYDER STREET TUM RIGHT INTO NELSON MANDELA DRIVE PROCEED TURN RIGHT INTO N2 AND PROCEED ALONG NO PICKING UP PASSENGERS, TURN RIGHT INTO R56 PROCEED AND DROP OFF AT MBIZWENI HOSPITAL, DROP OFF AT RIETFLEGH PROCEED TO APPROVED TAXI RANK UMZIMKHULU AND LOAD OFF. 12.11 FROM APPROVED TAXI RANK UMZIMKHULU TUM INTO R56 PROCEED ALONG R56 TURN. LEFT INTO N2 PROCEED PASS HARDING PROCEED DROP OFF AT IZINGOLWENI, MURCHISON, BHOBHOYI, MARBURG, PROCEED AND TUM LEFT INTO NELSON MANDELA DRIVE TURN LEFT INTO RYDER STREET AND INTO APPROVED TAXI RANK PORT SHEPSTONE NO PICKING UP OF PASSENGERS ON THE ROUTE TO PORT SHEPSTONE.
- KZPRERC2710202 FROM APPROVED TAXI RANK IN PORT SHEPSTONE ALONG RYDER STREET TURN RIGHT INTO DENIS SHEPSTONE STREET TURN LEFT INTO CONNER STREET AND RIGHT INTO BAZLEY STREET TURN RIGHT INTO N2 PROCEED AND TURN LEFT INTO R620, PROCEED AND TURN RIGHT INTO R39 DROP OFF AND PICK UP AT SOUTH COAST MALL AT SHELLY BEACH RETURN ALONG R39 AND TURN RIGHT INTO R620 PROCEED DROP OFF PASSENGERS AT SHELLY BEACH, UVONGO, MANABA, NKONGWENI PROCEED STRAIGHT ALONG R620 PROCEED AND TURN LEFT INTO APPROVED TAXI RANK IN MARGATE AND OFF LOAD. 12.12 INBOUND ROUTE

INBOUND HOUTE
FROM APPROVED TAXI RANK MARGATE TURN RIGHT INTO R620 PROCEED ALONG AND DROP OFF AT MANABA, UVONGO, SHELLY BEACH AND TURN
LEFT INTO R39 DROP OFF AND PICK UP AT SOUTH COAST MALL, RETURN ALONG R39 AND LEFT INTO R620 PROCEED AND DROP OFF AND PICK UP
AT VILLA MOYA PROCEED AND DROP OFF AT SAYIDI FET COLLEGE PROCEED AND DROP OFF PROCEED TURN RIGHT INTO N2 TURN LEFT INTO
BAZLEY STREET, DROP OFF AT PORT SHEPSTONE DISTRICT HOSPITAL PROCEED AND DROP OFF AT PORT SHEPSTONE LIBRARY, TURN RIGHT INTO
CONNOR STREET AND LEFT INTO WOOLY STREET LEFT INTO DENIS SHEPSTONE STREET AND TURN INTO RYDER STREET PROCEED INTO APPROVED TAXI RANK IN PORT SHEPSTONE.

KZPRERC2710251 - FROM APPROVED RANK IN PORT SHEPSTONE PROCEED ALONG RYDER STREET TURN LEFT INTO DENIS SHEPSTONE STREET PROCEED AND TURN RIGHT INTO WOOLY STREET AND TURN LEFT INTO CONOR STREET AND TURN RIGHT INTO AIKEN STREET, PROCEED TURN LEFT INTO R102 PROCEED TURN RIGHT INTO N2 NORTH PROCEED AND TUM LEFT ISEZELA ROAD PROCEED ALONG OFF LOAD EMALANGENI PROCEED STRAIGHT TURN RIGHT INTO APPROVED TAXI RANT AT UMZINTO.

#### INBOLIND BOLITE:

FROM APPROVED TAXI RANK IN UMZINTO TURN LEFT INTO UMZINTO MAIN ROAD PROCEED ALONG INTO SEZELA ROAD TURN RIGHT INTO N2 SOUTH PROCEED AND DROP OFF EFAFA, MTHWALUME, HIBBERDENE PROCEED ALONG R102 TURN RIGHT INTO AIKEN STREET AND TURN LEFT INTO CONOR STREET AND TURN RIGHT INTO WOOLY STREET, AND LEFT INTO DENIS SHEPSTONE STREET AND TUM RIGHT INTO RYDER STREET STRAIGHT INTO APPROVED TAXI RANK IN PORT SHEPSTONE AND OFF LOAD.

KZPRERC2710349 - FROM APPROVED TAXI RANK PORT SHEPSTONE INTO RYDER STREET TURN RIGHT INTO NELSON MANDELA DRIVE PROCEED, TURN RIGHT INTO N2 NO PICK UP ON N2 PROCEED AND TURN RIGHT INTO HLOPHE STREET (R56) PROCEED TUM RIGHT INTO APPROVED TAXI RANK 12.14 KOKSTAD AND OFF LOAD.

#### INBOUND ROUTE

FROM APPROVED TAXI RANK KOKSTAD TURN LEFT INTO HLOPHE STREET NO PICK UP ON THE ROAD TURN LEFT INTO N2, PROCEED DROP OFF AT MURCHISON, BHOBHOYI, MARBURG TURN LEFT INTO NELSON MANDELA DRIVE TURN LEFT INTO RYDER STREET AND INTO APPROVED TAXI RANK PORT SHEPSTONE AND OFF LOAD

#### 12.15 KZPRERC2808006 - PORT SHEPSTONE TO DURBAN

FORWARD ROUTE

FORWARD ROUTE:
FROM APPROVED TAXI RANK PORT SHEPSTONE PROCEED ALONG RYDER STREET TURN LEFT INTO DENIS SHEPSTONE STREET AND TURN RIGHT
INTO REYNOLDS STREET PROCCED AND TURN LEFT INTO CONNER STREET, PROCEED AND TURN RIGHT INTO AIKEN STREET JOIN R102 NORTH,
PROCEED ALONG R102 AFTER MHLUNGWA BRIDGE TURN RIGHT TO JOIN N2, PROCEED ALONG AND PASS SCOTTBURGH, PASS UMKOMAAS, PASS
AMANZIMTOTI AND TURN LEFT INTO M4, PROCEED ALONG N2 AND TURN LEFT INTO M4 OR TURN LEFT INTO JOINER ROAD, PROCEED AND OFF-LOAD
AT ISIPINGO, REUNION, MEGA CITY, WEMA AND PROCEED ALONG ANF TURN RIGHT INTO HIMALAYA ROAD AND TURN LEFT JOIN M4 PROCEED
ALONG M4 AND CROSS SMITH (ANTON LEMBEDE STREET), CROSS WEST STREET (DR PIXLEY KASEME) AND JOIN BROOK STREET, PROCEED TO
RANK 61A ON BROOK STREET OFF-LOAD PASSENGERS.

FROM APPROVED TAXI RANK 61A BROOK STREET PROCEED AND JOIN WEST STREET (DR PIXLEY KASEME) AND PROCEED TURN RIGHT INTO BROAD STREET AND TURN RIGHT INTO SMITH STREET (ANTON LEMBEDE) PROCEED TURN LEFT TO M4 SOUTH PROCEED AND JOIN N2 SOUTH, PROCEED ALONG N2 PASS UMTHWALUME, PROCEED TURN LEFT INTO R102, PROCEED PASS HIBBERDENE PROCEED ALONG R102 TURN RIGHT INTO AIKEN STREET LEFT INTO CONNOR STREET AND TURN RIGHT INTO REYNOLD STREET TURN LEFT INTO DENIS SHEPSTONE TURN RIGHT INTO RYDER STREET, PROCEED TO APPROVED TAXI RANK PORT SHEPSTONE. NO PICK-UPS ON THE ROAD BEFORE DESTINATION



LGKZNG11-2023-JUN

**REGION: ALL** 

#### KZPRERC2808055 - PORT SHEPSTONE TO UMTATA FORWARD ROUTE: 12.16

FORWARD HOUTE:
FROM PORT SHEPSTONE TAXI RANK TURN RIGHT INTO MANDELA DRIVE, PROCEED AND TURN RIGHT INTO N2, PROCEED ALONG PASS
IZINGOLWENI, HARDING, LEFT INTO N2 PASS KOKSTAD, PASS MT AYLIFF, QUMBU, TSOLO, MT FRERE PROCEED TO UMTATA INTO MADEIRA STREET
RIGHT INTO UMTATA TAXI RANK. RETURN:

FROM APPROVED TAXI RANK IN UMTATA TURN LEFT INTO MADEIRA STREET TURN RIGHT INTO N2 PROCEED ALONG N2 PASS MOUNT FRERE, TSOLO, QUMBU, MT AYLIFF, KOKSTAD, HARDING, IZINGOLWENI, MURCHISTON, BOBOYI AND PROCEED, TURN LETT INTO MANDELA DRIVE, PROCEED AND TURN LEFT INTO RYDER STREET INTO APPROVED TAXI RANK IN PORT SHEPSTONE AND OFF-LOAD.

# KZPRERC2808104 - PORT SHEPSTONE TO JOHANNESBURG FORWARD ROUTE:

FORMAND ADDIE.
FROM APPROVED TAXI RANK IN PORT SHEPSTONE PROCEED ALONG RYDER STREET TURN LEFT INTO DENIS SHEPSTON STREET AND TURN RIGHT
INTO REYNOLDS STREET, TURN LEFT INTO CONNOR STREET TURN RIGHT INTO AIKEN STREET, TURN LEFT INTO R102 PROCEED AND TURN RIGHT
INTO N2 PROCEED AND TURN LEFT INTO R603, PROCEED AND TURN RIGHT INTO N3, PROCEED PASS MONTROSE GRAGGE, PROCEED PASS
VOSLOCRUS, PROCEED INTO HARROW ROAD, ANDERSON STREET TO WANDERERS STREET INTO TAXI RANK IN JOHANNESBURG.

HELIONN:
FROM APPROVED TAXI RANK IN WANDERERS STREET TAXI RANK IN JOHANNESBURG PROCEED TO N3, PROCEED TO PIETERMARITZBURG ALONG
N3 AND TURN RIGHT INTO R603 TO UMBUMBULU TURN RIGHT INTO N2, PROCEED ALONG AND TURN LEFT INTO R102 PASS HIBBERDENE, PROCEED
TURN RIGHT INTO AIKEN STREET TURN LEFT INTO CONNOR STREET RIGHT INTO REYNOLDS STREET LEFT INTO DENIS SHEPSTONE STREET RIGHT
INTO RYDER STREET PROCEED TO APPROVED TAXI RANK IN PORT SHEPSTONE AND OFF-LOAD.

#### 12.18 KZPRERC2808153 - PORT SHEPSTONE TO UMZINTO

FORWARD ROUTE: FROM APPROVED TAXI RANK IN PORT SHEPSTONE PROCEED ALONG RYDER STREET TURN LEFT INTO DENIS SHEPSTONE STREET, PROCEED AND TURN RIGHT INTO WOOLY STREET AND TURN LEFT INTO CONNOR STREET AND TURN RIGHT INTO AIKEN STREET, PROCEED TURN LEFT INTO R102, PROCEED AND TURN RIGHT INTO N2 NORTH PROCEED AND TURN LEFT ISEZELA ROAD, PROCEED ALONG, PASS EMALANGENI, PROCEED STRAIGHT TURN RIGHT INTO APPROVED TAXI RANK AT UMZINTO.

RE TOINS.
FROM APPROVED TAXI RANK INTO UMZINTO TURN LEFT INTO UMZINTO MAIN ROAD, PROCEED ALONG INTO SEZELA ROAD, TURN RIGHT INTO N2
SOUTH PROCEED AND PASS EFAFA, MTHWALUME, HIBBERDENE, PROCEED ALONG R102 TURN RIGHT INTO AIKEN STREET AND TURN LEFT INTO
CONNOR STREET AND TURN RIGHT INTO WOOLY STREET AND LEFT INTO DENIS SHEPSTONE STREET TURN RIGHT INTO RYDER STREET STRAIGHT
INTO APPROVED TAXI RANK IN PORT SHEPSTONE AND OFF-LOAD.

#### KZPRERC2808202 - PORT SHEPSTONE TO LUSIKISIKI (NEW) 12.19

FROM APPROVED TAXI RANK PORT SHEPSTONE ALONG RYDER STREET TURN RIGHT INTO NELSON MANDELA DRIVE, PROCEED TURN LEFT INTO QUALITY STREET, PROCEED TURN RIGHT INTO OSCAR NERO STREET AND TURN LEFT N2, PROCEED ALONG R61 NO PICK UP ON THE ROAD, PASS AT BHUKUZINI PROCEED AND APSS AT NHLEZI, FLAGSTAFF, PLANGWENI, NKONZO, MAGWAMBU, PHAMATHOU, THANDATHO, SAINT ELIZABETH HOSPITAL PROCEED, TURN LEFT INTO APPROVED TAXI RANK LUSIKISIKI. RETURN:

HE IUHN:
FROM APPROVED TAXI RANK LUSIKISIKI TURN LEFT INTO R61 NO PICK UP ON THE ROAD, PROCEED ALONG R61 NO PICK UP AT FLAGSTAFF, BIZANA,
PROCEED AND PASS AT REBOUDT, LUKHOLO, PELEPELE, SEAVIEW, PORT EDWARD, TONGASI, SOUTH BROOM TURN RIGHT INTO ALFODAVE TURN
LEFT INTO R620, PASS MARGATE, PASS SHELLY BEACH TURN LEFT INTO R103 IZOTSHA ROAD TURN RIGHT INTO R61 PROCEED AND TURN LEFT INTO
N2, PROCEED, TURN RIGHT INTO OSCAR NERO STREET TURN LEFT INTO QUALITY STREET, TURN RIGHT INTO NELSON MANDELA DRIVE, PROCEED
AND TURN LEFT INTO RYDER STREET INTO APPROVED TAXI RANK PORT SHEPSTONE AND OFF-LOAD. CONDITION: THERE IS NO PICK UP IN MARGATE ON ROUTE FROM LUSIKISIKI.

#### KZPRERC2808251 - PORT SHEPSTONE TO BIZANA (NEW)

FROM APPROVED TAXI RANK PORT SHEPSTONE INTO RYDER STREET TURN RIGHT INTO NELSON MANDELA DRIVE, PROCEED TURN LEFT INTO QUALITY STREET AND RIGHT INTO NELSON MANDELA DRIVE, PROCEED TURN LEFT INTO QUALITY STREET AND RIGHT INTO OSCAR NERO STREET, TURN LEFT INTO N2, PROCEED AND TURN RIGHT INTO R61 NO PICK UP OF PASSENGERS ON THE ROUTE, PROCEED ALONG R61 PASS SEA VIEW, REDOUBT, PELEPELE, PROCEED ALONG R61 AND LEFT INTO APPROVED TAXI RANK IN BIZANA AND OFF-LOAD.

FROM APPROVED TAXI RANK BIZANA INTO R61 PROCEED ALONG R61 NO PICKING UP PASSENGERS BEFORE REACHING PORT SHEPSTONE TAXI RANK LEFT INTO N2 PROCEED TURN RIGHT INTO OSCAR NERO STREET AND TURN LEFT INTO QUALITY STREET, PROCEED TURN RIGHT INTO NELSON MANDELA DRIVE AND TURN LEFT INTO RYDER STREET AND INTO APPROVED TAXI RANK PORT SHEPSTONE AND OFF-LOAD.

#### KZPRERC2808300 - PORT SHEPSTONE TO PIETERMARITZBURG (NEW) 12.21

FORWARD:
FROM APPROVED TAXI RANK PORT SHEPSTONE PROCEED ALONG RYDER STREET TURN LEFT INTO DENIS SHEPSTONE STREET, PROCEED TURN
RIGHT WOOLY STREET, PROCEED AND TURN RIGHT INTO AIKEN STREET, PROCEED TURN LEFT INTO R102, PROCEED TURN RIGHT INTO N2,
PROCEED AND TURN LEFT INTO R603, PROCEED AND TURN RIGHT INTO N3, NO PICK UP ON ROUTE TO PIETERMARITZBURG, TAKE OFF RAMP AT
BHAMBATHA ROAD (OLD GREYTOWN ROAD) TURN LEFT CHURCH STREET, LEFT INTO OLD MARKET TAXI RANK, DROP PASSENGERS. RETURN

HE IUNN:
FROM CHURCH STREET NO.3 INTO OLD MARKET STREET TURN INTO HENRIETTA STREET, TURN RIGHT INTO JABU NDLOVU STREET TURN LEFT INTO
CHIEF ALBERT LUTHULI STREET INTO ALLEN PATON STREET, PROCEED TO N3 TURN LEFT TO UMLAAZ ROAD AND RIGHT TO R603 AND PROCEED
WINKELSPRUIT TURN LEFT INTO N2 ON RAMP PROCEED ON N2 PASS SEZELA, IFAFA, UMTHWALUME, TURN LEFT INTO R102 PASS AT HIBBERDENE,
PASS MELVILLE, UMTENTWENI AND TURN RIGHT INTO AIKEN STREET AND TURN CONNOR STREET AND TURN RIGHT INTO REYNOLDS
STREET AND TURN LEFT INTO DENIS SHEPSTONE STREET TURN RIGHT INTO RYDER STREET PROCEED TO APPROVED TAXI RANK IN PORT SHEPSTONE AND DROP OFF NO PICKING UP OF PASSENGERS ON THE WAY UNTIL REACHING APPROVED TAXI RANK IN PORT SHEPSTONE

#### 12.22 KZPRERC2808349 - PORT SHEPSTONE TO UMZIMKHULU (NEW)

FROM APPROVED TAXI RANK PORT SHEPSTONE INTO RYDER STREET TURN RIGHT INTO NELSON MANDELA DRIVE, PROCEED TURN RIGHT INTO N2
AND PROCEED ALONG, NO PICKING UP PASSENGERS, TURN RIGHT INTO R56, PROCEED AND PASS AT MBIZWENI HOSPITAL, PASS AT RIETVLEI
PROCEED TO APPROVED TAXI RANK UMZIMKHULU AND OFF-LOAD PASSENGERS.

FROM APPROVED TAXI RANK UMZIMKHULU TURN INTO R56 PROCEED ALONG R56 TURN LEFT INTO N2, PROCEED PASS HARDING, PROCEED PASS IZINGOLWENI, MURCHISON, BHOBHOYI, MARBURG, PROCEED AND TURN LEFT INTO NELSON MANDELA DRIVE TURN LEFT INTO RYDER STREET AND INTO APPROVED TAXI RANK PORT SHEPSTONE NO PICKING UP OF PASSENGERS ON THE ROUTE TO PORT SHEPSTONE.

#### 12.23 KZPRERC2808398 - PORT SHEPSTONE TO KOSTAD (NEW)

FORWARD:

FROM APPROVED TAXI RANK PORT SHEPSTONE INTO RYDER STREET TURN RIGHT INTO NELSON MANDELA DRIVE PROCEED, TURN RIGHT N2 NO PICK UP ON N2, PROCEED AND TURN INTO R56 PROCEED AND JOIN KOKSTAD MAIN ROAD RIGHT INTO HOPE STREET, PROCEED TURN RIGHT INTO APPROVED TAXI RANK KOKSTAD AND OFF-LOAD PASSENGERS.

COM APPROVED TAXI RANK KOKSTAD LEFT INTO HOPE STREET LEFT INTO MAIN ROAD JOIN R56 NO PICK UP ON THE ROAD TURN LEFT INTO N2, PROCEED PASS MURCHISON, BHOBHOYI, MARBURG TURN LEFT INTO NELSON MANDELA DRIVE, TURN LEFT INTO RYDER STREET AND INTO APPROVED TAXI RANK PORT SHEPSTONE AND OFF-LOAD PASSENGERS.



LGKZNG11-2023-JUN

**REGION: ALL** 

Application Number: APP0153563 1)

3) Applicant: GM NTANZA ID NO. 8502255419084

Association: ZAMOKUHLE TAXI ASSSOCIATION (PORT SHEPS)

Existing Licence Holder: NOT APPLICABLE 5)

**ID NO.** NOT APPLICABLE

Gazette Number: LGKZNG11-2023-JUN 2)

4) Applicant Address: O BOX 2303 MARGATE

**Existing Licence Holder Address:** 6)

NOT APPLICABLE

Type of application: NEW OPERATING LICENCE 7)

9) Vehicle Type: MINIBUS Region: UGU-OGWINI

11)

8) **Operating Licence Number: NOTAVAILABLE** 

1 X 15 (SEATED) + 0 (STANDING) 10)

12.1 2100HE11008Z10054980 - 4. PORT SHEPSTONE TO JOHANNESBURG.

> PORT SHEPSTONE TAXI RANK TO RYDER STREET JOINING R102 TO HIBBERDENE TURN WINKELSPRUIT TO UMBUMBULU TO PIETERMARITZBURG TO N3 WEST JOHANNESBURG, INTO AND ALONG HARROW ROAD, ANDERSON STREET TO WANDERERS STREET TAXI RANK JOHANNESBURG AND

12.2 2100HE21004B10054976 - PORT SHEPSTONE TO DURBAN

> PORT SHEPSTONE ALONG RYDER STREET JOINING R102 TO HIBBERDENE LOAD HIBBERDENE, FAFA, UMKOMAAS, AMANZIMTOTI JOINING JOURNEY ROAD TO OFF LOAD ISIPHINGO, REUNION, WEMA TO BROOK STREET 61, AND RETURN TO PORT SHEPSTONE OFFLOAD, UMTHWALUME, HIBBERDENE TO PORT SHEPSTONE TAXI RANK RYDER STREET.

12.3 2100HE3202US10054979 - PORT SHEPSTONE TO MTATA

> PORT SHEPSTONE TAXI RANK TO MANDELA DRIVE ALONG N2 IZINGOLWENI- HARDING- KOKSTAD OFF LOAD MT AYLIFF, QUMBU, TSOLO, MT FREE TO UMTATA TO MADERIA STREET, AND RETURN TO PORT SHEPSTONE. OFF LOAD PADDOCK, MURCHISON, BOBOYI, MARBURG BATES DIRECT TO PORT SHEPSTONE TAXI RANK

12.4 22067A22066O10054977 - 2. PORT SHEPSTONE TO UMZINTO

PORT SHEPSTONE TAXI RANK ALONG RYDER STREET JOINING R102 TO HIBBERDEN JOINING SEZELA ROAD TO UMZINTO TAXI RANK RETURN TO PORT SHEPSTONE TAXI RANK OFF LOAD FAFA, HIBBERDENE DIRECT TO PORT SHEPSTONE TAXI RANK.

22067A22067A00054982 - FROM ZAMOKUHLE TAXI RANK TO POINT WITHIN THE PROVINCE OF KZN ONLY. NO PICKING UP OR SETTING DOWN OF 12.5

12.6 K2NPR32000882OL98009 - PORT SHEPSTONE TO KOKSTAD.

FROM APPROVED TAXI RANK PORT SHEPSTONE INTO RYDER STREET TURN RIGHT INTO NELSON MANDELA DRIVE PROCEED, TURN RIGHT INTO N2 NO PICK UP ON N2 PROCEED AND TURN INTO R56 PROCEED AND JOIN KOKSTAD MAIN ROAD RIGHT INTO HOPE STREET PROCEED TURN RIGHT INTO APPROVED TAXI RANK KOKSTAD AND OFFLOAD PASSENGERS.

RETURN ROUTE

FROM APPROVED TAXI RANK KOKSTAD LEFT INTO HOPE STREET LEFT INTO MAIN ROAD JOIN R56, NO PICK UP ON THE ROAD TURN LEFT INTO N2, PROCEED PASS MURCHISON, BHOBHOYI, MARBURG TURN LEFT INTO NELSON MANDELA DRIVE TURN LEFT INTO RYDER STREET AND INTO APPROVED TAXI RANK PORT SHEPSTONE AND OFFLOAD PASSENGERS.

12.7 K2NPR32000882OL98017 - PORT SHEPSTONE TO BIZANA

FORWARD BOLITE

FROM APPROVED TAXI RANK PORT SHEPSTONE INTO RYDER STREET TURN RIGHT INTO NELSON MANDELA DRIVE PROCEED TURN LEFT INTO QUALITY STREET AND RIGHT INTO OSCAR NERO STREET, TURN LEFT INTO N2 PROCEED AND TURN RIGHT INTO R61 NO PICKING UP OF PASSENGERS ON THE ROUTE PROCEED ALONG R61 PASS SEA VIEW, REDOUBT, PELEPELE PROCEED ALONG R61 AND LEFT INTO APPROVED TAXI RANK IN BIZANA AND OFF LOAD.

RETURN ROUTE

FROM APPROVED TAXI RANK BIZANA TURN INTO R61 PROCEED ALONG R61 NO PICKING UP PASSENGERS BEFORE REACHING PORT SHEPSTONE TAXI RANK TURN LEFT INTO N2 PROCEED TURN RIGHT INTO OSCAR NERO STREET AND TURN LEFT INTO QUALITY STREET, PROCEED TURN RIGHT INTO NELSON MANDELA DRIVE AND TURN LEFT INTO RYDER STREET AND INTO APPROVED TAXI RANK PORT SHEPSTONE AND OFF LOAD.

12.8 K2NPR32000882OL98041 - PORT SHEPSTONE TO PIETERMARITZBURG.

FORWARD ROUTE.

FROM APPROVED TAXI RANK PORT SHEPSTONE PROCEED ALONG RYDER STREET TURN LEFT INTO DENIS SHEPSTONE STREET PROCEED TURN RIGHT WOOLLY STREET PROCEED AND TURN INTO AIKEN STREET PROCEED TURN LEFT INTO R102 PROCEED TURN RIGHT INTO N2 PROCEED AND TURN LEFT INTO R603 PROCEED AND TURN RIGHT INTO N3, NO PICK UP ON ROUTE TO PIETERMARITZBURG TAKE OFF RAMP AT BHAMBATHA ROAD (OLD GREY TOWN ROAD) TURN LEFT CHURCH STREET, LEFT INTO OLD MARKET TAXI RANK, DROP PASSENGERS.

FROM CHURCH STREET NO3 INTO OLD MARKET STREET TURN INTO HENRIETTA STREET, TURN RIGHT INTO JABU NDLOVU STREET TURN LEFT INTO CHIEF ALBERT LUTHULI STREET INTO ALLEN PATON STREET, PROCEED TO N3 TURN LEFT TO UMLAAZ RD AND RIGHT TO R603 AND PROCEED WINKELSPRUIT TURN LEFT INTO N2 ON RAMP PROCEED ON N2 PASS SEZELA, IFAFA,UMTHWALUME, TURN LEFT INTO R102 PASS AT HIBBERDENE, PASS MELVILLE, UMTENTWENI AND TURN RIGHT INTO AIKEN STREET AND TURN LEFT INTO CONNOR STREET AND TURN RIGHT INTO REYNOLDS STREET AND TURN LEFT INTO DENIS SHEPSTONE STREET TURN RIGHT INTO RYDER STREET PROCEED TO APPROVED TAXI RANK IN PORT SHEPSTONE.



LGKZNG11-2023-JUN

**REGION: ALL** 

12.9 K2NPR32000882OL98049 - PORT SHEPSTONE TO LUSIKISIKI.

#### FORWARD ROUTE.

FROM APPROVED TAXI RANK PORT SHEPSTONE ALONG RYDER STREET TURN RIGHT INTO NELSON MANDELA DRIVE, PROCEED TURN LEFT INTO QUALITY STREET PROCEED TURN RIGHT INTO OSCAR NERO STREET AND TURN LEFT N2, PROCEED ALONG R61 NO PICK UP ON THE ROAD, PASS AT BHUKUZINI PROCEED AND PASS AT NHLEZI, FLAGSTAFF, PLANGWENI, NKONZO, MAGWAMBU, PHAMATHOU, THANDATHO, SAINT ELIZABETH HOSPITAL PROCEED TURN LEFT INTO APPROVED TAXI RANK LUSIKISIKI.

FROM APPROVED TAXI RANK LUSIKISIKI TURN LEFT INTO R61 NO PICK UP ON THE ROAD, PROCEED ALONG R61 NO PICK UP AT FLAGSTAFF, BIZANA PROCEED AND PASS AT REDOUBT, LUKHOLO, PELEPELE, SEA VIEW, PORT EDWARD, TONGASI, SOUTH BROOM TURN RIGHT INTO ALFODAVE TURN LEFT INTO R620, PASS MARGATE PASS SHELLY BEACH TURN LEFT INTO R103 IZOTSHA ROAD TURN RIGHT INTO R61 PROCEED AND TURN LEFT INTO R2 PROCEED, TURN RIGHT INTO OSCAR NERO STREET TURN LEFT INTO QUALITY STREET TURN RIGHT INTO NELSON MANDELA DRIVE, PROCEED AND TURN LEFT INTO RYDER STREET INTO APPROVED TAXI RANK PORT SHEPSTONE AND OFF LOAD.

K2NPR32000882OL98065 - PORT SHEPSTONE TO UMZIMKHULU. 12.10

#### FORWARD ROUTE.

FROM APPROVED TAXI RANK PORT SHEPSTONE INTO RYDER STREET TURN RIGHT INTO NELSON MANDELA DRIVE PROCEED TURN RIGHT INTO N2 AND PROCEED ALONG NO PICKING UP PASSENGERS, TURN RIGHT INTO R56 PROCEED AND PASS AT MBIZWENI HOSPITAL, PASS AT RIETVLEI PROCEED TO APPROVED TAXI RANK UMZIMKHULU AND OFF LOAD PASSENGERS.

FROM APPROVED TAXI BANK UMZIMKHULU TURN INTO R56 PROCEED ALONG R56 TURN LEFT INTO N2 PROCEED PASS HARDING PROCEED PASS AT IZINGOLWENI, MURCHISON, BHOBHOYI, MARBURG, PROCEED AND TURN LEFT INTO NELSON MANDELA DRIVE TURN LEFT INTO RYDER STREET AND INTO APPROVED TAXI RANK PORT SHEPSTONE NO PICKING UP OF PASSENGERS ON THE ROUTE TO PORT SHEPSTONE.

- KZPRERC2710153 FROM APPROVED TAXI RANK PORT SHEPSTONE INTO RYDER STREET TUM RIGHT INTO NELSON MANDELA DRIVE PROCEED TURN RIGHT INTO N2 AND PROCEED ALONG NO PICKING UP PASSENGERS, TURN RIGHT INTO R56 PROCEED AND DROP OFF AT MBIZWENI HOSPITAL, DROP OFF AT RIETFLEGH PROCEED TO APPROVED TAXI RANK UMZIMKHULU AND LOAD OFF. 12.11
- FROM APPROVED TAXI RANK UMZIMKHULU TUM INTO R56 PROCEED ALONG R56 TURN. LEFT INTO N2 PROCEED PASS HARDING PROCEED DROP OFF AT IZINGOLWENI, MURCHISON, BHOBHOYI, MARBURG, PROCEED AND TUM LEFT INTO NELSON MANDELA DRIVE TURN LEFT INTO RYDER STREET AND INTO APPROVED TAXI RANK PORT SHEPSTONE NO PICKING UP OF PASSENGERS ON THE ROUTE TO PORT SHEPSTONE.
- KZPRERC2710202 FROM APPROVED TAXI RANK IN PORT SHEPSTONE ALONG RYDER STREET TURN RIGHT INTO DENIS SHEPSTONE STREET TURN LEFT INTO CONNER STREET AND RIGHT INTO BAZLEY STREET TURN RIGHT INTO N2 PROCEED AND TURN LEFT INTO R620, PROCEED AND TURN RIGHT INTO R39 DROP OFF AND PICK UP AT SOUTH COAST MALL AT SHELLY BEACH RETURN ALONG R39 AND TURN RIGHT INTO R620 PROCEED DROP OFF PASSENGERS AT SHELLY BEACH, UVONGO, MANABA, NKONGWENI PROCEED STRAIGHT ALONG R620 PROCEED AND TURN LEFT INTO APPROVED TAXI RANK IN MARGATE AND OFF LOAD. 12.12 INBOUND ROUTE

INBOUND HOUTE
FROM APPROVED TAXI RANK MARGATE TURN RIGHT INTO R620 PROCEED ALONG AND DROP OFF AT MANABA, UVONGO, SHELLY BEACH AND TURN
LEFT INTO R39 DROP OFF AND PICK UP AT SOUTH COAST MALL, RETURN ALONG R39 AND LEFT INTO R620 PROCEED AND DROP OFF AND PICK UP
AT VILLA MOYA PROCEED AND DROP OFF AT SAYIDI FET COLLEGE PROCEED AND DROP OFF PROCEED TURN RIGHT INTO N2 TURN LEFT INTO
BAZLEY STREET, DROP OFF AT PORT SHEPSTONE DISTRICT HOSPITAL PROCEED AND DROP OFF AT PORT SHEPSTONE LIBRARY, TURN RIGHT INTO
CONNOR STREET AND LEFT INTO WOOLY STREET LEFT INTO DENIS SHEPSTONE STREET AND TURN INTO RYDER STREET PROCEED INTO APPROVED TAXI RANK IN PORT SHEPSTONE.

KZPRERC2710251 - FROM APPROVED RANK IN PORT SHEPSTONE PROCEED ALONG RYDER STREET TURN LEFT INTO DENIS SHEPSTONE STREET PROCEED AND TURN RIGHT INTO WOOLY STREET AND TURN LEFT INTO CONOR STREET AND TURN RIGHT INTO AIKEN STREET, PROCEED TURN LEFT INTO R102 PROCEED TURN RIGHT INTO N2 NORTH PROCEED AND TUM LEFT ISEZELA ROAD PROCEED ALONG OFF LOAD EMALANGENI PROCEED STRAIGHT TURN RIGHT INTO APPROVED TAXI RANT AT UMZINTO.

#### INBOLIND BOLITE:

FROM APPROVED TAXI RANK IN UMZINTO TURN LEFT INTO UMZINTO MAIN ROAD PROCEED ALONG INTO SEZELA ROAD TURN RIGHT INTO N2 SOUTH PROCEED AND DROP OFF EFAFA, MTHWALUME, HIBBERDENE PROCEED ALONG R102 TURN RIGHT INTO AIKEN STREET AND TURN LEFT INTO CONOR STREET AND TURN RIGHT INTO WOOLY STREET, AND LEFT INTO DENIS SHEPSTONE STREET AND TUM RIGHT INTO RYDER STREET STRAIGHT INTO APPROVED TAXI RANK IN PORT SHEPSTONE AND OFF LOAD.

KZPRERC2710349 - FROM APPROVED TAXI RANK PORT SHEPSTONE INTO RYDER STREET TURN RIGHT INTO NELSON MANDELA DRIVE PROCEED, TURN RIGHT INTO N2 NO PICK UP ON N2 PROCEED AND TURN RIGHT INTO HLOPHE STREET (R56) PROCEED TUM RIGHT INTO APPROVED TAXI RANK 12.14 KOKSTAD AND OFF LOAD.

#### INBOUND ROUTE

FROM APPROVED TAXI RANK KOKSTAD TURN LEFT INTO HLOPHE STREET NO PICK UP ON THE ROAD TURN LEFT INTO N2, PROCEED DROP OFF AT MURCHISON, BHOBHOYI, MARBURG TURN LEFT INTO NELSON MANDELA DRIVE TURN LEFT INTO RYDER STREET AND INTO APPROVED TAXI RANK PORT SHEPSTONE AND OFF LOAD

#### 12.15 KZPRERC2808006 - PORT SHEPSTONE TO DURBAN

FORWARD ROUTE

FORWARD ROUTE:
FROM APPROVED TAXI RANK PORT SHEPSTONE PROCEED ALONG RYDER STREET TURN LEFT INTO DENIS SHEPSTONE STREET AND TURN RIGHT
INTO REYNOLDS STREET PROCCED AND TURN LEFT INTO CONNER STREET, PROCEED AND TURN RIGHT INTO AIKEN STREET JOIN R102 NORTH,
PROCEED ALONG R102 AFTER MHLUNGWA BRIDGE TURN RIGHT TO JOIN N2, PROCEED ALONG AND PASS SCOTTBURGH, PASS UMKOMAAS, PASS
AMANZIMTOTI AND TURN LEFT INTO M4, PROCEED ALONG N2 AND TURN LEFT INTO M4 OR TURN LEFT INTO JOINER ROAD, PROCEED AND OFF-LOAD
AT ISIPINGO, REUNION, MEGA CITY, WEMA AND PROCEED ALONG ANF TURN RIGHT INTO HIMALAYA ROAD AND TURN LEFT JOIN M4 PROCEED
ALONG M4 AND CROSS SMITH (ANTON LEMBEDE STREET), CROSS WEST STREET (DR PIXLEY KASEME) AND JOIN BROOK STREET, PROCEED TO
RANK 61A ON BROOK STREET OFF-LOAD PASSENGERS.

FROM APPROVED TAXI RANK 61A BROOK STREET PROCEED AND JOIN WEST STREET (DR PIXLEY KASEME) AND PROCEED TURN RIGHT INTO BROAD STREET AND TURN RIGHT INTO SMITH STREET (ANTON LEMBEDE) PROCEED TURN LEFT TO M4 SOUTH PROCEED AND JOIN N2 SOUTH, PROCEED ALONG N2 PASS UMTHWALUME, PROCEED TURN LEFT INTO R102, PROCEED PASS HIBBERDENE PROCEED ALONG R102 TURN RIGHT INTO AIKEN STREET LEFT INTO CONNOR STREET AND TURN RIGHT INTO REYNOLD STREET TURN LEFT INTO DENIS SHEPSTONE TURN RIGHT INTO RYDER STREET, PROCEED TO APPROVED TAXI RANK PORT SHEPSTONE. NO PICK-UPS ON THE ROAD BEFORE DESTINATION



LGKZNG11-2023-JUN

**REGION: ALL** 

#### 12.16

KZPRERC2808055 - PORT SHEPSTONE TO UMTATA FORWARD ROUTE:
FROM PORT SHEPSTONE TAXI RANK TURN RIGHT INTO MANDELA DRIVE, PROCEED AND TURN RIGHT INTO N2, PROCEED ALONG PASS IZINGOLWENI, HARDING, LEFT INTO N2 PASS KOKSTAD, PASS MT AYLIFF, QUMBU, TSOLO, MT FRERE PROCEED TO UMTATA INTO MADEIRA STREET RIGHT INTO UMTATA TAXI RANK. RETURN:

FROM APPROVED TAXI RANK IN UMTATA TURN LEFT INTO MADEIRA STREET TURN RIGHT INTO N2 PROCEED ALONG N2 PASS MOUNT FRERE, TSOLO, QUMBU, MT AYLIFF, KOKSTAD, HARDING, IZINGOLWENI, MURCHISTON, BOBOYI AND PROCEED, TURN LETT INTO MANDELA DRIVE, PROCEED AND TURN LEFT INTO RYDER STREET INTO APPROVED TAXI RANK IN PORT SHEPSTONE AND OFF-LOAD.

# KZPRERC2808104 - PORT SHEPSTONE TO JOHANNESBURG FORWARD ROUTE:

FORMAND ADDIE.
FROM APPROVED TAXI RANK IN PORT SHEPSTONE PROCEED ALONG RYDER STREET TURN LEFT INTO DENIS SHEPSTON STREET AND TURN RIGHT
INTO REYNOLDS STREET, TURN LEFT INTO CONNOR STREET TURN RIGHT INTO AIKEN STREET, TURN LEFT INTO R102 PROCEED AND TURN RIGHT
INTO N2 PROCEED AND TURN LEFT INTO R603, PROCEED AND TURN RIGHT INTO N3, PROCEED PASS MONTROSE GRAGGE, PROCEED PASS
VOSLOCRUS, PROCEED INTO HARROW ROAD, ANDERSON STREET TO WANDERERS STREET INTO TAXI RANK IN JOHANNESBURG.

HELIONN:
FROM APPROVED TAXI RANK IN WANDERERS STREET TAXI RANK IN JOHANNESBURG PROCEED TO N3, PROCEED TO PIETERMARITZBURG ALONG
N3 AND TURN RIGHT INTO R603 TO UMBUMBULU TURN RIGHT INTO N2, PROCEED ALONG AND TURN LEFT INTO R102 PASS HIBBERDENE, PROCEED
TURN RIGHT INTO AIKEN STREET TURN LEFT INTO CONNOR STREET RIGHT INTO REYNOLDS STREET LEFT INTO DENIS SHEPSTONE STREET RIGHT
INTO RYDER STREET PROCEED TO APPROVED TAXI RANK IN PORT SHEPSTONE AND OFF-LOAD.

#### 12.18 KZPRERC2808153 - PORT SHEPSTONE TO UMZINTO

FORWARD ROUTE: FROM APPROVED TAXI RANK IN PORT SHEPSTONE PROCEED ALONG RYDER STREET TURN LEFT INTO DENIS SHEPSTONE STREET, PROCEED AND TURN RIGHT INTO WOOLY STREET AND TURN LEFT INTO CONNOR STREET AND TURN RIGHT INTO AIKEN STREET, PROCEED TURN LEFT INTO R102, PROCEED AND TURN RIGHT INTO N2 NORTH PROCEED AND TURN LEFT ISEZELA ROAD, PROCEED ALONG, PASS EMALANGENI, PROCEED STRAIGHT TURN RIGHT INTO APPROVED TAXI RANK AT UMZINTO.

RE TOINS.
FROM APPROVED TAXI RANK INTO UMZINTO TURN LEFT INTO UMZINTO MAIN ROAD, PROCEED ALONG INTO SEZELA ROAD, TURN RIGHT INTO N2
SOUTH PROCEED AND PASS EFAFA, MTHWALUME, HIBBERDENE, PROCEED ALONG R102 TURN RIGHT INTO AIKEN STREET AND TURN LEFT INTO
CONNOR STREET AND TURN RIGHT INTO WOOLY STREET AND LEFT INTO DENIS SHEPSTONE STREET TURN RIGHT INTO RYDER STREET STRAIGHT
INTO APPROVED TAXI RANK IN PORT SHEPSTONE AND OFF-LOAD.

#### KZPRERC2808202 - PORT SHEPSTONE TO LUSIKISIKI (NEW) 12.19

FROM APPROVED TAXI RANK PORT SHEPSTONE ALONG RYDER STREET TURN RIGHT INTO NELSON MANDELA DRIVE, PROCEED TURN LEFT INTO QUALITY STREET, PROCEED TURN RIGHT INTO OSCAR NERO STREET AND TURN LEFT N2, PROCEED ALONG R61 NO PICK UP ON THE ROAD, PASS AT BHUKUZINI PROCEED AND APSS AT NHLEZI, FLAGSTAFF, PLANGWENI, NKONZO, MAGWAMBU, PHAMATHOU, THANDATHO, SAINT ELIZABETH HOSPITAL PROCEED, TURN LEFT INTO APPROVED TAXI RANK LUSIKISIKI. RETURN:

HE IUHN:
FROM APPROVED TAXI RANK LUSIKISIKI TURN LEFT INTO R61 NO PICK UP ON THE ROAD, PROCEED ALONG R61 NO PICK UP AT FLAGSTAFF, BIZANA,
PROCEED AND PASS AT REBOUDT, LUKHOLO, PELEPELE, SEAVIEW, PORT EDWARD, TONGASI, SOUTH BROOM TURN RIGHT INTO ALFODAVE TURN
LEFT INTO R620, PASS MARGATE, PASS SHELLY BEACH TURN LEFT INTO R103 IZOTSHA ROAD TURN RIGHT INTO R61 PROCEED AND TURN LEFT INTO
N2, PROCEED, TURN RIGHT INTO OSCAR NERO STREET TURN LEFT INTO QUALITY STREET, TURN RIGHT INTO NELSON MANDELA DRIVE, PROCEED
AND TURN LEFT INTO RYDER STREET INTO APPROVED TAXI RANK PORT SHEPSTONE AND OFF-LOAD. CONDITION: THERE IS NO PICK UP IN MARGATE ON ROUTE FROM LUSIKISIKI.

#### KZPRERC2808251 - PORT SHEPSTONE TO BIZANA (NEW)

FROM APPROVED TAXI RANK PORT SHEPSTONE INTO RYDER STREET TURN RIGHT INTO NELSON MANDELA DRIVE, PROCEED TURN LEFT INTO QUALITY STREET AND RIGHT INTO NELSON MANDELA DRIVE, PROCEED TURN LEFT INTO QUALITY STREET AND RIGHT INTO OSCAR NERO STREET, TURN LEFT INTO N2, PROCEED AND TURN RIGHT INTO R61 NO PICK UP OF PASSENGERS ON THE ROUTE, PROCEED ALONG R61 PASS SEA VIEW, REDOUBT, PELEPELE, PROCEED ALONG R61 AND LEFT INTO APPROVED TAXI RANK IN BIZANA AND OFF-LOAD.

FROM APPROVED TAXI RANK BIZANA INTO R61 PROCEED ALONG R61 NO PICKING UP PASSENGERS BEFORE REACHING PORT SHEPSTONE TAXI RANK LEFT INTO N2 PROCEED TURN RIGHT INTO OSCAR NERO STREET AND TURN LEFT INTO QUALITY STREET, PROCEED TURN RIGHT INTO NELSON MANDELA DRIVE AND TURN LEFT INTO RYDER STREET AND INTO APPROVED TAXI RANK PORT SHEPSTONE AND OFF-LOAD.

#### KZPRERC2808300 - PORT SHEPSTONE TO PIETERMARITZBURG (NEW) 12.21

FORWARD:
FROM APPROVED TAXI RANK PORT SHEPSTONE PROCEED ALONG RYDER STREET TURN LEFT INTO DENIS SHEPSTONE STREET, PROCEED TURN
RIGHT WOOLY STREET, PROCEED AND TURN RIGHT INTO AIKEN STREET, PROCEED TURN LEFT INTO R102, PROCEED TURN RIGHT INTO N2,
PROCEED AND TURN LEFT INTO R603, PROCEED AND TURN RIGHT INTO N3, NO PICK UP ON ROUTE TO PIETERMARITZBURG, TAKE OFF RAMP AT
BHAMBATHA ROAD (OLD GREYTOWN ROAD) TURN LEFT CHURCH STREET, LEFT INTO OLD MARKET TAXI RANK, DROP PASSENGERS.

HE IUNN:
FROM CHURCH STREET NO.3 INTO OLD MARKET STREET TURN INTO HENRIETTA STREET, TURN RIGHT INTO JABU NDLOVU STREET TURN LEFT INTO
CHIEF ALBERT LUTHULI STREET INTO ALLEN PATON STREET, PROCEED TO N3 TURN LEFT TO UMLAAZ ROAD AND RIGHT TO R603 AND PROCEED
WINKELSPRUIT TURN LEFT INTO N2 ON RAMP PROCEED ON N2 PASS SEZELA, IFAFA, UMTHWALUME, TURN LEFT INTO R102 PASS AT HIBBERDENE,
PASS MELVILLE, UMTENTWENI AND TURN RIGHT INTO AIKEN STREET AND TURN CONNOR STREET AND TURN RIGHT INTO REYNOLDS
STREET AND TURN LEFT INTO DENIS SHEPSTONE STREET TURN RIGHT INTO RYDER STREET PROCEED TO APPROVED TAXI RANK IN PORT SHEPSTONE AND DROP OFF NO PICKING UP OF PASSENGERS ON THE WAY UNTIL REACHING APPROVED TAXI RANK IN PORT SHEPSTONE

#### KZPRERC2808349 - PORT SHEPSTONE TO UMZIMKHULU (NEW)

FROM APPROVED TAXI RANK PORT SHEPSTONE INTO RYDER STREET TURN RIGHT INTO NELSON MANDELA DRIVE, PROCEED TURN RIGHT INTO N2
AND PROCEED ALONG, NO PICKING UP PASSENGERS, TURN RIGHT INTO R56, PROCEED AND PASS AT MBIZWENI HOSPITAL, PASS AT RIETVLEI
PROCEED TO APPROVED TAXI RANK UMZIMKHULU AND OFF-LOAD PASSENGERS.

FROM APPROVED TAXI RANK UMZIMKHULU TURN INTO R56 PROCEED ALONG R56 TURN LEFT INTO N2, PROCEED PASS HARDING, PROCEED PASS IZINGOLWENI, MURCHISON, BHOBHOYI, MARBURG, PROCEED AND TURN LEFT INTO NELSON MANDELA DRIVE TURN LEFT INTO RYDER STREET AND INTO APPROVED TAXI RANK PORT SHEPSTONE NO PICKING UP OF PASSENGERS ON THE ROUTE TO PORT SHEPSTONE.

#### 12.23 KZPRERC2808398 - PORT SHEPSTONE TO KOSTAD (NEW)

FORWARD:

FROM APPROVED TAXI RANK PORT SHEPSTONE INTO RYDER STREET TURN RIGHT INTO NELSON MANDELA DRIVE PROCEED, TURN RIGHT N2 NO PICK UP ON N2, PROCEED AND TURN INTO R56 PROCEED AND JOIN KOKSTAD MAIN ROAD RIGHT INTO HOPE STREET, PROCEED TURN RIGHT INTO APPROVED TAXI RANK KOKSTAD AND OFF-LOAD PASSENGERS.

-ROM APPROVED TAXI RANK KOKSTAD LEFT INTO HOPE STREET LEFT INTO MAIN ROAD JOIN R56 NO PICK UP ON THE ROAD TURN LEFT INTO N2, PROCEED PASS MURCHISON, BHOBHOYI, MARBURG TURN LEFT INTO NELSON MANDELA DRIVE, TURN LEFT INTO RYDER STREET AND INTO APPROVED TAXI RANK PORT SHEPSTONE AND OFF-LOAD PASSENGERS.



LGKZNG11-2023-JUN

**REGION: ALL** 

3) Applicant: B SHANGE

ID NO. 4705185190089
Association: OLD ESHOWE ROAD TAXI ASSOCIATION

Existing Licence Holder: NOT APPLICABLE 5) **ID NO.** NOT APPLICABLE

Type of application: NEW OPERATING LICENCE

Vehicle Type: MINIBUS 9)

7)

Region: KING CETSHWAYO 11)

2) Gazette Number: LGKZNG11-2023-JUN

**Applicant Address:** 4) PO BOX 1228 EMPANGENI RAIL

Existing Licence Holder Address: NOT APPLICABLE 6)

Operating Licence Number: LGKZN0703001095 8)

1 X 15 (SEATED) + 0 (STANDING) 10)

2207XJ2207XJ00051587 - OLD ESHOWE TO EMPANGENIE (EKUPHUMULENI)
FROM OLD ESHOWE,PICK AND DROPS EMHLALINI, ENKWALINI, KWAQHAMUKA, MSUNDUZI, NCEKWANE, NTSHIDI, QEDUSIZI, DLAMU,
MATSHAMNYAMA DROP PASSENGERS TO BOXER RANK RETURN DOING THE SAME. 12.1

12.2 22071T2207XJ10051588 - OLD ESHOWE (MEVAMHLOPHE) TO EMPANGENI

> BINGOMA, ESIPHETHWINI, ENQATHAYI,KWAMSWELI, KHELI,QHUBANDABA, MANKWANYANENI, DIPHINI, SUNDWINI, MEVAMHLOPHE DIRECT AND RETURN DOING PICK AND DROPS TO BOXER RANK EMPANGENI.

12.3 22071T2207XJ10051590 - OLD ESHOWE (NQOLENI) TO EMPANGENI

BHOFANISI, DLANGUBO, FASIMBA, KWAMTHEMBU, MNQADAYI, NOMNYAKA, OYEMENI, NGODINI, MAKHEHLE, NTSHELUNTSHELU, MNGAMPONDO TO BOXER RANK, EMPANGENI DIRECT AND RETURN AND DROP DOING THE SAME.

ALTERNATIVE ROUTE TO EMPANGENI.

TURN LEFT WEIGHTMON, STRAIGHT ALONG BIYELA STREET, TURN RIGHT BRYNE STREET, DROP OFF PASSENGERS, BACK TO THE RANK.



LGKZNG11-2023-JUN

**REGION: ALL** 

Application Number: APP0154437 1)

3) Applicant: AMEER KALOO AND SONS AMEER KALOO AND SONS

ID NO. 1988/009361/23
Association: NOT AVAILABLE

Existing Licence Holder: NOT APPLICABLE 5)

**ID NO.** NOT APPLICABLE

Gazette Number: LGKZNG11-2023-JUN 2)

4) Applicant Address: **VERULAM** 

**Existing Licence Holder Address:** 6)

Operating Licence Number: 1275521

NOT APPLICABLE

Type of application: NEW OPERATING LICENCE 7)

9) Vehicle Type: BUS

Region: ETHEKWENI AND ILEMBE

1 X 36+ (SEATED) + 0 (STANDING) 10)

11)

12.1

KZPRERC2891257 - VARIOUS BUS ROUTES – AMEER KALOO AND SONS CC PASSENGERS AND THEIR PERSONAL EFFECTS: FROM BUS STOP OPPOSITE HOUSE B.131 COTTONWOOD DRIVE TRENANCE PARK PHASE 3, VERULAM (MAGISTERIAL DISTRICT OF INANDA TO

FROM BUS STOP OPPOSITE HOUSE B.131 COTTONWOOD DRIVE TRENANCE PARK PHASE 3, VERULAM (MAGISTERIAL DISTRICT OF INANDA TO SOLIDERSWAY BUS RANK DURBAN) (MAGISTERIAL DISTRICT OF DURBAN) AND RETURN.
FROM BUS STOP OPPOSITE HOUSE 131, COTTONWOOD DRIVE, TRENANCE PARK PHASE 3, VERULAM MAGISTERIAL DISTRICT OF INANDA PROCEED ALONG COTTONWOOD DRIVE TO JUNCTION WITH MADRONA DRIVE, TURN RIGHT ALONG MADRONA DRIVE TO JUNCTION WITH COTTONWOOD DRIVE TO JUNCTION WITH ROAD 93, TURN RIGHT ALONG ROAD 93 TO JUNCTION WITH ROAD 2, TURN RIGHT ALONG ROAD 93 TO JUNCTION WITH ROAD 2, TURN RIGHT ALONG ROAD 2 AND PROCEED INTO AND ALONG ROAD 94 TO JUNCTION WITH ROAD M4 (398) PROCEED SOUTH ON ROAD M4 (398) INTO AND ALONG LEO BOYD HIGHWAY, CONTINUE ALONG LEO BOYD HIGHWAY INTO AND ALONG NORTHERN FREEWAY, CONTINUE INTO AND ALONG STANGER STREET, CONTINUE ALONG STANGER PRINCE ALFED STREET, RIGHT ALONG ORDINANCE ROADLEFT INTO SOLDIERS WAYINTO SOLDIERS WAY BUS RANK AND RETURN FROM BUS RANK ALONG SOLDIERS WAYINTO AND ALONG FIELD STREET, CONTINUE ALONG ALBERT STREET INTO AND ALONG CLO FORT ROAD, CONTINUE ALONG OLD FORT ROAD INTO AND ALONG STANGER STREET INTO AND ALONG LOOR ONTHERN FREE WAY INTO AND ALONG LEO BOYD HIGHWAY AND CONTINUE AS PER FORWARD JOURNEY.

TOTAL DISTANCE: 37 KILOMETERS.
FORWARD JOURNEY:
FROM VERULAM BUS RANK PROCEED VIA IRELAND STREET, ROAD 79, ROAD MR96, NATIONAL HIGHWAY (N2), MAIN ROAD 398 (R627), LIGHTHOUSE

8)

FORM VERTULAM BUS RANK PROCEED VIA IRELAND STREET, ROAD 79, ROAD MR96, NATIONAL HIGHWAY (N2), MAIN ROAD 398 (R627), LIGHTHOUSE ROAD, TANAGAR WAY (UMHLANGA ROCKS TERMINUS) LAGOON DRIVE, OCEAN WAY, RIDGE ROAD, LIGHTHOUSE ROAD, ACROSS NATIONAL HIGHWAY (N2) INTO UMHLANGA ROCKS DRIVE (ROAD 92) PROCEED ACROSS ROAD 94 AND TURN LEFT INTO ADDISON DRIVE, ALONG ADDISON DRIVE TURN LEFT INTO WILLIAM CAMBELL DRIVE AND PROCEED ALONG THIS ROAD TO THE TERMINUS AT LA LUCIA MALL.

RETURN JOURNEY: FROM LA LUCIA MALL TERMINUS TO VERULAM BUS RANK VIA WILLIAM CAMBELL DRIVE, ADDISON DRIVE, UMHLANGA ROCKS DRIVE 9ROAD 92) ACROSS NATIONAL HIGHWAY (N2) SPUR INTO UMHLANGA ROCKS VIA ROUTE MENTIONED IN FORWARD JOURNEY, RETURN TO MAIN ROAD 398 (R627) AND PROCEED ALONG MAIN ROAD 398 (R627), NATIONAL HIGHWAY (N2) ROAD MR96, ROAD 79 AND IRELAND STREET TO TERMINUS IN

IRELAND STREET.
SUBJECT TO THE CONDITIONS THAT ON THE FORWARD TRIPS BETWEEN VERULAM AND LA LUCIA MALL NO PASSENGERS BE SET DOWN BETWEEN SUBJECT TO THE CONDITIONS THAT ON THE PORWARD THIPS BETWEEN VERULAM AND A LUCIA MALL NO PASSENGERS BE SET DOWN BETWEEN VERULAM AND THE INTERSECTION OF THE NATIONAL HIGHWAY NZ AND ROAD R627 AND ON THE RETURN TRIPS BETWEEN LA LUCIA MALL AND VERULAM NO PASSENGERS SHALL BE PICKED UP BETWEEN THE SAID RESTRICTION POINT AND VERULAM.
PASSENGERS AND THEIR PERSONAL EFFECTS: FROM EKUPHAKAMENI STORE TO VERULAM BUS RANK AND RETURN.

ROUTE DESCRIPTION: FROM EKUPHAKAMENI STORE SITUATED ON ROAD 93, 3.5KILOMETERS FROM INANDA POLICE STATION PROCEED NORTH EAST ALONG R93 FROM EKUPHAKAMENI STORE SITUATED ON ROAD 93, 3.5KILOMETERS FROM INANDA POLICE STATION PROCEED NORTH EAST ALONG R93,
PASSING INANDA POLICE STATION, TAFULENI, WYLD MEMORIAL SCHOOL, PARUK STORE, CHUBBY'S GARAGE, CROSS OVER R102 (ROAD 2/1) THEN
TURN INTO IRELAND STREET ALONG IRELAND STREET CROSS OVER TODD STREET AND CONTINUE ALONG IRELAND STREET INTO VERULAM BUS
RANK AND RETURN TO EKUPHAKAMENI STORE AS ON THE FORWARD JOURNEY.
SUBJECT TO THE CONDITION THAT ON FORWARD TRIPS TO VERULAM NO PASSENGERS BE SET DOWN AT OR BEFORE REACHING INANDA POLICE
STATION AND ON THE RETURN TRIP TO EKUPHAKAMENI STORE NO PASSENGERS BE PICKED UP AT OR AFTER PASSING INANDA POLICE STATION.
PERSONS WHO HAVEORGANISED THEMSELVES INTO A GROUP AND THEIR PERSONAL EFFECTS:
FROM VERULAM BUS RANK TO POINTS WITHIN AN AREA WITH A RADIUS OF 160 (ONE HUNDRED AND SIXTY) KILOMETERS FROM VERULAM BUS RANK

AND RETURN.

SUBJECT TO THE EXPLICIT CONDITION THAT THE CONVEYANCE OF SUCH A GROUP OF PERSONS MAY ONLY BE UNDERTAKEN IF THE SAME
GROUPOF PERSONS UNDERTAKE THE FORWARD AND THE RETURN JOURNEY AS A PARTY FOR THE EXCLUSIVE MUTUAL PURPOSE TO ATTEND ONE OR MORE OF THE FOLLOWING OCCASIONS:

(I) A WEDDING

(II) A FUNERAL

(III) A RELIGIOUS GATHERING (IV) A SPORTS MEETING, EITHER AS COMPETITORS OR AS SPECTATORS (V) A PICNIC OR ANY OTHER SIMILAR FORM OF ORGANISED AMUSEMENTS OR RECREATION.

PASSENGERS AND THEIR PERSONAL EFFECTS FROM GUMEDE'S STORE TO VERULAM BUS RANK VIA PUCKREE'S STORE, K.P NAICKERS STORE, CHUBBY'S GARAGE, BALDEO'S HOUSE, VERULAM.
ROUTE SCHEDULE:
PASSENGERS AND THEIR EPRSONAL EFFECTS:
FROM VERULAM BUS RANK TO MCHUNU'S STORE ALONG NORTH COAST ROAD AND INANDA ROAD VIA BALDEO'S HOUSE, AMAOUTI BUS STOP AND

RETURN.
ROUTE SCHEDULE

PASSENGERS AND THEIR PERSONAL EFFECTS BETWEEN VERULAM AND LA LUCIA VIA UMHLANGA ROCKS ALONG THE FOLLOWING ROUTE: ROUTE SCHEDULE:

PASSENGERS AND THEIR PERSONAL EFFECTS FROM VERULAM BUS RANK TO AMEERKALLO'S STORE ALONG NORTH COAST ROAD AND INANDA ROAD VIA BALDOE'S HOUSE, AMOUTI BUS STOP AND RETURN. ROUTE SCHEDULE:

PASSENGERS AND THEIR PERSONAL EFFECTS: AMEERKALLO'S STORE TO VERULAM BUS RANK, VIA HARIPARSADH'S STORE, PARUK'S STORE, K.P. NAICKERS STORE CHUBBY GARAGE, BALDOE'S HOUSE VERULAM STATION AND RETURN ALL VIA INANDA ROAD. PROPOSED ADDITIONAL AUTHORITY EXISTING AUTHORITY

EXISTING AUTHORITY
FROM VERULAM BUS RANK PROCEED TO UMHLANGA ROCKS TERMINUS VIA IRELAND STREET, ROAD 79, ROAD MR96, NATIONAL HIGHWAY N2, ROAD R627, LIGHTHOUSE ROAD AND TANAGER WAY TO TERMINUS IN TANAGER WAY.
PROPOSED ADDITIONAL AUTHORITY
ROUTE 1: FROM VERULAM BUS RANK TO UMHLANGA ROCKS VIA OTTAWA, SIBAYA, GATEWAY AND RETURN.
FROM VERULAM BUS RANK TURN RIGHT INTO IRELAND STREET PROCEED INTO M27, ALONG M27, TURN RIGHT INTO R79
(OLD NORTH COAST ROAD) TO ARRIVE AT OTTAWA, PICK UP PASSENGERS IN OTTAWA AT BUS STOPS AND CONTINUE ALONG OL NORTH COAST
RANK TO ARRIVE AT JUNCTION R102, PHOENIX HIGHWAY AND M41, TURN LEFT INTO M41, ALONG M41 TURN LEFT INTO N2 NORTH BOUND, ALONG N2
NORTH TURN LEFT INTO SLIPWAY TO SIBAYA DRIVE, ALONG SIBAYA DRIVE ENTER RIGHT INTO SIBAYA CASINO BUS PARKING AREA, PICK UP AND
SET DOWN PASSENGERS, TURN AROUND TO ARRIVE AT SIBAYA DRIVE, ALONG SIBAYA DRIVE ARRIVE AT N2 SOUTH BOUND, ALONG NS SOUTH TURN
LEFT INTO SLIPWAY TO M41, TURN LEFT INTO M41, ALONG M41 TURN LEFT TO SLIPWAY INTO UMHLANGA ROCKS DRIVE, TURN LEFT INTO
UMHLANGA ROCKS DRIVE ALONG UMHLANGA ROCKS DRIVE AT GATEWAY SET DOWN PASSENGERS AT BUS STOPS AND PROCEED INTO



LGKZNG11-2023-JUN

**REGION: ALL** 

LIGHTHOUSE ROAD, ALONG LIGHTHOUSE ROAD TURN LEFT INTO TANAGER WAY, ALONG TANAGER WAY INTO UMHLANGA ROCKS BUS RANK IN TANAGER WAY, RETURN TO VERULAM BUS RANK VIA TANAGER WAY RIGHT INTO LAGOON DRIVE RIGHT INTO LIGHTHOUSE ROAD AND CONTINUE AS PER FORWARD JOURNEY.

FROM VERULAM BUS BANK TO LIMHI ANGA BOCKS VIA M27 M4 SIBAYA GATEWAY AND BETLIBN

FROM VERULAM BUS RANK TURN RIGHT INTO IRELAND STREET, ALONG IRELAND STREET PROCEED INTO M27, ALONG M27 TURN RIGHT INTO M4, ALONG M4 TURN RIGHT INTO M5, ALONG M4 TURN RIGHT INTO M5, ALONG M4 TURN RIGHT INTO SIBAYA DRIVE, ALONG SIBAYA DRIVE TURN LEFT INTO SIBAYA CASINO BUS PARKING AREA. PICK UP AND SET DOWN PASSENGERS, TURN AROUND TO ARRIVE AT SIBAYA DRIVE, TURN LEFT INTO SIBAYA DRIVE TO ARRIVE AT N2 SOUTH BOUND, ALONG M2 SOUTH TURN LEFT INTO SIPWAY TO UMHLANGA ROCKS DRIVE, ALONG UMHLANGA ROCKS DRIVE AT GATEWAY SET DOWN PASSENGERS AT BUS STOPS AND PROCEED TO LIGHTHOUSE ROAD, ALONG LIGHTHOUSE ROAD TURN LEFT INTO TANAGER WAY, ALONG TANAGER WAY, INTO UMHLANGA ROCKS BUS RANK IN TANAGER WAY RETURN TO VERULAM BUS RANK VIA TANAGER WAY SIGHT INTO LIGHTHOUSE ROAD TO CONTINUE AS PER EORDWARD IN LIBINEY. WAY RIGHT INTO LAGOON DRIVE, RIGHT INTO LIGHTHOUSE ROAD AND CONTINUE AS PER FORWARD JOURNEY CHARTER SERVICE

FROM SUB 116 OF FARM INANDA TO 818 TO A PRE-ARRANGED PICK-UP POINT WITHIN THE METROPOLITAN AREA OF ETHEKWINI AND FROM SUCH POINTS TO POINTS WITHIN THE REPUBLIC OF SOUTH AFRICA AND RETURN PERSONS AND THEIR PERSONAL EFFECTS:

FROM TRENANCE PARK PHASE 3, TRENANCE PARK PHASE 1, MOUNTVIEW TOWNSHIP VERULAM TO SOLDIERS WAY BUS RANK IN DURBAN

FROM TREMANCE PARK PHASE 3, THENANCE PARK PHASE 1, MOUNT VIEW TOWNSHIP VENOLAMI TO SOLDIERS WAT BOSTRIKEN DOTION:
ROUTE DESCRIPTION:
FROM BUS STOP OPPOSITE HOUSE NUMBER 13, COTTONWOOD DRIVE, TRENANCE PARK PHASE 3, VERULAM, MAGISTERIAL DISTRICT OF INANDA, PROCEED ALONG COTTONWOOD DRIVE TO JUNCTION WITH MADRONA DRIVE TO JUNCTION WITH COTTONWOOD DRIVE, TURN RIGHT INTO COTTONWOOD DRIVE, ALONG COTTONWOOD DRIVE, TURN RIGHT INTO COTTONWOOD DRIVE, ALONG COTTONWOOD DRIVE TURN RIGHT INTO LINK ROAD, PROCEED ALONG LINK ROAD INTO TRENANCE DRIVE, TURN RIGHT INTO MARULA CIRCLE, ALONG MARULA CIRCLE PROCEED SOUTH THEN EAST AND THEN NORTH AND WEST TO JUNCTION WITH MARULA CIRCLE THEN TURN RIGHT INTO MARULA CIRCLE ALONG MARULA CIRCLE TURN INTO MAPLE DRIVE THEN TO MARULA CIRCLE ALONG MARULA CIRCLE TURN INTO MAPLE DRIVE THEN THE ALONG TO THE ALONG TO TENANCE DRIVE ALONG THENANCE DRIVE THEN ALONG THE RIGHT INTO ROAD 16 ALONG ROAD 16, ALONG ROAD 16 TURN MAPLE DRIVE TURN LEFT INTO TRENANCE DRIVE, ALONG TRENANCE DRIVE TURN RIGHT INTO ROAD 16 ALONG ROAD 16, ALONG ROAD 16 TURN RIGHT MR 93 ALONG MR93 TURN RIGHT INTO JACARANDA DRIVE (MOUNT VIEW TOWNSHIP), ALONG JACARANDA DRIVE TURN LEFT INTO BRIDGEFORD DRIVE, ALONG BRIDGEFORD DRIVE, ALONG BRIDGEFORD DRIVE TURN LEFT INTO KATZKOP DRIVE, ALONG KATZKOP DRIVE TURN LEFT INTO AMORA DRIVE, ALONG BRIDGEFORD DRIVE, ALONG BRIDGEFORD DRIVE TURN LEFT INTO KATZKOP DRIVE, ALONG KATZKOP DRIVE TURN LEFT INTO AMORA DRIVE, ALONG AMORO DRIVE TURN LEFT INTO OLEANDER ROAD TURN RIGHT INTO JACARANDER DRIVE CROSS OVER MR93 INTO ROSEMARY DRIVE (BRINDHAVEN TOWNSHIP) ALONG ROSEMARY DRIVE TURN RIGHT INTO FREET, ALONG TODD STREET, ALONG IRELAND STREET PROCEED SOUTH INTO R79 ALONG R79 (OLD NORTH COAST ROAD) TURN RIGHT INTO INTO TODD STREET, ALONG IRELAND STREET PROCEED SOUTH INTO R79 ALONG R79 (OLD NORTH COAST ROAD) TURN RIGHT INTO TODD STREET, ALONG IRELAND STREET PROCEED SOUTH INTO R79 ALONG R79 (OLD NORTH COAST ROAD) TURN RIGHT INTO TODD STREET, ALONG IRELAND STREET PROCEED SOUTH INTO R79 ALONG R79 (OLD NORTH COAST ROAD) TURN RIGHT INTO R102 (2/1) LEFT SAND PROCEED SOUTH ON M4 (398) INTO AND ALONG LEO HIGHWAY INTO AND ALONG NORTHERN FREEWAY THEN LEFT INTO SLIPWAY TO JUNCTION WITH ATHLONE DRIVE, TURN RIGHT INTO ATHLONE DRIVE, ALONG ATHLONE DRIVE LEFT INTO NMR AVENUE, ALONG NMR AVENUE TURN RIGHT INTO WALTER GILBERT ROAD, ALONG WALTER GILBERT ROAD THEN INTO SLIPWAY TO JUNCTION WITH ATHLONE DRIVE, ALONG ATHLONE DRIVE ROAD ALONG UMGENI ROAD LONG UMGENI ROAD HONG NMR AVENUE INTO AND ALONG MR AVENUE INTO AND ALONG ATHLONE DRIVE INTO AND ALONG AND ALONG UMGENI ROAD ALONG LEO BOYD HIGHWAY AND CONTINUE AS PER FORWARD JOURNEY. NORTH COAST ROAD INTO UMGENI ROAD ALONG UNGENI ROAD PROCEED INTO SOLDIERS WAY BUS RANK INTO AND ALONG FIELD STREET, INTO AND ALONG ALBERT STREET INTO AND ALONG UMGENI ROAD, INTO AND ALONG OLD ROATH ROAD INTO AND ALONG UMGENI ROAD ALONG HELD STREET, INTO AND ALONG ALBERT STREET INTO AND ALONG UMGENI ROAD JOURNEY. NORTH COAST ROAD, TURN RIGHT INTO SLIPWAY TO JUNCTION WITH ROAD 94 AND CONTINUE AS PER FORWARD JOURNEY.

FROM SOLDIERS WAY BUS RANK INTO AND ALONG FIELD STREET, INTO AND ALONG ALBERT STREET INTO AND ALONG UMGENI ROAD ALONG OLD ROTH LOCAST ROAD, TURN RIGHT INTO SLIPWAY TO JUNCTION WITH ROAD 94 AND CONTINUE AS PER FORWARD JOURNEY.

FROM SOLD RESUMBLY TO AND ALONG WITH ROAD SLIPWAY TO JUNCTION WITH ROAD 9

PROPOSED ADDITIONAL AUTHORITY
EXISTING ADDITIONAL AUTHORITY
PASSENGERS AND THEIR PERSONAL EFFECTS FROM VERULAM BUS RANK TO MEER KALOO'S STORE ALONG NORTH COAST ROAD AND INANDA ROAD VIA BALDOE'S HOUSE AMOUTI BUS STOP AND RETURN.

FROM AMEERKALOO'S BUS DEPOT AT JUNCTION OF R98 AND D1652, TARRED ROAD P100 TO MTHETHWA'S KRAAL, UMZINYATHI MARKET, ROAD 718 FAYA SOCCER GROUND AT EGUGWINI, NYONI SCHOOL, QUADI COURT, SEMES STORE AT OGODWENI AREA TO AMEERKALOO'S BUS DEPOT VIA ROADS D1609, D1608, ZM625 AND D1652. ROUTE DESCRIPTION:

FROM MTHETHWA'S KRAAL SITUATED SOUTH AND WEST OF UMZINYATHI RIVER AND WEST OF TARRED ROAD P100 PROCEED SOUTH ALONG TARRED ROAD P100 AND AT UMZINYATHI MARKET TURN RIGHT INTO ROAD 718, ALONG ROAD 718 TO FAYA SOCCER GROUND NEAR ODLAWINI'S KRAAL AT EGUGWINI, TURN AROUND AND ALONG ROAD 718 TO P100 TURN RIGHT INTO ROAD P100 ALONG ROAD P100 TURN RIGHT INTO ROAD NAMAL AT EGGGWINI, TORN AROUND AND ALONG HOAD 718 TO F100 TORN HIGHT INTO HOAD F100 TORN HIGHT INTO HOAD D1613, ALONG D1613 TO NYONI SCHOOL, TURN AROUND AND ALONG D1613 TO ROAD F100 TIGHT INTO P100 AND ALONG P100 TURN RIGHT INTO D1607 PASSING QADI COURT TURN RIGHT INTO P100 TO SEMES STORE TURN LEFT CROSS OVER BRIDGE INTO D1609 TO JUNCTION WITH D1608 LEFT INTO D1608 ALONG D1608 PROCEED INTO ZM695 TO JUNCTION WITH D1652 TURN RIGHT INTO D1652 TO JUNCTION WITH R98 AT AMEERKALOO'S BUS DEPOT, TURN RIGHT INTO R98 ALONG R98 TURN LEFT INTO R93 (M27) ALONG M27 (R93) CROSS OVER R102 TURN LEFT INTO IRELAND STREET, ALONG IRELAND STREET TURN LEFT INTO VERULAM BUS RANK, RETURN AS PER FORWARD JOURNEY.

AS AND WHEN REQUIRED.

AS AND WHEN REQUIRED.
PERSONS WHO HAVE ORGANISED THEMSELVES INTO A GROUP AND THEIR PERSONAL EFFECTS:
FROM POINTS WITHIN THE MAGISTERIAL DISTRICT OF INANDA AND NDWEDWE TO POINTS WITHIN THE REPUBLIC OF SOUTH AFRICA AND RETURN
TO POINTS WITHIN THE MAGISTERIAL DISTRICT OF INANDA AND NDWEDWE. SUBJECT

TO THE EXPLICIT CONDITION THAT THE CONVEYANCE OF SUCH A GROUP OF PERSONS MAY ONLY BE UNDERTAKEN IF THE SAME GROUP OF PERSONS UNDERTAKE THE FORWARD AND THE RETURN JOURNEY AS A PARTY FOR THE EXCLUSIVE MUTUAL PURPOSE TO ATTEND ONE OR MORE OF THE FOLLOWING OCCASIONS:-

- A WEDDING
- A FUNERAL
- A RELIGIOUS GATHERING'A SPORTS MEETING FITHER AS COMETITORS OR AS SPECTATORS
- A PICNIC OR ANY OTHER SIMILAR FORM OR ORGANISED AMUSEMENT OR RECREATION

#### BOLITE SCHEDULE

PASSENGERS AND THEIR PERSOANL EFFECTS FROM NKOSINATHI HIGH SCHOOL, WITHIN THE MAGISTERIAL DISTRICT OF NDWEDWE TO UMHLANGA ROCKS VIA LA LUCIA MALL WITHIN THE MAGISTERIAL DISTRICT OF INANDA, ALONG THE FOLLOWING ROUTE. FORWARD JOURNEY:

FORWARD JOURNEY:
DEPART FROM NKOSINATHI HIGH SCHOOL PROCEED NORTH ALONG ZD1608 TO JUNCTION WITH ZM203 LEFT INTO ZM203 THEN PROCEED INTO
ZM302, ALONG ZM302 TO JUNCTION WITH MR93 TURN RIGHT INTO MR93 LEFT INTO MR95 PROCEED INTO WESTHAM DRIVE (PHOENIX) ALONG
WESTHAM DRIVE INTO LENHAM DRIVE, RIGHT INTO PHOENIX HIGHWAY, RIGHT INTO STONEBRIDGE DRIVE RIGHT INTO R102 LEFT INTO GLEN ANIL
(OLD NORTH COAST ROAD) ALONG OLD NORTH COAST ROAD LEFT INTO SNEEZEWOOD LANE, RIGHT GLEN ANIL STREET, LEFT INTO SAGEWOOD
WAY, RIGHT INTO UMHLANGA ROCKS DRIVE, LEFT INTO ADDISON DRIVE, LEFT INTO WILLIAM CAMPBELL DRIVE, LEFT INTO ARMSTRONG AVENUE,
RIGHT INTO FOREST DRIVE, (LINK ROAD) LEFT INTO RIDGE ROAD, RIGHT INTO LIGHTHOUSE ROAD LEFT INTO TANAGER WAY, LEFT INTO UMHLANGA
ROCKS BUS RANK IN TANAGER WAY.
SUBJECT TO THE RESTRICTION THAT NO PASSENGERS BE PICKED UP OR SET DOWN WITHIN THE BOUNDARIES OF PHOENIX.

PERSONS AND THEIR PERSONAL EFFECTS

ROM VERULAM BUS ROUTE, VERULAM (MAGISTERIAL DISTRICT OF INANDA) TO SOLDIERS WAY BUS RANK, DURBAN

FROM VERULAM BUS BANK TURN RIGHT INTO IRFLAND STREET. ALONG IRELAND STREET TO JUNCTION WITH WICK STREET AND BOAD 93. TURN FROM VENULAM BUS HANK TURK RIGHT INTO HELAND STREET, ALONG IRELAND STREET TO JUNCTION WITH WICK STREET AND HOAD 93, TORM RIGHT INTO ROAD 93 TO JUNCTION WITH ROAD 24, TURK LEFT INTO ROAD 24 AND PROCEED INTO AND ALONG ROAD 94 TO JUNCTION WITH ROAD M4 (398) PROCEED SOUTH ON ROAD M4 (398) INTO AND ALONG LEO BOYD HIGHWAY, CONTINUE ALONG LEO BOYD HIGHWAY INTO AND ALONG NORTHERN FREEWAY, RIGHT INTO ARGYLE ROAD, ALONG ARGYLE ROAD TURK LEFT INTO UMGENI ROAD, PROCEED ALONG WIGHEN ROAD TO SOLIDERS WAY, RIGHT INTO QUEEN STREET, RIGHT INTO RUSSELL STREET LEFT INTO LEOPOLD STREET ALONG LEOPOLD STREET ALONG LEOPOLD STREET HORD LEOR STREET TURK RIGHT INTO WARWICK AVENUE THEN TURK RIGHT INTO ALICE STREET, ALONG ALICE STREET INTO OLD FORT ROAD, ALONG OLD



LGKZNG11-2023-JUN

**REGION: ALL** 

FORT ROAD, TURN RIGHT INTO SOLDIERS WAY INTO SOLDIERS WAY BUS RANK.

OUTWARD ROUTE

FROM SOLDIERS WAY BUS RANK, TURN RIGHT INTO PRINCE EDWARD STREET, RIGHT INTO SOLDIERS WAY, RIGHT INTO QUEEN STREET, RIGHT ITNO RUSSELL STREET, LEFT INTO LEOPOLD STREET, RIGHT INTO WARWICK AVENUE, RIGHT INTO ALICE STREET, LEFT INTO ALBERT STREET, LEFT INTO UMGENI ROAD, RIGHT INTO ARGYLE ROAD, LEFT INTO NORTHERN FREEWAY INTO LEO BOYD HIGHWAY AND CONTINUE AS PER FORWARD JOURNEY. ALTERNATIVELY:

FROM SOLIDERS WAY BUS RANK FOLLOW FIELD STREET, ALBERT STREET, UMGENI ROAD, ARGYLE ROAD, NORTHERN FREEWAY, LEO BOYD HIGHWAY AND CONTINUE AS PER FORWARD JOURNEY.

DISTANCE 32KM

FARE: R2.00 SINGLE
ROUTE SCHEDULE:
PASSENGERS AND THEIR PERSONAL EFFECTS FROM NKOSINATHI HIGH SCHOOL, WITHIN THE MAGISTERIAL DISTRICT OF NDWEDWE TO UMHLANGA
ROCKS VIA LA LUCIA MALL WITHIN THE MAGISTERIAL DISTRICT OF INANDA, ALONG THE FOLLOWING ROUTE:

ROCKS VIA LA LUCIA MALL WITHIN THE MAGISTERIAL DISTRICT OF INANDA, ALONG THE FOLLOWING ROUTE: FORWARD JOURNEY:

DEPART FROM NKOSINATHI HIGH SCHOOL PROCEED NORTH ALONG ZD1608 TO JUNCTION WITH ZM203, LEFT INTO ZM203 THEN PROCEED INTO ZM302 ALONG ZM302 TO JUNCTION WITH MR93, TURN RIGHT INTO MR93 LEFT INTO MR95 PROCEED INTO WESTHAM DRIVE (PHOENIX) ALONG WESTHAM DRIVE INTO LENHAM DRIVE, RIGHT INTO PHOENIX HIGHWAY, RIGHT INTO STONEBRIDGE DRIVE, RIGHT INTO R102 LEFT INTO GLEN ANIL (OLD NORTH COAST ROAD) ALONG OLD NORTH COAST ROAD LEFT INTO SNEEZEWOOD LANE RIGHT GLEN ANIL STREET, LEFT INTO SAGEWOOD WAY RIGHT INTO UMHLANGA ROCKS DRIVE LEFT INTO ADDISON DEIVE LEFT INTO WILLAIM CAMPBELL DRIVE, LEFT INTO ARMSTRONG AVENUE, RIGHT INTO FOREST DRIVE (LINK ROAD) LEFT INTO RIDGE ROAD RIGHT INTO LIGHTHOUSE ROAD LEFT INTO TANAGER WAY.

RETURN JOURNET:

FROM UMHLANGA ROCKS BUS RANK IN TANAGER WAY LEFT INTO TANAGER WAY RIGHT INTO LAGOON DRIVE, RIGHT INTO LIGHTHOUSE ROAD LEFT INTO RIDGE ROAD RIGHT INTO FORREST DRIVE (LINK ROAD) TO ARMSTRONG AVENUE LEFT INTO ARMSTRONG AVENUE RIGHT INTO WILLIAM CAMPBELL DRIVE LEFT INTO ADDISON DRIVE THEN AS PER FORWARD ROUTE IN REVERSE.

SUBJECT TO THE RESTRICTION THAT NO PERSONS BE PICKED UP OR SET DOWN WITHIN THE BOUNDARIES OF PHOENIX.



LGKZNG11-2023-JUN

**REGION: ALL** 

**Application Number:** APP0154805

3) Applicant: DJ KING ID NO. 7404155230086

Association: GAMALAKHE TAXI OWNERS ASSOCIATION

Existing Licence Holder: NOT APPLICABLE 5)

Type of application: NEW OPERATING LICENCE 7)

Vehicle Type: MINIBUS 9) Region: UGU-OGWINI

**ID NO.** NOT APPLICABLE

8) **Operating Licence Number: NOTAVAILABLE** 

**Existing Licence Holder Address:** 

Gazette Number: LGKZNG11-2023-JUN

1 X 15 (SEATED) + 0 (STANDING) 10)

Applicant Address:

UMTENTWENI KZN

NOT APPLICABLE

O BOX 620

11) 12.1 2206EX22067A00055114 - GAMALAKHE TO PORT SHEPSTONE VIA SHELLY BEACH ROUTE DESRIPTION:

FROM GAMALAKHE TOWNSHIP, OUR TAXIS PROCEED STRAIGHT TO ST MICHAELS USING KNOX GORE ROAD, TURN LEFT ONTO MARINE DRIVE, PROCEED TO R620, TURN RIGHT ONTO R012, TURN LEFT ONTO BAZLEY STREET, TURN RIGHT ONTO REVOLD STREET, TURN LEFT ONTO DENNIS SHEPSTONE STREET AND BACK, TURN LEFT ONTO RYDER STREET, TURN LEFT ONTO BE STREET, TURN LEFT ONTO MBANGO VALLEY AND BACK, TURN LEFT ONTO RYDER STREET, TURN LEFT ONTO MBANGO VALLEY AND BACK, TURN LEFT ONTO ALBERTILE ROAD, TURN LEFT ONTO MIZIMKHULU SUGAR MILL ROAD /OLD DURBAN ROAD, TURN RIGHT ONTO NZ AND BACK TO R102, TURN LEFT ONTO MAIN HARDING THROUGH ESCOMBE STREET, TURN RIGHT ONTO REYNOLD STREET OR STRAIGHT TO AIKEN STREET, TURN RIGHT ONTO R102/ N2, TURN LEFT ONTO MBOX BACK TO GAMALAKHE USING THE ROUTE MENTIONED ARDIVE ABOVE

2)

4)

6)

STOPPING POINTS.

FROM GAMALAKHE TOWNSHIP, INKULU, EMOOLOMBENI, QINABOUT, ESIGEDLENI, KWAXABA AND THEMBELIHLE PICKING AND DROPPING OFF PASSENGERS IN THE FOLLOWING AREA:- ST MICHAELS, SURF BAY, MYOLA, BEAXH TERMINUS, DAWN VIEW, OLD MAC DONALD, SHELLY BEACH, DRIVE IN NASH SERVICE STATION, ESAVIDI TECHNICAL COLLEGE, ZEBRA-MBANGO VALLEY, OGWINI REGIONAL OFFICE, PICKS PAY, PORT SHEPSTONE PROVINCIAL HOSPITAL, PORT SHEPSTONE POST OFFICE SHOPRITE CHECKERS, O.K. FURNITURE STORE, PORT SHEPSTONE HIGH SCHOOL, PORT SHEPSTONE JUNIOR PRIMARY, PORT SHEPSTONE SENIOR PRIMARY, SUID-NATAL HOERSKOOL, SUID-NATAL PRIMERE SKOOL, PC SHEPSTONE PRIMARY, PORT SHEPSTONE SECONDARY SCHOOL, JAI HINDU PRIMARY, R.A. ENGAR PRIMARY, MARBURG PRIMARY, MERLEWOOD PRIMARY, MERLEWOOD SECONDARY, MARBURG SECONDARY, MERLEWOOD PRIMARY AND MERLEWOOD PRE-PRIMARY SCHOOL. DECISION: APPROVED

12.2 2206EX22067A00056412 - GAMALAKHE TO PORT SHEPSTONE ROUTE DESCRIPTION:

FROM GAMALAKHE TOWNSHIP, TURN LEFT ONTO IZOTSHA/ OLD MAIN BUSHVALE ROAD, TURN RIGHT ONTO R102, TURN LEFT ONTO MAIN HARDING ROAD TO ESCOMBE STREET, TURN RIGHT ONTO AIKEN STREET, TURN LEFT ONTO REYNOLD STREET, TURN LEFT ONTO BAZLEY STREET, TURN RIGHT ONTO VERYNOLD STREET, TURN LEFT ONTO BAZLEY STREET, TURN RIGHT ONTO ORANGE TOWN, TURN LEFT ONTO MAINE DRIVE, TURN LEFT ONTO MAINE TOWN LEFT ONTO BAZLEY STREET, TURN RIGHT ONTO PROSE ONTO WARTSKI DRIVE, PROCEED TO ROOSEVELDT ROAD, TURN LEFT ONTO TEDDER ROAD AND BACK, TURN LEFT ONTO BOBBY LOCK ROAD, TURN LEFT ONTO LOUIS BOTH AVENUE, TURN LEFT ONTO LINKS ROAD, PROCEED TO BOBBY LOCK ROAD, AND TURN RIGHT ONTO BUSHVALE ROAD OR FROM BOBBY LOCK ROAD TURN RIGHT TO LINKS ROAD, PROCEED TO BOBBY LOCK ROAD, AND TURN RIGHT ONTO BUSHVALE ROAD OR FROM BOBBY LOCK ROAD TURN RIGHT TO LINKS ROAD, TURN LEFT TO TEDDER ROAD, PROCEED TO A LEXANDER ROAD, TURN LEFT ONTO BUSHVALE ROAD TO GAMALAKHE OR BACK TO PORT SHEPSTONE. STOPPING POINTS: PICK UP AND DROP OF PASSENGERS FROM THE FOLLOWING AREAS:- GAMALAKHE TOWNSHIP, INKULU, QINABOUT, ESIGEDLEIN, KWAXABA, EMQOLOMBENI, MARBURG, PORT SHEPSTONE TOWN, ZEBRA / MBANGO VALLEY, OGWINI REGIONAL OFFICE, NASH SERVICE STATION, PORT SHEPSTONE / ESAVIDI TECHNICAL COLLEGE, PORT SHEPSTONE HOSPITAL, PICK 'N PAY, PORT SHEPSTONE POST OFFICE, O.K. FURNITURE, SHOPRITE CHECKERS, OLD MAC DONALD, DAWN VIEW, BEACH TERMINUS, MYOLA, SURF BAY, ST MICHAEL'S SHELLY BEACH, ESKOM, IVUNGU, IKOMITI EZINYONINI, MANABA FEDERATED TIMBERS, BP GARAGE, ENGINE GARAGE, SPAR SUPERMARKET, MANABA, ENKONGWENI, MARGATE TOWN, CHECKERS, SHOPRITE TOWN, CHECKERS, SHOPRITE TOWN, CHECKERS, SHOPRITE CHECKERS, MARGATE POLICE STATION, PICK 'N PAY, VILLAGE OF HAPPINESS, MARGATE SPORTS SCHOOL, MARGATE PROVINCIAL HOSPITAL, MARGATE PRE-PRIMARY, MARGATE AIRPORT, SOUTH COAST ACADEMY, KWAGXAGXA, EZINSIMBINI/ FROM GAMALAKHE TOWNSHIP, TURN LEFT ONTO IZOTSHA/ OLD MAIN BUSHVALE ROAD, TURN RIGHT ONTO R102, TURN LEFT ONTO MAIN HARDING PLATING, KWAMALANDELA, MARGATE EXTENSION 3&7.

12.3 2206EX22067A00056413 - GAMALAKHE TO PORT SHEPSTONE VIA IZOTSHA

FROM GAMALAKHE TOWNSHIP PROCEED TO LAMALIA, TURN LEFT ONTO IZOTSHA/ BUSHVALE ROAD, PROCEED TO MARBURG, TURN LEFT ONTO HARDING ROAD/ N2 AND BACK, TURN LEFT ONTO UMZIMKHULU SUGAR MILL ROAD, TURN RIGHT ONTO ALBERSVILLE ROAD, TURN RIGHT ONTO ALBERSVILLE ROAD, PROCEED ONTO REYNOLD STREET, TURN RIGHT ONTO DENNIS PORT SHEPSTONE STREET, PROCEED TO MARINE DRIVE AND BACK, TURN RIGHT ONTO REYNOLD STREET, TURN LEFT ONTO BAZLEY STREET AND BACK TO GAMALAKHE. STOPPING POINTS: GAMALAKHE • WARGATE TAXI OWNERS ASSOCIATION'S TAXIS TRANSPORT PASSENGERS FROM GAMALAKHE TOWNSHIP, IMKULU, QINABOUT, ESIGEDLENI, EMOOLOMBENIAND THEMBALIHLE FULL OF PASSENGERS PICKING AND PROPPING OF PASSENGERS IN THE FOLLOWING AREA:—IZOTSHA, EMNQAMULEZWENI, SKOGHEIM, MARBURG BATES AND PORT SHEPSTONE TOWN, PICK AND DROP OFF LEARNERS AT MARBURG SECONDARY, MELERWOOD SECONDARY, MERLEYWOOD PRIMARY, MERLEWOOD PRE-PRIMARY. MARBURG PRIMARY, SA ENGAR PRIMARY, PORT SHEPSTONE PRIMARY, JAI HINDU PRIMARY, PORT SHEPSTONE SECONDARY, PORT SHEPSTONE JUNIOR AND SENIOR PRIMARY, SUID-NATAL HOERSKOOL. PORT SHEPSTONE PROVINCIAL HOSPITAL, PORT SHEPSTONE HIGH SCHOOL, PICK 'N PAY, PORT SHEPSTONE POST OFFICE, O.K. FURNITURE, SHOPRITE CHECKERS AND BACK TO GAMALAKHE TOWNSHIP.

12.4

MARGATE - GAMALAKHE TAXI OWNERS ASSOCIATION TAXIS FROM THEIR PICK UP POINT IN MARGATE TOWN PICK UP PASSENGERS FROM MARGATE USING MARINE DRIVE, TURN RIGHT ONTO ERAMUS ROAD, PROCEED TO WARSTKI DRIVE, ROOSEVELDT STREET, TURN RIGHT ONTO ALEXANDER ROAD, TURN RIGHT ONTO TEDDER STREET, PROCEED TO LOUIS BOTHA AVENUE, LINKS ROAD, BOBBY LOCK AND BACK TO PETER ROAD, PROCEED TO ROOSEVELDT STREET, WARSTKI DRIVE, TURN LEFT ONTO R620, PROCEED TO MARINE DRIVE, TURN RIGHT ONTO R102, TURN LEFT ONTO R620, PROCEED TO MARINE DRIVE, TURN RIGHT ONTO R102, TURN LEFT ONTO BAZLEY STREET, TURN RIGHT ONTO CONNER STREET, TURN LEFT ONTO REYNOLD STREET, TURN LEFT ONTO DENNIS SHEPSTONE STREET, AND BACK TO RYDER STREET, TURN RIGHT ONTO CONNER STREET, TURN LEFT ONTO ROBINSON STREET, TURN LEFT ONTO REYNOLD STREET, TURN LEFT ONTO MBANUO VALLEY ROAD AND BACK, TURN LEFT ONTO ALBERSVILLE ROAD, TURN LEFT ONTO UMZIMKHULU/OLD DURBAN ROAD, TURN RIGHT ONTO N2 AND BACK. TURN LEFT ONTO MAIN HARDING ROAD, PROCEED TO ESCOMBE STREET, RETURN TO MARGATE USING THE SAME ROUTE AS MENTIONED ABOVE. STOPPING POINTS: OUR TAXIS FROM OUR PICK UP POINTS IN MARGATE PICK UP AND DROP OFF PASSENGERS FROM THE FOLLOWING AREAS: CHECKERS, PRIDE AND PRIDE, MARGATE TOWN, MARGATE POLICE STATION, PICK 'N PAY, SHOPRITE CHECKERS, MARGATE SPORTS SCHOOL, MARGATE PRE - PRIMARY, VILLAGE OF HAPPINESS, MARGATE POLICE STATION, PICK 'N PAY, SHOPRITE CHECKERS, MARGATE SPORTS SCHOOL, MARGATE PRE - PRIMARY, VILLAGE OF HAPPINESS, MARGATE PRIVATE HOSPITAL, EXTENSION 3&7, MARGATE AIRPORT, EXIMSMBINI, JUSTRE PLATINU, KWAMALANDELA, KWAGXAGXA, SOUTH COAST ACADEMY, ENKONGWENI, MANDA, EZINYOWINI, KOMITI, ST MICHAEL'S, SURF BAY, ESKOM, SHELLY BEACH, MYOLA, BEACH TERMINUS, DRIVE INN, DAWN VIEWOLD MAC DONALD, NASH SERVICE STATION, PORT SHEPSTONE/ESYIDI TECHNICAL COLLEGE, DUWINI REGIONAL OFFICE, OSLO BEACH, ZEBRA' UMBAUGO VALLEY, PICK N'PAY, PORT SHEPSTONE HIGH SCHOOL, PORT SHEPSTONE PROVINCIAL HOSPITAL, PORT SHEPSTONE PRIMARY, PORT SHEPSTONE PROVINCIAL HOSPITAL, PORT SHEPSTONE PRIMARY, PORT SHEPSTONE SECON



LGKZNG11-2023-JUN

**REGION: ALL** 

#### 12.5 2206EX2206EZ00055111 - GAMALAKHE TO MARGATE.

FROM GAMALAKHE TAXI RANK, TURN RIGHT INTO BUSHVALE ROAD, TURN LEFT INTO BOBBY LOCK, TURN RIGHT INTO TEDDER ROAD AND BACK, TURN LEFT ONTO LOUIS BOTHA AVENUE, TURN RIGHT INTO BOBBY LOCK, TURN, RIGHT ONTO LINKS ROAD, TURN RIGHT ONTO ROOSEVELDT ROAD, PASS SEASLOPES, PROCEED TO WARTSKI DRIVE, THROUGH ERASMUS ROAD, TURN RIGHT ONTO MARINE DRIVE, PROCEED TO R620 THROUGH TO MARINE DRIVE, TURN RIGHT ONTO R102, TURN LEFT ONTO BAZLEY STREET, TURN LEFT ONTO BEYNOLD STREET, TURN LEFT ONTO DENNIS SHEPSTONE STREET AND BACK, TURN LEFT ONTO RYDER STREET, TURN RIGHT ONTO ESCOMBE STREET, TURN LEFT ONTO REYNOLD, TURN LEFT ONTO MBANGO VALLEY ROAD AND BACK TO ALBERSVILLE ROAD, TURN LEFT ONTO UMZIMKHULU SUGAR MILL ROAD PROCEED TO MARBURG, TURN RIGHT ONTO R102 AND BACK, TURN LEFT ONTO MAIN HARDING ROAD OR PROCEED TO R102 AND BACK TO PORT SHEPSTONE.

STOPPING POINTS

FROM GAMALAKHE TOWNSHIP, INKULU, QINABOUT, ESIGEDLENI, EMQOLOMBENI, ESIKHALENI, THEMBALIHLE AND KWAXABA TO MARGATE, PICKING UP AND DROPPING OFF PASSENGERS IN THE FOLLOWING AREA: MARGATE EXTENSION 3&7, EZINSIMBI/LUSTRE PLATING, MARGATE PRIVATE HOSPITAL MARGATE SPORT SCHOOL, MARGATE PRE-PRIMARY SCHOOL, MARGATE PRIMARY SCHOOL, SOUTH COAST ACADEMY, MARGATE POLICE STATION, VILLAGE OF HAPPINESS, CHECKERS, PICK N PAY, SHOPRITE CHECKERS, KWAMALANDELA, KWAGXAGXA, ENKONGWENI, MANABA, EZINYONINI, IVUNGU, IKOMITI ST MICHAEL'S SURF BAY, SHELLY BEACH, MYOLA BEACH TERMINUS, OLD MAC DONALD, DRIVE-IN, DAWN VIEW, NASH SERVICE STATION, PORT SHEPSTONE / ESAVIDI TECHNICAL COLLEGE, OGWINI REGIONAL OFFICE, OSLO BEACH, ZEBRA/MBANGO VALLEY, PICK 'N PAY, PORT SHEPSTONE PROVINCIAL HOSPITAL, PORT SHEPSTONE OST OFFICE, SHOPRITE CHECKERS IN PORT SHEPSTONE TOWN, PORT SHEPSTONE HIGH SCHOOL, PORT SHEPSTONE JUNIOR PRIMARY SCHOOL, PORT SHEPSTONE SECONDARY SCHOOL, JAIHINDU PRIMARY SCHOLL, MARBURG SECONDARY SCHOOL, MARBURG PRIMARY SCHOOL, RA ENGAR PRIMARY SCHOOL, MERLEWOOD SECONDARY SCHOOL, MERLEWOOD PRIMARY SCHOOL AND SUID-NATAL PRIMERE SKOOL, AND BACK.

12.6 2206EX2206EZ00056417 - GAMALAKHE VIA MARGATE VIA IVUNGU/ST MICHAEL/SHELLY BEACH/IZOTSHA ROUTE DESCRIPTION

FROM GAMALAKHE TOWNSHIP OUR TAXIS PROCEED ONTO LAMALIA STRAIGHT TO ST MICHAEL'S, TURN LEFT ONTO MARINE DRIVE, PAST SURF BAY, ESKOM, SHELLY BEACH AND BACK STILL USING MARINE DRIVE, TURN LEFT INTO MARGATE TOWN, TURN RIGHT ONTO ERASMUS ROAD, PROCEED TO WARSTKI DRIVE ONTO ROOSEVELDT STREET PICKING UP AND DROPPING OF PASSENGERS, PROCEED ONTO TEDDER STREET, ACROSS BOBBY LOCK AND BACK, USING THE SAME ROUTE AS MENTIONED - ABOVE BACK TO GAMALAKHE TOWNSHIP.STOPPING POINTS: MARGATE - GAMALKHE ASSOCIATION'S TAXIS PICK UP AND DROP OFF PASSENGERS FROM GAMALAKHE TOWNSHIP, INKULU, THEMBALIHLE, EMOOLOMBENI, ENSAMUWINI, OIMAABOUT, ESIGEDLENI, KWAXABA, ST MICHAELS, SHELLY BEACH, IVUNGU EZINYONINI, MANBA, ENKONGWENI, MARGATEIN TOWN, VILLAGE OF HAPPINESS, MARGATE PRIVATE HOSPITAL, MARGATE SPORT SCHOOL, MARGATE PRE-PRIMARY, MARGATE PRIMARY, SOUTH COAST ACADEMY, AND EZINSIMBINI, LUSTRE PLATING OR VIA ZOTSHA USING BUSHYVALE ROAD ZOTSHA, TURN RIGHT ONTO R39, IE SHELLY BEACH, JOIN MARINE DRIVE TO MARGATE.

#### 12.7 KZPRERC272493/1 - 1.4 GAMALAKHE TO MARGATE

ALTERNATE ROUTE 2

FORWARD JOURNEY

FROM APPROVED TAXI RANK IN GAMALAKHE, FOLLOW ROUTE AS PER 1.4 ABOVE UP TO R620 AT ST MICHAEL'S — ON — SEA, TURN RIGHT INTO AND ALONG D202, TURN LEFT INTO AND ALONG HILLSIDE CRESC., NOLANGENI RD 5 — 84, FAIRWAY 1 — 17 TO VENICE DR / BERON DR / GRINDEWALD DR 5 / VIENNA DR, BOND AVE / TURN RIGHT INTO AND ALONG MARIINE DR, TURN RIGHT INTO AND ALONG OSTEN DR 28, 32 — PICK UP AND DROP OFF AU VIENNA DR, BOND AVE / TURN RIGHT INTO AND ALONG MARIINE DR, TURN LEFT INTO AND ALONG GOSTEN DR 28, 32 — PICK UP AND DROP OFF EN ROUTE RETURN TO UVONGO DR TURN RIGHT INTO AND ALONG REOLOR PIONDEER RD JUVONGG OB / J0887 — PICK UP AND DROP OFF EN ROUTE RETURN TO UVONGO DR TURN RIGHT INTO AND ALONG R620 PICK UP AND DROP OFF ALONG R620 — TURN RIGHT INTO AND ALONG SEASLOPES RD, TURN LEFT INTO AND ALONG BAUHANIA AVE 45, TURN RIGHT ONTO FIR AVE 10, TURN LEFT INTO AND ALONG BAUHANIA AVE 15, TURN LEFT INTO AND ALONG FLAMBOYANT AVE — PICK UP AND DROP OFF EN ROUTE — PROCEED INTO AND ALONG COLLINGWOOD 184 44, TURN LEFT INTO AND ALONG ALEXANDER AVE PICK UP AND DROP OFF EN ROUTE — PROCEED INTO AND ALONG COLLINGWOOD 184 44, TURN LEFT INTO AND ALONG RALLY RD 36 —42 PICK UP AND DROP OFF EN ROUTE — TURN RIGHT INTO AND ALONG MC CULLUM RD 89 — 1, TURN RIGHT INTO AND ALONG LAWENSKI DR, TURN LEFT INTO AND ALONG VAN NIEKERK ST, TURN RIGHT INTO AND ALONG MC CULLUM RD 89 — 1, TURN RIGHT INTO AND ALONG LAWENSKI DR, TURN LEFT INTO AND ALONG LEONARD ST / BERMAN RD, TURN RIGHT INTO AND ALONG MORE ALONG TO AND ALONG MORE AND

RETURN ROUTE

RETURN TO GAMALAKHE TOWNSHIP GENERALLY ALONG THE FORWARD ROUTE IN REVERSE

#### 12.8 KZPRERC2740533 - 1.5 GAMALAKHE TO SOUTH COAST MALL

FORWARD ROUTE

FROM APPROVED TAXI RANK IN GAMALAKHE, TURN LEFT INTO AND ALONG RAY NKONYENI ROAD, PROCEED INTO AND ALONG RAY NKONYENI ROAD, AT THE TRAFFIC CIRCLE, YIELD LEFT, PROCEED INTO AND ALONG D2125 WHICH BECOMES P482, PROCEED WITH P482, TURN LEFT INTO AND ALONG P200, TURN RIGHT INTO AND ALONG P55, PROCEED WITH P55, TURN RIGHT ONTO ROUND ABOUT, TURN LEFT TO SOUTH COAST TOYOTA — PICK UP AND DROP OFF NEXT TO SOUTH COAST TOYOTA — RETURN AND TURN LEFT ONTO ROUND — ABOUT, TURN RIGHT INTO AND ALONG P55, TURN LEFT ONTO SOUTH COAST MALL.

RETURN JOURNEY

RETURN TO GAMALAKHE TOWNSHIP GENERALLY ALONG THE FORWARD ROUTE IN REVERSE.

#### 12.9 KZPRERC2740582 - 1.6 GAMALAKHE TO SHELLY BEACH

FORWARD JOURNEY

FROM APPROVED TAXI RANK IN GAMALAKHE TOWNSHIP, TURN LEFT INTO AND ALONG RAY NKONYENI ROAD PROCEED WITH RAY NKONYENI ROAD, AT TRAFFIC, CIRCLE YIELD LEFT, PROCEED TO D2125 WHICH BECOMES P482, PROCEED WITH P482, CROSS P200 ONTO D202, TURN LEFT INTO AND ALONG R620 — PICK UP AND DROP OFF NEXT TO ST MICHAEL'S — ON — SEA, ABRIE SPIES, ESKOM AND AT SHELLY BEACH PICK UP AND DROP OFF TONE

RETURN JOURNEY

RETURN TO GAMALAKHE TOWNSHIP GENERALLY FOLLOWING THE FORWARD ROUTE IN REVERSE.



LGKZNG11-2023-JUN

**REGION: ALL** 

#### 12.10 KZPRERC2740631 - 1.7 GAMALAKHE TO EXT 3, 7 & 8

FORWARD JOURNEY

FROM APPROVED TAXI RANK IN GAMALAKHE, TURN LEFT INTO AND ALONG RAY NKONYENI ROAD, PROCEED WITH RAY NKONYENI ROAD, AT TRAFFIC CIRCLE YIELD LEFT, PROCEED INTO AND ALONG D2125 WHICH BECOMES PA82, PROCEED WITH PA82, TURN RIGHT INTO AND ALONG P200, PROCEED WITH PA920, TURN LEFT INTO AND ALONG BOBBY LOCK, PROCEED TO SHEPSTONE AVENUE - PICK UP AND DROP OFF EN ROUTE — TURN LEFT INTO AND ALONG WARTSKI DR / ROOSEVELDT ST — PICK UP AND DROP OFF EN ROUTE — TURN RIGHT INTO AND ALONG TEDDER / JELLICOE AVE, TURN LEFT INTO AND ALONG ALEXANDER AVENUE, TURN RIGHT INTO AND ALONG WINGATE AVENUE, TURN RIGHT INTO AND ALONG ELAMBOYANT AVE, AZALEA ST 9, 93, BAUHANIA AVE 15, TURN LEFT INTO AND ALONG FIR AVE 10, TURN RIGHT INTO AND ALONG BAUHANIA AVE 45, CROSS WINGATE AVE, PROCEED TO QUARRY RD — PICK UP AND DROP OFF EN ROUTE — TURN LEFT TO KWAMASINENGE / EXTENSION 8.

RETURN ROUTE

RETURN TO GAMALAKHE TOWNSHIP GENERALLY ALONG THE FORWARD ROUTE IN REVERSE.

12.11 KZPRERC2740729 - CHARTER SERVICE

FROM APPROVED TAXI RANK IN GAMALAKHE TOWNSHIP TO POINTS WITHIN THE PROVINCE OF KWAZULU — NATAL ONLY.

NO PICK UP OR SETTING DOWN OF PASSENGERS ALONG THE ROUTE

12.12 KZPRERC2740778 - 1.1 GAMALAKHE TO MARGATE

FORWARD ROUTE

FROM APPROVED TAXI RANK IN GAMALAKHE TOWNSHIP, TURN LEFT INTO AND ALONG RAY NKONYENI RD, PROCEED WITH RAY NKONYENI RD, AT THE TRAFFIC CIRCLE YIELD LEFT, PROCEED INTO AND ALONG D2125 WHICH BECOMES P482, PROCEED WITH P482, TURN RIGHT INTO AND ALONG BUSHYVALE RD, TURN LEFT INTO AND ALONG BOBBY LOCK, TURN RIGHT INTO AND ALONG TEDDER AVE AND BACK PICK UP AND DROP OFF EN ROUTE TURN LEFT INTO AND ALONG LOUIS BOTHA AVE, TURN RIGHT INTO AND ALONG BOBBY LOCK, TURN RIGHT INTO AND ALONG RODSEYLDT ST, PASS SEASLOPE PICK UP AND DROP OFF AT SEASLOPE PROCEED WITH WARTSKI DR PICK UP AND DROP OFF NEXT TO MARGATE HOSPITAL AND SHOPRITE CHECKERS - TURN RIGHT INTO AND ALONG R620 ( MARINE DR ) PICK UP AND DROP OFF NEXT TO PICK N PAY TURN LEFT INTO MARGATE / EMOYENI TAXI RANK.

RETURN JOURNEY

RETURN TO GAMALAKHE TOWNSHIP GENERALLY ALONG THE FORWARD ROUTE IN REVERSE.

12.13 KZPRERC2740827 - 1.2 GAMALAKHE TO PORT SHEPSTONE / SHELLY BEACH

FORWARD ROUTE

FROM GAMALAKHE TOWNSHIP, PROCEED STRAIGHT TO ST MICHAEL'S USING KNOX GORE RD, TURN LEFT INTO AND ALONG MARINE DR, PROCEED WITH R620 PICK UP AND DROP OFF ALONG R620 TURN RIGHT INTO AND ALONG R102, TURN LEFT INTO AND ALONG BAZLEY ST PICK UP AND DROP OFF NEXT TO PORT SHEPSTONE HIGH SCHOOL, PORT SHEPSTONE HOSPITAL, HIBISCUS HOSPITAL, TURN RIGHT INTO AND ALONG CONNOR ST, TURN LEFT INTO AND ALONG REYNOLDT ST, TURN LEFT INTO AND ALONG SHEPSTONE ST PICK UP AND DROP OFF NEXT TO PORT SHEPSTONE JUNIOR / SENIOR PRIMARY, SUID NATAL HIGH SCHOOL RETURN AND TURN LEFT INTO AND ALONG RYDER ST PICK UP AND DROP OFF NEXT TO SHOPRITE AND TOTAL GARAGE TURN LEFT INTO AND ALONG RYDER ST PICK UP AND DROP OFF NEXT TO SHOPRITE AND TOTAL GARAGE TURN LEFT INTO AND ALONG ESCOMBE ST / NELSON MANDELA DR, TURN RIGHT INTO PORT SHEPSTONE TAXI RANK.

RETURN JOURNEY

RETURN TO GAMALAKHE TOWNSHIP GENERALLY ALONG THE FORWARD ROUTE IN REVERSE

12.14 KZPRERC2740876 - 1.3 GAMALAKHE TO PORT SHEPSTONE

FORWARD ROUTE

FROM APPROVED TAXI RANK IN GAMALAKHE, TURN RIGHT INTO AND ALONG RAY NKONYENI RD, ( D916) PICK UP AND DROP OFF AT LNKULU, EMGOLOMBENI, NSANGWINI, MADLALA, OKHALWENI, THAFENI, QINABOUT, MSIKABA, RETURN AND PROCEED INTO AND ALONG D916, TURN LEFT INTO AND ALONG L1025 AND BACK TO D916, AT THE TRAFFIC CIRCLE YIELD LEFT, PROCEED INTO AND ALONG D2125, WHICH BECOMES P482, TURN LEFT INTO AND ALONG P200 PICK UP AND DROP OFF EN ROUTE TURN RIGHT INTO AND ALONG N2, TURN LEFT INTO AND ALONG MAIN HARDING RD (P196) TURN LEFT INTO PORT SHEPSTONE TAXI RANK.

RETURN JOURNEY

RETURN TO GAMALAKHE TOWNSHIP GENERALLY ALONG THE FORWARD ROUTE IN REVERSE.

12.15 KZPRERC2740925 - 1.4 GAMALAKHE TO PORT SHEPSTONE

FORWARD ROUTE

FROM APPROVED TAXI RANK IN GAMALAKHE, TURN LEFT INTO AND ALONG RAY NKONYENI RD ( D916 ), AT THE TRAFFIC CIRCLE YIELD LEFT, PROCEED TO D2125 WHICH BECOMES P482, PROCEED TO LAMALIA, TURN LEFT INTO AND ALONG BUSHYVALE RD PICK UP AND DROP OFF EN ROUTE PROCEED WITH BUSHYVALE RD, TURN LEFT INTO AND ALONG N2 AND BACK PICK UP AND DROP OFF NEXT TO MERLEWOOD SECONDARY, HLANGANANI PRIMARY / MERLEWOOD PRE- PRIMARY, MARBURG SECONDARY, MARBURG PRIMARY, RA ENGAR PRIMARY, JAI HIND PRIMARY TURN LEFT INTO AND ALONG UMZIMKHULU SUGAR MILL RD (P464), TURN RIGHT INTO AND ALONG PELICAN / ALBERSVILLE RD PICK UP AND DROP OFF NEXT TO JAI HIND AND PORT SHEPSTONE SECONDARY PROCEED WITH ALBERSVILLE RD, TURN RIGHT INTO AND ALONG MBANGO VALLEY RD AND BACK PICK UP AND DROP OFF NEXT TO PORT SHEPSTONE PRIMARY - TURN RIGHT INTO AND ALONG MEMORIAL / REVNOLDT ST, TURN RIGHT INTO AND ALONG DENNIS SHEPSTONE ST - PICK UP AND DROP OFF NEXT TO PORT SHEPSTONE JUNIOR / SENIOR PRIMARY, SUID - NATAL HIGH SCHOOL RETURN AND TURN LEFT INTO AND ALONG RYDER ST, PROCEED INTO PORT SHEPSTONE TAXI RANK.

RETURN JOURNEY

RETURN TO GAMALAKHE TOWNSHIP GENERALLY ALONG THE FORWARD ROUTE IN REVERSE.



LGKZNG11-2023-JUN

**REGION: ALL** 

#### 12.16 KZPRERC2740974 - 1, 5 GAMALAKHE TO MARGATE / IZOTSHA / IVUNGU /ST MICHAELS / SHELLY BEACH

#### FORWARD ROUTE

FROM APPROVED TAXI RANK IN GAMALAKHE, TURN RIGHT INTO AND ALONG D916 - PICK UP COMMUTERS AT LNKULU, GUGULETHU, EMQOLOMBENI, NSANGWINI, QINABOUT, ESIGEDLENI, KWAXABA, KWAMADLALA USING D916, RETURN AND TURN LEFT INTO AND ALONG L1025 PICK UP COMMUTERS AT MSIKABA, TURN RIGHT ONTO P55, TURN RIGHT ONTO R620, PROCEED TO MARGATE / EXT 3, 7 & 8 OR ALTERNATIVELY FROM D916 PROCEED ONTO D21251 / P482, TURN LEFT ONTO P200 PICK UP AND DROP OFF EN ROUTE TURN RIGHT ONTO R39 / P55 / LZOTSHA RD, TURN RIGHT INTO AND ALONG R620 / MARINE DR, OR ALTERNATIVELY FROM LZOTSHA PROCEED WITH P200, TURN RIGHT INTO AND ALONG N2, TURN LEFT INTO AND ALONG P196 PICK UP AND DROP OFF EN ROUTE TURN RIGHT ONTO R102, TURN LEFT ONTO R620 – PICK UP AND DROP OFF EN ROUTE PROCEED TO SHELLY BEACH PICK UP AND DROP OFF OPPOSITE ESKOM, SURF BAY, ST MICHAEL'S, LVUNGU, MANABA TURN LEFT ONTO MARINE DR, TURN RIGHT INTO AND ALONG UPLANDS / ERASMUS RD PICK UP AND DROP OFF OPPOSITE OLD PRICE AND PRIDE, MARGATE POLICE STATION, PICK N PAY, CHECKERS, MARGATE PRIVATE HOSPITAL - PROCEED ONTO WARTSKI / LAWENSKI DR - TURN LEFT ONTO ROOSEVELDT / TEDDER / JELLICOE AVE, TURN RIGHT ONTO LINKS RD, TURN LEFT ONTO BOBBY LOCKE, TURN LEFT ONTO LOUIS BOTHA AVE, TURN RIGHT ONTO LAWENSKI / WARTSKI DR, 18620. TURN LEFT INTO MARGATE / EMOYENI TAXI RANK.

RETURN JOURNEY

RETURN TO GAMALAKHE TOWNSHIP GENERALLY ALONG THE FORWARD ROUTE IN REVERSE USING MAINLY R620, R102, P196, P200 AND P482 / D2125 AND D916.

#### 12.17 KZPRERC2741366 - 1.1 GAMALAKHE TO PORT SHEPSTONE

#### FORWARD JOURNEY

FROM APPROVED TAXI RANK IN GAMALAKHE, TURN LEFT INTO AND ALONG RAY NKONYENI ROAD ( 0916 PROCEED WITH RAY NKONYENI ROAD, AT TRAFFIC CIRCLE, YIELD LEFT, PROCEED INTO AND ALONG D2125 OR ALTERNATIVELY, FROM APPROVED TAXI RANK IN GAMALAKHE TOWNSHIP, TURN RIGHT INTO AND ALONG RAY NKONYENI ROAD, TURN RIGHT INTO AND ALONG 11025 — PICK UP AND DROP OFF EN ROUTE — PROCEED WITH L 1025, RETURN AND TURN LEFT INTO AND ALONG 02125, WHICH BECOMES P482, PROCEED WITH P482, TURN LEFT INTO AND ALONG P200 — PICK UP AND DROP OFF NEXT TO IZOTSHA PRIMARY — PROCEED WITH P200 — PICK UP AND DROP OFF ALONG P200 EG IZOTSHA, EMNQAMULEZWENI, SKOGHEIM — TURN LEFT INTO AND ALONG N2 — PICK UP AND DROP OFF NEXT TO MERLEWOOD SECONDARY — PROCEED WITH N2 — PICK UP AND DROP OFF NEXT TO HLANGANANI PRIMARY — RETURN TO N2 AND TURN LEFT INTO AND ALONG PINE ST — PICK UP AND DROP OFF NEXT TO MERLEWOOD PRIMARY AND MERLEWOOD PRE-PRIMARY — RETURN TO WATTLE DR, TURN LEFT INTO AND ALONG PALM DR, N2, PROCEED TO MARBURG — PICK UP AND DROP OFF ROUTE — TURN LEFT INTO AND ALONG PALM DR, N2, PROCEED TO MARBURG — PICK UP AND DROP OFF ROUTE — TURN LEFT INTO AND ALONG N2, P196 (MAIN HARDING RD ) — PICK UP AND DROP OFF EN ROUTE — PROCEED WITH P196, TURN LEFT INTO AND ALONG SLIPWAY ST, TURN RIGHT INTO PORT SHEPSTONE TAXI RANK

#### RETURN JOURNEY

FROM APPROVED TAXI RANK IN PORT SHEPSTONE, TURN LEFT INTO AND ALONG SLIPWAY ST, TURN RIGHT INTO AND ALONG P196 (MAIN HARDING RD TURN RIGHT INTO AND ALONG N2 — PICK UP AND DROP OFF NEXT TO MERLEWOOD SECONDARY — PROCEED WITH N2 — PICK UP AND DROP OFF NEXT TO HLANGANANI PRIMARY — RETURN INTO AND ALONG N2, TURN LEFT INTO AND ALONG PALM DR, WATTLE OR, TURN RIGHT INTO AND ALONG PINE ST— PICK UP AND DROP OFF NEXT TO MERLEWOOD PRIMARY AND MERLEWOOD PRE — PRIMARY, RETURN AND TURN LEFT INTO AND ALONG WATTLE DR, PALM DR, N2, AT MARBURG TURN RIGHT INTO AND ALONG P200 — PICK UP AND DROP OFF ALONG P200 — PROCEED INTO AND ALONG P200, TURN RIGHT INTO AND ALONG P482, PROCEED TO D2125 / RAY NKONYENI ROAD, TURN RIGHT INTO AND ALONG LL 025, PROCEED WITH LL 025 PICK UP AND DROP OFF ALONG 1.41025 — RETURN AND TURN RIGHT INTO AND ALONG D16, TURN LEFT INTO AND ALONG DL 089 — PICK UP AND DROP OFF ALONG DL 089 — RETURN AND TURN LEFT INTO AND ALONG D916, TURN RIGHT INTO AND ALONG A2413, A2410, A2409, A2408, A2407 — PICK UP AND DROP OFF EN ROUTE

#### 12.18 KZPRERC2741366/1 - 1.1 GAMALAKHE TO PORT SHEPSTONE

#### ALTERNATE ROUTE 1

FROM APPROVED TAXI RANK IN GAMALAKHE, FOLLOW ROUTE AS PER 1.1 ABOVE UP TO SKOGHEIM, TURN RIGHT INTO AND ALONG D440 TO CRESTON COLLEGE — PICK UP AND DROP OFF ALONG D440 — TURN LEFT INTO AND ALONG MARINE DR PICK UP AND DROP OFF ALONG R620 — TURN RIGHT INTO AND ALONG RI 02, TURN LEFT INTO AND ALONG BAZLEY ST — PICK UP AND DROP OFF NEXT TO PORT SHEPSTONE HOSPITAL — RETURN INTO AND ALONG BAZLEY ST — TURN RIGHT INTO AND ALONG REYNOLDT ST, TURN LEFT INTO AND ALONG DENNIS SHEPSTONE ST — PICK UP AND DROP OFF NEXT TO PORT SHEPSTONE JUNIOR / SENIOR PRIMARY — PROCEED WITH DENNIS SHEPSTONE ST, TURN LEFT INTO AND ALONG VOORTREKKER ST — PICK UP AND DROP NEXT TO SUID — NATAL HIGH SCHOOL —RETURN AND TURN LEFT INTO AND ALONG DENNIS SHEPSTONE ST, TURN LEFT INTO AND ALONG DENNIS SHEPSTONE ST, TURN LEFT INTO AND ALONG TORNIS SHEPSTONE ST, TURN LEFT INTO AND ALONG DENNIS SHEPSTONE TAXI RANK.

RETURN JOURNEY

RETURN TO GAMALAKHE TOWNSHIP GENERALLY ALONG THE FORWARD ROUTE IN REVERSE.

#### 12.19 KZPRERC2741366/2 - 1.1 GAMALAKHE TO PORT SHEPSTONE

#### ALTERNATE ROUTE 2

FROM APPROVED TAXI RANK IN GAMALAKHE, FOLLOW ROUTE AS PER 1.1 ABOVE UP TO MARBURG, PROCEED INTO AND ALONG P464, PROCEED TO WHITE CITY — PICK UP AND DROP OFF NEXT TO COVENANT CHURCH — PROCEED INTO AND ALONG STRELITZIARD ST — PICK UP AND DROP OFF EN ROUTE — RETURN TO WHITE CITY, CROSS P464 AND JOIN PELICAN ST, TURN RIGHT ONTO ALBERSVILLE RD — PICK UP AND DROP OFF NEXT JAI HIND AND PORT SHEPSTONE SECONDARY — PROCEED WITH ALBERSVILLE RD, TURN LEFT INTO AND ALONG MEMORIAL / REYNOLDT ST, TURN RIGHT INTO AND ALONG RYDER ST INTO PORT SHEPSTONE TAXI RANK

OR

#### ALTERNATIVELY

FROM APPROVED TAXI RANK IN GAMALAKHE FOLLOW ROUTE AS PER 1.1 ABOVE UP TO SKOGHEIM, TURN LEFT INTO AND ALONG D247, DL 014—PICK UP AND DROP OFF EN ROUTE—PROCEED WITH DL 014 AND TURN RIGHT INTO AND ALONG N2—PICK UP AND DROP OFF EN ROUTE—TURN LEFT INTO AND ALONG PL 96, TURN LEFT INTO AND ALONG SLIPWAY ST, TURN RIGHT INTO PORT SHEPSTONE TAXI RANK.

#### RETURN JOURNEY

RETURN TO GAMALAKHE TOWNSHIP GENERALLY ALONG THE FORWARD ROUTE IN REVERSE



LGKZNG11-2023-JUN

**REGION: ALL** 

## 12.20 KZPRERC2741366/3 - 1.1 GAMALAKHE TO PORT SHEPSTONE

#### ALTERNATE ROUTE 3

FROM APPROVED TAXI RANK IN GAMALAKHE TOWNSHIP, FOLLOW ROUTE AS PER 1.1 ABOVE UP TO IZOTSHA,
TURN RIGHT INTO AND ALONG P55, TURN RIGHT ONTO ROUND -- ABOUT, TURN LEFT ONTO SOUTH COAST TOYOTA — PICK UP AND DROP OFF NEXT
TO SOUTH COAST TOYOTA — RETURN ONTO ROUND — ABOUT, TURN RIGHT INTO AND ALONG P55 — PICK UP AND DROP OFF EN ROUTE — TURN
LEFT INTO AND ALONG R620, TURN LEFT INTO AND ALONG UP AND DROP OFF EN ROUTE
-- TURN LEFT INTO AND ALONG ENTERPROSE / LALA RD, TURN RIGHT INTO AND ALONG RANGE RD, LALA RD, ALESUND RD PICK UP AND DROP OFF
NEXT TO RADIO SUNNY SOUTH, UGU MUNICIPALITY DISASTER MANAGEMENT CENTRE -- PROCEED WITH N2, TURN LEFT INTO AND ALONG QUARRY
RD, JOIN MITCHELL DR, PROCEED INTO AND ALONG DENNIS SHEPSTONE ST, TURN LEFT INTO AND ALONG RYDER ST, PROCEED INTO PORT
SHEPSTONE TAXI RANK

OR

#### ALTERNATIVELY

FROM APPROVED TAXI RANK IN GAMALAKHE FOLLOW ROUTE AS PER 1.1 UP TO D916, TURN RIGHT INTO AND ALONG LL 025 — PICK UP AND DROP OFF ALONG LL 025 — TURN RIGHT INTO AND ALONG P55, PROCEED WITH P55 AND TURN LEFT INTO AND ALONG P200, TURN RIGHT INTO AND ALONG N2 — PICK UP AND DROP OFFEN ROUTE — TURN LEFT INTO AND ALONG MAIN HARDING RD — PICK UP AND DROP OFF ALONG P 196, TURN LEFT INTO AND ALONG SLIPWAY ST, TURN RIGHT INTO PORT SHEPSTONE TAXI RANK.

RETURN JOURNEY

FROM APPROVED TAXI RANK IN PORT SHEPSTONE RETURN TO GAMALAKHE TOWNSHIP GENERALLY ALONG THE FORWARD ROUTE IN REVERSE.

#### 12.21 KZPRERC2741366/4 - 1.1 GAMALAKHE TO PORT SHEPSTONE

#### ALTERNATE ROUTE 4

FROM APPROVED TAXI RANK IN GAMALAKHE, FOLLOW ROUTE AS PER 1.1 ABOVE UP TO IZOTSHA, TURN RIGHT INTO AND ALONG P55, TURN LEFT INTO AND ALONG ROBIN RD / STRELITZIA RD / JACARANDA RD, PROCEED INTO AND ALONG STOTT ST, TURN LEFT INTO AND ALONG R620 — PICK UP AND DROP OFF ALONG R620 - TURN LEFT INTO AND ALONG B620 - PICK UP AND DROP OFF ALONG REAVENDED IN 57, KING HARON RD 5, R620, R102 — PICK UP AND DROP OFF NEXT TO PORT SHEPSTONE COUNTRY CLUB — TURN LEFT INTO AND ALONG ABINGDON ST — PICK UP AND DROP OFF NEXT TO SPAR SUPERMARKET AND ALONG ABINGDON ST - RETURN AND TURN RIGHT INTO AND ALONG ABINGDON ST - RETURN AND TURN RIGHT INTO AND ALONG MICHWOOD RD, TURN RIGHT INTO AND ALONG MICHWOOD ROBED AND TURN RIGHT INTO AND ALONG COMMERCIAL RD, PROCEED AND TURN LEFT INTO AND ALONG RICH INTO AND ALONG SHOOTER'S HILL — PICK UP AND DROP OFF ALONG PROCEED WITH P464, TURN LEFT ONTO PELICAN ST, TURN RIGHT INTO AND ALONG ALBERSVILLE RD — PICK UP AND DROP OFF ALONG PER ALONG ALBERSVILLE RD — PICK UP AND DROP OFF ALONG ALBERSVILLE RD — PICK UP AND DROP OFF ALONG RICH INTO AND ALONG RESSVILLE RD — PICK UP AND DROP OFF ALONG RICH INTO AND ALONG RESSVILLE RD — PICK UP AND DROP OFF ALONG RESSVILLE RD — PICK UP AND DROP OFF ALONG RESSVILLE RD — PICK UP AND DROP OFF ALONG RESSVILLE RD — PICK UP AND DROP OFF ALONG RESSVILLE RD — PICK UP AND DROP OFF ALONG RESSVILLE RD — PICK UP AND DROP OFF ALONG RESSVILLE RD — PICK UP AND DROP OFF ALONG RESSVILLE RD — PICK UP AND DROP OFF ALONG RESSVILLE RD — PICK UP AND DROP OFF ALONG RESSVILLE RD — PICK UP AND DROP OFF ALONG RESSVILLE RD — PICK UP AND DROP OFF ALONG RESSVILLE RD — PICK UP AND DROP OFF ALONG RESSVILLE RD — PICK UP AND DROP OFF ALONG RESSVILLE RD — PICK UP AND DROP OFF ALONG RESSVIL

RETURN JOURNEY

FROM PORT SHEPSTONE TAXI RANK RETURN TO GAMALAKHE TOWNSHIP GENERALLY ALONG THE FORWARD. ROUTE IN REVERSE.

## 12.22 KZPRERC2741366/5 - 1.1 GAMALAKHE TO PORT SHEPSTONE

## ALTERNATE ROUTE 5

FROM APPROVED TAXI RANK IN GAMALAKHE TOWNSHIP, FOLLOW ROUTE AS PER 1.1 ABOVE UP TO IZOTSHA, TURN RIGHT INTO AND ALONG P55, PROCEED WITH P55, TURN LEFT INTO AND ALONG R61, EXIT FREEWAY AT MARBURG, TURN LEFT INTO AND ALONG N2, TURN LEFT INTO AND ALONG PROTEA ST, CROSS P464, PROCEED INTO AND ALONG DAIRY ST, TURN RIGHT INTO AND ALONG FRIESLAND DR, TURN LEFT INTO AND ALONG OCEAN VIEW TO RA ENGAR PRIMARY — PICK UP AND DROP OFF EN ROUTE — RETURN AND TURN LEFT INTO AND ALONG CRESCENT ST, CROSS P464, TURN LEFT INTO AND ALONG DEEP VALE RD / ANDREASON ST — PICK UP AND DROP OFF ALONG ANDREASON ST — TURN RIGHT INTO AND ALONG MEMORIAL ST / REYNOLDT ST / P196 / MANDELA EXTENSION AND RYDER ST INTO PORT SHEPSTONE TAXI RANK.

RETURN JOURNEY

RETURN TO GAMALAKHE TOWNSHIP GENERALLY ALONG THE FORWARD ROUTE IN REVERSE.

## 12.23 KZPRERC2742493 - 1.4 GAMALAKHE TO MARGATE

## ALTERNATE ROUTE 1

## FORWARD JOURNEY

FROM APPROVED TAXI RANK IN GAMALAKHE, FOLLOW ROUTE AS PER 1.4 ABOVE UP TO D916, TURN LEFT INTO AND ALONG D1089, RETURN AND TURN LEFT INTO AND ALONG D916 — PICK UP AND DROP OFF AT GUGULETHU, SANGWENI, OKHALWENI, ENSANGWINI,EMQOLOMBENI, AND KWAMADLALA — TURN RIGHT INTO AND ALONG A2407, A2408, A2409, A2410 AND A2413, RETURN AND PROCEED INTO AND ALONG D916, TURN LEFT INTO AND ALONG L1025 — PICK UP AND DROP OFF EN ROUTE PROCEED AND TURN RIGHT INTO AND ALONG P55, R620 PICK UP AND DROP OFF ALONG R620, TURN LEFT INTO AND ALONG MARINE DR — TURN RIGHT INTO AND ALONG UPLANDS / ERASMUS ST— PICK UP AND DROP OFF NEXT TO PAVILLION AND MARGATE POLICE STATION — TURN LEFT INTO AND ALONG R620, TURN LEFT INTO EMOYENI TAXI RANK OR ALTERNATIVELY FROM APPROVED TAXI RANK IN GAMALAKHE, FOLLOW ROUTE AS PER 1.4 ABOVE UP TO P55 (SOUTH COAST MALL), TURN RIGHT INTO AND ALONG BUCKINGHAM RD, TURN LEFT INTO AND ALONG MITCHELL / GREY / QUEEN ST, TURN RIGHT INTO AND ALONG BUGLE RD, TURN LEFT INTO AND ALONG BEACH ST, TURN RIGHT INTO AND ALONG R620 PROCEED WITH R620, TURN LEFT INTO EMOYENI TAXI RANK.

RETURN JOURNEY

RETURN TO GAMALAKHE GENERALLY ALONG THE FORWARD ROUTE IN REVERSE



LGKZNG11-2023-JUN

**REGION: ALL** 

KZPRERC2742493/2 - 1.4 GAMALAKHE TO MARGATE 12.24

ALTERNATE ROUTE 3

FORWARD JOURNEY

FROM APPROVED TAXI RANK IN GAMALAKHE, FOLLOW ROUTE AS PER ROUTE 1.4 ABOVE UP TO LAMALIA, TURN RIGHT INTO AND ALONG P200, TURN LEFT INTO AND ALONG WINGATE AVE, TURN RIGHT INTO AND ALONG ALEXANDER AVE, TURN RIGHT INTO AND ALONG JELLICOE / TEDDER AVE — PICK UP AND DROP OFF EN ROUTE — TURN LEFT INTO AND ALONG PETER RD, TURN RIGHT INTO AND ALONG CHRISTOPHER RD, TURN RIGHT INTO AND ALONG BONZAIER ST 20, TURN RIGHT INTO AND ALONG FREDERICK RD 79, 49, 26, TURN LEFT INTO AND ALONG VAN RIEBEECK ST 51, 94, TURN LEFT INTO AND ALONG LOUIS BOTHA 8 TO LEONARD RD 53, TURN LEFT INTO AND ALONG SHEPSTONE AVE — PICK UP AND DROP OFF NEXT TO SEASLOPE, MARGATE SPORT'S SCHOOL — TURN LEFT INTO AND ALONG LAWENSKI DR, TURN RIGHT INTO AND ALONG O'RELLY RD, TURN LEFT INTO AND ALONG HARCOURT ST, TURN LEFT INTO AND ALONG RRUGER RD, TURN LEFT INTO AND ALONG BROWN'S RD, AND BACK TURN RIGHT INTO AND ALONG STEYNS RD, PROCEED TO MOURANTE RD, TURN RIGHT INTO AND ALONG HARCOURT ST, TURN RIGHT INTO AND ALONG O'REILLY RD, TURN RIGHT INTO AND ALONG WARTSKI / LAWENSKI DR 63, TURN RIGHT INTO AND ALONG WINDSOR AVE 1 TO ELGIN PL. CARILSE CRESS, TURN RIGHT INTO AND ALONG URNBULR RD — PICK UP AND DROP OFF EN ROUTE — CROSS R620 AND JOIN NATIONAL RD 197, 185 TO MARINE DR 197, 180, TURN LEFT INTO AND ALONG HOMESTEAD RD, TURN LEFT INTO AND ALONG CHEILLY RD, TURN LEFT INTO AND ALONG CHEILLY RD, TURN LEFT INTO AND ALONG HOMESTEAD RD, TURN LEFT INTO AND ALONG CHERCHILL RD 60, TURN LEFT INTO AND ALONG ERASMUS RD 5, 45, TURN LEFT INTO AND ALONG R820 — PICK UP AND DROP OFF PICK TO PROVEN IT TO PMOYEN IT AND RALONG BRASMUS RD 5, 45, TURN LEFT INTO AND ALONG R820 — PICK UP AND DROP OFF PICK TO PROVEN IT TO PMOYEN IT AND ALONG ERASMUS RD 5, 45, TURN LEFT INTO AND ALONG R820 — PICK UP AND DROP OFF PICK TO PROVEN IT TO PMOYEN IT AND ALONG ERASMUS RD 5, 45, TURN LEFT INTO AND ALONG REASMUS RD 5, 45, TURN LEFT INTO AND ALONG REASMUS RD 5, 45, TURN LEFT INTO AND ALONG REASMUS RD 5, 45, TURN LEFT INTO AND ALONG REASMUS RD 5, 45, TURN LEFT INTO AND ALONG REASMUS RD 5, 45, TURN R620 — PICK UP AND DROP OFF NEXT TO PICK N PAY — TURN LEFT INTO EMOYENI TAXI RANK.

RETURN ROUTE

RETURN TO GAMALAKHE GENERALLY ALONG THE FORWARD ROUTE IN REVERSE.

12.25 KZPRERC2742493/3 - 1.4 GAMALAKHE TO MARGATE

ALTERNATE BOUTE 4

FORWARD JOURNEY

FROM APPROVED TAXI RANK IN GAMALAKHE, FOLLOW ROUTE AS PER ROUTE 1.4 UP TO LAMALIA, TURN RIGHT INTO AND ALONG P200, TURN RIGHT INTO AND ALONG P520, TURN RIGHT INTO AND ALONG P520, TURN RIGHT INTO AND ALONG P520, TURN RIGHT INTO AND ALONG D337, P520, TURN RIGHT INTO AND ALONG P200, TURN LEFT INTO AND ALONG BOBBY LOCK, TURN LEFT ONTO LINKS RD / TEDDER AVE, PROCEED AND TURN LEFT ONTO ALEXANDER AVE, TURN RIGHT ONTO WINGATE AVE, TURN LEFT ONTO QUARRY RD — PICK UP AND DROP OFF AT EXTENSION 8 — RETURN AND TURN LEFT INTO AND ALONG SEASLOPE RD, TURN RIGHT ONTO R620 — PICK UP AND DROP OFF ALONG R620 - TURN LEFT INTO AND ALONG MARINE DR— PICK UP AND DROP OFF EN ROUTE — TURN RIGHT ONTO UPLANDS / ERASMUS RD — PICK UP AND DROP OFF NEXT TO PAVILLION AND MARGATE POLICE STATION — TURN LEFT INTO AND ALONG R620 — PICK UP AND DROP OFF NEXT TO PICK N PAY — TURN LEFT INTO EMOYENI TAXI RANK.

RETURN JOURNEY

RETURN TO EXT 3 & 7, KWANOSITHA AND GAMALAKHE GENERALLY ALONG THE FORWARD ROUTE IN REVERSE.

12.26 KZPRERC2742493/4 - 1.4 GAMALAKHE TO MARGATE

ALTERNATE ROUTE 5

FROM GAMALAKHE TAXI RANK, FOLLOW ROUTE AS PER 1.4 UP TO LAMALIA, TURN RIGHT ONTO AND ALONG P200, PICK UP AND DROP OFF NEXT TO LUSTRE PLATING, EZINSIMBINI, AND CHRISTIAN COLLEGE TURN LEFT INTO AND ALONG PIONEER RD / TOMLEY RD / KEMBLE RD, PROCEED TO PIONEER RD, TURN LEFT INTO AND ALONG JULIA RD, TURN RIGHT INTO AND ALONG JOHN CRANE RD, TURN LEFT INTO AND ALONG CAPTAIN DAVIES RD, TURN RIGHT INTO AND ALONG HALSTERD RD, TURN LEFT INTO AND ALONG SETTLERS RD, RETURN TO CAPTAIN DAVIES RD, TURN RIGHT INTO AND ALONG HALSTERD RD, TURN LEFT INTO AND ALONG TO CHIDDINGSTONE RD, RETURN TO PONDEER RD, TURN LIGHT INTO AND ALONG JOHN CAVE RD — PICK UP AND DROP OFF EN ROUTE — PROCEIT OF CHIDDINGSTONE RD, RETURN TO PIONEER RD, TURN LEFT INTO AND ALONG P35 - PICK UP AND DROP OFF EN ROUTE - PROCEED AND TURN RIGHT INTO AND ALONG P200, TURN LEFT INTO AND ALONG R620 / MARINE DR. PROCEED TO MARGATE TAXI RANK. - PROCEED

RETURN TO GAMALAKHE GENERALLY ALONG THE FORWARD ROUTE IN REVERSE

12.27 KZPRERC2742591 - 1.2 GAMALAKHE TO PORT SHEPSTONE

FORWARD JOURNEY

FROM APPROVED TAXI RANK IN GAMALAKHE, TURN RIGHT INTO AND ALONG RAY NKONYENI ROAD / S MAVUNDLA RD — PICK UP AND DROP OFF EN ROUTE PROCEED TO MZOBE RD, TURN LEFT INTO AND ALONG D337, P520, P200, TURN RIGHT INTO AND ALONG WINGATE AVENUE, TURN LEFT INTO AND ALONG QUARRY RD (EXTENSION 8) — PICK UP AND DROP OFF EN ROUTE — RETURN AND TURN LEFT INTO AND ALONG QUARRY RD — PICK UP AND DROP OFF EN ROUTE — RETURN AND PROCEED WITH QUARRY RD, TURN LEFT INTO AND ALONG SEASLOPE RD / WINGATE AVENUE / R61, EXIT TURN RIGHT INTO AND ALONG ROUTE / R61, EXIT TURN RIGHT INTO PORT SHEPSTONE TAXI RANK OR ALTERNATIVELY FOLLOW ROUTE AS PER 1.2 ABOVE UP TO QUARRY RD, TURN RIGHT INTO AND ALONG SLIPWAY ST, TURN RIGHT INTO PORT SHEPSTONE TAXI RANK OR ALTERNATIVELY FOLLOW ROUTE AS PER 1.2 ABOVE UP TO QUARRY RD, TURN RIGHT INTO AND ALONG WINGATE AVENUE, TURN LEFT INTO AND ALONG ALEXANDER AVENUE, TURN RIGHT INTO AND ALONG JELLICOE / TEDDER AVENUE PICK UP AND DROP OFF EN ROUTE — TURN LEFT INTO AND ALONG ALEXANDER AVENUE, TURN RIGHT INTO AND ALONG SELLICOE / TEDDER AVENUE PICK UP AND DROP OFF EN REXT TO MIDDLE SCHOOL — TURN LEFT INTO AND ALONG LOUIS BOTHA AVENUE, TURN RIGHT INTO AND ALONG WARTSKI / LAWENSKI DR, PROCEED WITH WARTSKI DR — PICK UP AND DROP OFF NEXT TO MARGATE POLICE STATION AND PAVILLION — TURN LEFT INTO AND ALONG WARTSKI / LAWENSKI DR, PICK UP AND DROP OFF NEXT TO MARGATE POLICE STATION AND PAVILLION — TURN LEFT INTO AND ALONG DREAD OFF NEXT TO MAD ALONG R620 — PICK UP AND DROP OFF NEXT TO SOUTH COAST TOYOTA — RETURN AND TURN RIGHT INTO AND ALONG R620 — TURN LEFT INTO AND ALONG R620 — PICK UP AND DROP OFF NEXT TO SOUTH COAST TO YOTA — RETURN AND TURN RIGHT INTO AND ALONG R620 — TURN RIGHT INTO AND ALONG R620 — PICK UP AND DROP OFF NEXT TO PICK UP AND ALONG R502 — TURN LEFT INTO AND ALONG R502 — TURN RIGHT INTO AND ALONG R502 — TURN



LGKZNG11-2023-JUN

**REGION: ALL** 

#### KZPRERC2742689 - 1.2 PORT SHEPSTONE TO GAMALAKHE 12.28

#### RETURN JOURNEY

FROM APPROVED TAXI RANK IN PORT SHEPSTONE, PICK UP COMMUTERS HEADING TO OSLO BEACH, SOUTH COAST MALL, SOUTH COAST TOYOTA, SHELLY BEACH, ST MICHAEL'S, UVONGO, MANABA, MARGATE, MARGATE EXT 3, 7 & 8 KWANOSITHA AND GAMALAKHE, TURN LEFT INTO AND ALONG SHELLY BEACH, ST MICHAEL'S, UVONGO, MANABA, MARGATE, MARGATE EXT 3, 7 & 8 KWANOSITHA AND GAMALAKHE, TURN LEFT INTO AND ALONG SLIPWAY ST, TURN LEFT INTO AND ALONG NELSON MANDELA DR, TURN RIGHT INTO AND ALONG AIKEN ST, TURN RIGHT INTO AND ALONG R102 — PICK UP AND DROP OFF ALONG R620 — TURN LEFT INTO AND ALONG R620, PROCEED WITH R620 — PICK UP AND DROP OFF ALONG R620 — TURN RIGHT INTO AND ALONG P55 — PICK UP AND DROP OFF NEXT TO SOUTH COAST TOYOTA — RETURN AND TURN RIGHT INTO AND ALONG P55 — PICK UP AND DROP OFF NEXT TO SOUTH COAST MALL — TURN RIGHT INTO AND ALONG R620, PROCEED WITH R620 PICK UP AND DROP OFF ALONG R620 — TURN LEFT INTO AND ALONG MARINE DR, TURN RIGHT INTO AND ALONG UPLANDS RD / ERASMUS ST PICK UP AND DROP OFF NEXT TO MARGATE POLICE STATION, PAVILLION — PROCEED TO WARTSKI / LAWENSKI DR, TURN LEFT INTO AND ALONG ROOSEVELDT ST, TURN RIGHT INTO AND ALONG TEDDER / JELLICOE AVENUE, TURN LEFT INTO AND ALONG ALEXANDER AVENUE, TURN RIGHT INTO AND ALONG WINGATE AVENUE OR ALTERNATIVELY FROM P/SHEPSTONE T/RANK TURN RIGHT ONTO MAIN HARDING RD, TURN RIGHT INTO AND ALONG WINGATE AVENUE OR ALTERNATIVELY FROM P/SHEPSTONE T/RANK TURN RIGHT ONTO MAIN HARDING RD, TURN RIGHT ONTO WINGATE RD, RETURN TO PORT SHEPSTONE OR PROCEED INTO AND ALONG P200, TURN RIGHT INTO AND ALONG P200, TURN RIGHT INTO AND SMAVUNDLA RD INTO GAMALAKHE TOWNSHIP. GAMALAKHE TOWNSHIP

#### 12.29 KZPRERC2742738 - 1.3 GAMALAKHE TO PORT SHEPSTONE

#### FORWARD JOURNEY

FROM APPROVED TAXI RANK IN GAMALAKHE, TURN LEFT INTO AND ALONG RAY NKONYENI ROAD, PROCEED TO TRAFFIC CIRCLE, YIELD LEFT, PROCEED TO D2125 WHICH BECOMES P482, PROCEED TO LAMALIA, TURN RIGHT INTO AND ALONG P200, TURN LEFT INTO AND ALONG WINGATE AVENUE / QUARRY RD — PICK UP AND DROP OFF AT EXTENSION 8 — RETURN AND TURN LEFT INTO AND ALONG WINGATE AVENUE / SEASLOPE RD, JOIN R61, EXIT FREEWAY AT MARBURG, TURN LEFT INTO AND ALONG N2, TURN RIGHT INTO AND ALONG P196 — PICK UP AND DROP OFF EN ROUTE — TURN LEFT INTO AND ALONG SLIPWAY RD TURN RIGHT INTO PORT SHEPSTONE TAXI RANK OR ALTERNATIVELY FROM APPROVED TAXI RANK IN GAMALAKHE, FOLLOW ROUTE AS PER 1.3 ABOVE UP TO QUARRY RD, TURN RIGHT INTO AND ALONG WINGATE AVENUE, TURN LEFT INTO AND ALONG ALEXANDER AVENUE, TURN RIGHT INTO AND ALONG JELLICOE / TEDDER AVENUE — PICK UP AND DROP OFF ALONG JELLICOE / TEDDER AVENUE — TURN RIGHT INTO AND ALONG JELLICOE / TEDDER AVENUE — TURN RIGHT INTO AND ALONG BOSTHA AVENUE, TURN RIGHT INTO LAWENSKI / WARTSKI DR— PICK UP AND DROP OFF AT SEASLOPE / MARGATE HOSPITAL / CHECKERS — PROCEED INTO AND ALONG ERASMUS RD PICK UP AND DROP OFF NEXT TO SHOPPITE, PRICE AND PRIDE — TURN RIGHT INTO AND ALONG MARINE DR, PROCEED WITH MARINE DR — PICK UP AND DROP OFF ALONG MARINE DR— TURN RIGHT INTO AND ALONG MARINE DR, PROCEED WITH MRAINE DR — PICK UP AND DROP OFF ALONG MARINE DR— TURN RIGHT INTO AND ALONG R620, PROCEED WITH R620 PICK UP AND DROP OFF ALONG MARINE DR— PICK UP AND DROP OFF ALONG MARINE DR— TURN RIGHT INTO AND ALONG R620, PROCEED WITH R620 PICK UP AND DROP OFF REXT TO SOUTH COAST TOYOTA — RETURN AND TURN LEFT ONTO ROUND ABOUT, TROCEED TO SOUTH COAST TOYOTA — PICK UP AND DROP OFF NEXT TO SOUTH COAST TOYOTA — RETURN AND TURN LEFT INTO AND ALONG R620 — PICK UP AND DROP OFF NEXT TO SOUTH COAST TOYOTA — RETURN AND TURN LEFT INTO AND ALONG R620 — PICK UP AND DROP OFF NEXT TO SOUTH COAST MALL — PROCEED WITH PS5, TURN LEFT INTO AND ALONG R620 — PICK UP AND DROP OFF NEXT TO SOUTH COAST MALL — RETURN AND TURN LEFT INTO AND ALONG R620 — PICK UP AND DROP WITH RYDER ST INTO PORT SHEPSTONE TAXI RANK

#### 12.30 KZPRERC2742787 - 1.3 PORT SHEPSTONE TO GAMALAKHE

## RETURN JOURNEY

FROM APPROVED TAXI RANK IN PORT SHEPSTONE, PICK UP COMMUTERS HEADING TO OSLO BEACH, SOUTH COAST MALI, SHELLY BEACH, ST MICHAEL'S — ON SEA, UVONGO, MANABA, MARGATE, EXTENSION 3, 7 & 8 / GAMALAKHE, TURN LEFT ONTO SLIPWAY ST, RETURN GENERALLY ALONG THE FORWARD ROUTE IN REVERSE, OR ALTERNATIVELY TURN LEFT INTO AND ALONG P196, TURN RIGHT INTO AND ALONG RYDER ST, TURN RIGHT INTO AND ALONG DENNIS SHEPSTONE ST, TURN LEFT INTO AND ALONG MC ARTHUR / CONNOR ST, TURN RIGHT INTO AND ALONG BAZIEY ST — PICK UP AND DROP OFFE NE NOUTE TURN RIGHT INTO AND ALONG R102, TVRN LEFT INTO AND ALONG R620, PROCEED WITH R620 — PICK UP AND DROP OFF ALONG R620 — TURN RIGHT INTO AND ALONG P55 — TURN LEFT ONTO ROUND — ABOUT -PICK UP AND DROP OFF NEXT TO SOUTH COAST TOYOTA — RETURN AND TURN RIGHT ONTO P55 — PICK UP AND DROP OFF NEXT TO SOUTH COAST MALL — PROCEED WITH P55, TURN RIGHT INTO AND ALONG R620, PROCEED WITH P55, TURN RIGHT INTO AND ALONG R620 — TURN LEFT INTO AND ALONG MRRINE DR - PICK UP AND DROP OFF RENT TO SOUTH COAST MALL — PROCEED WITH P55, TURN RIGHT INTO AND ALONG WITH R620 — PICK UP AND DROP OFF RENT TO SOUTH COAST MALL — PROCEED WITH P55, TURN RIGHT INTO AND ALONG WITH R620 — PICK UP AND DROP OFF RENT TO SOUTH COAST MALL — PROCEED WITH P55, TURN RIGHT INTO AND ALONG WITH R620 — PICK UP AND DROP OFF RENT TO SOUTH COAST MALL — PROCEED WITH P55, TURN RIGHT INTO AND ALONG WITH R620 — PICK UP AND DROP OFF RENT TO PAVILLION / MARGATE POLICE STATION, PROCEED TO WARTSKI / LAWENSKI DR — PICK UP AND DROP OFF ROUTE TURN LEFT INTO AND ALONG SHEPSTONE AVE, TURN RIGHT INTO AND ALONG WINGATE AVENUE, TURN LEFT INTO AND ALONG WINGATE AVENUE, TURN RIGHT INTO AND ALONG QUARRY RD — PICK UP AND DROP OFF NEXT TO EXTENSION 8— RETURN AND TURN RIGHT INTO AND ALONG ROURGATE AVENUE, RETURN TO PORT SHEPSTONE OR PROCEED TO GAMALAKHE TOWNSHIP - TURN RIGHT INTO AND ALONG P482, D2125 / D916 TO GAMALAKHE TOWNSHIP. RIGHT INTO AND ALONG P200, TURN LEFT INTO AND ALONG P482, D2125 / D916 TO GAMALAKHE TOWNSHIP

## KZPRERC2742836 - 1.4 GAMALAKHE TO MARGATE

## FORWARD JOURNEY

FROM APPROVED TAXI RANK IN GAMALAKHE TURN RIGHT INTO AND ALONG RAY NKONYENI RD, L1025 — PICK UP AND DROP OFF EN ROUTE — RETURN AND LEFT INTO AND ALONG D2125, TURN LEFT INTO AND ALONG D2125, PROCEED TO P482, PROCEED INTO AND ALONG D202, TURN RIGHT INTO AND ALONG R620, PROCEED WITH R620 — PICK UP AND DROP OFF ALONG R620 —TURN LEFT INTO AND ALONG MARINE DR— PICK UP AND DROP OFF EN ROUTE — TURN RIGHT INTO AND ALONG UPLANDS / ERASMUS ST PICK UP AND DROP OFF NEXT TO PAVILLION / MARGATE POLICE STATION — -PICK UP AND DROP OFF NEXT TO PICK N PAY - TURN LEFT INTO AND ALONG R620 INTO MARGATE TAXI RANK

## RETURN JOURNEY

RETURN TO GAMALAKHE TOWNSHIP GENERALLY ALONG THE FORWARD ROUTE IN REVERSE



LGKZNG11-2023-JUN

**REGION: ALL** 

KZPRERC2742934 - 1.8 GAMALAKHE TO MARGATE BY WAY OF PORT SHEPSTONE 12.32

FORWARD JOURNEY

FORWARD JOURNEY

FROM APPROVED TAXI RANK IN GAMALAKHE TOWNSHIP, TURN LEFT ONTO D916, TURN LEFT ONTO D2125 WHICH BECOMES P482, TURN LEFT ONTO P200 — PICK UP & DROP OFF AT IZOTSHA, EMNQAMULEZWENI (OR ALTERNATIVELY TURN RIGHT ONTO D440 TO CRESTON COLLEGE, TURN LEFT ONTO D100 — PICK UP & DROP OFF AT IZOTSHA, EMNQAMULEZWENI (OR ALTERNATIVELY TURN RIGHT ONTO D440 TO CRESTON COLLEGE, TURN LEFT ONTO P196/ MAIN HARDING RD TO PORT SHEPSTONE) SKOGHEIM - TURN RIGHT ONTO N2 AT MARBURG - PICK UP & DROP OFF AT MARBURG - TURN LEFT ONTO P196/ MAIN HARDING RD / NELSON M&ELA DR - PICK UP & DROP OFF OPPOSITE BATES, MARBURG CLINIC, BP GARAGE, TAJ HOTEL - TURN RIGHT ONTO RYDER STREET, TURN RIGHT ONTO DENNIS SHEPSTONE/ MITCHELL DR, TURN LEFT ONTO ARTHUR ST/ CONNOR ST, TURN RIGHT ONTO BAZLEY ST - PICK UP & DROP OFF OPPOSITE OGWINI WATER SUPPLY, HIBISCUS & PORT SHEPSTONE HOSPITAL, TURN LEFT ONTO COOLEY ST - PICK UP & DROP OFF OPPOSITE BATES, WARBURG CLINIC, BP GARAGE, TAJ HOTEL - TURN RIGHT ONTO BAZLEY ST - PICK UP & DROP OFF OPPOSITE ONTO COOLEY ST - PICK UP & DROP OFF OPPOSITE BATES, WARBURG CLINIC, BP GARAGE, TAJ HOTEL - TURN RIGHT ONTO BAZLEY ST - PICK UP & DROP OFF OPPOSITE SUBJECT ONTO SHOW IN A STATE ONTO RESOLUTION OF TOWN OFF OPPOSITE SUBJECT ONTO COLEY ST - PICK UP & DROP OFF OPPOSITE SUBJECT ONTO RESOLUTION OF STORY OF SUBJECT ONTO RESOLUTION OF STORY OF SUBJECT ONTO POSS TOWN OF SUBJECT

12.33 KZPRERC2743032 - 1.6 GAMALAKHE TO PORT SHEPSTONE

FORWARD JOURNEY

FROM APPROVED TAXI RANK IN GAMALAKHE, MARGATE GAMALAKHE TAXIS PROCEED TO MARGATE USING ANY APPROVED ROUTE TO MARGATE & FROM MARGATE, MARGATE - GAMALAKHE TAXI ASSOCIATION'S TAXIS, PICK UP PASSENGERS FROM MARGATE TOWN USING MARINE DR, TURN RIGHT ONTO UPL&S / ERASMUS RD - PICK UP COMMUTERS OPPOSITE PRICE & PRIDE, SHOPRITE, MARGATE POLICE STATION, PROCEED TO WARTSKI DRIVE - PICK UP & DROP OFF NEXT TO PICK N PAY, - TURN LEFT ONTO ROOSEVELDT ST, TURN RIGHT INTO & ALONG TEDDER/JELLICOE AVE, TURN LEFT INTO & ALONG ALEX&ER AVE - PICK UP & DROP OFF EP NOUTE - TURN RIGHT INTO & ALONG SEASLOPES / WINGATE AVE, TURN LEFT INTO & ALONG QUARRY RD, PROCEED TO EXT 8 PICKUP & DROP OFF BEYOND / AT OR NEAR THE TESTING GROUND, RETURN STILL USING QUARRY RD, TURN RIGHT INTO & ALONG WINGATE AVE, TURN LEFT INTO & ALONG ALEX&ER AVE, TURN RIGHT INTO & ALONG JELLICOE / TEDDER AVE TURN RIGHT INTO & ALONG SURICATE AVE, TURN RIGHT INTO & ALONG JELLICOE / TEDDER AVE TURN RIGHT INTO & ALONG SURICATE AVE, TURN RIGHT INTO & ALONG JELLICOE / TEDDER ALONG TEDDER AVE, TURN RIGHT INTO & ALONG SURICATE AVE, TURN RIGHT INTO & ALONG JELLICOE / TEDDER ALONG TEDDER AVE, TURN RIGHT INTO & ALONG ROOSEVELDT ST, PROCEED INTO & ALONG WARTSKI DR PICK UP & DROP OFF NEXT TO SEASLOPES, MARGATE HOSPITAL, SHOPPITE, PROCEED TO ERASMUS ST, TURN LEFT INTO & ALONG UPL&S RD TURN LEFT INTO & ALONG MARINE DR TURN RIGHT INTO & ALONG R620 - PICK UP & DROP OFF ALONG R620 TURN RIGHT ONTO R102, TURN LEFT INTO & ALONG BAZLEY ST PICK UP & DROP NEXT TO PORT SHEPSTONE HIGH SCHOOL, PORT SHEPSTONE / HIBISCUS HOSPITAL, UGU WATER SUPPLY - TURN RIGHT INTO & ALONG R670 TURN LEFT INTO & ALONG CONNOR ST, TURN LEFT INTO & ALONG REYNOLDT S

12.34 KZPRERC2743081 - 1.6 PORT SHEPSTONE TO GAMALAKHE

FROM APPROVED TAXI RANK IN PORT SHEPSTONE, PICK UP COMMUTERS HEADING TO OSLO BEACH, SHELLY BEACH, LVUNGU, MANABA, MARGATE, EXTENSION 3 & 7 & / OR GAMALAKHE TOWNSHIP, TURN LEFT INTO & ALONG ESCOMBE ST/ NELSON M&ELA DR, TURN RIGHT INTO & ALONG RYDER ST. TURN LEFT INTO & ALONG DENNIS SHEPSTONE ST, TURN RIGHT INTO & ALONG REYNOLDT ST, TURN RIGHT INTO & ALONG CONNOR ST, TURN LEFT INTO & ALONG BAZLEY ST PICK UP & DROP OFF OPPOSITE HIBISCUS / PORT SHEPSTONE HOSPITAL / PORT SHEPSTONE HIGH SCHOOL TURN RIGHT INTO & ALONG R102, TURN LEFT INTO & ALONG R620 / MARINE DR PICK UP & DROP OFF EN - ROUTE - AT THE 1ST MANABA ROBOT, TURN RIGHT INTO & ALONG SEASLOPES RD, TURN RIGHT INTO & ALONG QUARY RD TO EXTENSION 8 LOCATION OR ALTERNATIVELY FROM 1ST MANABA ROBOT PROCEED WITH R620 TO MARGATE TOWN / MARGATE EXT 3, 7 & 8 - TURN LEFT INTO & ALONG MARINE DR, TURN RIGHT INTO & ALONG UPL&S RD PICK UP & DROP OFF NEXT TO MARGATE POLICE STATION - PROCEED TO WARTSKI DR, TURN LEFT INTO & ALONG ROOSEVELDT ST PICK UP & DROP OFF EN ROUTE TURN RIGHT INTO & ALONG TEDDER AVE, TURN LEFT INTO & ALONG ALEX&ER AVE, TURN RIGHT INTO & ALONG WINGATE AVE / SEASLOPES RD TURN LEFT INTO & ALONG GOARY RD PICK UP & DROP OFF AT EXTENSION 8 LOCATION RETURN & TURN FORWARD ROUTE IN REVERSE OR PROCEED TO GAMALAKHE BY TURNING RIGHT INTO & ALONG BUSHYVALE RD / P200, TURN LEFT INTO & ALONG P482, PROCEED TO D2125 D916 INTO GAMALAKHE TOWNSHIP.



LGKZNG11-2023-JUN

**REGION: ALL** 

Application Number: APP0155577

3) Applicant: ZNW KHUMALO ID NO. 7901125442089

Association: MADADENI TAXI OWNERS ASSOCIATION

**Existing Licence Holder:** NOT APPLICABLE **ID NO.** NOT APPLICABLE 5)

Type of application: NEW OPERATING LICENCE 7)

Vehicle Type: MINIBUS 9) Region: AMAJUBA

11)

Gazette Number: LGKZNG11-2023-JUN 2)

4) Applicant Address: MADADENI KWAZULU-NATAL 2951

**Existing Licence Holder Address:** 6)

NOT APPLICABLE

Operating Licence Number: LGKZN0103000811 8)

1 X 15 (SEATED) + 0 (STANDING) 10)

12.1 2202BR2202BR00047653 - KWAHOFINA ECANAN SECTION TO MADADENI TOWNSHIP

2202BR2202BR00047653 - KWAHOFINA ECANAN SECTION TO MADADENI TOWNSHIP FROM KWAHOFINA CANAN SECTION NEW SETTLEMENT HOUSING AND THE RIVERSIDE PROCEED STRAIGHT ON ROAD BETWEEN SECTION 3 AND RIVERSIDE HOUSING AT FOUR WAY STOP PROCEED STRAIGHT VIA METHODIST CHURCH VIA SECTION 1 CLINIC AND TAXI RANK, TURN RIGHT AT SECTION 1 RANK PROCEED STRAIGHT TURN LEFT AT KWAMAVUSO CORNER HOUSE PROCEED STRAIGHT TURN LEFT AT LUTHERAN CHURCH PROCEED STRAIGHT TURN RIGHT AT EMBONGOLWENI CHURCH, VIA BP GARAGE VIA AMAJUBA DISTRICT OFFICE IKHWEZI SECTION AND VIA SAPS STATION MADADENI AT ROBOT TURN RIGHT TO TINGAGANE INTERSECTION, TURN RIGHT AT THE ROBOT CROSSING INGAGANE RIVER VIA MATUKUSA NEW TOWNSHIP AT KEYWAY MOTORS (MASTUKUSA) ROBOT PROCEED STRAIGHT VIA RAILWAY STATION KARBOCHEM, TURN LEFT ENTER REWCASTLE, TURN LEFT AT KIRKLAND STREET, TURN RIGHT AT VOORTREKKER STREET PROCEED STRAIGHT ACROSS TERMINUS STREET TAXI RANK RETURN WITH SAME ROUTE TO MADADENI TOWNSHIP. TURN RIGHT AT KEYWAY MOTORS ROBOT INTO ALBERT WESSWLS ROAD VIA EMBHODINI(NEWCASLE TEXTILE INDUSTRIES AND HEAVY ENGINEERING INDUSTRY), PROCEED STRAIGHT ENGEN GARAGE VIA FOUR WAY STOP PROCEED STRAIGHT, TURN RIGHT AT ROBOT VIA KARDBRO TESTING STATION, TURN RIGHT ENTER REPORTED STRAIGHT ENGEN GARAGE VIA FOUR WAY STOP PROCEED STRAIGHT, TURN LEFT AT KINGS HOTEL INTO HARDING STREET PROCEED STRAIGHT, TURN RIGHT AT BP GARAGE AND BRADROWS FURTHERS, INTO ALLEN STREET PROCEED STRAIGHT, TURN LEFT AT KIRKLANDS STREET, TURN RIGHT INTO VOORTRKKER STREET PROCEED STRAIGHT ACROSS TERMINUS STREET ENTER NEWCASTLE APPROVED TAXI RANK RETURN WITH SAME ROUTE TO MADADENI TOWNSHIP. RETURN WITH SAME ROUTE TO MADADENI TOWNSHIP.

12.2 2202BR2202BQ00057614 - MADADENI (KWABESTER) TO NEWCASTLE

2202BR2202BQ00057614 - MADADENI (KWABESTER) TO NEWCASTLE FROM KWABESTER (TURN OFF TO ISCOR), VIA HOSTEL, VIA EGESINI, RIGHT AT ROAD INTERSECTION, RIGHT AT ZENZELE T-JUNCTION (BETWEEN 4 AND 5), VIA WALL TO WALL SHOP, VIA SURGERY, VIA EZINCWADINI, VIA MAZIBUYE TESTING STATION, LEFT OF RIGHT VIA AMAJUBA COLLEGE, VIA MAGISTRATES OFFICE, VIA POLICE STATION, TURN RIGHT AT INGAGANE INTERSECTION AND ROBOT. AT KEYWAY MOORS PROCEED STRAIGHT VIA RAILWAY STATION, VIA KARBOCHEM, TURN LEFT OR ENTER NIT ROAD, TURN RIGHT AT ALLEN STREET, VIA ARBOR PARK, POLICE STATION,NEWCASTLE HIGH SCHOOL, TURN LEFT AT KIRKLAND STREET, TURN RIGHT AT VOORTREKKER STREET PROCEED ACROSS TERMINUS STREET ENTER APPROVED NEWCASTLE TAXI RANK, RETURN WITH SAME ROUTE TO MADADENI TOWNSHIP OR FROM BESTER STOP T-DISJUNCTION (ISCOR PTY LTD), TURN OFF. TURN LEFT AT EMATSHENI AMHLOPHE PROCEED STRAIGHT VIA OLD KZT DEPOT, VIA WORLD OF PRAISE CHURCH, TURN RIGHT AT T-JUNCTION, TURN LEFT AT ROBOT BEER WHOLESALE, ENTER ROAD BETWEEN SECTION 2 EAST AND SECTION 5 WEST, TURN RIGHT PROCEED ON ROAD, VIA SECTION 5, AMAJUBA COLLEGE, MAGISTRATES OFFICE AND POLICE STATION PROCEED TO INGAGANE T-JUNCTION, TURN RIGHT TO INGAGANE INTERSECTION. AT KEWWAY MOTORS (MATUKUSA) ROBOT PROCEED STRAIGHT VIA RAILWAY STATION KARBOCHEM, TURN RIGHT TO INGAGANE INTERSECTION. AT KEWWAY MOTORS (MATUKUSA) ROBOT PROCEED STRAIGHT VIA RAILWAY STATION KARBOCHEM, TURN LEFT AT KIRKLAND STREET TO NEWCASTLE. VIA ARBOR PARK TOWN HOUSES, PROCEED ON ALLEN STREET ENTER NEWCASTLE, TURN LEFT AT KIRKLAND STREET, TURN RIGHT AT VOORTREKKER STREET PROCEED ACROSS TERMINUS STREET ENTER APPROVED NEWCASTLE TAXI RANK. RETURN WITH SAME ROUTE TO MADADENI TOWNSHIP.

12.3 2202BR2100F500057617 - MADADENI (KWANYEMBE) TO NEWCASTLE

2202BR2100F500057617 - MADADENI (KWANYEMBE) TO NEWCASTLE FROM N SECTION TAXI RANK KWANYEMBE, TURN RIGHT ENTER P SECTION ENTER ROAD FROM P1 STOP, VIA POST BOX, TURN LEFT AT STAFFORD CLINIC OR RIGHT. TURN RIGHT ENTER M SECTION. TURN RIGHT AT ROAD INTERSECTION VIA DEDANGIFUNDE HIGH SCHOOL, TURN LEFT MUZIKAYISE JUNIOR PRIMARY, TURN RIGHT ENTER L SECTION STRAIGHT TURN LEFT ON ROAD BETWEEN SECTION 7 AND SECTION 6 TO MADADENI BREWERRY VIA VIRGINIA SUPERMARKET, VIA MADADENI LIGHT INDUSTRIES, VIA BINDA HARDWARE MOYOMUHLE TAXI RANK AND COMMUNITY CENTRE. AT ROBOT TURN RIGHT ENTER MAIN ROAD P483 FROM NEWCASTLE TO OSIZWENI, BUFFALO FLATS AND UTRECHT TO NEWCASTLE AT INGAGANE ROBOT CROSS-OVER INGAGANE RIVER TURN LEFT AT KEYWAY MOTORS ROBOT INTO ASIPHEPHE ROAD ENTER ALBERT WESSELS ROAD. VIA LIGHT AND TEXTILE INDUSTRIES EMABHODINI TO NEWCASTLE VIA PROTECTION SERVICE TURN RIGHT ALLEN STREET PROCEED TURN LEFT AT KIRKLAND STREET, TURN RIGHT AT VOORTREKKER STREET PROCEED ACROSS TERMINUS STREET, ENTER APPROVED NEWCASTLE TAXI RANK. RETURN WITH SAME ROUTE TO MADADAENI TOWNSHIP.

12.4 2202BR2100F500057618 - MADADENI TO NEWCASTLE

22028H2100F500057618 - MADADENI 1O NEWCASILE
FROM R-SECTION TAXI RANK R826 HOUSE RIGHT, ENTER ROAD BETWEEN R-SECTION AND SECTION 6, TURN LEFT RASTA PAZZA SHOP, STRAIGHT,
VIA ZENZELE SHOPPING COMPLEX, VIA MADADENI HOSPITAL, TURN RIGHT AT INTERSECTION, VIA CRIPPLE CENTRE AND VIA CIRCUIT OFFICE, VIA
AMAJUBA TECHNOLOGY CENTRE, TURN LEFT ENTER SECTION 2, VIA AMAJUBA COLLEGE, VIA MAGISTRATES OFFICES AND MADADENI POLICE
SERVICE, TURN LEFT AT INGAGANE INTERSECTION ROBOT ROAD 483, VIA MATUKUSA NEW SETTLEMENT, AT AMATUKUSA ROBOT, TURN RIGHT INTO
ASIPHEPHE ROAD, PROCEED STRAIGHT ENTER ALBERT WESSELS ROAD, VIA EMABHODINI TEXTILE AND LIGHT INDUSTRIES. ALTERNATIVE BOLITE

ALTERNATIVE ROUTE
FROM EGESINI SECTION 7 R VIA KHULAKAHLE CRÈCHE, VIA MCEBOWOLWAZI PRIMARY SCHOOL, TURN RIGHT AT MCEBOWOLWAZI PRIMARY
SCHOOL, TURN LEFT AT L POST OFFICE BOX, TURN LEFT AT HOUSE L597, TURN RIGHT AT MAZULU HIGH SCHOOL, TURN LEFT AT ZENZELE
SUPERMARKET, VIA MADADENI HOSPITAL, TURN RIGHT AT ROAD INTERSECTION, VIA CRIPPLE CENTRE, VIA EDUCATION CIRCUIT OFFICE, VIA
AMAJUBA TECHNOLOGY, TURN LEFT, ENTER SECTION 2 ROAD, VIA AMAJUBA COLLEGE, VIA MAGISTRATES OFFICE AND SAPS STATION, PROCEED
STRAIGHT, VIA IKHWEZI STATION, TURN RIGHT AT ASIPHEPHE ROAD, ENTER ALBERT WESSELS ROAD, VIA AMABHODINI PROCEED STRAIGHT, VIA
PROTECTION SERVICES, TURN RIGHT, ENTER ALLEN STREET, PROCEED STRAIGHT, TURN LEFT AT KIRKLAND STREET, TURN RIGHT AT
VOORTREKKER STREET, PROCEED ACROSS TERMINAL STREET, ENTER NEWCASTLE APPROVED TAXI RANK AND RETURN WITH SAME ROUTE TO
MADADENI SECTION MADADENI SECTION.

12.5

MADADENI SECTION.

2202BR2100F500057619 - MADADENI (LISTER FARM) TO NEWCASTLE
LISTER FARM/SIZANANI SCHOOL GRAVEL ROAD, VIA SIZAMOKUHLE PRIMARY, VIA FAMILY PACK STORE, TURN RIGHT STRAIGHT, ACROSS THE
THEKU RIVER/BUTHELEZI SHOP 1087, VIA HLONIPHANI REST ON THE RIGHT, ENTER P 1 SECTION (MTN ARIAL) BUHLEBOMSHADO SHOP, TURN LEFT
AT MKHULUKHULU STORE, TURN RIGHT AT KUSAKUSA/SOMETHING XM SECTION, VIA EYAKHO COMPLEX GO STRAIGHT VIA EKUPHAKAMENI STORE,
TURN LEFT AT LOKOTHWAYO BRICK BLOCKS, TURN RIGHT AT EKHAMDUZE LIQUOR STORE L SECTION, VIA MADADDA BUTCHERY AND CAFÉ
ENTERPRISE, TURN RIGHT AT MADADENI BREWERY VIA VIRGINIA SUPERMARKET, VIA MADADENI LIGHT TEXTILE INDUSTRIES, VIA BINDA BUILDING
MATERIAL SUPPLY STORE, STRAIGHT MOYOMUHLE TAXI RANK VIA COMMUNITY CENTRE. AT ROBOT TURN RIGHT ENTER MAIN ROAD FROM
NEWCASTLE TO OSIZWENI UTRECHT- STRAIGHT ACROSS INGAGANE RIVER ROBOT TO THE NEXT ROBOT VIA KEYWAY MOTORS, RETURN RIGHT TO
ALBERT WESSELS DRIVE OR STRAIGHT, VIA RAILWAY STATION KARBOCHEM OFF-RAMP, TURN LEFT ENTER N11 ABOUT 1 KILOMETER DRIVE TURN
RIGHT INTO ALLEN STREET, VIA ARBOR PARK STRAIGHT INTO TOWN (ALLEN STREET) TURN LEFT AT KIRKLAND STREET, TURN RIGHT AND DRIVE
ACROSS STREET ENTER APPROVED NEWCASTLE TAXI RANK.

12.6

2202BR2202BR00057631 - MADADENI TO ALL SECTIONS
FROM MADADENI SHOPRITE SHOPPING CENTRE TO ALL SECTIONS WITHIN MADADENI TOWNSHIP. PICK AND DROP TO AND FROM AND TURN TO
MADADENI SHOPRITE SHOPPING CENTRE.



LGKZNG11-2023-JUN

**REGION: ALL** 

2202BQ2100F500057632 - NEWCASTLE TAXI RANK TO NEWCASTLE TOWNLANDS
FROM TAXI RANK INTO TERMINUS STREET TURN LEFT AT VOORTREKKER STREET TURN LEFT INTO KIRKLAND STREET, TURN LEFT INTO ALLEN
STREET, PROCEED STRAIGHT TURN RIGHT AT DRAKENSBURG DRIVE PROCEED STRAIGHT, VIA MONTE VISTA, TURN LEFT INTO AQUAMARINE DRIVE,
TURN RIGHT INTO AMETHYST ROAD PROCEED STRAIGHT TURN RIGHT AT DRAKENSBURG DRIVE, TURN LEFT INTO VICTORIA ROAD PROCEED
STRAIGHT VIA AMAJUBA LODGE, CHECKERS SHOPPING CENTRE, TURN RIGHT AT ROBOT INTO ALLEN STREET PICK AND DROP TO AND FROM.
RETURN WITH SAME ROUTE TO NEWCASTLE TAXI RANK. 12.7

#### 12.8 2100F582026010057648 - NEWCASTLE TO ERMELO

FROM NEWCASTLE TAXI RANK EXIT WITH VOLKTREKKER STREET AND TURN LEFT TO 34 KIRKLAND STREET AND TURN LEFT TO 31 ALLEN STREET AND TURN LEFT TO JOIN N11 ROAD TO VOLKRUST ENTER TO VOLKRUST WITH LAINGSNEK STREET AREMESFORT ENTER WITH N11 ROAD TO ERMELO WITH KIRK STREET AND TURN RIGHT TO NAUDE STREET TO APPROVED ERMELO TAXI RANK AND RETURN USING THE SAME ROUTE.

#### 12.9 2100F58201I410057649 - NEWCASTLE TO PIET RETIET

FROM NEWCASTLE TAXI RANK EXIT WITH VOLKTREKKER STREET AND TURN LEFT TO R34 KIRKLAND STREET AND TURN LEFT TO 31 ALLEN STREET AND TURN LEFT VOLKRUST ROAD N11 ROAD TO VOLKRUST WITH LAINGSNEK STREET AND TURN RIGHT TO ROAD R543 TO WAKKERSTROOM TO AMABOLA ENTER WITH R543 TO PIET RETIEF ENTER WITH KRUGER STREET AND TURN WITH WEST END STREET AND TURN LEFT WITH BRAND STREET AND TURN LEFT WITH MARK STREET ENTER INTO APPROVED TAXI RANK IN PIET RETIEF AND RETURN USING THE SAME ROUTE

#### 2100F57100LX10057655 - NEWCASTLE TO VREDE 12.10

FROM NEWCASTLE TAXI RANK EXIT WITH VOLKTREKKER STREET TURN LEFT TO 34 KIRKLAND STREET TURN LEFT TO 31 ALLEN STREET AND TURN LEFT TO VREDE AND TURN RIGHT TO R543 TURN LEFT WITH KERK STREET AND TURN RIGHT WITH CILLERS STREET TO APPROVED VREDE TAXI RANK AND RETURN USING THE SAME ROUTE.

#### 12.11 2100F571005R10057656 - NEWCASTLE TO FRANKFORT

FROM NEWCASTLE TAXI RANK EXIT WITH VOORTREKKER STREET AND TURN LEFT TO 34 KIRKLAND STREET AND TURN LEFT TO 31 ALLEN STREET AND TURN LEFT TO ROAD R34 TURN RIGHT TO R103 AND TURN LEFT TO R34 ENTER WITH BACK STREET FRANKFORT WITH RIGHT AND TURN RIGHT NAMAHADI STREET ENTER INTO APPROVED TAXI RANK IN FRANKFORT AND RETURN USING THE SAME ROUTE.

#### 12.12 2100E58207B610057659 - NEWCASTLE TO AMERSEOORT

N11 ROAD TO VOLKRUST ENTER VOLKRUST WITH LEMMINUS STREET 1UHN LEFT WITH 34 KIRKLAND STREET AND TURN LEFT TO 31 ALLEN STREET AND J N11 ROAD TO VOLKRUST ENTER VOLKRUST WITH LAINGSNEK STREET N11 AMERSFOORT ENTER WITH SCHEDING STREET INTO APPROVED TAXI RANK AND RETURN. FROM NEWCASTLE TAXI RANK EXIT WITH TERMINUS STREET TURN LEFT WITH 34 KIRKLAND STREET AND TURN LEFT TO 31 ALLEN STREET AND JOIN

#### 12.13 2100F52202BQ00057662 - NEWCASTLE TO NORMANDEEN

FROM NEWCASTLE TAXI RANK EXIT WITH TERMINUS STREET TURN LEFT WITH SUTHERLAND STREET TURN RIGHT WITH SCOTT STREET TO LENNOXTON WITH ROAD P39 TO NORMANDIEN PICK AND DROP RETURNING USING SAME ROUTE.

## 2202BR2100F500057612 - MADADENI (LIBRARY) TO NEWCASTLE

FROM MADADENI LIBRARY AND COMMUNITY HALL. TURN LEFT INTO BEER WHOLESALE. TURN RIGHT AT ROBOT, AND PROCEED TO AMAJUBA FHOM MADADENI LIBRARY AND COMMUNITY HALL, I UNIN LEFT INTO BEER WHOLESALE, I UHN HIGHT AT HOBOT, AND PHOCEED TO AMAJUBA COLLEGE, MAGISTRATE OFFICE. OR FROM MADADENI LIBRARY, TURN RIGHT TO ROAD INTERSECTION BETWEEN SECTION 2 AND 3, TURN LEFT TO KWASBALI TAVERN (BETWEEN 2 AND 3), TURN LEFT METHODIST CHURCH, PROCEED TO SECTION 1 CLINIC, KHUZANI SHOPPING CENTRE, PROCEED STRAIGHT TO BP GARAGE, AMAJUBA DISTRICT MUNICIPALITY OFFICE, IKHWEZI SECTION/POLICE STATION, TURN RIGHT AT ROBOT, TURN RIGHT TO INGAGANE ROAD INTERSECTION. TURN RIGHT AT THE ROBOT CROSSING INGAGANE RIVER TO MATUKUSA NEW TOWNSHIP AT KEYWAY MOTORS (MATUKUSA) ROBOT PROCEED STRAIGHT TO RAILWAY STATION KARBOCHEM. TURN LEFT ENTER ROAD N11 AND RIGHT INTO ALLEN STREET TO NEWCASTLE INTO ARBOR PARK TOWN HOUSES, PROCEED ON ALLEN STREET ENTER NEWCASTLE. TURN LEFT AT KIRKLAND STREET, TURN RIGHT AT VOORTREKKER STREET PROCEED ACROSS TERMINUS STREET ENTER APPROVED NEWCASTLE TAXI RANK. RETURN WITH THE SAME ROUTE TO

## 12.15

MADADENI TOWNSHIP

2202BR2100F50057613 - MADADENI (HIGH SCHOOL) TO NEWCASTLE
FROM MADADENI HIGH SCHOOL, TURN RIGHT AT EMATSHENI AMHLOPHE TO ENYOKENI SECTION 3, TURN LEFT VODACOM CONTAINERS TO
BHEKUKUPHIWA RESTAURANT, LEFT AT EHASHINI STOP TO ST JOHN CHURCH, TURN RIGHT TOWARDS SHOPRITE CENTRE, RIGHT AT CLINIC NO.7,
TO KWASBALI TAVERN, TURN LEFT AT METHODIST CHURCH, TO CLINIC NO.1 AT SECTION 1 TO SECTION1, TURN LEFT AT BP GARAGE, TO AMAJUBA
MUNICIPALITY OFFICE, INTO IKHWEZI SECTION, TO MADADENI POLICE STATION, TURN RIGHT AT ROBOT, RIGHT AT INGAGANE INTERSECTION
ROBOT, ENTER ROAD 0483 FROM UTRECHT, OSIZWENI TO NEWCASTLE, TURN RIGHT AT KEYWAY MOTORS TO EMABHODI, PROTECTION SERVICE
TURN ENTER RIGHT ALLEN STREET AT KEYWAY MOTORS PROCEED STRAIGHT, INTO RAILWAY STATION, KARBOCHEM OFF-RAMP TURN LEFT ENTER
N11, TURN RIGHT AT ALLEN STREET TO NEWCASTLE, PROCEED ON ALLEN STREET, TURN LEFT AT KIRKLAND STREET, TURN RIGHT AT
VOORTREKKER STREET, PROCEED ACROSS TERMINUS STREET ENTER APPROVED NEWCASTLE TAXI RANK. RETURN WITH SAME ROUTE TO
MADADDENI TOWNSHIP MADADENI TOWNSHIP

STARTING POINT SAME AS ABOVE BUT AT KEYWAY MOTORS PROCEED STRAIGHT, TO RAILWAY STATION, TO KARBOCHEM OFF-RAMP, TURN LEFT ENTER N11, TURN RIGHT AT ALLEN STREET TO NEWCASTLE, PROCEED STRAIGHT INTO ARBOR PARK SUBURBS PROCEED ALONG TERMINUS STREET ENTER NEWCASTLE APPROVED TAXI RANK. RETURN SAME ROUTE TO MADADENI TOWNSHIP.

## 12.16

2202BR2100F500057615 - MADADENI TO NEWCASTLE (TEXTILE INDUSTRY)
FROM ZENZELE SHOPPING CENTRE, TURN RIGHT AT MADADENI HOSPITAL, TURN LEFT AT THOKOZA SHOPPING CENTRE, TURN RIGHT AT SCHOOL
FOR DEAF, TURN LEFT CLINIC NO.5, SECTIONS, VIA NTOBEKO L. P. SCHOOL, TURN LEFT OR RIGHT AMAJUBA COLLEGE, VIA MAGISTRATE OFFICE, VIA
POLICE STATION, TURN RIGHT TO INGAGANE INTERSECTION, TURN RIGHT AT THE ROBOT CROSSING INGAGANE RIVER, VIA MATUKUSA NEW
TOWNSHIP. AT KEWAY MOTORS (MATUKUSA) ROBOT TURN RIGHT AT INTERSECTION BETWEEN 5 AND 2 TOWARDS BEER WHOLESALE, TURN LEFT
AT ROBOT, PROCEED. TURN LEFT AT CLINIC 3 SECTION 3 VIA KWASIBALI TAVERN, TURN LEFT AT METHODIST, VIA SECTION I, VIA AMAJUBA DISTRICT
OFFICE, VIA KHUZANI SHOPPING CENTER, LEFT AT BP GARAGE, VIA MAGISTRATE VIA AMAJUBA DISTRICT, VIA IKHUWEZI SECTION, TURN RIGHT AT
MADADENI POLICE STATION ROBOT, PROCEED STRAIGHT TURN RIGHT INTO P483 ROAD TO MATUKUSA NEW SETTLEMENT (PICK AND DROP)
PROCEED STRAIGHT, TURN AT KEWAY MOTORS INTO ASIPHEPHE ROAD PROCEED STRAIGHT ENTER ALBERT WESSELS DRIVE TO NEWCASTLE
TEXT IL INDUISTRIES OFFI OAD AND I OAD ALL A ROQUIND TEXT IL INDUISTRIES OR RETLIEN WITH SAME ROLITE TO MADADENI APPROVED TAXI RANK TEXTILE INDUSTRIES OFFLOAD AND LOAD ALL AROUND TEXTILE INDUSTRIES OR RETURN WITH SAME ROUTE TO MADADENI APPROVED TAXI RANK. PROCEED TURN LEFT AT CLINIC 3 SECTION 3 VIA KWASBALI TAVERN, LEFT AT METHODIST, VIA SECTION 1, VIA AMAJUBA DISTRICT OFFICE, VIA KHUZANI SHOPPING CENTER, LEFT AT BP GARAGE VIA MAGISTRATES OFFICE VIA AMAJUBA DISTRICT VIA IKHWEZI SECTION, RIGHT AT MADADENI POLICE STATION ROBOT, PROCEED TO NEWCASTLE OR RETURN WITH SAME ROUTE TO APPROVED CHECKERS TAXI RANK.

## 12.17

2202BR2100F50057616 - MADADENI (KWAMSIMANGO) TO NEWCASTLE
FROM BREWERY (SORGHUM BEER) TOWN MILES TAVERN (KWAMSIMANGO), TURN LEFT AT BREWERY, VIA ITHALA INDUSTRIAL SITE AT SECTION 6,
TURN RIGHT ACROSS ROAD MOYOMUHLE TAXI RANK, TURN RIGHT AT KWADLAMINI CORNER HOUSE BETWEEN HOSPITAL AND SECTION 6, PROCEED
STRAIGHT, TURN LEFT ZENZELE SHOPPING CENTER AT SECTION 5, PROCEED BETWEEN SECTIONS AND MADADENI HOSPITAL. TURN RIGHT AT
ROAD INTERSECTION SHORT HOMES. VIA CRIPPLE CENTRE VIA EDUCATION (OFFICE CIRCUIT OFFICE) ROAD BETWEEN SECTION 5 OPENING VELD,
VIA AMAJUBA TECHNOLOGY CENTRE, LEFT ENTER ROAD FROM OLD KZT DEPOT, BEER WHOLESALER, VIA AMAJUBA COLLEGE, VIA MAGISTRATE
OFFICE PROCEED STRAIGHT TO INGAGANE RIVER, VIA MATUKUSA NEW TOWNSHIP. AT KEWAY MOTORS (MATUKUSA) ROBOT PROCEED STRAIGHT
VIA RAILWAY STATION, KARBOCHEM, TURN LEFT ENTER ROAD N11 AND RETURN RIGHT INTO ALLEN STREET TO NEWCASTLE, VIA ARBOP PARK
TOWN HOUSES, PROCEED ON ALLEN STREET ENTER ROWCASTLE, TURN LEFT AT KIRKLAND STREET, TURN RIGHT AT VOORTREKKER STREET,
PROCEED ACROSS TERMINUS ENTER APPROVED NEWCASTLE TAXI RANK. RETURN WITH SAME ROUTE TO MADADENI TOWNSHIP.



LGKZNG11-2023-JUN

**REGION: ALL** 

#### 2202BR2202BR00057620 - MADADENI (JOBSTOWN / EMASONDEZA) TO MADADENI 12.18

FROM KWADANISA STOP JOBSTOWN, TURN RIGHT ON ROAD D1335, VIA ZUKA TRUST FARM, TURN LEFT JOBSTOWN SCHOOL AND ISIKHALISEZWE S. PRIMARY SCHOOL, PROCEED ACROSS THEKU RIVIA MASKRAAL PROCEED STRAIGHT, ENTER SECTION MADADENI, TURN RIGHT AT ISCOR HOSTEL, VIA ISCOR HOSTEL (INGQAYI HOSTEL) PROCEED STRAIGHT TURN LEFT AT EMATSHENI AMHLOPHE, TURN RIGHT AT CORNER HOUSE KWAMDLALOSE PROCEED STRAIGHT TURN LEFT SHOPRITE CHECKERS ENTER CHECKERS APPROVED TAXI RANK OFF-LOAD AND RETURN WITH SAME ROUTE TO MASONDEZA. ALTERNAIVE ROUTE FROM KWAMDLALOSE CORNER HOUSE PROCEED STRAIGHT VIA CHECKERS SHOPPING CENTER, VIA SECTION 3 CLINIC, TURN RIGHT AT ROAD INTERSECTION PROCEED STRAIGHT VIA KWASIBALI TURN LEFT AT METHODIST CHURCH PROCEED STRAIGHT VIA SECTION 31 TAXI RANK VIA EKHUZANI, VIA EMBONGOLWENI, VIA BP GARRAGE, VIAI KHWAEJ SECTION, VIA MADADENI POLICE STATION AT THE ROBOT TURN LEFT PROCEED STRAIGHT ENTER MAGISTRATE AND WELFARE OFFICE PARKING AND LOAD / OFFLOAD. RETURN THE SAME ROUTE TO

#### 12.19 2202BR2202BR00057621 - MADADENI TO MADADENI (SIBHASHA KILBARCHAN)

FROM NEWCASTLE TAXI RANK, TURN LEFT INTO TERMINUS STREET, TURN RIGHT AT VOORTREKKER STREET, TURN LEFT AT KIRKLAND STREET, AND TURN RIGHT AT ALLEN STREET.

FROM NEWCASTLE TAXI RANK, TURN RIGHT AT TERMINUS STREET, TURN LEFT AT SUTHERLAND STREET, TURN LEFT AT HOSPITAL VIA PROVINCIAL HOSPITAL NEWCASTLE PRISON TURN RIGHT INTO ALLEN STREET, PROCEED TURN RIGHT INTON11 LADYSMITH ROAD, TURN RIGHT TO INDIAN VILLAGE RETURN SAME ROUTE ACROSS N11, LEFT INTO KILBARCHEN VILLAGE, TURN LEFT AT 4TH AVENUE RETURN SAME ROUTE TURN LEFT INTO INGAGANE ROAD, TURN LEFT TO KILBARCHEN GOLF CLUB RETURN SAME ROUTE TURN LEFT, AT BUTHELEZI STREET VIA OLD POWERSTATION. PROCEED STRAIGHT INTO INGAGANE TOWNSHIP TURN LEFT INTO INGAGANE CLUB INTO 3RD AVENUE AT INGAGANE TOWNSHIP OFFICE RETURN WITH SAME ROUTE TO MADADENI.

ROUTE FROM NEWCASTLE TAXI RANK PROCEED ACROSS TERMINUS STREET, TURN LEFT AT VOORTREKKER STREET, TURN RIGHT AT KIRKLAND STREET, PROCEED STRAIGHT TURN LEFT AT SUTHERLAND STREET VIA PICK N PAY SHOPPING CENTER VIA TECHNIKON SA. TURN LEFT AT HOSPITAL STREET PROCEED STRAIGHT TURN RIGHT ALLEN STREET VIA ARBOO PARK SUBURB, TURN LEFT ENTER N11 TURN RIGHT INTO P483 ROAD TO MADADENI, OSIZWENI AND UTRECHT, TURN RIGHT KARBOCHEM VIA KARBOCHEM PROCEED STRAIGHT VIA ROY POINT CEMETERY, PROCEED STRAIGHT ENTER VEZIBUHLE SETTLEMENT (KNOWN AS EMPONGPONGWENI) RETURN WITH THE SAME ROUTE TO NEWCASTLE APPROVED TAXI RANK. ALTERNATIVE TO ROUTE 11TURN RIGHT TO BALLANGEIGCH AND RETURN AND TURN LEFT TO VEZIBUHLE

## 2202BR2202BS00057622 - MADADENI TO OSIZWENI

2202BR2202BS00057622 - MADADENI TO OSIZWENI
FROM MADADENI TO OSIZWENI TOWNSHIP FROM MAGISTRATE OFFICE, MADADENI TOWNSHIP, TURN LEFT ENTER ROAD BETWEEN SECTION 2 AND
MUNICIPALITY OFFICES. TURN RIGHT AT BP GARAGE PROCEED STRAIGHT VIA IMBONGOLWENI CHURCH, VIA KHUZANI SHOPPING CENTRE VIA
METHODIST CHURCH. SECTIONS 1 PROCEED STRAIGHT AT FOUR WAY STOP ON ROAD BETWEEN RIVERSIDE HOUSES AND SECTION 3 TURN RIGHT
AT KWAMABOYA. VIA EHASHINI STOP. VIA ST HOHN CHURCH, TURN RIGHT AT CHECKERS SHOPPING CENTER VIA CLINIC, SECTION 3, TURN LEFT AT
CLINIC, AND PROCEED VIA MADADENI LIBRARY, VIA BEER WHOLESALE DEPORT, VIA MAZIBUYE TESTING STATION, PROCEED STRAIGHT, AT
ZENZELE SHOPPING CENTER, TURN RIGHT AND TURN LEFT VIA MADADENI HOSPITAL ROAD BETWEEN SECTION 6 AND MADADENI HOSPITAL, TURN
LEFT AT AMAZULU HIGH SCHOOL, TURN RIGHT AT ROAD INTERSECTION (ROAD BETWEEN SECTION 6 AND SECTIONY), VIA MADODA SHOPPING
ENTERPRISE, TURN RIGHT AT MADADENI BREWERY VIA MOYOMUHLE TAXI RANK, TURN LEFT AT THE ROBOT ENTER ROAD TO OSIZWENI AND
UTRECHT VIA NINE MILE STOP, VIA BLAAUBOSCH AREA, TURN RIGHT AT EMPANGENI, TURN LEFT ENTER OSIZWENI TOWNSHIP (SOUTH), PROCEED
STRAIGHT VIA QHUBIMFUNDO S. P. SCHOOL AND VIA XOLANI HIGH SCHOOL. TURN RIGHT AT KWAMASHU STOP. TURN LEFT AT MPHAZIMA
RESTAURANT AND HLANGANANI SHOPPING CENTRE, PROCEED STRAIGHT, TURN RIGHT AT ROAD INTERSECTION VIA OSIZWENI BUSINESS ARE, VIA
POST OFFICE (OSIZWENI) AND S.A.P.S. STATION, TURN LEFT PROCEED STRAIGHT TO TOP TANK, TURN LEFT KWAMBHOKO (SAND SUPPLY DEPORT)
VIA LONG HOMES HOUSING, TURN RIGHT AT MATSHEKETSHENI SECTION, VIA KWA BOB SHOPPING CENTRE, AND MASKOPHASINI, TURN LEFT AT
DEPOT. ON THE THIRD ROAD FROM KHUZANI SHOPPING CENTRE, TURN RIGHT VIA KWAMAKHANYA SHOPPING CENTER, TURN RIGHT AT KWA

VILAKAZI CORNER HOUSING, TURN RIGHT AT MATSHEKETSHENI SECTION, VIA KWA BOB SHOPPING CENTRE, AND MASKOPHASINI, TURN LEFT AT
DEPOT. ON THE THIRD ROAD FROM KHUZANI SHOPPING CENTRE, TURN RIGHT VIA KWAMAKHANYA SHOPPING CENTER, TURN RIGHT TA TKWA

VILAKAZI CORNER HOUSIG, VIA 5 STAR CENTRE AND FIRE STATIO

#### 12.21 2100F52202BQ00057623 - NEWCASTLE TO NEWCASTLE (IMPONDO/BAHLOKAZI)

FROM NEWCASTLE APPROVED TAXI RANK, TURN RIGHT AT TERMINUS STREET, TURN LEFT AT GURTHERLAND STREET, TURN RIGHT AT SCOTTS STREET, VIA PICK N PAY SHOPPING CENTRE, PROCEED STRAIGHT VIA CAPRICORNA HOTEL, ENTER BOUNDARY STREET AT LENOXTON TOWNSHIP, PROCEED VIA CALTEX GARAGE (PETROL), VIA RICHVIEW CIVIC HALL, VIA BABS SCRAP YARD, VIA NCANDU COMBINED SCHOOL, TURN LEFT AT CHEMSFORD ROAD, VIA FARMERS ASSOCIATION AUCTION SALE, TURN RIGHT TO ROAD 502 TO EKUSENI YOUTH DEVELOPMENT CENTRE, ENTER CHEMPSFORD ROAD, PROCEED STRAIGHT. AT CHEMPSFORD DAM, TURN RIGHT INTO ROAD R621 TO BAHLOKAZI HIGH SCHOOL, RETURN WITH THE SAME ROAD R621 FROM HAIGH SCHOOL VIA CHEMSFORD WATER WORKS. RETURN WITH THE SAME ROUTE FROM GIJIMA SCHOOL R621, TURN RIGHT AT CHELMSFORD DAM. RETURN WITH THE SAME ROUTE APPROVED TAXI RANK.

## 2202BR2100F500057624 - MADADENI TO NEWCASTLE

FROM P1 SECTION 7(P) PROCEED STRAIGHT TO KWAMAKHULUKHULU SUPERMARKET, TURN LEFT AT THE CORNER PROCEED STRAIGHT, TURN RIGHT ENGULUBENI OR KUSAKUSA ENTER M-SECTION 7, VIA EYAKHO SHOPPING COMPLEX PROCEED STRAIGHT VIA EKHAMDUZE STORE, TURN LEFT AT LOKOTHWAYO BRICK & TILE SUPPLY, TURN RIGHT AT EKHAMDUZELIQUOR STORE ENTER L SECTION PROCEED, STRAIGHT TURN RIGHT, AT INTERSECTION, ENTER ROAD BETWEEN SECTION 7 (LO AND SECTION 6, TURN LEFT PROCEED STRAIGHT, VIA AMAZULU HIGH SCHOOL, TURN LEFT AT EYETHU MOTORS SPARES. PROCEED STRAIGHT ON ROAD BETWEEN MADADENI HOSPITAL AND SECTION 6, TURN LEFT AT ZENZELE SHOPPING CENTRE ENTER ROAD BETWEEN SECTION 5 AND OPEN VELD, VIA CRIPTLE CENTRE, VIA CIRCUIT OFFICE, VIA AMAJUBA TECHNOLOGY CENTRE PROCEED STRAIGHT TURN LEFT, VIA AMAJUBA COLLEGE, VIA MAGISTRATES OFFICE, VIA MADADENI POLICE STATION PROCEED STRAIGHT ACROSS ROBOT, TURN RIGHT ON P483 ROAD, TO NEWCASTLE, VIA MATUKUSA NEW SETTLEMENT, TURN RIGHT KEYWAY ROBOT ENTER ASIPHEPHE ROAD PROCEED STRAIGHT ENTER ALBERT WESSELS DRIVE, VIA EMABDINI PROCEED STRAIGHT VIAN STOP TURN RIGHT AT ROBOT INTO FARADAY STREET, VIA KADBRO VEHICLE TESTING ENTER HARDWICK STREET, TURN OR PROCEED STRAIGHT, VIA VLAM CRESCENT TURN RIGHT AT HARDWICK STREET PROCEED STRAIGHT, VIAN LEFT. ALLEN STREET PROCEED STRAIGHT, TURN LEFT. ALLEN STREET PROCEED STRAIGHT, TURN LEFT AT KIRKLAND STREET PROCEED STRAIGHT, TORN LEFT AT KIRKLAND STREET PROCEED STRAIGHT, TERMINUS ENTER APPROVED NEWCASTLE TAXI TURN LEFT AT KIRKLAND STREET, TURN RIGHT AT VOORTREKKER STREET PROCEED STRAIGHT TERMINUS ENTER APPROVED NEWCASTLE TAXI RANK. RETURN SAME ROUTE TO P1 SECTION7.

#### 12.23 2100E52207I010057635 - NEWCASTLE TO MONDLO

21001-52207/1010057633 - NEWCAST LE TO MONDLO FROM APPROVED TAXI RANK IN THE TOTAL TOTAL TOTAL TOTAL TOTAL TOTAL TOTAL TOTAL THE TOTAL THE TOTAL TOT

#### 2100F582025L10057652 - NEWCASTLE TO BETHAL 12 24

2100-582025L1005/652 - NEWCAST LE TO BE HALL FOR THALL FROM TURN LEFT TO R34 KIRKLAND STREET AND TURN LEFT TO 31 ALLEN STREET FROM NEWCASTLE TAXI RANK EXIT WITH VOLTREKKER STREET AND TURN LEFT TO SYBRANDS VAN NIE KERK STREET ENTER TO VOLKRUST WITH LAINGSNEK TO AMEEFOORT N11 ENTER WITH SCHEPING STREET, TURN LEFT TO SYBRANDS VAN NIE KERK STREET R39 TO MARGEZON ENTER WITH R39 TURN RIGHT TO R17, TURN RIGHT TO R39 TO BETHAL TURN LEFT N17 ERMELO ROAD ENTER TO BETHAL SCHWEPING STREET, TURN LEFT TO CHURCH STREET TURN LEFT AND TURN RIGHT TO CLER STREET TO APPROVED TAXI RANK TO BETHAL AND RETURN USING THE SAME ROUTE.



LGKZNG11-2023-JUN

**REGION: ALL** 

2100F57207DR10057654 - NEWCASTLE TO MEMELSDORP FROM NEWCASTLE TAXI RANK EXIT VOLTREKKER STREET TURN LEFT TO 34 KIRK STREET TURN LEFT TO31 ALLEN STREET AND TURN LEFT TO ROAD R34 TO MEMEL TURN RIGHT WITH EELIFEES STREET TO APPROVED MEMELSDORP TAXI RANK AND RETURN USING THE SAME ROUTE. 12.25

#### 12.26

2202BR1205D010057666 - MADADENI TO GERMISTON
FROM MADADENI CHECKERS LEFT TO BEER WHOLESALE, TURN RIGHT BETWEEN SECTION 5 AND SECTION 2 TURN RIGHT TO MAJUBA COLLEGE
PASS MAGISTRATE OFFICE PROCEED TO TURN RIGHT AT INGAGANE RIVER PROCEED TO MATUKUZA ROBOT PROCEED STRAIGHT TO RAILWAY
STATION KARBOCHEM, TURN LEFT ENTER ROAD N.1 AND TURN RIGHT INTO ALLEN STREET TO NEWCASTLE LEFT R34 RIGHT R103 RIGHT N3 RIGHT
M2 NORTH LEFT TO RAILWAY STREET GERMISTON TAXI RANK AND RETURN.

#### 12.27 2202BQ2100HB10057641 - NEWCASTLE TO PONGOLA

FROM NEWCASTLE TAXI RANK PROCEED STRAIGHT ACROSS TERMINUS STREET TURN LEFT AT KIRKLAND STREET TURN RIGHT AT ALLEN STREET FROM NEWCASTLE TAXI HANN PROJECT I HAIGHT ACROSS TERMINOS STREET FOR INTERNATION STREET FOR MIGHT AT ALLERS STREET (MAIN STREET) PROCEED STRAIGHT TO ARBOR PARK SUBURB TURN LEFT ENTER NIT ROAD, PROCEED STRAIGHT TURN RIGHT INTO RA83 TO OSIZWENI, UTRECHT TURN RIGHT AT UTRECHT ROAD INTERSECTION ENTER R34 ROAD PROCEED STRAIGHT TURN LEFT AT BLOODRIVER ROAD INTERSECTION ENTER R33 AND R34 PROCEED STRAIGHT TO STILWATER BP GARAGE TURN LIGHT AT CROSS ROAD BEFORE REACHING VRYHEID PROCEED ON R34 TO BHEKZULU TOWNSHIP ENTER R69 ROAD TO LOUWSBURG TURN LEFT AT ROAD INTERSECTION ENTER R66 ROAD TO MAGUDU, TURN LEFT ENTER N2 ROAD PROCEED STRAIGHT ENTER PONGOLA TAXI RANK RETURN SAME ROUTE TO NEWCASTLE

#### 2202BQ2202BQ00057642 - NEWCASTLE TO DANNHAUSER 12.28

FROM NEWCASTLE TAXI RANK ENTER TERMINUS STREET, TURN LEFT AT VOORTREKKER STREET TURN LEFT KIRKLAND STREET, TURN RIGHT INTO ALLEN STREET PROCEED STRAIGHT TO ARBOR PARK SUBURB, TURN RIGHT INTO N11 ROAD PROCEED STRAIGHT TO BALLENGICH TURN LEFT INTO R621 ROAD TO SKOBARIN SETTLEMENT PROCEED STRAIGHT TURN RIGHT ENTER DANNHAUSER TOWN TURN LEFT TO DANNHAUSER APPROVED TAXI RANK, RETURN WITH SAME ROUTE TO NEWCASTLE.

#### 12.29 2100F58202BV10057643 - NEWCASTLE TO VOLKSRUST

FROM NEWCASTLE TAXI RANK EXIT WITH VOLTREKER STREET, TURN LEFT TO R34 KIRKLAND STREET AND TURN LEFT TO 31 ALLEN STREET, TURN LEFT TO N11 ROAD VOLKRUST ENTER TO VOLKRUST WITH LAINGNEK STREET, TURN LEFT TO SAREL CILLIERS STREET AND TURN RIGHT INTO APPROVED VOLKSRUST TAXI RANK AND RETURN RIGHT WITH LOUWES STREET, TURN RIGHT TO LAINGSNEK STREET RETURNING USING THE SAME

#### 12.30

2202BQ8100JS10057644 - NEWCASTLE TO STANDERTON
FROM NEWCASTLE TAXI RANK EXIT WITH VOLKTREKER STREET TURN LEFT TO R34 KIRKLAND STREET AND TURN LEFT 31 ALLEN STREET AND TURN
TO JOIN ROAD N11 TO VOLKRUST TO ENTER VOLKRUST WITH LAINGSNEK STREET AND TURN LEFT TO JOUBERT AND TURN RIGHT TO DANPIENAAR
STREET ROAD R23ENTER STANDERTON WITH BOTHA STREET TURN RIGHT TO VRY STREET ENTER TO APPROVED STRANDERTON TAXI RANK EXIT WITH ANDRIES PRETORIUS STREET AND RETURN USING THE SAME ROUTE.

#### 12.31 2202BQ8203FF10189337 - NEWCASTLE TO WITBANK

FROM NEWCASTLE TAXI RANK EXIT WITH VOLTREKKER STREET AND TURN LEFT TO 34 KIRKLAND STREET AND TURN LEFT INTO 31 ALLENSTREET ENTER VOLKRUST WITH LAINGSNEK STREET TO AMESFOORT N11 ENTER WITH SCHEOING STREET TURN LEFT TO SYBRAND VAN NIE KERK STREET R39 TO MARGEZON ENTER WITH R39 TURN RIGHT TO R17 TURN LEFT TO R39 TO BETHAL ENTER WITH R545.

#### 12.32 2202BR2100F500057611 - MADADENI TO NEWCASTLE

FROM KWAHOFINA ECANAN SECTION NEW SETTLEMENT HOUSING AND THE RIVERSIDE PROCEED STRAIGHT ON ROAD BETWEEN SECTION 3 AND RIVERSIDE HOUSING AT FOUR WAY STOP PROCEED STRAIGHT VIA METHODIST CHURCH VIA SECTION 1 CLINIC AND TAXI RANK, TURN RIGHT AT SECTION 1 RANK PROCEED STRAIGHT, TURN LEFT AT KWAMAVUSO CORNER HOUSE PROCEED STRAIGHT, TURN LEFT AT LUTHERAN CHURCH PROCEED STRAIGHT, TURN LEFT AT LUTHERAN CHURCH STATION MADISTALL STRICT OFFICE IKHWEZI SECTION AND VIA SAPS STATION MADADENI AT ROBOT, TURN RIGHT TO INGAGANE INTERSECTION, TURN RIGHT AT THE ROBOT CROSSING INGAGANE RIVER VIA RAILWAY STATION MATUKUSA NEW TOWNSHIP AT KEYWAY MOTORS (MATUKUSA) ROBOT PROCEED STRAIGHT VIA RAILWAY STATION KARBOCHEM, TURN LEFT ENTER ROAD N11 AND TURN RIGHT INTO ALLEN STREET TO NEWCASTLE, VIA RABOR PARK TOWN HOUSES, PROCEED ON ALLEN STREET ENTER NEWCASTLE, TURN LEFT AT KIRKLAND STREET, TURN RIGHT AT VOORTREKKER STREET PROCEED STRAIGHT ACROSS TERMINUS STREET TAXI RANK. RETURN WITH THE SAME ROUTE TO MADADENI TOWNSHIP.

TURN RIGHT AT KEYWAY MOTORS ROBOT INTO ALBERT WESSELS ROAD VIA EMABHODINI NEWCASTLE TEXTILE INDUSTRIES AND HEAVY ENGINEERING INDUSTRY. PROCEED STRAIGHT VIA ENGINE GARAGE. VIA FOUR WAY STOP PROCEED STRAIGHT, TURN RIGHT AT ROBOT VIA KARDBRO TESTING STATION, TURN RIGHT ENTER HARDWICK STREET, TURN LEFT AT KINGS HOTEL INTO HARDING STREET PROCEED STRAIGHT, TURN RIGHT AT BP GARAGE AND BRAD LOWS FURNISHERS, INTO ALLEN STREET PROCEED STRAIGHT, TURN LEFT AT KIRKLAND STREET, TURN RIGHT INTO VOORTREKKER STREET PROCEED STRAIGHT ACROSS TERMINUS STREET ENTER NEWCASTLE APPROVED TAXI RANK. RETURN WITH



LGKZNG11-2023-JUN

**REGION: ALL** 

| 1)       | Application Number: APP0155607  | 2)                  | Gazette Number: LGKZNG11-2023-JUN   |
|----------|---|---------------------|---|
| 3)       | Applicant: NM SIBIYA ID NO. 7604040616080 Association: MANDINI-SUNDUMBILI AND TUGELA TAXI O.A   | 4)                  | Applicant Address:<br>37 PATRYS ROAD<br>MANDENI   |
| 5)       | Existing Licence Holder: NOT APPLICABLE ID NO. NOT APPLICABLE   | 6)                  | 4490 Existing Licence Holder Address: NOT APPLICABLE  |
| 7)       | Type of application: NEW OPERATING LICENCE  | 8)                  | Operating Licence Number: NOTAVAILABLE  |
| 9)       | Vehicle Type: MINIBUS   | 10)                 | 1 X 15 (SEATED) + 0 (STANDING)  |
| 11)      | Region: ILEMBE  |                     |   |
| 12.1     | 196RCN8500T508 - MANDINI TO OTHINI<br>FROM MANDENI TAXI RANK TURNS LEFT TO P 459, RIGHT TO UNNAMED ROA<br>LEFT TO P459 AND THEN TURN RIGHT AND IMMEDIATE LEFT TO MANDENI TA<br>NOTE: TO ALL ROADS THAT HAVE BEEN MENTIONED ABOVE ARE LOCAL OP<br>UNTIL REACHING MANDENI TAXI RANK.  | AXÍ RANI            | Κ.  |
| 12.2     | 196RCN85017516 - MANDINI TO VUTHA FROM MANDENI TAXI RANK LEFT TO P 459, LEFT TO UNNAMED ROAD AND R CLINIC. PASS NYONI UNTIL REACHING VUTHA AND RETURN BACK WITH P45: NOTE: TO ALL ROADS THAT HAVE BEEN MENTIONED ABOVE ARE LOCAL OP UNTIL REACHING MANDENI TAXI RANK.   | 9 TO MA             | NDENI TAXI RANK.  |
| 12.3     | 196RCN8500T532 - MANDENI TO KWATASI<br>FROM MANDENI TAXI RANK RIGHT TO P459, AND RIGHT TO ROAD 258, RIGHT<br>UNNAMED ROAD LEFT TO P458 LEFT TO P569 AND RETURN TO MANDENI TA<br>NOTE: TO ALL ROADS THATHAVE BEEN MENTIONED ABOVE ARE LOCAL OPE<br>REACHING MANDENITAXI RANK.  | XI RANK             | ON THE SAME ROUTE.  |
| 12.4     | 196RCN8500T540 - MANDINI TO PMB/MSUNDUZI<br>FROM MANDENI TAXI RANK LEFT TO P459, LEFT TO BROXWN STREET, RIGH<br>RIVER AND RETURN TO UNNAMED STREET, TO YELLOW STREET RIGHT TO<br>NOTE: TO ALL ROADS THAT HAVE BEEN MENTIONED ABOVE ARE LOCAL OP<br>UNTIT REACHING MANDENI TAXI RANK.  | GREEN S             | STREET, RIGHT TO P459 INTO MANDENI TAXI RANK.   |
| 12.5     | 196RCN8500T548 - MANDINI TO MASOMONCO<br>FROM MANDENI TAXI RANK LEFT TO P459, LEFT TO MASOMONCO ROAD, PA<br>RANK.<br>NOTE: TO ALL ROADS THAT HAVE BEEN MENTIONED ABOVE ARE LOCAL OP<br>UNTIL REACHING MANDENI TAXI RANK.  |                     |   |
| 12.6     | 196RCN8500T564 - MANDINI TO WHITE CITY FROM MANDENI TAXI RANK LEFT TO P459 LEFT TO LNKONJANE ROAD, RIGH ROAD, RIGHT TO MALANDELA ROAD INTO P459 AND TURN RIGHT TO MANDE NOTE: TO ALL ROADS THAT HAVE BEEN MENTIONED ABOVE ARE LOCAL OP UNTIL REACHING MANDENITAXI RANK.   | NI TAXI             | RANK.   |
| 12.7     | 196RCN8500T572 - MANDINI TO CHAPPIES FROM MANDENI TAXI RANK LEFT TO P459, LEFT TO NKONJANE ROAD, RIGHT ROAD LEFT TO ROAD R116, LEFT TO, GCUMASHE ROAD, RIGHT TO INTSHE LEFT TO ROAD 92, RIGHT TO EKUTHULENI ROAD. LEFT TO MASAKHANE ROANOTE: TO ALL ROADS THAT HAVEBEEN MENTIONED ABOVE ARE LOCAL OPEREACHING MANDENITAXI RANK.                 | ROAD, R<br>AD, INTO | IGHT TO MABHENGWANE ROAD, LEFT TO MASAKHANE ROAD,<br>P459 AND RIGHT TO MANDENI TAXI RANK                    |
| 12.8     | 196RCN8500T596 - MANDINI TO IRELAND STREET FROM MANDENI TAXI RANK LEFT TO P459 LEFT TO NKONJANE STREET, RIGI SALVESH ROAD, LEFT TO UMVEMVE, RIGHT TO IMBILA ROAD, LEFT TO SIYA ROAD 61, LEFT TO PHUMULA ROAD AND RETURN ON THE SAME ROUTE TO I NOTE: TO ALL ROADS THAT HAVE BEEN MENTIONED ABOVE ARE LOCAL OP UNTIL REACHING MANDENI TAXI RANK. | KHULA I<br>MANDEN   | ROAD, RIGHT TO ROAD 67, RIGHT TO NDUMO ROAD, LEFT TO<br>II TAXI RANK.                                       |
| 12.9     | 21004R2206LS00053101 - CHARTER SERVICE<br>FROM MANDINI TAXI RANK TO POINT WITHIN PROVINCE OF KZN ONLY. NO P   | ICKING              | UP OR SETTING DOWN OF PASSENGERS EN ROUTE.  |
| 12.10    | 2206WA1205GJ10047523 - MANDINI TO STANGER   |                     |   |
|          | FROM MANDINI TAXI RANK MAKE USE OF OUTWARD ROUTES AS DETAILED BLYTHEDALE BEACH IN STANGER TURN RIGHT INTO LINK STREET AND RIGRANK. RETURN USING THE SAME ROUTE  |                     |   |
| 12.11    | 2206WA2100DX10047487 - MANDINI TAXI RANK TO MELMOTH TAXI RANK<br>FROM MANDINI TAXI RANK USE THE OUTWARD ROUTES AS STATED IN ROU<br>STREET TURN RIGHT INTO VICTORIA STREET AND THEN TURN LEFT INTO M   |                     |   |
| <u> </u> | FROM MELMOTH TAXI RANK TURN RIGHT INTO VICTORIA STREET AND LEFT BACKWARDS TO THE STARTING POINT USING THE SAME FORWARD ROUTE  |                     | ET RETIEF STREET BECOMING R66 PROCEED ALONG   |
| 12.12    | 2206WA2202H110047518 - MANDINI TO EMPANGENI   |                     |   |
|          | FROM MANDINI TAXI RANK EITHER DRIVE ALONG ROAD NO.P459 THEN JOIN NO.P459 BECOMING WHITE STREET AT ISITHEBE AND PROCEED ALONG AS BECOMES GRANTHAM HIGHWAY THEN TURN RIGHT TOWARDS FOURTH AVEINTO A DRIVE-WAY WHICH LEADS TO EMPANGENI TAXI RANK A AND FINALLY  | DETAILE<br>ENUE CI  | ED ABOVE IN ROUTE 2 TOWARDS R102,AT EMPANGENI R102<br>RCLE THEN LEFT AND DRIVE ALONG TANNER ROAD THEN RIGHT |
|          | REVERSE ROUTE.  |                     |   |
|          | FROM EMPANGENI TAXI RANK JOIN TANNER ROAD THEN TURN LEFT AND DI<br>THE SAME FORWARD ROUTE TO DRIVE BACK TO THE STARTING POINT.  | RIVE INT            | O FOURTH AVENUE CIRCLE AND PROCEED ALONG R102, USE  |



LGKZNG11-2023-JUN

**REGION: ALL** 

12.13

2206WA2206LS10047529 - MANDINI TAXI RANK TO DURBAN TAXI RANK
FROM MANDINI TAXI RANK PROCEED ALONG AN OUTWARD ROAD FROM THE RANK THEN TURN RIGHT INTO ROAD NO.P459, DRIVE ALONG THEN
TURN LEFT INTO ROAD NO.258 THEN PROCEED ONTO AN ON RAMP TO R102, TURN LEFT SOUTHWARDS ALONG R102.AT STANGER TURN LEFT INTO
BLYTHEDALE BEACH DRIVE ALONG R74 AND THEN JOIN INTO NZ FREEWAY. PROCEED ALONG NZ FREEWAY AND TURN LEFT AT UMILLAND MITO M41
LEFT INTO M4, THEN PROCEED TOWARDS THE CITY CENTRE ALONG M4 AND TURN RIGHT INTO M17W ARGYLE ROAD THEN LEFT INTO R102 UMGENI
ROAD. PROCEED ALONG AND TURN RIGHT INTO LEOPOLD STREET THEN LEFT MARKET ROAD AND THEN JOIN WILLIAMS ROAD. TURN RIGHT INTO SMITH STREET THEN RIGHT INTO WARWICK AVENUE. RIGHT INTO ALICE STREET AND THEN LEFT INTO ALBERT STREET AND PARK ON THE RIGHT INTO THE TEACHER'S CENTRE TAXI RANK.

#### ALTERNATIVE BOUTE

ALTERNATIVE HOUTE
FROM MANDINI TAXI RANK PROCEED AS STATED ABOVE IN ROUTE 1.ALONG ROAD NO.258 TURN RIGHT INTO N2 FREEWAY DRIVE ALONG AND AT E.B.
CLOETE JUNCTION TURN LEFT INTO N3 TOWARDS EAST THEN JOIN OLD DUTCH ROAD BECOMING ALICE STREET THEN RIGHT INTO MARKET ROAD
PROCEED ALONG AND DROP OFF PASSENGERS AT BEREA STATION THEN PROCEED ALONG WILLIAMS ROAD AND TURN RIGHT INTO SMIT STREET AND PROCEED AS STATED ABOVE TO THE FINAL DESTINATION.

#### RETURN ROUTE

FROM TEACHER'S CENTRE TAXI RANK EITHER RIGHT INTO UMGENI ROAD TURN RIGHT INTO LEOPOLD STREET AND JOIN CANONGATE ROAD THEN PROCEED STRAIGHT INTO N3 FREEWAY AND DRIVE BACKWARDS USING THE SAME FORWARD ROUTE AS STATED ABOVE OR DRIVE ALONG UMGENI ROAD THEN PROCEED AS STATED IN THE FORWARD ROUTE ABOVE.

#### 2206WA2206W900047516 - MANDINI TAXI RANK TO MTUBATUBA TAXI RANK 12.14

FROM MANDINI TAXI RANK USE THE OUTWARD ROUTES MENTIONED IN ROUTE 2 ABOVE THEN ALONG ROAD NO. 258 TURN LEFT AND PROCEED ALONG N2 FREE WAY. DRIVE ALONG N2 AND AFTER PASSING KWAMSANE TOWNSHIP TURN RIGHT INTO ROAD NO.P237/ R618 PROCEED ALONG THEN TURN LEFT INTO RIVERVIEW ROAD AND THEN RIGHT INTO INYATHI ROAD RIGHT AGAIN INTO INKOSI MTUBATUBA ROAD THEN PROCEED STRAIGHT TO THE TAXI RANK

#### RETURN ROUTE

FROM MTUBATUBA TAXI RANK DRIVE ALONG INKOSI MTUBATUBA ROAD THE TURN LEFT INTO INYATHI ROAD AND THEN DRIVE BACKWARDS USING THE SAME FORWARD ROUTE

#### 2206WA2206W900047517 - MANDINI TAXI BANK TO NONGOMA 12.15

FROM MANDINI TAXI RANK USE THE OUTWARDS ROUTES AS STATED IN ROUTE 2 ABOVE THEN ALONG R66 BECOMING KING DINIZULU HIGHWAY IN ULUNDI WHICH CHANGES BACK TO R66 AFTER PASSING ULUNDI, THEN IN NONGOMA STILL ALONG THE SAME ROUTE TURN LEFT INTO NONGOMA TAXI RANK.

REVERSE ROUTE.

FROM NONGOMA TAXI RANK TURN RIGHT INTO R66 THEN PROCEED STRAIGHT TO THE STARTING POINT USING THE SAME FORWARD ROUTE.

#### 12.16 2206WA22071T10047514 - MANDINI TO ESHOWE

FROM MANDINI TAXI RANK TURN LEFT INTO ROAD NO.P459 BECOMING WHITE STREET AT ISITHEBE WHICH ALSO CHANGES INTO ROAD NO. P265, PROCEED ALONG AND TURN LEFT AND JOIN R102.TURN LEFT AND PROCEED ALONG R66, TURN LEFT INTO ROAD NO. P323 BECOMING JOHN ROSS HIGHWAY THEN RIGHT INTO OSBORNE ROAD AND INTO A ROAD WHICH LEADS TO ESHOWE TAXI RANK.

FROM MANDINI TAXI RANK TURN RIGHT INTO ROAD NO.459 TURN LEFT INTO ROAD NO. 258 PROCEED

STRAIGHT AND TURN LEFT INTO R102 THEN DRIVE ALONG AS STATED ABOVE TO THE FINAL DESTINATION.

DRIVE ALONG ROAD NO.258 AND TURN LEFT INTO N2 FREE WAY THEN LEFT INTO R66 ESHOWE DIRECTION AND PROCEED ALONG R66 THEN LEFT TURN INTO KANGELA ROAD AND LEFT TURN IN TO MANGOSUTHU BUTHELEZI DRIVE AND LEFT INTO OSBORNE ROAD THEN RIGHT INTO A ROAD WHICH LEADS TO ESHOWE TAXI RANK.

FROM ESHOWE TAXI RANK TURN LEFT INTO MAIN ROAD THEN RIGHT INTO JOHN ROSS HIGHWAY BECOMING ROAD NO.P323 AND THEN DRIVE BACKWARDS USING THE SAME FORWARD ROUTE OR FROM JOHN ROSS HIGHWAY PROCEED INTO OSBORNE ROAD, THEN RIGHT INTO MANGOSUTHU BUTHELEZI DRIVE AND RIGHT INTO KANGELA ROAD THEN RIGHT INTO R66 AND DRIVE BACKWARDS USING THE SAME FORWARD

2206WA22074410047527 - MANDINI TAXI RANK TO MKUZE TAXI RANK FROM MANDINI TAXI RANK MAKE USE OF OUTWARDS ROUTES AS DETAILED IN ROUTES 8 & 9 ABOVE, THEN ALONG R102 PROCEED ALONG AS STATED IN ROUTE 14 ABOVE AND ARRIVE AT MKUZE TAXI RANK.

## 12.18

2206WA22076I10047489 - MANDINI TAXI RANK TO ULUNDI TAXI RANK FROM MANDINI TAXI RANK USE THE OUTWARD ROUTES AS STATED IN ROUTE 2 ABOVE THEN ALONG R66/ R34 BECOMING R66 WHICH CHANGES INTO KING DINIZULU HIGHWAY IN ULUNDI TURN RIGHT INTO PRINCESS MAGOGO STREET THEN LEFT INTO ULUNDI TAXI RANK

## REVERSE ROUTE

FROM ULUNDI TAXI RANK TURN RIGHT INTO PRINCESS MAGOGO STREET THEN LEFT INTO KING DINIZULU HIGHWAY BECOMING R66 THEN DRIVE BACKWARDS ALONG THE SAME FORWARD ROUTE.

#### 12.19 2206WA2207XJ10047520 - MANDINI TAXI RANK TO EMPANGENI TAXI RANK

FROM MANDINI TAXI RANK TO EMPANGENI TAXI RANK, TURN RIGHT FROM MANDINI ROBOT, TURN LEFT INTO R102 (N2), TURN RIGHT USING TANNER ROAD TO EMPANGENI TAXI RANK DROP OFF AND PICK UP AT THE RANK, BACK TO MANDINI USING THE SAME ROUTE

## 12.20

2206WA2209QT00047515 - UNIVERSITY PARK TO REKENS/ISITHEBE, SUNDUMBILI TO ISITHEBE INDUSTRIAL AREA FROM MANDINI TAXI RANK DRIVE ALONG AS DETAILED IN ROUTE 2 ABOVE THEN AT ISITHEBE TURN LEFT INTO BLUE STREET THEN GO ALONG GREEN STREET THEN DRIVE ALONG ALL THE MAIN STREETS SUCH AS YELLOW STREET, BROWN STREET, ORANGE STREET AND RED STREET,

THE DOMESTIC PROPERTY OF THE STATE OF THE ST SAME FORWARD ROUTE

#### 12.21 KZNNRCBC601NS110596 - MANDENI TO REDHILL

FROM MANDENI TAXI RANK LEFT TO P459, RIGHT TO NKONJANE ROAD, RIGHT TO MAFUNDA ROAD, LEFT TO BAMBANANI ROAD, LEFT TO INSIMBA ROAD, LEFT TO IMVUBU ROAD, RIGHT TO ROAD 55, LEFT TO NEMBE ROAD, INTO P459, RIGHT TO MANDENI TAXI RANK. NOTE: TO ALL ROADS THAT HAVE BEEN MENTIONED ABOVE ARE LOCAL OPERATION, THERE IS PICKING AND SETTING DOWN OF PASSENGERS JNTIL REACHING MANDENI TAXI RANK



LGKZNG11-2023-JUN

**REGION: ALL** 

12.22

SUNDUMBILI TO ISITHEBE INDUSTRIAL AREA - NULL, EXISTING AUTHORITY IN THE CURRENT ROUTE NETWORK ROUTE 10 UNIVERSITY PARK TO REKENS/ ISITHEBE, SUNDUMBILI TO ISITHEBE INDUSTRIAL AREA, FROM MANDINI TAXI RANK DRIVE ALONG AS DETAILED IN ROUTE 2 ABOVE THEN AT ISITHEBE TURN LEFT INTO BLUE STREET THEN GO ALONG GREEN STREET THEN DRIVE ALONG ALL THE MAIN STREETS SUCH AS YELLOW STREET, BROWN STREET, ORANGE STREET AND RED STREET.REVERSE ROUTE.FROM AGREED UPON PICK-UP POINTS IN ISITHEBE INDUSTRIAL AREA DRIVE ALONG ALL MAIN STREETS BACK TO THE STARTING POINT USING THE SAME FORWARD ROUTE.

2)

4)

6)

8)

10)



# GAZETTE

LGKZNG11-2023-JUN

**REGION: ALL** 

Gazette Number: LGKZNG11-2023-JUN

**Existing Licence Holder Address:** 

1 X 15 (SEATED) + 0 (STANDING)

**Operating Licence Number: NOTAVAILABLE** 

Applicant Address:

NOT APPLICABLE

MURCHISON

**Application Number:** APP0155715 1)

3) Applicant: SM SIKHOSANA

ID NO. 5301230261080
Association: ZAMUKUKHANYA TAXI OWNERS ASSOCIATION

**Existing Licence Holder:** NOT APPLICABLE **ID NO.** NOT APPLICABLE 5)

Vehicle Type: MINIBUS 9)

7)

Region: UGU-OGWINI 11)

Type of application: NEW OPERATING LICENCE

12.1 KZPRERC2717062 - MURCHISON (REHOBOTH) TO PORT SHEPSTONE

FROM MURCHISON TAXI RANK TURN RIGHT INTO MAIN HARDING ROAD AND TURN RIGHT INTO D412 ESPERANZER DRIVE PICK AND DROP TO REHOBOTH AND RETURN BACK INTO MAIN HARDING ROAD PROCEED TO MARBURG AND TURN LEFT INTO NELSON MANDELA DRIVE PICK AND DROP ALONG THE WAY TURN RIGHT INTO RYDER STREET ANOTHER RIGHT INTO DENNIS SHEPSTONE ROAD AND LEFT INTO CORNER STREET PROCEED AND TURN PROCEED TO PASS MARBURG AND TURN LEFT INTO NELSON MANDELA DRIVE PICK AND DROP ALONG THE WAY TURN RIGHT INTO RYDER STREET ANOTHER RIGHT INTO DENNIS SHEPSTONE ROAD AND LEFT INTO CORNER STREET PROCEED AND TURN RIGHT INTO BAZLEY CROSS R102 AND TURN LEFT INTO SINCLAIR ROAD PICK AND DROP INTO ORIBI PLAZA THEN PROCEED INTO AIKEN STREET TURN LEFT ON NELSON MANDELA DRIVE THEN RIGHT INTO RYDER STREET PROCEED INTO PORT SHEPSTONE TAXI RANK AND RETURN BACK USING THE SAME ROUTES AS DESCRIPED.

12.2 KZPRERC2717111 - MURCHISON (ORIBI FLATS) TO PORT SHEPSTONE

> FROM MURCHISON TAXI RANK TURN LEFT INTO MAIN HARDING ROAD AND TURN LEFT INTO P262 ORIBI FLATS PICK AND DROP PROCEED TO IDWALA MILLS AND RETURN AND TURN LEFT INTO MAIN HARDING ROAD PROCEED TO MARBURG TURN LEFT TO NELSON MANDELA DRIVE

12.3 KZPRERC2717160 - MURCHISON (MADAKANE) TO PORT SHEPSTONE

> FROM MURCHISON TAXI RANK TURN RIGHT INTO MAIN HARDING ROAD THEN LEFT INTO D1098 INTO MADAKANE AREA PICK AND DROP ALONG THE WAY AND RETURN BACK INTO HARDING MAIN ROAD TURN RIGHT PROCEED INTO MARBURG PICK AND DROP. TURN LEFT INTO NELSON MANDELA DRIVE PICK AND DROP ALONG THE WAY TURN RIGHT INTO RYDER STREET ANOTHER RIGHT INTO DENNIS SHEPSTONE ROAD LEFT INTO CORNER STREET PROCEED AND TURN RIGHT INTO BAZLEY CROSS RIOZ AND TURN LEFT INTO SINCLAIR ROAD PICK AND DROP INTO ORBIB PLAZA THEN PROCEED INTO AIKEN STREET TURN LEFT ON NELSON MANDELA DRIVE THEN RIGHT IN RYDER STREET PROCEED INTO PORT SHEPSTONE TAXI RANK AND RETURN BACK USING THE SAME ROUTES AS DESCRIBED.

12.4 KZPRERC2717209 - MURCHISON (JESUS) TO PORT SHEPSTONE

FROM MURCHISON TAXI RANK TURN LEFT INTO MAIN HARDING ROAD AND TURN LEFT INTO KWANGWABE PROCEEDING INTO JESUS LOCATION PICK AND DROP INTO SASTI ROAD AND TURN LEFT INTO DAIRY ROAD CROSS P464 INTO PROTEA ROAD THEN TURN LEFT INTO NELSON MANDELA DRIVE PICK AND DROP ALONG THE WAY TURN RIGHT INTO RYDER STREET ANOTHER RIGHT INTO DENNIS SHEPSTONE ROAD AND LEFT INTO CORNER STREET PROCEED AND TURN RIGHT INTO BAZLEY CROSS R102 AND TURN LEFT INTO SINCLAIR ROAD PICK AND DROP INTO ORIBI PLAZA THEN PROCEED INTO AIKEN STREET TURN LEFT ON NELSON MANDELA DRIVE THEN RIGHT INTO RYDER STREET PROCEED INTO PORT SHEPSTONE TAXI RANK AND RETURN BACK USING THE SAME ROUTES AS DESCRIBED.

12.5 KZPRERC2717258 - MURCHISON TO (MBOTSHA) TO PORT SHEPSTONE (ALTERNATIVE)

FROM MURCHISON TAXI RANK TURN LEFT INTO MAIN HARDING ROAD AND TURN RIGHT INTO D1014 PICK AND DROP PROCEED INTO MBOTSHA PASSING MGANKA AND TURN BACK INTO MAIN HARDING ROAD PROCEED INTO MARBURG TURN LEFT INTO NELSON MANDELA DRIVE AND PICK AND DROP ALONG THE WAY TURN RIGHT INTO RYDER STREET ANOTHER RIGHT INTO DENNIS SHEPSTONE ROAD AND LEFT INTO CORNER STREET PROCEED AND TURN RIGHT INTO BAZLEY CROSS R102 AND TURN LEFT INTO SINCLAIR ROAD PICK AND DROP INTO ORIBI PLAZA THEN PROCEED INTO AIKEN STREET TURN LEFT ON NELSON MANDELA DRIVE THEN RIGHT INTO RYDER STREET PROCEED INTO PORT SHEPSTONE TAXI RANK AND RETURN BACK USING THE SAME ROUTES AS DESCRIBED.

12.6 KZPRERC2717307 - MURCHISON TO IZINGOLWENI

MURCHISON TAXI RANK TURN RIGHT INTO MAIN HARDING ROAD AND PROCEED ALONG MAIN HARDING ROAD DROP ALONG THE WAY TURN LEFT INTO IZINGOLWENI AND RIGHT P284 IZINGOLWENI TAXI RANK. RETURN BACK WITH NO PASSENGER USING THE SAME ROUTES AS DESCRIBED.

12.7 KZPRERC2717356 - MURCHISON TO PORT SHEPSTONE

> FROM MURCHISON TAXI RANK TURN LEFT INTO MAIN HARDING ROAD PICK AND DROP MAVESHE, CROSS ROADS, NKONKA, KWASTHOLE, KING, MASHEMBENI, GANYAZA, NDUNENI, NOBAMBA, JOJI, ABC, NGWABE, NYENYEZI, MERLEWOOD, MARBURG PROCEED ALONG TURN LEFT INTO NELSON MANDELA DRIVE PICK AND DROP ALONG THE WAY TURN RIGHT INTO RYDER STREET ANOTHER RIGHT INTO DENNIS SHEPSTONE ROAD AND LEFT INTO SINCLAIR ROAD PICK AND DROP INTO CORNER STREET PROCEED AND TURN RIGHT INTO BAZLEY CROSS R102 AND TURN LEFT INTO SINCLAIR ROAD PICK AND DROP INTO ORIBI PLAZA THEN PROCEED INTO AIKEN STREET TURN LEFT ON NELSON MANDELA DRIVE THEN RIGHT INTO RYDER STREET PORT SHEPSTONE TAXI RANK AND RETURN BACK USING THE SAME ROUTES AS DESCRIBED

KZPRERC2717405 - MURCHISON (ILLOVO MILLS) TO PORT SHEPSTONE 12.8

FROM MURCHISON TAXI RANK LEFT INTO MAIN HARDING ROAD PROCEED INTO MARBURG PICK AND DROP TURN LEFT INTO LEFT INTO P464
PROCEED INTO ILLOVO MILLS AND TURN LEFT INTO PELICAN ROAD AND TURN RIGHT INTO ALBERSVILLE ROAD AND LEFT INTO MEMORIAL ROAD
PROCEED INTO REYNOLDS STREET AND TURN RIGHT INTO NELSON MANDELA DRIVE PICK AND DROP ALONG THE WAY TURN RIGHT INTO RYDER
STREET ANOTHER RIGHT INTO DENNIS SHEPSTONE ROAD AND LEFT INTO CORNER STREET PROCEED AND TURN RIGHT INTO BAZLEY CROSS R102
AND TURN LEFT INTO SINCLAIR ROAD PICK AND DROP INTO ORIBI PLAZA THEN PROCEED INTO AIKEN STREET TURN LEFT INTO -NELSON MANDELA
DRIVE THEN RIGHT INTO RYDER STREET PROCEED INTO PORT SHEPSTONE TAXI RANK AND RETURN BACK USING THE SAME ROUTES AS
DESCRIPED.

12.9 KZPRERC2717454 - MURCHISON (MKHOLOMBE) TO PORT SHEPSTONE

> FROM MURCHISON TAXI RANK TURN LEFT INTO MAIN HARDING ROAD AND TURN LEFT INTO MKHOLOMBE RETURN BACK INTO CROSS MAIN HARDING ROAD INTO PALM ROAD (MERLEWOOD) AND TURN RIGHT (UNKNOWN ROAD) BACK INTO MAIN HARDING ROAD PROCEED TO PASS MARBURG AND TURN LEFT INTO NELSON MANDELA DRIVE PICK AND DROP ALONG THE WAY TURN RIGHT INTO RYDER STREET ANOTHER RIGHT INTO DENNIS SHEPSTONE ROAD AND LEFT INTO CORNER STREET PROCEED AND TURN RIGHT INTO BAZLEY CROSS R102 AND TURN LEFT INTO SINCLAIR ROAD PICK AND DROP INTO ORIBI PLAZA THEN PROCEED INTO AIKEN STREET TURN LEFT ON NELSON MANDELA DRIVE THEN RIGHT INTO RYDER STREET PROCEED INTO HORD SHEPSTONE TAXI RANK AND RETURN BACK USING THE SAME ROUTES AS DESCRIBED.



LGKZNG11-2023-JUN

**REGION: ALL** 

Application Number: APP0155716 1)

Applicant: SM SIKHOSANA

ID NO. 5301230261080
Association: ZAMUKUKHANYA TAXI OWNERS ASSOCIATION

**Existing Licence Holder:** NOT APPLICABLE **ID NO.** NOT APPLICABLE 5)

Type of application: NEW OPERATING LICENCE 7)

Vehicle Type: MINIBUS 9)

3)

Region: UGU-OGWINI 11)

Gazette Number: LGKZNG11-2023-JUN 2)

Applicant Address: 4) MURCHISON

**Existing Licence Holder Address:** 6)

NOT APPLICABLE

**Operating Licence Number: NOTAVAILABLE** 8)

1 X 15 (SEATED) + 0 (STANDING) 10)

12.1 KZPRERC2717062 - MURCHISON (REHOBOTH) TO PORT SHEPSTONE

FROM MURCHISON TAXI RANK TURN RIGHT INTO MAIN HARDING ROAD AND TURN RIGHT INTO D412 ESPERANZER DRIVE PICK AND DROP TO REHOBOTH AND RETURN BACK INTO MAIN HARDING ROAD PROCEED TO MARBURG AND TURN LEFT INTO NELSON MANDELA DRIVE PICK AND DROP ALONG THE WAY TURN RIGHT INTO RYDER STREET ANOTHER RIGHT INTO DENNIS SHEPSTONE ROAD AND LEFT INTO CORNER STREET PROCEED AND TURN PROCEED TO PASS MARBURG AND TURN LEFT INTO NELSON MANDELA DRIVE PICK AND DROP ALONG THE WAY TURN RIGHT INTO RYDER STREET ANOTHER RIGHT INTO DENNIS SHEPSTONE ROAD AND LEFT INTO CORNER STREET PROCEED AND TURN RIGHT INTO BAZLEY CROSS R102 AND TURN LEFT INTO SINCLAIR ROAD PICK AND DROP INTO ORIBI PLAZA THEN PROCEED INTO AIKEN STREET TURN LEFT ON NELSON MANDELA DRIVE THEN RIGHT INTO RYDER STREET PROCEED INTO PORT SHEPSTONE TAXI RANK AND RETURN BACK USING THE SAME ROUTES AS DESCRIPED. DESCRIBED.

12.2 KZPRERC2717111 - MURCHISON (ORIBI FLATS) TO PORT SHEPSTONE

> FROM MURCHISON TAXI RANK TURN LEFT INTO MAIN HARDING ROAD AND TURN LEFT INTO P262 ORIBI FLATS PICK AND DROP PROCEED TO IDWALA MILLS AND RETURN AND TURN LEFT INTO MAIN HARDING ROAD PROCEED TO MARBURG TURN LEFT TO NELSON MANDELA DRIVE

12.3 KZPRERC2717160 - MURCHISON (MADAKANE) TO PORT SHEPSTONE

> FROM MURCHISON TAXI RANK TURN RIGHT INTO MAIN HARDING ROAD THEN LEFT INTO D1098 INTO MADAKANE AREA PICK AND DROP ALONG THE WAY AND RETURN BACK INTO HARDING MAIN ROAD TURN RIGHT PROCEED INTO MARBURG PICK AND DROP. TURN LEFT INTO NELSON MANDELA DRIVE PICK AND DROP ALONG THE WAY TURN RIGHT INTO RYDER STREET ANOTHER RIGHT INTO DENNIS SHEPSTONE ROAD LEFT INTO CORNER STREET PROCEED AND TURN RIGHT INTO BAZLEY CROSS RIOZ AND TURN LEFT INTO SINCLAIR ROAD PICK AND DROP INTO ORBIB PLAZA THEN PROCEED INTO AIKEN STREET TURN LEFT ON NELSON MANDELA DRIVE THEN RIGHT IN RYDER STREET PROCEED INTO PORT SHEPSTONE TAXI RANK AND RETURN BACK USING THE SAME ROUTES AS DESCRIBED.

12.4 KZPRERC2717209 - MURCHISON (JESUS) TO PORT SHEPSTONE

FROM MURCHISON TAXI RANK TURN LEFT INTO MAIN HARDING ROAD AND TURN LEFT INTO KWANGWABE PROCEEDING INTO JESUS LOCATION PICK AND DROP INTO SASTI ROAD AND TURN LEFT INTO DAIRY ROAD CROSS P464 INTO PROTEA ROAD THEN TURN LEFT INTO NELSON MANDELA DRIVE PICK AND DROP ALONG THE WAY TURN RIGHT INTO RYDER STREET ANOTHER RIGHT INTO DENNIS SHEPSTONE ROAD AND LEFT INTO CORNER STREET PROCEED AND TURN RIGHT INTO BAZLEY CROSS R102 AND TURN LEFT INTO SINCLAIR ROAD PICK AND DROP INTO ORIBI PLAZA THEN PROCEED INTO AIKEN STREET TURN LEFT ON NELSON MANDELA DRIVE THEN RIGHT INTO RYDER STREET PROCEED INTO PORT SHEPSTONE TAXI RANK AND RETURN BACK USING THE SAME ROUTES AS DESCRIBED.

12.5 KZPRERC2717258 - MURCHISON TO (MBOTSHA) TO PORT SHEPSTONE (ALTERNATIVE)

FROM MURCHISON TAXI RANK TURN LEFT INTO MAIN HARDING ROAD AND TURN RIGHT INTO D1014 PICK AND DROP PROCEED INTO MBOTSHA PASSING MGANKA AND TURN BACK INTO MAIN HARDING ROAD PROCEED INTO MARBURG TURN LEFT INTO NELSON MANDELA DRIVE AND PICK AND DROP ALONG THE WAY TURN RIGHT INTO RYDER STREET ANOTHER RIGHT INTO DENNIS SHEPSTONE ROAD AND LEFT INTO CORNER STREET PROCEED AND TURN RIGHT INTO BAZLEY CROSS R102 AND TURN LEFT INTO SINCLAIR ROAD PICK AND DROP INTO ORIBI PLAZA THEN PROCEED INTO AIKEN STREET TURN LEFT ON NELSON MANDELA DRIVE THEN RIGHT INTO RYDER STREET PROCEED INTO PORT SHEPSTONE TAXI RANK AND RETURN BACK USING THE SAME ROUTES AS DESCRIBED.

12.6 KZPRERC2717307 - MURCHISON TO IZINGOLWENI

MURCHISON TAXI RANK TURN RIGHT INTO MAIN HARDING ROAD AND PROCEED ALONG MAIN HARDING ROAD DROP ALONG THE WAY TURN LEFT INTO IZINGOLWENI AND RIGHT P284 IZINGOLWENI TAXI RANK. RETURN BACK WITH NO PASSENGER USING THE SAME ROUTES AS DESCRIBED.

12.7 KZPRERC2717356 - MURCHISON TO PORT SHEPSTONE

> FROM MURCHISON TAXI RANK TURN LEFT INTO MAIN HARDING ROAD PICK AND DROP MAVESHE, CROSS ROADS, NKONKA, KWASTHOLE, KING, MASHEMBENI, GANYAZA, NDUNENI, NOBAMBA, JOJI, ABC, NGWABE, NYENYEZI, MERLEWOOD, MARBURG PROCEED ALONG TURN LEFT INTO NELSON MANDELA DRIVE PICK AND DROP ALONG THE WAY TURN RIGHT INTO RYDER STREET ANOTHER RIGHT INTO DENNIS SHEPSTONE ROAD AND LEFT INTO SINCLAIR ROAD PICK AND DROP INTO CORNER STREET PROCEED AND TURN RIGHT INTO BAZLEY CROSS R102 AND TURN LEFT INTO SINCLAIR ROAD PICK AND DROP INTO ORIBI PLAZA THEN PROCEED INTO AIKEN STREET TURN LEFT ON NELSON MANDELA DRIVE THEN RIGHT INTO RYDER STREET PORT SHEPSTONE TAXI RANK AND RETURN BACK USING THE SAME ROUTES AS DESCRIBED

KZPRERC2717405 - MURCHISON (ILLOVO MILLS) TO PORT SHEPSTONE 12.8

FROM MURCHISON TAXI RANK LEFT INTO MAIN HARDING ROAD PROCEED INTO MARBURG PICK AND DROP TURN LEFT INTO LEFT INTO P464
PROCEED INTO ILLOVO MILLS AND TURN LEFT INTO PELICAN ROAD AND TURN RIGHT INTO ALBERSVILLE ROAD AND LEFT INTO MEMORIAL ROAD
PROCEED INTO REYNOLDS STREET AND TURN RIGHT INTO NELSON MANDELA DRIVE PICK AND DROP ALONG THE WAY TURN RIGHT INTO RYDER
STREET ANOTHER RIGHT INTO DENNIS SHEPSTONE ROAD AND LEFT INTO CORNER STREET PROCEED AND TURN RIGHT INTO BAZLEY CROSS R102
AND TURN LEFT INTO SINCLAIR ROAD PICK AND DROP INTO ORIBI PLAZA THEN PROCEED INTO AIKEN STREET TURN LEFT INTO -NELSON MANDELA
DRIVE THEN RIGHT INTO RYDER STREET PROCEED INTO PORT SHEPSTONE TAXI RANK AND RETURN BACK USING THE SAME ROUTES AS
DESCRIPED.

12.9 KZPRERC2717454 - MURCHISON (MKHOLOMBE) TO PORT SHEPSTONE

> FROM MURCHISON TAXI RANK TURN LEFT INTO MAIN HARDING ROAD AND TURN LEFT INTO MKHOLOMBE RETURN BACK INTO CROSS MAIN HARDING ROAD INTO PALM ROAD (MERLEWOOD) AND TURN RIGHT (UNKNOWN ROAD) BACK INTO MAIN HARDING ROAD PROCEED TO PASS MARBURG AND TURN LEFT INTO NELSON MANDELA DRIVE PICK AND DROP ALONG THE WAY TURN RIGHT INTO RYDER STREET ANOTHER RIGHT INTO DENNIS SHEPSTONE ROAD AND LEFT INTO CORNER STREET PROCEED AND TURN RIGHT INTO BAZLEY CROSS R102 AND TURN LEFT INTO SINCLAIR ROAD PICK AND DROP INTO ORIBI PLAZA THEN PROCEED INTO AIKEN STREET TURN LEFT ON NELSON MANDELA DRIVE THEN RIGHT INTO RYDER STREET PROCEED INTO HORD SHEPSTONE TAXI RANK AND RETURN BACK USING THE SAME ROUTES AS DESCRIBED.

3)



# GAZETTE

LGKZNG11-2023-JUN

**REGION: ALL** 

Application Number: APP0155717 1)

Applicant: SM SIKHOSANA

ID NO. 5301230261080
Association: ZAMUKUKHANYA TAXI OWNERS ASSOCIATION

**Existing Licence Holder:** NOT APPLICABLE **ID NO.** NOT APPLICABLE 5)

Type of application: NEW OPERATING LICENCE 7)

Vehicle Type: MINIBUS 9)

Region: UGU-OGWINI 11)

Gazette Number: LGKZNG11-2023-JUN 2)

Applicant Address: 4) MURCHISON

**Existing Licence Holder Address:** 6)

NOT APPLICABLE

**Operating Licence Number: NOTAVAILABLE** 8)

1 X 15 (SEATED) + 0 (STANDING) 10)

12.1 KZPRERC2717062 - MURCHISON (REHOBOTH) TO PORT SHEPSTONE

FROM MURCHISON TAXI RANK TURN RIGHT INTO MAIN HARDING ROAD AND TURN RIGHT INTO D412 ESPERANZER DRIVE PICK AND DROP TO REHOBOTH AND RETURN BACK INTO MAIN HARDING ROAD PROCEED TO MARBURG AND TURN LEFT INTO NELSON MANDELA DRIVE PICK AND DROP ALONG THE WAY TURN RIGHT INTO RYDER STREET ANOTHER RIGHT INTO DENNIS SHEPSTONE ROAD AND LEFT INTO CORNER STREET PROCEED AND TURN PROCEED TO PASS MARBURG AND TURN LEFT INTO NELSON MANDELA DRIVE PICK AND DROP ALONG THE WAY TURN RIGHT INTO RYDER STREET ANOTHER RIGHT INTO DENNIS SHEPSTONE ROAD AND LEFT INTO CORNER STREET PROCEED AND TURN RIGHT INTO BAZLEY CROSS R102 AND TURN LEFT INTO SINCLAIR ROAD PICK AND DROP INTO ORIBI PLAZA THEN PROCEED INTO AIKEN STREET TURN LEFT ON NELSON MANDELA DRIVE THEN RIGHT INTO RYDER STREET PROCEED INTO PORT SHEPSTONE TAXI RANK AND RETURN BACK USING THE SAME ROUTES AS DESCRIPED.

12.2 KZPRERC2717111 - MURCHISON (ORIBI FLATS) TO PORT SHEPSTONE

> FROM MURCHISON TAXI RANK TURN LEFT INTO MAIN HARDING ROAD AND TURN LEFT INTO P262 ORIBI FLATS PICK AND DROP PROCEED TO IDWALA MILLS AND RETURN AND TURN LEFT INTO MAIN HARDING ROAD PROCEED TO MARBURG TURN LEFT TO NELSON MANDELA DRIVE

12.3 KZPRERC2717160 - MURCHISON (MADAKANE) TO PORT SHEPSTONE

> FROM MURCHISON TAXI RANK TURN RIGHT INTO MAIN HARDING ROAD THEN LEFT INTO D1098 INTO MADAKANE AREA PICK AND DROP ALONG THE WAY AND RETURN BACK INTO HARDING MAIN ROAD TURN RIGHT PROCEED INTO MARBURG PICK AND DROP. TURN LEFT INTO NELSON MANDELA DRIVE PICK AND DROP ALONG THE WAY TURN RIGHT INTO RYDER STREET ANOTHER RIGHT INTO DENNIS SHEPSTONE ROAD LEFT INTO CORNER STREET PROCEED AND TURN RIGHT INTO BAZLEY CROSS RIOZ AND TURN LEFT INTO SINCLAIR ROAD PICK AND DROP INTO ORBIB PLAZA THEN PROCEED INTO AIKEN STREET TURN LEFT ON NELSON MANDELA DRIVE THEN RIGHT IN RYDER STREET PROCEED INTO PORT SHEPSTONE TAXI RANK AND RETURN BACK USING THE SAME ROUTES AS DESCRIBED.

12.4 KZPRERC2717209 - MURCHISON (JESUS) TO PORT SHEPSTONE

FROM MURCHISON TAXI RANK TURN LEFT INTO MAIN HARDING ROAD AND TURN LEFT INTO KWANGWABE PROCEEDING INTO JESUS LOCATION PICK AND DROP INTO SASTI ROAD AND TURN LEFT INTO DAIRY ROAD CROSS P464 INTO PROTEA ROAD THEN TURN LEFT INTO NELSON MANDELA DRIVE PICK AND DROP ALONG THE WAY TURN RIGHT INTO RYDER STREET ANOTHER RIGHT INTO DENNIS SHEPSTONE ROAD AND LEFT INTO CORNER STREET PROCEED AND TURN RIGHT INTO BAZLEY CROSS R102 AND TURN LEFT INTO SINCLAIR ROAD PICK AND DROP INTO ORIBI PLAZA THEN PROCEED INTO AIKEN STREET TURN LEFT ON NELSON MANDELA DRIVE THEN RIGHT INTO RYDER STREET PROCEED INTO PORT SHEPSTONE TAXI RANK AND RETURN BACK USING THE SAME ROUTES AS DESCRIBED.

12.5 KZPRERC2717258 - MURCHISON TO (MBOTSHA) TO PORT SHEPSTONE (ALTERNATIVE)

FROM MURCHISON TAXI RANK TURN LEFT INTO MAIN HARDING ROAD AND TURN RIGHT INTO D1014 PICK AND DROP PROCEED INTO MBOTSHA PASSING MGANKA AND TURN BACK INTO MAIN HARDING ROAD PROCEED INTO MARBURG TURN LEFT INTO NELSON MANDELA DRIVE AND PICK AND DROP ALONG THE WAY TURN RIGHT INTO RYDER STREET ANOTHER RIGHT INTO DENNIS SHEPSTONE ROAD AND LEFT INTO CORNER STREET PROCEED AND TURN RIGHT INTO BAZLEY CROSS R102 AND TURN LEFT INTO SINCLAIR ROAD PICK AND DROP INTO ORIBI PLAZA THEN PROCEED INTO AIKEN STREET TURN LEFT ON NELSON MANDELA DRIVE THEN RIGHT INTO RYDER STREET PROCEED INTO PORT SHEPSTONE TAXI RANK AND RETURN BACK USING THE SAME ROUTES AS DESCRIBED.

12.6 KZPRERC2717307 - MURCHISON TO IZINGOLWENI

MURCHISON TAXI RANK TURN RIGHT INTO MAIN HARDING ROAD AND PROCEED ALONG MAIN HARDING ROAD DROP ALONG THE WAY TURN LEFT INTO IZINGOLWENI AND RIGHT P284 IZINGOLWENI TAXI RANK. RETURN BACK WITH NO PASSENGER USING THE SAME ROUTES AS DESCRIBED.

12.7 KZPRERC2717356 - MURCHISON TO PORT SHEPSTONE

> FROM MURCHISON TAXI RANK TURN LEFT INTO MAIN HARDING ROAD PICK AND DROP MAVESHE, CROSS ROADS, NKONKA, KWASTHOLE, KING, MASHEMBENI, GANYAZA, NDUNENI, NOBAMBA, JOJI, ABC, NGWABE, NYENYEZI, MERLEWOOD, MARBURG PROCEED ALONG TURN LEFT INTO NELSON MANDELA DRIVE PICK AND DROP ALONG THE WAY TURN RIGHT INTO RYDER STREET ANOTHER RIGHT INTO DENNIS SHEPSTONE ROAD AND LEFT INTO SINCLAIR ROAD PICK AND DROP INTO CORNER STREET PROCEED AND TURN RIGHT INTO BAZLEY CROSS R102 AND TURN LEFT INTO SINCLAIR ROAD PICK AND DROP INTO ORIBI PLAZA THEN PROCEED INTO AIKEN STREET TURN LEFT ON NELSON MANDELA DRIVE THEN RIGHT INTO RYDER STREET PORT SHEPSTONE TAXI RANK AND RETURN BACK USING THE SAME ROUTES AS DESCRIBED

KZPRERC2717405 - MURCHISON (ILLOVO MILLS) TO PORT SHEPSTONE 12.8

FROM MURCHISON TAXI RANK LEFT INTO MAIN HARDING ROAD PROCEED INTO MARBURG PICK AND DROP TURN LEFT INTO LEFT INTO P464
PROCEED INTO ILLOVO MILLS AND TURN LEFT INTO PELICAN ROAD AND TURN RIGHT INTO ALBERSVILLE ROAD AND LEFT INTO MEMORIAL ROAD
PROCEED INTO REYNOLDS STREET AND TURN RIGHT INTO NELSON MANDELA DRIVE PICK AND DROP ALONG THE WAY TURN RIGHT INTO RYDER
STREET ANOTHER RIGHT INTO DENNIS SHEPSTONE ROAD AND LEFT INTO CORNER STREET PROCEED AND TURN RIGHT INTO BAZLEY CROSS R102
AND TURN LEFT INTO SINCLAIR ROAD PICK AND DROP INTO ORIBI PLAZA THEN PROCEED INTO AIKEN STREET TURN LEFT INTO -NELSON MANDELA
DRIVE THEN RIGHT INTO RYDER STREET PROCEED INTO PORT SHEPSTONE TAXI RANK AND RETURN BACK USING THE SAME ROUTES AS
DESCRIPED.

12.9 KZPRERC2717454 - MURCHISON (MKHOLOMBE) TO PORT SHEPSTONE

> FROM MURCHISON TAXI RANK TURN LEFT INTO MAIN HARDING ROAD AND TURN LEFT INTO MKHOLOMBE RETURN BACK INTO CROSS MAIN HARDING ROAD INTO PALM ROAD (MERLEWOOD) AND TURN RIGHT (UNKNOWN ROAD) BACK INTO MAIN HARDING ROAD PROCEED TO PASS MARBURG AND TURN LEFT INTO NELSON MANDELA DRIVE PICK AND DROP ALONG THE WAY TURN RIGHT INTO RYDER STREET ANOTHER RIGHT INTO DENNIS SHEPSTONE ROAD AND LEFT INTO CORNER STREET PROCEED AND TURN RIGHT INTO BAZLEY CROSS R102 AND TURN LEFT INTO SINCLAIR ROAD PICK AND DROP INTO ORIBI PLAZA THEN PROCEED INTO AIKEN STREET TURN LEFT ON NELSON MANDELA DRIVE THEN RIGHT INTO RYDER STREET PROCEED INTO HORD SHEPSTONE TAXI RANK AND RETURN BACK USING THE SAME ROUTES AS DESCRIBED.



LGKZNG11-2023-JUN

**REGION: ALL** 

| Application Number: APP0155744  | 2)   | Gazette Number: LGKZNG11-2023-JUN   |
|---|--|---|
| Applicant: SE MHLONGO ID NO. 3903075302085 Association: KWADLANGEZWA TAXI ASSOCIATION                   | 4)   | Applicant Address: P.O. BOX 128 KWADLANGEZWA, EMPANGENI KWAZULU-NATAL   |
|   |  | 3886  |
| Existing Licence Holder: NOT APPLICABLE ID NO. NOT APPLICABLE   | 6)   | Existing Licence Holder Address: NOT APPLICABLE   |
| Type of application: NEW OPERATING LICENCE  | 8)   | Operating Licence Number: LGKZN0703001175   |
| Vehicle Type: MINIBUS   | 10)  | 1 X 14 (SEATED) + 0 (STANDING)  |
| Region: KING CETSHWAYO  | •  |   |
| 21005B21005B00056089 - DLANGEZWA TO EMPANGENI   |  |   |
| CROSS ROAD TO EMPANGENI, TURN RIGHT TO TANNER ROAD, TURN RIG  | HT TO ZU   | LUMET PARK, DRIVE BACK TO TANNER ROAD, TURN LEFT TO MAIN  |
| 21001721001700056090 - DLANGEZWA TO ESIKHAWINI  |  |   |
| FROM POST OFFICE KWA-DLANGEZWA (TAXI RANK) MFUNDO STREET, PI<br>ESIKHAWINI AND RETURN TO KWA-DLANGEZWA. | CK UP AN   | D DROP OFF PASSENGERS, STRAIGHT TO CROSS ROAD R102 TO   |
| 21001721001700056091 - DLANGEZWA TO RICHARDS BAY  |  |   |
|   |  |   |
|   | Applicant: SE MHLONGO ID NO. 3903075302085 Association: KWADLANGEZWA TAXI ASSOCIATION  Existing Licence Holder: NOT APPLICABLE ID NO. NOT APPLICABLE  Type of application: NEW OPERATING LICENCE  Vehicle Type: MINIBUS Region: KING CETSHWAYO  21005B21005B00056089 - DLANGEZWA TO EMPANGENI FROM POST OFFICE KWA-DLANGEZWA MFUNDO STREET (PICK UP AND DE CROSS ROAD TO EMPANGENI, TURN RIGHT TO TANNER ROAD, TURN RIGROAD, TURN RIGHT TO TANNER ROAD, TURN RIGROAD, TURN RIGHT TO TANNER ROAD, TURN RIGROAD, TURN RIGHT TO DEARCE CRESENT, TURN LEFT TO CORMMERCIA  21001721001700056090 - DLANGEZWA TO ESIKHAWINI FROM POST OFFICE KWA-DLANGEZWA (TAXI RANK) MFUNDO STREET, PIESIKHAWINI AND RETURN TO KWA-DLANGEZWA.  21001721001700056091 - DLANGEZWA TO RICHARDS BAY FROM POST OFFICE KWA-DLANGEZWA MFUNDO STREET, UNIVERSITY OF LEFT TO JOIN NZ, TURN LEFT AGAIN TO THE RIGHT DIRECTION OF JOHN | Applicant: SE MHLONGO ID NO. 3903075302085 Association: KWADLANGEZWA TAXI ASSOCIATION  Existing Licence Holder: NOT APPLICABLE ID NO. NOT APPLICABLE  Type of application: NEW OPERATING LICENCE 8) Vehicle Type: MINIBUS 10) Region: KING CETSHWAYO  21005B21005B00056089 - DLANGEZWA TO EMPANGENI FROM POST OFFICE KWA-DLANGEZWA MFUNDO STREET (PICK UP AND DROP OFF CROSS ROAD TO EMPANGENI, TURN RIGHT TO TANNER ROAD, TURN RIGHT TO ZUROAD, TURN RIGHT TO PEARCE CRESENT, TURN LEFT TO CORMMERCIAL ROAD, T 21001721001700056090 - DLANGEZWA TO ESIKHAWINI FROM POST OFFICE KWA-DLANGEZWA TO ESIKHAWINI FROM POST OFFICE KWA-DLANGEZWA TO RICHARDS BAY FROM POST OFFICE KWA-DLANGEZWA MFUNDO STREET, UNIVERSITY OF ZULULAI LEFT TO JOIN N2, TURN LEFT AGAIN TO THE RIGHT DIRECTION OF JOHN ROSS HIG |

12.7



# **GAZETTE**

LGKZNG11-2023-JUN

**REGION: ALL** 

| 1)   | Application Number: APP0155775  | 2)          | Gazette Number: LGKZNG11-2023-JUN                          |
|------|---|-------------|--|
| 3)   | Applicant: BC FAKAZI ID NO. 7305105886085 Association: DOLPHIN COAST TAXI OWNERS ASSOCIATION  | 4)          | Applicant Address: PO BOX 145 SHAKASKRAAL 4430             |
| 5)   | Existing Licence Holder: NOT APPLICABLE ID NO. NOT APPLICABLE   | 6)          | Existing Licence Holder Address: NOT APPLICABLE            |
| 7)   | Type of application: NEW OPERATING LICENCE  | 8)          | Operating Licence Number: NOTAVAILABLE                     |
| 9)   | Vehicle Type: MINIBUS   | 10)         | 1 X 15 (SEATED) + 0 (STANDING)                             |
| 11)  | Region: ILEMBE  |             |  |
| 12.1 | 2100JU2206LS10047557 - SHAKASKRAAL - TONGAAT<br>BALLITO VIA SHAKASKRAAL TO TONGAAT<br>FROM BALLITO BUSINESS PARK TAXI RANK (PICK UP PASSENGERS) JO<br>UMHLALI,SHAKAHEAD,COMPENSATION AND FRASERS AND DROPPING<br>ROUTE TO FRASERS,SHAKASHEAD,COMPENSATION,UMHLALI, SHAKAS | OFF IN TOW  | VN CENTRE AT TONGAAT TAXI RANK AND RETURN ALONG SAME       |
| 12.2 | 2206LS22027Q10047560 - BALLITO TO STANGER FROM BALLITO BUSINESS PARK TAXI RANK (PICK & DROP), ZIMBALI ENTOCEAN DRIVE, SHEFFIELD DRIVE, MR474,N2 TO SHAKA'S HEAD,R102,UM TOWNSHIP, GLENDALE,R102 TO ETETE TOWNSHIP, SHAVIN'S TRANING STO BALLITO BUSINESS PARK TAXI RANK.  | IHLALI VİLL | AGE,R102 TO SHAKA KRAAL, NKOBONGO                          |
| 12.3 | 2206LS2206LS00047558 - BALLITO TO TONGAAT<br>FROM BALLITO BUSINESS PARK, NORTH ALONG N2,MR474,SHEFFIELD I<br>BALLITO DRIVE,M4 SOUTH, ZIMBALI(PICK AND DROP) AND FINALLY ALOI<br>RETURN ALONG THE SAME ROUTE.  |             |  |
| 12.4 | 2206LS2206LS00047561 - BALLITO TO DURBAN<br>FROM BALLITO BUSINESS PARK TAXI RANK,PICK UP,ALONG M4 SOUTH,<br>SAME ROUTE TO BALLITO BUSINESS PARK.  | ZIMBALI (PI | ICK UP) TO DURBAN CITY CENTRE PICK UP AND RETURN ALONG     |
| 12.5 | 2206LS2206LS00047563 - BALLITO TO EMPANGENI<br>FROM BALLITO BUSINESS PARK TAXI RANK, M4 NORTH,DIRECT TO TAW<br>BALLITO BUSINESS PARK.   | /A ROAD,R3  | 34, TO "A" TAXI RANK DROPPING OFF ONLY AND RETURN EMPTY TO |
| 12.6 | 2206LS2206LS00047564 - BALLITO TO DRIEFONTEIN  FROM BALLITO BUSINESS PARK TAXI RANK, PICK UP,SHAKASKRAAL TA SAME ROUTE TO BALLITO BUSINESS PARK TAXI RANK.  | XI RANK TO  | D DRIEFONTEIN (DROP OFF AND PICK UP) AND RETURN ALONG      |

2206LS2206LS00047565 - BALLITO TO GLENDALE
FROM BALLITO BUSINESS PARK,PICKING UP AND DROPPING OFF ALONG N2, SHAKASHEAD, UMHLALI, BHIDAKHONA PRIMARY, GLENDALE SAPS AND
RETURN ALONG SAME ROUTE TO BALLITO BUSINESS PARK PICKING UP & DROPPING OFF ALONG THE ROAD.



12.7

# **GAZETTE**

LGKZNG11-2023-JUN

**REGION: ALL** 

| 1)   | Application Number: APP0155794   | 2)                      | Gazette Number: LGKZNG11-2023-JUN   |
|------|--|-------------------------|---|
| 3)   | Applicant: MVS NDLOVU ID NO. 7704065619082 Association: DOLPHIN COAST TAXI OWNERS ASSOCIATION  | 4)                      | Applicant Address: 39 KINGSTON ESTATE SIMBITHI 4420   |
| 5)   | Existing Licence Holder: NOT APPLICABLE ID NO. NOT APPLICABLE  | 6)                      | Existing Licence Holder Address:<br>NOT APPLICABLE  |
| 7)   | Type of application: NEW OPERATING LICENCE   | 8)                      | Operating Licence Number: NOTAVAILABLE  |
| 9)   | Vehicle Type: MINIBUS  | 10)                     | 1 X 15 (SEATED) + 0 (STANDING)  |
| 11)  | Region: ILEMBE   |                         |   |
| 12.1 | 2100JU2206LS10047557 - SHAKASKRAAL - TONGAAT<br>BALLITO VIA SHAKASKRAAL TO TONGAAT<br>FROM BALLITO BUSINESS PARK TAXI RANK (PICK UP PASSENGERS) JOI<br>UMHLALI,SHAKAHEAD,COMPENSATION AND FRASERS AND DROPPING O<br>ROUTE TO FRASERS,SHAKASHEAD,COMPENSATION,UMHLALI, SHAKAS         | OFF IN TOW              | IN CENTRE AT TONGAAT TAXI RANK AND RETURN ALONG SAME  |
| 12.2 | 2206LS22027Q10047560 - BALLITO TO STANGER<br>FROM BALLITO BUSINESS PARK TAXI RANK (PICK & DROP), ZIMBALI ENT<br>OCEAN DRIVE, SHEFFIELD DRIVE,MR474,N2 TO SHAKA'S HEAD,R102,UM<br>TOWNSHIP,GLENDALE,R102 TO ETETE TOWNSHIP, SHAVIN'S TRANING S<br>TO BALLITO BUSINESS PARK TAXI RANK. | HLALI VILLA             | AGE,R102 TO SHAKA KRAAL, NKOBONGO   |
| 12.3 | 2206LS2206LS00047558 - BALLITO TO TONGAAT<br>FROM BALLITO BUSINESS PARK, NORTH ALONG N2,MR474,SHEFFIELD D<br>BALLITO DRIVE,M4 SOUTH, ZIMBALI(PICK AND DROP) AND FINALLY ALON<br>RETURN ALONG THE SAME ROUTE.   | ORIVE, OCE<br>NG WATSOI | AN DRIVE, DOLPHIN CRESCENT, COMPENSATION BEACH ROAD,<br>N HIGHWAY TO TONGAAT TOWN CENTRE FOR DROP OFF AND |
| 12.4 | 2206LS2206LS00047561 - BALLITO TO DURBAN<br>FROM BALLITO BUSINESS PARK TAXI RANK,PICK UP,ALONG M4 SOUTH,<br>SAME ROUTE TO BALLITO BUSINESS PARK.   | ZIMBALI (PI             | CK UP) TO DURBAN CITY CENTRE PICK UP AND RETURN ALONG   |
| 12.5 | 2206LS2206LS00047563 - BALLITO TO EMPANGENI<br>FROM BALLITO BUSINESS PARK TAXI RANK, M4 NORTH,DIRECT TO TAW<br>BALLITO BUSINESS PARK.  | 'A ROAD,R3              | 34, TO "A" TAXI RANK DROPPING OFF ONLY AND RETURN EMPTY TO  |
| 12.6 | 2206LS2206LS00047564 - BALLITO TO DRIEFONTEIN FROM BALLITO BUSINESS PARK TAXI RANK, PICK UP, SHAKASKRAAL TAX SAME ROUTE TO BALLITO BUSINESS PARK TAXI RANK.  | XI RANK TO              | D DRIEFONTEIN (DROP OFF AND PICK UP) AND RETURN ALONG   |

2206LS2206LS00047565 - BALLITO TO GLENDALE
FROM BALLITO BUSINESS PARK,PICKING UP AND DROPPING OFF ALONG N2, SHAKASHEAD, UMHLALI, BHIDAKHONA PRIMARY, GLENDALE SAPS AND
RETURN ALONG SAME ROUTE TO BALLITO BUSINESS PARK PICKING UP & DROPPING OFF ALONG THE ROAD.



LGKZNG11-2023-JUN

**REGION: ALL** 

Application Number: APP0155800

Applicant: CS NSIMBI 3) ID NO. 5812245450088

Association: GAMALAKHE TAXI OWNERS ASSOCIATION

Existing Licence Holder: NOT APPLICABLE 5)

**ID NO.** NOT APPLICABLE

**Existing Licence Holder Address:** 6)

NOT APPLICABLE

**GAMALAKHE** 

Applicant Address:

Type of application: NEW OPERATING LICENCE 7)

Vehicle Type: MINIBUS 9) Region: UGU-OGWINI

11)

8) **Operating Licence Number: NOTAVAILABLE** 

Gazette Number: LGKZNG11-2023-JUN

1 X 15 (SEATED) + 0 (STANDING) 10)

12.1 2206EX22067A00055114 - GAMALAKHE TO PORT SHEPSTONE VIA SHELLY BEACH ROUTE DESRIPTION:

FROM GAMALAKHE TOWNSHIP, OUR TAXIS PROCEED STRAIGHT TO ST MICHAELS USING KNOX GORE ROAD, TURN LEFT ONTO MARINE DRIVE, PROCEED TO R620, TURN RIGHT ONTO R012, TURN LEFT ONTO BAZLEY STREET, TURN RIGHT ONTO REVOLD STREET, TURN LEFT ONTO DENNIS SHEPSTONE STREET AND BACK, TURN LEFT ONTO RYDER STREET, TURN LEFT ONTO BE STREET, TURN LEFT ONTO MBANGO VALLEY AND BACK, TURN LEFT ONTO RYDER STREET, TURN LEFT ONTO MBANGO VALLEY AND BACK, TURN LEFT ONTO ALBERTILE ROAD, TURN LEFT ONTO MIZIMKHULU SUGAR MILL ROAD /OLD DURBAN ROAD, TURN RIGHT ONTO NZ AND BACK TO R102, TURN LEFT ONTO MAIN HARDING THROUGH ESCOMBE STREET, TURN RIGHT ONTO REYNOLD STREET OR STRAIGHT TO AIKEN STREET, TURN RIGHT ONTO R102/ N2, TURN LEFT ONTO MBOX BACK TO GAMALAKHE USING THE ROUTE MENTIONED ARDIVE ABOVE

2)

4)

STOPPING POINTS.

FROM GAMALAKHE TOWNSHIP, INKULU, EMOOLOMBENI, QINABOUT, ESIGEDLENI, KWAXABA AND THEMBELIHLE PICKING AND DROPPING OFF PASSENGERS IN THE FOLLOWING AREA:- ST MICHAELS, SURF BAY, MYOLA, BEAXH TERMINUS, DAWN VIEW, OLD MAC DONALD, SHELLY BEACH, DRIVE IN NASH SERVICE STATION, ESAVIDI TECHNICAL COLLEGE, ZEBRA-MBANGO VALLEY, OGWINI REGIONAL OFFICE, PICKS PAY, PORT SHEPSTONE PROVINCIAL HOSPITAL, PORT SHEPSTONE POST OFFICE SHOPRITE CHECKERS, O.K. FURNITURE STORE, PORT SHEPSTONE HIGH SCHOOL, PORT SHEPSTONE JUNIOR PRIMARY, PORT SHEPSTONE SENIOR PRIMARY, SUID-NATAL HOERSKOOL, SUID-NATAL PRIMERE SKOOL, PC SHEPSTONE PRIMARY, PORT SHEPSTONE SECONDARY SCHOOL, JAI HINDU PRIMARY, R.A. ENGAR PRIMARY, MARBURG PRIMARY, MERLEWOOD PRIMARY, MERLEWOOD SECONDARY, MARBURG SECONDARY, MERLEWOOD PRIMARY AND MERLEWOOD PRE-PRIMARY SCHOOL. DECISION: APPROVED

12.2 2206EX22067A00056412 - GAMALAKHE TO PORT SHEPSTONE ROUTE DESCRIPTION:

FROM GAMALAKHE TOWNSHIP, TURN LEFT ONTO IZOTSHA/ OLD MAIN BUSHVALE ROAD, TURN RIGHT ONTO R102, TURN LEFT ONTO MAIN HARDING ROAD TO ESCOMBE STREET, TURN RIGHT ONTO AIKEN STREET, TURN LEFT ONTO REYNOLD STREET, TURN LEFT ONTO BAZLEY STREET, TURN RIGHT ONTO VERYNOLD STREET, TURN LEFT ONTO BAZLEY STREET, TURN RIGHT ONTO ORANGE TOWN, TURN LEFT ONTO MAINE DRIVE, TURN LEFT ONTO MAINE TOWN LEFT ONTO BAZLEY STREET, TURN RIGHT ONTO PROSE ONTO WARTSKI DRIVE, PROCEED TO ROOSEVELDT ROAD, TURN LEFT ONTO TEDDER ROAD AND BACK, TURN LEFT ONTO BOBBY LOCK ROAD, TURN LEFT ONTO LOUIS BOTH AVENUE, TURN LEFT ONTO LINKS ROAD, PROCEED TO BOBBY LOCK ROAD, AND TURN RIGHT ONTO BUSHVALE ROAD OR FROM BOBBY LOCK ROAD TURN RIGHT TO LINKS ROAD, PROCEED TO BOBBY LOCK ROAD, AND TURN RIGHT ONTO BUSHVALE ROAD OR FROM BOBBY LOCK ROAD TURN RIGHT TO LINKS ROAD, TURN LEFT TO TEDDER ROAD, PROCEED TO A LEXANDER ROAD, TURN LEFT ONTO BUSHVALE ROAD TO GAMALAKHE OR BACK TO PORT SHEPSTONE. STOPPING POINTS: PICK UP AND DROP OF PASSENGERS FROM THE FOLLOWING AREAS:- GAMALAKHE TOWNSHIP, INKULU, QINABOUT, ESIGEDLEIN, KWAXABA, EMQOLOMBENI, MARBURG, PORT SHEPSTONE TOWN, ZEBRA / MBANGO VALLEY, OGWINI REGIONAL OFFICE, NASH SERVICE STATION, PORT SHEPSTONE / ESAVIDI TECHNICAL COLLEGE, PORT SHEPSTONE HOSPITAL, PICK 'N PAY, PORT SHEPSTONE POST OFFICE, O.K. FURNITURE, SHOPRITE CHECKERS, OLD MAC DONALD, DAWN VIEW, BEACH TERMINUS, MYOLA, SURF BAY, ST MICHAEL'S SHELLY BEACH, ESKOM, IVUNGU, IKOMITI EZINYONINI, MANABA FEDERATED TIMBERS, BP GARAGE, ENGINE GARAGE, SPAR SUPERMARKET, MANABA, ENKONGWENI, MARGATE TOWN, CHECKERS, SHOPRITE TOWN, CHECKERS, SHOPRITE TOWN, CHECKERS, SHOPRITE CHECKERS, MARGATE POLICE STATION, PICK 'N PAY, VILLAGE OF HAPPINESS, MARGATE SPORTS SCHOOL, MARGATE PROVINCIAL HOSPITAL, MARGATE PRE-PRIMARY, MARGATE PROV FROM GAMALAKHE TOWNSHIP, TURN LEFT ONTO IZOTSHA/ OLD MAIN BUSHVALE ROAD, TURN RIGHT ONTO R102, TURN LEFT ONTO MAIN HARDING PLATING, KWAMALANDELA, MARGATE EXTENSION 3&7.

12.3 2206EX22067A00056413 - GAMALAKHE TO PORT SHEPSTONE VIA IZOTSHA

FROM GAMALAKHE TOWNSHIP PROCEED TO LAMALIA, TURN LEFT ONTO IZOTSHA/ BUSHVALE ROAD, PROCEED TO MARBURG, TURN LEFT ONTO HARDING ROAD/ N2 AND BACK, TURN LEFT ONTO UMZIMKHULU SUGAR MILL ROAD, TURN RIGHT ONTO ALBERSVILLE ROAD, TURN RIGHT ONTO ALBERSVILLE ROAD, PROCEED ONTO REYNOLD STREET, TURN RIGHT ONTO DENNIS PORT SHEPSTONE STREET, PROCEED TO MARINE DRIVE AND BACK, TURN RIGHT ONTO REYNOLD STREET, TURN LEFT ONTO BAZLEY STREET AND BACK TO GAMALAKHE. STOPPING POINTS: GAMALAKHE • WARGATE TAXI OWNERS ASSOCIATION'S TAXIS TRANSPORT PASSENGERS FROM GAMALAKHE TOWNSHIP, IMKULU, QINABOUT, ESIGEDLENI, EMOOLOMBENIAND THEMBALIHLE FULL OF PASSENGERS PICKING AND PROPPING OF PASSENGERS IN THE FOLLOWING AREA:—IZOTSHA, EMNQAMULEZWENI, SKOGHEIM, MARBURG BATES AND PORT SHEPSTONE TOWN, PICK AND DROP OFF LEARNERS AT MARBURG SECONDARY, MELERWOOD SECONDARY, MERLEYWOOD PRIMARY, MERLEWOOD PRE-PRIMARY. MARBURG PRIMARY, SA ENGAR PRIMARY, PORT SHEPSTONE PRIMARY, JAI HINDU PRIMARY, PORT SHEPSTONE SECONDARY, PORT SHEPSTONE JUNIOR AND SENIOR PRIMARY, SUID-NATAL HOERSKOOL. PORT SHEPSTONE PROVINCIAL HOSPITAL, PORT SHEPSTONE HIGH SCHOOL, PICK 'N PAY, PORT SHEPSTONE POST OFFICE, O.K. FURNITURE, SHOPRITE CHECKERS AND BACK TO GAMALAKHE TOWNSHIP.

12.4

MARGATE - GAMALAKHE TAXI OWNERS ASSOCIATION TAXIS FROM THEIR PICK UP POINT IN MARGATE TOWN PICK UP PASSENGERS FROM MARGATE USING MARINE DRIVE, TURN RIGHT ONTO ERAMUS ROAD, PROCEED TO WARSTKI DRIVE, ROOSEVELDT STREET, TURN RIGHT ONTO ALEXANDER ROAD, TURN RIGHT ONTO TEDDER STREET, PROCEED TO LOUIS BOTHA AVENUE, LINKS ROAD, BOBBY LOCK AND BACK TO PETER ROAD, PROCEED TO ROOSEVELDT STREET, WARSTKI DRIVE, TURN LEFT ONTO R620, PROCEED TO MARINE DRIVE, TURN RIGHT ONTO R102, TURN LEFT ONTO R620, PROCEED TO MARINE DRIVE, TURN RIGHT ONTO R102, TURN LEFT ONTO BAZLEY STREET, TURN RIGHT ONTO CONNER STREET, TURN LEFT ONTO REYNOLD STREET, TURN LEFT ONTO DENNIS SHEPSTONE STREET, AND BACK TO RYDER STREET, TURN RIGHT ONTO CONNER STREET, TURN LEFT ONTO ROBINSON STREET, TURN LEFT ONTO REYNOLD STREET, TURN LEFT ONTO MBANUO VALLEY ROAD AND BACK, TURN LEFT ONTO ALBERSVILLE ROAD, TURN LEFT ONTO UMZIMKHULU/OLD DURBAN ROAD, TURN RIGHT ONTO N2 AND BACK. TURN LEFT ONTO MAIN HARDING ROAD, PROCEED TO ESCOMBE STREET, RETURN TO MARGATE USING THE SAME ROUTE AS MENTIONED ABOVE. STOPPING POINTS: OUR TAXIS FROM OUR PICK UP POINTS IN MARGATE PICK UP AND DROP OFF PASSENGERS FROM THE FOLLOWING AREAS: CHECKERS, PRIDE AND PRIDE, MARGATE TOWN, MARGATE POLICE STATION, PICK 'N PAY, SHOPRITE CHECKERS, MARGATE SPORTS SCHOOL, MARGATE PRE - PRIMARY, VILLAGE OF HAPPINESS, MARGATE POLICE STATION, PICK 'N PAY, SHOPRITE CHECKERS, MARGATE SPORTS SCHOOL, MARGATE PRE - PRIMARY, VILLAGE OF HAPPINESS, MARGATE PRIVATE HOSPITAL, EXTENSION 3&7, MARGATE AIRPORT, EXIMSMBINI, JUSTRE PLATINU, KWAMALANDELA, KWAGXAGXA, SOUTH COAST ACADEMY, ENKONGWENI, MANDA, EZINYOWINI, KOMITI, ST MICHAEL'S, SURF BAY, ESKOM, SHELLY BEACH, MYOLA, BEACH TERMINUS, DRIVE INN, DAWN VIEWOLD MAC DONALD, NASH SERVICE STATION, PORT SHEPSTONE/ESYIDI TECHNICAL COLLEGE, DUWINI REGIONAL OFFICE, OSLO BEACH, ZEBRA' UMBAUGO VALLEY, PICK N'PAY, PORT SHEPSTONE HIGH SCHOOL, PORT SHEPSTONE PROVINCIAL HOSPITAL, PORT SHEPSTONE PRIMARY, PORT SHEPSTONE PROVINCIAL HOSPITAL, PORT SHEPSTONE PRIMARY, PORT SHEPSTONE SECON



LGKZNG11-2023-JUN

**REGION: ALL** 

#### 12.5 2206EX2206EZ00055111 - GAMALAKHE TO MARGATE.

FROM GAMALAKHE TAXI RANK, TURN RIGHT INTO BUSHVALE ROAD, TURN LEFT INTO BOBBY LOCK, TURN RIGHT INTO TEDDER ROAD AND BACK, TURN LEFT ONTO LOUIS BOTHA AVENUE, TURN RIGHT INTO BOBBY LOCK, TURN, RIGHT ONTO LINKS ROAD, TURN RIGHT ONTO ROOSEVELDT ROAD, PASS SEASLOPES, PROCEED TO WARTSKI DRIVE, THROUGH ERASMUS ROAD, TURN RIGHT ONTO MARINE DRIVE, PROCEED TO R620 THROUGH TO MARINE DRIVE, TURN RIGHT ONTO R102, TURN LEFT ONTO DENNIS SHEPSTONE STREET, TURN LEFT ONTO REYNOLD, TURN LEFT ONTO REYNOLD, TURN LEFT ONTO MBANGO VALLEY ROAD AND BACK, TO ALBERSVILLE ROAD, TURN LEFT ONTO UMZIMKHULU SUGAR MILL ROAD PROCEED TO MARBURG, TURN LIGHT ONTO REPROFEED. RIGHT ONTO R102 AND BACK, TURN LEFT ONTO MAIN HARDING ROAD OR PROCEED TO R102 AND BACK TO PORT SHEPSTONE.

FROM GAMALAKHE TOWNSHIP, INKULU, QINABOUT, ESIGEDLENI, EMQOLOMBENI, ESIKHALENI, THEMBALIHLE AND KWAXABA TO MARGATE, PICKING UP AND DROPPING OFF PASSENGERS IN THE FOLLOWING AREA: MARGATE EXTENSION 3&7, EZINSIMBI/ LUSTRE PLATING, MARGATE PRIVATE HOSPITAL MARGATE SPORT SCHOOL, MARGATE PRE-PRIMARY SCHOOL, MARGATE PRIMARY SCHOOL, SOUTH COAST ACADEMY, MARGATE POLICE STATION, VILLAGE OF HAPPINESS, CHECKERS, PICK N PAY, SHOPRITE CHECKERS, KWAMALANDELA, KWAGXAGXA, ENKONGWENI, MANABA, EZINYONINI, IVUNGU, IKOMITI ST MICHAEL'S SURF BAY, SHELLY BEACH, MYOLA BEACH TERMINUS, OLD MAC DONALD, DRIVE-IN, DAWN VIEW, NASH SERVICE STATION, PORT SHEPSTONE / ESAVIDI TECHNICAL COLLEGE, OGWINI REGIONAL OFFICE, OSLO BEACH, ZEBRA/MBANGO VALLEY, PICK 'N PAY, PORT SHEPSTONE PROVINCIAL HOSPITAL, PORT SHEPSTONE POST OFFICE, SHOPRITE CHECKERS IN PORT SHEPSTONE TOWN, PORT SHEPSTONE HIGH SCHOOL, PORT SHEPSTONE JUNIOR PRIMARY SCHOOL, PORT SHEPSTONE SENIOR PRIMARY, SUID-NATAL HOERSKOOL, PORT SHEPSTONE PRIMARY SCHOOL, PORT SHEPSTONE SECONDARY SCHOOL, JAIHINDU PRIMARY SCHOLL, MARBURG SECONDARY SCHOOL, MARBURG PRIMARY SCHOOL, R.A ENGAR PRIMARY SCHOOL, MERLEWOOD SECONDARY SCHOOL, MERLEWOOD PRIMARY SCHOOL AND SUID-NATAL PRIMERE SKOOL, AND BACK.

2206EX2206EZ00056417 - GAMALAKHE VIA MARGATE VIA IVUNGU/ST MICHAEL/SHELLY BEACH/IZOTSHA ROUTE DESCRIPTION: 12.6

FROM GAMALAKHE TOWNSHIP OUR TAXIS PROCEED ONTO LAMALIA STRAIGHT TO ST MICHAEL'S, TURN LEFT ONTO MARINE DRIVE, PAST SURF BAY, ESKOM, SHELLY BEACH AND BACK STILL USING MARINE DRIVE, TURN LEFT INTO MARGATE TOWN, TURN RIGHT ONTO ERASMUS ROAD, PROCEED TO WARSTKI DRIVE ONTO ROOSEVELDT STREET PICKING UP AND DROPPING OF PASSENGERS, PROCEED ONTO TEDDER STREET, ACROSS BOBBY LOCK AND BACK, USING THE SAME ROUTE AS MENTIONED - ABOVE BACK TO GAMALAKHE TOWNSHIP.STOPPING POINTS: MARGATE - GAMALKHE ASSOCIATION'S TAXIS PICK UP AND DROP OFF PASSENGERS FROM GAMALAKHE TOWNSHIP, INKULU, THEMBALIHLE, EMQOLOMBENI, ENSAMUWINI, QIMMABOUT, ESIGEDLENI, KWAXABA, ST MICHAELS, SHELLY BEACH, IVUNGU EZINYONINI, MANABA, ENKONGWENI, MARGATEIN TOWN, VILLAGE OF HAPPINESS, MARGATE PRIMARY, SOUTH COAST ACADEMY, AND EZINSIMBINI, LUSTRE PLATING OR VIA ZOTSHA USING BUSHYVALE ROAD ZOTSHA, TURN RIGHT ONTO R39, IE SHELLY BEACH, JOIN MARINE DRIVE TO MARGATE

#### 12.7 KZPRERC272493/1 - 1.4 GAMALAKHE TO MARGATE

ALTERNATE ROUTE 2

FORWARD JOURNEY

FROM APPROVED TAXI RANK IN GAMALAKHE, FOLLOW ROUTE AS PER 1.4 ABOVE UP TO R620 AT ST MICHAEL'S — ON — SEA, TURN RIGHT INTO AND ALONG D202, TURN LEFT INTO AND ALONG HILLSIDE CRESC., NOLANGENI RD 5 — 84, FAIRWAY 1 — 17 TO VENICE DR / BERON DR / GRINDEWALD DR 5 / VIENNA DR, BOND AVE / TURN RIGHT INTO AND ALONG MARIINE DR, TURN RIGHT INTO AND ALONG OSTEN DR 28, 32 — PICK UP AND DROP OFF AU VIENNA DR, BOND AVE / TURN RIGHT INTO AND ALONG MARIINE DR, TURN LEFT INTO AND ALONG GOSTEN DR 28, 32 — PICK UP AND DROP OFF EN ROUTE RETURN TO UVONGO DR TURN RIGHT INTO AND ALONG REOLOR PIONDEER RD JUVONGG OB / J0887 — PICK UP AND DROP OFF EN ROUTE RETURN TO UVONGO DR TURN RIGHT INTO AND ALONG R620 PICK UP AND DROP OFF ALONG R620 — TURN RIGHT INTO AND ALONG SEASLOPES RD, TURN LEFT INTO AND ALONG BAUHANIA AVE 45, TURN RIGHT ONTO FIR AVE 10, TURN LEFT INTO AND ALONG BAUHANIA AVE 15, TURN LEFT INTO AND ALONG FLAMBOYANT AVE — PICK UP AND DROP OFF EN ROUTE — PROCEED INTO AND ALONG COLLINGWOOD 184 44, TURN LEFT INTO AND ALONG ALEXANDER AVE PICK UP AND DROP OFF EN ROUTE — PROCEED INTO AND ALONG COLLINGWOOD 184 44, TURN LEFT INTO AND ALONG RALLY RD 36 —42 PICK UP AND DROP OFF EN ROUTE — TURN RIGHT INTO AND ALONG PIET RETIEFS 76 7 — 29, TURN LEFT INTO AND ALONG ROSEVELDT ST, TURN LEFT INTO AND ALONG VAN NIEKERK ST, TURN RIGHT INTO AND ALONG MC CULLUM RD 89 — 1, TURN RIGHT INTO AND ALONG LAWENSKI DR, TURN LEFT INTO AND ALONG LEONARD ST / BERMAN RD, TURN RIGHT INTO AND ALONG MORE ALONG TO AND ALONG MORE FROM APPROVED TAXI RANK IN GAMALAKHE, FOLLOW ROUTE AS PER 1.4 ABOVE UP TO R620 AT ST MICHAEL'S — ON -SEA. TURN RIGHT INTO AND

RETURN TO GAMALAKHE TOWNSHIP GENERALLY ALONG THE FORWARD ROUTE IN REVERSE

## KZPRERC2740533 - 1.5 GAMALAKHE TO SOUTH COAST MALL

FROM APPROVED TAXI RANK IN GAMALAKHE. TURN LEFT INTO AND ALONG RAY NKONYENI ROAD. PROCEED INTO AND ALONG RAY NKONYENI ROAD, AT THE TRAFFIC CIRCLE, YIELD LEFT, PROCEED INTO AND ALONG D2125 WHICH BECOMES P482, PROCEED WITH P482, TURN LEFT INTO AND ALONG P205, TURN RIGHT INTO AND ALONG P55, PROCEED WITH P55, TURN RIGHT ONTO ROUND ABOUT, TURN LEFT TO SOUTH COAST TOYOTA — PICK UP AND DROP OFF NEXT TO SOUTH COAST TOYOTA — PICK UP AND DROP OFF NEXT TO SOUTH COAST TOYOTA — PICK UP AND DROP OFF NEXT TO SOUTH COAST MALL PICK UP AND DROP OFF NEXT OSOUTH COAST MALL PICK UP AND DROP OFF AT SOUTH COAST MALL.

RETURN JOURNEY

RETURN TO GAMALAKHE TOWNSHIP GENERALLY ALONG THE FORWARD ROUTE IN REVERSE.

#### 12.9 KZPRERC2740582 - 1.6 GAMALAKHE TO SHELLY BEACH

FROM APPROVED TAXI RANK IN GAMALAKHE TOWNSHIP, TURN LEFT INTO AND ALONG RAY NKONYENI ROAD PROCEED WITH RAY NKONYENI ROAD, AT TRAFFIC, CIRCLE YIELD LEFT, PROCEED TO D2125 WHICH BECOMES P482, PROCEED WITH P482, CROSS P200 ONTO D202, TURN LEFT INTO AND ALONG R620 — PICK UP AND DROP OFF NEXT TO ST MICHAEL'S — ON — SEA, ABRIE SPIES, ESKOM AND AT SHELLY BEACH PICK UP AND DROP OFF

RETURN JOURNEY

RETURN TO GAMALAKHE TOWNSHIP GENERALLY FOLLOWING THE FORWARD ROUTE IN REVERSE.

CONTINUES ON PAGE 130 OF BOOK 2

Printed by and obtainable from the Government Printer, Bosman Street, Private Bag X85, Pretoria, 0001. Contact Centre Tel: 012-748 6200. eMail: info.egazette@gpw.gov.za Publications: Tel: (012) 748 6053, 748 6061, 748 6065



Vol: 17

# KwaZulu-Natal Province KwaZulu-Natal Province Isifundazwe saKwaZulu-Natali


# Provincial Gazette • Provinsiale Koerant • Igazethi Yesifundazwe

(Registered at the post office as a newspaper) • (As 'n nuusblad by die poskantoor geregistreer) (Irejistiwee njengephephandaba eposihhovisi)

**PIETERMARITZBURG** 

13 JULY 2023 13 JULIE 2023

Part 2 of 3



We all have the power to prevent AIDS

Prevention is the cure

AIDS HEWUNE

No: 2571

0800 012 322

DEPARTMENT OF HEALTH

N.B. The Government Printing Works will not be held responsible for the quality of "Hard Copies" or "Electronic Files" submitted for publication purposes







LGKZNG11-2023-JUN

**REGION: ALL** 

## 12.10 KZPRERC2740631 - 1.7 GAMALAKHE TO EXT 3, 7 & 8

FORWARD JOURNEY

FROM APPROVED TAXI RANK IN GAMALAKHE, TURN LEFT INTO AND ALONG RAY NKONYENI ROAD, PROCEED WITH RAY NKONYENI ROAD, AT TRAFFIC CIRCLE YIELD LEFT, PROCEED INTO AND ALONG D2125 WHICH BECOMES PA82, PROCEED WITH PA82, TURN RIGHT INTO AND ALONG P200, PROCEED WITH PA920, TURN LEFT INTO AND ALONG BOBBY LOCK, PROCEED TO SHEPSTONE AVENUE - PICK UP AND DROP OFF EN ROUTE — TURN LEFT INTO AND ALONG WARTSKI DR / ROOSEVELDT ST — PICK UP AND DROP OFF EN ROUTE — TURN RIGHT INTO AND ALONG TEDDER / JELLICOE AVE, TURN LEFT INTO AND ALONG ALEXANDER AVENUE, TURN RIGHT INTO AND ALONG WINGATE AVENUE, TURN RIGHT INTO AND ALONG ELAMBOYANT AVE, AZALEA ST 9, 93, BAUHANIA AVE 15, TURN LEFT INTO AND ALONG FIR AVE 10, TURN RIGHT INTO AND ALONG BAUHANIA AVE 45, CROSS WINGATE AVE, PROCEED TO QUARRY RD — PICK UP AND DROP OFF EN ROUTE — TURN LEFT TO KWAMASINENGE / EXTENSION 8.

RETURN ROUTE

RETURN TO GAMALAKHE TOWNSHIP GENERALLY ALONG THE FORWARD ROUTE IN REVERSE.

#### 12.11 KZPRERC2740729 - CHARTER SERVICE

FROM APPROVED TAXI RANK IN GAMALAKHE TOWNSHIP TO POINTS WITHIN THE PROVINCE OF KWAZULU — NATAL ONLY.

NO PICK UP OR SETTING DOWN OF PASSENGERS ALONG THE ROUTE

#### 12.12 KZPRERC2740778 - 1.1 GAMALAKHE TO MARGATE

FORWARD ROUTE

FROM APPROVED TAXI RANK IN GAMALAKHE TOWNSHIP, TURN LEFT INTO AND ALONG RAY NKONYENI RD, PROCEED WITH RAY NKONYENI RD, AT THE TRAFFIC CIRCLE YIELD LEFT, PROCEED INTO AND ALONG D2125 WHICH BECOMES P482, PROCEED WITH P482, TURN RIGHT INTO AND ALONG BUSHYVALE RD, TURN LEFT INTO AND ALONG BOBBY LOCK, TURN RIGHT INTO AND ALONG TEDDER AVE AND BACK PICK UP AND DROP OFF EN ROUTE TURN LEFT INTO AND ALONG LOUIS BOTHA AVE, TURN RIGHT INTO AND ALONG BOBBY LOCK, TURN RIGHT INTO AND ALONG ROSEVELDT ST, PASS SEASLOPE PICK UP AND DROP OFF AT SEASLOPE PROCEED WITH WARTSKI DR PICK UP AND DROP OFF NEXT TO MARGATE HOSPITAL AND SHOPRITE CHECKERS - TURN RIGHT INTO AND ALONG R620 ( MARINE DR ) PICK UP AND DROP OFF NEXT TO PICK N PAY TURN LEFT INTO MARGATE / EMOYENI TAXI RANK.

**RETURN JOURNEY** 

RETURN TO GAMALAKHE TOWNSHIP GENERALLY ALONG THE FORWARD ROUTE IN REVERSE.

## 12.13 KZPRERC2740827 - 1.2 GAMALAKHE TO PORT SHEPSTONE / SHELLY BEACH

FORWARD ROUTE

FROM GAMALAKHE TOWNSHIP, PROCEED STRAIGHT TO ST MICHAEL'S USING KNOX GORE RD, TURN LEFT INTO AND ALONG MARINE DR, PROCEED WITH R620 PICK UP AND DROP OFF ALONG R620 TURN RIGHT INTO AND ALONG R102, TURN LEFT INTO AND ALONG BAZLEY ST PICK UP AND DROP OFF NEXT TO PORT SHEPSTONE HIGH SCHOOL, PORT SHEPSTONE HOSPITAL, HIBISCUS HOSPITAL, TURN RIGHT INTO AND ALONG CONNOR ST, TURN LEFT INTO AND ALONG REYNOLDT ST, TURN LEFT INTO AND ALONG DENNIS SHEPSTONE ST PICK UP AND DROP OFF NEXT TO PORT SHEPSTONE JUNIOR / SENIOR PRIMARY, SUID NATAL HIGH SCHOOL RETURN AND TURN LEFT INTO AND ALONG RYDER ST PICK UP AND DROP OFF NEXT TO SHOPRITE AND TOTAL GARAGE TURN LEFT INTO AND ALONG ESCOMBE ST / NELSON MANDELA DR, TURN RIGHT INTO PORT SHEPSTONE TAXI RANK.

RETURN JOURNEY

| | RETURN TO GAMALAKHE TOWNSHIP GENERALLY ALONG THE FORWARD ROUTE IN REVERSE

## 12.14 KZPRERC2740876 - 1.3 GAMALAKHE TO PORT SHEPSTONE

FORWARD ROUTE

FROM APPROVED TAXI RANK IN GAMALAKHE, TURN RIGHT INTO AND ALONG RAY NKONYENI RD, ( D916) PICK UP AND DROP OFF AT LNKULU, EMOOLOMBENI, NSANGWINI, MADLALA, OKHALWENI, THAFENI, QINABOUT, MSIKABA, RETURN AND PROCEED INTO AND ALONG D916, TURN LEFT INTO AND ALONG L1025 AND BACK TO D916, AT THE TRAFFIC CIRCLE YIELD LEFT, PROCEED INTO AND ALONG D2125, WHICH BECOMES P482, TURN LEFT INTO AND ALONG P200 PICK UP AND DROP OFF EN ROUTE TURN RIGHT INTO AND ALONG N2, TURN LEFT INTO AND ALONG MAIN HARDING RD (P196 )TURN LEFT INTO PORT SHEPSTONE TAXI RANK.

RETURN JOURNEY

RETURN TO GAMALAKHE TOWNSHIP GENERALLY ALONG THE FORWARD ROUTE IN REVERSE.

## 12.15 KZPRERC2740925 - 1.4 GAMALAKHE TO PORT SHEPSTONE

FORWARD ROUTE

FROM APPROVED TAXI RANK IN GAMALAKHE, TURN LEFT INTO AND ALONG RAY NKONYENI RD ( D916), AT THE TRAFFIC CIRCLE YIELD LEFT, PROCEED TO D2125 WHICH BECOMES P482, PROCEED TO LAMALIA, TURN LEFT INTO AND ALONG BUSHYVALE RD PICK UP AND DROP OFF EN ROUTE PROCEED WITH BUSHYVALE RD, TURN LEFT INTO AND ALONG N2 AND BACK PICK UP AND DROP OFF NEXT TO MERLEWOOD SECONDARY, HLANGANANI PRIMARY / MERLEWOOD PRE- PRIMARY, MARBURG SECONDARY, MARBURG PRIMARY, RA ENGAR PRIMARY, JAI HIND PRIMARY TURN LEFT INTO AND ALONG UMZIMKHULU SUGAR MILL RD (P464), TURN RIGHT INTO AND ALONG PELICAN / ALBERSVILLE RD PICK UP AND DROP OFF NEXT TO JAI HIND AND PORT SHEPSTONE SECONDARY PROCEED WITH ALBERSVILLE RD, TURN RIGHT INTO AND ALONG MBANGO VALLEY RD AND BACK PICK UP AND DROP OFF NEXT TO PORT SHEPSTONE PRIMARY - TURN RIGHT INTO AND ALONG MEMORIAL / REYNOLDT ST, TURN RIGHT INTO AND ALONG DENNIS SHEPSTONE ST - PICK UP AND DROP OFF NEXT TO PORT SHEPSTONE JUNIOR / SENIOR PRIMARY, SUID - NATAL HIGH SCHOOL-RETURN AND TURN LEFT INTO AND ALONG RYDER ST, PROCEED INTO PORT SHEPSTONE TAXI RANK.

RETURN JOURNEY

RETURN TO GAMALAKHE TOWNSHIP GENERALLY ALONG THE FORWARD ROUTE IN REVERSE.



LGKZNG11-2023-JUN

**REGION: ALL** 

## 12.16 KZPRERC2740974 - 1, 5 GAMALAKHE TO MARGATE / IZOTSHA / IVUNGU /ST MICHAELS / SHELLY BEACH

#### FORWARD ROUTE

FROM APPROVED TAXI RANK IN GAMALAKHE, TURN RIGHT INTO AND ALONG D916 - PICK UP COMMUTERS AT LNKULU, GUGULETHU, EMQOLOMBENI, NSANGWINI, QINABOUT, ESIGEDLENI, KWAXABA, KWAMADLALA USING D916, RETURN AND TURN LEFT INTO AND ALONG L1025 PICK UP COMMUTERS AT MSIKABA, TURN RIGHT ONTO P55, TURN RIGHT ONTO P562, PROCEED TO MARGATE / EXT 3, 7 & 8 OR ALTERNATIVELY FROM D916 PROCEED ONTO D21251 / P482, TURN LEFT ONTO P200 PICK UP AND DROP OFF EN ROUTE TURN RIGHT ONTO R39 / P55 / LZOTSHA RD, TURN RIGHT INTO AND ALONG R620 / MARINE DR, OR ALTERNATIVELY FROM LZOTSHA PROCEED WITH P200, TURN RIGHT INTO AND ALONG N2, TURN LEFT INTO AND ALONG R996 PICK UP AND DROP OFF EN ROUTE TURN RIGHT ONTO R102, TURN LEFT ONTO R620 – PICK UP AND DROP OFF EN ROUTE PROCEED TO SHELLY BEACH PICK UP AND DROP OFF OPPOSITE ESKOM, SURF BAY, ST MICHAEL'S, LVUNGU, MANABA TURN LEFT ONTO MARINE DR, TURN RIGHT INTO AND ALONG UPLANDS / ERASMUS RD PICK UP AND DROP OFF POSITE OLD PRICE AND PRIDE, MARGATE POLICE STATION, PICK N PAY, CHECKERS, MARGATE PRIVATE HOSPITAL - PROCEED ONTO WARTSKI / LAWENSKI DR - TURN LEFT ONTO ROOSEVELDT / TEDDER / JELLICOE AVE, TURN RIGHT ONTO LINKS RD, TURN LEFT ONTO BOBBY LOCKE, TURN LEFT ONTO LOUIS BOTHA AVE, TURN RIGHT ONTO LAWENSKI / WARTSKI DR, R820, TURN LEFT INTO MARGATE / EMOYENI TAXI RANK.

#### RETURN JOURNEY

RETURN TO GAMALAKHE TOWNSHIP GENERALLY ALONG THE FORWARD ROUTE IN REVERSE USING MAINLY R620, R102, P196, P200 AND P482 / D2125 AND D916.

#### 12.17 KZPRERC2741366 - 1.1 GAMALAKHE TO PORT SHEPSTONE

#### FORWARD JOURNEY

FROM APPROVED TAXI RANK IN GAMALAKHE, TURN LEFT INTO AND ALONG RAY NKONYENI ROAD ( 0916 PROCEED WITH RAY NKONYENI ROAD, AT TRAFFIC CIRCLE, YIELD LEFT, PROCEED INTO AND ALONG D2125 OR ALTERNATIVELY, FROM APPROVED TAXI RANK IN GAMALAKHE TOWNSHIP, TURN RIGHT INTO AND ALONG RAY NKONYENI ROAD, TURN RIGHT INTO AND ALONG 11025 — PICK UP AND DROP OFF EN ROUTE — PROCEED WITH L 1025, RETURN AND TURN LEFT INTO AND ALONG 02125, WHICH BECOMES P482, PROCEED WITH P482, TURN LEFT INTO AND ALONG P200 — PICK UP AND DROP OFF NEXT TO IZOTSHA PRIMARY — PROCEED WITH P200 — PICK UP AND DROP OFF ALONG P200 EG IZOTSHA, EMNQAMULEZWENI, SKOGHEIM — TURN LEFT INTO AND ALONG N2 — PICK UP AND DROP OFF NEXT TO MERLEWOOD SECONDARY — PROCEED WITH N2 — PICK UP AND DROP OFF NEXT TO HLANGANANI PRIMARY — RETURN TO N2 AND TURN LEFT INTO AND ALONG PALM DR. TURN LEFT INTO AND ALONG WATTLE DR, TURN RIGHT INTO AND ALONG PINE ST — PICK UP AND DROP OFF NEXT TO MERLEWOOD PRIMARY AND MERLEWOOD PRE-PRIMARY — RETURN TO WATTLE DR, TURN LEFT INTO AND ALONG PALM DR, N2, PROCEED TO MARBURG — PICK UP AND DROP OFF EN ROUTE — TURN LEFT INTO AND ALONG N2, P196 (MAIN HARDING RD) — PICK UP AND DROP OFF EN ROUTE — TURN LEFT INTO AND ALONG N2, P196 (MAIN HARDING RD) — PICK UP AND DROP OFF EN ROUTE — PROCEED WITH P196, TURN LEFT INTO AND ALONG SLIPWAY ST, TURN RIGHT INTO PORT SHEPSTONE TAXI RANK

## RETURN JOURNEY

FROM APPROVED TAXI RANK IN PORT SHEPSTONE, TURN LEFT INTO AND ALONG SLIPWAY ST, TURN RIGHT INTO AND ALONG P196 (MAIN HARDING RD TURN RIGHT INTO AND ALONG N2 — PICK UP AND DROP OFF NEXT TO MERLEWOOD SECONDARY — PROCEED WITH N2 — PICK UP AND DROP OFF NEXT TO HLANGANANI PRIMARY — RETURN INTO AND ALONG N2, TURN LEFT INTO AND ALONG PALM DR, WATTLE OR, TURN RIGHT INTO AND ALONG PINE ST— PICK UP AND DROP OFF NEXT TO MERLEWOOD PRIMARY AND MERLEWOOD PRE — PRIMARY, RETURN AND TURN LEFT INTO AND ALONG WATTLE DR, PALM DR, N2, AT MARBURG TURN RIGHT INTO AND ALONG P200 — PICK UP AND DROP OFF ALONG P200 — PROCEED INTO AND ALONG P200, TURN RIGHT INTO AND ALONG P482, PROCEED TO D2125 / RAY NKONYENI ROAD, TURN RIGHT INTO AND ALONG LL 025, PROCEED WITH LL 025 PICK UP AND DROP OFF ALONG 1.41025 — RETURN AND TURN RIGHT INTO AND ALONG D16, TURN LEFT INTO AND ALONG DL 089 — PICK UP AND DROP OFF ALONG DL 089 — RETURN AND TURN LEFT INTO AND ALONG D916, TURN RIGHT INTO AND ALONG A2413, A2410, A2409, A2408, A2407 — PICK UP AND DROP OFF EN ROUTE

## 12.18 KZPRERC2741366/1 - 1.1 GAMALAKHE TO PORT SHEPSTONE

## ALTERNATE ROUTE 1

FROM APPROVED TAXI RANK IN GAMALAKHE, FOLLOW ROUTE AS PER 1.1 ABOVE UP TO SKOGHEIM, TURN RIGHT INTO AND ALONG D440 TO CRESTON COLLEGE — PICK UP AND DROP OFF ALONG D440 — TURN LEFT INTO AND ALONG MARINE DR PICK UP AND DROP OFF ALONG R620 — TURN RIGHT INTO AND ALONG RI 02, TURN LEFT INTO AND ALONG BAZLEY ST — PICK UP AND DROP OFF NEXT TO PORT SHEPSTONE HOSPITAL — RETURN INTO AND ALONG BAZLEY ST — TURN RIGHT INTO AND ALONG CONNOR ST, TURN LEFT INTO AND ALONG REYNOLDT ST, TURN LEFT INTO AND ALONG DENNIS SHEPSTONE ST — PICK UP AND DROP OFF NEXT TO PORT SHEPSTONE JUNIOR / SENIOR PRIMARY — PROCEED WITH DENNIS SHEPSTONE ST, TURN LEFT INTO AND ALONG VOORTREKKER ST — PICK UP AND DROP NEXT TO SUID — NATAL HIGH SCHOOL —RETURN AND TURN LEFT INTO AND ALONG DENNIS SHEPSTONE ST, TURN LEFT INTO AND ALONG RYDER ST — PICK UP AND DROP OFF NEXT TO SHOPRITE AND TOTAL GARAGE, PROCEED INTO PORT SHEPSTONE TAXI RANK.

## RETURN JOURNEY

RETURN TO GAMALAKHE TOWNSHIP GENERALLY ALONG THE FORWARD ROUTE IN REVERSE.

## 12.19 KZPRERC2741366/2 - 1.1 GAMALAKHE TO PORT SHEPSTONE

## ALTERNATE ROUTE 2

FROM APPROVED TAXI RANK IN GAMALAKHE, FOLLOW ROUTE AS PER 1.1 ABOVE UP TO MARBURG, PROCEED INTO AND ALONG P464, PROCEED TO WHITE CITY — PICK UP AND DROP OFF REXT TO COVENANT CHURCH — PROCEED INTO AND ALONG STRELITZIARD ST — PICK UP AND DROP OFF EN ROUTE — RETURN TO WHITE CITY, CROSS P464 AND JOIN PELICAN ST, TURN RIGHT ONTO ALBERSVILLE RD — PICK UP AND DROP OFF NEXT JAI HIND AND PORT SHEPSTONE SECONDARY — PROCEED WITH ALBERSVILLE RD, TURN LEFT INTO AND ALONG MEMORIAL / REYNOLDT ST, TURN RIGHT INTO AND ALONG RYDER ST INTO PORT SHEPSTONE TAXI RANK

## OR

## ALTERNATIVELY

FROM APPROVED TAXI RANK IN GAMALAKHE FOLLOW ROUTE AS PER 1.1 ABOVE UP TO SKOGHEIM, TURN LEFT INTO AND ALONG D247, DL 014—PICK UP AND DROP OFF EN ROUTE—PROCEED WITH DL 014 AND TURN RIGHT INTO AND ALONG N2—PICK UP AND DROP OFF EN ROUTE—TURN LEFT INTO AND ALONG PL 96, TURN LEFT INTO AND ALONG SLIPWAY ST, TURN RIGHT INTO PORT SHEPSTONE TAXI RANK.

## RETURN JOURNEY

RETURN TO GAMALAKHE TOWNSHIP GENERALLY ALONG THE FORWARD ROUTE IN REVERSE



LGKZNG11-2023-JUN

**REGION: ALL** 

## 12.20 KZPRERC2741366/3 - 1.1 GAMALAKHE TO PORT SHEPSTONE

ALTERNATE ROUTE 3

FROM APPROVED TAXI RANK IN GAMALAKHE TOWNSHIP, FOLLOW ROUTE AS PER 1.1 ABOVE UP TO IZOTSHA,
TURN RIGHT INTO AND ALONG P55, TURN RIGHT ONTO ROUND -- ABOUT, TURN LEFT ONTO SOUTH COAST TOYOTA -- PICK UP AND DROP OFF NEXT
TO SOUTH COAST TOYOTA -- RETURN ONTO ROUND -- ABOUT, TURN RIGHT INTO AND ALONG P55 -- PICK UP AND DROP OFF EN ROUTE -- TURN
LEFT INTO AND ALONG R620, TURN LEFT INTO AND ALONG UMDONI ST / HAAKON ST / SANDDUNE LN AND BACK -- PICK UP AND DROP OFFEN ROUTE
-- TURN LEFT INTO AND ALONG ENTERPROSE / LALA RD, TURN RIGHT INTO AND ALONG RANGE RD, LALA RD, ALESUND RD PICK UP AND DROP OFF
NEXT TO RADIO SUNNY SOUTH, UGU MUNICIPALITY DISASTER MANAGEMENT CENTRE -- PROCEED WITH N2, TURN LEFT INTO AND ALONG QUARRY
RD, JOIN MITCHELL DR, PROCEED INTO AND ALONG DENNIS SHEPSTONE ST, TURN LEFT INTO AND ALONG RYDER ST, PROCEED INTO PORT
SHEPSTONE TAXI RANK

OR

ALTERNATIVELY

FROM APPROVED TAXI RANK IN GAMALAKHE FOLLOW ROUTE AS PER 1.1 UP TO D916, TURN RIGHT INTO AND ALONG LL 025 — PICK UP AND DROP OFF ALONG LL 025 — TURN RIGHT INTO AND ALONG P55, PROCEED WITH P55 AND TURN LEFT INTO AND ALONG P200, TURN RIGHT INTO AND ALONG N2 — PICK UP AND DROP OFFEN ROUTE — TURN LEFT INTO AND ALONG MAIN HARDING RD — PICK UP AND DROP OFF ALONG P 196, TURN LEFT INTO AND ALONG SLIPWAY ST, TURN RIGHT INTO PORT SHEPSTONE TAXI RANK.

RETURN JOURNEY

FROM APPROVED TAXI RANK IN PORT SHEPSTONE RETURN TO GAMALAKHE TOWNSHIP GENERALLY ALONG THE FORWARD ROUTE IN REVERSE.

#### 12.21 KZPRERC2741366/4 - 1.1 GAMALAKHE TO PORT SHEPSTONE

ALTERNATE ROUTE 4

FROM APPROVED TAXI RANK IN GAMALAKHE, FOLLOW ROUTE AS PER 1.1 ABOVE UP TO IZOTSHA, TURN RIGHT INTO AND ALONG P55, TURN LEFT INTO AND ALONG ROBIN RD / STRELITZIA RD / JACARANDA RD, PROCEED INTO AND ALONG STOTT ST, TURN LEFT INTO AND ALONG R620 — PICK UP AND DROP OFF ALONG R620 - TURN LEFT INTO AND ALONG BEAVE TO PICK UP AND DROP OFF ALONG BEAVE TO PORT SHEPSTONE COUNTRY CLUB — TURN LEFT INTO AND ALONG ABINGDON ST — PICK UP AND DROP OFF NEXT TO SPAR SUPERMARKET AND ALONG ABINGDON ST - RETURN AND TURN RIGHT INTO AND ALONG ABINGDON ST - RETURN AND TURN RIGHT INTO AND ALONG ABINGDON ST - RETURN AND TURN RIGHT INTO AND ALONG MICHWOOD RD, TURN RIGHT INTO AND ALONG MICHWOOD ROBED AND TURN RIGHT INTO AND ALONG COMMERCIAL RD, PROCEED AND TURN LEFT INTO AND ALONG ROBED AND TURN RIGHT INTO AND ALONG COMMERCIAL RD, PROCEED AND TURN LEFT INTO AND ALONG RICE — PICK UP AND DROP OFF ALONG RICE TO PROCEED WITH P464, TURN LEFT ONTO PELICAN ST, TURN RIGHT INTO AND ALONG SHOOTER'S HILL — PICK UP AND DROP OFF ALONG PER ALONG ALBERSVILLE RD — PICK UP AND DROP OFF ALONG PER ALONG ALBERSVILLE RD — PICK UP AND DROP OFF ALONG ALBERSVILLE RD — PICK UP AND DROP OFF ALONG ALBERSVILLE RD — PICK UP AND DROP OFF ALONG ALBERSVILLE RD — PICK UP AND DROP OFF ALONG ALBERSVILLE RD — PICK UP AND DROP OFF ALONG ALBERSVILLE RD — PICK UP AND DROP OFF ALONG ALBERSVILLE RD — PICK UP AND DROP OFF ALONG ALBERSVILLE RD — PICK UP AND DROP OFF ALONG ALBERSVILLE RD — PICK UP AND DROP OFF ALONG ALBERSVILLE RD — PICK UP AND DROP OFF ALONG ALBERSVILLE RD — PICK UP AND DROP OFF ALONG ALBERSVILLE RD — PICK UP AND DROP OFF ALONG ALBERSVILLE RD — PICK UP AND DROP OFF ALONG ALBERSVILLE RD — PICK UP AND DROP OFF ALONG ALBERSVILLE RD — PICK UP AND DROP OFF ALONG ALBERSVILLE RD — PICK UP AND DROP OFF ALONG ALBERSVILLE RD — PICK UP AND DROP OFF ALONG ALBERSVILLE RD — PICK UP AND D

RETURN JOURNEY

FROM PORT SHEPSTONE TAXI RANK RETURN TO GAMALAKHE TOWNSHIP GENERALLY ALONG THE FORWARD. ROUTE IN REVERSE.

## 12.22 KZPRERC2741366/5 - 1.1 GAMALAKHE TO PORT SHEPSTONE

ALTERNATE ROUTE 5

FROM APPROVED TAXI RANK IN GAMALAKHE TOWNSHIP, FOLLOW ROUTE AS PER 1.1 ABOVE UP TO IZOTSHA, TURN RIGHT INTO AND ALONG P55, PROCEED WITH P55, TURN LEFT INTO AND ALONG R61, EXIT FREEWAY AT MARBURG, TURN LEFT INTO AND ALONG N2, TURN LEFT INTO AND ALONG PROTEA ST, CROSS P464, PROCEED INTO AND ALONG DAIRY ST, TURN RIGHT INTO AND ALONG FRIESLAND DR, TURN LEFT INTO AND ALONG OCEAN VIEW TO RA ENGAR PRIMARY — PICK UP AND DROP OFF EN ROUTE — RETURN AND TURN LEFT INTO AND ALONG CRESCENT ST, CROSS P464, TURN LEFT INTO AND ALONG DEEP VALE RD / ANDREASON ST — PICK UP AND DROP OFF ALONG ANDREASON ST — TURN RIGHT INTO AND ALONG MEMORIAL ST / REYNOLDT ST / P196 / MANDELA EXTENSION AND RYDER ST INTO PORT SHEPSTONE TAXI RANK.

RETURN JOURNEY

RETURN TO GAMALAKHE TOWNSHIP GENERALLY ALONG THE FORWARD ROUTE IN REVERSE.

## 12.23 KZPRERC2742493 - 1.4 GAMALAKHE TO MARGATE

ALTERNATE ROUTE 1

FORWARD JOURNEY

FROM APPROVED TAXI RANK IN GAMALAKHE, FOLLOW ROUTE AS PER 1.4 ABOVE UP TO D916, TURN LEFT INTO AND ALONG D1089, RETURN AND TURN LEFT INTO AND ALONG D916 — PICK UP AND DROP OFF AT GUGULETHU, SANGWENI, OKHALWENI, ENSANGWINI,EMQOLOMBENI, AND KWAMADLALA — TURN RIGHT INTO AND ALONG A2407, A2408, A2409, A2410 AND A2413, RETURN AND PROCEED INTO AND ALONG D916, TURN LEFT INTO AND ALONG L1025 — PICK UP AND DROP OFF EN ROUTE PROCEED AND TURN RIGHT INTO AND ALONG P55, R620 PICK UP AND DROP OFF ALONG R620, TURN LEFT INTO AND ALONG MARINE DR — TURN RIGHT INTO AND ALONG UPLANDS / ERASMUS ST— PICK UP AND DROP OFF NEXT TO PAVILLION AND MARGATE POLICE STATION — TURN LEFT INTO AND ALONG R620, TURN LEFT INTO EMOYENI TAXI RANK OR ALTERNATIVELY FROM APPROVED TAXI RANK IN GAMALAKHE, FOLLOW ROUTE AS PER 1.4 ABOVE UP TO P55 (SOUTH COAST MALL), TURN RIGHT INTO AND ALONG BUCKINGHAM RD, TURN LEFT INTO AND ALONG MITCHELL / GREY / QUEEN ST, TURN RIGHT INTO AND ALONG BUGLE RD, TURN LEFT INTO AND A LONG BEACH ST, TURN RIGHT INTO AND ALONG R620 — PICK UP AND DROP OFF ALONG R620 PROCEED WITH R620, TURN LEFT INTO EMOYENI TAXI RANK

RETURN JOURNEY

RETURN TO GAMALAKHE GENERALLY ALONG THE FORWARD ROUTE IN REVERSE



LGKZNG11-2023-JUN

**REGION: ALL** 

## 12.24 KZPRERC2742493/2 - 1.4 GAMALAKHE TO MARGATE

ALTERNATE ROUTE 3

FORWARD JOURNEY

FROM APPROVED TAXI RANK IN GAMALAKHE, FOLLOW ROUTE AS PER ROUTE 1.4 ABOVE UP TO LAMALIA, TURN RIGHT INTO AND ALONG P200, TURN LEFT INTO AND ALONG WINGATE AVE, TURN RIGHT INTO AND ALONG ALEXANDER AVE, TURN RIGHT INTO AND ALONG JELLICOE / TEDDER AVE — PICK UP AND DROP OFF EN ROUTE — TURN LEFT INTO AND ALONG PETER RD, TURN RIGHT INTO AND ALONG CHRISTOPHER RD, TURN RIGHT INTO AND ALONG BONZAIER ST 20, TURN RIGHT INTO AND ALONG FREDERICK RD 79, 49, 26, TURN LEFT INTO AND ALONG VAN RIEBEECK ST 51, 94, TURN LEFT INTO AND ALONG LOUIS BOTHA 8 TO LEONARD RD 53, TURN LEFT INTO AND ALONG SHEPSTONE AVE — PICK UP AND DROP OFF NEXT TO SEASLOPE, MARGATE SPORT'S SCHOOL — TURN LEFT INTO AND ALONG LAWENSKI DR, TURN RIGHT INTO AND ALONG O'RELLY RD, TURN LEFT INTO AND ALONG HARCOURT ST, TURN LEFT INTO AND ALONG KRUGER RD, TURN LEFT INTO AND ALONG BOWN'S RD, AND BACK TURN RIGHT INTO AND ALONG STEYNS RD, PROCEED TO MOURANTE RD, TURN RIGHT INTO AND ALONG HARCOURT ST, TURN RIGHT INTO AND ALONG O'REILLY RD, TURN RIGHT INTO AND ALONG WARTSKI / LAWENSKI DR 63, TURN RIGHT INTO AND ALONG WARTSKI / LAWENSKI DR 63, TURN RIGHT INTO AND ALONG WARTSKI / LAWENSKI DR 63, TURN RIGHT INTO AND ALONG WARTSKI / LAWENSKI DR 63, TURN RIGHT INTO AND ALONG WARTSKI / LAWENSKI DR 68, TURN RIGHT INTO AND ALONG WARTSKI / LAWENSKI DR 68, TURN RIGHT INTO AND ALONG WARTSKI / LAWENSKI DR 68, TURN RIGHT INTO AND ALONG WARTSKI / LAWENSKI DR 69, TURN RIGHT INTO AND ALONG MARINE DR 197, 160, TURN LEFT INTO AND ALONG MARINE DR 197, 160, TURN LEFT INTO AND ALONG HOMESTEAD RD, TURN LEFT INTO AND ALONG CHURCHILL RD, FURN LEFT INTO AND ALONG HOMESTEAD RD, TURN LEFT INTO AND ALONG CHURCHILL RD, TURN LEFT INTO AND ALONG BRASMUS RD 5, 45, TURN LEFT INTO AND ALONG RASMOR DROP OFF NEXT TO PICK N PAY — TURN LEFT INTO EMOYEN! TAXI RANK.

RETURN ROUTE

RETURN TO GAMALAKHE GENERALLY ALONG THE FORWARD ROUTE IN REVERSE.

#### 12.25 KZPRERC2742493/3 - 1.4 GAMALAKHE TO MARGATE

ALTERNATE BOUTE 4

FORWARD JOURNEY

FROM APPROVED TAXI RANK IN GAMALAKHE, FOLLOW ROUTE AS PER ROUTE 1.4 UP TO LAMALIA, TURN RIGHT INTO AND ALONG P200, TURN RIGHT INTO AND ALONG P520, TURN RIGHT INTO AND ALONG D337, PROCEED TO MZOBE RD — PICK UP AND DROP OFF EN ROUTE — RETURN AND PROCEED WITH MZOBE RD, TURN LEFT INTO AND ALONG D337 / P520, TURN RIGHT INTO AND ALONG P200, TURN LEFT INTO AND ALONG BOBBY LOCK, TURN LEFT ONTO LINKS RD / TEDDER AVE, PROCEED AND TURN LEFT ONTO ALEXANDER AVE, TURN RIGHT ONTO WINGATE AVE, TURN LEFT ONTO QUARRY RD — PICK UP AND DROP OFF AT EXTENSION 8 — RETURN AND TURN LEFT INTO AND ALONG SEASLOPE RD, TURN RIGHT ONTO R620 — PICK UP AND DROP OFF ALONG R620 - TURN LEFT INTO AND ALONG MARINE DR— PICK UP AND DROP OFF ROUTE — TURN RIGHT ONTO UPLANDS / ERASMUS RD — PICK UP AND DROP OFF NEXT TO PAVILLION AND MARGATE POLICE STATION — TURN LEFT INTO AND ALONG R620 — PICK UP AND DROP OFF NEXT TO PICK UP AND LEFT INTO EMOYENI TAXI RANK.

RETURN JOURNEY

RETURN TO EXT 3 & 7, KWANOSITHA AND GAMALAKHE GENERALLY ALONG THE FORWARD ROUTE IN REVERSE.

## 12.26 KZPRERC2742493/4 - 1.4 GAMALAKHE TO MARGATE

ALTERNATE ROUTE 5

FORWARD JOURNEY

FROM GAMALAKHE TAXI RANK, FOLLOW ROUTE AS PER 1.4 UP TO LAMALIA, TURN RIGHT ONTO AND ALONG P200, PICK UP AND DROP OFF NEXT TO LUSTRE PLATING, EZINSIMBINI, AND CHRISTIAN COLLEGE TURN LEFT INTO AND ALONG PIONEER RD / TOMLEY RD / KEMBLE RD, PROCEED TO PIONEER RD, TURN LEFT INTO AND ALONG JOHN RIGHT INTO AND ALONG CHARLES ADAMS RD, TURN LEFT INTO AND ALONG JOHN CRANE RD, TURN LEFT INTO AND ALONG CAPTAIN DAVIES RD, TURN RIGHT INTO AND ALONG HALSTERD RD, TURN LEFT INTO AND ALONG SETTLERS RD, RETURN TO CAPTAIN DAVIES RD, TURN RIGHT INTO AND ALONG JOHN CAVE RD — PICK UP AND DROP OFF EN ROUTE — PROCEED TO CHIDINGSTONE RD, RETURN TO PONEER RD, TURN LEFT INTO AND ALONG P3S - PICK UP AND DROP OFF EN ROUTE - PROCEED AND TURN RIGHT INTO AND ALONG P3S - PICK UP AND DROP OFF EN ROUTE - PROCEED AND TURN RIGHT INTO AND ALONG P3S - PICK UP AND DROP OFF EN ROUTE - PROCEED AND TURN RIGHT INTO AND ALONG P3C / MARINE DR. PROCEED TO MARGATE TAXI RANK.

RETURN JOURNEY

RETURN TO GAMALAKHE GENERALLY ALONG THE FORWARD ROUTE IN REVERSE

## 12.27 KZPRERC2742591 - 1.2 GAMALAKHE TO PORT SHEPSTONE

FORWARD JOURNEY

FROM APPROVED TAXI RANK IN GAMALAKHE, TURN RIGHT INTO AND ALONG RAY NKONYENI ROAD / S MAVUNDLA RD — PICK UP AND DROP OFF EN ROUTE PROCEED TO MZOBE RD, TURN LEFT INTO AND ALONG D337, P520, P200, TURN RIGHT INTO AND ALONG WINGATE AVENUE, TURN LEFT INTO AND ALONG QUARRY RD (EXTENSION 8) — PICK UP AND DROP OFF EN ROUTE — RETURN AND TURN LEFT INTO AND ALONG QUARRY RD — PICK UP AND DROP OFF EN ROUTE — RETURN AND PROCEED WITH QUARRY RD, TURN LEFT INTO AND ALONG SEASLOPE RD / WINGATE AVENUE / R61, EXIT TURN RIGHT INTO PORT SHEPSTONE TAXI RANK OR ALTERNATIVELY FOLLOW ROUTE AS PER 1.2 ABOVE UP TO QUARRY RD, TURN RIGHT INTO AND ALONG SLIPWAY ST, TURN RIGHT INTO PORT SHEPSTONE TAXI RANK OR ALTERNATIVELY FOLLOW ROUTE AS PER 1.2 ABOVE UP TO QUARRY RD, TURN RIGHT INTO AND ALONG WINGATE AVENUE, TURN LEFT INTO AND ALONG ALEXANDER AVENUE, TURN RIGHT INTO AND ALONG JELLICOE / TEDDER AVENUE PICK UP AND DROP OFF EN ROUTE — TURN LEFT INTO AND ALONG ALEXANDER AVENUE, TURN RIGHT INTO AND ALONG WARTSKI / LAWENSKI DR, PROCEED WITH WARTSKI DR — PICK UP AND DROP OFF NEXT TO MIDDLE SCHOOL — TURN LEFT INTO AND ALONG LOUIS BOTHA AVENUE, TURN RIGHT INTO AND ALONG WARTSKI / LAWENSKI DR, PROCEED WITH WARTSKI DR — PICK UP AND DROP OFF NEXT TO SEASIOPE, MARGATE HOSPITAL, CHECKERS — PROCEED TO ERASMUS ST — PICK UP AND DROP OFF NEXT TO MARGATE POLICE STATION AND PAULLION — TURN LEFT INTO AND ALONG ROPO OFF NEXT TO AND ALONG PS5 — PICK UP AND DROP OFF NEXT TO SOUTH COAST TOYOTA — RETURN AND TURN RIGHT INTO AND ALONG PS5 — PICK UP AND DROP OFF NEXT TO SOUTH COAST MALL HIT OF AND ALONG R820 — PICK UP AND DROP OFF NEXT TO PICK UP AND BOOND TO PICK UP AND



LGKZNG11-2023-JUN

**REGION: ALL** 

#### KZPRERC2742689 - 1.2 PORT SHEPSTONE TO GAMALAKHE 12.28

#### RETURN JOURNEY

FROM APPROVED TAXI RANK IN PORT SHEPSTONE, PICK UP COMMUTERS HEADING TO OSLO BEACH, SOUTH COAST MALL, SOUTH COAST TOYOTA, SHELLY BEACH, ST MICHAEL'S, UVONGO, MANABA, MARGATE, MARGATE EXT 3, 7 & 8 KWANOSITHA AND GAMALAKHE, TURN LEFT INTO AND ALONG SHELLY BEACH, ST MICHAEL'S, UVONGO, MANABA, MARGATE, MARGATE EXT 3, 7 & 8 KWANOSITHA AND GAMALAKHE, TURN LEFT INTO AND ALONG SLIPWAY ST, TURN LEFT INTO AND ALONG NELSON MANDELA DR, TURN RIGHT INTO AND ALONG AIKEN ST, TURN RIGHT INTO AND ALONG R102 — PICK UP AND DROP OFF ALONG R620 — TURN LEFT INTO AND ALONG R620, PROCEED WITH R620 — PICK UP AND DROP OFF ALONG R620 — TURN RIGHT INTO AND ALONG P55 — PICK UP AND DROP OFF NEXT TO SOUTH COAST TOYOTA — RETURN AND TURN RIGHT INTO AND ALONG P55 — PICK UP AND DROP OFF NEXT TO SOUTH COAST MALL — TURN RIGHT INTO AND ALONG R620, PROCEED WITH R620 PICK UP AND DROP OFF ALONG R620 — TURN LEFT INTO AND ALONG MARINE DR, TURN RIGHT INTO AND ALONG UPLANDS RD / ERASMUS ST PICK UP AND DROP OFF NEXT TO MARGATE POLICE STATION, PAVILLION — PROCEED TO WARTSKI / LAWENSKI DR, TURN LEFT INTO AND ALONG ROOSEVELDT ST, TURN RIGHT INTO AND ALONG TEDDER / JELLICOE AVENUE, TURN LEFT INTO AND ALONG ALEXANDER AVENUE, TURN RIGHT INTO AND ALONG WINGATE AVENUE OR ALTERNATIVELY FROM P/SHEPSTONE T/RANK TURN RIGHT ONTO MAIN HARDING RD, TURN RIGHT INTO AND ALONG WINGATE AVENUE OR ALTERNATIVELY FROM P/SHEPSTONE T/RANK TURN RIGHT ONTO MAIN HARDING RD, TURN RIGHT ONTO WINGATE RD, RETURN TO PORT SHEPSTONE OR PROCEED INTO AND ALONG P200, TURN RIGHT INTO AND ALONG P200, TURN RIGHT INTO AND SMAVUNDLA RD INTO GAMALAKHE TOWNSHIP. GAMALAKHE TOWNSHIP

#### 12.29 KZPRERC2742738 - 1.3 GAMALAKHE TO PORT SHEPSTONE

#### FORWARD JOURNEY

FROM APPROVED TAXI RANK IN GAMALAKHE, TURN LEFT INTO AND ALONG RAY NKONYENI ROAD, PROCEED TO TRAFFIC CIRCLE, YIELD LEFT, PROCEED TO D2125 WHICH BECOMES P482, PROCEED TO LAMALIA, TURN RIGHT INTO AND ALONG P200, TURN LEFT INTO AND ALONG WINGATE AVENUE / QUARRY RD — PICK UP AND DROP OFF AT EXTENSION 8 — RETURN AND TURN LEFT INTO AND ALONG WINGATE AVENUE / SEASLOPE RD, JOIN R61, EXIT FREEWAY AT MARBURG, TURN LEFT INTO AND ALONG N2, TURN RIGHT INTO AND ALONG WINGATE AVENUE / SEASLOPE RD, JOIN R61, EXIT FREEWAY AT MARBURG, TURN LEFT INTO AND ALONG N2, TURN RIGHT INTO AND ALONG P196 — PICK UP AND DROP OFF EN ROUTE — TURN LEFT INTO AND ALONG SLIPWAY RD TURN RIGHT INTO PORT SHEPSTONE TAXI RANK OR ALTERNATIVELY FROM APPROVED TAXI RANK IN GAMALAKHE, FOLLOW ROUTE AS PER 1.3 ABOVE UP TO QUARRY RD, TURN RIGHT INTO AND ALONG WINGATE AVENUE, TURN LEFT INTO AND ALONG ALEXANDER AVENUE, TURN RIGHT INTO AND ALONG JELLICOE / TEDDER AVENUE — PICK UP AND DROP OFF ALONG JELLICOE / TEDDER AVENUE — TURN RIGHT INTO AND ALONG LINKS RD, TURN LEFT INTO AND ALONG BOBBY LOCK, LOUIS BOTHA AVENUE, TURN RIGHT INTO LAWENSKI /WARTSKI DR— PICK UP AND DROP OFF AT SEASLOPE / MARGATE HOSPITAL / CHECKERS — PROCEED INTO AND ALONG BRASMUS RD PICK UP AND DROP OFF ALONG MARINE DR — PICK UP AND DROP OFF NEXT TO AND ALONG MARINE DR, PROCEED WITH MARINE DR — PICK UP AND DROP OFF ALONG MARINE DR, PROCEED WITH MARINE DR — PICK UP AND DROP OFF ALONG MARINE DR.— TURN RIGHT INTO AND ALONG R620, PROCEED WITH R620 PICK UP AND DROP OFF ALONG MARINE DR.— PICK UP AND DROP OFF ALONG MARINE DR.— TURN RIGHT INTO AND ALONG R620, PROCEED WITH R620 PICK UP AND DROP OFF NEXT TO SOUTH COAST TOYOTA — RETURN AND TURN LEFT ONTO ROUND ABOUT, PROCEED TO SOUTH COAST TOYOTA — PICK UP AND DROP OFF NEXT TO SOUTH COAST MALL — RETURN AND TURN LEFT INTO AND ALONG R620 — PICK UP AND DROP OFF NEXT TO SOUTH COAST MALL — RETURN AND TURN LEFT INTO AND ALONG R620 — PICK UP AND DROP OFF NEXT TO SOUTH COAST MALL — RETURN AND TURN LEFT INTO AND ALONG R620 — PICK UP AND DROP OFF NEXT TO SOUTH COAST WITH RYDER ST INTO PORT SHEPSTONE TAXI RANK

#### 12.30 KZPRERC2742787 - 1.3 PORT SHEPSTONE TO GAMALAKHE

## RETURN JOURNEY

FROM APPROVED TAXI RANK IN PORT SHEPSTONE, PICK UP COMMUTERS HEADING TO OSLO BEACH, SOUTH COAST MALI, SHELLY BEACH, ST MICHAEL'S — ON SEA, UVONGO, MANABA, MARGATE, EXTENSION 3, 7 & 8 / GAMALAKHE, TURN LEFT ONTO SLIPWAY ST, RETURN GENERALLY ALONG THE FORWARD ROUTE IN REVERSE, OR ALTERNATIVELY TURN LEFT INTO AND ALONG P196, TURN RIGHT INTO AND ALONG RYDER ST, TURN RIGHT INTO AND ALONG DENNIS SHEPSTONE ST, TURN LEFT INTO AND ALONG MC ARTHUR / CONNOR ST, TURN RIGHT INTO AND ALONG BAZIEY ST — PICK UP AND DROP OFFE NE NOUTE TURN RIGHT INTO AND ALONG R102, TVRN LEFT INTO AND ALONG R620, PROCEED WITH R620 — PICK UP AND DROP OFF ALONG R620 — TURN RIGHT INTO AND ALONG P55 — TURN LEFT ONTO ROUND — ABOUT -PICK UP AND DROP OFF NEXT TO SOUTH COAST TOYOTA — RETURN AND TURN RIGHT ONTO P55 — PICK UP AND DROP OFF NEXT TO SOUTH COAST MALL — PROCEED WITH P55, TURN RIGHT INTO AND ALONG R620, PROCEED WITH P55, TURN RIGHT INTO AND ALONG R620 — TURN LEFT INTO AND ALONG MRRINE DR - PICK UP AND DROP OFF RENT TO SOUTH COAST MALL — PROCEED WITH P55, TURN RIGHT INTO AND ALONG WITH R620 — PICK UP AND DROP OFF RENT TO SOUTH COAST MALL — PROCEED WITH P55, TURN RIGHT INTO AND ALONG WITH R620 — PICK UP AND DROP OFF RENT TO SOUTH COAST MALL — PROCEED WITH P55, TURN RIGHT INTO AND ALONG WITH R620 — PICK UP AND DROP OFF RENT TO SOUTH COAST MALL — PROCEED WITH P55, TURN RIGHT INTO AND ALONG WITH R620 — PICK UP AND DROP OFF RENT TO PAVILLION / MARGATE POLICE STATION, PROCEED TO WARTSKI / LAWENSKI DR — PICK UP AND DROP OFF ROUTE TURN LEFT INTO AND ALONG SHEPSTONE AVE, TURN RIGHT INTO AND ALONG WINGATE AVENUE, TURN LEFT INTO AND ALONG WINGATE AVENUE, TURN RIGHT INTO AND ALONG QUARRY RD — PICK UP AND DROP OFF NEXT TO EXTENSION 8— RETURN AND TURN RIGHT INTO AND ALONG ROURGATE AVENUE, RETURN TO PORT SHEPSTONE OR PROCEED TO GAMALAKHE TOWNSHIP - TURN RIGHT INTO AND ALONG P482, D2125 / D916 TO GAMALAKHE TOWNSHIP. RIGHT INTO AND ALONG P200, TURN LEFT INTO AND ALONG P482, D2125 / D916 TO GAMALAKHE TOWNSHIP

## KZPRERC2742836 - 1.4 GAMALAKHE TO MARGATE

## FORWARD JOURNEY

FROM APPROVED TAXI RANK IN GAMALAKHE TURN RIGHT INTO AND ALONG RAY NKONYENI RD, L1025 — PICK UP AND DROP OFF EN ROUTE — RETURN AND LEFT INTO AND ALONG D2125, TURN LEFT INTO AND ALONG D2125, PROCEED TO P482, PROCEED INTO AND ALONG D202, TURN RIGHT INTO AND ALONG R620, PROCEED WITH R620 — PICK UP AND DROP OFF ALONG R620 —TURN LEFT INTO AND ALONG MARINE DR— PICK UP AND DROP OFF EN ROUTE — TURN RIGHT INTO AND ALONG UPLANDS / ERASMUS ST PICK UP AND DROP OFF NEXT TO PAVILLION / MARGATE POLICE STATION — -PICK UP AND DROP OFF NEXT TO PICK N PAY - TURN LEFT INTO AND ALONG R620 INTO MARGATE TAXI RANK

## RETURN JOURNEY

RETURN TO GAMALAKHE TOWNSHIP GENERALLY ALONG THE FORWARD ROUTE IN REVERSE



LGKZNG11-2023-JUN

**REGION: ALL** 

KZPRERC2742934 - 1.8 GAMALAKHE TO MARGATE BY WAY OF PORT SHEPSTONE 12.32

FORWARD JOURNEY

FROM APPROVED TAXI RANK IN GAMALAKHE TOWNSHIP, TURN LEFT ONTO D916, TURN LEFT ONTO D2125 WHICH BECOMES P482, TURN LEFT ONTO P200 — PICK UP & DROP OFF AT IZOTSHA, EMNQAMULEZWENI (OR ALTERNATIVELY TURN RIGHT ONTO D440 TO CRESTON COLLEGE, TURN LEFT PROM APPROVED TAXT HANK IN GAMALAKHE TOWNSHIP, TURN LEFT ONTO 1916, TURN LEFT ONTO 12/125 WHICH BECOMES 1948; TURN LEFT ONTO 10/12/125 WHICH BECOMES 1948; TURN LEFT ONTO 10/12/125 WHICH BECOMES 1948; TURN LEFT ONTO 10/12/125 WHICH BECOMES 1948; TURN LEFT ONTO MARINE DR TO PORT SHEPSTONE) SKOGHEIM - TURN RIGHT ONTO N2 AT MARBURG - PICK UP & DROP OFF AT MARBURG - TURN LEFT ONTO P196/ MAIN HARDING RDI) NELSCO NA MÆLA DR - PICK UP & DROP OFF OPPOSITE BATES, MARBURG CLINIC, BP GARAGE, TAJ HOTEL - TURN RIGHT ONTO DYDEN STREET, TURN RIGHT ONTO DENNIS SHEPSTONE/ MITCHELL DR, TURN LEFT ONTO ARTHUR ST/ CONNOR ST, TURN RIGHT ONTO BAZLEY ST - PICK UP & DROP OFF OPPOSITE OGWINI WATER SUPPLY, HIBISCUS & PORT SHEPSTONE HOSPITAL, TURN LEFT ONTO COOLEY ST - PICK UP & DROP OFF OPPOSITE BATTERY CENTRE - RETURN TO BAZLEY ST, TURN RIGHT ONTO R102, TURN LEFT ONTO R620 - PICK UP & DROP OFF OPPOSITE SERVICE STATION, MAC DONALD FARM, DAWN VIEW, BEACH TERMINUS, MYOLA, DR INN - TURN RIGHT ONTO P55, TURN LEFT ONTO R620 - PICK UP & DROP OFF OPPOSITE SOUTH COAST TOYOTA - RETURN TO ROUND - ABOUT, TURN RIGHT ONTO P55. TURN LEFT ONTO P55, TURN LEFT ONTO P55, TURN LEFT ONTO P55, TURN LEFT ONTO P55 - PICK UP & DROP OFF OPPOSITE SOUTH COAST TOYOTA - RETURN TO ROUND - ABOUT, TURN RIGHT ONTO P55 - TURN LEFT ONTO P55. TURN LEFT ONTO P55 - PICK UP & DROP OFF POPPOSITE SOUTH COAST TOYOTA - RETURN TO ROUND - ABOUT, TURN RIGHT ONTO P55 - TURN LEFT ONTO P55

12.33 KZPRERC2742983 - 1.8 MARGATE BY WAY OF PORT SHEPSTONE TO GAMALAKHE

RETURN JOURNEY

FROM MARGATE TAXI RANK RETURN TO PORT SHEPSTONE / GAMALAKHE GENERALLY ALONG THE FORWARD ROUTE IN REVERSE.

12.34 KZPRERC2743032 - 1.6 GAMALAKHE TO PORT SHEPSTONE

FORWARD JOURNEY

FROM APPROVED TAXI RANK IN GAMALAKHE, MARGATE GAMALAKHE TAXIS PROCEED TO MARGATE USING ANY APPROVED ROUTE TO MARGATE & FROM MARGATE, MARGATE - GAMALAKHE TAXI ASSOCIATION'S TAXIS, PICK UP PASSENGERS FROM MARGATE TOWN USING MARINE DR, TURN RIGHT ONTO UPL&S / ERASMUS RD - PICK UP COMMUTERS OPPOSITE PRICE & PRIDE, SHOPRITE, MARGATE POLICE STATION, PROCEED TO WARTSKI DRIVE - PICK UP & DROP OFF NEXT TO PICK N PAY, - TURN LEFT ONTO ROOSEVELDT ST, TURN RIGHT INTO & ALONG TEDDER/ JELLICOE AVE, TURN LEFT INTO & ALONG ALEX&ER AVE - PICK UP & DROP OFF EN ROUTE - TURN RIGHT INTO & ALONG SEASLOPES / WINGATE AVE, TURN LEFT INTO & ALONG QUARRY RD, PROCEED TO EXT 8 PICKUP & DROP OFF BEYOND / ATO RN ARAT THE TESTING GROUND, RETURN STILL USING QUARRY RD, TURN RIGHT INTO & ALONG WINGATE AVE, TURN LEFT INTO & ALONG ALEX&ER AVE, TURN RIGHT INTO & ALONG JELLICOE / TEDDER AVE TURN RIGHT INTO & ALONG MORE AVE, TURN RIGHT INTO & ALONG MARTSKI DR PICK UP & DROP OFF NEXT TO SEASLOPES, MARGATE HOSPITAL, SHOPRITE, PROCEED TO ERASMUS ST, TURN LEFT INTO & ALONG UPL&S RD TURN LEFT INTO & ALONG MARINE DR TURN RIGHT INTO & ALONG ROBEY LOCK, TURN RIGHT INTO & ALONG BAZLEY ST PICK UP & DROP OFF NEXT TO DROP ISHEPSTONE HIGH SCHOOL, PORT SHEPSTONE / HIBBISCUS HOSPITAL, UGU WATERS UPPLY - TURN RIGHT INTO & ALONG BAZLEY ST PICK UP & DROP OFF SHEPSTONE HIGH SCHOOL, PORT SHEPSTONE / HIBBISCUS HOSPITAL, UGU WATERS UPPLY - TURN RIGHT INTO & ALONG CONNOR ST, TURN LEFT INTO & ALONG REYNOLDT ST, TURN LEFT INTO & ALONG BORD OFF NEXT TO PORT SHEPSTONE HIGH SCHOOL, PORT SHEPSTONE / HIBBISCUS HOSPITAL, UGU WATERS UPPLY - TURN RIGHT INTO & ALONG CONNOR ST, TURN LEFT INTO & ALONG REYNOLDT ST, TURN LEFT INTO & ALONG BORD OFF DEPOSITE PORT SHEPSTONE ST, PICK UP & DROP OFF OPPOSITE PORT SHEPSTONE ST, PICK UP & DROP OFF OPPOSITE PORT SHEPSTONE ST, PICK UP & DROP OFF OPPOSITE PORT SHEPSTONE ST, PICK UP & DROP OFF OPPOSITE PORT SHEPSTONE ST, PICK UP & DROP OFF OPPOSITE PORT SHEPSTONE ST, PICK UP & DROP OFF OPPOSITE PORT SHEPSTONE ST, PICK UP & DROP OFF OPPOSITE PORT SHE FROM APPROVED TAXI RANK IN GAMALAKHE, MARGATE GAMALAKHE TAXIS PROCEED TO MARGATE USING ANY APPROVED ROUTE TO MARGATE &

KZPRERC2743081 - 1.6 PORT SHEPSTONE TO GAMALAKHE 12.35

**RETURN JOURNEY** 

FROM APPROVED TAXI RANK IN PORT SHEPSTONE. PICK UP COMMUTERS HEADING TO OSLO BEACH, SHELLY BEACH, LVUNGU, MANABA, MARGATE, FROM APPROVED TAXI RANK IN PORT SHEPSTONE, PICK UP COMMUTERS HEADING TO OSLO BEACH, SHELLY BEACH, LVUNGU, MANABA, MARGATE, EXTENSION 3 & 7 & / OR GAMALAKHE TOWNSHIP, TURN LEFT INTO & ALONG ESCOMBE ST/ NELSON M&ELA DR, TURN RIGHT INTO & ALONG RYDER ST. TURN LEFT INTO & ALONG DENNIS SHEPSTONE ST, TURN RIGHT INTO & ALONG REYNOLDT ST, TURN RIGHT INTO & ALONG CONNOR ST, TURN LEFT INTO & ALONG BAZLEY ST PICK UP & DROP OFF OPPOSITE HIBISCUS / PORT SHEPSTONE HOSPITAL / PORT SHEPSTONE HIGH SCHOOL TURN RIGHT INTO & ALONG R102, TURN LEFT INTO & ALONG R620 / MARINE DR PICK UP & DROP OFF EN - ROUTE - AT THE 1ST MANABA ROBOT, TURN RIGHT INTO & ALONG SEASLOPES RD, TURN RIGHT INTO & ALONG ALONG SEASLOPES RD, TURN RIGHT INTO & ALONG ALONG MARGATE TOWN / MARGATE EXT 3, 7 & 8 - TURN LEFT INTO & ALONG MARINE DR, TURN RIGHT INTO & ALONG UPL&S RD PICK UP & DROP OFF EN ROUTE TURN RIGHT INTO & ALONG ROOSEVELDT ST PICK UP & DROP OFF EN ROUTE TURN RIGHT INTO & ALONG TIDDER AVE, TURN LEFT INTO & ALONG ALONG ROOSEVELDT ST PICK UP & DROP OFF EN ROUTE TURN RIGHT INTO & ALONG WINGATE AVE, SEASLOPES RD TURN LEFT INTO & ALONG QUARY RD PICK UP & DROP OFF AT EXTENSION 8 LOCATION RETURN & TURN FORWARD ROUTE IN REVERSE OR PROCEFOL TO GAMAI AKHE BY THRINGE RINTO & ROOSE FOR TO GROW THE REST RESTORED. REVERSE OR PROCEED TO GAMALAKHE BY TURNING RIGHT INTO & ALONG BUSHYVALE RD / P200, TURN LEFT INTO & ALONG P482, PROCEED TO D2125 D916 INTO GAMALAKHE TOWNSHIP.



LGKZNG11-2023-JUN

**REGION: ALL** 

**Application Number:** APP0155802

Applicant: CS NSIMBI 3) ID NO. 5812245450088

Association: GAMALAKHE TAXI OWNERS ASSOCIATION

Existing Licence Holder: NOT APPLICABLE 5)

**ID NO.** NOT APPLICABLE

Type of application: NEW OPERATING LICENCE

Vehicle Type: MINIBUS 9)

7)

Region: UGU-OGWINI 11)

Gazette Number: LGKZNG11-2023-JUN 2)

4) Applicant Address: **GAMALAKHE** 

**Existing Licence Holder Address:** 6) NOT APPLICABLE

8) **Operating Licence Number: NOTAVAILABLE** 

1 X 15 (SEATED) + 0 (STANDING) 10)

12.1 2206EX22067A00055114 - GAMALAKHE TO PORT SHEPSTONE VIA SHELLY BEACH ROUTE DESRIPTION:

FROM GAMALAKHE TOWNSHIP, OUR TAXIS PROCEED STRAIGHT TO ST MICHAELS USING KNOX GORE ROAD, TURN LEFT ONTO MARINE DRIVE, PROCEED TO R620, TURN RIGHT ONTO R012, TURN LEFT ONTO BAZLEY STREET, TURN RIGHT ONTO REVOLD STREET, TURN LEFT ONTO DENNIS SHEPSTONE STREET AND BACK, TURN LEFT ONTO RYDER STREET, TURN LEFT ONTO BE STREET, TURN LEFT ONTO MBANGO VALLEY AND BACK, TURN LEFT ONTO RYDER STREET, TURN LEFT ONTO MBANGO VALLEY AND BACK, TURN LEFT ONTO ALBERTILE ROAD, TURN LEFT ONTO MIZIMKHULU SUGAR MILL ROAD /OLD DURBAN ROAD, TURN RIGHT ONTO NZ AND BACK TO R102, TURN LEFT ONTO MAIN HARDING THROUGH ESCOMBE STREET, TURN RIGHT ONTO REYNOLD STREET OR STRAIGHT TO AIKEN STREET, TURN RIGHT ONTO R102/ N2, TURN LEFT ONTO MBOX BACK TO GAMALAKHE USING THE ROUTE MENTIONED ARDIVE ABOVE

STOPPING POINTS.

FROM GAMALAKHE TOWNSHIP, INKULU, EMOOLOMBENI, QINABOUT, ESIGEDLENI, KWAXABA AND THEMBELIHLE PICKING AND DROPPING OFF PASSENGERS IN THE FOLLOWING AREA:- ST MICHAELS, SURF BAY, MYOLA, BEAXH TERMINUS, DAWN VIEW, OLD MAC DONALD, SHELLY BEACH, DRIVE IN NASH SERVICE STATION, ESAVIDI TECHNICAL COLLEGE, ZEBRA-MBANGO VALLEY, OGWINI REGIONAL OFFICE, PICKS PAY, PORT SHEPSTONE PROVINCIAL HOSPITAL, PORT SHEPSTONE POST OFFICE SHOPRITE CHECKERS, O.K. FURNITURE STORE, PORT SHEPSTONE HIGH SCHOOL, PORT SHEPSTONE JUNIOR PRIMARY, PORT SHEPSTONE SENIOR PRIMARY, SUID-NATAL HOERSKOOL, SUID-NATAL PRIMERE SKOOL, PC SHEPSTONE PRIMARY, PORT SHEPSTONE SECONDARY SCHOOL, JAI HINDU PRIMARY, R.A. ENGAR PRIMARY, MARBURG PRIMARY, MERLEWOOD PRIMARY, MERLEWOOD SECONDARY, MARBURG SECONDARY, MERLEWOOD PRIMARY AND MERLEWOOD PRE-PRIMARY SCHOOL. DECISION: APPROVED

12.2 2206EX22067A00056412 - GAMALAKHE TO PORT SHEPSTONE ROUTE DESCRIPTION:

FROM GAMALAKHE TOWNSHIP, TURN LEFT ONTO IZOTSHA/ OLD MAIN BUSHVALE ROAD, TURN RIGHT ONTO R102, TURN LEFT ONTO MAIN HARDING ROAD TO ESCOMBE STREET, TURN RIGHT ONTO AIKEN STREET, TURN LEFT ONTO REYNOLD STREET, TURN LEFT ONTO BAZLEY STREET, TURN RIGHT ONTO VERYNOLD STREET, TURN LEFT ONTO BAZLEY STREET, TURN RIGHT ONTO ORANGE TOWN, TURN LEFT ONTO MAINE DRIVE, TURN LEFT ONTO MAINE TOWN LEFT ONTO BAZLEY STREET, TURN RIGHT ONTO PROSE ONTO WARTSKI DRIVE, PROCEED TO ROOSEVELDT ROAD, TURN LEFT ONTO TEDDER ROAD AND BACK, TURN LEFT ONTO BOBBY LOCK ROAD, TURN LEFT ONTO LOUIS BOTH AVENUE, TURN LEFT ONTO LINKS ROAD, PROCEED TO BOBBY LOCK ROAD, AND TURN RIGHT ONTO BUSHVALE ROAD OR FROM BOBBY LOCK ROAD TURN RIGHT TO LINKS ROAD, PROCEED TO BOBBY LOCK ROAD, AND TURN RIGHT ONTO BUSHVALE ROAD OR FROM BOBBY LOCK ROAD TURN RIGHT TO LINKS ROAD, TURN LEFT TO TEDDER ROAD, PROCEED TO A LEXANDER ROAD, TURN LEFT ONTO BUSHVALE ROAD TO GAMALAKHE OR BACK TO PORT SHEPSTONE. STOPPING POINTS: PICK UP AND DROP OF PASSENGERS FROM THE FOLLOWING AREAS:- GAMALAKHE TOWNSHIP, INKULU, QINABOUT, ESIGEDLEIN, KWAXABA, EMQOLOMBENI, MARBURG, PORT SHEPSTONE TOWN, ZEBRA / MBANGO VALLEY, OGWINI REGIONAL OFFICE, NASH SERVICE STATION, PORT SHEPSTONE / ESAVIDI TECHNICAL COLLEGE, PORT SHEPSTONE HOSPITAL, PICK 'N PAY, PORT SHEPSTONE POST OFFICE, O.K. FURNITURE, SHOPRITE CHECKERS, OLD MAC DONALD, DAWN VIEW, BEACH TERMINUS, MYOLA, SURF BAY, ST MICHAEL'S SHELLY BEACH, ESKOM, IVUNGU, IKOMITI EZINYONINI, MANABA FEDERATED TIMBERS, BP GARAGE, ENGINE GARAGE, SPAR SUPERMARKET, MANABA, ENKONGWENI, MARGATE TOWN, CHECKERS, SHOPRITE TOWN, CHECKERS, SHOPRITE TOWN, CHECKERS, SHOPRITE CHECKERS, MARGATE POLICE STATION, PICK 'N PAY, VILLAGE OF HAPPINESS, MARGATE SPORTS SCHOOL, MARGATE PROVINCIAL HOSPITAL, MARGATE PRE-PRIMARY, MARGATE PROV FROM GAMALAKHE TOWNSHIP, TURN LEFT ONTO IZOTSHA/ OLD MAIN BUSHVALE ROAD, TURN RIGHT ONTO R102, TURN LEFT ONTO MAIN HARDING PLATING, KWAMALANDELA, MARGATE EXTENSION 3&7.

12.3 2206EX22067A00056413 - GAMALAKHE TO PORT SHEPSTONE VIA IZOTSHA

FROM GAMALAKHE TOWNSHIP PROCEED TO LAMALIA, TURN LEFT ONTO IZOTSHA/ BUSHVALE ROAD, PROCEED TO MARBURG, TURN LEFT ONTO HARDING ROAD/ N2 AND BACK, TURN LEFT ONTO UMZIMKHULU SUGAR MILL ROAD, TURN RIGHT ONTO ALBERSVILLE ROAD, TURN RIGHT ONTO ALBERSVILLE ROAD, PROCEED ONTO REYNOLD STREET, TURN RIGHT ONTO DENNIS PORT SHEPSTONE STREET, PROCEED TO MARINE DRIVE AND BACK, TURN RIGHT ONTO REYNOLD STREET, TURN LEFT ONTO BAZLEY STREET AND BACK TO GAMALAKHE. STOPPING POINTS: GAMALAKHE • WARGATE TAXI OWNERS ASSOCIATION'S TAXIS TRANSPORT PASSENGERS FROM GAMALAKHE TOWNSHIP, IMKULU, QINABOUT, ESIGEDLENI, EMOOLOMBENIAND THEMBALIHLE FULL OF PASSENGERS PICKING AND PROPPING OF PASSENGERS IN THE FOLLOWING AREA:—IZOTSHA, EMNQAMULEZWENI, SKOGHEIM, MARBURG BATES AND PORT SHEPSTONE TOWN, PICK AND DROP OFF LEARNERS AT MARBURG SECONDARY, MELERWOOD SECONDARY, MERLEYWOOD PRIMARY, MERLEWOOD PRE-PRIMARY. MARBURG PRIMARY, SA ENGAR PRIMARY, PORT SHEPSTONE PRIMARY, JAI HINDU PRIMARY, PORT SHEPSTONE SECONDARY, PORT SHEPSTONE JUNIOR AND SENIOR PRIMARY, SUID-NATAL HOERSKOOL. PORT SHEPSTONE PROVINCIAL HOSPITAL, PORT SHEPSTONE HIGH SCHOOL, PICK 'N PAY, PORT SHEPSTONE POST OFFICE, O.K. FURNITURE, SHOPRITE CHECKERS AND BACK TO GAMALAKHE TOWNSHIP.

12.4

MARGATE - GAMALAKHE TAXI OWNERS ASSOCIATION TAXIS FROM THEIR PICK UP POINT IN MARGATE TOWN PICK UP PASSENGERS FROM MARGATE USING MARINE DRIVE, TURN RIGHT ONTO ERAMUS ROAD, PROCEED TO WARSTKI DRIVE, ROOSEVELDT STREET, TURN RIGHT ONTO ALEXANDER ROAD, TURN RIGHT ONTO TEDDER STREET, PROCEED TO LOUIS BOTHA AVENUE, LINKS ROAD, BOBBY LOCK AND BACK TO PETER ROAD, PROCEED TO ROOSEVELDT STREET, WARSTKI DRIVE, TURN LEFT ONTO R620, PROCEED TO MARINE DRIVE, TURN RIGHT ONTO R102, TURN LEFT ONTO R620, PROCEED TO MARINE DRIVE, TURN RIGHT ONTO R102, TURN LEFT ONTO BAZLEY STREET, TURN RIGHT ONTO CONNER STREET, TURN LEFT ONTO REYNOLD STREET, TURN LEFT ONTO DENNIS SHEPSTONE STREET, AND BACK TO RYDER STREET, TURN RIGHT ONTO CONNER STREET, TURN LEFT ONTO ROBINSON STREET, TURN LEFT ONTO REYNOLD STREET, TURN LEFT ONTO MBANUO VALLEY ROAD AND BACK, TURN LEFT ONTO ALBERSVILLE ROAD, TURN LEFT ONTO UMZIMKHULU/OLD DURBAN ROAD, TURN RIGHT ONTO N2 AND BACK. TURN LEFT ONTO MAIN HARDING ROAD, PROCEED TO ESCOMBE STREET, RETURN TO MARGATE USING THE SAME ROUTE AS MENTIONED ABOVE. STOPPING POINTS: OUR TAXIS FROM OUR PICK UP POINTS IN MARGATE PICK UP AND DROP OFF PASSENGERS FROM THE FOLLOWING AREAS: CHECKERS, PRIDE AND PRIDE, MARGATE TOWN, MARGATE POLICE STATION, PICK 'N PAY, SHOPRITE CHECKERS, MARGATE SPORTS SCHOOL, MARGATE PRE - PRIMARY, VILLAGE OF HAPPINESS, MARGATE POLICE STATION, PICK 'N PAY, SHOPRITE CHECKERS, MARGATE SPORTS SCHOOL, MARGATE PRE - PRIMARY, VILLAGE OF HAPPINESS, MARGATE PRIVATE HOSPITAL, EXTENSION 3&7, MARGATE AIRPORT, EXIMSMBINI, JUSTRE PLATINU, KWAMALANDELA, KWAGXAGXA, SOUTH COAST ACADEMY, ENKONGWENI, MANDA, EZINYOWINI, KOMITI, ST MICHAEL'S, SURF BAY, ESKOM, SHELLY BEACH, MYOLA, BEACH TERMINUS, DRIVE INN, DAWN VIEWOLD MAC DONALD, NASH SERVICE STATION, PORT SHEPSTONE/ESYIDI TECHNICAL COLLEGE, DUWINI REGIONAL OFFICE, OSLO BEACH, ZEBRA' UMBAUGO VALLEY, PICK N'PAY, PORT SHEPSTONE HIGH SCHOOL, PORT SHEPSTONE PROVINCIAL HOSPITAL, PORT SHEPSTONE PRIMARY, PORT SHEPSTONE PROVINCIAL HOSPITAL, PORT SHEPSTONE PRIMARY, PORT SHEPSTONE SECON



LGKZNG11-2023-JUN

**REGION: ALL** 

## 12.5 2206EX2206EZ00055111 - GAMALAKHE TO MARGATE.

FROM GAMALAKHE TAXI RANK, TURN RIGHT INTO BUSHVALE ROAD, TURN LEFT INTO BOBBY LOCK, TURN RIGHT INTO TEDDER ROAD AND BACK, TURN LEFT ONTO LOUIS BOTHA AVENUE, TURN RIGHT INTO BOBBY LOCK, TURN, RIGHT ONTO LINKS ROAD, TURN RIGHT ONTO ROOSEVELDT ROAD, PASS SEASLOPES, PROCEED TO WARTSKI DRIVE, THROUGH ERASMUS ROAD, TURN RIGHT ONTO MARINE DRIVE, PROCEED TO R620 THROUGH TO MARINE DRIVE, TURN RIGHT ONTO R102, TURN LEFT ONTO BAZLEY STREET, TURN LEFT ONTO REYNOLD STREET, TURN LEFT TONTO DRIVIS SHEPSTONE STREET AND BACK, TURN LEFT ONTO TO RYDER STREET, TURN RIGHT ONTO ESCOMBE STREET, TURN LEFT ONTO RYDNOLD, TURN LEFT ONTO MBANGO VALLEY ROAD AND BACK TO ALBERSVILLE ROAD, TURN LEFT ONTO UMZIMKHULU SUGAR MILL ROAD PROCEED TO MARBURG, TURN RIGHT ONTO R102 AND BACK, TURN LEFT ONTO MAIN HARDING ROAD OR PROCEED TO R102 AND BACK TO PORT SHEPSTONE.

STOPPING POINTS

FROM GAMALAKHE TOWNSHIP, INKULU, QINABOUT, ESIGEDLENI, EMQOLOMBENI, ESIKHALENI, THEMBALIHLE AND KWAXABA TO MARGATE, PICKING UP AND DROPPING OFF PASSENGERS IN THE FOLLOWING AREA: MARGATE EXTENSION 3&7, EZINSIMBI/LUSTRE PLATING, MARGATE PRIVATE HOSPITAL MARGATE SPORT SCHOOL, MARGATE PRE-PRIMARY SCHOOL, MARGATE PRIMARY SCHOOL, SOUTH COAST ACADEMY, MARGATE POLICE STATION, VILLAGE OF HAPPINESS, CHECKERS, PICK N PAY, SHOPRITE CHECKERS, KWAMALANDELA, KWAGXAGXA, ENKONGWENI, MANABA, EZINYONINI, IVUNGU, IKOMITI ST MICHAEL'S SURF BAY, SHELLY BEACH, MYOLA BEACH TERMINUS, OLD MAC DONALD, DRIVE-IN, DAWN VIEW, NASH SERVICE STATION, PORT SHEPSTONE / ESAVIDI TECHNICAL COLLEGE, OGWINI REGIONAL OFFICE, OSLO BEACH, ZEBRA/MBANGO VALLEY, PICK 'N PAY, PORT SHEPSTONE PROVINCIAL HOSPITAL, PORT SHEPSTONE OST OFFICE, SHOPRITE CHECKERS IN PORT SHEPSTONE TOWN, PORT SHEPSTONE HIGH SCHOOL, PORT SHEPSTONE JUNIOR PRIMARY SCHOOL, PORT SHEPSTONE SECONDARY SCHOOL, JAIHINDU PRIMARY SCHOLL, MARBURG SECONDARY SCHOOL, MARBURG PRIMARY SCHOOL, RA ENGAR PRIMARY SCHOOL, MERLEWOOD SECONDARY SCHOOL, MERLEWOOD PRIMARY SCHOOL AND SUID-NATAL PRIMERE SKOOL, AND BACK.

12.6 2206EX2206EZ00056417 - GAMALAKHE VIA MARGATE VIA IVUNGU/ST MICHAEL/SHELLY BEACH/IZOTSHA ROUTE DESCRIPTION:

FROM GAMALAKHE TOWNSHIP OUR TAXIS PROCEED ONTO LAMALIA STRAIGHT TO ST MICHAEL'S, TURN LEFT ONTO MARINE DRIVE, PAST SURF BAY, ESKOM, SHELLY BEACH AND BACK STILL USING MARINE DRIVE, TURN LEFT INTO MARGATE TOWN, TURN RIGHT ONTO ERASMUS ROAD, PROCEED TO WARSTKI DRIVE ONTO ROOSEVELDT STREET PICKING UP AND DROPPING OF PASSENGERS, PROCEED ONTO TEDDER STREET, ACROSS BOBBY LOCK AND BACK, USING THE SAME ROUTE AS MENTIONED - ABOVE BACK TO GAMALAKHE TOWNSHIP.STOPPING POINTS: MARGATE - GAMALKHE ASSOCIATION'S TAXIS PICK UP AND DROP OFF PASSENGERS FROM GAMALAKHE TOWNSHIP, INKULU, THEMBALIHLE, EMOOLOMBENI, ENSAMUWINI, OIMAABOUT, ESIGEDLENI, KWAXABA, ST MICHAELS, SHELLY BEACH, IVUNGU EZINYONINI, MANBA, ENKONGWENI, MARGATEIN TOWN, VILLAGE OF HAPPINESS, MARGATE PRIVATE HOSPITAL, MARGATE SPORT SCHOOL, MARGATE PRE-PRIMARY, MARGATE PRIMARY, SOUTH COAST ACADEMY, AND EZINSIMBINI, LUSTRE PLATING OR VIA ZOTSHA USING BUSHYVALE ROAD ZOTSHA, TURN RIGHT ONTO R39, IE SHELLY BEACH, JOIN MARINE DRIVE TO MARGATE.

#### 12.7 KZPRERC272493/1 - 1.4 GAMALAKHE TO MARGATE

ALTERNATE ROUTE 2

FORWARD JOURNEY

FROM APPROVED TAXI RANK IN GAMALAKHE, FOLLOW ROUTE AS PER 1.4 ABOVE UP TO R620 AT ST MICHAEL'S — ON — SEA, TURN RIGHT INTO AND ALONG D202, TURN LEFT INTO AND ALONG HILLSIDE CRESC., NOLANGENI RD 5 — 84, FAIRWAY 1 — 17 TO VENICE DR / BERON DR / GRINDEWALD DR 5 / VIENNA DR, BOND AVE / TURN RIGHT INTO AND ALONG MARIINE DR, TURN RIGHT INTO AND ALONG OSTEN DR 28, 32 — PICK UP AND DROP OFF AU VIENNA DR, BOND AVE / TURN RIGHT INTO AND ALONG MARIINE DR, TURN LEFT INTO AND ALONG GOSTEN DR 28, 32 — PICK UP AND DROP OFF EN ROUTE RETURN TO UVONGO DR TURN RIGHT INTO AND ALONG REOLOR PIONDEER RD JUVONGG OB / J0887 — PICK UP AND DROP OFF EN ROUTE RETURN TO UVONGO DR TURN RIGHT INTO AND ALONG R620 PICK UP AND DROP OFF ALONG R620 — TURN RIGHT INTO AND ALONG SEASLOPES RD, TURN LEFT INTO AND ALONG BAUHANIA AVE 45, TURN RIGHT ONTO FIR AVE 10, TURN LEFT INTO AND ALONG BAUHANIA AVE 15, TURN LEFT INTO AND ALONG FLAMBOYANT AVE — PICK UP AND DROP OFF EN ROUTE — PROCEED INTO AND ALONG COLLINGWOOD 184 44, TURN LEFT INTO AND ALONG ALEXANDER AVE PICK UP AND DROP OFF EN ROUTE — PROCEED INTO AND ALONG COLLINGWOOD 184 44, TURN LEFT INTO AND ALONG RALLY RD 36 —42 PICK UP AND DROP OFF EN ROUTE — TURN RIGHT INTO AND ALONG PIET RETIEFS 76 7 — 29, TURN LEFT INTO AND ALONG ROSEVELDT ST, TURN LEFT INTO AND ALONG VAN NIEKERK ST, TURN RIGHT INTO AND ALONG MC CULLUM RD 89 — 1, TURN RIGHT INTO AND ALONG LAWENSKI DR, TURN LEFT INTO AND ALONG LEONARD ST / BERMAN RD, TURN RIGHT INTO AND ALONG MORE ALONG TO AND ALONG MORE 
RETURN ROUTE

RETURN TO GAMALAKHE TOWNSHIP GENERALLY ALONG THE FORWARD ROUTE IN REVERSE

## 12.8 KZPRERC2740533 - 1.5 GAMALAKHE TO SOUTH COAST MALL

FORWARD ROUTE

FROM APPROVED TAXI RANK IN GAMALAKHE, TURN LEFT INTO AND ALONG RAY NKONYENI ROAD, PROCEED INTO AND ALONG RAY NKONYENI ROAD, AT THE TRAFFIC CIRCLE, YIELD LEFT, PROCEED INTO AND ALONG D2125 WHICH BECOMES P482, PROCEED WITH P482, TURN LEFT INTO AND ALONG P200, TURN RIGHT INTO AND ALONG P55, PROCEED WITH P55, TURN RIGHT ONTO ROUND ABOUT, TURN LEFT TO SOUTH COAST TOYOTA — PICK UP AND DROP OFF NEXT TO SOUTH COAST TOYOTA — RETURN AND TURN LEFT ONTO ROUND — ABOUT, TURN RIGHT INTO AND ALONG P55, TURN LEFT ONTO SOUTH COAST MALL.

RETURN JOURNEY

RETURN TO GAMALAKHE TOWNSHIP GENERALLY ALONG THE FORWARD ROUTE IN REVERSE.

## 12.9 KZPRERC2740582 - 1.6 GAMALAKHE TO SHELLY BEACH

FORWARD JOURNEY

FROM APPROVED TAXI RANK IN GAMALAKHE TOWNSHIP, TURN LEFT INTO AND ALONG RAY NKONYENI ROAD PROCEED WITH RAY NKONYENI ROAD, AT TRAFFIC, CIRCLE YIELD LEFT, PROCEED TO D2125 WHICH BECOMES P482, PROCEED WITH P482, CROSS P200 ONTO D202, TURN LEFT INTO AND ALONG R620 — PICK UP AND DROP OFF NEXT TO ST MICHAEL'S — ON — SEA, ABRIE SPIES, ESKOM AND AT SHELLY BEACH PICK UP AND DROP OFF ZONE

RETURN JOURNEY

RETURN TO GAMALAKHE TOWNSHIP GENERALLY FOLLOWING THE FORWARD ROUTE IN REVERSE.



LGKZNG11-2023-JUN

**REGION: ALL** 

## 12.10 KZPRERC2740631 - 1.7 GAMALAKHE TO EXT 3, 7 & 8

FORWARD JOURNEY

FROM APPROVED TAXI RANK IN GAMALAKHE, TURN LEFT INTO AND ALONG RAY NKONYENI ROAD, PROCEED WITH RAY NKONYENI ROAD, AT TRAFFIC CIRCLE YIELD LEFT, PROCEED INTO AND ALONG D2125 WHICH BECOMES PA82, PROCEED WITH PA82, TURN RIGHT INTO AND ALONG P200, PROCEED WITH PA920, TURN LEFT INTO AND ALONG BOBBY LOCK, PROCEED TO SHEPSTONE AVENUE - PICK UP AND DROP OFF EN ROUTE — TURN LEFT INTO AND ALONG WARTSKI DR / ROOSEVELDT ST — PICK UP AND DROP OFF EN ROUTE — TURN RIGHT INTO AND ALONG TEDDER / JELLICOE AVE, TURN LEFT INTO AND ALONG ALEXANDER AVENUE, TURN RIGHT INTO AND ALONG WINGATE AVENUE, TURN RIGHT INTO AND ALONG ELAMBOYANT AVE, AZALEA ST 9, 93, BAUHANIA AVE 15, TURN LEFT INTO AND ALONG FIR AVE 10, TURN RIGHT INTO AND ALONG BAUHANIA AVE 45, CROSS WINGATE AVE, PROCEED TO QUARRY RD — PICK UP AND DROP OFF EN ROUTE — TURN LEFT TO KWAMASINENGE / EXTENSION 8.

RETURN ROUTE

RETURN TO GAMALAKHE TOWNSHIP GENERALLY ALONG THE FORWARD ROUTE IN REVERSE.

#### 12.11 KZPRERC2740729 - CHARTER SERVICE

FROM APPROVED TAXI RANK IN GAMALAKHE TOWNSHIP TO POINTS WITHIN THE PROVINCE OF KWAZULU — NATAL ONLY.

NO PICK UP OR SETTING DOWN OF PASSENGERS ALONG THE ROUTE

#### 12.12 KZPRERC2740778 - 1.1 GAMALAKHE TO MARGATE

FORWARD ROUTE

FROM APPROVED TAXI RANK IN GAMALAKHE TOWNSHIP, TURN LEFT INTO AND ALONG RAY NKONYENI RD, PROCEED WITH RAY NKONYENI RD, AT THE TRAFFIC CIRCLE YIELD LEFT, PROCEED INTO AND ALONG D2125 WHICH BECOMES P482, PROCEED WITH P482, TURN RIGHT INTO AND ALONG BUSHYVALE RD, TURN LEFT INTO AND ALONG BOBBY LOCK, TURN RIGHT INTO AND ALONG TEDDER AVE AND BACK PICK UP AND DROP OFF EN ROUTE TURN LEFT INTO AND ALONG LOUIS BOTHA AVE, TURN RIGHT INTO AND ALONG BOBBY LOCK, TURN RIGHT INTO AND ALONG RODSEYLDT ST, PASS SEASLOPE PICK UP AND DROP OFF AT SEASLOPE PROCEED WITH WARTSKI DR PICK UP AND DROP OFF NEXT TO MARGATE HOSPITAL AND SHOPRITE CHECKERS - TURN RIGHT INTO AND ALONG R620 ( MARINE DR ) PICK UP AND DROP OFF NEXT TO PICK N PAY TURN LEFT INTO MARGATE / EMOYENI TAXI RANK.

**RETURN JOURNEY** 

RETURN TO GAMALAKHE TOWNSHIP GENERALLY ALONG THE FORWARD ROUTE IN REVERSE.

## 12.13 KZPRERC2740827 - 1.2 GAMALAKHE TO PORT SHEPSTONE / SHELLY BEACH

FORWARD ROUTE

FROM GAMALAKHE TOWNSHIP, PROCEED STRAIGHT TO ST MICHAEL'S USING KNOX GORE RD, TURN LEFT INTO AND ALONG MARINE DR, PROCEED WITH R620 PICK UP AND DROP OFF ALONG R620 TURN RIGHT INTO AND ALONG R102, TURN LEFT INTO AND ALONG BAZLEY ST PICK UP AND DROP OFF NEXT TO PORT SHEPSTONE HIGH SCHOOL, PORT SHEPSTONE HOSPITAL, HIBISCUS HOSPITAL, TURN RIGHT INTO AND ALONG CONNOR ST, TURN LEFT INTO AND ALONG REYNOLDT ST, TURN LEFT INTO AND ALONG DENNIS SHEPSTONE ST PICK UP AND DROP OFF NEXT TO PORT SHEPSTONE JUNIOR / SENIOR PRIMARY, SUID NATAL HIGH SCHOOL RETURN AND TURN LEFT INTO AND ALONG RYDER ST PICK UP AND DROP OFF NEXT TO SHOPRITE AND TOTAL GARAGE TURN LEFT INTO AND ALONG ESCOMBE ST / NELSON MANDELA DR, TURN RIGHT INTO PORT SHEPSTONE TAXI RANK.

RETURN JOURNEY

RETURN TO GAMALAKHE TOWNSHIP GENERALLY ALONG THE FORWARD ROUTE IN REVERSE

## 12.14 KZPRERC2740876 - 1.3 GAMALAKHE TO PORT SHEPSTONE

FORWARD ROUTE

FROM APPROVED TAXI RANK IN GAMALAKHE, TURN RIGHT INTO AND ALONG RAY NKONYENI RD, ( D916) PICK UP AND DROP OFF AT LNKULU, EMGOLOMBENI, NSANGWINI, MADLALA, OKHALWENI, THAFENI, QINABOUT, MSIKABA, RETURN AND PROCEED INTO AND ALONG D916, TURN LEFT INTO AND ALONG L1025 AND BACK TO D916, AT THE TRAFFIC CIRCLE YIELD LEFT, PROCEED INTO AND ALONG D2125, WHICH BECOMES P482, TURN LEFT INTO AND ALONG P200 PICK UP AND DROP OFF EN ROUTE TURN RIGHT INTO AND ALONG N2, TURN LEFT INTO AND ALONG MAIN HARDING RD (P196) TURN LEFT INTO PORT SHEPSTONE TAXI RANK.

RETURN JOURNEY

RETURN TO GAMALAKHE TOWNSHIP GENERALLY ALONG THE FORWARD ROUTE IN REVERSE.

## 12.15 KZPRERC2740925 - 1.4 GAMALAKHE TO PORT SHEPSTONE

FORWARD ROUTE

FROM APPROVED TAXI RANK IN GAMALAKHE, TURN LEFT INTO AND ALONG RAY NKONYENI RD ( D916), AT THE TRAFFIC CIRCLE YIELD LEFT, PROCEED TO D2125 WHICH BECOMES P482, PROCEED TO LAMALIA, TURN LEFT INTO AND ALONG BUSHYVALE RD PICK UP AND DROP OFF EN ROUTE PROCEED WITH BUSHYVALE RD, TURN LEFT INTO AND ALONG N2 AND BACK PICK UP AND DROP OFF NEXT TO MERLEWOOD SECONDARY, HLANGANANI PRIMARY / MERLEWOOD PRE- PRIMARY, MARBURG SECONDARY, MARBURG PRIMARY, RA ENGAR PRIMARY, JAI HIND PRIMARY TURN LEFT INTO AND ALONG UMZIMKHULU SUGAR MILL RD (P464), TURN RIGHT INTO AND ALONG PELICAN / ALBERSVILLE RD PICK UP AND DROP OFF NEXT TO JAI HIND AND PORT SHEPSTONE SECONDARY PROCEED WITH ALBERSVILLE RD, TURN RIGHT INTO AND ALONG MBANGO VALLEY RD AND BACK PICK UP AND DROP OFF NEXT TO PORT SHEPSTONE PRIMARY - TURN RIGHT INTO AND ALONG MEMORIAL / REYNOLDT ST, TURN RIGHT INTO AND ALONG DENNIS SHEPSTONE ST - PICK UP AND DROP OFF NEXT TO PORT SHEPSTONE JUNIOR / SENIOR PRIMARY, SUID - NATAL HIGH SCHOOL - RETURN AND TURN LEFT INTO AND ALONG RYDER ST, PROCEED INTO PORT SHEPSTONE TAXI RANK.

RETURN JOURNEY

RETURN TO GAMALAKHE TOWNSHIP GENERALLY ALONG THE FORWARD ROUTE IN REVERSE.



LGKZNG11-2023-JUN

**REGION: ALL** 

## 12.16 KZPRERC2740974 - 1, 5 GAMALAKHE TO MARGATE / IZOTSHA / IVUNGU /ST MICHAELS / SHELLY BEACH

#### FORWARD ROUTE

FROM APPROVED TAXI RANK IN GAMALAKHE, TURN RIGHT INTO AND ALONG D916 - PICK UP COMMUTERS AT LNKULU, GUGULETHU, EMQOLOMBENI, NSANGWINI, QINABOUT, ESIGEDLENI, KWAXABA, KWAMADLALA USING D916, RETURN AND TURN LEFT INTO AND ALONG L1025 PICK UP COMMUTERS AT MSIKABA, TURN RIGHT ONTO P55, TURN RIGHT ONTO P562, PROCEED TO MARGATE / EXT 3, 7 & 8 OR ALTERNATIVELY FROM D916 PROCEED ONTO D21251 / P482, TURN LEFT ONTO P200 PICK UP AND DROP OFF EN ROUTE TURN RIGHT ONTO R39 / P55 / LZOTSHA RD, TURN RIGHT INTO AND ALONG R620 / MARINE DR, OR ALTERNATIVELY FROM LZOTSHA PROCEED WITH P200, TURN RIGHT INTO AND ALONG N2, TURN LEFT INTO AND ALONG R996 PICK UP AND DROP OFF EN ROUTE TURN RIGHT ONTO R102, TURN LEFT ONTO R620 – PICK UP AND DROP OFF EN ROUTE PROCEED TO SHELLY BEACH PICK UP AND DROP OFF OPPOSITE ESKOM, SURF BAY, ST MICHAEL'S, LVUNGU, MANABA TURN LEFT ONTO MARINE DR, TURN RIGHT INTO AND ALONG UPLANDS / ERASMUS RD PICK UP AND DROP OFF POSITE OLD PRICE AND PRIDE, MARGATE POLICE STATION, PICK N PAY, CHECKERS, MARGATE PRIVATE HOSPITAL - PROCEED ONTO WARTSKI / LAWENSKI DR - TURN LEFT ONTO ROOSEVELDT / TEDDER / JELLICOE AVE, TURN RIGHT ONTO LINKS RD, TURN LEFT ONTO BOBBY LOCKE, TURN LEFT ONTO LOUIS BOTHA AVE, TURN RIGHT ONTO LAWENSKI / WARTSKI DR, R820, TURN LEFT INTO MARGATE / EMOYENI TAXI RANK.

RETURN JOURNEY

RETURN TO GAMALAKHE TOWNSHIP GENERALLY ALONG THE FORWARD ROUTE IN REVERSE USING MAINLY R620, R102, P196, P200 AND P482 / D2125 AND D916.

#### 12.17 KZPRERC2741366 - 1.1 GAMALAKHE TO PORT SHEPSTONE

#### FORWARD JOURNEY

FROM APPROVED TAXI RANK IN GAMALAKHE, TURN LEFT INTO AND ALONG RAY NKONYENI ROAD ( 0916 PROCEED WITH RAY NKONYENI ROAD, AT TRAFFIC CIRCLE, YIELD LEFT, PROCEED INTO AND ALONG D2125 OR ALTERNATIVELY, FROM APPROVED TAXI RANK IN GAMALAKHE TOWNSHIP, TURN RIGHT INTO AND ALONG RAY NKONYENI ROAD, TURN RIGHT INTO AND ALONG 11025 — PICK UP AND DROP OFF EN ROUTE — PROCEED WITH L 1025, RETURN AND TURN LEFT INTO AND ALONG 02125, WHICH BECOMES P482, PROCEED WITH P482, TURN LEFT INTO AND ALONG P200 — PICK UP AND DROP OFF NEXT TO IZOTSHA PRIMARY — PROCEED WITH P200 — PICK UP AND DROP OFF ALONG P200 EG IZOTSHA, EMNQAMULEZWENI, SKOGHEIM — TURN LEFT INTO AND ALONG N2 — PICK UP AND DROP OFF NEXT TO MERLEWOOD SECONDARY — PROCEED WITH N2 — PICK UP AND DROP OFF NEXT TO HLANGANANI PRIMARY — RETURN TO N2 AND TURN LEFT INTO AND ALONG PALM DR. TURN LEFT INTO AND ALONG WATTLE DR, TURN RIGHT INTO AND ALONG PINE ST — PICK UP AND DROP OFF NEXT TO MERLEWOOD PRIMARY AND MERLEWOOD PRE-PRIMARY — RETURN TO WATTLE DR, TURN LEFT INTO AND ALONG PALM DR, N2, PROCEED TO MARBURG — PICK UP AND DROP OFF EN ROUTE — TURN LEFT INTO AND ALONG N2, P196 (MAIN HARDING RD) — PICK UP AND DROP OFF EN ROUTE — TURN LEFT INTO AND ALONG N2, P196 (MAIN HARDING RD) — PICK UP AND DROP OFF EN ROUTE — PROCEED WITH P196, TURN LEFT INTO AND ALONG SLIPWAY ST, TURN RIGHT INTO PORT SHEPSTONE TAXI RANK

## RETURN JOURNEY

FROM APPROVED TAXI RANK IN PORT SHEPSTONE, TURN LEFT INTO AND ALONG SLIPWAY ST, TURN RIGHT INTO AND ALONG P196 (MAIN HARDING RD TURN RIGHT INTO AND ALONG N2 — PICK UP AND DROP OFF NEXT TO MERLEWOOD SECONDARY — PROCEED WITH N2 — PICK UP AND DROP OFF NEXT TO HLANGANANI PRIMARY — RETURN INTO AND ALONG N2, TURN LEFT INTO AND ALONG PALM DR, WATTLE OR, TURN RIGHT INTO AND ALONG PINE ST— PICK UP AND DROP OFF NEXT TO MERLEWOOD PRIMARY AND MERLEWOOD PRE — PRIMARY, RETURN AND TURN LEFT INTO AND ALONG WATTLE DR, PALM DR, N2, AT MARBURG TURN RIGHT INTO AND ALONG P200 — PICK UP AND DROP OFF ALONG P200 — PROCEED INTO AND ALONG P200, TURN RIGHT INTO AND ALONG P482, PROCEED TO D2125 / RAY NKONYENI ROAD, TURN RIGHT INTO AND ALONG LL 025, PROCEED WITH LL 025 PICK UP AND DROP OFF ALONG 1.41025 — RETURN AND TURN RIGHT INTO AND ALONG D16, TURN LEFT INTO AND ALONG DL 089 — PICK UP AND DROP OFF ALONG DL 089 — RETURN AND TURN LEFT INTO AND ALONG D916, TURN RIGHT INTO AND ALONG A2413, A2410, A2409, A2408, A2407 — PICK UP AND DROP OFF EN ROUTE

## 12.18 KZPRERC2741366/1 - 1.1 GAMALAKHE TO PORT SHEPSTONE

## ALTERNATE ROUTE 1

FROM APPROVED TAXI RANK IN GAMALAKHE, FOLLOW ROUTE AS PER 1.1 ABOVE UP TO SKOGHEIM, TURN RIGHT INTO AND ALONG D440 TO CRESTON COLLEGE — PICK UP AND DROP OFF ALONG D440 — TURN LEFT INTO AND ALONG MARINE DR PICK UP AND DROP OFF ALONG R620 — TURN RIGHT INTO AND ALONG RI 02, TURN LEFT INTO AND ALONG BAZLEY ST — PICK UP AND DROP OFF NEXT TO PORT SHEPSTONE HOSPITAL — RETURN INTO AND ALONG BAZLEY ST — TURN RIGHT INTO AND ALONG CONNOR ST, TURN LEFT INTO AND ALONG REYNOLDT ST, TURN LEFT INTO AND ALONG DENNIS SHEPSTONE ST — PICK UP AND DROP OFF NEXT TO PORT SHEPSTONE JUNIOR / SENIOR PRIMARY — PROCEED WITH DENNIS SHEPSTONE ST, TURN LEFT INTO AND ALONG VOORTREKKER ST — PICK UP AND DROP NEXT TO SUID — NATAL HIGH SCHOOL —RETURN AND TURN LEFT INTO AND ALONG DENNIS SHEPSTONE ST, TURN LEFT INTO AND ALONG RYDER ST — PICK UP AND DROP OFF NEXT TO SHOPRITE AND TOTAL GARAGE, PROCEED INTO PORT SHEPSTONE TAXI RANK.

RETURN JOURNEY

RETURN TO GAMALAKHE TOWNSHIP GENERALLY ALONG THE FORWARD ROUTE IN REVERSE.

## 12.19 KZPRERC2741366/2 - 1.1 GAMALAKHE TO PORT SHEPSTONE

## ALTERNATE ROUTE 2

FROM APPROVED TAXI RANK IN GAMALAKHE, FOLLOW ROUTE AS PER 1.1 ABOVE UP TO MARBURG, PROCEED INTO AND ALONG P464, PROCEED TO WHITE CITY — PICK UP AND DROP OFF REXT TO COVENANT CHURCH — PROCEED INTO AND ALONG STRELITZIARD ST — PICK UP AND DROP OFF EN ROUTE — RETURN TO WHITE CITY, CROSS P464 AND JOIN PELICAN ST, TURN RIGHT ONTO ALBERSVILLE RD — PICK UP AND DROP OFF NEXT JAI HIND AND PORT SHEPSTONE SECONDARY — PROCEED WITH ALBERSVILLE RD, TURN LEFT INTO AND ALONG MEMORIAL / REYNOLDT ST, TURN RIGHT INTO AND ALONG RYDER ST INTO PORT SHEPSTONE TAXI RANK

OR

## ALTERNATIVELY

FROM APPROVED TAXI RANK IN GAMALAKHE FOLLOW ROUTE AS PER 1.1 ABOVE UP TO SKOGHEIM, TURN LEFT INTO AND ALONG D247, DL 014—
PICK UP AND DROP OFF EN ROUTE— PROCEED WITH DL 014 AND TURN RIGHT INTO AND ALONG N2— PICK UP AND DROP OFF EN ROUTE— TURN
LEFT INTO AND ALONG PL 96, TURN LEFT INTO AND ALONG SLIPWAY ST, TURN RIGHT INTO PORT SHEPSTONE TAXI RANK.

## RETURN JOURNEY

RETURN TO GAMALAKHE TOWNSHIP GENERALLY ALONG THE FORWARD ROUTE IN REVERSE



LGKZNG11-2023-JUN

**REGION: ALL** 

## 12.20 KZPRERC2741366/3 - 1.1 GAMALAKHE TO PORT SHEPSTONE

#### ALTERNATE ROUTE 3

FROM APPROVED TAXI RANK IN GAMALAKHE TOWNSHIP, FOLLOW ROUTE AS PER 1.1 ABOVE UP TO IZOTSHA,
TURN RIGHT INTO AND ALONG P55, TURN RIGHT ONTO ROUND -- ABOUT, TURN LEFT ONTO SOUTH COAST TOYOTA — PICK UP AND DROP OFF NEXT
TO SOUTH COAST TOYOTA — RETURN ONTO ROUND — ABOUT, TURN RIGHT INTO AND ALONG P55 — PICK UP AND DROP OFF EN ROUTE — TURN
LEFT INTO AND ALONG R620, TURN LEFT INTO AND ALONG UP AND DROP OFF EN ROUTE
-- TURN LEFT INTO AND ALONG ENTERPROSE / LALA RD, TURN RIGHT INTO AND ALONG RANGE RD, LALA RD, ALESUND RD PICK UP AND DROP OFF
NEXT TO RADIO SUNNY SOUTH, UGU MUNICIPALITY DISASTER MANAGEMENT CENTRE -- PROCEED WITH N2, TURN LEFT INTO AND ALONG QUARRY
RD, JOIN MITCHELL DR, PROCEED INTO AND ALONG DENNIS SHEPSTONE ST, TURN LEFT INTO AND ALONG RYDER ST, PROCEED INTO PORT
SHEPSTONE TAXI RANK

OR

#### ALTERNATIVELY

FROM APPROVED TAXI RANK IN GAMALAKHE FOLLOW ROUTE AS PER 1.1 UP TO D916, TURN RIGHT INTO AND ALONG LL 025 — PICK UP AND DROP OFF ALONG LL 025 — TURN RIGHT INTO AND ALONG P55, PROCEED WITH P55 AND TURN LEFT INTO AND ALONG P200, TURN RIGHT INTO AND ALONG N2 — PICK UP AND DROP OFFEN ROUTE — TURN LEFT INTO AND ALONG MAIN HARDING RD — PICK UP AND DROP OFF ALONG P 196, TURN LEFT INTO AND ALONG SLIPWAY ST, TURN RIGHT INTO PORT SHEPSTONE TAXI RANK.

RETURN JOURNEY

FROM APPROVED TAXI RANK IN PORT SHEPSTONE RETURN TO GAMALAKHE TOWNSHIP GENERALLY ALONG THE FORWARD ROUTE IN REVERSE.

#### 12.21 KZPRERC2741366/4 - 1.1 GAMALAKHE TO PORT SHEPSTONE

#### ALTERNATE ROUTE 4

FROM APPROVED TAXI RANK IN GAMALAKHE, FOLLOW ROUTE AS PER 1.1 ABOVE UP TO IZOTSHA, TURN RIGHT INTO AND ALONG P55, TURN LEFT INTO AND ALONG ROBIN RD / STRELITZIA RD / JACARANDA RD, PROCEED INTO AND ALONG STOTT ST, TURN LEFT INTO AND ALONG R620 — PICK UP AND DROP OFF ALONG R620 - TURN LEFT INTO AND ALONG B620 - PICK UP AND DROP OFF ALONG REAVENDED IN 57, KING HARON RD 5, R620, R102 — PICK UP AND DROP OFF NEXT TO PORT SHEPSTONE COUNTRY CLUB — TURN LEFT INTO AND ALONG ABINGDON ST — PICK UP AND DROP OFF NEXT TO SPAR SUPERMARKET AND ALONG ABINGDON ST - RETURN AND TURN RIGHT INTO AND ALONG ABINGDON ST - RETURN AND TURN RIGHT INTO AND ALONG MICHWOOD RD, TURN RIGHT INTO AND ALONG MICHWOOD ROBED AND TURN RIGHT INTO AND ALONG COMMERCIAL RD, PROCEED AND TURN LEFT INTO AND ALONG RICH INTO AND ALONG SHOOTER'S HILL — PICK UP AND DROP OFF ALONG PROCEED WITH P464, TURN LEFT ONTO PELICAN ST, TURN RIGHT INTO AND ALONG ALBERSVILLE RD — PICK UP AND DROP OFF ALONG PER ALONG ALBERSVILLE RD — PICK UP AND DROP OFF ALONG ALBERSVILLE RD — PICK UP AND DROP OFF ALONG RICH INTO AND ALONG RESSVILLE RD — PICK UP AND DROP OFF ALONG RICH INTO AND ALONG RESSVILLE RD — PICK UP AND DROP OFF ALONG RESSVILLE RD — PICK UP AND DROP OFF ALONG RESSVILLE RD — PICK UP AND DROP OFF ALONG RESSVILLE RD — PICK UP AND DROP OFF ALONG RESSVILLE RD — PICK UP AND DROP OFF ALONG RESSVILLE RD — PICK UP AND DROP OFF ALONG RESSVILLE RD — PICK UP AND DROP OFF ALONG RESSVILLE RD — PICK UP AND DROP OFF ALONG RESSVILLE RD — PICK UP AND DROP OFF ALONG RESSVILLE RD — PICK UP AND DROP OFF ALONG RESSVILLE RD — PICK UP AND DROP OFF ALONG RESSVILLE RD — PICK UP AND DROP OFF ALONG RESSVILLE RD — PICK UP AND DROP OFF ALONG RESSVILLE RD — PICK UP AND DROP OFF ALONG RESSVIL

RETURN JOURNEY

FROM PORT SHEPSTONE TAXI RANK RETURN TO GAMALAKHE TOWNSHIP GENERALLY ALONG THE FORWARD. ROUTE IN REVERSE.

## 12.22 KZPRERC2741366/5 - 1.1 GAMALAKHE TO PORT SHEPSTONE

## ALTERNATE ROUTE 5

FROM APPROVED TAXI RANK IN GAMALAKHE TOWNSHIP, FOLLOW ROUTE AS PER 1.1 ABOVE UP TO IZOTSHA, TURN RIGHT INTO AND ALONG P55, PROCEED WITH P55, TURN LEFT INTO AND ALONG R61, EXIT FREEWAY AT MARBURG, TURN LEFT INTO AND ALONG N2, TURN LEFT INTO AND ALONG PROTEA ST, CROSS P464, PROCEED INTO AND ALONG DAIRY ST, TURN RIGHT INTO AND ALONG FRIESLAND DR, TURN LEFT INTO AND ALONG OCEAN VIEW TO RA ENGAR PRIMARY — PICK UP AND DROP OFF EN ROUTE — RETURN AND TURN LEFT INTO AND ALONG CRESCENT ST, CROSS P464, TURN LEFT INTO AND ALONG DEEP VALE RD / ANDREASON ST — PICK UP AND DROP OFF ALONG ANDREASON ST — TURN RIGHT INTO AND ALONG MEMORIAL ST / REYNOLDT ST / P196 / MANDELA EXTENSION AND RYDER ST INTO PORT SHEPSTONE TAXI RANK.

RETURN JOURNEY

RETURN TO GAMALAKHE TOWNSHIP GENERALLY ALONG THE FORWARD ROUTE IN REVERSE.

## 12.23 KZPRERC2742493 - 1.4 GAMALAKHE TO MARGATE

## ALTERNATE ROUTE 1

## FORWARD JOURNEY

FROM APPROVED TAXI RANK IN GAMALAKHE, FOLLOW ROUTE AS PER 1.4 ABOVE UP TO D916, TURN LEFT INTO AND ALONG D1089, RETURN AND TURN LEFT INTO AND ALONG D916 — PICK UP AND DROP OFF AT GUGULETHU, SANGWENI, OKHALWENI, ENSANGWINI,EMQOLOMBENI, AND KWAMADLALA — TURN RIGHT INTO AND ALONG A2407, A2408, A2409, A2410, AND A2413, RETURN AND PROCEED INTO AND ALONG D916, TURN LEFT INTO AND ALONG L1025 — PICK UP AND DROP OFF EN ROUTE PROCEED AND TURN RIGHT INTO AND ALONG P55, R620 PICK UP AND DROP OFF ALONG R620, TURN LEFT INTO AND ALONG MARINE DR — TURN RIGHT INTO AND ALONG UPLANDS / ERASMUS ST— PICK UP AND DROP OFF NEXT TO PAVILLION AND MARGATE POLICE STATION — TURN LEFT INTO AND ALONG R620, TURN LEFT INTO EMCYENI TAXI RANK OR ALTERNATIVELY FROM APPROVED TAXI RANK IN GAMALAKHE, FOLLOW ROUTE AS PER 1.4 ABOVE UP TO P55 (SOUTH COAST MALL), TURN LIGHT INTO AND ALONG BUCKINGHAM RD, TURN LEFT INTO AND ALONG MITCHELL / GREY / QUEEN ST, TURN RIGHT INTO AND ALONG BUCKINGHAM RD, TURN LIEFT INTO AND ALONG R620 — PICK UP AND DROP OFF ALONG R620 PROCEED WITH R620, TURN LEFT INTO EMOYENI TAXI RANK

RETURN JOURNEY

RETURN TO GAMALAKHE GENERALLY ALONG THE FORWARD ROUTE IN REVERSE



LGKZNG11-2023-JUN

**REGION: ALL** 

KZPRERC2742493/2 - 1.4 GAMALAKHE TO MARGATE 12.24

ALTERNATE ROUTE 3

FORWARD JOURNEY

FROM APPROVED TAXI RANK IN GAMALAKHE, FOLLOW ROUTE AS PER ROUTE 1.4 ABOVE UP TO LAMALIA, TURN RIGHT INTO AND ALONG P200, TURN LEFT INTO AND ALONG WINGATE AVE, TURN RIGHT INTO AND ALONG ALEXANDER AVE, TURN RIGHT INTO AND ALONG JELLICOE / TEDDER AVE — PICK UP AND DROP OFF EN ROUTE — TURN LEFT INTO AND ALONG PETER RD, TURN RIGHT INTO AND ALONG CHRISTOPHER RD, TURN RIGHT INTO AND ALONG BONZAIER ST 20, TURN RIGHT INTO AND ALONG FREDERICK RD 79, 49, 26, TURN LEFT INTO AND ALONG VAN RIEBEECK ST 51, 94, TURN LEFT INTO AND ALONG LOUIS BOTHA 8 TO LEONARD RD 53, TURN LEFT INTO AND ALONG SHEPSTONE AVE — PICK UP AND DROP OFF NEXT TO SEASLOPE, MARGATE SPORT'S SCHOOL — TURN LEFT INTO AND ALONG LAWENSKI DR, TURN RIGHT INTO AND ALONG O'RELLY RD, TURN LEFT INTO AND ALONG HARCOURT ST, TURN LEFT INTO AND ALONG RRUGER RD, TURN LEFT INTO AND ALONG BROWN'S RD, AND BACK TURN RIGHT INTO AND ALONG STEYNS RD, PROCEED TO MOURANTE RD, TURN RIGHT INTO AND ALONG HARCOURT ST, TURN RIGHT INTO AND ALONG O'REILLY RD, TURN RIGHT INTO AND ALONG WARTSKI / LAWENSKI DR 63, TURN RIGHT INTO AND ALONG WINDSOR AVE 1 TO ELGIN PL. CARILSE CRESS, TURN RIGHT INTO AND ALONG URNBULR RD — PICK UP AND DROP OFF EN ROUTE — CROSS R620 AND JOIN NATIONAL RD 197, 185 TO MARINE DR 197, 180, TURN LEFT INTO AND ALONG HOMESTEAD RD, TURN LEFT INTO AND ALONG CHEILLY RD, TURN LEFT INTO AND ALONG CHEILLY RD, TURN LEFT INTO AND ALONG HOMESTEAD RD, TURN LEFT INTO AND ALONG CHERCHILL RD 60, TURN LEFT INTO AND ALONG ERASMUS RD 5, 45, TURN LEFT INTO AND ALONG R820 — PICK UP AND DROP OFF PICK TO PROVEN IT TO PMOYEN IT AND RALONG BRASMUS RD 5, 45, TURN LEFT INTO AND ALONG R820 — PICK UP AND DROP OFF PICK TO PROVEN IT TO PMOYEN IT AND ALONG ERASMUS RD 5, 45, TURN LEFT INTO AND ALONG R820 — PICK UP AND DROP OFF PICK TO PROVEN IT TO PMOYEN IT AND ALONG ERASMUS RD 5, 45, TURN LEFT INTO AND ALONG REASMUS RD 5, 45, TURN LEFT INTO AND ALONG REASMUS RD 5, 45, TURN LEFT INTO AND ALONG REASMUS RD 5, 45, TURN LEFT INTO AND ALONG REASMUS RD 5, 45, TURN LEFT INTO AND ALONG REASMUS RD 5, 45, TURN R620 — PICK UP AND DROP OFF NEXT TO PICK N PAY — TURN LEFT INTO EMOYENI TAXI RANK.

RETURN ROUTE

RETURN TO GAMALAKHE GENERALLY ALONG THE FORWARD ROUTE IN REVERSE.

12.25 KZPRERC2742493/3 - 1.4 GAMALAKHE TO MARGATE

ALTERNATE BOUTE 4

FORWARD JOURNEY

FROM APPROVED TAXI RANK IN GAMALAKHE, FOLLOW ROUTE AS PER ROUTE 1.4 UP TO LAMALIA, TURN RIGHT INTO AND ALONG P200, TURN RIGHT INTO AND ALONG P520, TURN RIGHT INTO AND ALONG P520, TURN RIGHT INTO AND ALONG P520, TURN RIGHT INTO AND ALONG D337, P520, TURN RIGHT INTO AND ALONG P200, TURN LEFT INTO AND ALONG BOBBY LOCK, TURN LEFT ONTO LINKS RD / TEDDER AVE, PROCEED AND TURN LEFT ONTO ALEXANDER AVE, TURN RIGHT ONTO WINGATE AVE, TURN LEFT ONTO QUARRY RD — PICK UP AND DROP OFF AT EXTENSION 8 — RETURN AND TURN LEFT INTO AND ALONG SEASLOPE RD, TURN RIGHT ONTO R620 — PICK UP AND DROP OFF ALONG R620 - TURN LEFT INTO AND ALONG MARINE DR— PICK UP AND DROP OFF EN ROUTE — TURN RIGHT ONTO UPLANDS / ERASMUS RD — PICK UP AND DROP OFF NEXT TO PAVILLION AND MARGATE POLICE STATION — TURN LEFT INTO AND ALONG R620 — PICK UP AND DROP OFF NEXT TO PICK N PAY — TURN LEFT INTO EMOYENI TAXI RANK.

RETURN JOURNEY

RETURN TO EXT 3 & 7, KWANOSITHA AND GAMALAKHE GENERALLY ALONG THE FORWARD ROUTE IN REVERSE.

12.26 KZPRERC2742493/4 - 1.4 GAMALAKHE TO MARGATE

ALTERNATE ROUTE 5

FROM GAMALAKHE TAXI RANK, FOLLOW ROUTE AS PER 1.4 UP TO LAMALIA, TURN RIGHT ONTO AND ALONG P200, PICK UP AND DROP OFF NEXT TO LUSTRE PLATING, EZINSIMBINI, AND CHRISTIAN COLLEGE TURN LEFT INTO AND ALONG PIONEER RD / TOMLEY RD / KEMBLE RD, PROCEED TO PIONEER RD, TURN LEFT INTO AND ALONG JULIA RD, TURN RIGHT INTO AND ALONG JOHN CRANE RD, TURN LEFT INTO AND ALONG CAPTAIN DAVIES RD, TURN RIGHT INTO AND ALONG HALSTERD RD, TURN LEFT INTO AND ALONG SETTLERS RD, RETURN TO CAPTAIN DAVIES RD, TURN RIGHT INTO AND ALONG HALSTERD RD, TURN LEFT INTO AND ALONG TO CHIDDINGSTONE RD, RETURN TO PONDEER RD, TURN LIGHT INTO AND ALONG JOHN CAVE RD — PICK UP AND DROP OFF EN ROUTE — PROCEIT OF CHIDDINGSTONE RD, RETURN TO PIONEER RD, TURN LEFT INTO AND ALONG P35 - PICK UP AND DROP OFF EN ROUTE - PROCEED AND TURN RIGHT INTO AND ALONG P200, TURN LEFT INTO AND ALONG R620 / MARINE DR. PROCEED TO MARGATE TAXI RANK. - PROCEED

RETURN TO GAMALAKHE GENERALLY ALONG THE FORWARD ROUTE IN REVERSE

12.27 KZPRERC2742591 - 1.2 GAMALAKHE TO PORT SHEPSTONE

FORWARD JOURNEY

FROM APPROVED TAXI RANK IN GAMALAKHE, TURN RIGHT INTO AND ALONG RAY NKONYENI ROAD / S MAVUNDLA RD — PICK UP AND DROP OFF EN ROUTE PROCEED TO MZOBE RD, TURN LEFT INTO AND ALONG D337, P520, P200, TURN RIGHT INTO AND ALONG WINGATE AVENUE, TURN LEFT INTO AND ALONG QUARRY RD — PICK UP AND DROP OFF EN ROUTE — RETURN AND TURN LEFT INTO AND ALONG QUARRY RD — PICK UP AND DROP OFF EN ROUTE — RETURN AND PROCEED WITH QUARRY RD, TURN LEFT INTO AND ALONG SEASLOPE RD / WINGATE AVENUE / R61, EXIT TURN RIGHT INTO AND ALONG LEPT INTO AND ALONG SLIPWAY ST, TURN RIGHT INTO PORT SHEPSTONE TAXI RANK OR ALTERNATIVELY FOLLOW ROUTE AS PER 1.2 ABOVE UP TO QUARRY RD, TURN RIGHT INTO AND ALONG SLIPWAY ST, TURN RIGHT INTO PORT SHEPSTONE TAXI RANK OR ALTERNATIVELY FOLLOW ROUTE AS PER 1.2 ABOVE UP TO QUARRY RD, TURN RIGHT INTO AND ALONG WINGATE AVENUE, TURN LEFT INTO AND ALONG ALEXANDER AVENUE, TURN RIGHT INTO AND ALONG JELLICOE / TEDDER AVENUE PICK UP AND DROP OFF EN ROUTE — TURN LEFT INTO AND ALONG ALEXANDER AVENUE, TURN RIGHT INTO AND ALONG SELLICOE / TEDDER AVENUE PICK UP AND DROP OFF EN REXT TO MIDDLE SCHOOL — TURN LEFT INTO AND ALONG LOUIS BOTHA AVENUE, TURN RIGHT INTO AND ALONG WARTSKI / LAWENSKI DR, PROCEED WITH WARTSKI DR — PICK UP AND DROP OFF NEXT TO MARGATE POLICE STATION AND PAVILLION — TURN LEFT INTO AND ALONG WARTSKI / LAWENSKI DR, PICK UP AND DROP OFF NEXT TO MARGATE POLICE STATION AND PAVILLION — TURN LEFT INTO AND ALONG DREAD OFF NEXT TO MAD ALONG R620 — PICK UP AND DROP OFF NEXT TO SOUTH COAST TOYOTA — RETURN AND TURN RIGHT INTO AND ALONG R620 — TURN LEFT INTO AND ALONG R620 — PICK UP AND DROP OFF NEXT TO SOUTH COAST TO YOTA — RETURN AND TURN RIGHT INTO AND ALONG R620 — TURN RIGHT INTO AND ALONG R620 — PICK UP AND DROP OFF NEXT TO PICK UP AND ALONG R102 — PICK UP AND DROP OFF NEXT TO PICK UP AND ALONG R102 — TURN LEFT INTO



LGKZNG11-2023-JUN

**REGION: ALL** 

KZPRERC2742689 - 1.2 PORT SHEPSTONE TO GAMALAKHE 12.28

#### RETURN JOURNEY

FROM APPROVED TAXI RANK IN PORT SHEPSTONE, PICK UP COMMUTERS HEADING TO OSLO BEACH, SOUTH COAST MALL, SOUTH COAST TOYOTA, SHELLY BEACH, ST MICHAEL'S, UVONGO, MANABA, MARGATE, MARGATE EXT 3, 7 & 8 KWANOSITHA AND GAMALAKHE, TURN LEFT INTO AND ALONG SHELLY BEACH, ST MICHAEL'S, UVONGO, MANABA, MARGATE, MARGATE EXT 3, 7 & 8 KWANOSITHA AND GAMALAKHE, TURN LEFT INTO AND ALONG SLIPWAY ST, TURN LEFT INTO AND ALONG NELSON MANDELA DR, TURN RIGHT INTO AND ALONG AIKEN ST, TURN RIGHT INTO AND ALONG R102 — PICK UP AND DROP OFF ALONG R620 — TURN LEFT INTO AND ALONG R620, PROCEED WITH R620 — PICK UP AND DROP OFF ALONG R620 — TURN RIGHT INTO AND ALONG P55 — PICK UP AND DROP OFF NEXT TO SOUTH COAST TOYOTA — RETURN AND TURN RIGHT INTO AND ALONG P55 — PICK UP AND DROP OFF NEXT TO SOUTH COAST MALL — TURN RIGHT INTO AND ALONG R620, PROCEED WITH R620 PICK UP AND DROP OFF ALONG R620 — TURN LEFT INTO AND ALONG MARINE DR, TURN RIGHT INTO AND ALONG UPLANDS RD / ERASMUS ST PICK UP AND DROP OFF NEXT TO MARGATE POLICE STATION, PAVILLION — PROCEED TO WARTSKI / LAWENSKI DR, TURN LEFT INTO AND ALONG ROOSEVELDT ST, TURN RIGHT INTO AND ALONG TEDDER / JELLICOE AVENUE, TURN LEFT INTO AND ALONG ALEXANDER AVENUE, TURN RIGHT INTO AND ALONG WINGATE AVENUE OR ALTERNATIVELY FROM P/SHEPSTONE T/RANK TURN RIGHT ONTO MAIN HARDING RD, TURN RIGHT INTO AND ALONG WINGATE AVENUE OR ALTERNATIVELY FROM P/SHEPSTONE T/RANK TURN RIGHT ONTO MAIN HARDING RD, TURN RIGHT ONTO WINGATE RD, RETURN TO PORT SHEPSTONE OR PROCEED INTO AND ALONG P200, TURN RIGHT INTO AND ALONG P200, TURN RIGHT INTO AND SMAVUNDLA RD INTO GAMALAKHE TOWNSHIP. GAMALAKHE TOWNSHIP

#### 12.29 KZPRERC2742738 - 1.3 GAMALAKHE TO PORT SHEPSTONE

#### FORWARD JOURNEY

FROM APPROVED TAXI RANK IN GAMALAKHE, TURN LEFT INTO AND ALONG RAY NKONYENI ROAD, PROCEED TO TRAFFIC CIRCLE, YIELD LEFT, PROCEED TO D2125 WHICH BECOMES P482, PROCEED TO LAMALIA, TURN RIGHT INTO AND ALONG P200, TURN LEFT INTO AND ALONG WINGATE AVENUE / QUARRY RD — PICK UP AND DROP OFF AT EXTENSION 8 — RETURN AND TURN LEFT INTO AND ALONG WINGATE AVENUE / SEASLOPE RD, JOIN R61, EXIT FREEWAY AT MARBURG, TURN LEFT INTO AND ALONG N2, TURN RIGHT INTO AND ALONG WINGATE AVENUE / SEASLOPE RD, JOIN R61, EXIT FREEWAY AT MARBURG, TURN LEFT INTO AND ALONG N2, TURN RIGHT INTO AND ALONG P196 — PICK UP AND DROP OFF EN ROUTE — TURN LEFT INTO AND ALONG SLIPWAY RD TURN RIGHT INTO PORT SHEPSTONE TAXI RANK OR ALTERNATIVELY FROM APPROVED TAXI RANK IN GAMALAKHE, FOLLOW ROUTE AS PER 1.3 ABOVE UP TO QUARRY RD, TURN RIGHT INTO AND ALONG WINGATE AVENUE, TURN LEFT INTO AND ALONG ALEXANDER AVENUE, TURN RIGHT INTO AND ALONG JELLICOE / TEDDER AVENUE — PICK UP AND DROP OFF ALONG JELLICOE / TEDDER AVENUE — TURN RIGHT INTO AND ALONG LINKS RD, TURN LEFT INTO AND ALONG BOBBY LOCK, LOUIS BOTHA AVENUE, TURN RIGHT INTO LAWENSKI /WARTSKI DR— PICK UP AND DROP OFF AT SEASLOPE / MARGATE HOSPITAL / CHECKERS — PROCEED INTO AND ALONG ERASMUS RD PICK UP AND DROP OFF ALONG MARINE DR — PICK UP AND DROP OFF NEXT TO AND ALONG MARINE DR. — PICK UP AND DROP OFF REXT TO AND ALONG MARINE DR, PROCEED WITH MARINE DR — PICK UP AND DROP OFF ALONG MARINE DR. — TURN RIGHT INTO AND ALONG R620, PROCEED WITH R620 PICK UP AND DROP OFF ALONG MARINE DR. — TURN RIGHT INTO AND ALONG R620, PROCEED WITH R620 PICK UP AND DROP OFF NEXT TO SOUTH COAST TOYOTA — RETURN AND TURN LEFT ONTO ROUND ABOUT, PROCEED TO SOUTH COAST TOYOTA — PICK UP AND DROP OFF NEXT TO SOUTH COAST MALL — RETURN AND TURN LEFT ONTO ROUND ABOUT, TROCEED TO SOUTH COAST TOYOTA — PICK UP AND DROP OFF NEXT TO SOUTH COAST MALL — RETURN AND TURN LEFT INTO AND ALONG R620 — PICK UP AND DROP OFF NEXT TO SOUTH COAST MALL — RETURN AND TURN LEFT INTO AND ALONG R620 — PICK UP AND DROP OFF NEXT TO SOUTH COAST MALL — RETURN AND T WITH RYDER ST INTO PORT SHEPSTONE TAXI RANK

#### 12.30 KZPRERC2742787 - 1.3 PORT SHEPSTONE TO GAMALAKHE

## RETURN JOURNEY

FROM APPROVED TAXI RANK IN PORT SHEPSTONE, PICK UP COMMUTERS HEADING TO OSLO BEACH, SOUTH COAST MALI, SHELLY BEACH, ST MICHAEL'S — ON SEA, UVONGO, MANABA, MARGATE, EXTENSION 3, 7 & 8 / GAMALAKHE, TURN LEFT ONTO SLIPWAY ST, RETURN GENERALLY ALONG THE FORWARD ROUTE IN REVERSE, OR ALTERNATIVELY TURN LEFT INTO AND ALONG P196, TURN RIGHT INTO AND ALONG RYDER ST, TURN RIGHT INTO AND ALONG DENNIS SHEPSTONE ST, TURN LEFT INTO AND ALONG MC ARTHUR / CONNOR ST, TURN RIGHT INTO AND ALONG BAZIEY ST — PICK UP AND DROP OFFE NE NOUTE TURN RIGHT INTO AND ALONG R102, TVRN LEFT INTO AND ALONG R620, PROCEED WITH R620 — PICK UP AND DROP OFF ALONG R620 — TURN RIGHT INTO AND ALONG P55 — TURN LEFT ONTO ROUND — ABOUT -PICK UP AND DROP OFF NEXT TO SOUTH COAST TOYOTA — RETURN AND TURN RIGHT ONTO P55 — PICK UP AND DROP OFF NEXT TO SOUTH COAST MALL — PROCEED WITH P55, TURN RIGHT INTO AND ALONG R620, PROCEED WITH P55, TURN RIGHT INTO AND ALONG R620 — TURN LEFT INTO AND ALONG MRRINE DR - PICK UP AND DROP OFF RENT TO SOUTH COAST MALL — PROCEED WITH P55, TURN RIGHT INTO AND ALONG WITH R620 — PICK UP AND DROP OFF RENT TO SOUTH COAST MALL — PROCEED WITH P55, TURN RIGHT INTO AND ALONG WITH R620 — PICK UP AND DROP OFF RENT TO SOUTH COAST MALL — PROCEED WITH P55, TURN RIGHT INTO AND ALONG WITH R620 — PICK UP AND DROP OFF RENT TO SOUTH COAST MALL — PROCEED WITH P55, TURN RIGHT INTO AND ALONG WITH R620 — PICK UP AND DROP OFF RENT TO PAVILLION / MARGATE POLICE STATION, PROCEED TO WARTSKI / LAWENSKI DR — PICK UP AND DROP OFF ROUTE TURN LEFT INTO AND ALONG SHEPSTONE AVE, TURN RIGHT INTO AND ALONG WINGATE AVENUE, TURN LEFT INTO AND ALONG WINGATE AVENUE, TURN RIGHT INTO AND ALONG QUARRY RD — PICK UP AND DROP OFF NEXT TO EXTENSION 8— RETURN AND TURN RIGHT INTO AND ALONG ROURGATE AVENUE, RETURN TO PORT SHEPSTONE OR PROCEED TO GAMALAKHE TOWNSHIP - TURN RIGHT INTO AND ALONG P482, D2125 / D916 TO GAMALAKHE TOWNSHIP. RIGHT INTO AND ALONG P200, TURN LEFT INTO AND ALONG P482, D2125 / D916 TO GAMALAKHE TOWNSHIP

## KZPRERC2742836 - 1.4 GAMALAKHE TO MARGATE

## FORWARD JOURNEY

FROM APPROVED TAXI RANK IN GAMALAKHE TURN RIGHT INTO AND ALONG RAY NKONYENI RD, L1025 — PICK UP AND DROP OFF EN ROUTE — RETURN AND LEFT INTO AND ALONG D2125, TURN LEFT INTO AND ALONG D2125, PROCEED TO P482, PROCEED INTO AND ALONG D202, TURN RIGHT INTO AND ALONG R620, PROCEED WITH R620 — PICK UP AND DROP OFF ALONG R620 —TURN LEFT INTO AND ALONG MARINE DR— PICK UP AND DROP OFF EN ROUTE — TURN RIGHT INTO AND ALONG UPLANDS / ERASMUS ST PICK UP AND DROP OFF NEXT TO PAVILLION / MARGATE POLICE STATION — -PICK UP AND DROP OFF NEXT TO PICK N PAY - TURN LEFT INTO AND ALONG R620 INTO MARGATE TAXI RANK

## RETURN JOURNEY

RETURN TO GAMALAKHE TOWNSHIP GENERALLY ALONG THE FORWARD ROUTE IN REVERSE



LGKZNG11-2023-JUN

**REGION: ALL** 

KZPRERC2742934 - 1.8 GAMALAKHE TO MARGATE BY WAY OF PORT SHEPSTONE 12.32

FORWARD JOURNEY

FROM APPROVED TAXI RANK IN GAMALAKHE TOWNSHIP, TURN LEFT ONTO D916, TURN LEFT ONTO D2125 WHICH BECOMES P482, TURN LEFT ONTO P200 — PICK UP & DROP OFF AT IZOTSHA, EMNQAMULEZWENI (OR ALTERNATIVELY TURN RIGHT ONTO D440 TO CRESTON COLLEGE, TURN LEFT PROM APPROVED TAXT HANK IN GAMALAKHE TOWNSHIP, TURN LEFT ONTO DIPTS, TURN LEFT ONTO DE125 WHICH BECOMES P482, TURN LEFT ONTO P200 — PICK UP & DROP OFF AT IZOTSHA, EMNQAMULEZWENI (OR ALTERNATIVELY TURN RIGHT ONTO D440 TO CRESTON COLLEGE, TURN LEFT ONTO MARINE DR TO PORT SHEPSTONE) SKOGHEIM - TURN RIGHT ONTO N2 AT MARBURG - PICK UP & DROP OFF AT MARBURG - TURN LEFT ONTO P196/ MAIN HARDING RDI) NELSCO NA MÆLA DR - PICK UP & DROP OFF OPPOSITE BATES, MARBURG CLINIC, BP GARAGE, TAJ HOTEL - TURN RIGHT ONTO DYDEN STREET, TURN RIGHT ONTO DENNIS SHEPSTONE/ MITCHELL DR, TURN LEFT ONTO ARTHUR ST/ CONNOR ST, TURN RIGHT ONTO BAZLEY ST - PICK UP & DROP OFF OPPOSITE OGWINI WATER SUPPLY, HIBISCUS & PORT SHEPSTONE HOSPITAL, TURN LEFT ONTO COOLEY ST - PICK UP & DROP OFF OPPOSITE BATTERY CENTRE - RETURN TO BAZLEY ST, TURN RIGHT ONTO R102, TURN LEFT ONTO R620 - PICK UP & DROP OFF OPPOSITE SETTION, MAC DONALD FARM, DAWN VIEW, BEACH TERMINUS, MYOLA, DR INN - TURN RIGHT ONTO P55, TURN LEFT ONTO R620 - PICK UP & DROP OFF OPPOSITE SOUTH COAST TOYOTA - RETURN TO ROUND - ABOUT, TURN RIGHT ONTO P55. TURN LEFT ONTO P55, TURN LEFT ONTO P55, TURN LEFT ONTO P55, TURN LEFT ONTO P55, TURN LEFT ONTO P55 - PICK UP & DROP OFF OPPOSITE SOUTH COAST TOYOTA - RETURN TO ROUND - ABOUT, TURN RIGHT ONTO P55 - TURN LEFT ONTO P55. TURN LEFT ONTO P55 - PICK UP & DROP OFF POPPOSITE SOUTH COAST TOYOTA - RETURN TO ROUND - ABOUT, TURN RIGHT ONTO P55 - TURN LEFT ONTO

12.33 KZPRERC2742983 - 1.8 MARGATE BY WAY OF PORT SHEPSTONE TO GAMALAKHE

RETURN JOURNEY

FROM MARGATE TAXI RANK RETURN TO PORT SHEPSTONE / GAMALAKHE GENERALLY ALONG THE FORWARD ROUTE IN REVERSE.

12.34 KZPRERC2743032 - 1.6 GAMALAKHE TO PORT SHEPSTONE

FORWARD JOURNEY

FROM APPROVED TAXI RANK IN GAMALAKHE, MARGATE GAMALAKHE TAXIS PROCEED TO MARGATE USING ANY APPROVED ROUTE TO MARGATE & FROM MARGATE, MARGATE - GAMALAKHE TAXI ASSOCIATION'S TAXIS, PICK UP PASSENGERS FROM MARGATE TOWN USING MARINE DR, TURN RIGHT ONTO UPL&S / ERASMUS RD - PICK UP COMMUTERS OPPOSITE PRICE & PRIDE, SHOPRITE, MARGATE POLICE STATION, PROCEED TO WARTSKI DRIVE - PICK UP & DROP OFF NEXT TO PICK N PAY, - TURN LEFT ONTO ROOSEVELDT ST, TURN RIGHT INTO & ALONG TEDDER/ JELLICOE AVE, TURN LEFT INTO & ALONG ALEX&ER AVE - PICK UP & DROP OFF EN ROUTE - TURN RIGHT INTO & ALONG SEASLOPES / WINGATE AVE, TURN LEFT INTO & ALONG QUARRY RD, PROCEED TO EXT 8 PICKUP & DROP OFF BEYOND / ATO RN ARAT THE TESTING GROUND, RETURN STILL USING QUARRY RD, TURN RIGHT INTO & ALONG WINGATE AVE, TURN LEFT INTO & ALONG ALEX&ER AVE, TURN RIGHT INTO & ALONG JELLICOE / TEDDER AVE TURN RIGHT INTO & ALONG MORGATE AVE, TURN RIGHT INTO & ALONG MARTINE DROTE ON THE PROCEED INTO & ALONG MARTINE DROTE ON THE PROCEED INTO & ALONG WARTSKI DR PICK UP & DROP OFF NEXT TO SEASLOPES, MARGATE HOSPITAL, SHOPRITE, PROCEED TO ERASMUS ST, TURN LEFT INTO & ALONG UPL&S RD TURN LEFT INTO & ALONG MARINE DR TURN RIGHT INTO & ALONG ROBEY OF REXT TO OSA ALONG MARTINE DR TURN RIGHT INTO & ALONG BOBY LOCK, TURN LEFT INTO & ALONG BAZLEY ST PICK UP & DROP OFF NEXT TO DROTE SHEPSTONE HIGH SCHOOL, PORT SHEPSTONE HIGH SCHOOL, PORT SHEPSTONE ST. TURN LEFT INTO & ALONG BAZLEY ST PICK UP & DROP OFF SHEPSTONE HIGH SCHOOL, PORT SHEPSTONE ST. PICK UP & DROP OFF OPPOSITE PORT SHEPSTONE JUNIOR / SENIOR PRIMARY / SUID NATAL HIGH SCHOOL RETURN TO DENNIS SHEPSTONE ST. FUCK UP & DROP OFF OPPOSITE PORT SHEPSTONE ST. FUCK UP & DROP OFF OPPOSITE PORT SHEPSTONE ST. FUCK UP & DROP OFF OPPOSITE PORT SHEPSTONE ST. FUCK UP & DROP OFF OPPOSITE PORT SHEPSTONE ST. FUCK UP & DROP OFF OPPOSITE PORT SHEPSTONE ST. FUCK UP & DROP OFF OPPOSITE PORT SHEPSTONE ST. FUCK UP & DROP OFF OPPOSITE PORT SHEPSTONE ST. FUCK UP & DROP OFF OPPOSITE PORT SHEPSTONE ST. FUCK UP & DROP OFF OPPOSITE PORT SHEPSTONE ST FROM APPROVED TAXI RANK IN GAMALAKHE, MARGATE GAMALAKHE TAXIS PROCEED TO MARGATE USING ANY APPROVED ROUTE TO MARGATE &

KZPRERC2743081 - 1.6 PORT SHEPSTONE TO GAMALAKHE 12.35

**RETURN JOURNEY** 

FROM APPROVED TAXI RANK IN PORT SHEPSTONE. PICK UP COMMUTERS HEADING TO OSLO BEACH, SHELLY BEACH, LVUNGU, MANABA, MARGATE, FROM APPROVED TAXI RANK IN PORT SHEPSTONE, PICK UP COMMUTERS HEADING TO OSLO BEACH, SHELLY BEACH, LVUNGU, MANABA, MARGATE, EXTENSION 3 & 7 & / OR GAMALAKHE TOWNSHIP, TURN LEFT INTO & ALONG ESCOMBE ST/ NELSON M&ELA DR, TURN RIGHT INTO & ALONG RYDER ST. TURN LEFT INTO & ALONG DENNIS SHEPSTONE ST, TURN RIGHT INTO & ALONG REYNOLDT ST, TURN RIGHT INTO & ALONG CONNOR ST, TURN LEFT INTO & ALONG BAZLEY ST PICK UP & DROP OFF OPPOSITE HIBISCUS / PORT SHEPSTONE HOSPITAL / PORT SHEPSTONE HIGH SCHOOL TURN RIGHT INTO & ALONG R102, TURN LEFT INTO & ALONG R620 / MARINE DR PICK UP & DROP OFF EN - ROUTE - AT THE 1ST MANABA ROBOT, TURN RIGHT INTO & ALONG SEASLOPES RD, TURN RIGHT INTO & ALONG ALONG SEASLOPES RD, TURN RIGHT INTO & ALONG ALONG MARGATE TOWN / MARGATE EXT 3, 7 & 8 - TURN LEFT INTO & ALONG MARINE DR, TURN RIGHT INTO & ALONG UPL&S RD PICK UP & DROP OFF EN ROUTE TURN RIGHT INTO & ALONG ROOSEVELDT ST PICK UP & DROP OFF EN ROUTE TURN RIGHT INTO & ALONG TIDDER AVE, TURN LEFT INTO & ALONG ALONG ROOSEVELDT ST PICK UP & DROP OFF EN ROUTE TURN RIGHT INTO & ALONG WINGATE AVE, SEASLOPES RD TURN LEFT INTO & ALONG QUARY RD PICK UP & DROP OFF AT EXTENSION 8 LOCATION RETURN & TURN FORWARD ROUTE IN REVERSE OR PROCEFOL TO GAMAI AKHE BY THRINGE RINTO & ROOSE FOR TO GROW THE REST RESTORED. REVERSE OR PROCEED TO GAMALAKHE BY TURNING RIGHT INTO & ALONG BUSHYVALE RD / P200, TURN LEFT INTO & ALONG P482, PROCEED TO D2125 D916 INTO GAMALAKHE TOWNSHIP.



LGKZNG11-2023-JUN

**REGION: ALL** 

| 4)   | Application Number: APP0155863  |             | Gazette Number: LGKZNG11-2023-JUN                          |
|------|---|-------------|--|
| 1)   | ••  | 2)          |  |
| 3)   | Applicant: NA GUMEDE<br>ID NO. 5210045467081  | 4)          | Applicant Address:<br>HOUSE NO. 1761                       |
|      | Association: DOLPHIN COAST TAXI OWNERS ASSOCIATION  |             | VELANE TOWNSHIP  |
|      |   |             | ETETE<br>STANGER   |
|      |   |             | 4450   |
| 5)   | Existing Licence Holder: NOT APPLICABLE ID NO. NOT APPLICABLE   | 6)          | Existing Licence Holder Address: NOT APPLICABLE            |
|      |   |             |  |
| 7)   | Type of application: NEW OPERATING LICENCE  | 8)          | Operating Licence Number: NOTAVAILABLE                     |
| 9)   | Vehicle Type: MINIBUS   | 10)         | 1 X 15 (SEATED) + 0 (STANDING)                             |
| 11)  | Region: ILEMBE  |             |  |
| 12.1 | 2100JU2206LS10047557 - SHAKASKRAAL - TONGAAT<br>BALLITO VIA SHAKASKRAAL TO TONGAAT<br>FROM BALLITO BUSINESS PARK TAXI RANK (PICK UP PASSENGERS) JO<br>UMHLALLSHAKAHEAD.COMPENSATION AND FRASERS AND DROPPING  |             |  |
|      | ROUTE TO FRASERS, SHAKASHEAD, COMPENSATION, UMHLALI, SHAKAS   |             |  |
| 12.2 | 2206LS22027Q10047560 - BALLITO TO STANGER FROM BALLITO BUSINESS PARK TAXI RANK (PICK & DROP), ZIMBALI EN' OCEAN DRIVE, SHEFFIELD DRIVE, MR474,N2 TO SHAKA'S HEAD,R102,UM TOWNSHIP, GLENDALE,R102 TO ETETE TOWNSHIP, SHAVIN'S TRANING STO BALLITO BUSINESS PARK TAXI RANK. | IHLALI VILL | AGE,R102 TO SHAKA KRAAL, NKOBONGO                          |
| 12.3 | 2206LS2206LS00047558 - BALLITO TO TONGAAT<br>FROM BALLITO BUSINESS PARK, NORTH ALONG N2,MR474,SHEFFIELD I<br>BALLITO DRIVE,M4 SOUTH, ZIMBAL(PICK AND DROP) AND FINALLY ALO<br>RETURN ALONG THE SAME ROUTE.  |             |  |
| 12.4 | 2206LS2206LS00047561 - BALLITO TO DURBAN<br>FROM BALLITO BUSINESS PARK TAXI RANK,PICK UP,ALONG M4 SOUTH,<br>SAME ROUTE TO BALLITO BUSINESS PARK.  | ZIMBALI (P  | ICK UP) TO DURBAN CITY CENTRE PICK UP AND RETURN ALONG     |
| 12.5 | 2206LS2206LS00047563 - BALLITO TO EMPANGENI<br>FROM BALLITO BUSINESS PARK TAXI RANK, M4 NORTH,DIRECT TO TAW<br>BALLITO BUSINESS PARK.   | /A ROAD,R3  | 34, TO "A" TAXI RANK DROPPING OFF ONLY AND RETURN EMPTY TO |
| 12.6 | 2206LS2206LS00047564 - BALLITO TO DRIEFONTEIN   |             |  |
|      | FROM BALLITO BUSINESS PARK TAXI RANK, PICK UP,SHAKASKRAAL TA<br>SAME ROUTE TO BALLITO BUSINESS PARK TAXI RANK.  | XI RANK TO  | D DRIEFONTEIN (DROP OFF AND PICK UP) AND RETURN ALONG      |
| 12.7 | 2206LS2206LS00047565 - BALLITO TO GLENDALE<br>FROM BALLITO BUSINESS PARK, PICKING UP AND DROPPING OFF ALON<br>RETURN ALONG SAME ROUTE TO BALLITO BUSINESS PARK PICKING UF   |             |  |



LGKZNG11-2023-JUN

**REGION: ALL** 

| 1)   | Application Number: APP0155866  | 2)         | Gazette Number: LGKZNG11-2023-JUN                                    |  |  |  |
|------|---|------------|--|--|--|--|
| 3)   | Applicant: NA GUMEDE ID NO. 5210045467081 Association: DOLPHIN COAST TAXI OWNERS ASSOCIATION  | 4)         | Applicant Address: HOUSE NO. 1761 VELANE TOWNSHIP ETETE STANGER 4450 |  |  |  |
| 5)   | Existing Licence Holder: NOT APPLICABLE ID NO. NOT APPLICABLE   | 6)         | Existing Licence Holder Address:<br>NOT APPLICABLE                   |  |  |  |
| 7)   | Type of application: NEW OPERATING LICENCE  | 8)         | Operating Licence Number: NOTAVAILABLE                               |  |  |  |
| 9)   | Vehicle Type: MINIBUS   | 10)        | 1 X 15 (SEATED) + 0 (STANDING)                                       |  |  |  |
| 11)  | Region: ILEMBE  |            |  |  |  |  |
| 12.1 | 2100JU2206LS10047557 - SHAKASKRAAL - TONGAAT BALLITO VIA SHAKASKRAAL TO TONGAAT FROM BALLITO BUSINESS PARK TAXI RANK (PICK UP PASSENGERS) JOIN R102 SHAKASKRAAL (PICKING UP AND DROPPING OFF) UMHLALI,SHAKAHEAD,COMPENSATION AND FRASERS AND DROPPING OFF IN TOWN CENTRE AT TONGAAT TAXI RANK AND RETURN ALONG SAME ROUTE TO FRASERS,SHAKASHEAD,COMPENSATION, UMHLALI, SHAKASKRAAL AND FINALLY TO BALLITO BUSINESS PARK TAXI RANK.  |            |  |  |  |  |
| 12.2 | 2206LS22027C110047560 - BALLITO TO STANGER FROM BALLITO TO STANGER FROM BALLITO BUSINESS PARK TAXI RANK (PICK & DROP), ZIMBALI ENTRANCE, BALIITO DRIVE, COMPENSATION BEACH ROAD, DOLPHIN CRESCENT, OCEAN DRIVE, SHEFFIELD DRIVE,MR474,N2 TO SHAKA'S HEAD,R102,UMHLALI VILLAGE,R102 TO SHAKA KRAAL, NKOBONGO TOWNSHIP,GLENDALE,R102 TO ETETE TOWNSHIP, SHAVIN'S TRANING STORE, R102 TO STANGER TOWN CENTRE AND RETURN ALONG SAME ROUTE TO BALLITO BUSINESS PARK TAXI RANK. |            |  |  |  |  |
| 12.3 | 2206LS2206LS00047558 - BALLITO TO TONGAAT FROM BALLITO BUSINESS PARK, NORTH ALONG N2,MR474,SHEFFIELD DRIVE, OCEAN DRIVE, DOLPHIN CRESCENT, COMPENSATION BEACH ROAD, BALLITO DRIVE,M4 SOUTH, ZIMBALI(PICK AND DROP) AND FINALLY ALONG WATSON HIGHWAY TO TONGAAT TOWN CENTRE FOR DROP OFF AND RETURN ALONG THE SAME ROUTE.  |            |  |  |  |  |
| 12.4 | 2206LS2206LS00047561 - BALLITO TO DURBAN FROM BALLITO BUSINESS PARK TAXI RANK,PICK UP,ALONG M4 SOUTH,ZIMBALI (PICK UP) TO DURBAN CITY CENTRE PICK UP AND RETURN ALONG SAME ROUTE TO BALLITO BUSINESS PARK.  |            |  |  |  |  |
| 12.5 | 2206LS2206LS00047563 - BALLITO TO EMPANGENI<br>FROM BALLITO BUSINESS PARK TAXI RANK, M4 NORTH,DIRECT TO TAW<br>BALLITO BUSINESS PARK.   | /A ROAD,R3 | 34, TO "A" TAXI RANK DROPPING OFF ONLY AND RETURN EMPTY TO           |  |  |  |
| 12.6 | 2206LS2206LS00047564 - BALLITO TO DRIEFONTEIN FROM BALLITO BUSINESS PARK TAXI RANK, PICK UP, SHAKASKRAAL TA: SAME ROUTE TO BALLITO BUSINESS PARK TAXI RANK.   | XI RANK TO | D DRIEFONTEIN (DROP OFF AND PICK UP) AND RETURN ALONG                |  |  |  |
| 12.7 | 2206LS2206LS00047565 - BALLITO TO GLENDALE<br>FROM BALLITO BUSINESS PARK,PICKING UP AND DROPPING OFF ALON<br>RETURN ALONG SAME ROUTE TO BALLITO BUSINESS PARK PICKING UF  |            |  |  |  |  |



LGKZNG11-2023-JUN

**REGION: ALL** 

Application Number: APP0155879 Gazette Number: LGKZNG11-2023-JUN 1) 2) 3) Applicant: SP MADONSELA 4) Applicant Address: ID NO. 6308020463080 Association: ESIKHAWINI TAXI ASSOCIATION **ESIKHAWINI** Existing Licence Holder: NOT APPLICABLE **Existing Licence Holder Address:** 5) 6) **ID NO.** NOT APPLICABLE NOT APPLICABLE Type of application: NEW OPERATING LICENCE 7) 8) Operating Licence Number: LKNKZN0125560 Vehicle Type: MINIBUS 1 X 15 (SEATED) + 0 (STANDING) 9) 10) Region: KING CETSHWAYO 11) 12.1 2207YW2207W300050647 - ESIKHAWINI TO RICHARDSBAY DEPART ESIKHAWINI TAXI RANK, TURN LEFT INTO MTHOMBONI ROAD, RIGHT INTO MDLEBE MPUMA (EAST), INTO MELONI (P106). CARRY STRAIGHT DOWN THE B10 (P106), PAST MADLANKALA, TURN RIGHT INTO R34 (JOHN ROSS PARKWAY), TURN LEFT WEST CENTRAL ARTERIAL CARRY STRAIGHT INTO BULLION BOULEVARD, THEN TURN LEFT INTO TAXI CITY RANK RICHARDSBAY, RETURN ALONG THE SAME ROUTE. 2207YW2207W300050648 - ESIKHAWINI TO RICHARDS BAY VIA ALTON 12.2 2. DEPART ESIKHAWINI RANK, LEFT INTO MTHOMBONI ROAD, RIGHT INTO MDLEBE MPUMA (EAST), INTO MELONI (P106), CARRY ON STRAIGHT DOWN THE B10 (P106), PAST MADLANKALA, TURN RIGHT INTO R34 (JOHN ROSS PARKWAY), TURN RIGHT INTO ALUMINA ALLEE, 100 METRES AWAY FROM THE ROAD, OFF LOADING AT BUS STOP (MARINGINI), RETURN. STRAIGHT ACROSS ALUMINA ALLEE, OFF LOADING AT AMALGAMATED, ENGINE GARAGE, IKHWEZI DEPORT BELL, SHELL GARAGE, ZCBF, DOLLAR DRIVE, TURN RIGHT AND LEFT INTO BULLION BOULEVARD AND TURN LEFT INTO TAXI RANK RICHARDSBAY, AND RETURN ALONG THE SAME ROUTE 12.3 2207YW2207XJ00050650 - ESIKHAWINI TO EMPANGENI RAIL DEPART ESIKHAWINI RANK, TURN LEFT INTO MTHOMBONI ROAD, CARRY STRAIGHT INTO D1567, TURN RIGHT INTO N2 (FREEWAY), TURN LEFT INTO R34 (JOHN ROSS PARKWAY), STRAIGHT INTO TANNER ROAD, OFF LOADING AT KENTUCKY, POST OFFICE, EMRICMOTORS AND TURN LEFT INTO B RANK, OFF LOADING THEN TURN INTO MAIN ROAD, TURN LEFT AND RIGHT GRANTHAM HIGHWAY, BACK INTO R34, TURN RIGHT INTO MAXWELL STREET, THEN LEFT INTO LOT 63 TAXI RANK, TURN RIGHT INTO N2 (NGOYA X ROADS) STRAIGHT TO TANNER ROAD, TURN LEFT INTO R34, RIGHT INTO MAXWELL STREET, LEFT INTO LOT 63, TAXI RANK EMPANGENI AND RETURN ALONG THE SAME ROUTE. 12.4 2207YW2207XJ00050654 - ESIKHAWINI TO EMPANGENI LOT 63 DEPART ESIKHAWINI RANK, TURN LEFT INTO MTHOMBONI ROAD, STRAIGHT INTO D1567, TURN RIGHT INTO N2, LEFT INTO R34 (JOHN ROSS PARKWAY), STRAIGHT INTO MAIN ROAD, OFF LOADING AT SPEEDY, TURN LEFT INTO PRESIDENT SWART AVENUE, OFF LOADING AT CENTRAL PARK, TOTAL GARAGE, TURN RIGHT INTO MAXWELL STREET, THEN LEFT INTO LOT 63 TAXI RANK EMPANGENI AND RETURN ALONG THE SAME ROUTE. 12.5 2207YW2207W300050655 - ESIKHAWINI (MPEMBENI) TO RICHARDS BAY DEPART ESIKHAWINI TAXI RANK, TURN RIGHT INTO MTHOMBONI ROAD, CARRY STRAIGHT ACROSS MDLEBE MPUMA ROBOTS ALONG D887 TO MPEMBENI (LEXON TEA ROOM), TURN BACK ALONG D887, STRAIGHT DOWN THE B10 (P106), PAST MADLANKALA, TURN RIGHT INTO R34 (JOHN ROSS PARKWAY), TURN LEFT INTO WEST CENTRAL ARTERIAL, CARRY STRAIGHT TO BULLION BOULEVARD, THEN LEFT INTO TAXI CITY RANK RICHARDSBAY, ALONG THE SAME ROUTE. 12.6 2207YW2207XJ00050657 - ESIKHAWINI (PORT DUNFORD) TO EMPANGENI DEPART ESIKHAWINI RANK TO PORT DUNFORD, ALONG D537 TO KWAMOLI TEA ROOM AND TURN BACK ALONG D537, TURN LEFT INTO D1597, STRAIGHT TO MASONGO X ROADS, TURN LEFT INTO MDLEBE MPUMA, RIGHT INTO MELONI (P106), CARRY STRAIGHT DOWNTHE B10 (P106), PAST MADLANKAL, TURN LEFT INTO R34 (JOHN ROSS PARKWAY), TURN LEFT INTO TANNER ROAD, OFFLOADING AT KENTUCKY, POST OFFICE, EMRIC MOTORS, LEFT INTO B-RANK, BACK INTO MAIN ROAD, LEFT AND RIGHT INTO GRANTAM HIGHWAY, TURN RIGHT INTO MAXWELL STREET, THEN LEFT INTO LOT 63 TAXI RANK EMPANGNI, AND RETURN ALONG THE SAME ROUTE. 2207YW2207YW00050661 - 1.PASSENGERS MAY BE PICKED UP AND/OR SET DOWN ONLY AT DESIGNATED 12.7 TAXI RANK OR TAXI STOP, WHICH SHALL EXCLUDE BUS STOPS.
2.ENTRY OR RANKING ON PRIVATE PROPERTY IS NOT PERMITTED WITHOUT WRITTEN PERMISSION OF THE LANDLORD, A COPY OF WHICH MUST BE SUPPLIED TO THE BOARD.

3. WITHOUT HAVING ENTERED INTO AN AGREEMENT WITH OTHER OPERATORS ON A COMMON ROUTE, AS CONTEMPLATED BY SECTION 88(2)(B) OF ACT 22 OF 2000, THE PICKING UP OR SETTING DOWN OF PASSENGERS ON SUCH ROUTE IS NOT PERMITTED. A COPY OF SUCH AGREEMENT MUST BE SUPPLIED TO THE BOARD. AT RANKS, WHETHER ON – STREET OR OFF – STREET, ONLY THE TAXIS
THAT CAN BE ACCOMODATED IN THE DEMARCATED AREA MAY OCCUPY THE
RANK, EXCESS VEHICLES MUST HOLD ELSEWHERE AT DESIGNATED HANK, EXCESS VEHICLES MUST HOLD ELSEWHERE AT DESIGNATED HOLDING AREAS.

5. RANK PERMITS OR LETTERS OF AUTHORITY MUST BE PRODUCED IN RESPECT OF ALL RANKS IN MUNICIPAL AREAS, IN PARTICULAR MAJOR TOWNS AND CITIES AND IN PARTICULAR INTER-PROVINCIAL DESTINATIONS. 6.THE ALLOCATION OF ANY ROUTE OR PORTION OF A ROUTE IS SUBJECT 6. THE ALLOCATION OF ANY ROUTE OR PORTION OF A ROUTE IS SUBJECT TO THE CONDITION THAT IT HAS BEEN APPROVED AND ALLOCATED IN GOOD FAITH AND THAT SUCH ROUTE WILL BE INVALID SHOULD IT TRANSPIRE THAT THE ROUTE OR PORTION THEREOF WILL, OR HAS CAUSED CONFLICT DUE TO IT HAVING BEEN APPROVED BASED ON INCORRECT OR FALSE INFORMATION SUPPLIED TO THE BOARD OR AS A RESULT OF AN ERROR. IN SUCH INSTANCE THE OPERATING LICENCE MUST BE RETURNED TO THE BOARD FOR CORRECTION.

7. THE VEHICLE MUST BE COVERED BY MOTOR VEHICLE INSURANCE AS WELL AS PERSONAL LIABILITY INSURANCE



LGKZNG11-2023-JUN

**REGION: ALL** 

Application Number: APP0155916 1)

3) Applicant: MA KOBA ID NO. 7002145336086

Association: BAMBANANI TAXI ASSOCIATION(KZN)

Existing Licence Holder: NOT APPLICABLE 5)

**ID NO.** NOT APPLICABLE

Type of application: NEW OPERATING LICENCE 7)

Vehicle Type: MINIBUS 9) Region: UGU-OGWINI

11)

Gazette Number: LGKZNG11-2023-JUN 2)

4) Applicant Address: PORT SHEPSTONE

**Existing Licence Holder Address:** 6) NOT APPLICABLE

8) **Operating Licence Number: NOTAVAILABLE** 

1 X 15 (SEATED) + 0 (STANDING) 10)

2206EO2206EZ00055165 - 4 PORT EDWARD / XOLO / GCILIMA ROUTE
PORT EDWARD TAXI RANK TOWARDS XOLO ROUTE TRIBAL AREA, PORT EDWARD / IZINGOLWENI TAR ROAD, TURN RIGHT PENDUKA TOWARDS
GCILIMA AND TOWARDS MARGATE TAXI RANK PROCEED WITH GRAVEL ROAD -PENDUKA MANZAMHLOPHE GRAVEL ROAD PROCEED PASS JABULANI
STORE D1095 GRAVEL XOLO SERVICE GRAVEL ROAD PROCEED ALONG TOWARDS GDILIMA, KWAMKHIZA STORE - DROP OFF AND PICK UP TURN
LEFT TO D1092 NKONENI, TURN AROUND AT NKONENI / TUTUKA TAXI RANK, TURN RIGHT - OKHUSHWINI GRAVEL ROAD - THOKOTHE ROAD - SERVICE
ROAD, DELIHLAZO TAXI RANK, TURN AROUND SAME ROUTE BACK. 12.1

12.2 2206EO2206EZ00194263 - GCILIMA TO MARGATE GCILIMA TAXI RANK.

> FROM GCILIMA R-D MARGATE. SERVICE TURN LEFT NKAMPINI-MBAMBI HIGH SCHOOL PICK UP DROP OFF MQADI STOPPING ZONE. TURN RIGHT D203- BHOKODISA, STOP AT MHLABULUNGILE SCHOOL, THANDOKUHLE STORE/SHAKA STORE DROP OFF AND PICK UP, PROCEED ALONG D203, TURN LEFT R61 TOWARDS MARGATE, TURN LEFT AT RAMSGATE TURN OFF, TURN RIGHT AT ALFORD AVENUE, TURN LEFT IN MARINE DRIVE, TURN INTO EMOYENI TAXI RANK, RETURN SAME BACK TO GCILIMA.

12.3 2206EO2206EZ00194265 - 8.GCILIMA ROUTE TO MARGATE

> FROM GCILIMA TAXI RANK, GCILIMA ROAD, MARGATE SERVICE TURN LEFT NKAMPINI MBAMBI HIGH SCHOOL PICK UP AND DROP OFF, MQADI STOPPING ZONE TURN RIGHT D203 BHOKODISA, STOP AT MHLABULUNGILE SCHOOL, THANDOKUHLE / SHAKA STORE DROP OFF AND PICK UP, PROCEED ALONG D203, TURN LEFT AT R61 TOWARDS MARGATE, TURN LEFT AT RAMSGATE TURN OFF, TURN LEFT IN MARINE DRIVE, TURN RIGHT INTO EMOYENI TAXI RANK, AND RETURN OPPOSITE ROUTE BACK.

12.4 2206EV2206EZ00055166 - GCILIMA TO MARGATE

> GCILIMA TAXI RANK, GCILIMA ROAD, MARGATE, SERVICE - TURN LEFT NKAMPINI - MBAMBI HIGH SCHOOL PICK UP AND DROP OFF, MQADI STOPPING ZONE, TURN RIGHT D203 - BHODISA, STOP AT MHLABULUNGILE SCHOOL, THANDOKUHLE / SHAKA STORE DROP OFF AND PICK UP PROCEED ALONG D203, TURN LEFT R61 TOWARDS MARGATE, TURN LEFT AT RAMSGATE TURN OFF, TURN RIGHT AT ALFORD AVENUE, TURN LEFT IN MARINE DRIVE, TURN RIGHT INTO EMOYENI TAXI RANK, RETURN OPPOSITE ROUTE BACK

2206EV2206EZ00194264 - MVUTSHINI TO MARGATE. 12.5

> FROM MVUTSHINI STAR POINTS TAXI RANK, PROCEED WITH GRAVEL ROAD TO MANKUNTSHANE PICK UP AT MBHELE BUS STOP, TURN RIGHT TO D1091 AT BANGUNI STORE PICK UP BANGUNI STORE, PROCEED THEN TURN LEFT INTO GRAVEL ROAD OATLANDS TOWARDS GAMALAKHE, TURN RIGHT INTO FASCADALE ROAD TO RAMSGATE PICK UP AND DROP OFF RAMSGATE TURN LEFT WITH R620 TO MARGATE-PROCEED WITH MARINE DRIVE TURN RIGHT TO MARGATE TAXI RANK, SAME ROUTE BACK TO MVUTSHINI

2206EZ2100CY00055167 - GCILIMA TO MARGATE TAXI RANK 12.6

2206E22100CY00055167 - GCILIMA 10 MARGATE TAXI HANK
FROM MARGATE TAXI RANK TURN LEFT IN R61 MARINE DRIVE PROCEED ON THE R61 TOWARDS RAMSGATE, USE OLD RAMSGATE ROAD - ROAD AT
SOUTHBROOM, TURN RIGHT INTO BUSHY VALE NO.1 PROCEED ON GRAVEL ROAD COME OUT AT BUSHY VALE NO.3 D337 - MARINA BEACH, PICK UP
AT GCILIMA PHATHWA HIGH SCHOOL, TURN ON THE R102MARINA BEACH, PICK AND DROP OFF ZONE AT SOUTHBROOM, TURN LEFT ON THE R102 TO
RAMSGATE, TAKE RAMSGATE TURN OFF ON TOLL ROAD, TURN RIGHT AT ALFORD AVENUE, TURN LEFT IN R61 MARINE DRIVE TURN RIGHT INTO
EMOYENI TAXI RANK.

12.7 2206EZ22067A00055168 - MVUSHINI TO MARGATE

> MVUSHINI ROUTE TURN LEFT INTO MARINE DRIVE, PROCEED STRAIGHT INTO MARINE DRIVE, TURN RIGHT INTO FASCADALE ROAD TURN RIGHT INTO GRAVEL ROAD - OATSLANDS - TOWARDS GAMALAKHE, TURN RIGHT INTO D1097,TURN LEFT INTO D1091 AT BUNGANI STORE PROCEED STRAIGHT INTO GRAVEL ROAD, PICK UP AND DROP OFF AT THE STAR POINTS RANK, MVUTSHINI STOP - OFF AND PICK UP, WILTON ROAD - PROCEED LEFT STOP AT MBHELE STOP - PICK UP AND DROP OFF POINTS, TURN RIGHT MANKUTSHANE ROAD GRAVEL, TURN AROUND AT MANKUTSHANE RANK SAME ROUTE BACK TO MARGATE

12.8 2206FG21008S10055171 - PORT EDWARD TO PORT SHEPSTONE

FROM TAXI RANK TURN RIGHT IN MARINE DRIVE - R61, PROCEED WITH MARINE DRIVE TOWARDS SHELLEY BEACH, MANABA PICK UP ON MARINE DRIVE - GOLDEN MOON, DROP OFF IN MARINE DRIVE - UVONGO BUS STOP UVONGO - MARINE DRIVE PICK UP AND DROP OFF AT ST. MICHAEL-ON-SEA PROCEED MARINE DRIVE R61 TOWARDS SHELLY BEACH, STOP AT ABRIE SPIES MARINE DRIVE AT PICK UP AND DROP OFF ZONE PROCEED WITH MARINE DRIVE, STOP AND PICK UP IN MARINE DRIVE (OLD DRIVE-IN), PROCEED WITH MARINE DRIVE-PICK UP AND DROP OFF AT OLD MCDONALDS FARM, STOP AND DROP OFF AT PORT SHEPSTONE TECHNIKON PROCEED WITH THE R61 - TURN RIGHT AT QUARRY ROAD INTERSECTION, TURN LEFT IN BAZELY ROAD, TURN LEFT IN CONNER STREET, TURN RIGHT IN MCARTHUR STREET, TURN RIGHT IN DENNIS SHEPSTONE, TURN LEFT IN RYDER STREET ACROSS NELSON MANDELA DRIVE INTO PORT SHEPSTONE TAXI RANK SAME ROUTE BACK.

12.9 2206FG22067A00194261 - PORT EDWARD TO PORT SHEPSTONE

FROM PORT EDWARD TAXI RANK TURN RIGHT TO THE ROBOT, AT THE ROBOT TURN LEFT TO R61 AND PROCEED WITH R61 TOWARDS MUNSTER PICK UP AND DROP OFF AT MUNSTER, PROCEED TO TRAFALGAR PICK UP AND DROP OFF AND PROCEED TOWARDS SAN LAMEER PICK UP AND DROP OFF AND PROCEED TOWARDS SAN LAMEER PICK UP AND DROP OFF AND ROCEED STRAIGHT WITH R61, TURN LEFT TO ALFORD ROAD AND TURN RIGHT WITH ALFORD TO R620, PROCEED WITH R620 MARINED RIVE TO MANDAR PICK UP AND DROP OFF AT MANABA BUS STOP, PROCEED WITH MARINE DRIVE UVONGO PICK UP AND DROP OFF UVONGO BUS STOP, PROCEED TO ST MICHAELS PICK UP AND DROP OFF AT ST MICHAELS, PROCEED TO SHELLY BEACH STOP AT ABRI SPIES PICK UP AND DROP OFF, PROCEED WITH MARINE DRIVE TOWARDS MC DONALDS FARM STOP AND DROP OFF PORT SHEPSTONE TECHNIKON PROCEED WITH R61 TURN RIGHT AT QUARRY ROAD INTERSECTION TURN LEFT IN BAZLEY ROAD TURN LEFT INTO CORNNER ROAD TURN RIGHT IN MC ARTHUR STREET TURN RIGHT IN DENNIS SHEPSTONE TURN LEFT IN RYDER STREET ACROSS NELSON MANDELA INTO PORT SHEPSTONE TAXI RANK SAME ROUTE BACK TO PORT EDWARD.(CHANGE OF STARTING POINT) AS PERT THE DECISION OF THE BOARD. POINT) AS PER THE DECISION OF THE BOARD.



LGKZNG11-2023-JUN

**REGION: ALL** 

| 12.10 | 2206FG2206EZ00055162 - MARGATE TO PORT EDWARD

FROM MARGATE TAXI RANK TURN LEFT TO MARINE DRIVE,PICK UP AT VILLA DEL SOL,TURN RIGHT ALFORD AVENUE 61 - TURN LEFT R61 TOLL ROAD,PROCEED WITH TOLL THROUGH SOUTHBHROOM,PICK UP AND DROP OFF SOUTHBROOM,PROCEED ALONG R620 TOWARDS PORT EDWARD,PICK UP AND DROPOFF AT SAN LAMEER,PROCEED ON THE R620 TOWARDS TRAFALGAR,PICK AND DROP OFF AT TRAFALGAR PROCEED ON THE R620 TOWARDS MUNSTER,PICK UP AND DROP OFF AT IZINGOLWENI TURN OFF,PROCEED ON THE R620 TOWARDS PORT EDWARDS SAME ROUTE BACK TO MARGATE.

12.11 2206FG2206FK00055163 - 2. PORT EDWARD //ZINGOLWENI/BRAEMER/MARGATE ROUTE

FROM BRAEMAR ROAD, IZINGOLWENI, PORT EDWARD, TURN LEFT INTO BRAEMAR ROAD, PROCEED ALONG BRAEMAR ROAD TOWARDS IZINGOLWENI, TURN RIGHT - GRAVEL ROAD BRAEMAR/ NZIMANDE ROAD, ENKONENI STORE-DROP OFF AND PICK UP, PROCEED ALONG GRAVEL ROAD- ENKOMENI TOWARDS NZIMANDE, PROCEED ALONG PASS ENTABENI SCHOOL, PROCEED SOMBISI STORE, TURN LEFT D861 TO WOZA PROCEED TO BAMBULA TAXI RANK TONGAAT ROAD TOWARDS PORT EDWARD PROCEED PAST TONGASI SCHOOL, TONGASI TAXI RANK,BALUNA ROAD TURN RIGHT TOWARDS PORT EDWARD TAXI RANK SAME ROUTE BACK.

12.12 2206FG2206FQ00055164 - PORT EDWARD TO WOZA
FROM PORT EDWARD TAXI RANK TURN RIGHT INTO MAIN ROAD ROBOTS PROCEED R61 TOLL TOWARDS MARGATE, PROCEED R61 PAST PALM
BEACH, TURN LEFT TOWARDS IZINGOLWENI, NZIMAKWE ROAD - TAR ROAD PROCEED TO THE OLD MUNSTER ROAD – MUNSTER SHOPPING CENTRE,
TURN RIGHT INTO IZINGOLWENI GRAVEL ROAD PASS JERICO STORE, PICK UP AND DROP OFF AT GATE STORE, TONGASI ROAD D1097, TURN RIGHT
D0861 - WOZA ROAD PROCEED STRAIGHT ALONG WOZA ROAD, TURN LEFT TO PORT EDWARD TAXI RANK.

12.13 | 2206FG2206LS10055170 - 8. LAMONT ROUTE - MARGATE.

FROM MANKUTSHANE RANK, TURN RIGHT GRAVEL ROAD D1091, STOP MONDE HIGH SCHOOL PROCEED ALONG D1091 GRAVEL ROAD, DLAMINI STOP PICK AND DROP OFF,MTHOMBOTHI SCHOOL STOPPING ZONE PROCEED ALONG TO LUDIMOLA CLINIC – PICK AND DROP OFF ZONE, LAMONG BIG STOP - STOP OFF AND PICK UP - DIP TANK, TURN OFF TO SERVICE ROAD NOMWEMABALA, TURN RIGHT TOWARDS SUNDUZA ROAD PROCEED STRAIGHT WITH DINGSTONE GRAVEL ROAD, TURN AROUND AT SUNDUZA TAXI RANK USE THE SAME ROUTE BACK TO MARGATE TAXI RANK AND

12.14 | 2206FG220BGG00194259 - PORT EDWARD TO WOZA / NZIMAKWE ROUTE.

FROM PORT EDWARD TAXI RANK TURN RIGHT INTO MAIN ROAD ROBOT, PROCEED R61 TOLL TOWARDS MARGATE, PROCEED R61 PALM BEACH, TURN LEFT TOWARDS IZINGOLWENI. NZIMAKWE ROAD "--TARR ROAD, PROCEED TO MUNSTER ROAD "MUNSTER SHOPPING CENTRE, TURN RIGHT INTO IZINGOLWENI GRAVEL ROAD PASS JERICHO STORE PICK UP AND DROP OFF AT GATE STORE, THONGASI ROAD D1097, TURN RIGHT D0861-WOZA ROAD, PROCEED STRAIGHT ALONG WOZA ROADD, TURN LEFT TO PORT EDWARD TAXI RANK.

12.15 | 2206FG220BGG00194260 - PORT EDWARD - XOLO/ GCILIMA ROUTE

FROM PORT EDWARD / XOLO/ GCILIMA ROUTEPORT EDWARD TAXI RANK TOWARDS XOLO ROUTE TRIBAL AREA, PORT EDWARD/ IZINGOLWENI TARR ROAD, TURN RIGHT PENDUKA TOWARDS GCILIMA AND MARGATE TAXI RANK, PROCEED WITH GRAVEL ROAD --- PENDUKA MANZAMHLOPHE GRAVEL ROAD, PROCEED PASS JABULANI STORE D1095 GRAVEL XOLO SERVICE GRAVEL ROAD, PROCEED ALONG TOWARDS GCILIMA, KWA MKHIZE STORE? DROP OFF AND PICK UP, TURN LEFT TO D1092 NKOTHANENI, TURN AROUND AT NKOTHANENI/THUTHUKA TAXI RANK, TURN RIGHT OKHUSHWINI GRAVEL ROAD, THOKOTHE ROAD SERVICE DELIHLAZO TAXI RANK, TURN AROUND SAME BACK.

12.16 220BGG2206EZ00194262 - PORT EDWARD TO MARGATE.

FROM PORT EDWARD TAXI RANK TURN RIGHT TO THE ROBOT, AT THE ROBOT TURN LEFT TO R61 AND PROCEED WITH R61 TOWARDS MUNSTER PICK UP AND DROP OFF AND PROCEED TOWARDS SAN LAMEER PICK UP AND DROP OFF AND PROCEED TOWARDS SAN LAMEER PICK UP AND DROP OFF MARINA BEACH PROCEED TOWARDS SOUTHBROOM BUS STOP PICK UP AND DROP OFF, PROCEED STRAIGHT WITH R61, TURN LEFT TO ALFORD ROAD AND TURN RIGHT WITH ALFORD TO R620, PROCEED WITH R620 TO EMOYENI TAXI RANK, SAME ROUTE BACK TO THE RANK.

12.17 220BGG2206FG00194258 - PORT EDWARD / BRAEMAR/IZINGOLWENI/ MARGATE ROUTE

STARTING POINT – BREAMER ROAD, IZINGOLWENI, PORT EDWARD TURN LEFT INTO BREAMER ROAD. PROCEED ALONG BREAMER ROAD TOWARDS IZINGOLWENI, TURN RIGHT- GRAVEL ROAD BREAMER /NZIMAKWE ROAD, ENKONENI STORE- DROP OFF AND PICK UP, PROCEED ALONG GRAVEL ROAD – ENKONENI TOWARDS NZIMAKWE, PROCEED ALONG, PASS ENTABENI SCHOOL, PROCEED SOMPISI STORE, TURN LEFT D861 TO WOZA, PROCEED TO BHAMBULA TAXI RANK, THONGASI ROAD TOWARDS PORT EDWARD, PROCEED PASS THONGASI SCHOOL, THONGASI TAXI RANK, BALULA ROAD, TURN RIGHT TOWARDS PORT EDWARD TAXI RANK, SAME ROUTINE BACK.

12.18 220BGY2206EZ00194266 - .LAMONT ROUTE- MARGATE

FROM MANKUNTSHANE RANK, TURN RIGHT GRAVEL ROAD D1091, STOP MLONDE HIGH SCHOOL, PROCEED ALONG D1091 GRAVEL ROAD, DLAMINI STOP PICK UP AND DROP OFF, MTHOMBOTHI SCHOOL STOPPING ZONE, PROCEED ALONG TO LUDIMALA CLINIC --- PICK UP AND DROP OFF ZONE, LAMONT BIG STOP ? DROP OFF AND PICK UP ? DIP TANK, TURN OFF TO SERVICE ROAD NGWEMABALA, TURN TOWARDS SUNDUZA TAXI RANK. USE THE SAME ROUTE BACK TO MARGATE TAXI RANK AND RETURN.



LGKZNG11-2023-JUN

**REGION: ALL** 

1) Application Number: APP0155919

3) Applicant: MA KOBA ID NO. 7002145336086

Association: BAMBANANI TAXI ASSOCIATION(KZN)

5) Existing Licence Holder: NOT APPLICABLE

ID NO. NOT APPLICABLE

7) Type of application: NEW OPERATING LICENCE

9) Vehicle Type: MINIBUS

11) Region: UGU-OGWINI

2) Gazette Number: LGKZNG11-2023-JUN

4) Applicant Address: PO BOX 2145 PORT SHEPSTONE

6) Existing Licence Holder Address: NOT APPLICABLE

8) Operating Licence Number: NOTAVAILABLE

10) 1 X 15 (SEATED) + 0 (STANDING)

12.1 2206E02206EZ00055165 - 4 PORT EDWARD / XOLO / GCILIMA ROUTE
PORT EDWARD TAXI RANK TOWARDS XOLO ROUTE TRIBAL AREA, PORT EDWARD / IZINGOLWENI TAR ROAD, TURN RIGHT PENDUKA TOWARDS
GCILIMA AND TOWARDS MARGATE TAXI RANK PROCEED WITH GRAVEL ROAD -PENDUKA MANZAMHLOPHE GRAVEL ROAD PROCEED PASS JABULANI
STORE D1095 GRAVEL XOLO SERVICE GRAVEL ROAD PROCEED ALONG TOWARDS GDILIMA, KWAMKHIZA STORE - DROP OFF AND PICK UP TURN
LEFT TO D1092 NKONENI, TURN AROUND AT NKONENI / TUTUKA TAXI RANK, TURN RIGHT - OKHUSHWINI GRAVEL ROAD - THOKOTHE ROAD - SERVICE
ROAD, DELIHLAZO TAXI RANK, TURN AROUND SAME ROUTE BACK.

12.2 2206EO2206EZ00194263 - GCILIMA TO MARGATE GCILIMA TAXI RANK.

FROM GCILIMA R-D MARGATE, SERVICE TURN LEFT NKAMPINI-MBAMBI HIGH SCHOOL PICK UP DROP OFF MQADI STOPPING ZONE, TURN RIGHT D203- BHOKODISA, STOP AT MHLABULUNGILE SCHOOL, THANDOKUHLE STORE/SHAKA STORE DROP OFF AND PICK UP, PROCEED ALONG D203, TURN LEFT R61 TOWARDS MARGATE, TURN LEFT AT RAMSGATE TURN OFF, TURN RIGHT AT ALFORD AVENUE, TURN LEFT IN MARINE DRIVE, TURN INTO EMOYENI TAXI RANK, RETURN SAME BACK TO GCILIMA.

12.3 2206EO2206EZ00194265 - 8.GCILIMA ROUTE TO MARGATE

FROM GCILIMA TAXI RANK, GCILIMA ROAD, MARGATE SERVICE TURN LEFT NKAMPINI MBAMBI HIGH SCHOOL PICK UP AND DROP OFF, MQADI STOPPING ZONE TURN RIGHT D203 BHOKODISA, STOP AT MHLABULUNGILE SCHOOL, THANDOKUHLE / SHAKA STORE DROP OFF AND PICK UP, PROCEED ALONG D203, TURN LEFT AT R61 TOWARDS MARGATE, TURN LEFT AT RAMSGATE TURN OFF, TURN LEFT IN MARINE DRIVE, TURN RIGHT INTO EMOYENI TAXI RANK, AND RETURN OPPOSITE ROUTE BACK.

12.4 2206EV2206EZ00055166 - GCILIMA TO MARGATE

GCILIMA TAXI RANK, GCILIMA ROAD, MARGATE, SERVICE - TURN LEFT NKAMPINI - MBAMBI HIGH SCHOOL PICK UP AND DROP OFF, MQADI STOPPING ZONE, TURN RIGHT D203 - BHODISA, STOP AT MHLABULUNGILE SCHOOL, THANDOKUHLE / SHAKA STORE DROP OFF AND PICK UP PROCEED ALONG D203, TURN LEFT R61 TOWARDS MARGATE, TURN LEFT AT RAMSGATE TURN OFF, TURN RIGHT AT ALFORD AVENUE, TURN LEFT IN MARINE DRIVE, TURN RIGHT INTO EMOYENI TAXI RANK, RETURN OPPOSITE ROUTE BACK.

12.5 2206EV2206EZ00194264 - MVUTSHINI TO MARGATE.

FROM MVUTSHINI STAR POINTS TAXI RANK, PROCEED WITH GRAVEL ROAD TO MANKUNTSHANE PICK UP AT MBHELE BUS STOP, TURN RIGHT TO D1091 AT BANGUNI STORE PICK UP BANGUNI STORE, PROCEED THEN TURN LEFT INTO GRAVEL ROAD OATLANDS TOWARDS GAMALAKHE, TURN RIGHT INTO FASCADALE ROAD TO RAMSGATE PICK UP AND DROP OFF RAMSGATE TURN LEFT WITH R620 TO MARGATE-PROCEED WITH MARINE DRIVE TURN RIGHT TO MARGATE TAXI RANK, SAME ROUTE BACK TO MVUTSHINI.

12.6 2206EZ2100CY00055167 - GCILIMA TO MARGATE TAXI RANK

12206E22100CY00055167 - GCILIMA TO MARGATE TAXI RANK
FROM MARGATE TAXI RANK TURN LEFT IN R61 MARINE DRIVE PROCEED ON THE R61 TOWARDS RAMSGATE, USE OLD RAMSGATE ROAD - ROAD AT
SOUTHBROOM, TURN RIGHT INTO BUSHY VALE NO.1 PROCEED ON GRAVEL ROAD COME OUT AT BUSHY VALE NO.3 D337 - MARINA BEACH, PICK UP
AT GCILIMA PHATHWA HIGH SCHOOL, TURN ON THE R102MARINA BEACH, PICK AND DROP OFF ZONE AT SOUTHBROOM, TURN LEFT ON THE R102 TO
RAMSGATE, TAKE RAMSGATE TURN OFF ON TOLL ROAD, TURN RIGHT AT ALFORD AVENUE, TURN LEFT IN R61 MARINE DRIVE TURN RIGHT INTO
EMOYENI TAXI RANK.

12.7 2206EZ22067A00055168 - MVUSHINI TO MARGATE

MVUSHINI ROUTE TURN LEFT INTO MARINE DRIVE, PROCEED STRAIGHT INTO MARINE DRIVE, TURN RIGHT INTO FASCADALE ROAD TURN RIGHT INTO GRAVEL ROAD - OATSLANDS - TOWARDS GAMALAKHE, TURN RIGHT INTO D1097,TURN LEFT INTO D1091 AT BUNGANI STORE PROCEED STRAIGHT INTO GRAVEL ROAD, PICK UP AND DROP OFF AT THE STAR POINTS RANK, MVUTSHINI STOP - OFF AND PICK UP, WILTON ROAD - PROCEED LEFT STOP AT MBHELE STOP - PICK UP AND DROP OFF POINTS, TURN RIGHT MANKUTSHANE ROAD GRAVEL,TURN AROUND AT MANKUTSHANE RANK SAME ROUTE BACK TO MARGATE.

12.8 2206FG21008S10055171 - PORT EDWARD TO PORT SHEPSTONE

FROM TAXI RANK TURN RIGHT IN MARINE DRIVE - R61, PROCEED WITH MARINE DRIVE TOWARDS SHELLEY BEACH, MANABA PICK UP ON MARINE DRIVE - GOLDEN MOON, DROP OFF IN MARINE DRIVE - UVONGO BUS STOP UVONGO - MARINE DRIVE PICK UP AND DROP OFF AT ST. MICHAEL-ON-SEA PROCEED MARINE DRIVE R61 TOWARDS SHELLY BEACH, STOP AT ABRIE SPIES MARINE DRIVE AT PICK UP AND DROP OFF ZONE PROCEED WITH MARINE DRIVE, STOP AND PICK UP IN MARINE DRIVE (OLD DRIVE-IN), PROCEED WITH MARINE DRIVE-PICK UP AND DROP OFF AT OLD MCDONALDS FARM, STOP AND DROP OFF AT PORT SHEPSTONE TECHNIKON PROCEED WITH THE R61 - TURN RIGHT AT QUARRY ROAD INTERSECTION, TURN LEFT IN BAZELY ROAD, TURN LEFT IN CONNER STREET, TURN RIGHT IN MCARTHUR STREET, TURN RIGHT IN DENNIS SHEPSTONE, TURN LEFT IN RYDER STREET ACROSS NELSON MANDELA DRIVE INTO PORT SHEPSTONE TAXI RANK SAME ROUTE BACK.

12.9 2206FG22067A00194261 - PORT EDWARD TO PORT SHEPSTONE

FROM PORT EDWARD TAXI RANK TURN RIGHT TO THE ROBOT, AT THE ROBOT TURN LEFT TO R61 AND PROCEED WITH R61 TOWARDS MUNSTER PICK UP AND DROP OFF AT MUNSTER, PROCEED TO TRAFALGAR PICK UP AND DROP OFF AND PROCEED TOWARDS SAN LAMEER PICK UP AND DROP OFF MARINA BEACH PROCEED TOWARDS SOUTHBROOM BUS STOP PICK UP AND DROP. PROCEED TOWARDS SAN LAMEER PICK UP AND ALFORD ROAD AND TURN RIGHT WITH ALFORD TO R620, PROCEED WITH R620 MARINE DRIVE TO MANABA PICK UP AND DROP OFF AT MANABA BUS STOP, PROCEED WITH MARINE DRIVE UVONGO PICK UP AND DROP OFF UVONGO BUS STOP, PROCEED TO ST MICHAELS PICK UP AND DROP OFF AT ST MICHAELS, PROCEED TO SHELLY BEACH STOP AT ABRI SPIES PICK UP AND DROP OFF, PROCEED WITH MARINE DRIVE TOWARDS MC DONALDS FARM STOP AND DROP OFF PORT SHEPSTONE TECHNIKON PROCEED WITH R61TURN RIGHT AT QUARRY ROAD INTERSECTION TURN LEFT IN BAZLEY ROAD TURN LEFT INTO CORNNER ROAD TURN RIGHT IN MC ARTHUR STREET TURN RIGHT IN DENNIS SHEPSTONE TURN LEFT IN RYDER STREET ACROSS NELSON MANDELA INTO PORT SHEPSTONE TAXI RANK SAME ROUTE BACK TO PORT EDWARD. (CHANGE OF STARTING POINT) AS PER THE DECISION OF THE BOARD.



LGKZNG11-2023-JUN

**REGION: ALL** 

| 12.10 | 2206FG2206EZ00055162 - MARGATE TO PORT EDWARD

FROM MARGATE TAXI RANK TURN LEFT TO MARINE DRIVE,PICK UP AT VILLA DEL SOL,TURN RIGHT ALFORD AVENUE 61 - TURN LEFT R61 TOLL ROAD,PROCEED WITH TOLL THROUGH SOUTHBHROOM,PICK UP AND DROP OFF SOUTHBROOM,PROCEED ALONG R620 TOWARDS PORT EDWARD,PICK UP AND DROPOFF AT SAN LAMEER,PROCEED ON THE R620 TOWARDS TRAFALGAR,PICK AND DROP OFF AT TRAFALGAR PROCEED ON THE R620 TOWARDS MUNSTER,PICK UP AND DROP OFF AT IZINGOLWENI TURN OFF,PROCEED ON THE R620 TOWARDS PORT EDWARDS SAME ROUTE BACK TO MARGATE.

12.11 2206FG2206FK00055163 - 2. PORT EDWARD /IZINGOLWENI/BRAEMER/MARGATE ROUTE

FROM BRAEMAR ROAD, IZINGOLWENI, PORT EDWARD, TURN LEFT INTO BRAEMAR ROAD, PROCEED ALONG BRAEMAR ROAD TOWARDS IZINGOLWENI, TURN RIGHT - GRAVEL ROAD BRAEMAR/ NZIMANDE ROAD, ENKONENI STORE-DROP OFF AND PICK UP, PROCEED ALONG GRAVEL ROAD- ENKOMENI TOWARDS NZIMANDE, PROCEED ALONG PASS ENTABENI SCHOOL, PROCEED SOMBISI STORE, TURN LEFT D861 TO WOZA PROCEED TO BAMBULA TAXI RANK TONGAAT ROAD TOWARDS PORT EDWARD PROCEED PAST TONGASI SCHOOL, TONGASI TAXI RANK,BALUNA ROAD TURN RIGHT TOWARDS PORT EDWARD TAXI RANK SAME ROUTE BACK.

12.12 2206FG2206FQ00055164 - PORT EDWARD TO WOZA
FROM PORT EDWARD TAXI RANK TURN RIGHT INTO MAIN ROAD ROBOTS PROCEED R61 TOLL TOWARDS MARGATE, PROCEED R61 PAST PALM
BEACH, TURN LEFT TOWARDS IZINGOLWENI, NZIMAKWE ROAD - TAR ROAD PROCEED TO THE OLD MUNSTER ROAD – MUNSTER SHOPPING CENTRE,
TURN RIGHT INTO IZINGOLWENI GRAVEL ROAD PASS JERICO STORE, PICK UP AND DROP OFF AT GATE STORE, TONGASI ROAD D1097, TURN RIGHT
D0861 - WOZA ROAD PROCEED STRAIGHT ALONG WOZA ROAD, TURN LEFT TO PORT EDWARD TAXI RANK.

12.13 | 2206FG2206LS10055170 - 8. LAMONT ROUTE - MARGATE.

FROM MANKUTSHANE RANK, TURN RIGHT GRAVEL ROAD D1091, STOP MONDE HIGH SCHOOL PROCEED ALONG D1091 GRAVEL ROAD, DLAMINI STOP PICK AND DROP OFF,MTHOMBOTHI SCHOOL STOPPING ZONE PROCEED ALONG TO LUDIMOLA CLINIC – PICK AND DROP OFF ZONE, LAMONG BIG STOP - STOP OFF AND PICK UP - DIP TANK, TURN OFF TO SERVICE ROAD NOMWEMABALA, TURN RIGHT TOWARDS SUNDUZA ROAD PROCEED STRAIGHT WITH DINGSTONE GRAVEL ROAD, TURN AROUND AT SUNDUZA TAXI RANK USE THE SAME ROUTE BACK TO MARGATE TAXI RANK AND RETURN.

12.14 2206FG220BGG00194259 - PORT EDWARD TO WOZA / NZIMAKWE ROUTE

FROM PORT EDWARD TAXI RANK TURN RIGHT INTO MAIN ROAD ROBOT, PROCEED R61 TOLL TOWARDS MARGATE, PROCEED R61 PALM BEACH, TURN LEFT TOWARDS IZINGOLWENI. NZIMAKWE ROAD "--TARR ROAD, PROCEED TO MUNSTER ROAD "MUNSTER SHOPPING CENTRE, TURN RIGHT INTO IZINGOLWENI GRAVEL ROAD PASS JERICHO STORE PICK UP AND DROP OFF AT GATE STORE, THONGASI ROAD D1097, TURN RIGHT D0861-WOZA ROAD, PROCEED STRAIGHT ALONG WOZA ROADD, TURN LEFT TO PORT EDWARD TAXI RANK.

12.15 | 2206FG220BGG00194260 - PORT EDWARD - XOLO/ GCILIMA ROUTE

FROM PORT EDWARD / XOLO/ GCILIMA ROUTEPORT EDWARD TAXI RANK TOWARDS XOLO ROUTE TRIBAL AREA, PORT EDWARD/ IZINGOLWENI TARR ROAD, TURN RIGHT PENDUKA TOWARDS GCILIMA AND MARGATE TAXI RANK, PROCEED WITH GRAVEL ROAD --- PENDUKA MANZAMHLOPHE GRAVEL ROAD, PROCEED PASS JABULANI STORE D1095 GRAVEL XOLO SERVICE GRAVEL ROAD, PROCEED ALONG TOWARDS GCILIMA, KWA MKHIZE STORE? DROP OFF AND PICK UP, TURN LEFT TO D1092 NKOTHANENI, TURN AROUND AT NKOTHANENI/THUTHUKA TAXI RANK, TURN RIGHT OKHUSHWINI GRAVEL ROAD, THOKOTHE ROAD SERVICE DELIHLAZO TAXI RANK, TURN AROUND SAME BACK.

12.16 220BGG2206EZ00194262 - PORT EDWARD TO MARGATE.

FROM PORT EDWARD TAXI RANK TURN RIGHT TO THE ROBOT, AT THE ROBOT TURN LEFT TO R61 AND PROCEED WITH R61 TOWARDS MUNSTER PICK UP AND DROP OFF AND PROCEED TOWARDS SAN LAMEER PICK UP AND DROP OFF AND PROCEED TOWARDS SAN LAMEER PICK UP AND DROP OFF, PROCEED STRAIGHT WITH R61, TURN LEFT TO ALFORD ROAD AND TURN RIGHT WITH ALFORD TO R620, PROCEED WITH R620 TO EMOYENI TAXI RANK, SAME ROUTE BACK TO THE RANK.

12.17 220BGG2206FG00194258 - PORT EDWARD / BRAEMAR/IZINGOLWENI/ MARGATE ROUTE

STARTING POINT – BREAMER ROAD, IZINGOLWENI, PORT EDWARD TURN LEFT INTO BREAMER ROAD. PROCEED ALONG BREAMER ROAD TOWARDS IZINGOLWENI, TURN RIGHT- GRAVEL ROAD BREAMER /NZIMAKWE ROAD, ENKONENI STORE- DROP OFF AND PICK UP, PROCEED ALONG GRAVEL ROAD – ENKONENI TOWARDS NZIMAKWE, PROCEED ALONG, PASS ENTABENI SCHOOL, PROCEED SOMPISI STORE, TURN LEFT D861 TO WOZA, PROCEED TO BHAMBULA TAXI RANK, THONGASI ROAD TOWARDS PORT EDWARD, PROCEED PASS THONGASI SCHOOL, THONGASI TAXI RANK, BALULA ROAD, TURN RIGHT TOWARDS PORT EDWARD TAXI RANK, SAME ROUTINE BACK.

12.18 220BGY2206EZ00194266 - .LAMONT ROUTE- MARGATE

FROM MANKUNTSHANE RANK, TURN RIGHT GRAVEL ROAD D1091, STOP MLONDE HIGH SCHOOL, PROCEED ALONG D1091 GRAVEL ROAD, DLAMINI STOP PICK UP AND DROP OFF, MTHOMBOTHI SCHOOL STOPPING ZONE, PROCEED ALONG TO LUDIMALA CLINIC --- PICK UP AND DROP OFF ZONE, LAMONT BIG STOP ? DROP OFF AND PICK UP ? DIP TANK, TURN OFF TO SERVICE ROAD NGWEMABALA, TURN TOWARDS SUNDUZA TAXI RANK. USE THE SAME ROUTE BACK TO MARGATE TAXI RANK AND RETURN.



LGKZNG11-2023-JUN

**REGION: ALL** 

**Application Number:** APP0156175

3) Applicant: SB RADEBE ID NO. 7710290745089

Association: FYNNLAND TAXI OWNERS ASSOCIATION

Existing Licence Holder: M RADEBE ID NO. 7402275346089 5)

Gazette Number: LGKZNG11-2023-JUN 2)

4) Applicant Address: 612 MAIN RD **HIGHFLATS** 

Existing Licence Holder Address: 11 CHERWELL RD 6)

BLUFF, DURBAN KWA ZULU NATAL KWA-ZULU NATAL 4052

Type of application: DECEASED TRANSFER AND NEW OPERATING 7)

9) Vehicle Type: MINIBUS TAXI

Region: DURBAN CENTRAL 11)

8) Operating Licence Number: LKNKZN0112925

10) 1 X 9-16 (SEATED) + 0 (STANDING)

12.1

2206KJ21004R00053085 - FYNNLANDS TO DURBAN METRO
WARWICK AVENUE RANK 105, RIGHT INTO LINK ROAD, INTO MARKET ROAD, RIGHT TO WILLIAMS ROAD, LEFT INTO MOORE ROAD, JOINING M4 INKOSI
LUTHULI FREEWAY, LEFT TO EDWINSWALES DRIVE RIGHT TO DOONE ROAD, AND THEN INTO BRIGHTON ROAD, RIGHT TO WADE ROAD, LEFT TO
PARSONS ROAD, LEFT TO TARA ROAD, LEFT TO GRAYS INN ROAD, RIGHT TO BRIGHTON ROAD, LEFT TO OLD MISSION ROAD, RIGHT TO BLUFF ROAD,
RIGHT TO LIGHT HOUSE ROAD, LEFT TO ISLANDVIEW ROAD, END OF ISLANDVIEW CIRCLE TURN BACK, THEN RIGHT TO TURNERS STREETINTO
BLUFF ROAD, LEFT TO DONEGAL ROAD, RIGHT TO LIGHT HOUSE ROAD LEFT TO BLUFF ROAD, LEFT TO OLD MISSION ROAD, RIGHT TO BRIGHTON
ROAD, LEFT TO ETRICK ROAD, LEFT TO POSTLOOPER ROAD, LEFT TO GREYS INN ROAD,LEFT TO BRIGHTON ROAD, RIGHT TO DOON ROAD RIGHT
TO BLUFF ROAD, LEFT TO EDWINSWALES DRIVE (WEST) THEN LEFT TO RECREATION ROAD PROCEEDING ONTO M4 INKOSI LUTHULI FREEWAY THEN
OFF RAMP TO VICTORIA EMBANKMENT LEADING INTO WINDER STREET, RIGHT INTO POINT ROAD LEFT TO SHEPSTONE ROAD LEFT TO SMITH
STREET, RIGHT TO WARWICK AVENUE RANK 105. STREET, RIGHT TO WARWICK AVENUE RANK 105.

2206KJ21004R00053087 - FYNNLANDS TO DURBAN METRO 12.2

2206KJ21004R00053087 - FYNNLANDS TO DURBAN METRO
FROM WARWICK AVENUE RANK 105 RIGHT INTO LINK ROAD, RIGHT INTO MARKET ROAD, RIGHT TO WILLIAMS ROAD, LEFT INTO MOORE ROAD,
JOINING M4 INKOSI LUTHULI FREEWAY, LEFT TO EDWINSWALES DRIVE, RIGHT TO DOON ROAD, AND THEN INTO BRIGHTON ROAD, RIGHT TO WADE
ROAD LEFT TO PARSONS ROAD, RIGHT TO TARA ROAD, LEFT TO OSLEN ROAD, RIGHT TO KINGSLEY ROAD, LEFT TO HIGHBURY ROAD, INTO ROBERT
PLACE, LEFT TO MARINE DRIVE PROCEEDING TO LIGHTHOUSE ROAD, LEFT TO BLUFF ROAD, LEFT TO OLD MISSION ROAD, RIGHT TO BRIGHTON
ROAD, LEFT TO ETTRICK ROAD, LEFT TO POSTLOOPER ROAD, LEFT TO GREYS INN ROAD, LEFT TO BRIGHTON ROAD, RIGHT TO DOON ROAD RIGHT
TO BLUFF ROAD, LEFT TO EDWIN SWALES DRIVE (WEST) THEN LEFT TO RECREATION ROAD PROCEEDING ONTO M4 INKOSI LUTHULI FREEWAY THEN
OFF RAMP TO VICTORIAE AMBANKMENT LEADING INTO WINDER STREET, RIGHT INTO POINT ROAD LEFT TO SHEPSTONE ROAD LEFT TO SMITH
STREFT RIGHT TO WARWICK AVENUE RANK 105 STREET, RIGHT TO WARWICK AVENUE RANK 105

12.3 2206KJ2206LS00053089 - FYNNLANDS TO DURBAN

FROM HOLDING AREA ON ISLAND VIEW ROAD LEFT TO TURNER STREET, PROCEED TO IRAN ROAD, LEFT TO BAYHEAD ROAD, RIGHT TO SOUTH COAST ROAD PROCEEDING TO MAYDON ROAD, LEFT INTO MOORE ROAD, RIGHT TO WARWICK AVENUE AND PROCEED TO WARWICK AVENUE TAXI RANK.



LGKZNG11-2023-JUN

**REGION: ALL** 

| 1)   | Application Number: APP0156209  | 2)                           | Gazette Number: LGKZNG11-2023-JUN   |
|------|---|------------------------------|---|
| 3)   | Applicant: P DLADLA ID NO. 7603185446089 Association: DURBAN LINER TAXI ASSOCIATION   | 4)                           | Applicant Address:<br>79 STREET 106409<br>D1817<br>KWAMASHU<br>4359   |
| 5)   | Existing Licence Holder: NOT APPLICABLE ID NO. NOT APPLICABLE   | 6)                           | Existing Licence Holder Address:<br>NOT APPLICABLE  |
| 7)   | Type of application: NEW OPERATING LICENCE  | 8)                           | Operating Licence Number: LGKZN1303001110   |
| 9)   | Vehicle Type: MINIBUS   | 10)                          | 1 X 15 (SEATED) + 0 (STANDING)  |
| 11)  | Region: DURBAN CENTRAL  |                              |   |
| 12.1 | 21004R21004R00047273 - DURBAN METRO TO REDHILL POST OFFICE DURBAN TO REDHILL VIA ALICE STREET, RUSSEL STREET, UMGENI ROAD   |                              |   |
| 12.2 | 21004R21004R00047274 - DURBAN METRO TO REDHILL POST OFFICE<br>DURBAN TO REDHILL VIA ALICE STREET, RUSSEL STREET, UMGENI ROAD  |                              |   |
| 12.3 | 2206LS2206LS00147581 - DURBAN LINER<br>FROM THEATRE LANE, RANK NO. 82 WEST STREET, LEFT INTO RUSSELL ST<br>UMGENI ROAD, NO PICKING UP OF PASSENGERS, INTO NORTH COAST ROA<br>PICKING UP OF PASSENGERS AND RETURN ALONG NORTH COAST ROAD, L<br>RUSSELL STREET, LEFT INTO LEOPOLD STREET, RIGHT INTO WARWICK AV<br>WEST STREET, LEFT INTO BROOK STREET, RIGHT INTO THEATRE LANE AND | D, RIĞH<br>IMGENI<br>ENUE, R | T INTO OLD NORTH COAST ROAD TO RED HILL POST OFFICE, NO<br>ROAD, SOLDIERS WAY, RIGHT INTO QUEEN STREET, RIGHT INTO<br>IGHT INTO ALICE STREET, RIGHT INTO MARKET ROAD, LEFT INTO |



LGKZNG11-2023-JUN

**REGION: ALL** 

1) Application Number: APP0156402

3) Applicant: PS LUBANYANA ID NO. 0211295285087

Association: NYANDEZULU TAXI ASSOCIATION

5) Existing Licence Holder: NOT APPLICABLE

ID NO. NOT APPLICABLE

7) Type of application: NEW OPERATING LICENCE

9) Vehicle Type: MINIBUS

11) Region: UGU-OGWINI

2) Gazette Number: LGKZNG11-2023-JUN

4) Applicant Address: P.O BOX 40887 PORT SHEPSTONE

6) Existing Licence Holder Address: NOT APPLICABLE

8) Operating Licence Number: NOTAVAILABLE

10) 1 X 15 (SEATED) + 0 (STANDING)

12.1 22067A22067A00054999 - NYANDEZULU TO PORT SHEPSTONE

NYANDEZULU TAXI RANK, MBUTHWENI, SHABENI, THINGWANA RIVER, DAFELENI STORE ROAD A442, MAPHUMULO, NKOMO, DLANGENI ESIKHALENI, NDUMENI FARM TURN OFF DIP TANK, WESELI, BHULUNGA, THAFENI KWAHLONGWA, BHEQU, BRIDGE, INSINGIZI SCHOOL D1055 BACK TO P55 PROCEED TO PORT SHEPSTONE USING PARAGRAPH 01 DIRECT AND RETURN NYANDEZULU P55 PROCEED TO PORT SHEPSTONE TURN RIGHT TO KWAMAMTOLO STORE ROAD A2408, SHIBE TO MASELE, MBELE MKHIZE, MATOTO TURN AROUND PROCEED AND JOIN P55 TO PORT SHEPSTONE TAXI RANK

12.2 22067A22067A00055002 - ESIGQONGWENI TO PORT SHEPSTONE

ESIGQOKWENI CRÈCHE, MACHI, TURN RIGHT INTO P55 INYANDEZULU KWANTAKA, BOMELA CHURCH, FAITH MISSION, KWATATA, NQOKO BOTTLE STORE, MDLUNGWANA, SANGWENI, RANK, BETINIA, SPORT GROUND, KLUSNER FARM SETTLEMENT STORE, TURN LEFT IZOTSHA ROBOTS, ZEST, APOSTOLIDEN, MEMEZI, NORWEGIAN CHURCH, KZT JOIN N2 MARBURG AND TURN RIGHT INTO MANDELA DRIVE, BATES, PORT SHEPSTONE TAXI RANK DIRECT AND RETURN.

12.3 22067A2206EZ00055003 - ESIGQONGWENI TO MARGATE

FROM ESIGQOKWENI CRÈCHE MACHU TURN RIGHT INTO P55 INYANDEZULU KWANTAKA, BOMELA CHURCH, FAITH MISSION, KWATATA, NQOKO BOTTLE STORE, MDLUNGWANA, SANGWENI RANK, BETINA SPORT GROUND, KLUSNER FARM SETTLEMENT STORE, GO THROUGH IZOTSHA ROBOTS, KWAFOSI, SOUTH COAST MALL, JOIN R620. SHELLY BEACH BUS STOP, UNION MOTORS, ST MITCHEL, UVONGO BUS STOP, DOUGLAS MITCHEL, BIRD PARK DROP OFF, FEDERATED TIMBERS, MANABA, LUCKY LOMATI, MIDAS, TURN LEFT AT ROBOT INTO MARINE DRIVE, MARGATE HOTEL, MARGATE SANDS, TURN RIGHT INTO UPLAND ROAD AND TURN RIGHT INTO ERASMUS ROAD, SAPS, AND TURN LEFT INTO R620 TO MARGATE TAXI RANK DIRECT AND RETURN USING THE SAME ROUTE.

12.4 2206EZ2206EZ00055001 - SANGWENI TO MARGATE

FROM SANGWENI TAXI RANK TURN LEFT TO ROAD D1014, MZOTHO PICK UP, ZULU GUMBI, MTOLO PICK UP, NKOSI NDWALANE, IZOTSHA RIVER BOUNDARY TURN AROUND TO P55 TOWARDS, MARGATE DIRECT AND RETURN.

12.5 2206F42206EZ00055000 - NYANDEZULU TO MARGATE

FROM OHLANGENI (BOUNDARIES), EZIMANGWENI, MAVUNDLA SCHOOL TURN SHELEMBE FLUSNERS FARM, STAND PIPE, MSIKABA A2410, SANGWENI TAXI RANK, BETHANI SPORT GROUND, BUYANI, CROSS ROBOTS P55, FOSI, SHELLY BEACH BUS STOP, TURN RIGHT AND JOIN R620. PICK & PAY, UNION MOTORS, ST MIKES DROP OFF R620, UVONGO BUS STOP, DOUGLAS MITCHEL BIRD PARK DROP OFF, FEDERATED TIMBERS, MANABA, LUCKYS LOMAN, MIDAS, INTO MARINE DRIVE, ROAD, INTO R620, TO MARGATE TAXI.

12.6 2206LS22067A10054998 - GUGULETHU TO PORT SHEPSTONE

1. GUGULETHU D916, OKHALWENI, MADLALA, RAILWAY TRACKING, TURN RIGHT TO P55 NORTON FARM. NYANDEZULU RANK, KWANTAKA, BOMELA CHURCH, FAITH CHURCH, KWATATA, NQOKO BOTTLE STORE, MDLUNGWANA, SANGWENI RANK, BETENIA, SPORT GROUND, FLUSNER FARM SETTLEMENT STORE, TURN LEFT IZOTSHA ROBOTS, ZEST, APOSTODEN, MEMEZI, NORWEGIAN CHURCH, KZT, JOIN N2 MARBURG AND TURN RIGHT MANDELA DRIVE GATES, PORT NATAL, TAJ HOTEL, TURN LEFT ROBOTS AND RIGHT INTO PORT SHEPSTONE RANK DIRECT AND RETURN.

(THESE ARE PICKING AND DROPPINGS).

ALTERNATIVE 1.

GUGULETHU D916 OKHALWENI, MADLALA, RAILWAY TRACKING, TURN LEFT ON P55 PADDOCK ROAD, TURN LEFT AT PLANGWENI, MATHANGE, MADLALA, MANSFIELD FARM, LAYNETTE ROAD, D178 MCHUNU STORE, MBUMBAZI, TURN OFF NORTON FARM, NYANDEZULU TAXI RANK, PROCEED WITH PICKUPS AND DROPS ON PARAGRAPH 01 TURN LEFT AT ROBOT T O RIDER STREET TO PORT SHEPSTONE TAXI RANK DIRECT AND RETURN.

ALTERNATIVE 2.

GUGULETHU D916 OKHALWENI SPORT GROUNDS, COMMUNITY HALL ESIKHALENI, MZINDLE, KWA MAFU, NO1. THINGWANA BRIDGE, MADWALENI, MZINDLE, KWA MAFU, NO. 1 THINGWANA BRIDGE, MADWALENI, KWAMAFU NO.2, RAILWAY TRACKING TURN RIGHT P55 USING ROUTE STATE ON PARAGRAPH 02.

ALTERNATIVE 3.

GUGULETHU D916 OKHALWENI, MADLALA, NSANGWINI, MADLALA TURN RIGHT TO P55 NYANDEZULU, KWANTAKA, BOMELA, KWATATA, ASSEMBLIES OF GOD, SANGWENI, BUYANI, CROSS IZOTSHA ROBOTS P55, FOSI, TURN LEFT MYOLA, DRIVE INN, MC DONALD FARM, NASH GARAGE, BOBOYI RIVER, OSLO BEACH 01, OLSO BEACH 02, DAWN VIEW, SHIP WRECK, HOSPITAL, CORNER STREET, MCARTHUR STREET REYNOLD STREET, DENNIS SHEPSTONE STREET, QUARRY ROAD CROSS ROBOT AT NELSON MANDELA DRIVE INTO RIDER STREET INTO PORT SHEPSTONE TAXI RANK DIRECT AND RETURN.

12.9

12.10

22026D22026D00052019 - HARDING TO KWA-GOIGOA

22026D22026D00052020 - HARDING TO KWAMACHI

THE FORWARD ROUTE IN REVERSE



# **GAZETTE**

LGKZNG11-2023-JUN

**REGION: ALL** 

Application Number: APP0156409 Gazette Number: LGKZNG11-2023-JUN 1) 2) 3) Applicant: TA MBUTHUMA 4) Applicant Address: O BOX 323 ID NO. 5308245253085 Association: THUTHUKANI TAXI ASSOCIATION (HARDING) HARDING Existing Licence Holder: NOT APPLICABLE **Existing Licence Holder Address:** 5) 6) **ID NO.** NOT APPLICABLE NOT APPLICABLE Type of application: NEW OPERATING LICENCE 7) 8) **Operating Licence Number: NOTAVAILABLE** Vehicle Type: MINIBUS 1 X 15 (SEATED) + 0 (STANDING) 9) 10) Region: UGU-OGWINI 11) 12.1 22026D22026D00052010 - HARDING TAXI RANK TO EGUGWINI. FROM APPROVED TAXI RANK IN HARDING TURN LEFT TO FIELD STREET UPON REACHING THE INTERSECTION, TURN LEFT INTO LIVINGSTONE STREET UNTIL APPROACHING THE LIVINGSTONE / HAWKINS STREET INTERSECTION; TURN RIGHT INTO HAWKINS STREET LEADING TO N2. PROCEED ALONG N2 AND TURN TO THE RIGHT, PROCEED UNTIL YOU TURN TO THE LEFT TO UMZIMKULU ROAD AND PROCEED INTO APPROVED TAXI RANK IN GUGWINI. OFFLOAD, LOAD AND RETURN ALONG THE FORWARD ROUTE IN REVERSE. 12.2 22026D22026D00052011 - HARDING TO KWA-JALI FROM APPROVED TAXI RANK IN HARDING TURN LEFT TO FIELD STREET UPON REACHING THE INTERSECTION, TURN LEFT INTO LIVINGSTONE STREET UNTIL APPROACHING THE LIVINGSTONE / HAWKINS STREET INTERSECTION; AND TURN RIGHT INTO HAWKINS STREET LEADING TO N2. PROCEED ALONG N2 AND TURN LEFT (WEST), PROCEED UNTIL TURNING TO THE LEFT (WEZA ROAD), PROCEED AGAIN INTO APPROVED TAXI RANK IN KWA-JALI (D862). OFFLOAD, LOAD AND RETURN ALONG THE FORWARD ROUTE IN REVERSE. 22026D22026D00052012 - HARDING TO EKHWEZI
FROM APPROVED TAXI RANK IN HARDING TURN LEFT TO FIELD STREET UPON REACHING THE INTERSECTION, YOU TURN LEFT INTO LIVINGSTONE
STREET UNTIL APPROACHING THE LIVINGSTONE / HAWKINS STREET INTERSECTION; TURN RIGHT INTO HAWKINS STREET LEADING TO N2. PROCEED
ALONG N2 AND TURN LEFT (WEST) PROCEEDS INTO APPROVED TAXI RANK IN IKHWEZI (WEZA ROAD). OFFLOAD, LOAD AND RETURN ALONG THE
FORWARD ROUTE IN REVERSE. 12.3 12.4 22026D22026D00052013 - HARDING TAXI RANK TO WEZA SAWMILL. FROM APPROVED TAXI BANK IN HARDING TURN LEFT TO FIFLD STREET UPON BEACHING THE INTERSECTION. TURN LEFT INTO LIVINGSTONE STREET UNTIL YOU APPROACH THE LIVINGSTONE / HAWKINS STREET INTERSECTION; TURN RIGHT INTO HAWKINS STREET LEADING TO N2.
PROCEED ALONG N2 AND TURN LEFT (WEZA ROAD) INTO APPROVED TAXI RANK IN SAWMILL. OFFLOAD, LOAD AND RETURN ALONG THE FORWARD ROUTE IN REVERSE 12.5 22026D22026D00052014 - HARDING TAXI RANK TO KWA MBOTHO. FROM APPROVED TAXI RANK IN HARDING TURN LEFT TO FIELD STREET UPON REACHING THE INTERSECTION TURN LEFT INTO LIVINGSTONE STREET UNTIL APPROACHING THE LIVINGSTONE / HAWKINS STREET INTERSECTION, TURN RIGHT INTO HAWKINS STREET LEADING TO N2. PROCEED ALONG N2 AND TURN RIGHT (EAST), PROCEED INTO APPROVED TAXI RANK IN KWAMBOTHO. OFFLOAD, LOAD AND RETURN ALONG THE FORWARD **ROUTE IN REVERSE** 12.6 22026D22026D00052015 - HARDING TO SANTOMBE FROM APPROVED TAXI RANK IN HARDING TURN LEFT TO FIELD STREET UPON REACHING THE INTERSECTION, TURN LEFT INTO LIVINGSTONE STREET UNTIL APPROACHING LIVINGSTONE / HAWKINS STREET INTERSECTION, TURN RIGHT INTO HAWKINS STREET LEADING TO N2. PROCEED ALONG N2 AND TURN RIGHT (EAST), PROCEED INTO APPROVED TAXI RANK IN SANTOMBE. OFFLOAD, LOAD AND RETURN ALONG THE FORWARD 22026D22026D00052016 - HARDING TAXI RANK TO NYUSWA. 12.7 FROM APPROVED TAXI RANK IN HARDING TURN LEFT TO FIELD STREET UPON REACHING THE INTERSECTION, YOU TURN LEFT INTO LIVINGSTONE STREET UNTIL YOU APPROACH THE LIVINGSTONE / HAWKINS STREET INTERSECTION; TURN RIGHT INTO HAWKINS STREET LEADING TO N2. PROCEED ALONG N2 AND TURN RIGHT (EAST), PROCEED INTO APPROVED TAXI RANK IN NYUSWA. OFFLOAD, LOAD AND RETURN ALONG THE FORWARD ROUTE IN REVERSE. 12.8 22026D22026D00052017 - HARDING TO RIETVLEI FROM APPROVED TAXI RANK IN HARDING TURN LEFT TO FIELD STREET UPON REACHING THE INTERSECTION, TURN LEFT INTO LIVINGSTONE STREET UNTIL APPROACHING THE LIVINGSTONE/HAWKINS STREET INTERSECTION; TURN RIGHT INTO HAWKINS STREET LEADING TO N2. PROCEED ALONG N2 AND TURN LEFT (WEZA) PROCEED UNTIL YOU JOIN 756 (MANUBER) AND TURN RIGHT AND PROCEED INTO APPROVED TAXI RANK IN RIETVLEI. OFFLOAD, LOAD AND RETURN ALONG THE FORWARD ROUTE IN REVERSE.

FROM APPROVED TAXI RANK IN HARDING TURN LEFT TO FIELD STREET UPON REACHING THE INTERSECTION, LEFT INTO LIVINGSTONE STREET UNTIL APPROACHING THE LIVINGSTONE? HAWKINS STREET INTERSECTION, TURN RIGHT INTO HAWKINS STREET LEADING TO N2. AT HAWKINS STREET TURN LEFT AND PROCEED ALONG BIZANA ROAD UNTIL YOU TURN TO THE LEFT TO KWA-GQIGQA ROAD P327 AND PROCEED INTO APPROVED TAXI RANK. OFFLOAD, LOAD AND RETURN ALONG THE FORWARD ROUTE IN REVERSE.

FROM APPROVED TAXI RANK IN HARDING TURN TO FIELD STREET UPON REACHING THE LIVINGSTONE / FIELD STREET INTERSECTION, YOU TURN LEFT INTO LIVINGSTONE STREET UNTIL YOU APPROACH THE LIVINGSTONE / HAWKINS STREET YOU TURN TO THE LEFT AND PROCEED WITH BIZANA ROAD UNTIL YOU TURN TO THE LEFT TO KWAMACHI ROAD P58 AND PROCEED INTO APPROVED TAXI RANK. OFFLOAD, LOAD AND RETURN ALONG



LGKZNG11-2023-JUN

**REGION: ALL** 

Application Number: APP0156472 1)

Applicant: TA MBUTHUMA ID NO. 5308245253085

3)

Association: THUTHUKANI TAXI ASSOCIATION (HARDING)

Existing Licence Holder: NOT APPLICABLE 5)

**ID NO.** NOT APPLICABLE

Type of application: NEW OPERATING LICENCE 7)

Vehicle Type: MINIBUS 9)

Region: UGU-OGWINI 11)

Gazette Number: LGKZNG11-2023-JUN 2)

4) Applicant Address: O BOX 323 HARDING

**Existing Licence Holder Address:** 6) NOT APPLICABLE

8) **Operating Licence Number: NOTAVAILABLE** 

1 X 15 (SEATED) + 0 (STANDING) 10)

12.1 22026D22026D00052010 - HARDING TAXI RANK TO EGUGWINI.

> FROM APPROVED TAXI RANK IN HARDING TURN LEFT TO FIELD STREET UPON REACHING THE INTERSECTION, TURN LEFT INTO LIVINGSTONE STREET UNTIL APPROACHING THE LIVINGSTONE / HAWKINS STREET INTERSECTION; TURN RIGHT INTO HAWKINS STREET LEADING TO N2. PROCEED ALONG N2 AND TURN TO THE RIGHT, PROCEED UNTIL YOU TURN TO THE LEFT TO UMZIMKULU ROAD AND PROCEED INTO APPROVED TAXI RANK IN GUGWINI. OFFLOAD, LOAD AND RETURN ALONG THE FORWARD ROUTE IN REVERSE.

12.2 22026D22026D00052011 - HARDING TO KWA-JALI

> FROM APPROVED TAXI RANK IN HARDING TURN LEFT TO FIELD STREET UPON REACHING THE INTERSECTION, TURN LEFT INTO LIVINGSTONE STREET UNTIL APPROACHING THE LIVINGSTONE / HAWKINS STREET INTERSECTION; AND TURN RIGHT INTO HAWKINS STREET LEADING TO N2.
> PROCEED ALONG N2 AND TURN LEFT (WEST), PROCEED UNTIL TURNING TO THE LEFT (WEZA ROAD), PROCEED AGAIN INTO APPROVED TAXI RANK IN KWA-JALI (D862). OFFLOAD, LOAD AND RETURN ALONG THE FORWARD ROUTE IN REVERSE.

12.3

22026D22026D00052012 - HARDING TO EKHWEZI
FROM APPROVED TAXI RANK IN HARDING TURN LEFT TO FIELD STREET UPON REACHING THE INTERSECTION, YOU TURN LEFT INTO LIVINGSTONE
STREET UNTIL APPROACHING THE LIVINGSTONE / HAWKINS STREET INTERSECTION; TURN RIGHT INTO HAWKINS STREET LEADING TO N2. PROCEED
ALONG N2 AND TURN LEFT (WEST) PROCEEDS INTO APPROVED TAXI RANK IN IKHWEZI (WEZA ROAD). OFFLOAD, LOAD AND RETURN ALONG THE
FORWARD ROUTE IN REVERSE.

12.4 22026D22026D00052013 - HARDING TAXI RANK TO WEZA SAWMILL.

> FROM APPROVED TAXI BANK IN HARDING TURN LEFT TO FIFLD STREET UPON BEACHING THE INTERSECTION. TURN LEFT INTO LIVINGSTONE STREET UNTIL YOU APPROACH THE LIVINGSTONE / HAWKINS STREET INTERSECTION; TURN RIGHT INTO HAWKINS STREET LEADING TO N2.
> PROCEED ALONG N2 AND TURN LEFT (WEZA ROAD) INTO APPROVED TAXI RANK IN SAWMILL. OFFLOAD, LOAD AND RETURN ALONG THE FORWARD ROUTE IN REVERSE

12.5 22026D22026D00052014 - HARDING TAXI RANK TO KWA MBOTHO.

> FROM APPROVED TAXI RANK IN HARDING TURN LEFT TO FIELD STREET UPON REACHING THE INTERSECTION TURN LEFT INTO LIVINGSTONE STREET UNTIL APPROACHING THE LIVINGSTONE / HAWKINS STREET INTERSECTION, TURN RIGHT INTO HAWKINS STREET LEADING TO N2. PROCEED ALONG N2 AND TURN RIGHT (EAST), PROCEED INTO APPROVED TAXI RANK IN KWAMBOTHO. OFFLOAD, LOAD AND RETURN ALONG THE FORWARD **ROUTE IN REVERSE**

12.6 22026D22026D00052015 - HARDING TO SANTOMBE

FROM APPROVED TAXI RANK IN HARDING TURN LEFT TO FIELD STREET UPON REACHING THE INTERSECTION, TURN LEFT INTO LIVINGSTONE STREET UNTIL APPROACHING LIVINGSTONE / HAWKINS STREET INTERSECTION, TURN RIGHT INTO HAWKINS STREET LEADING TO N2. PROCEED ALONG N2 AND TURN RIGHT (EAST), PROCEED INTO APPROVED TAXI RANK IN SANTOMBE. OFFLOAD, LOAD AND RETURN ALONG THE FORWARD

22026D22026D00052016 - HARDING TAXI RANK TO NYUSWA. 12.7

> FROM APPROVED TAXI RANK IN HARDING TURN LEFT TO FIELD STREET UPON REACHING THE INTERSECTION, YOU TURN LEFT INTO LIVINGSTONE STREET UNTIL YOU APPROACH THE LIVINGSTONE / HAWKINS STREET INTERSECTION; TURN RIGHT INTO HAWKINS STREET LEADING TO N2. PROCEED ALONG N2 AND TURN RIGHT (EAST), PROCEED INTO APPROVED TAXI RANK IN NYUSWA. OFFLOAD, LOAD AND RETURN ALONG THE FORWARD ROUTE IN REVERSE.

22026D22026D00052017 - HARDING TO RIETVLEI 12.8

FROM APPROVED TAXI RANK IN HARDING TURN LEFT TO FIELD STREET UPON REACHING THE INTERSECTION, TURN LEFT INTO LIVINGSTONE STREET UNTIL APPROACHING THE LIVINGSTONE/HAWKINS STREET INTERSECTION; TURN RIGHT INTO HAWKINS STREET LEADING TO N2. PROCEED ALONG N2 AND TURN LEFT (WEZA) PROCEED UNTIL YOU JOIN 756 (MANUBER) AND TURN RIGHT AND PROCEED INTO APPROVED TAXI RANK IN RIETVLEI. OFFLOAD, LOAD AND RETURN ALONG THE FORWARD ROUTE IN REVERSE.

12.9 22026D22026D00052019 - HARDING TO KWA-GOIGOA

> FROM APPROVED TAXI RANK IN HARDING TURN LEFT TO FIELD STREET UPON REACHING THE INTERSECTION, LEFT INTO LIVINGSTONE STREET UNTIL APPROACHING THE LIVINGSTONE HAWKINS STREET INTERSECTION, TURN RIGHT INTO HAWKINS STREET LEADING TO N2. AT HAWKINS STREET TURN LEFT AND PROCEED ALONG BIZANA ROAD UNTIL YOU TURN TO THE LEFT TO KWA-GQIGQA ROAD P327 AND PROCEED INTO APPROVED TAXI RANK. OFFLOAD, LOAD AND RETURN ALONG THE FORWARD ROUTE IN REVERSE.

12.10 22026D22026D00052020 - HARDING TO KWAMACHI

> FROM APPROVED TAXI RANK IN HARDING TURN TO FIELD STREET UPON REACHING THE LIVINGSTONE / FIELD STREET INTERSECTION, YOU TURN LEFT INTO LIVINGSTONE STREET UNTIL YOU APPROACH THE LIVINGSTONE / HAWKINS STREET YOU TURN TO THE LEFT AND PROCEED WITH BIZANA ROAD UNTIL YOU TURN TO THE LEFT TO KWAMACHI ROAD P58 AND PROCEED INTO APPROVED TAXI RANK. OFFLOAD, LOAD AND RETURN ALONG THE FORWARD ROUTE IN REVERSE



LGKZNG11-2023-JUN

**REGION: ALL** 

Application Number: APP0156474 1)

3) Applicant: NS DLAMINI ID NO. 7002080844086

Association: ZAMOKUHLE TAXI ASSSOCIATION (PORT SHEPS)

Existing Licence Holder: NOT APPLICABLE 5)

**ID NO.** NOT APPLICABLE

Gazette Number: LGKZNG11-2023-JUN 2)

4) Applicant Address: **UMZIMKHULU** 

**Existing Licence Holder Address:** 6)

NOT APPLICABLE

Type of application: NEW OPERATING LICENCE 7)

Vehicle Type: MINIBUS 9) Region: UGU-OGWINI

11)

8) **Operating Licence Number: NOTAVAILABLE** 

1 X 15 (SEATED) + 0 (STANDING) 10)

12.1 2100HE11008Z10054980 - 4. PORT SHEPSTONE TO JOHANNESBURG.

> PORT SHEPSTONE TAXI RANK TO RYDER STREET JOINING R102 TO HIBBERDENE TURN WINKELSPRUIT TO UMBUMBULU TO PIETERMARITZBURG TO N3 WEST JOHANNESBURG, INTO AND ALONG HARROW ROAD, ANDERSON STREET TO WANDERERS STREET TAXI RANK JOHANNESBURG AND

12.2 2100HE21004B10054976 - PORT SHEPSTONE TO DURBAN

> PORT SHEPSTONE ALONG RYDER STREET JOINING R102 TO HIBBERDENE LOAD HIBBERDENE, FAFA, UMKOMAAS, AMANZIMTOTI JOINING JOURNEY ROAD TO OFF LOAD ISIPHINGO, REUNION, WEMA TO BROOK STREET 61, AND RETURN TO PORT SHEPSTONE OFFLOAD, UMTHWALUME, HIBBERDENE TO PORT SHEPSTONE TAXI RANK RYDER STREET.

12.3 2100HE3202US10054979 - PORT SHEPSTONE TO MTATA

> PORT SHEPSTONE TAXI RANK TO MANDELA DRIVE ALONG N2 IZINGOLWENI- HARDING- KOKSTAD OFF LOAD MT AYLIFF, QUMBU, TSOLO, MT FREE TO UMTATA TO MADERIA STREET, AND RETURN TO PORT SHEPSTONE. OFF LOAD PADDOCK, MURCHISON, BOBOYI, MARBURG BATES DIRECT TO PORT SHEPSTONE TAXI RANK

12.4 22067A22066O10054977 - 2. PORT SHEPSTONE TO UMZINTO

PORT SHEPSTONE TAXI RANK ALONG RYDER STREET JOINING R102 TO HIBBERDEN JOINING SEZELA ROAD TO UMZINTO TAXI RANK RETURN TO PORT SHEPSTONE TAXI RANK OFF LOAD FAFA, HIBBERDENE DIRECT TO PORT SHEPSTONE TAXI RANK.

KZPRERC2808202 - PORT SHEPSTONE TO LUSIKISIKI (NEW) 12.5

FROM APPROVED TAXI RANK PORT SHEPSTONE ALONG RYDER STREET TURN RIGHT INTO NELSON MANDELA DRIVE, PROCEED TURN LEFT INTO QUALITY STREET, PROCEED TURN RIGHT INTO OSCAR NERO STREET AND TURN LEFT N2, PROCEED ALONG R61 NO PICK UP ON THE ROAD, PA AT BHUKUZINI PROCEED AND APSS AT NHLEZI, FLAGSTAFF, PLANGWENI, NKONZO, MAGWAMBU, PHAMATHOU, THANDATHO, SAINT ELIZABETH HOSPITAL PROCEED, TURN LEFT INTO APPROVED TAXI RANK LUSIKISIKI. RETURN:

HE IUHN:
FROM APPROVED TAXI RANK LUSIKISIKI TURN LEFT INTO R61 NO PICK UP ON THE ROAD, PROCEED ALONG R61 NO PICK UP AT FLAGSTAFF, BIZANA,
PROCEED AND PASS AT REBOUDT, LUKHOLO, PELEPELE, SEAVIEW, PORT EDWARD, TONGASI, SOUTH BROOM TURN RIGHT INTO ALFODAVE TURN
LEFT INTO R620, PASS MARGATE, PASS SHELLY BEACH TURN LEFT INTO R103 IZOTSHA ROAD TURN RIGHT INTO R61 PROCEED AND TURN LEFT INTO
N2, PROCEED, TURN RIGHT INTO OSCAR NERO STREET TURN LEFT INTO QUALITY STREET, TURN RIGHT INTO NELSON MANDELA DRIVE, PROCEED
AND TURN LEFT INTO RYDER STREET INTO APPROVED TAXI RANK PORT SHEPSTONE AND OFF-LOAD. CONDITION: THERE IS NO PICK UP IN MARGATE ON ROUTE FROM LUSIKISIKI.

12.6 KZPRERC2808251 - PORT SHEPSTONE TO BIZANA (NEW)

FORWARD:

FROM APPROVED TAXI RANK PORT SHEPSTONE INTO RYDER STREET TURN RIGHT INTO NELSON MANDELA DRIVE, PROCEED TURN LEFT INTO QUALITY STREET AND RIGHT INTO NELSON MANDELA DRIVE, PROCEED TURN LEFT INTO QUALITY STREET AND RIGHT INTO OSCAR NERO STREET, TURN LEFT INTO NZ, PROCEED AND TURN RIGHT INTO R61 NO PICK UP OF PASSENGERS ON THE ROUTE, PROCEED ALONG R61 PASS SEA VIEW, REDOUBT, PELEPELE, PROCEED ALONG R61 AND LEFT INTO APPROVED TAXI RANK IN BIZANA AND OFF-LOAD.

FROM APPROVED TAXI RANK BIZANA INTO R61 PROCEED ALONG R61 NO PICKING UP PASSENGERS BEFORE REACHING PORT SHEPSTONE TAXI RANK LEFT INTO N2 PROCEED TURN RIGHT INTO OSCAR NERO STREET AND TURN LEFT INTO QUALITY STREET, PROCEED TURN RIGHT INTO NELSON MANDELA DRIVE AND TURN LEFT INTO RYDER STREET AND INTO APPROVED TAXI RANK PORT SHEPSTONE AND OFF-LOAD.

12.7 KZPRERC2808349 - PORT SHEPSTONE TO UMZIMKHULU (NEW)

FORWARD:
FROM APPROVED TAXI RANK PORT SHEPSTONE INTO RYDER STREET TURN RIGHT INTO NELSON MANDELA DRIVE, PROCEED TURN RIGHT INTO N2
AND PROCEED ALONG, NO PICKING UP PASSENGERS, TURN RIGHT INTO R56, PROCEED AND PASS AT MBIZWENI HOSPITAL, PASS AT RIETVLEI
PROCEED TO APPROVED TAXI RANK UMZIMKHULU AND OFF-LOAD PASSENGERS.

FROM APPROVED TAXI BANK UMZIMKHULU TUBN INTO R56 PROCEED ALONG R56 TUBN LEET INTO N2 PROCEED PASS HARDING PROCEED PASS IZINGOLWENI, MURCHISON, BHOBHOYI, MARBURG, PROCEED AND TURN LEFT INTO NELSON MANDELA DRIVE TURN LEFT INTO RYDER STREET AND INTO APPROVED TAXI RANK PORT SHEPSTONE NO PICKING UP OF PASSENGERS ON THE ROUTE TO PORT SHEPSTONE.

12.8 KZPRERC2808398 - PORT SHEPSTONE TO KOSTAD (NEW)

FORWARD:
FROM APPROVED TAXI RANK PORT SHEPSTONE INTO RYDER STREET TURN RIGHT INTO NELSON MANDELA DRIVE PROCEED, TURN RIGHT N2 NO PICK UP ON N2, PROCEED AND TURN INTO R56 PROCEED AND JOIN KOKSTAD MAIN ROAD RIGHT INTO HOPE STREET, PROCEED TURN RIGHT INTO APPROVED TAXI RANK KOKSTAD AND OFF-LOAD PASSENGERS.

FROM APPROVED TAXI RANK KOKSTAD LEFT INTO HOPE STREET LEFT INTO MAIN ROAD JOIN R56 NO PICK UP ON THE ROAD TURN LEFT INTO N2, PROCEED PASS MURCHISON, BHOBHOYI, MARBURG TURN LEFT INTO NELSON MANDELA DRIVE, TURN LEFT INTO RYDER STREET AND INTO APPROVED TAXI RANK PORT SHEPSTONE AND OFF-LOAD PASSENGERS.



LGKZNG11-2023-JUN

**REGION: ALL** 

**Application Number:** APP0156475 1)

3) Applicant: NS DLAMINI ID NO. 7002080844086

Association: ZAMOKUHLE TAXI ASSSOCIATION (PORT SHEPS)

Existing Licence Holder: NOT APPLICABLE 5)

**ID NO.** NOT APPLICABLE

Gazette Number: LGKZNG11-2023-JUN 2)

4) Applicant Address: **UMZIMKHULU** 

**Existing Licence Holder Address:** 6)

NOT APPLICABLE

Type of application: NEW OPERATING LICENCE 7)

Vehicle Type: MINIBUS 9) Region: UGU-OGWINI

11)

8) **Operating Licence Number: NOTAVAILABLE** 

1 X 15 (SEATED) + 0 (STANDING) 10)

12.1 2100HE11008Z10054980 - 4. PORT SHEPSTONE TO JOHANNESBURG.

> PORT SHEPSTONE TAXI RANK TO RYDER STREET JOINING R102 TO HIBBERDENE TURN WINKELSPRUIT TO UMBUMBULU TO PIETERMARITZBURG TO N3 WEST JOHANNESBURG, INTO AND ALONG HARROW ROAD, ANDERSON STREET TO WANDERERS STREET TAXI RANK JOHANNESBURG AND

12.2 2100HE21004B10054976 - PORT SHEPSTONE TO DURBAN

> PORT SHEPSTONE ALONG RYDER STREET JOINING R102 TO HIBBERDENE LOAD HIBBERDENE, FAFA, UMKOMAAS, AMANZIMTOTI JOINING JOURNEY ROAD TO OFF LOAD ISIPHINGO, REUNION, WEMA TO BROOK STREET 61, AND RETURN TO PORT SHEPSTONE OFFLOAD, UMTHWALUME, HIBBERDENE TO PORT SHEPSTONE TAXI RANK RYDER STREET.

12.3 2100HE3202US10054979 - PORT SHEPSTONE TO MTATA

> PORT SHEPSTONE TAXI RANK TO MANDELA DRIVE ALONG N2 IZINGOLWENI- HARDING- KOKSTAD OFF LOAD MT AYLIFF, QUMBU, TSOLO, MT FREE TO UMTATA TO MADERIA STREET, AND RETURN TO PORT SHEPSTONE. OFF LOAD PADDOCK, MURCHISON, BOBOYI, MARBURG BATES DIRECT TO PORT SHEPSTONE TAXI RANK

12.4 KZPRERC2808202 - PORT SHEPSTONE TO LUSIKISIKI (NEW)

FORWARD:

FROM APPROVED TAXI RANK PORT SHEPSTONE ALONG RYDER STREET TURN RIGHT INTO NELSON MANDELA DRIVE, PROCEED TURN LEFT INTO QUALITY STREET, PROCEED TURN RIGHT INTO OSCAR NERO STREET AND TURN LEFT N2, PROCEED ALONG R61 NO PICK UP ON THE ROAD, PASS AT BHUKUZINI PROCEED AND APSS AT NHLEZI, FLAGSTAFF, PLANGWENI, NKONZO, MAGWAMBU, PHAMATHOU, THANDATHO, SAINT ELIZABETH HOSPITAL PROCEED, TURN LEFT INTO APPROVED TAXI RANK LUSIKISIKI

TRI OTHE.

THE TOTHE.

THE TOT PROCEED AND PASS AT REBOUDT, LUKHOLO, PELEPELE, SEAVIEW, PORT EDWARD, TONGASI, SOUTH BROOM TURN RIGHT INTO ALFODAVE TURN
LEFT INTO R620, PASS MARGATE, PASS SHELLY BEACH TURN LEFT INTO R103 IZOTSHA ROAD TURN RIGHT INTO R61 PROCEED AND TURN LEFT INTO
N2, PROCEED, TURN RIGHT INTO OSCAR NERO STREET TURN LEFT INTO QUALITY STREET, TURN RIGHT INTO NELSON MANDELA DRIVE, PROCEED AND TURN LEFT INTO RYDER STREET INTO APPROVED TAXI RANK PORT SHEPSTONE AND OFF-LOAD. CONDITION: THERE IS NO PICK UP IN MARGATE ON ROUTE FROM LUSIKISIKI.

12.5 KZPRERC2808251 - PORT SHEPSTONE TO BIZANA (NEW)

FORWARD: FROM APPROVED TAXI RANK PORT SHEPSTONE INTO RYDER STREET TURN RIGHT INTO NELSON MANDELA DRIVE, PROCEED TURN LEFT INTO QUALITY STREET AND RIGHT INTO NELSON MANDELA DRIVE, PROCEED TURN LEFT INTO QUALITY STREET AND RIGHT INTO OSCAR NERO STREET, TURN LEFT INTO N2, PROCEED AND TURN RIGHT INTO R61 NO PICK UP OF PASSENGERS ON THE ROUTE, PROCEED ALONG R61 PASS SEA VIEW, REDOUBT, PELEPELE, PROCEED ALONG R61 AND LEFT INTO APPROVED TAXI RANK IN BIZANA AND OFF-LOAD.

RETURN.
FROM APPROVED TAXI RANK BIZANA INTO R61 PROCEED ALONG R61 NO PICKING UP PASSENGERS BEFORE REACHING PORT SHEPSTONE TAXI
RANK LEFT INTO N2 PROCEED TURN RIGHT INTO OSCAR NERO STREET AND TURN LEFT INTO QUALITY STREET, PROCEED TURN RIGHT INTO
NELSON MANDELA DRIVE AND TURN LEFT INTO RYDER STREET AND INTO APPROVED TAXI RANK PORT SHEPSTONE AND OFF-LOAD.

12.6 KZPRERC2808349 - PORT SHEPSTONE TO UMZIMKHULU (NEW)

FORWARD:

FROM APPROVED TAXI RANK PORT SHEPSTONE INTO RYDER STREET TURN RIGHT INTO NELSON MANDELA DRIVE, PROCEED TURN RIGHT INTO N2
AND PROCEED ALONG, NO PICKING UP PASSENGERS, TURN RIGHT INTO R56, PROCEED AND PASS AT MBIZWENI HOSPITAL, PASS AT RIETVLEI
PROCEED TO APPROVED TAXI RANK UMZIMKHULU AND OFF-LOAD PASSENGERS.

ROM APPROVED TAXI RANK UMZIMKHULU TURN INTO R56 PROCEED ALONG R56 TURN LEFT INTO N2, PROCEED PASS HARDING, PROCEED PASS IZINGOLWENI, MURCHISON, BHOBHOYI, MARBURG, PROCEED AND TURN LEFT INTO NELSON MANDELA DRIVE TURN LEFT INTO RYDER STREET AND INTO APPROVED TAXI RANK PORT SHEPSTONE NO PICKING UP OF PASSENGERS ON THE ROUTE TO PORT SHEPSTONE.

12.7 KZPRERC2808398 - PORT SHEPSTONE TO KOSTAD (NEW)

FORWARD.
FROM APPROVED TAXI RANK PORT SHEPSTONE INTO RYDER STREET TURN RIGHT INTO NELSON MANDELA DRIVE PROCEED, TURN RIGHT N2 NO PICK UP ON N2, PROCEED AND TURN INTO R56 PROCEED AND JOIN KOKSTAD MAIN ROAD RIGHT INTO HOPE STREET, PROCEED TURN RIGHT INTO APPROVED TAXI RANK KOKSTAD AND OFF-LOAD PASSENGERS.

APPROVED TAXI RAIN ROTOTAL AND STATES AND STATES AND STATES AND THE ROAD TO THE ROAD TURN LEFT INTO MAIN ROAD JOIN R56 NO PICK UP ON THE ROAD TURN LEFT INTO N2, PROCEED PASS MURCHISON, BHOBHOYI, MARBURG TURN LEFT INTO NELSON MANDELA DRIVE, TURN LEFT INTO RYDER STREET AND INTO APPROVED TAXI RANK PORT SHEPSTONE AND OFF-LOAD PASSENGERS.



LGKZNG11-2023-JUN

**REGION: ALL** 

| 3) Applicant: AN DUBE ID NO. 6209090341083 Association: MANDINI-SUNDUMBILI AND TUGELA TAXI O.A  Association: MANDINI-SUNDUMBILI AND TUGELA TAXI O.A  SKHALAMBAZO SUNDUMBILI  4491  5) Existing Licence Holder: NOT APPLICABLE ID NO. NOT APPLICABLE ID NO. NOT APPLICABLE  7) Type of application: NEW OPERATING LICENCE 8) Operating Licence Number: NOTAVAILABLE  9) Vehicle Type: MINIBUS 10) 1 X 15 (SEATED) + 0 (STANDING)  11) Region: ILEMBE  12.1 196RCN8500T508 - MANDINI TO OTHINI FROM MANDENI TAXI RANK TURNS LEFT TO P 459, RIGHT TO UNNAMED ROAD, UNTIL REACHING KHENANA, AND RETURN ON THE UNNAME LEFT TO P 459 AND THEN TURN RIGHT AND IMMEDIATE LEFT TO MANDENI TAXI RANK.  NOTE: TO ALL ROADS THAT HAVE BEEN MENTIONED ABOVE ARE LOCAL OPERATION, THERE IS PICKING AND SETTING DOWN OF PASSENG UNITL REACHING MANDENI TAXI RANK.  12.2 196RCN8500T516 - MANDINI TO VUTHA FROM MANDENI TAXI RANK LEFT TO P 459, LEFT TO UNNAMED ROAD AND RETURN ON AN UNNAMED ROAD, TURN RIGHT TO P459 PASS IS CLINIC. PASS NYONI UNTIL REACHING VUTHA AND RETURN BACK WITH P459 TO MANDENI TAXI RANK.  NOTE: TO ALL ROADS THAT HAVE BEEN MENTIONED ABOVE ARE LOCAL OPERATION, THERE IS PICKING AND SETTING DOWN OF PASSENG UNTIL REACHING MANDENI TAXI RANK LEFT TO P 459, LEFT TO UNNAMED ROAD AND RETURN ON AN UNNAMED ROAD, TURN RIGHT TO P459 PASS IS CLINIC. PASS NYONI UNTIL REACHING VUTHA AND RETURN BACK WITH P459 TO MANDENI TAXI RANK.  NOTE: TO ALL ROADS THAT HAVE BEEN MENTIONED ABOVE ARE LOCAL OPERATION, THERE IS PICKING AND SETTING DOWN OF PASSENG UNTIL REACHING MANDENI TAXI RANK.  ROTE: TO ALL ROADS THAT HAVE BEEN MENTIONED ABOVE ARE LOCAL OPERATION, THERE IS PICKING AND SETTING DOWN OF PASSENG UNTIL REACHING MANDENI TAXI RANK.  ROTE: TO ALL ROADS THAT HAVE BEEN MENTIONED ABOVE ARE LOCAL OPERATION, THERE IS PICKING AND SETTING DOWN OF PASSENG UNTIL REACHING MANDENI TAXI RANK.  ROTE: TO ALL ROADS THAT HAVE BEEN MENTIONED ABOVE ARE LOCAL OPERATION, THERE IS PICKING AND SETTING DOWN OF PASSENG UNTIL REACHING MANDENI TAXI RANK.  ROTE: TO ALL ROADS THAT HAVE BEEN MENTIONED A | GERS    |
|--|---------|
| 5) Existing Licence Holder: NOT APPLICABLE BX Existing Licence Holder Address: NOT APPLICABLE  7) Type of application: NEW OPERATING LICENCE  8) Operating Licence Number: NOTAVAILABLE  9) Vehicle Type: MINIBUS  10) 1 X 15 (SEATED) + 0 (STANDING)  11) Region: ILEMBE  12.1 196RCN85007508 - MANDINI TO OTHINI FROM MANDENI TAXI RANK TURNS LEFT TO P 459, RIGHT TO UNNAMED ROAD, UNTIL REACHING KHENANA, AND RETURN ON THE UNNAME LEFT TO P459 AND THEN TURN RIGHT AND IMMEDIATE LEFT TO MANDENI TAXI RANK.  NOTE: TO ALL ROADS THAT HAVE BEEN MENTIONED ABOVE ARE LOCAL OPERATION, THERE IS PICKING AND SETTING DOWN OF PASSENG UNTIL REACHING MANDENI TAXI RANK LEFT TO P 459, LEFT TO UNNAMED ROAD AND RETURN ON AN UNNAMED ROAD, TURN RIGHT TO P459 PASS IS CLINIC. PASS NYONI UNTIL REACHING WITHA AND RETURN BACK WITH P459 TO MANDENI TAXI RANK.  NOTE: TO ALL ROADS THAT HAVE BEEN MENTIONED ABOVE ARE LOCAL OPERATION, THERE IS PICKING AND SETTING DOWN OF PASSENG UNTIL REACHING MANDENI TAXI RANK.  12.3 196RON85007532 - MANDENI TO KWATASI FROM MANDENI TAXI RANK RIGHT TO P459, AND RIGHT TO ROAD 258, RIGHT TO UNNAMED ROAD AND REACH INDIAN VILLAGE, RETURN TO FROM MANDENI TAXI RANK RIGHT TO P459, AND RIGHT TO ROAD 258, RIGHT TO UNNAMED ROAD AND REACH INDIAN VILLAGE, RETURN TO THE PROM MANDENI TAXI RANK RIGHT TO P459, AND RIGHT TO ROAD 258, RIGHT TO UNNAMED ROAD AND REACH INDIAN VILLAGE, RETURN TO PASS PROM MANDENI TAXI RANK RIGHT TO P459, AND RIGHT TO ROAD 258, RIGHT TO UNNAMED ROAD AND REACH INDIAN VILLAGE, RETURN TO PASS PROM MANDENI TAXI RANK RIGHT TO P459, AND RIGHT TO ROAD 258, RIGHT TO UNNAMED ROAD AND REACH INDIAN VILLAGE, RETURN TO PASS PROM MANDENI TAXI RANK RIGHT TO P459, AND RIGHT TO ROAD 258, RIGHT TO UNNAMED ROAD AND REACH INDIAN VILLAGE, RETURN TO PASS PROM P | GERS    |
| 9) Vehicle Type: MINIBUS 10) 1 X 15 (SEATED) + 0 (STANDING)  11) Region: ILEMBE  12.1   196RCN8500T508 - MANDINI TO OTHINI FROM MANDENI TAXI RANK TURNS LEFT TO P 459, RIGHT TO UNNAMED ROAD, UNTIL REACHING KHENANA, AND RETURN ON THE UNNAME LEFT TO P459 AND THEN TURN RIGHT AND IMMEDIATE LEFT TO MANDENI TAXI RANK.  NOTE: TO ALL ROADS THAT HAVE BEEN MENTIONED ABOVE ARE LOCAL OPERATION, THERE IS PICKING AND SETTING DOWN OF PASSENG UNTIL REACHING MANDENI TAXI RANK.  12.2   196RCN8500T516 - MANDINI TO VUTHA FROM MANDENI TAXI RANK LEFT TO P 459, LEFT TO UNNAMED ROAD AND RETURN ON AN UNNAMED ROAD, TURN RIGHT TO P459 PASS IS CLINIC, PASS NYONI UNTIL REACHING VUTHA AND RETURN BACK WITH P459 TO MANDENI TAXI RANK.  NOTE: TO ALL ROADS THAT HAVE BEEN MENTIONED ABOVE ARE LOCAL OPERATION, THERE IS PICKING AND SETTING DOWN OF PASSENG UNTIL REACHING MANDENI TAXI RANK.  12.3   196RCN8500T532 - MANDENI TO KWATASI FROM MANDENI TAXI RANK RIGHT TO P459, AND RIGHT TO ROAD 258, RIGHT TO UNNAMED ROAD AND REACH INDIAN VILLAGE, RETURN TO PASSENG PROM MANDENI TAXI RANK RIGHT TO P459, AND RIGHT TO ROAD 258, RIGHT TO UNNAMED ROAD AND REACH INDIAN VILLAGE, RETURN TO PASSENG PROM MANDENI TAXI RANK RIGHT TO P459, AND RIGHT TO ROAD 258, RIGHT TO UNNAMED ROAD AND REACH INDIAN VILLAGE, RETURN TO PASSENG PROM MANDENI TAXI RANK RIGHT TO P459, AND RIGHT TO ROAD 258, RIGHT TO UNNAMED ROAD AND REACH INDIAN VILLAGE, RETURN TO PASSENG PROM MANDENI TAXI RANK RIGHT TO P459, AND RIGHT TO ROAD 258, RIGHT TO UNNAMED ROAD AND REACH INDIAN VILLAGE, RETURN TO PASSENG PROM MANDENI TAXI RANK RIGHT TO P459, AND RIGHT TO ROAD 258, RIGHT TO UNNAMED ROAD AND REACH INDIAN VILLAGE, RETURN TO PASSENG PROM PROM PASSENG PROM PROM PASSENG PROM | GERS    |
| 11) Region: ILEMBE  12.1   196RCN8500T508 - MANDINI TO OTHINI FROM MANDENI TAXI RANK TURNS LEFT TO P 459, RIGHT TO UNNAMED ROAD, UNTIL REACHING KHENANA, AND RETURN ON THE UNNAME LEFT TO P459 AND THEN TURN RIGHT AND IMMEDIATE LEFT TO MANDENI TAXI RANK.  NOTE: TO ALL ROADS THAT HAVE BEEN MENTIONED ABOVE ARE LOCAL OPERATION, THERE IS PICKING AND SETTING DOWN OF PASSEND UNTIL REACHING MANDENI TAXI RANK.  12.2   196RCN8500T516 - MANDINI TO VUTHA FROM MANDENI TAXI RANK LEFT TO P 459, LEFT TO UNNAMED ROAD AND RETURN ON AN UNNAMED ROAD, TURN RIGHT TO P459 PASS IS CLINIC. PASS NYONI UNTIL REACHING VUTHA AND RETURN BACK WITH P459 TO MANDENI TAXI RANK.  NOTE: TO ALL ROADS THAT HAVE BEEN MENTIONED ABOVE ARE LOCAL OPERATION, THERE IS PICKING AND SETTING DOWN OF PASSEND UNTIL REACHING MANDENI TAXI RANK.  12.3   196RCN8500T532 - MANDENI TO KWATASI FROM MANDENI TAXI RANK RIGHT TO P459, AND RIGHT TO ROAD 258, RIGHT TO UNNAMED ROAD AND REACH INDIAN VILLAGE, RETURN TO PASSEND TO WANDENI TAXI RANK RIGHT TO P459, AND RIGHT TO ROAD 258, RIGHT TO UNNAMED ROAD AND REACH INDIAN VILLAGE, RETURN TO   | GERS    |
| 12.1 196RCN8500T508 - MANDINI TO OTHINI FROM MANDENI TAXI RANK TURNS LEFT TO P 459, RIGHT TO UNNAMED ROAD, UNTIL REACHING KHENANA, AND RETURN ON THE UNNAME LEFT TO P459 AND THEN TURN RIGHT AND IMMEDIATE LEFT TO MANDENI TAXI RANK. NOTE: TO ALL ROADS THAT HAVE BEEN MENTIONED ABOVE ARE LOCAL OPERATION, THERE IS PICKING AND SETTING DOWN OF PASSENG UNTIL REACHING MANDENI TAXI RANK.  12.2 196RCN8500T516 - MANDINI TO VUTHA FROM MANDENI TAXI RANK LEFT TO P 459, LEFT TO UNNAMED ROAD AND RETURN ON AN UNNAMED ROAD, TURN RIGHT TO P459 PASS IS CLINIC PASS NYONI UNTIL REACHING VUTHA AND RETURN BACK WITH P459 TO MANDENI TAXI RANK. NOTE: TO ALL ROADS THAT HAVE BEEN MENTIONED ABOVE ARE LOCAL OPERATION, THERE IS PICKING AND SETTING DOWN OF PASSENG UNTIL REACHING MANDENI TAXI RANK.  12.3 196RCN8500T532 - MANDENI TO KWATASI FROM MANDENI TAXI RANK RIGHT TO P459, AND RIGHT TO ROAD 258, RIGHT TO UNNAMED ROAD AND REACH INDIAN VILLAGE, RETURN TO   | GERS    |
| FROM MANDENI TAXI RANK TURNS LEFT TO P 459, RIGHT TO UNNAMED ROAD, UNTIL REACHING KHENANA, AND RETURN ON THE UNNAME LEFT TO P459 AND THEN TURN RIGHT AND IMMEDIATE LEFT TO MANDENI TAXI RANK.  NOTE: TO ALL ROADS THAT HAVE BEEN MENTIONED ABOVE ARE LOCAL OPERATION, THERE IS PICKING AND SETTING DOWN OF PASSENG UNTIL REACHING MANDENI TAXI RANK.  12.2 196RCN8500T516 - MANDINI TO VUTHA FROM MANDENI TAXI RANK LEFT TO P 459, LEFT TO UNNAMED ROAD AND RETURN ON AN UNNAMED ROAD, TURN RIGHT TO P459 PASS IS CLINIC PASS NYONI UNTIL REACHING VUTHA AND RETURN BACK WITH P459 TO MANDENI TAXI RANK.  NOTE: TO ALL ROADS THAT HAVE BEEN MENTIONED ABOVE ARE LOCAL OPERATION, THERE IS PICKING AND SETTING DOWN OF PASSENG UNTIL REACHING MANDENI TAXI RANK.  12.3 196RCN8500T532 - MANDENI TO KWATASI FROM MANDENI TAXI RANK RIGHT TO P459, AND RIGHT TO ROAD 258, RIGHT TO UNNAMED ROAD AND REACH INDIAN VILLAGE, RETURN TO FROM MANDENI TAXI RANK RIGHT TO P459, AND RIGHT TO ROAD 258, RIGHT TO UNNAMED ROAD AND REACH INDIAN VILLAGE, RETURN TO  | GERS    |
| FROM MANDENI TAXI RANK LEFT TO P 459, LEFT TO UNNAMED ROAD AND RETURN ON AN UNNAMED ROAD, TURN RIGHT TO P459 PASS IS CLINIC. PASS NYONI UNTIL REACHING VUTHA AND RETURN BACK WITH P459 TO MANDENI TAXI RANK.  NOTE: TO ALL ROADS THAT HAVE BEEN MENTIONED ABOVE ARE LOCAL OPERATION, THERE IS PICKING AND SETTING DOWN OF PASSENG UNTIL REACHING MANDENI TAXI RANK.  12.3 196RCN8500T532 - MANDENI TO KWATASI FROM MANDENI TAXI RANK RIGHT TO P459, AND RIGHT TO ROAD 258, RIGHT TO UNNAMED ROAD AND REACH INDIAN VILLAGE, RETURN TO   |         |
| FROM MANDENI TAXI RANK RIGHT TO P459, AND RIGHT TO ROAD 258, RIGHT TO UNNAMED ROAD AND REACH INDIAN VILLAGE, RETURN TO   |         |
| UNNAMED ROAD LEFT TO P458 LEFT TO P569 AND RETURN TO MANDENI TAXI RANK ON THE SAME ROUTE.  NOTE: TO ALL ROADS THATHAVE BEEN MENTIONED ABOVE ARE LOCAL OPERATION, THERE IS PICKING AND SETTING DOWN OF PASSENG REACHING MANDENITAXI RANK.   |         |
| 12.4 196RCN8500T540 - MANDINI TO PMB/MSUNDUZI FROM MANDENI TAXI RANK LEFT TO P459, LEFT TO BROXWN STREET, RIGHT TO YELLOW STREET RIGHT TO UNNAMED ROAD PASS UMSU RIVER AND RETURN TO UNNAMED STREET, TO YELLOW STREET RIGHT TO GREEN STREET, RIGHT TO P459 INTO MANDENI TAXI RANK. NOTE: TO ALL ROADS THAT HAVE BEEN MENTIONED ABOVE ARE LOCAL OPERATION, THERE IS PICKING AND SETTING DOWN OF PASSENCUNTIT REACHING MANDENI TAXI RANK.  |         |
| 12.5 196RCN8500T548 - MANDINI TO MASOMONCO FROM MANDENI TAXI RANK LEFT TO P459, LEFT TO MASOMONCO ROAD, PASS ZITHULELE STORE RIGHT TO P459 AND RIGHT TO MANDENI RANK.  NOTE: TO ALL ROADS THAT HAVE BEEN MENTIONED ABOVE ARE LOCAL OPERATION, THERE IS PICKING AND SETTING DOWN OF PASSENCUNTIL REACHING MANDENI TAXI RANK.  |         |
| 12.6 196RCN8500T564 - MANDINI TO WHITE CITY FROM MANDENI TAXI RANK LEFT TO P459 LEFT TO LNKONJANE ROAD, RIGHT TO MAFUNDA ROAD, LEFT TO NEMBE ROAD, RIGHT TO PHUN ROAD, RIGHT TO MALANDELA ROAD INTO P459 AND TURN RIGHT TO MANDENI TAXI RANK. NOTE: TO ALL ROADS THAT HAVE BEEN MENTIONED ABOVE ARE LOCAL OPERATION, THERE IS PICKING AND SETTING DOWN OF PASSENCE UNTIL REACHING MANDENITAXI RANK.  |         |
| 12.7 196RCN8500T572 - MANDINI TO CHAPPIES FROM MANDENI TAXI RANK LEFT TO P459, LEFT TO NKONJANE ROAD, RIGHT TO MAFUNDA ROAD, LEFT TO NEMBE ROAD, LEFT TO MASAK ROAD LEFT TO ROAD R116, LEFT TO, GCUMASHE ROAD, RIGHT TO INTSHE ROAD, RIGHT TO MABHENGWANE ROAD, LEFT TO MASAKHANE LEFT TO ROAD 92, RIGHT TO EKUTHULENI ROAD. LEFT TO MASAKHANE ROAD, INTO P459 AND RIGHT TO MANDENI TAXI RANK NOTE: TO ALL ROADS THAT HAVEBEEN MENTIONED ABOVE ARE LOCAL OPERATION, THERE IS PICKING AND SETTING DOWN OF PASSENG REACHING MANDENITAXI RANK.  | ROAD,   |
| 12.8 196FCN8500T596 - MANDINI TO IRELAND STREET FROM MANDENI TAXI RANK LEFT TO P459 LEFT TO NKONJANE STREET, RIGHT TO MAFUNDA STREET, LEFT TO BAMBANANI STREET, RIGHT SALVESH ROAD, LEFT TO UMVEMVE, RIGHT TO IMBILA ROAD, LEFT TO SIYAKHULA ROAD, RIGHT TO ROAD 67, RIGHT TO NDUMO ROAD, LE ROAD 61, LEFT TO PHUMULA ROAD AND RETURN ON THE SAME ROUTE TO MANDENI TAXI RANK.  NOTE: TO ALL ROADS THAT HAVE BEEN MENTIONED ABOVE ARE LOCAL OPERATION, THERE IS PICKING AND SETTING DOWN OF PASSENG UNTIL REACHING MANDENI TAXI RANK.   | EFT TO  |
| 12.9 21004R2206LS00053101 - CHARTER SERVICE FROM MANDINI TAXI RANK TO POINT WITHIN PROVINCE OF KZN ONLY. NO PICKING UP OR SETTING DOWN OF PASSENGERS EN ROUTE.   |         |
| 12.10 2206WA1205GJ10047523 - MANDINI TO STANGER  FROM MANDINI TAXI RANK MAKE USE OF OUTWARD ROUTES AS DETAILED IN ROUTE 1 ABOVE THEN AT AN INTERSECTION OF R102 AND BLYTHEDALE BEACH IN STANGER TURN RIGHT INTO LINK STREET AND RIGHT AGAIN JOINING BALCOMB STREET THEN LEFT INTO STANG RANK. RETURN USING THE SAME ROUTE  | ER TAXI |
| 12.11 2206WA2100DX10047487 - MANDINI TAXI RANK TO MELMOTH TAXI RANK FROM MANDINI TAXI RANK USE THE OUTWARD ROUTES AS STATED IN ROUTE 2 ABOVE THEN ALONG R66/ R34 MELMOTH BECOMING PIET STREET TURN RIGHT INTO VICTORIA STREET AND THEN TURN LEFT INTO MELMOTH TAXI RANK.   | RETIEF  |
| FROM MELMOTH TAXI RANK TURN RIGHT INTO VICTORIA STREET AND LEFT INTO PIET RETIEF STREET BECOMING R66 PROCEED ALONG BACKWARDS TO THE STARTING POINT USING THE SAME FORWARD ROUTE.   |         |
| 12.12 2206WA2202H110047518 - MANDINI TO EMPANGENI  | _       |
| FROM MANDINI TAXI RANK EITHER DRIVE ALONG ROAD NO.P459 THEN JOIN ROAD NO.258 TOWARDS R102 NORTHWARDS OR DRIVE ALON NO.P459 BECOMING WHITE STREET AT ISITHEBE AND PROCEED ALONG AS DETAILED ABOVE IN ROUTE 2 TOWARDS R102,AT EMPANGENI BECOMES GRANTHAM HIGHWAY THEN TURN RIGHT TOWARDS FOURTH AVENUE CIRCLE THEN LEFT AND DRIVE ALONG TANNER ROAD THINTO A DRIVE-WAY WHICH LEADS TO EMPANGENI TAXI RANK A AND FINALLY LEFT INTO A LONG DISTANCE TAXI RANK.   | R102    |
| REVERSE ROUTE.   |         |
| FROM EMPANGENI TAXI RANK JOIN TANNER ROAD THEN TURN LEFT AND DRIVE INTO FOURTH AVENUE CIRCLE AND PROCEED ALONG R1 THE SAME FORWARD ROUTE TO DRIVE BACK TO THE STARTING POINT.  | 02, USE |



LGKZNG11-2023-JUN

**REGION: ALL** 

12.13

2206WA2206LS10047529 - MANDINI TAXI RANK TO DURBAN TAXI RANK
FROM MANDINI TAXI RANK PROCEED ALONG AN OUTWARD ROAD FROM THE RANK THEN TURN RIGHT INTO ROAD NO.P459, DRIVE ALONG THEN
TURN LEFT INTO ROAD NO.258 THEN PROCEED ONTO AN ON RAMP TO R102, TURN LEFT SOUTHWARDS ALONG R102.AT STANGER TURN LEFT INTO
BLYTHEDALE BEACH DRIVE ALONG R74 AND THEN JOIN INTO NZ FREEWAY. PROCEED ALONG NZ FREEWAY AND TURN LEFT AT UNILLARY AND THEN LEFT INTO M4.
THEN PROCEED TOWARDS THE CITY CENTRE ALONG M4 AND TURN RIGHT INTO M17W ARGYLE ROAD THEN LEFT INTO R102 UMGENI
ROAD. PROCEED ALONG AND TURN RIGHT INTO LEOPOLD STREET THEN LEFT MARKET ROAD AND THEN JOIN WILLIAMS ROAD. TURN RIGHT INTO SMITH STREET THEN RIGHT INTO WARWICK AVENUE. RIGHT INTO ALICE STREET AND THEN LEFT INTO ALBERT STREET AND PARK ON THE RIGHT INTO THE TEACHER'S CENTRE TAXI RANK.

### ALTERNATIVE BOUTE

ALTERNATIVE HOUTE
FROM MANDINI TAXI RANK PROCEED AS STATED ABOVE IN ROUTE 1.ALONG ROAD NO.258 TURN RIGHT INTO N2 FREEWAY DRIVE ALONG AND AT E.B.
CLOETE JUNCTION TURN LEFT INTO N3 TOWARDS EAST THEN JOIN OLD DUTCH ROAD BECOMING ALICE STREET THEN RIGHT INTO MARKET ROAD
PROCEED ALONG AND DROP OFF PASSENGERS AT BEREA STATION THEN PROCEED ALONG WILLIAMS ROAD AND TURN RIGHT INTO SMIT STREET AND PROCEED AS STATED ABOVE TO THE FINAL DESTINATION.

### RETURN ROUTE

FROM TEACHER'S CENTRE TAXI RANK EITHER RIGHT INTO UMGENI ROAD TURN RIGHT INTO LEOPOLD STREET AND JOIN CANONGATE ROAD THEN PROCEED STRAIGHT INTO N3 FREEWAY AND DRIVE BACKWARDS USING THE SAME FORWARD ROUTE AS STATED ABOVE OR DRIVE ALONG UMGENI ROAD THEN PROCEED AS STATED IN THE FORWARD ROUTE ABOVE.

### 2206WA2206W900047516 - MANDINI TAXI RANK TO MTUBATUBA TAXI RANK 12.14

FROM MANDINI TAXI RANK USE THE OUTWARD ROUTES MENTIONED IN ROUTE 2 ABOVE THEN ALONG ROAD NO. 258 TURN LEFT AND PROCEED ALONG N2 FREE WAY. DRIVE ALONG N2 AND AFTER PASSING KWAMSANE TOWNSHIP TURN RIGHT INTO ROAD NO.P237/ R618 PROCEED ALONG THEN TURN LEFT INTO RIVERVIEW ROAD AND THEN RIGHT INTO INYATHI ROAD RIGHT AGAIN INTO INKOSI MTUBATUBA ROAD THEN PROCEED STRAIGHT TO THE TAXI RANK

## RETURN ROUTE

FROM MTUBATUBA TAXI RANK DRIVE ALONG INKOSI MTUBATUBA ROAD THE TURN LEFT INTO INYATHI ROAD AND THEN DRIVE BACKWARDS USING THE SAME FORWARD ROUTE

### 2206WA2206W900047517 - MANDINI TAXI RANK TO NONGOMA 12.15

FROM MANDINI TAXI RANK USE THE OUTWARDS ROUTES AS STATED IN ROUTE 2 ABOVE THEN ALONG R66 BECOMING KING DINIZULU HIGHWAY IN ULUNDI WHICH CHANGES BACK TO R66 AFTER PASSING ULUNDI, THEN IN NONGOMA STILL ALONG THE SAME ROUTE TURN LEFT INTO NONGOMA TAXI RANK.

REVERSE ROUTE.

FROM NONGOMA TAXI RANK TURN RIGHT INTO R66 THEN PROCEED STRAIGHT TO THE STARTING POINT USING THE SAME FORWARD ROUTE.

### 12.16 2206WA22071T10047514 - MANDINI TO ESHOWE

FROM MANDINI TAXI RANK TURN LEFT INTO ROAD NO.P459 BECOMING WHITE STREET AT ISITHEBE WHICH ALSO CHANGES INTO ROAD NO. P265, PROCEED ALONG AND TURN LEFT AND JOIN R102.TURN LEFT AND PROCEED ALONG R66, TURN LEFT INTO ROAD NO. P323 BECOMING JOHN ROSS HIGHWAY THEN RIGHT INTO OSBORNE ROAD AND INTO A ROAD WHICH LEADS TO ESHOWE TAXI RANK.

FROM MANDINI TAXI RANK TURN RIGHT INTO ROAD NO.459 TURN LEFT INTO ROAD NO. 258 PROCEED STRAIGHT AND TURN LEFT INTO R102 THEN DRIVE ALONG AS STATED ABOVE TO THE FINAL DESTINATION.

DRIVE ALONG ROAD NO.258 AND TURN LEFT INTO N2 FREE WAY THEN LEFT INTO R66 ESHOWE DIRECTION AND PROCEED ALONG R66 THEN LEFT TURN INTO KANGELA ROAD AND LEFT TURN IN TO MANGOSUTHU BUTHELEZI DRIVE AND LEFT INTO OSBORNE ROAD THEN RIGHT INTO A ROAD WHICH LEADS TO ESHOWE TAXI RANK.

FROM ESHOWE TAXI RANK TURN LEFT INTO MAIN ROAD THEN RIGHT INTO JOHN ROSS HIGHWAY BECOMING ROAD NO.P323 AND THEN DRIVE BACKWARDS USING THE SAME FORWARD ROUTE OR FROM JOHN ROSS HIGHWAY PROCEED INTO OSBORNE ROAD, THEN RIGHT INTO MANGOSUTHU BUTHELEZI DRIVE AND RIGHT INTO KANGELA ROAD THEN RIGHT INTO R66 AND DRIVE BACKWARDS USING THE SAME FORWARD

2206WA22074410047527 - MANDINI TAXI RANK TO MKUZE TAXI RANK FROM MANDINI TAXI RANK MAKE USE OF OUTWARDS ROUTES AS DETAILED IN ROUTES 8 & 9 ABOVE, THEN ALONG R102 PROCEED ALONG AS STATED IN ROUTE 14 ABOVE AND ARRIVE AT MKUZE TAXI RANK.

## 12.18

2206WA22076I10047489 - MANDINI TAXI RANK TO ULUNDI TAXI RANK FROM MANDINI TAXI RANK USE THE OUTWARD ROUTES AS STATED IN ROUTE 2 ABOVE THEN ALONG R66/ R34 BECOMING R66 WHICH CHANGES INTO KING DINIZULU HIGHWAY IN ULUNDI TURN RIGHT INTO PRINCESS MAGOGO STREET THEN LEFT INTO ULUNDI TAXI RANK

## REVERSE ROUTE

FROM ULUNDI TAXI RANK TURN RIGHT INTO PRINCESS MAGOGO STREET THEN LEFT INTO KING DINIZULU HIGHWAY BECOMING R66 THEN DRIVE BACKWARDS ALONG THE SAME FORWARD ROUTE.

### 12.19 2206WA2207XJ10047520 - MANDINI TAXI RANK TO EMPANGENI TAXI RANK

FROM MANDINI TAXI RANK TO EMPANGENI TAXI RANK, TURN RIGHT FROM MANDINI ROBOT, TURN LEFT INTO R102 (N2), TURN RIGHT USING TANNER ROAD TO EMPANGENI TAXI RANK DROP OFF AND PICK UP AT THE RANK, BACK TO MANDINI USING THE SAME ROUTE

## 12.20

2206WA2209QT00047515 - UNIVERSITY PARK TO REKENS/ISITHEBE, SUNDUMBILI TO ISITHEBE INDUSTRIAL AREA FROM MANDINI TAXI RANK DRIVE ALONG AS DETAILED IN ROUTE 2 ABOVE THEN AT ISITHEBE TURN LEFT INTO BLUE STREET THEN GO ALONG GREEN STREET THEN DRIVE ALONG ALL THE MAIN STREETS SUCH AS YELLOW STREET, BROWN STREET, ORANGE STREET AND RED STREET,

THE DOMESTIC PROPERTY OF THE STATE OF THE ST SAME FORWARD ROUTE

### 12.21 KZNNRCBC601NS110596 - MANDENI TO REDHILL

FROM MANDENI TAXI RANK LEFT TO P459, RIGHT TO NKONJANE ROAD, RIGHT TO MAFUNDA ROAD, LEFT TO BAMBANANI ROAD, LEFT TO INSIMBA ROAD, LEFT TO IMVUBU ROAD, RIGHT TO ROAD 55, LEFT TO NEMBE ROAD, INTO P459, RIGHT TO MANDENI TAXI RANK. NOTE: TO ALL ROADS THAT HAVE BEEN MENTIONED ABOVE ARE LOCAL OPERATION, THERE IS PICKING AND SETTING DOWN OF PASSENGERS JNTIL REACHING MANDENI TAXI RANK



LGKZNG11-2023-JUN

**REGION: ALL** 

12.22

SUNDUMBILI TO ISITHEBE INDUSTRIAL AREA - NULL, EXISTING AUTHORITY IN THE CURRENT ROUTE NETWORK ROUTE 10 UNIVERSITY PARK TO REKENS/ ISITHEBE, SUNDUMBILI TO ISITHEBE INDUSTRIAL AREA, FROM MANDINI TAXI RANK DRIVE ALONG AS DETAILED IN ROUTE 2 ABOVE THEN AT ISITHEBE TURN LEFT INTO BLUE STREET THEN GO ALONG GREEN STREET THEN DRIVE ALONG ALL THE MAIN STREETS SUCH AS YELLOW STREET, BROWN STREET, ORANGE STREET AND RED STREET.REVERSE ROUTE.FROM AGREED UPON PICK-UP POINTS IN ISITHEBE INDUSTRIAL AREA DRIVE ALONG ALL MAIN STREETS BACK TO THE STARTING POINT USING THE SAME FORWARD ROUTE.



LGKZNG11-2023-JUN

**REGION: ALL** 

**Application Number:** APP0156688 1)

3) Applicant: HM MBHELE

ID NO. 8010215576084

Association: VULAMEHLO TAXI OWNERS ASSOCIATION

Existing Licence Holder: NOT APPLICABLE 5)

**ID NO.** NOT APPLICABLE

4)

Gazette Number: LGKZNG11-2023-JUN

Applicant Address: .O BOX 67784 SCOTTBURGH 4200

**Existing Licence Holder Address:** 6)

NOT APPLICABLE

Type of application: NEW OPERATING LICENCE 7)

Vehicle Type: MINIBUS 9) Region: UGU-OGWINI 11)

8) **Operating Licence Number: NOTAVAILABLE** 

1 X 15 (SEATED) + 0 (STANDING) 10)

12.1 22067421004R10055280 - MKHUNYA TO DURBAN

2)

REVERSE BOUTE

FROM RANK NUMBER 68A IN DURBAN DRIVE BACKWARDS AS STATED IN THE REVERSE ROUTE2 ABOVE THEN PROCEED BACK TO THE DIFFERENT PICK-UP POINTS MENTIONED TO THE DESTINATION POINTS.

22067422066O00055312 - MKHUNYA TO UMZINTO 12.2

> FROM ALL PICK-UP POINTS ALONG ALL MARKED AND UNMARKED ROARDS PROCEED ALONG P197/3 TURN BACK AT AMANDAWE JUCTION CORNER OF P197/3 AND P188 THEN PROCEED ALONG P197/3 UNTIL ARRIVING AT A DESTINATION POINT.

FROM THE TAXI RANK IN UMZINTO DRIVE BACKWARDS THEN PROCEED ALONG TO ALL THE PICK-UP POINTS.

12.3 2206SL2206LS10055295 - AMANDAWE TO DURBAN

> FROM AMANDAWE JUCTION TAXI RANK PROCEED ALONG R102 / P188 TURN LEFT INTO N2 FREEWAY TOWARDS NORTH AND DRIVE ALONG AS STATED ABOVE IN ROUTE 1.

ALTERNATIVELY

FROM AMANDAWE JUNCTION TAXI RANK PROCEED ALONG ROAD NUMBER P197 / 3 TURN RIGHT INTO ROAD NUMBER P78 THEN LEFT INTO N2 FREEWAY NORTH AND THEN PROCEED AS STATED IN ROUTE 1. ALTERNATIVELY

DROM AMANDAWE JUNCTION TAXI RANK PROCEED ALONG ROAD NUMBER P197/3 DRIVE STRAIGHT AND AFTER PASSING SAPPI THEN MAGABHENI AND TURN RIGHT AND JOIN N2 FREEWAY NORTH.

12.4 2206SL2206LS10055308 - AMANDAWE TO DURBAN

FROM AMANDAWE JUCTION TAXI RANK PROCEED ALONG P188 BECOMING R102 SCOTTSBURGH DIRECTION TURN LEFT INTO R102 UMKOMAAS PROCEED ALONG R102 PASSING IIFRACOMBE THEN DRIVE TO THE DESTINATION POINTS USING THE SAME FORWARD ROUTE IN 1 ABOVE.

FROM AMANDAWE JUCTION TAXI RANK PROCEED ALONG P197/3 TURN RIGHT INTO P78 THEN LEFT INTO N2 FREEWAY NORTH AND DRIVE ALONG AS STATED ABOVE IN ROUTE 1 CARRY ON WITH P78 BECOMING MACLEAN STREET THEN TURN RIGHT INTO NZTREEWAY NORTH AND DRIVE ALONG AS STATED ABOVE IN ROUTE 1 CARRY ON WITH P78 BECOMING MACLEAN STREET THEN TURN RIGHT INTO PATTERSON STREET BECOMING HARVEY STREET, TURN LEFT INTO MOODIE STREET THE RIGHT INTO R102 FROM SCOTTBURGH. AFTER PASSING IIFRACOMBE THEN UMGABABA CONTINUED ALONG AND FOLLOW THE SAME FORWARD ROUTE IN 1 ABOVE. REVERSE ROUTE FROM RANK NUMBER 68A IN DURBAN FOLLOW THE REVERSE ROUTE AS STATED IN 1 ABOVE THEN ALONG N2 FREEWAY EITHER TAKE AN OFF RAMP AT UMKOMAAS AND JOIN P78 THEN DRIVE BACKWARDS USING THE SAME FORWARD ROUTE IN REVERSE TO THE STARTING POINT OR TURN LEFT INTO R102 SCOTTBURGH THEN RIGHT INTO P188 AND DRIVE BACK TO THE STARTING POINT.

12.5 2206SL2206SH00055297 - AMANDAWE TO SCOTTBURGH

FROM AMANDAWE JUCTION TAXI RANK PROCEED ALONG R102/ P188 TURN RIGHT INTO R102 SCOTTBURGH DIRECTION THEN LEFT AIRTH STREET THEN PARK IN THE TAXI RANK IN SCOTTBURGH.

FOR PURPOSE OF SETTING DOWN PASSENGERS WHOSE DESTINATION POINTS IS PARK BYNE. PROCEED ALONG AIRTH STREET TOWARDS SCOTT STREET TRAFFIC CIRCLE THEN DRIVE BACK INTO AIRTH STREET AND DRIVE STRAIGHT THEN TURN LEFT INTO R102 AND FOLLOW THE SAME FORWARS ROUTE IN REVERSE, AS STATED ABOVE IN 12. THE DIRECTION WILL LEAD BACK TO THE STARTING POINT IN AMANDAWE JUNCTION. TO PARK RYNE, PROCEED LEFT ALONG R102 AND DRIVE STRAIGHT INTO PARK RYNE TAXI RANK ON THE LEFT HAND SIDE. AFTER SETTING DOWN PASSENGERS USING THE ROAD R102 TO THE STARTING POINT.

2206SP2206SH10055299 - AMAHLONGWA TO SCOTTBURGH 12.6

> FORM PICK-UP POINTS IN AMAHLONGWA RURAL AREA ALONG ALL UNMARKED ROADS WHICH LEAD TO THE MAIN ROAD NUMBER P197/3, TURN LEFT INTO ROAD NUMBER P188 BECOMING R102 SCOTTBURGH DIRECTION THEN FOLLOW THR ROUTE AS STATED IN ROUTE 12 ABOVE TO BOTH DESTINATION POINTS

SAME AS THE REVERSE ROUTE IN 12 ABOVE, THEN ALONG ROAD NUMBER P197/3 DRIVE BACK TO ALL PICK-UP POINTS USING THE SAME FORWARD ROUTES WHICJ WERE USE IN 12 ABOVE



LGKZNG11-2023-JUN

**REGION: ALL** 

### 12.7 2206SW21004R00055270 - UMKOMAAS TO DURBAN

FROM THE TAXI RANK IN UMKOMAAS DRIVE ALONG PATTERSON STREET BECOMING HARVEY ROAD TURN LEFT INTO MOODIE STREET THEN CONTINUE AND TURN RIGHT INTO R102 FROM SCOTTBURGH, AND PROCEED STRAIGHT ALONG R102 NORTH PASSING IIFRACOMBE, AND EITHER TURN LEFT INTO P491 WHICH LEADS TO N2 FREEWAY TOWARDS NORTH.

FOR THE PURPOSES OF SETTING DOWN PASSENGERS EN ROUTE CONTINUE ALONG R102. TURN LEFT INTO R603 (KINGSWAY/WINKLESPRUIT) AND RIGHT INTO N2 ON RAMP PROCEED ALONG N2 FREEWAY THEN LEFT INTO SEADOONE ROAD DOONSIDE OFF RAMP AFTER SETTING DOWN PASSENGERS AT A DESIGNATED AREA DRIVE BACK TO N2 FREEWAY NORTHWADS. TURN LEFT INTO ADAMS ROAD OFF RAMP AND LEFT INTO LEWIS DRIVE THEN LEFT AGAIN INTO ADAMS ROAD IN AMANZIMTOTI. TURN RIGHT INTO KINGSWAY R102 AND LEFT INTO ADAMS ROAD AND THEN DRIVE BACK INTO N2 FREEWAY.

### ALTERNATIVELY.

TURN LEFT INTO MOSS KOLNIC DRIVE, RIGHT INTO R102 KINGSWAY AND THEN PROCEED ALONG R102 PASSING KINGSWAY HISPITAL. LEFT INTO HEATHER ROAD AND LEFT AGAIN INTO DICKENS ROAD THEN RIGHT INTO N2 FREEWAY NORTHWARDS AND CONTINUED DRIVING ALONG THE FREEWAY. ON ARRIVAL AT PROSPECTON TURN LEFT INTO JOYNER ROAD BECOMING JEFFELS ROAD AND PROCEED ALONG THEN TURN RIGHT INTO WILCOX ROAD M35 AND THEN TURN RIGHT INTO PROSPECTON ROAD THEN LEFT INTO N2 FREEWAY NORTHWARDS AND PROCEED ALONG TOWARDS DURBAN.

### ALTERNATIVELY.

TURN LEFT INTO PROSPECTON ROAD AND RIGHT INTO OLD MAIN ROAD AND RIGHT INTO PRINCE MCWAYIZENI DRIVE. TURN RIGHT INTO M30 THEN JOIN R102 SOUTH COAST ROAD TOWARDS MEREBANK THEN DURBAN.

FROM OLD MAIN ROAD IN ISIPINGO AREA TURN RIGHT INTO RANA ROAD THEN THEN LEFT INTO R102 TOWARDS DURBAN. PROCEED ALONG AND JOIN M4 INKOSI ALBERT LUTHULI AND CONTINUE DRIVING ALONG M4, OR TURN LEFT INTO AN OFF RAMP NEAR CLAIRWOOD HORSE RACE COURSE AND PROCEED ALONG HIMALAYAS ROAD THEN TURN RIGHT INTO R102 SOUTH COAST ROAD.

TURN RIGHT INTO QUALITY STREET IN JACOBS EITHER TURN LEFT INTO M4 INKOSI ALBERT OR PRECEED ALONG QUALITY STREET THEN TURN LEFT INTO BALFOR ROAD BECOMING JACOBS ROAD THEN RIGHT INTO M4 ON RAMP AND DRIVE ALONG TOWARDS DURBAN. ALONG SOUTH COAST ROAD

(A) TURN LEFT INTO M7 / EDWIN SWALES DRIVE THEN RIGHT INTO R102 UMBILO DIRECTION AND PROCEED ALONG R102N BECOMING UMBILO ROAD

AND FINALLY TURN RIGHT INTO BEREA AND JOIN WEST STREET..

(B) PROCEED AND JOIN WISLEY ROAD TOWARDS MAYDON WARF THEN JOIN MYDON ROAD AND TURN LEFT INTO M11 / MOORE ROAD.

(C)LEFT INTO M7 RIGHT ON M5 TOWARDS UMBILO DIRECTION AGAIN INTO UMBILO ROAD BECOMING THEN DRIVE FORWARD AS STATED IN PÁRAGRAPH 9A0 ABOVE

### 12.8 2206SW2206LS00055277 - DUDUDU TO DURBAN

FROM DUDUDU TAXI RANK PICK-UP PASSENGERS FROM ALL MAIN SUCH AS D1112 AND OTHER UNMARKED ROADS, THEN DRIVE ALONG ROAD NUMBER P77 BECOMING P77/0 WHICH BECOMES P197/3 TURN RIGHT INTO ROAD NUMBER P78 THEN LEFT INTO N2 FREEWAY TOWARDS NORTH AND DRIVE ALONG AS STATED IN ROUTE1 ABOVE.

ALONG P197/3 TURN RIGHT INTO P188 THEN LEFT INTO N2 FREEWAY NORTH AND PROCEED AS STATED IN ROUTE 1 ABOUVE.

REVENDE MODIFIE. FROM NUMBER 684 IN DURBAN DRIVE BACKWARDS AS STATED ABOVE ROUTE 1 THEN ALONG N2 FREEWAY EITHER TURN RIGHT INTO ROAD NUMBER P188 OR TAKE AN OFF RAMP AT UMKOMAAS AND JOIN ROAD NUMBER P78 TOWARDS THE LEFT THEN DRIVE BACK TO THE STARTING POINT USING THE SAME FORWARD ROUTE.



LGKZNG11-2023-JUN

**REGION: ALL** 

Application Number: APP0156737 1)

3) Applicant: S NGUBELANGA ID NO. 9110016501080

Association: THUTHUKANI TAXI ASSOCIATION (HARDING)

Existing Licence Holder: VN NGUBELANGA 5)

ID NO. 5904060719083

Gazette Number: LGKZNG11-2023-JUN 2)

4) Applicant Address: O BOX 323 HARDING 4680

**Existing Licence Holder Address:** 6)

P.O.BOX 752 HARDING KWAZULU-NATAL KWA-ZULU NATAL 4680

Type of application: DECEASED TRANSFER AND NEW OPERATING 7)

LICENCE 9) Vehicle Type: MINIBUS TAXI

Region: UGU-OGWINI 11)

8) Operating Licence Number: LKNKZN0124032

1 X 9-16 (SEATED) + 0 (STANDING) 10)

22026D21004R10052004 - HARDING TAXI RANK TO DURBAN. 12.1

> APPROVED TAXI RANK IN HARDING, TURN LEFT TO FIELD STREET UPON REACHING THE INTERSECTION, TURN LEFT INTO LIVINGSTONE STREET UNTIL APPROACHING LIVINGSTONE / HAWKINS STREET INTERSECTION, TURN RIGHT INTO HAWKINS STREET LEADING TO N2. PROCEED ALONG N2 AND TURN TO THE RIGHT (EAST) PROCEED AND TURN LEFT INTO JOYNER ROAD, TURN LEFT INTO PROSPECTON ROAD, TURN RIGHT TO WILCOX ROAD, TURN RIGHT TO OLD MAIN ROAD (TE HUIS), TURN RIGHT TO MOBENI ROAD JOIN HIMALAYAS ROAD (PENDLEBURY ROAD), TO RANK 59A (OFFLOAD & LOAD), (SWINTON ROAD), PROCEED TO N2 UNTIL YOU JOIN SMITH STREET, WARWICK AVENUE, OLD DUTCH ROAD, CENTENARY UNTIL YOU JOIN SMITH STREET, WARWICK AVENUE, OLD DUTCH ROAD, CENTENARY UNTIL YOU DOINTS HE ROAD, LOAD, LOAD AND RETURN ALONG THE FORWARD ROUTE IN REVERSE.

12.2 22026D22067A10052006 - HARDING TO PORT SHEPSTONE

> UPON LEAVING HARDING TAXI RANK, TURN LEFT TO FIELD STREET UPON REACHING THE INTERSECTION, TURN LEFT INTO LIVINGSTONE STREET UNTIL APPROACHING THE LIVINGSTONE / HAWKINS STREET INTERSECTION, AND TURN RIGHT INTO HAWKINS STREET LEADING TO N2. PROCEED ALONG N2, TURN TO THE RIGHT (EAST) AND PROCEED TO APPROVED TAXI RANK IN PORT SHEPSTONE. OFFLOAD, LOAD AND RETURN ALONG THE FORWARD ROUTE IN REVERSE

12.3 22026D22026D00052007 - HARDING TAXI RANK TO IZINGOLWENI.

FROM APPROVED TAXI RANK IN HARDING, TURN LEFT INTO FIELD STREET UPON REACHING THE INTERSECTION YOU TURN LEFT INTO LIVINGSTONE STREET UNTIL YOU APPROACH THE LIVINGSTONE / HAWKINS STREET INTERSECTION; TURN RIGHT INTO HAWKINS STREET LEADING TO N2. PROCEED ALONG N2AND TURN TO THE RIGHT (EAST) PROCEED UNTIL YOU TURN TO THE RIGHT (HAVE) PROVED TAXI RANK IN IZINGOLWENI. OFFLOAD, LOAD AND RETURN ALONG THE FORWARD ROUTE IN REVERSE.

22026D22068T10052008 - HARDING TAXI RANK TO PIETERMARITZBURG. 12.4

> FROM HARDING TAXI RANK, TURN LEFT TO FIELD STREET, UPON REACHING THE INTERSECTION, TURN LEFT INTO LIVINGSTONE STREET UNTIL APPROACHING THE LIVINGSTONE / HAWKINS STREET INTERSECTION AND TURN RIGHT INTO HAWKINS STREET LEADING TO N2. AT N2, TURN TO THE LEFT (WEST) PROCEED UNTIL TURNING RIGHT TO R56. PROCEED ALONG R56 AND PASS UMZIMKULU, IXOPO, RICHMOND, AND AT PIETERMARITZBURG EITHER TURN LEFT INTO COLLEGE ROAD OR TURN LEFT INTO COMMERCIAL ROAD UNTIL JOINING LONGMARKET STREET INTO APPROVED TAXI RANK IN PIETERMARITZBURG. OFFLOAD, LOAD AND RETURN ALONG THE FORWARD ROUTE IN REVERSE.

ONLY DROP OFF AT MZIMKHULU, IXOPO AND RICHMOND

12.5 22026D22024E10052009 - HARDING TAXI RANK TO KOKSTAD.

> FROM APPROVED TAXI RANK IN HARDING TURN LEFT INTO FIELD STREET UPON REACHING THE INTERSECTION, TURN LEFT INTO LIVINGSTONE STREET UNTIL YOU APPROACH THE LIVINGSTONE / HAWKINS STREET INTERSECTION TURN RIGHT INTO HAWKINS STREET LEADING TO N2. PROCEED ALONG N2 AND TURN LEFT (WEST) JOIN R56 AND PROCEED INTO APPROVED TAXI RANK IN KOKSTAD TAXI RANK OFFLOAD, LOAD AND RETURN ALONG THE FORWARD ROUTE IN REVERSE.

12.6 22026D22026D00052010 - HARDING TAXI RANK TO EGUGWINI.

FROM APPROVED TAXI RANK IN HARDING TURN LEFT TO FIELD STREET UPON REACHING THE INTERSECTION, TURN LEFT INTO LIVINGSTONE STREET UNTIL APPROACHING THE LIVINGSTONE / HAWKINS STREET INTERSECTION; TURN RIGHT INTO HAWKINS STREET LEADING TO N2. PROCEED ALONG N2 AND TURN TO THE RIGHT, PROCEED UNTIL YOU TURN TO THE LEFT TO UMZIMKULU ROAD AND PROCEED INTO APPROVED TAXI RANK IN GUGWINI. OFFLOAD, LOAD AND RETURN ALONG THE FORWARD ROUTE IN REVERSE.

12.7 22026D22026D00052011 - HARDING TO KWA-JALI

> FROM APPROVED TAXI RANK IN HARDING TURN LEFT TO FIELD STREET UPON REACHING THE INTERSECTION, TURN LEFT INTO LIVINGSTONE STREET UNTIL APPROACHING THE LIVINGSTONE / HAWKINS STREET INTERSECTION; AND TURN RIGHT INTO HAWKINS STREET LEADING TO N2. PROCEED ALONG N2 AND TURN LEFT (WEST), PROCEED UNTIL TURNING TO THE LEFT (WEZA ROAD), PROCEED AGAIN INTO APPROVED TAXI RANK IN KWA-JALI (D862). OFFLOAD, LOAD AND RETURN ALONG THE FORWARD ROUTE IN REVERSE.

22026D22026D00052012 - HARDING TO EKHWEZI
FROM APPROVED TAXI RANK IN HARDING TURN LEFT TO FIELD STREET UPON REACHING THE INTERSECTION, YOU TURN LEFT INTO LIVINGSTONE
STREET UNTIL APPROACHING THE LIVINGSTONE / HAWKINS STREET INTERSECTION; TURN RIGHT INTO HAWKINS STREET LEADING TO N2. PROCEED
ALONG N2 AND TURN LEFT (WEST) PROCEEDS INTO APPROVED TAXI RANK IN IKHWEZI (WEZA ROAD). OFFLOAD, LOAD AND RETURN ALONG THE FORWARD ROUTE IN REVERSE

12.9 22026D22026D00052013 - HARDING TAXI RANK TO WEZA SAWMILL.

> FROM APPROVED TAXI RANK IN HARDING TURN LEFT TO FIELD STREET UPON REACHING THE INTERSECTION. TURN LEFT INTO LIVINGSTONE STREET UNTIL YOU APPROACH THE LIVINGSTONE / HAWKINS STREET INTERSECTION; TURN RIGHT INTO HAWKINS STREET LEADING TO N2.
> PROCEED ALONG N2 AND TURN LEFT (WEZA ROAD) INTO APPROVED TAXI RANK IN SAWMILL. OFFLOAD, LOAD AND RETURN ALONG THE FORWARD ROUTE IN REVERSE.

22026D22026D00052014 - HARDING TAXI RANK TO KWA MBOTHO.

FROM APPROVED TAXI RANK IN HARDING TURN LEFT TO FIELD STREET UPON REACHING THE INTERSECTION TURN LEFT INTO LIVINGSTONE STREET UNTIL APPROACHING THE LIVINGSTONE / HAWKINS STREET INTERSECTION, TURN RIGHT INTO HAWKINS STREET LEADING TO N2. PROCEED ALONG N2 AND TURN RIGHT (EAST), PROCEED INTO APPROVED TAXI RANK IN KWAMBOTHO. OFFLOAD, LOAD AND RETURN ALONG THE FORWARD ROUTE IN REVERSE



LGKZNG11-2023-JUN

**REGION: ALL** 

22026D22026D00052015 - HARDING TO SANTOMBE 12.11

> FROM APPROVED TAXI RANK IN HARDING TURN LEFT TO FIELD STREET UPON REACHING THE INTERSECTION. TURN LEFT INTO LIVINGSTONE STREET UNTIL APPROACHING LIVINGSTONE / HAWKINS STREET INTERSECTION, TURN RIGHT INTO HAWKINS STREET LEADING TO N2. PROCEED ALONG N2 AND TURN RIGHT (EAST), PROCEED INTO APPROVED TAXI RANK IN SANTOMBE. OFFLOAD, LOAD AND RETURN ALONG THE FORWARD ROUTE IN REVERSE

12.12 22026D22026D00052016 - HARDING TAXI RANK TO NYUSWA.

> FROM APPROVED TAXI RANK IN HARDING TURN LEFT TO FIELD STREET UPON REACHING THE INTERSECTION, YOU TURN LEFT INTO LIVINGSTONE THOM: AT THE VECTOR TO A PPROACH THE LIVINGSTONE / HAWKINS STREET INTERSECTION; TURN RIGHT INTO HAWKINS STREET LEADING TO N2.
>
> PROCEED ALONG N2 AND TURN RIGHT (EAST), PROCEED INTO APPROVED TAXI RANK IN NYUSWA. OFFLOAD, LOAD AND RETURN ALONG THE FORWARD ROUTE IN REVERSE.

12.13 22026D22026D00052017 - HARDING TO RIETVLEI

FROM APPROVED TAXI RANK IN HARDING TURN LEFT TO FIELD STREET UPON REACHING THE INTERSECTION, TURN LEFT INTO LIVINGSTONE STREET UNTIL APPROACHING THE LIVINGSTONE/HAWKINS STREET INTERSECTION; TURN RIGHT INTO HAWKINS STREET LEADING TO N2. PROCEED ALONG N2 AND TURN LEFT (WEZA) PROCEED UNTIL YOU JOIN R56 (MANUBER) AND TURN RIGHT AND PROCEED INTO APPROVED TAXI RANK IN RIETVLEI. OFFLOAD, LOAD AND RETURN ALONG THE FORWARD ROUTE IN REVERSE.

12.14 22026D22026D00052018 - HARDING TO NGUNJINI

> FROM APPROVED TAXI RANK IN HARDING TURN LEFT TO FIELD STREET UPON REACHING THE INTERSECTION, YOU TURN LEFT INTO LIVINGSTONE STREET UNTIL YOU APPROACH THE LIVINGSTONE / HAWKINS STREET INTERSECTION; TURN RIGHT INTO HAWKINS STREET LEADING TO N2. PROCEED ALONG N2 AND TURN LEFT AND PROCEED UNTIL YOU TURN TO THE RIGHT AT SINGISI ROAD AND PROCEED INTO APPROVED TAXI RANK IN NGUNGINI. OFFLOAD, LOAD AND RETURN ALONG THE FORWARD ROUTE IN REVERSE.

12.15 22026D22026D00052019 - HARDING TO KWA-GOIGOA

FROM APPROVED TAXI RANK IN HARDING TURN LEFT TO FIELD STREET UPON REACHING THE INTERSECTION, LEFT INTO LIVINGSTONE STREET UNTIL APPROACHING THE LIVINGSTONE / HAWKINS STREET INTERSECTION, TURN RIGHT INTO HAWKINS STREET LEADING TO N2. AT HAWKINS STREET TURN LEFT AND PROCEED ALONG BIZANA ROAD UNTIL YOU TURN TO THE LEFT TO KWA-GQIGQA ROAD P327 AND PROCEED INTO APPROVED TAXI RANK. OFFLOAD, LOAD AND RETURN ALONG THE FORWARD ROUTE IN REVERSE.

12.16 22026D22026D00052020 - HARDING TO KWAMACHI

> FROM APPROVED TAXI RANK IN HARDING TURN TO FIELD STREET UPON REACHING THE LIVINGSTONE / FIELD STREET INTERSECTION, YOU TURN LEFT INTO LIVINGSTONE STREET UNTIL YOU APPROACH THE LIVINGSTONE / HAWKINS STREET YOU TURN TO THE LEFT AND PROCEED WITH BIZANA ROAD UNTIL YOU TURN TO THE LEFT TO KWAMACHI ROAD P58 AND PROCEED INTO APPROVED TAXI RANK. OFFLOAD, LOAD AND RETURN ALONG THE FORWARD ROUTE IN REVERSE

12.17 22026D22026D00052021 - HARDING TO UMZIMKHULU.

FROM APPROVED TAXI RANK IN HARDING PROCEED ALONG HAWKINS STREET INTO N2, JOIN R56 TO APPROVED TAXI RANK UMZIMKHULU. OFFLOAD, LOAD AND RETURN ALONG THE FORWARD ROUTE IN REVERSE.

12.18 22026D22026D00052022 - HARDING TO BIZANA

> FROM APPROVED TAXI RANK HARDING PROCEED ALONG HAWKINS STREET INTO N2, PROCEED UNTIL YOU JOIN GUNDRIFT/BIZANA, AND TURN LEFT INTO R56 TO APPROVED TAXI RANK IN BIZANA IN THE EASTERN CAPE. OFFLOAD, LOAD AND RETURN ALONG THE FORWARD ROUTE FORWARD ROUTE IN REVERSE.

22026D22026D00052024 - FROM APPROVED TAXI RANK IN HARDING PROCEED ALONG HAWKINS STREET INTO N2, PROCEED TOWARDS KOKSTAD THEN TURN LEFT INTO N2 TOWARDS UMTATA, TURN LEFT INTO R61 (PHAKADE) PROCEED INTO APPROVED TAXI RANK IN FLAGSTAFF. 12.19 OFFLOAD, LOAD AND RETURN ALONG THE FORWARD ROUTE IN REVERSE.

ALTERNATIVELY: TURN AT MAGUSHENI (R61) TOWARDS BIZANA, TURN LEFT AND JOIN HARDING ROAD AT THE NOMLACU TURN OFF PROCEED TO

12.20 22026D22026D00052025 - FROM APPROVED TAXI RANK IN HARDING PROCEED ALONG HAWKINS STREET INTO N2, PROCEED AND PASS KOKSTAD AND TURN LEFT TOWARDS UMTATA AND TURN LEFT INTO R61 (PHAKADE) PROCEDD AND TURN RIGHT AT MAGUSHENI AND PROCEED TO FLAGSTAFF (DROP OFF), PROCEED ALONG R61 TO LUSIKISIKI TAXI RANK. OFFLOAD, LOAD AND RETURN ALONG THE FORWARD ROUTE IN REVERSE. ALTERNATIVÈLY TURN ÂT MAGUSHENI (R61) TOWARDS BIZANA, TURN LEFT AND JOIN HARDING ROAD AT THE NOMLACU TURN OFF AND PROCEED TO HARDING.

22026D11008Z10052026 - HARDING TO JOHANNESBURG

21. FROM APPROVED TAXI RANK HARDING PROCEED ALONG HAWKINS STREET INTO N2, JOIN R56, PASS UMZIMKHULU, RICHMOND, THORNVILLE, AND JOIN ALEXANDRA ROAD INTO COMMERCIAL STREET IN PIETERMARITZBURG, JOIN N3 AND PASS HOWICK, MOOI RIVER, HARRISMITH, WARDEN, VILLIERS, HEIDELBERG, BOKSBURG, SPRUIT, ALBERTON AND JOINING M2 TO RISSIK STREET AND TURN RIGHT INTO DE VILLIERS IN JOHANNESBURG PARK CITY TAXI RANK AND PROCEED INTO APPROVED TAXI RANK IN JOHANNESBURG. OFFLOAD, LOAD AND RETURN ALONG THE FORWARD ROUTE IN REVERSE.

12.22 22026D7204W610052027 - HARDING TO WELKOM

> FROM APPROVED TAXI RANK IN HARDING PROCEED ALONG HAWKINS STREET INTO N2, JOIN R56, PASS UMZIMKHULU, RICHMOND, THORNVILLE, AND JOIN ALEXANDRA ROAD INTO COMMERCIAL STREET IN PIETERMARITZBURG, JOIN N3 AND PASS HOWICK, MOOI RIVER, HARRISMITH, JOIN N5 AND PASS BETHLEHEM, SENEKAL, WINBURG, JOIN R73 TO VIRGINIA INTO WELKOM TAXI RANK. OFFLOAD, LOAD AND RETURN ALONG THE FORWARD ROUTE IN REVERSE.



LGKZNG11-2023-JUN

**REGION: ALL** 

**Operating Licence Number: NOTAVAILABLE** 

**Application Number:** APP0156795 1)

3) Applicant: TA MABASO ID NO. 5312260721083

Association: DURBAN LONG DISTANCE TAXI ASSOCIATION

Gazette Number: LGKZNG11-2023-JUN 2) 4)

Applicant Address:

30 RUTH RD HYDE PARK, LADYSMITH KWAZULU-NATAL

3370

**Existing Licence Holder:** NOT APPLICABLE **ID NO.** NOT APPLICABLE 5)

**Existing Licence Holder Address:** 6)

NOT APPLICABLE

Type of application: NEW OPERATING LICENCE 7)

Vehicle Type: MINIBUS 9)

1 X 15 (SEATED) + 0 (STANDING) 10)

Region: DURBAN CENTRAL 11)

12.1

21004R11008Z10049758 - DURBAN TO JOHANNESBURG FROM APPROVED TAXI RANK IN DURBAN TO WANDERERS STREET, JOHANNESBURG TO PARK CITY TAXI RANK NO. 2 DIRECT AND RETURN.

ROUTE: FROM CRABBE STREET / OSBORNE STREET TAXI RANK INTO FIRST AVENUE, EPSOME ROAD, UMGENI ROAD, LEOPOLD STREET, INTO AND ALONG N3 BY PASSING PIETERMARTIZBURG, HARRISMITH TO M2 WEST JOHANNESBURG, INTO AND ALONG HARROW ROAD, ANDERSON STREET, TROY STREET, PLAIN STREET, WANDERERS STREET, TO WANDERERS STREET TAXI RANK JOHANNESBURG AND RETURN.

8)

ROUTE: FROM WANDERERS STREET TAXI RANK INTO PLAIN STREET, TROY STREET, ANDERSON STREET, INTO AND ALONG HARROW ROAD, INTO AND ALONG M3 PASSING HARRISMITH, AND PIETERMARITZBURG TO DURBAN, INTO OLD DUTCH ROAD, ALICE STREET, LEFT INTO ALBERT STREET, UMGENI ROAD INTO CRABBE STREET / OSBORNE STREET TAXI RANK.

12.2 21004R21004R00049732 - DURBAN TO KRANSKOP

21004H21004H200049732 - DOHBAN 10 KHANSKOP FROM CARTWRIGHT FLATS TAXI RANK, INTO UMGENI ROAD TURN INTO ARGYLE ROAD AND JOIN M4 PROCEED TO N2 AT BALLITO, PROCEED ALONG N2 INTO AND ALONG R74 BY PASSING STANGER TO KRANSKOP, RIGHT INTO MAIN ROAD KRANSKOP TO KRANSKOP TAXI RANK AND RETURN.

FROM KRANSKOP TAXI RANK. INTO MAIN ROAD. INTO AND ALONG R74 BY PASSING STANGER. INTO AND ALONG N2. JOIN M4 AT BALLITO. PROCEED ALONG M4 TO DURBAN, RIGHT INTO ARGYLE ROAD, LEFT INTO UMGENI ROAD, RIGHT INTO LEOPOLD STREET, RIGHT INTO WARWICK AVENUE, RIGHT INTO ALICE STREET, LEFT INTO ALBERT STREET TO CARTWRIGHT FLATS TAXI RANK.

123 21004B21004B00049746 - DUBBAN TO MANGUZA

FROM APPROVED TAXI RANKS IN DURBAN TO APPROVED TAXI RANKS IN MANGUZA DIRECT AND RETURN

FROM CARTWRIGHT FLATS TAXI RANK INTO UMGENI ROAD TURN INTO ARGYLE ROAD AND JOIN M4 PROCEED TO N2 AT BALLITO, INTO AND ALONG N2, INTO AND ALONG R38, INTO AND ALONG R38 BY PASSING JOZINI INTO AND ALONG R22 TO KWANGWANASE, INTO MAIN ROAD KWANGWANASE TO KWANGWANSE TAXI RANK AND RETURN.

FROM KWANGWANASE TAXI RANK INTO MAIN ROAD, INTO AND ALONG R22, INTO AND ALONG R38 PASSING JOZINI, INTO AND ALONG N2, JOIN M4 AT BALLITO, PROCEED ALONG M4 TO DURBAN, RIGHT INTO ARGYLE STREET, LEFT INTO UMGENI ROAD, RIGHT INTO LEOPOLD STREET, RIGHT INTO WARWICK AVENUE, RIGHT INTO ALICE STREET, LEFT INTO ALBERT STREET, TO CARTWRIGHT FLATS TAXI RANK.

12.4

21004R21004R00049751 - DURBAN TO PONGOLA APPROVED TAXI RANKS IN DURBAN TO APPROVED TAXI RANKS IN PONGOLA DIRECT AND RETURN.

FROM CARTWRIGHT FLATS TAXI RANK, INTO UMGENI ROAD, INTO ARGYLE ROAD JOIN M4 PROCEED TO N2 AT BALLITO, INTO AND ALONG N2 TO PONGOLA, TURNING INTO PONGOLA TAXI RANK AND RETURN.

FROM PONGOLA TAXI RANK, INTO AND ALONG N2, JOIN M4 AT BALLITO, PROCEED ALONG M4 TO DURBAN, RIGHT INTO ARGYLE ROAD, LEFT INTO UMGENI ROAD, RIGHT INTO LEOPOLD STREET, RIGHT INTO WARWICK ÁVENUE, RIGHT INTO ALICE STREET LEFT INTO ALBERT STREET, INTO CARTWRIGHT FLATS TAXI RANK.

12.5 21004B21004B00049757 - DUBBAN TO FICKSBURG

ROUTE: FROM CARTWRIGHT FLATS TAXI RANK INTO AND ALONG UMGENI ROAD RIGHT INTO AND ALONG LEOPOLD STREET INTO AND ALONG N3 TO HARRISMITH INTO AND ALONG R712, INTO AND ALONG R711 VIA FOURIESBERG, INTO AND ALONG R26 TO FICKSBURG, INTO MC CABE STREET, INTO AND ALONG TOORN STREET TO TAXI RANK IN FICKSBURG AND RETURN.

ROUTE: FROM FICKSBURG TAXI RANK INTO AND ALONG TOORN STREET, INTO MCCABE STREET INTO AND ALONG R26, INTO AND ALONG R711 VIA FICKSBURG, INTO AND ALONG R712 TO HARRISMITH INTO AND ALONG N3 TO DURBAN, INTO OLD DUTCH ROAD, ALICE STREET, LEFT INTO ALBERT STREET, INTO CARTWRIGHT FLATS TAXI RANK.

ALTERNATIVELY: VIA PINETOWN ON RETURN TRIPS TO DURBAN (DROP PASSENGERS ONLY):
FROM FICKSBURG TAXI RANK...TO N3 INTO AND ALONG M13 TO PINETOWN INTO AND ALONG OLD MAIN ROAD RIGHT INTO CROMPTON STREET TO
M13, JOIN N3 AT PARADISE VALLEY INTO AND ALONG N3 TO DURBAN, INTO OLD DUTCH ROAD, ALICE STREET LEFT INTO ALBERT STREET TO
CARTWRIGHT FLATS TAXI RANK.
NO PASSENGERS TO BE PICKED UP IN PINETOWN.

12.6

21004R21004R00049761 - CHARTER SERVICE: DURBAN TO POINTS WITHIN THE PROVINCE OF KZN ONLY. NO PICKING UP OR SETTING DOWN OF PASSENGERS EN ROUTE.



I GK7NG11-2023-JUN

**REGION: ALL** 

21004R21007X10049753 - DURBAN TO HLABISA FROM CRABBE STREET TAXI RANK LEFT INTO OSBORNE STREET, INTO FIRST AVENUE / STAMFORDHILL ROAD INTO ARGYLE ROAD JOIN N 12.7 PROCEED TO N2 AT BALLITO, INTO AND ALONG N2 TO R618 AT MTUBATUBA, INTO AND ALONG R618 TO TAXI RANK AT HLABISA AND RETURN.

FROM HLABISA TAXI RANK INTO AND ALONG R618, INTO AND ALONG N2, JOIN M4 AT BALLITO, PROCEED ALONG M4 TO DURBAN, RIGHT INTO ARGYLE ROAD, LEFT INTO UMGENI ROAD, RIGHT INTO LEOPOLD STREET, RIGHT INTO WARWICK AVENUE, RIGHT INTO ALICE STREET, LEFT INTO ALBERT STREET, UMGENI ROAD TO CRABBE STREET TAXI RANK.

12.8 21004R2100BF10049739 - DURBAN TO LADYSMITH/ EMNAMBITH

> FROM CRABBE STREET TAXI RANK, INTO OSBORNE STREET INTO FIRST AVENUE, JOIN EPSOME ROAD, UMGENI ROAD INTO LEOPOLD STREET, JOIN N3 AND PROCEED ALONG N3, FROM N3 ONTO R103 AT COLENSO JOIN N11 INTO LADYSMITH AND TURN AT QUEEN STREET TO LADYSMITH TAXI RANK AND RETURN.

RETURN

FROM LADYSMITH TAXI RANK INTO QUEEN STREET, INTO N11, INTO AND ALONG R103, JOIN N3 AT COLENSO, INTO AND ALONG N3 TO DURBAN, INTO OLD DUTCH ROAD, ALICE STREET, LEFT INTO ALBERT STREET, UMGENI ROAD TO CRABBE STREET TAXI RANK.

21004R2100CQ10049742 - DURBAN TO MANDENI 12.9 FROM APPROVED TAXI RANK IN DURBAN TO APPROVED TAXI RANK IN MANDINI DIRECT AND RETURN

ROUTE: FROM CARTWRIGHT FLATS TAXI RANK INTO UMGENI ROAD TURN INTO ARGYLE ROAD AND JOIN M4 PROCEED TO N2 AT BALLITO, INTO AND ALONG N2 UNTIL R245, INTO AND ALONG R245 VIA DARNALL TO R102, INTO AND ALONG R102 TO R258 INTO MANDINI, INTO AND ALONG MAIN ROAD MANDINI TO AMATIKULU RANKING AT THE MANDINI TAXI RANK AND RETURN.

ROUTE: FROM MANDINI TAXI RANK INTO AND ALONG MAIN ROAD FROM AMATIKULU, INTO R258, INTO AND ALONG R102 VIA DARNALL INTO AND ALONG R245, INTO N2, JOIN M4 AT BALLITO, PROCEED ALONG M4 TO DURBAN, RIGHT INTO ARGYLE ROAD, LEFT INTO UMGENI ROAD, RIGHT INTO LEOPOLD STREET, RIGHT INTO WARWICK AVENUE, RIGHT INTO ALICE STREET, LEFT INTO ALBERT STREET TO CARTWRIGHT FLATS TAXI RANK.

12.10 21004B2100F510049737 - DURBAN TO NEWCASTLE

FROM CRABBE STREET TAXI RANK, INTO OSBORNE STREET, INTO FIRST AVENUE INTO EPSOME ROAD AND TURN INTO LEOPOLD STREET, INTO AND ALONG N3 AND PROCEED TO R103 AT COLENSO INTO AND ALONG R103, INTO AND ALONG N11 TO NEWCASTLE, TURN INTO ALLEN STREET, INTO KIRKLAND STREET, VOORTREKKER STREET TO NEWCASTLE TAXI RANK AND RETURN.

FROM NEWCASTLE TAXI RANK INTO VOORTREKKER STREET, INTO KIRKLAND STREET, INTO ALLEN STREET, INTO AND ALONG N11, INTO AND ALONG R103, JOIN N3 AT COLENSO, INTO AND ALONG N3 TO DURBAN, INTO OLD DUTCH ROAD, ALICE STREET

12.11 21004R22027Q10049750 - DURBAN TO STANGER FROM APPROVED TAXI RANK IN DURBAN TO APPROVED TAXI RANK IN STANGER DIRECT AND RE TURN

FORWARD TRIP

ROUTE: FROM CARTWRIGHT FLATS TAXI RANK INTO UMGENI ROAD TURN INTO ARGYLE ROAD AND JOIN M4. INTO AND ALONG M4. INTO R214 VIA UMHLALI, JOIN R102 VIA SHAKASKRAAL TURN INTO CHIEF ALBERT LUTHULI STREET INTO BALCOMBE ROAD TO KWA DUKUZA/STANGER TAXI RANK

RETURN TRIP.

ROUTE: FROM KWADUKUZA / STANGER TAXI RANK INTO BALCOMBE ROAD. INTO CHIEF ALBERT LUTHULI STREET. JOIN THE R102 VIA SHAKASKRAAL. INTO R214 VIA UMHLALI , INTO AND ALONG M4 TO DURBAN, INTO ARGYLE ROAD, LEFT INTO UMGENI ROAD, RIGHT INTO LEOPOLD STREET, RIGHT INTO WARWICK AVENUE, RIGHT INTO ALICE STREET LEFT INTO ALBERT STREET, INTO CARTWRIGHT FLATS TAXI RANK.

12.12 21004B2206LS00049749 - DURBAN TO MKUZE

FROM APPROVED TAXI RANK IN DURBAN TO APPROVED TAXI RANK IN MKUZE DIRECT AND RETURN.

FROM CARTWRIGHT FLATS TAXI RANK INTO UMGENI ROAD TURN INTO ARGYLE ROAD AND JOIN M4 PROCEED TO N2 AT BALLITO, INTO AND ALONG N2 RIGHT INTO MKUZE MAIN ROAD, INTO EAGLE AVENUE TO MKUZE TAXI RANK AND RETURN.

FROM MKUZE TAXI RANK INTO EAGLE AVENUE, INTO MAIN ROAD, INTO AND ALONG N2, JOIN M4 AT BALLITO, PROCEED ALONG M4 TO DURBAN RIGHT INTO ARGYLE ROAD, LEFT INTO UMGENI ROAD, RIGHT INTO LEOPOLD STREET, RIGHT INTO WARWICK AVENUE, RIGHT INTO ALICE STREET, LEFT INTO ALBERT STREET TO CARTWRIGHT FLATS TAXI RANK.

21004R2206Y410049743 - DURBAN TO MELMOTH 12.13

FROM APPROVED TAXI RANKS IN DURBAN TO APPROVED TAXI RANK IN MELMOTH DIRECT AND RETURN.

FROM CRABBE STREET TAXI RANK, LEFT INTO OSBORNE, INTO FIRST AVENUE / STAMFORDHILL ROAD INTO ARGYLE ROAD JOIN M4 PROCEED TO N2 AT BALLITO, INTO AND ALONG N2 TO R66, INTO AND ALONG R66 TO MELMOTH, INTO AND VICTORIA STREET TO MELMOTH TAXI RANK AND RETURN.

FROM MELMOTH TAXI RANK INTO VICTORIA STREET, INTO AND ALONG R66, INTO AND ALONG N2, JOIN M4 AT BALLITO; PROCEED ALONG M4 TO DURBAN, RIGHT INTO ARGYLE ROAD, LEFT INTO UMGENI ROAD, RIGHT INTO LEOPOLD STREET, RIGHT IN TO WARWICK AVENUE, RIGHT INTO ALICE STREET, LEFT INTO ALBERT STREET, INTO UMGENI ROAD TO CRABBE STREET TAXI RANK.

12.14 21004R22071P10049740 - DURBAN TO GINGINDLOVU

FROM APPROVED TAXI RANK IN DURBAN TO APPROVED TAXI RANK IN GINGINDLOVU DIRECT AND RETURN

FORWARD TRIP ROUTE: FROM CRABBE STREET TAXI RANK, INTO OSBORNE STREET, INTO FIRST AVENUE / STAMFORDHILL ROAD INTO ARGYLE ROAD JOIN M4 PROCEED TO N2 AT BALLITO, PROCEED ALONG THE N2 TO R258, INTO AND ALONG R258, INTO AND ALONG ROAD R102 TO MAIN STREET, GINGINDLOVU, CONTINUE ALONG MAIN STREET TO GINGINDLOVU TAXI RANK AND RETURN.

RETURN TRIP ROUTE: FROM GINGINDLOVU TAXI RANK INTO MAIN STREET, INTO AND ALONG R102, INTO AND ALONG R258, INTO N2, JOIN M4 AT BALLITO, PROCEED ALONG M4 TO DURBAN, RIGHT INTO ARGYLE ROAD, LEFT INTO UMGENI ROAD, RIGHT INTO LEOPOLD STREET, RIGHT INTO WARWICK AVENUE, RIGHT INTO ALICE STREET, LEFT INTO ALBERT STREET, INTO UMGENI ROAD TO CRABBE STREET TAXI RANK.



LGKZNG11-2023-JUN

**REGION: ALL** 

12.15

21004R22074410049747 - DURBAN TO MTUBATUBA FROM APPROVED TAXI RANK IN DURBAN TO APPROVED TAXI RANK IN MTUBATUBA DIRECT AND RETURN

FORWARD TRIP.

ROUTE: FROM CRABBE STREET TAXI RANK, LEFT INTO OSBORNE STREET INTO FIRST AVENUE / STAMFORDHILL ROAD INTO ARGYLE ROAD JOIN M4 PROCEED TO N2 AT BALLITO, INTO AND ALONG N2 TO BHOBOZA ROAD (MTUBATUBA) INTO AND ALONG BHOBOZA ROAD, INTO AND ALONG RIVERVIEW ROAD, INTO AND ALONG JOHN ROSS ROAD, INTO AND ALONG NYATHI RÓAD TO MTUBATUBA TAXI RANK AND RETURN.

ROUTE: FROM MTUBATUBA TAXI RANK, INTO AND ALONG NYATHI ROAD, INTO AND ALONG JOHN ROSS ROAD, INTO AND ALONG RIVERVIEW ROAD, INTO AND ALONG BHOBOZA ROAD, INTO AND ALONG N2, JOIN M4 AT BALLITO, PROCEED ALONG M4 TO DURBAN, RIGHT INTO ARGYLE ROAD, LEFT INTO UMGENI ROAD, RIGHT INTO LEOPOLD STREET, RIGHT INTO WARWICK AVENUE, RIGHT INTO ALICE STREET, LEFT INTO ALBERT STREET, UMGENI ROAD TO CRABBE STREET TAXI RANK

21004B22076I10049752 - DURBAN TO NONGOMA 12.16

FROM APPROVED TAXI RANK IN DURBAN TO APPROVED TAXI RANK IN NONGOMA

FORWARD TRIP

ROUTE: FROM CRABBE STREET TAXI RANK LEFT INTO OSBORNE STREET, INTO FIRST AVENUE / STAMFORDHILL ROAD INTO ARGYLE ROAD AND JOIN M4 PROCEED TO N2 AT BALLITO, INTO AND ALONG N2 TO R66, INTO AND ALONG R66 BY PASSING ESHOWE, INTO AND ALONG R34, TURN TO R66 TO NONGOMA BY PASSING ULUNDI TO NONGOMA TAXI RANK AND RETURN.

ROUTE: FROM NONGOMA TAXI RANK, TURN INTO R66 BY PASSING ULUNDI, INTO AND ALONG R34, INTO AND ALONG R66 BY PASSING ESHOWE, INTO AND ALONG N2, JOIN M4 AT BALLITO, PROCEED ALONG M4 TO DURBAN, RIGHT INTO ARGYLE ROAD, LEFT INTO UMGENI ROAD, RIGHT INTO LEOPOLD STREET, RIGHT INTO WARWICK AVENUE, RIGHT INTO ALICE STREET, LEFT INTO ALBERT STREET, UMGENI ROAD, TO CRABBE STREET TAXI RANK.

21004B2207BP10049733 - DURBAN TO DUNDEE 12.17

> FROM CRABBE STREET TAXI RANK, INTO OSBORNE STREET, INTO FIRST AVENUE JOIN EPSOME ROAD, UMGENI ROAD INTO LEOPOLD STREET JOIN N3 AND PROCEED ALONG N3 TO R103 AT COLENSO, ALONG R103, JOIN N11 PROCEED TO R692 TO DUNDEE INTO AND ALONG R68, INTO DUNDEE AND TURN TO VICTORIA STREET TAXI RANK IN DUNDEE AND RETURN.

FROM VICTORIA STREET TAXI RANK INTO AND ALONG R68, INTO AND ALONG R692, INTO AND ALONG N11, INTO AND ALONG R103, JOIN N3 AT COLENSO, INTO AND ALONG N3 TO DURBAN, OLD DUTCH ROAD, ALICE STREET, LEFT INTO ALBERT STREET, UMGENI ROAD TO CRABBE STREET

12.18 21004R2207FP10049745 - DURBAN TO BABANANGO

FROM APPROVED TAXI RANK IN DURBAN TO APPROVED TAXI RANK IN BABANANGO DIRECT AND RETURN.

FROM CARTWRIGHT FLATS TAXI RANK INTO UMGENI ROAD TURN INTO ARGYLE ROAD AND JOIN M4 PROCEED TO N2 AT BALLITO, INTO AND ALONG THE N2 TO R66, INTO AND ALONG R66, LEFT INTO AND ALONG R68 TO TAXI RANK AT BABANANGO AND RETURN.

RETURN TRIP

FROM BABANANGO TAXI RANK INTO AND ALONG R68, INTO AND ALONG R66, INTO N2, JOIN M4 AT BALLITO; PROCEED ALONG M4 TO DURBAN, RIGHT INTO ARGYLE ROAD, LEFT INTO UMGENI ROAD, RIGHT INTO LEOPOLD STREET, RIGHT INTO WARWICK AVENUE, RIGHT INTO ALICE STREET, LEFT INTO ALBERT STREET, TO CARTWRIGHT FLATS TAXI RANK.

21004R2207J510049756 - DURBAN TO VRYHEID 12.19

FROM APPROVED TAXI RANK IN DURBAN TO APPROVED TAXI RANK IN VRYHEID DIRECT AND RETURN FORWARD TRIF

BOUTE: FROM CRABBE STREET TAXI RANK LEFT INTO OSBORNE STREET. INTO FIRST AVENUE. STAMFORDHILL ROAD JOIN M4 PROCEED TO N2 AT BALLITO INTO AND ALONG N2, TO R66 VIA GINGINDLOVU INTO AND ALONG R34 VIA MELMOTH AND CONTINUE TO VRYHEID EAST ON R34 JOIN STRETCH STREET AND TURN AT BOCRET STREET TO VRYHEID TAXI RANK AND RETURN.

ROUTE: FROM VRYHEID TAXI RANK INTO BOCRET STREET, INTO STRETCH STREET, INTO R34 WEST, INTO AND ALONG R34 VIA MELMOTH, INTO AND ALONG R66 VIA GINGINDLOVU, INTO AND ALONG N2, JOIN M4 AT BALLITO, PROCEED ALONG M4 TO DURBAN, RIGHT INTO ARGYLE ROAD, LEFT INTO UMGENI ROAD, RIGHT INTO LEOPOLD STREET, RIGHT INTO WARWICK AVENUE, RIGHT INTO ALICE STREET, LEFT INTO ALBERT STREET, UMGENI ROAD TO CRABBE STREET TAXI RANK.

NB: RETURN JOURNEY

THE RETURN TRIP IS THE FORWARD TRIP IN REVERSE SAVE AND EXCEPT WHERE ONE WAY STREETS IN CITY AREAS DO NOT ALLOW THIS WHEREUPON THE ROUTE SHALL BE AS CLOSE AS POSSIBLE TO THAT OF THE FORWARD TRIP AND AS PRESCRIBED BY THE RELEVANT LOCAL AUTHORITY.

21004R2207TM10049736 - DURBAN TO HLUHLUWE 12.20

FROM CRABBE STREET TAXI RANK, INTO OSBORNE STREET, INTO FIRST AVENUE / STAMFORDHILL ROAD INTO ARGYLE ROAD JOIN M4 PROCEED TO N2 AT BALLITO, INTO AND ALONG N2 TO R22 AT HLUHLUWE INTO MAIN ROAD HLULUWE, INTO HLULUWE TAXI RANK AND RETURN.

FROM HULLUWE TAXI RANK, INTO MAIN ROAD, INTO AND ALONG R22, INTO AND ALONG N2, JOIN M4 AT BALLITO; PROCEED ALONG M4 TO DURBAN, RIGHT INTO ARGYLE ROAD, LEFT INTO UMGENI ROAD, RIGHT INTO LEOPOLD STREET, RIGHT INTO WARWICK AVENUE, RIGHT INTO ALICE STREET, LEFT INTO ALBERT STREET, INTO UMGENI ROAD TO CRABBE STREET TAXI RANK

12.21 21004R2207W310049734 - DURBAN TO RICHARDS BAY

FROM CRABBE STREET TAXI RANK, INTO OSBORNE STREET, INTO FIRST AVENUE / STAMFORDHILL ROAD INTO ARGYLE ROAD JOIN M4 PROCEED TO N2 AT BALLITO, INTO AND ALONG N2 TO R34, INTO AND ALONG R34 (JOHN ROSS HIGHWAY), INTO AND ALONG BULLION ROAD, INTO KRUGER RAND ROAD TO RICHARDSBAY TAXI RANK AND RETURN.

FROM RICHARDSBAY TAXI RANK, INTO KRUGER RAND ROAD, INTO AND ALONG BULLION ROAD, ALONG R34 (JOHN ROSS HIGHWAY), INTO AND ALONG N2, JOIN M4 AT BALLITO, PROCEED ALONG M4 TO DURBAN, RIGHT INTO ARGYLE ROAD, LEFT INTO UMGENI ROAD, RIGHT INTO LEOPOLD STREET, RIGHT INTO WARWICK AVENUE, RIGHT INTO ALICE STREET, LEFT INTO ALBERT STREET, INTO UMGENI ROAD INTO CRABBE STREET TAXI



LGKZNG11-2023-JUN

**REGION: ALL** 

## 12.22

21004R2207XJ10049741 - DURBAN TO EMPANGENI FROM APPROVED TAXI RANK IN DURBAN TO APPROVED TAXI RANKS IN EMPANGENI DIRECT AND RETURN.

FROM CRABBE STREET TAXI RANK, INTO OSBORNE STREET, INTO FIRST AVENUE / STAMFORDHILL ROAD INTO ARGYLE ROAD JOIN M4 PROCEED TO N2 AT BALLITO, INTO AND ALONG N2 TO R66, INTO AND ALONG R66 BY PASSING GINGINDLOVU, INTO ALONG R102 TO EMPANGENI, LEFT INTO AND ALONG JOHN ROSS HIGHWAY TO EMPANGENI "A" TAXI RANK AND RETURN.

FROM EMPANGENI "A" TAXI RANK INTO AND ALONG JOHN ROSS HIGHWAY, RIGHT INTO R102, INTO AND ALONG R66 BY PASSING GINGINDLOVU, INTO AND ALONG N2, JOIN M4 AT BALLITO, PROCEED ALONG M4 TO DURBAN, RIGHT INTO ARGYLE ROAD, LEFT INTO UMGENI ROAD, RIGHT INTO LEOPOLD STREET, RIGHT INTO WARWICK AVENUE, RIGHT INTO ALICE STREET, LEFT INTO ALBERT STREET, INTO UMGENI ROAD TO CRABBE STREET TAXI

FROM CRABBE STREET TAXI RANK, INTO OSBORNE STREET, INTO FIRST AVENUE / STAMFORDHILL ROAD INTO ARGYLE ROAD JOIN M4 PROCEED TO N2 AT BALLITO, INTO AND ALONG N2 TO R66, INTO AND ALONG R66 BY PASSING GINGINDLOVU INTO AND ALONG R102, INTO AND ALONG TANNER ROAD (EMPANGENI RAIL), TO "B" RANK EMPANGENI RAIL AND RETURN.

### RETURN

FROM "B" RANK EMPANGENI RAIL INTO AND ALONG TANNER ROAD, INTO AND ALONG R102, INTO AND ALONG R66 BY PASSING GINGINDLOVU. INTO N2, JOIN M4 AT BALLITO, PROCEED ALONG M4 TO DURBAN, RIGHT INTO ARGYLE ROAD, INTO UMGENI ROAD, RIGHT INTO LEOPOLD STREET, RIGHT INTO WARWICK AVENUE, RIGHT INTO ALICE STREET, LEFT INTO ALBERT STREET, INTO UMGENI ROAD TO CRABBE STREET TAXI RANK.

### 12.23 21004B7100MF10049760 - DURBAN TO WELKOM.

ROUTE: FROM CARTWRIGHT FLATS TAXI RANK INTO AND ALONG UMGENI ROAD, RIGHT INTO AND ALONG LEOPOLD STREET INTO AND ALONG N3 TO HARRISMITH, INTO AND ALONG N5 VIA BETHLEHEM, SENEKAL, INTO AND ALONG R70 VIA VENTERSBERG, INTO AND ALONG R73 VIA VIRGINIA INTO AND ALONG POWER ROAD TO CONSTANTIA / MOTHUSI ROAD TO TAXI RANK IN WELKOM AND RETURN.

ROUTE: FROM WELKOM TAXI RANK INTO CONSTANTIA / MOTHUSI ROAD, INTO AND ALONG POWER ROAD, INTO AND ALONG R73 VIA VIRGINIA, INTO AND ALONG 870 VIA VENTERSBERG, INTO AND ALONG NS VIA SENEKAL AND BETHLEHEM, INTO HARRISMITH, INTO AND ALONG N3 TO DURBAN, INTO OLD DUTCH ROAD, ALICE STREET, LEFT INTO ALBERT STREET, INTO CARTWRIGHT FLATS TAXI RANK.

ALTERNATIVELY: VIA PINETOWN ON RETURN TRIPS TO DURBAN (DROP PASSENGERS ONLY)

FROM WELKOM...TO N3 INTO AND ALONG M13 TO PINETOWN INTO AND ALONG OLD MAIN ROAD RIGHT INTO CROMPTON STREET TO M13, JOIN N3 AT PARADISE VALLEY INTO AND ALONG N3 TO DURBAN INTO OLD DUTCH ROAD, ALICE STREET TO CARTWRIGHT FLATS TAXI RANK.

PASSENGERS TO BE PICKED UP IN PINETOWN

NB: RETURN JOURNEY
THE RETURN TRIP IS THE FORWARD TRIP IN REVERSE SAVE AND EXCEPT WHERE ONE WAY STREETS IN CITY AREAS DO NOT ALLOW THIS WHER EUPON THE ROUTE SHALL BE AS CLOSE AS POSSIBLE TO THAT OF THE FORWARD TRIP AND AS PRESCRIBED BY THE RELEVANT LOCAL AUTHORITY.

### 21004R7203CE10049759 - DURBAN TO QWA QWA 12.24

FROM APPROVED TAXI RANK IN DURBAN TO APPROVED TAXI RANK IN QWAQWA DIRECT AND RETURN FORWARD TRIP.

ROUTE: FROM CARTWRIGHT FLATS TAXI RANK INTO AND ALONG UMGENI ROAD, INTO AND ALONG LEOPOLD STREET, INTO AND ALONG N3 TO HARRISMITH FROM HARRISMITH ALONG R712, INTO AND ALONG R57 TO PHUTHADITJABA INTO AND ALONG MAMPOI STREET TO QWAQWA TAXI RANK AND RETURN

ERNATIVELY ...INTO AND ALONG N3 TO R74, INTO AND ALONG R74, TO R712, INTO AND ALONG R712, INTO AND ALONG R57 TO PHUTHADITJABA,

MAMPOI STREET TO QWAQWA TAXI RANK AND RETURN.

12.25

ROUTE: FROM QWAQWA TAXI RANK INTO AND ALONG MAMPOI STREET, INTO AND ALONG R57, INTO AND ALONG R712 TO HARRISMITH, INTO AND ALONG N3 TO DURBAN, INTO OLD DUTCH ROAD, ALICE STREET, LEFT INTO ALBERT STREET, INTO CARTWRIGHT FLATS TAXI RANK.

ALTERNATIVELY: VIA PINETOWN ON RETURN TRIPS TO DURBAN (DROP PASSENGERS ONLY).

FROM: QWAQWA TAXI RANK...TO N3 INTO AND ALONG M13 TO PINETOWN INTO AND ALONG OLD MAIN ROAD RIGHT INTO CROMPTON STREET TO M13, JOIN N3 AT PARADISE VALLEY INTO AND ALONG N3 TO DURBAN INTO OLD DUTCH ROAD, ALICE STREET LEFT INTO ALBERT STREET TO CARTWRIGHT FLATS TAXI RANK

## NO PASSENGERS TO BE PICKED UP IN PINETOWN.

2206LS2206YW10049731 - DURBAN TO MAHLABATHINI
FROM CRABBE STREET TAXI RANK, INTO OSBORNE STREET, INTO FIRST AVENUE / STAMFORDHILL ROAD INTO ARGYLE ROAD AND JOIN M4
PROCEED TO N2 AT BALLITO, INTO AND ALONG N2 TO R66, INTO AND ALONG R66 BY PASSING ESHOWE, INTO AND ALONG R34, RIGHT INTO AND
ALONG R66 TO ULUNDI, INTO PRINCESS MAGOGO STREET TO ULUNDI TAXI RANK AND RETURN.

FROM ULUNDI TAXI RANK INTO PRINCESS MGOGO STREET. INTO AND ALONG R66. INTO AND ALONG R34. INTO AND ALONG R66 BY PASSING ESHOWE, INTO AND ALONG N2, JOIN M4 AT BALLITO, PROCEED ALONG M4 TO DURBAN, RIGHT INTO ARGYLE ROAD, LEFT INTO UMGENI ROAD, RIGHT INTO LEOPOLD STREET, RIGHT INTO WARWICK AVENUE, RIGHT INTO ALICE STREET, LEFT INTO ALBERT STREET, INTO UMGENI ROAD TO CRABBE STREET TAXI RANK

### 2206LS22071P10053699 - DURBAN TO GINGINDLOVU 12.26

FROM APPROVED TAXI RANK IN DURBAN TO APPROVED TAXI RANK IN GINGINDLOVU DIRECT AND RETURN.

ROUTE: FROM CRABBE STREET TAXI RANK, INTO OSBORNE STREET, INTO FIRST AVENUE/STAMFORDHILL ROAD INTO ARGYLE ROAD JOIN M4 PROCEED TO N2 AT BALLITO, PROCEED ALONG THE N2 TO R258, INTO AND ALONG R258, INTO AND ALONG ROAD R102 TO MAIN STREET, GINGINDLOVU, CONTINUE ALONG MAIN STREET TO GINGINDLOVU TAXI RANK AND RETURN.

## RETURN TRIP

ROUTE: FROM GINGINDLOVU TAXI RANK INTO MAIN STREET, INTO AND ALONG R258, INTO N2, JOIN M4 AT BALLITO; PROCEED ALONG M4 TO DURBAN, RIGHT INTO ARGYLE ROAD, LEFT INTO UMGENI ROAD, RIGHT INTO LEOPOLD STREET, RIGHT INTO WARWICK AVENUE, RIGHT INTO ALICE STREET, LEFT INTO ALBERT STREET, INTO UMGENI ROAD TO CRABBE STREET TAXI RANK.



LGKZNG11-2023-JUN

**REGION: ALL** 

## 12.27

2206LS22071T10049748 - DURBAN TO ESHOWE FROM APPROVED TAXI RANK IN DURBAN TO APPROVED TAXI RANK IN ESHOWE DIRECT AND RETURN.

FROM CRABBE STREET TAXI RANK, LEFT INTO OSBORNE STREET INTO FIRST AVENUE / STAMFORDHILL ROAD INTO ARGYLE ROAD JOIN M4 PROCEED TO N2 AT BALLITO, CONTINUE ALONG N2 TO R66, INTO AND ALONG R66, TO ESHOWE, INTO AND ALONG JOHN ROSS HIGHWAY, INTO OSBORNE ROAD TO ESHOWE TAXI RANK AND RETURN.

FROM ESHOWE TAXI RANK INTO OSBORNE ROAD, INTO AND ALONG JOHN ROSS HIGHWAY, INTO AND ALONG R66, INTO AND ALONG N2, JOIN M4 AT BALLITO, PROCEED ALONG M4 TO DURBAN, RIGHT INTO ARGYLE ROAD, LEFT INTO UMGENI ROAD, RIGHT INTO LEOPOLD STREET, RIGHT INTO WARWICK AVENUE, RIGHT INTO ALICE STREET, LEFT INTO ALBERT STREET, UMGENI ROAD TO CRABBE STREET TAXI RANK.

### 12.28 KZPRERC2728038 - DURBAN TO STANDERTON.

FROM OSBORNE ROAD TAXI RANK, LEFT TO FIRST AVENUE, BECOMES EPSOM ROAD, WHICH BECOMES INGUCE, RIGHT DAVID WEBSTER (LEOPOLD STREET), INTO N3, PASS MOOI RIVER OFF RAMP AND TURN RIGHT TO N11, INTO LYELL STREET, LYELL STREET BECOMES N11, PASS NEWCASTLE, LEFT TO ADELADE TAMBO STREET, PASS VOLKSRUST, RIGHT TO GOVAN MBEKLDRIVE, INTO R23 PASS PERDEKOP, R23 BECOMES R546, RIGHT TO VRY STREET, RIGHT TO BURGER STREET INTO BURGER STREET INTO BURGER STREET INTO BURGER STREET TAXI RANK.

### RETURN ROUTE.

FROM STANDERTON TAXI RANK IN BURGER STREET, INTO MONANI MASIYELA STREET, LEFT TO VRY STREET, LEFT TO R23, RIGHT TO ADELADE TAMBO STREET, LEFT TO N11 OFF RAMP AND TURN LEFT TO R103, PASS ROOSBOM AND COLENSO OFF RAMP AND LEFT TO N3, PASS ALL PLACES MENTIONED BEFORE ON N3, LEFT TO OLD DUTCH ROAD, INTO JOHANNES NKOSI (ALICE STREET), LEFT TO INGCUCE (ALBERT STREET), INTO UMNGENI ROAD, LEFT TO CRABBE STREET TAXI RANK.

### 12.29 KZPRERC2728283 - DURBAN TO WITBANK.

FROM OSBORNE ROAD TAXI RANK, LEFT TO FIRST AVENUE, BECOMES EPSOM ROAD, WHICH BECOMES INGUCE, RIGHT DAVID WEBSTER (LEOPOLD STREET, INTO N3, PASS MOOI RIVER OFF RAMP AND TURN RIGHT TO R103, PASS COLENSO, PASS ROOSBOM OFF RAMP AND TURN RIGHT TO N11, INTO LYELL STREET, LYELL STREET BECOMING N11, PASS LADYSMITH, PASS NEWCASTLE, PASS CHARLESTOWN, PASS VOLKSRUST, PASS AMERSFORT, PASS ERMELO, PASS HENDRINA, LEFT TO R38, RIGHT TO R542, RIGHT TO R544, RIGHT TO BEAUTY AVENUE, TO DUVAN TAXI RANK IN WITBANK.

## RETURN ROUTE.

FROM DUVAN TAXI RANK IN WITBANK, LEFT TO BEAUTY STREET, LEFT TO R544, RIGHT TO M35, LEFT TO N17, RIGHT TO M35, INTO N11 OFF RAMP AND LEFT TO R103, PASS ROOSBOM AND COLENSO OFF RAMP AND LEFT TO N3, LEFT TO OLD DUTCH ROAD, INTO JOHANNES NKOSI (ALICE STREET), LEFT TO INGCUCE (ALBERT STREET), INTO UMNGENI ROAD, LEFT TO CRABBE STREET TAXI RANK.

### 12.30 KZPRERC2728577 - DURBAN TO VEREENIGING

FROM OSBORNE ROAD TAXI RANK, LEFT TO FIRST AVENUE, BECOMES EPSOM ROAD, WHICH BECOMES INGUCE, RIGHT DAVID WEBSTER (LEOPOLD STREET), INTO N3, PASS PIETERMARITZBURG, PASS MOOI RIVER, PASS HARRISMITH, PASS WARDEN, LEFT TO R54, LEFT TO R42, RIGHT TO GENERAL HERTZOG STREET, LEFT TO UNION STREET, TO VEREENIGING TAXI RANK (RS022) AND RETURN ON THE SAME ROUTE.

FROM VEREENIGING TAXI RANK (RS022), RIGHT TO GENERAL HERTZOG, RIGHT R54, TO N3, PASS ALL ABOVE MENTIONED PLACES THAT ARE ON THE N3 AND THEN LEFT TO OLD DUTCH ROAD, INTO JOHANNES NKOSI (ALICE STREET), LEFT TO INGUCE (ALBERT STREET), INTO UMGENI ROAD, LEFT TO CRABBE STREET TAXI RANK.



LGKZNG11-2023-JUN

**REGION: ALL** 

**Operating Licence Number: NOTAVAILABLE** 

Application Number: APP0156857 1)

3) Applicant: M NALA

ID NO. 5702165357084

Association: DURBAN LONG DISTANCE TAXI ASSOCIATION

Gazette Number: LGKZNG11-2023-JUN 2)

4) Applicant Address: 273 UMNGENI CENTER 32 UMNGENI ROAD DURBAN

4001

**Existing Licence Holder:** NOT APPLICABLE **ID NO.** NOT APPLICABLE 5)

**Existing Licence Holder Address:** 6)

NOT APPLICABLE

Type of application: NEW OPERATING LICENCE 7)

Vehicle Type: MINIBUS 9)

8)

1 X 15 (SEATED) + 0 (STANDING) 10)

Region: DURBAN CENTRAL 11)

12.1

21004R11008Z10049758 - DURBAN TO JOHANNESBURG FROM APPROVED TAXI RANK IN DURBAN TO WANDERERS STREET, JOHANNESBURG TO PARK CITY TAXI RANK NO. 2 DIRECT AND RETURN.

ROUTE: FROM CRABBE STREET / OSBORNE STREET TAXI RANK INTO FIRST AVENUE, EPSOME ROAD, UMGENI ROAD, LEOPOLD STREET, INTO AND ALONG N3 BY PASSING PIETERMARTIZBURG, HARRISMITH TO M2 WEST JOHANNESBURG, INTO AND ALONG HARROW ROAD, ANDERSON STREET, TROY STREET, PLAIN STREET, WANDERERS STREET, TO WANDERERS STREET TAXI RANK JOHANNESBURG AND RETURN.

ROUTE: FROM WANDERERS STREET TAXI RANK INTO PLAIN STREET, TROY STREET, ANDERSON STREET, INTO AND ALONG HARROW ROAD, INTO AND ALONG M3 PASSING HARRISMITH, AND PIETERMARITZBURG TO DURBAN, INTO OLD DUTCH ROAD, ALICE STREET, LEFT INTO ALBERT STREET, UMGENI ROAD INTO CRABBE STREET / OSBORNE STREET TAXI RANK.

12.2 21004R21004R00049732 - DURBAN TO KRANSKOP

21004H21004H200049732 - DOHBAN 10 KHANSKOP FROM CARTWRIGHT FLATS TAXI RANK, INTO UMGENI ROAD TURN INTO ARGYLE ROAD AND JOIN M4 PROCEED TO N2 AT BALLITO, PROCEED ALONG N2 INTO AND ALONG R74 BY PASSING STANGER TO KRANSKOP, RIGHT INTO MAIN ROAD KRANSKOP TO KRANSKOP TAXI RANK AND RETURN.

FROM KRANSKOP TAXI RANK. INTO MAIN ROAD. INTO AND ALONG R74 BY PASSING STANGER. INTO AND ALONG N2. JOIN M4 AT BALLITO. PROCEED ALONG M4 TO DURBAN, RIGHT INTO ARGYLE ROAD, LEFT INTO UMGENI ROAD, RIGHT INTO LEOPOLD STREET, RIGHT INTO WARWICK AVENUE, RIGHT INTO ALICE STREET, LEFT INTO ALBERT STREET TO CARTWRIGHT FLATS TAXI RANK.

123 21004B21004B00049746 - DUBBAN TO MANGUZA

FROM APPROVED TAXI RANKS IN DURBAN TO APPROVED TAXI RANKS IN MANGUZA DIRECT AND RETURN

FROM CARTWRIGHT FLATS TAXI RANK INTO UMGENI ROAD TURN INTO ARGYLE ROAD AND JOIN M4 PROCEED TO N2 AT BALLITO, INTO AND ALONG N2, INTO AND ALONG R38, INTO AND ALONG R38 BY PASSING JOZINI INTO AND ALONG R22 TO KWANGWANASE, INTO MAIN ROAD KWANGWANASE TO KWANGWANSE TAXI RANK AND RETURN.

FROM KWANGWANASE TAXI RANK INTO MAIN ROAD, INTO AND ALONG R22, INTO AND ALONG R38 PASSING JOZINI, INTO AND ALONG N2, JOIN M4 AT BALLITO, PROCEED ALONG M4 TO DURBAN, RIGHT INTO ARGYLE STREET, LEFT INTO UMGENI ROAD, RIGHT INTO LEOPOLD STREET, RIGHT INTO WARWICK AVENUE, RIGHT INTO ALICE STREET, LEFT INTO ALBERT STREET, TO CARTWRIGHT FLATS TAXI RANK.

12.4

21004R21004R00049751 - DURBAN TO PONGOLA APPROVED TAXI RANKS IN DURBAN TO APPROVED TAXI RANKS IN PONGOLA DIRECT AND RETURN.

FROM CARTWRIGHT FLATS TAXI RANK, INTO UMGENI ROAD, INTO ARGYLE ROAD JOIN M4 PROCEED TO N2 AT BALLITO, INTO AND ALONG N2 TO PONGOLA, TURNING INTO PONGOLA TAXI RANK AND RETURN.

FROM PONGOLA TAXI RANK, INTO AND ALONG N2, JOIN M4 AT BALLITO, PROCEED ALONG M4 TO DURBAN, RIGHT INTO ARGYLE ROAD, LEFT INTO UMGENI ROAD, RIGHT INTO LEOPOLD STREET, RIGHT INTO WARWICK ÁVENUE, RIGHT INTO ALICE STREET LEFT INTO ALBERT STREET, INTO CARTWRIGHT FLATS TAXI RANK.

12.5 21004B21004B00049757 - DUBBAN TO FICKSBURG

ROUTE: FROM CARTWRIGHT FLATS TAXI RANK INTO AND ALONG UMGENI ROAD RIGHT INTO AND ALONG LEOPOLD STREET INTO AND ALONG N3 TO HARRISMITH INTO AND ALONG R712, INTO AND ALONG R711 VIA FOURIESBERG, INTO AND ALONG R26 TO FICKSBURG, INTO MC CABE STREET, INTO AND ALONG TOORN STREET TO TAXI RANK IN FICKSBURG AND RETURN.

ROUTE: FROM FICKSBURG TAXI RANK INTO AND ALONG TOORN STREET, INTO MCCABE STREET INTO AND ALONG R26, INTO AND ALONG R711 VIA FICKSBURG, INTO AND ALONG R712 TO HARRISMITH INTO AND ALONG N3 TO DURBAN, INTO OLD DUTCH ROAD, ALICE STREET, LEFT INTO ALBERT STREET, INTO CARTWRIGHT FLATS TAXI RANK.

ALTERNATIVELY: VIA PINETOWN ON RETURN TRIPS TO DURBAN (DROP PASSENGERS ONLY):
FROM FICKSBURG TAXI RANK...TO N3 INTO AND ALONG M13 TO PINETOWN INTO AND ALONG OLD MAIN ROAD RIGHT INTO CROMPTON STREET TO
M13, JOIN N3 AT PARADISE VALLEY INTO AND ALONG N3 TO DURBAN, INTO OLD DUTCH ROAD, ALICE STREET LEFT INTO ALBERT STREET TO
CARTWRIGHT FLATS TAXI RANK.
NO PASSENGERS TO BE PICKED UP IN PINETOWN.

12.6

21004R21004R00049761 - CHARTER SERVICE: DURBAN TO POINTS WITHIN THE PROVINCE OF KZN ONLY. NO PICKING UP OR SETTING DOWN OF PASSENGERS EN ROUTE.



LGKZNG11-2023-JUN

**REGION: ALL** 

12.7

21004R21007X10049753 - DURBAN TO HLABISA FROM CRABBE STREET TAXI RANK LEFT INTO OSBORNE STREET, INTO FIRST AVENUE / STAMFORDHILL ROAD INTO ARGYLE ROAD JOIN N PROCEED TO N2 AT BALLITO, INTO AND ALONG N2 TO R618 AT MTUBATUBA, INTO AND ALONG R618 TO TAXI RANK AT HLABISA AND RETURN.

FROM HLABISA TAXI RANK INTO AND ALONG R618, INTO AND ALONG N2, JOIN M4 AT BALLITO, PROCEED ALONG M4 TO DURBAN, RIGHT INTO ARGYLE ROAD, LEFT INTO UMGENI ROAD, RIGHT INTO LEOPOLD STREET, RIGHT INTO WARWICK AVENUE, RIGHT INTO ALICE STREET, LEFT INTO ALBERT STREET, UMGENI ROAD TO CRABBE STREET TAXI RANK.

12.8 21004R2100BF10049739 - DURBAN TO LADYSMITH/EMNAMBITH

> FROM CRABBE STREET TAXI RANK, INTO OSBORNE STREET INTO FIRST AVENUE, JOIN EPSOME ROAD, UMGENI ROAD INTO LEOPOLD STREET, JOIN N3 AND PROCEED ALONG N3, FROM N3 ONTO R103 AT COLENSO JOIN N11 INTO LADYSMITH AND TURN AT QUEEN STREET TO LADYSMITH TAXI RANK AND RETURN.

RETURN

FROM LADYSMITH TAXI RANK INTO QUEEN STREET, INTO N11, INTO AND ALONG R103, JOIN N3 AT COLENSO, INTO AND ALONG N3 TO DURBAN, INTO OLD DUTCH ROAD, ALICE STREET, LEFT INTO ALBERT STREET, UMGENI ROAD TO CRABBE STREET TAXI RANK.

21004R2100CQ10049742 - DURBAN TO MANDENI 12.9

FROM APPROVED TAXI RANK IN DURBAN TO APPROVED TAXI RANK IN MANDINI DIRECT AND RETURN

ROUTE: FROM CARTWRIGHT FLATS TAXI RANK INTO UMGENI ROAD TURN INTO ARGYLE ROAD AND JOIN M4 PROCEED TO N2 AT BALLITO, INTO AND ALONG N2 UNTIL R245, INTO AND ALONG R245 VIA DARNALL TO R102, INTO AND ALONG R102 TO R258 INTO MANDINI, INTO AND ALONG MAIN ROAD MANDINI TO AMATIKULU RANKING AT THE MANDINI TAXI RANK AND RETURN.

ROUTE: FROM MANDINI TAXI RANK INTO AND ALONG MAIN ROAD FROM AMATIKULU, INTO R258, INTO AND ALONG R102 VIA DARNALL INTO AND ALONG R245, INTO N2, JOIN M4 AT BALLITO, PROCEED ALONG M4 TO DURBAN, RIGHT INTO ARGYLE ROAD, LEFT INTO UMGENI ROAD, RIGHT INTO LEOPOLD STREET, RIGHT INTO WARWICK AVENUE, RIGHT INTO ALICE STREET, LEFT INTO ALBERT STREET TO CARTWRIGHT FLATS TAXI RANK.

12.10 21004B2100F510049737 - DURBAN TO NEWCASTLE

FROM CRABBE STREET TAXI RANK, INTO OSBORNE STREET, INTO FIRST AVENUE INTO EPSOME ROAD AND TURN INTO LEOPOLD STREET, INTO AND ALONG N3 AND PROCEED TO R103 AT COLENSO INTO AND ALONG R103, INTO AND ALONG N11 TO NEWCASTLE, TURN INTO ALLEN STREET, INTO KIRKLAND STREET, VOORTREKKER STREET TO NEWCASTLE TAXI RANK AND RETURN.

FROM NEWCASTLE TAXI RANK INTO VOORTREKKER STREET, INTO KIRKLAND STREET, INTO ALLEN STREET, INTO AND ALONG N11, INTO AND ALONG R103, JOIN N3 AT COLENSO, INTO AND ALONG N3 TO DURBAN, INTO OLD DUTCH ROAD, ALICE STREET

12.11 21004R22027Q10049750 - DURBAN TO STANGER

FROM APPROVED TAXI RANK IN DURBAN TO APPROVED TAXI RANK IN STANGER DIRECT AND RE TURN FORWARD TRIP

ROUTE: FROM CARTWRIGHT FLATS TAXI RANK INTO UMGENI ROAD TURN INTO ARGYLE ROAD AND JOIN M4. INTO AND ALONG M4. INTO R214 VIA UMHLALI, JOIN R102 VIA SHAKASKRAAL TURN INTO CHIEF ALBERT LUTHULI STREET INTO BALCOMBE ROAD TO KWA DUKUZA/STANGER TAXI RANK

RETURN TRIP.

ROUTE: FROM KWADUKUZA / STANGER TAXI RANK INTO BALCOMBE ROAD. INTO CHIEF ALBERT LUTHULI STREET. JOIN THE R102 VIA SHAKASKRAAL. INTO R214 VIA UMHLALI , INTO AND ALONG M4 TO DURBAN, INTO ARGYLE ROAD, LEFT INTO UMGENI ROAD, RIGHT INTO LEOPOLD STREET, RIGHT INTO WARWICK AVENUE, RIGHT INTO ALICE STREET LEFT INTO ALBERT STREET, INTO CARTWRIGHT FLATS TAXI RANK.

12.12 21004B2206LS00049749 - DURBAN TO MKUZE

FROM APPROVED TAXI RANK IN DURBAN TO APPROVED TAXI RANK IN MKUZE DIRECT AND RETURN.

FROM CARTWRIGHT FLATS TAXI RANK INTO UMGENI ROAD TURN INTO ARGYLE ROAD AND JOIN M4 PROCEED TO N2 AT BALLITO, INTO AND ALONG N2 RIGHT INTO MKUZE MAIN ROAD, INTO EAGLE AVENUE TO MKUZE TAXI RANK AND RETURN.

FROM MKUZE TAXI RANK INTO EAGLE AVENUE, INTO MAIN ROAD, INTO AND ALONG N2, JOIN M4 AT BALLITO, PROCEED ALONG M4 TO DURBAN RIGHT INTO ARGYLE ROAD, LEFT INTO UMGENÍ ROAD, RIGHT INTO LEOPOLD STREET, RIGHT INTO WARWICK AVENUE, RIGHT INTO ALICE STRÉET, LEFT INTO ALBERT STREET TO CARTWRIGHT FLATS TAXI RANK.

21004R2206Y410049743 - DURBAN TO MELMOTH 12.13

FROM APPROVED TAXI RANKS IN DURBAN TO APPROVED TAXI RANK IN MELMOTH DIRECT AND RETURN.

FROM CRABBE STREET TAXI RANK, LEFT INTO OSBORNE, INTO FIRST AVENUE / STAMFORDHILL ROAD INTO ARGYLE ROAD JOIN M4 PROCEED TO N2 AT BALLITO, INTO AND ALONG N2 TO R66, INTO AND ALONG R66 TO MELMOTH, INTO AND VICTORIA STREET TO MELMOTH TAXI RANK AND RETURN.

FROM MELMOTH TAXI RANK INTO VICTORIA STREET, INTO AND ALONG R66, INTO AND ALONG N2, JOIN M4 AT BALLITO; PROCEED ALONG M4 TO DURBAN, RIGHT INTO ARGYLE ROAD, LEFT INTO UMGENI ROAD, RIGHT INTO LEOPOLD STREET, RIGHT IN TO WARWICK AVENUE, RIGHT INTO ALICE STREET, LEFT INTO ALBERT STREET, INTO UMGENI ROAD TO CRABBE STREET TAXI RANK.

12.14 21004R22071P10049740 - DURBAN TO GINGINDLOVU

FROM APPROVED TAXI RANK IN DURBAN TO APPROVED TAXI RANK IN GINGINDLOVU DIRECT AND RETURN

FORWARD TRIP ROUTE: FROM CRABBE STREET TAXI RANK, INTO OSBORNE STREET, INTO FIRST AVENUE / STAMFORDHILL ROAD INTO ARGYLE ROAD JOIN M4 PROCEED TO N2 AT BALLITO, PROCEED ALONG THE N2 TO R258, INTO AND ALONG R258, INTO AND ALONG ROAD R102 TO MAIN STREET, GINGINDLOVU, CONTINUE ALONG MAIN STREET TO GINGINDLOVU TAXI RANK AND RETURN.

RETURN TRIP ROUTE: FROM GINGINDLOVU TAXI RANK INTO MAIN STREET, INTO AND ALONG R102, INTO AND ALONG R258, INTO N2, JOIN M4 AT BALLITO, PROCEED ALONG M4 TO DURBAN, RIGHT INTO ARGYLE ROAD, LEFT INTO UMGENI ROAD, RIGHT INTO LEOPOLD STREET, RIGHT INTO WARWICK AVENUE, RIGHT INTO ALICE STREET, LEFT INTO ALBERT STREET, INTO UMGENI ROAD TO CRABBE STREET TAXI RANK.



LGKZNG11-2023-JUN

**REGION: ALL** 

### 12.15

21004R22074410049747 - DURBAN TO MTUBATUBA FROM APPROVED TAXI RANK IN DURBAN TO APPROVED TAXI RANK IN MTUBATUBA DIRECT AND RETURN FORWARD TRIP.

ROUTE: FROM CRABBE STREET TAXI RANK, LEFT INTO OSBORNE STREET INTO FIRST AVENUE / STAMFORDHILL ROAD INTO ARGYLE ROAD JOIN M4 PROCEED TO N2 AT BALLITO, INTO AND ALONG N2 TO BHOBOZA ROAD (MTUBATUBA) INTO AND ALONG BHOBOZA ROAD, INTO AND ALONG RIVERVIEW ROAD, INTO AND ALONG JOHN ROSS ROAD, INTO AND ALONG NYATHI ROAD TO MTUBATUBA TAXI RANK AND RETURN.

ROUTE: FROM MTUBATUBA TAXI RANK, INTO AND ALONG NYATHI ROAD, INTO AND ALONG JOHN ROSS ROAD, INTO AND ALONG RIVERVIEW ROAD, INTO AND ALONG BHOBOZA ROAD, INTO AND ALONG N2, JOIN M4 AT BALLITO, PROCEED ALONG M4 TO DURBAN, RIGHT INTO ARGYLE ROAD, LEFT INTO UMGENI ROAD, RIGHT INTO LEOPOLD STREET, RIGHT INTO WARWICK AVENUE, RIGHT INTO ALICE STREET, LEFT INTO ALBERT STREET, UMGENI ROAD TO CRABBE STREET TAXI RANK

### 21004B22076I10049752 - DURBAN TO NONGOMA 12.16

FROM APPROVED TAXI RANK IN DURBAN TO APPROVED TAXI RANK IN NONGOMA

FORWARD TRIP

ROUTE: FROM CRABBE STREET TAXI RANK LEFT INTO OSBORNE STREET, INTO FIRST AVENUE / STAMFORDHILL ROAD INTO ARGYLE ROAD AND JOIN M4 PROCEED TO N2 AT BALLITO, INTO AND ALONG N2 TO R66, INTO AND ALONG R66 BY PASSING ESHOWE, INTO AND ALONG R34, TURN TO R66 TO NONGOMA BY PASSING ULUNDI TO NONGOMA TAXI RANK AND RETURN.

ROUTE: FROM NONGOMA TAXI RANK, TURN INTO R66 BY PASSING ULUNDI, INTO AND ALONG R34, INTO AND ALONG R66 BY PASSING ESHOWE, INTO AND ALONG N2, JOIN M4 AT BALLITO, PROCEED ALONG M4 TO DURBAN, RIGHT INTO ARGYLE ROAD, LEFT INTO UMGENI ROAD, RIGHT INTO LEOPOLD STREET, RIGHT INTO WARWICK AVENUE, RIGHT INTO ALICE STREET, LEFT INTO ALBERT STREET, UMGENI ROAD, TO CRABBE STREET TAXI RANK.

### 21004B2207BP10049733 - DURBAN TO DUNDEE 12.17

FROM CRABBE STREET TAXI RANK, INTO OSBORNE STREET, INTO FIRST AVENUE JOIN EPSOME ROAD, UMGENI ROAD INTO LEOPOLD STREET JOIN N3 AND PROCEED ALONG N3 TO R103 AT COLENSO, ALONG R103, JOIN N11 PROCEED TO R692 TO DUNDEE INTO AND ALONG R68, INTO DUNDEE AND TURN TO VICTORIA STREET TAXI RANK IN DUNDEE AND RETURN.

FROM VICTORIA STREET TAXI RANK INTO AND ALONG R68, INTO AND ALONG R692, INTO AND ALONG N11, INTO AND ALONG R103, JOIN N3 AT COLENSO, INTO AND ALONG N3 TO DURBAN, OLD DUTCH ROAD, ALICE STREET, LEFT INTO ALBERT STREET, UMGENI ROAD TO CRABBE STREET

### 12.18 21004R2207FP10049745 - DURBAN TO BABANANGO

FROM APPROVED TAXI RANK IN DURBAN TO APPROVED TAXI RANK IN BABANANGO DIRECT AND RETURN.

FROM CARTWRIGHT FLATS TAXI RANK INTO UMGENI ROAD TURN INTO ARGYLE ROAD AND JOIN M4 PROCEED TO N2 AT BALLITO, INTO AND ALONG THE N2 TO R66, INTO AND ALONG R66, LEFT INTO AND ALONG R68 TO TAXI RANK AT BABANANGO AND RETURN.

RETURN TRIP

FROM BABANANGO TAXI RANK INTO AND ALONG R68, INTO AND ALONG R66, INTO N2, JOIN M4 AT BALLITO; PROCEED ALONG M4 TO DURBAN, RIGHT INTO ARGYLE ROAD, LEFT INTO UMGENI ROAD, RIGHT INTO LEOPOLD STREET, RIGHT INTO WARWICK AVENUE, RIGHT INTO ALICE STREET, LEFT INTO ALBERT STREET, TO CARTWRIGHT FLATS TAXI RANK.

### 21004R2207J510049756 - DURBAN TO VRYHEID 12.19

FROM APPROVED TAXI RANK IN DURBAN TO APPROVED TAXI RANK IN VRYHEID DIRECT AND RETURN FORWARD TRIF

BOUTE: FROM CRABBE STREET TAXI RANK LEFT INTO OSBORNE STREET. INTO FIRST AVENUE. STAMFORDHILL ROAD JOIN M4 PROCEED TO N2 AT BALLITO INTO AND ALONG N2, TO R66 VIA GINGINDLOVU INTO AND ALONG R34 VIA MELMOTH AND CONTINUE TO VRYHEID EAST ON R34 JOIN STRETCH STREET AND TURN AT BOCRET STREET TO VRYHEID TAXI RANK AND RETURN.

ROUTE: FROM VRYHEID TAXI RANK INTO BOCRET STREET, INTO STRETCH STREET, INTO R34 WEST, INTO AND ALONG R34 VIA MELMOTH, INTO AND ALONG R66 VIA GINGINDLOVU, INTO AND ALONG N2, JOIN M4 AT BALLITO, PROCEED ALONG M4 TO DURBAN, RIGHT INTO ARGYLE ROAD, LEFT INTO UMGENI ROAD, RIGHT INTO LEOPOLD STREET, RIGHT INTO WARWICK AVENUE, RIGHT INTO ALICE STREET, LEFT INTO ALBERT STREET, UMGENI ROAD TO CRABBE STREET TAXI RANK.

NB: RETURN JOURNEY

THE RETURN TRIP IS THE FORWARD TRIP IN REVERSE SAVE AND EXCEPT WHERE ONE WAY STREETS IN CITY AREAS DO NOT ALLOW THIS WHEREUPON THE ROUTE SHALL BE AS CLOSE AS POSSIBLE TO THAT OF THE FORWARD TRIP AND AS PRESCRIBED BY THE RELEVANT LOCAL AUTHORITY.

### 21004R2207TM10049736 - DURBAN TO HLUHLUWE 12.20

FROM CRABBE STREET TAXI RANK, INTO OSBORNE STREET, INTO FIRST AVENUE / STAMFORDHILL ROAD INTO ARGYLE ROAD JOIN M4 PROCEED TO N2 AT BALLITO, INTO AND ALONG N2 TO R22 AT HLUHLUWE INTO MAIN ROAD HLULUWE, INTO HLULUWE TAXI RANK AND RETURN.

FROM HULLUWE TAXI RANK, INTO MAIN ROAD, INTO AND ALONG R22, INTO AND ALONG N2, JOIN M4 AT BALLITO; PROCEED ALONG M4 TO DURBAN, RIGHT INTO ARGYLE ROAD, LEFT INTO UMGENI ROAD, RIGHT INTO LEOPOLD STREET, RIGHT INTO WARWICK AVENUE, RIGHT INTO ALICE STREET, LEFT INTO ALBERT STREET, INTO UMGENI ROAD TO CRABBE STREET TAXI RANK

### 12.21 21004R2207W310049734 - DURBAN TO RICHARDS BAY

FROM CRABBE STREET TAXI RANK, INTO OSBORNE STREET, INTO FIRST AVENUE / STAMFORDHILL ROAD INTO ARGYLE ROAD JOIN M4 PROCEED TO N2 AT BALLITO, INTO AND ALONG N2 TO R34, INTO AND ALONG R34 (JOHN ROSS HIGHWAY), INTO AND ALONG BULLION ROAD, INTO KRUGER RAND ROAD TO RICHARDSBAY TAXI RANK AND RETURN.

FROM RICHARDSBAY TAXI RANK, INTO KRUGER RAND ROAD, INTO AND ALONG BULLION ROAD, ALONG R34 (JOHN ROSS HIGHWAY), INTO AND ALONG N2, JOIN M4 AT BALLITO, PROCEED ALONG M4 TO DURBAN, RIGHT INTO ARGYLE ROAD, LEFT INTO UMGENI ROAD, RIGHT INTO LEOPOLD STREET, RIGHT INTO WARWICK AVENUE, RIGHT INTO ALICE STREET, LEFT INTO ALBERT STREET, INTO UMGENI ROAD INTO CRABBE STREET TAXI



LGKZNG11-2023-JUN

**REGION: ALL** 

## 12.22

21004R2207XJ10049741 - DURBAN TO EMPANGENI FROM APPROVED TAXI RANK IN DURBAN TO APPROVED TAXI RANKS IN EMPANGENI DIRECT AND RETURN.

FROM CRABBE STREET TAXI RANK, INTO OSBORNE STREET, INTO FIRST AVENUE / STAMFORDHILL ROAD INTO ARGYLE ROAD JOIN M4 PROCEED TO N2 AT BALLITO, INTO AND ALONG N2 TO R66, INTO AND ALONG R66 BY PASSING GINGINDLOVU, INTO ALONG R102 TO EMPANGENI, LEFT INTO AND ALONG JOHN ROSS HIGHWAY TO EMPANGENI "A" TAXI RANK AND RETURN.

FROM EMPANGENI "A" TAXI RANK INTO AND ALONG JOHN ROSS HIGHWAY, RIGHT INTO R102, INTO AND ALONG R66 BY PASSING GINGINDLOVU, INTO AND ALONG N2, JOIN M4 AT BALLITO, PROCEED ALONG M4 TO DURBAN, RIGHT INTO ARGYLE ROAD, LEFT INTO UMGENI ROAD, RIGHT INTO LEOPOLD STREET, RIGHT INTO WARWICK AVENUE, RIGHT INTO ALICE STREET, LEFT INTO ALBERT STREET, INTO UMGENI ROAD TO CRABBE STREET TAXI

FROM CRABBE STREET TAXI RANK, INTO OSBORNE STREET, INTO FIRST AVENUE / STAMFORDHILL ROAD INTO ARGYLE ROAD JOIN M4 PROCEED TO N2 AT BALLITO, INTO AND ALONG N2 TO R66, INTO AND ALONG R66 BY PASSING GINGINDLOVU INTO AND ALONG R102, INTO AND ALONG TANNER ROAD (EMPANGENI RAIL), TO "B" RANK EMPANGENI RAIL AND RETURN.

### RETURN

FROM "B" RANK EMPANGENI RAIL INTO AND ALONG TANNER ROAD, INTO AND ALONG R102, INTO AND ALONG R66 BY PASSING GINGINDLOVU. INTO N2, JOIN M4 AT BALLITO, PROCEED ALONG M4 TO DURBAN, RIGHT INTO ARGYLE ROAD, INTO UMGENI ROAD, RIGHT INTO LEOPOLD STREET, RIGHT INTO WARWICK AVENUE, RIGHT INTO ALICE STREET, LEFT INTO ALBERT STREET, INTO UMGENI ROAD TO CRABBE STREET TAXI RANK.

### 12.23 21004B7100MF10049760 - DURBAN TO WELKOM.

ROUTE: FROM CARTWRIGHT FLATS TAXI RANK INTO AND ALONG UMGENI ROAD, RIGHT INTO AND ALONG LEOPOLD STREET INTO AND ALONG N3 TO HARRISMITH, INTO AND ALONG N5 VIA BETHLEHEM, SENEKAL, INTO AND ALONG R70 VIA VENTERSBERG, INTO AND ALONG R73 VIA VIRGINIA INTO AND ALONG POWER ROAD TO CONSTANTIA / MOTHUSI ROAD TO TAXI RANK IN WELKOM AND RETURN.

ROUTE: FROM WELKOM TAXI RANK INTO CONSTANTIA / MOTHUSI ROAD, INTO AND ALONG POWER ROAD, INTO AND ALONG R73 VIA VIRGINIA, INTO AND ALONG R70 VIA VENTERSBERG, INTO AND ALONG N5 VIA SENEKAL AND BETHLEHEM, INTO HARRISMITH, INTO AND ALONG N3 TO DURBAN, INTO OLD DUTCH ROAD, ALICE STREET, LEFT INTO ALBERT STREET, INTO CARTWRIGHT FLATS TAXI RANK.

ALTERNATIVELY: VIA PINETOWN ON RETURN TRIPS TO DURBAN (DROP PASSENGERS ONLY)

FROM WELKOM...TO N3 INTO AND ALONG M13 TO PINETOWN INTO AND ALONG OLD MAIN ROAD RIGHT INTO CROMPTON STREET TO M13, JOIN N3 AT PARADISE VALLEY INTO AND ALONG N3 TO DURBAN INTO OLD DUTCH ROAD, ALICE STREET TO CARTWRIGHT FLATS TAXI RANK

PASSENGERS TO BE PICKED UP IN PINETOWN

NB: RETURN JOURNEY
THE RETURN TRIP IS THE FORWARD TRIP IN REVERSE SAVE AND EXCEPT WHERE ONE WAY STREETS IN CITY AREAS DO NOT ALLOW THIS WHER EUPON THE ROUTE SHALL BE AS CLOSE AS POSSIBLE TO THAT OF THE FORWARD TRIP AND AS PRESCRIBED BY THE RELEVANT LOCAL AUTHORITY.

### 12.24 21004B7203CE10049759 - DURBAN TO OWA OWA

FROM APPROVED TAXI RANK IN DURBAN TO APPROVED TAXI RANK IN QWAQWA DIRECT AND RETURN FORWARD TRIP.

ROUTE: FROM CARTWRIGHT FLATS TAXI RANK INTO AND ALONG UMGENI ROAD, INTO AND ALONG LEOPOLD STREET, INTO AND ALONG N3 TO HARRISMITH FROM HARRISMITH ALONG R712, INTO AND ALONG R57 TO PHUTHADITJABA INTO AND ALONG MAMPOI STREET TO QWAQWA TAXI RANK AND RETURN

ATIVELY ...INTO AND ALONG N3 TO R74, INTO AND ALONG R74, TO R712, INTO AND ALONG R712, INTO AND ALONG R57 TO PHUTHADITJABA, MAMPOI STREET TO QWAQWA TAXI RANK AND RETURN.

ROUTE: FROM QWAQWA TAXI RANK INTO AND ALONG MAMPOI STREET, INTO AND ALONG R57, INTO AND ALONG R712 TO HARRISMITH, INTO AND ALONG N3 TO DURBAN, INTO OLD DUTCH ROAD, ALICE STREET, LEFT INTO ALBERT STREET, INTO CARTWRIGHT FLATS TAXI RANK.

ALTERNATIVELY: VIA PINETOWN ON RETURN TRIPS TO DURBAN (DROP PASSENGERS ONLY).

FROM: QWAQWA TAXI RANK...TO N3 INTO AND ALONG M13 TO PINETOWN INTO AND ALONG OLD MAIN ROAD RIGHT INTO CROMPTON STREET TO M13, JOIN N3 AT PARADISE VALLEY INTO AND ALONG N3 TO DURBAN INTO OLD DUTCH ROAD, ALICE STREET LEFT INTO ALBERT STREET TO CARTWRIGHT FLATS TAXI RANK NO PASSENGERS TO BE PICKED UP IN PINETOWN.

# 12.25

2206LS2206YW10049731 - DURBAN TO MAHLABATHINI
FROM CRABBE STREET TAXI RANK, INTO OSBORNE STREET, INTO FIRST AVENUE / STAMFORDHILL ROAD INTO ARGYLE ROAD AND JOIN M4
PROCEED TO N2 AT BALLITO, INTO AND ALONG N2 TO R66, INTO AND ALONG R66 BY PASSING ESHOWE, INTO AND ALONG R34, RIGHT INTO AND
ALONG R66 TO ULUNDI, INTO PRINCESS MAGOGO STREET TO ULUNDI TAXI RANK AND RETURN.

FROM ULUNDI TAXI RANK INTO PRINCESS MGOGO STREET. INTO AND ALONG R66. INTO AND ALONG R34. INTO AND ALONG R66 BY PASSING ESHOWE, INTO AND ALONG N2, JOIN M4 AT BALLITO, PROCEED ALONG M4 TO DURBAN, RIGHT INTO ARGYLE ROAD, LEFT INTO UMGENI ROAD, RIGHT INTO LEOPOLD STREET, RIGHT INTO WARWICK AVENUE, RIGHT INTO ALICE STREET, LEFT INTO ALBERT STREET, INTO UMGENI ROAD TO CRABBE STREET TAXI RANK

### 2206LS22071P10053699 - DURBAN TO GINGINDLOVU 12.26

FROM APPROVED TAXI RANK IN DURBAN TO APPROVED TAXI RANK IN GINGINDLOVU DIRECT AND RETURN.

ROUTE: FROM CRABBE STREET TAXI RANK, INTO OSBORNE STREET, INTO FIRST AVENUE/STAMFORDHILL ROAD INTO ARGYLE ROAD JOIN M4 PROCEED TO N2 AT BALLITO, PROCEED ALONG THE N2 TO R258, INTO AND ALONG R258, INTO AND ALONG ROAD R102 TO MAIN STREET, GINGINDLOVU, CONTINUE ALONG MAIN STREET TO GINGINDLOVU TAXI RANK AND RETURN.

## RETURN TRIP

ROUTE: FROM GINGINDLOVU TAXI RANK INTO MAIN STREET, INTO AND ALONG R258, INTO N2, JOIN M4 AT BALLITO; PROCEED ALONG M4 TO DURBAN, RIGHT INTO ARGYLE ROAD, LEFT INTO UMGENI ROAD, RIGHT INTO LEOPOLD STREET, RIGHT INTO WARWICK AVENUE, RIGHT INTO ALICE STREET, LEFT INTO ALBERT STREET, INTO UMGENI ROAD TO CRABBE STREET TAXI RANK.



LGKZNG11-2023-JUN

**REGION: ALL** 

## 12.27

2206LS22071T10049748 - DURBAN TO ESHOWE FROM APPROVED TAXI RANK IN DURBAN TO APPROVED TAXI RANK IN ESHOWE DIRECT AND RETURN.

FROM CRABBE STREET TAXI RANK, LEFT INTO OSBORNE STREET INTO FIRST AVENUE / STAMFORDHILL ROAD INTO ARGYLE ROAD JOIN M4 PROCEED TO N2 AT BALLITO, CONTINUE ALONG N2 TO R66, INTO AND ALONG R66, TO ESHOWE, INTO AND ALONG JOHN ROSS HIGHWAY, INTO OSBORNE ROAD TO ESHOWE TAXI RANK AND RETURN.

FROM ESHOWE TAXI RANK INTO OSBORNE ROAD, INTO AND ALONG JOHN ROSS HIGHWAY, INTO AND ALONG R66, INTO AND ALONG N2, JOIN M4 AT BALLITO, PROCEED ALONG M4 TO DURBAN, RIGHT INTO ARGYLE ROAD, LEFT INTO UMGENI ROAD, RIGHT INTO LEOPOLD STREET, RIGHT INTO WARWICK AVENUE, RIGHT INTO ALICE STREET, LEFT INTO ALBERT STREET, UMGENI ROAD TO CRABBE STREET TAXI RANK.

### 12.28 KZPRERC2728038 - DURBAN TO STANDERTON.

FROM OSBORNE ROAD TAXI RANK, LEFT TO FIRST AVENUE, BECOMES EPSOM ROAD, WHICH BECOMES INGUCE, RIGHT DAVID WEBSTER (LEOPOLD STREET), INTO N3, PASS MOOI RIVER OFF RAMP AND TURN RIGHT TO R113, PASS COLENSO, PASS ROOSBOM OFF RAMP AND TURN RIGHT TO R11, INTO LYELL STREET, LYELL STREET BECOMES N11, PASS NEWCASTLE, LEFT TO ADELADE TAMBO STREET, PASS VOLKSRUST, RIGHT TO GOVAN MBEKLDRIVE, INTO R23 PASS PERDEKOP, R23 BECOMES R546, RIGHT TO VRY STREET, RIGHT TO BURGER STREET INTO BURGER STREET INTO BURGER STREET INTO BURGER STREET TAXI RANK.

### RETURN ROUTE.

FROM STANDERTON TAXI RANK IN BURGER STREET, INTO MONANI MASIYELA STREET, LEFT TO VRY STREET, LEFT TO R23, RIGHT TO ADELADE TAMBO STREET, LEFT TO N11 OFF RAMP AND TURN LEFT TO R103, PASS ROOSBOM AND COLENSO OFF RAMP AND LEFT TO N3, PASS ALL PLACES MENTIONED BEFORE ON N3, LEFT TO OLD DUTCH ROAD, INTO JOHANNES NKOSI (ALICE STREET), LEFT TO INGCUCE (ALBERT STREET), INTO UMNGENI ROAD, LEFT TO CRABBE STREET TAXI RANK.

### 12.29 KZPRERC2728283 - DURBAN TO WITBANK.

FROM OSBORNE ROAD TAXI RANK, LEFT TO FIRST AVENUE, BECOMES EPSOM ROAD, WHICH BECOMES INGUCE, RIGHT DAVID WEBSTER (LEOPOLD STREET, INTO N3, PASS MOOI RIVER OFF RAMP AND TURN RIGHT TO R103, PASS COLENSO, PASS ROOSBOM OFF RAMP AND TURN RIGHT TO N11, INTO LYELL STREET, LYELL STREET BECOMING N11, PASS LADYSMITH, PASS NEWCASTLE, PASS CHARLESTOWN, PASS VOLKSRUST, PASS AMERSFORT, PASS ERMELO, PASS HENDRINA, LEFT TO R38, RIGHT TO R542, RIGHT TO R544, RIGHT TO BEAUTY AVENUE, TO DUVAN TAXI RANK IN WITBANK.

## RETURN ROUTE.

FROM DUVAN TAXI RANK IN WITBANK, LEFT TO BEAUTY STREET, LEFT TO R544, RIGHT TO M35, LEFT TO N17, RIGHT TO M35, INTO N11 OFF RAMP AND LEFT TO R103, PASS ROOSBOM AND COLENSO OFF RAMP AND LEFT TO N3, LEFT TO OLD DUTCH ROAD, INTO JOHANNES NKOSI (ALICE STREET), LEFT TO INGCUCE (ALBERT STREET), INTO UMNGENI ROAD, LEFT TO CRABBE STREET TAXI RANK.

### 12.30 KZPRERC2728577 - DURBAN TO VEREENIGING

FROM OSBORNE ROAD TAXI RANK, LEFT TO FIRST AVENUE, BECOMES EPSOM ROAD, WHICH BECOMES INGUCE, RIGHT DAVID WEBSTER (LEOPOLD STREET), INTO N3, PASS PIETERMARITZBURG, PASS MOOI RIVER, PASS HARRISMITH, PASS WARDEN, LEFT TO R54, LEFT TO R42, RIGHT TO GENERAL HERTZOG STREET, LEFT TO UNION STREET, TO VEREENIGING TAXI RANK (RS022) AND RETURN ON THE SAME ROUTE.

FROM VEREENIGING TAXI RANK (RS022), RIGHT TO GENERAL HERTZOG, RIGHT R54, TO N3, PASS ALL ABOVE MENTIONED PLACES THAT ARE ON THE N3 AND THEN LEFT TO OLD DUTCH ROAD, INTO JOHANNES NKOSI (ALICE STREET), LEFT TO INGUCE (ALBERT STREET), INTO UMGENI ROAD, LEFT TO CRABBE STREET TAXI RANK.



LGKZNG11-2023-JUN

**REGION: ALL** 

Application Number: APP0156891 1)

3) Applicant: TJ SHEZI ID NO. 6901285459080

Association: DURBAN LONG DISTANCE TAXI ASSOCIATION

**Existing Licence Holder:** NOT APPLICABLE **ID NO.** NOT APPLICABLE 5)

Type of application: NEW OPERATING LICENCE 7)

Vehicle Type: MINIBUS 9)

Region: DURBAN CENTRAL 11)

Gazette Number: LGKZNG11-2023-JUN 2)

4) Applicant Address:

SUITE 32 UMNGENI CENTRE 273 UMNGENI ROAD 4001

**Existing Licence Holder Address:** 

NOT APPLICABLE

**Operating Licence Number: NOTAVAILABLE** 8)

1 X 15 (SEATED) + 0 (STANDING) 10)

12.1

21004R11008Z10049758 - DURBAN TO JOHANNESBURG FROM APPROVED TAXI RANK IN DURBAN TO WANDERERS STREET, JOHANNESBURG TO PARK CITY TAXI RANK NO. 2 DIRECT AND RETURN.

ROUTE: FROM CRABBE STREET / OSBORNE STREET TAXI RANK INTO FIRST AVENUE, EPSOME ROAD, UMGENI ROAD, LEOPOLD STREET, INTO AND ALONG N3 BY PASSING PIETERMARTIZBURG, HARRISMITH TO M2 WEST JOHANNESBURG, INTO AND ALONG HARROW ROAD, ANDERSON STREET, TROY STREET, PLAIN STREET, WANDERERS STREET, TO WANDERERS STREET TAXI RANK JOHANNESBURG AND RETURN.

6)

ROUTE: FROM WANDERERS STREET TAXI RANK INTO PLAIN STREET, TROY STREET, ANDERSON STREET, INTO AND ALONG HARROW ROAD, INTO AND ALONG M3 PASSING HARRISMITH, AND PIETERMARITZBURG TO DURBAN, INTO OLD DUTCH ROAD, ALICE STREET, LEFT INTO ALBERT STREET, UMGENI ROAD INTO CRABBE STREET / OSBORNE STREET TAXI RANK.

12.2 21004R21004R00049732 - DURBAN TO KRANSKOP

21004H21004H200049732 - DOHBAN 10 KHANSKOP FROM CARTWRIGHT FLATS TAXI RANK, INTO UMGENI ROAD TURN INTO ARGYLE ROAD AND JOIN M4 PROCEED TO N2 AT BALLITO, PROCEED ALONG N2 INTO AND ALONG R74 BY PASSING STANGER TO KRANSKOP, RIGHT INTO MAIN ROAD KRANSKOP TO KRANSKOP TAXI RANK AND RETURN.

FROM KRANSKOP TAXI RANK, INTO MAIN ROAD. INTO AND ALONG R74 BY PASSING STANGER. INTO AND ALONG N2, JOIN M4 AT BALLITO, PROCEED ALONG M4 TO DURBAN, RIGHT INTO ARGYLE ROAD, LEFT INTO UMGENI ROAD, RIGHT INTO LEOPOLD STREET, RIGHT INTO WARWICK AVENUE, RIGHT INTO ALICE STREET, LEFT INTO ALBERT STREET TO CARTWRIGHT FLATS TAXI RANK.

12.3 21004R21004R00049746 - DURBAN TO MANGUZA

FROM APPROVED TAXI RANKS IN DURBAN TO APPROVED TAXI RANKS IN MANGUZA DIRECT AND RETURN

FROM CARTWRIGHT FLATS TAXI RANK INTO UMGENI ROAD TURN INTO ARGYLE ROAD AND JOIN M4 PROCEED TO N2 AT BALLITO, INTO AND ALONG N2, INTO AND ALONG R38, INTO AND ALONG R38 BY PASSING JOZINI INTO AND ALONG R22 TO KWANGWANASE, INTO MAIN ROAD KWANGWANASE TO KWANGWANSE TAXI RANK AND RETURN.

FROM KWANGWANASE TAXI RANK INTO MAIN ROAD, INTO AND ALONG R22, INTO AND ALONG R38 PASSING JOZINI, INTO AND ALONG N2, JOIN M4 AT BALLITO, PROCEED ALONG M4 TO DURBAN, RIGHT INTO ARGYLE STREET, LEFT INTO UMGENI ROAD, RIGHT INTO LEOPOLD STREET, RIGHT INTO WARWICK AVENUE, RIGHT INTO ALICE STREET, LEFT INTO ALBERT STREET, TO CARTWRIGHT FLATS TAXI RANK.

12.4

21004R21004R00049751 - DURBAN TO PONGOLA APPROVED TAXI RANKS IN DURBAN TO APPROVED TAXI RANKS IN PONGOLA DIRECT AND RETURN.

FROM CARTWRIGHT FLATS TAXI RANK, INTO UMGENI ROAD, INTO ARGYLE ROAD JOIN M4 PROCEED TO N2 AT BALLITO, INTO AND ALONG N2 TO PONGOLA, TURNING INTO PONGOLA TAXI RANK AND RETURN.

FROM PONGOLA TAXI RANK, INTO AND ALONG N2, JOIN M4 AT BALLITO, PROCEED ALONG M4 TO DURBAN, RIGHT INTO ARGYLE ROAD, LEFT INTO UMGENI ROAD, RIGHT INTO LEOPOLD STREET, RIGHT INTO WARWICK ÁVENUE, RIGHT INTO ALICE STREET LEFT INTO ALBERT STREET, INTO CARTWRIGHT FLATS TAXI RANK.

21004B21004B00049757 - DUBBAN TO FICKSBURG 12.5

ROUTE: FROM CARTWRIGHT FLATS TAXI RANK INTO AND ALONG UMGENI ROAD RIGHT INTO AND ALONG LEOPOLD STREET INTO AND ALONG N3 TO HARRISMITH INTO AND ALONG R712, INTO AND ALONG R711 VIA FOURIESBERG, INTO AND ALONG R26 TO FICKSBURG, INTO MC CABE STREET, INTO AND ALONG TOORN STREET TO TAXI RANK IN FICKSBURG AND RETURN.

ROUTE: FROM FICKSBURG TAXI RANK INTO AND ALONG TOORN STREET, INTO MCCABE STREET INTO AND ALONG R26, INTO AND ALONG R711 VIA FICKSBURG, INTO AND ALONG R712 TO HARRISMITH INTO AND ALONG N3 TO DURBAN, INTO OLD DUTCH ROAD, ALICE STREET, LEFT INTO ALBERT STREET, INTO CARTWRIGHT FLATS TAXI RANK.

ALTERNATIVELY: VIA PINETOWN ON RETURN TRIPS TO DURBAN (DROP PASSENGERS ONLY):
FROM FICKSBURG TAXI RANK...TO N3 INTO AND ALONG M13 TO PINETOWN INTO AND ALONG OLD MAIN ROAD RIGHT INTO CROMPTON STREET TO
M13, JOIN N3 AT PARADISE VALLEY INTO AND ALONG N3 TO DURBAN, INTO OLD DUTCH ROAD, ALICE STREET LEFT INTO ALBERT STREET TO
CARTWRIGHT FLATS TAXI RANK.
NO PASSENGERS TO BE PICKED UP IN PINETOWN.

12.6

21004R21004R00049761 - CHARTER SERVICE: DURBAN TO POINTS WITHIN THE PROVINCE OF KZN ONLY. NO PICKING UP OR SETTING DOWN OF PASSENGERS EN ROUTE.

12.7 21004R21007X10049753 - DURBAN TO HLABISA FROM CRABBE STREET TAXI RANK LEFT INTO OSBORNE STREET, INTO FIRST AVENUE / STAMFORDHILL ROAD INTO ARGYLE ROAD JOIN M4 PROCEED TO N2 AT BALLITO, INTO AND ALONG N2 TO R618 AT MTUBATUBA, INTO AND ALONG R618 TO TAXI RANK AT HLABISA AND RETURN.

FROM HLABISA TAXI RANK INTO AND ALONG R618, INTO AND ALONG N2, JOIN M4 AT BALLITO, PROCEED ALONG M4 TO DURBAN, RIGHT INTO ARGYLE ROAD, LEFT INTO UMGENI ROAD, RIGHT INTO LEOPOLD STREET, RIGHT INTO WARWICK AVENUE, RIGHT INTO ALICE STREET, LEFT INTO ALBERT STREET, UMGENI ROAD TO CRABBE STREET TAXI RANK.



LGKZNG11-2023-JUN

**REGION: ALL** 

12.8 21004R2100BF10049739 - DURBAN TO LADYSMITH/ EMNAMBITHI

> FROM CRABBE STREET TAXI RANK, INTO OSBORNE STREET INTO FIRST AVENUE, JOIN EPSOME ROAD, UMGENI ROAD INTO LEOPOLD STREET, JOIN N3 AND PROCEED ALONG N3, FROM N3 ONTO R103 AT COLENSO JOIN N11 INTO LADYSMITH AND TURN AT QUEEN STREET TO LADYSMITH TAXI RANK AND RETURN

FROM LADYSMITH TAXI RANK INTO QUEEN STREET, INTO N11, INTO AND ALONG R103, JOIN N3 AT COLENSO, INTO AND ALONG N3 TO DURBAN, INTO OLD DUTCH ROAD, ALICE STREET, LEFT INTO ALBERT STREET, UMGENI ROAD TO CRABBE STREET TAXI RANK

21004R2100CQ10049742 - DURBAN TO MANDENI FROM APPROVED TAXI RANK IN DURBAN TO APPROVED TAXI RANK IN MANDINI DIRECT AND RETURN

FORWARD TRIP.

ROUTE: FROM CARTWRIGHT FLATS TAXI RANK INTO UMGENI ROAD TURN INTO ARGYLE ROAD AND JOIN M4 PROCEED TO N2 AT BALLITO, INTO AND ALONG N2 UNTIL R245, INTO AND ALONG R245 VIA DARNALL TO R102, INTO AND ALONG R102 TO R258 INTO MANDINI, INTO AND ALONG MAIN ROAD MANDINI TO AMATIKULU RANKING AT THE MANDINI TAXI RANK AND RETURN.

RETURN TRIP

ROUTE: FROM MANDINI TAXI RANK INTO AND ALONG MAIN ROAD FROM AMATIKULU, INTO R258, INTO AND ALONG R102 VIA DARNALL INTO AND ALONG R245, INTO N2, JOIN M4 AT BALLITO, PROCEED ALONG M4 TO DURBAN, RIGHT INTO ARGYLE ROAD, LEFT INTO UMGENI ROAD, RIGHT INTO LEOPOLD STREET, RIGHT INTO WARWICK AVENUE, RIGHT INTO ALICE STREET, LEFT INTO ALBERT STREET TO CARTWRIGHT FLATS TAXI RANK.

12.10 21004R2100F510049737 - DURBAN TO NEWCASTLE

FROM CRABBE STREET TAXI RANK, INTO OSBORNE STREET, INTO FIRST AVENUE INTO EPSOME ROAD AND TURN INTO LEOPOLD STREET, INTO AND ALONG N3 AND PROCEED TO R103 AT COLENSO INTO AND ALONG R103, INTO AND ALONG N11 TO NEWCASTLE, TURN INTO ALLEN STREET, INTO KIRKLAND STREET, VOORTREKKER STREET TO NEWCASTLE TAXI RANK AND RETURN.

RETURN

FROM NEWCASTLE TAXI RANK INTO VOORTREKKER STREET, INTO KIRKLAND STREET, INTO ALLEN STREET, INTO AND ALONG N11, INTO AND ALONG R103, JOIN N3 AT COLENSO, INTO AND ALONG N3 TO DURBAN, INTO OLD DUTCH ROAD, ALICE STREET

21004R22027Q10049750 - DURBAN TO STANGER 12.11

FROM APPROVED TAXI RANK IN DURBAN TO APPROVED TAXI RANK IN STANGER DIRECT AND RE TURN

ROUTE: FROM CARTWRIGHT FLATS TAXI RANK INTO UMGENI ROAD TURN INTO ARGYLE ROAD AND JOIN M4, INTO AND ALONG M4, INTO R214 VIA UMHLALI, JOIN R102 VIA SHAKASKRAAL TURN INTO CHIEF ALBERT LUTHULI STREET INTO BALCOMBE ROAD TO KWA DUKUZA/STANGER TAXI RANK AND RETURN.

ROUTE: FROM KWADUKUZA / STANGER TAXI RANK INTO BALCOMBE ROAD, INTO CHIEF ALBERT LUTHULI STREET, JOIN THE R102 VIA SHAKASKRAAL, INTO R214 VIA UMHLALI , INTO AND ALONG M4 TO DURBAN, INTO ARGYLE ROAD, LEFT INTO UMGENI ROAD, RIGHT INTO LEOPOLD STREET, RIGHT INTO WARWICK AVENUE, RIGHT INTO ALICE STREET LEFT INTO ALBERT STREET, INTO CARTWRIGHT FLATS TAXI RANK.

21004R2206LS00049749 - DURBAN TO MKUZE

FROM APPROVED TAXI RANK IN DURBAN TO APPROVED TAXI RANK IN MKUZE DIRECT AND RETURN.

FROM CARTWRIGHT FLATS TAXI RANK INTO UMGENI ROAD TURN INTO ARGYLE ROAD AND JOIN M4 PROCEED TO N2 AT BALLITO, INTO AND ALONG N2 RIGHT INTO MKUZE MAIN ROAD, INTO EAGLE AVENUE TO MKUZE TAXI RANK AND RETURN.

FROM MKUZE TAXI RANK INTO EAGLE AVENUE, INTO MAIN ROAD, INTO AND ALONG N2, JOIN M4 AT BALLITO, PROCEED ALONG M4 TO DURBAN, RIGHT INTO ARGYLE ROAD, LEFT INTO UMGENI ROAD, RIGHT INTO LEOPOLD STREET, RIGHT INTO WARWICK AVENUE, RIGHT INTO ALICE STREET, LEFT INTO ALBERT STREET TO CARTWRIGHT FLATS TAXI RANK.

21004R2206Y410049743 - DURBAN TO MELMOTH FROM APPROVED TAXI RANKS IN DURBAN TO APPROVED TAXI RANK IN MELMOTH DIRECT AND RETURN.

FROM CRABBE STREET TAXI RANK, LEFT INTO OSBORNE, INTO FIRST AVENUE / STAMFORDHILL ROAD INTO ARGYLE ROAD JOIN M4 PROCEED TO N2 AT BALLITO, INTO AND ALONG N2 TO R66, INTO AND ALONG R66 TO MELMOTH, INTO AND VICTORIA STREET TO MELMOTH TAXI RANK AND RETURN.

FROM MELMOTH TAXI RANK INTO VICTORIA STREET, INTO AND ALONG R66, INTO AND ALONG N2, JOIN M4 AT BALLITO; PROCEED ALONG M4 TO DURBAN, RIGHT INTO ARGYLE ROAD, LEFT INTO UMGENI ROAD, RIGHT INTO LEOPOLD STREET, RIGHT IN TO WARWICK AVENUE, RIGHT INTO ALICE STREET, LEFT INTO ALBERT STREET, INTO UMGENI ROAD TO CRABBE STREET TAXI RANK.

12 14 21004R22071P10049740 - DURBAN TO GINGINDLOVU

FROM APPROVED TAXI RANK IN DURBAN TO APPROVED TAXI RANK IN GINGINDLOVU DIRECT AND RETURN

FORWARD TRIP ROUTE: FROM CRABBE STREET TAXI RANK, INTO OSBORNE STREET, INTO FIRST AVENUE / STAMFORDHILL ROAD INTO ARGYLE ROAD JOIN M4 PROCEED TO N2 AT BALLITO, PROCEED ALONG THE N2 TO R258, INTO AND ALONG R258, INTO AND ALONG ROAD R102 TO MAIN STREET, GINGINDLOVU, CONTINUE ALONG MAIN STREET TO GINGINDLOVU TAXI RANK AND RETURN.

RETURN TRIP ROUTE: FROM GINGINDLOVU TAXI RANK INTO MAIN STREET, INTO AND ALONG R102, INTO AND ALONG R258, INTO N2, JOIN M4 AT BALLITO, PROCEED ALONG M4 TO DURBAN, RIGHT INTO ARGYLE ROAD, LEFT INTO UMGENI ROAD, RIGHT INTO LEOPOLD STREET, RIGHT INTO WARWICK AVENUE, RIGHT INTO ALICE STREET, LEFT INTO ALBERT STREET, INTO UMGENI ROAD TO CRABBE STREET TAXI RANK.



LGKZNG11-2023-JUN

**REGION: ALL** 

12.15

21004R22074410049747 - DURBAN TO MTUBATUBA FROM APPROVED TAXI RANK IN DURBAN TO APPROVED TAXI RANK IN MTUBATUBA DIRECT AND RETURN FORWARD TRIP.

ROUTE: FROM CRABBE STREET TAXI RANK, LEFT INTO OSBORNE STREET INTO FIRST AVENUE / STAMFORDHILL ROAD INTO ARGYLE ROAD JOIN M4 PROCEED TO N2 AT BALLITO, INTO AND ALONG N2 TO BHOBOZA ROAD (MTUBATUBA) INTO AND ALONG BHOBOZA ROAD, INTO AND ALONG RIVERVIEW ROAD, INTO AND ALONG JOHN ROSS ROAD, INTO AND ALONG NYATHI RÓAD TO MTUBATUBA TAXI RANK AND RETURN.

ROUTE: FROM MTUBATUBA TAXI RANK, INTO AND ALONG NYATHI ROAD, INTO AND ALONG JOHN ROSS ROAD, INTO AND ALONG RIVERVIEW ROAD, INTO AND ALONG BHOBOZA ROAD, INTO AND ALONG N2, JOIN M4 AT BALLITO, PROCEED ALONG M4 TO DURBAN, RIGHT INTO ARGYLE ROAD, LEFT INTO UMGENI ROAD, RIGHT INTO LEOPOLD STREET, RIGHT INTO WARWICK AVENUE, RIGHT INTO ALICE STREET, LEFT INTO ALBERT STREET, UMGENI ROAD TO CRABBE STREET TAXI RANK

21004B22076I10049752 - DURBAN TO NONGOMA 12.16

FROM APPROVED TAXI RANK IN DURBAN TO APPROVED TAXI RANK IN NONGOMA

FORWARD TRIP

ROUTE: FROM CRABBE STREET TAXI RANK LEFT INTO OSBORNE STREET, INTO FIRST AVENUE / STAMFORDHILL ROAD INTO ARGYLE ROAD AND JOIN M4 PROCEED TO N2 AT BALLITO, INTO AND ALONG N2 TO R66, INTO AND ALONG R66 BY PASSING ESHOWE, INTO AND ALONG R34, TURN TO R66 TO NONGOMA BY PASSING ULUNDI TO NONGOMA TAXI RANK AND RETURN.

ROUTE: FROM NONGOMA TAXI RANK, TURN INTO R66 BY PASSING ULUNDI, INTO AND ALONG R34, INTO AND ALONG R66 BY PASSING ESHOWE, INTO AND ALONG N2, JOIN M4 AT BALLITO, PROCEED ALONG M4 TO DURBAN, RIGHT INTO ARGYLE ROAD, LEFT INTO UMGENI ROAD, RIGHT INTO LEOPOLD STREET, RIGHT INTO WARWICK AVENUE, RIGHT INTO ALICE STREET, LEFT INTO ALBERT STREET, UMGENI ROAD, TO CRABBE STREET TAXI RANK.

21004B2207BP10049733 - DURBAN TO DUNDEE 12.17

> FROM CRABBE STREET TAXI RANK, INTO OSBORNE STREET, INTO FIRST AVENUE JOIN EPSOME ROAD, UMGENI ROAD INTO LEOPOLD STREET JOIN N3 AND PROCEED ALONG N3 TO R103 AT COLENSO, ALONG R103, JOIN N11 PROCEED TO R692 TO DUNDEE INTO AND ALONG R68, INTO DUNDEE AND TURN TO VICTORIA STREET TAXI RANK IN DUNDEE AND RETURN.

FROM VICTORIA STREET TAXI RANK INTO AND ALONG R68, INTO AND ALONG R692, INTO AND ALONG N11, INTO AND ALONG R103, JOIN N3 AT COLENSO, INTO AND ALONG N3 TO DURBAN, OLD DUTCH ROAD, ALICE STREET, LEFT INTO ALBERT STREET, UMGENI ROAD TO CRABBE STREET

12.18 21004R2207FP10049745 - DURBAN TO BABANANGO

FROM APPROVED TAXI RANK IN DURBAN TO APPROVED TAXI RANK IN BABANANGO DIRECT AND RETURN.

FROM CARTWRIGHT FLATS TAXI RANK INTO UMGENI ROAD TURN INTO ARGYLE ROAD AND JOIN M4 PROCEED TO N2 AT BALLITO, INTO AND ALONG THE N2 TO R66, INTO AND ALONG R66, LEFT INTO AND ALONG R68 TO TAXI RANK AT BABANANGO AND RETURN.

RETURN TRIP

FROM BABANANGO TAXI RANK INTO AND ALONG R68, INTO AND ALONG R66, INTO N2, JOIN M4 AT BALLITO; PROCEED ALONG M4 TO DURBAN, RIGHT INTO ARGYLE ROAD, LEFT INTO UMGENI ROAD, RIGHT INTO LEOPOLD STREET, RIGHT INTO WARWICK AVENUE, RIGHT INTO ALICE STREET, LEFT INTO ALBERT STREET, TO CARTWRIGHT FLATS TAXI RANK.

21004R2207J510049756 - DURBAN TO VRYHEID 12.19

FROM APPROVED TAXI RANK IN DURBAN TO APPROVED TAXI RANK IN VRYHEID DIRECT AND RETURN FORWARD TRIF

BOUTE: FROM CRABBE STREET TAXI RANK LEFT INTO OSBORNE STREET. INTO FIRST AVENUE. STAMFORDHILL ROAD JOIN M4 PROCEED TO N2 AT BALLITO INTO AND ALONG N2, TO R66 VIA GINGINDLOVU INTO AND ALONG R34 VIA MELMOTH AND CONTINUE TO VRYHEID EAST ON R34 JOIN STRETCH STREET AND TURN AT BOCRET STREET TO VRYHEID TAXI RANK AND RETURN.

ROUTE: FROM VRYHEID TAXI RANK INTO BOCRET STREET, INTO STRETCH STREET, INTO R34 WEST, INTO AND ALONG R34 VIA MELMOTH, INTO AND ALONG R66 VIA GINGINDLOVU, INTO AND ALONG N2, JOIN M4 AT BALLITO, PROCEED ALONG M4 TO DURBAN, RIGHT INTO ARGYLE ROAD, LEFT INTO UMGENI ROAD, RIGHT INTO LEOPOLD STREET, RIGHT INTO WARWICK AVENUE, RIGHT INTO ALICE STREET, LEFT INTO ALBERT STREET, UMGENI ROAD TO CRABBE STREET TAXI RANK.

NB: RETURN JOURNEY

THE RETURN TRIP IS THE FORWARD TRIP IN REVERSE SAVE AND EXCEPT WHERE ONE WAY STREETS IN CITY AREAS DO NOT ALLOW THIS WHEREUPON THE ROUTE SHALL BE AS CLOSE AS POSSIBLE TO THAT OF THE FORWARD TRIP AND AS PRESCRIBED BY THE RELEVANT LOCAL AUTHORITY.

21004R2207TM10049736 - DURBAN TO HLUHLUWE 12.20

FROM CRABBE STREET TAXI RANK, INTO OSBORNE STREET, INTO FIRST AVENUE / STAMFORDHILL ROAD INTO ARGYLE ROAD JOIN M4 PROCEED TO N2 AT BALLITO, INTO AND ALONG N2 TO R22 AT HLUHLUWE INTO MAIN ROAD HLULUWE, INTO HLULUWE TAXI RANK AND RETURN.

FROM HULLUWE TAXI RANK, INTO MAIN ROAD, INTO AND ALONG R22, INTO AND ALONG N2, JOIN M4 AT BALLITO; PROCEED ALONG M4 TO DURBAN, RIGHT INTO ARGYLE ROAD, LEFT INTO UMGENI ROAD, RIGHT INTO LEOPOLD STREET, RIGHT INTO WARWICK AVENUE, RIGHT INTO ALICE STREET, LEFT INTO ALBERT STREET, INTO UMGENI ROAD TO CRABBE STREET TAXI RANK

12.21 21004R2207W310049734 - DURBAN TO RICHARDS BAY

FROM CRABBE STREET TAXI RANK, INTO OSBORNE STREET, INTO FIRST AVENUE / STAMFORDHILL ROAD INTO ARGYLE ROAD JOIN M4 PROCEED TO N2 AT BALLITO, INTO AND ALONG N2 TO R34, INTO AND ALONG R34 (JOHN ROSS HIGHWAY), INTO AND ALONG BULLION ROAD, INTO KRUGER RAND ROAD TO RICHARDSBAY TAXI RANK AND RETURN.

FROM RICHARDSBAY TAXI RANK, INTO KRUGER RAND ROAD, INTO AND ALONG BULLION ROAD, ALONG R34 (JOHN ROSS HIGHWAY), INTO AND ALONG N2, JOIN M4 AT BALLITO, PROCEED ALONG M4 TO DURBAN, RIGHT INTO ARGYLE ROAD, LEFT INTO UMGENI ROAD, RIGHT INTO LEOPOLD STREET, RIGHT INTO WARWICK AVENUE, RIGHT INTO ALICE STREET, LEFT INTO ALBERT STREET, INTO UMGENI ROAD INTO CRABBE STREET TAXI



LGKZNG11-2023-JUN

**REGION: ALL** 

## 12.22

21004R2207XJ10049741 - DURBAN TO EMPANGENI FROM APPROVED TAXI RANK IN DURBAN TO APPROVED TAXI RANKS IN EMPANGENI DIRECT AND RETURN.

FROM CRABBE STREET TAXI RANK, INTO OSBORNE STREET, INTO FIRST AVENUE / STAMFORDHILL ROAD INTO ARGYLE ROAD JOIN M4 PROCEED TO N2 AT BALLITO, INTO AND ALONG N2 TO R66, INTO AND ALONG R66 BY PASSING GINGINDLOVU, INTO ALONG R102 TO EMPANGENI, LEFT INTO AND ALONG JOHN ROSS HIGHWAY TO EMPANGENI "A" TAXI RANK AND RETURN.

FROM EMPANGENI "A" TAXI RANK INTO AND ALONG JOHN ROSS HIGHWAY, RIGHT INTO R102, INTO AND ALONG R66 BY PASSING GINGINDLOVU, INTO AND ALONG N2, JOIN M4 AT BALLITO, PROCEED ALONG M4 TO DURBAN, RIGHT INTO ARGYLE ROAD, LEFT INTO UMGENI ROAD, RIGHT INTO LEOPOLD STREET, RIGHT INTO WARWICK AVENUE, RIGHT INTO ALICE STREET, LEFT INTO ALBERT STREET, INTO UMGENI ROAD TO CRABBE STREET TAXI

FROM CRABBE STREET TAXI RANK, INTO OSBORNE STREET, INTO FIRST AVENUE / STAMFORDHILL ROAD INTO ARGYLE ROAD JOIN M4 PROCEED TO N2 AT BALLITO, INTO AND ALONG N2 TO R66, INTO AND ALONG R66 BY PASSING GINGINDLOVU INTO AND ALONG R102, INTO AND ALONG TANNER ROAD (EMPANGENI RAIL), TO "B" RANK EMPANGENI RAIL AND RETURN.

### RETURN

FROM "B" RANK EMPANGENI RAIL INTO AND ALONG TANNER ROAD, INTO AND ALONG R102, INTO AND ALONG R66 BY PASSING GINGINDLOVU. INTO N2, JOIN M4 AT BALLITO, PROCEED ALONG M4 TO DURBAN, RIGHT INTO ARGYLE ROAD, INTO UMGENI ROAD, RIGHT INTO LEOPOLD STREET, RIGHT INTO WARWICK AVENUE, RIGHT INTO ALICE STREET, LEFT INTO ALBERT STREET, INTO UMGENI ROAD TO CRABBE STREET TAXI RANK.

### 12.23 21004R7100MF10049760 - DURBAN TO WELKOM.

ROUTE: FROM CARTWRIGHT FLATS TAXI RANK INTO AND ALONG UMGENI ROAD, RIGHT INTO AND ALONG LEOPOLD STREET INTO AND ALONG N3 TO HARRISMITH, INTO AND ALONG N5 VIA BETHLEHEM, SENEKAL, INTO AND ALONG R70 VIA VENTERSBERG, INTO AND ALONG R73 VIA VIRGINIA INTO AND ALONG POWER ROAD TO CONSTANTIA / MOTHUSI ROAD TO TAXI RANK IN WELKOM AND RETURN.

ROUTE: FROM WELKOM TAXI RANK INTO CONSTANTIA / MOTHUSI ROAD, INTO AND ALONG POWER ROAD, INTO AND ALONG R73 VIA VIRGINIA, INTO AND ALONG 870 VIA VENTERSBERG, INTO AND ALONG NS VIA SENEKAL AND BETHLEHEM, INTO HARRISMITH, INTO AND ALONG N3 TO DURBAN, INTO OLD DUTCH ROAD, ALICE STREET, LEFT INTO ALBERT STREET, INTO CARTWRIGHT FLATS TAXI RANK.

ALTERNATIVELY: VIA PINETOWN ON RETURN TRIPS TO DURBAN (DROP PASSENGERS ONLY)

FROM WELKOM...TO N3 INTO AND ALONG M13 TO PINETOWN INTO AND ALONG OLD MAIN ROAD RIGHT INTO CROMPTON STREET TO M13, JOIN N3 AT PARADISE VALLEY INTO AND ALONG N3 TO DURBAN INTO OLD DUTCH ROAD, ALICE STREET TO CARTWRIGHT FLATS TAXI RANK.

PASSENGERS TO BE PICKED UP IN PINETOWN

NB: RETURN JOURNEY
THE RETURN TRIP IS THE FORWARD TRIP IN REVERSE SAVE AND EXCEPT WHERE ONE WAY STREETS IN CITY AREAS DO NOT ALLOW THIS WHER EUPON THE ROUTE SHALL BE AS CLOSE AS POSSIBLE TO THAT OF THE FORWARD TRIP AND AS PRESCRIBED BY THE RELEVANT LOCAL AUTHORITY.

### 21004R7203CE10049759 - DURBAN TO QWA QWA 12.24

FROM APPROVED TAXI RANK IN DURBAN TO APPROVED TAXI RANK IN QWAQWA DIRECT AND RETURN FORWARD TRIP.

ROUTE: FROM CARTWRIGHT FLATS TAXI RANK INTO AND ALONG UMGENI ROAD, INTO AND ALONG LEOPOLD STREET, INTO AND ALONG N3 TO HARRISMITH FROM HARRISMITH ALONG R712, INTO AND ALONG R57 TO PHUTHADITJABA INTO AND ALONG MAMPOI STREET TO QWAQWA TAXI RANK AND RETURN

ERNATIVELY ...INTO AND ALONG N3 TO R74, INTO AND ALONG R74, TO R712, INTO AND ALONG R712, INTO AND ALONG R57 TO PHUTHADITJABA,

MAMPOI STREET TO QWAQWA TAXI RANK AND RETURN.

12.25

ROUTE: FROM QWAQWA TAXI RANK INTO AND ALONG MAMPOI STREET, INTO AND ALONG R57, INTO AND ALONG R712 TO HARRISMITH, INTO AND ALONG N3 TO DURBAN, INTO OLD DUTCH ROAD, ALICE STREET, LEFT INTO ALBERT STREET, INTO CARTWRIGHT FLATS TAXI RANK.

ALTERNATIVELY: VIA PINETOWN ON RETURN TRIPS TO DURBAN (DROP PASSENGERS ONLY).

FROM: QWAQWA TAXI RANK...TO N3 INTO AND ALONG M13 TO PINETOWN INTO AND ALONG OLD MAIN ROAD RIGHT INTO CROMPTON STREET TO M13, JOIN N3 AT PARADISE VALLEY INTO AND ALONG N3 TO DURBAN INTO OLD DUTCH ROAD, ALICE STREET LEFT INTO ALBERT STREET TO CARTWRIGHT FLATS TAXI RANK

## NO PASSENGERS TO BE PICKED UP IN PINETOWN.

2206LS2206YW10049731 - DURBAN TO MAHLABATHINI
FROM CRABBE STREET TAXI RANK, INTO OSBORNE STREET, INTO FIRST AVENUE / STAMFORDHILL ROAD INTO ARGYLE ROAD AND JOIN M4
PROCEED TO N2 AT BALLITO, INTO AND ALONG N2 TO R66, INTO AND ALONG R66 BY PASSING ESHOWE, INTO AND ALONG R34, RIGHT INTO AND
ALONG R66 TO ULUNDI, INTO PRINCESS MAGOGO STREET TO ULUNDI TAXI RANK AND RETURN.

FROM ULUNDI TAXI RANK INTO PRINCESS MGOGO STREET. INTO AND ALONG R66. INTO AND ALONG R34. INTO AND ALONG R66 BY PASSING ESHOWE, INTO AND ALONG N2, JOIN M4 AT BALLITO, PROCEED ALONG M4 TO DURBAN, RIGHT INTO ARGYLE ROAD, LEFT INTO UMGENI ROAD, RIGHT INTO LEOPOLD STREET, RIGHT INTO WARWICK AVENUE, RIGHT INTO ALICE STREET, LEFT INTO ALBERT STREET, INTO UMGENI ROAD TO CRABBE STREET TAXI RANK

### 2206LS22071P10053699 - DURBAN TO GINGINDLOVU 12.26

FROM APPROVED TAXI RANK IN DURBAN TO APPROVED TAXI RANK IN GINGINDLOVU DIRECT AND RETURN.

ROUTE: FROM CRABBE STREET TAXI RANK, INTO OSBORNE STREET, INTO FIRST AVENUE/STAMFORDHILL ROAD INTO ARGYLE ROAD JOIN M4 PROCEED TO N2 AT BALLITO, PROCEED ALONG THE N2 TO R258, INTO AND ALONG R258, INTO AND ALONG ROAD R102 TO MAIN STREET, GINGINDLOVU, CONTINUE ALONG MAIN STREET TO GINGINDLOVU TAXI RANK AND RETURN.

## RETURN TRIP

ROUTE: FROM GINGINDLOVU TAXI RANK INTO MAIN STREET, INTO AND ALONG R258, INTO N2, JOIN M4 AT BALLITO; PROCEED ALONG M4 TO DURBAN, RIGHT INTO ARGYLE ROAD, LEFT INTO UMGENI ROAD, RIGHT INTO LEOPOLD STREET, RIGHT INTO WARWICK AVENUE, RIGHT INTO ALICE STREET, LEFT INTO ALBERT STREET, INTO UMGENI ROAD TO CRABBE STREET TAXI RANK.



LGKZNG11-2023-JUN

**REGION: ALL** 

## 12.27

2206LS22071T10049748 - DURBAN TO ESHOWE FROM APPROVED TAXI RANK IN DURBAN TO APPROVED TAXI RANK IN ESHOWE DIRECT AND RETURN.

FROM CRABBE STREET TAXI RANK, LEFT INTO OSBORNE STREET INTO FIRST AVENUE / STAMFORDHILL ROAD INTO ARGYLE ROAD JOIN M4 PROCEED TO N2 AT BALLITO, CONTINUE ALONG N2 TO R66, INTO AND ALONG R66, TO ESHOWE, INTO AND ALONG JOHN ROSS HIGHWAY, INTO OSBORNE ROAD TO ESHOWE TAXI RANK AND RETURN.

FROM ESHOWE TAXI RANK INTO OSBORNE ROAD, INTO AND ALONG JOHN ROSS HIGHWAY, INTO AND ALONG R66, INTO AND ALONG N2, JOIN M4 AT BALLITO, PROCEED ALONG M4 TO DURBAN, RIGHT INTO ARGYLE ROAD, LEFT INTO UMGENI ROAD, RIGHT INTO LEOPOLD STREET, RIGHT INTO WARWICK AVENUE, RIGHT INTO ALICE STREET, LEFT INTO ALBERT STREET, UMGENI ROAD TO CRABBE STREET TAXI RANK.

### 12.28 KZPRERC2728038 - DURBAN TO STANDERTON.

FROM OSBORNE ROAD TAXI RANK, LEFT TO FIRST AVENUE, BECOMES EPSOM ROAD, WHICH BECOMES INGUCE, RIGHT DAVID WEBSTER (LEOPOLD STREET), INTO N3, PASS MOOI RIVER OFF RAMP AND TURN RIGHT TO N11, INTO LYELL STREET, LYELL STREET BECOMES N11, PASS NEWCASTLE, LEFT TO ADELADE TAMBO STREET, PASS VOLKSRUST, RIGHT TO GOVAN MBEKLDRIVE, INTO R23 PASS PERDEKOP, R23 BECOMES R546, RIGHT TO VRY STREET, RIGHT TO BURGER STREET INTO BURGER STREET INTO BURGER STREET INTO BURGER STREET TAXI RANK.

### RETURN ROUTE.

FROM STANDERTON TAXI RANK IN BURGER STREET, INTO MONANI MASIYELA STREET, LEFT TO VRY STREET, LEFT TO R23, RIGHT TO ADELADE TAMBO STREET, LEFT TO N11 OFF RAMP AND TURN LEFT TO R103, PASS ROOSBOM AND COLENSO OFF RAMP AND LEFT TO N3, PASS ALL PLACES MENTIONED BEFORE ON N3, LEFT TO OLD DUTCH ROAD, INTO JOHANNES NKOSI (ALICE STREET), LEFT TO INGCUCE (ALBERT STREET), INTO UMNGENI ROAD, LEFT TO CRABBE STREET TAXI RANK.

### 12.29 KZPRERC2728283 - DURBAN TO WITBANK.

FROM OSBORNE ROAD TAXI RANK, LEFT TO FIRST AVENUE, BECOMES EPSOM ROAD, WHICH BECOMES INGUCE, RIGHT DAVID WEBSTER (LEOPOLD STREET, INTO N3, PASS MOOI RIVER OFF RAMP AND TURN RIGHT TO R103, PASS COLENSO, PASS ROOSBOM OFF RAMP AND TURN RIGHT TO N11, INTO LYELL STREET, LYELL STREET BECOMING N11, PASS LADYSMITH, PASS NEWCASTLE, PASS CHARLESTOWN, PASS VOLKSRUST, PASS AMERSFORT, PASS ERMELO, PASS HENDRINA, LEFT TO R38, RIGHT TO R542, RIGHT TO R544, RIGHT TO BEAUTY AVENUE, TO DUVAN TAXI RANK IN WITBANK.

## RETURN ROUTE.

FROM DUVAN TAXI RANK IN WITBANK, LEFT TO BEAUTY STREET, LEFT TO R544, RIGHT TO M35, LEFT TO N17, RIGHT TO M35, INTO N11 OFF RAMP AND LEFT TO R103, PASS ROOSBOM AND COLENSO OFF RAMP AND LEFT TO N3, LEFT TO OLD DUTCH ROAD, INTO JOHANNES NKOSI (ALICE STREET), LEFT TO INGCUCE (ALBERT STREET), INTO UMNGENI ROAD, LEFT TO CRABBE STREET TAXI RANK.

### 12.30 KZPRERC2728577 - DURBAN TO VEREENIGING

FROM OSBORNE ROAD TAXI RANK, LEFT TO FIRST AVENUE, BECOMES EPSOM ROAD, WHICH BECOMES INGUCE, RIGHT DAVID WEBSTER (LEOPOLD STREET), INTO N3, PASS PIETERMARITZBURG, PASS MOOI RIVER, PASS HARRISMITH, PASS WARDEN, LEFT TO R54, LEFT TO R42, RIGHT TO GENERAL HERTZOG STREET, LEFT TO UNION STREET, TO VEREENIGING TAXI RANK (RS022) AND RETURN ON THE SAME ROUTE.

FROM VEREENIGING TAXI RANK (RS022), RIGHT TO GENERAL HERTZOG, RIGHT R54, TO N3, PASS ALL ABOVE MENTIONED PLACES THAT ARE ON THE N3 AND THEN LEFT TO OLD DUTCH ROAD, INTO JOHANNES NKOSI (ALICE STREET), LEFT TO INGUCE (ALBERT STREET), INTO UMGENI ROAD, LEFT TO CRABBE STREET TAXI RANK.



LGKZNG11-2023-JUN

**REGION: ALL** 

Application Number: APP0156917 1)

3) Applicant: VW ZINCUME ID NO. 7804245485089

Association: DURBAN LONG DISTANCE TAXI ASSOCIATION

**Existing Licence Holder:** NOT APPLICABLE **ID NO.** NOT APPLICABLE 5)

Type of application: NEW OPERATING LICENCE 7)

Vehicle Type: MINIBUS 9)

Region: DURBAN CENTRAL 11)

Gazette Number: LGKZNG11-2023-JUN 2)

4) Applicant Address: 32 UMNGENI ROAD 273 UMNGENI CENTRE 4001

**Existing Licence Holder Address:** 6)

NOT APPLICABLE

**Operating Licence Number: NOTAVAILABLE** 8)

1 X 15 (SEATED) + 0 (STANDING) 10)

12.1 21004R11008Z10049758 - DURBAN TO JOHANNESBURG

FROM APPROVED TAXI RANK IN DURBAN TO WANDERERS STREET, JOHANNESBURG TO PARK CITY TAXI RANK NO. 2 DIRECT AND RETURN.

ROUTE: FROM CRABBE STREET / OSBORNE STREET TAXI RANK INTO FIRST AVENUE, EPSOME ROAD, UMGENI ROAD, LEOPOLD STREET, INTO AND ALONG N3 BY PASSING PIETERMARTIZBURG, HARRISMITH TO M2 WEST JOHANNESBURG, INTO AND ALONG HARROW ROAD, ANDERSON STREET, TROY STREET, PLAIN STREET, WANDERERS STREET, TO WANDERERS STREET TAXI RANK JOHANNESBURG AND RETURN.

RETURN TRIP

ROUTE: FROM WANDERERS STREET TAXI RANK INTO PLAIN STREET, TROY STREET, ANDERSON STREET, INTO AND ALONG HARROW ROAD, INTO AND ALONG M2 EAST, INTO AND ALONG M3 PASSING HARRISMITH, AND PIETERMARITZBURG TO DURBAN, INTO OLD DUTCH ROAD, ALICE STREET, LEFT INTO ALBERT STREET, UMGENI ROAD INTO CRABBE STREET / OSBORNE STREET TAXI RANK.

21004R21004R00049732 - DURBAN TO KRANSKOP 12.2

FROM CARTWRIGHT FLATS TAXI RANK, INTO UMGENI ROAD TURN INTO ARGYLE ROAD AND JOIN M4 PROCEED TO N2 AT BALLITO, PROCEED ALONG N2 INTO AND ALONG R74 BY PASSING STANGER TO KRANSKOP, RIGHT INTO MAIN ROAD KRANSKOP TO KRANSKOP TAXI RANK AND RETURN.

FROM KRANSKOP TAXI RANK, INTO MAIN ROAD, INTO AND ALONG R74 BY PASSING STANGER, INTO AND ALONG N2, JOIN M4 AT BALLITO, PROCEED ALONG M4 TO DURBAN, RIGHT INTO ARGYLE ROAD, LEFT INTO UMGENI ROAD, RIGHT INTO LEOPOLD STREET, RIGHT INTO WARWICK AVENUE, RIGHT INTO ALICE STREET, LEFT INTO ALBERT STREET TO CARTWRIGHT FLATS TAXI RANK.

12.3

21004R21004R00049746 - DURBAN TO MANGUZA FROM APPROVED TAXI RANKS IN DURBAN TO APPROVED TAXI RANKS IN MANGUZA DIRECT AND RETURN.

FROM CARTWRIGHT FLATS TAXI RANK INTO UMGENI ROAD TURN INTO ARGYLE ROAD AND JOIN M4 PROCEED TO N2 AT BALLITO, INTO AND ALONG N2, INTO AND ALONG R38, INTO AND ALONG R38 BY PASSING JOZINI INTO AND ALONG R22 TO KWANGWANASE, INTO MAIN ROAD KWANGWANASE TO KWANGWANSE TAXI RANK AND RETURN.

RETURN

FROM KWANGWANASE TAXI RANK INTO MAIN ROAD, INTO AND ALONG R22, INTO AND ALONG R38 PASSING JOZINI, INTO AND ALONG N2, JOIN M4 AT BALLITO, PROCEED ALONG M4 TO DURBAN, RIGHT INTO ARGYLE STREET, LEFT INTO UMGENI ROAD, RIGHT INTO LEOPOLD STREET, RIGHT INTO WARWICK AVENUE, RIGHT INTO ALICE STREET, LEFT INTO ALBERT STREET, TO CARTWRIGHT FLATS TAXI RANK.

12.4

21004R21004R00049751 - DURBAN TO PONGOLA APPROVED TAXI RANKS IN DURBAN TO APPROVED TAXI RANKS IN PONGOLA DIRECT AND RETURN.

FROM CARTWRIGHT FLATS TAXI RANK, INTO UMGENI ROAD, INTO ARGYLE ROAD JOIN M4 PROCEED TO N2 AT BALLITO, INTO AND ALONG N2 TO PONGOLA, TURNING INTO PONGOLA TAXI RANK AND RETURN.

FROM PONGOLA TAXI RANK, INTO AND ALONG N2, JOIN M4 AT BALLITO, PROCEED ALONG M4 TO DURBAN, RIGHT INTO ARGYLE ROAD, LEFT INTO UMGENI ROAD, RIGHT INTO LEOPOLD STREET, RIGHT INTO WARWICK AVENUE, RIGHT INTO ALICE STREET LEFT INTO ALBERT STREET, INTO CARTWRIGHT FLATS TAXI RANK.

12.5

21004R21004R00049757 - DURBAN TO FICKSBURG FROM APPROVED TAXI RANK IN DURBAN TO APPROVED TAXI RANK IN FICKSBURG DIRECT AND RETURN FORWARD TRIP

ROUTE: FROM CARTWRIGHT FLATS TAXI RANK INTO AND ALONG UMGENI ROAD RIGHT INTO AND ALONG LEOPOLD STREET INTO AND ALONG N3 TO HARRISMITH INTO AND ALONG R712, INTO AND ALONG R711 VIA FOURIESBERG, INTO AND ALONG R26 TO FICKSBURG, INTO MC CABE STREET, INTO AND ALONG TOORN STREET TO TAXI RANK IN FICKSBURG AND RETURN.

ROUTE: FROM FICKSBURG TAXI RANK INTO AND ALONG TOORN STREET, INTO MCCABE STREET INTO AND ALONG R26, INTO AND ALONG R711 VIA FICKSBURG, INTO AND ALONG R712 TO HARRISMITH INTO AND ALONG N3 TO DURBAN, INTO OLD DUTCH ROAD, ALICE STREET, LEFT INTO ALBERT STREET, INTO CARTWRIGHT FLATS TAXI RANK.

ALTERNATIVELY: VIA PINETOWN ON RETURN TRIPS TO DURBAN (DROP PASSENGERS ONLY):
FROM FICKSBURG TAXI RANK...TO N3 INTO AND ALONG M13 TO PINETOWN INTO AND ALONG OLD MAIN ROAD RIGHT INTO CROMPTON STREET TO
M13, JOIN N3 AT PARADISE VALLEY INTO AND ALONG N3 TO DURBAN, INTO OLD DUTCH ROAD, ALICE STREET LEFT INTO ALBERT STREET TO
CARTWRIGHT FLATS TAXI RANK.

NO PASSENGERS TO BE PICKED UP IN PINETOWN 21004R21004R00049761 - CHARTER SERVICE

12.6 DURBAN TO POINTS WITHIN THE PROVINCE OF KZN ONLY. NO PICKING UP OR SETTING DOWN OF PASSENGERS EN ROUTE.

12.7

21004R21007X10049753 - DURBAN TO HLABISA FROM CRABBE STREET TAXI RANK LEFT INTO OSBORNE STREET, INTO FIRST AVENUE / STAMFORDHILL ROAD INTO ARGYLE ROAD JOIN M4 PROCEED TO N2 AT BALLITO, INTO AND ALONG N2 TO R618 AT MTUBATUBA, INTO AND ALONG R618 TO TAXI RANK AT HLABISA AND RETURN.

FROM HEABISA TAXI BANK INTO AND ALONG R618. INTO AND ALONG N2. JOIN M4 AT BALLITO, PROCEED ALONG M4 TO DURBAN, RIGHT INTO ARGYLE ROAD, LEFT INTO UMGENI ROAD, RIGHT INTO LEOPOLD STREET, RIGHT INTO WARWICK AVENUE, RIGHT INTO ALICE STREET, LEFT INTO ALBERT STREET, UMGENI ROAD TO CRABBE STREET TAXI RANK.



LGKZNG11-2023-JUN

**REGION: ALL** 

12.8 21004R2100BF10049739 - DURBAN TO LADYSMITH/ EMNAMBITHI

> FROM CRABBE STREET TAXI RANK, INTO OSBORNE STREET INTO FIRST AVENUE, JOIN EPSOME ROAD, UMGENI ROAD INTO LEOPOLD STREET, JOIN N3 AND PROCEED ALONG N3, FROM N3 ONTO R103 AT COLENSO JOIN N11 INTO LADYSMITH AND TURN AT QUEEN STREET TO LADYSMITH TAXI RANK AND RETURN

FROM LADYSMITH TAXI RANK INTO QUEEN STREET, INTO N11, INTO AND ALONG R103, JOIN N3 AT COLENSO, INTO AND ALONG N3 TO DURBAN, INTO OLD DUTCH ROAD, ALICE STREET, LEFT INTO ALBERT STREET, UMGENI ROAD TO CRABBE STREET TAXI RANK.

21004R2100CQ10049742 - DURBAN TO MANDENI FROM APPROVED TAXI RANK IN DURBAN TO APPROVED TAXI RANK IN MANDINI DIRECT AND RETURN

FORWARD TRIP.

ROUTE: FROM CARTWRIGHT FLATS TAXI RANK INTO UMGENI ROAD TURN INTO ARGYLE ROAD AND JOIN M4 PROCEED TO N2 AT BALLITO, INTO AND ALONG N2 UNTIL R245, INTO AND ALONG R245 VIA DARNALL TO R102, INTO AND ALONG R102 TO R258 INTO MANDINI, INTO AND ALONG MAIN ROAD MANDINI TO AMATIKULU RANKING AT THE MANDINI TAXI RANK AND RETURN.

RETURN TRIP

ROUTE: FROM MANDINI TAXI RANK INTO AND ALONG MAIN ROAD FROM AMATIKULU, INTO R258, INTO AND ALONG R102 VIA DARNALL INTO AND ALONG R245, INTO N2, JOIN M4 AT BALLITO, PROCEED ALONG M4 TO DURBAN, RIGHT INTO ARGYLE ROAD, LEFT INTO UMGENI ROAD, RIGHT INTO LEOPOLD STREET, RIGHT INTO WARWICK AVENUE, RIGHT INTO ALICE STREET, LEFT INTO ALBERT STREET TO CARTWRIGHT FLATS TAXI RANK.

12.10 21004R2100F510049737 - DURBAN TO NEWCASTLE

FROM CRABBE STREET TAXI RANK, INTO OSBORNE STREET, INTO FIRST AVENUE INTO EPSOME ROAD AND TURN INTO LEOPOLD STREET, INTO AND ALONG N3 AND PROCEED TO R103 AT COLENSO INTO AND ALONG R103, INTO AND ALONG N11 TO NEWCASTLE, TURN INTO ALLEN STREET, INTO KIRKLAND STREET, VOORTREKKER STREET TO NEWCASTLE TAXI RANK AND RETURN.

RETURN

FROM NEWCASTLE TAXI RANK INTO VOORTREKKER STREET, INTO KIRKLAND STREET, INTO ALLEN STREET, INTO AND ALONG N11, INTO AND ALONG R103, JOIN N3 AT COLENSO, INTO AND ALONG N3 TO DURBAN, INTO OLD DUTCH ROAD, ALICE STREET

21004B22027Q10049750 - DUBBAN TO STANGER 12.11

FROM APPROVED TAXI RANK IN DURBAN TO APPROVED TAXI RANK IN STANGER DIRECT AND RE TURN

ROUTE: FROM CARTWRIGHT FLATS TAXI RANK INTO UMGENI ROAD TURN INTO ARGYLE ROAD AND JOIN M4, INTO AND ALONG M4, INTO R214 VIA UMHLALI, JOIN R102 VIA SHAKASKRAAL TURN INTO CHIEF ALBERT LUTHULI STREET INTO BALCOMBE ROAD TO KWA DUKUZA/STANGER TAXI RANK AND RETURN.

ROUTE: FROM KWADUKUZA / STANGER TAXI RANK INTO BALCOMBE ROAD, INTO CHIEF ALBERT LUTHULI STREET, JOIN THE R102 VIA SHAKASKRAAL, INTO R214 VIA UMHLALI , INTO AND ALONG M4 TO DURBAN, INTO ARGYLE ROAD, LEFT INTO UMGENI ROAD, RIGHT INTO LEOPOLD STREET, RIGHT INTO WARWICK AVENUE, RIGHT INTO ALICE STREET LEFT INTO ALBERT STREET, INTO CARTWRIGHT FLATS TAXI RANK.

21004R2206LS00049749 - DURBAN TO MKUZE

FROM APPROVED TAXI RANK IN DURBAN TO APPROVED TAXI RANK IN MKUZE DIRECT AND RETURN.

FROM CARTWRIGHT FLATS TAXI RANK INTO UMGENI ROAD TURN INTO ARGYLE ROAD AND JOIN M4 PROCEED TO N2 AT BALLITO, INTO AND ALONG N2 RIGHT INTO MKUZE MAIN ROAD, INTO EAGLE AVENUE TO MKUZE TAXI RANK AND RETURN.

FROM MKUZE TAXI RANK INTO EAGLE AVENUE, INTO MAIN ROAD, INTO AND ALONG N2, JOIN M4 AT BALLITO, PROCEED ALONG M4 TO DURBAN, RIGHT INTO ARGYLE ROAD, LEFT INTO UMGENI ROAD, RIGHT INTO LEOPOLD STREET, RIGHT INTO WARWICK AVENUE, RIGHT INTO ALICE STREET, LEFT INTO ALBERT STREET TO CARTWRIGHT FLATS TAXI RANK.

21004R2206Y410049743 - DURBAN TO MELMOTH FROM APPROVED TAXI RANKS IN DURBAN TO APPROVED TAXI RANK IN MELMOTH DIRECT AND RETURN.

FROM CRABBE STREET TAXI RANK, LEFT INTO OSBORNE, INTO FIRST AVENUE / STAMFORDHILL ROAD INTO ARGYLE ROAD JOIN M4 PROCEED TO N2 AT BALLITO, INTO AND ALONG N2 TO R66, INTO AND ALONG R66 TO MELMOTH, INTO AND VICTORIA STREET TO MELMOTH TAXI RANK AND RETURN.

FROM MELMOTH TAXI RANK INTO VICTORIA STREET, INTO AND ALONG R66, INTO AND ALONG N2, JOIN M4 AT BALLITO; PROCEED ALONG M4 TO DURBAN, RIGHT INTO ARGYLE ROAD, LEFT INTO UMGENI ROAD, RIGHT INTO LEOPOLD STREET, RIGHT IN TO WARWICK AVENUE, RIGHT INTO ALICE STREET, LEFT INTO ALBERT STREET, INTO UMGENI ROAD TO CRABBE STREET TAXI RANK.

12 14 21004R22071P10049740 - DURBAN TO GINGINDLOVU

FROM APPROVED TAXI RANK IN DURBAN TO APPROVED TAXI RANK IN GINGINDLOVU DIRECT AND RETURN

FORWARD TRIP ROUTE: FROM CRABBE STREET TAXI RANK, INTO OSBORNE STREET, INTO FIRST AVENUE / STAMFORDHILL ROAD INTO ARGYLE ROAD JOIN M4 PROCEED TO N2 AT BALLITO, PROCEED ALONG THE N2 TO R258, INTO AND ALONG R258, INTO AND ALONG ROAD R102 TO MAIN STREET, GINGINDLOVU, CONTINUE ALONG MAIN STREET TO GINGINDLOVU TAXI RANK AND RETURN.

RETURN TRIP ROUTE: FROM GINGINDLOVU TAXI RANK INTO MAIN STREET, INTO AND ALONG R102, INTO AND ALONG R258, INTO N2, JOIN M4 AT BALLITO, PROCEED ALONG M4 TO DURBAN, RIGHT INTO ARGYLE ROAD, LEFT INTO UMGENI ROAD, RIGHT INTO LEOPOLD STREET, RIGHT INTO WARWICK AVENUE, RIGHT INTO ALICE STREET, LEFT INTO ALBERT STREET, INTO UMGENI ROAD TO CRABBE STREET TAXI RANK.



LGKZNG11-2023-JUN

**REGION: ALL** 

## 12.15

21004R22074410049747 - DURBAN TO MTUBATUBA FROM APPROVED TAXI RANK IN DURBAN TO APPROVED TAXI RANK IN MTUBATUBA DIRECT AND RETURN FORWARD TRIP.

ROUTE: FROM CRABBE STREET TAXI RANK, LEFT INTO OSBORNE STREET INTO FIRST AVENUE / STAMFORDHILL ROAD INTO ARGYLE ROAD JOIN M4 PROCEED TO N2 AT BALLITO, INTO AND ALONG N2 TO BHOBOZA ROAD (MTUBATUBA) INTO AND ALONG BHOBOZA ROAD, INTO AND ALONG RIVERVIEW ROAD, INTO AND ALONG JOHN ROSS ROAD, INTO AND ALONG NYATHI ROAD TO MTUBATUBA TAXI RANK AND RETURN.

ROUTE: FROM MTUBATUBA TAXI RANK, INTO AND ALONG NYATHI ROAD, INTO AND ALONG JOHN ROSS ROAD, INTO AND ALONG RIVERVIEW ROAD, INTO AND ALONG BHOBOZA ROAD, INTO AND ALONG N2, JOIN M4 AT BALLITO, PROCEED ALONG M4 TO DURBAN, RIGHT INTO ARGYLE ROAD, LEFT INTO UMGENI ROAD, RIGHT INTO LEOPOLD STREET, RIGHT INTO WARWICK AVENUE, RIGHT INTO ALICE STREET, LEFT INTO ALBERT STREET, UMGENI ROAD TO CRABBE STREET TAXI RANK

### 21004B22076I10049752 - DURBAN TO NONGOMA 12.16

FROM APPROVED TAXI RANK IN DURBAN TO APPROVED TAXI RANK IN NONGOMA

FORWARD TRIP

ROUTE: FROM CRABBE STREET TAXI RANK LEFT INTO OSBORNE STREET, INTO FIRST AVENUE / STAMFORDHILL ROAD INTO ARGYLE ROAD AND JOIN M4 PROCEED TO N2 AT BALLITO, INTO AND ALONG N2 TO R66, INTO AND ALONG R66 BY PASSING ESHOWE, INTO AND ALONG R34, TURN TO R66 TO NONGOMA BY PASSING ULUNDI TO NONGOMA TAXI RANK AND RETURN.

ROUTE: FROM NONGOMA TAXI RANK, TURN INTO R66 BY PASSING ULUNDI, INTO AND ALONG R34, INTO AND ALONG R66 BY PASSING ESHOWE, INTO AND ALONG N2, JOIN M4 AT BALLITO, PROCEED ALONG M4 TO DURBAN, RIGHT INTO ARGYLE ROAD, LEFT INTO UMGENI ROAD, RIGHT INTO LEOPOLD STREET, RIGHT INTO WARWICK AVENUE, RIGHT INTO ALICE STREET, LEFT INTO ALBERT STREET, UMGENI ROAD, TO CRABBE STREET TAXI RANK.

### 21004B2207BP10049733 - DURBAN TO DUNDEE 12.17

FROM CRABBE STREET TAXI RANK, INTO OSBORNE STREET, INTO FIRST AVENUE JOIN EPSOME ROAD, UMGENI ROAD INTO LEOPOLD STREET JOIN N3 AND PROCEED ALONG N3 TO R103 AT COLENSO, ALONG R103, JOIN N11 PROCEED TO R692 TO DUNDEE INTO AND ALONG R68, INTO DUNDEE AND TURN TO VICTORIA STREET TAXI RANK IN DUNDEE AND RETURN.

FROM VICTORIA STREET TAXI RANK INTO AND ALONG R68, INTO AND ALONG R692, INTO AND ALONG N11, INTO AND ALONG R103, JOIN N3 AT COLENSO, INTO AND ALONG N3 TO DURBAN, OLD DUTCH ROAD, ALICE STREET, LEFT INTO ALBERT STREET, UMGENI ROAD TO CRABBE STREET

### 12.18 21004R2207FP10049745 - DURBAN TO BABANANGO

FROM APPROVED TAXI RANK IN DURBAN TO APPROVED TAXI RANK IN BABANANGO DIRECT AND RETURN.

FROM CARTWRIGHT FLATS TAXI RANK INTO UMGENI ROAD TURN INTO ARGYLE ROAD AND JOIN M4 PROCEED TO N2 AT BALLITO, INTO AND ALONG THE N2 TO R66, INTO AND ALONG R66, LEFT INTO AND ALONG R68 TO TAXI RANK AT BABANANGO AND RETURN.

RETURN TRIP

FROM BABANANGO TAXI RANK INTO AND ALONG R68, INTO AND ALONG R66, INTO N2, JOIN M4 AT BALLITO; PROCEED ALONG M4 TO DURBAN, RIGHT INTO ARGYLE ROAD, LEFT INTO UMGENI ROAD, RIGHT INTO LEOPOLD STREET, RIGHT INTO WARWICK AVENUE, RIGHT INTO ALICE STREET, LEFT INTO ALBERT STREET, TO CARTWRIGHT FLATS TAXI RANK.

## 21004R2207J510049756 - DURBAN TO VRYHEID 12.19

FROM APPROVED TAXI RANK IN DURBAN TO APPROVED TAXI RANK IN VRYHEID DIRECT AND RETURN FORWARD TRIF

BOUTE: FROM CRABBE STREET TAXI RANK LEFT INTO OSBORNE STREET. INTO FIRST AVENUE. STAMFORDHILL ROAD JOIN M4 PROCEED TO N2 AT BALLITO INTO AND ALONG N2, TO R66 VIA GINGINDLOVU INTO AND ALONG R34 VIA MELMOTH AND CONTINUE TO VRYHEID EAST ON R34 JOIN STRETCH STREET AND TURN AT BOCRET STREET TO VRYHEID TAXI RANK AND RETURN.

ROUTE: FROM VRYHEID TAXI RANK INTO BOCRET STREET, INTO STRETCH STREET, INTO R34 WEST, INTO AND ALONG R34 VIA MELMOTH, INTO AND ALONG R66 VIA GINGINDLOVU, INTO AND ALONG N2, JOIN M4 AT BALLITO, PROCEED ALONG M4 TO DURBAN, RIGHT INTO ARGYLE ROAD, LEFT INTO UMGENI ROAD, RIGHT INTO LEOPOLD STREET, RIGHT INTO WARWICK AVENUE, RIGHT INTO ALICE STREET, LEFT INTO ALBERT STREET, UMGENI ROAD TO CRABBE STREET TAXI RANK.

NB: RETURN JOURNEY

THE RETURN TRIP IS THE FORWARD TRIP IN REVERSE SAVE AND EXCEPT WHERE ONE WAY STREETS IN CITY AREAS DO NOT ALLOW THIS WHEREUPON THE ROUTE SHALL BE AS CLOSE AS POSSIBLE TO THAT OF THE FORWARD TRIP AND AS PRESCRIBED BY THE RELEVANT LOCAL AUTHORITY.

## 21004R2207TM10049736 - DURBAN TO HLUHLUWE 12.20

FROM CRABBE STREET TAXI RANK, INTO OSBORNE STREET, INTO FIRST AVENUE / STAMFORDHILL ROAD INTO ARGYLE ROAD JOIN M4 PROCEED TO N2 AT BALLITO, INTO AND ALONG N2 TO R22 AT HLUHLUWE INTO MAIN ROAD HLULUWE, INTO HLULUWE TAXI RANK AND RETURN.

FROM HULLUWE TAXI RANK, INTO MAIN ROAD, INTO AND ALONG R22, INTO AND ALONG N2, JOIN M4 AT BALLITO; PROCEED ALONG M4 TO DURBAN, RIGHT INTO ARGYLE ROAD, LEFT INTO UMGENI ROAD, RIGHT INTO LEOPOLD STREET, RIGHT INTO WARWICK AVENUE, RIGHT INTO ALICE STREET, LEFT INTO ALBERT STREET, INTO UMGENI ROAD TO CRABBE STREET TAXI RANK

### 12.21 21004R2207W310049734 - DURBAN TO RICHARDS BAY

FROM CRABBE STREET TAXI RANK, INTO OSBORNE STREET, INTO FIRST AVENUE / STAMFORDHILL ROAD INTO ARGYLE ROAD JOIN M4 PROCEED TO N2 AT BALLITO, INTO AND ALONG N2 TO R34, INTO AND ALONG R34 (JOHN ROSS HIGHWAY), INTO AND ALONG BULLION ROAD, INTO KRUGER RAND ROAD TO RICHARDSBAY TAXI RANK AND RETURN.

FROM RICHARDSBAY TAXI RANK, INTO KRUGER RAND ROAD, INTO AND ALONG BULLION ROAD, ALONG R34 (JOHN ROSS HIGHWAY), INTO AND ALONG N2, JOIN M4 AT BALLITO, PROCEED ALONG M4 TO DURBAN, RIGHT INTO ARGYLE ROAD, LEFT INTO UMGENI ROAD, RIGHT INTO LEOPOLD STREET, RIGHT INTO WARWICK AVENUE, RIGHT INTO ALICE STREET, LEFT INTO ALBERT STREET, INTO UMGENI ROAD INTO CRABBE STREET TAXI



LGKZNG11-2023-JUN

**REGION: ALL** 

## 12.22

21004R2207XJ10049741 - DURBAN TO EMPANGENI FROM APPROVED TAXI RANK IN DURBAN TO APPROVED TAXI RANKS IN EMPANGENI DIRECT AND RETURN.

FROM CRABBE STREET TAXI RANK, INTO OSBORNE STREET, INTO FIRST AVENUE / STAMFORDHILL ROAD INTO ARGYLE ROAD JOIN M4 PROCEED TO N2 AT BALLITO, INTO AND ALONG N2 TO R66, INTO AND ALONG R66 BY PASSING GINGINDLOVU, INTO ALONG R102 TO EMPANGENI, LEFT INTO AND ALONG JOHN ROSS HIGHWAY TO EMPANGENI "A" TAXI RANK AND RETURN.

FROM EMPANGENI "A" TAXI RANK INTO AND ALONG JOHN ROSS HIGHWAY, RIGHT INTO R102, INTO AND ALONG R66 BY PASSING GINGINDLOVU, INTO AND ALONG N2, JOIN M4 AT BALLITO, PROCEED ALONG M4 TO DURBAN, RIGHT INTO ARGYLE ROAD, LEFT INTO UMGENI ROAD, RIGHT INTO LEOPOLD STREET, RIGHT INTO WARWICK AVENUE, RIGHT INTO ALICE STREET, LEFT INTO ALBERT STREET, INTO UMGENI ROAD TO CRABBE STREET TAXI

FROM CRABBE STREET TAXI RANK, INTO OSBORNE STREET, INTO FIRST AVENUE / STAMFORDHILL ROAD INTO ARGYLE ROAD JOIN M4 PROCEED TO N2 AT BALLITO, INTO AND ALONG N2 TO R66, INTO AND ALONG R66 BY PASSING GINGINDLOVU INTO AND ALONG R102, INTO AND ALONG TANNER ROAD (EMPANGENI RAIL), TO "B" RANK EMPANGENI RAIL AND RETURN.

## RETURN

FROM "B" RANK EMPANGENI RAIL INTO AND ALONG TANNER ROAD, INTO AND ALONG R102, INTO AND ALONG R66 BY PASSING GINGINDLOVU. INTO N2, JOIN M4 AT BALLITO, PROCEED ALONG M4 TO DURBAN, RIGHT INTO ARGYLE ROAD, INTO UMGENI ROAD, RIGHT INTO LEOPOLD STREET, RIGHT INTO WARWICK AVENUE, RIGHT INTO ALICE STREET, LEFT INTO ALBERT STREET, INTO UMGENI ROAD TO CRABBE STREET TAXI RANK.

### 12.23 21004R7100MF10049760 - DURBAN TO WELKOM.

ROUTE: FROM CARTWRIGHT FLATS TAXI RANK INTO AND ALONG UMGENI ROAD, RIGHT INTO AND ALONG LEOPOLD STREET INTO AND ALONG N3 TO HARRISMITH, INTO AND ALONG N5 VIA BETHLEHEM, SENEKAL, INTO AND ALONG R70 VIA VENTERSBERG, INTO AND ALONG R73 VIA VIRGINIA INTO AND ALONG POWER ROAD TO CONSTANTIA / MOTHUSI ROAD TO TAXI RANK IN WELKOM AND RETURN.

ROUTE: FROM WELKOM TAXI RANK INTO CONSTANTIA / MOTHUSI ROAD, INTO AND ALONG POWER ROAD, INTO AND ALONG R73 VIA VIRGINIA, INTO AND ALONG R70 VIA VENTERSBERG, INTO AND ALONG N5 VIA SENEKAL AND BETHLEHEM, INTO HARRISMITH, INTO AND ALONG N3 TO DURBAN, INTO OLD DUTCH ROAD, ALICE STREET, LEFT INTO ALBERT STREET, INTO CARTWRIGHT FLATS TAXI RANK.

ALTERNATIVELY: VIA PINETOWN ON RETURN TRIPS TO DURBAN (DROP PASSENGERS ONLY)

FROM WELKOM...TO N3 INTO AND ALONG M13 TO PINETOWN INTO AND ALONG OLD MAIN ROAD RIGHT INTO CROMPTON STREET TO M13, JOIN N3 AT PARADISE VALLEY INTO AND ALONG N3 TO DURBAN INTO OLD DUTCH ROAD, ALICE STREET TO CARTWRIGHT FLATS TAXI RANK

PASSENGERS TO BE PICKED UP IN PINETOWN

NB: RETURN JOURNEY
THE RETURN TRIP IS THE FORWARD TRIP IN REVERSE SAVE AND EXCEPT WHERE ONE WAY STREETS IN CITY AREAS DO NOT ALLOW THIS WHER EUPON THE ROUTE SHALL BE AS CLOSE AS POSSIBLE TO THAT OF THE FORWARD TRIP AND AS PRESCRIBED BY THE RELEVANT LOCAL AUTHORITY.

### 12.24 21004B7203CE10049759 - DURBAN TO OWA OWA

FROM APPROVED TAXI RANK IN DURBAN TO APPROVED TAXI RANK IN QWAQWA DIRECT AND RETURN FORWARD TRIP.

ROUTE: FROM CARTWRIGHT FLATS TAXI RANK INTO AND ALONG UMGENI ROAD, INTO AND ALONG LEOPOLD STREET, INTO AND ALONG N3 TO HARRISMITH FROM HARRISMITH ALONG R712, INTO AND ALONG R57 TO PHUTHADITJABA INTO AND ALONG MAMPOI STREET TO QWAQWA TAXI RANK

ONTIVELY ...INTO AND ALONG N3 TO R74, INTO AND ALONG R74, TO R712, INTO AND ALONG R712, INTO AND ALONG R57 TO PHUTHADITJABA,

MAMPOI STREET TO QWAQWA TAXI RANK AND RETURN.

AND RETURN

ROUTE: FROM QWAQWA TAXI RANK INTO AND ALONG MAMPOI STREET, INTO AND ALONG R57, INTO AND ALONG R712 TO HARRISMITH, INTO AND ALONG N3 TO DURBAN, INTO OLD DUTCH ROAD, ALICE STREET, LEFT INTO ALBERT STREET, INTO CARTWRIGHT FLATS TAXI RANK.

ALTERNATIVELY: VIA PINETOWN ON RETURN TRIPS TO DURBAN (DROP PASSENGERS ONLY).

FROM: QWAQWA TAXI RANK...TO N3 INTO AND ALONG M13 TO PINETOWN INTO AND ALONG OLD MAIN ROAD RIGHT INTO CROMPTON STREET TO M13, JOIN N3 AT PARADISE VALLEY INTO AND ALONG N3 TO DURBAN INTO OLD DUTCH ROAD, ALICE STREET LEFT INTO ALBERT STREET TO CARTWRIGHT FLATS TAXI RANK

NO PASSENGERS TO BE PICKED UP IN PINETOWN.

## 12.25

2206LS2206YW10049731 - DURBAN TO MAHLABATHINI
FROM CRABBE STREET TAXI RANK, INTO OSBORNE STREET, INTO FIRST AVENUE / STAMFORDHILL ROAD INTO ARGYLE ROAD AND JOIN M4
PROCEED TO N2 AT BALLITO, INTO AND ALONG N2 TO R66, INTO AND ALONG R66 BY PASSING ESHOWE, INTO AND ALONG R34, RIGHT INTO AND
ALONG R66 TO ULUNDI, INTO PRINCESS MAGOGO STREET TO ULUNDI TAXI RANK AND RETURN.

FROM ULUNDI TAXI RANK INTO PRINCESS MGOGO STREET. INTO AND ALONG R66. INTO AND ALONG R34. INTO AND ALONG R66 BY PASSING ESHOWE, INTO AND ALONG N2, JOIN M4 AT BALLITO, PROCEED ALONG M4 TO DURBAN, RIGHT INTO ARGYLE ROAD, LEFT INTO UMGENI ROAD, RIGHT INTO LEOPOLD STREET, RIGHT INTO WARWICK AVENUE, RIGHT INTO ALICE STREET, LEFT INTO ALBERT STREET, INTO UMGENI ROAD TO CRABBE STREET TAXI RANK

### 2206LS22071P10053699 - DURBAN TO GINGINDLOVU 12.26

FROM APPROVED TAXI RANK IN DURBAN TO APPROVED TAXI RANK IN GINGINDLOVU DIRECT AND RETURN.

ROUTE: FROM CRABBE STREET TAXI RANK, INTO OSBORNE STREET, INTO FIRST AVENUE/STAMFORDHILL ROAD INTO ARGYLE ROAD JOIN M4 PROCEED TO N2 AT BALLITO, PROCEED ALONG THE N2 TO R258, INTO AND ALONG R258, INTO AND ALONG ROAD R102 TO MAIN STREET, GINGINDLOVU, CONTINUE ALONG MAIN STREET TO GINGINDLOVU TAXI RANK AND RETURN.

## RETURN TRIP

ROUTE: FROM GINGINDLOVU TAXI RANK INTO MAIN STREET, INTO AND ALONG R258, INTO N2, JOIN M4 AT BALLITO; PROCEED ALONG M4 TO DURBAN, RIGHT INTO ARGYLE ROAD, LEFT INTO UMGENI ROAD, RIGHT INTO LEOPOLD STREET, RIGHT INTO WARWICK AVENUE, RIGHT INTO ALICE STREET, LEFT INTO ALBERT STREET, INTO UMGENI ROAD TO CRABBE STREET TAXI RANK.



LGKZNG11-2023-JUN

**REGION: ALL** 

12.27 | 2206LS22071T10049748 - DURBAN TO ESHOWE FROM APPROVED TAXI RANK IN DURBAN TO APPROVED TAXI RANK IN ESHOWE DIRECT AND RETURN.

FROM CRABBE STREET TAXI RANK, LEFT INTO OSBORNE STREET INTO FIRST AVENUE / STAMFORDHILL ROAD INTO ARGYLE ROAD JOIN M4 PROCEED TO N2 AT BALLITO, CONTINUE ALONG N2 TO R66, INTO AND ALONG R66, TO ESHOWE, INTO AND ALONG JOHN ROSS HIGHWAY, INTO OSBORNE ROAD TO ESHOWE TAXI RANK AND RETURN.

## RETURN

FROM ESHOWE TAXI RANK INTO OSBORNE ROAD, INTO AND ALONG JOHN ROSS HIGHWAY, INTO AND ALONG R66, INTO AND ALONG N2, JOIN M4 AT BALLITO, PROCEED ALONG M4 TO DURBAN, RIGHT INTO ARGYLE ROAD, LEFT INTO UMGENI ROAD, RIGHT INTO LEOPOLD STREET, RIGHT INTO WARWICK AVENUE, RIGHT INTO ALICE STREET, LEFT INTO ALBERT STREET, UMGENI ROAD TO CRABBE STREET TAXI RANK.

## 12.28 KZPRERC2728038 - DURBAN TO STANDERTON.

FROM OSBORNE ROAD TAXI RANK, LEFT TO FIRST AVENUE, BECOMES EPSOM ROAD, WHICH BECOMES INGUCE, RIGHT DAVID WEBSTER (LEOPOLD STREET), INTO N3, PASS MOOI RIVER OFF RAMP AND TURN RIGHT TO R103, PASS COLENSO, PASS ROOSBOM OFF RAMP AND TURN RIGHT TO N11, INTO LYELL STREET, LYELL STREET BECOMES N11, PASS NEWCASTLE, LEFT TO ADELADE TAMBO STREET, PASS VOLKSRUST, RIGHT TO GOVAN MBEKI DRIVE, INTO R23 PASS PERDEKOP, R23 BECOMES R546, RIGHT TO VRY STREET, RIGHT TO BURGER STREET INTO BURGER STREET INTO BURGER STREET TAXI RANK.

## RETURN ROUTE.

FROM STANDERTON TAXI RANK IN BURGER STREET, INTO MONANI MASIYELA STREET, LEFT TO VRY STREET, LEFT TO R23, RIGHT TO ADELADE TAMBO STREET, LEFT TO N11 OFF RAMP AND TURN LEFT TO R103, PASS ROOSBOM AND COLENSO OFF RAMP AND LEFT TO N3, PASS ALL PLACES MENTIONED BEFORE ON N3, LEFT TO OLD DUTCH ROAD, INTO JOHANNES NKOSI (ALICE STREET), LEFT TO INGCUCE (ALBERT STREET), INTO UMNGENI ROAD, LEFT TO CRABBE STREET TAXI RANK.

## 12.29 KZPRERC2728283 - DURBAN TO WITBANK.

FROM OSBORNE ROAD TAXI RANK, LEFT TO FIRST AVENUE, BECOMES EPSOM ROAD, WHICH BECOMES INGUCE, RIGHT DAVID WEBSTER (LEOPOLD STREET), INTO N3, PASS MOOI RIVER OFF RAMP AND TURN RIGHT TO R103, PASS COLENSO, PASS ROOSBOM OFF RAMP AND TURN RIGHT TO N11, INTO LYELL STREET, LYELL STREET BECOMING N11, PASS LADYSMITH, PASS NEWCASTLE, PASS CHARLESTOWN, PASS VOLKSRUST, PASS AMERSFORT, PASS ERMELO, PASS HENDRINA, LEFT TO R38, RIGHT TO R542, RIGHT TO R544, RIGHT TO BEAUTY AVENUE, TO DUVAN TAXI RANK IN WITBANK.

## RETURN ROUTE.

FROM DUVAN TAXI RANK IN WITBANK, LEFT TO BEAUTY STREET, LEFT TO R544, RIGHT TO M35, LEFT TO N17, RIGHT TO M35, INTO N11 OFF RAMP AND LEFT TO R103, PASS ROOSBOM AND COLENSO OFF RAMP AND LEFT TO N3, LEFT TO OLD DUTCH ROAD, INTO JOHANNES NKOSI (ALICE STREET), LEFT TO INGCUCE (ALBERT STREET), INTO UMNGENI ROAD, LEFT TO CRABBE STREET TAXI RANK.

## 12.30 KZPRERC2728577 - DURBAN TO VEREENIGING

FROM OSBORNE ROAD TAXI RANK, LEFT TO FIRST AVENUE, BECOMES EPSOM ROAD, WHICH BECOMES INGUCE, RIGHT DAVID WEBSTER (LEOPOLD STREET), INTO N3, PASS PIETERMARITZBURG, PASS MOOI RIVER, PASS HARRISMITH, PASS WARDEN, LEFT TO R54, LEFT TO R42, RIGHT TO GENERAL HERTZOG STREET, LEFT TO UNION STREET, TO VEREENIGING TAXI RANK (RS022) AND RETURN ON THE SAME ROUTE.

## RETURN ROUTE

FROM VEREENIGING TAXI RANK (RS022), RIGHT TO GENERAL HERTZOG, RIGHT R54, TO N3, PASS ALL ABOVE MENTIONED PLACES THAT ARE ON THE N3 AND THEN LEFT TO OLD DUTCH ROAD, INTO JOHANNES NKOSI (ALICE STREET), LEFT TO INGUCE (ALBERT STREET), INTO UMGENI ROAD, LEFT TO CRABBE STREET TAXI RANK.



LGKZNG11-2023-JUN

**REGION: ALL** 

Application Number: APP0156924 1)

3) Applicant: BQ NZUZA

ID NO. 5311165751088

Association: DURBAN LONG DISTANCE TAXI ASSOCIATION

**Existing Licence Holder:** NOT APPLICABLE **ID NO.** NOT APPLICABLE 5)

Type of application: NEW OPERATING LICENCE 7)

Vehicle Type: MINIBUS 9)

Region: DURBAN CENTRAL 11)

Gazette Number: LGKZNG11-2023-JUN 2)

4) Applicant Address: SUIT 32 UMNGENI CENTRE 273 UMNGENI ROAD **DURBAN** 4001

**Existing Licence Holder Address:** 6)

NOT APPLICABLE

**Operating Licence Number: NOTAVAILABLE** 8)

1 X 15 (SEATED) + 0 (STANDING) 10)

12.1 21004R11008Z10049758 - DURBAN TO JOHANNESBURG

FROM APPROVED TAXI RANK IN DURBAN TO WANDERERS STREET, JOHANNESBURG TO PARK CITY TAXI RANK NO. 2 DIRECT AND RETURN.

ROUTE: FROM CRABBE STREET / OSBORNE STREET TAXI RANK INTO FIRST AVENUE, EPSOME ROAD, UMGENI ROAD, LEOPOLD STREET, INTO AND ALONG N3 BY PASSING PIETERMARTIZBURG, HARRISMITH TO M2 WEST JOHANNESBURG, INTO AND ALONG HARROW ROAD, ANDERSON STREET, TROY STREET, PLAIN STREET, WANDERERS STREET, TO WANDERERS STREET TAXI RANK JOHANNESBURG AND RETURN.

RETURN TRIP

ROUTE: FROM WANDERERS STREET TAXI RANK INTO PLAIN STREET, TROY STREET, ANDERSON STREET, INTO AND ALONG HARROW ROAD, INTO AND ALONG M2 EAST, INTO AND ALONG M3 PASSING HARRISMITH, AND PIETERMARITZBURG TO DURBAN, INTO OLD DUTCH ROAD, ALICE STREET, LEFT INTO ALBERT STREET, UMGENI ROAD INTO CRABBE STREET / OSBORNE STREET TAXI RANK.

21004R21004R00049732 - DURBAN TO KRANSKOP 12.2

FROM CARTWRIGHT FLATS TAXI RANK, INTO UMGENI ROAD TURN INTO ARGYLE ROAD AND JOIN M4 PROCEED TO N2 AT BALLITO, PROCEED ALONG N2 INTO AND ALONG R74 BY PASSING STANGER TO KRANSKOP, RIGHT INTO MAIN ROAD KRANSKOP TO KRANSKOP TAXI RANK AND RETURN.

FROM KRANSKOP TAXI RANK, INTO MAIN ROAD, INTO AND ALONG R74 BY PASSING STANGER, INTO AND ALONG N2, JOIN M4 AT BALLITO, PROCEED ALONG M4 TO DURBAN, RIGHT INTO ARGYLE ROAD, LEFT INTO UMGENI ROAD, RIGHT INTO LEOPOLD STREET, RIGHT INTO WARWICK AVENUE, RIGHT INTO ALICE STREET, LEFT INTO ALBERT STREET TO CARTWRIGHT FLATS TAXI RANK.

12.3

21004R21004R00049746 - DURBAN TO MANGUZA FROM APPROVED TAXI RANKS IN DURBAN TO APPROVED TAXI RANKS IN MANGUZA DIRECT AND RETURN.

FROM CARTWRIGHT FLATS TAXI RANK INTO UMGENI ROAD TURN INTO ARGYLE ROAD AND JOIN M4 PROCEED TO N2 AT BALLITO, INTO AND ALONG N2, INTO AND ALONG R38, INTO AND ALONG R38 BY PASSING JOZINI INTO AND ALONG R22 TO KWANGWANASE, INTO MAIN ROAD KWANGWANASE TO KWANGWANSE TAXI RANK AND RETURN.

RETURN

FROM KWANGWANASE TAXI RANK INTO MAIN ROAD, INTO AND ALONG R22, INTO AND ALONG R38 PASSING JOZINI, INTO AND ALONG N2, JOIN M4 AT BALLITO, PROCEED ALONG M4 TO DURBAN, RIGHT INTO ARGYLE STREET, LEFT INTO UMGENI ROAD, RIGHT INTO LEOPOLD STREET, RIGHT INTO WARWICK AVENUE, RIGHT INTO ALICE STREET, LEFT INTO ALBERT STREET, TO CARTWRIGHT FLATS TAXI RANK.

12.4

21004R21004R00049751 - DURBAN TO PONGOLA APPROVED TAXI RANKS IN DURBAN TO APPROVED TAXI RANKS IN PONGOLA DIRECT AND RETURN.

FROM CARTWRIGHT FLATS TAXI RANK, INTO UMGENI ROAD, INTO ARGYLE ROAD JOIN M4 PROCEED TO N2 AT BALLITO, INTO AND ALONG N2 TO PONGOLA, TURNING INTO PONGOLA TAXI RANK AND RETURN.

FROM PONGOLA TAXI RANK, INTO AND ALONG N2, JOIN M4 AT BALLITO, PROCEED ALONG M4 TO DURBAN, RIGHT INTO ARGYLE ROAD, LEFT INTO UMGENI ROAD, RIGHT INTO LEOPOLD STREET, RIGHT INTO WARWICK AVENUE, RIGHT INTO ALICE STREET LEFT INTO ALBERT STREET, INTO CARTWRIGHT FLATS TAXI RANK.

12.5

21004R21004R00049757 - DURBAN TO FICKSBURG FROM APPROVED TAXI RANK IN DURBAN TO APPROVED TAXI RANK IN FICKSBURG DIRECT AND RETURN FORWARD TRIP

ROUTE: FROM CARTWRIGHT FLATS TAXI RANK INTO AND ALONG UMGENI ROAD RIGHT INTO AND ALONG LEOPOLD STREET INTO AND ALONG N3 TO HARRISMITH INTO AND ALONG R712, INTO AND ALONG R711 VIA FOURIESBERG, INTO AND ALONG R26 TO FICKSBURG, INTO MC CABE STREET, INTO AND ALONG TOORN STREET TO TAXI RANK IN FICKSBURG AND RETURN.

ROUTE: FROM FICKSBURG TAXI RANK INTO AND ALONG TOORN STREET, INTO MCCABE STREET INTO AND ALONG R26, INTO AND ALONG R711 VIA FICKSBURG, INTO AND ALONG R712 TO HARRISMITH INTO AND ALONG N3 TO DURBAN, INTO OLD DUTCH ROAD, ALICE STREET, LEFT INTO ALBERT STREET, INTO CARTWRIGHT FLATS TAXI RANK.

ALTERNATIVELY: VIA PINETOWN ON RETURN TRIPS TO DURBAN (DROP PASSENGERS ONLY): FROM FICKSBURG TAXI RANK...TO N3 INTO AND ALONG M13 TO PINETOWN INTO AND ALONG OLD MAIN ROAD RIGHT INTO CROMPTON STREET TO M13, JOIN N3 AT PARADISE VALLEY INTO AND ALONG N3 TO DURBAN, INTO OLD DUTCH ROAD, ALICE STREET LEFT INTO ALBERT STREET TO CARTWRIGHT FLATS TAXI RANK.

NO PASSENGERS TO BE PICKED UP IN PINETOWN

21004R21004R00049761 - CHARTER SERVICE 12.6

DURBAN TO POINTS WITHIN THE PROVINCE OF KZN ONLY. NO PICKING UP OR SETTING DOWN OF PASSENGERS EN ROUTE.

12.7

21004R21007X10049753 - DURBAN TO HLABISA FROM CRABBE STREET TAXI RANK LEFT INTO OSBORNE STREET, INTO FIRST AVENUE / STAMFORDHILL ROAD INTO ARGYLE ROAD JOIN M4 PROCEED TO N2 AT BALLITO, INTO AND ALONG N2 TO R618 AT MTUBATUBA, INTO AND ALONG R618 TO TAXI RANK AT HLABISA AND RETURN.

FROM HLABISA TAXI RANK INTO AND ALONG R618, INTO AND ALONG N2, JOIN M4 AT BALLITO, PROCEED ALONG M4 TO DURBAN, RIGHT INTO ARGYLE ROAD, LEFT INTO UMGENI ROAD, RIGHT INTO LEOPOLD STREET, RIGHT INTO WARWICK AVENUE, RIGHT INTO ALICE STREET, LEFT INTO ALBERT STREET, UMGENI ROAD TO CRABBE STREET TAXI RANK.



LGKZNG11-2023-JUN

**REGION: ALL** 

12.8 21004R2100BF10049739 - DURBAN TO LADYSMITH/ EMNAMBITHI

> FROM CRABBE STREET TAXI RANK, INTO OSBORNE STREET INTO FIRST AVENUE, JOIN EPSOME ROAD, UMGENI ROAD INTO LEOPOLD STREET, JOIN N3 AND PROCEED ALONG N3, FROM N3 ONTO R103 AT COLENSO JOIN N11 INTO LADYSMITH AND TURN AT QUEEN STREET TO LADYSMITH TAXI RANK AND RETURN

FROM LADYSMITH TAXI RANK INTO QUEEN STREET, INTO N11, INTO AND ALONG R103, JOIN N3 AT COLENSO, INTO AND ALONG N3 TO DURBAN, INTO OLD DUTCH ROAD, ALICE STREET, LEFT INTO ALBERT STREET, UMGENI ROAD TO CRABBE STREET TAXI RANK

21004R2100CQ10049742 - DURBAN TO MANDENI FROM APPROVED TAXI RANK IN DURBAN TO APPROVED TAXI RANK IN MANDINI DIRECT AND RETURN

FORWARD TRIP.

ROUTE: FROM CARTWRIGHT FLATS TAXI RANK INTO UMGENI ROAD TURN INTO ARGYLE ROAD AND JOIN M4 PROCEED TO N2 AT BALLITO, INTO AND ALONG N2 UNTIL R245, INTO AND ALONG R245 VIA DARNALL TO R102, INTO AND ALONG R102 TO R258 INTO MANDINI, INTO AND ALONG MAIN ROAD MANDINI TO AMATIKULU RANKING AT THE MANDINI TAXI RANK AND RETURN.

RETURN TRIP

ROUTE: FROM MANDINI TAXI RANK INTO AND ALONG MAIN ROAD FROM AMATIKULU, INTO R258, INTO AND ALONG R102 VIA DARNALL INTO AND ALONG R245, INTO N2, JOIN M4 AT BALLITO, PROCEED ALONG M4 TO DURBAN, RIGHT INTO ARGYLE ROAD, LEFT INTO UMGENI ROAD, RIGHT INTO LEOPOLD STREET, RIGHT INTO WARWICK AVENUE, RIGHT INTO ALICE STREET, LEFT INTO ALBERT STREET TO CARTWRIGHT FLATS TAXI RANK.

12.10 21004R2100F510049737 - DURBAN TO NEWCASTLE

FROM CRABBE STREET TAXI RANK, INTO OSBORNE STREET, INTO FIRST AVENUE INTO EPSOME ROAD AND TURN INTO LEOPOLD STREET, INTO AND ALONG N3 AND PROCEED TO R103 AT COLENSO INTO AND ALONG R103, INTO AND ALONG N11 TO NEWCASTLE, TURN INTO ALLEN STREET, INTO KIRKLAND STREET, VOORTREKKER STREET TO NEWCASTLE TAXI RANK AND RETURN.

RETURN

FROM NEWCASTLE TAXI RANK INTO VOORTREKKER STREET, INTO KIRKLAND STREET, INTO ALLEN STREET, INTO AND ALONG N11, INTO AND ALONG R103, JOIN N3 AT COLENSO, INTO AND ALONG N3 TO DURBAN, INTO OLD DUTCH ROAD, ALICE STREET

21004R22027Q10049750 - DURBAN TO STANGER 12.11

FROM APPROVED TAXI RANK IN DURBAN TO APPROVED TAXI RANK IN STANGER DIRECT AND RE TURN

ROUTE: FROM CARTWRIGHT FLATS TAXI RANK INTO UMGENI ROAD TURN INTO ARGYLE ROAD AND JOIN M4, INTO AND ALONG M4, INTO R214 VIA UMHLALI, JOIN R102 VIA SHAKASKRAAL TURN INTO CHIEF ALBERT LUTHULI STREET INTO BALCOMBE ROAD TO KWA DUKUZA/STANGER TAXI RANK AND RETURN.

ROUTE: FROM KWADUKUZA / STANGER TAXI RANK INTO BALCOMBE ROAD, INTO CHIEF ALBERT LUTHULI STREET, JOIN THE R102 VIA SHAKASKRAAL, INTO R214 VIA UMHLALI , INTO AND ALONG M4 TO DURBAN, INTO ARGYLE ROAD, LEFT INTO UMGENI ROAD, RIGHT INTO LEOPOLD STREET, RIGHT INTO WARWICK AVENUE, RIGHT INTO ALICE STREET LEFT INTO ALBERT STREET, INTO CARTWRIGHT FLATS TAXI RANK.

21004R2206LS00049749 - DURBAN TO MKUZE

FROM APPROVED TAXI RANK IN DURBAN TO APPROVED TAXI RANK IN MKUZE DIRECT AND RETURN.

FROM CARTWRIGHT FLATS TAXI RANK INTO UMGENI ROAD TURN INTO ARGYLE ROAD AND JOIN M4 PROCEED TO N2 AT BALLITO, INTO AND ALONG N2 RIGHT INTO MKUZE MAIN ROAD, INTO EAGLE AVENUE TO MKUZE TAXI RANK AND RETURN.

FROM MKUZE TAXI RANK INTO EAGLE AVENUE, INTO MAIN ROAD, INTO AND ALONG N2, JOIN M4 AT BALLITO, PROCEED ALONG M4 TO DURBAN, RIGHT INTO ARGYLE ROAD, LEFT INTO UMGENI ROAD, RIGHT INTO LEOPOLD STREET, RIGHT INTO WARWICK AVENUE, RIGHT INTO ALICE STREET, LEFT INTO ALBERT STREET TO CARTWRIGHT FLATS TAXI RANK.

21004R2206Y410049743 - DURBAN TO MELMOTH FROM APPROVED TAXI RANKS IN DURBAN TO APPROVED TAXI RANK IN MELMOTH DIRECT AND RETURN.

FROM CRABBE STREET TAXI RANK, LEFT INTO OSBORNE, INTO FIRST AVENUE / STAMFORDHILL ROAD INTO ARGYLE ROAD JOIN M4 PROCEED TO N2 AT BALLITO, INTO AND ALONG N2 TO R66, INTO AND ALONG R66 TO MELMOTH, INTO AND VICTORIA STREET TO MELMOTH TAXI RANK AND RETURN.

FROM MELMOTH TAXI RANK INTO VICTORIA STREET, INTO AND ALONG R66, INTO AND ALONG N2, JOIN M4 AT BALLITO; PROCEED ALONG M4 TO DURBAN, RIGHT INTO ARGYLE ROAD, LEFT INTO UMGENI ROAD, RIGHT INTO LEOPOLD STREET, RIGHT IN TO WARWICK AVENUE, RIGHT INTO ALICE STREET, LEFT INTO ALBERT STREET, INTO UMGENI ROAD TO CRABBE STREET TAXI RANK.

12 14 21004R22071P10049740 - DURBAN TO GINGINDLOVU

FROM APPROVED TAXI RANK IN DURBAN TO APPROVED TAXI RANK IN GINGINDLOVU DIRECT AND RETURN

FORWARD TRIP ROUTE: FROM CRABBE STREET TAXI RANK, INTO OSBORNE STREET, INTO FIRST AVENUE / STAMFORDHILL ROAD INTO ARGYLE ROAD JOIN M4 PROCEED TO N2 AT BALLITO, PROCEED ALONG THE N2 TO R258, INTO AND ALONG R258, INTO AND ALONG ROAD R102 TO MAIN STREET, GINGINDLOVU, CONTINUE ALONG MAIN STREET TO GINGINDLOVU TAXI RANK AND RETURN.

RETURN TRIP ROUTE: FROM GINGINDLOVU TAXI RANK INTO MAIN STREET, INTO AND ALONG R102, INTO AND ALONG R258, INTO N2, JOIN M4 AT BALLITO, PROCEED ALONG M4 TO DURBAN, RIGHT INTO ARGYLE ROAD, LEFT INTO UMGENI ROAD, RIGHT INTO LEOPOLD STREET, RIGHT INTO WARWICK AVENUE, RIGHT INTO ALICE STREET, LEFT INTO ALBERT STREET, INTO UMGENI ROAD TO CRABBE STREET TAXI RANK.



LGKZNG11-2023-JUN

**REGION: ALL** 

12.15

21004R22074410049747 - DURBAN TO MTUBATUBA FROM APPROVED TAXI RANK IN DURBAN TO APPROVED TAXI RANK IN MTUBATUBA DIRECT AND RETURN FORWARD TRIP.

ROUTE: FROM CRABBE STREET TAXI RANK, LEFT INTO OSBORNE STREET INTO FIRST AVENUE / STAMFORDHILL ROAD INTO ARGYLE ROAD JOIN M4 PROCEED TO N2 AT BALLITO, INTO AND ALONG N2 TO BHOBOZA ROAD (MTUBATUBA) INTO AND ALONG BHOBOZA ROAD, INTO AND ALONG RIVERVIEW ROAD, INTO AND ALONG JOHN ROSS ROAD, INTO AND ALONG NYATHI RÓAD TO MTUBATUBA TAXI RANK AND RETURN.

ROUTE: FROM MTUBATUBA TAXI RANK, INTO AND ALONG NYATHI ROAD, INTO AND ALONG JOHN ROSS ROAD, INTO AND ALONG RIVERVIEW ROAD, INTO AND ALONG BHOBOZA ROAD, INTO AND ALONG N2, JOIN M4 AT BALLITO, PROCEED ALONG M4 TO DURBAN, RIGHT INTO ARGYLE ROAD, LEFT INTO UMGENI ROAD, RIGHT INTO LEOPOLD STREET, RIGHT INTO WARWICK AVENUE, RIGHT INTO ALICE STREET, LEFT INTO ALBERT STREET, UMGENI ROAD TO CRABBE STREET TAXI RANK

21004B22076I10049752 - DURBAN TO NONGOMA 12.16

FROM APPROVED TAXI RANK IN DURBAN TO APPROVED TAXI RANK IN NONGOMA

FORWARD TRIP

ROUTE: FROM CRABBE STREET TAXI RANK LEFT INTO OSBORNE STREET, INTO FIRST AVENUE / STAMFORDHILL ROAD INTO ARGYLE ROAD AND JOIN M4 PROCEED TO N2 AT BALLITO, INTO AND ALONG N2 TO R66, INTO AND ALONG R66 BY PASSING ESHOWE, INTO AND ALONG R34, TURN TO R66 TO NONGOMA BY PASSING ULUNDI TO NONGOMA TAXI RANK AND RETURN.

ROUTE: FROM NONGOMA TAXI RANK, TURN INTO R66 BY PASSING ULUNDI, INTO AND ALONG R34, INTO AND ALONG R66 BY PASSING ESHOWE, INTO AND ALONG N2, JOIN M4 AT BALLITO, PROCEED ALONG M4 TO DURBAN, RIGHT INTO ARGYLE ROAD, LEFT INTO UMGENI ROAD, RIGHT INTO LEOPOLD STREET, RIGHT INTO WARWICK AVENUE, RIGHT INTO ALICE STREET, LEFT INTO ALBERT STREET, UMGENI ROAD, TO CRABBE STREET TAXI RANK.

21004B2207BP10049733 - DURBAN TO DUNDEE 12.17

> FROM CRABBE STREET TAXI RANK, INTO OSBORNE STREET, INTO FIRST AVENUE JOIN EPSOME ROAD, UMGENI ROAD INTO LEOPOLD STREET JOIN N3 AND PROCEED ALONG N3 TO R103 AT COLENSO, ALONG R103, JOIN N11 PROCEED TO R692 TO DUNDEE INTO AND ALONG R68, INTO DUNDEE AND TURN TO VICTORIA STREET TAXI RANK IN DUNDEE AND RETURN.

FROM VICTORIA STREET TAXI RANK INTO AND ALONG R68, INTO AND ALONG R692, INTO AND ALONG N11, INTO AND ALONG R103, JOIN N3 AT COLENSO, INTO AND ALONG N3 TO DURBAN, OLD DUTCH ROAD, ALICE STREET, LEFT INTO ALBERT STREET, UMGENI ROAD TO CRABBE STREET

12.18 21004R2207FP10049745 - DURBAN TO BABANANGO

FROM APPROVED TAXI RANK IN DURBAN TO APPROVED TAXI RANK IN BABANANGO DIRECT AND RETURN.

FROM CARTWRIGHT FLATS TAXI RANK INTO UMGENI ROAD TURN INTO ARGYLE ROAD AND JOIN M4 PROCEED TO N2 AT BALLITO, INTO AND ALONG THE N2 TO R66, INTO AND ALONG R66, LEFT INTO AND ALONG R68 TO TAXI RANK AT BABANANGO AND RETURN.

RETURN TRIP

FROM BABANANGO TAXI RANK INTO AND ALONG R68, INTO AND ALONG R66, INTO N2, JOIN M4 AT BALLITO; PROCEED ALONG M4 TO DURBAN, RIGHT INTO ARGYLE ROAD, LEFT INTO UMGENI ROAD, RIGHT INTO LEOPOLD STREET, RIGHT INTO WARWICK AVENUE, RIGHT INTO ALICE STREET, LEFT INTO ALBERT STREET, TO CARTWRIGHT FLATS TAXI RANK.

21004R2207J510049756 - DURBAN TO VRYHEID 12.19

FROM APPROVED TAXI RANK IN DURBAN TO APPROVED TAXI RANK IN VRYHEID DIRECT AND RETURN FORWARD TRIF

BOUTE: FROM CRABBE STREET TAXI RANK LEFT INTO OSBORNE STREET. INTO FIRST AVENUE. STAMFORDHILL ROAD JOIN M4 PROCEED TO N2 AT BALLITO INTO AND ALONG N2, TO R66 VIA GINGINDLOVU INTO AND ALONG R34 VIA MELMOTH AND CONTINUE TO VRYHEID EAST ON R34 JOIN STRETCH STREET AND TURN AT BOCRET STREET TO VRYHEID TAXI RANK AND RETURN.

ROUTE: FROM VRYHEID TAXI RANK INTO BOCRET STREET, INTO STRETCH STREET, INTO R34 WEST, INTO AND ALONG R34 VIA MELMOTH, INTO AND ALONG R66 VIA GINGINDLOVU, INTO AND ALONG N2, JOIN M4 AT BALLITO, PROCEED ALONG M4 TO DURBAN, RIGHT INTO ARGYLE ROAD, LEFT INTO UMGENI ROAD, RIGHT INTO LEOPOLD STREET, RIGHT INTO WARWICK AVENUE, RIGHT INTO ALICE STREET, LEFT INTO ALBERT STREET, UMGENI ROAD TO CRABBE STREET TAXI RANK.

NB: RETURN JOURNEY

THE RETURN TRIP IS THE FORWARD TRIP IN REVERSE SAVE AND EXCEPT WHERE ONE WAY STREETS IN CITY AREAS DO NOT ALLOW THIS WHEREUPON THE ROUTE SHALL BE AS CLOSE AS POSSIBLE TO THAT OF THE FORWARD TRIP AND AS PRESCRIBED BY THE RELEVANT LOCAL AUTHORITY.

21004R2207TM10049736 - DURBAN TO HLUHLUWE 12.20

FROM CRABBE STREET TAXI RANK, INTO OSBORNE STREET, INTO FIRST AVENUE / STAMFORDHILL ROAD INTO ARGYLE ROAD JOIN M4 PROCEED TO N2 AT BALLITO, INTO AND ALONG N2 TO R22 AT HLUHLUWE INTO MAIN ROAD HLULUWE, INTO HLULUWE TAXI RANK AND RETURN.

FROM HULLUWE TAXI RANK, INTO MAIN ROAD, INTO AND ALONG R22, INTO AND ALONG N2, JOIN M4 AT BALLITO; PROCEED ALONG M4 TO DURBAN, RIGHT INTO ARGYLE ROAD, LEFT INTO UMGENI ROAD, RIGHT INTO LEOPOLD STREET, RIGHT INTO WARWICK AVENUE, RIGHT INTO ALICE STREET, LEFT INTO ALBERT STREET, INTO UMGENI ROAD TO CRABBE STREET TAXI RANK

12.21 21004R2207W310049734 - DURBAN TO RICHARDS BAY

FROM CRABBE STREET TAXI RANK, INTO OSBORNE STREET, INTO FIRST AVENUE / STAMFORDHILL ROAD INTO ARGYLE ROAD JOIN M4 PROCEED TO N2 AT BALLITO, INTO AND ALONG N2 TO R34, INTO AND ALONG R34 (JOHN ROSS HIGHWAY), INTO AND ALONG BULLION ROAD, INTO KRUGER RAND ROAD TO RICHARDSBAY TAXI RANK AND RETURN.

FROM RICHARDSBAY TAXI RANK, INTO KRUGER RAND ROAD, INTO AND ALONG BULLION ROAD, ALONG R34 (JOHN ROSS HIGHWAY), INTO AND ALONG N2, JOIN M4 AT BALLITO, PROCEED ALONG M4 TO DURBAN, RIGHT INTO ARGYLE ROAD, LEFT INTO UMGENI ROAD, RIGHT INTO LEOPOLD STREET, RIGHT INTO WARWICK AVENUE, RIGHT INTO ALICE STREET, LEFT INTO ALBERT STREET, INTO UMGENI ROAD INTO CRABBE STREET TAXI



LGKZNG11-2023-JUN

**REGION: ALL** 

## 12.22

21004R2207XJ10049741 - DURBAN TO EMPANGENI FROM APPROVED TAXI RANK IN DURBAN TO APPROVED TAXI RANKS IN EMPANGENI DIRECT AND RETURN.

FROM CRABBE STREET TAXI RANK, INTO OSBORNE STREET, INTO FIRST AVENUE / STAMFORDHILL ROAD INTO ARGYLE ROAD JOIN M4 PROCEED TO N2 AT BALLITO, INTO AND ALONG N2 TO R66, INTO AND ALONG R66 BY PASSING GINGINDLOVU, INTO ALONG R102 TO EMPANGENI, LEFT INTO AND ALONG JOHN ROSS HIGHWAY TO EMPANGENI "A" TAXI RANK AND RETURN.

FROM EMPANGENI "A" TAXI RANK INTO AND ALONG JOHN ROSS HIGHWAY, RIGHT INTO R102, INTO AND ALONG R66 BY PASSING GINGINDLOVU, INTO AND ALONG N2, JOIN M4 AT BALLITO, PROCEED ALONG M4 TO DURBAN, RIGHT INTO ARGYLE ROAD, LEFT INTO UMGENI ROAD, RIGHT INTO LEOPOLD STREET, RIGHT INTO WARWICK AVENUE, RIGHT INTO ALICE STREET, LEFT INTO ALBERT STREET, INTO UMGENI ROAD TO CRABBE STREET TAXI

FROM CRABBE STREET TAXI RANK, INTO OSBORNE STREET, INTO FIRST AVENUE / STAMFORDHILL ROAD INTO ARGYLE ROAD JOIN M4 PROCEED TO N2 AT BALLITO, INTO AND ALONG N2 TO R66, INTO AND ALONG R66 BY PASSING GINGINDLOVU INTO AND ALONG R102, INTO AND ALONG TANNER ROAD (EMPANGENI RAIL), TO "B" RANK EMPANGENI RAIL AND RETURN.

## RETURN

FROM "B" RANK EMPANGENI RAIL INTO AND ALONG TANNER ROAD, INTO AND ALONG R102, INTO AND ALONG R66 BY PASSING GINGINDLOVU. INTO N2, JOIN M4 AT BALLITO, PROCEED ALONG M4 TO DURBAN, RIGHT INTO ARGYLE ROAD, INTO UMGENI ROAD, RIGHT INTO LEOPOLD STREET, RIGHT INTO WARWICK AVENUE, RIGHT INTO ALICE STREET, LEFT INTO ALBERT STREET, INTO UMGENI ROAD TO CRABBE STREET TAXI RANK.

### 12.23 21004B7100MF10049760 - DURBAN TO WELKOM.

ROUTE: FROM CARTWRIGHT FLATS TAXI RANK INTO AND ALONG UMGENI ROAD, RIGHT INTO AND ALONG LEOPOLD STREET INTO AND ALONG N3 TO HARRISMITH, INTO AND ALONG N5 VIA BETHLEHEM, SENEKAL, INTO AND ALONG R70 VIA VENTERSBERG, INTO AND ALONG R73 VIA VIRGINIA INTO AND ALONG POWER ROAD TO CONSTANTIA / MOTHUSI ROAD TO TAXI RANK IN WELKOM AND RETURN.

ROUTE: FROM WELKOM TAXI RANK INTO CONSTANTIA / MOTHUSI ROAD, INTO AND ALONG POWER ROAD, INTO AND ALONG R73 VIA VIRGINIA, INTO AND ALONG 870 VIA VENTERSBERG, INTO AND ALONG NS VIA SENEKAL AND BETHLEHEM, INTO HARRISMITH, INTO AND ALONG N3 TO DURBAN, INTO OLD DUTCH ROAD, ALICE STREET, LEFT INTO ALBERT STREET, INTO CARTWRIGHT FLATS TAXI RANK.

ALTERNATIVELY: VIA PINETOWN ON RETURN TRIPS TO DURBAN (DROP PASSENGERS ONLY)

FROM WELKOM...TO N3 INTO AND ALONG M13 TO PINETOWN INTO AND ALONG OLD MAIN ROAD RIGHT INTO CROMPTON STREET TO M13, JOIN N3 AT PARADISE VALLEY INTO AND ALONG N3 TO DURBAN INTO OLD DUTCH ROAD, ALICE STREET TO CARTWRIGHT FLATS TAXI RANK.

PASSENGERS TO BE PICKED UP IN PINETOWN

NB: RETURN JOURNEY
THE RETURN TRIP IS THE FORWARD TRIP IN REVERSE SAVE AND EXCEPT WHERE ONE WAY STREETS IN CITY AREAS DO NOT ALLOW THIS WHER EUPON THE ROUTE SHALL BE AS CLOSE AS POSSIBLE TO THAT OF THE FORWARD TRIP AND AS PRESCRIBED BY THE RELEVANT LOCAL AUTHORITY.

## 21004R7203CE10049759 - DURBAN TO QWA QWA 12.24

FROM APPROVED TAXI RANK IN DURBAN TO APPROVED TAXI RANK IN QWAQWA DIRECT AND RETURN FORWARD TRIP.

ROUTE: FROM CARTWRIGHT FLATS TAXI RANK INTO AND ALONG UMGENI ROAD, INTO AND ALONG LEOPOLD STREET, INTO AND ALONG N3 TO HARRISMITH FROM HARRISMITH ALONG R712, INTO AND ALONG R57 TO PHUTHADITJABA INTO AND ALONG MAMPOI STREET TO QWAQWA TAXI RANK AND RETURN

ERNATIVELY ...INTO AND ALONG N3 TO R74, INTO AND ALONG R74, TO R712, INTO AND ALONG R712, INTO AND ALONG R57 TO PHUTHADITJABA,

MAMPOI STREET TO QWAQWA TAXI RANK AND RETURN.

ROUTE: FROM QWAQWA TAXI RANK INTO AND ALONG MAMPOI STREET, INTO AND ALONG R57, INTO AND ALONG R712 TO HARRISMITH, INTO AND ALONG N3 TO DURBAN, INTO OLD DUTCH ROAD, ALICE STREET, LEFT INTO ALBERT STREET, INTO CARTWRIGHT FLATS TAXI RANK.

ALTERNATIVELY: VIA PINETOWN ON RETURN TRIPS TO DURBAN (DROP PASSENGERS ONLY).

FROM: QWAQWA TAXI RANK...TO N3 INTO AND ALONG M13 TO PINETOWN INTO AND ALONG OLD MAIN ROAD RIGHT INTO CROMPTON STREET TO M13, JOIN N3 AT PARADISE VALLEY INTO AND ALONG N3 TO DURBAN INTO OLD DUTCH ROAD, ALICE STREET LEFT INTO ALBERT STREET TO CARTWRIGHT FLATS TAXI RANK NO PASSENGERS TO BE PICKED UP IN PINETOWN.

# 12.25

2206LS2206YW10049731 - DURBAN TO MAHLABATHINI
FROM CRABBE STREET TAXI RANK, INTO OSBORNE STREET, INTO FIRST AVENUE / STAMFORDHILL ROAD INTO ARGYLE ROAD AND JOIN M4
PROCEED TO N2 AT BALLITO, INTO AND ALONG N2 TO R66, INTO AND ALONG R66 BY PASSING ESHOWE, INTO AND ALONG R34, RIGHT INTO AND
ALONG R66 TO ULUNDI, INTO PRINCESS MAGOGO STREET TO ULUNDI TAXI RANK AND RETURN.

FROM ULUNDI TAXI RANK INTO PRINCESS MGOGO STREET. INTO AND ALONG R66. INTO AND ALONG R34. INTO AND ALONG R66 BY PASSING ESHOWE, INTO AND ALONG N2, JOIN M4 AT BALLITO, PROCEED ALONG M4 TO DURBAN, RIGHT INTO ARGYLE ROAD, LEFT INTO UMGENI ROAD, RIGHT INTO LEOPOLD STREET, RIGHT INTO WARWICK AVENUE, RIGHT INTO ALICE STREET, LEFT INTO ALBERT STREET, INTO UMGENI ROAD TO CRABBE STREET TAXI RANK

## 2206LS22071P10053699 - DURBAN TO GINGINDLOVU 12.26

FROM APPROVED TAXI RANK IN DURBAN TO APPROVED TAXI RANK IN GINGINDLOVU DIRECT AND RETURN.

ROUTE: FROM CRABBE STREET TAXI RANK, INTO OSBORNE STREET, INTO FIRST AVENUE/STAMFORDHILL ROAD INTO ARGYLE ROAD JOIN M4 PROCEED TO N2 AT BALLITO, PROCEED ALONG THE N2 TO R258, INTO AND ALONG R258, INTO AND ALONG ROAD R102 TO MAIN STREET, GINGINDLOVU, CONTINUE ALONG MAIN STREET TO GINGINDLOVU TAXI RANK AND RETURN.

## RETURN TRIP

ROUTE: FROM GINGINDLOVU TAXI RANK INTO MAIN STREET, INTO AND ALONG R258, INTO N2, JOIN M4 AT BALLITO; PROCEED ALONG M4 TO DURBAN, RIGHT INTO ARGYLE ROAD, LEFT INTO UMGENI ROAD, RIGHT INTO LEOPOLD STREET, RIGHT INTO WARWICK AVENUE, RIGHT INTO ALICE STREET, LEFT INTO ALBERT STREET, INTO UMGENI ROAD TO CRABBE STREET TAXI RANK.



LGKZNG11-2023-JUN

**REGION: ALL** 

## 12.27

2206LS22071T10049748 - DURBAN TO ESHOWE FROM APPROVED TAXI RANK IN DURBAN TO APPROVED TAXI RANK IN ESHOWE DIRECT AND RETURN.

FROM CRABBE STREET TAXI RANK, LEFT INTO OSBORNE STREET INTO FIRST AVENUE / STAMFORDHILL ROAD INTO ARGYLE ROAD JOIN M4 PROCEED TO N2 AT BALLITO, CONTINUE ALONG N2 TO R66, INTO AND ALONG R66, TO ESHOWE, INTO AND ALONG JOHN ROSS HIGHWAY, INTO OSBORNE ROAD TO ESHOWE TAXI RANK AND RETURN.

FROM ESHOWE TAXI RANK INTO OSBORNE ROAD, INTO AND ALONG JOHN ROSS HIGHWAY, INTO AND ALONG R66, INTO AND ALONG N2, JOIN M4 AT BALLITO, PROCEED ALONG M4 TO DURBAN, RIGHT INTO ARGYLE ROAD, LEFT INTO UMGENI ROAD, RIGHT INTO LEOPOLD STREET, RIGHT INTO WARWICK AVENUE, RIGHT INTO ALICE STREET, LEFT INTO ALBERT STREET, UMGENI ROAD TO CRABBE STREET TAXI RANK.

### 12.28 KZPRERC2728038 - DURBAN TO STANDERTON.

FROM OSBORNE ROAD TAXI RANK, LEFT TO FIRST AVENUE, BECOMES EPSOM ROAD, WHICH BECOMES INGUCE, RIGHT DAVID WEBSTER (LEOPOLD STREET), INTO N3, PASS MOOI RIVER OFF RAMP AND TURN RIGHT TO R113, PASS COLENSO, PASS ROOSBOM OFF RAMP AND TURN RIGHT TO R11, INTO LYELL STREET, LYELL STREET BECOMES N11, PASS NEWCASTLE, LEFT TO ADELADE TAMBO STREET, PASS VOLKSRUST, RIGHT TO GOVAN MBEKLDRIVE, INTO R23 PASS PERDEKOP, R23 BECOMES R546, RIGHT TO VRY STREET, RIGHT TO BURGER STREET INTO BURGER STREET INTO BURGER STREET INTO BURGER STREET TAXI RANK.

## RETURN ROUTE.

FROM STANDERTON TAXI RANK IN BURGER STREET, INTO MONANI MASIYELA STREET, LEFT TO VRY STREET, LEFT TO R23, RIGHT TO ADELADE TAMBO STREET, LEFT TO N11 OFF RAMP AND TURN LEFT TO R103, PASS ROOSBOM AND COLENSO OFF RAMP AND LEFT TO N3, PASS ALL PLACES MENTIONED BEFORE ON N3, LEFT TO OLD DUTCH ROAD, INTO JOHANNES NKOSI (ALICE STREET), LEFT TO INGCUCE (ALBERT STREET), INTO UMNGENI ROAD, LEFT TO CRABBE STREET TAXI RANK.

### 12.29 KZPRERC2728283 - DURBAN TO WITBANK.

FROM OSBORNE ROAD TAXI RANK, LEFT TO FIRST AVENUE, BECOMES EPSOM ROAD, WHICH BECOMES INGUCE, RIGHT DAVID WEBSTER (LEOPOLD STREET, INTO N3, PASS MOOI RIVER OFF RAMP AND TURN RIGHT TO R103, PASS COLENSO, PASS ROOSBOM OFF RAMP AND TURN RIGHT TO N11, INTO LYELL STREET, LYELL STREET BECOMING N11, PASS LADYSMITH, PASS NEWCASTLE, PASS CHARLESTOWN, PASS VOLKSRUST, PASS AMERSFORT, PASS ERMELO, PASS HENDRINA, LEFT TO R38, RIGHT TO R542, RIGHT TO R544, RIGHT TO BEAUTY AVENUE, TO DUVAN TAXI RANK IN WITBANK.

## RETURN ROUTE.

FROM DUVAN TAXI RANK IN WITBANK, LEFT TO BEAUTY STREET, LEFT TO R544, RIGHT TO M35, LEFT TO N17, RIGHT TO M35, INTO N11 OFF RAMP AND LEFT TO R103, PASS ROOSBOM AND COLENSO OFF RAMP AND LEFT TO N3, LEFT TO OLD DUTCH ROAD, INTO JOHANNES NKOSI (ALICE STREET), LEFT TO INGCUCE (ALBERT STREET), INTO UMNGENI ROAD, LEFT TO CRABBE STREET TAXI RANK.

### 12.30 KZPRERC2728577 - DURBAN TO VEREENIGING

FROM OSBORNE ROAD TAXI RANK, LEFT TO FIRST AVENUE, BECOMES EPSOM ROAD, WHICH BECOMES INGUCE, RIGHT DAVID WEBSTER (LEOPOLD STREET), INTO N3, PASS PIETERMARITZBURG, PASS MOOI RIVER, PASS HARRISMITH, PASS WARDEN, LEFT TO R54, LEFT TO R42, RIGHT TO GENERAL HERTZOG STREET, LEFT TO UNION STREET, TO VEREENIGING TAXI RANK (RS022) AND RETURN ON THE SAME ROUTE.

FROM VEREENIGING TAXI RANK (RS022), RIGHT TO GENERAL HERTZOG, RIGHT R54, TO N3, PASS ALL ABOVE MENTIONED PLACES THAT ARE ON THE N3 AND THEN LEFT TO OLD DUTCH ROAD, INTO JOHANNES NKOSI (ALICE STREET), LEFT TO INGUCE (ALBERT STREET), INTO UMGENI ROAD, LEFT TO CRABBE STREET TAXI RANK.



LGKZNG11-2023-JUN

**REGION: ALL** 

|      | Province of Kwazulu-Natal   |   |  |  |  |
|------|---|---|--|--|--|
| 1)   | Application Number: APP0156935  | 2)  | Gazette Number: LGKZNG11-2023-JUN  |  |  |
| 3)   | Applicant: BA GASELA ID NO. 6607085415087 Association: UMHLANGA ROCKS DURBAN NORTH TAXI ASSOCIATION   | 4)  | Applicant Address:<br>35 STEVEN PARK<br>39 SOUTH BEACH ROAD<br>DURBAN NORTH<br>DURBAN  |  |  |
| 5)   | Existing Licence Holder: NOT APPLICABLE ID NO. NOT APPLICABLE   | 6)  | 4001 Existing Licence Holder Address: NOT APPLICABLE   |  |  |
| 7)   | Type of application: NEW OPERATING LICENCE  | 8)  | Operating Licence Number: LGKZN1403000940  |  |  |
| 9)   | Vehicle Type: MINIBUS TAXI  | 10)   | 1 X 9-16 (SEATED) + 0 (STANDING)   |  |  |
| 11)  | Region: GREATER NORTH   |   |  |  |  |
| 12.1 | 2206U82206LS00054238 - CENTENARY ROAD TO UMHLANGA ROCKS FROM TAXI RANK ON MARKET ROAD, LEFT INTO ALICE STREET, INTO OLD FORT ROAD, LEFT INTO NMR AVENUE, LEFT INTO STANGER STREET INTO M4, INTO NORTHWAY, RIGHT INTO BEACHWAY, LEFT INTO KENSINGTON DRIVE, INTO NEWPORT AVENUE, INTO WILLIAM CAMPBELL DRIVE, LEFT INTO ADDISON DRIVE, AND CONTINUE TO UMHLANGA ROCKS DRIVE. RETURN ALONG ADDISON DRIVE, RIGHT INTO WILLIAM CAMPBELL DRIVE, INTO NEWPORT AVENUE, INTO KENSINGTON DRIVE, RIGHT INTO MARGARET MAYTOM AVENUE AND PROCEED TO UMHLANGA ROCKS DRIVE AND RETURN TO APPROVED RANK. |   |  |  |  |
| 12.2 | 2206LS2206LS00054240 - REDHILL TO LA LUCIA<br>FROM AN APPROVED TAXI RANK ON BLACKBURN ROAD (RED HILL) ,<br>KENSINGTON DRIVE, INTO NEWPORT AVENUE, RIGHT INTO AUBREY<br>ARMSTRONG AVENUE, AND PROCEED TO LA-LUCIA RANK, OPPOSIT<br>IN WILLIAM CAMPBELL DRIVE, LEFT INTO ADDISON DRIVE LEFT INTO<br>WALNUT ROAD, RIGHT INTO MANSFIELD ROAD, RIGHT INTO MARKE  | ' DRIVE , LEFT I<br>E LA-LUCIA MA<br>D UMHLANGA R | INTO DAVID AVENUE , LEFT INTO BREAMER AVENUE , RIGHT INTO<br>LLL FROM LA-LUCIA TAXI RANK INTO ARMSTRONG AVENUE RIGHT<br>IOCKS DRIVE, LEFT INTO NORTHWAY, INTO N.M.R AVENUE ,INTO |  |  |
| 12.3 | 2206LS2206LS00054243 - 3. UMHLANGA ROCKS TO DURBAN CBD.   |   |  |  |  |
|      | INTO TANAGER RIGHT INTO LAGOON DRIVE, RIGHT INTO LIGHTHOU PROCEED TO LA-LUCIA TAXI RANK, FROM LA LUCIA TAXI RANK INTO AVENUE, INTO KENSINGTON DRIVE, RIGHT INTO BEACH WAY, LEF ORDINANCE ROAD, INTO LEOPOLD STREET, RIGHT INTO WARWICK ROAD AND RETURN ALONG THE SAME ROUTE.  | ARMSTRONG A                                       | AVENUE , LEFT INTO WILLIAM CAMPBELL DRIVE , INTO NEWPORT WAY , INTO N.M.R AVENUE , INTO WALNUT ROAD , RIGHT INTO   |  |  |
| 12.4 | 2206LS2206LS00054244 - 4. UMHLANGA VIA LA LUCIA TO DURBAN CBD.  |   |  |  |  |
|      | INTO TANAGER WAY, RIGHT INTO LAGOON DRIVE, RIGHT INTO LIGH DRIVE, LEFT INTO WILLIAM CAMPBELL DRIVE, RIGHT INTO ARMSTRO AVENUE AND PROCEED TO LA LUCIA TAXI RANK, BACK INTO ARMSTRIGHT INTO AUBREY DRIVE, LEFT INTO NEWPORT AVENUE, INTO K BLACKBURN ROAD, AND LEFT INTO NORTHCOAST ROAD INTO UMGI PROCEED TO THE RANK IN CENTENARY ROAD.  | ONG AVENUE A<br>FONG AVENUE ,<br>ENSINGTON DF     | IND PROCEED TO LA LUCIA TAXI RANK , BACK INTO ARMSTRONG<br>, LEFT INTO BREAMAR AVENUE , RIGHT INTO DAVID AVENUE,<br>RIVE, RIGHT INTO BEACHWAY , RIGHT INTO NORTHWAY , INTO       |  |  |
| 12.5 | 2206LS2206LS00054245 - 5. UMHLANGA VIA REDHILL TO DURBAN CBD.   |   |  |  |  |
|      | FROM: TANAGER WAY TO AN APPROVED TAXI RANK IN DURBAN INT<br>NEWLANDS DRIVE, RIGHT INTO PARK DRIVE, LEFT INTO PROTLAND<br>DRIVE, INTO UMHLANGA ROCKS DRIVE, RIGHT INTO NORTHWAY, I<br>RIGHT INTO LEOPOLD STREET, RIGHT INTO WARWICK AVENUE, INT<br>CENTENARY ROAD.   | DRIVE , INTO H<br>NTO BLACK BU                    | HERALD, LEFT INTÓ CAMPBELL DRIVE, RIGHT INTO HERRWOOD<br>IRN ROAD, LEFT INTO NORTH COAST ROAD, INTO UMGENI ROAD,   |  |  |
| 12.6 | 2206LS2206LS00054247 - 6. UMHLANGA VIA SOLDIERS WAY TO CENT   | TENARY ROAD                                       |  |  |  |
| 1    | 1   |   |  |  |  |

FROM TANAGER WAY TO AN APPROVED TAXI RANK IN DURBAN, INTO TANAGER WAY, RIGHT INTO LAGOON DRIVE, RIGHT INTO LIGHTHOUSE ROADS, LEFT INTO THE M4, ALONG THE M4, INTO STANGER STREET, RIGHT INTO ORDANANCE ROAD, INTO LEOPOLD STEET, RIGHT INTO WARWICK AVENUE, INTO CENTENARY ROAD, TURN RIGHT AND PROCEED TO THE RANK ON CENTENARY ROAD.

2)

4)

6)

8)

10)



# GAZETTE

LGKZNG11-2023-JUN

**REGION: ALL** 

Gazette Number: LGKZNG11-2023-JUN

**Existing Licence Holder Address:** NOT APPLICABLE

1 X 15 (SEATED) + 0 (STANDING)

**Operating Licence Number: NOTAVAILABLE** 

Applicant Address:

32 UMNGENI ROAD UMNGENI CENTRE **KWA-ZULU NATAL** 

4001

Application Number: APP0156964 1)

3) Applicant: M KHOZA

ID NO. 5901105720084

Association: DURBAN LONG DISTANCE TAXI ASSOCIATION

Existing Licence Holder: NOT APPLICABLE ID NO. NOT APPLICABLE 5)

Type of application: NEW OPERATING LICENCE 7)

Vehicle Type: MINIBUS 9)

12.1

Region: DURBAN CENTRAL 11)

21004R11008Z10049758 - DURBAN TO JOHANNESBURG

FROM APPROVED TAXI RANK IN DURBAN TO WANDERERS STREET, JOHANNESBURG TO PARK CITY TAXI RANK NO. 2 DIRECT AND RETURN.

ROUTE: FROM CRABBE STREET / OSBORNE STREET TAXI RANK INTO FIRST AVENUE, EPSOME ROAD, UMGENI ROAD, LEOPOLD STREET, INTO AND ALONG N3 BY PASSING PIETERMARTIZBURG, HARRISMITH TO M2 WEST JOHANNESBURG, INTO AND ALONG HARROW ROAD, ANDERSON STREET, TROY STREET, PLAIN STREET, WANDERERS STREET, TO WANDERERS STREET TAXI RANK JOHANNESBURG AND RETURN.

RETURN TRIP

ROUTE: FROM WANDERERS STREET TAXI RANK INTO PLAIN STREET, TROY STREET, ANDERSON STREET, INTO AND ALONG HARROW ROAD, INTO AND ALONG M2 EAST, INTO AND ALONG M3 PASSING HARRISMITH, AND PIETERMARITZBURG TO DURBAN, INTO OLD DUTCH ROAD, ALICE STREET, LEFT INTO ALBERT STREET, UMGENI ROAD INTO CRABBE STREET / OSBORNE STREET TAXI RANK.

21004R21004R00049732 - DURBAN TO KRANSKOP 12.2

FROM CARTWRIGHT FLATS TAXI RANK, INTO UMGENI ROAD TURN INTO ARGYLE ROAD AND JOIN M4 PROCEED TO N2 AT BALLITO, PROCEED ALONG N2 INTO AND ALONG R74 BY PASSING STANGER TO KRANSKOP, RIGHT INTO MAIN ROAD KRANSKOP TO KRANSKOP TAXI RANK AND RETURN.

FROM KRANSKOP TAXI RANK, INTO MAIN ROAD, INTO AND ALONG R74 BY PASSING STANGER, INTO AND ALONG N2, JOIN M4 AT BALLITO, PROCEED ALONG M4 TO DURBAN, RIGHT INTO ARGYLE ROAD, LEFT INTO UMGENI ROAD, RIGHT INTO LEOPOLD STREET, RIGHT INTO WARWICK AVENUE, RIGHT INTO ALICE STREET, LEFT INTO ALBERT STREET TO CARTWRIGHT FLATS TAXI RANK.

12.3

21004R21004R00049746 - DURBAN TO MANGUZA FROM APPROVED TAXI RANKS IN DURBAN TO APPROVED TAXI RANKS IN MANGUZA DIRECT AND RETURN.

FROM CARTWRIGHT FLATS TAXI RANK INTO UMGENI ROAD TURN INTO ARGYLE ROAD AND JOIN M4 PROCEED TO N2 AT BALLITO, INTO AND ALONG N2, INTO AND ALONG R38, INTO AND ALONG R38 BY PASSING JOZINI INTO AND ALONG R22 TO KWANGWANASE, INTO MAIN ROAD KWANGWANASE TO KWANGWANSE TAXI RANK AND RETURN.

RETURN

FROM KWANGWANASE TAXI RANK INTO MAIN ROAD, INTO AND ALONG R22, INTO AND ALONG R38 PASSING JOZINI, INTO AND ALONG N2, JOIN M4 AT BALLITO, PROCEED ALONG M4 TO DURBAN, RIGHT INTO ARGYLE STREET, LEFT INTO UMGENI ROAD, RIGHT INTO LEOPOLD STREET, RIGHT INTO WARWICK AVENUE, RIGHT INTO ALICE STREET, LEFT INTO ALBERT STREET, TO CARTWRIGHT FLATS TAXI RANK.

12.4

21004R21004R00049751 - DURBAN TO PONGOLA APPROVED TAXI RANKS IN DURBAN TO APPROVED TAXI RANKS IN PONGOLA DIRECT AND RETURN.

FROM CARTWRIGHT FLATS TAXI RANK, INTO UMGENI ROAD, INTO ARGYLE ROAD JOIN M4 PROCEED TO N2 AT BALLITO, INTO AND ALONG N2 TO PONGOLA, TURNING INTO PONGOLA TAXI RANK AND RETURN.

FROM PONGOLA TAXI RANK, INTO AND ALONG N2, JOIN M4 AT BALLITO, PROCEED ALONG M4 TO DURBAN, RIGHT INTO ARGYLE ROAD, LEFT INTO UMGENI ROAD, RIGHT INTO LEOPOLD STREET, RIGHT INTO WARWICK AVENUE, RIGHT INTO ALICE STREET LEFT INTO ALBERT STREET, INTO CARTWRIGHT FLATS TAXI RANK.

12.5

21004R21004R00049757 - DURBAN TO FICKSBURG FROM APPROVED TAXI RANK IN DURBAN TO APPROVED TAXI RANK IN FICKSBURG DIRECT AND RETURN FORWARD TRIP

ROUTE: FROM CARTWRIGHT FLATS TAXI RANK INTO AND ALONG UMGENI ROAD RIGHT INTO AND ALONG LEOPOLD STREET INTO AND ALONG N3 TO HARRISMITH INTO AND ALONG R712, INTO AND ALONG R711 VIA FOURIESBERG, INTO AND ALONG R26 TO FICKSBURG, INTO MC CABE STREET, INTO AND ALONG TOORN STREET TO TAXI RANK IN FICKSBURG AND RETURN.

ROUTE: FROM FICKSBURG TAXI RANK INTO AND ALONG TOORN STREET, INTO MCCABE STREET INTO AND ALONG R26, INTO AND ALONG R711 VIA FICKSBURG, INTO AND ALONG R712 TO HARRISMITH INTO AND ALONG N3 TO DURBAN, INTO OLD DUTCH ROAD, ALICE STREET, LEFT INTO ALBERT STREET, INTO CARTWRIGHT FLATS TAXI RANK.

ALTERNATIVELY: VIA PINETOWN ON RETURN TRIPS TO DURBAN (DROP PASSENGERS ONLY): FROM FICKSBURG TAXI RANK...TO N3 INTO AND ALONG M13 TO PINETOWN INTO AND ALONG OLD MAIN ROAD RIGHT INTO CROMPTON STREET TO M13, JOIN N3 AT PARADISE VALLEY INTO AND ALONG N3 TO DURBAN, INTO OLD DUTCH ROAD, ALICE STREET LEFT INTO ALBERT STREET TO CARTWRIGHT FLATS TAXI RANK.

NO PASSENGERS TO BE PICKED UP IN PINETOWN

21004R21004R00049761 - CHARTER SERVICE 12.6

DURBAN TO POINTS WITHIN THE PROVINCE OF KZN ONLY. NO PICKING UP OR SETTING DOWN OF PASSENGERS EN ROUTE.

12.7

21004R21007X10049753 - DURBAN TO HLABISA FROM CRABBE STREET TAXI RANK LEFT INTO OSBORNE STREET, INTO FIRST AVENUE / STAMFORDHILL ROAD INTO ARGYLE ROAD JOIN M4 PROCEED TO N2 AT BALLITO, INTO AND ALONG N2 TO R618 AT MTUBATUBA, INTO AND ALONG R618 TO TAXI RANK AT HLABISA AND RETURN.

FROM HLABISA TAXI RANK INTO AND ALONG R618, INTO AND ALONG N2, JOIN M4 AT BALLITO, PROCEED ALONG M4 TO DURBAN, RIGHT INTO ARGYLE ROAD, LEFT INTO UMGENI ROAD, RIGHT INTO LEOPOLD STREET, RIGHT INTO WARWICK AVENUE, RIGHT INTO ALICE STREET, LEFT INTO ALBERT STREET, UMGENI ROAD TO CRABBE STREET TAXI RANK.



LGKZNG11-2023-JUN

**REGION: ALL** 

12.8 21004R2100BF10049739 - DURBAN TO LADYSMITH/ EMNAMBITHI

> FROM CRABBE STREET TAXI RANK, INTO OSBORNE STREET INTO FIRST AVENUE, JOIN EPSOME ROAD, UMGENI ROAD INTO LEOPOLD STREET, JOIN N3 AND PROCEED ALONG N3, FROM N3 ONTO R103 AT COLENSO JOIN N11 INTO LADYSMITH AND TURN AT QUEEN STREET TO LADYSMITH TAXI RANK AND RETURN

FROM LADYSMITH TAXI RANK INTO QUEEN STREET, INTO N11, INTO AND ALONG R103, JOIN N3 AT COLENSO, INTO AND ALONG N3 TO DURBAN, INTO OLD DUTCH ROAD, ALICE STREET, LEFT INTO ALBERT STREET, UMGENI ROAD TO CRABBE STREET TAXI RANK

21004R2100CQ10049742 - DURBAN TO MANDENI FROM APPROVED TAXI RANK IN DURBAN TO APPROVED TAXI RANK IN MANDINI DIRECT AND RETURN

FORWARD TRIP.

ROUTE: FROM CARTWRIGHT FLATS TAXI RANK INTO UMGENI ROAD TURN INTO ARGYLE ROAD AND JOIN M4 PROCEED TO N2 AT BALLITO, INTO AND ALONG N2 UNTIL R245, INTO AND ALONG R245 VIA DARNALL TO R102, INTO AND ALONG R102 TO R258 INTO MANDINI, INTO AND ALONG MAIN ROAD MANDINI TO AMATIKULU RANKING AT THE MANDINI TAXI RANK AND RETURN.

RETURN TRIP

ROUTE: FROM MANDINI TAXI RANK INTO AND ALONG MAIN ROAD FROM AMATIKULU, INTO R258, INTO AND ALONG R102 VIA DARNALL INTO AND ALONG R245, INTO N2, JOIN M4 AT BALLITO, PROCEED ALONG M4 TO DURBAN, RIGHT INTO ARGYLE ROAD, LEFT INTO UMGENI ROAD, RIGHT INTO LEOPOLD STREET, RIGHT INTO WARWICK AVENUE, RIGHT INTO ALICE STREET, LEFT INTO ALBERT STREET TO CARTWRIGHT FLATS TAXI RANK.

12.10 21004R2100F510049737 - DURBAN TO NEWCASTLE

FROM CRABBE STREET TAXI RANK, INTO OSBORNE STREET, INTO FIRST AVENUE INTO EPSOME ROAD AND TURN INTO LEOPOLD STREET, INTO AND ALONG N3 AND PROCEED TO R103 AT COLENSO INTO AND ALONG R103, INTO AND ALONG N11 TO NEWCASTLE, TURN INTO ALLEN STREET, INTO KIRKLAND STREET, VOORTREKKER STREET TO NEWCASTLE TAXI RANK AND RETURN.

RETURN

FROM NEWCASTLE TAXI RANK INTO VOORTREKKER STREET, INTO KIRKLAND STREET, INTO ALLEN STREET, INTO AND ALONG N11, INTO AND ALONG R103, JOIN N3 AT COLENSO, INTO AND ALONG N3 TO DURBAN, INTO OLD DUTCH ROAD, ALICE STREET

21004R22027Q10049750 - DURBAN TO STANGER 12.11

FROM APPROVED TAXI RANK IN DURBAN TO APPROVED TAXI RANK IN STANGER DIRECT AND RE TURN

ROUTE: FROM CARTWRIGHT FLATS TAXI RANK INTO UMGENI ROAD TURN INTO ARGYLE ROAD AND JOIN M4, INTO AND ALONG M4, INTO R214 VIA UMHLALI, JOIN R102 VIA SHAKASKRAAL TURN INTO CHIEF ALBERT LUTHULI STREET INTO BALCOMBE ROAD TO KWA DUKUZA/STANGER TAXI RANK AND RETURN.

ROUTE: FROM KWADUKUZA / STANGER TAXI RANK INTO BALCOMBE ROAD, INTO CHIEF ALBERT LUTHULI STREET, JOIN THE R102 VIA SHAKASKRAAL, INTO R214 VIA UMHLALI , INTO AND ALONG M4 TO DURBAN, INTO ARGYLE ROAD, LEFT INTO UMGENI ROAD, RIGHT INTO LEOPOLD STREET, RIGHT INTO WARWICK AVENUE, RIGHT INTO ALICE STREET LEFT INTO ALBERT STREET, INTO CARTWRIGHT FLATS TAXI RANK.

21004R2206LS00049749 - DURBAN TO MKUZE

FROM APPROVED TAXI RANK IN DURBAN TO APPROVED TAXI RANK IN MKUZE DIRECT AND RETURN.

FROM CARTWRIGHT FLATS TAXI RANK INTO UMGENI ROAD TURN INTO ARGYLE ROAD AND JOIN M4 PROCEED TO N2 AT BALLITO, INTO AND ALONG N2 RIGHT INTO MKUZE MAIN ROAD, INTO EAGLE AVENUE TO MKUZE TAXI RANK AND RETURN.

FROM MKUZE TAXI RANK INTO EAGLE AVENUE, INTO MAIN ROAD, INTO AND ALONG N2, JOIN M4 AT BALLITO, PROCEED ALONG M4 TO DURBAN, RIGHT INTO ARGYLE ROAD, LEFT INTO UMGENI ROAD, RIGHT INTO LEOPOLD STREET, RIGHT INTO WARWICK AVENUE, RIGHT INTO ALICE STREET, LEFT INTO ALBERT STREET TO CARTWRIGHT FLATS TAXI RANK.

21004R2206Y410049743 - DURBAN TO MELMOTH FROM APPROVED TAXI RANKS IN DURBAN TO APPROVED TAXI RANK IN MELMOTH DIRECT AND RETURN.

FROM CRABBE STREET TAXI RANK, LEFT INTO OSBORNE, INTO FIRST AVENUE / STAMFORDHILL ROAD INTO ARGYLE ROAD JOIN M4 PROCEED TO N2 AT BALLITO, INTO AND ALONG N2 TO R66, INTO AND ALONG R66 TO MELMOTH, INTO AND VICTORIA STREET TO MELMOTH TAXI RANK AND RETURN.

FROM MELMOTH TAXI RANK INTO VICTORIA STREET, INTO AND ALONG R66, INTO AND ALONG N2, JOIN M4 AT BALLITO; PROCEED ALONG M4 TO DURBAN, RIGHT INTO ARGYLE ROAD, LEFT INTO UMGENI ROAD, RIGHT INTO LEOPOLD STREET, RIGHT IN TO WARWICK AVENUE, RIGHT INTO ALICE STREET, LEFT INTO ALBERT STREET, INTO UMGENI ROAD TO CRABBE STREET TAXI RANK.

12 14 21004R22071P10049740 - DURBAN TO GINGINDLOVU

FROM APPROVED TAXI RANK IN DURBAN TO APPROVED TAXI RANK IN GINGINDLOVU DIRECT AND RETURN

FORWARD TRIP ROUTE: FROM CRABBE STREET TAXI RANK, INTO OSBORNE STREET, INTO FIRST AVENUE / STAMFORDHILL ROAD INTO ARGYLE ROAD JOIN M4 PROCEED TO N2 AT BALLITO, PROCEED ALONG THE N2 TO R258, INTO AND ALONG R258, INTO AND ALONG ROAD R102 TO MAIN STREET, GINGINDLOVU, CONTINUE ALONG MAIN STREET TO GINGINDLOVU TAXI RANK AND RETURN.

RETURN TRIP ROUTE: FROM GINGINDLOVU TAXI RANK INTO MAIN STREET, INTO AND ALONG R102, INTO AND ALONG R258, INTO N2, JOIN M4 AT BALLITO, PROCEED ALONG M4 TO DURBAN, RIGHT INTO ARGYLE ROAD, LEFT INTO UMGENI ROAD, RIGHT INTO LEOPOLD STREET, RIGHT INTO WARWICK AVENUE, RIGHT INTO ALICE STREET, LEFT INTO ALBERT STREET, INTO UMGENI ROAD TO CRABBE STREET TAXI RANK.



LGKZNG11-2023-JUN

**REGION: ALL** 

12.15

21004R22074410049747 - DURBAN TO MTUBATUBA FROM APPROVED TAXI RANK IN DURBAN TO APPROVED TAXI RANK IN MTUBATUBA DIRECT AND RETURN FORWARD TRIP.

ROUTE: FROM CRABBE STREET TAXI RANK, LEFT INTO OSBORNE STREET INTO FIRST AVENUE / STAMFORDHILL ROAD INTO ARGYLE ROAD JOIN M4 PROCEED TO N2 AT BALLITO, INTO AND ALONG N2 TO BHOBOZA ROAD (MTUBATUBA) INTO AND ALONG BHOBOZA ROAD, INTO AND ALONG RIVERVIEW ROAD, INTO AND ALONG JOHN ROSS ROAD, INTO AND ALONG NYATHI RÓAD TO MTUBATUBA TAXI RANK AND RETURN.

ROUTE: FROM MTUBATUBA TAXI RANK, INTO AND ALONG NYATHI ROAD, INTO AND ALONG JOHN ROSS ROAD, INTO AND ALONG RIVERVIEW ROAD, INTO AND ALONG BHOBOZA ROAD, INTO AND ALONG N2, JOIN M4 AT BALLITO, PROCEED ALONG M4 TO DURBAN, RIGHT INTO ARGYLE ROAD, LEFT INTO UMGENI ROAD, RIGHT INTO LEOPOLD STREET, RIGHT INTO WARWICK AVENUE, RIGHT INTO ALICE STREET, LEFT INTO ALBERT STREET, UMGENI ROAD TO CRABBE STREET TAXI RANK

21004B22076I10049752 - DURBAN TO NONGOMA 12.16

FROM APPROVED TAXI RANK IN DURBAN TO APPROVED TAXI RANK IN NONGOMA

FORWARD TRIP

ROUTE: FROM CRABBE STREET TAXI RANK LEFT INTO OSBORNE STREET, INTO FIRST AVENUE / STAMFORDHILL ROAD INTO ARGYLE ROAD AND JOIN M4 PROCEED TO N2 AT BALLITO, INTO AND ALONG N2 TO R66, INTO AND ALONG R66 BY PASSING ESHOWE, INTO AND ALONG R34, TURN TO R66 TO NONGOMA BY PASSING ULUNDI TO NONGOMA TAXI RANK AND RETURN.

ROUTE: FROM NONGOMA TAXI RANK, TURN INTO R66 BY PASSING ULUNDI, INTO AND ALONG R34, INTO AND ALONG R66 BY PASSING ESHOWE, INTO AND ALONG N2, JOIN M4 AT BALLITO, PROCEED ALONG M4 TO DURBAN, RIGHT INTO ARGYLE ROAD, LEFT INTO UMGENI ROAD, RIGHT INTO LEOPOLD STREET, RIGHT INTO WARWICK AVENUE, RIGHT INTO ALICE STREET, LEFT INTO ALBERT STREET, UMGENI ROAD, TO CRABBE STREET TAXI RANK.

21004B2207BP10049733 - DURBAN TO DUNDEE 12.17

> FROM CRABBE STREET TAXI RANK, INTO OSBORNE STREET, INTO FIRST AVENUE JOIN EPSOME ROAD, UMGENI ROAD INTO LEOPOLD STREET JOIN N3 AND PROCEED ALONG N3 TO R103 AT COLENSO, ALONG R103, JOIN N11 PROCEED TO R692 TO DUNDEE INTO AND ALONG R68, INTO DUNDEE AND TURN TO VICTORIA STREET TAXI RANK IN DUNDEE AND RETURN.

FROM VICTORIA STREET TAXI RANK INTO AND ALONG R68, INTO AND ALONG R692, INTO AND ALONG N11, INTO AND ALONG R103, JOIN N3 AT COLENSO, INTO AND ALONG N3 TO DURBAN, OLD DUTCH ROAD, ALICE STREET, LEFT INTO ALBERT STREET, UMGENI ROAD TO CRABBE STREET

12.18 21004R2207FP10049745 - DURBAN TO BABANANGO

FROM APPROVED TAXI RANK IN DURBAN TO APPROVED TAXI RANK IN BABANANGO DIRECT AND RETURN.

FROM CARTWRIGHT FLATS TAXI RANK INTO UMGENI ROAD TURN INTO ARGYLE ROAD AND JOIN M4 PROCEED TO N2 AT BALLITO, INTO AND ALONG THE N2 TO R66, INTO AND ALONG R66, LEFT INTO AND ALONG R68 TO TAXI RANK AT BABANANGO AND RETURN.

RETURN TRIP

FROM BABANANGO TAXI RANK INTO AND ALONG R68, INTO AND ALONG R66, INTO N2, JOIN M4 AT BALLITO; PROCEED ALONG M4 TO DURBAN, RIGHT INTO ARGYLE ROAD, LEFT INTO UMGENI ROAD, RIGHT INTO LEOPOLD STREET, RIGHT INTO WARWICK AVENUE, RIGHT INTO ALICE STREET, LEFT INTO ALBERT STREET, TO CARTWRIGHT FLATS TAXI RANK.

21004R2207J510049756 - DURBAN TO VRYHEID 12.19

FROM APPROVED TAXI RANK IN DURBAN TO APPROVED TAXI RANK IN VRYHEID DIRECT AND RETURN FORWARD TRIF

BOUTE: FROM CRABBE STREET TAXI RANK LEFT INTO OSBORNE STREET. INTO FIRST AVENUE. STAMFORDHILL ROAD JOIN M4 PROCEED TO N2 AT BALLITO INTO AND ALONG N2, TO R66 VIA GINGINDLOVU INTO AND ALONG R34 VIA MELMOTH AND CONTINUE TO VRYHEID EAST ON R34 JOIN STRETCH STREET AND TURN AT BOCRET STREET TO VRYHEID TAXI RANK AND RETURN.

ROUTE: FROM VRYHEID TAXI RANK INTO BOCRET STREET, INTO STRETCH STREET, INTO R34 WEST, INTO AND ALONG R34 VIA MELMOTH, INTO AND ALONG R66 VIA GINGINDLOVU, INTO AND ALONG N2, JOIN M4 AT BALLITO, PROCEED ALONG M4 TO DURBAN, RIGHT INTO ARGYLE ROAD, LEFT INTO UMGENI ROAD, RIGHT INTO LEOPOLD STREET, RIGHT INTO WARWICK AVENUE, RIGHT INTO ALICE STREET, LEFT INTO ALBERT STREET, UMGENI ROAD TO CRABBE STREET TAXI RANK.

NB: RETURN JOURNEY

THE RETURN TRIP IS THE FORWARD TRIP IN REVERSE SAVE AND EXCEPT WHERE ONE WAY STREETS IN CITY AREAS DO NOT ALLOW THIS WHEREUPON THE ROUTE SHALL BE AS CLOSE AS POSSIBLE TO THAT OF THE FORWARD TRIP AND AS PRESCRIBED BY THE RELEVANT LOCAL AUTHORITY.

21004R2207TM10049736 - DURBAN TO HLUHLUWE 12.20

FROM CRABBE STREET TAXI RANK, INTO OSBORNE STREET, INTO FIRST AVENUE / STAMFORDHILL ROAD INTO ARGYLE ROAD JOIN M4 PROCEED TO N2 AT BALLITO, INTO AND ALONG N2 TO R22 AT HLUHLUWE INTO MAIN ROAD HLULUWE, INTO HLULUWE TAXI RANK AND RETURN.

FROM HULLUWE TAXI RANK, INTO MAIN ROAD, INTO AND ALONG R22, INTO AND ALONG N2, JOIN M4 AT BALLITO; PROCEED ALONG M4 TO DURBAN, RIGHT INTO ARGYLE ROAD, LEFT INTO UMGENI ROAD, RIGHT INTO LEOPOLD STREET, RIGHT INTO WARWICK AVENUE, RIGHT INTO ALICE STREET, LEFT INTO ALBERT STREET, INTO UMGENI ROAD TO CRABBE STREET TAXI RANK

12.21 21004R2207W310049734 - DURBAN TO RICHARDS BAY

FROM CRABBE STREET TAXI RANK, INTO OSBORNE STREET, INTO FIRST AVENUE / STAMFORDHILL ROAD INTO ARGYLE ROAD JOIN M4 PROCEED TO N2 AT BALLITO, INTO AND ALONG N2 TO R34, INTO AND ALONG R34 (JOHN ROSS HIGHWAY), INTO AND ALONG BULLION ROAD, INTO KRUGER RAND ROAD TO RICHARDSBAY TAXI RANK AND RETURN.

FROM RICHARDSBAY TAXI RANK, INTO KRUGER RAND ROAD, INTO AND ALONG BULLION ROAD, ALONG R34 (JOHN ROSS HIGHWAY), INTO AND ALONG N2, JOIN M4 AT BALLITO, PROCEED ALONG M4 TO DURBAN, RIGHT INTO ARGYLE ROAD, LEFT INTO UMGENI ROAD, RIGHT INTO LEOPOLD STREET, RIGHT INTO WARWICK AVENUE, RIGHT INTO ALICE STREET, LEFT INTO ALBERT STREET, INTO UMGENI ROAD INTO CRABBE STREET TAXI



LGKZNG11-2023-JUN

**REGION: ALL** 

## 12.22

21004R2207XJ10049741 - DURBAN TO EMPANGENI FROM APPROVED TAXI RANK IN DURBAN TO APPROVED TAXI RANKS IN EMPANGENI DIRECT AND RETURN.

FROM CRABBE STREET TAXI RANK, INTO OSBORNE STREET, INTO FIRST AVENUE / STAMFORDHILL ROAD INTO ARGYLE ROAD JOIN M4 PROCEED TO N2 AT BALLITO, INTO AND ALONG N2 TO R66, INTO AND ALONG R66 BY PASSING GINGINDLOVU, INTO ALONG R102 TO EMPANGENI, LEFT INTO AND ALONG JOHN ROSS HIGHWAY TO EMPANGENI "A" TAXI RANK AND RETURN.

FROM EMPANGENI "A" TAXI RANK INTO AND ALONG JOHN ROSS HIGHWAY, RIGHT INTO R102, INTO AND ALONG R66 BY PASSING GINGINDLOVU, INTO AND ALONG N2, JOIN M4 AT BALLITO, PROCEED ALONG M4 TO DURBAN, RIGHT INTO ARGYLE ROAD, LEFT INTO UMGENI ROAD, RIGHT INTO LEOPOLD STREET, RIGHT INTO WARWICK AVENUE, RIGHT INTO ALICE STREET, LEFT INTO ALBERT STREET, INTO UMGENI ROAD TO CRABBE STREET TAXI

FROM CRABBE STREET TAXI RANK, INTO OSBORNE STREET, INTO FIRST AVENUE / STAMFORDHILL ROAD INTO ARGYLE ROAD JOIN M4 PROCEED TO N2 AT BALLITO, INTO AND ALONG N2 TO R66, INTO AND ALONG R66 BY PASSING GINGINDLOVU INTO AND ALONG R102, INTO AND ALONG TANNER ROAD (EMPANGENI RAIL), TO "B" RANK EMPANGENI RAIL AND RETURN.

## RETURN

FROM "B" RANK EMPANGENI RAIL INTO AND ALONG TANNER ROAD, INTO AND ALONG R102, INTO AND ALONG R66 BY PASSING GINGINDLOVU. INTO N2, JOIN M4 AT BALLITO, PROCEED ALONG M4 TO DURBAN, RIGHT INTO ARGYLE ROAD, INTO UMGENI ROAD, RIGHT INTO LEOPOLD STREET, RIGHT INTO WARWICK AVENUE, RIGHT INTO ALICE STREET, LEFT INTO ALBERT STREET, INTO UMGENI ROAD TO CRABBE STREET TAXI RANK.

### 12.23 21004B7100MF10049760 - DURBAN TO WELKOM.

ROUTE: FROM CARTWRIGHT FLATS TAXI RANK INTO AND ALONG UMGENI ROAD, RIGHT INTO AND ALONG LEOPOLD STREET INTO AND ALONG N3 TO HARRISMITH, INTO AND ALONG N5 VIA BETHLEHEM, SENEKAL, INTO AND ALONG R70 VIA VENTERSBERG, INTO AND ALONG R73 VIA VIRGINIA INTO AND ALONG POWER ROAD TO CONSTANTIA / MOTHUSI ROAD TO TAXI RANK IN WELKOM AND RETURN.

ROUTE: FROM WELKOM TAXI RANK INTO CONSTANTIA / MOTHUSI ROAD, INTO AND ALONG POWER ROAD, INTO AND ALONG R73 VIA VIRGINIA, INTO AND ALONG 870 VIA VENTERSBERG, INTO AND ALONG NS VIA SENEKAL AND BETHLEHEM, INTO HARRISMITH, INTO AND ALONG N3 TO DURBAN, INTO OLD DUTCH ROAD, ALICE STREET, LEFT INTO ALBERT STREET, INTO CARTWRIGHT FLATS TAXI RANK.

ALTERNATIVELY: VIA PINETOWN ON RETURN TRIPS TO DURBAN (DROP PASSENGERS ONLY)

FROM WELKOM...TO N3 INTO AND ALONG M13 TO PINETOWN INTO AND ALONG OLD MAIN ROAD RIGHT INTO CROMPTON STREET TO M13, JOIN N3 AT PARADISE VALLEY INTO AND ALONG N3 TO DURBAN INTO OLD DUTCH ROAD, ALICE STREET TO CARTWRIGHT FLATS TAXI RANK.

PASSENGERS TO BE PICKED UP IN PINETOWN

NB: RETURN JOURNEY
THE RETURN TRIP IS THE FORWARD TRIP IN REVERSE SAVE AND EXCEPT WHERE ONE WAY STREETS IN CITY AREAS DO NOT ALLOW THIS WHER EUPON THE ROUTE SHALL BE AS CLOSE AS POSSIBLE TO THAT OF THE FORWARD TRIP AND AS PRESCRIBED BY THE RELEVANT LOCAL AUTHORITY.

## 21004R7203CE10049759 - DURBAN TO QWA QWA 12.24

FROM APPROVED TAXI RANK IN DURBAN TO APPROVED TAXI RANK IN QWAQWA DIRECT AND RETURN FORWARD TRIP.

ROUTE: FROM CARTWRIGHT FLATS TAXI RANK INTO AND ALONG UMGENI ROAD, INTO AND ALONG LEOPOLD STREET, INTO AND ALONG N3 TO HARRISMITH FROM HARRISMITH ALONG R712, INTO AND ALONG R57 TO PHUTHADITJABA INTO AND ALONG MAMPOI STREET TO QWAQWA TAXI RANK AND RETURN

ERNATIVELY ...INTO AND ALONG N3 TO R74, INTO AND ALONG R74, TO R712, INTO AND ALONG R712, INTO AND ALONG R57 TO PHUTHADITJABA, MAMPOI STREET TO QWAQWA TAXI RANK AND RETURN.

ROUTE: FROM QWAQWA TAXI RANK INTO AND ALONG MAMPOI STREET, INTO AND ALONG R57, INTO AND ALONG R712 TO HARRISMITH, INTO AND ALONG N3 TO DURBAN, INTO OLD DUTCH ROAD, ALICE STREET, LEFT INTO ALBERT STREET, INTO CARTWRIGHT FLATS TAXI RANK.

ALTERNATIVELY: VIA PINETOWN ON RETURN TRIPS TO DURBAN (DROP PASSENGERS ONLY).

FROM: QWAQWA TAXI RANK...TO N3 INTO AND ALONG M13 TO PINETOWN INTO AND ALONG OLD MAIN ROAD RIGHT INTO CROMPTON STREET TO M13, JOIN N3 AT PARADISE VALLEY INTO AND ALONG N3 TO DURBAN INTO OLD DUTCH ROAD, ALICE STREET LEFT INTO ALBERT STREET TO CARTWRIGHT FLATS TAXI RANK NO PASSENGERS TO BE PICKED UP IN PINETOWN.

## 12.25

2206LS2206YW10049731 - DURBAN TO MAHLABATHINI
FROM CRABBE STREET TAXI RANK, INTO OSBORNE STREET, INTO FIRST AVENUE / STAMFORDHILL ROAD INTO ARGYLE ROAD AND JOIN M4
PROCEED TO N2 AT BALLITO, INTO AND ALONG N2 TO R66, INTO AND ALONG R66 BY PASSING ESHOWE, INTO AND ALONG R34, RIGHT INTO AND
ALONG R66 TO ULUNDI, INTO PRINCESS MAGOGO STREET TO ULUNDI TAXI RANK AND RETURN.

FROM ULUNDI TAXI RANK INTO PRINCESS MGOGO STREET. INTO AND ALONG R66. INTO AND ALONG R34. INTO AND ALONG R66 BY PASSING ESHOWE, INTO AND ALONG N2, JOIN M4 AT BALLITO, PROCEED ALONG M4 TO DURBAN, RIGHT INTO ARGYLE ROAD, LEFT INTO UMGENI ROAD, RIGHT INTO LEOPOLD STREET, RIGHT INTO WARWICK AVENUE, RIGHT INTO ALICE STREET, LEFT INTO ALBERT STREET, INTO UMGENI ROAD TO CRABBE STREET TAXI RANK

## 2206LS22071P10053699 - DURBAN TO GINGINDLOVU 12.26

FROM APPROVED TAXI RANK IN DURBAN TO APPROVED TAXI RANK IN GINGINDLOVU DIRECT AND RETURN.

ROUTE: FROM CRABBE STREET TAXI RANK, INTO OSBORNE STREET, INTO FIRST AVENUE/STAMFORDHILL ROAD INTO ARGYLE ROAD JOIN M4 PROCEED TO N2 AT BALLITO, PROCEED ALONG THE N2 TO R258, INTO AND ALONG R258, INTO AND ALONG ROAD R102 TO MAIN STREET, GINGINDLOVU, CONTINUE ALONG MAIN STREET TO GINGINDLOVU TAXI RANK AND RETURN.

## RETURN TRIP

ROUTE: FROM GINGINDLOVU TAXI RANK INTO MAIN STREET, INTO AND ALONG R258, INTO N2, JOIN M4 AT BALLITO; PROCEED ALONG M4 TO DURBAN, RIGHT INTO ARGYLE ROAD, LEFT INTO UMGENI ROAD, RIGHT INTO LEOPOLD STREET, RIGHT INTO WARWICK AVENUE, RIGHT INTO ALICE STREET, LEFT INTO ALBERT STREET, INTO UMGENI ROAD TO CRABBE STREET TAXI RANK.



LGKZNG11-2023-JUN

**REGION: ALL** 

## 12.27

2206LS22071T10049748 - DURBAN TO ESHOWE FROM APPROVED TAXI RANK IN DURBAN TO APPROVED TAXI RANK IN ESHOWE DIRECT AND RETURN.

FROM CRABBE STREET TAXI RANK, LEFT INTO OSBORNE STREET INTO FIRST AVENUE / STAMFORDHILL ROAD INTO ARGYLE ROAD JOIN M4 PROCEED TO N2 AT BALLITO, CONTINUE ALONG N2 TO R66, INTO AND ALONG R66, TO ESHOWE, INTO AND ALONG JOHN ROSS HIGHWAY, INTO OSBORNE ROAD TO ESHOWE TAXI RANK AND RETURN.

FROM ESHOWE TAXI RANK INTO OSBORNE ROAD, INTO AND ALONG JOHN ROSS HIGHWAY, INTO AND ALONG R66, INTO AND ALONG N2, JOIN M4 AT BALLITO, PROCEED ALONG M4 TO DURBAN, RIGHT INTO ARGYLE ROAD, LEFT INTO UMGENI ROAD, RIGHT INTO LEOPOLD STREET, RIGHT INTO WARWICK AVENUE, RIGHT INTO ALICE STREET, LEFT INTO ALBERT STREET, UMGENI ROAD TO CRABBE STREET TAXI RANK.

### 12.28 KZPRERC2728038 - DURBAN TO STANDERTON.

FROM OSBORNE ROAD TAXI RANK, LEFT TO FIRST AVENUE, BECOMES EPSOM ROAD, WHICH BECOMES INGUCE, RIGHT DAVID WEBSTER (LEOPOLD STREET), INTO N3, PASS MOOI RIVER OFF RAMP AND TURN RIGHT TO N11, INTO LYELL STREET, LYELL STREET BECOMES N11, PASS NEWCASTLE, LEFT TO ADELADE TAMBO STREET, PASS VOLKSRUST, RIGHT TO GOVAN MBEKLDRIVE, INTO R23 PASS PERDEKOP, R23 BECOMES R546, RIGHT TO VRY STREET, RIGHT TO BURGER STREET INTO BURGER STREET INTO BURGER STREET INTO BURGER STREET TAXI RANK.

## RETURN ROUTE.

FROM STANDERTON TAXI RANK IN BURGER STREET, INTO MONANI MASIYELA STREET, LEFT TO VRY STREET, LEFT TO R23, RIGHT TO ADELADE TAMBO STREET, LEFT TO N11 OFF RAMP AND TURN LEFT TO R103, PASS ROOSBOM AND COLENSO OFF RAMP AND LEFT TO N3, PASS ALL PLACES MENTIONED BEFORE ON N3, LEFT TO OLD DUTCH ROAD, INTO JOHANNES NKOSI (ALICE STREET), LEFT TO INGCUCE (ALBERT STREET), INTO UMNGENI ROAD, LEFT TO CRABBE STREET TAXI RANK.

### 12.29 KZPRERC2728283 - DURBAN TO WITBANK.

FROM OSBORNE ROAD TAXI RANK, LEFT TO FIRST AVENUE, BECOMES EPSOM ROAD, WHICH BECOMES INGUCE, RIGHT DAVID WEBSTER (LEOPOLD STREET, INTO N3, PASS MOOI RIVER OFF RAMP AND TURN RIGHT TO R103, PASS COLENSO, PASS ROOSBOM OFF RAMP AND TURN RIGHT TO N11, INTO LYELL STREET, LYELL STREET BECOMING N11, PASS LADYSMITH, PASS NEWCASTLE, PASS CHARLESTOWN, PASS VOLKSRUST, PASS AMERSFORT, PASS ERMELO, PASS HENDRINA, LEFT TO R38, RIGHT TO R542, RIGHT TO R544, RIGHT TO BEAUTY AVENUE, TO DUVAN TAXI RANK IN WITBANK.

## RETURN ROUTE.

FROM DUVAN TAXI RANK IN WITBANK, LEFT TO BEAUTY STREET, LEFT TO R544, RIGHT TO M35, LEFT TO N17, RIGHT TO M35, INTO N11 OFF RAMP AND LEFT TO R103, PASS ROOSBOM AND COLENSO OFF RAMP AND LEFT TO N3, LEFT TO OLD DUTCH ROAD, INTO JOHANNES NKOSI (ALICE STREET), LEFT TO INGCUCE (ALBERT STREET), INTO UMNGENI ROAD, LEFT TO CRABBE STREET TAXI RANK.

### 12.30 KZPRERC2728577 - DURBAN TO VEREENIGING

FROM OSBORNE ROAD TAXI RANK, LEFT TO FIRST AVENUE, BECOMES EPSOM ROAD, WHICH BECOMES INGUCE, RIGHT DAVID WEBSTER (LEOPOLD STREET), INTO N3, PASS PIETERMARITZBURG, PASS MOOI RIVER, PASS HARRISMITH, PASS WARDEN, LEFT TO R54, LEFT TO R42, RIGHT TO GENERAL HERTZOG STREET, LEFT TO UNION STREET, TO VEREENIGING TAXI RANK (RS022) AND RETURN ON THE SAME ROUTE.

FROM VEREENIGING TAXI RANK (RS022), RIGHT TO GENERAL HERTZOG, RIGHT R54, TO N3, PASS ALL ABOVE MENTIONED PLACES THAT ARE ON THE N3 AND THEN LEFT TO OLD DUTCH ROAD, INTO JOHANNES NKOSI (ALICE STREET), LEFT TO INGUCE (ALBERT STREET), INTO UMGENI ROAD, LEFT TO CRABBE STREET TAXI RANK.



LGKZNG11-2023-JUN

**REGION: ALL** 

**Application Number:** APP0156978 1)

3) Applicant: M KHOZA

ID NO. 5901105720084

Association: DURBAN LONG DISTANCE TAXI ASSOCIATION

Existing Licence Holder: NOT APPLICABLE ID NO. NOT APPLICABLE 5)

Type of application: NEW OPERATING LICENCE 7)

Vehicle Type: MINIBUS 9)

Region: DURBAN CENTRAL 11)

Gazette Number: LGKZNG11-2023-JUN 2)

4) Applicant Address: SUITE 32 UMNGENI CENTRE 273 UMNGENI ROAD

KWA-ZULU NATAL 4001

**Existing Licence Holder Address:** NOT APPLICABLE 6)

**Operating Licence Number: NOTAVAILABLE** 8)

1 X 15 (SEATED) + 0 (STANDING) 10)

12.1 21004R11008Z10049758 - DURBAN TO JOHANNESBURG

FROM APPROVED TAXI RANK IN DURBAN TO WANDERERS STREET, JOHANNESBURG TO PARK CITY TAXI RANK NO. 2 DIRECT AND RETURN.

ROUTE: FROM CRABBE STREET / OSBORNE STREET TAXI RANK INTO FIRST AVENUE, EPSOME ROAD, UMGENI ROAD, LEOPOLD STREET, INTO AND ALONG N3 BY PASSING PIETERMARTIZBURG, HARRISMITH TO M2 WEST JOHANNESBURG, INTO AND ALONG HARROW ROAD, ANDERSON STREET, TROY STREET, PLAIN STREET, WANDERERS STREET, TO WANDERERS STREET TAXI RANK JOHANNESBURG AND RETURN.

RETURN TRIP

ROUTE: FROM WANDERERS STREET TAXI RANK INTO PLAIN STREET, TROY STREET, ANDERSON STREET, INTO AND ALONG HARROW ROAD, INTO AND ALONG M2 EAST, INTO AND ALONG M3 PASSING HARRISMITH, AND PIETERMARITZBURG TO DURBAN, INTO OLD DUTCH ROAD, ALICE STREET, LEFT INTO ALBERT STREET, UMGENI ROAD INTO CRABBE STREET / OSBORNE STREET TAXI RANK.

21004R21004R00049732 - DURBAN TO KRANSKOP 12.2

FROM CARTWRIGHT FLATS TAXI RANK, INTO UMGENI ROAD TURN INTO ARGYLE ROAD AND JOIN M4 PROCEED TO N2 AT BALLITO, PROCEED ALONG N2 INTO AND ALONG R74 BY PASSING STANGER TO KRANSKOP, RIGHT INTO MAIN ROAD KRANSKOP TO KRANSKOP TAXI RANK AND RETURN.

FROM KRANSKOP TAXI RANK, INTO MAIN ROAD, INTO AND ALONG R74 BY PASSING STANGER, INTO AND ALONG N2, JOIN M4 AT BALLITO, PROCEED ALONG M4 TO DURBAN, RIGHT INTO ARGYLE ROAD, LEFT INTO UMGENI ROAD, RIGHT INTO LEOPOLD STREET, RIGHT INTO WARWICK AVENUE, RIGHT INTO ALICE STREET, LEFT INTO ALBERT STREET TO CARTWRIGHT FLATS TAXI RANK.

12.3

21004R21004R00049746 - DURBAN TO MANGUZA FROM APPROVED TAXI RANKS IN DURBAN TO APPROVED TAXI RANKS IN MANGUZA DIRECT AND RETURN.

FROM CARTWRIGHT FLATS TAXI RANK INTO UMGENI ROAD TURN INTO ARGYLE ROAD AND JOIN M4 PROCEED TO N2 AT BALLITO, INTO AND ALONG N2, INTO AND ALONG R38, INTO AND ALONG R38 BY PASSING JOZINI INTO AND ALONG R22 TO KWANGWANASE, INTO MAIN ROAD KWANGWANASE TO KWANGWANSE TAXI RANK AND RETURN.

RETURN

FROM KWANGWANASE TAXI RANK INTO MAIN ROAD, INTO AND ALONG R22, INTO AND ALONG R38 PASSING JOZINI, INTO AND ALONG N2, JOIN M4 AT BALLITO, PROCEED ALONG M4 TO DURBAN, RIGHT INTO ARGYLE STREET, LEFT INTO UMGENI ROAD, RIGHT INTO LEOPOLD STREET, RIGHT INTO WARWICK AVENUE, RIGHT INTO ALICE STREET, LEFT INTO ALBERT STREET, TO CARTWRIGHT FLATS TAXI RANK.

12.4

21004R21004R00049751 - DURBAN TO PONGOLA APPROVED TAXI RANKS IN DURBAN TO APPROVED TAXI RANKS IN PONGOLA DIRECT AND RETURN.

FROM CARTWRIGHT FLATS TAXI RANK, INTO UMGENI ROAD, INTO ARGYLE ROAD JOIN M4 PROCEED TO N2 AT BALLITO, INTO AND ALONG N2 TO PONGOLA, TURNING INTO PONGOLA TAXI RANK AND RETURN.

FROM PONGOLA TAXI RANK, INTO AND ALONG N2, JOIN M4 AT BALLITO, PROCEED ALONG M4 TO DURBAN, RIGHT INTO ARGYLE ROAD, LEFT INTO UMGENI ROAD, RIGHT INTO LEOPOLD STREET, RIGHT INTO WARWICK AVENUE, RIGHT INTO ALICE STREET LEFT INTO ALBERT STREET, INTO CARTWRIGHT FLATS TAXI RANK.

12.5

21004R21004R00049757 - DURBAN TO FICKSBURG FROM APPROVED TAXI RANK IN DURBAN TO APPROVED TAXI RANK IN FICKSBURG DIRECT AND RETURN FORWARD TRIP

ROUTE: FROM CARTWRIGHT FLATS TAXI RANK INTO AND ALONG UMGENI ROAD RIGHT INTO AND ALONG LEOPOLD STREET INTO AND ALONG N3 TO HARRISMITH INTO AND ALONG R712, INTO AND ALONG R711 VIA FOURIESBERG, INTO AND ALONG R26 TO FICKSBURG, INTO MC CABE STREET, INTO AND ALONG TOORN STREET TO TAXI RANK IN FICKSBURG AND RETURN.

ROUTE: FROM FICKSBURG TAXI RANK INTO AND ALONG TOORN STREET, INTO MCCABE STREET INTO AND ALONG R26, INTO AND ALONG R711 VIA FICKSBURG, INTO AND ALONG R712 TO HARRISMITH INTO AND ALONG N3 TO DURBAN, INTO OLD DUTCH ROAD, ALICE STREET, LEFT INTO ALBERT STREET, INTO CARTWRIGHT FLATS TAXI RANK.

ALTERNATIVELY: VIA PINETOWN ON RETURN TRIPS TO DURBAN (DROP PASSENGERS ONLY):
FROM FICKSBURG TAXI RANK...TO N3 INTO AND ALONG M13 TO PINETOWN INTO AND ALONG OLD MAIN ROAD RIGHT INTO CROMPTON STREET TO
M13, JOIN N3 AT PARADISE VALLEY INTO AND ALONG N3 TO DURBAN, INTO OLD DUTCH ROAD, ALICE STREET LEFT INTO ALBERT STREET TO
CARTWRIGHT FLATS TAXI RANK.

NO PASSENGERS TO BE PICKED UP IN PINETOWN

21004R21004R00049761 - CHARTER SERVICE 12.6

DURBAN TO POINTS WITHIN THE PROVINCE OF KZN ONLY. NO PICKING UP OR SETTING DOWN OF PASSENGERS EN ROUTE.

12.7

21004R21007X10049753 - DURBAN TO HLABISA FROM CRABBE STREET TAXI RANK LEFT INTO OSBORNE STREET, INTO FIRST AVENUE / STAMFORDHILL ROAD INTO ARGYLE ROAD JOIN M4 PROCEED TO N2 AT BALLITO, INTO AND ALONG N2 TO R618 AT MTUBATUBA, INTO AND ALONG R618 TO TAXI RANK AT HLABISA AND RETURN.

FROM HEABISA TAXI BANK INTO AND ALONG R618. INTO AND ALONG N2. JOIN M4 AT BALLITO, PROCEED ALONG M4 TO DURBAN, RIGHT INTO ARGYLE ROAD, LEFT INTO UMGENI ROAD, RIGHT INTO LEOPOLD STREET, RIGHT INTO WARWICK AVENUE, RIGHT INTO ALICE STREET, LEFT INTO ALBERT STREET, UMGENI ROAD TO CRABBE STREET TAXI RANK.



LGKZNG11-2023-JUN

**REGION: ALL** 

12.8 21004R2100BF10049739 - DURBAN TO LADYSMITH/ EMNAMBITHI

> FROM CRABBE STREET TAXI RANK, INTO OSBORNE STREET INTO FIRST AVENUE, JOIN EPSOME ROAD, UMGENI ROAD INTO LEOPOLD STREET, JOIN N3 AND PROCEED ALONG N3, FROM N3 ONTO R103 AT COLENSO JOIN N11 INTO LADYSMITH AND TURN AT QUEEN STREET TO LADYSMITH TAXI RANK AND RETURN

FROM LADYSMITH TAXI RANK INTO QUEEN STREET, INTO N11, INTO AND ALONG R103, JOIN N3 AT COLENSO, INTO AND ALONG N3 TO DURBAN, INTO OLD DUTCH ROAD, ALICE STREET, LEFT INTO ALBERT STREET, UMGENI ROAD TO CRABBE STREET TAXI RANK.

21004R2100CQ10049742 - DURBAN TO MANDENI FROM APPROVED TAXI RANK IN DURBAN TO APPROVED TAXI RANK IN MANDINI DIRECT AND RETURN

FORWARD TRIP.

ROUTE: FROM CARTWRIGHT FLATS TAXI RANK INTO UMGENI ROAD TURN INTO ARGYLE ROAD AND JOIN M4 PROCEED TO N2 AT BALLITO, INTO AND ALONG N2 UNTIL R245, INTO AND ALONG R245 VIA DARNALL TO R102, INTO AND ALONG R102 TO R258 INTO MANDINI, INTO AND ALONG MAIN ROAD MANDINI TO AMATIKULU RANKING AT THE MANDINI TAXI RANK AND RETURN.

RETURN TRIP

ROUTE: FROM MANDINI TAXI RANK INTO AND ALONG MAIN ROAD FROM AMATIKULU, INTO R258, INTO AND ALONG R102 VIA DARNALL INTO AND ALONG R245, INTO N2, JOIN M4 AT BALLITO, PROCEED ALONG M4 TO DURBAN, RIGHT INTO ARGYLE ROAD, LEFT INTO UMGENI ROAD, RIGHT INTO LEOPOLD STREET, RIGHT INTO WARWICK AVENUE, RIGHT INTO ALICE STREET, LEFT INTO ALBERT STREET TO CARTWRIGHT FLATS TAXI RANK.

12.10 21004R2100F510049737 - DURBAN TO NEWCASTLE

FROM CRABBE STREET TAXI RANK, INTO OSBORNE STREET, INTO FIRST AVENUE INTO EPSOME ROAD AND TURN INTO LEOPOLD STREET, INTO AND ALONG N3 AND PROCEED TO R103 AT COLENSO INTO AND ALONG R103, INTO AND ALONG N11 TO NEWCASTLE, TURN INTO ALLEN STREET, INTO KIRKLAND STREET, VOORTREKKER STREET TO NEWCASTLE TAXI RANK AND RETURN.

RETURN

FROM NEWCASTLE TAXI RANK INTO VOORTREKKER STREET, INTO KIRKLAND STREET, INTO ALLEN STREET, INTO AND ALONG N11, INTO AND ALONG R103, JOIN N3 AT COLENSO, INTO AND ALONG N3 TO DURBAN, INTO OLD DUTCH ROAD, ALICE STREET

21004B22027Q10049750 - DUBBAN TO STANGER 12.11

FROM APPROVED TAXI RANK IN DURBAN TO APPROVED TAXI RANK IN STANGER DIRECT AND RE TURN

ROUTE: FROM CARTWRIGHT FLATS TAXI RANK INTO UMGENI ROAD TURN INTO ARGYLE ROAD AND JOIN M4, INTO AND ALONG M4, INTO R214 VIA UMHLALI, JOIN R102 VIA SHAKASKRAAL TURN INTO CHIEF ALBERT LUTHULI STREET INTO BALCOMBE ROAD TO KWA DUKUZA/STANGER TAXI RANK AND RETURN.

ROUTE: FROM KWADUKUZA / STANGER TAXI RANK INTO BALCOMBE ROAD, INTO CHIEF ALBERT LUTHULI STREET, JOIN THE R102 VIA SHAKASKRAAL, INTO R214 VIA UMHLALI , INTO AND ALONG M4 TO DURBAN, INTO ARGYLE ROAD, LEFT INTO UMGENI ROAD, RIGHT INTO LEOPOLD STREET, RIGHT INTO WARWICK AVENUE, RIGHT INTO ALICE STREET LEFT INTO ALBERT STREET, INTO CARTWRIGHT FLATS TAXI RANK.

21004R2206LS00049749 - DURBAN TO MKUZE

FROM APPROVED TAXI RANK IN DURBAN TO APPROVED TAXI RANK IN MKUZE DIRECT AND RETURN.

FROM CARTWRIGHT FLATS TAXI RANK INTO UMGENI ROAD TURN INTO ARGYLE ROAD AND JOIN M4 PROCEED TO N2 AT BALLITO, INTO AND ALONG N2 RIGHT INTO MKUZE MAIN ROAD, INTO EAGLE AVENUE TO MKUZE TAXI RANK AND RETURN.

FROM MKUZE TAXI RANK INTO EAGLE AVENUE, INTO MAIN ROAD, INTO AND ALONG N2, JOIN M4 AT BALLITO, PROCEED ALONG M4 TO DURBAN, RIGHT INTO ARGYLE ROAD, LEFT INTO UMGENI ROAD, RIGHT INTO LEOPOLD STREET, RIGHT INTO WARWICK AVENUE, RIGHT INTO ALICE STREET, LEFT INTO ALBERT STREET TO CARTWRIGHT FLATS TAXI RANK.

21004R2206Y410049743 - DURBAN TO MELMOTH FROM APPROVED TAXI RANKS IN DURBAN TO APPROVED TAXI RANK IN MELMOTH DIRECT AND RETURN.

FROM CRABBE STREET TAXI RANK, LEFT INTO OSBORNE, INTO FIRST AVENUE / STAMFORDHILL ROAD INTO ARGYLE ROAD JOIN M4 PROCEED TO N2 AT BALLITO, INTO AND ALONG N2 TO R66, INTO AND ALONG R66 TO MELMOTH, INTO AND VICTORIA STREET TO MELMOTH TAXI RANK AND RETURN.

FROM MELMOTH TAXI RANK INTO VICTORIA STREET, INTO AND ALONG R66, INTO AND ALONG N2, JOIN M4 AT BALLITO; PROCEED ALONG M4 TO DURBAN, RIGHT INTO ARGYLE ROAD, LEFT INTO UMGENI ROAD, RIGHT INTO LEOPOLD STREET, RIGHT IN TO WARWICK AVENUE, RIGHT INTO ALICE STREET, LEFT INTO ALBERT STREET, INTO UMGENI ROAD TO CRABBE STREET TAXI RANK.

12 14 21004R22071P10049740 - DURBAN TO GINGINDLOVU

FROM APPROVED TAXI RANK IN DURBAN TO APPROVED TAXI RANK IN GINGINDLOVU DIRECT AND RETURN

FORWARD TRIP ROUTE: FROM CRABBE STREET TAXI RANK, INTO OSBORNE STREET, INTO FIRST AVENUE / STAMFORDHILL ROAD INTO ARGYLE ROAD JOIN M4 PROCEED TO N2 AT BALLITO, PROCEED ALONG THE N2 TO R258, INTO AND ALONG R258, INTO AND ALONG ROAD R102 TO MAIN STREET, GINGINDLOVU, CONTINUE ALONG MAIN STREET TO GINGINDLOVU TAXI RANK AND RETURN.

RETURN TRIP ROUTE: FROM GINGINDLOVU TAXI RANK INTO MAIN STREET, INTO AND ALONG R102, INTO AND ALONG R258, INTO N2, JOIN M4 AT BALLITO, PROCEED ALONG M4 TO DURBAN, RIGHT INTO ARGYLE ROAD, LEFT INTO UMGENI ROAD, RIGHT INTO LEOPOLD STREET, RIGHT INTO WARWICK AVENUE, RIGHT INTO ALICE STREET, LEFT INTO ALBERT STREET, INTO UMGENI ROAD TO CRABBE STREET TAXI RANK.



LGKZNG11-2023-JUN

**REGION: ALL** 

## 12.15

21004R22074410049747 - DURBAN TO MTUBATUBA FROM APPROVED TAXI RANK IN DURBAN TO APPROVED TAXI RANK IN MTUBATUBA DIRECT AND RETURN FORWARD TRIP.

ROUTE: FROM CRABBE STREET TAXI RANK, LEFT INTO OSBORNE STREET INTO FIRST AVENUE / STAMFORDHILL ROAD INTO ARGYLE ROAD JOIN M4 PROCEED TO N2 AT BALLITO, INTO AND ALONG N2 TO BHOBOZA ROAD (MTUBATUBA) INTO AND ALONG BHOBOZA ROAD, INTO AND ALONG RIVERVIEW ROAD, INTO AND ALONG JOHN ROSS ROAD, INTO AND ALONG NYATHI ROAD TO MTUBATUBA TAXI RANK AND RETURN.

ROUTE: FROM MTUBATUBA TAXI RANK, INTO AND ALONG NYATHI ROAD, INTO AND ALONG JOHN ROSS ROAD, INTO AND ALONG RIVERVIEW ROAD, INTO AND ALONG BHOBOZA ROAD, INTO AND ALONG N2, JOIN M4 AT BALLITO, PROCEED ALONG M4 TO DURBAN, RIGHT INTO ARGYLE ROAD, LEFT INTO UMGENI ROAD, RIGHT INTO LEOPOLD STREET, RIGHT INTO WARWICK AVENUE, RIGHT INTO ALICE STREET, LEFT INTO ALBERT STREET, UMGENI ROAD TO CRABBE STREET TAXI RANK

### 21004B22076I10049752 - DURBAN TO NONGOMA 12.16

FROM APPROVED TAXI RANK IN DURBAN TO APPROVED TAXI RANK IN NONGOMA

FORWARD TRIP

ROUTE: FROM CRABBE STREET TAXI RANK LEFT INTO OSBORNE STREET, INTO FIRST AVENUE / STAMFORDHILL ROAD INTO ARGYLE ROAD AND JOIN M4 PROCEED TO N2 AT BALLITO, INTO AND ALONG N2 TO R66, INTO AND ALONG R66 BY PASSING ESHOWE, INTO AND ALONG R34, TURN TO R66 TO NONGOMA BY PASSING ULUNDI TO NONGOMA TAXI RANK AND RETURN.

ROUTE: FROM NONGOMA TAXI RANK, TURN INTO R66 BY PASSING ULUNDI, INTO AND ALONG R34, INTO AND ALONG R66 BY PASSING ESHOWE, INTO AND ALONG N2, JOIN M4 AT BALLITO, PROCEED ALONG M4 TO DURBAN, RIGHT INTO ARGYLE ROAD, LEFT INTO UMGENI ROAD, RIGHT INTO LEOPOLD STREET, RIGHT INTO WARWICK AVENUE, RIGHT INTO ALICE STREET, LEFT INTO ALBERT STREET, UMGENI ROAD, TO CRABBE STREET TAXI RANK.

### 21004B2207BP10049733 - DURBAN TO DUNDEE 12.17

FROM CRABBE STREET TAXI RANK, INTO OSBORNE STREET, INTO FIRST AVENUE JOIN EPSOME ROAD, UMGENI ROAD INTO LEOPOLD STREET JOIN N3 AND PROCEED ALONG N3 TO R103 AT COLENSO, ALONG R103, JOIN N11 PROCEED TO R692 TO DUNDEE INTO AND ALONG R68, INTO DUNDEE AND TURN TO VICTORIA STREET TAXI RANK IN DUNDEE AND RETURN.

FROM VICTORIA STREET TAXI RANK INTO AND ALONG R68, INTO AND ALONG R692, INTO AND ALONG N11, INTO AND ALONG R103, JOIN N3 AT COLENSO, INTO AND ALONG N3 TO DURBAN, OLD DUTCH ROAD, ALICE STREET, LEFT INTO ALBERT STREET, UMGENI ROAD TO CRABBE STREET

### 12.18 21004R2207FP10049745 - DURBAN TO BABANANGO

FROM APPROVED TAXI RANK IN DURBAN TO APPROVED TAXI RANK IN BABANANGO DIRECT AND RETURN.

FROM CARTWRIGHT FLATS TAXI RANK INTO UMGENI ROAD TURN INTO ARGYLE ROAD AND JOIN M4 PROCEED TO N2 AT BALLITO, INTO AND ALONG THE N2 TO R66, INTO AND ALONG R66, LEFT INTO AND ALONG R68 TO TAXI RANK AT BABANANGO AND RETURN.

RETURN TRIP

FROM BABANANGO TAXI RANK INTO AND ALONG R68, INTO AND ALONG R66, INTO N2, JOIN M4 AT BALLITO; PROCEED ALONG M4 TO DURBAN, RIGHT INTO ARGYLE ROAD, LEFT INTO UMGENI ROAD, RIGHT INTO LEOPOLD STREET, RIGHT INTO WARWICK AVENUE, RIGHT INTO ALICE STREET, LEFT INTO ALBERT STREET, TO CARTWRIGHT FLATS TAXI RANK.

## 21004R2207J510049756 - DURBAN TO VRYHEID 12.19

FROM APPROVED TAXI RANK IN DURBAN TO APPROVED TAXI RANK IN VRYHEID DIRECT AND RETURN FORWARD TRIF

BOUTE: FROM CRABBE STREET TAXI RANK LEFT INTO OSBORNE STREET. INTO FIRST AVENUE. STAMFORDHILL ROAD JOIN M4 PROCEED TO N2 AT BALLITO INTO AND ALONG N2, TO R66 VIA GINGINDLOVU INTO AND ALONG R34 VIA MELMOTH AND CONTINUE TO VRYHEID EAST ON R34 JOIN STRETCH STREET AND TURN AT BOCRET STREET TO VRYHEID TAXI RANK AND RETURN.

ROUTE: FROM VRYHEID TAXI RANK INTO BOCRET STREET, INTO STRETCH STREET, INTO R34 WEST, INTO AND ALONG R34 VIA MELMOTH, INTO AND ALONG R66 VIA GINGINDLOVU, INTO AND ALONG N2, JOIN M4 AT BALLITO, PROCEED ALONG M4 TO DURBAN, RIGHT INTO ARGYLE ROAD, LEFT INTO UMGENI ROAD, RIGHT INTO LEOPOLD STREET, RIGHT INTO WARWICK AVENUE, RIGHT INTO ALICE STREET, LEFT INTO ALBERT STREET, UMGENI ROAD TO CRABBE STREET TAXI RANK.

NB: RETURN JOURNEY

THE RETURN TRIP IS THE FORWARD TRIP IN REVERSE SAVE AND EXCEPT WHERE ONE WAY STREETS IN CITY AREAS DO NOT ALLOW THIS WHEREUPON THE ROUTE SHALL BE AS CLOSE AS POSSIBLE TO THAT OF THE FORWARD TRIP AND AS PRESCRIBED BY THE RELEVANT LOCAL AUTHORITY.

## 21004R2207TM10049736 - DURBAN TO HLUHLUWE 12.20

FROM CRABBE STREET TAXI RANK, INTO OSBORNE STREET, INTO FIRST AVENUE / STAMFORDHILL ROAD INTO ARGYLE ROAD JOIN M4 PROCEED TO N2 AT BALLITO, INTO AND ALONG N2 TO R22 AT HLUHLUWE INTO MAIN ROAD HLULUWE, INTO HLULUWE TAXI RANK AND RETURN.

FROM HULLUWE TAXI RANK, INTO MAIN ROAD, INTO AND ALONG R22, INTO AND ALONG N2, JOIN M4 AT BALLITO; PROCEED ALONG M4 TO DURBAN, RIGHT INTO ARGYLE ROAD, LEFT INTO UMGENI ROAD, RIGHT INTO LEOPOLD STREET, RIGHT INTO WARWICK AVENUE, RIGHT INTO ALICE STREET, LEFT INTO ALBERT STREET, INTO UMGENI ROAD TO CRABBE STREET TAXI RANK

### 12.21 21004R2207W310049734 - DURBAN TO RICHARDS BAY

FROM CRABBE STREET TAXI RANK, INTO OSBORNE STREET, INTO FIRST AVENUE / STAMFORDHILL ROAD INTO ARGYLE ROAD JOIN M4 PROCEED TO N2 AT BALLITO, INTO AND ALONG N2 TO R34, INTO AND ALONG R34 (JOHN ROSS HIGHWAY), INTO AND ALONG BULLION ROAD, INTO KRUGER RAND ROAD TO RICHARDSBAY TAXI RANK AND RETURN.

FROM RICHARDSBAY TAXI RANK, INTO KRUGER RAND ROAD, INTO AND ALONG BULLION ROAD, ALONG R34 (JOHN ROSS HIGHWAY), INTO AND ALONG N2, JOIN M4 AT BALLITO, PROCEED ALONG M4 TO DURBAN, RIGHT INTO ARGYLE ROAD, LEFT INTO UMGENI ROAD, RIGHT INTO LEOPOLD STREET, RIGHT INTO WARWICK AVENUE, RIGHT INTO ALICE STREET, LEFT INTO ALBERT STREET, INTO UMGENI ROAD INTO CRABBE STREET TAXI



LGKZNG11-2023-JUN

**REGION: ALL** 

## 12.22

21004R2207XJ10049741 - DURBAN TO EMPANGENI FROM APPROVED TAXI RANK IN DURBAN TO APPROVED TAXI RANKS IN EMPANGENI DIRECT AND RETURN.

FROM CRABBE STREET TAXI RANK, INTO OSBORNE STREET, INTO FIRST AVENUE / STAMFORDHILL ROAD INTO ARGYLE ROAD JOIN M4 PROCEED TO N2 AT BALLITO, INTO AND ALONG N2 TO R66, INTO AND ALONG R66 BY PASSING GINGINDLOVU, INTO ALONG R102 TO EMPANGENI, LEFT INTO AND ALONG JOHN ROSS HIGHWAY TO EMPANGENI "A" TAXI RANK AND RETURN.

FROM EMPANGENI "A" TAXI RANK INTO AND ALONG JOHN ROSS HIGHWAY, RIGHT INTO R102, INTO AND ALONG R66 BY PASSING GINGINDLOVU, INTO AND ALONG N2, JOIN M4 AT BALLITO, PROCEED ALONG M4 TO DURBAN, RIGHT INTO ARGYLE ROAD, LEFT INTO UMGENI ROAD, RIGHT INTO LEOPOLD STREET, RIGHT INTO WARWICK AVENUE, RIGHT INTO ALICE STREET, LEFT INTO ALBERT STREET, INTO UMGENI ROAD TO CRABBE STREET TAXI

FROM CRABBE STREET TAXI RANK, INTO OSBORNE STREET, INTO FIRST AVENUE / STAMFORDHILL ROAD INTO ARGYLE ROAD JOIN M4 PROCEED TO N2 AT BALLITO, INTO AND ALONG N2 TO R66, INTO AND ALONG R66 BY PASSING GINGINDLOVU INTO AND ALONG R102, INTO AND ALONG TANNER ROAD (EMPANGENI RAIL), TO "B" RANK EMPANGENI RAIL AND RETURN.

## RETURN

FROM "B" RANK EMPANGENI RAIL INTO AND ALONG TANNER ROAD, INTO AND ALONG R102, INTO AND ALONG R66 BY PASSING GINGINDLOVU, INTO N2, JOIN M4 AT BALLITO, PROCEED ALONG M4 TO DURBAN, RIGHT INTO ARGYLE ROAD, INTO UMGENI ROAD, RIGHT INTO LEOPOLD STREET, RIGHT INTO WARWICK AVENUE, RIGHT INTO ALICE STREET, LEFT INTO ALBERT STREET, INTO UMGENI ROAD TO CRABBE STREET TAXI RANK.

### 12.23 21004B7100MF10049760 - DURBAN TO WELKOM.

ROUTE: FROM CARTWRIGHT FLATS TAXI RANK INTO AND ALONG UMGENI ROAD, RIGHT INTO AND ALONG LEOPOLD STREET INTO AND ALONG N3 TO HARRISMITH, INTO AND ALONG N5 VIA BETHLEHEM, SENEKAL, INTO AND ALONG R70 VIA VENTERSBERG, INTO AND ALONG R73 VIA VIRGINIA INTO AND ALONG POWER ROAD TO CONSTANTIA / MOTHUSI ROAD TO TAXI RANK IN WELKOM AND RETURN.

ROUTE: FROM WELKOM TAXI RANK INTO CONSTANTIA / MOTHUSI ROAD, INTO AND ALONG POWER ROAD, INTO AND ALONG R73 VIA VIRGINIA, INTO AND ALONG R70 VIA VENTERSBERG, INTO AND ALONG N5 VIA SENEKAL AND BETHLEHEM, INTO HARRISMITH, INTO AND ALONG N3 TO DURBAN, INTO OLD DUTCH ROAD, ALICE STREET, LEFT INTO ALBERT STREET, INTO CARTWRIGHT FLATS TAXI RANK.

ALTERNATIVELY: VIA PINETOWN ON RETURN TRIPS TO DURBAN (DROP PASSENGERS ONLY)

FROM WELKOM...TO N3 INTO AND ALONG M13 TO PINETOWN INTO AND ALONG OLD MAIN ROAD RIGHT INTO CROMPTON STREET TO M13, JOIN N3 AT PARADISE VALLEY INTO AND ALONG N3 TO DURBAN INTO OLD DUTCH ROAD, ALICE STREET TO CARTWRIGHT FLATS TAXI RANK

PASSENGERS TO BE PICKED UP IN PINETOWN

NB: RETURN JOURNEY
THE RETURN TRIP IS THE FORWARD TRIP IN REVERSE SAVE AND EXCEPT WHERE ONE WAY STREETS IN CITY AREAS DO NOT ALLOW THIS WHER EUPON THE ROUTE SHALL BE AS CLOSE AS POSSIBLE TO THAT OF THE FORWARD TRIP AND AS PRESCRIBED BY THE RELEVANT LOCAL AUTHORITY.

### 12.24 21004B7203CE10049759 - DURBAN TO OWA OWA

FROM APPROVED TAXI RANK IN DURBAN TO APPROVED TAXI RANK IN QWAQWA DIRECT AND RETURN FORWARD TRIP.

ROUTE: FROM CARTWRIGHT FLATS TAXI RANK INTO AND ALONG UMGENI ROAD, INTO AND ALONG LEOPOLD STREET, INTO AND ALONG N3 TO HARRISMITH FROM HARRISMITH ALONG R712, INTO AND ALONG R57 TO PHUTHADITJABA INTO AND ALONG MAMPOI STREET TO QWAQWA TAXI RANK AND RETURN

ONTIVELY ...INTO AND ALONG N3 TO R74, INTO AND ALONG R74, TO R712, INTO AND ALONG R712, INTO AND ALONG R57 TO PHUTHADITJABA,

MAMPOI STREET TO QWAQWA TAXI RANK AND RETURN.

ROUTE: FROM QWAQWA TAXI RANK INTO AND ALONG MAMPOI STREET, INTO AND ALONG R57, INTO AND ALONG R712 TO HARRISMITH, INTO AND ALONG N3 TO DURBAN, INTO OLD DUTCH ROAD, ALICE STREET, LEFT INTO ALBERT STREET, INTO CARTWRIGHT FLATS TAXI RANK.

ALTERNATIVELY: VIA PINETOWN ON RETURN TRIPS TO DURBAN (DROP PASSENGERS ONLY).

FROM: QWAQWA TAXI RANK...TO N3 INTO AND ALONG M13 TO PINETOWN INTO AND ALONG OLD MAIN ROAD RIGHT INTO CROMPTON STREET TO M13, JOIN N3 AT PARADISE VALLEY INTO AND ALONG N3 TO DURBAN INTO OLD DUTCH ROAD, ALICE STREET LEFT INTO ALBERT STREET TO CARTWRIGHT FLATS TAXI RANK NO PASSENGERS TO BE PICKED UP IN PINETOWN.

# 12.25

2206LS2206YW10049731 - DURBAN TO MAHLABATHINI
FROM CRABBE STREET TAXI RANK, INTO OSBORNE STREET, INTO FIRST AVENUE / STAMFORDHILL ROAD INTO ARGYLE ROAD AND JOIN M4
PROCEED TO N2 AT BALLITO, INTO AND ALONG N2 TO R66, INTO AND ALONG R66 BY PASSING ESHOWE, INTO AND ALONG R34, RIGHT INTO AND
ALONG R66 TO ULUNDI, INTO PRINCESS MAGOGO STREET TO ULUNDI TAXI RANK AND RETURN.

FROM ULUNDI TAXI RANK INTO PRINCESS MGOGO STREET. INTO AND ALONG R66. INTO AND ALONG R34. INTO AND ALONG R66 BY PASSING ESHOWE, INTO AND ALONG N2, JOIN M4 AT BALLITO, PROCEED ALONG M4 TO DURBAN, RIGHT INTO ARGYLE ROAD, LEFT INTO UMGENI ROAD, RIGHT INTO LEOPOLD STREET, RIGHT INTO WARWICK AVENUE, RIGHT INTO ALICE STREET, LEFT INTO ALBERT STREET, INTO UMGENI ROAD TO CRABBE STREET TAXI RANK

### 2206LS22071P10053699 - DURBAN TO GINGINDLOVU 12.26

FROM APPROVED TAXI RANK IN DURBAN TO APPROVED TAXI RANK IN GINGINDLOVU DIRECT AND RETURN.

ROUTE: FROM CRABBE STREET TAXI RANK, INTO OSBORNE STREET, INTO FIRST AVENUE/STAMFORDHILL ROAD INTO ARGYLE ROAD JOIN M4 PROCEED TO N2 AT BALLITO, PROCEED ALONG THE N2 TO R258, INTO AND ALONG R258, INTO AND ALONG ROAD R102 TO MAIN STREET, GINGINDLOVU, CONTINUE ALONG MAIN STREET TO GINGINDLOVU TAXI RANK AND RETURN.

## RETURN TRIP

ROUTE: FROM GINGINDLOVU TAXI RANK INTO MAIN STREET, INTO AND ALONG R258, INTO N2, JOIN M4 AT BALLITO; PROCEED ALONG M4 TO DURBAN, RIGHT INTO ARGYLE ROAD, LEFT INTO UMGENI ROAD, RIGHT INTO LEOPOLD STREET, RIGHT INTO WARWICK AVENUE, RIGHT INTO ALICE STREET, LEFT INTO ALBERT STREET, INTO UMGENI ROAD TO CRABBE STREET TAXI RANK.



LGKZNG11-2023-JUN

**REGION: ALL** 

## 12.27

2206LS22071T10049748 - DURBAN TO ESHOWE FROM APPROVED TAXI RANK IN DURBAN TO APPROVED TAXI RANK IN ESHOWE DIRECT AND RETURN.

FROM CRABBE STREET TAXI RANK, LEFT INTO OSBORNE STREET INTO FIRST AVENUE / STAMFORDHILL ROAD INTO ARGYLE ROAD JOIN M4 PROCEED TO N2 AT BALLITO, CONTINUE ALONG N2 TO R66, INTO AND ALONG R66, TO ESHOWE, INTO AND ALONG JOHN ROSS HIGHWAY, INTO OSBORNE ROAD TO ESHOWE TAXI RANK AND RETURN.

FROM ESHOWE TAXI RANK INTO OSBORNE ROAD, INTO AND ALONG JOHN ROSS HIGHWAY, INTO AND ALONG R66, INTO AND ALONG N2, JOIN M4 AT BALLITO, PROCEED ALONG M4 TO DURBAN, RIGHT INTO ARGYLE ROAD, LEFT INTO UMGENI ROAD, RIGHT INTO LEOPOLD STREET, RIGHT INTO WARWICK AVENUE, RIGHT INTO ALICE STREET, LEFT INTO ALBERT STREET, UMGENI ROAD TO CRABBE STREET TAXI RANK.

### 12.28 KZPRERC2728038 - DURBAN TO STANDERTON.

FROM OSBORNE ROAD TAXI RANK, LEFT TO FIRST AVENUE, BECOMES EPSOM ROAD, WHICH BECOMES INGUCE, RIGHT DAVID WEBSTER (LEOPOLD STREET), INTO N3, PASS MOOI RIVER OFF RAMP AND TURN RIGHT TO R113, PASS COLENSO, PASS ROOSBOM OFF RAMP AND TURN RIGHT TO R11, INTO LYELL STREET, LYELL STREET BECOMES N11, PASS NEWCASTLE, LEFT TO ADELADE TAMBO STREET, PASS VOLKSRUST, RIGHT TO GOVAN MBEKLDRIVE, INTO R23 PASS PERDEKOP, R23 BECOMES R546, RIGHT TO VRY STREET, RIGHT TO BURGER STREET INTO BURGER STREET INTO BURGER STREET INTO BURGER STREET TAXI RANK.

## RETURN ROUTE.

FROM STANDERTON TAXI RANK IN BURGER STREET, INTO MONANI MASIYELA STREET, LEFT TO VRY STREET, LEFT TO R23, RIGHT TO ADELADE TAMBO STREET, LEFT TO N11 OFF RAMP AND TURN LEFT TO R103, PASS ROOSBOM AND COLENSO OFF RAMP AND LEFT TO N3, PASS ALL PLACES MENTIONED BEFORE ON N3, LEFT TO OLD DUTCH ROAD, INTO JOHANNES NKOSI (ALICE STREET), LEFT TO INGCUCE (ALBERT STREET), INTO UMNGENI ROAD, LEFT TO CRABBE STREET TAXI RANK.

### 12.29 KZPRERC2728283 - DURBAN TO WITBANK.

FROM OSBORNE ROAD TAXI RANK, LEFT TO FIRST AVENUE, BECOMES EPSOM ROAD, WHICH BECOMES INGUCE, RIGHT DAVID WEBSTER (LEOPOLD STREET, INTO N3, PASS MOOI RIVER OFF RAMP AND TURN RIGHT TO R103, PASS COLENSO, PASS ROOSBOM OFF RAMP AND TURN RIGHT TO N11, INTO LYELL STREET, LYELL STREET BECOMING N11, PASS LADYSMITH, PASS NEWCASTLE, PASS CHARLESTOWN, PASS VOLKSRUST, PASS AMERSFORT, PASS ERMELO, PASS HENDRINA, LEFT TO R38, RIGHT TO R542, RIGHT TO R544, RIGHT TO BEAUTY AVENUE, TO DUVAN TAXI RANK IN WITBANK.

## RETURN ROUTE.

FROM DUVAN TAXI RANK IN WITBANK, LEFT TO BEAUTY STREET, LEFT TO R544, RIGHT TO M35, LEFT TO N17, RIGHT TO M35, INTO N11 OFF RAMP AND LEFT TO R103, PASS ROOSBOM AND COLENSO OFF RAMP AND LEFT TO N3, LEFT TO OLD DUTCH ROAD, INTO JOHANNES NKOSI (ALICE STREET), LEFT TO INGCUCE (ALBERT STREET), INTO UMNGENI ROAD, LEFT TO CRABBE STREET TAXI RANK.

### 12.30 KZPRERC2728577 - DURBAN TO VEREENIGING

FROM OSBORNE ROAD TAXI RANK, LEFT TO FIRST AVENUE, BECOMES EPSOM ROAD, WHICH BECOMES INGUCE, RIGHT DAVID WEBSTER (LEOPOLD STREET), INTO N3, PASS PIETERMARITZBURG, PASS MOOI RIVER, PASS HARRISMITH, PASS WARDEN, LEFT TO R54, LEFT TO R42, RIGHT TO GENERAL HERTZOG STREET, LEFT TO UNION STREET, TO VEREENIGING TAXI RANK (RS022) AND RETURN ON THE SAME ROUTE.

FROM VEREENIGING TAXI RANK (RS022), RIGHT TO GENERAL HERTZOG, RIGHT R54, TO N3, PASS ALL ABOVE MENTIONED PLACES THAT ARE ON THE N3 AND THEN LEFT TO OLD DUTCH ROAD, INTO JOHANNES NKOSI (ALICE STREET), LEFT TO INGUCE (ALBERT STREET), INTO UMGENI ROAD, LEFT TO CRABBE STREET TAXI RANK.



LGKZNG11-2023-JUN

**REGION: ALL** 

**Application Number:** APP0156833

Applicant: BM MASINGA 3) ID NO. 7606060459085 Association: NOT AVAILABLE

Existing Licence Holder: NOT APPLICABLE 5)

**ID NO.** NOT APPLICABLE

Type of application: NEW OPERATING LICENCE 7)

Vehicle Type: OTHER 9) Region: UMKHANYAKUDE

11)

2) Gazette Number: LGKZNG11-2023-JUN

4) **Applicant Address:** PO BOX 122 RICHARDSBAY

Existing Licence Holder Address: NOT APPLICABLE 6)

Operating Licence Number: NOTAVAILABLE 8)

1 X 0 (SEATED) 10)

12.1

KZPRERC2918893 - SCHOLARS AND THEIR PERSONAL EFFECTS:
LOT 1400 KWAMSANE AREA TO UMFOLOZI PRIMARY SCHOOL
THE VEHICLE START AT HOME HOUSE NUMBER LOT 1400 KWAMSANE AREA AND TURN RIGHT TO UNNAMED ROAD PROCEED AND TURN TO
KWAMSANE ROAD AND PICK UP 5 LEARNERS AT HOUSE NO.1047 PROCEED STRAIGHT TO HOUSE NO.1050 AND PICK UP 3 LEARNERS PROCEED
STRAIGHT AND TURN RIGHT TO BHELSHEZA STREET AND PICK UP 2 LEARNERS AT HOUSE NO.271 PROCEED AND TURN LEFT TO UNNAMED ROAD
AND PICK UP 3 LEARNERS AT HOUSE NO.1017 PROCEED AND TURN LEFT TO LIT33 AND PICK UP 2 LEARNERS AT HOUSE NO.517, U-TURN AND TURN
LEFT TO NDUKUNJONI STREET THEN LEFT TO UNNAMED ROAD AND JOIN N2 AND PROCEED STRAIGHT AND TURN LEFT TO JOIN R237 PROCEED
STRAIGHT AND TURN LEFT TO BEILS PROCEED STRAIGHT AND TURN RIGHT TO EAGLE DRIVE THEN LEFT TO BLUE BELL AVENUE AND REACH
MTUBATUBA HIGH SCHOOL AND DROP OFF 5 LEARNERS, U-TURN TO R237 AND TURN LEFT TO P396 PROCEED STRAIGHT AND JOIN MILL ROAD THEN
RIGHT TO RIVER VIEW DRIVE AND REACH UMFOLOZI PRIMARY SCHOOL AND DROP OFF 10 LEARNERS.

I THEN PARK NEXT TO SCHOOL WAITING FOR SCHOOL DEPARTURE.



LGKZNG11-2023-JUN

**REGION: ALL** 

Application Number: APP0157054 1)

3) Applicant: DT MANZI ID NO. 6105105806088

Association: DURBAN LONG DISTANCE TAXI ASSOCIATION

Gazette Number: LGKZNG11-2023-JUN 2)

4) Applicant Address: 32 UMNGENI ROAD 273 UMNGENI CENTRE

4001

**Existing Licence Holder:** NOT APPLICABLE **ID NO.** NOT APPLICABLE 5)

**Existing Licence Holder Address:** NOT APPLICABLE 6)

**Operating Licence Number: NOTAVAILABLE** 

Type of application: NEW OPERATING LICENCE 7)

Vehicle Type: MINIBUS 9)

12.1

1 X 15 (SEATED) + 0 (STANDING) 10)

Region: DURBAN CENTRAL

11)

21004R11008Z10049758 - DURBAN TO JOHANNESBURG FROM APPROVED TAXI RANK IN DURBAN TO WANDERERS STREET, JOHANNESBURG TO PARK CITY TAXI RANK NO. 2 DIRECT AND RETURN.

ROUTE: FROM CRABBE STREET / OSBORNE STREET TAXI RANK INTO FIRST AVENUE, EPSOME ROAD, UMGENI ROAD, LEOPOLD STREET, INTO AND ALONG N3 BY PASSING PIETERMARTIZBURG, HARRISMITH TO M2 WEST JOHANNESBURG, INTO AND ALONG HARROW ROAD, ANDERSON STREET, TROY STREET, PLAIN STREET, WANDERERS STREET, TO WANDERERS STREET TAXI RANK JOHANNESBURG AND RETURN.

8)

ROUTE: FROM WANDERERS STREET TAXI RANK INTO PLAIN STREET, TROY STREET, ANDERSON STREET, INTO AND ALONG HARROW ROAD, INTO AND ALONG M3 PASSING HARRISMITH, AND PIETERMARITZBURG TO DURBAN, INTO OLD DUTCH ROAD, ALICE STREET, LEFT INTO ALBERT STREET, UMGENI ROAD INTO CRABBE STREET / OSBORNE STREET TAXI RANK.

12.2 21004R21004R00049732 - DURBAN TO KRANSKOP

21004H21004H200049732 - DOHBAN 10 KHANSKOP FROM CARTWRIGHT FLATS TAXI RANK, INTO UMGENI ROAD TURN INTO ARGYLE ROAD AND JOIN M4 PROCEED TO N2 AT BALLITO, PROCEED ALONG N2 INTO AND ALONG R74 BY PASSING STANGER TO KRANSKOP, RIGHT INTO MAIN ROAD KRANSKOP TO KRANSKOP TAXI RANK AND RETURN.

FROM KRANSKOP TAXI RANK. INTO MAIN ROAD. INTO AND ALONG R74 BY PASSING STANGER. INTO AND ALONG N2. JOIN M4 AT BALLITO. PROCEED ALONG M4 TO DURBAN, RIGHT INTO ARGYLE ROAD, LEFT INTO UMGENI ROAD, RIGHT INTO LEOPOLD STREET, RIGHT INTO WARWICK AVENUE, RIGHT INTO ALICE STREET, LEFT INTO ALBERT STREET TO CARTWRIGHT FLATS TAXI RANK.

123 21004B21004B00049746 - DUBBAN TO MANGUZA

FROM APPROVED TAXI RANKS IN DURBAN TO APPROVED TAXI RANKS IN MANGUZA DIRECT AND RETURN

FROM CARTWRIGHT FLATS TAXI RANK INTO UMGENI ROAD TURN INTO ARGYLE ROAD AND JOIN M4 PROCEED TO N2 AT BALLITO, INTO AND ALONG N2, INTO AND ALONG R38, INTO AND ALONG R38 BY PASSING JOZINI INTO AND ALONG R22 TO KWANGWANASE, INTO MAIN ROAD KWANGWANASE TO KWANGWANSE TAXI RANK AND RETURN.

FROM KWANGWANASE TAXI RANK INTO MAIN ROAD, INTO AND ALONG R22, INTO AND ALONG R38 PASSING JOZINI, INTO AND ALONG N2, JOIN M4 AT BALLITO, PROCEED ALONG M4 TO DURBAN, RIGHT INTO ARGYLE STREET, LEFT INTO UMGENI ROAD, RIGHT INTO LEOPOLD STREET, RIGHT INTO WARWICK AVENUE, RIGHT INTO ALICE STREET, LEFT INTO ALBERT STREET, TO CARTWRIGHT FLATS TAXI RANK.

12.4

21004R21004R00049751 - DURBAN TO PONGOLA APPROVED TAXI RANKS IN DURBAN TO APPROVED TAXI RANKS IN PONGOLA DIRECT AND RETURN.

FROM CARTWRIGHT FLATS TAXI RANK, INTO UMGENI ROAD, INTO ARGYLE ROAD JOIN M4 PROCEED TO N2 AT BALLITO, INTO AND ALONG N2 TO PONGOLA, TURNING INTO PONGOLA TAXI RANK AND RETURN.

FROM PONGOLA TAXI RANK, INTO AND ALONG N2, JOIN M4 AT BALLITO, PROCEED ALONG M4 TO DURBAN, RIGHT INTO ARGYLE ROAD, LEFT INTO UMGENI ROAD, RIGHT INTO LEOPOLD STREET, RIGHT INTO WARWICK ÁVENUE, RIGHT INTO ALICE STREET LEFT INTO ALBERT STREET, INTO CARTWRIGHT FLATS TAXI RANK.

12.5 21004B21004B00049757 - DUBBAN TO FICKSBURG

ROUTE: FROM CARTWRIGHT FLATS TAXI RANK INTO AND ALONG UMGENI ROAD RIGHT INTO AND ALONG LEOPOLD STREET INTO AND ALONG N3 TO HARRISMITH INTO AND ALONG R712, INTO AND ALONG R711 VIA FOURIESBERG, INTO AND ALONG R26 TO FICKSBURG, INTO MC CABE STREET, INTO AND ALONG TOORN STREET TO TAXI RANK IN FICKSBURG AND RETURN.

ROUTE: FROM FICKSBURG TAXI RANK INTO AND ALONG TOORN STREET, INTO MCCABE STREET INTO AND ALONG R26, INTO AND ALONG R711 VIA FICKSBURG, INTO AND ALONG R712 TO HARRISMITH INTO AND ALONG N3 TO DURBAN, INTO OLD DUTCH ROAD, ALICE STREET, LEFT INTO ALBERT STREET, INTO CARTWRIGHT FLATS TAXI RANK.

ALTERNATIVELY: VIA PINETOWN ON RETURN TRIPS TO DURBAN (DROP PASSENGERS ONLY):
FROM FICKSBURG TAXI RANK...TO N3 INTO AND ALONG M13 TO PINETOWN INTO AND ALONG OLD MAIN ROAD RIGHT INTO CROMPTON STREET TO
M13, JOIN N3 AT PARADISE VALLEY INTO AND ALONG N3 TO DURBAN, INTO OLD DUTCH ROAD, ALICE STREET LEFT INTO ALBERT STREET TO
CARTWRIGHT FLATS TAXI RANK.
NO PASSENGERS TO BE PICKED UP IN PINETOWN.

12.6

21004R21004R00049761 - CHARTER SERVICE: DURBAN TO POINTS WITHIN THE PROVINCE OF KZN ONLY. NO PICKING UP OR SETTING DOWN OF PASSENGERS EN ROUTE.



LGKZNG11-2023-JUN

**REGION: ALL** 

12.7

21004R21007X10049753 - DURBAN TO HLABISA FROM CRABBE STREET TAXI RANK LEFT INTO OSBORNE STREET, INTO FIRST AVENUE / STAMFORDHILL ROAD INTO ARGYLE ROAD JOIN N PROCEED TO N2 AT BALLITO, INTO AND ALONG N2 TO R618 AT MTUBATUBA, INTO AND ALONG R618 TO TAXI RANK AT HLABISA AND RETURN.

FROM HLABISA TAXI RANK INTO AND ALONG R618, INTO AND ALONG N2, JOIN M4 AT BALLITO, PROCEED ALONG M4 TO DURBAN, RIGHT INTO ARGYLE ROAD, LEFT INTO UMGENI ROAD, RIGHT INTO LEOPOLD STREET, RIGHT INTO WARWICK AVENUE, RIGHT INTO ALICE STREET, LEFT INTO ALBERT STREET, UMGENI ROAD TO CRABBE STREET TAXI RANK.

12.8 21004R2100BF10049739 - DURBAN TO LADYSMITH/EMNAMBITH

> FROM CRABBE STREET TAXI RANK, INTO OSBORNE STREET INTO FIRST AVENUE, JOIN EPSOME ROAD, UMGENI ROAD INTO LEOPOLD STREET, JOIN N3 AND PROCEED ALONG N3, FROM N3 ONTO R103 AT COLENSO JOIN N11 INTO LADYSMITH AND TURN AT QUEEN STREET TO LADYSMITH TAXI RANK AND RETURN.

RETURN

FROM LADYSMITH TAXI RANK INTO QUEEN STREET, INTO N11, INTO AND ALONG R103, JOIN N3 AT COLENSO, INTO AND ALONG N3 TO DURBAN, INTO OLD DUTCH ROAD, ALICE STREET, LEFT INTO ALBERT STREET, UMGENI ROAD TO CRABBE STREET TAXI RANK.

21004R2100CQ10049742 - DURBAN TO MANDENI 12.9

FROM APPROVED TAXI RANK IN DURBAN TO APPROVED TAXI RANK IN MANDINI DIRECT AND RETURN

ROUTE: FROM CARTWRIGHT FLATS TAXI RANK INTO UMGENI ROAD TURN INTO ARGYLE ROAD AND JOIN M4 PROCEED TO N2 AT BALLITO, INTO AND ALONG N2 UNTIL R245, INTO AND ALONG R245 VIA DARNALL TO R102, INTO AND ALONG R102 TO R258 INTO MANDINI, INTO AND ALONG MAIN ROAD MANDINI TO AMATIKULU RANKING AT THE MANDINI TAXI RANK AND RETURN.

ROUTE: FROM MANDINI TAXI RANK INTO AND ALONG MAIN ROAD FROM AMATIKULU, INTO R258, INTO AND ALONG R102 VIA DARNALL INTO AND ALONG R245, INTO N2, JOIN M4 AT BALLITO, PROCEED ALONG M4 TO DURBAN, RIGHT INTO ARGYLE ROAD, LEFT INTO UMGENI ROAD, RIGHT INTO LEOPOLD STREET, RIGHT INTO WARWICK AVENUE, RIGHT INTO ALICE STREET, LEFT INTO ALBERT STREET TO CARTWRIGHT FLATS TAXI RANK.

12.10 21004B2100F510049737 - DURBAN TO NEWCASTLE

FROM CRABBE STREET TAXI RANK, INTO OSBORNE STREET, INTO FIRST AVENUE INTO EPSOME ROAD AND TURN INTO LEOPOLD STREET, INTO AND ALONG N3 AND PROCEED TO R103 AT COLENSO INTO AND ALONG R103, INTO AND ALONG N11 TO NEWCASTLE, TURN INTO ALLEN STREET, INTO KIRKLAND STREET, VOORTREKKER STREET TO NEWCASTLE TAXI RANK AND RETURN.

FROM NEWCASTLE TAXI RANK INTO VOORTREKKER STREET, INTO KIRKLAND STREET, INTO ALLEN STREET, INTO AND ALONG N11, INTO AND ALONG R103, JOIN N3 AT COLENSO, INTO AND ALONG N3 TO DURBAN, INTO OLD DUTCH ROAD, ALICE STREET

12.11 21004R22027Q10049750 - DURBAN TO STANGER

FROM APPROVED TAXI RANK IN DURBAN TO APPROVED TAXI RANK IN STANGER DIRECT AND RE TURN FORWARD TRIP

ROUTE: FROM CARTWRIGHT FLATS TAXI RANK INTO UMGENI ROAD TURN INTO ARGYLE ROAD AND JOIN M4. INTO AND ALONG M4. INTO R214 VIA UMHLALI, JOIN R102 VIA SHAKASKRAAL TURN INTO CHIEF ALBERT LUTHULI STREET INTO BALCOMBE ROAD TO KWA DUKUZA/STANGER TAXI RANK

RETURN TRIP.

ROUTE: FROM KWADUKUZA / STANGER TAXI RANK INTO BALCOMBE ROAD. INTO CHIEF ALBERT LUTHULI STREET. JOIN THE R102 VIA SHAKASKRAAL. INTO R214 VIA UMHLALI , INTO AND ALONG M4 TO DURBAN, INTO ARGYLE ROAD, LEFT INTO UMGENI ROAD, RIGHT INTO LEOPOLD STREET, RIGHT INTO WARWICK AVENUE, RIGHT INTO ALICE STREET LEFT INTO ALBERT STREET, INTO CARTWRIGHT FLATS TAXI RANK.

12.12 21004B2206LS00049749 - DURBAN TO MKUZE

FROM APPROVED TAXI RANK IN DURBAN TO APPROVED TAXI RANK IN MKUZE DIRECT AND RETURN.

FROM CARTWRIGHT FLATS TAXI RANK INTO UMGENI ROAD TURN INTO ARGYLE ROAD AND JOIN M4 PROCEED TO N2 AT BALLITO, INTO AND ALONG N2 RIGHT INTO MKUZE MAIN ROAD, INTO EAGLE AVENUE TO MKUZE TAXI RANK AND RETURN.

FROM MKUZE TAXI RANK INTO EAGLE AVENUE, INTO MAIN ROAD, INTO AND ALONG N2, JOIN M4 AT BALLITO, PROCEED ALONG M4 TO DURBAN RIGHT INTO ARGYLE ROAD, LEFT INTO UMGENÍ ROAD, RIGHT INTO LEOPOLD STREET, RIGHT INTO WARWICK AVENUE, RIGHT INTO ALICE STRÉET, LEFT INTO ALBERT STREET TO CARTWRIGHT FLATS TAXI RANK.

21004R2206Y410049743 - DURBAN TO MELMOTH 12.13

FROM APPROVED TAXI RANKS IN DURBAN TO APPROVED TAXI RANK IN MELMOTH DIRECT AND RETURN.

FROM CRABBE STREET TAXI RANK, LEFT INTO OSBORNE, INTO FIRST AVENUE / STAMFORDHILL ROAD INTO ARGYLE ROAD JOIN M4 PROCEED TO N2 AT BALLITO, INTO AND ALONG N2 TO R66, INTO AND ALONG R66 TO MELMOTH, INTO AND VICTORIA STREET TO MELMOTH TAXI RANK AND RETURN.

FROM MELMOTH TAXI RANK INTO VICTORIA STREET, INTO AND ALONG R66, INTO AND ALONG N2, JOIN M4 AT BALLITO; PROCEED ALONG M4 TO DURBAN, RIGHT INTO ARGYLE ROAD, LEFT INTO UMGENI ROAD, RIGHT INTO LEOPOLD STREET, RIGHT IN TO WARWICK AVENUE, RIGHT INTO ALICE STREET, LEFT INTO ALBERT STREET, INTO UMGENI ROAD TO CRABBE STREET TAXI RANK.

12.14 21004R22071P10049740 - DURBAN TO GINGINDLOVU

FROM APPROVED TAXI RANK IN DURBAN TO APPROVED TAXI RANK IN GINGINDLOVU DIRECT AND RETURN

FORWARD TRIP ROUTE: FROM CRABBE STREET TAXI RANK, INTO OSBORNE STREET, INTO FIRST AVENUE / STAMFORDHILL ROAD INTO ARGYLE ROAD JOIN M4 PROCEED TO N2 AT BALLITO, PROCEED ALONG THE N2 TO R258, INTO AND ALONG R258, INTO AND ALONG ROAD R102 TO MAIN STREET, GINGINDLOVU, CONTINUE ALONG MAIN STREET TO GINGINDLOVU TAXI RANK AND RETURN.

RETURN TRIP ROUTE: FROM GINGINDLOVU TAXI RANK INTO MAIN STREET, INTO AND ALONG R102, INTO AND ALONG R258, INTO N2, JOIN M4 AT BALLITO, PROCEED ALONG M4 TO DURBAN, RIGHT INTO ARGYLE ROAD, LEFT INTO UMGENI ROAD, RIGHT INTO LEOPOLD STREET, RIGHT INTO WARWICK AVENUE, RIGHT INTO ALICE STREET, LEFT INTO ALBERT STREET, INTO UMGENI ROAD TO CRABBE STREET TAXI RANK.



LGKZNG11-2023-JUN

**REGION: ALL** 

## 12.15

21004R22074410049747 - DURBAN TO MTUBATUBA FROM APPROVED TAXI RANK IN DURBAN TO APPROVED TAXI RANK IN MTUBATUBA DIRECT AND RETURN FORWARD TRIP.

ROUTE: FROM CRABBE STREET TAXI RANK, LEFT INTO OSBORNE STREET INTO FIRST AVENUE / STAMFORDHILL ROAD INTO ARGYLE ROAD JOIN M4 PROCEED TO N2 AT BALLITO, INTO AND ALONG N2 TO BHOBOZA ROAD (MTUBATUBA) INTO AND ALONG BHOBOZA ROAD, INTO AND ALONG RIVERVIEW ROAD, INTO AND ALONG JOHN ROSS ROAD, INTO AND ALONG NYATHI ROAD TO MTUBATUBA TAXI RANK AND RETURN.

ROUTE: FROM MTUBATUBA TAXI RANK, INTO AND ALONG NYATHI ROAD, INTO AND ALONG JOHN ROSS ROAD, INTO AND ALONG RIVERVIEW ROAD, INTO AND ALONG BHOBOZA ROAD, INTO AND ALONG N2, JOIN M4 AT BALLITO, PROCEED ALONG M4 TO DURBAN, RIGHT INTO ARGYLE ROAD, LEFT INTO UMGENI ROAD, RIGHT INTO LEOPOLD STREET, RIGHT INTO WARWICK AVENUE, RIGHT INTO ALICE STREET, LEFT INTO ALBERT STREET, UMGENI ROAD TO CRABBE STREET TAXI RANK

### 21004B22076I10049752 - DURBAN TO NONGOMA 12.16

FROM APPROVED TAXI RANK IN DURBAN TO APPROVED TAXI RANK IN NONGOMA

FORWARD TRIP

ROUTE: FROM CRABBE STREET TAXI RANK LEFT INTO OSBORNE STREET, INTO FIRST AVENUE / STAMFORDHILL ROAD INTO ARGYLE ROAD AND JOIN M4 PROCEED TO N2 AT BALLITO, INTO AND ALONG N2 TO R66, INTO AND ALONG R66 BY PASSING ESHOWE, INTO AND ALONG R34, TURN TO R66 TO NONGOMA BY PASSING ULUNDI TO NONGOMA TAXI RANK AND RETURN.

ROUTE: FROM NONGOMA TAXI RANK, TURN INTO R66 BY PASSING ULUNDI, INTO AND ALONG R34, INTO AND ALONG R66 BY PASSING ESHOWE, INTO AND ALONG N2, JOIN M4 AT BALLITO, PROCEED ALONG M4 TO DURBAN, RIGHT INTO ARGYLE ROAD, LEFT INTO UMGENI ROAD, RIGHT INTO LEOPOLD STREET, RIGHT INTO WARWICK AVENUE, RIGHT INTO ALICE STREET, LEFT INTO ALBERT STREET, UMGENI ROAD, TO CRABBE STREET TAXI RANK.

### 21004B2207BP10049733 - DURBAN TO DUNDEE 12.17

FROM CRABBE STREET TAXI RANK, INTO OSBORNE STREET, INTO FIRST AVENUE JOIN EPSOME ROAD, UMGENI ROAD INTO LEOPOLD STREET JOIN N3 AND PROCEED ALONG N3 TO R103 AT COLENSO, ALONG R103, JOIN N11 PROCEED TO R692 TO DUNDEE INTO AND ALONG R68, INTO DUNDEE AND TURN TO VICTORIA STREET TAXI RANK IN DUNDEE AND RETURN.

FROM VICTORIA STREET TAXI RANK INTO AND ALONG R68, INTO AND ALONG R692, INTO AND ALONG N11, INTO AND ALONG R103, JOIN N3 AT COLENSO, INTO AND ALONG N3 TO DURBAN, OLD DUTCH ROAD, ALICE STREET, LEFT INTO ALBERT STREET, UMGENI ROAD TO CRABBE STREET

### 12.18 21004R2207FP10049745 - DURBAN TO BABANANGO

FROM APPROVED TAXI RANK IN DURBAN TO APPROVED TAXI RANK IN BABANANGO DIRECT AND RETURN.

FROM CARTWRIGHT FLATS TAXI RANK INTO UMGENI ROAD TURN INTO ARGYLE ROAD AND JOIN M4 PROCEED TO N2 AT BALLITO, INTO AND ALONG THE N2 TO R66, INTO AND ALONG R66, LEFT INTO AND ALONG R68 TO TAXI RANK AT BABANANGO AND RETURN.

RETURN TRIP

FROM BABANANGO TAXI RANK INTO AND ALONG R68, INTO AND ALONG R66, INTO N2, JOIN M4 AT BALLITO; PROCEED ALONG M4 TO DURBAN, RIGHT INTO ARGYLE ROAD, LEFT INTO UMGENI ROAD, RIGHT INTO LEOPOLD STREET, RIGHT INTO WARWICK AVENUE, RIGHT INTO ALICE STREET, LEFT INTO ALBERT STREET, TO CARTWRIGHT FLATS TAXI RANK.

## 21004R2207J510049756 - DURBAN TO VRYHEID 12.19

FROM APPROVED TAXI RANK IN DURBAN TO APPROVED TAXI RANK IN VRYHEID DIRECT AND RETURN FORWARD TRIF

BOUTE: FROM CRABBE STREET TAXI RANK LEFT INTO OSBORNE STREET. INTO FIRST AVENUE. STAMFORDHILL ROAD JOIN M4 PROCEED TO N2 AT BALLITO INTO AND ALONG N2, TO R66 VIA GINGINDLOVU INTO AND ALONG R34 VIA MELMOTH AND CONTINUE TO VRYHEID EAST ON R34 JOIN STRETCH STREET AND TURN AT BOCRET STREET TO VRYHEID TAXI RANK AND RETURN.

ROUTE: FROM VRYHEID TAXI RANK INTO BOCRET STREET, INTO STRETCH STREET, INTO R34 WEST, INTO AND ALONG R34 VIA MELMOTH, INTO AND ALONG R66 VIA GINGINDLOVU, INTO AND ALONG N2, JOIN M4 AT BALLITO, PROCEED ALONG M4 TO DURBAN, RIGHT INTO ARGYLE ROAD, LEFT INTO UMGENI ROAD, RIGHT INTO LEOPOLD STREET, RIGHT INTO WARWICK AVENUE, RIGHT INTO ALICE STREET, LEFT INTO ALBERT STREET, UMGENI ROAD TO CRABBE STREET TAXI RANK.

NB: RETURN JOURNEY

THE RETURN TRIP IS THE FORWARD TRIP IN REVERSE SAVE AND EXCEPT WHERE ONE WAY STREETS IN CITY AREAS DO NOT ALLOW THIS WHEREUPON THE ROUTE SHALL BE AS CLOSE AS POSSIBLE TO THAT OF THE FORWARD TRIP AND AS PRESCRIBED BY THE RELEVANT LOCAL AUTHORITY.

## 21004R2207TM10049736 - DURBAN TO HLUHLUWE 12.20

FROM CRABBE STREET TAXI RANK, INTO OSBORNE STREET, INTO FIRST AVENUE / STAMFORDHILL ROAD INTO ARGYLE ROAD JOIN M4 PROCEED TO N2 AT BALLITO, INTO AND ALONG N2 TO R22 AT HLUHLUWE INTO MAIN ROAD HLULUWE, INTO HLULUWE TAXI RANK AND RETURN.

FROM HULLUWE TAXI RANK, INTO MAIN ROAD, INTO AND ALONG R22, INTO AND ALONG N2, JOIN M4 AT BALLITO; PROCEED ALONG M4 TO DURBAN, RIGHT INTO ARGYLE ROAD, LEFT INTO UMGENI ROAD, RIGHT INTO LEOPOLD STREET, RIGHT INTO WARWICK AVENUE, RIGHT INTO ALICE STREET, LEFT INTO ALBERT STREET, INTO UMGENI ROAD TO CRABBE STREET TAXI RANK

### 12.21 21004R2207W310049734 - DURBAN TO RICHARDS BAY

FROM CRABBE STREET TAXI RANK, INTO OSBORNE STREET, INTO FIRST AVENUE / STAMFORDHILL ROAD INTO ARGYLE ROAD JOIN M4 PROCEED TO N2 AT BALLITO, INTO AND ALONG N2 TO R34, INTO AND ALONG R34 (JOHN ROSS HIGHWAY), INTO AND ALONG BULLION ROAD, INTO KRUGER RAND ROAD TO RICHARDSBAY TAXI RANK AND RETURN.

FROM RICHARDSBAY TAXI RANK, INTO KRUGER RAND ROAD, INTO AND ALONG BULLION ROAD, ALONG R34 (JOHN ROSS HIGHWAY), INTO AND ALONG N2, JOIN M4 AT BALLITO, PROCEED ALONG M4 TO DURBAN, RIGHT INTO ARGYLE ROAD, LEFT INTO UMGENI ROAD, RIGHT INTO LEOPOLD STREET, RIGHT INTO WARWICK AVENUE, RIGHT INTO ALICE STREET, LEFT INTO ALBERT STREET, INTO UMGENI ROAD INTO CRABBE STREET TAXI



LGKZNG11-2023-JUN

**REGION: ALL** 

## 12.22

21004R2207XJ10049741 - DURBAN TO EMPANGENI FROM APPROVED TAXI RANK IN DURBAN TO APPROVED TAXI RANKS IN EMPANGENI DIRECT AND RETURN.

FROM CRABBE STREET TAXI RANK, INTO OSBORNE STREET, INTO FIRST AVENUE / STAMFORDHILL ROAD INTO ARGYLE ROAD JOIN M4 PROCEED TO N2 AT BALLITO, INTO AND ALONG N2 TO R66, INTO AND ALONG R66 BY PASSING GINGINDLOVU, INTO ALONG R102 TO EMPANGENI, LEFT INTO AND ALONG JOHN ROSS HIGHWAY TO EMPANGENI "A" TAXI RANK AND RETURN.

FROM EMPANGENI "A" TAXI RANK INTO AND ALONG JOHN ROSS HIGHWAY, RIGHT INTO R102, INTO AND ALONG R66 BY PASSING GINGINDLOVU, INTO AND ALONG N2, JOIN M4 AT BALLITO, PROCEED ALONG M4 TO DURBAN, RIGHT INTO ARGYLE ROAD, LEFT INTO UMGENI ROAD, RIGHT INTO LEOPOLD STREET, RIGHT INTO WARWICK AVENUE, RIGHT INTO ALICE STREET, LEFT INTO ALBERT STREET, INTO UMGENI ROAD TO CRABBE STREET TAXI

FROM CRABBE STREET TAXI RANK, INTO OSBORNE STREET, INTO FIRST AVENUE / STAMFORDHILL ROAD INTO ARGYLE ROAD JOIN M4 PROCEED TO N2 AT BALLITO, INTO AND ALONG N2 TO R66, INTO AND ALONG R66 BY PASSING GINGINDLOVU INTO AND ALONG R102, INTO AND ALONG TANNER ROAD (EMPANGENI RAIL), TO "B" RANK EMPANGENI RAIL AND RETURN.

## RETURN

FROM "B" RANK EMPANGENI RAIL INTO AND ALONG TANNER ROAD, INTO AND ALONG R102, INTO AND ALONG R66 BY PASSING GINGINDLOVU, INTO N2, JOIN M4 AT BALLITO, PROCEED ALONG M4 TO DURBAN, RIGHT INTO ARGYLE ROAD, INTO UMGENI ROAD, RIGHT INTO LEOPOLD STREET, RIGHT INTO WARWICK AVENUE, RIGHT INTO ALICE STREET, LEFT INTO ALBERT STREET, INTO UMGENI ROAD TO CRABBE STREET TAXI RANK.

### 12.23 21004B7100MF10049760 - DURBAN TO WELKOM.

ROUTE: FROM CARTWRIGHT FLATS TAXI RANK INTO AND ALONG UMGENI ROAD, RIGHT INTO AND ALONG LEOPOLD STREET INTO AND ALONG N3 TO HARRISMITH, INTO AND ALONG N5 VIA BETHLEHEM, SENEKAL, INTO AND ALONG R70 VIA VENTERSBERG, INTO AND ALONG R73 VIA VIRGINIA INTO AND ALONG POWER ROAD TO CONSTANTIA / MOTHUSI ROAD TO TAXI RANK IN WELKOM AND RETURN.

ROUTE: FROM WELKOM TAXI RANK INTO CONSTANTIA / MOTHUSI ROAD, INTO AND ALONG POWER ROAD, INTO AND ALONG R73 VIA VIRGINIA, INTO AND ALONG R70 VIA VENTERSBERG, INTO AND ALONG N5 VIA SENEKAL AND BETHLEHEM, INTO HARRISMITH, INTO AND ALONG N3 TO DURBAN, INTO OLD DUTCH ROAD, ALICE STREET, LEFT INTO ALBERT STREET, INTO CARTWRIGHT FLATS TAXI RANK.

ALTERNATIVELY: VIA PINETOWN ON RETURN TRIPS TO DURBAN (DROP PASSENGERS ONLY)

FROM WELKOM...TO N3 INTO AND ALONG M13 TO PINETOWN INTO AND ALONG OLD MAIN ROAD RIGHT INTO CROMPTON STREET TO M13, JOIN N3 AT PARADISE VALLEY INTO AND ALONG N3 TO DURBAN INTO OLD DUTCH ROAD, ALICE STREET TO CARTWRIGHT FLATS TAXI RANK

PASSENGERS TO BE PICKED UP IN PINETOWN

NB: RETURN JOURNEY
THE RETURN TRIP IS THE FORWARD TRIP IN REVERSE SAVE AND EXCEPT WHERE ONE WAY STREETS IN CITY AREAS DO NOT ALLOW THIS WHER EUPON THE ROUTE SHALL BE AS CLOSE AS POSSIBLE TO THAT OF THE FORWARD TRIP AND AS PRESCRIBED BY THE RELEVANT LOCAL AUTHORITY.

### 12.24 21004B7203CE10049759 - DURBAN TO OWA OWA

FROM APPROVED TAXI RANK IN DURBAN TO APPROVED TAXI RANK IN QWAQWA DIRECT AND RETURN

FORWARD TRIP.

ROUTE: FROM CARTWRIGHT FLATS TAXI RANK INTO AND ALONG UMGENI ROAD, INTO AND ALONG LEOPOLD STREET, INTO AND ALONG N3 TO HARRISMITH FROM HARRISMITH ALONG R712, INTO AND ALONG R57 TO PHUTHADITJABA INTO AND ALONG MAMPOI STREET TO QWAQWA TAXI RANK AND RETURN

ONTIVELY ...INTO AND ALONG N3 TO R74, INTO AND ALONG R74, TO R712, INTO AND ALONG R712, INTO AND ALONG R57 TO PHUTHADITJABA, MAMPOI STREET TO QWAQWA TAXI RANK AND RETURN.

ROUTE: FROM QWAQWA TAXI RANK INTO AND ALONG MAMPOI STREET, INTO AND ALONG R57, INTO AND ALONG R712 TO HARRISMITH, INTO AND ALONG N3 TO DURBAN, INTO OLD DUTCH ROAD, ALICE STREET, LEFT INTO ALBERT STREET, INTO CARTWRIGHT FLATS TAXI RANK.

ALTERNATIVELY: VIA PINETOWN ON RETURN TRIPS TO DURBAN (DROP PASSENGERS ONLY).

FROM: QWAQWA TAXI RANK...TO N3 INTO AND ALONG M13 TO PINETOWN INTO AND ALONG OLD MAIN ROAD RIGHT INTO CROMPTON STREET TO M13, JOIN N3 AT PARADISE VALLEY INTO AND ALONG N3 TO DURBAN INTO OLD DUTCH ROAD, ALICE STREET LEFT INTO ALBERT STREET TO CARTWRIGHT FLATS TAXI RANK NO PASSENGERS TO BE PICKED UP IN PINETOWN.

## 12.25

2206LS2206YW10049731 - DURBAN TO MAHLABATHINI
FROM CRABBE STREET TAXI RANK, INTO OSBORNE STREET, INTO FIRST AVENUE / STAMFORDHILL ROAD INTO ARGYLE ROAD AND JOIN M4
PROCEED TO N2 AT BALLITO, INTO AND ALONG N2 TO R66, INTO AND ALONG R66 BY PASSING ESHOWE, INTO AND ALONG R34, RIGHT INTO AND
ALONG R66 TO ULUNDI, INTO PRINCESS MAGOGO STREET TO ULUNDI TAXI RANK AND RETURN.

FROM ULUNDI TAXI RANK INTO PRINCESS MGOGO STREET. INTO AND ALONG R66. INTO AND ALONG R34. INTO AND ALONG R66 BY PASSING ESHOWE, INTO AND ALONG N2, JOIN M4 AT BALLITO, PROCEED ALONG M4 TO DURBAN, RIGHT INTO ARGYLE ROAD, LEFT INTO UMGENI ROAD, RIGHT INTO LEOPOLD STREET, RIGHT INTO WARWICK AVENUE, RIGHT INTO ALICE STREET, LEFT INTO ALBERT STREET, INTO UMGENI ROAD TO CRABBE STREET TAXI RANK

### 2206LS22071P10053699 - DURBAN TO GINGINDLOVU 12.26

FROM APPROVED TAXI RANK IN DURBAN TO APPROVED TAXI RANK IN GINGINDLOVU DIRECT AND RETURN.

ROUTE: FROM CRABBE STREET TAXI RANK, INTO OSBORNE STREET, INTO FIRST AVENUE/STAMFORDHILL ROAD INTO ARGYLE ROAD JOIN M4 PROCEED TO N2 AT BALLITO, PROCEED ALONG THE N2 TO R258, INTO AND ALONG R258, INTO AND ALONG ROAD R102 TO MAIN STREET, GINGINDLOVU, CONTINUE ALONG MAIN STREET TO GINGINDLOVU TAXI RANK AND RETURN.

## RETURN TRIP

ROUTE: FROM GINGINDLOVU TAXI RANK INTO MAIN STREET, INTO AND ALONG R258, INTO N2, JOIN M4 AT BALLITO; PROCEED ALONG M4 TO DURBAN, RIGHT INTO ARGYLE ROAD, LEFT INTO UMGENI ROAD, RIGHT INTO LEOPOLD STREET, RIGHT INTO WARWICK AVENUE, RIGHT INTO ALICE STREET, LEFT INTO ALBERT STREET, INTO UMGENI ROAD TO CRABBE STREET TAXI RANK.



LGKZNG11-2023-JUN

**REGION: ALL** 

## 12.27

2206LS22071T10049748 - DURBAN TO ESHOWE FROM APPROVED TAXI RANK IN DURBAN TO APPROVED TAXI RANK IN ESHOWE DIRECT AND RETURN.

FROM CRABBE STREET TAXI RANK, LEFT INTO OSBORNE STREET INTO FIRST AVENUE / STAMFORDHILL ROAD INTO ARGYLE ROAD JOIN M4 PROCEED TO N2 AT BALLITO, CONTINUE ALONG N2 TO R66, INTO AND ALONG R66, TO ESHOWE, INTO AND ALONG JOHN ROSS HIGHWAY, INTO OSBORNE ROAD TO ESHOWE TAXI RANK AND RETURN.

FROM ESHOWE TAXI RANK INTO OSBORNE ROAD, INTO AND ALONG JOHN ROSS HIGHWAY, INTO AND ALONG R66, INTO AND ALONG N2, JOIN M4 AT BALLITO, PROCEED ALONG M4 TO DURBAN, RIGHT INTO ARGYLE ROAD, LEFT INTO UMGENI ROAD, RIGHT INTO LEOPOLD STREET, RIGHT INTO WARWICK AVENUE, RIGHT INTO ALICE STREET, LEFT INTO ALBERT STREET, UMGENI ROAD TO CRABBE STREET TAXI RANK.

### 12.28 KZPRERC2728038 - DURBAN TO STANDERTON.

FROM OSBORNE ROAD TAXI RANK, LEFT TO FIRST AVENUE, BECOMES EPSOM ROAD, WHICH BECOMES INGUCE, RIGHT DAVID WEBSTER (LEOPOLD STREET), INTO N3, PASS MOOI RIVER OFF RAMP AND TURN RIGHT TO R113, PASS COLENSO, PASS ROOSBOM OFF RAMP AND TURN RIGHT TO R11, INTO LYELL STREET, LYELL STREET BECOMES N11, PASS NEWCASTLE, LEFT TO ADELADE TAMBO STREET, PASS VOLKSRUST, RIGHT TO GOVAN MBEKLDRIVE, INTO R23 PASS PERDEKOP, R23 BECOMES R546, RIGHT TO VRY STREET, RIGHT TO BURGER STREET INTO BURGER STREET INTO BURGER STREET INTO BURGER STREET TAXI RANK.

## RETURN ROUTE.

FROM STANDERTON TAXI RANK IN BURGER STREET, INTO MONANI MASIYELA STREET, LEFT TO VRY STREET, LEFT TO R23, RIGHT TO ADELADE TAMBO STREET, LEFT TO N11 OFF RAMP AND TURN LEFT TO R103, PASS ROOSBOM AND COLENSO OFF RAMP AND LEFT TO N3, PASS ALL PLACES MENTIONED BEFORE ON N3, LEFT TO OLD DUTCH ROAD, INTO JOHANNES NKOSI (ALICE STREET), LEFT TO INGCUCE (ALBERT STREET), INTO UMNGENI ROAD, LEFT TO CRABBE STREET TAXI RANK.

### 12.29 KZPRERC2728283 - DURBAN TO WITBANK.

FROM OSBORNE ROAD TAXI RANK, LEFT TO FIRST AVENUE, BECOMES EPSOM ROAD, WHICH BECOMES INGUCE, RIGHT DAVID WEBSTER (LEOPOLD STREET, INTO N3, PASS MOOI RIVER OFF RAMP AND TURN RIGHT TO R103, PASS COLENSO, PASS ROOSBOM OFF RAMP AND TURN RIGHT TO N11, INTO LYELL STREET, LYELL STREET BECOMING N11, PASS LADYSMITH, PASS NEWCASTLE, PASS CHARLESTOWN, PASS VOLKSRUST, PASS AMERSFORT, PASS ERMELO, PASS HENDRINA, LEFT TO R38, RIGHT TO R542, RIGHT TO R544, RIGHT TO BEAUTY AVENUE, TO DUVAN TAXI RANK IN WITBANK.

## RETURN ROUTE.

FROM DUVAN TAXI RANK IN WITBANK, LEFT TO BEAUTY STREET, LEFT TO R544, RIGHT TO M35, LEFT TO N17, RIGHT TO M35, INTO N11 OFF RAMP AND LEFT TO R103, PASS ROOSBOM AND COLENSO OFF RAMP AND LEFT TO N3, LEFT TO OLD DUTCH ROAD, INTO JOHANNES NKOSI (ALICE STREET), LEFT TO INGCUCE (ALBERT STREET), INTO UMNGENI ROAD, LEFT TO CRABBE STREET TAXI RANK.

### 12.30 KZPRERC2728577 - DURBAN TO VEREENIGING

FROM OSBORNE ROAD TAXI RANK, LEFT TO FIRST AVENUE, BECOMES EPSOM ROAD, WHICH BECOMES INGUCE, RIGHT DAVID WEBSTER (LEOPOLD STREET), INTO N3, PASS PIETERMARITZBURG, PASS MOOI RIVER, PASS HARRISMITH, PASS WARDEN, LEFT TO R54, LEFT TO R42, RIGHT TO GENERAL HERTZOG STREET, LEFT TO UNION STREET, TO VEREENIGING TAXI RANK (RS022) AND RETURN ON THE SAME ROUTE.

FROM VEREENIGING TAXI RANK (RS022), RIGHT TO GENERAL HERTZOG, RIGHT R54, TO N3, PASS ALL ABOVE MENTIONED PLACES THAT ARE ON THE N3 AND THEN LEFT TO OLD DUTCH ROAD, INTO JOHANNES NKOSI (ALICE STREET), LEFT TO INGUCE (ALBERT STREET), INTO UMGENI ROAD, LEFT TO CRABBE STREET TAXI RANK.



LGKZNG11-2023-JUN

**REGION: ALL** 

Application Number: APP0157063 1)

3) Applicant: SL LANGA ID NO. 7107195424086

Association: DURBAN LONG DISTANCE TAXI ASSOCIATION

Existing Licence Holder: NOT APPLICABLE ID NO. NOT APPLICABLE 5)

Type of application: NEW OPERATING LICENCE 7)

Vehicle Type: MINIBUS 9)

Region: DURBAN CENTRAL 11)

Gazette Number: LGKZNG11-2023-JUN 2)

4) Applicant Address: SÜİTE 32 UMNGENI CENTRE 273 UMNGENI ROAD **DURBAN** 

4001

**Existing Licence Holder Address:** 6) NOT APPLICABLE

**Operating Licence Number: NOTAVAILABLE** 8)

1 X 15 (SEATED) + 0 (STANDING) 10)

12.1 21004R11008Z10049758 - DURBAN TO JOHANNESBURG

FROM APPROVED TAXI RANK IN DURBAN TO WANDERERS STREET, JOHANNESBURG TO PARK CITY TAXI RANK NO. 2 DIRECT AND RETURN.

ROUTE: FROM CRABBE STREET / OSBORNE STREET TAXI RANK INTO FIRST AVENUE, EPSOME ROAD, UMGENI ROAD, LEOPOLD STREET, INTO AND ALONG N3 BY PASSING PIETERMARTIZBURG, HARRISMITH TO M2 WEST JOHANNESBURG, INTO AND ALONG HARROW ROAD, ANDERSON STREET, TROY STREET, PLAIN STREET, WANDERERS STREET, TO WANDERERS STREET TAXI RANK JOHANNESBURG AND RETURN.

RETURN TRIP

ROUTE: FROM WANDERERS STREET TAXI RANK INTO PLAIN STREET, TROY STREET, ANDERSON STREET, INTO AND ALONG HARROW ROAD, INTO AND ALONG M2 EAST, INTO AND ALONG M3 PASSING HARRISMITH, AND PIETERMARITZBURG TO DURBAN, INTO OLD DUTCH ROAD, ALICE STREET, LEFT INTO ALBERT STREET, UMGENI ROAD INTO CRABBE STREET / OSBORNE STREET TAXI RANK.

21004R21004R00049732 - DURBAN TO KRANSKOP 12.2

FROM CARTWRIGHT FLATS TAXI RANK, INTO UMGENI ROAD TURN INTO ARGYLE ROAD AND JOIN M4 PROCEED TO N2 AT BALLITO, PROCEED ALONG N2 INTO AND ALONG R74 BY PASSING STANGER TO KRANSKOP, RIGHT INTO MAIN ROAD KRANSKOP TO KRANSKOP TAXI RANK AND RETURN.

FROM KRANSKOP TAXI RANK, INTO MAIN ROAD, INTO AND ALONG R74 BY PASSING STANGER, INTO AND ALONG N2, JOIN M4 AT BALLITO, PROCEED ALONG M4 TO DURBAN, RIGHT INTO ARGYLE ROAD, LEFT INTO UMGENI ROAD, RIGHT INTO LEOPOLD STREET, RIGHT INTO WARWICK AVENUE, RIGHT INTO ALICE STREET, LEFT INTO ALBERT STREET TO CARTWRIGHT FLATS TAXI RANK.

12.3

21004R21004R00049746 - DURBAN TO MANGUZA FROM APPROVED TAXI RANKS IN DURBAN TO APPROVED TAXI RANKS IN MANGUZA DIRECT AND RETURN.

FROM CARTWRIGHT FLATS TAXI RANK INTO UMGENI ROAD TURN INTO ARGYLE ROAD AND JOIN M4 PROCEED TO N2 AT BALLITO, INTO AND ALONG N2, INTO AND ALONG R38, INTO AND ALONG R38 BY PASSING JOZINI INTO AND ALONG R22 TO KWANGWANASE, INTO MAIN ROAD KWANGWANASE TO KWANGWANSE TAXI RANK AND RETURN.

RETURN

FROM KWANGWANASE TAXI RANK INTO MAIN ROAD, INTO AND ALONG R22, INTO AND ALONG R38 PASSING JOZINI, INTO AND ALONG N2, JOIN M4 AT BALLITO, PROCEED ALONG M4 TO DURBAN, RIGHT INTO ARGYLE STREET, LEFT INTO UMGENI ROAD, RIGHT INTO LEOPOLD STREET, RIGHT INTO WARWICK AVENUE, RIGHT INTO ALICE STREET, LEFT INTO ALBERT STREET, TO CARTWRIGHT FLATS TAXI RANK.

12.4

21004R21004R00049751 - DURBAN TO PONGOLA APPROVED TAXI RANKS IN DURBAN TO APPROVED TAXI RANKS IN PONGOLA DIRECT AND RETURN.

FROM CARTWRIGHT FLATS TAXI RANK, INTO UMGENI ROAD, INTO ARGYLE ROAD JOIN M4 PROCEED TO N2 AT BALLITO, INTO AND ALONG N2 TO PONGOLA, TURNING INTO PONGOLA TAXI RANK AND RETURN.

FROM PONGOLA TAXI RANK, INTO AND ALONG N2, JOIN M4 AT BALLITO, PROCEED ALONG M4 TO DURBAN, RIGHT INTO ARGYLE ROAD, LEFT INTO UMGENI ROAD, RIGHT INTO LEOPOLD STREET, RIGHT INTO WARWICK AVENUE, RIGHT INTO ALICE STREET LEFT INTO ALBERT STREET, INTO CARTWRIGHT FLATS TAXI RANK.

12.5

21004R21004R00049757 - DURBAN TO FICKSBURG FROM APPROVED TAXI RANK IN DURBAN TO APPROVED TAXI RANK IN FICKSBURG DIRECT AND RETURN FORWARD TRIP

ROUTE: FROM CARTWRIGHT FLATS TAXI RANK INTO AND ALONG UMGENI ROAD RIGHT INTO AND ALONG LEOPOLD STREET INTO AND ALONG N3 TO

HARRISMITH INTO AND ALONG R712, INTO AND ALONG R711 VIA FOURIESBERG, INTO AND ALONG R26 TO FICKSBURG, INTO MC CABE STREET, INTO AND ALONG TOORN STREET TO TAXI RANK IN FICKSBURG AND RETURN.

ROUTE: FROM FICKSBURG TAXI RANK INTO AND ALONG TOORN STREET, INTO MCCABE STREET INTO AND ALONG R26, INTO AND ALONG R711 VIA FICKSBURG, INTO AND ALONG R712 TO HARRISMITH INTO AND ALONG N3 TO DURBAN, INTO OLD DUTCH ROAD, ALICE STREET, LEFT INTO ALBERT STREET, INTO CARTWRIGHT FLATS TAXI RANK.

ALTERNATIVELY: VIA PINETOWN ON RETURN TRIPS TO DURBAN (DROP PASSENGERS ONLY): FROM FICKSBURG TAXI RANK...TO N3 INTO AND ALONG M13 TO PINETOWN INTO AND ALONG OLD MAIN ROAD RIGHT INTO CROMPTON STREET TO M13, JOIN N3 AT PARADISE VALLEY INTO AND ALONG N3 TO DURBAN, INTO OLD DUTCH ROAD, ALICE STREET LEFT INTO ALBERT STREET TO CARTWRIGHT FLATS TAXI RANK.

NO PASSENGERS TO BE PICKED UP IN PINETOWN

21004R21004R00049761 - CHARTER SERVICE 12.6

DURBAN TO POINTS WITHIN THE PROVINCE OF KZN ONLY. NO PICKING UP OR SETTING DOWN OF PASSENGERS EN ROUTE.

12.7

21004R21007X10049753 - DURBAN TO HLABISA FROM CRABBE STREET TAXI RANK LEFT INTO OSBORNE STREET, INTO FIRST AVENUE / STAMFORDHILL ROAD INTO ARGYLE ROAD JOIN M4 PROCEED TO N2 AT BALLITO, INTO AND ALONG N2 TO R618 AT MTUBATUBA, INTO AND ALONG R618 TO TAXI RANK AT HLABISA AND RETURN.

FROM HLABISA TAXI RANK INTO AND ALONG R618, INTO AND ALONG N2, JOIN M4 AT BALLITO, PROCEED ALONG M4 TO DURBAN, RIGHT INTO ARGYLE ROAD, LEFT INTO UMGENI ROAD, RIGHT INTO LEOPOLD STREET, RIGHT INTO WARWICK AVENUE, RIGHT INTO ALICE STREET, LEFT INTO ALBERT STREET, UMGENI ROAD TO CRABBE STREET TAXI RANK.



LGKZNG11-2023-JUN

**REGION: ALL** 

21004R2100BF10049739 - DURBAN TO LADYSMITH/ EMNAMBITHI

FROM CRABBE STREET TAXI RANK, INTO OSBORNE STREET INTO FIRST AVENUE, JOIN EPSOME ROAD, UMGENI ROAD INTO LEOPOLD STREET, JOIN N3 AND PROCEED ALONG N3, FROM N3 ONTO R103 AT COLENSO JOIN N11 INTO LADYSMITH AND TURN AT QUEEN STREET TO LADYSMITH TAXI RANK AND RETURN

12.8

FROM LADYSMITH TAXI RANK INTO QUEEN STREET, INTO N11, INTO AND ALONG R103, JOIN N3 AT COLENSO, INTO AND ALONG N3 TO DURBAN, INTO OLD DUTCH ROAD, ALICE STREET, LEFT INTO ALBERT STREET, UMGENI ROAD TO CRABBE STREET TAXI RANK.

21004R2100CQ10049742 - DURBAN TO MANDENI FROM APPROVED TAXI RANK IN DURBAN TO APPROVED TAXI RANK IN MANDINI DIRECT AND RETURN

ROUTE: FROM CARTWRIGHT FLATS TAXI RANK INTO UMGENI ROAD TURN INTO ARGYLE ROAD AND JOIN M4 PROCEED TO N2 AT BALLITO, INTO AND ALONG N2 UNTIL R245, INTO AND ALONG R245 VIA DARNALL TO R102, INTO AND ALONG R102 TO R258 INTO MANDINI, INTO AND ALONG MAIN ROAD MANDINI TO AMATIKULU RANKING AT THE MANDINI TAXI RANK AND RETURN.

RETURN TRIP

FORWARD TRIP.

ROUTE: FROM MANDINI TAXI RANK INTO AND ALONG MAIN ROAD FROM AMATIKULU, INTO R258, INTO AND ALONG R102 VIA DARNALL INTO AND ALONG R245, INTO N2, JOIN M4 AT BALLITO, PROCEED ALONG M4 TO DURBAN, RIGHT INTO ARGYLE ROAD, LEFT INTO UMGENI ROAD, RIGHT INTO LEOPOLD STREET, RIGHT INTO WARWICK AVENUE, RIGHT INTO ALICE STREET, LEFT INTO ALBERT STREET TO CARTWRIGHT FLATS TAXI RANK.

12.10 21004R2100F510049737 - DURBAN TO NEWCASTLE

FROM CRABBE STREET TAXI RANK, INTO OSBORNE STREET, INTO FIRST AVENUE INTO EPSOME ROAD AND TURN INTO LEOPOLD STREET, INTO AND ALONG N3 AND PROCEED TO R103 AT COLENSO INTO AND ALONG R103, INTO AND ALONG N11 TO NEWCASTLE, TURN INTO ALLEN STREET, INTO KIRKLAND STREET, VOORTREKKER STREET TO NEWCASTLE TAXI RANK AND RETURN.

RETURN

FROM NEWCASTLE TAXI RANK INTO VOORTREKKER STREET, INTO KIRKLAND STREET, INTO ALLEN STREET, INTO AND ALONG N11, INTO AND ALONG R103, JOIN N3 AT COLENSO, INTO AND ALONG N3 TO DURBAN, INTO OLD DUTCH ROAD, ALICE STREET

21004B22027Q10049750 - DUBBAN TO STANGER 12.11

FROM APPROVED TAXI RANK IN DURBAN TO APPROVED TAXI RANK IN STANGER DIRECT AND RE TURN

ROUTE: FROM CARTWRIGHT FLATS TAXI RANK INTO UMGENI ROAD TURN INTO ARGYLE ROAD AND JOIN M4, INTO AND ALONG M4, INTO R214 VIA UMHLALI, JOIN R102 VIA SHAKASKRAAL TURN INTO CHIEF ALBERT LUTHULI STREET INTO BALCOMBE ROAD TO KWA DUKUZA/STANGER TAXI RANK AND RETURN.

ROUTE: FROM KWADUKUZA / STANGER TAXI RANK INTO BALCOMBE ROAD, INTO CHIEF ALBERT LUTHULI STREET, JOIN THE R102 VIA SHAKASKRAAL, INTO R214 VIA UMHLALI , INTO AND ALONG M4 TO DURBAN, INTO ARGYLE ROAD, LEFT INTO UMGENI ROAD, RIGHT INTO LEOPOLD STREET, RIGHT INTO WARWICK AVENUE, RIGHT INTO ALICE STREET LEFT INTO ALBERT STREET, INTO CARTWRIGHT FLATS TAXI RANK.

21004R2206LS00049749 - DURBAN TO MKUZE

FROM APPROVED TAXI RANK IN DURBAN TO APPROVED TAXI RANK IN MKUZE DIRECT AND RETURN.

FROM CARTWRIGHT FLATS TAXI RANK INTO UMGENI ROAD TURN INTO ARGYLE ROAD AND JOIN M4 PROCEED TO N2 AT BALLITO, INTO AND ALONG N2 RIGHT INTO MKUZE MAIN ROAD, INTO EAGLE AVENUE TO MKUZE TAXI RANK AND RETURN.

FROM MKUZE TAXI RANK INTO EAGLE AVENUE, INTO MAIN ROAD, INTO AND ALONG N2, JOIN M4 AT BALLITO, PROCEED ALONG M4 TO DURBAN, RIGHT INTO ARGYLE ROAD, LEFT INTO UMGENI ROAD, RIGHT INTO LEOPOLD STREET, RIGHT INTO WARWICK AVENUE, RIGHT INTO ALICE STREET, LEFT INTO ALBERT STREET TO CARTWRIGHT FLATS TAXI RANK.

21004R2206Y410049743 - DURBAN TO MELMOTH FROM APPROVED TAXI RANKS IN DURBAN TO APPROVED TAXI RANK IN MELMOTH DIRECT AND RETURN.

FROM CRABBE STREET TAXI RANK, LEFT INTO OSBORNE, INTO FIRST AVENUE / STAMFORDHILL ROAD INTO ARGYLE ROAD JOIN M4 PROCEED TO N2 AT BALLITO, INTO AND ALONG N2 TO R66, INTO AND ALONG R66 TO MELMOTH, INTO AND VICTORIA STREET TO MELMOTH TAXI RANK AND RETURN.

FROM MELMOTH TAXI RANK INTO VICTORIA STREET, INTO AND ALONG R66, INTO AND ALONG N2, JOIN M4 AT BALLITO; PROCEED ALONG M4 TO DURBAN, RIGHT INTO ARGYLE ROAD, LEFT INTO UMGENI ROAD, RIGHT INTO LEOPOLD STREET, RIGHT IN TO WARWICK AVENUE, RIGHT INTO ALICE STREET, LEFT INTO ALBERT STREET, INTO UMGENI ROAD TO CRABBE STREET TAXI RANK.

12 14 21004R22071P10049740 - DURBAN TO GINGINDLOVU

FROM APPROVED TAXI RANK IN DURBAN TO APPROVED TAXI RANK IN GINGINDLOVU DIRECT AND RETURN

FORWARD TRIP ROUTE: FROM CRABBE STREET TAXI RANK, INTO OSBORNE STREET, INTO FIRST AVENUE / STAMFORDHILL ROAD INTO ARGYLE ROAD JOIN M4 PROCEED TO N2 AT BALLITO, PROCEED ALONG THE N2 TO R258, INTO AND ALONG R258, INTO AND ALONG ROAD R102 TO MAIN STREET, GINGINDLOVU, CONTINUE ALONG MAIN STREET TO GINGINDLOVU TAXI RANK AND RETURN.

RETURN TRIP ROUTE: FROM GINGINDLOVU TAXI RANK INTO MAIN STREET, INTO AND ALONG R102, INTO AND ALONG R258, INTO N2, JOIN M4 AT BALLITO, PROCEED ALONG M4 TO DURBAN, RIGHT INTO ARGYLE ROAD, LEFT INTO UMGENI ROAD, RIGHT INTO LEOPOLD STREET, RIGHT INTO WARWICK AVENUE, RIGHT INTO ALICE STREET, LEFT INTO ALBERT STREET, INTO UMGENI ROAD TO CRABBE STREET TAXI RANK.



LGKZNG11-2023-JUN

**REGION: ALL** 

## 12.15

21004R22074410049747 - DURBAN TO MTUBATUBA FROM APPROVED TAXI RANK IN DURBAN TO APPROVED TAXI RANK IN MTUBATUBA DIRECT AND RETURN FORWARD TRIP.

ROUTE: FROM CRABBE STREET TAXI RANK, LEFT INTO OSBORNE STREET INTO FIRST AVENUE / STAMFORDHILL ROAD INTO ARGYLE ROAD JOIN M4 PROCEED TO N2 AT BALLITO, INTO AND ALONG N2 TO BHOBOZA ROAD (MTUBATUBA) INTO AND ALONG BHOBOZA ROAD, INTO AND ALONG RIVERVIEW ROAD, INTO AND ALONG JOHN ROSS ROAD, INTO AND ALONG NYATHI RÓAD TO MTUBATUBA TAXI RANK AND RETURN.

ROUTE: FROM MTUBATUBA TAXI RANK, INTO AND ALONG NYATHI ROAD, INTO AND ALONG JOHN ROSS ROAD, INTO AND ALONG RIVERVIEW ROAD, INTO AND ALONG BHOBOZA ROAD, INTO AND ALONG N2, JOIN M4 AT BALLITO, PROCEED ALONG M4 TO DURBAN, RIGHT INTO ARGYLE ROAD, LEFT INTO UMGENI ROAD, RIGHT INTO LEOPOLD STREET, RIGHT INTO WARWICK AVENUE, RIGHT INTO ALICE STREET, LEFT INTO ALBERT STREET, UMGENI ROAD TO CRABBE STREET TAXI RANK

### 21004B22076I10049752 - DURBAN TO NONGOMA 12.16

FROM APPROVED TAXI RANK IN DURBAN TO APPROVED TAXI RANK IN NONGOMA

## FORWARD TRIP

ROUTE: FROM CRABBE STREET TAXI RANK LEFT INTO OSBORNE STREET, INTO FIRST AVENUE / STAMFORDHILL ROAD INTO ARGYLE ROAD AND JOIN M4 PROCEED TO N2 AT BALLITO, INTO AND ALONG N2 TO R66, INTO AND ALONG R66 BY PASSING ESHOWE, INTO AND ALONG R34, TURN TO R66 TO NONGOMA BY PASSING ULUNDI TO NONGOMA TAXI RANK AND RETURN.

ROUTE: FROM NONGOMA TAXI RANK, TURN INTO R66 BY PASSING ULUNDI, INTO AND ALONG R34, INTO AND ALONG R66 BY PASSING ESHOWE, INTO AND ALONG N2, JOIN M4 AT BALLITO, PROCEED ALONG M4 TO DURBAN, RIGHT INTO ARGYLE ROAD, LEFT INTO UMGENI ROAD, RIGHT INTO LEOPOLD STREET, RIGHT INTO WARWICK AVENUE, RIGHT INTO ALICE STREET, LEFT INTO ALBERT STREET, UMGENI ROAD, TO CRABBE STREET TAXI RANK.

### 21004B2207BP10049733 - DURBAN TO DUNDEE 12.17

FROM CRABBE STREET TAXI RANK, INTO OSBORNE STREET, INTO FIRST AVENUE JOIN EPSOME ROAD, UMGENI ROAD INTO LEOPOLD STREET JOIN N3 AND PROCEED ALONG N3 TO R103 AT COLENSO, ALONG R103, JOIN N11 PROCEED TO R692 TO DUNDEE INTO AND ALONG R68, INTO DUNDEE AND TURN TO VICTORIA STREET TAXI RANK IN DUNDEE AND RETURN.

FROM VICTORIA STREET TAXI RANK INTO AND ALONG R68, INTO AND ALONG R692, INTO AND ALONG N11, INTO AND ALONG R103, JOIN N3 AT COLENSO, INTO AND ALONG N3 TO DURBAN, OLD DUTCH ROAD, ALICE STREET, LEFT INTO ALBERT STREET, UMGENI ROAD TO CRABBE STREET

### 12.18 21004R2207FP10049745 - DURBAN TO BABANANGO

FROM APPROVED TAXI RANK IN DURBAN TO APPROVED TAXI RANK IN BABANANGO DIRECT AND RETURN.

FROM CARTWRIGHT FLATS TAXI RANK INTO UMGENI ROAD TURN INTO ARGYLE ROAD AND JOIN M4 PROCEED TO N2 AT BALLITO, INTO AND ALONG THE N2 TO R66, INTO AND ALONG R66, LEFT INTO AND ALONG R68 TO TAXI RANK AT BABANANGO AND RETURN.

## RETURN TRIP

FROM BABANANGO TAXI RANK INTO AND ALONG R68, INTO AND ALONG R66, INTO N2, JOIN M4 AT BALLITO; PROCEED ALONG M4 TO DURBAN, RIGHT INTO ARGYLE ROAD, LEFT INTO UMGENI ROAD, RIGHT INTO LEOPOLD STREET, RIGHT INTO WARWICK AVENUE, RIGHT INTO ALICE STREET, LEFT INTO ALBERT STREET, TO CARTWRIGHT FLATS TAXI RANK.

## 21004R2207J510049756 - DURBAN TO VRYHEID 12.19

FROM APPROVED TAXI RANK IN DURBAN TO APPROVED TAXI RANK IN VRYHEID DIRECT AND RETURN FORWARD TRIF

BOUTE: FROM CRABBE STREET TAXI RANK LEFT INTO OSBORNE STREET. INTO FIRST AVENUE. STAMFORDHILL ROAD JOIN M4 PROCEED TO N2 AT BALLITO INTO AND ALONG N2, TO R66 VIA GINGINDLOVU INTO AND ALONG R34 VIA MELMOTH AND CONTINUE TO VRYHEID EAST ON R34 JOIN STRETCH STREET AND TURN AT BOCRET STREET TO VRYHEID TAXI RANK AND RETURN.

ROUTE: FROM VRYHEID TAXI RANK INTO BOCRET STREET, INTO STRETCH STREET, INTO R34 WEST, INTO AND ALONG R34 VIA MELMOTH, INTO AND ALONG R66 VIA GINGINDLOVU, INTO AND ALONG N2, JOIN M4 AT BALLITO, PROCEED ALONG M4 TO DURBAN, RIGHT INTO ARGYLE ROAD, LEFT INTO UMGENI ROAD, RIGHT INTO LEOPOLD STREET, RIGHT INTO WARWICK AVENUE, RIGHT INTO ALICE STREET, LEFT INTO ALBERT STREET, UMGENI ROAD TO CRABBE STREET TAXI RANK.

## NB: RETURN JOURNEY

THE RETURN TRIP IS THE FORWARD TRIP IN REVERSE SAVE AND EXCEPT WHERE ONE WAY STREETS IN CITY AREAS DO NOT ALLOW THIS WHEREUPON THE ROUTE SHALL BE AS CLOSE AS POSSIBLE TO THAT OF THE FORWARD TRIP AND AS PRESCRIBED BY THE RELEVANT LOCAL AUTHORITY.

## 21004R2207TM10049736 - DURBAN TO HLUHLUWE 12.20

FROM CRABBE STREET TAXI RANK, INTO OSBORNE STREET, INTO FIRST AVENUE / STAMFORDHILL ROAD INTO ARGYLE ROAD JOIN M4 PROCEED TO N2 AT BALLITO, INTO AND ALONG N2 TO R22 AT HLUHLUWE INTO MAIN ROAD HLULUWE, INTO HLULUWE TAXI RANK AND RETURN.

FROM HULLUWE TAXI RANK, INTO MAIN ROAD, INTO AND ALONG R22, INTO AND ALONG N2, JOIN M4 AT BALLITO; PROCEED ALONG M4 TO DURBAN, RIGHT INTO ARGYLE ROAD, LEFT INTO UMGENI ROAD, RIGHT INTO LEOPOLD STREET, RIGHT INTO WARWICK AVENUE, RIGHT INTO ALICE STREET, LEFT INTO ALBERT STREET, INTO UMGENI ROAD TO CRABBE STREET TAXI RANK

### 12.21 21004R2207W310049734 - DURBAN TO RICHARDS BAY

FROM CRABBE STREET TAXI RANK, INTO OSBORNE STREET, INTO FIRST AVENUE / STAMFORDHILL ROAD INTO ARGYLE ROAD JOIN M4 PROCEED TO N2 AT BALLITO, INTO AND ALONG N2 TO R34, INTO AND ALONG R34 (JOHN ROSS HIGHWAY), INTO AND ALONG BULLION ROAD, INTO KRUGER RAND ROAD TO RICHARDSBAY TAXI RANK AND RETURN.

FROM RICHARDSBAY TAXI RANK, INTO KRUGER RAND ROAD, INTO AND ALONG BULLION ROAD, ALONG R34 (JOHN ROSS HIGHWAY), INTO AND ALONG N2, JOIN M4 AT BALLITO, PROCEED ALONG M4 TO DURBAN, RIGHT INTO ARGYLE ROAD, LEFT INTO UMGENI ROAD, RIGHT INTO LEOPOLD STREET, RIGHT INTO WARWICK AVENUE, RIGHT INTO ALICE STREET, LEFT INTO ALBERT STREET, INTO UMGENI ROAD INTO CRABBE STREET TAXI



LGKZNG11-2023-JUN

**REGION: ALL** 

## 12.22

21004R2207XJ10049741 - DURBAN TO EMPANGENI FROM APPROVED TAXI RANK IN DURBAN TO APPROVED TAXI RANKS IN EMPANGENI DIRECT AND RETURN.

FROM CRABBE STREET TAXI RANK, INTO OSBORNE STREET, INTO FIRST AVENUE / STAMFORDHILL ROAD INTO ARGYLE ROAD JOIN M4 PROCEED TO N2 AT BALLITO, INTO AND ALONG N2 TO R66, INTO AND ALONG R66 BY PASSING GINGINDLOVU, INTO ALONG R102 TO EMPANGENI, LEFT INTO AND ALONG JOHN ROSS HIGHWAY TO EMPANGENI "A" TAXI RANK AND RETURN.

FROM EMPANGENI "A" TAXI RANK INTO AND ALONG JOHN ROSS HIGHWAY, RIGHT INTO R102, INTO AND ALONG R66 BY PASSING GINGINDLOVU, INTO AND ALONG N2, JOIN M4 AT BALLITO, PROCEED ALONG M4 TO DURBAN, RIGHT INTO ARGYLE ROAD, LEFT INTO UMGENI ROAD, RIGHT INTO LEOPOLD STREET, RIGHT INTO WARWICK AVENUE, RIGHT INTO ALICE STREET, LEFT INTO ALBERT STREET, INTO UMGENI ROAD TO CRABBE STREET TAXI

FROM CRABBE STREET TAXI RANK, INTO OSBORNE STREET, INTO FIRST AVENUE / STAMFORDHILL ROAD INTO ARGYLE ROAD JOIN M4 PROCEED TO N2 AT BALLITO, INTO AND ALONG N2 TO R66, INTO AND ALONG R66 BY PASSING GINGINDLOVU INTO AND ALONG R102, INTO AND ALONG TANNER ROAD (EMPANGENI RAIL), TO "B" RANK EMPANGENI RAIL AND RETURN.

## RETURN

FROM "B" RANK EMPANGENI RAIL INTO AND ALONG TANNER ROAD, INTO AND ALONG R102, INTO AND ALONG R66 BY PASSING GINGINDLOVU, INTO N2, JOIN M4 AT BALLITO, PROCEED ALONG M4 TO DURBAN, RIGHT INTO ARGYLE ROAD, INTO UMGENI ROAD, RIGHT INTO LEOPOLD STREET, RIGHT INTO WARWICK AVENUE, RIGHT INTO ALICE STREET, LEFT INTO ALBERT STREET, INTO UMGENI ROAD TO CRABBE STREET TAXI RANK.

### 12.23 21004B7100MF10049760 - DURBAN TO WELKOM.

ROUTE: FROM CARTWRIGHT FLATS TAXI RANK INTO AND ALONG UMGENI ROAD, RIGHT INTO AND ALONG LEOPOLD STREET INTO AND ALONG N3 TO HARRISMITH, INTO AND ALONG N5 VIA BETHLEHEM, SENEKAL, INTO AND ALONG R70 VIA VENTERSBERG, INTO AND ALONG R73 VIA VIRGINIA INTO AND ALONG POWER ROAD TO CONSTANTIA / MOTHUSI ROAD TO TAXI RANK IN WELKOM AND RETURN.

ROUTE: FROM WELKOM TAXI RANK INTO CONSTANTIA / MOTHUSI ROAD, INTO AND ALONG POWER ROAD, INTO AND ALONG R73 VIA VIRGINIA, INTO AND ALONG 870 VIA VENTERSBERG, INTO AND ALONG NS VIA SENEKAL AND BETHLEHEM, INTO HARRISMITH, INTO AND ALONG N3 TO DURBAN, INTO OLD DUTCH ROAD, ALICE STREET, LEFT INTO ALBERT STREET, INTO CARTWRIGHT FLATS TAXI RANK.

ALTERNATIVELY: VIA PINETOWN ON RETURN TRIPS TO DURBAN (DROP PASSENGERS ONLY)

FROM WELKOM...TO N3 INTO AND ALONG M13 TO PINETOWN INTO AND ALONG OLD MAIN ROAD RIGHT INTO CROMPTON STREET TO M13, JOIN N3 AT PARADISE VALLEY INTO AND ALONG N3 TO DURBAN INTO OLD DUTCH ROAD, ALICE STREET TO CARTWRIGHT FLATS TAXI RANK.

PASSENGERS TO BE PICKED UP IN PINETOWN

NB: RETURN JOURNEY
THE RETURN TRIP IS THE FORWARD TRIP IN REVERSE SAVE AND EXCEPT WHERE ONE WAY STREETS IN CITY AREAS DO NOT ALLOW THIS WHER EUPON THE ROUTE SHALL BE AS CLOSE AS POSSIBLE TO THAT OF THE FORWARD TRIP AND AS PRESCRIBED BY THE RELEVANT LOCAL AUTHORITY.

## 21004R7203CE10049759 - DURBAN TO QWA QWA 12.24

FROM APPROVED TAXI RANK IN DURBAN TO APPROVED TAXI RANK IN QWAQWA DIRECT AND RETURN FORWARD TRIP.

ROUTE: FROM CARTWRIGHT FLATS TAXI RANK INTO AND ALONG UMGENI ROAD, INTO AND ALONG LEOPOLD STREET, INTO AND ALONG N3 TO HARRISMITH FROM HARRISMITH ALONG R712, INTO AND ALONG R57 TO PHUTHADITJABA INTO AND ALONG MAMPOI STREET TO QWAQWA TAXI RANK AND RETURN

ERNATIVELY ...INTO AND ALONG N3 TO R74, INTO AND ALONG R74, TO R712, INTO AND ALONG R712, INTO AND ALONG R57 TO PHUTHADITJABA,

MAMPOI STREET TO QWAQWA TAXI RANK AND RETURN.

ROUTE: FROM QWAQWA TAXI RANK INTO AND ALONG MAMPOI STREET, INTO AND ALONG R57, INTO AND ALONG R712 TO HARRISMITH, INTO AND ALONG N3 TO DURBAN, INTO OLD DUTCH ROAD, ALICE STREET, LEFT INTO ALBERT STREET, INTO CARTWRIGHT FLATS TAXI RANK.

ALTERNATIVELY: VIA PINETOWN ON RETURN TRIPS TO DURBAN (DROP PASSENGERS ONLY).

FROM: QWAQWA TAXI RANK...TO N3 INTO AND ALONG M13 TO PINETOWN INTO AND ALONG OLD MAIN ROAD RIGHT INTO CROMPTON STREET TO M13, JOIN N3 AT PARADISE VALLEY INTO AND ALONG N3 TO DURBAN INTO OLD DUTCH ROAD, ALICE STREET LEFT INTO ALBERT STREET TO CARTWRIGHT FLATS TAXI RANK NO PASSENGERS TO BE PICKED UP IN PINETOWN.

# 12.25

2206LS2206YW10049731 - DURBAN TO MAHLABATHINI
FROM CRABBE STREET TAXI RANK, INTO OSBORNE STREET, INTO FIRST AVENUE / STAMFORDHILL ROAD INTO ARGYLE ROAD AND JOIN M4
PROCEED TO N2 AT BALLITO, INTO AND ALONG N2 TO R66, INTO AND ALONG R66 BY PASSING ESHOWE, INTO AND ALONG R34, RIGHT INTO AND
ALONG R66 TO ULUNDI, INTO PRINCESS MAGOGO STREET TO ULUNDI TAXI RANK AND RETURN.

FROM ULUNDI TAXI RANK INTO PRINCESS MGOGO STREET. INTO AND ALONG R66. INTO AND ALONG R34. INTO AND ALONG R66 BY PASSING ESHOWE, INTO AND ALONG N2, JOIN M4 AT BALLITO, PROCEED ALONG M4 TO DURBAN, RIGHT INTO ARGYLE ROAD, LEFT INTO UMGENI ROAD, RIGHT INTO LEOPOLD STREET, RIGHT INTO WARWICK AVENUE, RIGHT INTO ALICE STREET, LEFT INTO ALBERT STREET, INTO UMGENI ROAD TO CRABBE STREET TAXI RANK

### 2206LS22071P10053699 - DURBAN TO GINGINDLOVU 12.26

FROM APPROVED TAXI RANK IN DURBAN TO APPROVED TAXI RANK IN GINGINDLOVU DIRECT AND RETURN.

ROUTE: FROM CRABBE STREET TAXI RANK, INTO OSBORNE STREET, INTO FIRST AVENUE/STAMFORDHILL ROAD INTO ARGYLE ROAD JOIN M4 PROCEED TO N2 AT BALLITO, PROCEED ALONG THE N2 TO R258, INTO AND ALONG R258, INTO AND ALONG ROAD R102 TO MAIN STREET, GINGINDLOVU, CONTINUE ALONG MAIN STREET TO GINGINDLOVU TAXI RANK AND RETURN.

## RETURN TRIP

ROUTE: FROM GINGINDLOVU TAXI RANK INTO MAIN STREET, INTO AND ALONG R258, INTO N2, JOIN M4 AT BALLITO; PROCEED ALONG M4 TO DURBAN, RIGHT INTO ARGYLE ROAD, LEFT INTO UMGENI ROAD, RIGHT INTO LEOPOLD STREET, RIGHT INTO WARWICK AVENUE, RIGHT INTO ALICE STREET, LEFT INTO ALBERT STREET, INTO UMGENI ROAD TO CRABBE STREET TAXI RANK.



LGKZNG11-2023-JUN

**REGION: ALL** 

## 12.27

2206LS22071T10049748 - DURBAN TO ESHOWE FROM APPROVED TAXI RANK IN DURBAN TO APPROVED TAXI RANK IN ESHOWE DIRECT AND RETURN.

FROM CRABBE STREET TAXI RANK, LEFT INTO OSBORNE STREET INTO FIRST AVENUE / STAMFORDHILL ROAD INTO ARGYLE ROAD JOIN M4 PROCEED TO N2 AT BALLITO, CONTINUE ALONG N2 TO R66, INTO AND ALONG R66, TO ESHOWE, INTO AND ALONG JOHN ROSS HIGHWAY, INTO OSBORNE ROAD TO ESHOWE TAXI RANK AND RETURN.

FROM ESHOWE TAXI RANK INTO OSBORNE ROAD, INTO AND ALONG JOHN ROSS HIGHWAY, INTO AND ALONG R66, INTO AND ALONG N2, JOIN M4 AT BALLITO, PROCEED ALONG M4 TO DURBAN, RIGHT INTO ARGYLE ROAD, LEFT INTO UMGENI ROAD, RIGHT INTO LEOPOLD STREET, RIGHT INTO WARWICK AVENUE, RIGHT INTO ALICE STREET, LEFT INTO ALBERT STREET, UMGENI ROAD TO CRABBE STREET TAXI RANK.

### 12.28 KZPRERC2728038 - DURBAN TO STANDERTON.

FROM OSBORNE ROAD TAXI RANK, LEFT TO FIRST AVENUE, BECOMES EPSOM ROAD, WHICH BECOMES INGUCE, RIGHT DAVID WEBSTER (LEOPOLD STREET), INTO N3, PASS MOOI RIVER OFF RAMP AND TURN RIGHT TO N11, INTO LYELL STREET, LYELL STREET BECOMES N11, PASS NEWCASTLE, LEFT TO ADELADE TAMBO STREET, PASS VOLKSRUST, RIGHT TO GOVAN MBEKLDRIVE, INTO R23 PASS PERDEKOP, R23 BECOMES R546, RIGHT TO VRY STREET, RIGHT TO BURGER STREET INTO BURGER STREET INTO BURGER STREET INTO BURGER STREET TAXI RANK.

## RETURN ROUTE.

FROM STANDERTON TAXI RANK IN BURGER STREET, INTO MONANI MASIYELA STREET, LEFT TO VRY STREET, LEFT TO R23, RIGHT TO ADELADE TAMBO STREET, LEFT TO N11 OFF RAMP AND TURN LEFT TO R103, PASS ROOSBOM AND COLENSO OFF RAMP AND LEFT TO N3, PASS ALL PLACES MENTIONED BEFORE ON N3, LEFT TO OLD DUTCH ROAD, INTO JOHANNES NKOSI (ALICE STREET), LEFT TO INGCUCE (ALBERT STREET), INTO UMNGENI ROAD, LEFT TO CRABBE STREET TAXI RANK.

### 12.29 KZPRERC2728283 - DURBAN TO WITBANK.

FROM OSBORNE ROAD TAXI RANK, LEFT TO FIRST AVENUE, BECOMES EPSOM ROAD, WHICH BECOMES INGUCE, RIGHT DAVID WEBSTER (LEOPOLD STREET, INTO N3, PASS MOOI RIVER OFF RAMP AND TURN RIGHT TO R103, PASS COLENSO, PASS ROOSBOM OFF RAMP AND TURN RIGHT TO N11, INTO LYELL STREET, LYELL STREET BECOMING N11, PASS LADYSMITH, PASS NEWCASTLE, PASS CHARLESTOWN, PASS VOLKSRUST, PASS AMERSFORT, PASS ERMELO, PASS HENDRINA, LEFT TO R38, RIGHT TO R542, RIGHT TO R544, RIGHT TO BEAUTY AVENUE, TO DUVAN TAXI RANK IN WITBANK.

## RETURN ROUTE.

FROM DUVAN TAXI RANK IN WITBANK, LEFT TO BEAUTY STREET, LEFT TO R544, RIGHT TO M35, LEFT TO N17, RIGHT TO M35, INTO N11 OFF RAMP AND LEFT TO R103, PASS ROOSBOM AND COLENSO OFF RAMP AND LEFT TO N3, LEFT TO OLD DUTCH ROAD, INTO JOHANNES NKOSI (ALICE STREET), LEFT TO INGCUCE (ALBERT STREET), INTO UMNGENI ROAD, LEFT TO CRABBE STREET TAXI RANK.

### 12.30 KZPRERC2728577 - DURBAN TO VEREENIGING

FROM OSBORNE ROAD TAXI RANK, LEFT TO FIRST AVENUE, BECOMES EPSOM ROAD, WHICH BECOMES INGUCE, RIGHT DAVID WEBSTER (LEOPOLD STREET), INTO N3, PASS PIETERMARITZBURG, PASS MOOI RIVER, PASS HARRISMITH, PASS WARDEN, LEFT TO R54, LEFT TO R42, RIGHT TO GENERAL HERTZOG STREET, LEFT TO UNION STREET, TO VEREENIGING TAXI RANK (RS022) AND RETURN ON THE SAME ROUTE.

FROM VEREENIGING TAXI RANK (RS022), RIGHT TO GENERAL HERTZOG, RIGHT R54, TO N3, PASS ALL ABOVE MENTIONED PLACES THAT ARE ON THE N3 AND THEN LEFT TO OLD DUTCH ROAD, INTO JOHANNES NKOSI (ALICE STREET), LEFT TO INGUCE (ALBERT STREET), INTO UMGENI ROAD, LEFT TO CRABBE STREET TAXI RANK.



LGKZNG11-2023-JUN

**REGION: ALL** 

|      | Province of KwaZulu-Natal  |         |  |  |  |  |
|------|--|---------|--|--|--|--|
| 1)   | Application Number: APP0157072   | 2)      | Gazette Number: LGKZNG11-2023-JUN  |  |  |  |
| 3)   | Applicant: D MNTUNGWA ID NO. 7103010322084 Association: MOPHELA ESTON TAXI OWNERS ASSOCIATION  | 4)      | Applicant Address:<br>40218 MR430<br>MOPHELA AREA<br>HAMMARSDALE<br>3699                   |  |  |  |
| 5)   | Existing Licence Holder: MR MNTUNGWA ID NO. 6208195496081  | 6)      | Existing Licence Holder Address: P O BOX 347 HAMMERSDALE KWAZULU NATAL KWA-ZULU NATAL 3700 |  |  |  |
| 7)   | Type of application: DECEASED TRANSFER AND NEW OPERATING LICENCE   | 8)      | Operating Licence Number: LKNKZN0122321  |  |  |  |
| 9)   | Vehicle Type: MINIBUS TAXI   | 10)     | 1 X 9-16 (SEATED) + 0 (STANDING)   |  |  |  |
| 11)  | Region: DURBAN WEST  |         |  |  |  |  |
| 12.1 | 22068T2100H300050934 - MOPHELA TO RICHMOND   |         |  |  |  |  |
|      | FROM APPROVED TAXI RANK AT ESTON (P21), INTO P24, TURN LEFT TO R624 TO RICHMOND, TURN RIGHT TO R56 RICHMOND AND IXOPO MAIN ROAD, TURN LEFT TO SHEPSTONE STREET TO TOWN, TURN RIGHT TO CHILLY STREET, RIGHT INTO NELSON STREET TO APPROVED TAXI RANK IN RICHMOND (CORNER OF CHILLY STREET AND NELSON STREET), DIRECT AND RETURN.  |         |  |  |  |  |
|      | FROM APPROVED TAXI RANK IN RICHMOND (CORNER CHILLY STREET AND INTO SHEPSTONE STREET, RIGHT INTO R56 RICHMOND AND IXOPO MAIN F DIRECT AND RETURN.   |         |  |  |  |  |
| 12.2 | 22068T2209WC10050935 - ESTON TAXI RANK (P21) TO ISIPINGO   |         |  |  |  |  |
|      | INBOUND.   |         |  |  |  |  |
|      | FROM APPROVED TAXI RANK AT ESTON (P21) INTO UMBUMBULU ROAD (R603), TURN LEFT AT FOLWENI OFF-RAMP AND INTO ISIPINGO, AT INTERSECTION OF ISIPINGO MAIN ROAD, TURN LEFT INTO ISIPINGO TAXI RANK, OPPOSITE ISIPINGO RAILWAY STATION, DIRECT AND RETURN   |         |  |  |  |  |
|      | OUTBOUND.  |         |  |  |  |  |
|      | FROM APPROVED TAXI RANK IN ISIPINGO (OPPOSITE ISIPINGO RAILWAY S<br>TOWARDS UMBUMBULU ROAD (R603) AND PROCEED TO APPROVED TAXI F   |         |  |  |  |  |
| 12.3 | 22068T2100H300050936 - MOPHELA TO PIETERMARITZBURG.  |         |  |  |  |  |
|      | FROM MOPHELA TO APPROVED TAXI RANK IN BERG STREET RANK NO. 2 -   | BELOW   | RETIEF STREET.   |  |  |  |
|      | FROM APPROVED TAXI RANK IN MOPHELA WHICH IS SITUATED AT THE CORNER OF MEYIWA ROAD AND SANKOTSHE AND MOPHELA ROAD, INTO P430, INTO P385, WHICH BECOMES UITKOMST STREET, CROSS OVER TO VAN DE PLANK SQUARE (PICK UP PASSENGERS ONLY, NO OFF LOADING PASSENGERS), BACK ONTO R103 TOWARDS UMLAAS ROAD, TURN HIGHT INTO R603, TOWARDS UMLAAS ROAD AND JOIN N3, TURN LEFT INTO CHURCH STREET / OLD GREYTOWN ROAD (R33), TURN RIGHT INTO EAST STREET, TURN LEFT INTO PIETERMARITZ STREET, TURN RIGHT INTO PINE STREET, TURN RIGHT INTO BERG STREET, TO THE RANK AT THE CORNER OF RETIEF AND BERG STREET, DIRECT AND RETURN. |         |  |  |  |  |
|      | FROM APPROVED TAXI RANK IN BERG STREET (RANK NO.2) TO APPROVED TAXI RANK IN MOPHELA.   |         |  |  |  |  |
|      | FROM BERG STREET RANK (NO. 2), RIGHT INTO EAST STREET, WHICH BECOMES ECHO ROAD, INTO AND ALONG ORTHMANN ROAD, INTO AND ALONG N3, INTO P385 AND INTO P430 AND PROCEED TO APPROVED TAXI RANK IN MOPHELA (AT THE CORNER OF MEYIWA ROAD AND SANKONTSHE AND MOPHELA ROAD), DIRECT AND RETURN.   |         |  |  |  |  |
| 12.4 | 2100H322068T00050937 - ESTON RANK (P21) TO MOPHELA.  |         |  |  |  |  |
|      | OUTBOUND: FROM APPROVED TAXI RANK IN ESTON (P21), TURN RIGHT INTO (D72) MOPHELA ROAD, VIA NJOBOKAZI DRIVE, PROCEED TO MOPHELA TAXI RANK (P430).  |         |  |  |  |  |
|      | ALTERNATIVELY, TURN RIGHT TO MEYIWA ROAD TO MCOYI AT MPUMALANGA TAXI RANK, DIRECT AND RETURN.  |         |  |  |  |  |
|      | INBOUND: FROM APPROVED TAXI RANK IN MOPHELA (430), INTO MOPHELA ROAD VIA NJOBOKAZI, INTO P489, PROCEED TOWARDS TAXI RANK AT ESTON (P21).   |         |  |  |  |  |
| 12.5 | 22068T22068T00050938 - ESTON TO MID ILLOVO.  |         |  |  |  |  |
|      | FROM APPROVED TAXI RANK IN ESTON (P21), TURN INTO R603, MID ILLOVO<br>KWA MATHIKANI STORE, DIRECT AND RETURN   | ), PROC | EED TO TAXI RANK AT SPAR, PASS ISMONT JABULA STORE AND                                     |  |  |  |

FROM APPROVED TAXI RANK IN MID ILLOVO, INTO R603, PROCEED TOWARDS APPROVED TAXI RANK IN ESTON (P21), DIRECT AND RETURN



LGKZNG11-2023-JUN

**REGION: ALL** 

Application Number: APP0157093

3) Applicant: BM GASELA

ID NO. 5412200577080
Association: STANGER TAXI OWNERS ASSOCIATION

Existing Licence Holder: NOT APPLICABLE 5)

**ID NO.** NOT APPLICABLE

Type of application: NEW OPERATING LICENCE 7)

Vehicle Type: MINIBUS 9)

Region: ILEMBE 11)

Gazette Number: LGKZNG11-2023-JUN 2)

4) Applicant Address: O BOX 4559 KWADUKUZA

**Existing Licence Holder Address:** 6)

NOT APPLICABLE

8) **Operating Licence Number: NOTAVAILABLE** 

1 X 15 (SEATED) + 0 (STANDING) 10)

22027Q2201EM10191823 - STANGER TO MANGUZI
FROM STANGER TAXI RANK AT THE CORNER OF CATO STREET AND BALCOMB STREET, TURN LEFT INTO BALCOMB STREET, TURN RIGHT INTO
GLEDOWMILL ROAD, TURN LEFT INTO R102 PASSING MANDINI, GINGINDLOVU AND TURN LEFT INTO R66, TURN RIGHT INTO R102 TO MTHUNZINI,
PASS MTUNZINI, PASS EMPANGENI USING R102 JOIN N2 TO MTUBATUBA PASS HLUHLUWE, PASS MKHUZE, TURN RIGHT INTO P522/1 PASS JOZINI
PROCEED AND TURN RIGHT INTO P55/2 PROCEED TO OPHONDWENI AND DROP OFF PASSENGERS PROCEED AND JOIN R22, PROCEED UNTIL
MANGUZI THEN TURN RIGHT INTO MANGUZI TAXI RANK (DROP OFF AND PICK UP PASSENGERS AND BACK TO STANGER TAXI RANK) 12.1

12.2 22027Q2202HJ00191826 - STANGER TO BALLITO BAY.

FROM STANGER TAXI RANK AT THE CORNER OF CATO AND BALCOMB STREET, TURN LEFT INTO BALCOMB STREET, TURN RIGHT INTO GLEDOWMILL ROAD, TURN RIGHT INTO R102 PASS NTSHAWINI, MELLVILLE, GROUTVILLE START PICKING UP AND DROPPING OFF AT ETETE PROCEED TO ROAD, TURN RIGHT INTO R102 PASS NTSHAWINI, MELLVILLE, GROUTVILLE START PICKING UP AND DROPPING OFF AT ETETE PROCEED TO SHAKASKRAAL RAILWAY STATION (PICK AND DROP) PROCEED AND TURN LEFT INTO SALT ROCK ROAD CROSS NZ FREEWAY PROCEED PASS SIZANI SCHOOL, PASS SHELL GARAGE, PASS SALT ROCK HOTEL, JOIN DOLPHIN CRESCENT ROAD, JOIN OCEAN DRIVE, JOIN DOLPHIN CRESCENT PROCEED AND TURN RIGHT INTO COMPENSATION BEACH BOULEVARD ROAD PROCEED AND TURN INTO TAXI STOP NEXT TO SPAR (DROP OFF AND PICK UP PASSENGERS), RETURN USING COMPENSATION BEACH ROAD, TURN LEFT TO JOIN HAWKINS ROAD, LEFT INTO BALLITO DRIVE PASS CALTEX GARAGE PROCEED TO A TRAFFIC CIRCLE AND TURN LEFT INTO BALLITO BUSINESS PARK (DROP OFF AND PICK UP PASSENGERS) RETURN TO STANGER TAXI RANK USING BALLITO DRIVE TURN LEFT TO JOIN N2 PROCEED TURN LEFT TO JOIN SALT ROCK ROAD, TURN RIGHT TO JOIN R102 PASS UMHLALI POLICE STATION, PASS STANGER POLICE STATION JOIN ALBERT LUTHULI STREET, TURN RIGHT INTO BALCOMB STREET AND TURN LEFT INTO STANGER TAXI RANK (DROP OFF AND PICK UP PASSENGERS).

12.3 22027Q22068T10191820 - STANGER TO PIETERMARITZBURG

FROM STANGER TAXI RANK RIGHT AT THE CORNER OF CATO AND BALCOMB STREET, TURN RIGHT INTO BALCOMB STREET, TURN LEFT INTO CATO STREET, TURN RIGHT INTO MAHTMA GHANDI STREET WHICH BECOMES ALBERT LUTHULI STREET, JOIN R74, PASS MAPHUMULO, PASS KRANSKOP AND PROCEED WITH R74 PROCEED AND TURN LEFT INTO R33 PROCEED PASSING SEVEN OAK, PASS NEW HANOVER PROCEED WITH R33 AND TURN LEFT TO BHAMBATHA ROAD WHICH BECOMES DR CHOTA MOTALA ROAD BECOMING CHURCH STREET TURN LEFT TO PIETERMARITZBURG TAXI RANK (DROP OFF AND PICK UP PASSENGERS TO STANGER TAXI RANK USING THE SAME ROUTE).

12.4 22027Q2206W100191815 - STANGER TO DARNALL

FROM STANGER TAXI RANK AT THE CORNER OF CATO STREET AND BALCOMB STREET, TURN LEFT INTO BALCOMB STREET, TURN RIGHT INTO GLEDOWMILL ROAD, TURN LEFT INTO R102 TURN LEFT INTO D159 CROSS RAILWAY BRIDGE (PICK AND DROP PASSENGERS) PROCEED AND TURN RIGHT, CROSS A BRIDGE TOWARDS HULLET SUGARMILL DROP OFF AND PICK UP PASSENGERS AT THE CORNER OF NALLAH AND SAMARDEE ROAD

12.5 22027Q2209QU10191818 - STANGER TO MANDENI.

> FROM STANGER TAXI RANK AT THE CORNER OF CATO AND BALCOMB STREET, TURN LEFT INTO BALCOMB STREET, TURN RIGHT INTO GLEDOWMILL ROAD, TURN LEFT TO JOIN R102 PROCEED PASSING NEWGEUDELAND, DARNAL, ZINKWAZI, FORT PEARSON TUGELA, TURN LEFT TO JOIN D258 PROCEED AND TURN RIGHT INTO P459 PROCEED AND TURN LEFT AT THE SET OF ROBOTS, PROCEED AND TURN LEFT INTO MANDENI TAXI RANK, DROP OFF PASSENGERS AND PICK UP PASSENGERS TO STANGER TAXI RANK USING THE SAME ROUTE.

12.6 22027Q220H.I00197122 - STANGER TO BALLITO BAN

FROM STANGER TAXI RANK AT THE CORNER OF CATO AND BALCOMB STREET, TURN LEFT INTO BALCOMB STREET, TURN RIGHT INTO GLEDOWMILL ROAD, TURN RIGHT INTO R102 PASS NTSHAWINI, MELLVILLE, GROUTVILLE START PICKING UP AND DROPPING OFF AT ETETE PROCEED TO SHAKASKRAAL RAILWAY STATION (PICK AND DROP) PROCEED AND TURN LEFT INTO SALT ROCK ROAD CROSS N2 FREEWAY PROCEED PASS SIZANI SCHOOL, PASS SHELL GARAGE, PASS SALT ROCK HOTEL, JOIN DOLPHIN CRESCENT ROAD, JOIN OCEAN DRIVE, JOIN DOLPHIN CRESCENT PROCEED AND TURN RIGHT INTO COMPENSATION BEACH BOULEVARD ROAD PROCEED AND TURN INTO TAXI STOP NEXT TO SPAR (DROP OFF AND PICK UP PASSENGERS), RETURN USING COMPENSATION BEACH ROAD, TURN LEFT TO JOIN HAWKINS ROAD, LEFT INTO BALLITO DRIVE PASS CALTEX GARAGE PROCEED TO A TRAFFIC CIRCLE AND TURN LEFT INTO BALLITO BUSINESS PARK (DROP OFF AND PICK UP PASSENGERS) RETURN TO STANGER TAXI RANK USING BALLITO DRIVE TURN LEFT TO JOIN N2 PROCEED TURN LEFT TO JOIN SALT ROCK ROAD, TURN RIGHT TO JOIN R102 PASS UMHLALI POLICE STATION, PASS STANGER POLICE STATION JOIN ALBERT LUTHULI STREET, TURN RIGHT INTO BALCOMB STREET AND TURN LEFT INTO STANGER TAXI RANK (DROP OFF AND PICK UP PASSENGERS).

KZNNBCBC601NS112332 - STANGER TO NTSHAWINI 12.7

REINVINCES OF THE STANDER TO MISTAWINI
FROM STANGER TAXI RANK TURN RIGHT TO BALCOMB STREET TURN LEFT INTO CHIEF ALBERT STREET PROCEED STANGER PASSING POLICE
STATION JOIN R102 TURN RIGHT AT GLEDOW CROSSING AND TURN RIGHT INTO NTSHAWINI AREA THEN LEFT AT MAGANGA COTTAGE TO DROP AND
PICK PASSENGERS AND RETURN TO STANGER TAXI RANK ON THE SAME.

12.8

KZNNRCBC601NS112363 - STANGER TO THEMBENI ONE FROM STANGER TAXI RANK TURN LEFT TO BALCOMB STREET TURN RIGHT TO R102, TURN LEFT BEFORE PASSING GROUTVILLE HIGH SCHOOL THEN INTO D226 AT THEMBENI ONE (MJOSTY STOP) TO DROP OFF AND PICK UP PASSENGERS AND RETURN TO STANGER TAXI RANK ON THE SAME

12.9 KZNNRCBC601NS112394 - STANGER TO GLEDOW MILL

FROM STANGER TAXI RANK TURN LEFT TO BALCOMB STREET TURN RIGHT INTO GLEDOW MILL ROAD CROSS R102 THEN PROCEED ALONG GLEDOW MILL ROAD PASSING GLEDOW SUGAR MILL DROP OFF PASSENGERS TO GLEDOW MINI MARKET AND DROP OFF AND PICK UP PASSENGERS PROCEED TO GLEDOW MILL MINI MARKET AND DROP OFF AND PICK UP PASSENGERS AND RETURN TO STANGER TAXI RANK IN THE SAME ROUTE.

KZNNRCBC601NS112425 - STANGER TO BLYTHEDALE BEACH FROM STANGER TAXI RANK TURN LEFT INTO BALCOMB STREET, RIGHT INTO GLEDOW MILL ROAD TURN LEFT INTO R102 TURN RIGHT INTO R74 PROCEED TO BLYTHEDALE BEACH TO DROP OFF AND PICK UP PASSENGERS AND RETURN TO STANGER TAXI RANK ON THE SAMEROUTE

KZNNRCBC601NS112456 - STANGER TO NEWGEELERLAND 12.11

FROM STANGER TAXI RANK LEFT BALCOMB STREET, TURN RIGHT TO GLEDOW MILL ROAD TURN RIGHT TO R102 TURN RIGHT INTO NEW GEELERLAND AND DROP OFF AND PICK UP PASSENGERS AND RETURN TO STANGER TYAXI RANK ON THE SAME ROUTE.



LGKZNG11-2023-JUN

**REGION: ALL** 

| 12.12 | KZNNRCBC601NS112487 - STANGER TO SHAKAVILLE FROM STANGER TAXI RANK TURN LEFT TO BALCOMB STREET TURN LEFT INTO GLEDOW MILL RAOD TURN RIGHT INTO KING SHAKA, TURN LEFT INTO MAHATMA GANDI ROAD TURN RIGHT INTO CATO STREET ALONG SHAKAVILLE, DROP OFF PASSENGER AND PICK UP TURN LEFT TO BAUHINIA RIGHT INTO SHAKAVILLE STREET LEFT TO SCHOOL STREET LEFT TO MDIMA RIGHT TO MAFAVILKE, RIGHT TO NOBAMBA RIGHT TO MFECANE AND DROP OFF AND PICK UP PASSENGERS AND RETURN TO STANGER TAXI RANK ON THE SAME ROUTE. |  |  |  |  |
|-------|---|--|--|--|--|
| 12.13 | KZNNRCBC601NS112518 - STANGER TO LINDELANI FROM STANGER TAXI RANK RIGHT INTO BALCOMB STREET LEFT INTO GLEDMILL ROAD, TURN RIGHT INTO KING SHAKA PROCEED INTO DOESBURG ROAD, LEFT INTO LINDELANI ROAD DROP OFF AND PICK UP PASSENGERS AND RETURN TO STANGER TAXI RANK ON THE SAME ROUTE.   |  |  |  |  |
| 12.14 | KZNNRCBC601NS112549 - STANGER TO DORINGKOP FROM STANGER TAXI RANK RIGHT INTO BALCOMB STREET LEFT INTO GLEDOMILL ROAD, TURN RIGHT INTO KING SHAKA ROAD PROCEED ALONG DOESBURGH ROAD, TURN LEFT TO P10 PASS SHAKAMBULA PASS EMPUMELELO CLINIC LEFT INTO DORINGKOP DROP AND PICK UP PASSENGERS AND RETURN ON TO STANGER TAXI RANK ON THE SAME ROUTE.   |  |  |  |  |
| 12.15 | KZNNRCBC601NS112580 - STANGER TO CHARLOTEDALE FROM STANGER TAXI RANK, TURN RIGHT INTO GLEDOW MILL ROAD, TURN RIGHT INTO R102 PROCEED ALONG R102,, TURN LEFT AND PASS GROUTVILLE CLINIC PASS ALD DENVILLE PRIMARY SCHOOL PASS THE CHARLOTEDALE RAILWAY STATION, TURN LEFT TO CHARLOTEDALE INFORMAL SETTELMENT, PICK UP AND DROP PASSENGERS AND RETURN TO STANGER TAXI RANK ON THE SAME ROUTE.  |  |  |  |  |
| 12.16 | KZNNRCBC601NS112611 - STANGER TO CRANBROOK FROM STANGER TAXI RANK RIGHT TO BALCOMB STREET LEFT TO CHIEF ALBERT STREET PROCEED PASSING STANGER POLICE STATION, TURN RIGHT TO R102 PASSING CRANBROOK ROAD PROCEED ALONG CRANBOOK ROAD AND PASS ZILUNGISELE PRIOMARY SCHOOL AND MGIGIMBE PRIMARY SCHOOL BOTH ON THE LEFT AND AT CRANBROOK PICK AND DROP PASSENGERS AND RETURN TO STANGER TAXI RANK ON THE SAME ROUTE.  |  |  |  |  |
| 12.17 | KZNNRCBC601NS112642 - STANGER TO GROUTVILLE FROM STANGER TAX! RANK TURN RIGHT TO BALCOMB STREET AND LEFT TO ALBERT LUTHULI STREET JOIN R102 PROCEED AND TURN RIGHT TO NOKUKHANYA LUTHULI STREET PASS LUTHULI MUSEUM, TURN LEFT AT THE T JUNCTION PASS THE GRAVE YARD AT MELANDA TO DROP OF AND PICK UP PASSENGERS AND RETURN TO STANGER TAX! RANK ON THE SAME ROUTE.  |  |  |  |  |
| 12.18 | KZNNRCBC601NS112673 - STANGER TO ETHEMBENI TWO FROM STANGER TAXI RANK TURN LEFT TO BALCOMB TURN, RIGHT TO GLEDOW MILL ROAD, LEFT TO R102 TURN RIGHT TO JOIN R74 PROCEED STRAIGHT UNTIL YOU JOIN N2 SOUTH FREEWAY PROCEED AND TURN TO THE FIRST LEFT TURN OFF, TURN RIGHT TO D226 AND CROSS OVER N2 FREEWAY, TURN TO THE FIRST RIGHT PALM LAND PASSING B&B TO ETHEMBENI TWO DROP OFF AND PICK UP PASSENGERS AND RETURN TO STANGER TAXI RANK ON THE SAME ROUTE  |  |  |  |  |
| 12.19 | KZNNRCBC601NS112704 - STANGER TO TINLEY MANOR FROM STANGER TAXI RANK LEFT INTO BALCOMB STREET TURN LEFT INTO CHIEF ALBERT LUTHULI STREET PROCEED PASSING STANGER POLICE STATION TURN RIGHT TO JOIN R102 TURN LEFT TINLEY MANOR ROAD PASS UNDERNEATH THE BRIDGE PROCEED STRAIGHT TO TINLEY MANOR PICK UP AND DROP OFF AND PICK UP PASSENGERS AND RETURN TO STANGER TAXI RANK ON THE SAME ROUTE.  |  |  |  |  |
| 12.20 | KZNNRCBC601NS112735 - STANGER TO EMPANGENI FROM STANGER TAXI RANK TURN LEFT TO BALCOMB STREET TURN RIGHT TO GLEDOW MILL TURN LEFT TO R102 NORTH, PROCEED STRAIGHT UNTIL TURN LEFT TO R34 TURN RIGHT TO UNNAMED ROAD AFTER MAXWELL TURN RIGHT TO COMMERCIAL ROAD AND TURN RIGHT INTO EMPANGENI B RANK. DROP OF AND PICK UP PASSENGERS AND RETURN TO STANGER TAXI RANK ON THE SAME ROUTE.   |  |  |  |  |
| 12.21 | KZNNRCBC601NS112797 - STANGER TO MTUBATUBA FROM STANGER TAXI RANK LEFT ONTO BALCOMB STREET TURN RIGHT INTO GLEDOW MILL ROAD LEFT INTO R102 RIGHT INTO R74 PROCEED TO JOIN NZ NORTH FREEWAY PASS MTHUNZINI TOLL PLAZA, PROCEED UNTIL TURN RIGHT TO JOIN TO JOIN R618 TURN LEFT TO INYATHI ROAD AND TURN RIGHT INTO MTUBATUBA TAXI RANK, DROP OFF AND PICK UP RETURN TO STANGER TAXI RANK ON THE SAME ROUTE.  |  |  |  |  |
| 12.22 | KZNNRCBC601NS112828 - STANGER TO ASHVILLE / MADUNDUBE FROM STANGER TAXI RANK TURN LEFT INTO BELCOMB STREET TURN LEFT TO GLEDOW MILL TURN RIGHT INTO KING SHAKA STREET TURN LEFT INTO R74 PASS STANGER KEARSENEY, DROP OFF PASSENGERS PASS KWANYONGO SPAZA SHOP AT MADUNDUBE AND DROP OF PASSENGERS TURN LEFT TO GLENDALE ROAD PASSING NYASENI STORE TO EMKHAMBINI STOP AT MADUNDUBE, DROP OFF AND PICK UP AT RETURN TO STANGER TAXI RANK ON THE SAME ROUTE.   |  |  |  |  |
| 12.23 | KZNNRCBC601NS112890 - STANGER TO SANSOSI FROM STANGER TAXI RANK LEFT TO BALCOMB STREET TURN LEFT TO GLEDOW MILL ROAD, TURN RIGHT TO KING SHAKA ROAD PROCEED ALONG DOESBURG ROAD TURN LEFT TO SANSOSI PICK UP AND DROP OFF PASSENGERS AND RETURN TO STANGER TAXI RANK ON THE SAME ROUTE.   |  |  |  |  |
| 12.24 | KZNNRCBC601NS112921 - STANGER TO DRIEFONTEIN FROM STANGER TAXI RANK, RIGHT BALCOMBE STREET, TURN LEFT TO CHIEF ALBERT LUTHULI STREET PROCEED PASSING STANGER POLICE STATION, TURN RIGHT TO R102 PROCEED ALONG R102, TURN RIGHT ON COMPENSATION ROAD PROCEED TO DRIEFONTEIN TAXI RANK DROP AND PICK UP PASSENGERS AND RETURN TO STANGER TAXI RANK ON THE SAME ROUTE.   |  |  |  |  |
| 12.25 | KZNNRCBC601NS112952 - STANGER TO SHEFIELD FROM STANGER TAXI RANK TURN LEFT TO BALCOMB STREET TURN RIGHT TO GLEDOW MILL ROAD PROCEED AND TURN RIGHT TO JOIN R102 ALONG R102 TURN LEFT SALT ROCK ROAD AND CROSSOVER N2 FREEWAY INTO SHEFIELD BEACH ROAD PROCEED SHEFIELD BEACH ROAD DROP OFF PASSENGERS PASSING CBD TO BP GARAGE TO SHEFIELD BEACH DROP OFF AND PICK UP PASSENGERS AND RETURN TO STANGER TAXI RANK ON THE SAME ROUTE.   |  |  |  |  |
| 12.26 | KZNNRCBC601NS112983 - STANGER TO GREYTOWN FROM STANGER TAXI RANK TURN LEFT INTO BELCOMB STREET TURN LEFT INTO GLEDOW MILL ROUTE, RIGHT INTO KING SHAKA STREET LEFT INTO R74, PROCEED AND TURN LEFT INTO DURBAN STREET INTO GREYTOWN TAXI RANK DROP OFF AND PICK UP PASSENGERS RETURN TO STANGER TAXI RANK ON THE SAME ROUTE.  |  |  |  |  |
| 12.27 | KZNNRCBC601NS113076 - STANGER TO TETE FROM STANGER TAXI RANK TURN INTO BALCOMB STREET TURN LEFT INTO CHIEF ALBERT LUTHULI PROCEED PASSING STANGER POLICE STATION TURN RIGHT R102 PROCEED TUR4 RIGHT TETE TOWNSHIP DROP OFF AND PICK UP PASSENGER AND RETURN TO STANGER TAXI RANK ON THE SAME ROUTE.   |  |  |  |  |
| 12.28 | KZNNRCBC601NS113138 - STANGER TO SHOMBELA FROM STANGER TAXI RANK TURN INTO BALCOMB STREET TURN LEFT INTO CHIEF ALBERT STREET PASSING STANGER POLICE STATION TURN INTO R102 TURN RIGHT TO ZIHLABATHINI PASSING LLOYD SCHOOL TURN LEFT PROCEED TO SHOMBELA TOWNSHIP DROP OFF AND PICK UP PASSENGER AND RETURN TO STANGER TAXI RANK ON THE SAME ROUTE.   |  |  |  |  |
| 12.29 | KZNNRCBC601NS113169 - STANGER TO NKOBONGO FROM STANGER TAXI RANK TURN INTO BALCOMB STREET TURN LEFT INTO CHIEF ALBERT STREET PASSING STANGER POLICE STATION TURN INTO R102 TURN RIGHT INTO CEMETERY ROAD PROCEED TO NKOBONGO TOWNSHIP DROP OFF AND PICK UP PASSENGER AND RETURN TO STQANGER TAXI RANK ON THE SAME ROUTE.  |  |  |  |  |
| 12.30 | KZNNRCBC601NS113200 - STANGER TO SHAKASKRAAL (NKOBONGO) FROM STANGER TAXI RANK TURN INTO BALCOMB STREET TURN LEFT INTO CHIEF ALBERT STREET PASSING STANGER POLICE STATION TURN INTO R102 INTO SHAKASKRAAL CBD TURN RIGHT INTO SCHOOL ROAD PROCEED TO NKOBONGO TOWNSHIP DROP OFF AND PICK UP PASSENGER AND RETURN TO STANGER TAXI RANK ON THE SAME ROUTE.  |  |  |  |  |



# GAZETTE LGKZNG11-2023-JUN

**REGION: ALL** 

| 12.31 | KZNNRCBC601NS113231 - STANGER TO GROUTVILLE<br>FROM STANGER TAXI RANK TURN INTO BALCOMB STREET TURN LEFT INTO CHIEF ALBERT STREET PASSING STANGER POLICE STATIONTURN RIGHT<br>TO JOIN R102 PASSING NONHLEVU HIGH SCHOOL AT GROUTVILLE DROP OFF AND PICK UP PASSENGER AND TURN RIGHT TO D393 AT GROUTVILLE<br>DROP OFF AND PICK UP PASSENGERS AND RETURN TO STANGER TAXI RANK ON THE SAME ROUTE. |
|-------|---|
| 12.32 | KZNNRCBC601NS113417 - STANGER TO NYATHIKAZI FROM STANGER TAXI RANK TURN INTO BALCOMB STREET TURN RIGHT GELDOW MILL ROAD, TURN LEFT INTO R102, TURN LEFT TO DARNALL ROAD, TURN LEFT AND PROCEED NYATHIKAZI PROCEED TO NYATHIKAZI DROP OFF AND PICK UP PASSENGER AND RETURN TO STANGER TAXI RANK ON THE SAME ROUTE  |
| 12.33 | KZNNRCBC601NS113479 - STANGER TO HLOMENDLINI.  FROM STANGER TAXI RANK TURN LEFT INTO BALCOMB STREET TURN RIGHT INTO GLEDOW MILL ROAD, TURN LEFT INTO R102 PROCEED, TURN LEFT BDWOOD ROAD PASS BP GARAGE PROCEED HLOMENDLINI TOWNSHIP DROP OF AND PICK UP PASSENGERS AND RETURN TO STANGER TAXI  |

3)

11)



# **GAZETTE**

LGKZNG11-2023-JUN

**REGION: ALL** 

Gazette Number: LGKZNG11-2023-JUN

**Existing Licence Holder Address:** 

1 X 15 (SEATED) + 0 (STANDING)

Operating Licence Number: NOTAVAILABLE

Applicant Address:

NOT APPLICABLE

**IZOTSHA** 

Application Number: APP0157094 1)

Applicant: TC NDWALANE ID NO. 6505240605081

Association: NYANDEZULU TAXI ASSOCIATION

Existing Licence Holder: NOT APPLICABLE 5) ID NO. NOT APPLICABLE

Type of application: NEW OPERATING LICENCE 7)

Vehicle Type: MINIBUS 9) Region: UGU-OGWINI

12.1 22067A22067A00054999 - NYANDEZULU TO PORT SHEPSTONE

NYANDEZULU TAXI RANK, MBUTHWENI, SHABENI, THINGWANA RIVER, DAFELENI STORE ROAD A442, MAPHUMULO, NKOMO, DLANGENI ESIKHALENI, NDUMENI FARM TURN OFF DIP TANK, WESELI, BHULUNGA, THAFENI KWAHLONGWA, BHEQU, BRIDGE, INSINGIZI SCHOOL D1055 BACK TO P55 PROCEED TO PORT SHEPSTONE USING PARAGRAPH 01 DIRECT AND RETURN NYANDEZULU P55 PROCEED TO PORT SHEPSTONE TURN RIGHT TO KWAMAMTOLO STORE ROAD A2408, SHIBE TO MASELE, MBELE MKHIZE, MATOTO TURN AROUND PROCEED AND JOIN P55 TO PORT SHEPSTONE TAXI

2)

4)

6)

8)

10)

12.2 22067A22067A00055002 - ESIGQONGWENI TO PORT SHEPSTONE

> ESIGQOKWENI CRÈCHE, MACHI, TURN RIGHT INTO P55 INYANDEZULU KWANTAKA, BOMELA CHURCH, FAITH MISSION, KWATATA, NQOKO BOTTLE STORE, MDLUNGWANA, SANGWENI, RANK, BETINIA, SPORT GROUND, KLUSNER FARM SETTLEMENT STORE, TURN LEFT IZOTSHA ROBOTS, ZEST, APOSTOLIDEN, MEMEZI, NORWEGIAN CHURCH, KZT JOIN N2 MARBURG AND TURN RIGHT INTO MANDELA DRIVE, BATES, PORT SHEPSTONE TAXI RANK DIRECT AND RETURN.

22067A2206EZ00055003 - ESIGQONGWENI TO MARGATE 12.3

> FROM ESIGOOKWENI CRÈCHE MACHU TURN RIGHT INTO P55 INYANDEZULU KWANTAKA. BOMELA CHURCH, FAITH MISSION, KWATATA, NOOKO FROM ESIGGORWENI CRECHE MACHU TURN RIGHT INTO P55 INVANDEZULU KWANTARA, BOMELA CHURCH, FAITH MISSION, KWATATA, NQOKO BOTTLE STORE, MDLUNGWANA, SANGWENI RANK, BETINA SPORT GROUND, KLUSNER FARM SETTLEMENT STORE, GO THROUGH IZOTSHA ROBOTS, KWAFOSI, SOUTH COAST MALL, JOIN R620. SHELLY BEACH BUS STOP, UNION MOTORS, ST MITCHEL, UVONGO BUS STOP, DOUGLAS MITCHEL, BIRD PARK DROP OFF, FEDERATED TIMBERS, MANABA, LUCKY LOMATI, MIDAS, TURN LEFT AT ROBOT INTO MARINE DRIVE, MARGATE HOTEL, MARGATE SANDS, TURN RIGHT INTO UPLAND RODA AND TURN RIGHT INTO ERASMUS ROAD, SAPS, AND TURN LEFT INTO R620 TO MARGATE TAXI RANK DIRECT AND RETURN USING THE SAME ROUTE.

12.4 2206EZ2206EZ00055001 - SANGWENI TO MARGATE

> FROM SANGWENI TAXI RANK TURN LEFT TO ROAD D1014, MZOTHO PICK UP, ZULU GUMBI, MTOLO PICK UP, NKOSI NDWALANE, IZOTSHA RIVER BOUNDARY TURN AROUND TO P55 TOWARDS, MARGATE DIRECT AND RETURN.

12.5 2206F42206EZ00055000 - NYANDEZULU TO MARGATE

FROM OHLANGENI (BOUNDARIES), EZIMANGWENI, MAVUNDLA SCHOOL TURN SHELEMBE FLUSNERS FARM, STAND PIPE, MSIKABA A2410, SANGWENI TAXI RANK, BETHANI SPORT GROUND, BUYANI, CROSS ROBOTS P55, FOSI, SHELLY BEACH BUS STOP, TURN RIGHT AND JOIN R620. PICK & PAY, UNION MOTORS, ST MIKES DROP OFF R620, UVONGO BUS STOP, DOUGLAS MITCHEL BIRD PARK DROP OFF, FEDERATED TIMBERS, MANABA, LUCKYS LOMAN, MIDAS, INTO MARINE DRIVE, ROAD, INTO R620, TO MARGATE TAXI.

2206LS22067A10054998 - GUGULETHU TO PORT SHEPSTONE 12.6

1. GUGULETHU D916, OKHALWENI, MADLALA, RAILWAY TRACKING, TURN RIGHT TO P55 NORTON FARM. NYANDEZULU RANK, KWANTAKA, BOMELA CHURCH, FAITH CHURCH, KWATATA, NQOKO BOTTLE STORE, MDLUNGWANA, SANGWENI RANK, BETENIA, SPORT GROUND, FLUSNER FARM SETTLEMENT STORE, TURN LEFT IZOTSHA ROBOTS, ZEST, APOSTODEN, MEMEZI, NORWEGIAN CHURCH, KZT, JOIN N2 MARBURG AND TURN RIGHT MANDELA DRIVE GATES, PORT NATAL, TAJ HOTEL, TURN LEFT ROBOTS AND RIGHT INTO PORT SHEPSTONE RANK DIRECT AND RETURN.

(THESE ARE PICKING AND DROPPINGS).

ALTERNATIVE 1.

GUGULETHU D916 OKHALWENI, MADLALA, RAILWAY TRACKING, TURN LEFT ON P55 PADDOCK ROAD, TURN LEFT AT PLANGWENI, MATHANGE, MADLALA, MANSFIELD FARM, LAYNETTE ROAD, D178 MCHUNU STORE, MBUMBAZI, TURN OFF NORTON FARM, NYANDEZULU TAXI RANK, PROCEED WITH PICKUPS AND DROPS ON PARAGRAPH 01 TURN LEFT AT ROBOT T O RIDER STREET TO PORT SHEPSTONE TAXI RANK DIRECT AND RETURN.

GUGULETHU D916 OKHALWENI SPORT GROUNDS, COMMUNITY HALL ESIKHALENI, MZINDLE, KWA MAFU, NO1. THINGWANA BRIDGE, MADWALENI, MZINDLE, KWA MAFU, NO. 1 THINGWANA BRIDGE, MADWALENI, KWAMAFU NO.2, RAILWAY TRACKING TURN RIGHT P55 USING ROUTE STATE ON PARAGRAPH 02.

ALTERNATIVE 3

GUGULETHU D916 OKHALWENI, MADLALA, NSANGWINI, MADLALA TURN RIGHT TO P55 NYANDEZULU, KWANTAKA, BOMELA, KWATATA, ASSEMBLIES OF GOD, SANGWENI, BUYANI, CROSS IZOTSHA ROBOTS P55, FOSI, TURN LEFT MYOLA, DRIVE INN, MC DONALD FARM, NASH GARAGE, BOBOYI RIVER, OSLO BEACH 01, OLSO BEACH 02, DAWN VIEW, SHIP WRECK, HOSPITAL, CORNER STREET, MCARTHUR STREET REYNOLD STREET, DENNIS SHEPSTONE STREET, QUARRY ROAD CROSS ROBOT AT NELSON MANDELA DRIVE INTO RIDER STREET INTO PORT SHEPSTONE TAXI RANK DIRECT AND RETURN.



LGKZNG11-2023-JUN

**REGION: ALL** 

**Application Number:** APP0157095

3) Applicant: BM GASELA

ID NO. 5412200577080
Association: STANGER TAXI OWNERS ASSOCIATION

Existing Licence Holder: NOT APPLICABLE 5)

**ID NO.** NOT APPLICABLE

Type of application: NEW OPERATING LICENCE 7)

Vehicle Type: MINIBUS 9)

Region: ILEMBE 11)

Gazette Number: LGKZNG11-2023-JUN 2)

4) Applicant Address: O BOX 4559 KWADUKUZA

**Existing Licence Holder Address:** 6)

NOT APPLICABLE

8) **Operating Licence Number: NOTAVAILABLE** 

1 X 15 (SEATED) + 0 (STANDING) 10)

12.1

22027Q2201EM10191823 - STANGER TO MANGUZI
FROM STANGER TAXI RANK AT THE CORNER OF CATO STREET AND BALCOMB STREET, TURN LEFT INTO BALCOMB STREET, TURN RIGHT INTO
GLEDOWMILL ROAD, TURN LEFT INTO R102 PASSING MANDINI, GINGINDLOVU AND TURN LEFT INTO R66, TURN RIGHT INTO R102 TO MTHUNZINI,
PASS MTUNZINI, PASS EMPANGENI USING R102 JOIN N2 TO MTUBATUBA PASS HLUHLUWE, PASS MKHUZE, TURN RIGHT INTO P522/1 PASS JOZINI
PROCEED AND TURN RIGHT INTO P55/2 PROCEED TO OPHONDWENI AND DROP OFF PASSENGERS PROCEED AND JOIN R22, PROCEED UNTIL
MANGUZI THEN TURN RIGHT INTO MANGUZI TAXI RANK (DROP OFF AND PICK UP PASSENGERS AND BACK TO STANGER TAXI RANK)

12.2 22027Q2202HJ00191826 - STANGER TO BALLITO BAY.

FROM STANGER TAXI RANK AT THE CORNER OF CATO AND BALCOMB STREET, TURN LEFT INTO BALCOMB STREET, TURN RIGHT INTO GLEDOWMILL ROAD, TURN RIGHT INTO R102 PASS NTSHAWINI, MELLVILLE, GROUTVILLE START PICKING UP AND DROPPING OFF AT ETETE PROCEED TO ROAD, TURN RIGHT INTO R102 PASS NTSHAWINI, MELLVILLE, GROUTVILLE START PICKING UP AND DROPPING OFF AT ETETE PROCEED TO SHAKASKRAAL RAILWAY STATION (PICK AND DROP) PROCEED AND TURN LEFT INTO SALT ROCK ROAD CROSS NZ FREEWAY PROCEED PASS SIZANI SCHOOL, PASS SHELL GARAGE, PASS SALT ROCK HOTEL, JOIN DOLPHIN CRESCENT ROAD, JOIN OCEAN DRIVE, JOIN DOLPHIN CRESCENT PROCEED AND TURN RIGHT INTO COMPENSATION BEACH BOULEVARD ROAD PROCEED AND TURN INTO TAXI STOP NEXT TO SPAR (DROP OFF AND PICK UP PASSENGERS), RETURN USING COMPENSATION BEACH ROAD, TURN LEFT TO JOIN HAWKINS ROAD, LEFT INTO BALLITO DRIVE PASS CALTEX GARAGE PROCEED TO A TRAFFIC CIRCLE AND TURN LEFT INTO BALLITO BUSINESS PARK (DROP OFF AND PICK UP PASSENGERS) RETURN TO STANGER TAXI RANK USING BALLITO DRIVE TURN LEFT TO JOIN N2 PROCEED TURN LEFT TO JOIN SALT ROCK ROAD, TURN RIGHT TO JOIN R102 PASS UMHLALI POLICE STATION, PASS STANGER POLICE STATION JOIN ALBERT LUTHULI STREET, TURN RIGHT INTO BALCOMB STREET AND TURN LEFT INTO STANGER TAXI RANK (DROP OFF AND PICK UP PASSENGERS).

12.3 22027Q22068T10191820 - STANGER TO PIETERMARITZBURG

FROM STANGER TAXI RANK RIGHT AT THE CORNER OF CATO AND BALCOMB STREET, TURN RIGHT INTO BALCOMB STREET, TURN LEFT INTO CATO STREET, TURN RIGHT INTO MAHTMA GHANDI STREET WHICH BECOMES ALBERT LUTHULI STREET, JOIN R74, PASS MAPHUMULO, PASS KRANSKOP AND PROCEED WITH R74 PROCEED AND TURN LEFT INTO R33 PROCEED PASSING SEVEN OAK, PASS NEW HANOVER PROCEED WITH R33 AND TURN LEFT TO BHAMBATHA ROAD WHICH BECOMES DR CHOTA MOTALA ROAD BECOMING CHURCH STREET TURN LEFT TO PIETERMARITZBURG TAXI RANK (DROP OFF AND PICK UP PASSENGERS TO STANGER TAXI RANK USING THE SAME ROUTE).

12.4 22027Q2206W100191815 - STANGER TO DARNALL

FROM STANGER TAXI RANK AT THE CORNER OF CATO STREET AND BALCOMB STREET, TURN LEFT INTO BALCOMB STREET, TURN RIGHT INTO GLEDOWMILL ROAD, TURN LEFT INTO R102 TURN LEFT INTO D159 CROSS RAILWAY BRIDGE (PICK AND DROP PASSENGERS) PROCEED AND TURN RIGHT, CROSS A BRIDGE TOWARDS HULLET SUGARMILL DROP OFF AND PICK UP PASSENGERS AT THE CORNER OF NALLAH AND SAMARDEE ROAD

12.5 22027Q2209QU10191818 - STANGER TO MANDENI.

> FROM STANGER TAXI RANK AT THE CORNER OF CATO AND BALCOMB STREET, TURN LEFT INTO BALCOMB STREET, TURN RIGHT INTO GLEDOWMILL ROAD, TURN LEFT TO JOIN R102 PROCEED PASSING NEWGEUDELAND, DARNAL, ZINKWAZI, FORT PEARSON TUGELA, TURN LEFT TO JOIN D258 PROCEED AND TURN RIGHT INTO P459 PROCEED AND TURN LEFT AT THE SET OF ROBOTS, PROCEED AND TURN LEFT INTO MANDENI TAXI RANK, DROP OFF PASSENGERS AND PICK UP PASSENGERS TO STANGER TAXI RANK USING THE SAME ROUTE.

12.6 22027Q220H.I00197122 - STANGER TO BALLITO BAN

FROM STANGER TAXI RANK AT THE CORNER OF CATO AND BALCOMB STREET, TURN LEFT INTO BALCOMB STREET, TURN RIGHT INTO GLEDOWMILL ROAD, TURN RIGHT INTO R102 PASS NTSHAWINI, MELLVILLE, GROUTVILLE START PICKING UP AND DROPPING OFF AT ETETE PROCEED TO SHAKASKRAAL RAILWAY STATION (PICK AND DROP) PROCEED AND TURN LEFT INTO SALT ROCK ROAD CROSS N2 FREEWAY PROCEED PASS SIZANI SCHOOL, PASS SHELL GARAGE, PASS SALT ROCK HOTEL, JOIN DOLPHIN CRESCENT ROAD, JOIN OCEAN DRIVE, JOIN DOLPHIN CRESCENT PROCEED AND TURN RIGHT INTO COMPENSATION BEACH BOULEVARD ROAD PROCEED AND TURN INTO TAXI STOP NEXT TO SPAR (DROP OFF AND PICK UP PASSENGERS), RETURN USING COMPENSATION BEACH ROAD, TURN LEFT TO JOIN HAWKINS ROAD, LEFT INTO BALLITO DRIVE PASS CALTEX GARAGE PROCEED TO A TRAFFIC CIRCLE AND TURN LEFT INTO BALLITO BUSINESS PARK (DROP OFF AND PICK UP PASSENGERS) RETURN TO STANGER TAXI RANK USING BALLITO DRIVE TURN LEFT TO JOIN N2 PROCEED TURN LEFT TO JOIN SALT ROCK ROAD, TURN RIGHT TO JOIN R102 PASS UMHLALI POLICE STATION, PASS STANGER POLICE STATION JOIN ALBERT LUTHULI STREET, TURN RIGHT INTO BALCOMB STREET AND TURN LEFT INTO STANGER TAXI RANK (DROP OFF AND PICK UP PASSENGERS).

KZNNBCBC601NS112332 - STANGER TO NTSHAWINI 12.7

REINVINCESCUITS 173325-3 TAINGER TO NTSTAWNIN FROM STANGER TAXI RANK TURN RIGHT TO BALCOMB STREET TURN LEFT INTO CHIEF ALBERT STREET PROCEED STANGER PASSING POLICE STATION JOIN R102 TURN RIGHT AT GLEDOW CROSSING AND TURN RIGHT INTO NTSHAWINI AREA THEN LEFT AT MAGANGA COTTAGE TO DROP AND PICK PASSENGERS AND RETURN TO STANGER TAXI RANK ON THE SAME.

12.8

KZNNRCBC601NS112363 - STANGER TO THEMBENI ONE FROM STANGER TAXI RANK TURN LEFT TO BALCOMB STREET TURN RIGHT TO R102, TURN LEFT BEFORE PASSING GROUTVILLE HIGH SCHOOL THEN INTO D226 AT THEMBENI ONE (MJOSTY STOP) TO DROP OFF AND PICK UP PASSENGERS AND RETURN TO STANGER TAXI RANK ON THE SAME

12.9 KZNNRCBC601NS112394 - STANGER TO GLEDOW MILL

FROM STANGER TAXI RANK TURN LEFT TO BALCOMB STREET TURN RIGHT INTO GLEDOW MILL ROAD CROSS R102 THEN PROCEED ALONG GLEDOW MILL ROAD PASSING GLEDOW SUGAR MILL DROP OFF PASSENGERS TO GLEDOW MINI MARKET AND DROP OFF AND PICK UP PASSENGERS PROCEED TO GLEDOW MILL MINI MARKET AND DROP OFF AND PICK UP PASSENGERS AND RETURN TO STANGER TAXI RANK IN THE SAME ROUTE.

KZNNRCBC601NS112425 - STANGER TO BLYTHEDALE BEACH FROM STANGER TAXI RANK TURN LEFT INTO BALCOMB STREET, RIGHT INTO GLEDOW MILL ROAD TURN LEFT INTO R102 TURN RIGHT INTO R74 PROCEED TO BLYTHEDALE BEACH TO DROP OFF AND PICK UP PASSENGERS AND RETURN TO STANGER TAXI RANK ON THE SAMEROUTE

KZNNRCBC601NS112456 - STANGER TO NEWGEELERLAND 12.11

FROM STANGER TAXI RANK LEFT BALCOMB STREET, TURN RIGHT TO GLEDOW MILL ROAD TURN RIGHT TO R102 TURN RIGHT INTO NEW GEELERLAND AND DROP OFF AND PICK UP PASSENGERS AND RETURN TO STANGER TYAXI RANK ON THE SAME ROUTE.



LGKZNG11-2023-JUN

| 12.12 | KZNNRCBC601NS112487 - STANGER TO SHAKAVILLE FROM STANGER TAXI RANK TURN LEFT TO BALCOMB STREET TURN LEFT INTO GLEDOW MILL RAOD TURN RIGHT INTO KING SHAKA, TURN LEFT INTO MAHATMA GANDI ROAD TURN RIGHT INTO CATO STREET ALONG SHAKAVILLE, DROP OFF PASSENGER AND PICK UP TURN LEFT TO BAUHINIA RIGHT INTO SHAKAVILLE STREET LEFT TO SCHOOL STREET LEFT TO MDIMA RIGHT TO MAFAVUKE, RIGHT TO NOBAMBA RIGHT TO MFECANE AND DROP OFF AND PICK UP PASSENGERS AND RETURN TO STANGER TAXI RANK ON THE SAME ROUTE. |
|-------|--|
| 12.13 | KZNNRCBC601NS112518 - STANGER TO LINDELANI<br>FROM STANGER TAXI RANK RIGHT INTO BALCOMB STREET LEFT INTO GLEDMILL ROAD, TURN RIGHT INTO KING SHAKA PROCEED INTO DOESBURG<br>ROAD, LEFT INTO LINDELANI ROAD DROP OFF AND PICK UP PASSENGERS AND RETURN TO STANGER TAXI RANK ON THE SAME ROUTE.  |
| 12.14 | KZNNRCBC601NS112549 - STANGER TO DORINGKOP FROM STANGER TAXI RANK RIGHT INTO BALCOMB STREET LEFT INTO GLEDOMILL ROAD, TURN RIGHT INTO KING SHAKA ROAD PROCEED ALONG DOESBURGH ROAD, TURN LEFT TO P10 PASS SHAKAMBULA PASS EMPUMELELO CLINIC LEFT INTO DORINGKOP DROP AND PICK UP PASSENGERS AND RETURN ON TO STANGER TAXI RANK ON THE SAME ROUTE.  |
| 12.15 | KZNNRCBC601NS112580 - STANGER TO CHARLOTEDALE FROM STANGER TAXI RANK, TURN RIGHT INTO GLEDOW MILL ROAD, TURN RIGHT INTO R102 PROCEED ALONG R102,, TURN LEFT AND PASS GROUTVILLE CLINIC PASS ALDENVILLE PRIMARY SCHOOL PASS THE CHARLOTEDALE RAILWAY STATION, TURN LEFT TO CHARLOTEDALE INFORMAL SETTELMENT, PICK UP AND DROP PASSENGERS AND RETURN TO STANGER TAXI RANK ON THE SAME ROUTE.   |
| 12.16 | KZNNRCBC601NS112611 - STANGER TO CRANBROOK FROM STANGER TAXI RANK RIGHT TO BALCOMB STREET LEFT TO CHIEF ALBERT STREET PROCEED PASSING STANGER POLICE STATION, TURN RIGHT TO R102 PASSING CRANBROOK ROAD PROCEED ALONG CRANBOOK ROAD AND PASS ZILUNGISELE PRIOMARY SCHOOL AND MGIGIMBE PRIMARY SCHOOL BOTH ON THE LEFT AND AT CRANBROOK PICK AND DROP PASSENGERS AND RETURN TO STANGER TAXI RANK ON THE SAME ROUTE.   |
| 12.17 | KZNNRCBC601NS112642 - STANGER TO GROUTVILLE FROM STANGER TAXI RANK TURN RIGHT TO BALCOMB STREET AND LEFT TO ALBERT LUTHULI STREET JOIN R102 PROCEED AND TURN RIGHT TO NOKUKHANYA LUTHULI STREET PASS LUTHULI MUSEUM, TURN LEFT AT THE T JUNCTION PASS THE GRAVE YARD AT MELANDA TO DROP OF AND PICK UP PASSENGERS AND RETURN TO STANGER TAXI RANK ON THE SAME ROUTE.   |
| 12.18 | KZNNRCBC601NS112673 - STANGER TO ETHEMBENI TWO FROM STANGER TAXI RANK TURN LEFT TO BALCOMB TURN, RIGHT TO GLEDOW MILL ROAD, LEFT TO R102 TURN RIGHT TO JOIN R74 PROCEED STRAIGHT UNTIL YOU JOIN N2 SOUTH FREEWAY PROCEED AND TURN TO THE FIRST LEFT TURN OFF, TURN RIGHT TO D226 AND CROSS OVER N2 FREEWAY, TURN TO THE FIRST RIGHT PALM LAND PASSING B&B TO ETHEMBENI TWO DROP OFF AND PICK UP PASSENGERS AND RETURN TO STANGER TAXI RANK ON THE SAME ROUTE   |
| 12.19 | KZNNRCBC601NS112704 - STANGER TO TINLEY MANOR FROM STANGER TAXI RANK LEFT INTO BALCOMB STREET TURN LEFT INTO CHIEF ALBERT LUTHULI STREET PROCEED PASSING STANGER POLICE STATION TURN RIGHT TO JOIN R102 TURN LEFT TINLEY MANOR ROAD PASS UNDERNEATH THE BRIDGE PROCEED STRAIGHT TO TINLEY MANOR PICK UP AND DROP OFF AND PICK UP PASSENGERS AND RETURN TO STANGER TAXI RANK ON THE SAME ROUTE.   |
| 12.20 | KZNNRCBC601NS112735 - STANGER TO EMPANGENI FROM STANGER TAXI RANK TURN LEFT TO BALCOMB STREET TURN RIGHT TO GLEDOW MILL TURN LEFT TO R102 NORTH, PROCEED STRAIGHT UNTIL TURN LEFT TO R34 TURN RIGHT TO UNNAMED ROAD AFTER MAXWELL TURN RIGHT TO COMMERCIAL ROAD AND TURN RIGHT INTO EMPANGENI B RANK. DROP OF AND PICK UP PASSENGERS AND RETURN TO STANGER TAXI RANK ON THE SAME ROUTE.  |
| 12.21 | KZNNRCBC601NS112797 - STANGER TO MTUBATUBA FROM STANGER TAXI RANK LEFT ONTO BALCOMB STREET TURN RIGHT INTO GLEDOW MILL ROAD LEFT INTO R102 RIGHT INTO R74 PROCEED TO JOIN N2 NORTH FREEWAY PASS MTHUNZINI TOLL PLAZA, PROCEED UNTIL TURN RIGHT TO JOIN TO JOIN R618 TURN LEFT TO INYATHI ROAD AND TURN RIGHT INTO MTUBATUBA TAXI RANK, DROP OFF AND PICK UP RETURN TO STANGER TAXI RANK ON THE SAME ROUTE.   |
| 12.22 | KZNNRCBC601NS112828 - STANGER TO ASHVILLE / MADUNDUBE FROM STANGER TAXI RANK TURN LEFT INTO BELCOMB STREET TURN LEFT TO GLEDOW MILL TURN RIGHT INTO KING SHAKA STREET TURN LEFT INTO R74 PASS STANGER KEARSENEY, DROP OFF PASSENGERS PASS KWANYONGO SPAZA SHOP AT MADUNDUBE AND DROP OF PASSENGERS TURN LEFT TO GLENDALE ROAD PASSING NYASENI STORE TO EMKHAMBINI STOP AT MADUNDUBE, DROP OFF AND PICK UP AT RETURN TO STANGER TAXI RANK ON THE SAME ROUTE.  |
| 12.23 | KZNNRCBC601NS112890 - STANGER TO SANSOSI FROM STANGER TAXI RANK LEFT TO BALCOMB STREET TURN LEFT TO GLEDOW MILL ROAD, TURN RIGHT TO KING SHAKA ROAD PROCEED ALONG DOESBURG ROAD TURN LEFT TO SANSOSI PICK UP AND DROP OFF PASSENGERS AND RETURN TO STANGER TAXI RANK ON THE SAME ROUTE.  |
| 12.24 | KZNNRCBC601NS112921 - STANGER TO DRIEFONTEIN FROM STANGER TAXI RANK, RIGHT BALCOMBE STREET, TURN LEFT TO CHIEF ALBERT LUTHULI STREET PROCEED PASSING STANGER POLICE STATION, TURN RIGHT TO R102 PROCEED ALONG R102, TURN RIGHT ON COMPENSATION ROAD PROCEED TO DRIEFONTEIN TAXI RANK DROP AND PICK UP PASSENGERS AND RETURN TO STANGER TAXI RANK ON THE SAME ROUTE.  |
| 12.25 | KZNNRCBC601NS112952 - STANGER TO SHEFIELD FROM STANGER TAXI RANK TURN LEFT TO BALCOMB STREET TURN RIGHT TO GLEDOW MILL ROAD PROCEED AND TURN RIGHT TO JOIN R102 ALONG R102 TURN LEFT SALT ROCK ROAD AND CROSSOVER N2 FREEWAY INTO SHEFIELD BEACH ROAD PROCEED SHEFIELD BEACH ROAD DROP OFF PASSENGERS PASSING CBD TO BP GARAGE TO SHEFIELD BEACH DROP OFF AND PICK UP PASSENGERS AND RETURN TO STANGER TAXI RANK ON THE SAME ROUTE.  |
| 12.26 | KZNNRCBC601NS112983 - STANGER TO GREYTOWN FROM STANGER TAXI RANK TURN LEFT INTO BELCOMB STREET TURN LEFT INTO GLEDOW MILL ROUTE, RIGHT INTO KING SHAKA STREET LEFT INTO R74, PROCEED AND TURN LEFT INTO DURBAN STREET INTO GREYTOWN TAXI RANK DROP OFF AND PICK UP PASSENGERS RETURN TO STANGER TAXI RANK ON THE SAME ROUTE.   |
| 12.27 | KZNNRCBC601NS113076 - STANGER TO TETE FROM STANGER TAXI RANK TURN INTO BALCOMB STREET TURN LEFT INTO CHIEF ALBERT LUTHULI PROCEED PASSING STANGER POLICE STATION TURN RIGHT R102 PROCEED TUR4 RIGHT TETE TOWNSHIP DROP OFF AND PICK UP PASSENGER AND RETURN TO STANGER TAXI RANK ON THE SAME ROUTE.  |
| 12.28 | KZNNRCBC601NS113138 - STANGER TO SHOMBELA FROM STANGER TAXI RANK TURN INTO BALCOMB STREET TURN LEFT INTO CHIEF ALBERT STREET PASSING STANGER POLICE STATION TURN INTO R102 TURN RIGHT TO ZIHLABATHINI PASSING LLOVD SCHOOL TURN LEFT PROCEED TO SHOMBELA TOWNSHIP DROP OFF AND PICK UP PASSENGER AND RETURN TO STANGER TAXI RANK ON THE SAME ROUTE.  |
| 12.29 | KZNNRCBC601NS113169 - STANGER TO NKOBONGO FROM STANGER TAXI RANK TURN INTO BALCOMB STREET TURN LEFT INTO CHIEF ALBERT STREET PASSING STANGER POLICE STATION TURN INTO R102 TURN RIGHT INTO CEMETERY ROAD PROCEED TO NKOBONGO TOWNSHIP DROP OFF AND PICK UP PASSENGER AND RETURN TO STQANGER TAXI RANK ON THE SAME ROUTE.   |
| 12.30 | KZNNRCBC601NS113200 - STANGER TO SHAKASKRAAL (NKOBONGO) FROM STANGER TAXI RANK TURN INTO BALCOMB STREET TURN LEFT INTO CHIEF ALBERT STREET PASSING STANGER POLICE STATION TURN INTO R102 INTO SHAKASKRAAL CBD TURN RIGHT INTO SCHOOL ROAD PROCEED TO NKOBONGO TOWNSHIP DROP OFF AND PICK UP PASSENGER AND RETURN TO STANGER TAXI RANK ON THE SAME ROUTE.   |



# GAZETTE LGKZNG11-2023-JUN

| 12.31 | KZNNRCBC601NS113231 - STANGER TO GROUTVILLE<br>FROM STANGER TAXI RANK TURN INTO BALCOMB STREET TURN LEFT INTO CHIEF ALBERT STREET PASSING STANGER POLICE STATIONTURN RIGHT<br>TO JOIN R102 PASSING NONHLEVU HIGH SCHOOL AT GROUTVILLE DROP OFF AND PICK UP PASSENGER AND TURN RIGHT TO D393 AT GROUTVILLE<br>DROP OFF AND PICK UP PASSENGERS AND RETURN TO STANGER TAXI RANK ON THE SAME ROUTE. |
|-------|---|
| 12.32 | KZNNRCBC601NS113417 - STANGER TO NYATHIKAZI FROM STANGER TAXI RANK TURN INTO BALCOMB STREET TURN RIGHT GELDOW MILL ROAD, TURN LEFT INTO R102, TURN LEFT TO DARNALL ROAD, TURN LEFT AND PROCEED NYATHIKAZI PROCEED TO NYATHIKAZI DROP OFF AND PICK UP PASSENGER AND RETURN TO STANGER TAXI RANK ON THE SAME ROUTE  |
| 12.33 | KZNNRCBC601NS113479 - STANGER TO HLOMENDLINI.  FROM STANGER TAXI RANK TURN LEFT INTO BALCOMB STREET TURN RIGHT INTO GLEDOW MILL ROAD, TURN LEFT INTO R102 PROCEED, TURN LEFT BDWOOD ROAD PASS BP GARAGE PROCEED HLOMENDLINI TOWNSHIP DROP OF AND PICK UP PASSENGERS AND RETURN TO STANGER TAXI  |



LGKZNG11-2023-JUN

**REGION: ALL** 

) Application Number: APP0157096

3) Applicant: EM MBUTHUMA ID NO. 6712015832086

Association: BAMBANANI TAXI ASSOCIATION(KZN)

5) Existing Licence Holder: NOT APPLICABLE

ID NO. NOT APPLICABLE

7) Type of application: NEW OPERATING LICENCE

9) Vehicle Type: MINIBUS

ID NO. NOT ALL EIGABLE

8) Operating Licence Number: NOTAVAILABLE

**Existing Licence Holder Address:** 

Gazette Number: LGKZNG11-2023-JUN

10) 1 X 15 (SEATED) + 0 (STANDING)

Applicant Address: PO BOX 2231

NOT APPLICABLE

MARGATE

2206EO2206EZ00055165 - 4 PORT EDWARD / XOLO / GCILIMA ROUTE
PORT EDWARD TAXI RANK TOWARDS XOLO ROUTE TRIBAL AREA, PORT EDWARD / IZINGOLWENI TAR ROAD, TURN RIGHT PENDUKA TOWARDS
GCILIMA AND TOWARDS MARGATE TAXI RANK PROCEED WITH GRAVEL ROAD -PENDUKA MANZAMHLOPHE GRAVEL ROAD PROCEED PASS JABULANI
STORE D1095 GRAVEL XOLO SERVICE GRAVEL ROAD PROCEED ALONG TOWARDS GDILIMA, KWAMKHIZA STORE - DROP OFF AND PICK UP TURN
LEFT TO D1092 NKONENI, TURN AROUND AT NKONENI / TUTUKA TAXI RANK, TURN RIGHT - OKHUSHWINI GRAVEL ROAD - THOKOTHE ROAD - SERVICE
ROAD, DELIHLAZO TAXI RANK, TURN AROUND SAME ROUTE BACK.

2)

4)

6)

12.2 2206EO2206EZ00194263 - GCILIMA TO MARGATE GCILIMA TAXI RANK.

FROM GCILIMA R-D MARGATE, SERVICE TURN LEFT NKAMPINI-MBAMBI HIGH SCHOOL PICK UP DROP OFF MQADI STOPPING ZONE, TURN RIGHT D203- BHOKODISA, STOP AT MHLABULUNGILE SCHOOL, THANDOKUHLE STORE/SHAKA STORE DROP OFF AND PICK UP, PROCEED ALONG D203, TURN LEFT R61 TOWARDS MARGATE, TURN LEFT AT RAMSGATE TURN OFF, TURN RIGHT AT ALFORD AVENUE, TURN LEFT IN MARINE DRIVE, TURN INTO EMOYENI TAXI RANK, RETURN SAME BACK TO GCILIMA.

12.3 2206EO2206EZ00194265 - 8.GCILIMA ROUTE TO MARGATE

FROM GCILIMA TAXI RANK, GCILIMA ROAD, MARGATE SERVICE TURN LEFT NKAMPINI MBAMBI HIGH SCHOOL PICK UP AND DROP OFF, MQADI STOPPING ZONE TURN RIGHT D203 BHOKODISA, STOP AT MHLABULUNGILE SCHOOL, THANDOKUHLE / SHAKA STORE DROP OFF AND PICK UP, PROCEED ALONG D203, TURN LEFT AT R61 TOWARDS MARGATE, TURN LEFT AT RAMSGATE TURN OFF, TURN LEFT IN MARINE DRIVE, TURN RIGHT INTO EMOYENI TAXI RANK, AND RETURN OPPOSITE ROUTE BACK.

12.4 2206EV2206EZ00055166 - GCILIMA TO MARGATE

GCILIMA TAXI RANK, GCILIMA ROAD, MARGATE, SERVICE - TURN LEFT NKAMPINI - MBAMBI HIGH SCHOOL PICK UP AND DROP OFF, MQADI STOPPING ZONE, TURN RIGHT D203 - BHODISA, STOP AT MHLABULUNGILE SCHOOL, THANDOKUHLE / SHAKA STORE DROP OFF AND PICK UP PROCEED ALONG D203, TURN LEFT R61 TOWARDS MARGATE, TURN LEFT AT RAMSGATE TURN OFF, TURN RIGHT AT ALFORD AVENUE, TURN LEFT IN MARINE DRIVE, TURN RIGHT INTO EMOYENI TAXI RANK, RETURN OPPOSITE ROUTE BACK.

12.5 2206EV2206EZ00194264 - MVUTSHINI TO MARGATE.

FROM MVUTSHINI STAR POINTS TAXI RANK, PROCEED WITH GRAVEL ROAD TO MANKUNTSHANE PICK UP AT MBHELE BUS STOP, TURN RIGHT TO D1091 AT BANGUNI STORE PICK UP BANGUNI STORE, PROCEED THEN TURN LEFT INTO GRAVEL ROAD OATLANDS TOWARDS GAMALAKHE, TURN RIGHT INTO FASCADALE ROAD TO RAMSGATE PICK UP AND DROP OFF RAMSGATE TURN LEFT WITH R620 TO MARGATE-PROCEED WITH MARINE DRIVE TURN RIGHT TO MARGATE TAXI RANK, SAME ROUTE BACK TO MVUTSHINI.

12.6 2206EZ2100CY00055167 - GCILIMA TO MARGATE TAXI RANK

12206E22100CY00055167 - GCILIMA TO MARGATE TAXI RANK
FROM MARGATE TAXI RANK TURN LEFT IN R61 MARINE DRIVE PROCEED ON THE R61 TOWARDS RAMSGATE, USE OLD RAMSGATE ROAD - ROAD AT
SOUTHBROOM, TURN RIGHT INTO BUSHY VALE NO.1 PROCEED ON GRAVEL ROAD COME OUT AT BUSHY VALE NO.3 D337 - MARINA BEACH, PICK UP
AT GCILIMA PHATHWA HIGH SCHOOL, TURN ON THE R102MARINA BEACH, PICK AND DROP OFF ZONE AT SOUTHBROOM, TURN LEFT ON THE R102 TO
RAMSGATE, TAKE RAMSGATE TURN OFF ON TOLL ROAD, TURN RIGHT AT ALFORD AVENUE, TURN LEFT IN R61 MARINE DRIVE TURN RIGHT INTO
EMOYENI TAXI RANK.

12.7 2206EZ22067A00055168 - MVUSHINI TO MARGATE

MVUSHINI ROUTE TURN LEFT INTO MARINE DRIVE, PROCEED STRAIGHT INTO MARINE DRIVE, TURN RIGHT INTO FASCADALE ROAD TURN RIGHT INTO GRAVEL ROAD - OATSLANDS - TOWARDS GAMALAKHE, TURN RIGHT INTO D1097,TURN LEFT INTO D1091 AT BUNGANI STORE PROCEED STRAIGHT INTO GRAVEL ROAD, PICK UP AND DROP OFF AT THE STAR POINTS RANK, MVUTSHINI STOP - OFF AND PICK UP, WILTON ROAD - PROCEED LEFT STOP AT MBHELE STOP - PICK UP AND DROP OFF POINTS, TURN RIGHT MANKUTSHANE ROAD GRAVEL,TURN AROUND AT MANKUTSHANE RANK SAME ROUTE BACK TO MARGATE.

12.8 2206FG21008S10055171 - PORT EDWARD TO PORT SHEPSTONE

FROM TAXI RANK TURN RIGHT IN MARINE DRIVE - R61, PROCEED WITH MARINE DRIVE TOWARDS SHELLEY BEACH, MANABA PICK UP ON MARINE DRIVE - GOLDEN MOON, DROP OFF IN MARINE DRIVE - UVONGO BUS STOP UVONGO - MARINE DRIVE PICK UP AND DROP OFF AT ST. MICHAEL-ON-SEA PROCEED MARINE DRIVE R61 TOWARDS SHELLY BEACH, STOP AT ABRIE SPIES MARINE DRIVE AT PICK UP AND DROP OFF ZONE PROCEED WITH MARINE DRIVE, STOP AND PICK UP IN MARINE DRIVE (OLD DRIVE-IN), PROCEED WITH MARINE DRIVE-PICK UP AND DROP OFF AT OLD MCDONALDS FARM, STOP AND DROP OFF AT PORT SHEPSTONE TECHNIKON PROCEED WITH THE R61 - TURN RIGHT AT QUARRY ROAD INTERSECTION, TURN LEFT IN BAZELY ROAD, TURN LEFT IN CONNER STREET, TURN RIGHT IN MCARTHUR STREET, TURN RIGHT IN DENNIS SHEPSTONE, TURN LEFT IN RYDER STREET ACROSS NELSON MANDELA DRIVE INTO PORT SHEPSTONE TAXI RANK SAME ROUTE BACK.

12.9 2206FG22067A00194261 - PORT EDWARD TO PORT SHEPSTONE

FROM PORT EDWARD TAXI RANK TURN RIGHT TO THE ROBOT, AT THE ROBOT TURN LEFT TO R61 AND PROCEED WITH R61 TOWARDS MUNSTER PICK UP AND DROP OFF AT MUNSTER, PROCEED TO TRAFALGAR PICK UP AND DROP OFF AND PROCEED TOWARDS SAN LAMEER PICK UP AND DROP OFF MARINA BEACH PROCEED TOWARDS SOUTHBROOM BUS STOP PICK UP AND DROP. PROCEED TOWARDS SAN LAMEER PICK UP AND ALFORD ROAD AND TURN RIGHT WITH ALFORD TO R620, PROCEED WITH R620 MARINE DRIVE TO MANABA PICK UP AND DROP OFF AT MANABA BUS STOP, PROCEED WITH MARINE DRIVE UVONGO PICK UP AND DROP OFF UVONGO BUS STOP, PROCEED TO ST MICHAELS PICK UP AND DROP OFF AT ST MICHAELS, PROCEED TO SHELLY BEACH STOP AT ABRI SPIES PICK UP AND DROP OFF, PROCEED WITH MARINE DRIVE TOWARDS MC DONALDS FARM STOP AND DROP OFF PORT SHEPSTONE TECHNIKON PROCEED WITH R61 TURN RIGHT AT QUARRY ROAD INTERSECTION TURN LEFT IN BAZLEY ROAD TURN LEFT INTO CORNNER ROAD TURN RIGHT IN MC ARTHUR STREET TURN RIGHT IN DENNIS SHEPSTONE TURN LEFT IN RYDER STREET ACROSS NELSON MANDELA INTO PORT SHEPSTONE TAXI RANK SAME ROUTE BACK TO PORT EDWARD. (CHANGE OF STARTING POINT) AS PER THE DECISION OF THE BOARD.



LGKZNG11-2023-JUN

**REGION: ALL** 

2206FG2206EZ00055162 - MARGATE TO PORT EDWARD 12.10

> FROM MARGATE TAXI RANK TURN LEFT TO MARINE DRIVE, PICK UP AT VILLA DEL SOL, TURN RIGHT ALFORD AVENUE 61 - TURN LEFT R61 TOLL ROAD, PROCEED WITH TOLL THROUGH SOUTHBROOM, PICK UP AND DROP OFF SOUTHBROOM, PROCEED ALONG R620 TOWARDS PORT EDWARD, PICK UP AND DROPOFF AT SAN LAMEER, PROCEED ON THE R620 TOWARDS TRAFALGAR, PICK AND DROP OFF AT TRAFALGAR PROCEED ON THE R620 TOWARDS MUNSTER, PICK UP AND DROP OFF AT MUNSTER, PROCEED ON THE R620 PICK UP AND DROP OFF AT IZINGOLWENI TURN OFF,PROCEED R620 TOWARDS PORT EDWARDS SAME ROUTE BACK TO MARGATE.

2206FG2206FK00055163 - 2. PORT EDWARD /IZINGOLWENI/BRAEMER/MARGATE ROUTE 12.11

FROM BRAEMAR ROAD, IZINGOLWENI, PORT EDWARD, TURN LEFT INTO BRAEMAR ROAD, PROCEED ALONG BRAEMAR ROAD TOWARDS IZINGOLWENI, TURN RIGHT - GRAVEL ROAD BRAEMAR/ NZIMANDE ROAD, ENKONENI STORE-DROP OFF AND PICK UP, PROCEED ALONG GRAVEL ROAD- ENKOMENI TOWARDS NZIMANDE, PROCEED LONG PASS ENTABENI SCHOOL, PROCEED SOMBISI STORE, TURN LEFT D861 TO WOZA PROCEED TO BAMBULA TAXI RANK TONGAAT ROAD TOWARDS PORT EDWARD PROCEED PAST TONGASI SCHOOL, TONGASI TAXI RANK,BALUNA ROAD TURN RIGHT TOWARDS PORT EDWARD TAXI RANK SAME ROUTE BACK.

2206FG2206FQ00055164 - PORT EDWARD TO WOZA
FROM PORT EDWARD TAXI RANK TURN RIGHT INTO MAIN ROAD ROBOTS PROCEED R61 TOLL TOWARDS MARGATE, PROCEED R61 PAST PALM
BEACH, TURN LEFT TOWARDS IZINGOLWENI, NZIMAKWE ROAD - TAR ROAD PROCEED TO THE OLD MUNSTER ROAD – MUNSTER SHOPPING CENTRE,
TURN RIGHT INTO IZINGOLWENI GRAVEL ROAD PASS JERICO STORE, PICK UP AND DROP OFF AT GATE STORE, TONGASI ROAD D1097, TURN RIGHT
D0861 - WOZA ROAD PROCEED STRAIGHT ALONG WOZA ROAD, TURN LEFT TO PORT EDWARD TAXI RANK. 12.12

12.13 2206FG2206LS10055170 - 8, LAMONT ROUTE - MARGATE.

FROM MANKUTSHANE RANK, TURN RIGHT GRAVEL ROAD D1091, STOP MONDE HIGH SCHOOL PROCEED ALONG D1091 GRAVEL ROAD, DLAMINI STOP PICK AND DROP OFF,MTHOMBOTHI SCHOOL STOPPING ZONE PROCEED ALONG TO LUDIMOLA CLINIC – PICK AND DROP OFF ZONE, LAMONG BIG STOP - STOP OFF AND PICK UP - DIP TANK, TURN OFF TO SERVICE ROAD NOMWEMABALA, TURN RIGHT TOWARDS SUNDUZA ROAD PROCEED STRAIGHT WITH DINGSTONE GRAVEL ROAD, TURN AROUND AT SUNDUZA TAXI RANK USE THE SAME ROUTE BACK TO MARGATE TAXI RANK AND

12.14 2206FG220BGG00194259 - PORT EDWARD TO WOZA / NZIMAKWE ROUTE

> FROM PORT EDWARD TAXI RANK TURN RIGHT INTO MAIN ROAD ROBOT, PROCEED R61 TOLL TOWARDS MARGATE, PROCEED R61 PALM BEACH, TURN LEFT TOWARDS IZINGOLWENI. NZIMAKWE ROAD ---TARR ROAD, PROCEED TO MUNSTER ROAD ?MUNSTER SHOPPING CENTRE, TURN RIGHT INTO IZINGOLWENI GRAVEL ROAD PASS JERICHO STORE PICK UP AND DROP OFF AT GATE STORE, THONGASI ROAD D1097, TURN RIGHT D0861-WOZA ROAD, PROCEED STRAIGHT ALONG WOZA ROADD, TURN LEFT TO PORT EDWARD TAXI RANK

2206FG220BGG00194260 - PORT EDWARD - XOLO/ GCILIMA ROUTE 12.15

FROM PORT EDWARD / XOLO/ GCILIMA ROUTEPORT EDWARD TAXI RANK TOWARDS XOLO ROUTE TRIBAL AREA, PORT EDWARD/ IZINGOLWENI TARR ROAD, TURN RIGHT PENDUKA TOWARDS GCILIMA AND MARGATE TAXI RANK, PROCEED WITH GRAVEL ROAD --- PENDUKA MANZAMHLOPHE GRAVEL ROAD, PROCEED PASS JABULANI STORE D1095 GRAVEL XOLO SERVICE GRAVEL ROAD, PROCEED ALONG TOWARDS GCILIMA, KWA MKHIZE STORE? DROP OFF AND PICK UP, TURN LEFT TO D1092 NKOTHANENI, TURN AROUND AT NKOTHANENI/THUTHUKA TAXI RANK, TURN RIGHT OKHUSHWINI GRAVEL ROAD, THOKOTHE ROAD SERVICE DELIHLAZO TAXI RANK, TURN AROUND SAME BACK.

12.16 220BGG2206EZ00194262 - PORT EDWARD TO MARGATE.

> FROM PORT EDWARD TAXI RANK TURN RIGHT TO THE ROBOT. AT THE ROBOT. TURN LEFT TO R61 AND PROCEED WITH R61 TOWARDS MUNSTER PICK UP AND DROP OFF AT MUNSTER, PROCEED TO TRAFALGAR PICK UP AND DROP OFF AND PROCEED TOWARDS SAN LAMEER PICK UP AND DROP OFF AND PROCEED TOWARDS SAN LAMEER PICK UP AND DROP OFF, PROCEED STRAIGHT WITH R61, TURN LEFT TO ALFORD ROAD AND TURN RIGHT WITH ALFORD TO R620, PROCEED WITH R620 TO EMOYENI TAXI RANK, SAME ROUTE BACK TO THE RANK.

12.17 220BGG2206FG00194258 - PORT EDWARD / BRAEMAR/IZINGOLWENI/ MARGATE ROUTE

STARTING POINT – BREAMER ROAD, IZINGOLWENI, PORT EDWARD TURN LEFT INTO BREAMER ROAD. PROCEED ALONG BREAMER ROAD TOWARDS IZINGOLWENI, TURN RIGHT- GRAVEL ROAD BREAMER /NZIMAKWE ROAD, ENKONENI STORE- DROP OFF AND PICK UP, PROCEED ALONG GRAVEL ROAD – ENKONENI TOWARDS NZIMAKWE, PROCEED ALONG, PASS ENTABENI SCHOOL, PROCEED SOMPISI STORE, TURN LEFT D861 TO WOZA, PROCEED TO BHAMBULA TAXI RANK, THONGASI ROAD TOWARDS PORT EDWARD, PROCEED PASS THONGASI SCHOOL, THONGASI TAXI RANK, BALULA ROAD, TURN RIGHT TOWARDS PORT EDWARD TAXI RANK, SAME ROUTINE BACK

12.18 220BGY2206EZ00194266 - LAMONT ROUTE- MARGATE

FROM MANKUNTSHANE RANK, TURN RIGHT GRAVEL ROAD D1091, STOP MLONDE HIGH SCHOOL, PROCEED ALONG D1091 GRAVEL ROAD, DLAMINI STOP PICK UP AND DROP OFF, MTHOMBOTHI SCHOOL STOPPING ZONE, PROCEED ALONG TO LUDIMALA CLINIC --- PICK UP AND DROP OFF ZONE, LAMONT BIG STOP ? DROP OFF AND PICK UP ? DIP TANK, TURN OFF TO SERVICE ROAD NGWEMABALA, TURN TOWARDS SUNDUZA TAXI RANK. USE THE SAME ROUTE BACK TO MARGATE TAXI RANK AND RETURN.

12.19

KZPRERC2807320 - PORT EDWARD TO WOZA (ALTERNATIVE ROUTE)
FROM WOZA NKONENI SPORTS FIELD PROCEED TO WOZA PICK AND DROP OFF KWANDELU, PROCEED TO MSINSINI PICK AND DROP OFF, PROCEED ALONG D0861 TURN LEFT P69 DROP OFF KWAMHAMBULA, TURN RIGHT D1097, PROCEED ALONG PICK AND DROP AT THONGATHI BUS STOP, TURN RIGHT INTO R61, PROCEED TO LEISURE BAY PICK AND DROP, THEN PROCEED TO PORT EDWARD AT THE ROBOT TURN RIGHT TO IZINGOLWENI AND TURN LEFT TO PORT EDWARD TAXI RANK AND RETURN BACK USING THE SAME ROUTE.

12.20 KZPRERC2807369 - PHENDUKA TO MARGATE

NZPHERCZBUZGG - PHENDUKA TO MARGATE
FROM PHENDUKA PICK AND DROP ESIDODANENI, PROCEED ALONG WITH P732 PICK AND DROP AT MANZAMHLOPHE MPCC, PROCEED PICK AND
DROP AT THOKOTHE, PROCEED PASS OKHUSHWINI, PROCEED PICK AND DROP THOLOTHE, PROCEED PICK AND DROP OFF JABULA INN, PROCEEI
PICK AND DROP TO SOUTHBROOM, TURN LEFT WITH R620 PICK UP AND DROP OFF AT PISTOL SALOON, PROCEED TO RAMSGATE BUS STOP PICK
AND DROP, TURN RIGHT TO EMOYENI CENTRE TAXI RANK AND RETURN BACK USING THE SAME ROUTE.

12.21 KZPRERC2807418 - BRAEMAR TO MARGATE

KZPHEHC280/418 - BHAEMAR I IO MARGATIE
FROM BRAEMAR STORE TURN RIGHT TO IZINGOLWENI ROAD, TURN LEFT INTO P69 PICK UP AND DROP OFF AT GATE STORE, PROCEED TO
MUNSTER ROAD, T JUNCTION TURN LEFT OR RIGHT TO MUNSTER PICK AND DROP AT MUNSTER SHOPPING CENTER, THEN TURN LEFT INTO R61
BOTH JOIN R61, PROCEED PICK AND DROP PASS TRAFALGAR, SAN-LAMEER, PROCEED PICK AND DROP MARINA BEACH, SOUTHBROOM, PROCEED
WITH R61 PICK AND DROP, RAMSGATE NORTH OFF RAMP PASS ALFORD ROAD, TURN LEFT INTO R620 PICK AND DROP AT RAMSGATE NORTH BUS STOP, PROCEED AND TURN RIGHT EMOYENI CENTRE TAXI RANK AND RETURN BACK USING THE SAME ROUTE

KZPRERC2807467 - NKONENI TO MARGATE 12.22

RZPHERC280/467 - NKONENI TO MARGATE
FROM NKONENI OPPOSITE NKONENI SPORT FIELD PROCEED WITH D0861 PICK AND DROP KWANDELU, PROCEED MSINSINI TURN LEFT INTO P69
DROP OFF BHAMBULA TAXI RANK, PROCEED PICK AND DROP AT GATE STORE, PROCEED TO MUNSTER SHOPPING CENTRE, TURN LEFT INTO R61
PROCEED PICK AND DROP TRAFAGAR, PROCEED PICK AND DROP SAN-LAMEER, PROCEED PICK AND DROP MARINA BEACH, PROCEED PICK AND
DROP OFF SOUTH BROOM, TURN LEFT R620 PICK AND DROP PISTOL SALOON, THEN PROCEED PICK AND DROP AT RAMSGATE BUS STOP, THEN
PROCEED AND TURN RIGHT INTO EMOYENI CENTRE (MARGATE) TAXI RANK AND RETURN BACK USING THE SAME ROUTE.

KZPRERC2807516 - KWALATSHODA TO MARGATE 12.23

REPRENZED TO TAMBLISHOUR TO MARGATE
FROM KWALATSHODA PROCEED WITH LATSHODA TURN LEFT INTO R61 PICK AND DROP MUNSTER, TRAFALGAR, SAN-LAMEER, PICK AND DROP
MARINA BEACH, PROCEED PASS SOUTHBROOM, TURN LEFT INTO R620 PICK AND DROP PASS PISTOL SALOON, PROCEED PICK AND DROP PASS
RAMSGATE BUS STOP PROCEED AND TURN RIGHT MARGATE/EMOYENI CENTRE TAXI RANK AND RETURN BACK USING THE SAME ROUTE.



LGKZNG11-2023-JUN

**REGION: ALL** 

12.24 KZPRERC2807565 - KWALATSHODA TO PORT EDWARD FROM KWALATSHODA PROCEED TO KWALATSHODA ROAD, TURN RIGHT R61, PROCEED PICK AND DROP PASS MATIRSON SQUARE, PICK AND DROP ESTUARY HOTEL, PROCEED AND TURN RIGHT AT THE ROBOT TO IZINGOLWENI ROAD, PROCEED AND TURN LEFT INTO PORT EDWARD TAXI RANK AND RETURN BACK USING THE SAME ROUTE.



LGKZNG11-2023-JUN

**REGION: ALL** 

Application Number: APP0157097

Applicant: EM MBUTHUMA 3) ID NO. 6712015832086

Association: BAMBANANI TAXI ASSOCIATION(KZN)

Existing Licence Holder: NOT APPLICABLE 5)

**ID NO.** NOT APPLICABLE

Type of application: NEW OPERATING LICENCE 7)

Vehicle Type: MINIBUS 9)

Region: UGU-OGWINI

11)

Gazette Number: LGKZNG11-2023-JUN 2)

4) Applicant Address: O BOX 2231 MARGATE

**Existing Licence Holder Address:** 6) NOT APPLICABLE

8) **Operating Licence Number: NOTAVAILABLE** 

1 X 15 (SEATED) + 0 (STANDING) 10)

2206EO2206EZ00055165 - 4 PORT EDWARD / XOLO / GCILIMA ROUTE
PORT EDWARD TAXI RANK TOWARDS XOLO ROUTE TRIBAL AREA, PORT EDWARD / IZINGOLWENI TAR ROAD, TURN RIGHT PENDUKA TOWARDS
GCILIMA AND TOWARDS MARGATE TAXI RANK PROCEED WITH GRAVEL ROAD -PENDUKA MANZAMHLOPHE GRAVEL ROAD PROCEED PASS JABULANI
STORE D1095 GRAVEL XOLO SERVICE GRAVEL ROAD PROCEED ALONG TOWARDS GDILIMA, KWAMKHIZA STORE - DROP OFF AND PICK UP TURN
LEFT TO D1092 NKONENI, TURN AROUND AT NKONENI / TUTUKA TAXI RANK, TURN RIGHT - OKHUSHWINI GRAVEL ROAD - THOKOTHE ROAD - SERVICE
ROAD, DELIHLAZO TAXI RANK, TURN AROUND SAME ROUTE BACK. 12.1

12.2 2206EO2206EZ00194263 - GCILIMA TO MARGATE GCILIMA TAXI RANK.

> FROM GCILIMA R-D MARGATE. SERVICE TURN LEFT NKAMPINI-MBAMBI HIGH SCHOOL PICK UP DROP OFF MQADI STOPPING ZONE. TURN RIGHT D203- BHOKODISA, STOP AT MHLABULUNGILE SCHOOL, THANDOKUHLE STORE/SHAKA STORE DROP OFF AND PICK UP, PROCEED ALONG D203, TURN LEFT R61 TOWARDS MARGATE, TURN LEFT AT RAMSGATE TURN OFF, TURN RIGHT AT ALFORD AVENUE, TURN LEFT IN MARINE DRIVE, TURN INTO EMOYENI TAXI RANK, RETURN SAME BACK TO GCILIMA.

12.3 2206EO2206EZ00194265 - 8.GCILIMA ROUTE TO MARGATE

> FROM GCILIMA TAXI RANK, GCILIMA ROAD, MARGATE SERVICE TURN LEFT NKAMPINI MBAMBI HIGH SCHOOL PICK UP AND DROP OFF, MQADI STOPPING ZONE TURN RIGHT D203 BHOKODISA, STOP AT MHLABULUNGILE SCHOOL, THANDOKUHLE / SHAKA STORE DROP OFF AND PICK UP, PROCEED ALONG D203, TURN LEFT AT R61 TOWARDS MARGATE, TURN LEFT AT RAMSGATE TURN OFF, TURN LEFT IN MARINE DRIVE, TURN RIGHT INTO EMOYENI TAXI RANK, AND RETURN OPPOSITE ROUTE BACK.

12.4 2206EV2206EZ00055166 - GCILIMA TO MARGATE

> GCILIMA TAXI RANK, GCILIMA ROAD, MARGATE, SERVICE - TURN LEFT NKAMPINI - MBAMBI HIGH SCHOOL PICK UP AND DROP OFF, MQADI STOPPING ZONE, TURN RIGHT D203 - BHODISA, STOP AT MHLABULUNGILE SCHOOL, THANDOKUHLE / SHAKA STORE DROP OFF AND PICK UP PROCEED ALONG D203, TURN LEFT R61 TOWARDS MARGATE, TURN LEFT AT RAMSGATE TURN OFF, TURN RIGHT AT ALFORD AVENUE, TURN LEFT IN MARINE DRIVE, TURN RIGHT INTO EMOYENI TAXI RANK, RETURN OPPOSITE ROUTE BACK

2206EV2206EZ00194264 - MVUTSHINI TO MARGATE. 12.5

> FROM MVUTSHINI STAR POINTS TAXI RANK, PROCEED WITH GRAVEL ROAD TO MANKUNTSHANE PICK UP AT MBHELE BUS STOP, TURN RIGHT TO D1091 AT BANGUNI STORE PICK UP BANGUNI STORE, PROCEED THEN TURN LEFT INTO GRAVEL ROAD OATLANDS TOWARDS GAMALAKHE, TURN RIGHT INTO FASCADALE ROAD TO RAMSGATE PICK UP AND DROP OFF RAMSGATE TURN LEFT WITH R620 TO MARGATE-PROCEED WITH MARINE DRIVE TURN RIGHT TO MARGATE TAXI RANK, SAME ROUTE BACK TO MVUTSHINI

2206EZ2100CY00055167 - GCILIMA TO MARGATE TAXI RANK 12.6

2206E22100CY00055167 - GCILIMA 10 MARGATE TAXI HANK
FROM MARGATE TAXI RANK TURN LEFT IN R61 MARINE DRIVE PROCEED ON THE R61 TOWARDS RAMSGATE, USE OLD RAMSGATE ROAD - ROAD AT
SOUTHBROOM, TURN RIGHT INTO BUSHY VALE NO.1 PROCEED ON GRAVEL ROAD COME OUT AT BUSHY VALE NO.3 D337 - MARINA BEACH, PICK UP
AT GCILIMA PHATHWA HIGH SCHOOL, TURN ON THE R102MARINA BEACH, PICK AND DROP OFF ZONE AT SOUTHBROOM, TURN LEFT ON THE R102 TO
RAMSGATE, TAKE RAMSGATE TURN OFF ON TOLL ROAD, TURN RIGHT AT ALFORD AVENUE, TURN LEFT IN R61 MARINE DRIVE TURN RIGHT INTO
EMOYENI TAXI RANK.

12.7 2206EZ22067A00055168 - MVUSHINI TO MARGATE

> MVUSHINI ROUTE TURN LEFT INTO MARINE DRIVE, PROCEED STRAIGHT INTO MARINE DRIVE ,TURN RIGHT INTO FASCADALE ROAD TURN RIGHT INTO GRAVEL ROAD - OATSLANDS - TOWARDS GAMALAKHE, TURN RIGHT INTO D1097,TURN LEFT INTO D1091 AT BUNGANI STORE PROCEED STRAIGHT INTO GRAVEL ROAD, PICK UP AND DROP OFF AT THE STAR POINTS RANK, MVUTSHINI STOP - OFF AND PICK UP, WILTON ROAD - PROCEED LEFT STOP AT MBHELE STOP - PICK UP AND DROP OFF POINTS, TURN RIGHT MANKUTSHANE ROAD GRAVEL ,TURN AROUND AT MANKUTSHANE RANK SAME ROUTE BACK TO MARGATE

12.8 2206FG21008S10055171 - PORT EDWARD TO PORT SHEPSTONE

FROM TAXI RANK TURN RIGHT IN MARINE DRIVE - R61, PROCEED WITH MARINE DRIVE TOWARDS SHELLEY BEACH, MANABA PICK UP ON MARINE DRIVE - GOLDEN MOON, DROP OFF IN MARINE DRIVE - UVONGO BUS STOP UVONGO - MARINE DRIVE PICK UP AND DROP OFF AT ST. MICHAEL-ON-SEA PROCEED MARINE DRIVE R61 TOWARDS SHELLY BEACH, STOP AT ABRIE SPIES MARINE DRIVE AT PICK UP AND DROP OFF ZONE PROCEED WITH MARINE DRIVE, STOP AND PICK UP IN MARINE DRIVE (OLD DRIVE-IN), PROCEED WITH MARINE DRIVE-PICK UP AND DROP OFF AT OLD MCDONALDS FARM, STOP AND DROP OFF AT PORT SHEPSTONE TECHNIKON PROCEED WITH THE R61 - TURN RIGHT AT QUARRY ROAD INTERSECTION, TURN LEFT IN BAZELY ROAD, TURN LEFT IN CONNER STREET, TURN RIGHT IN MCARTHUR STREET, TURN RIGHT IN DENNIS SHEPSTONE, TURN LEFT IN RYDER STREET ACROSS NELSON MANDELA DRIVE INTO PORT SHEPSTONE TAXI RANK SAME ROUTE BACK.

12.9 2206FG22067A00194261 - PORT EDWARD TO PORT SHEPSTONE

FROM PORT EDWARD TAXI RANK TURN RIGHT TO THE ROBOT, AT THE ROBOT TURN LEFT TO R61 AND PROCEED WITH R61 TOWARDS MUNSTER PICK UP AND DROP OFF AT MUNSTER, PROCEED TO TRAFALGAR PICK UP AND DROP OFF AND PROCEED TOWARDS SAN LAMEER PICK UP AND DROP OFF AND PROCEED TOWARDS SAN LAMEER PICK UP AND DROP OFF AND ROCEED STRAIGHT WITH R61, TURN LEFT TO ALFORD ROAD AND TURN RIGHT WITH ALFORD TO R620, PROCEED WITH R620 MARINED RIVE TO MANDAR PICK UP AND DROP OFF AT MANABA BUS STOP, PROCEED WITH MARINE DRIVE UVONGO PICK UP AND DROP OFF UVONGO BUS STOP, PROCEED TO ST MICHAELS PICK UP AND DROP OFF AT ST MICHAELS, PROCEED TO SHELLY BEACH STOP AT ABRI SPIES PICK UP AND DROP OFF, PROCEED WITH MARINE DRIVE TOWARDS MC DONALDS FARM STOP AND DROP OFF PORT SHEPSTONE TECHNIKON PROCEED WITH R61 TURN RIGHT AT QUARRY ROAD INTERSECTION TURN LEFT IN BAZLEY ROAD TURN LEFT INTO CORNNER ROAD TURN RIGHT IN MC ARTHUR STREET TURN RIGHT IN DENNIS SHEPSTONE TURN LEFT IN RYDER STREET ACROSS NELSON MANDELA INTO PORT SHEPSTONE TAXI RANK SAME ROUTE BACK TO PORT EDWARD.(CHANGE OF STARTING POINT) AS PERT THE DECISION OF THE BOARD. POINT) AS PER THE DECISION OF THE BOARD.



LGKZNG11-2023-JUN

**REGION: ALL** 

2206FG2206EZ00055162 - MARGATE TO PORT EDWARD 12.10

> FROM MARGATE TAXI RANK TURN LEFT TO MARINE DRIVE, PICK UP AT VILLA DEL SOL, TURN RIGHT ALFORD AVENUE 61 - TURN LEFT R61 TOLL ROAD, PROCEED WITH TOLL THROUGH SOUTHBROOM, PICK UP AND DROP OFF SOUTHBROOM, PROCEED ALONG R620 TOWARDS PORT EDWARD, PICK UP AND DROPOFF AT SAN LAMEER, PROCEED ON THE R620 TOWARDS TRAFALGAR, PICK AND DROP OFF AT TRAFALGAR PROCEED ON THE R620 TOWARDS MUNSTER, PICK UP AND DROP OFF AT MUNSTER, PROCEED ON THE R620 PICK UP AND DROP OFF AT IZINGOLWENI TURN OFF,PROCEED R620 TOWARDS PORT EDWARDS SAME ROUTE BACK TO MARGATE.

2206FG2206FK00055163 - 2. PORT EDWARD /IZINGOLWENI/BRAEMER/MARGATE ROUTE 12.11

FROM BRAEMAR ROAD, IZINGOLWENI, PORT EDWARD, TURN LEFT INTO BRAEMAR ROAD, PROCEED ALONG BRAEMAR ROAD TOWARDS IZINGOLWENI, TURN RIGHT - GRAVEL ROAD BRAEMAR/ NZIMANDE ROAD, ENKONENI STORE-DROP OFF AND PICK UP, PROCEED ALONG GRAVEL ROAD- ENKOMENI TOWARDS NZIMANDE, PROCEED LONG PASS ENTABENI SCHOOL, PROCEED SOMBISI STORE, TURN LEFT D861 TO WOZA PROCEED TO BAMBULA TAXI RANK TONGAAT ROAD TOWARDS PORT EDWARD PROCEED PAST TONGASI SCHOOL, TONGASI TAXI RANK,BALUNA ROAD TURN RIGHT TOWARDS PORT EDWARD TAXI RANK SAME ROUTE BACK.

2206FG2206FQ00055164 - PORT EDWARD TO WOZA
FROM PORT EDWARD TAXI RANK TURN RIGHT INTO MAIN ROAD ROBOTS PROCEED R61 TOLL TOWARDS MARGATE, PROCEED R61 PAST PALM
BEACH, TURN LEFT TOWARDS IZINGOLWENI, NZIMAKWE ROAD - TAR ROAD PROCEED TO THE OLD MUNSTER ROAD – MUNSTER SHOPPING CENTRE,
TURN RIGHT INTO IZINGOLWENI GRAVEL ROAD PASS JERICO STORE, PICK UP AND DROP OFF AT GATE STORE, TONGASI ROAD D1097, TURN RIGHT
D0861 - WOZA ROAD PROCEED STRAIGHT ALONG WOZA ROAD, TURN LEFT TO PORT EDWARD TAXI RANK. 12.12

12.13 2206FG2206LS10055170 - 8. LAMONT ROUTE - MARGATE.

FROM MANKUTSHANE RANK, TURN RIGHT GRAVEL ROAD D1091, STOP MONDE HIGH SCHOOL PROCEED ALONG D1091 GRAVEL ROAD, DLAMINI STOP PICK AND DROP OFF,MTHOMBOTHI SCHOOL STOPPING ZONE PROCEED ALONG TO LUDIMOLA CLINIC – PICK AND DROP OFF ZONE, LAMONG BIG STOP - STOP OFF AND PICK UP - DIP TANK, TURN OFF TO SERVICE ROAD NOMWEMABALA, TURN RIGHT TOWARDS SUNDUZA ROAD PROCEED STRAIGHT WITH DINGSTONE GRAVEL ROAD, TURN AROUND AT SUNDUZA TAXI RANK USE THE SAME ROUTE BACK TO MARGATE TAXI RANK AND

12.14 2206FG220BGG00194259 - PORT EDWARD TO WOZA / NZIMAKWE ROUTE

> FROM PORT EDWARD TAXI RANK TURN RIGHT INTO MAIN ROAD ROBOT, PROCEED R61 TOLL TOWARDS MARGATE, PROCEED R61 PALM BEACH, TURN LEFT TOWARDS IZINGOLWENI. NZIMAKWE ROAD ---TARR ROAD, PROCEED TO MUNSTER ROAD ?MUNSTER SHOPPING CENTRE, TURN RIGHT INTO IZINGOLWENI GRAVEL ROAD PASS JERICHO STORE PICK UP AND DROP OFF AT GATE STORE, THONGASI ROAD D1097, TURN RIGHT D0861-WOZA ROAD, PROCEED STRAIGHT ALONG WOZA ROADD, TURN LEFT TO PORT EDWARD TAXI RANK

2206FG220BGG00194260 - PORT EDWARD - XOLO/ GCILIMA ROUTE 12.15

FROM PORT EDWARD / XOLO/ GCILIMA ROUTEPORT EDWARD TAXI RANK TOWARDS XOLO ROUTE TRIBAL AREA, PORT EDWARD/ IZINGOLWENI TARR ROAD, TURN RIGHT PENDUKA TOWARDS GCILIMA AND MARGATE TAXI RANK, PROCEED WITH GRAVEL ROAD --- PENDUKA MANZAMHLOPHE GRAVEL ROAD, PROCEED PASS JABULANI STORE D1095 GRAVEL XOLO SERVICE GRAVEL ROAD, PROCEED ALONG TOWARDS GCILIMA, KWA MKHIZE STORE? DROP OFF AND PICK UP, TURN LEFT TO D1092 NKOTHANENI, TURN AROUND AT NKOTHANENI/THUTHUKA TAXI RANK, TURN RIGHT OKHUSHWINI GRAVEL ROAD, THOKOTHE ROAD SERVICE DELIHLAZO TAXI RANK, TURN AROUND SAME BACK.

12.16 220BGG2206EZ00194262 - PORT EDWARD TO MARGATE.

> FROM PORT EDWARD TAXI RANK TURN RIGHT TO THE ROBOT. AT THE ROBOT. TURN LEFT TO R61 AND PROCEED WITH R61 TOWARDS MUNSTER PICK UP AND DROP OFF AT MUNSTER, PROCEED TO TRAFALGAR PICK UP AND DROP OFF AND PROCEED TOWARDS SAN LAMEER PICK UP AND DROP OFF AND PROCEED TOWARDS SAN LAMEER PICK UP AND DROP OFF, PROCEED STRAIGHT WITH R61, TURN LEFT TO ALFORD ROAD AND TURN RIGHT WITH ALFORD TO R620, PROCEED WITH R620 TO EMOYENI TAXI RANK, SAME ROUTE BACK TO THE RANK.

12.17 220BGG2206FG00194258 - PORT EDWARD / BRAEMAR/IZINGOLWENI/ MARGATE ROUTE

STARTING POINT – BREAMER ROAD, IZINGOLWENI, PORT EDWARD TURN LEFT INTO BREAMER ROAD. PROCEED ALONG BREAMER ROAD TOWARDS IZINGOLWENI, TURN RIGHT- GRAVEL ROAD BREAMER /NZIMAKWE ROAD, ENKONENI STORE- DROP OFF AND PICK UP, PROCEED ALONG GRAVEL ROAD – ENKONENI TOWARDS NZIMAKWE, PROCEED ALONG, PASS ENTABENI SCHOOL, PROCEED SOMPISI STORE, TURN LEFT D861 TO WOZA, PROCEED TO BHAMBULA TAXI RANK, THONGASI ROAD TOWARDS PORT EDWARD, PROCEED PASS THONGASI SCHOOL, THONGASI TAXI RANK, BALULA ROAD, TURN RIGHT TOWARDS PORT EDWARD TAXI RANK, SAME ROUTINE BACK

12.18 220BGY2206EZ00194266 - LAMONT ROUTE- MARGATE

FROM MANKUNTSHANE RANK, TURN RIGHT GRAVEL ROAD D1091, STOP MLONDE HIGH SCHOOL, PROCEED ALONG D1091 GRAVEL ROAD, DLAMINI STOP PICK UP AND DROP OFF, MTHOMBOTHI SCHOOL STOPPING ZONE, PROCEED ALONG TO LUDIMALA CLINIC --- PICK UP AND DROP OFF ZONE, LAMONT BIG STOP ? DROP OFF AND PICK UP ? DIP TANK, TURN OFF TO SERVICE ROAD NGWEMABALA, TURN TOWARDS SUNDUZA TAXI RANK. USE THE SAME ROUTE BACK TO MARGATE TAXI RANK AND RETURN.

12.19

KZPRERC2807320 - PORT EDWARD TO WOZA (ALTERNATIVE ROUTE)
FROM WOZA NKONENI SPORTS FIELD PROCEED TO WOZA PICK AND DROP OFF KWANDELU, PROCEED TO MSINSINI PICK AND DROP OFF, PROCEED ALONG D0861 TURN LEFT P69 DROP OFF KWAMHAMBULA, TURN RIGHT D1097, PROCEED ALONG PICK AND DROP AT THONGATHI BUS STOP, TURN RIGHT INTO R61, PROCEED TO LEISURE BAY PICK AND DROP, THEN PROCEED TO PORT EDWARD AT THE ROBOT TURN RIGHT TO IZINGOLWENI AND TURN LEFT TO PORT EDWARD TAXI RANK AND RETURN BACK USING THE SAME ROUTE.

12.20 KZPRERC2807369 - PHENDUKA TO MARGATE

NZPHERCZBUZGG - PHENDUKA TO MARGATE
FROM PHENDUKA PICK AND DROP ESIDODANENI, PROCEED ALONG WITH P732 PICK AND DROP AT MANZAMHLOPHE MPCC, PROCEED PICK AND
DROP AT THOKOTHE, PROCEED PASS OKHUSHWINI, PROCEED PICK AND DROP THOLOTHE, PROCEED PICK AND DROP OFF JABULA INN, PROCEEI
PICK AND DROP TO SOUTHBROOM, TURN LEFT WITH R620 PICK UP AND DROP OFF AT PISTOL SALOON, PROCEED TO RAMSGATE BUS STOP PICK
AND DROP, TURN RIGHT TO EMOYENI CENTRE TAXI RANK AND RETURN BACK USING THE SAME ROUTE.

12.21 KZPRERC2807418 - BRAEMAR TO MARGATE

KZPHEHC280/418 - BHAEMAR I IO MARGATIE
FROM BRAEMAR STORE TURN RIGHT TO IZINGOLWENI ROAD, TURN LEFT INTO P69 PICK UP AND DROP OFF AT GATE STORE, PROCEED TO
MUNSTER ROAD, T JUNCTION TURN LEFT OR RIGHT TO MUNSTER PICK AND DROP AT MUNSTER SHOPPING CENTER, THEN TURN LEFT INTO R61
BOTH JOIN R61, PROCEED PICK AND DROP PASS TRAFALGAR, SAN-LAMEER, PROCEED PICK AND DROP MARINA BEACH, SOUTHBROOM, PROCEED
WITH R61 PICK AND DROP, RAMSGATE NORTH OFF RAMP PASS ALFORD ROAD, TURN LEFT INTO R620 PICK AND DROP AT RAMSGATE NORTH BUS STOP, PROCEED AND TURN RIGHT EMOYENI CENTRE TAXI RANK AND RETURN BACK USING THE SAME ROUTE

KZPRERC2807467 - NKONENI TO MARGATE 12.22

RZPHERC280/467 - NKONENI TO MARGATE
FROM NKONENI OPPOSITE NKONENI SPORT FIELD PROCEED WITH D0861 PICK AND DROP KWANDELU, PROCEED MSINSINI TURN LEFT INTO P69
DROP OFF BHAMBULA TAXI RANK, PROCEED PICK AND DROP AT GATE STORE, PROCEED TO MUNSTER SHOPPING CENTRE, TURN LEFT INTO R61
PROCEED PICK AND DROP TRAFAGAR, PROCEED PICK AND DROP SAN-LAMEER, PROCEED PICK AND DROP MARINA BEACH, PROCEED PICK AND
DROP OFF SOUTH BROOM, TURN LEFT R620 PICK AND DROP PISTOL SALOON, THEN PROCEED PICK AND DROP AT RAMSGATE BUS STOP, THEN
PROCEED AND TURN RIGHT INTO EMOYENI CENTRE (MARGATE) TAXI RANK AND RETURN BACK USING THE SAME ROUTE.

KZPRERC2807516 - KWALATSHODA TO MARGATE 12.23

REPRENZED TO TAMBLISHOUR TO MARGATE
FROM KWALATSHODA PROCEED WITH LATSHODA TURN LEFT INTO R61 PICK AND DROP MUNSTER, TRAFALGAR, SAN-LAMEER, PICK AND DROP
MARINA BEACH, PROCEED PASS SOUTHBROOM, TURN LEFT INTO R620 PICK AND DROP PASS PISTOL SALOON, PROCEED PICK AND DROP PASS
RAMSGATE BUS STOP PROCEED AND TURN RIGHT MARGATE/EMOYENI CENTRE TAXI RANK AND RETURN BACK USING THE SAME ROUTE.



LGKZNG11-2023-JUN

REGION: ALL

KZPRERC2807565 - KWALATSHODA TO PORT EDWARD FROM KWALATSHODA PROCEED TO KWALATSHODA ROAD, TURN RIGHT R61, PROCEED PICK AND DROP PASS MATIRSON SQUARE, PICK AND DROP ESTUARY HOTEL, PROCEED AND TURN RIGHT AT THE ROBOT TO IZINGOLWENI ROAD, PROCEED AND TURN LEFT INTO PORT EDWARD TAXI RANK AND RETURN BACK USING THE SAME ROUTE.



LGKZNG11-2023-JUN

|       | Province of KwaZulu-Natal  |                                  | REGION. ALL  |  |  |
|-------|--|----------------------------------|--|--|--|
| 1)    | Application Number: APP0157136   | 2)                               | Gazette Number: LGKZNG11-2023-JUN  |  |  |
| 3)    | Applicant: VT MTHETHWA   | 4)                               | Applicant Address:   |  |  |
|       | ID NO. 6307235879080 Association: MBAZWANA TAXI ASSOCIATION  |                                  | P.O. BOX 207<br>MBAZWANA   |  |  |
|       | Additional MB/LTV/IIV I/VI/Needell/IIIeII  |                                  |  |  |  |
| _,    | Existing Licence Holder: NOT APPLICABLE  | •                                | 3974 Existing Licence Holder Address:  |  |  |
| 5)    | ID NO. NOT APPLICABLE  | 6)                               | NOT APPLICABLE   |  |  |
|       |  |                                  |  |  |  |
| 7)    | Type of application: NEW OPERATING LICENCE   | 8)                               | Operating Licence Number: NOTAVAILABLE   |  |  |
| 9)    | Vehicle Type: MINIBUS  | 10)                              | 1 X 15 (SEATED) + 0 (STANDING)   |  |  |
| 11)   | Region: UMKHANYAKUDE   | ,                                |  |  |  |
| 12.1  | 22079A11008Z10151378 - MBAZWANA TO JOHANNESBURG  |                                  |  |  |  |
|       | MBAZWANA TAXI ASSOCIATION TO GP RANK, GAUTENG.   |                                  |  |  |  |
|       | FROM MBAZWANA TAXI ASSOCIATION TURN LEFT D447 INTO JOZIN<br>N2 NORTH VIA PHONGOLA VIA TSHELEJUBA HOSPITAL, VIA MAHAN                   | II, WE PROCEED                   | STRAIGHT ONTO R522/58 VIA NKONKONI AND TURN RIGHT ONTO   |  |  |
|       | TRICHARDT VIA KING ROASE VIA LESLEY, VIA SPRINGS VIA BENON   | I VIA GERMISTOI                  | N, TAKE COMMERCIAL STREET STRAIGHT AND RIGHT TO  |  |  |
| 100   | WALMARUS STREET AND TURN TO WANDERERS STREET TO THE F  | PARK CITY RANK                   | NO 1 AND RETURN THE SAME WAY.  |  |  |
| 12.2  | 22079A2100DX10053141 - MBAZWANA TO UMKUZE  |                                  |  |  |  |
| 100   | FROM MBAZWANA TAXI RANK TO MKHUZE TAXI RANK, TURN RIGHT  | AND TURN LEF                     | T TO D234 ALONG TO MKHUZE.   |  |  |
| 12.3  | 22079A2201EM00053138 - MBAZWANA TO MANGUZI   |                                  |  |  |  |
|       | FROM MBAZWANA TAXI RANK TO MANGUZI TAXI RANK, TURN RIGH  | T TO R22 ALONG                   | TO MANGUZI TAXI RANK AND RETURN TO THE SAME ROUTE.   |  |  |
| 12.4  | 22079A2201EM00053145 - MBAZWANA TO SODWANA BAY   |                                  |  |  |  |
|       | FROM MBAZWANA TAXI RANK,TURN LEFT TO AN UNNUMBERED RO  | AD TO SODWAN                     | A  |  |  |
| 12.5  | 22079A2206LS10053130 - MBAZWANA TAXI RANK TO DURBAN  |                                  |  |  |  |
|       | FROM TAXI RANK TURN LEFT TO R22 ALONG N2 DIRECT TO TURN L<br>TURN LEFT TO R102 DROP THE PASSENGER AT YMCA                              | EFT TO M41 ALC                   | ONG TURN LEFT TO M4 ALONG TURN RIGHT TO M17 W GRAY ROAD  |  |  |
| 12.6  | 22079A2206YH10053147 - FROM MBAZWANA TAXI RANK TO POINT V  | VITHIN THE PRO                   | VINCE OF KZN ONLY.NO PICKING UP OR SETTIGN DOWN OF   |  |  |
|       | PASSENGERS EN ROUTE.   |                                  |  |  |  |
| 12.7  | 22079A22074410053136 - MBAZWANA TO MTUBATUBA   |                                  |  |  |  |
|       | FROM MBAZWANA TAXI RANK TO MTUBATUBA TAXI RANK, TURN LEFT TO R22 ALONG TO R543 TURN LEFT TO N2 AND LEFT TO SOMKHELE ROAD TO TAXI RANK. |                                  |  |  |  |
| 12.8  | 22079A22079A00053134 - MBAZWANA TO MSELENI HOSPITAL  |                                  |  |  |  |
|       | FROM MBAZWANA TAXI RANK TO MSELENI HOSPITAL, TURN RIGHT TO R22 ALONG TURN RIGHT TO D 1885 TO MSELENI HOSPITAL AND RETURN TO            |                                  |  |  |  |
|       | THE SAME ROUTE   |                                  |  |  |  |
| 12.9  | 22079A2207TM10053140 - MBAZWANA TO HLUHLUWE  |                                  |  |  |  |
|       | FROM MBAZWANA TAXI RANK TO HLUHLUWE TAXI RANK : TURN LE  |                                  | ONG HLUHLUWE TAXI RANK.  |  |  |
| 12.10 | 22079A2207XJ10053132 - 2. FROM MBAZWANA TAXI RANK EMPANGENI TAXI RANK.   |                                  |  |  |  |
|       | TURN LEFT INTO R22, THEN LEFT INTO N2 PROCEED ALONG N2, TU<br>ALONG MORRIS ROAD AND TURN LEFT INTO EMPANGENI TAXI RAN                  |                                  | R102, THEN LEFT INTO TANNER ROAD AND TURN RIGHT AND  |  |  |
| 12.11 | KZPRERC2788210 - MBAZWANA TO RICHARDS BAY  | ir.                              |  |  |  |
|       | FROM MBAZWANA TAXI RANK TURN LEFT INTO P447, TURN LEFT IN<br>LEFT AND JOIN R614 TURN RIGHT INTO CENTRAL ARTERIAL AND R                 |                                  |  |  |  |
|       | TURN LEFT INTO RICHARDS BAY TAXI RANK DROP OFF AND RETUR   |                                  |  |  |  |
| 12.12 | KZPRERC2788259 - MBAZWANA TO MIDDLEBURG<br>FROM MBAZWANA TAXI RANK TURN LEFT INTO P447 STRAIGHT ANI                                    | D CDOSS Day ST                   | DAICHT JOIN DAAG DDOCEED DASS JOZINI MALL. THEN TUDNI LEET   |  |  |
|       | INTO R522/58 PASS JOZINI OLD SHOPPING CENTRE, NKONKONI PR  | OCEED AND RIG                    | HT INTO N2 NORTH STRAIGHT UP TO PHONGOLA PASS  |  |  |
|       | TSHELEJUBA HOSPITAL PASS MAHAMBA STRAIGHT UP TO THE ENI<br>MIDDLEBURG TAXI RANK AND RETURN WITH PASSENGERS USING                       |                                  |  |  |  |
| 12.13 |  |                                  |  |  |  |
|       | FROM APPROVED TAXI RANK MBAZWANA INTO LEFT P748 THEN RI<br>STRAIGHT TURN LEFT TO D1882 DROP/PICK PROCEED THEN TURN                     | GHT TURN R22 F<br>LEFT D2485 DR0 | ROAD TURN LEFT MBUZINI ROAD D2054 DROP/PICK ALONG<br>OP/PICK PROCEED STRAIGHT TO MANYAMPISI AND RETUN ON THE |  |  |
|       | SAME ROUTE IN REVERSE WITH PASSENGERS.   |                                  |  |  |  |
| 12.14 | KZPRERC2850734 - MBAZWANA TO NTSHONGWE<br>FROM APPROVED TAXI RANK MBAZWANA INTO LEFT P748 THEN CF                                      | ROSS OVER R22                    | ROAD INTO P447 PROCEED ALONG DROP/PICK STRAIGHT TO T-  |  |  |
|       | JUNCTION NTSHONGWE AND RETURN ON THE SAME ROUTE IN RE  |                                  |  |  |  |
| 12.15 | FROM MSELENI HOSPITAL RANK D1885 TURN LEFT R22 ROAD INTO   |                                  |  |  |  |
| 10.10 | STRAIGHT TO T-JUNCTION NTSHONGWE AND RETURN ON THE SAM   | ME ROUTE IN RE                   | VERSE WITH PASSENGERS.   |  |  |
| 12.16 | FROM APPROVED TAXI RANK MBAZWANA INTO LEFT P748 THEN CF  |                                  |  |  |  |
|       | RIGHT T-JUNCTION OF P444 PROCEED ALONG DROP/PICK INTO LEI<br>THE SAME ROUTE IN REVERSE WITH PASSENGERS.                                | FT TURN D1882 F                  | PROCEED ALONG DROP/PICK TO MANABA STORE AND RETURN ON  |  |  |
| 12.17 | KZPRERC2850881 - MSELENI TO MTHUNZINI  |                                  |  |  |  |
|       | FROM MSELENI HOSPITAL RANK D1885 INTO RIGHT THROUGH CIRC<br>SCHOOL ,KWASONTO PRIMARY GO STRAIGHT OVER SMALL BRIDG                      |                                  |  |  |  |
|       | ROUTE IN REVERSE WITH PASSENGERS.  |                                  |  |  |  |
| -     |  |                                  |  |  |  |



# GAZETTE LGKZNG11-2023-JUN

| 12.18 | KZPRERC2850930 - MBAZWANA TO SPHAHLENI FROM APPROVED TAXI RANK MBAZWANA INTO RIGHT P748 THEN RIGHT THROUGH THE CIRCLE ALSO P748 PROCEED STRAIGHT ALONG DROP/PICK INTO LEFT TURN L2105 PROCEED DROP/PICK PASS SPHAHLENI PRIMARY SCHOOL TO T-JUNCTION SPHAHLENI AND RETURN ON THE SAME ROUTE IN REVERSE WITH PASSENGERS.  |
|-------|---|
| 12.19 | KZPRERC2850979 - MBAZWANA TO OQONDWENI FROM APPROVED TAXI RANK MBAZWANA INTO LEFT P748 THEN TURN LEFT R22 ROAD PROCEED ALONG DROP/PICK TURN RIGHT L1379 JUST BEFORE SMANGALISO WETLANDS DROP/PICK ALONG TO OQONDWENI PRIMARY SCHOOL AND RETURN ON THE SAME ROUTE IN REVERSE.  |
| 12.20 | KZPRERC2851028 - MBAZWANA TO ENQENI FROM APPROVED TAXI RANK MBAZWANA INTO LEFT P748 THEN RIGHT TURN R22 ROAD INTO THE CIRCLE LEADING TOWARD D1848 PROCEED STRAIGHT ALONG DROP/PICK PASS EMABOMVINI TARVEN TO EZINQENI AND RETURN ON THE SAME ROUTE IN REVERSE.  |
| 12.21 | KZPRERC2851077 - MSELENI TO NJINJI FROM MSELENI HOSPITAL RANK D1885 INTO RIGHT TURN R22 ROAD PROCEED STRAIGHT DROP/PICK ALONG TURN LEFT L3019 STRAIGHT ALONG DROP/PICK TO NJINJI AND RETURN ON THE SAME ROUTE INREVERSE WITH PASSENGERS.  |
| 12.22 | KZPRERC2851126 - MBAZWANA TO MANZIBOMVU FROM APPROVED TAXI RANK MBAZWANA INTO LEFT P748 THEN RIGHT TURN R22 ROAD THROUGH CIRCLE PROCEED STRAIGHT ALONG R22 ROAD DROP/PICK TURN LEFT L2887 DROP/PICK ALONG PASS NGWENYENI SCHOOL, MNTANENKOSI SCHOOL PROCEED DROP/PICK THEN TURN LEFT T JUNCTION TO MANZIMBOVU STORE CIRCLE AND RETURN ON THE SAME ROUTE IN REVERSE WITH PASSENGERS. |
|       | MANZIBOMVU TO MBAZWANA (ALTERNATIVE ROUTE) FROM MANZIMBOVU STORE CIRCLE PROCEED STRAIGHT WITH PASSENGERS PICK/DROP ALONG TURN RIGHT R22 ROAD PICK/DROP PROCEED STRAIGHT TO MBAZWANA TAXI RANK DROP AND PICK PASSENGERS AND RETURN ON THE SAME ROUTE IN REVERSE WITH PASSENGERS.   |
| 12.23 | KZPRERC2851224 - MBAZWANA TO MADONELA FROM APPROVED TAXI RANK MBAZWANA INTO LEFT P748 THEN RIGHT TURN R22 TURN LEFT MBUZINI ROAD D2054 PROCEED TO MANABA AND TURN LEFT AND PROCEED TO D1835 AND RETURN WITH SAME ROUTE.   |
| 12.24 | KZPRERC2851273 - MSELENI TO MADONELA FROM MSELENI TURN LEFT MBUZINI ROAD D2054 PROCEED TO MANABA STORE TURN LEFT STRAIGHT TO D1835 PROCEED TO 34 TO MADONELA CLINIC AND RETURN.   |
| 12.25 | KZPRERC2851322 - NTSHONGWE TO MADONELA FROM NTSHONGWE STORE D1882 GO STRAIGHT TO ESBHOWENI CHURCH AND TO MANABA STORE TURN LEFT TO D1835 STRAIGHT AND PROCEED MANYAMPISI STRAIGHT TO MADONELA CLINIC AND WITH THE SAME ROUTE.   |



LGKZNG11-2023-JUN

**REGION: ALL** 

Application Number: APP0157152

Applicant: SB MABASO ID NO. 7606145547086 Association: NOT AVAILABLE 3)

**Existing Licence Holder:** NOT APPLICABLE **ID NO.** NOT APPLICABLE 5)

Type of application: NEW OPERATING LICENCE 7)

Vehicle Type: MOTORCAR 9)

Region: UTHUKELA 11)

Gazette Number: LGKZNG11-2023-JUN 2)

**Applicant Address:** 4) H24A UMBULWANE STEADVILLE

Existing Licence Holder Address: NOT APPLICABLE 6)

Operating Licence Number: NOTAVAILABLE 8)

1 X 4 (SEATED) + 0 (STANDING) 10)

KZPRERC2918795 - FROM PORTION 16 ERF 1179, UMBULWANE AREA TO PRE-ARRANGED PICK-UP POINTS TO POINTS WITHIN 50 KILOMETER RADIUS. 12.1



LGKZNG11-2023-JUN

| 1)       | Application Number: APP0157205   | 2)         | Gazette Number: LGKZNG11-2023-JUN  |  |  |
|----------|--|------------|--|--|--|
| 3)       | Applicant: ME NCUBE  | 4)         | Applicant Address:   |  |  |
| '        | ID NO. 5201225341089   | -,         | PO BOX 207   |  |  |
|          | Association: MBAZWANA TAXI ASSOCIATION   |            | MBAZWANA<br>KWAZULU-NATAL  |  |  |
|          |  |            | 3974   |  |  |
| 5)       | Existing Licence Holder: NOT APPLICABLE  | 6)         | Existing Licence Holder Address:   |  |  |
| -        | ID NO. NOT APPLICABLE  |            | NOT APPLICABLE   |  |  |
|          |  |            |  |  |  |
| 7)       | Type of application: NEW OPERATING LICENCE   | 8)         | Operating Licence Number: NOTAVAILABLE   |  |  |
| 9)       | Vehicle Type: MINIBUS  | 10)        | 1 X 14 (SEATED) + 0 (STANDING)   |  |  |
| 11)      | Region: UMKHANYAKUDE   | ,          |  |  |  |
| 12.1     | 22079A11008Z10151378 - MBAZWANA TO JOHANNESBURG  |            |  |  |  |
| 1.2      |  |            |  |  |  |
|          | MBAZWANA TAXI ASSOCIATION TO GP RANK, GAUTENG. FROM MBAZWANA TAXI ASSOCIATION TURN LEFT D447 INTO JOZINI, WE P N2 NORTH VIA PHONGOLA VIA TSHELEJUBA HOSPITAL, VIA MAHAMBA ANI TRICHARDT VIA KING ROASE VIA LESLEY, VIA SPRINGS VIA BENONI VIA GE WALMARUS STREET AND TURN TO WANDERERS STREET TO THE PARK CI | THE EN     | D OF N2/START N17 VIA EMELO PROCEED TO N17 BETHAL VIA<br>N, TAKE COMMERCIAL STREET STRAIGHT AND RIGHT TO |  |  |
| 12.2     | 22079A2100DX10053141 - MBAZWANA TO UMKUZE  |            |  |  |  |
|          | FROM MBAZWANA TAXI RANK TO MKHUZE TAXI RANK, TURN RIGHT AND T  | URN LEF    | T TO D234 ALONG TO MKHUZE.   |  |  |
| 12.3     | 22079A2201EM00053138 - MBAZWANA TO MANGUZI   |            |  |  |  |
|          | FROM MBAZWANA TAXI RANK TO MANGUZI TAXI RANK, TURN RIGHT TO R2   | OS AI ONG  | S TO MANGUZI TAYI BANK AND BETUDN TO THE SAME DOUTE  |  |  |
| 12.4     | 22079A2201EM00053145 - MBAZWANA TO SODWANA BAY   | LE ALUINO  | A TO MININGOZI TANI NAINK AND NETUNIN TO THE SAME NOUTE.   |  |  |
| 12.4     |  |            |  |  |  |
| 12.5     | FROM MBAZWANA TAXI RANK, TURN LEFT TO AN UNNUMBERED ROAD TO  | SODWAN     | A  |  |  |
| 12.5     | 22079A2206LS10053130 - MBAZWANA TAXI RANK TO DURBAN  |            |  |  |  |
|          | FROM TAXI RANK TURN LEFT TO R22 ALONG N2 DIRECT TO TURN LEFT TO TURN LEFT TO TURN LEFT TO R102 DROP THE PASSENGER AT YMCA  | M41 ALC    | ONG TURN LEFT TO M4 ALONG TURN RIGHT TO M17 W GRAY ROAD  |  |  |
| 12.6     | 22079A2206YH10053147 - FROM MBAZWANA TAXI RANK TO POINT WITHIN   | THE PRO    | VINCE OF KZN ONLY.NO PICKING UP OR SETTIGN DOWN OF   |  |  |
| <u> </u> | PASSENGERS EN ROUTE.   |            |  |  |  |
| 12.7     | 22079A22074410053136 - MBAZWANA TO MTUBATUBA   |            |  |  |  |
|          | FROM MBAZWANA TAXI RANK TO MTUBATUBA TAXI RANK, TURN LEFT TO TAXI RANK.  | R22 ALOI   | NG TO R543 TURN LEFT TO N2 AND LEFT TO SOMKHELE ROAD TO  |  |  |
| 12.8     | 22079A22079A00053134 - MBAZWANA TO MSELENI HOSPITAL  |            |  |  |  |
|          | FROM MBAZWANA TAXI RANK TO MSELENI HOSPITAL, TURN RIGHT TO R22   | ALONG      | TURN RIGHT TO D 1885 TO MSELENI HOSPITAL AND RETURN TO   |  |  |
| 12.9     | THE SAME ROUTE  22079A2207TM10053140 - MBAZWANA TO HLUHLUWE  |            |  |  |  |
| 12.0     |  |            | DNO LILLING TANK DANK  |  |  |
| 10.10    | FROM MBAZWANA TAXI RANK TO HLUHLUWE TAXI RANK : TURN LEFT INTO   |            | JNG HLUHLUWE TAXI HANK.  |  |  |
| 12.10    | 22079A2207XJ10053132 - 2. FROM MBAZWANA TAXI RANK EMPANGENI TAXI RANK.   |            |  |  |  |
|          | TURN LEFT INTO R22, THEN LEFT INTO N2 PROCEED ALONG N2, TURN RIG<br>ALONG MORRIS ROAD AND TURN LEFT INTO EMPANGENI TAXI RANK.  | HT INTO    | R102, THEN LEFT INTO TANNER ROAD AND TURN RIGHT AND  |  |  |
| 12.11    | KZPRERC2788210 - MBAZWANA TO RICHARDS BAY  |            |  |  |  |
|          | FROM MBAZWANA TAXI RANK TURN LEFT INTO P447, TURN LEFT INTO R22<br>LEFT AND JOIN R614 TURN RIGHT INTO CENTRAL ARTERIAL AND RIGHT IN  |            |  |  |  |
|          | TURN LEFT INTO RICHARDS BAY TAXI RANK DROP OFF AND RETURN WITH   |            |  |  |  |
| 12.12    | KZPRERC2788259 - MBAZWANA TO MIDDLEBURG  |            |  |  |  |
|          | FROM MBAZWANA TAXI RANK TURN LEFT INTO P447 STRAIGHT AND CROS<br>INTO R522/58 PASS JOZINI OLD SHOPPING CENTRE, NKONKONI PROCEED  |            |  |  |  |
|          | TSHELEJUBA HOSPITAL PASS MAHAMBA STRAIGHT UP TO THE END N2 TH<br>MIDDLEBURG TAXI RANK AND RETURN WITH PASSENGERS USING THE SA  | IAN JOIN   | N17 PASS ERMELO TURN RIGHT INTO N11 PASS HEDRIN UP TO  |  |  |
| 12.13    | KZPRERC2850685 - MBAZWANA TO MANYAMPISI  | IVIL HOU   | 160.   |  |  |
| 12.10    | FROM APPROVED TAXI RANK MBAZWANA INTO LEFT P748 THEN RIGHT TU  |            |  |  |  |
|          | STRAIGHT TURN LEFT TO D1882 DROP/PICK PROCEED THEN TURN LEFT D SAME ROUTE IN REVERSE WITH PASSENGERS.  | 12485 DR   | OP/PION PROCEED STRAIGHT TO MANYAMPISLAND RETUN ON THE   |  |  |
| 12.14    | KZPRERC2850734 - MBAZWANA TO NTSHONGWE   |            |  |  |  |
|          | FROM APPROVED TAXI RANK MBAZWANA INTO LEFT P748 THEN CROSS O JUNCTION NTSHONGWE AND RETURN ON THE SAME ROUTE IN REVERSE  |            |  |  |  |
| 12.15    | KZPRERC2850783 - MSELENI HOSPITAL TO NTSHONGWE   |            | <del> </del>   |  |  |
|          | FROM MSELENI HOSPITAL RANK D1885 TURN LEFT R22 ROAD INTO RIGHT<br>STRAIGHT TO T-JUNCTION NTSHONGWE AND RETURN ON THE SAME ROU  |            |  |  |  |
| 12.16    | KZPRERC2850832 - MBAZWANA TO MANABA  | I L IIN ME | VEHICL WITH FACCENCIENCE.  |  |  |
| 12.10    | FROM APPROVED TAXI RANK MBAZWANA INTO LEFT P748 THEN CROSS O   |            |  |  |  |
|          | RIGHT T-JUNCTION OF P444 PROCEED ALONG DROP/PICK INTO LEFT TURI<br>THE SAME ROUTE IN REVERSE WITH PASSENGERS.  | N D1882 I  | PROCEED ALONG DROP/PICK TO MANABA STORE AND RETURN ON  |  |  |
| 12.17    | KZPRERC2850881 - MSELENI TO MTHUNZINI  |            |  |  |  |
|          | FROM MSELENI HOSPITAL RANK D1885 INTO RIGHT THROUGH CIRCLE L13<br>SCHOOL ,KWASONTO PRIMARY GO STRAIGHT OVER SMALL BRIDGE DROF  |            |  |  |  |
|          | ROUTE IN REVERSE WITH PASSENGERS.  |            | STATE THE PROPERTY OF THE SAME   |  |  |
|          |  |            | ·  |  |  |



LGKZNG11-2023-JUN REGION: ALL

| 12.18 | KZPRERC2850930 - MBAZWANA TO SPHAHLENI FROM APPROVED TAXI RANK MBAZWANA INTO RIGHT P748 THEN RIGHT THROUGH THE CIRCLE ALSO P748 PROCEED STRAIGHT ALONG DROP/PICK INTO LEFT TURN L2105 PROCEED DROP/PICK PASS SPHAHLENI PRIMARY SCHOOL TO T-JUNCTION SPHAHLENI AND RETURN ON THE SAME ROUTE IN REVERSE WITH PASSENGERS.  |
|-------|---|
| 12.19 | KZPRERC2850979 - MBAZWANA TO OQONDWENI FROM APPROVED TAXI RANK MBAZWANA INTO LEFT P748 THEN TURN LEFT R22 ROAD PROCEED ALONG DROP/PICK TURN RIGHT L1379 JUST BEFORE SMANGALISO WETLANDS DROP/PICK ALONG TO OQONDWENI PRIMARY SCHOOL AND RETURN ON THE SAME ROUTE IN REVERSE.  |
| 12.20 | KZPRERC2851028 - MBAZWANA TO ENQENI<br>FROM APPROVED TAXI RANK MBAZWANA INTO LEFT P748 THEN RIGHT TURN R22 ROAD INTO THE CIRCLE LEADING TOWARD D1848 PROCEED<br>STRAIGHT ALONG DROP/PICK PASS EMABOMVINI TARVEN TO EZINQENI AND RETURN ON THE SAME ROUTE IN REVERSE.  |
| 12.21 | KZPRERC2851077 - MSELENI TO NJINJI FROM MSELENI HOSPITAL RANK D1885 INTO RIGHT TURN R22 ROAD PROCEED STRAIGHT DROP/PICK ALONG TURN LEFT L3019 STRAIGHT ALONG DROP/PICK TO NJINJI AND RETURN ON THE SAME ROUTE INREVERSE WITH PASSENGERS.  |
| 12.22 | KZPRERC2851126 - MBAZWANA TO MANZIBOMVU FROM APPROVED TAXI RANK MBAZWANA INTO LEFT P748 THEN RIGHT TURN R22 ROAD THROUGH CIRCLE PROCEED STRAIGHT ALONG R22 ROAD DROP/PICK TURN LEFT L2887 DROP/PICK ALONG PASS NGWENYENI SCHOOL, MNTANENKOSI SCHOOL PROCEED DROP/PICK THEN TURN LEFT T JUNCTION TO MANZIMBOVU STORE CIRCLE AND RETURN ON THE SAME ROUTE IN REVERSE WITH PASSENGERS. |
|       | MANZIBOMVU TO MBAZWANA (ALTERNATIVE ROUTE) FROM MANZIMBOVU STORE CIRCLE PROCEED STRAIGHT WITH PASSENGERS PICK/DROP ALONG TURN RIGHT R22 ROAD PICK/DROP PROCEED STRAIGHT TO MBAZWANA TAXI RANK DROP AND PICK PASSENGERS AND RETURN ON THE SAME ROUTE IN REVERSE WITH PASSENGERS.   |
| 12.23 | KZPRERC2851224 - MBAZWANA TO MADONELA FROM APPROVED TAXI RANK MBAZWANA INTO LEFT P748 THEN RIGHT TURN R22 TURN LEFT MBUZINI ROAD D2054 PROCEED TO MANABA AND TURN LEFT AND PROCEED TO D1835 AND RETURN WITH SAME ROUTE.   |
| 12.24 | KZPRERC2851273 - MSELENI TO MADONELA FROM MSELENI TURN LEFT MBUZINI ROAD D2054 PROCEED TO MANABA STORE TURN LEFT STRAIGHT TO D1835 PROCEED TO 34 TO MADONELA CLINIC AND RETURN.   |
| 12.25 | KZPRERC2851322 - NTSHONGWE TO MADONELA FROM NTSHONGWE STORE D1882 GO STRAIGHT TO ESBHOWENI CHURCH AND TO MANABA STORE TURN LEFT TO D1835 STRAIGHT AND PROCEED MANYAMPISI STRAIGHT TO MADONELA CLINIC AND WITH THE SAME ROUTE.   |



LGKZNG11-2023-JUN

| 1)    | Application Number: APP0157273   | 2)         | Gazette Number: LGKZNG11-2023-JUN                          |  |  |
|-------|--|------------|--|--|--|
| 3)    | Applicant: TA MBHELE ID NO. 8705051491088 Association: IZINGOLWENI TAXI OWNERS ASSOCIATION   | 4)         | Applicant Address: P.O BOX 7 NQABENI                       |  |  |
| 5)    | Existing Licence Holder: NOT APPLICABLE ID NO. NOT APPLICABLE  | 6)         | 4682 Existing Licence Holder Address: NOT APPLICABLE       |  |  |
| 7)    | Type of application: NEW OPERATING LICENCE   | 8)         | Operating Licence Number: NOTAVAILABLE                     |  |  |
| 9)    | Vehicle Type: MINIBUS  | 10)        | 1 X 15 (SEATED) + 0 (STANDING)                             |  |  |
| 11)   | Region: UGU-OGWINI   |            |  |  |  |
| 12.1  | 21008S21004R10050684 - IZINGOLWENI TO DURBAN   |            |  |  |  |
|       | FROM APPROVED TAXI RANK IN IZINGOLWENI, TURN LEFT INTO N2-22, A<br>RANK. OFFLOAD, LOAD AND RETURN ALONG THE FORWARD ROUTE IN I   |            | EFT INTO M4. PROCEED ALONG M4 TO DURBAN APPROVED TAXI      |  |  |
| 12.2  | 21008S21008S00050687 - IZINGOLWENI TO EDEN STORE   |            |  |  |  |
|       | FROM IZINGOLWENI TAXI RANK TAKE P284 TO EDEN STORE APPROVED REVERSE.   | TAXI RANK  | C. OFFLOAD, LOAD AND RETURN ALONG THE FORWARD ROUTE IN     |  |  |
| 12.3  | 21008S21008S00050709 - IZINGOLWENI RURAL TO HARDING  |            |  |  |  |
|       | FROM IZINGOLWENI TAXI RANK TURN LEFT TO N2-22.PROCEED ALONG N2-22 INTO HARDING TAXI RANK.OFFLOAD, LOAD AND RETURN ALONG THE FORWARD ROUTE IN REVERSE.                      |            |  |  |  |
| 12.4  | 4 21008S21008S00050719 - IZINGOLWENI TO MARGATE  |            |  |  |  |
|       | FROM IZINGOLWENI TAXI RANK TAKE P284 AND TURN LEFT TO P732 AND STRAIGHT TO MARGATE TAXI RANK AND RETURN ALONG THE SAME ROUTE.  |            |  |  |  |
| 12.5  | 21008S21008S00050732 - FROM IZINGOLWENI TAXI RANK TAKE P284, TURN LEFT TO P57 ROAD AND INTO BIZANA TAXI RANK. OFFLOAD, LOAD AND RETURN ALONG THE FORWARD ROUTE IN REVERSE. |            |  |  |  |
| 12.6  | 21008S21008S00050736 - IZINGOLWENI TO ORIBI FLATS  |            |  |  |  |
|       | FROM IZINGOLWENI TAXI RANK TURN TO N2-22 ORIBI FLATS AND RETUR   | RN ALONG   | THE SAME ROUTE.  |  |  |
| 12.7  | 21008S21008S00050769 - IZINGOLWENI TO THONJENI / MAHLABATHINI.   |            |  |  |  |
|       | FROM IZINGOLWENI TAXI RANK, TURN LEFT TO N2-22, TURN RIGHT TO  | 0860 TO TH | ONJENI / MAHLABATHINI AND RETURN ALONG THE SAME ROUTE.     |  |  |
| 12.8  | 21008S21008S00050773 - IZINGOLWENI TO THUNGWA TAXI RANK.   |            |  |  |  |
|       | FROM IZINGOLWENI TAXI RANK TURN LEFT TO N2-22, TURN RIGHT TO D1084 TO THUNGWA TAXI RANK. OFFLOAD, LOAD AND RETURN ALONG THE FORWARD ROUTE IN REVERSE.                      |            |  |  |  |
| 12.9  | 21008S2100HE10050765 - IZINGOLWENI TO PORT SHEPSTONE TAXI RANI   | K.         |  |  |  |
|       | FROM IZINGOLWENI TAXI RANK TAKE P284, THEN TURN LEFT TO N2-22 STRAIGHT THROUGH TO PORT SHEPSTONE TAXI RANK AND RETURN ALONG THE SAME ROUTE.                                |            |  |  |  |
| 12.10 | 22064C2206LS10050681 - IZINGOLWENI TO CHIBINI  |            |  |  |  |
|       | FROM APPROVED TAXI RANK IN IZINGOLWENI TURN RIGHT INTO P284,IN RETURN ALONG THE FORWARD ROUTE IN REVERSE.  | ITO N2,TUF | RN LEFT INTO P58, TO CHIBINI TAXI RANK. OFF LOAD, LOAD AND |  |  |
| 12.11 | 2209WC2209WC00050609 - IZINGOLWENI TO GCILIMA BAMBULA  |            |  |  |  |
|       | FROM APPROVED TAXI RANK IN IZINGOLWENI, INTO P284. PROCEED AL<br>P732 ROAD TO GCILIMA TAXI RANK, OFFLOAD, LOAD AND RETURN ALON   |            |  |  |  |



LGKZNG11-2023-JUN

**REGION: ALL** 

Application Number: APP0157354

3) Applicant: TF KING ID NO. 8409295089085

Association: ZAMUKUTHULA TAXI ASSOCIATION

Existing Licence Holder: NOT APPLICABLE 5)

**ID NO. NOT APPLICABLE** 

Type of application: NEW OPERATING LICENCE 7)

Vehicle Type: MINIBUS 9) Region: UGU-OGWINI

11)

2) Gazette Number: LGKZNG11-2023-JUN

4) **Applicant Address:** .O BOX 620 PORT SHEPSTONE

**Existing Licence Holder Address:** NOT APPLICABLE 6)

Operating Licence Number: NOTAVAILABLE 8)

1 X 15 (SEATED) + 0 (STANDING) 10)

12.1 2100HE2100HE00142971 - ASSISI TO PORT SHEPSTONE

> FROM ASSISI TAXI RANK, TURN LEFT ONTO ST FAITHS ROAD PROCEED ALONG ST FAITHS ROAD TOWARDS PORT SHEPSTONE, TURN RIGHT ONTO FROM ASSISI TAXI RANK, TURN LEFT ONTO ST FAITHS ROAD PROCEED ALONG ST FAITHS ROAD TOWARDS PORT SHEPSTONE, TURN RIGHT ONTO BOSTON DRIFT ROAD CROSS UMZIMKHULU RIVER, TURN LEFT TO KOIN UMZIMKHULU SUGAR MILL ROAD TOWARDS PORT SHEPSTONE TAXI AN BACK STOPPING POINTS: FROM ASSISI TAXI RANK MGOLOMI TURN LEFT ONTO ST FAITHS ROAD, PICKING UP AND DROPPING OF PASSENGERS IN THE FOLLOWING AREAS: ASSISI, MANGQUZUKA SCHOOL, KWAMAVUNGUZA, CHIEF ROAD, MPAKAMENI, KWA MCHUNU, VUSHABA, GREENSIDE ESILENGENI, MPONGWANE ZULU, STINI, SHESHISA, MAKHOWENI, TURN LEFT MASIDAWANE, LOUISIANA, THANELA, EBRIDGINI, ESIBHANANENI, EZIMBALINI, PORT SHEPSTONE, AN BACK ALTERNATIVE: ASSISI TAXI RANK TO PORT SHEPSTONE VIA MARBURGFROM ASSISI TAXI RANK, TURN LEFT ONTO ST FAITHS ROAD PROCEED ALONG WITH ST FAITHS ROAD TOWARDS PORT SHEPSTONE, TUR RIGHT ONTO BOSTON DRIFT ACROSS UMZIMALULU RIVER TURN RIGHT TO JOIN UMZIMKHULU SURGER TURN LEFT ONTO N2 MAIN HARING ROAD, PROCEED TOWARDS PORT SHEPSTONE, TURN LEFT PASS BYTE GARAGE, TAJ HOTEL, TURN LEFT ONTO PORT SHEPSTONE TAXI RANK AND BACK.STOPPING POINTS: FROM ASSISI TAXI RANK MGOLOMI TURN LEFT ONTO ST FAITHS ROAD, PICKING UP AND DROPPING OF PASSENGERS IN THE FOLLOWING A REAS: ASSISI TAXI RANK MGOLOMI TURN LEFT ONTO ST FAITHS ROAD, PICKING UP AND DROPPING OF PASSENGERS IN THE FOLLOWING A REAS: ASSISI TAXI RANK MGOLOMI TURN LEFT MASIDAWANE, LOUISIANA, THANELA, EBRIDGINI, EMSHININI, EMTHINI, PROTEA PARK, MARBURG (TAXI RANK), BYTE GARAGE, MBANGO VALLEY, TAJ HOTEL, PORT SHEPSTONE TAXI RANK AND BACK.



LGKZNG11-2023-JUN

**REGION: ALL** 

Application Number: APP0157356

3) Applicant: TF KING ID NO. 8409295089085

Association: ZAMUKUTHULA TAXI ASSOCIATION

Existing Licence Holder: NOT APPLICABLE 5)

**ID NO.** NOT APPLICABLE

Type of application: NEW OPERATING LICENCE 7)

Vehicle Type: MINIBUS 9)

Region: UGU-OGWINI 11)

2) Gazette Number: LGKZNG11-2023-JUN

4) **Applicant Address:** .O BOX 620 PORT SHEPSTONE

**Existing Licence Holder Address:** NOT APPLICABLE 6)

Operating Licence Number: NOTAVAILABLE 8)

1 X 15 (SEATED) + 0 (STANDING) 10)

12.1 2100HE2100HE00142971 - ASSISI TO PORT SHEPSTONE

> FROM ASSISI TAXI RANK, TURN LEFT ONTO ST FAITHS ROAD PROCEED ALONG ST FAITHS ROAD TOWARDS PORT SHEPSTONE, TURN RIGHT ONTO FROM ASSISI TAXI RANK, TURN LEFT ONTO ST FAITHS ROAD PROCEED ALONG ST FAITHS ROAD TOWARDS PORT SHEPSTONE, TURN RIGHT ONTO BOSTON DRIFT ROAD CROSS UMZIMKHULU RIVER, TURN LEFT TO KOIN UMZIMKHULU SUGAR MILL ROAD TOWARDS PORT SHEPSTONE TAXI AN BACK STOPPING POINTS: FROM ASSISI TAXI RANK MGOLOMI TURN LEFT ONTO ST FAITHS ROAD, PICKING UP AND DROPPING OF PASSENGERS IN THE FOLLOWING AREAS: ASSISI, MANGQUZUKA SCHOOL, KWAMAVUNGUZA, CHIEF ROAD, MPAKAMENI, KWA MCHUNU, VUSHABA, GREENSIDE ESILENGENI, MPONGWANE ZULU, STINI, SHESHISA, MAKHOWENI, TURN LEFT MASIDAWANE, LOUISIANA, THANELA, EBRIDGINI, ESIBHANANENI, EZIMBALINI, PORT SHEPSTONE, AN BACK ALTERNATIVE: ASSISI TAXI RANK TO PORT SHEPSTONE VIA MARBURGFROM ASSISI TAXI RANK, TURN LEFT ONTO ST FAITHS ROAD PROCEED ALONG WITH ST FAITHS ROAD TOWARDS PORT SHEPSTONE, TUR RIGHT ONTO BOSTON DRIFT ACROSS UMZIMALULU RIVER TURN RIGHT TO JOIN UMZIMKHULU SULGAR MILL ROAD TOWARDS MARBURG, TURN LEFT ONTO N2 MAIN HARING ROAD, PROCEED TOWARDS PORT SHEPSTONE, TURN LEFT PASS BYTE GARAGE, TAJ HOTEL, TURN LEFT ONTO PORT SHEPSTONE TAXI RANK AND BACK.STOPPING POINTS: FROM ASSISI TAXI RANK MGOLOMI TURN LEFT ONTO ST FAITHS ROAD, PICKING UP AND DROPPING OF PASSENGERS IN THE FOLLOWING AREAS: ASSISI TAXI RANK MGOLOMI TURN LEFT ONTO ST FAITHS ROAD, PICKING UP AND DROPPING OF PASSENGERS IN THE FOLLOWING AREAS: ASSISI, MANGQUZUKA SCHOOL, KWAMAVUNGUA, CHIEF ROAD, MPAKAMENI, KWA MCHUNU, VUSHABA, GREENSIDE ESILENGENI, MPONGWANE ZULU, STINI, SHESHISA, MAKHOWENI, TURN LEFT MASIDAWANE, LOUISIANA, THANELA, EBRIDGINI, EMSHININI, EMTHINI, PROTEA PARK, MARBURG (TAXI RANK), BYTE GARAGE, MBANGO VALLEY, TAJ HOTEL, PORT SHEPSTONE TAXI RANK AND BACK.



LGKZNG11-2023-JUN

**REGION: ALL** 

Application Number: APP0157357

3) Applicant: TF KING ID NO. 8409295089085

Association: ZAMUKUTHULA TAXI ASSOCIATION

Existing Licence Holder: NOT APPLICABLE 5)

**ID NO. NOT APPLICABLE** 

Type of application: NEW OPERATING LICENCE

Vehicle Type: MINIBUS 9) Region: UGU-OGWINI

11)

7)

12.1 2100HE2100HE00142971 - ASSISI TO PORT SHEPSTONE 2) Gazette Number: LGKZNG11-2023-JUN

4) **Applicant Address:** .O BOX 620 PORT SHEPSTONE

**Existing Licence Holder Address:** NOT APPLICABLE 6)

Operating Licence Number: NOTAVAILABLE 8)

1 X 15 (SEATED) + 0 (STANDING) 10)

FROM ASSISI TAXI RANK, TURN LEFT ONTO ST FAITHS ROAD PROCEED ALONG ST FAITHS ROAD TOWARDS PORT SHEPSTONE, TURN RIGHT ONTO FROM ASSISI TAXI RANK, TURN LEFT ONTO ST FAITHS ROAD PROCEED ALONG ST FAITHS ROAD TOWARDS PORT SHEPSTONE, TURN RIGHT ONTO BOSTON DRIFT ROAD CROSS UMZIMKHULU RIVER, TURN LEFT TO KOIN UMZIMKHULU SUGAR MILL ROAD TOWARDS PORT SHEPSTONE TAXI AN BACK STOPPING POINTS: FROM ASSISI TAXI RANK MGOLOMI TURN LEFT ONTO ST FAITHS ROAD, PICKING UP AND DROPPING OF PASSENGERS IN THE FOLLOWING AREAS: ASSISI, MANGQUZUKA SCHOOL, KWAMAVUNGUZA, CHIEF ROAD, MPAKAMENI, KWA MCHUNU, VUSHABA, GREENSIDE ESILENGENI, MPONGWANE ZULU, STINI, SHESHISA, MAKHOWENI, TURN LEFT MASIDAWANE, LOUISIANA, THANELA, EBRIDGINI, ESIBHANANENI, EZIMBALINI, PORT SHEPSTONE, AN BACK ALTERNATIVE: ASSISI TAXI RANK TO PORT SHEPSTONE VIA MARBURGFROM ASSISI TAXI RANK, TURN LEFT ONTO ST FAITHS ROAD PROCEED ALONG WITH ST FAITHS ROAD TOWARDS PORT SHEPSTONE, TUR RIGHT ONTO BOSTON DRIFT ACROSS UMZIMALULU RIVER TURN RIGHT TO JOIN UMZIMKHULU SURGER TURN LEFT ONTO N2 MAIN HARING ROAD, PROCEED TOWARDS PORT SHEPSTONE, TURN LEFT PASS BYTE GARAGE, TAJ HOTEL, TURN LEFT ONTO PORT SHEPSTONE TAXI RANK AND BACK.STOPPING POINTS: FROM ASSISI TAXI RANK MGOLOMI TURN LEFT ONTO ST FAITHS ROAD, PICKING UP AND DROPPING OF PASSENGERS IN THE FOLLOWING A REAS: ASSISI TAXI RANK MGOLOMI TURN LEFT ONTO ST FAITHS ROAD, PICKING UP AND DROPPING OF PASSENGERS IN THE FOLLOWING A REAS: ASSISI TAXI RANK MGOLOMI TURN LEFT MASIDAWANE, LOUISIANA, THANELA, EBRIDGINI, EMSHININI, EMTHINI, PROTEA PARK, MARBURG (TAXI RANK), BYTE GARAGE, MBANGO VALLEY, TAJ HOTEL, PORT SHEPSTONE TAXI RANK AND BACK.



LGKZNG11-2023-JUN

**REGION: ALL** 

Application Number: APP0157358

3) Applicant: TF KING ID NO. 8409295089085

Association: ZAMUKUTHULA TAXI ASSOCIATION

Existing Licence Holder: NOT APPLICABLE 5)

**ID NO.** NOT APPLICABLE

Type of application: NEW OPERATING LICENCE 7)

Vehicle Type: MINIBUS 9)

Region: UGU-OGWINI 11)

2) Gazette Number: LGKZNG11-2023-JUN

4) **Applicant Address:** .O BOX 620 PORT SHEPSTONE

**Existing Licence Holder Address:** NOT APPLICABLE 6)

Operating Licence Number: NOTAVAILABLE 8)

1 X 15 (SEATED) + 0 (STANDING) 10)

12.1 2100HE2100HE00142971 - ASSISI TO PORT SHEPSTONE

> FROM ASSISI TAXI RANK, TURN LEFT ONTO ST FAITHS ROAD PROCEED ALONG ST FAITHS ROAD TOWARDS PORT SHEPSTONE, TURN RIGHT ONTO FROM ASSISI TAXI RANK, TURN LEFT ONTO ST FAITHS ROAD PROCEED ALONG ST FAITHS ROAD TOWARDS PORT SHEPSTONE, TURN RIGHT ONTO BOSTON DRIFT ROAD CROSS UMZIMKHULU RIVER, TURN LEFT TO KOIN UMZIMKHULU SUGAR MILL ROAD TOWARDS PORT SHEPSTONE TAXI AN BACK STOPPING POINTS: FROM ASSISI TAXI RANK MGOLOMI TURN LEFT ONTO ST FAITHS ROAD, PICKING UP AND DROPPING OF PASSENGERS IN THE FOLLOWING AREAS: ASSISI, MANGQUZUKA SCHOOL, KWAMAVUNGUZA, CHIEF ROAD, MPAKAMENI, KWA MCHUNU, VUSHABA, GREENSIDE ESILENGENI, MPONGWANE ZULU, STINI, SHESHISA, MAKHOWENI, TURN LEFT MASIDAWANE, LOUISIANA, THANELA, EBRIDGINI, ESIBHANANENI, EZIMBALINI, PORT SHEPSTONE, AN BACK ALTERNATIVE: ASSISI TAXI RANK TO PORT SHEPSTONE VIA MARBURGFROM ASSISI TAXI RANK, TURN LEFT ONTO ST FAITHS ROAD PROCEED ALONG WITH ST FAITHS ROAD TOWARDS PORT SHEPSTONE, TUR RIGHT ONTO BOSTON DRIFT ACROSS UMZIMALULU RIVER TURN RIGHT TO JOIN UMZIMKHULU SULGAR MILL ROAD TOWARDS MARBURG, TURN LEFT ONTO N2 MAIN HARING ROAD, PROCEED TOWARDS PORT SHEPSTONE, TURN LEFT PASS BYTE GARAGE, TAJ HOTEL, TURN LEFT ONTO PORT SHEPSTONE TAXI RANK AND BACK.STOPPING POINTS: FROM ASSISI TAXI RANK MGOLOMI TURN LEFT ONTO ST FAITHS ROAD, PICKING UP AND DROPPING OF PASSENGERS IN THE FOLLOWING AREAS: ASSISI TAXI RANK MGOLOMI TURN LEFT ONTO ST FAITHS ROAD, PICKING UP AND DROPPING OF PASSENGERS IN THE FOLLOWING AREAS: ASSISI, MANGQUZUKA SCHOOL, KWAMAVUNGUA, CHIEF ROAD, MPAKAMENI, KWA MCHUNU, VUSHABA, GREENSIDE ESILENGENI, MPONGWANE ZULU, STINI, SHESHISA, MAKHOWENI, TURN LEFT MASIDAWANE, LOUISIANA, THANELA, EBRIDGINI, EMSHININI, EMTHINI, PROTEA PARK, MARBURG (TAXI RANK), BYTE GARAGE, MBANGO VALLEY, TAJ HOTEL, PORT SHEPSTONE TAXI RANK AND BACK.



LGKZNG11-2023-JUN

**REGION: ALL** 

Application Number: APP0157370

Applicant: MC NGWENYA 3) ID NO. 7310135566087 Association: NOT AVAILABLE

Existing Licence Holder: NOT APPLICABLE 5)

**ID NO.** NOT APPLICABLE

Type of application: NEW OPERATING LICENCE 7)

Vehicle Type: MINIBUS 9)

Region: UTHUKELA 11)

2) Gazette Number: LGKZNG11-2023-JUN

4) **Applicant Address:** NQUTHU

Existing Licence Holder Address: NOT APPLICABLE 6)

Operating Licence Number: NOTAVAILABLE 8)

1 X 15 (SEATED) + 0 (STANDING) 10)

12.1

KZPRERC2918599 - SCHOLARS AND THEIR PERSONAL EFFECTS:
NONDWENI, ZWELISHA AREA, HLATSHWAYO TRADITIONAL ADMINISTRATION CENTER TO THAKA PRIMARY SCHOOL.
HE VEHICLE IS PARKING AT NONDWENI, ZWELISHA AREA, HLATSHWAYO TRADITIONAL ADMINISTRATION CENTER. BY THE TIME OF 06H30, I DRIVE
THROUGH THE MAIN ROAD OF MSEBE, TO ODUDELA TO PICK UP TWO LEARNERS AT KWA KHOZA FAMILY, I RETURN TO EZIDULINI AREA TO PICK UP
FIVE LEARNERS BY THE SITHOLE FAMILY, NEXT TO MAIN B TUCK SHOP I DRIVE THROUGH P36/2 (NONDWENI ROAD) TURN RIGHT THROUGH
NONDWENI BOTTLE STORE TO COLLECT TWO LEARNERS AT SECTION A338 AT THANGOS RESIDENCE, USING THE SAME STREET, I COLLECT TWO
LEARNERS AT KWA MHLONGO HOUSE, SECTION A395 AFTER THAT, I DRIVE TO VIA MZAMO TUCK SHOP TO SECTION E AND PICK TWO LEARNERS
FROM DIFFERENT HOUSES, ONE FROM DLAMINI HOUSE NO.619 AND ONE LEANER FROM SITHOLE HOUSE NO.620 AFTER THAT I USE THE SMALL
STREET DRIVING TO SECTION G HOUSE NO.919 AT KWA NKAMBULE TAKING TWO LEARNERS TO DELIVER ALL OF THEM TO I THAKA PRIMARY
SCHOOL, THE ARRIVAL TIME TO SCHOOL IS 7H30. DURING THE AFTERNOON AROUND 14H00, I DELIVER THE LEANERS TO THEIR RESIDENTIAL
ADDRESS THAT ARE MENTIONED ABOVE.

2)



# **GAZETTE**

LGKZNG11-2023-JUN

**REGION: ALL** 

Application Number: APP0157408

3) Applicant: SM NENE ID NO. 7705075583085

Association: DURBAN LINER TAXI ASSOCIATION

5) Existing Licence Holder: SDE NENE

ID NO. 7410135497083

Gazette Number: LGKZNG11-2023-JUN

4) Applicant Address:

59 ST ANDREWS DURBAN 4001

6) Existing Licence Holder Address:

32 RALEIGM ROAD AMANZIMTOTI KWAZULU NATAL

4126

8) Operating Licence Number: LGKZN1303000562

10) 1 X 15 (SEATED) + 0 (STANDING)

7) Type of application: NORMAL TRANSFER

9) Vehicle Type: MINIBUS11) Region: DURBAN CENTRAL

12.1 2206LS2206LS00147581 - DURBAN LINER

FROM THEATRE LANE, RANK NO. 82 WEST STREET, LEFT INTO RUSSELL STREET, RIGHT INTO ALICE STREET, LEFT INTO ALBERT STREET INTO UMGENI ROAD, NO PICKING UP OF PASSENGERS, INTO NORTH COAST ROAD, RIGHT INTO OLD NORTH COAST ROAD TO RED HILL POST OFFICE, NO PICKING UP OF PASSENGERS AND RETURN ALONG NORTH COAST ROAD, UMGENI ROAD, SOLDIERS WAY, RIGHT INTO QUEEN STREET, RIGHT INTO RUSSELL STREET, LEFT INTO LEOPOLD STREET, RIGHT INTO WARNICK AVENUE, RIGHT INTO ALICE STREET, RIGHT INTO MARKET ROAD, LEFT INTO WEST STREET, LEFT INTO BROOK STREET, RIGHT INTO THEATRE LANE AND PROCEED TO RANK 82.

12.2 220BHH220BHI00198922 - THEATRE LANE TO SETTLERS'S NURSES HOME (HUTCHINISON ROAD).

A. FROM THEATRE LANE (RANK 82)INTO DR PIXLEY KA SEME STREET WEST STREET THEN LEFT INTO JOSEPH NDULI STREET
(RUSSELSTREET).PROCEED ALONG JOSEPH NDULI STREET THEN LEFT INTO JULIUS NYERERE AVE(WARWICK AVE).THEN LEFT INTO MARKET ROAD.
RIGHT INTO KHUZIMPI SHEZI ROAD(WILLIAMS ROAD).TURN INTO TOMATO HALL TO PICK UP PASSENGERS.FROM TOMATO HALL IN MARKET ROAD.
TURN LEFT INTO DR PIXLEY KA SEME STREET. AT THE FIRST SET OF ROBOTS, TURN RIGHT INTO KHUZIMPI SHEZI ROAD. PROCEED ALONG KHUZIMPI
SHEZI ROAD INTO SYDENY ROAD. PROCEED ALONG THIS ROAD AND TURN INTO FARIMOND ROAD. GO UP FARIMOND ROAD WHICH TURNS INTO
HILLIER ROAD. AT THE STOP STREET TURN LEFT INTO BARTLE ROAD. THEN TURN RIGHT INTO DIRK UYS STREET. PROCEED ALONG THIS ROAD
WHICH TURNS INTO HUTCHINSON ROAD INTO SETGTLER'S NURSES HOME. AT THIS POINT, MAKE A TURN AND RETURN. AS YOU GO DOWN HILLIER
ROAD TURN LEFT AT THE ROBOTS INTO UMBILO ROAD. PROCEED ALONG UMBILO ROAD WHICH SPLITS INTO TWO FURTHER DOWN.TAKE THE
MAPHALALA STREET, (GALE STREET) ROUTE AND PROCEED ALONG MAGWAZA MAPHALALA STREET INTO JULIUS NYERERE AVE (WARWICK AVE)
PROCEED ALONG JULIUS NYERERE AVE AND AT THE SET OF ROBOT VINDER THE FREEWAY BRIDGES, TURN RIGHT INTO JOHANNES NKOSI
STREET.PROCEED ALONG JOHANNES NKOSI STREET AND TURN RIGHT INTO JOSEPH NDULI STREET. AT THE SET OF ROBOTS TURN LEFT INTO
JULIUS NYERERE AVE. PROCEED ALONG THIS ROAD INTO MARKET ROAD.AT THE SET OF ROBOTS TURN LEFT INTO DR PIXLEY KA SEME ROAD. AT
THE FIRST SET OF ROBOTS, TURN LEFT AND BACK INTO THEATRE LANE.

12.3 220BHH220BHJ00198923 - FROM THEATRE LANE TO S.J SMITH HOSTEL (WEMA).

FROM THEATRE ALNE (RANK 28) INTO DR PIXLEY KA SEME STREET(WEST STREET)THEN LEFT INTO JOSEPH NDULI STREET(RUSSEL STREET).PROCEED ALONG JOSEPH NDULI STREET THEN LEFT INTO JULIUS NYERERE AVE (WARWICK AVE).THEN LEFT INTO MARKET ROAD.RIGHT INTO KHUZIMPI SHEZI ROAD (WARWICK ROAD) TURN INTO TOMATO HALL TO PICK UP PASSENGERS.

FROM TOMATO HALL IN MARKET ROAD TURN LEFT INTO DR PIXLEY KA SEME ROAD.AT THE ROBOTS TURN RIGHT INTO KHUZIMPI SHEZI ROAD.PROCEED ALONG THIS ROAD INTO SYDNEY ROAD. TURN LEFT INTO SARNIA ROAD.PROCEED ALONG THIS ROUTE TO JOIN SOLOMON MAHLANGU DRIVE(EDWIN SWALES DRIVE MYE).AT THE FIRST SET OF ROBOTS TURN RIGHT INTO SOUTH COAST ROAD.PROCEED ALONG SOUTH COAST ROAD INTO CLAIWOOD THEN INTO MOBENI.ALONG SOUTH COAST ROAD YOU'LL COME TO AN ENGEN JABULA SERVICE STATION ON THE RIGHT. AT THIS POINT, MAKE A U TURN AND RETURN BACK.

12.4 220BHH220BHL00198924 - THEATRE LANE TO UMHLATHUZANA

FROM THEATRE LANE (RANK 82 )INTO DR PIXLEY KA SEME STREET (WET STREET) THEN LEFT INTO JOSEPH NDULI STREET (RUSSEL STREET) PROCEED ALONG JOSEPH NDULI STREET THEN LEFT INTO JULIUS NYERERE AVE (WARWICK AVE). THEN LEFT INTO MARKET ROAD RIGHT INTO KHUZIMPI SHEZI ROAD (WILLIAMS ROAD) TURN INTO TOMATO HALL TO PICK UP PASSENGERS.

FROM TOMATO HALL IN MARKET ROAD TURN LEFT IN TO DR PIXLEY KA SEME ROAD. PROCEED ALONG THIS ROAD AND TURN RIGHT INTO PARK STREET. PROCEED ALONG PARK STREET AND TURN RIGT INTO THE CHIEF ALBERT LUTHULI SOUTHERN FREEWAY (M4) PROCEED ALONG THIS ROAD AND TAKE THE SOLOMON MAHLANGU DRIVE OFF RAMP. PROCEED ALONG THIS ROUTE TO JOIN SOLOMON MAHLANGU DRIVE (M7W). AT THE SET OF ROBOTS TURN LEFT INTO SOUTH COAST ROAD. PROCEED ALONG SOUTH COAST ROAD INTO CLAIRWOOD. WHEN IN CLAIRWOOD MAKE A U TURN AT THE INTERSECTION OF SOUTH COAST ROAD AND BLAMEY ROAD AND TURN BACK. PROCEED ALONG SOUTH COAST ROAD AND TURN LEFT INTO SEAWARD ROAD. PICK UP PASSENGERS AND PROCEED ALONG THIS ROAD WHICH TURNS INTO UMHLATUZANA ROAD. PROCEED ALONG UND THIS ROAD WHICH TURNS INTO THE SEAVIEW INDUSTRILA LAREA. THE ROAD WINDS BACK INTO UMHLATHUZANA ROAD. PROCEED TO DROP OFF PASSENGERS AT CO, POUND ROAD AND TERN TO CONTINUE ALONG THIS ROUTE TOWARDS DEEPDALED ROAD AT DEEPDALE ROAD MAKE A U TURN AND RETURN BACK.

12.5 220BHH2206LP00198925 - THEATRE LANE TO MAYDON WHARF

PROM THEATRE LANE (RANK 82)INTO DR PIXLEY KA SEME STREET(WEST STREET) THEN LEFT INTO JOSEPH NDULI STREET(RUSSEL STREET).

PROCEED ALONG JOSEPH NDULI STREET THEN LEFT INTO JULIUS NYERERE AVE (WARWICK AVE)THEN LEFT INTO MARKET ROAD. RIGHT INTO KHUZIMPI SHEZI ROAD (WILLIAMS ROAD). TURN INTO TOMATO HALL TO PICK UP PASSENGERS.

FROM TOMATO HALL IN MARKET ROAD TURN LEFT INTO DR PIXLEY KA SEME ROAD. TURN RIGHT INTO KHUZIMPI SHEZI ROAD. AT THE SECOND SET OF ROBOTS TURN RIGHT AND PROCEED TOWARDS MARGARET MNCADI AVENUE. AT THE ROBOTS UNDER THE M4 SOUTHERN FREEWAY TURN RIGHT INTO MAYDON ROAD. PROCEED ALONG THIS ROAD AND AT THE SPLIT JUNCTION PROCEED ALONG JOHNSTONE ROAD AND TURN RIGHT INTO CRABTREE ROAD. PROCEED ALONG THIS ROAD AND AT THE INTERSECTION OF SOUTH COAST ROAD A ND SOLOMON MAHLANGU DRIVE TURN RIGHT AND RETURN.



LGKZNG11-2023-JUN

**REGION: ALL** 

1) **Application Number:** APP0157412

3) Applicant: T MBHELE ID NO. 7508110360083

Association: DASSENHOEK TAXI ASSOCIATION

Existing Licence Holder: D MBHELE 5)

ID NO. 6209075885088

2) Gazette Number: LGKZNG11-2023-JUN

4) **Applicant Address:** 42 MPUMALANGA ROAD ST WENDOLINS **PINETOWN** 3609

**Existing Licence Holder Address:** 6)

PO BOX 55 ST WENDOLINS **PINETOWN KWAZULU-NATAL** 

3609

Type of application: DECEASED TRANSFER 7)

9) Vehicle Type: MINIBUS

Region: DURBAN WEST

8) Operating Licence Number: LGKZN1503000156

1 X 15 (SEATED) + 0 (STANDING) 10)

12.1 2206NB2206RK00047938 - DASSENHOEK TO PINETOWN VIA GERMANY.

FROM DASSENHOEK TAXI RANK TURN LEFT INTO MILKY WAY, PROCEED AND TURN LEFT INTO OLD RICHMOND ROAD M1 WHICH BECOMES RICHMOND ROAD THEN TURN LEFT INTO GLENUEGIE ROAD, TURN RIGHT INTO LAUTH AND THEN LEFT INTO CROMPTON STREET, TURN LEFT INTO SHEPSTONE ROAD, RIGHT INTO ESCOMBE ROAD AND LEFT INTO CHELSEA AVENUE AND LEFT INTO NEW GERMANY SHOPPING CENTRE.

11)

FROM NEW GERMANY DROP OFF/PICK UP POINT TURN RIGHT INTO CHELASEA AVENUE AND THEN RIGHT INTO ESCOMBE ROAD, LEFT INTO SHEPSTONE ROAD AND RIGHT INTO CROMPTON PROCEED AND TURN RIGHT INTO OLD MAIN ROAD. THEN LEFT INTO ANDERSON STREET. TAXI RANK IN PINETOWN, TURN LEFT INTO. OLD MAIN ROAD WHICH BECOME RICHMOND ROAD M1 THEN THE REST IS THE SAME AS FORWARD ROUTE.

12.2 2206NB21004R00047939 - DASSENHOEK TO DURBAN

> FROM DASSENHOEK TAXI RANK INTO MILKY WAY, PROCEED STRAIGHT AND TURN LEFT INTO OLD RICHMOND ROAD M1 WHICH BECOMES RICHMOND ROAD, TURN RIGHT ONTO THE N3 FREE WAY RAMP TOWARDS DURBAN, PROCEED ALONG OLD DUTCH ROAD WHICH BECOMES ALICE STREET THEN RIGHT INTO MARKET ROAD AND RIGHT AGAIN INTO SERVICE ROAD THEN PROCEED TO UNIVERSITY AVENUE RANK NO.98

FROM RANK NO.98 UNIVERSITY AVENUE TURN RIGHT INTO LANCERS ROAD AND RIGHT INTO ALIWAL ROAD THEN INTO CANON GATE ROAD AND PROCEED ONTO THE N3 FREE WAY RAMP, PROCEED ALONG N3 FREE WAY AND TURN LEFT INTO RICHMOND ROAD M1 WHICH BECOMES OLD RICHMOND ROAD, TURN RIGHT ONTO MILKY WAY THEN THE REST IS THE SAME AS FORWARD ROUTE.

12.3 2206NB2206R400047940 - DASSENHOEK TO WESTMEAD VIA MARIANRIDGE, KTT, NPA AND SURPRISE FARM.

FROM: DASSENHOEK TAXI RANK PROCEED ALONG MULKY AND TURN LEFT INTO M1 WHICH BECOMES RICHMOND ROAD, TURN LEFT INTO SWANFIELD ROAD, LEFT INTO AUBREY ROAD THEN LEFT INTO GILITS ROAD AND LEFT INTO WESTMEAD TAXI STOP.

RETURN.

FROM: WESTMEAD TAXI STOP TURN RIGHT INTO SWANFIELD ROAD, RIGHT INTO RICHMOND ROAD, WHICH BECOMES M1, TURN RIGHT INTO MILKY

WAY AND PROCEED TO DASSENHOEK



LGKZNG11-2023-JUN

| 3) A<br>ID<br>A<br>5) E: | Application Number: APP0157415 Applicant: NA MTHETHWA D NO. 6107185675086 Association: MBAZWANA TAXI ASSOCIATION Existing Licence Holder: NOT APPLICABLE D NO. NOT APPLICABLE  | 2)<br>4) | Gazette Number: LGKZNG11-2023-JUN  Applicant Address: PO BOX 207 MBAZWANE                                |  |  |
|--------------------------|--|----------|--|--|--|
| ´ IC<br>A<br>5) E:       | D NO. 6107185675086  ISSOCIATION  Existing Licence Holder: NOT APPLICABLE  D NO. NOT APPLICABLE  | •        | PO BOX 207   |  |  |
|                          | D NO. NOT APPLICABLE   |          | 3974   |  |  |
|                          | type of application, NEW OREDATING LICENICE  | 6)       | Existing Licence Holder Address: NOT APPLICABLE  |  |  |
| 7) T                     | ype of application: NEW OPERATING LICENCE  | 8)       | Operating Licence Number: NOTAVAILABLE   |  |  |
| -                        | ehicle Type: MINIBUS   | 10)      | 1 X 15 (SEATED) + 0 (STANDING)   |  |  |
| 11) R                    | legion: UMKHANYAKUDE   | •        |  |  |  |
| 12.1                     | 22079A11008Z10151378 - MBAZWANA TO JOHANNESBURG  |          |  |  |  |
|                          | MBAZWANA TAXI ASSOCIATION TO GP RANK, GAUTENG.<br>FROM MBAZWANA TAXI ASSOCIATION TURN LEFT D447 INTO JOZINI, WE PR<br>N2 NORTH VIA PHONGOLA VIA TSHELEJUBA HOSPITAL, VIA MAHAMBA AND<br>TRICHARDT VIA KING ROASE VIA LESLEY, VIA SPRINGS VIA BENONI VIA GEF<br>WALMARUS STREET AND TURN TO WANDERERS STREET TO THE PARK CIT  | THE ENI  | O OF N2/START N17 VIA EMELO PROCEED TO N17 BETHAL VIA<br>N, TAKE COMMERCIAL STREET STRAIGHT AND RIGHT TO |  |  |
| 12.2                     | 22079A2100DX10053141 - MBAZWANA TO UMKUZE  |          |  |  |  |
|                          | FROM MBAZWANA TAXI RANK TO MKHUZE TAXI RANK, TURN RIGHT AND TU   | RN LEF   | TO D234 ALONG TO MKHUZE.   |  |  |
| 12.3                     | 22079A2201EM00053138 - MBAZWANA TO MANGUZI   |          |  |  |  |
|                          | FROM MBAZWANA TAXI RANK TO MANGUZI TAXI RANK, TURN RIGHT TO R22  | ALONG    | TO MANGUZI TAXI RANK AND RETURN TO THE SAME ROUTE.   |  |  |
| 12.4                     | 22079A2201EM00053145 - MBAZWANA TO SODWANA BAY   |          |  |  |  |
| -                        | FROM MBAZWANA TAXI RANK, TURN LEFT TO AN UNNUMBERED ROAD TO S  | DDWAN    | A  |  |  |
| 12.5                     | 22079A2206LS10053130 - MBAZWANA TAXI RANK TO DURBAN  |          |  |  |  |
|                          | FROM TAXI RANK TURN LEFT TO R22 ALONG N2 DIRECT TO TURN LEFT TO N<br>TURN LEFT TO R102 DROP THE PASSENGER AT YMCA  | Л41 ALC  | NG TURN LEFT TO M4 ALONG TURN RIGHT TO M17 W GRAY ROAD   |  |  |
|                          | 22079A2206YH10053147 - FROM MBAZWANA TAXI RANK TO POINT WITHIN THPASSENGERS EN ROUTE.  | IE PRO\  | /INCE OF KZN ONLY.NO PICKING UP OR SETTIGN DOWN OF   |  |  |
| 12.7                     | 22079A22074410053136 - MBAZWANA TO MTUBATUBA   |          |  |  |  |
|                          | FROM MBAZWANA TAXI RANK TO MTUBATUBA TAXI RANK, TURN LEFT TO R22 ALONG TO R543 TURN LEFT TO N2 AND LEFT TO SOMKHELE ROAD TO TAXI RANK.   |          |  |  |  |
| 12.8                     | 22079A22079A00053134 - MBAZWANA TO MSELENI HOSPITAL  |          |  |  |  |
|                          | FROM MBAZWANA TAXI RANK TO MSELENI HOSPITAL,TURN RIGHT TO R22 A<br>THE SAME ROUTE  | LONG T   | URN RIGHT TO D 1885 TO MSELENI HOSPITAL AND RETURN TO  |  |  |
| 12.9                     | 22079A2207TM10053140 - MBAZWANA TO HLUHLUWE  |          |  |  |  |
|                          | FROM MBAZWANA TAXI RANK TO HLUHLUWE TAXI RANK : TURN LEFT INTO   | R22 ALC  | NG HLUHLUWE TAXI RANK.   |  |  |
| 12.10                    | 22079A2207XJ10053132 - 2. FROM MBAZWANA TAXI RANK EMPANGENI TAXI RANK.   |          |  |  |  |
|                          | TURN LEFT INTO R22, THEN LEFT INTO N2 PROCEED ALONG N2, TURN RIGH<br>ALONG MORRIS ROAD AND TURN LEFT INTO EMPANGENI TAXI RANK.   | T INTO   | R102, THEN LEFT INTO TANNER ROAD AND TURN RIGHT AND  |  |  |
|                          | KZPRERC2788210 - MBAZWANA TO RICHARDS BAY<br>FROM MBAZWANA TAXI RANK TURN LEFT INTO P447, TURN LEFT INTO R22 F<br>LEFT AND JOIN R614 TURN RIGHT INTO CENTRAL ARTERIAL AND RIGHT INT<br>TURN LEFT INTO RICHARDS BAY TAXI RANK DROP OFF AND RETURN WITH I  | O BULLI  | ON BOULEVARD AND THAN TURN RIGHT INTO KRUGER RAND  |  |  |
|                          | KZPRERC2788259 - MBAZWANA TO MIDDLEBURG FROM MBAZWANA TAXI RANK TURN LEFT INTO P447 STRAIGHT AND CROSS R22 STRAIGHT JOIN P449 PROCEED PASS JOZINI MALL, THEN TURN LEFT INTO R522/58 PASS JOZINI OLD SHOPPING CENTRE, NKONKONI PROCEED AND RIGHT INTO N2 NORTH STRAIGHT UP TO PHONGOLA PASS TSHELEJUBA HOSPITAL PASS MAHAMBA STRAIGHT UP TO THE END N2 THAN JOIN N17 PASS ERMELO TURN RIGHT INTO N11 PASS HEDRIN UP TO MIDDLEBURG TAXI RANK AND RETURN WITH PASSENGERS USING THE SAME ROUTES. |          |  |  |  |
|                          | KZPRERC2850685 - MBAZWANA TO MANYAMPISI FROM APPROVED TAXI RANK MBAZWANA INTO LEFT P748 THEN RIGHT TURN R22 ROAD TURN LEFT MBUZINI ROAD D2054 DROP/PICK ALONG STRAIGHT TURN LEFT TO D1882 DROP/PICK PROCEED THEN TURN LEFT D2485 DROP/PICK PROCEED STRAIGHT TO MANYAMPISI AND RETUN ON THE SAME ROUTE IN REVERSE WITH PASSENGERS.  |          |  |  |  |
|                          | KZPRERC2850734 - MBAZWANA TO NTSHONGWE FROM APPROVED TAXI RANK MBAZWANA INTO LEFT P748 THEN CROSS OVER R22 ROAD INTO P447 PROCEED ALONG DROP/PICK STRAIGHT TO T- JUNCTION NTSHONGWE AND RETURN ON THE SAME ROUTE IN REVERSE WITH PASSENGERS.   |          |  |  |  |
|                          | KZPRERC2850783 - MSELENI HOSPITAL TO NTSHONGWE<br>FROM MSELENI HOSPITAL RANK D1885 TURN LEFT R22 ROAD INTO RIGHT T<br>STRAIGHT TO T-JUNCTION NTSHONGWE AND RETURN ON THE SAME ROUT   |          |  |  |  |
|                          | KZPRERC2850832 - MBAZWANA TO MANABA FROM APPROVED TAXI RANK MBAZWANA INTO LEFT P748 THEN CROSS OVER R22 ROAD INTO P447 PROCEED ALONG DROP/PICK STRAIGHT TO RIGHT T-JUNCTION OF P444 PROCEED ALONG DROP/PICK INTO LEFT TURN D1882 PROCEED ALONG DROP/PICK TO MANABA STORE AND RETURN ON THE SAME ROUTE IN REVERSE WITH PASSENGERS.  |          |  |  |  |
|                          | KZPRERC2850881 - MSELENI TO MTHUNZINI FROM MSELENI HOSPITAL RANK D1885 INTO RIGHT THROUGH CIRCLE L1378 PROCEED ALONG DROP/PICK STRAIGHT PASS ESIZOFIKA PRIMARY SCHOOL ,KWASONTO PRIMARY GO STRAIGHT OVER SMALL BRIDGE DROP/PICK ALONG TILL REACH TO MTHUNZINI AND RETURN ON THE SAME ROUTE IN REVERSE WITH PASSENGERS.   |          |  |  |  |



# GAZETTE LGKZNG11-2023-JUN

| 12.18 | KZPRERC2850930 - MBAZWANA TO SPHAHLENI FROM APPROVED TAXI RANK MBAZWANA INTO RIGHT P748 THEN RIGHT THROUGH THE CIRCLE ALSO P748 PROCEED STRAIGHT ALONG DROP/PICK INTO LEFT TURN L2105 PROCEED DROP/PICK PASS SPHAHLENI PRIMARY SCHOOL TO T-JUNCTION SPHAHLENI AND RETURN ON THE SAME ROUTE IN REVERSE WITH PASSENGERS.  |
|-------|---|
| 12.19 | KZPRERC2850979 - MBAZWANA TO OQONDWENI<br>FROM APPROVED TAXI RANK MBAZWANA INTO LEFT P748 THEN TURN LEFT R22 ROAD PROCEED ALONG DROP/PICK TURN RIGHT L1379 JUST<br>BEFORE SMANGALISO WETLANDS DROP/PICK ALONG TO OQONDWENI PRIMARY SCHOOL AND RETURN ON THE SAME ROUTE IN REVERSE.  |
| 12.20 | KZPRERC2851028 - MBAZWANA TO ENQENI<br>FROM APPROVED TAXI RANK MBAZWANA INTO LEFT P748 THEN RIGHT TURN R22 ROAD INTO THE CIRCLE LEADING TOWARD D1848 PROCEED<br>STRAIGHT ALONG DROP/PICK PASS EMABOMVINI TARVEN TO EZINQENI AND RETURN ON THE SAME ROUTE IN REVERSE.  |
| 12.21 | KZPRERC2851077 - MSELENI TO NJINJI FROM MSELENI HOSPITAL RANK D1885 INTO RIGHT TURN R22 ROAD PROCEED STRAIGHT DROP/PICK ALONG TURN LEFT L3019 STRAIGHT ALONG DROP/PICK TO NJINJI AND RETURN ON THE SAME ROUTE INREVERSE WITH PASSENGERS.  |
| 12.22 | KZPRERC2851126 - MBAZWANA TO MANZIBOMVU FROM APPROVED TAXI RANK MBAZWANA INTO LEFT P748 THEN RIGHT TURN R22 ROAD THROUGH CIRCLE PROCEED STRAIGHT ALONG R22 ROAD DROP/PICK TURN LEFT L2887 DROP/PICK ALONG PASS NGWENYENI SCHOOL, MNTANENKOSI SCHOOL PROCEED DROP/PICK THEN TURN LEFT T JUNCTION TO MANZIMBOVU STORE CIRCLE AND RETURN ON THE SAME ROUTE IN REVERSE WITH PASSENGERS. |
|       | MANZIBOMVU TO MBAZWANA (ALTERNATIVE ROUTE) FROM MANZIMBOVU STORE CIRCLE PROCEED STRAIGHT WITH PASSENGERS PICK/DROP ALONG TURN RIGHT R22 ROAD PICK/DROP PROCEED STRAIGHT TO MBAZWANA TAXI RANK DROP AND PICK PASSENGERS AND RETURN ON THE SAME ROUTE IN REVERSE WITH PASSENGERS.   |
| 12.23 | KZPRERC2851224 - MBAZWANA TO MADONELA FROM APPROVED TAXI RANK MBAZWANA INTO LEFT P748 THEN RIGHT TURN R22 TURN LEFT MBUZINI ROAD D2054 PROCEED TO MANABA AND TURN LEFT AND PROCEED TO D1835 AND RETURN WITH SAME ROUTE.   |
| 12.24 | KZPRERC2851273 - MSELENI TO MADONELA<br>FROM MSELENI TURN LEFT MBUZINI ROAD D2054 PROCEED TO MANABA STORE TURN LEFT STRAIGHT TO D1835 PROCEED TO 34 TO MADONELA<br>CLINIC AND RETURN.   |
| 12.25 | KZPRERC2851322 - NTSHONGWE TO MADONELA FROM NTSHONGWE STORE D1882 GO STRAIGHT TO ESBHOWENI CHURCH AND TO MANABA STORE TURN LEFT TO D1835 STRAIGHT AND PROCEED MANYAMPISI STRAIGHT TO MADONELA CLINIC AND WITH THE SAME ROUTE.   |



LGKZNG11-2023-JUN

**REGION: ALL** 

Application Number: APP0157417 1)

3) Applicant: T MBHELE ID NO. 7508110360083

Association: ST WENDOLINS KLAARWATER TAXLOWNERS ASS.

Existing Licence Holder: D MBHELE 5)

ID NO. 6209075885088

Gazette Number: LGKZNG11-2023-JUN 2)

4) Applicant Address: 42 MPUMALANGA ROAD ST WENDOLINS **PINETOWN** 3609

**Existing Licence Holder Address:** 6)

PO BOX 55 ST WENDOLINS **PINETOWN KWAZULU-NATAL** 

3609

7) Type of application: DECEASED TRANSFER

9) Vehicle Type: MINIBUS Region: DURBAN WEST

11)

- 8) Operating Licence Number: LGKZN1503001966
- 10) 1 X 15 (SEATED) + 0 (STANDING)

12.1 2206R62206RK00051171 - ST WENDOLINS TO PINETOWN

> FROM APPROVED TAXI RANK IN ST WENDOLINS TURN RIGHT INTO M1 (RICHMOND ROAD) TURN LEFT INTO ABBOT FRANCIS ROAD, TURN RIGHT INTO HOSPITAL ROAD, LEFT INTO MARIANHILL HOSPITAL TAXI RANK AND BACK INTO HOSPITAL ROAD, TURN LEFT INTO ABBOT FRANCIS ROAD, TURN LEFT INTO MABOT THE TOTAL ROAD, TURN LEFT INTO ABBOT FRANCIS ROAD, TURN LEFT INTO M1 (RICHMOND ROAD) TURN LEFT INTO WESTMEAD ROAD, TURN RIGHT INTO CIRCUIT ROAD, TURN RIGHT INTO CLARK ROAD, TURN RIGHT INTO ALEXANDER ROAD, TURN LEFT INTO M1 (RICHMOND ROAD) BECOMING OLD MAIN ROAD, TURN RIGHT INTO ANDERSON ROAD STRAIGHT INTO ANDERSON TAXI RANK AND BACK TO ST WENDOLINS TAXI RANK.

> FROM ST WENDOLINS TAXI RANK ALONG KLAARWATER ROAD TO KLAARWATER, TURN RIGHT INTO INTAKE ROAD, TURN LEFT INTO M1 (RICHMOND ROAD), TURN LEFT INTO ABBOT FRANCIS ROAD, TURN RIGHT INTO HOSPITAL ROAD, LEFT INTO MARIANHILL HOSPITAL TAXI RANK AND BACK INTO HOSPITAL ROAD, TURN LEFT INTO ABBOT FRANCIS ROAD, TURN LEFT INTO M1 (RICHMOND ROAD) TURN LEFT INTO WESTMEAD ROAD, TURN RIGHT INTO CIRCUIT ROAD, TURN RIGHT INTO CLARK ROAD, TURN RIGHT INTO ALEXANDER ROAD, TURN LEFT INTO M1 (RICHMOND ROAD) BECOMING OLD MAIN ROAD, TURN RIGHT INTO ANDERSON ROAD STRAIGHT INTO ANDERSON TAXI RANK AND BACK TO KLAARWATER TAXI RANK AND ST

FROM ST WENDOLINS TAXI RANK INTO KLAARWATER ROAD, RIGHT INTO DERMAT ROAD TO LUGANDA, TURN LEFT INTO INTAKE ROAD, TURN LEFT INTO M1 (RICHMOND ROAD), TURN LEFT INTO ABBOT FRANCIS ROAD, TURN RIGHT INTO HOSPITAL ROAD, LEFT INTO MARIANHILL HOSPITAL TAXI RANK AND BACK INTO HOSPITAL ROAD, TURN LEFT INTO ABBOT FRANCIS ROAD, TURN LEFT INTO M1 (RICHMOND ROAD) TURN LEFT INTO WESTMEAD ROAD, TURN RIGHT INTO CIRCUIT ROAD, TURN RIGHT INTO CLARK ROAD, TURN RIGHT INTO ALEXANDER ROAD, TURN LEFT INTO M1 (RICHMOND ROAD) BECOMING OLD MAIN ROAD, TURN RIGHT INTO ANDERSON ROAD STRAIGHT INTO ANDERSON TAXI RANK AND BACK INTO LUGAND TAXI RANK KLAARWATER TAXI RANK AND ST WENDOLINS TAXI RANK.

FROM ST WENDOLINS TAXI RANK TO WELDEDATCH WEST INTO DERMAT ROAD TURN RIGHT TO THORNTREE AVENUE JOINING SAVANNA DRIVE, TURN LEFT INTO M1 (RICHMOND ROAD) TURN LEFT INTO ABBOT FRANCIS ROAD, TURN RIGHT INTO HOSPITAL ROAD, LEFT INTO MARIANHILL HOSPITAL TAXI RANK AND BACK INTO HOSPITAL ROAD, TURN LEFT INTO ABBOT FRANCIS ROAD, TURN LEFT INTO M1 (RICHMOND ROAD) TURN LEFT INTO WESTMEAD ROAD, TURN RIGHT INTO CIRCUIT ROAD, TURN RIGHT INTO CLARK ROAD, TURN RIGHT INTO ALEXANDER ROAD, TURN LEFT INTO M1 (RICHMOND ROAD) BECOMING OLD MAIN ROAD.

12.2 2206R621004R00048151 - ST WENDOLINS - DURBAN VIA JACOBS

> FROM ST WENDOLINS TAXI RANK TO WELBEDATCH WEST INTO DERMAR ROAD TURN RIGHT INTO THORNTREE AVENUE JOINING SAVANNA DRIVE. TURN RIGHT INTO M1 (HIGGINSON HIGHWAY), TURN LEFT INTO SOUTH COAST ROAD (R102) TURN LEFT INTO BARRIER LANE, TURN LEFT INTO QUALITY STREET, TURN RIGHT INTO M4 PROCEED TO DURBAN, TURN LEFT INTO SMITH STREET, TURN RIGHT INTO WARWICK AVENUE TAXI RANK NO.107 WARWICK AVENUE AND RETURN TO ST WENDOLINS TAXI RANK.

2206R62209WC00048152 - ST WENDOLINS TO ISIPINGO 12.3

FROM ST WENDOLINS TAXI RANK TO WELBEDACTH WEST INTO DERMAT ROAD TURN RIGHT INTO THORNTREE AVENUE JOINING SAVANNA DRIVE, TURN RIGHT INTO M1 (HIGGINSON HIGHWAY), TURN LEFT INTO SOUTH COAST ROAD (R102) TURN LEFT INTO PRINCE MCWAYIZENI DRIVE, LEFT INTO OLD MAIN ROAD (M35), RIGHT ALEXANDER AVENUE INTO TAXI RANK AND BACK TO WELBEDATCH WEST AND ST WENDOLINS TAXI RANK.

12.4 2206R621004R00048150 - ST WENDOLINS TO DURBAN

2.1 FROM APPROVED TAXI RANK IN ST WENDOLINS, TURN RIGHT INTO M1 (RICHMOND ROAD) TURN RIGHT INTO N3 TURN LEFT INTO OLD DUCHT ROAD, TURN RIGHT INTO MARKET ROAD, RIGHT INTO SERVICE ROAD BEHIND ENGLISH MARKET, RIGHT INTO WARWICK AVENUE RANK NO.107 AND

2.2 FROM ST WENDOLINS TAXI RANK ALONG KLAARWATER ROAD TO KLAARWATER, TURN LEFT INTO M1 (RICHMOND ROAD) TURN RIGHT INTO N3 TURN LEFT INTO OLD DUTCH ROAD, JOINING ALICE STREET TURN RIGHT INTO SOLDIERS WAY, RIGHT INTO PINE STREET, TURN RIGHT INTO RUSSEL STREET, TURN LEFT INTO LEOPOLD STREET, LEFT MARKET ROAD, RIGHT SERVICE ROAD TO ENGLISH MARKET, RIGHT INTO WARWICK AVENUE RANK NO.107 AND BACK TO KLAARWATER AND ST WENDOLINS TAXI RANK.

2.3 FROM ST WENDOLINS TAXI RANK ALONG KLAARWATER ROAD, DERMAT ROAD TO LUGANDA, TURN LEFT INTO INTAKE ROAD, TURN LEFT M1 TURN RIGHT INTO N3, TURN LEFT INTO OLD DUTCH ROAD, RIGHT MARKET ROAD, RIGHT SERVICE ROAD BEHIND ENGLISH MARKET, TURN LEFT INTO WARWICK PLACE PROCEED TO TAXI RANK NO.107 AND BACK TO LUGANDA AND ST WENDOLINS TAXI RANK.

2.4 FROM ST WENDOLINS TAXI RANK TO WELBEDATCH WEST INTO DERMAT ROAD TO LUGANDA TURN RIGHT INTO THORNTREE AVENUE JOINING SAVANNA DRIVE, TURN RIGHT INTO M1, TURN LEFT INTO HANS DETTMAN HIGHWAY (M34) INTO LIMPUS ROAD, LEFT INTO (M5) UNDERWOOD ROAD, TURN RIGHT M13, TURN LEFT INTO N3, TURN LEFT INTO OLD DUTCH ROAD, RIGHT MARKET ROAD, RIGHT SERVICE ROAD BEHIND ENGLISH MARKET, RIGHT INTO WARWICK AVENUE TAXI RANK NO.107 AND BACK TO WELBEDATCH WEST AND ST



LGKZNG11-2023-JUN

**REGION: ALL** 

Application Number: APP0157429 1)

3) Applicant: BM NXUMALO

ID NO. 7812255929086 Association: MTWALUME TAXI ASSOCIATION

Existing Licence Holder: MM NXELE 5)

ID NO. 4906125210082

Gazette Number: LGKZNG11-2023-JUN 2)

4) Applicant Address:

> MATHULINI TRIBAL AUTHORITY NYANGWINI AREA **HIBBERDENE** 4220

**Existing Licence Holder Address:** 6)

P.O BOX 606 **HIBBERDENE** 

8) Operating Licence Number: LGKZN1003001657

1 X 15 (SEATED) + 0 (STANDING) 10)

7) Type of application: NORMAL TRANSFER

9) Vehicle Type: MINIBUS Region: UGU-OGWINI 11)

12.1 2206LS22067A10047684 - MTWALUME TO PORT SHEPSTONE

> 1.2 FROM MTWALUME TAXI RANK, ALONG OLD MAIN ROAD PORT SHEPSTONE AND HIBBERDENE TURN LEFT INTO HIBBERDENE SPAR TAXI RANK DROP AND PICK UP THEN TURN LEFT INTO PORT SHEPSTONE OLD MAIN ROAD ALONG RIGHT TURN INTO BAISLY STREET RIGHT TURN INTO CONNOR STREET ALONG LEFT TURN INTO REYNOLD STREET ALONG LEFT TURN INTO NELSON MANDELA AVENUE ALONG RIGHT TURN INTO PORT SHEPSTONE TAXI RANK.

ALONG OLD MAIN ROAD, RIGHT TURN INTO ANGLICAN CHURCH ROAD ALONG LEFT TURN INTO NELSON MANDELA AVENUE ALONG RIGHT TURN INTO PORT SHEPSTONE TAXI RANK OR ALONG MARBURGH ROAD INTO FACTORIES DROP AND PICK BACK INTO PORT SHEPSTONETAXI RANK.

12.2 2206LS22066V10047685 - MTWALUME TO UMZINTO

> FROM MTWALUME ALONG OLD MAIN ROAD UMZINTO RIGHT TURN INTO MTWALUME STATION NO.79,LEFT TURN INTO N2 FREEWAY LEFT TURN INTO IFAFA BEACH NO.84 DROP AND PICK UP BACK TO N2 FREEWAY ALONG LEFT TURN INTO PARK RYNIE UMZINTO 104 ALONG WEST OF PARK RYNIE TO UMZINTO, RIGHT TURN INTO UMZINTO ALONG LEFT TURN INTO UMZINTO TAXI RANK.

-OR-

FROM MTWALUME TAXI RANK LEFT TURN INTO UMZINTO OLD MAIN ROAD ALONG LEFT TURN INTO ESPERANZA MAIN ROAD TO UMZINTO ALONG RIGHT INTO UMZINTO MAIN ROAD ALONG RIGHT TURN INTO UMZINTO TAXI RANK OR RIGHT TURN INTO PARK RYNIE OLD MAIN ROAD ALONG SCOTTBURGH HOSPITAL RIGHT TURN INTO SCOTTBURGH HOSPITAL RIGHT TURN INTO SCOTTBURGH TAXI RANK DROP OFF OR ALONG PENNINGTON DROP OFF RENISHAW STATION BACK TO UMZINTO TAXI RANK.

RETURN JOURNEY

ALONG MAIN ROAD UMZINTO LEFT TURN INTO PARK RYNIE ROAD RIGHT TURN INTO N2 FREEWAY ALONG LEFT TURN INTO IFAFA BEACH 84 DROP BACK INTO N2 FREEWAY LEFT TURN INTO UMZUMBE RIGHT TURN ALONG MTWALUME 79 LEFT TURN INTO PORT SHEPSTONE OLD MAIN ROAD ALONG RIGHT TURN INTO MTWALUME TAXI RANK

RETURN FROM UMZINTO TAXI RANK ALONG MAIN ROAD RIGHT TURN INTO HIBBERDENE OLD MAIN ROAD ALONG RIGHT TURNS MTWALUME TAXI RANK

12.3 22064C22063V00047687 - MTWALUME TO HIBBERDENE

> ALONG MTWALUME TAXI RANK TO HIBBERDENE LEFT TURN INTO UMZINTO OLD MAIN ROAD, RIGHT TURN INTO MTWALUME STATION 79 RIGHT TURN INTO N2 FREEWAY ALONG LEFT TURN INTO HIBBERDENE SPAR TAXI RANK

22064C22063U00047688 - 1.7 FROM MTWALUME TAXI RANK TO UMZUMBE 12.4

ALONG ISIPOFU ROAD P73 ALONG LEFT TURN INTO PEAKSTONE D895, ALONG LEFT TURN MSWILILI D946, ALONG RETURN FROM KWAHLONGWA STORE PICK AND DROP BACK TO MORRISONS CLINIC TAXI RANK D949 LEFT TURN INTO ETSHENI D950 PICK AND DROP ALONG KWAHLONGWA TRIBAL AUTHORITY TO HIBBERDENE.

-OR-ALONG KWAHLONGWA TRIBAL AUTHORITY ROAD RIGHT TURN INTO PORT SHEPSTONE OLD MAIN ROAD RIGHT TURN INTO BAISLY STREET ALONG LEFT TURN INTO CONNOR STREET ALONG RIGHT TURN TO REYNOLD STREET ALONG LEFT TURN TO PORT SHEPSTONE TAXI RANK.

USE THE SAME ROUTES AS ABOVE. ALL LOCAL ROUTES DROP AND PICK UPS.

22064C21004R10049099 - MTWALUME TO DURBAN METRO 12.5

FROM MTWALUME TAXI RANK, TURTON, ALONG ISIPOFU ROAD UP TO THE N2 ALONG THE N2, INTO M4 (ALBERT LUTHULI FREEWAY), LEFT INTO MOORE ROAD OFF-RAMP, RIGHT INTO WARWICK AVENUE, LEFT INTO ETNA LANE AND PROCEED TO AN APPROVED TAXI RANK AT THE CORNER OF CANONGATE ROAD AND WARWICK AVENUE AND RETURN AS PER 1.1.

FROM AN APPROVED TAXI RANK AT THE CORNER OF WARWICK AVENUE AND CAONGATE ROAD, LEFT INTO WARWICK AVENUE, RIGHT INTO ALICE STREET, RIGHT INTO MARKET ROAD, LEFT INTO MOORE ROAD, INTO M4 (ALBERT LUTHULI FREEWAY) ALONG THE M4, INTO THE M2 AND PROCEED AS DESCRIBED IN 1, TO THE MTWALUME TAXI RANK.



LGKZNG11-2023-JUN

**REGION: ALL** 

### 12.6 22064C2100HE00049100 - MTWALUME TO PORT SHEPSTONE

FROM MTWALUME TAXI RANK, ALONG ISIPOFU ROAD TO OLD MAIN ROAD (PORT SHEPSTONE AND HIBBERDENE) LEFT INTO HIBBERDENE SPAR TAXI RANK (DROP AND PICK UP) LEFT INTO PORT SHEPSTONE OLD MAIN ROAD, TURN RIGHT INTO BAISLY STREET, RIGHT INTO CONNOR STREET, LEFT INTO REYNOLD STREET, LEFT INTO NELSON MANDELA AVENUE, RIGHT INTO PORT SHEPSTONE TAXI RANK.

ON ALONG MAIN ROAD, RIGHT INTO ANGLICAN CHURCH ROAD, LEFT INTO NELSON MANDELA AVENUE, RIGHT INTO PORT SHEPSTONE TAXI RANK. OR

ALONG MARBURGH ROAD INTO INDUSTRIAL AREA, DROP AND PICK AND RETURN INTO PORT SHEPSTONE TAXI RANK ALONG THE SAME ROUTE.

ALONG NELSON MANDELA AVENUE RIGHT INTO REYNOLD STREET, LEFT INTO ACKEN STREET LEFT INTO DURBAN OLD MAIN ROAD TO HIBBERDENE AND INTO ISIPOFU OLD MAIN ROAD TO UMZUMBE MAGESTERIAL DISTRICT COURT AT TURTON INTO MTWALUME TAXI RANK.

LEFT INTO ISIPOFU ROAD TO MABHELENI SHAYA MOYA TAXI BANK, DROP AND PICK UP, AND RETURN TO MTWALUME TAXI BANK.

FROM MTWALUME TAXI RANK ALONG KWAHLONGWA TRIBAL AUTHORITY ROAD, RIGHT INTO PORT SHEPSTONE OLD MAIN ROAD, RIGHT INTO BAISLY STREET, LEFT INTO CONNOR STREET ALONG RIGHT INTO REYNOLD STREET INTO PORT SHEPSTONE TAXI RANK AND RETURN ALONG SAME ROUTE INTO REVERSE.

### 12.7 22064C22066V10049101 - MTWALUME TO UMZINTO

FROM MTWALUME TAXI RANK ALONG ISIPOFU OLD MAIN ROAD TO UMZINTO, RIGHT INTO MTWALUME STATION, NO 79, LEFT INTO N2 FREEWAY, LEFT INTO IFAFA BEACH, NO R84 (DROP AND PICK UP) AND RETURN TO N2 FREEWAY, ALONG N2, LEFT INTO PARK RYNIE AND PROCEED TO UMZINTO ALONG R104 WEST, RIGHT INTO UMZINTO AND PROCEED TO UMZINTO TAXI RANK.

OR
FROM MTWALUME TAXI RANK LEFT INTO AND ALONG UMZINTO OLD MAIN ROAD, LEFT INTO ESPERANZA MAIN ROAD TO UMZINTO, RIGHT INTO UMZINTO MAIN ROAD AND PROCEED RIGHT INTO UMZINTO TAXI RANK.

OR RIGHT INTO PARK RYNIE OLD MAIN ROAD AND PROCEED TO SCOTTBURGH HOSPITAL, RIGHT TURN INTO SCOTTBURGH TAXI RANK, DROP OFF, AND PROCEED ALONG THE SAME ROUTE TO UMZINTO.

### RETURN JOURNEY:

ALONG MAIN ROAD, R104 FROM UMZINTO, LEFT INTO PARK RYNIE ROAD RIGHT INTO N2 FREEWAY, LEFT INTO IFAFA BEACH, R84 DROP AND RETURN INTO N2 FREEWAY, LEFT INTO UMZUMBE RIGHT TURN ALONG MTWALUME WEST SIDE OF MTWALUME R79 LEFT INTO PORT SHESPTONE OLD MAIN ROAD ALONG ISIPOFU ROAD, RIGHT INTO MTWALUME TAXI RANK.



LGKZNG11-2023-JUN

| 1)    | Application Number: APP0157443  | 2)                  | Gazette Number: LGKZNG11-2023-JUN   |
|-------|---|---------------------|---|
| '     | Applicant: ML MAGUBANE ID NO. 7412275377083 Association: MANDINI-SUNDUMBILI AND TUGELA TAXI O.A   | 4)                  | Applicant Address:<br>P.O.BOX 4304<br>SUNDUMBILI  |
|       | Existing Licence Holder: NOT APPLICABLE ID NO. NOT APPLICABLE   | 6)                  | 4491 Existing Licence Holder Address: NOT APPLICABLE  |
| 1 '   | Type of application: NEW OPERATING LICENCE  | 8)                  | Operating Licence Number: NOTAVAILABLE  |
| '     | Vehicle Type: MINIBUS   | 10)                 | 1 X 15 (SEATED) + 0 (STANDING)  |
| ··/   | Region: ILEMBE  |                     |   |
| 12.1  | 196RCN8500T508 - MANDINI TO OTHINI<br>FROM MANDENI TAXI RANK TURNS LEFT TO P 459, RIGHT TO UNNAMED ROA<br>LEFT TO P459 AND THEN TURN RIGHT AND IMMEDIATE LEFT TO MANDENI TA<br>NOTE: TO ALL ROADS THAT HAVE BEEN MENTIONED ABOVE ARE LOCAL OP<br>UNTIL REACHING MANDENI TAXI RANK.  | AXÎ RANI            | K.  |
| 12.2  | 196RCN8500T516 - MANDINI TO VUTHA FROM MANDENI TAXI RANK LEFT TO P 459, LEFT TO UNNAMED ROAD AND R CLINIC . PASS NYONI UNTIL REACHING VUTHA AND RETURN BACK WITH P45: NOTE: TO ALL ROADS THAT HAVE BEEN MENTIONED ABOVE ARE LOCAL OP UNTIL REACHING MANDENI TAXI RANK.  | 9 TO MA             | NDENI TAXI RANK.  |
| 12.3  | 196RCN8500T532 - MANDENI TO KWATASI<br>FROM MANDENI TAXI RANK RIGHT TO P459, AND RIGHT TO ROAD 258, RIGH<br>UNNAMED ROAD LEFT TO P458 LEFT TO P569 AND RETURN TO MANDENI TA<br>NOTE: TO ALL ROADS THATHAVE BEEN MENTIONED ABOVE ARE LOCAL OPE<br>REACHING MANDENITAXI RANK.   | XI RANK             | ON THE SAME ROUTE.  |
| 12.4  | 196RCN8500T540 - MANDINI TO PMB/MSUNDUZI<br>FROM MANDENI TAXI RANK LEFT TO P459, LEFT TO BROXWN STREET, RIGH<br>RIVER AND RETURN TO UNNAMED STREET, TO YELLOW STREET RIGHT TO<br>NOTE: TO ALL ROADS THAT HAVE BEEN MENTIONED ABOVE ARE LOCAL OP<br>UNTIT REACHING MANDENI TAXI RANK.  | GREEN S             | STREET, RIGHT TO P459 INTO MANDENI TAXI RANK.   |
| 12.5  | 196RCN8500T548 - MANDINI TO MASOMONCO<br>FROM MANDENI TAXI RANK LEFT TO P459, LEFT TO MASOMONCO ROAD, PA<br>RANK.<br>NOTE: TO ALL ROADS THAT HAVE BEEN MENTIONED ABOVE ARE LOCAL OP<br>UNTIL REACHING MANDENI TAXI RANK.  |                     |   |
| 12.6  | 196RCN8500T564 - MANDINI TO WHITE CITY FROM MANDENI TAXI RANK LEFT TO P459 LEFT TO LNKONJANE ROAD, RIGH ROAD, RIGHT TO MALANDELA ROAD INTO P459 AND TURN RIGHT TO MANDE NOTE: TO ALL ROADS THAT HAVE BEEN MENTIONED ABOVE ARE LOCAL OP UNTIL REACHING MANDENITAXI RANK.   | NI TAXI             | RANK.   |
| 12.7  | 196RCN8500T572 - MANDINI TO CHAPPIES FROM MANDENI TAXI RANK LEFT TO P459, LEFT TO NKONJANE ROAD, RIGHT ROAD LEFT TO ROAD R116, LEFT TO, GCUMASHE ROAD, RIGHT TO INTSHE LEFT TO ROAD 92, RIGHT TO EKUTHULENI ROAD. LEFT TO MASAKHANE ROA NOTE: TO ALL ROADS THAT HAVEBEEN MENTIONED ABOVE ARE LOCAL OPE REACHING MANDENITAXI RANK.       | road, r<br>ad, into | IGHT TO MABHENGWANE ROAD, LEFT TO MASAKHANE ROAD,<br>P459 AND RIGHT TO MANDENI TAXI RANK                    |
| 12.8  | 196RCN8500T596 - MANDINI TO IRELAND STREET FROM MANDENI TAXI RANK LEFT TO P459 LEFT TO NKONJANE STREET, RIG SALVESH ROAD, LEFT TO UMVEMVE, RIGHT TO IMBILA ROAD, LEFT TO ROAD 61, LEFT TO PHUMULA ROAD AND RETURN ON THE SAME ROUTE TO NOTE: TO ALL ROADS THAT HAVE BEEN MENTIONED ABOVE ARE LOCAL OP UNTIL REACHING MANDENI TAXI RANK. | KHULA I<br>MANDEN   | ROAD, RIGHT TO ROAD 67, RIGHT TO NDUMO ROAD, LEFT TO<br>II TAXI RANK.                                       |
| 12.9  | 21004R2206LS00053101 - CHARTER SERVICE<br>FROM MANDINI TAXI RANK TO POINT WITHIN PROVINCE OF KZN ONLY. NO P   | ICKING              | UP OR SETTING DOWN OF PASSENGERS EN ROUTE.  |
| 12.10 | 2206WA1205GJ10047523 - MANDINI TO STANGER   |                     |   |
|       | FROM MANDINI TAXI RANK MAKE USE OF OUTWARD ROUTES AS DETAILED BLYTHEDALE BEACH IN STANGER TURN RIGHT INTO LINK STREET AND RIGRANK. RETURN USING THE SAME ROUTE  |                     |   |
| 12.11 | 2206WA2100DX10047487 - MANDINI TAXI RANK TO MELMOTH TAXI RANK<br>FROM MANDINI TAXI RANK USE THE OUTWARD ROUTES AS STATED IN ROU<br>STREET TURN RIGHT INTO VICTORIA STREET AND THEN TURN LEFT INTO M   |                     |   |
|       | FROM MELMOTH TAXI RANK TURN RIGHT INTO VICTORIA STREET AND LEFT BACKWARDS TO THE STARTING POINT USING THE SAME FORWARD ROUTE  |                     | ET RETIEF STREET BECOMING R66 PROCEED ALONG   |
| 12.12 | 2206WA2202H110047518 - MANDINI TO EMPANGENI   |                     |   |
|       | FROM MANDINI TAXI RANK EITHER DRIVE ALONG ROAD NO.P459 THEN JOIN NO.P459 BECOMING WHITE STREET AT ISITHEBE AND PROCEED ALONG AS BECOMES GRANTHAM HIGHWAY THEN TURN RIGHT TOWARDS FOURTH AVI INTO A DRIVE-WAY WHICH LEADS TO EMPANGENI TAXI RANK A AND FINALL  | DETAILE<br>ENUE CI  | ED ABOVE IN ROUTE 2 TOWARDS R102,AT EMPANGENI R102<br>RCLE THEN LEFT AND DRIVE ALONG TANNER ROAD THEN RIGHT |
|       | REVERSE ROUTE.  |                     |   |
|       | FROM EMPANGENI TAXI RANK JOIN TANNER ROAD THEN TURN LEFT AND D<br>THE SAME FORWARD ROUTE TO DRIVE BACK TO THE STARTING POINT.   | RIVE INT            | TO FOURTH AVENUE CIRCLE AND PROCEED ALONG R102, USE   |



LGKZNG11-2023-JUN

**REGION: ALL** 

12.13

2206WA2206LS10047529 - MANDINI TAXI RANK TO DURBAN TAXI RANK
FROM MANDINI TAXI RANK PROCEED ALONG AN OUTWARD ROAD FROM THE RANK THEN TURN RIGHT INTO ROAD NO.P459, DRIVE ALONG THEN
TURN LEFT INTO ROAD NO.258 THEN PROCEED ONTO AN ON RAMP TO R102, TURN LEFT SOUTHWARDS ALONG R102.AT STANGER TURN LEFT INTO
BLYTHEDALE BEACH DRIVE ALONG R74 AND THEN JOIN INTO NZ FREEWAY. PROCEED ALONG NZ FREEWAY AND TURN LEFT AT UNHLANGA INTO M41
LEFT INTO M4, THEN PROCEED TOWARDS THE CITY CENTRE ALONG M4 AND TURN RIGHT INTO M17W ARGYLE ROAD THEN LEFT INTO R102 UMGENI
ROAD. PROCEED ALONG AND TURN RIGHT INTO LEOPOLD STREET THEN LEFT MARKET ROAD AND THEN JOIN WILLIAMS ROAD. TURN RIGHT INTO SMITH STREET THEN RIGHT INTO WARWICK AVENUE. RIGHT INTO ALICE STREET AND THEN LEFT INTO ALBERT STREET AND PARK ON THE RIGHT INTO THE TEACHER'S CENTRE TAXI RANK.

### ALTERNATIVE BOUTE

ALTERNATIVE HOUTE
FROM MANDINI TAXI RANK PROCEED AS STATED ABOVE IN ROUTE 1.ALONG ROAD NO.258 TURN RIGHT INTO N2 FREEWAY DRIVE ALONG AND AT E.B.
CLOETE JUNCTION TURN LEFT INTO N3 TOWARDS EAST THEN JOIN OLD DUTCH ROAD BECOMING ALICE STREET THEN RIGHT INTO MARKET ROAD
PROCEED ALONG AND DROP OFF PASSENGERS AT BEREA STATION THEN PROCEED ALONG WILLIAMS ROAD AND TURN RIGHT INTO SMIT STREET AND PROCEED AS STATED ABOVE TO THE FINAL DESTINATION.

### RETURN ROUTE

FROM TEACHER'S CENTRE TAXI RANK EITHER RIGHT INTO UMGENI ROAD TURN RIGHT INTO LEOPOLD STREET AND JOIN CANONGATE ROAD THEN PROCEED STRAIGHT INTO N3 FREEWAY AND DRIVE BACKWARDS USING THE SAME FORWARD ROUTE AS STATED ABOVE OR DRIVE ALONG UMGENI ROAD THEN PROCEED AS STATED IN THE FORWARD ROUTE ABOVE.

### 2206WA2206W900047516 - MANDINI TAXI RANK TO MTUBATUBA TAXI RANK 12.14

FROM MANDINI TAXI RANK USE THE OUTWARD ROUTES MENTIONED IN ROUTE 2 ABOVE THEN ALONG ROAD NO. 258 TURN LEFT AND PROCEED ALONG N2 FREE WAY. DRIVE ALONG N2 AND AFTER PASSING KWAMSANE TOWNSHIP TURN RIGHT INTO ROAD NO.P237/ R618 PROCEED ALONG THEN TURN LEFT INTO RIVERVIEW ROAD AND THEN RIGHT INTO INYATHI ROAD RIGHT AGAIN INTO INKOSI MTUBATUBA ROAD THEN PROCEED STRAIGHT TO THE TAXI RANK

### RETURN ROUTE

FROM MTUBATUBA TAXI RANK DRIVE ALONG INKOSI MTUBATUBA ROAD THE TURN LEFT INTO INYATHI ROAD AND THEN DRIVE BACKWARDS USING THE SAME FORWARD ROUTE

### 2206WA2206W900047517 - MANDINI TAXI RANK TO NONGOMA 12.15

FROM MANDINI TAXI RANK USE THE OUTWARDS ROUTES AS STATED IN ROUTE 2 ABOVE THEN ALONG R66 BECOMING KING DINIZULU HIGHWAY IN ULUNDI WHICH CHANGES BACK TO R66 AFTER PASSING ULUNDI, THEN IN NONGOMA STILL ALONG THE SAME ROUTE TURN LEFT INTO NONGOMA TAXI RANK.

REVERSE ROUTE.

FROM NONGOMA TAXI RANK TURN RIGHT INTO R66 THEN PROCEED STRAIGHT TO THE STARTING POINT USING THE SAME FORWARD ROUTE.

### 12.16 2206WA22071T10047514 - MANDINI TO ESHOWE

FROM MANDINI TAXI RANK TURN LEFT INTO ROAD NO.P459 BECOMING WHITE STREET AT ISITHEBE WHICH ALSO CHANGES INTO ROAD NO. P265, PROCEED ALONG AND TURN LEFT AND JOIN R102.TURN LEFT AND PROCEED ALONG R66, TURN LEFT INTO ROAD NO. P323 BECOMING JOHN ROSS HIGHWAY THEN RIGHT INTO OSBORNE ROAD AND INTO A ROAD WHICH LEADS TO ESHOWE TAXI RANK.

FROM MANDINI TAXI RANK TURN RIGHT INTO ROAD NO.459 TURN LEFT INTO ROAD NO. 258 PROCEED STRAIGHT AND TURN LEFT INTO R102 THEN DRIVE ALONG AS STATED ABOVE TO THE FINAL DESTINATION.

DRIVE ALONG ROAD NO.258 AND TURN LEFT INTO N2 FREE WAY THEN LEFT INTO R66 ESHOWE DIRECTION AND PROCEED ALONG R66 THEN LEFT TURN INTO KANGELA ROAD AND LEFT TURN IN TO MANGOSUTHU BUTHELEZI DRIVE AND LEFT INTO OSBORNE ROAD THEN RIGHT INTO A ROAD WHICH LEADS TO ESHOWE TAXI RANK.

FROM ESHOWE TAXI RANK TURN LEFT INTO MAIN ROAD THEN RIGHT INTO JOHN ROSS HIGHWAY BECOMING ROAD NO.P323 AND THEN DRIVE BACKWARDS USING THE SAME FORWARD ROUTE OR FROM JOHN ROSS HIGHWAY PROCEED INTO OSBORNE ROAD, THEN RIGHT INTO MANGOSUTHU BUTHELEZI DRIVE AND RIGHT INTO KANGELA ROAD THEN RIGHT INTO R66 AND DRIVE BACKWARDS USING THE SAME FORWARD

2206WA22074410047527 - MANDINI TAXI RANK TO MKUZE TAXI RANK FROM MANDINI TAXI RANK MAKE USE OF OUTWARDS ROUTES AS DETAILED IN ROUTES 8 & 9 ABOVE, THEN ALONG R102 PROCEED ALONG AS STATED IN ROUTE 14 ABOVE AND ARRIVE AT MKUZE TAXI RANK.

### 12.18

2206WA22076I10047489 - MANDINI TAXI RANK TO ULUNDI TAXI RANK FROM MANDINI TAXI RANK USE THE OUTWARD ROUTES AS STATED IN ROUTE 2 ABOVE THEN ALONG R66/ R34 BECOMING R66 WHICH CHANGES INTO KING DINIZULU HIGHWAY IN ULUNDI TURN RIGHT INTO PRINCESS MAGOGO STREET THEN LEFT INTO ULUNDI TAXI RANK

### REVERSE ROUTE

FROM ULUNDI TAXI RANK TURN RIGHT INTO PRINCESS MAGOGO STREET THEN LEFT INTO KING DINIZULU HIGHWAY BECOMING R66 THEN DRIVE BACKWARDS ALONG THE SAME FORWARD ROUTE.

### 12.19 2206WA2207XJ10047520 - MANDINI TAXI RANK TO EMPANGENI TAXI RANK

FROM MANDINI TAXI RANK TO EMPANGENI TAXI RANK, TURN RIGHT FROM MANDINI ROBOT, TURN LEFT INTO R102 (N2), TURN RIGHT USING TANNER ROAD TO EMPANGENI TAXI RANK DROP OFF AND PICK UP AT THE RANK, BACK TO MANDINI USING THE SAME ROUTE

### 2206WA2209QT00047515 - UNIVERSITY PARK TO REKENS/ISITHEBE, SUNDUMBILI TO ISITHEBE INDUSTRIAL AREA FROM MANDINI TAXI RANK DRIVE ALONG AS DETAILED IN ROUTE 2 ABOVE THEN AT ISITHEBE TURN LEFT INTO BLUE STREET THEN GO ALONG 12.20

GREEN STREET THEN DRIVE ALONG ALL THE MAIN STREETS SUCH AS YELLOW STREET, BROWN STREET, ORANGE STREET AND RED STREET,

THE DOMESTIC PROPERTY OF THE STATE OF THE ST SAME FORWARD ROUTE

### 12.21 KZNNRCBC601NS110596 - MANDENI TO REDHILL

FROM MANDENI TAXI RANK LEFT TO P459, RIGHT TO NKONJANE ROAD, RIGHT TO MAFUNDA ROAD, LEFT TO BAMBANANI ROAD, LEFT TO INSIMBA ROAD, LEFT TO IMVUBU ROAD, RIGHT TO ROAD 55, LEFT TO NEMBE ROAD, INTO P459, RIGHT TO MANDENI TAXI RANK. NOTE: TO ALL ROADS THAT HAVE BEEN MENTIONED ABOVE ARE LOCAL OPERATION, THERE IS PICKING AND SETTING DOWN OF PASSENGERS JNTIL REACHING MANDENI TAXI RANK



LGKZNG11-2023-JUN

**REGION: ALL** 

12.22 SUNDUMBILI TO ISITHEBE INDUSTRIAL AREA - NULL, EXISTING AUTHORITY IN THE CURRENT ROUTE NETWORK ROUTE 10 UNIVERSITY PARK TO REKENS/ ISITHEBE, SUNDUMBILI TO ISITHEBE INDUSTRIAL AREA, FROM MANDINI TAXI RANK DRIVE ALONG AS DETAILED IN ROUTE 2 ABOVE THEN AT ISITHEBE TURN LEFT INTO BLUE STREET THEN GO ALONG GREEN STREET THEN DRIVE ALONG ALL THE MAIN STREETS SUCH AS YELLOW STREET, BROWN STREET, ORANGE STREET AND RED STREET. REVERSE ROUTE, FROM AGREED UPON PICK-UP POINTS IN ISITHEBE INDUSTRIAL AREA DRIVE ALONG ALL MAIN STREETS BACK TO THE STARTING POINT USING THE SAME FORWARD ROUTE.



LGKZNG11-2023-JUN

|       | SAKIN   | Province of KwaZulu-N  | vatai  |                     | REGION. ALL   |
|-------|---|--|--|---------------------|---|
| 1)    | Application Num   | nber: APP0157450   |  | 2)                  | Gazette Number: LGKZNG11-2023-JUN   |
| 3)    | Applicant: LV M. ID NO. 88010708<br>Association: KR   |  | ı  | 4)                  | Applicant Address:  1 MXHOSA AREA MAPHUMULO 4470  |
| 5)    | Existing Licence<br>ID NO. NOT APP  | e Holder: NOT APPLICABLE<br>PLICABLE   |  | 6)                  | Existing Licence Holder Address:<br>NOT APPLICABLE  |
| 7)    | Type of applicat  | ion: NEW OPERATING LICEN   | ICE  | 8)                  | Operating Licence Number: NOTAVAILABLE  |
| 9)    | Vehicle Type: M   | INIBUS   |  | 10)                 | 1 X 15 (SEATED) + 0 (STANDING)  |
| 11)   | Region: UMGUN   | IGUNDLOVU  |  |                     |   |
| 12.1  | 2202C722068T10  | 054174 - KRANSKOP TO PIETERI   | MARITZBURG AND RETURN                              |                     |   |
|       | R33 TO LEFT MIS   | SPAH R33 DELIVER PASSENGER   | S TO PIETERMARITZBURG                              | ON R33 I            | FROM MAIN ROAD TURN RIGHT R74 AND THEN TURN LEFT AHERN:<br>ROAD, PICK AND DROP NEW HANOVER, MPOLWENI UNTIL<br>'O MASUKWANA TAXI ASSOCIATION AND RETURN.   |
| 12.2  | 2207KA1205GJ10  | 0054181 - KRANSKOP TO JOHANN   | NESBURG AND RETURN.                                |                     |   |
|       | WEENEN, JOIN F  |  | ND M1 IN JOHANNESBURG                              |                     | D STRAIGHT TO R74 TURN RIGHT AT R74 PASS GREYTOWN TO<br>11 JOIN JOE SLOVO STREET TO ANDERSON STREET AND THEN TO   |
| 12.3  | 2207KA22027Q10  | 0054167 - KRANSKOP TO STANGI   | ER AND RETURN.                                     |                     |   |
|       | STANGER AT ST   | DP TAXI RANK TO ALWYN STREE<br>ANGER R74 TURN RIGHT KINGSI<br>IXI RANK AND RETURN. | T AND TURN TO MAIN ROAL<br>HAKA ROAD AND LEFT LINK | D, FROM<br>K ROAD F | MAIN ROAD TURN LEFT R74 PASS MAPHUMALO STRAIGHT TO FROM LINK ROAD TURN RIGHT TO BALCOMB STREET AND RIGHT  |
| 12.4  | 2207KA2202C700054172 - KRANSKOP TO GREYTOWN. FROM KRANSKOP TAXI RANK TURN RIGHT ALWYN STREET, FROM ALWYN STREET TURN RIGHT MAIN ROAD AND TURN RIGHT R74 STRAIGHT TO GREYTOWN FROM DURBAN STREET TURN LEFT MAIKLAND STREET AND TURN RIGHT SARGEANT STREET TO GREYTOWN TAXI RANK AND RETURN.  |  |  |                     |   |
| 12.5  | 2207KA2206LS10054162 - KRANSKOP TO DURBAN AND RETURN:   |  |  |                     |   |
|       | FROM KRANSKOP TAXI RANK TURN RIGHT TO ALWYN STREET, FROM ALWYN TURN RIGHT TO MAIN ROAD, AND THEN TURN LEFT TO R74 DOWN TO STANGER. FROM STANGER JOIN N2 STRAIGHT TO DURBAN FROM N2 TURN LEFT TO M41 AND TURN LEFT TO M4, JOIN M17 FROM M4 TO UMNGENI ROAD AND TURN RIGHT TO LEOPOLD ROAD FROM THERE TO M13 BEREA, TURN RIGHT TO WARWICK AVENUE ROM M13 BEREA AND THEN JOIN M4 NORTH COAST ALICE STREET TO YMCA RANK IN DURBAN AND RETURN. |  |  |                     |   |
| 12.6  | 2207KA2206WA1   | 0054166 - FROM KRANSKOP TO I   | MANDINI AND RETURN                                 |                     |   |
|       | FROM KRANSKOP TAXI RANK TO ALWYN STREET FROM ALWYN STREET TURN RIGHT TO MAIN TURN ELFT KWAJIM R74 TIO P110 AND TURN LEFT R102, FROM R102 TOP P415 AND TURN RIGHT TO P459 AND LEFT MANDINI TAXI RANK AND RETURN.   |  |  |                     |   |
| 12.7  | 2207KA2207KA00  | 0054169 - KRANSKOP TO MAPHU  | MALO AND RETURN.                                   |                     |   |
|       | FROM KRANSKOP TAXI RANK JOIN ALWYN STREET AND RIGHT MAIN ROAD, FROM MAIN ROAD TURN LEFT R74 PASS KWAMXHOSA RANK PICK AND DROP RIGHT TO KWAMAPHUMALO. FROM R74 TURN RIGHT D893 TO MAPHUMALO TAXI RANK AND RETURN.  |  |  |                     |   |
| 12.8  | 2207KA2207KA00  | 0054178 - KRANSKOP TO NTUNJA   | AMBALI AND RETURN.                                 |                     |   |
|       | FROM KRANSKO<br>AND DROP AND  |  | YN STREET TO MAIN ROAD,                            | TURN L              | EFT TO MAIN ROAD STRAIGHT TO D1338 NTUNJAMBILI RANK PICK  |
| 12.9  | 2207KA2207KA00  | 0054180 - KRANSKOP TO NDOND  | ONDWANE AND RETURN                                 |                     |   |
|       |   | DP TAXI RANK TURN RIGHT ALWY<br>E TAXI RANK USING D881 AND RE                      |  | MAIN RO             | AD , TAKE LEFT FROM ALWYN AND PASS NTUNJAMBILI TO   |
| 12.10 | 2207KA2207XJ10  | 0054164 - KRANSKOP TO EMPANO   | GENI AND RETURN                                    |                     |   |
|       | P110, TURN LEF<br>RAIL TAXI RANK  | T TO R102, FROM P110 STRAIGH<br>OFF LOAD AND CONTINUE TO E                         | T TO GINGINDLOVU AND LE<br>MPANGENI TOP RANK, FRO  | EFT R66<br>OM EMPA  | THEN TURN LEFT TO P74, FROM P74 TURN LEFT AT KWAJIM TO<br>TO RIGHT R102 AGAIN STRAIGHT TO EMPANGENI, AT EMPANGENI<br>AMGENI RAIL TAXI RANK TURN RIGHT TO TANNER ROAD TO MAIN<br>RIGHT TO EMPANGENI TOP RANK AND RETURN. |



LGKZNG11-2023-JUN

|       | Annilla-Man Niverban ADD0457454  |                   | 0  |  |  |
|-------|--|-------------------|--|--|--|
| 1)    | Application Number: APP0157451   | 2)                | Gazette Number: LGKZNG11-2023-JUN  |  |  |
| 3)    | Applicant: B DLOMO<br>ID NO. 5804135818086   | 4)                | Applicant Address: MAKHABELENI AREA ESBUYANE   |  |  |
|       | Association: KRANSKOP TAXI ASSOCIATION   |                   | WARD 6 MAKHABELENI   |  |  |
|       |  |                   | GREYTOWN   |  |  |
|       |  |                   | 3250   |  |  |
| 5)    | Existing Licence Holder: NOT APPLICABLE  ID NO. NOT APPLICABLE   | 6)                | Existing Licence Holder Address: NOT APPLICABLE  |  |  |
|       | ID NO. NOT ALL EIGABLE   |                   | NOT ALL EIGABLE  |  |  |
|       |  |                   |  |  |  |
| 7)    | Type of application: NEW OPERATING LICENCE   | 8)                | Operating Licence Number: NOTAVAILABLE   |  |  |
| 9)    | Vehicle Type: MINIBUS  | 10)               | 1 X 15 (SEATED) + 0 (STANDING)   |  |  |
| 11)   | Region: UMGUNGUNDLOVU  |                   |  |  |  |
| 12.1  | 2202C722068T10054174 - KRANSKOP TO PIETERMARITZBURG AND RETURN   |                   |  |  |  |
|       | FROM KRANSKOP TAXI RANK TURN RIGHT ALWYN STREET AND JOIN MAIN  |                   |  |  |  |
|       | R33 TO LEFT MISPAH R33 DELIVER PASSENGERS TO PIETERMARITZBURG<br>PIETERMARITZBURGIN CHURCH STREET AND DELIVER THE PASSENGERS   |                   |  |  |  |
| 12.2  | 2207KA1205GJ10054181 - KRANSKOP TO JOHANNESBURG AND RETURN.  |                   | - III COLLIN III I I I I I I I I I I I I I I I I   |  |  |
|       | FROM KRANSKOP TAXI RANK JOIN ALWYN STREET AND TURN RIGHT AT MA   | AINI ROA          | D STRAIGHT TO R7/ TURN RIGHT AT R7/ PASS GREVTOWN TO   |  |  |
|       | WEENEN, JOIN R104 TO N11, FROM N11 TO N3 AND M1 IN JOHANNESBURG  |                   |  |  |  |
|       | COMMITION INTO WANDERES TAXI AND RETURN.   |                   |  |  |  |
| 12.3  | 2207KA22027Q10054167 - KRANSKOP TO STANGER AND RETURN.   |                   |  |  |  |
|       | FROM KRANSKOP TAXI RANK TO ALWYN STREET AND TURN TO MAIN ROAD, FROM MAIN ROAD TURN LEFT R74 PASS MAPHUMALO STRAIGHT TO STANGER AT STANGER R74 TURN RIGHT KINGSHAKA ROAD AND LEFT LINK ROAD FROM LINK ROAD TURN RIGHT TO BALCOMB STREET AND RIGHT |                   |  |  |  |
|       | TO STANGER TAXI RANK AND RETURN.   | ROAD              | FROM LINK ROAD TURN RIGHT TO BALCOMB STREET AND RIGHT  |  |  |
| 12.4  | 2207KA2202C700054172 - KRANSKOP TO GREYTOWN. FROM KRANSKOP TA  |                   |  |  |  |
|       | MAIN ROAD AND TURN RIGHT R74 STRAIGHT TO GREYTOWN FROM DURBA STREET TO GREYTOWN TAXI RANK AND RETURN.  | N STRE            | ET TURN LEFT MAIKLAND STREET AND TURN RIGHT SARGEANT   |  |  |
| 12.5  | 2207KA2206LS10054162 - KRANSKOP TO DURBAN AND RETURN:  |                   |  |  |  |
|       | FROM KRANSKOP TAXI RANK TURN RIGHT TO ALWYN STREET, FROM ALWYN   | YN TURI           | RIGHT TO MAIN ROAD. AND THEN TURN LEFT TO R74 DOWN TO  |  |  |
|       | STANGER. FROM STANGER JOIN N2 STRAIGHT TO DURBAN FROM N2 TURN  | LEFT T            | O M41 AND TURN LEFT TO M4, JOIN M17 FROM M4 TO UMNGENI   |  |  |
|       | ROAD AND TURN RIGHT TO LEOPOLD ROAD FROM THERE TO M13 BEREA, NORTH COAST ALICE STREET TO YMCA RANK IN DURBAN AND RETURN.   | TURN R            | GHT TO WARWICK AVENUE ROM M13 BEREA AND THEN JOIN M4   |  |  |
| 12.6  | 2207KA2206WA10054166 - FROM KRANSKOP TO MANDINI AND RETURN   |                   |  |  |  |
|       | FROM KRANSKOP TAXI RANK TO ALWYN STREET FROM ALWYN STREET TU   | JRN RIG           | HT TO MAIN TURN ELFT KWAJIM R74 TIO P110 AND TURN LEFT   |  |  |
|       | R102, FROM R102 TOP P415 AND TURN RIGHT TO P459 AND LEFT MANDINI   | TAXI RA           | NK AND RETURN.   |  |  |
| 12.7  | 2207KA2207KA00054169 - KRANSKOP TO MAPHUMALO AND RETURN.   |                   |  |  |  |
|       | FROM KRANSKOP TAXI RANK JOIN ALWYN STREET AND RIGHT MAIN ROAD DROP RIGHT TO KWAMAPHUMALO. FROM R74 TURN RIGHT D893 TO MAPHI  |                   |  |  |  |
| 12.8  | 2207KA2207KA00054178 - KRANSKOP TO NTUNJAMBALI AND RETURN.   | DIVIALO           | AXI HAINK AIND RETURIN.  |  |  |
| 1.2.0 |  | TUD.::            |  |  |  |
|       | FROM KRANSKOP TAXI RANK TURN RIGHT ALWYN STREET TO MAIN ROAD, AND DROP AND RETURN.   | TURN L            | EFT TO MAIN HOAD STRAIGHT TO D1338 NTUNJAMBILI RANK PICK   |  |  |
| 12.9  | 2207KA2207KA00054180 - KRANSKOP TO NDONDONDWANE AND RETURN   |                   |  |  |  |
|       | FROM KRANSKOP TAXI RANK TURN RIGHT ALWYN STREET AND THEN TO N<br>NDONDONWANE TAXI RANK USING D881 AND RETURN - PICK AND DROP.  | MAIN RO           | AD , TAKE LEFT FROM ALWYN AND PASS NTUNJAMBILI TO  |  |  |
| 12.10 | 2207KA2207XJ10054164 - KRANSKOP TO EMPANGENI AND RETURN  |                   |  |  |  |
|       | FROM KRANSKOP TAXI RANK TO ALWYN STREET TURN RIGHT TO MAN ROA  | AD AND            | THEN TURN LEFT TO P74, FROM P74 TURN LEFT AT KWAJIM TO   |  |  |
|       | P110, TURN LEFT TO R102, FROM P110 STRAIGHT TO GINGINDLOVU AND LE  | FT R66            | TO RIGHT R102 AGAIN STRAIGHT TO EMPANGENI, AT EMPANGENI  |  |  |
|       | RAIL TAXI RANK OFF LOAD AND CONTINUE TO EMPANGENI TOP RANK, FRO<br>ROAD TO MAXWELL STREET AND THEN TURN LEFT TO BYNNE STREET AND   | OM EMPA<br>O TURN | AMGENI HAIL TAXI HANK TURN RIGHT TO TANNER ROAD TO MAIN<br>RIGHT TO EMPANGENI TOP RANK AND RETURN. |  |  |
|       |  |                   |  |  |  |



LGKZNG11-2023-JUN

**REGION: ALL** 

Application Number: APP0157452 1)

Applicant: MH GUTSHWA 3) ID NO. 6704225333088

Association: HIGHFLATS TAXI ASSOCIATION

Existing Licence Holder: NOT APPLICABLE 5)

**ID NO.** NOT APPLICABLE

Type of application: NEW OPERATING LICENCE 7)

9) Vehicle Type: MINIBUS

Region: HARRY GWALA 11)

Gazette Number: LGKZNG11-2023-JUN 2)

4) Applicant Address: ... O BOX 242 **HIGHFLATS** 

**Existing Licence Holder Address:** 6)

NOT APPLICABLE

8) **Operating Licence Number: NOTAVAILABLE** 

1 X 15 (SEATED) + 0 (STANDING) 10)

12.1

2100HE21004R10048948 - HIGHFLATS TO DURBAN
FROM HIGHFLATS TAXI RANK, TURN LEFT INTO R612 AND PROCEED TO PARK RYNIE, LEFT INTO N2 AND PROCEED TO DURBAN, ENTERING DURBAN
ALONG THE (M4) SOUTHERN FREEWAY, TURN LEFT INTO MOORE ROAD AND PROCEED TO RANK 100A IN SYDNEY ROAD AND RETURN TO HIGHFLATS TAXI RANK AS FOLLOWS:

FROM SYDNEY ROAD TAXI RANK, RIGHT INTO CANBERRA ROAD OR MC DONALD ROAD, RIGHT INTO GALE STREET AND PROCEED AS PER ROUTE 1 IN THE OPPOSITE DIRECTION TO HIGHFLATS TAXI RANK.

INBOUND ROUTE

SAME AS ROUTE 1 UP TO M4 THEN: LEFT INTO SMITH STREET OR LEFT INTO MOORE ROAD, RIGHT INTO WARWICK AVENUE, LEFT INTO ETNA LANE AND PROCEED TO ETNA ROAD TAXI RANK, AND RETURN SUBSTANTIALLY ALONG THE SAME ROUTES TO HIGHFLATS.

12.2 2100HE2100H310048949 - HIGHFLATS TO PIETERMARITZBURG

IZTUMBEZTUMBITUMB9949 - HIGHELATS TO PIETEMMARITZBURG
FROM HIGH FLATS TAXI RANK, RIGHT INTO AND ALONG R612, TURN RIGHT INTO R56 AND PROCEED TO PORT SHEPSTONE ROAD TAXI RANK IN
RICHMOND AND RETURN TO R56 AND PROCEED TO PIETERMARITZBURG, ENTERING PIETERMARITZBURG ALONG RICHMOND ROAD, ALEXANDRA
ROAD, LEFT INTO COMMERCIAL ROAD, RIGHT INTO LONGMARKET STREET, LEFT INTO OLD MARKET TAXI RANK AND RETURN ALONG LONGMARKET
STREET, RIGHT INTO BOSCHOFF STREET, RIGHT INTO LOOP STREET, LEFT INTO COMMERCIAL ROAD AND RETURN TO HIGHFLATS ALONG THE SAME
ROULTE IN THE OPPOSITE DIRECTION ROUTE IN THE OPPOSITE DIRECTION

12.3 2100HE2100HE00048954 - PASSENGERS MAY BE PICKED UP AND / OR SET DOWN ONLY AT DESIGNATED TAXI RANKS OR TAXI STOPS. WHICH

ON INBOUND TRIP TO DURBAN, NO PASSENGERS MAYBE PICKED UP EN ROUTE FROM ENTERING N2. UNTIL REACHING 100A IN SYDNEY ROAD/ETNA

ON THE RETURN TRIP TO HIGHELATS NO PASSENGERS MAY BE SET DOWN UNTIL REACHING R612

ENTRY OR RANKING ON PRIVATE PROPERTY IS NOT PERMITTED WITHOUT THE WRITTEN PERMISSION OF THE LANDLORD, A COPY OF WHICH MUST

BE SUPPLIED TO THE BOARD

WITHOUT HAVING ENTERED INTO AN AGREEMENT WITH OTHER OPERATORS ON A COMMON ROUTE AS CONTEMPLATED BY SECTION 88(2)(B)OF ACT 22 OF 2000, THE PICKING UP OR SETTING DOWN OF PASSENGERS ON SUCH ROUTE IS NOT PERMITTED. A COPY OF SUCH AGREEMENT MUST BE SUPPLIED TO THE BOARD.

RANK PERMITS ISSUED BY THE RESPECTIVE MUNICIPALITIES MUST BE OBTAINED AND PRODUCED IN RESPECT OF ALL LONG DISTANCE DESTINATIONS SUCH AS DURBAN AND PIETERMARITZBURG

AT RANKS, WHETHER ON STREET OR OFF STREET, ONLY TAXI THAT CAN BE ACCOMODATED IN THE DERMACATED AREA MAY OCCUPY THE RANK. EXCESS VEHICLES MUST HOLD ELSEWHERE

2100HE22066O10048951 - HIGHFLATS TO UMZINTO 12.4

FROM HIGHFLATS TAXI RANK, TURNS LEFT INTO R612 AND PROCEED TO UMZINTO TAXI RANK AND RETURN ALONG THE SAME ROUTE.

12.5 2100HE22066O10048952 - HIGHELATS TO HLOKOZI

FROM HIGHFLATS TAXI RANK INTO R612, TURN INTO AND ALONG P73 TO HLOKOZI TAXI RANK AND RETURN ALONG THE SAME ROUTE.

12.6 2100HE22066V10048953 - HIGHFLATS TO ST FAITHS

FROM HIGHFLATS TAXI RANK TO ST FAITHS TAXI RANK ALONG P68 AND RETURN.

12.7 2100HE22069U10048950 - HIGHELATS TO IXOPO

FROM HIGHFLATS TAXI RANK INTO ALONG R612 TO IXOPO, LEFT INTO MAIN STREET TO THE IXOPO TAXI RANK IN MAIN STREET AND RETURN TO HIGHFLATS TAXI RANK ALONG THE SAME ROUTE.

12.8 KZPRERC2750333 - HIGHFLATS TO ENDWEBU

> FROM HIGHFLATS TAXI RANK TURN LEFT INTO R612 AND TURN RIGHT INTO P68 TURN LEFT INTO D158 PROCEED ALONG THIS ROAD TO ENDWEBU HOLDING AREA PICKING AND DROPPING PASSENGERS ALONG THE ROUTE AND RETURN TO HIGHFLATS TAXI RANK



HIGHFLATS TAXI RANK ALONG THE SAME ROUTE

KZPRERC2750333 - HIGHFLATS TO ENDWEBU

12.7

## GAZETTE

LGKZNG11-2023-JUN

**REGION: ALL** 

Application Number: APP0157454 Gazette Number: LGKZNG11-2023-JUN 1) 2) 3) Applicant: MH GUTSHWA 4) Applicant Address: ID NO. 6704225333088 SHEYI PRIMARY SCHOOL P O BOX 242 Association: HIGHFLATS TAXI ASSOCIATION **HIGHFLATS** 3306 **Existing Licence Holder:** NOT APPLICABLE **ID NO.** NOT APPLICABLE **Existing Licence Holder Address:** 5) 6) NOT APPLICABLE Type of application: NEW OPERATING LICENCE Operating Licence Number: NOTAVAILABLE 7) 8) Vehicle Type: MINIBUS 1 X 15 (SEATED) + 0 (STANDING) 9) 10) Region: HARRY GWALA 11) 12.1 2100HE21004R10048948 - HIGHFLATS TO DURBAN FROM HIGHFLATS TAXI RANK, TURN LEFT INTO R612 AND PROCEED TO PARK RYNIE, LEFT INTO N2 AND PROCEED TO DURBAN, ENTERING DURBAN ALONG THE (M4) SOUTHERN FREEWAY, TURN LEFT INTO MOORE ROAD AND PROCEED TO RANK 100A IN SYDNEY ROAD AND RETURN TO HIGHFLATS TAXI RANK AS FOLLOWS: FROM SYDNEY ROAD TAXI RANK, RIGHT INTO CANBERRA ROAD OR MC DONALD ROAD, RIGHT INTO GALE STREET AND PROCEED AS PER ROUTE 1 IN THE OPPOSITE DIRECTION TO HIGHFLATS TAXI RANK. SAME AS ROUTE 1 UP TO M4 THEN: LEFT INTO SMITH STREET OR LEFT INTO MOORE ROAD, RIGHT INTO WARWICK AVENUE, LEFT INTO ETNA LANE AND PROCEED TO ETNA ROAD TAXI RANK, AND RETURN SUBSTANTIALLY ALONG THE SAME ROUTES TO HIGHFLATS. 2100HE2100H310048949 - HIGHFLATS TO PIETERMARITZBURG FROM HIGH FLATS TAXI RANK, RIGHT INTO AND ALONG R612, TURN RIGHT INTO R56 AND PROCEED TO PORT SHEPSTONE ROAD TAXI RANK IN 12.2 RICHMOND AND RETURN TO R56 AND PROCEED TO PIETERMARITZBURG, ENTERING PIETERMARITZBURG ALONG RICHMOND ROAD, ALEXANDRA ROAD, LEFT INTO COMMERCIAL ROAD, RIGHT INTO LONGMARKET STREET, LEFT INTO OLD MARKET TAXI RANK AND RETURN ALONG LONGMARKET STREET, RIGHT INTO BOSCHOFF STREET, RIGHT INTO LOOP STREET, LEFT INTO COMMERCIAL ROAD AND RETURN TO HIGHFLATS ALONG THE SAME ROUTE IN THE OPPOSITE DIRECTION. 2100HE2100HE00048954 - PASSENGERS MAY BE PICKED UP AND / OR SET DOWN ONLY AT DESIGNATED TAXI RANKS OR TAXI STOPS, WHICH 12.3 EXCLUDE BUS STOPS. ON INBOUND TRIP TO DURBAN, NO PASSENGERS MAYBE PICKED UP EN ROUTE FROM ENTERING N2, UNTIL REACHING 100A IN SYDNEY ROAD/ETNA LANE. ON THE RETURN TRIP TO HIGHFLATS, NO PASSENGERS MAY BE SET DOWN UNTIL REACHING R612. ENTRY OR RANKING ON PRIVATE PROPERTY IS NOT PERMITTED WITHOUT THE WRITTEN PERMISSION OF THE LANDLORD, A COPY OF WHICH MUST BE SUPPLIED TO THE BOARD WITHOUT HAVING ENTERED INTO AN AGREEMENT WITH OTHER OPERATORS ON A COMMON ROUTE AS CONTEMPLATED BY SECTION 88(2)(B)OF ACT 22 OF 2000, THE PICKING UP OR SETTING DOWN OF PASSENGERS ON SUCH ROUTE IS NOT PERMITTED. A COPY OF SUCH AGREEMENT MUST BE SUPPLIED TO THE BOARD. RANK PERMITS ISSUED BY THE RESPECTIVE MUNICIPALITIES MUST BE OBTAINED AND PRODUCED IN RESPECT OF ALL LONG DISTANCE DESTINATIONS SUCH AS DURBAN AND PIETERMARITZBURG. AT RANKS, WHETHER ON STREET OR OFF STREET, ONLY TAXI THAT CAN BE ACCOMODATED IN THE DERMACATED AREA MAY OCCUPY THE RANK. EXCESS VEHICLES MUST HOLD ELSEWHERE 12.4 2100HE22066O10048951 - HIGHFLATS TO UMZINTO FROM HIGHFLATS TAXI RANK, TURNS LEFT INTO R612 AND PROCEED TO UMZINTO TAXI RANK AND RETURN ALONG THE SAME ROUTE. 12.5 2100HE22066O10048952 - HIGHFLATS TO HLOKOZI FROM HIGHFLATS TAXI RANK INTO R612, TURN INTO AND ALONG P73 TO HLOKOZI TAXI RANK AND RETURN ALONG THE SAME ROUTE. 2100HE22069U10048950 - HIGHFLATS TO IXOPO FROM HIGHFLATS TAXI RANK INTO ALONG R612 TO IXOPO, LEFT INTO MAIN STREET TO THE IXOPO TAXI RANK IN MAIN STREET AND RETURN TO 12.6

FROM HIGHFLATS TAXI RANK TURN LEFT INTO R612 AND TURN RIGHT INTO P68 TURN LEFT INTO D158 PROCEED ALONG THIS ROAD TO ENDWEBU HOLDING AREA PICKING AND DROPPING PASSENGERS ALONG THE ROUTE AND RETURN TO HIGHFLATS TAXI RANK.



LGKZNG11-2023-JUN

**REGION: ALL** 

Application Number: APP0157456

3) Applicant: MK MURUGAN ID NO. 5411185053083

ID NO. 5411185053083
Association: MERERIDGE TAXI ASSOCIATION

5) Existing Licence Holder: NOT APPLICABLE ID NO. NOT APPLICABLE

7) Type of application: NEW OPERATING LICENCE

9) Vehicle Type: MINIBUS TAXI

11) Region: NINGIZMU 2

2) Gazette Number: LGKZNG11-2023-JUN

4) Applicant Address: 53 DAWNVIEW ROAD SILVERGLEN CHATSWORTH DURBAN 4092

6) Existing Licence Holder Address: NOT APPLICABLE

NOT / II T EIG/IBEE

8) Operating Licence Number: LGKZN1203000744

10) 1 X 9-16 (SEATED) + 0 (STANDING)

12.1

21004R21004R00048971 - MERERIDGE TO DURBAN METRO
FROM RANK NO 67 IN BIKANER ROAD, MERBANK TO DURBAN FROM RANK NO 67 IN BIKANER ROAD, DRIVE ALONG BIKANER ROAD AND STOP STREET
TURN RIGHT INTO DURANTA ROAD, BECOMING BADULLA DRIVE THEN RIGHT INTO WARANGAL ROAD AND AT THE END OF WARANGAL ROAD TURN
RIGHT INTO BULDANHA ROAD THEN TURN RIGHT INTO TRAVANCORE DRIVE AND AT THE INTERSECTION TURN LEFT INTO DIMPUR ROAD THEN LEFT
INTO BADULLA DRIVE, TURN LEFT INTO BIKANER ROAD AND PROCEED STRAIGHT INTO DHARWAR ROAD UNTIL REACHING A STOP STREET. THEN AT
ROBOTS TURN RIGHT INTO M4 ON RAMP INTO ALBERT LUTHULI FREEWAY THEN PROCEED ALONG.

2)



## GAZETTE

LGKZNG11-2023-JUN

**REGION: ALL** 

Application Number: APP0157464 1)

3) Applicant: EL ZUMA

ID NO. 6901016990080 Association: UZIMELENI TAXI ASSOCIATION

Existing Licence Holder: NOT APPLICABLE 5)

**ID NO.** NOT APPLICABLE

Type of application: NEW OPERATING LICENCE 7)

Vehicle Type: MINIBUS TAXI 9) Region: UMGUNGUNDLOVU 11)

4) Applicant Address: O BOX 11972 **MERRIVALE** 

**Existing Licence Holder Address:** 6)

NOT APPLICABLE

8) Operating Licence Number: LGKZN0403000927

Gazette Number: LGKZNG11-2023-JUN

1 X 9-16 (SEATED) + 0 (STANDING) 10)

12.1 22068A22068A00051242 - HOWICK TO DARGLE OLD POLICE STATION:

> FROM SOMME STREET TAXI RANK PROCEED STRAIGHT CROSS BELL STREET AND TURN LEFT INTO (R103) MAIN STREET AND THEN OPERATE AS PER FORWARD ROUTE BACK TO DARGLE OLD POLICE STATION (KAMU).

RETURN ROUTE: FROM DARGLE OLD POLICE STATION OPERATE ALONG (P134) DARGLE ROAD AND THEN PASS THE FOLLOWING LOCATIONS: ENTRANCE TO (D666), FINCHLY NURSEY, SALGADES FARM, (D17), DARGLE SUPPLY STORE, LIONS RIVER POLO GROUND, HEBRON HAVEN TURN OFF AND THEN TURN RIGHT INTO (R103) PASS LIONS RIVER CATTLE SALE YARD, THOKANS STORE, LIONS RIVER CEMENTERY, MANDELA MANUMENT AND TURN LEFT INTO (R103) MAIN STREET PASS TWEEDIE STORE, PALLET LINK, LEMAC TIMBERS, SUNFIELD, ROMAN CATHOLIC CHURCH, MINI MARKET, TOYOTA HALFWAY AND THEN TURN RIGHT INTO SOMME STREET AND PROCEED TO SOMME TAXI RANK.

12.2 22068A22068G00051239 - HOWICK TO MOUNT WEST.

FROM BELL STREET TAXI RANK, TURN LEFT INTO (R103) MAIN STREET AND THEN OPERATE AS PER FORWARD ROUTE BACK TO MOUNT WEST BP SERVICE STATION.

RETURN ROUTE: FROM MOUNT WEST BP SERVICE STATION PROCEED ALONG (P165) AND THEN PASS THE FOLLOWING LOCATIONS: GREEN FARM, ARLINGTON SAWMILL, AND THEN PROCEED INTO (P165) CURRY'S POST BODD ASS BALGOWAN TURN OFF CURRY'S POST STORE, CURRY'S POST LODGE, MULBERRY HILL GUEST HOUSE, FAIR FIELD TURN OFF, OLD HALLIWEL HOTEL, GROUNDCOVER, D369, D287 AND THEN TURN LEFT INTO (R103) MAIN STREET PROCEED TILL TURN RIGHT INTO SOMME STREET AND TURN LEFT INTO BELL STREET LEADING TO BELL STREET TAXI RANK

NB: NO RESTRICTION FROM PICKING UP AND SETTING DOWN ON FORWARD AND RETURN JOURNEY, BUT PASSENGERS TO BE PICKED UP DROPPED OFF ALONG THE ROUTE ONLY AT TAXI STOPS DESIGNATED BY THE MUNICIPALITY.

12.3 22068322068T10051237 - MPOPHOMENL TO PIETERMARITZBURG

FROM MPOPHOMENI TAXI RANK PROCEED INTO MANDELA HIGHWAY, TURN RIGHT INTO (R617) BOSTON ROAD AND THEN PROCEED TILL TURN RIGHT TO JOIN (N3) FREEWAY (EAST BOUND) AND THEN OPERATE AS PER ROUTE (2) TO MASUKWANE TAXI RANK IN PIETERMARITZBURG.

FROM MASUKWANE TAXI RANK, TURN LEFT INTO (M70) CHURCH STREET, TURN LEFT TO JOIN (N3) FREEWAY (WEST BOUND) AND THEN PROCEED TILL HOWICK AND UNDERBERG OFF RAMP, AT THE STOP SIGN, TURN LEFT INTO (R617) BOSTON ROAD AND THEN OPERATE AS PER FORWARD ROUTE BACK TO MPOPHOMENI.

NB: RESTRICTED FROM PICKING UP ON FORWARD ROUTE BETWEEN CHATTERTON ROAD AND CHURCH STREET. BUT AT SELGRO CENTRE ALONG BOSHOFF STREET, ONLY PICK UP MPOPHOMENI AND INTENDED PASSENGERS ONLY AND CONVEY THEM TO MASUKWANE TAXI RANK FREE OF CHARGE, BUT PASSENGERS TO BE DROPPED OFF ALONG THE ROUTE, ONLY AT THE TAXI STOPS DESIGNATED BY THE MUNICIPALITY.

12.4 22068A22068T10051238 - HOWICK TO HILTON COLLEGE

> FROM SOMME STREET TAXI RANK IN HOWICK TURN RIGHT INTO HARVARD STREET, TURN RIGHT INTO (R103) MAIN STREET AND THEN OPERATE AS ROUTE (2) TILL CEDARA INTERCHANGE AND TURN INTO (R103) OLD HOWICK ROAD AND TURN LEFT INTO (M80) HILTON AVENUE PASS HILTON CENTRE AND PROCEED TILL HILTON COLLEGE MAIN ENTRANCE.

> FROM HILTON COLLEGE (MAIN ENTRANCE) PROCEED ALONG (M80) HILTON AVENUE TILL TURN RIGHT INTO (R103) OLD HOWICK ROAD AND TURN LEFT TO JOIN (N3) FREEWAY (WEST BOUND) AND THE PROCEED TILL HOWICK AND UNDERBERG OFF RAMP AT THE STOP SIGN TURN RIGHT INTO ZEERDERBERG ROAD AND THEN OPERATE AS PER FORWARD ROUTE TILL CROSS UMNGENI BRIDGE AND TURN LEFT INTO MORLING STREET, TURN RIGHT INTO SOMME STREET TAXI RANK AND THEN OPERATE AS PER RETURN ROUTE OF (1.1) TO THE AFFECTED AREAS

2)

4)

6)



# GAZETTE

LGKZNG11-2023-JUN

**REGION: ALL** 

Application Number: APP0157467

3) Applicant: EL ZUMA

ID NO. 6901016990080 Association: UZIMELENI TAXI ASSOCIATION

Existing Licence Holder: NOT APPLICABLE 5)

**ID NO.** NOT APPLICABLE

Type of application: NEW OPERATING LICENCE 7)

Vehicle Type: MINIBUS TAXI 9) Region: UMGUNGUNDLOVU 11)

**Existing Licence Holder Address:** NOT APPLICABLE

**MERRIVALE** 

Applicant Address:

8) Operating Licence Number: LGKZN0403001009

Gazette Number: LGKZNG11-2023-JUN

1 X 9-16 (SEATED) + 0 (STANDING) 10)

22068A22068A00051962 - FROM UZIMELENI TAXI RANK TO POINT WITHIN THE PROVINCE OF KZN ONLY. NO PICKING UP OR SETTING DOWN OF 12.1 PASSENGERS EN ROUTE.

12.2 22068A22068300051236 - HOWICK TO MPOPHOMENI

FROM APPROVED TAXI RANK IN HOWICK, SOMME STREET TURN RIGHT INTO HARVARD STREET, TURN RIGHT INTO R103 MAIN STREET AND THEN PASS THE FOLLOWING LOCATIONS SARMCOL, MIDLANDS HOSPITAL (ENKAMBINI), GREENFIELD, ESOKENI AND THEN PROCEED INTO ZEEDERBERG ROAD, TURN RIGHT AT TRAFFIC LIGHTS AT MERRIVALE SHELL SERVICE STATION, TURN RIGHT INTO R617 BOSTON ROAD AND THEN PASS SATAN STORES, TUMBLE ROAD, EMAKANINI, N.P.B. AND THEN TURN RIGHT INTO MANDELA HIGHWAY, TURN RIGHT INTO TAMBO ROAD, TURN LEFT INTO CHRIS HANI HIGHWAY THEN TURN LEFT INTO MILONGO ROAD AT ST. ANNE TRANSITS TAXI RANK, TURN RIGHT INTO MANDELA HIGHWAY THEN PASS MPOPHOMENI TAXI RANK PROCEED ALONG THE SAME ROAD TILL PASS TRANSITS TAXI RANK AT ANGLICAN CHURCH THEN PROCEED TO EBUMNANDINI, MPOPHOMENI CEMENTARY AND WARD 8 (EMASHINGENI).

FROM WARD 8 (EMASHINGENI), MPOPHOMENI CEMENTARY AND EBUMNANDINI OPERATE ALONG MANDELA HIGHWAY TILL PASS MPOPHOMENI TAXI RANK AND EMILANGENI THEN TURN RIGHT INTO (R617) BOSTON ROAD AND THEN FOLLOW FORWARD ROUTE TILL CROSS UMNGENI BRIDGE AND THEN TURN LEFT INTO MORLING STREET, TURN RIGHT INTO SOMME STREET TAXI RANK THEN PROCEED STRAIGHT CROSS HARVARD STREET, BELL STREET AND THEN TURN LEFT INTO MAIN STREET PASS HALFWAY TOYOTA, MINI MARKET, ROMAN CATHOLIC CHURCH, SUNFIELD AND THEN TURN LEFT INTO GREENDALE SHOPPING CENTRE AND THEN RETURN ALONG MAIN STREET TILL TURN LEFT INTO GUSH AVE AT MINI MARKET, TURN RIGHT INTO MARE STREET, TURN RIGHT INTO KARKLOOF ROAD AND PROCEED LEFT INTO MAIN STREET AND TURN RIGHT INTO MORLING STREET AND TURN INTO SOMME STREET TAXI RANK.



LGKZNG11-2023-JUN

**REGION: ALL** 

Application Number: APP0157482 1) Applicant: DD MZOBE 3)

ID NO. 6010220233087 Association: BAMBANANI TAXI ASSOCIATION(KZN)

**Existing Licence Holder:** NOT APPLICABLE **ID NO.** NOT APPLICABLE 5)

Type of application: NEW OPERATING LICENCE 7)

Vehicle Type: MINIBUS 9)

Region: UGU-OGWINI 11)

Gazette Number: LGKZNG11-2023-JUN 2)

4) Applicant Address: MARGATE

**Existing Licence Holder Address:** 6) NOT APPLICABLE

**Operating Licence Number: NOTAVAILABLE** 8)

1 X 15 (SEATED) + 0 (STANDING) 10)

12.1 2206EO2206EZ00055165 - 4 PORT EDWARD / XOLO / GCILIMA ROUTE 2206E02206E200055165 - 4 PORT EDWARD / XOLO / GOLLIMA HOUTE
PORT EDWARD TAXI RANK TOWARDS XOLO ROUTE TRIBAL AREA, PORT EDWARD / IZINGOLWENI TAR ROAD, TURN RIGHT PENDUKA TOWARDS
GCILIMA AND TOWARDS MARGATE TAXI RANK PROCEED WITH GRAVEL ROAD -PENDUKA MANZAMHLOPHE GRAVEL ROAD PROCEED PASS JABULANI
STORE D1095 GRAVEL XOLO SERVICE GRAVEL ROAD PROCEED ALONG TOWARDS GDILIMA, KWAMKHIZA STORE - DROP OFF AND PICK UP TURN
LEFT TO D1092 NKONENI, TURN AROUND AT NKONENI / TUTUKA TAXI RANK, TURN RIGHT - OKHUSHWINI GRAVEL ROAD - THOKOTHE ROAD - SERVICE ROAD, DELIHLAZO TAXI RANK, TURN AROUND SAME ROUTE BACK.

12.2 2206EO2206EZ00194263 - GCILIMA TO MARGATE GCILIMA TAXI RANK

FROM GCILIMA R-D MARGATE, SERVICE TURN LEFT NKAMPINI-MBAMBI HIGH SCHOOL PICK UP DROP OFF MQADI STOPPING ZONE, TURN RIGHT D203- BHOKODISA, STOP AT MHLABULUNGILE SCHOOL, THANDOKUHLE STORE/SHAKA STORE DROP OFF AND PICK UP, PROCEED ALONG D203, TURN LEFT R61 TOWARDS MARGATE, TURN LEFT AT RAMSGATE TURN OFF, TURN RIGHT AT ALFORD AVENUE, TURN LEFT IN MARINE DRIVE, TURN INTO EMOYENI TAXI RANK, RETURN SAME BACK TO GCILIMA.

12.3 2206EO2206EZ00194265 - 8.GCILIMA ROUTE TO MARGATE.

FROM GCILIMA TAXI RANK, GCILIMA ROAD, MARGATE SERVICE TURN LEFT NKAMPINI MBAMBI HIGH SCHOOL PICK UP AND DROP OFF, MQADI STOPPING ZONE TURN RIGHT D203 BHOKODISA, STOP AT MHLABULUNGILE SCHOOL, THANDOKUHLE / SHAKA STORE DROP OFF AND PICK UP, PROCEED ALONG D203, TURN LEFT AT R61 TOWARDS MARGATE, TURN LEFT AT RAMSGATE TURN OFF, TURN LEFT IN MARINE DRIVE, TURN RIGHT INTO EMOYENI TAXI RANK, AND RETURN OPPOSITE ROUTE BACK.

12.4 2206EV2206EZ00055166 - GCILIMA TO MARGATE

> GCILIMA TAXI RANK. GCILIMA BOAD. MARGATE. SERVICE - TURN LEET NKAMPINI - MBAMBI HIGH SCHOOL PICK UP AND DROP OFF. MOADI STOPPING ZONE, TURN RIGHT D203 - BHODISA, STOP AT MILABULUNGILE SCHOOL, THANDOKUHLE / SHAKA STORE DROP OFF AND PICK UP PROCEED ALONG D203, TURN LEFT R61 TOWARDS MARGATE, TURN LEFT AT RAMSGATE TURN OFF, TURN RIGHT AT ALFORD AVENUE, TURN LEFT IN MARINE DRIVE, TURN RIGHT INTO EMOYENI TAXI RANK, RETURN OPPOSITE ROUTE BACK.

2206EV2206EZ00194264 - MVUTSHINI TO MARGATE. 12.5

> FROM MVUTSHINI STAR POINTS TAXI RANK, PROCEED WITH GRAVEL ROAD TO MANKUNTSHANE PICK UP AT MBHELE BUS STOP, TURN RIGHT TO D1091 AT BANGUNI STORE PICK UP BANGUNI STORE, PROCEED THEN TURN LEFT INTO GRAVEL ROAD OATLANDS TOWARDS GAMALAKHE, TURN RIGHT INTO FASCADALE ROAD TO RAMSGATE PICK UP AND DROP OFF RAMSGATE TURN LEFT WITH R620 TO MARGATE-PROCEED WITH MARINE DRIVE TURN RIGHT TO MARGATE TAXI RANK, SAME ROUTE BACK TO MVUTSHINI.

2206EZ2100CY00055167 - GCILIMA TO MARGATE TAXI RANK 12.6

12206EZ2100CY0005516 / - GCILIMA 10 MARGATE TAXI RANK
FROM MARGATE TAXI RANK TURN LEFT IN R61 MARINE DRIVE PROCEED ON THE R61 TOWARDS RAMSGATE, USE OLD RAMSGATE ROAD - ROAD AT
SOUTHBROOM, TURN RIGHT INTO BUSHY VALE NO.1 PROCEED ON GRAVEL ROAD COME OUT AT BUSHY VALE NO.3 D337 - MARINA BEACH, PICK UP
AT GCILIMA PHATHWA HIGH SCHOOL, TURN ON THE R102MARINA BEACH, PICK AND DROP OFF ZONE AT SOUTHBROOM, TURN LEFT ON THE R102 TO
RAMSGATE, TAKE RAMSGATE TURN OFF ON TOLL ROAD, TURN RIGHT AT ALFORD AVENUE, TURN LEFT IN R61 MARINE DRIVE TURN RIGHT INTO EMOYENI TAXI RANK

12.7 2206EZ22067A00055168 - MVUSHINI TO MARGATE

MVUSHINI ROUTE TURN LEFT INTO MARINE DRIVE, PROCEED STRAIGHT INTO MARINE DRIVE ,TURN RIGHT INTO FASCADALE ROAD TURN RIGHT INTO GRAVEL ROAD - OATSLANDS - TOWARDS GAMALAKHE, TURN RIGHT INTO D1097,TURN LEFT INTO D1091 AT BUNGANI STORE PROCEED STRAIGHT INTO GRAVEL ROAD, PICK UP AND DROP OFF AT THE STAR POINTS RANK, MVUTSHINI STOP - OFF AND PICK UP, WILTON ROAD - PROCEED LEFT STOP A PICK UP AND DROP OFF POINTS, TURN RIGHT MANKUTSHANE ROAD GRAVEL ,TURN AROUND AT MANKUTSHANE RANK SAME ROUTE BACK TO MARGATE.

12.8 2206FG21008S10055171 - PORT EDWARD TO PORT SHEPSTONE

FROM TAXI RANK TURN RIGHT IN MARINE DRIVE - R61, PROCEED WITH MARINE DRIVE TOWARDS SHELLEY BEACH, MANABA PICK UP ON MARINE DRIVE - GOLDEN MOON, DROP OFF IN MARINE DRIVE - UVONGO BUS STOP UVONGO - MARINE DRIVE PICK UP AND DROP OFF AT ST. MICHAEL-ON-SEA PROCEED MARINE DRIVE R61 TOWARDS SHELLY BEACH, STOP AT ABRIE SPIES MARINE DRIVE AT PICK UP AND DROP OFF ZONE PROCEED WITH MARINE DRIVE, STOP AND PICK UP IN MARINE DRIVE (OLD DRIVE-IN), PROCEED WITH MARINE DRIVE-PICK UP AND DROP OFF AT OLD MCDONALDS FARM, STOP AND DROP OFF AT PORT SHEPSTONE TECHNIKON PROCEED WITH THE R61 - TURN RIGHT AT QUARRY ROAD INTERSECTION, TURN LEFT IN BAZELY ROAD, TURN LEFT IN CONNER STREET, TURN RIGHT IN MCARTHUR STREET, TURN RIGHT IN DENNIS SHEPSTONE, TURN LEFT IN RYDER STREET ACROSS NELSON MANDELA DRIVE INTO PORT SHEPSTONE TAXI RANK SAME ROUTE BACK.

2206FG22067A00194261 - PORT EDWARD TO PORT SHEPSTONE 12.9

> FROM PORT EDWARD TAXI RANK TURN RIGHT TO THE ROBOT, AT THE ROBOT TURN LEFT TO R61 AND PROCEED WITH R61 TOWARDS MUNSTER PICK UP AND DROP OFF AT MUNSTER, PROCEED TO TRAFALGAR PICK UP AND DROP OFF AND PROCEED TOWARDS SAN LAMEER PICK UP AND DROP OFF AND PROCEED TOWARDS SAN LAMEER PICK UP AND DROP OFF MARINA BEACH PROCEED TOWARDS SOUTHBROOM BUS STOP PICK UP AND DROP. PROCEED STRAIGHT WITH R61, TURN LEFT TO ALFORD ROAD AND TURN RIGHT WITH ALFORD TO R620, PROCEED WITH R620 MARINED BRIVE TO MANABA PICK UP AND DROP OFF AT MANABAB BUS STOP, PROCEED WITH MARINE DRIVE UVONGO PICK UP AND DROP OFF UVONGO BUS STOP, PROCEED TO ST MICHAELS PICK UP AND DROP OFF AT ST MICHAELS, PROCEED TO SHELLY BEACH STOP AT ABRI SPIES PICK UP AND DROP OFF, PROCEED WITH MARINE DRIVE TOWARDS MC DONALDS FARM STOP AND DROP OFF PORT SHEPSTONE TECHNIKON PROCEED WITH R61 TURN RIGHT AT QUARRY ROAD INTERSECTION TURN LEFT IN BAZLEY ROAD TURN LEFT INTO CORNNER ROAD TURN RIGHT IN MC ARTHUR STREET TURN RIGHT IN DENNIS SHEPSTONE TURN LEFT IN RYDER STREET ACROSS NELSON MANDELA INTO PORT SHEPSTONE TAXI RANK SAME ROUTE BACK TO PORT EDWARD.(CHANGE OF STARTING POINT). POINT) AS PER THE DECISION OF THE BOARD.



LGKZNG11-2023-JUN

**REGION: ALL** 

2206FG2206EZ00055162 - MARGATE TO PORT EDWARD 12.10

> FROM MARGATE TAXI RANK TURN LEFT TO MARINE DRIVE, PICK UP AT VILLA DEL SOL, TURN RIGHT ALFORD AVENUE 61 - TURN LEFT R61 TOLL ROAD, PROCEED WITH TOLL THROUGH SOUTHBROOM, PICK UP AND DROP OFF SOUTHBROOM, PROCEED ALONG R620 TOWARDS PORT EDWARD, PICK UP AND DROPOFF AT SAN LAMEER, PROCEED ON THE R620 TOWARDS TRAFALGAR, PICK AND DROP OFF AT TRAFALGAR PROCEED ON THE R620 TOWARDS MUNSTER, PICK UP AND DROP OFF AT MUNSTER, PROCEED ON THE R620 PICK UP AND DROP OFF AT IZINGOLWENI TURN OFF,PROCEED R620 TOWARDS PORT EDWARDS SAME ROUTE BACK TO MARGATE.

2206FG2206FK00055163 - 2. PORT EDWARD /IZINGOLWENI/BRAEMER/MARGATE ROUTE 12.11

FROM BRAEMAR ROAD, IZINGOLWENI, PORT EDWARD, TURN LEFT INTO BRAEMAR ROAD, PROCEED ALONG BRAEMAR ROAD TOWARDS IZINGOLWENI, TURN RIGHT - GRAVEL ROAD BRAEMAR/ NZIMANDE ROAD, ENKONENI STORE-DROP OFF AND PICK UP, PROCEED ALONG GRAVEL ROAD- ENKOMENI TOWARDS NZIMANDE, PROCEED LONG PASS ENTABENI SCHOOL, PROCEED SOMBISI STORE, TURN LEFT D861 TO WOZA PROCEED TO BAMBULA TAXI RANK TONGAAT ROAD TOWARDS PORT EDWARD PROCEED PAST TONGASI SCHOOL, TONGASI TAXI RANK,BALUNA ROAD TURN RIGHT TOWARDS PORT EDWARD TAXI RANK SAME ROUTE BACK.

12.12

2206FG2206FQ00055164 - PORT EDWARD TO WOZA
FROM PORT EDWARD TAXI RANK TURN RIGHT INTO MAIN ROAD ROBOTS PROCEED R61 TOLL TOWARDS MARGATE, PROCEED R61 PAST PALM
BEACH, TURN LEFT TOWARDS IZINGOLWENI, NZIMAKWE ROAD - TAR ROAD PROCEED TO THE OLD MUNSTER ROAD – MUNSTER SHOPPING CENTRE,
TURN RIGHT INTO IZINGOLWENI GRAVEL ROAD PASS JERICO STORE, PICK UP AND DROP OFF AT GATE STORE, TONGASI ROAD D1097, TURN RIGHT
D0861 - WOZA ROAD PROCEED STRAIGHT ALONG WOZA ROAD, TURN LEFT TO PORT EDWARD TAXI RANK.

12.13 2206FG2206LS10055170 - 8, LAMONT ROUTE - MARGATE.

FROM MANKUTSHANE RANK, TURN RIGHT GRAVEL ROAD D1091, STOP MONDE HIGH SCHOOL PROCEED ALONG D1091 GRAVEL ROAD, DLAMINI STOP PICK AND DROP OFF,MTHOMBOTHI SCHOOL STOPPING ZONE PROCEED ALONG TO LUDIMOLA CLINIC – PICK AND DROP OFF ZONE, LAMONG BIG STOP - STOP OFF AND PICK UP - DIP TANK, TURN OFF TO SERVICE ROAD NOMWEMABALA, TURN RIGHT TOWARDS SUNDUZA ROAD PROCEED STRAIGHT WITH DINGSTONE GRAVEL ROAD, TURN AROUND AT SUNDUZA TAXI RANK USE THE SAME ROUTE BACK TO MARGATE TAXI RANK AND

12.14 2206FG220BGG00194259 - PORT EDWARD TO WOZA / NZIMAKWE ROUTE

> FROM PORT EDWARD TAXI RANK TURN RIGHT INTO MAIN ROAD ROBOT, PROCEED R61 TOLL TOWARDS MARGATE, PROCEED R61 PALM BEACH, TURN LEFT TOWARDS IZINGOLWENI. NZIMAKWE ROAD ---TARR ROAD, PROCEED TO MUNSTER ROAD ?MUNSTER SHOPPING CENTRE, TURN RIGHT INTO IZINGOLWENI GRAVEL ROAD PASS JERICHO STORE PICK UP AND DROP OFF AT GATE STORE, THONGASI ROAD D1097, TURN RIGHT D0861-WOZA ROAD, PROCEED STRAIGHT ALONG WOZA ROADD, TURN LEFT TO PORT EDWARD TAXI RANK

2206FG220BGG00194260 - PORT EDWARD - XOLO/ GCILIMA ROUTE 12.15

FROM PORT EDWARD / XOLO/ GCILIMA ROUTEPORT EDWARD TAXI RANK TOWARDS XOLO ROUTE TRIBAL AREA, PORT EDWARD/ IZINGOLWENI TARR ROAD, TURN RIGHT PENDUKA TOWARDS GCILIMA AND MARGATE TAXI RANK, PROCEED WITH GRAVEL ROAD --- PENDUKA MANZAMHLOPHE GRAVEL ROAD, PROCEED PASS JABULANI STORE D1095 GRAVEL XOLO SERVICE GRAVEL ROAD, PROCEED ALONG TOWARDS GCILIMA, KWA MKHIZE STORE? DROP OFF AND PICK UP, TURN LEFT TO D1092 NKOTHANENI, TURN AROUND AT NKOTHANENI/THUTHUKA TAXI RANK, TURN RIGHT OKHUSHWINI GRAVEL ROAD, THOKOTHE ROAD SERVICE DELIHLAZO TAXI RANK, TURN AROUND SAME BACK.

12.16 220BGG2206EZ00194262 - PORT EDWARD TO MARGATE.

> FROM PORT EDWARD TAXI RANK TURN RIGHT TO THE ROBOT. AT THE ROBOT. TURN LEFT TO R61 AND PROCEED WITH R61 TOWARDS MUNSTER PICK UP AND DROP OFF AT MUNSTER, PROCEED TO TRAFALGAR PICK UP AND DROP OFF AND PROCEED TOWARDS SAN LAMEER PICK UP AND DROP OFF AND PROCEED TOWARDS SAN LAMEER PICK UP AND DROP OFF, PROCEED STRAIGHT WITH R61, TURN LEFT TO ALFORD ROAD AND TURN RIGHT WITH ALFORD TO R620, PROCEED WITH R620 TO EMOYENI TAXI RANK, SAME ROUTE BACK TO THE RANK.

12.17 220BGG2206FG00194258 - PORT EDWARD / BRAEMAR/IZINGOLWENI/ MARGATE ROUTE

STARTING POINT – BREAMER ROAD, IZINGOLWENI, PORT EDWARD TURN LEFT INTO BREAMER ROAD. PROCEED ALONG BREAMER ROAD TOWARDS IZINGOLWENI, TURN RIGHT- GRAVEL ROAD BREAMER /NZIMAKWE ROAD, ENKONENI STORE- DROP OFF AND PICK UP, PROCEED ALONG GRAVEL ROAD – ENKONENI TOWARDS NZIMAKWE, PROCEED ALONG, PASS ENTABENI SCHOOL, PROCEED SOMPISI STORE, TURN LEFT D861 TO WOZA, PROCEED TO BHAMBULA TAXI RANK, THONGASI ROAD TOWARDS PORT EDWARD, PROCEED PASS THONGASI SCHOOL, THONGASI TAXI RANK, BALULA ROAD, TURN RIGHT TOWARDS PORT EDWARD TAXI RANK, SAME ROUTINE BACK

12.18 220BGY2206EZ00194266 - LAMONT ROUTE- MARGATE

FROM MANKUNTSHANE RANK, TURN RIGHT GRAVEL ROAD D1091, STOP MLONDE HIGH SCHOOL, PROCEED ALONG D1091 GRAVEL ROAD, DLAMINI STOP PICK UP AND DROP OFF, MTHOMBOTHI SCHOOL STOPPING ZONE, PROCEED ALONG TO LUDIMALA CLINIC --- PICK UP AND DROP OFF ZONE, LAMONT BIG STOP ? DROP OFF AND PICK UP ? DIP TANK, TURN OFF TO SERVICE ROAD NGWEMABALA, TURN TOWARDS SUNDUZA TAXI RANK. USE THE SAME ROUTE BACK TO MARGATE TAXI RANK AND RETURN.

12.19

KZPRERC2807320 - PORT EDWARD TO WOZA (ALTERNATIVE ROUTE)
FROM WOZA NKONENI SPORTS FIELD PROCEED TO WOZA PICK AND DROP OFF KWANDELU, PROCEED TO MSINSINI PICK AND DROP OFF, PROCEED ALONG D0861 TURN LEFT P69 DROP OFF KWAMHAMBULA, TURN RIGHT D1097, PROCEED ALONG PICK AND DROP AT THONGATHI BUS STOP, TURN RIGHT INTO R61, PROCEED TO LEISURE BAY PICK AND DROP, THEN PROCEED TO PORT EDWARD AT THE ROBOT TURN RIGHT TO IZINGOLWENI AND TURN LEFT TO PORT EDWARD TAXI RANK AND RETURN BACK USING THE SAME ROUTE.

12.20 KZPRERC2807369 - PHENDUKA TO MARGATE

NZPHERCZBUZGG - PHENDUKA TO MARGATE
FROM PHENDUKA PICK AND DROP ESIDODANENI, PROCEED ALONG WITH P732 PICK AND DROP AT MANZAMHLOPHE MPCC, PROCEED PICK AND
DROP AT THOKOTHE, PROCEED PASS OKHUSHWINI, PROCEED PICK AND DROP THOLOTHE, PROCEED PICK AND DROP OFF JABULA INN, PROCEEI
PICK AND DROP TO SOUTHBROOM, TURN LEFT WITH R620 PICK UP AND DROP OFF AT PISTOL SALOON, PROCEED TO RAMSGATE BUS STOP PICK
AND DROP, TURN RIGHT TO EMOYENI CENTRE TAXI RANK AND RETURN BACK USING THE SAME ROUTE.

12.21 KZPRERC2807418 - BRAEMAR TO MARGATE

KZPHEHC280/418 - BHAEMAR I IO MARGATIE
FROM BRAEMAR STORE TURN RIGHT TO IZINGOLWENI ROAD, TURN LEFT INTO P69 PICK UP AND DROP OFF AT GATE STORE, PROCEED TO
MUNSTER ROAD, T JUNCTION TURN LEFT OR RIGHT TO MUNSTER PICK AND DROP AT MUNSTER SHOPPING CENTER, THEN TURN LEFT INTO R61
BOTH JOIN R61, PROCEED PICK AND DROP PASS TRAFALGAR, SAN-LAMEER, PROCEED PICK AND DROP MARINA BEACH, SOUTHBROOM, PROCEED
WITH R61 PICK AND DROP, RAMSGATE NORTH OFF RAMP PASS ALFORD ROAD, TURN LEFT INTO R620 PICK AND DROP AT RAMSGATE NORTH BUS STOP, PROCEED AND TURN RIGHT EMOYENI CENTRE TAXI RANK AND RETURN BACK USING THE SAME ROUTE

KZPRERC2807467 - NKONENI TO MARGATE 12.22

RZPHERC280/467 - NKONENI TO MARGATE
FROM NKONENI OPPOSITE NKONENI SPORT FIELD PROCEED WITH D0861 PICK AND DROP KWANDELU, PROCEED MSINSINI TURN LEFT INTO P69
DROP OFF BHAMBULA TAXI RANK, PROCEED PICK AND DROP AT GATE STORE, PROCEED TO MUNSTER SHOPPING CENTRE, TURN LEFT INTO R61
PROCEED PICK AND DROP TRAFALGAR, PROCEED PICK AND DROP SAN-LAMEER, PROCEED PICK AND DROP MARINA BEACH, PROCEED PICK AND
DROP OFF SOUTH BROOM, TURN LEFT R620 PICK AND DROP PISTOL SALOON, THEN PROCEED PICK AND DROP AT RAMSGATE BUS STOP, THEN
PROCEED AND TURN RIGHT INTO EMOYENI CENTRE (MARGATE) TAXI RANK AND RETURN BACK USING THE SAME ROUTE.

KZPRERC2807516 - KWALATSHODA TO MARGATE 12.23

REPRENZEOTS - NWALATSHOUD IN MARGATE
FROM KWALATSHOUD PROCEED WITH LATSHOUD TURN LEFT INTO R61 PICK AND DROP MUNSTER, TRAFALGAR, SAN-LAMEER, PICK AND DROP
MARINA BEACH, PROCEED PASS SOUTHBROOM, TURN LEFT INTO R620 PICK AND DROP PASS PISTOL SALOON, PROCEED PICK AND DROP PASS
RAMSGATE BUS STOP PROCEED AND TURN RIGHT MARGATE/EMOYENI CENTRE TAXI RANK AND RETURN BACK USING THE SAME ROUTE.

CONTINUES ON PAGE 258 OF BOOK 3

Printed by and obtainable from the Government Printer, Bosman Street, Private Bag X85, Pretoria, 0001. Contact Centre Tel: 012-748 6200. eMail: info.egazette@gpw.gov.za Publications: Tel: (012) 748 6053, 748 6061, 748 6065



Vol: 17

# KwaZulu-Natal Province KwaZulu-Natal Province Isifundazwe saKwaZulu-Natali

# Provincial Gazette • Provinsiale Koerant • Igazethi Yesifundazwe


(Registered at the post office as a newspaper) • (As 'n nuusblad by die poskantoor geregistreer) (Irejistiwee njengephephandaba eposihhovisi)

**PIETERMARITZBURG** 

13 JULY 2023 13 JULIE 2023

Part 3 of 3

# We all have the power to prevent AIDS



Prevention is the cure

AIDS HEWUNE

No: 2571

0800 012 322

DEPARTMENT OF HEALTH

N.B. The Government Printing Works will not be held responsible for the quality of "Hard Copies" or "Electronic Files" submitted for publication purposes





12.25



**GAZETTE** 

LGKZNG11-2023-JUN

**REGION: ALL** 

12.24 KZPRERC2807565 - KWALATSHODA TO PORT EDWARD FROM KWALATSHODA PROCEED TO KWALATSHODA ROAD, TURN RIGHT R61, PROCEED PICK AND DROP PASS MATIRSON SQUARE, PICK AND DROP ESTUARY HOTEL, PROCEED AND TURN RIGHT AT THE ROBOT TO IZINGOLWENI ROAD, PROCEED AND TURN LEFT INTO PORT EDWARD TAXI RANK AND RETURN BACK USING THE SAME ROUTE.

KZPRERC2807810 - NOSITHE TO MARGATE FROM EMBHOSHOTH TO NOSITHE TO WINGATE PICK AND DROP, GAYRDGE CHICKEN FARM, THEN PROCEED WITH D337, THEN TURN LEFT INTO OATLANDS ROAD, PROCEED TURN RIGHT TO WINGATE PICK AND DROP, GAYRDGE CHICKEN FARM, THEN PROCEED PASS KWAMASINENGE, TURN RIGHT MARINE DRIVE PICK AND DROP, PASS MANABA PICK AND DROP, PASS MARGATE HOTEL, PROCEED PICK AND DROP PASS KINGS VIEW, THEN TURN RIGHT INTO ERASMUS ROAD, PROCEED PASS MARGATE POLICE STATION DROP OFF, THEN TURN LEFT INTO MARGATE /EMOYENI CENTRE TAXI RANK AND RETURN BACK USING THE SAME ROUTE.

2)

4)

6)

8)

10)



# GAZETTE

LGKZNG11-2023-JUN

**REGION: ALL** 

Gazette Number: LGKZNG11-2023-JUN

180611 KWASHAGE LOCATION VULINDLELA

Existing Licence Holder Address: PO BOX 96743

1 X 15 (SEATED) + 0 (STANDING)

Operating Licence Number: LGKZN0403000441

Applicant Address:

PIETERMARITZBURG KWA ZULU NATAL

3201

3201

1) Application Number: APP0157483

Applicant: SD MCHUNU ID NO. 7504295391084

3)

12.1

Association: ZWARTKOP TAXI ASSOCIATION

5) Existing Licence Holder: AM NDLOVU

ID NO. 7301025792081

7) Type of application: NORMAL TRANSFER

9) Vehicle Type: MINIBUS

11) Region: UMGUNGUNDLOVU

2202GM238N1W00051170 - ZWARTKOP TAXI ASSOCIATION.

1.1 FROM GUBESHE TO RETIEF STREET TERMINAL

INBOUND: FROM GUBESHE TERMINUS INTO AND ALONG P399 INTO ZM109, INTO MR139, INTO SWEETWATERS ROAD, INTO SWARTKOP ROAD, INTO MAYORS WALK ( M80), INTO AND ALONG BERG STREET TO THE RANK AT THE CORNER OF RETIEF AND BERG STREET.

1.2 FROM RETIEF STREET TERMINAL TO GUBESHE

OUTBOUND: FROM RETIEF STREET TERMINAL INTO BERG STREET, LEFT INTO EAST STREET, LEFT INTO BOOM STREET, RIGHT INTO RETIEF STREET, LEFT INTO VICTORIA ROAD WHICH BECOMES WINSTON ROAD AND RIGHT INTO MAYORS WALK WHICH BECOMES SWARTKOP ROAD AND INTO SWEETWATERS ROAD (M80), INTO M139, INTO ZM109, INTO P399 AND PROCEED TO GUBESHE TERMINUS.

12.2 22068T22068T00051191 - HILTON COLLEGE TO PIETERMARITZBURG

FROM HILTON COLLEGE INTO MR139, INTO HILTON (QUARRY SHOPPING CENTRE), RETURN TO N3 INTERSECTION AND RIGHT INTO N3, INTO DUNCAN MCKENZIE, AND INTO HYSLOP ROAD, INTO COMMERCIAL ROAD AND LEFT INTO LONGMARKET STREET AND LEFT INTO FREEDOM SQUARE( NEW TAXI RANK).

FROM CITY TERMINAL (FREEDOM SQUARE), RIGHT INTO CHURCH STREET, LEFT INTO BOSHOFF STREET, INTO CHATTERTON ROAD, INTO THE N3, INTO HILTON (QUARRY SHOPPING CENTRE), RETURN TO HILTON AND PROCEED TO HILTON COLLEGE; AS PER THE FORWARD ROUTE IN REVERSE;

FROM CITY TERMINAL (FREEDOM SQUARE), RIGHT INTO CHURCH STREET, AND LEFT INTO N3, INTO HILTON (QUARRY SHOPPING CENTRE), RETURN TO HILTON AND PROCEED TO HILTON COLLEGE AS PER THE FORWARD ROUTE IN REVERSE.

12.3 22068822068T00051192 - ZAYEKA TO PIETERMARITZBURG

FROM ZAYEKA-BHEKIZIZWE SCHOOL (D1132), INTO AND ALONG P399 INTO ZM109, INTO MR139, INTO SWEETWATERS ROAD, INTO SWARTKOP ROAD, INTO MAYORS WALK (M80), INTO AND ALONG BERG STREET TO THE RANK AT THE CORNER OF RETIEF AND BERG STREET

FROM RETIEF STREET TERMINAL INTO BERG STREET, LEFT INTO EAST STREET, LEFT INTO BOOM STREET, RIGHT INTO RETIEF STREET, LEFT INTO VICTORIA ROAD WHICH BECOMES WINSTON ROAD AND RIGHT INTO MAYORS WALK WHICH BECOMES SWARTKOP ROAD AND INTO SWEETWATERS ROAD (M80), INTO M139, INTO ZM109, INTO P399 AND PROCEED TO ZAYEKA- BHEKIZIZWE SCHOOL (D1132).



LGKZNG11-2023-JUN

**REGION: ALL** 

Application Number: APP0157509

Applicant: CN RHADEBE 3) ID NO. 7610102335089

Association: UMZIMKULU UNCEDO SERVICE TAXI ASSOCIATION

Existing Licence Holder: NOT APPLICABLE 5)

**ID NO. NOT APPLICABLE** 

Type of application: NEW OPERATING LICENCE 7)

Vehicle Type: MINIBUS 9)

Region: HARRY GWALA 11)

2) Gazette Number: LGKZNG11-2023-JUN

4) Applicant Address: DRIEFONTEN LOCATION UMZIMKULU

**Existing Licence Holder Address:** NOT APPLICABLE 6)

8) Operating Licence Number: NOTAVAILABLE

1 X 15 (SEATED) + 0 (STANDING) 10)

3100LL21007710047955 - FROM UMZIMKULU TO DESTINATION :HARDING FROM UMZIMKULU TAXI RANK TURN RIGHT JOIN R56 PROCEED AND PASS CLYDESDALE PROCEED AND PASS IBISI TOWNSHIP PROCEED AND PASS RIETVLEI SECONDARY SENIOR SECONDARY SCHOOL PROCEED AND TURN RIGHT TO RIETVLEI TAXI RANK AND HOSPITAL THERE ARE DROP-OFF AND PICK-UPS RETURN BACK AND TURN RIGHT JOIN R56 PROCEED ABND TURN LEFT AT MAGALELA JOIN N2 DROP -OFF AND PICK-UPS PROCEED AND TURN RIGHT JOIN MARCHISON STREET AND CROSS MASGRAVE STREET PROCEED AND TURN LEFT JOIN FIELD STREET TO HARDING TAXI RANK AND RETURN ON THE SAME ROUTE. 12.1

12.2 3100LL3100LL00047956 - UMZIMKULU - RIETVLEL

> FROM UMZIMKHULU TAXI RANK TURN RIGHT JOIN R56 PROCEED AND PASS CLYDESDALE PASS MABHOLIDI BRANCH AND THERE ARE DROP-OFFS & PICK-UPS PASS STRAL HOEK BRANCH (DROP-OFF & PICK-UPS) PROCEED TO ELUTHUMENI THERE ARE (DROP-OFFS & PICK UPS) PROCESS TO MACK-UPS PASS STALL HOEK BRANCH (DROP-OFF & PICK-UPS) PROCEED TO LEUTHOMERI THERE ARE (DROP-OFFS & PICK-UPS) PROCEES TO WER KWAZULU AND SLOVAS (DROP-OFFS & PICK-UPS) PROCEED AND CROSS (DROP-OFFS & PICK-UPS) PROCEED TO KWANKOSI STOP (DROP-OFF & PICK-UPS) PROCEED TO KWANKOSI STOP (DROP-OFFS & PICK-UPS) PROCEED TO KWANKOSI STOP (DROP-OFFS & PICK-UPS) PROCESS & PASS GRAVE YARD TO PHOLAPAKI & MAHOBE BRANCH (DROP-OFFS & PICK-UPS) PROCESS & PASS GRAVE YARD TO PHOLAPAKI & MAHOBE BRANCH (DROP-OFFS & PICK-UPS) PROCESS & PASS GRAVE YARD TO PHOLAPAKI & PASS BRIDGE PASS & PASS GRAVE YARD TO PHOLAPAKI & PASS BRIDGE PASS & PASS GRAVE YARD TO PHOLAPAKI & PASS BRIDGE PASS & PASS GRAVE YARD TO PHOLAPAKI & PASS BRIDGE PASS & PASS GRAVE YARD TO PHOLAPAKI & PASS BRIDGE PASS & PASS GRAVE YARD TO PHOLAPAKI & PASS BRIDGE PASS & PASS GRAVE YARD TO PHOLAPAKI & PASS BRIDGE PASS & PASS GRAVE YARD TO PHOLAPAKI & PASS BRIDGE PASS & PASS GRAVE YARD TO PHOLAPAKI & PASS BRIDGE PASS & PASS GRAVE YARD TO PHOLAPAKI & PASS BRIDGE PASS & PASS GRAVE YARD TO PHOLAPAKI & PASS BRIDGE PASS & PASS GRAVE YARD TO PHOLAPAKI & PASS BRIDGE PASS & PASS GRAVE YARD TO PHOLAPAKI & PASS BRIDGE PASS & PASS GRAVE YARD TO PHOLAPAKI & PASS BRIDGE PASS & PASS GRAVE YARD TO PHOLAPAKI & PASS BRIDGE PASS & PASS GRAVE YARD TO PHOLAPAKI & PASS BRIDGE PASS & PASS GRAVE YARD TO PHOLAPAKI & PASS BRIDGE PASS & PASS GRAVE YARD TO PHOLAPAKI & PASS BRIDGE PASS BRIDGE PASS & PASS GRAVE YARD TO PHOLAPAKI & PASS BRIDGE PASS BRI ERHAWUKA BRANCH TURN RIGHT TAXI RANK AND RETURN ON THE SAME ROUTE.



LGKZNG11-2023-JUN

**REGION: ALL** 

**Application Number:** APP0157512

3) Applicant: TC NENE ID NO. 5603060823081

Association: ASHDOWN TAXI ASSOCIATION

Existing Licence Holder: TM NENE 5)

ID NO. 5412165154081

Type of application: RENEWAL AND DECEASED TRANSFER 7)

Vehicle Type: MINIBUS 9)

Region: UMGUNGUNDLOVU 11)

2) Gazette Number: LGKZNG11-2023-JUN

4) Applicant Address: D69 MNGADI ROAD ASHDOWN PIETERMARITZBURG

3201

Existing Licence Holder Address: PO BOX 336 6)

PMBURG KWA ZULU NATAL 3200

Operating Licence Number: LGKZN0403000894 8)

1 X 15 (SEATED) + 0 (STANDING) 10)

12.1 2100GG2100GG00047288 - ASHDOWN TERMINUS - DINGANE / DR DUBE (KPE0070) TO FREEDOM SQUARE TERMINAL NO.1 OFF CHURCH (KPC0007).

FROM DR DUBE, B18 MSIMANG, DABULAMANZI, MKHIZE'S HILL, OLD EDENDALE, MR7, MOSES MABHIDA (EDENDALE), LANGALIBALELE(LONGMARKET),

OUTBOUND

FROM FREEDOM SQUARE TERMINAL NO.1 - OFF (KPC0007) TO ASHDOWN TERMINUS'S/DR. DUBE (KPE007).

FROM: ARCHBELL, JABU NDLOVU(LOOP),MOSES MABHIDA (EDENDALE),MR7,OLD EDENDALE, MKHIZES HILL DABULAMANZI,MSIMANG,B18,DR.DUBE.

ALTERNATE ROUTINGS:

OUTBOUND: A. ARCHBELL, JABU NDLOVU (LOOP), WEST, PRINCE ALFRED, CAMPSDRIFT, MOSES OLD EDENDALE, MR7 OLD EDENDALE, MKHIZES HILL, DABULAMANZI MSIMANG 818, DR. DUBE.

RESTRICTIONS:

NONE
DISPUTES AGAINST ASHDOWN TAXI ASSOCIATION

ALTERNATE BOUTINGS:

OUTBOUND:

A.1 RETIEF, PIETERMARITZ, WEST STREET BUS/TAXI STATION, WEST, LOOP, MOSES MABHIDA (EDENDALE), MR7 OLD EDENDALE, HERCHENSOHN.
A.2 RETIEF, PIETERMARITZ, WEST STREET BUS/TAXI STATION, WEST, BURGER MOSES MABHIDA EDENDALE, MR7, OLD EDENDALE, HERCHENSOHN.
A.3 RETIEF, PIETERMARITZ, WEST STREET BUS/TAXI STATION, WEST, PRINCE ALFRED, CAMPSDRIFT, MOSES MABHIDA (EDENDALE) LOOP, MOSES
MABHIDA (EDENDALE), MR7 OLD EDENDALE, HERCHENSON.
B1: RETIEF, BOOM, PINE, MOSES MABHIDA (EDENDALE), MR7, OLD EDENDALE, HERCHENSON.

RESTRICTIONS:

NONE

SPECIAL CONDITIONS:

DISPUTES AGAINST ASHDOWN TAXI ASSOCIATION

NONE



LGKZNG11-2023-JUN

**REGION: ALL** 

Application Number: APP0157513

3) Applicant: NP NTANZI ID NO. 8012161066086

Association: SIYANDA TAXI ASSOCIATION

Existing Licence Holder: B KHUZWAYO 5)

ID NO. 5103155653089

2) Gazette Number: LGKZNG11-2023-JUN

4) Applicant Address: 91 MILARINA DRIVE NEWLANDS WEST MARBLE RAY 4037

**Existing Licence Holder Address:** 6)

P.O. BOX 62539 BISHOPGATE **DURBAN** KWA-ZULU NATAL

Type of application: DECEASED TRANSFER AND NEW OPERATING LICENCE 7)

Vehicle Type: MINIBUS TAXI

Region: GREATER NORTH 11)

Operating Licence Number: LGKZN1403000501

1 X 9-16 (SEATED) + 0 (STANDING) 10)

2206LD21004R00049580 - SIYANDA TO DURBAN 12.1

2206LD21004R00049580 - SIYANDA TO DURBAN
A. FORWARD JOURNEY:
1.SIYANDA EAST AND WEST INTO MALANDELA ROAD, INTO INANDA ROAD (M21), PROCEED ALONG INANDA HIGHWAY INTO INANDA ROAD,
SPRINGFIELD PARK INTO SEACOW LAKE ROAD, RIGHT INTO NORTH COAST (R102), INTO UMNGENI ROAD INTO SOLDIERS WAY, RIGHT TURN INTO
QUEEN STREET, RIGHT INTO RUSSEL STREET TO LEOPOLD STREET, RIGHT TURN TO WARWICK AVENUE INTO SIYANDA RANK AT ETNA LANE.
2.SIYANDA INTO MALANDELA ROAD, TO NEWLANDS EAST DRIVE, INTO QUEEN NANDI DRIVE, RIGHT TURN INTO NORTH COAST ROAD INTO UMGENI
ROAD, INTO SOLDIERS WAY, RIGHT INTO QUEEN STREET INTO RUSSEL STREET, TO LEOPOLD STREET, TO WARWICK AVENUE TO SIYANDA RANK AT
CORNER OF OLD DUTCH AND WARWICK AVENUE IN ETNA LANE.
3.SIYANDA TO MALANDELA ROAD INTO NEWLANDS EAST DRIVE TO QUEEN NANDI DRIVE, TURN TO N2, LEFT TO ON RAMP AND LEFT TURN INTO
UMNGENI ROAD (M9) BECOMING UMNGENI ROAD (R102) INTO SOLDIERS WAY, QUEEN STREET, RUSSEL STREET, INTO LEOPOLD STREET TO
WARWICK AVENUE AND END AT SIYANDA RANK AT ETNA LANE.
4. SIYANDA EAST AND WEST TO MALANDELA ROAD, TO INANDA ROAD TO M19, INTO N2 TO N3, INTO OLD DUTCH ROAD, INTO ALICE STREET, INTO
SOLDIERS WAY, INTO LEOPOLD STREET INTO WARWICK AVENUE AND END AT SIYANDA RANK AT ETNA LANE.
B.RETURN ROUTE: DURBAN TO SIYANDA
1. FROM RANK INTO WARWICK AVENUE, RIGHT INTO ALICE STREET, LEFT INTO ALBERT STREET, INTO UMNGENI ROAD, LEFT INTO SEA COW LAKE
ROAD, INTO INANDA HIGHWAY (M21), TO INANDA ROAD, INTO MALANDELA ROAD TO SIYANDA EAST & WEST TAXI RANK.
2. FROM TAXI RANK INTO WARWICK AVENUE, RIGHT INTO ALICE STREET, LEFT INTO MARKET ROAD, RIGHT INTO LEOPOLD STREET INTO
CANONGATE ROAD, INTO N3, INTO N3, INTO N9, INTO M19/M21, OFF RAMP LEFT INTO INANDA HIGHWAY, INTO INANDA HIGHWAY, INTO INANDA ROAD TO
MALANDELA ROAD TO SIYANDA EAST & WEST TAXI RANK.
3. FROM TAXI RANK INTO WARRICK AVENUE INTO ALICE STREET INTO OLD FORT ROAD, INTO INANDA HIGHWAY, INTO INANDA HIGHWAY, INTO INANDA ROAD, TO NORTH COAST ROAD, LEFT INTO QUEEN NANDI DRIVE, INTO NEWLANDS EAST DRIVE, RIGHT INTO MALANDELA ROAD, THEN
SIYAN



LGKZNG11-2023-JUN

**REGION: ALL** 

**Application Number:** APP0157515 1)

3) Applicant: C GUMEDE ID NO. 5611060847083

Association: INANDA TAXI OWNERS ASSOCIATION

**Existing Licence Holder:** NOT APPLICABLE **ID NO.** NOT APPLICABLE 5)

Type of application: NEW OPERATING LICENCE 7)

Vehicle Type: MINIBUS TAXI 9)

Region: GREATER NORTH 11)

Gazette Number: LGKZNG11-2023-JUN 2)

4) Applicant Address: 526 OHLANGE TOWNSHIP INANDA

Existing Licence Holder Address: NOT APPLICABLE 6)

Operating Licence Number: LGKZN1403001163 8)

1 X 9-16 (SEATED) + 0 (STANDING) 10)

12.1 2206OA2206LS00049212 - 1.5 EMTSHEBHENI TO DURBAN VIA CONGO INANDA

CONGO TO DURBAN
FROM THE STARTING POINT AT EMSTHEBHENI TAXI RANK ON M25/MR93, ALONG MR93 AROUND THE CIRCLE, TURNING RIGHT INTO M27, ALONG M27,
TURNING RIGHT INTO UN-NAMED ROAD AND PROCEED TO CONGO AND RETURN ALONG THE SAME ROUTE TURNING LEFT INTO M27, ALONG M27,
TURN LEFT INTO MR93, ALONG MR93, INTO KWAMASHU HIGHWAY (M25), INTO NORTH COAST ROAD (R12), INTO UMGENI ROAD, (INTO SOLDIER'S WAY
AND PROCEED TO SOLDIER'S WAY TAXI RANK), OR (RIGHT INTO LEOPOLD STREET, RIGHT INTO WARWICK AVENUE, INTO CENTENARY ROAD, AND
PROCEED TO CENTENARY ROAD TAXI RANK). AI TERNATIVEI Y

ALTERNATIVELY
UMGENI ROAD, (LEFT INTO ARGYLE ROAD, RIGHT INTO BRICKHILL ROAD, INTO POINT ROAD, RIGHT INTO BAY TERRACE, RIGHT INTO STANGER
STREET, LEFT INTO ORDNANCE ROAD, LEFT INTO SOLDIER'S WAY, RIGHT INTO QUEEN STREET, RIGHT INTO FIELD STREET AND PROCEED TO
SOLDIER'S WAY TAXI RANK). SOLDIER'S WAY, RIGHT INTO QUEEN STREET, INTO RUSSEL STREET, LEFT INTO LEOPOLD STREET, RIGHT INTO
WARWICK AVENUE, INTO CENTENARY ROAD AND PROCEED TO CENTENARY ROAD TAXI RANK. SOLDIER'S WAY, RIGHT INTO PINE STREET, INTO
RUSSEL STREET, LEFT INTO LEOPOLD SREET, RIGHT INTO WARWICK AVENUE, INTO CENTENARY ROAD AND PROCEED TO CENTENARY ROAD TAXI
RANK. RIGHT INTO LEOPOLD STREET, RIGHT INTO WARWICK AVENUE, RIGHT INTO ALICE STREET, RIGHT INTO SOLDIER'S WAY AND PROCEED TO SOLDIER'S WAY TAXI RANK

2206OA21004R00049215 - EMTSHEBHENI TO DURBAN VIA NAMIBIA (INANDA): 12.2

2206OA21004R00049215 - EMTSHEBHENI I'U DUHBAN VIA NAMIDIA (IINANDA).

NAMIBIA TO DURBAN
FROM THE STARTING POINT AT EMTSHEBHENI TAXI RANK ON M25/MR93, ALONG MR93 AROUND THE CIRCLE, PROCEED STRAIGHT PASSING INANDA
POLICE STATION, ALONG NEWLANDS EXPRESS WAY, TURNING INTO F16 TREE ROAD, ALONG F16 TREE ROAD, TURNING LEFT INTO AN UN-NAMED
ROAD TO NAMIBIA, CONTINUE ALONG AN UN-NAMED ROAD, TURN RIGHT INTO F16 TREE ROAD, RIGHT INTO NEWLANDS EXPRESS WAY, ALONG
NEWLANDS EXPRESS WAY, INTO MR93, ALONG MR93, INTO KWAMASHU HIGHWAY (M25), ALONG M25, TURN RIGHT INTO N2, ALONG N2, LEFT INTO
M21 OFF-RAMP, CONTINUE ALONG THE OFF-RAMP TO THE INTERSECTION WITH M19 (UMGENI ROAD), LEFT INTO M19, INTO UMGENI ROAD (R102),
ALONG UMGENI ROAD AND CONTINUE AS PER (1.4) OR (1.5) ABOVE.

12.3 2206OA21004R00049216 - INANDA TO DURBAN

INANDA GLEBE' NAMIBIA' MASTEBHINI' NONHLANHLA'S PLACE FROM EMTSHEBHENI TAXI RANK ON M25/MR93, ALONG THE M25, PASSING THE TRAFFIC CIRCLE, INTO NEWLANDS EXPRESS WAY (P138), PASSING INANDA POLICE STATION-(INTO EMASTEBHISINI OR TURN LEFT INTO BHEKUZULU DRIVE, ALONG BHEKUZULU DRIVE, TURN LEFT INTO A ROAD LEADING TO NAMIBIA AND RETURN TURNING TO BHEKUZULU DRIVE OR TURNING LEFT INTO ITHENDE DRIVE PASSING THE FIRST LEFT, TURNING LEFT JUST BEFORE ETHEMBENI BUTCHERY, ALONG THIS ROAD UNTIL THE T-JUNCTION WITH BHEKUZULU DRIVE, TURN LEFT INTO BHEKUZULU DRIVE, RIGHT INTO P138 AND PROCEED TO TAXI RANK IN EMTSHEBHENI ON M25/MR93.

2206OA21004R00049217 - EMTSHEBHENI TO UMHLANGA ROCKS 12.4

EROM EMTSHEBHENI TAXI RANK ON M25/MR93, ALONG MR93, INTO KWAMASHU HIGHWAY (M25), ALONG THE M25, LEFT INTO THE N2, ALONG THE N2, LEFT INTO AN OFF-RAMP TO THE M41, RIGHT INTO THE M41, ALONG THE M41, LEFT INTO AN OFF-RAMP TO UMHLANGA ROCKS DRIVE, LEFT INTO UMHLANGA ROCKS DRIVE, INTO LIGHTHOUSE ROAD, LEFT INTO TANAGER WAY TO AN APPROVED TAXI RANK ON TANAGER WAY.

12.5

2206OA21004R00049218 - INANDA TO DURBAN FROM ANY OF THE ABOVE ROUTES IN 1 TO DURBAN: VIA SPHAGHETTI JUNCTION.

INTO MR93, ALONG MR93, INTO KWAMASHU HIGHWAY (M25), ALONG M25 TURN RIGHT INTO THE N2, ALONG THE N2, LEFT INTO THE N3 ON RAMP, ALONG THE N3, INTO OLD DUTCH ROAD? (LEFT INTO CENTENARY ROAD AND PROCEED TO CENTENARY ROAD TAXI RANK) OR (INTO ALICE STREET, RIGHT INTO SOLDIERS WAY AND PROCEED TO SOLDIERS WAY TAXI RANK AND RETURN AS FOLLOWS: RETURN ROUTES

1.1. FROM CENTENARY ROAD TAXI RANK RETURN TO WESTERN FREEWAY, M3 AND RETURN TO STARTING POINT ALONG THE SAME ROUTE IN

4.2. FROM SOLDIERS WAY TAXI RANK INTO PINE STREET AND PROCEED TO THE WESTERN FREEWAY (N3) AND RETURN TO THE STARTING POINT AS 4.2. FROM SOLDIETS WITH THE MEDICAL TO THE ABOVE STARTING POINTS TO DURBAN: VIA NORTH COAST ROAD:
INTO MR93, ALONG THE MR93, INTO KWAMASHU HIGHWAY (M25), ALONG M25, INTO NORTH COAST ROAD, INTO UMGENI ROAD AND CONTINUE AS

2206OA21004R00049219 - EMTSHEBHENI TO DURBAN. 12.6

ERROM ENTSHEBHENI TAXI RANK ON M25/MR93, ALONG MR93, INTO KWAMASHU HIGHWAY (M25), ALONG THE M25, LEFT INTO THE N2, ALONG THE N2, LEFT INTO AN OFF-RAMP TO THE M41, RIGHT INTO THE M41, ALONG THE M41, LEFT INTO AN OFF-RAMP TO UMHLANGA ROCKS DRIVE, LEFT INTO UMHLANGA ROCKS DRIVE, INTO LIGHTHOUSE ROAD, LEFT INTO TANAGER WAY TO THE APPROVED TAXI RANK IN TANAGER WAY. RETURN ROUTE

TILLIONIN TIGHT.

UMHLANGA ROCKS TO EMTSHEBHENI

FROM AN APPROVED TAXI RANK IN TANAGER WAY, ALONG TANAGER WAY, RIGHT INTO LAGOON DRIVE, RIGHT INTO LIGHTHOUSE ROAD, INTO UMHLANGA ROCKS DRIVE,

RIGHT INTO THE ON-RAMP TO THE M41, ALONG THE M41, LEFT INTO THE N2, ALONG THE N2, LEFT INTO THE OFF-RAMP TO KWAMASHU HIGHWAY (M25), RIGHT INTO KWAMASHU HIGHWAY, ALONG M25, INTO MR93, AND PROCEED TO EMTSHEBHENI TAXI RANK ON M25/MR93 ALTERNATE 2

UMHLANGA ROCKS DRIVE. RIGHT INTO BLACKBURN ROAD, RIGHT INTO NORTH COAST ROAD, INTO KWAMASHU HIGHWAY (M25), ALONG THE M25. INTO MR93 AND PROCEED TO EMTSHEBHENI TAXI RANK ON M25/MR93.

RESTRICTION NO SETTING DOWN OF PASSENGERS ON UMHLANGA ROCKS DRIVE AND BLACKBURN ROAD ON RETURN LEG, PASSENGERS TO BE DROPPED OFF ONLY ON FORWARD LEG

12.7 2206OA21004R00049220 - PUTCO DEPORT TO DURBAN VIA MSHAYAZAFE.

> FROM EMTSHEBHENI TAXI RANK ON M25/MR93, ALONG M25, TURN RIGHT INTO KWAMSHAYAZAFE (OLD CASSIM STORE), PROCEED ALONG THAT ROAD, TURNING RIGHT BEFORE DEPART, PROCEED ALONG THE NARROW ROAD AND RETURN TURNING RIGHT INTO M25 AND PROCEED AS IN (1.4) OR (1.5) ABOVE



LGKZNG11-2023-JUN

**REGION: ALL** 

2206OA21004R00049221 - PUTCO DEPOT TO DURBAN
PUTCO DEPORT/SPORTS GROUND/SAWOTIFROM: EMTSHEBHENI TAXI RANK ON M25/MR93, ALONG M25, PASSING SHEMBE
MEMEORIAL/KWAMAWULA, TURN LEFT INTO A ROAD OPPOSITE THE ROAD LEADING TO THE OLD PUTCO DEPORT, ALONG THIS ROAD TURNING LEFT
JUST AFTER THE SPORTS GROUND, CONTINEU PASSING KWASAWOTI, AT THE T-JUNCTION TURN RIGHT PROCEEDING UNTIL THE T-JUNCTION
WHICH BECOMES WESTHAM DRIVE, TURN RIGHT PASSING THE SPORTS GROUND, TURN LEFT INTO M25. 12.8

2206RP21004R00049209 - AMATIKWE TO DURBAN
FROM EMTSHEBHENI TAXI RANK ON MR25/MR93, ALONG MR93, AROUND THE CIRCLE, PROCEED TURNING RIGHT INTO M27, AND PROCEED TO
AMATIKWE(SS), AND RETURN ALONG M27, TURN LEFT INTO MR93, ALONG MR93, INTO KWAMASHU HIGHWAY(M25), ALONG M25, RIGHT INTO N2,
ALONG N2, LEFT INTO INANDA ROAD (M21) OFF-RAMP, LEFT INT INTO INANDA ROAD, ALONG INANDA ROAD, INTO SEA COW LAKE ROAD, RIGHT INTO 129 NORTH COAST ROAD, INTO UMGENI ROAD.

2206OA21004B00049210 - NYONI THWELENYE TO DURBAN 12.10

FROM EMTSHEBHENI TAXI RANK ON MR25/MR93, AROUND THE CIRCLE, TURNING RIGHT INTO M27, ALONG M27, PASSING HLOLOHOLO AND PROCEED ALONG ALONG ROAD TO NYONI THWELENYE, AND RETURN TO M27, ALONG M27, LEFT INTO MR93, ALONG M893, INTO MR936, INTO M8936, INTO M893, INTO M8936, INTO M9936, INT

12.11 2206OA21004R00049213 - EMSTHEBHENI TO DURBAN VIA EMACHOBENI (INANDA) / GWALA'S HOUSE

FROM THE STARTING POINT AT EMSTHABHENI TAXI RANK ON M25/MR93, ALONG MR93,AROUND THE CIRCLE, PROCEED STRAIGHT PASSING INANDA POLICE STATION, ALONG NEWLANDS EXPRESS WAY(D138), ALONG NEWLANDS EXPRESS WAY, TURNING LEFT INTO DALMENY ROAD, CONTINUE PASSING (ETHEMBENI) STORE TO EMEPHENI.

ALONG DALMENNY ROAD, TURNING LEFT INTO NEWLANDS EXPRESS WAY, PROCEED ALONG NEWLANDS EXPRESS WAY TO GWALA'S HOUSE AND RETURN ALONG NEWLANDS EXPRESS WAY, INTO MR93, ALONG MR93, INTO KWAMASHU HIGHWAY (M25), ALONG M25, RIGHT INTO N2, ALONG N2, LEFT INTO M25 OFF-RAMP, (LEFT INTO M21 (INANDA ROAD), ALONG M21, INTO SEA COW LAKE ROAD, RIGHT INTO NORTH COAST ROAD, RIGHT INTO NORTH COAST ROAD OR PROCEED ALONG THE OFF-RAMP, TURN LEFT INTO M19 (UMGENI ROAD) INTO UMGENI ROAD (R102), ALONG UMGENI ROAD, AND CONTINUE AS PER (1.4) OR (1.5).

12.12 2206OA21004R00049214 - NGONGWENI TO DURBAN

FROM THE TAXI RANK AT EMSTHEBHENI ON M25/MR93, ALONG MR93 PASSING THE TRAFFIC CIRCLE INTO NEWLANDA EXPRESS WAY (P138), ALONG P138, TURING RIGHT AFTER PASSING EMASTEBHISINI, CONTINUE ALONG THE ROADP138, TURNING RIGHT AFTER PASSING EMASTEBHISINI, CONTINUE ALONG OLD MACHOBENI ROAD, ALONG OLD MACHOBENI ROAD, TURN LEFT NEAR THE OLD POST OFFICE BUILDING AND CONTINUE PASSING ZIMELENI STORE CONTINUE PASSING VUSUKUKHANYA PRIMARY SCHOOL. AT THE T-JUNCTION WITH M27 AND PROCEED UNTIL THE T-JUNCTION WITH M27 AND PROCEED TO EMTSHEBHENI TAXI RANK ON M25/MR93.

12.13 2206LS2206OA00049231 - RETURN ROUTES: DURBAN TO INANDA (EMTSHEBHENI TAXI RANK)

3.1. FROM SOLDIERS WAY TAXI RANK, RIGHT INTO FIELD STREET, INTO ALBERT STREET, INTO UMGENI ROAD (R102) INTO NORTH COAST ROAD INTO KWAMASHU HIGHWAY (M25), INTO MR93 AND PROCEED TO EMTSHEBHENI TAXI RANK AND TO ANY OF THE STARTING POINTS MENTIONED IN

3.2. RIGHT INTO FIELD STREET, LEFT INTO LEOPOLD STREET, INTO CANNONGATE ROAD INTO THE N3, ALONG THE N3 (WEST BOUND ), INTO THE N2, ALONG THE N2, LEFT INTO KWAMASHU HIGHWAY (M25), ALONG THE M25AND PROCEED AS IN (1.4.) ABOVE IN REVERSE TO THE STARTING POINT.

2206LS2206OA00049232 - FROM CENTENARY ROAD TAXI RANK. 12.14

RIGHT INTO MARKET ROAD, LEFT INTO ALICE STREET, LEFT INTO ALBERT STREET INTO UMGENI ROAD, INTO NORTH COAST ROAD, INTO KWAMASHU HIGHWAY (M25) INTO M93, PROCEED TO EMTSHEBHENI TAXI RANK AND TO ANY OF THE STARTING POINTS MENTIONED ON THE FORWARD JOURNEY IN REVERSE.

RIGHT INTO MARKET ROAD, ALONG MARKET ROAD, RIGHT INTO LEOPOLD STREET, INTO CANONGATE ROAD, INTO THE N3 ALONG THE N3 (WEST BOUND), INTO THE N2 ALONG THE N2, LEFT INTO KWAMASHU HIGHWAY (M25), ALONG THE M25 AND PROCEED A IN (1.5) ABOVE IN REVERSE TO THE STARTIÑG

12.15

2206O52206LS00049239 - CENTENARY TO SOLDIERS WAY FROM ANY OF THE ABOVE STARTING POINTS TO DURBAN:VIA NORTH COAST ROAD:INTO MR93,ALONG THE MR93, INTO KWAMASUH HIGHWAY (M25) ALONG M25,INTO NORTH COAST ROAD, INTO UMGENI ROAD AND CONTINUE AS PER (1.4)OR(1.5).

2206OA21004R00049208 - 1. MTSEBHENI TO DURBAN VIA EKUKHANYENI. 12.16

1 1 EKLIKHANYENI TO DURBAN

1.1 ENGNAMYEN TO DUBBAN
FROM EMTSHEBHENI TAXI RANK(DESPATCHING POINT)ONM25/MR93, ALONG MR93, AROUND THA CIRCLE, PROCEED AND TURNING RIGHT INTO M27,
ALONG M27 AND PROCEED INTO EKUKHANYENI, RETURN ALONG M27, TURNING LEFT INTO MR93, ALONG MR93, INTO KWAMASHU HIGHWAY(M25),
ALONG M25, RIGHT INTO N2, ALONG THE N2, TURNING LEFT AT THE OFF-RAMP TO M21(INANDA ROAD), LEFT INTO INANDA ROAD, INTO SEA COW
LAKE ROAD, RIGHT INTO NORTH COAST ROAD, INTO UMGENI ROAD AND CONTINUE AS PER(1.4) OR (1.5)BELOW, PICKING UP AND DROPPING OFF EN

12.17 2206OA2206LS00049211 - 1.4 MTSHEBHENI TO DURBAN VIA NGOQOKAZI.

NGOOOKAZI TO DURBAN

NGOGORAZI TO DURBAN.
FROM THE STARTING POINT AT EMTSHEBHENI TAXI RANK ON MR25/MR93,ALONG MR93 AROUND THE CIRCLE, TURNING RIGHT INTO M27, ALONG
M27, LEFT INTO MR93/M25, ALONG M25, INTO KWA-MASHU HIGHWAY (M25), TURN RIGHT INTO N2, ALONG THE N2, TURN LEFT INTO THE M21 (INANDA
ROAD)OFF-RAMP, LEFT INTO M21, INTO SEA COW LAKE ROAD, RIGHT INTO NORTH COAST ROAD, INTO SOLDIER'S WAY AND PROCEED TO SOLDIER'S WAY TAXI RANK, OR RIGHT INTO LEOPOLD STREET, RIGHT INTO WARWICK AVENUE, INTO CENTENARY ROAD AND PROCEED TO CENTENARY ROAD



LGKZNG11-2023-JUN

**REGION: ALL** 

**Application Number:** APP0157520

Applicant: NH NGUBANE 3) ID NO. 8009255558085 Association: NOT AVAILABLE

Existing Licence Holder: NOT APPLICABLE ID NO. NOT APPLICABLE 5)

Type of application: NEW OPERATING LICENCE 7)

Vehicle Type: MINIBUS 9)

Region: UMGUNGUNDLOVU 11)

2) Gazette Number: LGKZNG11-2023-JUN

4) **Applicant Address:** 146 JACARANDA ROAD IMBALI **UNIT 133** 3201

**Existing Licence Holder Address:** 6)

NOT APPLICABLE

**Operating Licence Number: NOTAVAILABLE** 8)

1 X 15 (SEATED) + 0 (STANDING) 10)

12.1 KZPRERC2918746 - SCHOLARS AND THEIR PERSONAL EFFECTS:

KZPRERC2918746 - SCHOLARS AND THEIR PERSONAL EFFECTS:

146 JACARANDA ROAD TO PIET RETIEF PRIMARY SCHOOL

I REVERSE FROM 146 JACARANDA ROAD WITH 1 CHILD THEN PROCEED TO SAMELA DRIVE AND THE RIGHT TURN AND TURN RIGHT TO NHLOSWANA ROAD AND PICK UP A CHILD AT NO.166 THEN REVERSE BACK TO SAMELA DRIVE AND PROCEED TO NOZULA ROAD THEN TAKE RIGHT TURN TO WILLOMOUNTEIN ROAD AND TAKE LEFT THEN OFF RAMP AT NO.1126, NO.10 STREET AND PICK A CHILD AT CORNER HOUSE NO.1087, NO.10 STREET THEN PROCEED TO NO.3451 AND PICK UP A CHILD THERE, THEN MAKE A U-TURN TO WILLOWFOUNTAIN ROAD AND TAKE A RIGHT TURN AND TAKE RIGHT TURN BY NXALA ROAD, THEN PROCEED TO NO.182, NO.1 TURN TO WILLOWFOUNTAIN ROAD AND TAKE A RIGHT TURN AND TAKE RIGHT TURN BY NXALA ROAD, THEN PROCEED TO MPALA ROAD AND TAKE RIGHT TURN AND OFF RAMP AT MONDI ROAD AND TAKE LEFT TURN AT MGANKA ROAD AND PROCEED TO MBHELEBHELE ROAD AND TAKE A RIGHT TURN AND OFF RAMP AT MONDAY ROAD AND TAKE LEFT TURN AT MGANKA ROAD AND PROCEED TO MBHELEBHELE ROAD AND TAKE LEFT TURN AND OFF RAMP AT TO MNOAY! ROAD AND TAKE LEFT TURN PICK UP A CHILD AT NO.2039 AND PROCEED TO MONDI ROAD AND CONTINUE STRAIGHT TURN BY MAJOLA ROAD THEN TAKE LEFT TURN PICK UP A CHILD AT NO.2021 UNIT CC, THEN PROCEED AND TAKE TURN BY MAGWAZA ROAD THEN TAKE LEFT TURN BY NGCOBO ROAD THEN TAKE RIGHT TURN BY MAJOLA ROAD THEN TAKE LEFT BY MNYINGWANA ROAD AND PICK UP TWO? CHILDREN TO NEW

2)

4)

6)

3)



# GAZETTE

LGKZNG11-2023-JUN

**REGION: ALL** 

**Application Number:** APP0157535

Applicant: SE NJILO ID NO. 6512050055084

Association: UMZIMKULU UNCEDO SERVICE TAXI ASSOCIATION

Existing Licence Holder: NOT APPLICABLE 5)

**ID NO.** NOT APPLICABLE

Type of application: NEW OPERATING LICENCE 7) **Operating Licence Number: NOTAVAILABLE** 

Vehicle Type: MINIBUS 9)

Region: HARRY GWALA 11)

8)

**Existing Licence Holder Address:** 

Gazette Number: LGKZNG11-2023-JUN

1 X 15 (SEATED) + 0 (STANDING) 10)

Applicant Address:

NOT APPLICABLE

CREIGHTON 3263

3100LL21009Z10047056 - FROM UMZIMKULU TAXI RANK TURN RIGHT JOIN R576 PROCEED PASS CLYDSDALE J.S.S. PROCEED AND PASS IBISI/ SHIP PROCEED AND PASS RIETVLEI LOCATION PROCEED AND PASS NGQUMARHENI JUCTION PROCEED AND TURN RIGHT JOIN R56, PASS WIMPY PROCEED AND JOIN HOPE STREET TURN RIGHT JOIN DOWER STREET TO KOKSTAD TAXI RANK AND RETURN ON THE SAME ROUTE. 12.1

3100LL6100IN10047054 - FROM UMZIMKHULU TO RUSTENBURG
FROM UMZIMKHULU TAXI RANK TURN LEFT JOIN R56 PASS IXOPO PROCEED PASS RICHMOND PROCEED AND PASS THORNVILLE AND JOIN
ALEXANDER ROAD PROCEED AND TURN LEFT JOIN CHIEF ALBERT LUTHULI STREET PROCEED AND JOIN HICK ROAD JOIN N3 PROCEED AND PASS
HICK, MOOIRIVER PROCEED AND AND PASS TUGELA TOLL PLAZA PROCEED AND PASS WAN REENEN AND PASS MONTROSE PROCEED AND PASS
HARRISMITH TAXI RANK PROCEED AND JOIN N3 PASS WARDEN PROCEED AND PASS VILLERS TOLL PLAZA PROCEED AND PASS HEIDELBERG TURN
LEFT JOIN 89 BARRYMARITZ ROAD TO VOSLOORUS TAXI RANK TURN BACK AND JOIN N3 PASS WAS CLIVER TAMBO AIRPORT BRANCH TURN
LEFT JOIN 8564 AND TURN RIGHT JOIN R511 PROCEED AND PASS HARETBEESPOORT AND PROCEED AND TURN LEFT JOIN R27 PASS MOOINOOI
PROCEED PASS MARIKANA JOIN THABO MBEKI STREET TURN RIGHT JOIN MALAN STREET TO RUSTENBURG TAXI RANK AND RETURN ON THE SAME 12.2

3100LL8100JS10047961 - FROM:UMZIMKULU TO STANDERTON (SECUNDA)
FROM UMZIMKULU TAXI RANK LEFT JOIN R56 PASS IXOPO PROCEED AND PASS RICHMOND PROCEED AND UMLAZI ROAD, THORNVILLE PROCEED
AND JOIN ALEXANDER ROAD TURN LEFT JOIN CHIEF ALBERT STREET PROCEED AND JOIN HOWICK ROAD JOIN N3 PASS HOWICK, MOOI RIVER
PROCEED AND PASS HARRISMITH, WARDEN PROCEED TURN LEFT JOIN R103 PROCEED TURN RIGHT JOIN R34 PASS VREDE STANDERTON AND JOIN
R546 PROCEED AND PASS CHARLICILIES PROCEED AND TURN LEFT JOIN NXIMENI STREET PROCEED AND TURN RIGHT TO MBALENTLE TAXI RANK 12.3 (BLUE TAXI RANK) AND RETURN ON THE SAME ROUTE.

3100LL8100MX10047055 - UMZIMKULU TO WITBANK
FROM UMZIMKULU TAXI RANK TURN LEFT JOIN R56 PASS IXOPO PROCEED AND PASS RICHMOND PROCEED AND PASS THORNVILLE PROCEED AND
JOIN ALEXANDER ROAD PROCEED TURN LEFT JOIN CHIEF ALBERT LUTHULI STREET PROCEED JOIN HOWICK ROAD JOIN N3 PASS MOOI RIVER
PROCEED PASS TUGELA PLAZA, VAN REENEN MONTROSE PROCEED PASS HARRISMITH, WARDEN PROCEED TURN LEFT JOIN R103 PROCEED RIGHT
JOIN R34 PASS VREDE JOIN R546 TO STANDERTON PROCEED AND PASS CHARLICITIES PROCEED TO KINROSS PROCEED PASS KRIEL PROCEED AND 12.4 PASS TOTAL GARAGE TURN RIGHT TO VAN DYK TAXI RANK AND RETURN ON THE SAME ROUTE

12.5 320AIL12059J10047061 - RIVERSIDE TO JOHANNESBURG.

FROM UMZIMKHULU RIVERSIDE TAXI RANK PASS CREIGHTON JOIN R612 TURN LEFT PROCEED DONNYBROOK TURN RIGHT JOIN R617 PASS BULWER PROCEED TURN LEFT JOIN N3 PASS MOOI RIVER PASS TUGELA TOLL PLAZA PROCEED PASS VAN RENEEN, MONTROSE HARRISMITH, WARDEN, VILLIERS PLAZA PROCEED AND PASS GROOTVLEI PROCEED AND PASS DE HOEK TOLL PLAZA HEIDELBERG TURN LEFT TO VOLSOORUS TAXI RANK. THERE ARE DOPO-OFFS PROCEED AND JOIN N3 PROCEED AND TURN LEFT JOIN MY TURN LEFT TO CITY DEEP. THERE ARE DROP-OFFS PROCEED JOIN HARROW ROAD THROUGH COMMISSIONER STREET PROCEED AND TURN RIGHT JOIN RIGHT JOIN RISSIK STREET PROCEED TURN RIGHT JOIN DE VILLIERS STREET, TRUMP STREET TURN RIGHT TO (WEST GATE) SELBY, MARTIN STREET. THERE ARE DROP-OFFS PROCEED AND TURN LEFT JOIN MTEMI PILISO STREET PROCEED AND JOIN BREE STREET. THERE ARE DROP-OFFS PROCEED TURN RIGHT JOIN DE VILLIERS STREET TURN LEFT JOIN WANDERERS STREET PROCEED AND TURN LEFT TO JOHANNESBURG PARK CITY RANK.

320AIL21007710047059 - DEPART FROM RIVERSIDE TO DESTINATION HARDING FROM UMZIMKULU (RIVERSIDE) TAXI RANK PROCEED AND PASS NYANISWENI LOCATION CROSS RAILWAY LINE PROCEED AND PASS SIDIKIDENI LOCATION, PROCEED AND PASS EGITON LOCATION, PROCEED AND PASS NTSIKENI PROCEED MALENGE BRIDGE PROCEED AND PASS BAWINILE STORE PROCEED AND PASS BHISHOBHI TRIBAL AUTHORITY PROCEED 12.6 PASS NTSIKENI PROCEED MALENGE BRIDGE PROCEED AND PASS BAWINILE STORE PROCEED AND PASS BHISHOBHI TRIBAL AUTHORITY PROCEED AND PASS AMAKANGED ROOS MARHEWINI BRIDGE PROCEED AND PASS NOMARHANJANA LOCATION PROCEED AND PASS MAKANGALA LOCATION, DONTSU MLENZANA PROCEED TURN LEFT TO SINGISI FOREST PRODUCT PASS MPHURHU PLANTATION, NGUNJINI, NJUNGA, SEKELAN NCAMBELE KWAMADLATHU FARM, REDSDALE LOCATION, KWAFILE LOCATION LANGEWAGHT PLANTATION PROCEED TO NGQUMARHENI JUCTION TURN LEFT JOIN R50 PROCEED AND PASS MDLANTSIMBI FOREST AND THEN PASS ENGELE FOREST AND PASS MAGALELA SERVICE STATION TURN RIGHT JOIN V2 PROCEED AND PASS FOREST PLANTATION AND PASS GUY SAWMILL PROCEED AND PASS WEZA JUNCTION PROCEED AND TURN RIGHT JOIN MURCHISON PROCEED AND CROSS STOP STREET, CROSS MUSGRAVE STREET PROCEED AND TURN LEFT JOIN FIELD STREET TO HARDING TAXI RANK AND RETURN ON THE SAME ROUTE.

NB:THERE ARE PICK UPS AND DROP OFFS ALONG THE WAY.

320AIL22068T10047058 - FROM:UMZIMKULU RIVERSIDE TO DESTINATION:PIETERMARITZBURG FROM UMZIMKULU RIVERSIDE TAXI RANK JOIN T8 12.7 ACCOUNT OF THE STREET TURN LEFT TO PIETERMARIZBURG TAXI RANK AND RETURN ON THE SAME ROUTE.

10 JULY 100 - TAXIN TOWN TO THE STREET TURN DRIVE TO THE STREET TURN RIGHT JOIN LANGALIBALELE STREET TURN LEFT JOIN ALEXANDER ROAD PROCEED AND TURN LEFT JOIN CHIEF ALBERT LUTHULI STREET TURN RIGHT JOIN LANGALIBALELE STREET TURN LEFT JOIN BOSCHOFF STREET TURN LEFT TO PIETERMARIZBURG TAXI RANK AND RETURN ON THE SAME ROUTE.

320AIL2206LS10047060 - FROM UMZIMKULU RIVERSIDE TO DESTINATION: DURBAN FROM UMZIMKULU RIVERSIDE TAXI RANK JOIN T8 PROCEED PASS CREIGHTON AND JOIN R612 TURN RIGHT PROCEED PASS R612 TURN RIGHT PROCEED PASS RICHMOND PROCEED AND TURN LEFT JOIN R56 PROCEED AND TURN LEFT TO RICHMOND ROAD DROPOFF AND PROCEED TURN RIGHT TO CROMPTON ROAD, TURN LEFT TO M13 PROCEED TO JOIN N3 PROCEED TURN RIGHT TO BEREA ROAD AND TURN LEFT JOIN WEST STREET TURN LEFT TO DURBAN THEATRE LANE AND RETURN ON THE SAME ROUTE. NB.THERE ARE DROP - OFFS ALONG THE WAY.

320AIL3100LL00047052 - UMZIMKULU(RIVERSIDE) TO DESTINATION: UMZIMKULU TAXI RANK FROM UMZIMKULU RIVERSIDE TAXI RANK JOIN T8 ROAD PROCEED AND PASS MALENE SAW MILL PROCEED AND CROSS NGWANGWANE BRIDGE PROCEED AND PASS SANYONGWANA HIGH SCHOOL PROCEED AND CROSS UMZIMKULU BRIDGE PROCEED AND ASS MONDI, CREIGHTON PROCEED TURN RIGHT JOIN T52 PROCEED AND PASS MAHEHLE LOCATION PROCEED AND PASS NCOMANI HIGH SCHOOL PROCEED AND TURN RIGHT TO UMZIMKULU TAXI RANK AND 12.9 RETURN ON THE SAME ROUTE

320AIL31000500047053 - UMZIMKULU (RIVERSIDE) TO DESTINATION:IXOPO FROM UMZIMKULU RIVERS TAXI RANK JOIN T8 ROAD PROCEED AND PASS MALENGE SAW MILL PROCEED AND CROSS NGWANGWANE BRIDGE PROCEED AND PASS SONYONGWANA HIGH SCHOOL PROCEED AND CROSS UMZIMKULU BRIDGE PROCEED AND PASS MONDI PROCEED AND PASS CREIGHTON PROCEED AND PASS MEALIES FACTORY JOIN R612 PROCEED AND PASS TREATED TIMBER PROCEED AND PASS ESKOM PROCEED CLOVER SA PROCEED AND TURN RIGHT JOIN MARGARET ROAD AND TURN LEFT TO IXOPO TAXI RANK AND RETURN ON THE SAME ROUTE.NB:THERE ARE PICK-UPS AND DROP-OFFS ALONG THE WAY.



LGKZNG11-2023-JUN

**REGION: ALL** 

Application Number: APP0157541

Applicant: NH NGUBANE 3) ID NO. 8009255558085 Association: NOT AVAILABLE

Existing Licence Holder: NOT APPLICABLE ID NO. NOT APPLICABLE 5)

Type of application: NEW OPERATING LICENCE 7)

Vehicle Type: MINIBUS 9)

Region: UMGUNGUNDLOVU 11)

2) Gazette Number: LGKZNG11-2023-JUN

4) **Applicant Address:** 146 JACARANDA ROAD IMBALI **UNIT 133** 3201

**Existing Licence Holder Address:** 6)

NOT APPLICABLE

**Operating Licence Number: NOTAVAILABLE** 8)

1 X 15 (SEATED) + 0 (STANDING) 10)

12.1 KZPRERC2918697 - SCHOLARS AND THEIR PERSONAL EFFECTS:

KZPRERC2918697 - SCHOLARS AND THEIR PERSONAL EFFECTS:
146 JACARANDA ROAD TO PIET RETIEF PRIMARY SCHOOL
AT 5:30AM THE DRIVER REVERSE FROM 146 JACARANDA ROAD AND PROCEED TO SAMELA ROAD AND TAKE LEFT TURN STRAIGHT TO PHEZULU
ROAD AND TAKE LEFT TURN TO 2277 ROAD TAKE RIGHT TO OFF RAMP LEFT TURN BY SPINACH ROAD UNIT 14 AND PICK UP FOUR (4) CHILDREN BY
MATHANGINI ROAD AND MAKE A U-TURN BACK TO 2277 ROAD THEN TAKE RIGHT TURN TO M81 ROAD AND TAKE LEFT TURN BY SEDAR ROAD, THEN
TAKE RIGHT TURN BY SEDAR ROAD AND PICK UP ONE (1) CHILD AT NO.474 THEN PROCEED TO EKUTHULENI ROAD, THEN TAKE LEFT TURN
YELLOWOOD ROAD AND TAKE RIGHT TURN TO NTENGU ROAD AND TAKE RIGHT TURN AGAIN AT NKWAZI ROAD, AND TAKE RIGHT BY THEKWANE
ROAD THEN PROCEED TO HOKOHLOKO ROAD AND PICK UP ONE CHILD AT NO.20410 THEN PROCEED TO SKHUMBUZO NGWENYA ROAD AND TAKE
RIGHT TURN STRAIGHT TO BAFFER AND TAKE RIGHT TURN AND PICK UP ONE CHILD AT NO.184 BHECE ROAD, THEN PROCEED AND TAKE LEFT TO
MBOZANA ROAD AND PICK UP TWO (2) CHILDREN AT NO.327 THEN REVERSE BACK TO BHECE ROAD AND TAKE RIGHT BY SKHUMBUZO NGWENYA
ROAD THEN PROCEED STRAIGHT TO PENTRICH ROAD AND TAKE RIGHT TURN BY WORSLEY ROAD THEN PROCEED AND TAKE LEFT BY WESTGARTH
ROAD AND TURN LEFT BY WHILE ROAD THEN TURN RIGHT BY CHARLES BARTER THEN PICK UP ONE CHILD AT NO.15 DAGAMA ROAD THEN REVERSE
LEFT TO NO.03 JESSUP THEN PICK UP THREE (3) CHILDREN, THEN TURN RIGHT STRAIGHT TO CAMPS DRIFT ROAD THEN TURN LEFT STRAIGHT
TO MOSES MABHIDA ROAD THEN TURN RIGHT TO AND OFF RAMP LEFT BY DAVONSHIR ROAD THEN TAKE RIGHT TURN RETIEF PRIMARY SCHOOL
AT 07:00AM THEN PARK A CAR NEARBY PARK AND WAIT FOR SCHOOL DEPARTURE. AT 07:00AM THEN PARK A CAR NEARBY PARK AND WAIT FOR SCHOOL DEPARTURE.

2)

4)

3)



### GAZETTE

LGKZNG11-2023-JUN

**REGION: ALL** 

Application Number: APP0157543

Applicant: SE NJILO ID NO. 6512050055084

Association: UMZIMKULU UNCEDO SERVICE TAXI ASSOCIATION

Existing Licence Holder: NOT APPLICABLE 5)

**ID NO.** NOT APPLICABLE

CREIGHTON 3263

Applicant Address:

**Existing Licence Holder Address:** 6)

NOT APPLICABLE

Type of application: NEW OPERATING LICENCE 7)

Vehicle Type: MINIBUS 9) Region: HARRY GWALA 11)

8) **Operating Licence Number: NOTAVAILABLE** 

Gazette Number: LGKZNG11-2023-JUN

1 X 15 (SEATED) + 0 (STANDING) 10)

3100LL21009Z10047056 - FROM UMZIMKULU TAXI RANK TURN RIGHT JOIN R576 PROCEED PASS CLYDSDALE J.S.S. PROCEED AND PASS IBISI/ SHIP PROCEED AND PASS RIETVLEI LOCATION PROCEED AND PASS NGQUMARHENI JUCTION PROCEED AND TURN RIGHT JOIN R56, PASS WIMPY PROCEED AND JOIN HOPE STREET TURN RIGHT JOIN DOWER STREET TO KOKSTAD TAXI RANK AND RETURN ON THE SAME ROUTE. 12.1

3100LL6100IN10047054 - FROM UMZIMKHULU TO RUSTENBURG
FROM UMZIMKHULU TAXI RANK TURN LEFT JOIN R56 PASS IXOPO PROCEED PASS RICHMOND PROCEED AND PASS THORNVILLE AND JOIN
ALEXANDER ROAD PROCEED AND TURN LEFT JOIN CHIEF ALBERT LUTHULI STREET PROCEED AND JOIN HICK ROAD JOIN N3 PROCEED AND PASS
HICK, MOOIRIVER PROCEED AND AND PASS TUGELA TOLL PLAZA PROCEED AND PASS WAN REENEN AND PASS MONTROSE PROCEED AND PASS
HARRISMITH TAXI RANK PROCEED AND JOIN N3 PASS WARDEN PROCEED AND PASS VILLERS TOLL PLAZA PROCEED AND PASS HEIDELBERG TURN
LEFT JOIN 89 BARRYMARITZ ROAD TO VOSLOORUS TAXI RANK TURN BACK AND JOIN N3 PASS WAS CLIVER TAMBO AIRPORT BRANCH TURN
LEFT JOIN 8564 AND TURN RIGHT JOIN R511 PROCEED AND PASS HARETBEESPOORT AND PROCEED AND TURN LEFT JOIN R27 PASS MOOINOOI
PROCEED PASS MARIKANA JOIN THABO MBEKI STREET TURN RIGHT JOIN MALAN STREET TO RUSTENBURG TAXI RANK AND RETURN ON THE SAME 12.2

3100LL8100JS10047961 - FROM:UMZIMKULU TO STANDERTON (SECUNDA)
FROM UMZIMKULU TAXI RANK LEFT JOIN R56 PASS IXOPO PROCEED AND PASS RICHMOND PROCEED AND UMLAZI ROAD, THORNVILLE PROCEED
AND JOIN ALEXANDER ROAD TURN LEFT JOIN CHIEF ALBERT STREET PROCEED AND JOIN HOWICK ROAD JOIN N3 PASS HOWICK, MOOI RIVER
PROCEED AND PASS HARRISMITH, WARDEN PROCEED TURN LEFT JOIN R103 PROCEED TURN RIGHT JOIN R34 PASS VREDE STANDERTON AND JOIN
R546 PROCEED AND PASS CHARLICILIES PROCEED AND TURN LEFT JOIN NXIMENI STREET PROCEED AND TURN RIGHT TO MBALENTLE TAXI RANK 12.3 (BLUE TAXI RANK) AND RETURN ON THE SAME ROUTE.

3100LL8100MX10047055 - UMZIMKULU TO WITBANK
FROM UMZIMKULU TAXI RANK TURN LEFT JOIN R56 PASS IXOPO PROCEED AND PASS RICHMOND PROCEED AND PASS THORNVILLE PROCEED AND
JOIN ALEXANDER ROAD PROCEED TURN LEFT JOIN CHIEF ALBERT LUTHULI STREET PROCEED JOIN HOWICK ROAD JOIN N3 PASS MOOI RIVER
PROCEED PASS TUGELA PLAZA, VAN REENEN MONTROSE PROCEED PASS HARRISMITH, WARDEN PROCEED TURN LEFT JOIN R103 PROCEED RIGHT
JOIN R34 PASS VREDE JOIN R546 TO STANDERTON PROCEED AND PASS CHARLICITIES PROCEED TO KINROSS PROCEED PASS KRIEL PROCEED AND 12.4 PASS TOTAL GARAGE TURN RIGHT TO VAN DYK TAXI RANK AND RETURN ON THE SAME ROUTE

12.5 320AIL12059J10047061 - RIVERSIDE TO JOHANNESBURG.

FROM UMZIMKHULU RIVERSIDE TAXI RANK PASS CREIGHTON JOIN R612 TURN LEFT PROCEED DONNYBROOK TURN RIGHT JOIN R617 PASS BULWER PROCEED TURN LEFT JOIN N3 PASS MOOI RIVER PASS TUGELA TOLL PLAZA PROCEED PASS VAN RENEEN, MONTROSE HARRISMITH, WARDEN, VILLIERS PLAZA PROCEED AND PASS GROOTVLEI PROCEED AND PASS DE HOEK TOLL PLAZA HEIDELBERG TURN LEFT TO VOLSOORUS TAXI RANK. THERE ARE DOPO-OFFS PROCEED AND JOIN N3 PROCEED AND TURN LEFT JOIN MY TURN LEFT TO CITY DEEP. THERE ARE DROP-OFFS PROCEED JOIN HARROW ROAD THROUGH COMMISSIONER STREET PROCEED AND TURN RIGHT JOIN RIGHT JOIN RISSIK STREET PROCEED TURN RIGHT JOIN DE VILLIERS STREET, TRUMP STREET TURN RIGHT TO (WEST GATE) SELBY, MARTIN STREET. THERE ARE DROP-OFFS PROCEED AND TURN LEFT JOIN MTEMI PILISO STREET PROCEED AND JOIN BREE STREET. THERE ARE DROP-OFFS PROCEED TURN RIGHT JOIN DE VILLIERS STREET TURN LEFT JOIN WANDERERS STREET PROCEED AND TURN LEFT TO JOHANNESBURG PARK CITY RANK.

320AIL21007710047059 - DEPART FROM RIVERSIDE TO DESTINATION HARDING FROM UMZIMKULU (RIVERSIDE) TAXI RANK PROCEED AND PASS NYANISWENI LOCATION CROSS RAILWAY LINE PROCEED AND PASS SIDIKIDENI LOCATION, PROCEED AND PASS EGITON LOCATION, PROCEED AND PASS NTSIKENI PROCEED MALENGE BRIDGE PROCEED AND PASS BAWINILE STORE PROCEED AND PASS BHISHOBHI TRIBAL AUTHORITY PROCEED 12.6 PASS NTSIKENI PROCEED MALENGE BRIDGE PROCEED AND PASS BAWINILE STORE PROCEED AND PASS BHISHOBHI TRIBAL AUTHORITY PROCEED AND PASS AMAKANGED ROOS MARHEWINI BRIDGE PROCEED AND PASS NOMARHANJANA LOCATION PROCEED AND PASS MAKANGALA LOCATION, DONTSU MLENZANA PROCEED TURN LEFT TO SINGISI FOREST PRODUCT PASS MPHURHU PLANTATION, NGUNJINI, NJUNGA, SEKELAN NCAMBELE KWAMADLATHU FARM, REDSDALE LOCATION, KWAFILE LOCATION LANGEWAGHT PLANTATION PROCEED TO NGQUMARHENI JUCTION TURN LEFT JOIN R50 PROCEED AND PASS MDLANTSIMBI FOREST AND THEN PASS ENGELE FOREST AND PASS MAGALELA SERVICE STATION TURN RIGHT JOIN V2 PROCEED AND PASS FOREST PLANTATION AND PASS GUY SAWMILL PROCEED AND PASS WEZA JUNCTION PROCEED AND TURN RIGHT JOIN MURCHISON PROCEED AND CROSS STOP STREET, CROSS MUSGRAVE STREET PROCEED AND TURN LEFT JOIN FIELD STREET TO HARDING TAXI RANK AND RETURN ON THE SAME ROUTE.

NB:THERE ARE PICK UPS AND DROP OFFS ALONG THE WAY.

320AIL22068T10047058 - FROM:UMZIMKULU RIVERSIDE TO DESTINATION:PIETERMARITZBURG FROM UMZIMKULU RIVERSIDE TAXI RANK JOIN T8 12.7 ACCOUNT OF THE STREET TURN LEFT TO PIETERMARIZBURG TAXI RANK AND RETURN ON THE SAME ROUTE.

10 JULY 100 - TAXIN TOWN TO THE STREET TURN DRIVE TO THE STREET TURN RIGHT JOIN LANGALIBALELE STREET TURN LEFT JOIN ALEXANDER ROAD PROCEED AND TURN LEFT JOIN CHIEF ALBERT LUTHULI STREET TURN RIGHT JOIN LANGALIBALELE STREET TURN LEFT JOIN BOSCHOFF STREET TURN LEFT TO PIETERMARIZBURG TAXI RANK AND RETURN ON THE SAME ROUTE.

320AIL2206LS10047060 - FROM UMZIMKULU RIVERSIDE TO DESTINATION: DURBAN FROM UMZIMKULU RIVERSIDE TAXI RANK JOIN T8 PROCEED PASS CREIGHTON AND JOIN R612 TURN RIGHT PROCEED PASS R612 TURN RIGHT PROCEED PASS RICHMOND PROCEED AND TURN LEFT JOIN R56 PROCEED AND TURN LEFT TO RICHMOND ROAD DROPOFF AND PROCEED TURN RIGHT TO CROMPTON ROAD, TURN LEFT TO M13 PROCEED TO JOIN N3 PROCEED TURN RIGHT TO BEREA ROAD AND TURN LEFT JOIN WEST STREET TURN LEFT TO DURBAN THEATRE LANE AND RETURN ON THE SAME ROUTE. NB.THERE ARE DROP - OFFS ALONG THE WAY.

320AIL3100LL00047052 - UMZIMKULU(RIVERSIDE) TO DESTINATION: UMZIMKULU TAXI RANK FROM UMZIMKULU RIVERSIDE TAXI RANK JOIN T8 ROAD PROCEED AND PASS MALENE SAW MILL PROCEED AND CROSS NGWANGWANE BRIDGE PROCEED AND PASS SANYONGWANA HIGH SCHOOL PROCEED AND CROSS UMZIMKULU BRIDGE PROCEED AND ASS MONDI, CREIGHTON PROCEED TURN RIGHT JOIN T52 PROCEED AND PASS MAHEHLE LOCATION PROCEED AND PASS NCOMANI HIGH SCHOOL PROCEED AND TURN RIGHT TO UMZIMKULU TAXI RANK AND 12.9 RETURN ON THE SAME ROUTE

320AIL31000500047053 - UMZIMKULU (RIVERSIDE) TO DESTINATION:IXOPO FROM UMZIMKULU RIVERS TAXI RANK JOIN T8 ROAD PROCEED AND PASS MALENGE SAW MILL PROCEED AND CROSS NGWANGWANE BRIDGE PROCEED AND PASS SONYONGWANA HIGH SCHOOL PROCEED AND CROSS UMZIMKULU BRIDGE PROCEED AND PASS MONDI PROCEED AND PASS CREIGHTON PROCEED AND PASS MEALIES FACTORY JOIN R612 PROCEED AND PASS TREATED TIMBER PROCEED AND PASS ESKOM PROCEED CLOVER SA PROCEED AND TURN RIGHT JOIN MARGARET ROAD AND TURN LEFT TO IXOPO TAXI RANK AND RETURN ON THE SAME ROUTE.NB:THERE ARE PICK-UPS AND DROP-OFFS ALONG THE WAY.



LGKZNG11-2023-JUN

**REGION: ALL** 

Application Number: APP0157561 1)

3) Applicant: LM JAICHAND ID NO. 0408035311088

Association: INNERCITY CIRCLE MINIBUS ASSOCIATION

Existing Licence Holder: E PILLAY 5)

Type of application: NORMAL TRANSFER

ID NO. 7702275112088

Gazette Number: LGKZNG11-2023-JUN 2)

4) Applicant Address: 600 EDEN HEIGHTS 4 MORRISON STREET **DURBAN** 4001

**Existing Licence Holder Address:** 6) 26 FIELDHAVEN GROVE

FORESTHAVEN **PHOENIX** 

8) Operating Licence Number: LGKZN1303000721

1 X 13 (SEATED) + 0 (STANDING) 10)

9) Vehicle Type: MINIBUS Region: DURBAN CENTRAL 11)

12.1

2206LS2206LS00053080 - DURBAN ALICE STREET AND MARKET TO DURBAN 44 C&D POINT ROAD
FROM RANK NO. 44B, SOUTH SIDE OF ALICE STREET AND MARKET ROAD CORNER TO RANK NO. 44D IN POINT ROAD AT FISHER STREET OR TO
RANK 44C INTO POINT ROAD AT SOUTHAMPTON STREET.

ALONG ALICE STREET, INTO OLD FORT ROAD, LEFT INTO NMR AVENUE OR STANGER STREET, RIGHT INTO SOMTSEU ROAD, RIGHT INTO BRICKHILL ROAD/PLAYFAIR ROAD, RIGHT INTO OLD FORT ROAD, LEFT INTO BRICKHILL ROAD, INTO POINT ROAD, INTO RANK 44D ON POINT ROAD AT FISHER STREET OR PROCEED TO RANK 44C ONTO POINT ROAD AT SOUTHAMPTON STREET.

FROM RANK 44A, SOUTH SIDE OF LEOPOLD STREET BEFORE MARKET ROAD TO RANK 44D INTO POINT ROAD AT FISHER STREET OR TO RANK 44C INTO POINT ROAD AT SOUTHAMPTON STREET.

INTO MARKET ROAD, LEFT INTO WEST STREET, RIGHT INTO POINT ROAD INTO RANK 44D ON POINT ROAD AT FISHER STREET OR PROCEED TO RANK 44C INTO POINT BOAD AT SOUTHAMPTON STREET

OR

7)

INTO MARKET ROAD, LEFT INTO WEST STREET, LEFT INTO POINT ROAD, INTO BRICKHILL ROAD, RIGHT INTO SOMTSEU ROAD, RIGHT INTO BRICKHILL ROAD, PLAYFAIR ROAD, RIGHT INTO OLD FORT ROAD, LEFT INTO BRICKHILL ROAD, INTO POINT ROAD, INTO RANK 44D ON POINT ROAD AT FISHER STREET OR PROCEED TO RANK 44C INTO POINT ROAD AT SOUTHAMPTON STREET.

2206LS2206LS00053081 - DURBAN RANK 44D POINT ROAD TO DURBAN RANKS 44A & 44B FROM RANK 44D IN POINT ROAD AT FISHER STREET TO RANKS 44A AND 44B, ALONG POINT ROAD, LEFT INTO PINE STREET, RIGHT INTO RUSSELL 12.2

STREET, LEFT INTO LEOPOLD STREET, [TO RANK 44A ON, LEOPOLD STREET

OR

INTO CANONGATE ROAD, RIGHT INTO WARWICK AVENUE, INTO CENTENARY ROAD, INTO MARKET ROAD, LEFT INTO ALICE STREET, TO RANK 44B ON SOUTH EAST CORNER OF ALICE STREET AND MARKET ROAD.

ALONG POINT ROAD, INTO BRICKHILL ROAD, LEFT INTO SOMTSEU ROAD, LEFT INTO - STANGER STREET, INTO PRINCE ALFRED STREET, RIGHT INTO ORDINANCE ROAD INTO LEOPOLD STREET TO RANK 44A ON LEOPOLD STREET.

FROM SOMTSUE ROAD LEFT INTO NMR AVENUE INTO WALNUT ROAD RIGHT INTO ORDINANCE ROAD – INTO LEOPOLD STREET – TO RANK 44A ON LEOPOLD STREET NEAR BEREA STATION

LEOPOLD STREET, RIGHT INTO WARWICK AVENUE, INTO CENTENARY ROAD, "U" TURN BEFORE SYDENHAM ROAD BACK INTO CENTENARY ROAD, INTO MARKET ROAD, LEFT INTO ALICE STREET, TO RANK 44B ON SOUTH EAST CORNER OF ALICE STREET AND MARKET ROAD.

FROM RANK 44C IN POINT ROAD AT SOUTHAMPTON STREET TO RANKS 44A AND 44B.
ALONG POINT ROAD, INTO SHEPSTONE STREET, RIGHT INTO BELL STREET, LEFT INTO PRINCE STREET, INTO GILLESPIE STREET, LEFT INTO WEST
STREET - INTO FAREWELL STREET, RIGHT INTO SMITH STREET, RIGHT INTO WARWICK AVENUE.

RIGHT INTO POINT ROAD, INTO BRICKHILL ROAD, LEFT INTO SOMTSEU ROAD, LEFT INTO - STANGER STREET, INTO PRINCE ALFRED STREET.

OR

NMR AVENUE INTO WALNUT ROAD – RIGHT INTO ORDINANCE ROAD, INTO LEOPOLD STREET – TO RANK 44A ON LEOPOLD STREET NEAR BEREA STATION

OR

RIGHT INTO WARWICK AVENUE, INTO CENTENARY ROAD, TURN RIGHT BEFORE SYDENHAM ROAD. BACK INTO CENTENARY ROAD, INTO MARKET ROAD, LEFT INTO ALICE STREET, TO RANK 44B ON SOUTH EAST CORNER OF ALICE STREET AND MARKET ROAD.

ALONG POINT ROAD, INTO SHEPSTONE STREET INTO MAZZEPA STREET, RIGHT WINDER STREET, LEFT INTO POINT ROAD, LEFT INTO PINE STREET, RIGHT INTO RUSSELL STREET, LEFT INTO LEOPOLD STREET TO RANK 44A ON LEOPOLD STREET NEAR BEREA STATION -

RIGHT INTO WARWICK AVENUE, INTO CENTENARY ROAD, "U"TURN BEFORE SYDENHAM ROAD BACK INTO CENTENARY ROAD, INTO MARKET ROAD, LEFT INTO ALICE STREET, TO RANK 44B ON SOUTH EAST CORNER OF ALICE STREET AND MARKET ROAD. NB: PASSENGERS TO BE PICKED UP/DROPPED OFF ALONG THE ROUTE, ONLY AT TAXI STOPS PROVIDED

12.3



2001A12202EN10053928 - LOSKOP TO DRAKENSBURG SUN

# **GAZETTE**

LGKZNG11-2023-JUN

**REGION: ALL** 

| 1)   | Application Number: APP0157569   | 2)  | Gazette Number: LGKZNG11-2023-JUN                            |
|------|--|-----|--|
| 3)   | Applicant: PS HADEBE ID NO. 7907075550086 Association: AMANGWE-BHEKUZULU TAXI ASSOCIATION  | 4)  | Applicant Address:<br>BHEKUZULU LOCATION<br>ESTCOURT<br>3310 |
| 5)   | Existing Licence Holder: NOT APPLICABLE ID NO. NOT APPLICABLE  | 6)  | Existing Licence Holder Address:<br>NOT APPLICABLE           |
| 7)   | Type of application: NEW OPERATING LICENCE   | 8)  | Operating Licence Number: NOTAVAILABLE                       |
| 9)   | Vehicle Type: MINIBUS  | 10) | 1 X 15 (SEATED) + 0 (STANDING)                               |
| 11)  | Region: UTHUKELA   |     |  |
| 12.1 | 2001A12202EF00053914 - LOSKOP TO WINTERTON   |     |  |
|      | FROM AMANGWE TRIBAL COURT (TAXI RANK), TAKE LEFT JOIN P10, LOADING AND OFF LOADING, TURN RIGHT TO R600, STRAIGHT TO WINTERTON, LOADING AND OFFLOADING, LOADING AT WINTERTON AND RETURN ALONG THE SAME ROUTE.   |     |  |
| 12.2 | 2001A12202EN10053927 - LOSKOP TO ESTCOURT  |     |  |
|      | FROM DLANGALALA STORE LOSKOP MDUTSHINI JOIN D214 MJWAYELI PRIMARY SCHOOL BHENGU STORE. SAVE MOR STORE, CLINIC JOIN P10 LOADING, BATA SHOE CO. KWAMDAKANE, LOSKOP POLICE STATION, LINDOKUHLE DRYCOTT STORE OFF – LOADING TENISIN MOONILIEGH TURN LEFT JOIN BROOMCLIFF ROAD. TONGAAT. MASONITE TURN RIGHT JOIN ALEXANDRA STREET TURN RIGHT COME TO ESTCOURT. |     |  |

FROM ESTCOURT TAXI RANK TURN LEFT TO PHILIP STREET AND TURN RIGHT TO LOSKOP ROAD P10 TO AMANGWE TAXI RANK AND RETURN.

FROM APPROVED TAXI RANK IN TRIBAL COURT TURN LEFT TO JOIN D128, TURN RIGHT TO CHURIC, SAVEMORE, BONKHULE HIGH SCHOOL, MJUREYELI PRIMARY SCHOOL, BHENGU STORE AND TURN LEFT TO JOIN R600, LOADING AND OFF LOADING AT NESS HOTEL, CHAMPAGNE SPORT, TURN RIGHT TO JOIN SOUTHERN SUN ROAD.



LGKZNG11-2023-JUN

**REGION: ALL** 

3)

Applicant: BE HADEBE ID NO. 5101230315088 Association: BERGVILLE TAXI ASSOCIATION

**Existing Licence Holder:** NOT APPLICABLE **ID NO.** NOT APPLICABLE 5)

Type of application: NEW OPERATING LICENCE 7)

Vehicle Type: MINIBUS 9) Region: UTHUKELA 11)

Gazette Number: LGKZNG11-2023-JUN 2)

**Applicant Address:** PO BOX 397 BERGVILLE 4)

3350

**Existing Licence Holder Address:** NOT APPLICABLE 6)

Operating Licence Number: NOTAVAILABLE 8)

1 X 15 (SEATED) + 0 (STANDING) 10)

12.1

2202F721001900047613 - ROCKDALE TO BERGVILLE FROM ROCKDALE TAXI RANK, STRAIGHT WITH P722, TURN LEFT TO P288, AND TURN RIGHT TO P304, TURN RIGHT TO KINGSWAY, TURN RIGHT TO TATHAM ROAD, TURN LEFT TO WEST STREET, TURN LEFT TO BERGVILLE TAXI RANK AND RETURN.



LGKZNG11-2023-JUN

**REGION: ALL** 

Application Number: APP0157588

Applicant: SB LUSHABA 3) ID NO. 5709305794084

Association: GAMALAKHE TAXI OWNERS ASSOCIATION

Existing Licence Holder: NOT APPLICABLE 5)

**ID NO.** NOT APPLICABLE

Type of application: NEW OPERATING LICENCE 7)

Vehicle Type: MINIBUS TAXI 9)

Region: UGU-OGWINI 11)

Gazette Number: LGKZNG11-2023-JUN 2)

4) Applicant Address: PORT SHEPSTONE

**Existing Licence Holder Address:** 6)

NOT APPLICABLE

8) Operating Licence Number: LGKZN1003000367

10) 1 X 9-16 (SEATED) + 0 (STANDING)

12.1 2206EX2206EZ00055111 - GAMALAKHE TO MARGATE

FROM GAMALAKHE TAXI RANK, TURN RIGHT INTO BUSHVALE ROAD, TURN LEFT INTO BOBBY LOCK, TURN RIGHT INTO TEDDER ROAD AND BACK, TURN LEFT ONTO LOUIS BOTHA AVENUE, TURN RIGHT INTO BOBBY LOCK, TURN, RIGHT ONTO LINKS ROAD, TURN RIGHT ONTO ROOSEVELDT ROAD, PASS SEASLOPES, PROCEED TO WARTSKI DRIVE, THROUGH ERASMUS ROAD, TURN RIGHT ONTO MARINE DRIVE, PROCEED TO R620 THROUGH TO MARINE DRIVE, TURN RIGHT ONTO R102, TURN LEFT ONTO BAZLEY STREET, TURN LEFT ONTO REYNOLD STREET, TURN LEFT ONTO DENNIS SHEPSTONE STREET AND BACK, TURN LEFT ONTO RYDER STREET, TURN RIGHT ONTO SSCOMBE STREET, TURN LEFT ONTO REYNOLD, TURN LEFT ONTO MBANGO VALLEY ROAD AND BACK TO ALBERSVILLE ROAD, TURN LEFT ONTO UMZIMKHULU SUGAR MILL ROAD PROCEED TO MARBURG, TURN RIGHT ONTO R102 AND BACK, TURN LEFT ONTO MAIN HARDING ROAD OR PROCEED TO R102 AND BACK TO PORT SHEPSTONE.

FROM GAMALAKHE TOWNSHIP, INKULU, QINABOUT, ESIGEDLENI, EMQOLOMBENI, ESIKHALENI, THEMBALIHLE AND KWAXABA TO MARGATE, PICKING UP AND DROPPING OFF PASSENGERS IN THE FOLLOWING AREA: MARGATE EXTENSION 3&7, EZINSIMBI/ LUSTRE PLATING, MARGATE PRIVATE HOSPITAL MARGATE SPORT SCHOOL, MARGATE PRE-PRIMARY SCHOOL, MARGATE PRIMARY SCHOOL, SOUTH COAST ACADEMY, MARGATE POLICE STATION, VILLAGE OF HAPPINESS, CHECKERS, PICK N PAY, SHOPRITE CHECKERS, KWAMALANDELA, KWAGXAGXA, ENKONGWENI, MANABA, EZINYONINI, IVUNGU, IKOMITI ST MICHAEL'S SURF BAY, SHELLY BEACH, MYOLA BEACH TERMINUS, OLD MAC DONALD, DRIVE-IN, DAWN VIEW, NASH SERVICE STATION, PORT SHEPSTONE / ESAVIDI TECHNICAL COLLEGE, OGWINI REGIONAL OFFICE, OSLO BEACH, ZEBRA/MBANGO VALLEY, PICK 'N PAY, PORT SHEPSTONE PROVINCIAL HOSPITAL, PORT SHEPSTONE CHECKERS IN PORT SHEPSTONE TOWN, PORT SHEPSTONE TOWN, PORT SHEPSTONE PROVINCIAL HOSPITAL, PORT SHEPSTONE PROVINCIAL HOSPITAL, PORT SHEPSTONE PROVINCIAL HOSPITAL, PORT SHEPSTONE PRIMARY, SCHOOL, PORT SHEPSTONE SECONDARY SCHOOL, MARBURG SECONDARY SCHOOL, MARBURG SECONDARY SCHOOL, MERI EWOOD PERIMARY, SCHOOL, MARBURG SECONDARY SCHOOL, MERI EWOOD PERIMARY, SCHOOL, MARBURG SECONDARY AND PRIMARE PRIMARES. PRIMARY SCHOOL, R.A ENGAR PRIMARY SCHOOL, MERLEWOOD SECONDARY SCHOOL, MERLEWOOD PRIMARY SCHOOL AND SUID-NATAL PRIMERE SKOOL, AND BACK.

12.2 2206EX2206EZ00056417 - GAMALAKHE VIA MARGATE VIA IVUNGU/ST MICHAEL/SHELLY BEACH/IZOTSHA ROUTE DESCRIPTION:

FROM GAMALAKHE TOWNSHIP OUR TAXIS PROCEED ONTO LAMALIA STRAIGHT TO ST MICHAEL'S, TURN LEFT ONTO MARINE DRIVE, PAST SURF BAY, ESKOM, SHELLY BEACH AND BACK STILL USING MARINE DRIVE, TURN LEFT INTO MARGATE TOWN, TURN RIGHT ONTO ERASMUS ROAD, PROCEED TO WARSTKI DRIVE ONTO ROOSEVELDT STREET PICKING UP AND DROPPING OF PASSENGERS, PROCEED ONTO TEDDER STREET, ACROSS BOBBY LOCK AND BACK, USING THE SAME ROUTE AS MENTIONED - ABOVE BACK TO GAMALAKHE TOWNSHIP.STOPPING POINTS: MARGATE - GAMALKHE ASSOCIATION'S TAXIS PICK UP AND DROP OFF PASSENGERS FROM GAMALAKHE TOWNSHIP, INKULU, THEMBALIHLE, EMOOLOMBENI, ENSAMUWINI, QIMAABOUT, ESIGEDLENI, KWAXABA, ST MICHAELS, SHELLY BEACH, IVUNGU EZINYONINI, MANABA, ENKONGWENI, MARGATEIN TOWN, VILLAGE OF HAPPINESS, MARGATE PRIVATE HOSPITAL, MARGATE SPORT SCHOOL, MARGATE PRE-PRIMARY, MARGATE PRIMARY, SOUTH COAST ACADEMY, AND EZINSIMBINI LISTRE PI ATING OR VIA ZOTSHA LISING RUSHYVALE BOAD ZOTSHA TIJEN BIGHT ONTO RIS IS SHELLY BEACH, JOINM ARBINE AND EZINSIMBINI, LUSTRE PLATING OR VIA ZOTSHA USING BUSHYVALE ROAD ZOTSHA, TURN RIGHT ONTO R39, IE SHELLY BEACH, JOIN MARINE DRIVE TO MARGATE

12.3 2206EX22067A00056418 - GAMALAKHE VIA MARGATE TO PORT SHEPSTONE ROUTE DESCRIPTION

MARGATE - GAMALAKHE VIA MARGATE TO PORT SHEPSTONE ROUTE DESCRIPTION

MARGATE USING MARINE DRIVE, TURN RIGHT ONTO ERAMUS ROAD, PROCEED TO WARSTKI DRIVE, ROOSEVELDT STREET, TURN RIGHT ONTO
ALEXANDER ROAD, TURN RIGHT ONTO TEDDER STREET, PROCEED TO LOUIS BOTHA AVENUE, LINKS ROAD, BOBBY LOCK AND BACK TO PETER
ROAD, PROCEED TO ROOSEVELDT STREET, WARSTKI DRIVE, TURN LEFT ONTO R620, PROCEED TO MARINE DRIVE, TURN RIGHT ONTO R102, TURN
LEFT ONTO BAZLEY STREET, TURN RIGHT ONTO CONNER STREET, TURN LEFT ONTO REYNOLD STREET, TURN LEFT ONTO DENNIS SHEPSTONE
STREET, AND BACK TO RYDER STREET, TURN RIGHT ONTO CONNER STREET, TURN LEFT ONTO REYNOLD STREET, TURN LEFT ONTO DENNIS SHEPSTONE
STREET, AND BACK TO RYDER STREET, TURN RIGHT ONTO CSCOMBE STREET, TURN LEFT ONTO ROBINSON STREET, TURN LEFT ONTO REYNOLD
STREET, TURN LEFT ONTO MBANUO VALLEY ROAD AND BACK, TURN LEFT ONTO ALBERSVILLE ROAD, TURN LEFT ONTO UMZIMKHULU/OLD DURBAN
ROAD, TURN RIGHT ONTO N2 AND BACK. TURN LEFT ONTO MAIN HARDING ROAD, PROCEED TO ESCOMBE STREET, RETURN TO MARGATE USING
THE SAME ROUTE AS MENTIONED ABOVE. STOPPING POINTS: OUR TAXIS FROM OUR PICK UP POINTS IN MARGATE PICK UP AND DROP OFF
PASSENGERS FROM THE FOLLOWING AREAS: CHECKERS, PRIDE AND PRIDE, MARGATE TOWN, MARGATE PICK UP AND DROP OFF
CHECKERS, MARGATE SPORTS SCHOOL, MARGATE PRE - PRIMARY, VILLAGE OF HAPPINESS, MARGATE PICKUP AND DROP OFF
CHECKERS, MARGATE SPORTS SCHOOL, MARGATE PRE - PRIMARY, VILLAGE OF HAPPINESS, MARGATE PICK UP AND DROP OFF
CHECKERS, MARGATE SPORTS SCHOOL, MARGATE PRE - PRIMARY, VILLAGE OF HAPPINESS, MARGATE PICK UP AND DROP OFF
CHECKERS, MARGATE SPORTS SCHOOL, MARGATE PRE - PRIMARY, VILLAGE OF HAPPINESS, MARGATE PICK UP AND DROP OFF
CHECKERS, MARGATE SPORTS SCHOOL, MARGATE PRE - PRIMARY, VILLAGE OF HAPPINESS, MARGATE PICK UP AND DROP OFF
CHECKERS, MARGATE PICK UP AND DROP OFF
CHECKERS, MARGATE SPORTS SCHOOL, PORT SHEPSTONE SECONDARY, MARBURG PRIMARY, PORT SHEPSTONE JURIOR PRIMARY, PORT SHEPSTONE PROVINCIAL HOSPITAL, PORT SHEPSTONE PROVINCIAL HOSPITAL, PORT SHEPSTONE PROVINCIAL HOS



LGKZNG11-2023-JUN

**REGION: ALL** 

#### 12.4 2206EX22067A00055114 - GAMALAKHE TO PORT SHEPSTONE VIA SHELLY BEACH ROUTE DESRIPTION:

FROM GAMALAKHE TOWNSHIP, OUR TAXIS PROCEED STRAIGHT TO ST MICHAELS USING KNOX GORE ROAD, TURN LEFT ONTO MARINE DRIVE, PROCEED TO R620, TURN RIGHT ONTO R012, TURN LEFT ONTO BAZLEY STREET, TURN RIGHT ONTO REYNOLD STREET, TURN LEFT ONTO DENNIS SHEPSTONE STREET AND BACK, TURN LEFT ONTO RYDER STREET, TURN LEFT ONTO BAZLEY STREET, TURN LEFT ONTO REYNOLD STREET, TURN LEFT ONTO MBANGO VALLEY AND BACK, TURN LEFT ONTO ALBERVILLE ROAD, TURN LEFT ONTO UMZIMKHULU SUGAR MILL ROAD /OLD DURBAN ROAD, TURN RIGHT ONTO N2 AND BACK TO R102, TURN LEFT ONTO MAIN HARDING THROUGH ESCOMBE STREET, TURN RIGHT ONTO REYNOLD STREET OR STRAIGHT TO AIKEN STREET, TURN RIGHT ONTO R102/ N2,TURN LEFT ONTO R620 BACK TO GAMALAKHE USING THE ROUTE MENTIONED ABOVE.

FROM GAMALAKHE TOWNSHIP, INKULU, EMQOLOMBENI, QINABOUT, ESIGEDLENI, KWAXABA AND THEMBELIHLE PICKING AND DROPPING OFF PASSENGERS IN THE FOLLOWING AREA:- ST MICHAELS, SURF BAY, MYOLA, BEAXH TERMINUS, DAWN VIEW, OLD MAC DONALD, SHELLY BEACH, DRIVE IN NASH SERVICE STATION, ESAVIDI TECHNICAL COLLEGE, ZEBRA-MBANGO VALLEY, OGWINI REGIONAL OFFICE, PICKS PAY, PORT SHEPSTONE PROVINCIAL HOSPITAL, PORT SHEPSTONE POST OFFICE SHOPRITE CHECKERS, O.K. FURNITURE STORE, PORT SHEPSTONE HIGH SCHOOL, PORT SHEPSTONE JUNIOR PRIMARY, PORT SHEPSTONE SENIOR PRIMARY, SUID-NATAL HOERSKOOL, SUID-NATAL PRIMERE SKOOL, POST SHEPSTONE SECONDARY SCHOOL, JAI HINDU PRIMARY, R.A. ENGAR PRIMARY, MARBURG PRIMARY, MERLEWOOD PRIMARY, MERLEWOOD SECONDARY, MARBURG SECONDARY, MERLEWOOD PRIMARY AND MERLEWOOD PRE-PRIMARY SCHOOL. DECISION: APPROVED.

#### 125 2206EX22067A00056412 - GAMALAKHE TO PORT SHEPSTONE ROUTE DESCRIPTION:

FROM GAMALAKHE TOWNSHIP, TURN LEFT ONTO IZOTSHA/ OLD MAIN BUSHVALE ROAD, TURN RIGHT ONTO R102, TURN LEFT ONTO MAIN HARDING ROAD TO ESCOMBE STREET, TURN LEFT ONTO IZOTSHA/ OLD MAIN BUSHVALE ROAD, TURN RIGHT ONTO R102, TURN LEFT ONTO BAZLEY STREET, TURN RIGHT ONTO N2/R102, TURN LEFT ONTO R620, TURN LEFT ONTO MARINE DRIVE, TURN LEFT TO MARGATE TOWN, TURN RIGHT ONTO ERASMUS ROAD, PROCEED ONTO WARTSKI DRIVE, PROCEED TO ROOSEVELDT ROAD, TURN LEFT ONTO TEDDER ROAD AND BACK, TURN LEFT ONTO BOBBY LOCK ROAD, TURN NOTTO LOUIS BOTH AVENUE, TURN LEFT ONTO LINKS ROAD, PROCEED TO BOBBY LOCK ROAD, AND TURN RIGHT ONTO BUSHVALE ROAD OR FROM BOBBY LOCK ROAD TURN RIGHT TO TURN LEFT ONTO BUSHVALE ROAD TO GAMALAKHE OR BACK TO PORT SHEPSTONE. STOPPING POINTS: PICK UP AND DROP OF PASSENGERS FROM THE FOLLOWING AREAS: GAMALAKHE TOWNSHIP, INKULU, QINABOUT, ESIGEDLENI, KWAXABA, EMQOLOMBENI, MARBURG, PORT SHEPSTONE TOWN, ZEBRA / MBANGO VALLEY, OGWINI REGIONAL OFFICE, NASH SERVICE STATION, PORT SHEPSTONE / ESAVIDI TECHNICAL COLLEGE, PORT SHEPSTONE HOSPITAL, PICK 'N PAY, PORT SHEPSTONE POST OFFICE, O.K. FURNITURE, SHOPRITE CHECKERS, OLD MAC DONALD, DAWN VIEW, BEACH TERMINUS, MYOLA, SURF BAY, ST MICHAEL'S SHELLY BEACH, EKKOM, IVUNGU, IKOMITI EZINYONINI, MANABA FEDERATED TIMBERS, BP GARAGE, ENGINE GARAGE, SPAR SUPERMARKET, MANABA, ENKONGWENI, MARGATE TOWN, CHECKERS, SHOPRITE TOWN, CHECKERS, SHOPRITE TOWN, CHECKERS, SHOPRITE TOWN, CHECKERS, CLID MARGATE PROVINCIAL HOSPITAL, MARGATE PRIMARY, MARGATE AIRPORT, SOUTH COAST ACADEMY, KWAGXAGXA, EZINSIMBINI/ LUSTRE PLATING, KWAMALANDELA, MARGATE EXTENSION 3&7. PLATING, KWAMALANDELA, MARGATE EXTENSION 3&7.

#### 12.6 2206EX22067A00056413 - GAMALAKHE TO PORT SHEPSTONE VIA IZOTSHA

FROM GAMALAKHE TOWNSHIP PROCEED TO LAMALIA, TURN LEFT ONTO IZOTSHA/ BUSHVALE ROAD, PROCEED TO MARBURG, TURN LEFT ONTO HARDING ROAD/ N2 AND BACK, TURN LEFT ONTO UMZIMKHULU SUGAR MILL ROAD, TURN RIGHT ONTO ALBERSVILLE ROAD, TURN RIGHT ONTO ALBERSVILLE ROAD, PROCEED ONTO REYNOLD STREET, TURN RIGHT ONTO DENNIS PORT SHEPSTONE STREET, PROCEED TO MARINE DRIVE AND BACK, TURN RIGHT ONTO REYNOLD STREET, TURN LEFT ONTO BAZLEY STREET, OFFICE, O.K. FURNITURE, SHOPRITE CHECKERS AND BACK TO GAMALAKHE TOWNSHIP



LGKZNG11-2023-JUN

**REGION: ALL** 

Application Number: APP0157590

Applicant: SB LUSHABA 3) ID NO. 5709305794084

Association: GAMALAKHE TAXI OWNERS ASSOCIATION

Existing Licence Holder: NOT APPLICABLE 5)

**ID NO.** NOT APPLICABLE

Type of application: NEW OPERATING LICENCE 7)

Vehicle Type: MINIBUS TAXI 9)

Region: UGU-OGWINI 11)

Gazette Number: LGKZNG11-2023-JUN 2)

4) Applicant Address: PORT SHEPSTONE

**Existing Licence Holder Address:** 6)

NOT APPLICABLE

8) Operating Licence Number: LGKZN1003000366

10) 1 X 9-16 (SEATED) + 0 (STANDING)

12.1 2206EX2206EZ00055111 - GAMALAKHE TO MARGATE

FROM GAMALAKHE TAXI RANK, TURN RIGHT INTO BUSHVALE ROAD, TURN LEFT INTO BOBBY LOCK, TURN RIGHT INTO TEDDER ROAD AND BACK, TURN LEFT ONTO LOUIS BOTHA AVENUE, TURN RIGHT INTO BOBBY LOCK, TURN, RIGHT ONTO LINKS ROAD, TURN RIGHT ONTO ROOSEVELDT ROAD, PASS SEASLOPES, PROCEED TO WARTSKI DRIVE, THROUGH ERASMUS ROAD, TURN RIGHT ONTO MARINE DRIVE, PROCEED TO R620 THROUGH TO MARINE DRIVE, TURN RIGHT ONTO R102, TURN LEFT ONTO BAZLEY STREET, TURN LEFT ONTO REYNOLD STREET, TURN LEFT ONTO DENNIS SHEPSTONE STREET AND BACK, TURN LEFT ONTO RYDER STREET, TURN RIGHT ONTO SSCOMBE STREET, TURN LEFT ONTO REYNOLD, TURN LEFT ONTO MBANGO VALLEY ROAD AND BACK TO ALBERSVILLE ROAD, TURN LEFT ONTO UMZIMKHULU SUGAR MILL ROAD PROCEED TO MARBURG, TURN RIGHT ONTO R102 AND BACK, TURN LEFT ONTO MAIN HARDING ROAD OR PROCEED TO R102 AND BACK TO PORT SHEPSTONE.

FROM GAMALAKHE TOWNSHIP, INKULU, QINABOUT, ESIGEDLENI, EMQOLOMBENI, ESIKHALENI, THEMBALIHLE AND KWAXABA TO MARGATE, PICKING UP AND DROPPING OFF PASSENGERS IN THE FOLLOWING AREA: MARGATE EXTENSION 3&7, EZINSIMBI/ LUSTRE PLATING, MARGATE PRIVATE HOSPITAL MARGATE SPORT SCHOOL, MARGATE PRE-PRIMARY SCHOOL, MARGATE PRIMARY SCHOOL, SOUTH COAST ACADEMY, MARGATE POLICE STATION, VILLAGE OF HAPPINESS, CHECKERS, PICK N PAY, SHOPRITE CHECKERS, KWAMALANDELA, KWAGXAGXA, ENKONGWENI, MANABA, EZINYONINI, IVUNGU, IKOMITI ST MICHAEL'S SURF BAY, SHELLY BEACH, MYOLA BEACH TERMINUS, OLD MAC DONALD, DRIVE-IN, DAWN VIEW, NASH SERVICE STATION, PORT SHEPSTONE / ESAVIDI TECHNICAL COLLEGE, OGWINI REGIONAL OFFICE, OSLO BEACH, ZEBRA/MBANGO VALLEY, PICK 'N PAY, PORT SHEPSTONE PROVINCIAL HOSPITAL, PORT SHEPSTONE CHECKERS IN PORT SHEPSTONE TOWN, PORT SHEPSTONE TOWN, PORT SHEPSTONE PROVINCIAL HOSPITAL, PORT SHEPSTONE PROVINCIAL HOSPITAL, PORT SHEPSTONE PROVINCIAL HOSPITAL, PORT SHEPSTONE PRIMARY, SCHOOL, PORT SHEPSTONE SECONDARY SCHOOL, MARBURG SECONDARY SCHOOL, MARBURG SECONDARY SCHOOL, MERI EWOOD PERIMARY, SCHOOL, MARBURG SECONDARY SCHOOL, MERI EWOOD PERIMARY, SCHOOL, MARBURG SECONDARY AND PRIMARE PRIMARES. PRIMARY SCHOOL, R.A ENGAR PRIMARY SCHOOL, MERLEWOOD SECONDARY SCHOOL, MERLEWOOD PRIMARY SCHOOL AND SUID-NATAL PRIMERE SKOOL, AND BACK.

12.2 2206EX2206EZ00056417 - GAMALAKHE VIA MARGATE VIA IVUNGU/ST MICHAEL/SHELLY BEACH/IZOTSHA ROUTE DESCRIPTION:

FROM GAMALAKHE TOWNSHIP OUR TAXIS PROCEED ONTO LAMALIA STRAIGHT TO ST MICHAEL'S, TURN LEFT ONTO MARINE DRIVE, PAST SURF BAY, ESKOM, SHELLY BEACH AND BACK STILL USING MARINE DRIVE, TURN LEFT INTO MARGATE TOWN, TURN RIGHT ONTO ERASMUS ROAD, PROCEED TO WARSTKI DRIVE ONTO ROOSEVELDT STREET PICKING UP AND DROPPING OF PASSENGERS, PROCEED ONTO TEDDER STREET, ACROSS BOBBY LOCK AND BACK, USING THE SAME ROUTE AS MENTIONED - ABOVE BACK TO GAMALAKHE TOWNSHIP.STOPPING POINTS: MARGATE - GAMALKHE ASSOCIATION'S TAXIS PICK UP AND DROP OFF PASSENGERS FROM GAMALAKHE TOWNSHIP, INKULU, THEMBALIHLE, EMOOLOMBENI, ENSAMUWINI, QIMAABOUT, ESIGEDLENI, KWAXABA, ST MICHAELS, SHELLY BEACH, IVUNGU EZINYONINI, MANABA, ENKONGWENI, MARGATEIN TOWN, VILLAGE OF HAPPINESS, MARGATE PRIVATE HOSPITAL, MARGATE SPORT SCHOOL, MARGATE PRE-PRIMARY, MARGATE PRIMARY, SOUTH COAST ACADEMY, AND EZINSIMBINI LISTRE PI ATING OR VIA ZOTSHA LISING RUSHYVALE BOAD ZOTSHA TIJEN BIGHT ONTO RIS IS SHELLY BEACH, JOINM ARBINE AND EZINSIMBINI, LUSTRE PLATING OR VIA ZOTSHA USING BUSHYVALE ROAD ZOTSHA, TURN RIGHT ONTO R39, IE SHELLY BEACH, JOIN MARINE DRIVE TO MARGATE

12.3 2206EX22067A00056418 - GAMALAKHE VIA MARGATE TO PORT SHEPSTONE ROUTE DESCRIPTION

MARGATE - GAMALAKHE VIA MARGATE TO PORT SHEPSTONE ROUTE DESCRIPTION

MARGATE USING MARINE DRIVE, TURN RIGHT ONTO ERAMUS ROAD, PROCEED TO WARSTKI DRIVE, ROOSEVELDT STREET, TURN RIGHT ONTO
ALEXANDER ROAD, TURN RIGHT ONTO TEDDER STREET, PROCEED TO LOUIS BOTHA AVENUE, LINKS ROAD, BOBBY LOCK AND BACK TO PETER
ROAD, PROCEED TO ROOSEVELDT STREET, WARSTKI DRIVE, TURN LEFT ONTO R620, PROCEED TO MARINE DRIVE, TURN RIGHT ONTO R102, TURN
LEFT ONTO BAZLEY STREET, TURN RIGHT ONTO CONNER STREET, TURN LEFT ONTO REYNOLD STREET, TURN LEFT ONTO DENNIS SHEPSTONE
STREET, AND BACK TO RYDER STREET, TURN RIGHT ONTO CONNER STREET, TURN LEFT ONTO REYNOLD STREET, TURN LEFT ONTO DENNIS SHEPSTONE
STREET, AND BACK TO RYDER STREET, TURN RIGHT ONTO CSCOMBE STREET, TURN LEFT ONTO ROBINSON STREET, TURN LEFT ONTO REYNOLD
STREET, TURN LEFT ONTO MBANUO VALLEY ROAD AND BACK, TURN LEFT ONTO ALBERSVILLE ROAD, TURN LEFT ONTO UMZIMKHULU/OLD DURBAN
ROAD, TURN RIGHT ONTO N2 AND BACK. TURN LEFT ONTO MAIN HARDING ROAD, PROCEED TO ESCOMBE STREET, RETURN TO MARGATE USING
THE SAME ROUTE AS MENTIONED ABOVE. STOPPING POINTS: OUR TAXIS FROM OUR PICK UP POINTS IN MARGATE PICK UP AND DROP OFF
PASSENGERS FROM THE FOLLOWING AREAS: CHECKERS, PRIDE AND PRIDE, MARGATE TOWN, MARGATE PICK UP AND DROP OFF
CHECKERS, MARGATE SPORTS SCHOOL, MARGATE PRE - PRIMARY, VILLAGE OF HAPPINESS, MARGATE PICKUP AND DROP OFF
CHECKERS, MARGATE SPORTS SCHOOL, MARGATE PRE - PRIMARY, VILLAGE OF HAPPINESS, MARGATE PICK UP AND DROP OFF
CHECKERS, MARGATE SPORTS SCHOOL, MARGATE PRE - PRIMARY, VILLAGE OF HAPPINESS, MARGATE PICK UP AND DROP OFF
CHECKERS, MARGATE SPORTS SCHOOL, MARGATE PRE - PRIMARY, VILLAGE OF HAPPINESS, MARGATE PICK UP AND DROP OFF
CHECKERS, MARGATE SPORTS SCHOOL, MARGATE PRE - PRIMARY, VILLAGE OF HAPPINESS, MARGATE PICK UP AND DROP OFF
CHECKERS, MARGATE PICK UP AND DROP OFF
CHECKERS, MARGATE SPORTS SCHOOL, PORT SHEPSTONE SECONDARY, MARBURG PRIMARY, PORT SHEPSTONE JURIOR PRIMARY, PORT SHEPSTONE PROVINCIAL HOSPITAL, PORT SHEPSTONE PROVINCIAL HOSPITAL, PORT SHEPSTONE PROVINCIAL HOS



LGKZNG11-2023-JUN

**REGION: ALL** 

#### 12.4 2206EX22067A00055114 - GAMALAKHE TO PORT SHEPSTONE VIA SHELLY BEACH ROUTE DESRIPTION:

FROM GAMALAKHE TOWNSHIP, OUR TAXIS PROCEED STRAIGHT TO ST MICHAELS USING KNOX GORE ROAD, TURN LEFT ONTO MARINE DRIVE, PROCEED TO R620, TURN RIGHT ONTO R012, TURN LEFT ONTO BAZLEY STREET, TURN RIGHT ONTO REYNOLD STREET, TURN LEFT ONTO DENNIS SHEPSTONE STREET AND BACK, TURN LEFT ONTO RYDER STREET, TURN LEFT ONTO BAZLEY STREET, TURN LEFT ONTO REYNOLD STREET, TURN LEFT ONTO MBANGO VALLEY AND BACK, TURN LEFT ONTO ALBERVILLE ROAD, TURN LEFT ONTO UMZIMKHULU SUGAR MILL ROAD /OLD DURBAN ROAD, TURN RIGHT ONTO N2 AND BACK TO R102, TURN LEFT ONTO MAIN HARDING THROUGH ESCOMBE STREET, TURN RIGHT ONTO REYNOLD STREET OR STRAIGHT TO AIKEN STREET, TURN RIGHT ONTO R102/ N2,TURN LEFT ONTO R620 BACK TO GAMALAKHE USING THE ROUTE MENTIONED ABOVE.

FROM GAMALAKHE TOWNSHIP, INKULU, EMQOLOMBENI, QINABOUT, ESIGEDLENI, KWAXABA AND THEMBELIHLE PICKING AND DROPPING OFF PASSENGERS IN THE FOLLOWING AREA:- ST MICHAELS, SURF BAY, MYOLA, BEAXH TERMINUS, DAWN VIEW, OLD MAC DONALD, SHELLY BEACH, DRIVE IN NASH SERVICE STATION, ESAVIDI TECHNICAL COLLEGE, ZEBRA-MBANGO VALLEY, OGWINI REGIONAL OFFICE, PICKS PAY, PORT SHEPSTONE PROVINCIAL HOSPITAL, PORT SHEPSTONE POST OFFICE SHOPRITE CHECKERS, O.K. FURNITURE STORE, PORT SHEPSTONE HIGH SCHOOL, PORT SHEPSTONE JUNIOR PRIMARY, PORT SHEPSTONE SENIOR PRIMARY, SUID-NATAL HOERSKOOL, SUID-NATAL PRIMERE SKOOL, POST SHEPSTONE SECONDARY SCHOOL, JAI HINDU PRIMARY, R.A. ENGAR PRIMARY, MARBURG PRIMARY, MERLEWOOD PRIMARY, MERLEWOOD SECONDARY, MARBURG SECONDARY, MERLEWOOD PRIMARY AND MERLEWOOD PRE-PRIMARY SCHOOL. DECISION: APPROVED.

#### 125 2206EX22067A00056412 - GAMALAKHE TO PORT SHEPSTONE ROUTE DESCRIPTION:

FROM GAMALAKHE TOWNSHIP, TURN LEFT ONTO IZOTSHA/ OLD MAIN BUSHVALE ROAD, TURN RIGHT ONTO R102, TURN LEFT ONTO MAIN HARDING ROAD TO ESCOMBE STREET, TURN LEFT ONTO IZOTSHA/ OLD MAIN BUSHVALE ROAD, TURN RIGHT ONTO R102, TURN LEFT ONTO BAZLEY STREET, TURN RIGHT ONTO N2/R102, TURN LEFT ONTO R620, TURN LEFT ONTO MARINE DRIVE, TURN LEFT TO MARGATE TOWN, TURN RIGHT ONTO ERASMUS ROAD, PROCEED ONTO WARTSKI DRIVE, PROCEED TO ROOSEVELDT ROAD, TURN LEFT ONTO TEDDER ROAD AND BACK, TURN LEFT ONTO BOBBY LOCK ROAD, TURN NOTTO LOUIS BOTH AVENUE, TURN LEFT ONTO LINKS ROAD, PROCEED TO BOBBY LOCK ROAD, AND TURN RIGHT ONTO BUSHVALE ROAD OR FROM BOBBY LOCK ROAD TURN RIGHT TO TURN LEFT ONTO BUSHVALE ROAD TO GAMALAKHE OR BACK TO PORT SHEPSTONE. STOPPING POINTS: PICK UP AND DROP OF PASSENGERS FROM THE FOLLOWING AREAS: GAMALAKHE TOWNSHIP, INKULU, QINABOUT, ESIGEDLENI, KWAXABA, EMQOLOMBENI, MARBURG, PORT SHEPSTONE TOWN, ZEBRA / MBANGO VALLEY, OGWINI REGIONAL OFFICE, NASH SERVICE STATION, PORT SHEPSTONE / ESAVIDI TECHNICAL COLLEGE, PORT SHEPSTONE HOSPITAL, PICK 'N PAY, PORT SHEPSTONE POST OFFICE, O.K. FURNITURE, SHOPRITE CHECKERS, OLD MAC DONALD, DAWN VIEW, BEACH TERMINUS, MYOLA, SURF BAY, ST MICHAEL'S SHELLY BEACH, EKKOM, IVUNGU, IKOMITI EZINYONINI, MANABA FEDERATED TIMBERS, BP GARAGE, ENGINE GARAGE, SPAR SUPERMARKET, MANABA, ENKONGWENI, MARGATE TOWN, CHECKERS, SHOPRITE TOWN, CHECKERS, SHOPRITE TOWN, CHECKERS, SHOPRITE TOWN, CHECKERS, CLID MARGATE PROVINCIAL HOSPITAL, MARGATE PRIMARY, MARGATE AIRPORT, SOUTH COAST ACADEMY, KWAGXAGXA, EZINSIMBINI/ LUSTRE PLATING, KWAMALANDELA, MARGATE EXTENSION 3&7. PLATING, KWAMALANDELA, MARGATE EXTENSION 3&7.

#### 12.6 2206EX22067A00056413 - GAMALAKHE TO PORT SHEPSTONE VIA IZOTSHA

FROM GAMALAKHE TOWNSHIP PROCEED TO LAMALIA, TURN LEFT ONTO IZOTSHA/ BUSHVALE ROAD, PROCEED TO MARBURG, TURN LEFT ONTO HARDING ROAD/ N2 AND BACK, TURN LEFT ONTO UMZIMKHULU SUGAR MILL ROAD, TURN RIGHT ONTO ALBERSVILLE ROAD, TURN RIGHT ONTO ALBERSVILLE ROAD, PROCEED ONTO REYNOLD STREET, TURN RIGHT ONTO DENNIS PORT SHEPSTONE STREET, PROCEED TO MARINE DRIVE AND BACK, TURN RIGHT ONTO REYNOLD STREET, TURN LEFT ONTO BAZLEY STREET, OFFICE, O.K. FURNITURE, SHOPRITE CHECKERS AND BACK TO GAMALAKHE TOWNSHIP



LGKZNG11-2023-JUN

**REGION: ALL** 

| 1) | Application Number: APP0157594               |  |  |  |  |
|----|--|--|--|--|--|
| 3) | Applicant: SB LUSHABA                        |  |  |  |  |
|    | ID NO. 5709305794084                         |  |  |  |  |
| ı  | A !-+! 74440KUUU E TAVU 400000UATION (DODT ( |  |  |  |  |

Association: ZAMOKUHLE TAXI ASSSOCIATION (PORT SHEPS)

5) Existing Licence Holder: NOT APPLICABLE ID NO. NOT APPLICABLE

7) Type of application: NEW OPERATING LICENCE

9) Vehicle Type: MINIBUS TAXI

11) Region: UGU-OGWINI

2) Gazette Number: LGKZNG11-2023-JUN

4) Applicant Address: PO BOX 1663 PORT SHEPSTONE 4240

6) Existing Licence Holder Address: NOT APPLICABLE

8) Operating Licence Number: LKNKZN0130005

10) 1 X 9-16 (SEATED) + 0 (STANDING)

12.1 2100HE21004R10054976 - PORT SHEPSTONE TO DURBAN

PORT SHEPSTONE ALONG RYDER STREET JOINING R102 TO HIBBERDENE LOAD HIBBERDENE, FAFA, UMKOMAAS, AMANZIMTOTI JOINING JOURNEY ROAD TO OFF LOAD ISIPHINGO, REUNION, WEMA TO BROOK STREET 61, AND RETURN TO PORT SHEPSTONE OFFLOAD, UMTHWALUME, HIBBERDENE TO PORT SHEPSTONE TAXI RANK RYDER STREET.

12.2 22067A22066O10054977 - 2. PORT SHEPSTONE TO UMZINTO

PORT SHEPSTONE TAXI RANK ALONG RYDER STREET JOINING R102 TO HIBBERDEN JOINING SEZELA ROAD TO UMZINTO TAXI RANK RETURN TO PORT SHEPSTONE TAXI RANK OFF LOAD FAFA, HIBBERDENE DIRECT TO PORT SHEPSTONE TAXI RANK.

12.3 2100HE3202US10054979 - PORT SHEPSTONE TO MTATA

PORT SHEPSTONE TAXI RANK TO MANDELA DRIVE ALONG N2 IZINGOLWENI- HARDING- KOKSTAD OFF LOAD MT AYLIFF, QUMBU, TSOLO, MT FREE TO UMTATA TO MADERIA STREET, AND RETURN TO PORT SHEPSTONE. OFF LOAD PADDOCK, MURCHISON, BOBOYI, MARBURG BATES DIRECT TO PORT SHEPSTONE TAXI RANK.

12.4 2100HE11008Z10054980 - 4. PORT SHEPSTONE TO JOHANNESBURG.

PORT SHEPSTONE TAXI RANK TO RYDER STREET JOINING R102 TO HIBBERDENE TURN WINKELSPRUIT TO UMBUMBULU TO PIETERMARITZBURG TO N3 WEST JOHANNESBURG, INTO AND ALONG HARROW ROAD, ANDERSON STREET TO WANDERERS STREET TAXI RANK JOHANNESBURG AND RETURN.



LGKZNG11-2023-JUN

**REGION: ALL** 

Applicant: SB LUSHABA ID NO. 5709305794084

3)

11)

Association: ZAMOKUHLE TAXI ASSSOCIATION (PORT SHEPS)

Existing Licence Holder: NOT APPLICABLE 5)

**ID NO.** NOT APPLICABLE

2) Gazette Number: LGKZNG11-2023-JUN

4) **Applicant Address:** PO BOX 1663 PORT SHEPSTONE

**Existing Licence Holder Address:** NOT APPLICABLE 6)

Type of application: NEW OPERATING LICENCE 7)

Vehicle Type: MINIBUS 9) Region: UGU-OGWINI

8) Operating Licence Number: NOTAVAILABLE

1 X 15 (SEATED) + 0 (STANDING) 10)

12.1 2100HE11008Z10054980 - 4. PORT SHEPSTONE TO JOHANNESBURG.

> PORT SHEPSTONE TAXI RANK TO RYDER STREET JOINING R102 TO HIBBERDENE TURN WINKELSPRUIT TO UMBUMBULU TO PIETERMARITZBURG TO N3 WEST JOHANNESBURG, INTO AND ALONG HARROW ROAD, ANDERSON STREET TO WANDERERS STREET TAXI RANK JOHANNESBURG AND RETURN.

2100HE21004R10054976 - PORT SHEPSTONE TO DURBAN 12.2

> PORT SHEPSTONE ALONG RYDER STREET JOINING R102 TO HIBBERDENE LOAD HIBBERDENE, FAFA, UMKOMAAS, AMANZIMTOTI JOINING JOURNEY ROAD TO OFF LOAD ISIPHINGO, REUNION, WEMA TO BROOK STREET 61, AND RETURN TO PORT SHEPSTONE OFFLOAD, UMTHWALUME, HIBBERDENE TO PORT SHEPSTONE TAXI RANK RYDER STREET.

12.3 2100HE3202US10054979 - PORT SHEPSTONE TO MTATA

> PORT SHEPSTONE TAXI RANK TO MANDELA DRIVE ALONG N2 IZINGOLWENI- HARDING- KOKSTAD OFF LOAD MT AYLIFF, QUMBU, TSOLO, MT FREE TO UMTATA TO MADERIA STREET, AND RETURN TO PORT SHEPSTONE. OFF LOAD PADDOCK, MURCHISON, BOBOYI, MARBURG BATES DIRECT TO PORT SHEPSTONE TAXI RANK.

12.4 22067A22066O10054977 - 2. PORT SHEPSTONE TO UMZINTO

PORT SHEPSTONE TAXI RANK ALONG RYDER STREET JOINING R102 TO HIBBERDEN JOINING SEZELA ROAD TO UMZINTO TAXI RANK RETURN TO PORT SHEPSTONE TAXI RANK OFF LOAD FAFA, HIBBERDENE DIRECT TO PORT SHEPSTONE TAXI RANK.



LGKZNG11-2023-JUN

**REGION: ALL** 

Application Number: APP0157596 1)

3) Applicant: SB LUSHABA ID NO. 5709305794084

Association: ZAMOKUHLE TAXI ASSSOCIATION (PORT SHEPS)

Existing Licence Holder: NOT APPLICABLE 5)

**ID NO.** NOT APPLICABLE

Gazette Number: LGKZNG11-2023-JUN 2)

4) Applicant Address: PO BOX 1663 PORT SHEPSTONE

**Existing Licence Holder Address:** 6)

NOT APPLICABLE

Type of application: NEW OPERATING LICENCE 7)

Vehicle Type: MINIBUS 9) Region: UGU-OGWINI

11)

8) **Operating Licence Number: NOTAVAILABLE** 

1 X 15 (SEATED) + 0 (STANDING) 10)

12.1 2100HE11008Z10054980 - 4, PORT SHEPSTONE TO JOHANNESBURG.

PORT SHEPSTONE TAXI RANK TO RYDER STREET JOINING R102 TO HIBBERDENE TURN WINKELSPRUIT TO UMBUMBULU TO PIETERMARITZBURG TO N3 WEST JOHANNESBURG, INTO AND ALONG HARROW ROAD, ANDERSON STREET TO WANDERERS STREET TAXI RANK JOHANNESBURG AND

K2NPB32000882OL98065 - PORT SHEPSTONE TO UMZIMKHULU 12.2

FORWARD ROUTE

FROM APPROVED TAXI RANK PORT SHEPSTONE INTO RYDER STREET TURN RIGHT INTO NELSON MANDELA DRIVE PROCEED TURN RIGHT INTO N2 AND PROCEED ALONG NO PICKING UP PASSENGERS, TURN RIGHT INTO R56 PROCEED AND PASS AT MBIZWENI HOSPITAL, PASS AT RIETVLEI PROCEED TO APPROVED TAXI RANK UMZIMKHULU AND OFF LOAD PASSENGERS.

FROM APPROVED TAXI RANK UMZIMKHULU TURN INTO R56 PROCEED ALONG R56 TURN LEFT INTO N2 PROCEED PASS HARDING PROCEED PASS AT IZINGOLWENI, MURCHISON, BHOBHOYI, MARBURG, PROCEED AND TURN LEFT INTO NELSON MANDELA DRIVE TURN LEFT INTO RYDER STREET AND INTO APPROVED TAXI RANK PORT SHEPSTONE NO PICKING UP OF PASSENGERS ON THE ROUTE TO PORT SHEPSTONE.

KZPRERC2710251 - FROM APPROVED RANK IN PORT SHEPSTONE PROCEED ALONG RYDER STREET TURN LEFT INTO DENIS SHEPSTONE STREET PROCEED AND TURN RIGHT INTO WOOLY STREET AND TURN LEFT INTO CONOR STREET AND TURN RIGHT INTO AIKEN STREET, PROCEED TURN LEFT INTO R102 PROCEED TURN RIGHT INTO N2 NORTH PROCEED AND TUM LEFT ISEZELA ROAD PROCEED ALONG OFF LOAD EMALANGENI 12.3 PROCEED STRAIGHT TURN RIGHT INTO APPROVED TAXI RANT AT UMZINTO.

INBOUND BOUTE:

FROM APPROVED TAXI RANK IN UMZINTO TURN LEFT INTO UMZINTO MAIN ROAD PROCEED ALONG INTO SEZELA ROAD TURN RIGHT INTO N2 SOUTH PROCEED AND DROP OFF EFAFA, MTHWALUME, HIBBERDENE PROCEED ALONG R102 TURN RIGHT INTO AIKEN STREET AND TURN LEFT INTO CONOR STREET AND TURN RIGHT INTO WOOLY STREET, AND LEFT INTO DENIS SHEPSTONE STREET AND TUM RIGHT INTO RYDER STREET STRAIGHT INTO APPROVED TAXI RANK IN PORT SHEPSTONE AND OFF LOAD.

12.4 KZPRERC2808055 - PORT SHEPSTONE TO UMTATA

FORWARD ROUTE:
FROM PORT SHEPSTONE TO UNITATA
FORWARD ROUTE:
FROM PORT SHEPSTONE TAXI RANK TURN RIGHT INTO MANDELA DRIVE, PROCEED AND TURN RIGHT INTO N2, PROCEED ALONG PASS
IZINGOLWENI, HARDING, LEFT INTO N2 PASS KOKSTAD, PASS MT AYLIFF, QUMBU, TSOLO, MT FRERE PROCEED TO UMTATA INTO MADEIRA STREET
RIGHT INTO UMTATA TAXI RANK.

RETURN:

RECOMN.

REC

12.5 KZPRERC2808202 - PORT SHEPSTONE TO LUSIKISIKI (NEW)

FORMARD:
FROM APPROVED TAXI RANK PORT SHEPSTONE ALONG RYDER STREET TURN RIGHT INTO NELSON MANDELA DRIVE, PROCEED TURN LEFT INTO
QUALITY STREET, PROCEED TURN RIGHT INTO OSCAR NERO STREET AND TURN LEFT N2, PROCEED ALONG R61 NO PICK UP ON THE ROAD, PASS
AT BHUKUZINI PROCEED AND APSS AT NHLEZI, FLAGSTAFF, PLANGWENI, NKONZO, MAGWAMBU, PHAMATHOU, THANDATHO, SAINT ELIZABETH
HOSPITAL PROCEED, TURN LEFT INTO APPROVED TAXI RANK LUSIKISIK.

RETURN:
FROM APPROVED TAXI RANK LUSIKISIKI TURN LEFT INTO R61 NO PICK UP ON THE ROAD, PROCEED ALONG R61 NO PICK UP AT FLAGSTAFF, BIZANA,
PROCEED AND PASS AT REBOUDT, LUKHOLO, PELEPELE, SEAVIEW, PORT EDWARD, TONGASI, SOUTH BROOM TURN RIGHT INTO ALFODAVE TURN
LEFT INTO R620, PASS MARGATE, PASS SHELLY BEACH TURN LEFT INTO R103 IZOTSHA ROAD TURN RIGHT INTO R61 PROCEED AND TURN LEFT INTO
N2, PROCEED, TURN RIGHT INTO OSCAR NERO STREET TURN LEFT INTO QUALITY STREET, TURN RIGHT INTO NELSON MANDELA DRIVE, PROCEED
AND TURN LEFT INTO RYDER STREET INTO APPROVED TAXI RANK PORT SHEPSTONE AND OFF-LOAD.
CONDITION: THERE IS NO PICK UP IN MARGATE ON ROUTE FROM LUSIKISIKI.

12.6 KZPRERC2808251 - PORT SHEPSTONE TO BIZANA (NEW)

FORWARD:
FROM APPROVED TAXI RANK PORT SHEPSTONE INTO RYDER STREET TURN RIGHT INTO NELSON MANDELA DRIVE, PROCEED TURN LEFT INTO
QUALITY STREET AND RIGHT INTO NELSON MANDELA DRIVE, PROCEED TURN LEFT INTO QUALITY STREET AND RIGHT INTO OSCAR NERO STREET,
TURN LEFT INTO N2, PROCEED AND TURN RIGHT INTO R61 NO PICK UP OF PASSENGERS ON THE ROUTE, PROCEED ALONG R61 PASS SEA VIEW,
REDOUBT, PELEPELE, PROCEED ALONG R61 AND LEFT INTO APPROVED TAXI RANK IN BIZANA AND OFF-LOAD.

NELIONN.
FROM APPROVED TAXI RANK BIZANA INTO R61 PROCEED ALONG R61 NO PICKING UP PASSENGERS BEFORE REACHING PORT SHEPSTONE TAXI
RANK LEFT INTO N2 PROCEED TURN RIGHT INTO OSCAR NERO STREET AND TURN LEFT INTO QUALITY STREET, PROCEED TURN RIGHT INTO
NELSON MANDELA DRIVE AND TURN LEFT INTO RYDER STREET AND INTO APPROVED TAXI RANK PORT SHEPSTONE AND OFF-LOAD.

KZPRERC2808349 - PORT SHEPSTONE TO UMZIMKHULU (NEW) FORWARD: 12.7

FORWARD.

FORM APPROVED TAXI RANK PORT SHEPSTONE INTO RYDER STREET TURN RIGHT INTO NELSON MANDELA DRIVE, PROCEED TURN RIGHT INTO N2
AND PROCEED ALONG, NO PICKING UP PASSENGERS, TURN RIGHT INTO R56, PROCEED AND PASS AT MBIZWENI HOSPITAL, PASS AT RIETVLEI
PROCEED TO APPROVED TAXI RANK UMZIMKHULU AND OFF-LOAD PASSENGERS.

NETURN.

FROM APPROVED TAXI RANK UMZIMKHULU TURN INTO R56 PROCEED ALONG R56 TURN LEFT INTO N2, PROCEED PASS HARDING, PROCEED PASS IZINGOLWENI, MURCHISON, BHOBHOYI, MARBURG, PROCEED AND TURN LEFT INTO NELSON MANDELA DRIVE TURN LEFT INTO RYDER STREET AND INTO APPROVED TAXI RANK PORT SHEPSTONE NO PICKING UP OF PASSENGERS ON THE ROUTE TO PORT SHEPSTONE.



LGKZNG11-2023-JUN **REGION: ALL** 

12.8

KZPRERC2808398 - PORT SHEPSTONE TO KOSTAD (NEW)
FORWARD:
FROM APPROVED TAXI RANK PORT SHEPSTONE INTO RYDER STREET TURN RIGHT INTO NELSON MANDELA DRIVE PROCEED, TURN RIGHT N2 NO
PICK UP ON N2, PROCEED AND TURN INTO R56 PROCEED AND JOIN KOKSTAD MAIN ROAD RIGHT INTO HOPE STREET, PROCEED TURN RIGHT INTO
APPROVED TAXI RANK KOKSTAD AND OFF-LOAD PASSENGERS.
RETURN:

PROM APPROVED TAXI RANK KOKSTAD LEFT INTO HOPE STREET LEFT INTO MAIN ROAD JOIN R56 NO PICK UP ON THE ROAD TURN LEFT INTO N2, PROCEED PASS MURCHISON, BHOBHOYI, MARBURG TURN LEFT INTO NELSON MANDELA DRIVE, TURN LEFT INTO RYDER STREET AND INTO APPROVED TAXI RANK PORT SHEPSTONE AND OFF-LOAD PASSENGERS.

3)

12.2



# **GAZETTE**

LGKZNG11-2023-JUN

**REGION: ALL** 

Gazette Number: LGKZNG11-2023-JUN

Applicant Address:

**DURBAN CENTRAL** 

9KEERATH ROAD ISIPINGO HILLS

4001

102 THE GABLES 176 VICTORIA EMANKMENT

**Existing Licence Holder Address:** 

1 X 15 (SEATED) + 0 (STANDING)

Operating Licence Number: LGKZN1403002942

Application Number: APP0157598 1)

Applicant: F KHESWA ID NO. 7702145466086

Association: NEWLANDS-WEST TAXI ASSOCIATION

Existing Licence Holder: SE LANGA 5)

ID NO. 9708285207089

7)

Vehicle Type: MINIBUS 9)

Region: GREATER NORTH 11)

Type of application: NORMAL TRANSFER

12.1 2206LA21004R00049138 - NEWLANDS WEST TO DURBAN METRO

FROM NEWLANDS WEST B5, INTO CASTLEHILL DRIVE, LEFT INTO HILLDALE DRIVE, RIGHT INTO BRIARDALE DRIVE, RIGHT INTO INANDA ROAD, RIGHT INTO THE N2, ALONG INTO THE N3, ALONG THE N3 INTO BEREA NORTH, INTO OLD DUTCH ROAD, INTO ALICE STREET, AND PROCEED TO RANK NO.69

2)

4)

6)

8)

10)

ON ALICE STREET

2206LA21004R00049135 - NEWLANDS WEST TO DURBAN
FROM NEWLANDS WEST/WESTRIDGE(NEWLANDS WEST)TO DURBAN TO ALL THE ROUTES WITHIN THE NEWLANDS WEST AREA INTO NEWLANDS
WEST DRIVE RIGHT INTO INANDA ROAD (M21)AND ALONG ANY OF THE FOLLOWING ROUTES: I. RIGHT INTO THE N2 LEFT INTO UMGENI ROAD, RIGHT
INTO ALPINE ROAD INTO BRICKFIELD ROAD LEFT INTO RAMSAY AVENUE, INTO BEREA ROAD NORTH INTO OLD DUTCH ROAD INTO ALICE STREET
AND PROCEED TO RANK NO.69 ON ALICE STREET OR ALONG ALICE STREET RIGHT INTO SOLDIERS WAY, RIGHT INTO PINE STREET, RIGHT INTO FIELD STREET AND PROCEED TO THE TAXLSTOP ON FIELD STREET

(RESTRICTED FROM PICKING UP ON FORWARD LEG BETWEEN ALPINE ROAD AND BRICKFIELD ROAD) (RE RESTRICTED FROM SETTING DOWN ON RETURN LEG BETWEEN ALPINE AND BRICKFIELD ROAD).

II. RIGHT INTO THE N2 LEFT INTO UMGENI ROAD (M19) OR ALONG INANDA ROAD, INTO SEA COW ROAD, RIGHT INTO NORTH COAST ROAD, INTO UMGENI ROAD, SOLDIERS WAY, RIGHT INTO PINE STREET, RIGHT INTO FIELD STREET, AND PROCEED TO THE TAXI STOP ON FIELD STREET OR PROCEED ALONG FIELD STREET, LEFT INTO QUEEN STREET, RIGHT INTO RUSSEL STREET, RIGHT INTO ALICE STREET AND PROCEED TO RANK NO.69 ON ALICE STREET.

(RESTRICTED FROM PICKING UP ON FORWARD LEG ALONG UMGENI ROAD. RE RESTRICTED FROM SETTING DOWN ON RETURN LEG ALONG UMGENI

ON THE RETURN TRIP TO NEWLANDS WEST, NO PASSENGERS MAY BE SET DOWN UNTIL REACHING NEWLANDS WEST DRIVE OR BRIARDALE DRIVE.

12.3 2206LA21004R00049136 - DURBAN TO NEWLANDS.

FROM RANK NO.69 ALICE STREET, RIGHT INTO SOLDIERS WAY, RIGHT INTO LEOPOLD STREET, INTO CANONGATE ROAD, INTO THE N3,INTO THE N2,LEFT INTO THE M19 OFF RAMP, LEFT INTO INANDA ROAD, LEFT INTO NEWLANDS WEST DRIVE OR BRIARDALE DRIVE AND CONTINUE ALONG ANY OF THE NEWLANDS WEST ROUTE TO NEWLANDS/WESTRIDGE.

FROM THE TAXI STOP ON FIELD SREET, ALONG FIELD STREET, LEFT INTO LEOPOND STREET, INTO CANONGATE ROAD, INTO THE N3INTO THE N2LEFT INTO THE M19 OFF RAMP LEFT INTO INANDA ROAD, LEFT INTO NEWLANDS WEST DRIVE OR BRIARDALE DRIVE AND CONTINUE ALONG ANY OF THE NEWLANDS WEST ROUTES TO NEWLANDS/WESTRIDGE.

FROM THE TAXI STOP ON FIELD STREET, ALONG FIELD STREET LEFT INTO LEOPOLD STREET, INTO CANONGATE ROAD, INTO N3, INTO N2, LEFT INTO THE M19 OFF – RAMP, LEFT INTO INANDA ROAD, LEFT INTO NEWLANDS WEST DRIVE.

BRIARDALE DRIVE AND CONTINUE ALONG ANY OF THE NEWLANDS WEST ROUTES TO NEWLANDS WEST /WESTRIDGE.

ALTERNATIVELY

FROM THE TAXI STOP ON FIELD STREET, ALONG FIELD STREET INTO ALBERT STREET, INTO UMGENI ROAD INTO NORTH COAST ROAD [INTO UMGENI ROAD (M19), RIGHT INTO THE N2 OFF - RAMP

DITO NORTH COAST ROAD, RIGHT INTO SEA COW LAKE ROAD, INTO INANDA ROAD AND PROCEED AS IN (1.3).

12.4

2206LA21004R00049137 - NEWLANDS WEST TO DURBAN METRO
FROM NEWLANDS WEST (CASTLEHILL AREA/MILARINA DRIVE, VIA NEWLANDS WEST PARK REHABILITATION CENTRE(KHULULA HOUSING
PROJECT),INTO BRIARDALE DRIVE, ALONG BRIARDALE DRIVE, RIGHT INTO INANDA ROAD, RIGHT INTO THE N2,INTO N3,INTO BEREA ROAD NORTH,
INTO OLD DUTCH ROAD, INTO ALICE STREET AND PROCEED TO RANK NO.69 ON ALICE STREET.



LGKZNG11-2023-JUN

**REGION: ALL** 

|   | Flovilice of Rwazulu-Natal  |     |   |  |
|---|---|-----|---|--|
| 1)  | Application Number: APP0157599  | 2)  | Gazette Number: LGKZNG11-2023-JUN                           |  |
| 3)  | Applicant: AT NDLOVU ID NO. 6406225394082 Association: DALTON TAXI ASSOCIATION (PMB)  | 4)  | Applicant Address: P.O.BOX 541 DALTON PIETERMARITZBURG 3236 |  |
| 5)  | Existing Licence Holder: NOT APPLICABLE ID NO. NOT APPLICABLE   | 6)  | Existing Licence Holder Address:<br>NOT APPLICABLE          |  |
| 7)  | Type of application: NEW OPERATING LICENCE  | 8)  | Operating Licence Number: NOTAVAILABLE                      |  |
| 9)  | Vehicle Type: MINIBUS   | 10) | 1 X 15 (SEATED) + 0 (STANDING)                              |  |
| 11)   | Region: UMGUNGUNDLOVU   |     |   |  |
| 12.1  | 2100H321004R10049464 - DALTON TO DURBAN   |     |   |  |
|   | INBOUND: FROM DALTON RANK NO.1 (KPX0051) VIA P503, P63, P424, MR6, GREYTOWN, OHRTMANN, N3 TO DURBAN<br>OUTBOUND: FROM DURBAN VIA N3, OHRTMANN, GREYTOWN, MR6, P424, MR25, P63, P503 TO DALTON RANK NO.1 (KPX0051).  |     |   |  |
| 12.2 2100H321004R10049465 - DALTON TO TONGAAT   |   |     |   |  |
|   | INBOUND: FROM DALTON RANK NO.1 (KPX0051) VIA P581, P156, MR25 (P2-2) TO TONGAAT. OUTBOUND: FROM TONGAAT VIA (P2-2), MR25, P181 TO DALTON RANK NO. 1 (KPX0051).  |     |   |  |
| 12.3  | 2100H32100H300049469 - NEW HANOVER TO DALTON  |     |   |  |
|   | INBOUND: FROM NEW HANOVER RANK- MR6 (KPX0050) VIA MR6, P156 TO DALTON RANK NO.1 (KPX0050). OUTBOUND: FROM DALTON RANK NO.1 (KPX0050) VIA: P156, MR6 TO NEW HANOVER RANK- MR6 (KPX0050).   |     |   |  |
| 12.4 2100H32100H300049470 - NJENGABANTU TO DALTON   |   |     |   |  |
| INBOUND: FROM NJENGABANTU VIA P278, P158, P156 TO DALTON RANK NO.1 (KPX0051).<br>OUTBOUND: FROM DALTON RANK NO.1 (KPX0051) VIA P156, P158, P278 TO NJENGABANTU (KPX0080). |   |     |   |  |
| 12.5  | 2100H32202C710049463 - DALTON TO GREYTOWN   |     |   |  |
|   | INBOUND: FROM GREYTOWN AND JOHANNESBURG VIA P342, P159, MR6, (GREYTOWN - P12, P294, N3) TO GREYTOWN AND JOHANNESBURG. OUTBOUND: FROM GREYTOWN AND JOHANNESBURG VIA (N3, P294, P12 – GREYTOWN) MR6, P159, P342 TO DALTON (KPX0051).  |     |   |  |
| 12.6  | 238O0Y2100H300049462 - DALTON TO PIETERMARITZBURG   |     |   |  |
|   | INBOUND FROM: DALTON – RANK NO.1 (KPX0051) VIA P503, P36, MR52, P424, MR6, GREYTOWN, CHURCH, OLD MARKET TO LONGMARKET - ADJACENT CAPITAL CENTRE CAR PARK RANK NO.4, (KPC0083).  OUTBOUND: FROM LONGMARKET STREET - ADJACENT CAPITAL CENTRE CAR PARK NO.4 (KPC0083), VIA LONGMARKET, EAST, CHURCH, GREYTOWN, MR6, P424, MR25, P36, P503 TO DALTON RANK NO.4 (KPX0051). |     |   |  |

12.6



3100LL21009Z10047953 - UMZIMKULU TO KOKSTAD.

# **GAZETTE**

LGKZNG11-2023-JUN

**REGION: ALL** 

| 1)   | Application Number: APP0157604  | 2)   | Gazette Number: LGKZNG11-2023-JUN  |
|------|---|--|--|
| 3)   | Applicant: RS MNGUNI ID NO. 8207240772080 Association: UMZIMKULU UNCEDO SERVICE TAXI ASSOCIATION  | 4)   | Applicant Address:<br>P O BOX 321<br>CREIGHTON<br>3263   |
| 5)   | Existing Licence Holder: M A MNGUNI<br>ID NO. 7312205452081   | 6)   | Existing Licence Holder Address:<br>PO BOX 321<br>CREIGHTON  |
|      |   |  | 3263   |
| 7)   | Type of application: DECEASED TRANSFER  | 8)   | Operating Licence Number: LGKZN0502000160  |
| 9)   | Vehicle Type: MIDIBUS   | 10)  | 1 X 22 (SEATED) + 0 (STANDING)   |
| 11)  | Region: HARRY GWALA   |  |  |
| 12.1 | 320AIL3100LL00047052 - UMZIMKULU(RIVERSIDE) TO DESTINATION: UMZIMKULU TAXI RANK FROM UMZIMKULU RIVERSIDE TAXI RANK JOIN T8 ROAD PROCEED AND PASS MALENE SAW MILL PROCEED AND CROSS NGWANGWANE BRIDGE PROCEED AND PASS SANYONGWANA HIGH SCHOOL PROCEED AND CROSS UMZIMKULU BRIDGE PROCEED PASS MONDI, CREIGHTON PROCEED TURN RIGHT JOIN T52 PROCEED AND PASS MAHEHLE LOCATION PROCEED AND PASS NCOMANI HIGH SCHOOL PROCEED AND TURN RIGHT TO JOIN R56 AND TURN RIGHT TO UMZIMKULU TAXI RANK AND RETURN ON THE SAME ROUTE.  |  |  |
| 12.2 | 320AIL31000500047053 - UMZIMKULU (RIVERSIDE) TO DESTINATION:IXOPO MALENGE SAW MILL PROCEED AND CROSS NGWANGWANE BRIDGE PROCUMZIMKULU BRIDGE PROCEED AND PASS MONDI PROCEED AND PASS TREATED TIMBER PROCEED AND PASS ESKOM PROCEED CLO LEFT TO IXOPO TAXI RANK AND RETURN ON THE SAME ROUTE.NB:THERE   | CEED AND<br>REIGHTON<br>VER SA P                                       | D PASS SONYONGWANA HIGH SCHOOL PROCEED AND CROSS<br>N PROCEED AND PASS MEALIES FACTORY JOIN R612 PROCEED<br>ROCEED AND TURN RIGHT JOIN MARGARET ROAD AND TURN  |
| 12.3 | 3100LL21009Z10047056 - FROM UMZIMKULU TAXI RANK TURN RIGHT JOIN<br>PROCEED AND PASS RIETVLEI LOCATION PROCEED AND PASS NGQUMA<br>PROCEED AND JOIN HOPE STREET TURN RIGHT JOIN DOWER STREET TO   | RHENI JU   | CTION PROCEED AND TURN RIGHT JOIN R56, PASS WIMPY  |
| 12.4 | 320AIL21007710047059 - DEPART FROM RIVERSIDE TO DESTINATION HARI NYANISWENI LOCATION CROSS RAILWAY LINE PROCEED AND PASS SIDIK PASS NTSIKENI PROCEED MALENGE BRIDGE PROCEED AND PASS BAWIN AND PASS ZAMA STORE AND CROSS MARHEWINI BRIDGE PROCEED AND LOCATION, DONTSU MLENZANA PROCEED TURN LEFT TO SINGISI FORES' NCAMBELE KWAMADLATHU FARM, REDSDALE LOCATION, KWAFILE LOCA'TURN LEFT JOIN R56 PROCEED AND PASS MOLANTSIMBI FOREST AND TH RIGHT JOIN N2 PROCEED AND PASS FOREST PLANTATION AND PASS GURIGHT JOIN MURCHISON PROCEED AND CROSS STOP STREET, CROSS MI HARDING TAXI RANK AND RETURN ON THE SAME ROUTE.  NB:THERE ARE PICK UPS AND DROP OFFS ALONG THE WAY. | KIDENI LO IILE STOR PASS NO T PRODUCTION LAN IEN PASS Y SAWMIL         | CATION, PROCÉED AND PASS EGITON LOCATION, PROCEED AND<br>IE PROCEED AND PASS BHISHOBHI TRIBAL AUTHORITY PROCEED<br>MARHANJANA LOCATION PROCEED AND PASS MAKANGALA<br>CT PASS MPHURHU PLANTATION, NGUNJINI, NJUNGA, SEKELAN<br>GEWAGHT PLANTATION PROCEED TO NGQUMARHENI JUCTION<br>ENGELE FOREST AND PASS MAGALELA SERVICE STATION TURN<br>L PROCEED AND PASS WEZA JUNCTION PROCEED AND TURN |
| 12.5 | 320AIL12059J10047061 - RIVERSIDE TO JOHANNESBURG.   |  |  |
|      | FROM UMZIMKHULU RIVERSIDE TAXI RANK PASS CREIGHTON JOIN R612 T PROCEED TURN LEFT JOIN N3 PASS MOOI RIVER PASS TUGELA TOLL PLA VILLIERS PLAZA PROCEED AND PASS GROOTVLEI PROCEED AND PASS D THERE ARE DROP-OFFS PROCEED AND JOIN N3 PROCEED AND TURN LEF JOIN HARROW ROAD THROUGH COMMISSIONER STREET PROCEED AND STREET, TRUMP STREET TURN RIGHT TO (WEST GATE) SELBY, MARTIN S PILISO STREET PROCEED AND JOIN BREE STREET. THERE ARE DROP-OF DE VILLIERS STREET TURN LEFT JOIN WANDERERS STREET PROCEED AND  | AZA PROC<br>E HOEK T<br>FT JOIN M<br>TURN RIG<br>TREET. TI<br>FS PROCI | EED PASS VAN RENEEN, MONTROSE HARRISMITH, WARDEN, 'OLL PLAZA HEIDELBERG TURN LEFT TO VOLSOORUS TAXI RANK. 2 TURN LEFT TO CITY DEEP. THERE ARE DROP-OFFS PROCEED HIT JOIN RISSIK STREET PROCEED TURN RIGHT JOIN DE VILLIERS HERE ARE DROP-OFFS PROCEED AND TURN LEFT JOIN MTEMI EED TURN LEFT JOIN RISSIK STREET PROCEED TURN RIGHT JOIN  |

FROM UMZIMKULU TAXI RANK TURN RIGHT JOIN R576 PROCEED AND PASS CLYDSDALE J.S.S. PROCEED AND PASS IBISI/SHIP PROCEED PASS RIETVLEI LOCATION PROCEED AND PASS, NGQUMARHENI JUNCTION PROCEED AND TURN RIGHT JOIN R56, PASS WIMPY PROCEED AND JOIN HOPE STREET PROCEED TURN RIGHT JOIN DOWER STREET TO KOKSTAD TAXI RANK AND RETURN ON THE SAME ROUTE.



LGKZNG11-2023-JUN

**REGION: ALL** 

**Application Number:** APP0157605

Applicant: RNS MHLONGO

ID NO. 7902275372084 Association: ISIPINGO PINETOWN TRANSPORT ASSOCIATION

**Existing Licence Holder:** NOT APPLICABLE **ID NO.** NOT APPLICABLE 5)

Type of application: NEW OPERATING LICENCE 7)

Vehicle Type: MINIBUS 9)

Region: NINGIZMU 1 11)

3)

2) Gazette Number: LGKZNG11-2023-JUN

Applicant Address: 4) 8 PINESIDE RD PINETOWN

Existing Licence Holder Address: NOT APPLICABLE 6)

Operating Licence Number: LGKZN1103000772 8)

1 X 15 (SEATED) + 0 (STANDING) 10)

2206RK2206RK00053382 - ISIPINGO TO PINETOWN:

1. FROM TAXI RANK KAJEE STREET, LEFT INTO OLD MAIN ROAD, RIGHT PROSPECTON ROAD / R102, LEFT N2, LEFT N3, TURN LEFT TO SPINE ROAD M32 LEFT TO DROP OFF PASSENGERS AT PAVILLION, BACK AROUND AT PAVILLION, BACK TO SPINE ROAD, LEFT N3, TOWARDS PINETOWN, LEFT M3, RIGHT EDEN ROAD, TURN RIGHT STAPLETON ROAD, LEFT TO JOIN OLD MAIN ROAD, TURN RIGHT ESCOM ROAD (DROP OFF PASSENGERS), TURN LEFT SHEPSTONE ROAD (OFF LOADING), TURN RIGHT CROMPTON STREET, PASS STANELY ROAD, TURN RIGHT OLD MAIN ROAD, TURN LEFT ANDERSON ROAD, TURN LEFT STANFIELD LANE, TURN RIGHT INTO HILL STREET BUS RANK. 12.1



LGKZNG11-2023-JUN

**REGION: ALL** 

| 1)   | Application Number: APP0157608   | 2)  | Gazette Number: LGKZNG11-2023-JUN   |
|------|--|---|---|
| 3)   | Applicant: RS MNGUNI ID NO. 8207240772080 Association: UMZIMKULU UNCEDO SERVICE TAXI ASSOCIATION   | 4)  | Applicant Address:<br>P O BOX 321<br>CREIGHTON<br>3263  |
| 5)   | Existing Licence Holder: M A MNGUNI<br>ID NO. 7312205452081  | 6)  | Existing Licence Holder Address:<br>PO BOX 321<br>CREIGHTON   |
| >    | Type of application: DECEASED TRANSFER   | 0)  | 3263 Operating Licence Number: LGKZN0502000158  |
| 7)   | · · · · · · · · · · · · · · · · · · ·  | 8)  |   |
| 9)   | Vehicle Type: MIDIBUS  | 10)   | 1 X 22 (SEATED) + 0 (STANDING)  |
| 11)  | Region: HARRY GWALA  |   |   |
| 12.1 | 320AIL3100LL00047052 - UMZIMKULU(RIVERSIDE) TO DESTINATION: UMZIMI PROCEED AND PASS MALENE SAW MILL PROCEED AND CROSS NGWANGY PROCEED AND CROSS UMZIMKULU BRIDGE PROCEED PASS MONDI, CREIG LOCATION PROCEED AND PASS NCOMANI HIGH SCHOOL PROCEED AND TRETURN ON THE SAME ROUTE.  | WANE BE   | RIDGE PROCEED AND PASS SANYONGWANA HIGH SCHOOL<br>ROCEED TURN RIGHT JOIN T52 PROCEED AND PASS MAHEHLE   |
| 12.2 | 320AIL31000500047053 - UMZIMKULU (RIVERSIDE) TO DESTINATION:IXOPO MALENGE SAW MILL PROCEED AND CROSS NGWANGWANE BRIDGE PROCUMZIMKULU BRIDGE PROCEED AND PASS MONDI PROCEED AND PASS CRAND PASS TREATED TIMBER PROCEED AND PASS ESKOM PROCEED CLOVLEFT TO IXOPO TAXI RANK AND RETURN ON THE SAME ROUTE.NB:THERE   | EED ANI<br>EIGHTOI<br>/ER SA P                          | D PASS SONYONGWANA HIGH SCHOOL PROCEED AND CROSS<br>N PROCEED AND PASS MEALIES FACTORY JOIN R612 PROCEED<br>ROCEED AND TURN RIGHT JOIN MARGARET ROAD AND TURN   |
| 12.3 | 3100LL21009Z10047056 - FROM UMZIMKULU TAXI RANK TURN RIGHT JOIN P<br>PROCEED AND PASS RIETVLEI LOCATION PROCEED AND PASS NGQUMAF<br>PROCEED AND JOIN HOPE STREET TURN RIGHT JOIN DOWER STREET TO   | RHENI JU  | CTION PROCEED AND TURN RIGHT JOIN R56, PASS WIMPY   |
| 12.4 | 320AIL22068T10047058 - FROM:UMZIMKULU RIVERSIDE TO DESTINATION:PI<br>ROAD PROCEED AND PASS CREIGHTON PROCEED AND JOIN 6612 PROCE<br>ALEXANDER ROAD PROCEED AND TURN LEFT JOIN CHIEF ALBERT LUTHUI<br>BOSCHOFF STREET TURN LEFT TO PIETERMARIZBURG TAXI RANK AND RE   | ED AND .<br>LI STREE                                    | JOIN R56 PROCEED AND PASS RICHMOND PROCEED AND JOIN<br>T TURN RIGHT JOIN LANGALIBALELE STREET TURN LEFT JOIN  |
| 12.5 | 320AIL21007710047059 - DEPART FROM RIVERSIDE TO DESTINATION HARD NYANISWENI LOCATION CROSS RAILWAY LINE PROCEED AND PASS SIDIK, PASS NTSIKENI PROCEED MALENGE BRIDGE PROCEED AND PASS BAWINI AND PASS ZAMA STORE AND CROSS MARHEWINI BRIDGE PROCEED AND FLOCATION, DONTSU MLENZANA PROCEED TURN LEFT TO SINGISI FOREST NCAMBELE KWAMADLATHU FARM, REDSDALE LOCATION, KWAFILE LOCAT TURN LEFT JOIN R56 PROCEED AND PASS MDLANTSIMBI FOREST AND THE RIGHT JOIN N2 PROCEED AND PASS FOREST PLANTATION AND PASS GUY RIGHT JOIN MURCHISON PROCEED AND CROSS STOP STREET, CROSS ML HARDING TAXI RANK AND RETURN ON THE SAME ROUTE. | IDENI LO ILE STOF PASS NO PRODUI TON LAN EN PASS SAWMIL | CATION, PROCÉED AND PASS EGITON LOCATION, PROCEED AND RE PROCEED AND PASS BHISHOBHI TRIBAL AUTHORITY PROCEED MARHANJANA LOCATION PROCEED AND PASS MAKANGALA CT PASS MPHURHU PLANTATION, NGUNJINI, NJUNGA, SEKELAN GEWAGHT PLANTATION PROCEED TO NGQUMARHENI JUCTION ENGELE FOREST AND PASS MAGALELA SERVICE STATION TURN L. PROCEED AND PASS WEZA JUNCTION PROCEED AND TURN |
| 12.6 | 3100LL21009Z10047953 - UMZIMKULU TO KOKSTAD.   |   |   |

FROM UMZIMKULU TAXI RANK TURN RIGHT JOIN R576 PROCEED AND PASS CLYDSDALE J.S.S. PROCEED AND PASS IBISI/SHIP PROCEED PASS RIETVLEI LOCATION PROCEED AND PASS, NGQUMARHENI JUNCTION PROCEED AND TURN RIGHT JOIN R56, PASS WIMPY PROCEED AND JOIN HOPE STREET PROCEED TURN RIGHT JOIN DOWER STREET TO KOKSTAD TAXI RANK AND RETURN ON THE SAME ROUTE.



3100LL21009Z10047953 - UMZIMKULU TO KOKSTAD.

12.7

# **GAZETTE**

LGKZNG11-2023-JUN

**REGION: ALL** 

|      | 1 TOVINGE OF INVALANTANCE  |   |  |  |
|------|--|---|--|--|
| 1)   | Application Number: APP0157612   | 2)  | Gazette Number: LGKZNG11-2023-JUN  |  |
| 3)   | Applicant: RS MNGUNI ID NO. 8207240772080 Association: UMZIMKULU UNCEDO SERVICE TAXI ASSOCIATION   | 4)  | Applicant Address:<br>P O BOX 321<br>CREIGHTON<br>3263   |  |
| 5)   | Existing Licence Holder: M A MNGUNI<br>ID NO. 7312205452081  | 6)  | Existing Licence Holder Address:<br>PO BOX 321<br>CREIGHTON  |  |
| -,   | Type of application, DECEASED TRANSFER   | ۵)  | 3263   |  |
| 7)   | Type of application: DECEASED TRANSFER   | 8)  | Operating Licence Number: LGKZN0503000444  |  |
| 9)   | Vehicle Type: MINIBUS  | 10)   | 1 X 15 (SEATED) + 0 (STANDING)   |  |
| 11)  | Region: HARRY GWALA  |   |  |  |
| 12.1 | 320AIL3100LL00047052 - UMZIMKULU(RIVERSIDE) TO DESTINATION: UMZIMKULU TAXI RANK FROM UMZIMKULU RIVERSIDE TAXI RANK JOIN T8 ROAD PROCEED AND PASS MALENE SAW MILL PROCEED AND CROSS NGWANGWANE BRIDGE PROCEED AND PASS SANYONGWANA HIGH SCHOOL PROCEED AND CROSS UMZIMKULU BRIDGE PROCEED PASS MONDI, CREIGHTON PROCEED TURN RIGHT JOIN T52 PROCEED AND PASS MAHEHLE LOCATION PROCEED AND PASS NCOMANI HIGH SCHOOL PROCEED AND TURN RIGHT TO JOIN R56 AND TURN RIGHT TO UMZIMKULU TAXI RANK AND RETURN ON THE SAME ROUTE.   |   |  |  |
| 12.2 | 3100LL21009Z10047056 - FROM UMZIMKULU TAXI RANK TURN RIGHT JOIN R<br>PROCEED AND PASS RIETVLEI LOCATION PROCEED AND PASS NGQUMAR<br>PROCEED AND JOIN HOPE STREET TURN RIGHT JOIN DOWER STREET TO I   | HENI JU   | CTION PROCEED AND TURN RIGHT JOIN R56, PASS WIMPY  |  |
| 12.3 | 3100LL2206LS10047062 - UMZIMKHULU TO DURBAN UMZIMKHULU TAXI RANK TURN LEFT JOIN R56 PROCEED PASS IXOPO PASS RICHMOND PROCEED AND TURN RIGHT JOIN UMLAAS ROAD AND JOIN N3 PASS CAMPERDOWN PASS MARIAN HILL TOLL PLAZA PROCEED AND TURN LEFT TO M1 RICHMOND ROAD OFF RAMP TURN LEFT TO RICHMOND ROAD PROCEED JOIN M31 OLD MAIN ROAD (DROP OFF) AND PROCEED AND TURN RIGHT TO CROMPTON ROAD TURN LEFT TO M13 PROCEED AND TURN RIGHT TO BEREA ROAD JOIN WEST STREET AND TURN LEFT TO BROOK ROAD AND TURN TO DURBAN THEATRE LANE TAXI RANK.  PINETOWN ALTERNATIVE ROUTE:FROM UMZIMKULU TAXI RANK TURN RIGHT JOIN R56 PASS IXOPO,PASS RICHMOND TURN RIGHT TO UMLAAS ROAD JOIN N3 TAKE M13 OFF RAMP PROCEED ON M13 TURN LEFT TO M31 OLD MAIN ROAD (DROP OFF PROCEED AND TURN RIGHT TO CROMPTON TURN LEFT TO M13 JOIN N3 PROCEED TURN RIGHT TO BEREA ROAD JOIN WEST STREET AND TURN LEFT TO BROOK ROAD AND TURN RIGHT TO DURBAN THEATRE LANE TAXI RANK.  RETURN ROUTE:FROM THEATRE LANE TAXI RANK JOIN WEST STREET TURN LEFT TO RUSSELL STREET TURN LEFT TO PINE STREET JOIN N3 PASS MARIAN HILL,PASS CAMPER DOWN TURN LEFT TO UMLAAS ROAD TURN LEFT TO R56 PASS RICHMOND PASS IXOPO PROCEED TURN RIGHT TO |   |  |  |
|      | UMZIMKHULU TAXI RANK.  |   |  |  |
| 12.4 | 3100LL3100C500047954 - FROM UMZIMKHULU TAXI RANK TURN LEFT JOIN F<br>HOPEWELL BRANCH AND TURN LEFT JOIN MARGARET STREET PASS IXOP<br>TAXI RANK AND RETURN ONTHE ROUTE.<br>N.B:THERE ARE PICK-UPS AND DROP-OFFS ALONG THE WAY.  |   |  |  |
| 12.5 | 3100LL3100LL00047956 - UMZIMKULU - RIETVLEI  |   |  |  |
|      | FROM UMZIMKHULU TAXI RANK TURN RIGHT JOIN R56 PROCEED AND PASS PICK-UPS PASS STRAL HOEK BRANCH (DROP-OFF & PICK-UPS) PROCEED TKWAZULU AND SLOVAS (DROP-OFFS & PICK-UPS) PROCESS TO DUZE & SIMATUGULU BRIDGE, TO MLOZANA (DROP-OFFS & PICK-UPS) PROCEED AND & PICK-UPS) PROCEED & CROSS ELUCINGWENI BRIDGE TO KOKSHILL STO PICKUPS) PROCEED TO KWANKOSI STOP (DROP-OFFS & PICK-UPS) PROCES AND PASS KWANOBILA SCHOOL & RIETVLEI JS.S. PERHAWUKA BRANCH TURN RIGHT TAXI RANK AND RETURN ON THE SAME  | TO ELUTI<br>DAMOYI CROSS<br>DP (DROFESS & PAPROCEEL | HUMENI THERE ARE (DROP-OFFS & PICK UPS) PROCESS TO THERE ARE (DROP-OFFS & PICK-UPS) PROCEED AND CROSS IBISI LOCATION TO ESIMPINTSHWENI & ESIHLAHLENI (DROP-OFFS P-OFF & PICKUPS) PROCEED TO KWANKOSI STOP (DROP-OFF & S GRAVE YARD TO PHOLAPAKI & MAHOBE BRANCH (DROP-OFFS |  |
| 12.6 | 3100LL22068T10047952 - UMZIMKULU - PIETERMARITZBURG  |   |  |  |
|      | FROM UMZIMKHULU TAXI RANK TURN LEFT JOIN R56 PASS IXOPO PROCEE<br>JOIN ALEXANDER PROCEED TURN LEFT JOIN CHIEF ALBERT STREET PROC<br>JOIN BOSCHOF TURN LEFT TO SHOPRITE PIETERMARITZBURG TAXI RANK  | CEED TU   | RN RIGHT JOIN LANGALIBALELE STREET PROCEED TURN LEFT   |  |

FROM UMZIMKULU TAXI RANK TURN RIGHT JOIN R576 PROCEED AND PASS CLYDSDALE J.S.S. PROCEED AND PASS IBISI/SHIP PROCEED PASS RIETVLEI LOCATION PROCEED AND PASS, NGQUMARHENI JUNCTION PROCEED AND TURN RIGHT JOIN R56, PASS WIMPY PROCEED AND JOIN HOPE STREET PROCEED TURN RIGHT JOIN DOWER STREET TO KOKSTAD TAXI RANK AND RETURN ON THE SAME ROUTE.



LGKZNG11-2023-JUN

**REGION: ALL** 

1) Application Number: APP0157645

3) Applicant: N MAVIMBELA ID NO. 5208085480089

Association: KLIPRIVER TAXI ASSOCIATION

5) Existing Licence Holder: NOT APPLICABLE

**ID NO.** NOT APPLICABLE

1 X 14 (SEATED) + 0 (STANDING)

Operating Licence Number: LGKZN0303001272

**Existing Licence Holder Address:** 

Gazette Number: LGKZNG11-2023-JUN

NOT APPLICABLE

WASBANK 2920

Applicant Address: P.O BOX 54

7) Type of application: NEW OPERATING LICENCE

9) Vehicle Type: MINIBUS

11) Region: UTHUKELA

2202DH2202DH00051131 - 30.WASBANK TO LADYSMITH / ILLING ROAD TAXI RANK.

INDOLINE

12.1

FROM APPROVED TAXI RANK IN WASBANK, TURN LEFT INTO P33 ROAD, TURN LEFT INTO R602 ROAD, TURN LEFT INTO NEWCASTLE N11, LOAD AND OFF LOAD PASSENGERS AT APPROVED AREAS, INTO MATIWANE STATION TURN OFF, LOAD AND OFF LOAD PASSENGERS, PROCEED BY NEWCASTLE ROAD N11, ENDAKANE TURN OFF, LOAD AND OFF LOAD PASSENGERS, TURN RIGHT INTO ALFRED STREET, TURN LEFT INTO CRAWSHAW ROAD, INTO LYELL STREET, TURN LEFT INTO LYELL STREET TAXI RANK OPPOSITE OK'S AND BACK TO ILLING ROAD TAXI RANK.

2)

4)

6)

8)

10)

OUTBOUND

FROM ILLING ROAD TAXI RANK, TURN LEFT INTO ILLING ROAD TURN RIGHT INTO ALFRED STREET, TURN RIGHT INTO NEWCASTLE ROAD N11 OR FROM ILLING ROAD TAXI RANK TURN RIGHT INTO ILLING ROAD INTO THOMPSON ROAD, TURN RIGHT INTO NEWCASTLE ROAD, N11 TURN RIGHT INTO R602, LOAD AND OFF LOAD PASSENGERS ALONG R602 ROAD, TURN RIGHT INTO P33 ROAD, TURN RIGHT INTO WASBANK TAXI RANK.

12.2 2207CF2202DH10054940 - WASBANK TO LADYSMITH / ILLING BOAD TAXI BANK A

INBOUND FROM WASBANK TAXI RANK TURN LEFT INTO P33 ROAD TURN LEFT INTO R602 ROAD TURN LEFT INTO NEWCASTLE N11 LOAD AND OFFLOAD INTO MATIWANE STATION TURN OFF LOAD AND OFFLOAD PROCEED BY NEWCASTLE ROAD N11, ENDAKANE TURN OFF LOAD AND OFFLOAD TURN LEFT INTO THOMPSON ROAD INT ILLING ROAD LOAD AND OFFLOAD TURN RIGHT INTO ALFREAD STREET TURN LEFT INTO CRAWSHAW ROAD INTO LYELL STREET TURN LEFT INTO LYELL STREET TAXI RANK OPPOSITE OK'S AND BACK TO ILLING ROAD TAXI RANK. B

OUTBOUND FROM ILLING ROAD TAXI RANK TURN LEFT INTO ILLING ROAD TURN RIGHT INTO ALFRED STREET TURN RIGHT INTO NEWCASTLE ROAD N 11 OR FROM ILLING ROAD TAXI RANK TURN RIGHT INTO ILLING ROAD INTO THOMPSON ROAD TURN RIGHT INTO NEWCASTLE ROAD N11 TURN RIGHT INTO R602 LOAD AND OFFLOAD ALONG R602 ROAD TURN RIGHT INTO P33 ROAD TURN RIGHT INTO WASBANK TAXI RANK.

12.3 2202DH2202DH00054943 - WESELNEK TO LADYSMITH/ILLING ROAD TAXI RANK.

INBOUND

FROM WESELSNEK STATION TAXI RANK WESELSNEK ROAD TURN LEFT INTO R602 ROAD TURN LEFT INTO NEWCASTLE ROAD N11 TURN LEFT INTO THOMPSON ROAD INTO ILLING ROAD TURN LEFT INTO ILLING ROAD TAXI RANK.

OUTBOUND.

FROM ILLING ROAD TAXI RANK TURN RIGHT INTO ILLING ROAD INTO THOMPSON ROAD TURN RIGHT INTO NEWCASTLE ROAD N11 TURN RIGHT INTO R602 ROAD TURN RIGHT INTO WESSELSNEK ROAD INTO WESSELS STATION TAXI RANK.

12.4 PROAD TURN RIGHT INTO WESSELSNEK ROAD INTO WESSELS STA

PASSENGERS MAY BE PICKED UP AND/OR SET DOWN ONLY AT DESIGNATED TAXI RANK OR TAXI STOP. WHICH SHALL EXCLUDE BUS STOPS.

ON THE INBOUND TRIP TO DURBAN, NEWCASTLE, DUNDEE, COLENSO, GREYTOWN NO PASSENGERS MAY BE PICKED UP ENROUTE FROM LEAVING THE MAGISTERIAL OF KLIPRIVER UNTIL REACHING THE DESTINATION RANK.

ON THE RETURN TRIP TO KKLIPRIVER, NO PASSENGERS MAY BE SET DOWN UNTIL REACHING THE MAGISTERIAL DISTRICT OF KLIPRIVER.

ENTRY OR RANKING ON PRIVATE PROPERTY IS NOT PERMITTED WITHOUT PERMISSION OF THE LANDLORD, A COPY OF WHICH MUST BE SUPPLIED TO THE BOARD BEFORE ISSUE OPERATING LICENCE.

WITHOUT HAVING ENTERED INTO AN AGREEMENT WITH OTHER OPERATORS ON A COMMON ROUTE, AS CONTEMPLATED BY SECTION 88 (2) (B) OF ACT 22 OF 2000, THE PICKING UP OR SETTING DOWN OF PASSENGERS ON SUCH ROUTE IS NOT PERMITTED. A COPY OF SUCH AGREEMENT MUST BE SUPPLIED TO THE BOARD.

AT RANKS, WHETHER ON -STREET OR OFF-STREET, ONLY THE TAXIS THAT CAN BE ACCOMMODATED IN THE DEMARCATED AREA MAY OCCUPY THE RANK, EXCESS VEHICLES MUST HOLD ELSEWHERE AT DESIGNATED HOLDING AREAS.

RANK PERMITS OR LETTERS OF AUTHORITY MUST BE PRODUCED IN RESPECT OF ALL RANKS IN MUNICIPAL ARREARS, IN PARTICULAR MAJOR TOWNS AND CITIES.

THE ALLOCATION OF ANY ROUTE OR PORTION OF A ROUTE IS SUBJECT TO THE CONDITION THAT IT HAS BEEN APPROVED AND ALLOCATED IN GOOD FAITH AND THAT SUCH ROUTE WILL BE INVALID SHOULD IT TRANSPIRE THAT THE ROUTE OR PORTION THEREOF WILL, OR HAS CAUSED CONFLICT DUE TO IT HAVING BEEN APPROVED BASED ON INCORRECT OR FALSE INFORMATION SUPPLIED TO THE BOARD OR AS A RESULT OF AN ERROR. IN SUCH INSTANCE THE OPERATING LICENCE MUST BE RETURNED TO THE BOARD FOR CORRECTION.

THE VEHICLE MUST BE COVERED BY MOTOR VEHICLE INSURANCE AS WELL AS PERSONAL LIABILITY INSURANCE



LGKZNG11-2023-JUN

**REGION: ALL** 

Application Number: APP0157649

Applicant: BL MZIMELA ID NO. 6311280716080

3)

Association: TSHELIMNYAMA MARRIANHILL TAXI ASS.

**Existing Licence Holder:** NOT APPLICABLE **ID NO.** NOT APPLICABLE 5)

Type of application: NEW OPERATING LICENCE 7)

Vehicle Type: MINIBUS 9)

Region: DURBAN WEST 11)

2) Gazette Number: LGKZNG11-2023-JUN

4) **Applicant Address:** 1432 MLONDI MACKENZE NEW GERMANY

**Existing Licence Holder Address:** NOT APPLICABLE 6)

Operating Licence Number: LGKZN1503001655 8)

1 X 15 (SEATED) + 0 (STANDING) 10)

12.1 2206R121004R00049304 - TSHELIMNYAMA TO DURBAN, RANK NO. 107:

IZUDANIZIOUAHUUUA9304 - ISHELIMNYAMA I U DUNBAN, HANK NO. 107:
USING THE SAME ROUTE TURN LEFT INTO ABBOT FRANCIS ROAD THEN LEFT AGAIN INTO RICHMOND ROAD (M1), RIGHT TURN INTO AN ON RAMP TO N3 FREEWAY TOWARDS DURBAN, DRIVE ALONG N3 AND TURN LEFT INTO BEREA ROAD NORTH, RIGHT INTO BOTANIC GARDENS, LEFT INTO BEREA ROAD AND TURN LEFT INTO LANCERS ROAD THEN RIGHT INTO WILLS ROAD AND LEFT INTO WARWICK AVENUE AND PARK IN RANK NO.107.
RETURN FROM RANK 107 ALONG WARWICK AVENUE AND TURN LEFT INTO CANNONGATE ROAD, RIGHT JOINING AN ON RAMP INTO N3 FREEWAY.
PROCEED ALONG AND TURN LEFT ON AN OFF RAMP INTO RICHMOND ROAD (M1) AND DRIVE BACK TO THE STARTING POINT USING THE SAME FORWARD ROUTE IN REVERSE.

12.2 2206R12206RK00049302 - TSHELIMNYAMA TO PINETOWN

FORWARD ROUTE:FROM TSHELIMNYAMA TAXI RANK TURN LEFT INTO ABBOT FRANCIS ROAD, THEN LEFT INTO RICHMOND ROAD (M1). DRIVE ALONG AND THEN TURN LEFT INTO ALEXANDER ROAD AND LEFT INTO ALBERT ROAD. RIGHT TURN INTO WESTMEAD ROAD AND LEFT INTO EMMAUS ROAD. DRIVE ALONG THE RESIDENTIAL AREA AT EMMAUS TO A DESIGNATED PICK-UP POINT/ DROP-OFF POINT AND PROCEED ALONG EMMAUS ROAD, TURN RIGHT INTO WESTMEAD ROAD, THEN LEFT INTO RICHMOND ROAD BECOMING OLD MAIN ROAD (M31). TURN RIGHT INTO ANDERSON STREET AND PROCEED TO ANDERSON TAXI RANK IN PINETOWN RETURN ROUTE BACK TO THE STARTING POINT AT TSHELIMNYAMA: FROM ANDERSON TAXI RANK TURN LEFT INTO ANDERSON STREET AND LEFT INTO OLD MAIN ROAD (M31) BECOMING RICHMOND ROAD, DRIVE BACKWARDS TO ALL DROP-OFF POINTS USING THE FORWARD ROUTE IN REVERSE.

12.3 2206R12206R400049303 - TSHELIMNYAMA TO WESTMEAD

> FROM TSHELIMNYAMA TAXI RANK DRIVE ALONG AS STATED IN ROUTE 1 ABOVE. ALONG RICHMOND ROAD M1 TURN LEFT INTO SWANFIELD ROAD, LEFT AGAIN INTO AUBREY ROAD. LEFT INTO GILLITS ROAD AND THEN LEFT INTO WESTMEAD TAXI STOP AND RETURN ALONG GILLITS ROAD, TURN RIGHT INTO SWANFIELD ROAD AND RIGHT AGAIN INTO RICHMOND ROAD (M1). DRIVE BACKWARDS TO THE STARTING POINT USING THE FORWARD ROUTE IN REVERSE



LGKZNG11-2023-JUN

**REGION: ALL** 

Application Number: APP0157652 1)

3) Applicant: MB KHATHI ID NO. 8506225075082

Association: MTWALUME TAXI ASSOCIATION

Existing Licence Holder: NOT APPLICABLE 5)

**ID NO.** NOT APPLICABLE

Type of application: NEW OPERATING LICENCE 7)

Region: UGU-OGWINI

11)

9) Vehicle Type: MINIBUS

Gazette Number: LGKZNG11-2023-JUN 2)

4) Applicant Address: O BOX 28092 HIBBERDENE

**Existing Licence Holder Address:** 6)

NOT APPLICABLE

8) **Operating Licence Number: NOTAVAILABLE** 

1 X 15 (SEATED) + 0 (STANDING) 10)

12.1 22064C21004R10049099 - MTWALUME TO DURBAN METRO

> FROM MTWALUME TAXI RANK, TURTON, ALONG ISIPOFU ROAD UP TO THE N2 ALONG THE N2, INTO M4 (ALBERT LUTHULI FREEWAY), LEFT INTO MOORE ROAD OFF-RAMP, RIGHT INTO WARWICK AVENUE, LEFT INTO ETNA LANE AND PROCEED TO AN APPROVED TAXI RANK AT THE CORNER OF CANONGATE ROAD AND WARWICK AVENUE AND RETURN AS PER 1.1.

> FROM AN APPROVED TAXI RANK AT THE CORNER OF WARWICK AVENUE AND CAONGATE ROAD. LEFT INTO WARWICK AVENUE. RIGHT INTO ALICE STREET, RIGHT INTO MARKET ROAD, LEFT INTO MOORE ROAD, INTO M4 (ALBERT LUTHULI FREEWAY) ALONG THE M4, INTO THE M2 AND PROCEED AS DESCRIBED IN 1, TO THE MTWALUME TAXI RANK.

12.2 22064C2100HE00049100 - MTWALUME TO PORT SHEPSTONE

> FROM MTWALUME TAXI RANK, ALONG ISIPOFU ROAD TO OLD MAIN ROAD (PORT SHEPSTONE AND HIBBERDENE) LEFT INTO HIBBERDENE SPAR TAXI RANK (DROP AND PICK UP) LEFT INTO PORT SHEPSTONE OLD MAIN ROAD, TURN RIGHT INTO BAISLY STREET, RIGHT INTO CONNOR STREET, LEFT INTO REYNOLD STREET, LEFT INTO NELSON MANDELA AVENUE, RIGHT INTO PORT SHEPSTONE TAXI RANK.

ALONG MAIN ROAD, RIGHT INTO ANGLICAN CHURCH ROAD, LEFT INTO NELSON MANDELA AVENUE, RIGHT INTO PORT SHEPSTONE TAXI RANK.

ALONG MARBURGH ROAD INTO INDUSTRIAL AREA. DROP AND PICK AND RETURN INTO PORT SHEPSTONE TAXI RANK ALONG THE SAME ROUTE.

AND INTO ISIPOFU OLD MAIN ROAD TO UMZUMBE MAGESTERIAL DISTRICT COURT AT TURTON INTO MTWALUME TAXI RANK. OR ALONG NELSON MANDELA AVENUE RIGHT INTO REYNOLD STREET. LEFT INTO ACKEN STREET LEFT INTO DURBAN OLD MAIN ROAD TO HIBBERDENE

LEFT INTO ISIPOFU ROAD TO MABHELENI SHAYA MOYA TAXI RANK, DROP AND PICK UP, AND RETURN TO MTWALUME TAXI RANK.

FROM MTWALUME TAXI RANK ALONG KWAHLONGWA TRIBAL AUTHORITY ROAD, RIGHT INTO PORT SHEPSTONE OLD MAIN ROAD, RIGHT INTO
BAISLY STREET, LEFT INTO CONNOR STREET ALONG RIGHT INTO REYNOLD STREET INTO PORT SHEPSTONE TAXI RANK AND RETURN ALONG SAME ROUTE INTO RÉVERSE.

22064C22063U00047688 - 1.7 FROM MTWALUME TAXI RANK TO UMZUMBE 12.3

ALONG ISIPOFU ROAD P73 ALONG LEFT TURN INTO PEAKSTONE D895, ALONG LEFT TURN MSWILILI D946, ALONG RETURN FROM KWAHLONGWA STORE PICK AND DROP BACK TO MORRISONS CLINIC TAXI RANK D949 LEFT TURN INTO ETSHENI D950 PICK AND DROP ALONG KWAHLONGWA TRIBAL AUTHORITY TO HIBBERDENE.

OLONG KWAHLONGWA TRIBAL AUTHORITY ROAD RIGHT TURN INTO PORT SHEPSTONE OLD MAIN ROAD RIGHT TURN INTO BAISLY STREET ALONG

LEFT TURN INTO CONNOR STREET ALONG RIGHT TURN TO REYNOLD STREET ALONG LEFT TURN TO PORT SHEPSTONE TAXI RANK.

USE THE SAME BOUTES AS ABOVE ALL LOCAL BOUTES DROP AND PICK UPS

12.4 22064C22063V00047687 - MTWALUME TO HIBBERDENE

ALONG MTWALUME TAXI RANK TO HIBBERDENE LEFT TURN INTO UMZINTO OLD MAIN ROAD, RIGHT TURN INTO MTWALUME STATION 79 RIGHT TURN INTO N2 FREEWAY ALONG LEFT TURN INTO HIBBERDENE SPAR TAXI RANK.

22064C22066V10049101 - MTWALUME TO UMZINTO 12.5

> FROM MTWALUME TAXI RANK ALONG ISIPOFU OLD MAIN ROAD TO UMZINTO, RIGHT INTO MTWALUME STATION, NO 79, LEFT INTO N2 FREEWAY, LEFT INTO IFAFA BEACH, NO R84 (DROP AND PICK UP) AND RETURN TO N2 FREEWAY, ALONG N2, LEFT INTO PARK RYNIE AND PROCEED TO UMZINTO ALONG R104 WEST, RIGHT INTO UMZINTO AND PROCEED TO UMZINTO TAXI RANK. OR

FROM MTWALUME TAXI RANK LEFT INTO AND ALONG UMZINTO OLD MAIN ROAD, LEFT INTO ESPERANZA MAIN ROAD TO UMZINTO, RIGHT INTO UMZINTO MAIN ROAD AND PROCEED RIGHT INTO UMZINTO TAXI RANK.

RIGHT INTO PARK RYNIE OLD MAIN ROAD AND PROCEED TO SCOTTBURGH HOSPITAL, RIGHT TURN INTO SCOTTBURGH TAXI RANK, DROP OFF, AND PROCEED ALONG THE SAME ROUTE TO UMZINTO

RETURN JOURNEY:

ALONG MAIN ROAD, R104 FROM UMZINTO, LEFT INTO PARK RYNIE ROAD RIGHT INTO N2 FREEWAY, LEFT INTO IFAFA BEACH, R84 DROP AND RETURN INTO N2 FREEWAY, LEFT INTO UMZUMBE RIGHT TURN ALONG MTWALUME WEST SIDE OF MTWALUME R79 LEFT INTO PORT SHESPTONE OLD MAIN ROAD ALONG ISIPOFU ROAD, RIGHT INTO MTWALUME TAXI RANK.



LGKZNG11-2023-JUN

**REGION: ALL** 

12.6 | 2206LS22066V10047685 - MTWALUME TO UMZINTO

FROM MTWALUME ALONG OLD MAIN ROAD UMZINTO RIGHT TURN INTO MTWALUME STATION NO.79,LEFT TURN INTO N2 FREEWAY LEFT TURN INTO IFAFA BEACH NO.84 DROP AND PICK UP BACK TO N2 FREEWAY ALONG LEFT TURN INTO PARK RYNIE UMZINTO 104 ALONG WEST OF PARK RYNIE TO UMZINTO, RIGHT TURN INTO UMZINTO ALONG LEFT TURN INTO UMZINTO TAXI RANK.

OR-

FROM MTWALUME TAXI RANK LEFT TURN INTO UMZINTO OLD MAIN ROAD ALONG LEFT TURN INTO ESPERANZA MAIN ROAD TO UMZINTO ALONG RIGHT INTO UMZINTO MAIN ROAD ALONG RIGHT TURN INTO WAINTO TAXI RANK OR RIGHT TURN INTO PARK RYNIE OLD MAIN ROAD ALONG SCOTTBURGH HOSPITAL RIGHT TURN INTO SCOTTBURGH TAXI RANK DROP OFF OR ALONG PENNINGTON DROP OFF RENISHAW STATION BACK TO UMZINTO TAXI RANK.

RETURN JOURNEY

ALONG MAIN ROAD UMZINTO LEFT TURN INTO PARK RYNIE ROAD RIGHT TURN INTO N2 FREEWAY ALONG LEFT TURN INTO IFAFA BEACH 84 DROP BACK INTO N2 FREEWAY LEFT TURN INTO UMZUMBE RIGHT TURN ALONG MTWALUME 79 LEFT TURN INTO PORT SHEPSTONE OLD MAIN ROAD ALONG RIGHT TURN INTO MTWALUME TAXI RANK.

-OR-

RETURN FROM UMZINTO TAXI RANK ALONG MAIN ROAD RIGHT TURN INTO HIBBERDENE OLD MAIN ROAD ALONG RIGHT TURNS MTWALUME TAXI RANK.

12.7 | 2206LS22067A10047684 - MTWALUME TO PORT SHEPSTONE

1.2 FROM MTWALUME TAXI RANK, ALONG OLD MAIN ROAD PORT SHEPSTONE AND HIBBERDENE TURN LEFT INTO HIBBERDENE SPAR TAXI RANK DROP AND PICK UP THEN TURN LEFT INTO PORT SHEPSTONE OLD MAIN ROAD ALONG RIGHT TURN INTO BAISLY STREET RIGHT TURN INTO CONNOR STREET ALONG LEFT TURN INTO REYNOLD STREET ALONG LEFT TURN INTO NELSON MANDELA AVENUE ALONG RIGHT TURN INTO PORT SHEPSTONE TAXI RANK.

-OR-

ALONG OLD MAIN ROAD, RIGHT TURN INTO ANGLICAN CHURCH ROAD ALONG LEFT TURN INTO NELSON MANDELA AVENUE ALONG RIGHT TURN INTO PORT SHEPSTONE TAXI RANK OR ALONG MARBURGH ROAD INTO FACTORIES DROP AND PICK BACK INTO PORT SHEPSTONETAXI RANK.



LGKZNG11-2023-JUN

**REGION: ALL** 

Application Number: APP0157654 1)

3) Applicant: MB KHATHI ID NO. 8506225075082

Association: MTWALUME TAXI ASSOCIATION

Existing Licence Holder: NOT APPLICABLE 5)

**ID NO.** NOT APPLICABLE

Type of application: NEW OPERATING LICENCE 7)

9) Vehicle Type: MINIBUS

Region: UGU-OGWINI 11)

Gazette Number: LGKZNG11-2023-JUN 2)

4) Applicant Address: O BOX 28092 HIBBERDENE

**Existing Licence Holder Address:** 6) NOT APPLICABLE

8) **Operating Licence Number: NOTAVAILABLE** 

1 X 15 (SEATED) + 0 (STANDING) 10)

12.1 22064C21004R10049099 - MTWALUME TO DURBAN METRO

> FROM MTWALUME TAXI RANK, TURTON, ALONG ISIPOFU ROAD UP TO THE N2 ALONG THE N2, INTO M4 (ALBERT LUTHULI FREEWAY), LEFT INTO MOORE ROAD OFF-RAMP, RIGHT INTO WARWICK AVENUE, LEFT INTO ETNA LANE AND PROCEED TO AN APPROVED TAXI RANK AT THE CORNER OF CANONGATE ROAD AND WARWICK AVENUE AND RETURN AS PER 1.1.

> FROM AN APPROVED TAXI RANK AT THE CORNER OF WARWICK AVENUE AND CAONGATE ROAD. LEFT INTO WARWICK AVENUE. RIGHT INTO ALICE STREET, RIGHT INTO MARKET ROAD, LEFT INTO MOORE ROAD, INTO M4 (ALBERT LUTHULI FREEWAY) ALONG THE M4, INTO THE M2 AND PROCEED AS DESCRIBED IN 1, TO THE MTWALUME TAXI RANK.

12.2 22064C2100HE00049100 - MTWALUME TO PORT SHEPSTONE

> FROM MTWALUME TAXI RANK, ALONG ISIPOFU ROAD TO OLD MAIN ROAD (PORT SHEPSTONE AND HIBBERDENE) LEFT INTO HIBBERDENE SPAR TAXI RANK (DROP AND PICK UP) LEFT INTO PORT SHEPSTONE OLD MAIN ROAD, TURN RIGHT INTO BAISLY STREET, RIGHT INTO CONNOR STREET, LEFT INTO REYNOLD STREET, LEFT INTO NELSON MANDELA AVENUE, RIGHT INTO PORT SHEPSTONE TAXI RANK.

ALONG MAIN ROAD, RIGHT INTO ANGLICAN CHURCH ROAD, LEFT INTO NELSON MANDELA AVENUE, RIGHT INTO PORT SHEPSTONE TAXI RANK.

ALONG MARBURGH ROAD INTO INDUSTRIAL AREA. DROP AND PICK AND RETURN INTO PORT SHEPSTONE TAXI RANK ALONG THE SAME ROUTE.

AND INTO ISIPOFU OLD MAIN ROAD TO UMZUMBE MAGESTERIAL DISTRICT COURT AT TURTON INTO MTWALUME TAXI RANK. OR ALONG NELSON MANDELA AVENUE RIGHT INTO REYNOLD STREET. LEFT INTO ACKEN STREET LEFT INTO DURBAN OLD MAIN ROAD TO HIBBERDENE

LEFT INTO ISIPOFU ROAD TO MABHELENI SHAYA MOYA TAXI RANK, DROP AND PICK UP, AND RETURN TO MTWALUME TAXI RANK.

FROM MTWALUME TAXI RANK ALONG KWAHLONGWA TRIBAL AUTHORITY ROAD, RIGHT INTO PORT SHEPSTONE OLD MAIN ROAD, RIGHT INTO BAISLY STREET, LEFT INTO CONNOR STREET ALONG RIGHT INTO REYNOLD STREET INTO PORT SHEPSTONE TAXI RANK AND RETURN ALONG SAME ROUTE INTO RÉVERSE.

22064C22063U00047688 - 1.7 FROM MTWALUME TAXI RANK TO UMZUMBE 12.3

ALONG ISIPOFU ROAD P73 ALONG LEFT TURN INTO PEAKSTONE D895, ALONG LEFT TURN MSWILILI D946, ALONG RETURN FROM KWAHLONGWA STORE PICK AND DROP BACK TO MORRISONS CLINIC TAXI RANK D949 LEFT TURN INTO ETSHENI D950 PICK AND DROP ALONG KWAHLONGWA TRIBAL AUTHORITY TO HIBBERDENE.

OLONG KWAHLONGWA TRIBAL AUTHORITY ROAD RIGHT TURN INTO PORT SHEPSTONE OLD MAIN ROAD RIGHT TURN INTO BAISLY STREET ALONG

LEFT TURN INTO CONNOR STREET ALONG RIGHT TURN TO REYNOLD STREET ALONG LEFT TURN TO PORT SHEPSTONE TAXI RANK.

USE THE SAME BOUTES AS ABOVE ALL LOCAL BOUTES DROP AND PICK UPS

12.4 22064C22063V00047687 - MTWALUME TO HIBBERDENE

ALONG MTWALUME TAXI RANK TO HIBBERDENE LEFT TURN INTO UMZINTO OLD MAIN ROAD, RIGHT TURN INTO MTWALUME STATION 79 RIGHT TURN INTO N2 FREEWAY ALONG LEFT TURN INTO HIBBERDENE SPAR TAXI RANK.

22064C22066V10049101 - MTWALUME TO UMZINTO 12.5

> FROM MTWALUME TAXI RANK ALONG ISIPOFU OLD MAIN ROAD TO UMZINTO, RIGHT INTO MTWALUME STATION, NO 79, LEFT INTO N2 FREEWAY, LEFT INTO IFAFA BEACH, NO R84 (DROP AND PICK UP) AND RETURN TO N2 FREEWAY, ALONG N2, LEFT INTO PARK RYNIE AND PROCEED TO UMZINTO ALONG R104 WEST, RIGHT INTO UMZINTO AND PROCEED TO UMZINTO TAXI RANK. OR

FROM MTWALUME TAXI RANK LEFT INTO AND ALONG UMZINTO OLD MAIN ROAD, LEFT INTO ESPERANZA MAIN ROAD TO UMZINTO, RIGHT INTO UMZINTO MAIN ROAD AND PROCEED RIGHT INTO UMZINTO TAXI RANK.

RIGHT INTO PARK RYNIE OLD MAIN ROAD AND PROCEED TO SCOTTBURGH HOSPITAL, RIGHT TURN INTO SCOTTBURGH TAXI RANK, DROP OFF, AND PROCEED ALONG THE SAME ROUTE TO UMZINTO

RETURN JOURNEY:

ALONG MAIN ROAD, R104 FROM UMZINTO, LEFT INTO PARK RYNIE ROAD RIGHT INTO N2 FREEWAY, LEFT INTO IFAFA BEACH, R84 DROP AND RETURN INTO N2 FREEWAY, LEFT INTO UMZUMBE RIGHT TURN ALONG MTWALUME WEST SIDE OF MTWALUME R79 LEFT INTO PORT SHESPTONE OLD MAIN ROAD ALONG ISIPOFU ROAD, RIGHT INTO MTWALUME TAXI RANK.



LGKZNG11-2023-JUN

**REGION: ALL** 

### 12.6 2206LS22066V10047685 - MTWALUME TO UMZINTO

FROM MTWALUME ALONG OLD MAIN ROAD UMZINTO RIGHT TURN INTO MTWALUME STATION NO.79,LEFT TURN INTO N2 FREEWAY LEFT TURN INTO IFAFA BEACH NO.84 DROP AND PICK UP BACK TO N2 FREEWAY ALONG LEFT TURN INTO PARK RYNIE UMZINTO 104 ALONG WEST OF PARK RYNIE TO UMZINTO, RIGHT TURN INTO UMZINTO ALONG LEFT TURN INTO UMZINTO TAXI RANK.

-OR-

FROM MTWALUME TAXI RANK LEFT TURN INTO UMZINTO OLD MAIN ROAD ALONG LEFT TURN INTO ESPERANZA MAIN ROAD TO UMZINTO ALONG RIGHT INTO UMZINTO MAIN ROAD ALONG RIGHT TURN INTO UMZINTO TAXI RANK OR RIGHT TURN INTO PARK RYNIE OLD MAIN ROAD ALONG SCOTTBURGH HOSPITAL RIGHT TURN INTO SCOTTBURGH HOSPITAL RIGHT TURN INTO SCOTTBURGH TAXI RANK DROP OFF OR ALONG PENNINGTON DROP OFF RENISHAW STATION BACK TO UMZINTO TAXI RANK.

#### RETURN JOURNEY

ALONG MAIN ROAD UMZINTO LEFT TURN INTO PARK RYNIE ROAD RIGHT TURN INTO N2 FREEWAY ALONG LEFT TURN INTO IFAFA BEACH 84 DROP BACK INTO N2 FREEWAY LEFT TURN INTO UMZUMBE RIGHT TURN ALONG MTWALUME 79 LEFT TURN INTO PORT SHEPSTONE OLD MAIN ROAD ALONG RIGHT TURN INTO MTWALUME TAXI RANK.

-OR-

RETURN FROM UMZINTO TAXI RANK ALONG MAIN ROAD RIGHT TURN INTO HIBBERDENE OLD MAIN ROAD ALONG RIGHT TURNS MTWALUME TAXI RANK.

### 12.7 | 2206LS22067A10047684 - MTWALUME TO PORT SHEPSTONE

1.2 FROM MTWALUME TAXI RANK, ALONG OLD MAIN ROAD PORT SHEPSTONE AND HIBBERDENE TURN LEFT INTO HIBBERDENE SPAR TAXI RANK DROP AND PICK UP THEN TURN LEFT INTO PORT SHEPSTONE OLD MAIN ROAD ALONG RIGHT TURN INTO BAISLY STREET RIGHT TURN INTO CONNOR STREET ALONG LEFT TURN INTO REYNOLD STREET ALONG LEFT TURN INTO NELSON MANDELA AVENUE ALONG RIGHT TURN INTO PORT

-OR-

ALONG OLD MAIN ROAD, RIGHT TURN INTO ANGLICAN CHURCH ROAD ALONG LEFT TURN INTO NELSON MANDELA AVENUE ALONG RIGHT TURN INTO PORT SHEPSTONE TAXI RANK OR ALONG MARBURGH ROAD INTO FACTORIES DROP AND PICK BACK INTO PORT SHEPSTONETAXI RANK.



LGKZNG11-2023-JUN

**REGION: ALL** 

Application Number: APP0157657 1)

3) Applicant: MB KHATHI ID NO. 8506225075082

Association: MTWALUME TAXI ASSOCIATION

Existing Licence Holder: NOT APPLICABLE 5) **ID NO.** NOT APPLICABLE

Type of application: NEW OPERATING LICENCE 7)

9) Vehicle Type: MINIBUS

Region: UGU-OGWINI 11)

Gazette Number: LGKZNG11-2023-JUN

4) Applicant Address: O BOX 28092 HIBBERDENE

**Existing Licence Holder Address:** 6) NOT APPLICABLE

8) **Operating Licence Number: NOTAVAILABLE** 

1 X 15 (SEATED) + 0 (STANDING) 10)

12.1 22064C21004R10049099 - MTWALUME TO DURBAN METRO

> FROM MTWALUME TAXI RANK, TURTON, ALONG ISIPOFU ROAD UP TO THE N2 ALONG THE N2, INTO M4 (ALBERT LUTHULI FREEWAY), LEFT INTO MOORE ROAD OFF-RAMP, RIGHT INTO WARWICK AVENUE, LEFT INTO ETNA LANE AND PROCEED TO AN APPROVED TAXI RANK AT THE CORNER OF CANONGATE ROAD AND WARWICK AVENUE AND RETURN AS PER 1.1.

2)

FROM AN APPROVED TAXI RANK AT THE CORNER OF WARWICK AVENUE AND CAONGATE ROAD. LEFT INTO WARWICK AVENUE. RIGHT INTO ALICE STREET, RIGHT INTO MARKET ROAD, LEFT INTO MOORE ROAD, INTO M4 (ALBERT LUTHULI FREEWAY) ALONG THE M4, INTO THE M2 AND PROCEED AS DESCRIBED IN 1, TO THE MTWALUME TAXI RANK.

12.2 22064C2100HE00049100 - MTWALUME TO PORT SHEPSTONE

> FROM MTWALUME TAXI RANK, ALONG ISIPOFU ROAD TO OLD MAIN ROAD (PORT SHEPSTONE AND HIBBERDENE) LEFT INTO HIBBERDENE SPAR TAXI RANK (DROP AND PICK UP) LEFT INTO PORT SHEPSTONE OLD MAIN ROAD, TURN RIGHT INTO BAISLY STREET, RIGHT INTO CONNOR STREET, LEFT INTO REYNOLD STREET, LEFT INTO NELSON MANDELA AVENUE, RIGHT INTO PORT SHEPSTONE TAXI RANK.

ALONG MAIN ROAD, RIGHT INTO ANGLICAN CHURCH ROAD, LEFT INTO NELSON MANDELA AVENUE, RIGHT INTO PORT SHEPSTONE TAXI RANK.

ALONG MARBURGH ROAD INTO INDUSTRIAL AREA. DROP AND PICK AND RETURN INTO PORT SHEPSTONE TAXI RANK ALONG THE SAME ROUTE.

AND INTO ISIPOFU OLD MAIN ROAD TO UMZUMBE MAGESTERIAL DISTRICT COURT AT TURTON INTO MTWALUME TAXI RANK. OR ALONG NELSON MANDELA AVENUE RIGHT INTO REYNOLD STREET. LEFT INTO ACKEN STREET LEFT INTO DURBAN OLD MAIN ROAD TO HIBBERDENE

LEFT INTO ISIPOFU ROAD TO MABHELENI SHAYA MOYA TAXI RANK, DROP AND PICK UP, AND RETURN TO MTWALUME TAXI RANK.

FROM MTWALUME TAXI RANK ALONG KWAHLONGWA TRIBAL AUTHORITY ROAD, RIGHT INTO PORT SHEPSTONE OLD MAIN ROAD, RIGHT INTO BAISLY STREET, LEFT INTO CONNOR STREET ALONG RIGHT INTO REYNOLD STREET INTO PORT SHEPSTONE TAXI RANK AND RETURN ALONG SAME ROUTE INTO RÉVERSE.

22064C22063U00047688 - 1.7 FROM MTWALUME TAXI RANK TO UMZUMBE 12.3

ALONG ISIPOFU ROAD P73 ALONG LEFT TURN INTO PEAKSTONE D895, ALONG LEFT TURN MSWILILI D946, ALONG RETURN FROM KWAHLONGWA STORE PICK AND DROP BACK TO MORRISONS CLINIC TAXI RANK D949 LEFT TURN INTO ETSHENI D950 PICK AND DROP ALONG KWAHLONGWA TRIBAL AUTHORITY TO HIBBERDENE.

OLONG KWAHLONGWA TRIBAL AUTHORITY ROAD RIGHT TURN INTO PORT SHEPSTONE OLD MAIN ROAD RIGHT TURN INTO BAISLY STREET ALONG

LEFT TURN INTO CONNOR STREET ALONG RIGHT TURN TO REYNOLD STREET ALONG LEFT TURN TO PORT SHEPSTONE TAXI RANK.

USE THE SAME BOUTES AS ABOVE ALL LOCAL BOUTES DROP AND PICK UPS

12.4 22064C22063V00047687 - MTWALUME TO HIBBERDENE

ALONG MTWALUME TAXI RANK TO HIBBERDENE LEFT TURN INTO UMZINTO OLD MAIN ROAD, RIGHT TURN INTO MTWALUME STATION 79 RIGHT TURN INTO N2 FREEWAY ALONG LEFT TURN INTO HIBBERDENE SPAR TAXI RANK.

22064C22066V10049101 - MTWALUME TO UMZINTO 12.5

> FROM MTWALUME TAXI RANK ALONG ISIPOFU OLD MAIN ROAD TO UMZINTO, RIGHT INTO MTWALUME STATION, NO 79, LEFT INTO N2 FREEWAY, LEFT INTO IFAFA BEACH, NO R84 (DROP AND PICK UP) AND RETURN TO N2 FREEWAY, ALONG N2, LEFT INTO PARK RYNIE AND PROCEED TO UMZINTO ALONG R104 WEST, RIGHT INTO UMZINTO AND PROCEED TO UMZINTO TAXI RANK. OR

FROM MTWALUME TAXI RANK LEFT INTO AND ALONG UMZINTO OLD MAIN ROAD, LEFT INTO ESPERANZA MAIN ROAD TO UMZINTO, RIGHT INTO UMZINTO MAIN ROAD AND PROCEED RIGHT INTO UMZINTO TAXI RANK.

RIGHT INTO PARK RYNIE OLD MAIN ROAD AND PROCEED TO SCOTTBURGH HOSPITAL, RIGHT TURN INTO SCOTTBURGH TAXI RANK, DROP OFF, AND PROCEED ALONG THE SAME ROUTE TO UMZINTO

RETURN JOURNEY:

ALONG MAIN ROAD, R104 FROM UMZINTO, LEFT INTO PARK RYNIE ROAD RIGHT INTO N2 FREEWAY, LEFT INTO IFAFA BEACH, R84 DROP AND RETURN INTO N2 FREEWAY, LEFT INTO UMZUMBE RIGHT TURN ALONG MTWALUME WEST SIDE OF MTWALUME R79 LEFT INTO PORT SHESPTONE OLD MAIN ROAD ALONG ISIPOFU ROAD, RIGHT INTO MTWALUME TAXI RANK.



LGKZNG11-2023-JUN

**REGION: ALL** 

12.6 2206LS22066V10047685 - MTWALUME TO UMZINTO

FROM MTWALUME ALONG OLD MAIN ROAD UMZINTO RIGHT TURN INTO MTWALUME STATION NO.79,LEFT TURN INTO N2 FREEWAY LEFT TURN INTO IFAFA BEACH NO.84 DROP AND PICK UP BACK TO N2 FREEWAY ALONG LEFT TURN INTO PARK RYNIE UMZINTO 104 ALONG WEST OF PARK RYNIE TO UMZINTO, RIGHT TURN INTO UMZINTO ALONG LEFT TURN INTO UMZINTO TAXI RANK.

-OR-

FROM MTWALUME TAXI RANK LEFT TURN INTO UMZINTO OLD MAIN ROAD ALONG LEFT TURN INTO ESPERANZA MAIN ROAD TO UMZINTO ALONG RIGHT INTO UMZINTO MAIN ROAD ALONG RIGHT TURN INTO WAINTO TAXI RANK OR RIGHT TURN INTO PARK RYNIE OLD MAIN ROAD ALONG SCOTTBURGH HOSPITAL RIGHT TURN INTO SCOTTBURGH TAXI RANK DROP OFF OR ALONG PENNINGTON DROP OFF RENISHAW STATION BACK TO UMZINTO TAXI RANK.

RETURN JOURNEY

ALONG MAIN ROAD UMZINTO LEFT TURN INTO PARK RYNIE ROAD RIGHT TURN INTO N2 FREEWAY ALONG LEFT TURN INTO IFAFA BEACH 84 DROP BACK INTO N2 FREEWAY LEFT TURN INTO UMZUMBE RIGHT TURN ALONG MTWALUME 79 LEFT TURN INTO PORT SHEPSTONE OLD MAIN ROAD ALONG RIGHT TURN INTO MTWALUME TAXI RANK.

-OR-

RETURN FROM UMZINTO TAXI RANK ALONG MAIN ROAD RIGHT TURN INTO HIBBERDENE OLD MAIN ROAD ALONG RIGHT TURNS MTWALUME TAXI RANK.

12.7 | 2206LS22067A10047684 - MTWALUME TO PORT SHEPSTONE

1.2 FROM MTWALUME TAXI RANK, ALONG OLD MAIN ROAD PORT SHEPSTONE AND HIBBERDENE TURN LEFT INTO HIBBERDENE SPAR TAXI RANK DROP AND PICK UP THEN TURN LEFT INTO PORT SHEPSTONE OLD MAIN ROAD ALONG RIGHT TURN INTO BAISLY STREET RIGHT TURN INTO CONNOR STREET ALONG LEFT TURN INTO REYNOLD STREET ALONG LEFT TURN INTO NELSON MANDELA AVENUE ALONG RIGHT TURN INTO PORT SHEPSTONE TAXI RANK.

-OR-

ALONG OLD MAIN ROAD, RIGHT TURN INTO ANGLICAN CHURCH ROAD ALONG LEFT TURN INTO NELSON MANDELA AVENUE ALONG RIGHT TURN INTO PORT SHEPSTONE TAXI RANK OR ALONG MARBURGH ROAD INTO FACTORIES DROP AND PICK BACK INTO PORT SHEPSTONETAXI RANK.



LGKZNG11-2023-JUN

**REGION: ALL** 

**Application Number:** APP0157658 1)

3) Applicant: B HADEBE

ID NO. 7509270456083

Association: KLIPRIVER TAXI ASSOCIATION

Existing Licence Holder: NB HADEBE 5)

ID NO. 4709115602080

Gazette Number: LGKZNG11-2023-JUN 2)

4) Applicant Address: O BOX 4245 LADYSMITH 3370

**Existing Licence Holder Address:** 6)

PO. BOX 4245 LADYSMITH

3370

Type of application: DECEASED TRANSFER AND NEW OPERATING Operating Licence Number: LGKZN0303001256 7) 8)

Vehicle Type: MINIBUS 1 X 15 (SEATED) + 0 (STANDING) 9) 10)

11) Region: UTHUKELA

12.1 2202DH2202DH00053442 - EZAKHENI TO LADYSMITH/LYELL STREET TAXI RANK ROUTE ONE 22022B12202DH00053442 - EZARHENI I O LADYSMITHILYELL STHEET TAXI HANK HOUTE ONE
A INBOUND: FROM EZAKHENI TAXI RANK AT SHAKA STREET, ALONG SHAKA STREET TURN INTO P325 LOAD AND OFFLOAD,ALONG P325 TURN LEFT
INTO HELPMEKAAR ROAD LOAD AND OFFLOAD INTO DANSKRAAL LOAD AND OFFLOAD,ALONG HELPMEKAAR ROAD TURN LEFT INTO NEWCASTLE
ROAD,TURN LEFT INTO THOMPSON ROAD INTO ILLING ROAD LOAD AND OFFLOAD ALONG ILLING ROAD TURN RIGHT INTO ALFRED STREET TURN
LEFT INTO CRAWSHAW ROAD INTO LYEEL STREET,TURNRIGHT INTO LYELL STREET TAXI RANK.OR PROCEED ALONG ALFRED STREET,TURN LEFT INTO MURCHISON STREET OFFLOAD ALONG MURCHISON TURN LEFT INTO KING STREET TURN LEFT INTO LYELL STREET AND TURN RIGHT INTO LYELL STREET TAXI RANK

B. OUTBOUND: FROM LYELL STREET TAXI RANK TURN LEFT INTO QUEEN STREET,TURN RIGHT INTO LYELL STREET ALONG LYEEL STREET INTO CRASHSHAW ROAD ALONG CRAWSHAW ROAD INTO NEWCASTLE ROAD ALONG NEWCASTLE ROAD TURN RIGHT INTO HELPMEKAAR ROAD ALONG HELPMEKAAR ROAD TURN RIGHT INTO P323 ROAD ALONG P325 ROAD TURN RIGHT INTO SHAKA STREET IN EZAKHENI TAXI RANK

ROUTE TWO A. INBOUND : FROM EZAKHENI D SECTION BUS TERMINUS STIMELA ROAD ALONG STIMELA ROAD TURN LEFT INTO P333 TURN LEFT INTO EZAKHENI INDUSTRIAL AREA(PIETERS)

B. OUTBOUND: USE THE SAME ROUTE AS PER FORWARD ROUTE

12.2 2202DH2202DH00051141 - CONDITIONS/RESTRICTIONS

PASSENGERS MAY BE PICKED UP AND/OR SET DOWN ONLY AT DESIGNATED TAXI RANK OR TAXI STOP, WHICH SHALL EXCLUDE BUS STOPS.

ON THE INBOUND TRIP TO DURBAN, NEWCASTLE, DUNDEE, COLENSO, GREYTOWN NO PASSENGERS MAY BE PICKED UP ENROUTE FROM LEAVING THE MAGISTERIAL OF KLIPRIVER UNTIL REACHING THE DESTINATION RANK.

ON THE RETURN TRIP TO KKLIPRIVER, NO PASSENGERS MAY BE SET DOWN UNTIL REACHING THE MAGISTERIAL DISTRICT OF KLIPRIVER.

ENTRY OR RANKING ON PRIVATE PROPERTY IS NOT PERMITTED WITHOUT PERMISSION OF THE LANDLORD, A COPY OF WHICH MUST BE SUPPLIED TO THE BOARD BEFORE ISSUE OPERATING LICENCE.

WITHOUT HAVING ENTERED INTO AN AGREEMENT WITH OTHER OPERATORS ON A COMMON ROUTE, AS CONTEMPLATED BY SECTION 88 (2) (B) OF ACT 22 OF 2000, THE PICKING UP OR SETTING DOWN OF PASSENGERS ON SUCH ROUTE IS NOT PERMITTED. A COPY OF SUCH AGREEMENT MUST BE SUPPLIED TO THE BOARD

AT RANKS, WHETHER ON -STREET OR OFF-STREET, ONLY THE TAXIS THAT CAN BE ACCOMMODATED IN THE DEMARCATED AREA MAY OCCUPY THE RANK, EXCESS VEHICLES MUST HOLD ELSEWHERE AT DESIGNATED HOLDING AREAS.

RANK PERMITS OR LETTERS OF AUTHORITY MUST BE PRODUCED IN RESPECT OF ALL RANKS IN MUNICIPAL ARREARS, IN PARTICULAR MAJOR TOWNS AND CITIES

THE ALLOCATION OF ANY ROUTE OR PORTION OF A ROUTE IS SUBJECT TO THE CONDITION THAT IT HAS BEEN APPROVED AND ALLOCATED IN GOOD FAITH AND THAT SUCH ROUTE WILL BE INVALID SHOULD IT TRANSPIRE THAT THE ROUTE OR PORTION THEREOF WILL, OR HAS CAUSED CONFLICT DUE TO IT HAVING BEEN APPROVED BASED ON INCORRECT OR FALSE INFORMATION SUPPLIED TO THE BOARD OR AS A RESULT OF AN ERROR. IN SUCH INSTANCE THE OPERATING LICENCE MUST BE RETURNED TO THE BOARD FOR CORRECTION.

THE VEHICLE MUST BE COVERED BY MOTOR VEHICLE INSURANCE AS WELL AS PERSONAL LIABILITY INSURANCE.



LGKZNG11-2023-JUN

**REGION: ALL** 

Application Number: APP0157663 1)

3) Applicant: MA MVELASE ID NO. 5506015610083

Association: ESTCOURT DISTRICT TAXI ASSOCIATION

Existing Licence Holder: NOT APPLICABLE 5)

**ID NO.** NOT APPLICABLE

Type of application: NEW OPERATING LICENCE 7)

9) Region: UTHUKELA

11)

Vehicle Type: MINIBUS

Gazette Number: LGKZNG11-2023-JUN 2)

4) Applicant Address: .O BOX 54 **ESTCOURT** 

**Existing Licence Holder Address:** 6)

NOT APPLICABLE

8) **Operating Licence Number: NOTAVAILABLE** 

1 X 15 (SEATED) + 0 (STANDING) 10)

12.1 2202EK2202EN00050211 - WEMBEZI TO ESCOURT

> FROM APPROVED TAXI RANK IN WEMBEZI TO APPROVED TAXI RANK IN ESCOURT AND WEMBEZI RANK, INTO LONGHOMES, MAHHASHINI, KHWEZI, V. Q. DEPO, FIVE ROOM, NKWEZELA, TURN LEFT TO LOCKSLOY, NEWLANDS, LOADING AND OFFLOADING AND TURN INTO C SECTION LOADING AND OFFLOADING TURN RIGHT INTO P29 NTABAMHLOPHE ROAD INTO MARTIN ROAD, HELLET ROAD, CONNOR STREET AND TURN LEFT INTO ALEXANDRA STREET INTO TAXI RANK, OFFLOADING AND LOADING AND RETURN ALONG THE FORWARD ROUTE IN REVERSE.

ALTERNATIVE ROUTE

FROM P29 NTABAMHLOPHE ROAD, INTO HARRY MILLER ROAD, SUBWAY ROAD, ALBERT STREET, PHILLIP STREET, AND TURN RIGHT INTO ALEXANDRA STREET INTO TAXI RANK. OFFLOADING, LOADING AND RETURN THE FORWARD ROUTE IN REVERSE.

SETTING DOWN AND PICKING UP PASSENGERS:

1. BACON FACTORY ROAD R103 INTO CONNOR STREET INTO ALEXANDRA STREET INTO TAXI RANK.

- 2. NARROWTEX INTO LOSKOP ROAD.
  3. MASONITE INTO BROOMCLIFFE ROAD.
  4. MASONITE INTO BANK ROAD.

- 5. MOSAIC INTO BANK ROAD.

2202EN2202DR10050199 - HLATHIKHULU TO MOOI RIVER 12.2

> FROM HLATHIKHULU TAXI RANK, INTO P169, PROCEED TO P1-7, INTO K. P. X. 0088 MOOI RIVER TAXI RANK AND RETURN ALONG THE FORWARD ROUTE IN REVERSE.

12.3

2202EN2202EN00050181 - CORNFIELDS TO ESCOURT
FROM APPROVED TAXI RANK IN CORNFIELDS ALONG D489 LEFT INTO R74, LEFT INTO R103, INTO LORNE STREET, INTO HARDING STREET, INTO
ALEXANDRA STREET TO APPROVED TAXI RANK IN ALEXANDRA STREET AND RETURN ALONG THE FORWARD ROUTE IN REVERSE (SUBJECT TO
RESTRICTION NUMBER 5, PICKING UP AND SETTING DOWN ENROUTE).

ALTERNATIVE ROUTE

APPROVED TAXI RANK IN FRERE, TURN RIGHT INTO R103, INTO LORNE STREET, INTO HARDING STREET, TURN INTO ALEXANDRA STREET INTO APPROVED TAXI RANK IN ALEXANDRA STREET AND RETURN ALONG FORWARD ROUTE IN REVERSE.
SETTING DOWN AND PICKING UP PASSENGERS.

1. BACON FACTORY ROAD RIOS INTO CONNOR STREET INTO ALEXANDRA STREET INTO TAXI RANK.
2. NARROWTEX INTO LOSKOP ROAD.
3. MASONITE INTO BROOMCLIFFE ROAD.

- 4. MASONITE INTO BANK ROAD. 5. MOSAIC INTO BANK ROAD.

12.4

2202EN2202EN00050182 - DUTCH GOODHOME - ESTCOURT
FROM APPROVED TAXI RANK IN D1246, DUTCH GOODHOME TURN RIGHT TO P29 LOADING TOWARDS ESCOURT PASS UMTSHEZI HIGH SCHOOL,
PROCEED ALONG P29 OFFLOADING, PASS SHAYAMOYA, NEWLANDS, LOCKSLOY, WEMBEZI TOWNSHIP ALONG P29 INTO MARTIN ROAD, HELLET
ROAD, RICHMOND ROAD, CONNOR STREET, TURN LEFT TO ALEXANDRA STREET INTO TAXI RANK OFFLOAD AND LOAD AND RETURN ALONG FORWARD ROUTE IN REVERSE.

ALTERNATIVE ROUTE

FROM P29 INTO HARRY MILLER ROAD, ALBERT STREET, INTO PHILLIP STREET AND ALONG ALEXANDRA STREET, INTO TAXI RANK.

2202EN2202EN00050183 - ESTCOURT TO MABHALONINI 12.5

FROM APPROVED TAXI RANK IN MABHALONINI, INTO AND ALONG R103, INTO DRUMMOND ROAD, LEFT INTO ALBERT STREET, RIGHT INTO PHILLIP STREET, INTO ALEXANDRA STREET, INTO ALEXANDRA STREET TAXI RANK AND RETURN ALONG THE FORWARD ROUTE IN REVERSE.

12.6

2202EN2202EN00050184 - ESIGODLWENI TO ESTCOURT FROM APPROVED TAXI RANK IN ESIGODLWENI, INTO R17, INTO AND ALONG R103, INTO LORNE STREET, INTO HARDING STREET, INTO ALEXANDRA STREET, INTO ALEXANDRA TAXI RANK AND RETURN ALONG FORWARD ROUTE IN REVERSE.



LGKZNG11-2023-JUN

**REGION: ALL** 

#### 12.7 2202EN2202EN00050198 - HLATHIKHULU TO ESCOURT

FROM APPROVED TAXI RANK IN HLATHIKHULU INTO C1326, INTO P391, ALONG D1240, PROCEED ALONG P28-9 VIA NHLALAKAHLE NTABAMHLOPHE POLICE STATION, TURN TO P29 LOADING ALONG THE ROUTE UP DUTCH GOODHOME, OFFLOADING ONLY ALONG P29 INTO MARTIN ROAD, HELLET ROAD, RICHMOND ROAD, CONNOR STREET, TURN LET INTO ALEXANDRA STREET INTO TAXI RANK ESCOURT AND RETURN ALONG FORWARD ROUTE IN REVERSE.

SROM APPROVED TAXI RANK IN HLATHIKHULU P170, INTO R103, INTO DRUMMOND ROAD, INTO ALBERT STREET INTO HARDING STREET, INTO ALEXANDRA STREET RANK ESCOURT, DIRECT AND RETURN

ONION TROM APPROVED TAXI RANK IN HLATHIKHULU P171 INTO R103, INTO P29, HARRY MILLER ROAD, SUBWAY ROAD, ALBERT STREET, PHILLIP STREET, ALONG ALEXANDRA STREET INTO TAXI RANK ESCOURT AND RETURN.

FROM APPROVED TAXI RANK IN HLATHIKHULU INTO P28 JOIN P379, PASSING KWADLAMINI, KWANDABA, JOIN P29, PROCEED TO HARRY MILLER ROAD, SUBWAY ROAD, INTO ALBERT STREET, PHILLIP STREET, ALEXANDRA STREET, INTO TAXI RANK ESCOURT. OFFLOADING, LOADING AND RETURN.

SETTING DOWN AND PICKING UP PASSENGERS:

- 1. BACON FACTORY ROAD R103 INTO CONNOR STREET INTO ALEXANDRA STREET INTO TAXI RANK.
- 2. NARROWTEX INTO LOSKOP ROAD; 3. MASONITE INTO BROOMCLIFFE RO 4. MASONITE INTO BANK ROAD; AND

- MOSAIC INTO BANK ROAD.

#### 12.8 2202EN2202EN00050200 - ESCOURT TO HOSPITAL.

FROM ALEXANDRA TAXI RANK RIGHT INTO HARDING STREET, LEFT INTO ALBERT STREET, RIGHT INTO DRUMMOND ROAD, INTO LORNE STREET (R103), TO HOSPITAL TAXI RANK AND RETURN ALONG R103, INTO LORNE STREET, INTO HARDING STREET, INTO ALEXANDRA STREET INTO THE TAXI RANK

OR

ESCOURT TAXI RANK INTO ALEXANDRA STREET, LEFT INTO HARDING STREET, INTO THE R103 AND PROCEED TO COLITA AND RETURN ALONG THE FORWARD ROUTE IN REVERSE.

12.9 2202EN2202EN00050201 - ESCOURT HOSTEL TO ESCOURT

> FROM ESCOURT TAXI RANK INTO ALEXANDRA STREET, RIGHT INTO HARDING STREET, LEFT INTO ALBERT STREET, INTO EXTENSION ROAD, INTO DRUMMOND ROAD, LEFT INTO LORNE STREET, INTO R103, LEFT INTO KEMPS ROAD AND PROCEED TO THE HOSTEL TAXI RANK AND RETURN ALONG THE FORWARD ROUTE IN REVERSE

#### 2202EN2202EN00050204 - MHUBHENLTO ESTCOURT 12.10

2202EN220ZEN00050204 - MINUBELINI TO ESTICUONT FROM MHUBHENI TAXI RANK INTO D1381 LOADING AND OFFLOADING ALONG THE WAY. PASS GREYSTONE, HILTON FARM, WEMBEZI OFFLOADING AND TURN RIGHT INTO P29 NTABAMHLOPHE ROAD, OFFLOADING, INTO MARTIN ROAD, HELLET ROAD, RICHMOND ROAD, CONNOR STREET, AND TURN LEFT INTO ALEXANDRA STREET INTO TAXI RANK AND RETURN ALONG THE FORWARD ROUTE IN REVERSE. FROM MHUBHENI ALONG P17, DALTON, LOADING AND OFFLOADING ALONG THE WAY, PASS GREYSTONE, BLUE HAZE, INTO P29 NTABAMHLOPHE

ROAD, INTO MARTIN ROAD, HELLET ROAD, CONNOR STREET, AND TURN LEFT INTO ALEXANDRA STREET, INTO TAXI RANK, OFFLOADING, LOADING AND RETURN

FROM P29 INTO HARRY MILLER ROAD, RIGHT INTO SUBWAY ROAD, RIGHT INTO ALBERT STREET, LEFT INTO PHILLIP STREET, INTO ALEXANDRA STREET, INTO THE TAXI RANK AND RETURN.

FROM P29. INTO HARY MILLER ROAD, INTO SUBWAY ROAD,INTO ALBERT STREET INTO PHILLIPS STREET INTO ALEXANDRA STREET INTO TAXI RANK AND RETURN

12.11 2202EN2202EN00050205 - MDWEBU TO ESCOURT

> FROM APPROVED TAXI RANK IN NDWEBU INTO AND ALONG D1382, LEFT INTO P29, PASS EMTSHEZI HIGH SCHOOL, SHAYAMOYA, NEWLANDS, LOCHSLOY, WEMBEZI, INTO MARTIN ROAD, HELLET ROAD, RICHMOND ROAD, CONNOR STREET, LEFT INTO ALEXANDRA STREET, INTO TAXI RANK AND RETURN ALONG THE FORWARD IN REVERSE

12.12 2202EN2202EN00050206 - PHAPHAKHULU TO ESCOURT

> FROM APPROVED TAXI RANK IN PHAPHAKHULU INTO SAGITTARIUS AVENUE. PHAPHAKHULUINTO R74. WEENEN ROAD AND LEET TO ESIGODI WENI LOADING AND OFFLOADING AND TURN RIGHT INTO R74, INTO R103, INTO LORNE STREET, INTO HARDING STREET AND TURN RIGHT INTO ALEXANDRA STREET INTO THE TAXI RANK, OFFLOADING, LOADING AND RETURN ALONG THE FORWARD ROUTE IN REVERSE.

12.13 2202EN2202EN00050207 - SHAYAMOYA TO ESCOURT

FROM APPROVED TAXI RANK IN KWA-XABA STORE, INTO BOSHI, INTO SHAYAMOYA A, INTO SHAYAMOYA B, RIGHT INTO P29, NTABAMHLOPHE ROAD, LOADING AND OFFLOADING, PASS SHAYAMOYA, NEWLANDS, LOCHSLOY, WEMBEZI, OFFLOADING ONLY, INTO MELLET ROAD, RICHMOND ROAD, CONNOR STREET, INTO ALEXANDRA STREET INTO THE TAXI RANK. OFFLOADING, LOADING AND RETURN ALONG THE FORWARD ROUTE IN REVERSE.

ALTERNATIVE ROUTE

FROM P29 INTO HARRY MILLER ROAD, SUBWAY ROAD, ALBERT STREET, ALONG ALEXANDRA STREET INTO THE TAXI RANK AND RETURN ALONG THE FORWARD ROUTE IN REVERSE.

SETTING DOWN AND PICKING UP PASSENGERS:

1.BACON FACTORY ROAD R103 INTO CONNOR STREET INTO ALEXANDRA

STREET INTO TAXI RANK.

2.NARROWTEX INTO LOSKOP ROAD.

3.MASONITE INTO BROOMCLIFFE ROAD.

4 MASONITE INTO BANK BOAD

5.MOSAIC INTO BANK ROAD



LGKZNG11-2023-JUN

**REGION: ALL** 

12.14

2202EN2202EN00050208 - ESTCOURT TO ESTCOURT
FROM APPROVED TAXI RANK IN MVUNDLWENI KWANDABA, MHLUNGWINI SCHOOL, A 1416, LOADING AND OFFLOADING INTO EMTSHEZI HIGH
SCHOOL, INTO P29, NTABAMHLOPHE ROAD, OFFLOADING ONLY PASS SHAYAMOYA, NEWLANDS, LOCKSLOY, WEMBEZ INTO A MARTIN ROAD, HELLET ROAD, RICHMOND ROAD, CONNOR STREET AND TURN LEFT INTO ALEXANDRA STREET INTO THE TAXI RANK, OFFLOADING AND LOADING AND RETURN ALONG THE FORWARD ROUTE IN REVERSE.

ROM P29 INTO HARRY MILLER ROAD, SUBWAY ROAD, ALBERT STREET ALONG ALEXANDRA STREET, INTO THE TAXI RANK, OFFLOADING, LOADING AND RETURN.

2202EN2202EN00050210 - SOBABILI TO ESCOURT

FROM APPROVED TAXI RANK IN SOBABILI, INTO AND ALONG D1241, LEFT INTO P29 NTABAMHLOPHE ROAD LOADING AND OFFLOADING. PASS EMTSHEZI HIGH SCHOOL, SHAYAMOYA, NEWLANDS, LOCHSLOY, WEMBEZI INTO MARTIN ROAD, HELLET ROAD, RICHMOND ROAD, CONNOR STREET, TURN LEFT INTO ALEXANDRA STREET INTO THE TAXI RANK AND RETURN ALONG THE FORWARD ROUTE IN REVERSE.

ALTRERANTIVE ROUTE

FROM P29 INTO HARRY MILLER ROAD, SUBWAY ROAD, ALBERT STREET, PHILLIP STREET ALONG ALEXANDRA STREET INTO THE TAXI RANK AND RETURN.

SETTING DOWN AND PICKING UP PASSENGERS:

1.BACON FACTORY ROAD R103 INTO CONNOR STREET INTO ALEXANDRA

STREET INTO TAXI RANK.

2.NARROWTEX INTO LOSKOP ROAD.

3.MASONITE INTO BROOMCLIFFE ROAD.

4.MASONITE INTO BANK ROAD 5.MOSAIC INTO BANK ROAD.

12.16

2202EN2203BL10050215 - ESTCOURT TO ZWELISHA:
FROM APPROVED TAXI RANK IN ZWELITSHA LOCATION AND TURN LEFT INTO P29 NTABAMHLOPHE ROAD LOADING AND OFFLOADING ALONG THE
WAY. UP TO WEMBEZI, PROCEED ALONG P29, INTO MARTIN ROAD, HELLET ROAD, RICHMOND ROAD, CONNOR STREET ,TURN INTO ALEXANDRA STREET INTO TAXI RANK AND RETURN ALONG THE FORWARD ROUTE IN REVERSE.

12.17

KZPRERC2796246 - ESTCOURT TO KHWEZI FROM APPROVED TAXI RANK IN ESTCOURT WITH PASSENGERS TURN RIGHT INTO ALEXANDRA STREET CROSSING ROBOTS TURN RIGHT PATERSON STREET, LEFT INTO ALBERT STREET DROP/PICK ALONG LEFT LORNE STREET CROSSING THE BRIDGE DROP/PICK PROCEED, TURN LEFT KEMPS ROAD, PROCEED STRAIGHT THEN RIGHT UNNAMED ROAD TO KHWEZI DROPPING OFF PASSENGERS AND PICKING UP PASSENGERS ALONG ROAD IN

REVERSE ROUTES TO ESTCOURT TAXI RANK.

ALTERNATIVE BACKWARD ROUTE:

FROM KHWEZI UNNMAED ROADS WITH PASSENGERS INTO LEFT KEMPS ROAD, TURN RIGHT R103 CROSSING THE BRIDGE BECOMES LORNE STREET

STRAIGHT TILL HARDING STREET LEFT ALBERT STREET RIGHT PHILIP STREET THEN RIGHT INTO APPROVED TAXI RANK IN ESTCOURT

DROPPING RICHING BASSENGERS



LGKZNG11-2023-JUN

**REGION: ALL** 

Application Number: APP0157684

Applicant: KT MOTLOUNG 3) ID NO. 5705105548084 Association: NOT AVAILABLE

Existing Licence Holder: NOT APPLICABLE 5)

**ID NO.** NOT APPLICABLE

Type of application: NEW OPERATING LICENCE 7)

Vehicle Type: MINIBUS 9)

Region: UTHUKELA 11)

2) Gazette Number: LGKZNG11-2023-JUN

4) **Applicant Address:** BLOODRIVER

Existing Licence Holder Address: NOT APPLICABLE 6)

Operating Licence Number: NOTAVAILABLE 8)

1 X 15 (SEATED) + 0 (STANDING) 10)

KZPRERC2918844 - SCHOLARS AND THEIR PERSONAL EFFECTS:
HOUSE NO.562017 NKANDE AREA TO NTSHANGASE PRIMARY SCHOOL
STARTING POINT IS HOUSE NO.562017 NKANDE AREA AT 06:10AM, MY HOME WHERE THE VEHICLE IS STATIONED, I TAKE LEFT TO JOIN R34 ROAD GO
STRAIGHT TO PICK UP 3 LEARNERS AT HOUSE NO.2722 MAJUBA AREA AT 06:15AM, THEN PROCEED STRAIGHT TO PICK UP 5 LEARNERS AT HOUSE
NO.561054 NEAR LENEHA HIGH SCHOOL AT 06:20AM, THEN PROCEED STRAIGHT TO PICK UP 7 LEARNERS AT HOUSE NO.561288 LKAHENG AREA AT
05:25AM, THEN PROCEED STRAIGHT UNTIL HALADU CROSS THEN TURN RIGHT TO JOIN A GRAVEL ROAD TO HALADU PRIMARY SCHOOL TO DROP
OFF ALL 15 LEARNERS ON THE LEFT SIDE AT 06:30AM, MAKE A U-TURN THEN GO STRAIGHT ON THE GRAVEL ROAD TILL THE HALADU CROSS AND
TURN LEFT TO JOIN R34 ROAD, THEN PROCEED STRAIGHT TO PICK UP 5 LEARNERS AT HOUSE NO.561288 LKAHENG AT 06:40AM, THEN PROCEED
STRAIGHT TO PICK UP 3 LEARNERS AT HOUSE NO.3806 AT 06:45AM, THEN PROCEED STRAIGHT TO PICK UP 6 LEARNERS AT HOUSE NO.2722 MAJUBA
AREA AT 06:50AM PROCEED STRAIGHT TO DROP OFF ALL LEARNERS AT NTSHANGASE PRIMARY SCHOOL ON THE LEFT.
THE VEHICLE IS STATIONED AT NTSHANGASE PRIMARY SCHOOL ON THE ROUTES ARE VISE VESA. 12.1



LGKZNG11-2023-JUN

**REGION: ALL** 

**Application Number:** APP0157700

Applicant: SE NTULI 3)

ID NO. 8605315300085 Association: KWAGCINA TABLE MOUNTAIN TAXI ASSOCIATION

Existing Licence Holder: SB NTULI ID NO. 6405260612085 5)

Existing Licence Holder Address: PO. BOX 8027 6)

CUMBERWOOD KWAZULU-NATAL

**Applicant Address:** 

CUMBERWOOD

Operating Licence Number: LGKZN0403000179 8)

Gazette Number: LGKZNG11-2023-JUN

1 X 15 (SEATED) + 0 (STANDING) 10)

Type of application: NORMAL TRANSFER 7)

Vehicle Type: MINIBUS 9) Region: UMGUNGUNDLOVU 11)

12.1

22068T22068T00055658 - KWAGCINA TO PIETERMARITZBURG

1.FROM APPROVED TAXI RANK AT KWAGCINA WE PICK AND, DROP, FROM MAQONGQO STORE TURN RIGHT VIA NONZILA AND MPISEMHLOPHE TO RETURN TO MAQONGQO STORE, PICK AND DROP GO STRAIGHT TO WARTBURG CROSS, TURN LEFT PICK AND DROP TILL L. C. M. FACTORY, EASTWOOD DROP

2)

4)

EAST WOOD DROP.
TURN RIGHT ON MANNING AVE ROAD GO STRAIGHT PICK AND DROP TURN LEFT TO ORTMAN ROAD (M20) PICK AND DROP, CROSS FREE WAY, TURN
RIGHT TO ECHO ROAD PICK AND DROP JOIN EAST STREET ON THE CIRCLE STRAIGHT, TURN LEFT TO LOOP STREET, TURN RIGHT TO RETIEF
STREET ON THE CROSS BOSHOP STREET TO MARKET SQUARE TURN RIGHT TO OTTO STREET AND TURN LEFT TO PIETERMARITZ STREET CROSS
COMMERCIAL STREET, CHAPEL AND TURN RIGHT BY WEST STREET, RETURN BY BERG STREET PICK AND DROP CROSS CHAPEL, COMMERCIAL,
BOSHOP STREET, RETIEF STREET PICK AND DROP CROSS EAST STREET STRAIGHT TO RANK NO.5 AND RETURN.



LGKZNG11-2023-JUN

**REGION: ALL** 

Application Number: APP0157703

3) Applicant: NW MNGUNI ID NO. 7603135791089

Association: SOUTH & NORTH BEACH ADDINGTON TAXI

ASSOCIATION

Existing Licence Holder: NOT APPLICABLE 5)

**ID NO.** NOT APPLICABLE

Type of application: NEW OPERATING LICENCE 7)

Vehicle Type: MINIBUS 9) Region: DURBAN CENTRAL 11)

Gazette Number: LGKZNG11-2023-JUN 2)

4) Applicant Address: . . 1247 UMLAZI T/SHIP DURBAN

**Existing Licence Holder Address:** 6) NOT APPLICABLE

8) **Operating Licence Number: NOTAVAILABLE** 

1 X 15 (SEATED) + 0 (STANDING) 10)

12.1

21004R239JGS00142027 - ADDINGTON HOSPITAL (RANK 112) TO BEREA ROAD.
FROM RANK (112A) ON ERSKINE TERRACE ADDINGTON HOSPITAL, LEFT INTO RUTHERFORD STREET PICK AND DROP, RIGHT INTO GILLESPIE
STREET PICK UP DROP, LEFT INTO BOSCOMBE PLACE AND ONTO MONTY NAICKER, PICK UP AND DROP ALONG THE WAY, RIGHT INTO STALWART
SIMELANE PICK UP AND DROP OFF, ONTO DAVID WEBSTER, INTO STEVE BIKO ROAD, PICK UP AND DROP OFF, LEFT INTO BOTANIC GARDENS ROAD
PICK UP AND DROP OFF, LEFT INTO KING DINIZULU ROAD PICK UP AND DROP OFF OPPOSITE BEREA CENTRE ON KING DINIZULU ROAD. RETURN
TRIP FROM BEREA ROAD TO RANK 112 A ADDINGTON HOSPITAL FROM BEREA ROAD (KING DINIZULU ROAD) OPPOSITE BEREA CENTRE, ONTO
PIXLEY KASEME STREET, RIGHT INTO MAHATMA GHANDI ROAD, LEFT INTO BELL STREET, LEFT INTO PRINCE STREET RIGHT INTO SOUTH BEACH AVENUE, LEFT INTO ERSKINE TERRACE INTO RANK 112A AT ADDINGTON HOSPITAL. PICKING UP AND DROPPING OFF ALONG THE WAY

2206LS2206LS00142039 - BLUE LAGOON 112C TO BEREA ROAD THROUGH ST ANDREWS. 12.2

FROM RANK 112C ON SNELL PARADE, INTO SUNCOAST CASINO THE DESIGNATED STOP, PICK UP AND DROP OFF, LEFT INTO SNELL PARADE, RIGHT INTO ARGYLE, LEFT INTO PLAYFAIR ROAD, RIGHT INTO SANDOWN ROAD, PICK UP AND DROP OFF, LEFT INTO SOL HARRIS CRESCENT, LEFT INTO SOMTSEU ROAD, RIGHT INTO PLAYFAIR LEFT INTO K E MASINGA ROAD, RIGHT INTO BOSCOMBE, LEFT INTO GILLESPIE STREET, RIGHT INTO PLAYFAIR, RIGHT INTO DR. PRIXLEY KASEME ROAD, LEFT INTO MAHATMA GHANDI, RIGHT INTO ANTON LEMBEDE, LEFT INTO BROAD STREET, RIGHT INTO STREET, STOP AT THE DESIGNATED STOP AREA, THEN LEFT INTO JOSEPH NDULI, LEFT INTO ANTO LEMBEDE STREET, ONTO RANK 112B. PICKING UP AND DROPPING OFF ALONG THE WAY ON DESIGNATED AREAS.

RETURN: FROM RANK 112B IN BEREA ROAD (KING DINIZULU ROAD), PICK UP AND DROP OFF, RIGHT INTO PARK STREET PICK UP AND DROP OFF, RIGHT INTO PARK STREET PICK UP AND DROP OFF, RIGHT INTO ALEXANDER STREET, LEFT INTO ST ANDREWS STREET, STOP AT THE DESIGNATED STOP FOR PICK UP?S AND DROP OFF?S, LEFT INTO JOSEPH NDULI STREET, RIGHT INTO DR PIXLEY KASEME DROP OFF AND PICK UP ALONG THE WAY, LEFT INTO GILLESPIE STREET, RIGHT INTO BOSCOMBE PLACE, LEFT INTO K.E MASINGA ROAD, RIGHT INTO PLAYFAIR ROAD, LEFT INTO SOMTSEU ROAD, RIGHT INTO ARGYLE ROAD, LEFT INTO SNELL PARADE, RIGHT INTO ARGYLE ROAD, LEFT INTO SNELL PARADE, RIGHT INTO DESIGNATED STOP AT SUNCOAST CASINO, THEN RIGHT INTO SNELL PARADE, LEFT INTO RANK 112C. PICKING UP AND DROPPING OFF ALONG THE WAY.

ALIERNATIVE ROUTE
FROM 112C BLUE LAGOON THROUGH PINE STREET TO BEREA ROAD (KING DINIZULU) FROM RANK 112C ON SNELL PARADE, INTO SUN COAST
CASINO THE DESIGNATED STOP, PICK UP AND DROP OFF, LEFT INTO SNELL PARADE, RIGHT INTO ARGYLE, LEFT INTO PLAYFAIR ROAD, RIGHT INTO
SANDOWN ROAD, PICK UP AND DROP OFF, LEFT INTO SOL HARRIS CRESCENT, LEFT INTO SOMTSEU ROAD, RIGHT INTO PLAYFAIR, LEFT INTO K.E
MASINGA ROAD, RIGHT INTO BOSCOMBE, ONTO MONTY NAICKER STREET, RIGHT INTO JOSEPH NDULI STREET, LEFT INTO DAVID WEBSTER STREET, RIGHT INTO JULIUS NYERERE AVENUE, ONTO CENTENARY ROAD, LEFT INTO STEVE BIKO ROAD, LEFT INTO BOTANIC GARDENS ROAD, LEFT INTO KING DINIZULU, DROPPING OFF ALONG THE WAY.

RETURN: FROM KING DINIZULU ROAD, OPPOSITE BEREA CENTRE ONTO DR. PIXLEY KASEME, LEFT INTO GILLESPIE STREET, RIGHT INTO BOSCOMBE PLACE, PICKING UP AND DROPPING OFF ALONG THE WAY. LEFT INTO K.E MASINGA ROAD, RIGHT INTO PLAYFAIR ROAD, LEFT INTO SOMTSEU, RIGHT ROAD.

12.3 2206LS2206LS00142041 - RANK 112B BEREA ROAD TO 112A ADDINGTON HOSPITAL.

FROM BANK 112B IN BEREA ROAD (KING DINIZULU) PICK UP AND DROP OFF RIGHT INTO PARK STREET PICK UP AND DROP OFF RIGHT INTO ALEXANDER STREET, LEFT INTO ST ANDREWS STREET, STOP AT THE DESIGNATED STOP FOR PICK UPS AND DROP OFFS, LEFT INTO JOSEPH NDULI STREET, RIGHT INTO DR. PIXLEY KASEME DROP OFF AND PICK UP ALONG THE WAY, RIGHT INTO MAHATMA GHANDI ROAD, THEN LEFT BELL STREET LEFT INTO PRINCE STREET, RIGHT INTO SOUTH BEACH AVENUE, LEFT INTO ERSKINE TERRACE, ONTO RANK 112A ADDINGTON HOSPITAL. PICK UP AND DROP OFF ALONG THE WAY

. RETURN: FROM RANK 112A ON ERSKINE TERRACE ADDINGTON HOSPITAL, LEFT INTO RUTHERFORD STREET PICK AND DROP, RIGHT INTO GILLESPIE STREET PICK AND DROP, LEFT INTO DR. PIXLEY KASEME, LEFT INTO MAHATMA GHANDI, RIGHT INTO ANTON LEMBEDE, RIGHT INTO JULIUS NYERERE AVENUE, PICK UP AND DROP OFF, LEFT INTO M.L SULTAN, LEFT INTO STEVE BIKO, LEFT INTO BOTANIC GARDENS ROAD PICK UP AND DROP OFF, LEFT INTO KING DINIZULU ROAD PICK UP AND DROP OFF OPPOSITE BEREA CENTRE ON BEREA ROAD ( KING DINIZULU ROAD).

12.4

2206LS206LS00142044 - RANK 112B BEREA ROAD TO RANK 112 BLUE LAGOON
FROM RANK 112B IN BEREA ROAD (KING DINIZULU ROAD), PICK UP AND DROP OFF, RIGHT INTO PARK STREET PICK UP AND DROP OFF, RIGHT INTO
ALEXANDER STREET, LEFT INTO ST ANDREWS STOP AT THE DESIGNATED STOP FOR PICK UPS AND DROP OFFS, LEFT INTO JOSEPH NDULI STREET,
RIGHT INTO DR PIXLEY KASEME DROP OFF AND PICK UP ALONG THE WAY, LEFT INTO GILLESPIE STREET, RIGHT INTO BOSCOMBE PLACE, LEFT INTO
K.E. MASINGA ROAD, RIGHT INTO PLAYFAIR ROAD, LEFT INTO SOMTSEU ROAD, RIGHT INTO SOL HARRIS CRESCENT, RIGHT INTO SANDOWN ROAD,
LEFT INTO PLAYFAIR ROAD, RIGHT INTO ARGYLE ROAD, LEFT INTO SNELL PARADE, RIGHT INTO DESIGNATED STOP AT SUNCOAST CASINO, THEN
RIGHT INTO SNELL PARADE, LEFT INTO RANK 112C.

RETURN
FROM RANK 112C ON SNELL PARADE, INTO SUNCOAST CASINO THE DESIGNATED STOP, PICK UP AND DROP OFF, LEFT INTO SNELL PARADE, RIGHT
INTO ARGYLE, LEFT INTO PLAYFAIR ROAD, RIGHT INTO SANDOWN ROAD, PICK UP AND DROP OFF, LEFT INTO SOL HARRIS CRESCENT LEFT INTO
SOMTSEU ROAD, RIGHT INTO PLAYFAIR, LEFT INTO K.E MASINGA ROAD, RIGHT INTO BOSCOMBE, LEFT INTO GILLESPIE STREET, RIGHT INTO
PLAYFAIR RIGHT INTO DR. PIXLEY KASEME ROAD, LEFT INTO MAHATMA GHANDI, RIGHT INTO ANTON LEMBEDE, LEFT INTO BROAD STREET, RIGHT
INTO ST. ANDREWS STREET, STOP AT DESIGNATED STOP AREA, THEN LEFT INTO JOSEPH NDULI, LEFT INTO ANTON LEMBEDE STREET, RIGHT INTO JULIUS NYERERE AVENUE, RIGHT INTO DR. PIXLEY KASEME STREET, ONTO RANK 112B.



LGKZNG11-2023-JUN

| 1)   | Application Number: APP0157716  | 2)               | Gazette Number: LGKZNG11-2023-JUN  |
|------|---|------------------|--|
| 3)   | Applicant: LM NKOSI<br>ID NO. 5602155543083<br>Association: VRYHEID TAXI ASSOCIATION  | 4)               | Applicant Address:<br>P O BOX 1548<br>VRYHEID<br>KWAZULU NATAL   |
| 5)   | Existing Licence Holder: NOT APPLICABLE ID NO. NOT APPLICABLE   | 6)               | 3100 Existing Licence Holder Address: NOT APPLICABLE   |
| 7)   | Type of application: NEW OPERATING LICENCE  | 8)               | Operating Licence Number: LGKZN0803001171  |
| 9)   | Vehicle Type: MINIBUS   | 10)              | 1 X 13 (SEATED) + 0 (STANDING)   |
| 11)  | Region: ZULULAND  |                  |  |
| 12.1 | 2100M12206KG10047701 - VRYHEID PLAZA TAXI RANK TO MSAHWENI TAXI I   | RANK             |  |
|      | FROM VRYHEID PLAZA TAXI RANK TO MSAHWENI TAXI RANK FROM VRYHE<br>LEFT INTO R69, CONTINUE AND TURN RIGHT INTO P274, CONTINUE AND P<br>RANK AND RETURN.   |                  |  |
| 12.2 | 2100M12100M100047987 - VRYHEID PLAZA TO SKOLBERG  |                  |  |
|      | FROM VRYHEID PLAZA TAXI RANK INTO CHURCH STREET, TURN RIGHT INTLEFT INTO SKOLBERG TAXI RANK AND RETURN.   | О ЕММЕ           | ET STREET, JOIN R33, CONTINUE WITH THE SAME ROAD AND TURN  |
| 12.3 | 2207J62207J500047989 - BHEKUZULU TO VRYHEID   |                  |  |
|      | FROM BHEKUZULU TAXI RANK TO VRYHEID PLAZAFROM BHEKUZULU TAXI<br>THE SAME ROAD AND JOIN CHURCH STREET, CONTINUE WITH SAME ROAD<br>AND TURN LEFT INTO SOUTH STREET, CONTINUE WITH THE SAME ROAD A<br>BHEKUZULU TAXI RANK.   | AND TU           | RN LEFT INTO WEST STREET, CONTINUE WITH THE SAME ROAD  |
| 12.4 | 2100M12207J500047986 - VRYHEID PLAZA TO DANNY DALTON  |                  |  |
|      | FROM VRYHEID PLAZA TAXI RANK INTO CHURCH STREET, CONTINUE WITH DALTON AND RETURN ALONG THE SAME ROUTE.  | THE SA           | ME ROAD, JOIN R34, CONTINUE WITH THE SAME ROAD, TO DANNY   |
| 12.5 | 2207J52207I800191940 - VRYHEID PLAZA TAXI RANK TO LAKE SIDE.  |                  |  |
|      | FROM VRYHEID PLAZA TAXI RANK TURN RIGHT INTO CHURCH STREET CO<br>WITH THE SAME ROAD AND TURN INTO SOUTH STREET, CONTINUE WITH I<br>TURN RIGHT INTO LAKE SIDE PARK TURN LEFT INTO SECOND STREET AN<br>CONTINUE WITH THE SAME ROAD AND TURN RIGHT INTO VRYHEID PALZA. | HE SAM<br>D COME | E ROAD TURN RIGHT INTO EAST STREET, CONTINUE AND JOIN R34  |
| 12.6 | 2207J62207J500192577 - BHEKUZULU TAXI RANK TO VRYHEID.  |                  |  |
|      | FROM BHEKUZULU TAXI RANK INTO R69 AND TURN RIGHT INTO STRETCH AND TURN RIGHT INTO VRYHEID PLAZA TAXI RANK DIRECT AND RETURN, TURN LEFT INTO WEST STREET, CONTINUE WITH THE SAME ROAD AND TL TURN RIGHT INTO STRETCH CRESCENT AND TURN INTO BHEKUZULU TAXI           | TURN RI          | GHT INTO CHURCH STREET, CONTINUE WITH THE SAME ROAD I INTO SOUTH STREET, CONTINUE WITH THE SAME ROAD AND |
| 12.7 | 2207J52100M100047988 - VRYHEID PLAZA TO HLOBANE.  |                  |  |
|      | FROM VRYHEID PLAZA TAXI RANK INTO STRETCH CRESCENT ROAD, TURN TAXI RANK.  | LEFT IN          | TO R69 AND TURN RIGHT INTO P49 AND PROCEED TO HLOBANE  |



LGKZNG11-2023-JUN

**REGION: ALL** 

Application Number: APP0157718

3) Applicant: NW MNGUNI ID NO. 7603135791089

Association: SOUTH & NORTH BEACH ADDINGTON TAXI

ASSOCIATION

Existing Licence Holder: NOT APPLICABLE 5)

**ID NO.** NOT APPLICABLE

Type of application: NEW OPERATING LICENCE 7)

Vehicle Type: MINIBUS 9) Region: DURBAN CENTRAL 11)

Gazette Number: LGKZNG11-2023-JUN 2)

4) Applicant Address: . . 1247 UMLAZI T/SHIP DURBAN

**Existing Licence Holder Address:** 6) NOT APPLICABLE

8) **Operating Licence Number: NOTAVAILABLE** 

1 X 15 (SEATED) + 0 (STANDING) 10)

12.1

21004R239JGS00142027 - ADDINGTON HOSPITAL (RANK 112) TO BEREA ROAD.
FROM RANK (112A) ON ERSKINE TERRACE ADDINGTON HOSPITAL, LEFT INTO RUTHERFORD STREET PICK AND DROP, RIGHT INTO GILLESPIE
STREET PICK UP DROP, LEFT INTO BOSCOMBE PLACE AND ONTO MONTY NAICKER, PICK UP AND DROP ALONG THE WAY, RIGHT INTO STALWART
SIMELANE PICK UP AND DROP OFF, ONTO DAVID WEBSTER, INTO STEVE BIKO ROAD, PICK UP AND DROP OFF, LEFT INTO BOTANIC GARDENS ROAD
PICK UP AND DROP OFF, LEFT INTO KING DINIZULU ROAD PICK UP AND DROP OFF OPPOSITE BEREA CENTRE ON KING DINIZULU ROAD. RETURN
TRIP FROM BEREA ROAD TO RANK 112 A ADDINGTON HOSPITAL FROM BEREA ROAD (KING DINIZULU ROAD) OPPOSITE BEREA CENTRE, ONTO
PIXLEY KASEME STREET, RIGHT INTO MAHATMA GHANDI ROAD, LEFT INTO BELL STREET, LEFT INTO PRINCE STREET RIGHT INTO SOUTH BEACH AVENUE, LEFT INTO ERSKINE TERRACE INTO RANK 112A AT ADDINGTON HOSPITAL. PICKING UP AND DROPPING OFF ALONG THE WAY

2206LS2206LS00142039 - BLUE LAGOON 112C TO BEREA ROAD THROUGH ST ANDREWS. 12.2

FROM RANK 112C ON SNELL PARADE, INTO SUNCOAST CASINO THE DESIGNATED STOP, PICK UP AND DROP OFF, LEFT INTO SNELL PARADE, RIGHT INTO ARGYLE, LEFT INTO PLAYFAIR ROAD, RIGHT INTO SANDOWN ROAD, PICK UP AND DROP OFF, LEFT INTO SOL HARRIS CRESCENT, LEFT INTO SOMTSEU ROAD, RIGHT INTO PLAYFAIR LEFT INTO K E MASINGA ROAD, RIGHT INTO BOSCOMBE, LEFT INTO GILLESPIE STREET, RIGHT INTO PLAYFAIR, RIGHT INTO DR. PRIXLEY KASEME ROAD, LEFT INTO MAHATMA GHANDI, RIGHT INTO ANTON LEMBEDE, LEFT INTO BROAD STREET, RIGHT INTO STREET, STOP AT THE DESIGNATED STOP AREA, THEN LEFT INTO JOSEPH NDULI, LEFT INTO ANTO LEMBEDE STREET, ONTO RANK 112B. PICKING UP AND DROPPING OFF ALONG THE WAY ON DESIGNATED AREAS.

RETURN: FROM RANK 112B IN BEREA ROAD (KING DINIZULU ROAD), PICK UP AND DROP OFF, RIGHT INTO PARK STREET PICK UP AND DROP OFF, RIGHT INTO PARK STREET PICK UP AND DROP OFF, RIGHT INTO ALEXANDER STREET, LEFT INTO ST ANDREWS STREET, STOP AT THE DESIGNATED STOP FOR PICK UP?S AND DROP OFF?S, LEFT INTO JOSEPH NDULI STREET, RIGHT INTO DR PIXLEY KASEME DROP OFF AND PICK UP ALONG THE WAY, LEFT INTO GILLESPIE STREET, RIGHT INTO BOSCOMBE PLACE, LEFT INTO K.E MASINGA ROAD, RIGHT INTO PLAYFAIR ROAD, LEFT INTO SOMTSEU ROAD, RIGHT INTO ARGYLE ROAD, LEFT INTO SNELL PARADE, RIGHT INTO ARGYLE ROAD, LEFT INTO SNELL PARADE, RIGHT INTO DESIGNATED STOP AT SUNCOAST CASINO, THEN RIGHT INTO SNELL PARADE, LEFT INTO RANK 112C. PICKING UP AND DROPPING OFF ALONG THE WAY.

ALIERNATIVE ROUTE
FROM 112C BLUE LAGOON THROUGH PINE STREET TO BEREA ROAD (KING DINIZULU) FROM RANK 112C ON SNELL PARADE, INTO SUN COAST
CASINO THE DESIGNATED STOP, PICK UP AND DROP OFF, LEFT INTO SNELL PARADE, RIGHT INTO ARGYLE, LEFT INTO PLAYFAIR ROAD, RIGHT INTO
SANDOWN ROAD, PICK UP AND DROP OFF, LEFT INTO SOL HARRIS CRESCENT, LEFT INTO SOMTSEU ROAD, RIGHT INTO PLAYFAIR, LEFT INTO K.E
MASINGA ROAD, RIGHT INTO BOSCOMBE, ONTO MONTY NAICKER STREET, RIGHT INTO JOSEPH NDULI STREET, LEFT INTO DAVID WEBSTER STREET, RIGHT INTO JULIUS NYERERE AVENUE, ONTO CENTENARY ROAD, LEFT INTO STEVE BIKO ROAD, LEFT INTO BOTANIC GARDENS ROAD, LEFT INTO KING DINIZULU, DROPPING OFF ALONG THE WAY.

RETURN: FROM KING DINIZULU ROAD, OPPOSITE BEREA CENTRE ONTO DR. PIXLEY KASEME, LEFT INTO GILLESPIE STREET, RIGHT INTO BOSCOMBE PLACE, PICKING UP AND DROPPING OFF ALONG THE WAY. LEFT INTO K.E MASINGA ROAD, RIGHT INTO PLAYFAIR ROAD, LEFT INTO SOMTSEU, RIGHT ROAD.

12.3 2206LS2206LS00142041 - RANK 112B BEREA ROAD TO 112A ADDINGTON HOSPITAL.

FROM BANK 112B IN BEREA ROAD (KING DINIZULU) PICK UP AND DROP OFF RIGHT INTO PARK STREET PICK UP AND DROP OFF RIGHT INTO ALEXANDER STREET, LEFT INTO ST ANDREWS STREET, STOP AT THE DESIGNATED STOP FOR PICK UPS AND DROP OFFS, LEFT INTO JOSEPH NDULI STREET, RIGHT INTO DR. PIXLEY KASEME DROP OFF AND PICK UP ALONG THE WAY, RIGHT INTO MAHATMA GHANDI ROAD, THEN LEFT BELL STREET LEFT INTO PRINCE STREET, RIGHT INTO SOUTH BEACH AVENUE, LEFT INTO ERSKINE TERRACE, ONTO RANK 112A ADDINGTON HOSPITAL. PICK UP AND DROP OFF ALONG THE WAY

. RETURN: FROM RANK 112A ON ERSKINE TERRACE ADDINGTON HOSPITAL, LEFT INTO RUTHERFORD STREET PICK AND DROP, RIGHT INTO GILLESPIE STREET PICK AND DROP, LEFT INTO DR. PIXLEY KASEME, LEFT INTO MAHATMA GHANDI, RIGHT INTO ANTON LEMBEDE, RIGHT INTO JULIUS NYERERE AVENUE, PICK UP AND DROP OFF, LEFT INTO M.L SULTAN, LEFT INTO STEVE BIKO, LEFT INTO BOTANIC GARDENS ROAD PICK UP AND DROP OFF, LEFT INTO KING DINIZULU ROAD PICK UP AND DROP OFF OPPOSITE BEREA CENTRE ON BEREA ROAD ( KING DINIZULU ROAD).

12.4

2206LS206LS00142044 - RANK 112B BEREA ROAD TO RANK 112 BLUE LAGOON
FROM RANK 112B IN BEREA ROAD (KING DINIZULU ROAD), PICK UP AND DROP OFF, RIGHT INTO PARK STREET PICK UP AND DROP OFF, RIGHT INTO
ALEXANDER STREET, LEFT INTO ST ANDREWS STOP AT THE DESIGNATED STOP FOR PICK UPS AND DROP OFFS, LEFT INTO JOSEPH NDULI STREET,
RIGHT INTO DR PIXLEY KASEME DROP OFF AND PICK UP ALONG THE WAY, LEFT INTO GILLESPIE STREET, RIGHT INTO BOSCOMBE PLACE, LEFT INTO
K.E. MASINGA ROAD, RIGHT INTO PLAYFAIR ROAD, LEFT INTO SOMTSEU ROAD, RIGHT INTO SOL HARRIS CRESCENT, RIGHT INTO SANDOWN ROAD,
LEFT INTO PLAYFAIR ROAD, RIGHT INTO ARGYLE ROAD, LEFT INTO SNELL PARADE, RIGHT INTO DESIGNATED STOP AT SUNCOAST CASINO, THEN
RIGHT INTO SNELL PARADE, LEFT INTO RANK 112C.

RETURN
FROM RANK 112C ON SNELL PARADE, INTO SUNCOAST CASINO THE DESIGNATED STOP, PICK UP AND DROP OFF, LEFT INTO SNELL PARADE, RIGHT
INTO ARGYLE, LEFT INTO PLAYFAIR ROAD, RIGHT INTO SANDOWN ROAD, PICK UP AND DROP OFF, LEFT INTO SOL HARRIS CRESCENT LEFT INTO
SOMTSEU ROAD, RIGHT INTO PLAYFAIR, LEFT INTO K.E MASINGA ROAD, RIGHT INTO BOSCOMBE, LEFT INTO GILLESPIE STREET, RIGHT INTO
PLAYFAIR RIGHT INTO DR. PIXLEY KASEME ROAD, LEFT INTO MAHATMA GHANDI, RIGHT INTO ANTON LEMBEDE, LEFT INTO BROAD STREET, RIGHT
INTO ST. ANDREWS STREET, STOP AT DESIGNATED STOP AREA, THEN LEFT INTO JOSEPH NDULI, LEFT INTO ANTON LEMBEDE STREET, RIGHT INTO JULIUS NYERERE AVENUE, RIGHT INTO DR. PIXLEY KASEME STREET, ONTO RANK 112B.



LGKZNG11-2023-JUN

**REGION: ALL** 

Application Number: APP0157720

3) Applicant: NW MNGUNI ID NO. 7603135791089

Association: SOUTH & NORTH BEACH ADDINGTON TAXI

ASSOCIATION

Existing Licence Holder: NOT APPLICABLE 5)

**ID NO.** NOT APPLICABLE

Type of application: NEW OPERATING LICENCE 7)

Vehicle Type: MINIBUS 9) Region: DURBAN CENTRAL 11)

Gazette Number: LGKZNG11-2023-JUN 2)

4) Applicant Address: . . 1247 UMLAZI T/SHIP DURBAN

**Existing Licence Holder Address:** 6) NOT APPLICABLE

8) **Operating Licence Number: NOTAVAILABLE** 

1 X 15 (SEATED) + 0 (STANDING) 10)

12.1

21004R239JGS00142027 - ADDINGTON HOSPITAL (RANK 112) TO BEREA ROAD.
FROM RANK (112A) ON ERSKINE TERRACE ADDINGTON HOSPITAL, LEFT INTO RUTHERFORD STREET PICK AND DROP, RIGHT INTO GILLESPIE
STREET PICK UP DROP, LEFT INTO BOSCOMBE PLACE AND ONTO MONTY NAICKER, PICK UP AND DROP ALONG THE WAY, RIGHT INTO STALWART
SIMELANE PICK UP AND DROP OFF, ONTO DAVID WEBSTER, INTO STEVE BIKO ROAD, PICK UP AND DROP OFF, LEFT INTO BOTANIC GARDENS ROAD
PICK UP AND DROP OFF, LEFT INTO KING DINIZULU ROAD PICK UP AND DROP OFF OPPOSITE BEREA CENTRE ON KING DINIZULU ROAD. RETURN
TRIP FROM BEREA ROAD TO RANK 112 A ADDINGTON HOSPITAL FROM BEREA ROAD (KING DINIZULU ROAD) OPPOSITE BEREA CENTRE, ONTO
PIXLEY KASEME STREET, RIGHT INTO MAHATMA GHANDI ROAD, LEFT INTO BELL STREET, LEFT INTO PRINCE STREET RIGHT INTO SOUTH BEACH AVENUE, LEFT INTO ERSKINE TERRACE INTO RANK 112A AT ADDINGTON HOSPITAL. PICKING UP AND DROPPING OFF ALONG THE WAY

12.2 2206LS2206LS00142039 - BLUE LAGOON 112C TO BEREA ROAD THROUGH ST ANDREWS

FROM RANK 112C ON SNELL PARADE, INTO SUNCOAST CASINO THE DESIGNATED STOP, PICK UP AND DROP OFF, LEFT INTO SNELL PARADE, RIGHT INTO ARGYLE, LEFT INTO PLAYFAIR ROAD, RIGHT INTO SANDOWN ROAD, PICK UP AND DROP OFF, LEFT INTO SOL HARRIS CRESCENT, LEFT INTO SOMTSEU ROAD, RIGHT INTO PLAYFAIR LEFT INTO K E MASINGA ROAD, RIGHT INTO BOSCOMBE, LEFT INTO GILLESPIE STREET, RIGHT INTO PLAYFAIR, RIGHT INTO DR. PRIXLEY KASEME ROAD, LEFT INTO MAHATMA GHANDI, RIGHT INTO ANTON LEMBEDE, LEFT INTO BROAD STREET, RIGHT INTO STREET, STOP AT THE DESIGNATED STOP AREA, THEN LEFT INTO JOSEPH NDULI, LEFT INTO ANTO LEMBEDE STREET, ONTO RANK 112B. PICKING UP AND DROPPING OFF ALONG THE WAY ON DESIGNATED AREAS.

RETURN: FROM RANK 112B IN BEREA ROAD (KING DINIZULU ROAD), PICK UP AND DROP OFF, RIGHT INTO PARK STREET PICK UP AND DROP OFF, RIGHT INTO PARK STREET PICK UP AND DROP OFF, RIGHT INTO ALEXANDER STREET, LEFT INTO ST ANDREWS STREET, STOP AT THE DESIGNATED STOP FOR PICK UP?S AND DROP OFF?S, LEFT INTO JOSEPH NDULI STREET, RIGHT INTO DR PIXLEY KASEME DROP OFF AND PICK UP ALONG THE WAY, LEFT INTO GILLESPIE STREET, RIGHT INTO BOSCOMBE PLACE, LEFT INTO K.E MASINGA ROAD, RIGHT INTO PLAYFAIR ROAD, LEFT INTO SOMTSEU ROAD, RIGHT INTO ARGYLE ROAD, LEFT INTO SNELL PARADE, RIGHT INTO ARGYLE ROAD, LEFT INTO SNELL PARADE, RIGHT INTO DESIGNATED STOP AT SUNCOAST CASINO, THEN RIGHT INTO SNELL PARADE, LEFT INTO RANK 112C. PICKING UP AND DROPPING OFF ALONG THE WAY.

ALIERNATIVE ROUTE
FROM 112C BLUE LAGOON THROUGH PINE STREET TO BEREA ROAD (KING DINIZULU) FROM RANK 112C ON SNELL PARADE, INTO SUN COAST
CASINO THE DESIGNATED STOP, PICK UP AND DROP OFF, LEFT INTO SNELL PARADE, RIGHT INTO ARGYLE, LEFT INTO PLAYFAIR ROAD, RIGHT INTO
SANDOWN ROAD, PICK UP AND DROP OFF, LEFT INTO SOL HARRIS CRESCENT, LEFT INTO SOMTSEU ROAD, RIGHT INTO PLAYFAIR, LEFT INTO K.E
MASINGA ROAD, RIGHT INTO BOSCOMBE, ONTO MONTY NAICKER STREET, RIGHT INTO JOSEPH NDULI STREET, LEFT INTO DAVID WEBSTER STREET, RIGHT INTO JULIUS NYERERE AVENUE, ONTO CENTENARY ROAD, LEFT INTO STEVE BIKO ROAD, LEFT INTO BOTANIC GARDENS ROAD, LEFT INTO KING DINIZULU, DROPPING OFF ALONG THE WAY.

RETURN: FROM KING DINIZULU ROAD, OPPOSITE BEREA CENTRE ONTO DR. PIXLEY KASEME, LEFT INTO GILLESPIE STREET, RIGHT INTO BOSCOMBE PLACE, PICKING UP AND DROPPING OFF ALONG THE WAY. LEFT INTO K.E MASINGA ROAD, RIGHT INTO PLAYFAIR ROAD, LEFT INTO SOMTSEU, RIGHT ROAD.

12.3 2206LS2206LS00142041 - RANK 112B BEREA ROAD TO 112A ADDINGTON HOSPITAL.

FROM BANK 112B IN BEREA ROAD (KING DINIZULU) PICK UP AND DROP OFF RIGHT INTO PARK STREET PICK UP AND DROP OFF RIGHT INTO ALEXANDER STREET, LEFT INTO ST ANDREWS STREET, STOP AT THE DESIGNATED STOP FOR PICK UPS AND DROP OFFS, LEFT INTO JOSEPH NDULI STREET, RIGHT INTO DR. PIXLEY KASEME DROP OFF AND PICK UP ALONG THE WAY, RIGHT INTO MAHATMA GHANDI ROAD, THEN LEFT BELL STREET LEFT INTO PRINCE STREET, RIGHT INTO SOUTH BEACH AVENUE, LEFT INTO ERSKINE TERRACE, ONTO RANK 112A ADDINGTON HOSPITAL. PICK UP AND DROP OFF ALONG THE WAY

.
RETURN: FROM RANK 112A ON ERSKINE TERRACE ADDINGTON HOSPITAL, LEFT INTO RUTHERFORD STREET PICK AND DROP, RIGHT INTO GILLESPIE
STREET PICK AND DROP, LEFT INTO DR. PIXLEY KASEME, LEFT INTO MAHATMA GHANDI, RIGHT INTO ANTON LEMBEDE, RIGHT INTO JULIUS NYERERE
AVENUE, PICK UP AND DROP OFF, LEFT INTO M.L SULTAN, LEFT INTO STEVE BIKO, LEFT INTO BOTANIC GARDENS ROAD PICK UP AND DROP OFF,
LEFT INTO KING DINIZULU ROAD PICK UP AND DROP OFF OPPOSITE BEREA CENTRE ON BEREA ROAD (KING DINIZULU ROAD).

12.4

2206LS206LS00142044 - RANK 112B BEREA ROAD TO RANK 112 BLUE LAGOON
FROM RANK 112B IN BEREA ROAD (KING DINIZULU ROAD), PICK UP AND DROP OFF, RIGHT INTO PARK STREET PICK UP AND DROP OFF, RIGHT INTO
ALEXANDER STREET, LEFT INTO ST ANDREWS STOP AT THE DESIGNATED STOP FOR PICK UPS AND DROP OFFS, LEFT INTO JOSEPH NDULI STREET,
RIGHT INTO DR PIXLEY KASEME DROP OFF AND PICK UP ALONG THE WAY, LEFT INTO GILLESPIE STREET, RIGHT INTO BOSCOMBE PLACE, LEFT INTO
K.E. MASINGA ROAD, RIGHT INTO PLAYFAIR ROAD, LEFT INTO SOMTSEU ROAD, RIGHT INTO SOL HARRIS CRESCENT, RIGHT INTO SANDOWN ROAD,
LEFT INTO PLAYFAIR ROAD, RIGHT INTO ARGYLE ROAD, LEFT INTO SNELL PARADE, RIGHT INTO DESIGNATED STOP AT SUNCOAST CASINO, THEN
RIGHT INTO SNELL PARADE, LEFT INTO RANK 112C.

RETURN
FROM RANK 112C ON SNELL PARADE, INTO SUNCOAST CASINO THE DESIGNATED STOP, PICK UP AND DROP OFF, LEFT INTO SNELL PARADE, RIGHT
INTO ARGYLE, LEFT INTO PLAYFAIR ROAD, RIGHT INTO SANDOWN ROAD, PICK UP AND DROP OFF, LEFT INTO SOL HARRIS CRESCENT LEFT INTO
SOMTSEU ROAD, RIGHT INTO PLAYFAIR, LEFT INTO K.E MASINGA ROAD, RIGHT INTO BOSCOMBE, LEFT INTO GILLESPIE STREET, RIGHT INTO
PLAYFAIR RIGHT INTO DR. PIXLEY KASEME ROAD, LEFT INTO MAHATMA GHANDI, RIGHT INTO ANTON LEMBEDE, LEFT INTO BROAD STREET, RIGHT
INTO ST. ANDREWS STREET, STOP AT DESIGNATED STOP AREA, THEN LEFT INTO JOSEPH NDULI, LEFT INTO ANTON LEMBEDE STREET, RIGHT INTO JULIUS NYERERE AVENUE, RIGHT INTO DR. PIXLEY KASEME STREET, ONTO RANK 112B.



LGKZNG11-2023-JUN

|           | Annella-Namehan ADD0457704  |   | 0   |
|-----------|---|---|---|
| 1)        | Application Number: APP0157721  | 2)  | Gazette Number: LGKZNG11-2023-JUN   |
| 3)        | Applicant: NP MAPHUMULO ID NO. 8610260787088 Association: JOLIVET TAXI OWNERS ASSOCIATION   | 4)  | Applicant Address:<br>82 ANNET DRIVE<br>RESERVOIR HILLS<br>DURBAN<br>4091   |
| 5)        | Existing Licence Holder: KB MAPHUMULO ID NO. 6807200336081  | 6)  | Existing Licence Holder Address: 82 ANNET DRIVE RESERVOIR HILLS DURBAN 4091   |
| 7)        | Type of application: DECEASED TRANSFER AND NEW OPERATING LICENCE AND CONVERSION   | 8)  | Operating Licence Number: 1355783   |
| 9)<br>11) | Vehicle Type: MINIBUS TAXI Region: HARRY GWALA  | 10)   | 1 X 9-16 (SEATED) + 0 (STANDING)  |
| 12.1      | 2100HE22067A00049321 - IMPUNGA TO HIGHFLATS<br>IMPUNGA TO HIGHFLATS FROM APPROVED TAXI RANK IN IMPUNGA,KENTE<br>WITH OWN PASSENGERS. (DROP AND PICK UP AT MACKENZIE KNOGHKAR<br>R,SJAHILE, KENTERTON, IMPUNGA.  |   |   |
| 12.2      | 22063U22067A00049325 - JOLIVET TO UMZINTO   |   |   |
|           | FROM APPROVED TAXI RANK IN JOLIVET PASSING THROUGH NKAWINI, GO ALONG R612 DROP ONLY. PROCEED TO UMZINTO TAXI RANK AND WAIT FO KENTERTON IMPUNGASJAHILE, NJANE R, JOLIVET, NKAWINI GOXE, HLUTHA  | R OWN P   | ASSENGERS, RETURN ALONG R612. START DROPPING AT   |
| 12.3      | 2206602206F110120894 - UMZINTO TO HIGHFLATS FROM APPROVED RANK IN UMZINTO, PI CKUP PASSENGERS, UMZINTO MAII TAXI RANK, DROP OFF PASSENGERS AND RETURN EMPTY TO UMZINTO TA   |   |   |
| 12.4      | 22067A21004R10049320 - JOLIVET TO DURBAN  |   |   |
|           | FROM APPROVED TAXI RANK IN IMPUNGA INTO AND ALONG R612, DROP OI TURN LEFT TO JOIN N2 FREEWAY AND PROCEED INTO M4 / ALBERT LUTHU TO RANK 292C ON WARWICK AVENUE, DURBAN AND RETURN WITH PASSEI JOIN WEST STREET AND TURN RIGHT ALONG PARK STREET RIGHT TO JOIN RIGHT AGAIN TO JOIN R612 AND PROCEED TO THE STARTING POINT AT IMI   | ILI HIGHW<br>NGERS F<br>N (M4) / A  | /AY, LEFT INTO SMITH STREET, RIGHT INTO WARWICK AVENUE<br>ROM RANK 292C, WARWICK AVENUE DURBAN. TURN LEFT TO  |
| 12.5      | 22067A21004R10049323 - JOLIVET TO DURBAN: FROM APPROVED TAXI RANK IN JOLIVET TO DURBAN RANK NO. 292C WARI BACK TO R612 AND TURN LEFT INTO NZ FREEWAY AND PROCEEDDIRECT INTO WARWICK AVENUE TO RANK 292C ON WARWICK AVENUE, DURBAN AI STREET, RIGHT INTO INKOSI ALBERT LUTHULI HIGHWAY, INTO (N2) SOUTH DROPPING IN KENTERTON, IMPUNGA, SJAHILE, NJANE R JOLIVET, NKAWIN STARTING POINT OF JOLIVET.  | NTO M4 /<br>ND RETU<br>COAST F  | ALBERT LUTHULI HIGHWAY, LEFT INTO SMITH STREET, RIGHT<br>RN. TURN LEFT INTO WEST STREET, TURN RIGHT INTO PARK<br>REEWAY TURN LEFT INTO PARK RYNIE INTO R612 AND START   |
| 12.6      | 22067A21004R10049326 - NYAVINI TO DURBAN FROM APPROVED TAXI RANK IN NYAVINI, PASSING THROUGH FLANTCHI HI MA SHANELA, JABULANE, UMHLOKLANEB, ALONG DIST ROAD D20 TO TURN TURN RIGHT INTO UMZINTO (DROP ONLY) AND BACK INTO R612. TURN LEF M4/ALBERT LUTHULI HIGHWAY, LEFT INTO SMITH STREET, RIGHT INTO WAI INTO WEST STREET, RIGHT PARK STREET, RIGHT TO JOIN M4/ ALBERT LUTTO NYAVANI ALONG THE FORWARD ROUTE IN REVERSE.  | I LEFT IN<br>T AT PAR<br>RWICK A  | JOLIVET AND TAKE R612. DROP ONLY AND PROCEED STRAIGHT<br>IK RYNIE INTO N2 FREEWAY, AND PROCEED DIRECT INTO<br>VENUE TO RANK 292 C ON WARWICK AVENUE AND RETURN. LEFT  |
| 12.7      | 22067A22067A00049322 - IMPUNGA TO UMZINTO<br>FROM APPROVED TAXI RANK IN IMPUNGA, KENTERTON INTO AND ALONG F<br>SAME ROUTE WITH PASSENGERS. START DROPPING IN KENTERTON, IMPU<br>AND STUARTVILLE.  |   |   |
| 12.8      | 22067A22067A00049324 - JOLIVET TO HIGHFLATS:<br>FROM APPROVED TAXI RANK IN JOLIVET, PASSING THROUGH NKAWINI, GC<br>KNOGHKAR, MACKENZIE INTO AND ALONG R612. AND PROCEED INTO HIGH<br>RETURNING ALONG R612 DROP AND PICK TO MACKENZIE, KNOGHKAR, MA<br>KENTTERTON, IMPUNGA UNTIL REACHING JOLIVET.   | IFLATS T  | AXI RANK AND WAIT FOR OWN PASSENGERS BEFORE   |
| 12.9      | 22067A22067A00049327 - NYAVINI TO UMZINTO:<br>FROM APPROVED TAXI RANK IN NYAVINI PASSING THROUGH, FLANTCHI, H<br>ROAD D20, TURN LEFT IN JOLIVET AND TAKE R612 (DROP ONLY) PROCEED<br>PASSENGERS AND RETURN ALONG R612. TURN LEFT INTO JOLIVET INTO D<br>MNGOMENI, ARD STORE, BHEKIZIZWE SQHA/KAZILE, MHLAHLANE.   | STRAIGH   | HT, TURN RIGHT INTO UMZINTO AND WAIT FOR OWN  |
| 12.10     | 2206LS2206LS00050317 - CONDITIONS:  1.PASSENGERS MAY BE PICKED UP AND/OR SET DOWN ONLY AT DESIGNA' 2.ON THE INBOUND TRIP TO DURBAN, NO PASSENGERS MAY BE PICKED UI WARWICK AVENUE RANK NO 292C TAXI RANK.  3.ON THE RETURN TRIP TO JOLIVET, NO PASSENGERS MAY BE SET DOWN 4.ENTRY OR RANKING ON PRIVATE PROPERTY IS NOT PERMITTED WITHOU 5.WIPLIED TO THE BOARD. 5.WITHOUT HAVING ENTERED INTO AN AGREEMENT WITH OTHER OPERAT- ACT 22 OF 2000, THE PICKING UP OR SETTING DOWN OF PASSENGERS ON BE SUPPLIED TO THE BOARD. 6.AT RANKS, WHETHER ON – STREET OR OFF – STREET, ONLY THE TAXIS THE RANK, EXCESS VEHICLES MUST HOLD ELSEWHERE AT DESIGNATED T. 7.RANK PERMITS OR LETTERS OF AUTHORITY MUST BE PRODUCED IN RES TOWNS AND CITIES SUCH AS DURBAN AND UMZINTO. 8.THE ALLOCATION OF ANY ROUTE OR PORTION OF A ROUTE IS SUBJECT' GOOD FAITH AND THAT SUCH ROUTE WILL BE INVALID SHOULD IT TRANSP CAUSED CONFLICT DUE TO IT HAVING BEEN APPROVED BASED ON INCOP RESULT OF AN ERROR. IN SUCH INSTANCE THE OPERATING LICENCE MUS 9.THE VEHICLE MUST BE COVERED BY MOTOR VEHICLE INSURANCE AS WI | PEND RO UNTIL LE UT WRITT ORS ON A SUCH RO THAT CA HOLDING RECT OF TO THE C IRE THAT RRECT OF | OUTE FROM ENTERING ROAD R612, UNTIL REACHING THE EAVING ROAD R612. TEN PERMISSION OF THE LANDLORD, A COPY OF WHICH MUST BE A COMMON ROUTE, AS CONTEMPLATED BY SECTION 88(2)(B) OF OUTE IS NOT PERMITTED. A COPY OF SUCH AGREEMENT MUST  IN BE ACCOMODATED IN THE DEMARCATED AREA MAY OCCUPY AREAS. FALL RANKS IN MUNICIPAL AREAS, IN PARTICULAR MAJOR CONDITION THAT IT HAS BEEN APPROVED AND ALLOCATED IN THE ROUTE OR PORTION THEREOF WILL, OR HAS R FALSE INFORMATION SUPPLIED TO THE BOARD OR AS A URNED TO THE BOARD FOR CORRECTION. |



2202C72207KA00054927 - ESHANE TO KRANSKOP

12.6

# **GAZETTE**

LGKZNG11-2023-JUN

**REGION: ALL** 

| 1)   | Application Number: APP0157733  | 2)             | Gazette Number: LGKZNG11-2023-JUN                          |
|------|---|----------------|--|
| 3)   | Applicant: BV ZONDI ID NO. 6010235336081 Association: MATIMATOLO TAXI ASSOCIATION   | 4)             | Applicant Address:<br>D934 JABULA ROAD<br>GREYTOWN<br>3250 |
| 5)   | Existing Licence Holder: NOT APPLICABLE ID NO. NOT APPLICABLE   | 6)             | Existing Licence Holder Address:<br>NOT APPLICABLE         |
| 7)   | Type of application: NEW OPERATING LICENCE  | 8)             | Operating Licence Number: NOTAVAILABLE                     |
| 9)   | Vehicle Type: MINIBUS   | 10)            | 1 X 15 (SEATED) + 0 (STANDING)                             |
| 11)  | Region: UMGUNGUNDLOVU   |                |  |
| 12.1 | 2202C72100H310054925 - 2. MATIMATOLO TO PIETERMARITZBURG  |                |  |
|      | FROM MATIMATOLO VIA D1627, TURN LEFT TO R74, PASS WELGEGUN<br>PIETERMARITZBURG, CHURCH STREET, TURN RIGHT TO PIETERMAR<br>LOAD PASSENGERS BACK TO MATIMATOLO VIA SAME ROUTE (NO PIC | RITZ STREET TO | O CHURCH STREET TO RANK (KWAMDAPHUNA), OFFLOAD AND         |
| 12.2 | 2202C72100H310054928 - RIETVLEI TO PIETERMARITZBURG   |                |  |
|      | FROM RIET VLEI TAXI RANK VIA R74, PASS HOWICK TO N3 TO PIETER<br>AND AGAIN TO CHURCH STREET TO KWAMDAPHUNA RANK WHERE V   |                |  |
| 12.3 | 2202C72202C700054924 - ESHANE TO GREYTOWN   |                |  |
|      | FROM SHANE VIA D1627 AND R74, PASS WELGEGUND GARAGE TO GI<br>BACK TO SHANE VIA SAME ROUTE.  | REYTOWN TUP    | RN LEFT TO SURGENT STREET OFFLOAD AND LOAD PASSENGERS      |
| 12.4 | 2202C72202C700054930 - MBALANE TO GREYTOWN  |                |  |
|      | FROM MBALANE VIA D21 PASS GREYTOWN TURN TO R622 TO GREYT SURGE3NT STREET LOAD BACK TO MBALANE VIA SAME ROUTE.   | TOWN TURN RI   | GHT TO DURBAN STREET RIGHT INTO BELL STREET LEFT INTO      |
| 12.5 | 2202C72207KA00054926 - MATIMATOLO TO DURBAN   |                |  |
|      | FROM MATIMATOLO VIA D1627, TURN LEFT TO R74, PASS WELGEGUN<br>PIETERMARITZBURG, JOIN N3 AGAIN TO DURBAN, OFFLOAD PASSEN<br>ROUTE.   |                |  |

FROM SHANE VIA D1627 PASS AHRENS TURN RIGHT TO R74, TURN LEFT TO KRANSKOP , TURN LEFT TO THE RANK OFFLOAD AND LOAD PASSENGERS BACK TO MATIMATOLO VIA SAME ROUTE.



LGKZNG11-2023-JUN

**REGION: ALL** 

Operating Licence Number: LGKZN0303001233

1) Application Number: APP0157735

3) Applicant: LT GAMA ID NO. 7706135462088

ID NO. 7706135462088

Association: KLIPRIVER TAXI ASSOCIATION

5) Existing Licence Holder: SF GAMA

ID NO. 5412300195080

2) Gazette Number: LGKZNG11-2023-JUN

4) Applicant Address: P.O BOX 4071 EZAKHENI

6) Existing Licence Holder Address:

P.O. BOX 4071 EZAKHENI

3381

7) Type of application: DECEASED TRANSFER AND NEW OPERATING LICENCE

9) Vehicle Type: MINIBUS

S 10) 1 X 15 (SEATED) + 0 (STANDING)

8)

11) Region: UTHUKELA

12.1 2202DH2202DH00051140 - FROM KLIPRIVER TAXI RANK TO POINTS WITHIN THE PROVINCE OF KWAZULU-NATAL ONLY. NO PICKING UP OR SETTING DOWN OF PASSENGERS EN ROUTE.

12.2 2202DI2202DH00051075 - STEADVILLE TO LADYSMITH / LYELL STREET TAXI RANK

INBOUND

FROM STEADVILLE TAXI RANK AT MADIBA STREET, JOIN CEMETRY ROAD, TURN LEFT TO ILIING ROAD, OFF AND LOAD PASSENGERS, TURN RIGHT TO ALFRED STREET, TURN LEFT TO CRAWSHAW ROAD, JOIN LYELL STREET, TURN LEFT TO LYELL STREET TAXI RANK.

OLITROLIND

FROM LYELL STREET TAXI RANK, TURN LEFT TO QUEEN STREET, TURN RIGHT TO LYELL STREET, JOIN CRAWSHAW ROAD, TURN RIGHT TO ALFRED STREET, TURN LEFT TO ILLING ROAD, OFF LOAD AND LOAD PASSENGERS, TURN RIGHT TO CEMETERY ROAD, JOIN MADIBA ROAD AT STEADVILLE TAXI RANK

12.3 2202DH2202DH00051141 - CONDITIONS/RESTRICTIONS

PASSENGERS MAY BE PICKED UP AND/OR SET DOWN ONLY AT DESIGNATED TAXI RANK OR TAXI STOP, WHICH SHALL EXCLUDE BUS STOPS.

ON THE INBOUND TRIP TO DURBAN, NEWCASTLE, DUNDEE, COLENSO, GREYTOWN NO PASSENGERS MAY BE PICKED UP ENROUTE FROM LEAVING THE MAGISTERIAL OF KLIPRIVER UNTIL REACHING THE DESTINATION RANK.

ON THE RETURN TRIP TO KKLIPRIVER, NO PASSENGERS MAY BE SET DOWN UNTIL REACHING THE MAGISTERIAL DISTRICT OF KLIPRIVER.

ENTRY OR RANKING ON PRIVATE PROPERTY IS NOT PERMITTED WITHOUT PERMISSION OF THE LANDLORD, A COPY OF WHICH MUST BE SUPPLIED TO THE BOARD BEFORE ISSUE OPERATING LICENCE.

WITHOUT HAVING ENTERED INTO AN AGREEMENT WITH OTHER OPERATORS ON A COMMON ROUTE, AS CONTEMPLATED BY SECTION 88 (2) (B) OF ACT 22 OF 2000, THE PICKING UP OR SETTING DOWN OF PASSENGERS ON SUCH ROUTE IS NOT PERMITTED. A COPY OF SUCH AGREEMENT MUST BE SUPPLIED TO THE BOARD.

AT RANKS, WHETHER ON -STREET OR OFF-STREET, ONLY THE TAXIS THAT CAN BE ACCOMMODATED IN THE DEMARCATED AREA MAY OCCUPY THE RANK, EXCESS VEHICLES MUST HOLD ELSEWHERE AT DESIGNATED HOLDING AREAS.

TANK, EXOLOG VEHICLES MISST HOLD LEGEWHELLE AT BESIGNATED HOLDING ATLAS.

RANK PERMITS OR LETTERS OF AUTHORITY MUST BE PRODUCED IN RESPECT OF ALL RANKS IN MUNICIPAL ARREARS, IN PARTICULAR MAJOR TOWNS AND CITIES.

THE ALLOCATION OF ANY ROUTE OR PORTION OF A ROUTE IS SUBJECT TO THE CONDITION THAT IT HAS BEEN APPROVED AND ALLOCATED IN GOOD FAITH AND THAT SUCH ROUTE WILL BE INVALID SHOULD IT TRANSPIRE THAT THE ROUTE OR PORTION THEREOF WILL, OR HAS CAUSED CONFLICT DUE TO IT HAVING BEEN APPROVED BASED ON INCORRECT OR FALSE INFORMATION SUPPLIED TO THE BOARD OR AS A RESULT OF AN ERROR. IN SUCH INSTANCE THE OPERATING LICENCE MUST BE RETURNED TO THE BOARD FOR CORRECTION.

THE VEHICLE MUST BE COVERED BY MOTOR VEHICLE INSURANCE AS WELL AS PERSONAL LIABILITY INSURANCE.



LGKZNG11-2023-JUN

**REGION: ALL** 

|  | Flovilice of Rwazulu-Natal   |  |  |  |  |
|--|--|--|--|--|--|
| 1)   | Application Number: APP0157736   | 2)   | Gazette Number: LGKZNG11-2023-JUN  |  |  |
| 3)   | Applicant: BM GAMBU  | 4)   | Applicant Address:   |  |  |
|  | ID NO. 8201225322086 Association: BULWER & DONNYBROOK TAXI ASSOCIATION   |  | PO BOX 529<br>CREIGHTON  |  |  |
| _,   | Evieting License Holder, NOT APPLICABLE  | •  | 3263   |  |  |
| 5)   | Existing Licence Holder: NOT APPLICABLE ID NO. NOT APPLICABLE  | 6)   | Existing Licence Holder Address: NOT APPLICABLE  |  |  |
|  |  |  |  |  |  |
| 7)   | Type of application: NEW OPERATING LICENCE   | 8)   | Operating Licence Number: NOTAVAILABLE   |  |  |
| 9)   | Vehicle Type: MINIBUS  | 10)  | 1 X 15 (SEATED) + 0 (STANDING)   |  |  |
| 11)  | Region: HARRY GWALA  |  |  |  |  |
| 12.1   | 22068T2100H300051144 - BULWER TO PIETERMARITZBURG.   |  |  |  |  |
|  | INBOUND: FROM BULWER. ROUTE: MR7, MOSES MABHIDA (EDENDALE) ROAD, LANGALIBALELE (LON STREET TO BAVERSTOCK TAXI TERMINAL-OFF PINE/HAVELOCK (KPC003 |  | ) STREET, RETIEF STREET, PIETERMARITZ STREET, HAVELOCK                                 |  |  |
|  | OUTBOUND: FROM BAVERSTOCK TAXI TERMINAL-OFF PINE/HAVELOCK (I<br>ROUTE -PASSING: HAVELOCK STREET,PINE STREET,MOSES MABHIDA(EI                     |  | ROAD, MR7 TO BULWER.   |  |  |
| 12.2   | 22068T22068T00051145 - DONNYBROOK TO PIETERMARITZBURG  |  |  |  |  |
|  | INBOUND  |  |  |  |  |
|  | FROM: DONNYBROOK, ROUTE - PASSING: (MR23), MR7, MOSES MABHIDA<br>STREET, PITERMARITZ STREET, HAVELOCK STREET TO BAVERSTOCK TA                    | (EDENDAL<br>AXI TERMIN                                 | .E) ROAD, LANGALIBALELE (LONGMARKET) STREET,RETIEF<br>IAL-OFF PINE/HAVELOCK (KPC0037). |  |  |
|  | OUTBOUND:  |  |  |  |  |
|  | FROM: BAVERSTOCK TAXI TERMINAL-OFF PINE/HAVELOCK (KPC0037), RC (EDENDALE) ROAD, MR7, (MR23) TO DONNYBROOK.                                       | OUTE - PAS   | SSING:HAVELOCK STREET, PINE STREET, MOSES MABHIDA                                      |  |  |
| 12.3   | 22068T22068T00051151 - DONNYBROOK TO CREIGHTON.  |  |  |  |  |
|  | INBOUND: FROM DONNYBROOK<br>ROUTE - PASSING: MR23,MR8,P246 TO CREIGHTON.   |  |  |  |  |
|  | OUTBOUND: FROM UNDERBERG<br>ROUTE - PASSING: P246, MR8,P89,MR23 TO BULWER.   |  |  |  |  |
| 12.4   | 22068T22069U10051152 - CENTECOW MISSION TO IXOPO.  |  |  |  |  |
|  | INBOUND FROM: CENTECOW MISSION ROUTE - PASSING: D1349, D1345, FTO IXOPO.   | P427,MR8,  | MR23   |  |  |
|  | OUTBOUND: FROM: IXOPO ROUTE - PASSING: MR23, MR8,P427,D1345,D13  | 349  |  |  |  |
|  | TO CENTOCOW MISSION.   |  |  |  |  |
| 12.5   | 2206L021004R00051147 - BULWER TO DURBAN  |  |  |  |  |
|  | INBOUND FROM: BULWER, ROUTE - PASSING: D782,MR23, MR7, MOSES M<br>MANZI (MURRAY) ROAD, CB DOWNES, MARKET, N3, M13, OLD MAIN ROAE                 |  |  |  |  |
|  | OUTBOUND:  |  |  |  |  |
| FROM: DURBAN ROUTE - PASSING: N3, MARKET ROAD, CB DOWNES, GLADYS MANZI (MURRAY)ROAD, ARCHIE GUM (EDENDALE) ROAD, MR7, MR23,D782 TO BULWER. |  | ZI (MURRAY)ROAD, ARCHIE GUMEDE (NEWPRT), MOSES MABHIDA |  |  |  |
|  | RESTRICTIONS:  |  |  |  |  |
|  | IN PINETOWN, ONLY OFF-LOADING OF PASSENGERS IS PERMITTED. THE  | LOADING  | OF PASSENGERS IN PINETOWN IS NOT PERMITTED.  |  |  |
| 12.6   | 2206L02202B910051150 - BULWER TO UNDERBERG   |  |  |  |  |
|  | INBOUND FROM: BULWER ROUTE - PASSING: MR7.P126 TO UNDERBERG.   |  |  |  |  |
|  | OUTBOUND FROM: UNDERBERG ROUTE - PASSING: P126,MR7 TO BULWE  | R.   |  |  |  |
| 12.7   | 2206L022068T10051148 - BULWER TO HLANGANANI.   |  |  |  |  |
|  | INBOUND: FROM BULWER<br>ROUTE: MR23, MR7, D1220, MR7, P419, D1208, RETURN P419, D1208, TO HL   | ANGANAN  | ı.   |  |  |
|  | OUTBOUND: FROM HLANGANANI<br>ROUTE - PASSING: P419, MR7 D1220,RETURN D1220, MR7,MR23 TO BULW   | /ER.   |  |  |  |
| 12.8   | 2206L022069U10051149 - BULWER TO IXOPO.  |  |  |  |  |

INBOUND FROM: BULWER ROUTE - PASSING: MR7, MR23 TO IXOPO.

OUTBOUND FROM: IXOPO ROUTE - PASSING: MR23,MR7 TO BULWER.



LGKZNG11-2023-JUN

**REGION: ALL** 

12.9 2206SC2100H310051146 - CENTECOW TO PIETEMARITZBURG.

INBOUND: FROM CENTECOW MISSION. ROUTE - PASSING: (D1349, D1345, P427, P422), MR7 MOSES MABHIDA (EDENDALE)ROAD,LANGALIBALELE (LONGMARKET) STREET, RETIEF STREET,PIETERMARITZ STREET,HAVELOCK STREET TO (DESTINATION): BAVERSTOCK TAXI TERMINAL- OFF PINE/HAVELOCK (KPC0037).

OUTBOUND: FROM BAVERSTOCK TAXI TERMINAL-OFF PINE/HAVELOCK (KPC0037). ROUTE - PASSING: HAVELOCK STREET,PINE STREET, MOSES MABHIDA (EDENDALE) ROAD, MR7, (P422, P427, D1345, D1349) TO CENTECOW MISSION.



LGKZNG11-2023-JUN REGION: ALL

| 1)    | Application Number: APP0157746  | 2)                             | Gazette Number: LGKZNG11-2023-JUN                      |
|-------|---|--------------------------------|--|
| 3)    | Applicant: BE ZONDI ID NO. 4507180441081 Association: SIQALOKUHLE TAXI ASSOCIATION  | 4)                             | Applicant Address:<br>BOX 9879<br>TONGAAT              |
| 5)    | Existing Licence Holder: NOT APPLICABLE ID NO. NOT APPLICABLE   | 6)                             | 4400 Existing Licence Holder Address: NOT APPLICABLE   |
| 7)    | Type of application: NEW OPERATING LICENCE  | 8)                             | Operating Licence Number: LKNKZN0110616                |
| 9)    | Vehicle Type: MINIBUS TAXI  | 10)                            | 1 X 9-16 (SEATED) + 0 (STANDING)                       |
| 11)   | Region: ILEMBE  |                                |  |
| 12.1  | 2202H12202H100047528 - BHAMSHELA TO TONGAAT<br>FROM TAXI RANK TO R614,PASS NSUZE POLICE STATION PICKING UP AND I<br>ROBOT,TURN RIGHT INTO R102 PROCEED TO TONGAAT WITH MAIN ROAD, T   |                                |  |
| 12.2  | 2202H12202H100047532 - TONGAAT TO STANGER FROM TONGAAT TAXI RANK ON MARKET LANE, TURN LEFT INTO R102 MAIN INTO BALCOM STREET AND PROCEED TO STANGER TAXI RANK NEAR CHECALONG THE SAME ROUTE.  |                                |  |
| 12.3  | 2202H12206U200047533 - TONGAAT TO VERULAM FROM TONGAAT TAXI RANK ON MARKET LANE TURN RIGHT TO R102 MAIN F STREET, LEFT INTO IRELAND STREET AND PROCEED TO THE TAXI RANK ON THE SAME ROUTE.  |                                |  |
| 12.4  | 2202H12202H100047534 - TONGAAT TO WEWE<br>FROM TONGAAT TAXI RANK ON MARKET LANE TURN LEFT TO R102 MAIN RO<br>FLYING LOTUS DEPOT, MAZIBUKO, MARY GREY, MSENGENI TO WEWE TAXI   |                                |  |
| 12.5  | 2202H12202H100047539 - TONGAAT TO BALLITO<br>FROM TONGAAT TAXI RANK ON MARKET LANE TURN LEFT TO THE MAIN RO<br>BOYD HIGHWAY (M4) TURN RIGHT INTO BALLITO DRIVE (M4),LEFT INTO CON<br>DRIEFONTEIN TAXI RANK ALONG COMPENSATION BEACH ROAD RIGHT INTO<br>MAIN ROAD TONGGAT, RIGHT INTO MARKET ROAD TO TONGAAT TAXI RANI | MPENSA <sup>*</sup><br>O HAWKI | TION BEACH ROAD TO DRIEFONTEIN TAXI RANK .FROM         |
| 12.6  | 2202H12202H100047541 - TONGAAT TO LA MERCY<br>FROM TONGAAT TAXI RANK ON MARKET LANE TURN LEFT AT MAIN ROAD (F<br>LEFT AT DOLPHIN AVENUE, LEFT AT SOUTH BEACH ROAD TO RANK AT LA M   |                                |  |
| 12.7  | 2202H12202IL00047542 - TONGAAT CBD TO BELVERDERE<br>FROM TONGAAT TAXI RANK TO BELVEDERE<br>ON MARKET LANE TURN RIGHT INTO MAIN ROAD R102 TURN RIGHT INTO DA   | AHLJA R                        | OAD TO STATION AND PROCEED TO RANK.                    |
| 12.8  | 2202H12202H100047543 - TONGAAT CBD TO BHAMSHELA<br>FROM TONGAAT TO BHAMSHELA<br>ON MARKET LANE TURN LEFT AT ROBOT TO R102 MAIN ROAD TURN LEFT R<br>RANK.  | 1614 TAK                       | E NOORDSBURG ROAD AND PROCEED TO BHAMSHELA TAXI        |
| 12.9  | 2202H12202H100047544 - TONGAAT TO CHIBINI<br>FROM TONGAAT TAXI RANK ON MARKET LANE TURN LEFT INTO R102 MAIN<br>RANK TURN RIGHT PASS DEDA SCHOOL AND PROCEED TO THE CHIBINI TAX  |                                |  |
| 12.10 | 2202H12100CV10047545 - TONGAAT TO MAPHUMULO FROM TONGAAT TAXI RANK ON MARKET LANE TO R102 MAIN ROAD TURN L QINISANI HIGH SCHOOL PROCEED INTO CROSS THE BRIDGE PASS UMVOTI THE SAME ROUTE.   |                                |  |
| 12.11 | 2202H12100H310047546 - TONGAAT TO PIETERMARITZBURG<br>FROM TONGAAT TAXI RANK ON MARKET LANE TURN RIGHT ONTO MAIN RO<br>CHURCH STREET OFF- RAMP INTO PIETERMARITZBURG ALONG CHURCH S'<br>(M80) TO PIETERMARITZ STREET TAXI RANK, LEFT INTO CHURCH STREET T   | TREÈT F                        | IIGHT INTO EAST STREET, LEFT INTO PIETERMARITZ STREET  |
| 12.12 | 2202H12202LC00047547 - TONGAAT TO PINETOWN<br>FROM TONGAAT TAXI RANK ON MARKET LANE TURN INTO R102 MAIN ROAD<br>M13 JS MRWICK HIGHWAY TAKE OLD MAIN ROAD OFF-RAMP RIGHT INTO OL<br>RETURN ALONG THE SAME ROUTE.   |                                |  |
| 12.13 | 2202H121005B10047549 - TONGAAT AT EMPANGENI<br>TONGAAT TAXI RANK TO EMPANGENI<br>TONGAAT TAXI RANK ON MARKET LANE TURN LEFT INTO R102 MAIN ROAD<br>TO THE EMPANGENI TAXI RANK NEAR BOXER SUPERMARKET AND RETURN   |                                |  |
| 12.14 | 2202H12202H100047551 - CHIBINI TO TONGAAT<br>FROM CHIBINI TAXI RANK PASS QALAKAHLE HIGH SCHOOL VIA NAMBITHAN<br>PROCEEDING WITH R614 TO FAIRBREEZE TURN RIGHT TO R102 MAIN ROAD   |                                |  |
| 12.15 | 2202H12202H100047554 - BHAMSHELA TO KWA-MAPHUMULO<br>FROM BHAMSHELA TAXI RANK ROAD R614 PASS NSUZE POLICE STATION LI<br>JUCTION AND TURN TOWARDS KWA-MAPHUMULO TAXI.  | EFT TUR                        | N TO QINISANI SCHOOL CROSS THE BRIDGE TO UMVOTI T      |
| 12.16 | 2202H12202H100047555 - CHARTER SERVICE : FROM SIQALOKUHLE TAXI RANK TO POINTS WITHIN THE PROVINCE OF KW/EN ROUTE.   | AZULU-N                        | ATAL ONLY. NO PICKING UP OR SETTING DOWN OF PASSENGERS |
| 12.17 | 2202H12202H100047556 - BHAMSHELA TO DALTON<br>FROM R614 ROAD PASS GLENSIDE FAWN LEAS STRAIGHT TO DALTON TAXI<br>THE SAME ROUTE.   | RANK A                         | ND RETURN ALONG THE SAME ROUTE. RANK RETURN ALONG      |



LGKZNG11-2023-JUN

**REGION: ALL** 

12.18

2202H12202H100047559 - CONDITIONS
1.PASSENGERS MAY BE PICKED UP AND/ OR SET DOWN ONLY AT DESIGNATED TAXI RANKS OR TAXI STOPS, WHICH SHALL EXCLUDE BUS STOPS.
2. ENTRY OR RANKING ON PRIVATE PROPERTY IS NOT PERMITTED WITHOUT THE WRITTEN PERMISSION OF THE LANDLORD, A COPY OF WHICH MUST BE SUPPLIED TO THE BOARD.
3. WITHOUT HAVING ENTERED INTO AN AGREEMENT WITH OTHER OPERATORS ON A COMMON ROUTE AS CONTEMPLATED BY SECTION 88(2)(B) OF ACT22 OF 2000 THE PICKING UP OR SETTING DOWN OF PASSENGERS ON SUCH ROUTE IS NOT PERMITTED. A COPY OF SUCH AGREEMENT MUST BE AUTROL FOR ADDRESS.

SUPPLIED TO THE BOARD.

4. AT RANKS WHETHER ON-STREET OR OFF-STREET ONLY THE TAXIS THAT CAN BE ACCOMMODATED IN THE DEMARCATED AREA MAY OCCUPY THE RANK. EXCESS VEHICLES MUST HOLD ELSEWHERE.

2202H12202H100047562 - TONGAAT TO UMVOTI FROM TONGAAT TAXI RANK ON MARKET LANE TURN LEFT INTO R102 MAIN ROAD TURN LEFT NOODSBURG ROAD R614 TURN RIGHT KWAMAZIBUKO PASS QINISANI HIGH SCHOOL STRAIGHT AND CROSS THE BRIDGE PROCEED TO UMVOTI TAXI RANK RETURN ALONG THE SAME ROUTE.



LGKZNG11-2023-JUN

| 3) Applicant X GUMBDE 10 NO. 707205356987 Association: MBAZWANA TAXI ASSOCIATION  **TOTAL TOTAL CONTROL OF THE PROPERTY OF THE | 1)       | Application Number: APP0157776   | 2)                 | Gazette Number: LGKZNG11-2023-JUN   |
|--|----------|--|--------------------|---|
| ID NO. 7307263336807 Association MBAZWANA TAXI ASSOCIATION MBAZWANA Association MBAZWANA TAXI ASSOCIATION MBAZWANA ASSOCIATION MBAZWANA MB | '        |  | •                  |   |
| STATEMENT OF APPLICABLE  STATEMENT OF APPLICABLE  TO NO. NOT APPLICABLE  TO NO. NOT APPLICABLE  TO NO. NOT APPLICABLE  TO NO. NOT APPLICABLE  TO STATEMENT OF APPLICABLE   | 3)       |  | 4)                 |   |
| Setting Licence Holder: NOT APPLICABLE  (a) Existing Licence Holder Address: NOT APPLICABLE  (b) Existing Licence Holder Address: NOT APPLICABLE  (c) Existing Licence Holder Address: NOT APPLICABLE  (c) Type: MINIBUS  (d) 1 X 15 (SEATED) + 0 (STANDING)  (e) Vehicle Type: MINIBUS  (e) 1 X 15 (SEATED) + 0 (STANDING)  (e) Vehicle Type: MINIBUS  (e) 1 X 15 (SEATED) + 0 (STANDING)  (e) Vehicle Type: MINIBUS  (e) 1 X 15 (SEATED) + 0 (STANDING)  (e) Vehicle Type: MINIBUS  (e) 1 X 15 (SEATED) + 0 (STANDING)  (e) 1 X 15 (SEATED) + 0 (STANDING)  (e) Vehicle Type: MINIBUS  (e) 1 X 15 (SEATED) + 0 (STANDING)  ( |          | Association: MBAZWANA TAXI ASSOCIATION   |                    |   |
| 5) Existing Licence Holder: NOT APPLICABLE  (b) NOT APPLICABLE  (c)           |  |                    |   |
| Type of application: NEW OPERATING LICENCE  9) Vehicle Type: MINIBUS  10) 1 X 15 (SEATED) + 0 (STANDING)  Region: UMCHANY/AKUDE  12.1 22078A1006210161378 - MBAZWANA TO JOHANNESBURG  MAGAZWANA TAM ASSOCIATION TION TO BY PAIN, GAUTEN) FROM MBAZWANA TAM ASSOCIATION TION, EET TOAY MITTOLOZAIN, WE PROCEED STRAIGHT ONTO RE2288 VIA MICKNIKONI AND TURN RIGHT ON TO NO PROME OF THE TOAY AND THE STANDARD TO NO PROCEED TO NIT SEELEMEN AND THE TOAY AND THE STANDARD TO NEW PROCEED TO NIT SEELEMEN AND THE TOAY OF THE STANDARD THE AND THE STANDARD TO MINIBULE TO NIT SEELEMEN AND THE STANDARD TO NIT SEELEMEN AND THE STANDARD THE AND THE STANDARD THE STANDARD TO MINIBULE TO NIT SEELEMEN AND THE STANDARD THE AND TO MINIBULE TO NIT SEELEMEN AND THE STANDARD TO MINIBULE TO THE STANDARD TO MINIBULE TO THE STANDARD THE AND THE STANDARD TO MINIBULE TO MINIBULE TO THE SAME PROVIDE TO MINIBULE TO MINIBULE TO THE SAME PROVIDE TO MINIBULE TO MINIBULE TO THE SAME PROVIDE TO MINIBULE TO MIN | 5)       | Existing Licence Holder: NOT APPLICABLE  | 6)                 |   |
| 10) 1 X 15 (SEATED) + 0 (STANDING) 11) Region: UMKHANYAKUDE 10) 1 X 15 (SEATED) + 0 (STANDING) 11) Region: UMKHANYAKUDE 11) Region: UMKHANYAKUDE 11) Region: UMKHANYAKUDE 12) 2079A11008Z10151379 - MBAZWANA TO JOHANNESBURG 12) MBAZWANA TAXI ASSOCIATION TO DE PANK, GAUTENG 13, FROM MBAZWANA TAXI ASSOCIATION TO DE PANK, GAUTENG 14, FROM MBAZWANA TAXI ASSOCIATION TO DE PANK, GAUTENG 15, FROM MBAZWANA TAXI ASSOCIATION TO DE PANK GAUTENG 16, FROM MBAZWANA TAXI ASSOCIATION TO DE PANK GAUTENG 17, FROM MBAZWANA TAXI ASSOCIATION TO BE PARK GAUTENG 18, WALMANIS STREET AND TUNN TO WANDERERS STREET TO THE PARK GATY RANK NO 1 AND BETURN THE SAME WAY. 18, WALMANIS STREET AND TUNN TO WANDERERS STREET TO THE PARK GATY RANK NO 1 AND BETURN THE SAME WAY. 19, TERM MBAZWANA TAXI FANK TO MIGHIZE TAXI FANK, TUNN RIGHT AND TURN LEFT TO D234 ALONG TO MKHUZE. 12, 2079A200EM0003416 - MBAZWANA TO UMKUZE 12, FROM MBAZWANA TAXI FANK TO MIGHIZE TAXI FANK, TURN RIGHT TO R22 ALONG TO MANGUZI TAXI FANK AND RETURN TO THE SAME ROUTE. 12, 2079A200EM0003416 - MBAZWANA TO SOOWANA BAY 12, 2079A200EM0003416 - MBAZWANA TO SOOWANA BAY 12, 2079A200ES100035130 - MBAZWANA TO SOOWANA BAY 12, PROM MBAZWANA TAXI FANK TURN LEFT TO AN UNNUMBERED ROAD TO SOOWANA 12, 2079A200ES100035130 - MBAZWANA TO SOOWANA BAY 12, PROM MBAZWANA TAXI FANK TO MERAWANA TO SOOWANA BAY 12, PROM MBAZWANA TAXI FANK TO MURBAN TO PROME THE PARK TO THE PARK GAUTENG 14, PROM MBAZWANA TAXI FANK TO MURBAN TO PROME THE PARK TO  | 5,       |  | 0,                 |   |
| 10) 1 X 15 (SEATED) + 0 (STANDING) 11) Region: UMKHANYAKUDE 10) 1 X 15 (SEATED) + 0 (STANDING) 11) Region: UMKHANYAKUDE 11) Region: UMKHANYAKUDE 11) Region: UMKHANYAKUDE 12) 2079A11008Z10151379 - MBAZWANA TO JOHANNESBURG 12) MBAZWANA TAXI ASSOCIATION TO DE PANK, GAUTENG 13, FROM MBAZWANA TAXI ASSOCIATION TO DE PANK, GAUTENG 14, FROM MBAZWANA TAXI ASSOCIATION TO DE PANK, GAUTENG 15, FROM MBAZWANA TAXI ASSOCIATION TO DE PANK GAUTENG 16, FROM MBAZWANA TAXI ASSOCIATION TO DE PANK GAUTENG 17, FROM MBAZWANA TAXI ASSOCIATION TO BE PARK GAUTENG 18, WALMANIS STREET AND TUNN TO WANDERERS STREET TO THE PARK GATY RANK NO 1 AND BETURN THE SAME WAY. 18, WALMANIS STREET AND TUNN TO WANDERERS STREET TO THE PARK GATY RANK NO 1 AND BETURN THE SAME WAY. 19, TERM MBAZWANA TAXI FANK TO MIGHIZE TAXI FANK, TUNN RIGHT AND TURN LEFT TO D234 ALONG TO MKHUZE. 12, 2079A200EM0003416 - MBAZWANA TO UMKUZE 12, FROM MBAZWANA TAXI FANK TO MIGHIZE TAXI FANK, TURN RIGHT TO R22 ALONG TO MANGUZI TAXI FANK AND RETURN TO THE SAME ROUTE. 12, 2079A200EM0003416 - MBAZWANA TO SOOWANA BAY 12, 2079A200EM0003416 - MBAZWANA TO SOOWANA BAY 12, 2079A200ES100035130 - MBAZWANA TO SOOWANA BAY 12, PROM MBAZWANA TAXI FANK TURN LEFT TO AN UNNUMBERED ROAD TO SOOWANA 12, 2079A200ES100035130 - MBAZWANA TO SOOWANA BAY 12, PROM MBAZWANA TAXI FANK TO MERAWANA TO SOOWANA BAY 12, PROM MBAZWANA TAXI FANK TO MURBAN TO PROME THE PARK TO THE PARK GAUTENG 14, PROM MBAZWANA TAXI FANK TO MURBAN TO PROME THE PARK TO  |          |  |                    |   |
| 10) 1 X 15 (SEATED) + 0 (STANDING) 11) Region: UMKHANYAKUDE 10) 1 X 15 (SEATED) + 0 (STANDING) 11) Region: UMKHANYAKUDE 11) Region: UMKHANYAKUDE 11) Region: UMKHANYAKUDE 12) 2079A11008Z10151379 - MBAZWANA TO JOHANNESBURG 12) MBAZWANA TAXI ASSOCIATION TO DE PANK, GAUTENG 13, FROM MBAZWANA TAXI ASSOCIATION TO DE PANK, GAUTENG 14, FROM MBAZWANA TAXI ASSOCIATION TO DE PANK, GAUTENG 15, FROM MBAZWANA TAXI ASSOCIATION TO DE PANK GAUTENG 16, FROM MBAZWANA TAXI ASSOCIATION TO DE PANK GAUTENG 17, FROM MBAZWANA TAXI ASSOCIATION TO BE PARK GAUTENG 18, WALMANIS STREET AND TUNN TO WANDERERS STREET TO THE PARK GATY RANK NO 1 AND BETURN THE SAME WAY. 18, WALMANIS STREET AND TUNN TO WANDERERS STREET TO THE PARK GATY RANK NO 1 AND BETURN THE SAME WAY. 19, TERM MBAZWANA TAXI FANK TO MIGHIZE TAXI FANK, TUNN RIGHT AND TURN LEFT TO D234 ALONG TO MKHUZE. 12, 2079A200EM0003416 - MBAZWANA TO UMKUZE 12, FROM MBAZWANA TAXI FANK TO MIGHIZE TAXI FANK, TURN RIGHT TO R22 ALONG TO MANGUZI TAXI FANK AND RETURN TO THE SAME ROUTE. 12, 2079A200EM0003416 - MBAZWANA TO SOOWANA BAY 12, 2079A200EM0003416 - MBAZWANA TO SOOWANA BAY 12, 2079A200ES100035130 - MBAZWANA TO SOOWANA BAY 12, PROM MBAZWANA TAXI FANK TURN LEFT TO AN UNNUMBERED ROAD TO SOOWANA 12, 2079A200ES100035130 - MBAZWANA TO SOOWANA BAY 12, PROM MBAZWANA TAXI FANK TO MERAWANA TO SOOWANA BAY 12, PROM MBAZWANA TAXI FANK TO MURBAN TO PROME THE PARK TO THE PARK GAUTENG 14, PROM MBAZWANA TAXI FANK TO MURBAN TO PROME THE PARK TO  | 7)       | Type of application: NEW OPERATING LICENCE   | 8)                 | Operating Licence Number: NOTAVAILABLE  |
| 11) Region: UMCHANYAKUDE  22079A100821051378 - MBAZWANA TO JOHANNESBURG  MBAZWANA TAXI ASSOCIATION TO QI PIANK, GAUTENG. FROM MBAZWANA TAXI ASSOCIATION TO QI PIANK, GAUTENG. FROM MBAZWANA TAXI ASSOCIATION TO QI PIANK, GAUTENG. FROM MBAZWANA TAXI ASSOCIATION TO QI PIANK, GAUTENG. FROM MBAZWANA TAXI ASSOCIATION TO QI PIANK, GAUTENG. FROM MBAZWANA TAXI ASSOCIATION TO QI PIANK, GAUTENG. THICHARIOTO VIA KING ROASE VIA LESLEY, VIA SPRINGS VIA MEMBAD THE END OF ROST ART TO TAX ME COMMERCIAL STREET STRAIGHT AND TURN TO WALMARIUS STREET AND TURN TO WANDERERS STREET TO THE PIANK GTY PIANK NO 1 AND RETURN THE SAME WAY.  12.2 22079A2016X0053134 - MBAZWANA TO WANDERERS STREET TO THE PIANK GTY PIANK NO 1 AND RETURN THE SAME WAY.  12.3 2079A22016X0053135 - MBAZWANA TO MINUMEERE TO THE PIANK GTY PIANK NO 1 AND RETURN THE SAME WAY.  12.4 22079A22016X0053135 - MBAZWANA TO MANUZE  12.5 PROM MBAZWANA TAXI RANK TO MANUZE TAXI RANK, TURN RIGHT TO REZ ALONG TO MANUZE TAXI RANK AND RETURN TO THE SAME ROUTE.  12.6 22079A22016X0053135 - MBAZWANA TO SODWANA BAY  12.6 PROM TAXI RANK TURN LETT TO REZ ALONG POINTED TO THE PIANK TO SODWANA  12.5 PROM TAXI RANK TURN LETT TO REZ ALONG POINTED TO THE NETT TO M41 ALONG TURN LEFT TO M4 ALONG TURN RIGHT TO M17 W GRAY ROAT TURN. LEFT TO M22 ALONG TO MANUZUZ TAXI RANK AND RETURN TO M17 W GRAY ROAT TURN. LEFT TO M22 ALONG TO RESETTION TO M17 W GRAY ROAT TURN. LEFT TO M22 ALONG TO RESETTION TO M17 W GRAY ROAT TURN. LEFT TO M24 ALONG TURN RIGHT TO M17 W GRAY ROAT TURN. LEFT TO M24 ALONG TURN RIGHT TO M17 W GRAY ROAT TURN. LEFT TO M24 ALONG TURN RIGHT TO M17 W GRAY ROAT TURN. LEFT TO M24 ALONG TURN RIGHT TO M17 W GRAY ROAT TURN. LEFT TO M24 ALONG TURN RIGHT TO M17 W GRAY ROAT TURN. LEFT TO M24 ALONG TURN RIGHT TO M17 W GRAY ROAT TURN. LEFT TO M17 W GRAY ROAT TURN. LEFT TO M17 W ALONG TURN RIGHT TO M17 W ALONG TURN RIGHT TO M17 W GRAY ROAT TURN. LEFT TO M17 W GRAY ROAT TURN. LEFT TO M17 W ALONG TURN RIGHT TO M17 W ALONG TURN RI | '        |  | •                  |   |
| 12.1 22079A11008Z10151378 - MBAZWANA TO JOHANNESBURG  MBAZWANA TAXI ASSOCIATION TO DE PRANK GAUTENS,  MBAZWANA TAXI ASSOCIATION TO DE PRANK GAUTENS,  FROM MBAZWANA TAXI ASSOCIATION TO DE PRANK GAUTENS,  TRICHARDT VIA KING ROASE VIA LESSLEY, VIA SPRINGS VIA BENONI VIA GERMISTON, TAKE COMMERCIAL STREET STRAIGHT AND THE RIGHT ONTO THE READ OF RECEIPT ON TO REPORT THE TOWN BREID OF PROCEED TO THE PROPERTY OF THE PRANK FOR THE READ OF THE READ OF RECEIPT ON THE PRANK FOR THE READ OF THE READ OF THE READ OF THE SAME WAY.  12.2 22079A20DEXTORSS141 - MBAZWANA TO UNKUZE  FROM MBAZWANA TAXI RANK TO MENDEZ THAT PRANK TO THE PRANK FOR THAT AND THEN THE SAME WAY.  12.3 22079A22DI EMBOOSS143 - MBAZWANA TO MANGUZI  12.4 22079A22DI EMBOOSS143 - MBAZWANA TO MANGUZI  12.5 22079A22DI EMBOOSS143 - MBAZWANA TO MANGUZI  12.6 22079A22DI EMBOOSS143 - MBAZWANA TO MANGUZI  12.6 22079A22DI EMBOOSS143 - MBAZWANA TO MANGUZI  12.7 22079A22DI EMBOOSS143 - MBAZWANA TO MANGUZI  12.8 22079A22DI EMBOOSS143 - MBAZWANA TO MANGUZI  12.9 22079A22DI EMBOOSS143 - MBAZWANA TO MANGUZI TAXI RANK TURN RIGHT TO RE2 ALONG TO MANGUZI TAXI RANK AND RETURN TO THE SAME ROUTE  12.7 22079A22DI EMBOOSS143 - MBAZWANA TO SOUGHANA BAY  FROM MBAZWANA TAXI RANK TURN LEFT TO AN UNNUMBERED ROAD TO SODWANA  12.6 22079A22DI EMBOOSS143 - MBAZWANA TO SOUGHANA BAY  FROM MBAZWANA TAXI RANK TO DURBAN FROM TAXI RANK TO DURBAN FROM TAXI RANK TO DURBAN FROM TAXI RANK TO BURBAN TO RESENDE AT TWO AND TAXI RANK TO BURBAN TAXI RANK TO DURBAN FROM TAXI RANK TO BURBAN TAXI RANK TO DURBAN FROM TAXI RANK TO BURBAN TAXI RANK TO DURBAN FROM TAXI RANK TO MURBAN TAXI RANK TO DURBAN FROM TAXI RANK TO MURBAN TAXI RANK TO DURBAN FROM TAXI RANK TO MURBAN TAXI RANK TO DURBAN FROM TAXI RANK TO MURBAN TAXI RANK TO MURBAN TAXI RANK TO MURBAN TAXI RANK TO MURBAN TAXI RANK TO MURBAN TAXI RANK TO MURBAN TAXI RANK TO MURBAN TAXI RANK TO MURBAN TAXI RANK TO MURBAN TAXI RANK TO MURBAN TAXI RANK TO MURBAN TAXI RANK TO MURBAN TAXI RANK TO MURBAN TAXI RANK TO MURBAN TAXI RANK TO MURBAN TAXI RANK TO MURBAN TAX | 1 '      | ••   | 10)                | TX 13 (OEXTED) + 0 (OTXIVDING)  |
| MIRAZWANA TAXI ASSOCIATION TO GIP FIAMS, GAUTENS FROM MIRAZWANA TAXI ASSOCIATION TO GIP FIAMS, GAUTENS FROM MIRAZWANA TAXI ASSOCIATION THRU HET TOAY INTO JOZINI, WE PROCEED STRAIGHT ONTO RESERVE VIA MIKONKONI AND TURN RIGHT ONTO READ ROTHIN VIA PRIOR GOAX VIA ESSEKE, VIA ASSOCIATION THRU HET TOAY INTO JOZINI, WE PROCEED STRAIGHT INTO VIA EMELO PROCEED TO INT RETHAL, VIA TRICHARDOT VIA KINGR ROSK VIA LESSEK, VIA ASSOCIATION TO WANDERERS STREET TO THE PARK CITY RAWN NO 1 AND RETURN THE SAME WAY.  12.2 22078A2201CM000S3138 - MBAZWANA TO WANDERERS STREET TO THE PARK CITY RAWN NO 1 AND RETURN THE SAME WAY.  12.3 22078A2201EM000S3138 - MBAZWANA TO MANGUZI FROM MBAZWANA TAXI RANK TO MARQUZI TAXI RANK, TURN RIGHT AND TURN LEFT TO D234 ALONG TO MKHUZE.  12.4 22078A2201EM000S3138 - MBAZWANA TO SAME AND THE PROVINCE OF A MARQUZI TAXI RANK AND RETURN TO THE SAME ROUTE.  12.5 22078A2201EM000S3138 - MBAZWANA TO SODWANA BAY  FROM MBAZWANA TAXI RANK TO MARQUZI TAXI RANK, TURN RIGHT TO RE2 ALONG TO MANGUZI TAXI RANK AND RETURN TO THE SAME ROUTE.  12.6 22078A2201EM000S3130 - MBAZWANA TAXI RANK TO DURBAN  FROM TAXI RANK TURN LEFT TO RE2 ALONG TO MERCENT TO THE NEET TO MAILONG TURN LEFT TO MAILONG TURN RIGHT TO MIT? W GRAY ROAL  TURN LEFT TO RICE 20070 THE PRASSENCE AT YMCA  12.6 22078A2200EM100S3130 - MBAZWANA TAXI RANK TO DURBAN  FROM MARZWANA TAXI RANK TURN LEFT TO MICE ALONG TO WAS ALONG TO RICH TO RICH AND THE PROVINCE OF THE PRASSENCE AT YMCA  12.6 22078A2200EM100S313C - MBAZWANA TO MITUBATUBA  FROM MARZWANA TAXI RANK TO MUBATUBA TO MICE TO THE NEET TO RE2 ALONG TO RICH | <u> </u> | <u>,                                     </u>  |                    |   |
| FROM MBAZWANA TAXI ASSOCIATION TURN LEFT DAY INTO JOZINI, WE PROCEED STRAIGHT ONTO RESZES VIA NKONKONI AND TURN RIGHT ONTO DE XORTH IN VIA PROMISED, VAIT STREELED HE ASSYTAL, VAIA MARAMARA AND HE RENO OF NASTARTH IN VIA MEMBER COCCERT ON YE PERHAL VIA WALKARD VAIN THE VIA MEMBER COLDED TO NY TERHAL VIA WALKARD VAIN TO WANDERERS STREET TO THE PARK CITY RANK NO 1 AND RETURN THE SAME WAY.  22078A201EM00053139 - MBAZWANA TO WANDERERS STREET TO THE PARK CITY RANK NO 1 AND RETURN THE SAME WAY.  22078A201EM00053139 - MBAZWANA TO MANGUZE  12.3 22078A201EM00053139 - MBAZWANA TO MANGUZE  12.4 22078A201EM00053139 - MBAZWANA TO MANGUZE  12.6 12078A201EM00053139 - MBAZWANA TO MANGUZE  12.6 12078A201EM00053139 - MBAZWANA TO MANGUZE  12.7 22078A201EM00053149 - MBAZWANA TO MANGUZE  12.8 12078A2001EM00053149 - MBAZWANA TO MANGUZE  12.9 12078A2001EM00053149 - MBAZWANA TO MANGUZE  12.1 22078A2001EM00053149 - MBAZWANA TO MANGUZE  12.2 12078A2001EM00053149 - REDZINAMA TO MEMBER TO MURBER TO MANGUZE TAXI RANK TURN LEFT TO TO AN UNDUBERNO THE PASSENGER TO WE ARROW THE PASSENGE | 12.1     |  |                    |   |
| 12.2 22079A2010DDX100S3141 - MBAZWANA TO UMKUZE FROM MBAZWANA TAXI RANK TO MKHUZE TAXI RANK, TURN RIGHT AND TURN LEFT TO D234 ALONG TO MKHUZE.  12.3 22079A201EM000S3145 - MBAZWANA TO MANGUZI FROM MBAZWANA TAXI RANK TO MANGUZI TAXI RANK, TURN RIGHT TO R22 ALONG TO MANGUZI TAXI RANK AND RETURN TO THE SAME ROUTE.  22079A2201EM000S3145 - MBAZWANA TO SODWANA BAY FROM MBAZWANA TAXI RANK TO MANGUZI TAXI RANK, TURN RIGHT TO R22 ALONG TO MANGUZI TAXI RANK AND RETURN TO THE SAME ROUTE.  22079A2201EM000S3145 - MBAZWANA TAXI RANK TO DURBAN FROM TAXI RANK TURN LEFT TO R22 ALONG NO RIGHT TO TO TURN LEFT TO MI ALONG TURN LEFT TO MA ALONG TURN RIGHT TO MIT W GRAY ROAL TURN LEFT TO RID 2 ROPE THE PASSENGER AT YMCA 22079A220SYH100S3147 - FROM MBAZWANA TAXI RANK TO POINT WITHIN THE PROVINCE OF KZN ONLY.NO PICKING UP OR SETTIGN DOWN OF PASSENGERS BEN ROUTE.  22079A22074100S3186 - MBAZWANA TO MTUBATUBA FROM MBAZWANA TAXI RANK TO MTUBATUBA TAXI RANK, TURN LEFT TO R22 ALONG TO RS43 TURN LEFT TO N2 AND LEFT TO SOMKHELE ROAD TO TAXI RANK.  12.6 22079A22074100S3136 - MBAZWANA TO MSELENI HOSPITAL. FROM MBAZWANA TAXI RANK TO MTUBATUBA TAXI RANK, TURN LEFT TO R22 ALONG TURN RIGHT TO D 1885 TO MSELENI HOSPITAL AND RETURN TO TAXI RANK.  12.6 22079A22077A100S3132 - MBAZWANA TO MSELENI HOSPITAL. FROM MBAZWANA TAXI RANK TO MSELENI HOSPITAL. FROM MBAZWANA TAXI RANK TO MSELENI HOSPITAL. FROM MBAZWANA TAXI RANK TO MSELENI HOSPITAL RANK : TURN LEFT INTO R22 ALONG HUHLUWE TAXI RANK.  12.10 22079A22077A100S3132 - S FROM MBAZWANA TAXI RANK EMPANGENI TAXI RANK.  12.11 EXPENCED.  12.12 22079A22077A100S3132 - S FROM MBAZWANA TAXI RANK EMPANGENI TAXI RANK.  12.13 12079A22077A100S3132 - S FROM MBAZWANA TAXI RANK EMPANGENI TAXI RANK.  12.14 KZPERCZEZOZI TAXI RANK TO HUHLUWE TAXI RANK : TURN LEFT INTO R22 ALONG HUHLUWE TAXI RANK.  12.15 12079A22077A100S3132 - S FROM MBAZWANA TO HURLUWE TAXI RANK EMPANGENI TAXI RANK.  12.16 12079A22077A100S3132 - S FROM MBAZWANA TO HURLUWE TAXI RANK EMPANGENI TAXI RANK.  12.17 12079A22077A100S3132 - S FROM MBAZWANA TO HURLUWE |          | FROM MBAZWANA TAXI ASSOCIATION TURN LEFT D447 INTO JOZINI, WE PF<br>N2 NORTH VIA PHONGOLA VIA TSHELEJUBA HOSPITAL, VIA MAHAMBA AND<br>TRICHARDT VIA KING ROASE VIA LESLEY, VIA SPRINGS VIA BENONI VIA GE | THE EN             | D OF N2/START N17 VIA EMELO PROCEED TO N17 BETHAL VIA<br>N, TAKE COMMERCIAL STREET STRAIGHT AND RIGHT TO  |
| FROM MBAZWANA TAXI RANK TO MKHUZE TAXI RANK, TURN RIGHT AND TURN LEFT TO D234 ALONG TO MKHUZE.  12.3 2079A2201EM0005318- MBAZWANAT TO MANSUZI FROM MBAZWANAT TAXI RANK TO MANGUZI TAXI RANK, TURN RIGHT TO R22 ALONG TO MANGUZI TAXI RANK AND RETURN TO THE SAME ROUTE.  12.4 22079A2201EM00053145 - MBAZWANAT TO SODWANA BAY FROM MBAZWANAT TAXI RANK, TURN LEFT TO AN UNNUMBERED ROAD TO SODWANA 12.5 22079A2201EM00053145 - MBAZWANAT AXI RANK TO DURBAN FROM MBAZWANAT TAXI RANK, TURN LEFT TO AN UNNUMBERED ROAD TO SODWANA 12.6 12079A2201EM00053145 - MBAZWANAT AXI RANK TO DURBAN FROM TAXI RANK TURN LEFT TO R22 ALONG N2 DIRECT TO TURN LEFT TO M41 ALONG TURN LEFT TO M4 ALONG TURN RIGHT TO M17 W GRAY ROAT 12.6 12079A2201FM005315 - FROM MBAZWANAT AXI RANK TO POINT WITHIN THE PROVINCE OF KZN ONLY.NO PICKING UP OR SETTIGN DOWN OF 12.7 12079A220741005315 - MBAZWANAT AXI RANK TO POINT WITHIN THE PROVINCE OF KZN ONLY.NO PICKING UP OR SETTIGN DOWN OF 12.7 12079A220741005315 - MBAZWANAT AXI RANK TO POINT WITHIN THE PROVINCE OF KZN ONLY.NO PICKING UP OR SETTIGN DOWN OF 12.7 12079A220741005315 - MBAZWANAT AXI RANK TO POINT WITHIN THE PROVINCE OF KZN ONLY.NO PICKING UP OR SETTIGN DOWN OF 12.7 12079A22079A005315 - MBAZWANAT AXI RANK TO POINT WITHIN THE PROVINCE OF KZN ONLY.NO PICKING UP OR SETTIGN DOWN OF 12.8 12079A22079A005315 - MBAZWANAT AXI RANK HOSPITAL, TURN LEFT TO R22 ALONG TOR RIGHT TO D 1885 TO MSELENI HOSPITAL AND RETURN TO 12.8 12079A22079A005315 - MBAZWANAT AXI RANK TO MSELENI HOSPITAL, TURN LEFT INTO R22 ALONG TURN RIGHT TO D 1885 TO MSELENI HOSPITAL AND RETURN TO 12.9 12079A22077A105316 - MBAZWANAT TO HULHULWE 12.9 12079A22077A105316 - MBAZWANAT TO HULHULWE TAXI RANK TO REPORT TO REPORT TO THE REPORT TO TAXIN RANK TO MSELENI HOSPITAL TO REPORT TO REPORT TO TAXIN RANK TO MSELENI HOSPITAL TO REPORT TO R | 12 2     |  | I HANK             | NO I AND RETORN THE SAME WAT.   |
| 12.3 2079A2201EM00053138 - MBAZWANA TO MANGUZI TAXI RANK, TURN RIGHT TO R22 ALONG TO MANGUZI TAXI RANK AND RETURN TO THE SAME ROUTE.  12.4 22079A2201EM0005319 - MBAZWANA TO SODWANA BAY FROM MBAZWANA TAXI RANK TO SODWANA BAY FROM MBAZWANA TAXI RANK TO TO SODWANA BAY FROM MBAZWANA TAXI RANK TURN LEFT TO R2 ALONG NO PROBERT TO TO SODWANA 12.5 2079A2201EM0005319 - MBAZWANA TAXI RANK TO DURBAN FROM TAXI RANK TURN LEFT TO R22 ALONG NO PROBERT TO TO TURN LEFT TO M4 ALONG TURN RIGHT TO M17 W GRAY ROAT TURN LEFT TO R102 DROP THE PASSENGER AT YMCA  12.6 2079A2207H0105317 - FROM MBAZWANA TAXI RANK TO POINT WITHIN THE PROVINCE OF KZN ONLY NO PICKING UP OR SETTIGN DOWN OF PASSENGERS EN ROUTE.  12.7 2079A22074410053136 - MBAZWANA TO MTUBATUBA TAXI RANK TURN LEFT TO R22 ALONG TO R543 TURN LEFT TO N2 AND LEFT TO SOMKHELE ROAD TO TAXI RANK.  12.8 2079A2207A400053136 - MBAZWANA TO MTUBATUBA TAXI RANK TURN LEFT TO R22 ALONG TO R543 TURN LEFT TO N2 AND LEFT TO SOMKHELE ROAD TO TAXI RANK.  12.8 2079A2207A400053136 - MBAZWANA TO MSELENI HOSPITAL FROM MBAZWANA TAXI RANK TO MSELENI HOSPITAL, TURN RIGHT TO R22 ALONG TURN RIGHT TO D 1885 TO MSELENI HOSPITAL AND RETURN TO THE SAME ROUTE  12.9 2079A2207XH100S3140 - MBAZWANA TO HLUHLUWE TAXI RANK.  12.10 2079A2207XH100S3132 - Z. FROM MBAZWANA TO HLUHLUWE TAXI RANK.  12.11 21 THE PROVINCE TO THE TOO TO PROCEED ALONG N2, TURN RIGHT INTO R102, THEN LEFT INTO TANNER ROAD AND TURN RIGHT AND ALONG MORRIS ROAD AND TURN LEFT INTO N2 PASS MTUBATURA. THEN TURN TO THE SAME ROUTE  12.12 KZPRECZYBSZIO - MBAZWANA TO HURLUWE TIND CREATED AND THEN RIGHT TO TO TANNER ROAD AND TURN RIGHT AND ALONG MORRIS ROAD AND TURN LEFT INTO N2 PASS MTUBATURA. THEN TURN TO NE LEFT INTO R22 THEN LEFT INTO N2 PASS MTUBATURA. THEN TURN THE PROM MBAZWANA TAXI RANK TO NEPROLEDED ALONG N2, TURN RIGHT INTO R102, THEN LEFT INTO TANNER ROAD AND TURN LEFT INTO N2 PASS MTUBATURA. THEN TURN TO NEPROLEDE TAXI RANK TON DELEDER THEN TO N2 PASS MTUBATURA. THEN TURN TO NEPROLEDE TAXI RANK TON DELEDER TO N2 PASS MTUBATURA. THEN TURN LEFT  |          |  | DN : ==            | TO DOMAN ONO TO MICHIEF   |
| FROM MBAZWANA TAXI RANK TO MANGUZI TAXI RANK, TURN RIGHT TO R22 ALONG TO MANGUZI TAXI RANK AND RETURN TO THE SAME ROUTE.  22079A22051EM00053145 - MBAZWANA TO SODWANA BAY FROM MBAZWANA TAXI RANK, TURN LEFT TO AN UNNUMBERED ROAD TO SODWANA  12.5 22079A22051EM0053130 - MBAZWANA TAXI RANK TO DURBAN FROM TAXI RANK TURN LEFT TO R22 ALONG N2 DIRECT TO TURN LEFT TO M4 ALONG TURN RIGHT TO M17 W GRAY ROAD TURN LEFT TO R102 DROPP THE PASSENGER AT VIACO.  12.6 22079A22051EM0053147 - FROM MBAZWANA TAXI RANK TO POINT WITHIN THE PROVINCE OF KZN ONLY.NO PICKING UP OR SETTIGN DOWN OF PASSENGERS EN RIGHT FROM MBAZWANA TAXI RANK TO MTUBATUBA FROM MBAZWANA TAXI RANK TO MTUBATUBA TAXI RANK, TURN LEFT TO R22 ALONG TO R543 TURN LEFT TO N2 AND LEFT TO SOMKHELE ROAD TO TAXI RANK.  12.6 22079A22079A00053134 - MBAZWANA TO MSELEN HOSPITAL. FROM MBAZWANA TAXI RANK TO MSELEN HOSPITAL. FROM MBAZWANA TAXI RANK TO MSELEN HOSPITAL. FROM MBAZWANA TAXI RANK TO MSELEN HOSPITAL. THE SAME ROUTE 12.9 22079A22077A10063139 - MBAZWANA TO HUHLUWE FROM MBAZWANA TAXI RANK TO HUHLUWE TAXI RANK. 12.10 22079A22077A10063139 - 2 FROM MBAZWANA TAXI RANK TURN LEFT INTO R22 ALONG TURN RIGHT TO D 1885 TO MSELENI HOSPITAL AND RETURN TO THE SAME ROUTE 12.9 12079A2207TA10063139 - 2 FROM MBAZWANA TAXI RANK TURN LEFT INTO R22 ALONG HUHLUWE TAXI RANK. 12.10 22079A2207TA10063139 - 2 FROM MBAZWANA TAXI RANK TURN LEFT INTO R22 ALONG HUHLUWE TAXI RANK. 12.11 12.7 12.7 12.7 12.7 12.7 12.7 12.7   | 12.2     |  | HN LEF             | I TO D234 ALONG TO MKHUZE.  |
| 12.4 22079A2201EM00053145 - MBAZWANA TO SODWANA BAY FROM MBAZWANA TAXI RANK, TURN LEFT TO AN UNNUMBERED ROAD TO SODWANA  12.5 22079A2205ES10053190 - MBAZWANA TAXI RANK TO DURBAN FROM TAXI RANK TURN LEFT TO R22 ALONG N2 DIRECT TO TURN LEFT TO M41 ALONG TURN LEFT TO M4 ALONG TURN RIGHT TO M17 W GRAY ROAD TURN LEFT TO RIVE DROP THE PASSENGER AT YMCA  12.6 22079A22079H10053147 - FROM MBAZWANA TAXI RANK TO POINT WITHIN THE PROVINCE OF KZN ONLY.NO PICKING UP OR SETTIGN DOWN OF PASSENGERS EN ROUTE.  12.7 22079A22073H10053193 - MBAZWANA TO MTUBATUBA FROM MBAZWANA TAXI RANK TO MTUBATUBA FROM MBAZWANA TAXI RANK TO MTUBATUBA TAXI RANK, TURN LEFT TO R22 ALONG TO R543 TURN LEFT TO N2 AND LEFT TO SOMKHELE ROAD TO TAXI RANK.  12.8 22079A22079A00053134 - MBAZWANA TO MTUBATUBA TO RESERVE TO R22 ALONG TURN RIGHT TO D 1885 TO MSELENI HOSPITAL AND RETURN TO THE SAME ROUTE  12.9 22079A22077H10053140 - MBAZWANA TO HLUHLUWE FROM MBAZWANA TAXI RANK TO HLUHLUWE TAXI RANK. TURN LEFT INTO R22 ALONG HLUHLUWE TAXI RANK.  12.10 22079A22077XH10053132 - Z. FROM MBAZWANA TO HLUHLUWE TAXI RANK.  12.11 22079A2207XH10053132 - Z. FROM MBAZWANA TO HLUHLUWE TAXI RANK TURN LEFT INTO R22 ALONG HLUHLUWE TAXI RANK.  12.12 22079A2207XH10053132 - Z. FROM MBAZWANA TO HLUHLUWE TAXI RANK SHANK.  12.13 CZERCERCZ RSSIO. MBAZWANA TO HLUHLUWE TAXI RANK SHANK.  12.14 CZERCERCZ RSSIO. MBAZWANA TO RICHARDS BAY FROM MBAZWANA TAXI RANK TOR LIFT INTO DE PROCEED ALONG RY. TURN RIGHT INTO R102, THEN LEFT INTO TANNER ROAD AND TURN RIGHT AND ALONG MORRIS ROAD AND TURN LEFT INTO DE PASSENTIAL ARTISH RIGHT INTO R102, THEN LEFT INTO R2 PASS MTUBATUBA, THEN TURN LEFT INTO R22, THEN LEFT INTO EMPASORSEN TAXI RANK.  12.11 CZERCERCZ RSSIO. MBAZWANA TO RICHARDS BAY FROM MBAZWANA TAXI RANK TORD CENTRAL ARTISHIAL AND RIGHT INTO BULLUON BOULEVARD AND THAN TURN RIGHT INTO KRUGER RAND TURN LEFT INTO R22, THEN LEFT INTO EMPASORSEN TAXI RANK.  12.12 CZERCECZ RSSIO. MBAZWANA TO RICHARDS BAY FROM MBAZWANA TAXI RANK TORD CROP OF AND RETURN WITH PASSENGERS USING THE SAME ROUTES.  12.13 FROM | 12.3     |  |                    |   |
| FROM MBAZWANA TAXI RANK,TURN LEFT TO AN UNNUMBERED ROAD TO SODWANA  12.5 2079A2208LS10053130 - MBAZWANA TAXI RANK TO DURBAN  FROM TAXI RANK TURN LEFT TO R22 ALONG N2 DIRECT TO TURN LEFT TO M41 ALONG TURN LEFT TO M4 ALONG TURN RIGHT TO M17 W GRAY ROAL TURN LEFT TO R10 DROP THE PASSENGER AT WIGA  12.6 2079A2206YH10053147 - FROM MBAZWANA TAXI RANK TO POINT WITHIN THE PROVINCE OF KZN ONLY.NO PICKING UP OR SETTIGN DOWN OF PASSENGERS EN ROUTE.  12.7 2079A22074H10053139 - MBAZWANA TO MTUBATUBA  FROM MBAZWANA TAXI RANK TO MTUBATUBA  FROM MBAZWANA TAXI RANK TO MTUBATUBA TAXI RANK, TURN LEFT TO R22 ALONG TO R543 TURN LEFT TO N2 AND LEFT TO SOMKHELE ROAD TO TAXI RANK.  12.8 2079A22079A00053134 - MBAZWANA TO MSELENI HOSPITAL, THEN RIGHT TO R22 ALONG TURN RIGHT TO D 1885 TO MSELENI HOSPITAL AND RETURN TO THE SAME ROUTE  12.9 2079A2207TM10053134 - MBAZWANA TO HUHLUWE TAXI RANK. TURN LEFT INTO R22 ALONG TURN RIGHT TO D 1885 TO MSELENI HOSPITAL AND RETURN TO THE SAME ROUTE  12.9 2079A2207TM10053134 - MBAZWANA TO HUHLUWE TAXI RANK. TURN LEFT INTO R22 ALONG HUHLUWE TAXI RANK.  12.10 2079A2207TM10053134 - SEROM MBAZWANA TAXI RANK EMPANGENI TAXI RANK.  12.11 XEPPERCEZBEZIO - MBAZWANA TO RICHARDS BAY FROM MBAZWANA TO RICHARDS PROCEED ALONG NZ. TURN RIGHT INTO R102, THEN LEFT INTO TANNER ROAD AND TURN RIGHT AND ALONG MORRIS ROAD AND TURN LEFT INTO EMPANGENI TAXI RANK.  12.11 KZPRERCZZBEZIO - MBAZWANA TO RICHARDS BAY FROM MBAZWANA TAXI RANK EMPANGENI TAXI RANK.  12.11 KZPRERCZZBEZIO - MBAZWANA TO RICHARDS BAY FROM MBAZWANA TAXI RANK TO BENCHED AND TAXI RANK TO RICHARDS BAY FROM MBAZWANA TAXI RANK TO RICHARDS BAY FROM MBAZWANA TAXI RANK TO SEPARAGENI TAXI RANK TO RICHARDS BAY FROM MBAZWANA TAXI RANK TO SEPARAGENI TAXI RANK TO RICHARDS BAY FROM MBAZWANA TAXI RANK TO SEPARAGENI TAXI RANK TO RICHARDS BAY TAXI RANK TO RICHARDS BAY TAXI RANK TO RICHARDS BAY TAXIRANG TO SEPARAGENI TAXI RANK TO RICHARDS BAY TAXIRANG TO RICHARDS BAY TAXIRANG TO RICHARDS BAY TAXIRANG TO RICHARDS BAY TAXIRANG TO RICHARDS BAY TAXIRANG TO RICHARDS BAY TAXIRANG TO | 4.5      |  | 2 ALONG            | TO MANGUZI TAXI RANK AND RETURN TO THE SAME ROUTE.  |
| 12.5 22079A2206LS100S3130 - MBAZWANA TAXI RANK TO DURBAN FROM TAXI RANK TURN LEFT TO R22 ALONG N2 DIRECT TO TURN LEFT TO M41 ALONG TURN LEFT TO M4 ALONG TURN RIGHT TO M17 W GRAY ROAI TURN LEFT TO R102 DROP THE PASSENGER AT YMCA  12.6 22079A22074H100S3147 - FROM MBAZWANA TAXI RANK TO POINT WITHIN THE PROVINCE OF KZN ONLY, NO PICKING UP OR SETTIGN DOWN OF PASSENGERS EN ROUTE.  12.7 22079A22074H100S3147 - FROM MBAZWANA TAXI RANK TO POINT WITHIN THE PROVINCE OF KZN ONLY, NO PICKING UP OR SETTIGN DOWN OF PASSENGERS EN ROUTE.  12.7 22079A22074H100S316 - MBAZWANA TO MTUBATUBA FROM MBAZWANA TAXI RANK TO MTUBATUBA TAXI RANK, TURN LEFT TO R22 ALONG TO R543 TURN LEFT TO N2 AND LEFT TO SOMKHELE ROAD TO TAXI RANK.  12.8 22079A22079A000S3134 - MBAZWANA TO MISELENI HOSPITAL FROM MBAZWANA TAXI RANK TO MSELENI HOSPITAL, TURN RIGHT TO R22 ALONG TURN RIGHT TO D 1885 TO MSELENI HOSPITAL AND RETURN TO THE SAME ROUTE  12.9 22079A22077H100S3140 - MBAZWANA TO HILUHUWE FROM MBAZWANA TAXI RANK TO HILUHUWE TAXI RANK : TURN LEFT INTO R22 ALONG HILUHUWE TAXI RANK.  12.10 22079A2207XH100S3132 - 22 FROM MBAZWANA TAXI RANK EMPANGENI TAXI RANK.  TURN LEFT INTO R22, THEN LEFT INTO N2 PROCEED ALONG N2, TURN RIGHT INTO R102, THEN LEFT INTO TANNER ROAD AND TURN RIGHT AND ALONG MORRIS ROAD AND TURN LEFT INTO P47. TURN LEFT INTO R22 PASS HILUHUWE TURN LEFT INTO N2 PASS MTUBATUBA, THEN TURN LEFT AND JOIN R614 TURN RIGHT TINO CEMPANGENI TAXI RANK.  12.11 KZPRECZYBS210 - MBAZWANA TO MICHARDS BAY FROM MBAZWANA TAXI RANK TURN LEFT INTO P47. TURN LEFT INTO R22 PASS HILUHUWE TURN LEFT INTO N2 PASS MTUBATUBA, THEN TURN LEFT INTO RICHARDS BAY TAXI RANK DROP OFF AND RETURN WITH PASSENGERS USING THE SAME ROUTES.  12.12 KZPRECZYBS210 - MBAZWANA TO MICHARDS BAY TAXI RANK DROP OFF AND RETURN WITH PASSENGERS USING THE SAME ROUTES.  12.13 KZPRECZYBS230 - MBAZWANA TO MIDDLEBURG FROM MBAZWANA TAXI RANK TURN LEFT INTO P47. TURN LEFT INTO R22 PASS HUNHLUWE TURN LEFT MTO RICHARDS BAY TAXI RANK BARD RETURN WITH PASSENGERS USING THE SAME ROUTE IN REPERSE WITH PASSENGERS.  | 12.4     | 22079A2201EM00053145 - MBAZWANA TO SODWANA BAY   |                    |   |
| FROM TAXI RANK TURN LEFT TO R22 ALONG N2 DIRECT TO TURN LEFT TO M41 ALONG TURN LEFT TO M4 ALONG TURN RIGHT TO M17 W GRAY ROAI  12.6 280794202694110053147 - FROM MBAZWANA TAXI RANK TO POINT WITHIN THE PROVINCE OF KZN ONLY.NO PICKING UP OR SETTIGN DOWN OF PASSENGERS BY ROUTE.  12.7 2807942074410053135 - MBAZWANA TO MTUBATUBA FROM MBAZWANA TAXI RANK TO MTUBATUBA TAXI RANK, TURN LEFT TO R22 ALONG TO R543 TURN LEFT TO N2 AND LEFT TO SOMKHELE ROAD TO TAXI RANK.  12.8 28079420794400053134 - MBAZWANA TO MSELENI HOSPITAL, TURN RIGHT TO R22 ALONG TURN RIGHT TO D 1885 TO MSELENI HOSPITAL AND RETURN TO TAXI RANK TO MISELENI HOSPITAL, TURN RIGHT TO R22 ALONG TURN RIGHT TO D 1885 TO MSELENI HOSPITAL AND RETURN TO THE SAME ROUTE FROM MBAZWANA TAXI RANK TO HLUHLUWE TAXI RANK: TURN LEFT INTO R22 ALONG HLUHLUWE TAXI RANK.  12.10 22079A22077M10053132 - 2. FROM MBAZWANA TAXI RANK EMPANGENI TAXI RANK.  12.11 LEFT INTO R22. THEN LEFT INTO N2 PROCEED ALONG N2. TURN RIGHT INTO R102, THEN LEFT INTO TANNER ROAD AND TURN RIGHT AND ALONG MORRIS ROAD AND TURN LEFT INTO PAPA?, TURN LEFT INTO R22 PASS HLUHLUWE TURN LEFT INTO TAYNER ROAD AND TURN RIGHT TURN LEFT INTO R25 RANGENI RANK.  12.11 CARBERCIZERS210 - MBAZWANA TO SHARK EMPANGENI TAXI RANK.  12.12 CARBERCIZERS210 - MBAZWANA TO SHARK EMPANGENI TAXI RANK.  12.13 CARBERCIZERS210 - MBAZWANA TO SHARK EMPANGENI TAXI RANK.  12.14 CARBERCIZERS210 - MBAZWANA TO TIND RAP PROCEED ALONG N2. TURN RIGHT INTO R102, THEN LEFT INTO TAYNER ROAD AND TURN RIGHT TURN LEFT INTO R26 PASS HLUHLUWE TURN LEFT INTO TAYNER ROAD AND TURN RIGHT TURN LEFT INTO R26 PASS HLUHLUWE TURN LEFT INTO TAYNER RIGHT TURN RIGHT TURN RIGHT TURN RIGHT TURN RIGHT TO R104 PASS MTUBATUBA. THEN TURN LEFT INTO R104 PASS AT AND RANGENI TAXI RANK.  12.12 CARBERCIZERS210 - MBAZWANA TO MIDDLEBURG RAND TURN WITH PASSENGERS USING THE SAME ROUTES.  12.13 CARBERCIZERS210 - MBAZWANA TO MIDDLEBURG RAND TURN WITH PASSENGERS USING THE SAME ROUTES.  12.14 CARBERCIZERS210 - MBAZWANA TO MIDDLEBURG RAND RIGHT TURN RIGHT TURN RIGHT TOR NITH RIGHT TO N |          | · · · · · · · · · · · · · · · · · · ·  | ODWAN              | A   |
| TURN LEFT TO RIOZ DROP THE PASSENGER AT YMCA  2.6 2079A2209YH0053147- FROM MBAZWANA TAXI RANK TO POINT WITHIN THE PROVINCE OF KZN ONLY.NO PICKING UP OR SETTIGN DOWN OF PASSENGERS EN ROUTE.  2.7079A2207410053136 - MBAZWANA TO MTUBATUBA FROM MBAZWANA TAXI RANK TO MTUBATUBA TAXI RANK, TURN LEFT TO R22 ALONG TO R543 TURN LEFT TO N2 AND LEFT TO SOMKHELE ROAD TO TAXI RANK.  2.7079A2207400053134 - MBAZWANA TO MSELENI HOSPITAL. FROM MBAZWANA TAXI RANK TO MSELENI HOSPITAL, TURN RIGHT TO R22 ALONG TURN RIGHT TO D 1885 TO MSELENI HOSPITAL AND RETURN TO THE SAME ROUTE  2.7079A2207TM10053140 - MBAZWANA TO HLUHLUWE FROM MBAZWANA TAXI RANK TO HLUHLUWE TAXI RANK.  2.7079A2207TM10053140 - MBAZWANA TO HLUHLUWE FROM MBAZWANA TAXI RANK TO HLUHLUWE TAXI RANK EMPANGENI TAXI RANK.  12.10  2.7079A2207TM10053132 - 2. FROM MBAZWANA TAXI RANK EMPANGENI TAXI RANK.  12.11  1.708 TURN LEFT INTO R22, THEN LEFT INTO N2 PROCEED ALONG N2, TURN RIGHT INTO R102, THEN LEFT INTO TANNER ROAD AND TURN LEFT INTO THAN ALONG MORRIES ROAD AND TURN LEFT INTO TO P447, TURN LEFT INTO R104 AND TURN LEFT INTO THAN THAN LEFT INTO N2 PASS MTUBATUBA, THEN TURN LEFT AND JOIN R814 TURN RIGHT INTO CHARLA TURN LEFT INTO TO P447, TURN LEFT INTO DEPTAY TO P447, TURN LEFT INTO THAN THAN THAN THAN THAN THAN THAN THAN   | 12.5     | 22079A2206LS10053130 - MBAZWANA TAXI RANK TO DURBAN  |                    |   |
| PASSENGERS EN ROUTE.  12.7 22079A22074410053136 - MBAZWANA TO MTUBATUBA FROM MBAZWANA TAXI RANK TO MTUBATUBA TAXI RANK, TURN LEFT TO R22 ALONG TO R543 TURN LEFT TO N2 AND LEFT TO SOMKHELE ROAD TO TAXI RANK.  12.8 22079A22079A00053134 - MBAZWANA TO MSELENI HOSPITAL, FROM MBAZWANA TAXI RANK TO MSELENI HOSPITAL, TURN RIGHT TO R22 ALONG TURN RIGHT TO D 1885 TO MSELENI HOSPITAL AND RETURN TO THE SAME ROUTE  12.9 22079A2207TM10053140 - MBAZWANA TO HLUHLUWE FROM MBAZWANA TAXI RANK TO HLUHLUWE TAXI RANK. TURN LEFT INTO R22 ALONG HLUHLUWE TAXI RANK.  12.10 22079A2207TM10053132 - 2 FROM MBAZWANA TO HLUHLUWE TAXI RANK EMPANGENI TAXI RANK.  12.11 TURN LEFT INTO R22, THEN LEFT INTO N2 PROCEED ALONG N2, TURN RIGHT INTO R102, THEN LEFT INTO TANNER ROAD AND TURN LEFT INTO R104 ALONG MORRIS ROAD AND TURN LEFT INTO PAPACED TAXI RANK.  12.11 RZPERECZ788210 - MBAZWANA TO RICHARDS BAY FROM MBAZWANA TAXI RANK TURN LEFT INTO P474, TURN LEFT INTO R22 PASS HLUHLUWE TURN LEFT INTO N2 PASS MTUBATUBA, THEN TURN LEFT LAND JOIN R614 TURN RIGHT INTO GATT, TURN LEFT INTO D82 PASS HLUHLUWE TURN LEFT INTO N2 PASS MTUBATUBA, THEN TURN LEFT LAND JOIN R614 TURN RIGHT INTO GATT, TURN LEFT INTO D82 PASS HLUHLUWE TURN LEFT INTO N2 PASS MTUBATUBA, THEN TURN LEFT LAND JOIN R614 TURN RIGHT INTO GATT, TURN LEFT INTO D82 PASS HLUHLUWE TURN LEFT INTO N2 PASS MTUBATUBA, THEN TURN LEFT LAND JOIN R614 TURN RIGHT INTO GATT, TURN LEFT INTO D82 PASS HLUHLUWE TURN RIGHT INTO R104 PASS TO RESERVE WITH AND ALONG MBAZWANA TAXI RANK CROP OFF AND RETURN WITH PASSENGERS USING HEA SAME ROUTES.  12.12 RZPERECZ788259 - MBAZWANA TO MIDDLEBURG FROM MBAZWANA TAXI RANK TURN LEFT INTO P474 STRAIGHT AND CROSS R22 STRAIGHT JOIN P449 PROCEED PASS JOZINI MALL, THEN TURN LEF INTO R52258 PASS JOZINI JOLD SHOPPING CENTRE, NKONKONI PROCEED AND RIGHT INTO N2 NORTH STRAIGHT UP TO POHONGOLA PASS TSHAIGHT AND ALONG MBAZWANA TO MANYAMPISI THE REPROPAGE TAXI RANK MBAZWANA TO MANYAMPISI THE REPROPAGE TAXI RANK MBAZWANA TO NTSHONGWE FROM APPROVED TAXI RANK MBAZWANA TO TISHONGWE FROM APPROVED  |          |  | M41 ALC            | NG TURN LEFT TO M4 ALONG TURN RIGHT TO M17 W GRAY ROAD  |
| FROM MBAZWANA TAXI RANK TO MTUBATUBA TAXI RANK, TURN LEFT TO R22 ALONG TO R543 TURN LEFT TO N2 AND LEFT TO SOMKHELE ROAD TO TAXI RANK.  22079A22079A00053134 - MBAZWANA TO MSELENI HOSPITAL FROM MBAZWANA TAXI RANK TO MSELENI HOSPITAL, TURN RIGHT TO R22 ALONG TURN RIGHT TO D 1885 TO MSELENI HOSPITAL AND RETURN TO THE SAME ROUTE  2.90 22079A2207TM10053140 - MBAZWANA TO HLUHLUWE TAXI RANK : TURN LEFT INTO R22 ALONG HLUHLUWE TAXI RANK.  12.10 22079A2207TM10053132 - 2. FROM MBAZWANA TAXI RANK TO HLUHLUWE TAXI RANK : TURN LEFT INTO R22 ALONG HLUHLUWE TAXI RANK.  12.11 TURN LEFT INTO R22, THEN LEFT INTO N2 PROCEED ALONG N2, TURN RIGHT INTO R102, THEN LEFT INTO TANNER ROAD AND TURN RIGHT AND ALONG MORRIS ROAD AND TURN LEFT INTO EMPANGENI TAXI RANK.  12.11 KZPRERCZ788210 - MBAZWANA TO DICHARDS BAY FROM MBAZWANA TAXI RANK TURN LEFT INTO P447, TURN LEFT INTO R22 PASS HLUHLUWE TURN LEFT INTO N2 PASS MTUBATUBA, THEN TURN LEFT AND JOIN REIA TURN RIGHT INTO CENTRAL ARTERIAL AND RIGHT INTO BULLION BOULEVARD AND THAN TURN RIGHT INTO KRUGER RAND TURN LEFT INTO RICHARDS BAY TAXI RANK DOPO OFF AND RETURN WITH PASSENGERS USING THE SAME ROUTES.  12.12 KZPRERCZ788250 - MBAZWANA TO MIDDLEBURG FROM MBAZWANA TAXI RANK TURN LEFT INTO CENTRAL ARTERIAL AND FROM THAN TURN RIGHT INTO RICHARDS BAY TAXI RANK DROP OFF AND RETURN WITH PASSENGERS USING THE SAME ROUTES.  12.12 KZPRERCZ788250 - MBAZWANA TO MIDDLEBURG FROM MBAZWANA TAXI RANK TURN LEFT INTO TO P447 STRAIGHT AND CROSS R22 STRAIGHT JOIN P449 PROCEED PASS JOZINI MALL, THEN TURN LEFT INTO RICHARDS BAY TAXI RANK TO BETTER, KKONKONI PROCEED AND RIGHT INTO N2 NORTH STRAIGHT UP TO PHONGOLE PASS TSHELEJUBA HOSPITAL PASS MAHAMBA STRAIGHT UP TO THE END N2 THAN JOIN N17 PASS ERMELO TURN RIGHT INTO N11 PASS HEDRIN UP TO MIDDLEBURG TAXI RANK MBAZWANA TO LEFT P748 THEN RIGHT TURN R22 ROAD TURN LEFT MBUZINI ROAD D2054 DROPPICK ALONG STRAIGHT TURN LEFT TO D 1882 DROPPICK PROCEED STRAIGHT TO MANYAMPISI AND RETURN ON THE SAME ROUTE IN REVERSE WITH PASSENGERS.  12.14 KZPRERCZ850783 - MBAZWANA TO MANYAMPIS | 12.6     |  | HE PRO             | /INCE OF KZN ONLY.NO PICKING UP OR SETTIGN DOWN OF  |
| 12.8 2079A22079A00053134 - MBAZWANA TO MSELENI HOSPITAL FROM MBAZWANA TAXI RANK TO MSELENI HOSPITAL, TURN RIGHT TO R22 ALONG TURN RIGHT TO D 1885 TO MSELENI HOSPITAL AND RETURN TO THE SAME ROUTE 12.9 2079A2207TM10053140 - MBAZWANA TO HLUHLUWE TAXI RANK : TURN LEFT INTO R22 ALONG HLUHLUWE TAXI RANK. 12.10 22079A2207TM10053132 - 2. FROM MBAZWANA TAXI RANK EMPANGENI TAXI RANK. 12.11 ZPRENCEYB8210 - MBAZWANA TAXI RANK TO HLUHLUWE TAXI RANK EMPANGENI TAXI RANK. 12.11 TURN LEFT INTO R22. THEN LEFT INTO R2 PROCEED ALONG R2, TURN RIGHT INTO R102, THEN LEFT INTO TANNER ROAD AND TURN RIGHT AND ALONG MORRIS ROAD AND TURN LEFT INTO EMPANGENI TAXI RANK. 12.11 EXPERECZ788210 - MBAZWANA TAXI RANK TO RICHARDS BAY FROM MBAZWANA TAXI RANK TURN LEFT INTO EMPANGENI TAXI RANK. 12.11 EXPERECZ788210 - MBAZWANA TAXI RANK EMPANGENI TAXI RANK. 12.11 EXPERECZ788210 - MBAZWANA TAXI RANK EMPANGENI TAXI RANK. 12.12 EXPERECZ788210 - MBAZWANA TAXI RANK EMPANGENI TAXI RANK. 12.13 EXPERECZ788210 - MBAZWANA TAXI RANK DIR LEFT INTO P447, TURN LEFT INTO R22 PASS HLUHLUWE TURN LEFT INTO N2 PASS MTUBATUBA, THEN TURN LEFT INTO R102 FASS MALAMBA TAXI RANK TURN LEFT INTO RESPONSE AND SUBJECT TO RESPONSE A | 12.7     | 22079A22074410053136 - MBAZWANA TO MTUBATUBA   |                    |   |
| FROM MBAZWANA TAXI RANK TO MSELENI HOSPITAL, TURN RIGHT TO R22 ALONG TURN RIGHT TO D 1885 TO MSELENI HOSPITAL AND RETURN TO THE SAME ROUTE  22079A2207TM10053140 - MBAZWANA TO HLUHLUWE TAXI RANK : TURN LEFT INTO R22 ALONG HLUHLUWE TAXI RANK.  12.10 22079A2207XX10053132 - 2. FROM MBAZWANA TAXI RANK EMPANGENI TAXI RANK.  TURN LEFT INTO R22, THEN LEFT INTO N2 PROCEED ALONG N2, TURN RIGHT INTO R102, THEN LEFT INTO TANNER ROAD AND TURN RIGHT AND ALONG MORRIS ROAD AND TURN LEFT INTO EMPANGENI TAXI RANK.  12.11 KZPRERC2788210 - MBAZWANA TO RICHARDS BAY FROM MBAZWANA TAXI RANK TURN LEFT INTO P447, TURN LEFT INTO R22 PASS HLUHLUWE TURN LEFT INTO N2 PASS MTUBATUBA, THEN TURN LEFT INTO R14 TAND JOIN REI 1 TURN RIGHT INTO CHILD RET INTO R14 TAND JOIN REI 1 TURN RIGHT INTO CHILD ROAD AND THAN TURN RIGHT INTO KRUGER RAND TURN LEFT INTO RICHARDS BAY TAXI RANK DROP OFF AND RETURN WITH PASSENGERS USING THE SAME ROUTES.  12.12 KZPRERC2788259 - MBAZWANA TO MIDDLEBURG FROM MBAZWANA TAXI RANK TURN LEFT INTO P447 STRAIGHT AND CROSS R22 STRAIGHT JOIN P449 PROCEED PASS JOZINI MALL, THEN TURN LEFT INTO R522788 PASS JOZINI OLD SHOPPING CENTRE, NKONKONI PROCEED AND RIGHT INTO X WORTH STRAIGHT UP TO PHONGOLA PASS THE LEJUBA HOSPITAL PASS MAHAMBA STRAIGHT UP TO THE END NZ THAN JOIN NT PASS ERMELO TURN RIGHT INTO NIT PASS HEDRIN UP TO MIDDLEBURG TAXI RANK AND RETURN WITH PASSENGERS USING THE SAME ROUTES.  12.13 KZPRERC285083 - MBAZWANA TO MANYAMPISI FROM APPROVED TAXI RANK AND RETURN WITH PASSENGERS USING THE SAME ROUTES.  12.14 KZPRERC285083 - MBAZWANA TO MANYAMPISI SHEN RIGHT TURN R22 ROAD TURN LEFT MBUZINI ROAD 2054 DROPPICK ALONG STRAIGHT TURN LEFT TO THE SAME ROUTES.  12.14 KZPRERC285083 - MBAZWANA TO NTSHONGWE FROM APPROVED TAXI RANK MBAZWANA INTO LEFT P748 THEN RIGHT TURN R22 ROAD TURN LEFT MBUZINI ROAD 2054 DROPPICK ALONG STRAIGHT TO THE SAME ROUTE IN REVERSE WITH PASSENGERS.  12.14 KZPRERC285083 - MBAZWANA TO NTSHONGWE FROM APPROVED TAXI RANK MBAZWANA INTO LEFT P748 THEN CROSS OVER R22 ROAD INTO P447 PROCEED ALONG DROPPICK STRAIGHT  |          |  | 22 ALON            | IG TO R543 TURN LEFT TO N2 AND LEFT TO SOMKHELE ROAD TO   |
| THE SAME ROUTE  12.9 22079A2207TM10053140 - MBAZWANA TO HLUHLUWE FROM MBAZWANA TAXI RANK TO HLUHLUWE TAXI RANK : TURN LEFT INTO R22 ALONG HLUHLUWE TAXI RANK.  12.10 22079A2207XJ10053132 - 2. FROM MBAZWANA TAXI RANK EMPANGENI TAXI RANK.  TURN LEFT INTO R22, THEN LEFT INTO N2 PROCEED ALONG N2, TURN RIGHT INTO R102, THEN LEFT INTO TANNER ROAD AND TURN RIGHT AND ALONG MORRIS ROAD AND TURN LEFT INTO EMPANGENI TAXI RANK.  12.11 KPEREC2788210 - MBAZWANA TO RICHARDS BAY FROM MBAZWANA TO RICHARDS BAY FROM MBAZWANA TAXI RANK TURN LEFT INTO PA47, TURN LEFT INTO P22 PASS HLUHLUWE TURN LEFT INTO N2 PASS MTUBATUBA, THEN TURN LEFT INTO D164 TAND JOIN BAT TURN RIGHT INTO ENTRY RIGHT INTO PA47, TURN LEFT INTO P22 PASS HLUHLUWE TURN LEFT INTO N2 PASS MTUBATUBA, THEN TURN LEFT INTO D164 TAND JOIN BAT TURN RIGHT INTO ENTRY RIGHT INTO BULLION BOOLLEVARD AND THAN TURN RIGHT INTO KRUGER RAND TURN LEFT INTO RICHARDS BAY TAXI RANK DROP OFF AND RETURN WITH PASSENGERS USING THE SAME ROUTES.  12.12 KZPRERC2788259 - MBAZWANA TO MIDDLEBURG FROM MBAZWANA TAXI RANK TURN LEFT INTO P447 STRAIGHT AND CROSS R22 STRAIGHT JOIN P449 PROCEED PASS JOZINI MALL, THEN TURN LEFT INTO R52258 PASS JOZINI OLD SHOPPING CENTRE, NKONKONI PROCEED AND RIGHT INTO NE NORTH STRAIGHT UP TO PHONGGLA PASS TSHELUJUBA HOSSITAL PASS MAHAMBA STRAIGHT UP TO THE END NO THAN JOIN NIT PASS ERMELO TURN RIGHT INTO NIT PASS HEDRIN UP TO MIDDLEBURG TAXI RANK AND RETURN WITH PASSENGERS USING THE SAME ROUTES.  12.13 KZPRERC2850836 - MBAZWANA TO MASSENGERS.  12.14 KZPRERC2850734 - MBAZWANA TO MISHONAMPISI FROM APPROVED TAXI RANK MBAZWANA INTO LEFT P748 THEN RIGHT TURN R22 ROAD TURN LEFT MBUZINI ROAD D2054 DROPPICK ALONG STRAIGHT TURN LEFT TO D1882 PROPPICK PROCEED THEN TURN LEFT D2485 DROPPICK STRAIGHT TO TO MANYAMPISI AND RETURN ON THE SAME ROUTE IN REVERSE WITH PASSENGERS.  12.14 KZPRERC2850734 - MBAZWANA TO NTSHONGWE FROM MSELENI HOSPITAL RON NTSHONGWE FROM MSELENI HOSPITAL RON NTSHONGWE FROM MSELENI HOSPITAL RON DSHITAL TO NTSHONGWE FROM MSELENI HOSPITAL TO NTSHONGWE FROM MSELENI | 12.8     | 22079A22079A00053134 - MBAZWANA TO MSELENI HOSPITAL  |                    |   |
| THE SAME ROUTE  12.9 22079A2207TM10053140 - MBAZWANA TO HLUHLUWE FROM MBAZWANA TAXI RANK TO HLUHLUWE TAXI RANK : TURN LEFT INTO R22 ALONG HLUHLUWE TAXI RANK.  12.10 22079A2207XJ10053132 - 2. FROM MBAZWANA TAXI RANK EMPANGENI TAXI RANK.  TURN LEFT INTO R22, THEN LEFT INTO N2 PROCEED ALONG N2, TURN RIGHT INTO R102, THEN LEFT INTO TANNER ROAD AND TURN RIGHT AND ALONG MORRIS ROAD AND TURN LEFT INTO EMPANGENI TAXI RANK.  12.11 KPEREC2788210 - MBAZWANA TO RICHARDS BAY FROM MBAZWANA TO RICHARDS BAY FROM MBAZWANA TAXI RANK TURN LEFT INTO PA47, TURN LEFT INTO P22 PASS HLUHLUWE TURN LEFT INTO N2 PASS MTUBATUBA, THEN TURN LEFT INTO D164 TAND JOIN BAT TURN RIGHT INTO ENTRY RIGHT INTO PA47, TURN LEFT INTO P22 PASS HLUHLUWE TURN LEFT INTO N2 PASS MTUBATUBA, THEN TURN LEFT INTO D164 TAND JOIN BAT TURN RIGHT INTO ENTRY RIGHT INTO BULLION BOOLLEVARD AND THAN TURN RIGHT INTO KRUGER RAND TURN LEFT INTO RICHARDS BAY TAXI RANK DROP OFF AND RETURN WITH PASSENGERS USING THE SAME ROUTES.  12.12 KZPRERC2788259 - MBAZWANA TO MIDDLEBURG FROM MBAZWANA TAXI RANK TURN LEFT INTO P447 STRAIGHT AND CROSS R22 STRAIGHT JOIN P449 PROCEED PASS JOZINI MALL, THEN TURN LEFT INTO R52258 PASS JOZINI OLD SHOPPING CENTRE, NKONKONI PROCEED AND RIGHT INTO NE NORTH STRAIGHT UP TO PHONGGLA PASS TSHELUJUBA HOSSITAL PASS MAHAMBA STRAIGHT UP TO THE END NO THAN JOIN NIT PASS ERMELO TURN RIGHT INTO NIT PASS HEDRIN UP TO MIDDLEBURG TAXI RANK AND RETURN WITH PASSENGERS USING THE SAME ROUTES.  12.13 KZPRERC2850836 - MBAZWANA TO MASSENGERS.  12.14 KZPRERC2850734 - MBAZWANA TO MISHONAMPISI FROM APPROVED TAXI RANK MBAZWANA INTO LEFT P748 THEN RIGHT TURN R22 ROAD TURN LEFT MBUZINI ROAD D2054 DROPPICK ALONG STRAIGHT TURN LEFT TO D1882 PROPPICK PROCEED THEN TURN LEFT D2485 DROPPICK STRAIGHT TO TO MANYAMPISI AND RETURN ON THE SAME ROUTE IN REVERSE WITH PASSENGERS.  12.14 KZPRERC2850734 - MBAZWANA TO NTSHONGWE FROM MSELENI HOSPITAL RON NTSHONGWE FROM MSELENI HOSPITAL RON NTSHONGWE FROM MSELENI HOSPITAL RON DSHITAL TO NTSHONGWE FROM MSELENI HOSPITAL TO NTSHONGWE FROM MSELENI |          | FROM MBAZWANA TAXI RANK TO MSELENI HOSPITAL, TURN RIGHT TO R22 A   | ALONG 1            | TURN RIGHT TO D 1885 TO MSELENI HOSPITAL AND RETURN TO  |
| FROM MBAZWANA TAXI RANK TO HLUHLUWE TAXI RANK : TURN LEFT INTO R22 ALONG HLUHLUWE TAXI RANK.  12.10 22079A2207XJ10053132 - 2. FROM MBAZWANA TAXI RANK EMPANGENI TAXI RANK.  TURN LEFT INTO R22, THEN LEFT INTO N2 PROCEED ALONG N2, TURN RIGHT INTO R102, THEN LEFT INTO TANNER ROAD AND TURN RIGHT AND ALONG MORRIS ROAD AND TURN LEFT INTO EMPANGENI TAXI RANK.  12.11 KZPRERC2788210 - MBAZWANA TO RICHARDS BAY FROM MBAZWANA TAXI RANK TURN LEFT INTO P447, TURN LEFT INTO R22 PASS HLUHLUWE TURN LEFT INTO N2 PASS MTUBATUBA, THEN TURN LEFT AND JOIN R614 TURN RIGHT INTO CENTRAL ARTERIAL AND RIGHT INTO BULLION BOULEVARD AND THAN TURN RIGHT INTO KRUGER RAND TURN LEFT INTO RICHARDS BAY TAXI RANK BORO PEF AND RETURN WITH PASSENGERS USING THE SAME ROUTES.  12.12 KZPRERC2788259 - MBAZWANA TO MIDDLEBURG FROM MBAZWANA TAXI RANK TURN LEFT INTO P447 STRAIGHT AND CROSS R22 STRAIGHT JOIN P449 PROCEED PASS JOZINI MALL, THEN TURN LEFT INTO RES2/58 PASS JOZINI OLD SHOPPING CENTRE, NKONKONI PROCEED AND RIGHT INTO N2 NORTH STRAIGHT UP TO PHONGOLA PASS TSHELEJUBA HOSPITLA PASS MAHAMBA STRAIGHT UP TO THE END N2 THAN JOIN N17 PASS ERMELO TURN RIGHT INTO N11 PASS HEDRIN UP TO MIDDLEBURG TAXI RANK AND RETURN WITH PASSENGERS USING THE SAME ROUTES.  12.13 KZPRERC285085 - MBAZWANA TO MANYAMPISI FROM APPROVED TAXI RANK MBAZWANA INTO LEFT P748 THEN RIGHT TURN R22 ROAD TURN LEFT MBUZINI ROAD D2054 DROP/PICK ALONG STRAIGHT TURN LEFT TO D 1882 DROP/PICK PROCEED THEN TURN LEFT D2485 DROP/PICK PROCEED STRAIGHT TO MANYAMPISI AND RETURN ON THE SAME ROUTE IN REVERSE WITH PASSENGERS.  12.14 KZPRERC2850734 - MBAZWANA TO NTSHONGWE FROM APPROVED TAXI RANK MBAZWANA INTO LEFT P748 THEN CROSS OVER R22 ROAD INTO P447 PROCEED ALONG DROP/PICK STRAIGHT TO TJUNCTION NTSHONGWE AND RETURN ON THE SAME ROUTE IN REVERSE WITH PASSENGERS.  12.14 KZPRERC2850783 - MSELENI HOSPITAL TO NTSHONGWE FROM APPROVED TAXI RANK MBAZWANA INTO LEFT P748 THEN CROSS OVER R22 ROAD INTO P447 PROCEED ALONG DROP/PICK STRAIGHT TO TJUNCTION OF P444 PROCEED ALONG DROP/PICK ALONG DROP/PICK STRAIGHT TO TJU |          |  |                    |   |
| 12.10 22079A2207XJ10053132 - 2. FROM MBAZWANA TAXI RANK EMPANGENI TAXI RANK. TURN LEFT INTO R22, THEN LEFT INTO N2 PROCEED ALONG N2, TURN RIGHT INTO R102, THEN LEFT INTO TANNER ROAD AND TURN RIGHT AND ALONG MORRIS ROAD AND TURN LEFT INTO EMPANGENI TAXI RANK.  12.11 ZPEREC2788219 - MBAZWANA TO RICHARDS BAY FROM MBAZWANA TO RICHARDS BAY FROM MBAZWANA TAXI RANK TURN LEFT INTO P447, TURN LEFT INTO R22 PASS HLUHLUWE TURN LEFT INTO N2 PASS MTUBATUBA, THEN TURN LEFT INTO N10 JOIN R614 TURN RIGHT INTO CONTRAL ARTERIAL AND RIGHT INTO BULLEVARD AND THAN TURN RIGHT INTO KRUGER RAND TURN LEFT INTO RICHARDS BAY TAXI RANK DROP OFF AND RETURN WITH PASSENGERS USING THE SAME ROUTES.  12.12 KZPRERC2788259 - MBAZWANA TO MIDDLEBURG FROM MBAZWANA TAXI RANK TURN LEFT INTO P447 STRAIGHT AND CROSS R22 STRAIGHT JOIN P449 PROCEED PASS JOZINI MALL, THEN TURN LEFT INTO R522/58 PASS JOZINI OLD SHOPPING CENTRE, NKONKONI PROCEED AND RIGHT INTO N2 NORTH STRAIGHT UP TO PHONGOLA PASS TSHELEJUBA HOSPITAL PASS MAHAMBAS STRAIGHT UP TO THE END N2 THAN JOIN 117 PASS ERMELO TURN RIGHT INTO N11 PASS HEDRIN UP TO MIDDLEBURG TAXI RANK AND RETURN WITH PASSENGERS USING THE SAME ROUTES.  12.13 KZPRERC2850685 - MBAZWANA TO MANYAMPISI FROM APPROVED TAXI RANK MBAZWANA INTO LEFT P748 THEN RIGHT TURN R22 ROAD TURN LEFT MBUZINI ROAD D2054 DROP/PICK ALONG STRAIGHT TURN LEFT TO D1882 DROP/PICK PROCEED THEN TURN LEFT D2485 DROP/PICK PROCEED STRAIGHT TO MANYAMPISI AND RETURN ON THE SAME ROUTE IN REVERSE WITH PASSENGERS.  12.14 KZPRERC2850734 - MBAZWANA TO NTSHONGWE FROM APPROVED TAXI RANK MBAZWANA INTO LEFT P748 THEN CROSS OVER R22 ROAD INTO P447 PROCEED ALONG DROP/PICK STRAIGHT TO TJUNCTION NTSHONGWE AND RETURN ON THE SAME ROUTE IN REVERSE WITH PASSENGERS.  12.15 KZPRERC2850733 - MSELENI HOSPITAL TO NTSHONGWE FROM ASPELON HOSPITAL TO NTSHONGWE AND RETURN ON THE SAME ROUTE IN REVERSE WITH PASSENGERS.  12.16 KZPRERC2850832 - MBAZWANA TO NANABA FTOR EATH PASSENGERS WITH PASSENGERS.  12.17 KZPRERC2850881 - MSELENI HOSPITAL TO NTSHONGWE FROM APPROVED TAXI RANK MBAZWANA  | 12.9     | 22079A2207TM10053140 - MBAZWANA TO HLUHLUWE  |                    |   |
| TURN LEFT INTO R22, THEN LEFT INTO N2 PROCEED ALONG N2, TURN RIGHT INTO R102, THEN LEFT INTO TANNER ROAD AND TURN RIGHT AND ALONG MORRIS ROAD AND TURN LEFT INTO EMPANGENI TAXI RANK.  12.11  KZPRERC2788210 - MBAZWANA TO RICHARDS BAY FROM MEAVANA TAXI RANK TURN LEFT INTO P447, TURN LEFT INTO R22 PASS HLUHLUWE TURN LEFT INTO N2 PASS MTUBATUBA, THEN TURN LEFT AND JOIN R614 TURN RIGHT INTO CENTRAL ARTERIAL AND RIGHT INTO BULLION BOULEVARD AND THAN TURN RIGHT INTO KRUGER RAND TURN LEFT INTO RICHARDS BAY TAXI RANK DROP OFF AND RETURN WITH PASSENGERS USING THE SAME ROUTES.  12.12  KZPRERC2788259 - MBAZWANA TO MIDDLEBURG FROM MBAZWANA TO MIDDLEBURG FROM MBAZWANA TAXI RANK TURN LEFT INTO P447 STRAIGHT AND CROSS R22 STRAIGHT JOIN P449 PROCEED PASS JOZINI MALL, THEN TURN LEF INTO R822/85 PASS JOZINI OLD SHOPPING CENTRE, NKONKONI PROCEED AND RIGHT INTO N2 NORTH STRAIGHT UP TO PHONGOLA PASS TSHELEJUBA HOSPITAL PASS MAHAMBA STRAIGHT UP TO THE END N2 THAN JOIN N17 PASS ERMELO TURN RIGHT INTO N11 PASS HEDRIN UP TO MIDDLEBURG TAXI RANK AND RETURN WITH PASSENGERS USING THE SAME ROUTES.  12.13  KZPRERC2850685 - MBAZWANA TO MANYAMPISI FROM END THE SAME ROUTE IN REVERSE WITH PASSENGERS.  12.14  KZPRERC2850734 - MBAZWANA TO MANYAMPISI FROM END THE SAME ROUTE IN REVERSE WITH PASSENGERS.  12.15  KZPRERC2850734 - MBAZWANA TO TISHONGWE FROM END THE SAME ROUTE IN REVERSE WITH PASSENGERS.  12.16  KZPRERC2850733 - MBAZWANA TO TISHONGWE FROM END THE SAME ROUTE IN REVERSE WITH PASSENGERS.  12.15  KZPRERC2850733 - MSELENI HOSPITAL TO NTSHONGWE FROM APPROVED TAXI RANK MBAZWANA INTO LEFT P748 THEN CROSS OVER R22 ROAD INTO P447 PROCEED ALONG DROP/PICK STRAIGHT TO TJUNCTION NTSHONGWE AND RETURN ON THE SAME ROUTE IN REVERSE WITH PASSENGERS.  12.16  KZPRERC2850783 - MSELENI HOSPITAL TO NTSHONGWE AND RETURN ON THE SAME ROUTE IN REVERSE WITH PASSENGERS.  12.16  KZPRERC2850831 - MBAZWANA TO MANABA FETURN ON THE SAME ROUTE IN REVERSE WITH PASSENGERS.  12.17  KZPRERC2850881 - MBAZWANA TO MANBA DRETURN ON THE SAME ROUTE IN REVERSE WITH PASSENGERS.  12.17  |          | FROM MBAZWANA TAXI RANK TO HLUHLUWE TAXI RANK : TURN LEFT INTO   | R22 ALC            | ING HLUHLUWE TAXI RANK.   |
| ALONG MORRIS ROAD AND TURN LEFT INTO EMPANGENI TAXI RANK.    12.11   KZPRERC2788210 - MBAZWANA TO RICHARDS BAY FROM MBAZWANA TAXI RANK TURN LEFT INTO P447, TURN LEFT INTO R22 PASS HLUHLUWE TURN LEFT INTO N2 PASS MTUBATUBA, THEN TURN LEFT AND JOIN R614 TURN RIGHT INTO CENTRAL ARTERIAL AND RIGHT INTO BULLION BOULEVARD AND THAN TURN RIGHT INTO KRUGER RAND TURN LEFT INTO RICHARDS BAY TAXI RANK DAY OPF AND RETURN WITH PASSENGERS USING THE SAME ROUTES.    12.12   KZPRERC2788259 - MBAZWANA TO MIDDLEBURG FROM MBAZWANA TAXI RANK TURN LEFT INTO P447 STRAIGHT AND CROSS R22 STRAIGHT JOIN P449 PROCEED PASS JOZINI MALL, THEN TURN LEF INTO R522758 PASS JOZINI OLD SHOPPING CENTRE, NKONKONI PROCEED AND RIGHT INTO N2 NORTH STRAIGHT UP TO PHONGGLA PASS TSHELEJUBA HOSPITAL PASS MAHAMBA STRAIGHT UP TO THE END N2 THAN JOIN N17 PASS ERMELO TURN RIGHT INTO N11 PASS HEDRIN UP TO MIDDLEBURG TAXI RANK AND RETURN WITH PASSENGERS USING THE SAME ROUTES.    12.13   KZPRERC2850685 - MBAZWANA TO MANYAMPISI FROM APPROVED TAXI RANK MBAZWANA INTO LEFT P748 THEN RIGHT TURN R22 ROAD TURN LEFT MBUZINI ROAD D2054 DROP/PICK ALONG STRAIGHT TURN LEFT TO D1882 DROP/PICK PROCEED THEN TURN LEFT D2485 DROP/PICK PROCEED STRAIGHT TO MANYAMPISI AND RETURN ON TH SAME ROUTE IN REVERSE WITH PASSENGERS.    12.14   KZPRERC2850734 - MBAZWANA TO NTSHONGWE FROM APPROVED TAXI RANK MBAZWANA INTO LEFT P748 THEN CROSS OVER R22 ROAD INTO P447 PROCEED ALONG DROP/PICK STRAIGHT TO TJUNCTION NTSHONGWE AND RETURN ON THE SAME ROUTE IN REVERSE WITH PASSENGERS.    12.15   KZPRERC2850783 - MSELENI HOSPITAL TO NTSHONGWE FROM MSELENI HOSPITAL RANK DIBSS TURN LEFT P22 ROAD INTO RIGHT TURN P444 DROP/PICK ALONG PASS VIMBUKHALO SCHOOL PROCEED STRAIGHT TO TJUNCTION NTSHONGWE AND RETURN ON THE SAME ROUTE IN REVERSE WITH PASSENGERS.    12.16   KZPRERC2850832 - MBAZWANA TO MANABA FROM APPROVED TAXI RANK MBAZWANA INTO LEFT P748 THEN CROSS OVER R22 ROAD INTO P447 PROCEED ALONG DROP/PICK STRAIGHT TO RIGHT TJUNCTION OF P444 PROCEED ALONG DROP/PICK INTO RIGHT TO HASSENGERS.    12.16   KZPRERC28   | 12.10    | 22079A2207XJ10053132 - 2. FROM MBAZWANA TAXI RANK EMPANGENI TAXI   | RANK.              |   |
| FROM MBAZWANA TAXI RANK TURN LEFT INTO P447, TURN LEFT INTO R22 PASS HLUHLUWE TURN LEFT INTO N2 PASS MTUBATUBA, THEN TURN LEFT AND JOIN R614 TURN RIGHT INTO CENTRAL ARTERIAL AND RIGHT INTO BULLION BOULEVARD AND THAN TURN RIGHT INTO KRUGER RAND TURN LEFT INTO RICHARDS BAY TAXI RANK DROP OFF AND RETURN WITH PASSENGERS USING THE SAME ROUTES.  12.12  KZPRERC2788259 - MBAZWANA TO MIDDLEBURG FROM MBAZWANA TO MIDDLEBURG FROM MBAZWANA TAXI RANK TURN LEFT INTO P447 STRAIGHT AND CROSS R22 STRAIGHT JOIN P449 PROCEED PASS JOZINI MALL, THEN TURN LEF INTO R522/58 PASS JOZINI OLD SHOPPING CENTRE, NKONKONI PROCEED AND RIGHT INTO N2 NORTH STRAIGHT UP TO PHONGOLA PASS TSHELEJUBA HOSPITAL PASS MAHAMBA STRAIGHT UP TO THE END N2 THAN JOIN N17 PASS ERMELO TURN RIGHT INTO N11 PASS HEDRIN UP TO MIDDLEBURG TAXI RANK AND RETURN WITH PASSENGERS USING THE SAME ROUTES.  12.13  KZPRERC2850685 - MBAZWANA TO MANYAMPISI FROM APPROVED TAXI RANK MBAZWANA INTO LEFT P748 THEN RIGHT TURN R22 ROAD TURN LEFT MBUZINI ROAD D2054 DROP/PICK ALONG STRAIGHT TURN LEFT TO D1882 DROP/PICK PROCEED THEN TURN LEFT D2485 DROP/PICK PROCEED STRAIGHT TO MANYAMPISI AND RETURN ON TH SAME ROUTE IN REVERSE WITH PASSENGERS.  12.14  KZPRERC2850734 - MBAZWANA TO NTSHONGWE FROM APPROVED TAXI RANK MBAZWANA INTO LEFT P748 THEN CROSS OVER R22 ROAD INTO P447 PROCEED ALONG DROP/PICK STRAIGHT TO TJUNCTION NTSHONGWE AND RETURN ON THE SAME ROUTE IN REVERSE WITH PASSENGERS.  12.15  KZPRERC2850783 - MSELENI HOSPITAL TO NTSHONGWE FROM MSELENI HOSPITAL TO NTSHONGWE AND RETURN ON THE SAME ROUTE IN REVERSE WITH PASSENGERS.  12.16  KZPRERC2850882 - MBAZWANA TO MANABA FROM THE SAME ROUTE IN REVERSE WITH PASSENGERS.  12.17  KZPRERC2850882 - MBAZWANA TO MANABA FROM THE SAME ROUTE IN REVERSE WITH PASSENGERS.  12.18  KZPRERC2850882 - MBAZWANA TO MANABA FROM THE SAME ROUTE IN REVERSE WITH PASSENGERS.  12.19  KZPRERC2850881 - MSELENI HOSPITAL TO MTHUNZINI FROM MSELENI HOSPITAL RANK DIBBS INTO RIGHT THROUGH CIRCLE L1378 PROCEED ALONG DROP/PICK STRAIGHT PASS ESIZOFIKA PRIMARY SCHOOL IN REVERSE WIT |          |  | HT INTO            | R102, THEN LEFT INTO TANNER ROAD AND TURN RIGHT AND   |
| LEFT AND JOIN R614 TURN RIGHT INTO CENTRAL ARTERIAL AND RIGHT INTO BULLION BOULEVARD AND THAN TURN RIGHT INTO KRUGER RAND TURN LEFT INTO RICHARDS BAY TAXI RANK DROP OFF AND RETURN WITH PASSENGERS USING THE SAME ROUTES.  12.12 KZPRERC2788259 - MBAZWANA TO MIDDLEBURG FROM MBAZWANA TAXI RANK TURN LEFT INTO P447 STRAIGHT AND CROSS R22 STRAIGHT JOIN P449 PROCEED PASS JOZINI MALL, THEN TURN LEF INTO R522/58 PASS JOZINI OLD SHOPPING CENTRE, NKONKONI PROCEED AND RIGHT INTO N2 NORTH STRAIGHT UP TO PHONGOLA PASS TSHELEJUBA HOSPITAL PASS MAHAMBA STRAIGHT UP TO THE END N2 THAN JOIN N17 PASS ERMELO TURN RIGHT INTO N11 PASS HEDRIN UP TO MIDDLEBURG TAXI RANK AND RETURN WITH PASSENGERS USING THE SAME ROUTES.  12.13 KZPRERC2850685 - MBAZWANA TO MANYAMPISI FROM APPROVED TAXI RANK MBAZWANA INTO LEFT P748 THEN RIGHT TURN R22 ROAD TURN LEFT MBUZINI ROAD D2054 DROP/PICK ALONG STRAIGHT TURN LEFT TO D1882 DROP/PICK PROCEED THEN TURN LEFT D2485 DROP/PICK PROCEED STRAIGHT TO MANYAMPISI AND RETUN ON TH SAME ROUTE IN REVERSE WITH PASSENGERS.  12.14 KZPRERC2850734 - MBAZWANA TO NTSHONGWE FROM APPROVED TAXI RANK MBAZWANA INTO LEFT P748 THEN CROSS OVER R22 ROAD INTO P447 PROCEED ALONG DROP/PICK STRAIGHT TO TJUNCTION NTSHONGWE AND RETURN ON THE SAME ROUTE IN REVERSE WITH PASSENGERS.  12.15 KZPRERC2850783 - MSELENI HOSPITAL TO NTSHONGWE FROM MSELENI HOSPITAL TO NTSHONGWE FROM APPROVED TAXI RANK D1885 TURN LEFT R22 ROAD INTO RIGHT TURN P444 DROP/PICK ALONG PASS VIMBUKHALO SCHOOL PROCEED STRAIGHT TO TJUNCTION NTSHONGWE AND RETURN ON THE SAME ROUTE IN REVERSE WITH PASSENGERS.  12.16 KZPRERC2850832 - MBAZWANA TO MANABA FROM APPROVED TAXI RANK MBAZWANA INTO LEFT P748 THEN CROSS OVER R22 ROAD INTO P447 PROCEED ALONG DROP/PICK STRAIGHT TO RIGHT TJUNCTION OF P444 PROCEED ALONG DROP/PICK INTO LEFT TURN D1882 PROCEED ALONG DROP/PICK TO MANABA STORE AND RETURN OF THE SAME ROUTE IN REVERSE WITH PASSENGERS.  12.16 KZPRERC2850881 - MBAZWANA INTO LEFT P748 THEN CROSS OVER R22 ROAD INTO P447 PROCEED ALONG DROP/PICK STRAIGHT TO RIGHT TJUNCTION OF P444 PROCEED  | 12.11    |  |                    |   |
| <ul> <li>12.12 KZPRERC2788259 - MBAZWANA TO MIDDLEBURG FROM MBAZWANA TAXI RANK TURN LEFT INTO P447 STRAIGHT AND CROSS R22 STRAIGHT JOIN P449 PROCEED PASS JOZINI MALL, THEN TURN LEF INTO R522/58 PASS JOZINI OLD SHOPPING CENTRE, NKONKONI PROCEED AND RIGHT INTO N2 NORTH STRAIGHT UP TO PHONGOLA PASS TSHELEJUBA HOSPITAL PASS MAHAMBA STRAIGHT UP TO THE END N2 THAN JOIN N17 PASS ERMELO TURN RIGHT INTO N11 PASS HEDRIN UP TO MIDDLEBURG TAXI RANK AND RETURN WITH PASSENGERS USING THE SAME ROUTES.</li> <li>12.13 KZPRERC285085 - MBAZWANA TO MANYAMPISI FROM APPROVED TAXI RANK MBAZWANA INTO LEFT P748 THEN RIGHT TURN R22 ROAD TURN LEFT MBUZINI ROAD D2054 DROP/PICK ALONG STRAIGHT TURN LEFT TO D1882 DROP/PICK PROCEED THEN TURN LEFT D2485 DROP/PICK PROCEED STRAIGHT TO MANYAMPISI AND RETUN ON TH SAME ROUTE IN REVERSE WITH PASSENGERS.</li> <li>12.14 KZPRERC2850734 - MBAZWANA TO NTSHONGWE FROM APPROVED TAXI RANK MBAZWANA INTO LEFT P748 THEN CROSS OVER R22 ROAD INTO P447 PROCEED ALONG DROP/PICK STRAIGHT TO T- JUNCTION NTSHONGWE AND RETURN ON THE SAME ROUTE IN REVERSE WITH PASSENGERS.</li> <li>12.15 KZPRERC2850783 - MSELENI HOSPITAL TO NTSHONGWE FROM MSELENI HOSPITAL RANK D1885 TURN LEFT R22 ROAD INTO RIGHT TURN P444 DROP/PICK ALONG PASS VIMBUKHALO SCHOOL PROCEED STRAIGHT TO T-JUNCTION NTSHONGWE AND RETURN ON THE SAME ROUTE IN REVERSE WITH PASSENGERS.</li> <li>12.16 KZPRERC2850832 - MBAZWANA TO MANABA FROM APPROVED TAXI RANK MBAZWANA INTO LEFT P748 THEN CROSS OVER R22 ROAD INTO P447 PROCEED ALONG DROP/PICK STRAIGHT TO RIGHT T-JUNCTION OF P444 PROCEED ALONG DROP/PICK INTO LEFT TURN D1882 PROCEED ALONG DROP/PICK TO MANABA STORE AND RETURN O THE SAME ROUTE IN REVERSE WITH PASSENGERS.</li> <li>12.17 KZPRERC2850881 - MSELENI TO MTHIUNZINI FROM MSELENI HOSPITAL RANK D1885 INTO RIGHT THROUGH CIRCLE L1378 PROCEED ALONG DROP/PICK STRAIGHT PASS ESIZOFIKA PRIMARY SCHOOL ,KWASONTO PRIMARY GO STRAIGHT OVER SMALL BRIDGE DROP/PICK ALONG TILL REACH TO MTHIUNZINI AND RETURN ON THE SAME</li> </ul>   |          |  |                    |   |
| FROM MBAZWANA TAXI RANK TURN LEFT INTO P447 STRAIGHT AND CROSS R22 STRAIGHT JOIN P449 PROCEED PASS JOZINI MALL, THEN TURN LEF INTO R522/58 PASS JOZINI OLD SHOPPING CENTRE, NKONKONI PROCEED AND RIGHT INTO N2 NORTH STRAIGHT UP TO PHONGOLA PASS TSHELEJUBA HOSPITAL PASS MAHAMBA STRAIGHT UP TO THE END N2 THAN JOIN N17 PASS ERMELO TURN RIGHT INTO N11 PASS HEDRIN UP TO MIDDLEBURG TAXI RANK AND RETURN WITH PASSENGERS USING THE SAME ROUTES.  12.13  KZPRERC2850685 - MBAZWANA TO MANYAMPISI FROM APPROVED TAXI RANK MBAZWANA INTO LEFT P748 THEN RIGHT TURN R22 ROAD TURN LEFT MBUZINI ROAD D2054 DROP/PICK ALONG STRAIGHT TURN LEFT TO D1882 DROP/PICK PROCEED THEN TURN LEFT D2485 DROP/PICK PROCEED STRAIGHT TO MANYAMPISI AND RETUN ON TH SAME ROUTE IN REVERSE WITH PASSENGERS.  12.14  KZPRERC2850734 - MBAZWANA TO NTSHONGWE FROM APPROVED TAXI RANK MBAZWANA INTO LEFT P748 THEN CROSS OVER R22 ROAD INTO P447 PROCEED ALONG DROP/PICK STRAIGHT TO TJUNCTION NTSHONGWE AND RETURN ON THE SAME ROUTE IN REVERSE WITH PASSENGERS.  12.15  KZPRERC2850783 - MSELENI HOSPITAL TO NTSHONGWE FROM MSELENI HOSPITAL TO NTSHONGWE AND RETURN ON THE SAME ROUTE IN REVERSE WITH PASSENGERS.  12.16  KZPRERC2850783 - MSELENI HOSPITAL TON STRAIL TO NTSHONGWE AND RETURN ON THE SAME ROUTE IN REVERSE WITH PASSENGERS.  12.16  KZPRERC2850832 - MBAZWANA TO MANABA FROM APPROVED TAXI RANK D1885 TURN LEFT R22 ROAD INTO RIGHT TURN P444 DROP/PICK ALONG PASS VIMBUKHALO SCHOOL PROCEED STRAIGHT TO TJUNCTION NTSHONGWE AND RETURN ON THE SAME ROUTE IN REVERSE WITH PASSENGERS.  12.16  KZPRERC2850832 - MBAZWANA TO MANABA FROM APPROVED TAXI RANK MBAZWANA INTO LEFT P748 THEN CROSS OVER R22 ROAD INTO P447 PROCEED ALONG DROP/PICK STRAIGHT TO RIGHT TJUNCTION OF P444 PROCEED ALONG DROP/PICK STRAIGHT TO RIGHT TJUNCTION OF P444 PROCEED ALONG DROP/PICK STRAIGHT TO RETURN ON THE SAME ROUTE IN REVERSE WITH PASSENGERS.  |          | TURN LEFT INTO RICHARDS BAY TAXI RANK DROP OFF AND RETURN WITH   |                    |   |
| FROM APPROVED TAXI RANK MBAZWANA INTO LEFT P748 THEN RIGHT TURN R22 ROAD TURN LEFT MBUZINI ROAD D2054 DROP/PICK ALONG STRAIGHT TURN LEFT TO D1882 DROP/PICK PROCEED THEN TURN LEFT D2485 DROP/PICK PROCEED STRAIGHT TO MANYAMPISI AND RETUN ON TH SAME ROUTE IN REVERSE WITH PASSENGERS.  12.14 KZPRERC2850734 - MBAZWANA TO NTSHONGWE FROM APPROVED TAXI RANK MBAZWANA INTO LEFT P748 THEN CROSS OVER R22 ROAD INTO P447 PROCEED ALONG DROP/PICK STRAIGHT TO TJUNCTION NTSHONGWE AND RETURN ON THE SAME ROUTE IN REVERSE WITH PASSENGERS.  12.15 KZPRERC2850783 - MSELENI HOSPITAL TO NTSHONGWE FROM MSELENI HOSPITAL RANK D1885 TURN LEFT R22 ROAD INTO RIGHT TURN P444 DROP/PICK ALONG PASS VIMBUKHALO SCHOOL PROCEED STRAIGHT TO TJUNCTION NTSHONGWE AND RETURN ON THE SAME ROUTE IN REVERSE WITH PASSENGERS.  12.16 KZPRERC2850832 - MBAZWANA TO MANABA FROM APPROVED TAXI RANK MBAZWANA INTO LEFT P748 THEN CROSS OVER R22 ROAD INTO P447 PROCEED ALONG DROP/PICK STRAIGHT TO RIGHT TJUNCTION OF P444 PROCEED ALONG DROP/PICK INTO LEFT TURN D1882 PROCEED ALONG DROP/PICK TO MANABA STORE AND RETURN OF THE SAME ROUTE IN REVERSE WITH PASSENGERS.  12.17 KZPRERC2850881 - MSELENI TO MTHUNZINI FROM MSELENI HOSPITAL RANK D1885 INTO RIGHT THROUGH CIRCLE L1378 PROCEED ALONG DROP/PICK STRAIGHT PASS ESIZOFIKA PRIMARY SCHOOL, KWASONTO PRIMARY GO STRAIGHT OVER SMALL BRIDGE DROP/PICK ALONG TILL REACH TO MTHUNZINI AND RETURN ON THE SAME  | 12.12    | FROM MBAZWANA TAXI RANK TURN LEFT INTO P447 STRAIGHT AND CROSS<br>INTO R522/58 PASS JOZINI OLD SHOPPING CENTRE, NKONKONI PROCEED /<br>TSHELEJUBA HOSPITAL PASS MAHAMBA STRAIGHT UP TO THE END N2 TH/     | AND RIG<br>AN JOIN | HT INTO N2 NORTH STRAIGHT UP TO PHONGOLA PASS<br>N17 PASS ERMELO TURN RIGHT INTO N11 PASS HEDRIN UP TO    |
| FROM APPROVED TAXI RANK MBAZWANA INTO LEFT P748 THEN CROSS OVER R22 ROAD INTO P447 PROCEED ALONG DROP/PICK STRAIGHT TO T- JUNCTION NTSHONGWE AND RETURN ON THE SAME ROUTE IN REVERSE WITH PASSENGERS.  12.15 KZPRERC2850783 - MSELENI HOSPITAL TO NTSHONGWE FROM MSELENI HOSPITAL RANK D1885 TURN LEFT R22 ROAD INTO RIGHT TURN P444 DROP/PICK ALONG PASS VIMBUKHALO SCHOOL PROCEED STRAIGHT TO T-JUNCTION NTSHONGWE AND RETURN ON THE SAME ROUTE IN REVERSE WITH PASSENGERS.  12.16 KZPRERC2850832 - MBAZWANA TO MANABA FROM APPROVED TAXI RANK MBAZWANA INTO LEFT P748 THEN CROSS OVER R22 ROAD INTO P447 PROCEED ALONG DROP/PICK STRAIGHT TO RIGHT T-JUNCTION OF P444 PROCEED ALONG DROP/PICK INTO LEFT TURN D1882 PROCEED ALONG DROP/PICK TO MANABA STORE AND RETURN O THE SAME ROUTE IN REVERSE WITH PASSENGERS.  12.17 KZPRERC2850881 - MSELENI TO MTHUNZINI FROM MSELENI HOSPITAL RANK D1885 INTO RIGHT THROUGH CIRCLE L1378 PROCEED ALONG DROP/PICK STRAIGHT PASS ESIZOFIKA PRIMARY SCHOOL ,KWASONTO PRIMARY GO STRAIGHT OVER SMALL BRIDGE DROP/PICK ALONG TILL REACH TO MTHUNZINI AND RETURN ON THE SAME  | 12.13    | FROM APPROVED TAXI RANK MBAZWANA INTO LEFT P748 THEN RIGHT TUF<br>STRAIGHT TURN LEFT TO D1882 DROP/PICK PROCEED THEN TURN LEFT D2  |                    |   |
| FROM MSELENI HOSPITAL RANK D1885 TURN LEFT R22 ROAD INTO RIGHT TURN P444 DROP/PICK ALONG PASS VIMBUKHALO SCHOOL PROCEED STRAIGHT TO T-JUNCTION NTSHONGWE AND RETURN ON THE SAME ROUTE IN REVERSE WITH PASSENGERS.  12.16  KZPRERC2850832 - MBAZWANA TO MANABA FROM APPROVED TAXI RANK MBAZWANA INTO LEFT P748 THEN CROSS OVER R22 ROAD INTO P447 PROCEED ALONG DROP/PICK STRAIGHT TO RIGHT T-JUNCTION OF P444 PROCEED ALONG DROP/PICK INTO LEFT TURN D1882 PROCEED ALONG DROP/PICK TO MANABA STORE AND RETURN OF THE SAME ROUTE IN REVERSE WITH PASSENGERS.  12.17  KZPRERC2850881 - MSELENI TO MTHUNZINI FROM MSELENI TO MTHUNZINI FROM MSELENI HOSPITAL RANK D1885 INTO RIGHT THROUGH CIRCLE L1378 PROCEED ALONG DROP/PICK STRAIGHT PASS ESIZOFIKA PRIMARY SCHOOL, KWASONTO PRIMARY GO STRAIGHT OVER SMALL BRIDGE DROP/PICK ALONG TILL REACH TO MTHUNZINI AND RETURN ON THE SAME   | 12.14    | FROM APPROVED TAXI RANK MBAZWANA INTO LEFT P748 THEN CROSS OV  |                    |   |
| FROM APPROVED TAXI RANK MBAZWANA INTO LEFT P748 THEN CROSS OVER R22 ROAD INTO P447 PROCEED ALONG DROP/PICK STRAIGHT TO RIGHT T-JUNCTION OF P444 PROCEED ALONG DROP/PICK INTO LEFT TURN D1882 PROCEED ALONG DROP/PICK TO MANABA STORE AND RETURN OF THE SAME ROUTE IN REVERSE WITH PASSENGERS.  12.17  KZPRERC2850881 - MSELENI TO MTHUNZINI FROM MSELENI TO MITHUZINI FROM MSELENI HOSPITAL RANK D1885 INTO RIGHT THROUGH CIRCLE L1378 PROCEED ALONG DROP/PICK STRAIGHT PASS ESIZOFIKA PRIMARY SCHOOL, KWASONTO PRIMARY GO STRAIGHT OVER SMALL BRIDGE DROP/PICK ALONG TILL REACH TO MTHUNZINI AND RETURN ON THE SAME   | 12.15    | FROM MSELENI HOSPITAL RANK D1885 TURN LEFT R22 ROAD INTO RIGHT T   |                    |   |
| FROM MSELENI HOSPITAL RANK D1885 INTO RIGHT THROUGH CIRCLE L1378 PROCEED ALONG DROP/PICK STRAIGHT PASS ESIZOFIKA PRIMARY SCHOOL ,KWASONTO PRIMARY GO STRAIGHT OVER SMALL BRIDGE DROP/PICK ALONG TILL REACH TO MTHUNZINI AND RETURN ON THE SAME   | 12.16    | FROM APPROVED TAXI RANK MBAZWANA INTO LEFT P748 THEN CROSS OV<br>RIGHT T-JUNCTION OF P444 PROCEED ALONG DROP/PICK INTO LEFT TURN   |                    |   |
|  | 12.17    | FROM MSELENI HOSPITAL RANK D1885 INTO RIGHT THROUGH CIRCLE L137<br>SCHOOL ,KWASONTO PRIMARY GO STRAIGHT OVER SMALL BRIDGE DROP/  | 8 PROC<br>PICK AL  | EED ALONG DROP/PICK STRAIGHT PASS ESIZOFIKA PRIMARY<br>ONG TILL REACH TO MTHUNZINI AND RETURN ON THE SAME |



LGKZNG11-2023-JUN

| 12.18 | KZPRERC2850930 - MBAZWANA TO SPHAHLENI<br>FROM APPROVED TAXI RANK MBAZWANA INTO RIGHT P748 THEN RIGHT THROUGH THE CIRCLE ALSO P748 PROCEED STRAIGHT ALONG DROP/PICK<br>INTO LEFT TURN L2105 PROCEED DROP/PICK PASS SPHAHLENI PRIMARY SCHOOL TO T-JUNCTION SPHAHLENI AND RETURN ON THE SAME ROUTE IN<br>REVERSE WITH PASSENGERS.   |
|-------|---|
| 12.19 | KZPRERC2850979 - MBAZWANA TO OQONDWENI<br>FROM APPROVED TAXI RANK MBAZWANA INTO LEFT P748 THEN TURN LEFT R22 ROAD PROCEED ALONG DROP/PICK TURN RIGHT L1379 JUST<br>BEFORE SMANGALISO WETLANDS DROP/PICK ALONG TO OQONDWENI PRIMARY SCHOOL AND RETURN ON THE SAME ROUTE IN REVERSE.  |
| 12.20 | KZPRERC2851028 - MBAZWANA TO ENQENI<br>FROM APPROVED TAXI RANK MBAZWANA INTO LEFT P748 THEN RIGHT TURN R22 ROAD INTO THE CIRCLE LEADING TOWARD D1848 PROCEED<br>STRAIGHT ALONG DROP/PICK PASS EMABOMVINI TARVEN TO EZINQENI AND RETURN ON THE SAME ROUTE IN REVERSE.  |
| 12.21 | KZPRERC2851077 - MSELENI TO NJINJI FROM MSELENI HOSPITAL RANK D1885 INTO RIGHT TURN R22 ROAD PROCEED STRAIGHT DROP/PICK ALONG TURN LEFT L3019 STRAIGHT ALONG DROP/PICK TO NJINJI AND RETURN ON THE SAME ROUTE INREVERSE WITH PASSENGERS.  |
| 12.22 | KZPRERC2851126 - MBAZWANA TO MANZIBOMVU FROM APPROVED TAXI RANK MBAZWANA INTO LEFT P748 THEN RIGHT TURN R22 ROAD THROUGH CIRCLE PROCEED STRAIGHT ALONG R22 ROAD DROP/PICK TURN LEFT L2887 DROP/PICK ALONG PASS NGWENYENI SCHOOL, MNTANENKOSI SCHOOL PROCEED DROP/PICK THEN TURN LEFT T JUNCTION TO MANZIMBOVU STORE CIRCLE AND RETURN ON THE SAME ROUTE IN REVERSE WITH PASSENGERS. |
|       | MANZIBOMVU TO MBAZWANA (ALTERNATIVE ROUTE) FROM MANZIMBOVU STORE CIRCLE PROCEED STRAIGHT WITH PASSENGERS PICK/DROP ALONG TURN RIGHT R22 ROAD PICK/DROP PROCEED STRAIGHT TO MBAZWANA TAXI RANK DROP AND PICK PASSENGERS AND RETURN ON THE SAME ROUTE IN REVERSE WITH PASSENGERS.   |
| 12.23 | KZPRERC2851224 - MBAZWANA TO MADONELA FROM APPROVED TAXI RANK MBAZWANA INTO LEFT P748 THEN RIGHT TURN R22 TURN LEFT MBUZINI ROAD D2054 PROCEED TO MANABA AND TURN LEFT AND PROCEED TO D1835 AND RETURN WITH SAME ROUTE.   |
| 12.24 | KZPRERC2851273 - MSELENI TO MADONELA<br>FROM MSELENI TURN LEFT MBUZINI ROAD D2054 PROCEED TO MANABA STORE TURN LEFT STRAIGHT TO D1835 PROCEED TO 34 TO MADONELA<br>CLINIC AND RETURN.   |
| 12.25 | KZPRERC2851322 - NTSHONGWE TO MADONELA FROM NTSHONGWE STORE D1882 GO STRAIGHT TO ESBHOWENI CHURCH AND TO MANABA STORE TURN LEFT TO D1835 STRAIGHT AND PROCEED MANYAMPISI STRAIGHT TO MADONELA CLINIC AND WITH THE SAME ROUTE.   |



LGKZNG11-2023-JUN

| 1)    | Application Number: APP0157777   | 2)                  | Gazette Number: LGKZNG11-2023-JUN  |
|-------|--|---------------------|--|
| 3)    | Applicant: JZ GUMEDE ID NO. 7307205326087  | 4)                  | Applicant Address:<br>PO BOX 207   |
|       | Association: MBAZWANA TAXI ASSOCIATION   |                     | MBAZWANA   |
|       |  |                     | KWAZULU-NATAL<br>3974  |
| 5)    | Existing Licence Holder: NOT APPLICABLE  | 6)                  | Existing Licence Holder Address:   |
| -     | ID NO. NOT APPLICABLE  | •                   | NOT APPLICABLE   |
|       |  |                     |  |
| 7)    | Type of application: NEW OPERATING LICENCE   | 8)                  | Operating Licence Number: NOTAVAILABLE   |
| 9)    | Vehicle Type: MINIBUS  | 10)                 | 1 X 15 (SEATED) + 0 (STANDING)   |
| 11)   | Region: UMKHANYAKUDE   |                     |  |
| 12.1  | 22079A11008Z10151378 - MBAZWANA TO JOHANNESBURG  |                     |  |
|       | MBAZWANA TAXI ASSOCIATION TO GP RANK, GAUTENG. FROM MBAZWANA TAXI ASSOCIATION TURN LEFT D447 INTO JOZINI, WE PF N2 NORTH VIA PHONGOLA VIA TSHELEJUBA HOSPITAL, VIA MAHAMBA AND TRICHARDT VIA KING ROASE VIA LESLEY, VIA SPRINGS VIA BENONI VIA GE WALMARUS STREET AND TURN TO WANDERERS STREET TO THE PARK CIT   | THE EN              | D OF N2/START N17 VIA EMELO PROCEED TO N17 BETHAL VIA<br>N, TAKE COMMERCIAL STREET STRAIGHT AND RIGHT TO |
| 12.2  | 22079A2100DX10053141 - MBAZWANA TO UMKUZE  |                     |  |
|       | FROM MBAZWANA TAXI RANK TO MKHUZE TAXI RANK, TURN RIGHT AND TU   | JRN LEF             | T TO D234 ALONG TO MKHUZE.   |
| 12.3  | 22079A2201EM00053138 - MBAZWANA TO MANGUZI   |                     |  |
|       | FROM MBAZWANA TAXI RANK TO MANGUZI TAXI RANK, TURN RIGHT TO R2   | 2 ALONG             | TO MANGUZI TAXI RANK AND RETURN TO THE SAME ROUTE.   |
| 12.4  | 22079A2201EM00053145 - MBAZWANA TO SODWANA BAY   |                     |  |
|       | FROM MBAZWANA TAXI RANK, TURN LEFT TO AN UNNUMBERED ROAD TO S  | ODWAN               | A  |
| 12.5  | 22079A2206LS10053130 - MBAZWANA TAXI RANK TO DURBAN  |                     |  |
|       | FROM TAXI RANK TURN LEFT TO R22 ALONG N2 DIRECT TO TURN LEFT TO TURN LEFT TO R102 DROP THE PASSENGER AT YMCA   | M41 ALC             | ONG TURN LEFT TO M4 ALONG TURN RIGHT TO M17 W GRAY ROAD  |
| 12.6  | 22079A2206YH10053147 - FROM MBAZWANA TAXI RANK TO POINT WITHIN TO PASSENGERS EN ROUTE.   | HE PRO              | VINCE OF KZN ONLY.NO PICKING UP OR SETTIGN DOWN OF   |
| 12.7  | 22079A22074410053136 - MBAZWANA TO MTUBATUBA   |                     |  |
|       | FROM MBAZWANA TAXI RANK TO MTUBATUBA TAXI RANK, TURN LEFT TO F<br>TAXI RANK.   | R22 ALON            | NG TO R543 TURN LEFT TO N2 AND LEFT TO SOMKHELE ROAD TO  |
| 12.8  | 22079A22079A00053134 - MBAZWANA TO MSELENI HOSPITAL  |                     |  |
|       | FROM MBAZWANA TAXI RANK TO MSELENI HOSPITAL, TURN RIGHT TO R22 /   | ALONG 1             | TURN RIGHT TO D 1885 TO MSELENI HOSPITAL AND RETURN TO   |
| 12.9  | 22079A2207TM10053140 - MBAZWANA TO HLUHLUWE  |                     |  |
|       | FROM MBAZWANA TAXI RANK TO HLUHLUWE TAXI RANK : TURN LEFT INTO   | R22 ALC             | DNG HLUHLUWE TAXI RANK.  |
| 12.10 | 22079A2207XJ10053132 - 2. FROM MBAZWANA TAXI RANK EMPANGENI TAXI   |                     |  |
|       | TURN LEFT INTO R22, THEN LEFT INTO N2 PROCEED ALONG N2, TURN RIGH<br>ALONG MORRIS ROAD AND TURN LEFT INTO EMPANGENI TAXI RANK.   | HT INTO             | R102, THEN LEFT INTO TANNER ROAD AND TURN RIGHT AND  |
| 12.11 | KZPRERC2788210 - MBAZWANA TO RICHARDS BAY<br>FROM MBAZWANA TAXI RANK TURN LEFT INTO P447, TURN LEFT INTO R22   | PASS HL             | UHLUWE TURN LEFT INTO N2 PASS MTUBATUBA, THEN TURN   |
|       | LEFT AND JOIN R614 TURN RIGHT INTO CENTRAL ARTERIAL AND RIGHT INT<br>TURN LEFT INTO RICHARDS BAY TAXI RANK DROP OFF AND RETURN WITH  |                     |  |
| 12.12 | KZPRERC2788259 - MBAZWANA TO MIDDLEBURG<br>FROM MBAZWANA TAXI RANK TURN LEFT INTO P447 STRAIGHT AND CROSS<br>INTO R522/58 PASS JOZINI OLD SHOPPING CENTRE, NKONKONI PROCEED A<br>TSHELEJUBA HOSPITAL PASS MAHAMBA STRAIGHT UP TO THE END N2 THA<br>MIDDLEBURG TAXI RANK AND RETURN WITH PASSENGERS USING THE SAN | AND RIG<br>AN JOIN  | HT INTO N2 NORTH STRAIGHT UP TO PHONGOLA PASS<br>N17 PASS ERMELO TURN RIGHT INTO N11 PASS HEDRIN UP TO   |
| 12.13 | KZPRERC2850685 - MBAZWANA TO MANYAMPISI<br>FROM APPROVED TAXI RANK MBAZWANA INTO LEFT P748 THEN RIGHT TUF<br>STRAIGHT TURN LEFT TO J1882 DROP/PICK PROCEED THEN TURN LEFT D2<br>SAME ROUTE IN REVERSE WITH PASSENGERS.   |                     |  |
| 12.14 | KZPRERC2850734 - MBAZWANA TO NTSHONGWE<br>FROM APPROVED TAXI RANK MBAZWANA INTO LEFT P748 THEN CROSS OV<br>JUNCTION NTSHONGWE AND RETURN ON THE SAME ROUTE IN REVERSE V  | 'ER R22<br>VITH PAS | ROAD INTO P447 PROCEED ALONG DROP/PICK STRAIGHT TO T-<br>SSENGERS.                                       |
| 12.15 | KZPRERC2850783 - MSELENI HOSPITAL TO NTSHONGWE<br>FROM MSELENI HOSPITAL RANK D1885 TURN LEFT R22 ROAD INTO RIGHT I<br>STRAIGHT TO T-JUNCTION NTSHONGWE AND RETURN ON THE SAME ROUT   |                     |  |
| 12.16 | KZPRERC2850832 - MBAZWANA TO MANABA<br>FROM APPROVED TAXI RANK MBAZWANA INTO LEFT P748 THEN CROSS OV<br>RIGHT T-JUNCTION OF P444 PROCEED ALONG DROP/PICK INTO LEFT TURN<br>THE SAME ROUTE IN REVERSE WITH PASSENGERS.  |                     |  |
| 12.17 | KZPRERC2850881 - MSELENI TO MTHUNZINI<br>FROM MSELENI HOSPITAL RANK D1885 INTO RIGHT THROUGH CIRCLE L137<br>SCHOOL ,KWASONTO PRIMARY GO STRAIGHT OVER SMALL BRIDGE DROP/<br>ROUTE IN REVERSE WITH PASSENGERS.  |                     |  |



LGKZNG11-2023-JUN REGION: ALL

| 12.18 | KZPRERC2850930 - MBAZWANA TO SPHAHLENI FROM APPROVED TAXI RANK MBAZWANA INTO RIGHT P748 THEN RIGHT THROUGH THE CIRCLE ALSO P748 PROCEED STRAIGHT ALONG DROP/PICK INTO LEFT TURN L2105 PROCEED DROP/PICK PASS SPHAHLENI PRIMARY SCHOOL TO T-JUNCTION SPHAHLENI AND RETURN ON THE SAME ROUTE IN REVERSE WITH PASSENGERS.  |
|-------|---|
| 12.19 | KZPRERC2850979 - MBAZWANA TO OQONDWENI FROM APPROVED TAXI RANK MBAZWANA INTO LEFT P748 THEN TURN LEFT R22 ROAD PROCEED ALONG DROP/PICK TURN RIGHT L1379 JUST BEFORE SMANGALISO WETLANDS DROP/PICK ALONG TO OQONDWENI PRIMARY SCHOOL AND RETURN ON THE SAME ROUTE IN REVERSE.  |
| 12.20 | KZPRERC2851028 - MBAZWANA TO ENQENI<br>FROM APPROVED TAXI RANK MBAZWANA INTO LEFT P748 THEN RIGHT TURN R22 ROAD INTO THE CIRCLE LEADING TOWARD D1848 PROCEED<br>STRAIGHT ALONG DROP/PICK PASS EMABOMVINI TARVEN TO EZINQENI AND RETURN ON THE SAME ROUTE IN REVERSE.  |
| 12.21 | KZPRERC2851077 - MSELENI TO NJINJI FROM MSELENI HOSPITAL RANK D1885 INTO RIGHT TURN R22 ROAD PROCEED STRAIGHT DROP/PICK ALONG TURN LEFT L3019 STRAIGHT ALONG DROP/PICK TO NJINJI AND RETURN ON THE SAME ROUTE INREVERSE WITH PASSENGERS.  |
| 12.22 | KZPRERC2851126 - MBAZWANA TO MANZIBOMVU FROM APPROVED TAXI RANK MBAZWANA INTO LEFT P748 THEN RIGHT TURN R22 ROAD THROUGH CIRCLE PROCEED STRAIGHT ALONG R22 ROAD DROP/PICK TURN LEFT L2887 DROP/PICK ALONG PASS NGWENYENI SCHOOL, MNTANENKOSI SCHOOL PROCEED DROP/PICK THEN TURN LEFT T JUNCTION TO MANZIMBOVU STORE CIRCLE AND RETURN ON THE SAME ROUTE IN REVERSE WITH PASSENGERS. |
|       | MANZIBOMVU TO MBAZWANA (ALTERNATIVE ROUTE) FROM MANZIMBOVU STORE CIRCLE PROCEED STRAIGHT WITH PASSENGERS PICK/DROP ALONG TURN RIGHT R22 ROAD PICK/DROP PROCEED STRAIGHT TO MBAZWANA TAXI RANK DROP AND PICK PASSENGERS AND RETURN ON THE SAME ROUTE IN REVERSE WITH PASSENGERS.   |
| 12.23 | KZPRERC2851224 - MBAZWANA TO MADONELA FROM APPROVED TAXI RANK MBAZWANA INTO LEFT P748 THEN RIGHT TURN R22 TURN LEFT MBUZINI ROAD D2054 PROCEED TO MANABA AND TURN LEFT AND PROCEED TO D1835 AND RETURN WITH SAME ROUTE.   |
| 12.24 | KZPRERC2851273 - MSELENI TO MADONELA FROM MSELENI TURN LEFT MBUZINI ROAD D2054 PROCEED TO MANABA STORE TURN LEFT STRAIGHT TO D1835 PROCEED TO 34 TO MADONELA CLINIC AND RETURN.   |
| 12.25 | KZPRERC2851322 - NTSHONGWE TO MADONELA FROM NTSHONGWE STORE D1882 GO STRAIGHT TO ESBHOWENI CHURCH AND TO MANABA STORE TURN LEFT TO D1835 STRAIGHT AND PROCEED MANYAMPISI STRAIGHT TO MADONELA CLINIC AND WITH THE SAME ROUTE.   |



LGKZNG11-2023-JUN

**REGION: ALL** 

Gazette Number: LGKZNG11-2023-JUN

**Existing Licence Holder Address:** 

1 X 15 (SEATED) + 0 (STANDING)

**Operating Licence Number: NOTAVAILABLE** 

Applicant Address:

NOT APPLICABLE

**ESTCOURT** 

Application Number: APP0157799 1)

Applicant: FT NDEBELE 3) ID NO. 6210035457083

Association: ESTCOURT DISTRICT TAXI ASSOCIATION

**Existing Licence Holder:** NOT APPLICABLE **ID NO.** NOT APPLICABLE 5)

Type of application: NEW OPERATING LICENCE 7)

Vehicle Type: MINIBUS 9)

Region: UTHUKELA 11)

12.1 2202EK2202EN00050211 - WEMBEZI TO ESCOURT

> FROM APPROVED TAXI RANK IN WEMBEZI TO APPROVED TAXI RANK IN ESCOURT AND WEMBEZI RANK, INTO LONGHOMES, MAHHASHINI, KHWEZI, V. Q. DEPO, FIVE ROOM, NKWEZELA, TURN LEFT TO LOCKSLOY, NEWLANDS, LOADING AND OFFLOADING AND TURN INTO C SECTION LOADING AND OFFLOADING TURN RIGHT INTO P29 NTABAMHLOPHE ROAD INTO MARTIN ROAD, HELLET ROAD, CONNOR STREET AND TURN LEFT INTO ALEXANDRA STREET INTO TAXI RANK, OFFLOADING AND LOADING AND RETURN ALONG THE FORWARD ROUTE IN REVERSE.

2)

4)

6)

8)

10)

ALTERNATIVE ROUTE

FROM P29 NTABAMHLOPHE ROAD, INTO HARRY MILLER ROAD, SUBWAY ROAD, ALBERT STREET, PHILLIP STREET, AND TURN RIGHT INTO ALEXANDRA STREET INTO TAXI RANK. OFFLOADING, LOADING AND RETURN THE FORWARD ROUTE IN REVERSE.

SETTING DOWN AND PICKING UP PASSENGERS:

- 1. BACON FACTORY ROAD R103 INTO CONNOR STREET INTO ALEXANDRA STREET INTO TAXI RANK.
- NARROWTEX INTO LOSKOP ROAD. MASONITE INTO BROOMCLIFFE ROAD. MASONITE INTO BANK ROAD.
- MOSAIC INTO BANK ROAD 12.2 2202EN2202DR10050199 - HLATHIKHULU TO MOOI RIVER

FROM HLATHIKHULU TAXI RANK, INTO P169, PROCEED TO P1-7, INTO K. P. X. 0088 MOOI RIVER TAXI RANK AND RETURN ALONG THE FORWARD ROUTE IN REVERSE

12.3 2202EN2202EN00050181 - CORNEIELDS TO ESCOURT

ZEVIZENZEVZENOUSSI 161 - COMMINIELDS TO ESCOUNT FROM APPROVED TAXI RANK IN CORNIFIELDS ALONG D489 LEFT INTO R74, LEFT INTO R103, INTO LORNE STREET, INTO HARDING STREET, INTO ALEXANDRA STREET TO APPROVED TAXI RANK IN ALEXANDRA STREET AND RETURN ALONG THE FORWARD ROUTE IN REVERSE (SUBJECT TO RESTRICTION NUMBER 5, PICKING UP AND SETTING DOWN ENROUTE).

ALTERNATIVE ROUTE

FROM APPROVED TAXI RANK IN FRERE, TURN RIGHT INTO R103, INTO LORNE STREET, INTO HARDING STREET, TURN INTO ALEXANDRA STREET INTO APPROVED TAXI RANK IN ALEXANDRA STREET AND RETURN ALONG FORWARD ROUTE IN REVERSE.
SETTING DOWN AND PICKING UP PASSENGERS.

- 1. BACON FACTORY ROAD R103 INTO CONNOR STREET INTO ALEXANDRA STREET INTO TAXI RANK.
  2. NARROWTEX INTO LOSKOP ROAD.
  3. MASONITE INTO BROOMCLIFFE ROAD.
  4. MASONITE INTO BANK ROAD.

- MOSAIC INTO BANK ROAD.

12.4

2202EN2202EN00050182 - DUTCH GOODHOME - ESTCOURT
FROM APPROVED TAXI RANK IN D1246, DUTCH GOODHOME TURN RIGHT TO P29 LOADING TOWARDS ESCOURT PASS UMTSHEZI HIGH SCHOOL,
PROCEED ALONG P29 OFFLOADING, PASS SHAYAMOYA, NEWLANDS, LOCKSLOY, WEMBEZI TOWNSHIP ALONG P29 INTO MARTIN ROAD, HELLET
ROAD, RICHMOND ROAD, CONNOR STREET, TURN LEFT TO ALEXANDRA STREET INTO TAXI RANK OFFLOAD AND LOAD AND RETURN ALONG FORWARD ROUTE IN REVERSE.

ALTERNATIVE ROUTE

FROM P29 INTO HARRY MILLER ROAD, ALBERT STREET, INTO PHILLIP STREET. AND ALONG ALEXANDRA STREET, INTO TAXI RANK.

12.5 2202EN2202EN00050183 - ESTCOURT TO MABHALONINI FROM APPROVED TAXI RANK IN MABHALONINI, INTO AND ALONG R103, INTO DRUMMOND ROAD, LEFT INTO ALBERT STREET, RIGHT INTO PHILLIP STREET, INTO ALEXANDRA STREET, INTO ALEXANDRA STREET TAXI RANK AND RETURN ALONG THE FORWARD ROUTE IN REVERSE.

2202EN2202EN00050184 - ESIGODLWENI TO ESTCOURT 12.6 ZZUZENZZUZENUU991 184 - ESIGODUWENI 10 ES TCODHI FROM APPROVED TAXI RANK IN ESIGODUWENI, INTO R17, INTO AND ALONG R103, INTO LORNE STREET, INTO HARDING STREET, INTO ALEXANDRA STREET, INTO ALEXANDRA TAXI RANK AND RETURN ALONG FORWARD ROUTE IN REVERSE.



LGKZNG11-2023-JUN

**REGION: ALL** 

12.7 2202EN2202EN00050198 - HLATHIKHULU TO ESCOURT

> FROM APPROVED TAXI RANK IN HLATHIKHULU INTO C1326, INTO P391, ALONG D1240, PROCEED ALONG P28-9 VIA NHLALAKAHLE NTABAMHLOPHE POLICE STATION, TURN TO P29 LOADING ALONG THE ROUTE UP DUTCH GOODHOME, OFFLOADING ONLY ALONG P29 INTO MARTIN ROAD, HELLET ROAD, RICHMOND ROAD, CONNOR STREET, TURN LET INTO ALEXANDRA STREET INTO TAXI RANK ESCOURT AND RETURN ALONG FORWARD ROUTE IN REVERSE.

SROM APPROVED TAXI RANK IN HLATHIKHULU P170, INTO R103, INTO DRUMMOND ROAD, INTO ALBERT STREET INTO HARDING STREET, INTO ALEXANDRA STREET RANK ESCOURT, DIRECT AND RETURN

OTT.

HEROM APPROVED TAXI RANK IN HLATHIKHULU P171 INTO R103, INTO P29, HARRY MILLER ROAD, SUBWAY ROAD, ALBERT STREET, PHILLIP STREET, ALONG ALEXANDRA STREET INTO TAXI RANK ESCOURT AND RETURN.

FROM APPROVED TAXI RANK IN HLATHIKHULU INTO P28 JOIN P379, PASSING KWADLAMINI, KWANDABA, JOIN P29, PROCEED TO HARRY MILLER ROAD, SUBWAY ROAD, INTO ALBERT STREET, PHILLIP STREET, ALEXANDRA STREET, INTO TAXI RANK ESCOURT. OFFLOADING, LOADING AND RETURN.

SETTING DOWN AND PICKING UP PASSENGERS:

- 1. BACON FACTORY ROAD R103 INTO CONNOR STREET INTO ALEXANDRA STREET INTO TAXI RANK.
- 2. NARROWTEX INTO LOSKOP ROAD; 3. MASONITE INTO BROOMCLIFFE RO 4. MASONITE INTO BANK ROAD; AND

- MOSAIC INTO BANK ROAD.

#### 12.8 2202EN2202EN00050200 - ESCOURT TO HOSPITAL.

FROM ALEXANDRA TAXI RANK RIGHT INTO HARDING STREET, LEFT INTO ALBERT STREET, RIGHT INTO DRUMMOND ROAD, INTO LORNE STREET (R103), TO HOSPITAL TAXI RANK AND RETURN ALONG R103, INTO LORNE STREET, INTO HARDING STREET, INTO ALEXANDRA STREET INTO THE TAXI RANK

OR

ESCOURT TAXI RANK INTO ALEXANDRA STREET, LEFT INTO HARDING STREET, INTO THE R103 AND PROCEED TO COLITA AND RETURN ALONG THE FORWARD ROUTE IN REVERSE.

12.9 2202EN2202EN00050201 - ESCOURT HOSTEL TO ESCOURT

> FROM ESCOURT TAXI RANK INTO ALEXANDRA STREET, RIGHT INTO HARDING STREET, LEFT INTO ALBERT STREET, INTO EXTENSION ROAD, INTO DRUMMOND ROAD, LEFT INTO LORNE STREET, INTO R103, LEFT INTO KEMPS ROAD AND PROCEED TO THE HOSTEL TAXI RANK AND RETURN ALONG THE FORWARD ROUTE IN REVERSE

2202EN2202EN00050203 - ESTCOURT TO KWA-DLAMINI 12.10

PROM APPROVED TAXI RANK IN KWA-DLAMINI INTO P379 LOADING AND OFFLOADING INTO EMTSHEZI HIGH SCHOOL AND TURN RIGHT INTO P29 NTABAMHLOPHE ROAD, OFFLOADING ONLY, PASS SHAYAMOYA, NEWLANDS, LOCKSLOY AND WEMBEZI, INTO MARTIN ROAD, HELLET ROAD, RICHMOND ROAD, CONNOR STREET, TURN LEFT INTO ALEXANDRA STREET INTO TAXI RANK AND RETURN THE FORWARD ROUTE IN REVERSE.

FROM P29 INTO HARRY MILLER ROAD, SUBWAY ROAD, ALBERT STREET, PHILLIP STREET, ALONG ALEXANDRA STREET INTO TAXI RANK OFFLOADING LOADING AND RETURN

<sup>2</sup>29 INTO HARRY MILLER ROAD, SUBWAY ROAD, ALBERT STREET, PHILLIP STREET, ALONG ALEXANDRA STREET INTO TAXI RANK OFFLOADING, LOADING AND RETURN.

2202EN2202EN00050204 - MHUBHENI TO ESTCOURT 12.11

2202EN2202EN00050204 - MHUBHENI 10 ESTCOURT FROM MHUBHENI TAXI RANK INTO D1381 LOADING AND OFFLOADING ALONG THE WAY. PASS GREYSTONE, HILTON FARM, WEMBEZI OFFLOADING AND TURN RIGHT INTO P29 NTABAMHLOPHE ROAD, OFFLOADING, INTO MARTIN ROAD, HELLET ROAD, RICHMOND ROAD, CONNOR STREET, AND TURN LEFT INTO ALEXANDRA STREET INTO TAXI RANK AND RETURN ALONG THE FORWARD ROUTE IN REVERSE. FROM MHUBHENI ALONG P17, DALTON, LOADING AND OFFLOADING ALONG THE WAY, PASS GREYSTONE, BLUE HAZE, INTO P29 NTABAMHLOPHE ROAD, INTO MARTIN ROAD, HELLET ROAD, CONNOR STREET, AND TURN LEFT INTO ALEXANDRA STREET, INTO TAXI RANK, OFFLOADING, LOADING

FROM P29 INTO HARRY MILLER ROAD, RIGHT INTO SUBWAY ROAD, RIGHT INTO ALBERT STREET, LEFT INTO PHILLIP STREET, INTO ALEXANDRA STREET, INTO THE TAXI RANK AND RETURN.

FROM P29, INTO HARY MILLER ROAD, INTO SUBWAY ROAD, INTO ALBERT STREET INTO PHILLIPS STREET INTO ALEXANDRA STREET INTO TAXI RANK

12.12 2202EN2202EN00050205 - MDWEBU TO ESCOURT

FROM APPROVED TAXI RANK IN NDWEBU INTO AND ALONG D1382, LEFT INTO P29, PASS EMTSHEZI HIGH SCHOOL, SHAYAMOYA, NEWLANDS, LOCHSLOY, WEMBEZI, INTO MARTIN ROAD, HELLET ROAD, RICHMOND ROAD, CONNOR STREET, LEFT INTO ALEXANDRA STREET, INTO TAXI RANK AND RETURN ALONG THE FORWARD IN REVERSE.

12.13 2202EN2202EN00050206 - PHAPHAKHULU TO ESCOURT

> FROM APPROVED TAXI RANK IN PHAPHAKHULU, INTO SAGITTARIUS AVENUE, PHAPHAKHULU INTO R74, WEENEN ROAD AND LEFT TO ESIGODLWENI, LOADING AND OFFLOADING AND TURN RIGHT INTO R74, INTO R103, INTO LORNE STREET, INTO HARDING STREET AND TURN RIGHT INTO ALEXANDRA STREET INTO THE TAXI RANK, OFFLOADING, LOADING AND RETURN ALONG THE FORWARD ROUTE IN REVERSE.



LGKZNG11-2023-JUN

**REGION: ALL** 

#### 2202EN2202EN00050207 - SHAYAMOYA TO ESCOURT. 12.14

FROM APPROVED TAXI RANK IN KWA-XABA STORE, INTO BOSHI, INTO SHAYAMOYA A, INTO SHAYAMOYA B , RIGHT INTO P29, NTABAMHLOPHE ROAD, LOADING AND OFFLOADING, PASS SHAYAMOYA, NEWLANDS, LOCHSLOY, WEMBEZI, OFFLOADING ONLY, INTO MARTIN ROAD, INTO HELLET ROAD, RICHMOND ROAD, CONNOR STREET, INTO ALEXANDRA STREET INTO THE TAXI RANK. OFFLOADING, LOADING AND RETURN ALONG THE FORWARD ROUTE IN REVERSE.

FROM P29 INTO HARRY MILLER ROAD, SUBWAY ROAD, ALBERT STREET, ALONG ALEXANDRA STREET INTO THE TAXI RANK AND RETURN ALONG THE FORWARD ROUTE IN REVERSE.

SETTING DOWN AND PICKING UP PASSENGERS:

1.BACON FACTORY ROAD R103 INTO CONNOR STREET INTO ALEXANDRA STREET INTO TAXI RANK.

2.NARROWTEX INTO LOSKOP ROAD.

3.MASONITE INTO BROOMCLIFFE ROAD.

4.MASONITE INTO BANK ROAD. 5.MOSAIC INTO BANK ROAD.

#### 12.15 2202EN2202EN00050208 - ESTCOURT TO ESTCOURT

ZZOZENIZZOZENOU030208 - ESTOUGHT TO ESTOUGHT TO ESTOUGHT TO FROM APPROVED TAXI RANK IN MYUNDLWENI KWANDABA, MHLUNGWINI SCHOOL, A 1416, LOADING AND OFFLOADING INTO EMTSHEZI HIGH SCHOOL, INTO P29, NTABAMHLOPHE ROAD, OFFLOADING ONLY PASS SHAYAMOYA, NEWLANDS, LOCKSLOY, WEMBEZI INTO A MARTIN ROAD, HELLET ROAD, RICHMOND ROAD, CONNOR STREET AND TURN LEFT INTO ALEXANDRA STREET INTO THE TAXI RANK, OFFLOADING AND LOADING AND RETURN ALONG THE FORWARD ROUTE IN REVERSE

#### ALTERNATIVE

INTO HARRY MILLER ROAD, SUBWAY ROAD, ALBERT STREET ALONG ALEXANDRA STREET, INTO THE TAXI RANK, OFFLOADING, LOADING FROM P29 INT AND RETURN.

#### 12.16 2202EN2202EN00050210 - SOBABILI TO ESCOURT

FROM APPROVED TAXI RANK IN SOBABILI, INTO AND ALONG D1241, LEFT INTO P29 NTABAMHLOPHE ROAD LOADING AND OFFLOADING. PASS EMTSHEZI HIGH SCHOOL, SHAYAMOYA, NEWLANDS, LOCHSLOY, WEMBEZI INTO MARTIN ROAD, HELLET ROAD, RICHMOND ROAD, CONNOR STREET, TURN LEFT INTO ALEXANDRA STREET INTO THE TAXI RANK AND RETURN ALONG THE FORWARD ROUTE IN REVERSE

### ALTRERANTIVE ROUTE

FROM P29 INTO HARRY MILLER ROAD, SUBWAY ROAD, ALBERT STREET, PHILLIP STREET ALONG ALEXANDRA STREET INTO THE TAXI RANK AND RETURN

SETTING DOWN AND PICKING UP PASSENGERS:

1.BACON FACTORY ROAD R103 INTO CONNOR STREET INTO ALEXANDRA

STREET INTO TAXI RANK.

2.NARROWTEX INTO LOSKOP ROAD.

3.MASONITE INTO BROOMCLIFFE ROAD.

4 MASONITE INTO BANK BOAD

5.MOSAIC INTO BANK ROAD.

#### 2202EN2203BL10050215 - ESTCOURT TO ZWELISHA: 12.17

FROM APPROVED TAXI RANK IN ZWELITSHA LOCATION AND TURN LEFT INTO P29 NTABAMHLOPHE ROAD LOADING AND OFFLOADING ALONG THE WAY. UP TO WEMBEZI, PROCEED ALONG P29, INTO MARTIN ROAD, HELLET ROAD, RICHMOND ROAD, CONNOR STREET, TURN INTO ALEXANDRA STREET INTO TAXI RANK AND RETURN ALONG THE FORWARD ROUTE IN REVERSE.

### 12.18

KZPRERC2796246 - ESTCOURT TO KHWEZI FROM APPROVED TAXI RANK IN ESTCOURT WITH PASSENGERS TURN RIGHT INTO ALEXANDRA STREET CROSSING ROBOTS TURN RIGHT PATERSON STREET, LEFT INTO ALBERT STREET DROP/PICK ALONG LEFT LORNE STREET CROSSING THE BRIDGE DROP/PICK PROCEED, TURN LEFT KEMPS ROAD, PROCEED STRAIGHT THEN RIGHT UNNAMED ROAD TO KHWEZI DROPPING OFF PASSENGERS AND PICKING UP PASSENGERS ALONG ROAD IN REVERSE ROUTES TO ESTCOURT TAXI RANK. ALTERNATIVE BACKWARD ROUTE:

ARCHIVATIVE DOCUMENT TO THE PASSENGERS INTO LEFT KEMPS ROAD, TURN RIGHT R103 CROSSING THE BRIDGE BECOMES LORNE STREET STRAIGHT TILL HARDING STREET LEFT ALBERT STREET RIGHT PHILIP STREET THEN RIGHT INTO APPROVED TAXI RANK IN ESTCOURT DROPPING/PICKING PASSENGERS.



LGKZNG11-2023-JUN

**REGION: ALL** 

**Application Number:** APP0157800

Applicant: SA PHENYANE 3)

ID NO. 4812075306088

Association: NQUTHU DISTRICT PIONEERS TAXI ASSOC.

**Existing Licence Holder:** NOT APPLICABLE **ID NO.** NOT APPLICABLE 5)

Type of application: NEW OPERATING LICENCE 7)

Vehicle Type: MINIBUS 9)

Region: UMZINYATHI 11)

2) Gazette Number: LGKZNG11-2023-JUN

4) **Applicant Address:** NQUTHU

Existing Licence Holder Address: NOT APPLICABLE 6)

Operating Licence Number: LGKZN0203000577 8)

1 X 15 (SEATED) + 0 (STANDING) 10)

12.1

2207GY1205GJ10047654 - NQUTU TO JOHANNESBURG
FROM NQUTHU TAXI RANK R66 PROCEED TO MNYANDU CROSSING TURN LEFT TO R33/R68 BYPASS DUNDEE ALONG VICTORIA STREET, INTO KAREL
LANDMAN, JOINING R68, RIGHT INTO AND LONG N11, BY PASS NEWCASTLE AND PROCEEDING THROUGH VOLKRUST ALONG JOUBERT STREET INTO
DAN PIENAAR STREET (R543) INTO AND ALONG R23 TO STANDERTON, PASSING THROUGH STANDERTON, ALONG BOTHA STREET, LOMBARD STREET,
KROG STREET INTO R23 BY PASSING GREYLINGSTAD AND BALFOUR TOWARDS HEIDELBERG, TURN RIGHT INTO N3, PROCEED DIRECT INTO
VOSLOORUS TAXI RANK AND PROCEED INTO AND ALONG N17 TO GERMISTON TAXI RANK, OFF LOADING ONLY AND PROCEED DIRECT TO M2 INTO
AND ALONG N12, PEASE ROAD INTO BARA CITY TAXI RANK AND RETURN INTO NQUTHU ALONG THE FORWARD ROUTE IN REVERSE.

# Closing times for ORDINARY WEEKLY KWAZULU-NATAL PROVINCIAL GAZETTE

The closing time is **15:00** sharp on the following days:

- 28 December, Wednesday for the issue of Thursday 05 January 2023
- 05 January, Thursday for the issue of Thursday 12 January 2023
- 12 January, Thursday for the issue of Thursday 19 January 2023
- 19 January, Thursday for the issue of Thursday 26 January 2023
- 26 January, Thursday for the issue of Thursday 02 February 2023
- 02 February, Thursday for the issue of Thursday 09 February 2023
- 09 February, Thursday for the issue of Thursday 16 February 2023
- 16 February, Thursday for the issue of Thursday 23 February 2023
- 23 February, Thursday for the issue of Thursday 02 March 2023
- 02 March, Thursday for the issue of Thursday 09 March 2023
- 09 March, Thursday for the issue of Thursday 16 March 2023
- 15 March, Wednesday for the issue of Thursday 23 March 2023
- 23 March, Thursday for the issue of Thursday 30 March 2023
- 30 March, Thursday for the issue of Thursday 06 April 2023
- 04 April, Tuesday for the issue of Thursday 13 April 2023
- 13 April, Thursday for the issue of Thursday 20 April 2023
- 20 April, Thursday for the issue of Thursday 27 April 2023
- 25 April, Tuesday for the issue of Thursday 04 May 2023
- 04 May, Thursday for the issue of Thursday 11 May 2023 11 May, Thursday for the issue of Thursday 18 May 2023
- 18 May, Thursday for the issue of Thursday 25 May 2023
- 25 May, Thursday for the issue of Thursday 01 June 2023
- 01 June, Thursday for the issue of Thursday 08 June 2023
- 08 June, Thursday for the issue of Thursday 15 June 2023
- 14 June, Wednesday for the issue of Thursday 22 June 2023
- 22 June, Thursday for the issue of Thursday 29 June 2023
- 29 June, Thursday for the issue of Thursday 06 July 2023
- 06 July, Thursday for the issue of Thursday 13 July 2023
- 13 July, Thursday, for the issue of Thursday 20 July 2023
- 20 July, Thursday for the issue of Thursday 27 July 2023
- 27 July, Thursday for the issue of Thursday 03 August 2023
- 02 August, Wednesday for the issue of Thursday 10 August 2023
- 10 August, Thursday for the issue of Thursday 17 August 2023
- 17 August, Thursday for the issue of Thursday 24 August 2023
- 24 August, Thursday for the issue of Thursday 31 August 2023
- 31 August, Thursday for the issue of Thursday 07 September 2023
- 07 September, Thursday for the issue of Thursday 14 September 2023
- 14 September, Thursday for the issue of Thursday 21 September 2023 20 September, Wednesday for the issue of Thursday 28 September 2023
- 28 September, Thursday for the issue of Thursday 05 October 2023
- 05 October, Thursday for the issue of Thursday 12 October 2023
- 12 October, Thursday for the issue of Thursday 19 October 2023
- 19 October, Thursday for the issue of Thursday 26 October 2023
- 26 October, Thursday for the issue of Thursday 02 November 2023
- 02 November, Thursday for the issue of Thursday 09 November 2023 09 November, Thursday for the issue of Thursday 16 November 2023
- 16 November, Thursday for the issue of Thursday 23 November 2023
- 23 November, Thursday for the issue of Thursday 30 December 2023
- 30 November, Thursday for the issue of Thursday 07 December 2023
- **07 December,** Thursday for the issue of Thursday **14 December 2023**
- 14 December, Thursday for the issue of Thursday 21 December 2023
- 19 December, Tuesday for the issue of Thursday 28 December 2023

Printed by and obtainable from the Government Printer, Bosman Street, Private Bag X85, Pretoria, 0001. Contact Centre Tel: 012-748 6200. eMail: info.egazette@gpw.gov.za Publications: Tel: (012) 748 6053, 748 6061, 748 6065