

KwaZulu-Natal Province KwaZulu-Natal Provinsie

ISIFUNDAZWE SAKWAZULU-NATALI


Provincial Gazette • Provinsiale Koerant • Igazethi Yesifundazwe

(Registered at the post office as a newspaper) • (As 'n nuusblad by die poskantoor geregistreer) (Irejistiwee njengephephandaba eposihhovisi)

Vol: 18

PIETERMARITZBURG 15 FEBRUARY 2024 15 FEBRUARIE 2024

No: 2658



IMPORTANT NOTICE:

THE GOVERNMENT PRINTING WORKS WILL NOT BE HELD RESPONSIBLE FOR ANY ERRORS THAT MIGHT OCCUR DUE TO THE SUBMISSION OF INCOMPLETE / INCORRECT / ILLEGIBLE COPY.

No future queries will be handled in connection with the above.

Contents

	Ga	zette	Page
No.	Λ	ю.	No.
	MUNICIPAL NOTICES • MUNISIPALE KENNISGEWINGS		
372	Local Government: Municipal Property Rates Act (6/2004): Calling for Inspection of General Valuation Roll and Lodging of Objections in respect of the Act	2658	3
375	Local Government: Municipal Property Rates Act (6/2004): Jozini Local Municipality: Public notice calling for inspection of the General Valuation Roll and lodging of objections	2658	4
376 377	Local Government: Municipal Property Rates Act (6/2004): Msinga Municipality: Public notice calling for inspection of the General Valuation Roll of 2024/2029 and lodging of objections Local Government: Municipal Property Rates Act, 2004: Abagulusi Municipality (KZN263): Public notice	2658	5
378	calling for inspection of the Valuation Roll 01 July 2024 – 30 June 2029 and lodging of objections Local Government: Municipal Property Rates Act, 2004: uMzimkhulu Local Municipality: Public notice calling	2658	6
	for inspection of 2024 General Valuation Roll and lodging of objections	2658	7
379	Local Government: Municipal Property Rates Act (6/2004): Newcastle Municipality: Public notice calling for inspection of the General Valuation Roll and lodging of objections	2658	9
380	Local Government: Municipal Systems Act (32/2000): Newcastle Municipality: Draft Bylaws relating to the keeping of animals	2658	11
	PROVINCIAL NOTICES • PROVINSIALE KENNISGEWINGS		
657 658	Pan South African Language Board: iKhwelo lokuphakanyiswa National Environmental Management: Protected Areas Act (57/2003): Consultation process in terms of section	2658	15
	33(1) of the Act: Notice of intention to declare the Umphafa Private Nature Reserve	2658	17
659	Road Carrier Permits: KwaZulu-Natal	2658	19

MUNICIPAL NOTICES • MUNISIPALE KENNISGEWINGS

MUNICIPAL NOTICE 372 OF 2024



uPhongolo Municipality

PUBLIC NOTICE

CALLING FOR INSPECTION OF GENERAL VALUATION ROLL AND LODGING OF OBJECTIONS IN RESPECT OF THE MUNICIPAL PROPERTY RATES ACT, NO.6 OF 2004.

Notice is hereby issued in terms of Section 49(1)(a)(i) of the Local Government: Municipal Property Rates Act, 2004 (Act No.6 of 2004), hereinafter referred to as the "Act", that the general valuation roll for the financial years 2024-2029 is open for public inspection from 19/02/2024 to 12/04/2024. In addition, the general valuation roll is available at the municipal main office, municipal libraries, and website: www.uphongolo.gov.za

An invitation is hereby made in terms of section 49(1)(a)(ii) of the Act inviting every person who wishes to lodge an objection in respect of any matter in, or omitted from, the roll to do so in the prescribed manner and within the stated period. You are required to follow the policy and procedures of lodging an objection as determined by the municipality from time to time.

Attention is specifically drawn to the fact that in terms of section 50(2) of the Act, an objection must be in relation to a specific individual property and not against the valuation roll as such.

The form for lodging an objection is obtainable from the municipal offices or on the municipality's website: www.uphongolo.gov.za. The completed forms must be returned to the municipal main offices, 61 Martin Street Pongola.

For any enquires please contact the Revenue Accountant, Mr. ML Maphalala, at (034) 413-1223 during office hours or email: minentlem@uphongolo.gov.za and technical inquiries can be directed to the Municipal Valuer, Ms. Candice Cooper or Assistant Municipal Valuer, Mr. William Finley Joseph Hamilton at (033) 343-2868.

Mr MB Khali

Municipal Manager

8-15

MUNICIPAL NOTICE 375 OF 2024



PUBLIC NOTICE CALLING FOR INSPECTION OF THE GENERAL VALUATION ROLL AND LODGING OF OBJECTIONS

Notice is hereby given in terms of Section 49(1)(a)(i) of the Local Government Municipal Property Rates Act 2004 (Act no 6 of 2004) as amended by the Local Government: Municipal Property Rates Amendment Act 29 of 2014 hereinafter referred to as the "Act" that the General Valuation Roll prepared for the financial years 1 JULY 2024 TO 30 JUNE 2029 is open for public inspection at the <u>JOZINI</u> <u>MUNICIPAL OFFICES, INGWAVUMA MUNICIPAL OFFICES AND THE MKUZE TRAFFIC OFFICES</u> <u>FROM 15 FEBRUARY 2024 TO 22 APRIL 2024.</u> In addition, the General Valuation Roll is available at the municipal website: www.jozini.gov.za.

The CLOSING DATE FOR OBJECTIONS is MONDAY 22 APRIL 2024.

An invitation is hereby made in terms of **Section 49(1)(a)(ii) of the Act** that any owner of property or other person who so desires should lodge an objection with the Municipal Manager in respect of any matter reflected in or omitted from the General valuation roll within the abovementioned period.

Attention is specifically drawn to the fact that in terms of Section 50(2) of the Act an objection must be in relation to a specific individual property and not against the General valuation roll as such.

The relevant form for lodging of an objection is obtainable at the following address: JOZINI MUNICIPAL OFFICE (MAIN OFFICE) situated in Circle Street, Bottom Town, Jozini or website: www.jozini.gov.za.

The completed forms **must be returned within the period specified above** to the following **address JOZINI MUNICIPAL OFFICE (MAIN OFFICE) situated in Circle Street, Bottom Town, Jozini or email to** <u>mmgumede@jozini.gov.za</u> and nmthethwa@jozini.gov.za

For enquiries, please contact the Assistant Revenue Manager: Mrs Ntombi Dube on 035 572 1292 during office hours and email address on nmgumede@jozini.gov.za or alternatively Rates Accountant: Mrs Nomndeni Mkhabela on 072 717 0472 during office hours or email address nmthethwa@jozini.gov.za.

MUNICIPAL NOTICE 376 OF 2024

MUNICIPAL NOTICE 001 of 2024



MSINGA MUNICIPALITY

PUBLIC NOTICE CALLING FOR INSPECTION OF GENERAL VALUATION ROLL OF 2024/2029 AND LODGING OF OBJECTIONS

Notice is hereby given in terms of Section 49(1)(a)(i) of the Local Government: Municipal Property Rates Act, no 6 of 2004, hereinafter referred to as the 'Act' that the General Valuation roll for the financial period 1 July 2024 to 30 June 2029 is open for public inspection at the Municipal Offices R33 Main Road, Tugela Ferry, and the Municipal website www.umsinga.gov.za.

An invitation is hereby made in terms of Section 49(1)(a)(ii) of the Act that any owner of property or other person who so desire, may lodge an objection with the municipal Manager in respect of any matter reflected in or omitted from the valuation roll within the below mentioned period.

Attention is specifically drawn to the fact that in terms of Section 50(2) of the Act, an objection must be in relation to a specific individual property and not against the valuation roll as such.

The Valuation roll is available for inspection for a period of 60 days from 12 February 2024 to 15 April 2024 at the municipal offices mentioned above. The form for lodging of an objection is obtainable at the aforementioned municipal offices during office hours Mon -Friday, 08h00 to 16h00.

The completed forms must be returned to the following address on or hand delivered to the municipal office before the expiry date of the period afforded for public inspection as stated above.

For enquiries please telephone: Miss L Zuma during office hours 033 493 8000/ 033 493 8029 or email: <u>lungie.zuma@umsinga.gov.za</u>

SL SOKHELA MUNICIPAL MANAGER

MUNICIPAL NOTICE 377 OF 2024

Enquiries: H Bure Dept: Finance Ref: 5/2/4



57, VRYHEID 3100 c/o, Mark & High Street (034) 982 2133 Fax: (034) 980 9637

Email: hbure@abaqulusi.gov.za

PUBLIC NOTICE CALLING FOR INSPECTION OF THE VALUATION ROLL 01 JULY 2024 -30 JUNE 2029 AND LODGING OF OBJECTIONS ABAQULUSI MUNICIPALITY (KZN263)

Notice is hereby given in terms of Section 49 (1) (a) (i) of the Local Government: Municipal Property Rates Act, 2004 (Act No. 6 of 2004), hereinafter referred to as the "Act", that the valuation roll for the financial years 1 July 2024 to 30 June 2029 is open for public inspection at the municipal offices and libraries within the municipal boundaries and/ or in addition at www.abaqulusi.gov.za from 14 February 2024 to 15 April 2024

An invitation is hereby made in terms of Section 49 (1) (a) (ii) of the Act that any owner of property or other person who so desires, should lodge an objection with the municipal manager in respect of any matter reflected in, or omitted from, the General Valuation Roll within the above mentioned period.

Attention is specifically drawn to the fact that in terms of Section 50 (2) of the Act an objection must be in relation to a specific individual property and not against the valuation roll as such. The objection form for the lodging of an objection is obtainable at the following address: Office no 11, corner of Mark and Hoog Street, Vryheid or website www.abaqulusi.gov.za. Objection form must completed and returned on or before the closing date and time by hand at municipal office room no (11).

For enquiries, phone Mr. H Bure 034 9822133 ext. 2246/2211/2212 or email please hbure@abaqulusi.gov.za

CLOSING DATE FOR SUBMISSION OF OBJECTION: MONDAY 15 APRIL 2024 BEFORE 16H00

SP DLAMINI ACTING MUNICIPAL MANAGER MPE MTHEMBU CHIEF FINANCIAL OFFICER


Notice No: 04/2024

2 Consecutive weeks Vrvheid Herald Ilanga Provincial Gazette

"LEADERSHIP AND SERVICE EXCELLENCE"

EXECUTIVE COMMITTEE CIIr SE Mkhwanazi (Mayor), CIIr NP Ndlela (Speaker – Ex officio), Mrs SP Dlamini (Acting Municipal Manager), CIIr LWC Mtshali, CIIr L Dube, CIIr HB Khumalo, CIIr ML Mtshali, CIIr LN Khan

MUNICIPAL NOTICE 378 OF 2024



UMZIMKHULU LOCAL MUNICIPALITY

PUBLIC NOTICE CALLING FOR INSPECTION OF 2024 GENERAL VALUATION ROLL AND LODGING OF OBJECTIONS

Notice is hereby given in terms of section 49(1)(a)(i) of the Local Government Municipal Property Rates Act of 2004 (Act No.6 of 2004), hereafter referred as the "Act", that the General Valuation roll for the financial period 1 July 2024 to 30 June 2029 is open for public inspection at the municipal offices listed below.

An invitation is hereby made in terms of section 49(1)(a)(i) of the Act that any owner of property or other person who desires should lodge an objection with the Municipal Manager in respect of any other matter reflected in, or omitted from, the valuation roll within the below mentioned period.

Attention is specifically drawn to the fact that in terms of Section 50(2) of the Act an objection must be in relation to a specific individual property and not against the valuation roll as such.

The valuation roll is available for inspection for a period of 60 days from 15 February 2024 to 15 April 2024 at the Municipal office as indicated below: uMzimkhulu Municipal Offices on 169 Main Street, uMzimkhulu, 3297.

Please note the office hours are Mon-Thurs, 07:45 to 16:30 and on Friday, 07:45 to 15:15.


In addition, the valuation roll is available on the Municipal website: www.umzimkhululm.gov.za

The form for the lodging objection is obtainable at the above-mentioned Municipal offices. The completed forms must be returned to the Municipal Offices on or before 15 April 2024 at the 169 Main Street, uMzimkhulu, 3297.

For enquiries please contact: Revenue Office - uMzimkhulu Municipality Office

Landline: 039 259 5000 (Ms N Mavuma / Mr Z Ndzimande / Ms N Ngubelanga / Ms P Gebashe)

Email: <u>mavuman@umzimkhululm.gov.za</u>; <u>sawulaz@umzimkhululm.gov.za</u>; <u>ngubelangan@umzimkhululm.gov.za</u> and <u>gebashep@umzimkhululm.gov.za</u>



ISAZISO ESIQONDENE NOKUHLOLWA KOHLU OLUQUKETHE AMANANI EZINTELA EZIKHOKHELWA IMIZI NEZAKHIWO KANYE NOKUFAKWA KWEZIKHALAZO

Umphakathi uyaziswa kulandelwa umthetho nokuklanywa kwezimali zezintela ezikhokhelwa izakhiwo kanye nomhlaba kwisigaba 49(1)(a)(i) (Local Government Propety Rates Act of 2004) ukuthi uhlu oluqukethe amanani entela yezindlu nezakhiwo isivulelekile.

Kumenywa bonke abanikazi bemihlaba kanye noma ubani ofisa ukufaka isikhalazo ngokomthetho kwesigaba 49(1)(a)(i)1, ofisa ukufaka isikhalazo ngokomthetho kwisigaba 50(2) iusikhalazo singafakwa ngokomhlaba oqondene nothize kuphela hay ngohlu lwamanani entela ezindlu nezakhiwo ewonke.

Ifomu liyatholakala kwihovisi 169 Main Street, uMzimkhulu umkhandlu waseMzimkhulu kusukela zingu 15 ku Nhlonjana kuya ku 15 Mbasa 2024.

Sicela niqaphele ukuthi amahovisi avulwa kusukela ngoMvulo ukuya kuLwesine ngo 07:45 kuya ku 16:30 bese ngoLwesihlanu ngo 07:45 kuya ku 15:15, ungawathola nakwi (website) www.umzimkhululm.gov.za.

Ifomu eseligcwalisiwe libuyiswa kwikheli elingaphezulu ngaphambili noma ngomhlaka 15 ku Mbasa 2024.

Uma unembizo, xhumana nehovisi: Revenue Office - uMzimkhulu Municipality Office

Inombolo yomsebenzi: 039 259 5000 (Ms N Mavuma / Mr Z Ndzimande / Ms N Ngubelanga / Ms P Gebashe)

I-imeyili: mavuman@umzimkhululm.gov.za; <u>sawulaz@umzimkhululm.gov.za</u>; ngubelangan@umzimkhululm.gov.za and gebashep@umzimkhululm.gov.za

Mr C.A Ngqoyiya Municipal Manager UMZIMKHULU LOCAL MUNICIPALITY

MUNICIPAL NOTICE 379 OF 2024

NEWCASTLE MUNICIPALITY

NOTICE Nº CS 05/2024

PUBLIC NOTICE CALLING FOR INSPECTION OF THE GENERAL VALUATION ROLL AND LODGING OF OBJECTIONS IN TERMS OF SECTION 49 OF THE LOCAL GOVERNMENT: MUNICIPAL PROPERTY RATES ACT NO 6 OF 2004,

Notice is hereby given in terms of the Local Government: Municipal Property Rates Act No 6 of 2004, Section 49(1)(a)(i)(ii) and section 78(2) of the Act and as amended by MPRA Act 29/2014. The General Valuation Roll for the 2024 to 2029 financial years will be open for public inspection and objections at the following Municipal Offices: 37 Murchison Street, Newcastle, the Madadeni, Osizweni, Stafford, Ngagane and Charlestown offices and all municipal libraries within Newcastle Municipality jurisdiction from **19 February 2024 to 17 May 2024.** In addition, the General Valuation Roll is available at the municipal website: www.newcastle.gov.za

Please note that this invitation is also made in terms of section 50(1)(c) of the MPRA Act, which stipulates that "any owner of property or other person who so desires to lodge an objection with the Municipal Manager in respect of any matter reflected in, or omitted from the General Valuation Roll must lodge the objection within the stipulated period of this notice. Attention is specifically drawn to the fact that in terms of section 50(2) of the Act an objection must be in relation to a specific individual property and not against the General Valuation Roll.

The form for the lodging of objections is obtainable at: Municipal Offices, 4th Floor, 37 Murchison Street, Newcastle, Monday to Friday, 08:00 to 16:00, or on the aforesaid website. Any person who so desire to lodge an objection must complete the above-mentioned form and be returned/submitted within a specified period mentioned above and be submitted to the following address:

37 Murchison Street, 4th Floor. Newcastle 2940

For enquiries please phone:	Valuation section	034 328 7665
	Thabisile Cele	034 328 7641
	Hlengiwe Zulu	034 328 7621

Z W Mcineka – Municipal Manager Municipal Offices: Newcastle Municipality Private Bag X6621 Newcastle, 2940

Date: 5 February 2024

Notice Nº CS 05/2024

UMASIPALA WASENYUKHASELA

ISAZISO ESINGUNOMBOLO CS 05/2024

ISAZISO ESIQONDENE NOKUHLOLWA KOHLU OLUQUKETHE AMANANI EZINTELA EZIKHOKHELWA IMIZI NEZAKHIWO KANYE NOKUFAKWA KWEZIKHALAZO

Umphakathi uyaziswa kulandelwa umthetho oqondene nokuklanywa kwezimali zezintela ezikhokhelwa izakhiwo kanye nomhlaba kwisigaba 49(1)(a)(i) (Local Government Property Rates Act of 2004) ukuthi uhlu oluqukethe amanani entela yezindlu nezakhiwo isivulelekile.

Kumenywa bonke abanikazi bemihlaba kanye noma ubani ofisa ukufaka isikhalazo ngokomthetho kwisigaba 49(1)(a)(i),ofisa ukufaka isikhalazo ngokomthetho kwisigaba 50(2) isikhalazo singafakwa ngokomhlaba oqondene nothize kuphela hhayi ngohlu lwamanani entela ezindlu nezakhiwo ewonke. Ifomu liyatholakala kwihhovisi lomkhandlu wase Nyukhasela, B447 kusukela zingu 19 ku Nhlolanja 2024 kuya ku 17 uNhlaba 2024. ungawathola naku <u>www.newcastle.gov.za</u> okuyi 'website' yamaspala. Sicela niqaphele ukuthi amahhovisi avulwa kusukela ngoMsobuluko kuya kuLwesihlanu ngo 08:00 kuya 16:00

lfomu eseligcwalisiwe libuyiselwa kulelikheli angezansi. Usuku lokugcina lokwamukela izikhalazo: 17 Nhlaba 2024, ngo 16H00(alikho ifomu elizokwamukelwa uma seludlulile usuku olungunyiwe)

37 Murchison Street, 4th Floor Newcastle 2940

Mayelana nemibuzo xhumana no:

Valuation section	034 328 7665
Thabisile Cele	034 328 7641
Hlengiwe Zulu	034 328 7621

Z W Mcineka – Municipal Manager Municipal Offices: Newcastle Municipality Private Bag X6621 Newcastle, 2940

Date: 5 February 2024

Notice № CS 05/2024

No. 2658 11

MUNICIPAL NOTICE 380 OF 2024

NEWCASTLE MUNICIPALITY DRAFT BYLAWS RELATING TO THE KEEPING OF ANIMALS

The Newcastle Municipality acting in terms of section 156(2) of the Constitution of the Republic of South Africa (Act 108 of 1996) read with section 13 of the Local Government Municipal Systems Act (Act 32 of 2000) hereby publishes the bylaws as set forth hereafter as bylaws made by the Newcastle Municipality which by-laws will come into effect on the first day of the month following the date of publication hereof.

1. Definitions

In these bylaws, unless the context indicates otherwise -

"animal" means any horse, mule, donkey, sheep, goat, pig, dog s, cat, bird, bees, poultry and any other domesticated animal;

"Area" means the area of jurisdiction of the Newcastle Municipality.

"Authorised official" means any person authorised as such by the Council for purposes of these bylaws to perform and exercise the functions specified herein, or any person employed by the Council who has been appointed in the capacity of peace officer in terms of the Criminal Procedure Act, Act No 51 of1977

"Council" means the council of the NEWCASTLE MUNICIPALITY.

"Dangerous animal" means any animal which is a threat or potential threat to the safety of any person or property or animal.

" **Keeper**" means the animal owner or any other person responsible for the feeding and caring thereof.

"Large animals" includes any horse, donkeys ,mule, cattle, sheep ,goat ,pig

"Nuisance" means any condition or conduct which is injurious or offensive to any person, comprises health and safety of any person or which causes disturbances to any person.

"Residential Area" means any area within the municipality which is zoned as such in terms of the Newcastle Land Use Scheme.

"Owner" In relation to any animal means the owner thereof or any other person responsible for the keeping ,feeding and caring of the animals

" wild animal " means a non-domesticated animal or an animal that is described / declared as a wild animal by a national or provincial prescript .

2. Application of bylaws

- a) Nothwistanding any to the contrary these bylaws do not apply to areas within the municipality's areas of jurisdiction, used for and zoned in terms of the Newcastle Land Use Scheme for Agricultural Purposes
- b) These Bylaws do not apply to any agricultural show or circus where animals are kept on a temporary basis
- c) These bylaws do not apply to any laboratory/institution where animals are kept for research and educational purposes on a temporary basis.

3. No Person shall

- a) Keep any dog which is vicious, ferocious or is a danger to any person or an animal
- b) Keep any dog in or any premises unless the dog is confined to premises by wall, fence, enclosure, kennel or by any other means
- c) Keep more than three dogs on any premises unless authorised by the council in writing
- d) Keep more than three cats on any premises unless authorised by a council in writing
- e) Keep any cat on any premises that causes nuisance or disturbance to any other person
- Keep any dog on any premises that causes nuisance or disturbances to any other person
- g) Keep any dog in a shelter with inadequate access for cleaning and eliminating pests
- h) Keep any cat in a shelter with inadequate access for cleaning and eliminating pests

4. No person shall

- a) In an area zoned residential keep more than twenty five (25) live poultry on lots of 2000 square metres or more than ten (10) live poultry on lots of less than 1000m², or more than five(5) live poultry on lots of less than 500m², except with the written permission of the municipality, which permission shall be granted only if the number of poultry will not create a nuisance.
- b) Erect or use a poultry house, any structure which is not constructed of cement, stone or other impermeable material.
- c) Erect a poultry house, which has walls and roof with a potential to create hollow spaces capable of harbouring rodents.
- d) Erect a poultry house within 3m from a boundary wall of the abutting property.

5. No person shall:

Keep and breed Bees in an area other than zoned for agricultural purposes

6. No person shall:

- a) Keep large animals in any premises less than 1 hectare in extent
- b) Keep large animals in or any premises contrary to the Newcastle Municipality Land Use Scheme

No. 2658 13

7. Duties of the Keeper of Large Animals

A person who keeps a large animal in an area zoned for such purposes shall:

- a) Maintain the premises, apparatus, equipment, container or receptacle in a clean and sanitary condition and good repair
- b) Store all feed in a rodent-proof storeroom
- c) Store all loose feed in rodent proof receptacles with close fitting lids
- d) Maintain stable in a clean and sanitary condition
- e) Remove and store manure and waste generated in a hygienic manner
- f) Provide a manure container constructed of a impervious material with a close fitting cover, no less than 50 meters from any dwelling or any boundary of the property on which the stable is erected
- g) Remove manure from premises at least once every seven days and dispose of contents in a way that will not create a nuisance.

8. Nuisance

- a) A person may not keep any animal that creates a nuisance, health hazard or nuisance that emanates from odour, sound or noise made by animal
- b) A person may not keep any animal that creates a nuisance by way of vectors, pests and rodents' infestation.

KEEPING OF WILD ANIMALS

- 9. a) No person may keep wild animals on premises in a residential area or area not zoned for such purpose without Council's written consent.
 - c) No person may keep wild animals in the area of jurisdiction of Council without the required approval / authorisation by a relevant authority.

9.Seizure and removal of an animal

- a) An animal kept contrary to the provision of these by-laws shall be seized or impounded by Council or an authorised official.
- b) Owner or person in charge of the animals kept contrary to this by laws shall be served with a 30 days compliance notice to remove the animals from the premises failing which Council shall invoke section 9(a) of the by law.
- c) All seized or impounded animals shall be kept at the Councils animal pound
- d) If the owner or person in charge has not claimed the animal within 21 days, council shall sell the animal by auction to defray costs incurred by Council. Council shall publish its intention to sell impounded animals in any of the local newspapers.
- e) Council may recover the reasonable veterinarian and other costs associated with impounding and keeping of the animals at the municipal pound.
- f) The person who claims the seized or impounded animal must pay council the council's tariff of charges applicable to the keeping of animals, which tariff of charges shall be determined by Council in its annual tariff of charges for keeping of animals.

- g) If an animal seized or impounded in terms of section 9(a) is so diseased, injured or in such poor physical condition that it would be cruel or that would bring unnecessary suffering to the animal to keep it alive and that it ought therefore to be destroyed without reasonable delay, council shall seek services of a veterinarian to examine the animal and provide certification that the animal must be destroyed in a way that the animal will not suffer.
- h) Council shall recover veterinarian and other costs associated with provisions of section
 (g) from the owner of the destroyed or euthanized animal.
- Any sick/diseased impounded animal shall be attended to by a veterinarian for medical attention and costs incurred by council shall be recovered from the owner or person in charge of the animal.
- j) Any contravention of the National Road Traffic Act: Reg 313 of Act 93 of 1996 in relation to animals on public roads shall result in the impoundment of animals as per these bylaws.

10. Offences and penalties

Any person who contravenes any provision of these by-laws or who fails to comply with the requirements thereof shall be guilty of an offence and upon conviction shall be liable for a fine determined by a Chief Magistrate's Court with jurisdiction in the area in which the offence has been committed or imprisonment as determined by a competent court.

11. Repeal of By-laws

All municipal by-laws relating to the keeping of animals made by the Newcastle Local Authority: PN 562, **20 November 1980** as amended are hereby repealed.

No. 2658 15

PAN SOUTH AFRICAN LANGUAGE BOARD

PROVINCIAL NOTICES • PROVINSIALE KENNISGEWINGS

PROVINCIAL NOTICE 657 OF 2024





IKHWELO LOKUPHAKANYISWA KWALABO ABANGAQOKELWA UKUBA NGAMALUNGU EKOMIDI LEZILIMI ZESIFUNDAZWE (PLC) LE-PANSALB, NGOKUHAMBISANA NESIGABA 8(8)(a) SOMTHETHO WEBHODI LEZILIMI ZONKE LASENINGIZIMU AFRIKA (UMTHETHO 59 we-1995), NEZICHIBIYELO ZAWO.

IBhodi Lezilimi Zonke LaseNingizimu Afrika (PanSALB) lihlaba ikhwelo lokuphakanyiswa kwalabo abangaqokelwa ukuba ngamalungu kuwo amaKomidi Ezilimi Ezifundazwe (PLC) eziyisishiyagalolunye. Abazophakanyiswa kumele bakhulume ulimi olulodwa olusemthethweni lwesiFundazwe esithintekayo, kubandakanya nezilimi zamaKhoe namaSan, uLimi Lwezimpawu LwaseNingizimu Afrika, nanoma yiziphi ezinye izilimi zamagugu ezivunyelwe kuso iSigaba 6(5)(b) soMthethosisekelo.

Isikhathi esibekelwe iPLC iminyaka emihlanu kusukela osukwini abaqokwe ngalo yiPanSALB

Abaphakanyisiwe:

- 1. Kumele kube abaluncele ebeleni noma abasebenzisi bolimi olusemthethweni esifundazweni sabo, babenentshisekelo ekuthuthukisweni nasekusetshenzisweni kwezilimi ezihlonishwa ngokoMthethosisekelo, abe isakhamuzi saseNingizimu Afrika futhi ahlale esifundazweni iKwaZulu Natal.
- 2. Babenolwazi olunzulu lwazo zonke izilimi zaseNingizimu Afrika zesiFundazwe, kanye nalezi:
 - 2.1 izilimi zamaKhoe namaSan,
 - 2.2 uLimi Lwezimpawu, kanye
 - 2.3 nezilimi zezenkolo namagugu.
- 3. Babenothando futhi babambe iqhaza ekuthuthukisweni kolimi ngokweluleka kule mikhakha elandelayo:
 - 3.1 Ukuhumusha nokutolika, kwezindaba zolimi zesifundazwe, kubandakanya nokusungulwa, ukuhlanganiswa kanye nokugcinwa kolwazi olubalulekile;
 - 3.2 Ukuhlelenjwa kanye nokwakhiwa kwemithetho yolimi, ukusetshenziswa kanye nokuqashwa kwalo;
 - 3.3 Izichazamazwi kanye nokuqanjwa kwamatemu;
 - 3.4 Ucwaningo lwezindaba zolimi kanye/noma
- 3.5 Ukuqapha izindaba zamalungelo abantu ngokolimi esifundazweni (ulwazi lwezomthetho luyoba usizo).

"One nation many languages"

- 4. Kumele bahlinzeke ngalokhu okulandelayo:
 - 4.1 Amakhophi aqinisekisiwe kamazisi wabo waseNingizimu Afika (ID);
 - 4.2 Amakhophi aqinisekisiwe azo zonke iziqu ezifanele emikhakheni yezilimi nocwaningo;
 - 4.3 I-CV efinyeziwe;
 - 4.4 Nefomu lokuqokwa, eligcwaliswe ngokuphelele. Ifomu liyatholakala kuwebhusayithi yakwaPanSALB ethi: <u>www.pansalb.org</u> noma licelwe ngqo ehhovisi elifanele lesifundazwe, ngokwemininingwane ekuwebhusayithi yakwaPanSALB.

Usuku lokuvala kokufakwa kweziceleo: 1 kuNdasa 2024

<u>www.pansalb.org</u>

PROVINCIAL NOTICE 658 OF 2024

KWAZULU-NATAL DEPARTMENT OF ECONOMIC DEVELOPMENT, TOURISM AND **ENVIRONMENTAL AFFAIRS**

CONSULTATION PROCESS IN TERMS OF SECTION 33(1) OF THE NATIONAL ENVIRONMENTAL MANAGEMENT: PROTECTED AREAS ACT, 2003 - NOTICE OF INTENTION TO DECLARE THE UMPHAFA PRIVATE NATURE RESERVE

I, Mr Siboniso Armstrong Duma, in my capacity as Member of the KwaZulu-Natal Executive Council for Economic Development, Tourism and Environmental Affairs, and in terms of section 33(1) of the National Environmental Management: Protected Areas Act, 2003 (Act No. 57 of 2003) hereby

(1) give notice of my intention to declare the properties described in the Schedule hereunder, as a Nature Reserve as contemplated in terms of section 23(1) of the National Environmental Management: Protected Areas Act, 2003, to be named the Umphafa Private Nature Reserve; and

(2) invite members of the public to submit written representations on, or objections to, the proposed declaration of the above-mentioned Umphafa Private Nature Reserve, as well as any comments on the draft Management Plan of the Umphafa Private Nature Reserve, within 60 days of the publication of this notice: Provided that -

(a) the Draft Management Plan may be viewed at the Offices of Ezemvelo KZN Wildlife at Queen Elizabeth Park, Pietermaritzburg, 3201. or on http://www.kznwildlife.com/stewardship.html; and

(b) written submissions must be lodged:

(i) in HARD COPY to The MEC for Economic Development, Tourism and Environmental Affairs, 270 Jabu Ndlovu Street, Pietermaritzburg, 3201, For Attention: The Chief Directorate: Environmental Management; or (ii) in PDF Format via e-mail to: biodiversitydeclarations@kznedtea.gov.za.

Given under my hand at DURBAN _____ on this _/ ____ day of _____ /2 _____ Two Thousand and Twenty three

MR. S. A Duma, MPL Member of the KwaZulu-Natal Executive Council responsible for Environmental Affairs

SCHEDULE

Name: Umphafa Private Nature Reserve Protected area type: Nature Reserve

Description of the properties which are proposed to be declared as the Umphafa Private Nature Reserve are described as-

- Remainder of the farm Gevonden no. 1243, registration division GS, Province of KwaZulua) Natal, measuring 874,0192 (Eight hundred and seventy-four comma zero one nine two) hectares and held under title T41998/2005
- b) Portion 1 of the farm Gevonden no. 1243, registration division GS, Province of KwaZulu-Natal, measuring 1061,289 (One thousand and sixty-one comma two eight nine) hectares in extent, under title deed T41998/2005
- The Farm Geluk no 15127, registration division GS, Province of KwaZulu-Natal, measuring c) 230,7908 (Two hundred and thirty comma seven nine zero eight) hectares in extent, under title deed T17258/2007
- Portion 8 of the Farm Geluk no. 1166, registration division GS, Province of KwaZulu-Natal, d) measuring 832,4391 (Eight hundred and thirty-two comma four three nine one) hectares in extent, under title deed T8911/2015

- e) Portion 9 of the Farm Geluk no. 1166, registration division GS, Province of KwaZulu-Natal, measuring 417,839 (Four hundred and seventeen comma eight three nine) hectares in extent, under title deed T8911/2015
- f) Portion 6 of the Farm Geluk no. 1166, registration division GS, Province of KwaZulu-Natal, measuring 202,343 (Two hundred and two comma three four three) hectares in extent, under title deed T17258/2007
- g) Portion 19 of the Farm Geluk no. 1166, registration division GS, Province of KwaZulu-Natal, measuring 1082,361 (One thousand and eighty-two comma three six one) hectares in extent, under title deed T17257/2007
- h) The Farm Fountaindale 17493, registration division GS, Province of KwaZulu-Natal, measuring 255,3467 (Two hundred and fifty-five comma three four six seven) hectares in extent, under title deed T5535/2014
- Portion 4 of the Farm Vertrek no. 1091, registration division GS, Province of KwaZulu-Natal, measuring 407,8833 (Four hundred and seven comma eight eight three three) hectares in extent, under title deed T17258/2007
- j) Portion 2 (remaining extent) of the Farm Vertrek no. 1091, registration division GS, Province of KwaZulu-Natal, measuring 596,5258 (Five hundred and ninety-six comma five two five eight) hectares in extent, under title deed T19706/2007

PROVINCIAL NOTICE 659 OF 2024

	transport Department: Transport Province of KwaZulu-Natal		GAZETTE LGKZNG41-2024-JAN REGION: ALL	
1)	Application Number: APP0166083	2)	Gazette Number: LGKZNG41-2024-JAN	
3)	Applicant: DEVENDRANATH S ID NO. 7109075009086 Association: NOT AVAILABLE	4)	Applicant Address: PO BOX73 HYPER BY SEA 4053	
5)	Existing Licence Holder: NOT APPLICABLE ID NO. NOT APPLICABLE	6)	Existing Licence Holder Address: NOT APPLICABLE	
7)	Type of application: NEW OPERATING LICENCE	8)	Operating Licence Number: 1295302	
9)	Vehicle Type: BUS	10)	1 X 36+ (SEATED) + 0 (STANDING)	
11)	Region: ETHEKWENI AND ILEMBE			
12.1	.1 KZPRERC2953242 - VARIOUS BUS ROUTES - FROM PICK N PAY HYPERMARKET DURBAN NORTH TO WARWICK AVENUE BUS TERMINAL PERSONS AND THEIR PERSONAL EFFECTS: INWARDS: FROM PICK N PAY HYPERMARKET DURBAN NORTH, TURN RIGHT INTO UITSIG ROAD THEN TURN RIGHT INTO WATERKANT ROAD AND THE PROCEED TO M4 SOUTH THEN TURN INTO ORDINANCE ROAD THEN LEFT INTO SOLDIERS WAY THEN TURN RIGHT INTO QUEEN STREET, TURN RIGHT INTO RUSSELL STREET, TURN LEFT INTO LEOPOLD STREET AND RIGHT INTO WARWICK AVENUE BUS TERMINAL. OUTWARDS: FROM WARWICK AVENUE BUS TERMINAL TURN RIGHT INTO ALICE STREET PROCEED INTO OLD FORT ROAD THEN TURN LEFT INTO M4 NORTH THEN TURN LEFT INTO WATERKANT ROAD, TURN LEFT INTO UITSIG ROAD, TURN LEFT INTO PICK AND PAY HYPERMARKET. SCALE OF CHARGE: FROM PICK AND PAY HYPERMARKET DURBAN NORTH TO DURBAN MARKET R2.00 SINGLE.			

		transport Department:		GAZETTE LGKZNG41-2024-JAN	
4		Transport Province of KwaZulu-Natal		REGION: ALL	
1)	Application Nur	nber: APP0168075	2)	Gazette Number: LGKZNG41-2024-JAN	
3)	Applicant: VP K ID NO. 6210045 Association: IK		4)	Applicant Address: P O BOX 1207 PONGOLA 3170	
5)	Existing Licenc ID NO. NOT APP	e Holder: NOT APPLICABLE PLICABLE	6)	Existing Licence Holder Address: NOT APPLICABLE	
7)	Type of applica	tion: NEW OPERATING LICENCE	8)	Operating Licence Number: LGKZN0803001283	
9)	Vehicle Type: N	IIDIBUS	10)	1 X 22 (SEATED) + 0 (STANDING)	
11)	Region: ZULUL/	AND			
12.1	2100HB2100HB0	00052390 - PONGOLA TO ONVERWACHT			
	FROM PONGOL	A TAXI RANK, TURN LEFT JOIN NAUDE STREET, TURN R	RIGHT TO ON	VERWACHT AND RETURN.	
12.2	2100HB2100HB0	00052391 - PONGOLA TO PONGOLA SUGAR MILL			
		A TAXI RANK, TURN LEFT JOIN N2, PROCEED AND TURN	N RIGHT TO F	PONGOLA SUGAR MILL AND RETURN.	
12.3	2100HB2100HB0	00052392 - PONGOLA TO KWANGWANASE			
	FROM PONGOLA TAXI RANK, JOIN N2 TO GOLELA CROSSING, TURN LEFT PROCEED TO GOLELA BOARDER POST AND RETURN TO THE CROSSING, TURN LEFT JOIN N2, PROCEED TO INKONKONI CROSSING (JOZINI TURN OFF), TURN LEFT JOINING JOZINI ROAD AND PROCEED TO JOZINI TOWN, PROCEED TO KWASKIIEMELELE CROSS, TURN RIGHT INTO MANGUZI ROAD AND PROCEED INTO KWANGANASE TAXI RANK AND RETURN.				
12.4	2100HB22076I10	0052393 - PONGOLA TO NONGOMA			
		A TAXI RANK, TURN LEFT INTO N2 AND RIGHT INTO R66 ULUNDI CITY COMPLEX TAXI RANK AND RETURN.	, PROCEED	TO MAGUDU TOWN AND PROCEED TO NONGOMA TOWN AND	
12.5	2100HB2100M11	0052394 - PONGOLA TO VRYHEID			
	VRYHEID, R69,			MAGUDU TOWN AND TURN RIGHT TO R60 AND PROCEED TO EMME STREET, TURN LEFT INTO UTRECHT STREET AND PROCEED	
12.6	2100HB2100F51	0052396 - PONGOLA TO NEWCASTLE			
	PAULPIETTERS	A TAXI RANK, TURN RIGHT INTO N2, PROCEED AND TUR BURG, MPEVANE, BLOEDRIVER, TURN RIGHT INTO R34 RIGHT INTO NEWCASTLE TAXI RANK AND RETURN.		N COMMONDALE ROAD, TURN LEFT INTO R33 TO AND TURN LEFT TO UTRECHT, JOIN MADADENI ROAD, PROCEED	
12.7	2100HB2100H31	0052397 - PONGOLA TO PIETERMARITZBURG			
	FROM PONGOLA TAXI RANK, TURN RIGHT INTO N2, PROCEED TO COMMONDALE, TURN LEFT INTO R33, TO PAULPIETTERSBURG, VRYHEID, BLOODRIVER, DUNDEE, JOIN R68 AND PROCEED TO N11, TURN LEFT INTO FIRST ROBOTS AND PROCEED, TURN RIGHT INTO R74, TURN LEFT INTO N3, PROCEED TO ESTCOURT, MOOIRIVER, HOWICK, PROCEED AND TURN OFF TO GREYTOWN ROAD, TURN RIGHT TO THE FIRST ROBOTS INTO PIETERMARITZBURG CITY AND PROCEED TO CHURCH STREET AND RETURN.				
12.8	2207WK2100HB	00052389 - NCONTSHANE TO PONGOLA.			
	RIGHT INTO PO	NGOLA TAXI RANK AND RETURN.	ONVERWACH	IT ROAD, AND TURN RIGHT PROCEED TO NAUDE STREET; TURN	
12.9	2100HB2100HB0	00052398 - PONGOLA TO PIET RETIEF.			
			RETIEF, TUF	RN LEFT INTO PIET RETIEF TAXI RANK AND RETURN.	
12.10	FROM PONGOLA TAXI RANK, TURN RIGHT INTO N2, PROCEED TO PIET RETIEF, TURN LEFT INTO PIET RETIEF TAXI RANK AND RETURN. KZNNRCBC601NS122779 - PONGOLA TO PONGOLA (NTUMBANE) DESCRIPTION: PONGOLA TO PONGOLA (NTUMBANE) FROM PONGOLA TAXI RANK, TURN RIGHT IN TO N2 AND PROCEED TO MADANYINI PICK UP AND DROP OFF, PROCEED WITH N2 TO KWALUBISI PICK UP AND DROP OFF, PROCEED WITH N2 TO GODLWAYO PICK UP AND DROP OFF, PROCEED WITH N2 TO ITSHELEJUBA PICK UP AND DROOP OFF , CONTINUE WITH N2 , LEAVE N2 AND TURN LEFT TO D1867, PROCEED TO BELGRADE PICK UP AND DROP OFF, CONTINUE WITH D1867 TO KHIPHUNYAWO PICK UP AND DROP OFF, CONTINUE WITH DL 867, LEAVE D1867 AND TURN LEFT TO DL 869 PROCEED TO KWAMASHAYA TAXI RANK AND RETURN WITH THE SAME ROUTE.				

×.		transport			
2		transport Department:		GAZETTE	
24		Transport		LGKZNG41-2024-JAN	
	ALCONOMIC STORE	Province of KwaZulu-Natal		REGION: ALL	
1)	Application Nun	nber: APP0168073	2)	Gazette Number: LGKZNG41-2024-JAN	
3)	Applicant: VP KI		4)	Applicant Address:	
	ID NO. 62100453 Association: IKH	WEZI LOCAL AND LONG DISTANCE TA		P O BOX 1207 PONGOLA	
5)	Existing Licence ID NO. NOT APP	e Holder: NOT APPLICABLE PLICABLE	6)	3170 Existing Licence Holder Address: NOT APPLICABLE	
7)	Type of applicat	ion: NEW OPERATING LICENCE	8)	Operating Licence Number: LGKZN0802000154	
9)	Vehicle Type: M	IDIBUS	10)	1 X 22 (SEATED) + 0 (STANDING)	
11)	Region: ZULULA	AND			
12.1	2100HB2100HB0	0052400 - CHARTER SERVICE			
	FROM AUTHORIS		OVINCE OF K	WAZULU-NATAL ONLY. NO PICKING UP OR SETTING DOWN OF	
12.2	2100HB2100HB0	0052390 - PONGOLA TO ONVERWACHT			
	FROM PONGOLA	A TAXI RANK, TURN LEFT JOIN NAUDE STREET, TURN R	IGHT TO ON	/ERWACHT AND RETURN.	
12.3	2100HB2100HB0	0052391 - PONGOLA TO PONGOLA SUGAR MILL			
		A TAXI RANK, TURN LEFT JOIN N2, PROCEED AND TURN	I RIGHT TO P	ONGOLA SUGAR MILL AND RETURN.	
12.4	2100HB2100HB0	0052392 - PONGOLA TO KWANGWANASE			
	TURN LEFT JOIN		N OFF), TURN	TO GOLELA BOARDER POST AND RETURN TO THE CROSSING, I LEFT JOINING JOZINI ROAD AND PROCEED TO JOZINI TOWN, ROCEED INTO KWANGANASE TAXI RANK AND RETURN.	
12.5	2100HB22076I10	052393 - PONGOLA TO NONGOMA			
		A TAXI RANK, TURN LEFT INTO N2 AND RIGHT INTO R66 ULUNDI CITY COMPLEX TAXI RANK AND RETURN.	, PROCEED T	O MAGUDU TOWN AND PROCEED TO NONGOMA TOWN AND	
12.6	2100HB2100M110052394 - PONGOLA TO VRYHEID				
	VRYHEID, R69, T			MAGUDU TOWN AND TURN RIGHT TO R60 AND PROCEED TO MME STREET, TURN LEFT INTO UTRECHT STREET AND PROCEED	
12.7	2100HB2100F510052396 - PONGOLA TO NEWCASTLE				
	FROM PONGOLA TAXI RANK, TURN RIGHT INTO N2, PROCEED AND TURN LEFT JOIN COMMONDALE ROAD, TURN LEFT INTO R33 TO PAULPIETTERSBURG, MPEVANE, BLOEDRIVER, TURN RIGHT INTO R34, PROCEED AND TURN LEFT TO UTRECHT, JOIN MADADENI ROAD, PROCEED TO N11, TURN RIGHT INTO NEWCASTLE TAXI RANK AND RETURN.				
12.8	2100HB2100H310	0052397 - PONGOLA TO PIETERMARITZBURG			
	FROM PONGOLA TAXI RANK, TURN RIGHT INTO N2, PROCEED TO COMMONDALE, TURN LEFT INTO R33, TO PAULPIETTERSBURG, VRYHEID, BLOODRIVER, DUNDEE, JOIN R68 AND PROCEED TO N11, TURN LEFT INTO FIRST ROBOTS AND PROCEED, TURN RIGHT INTO R74, TURN LEFT INTO N3, PROCEED TO ESTCOURT, MOOIRIVER, HOWICK, PROCEED AND TURN OFF TO GREYTOWN ROAD, TURN RIGHT TO THE FIRST ROBOTS INTO PIETERMARITZBURG CITY AND PROCEED TO CHURCH STREET AND RETURN.				
12.9	2207WK2100HB0	00052389 - NCONTSHANE TO PONGOLA.			
	FROM NCOTSHANE TAXI RANK B TURN RIGHT TO P343, PROCEED TO ONVERWACHT ROAD, AND TURN RIGHT PROCEED TO NAUDE STREET; TURN RIGHT INTO PONGOLA TAXI RANK AND RETURN.				
12.10	2100HB11008Z10	0052399 - PONGOLA TO JOHANNESBURG			
	FROM PONGOLA TAXI RANK, TURN RIGHT INTO N2, PROCEED TO PIET RETIEF, ERMELO, JOIN N17,PROCEED TO BETHAL, TRICHARDT, KINROSS, LEANDRA, DEVON, SPRINGS, BENONI, GERMISTON, PROCEED TO M1, TURN LEFT INTO RISSIK STREET , TURN RIGHT INTO DEVILARS STREET AND PROCEED INTO JOHANNESBURG PARK CITY TAXI RANK NO-2 AND RETURN				
12.11	2100HB21004R10	0052395 - PONGOLA TO DURBAN			
	FROM PONGOLA TAXI RANK, TURN RIGHT INTO AND ALONG N2, TO GOGELA, PROCEED TO HLUHLUWE, MTUBATUBA, EMPANGENI ON N2, LEAVING THE N2 AT MOUNT EDGECOMBE, JOIN AND PROCEED ALONG R67, TURN RIGHT AT THE FIRST INTERSECTION TO ARGYLE ROAD, TURN RIGHT AT THE FIRST ROBOTS, PROCEED TO UMGENI ROAD AND TURN RIGHT TO DURBAN TAXI RANK AND RETURN.				
12.12	2100HB2100HB0	0052398 - PONGOLA TO PIET RETIEF.			
	FROM PONGOLA TAXI RANK, TURN RIGHT INTO N2, PROCEED TO PIET RETIEF, TURN LEFT INTO PIET RETIEF TAXI RANK AND RETURN.				

		transport		GAZETTE			
- 5		Department:		LGKZNG41-2024-JAN			
4		Transport Province of KwaZulu-Natal		REGION: ALL			
1)	Application Nu	nber: APP0167749	2)	Gazette Number: LGKZNG41-2024-JAN			
3)	Applicant: BJ X ID NO. 5312145 Association: NO		4)	Applicant Address: P O BOX 1851 NONGOMA 3950			
5)	Existing Licenc ID NO. NOT APP	e Holder: NOT APPLICABLE PLICABLE	6)	Existing Licence Holder Address: NOT APPLICABLE			
7)	Type of applica	tion: NEW OPERATING LICENCE	8)	Operating Licence Number: LGKZN0803001319			
9)	Vehicle Type: N	IINIBUS	10)	1 X 15 (SEATED) + 0 (STANDING)			
11)	Region: ZULUL	AND					
12.1	22076I2206YH10	0050369 - FROM NONGOMA TO ULUNDI AND RETURN					
12.2	22076I2206WA1	0050370 - FROM NONGOMA TO MANDINI AND RETURN					
12.3	22076122074410	050371 - FROM NONGOMA TO MTUBATUBA AND RETU	RN				
12.4	22076I2207SN10	0050372 - NONGOMA TO HLABISA					
		IA TO HLABISA AND RETURN					
12.5	220761220761000	050374 - CHARTER SERVICE					
12.6		FROM NONGOMA TAXI RANK WITHIN THE PROVINCE OF KZN ONLY. NO PICKING UP OR SETTING DOWN OF PASSENGERS EN ROUTE. 22076i22076i00151383 - NONGOMA TO MAHHASHINI					
	FROM LOCAL TAXI RANK IN NONGOMA TURN (R) TO MAIN ROAD AND TAKE (L) ALONG ROAD R618 TO NGOMI AREA, AT NHLOPHENKULU AREA TURN (R) ALONG ROAD R66. AT MSHANELO AREA TURN (L) ON ROAD D1817 TO ESIQOKOLWENI AREA AND RETURN ALONG THE SAME ROUTE TO ROAD TO R618 AND PROCEED TO MAHHASHINI AREA TURN (L) ALONG ROAD D1820 WHERE COMMUNITY RANK IS PASSENGERS WILL BE OFF-LOADED AND PICKED UP BACK TO NONGOMA ALONG THE SAME ROUTE (PICK AND DROP IS MADE ALL THE WAY).						
12.7	2207612209QU10151384 - NONGOMA TO MANDENI FROM NONGOMA TAXI RANK TURN (R) JOINING ROAD R66 TO ULUDI, NO PICK-UP. PROCEED TO THE JUNCTION, TURN (L) AND PROCEED TO MELMOTH (DROP CAN BE MADE, NO PICK-UP) AND PROCEED ALONG THE SAME ROAD BUT RETURN TO BE R34 TO NDUNDULE WHERE THE ROAD BECOME R66 AND REACH ESHOWE, (DROP OFF IS MADE NO PICK-UP) AND PROCEED TO GINGINDLOVU AND TURN (R) ALONG RD R102 TO DARNAL. TURN (R) TO ROAD R258 VIA AMATIKULU DROP OFF NO PICK UPS AND PROCEED TO ISITHEBE ON THE SAME ROAD, OFF LOADING IS MADE AND PROCEED TO MANDENI TAXI RANK WHERE PASSENGERS WILL BE PICKED UP IN RETURN TRIP.						
12.8	22076I21007X10	151382 - NONGOMA TO HLABISA					
		IA TAXI RANK TURN (L) TO MAIN ROAD AND TURN (R) / D BE MANDE ALONG THIS ROUTE).	ALONG (R618)	VIA BUXEDEN TO APPROVED TAXI RANK IN HLABISA (NO PICK OR			
12.9	220761220761007	151385 - NONGOMA TO NJOKWE					
	FROM NONGOMA LOCAL TAXI RANK TURN RIGHT ALONG ROAD R618 TO ESIPHAMBANWENI, TURN LEFT ALONG ROAD P234. AT NGXONGWANE AREA, TURN LEFT ALONG D 1860 TO MADUMA AREA AND REACH ROAD D1859 TURN LEFT VIA KWA-VILANE RETURNING BACK TO ROAD R618 BACK TO NONGOMA TOWN.						
	ALTERNATIVELY, ALONG THE ROAD P234 AT NGOXNGWANE AREA, TURN RIGHT ALONG ROAD D1813 TO ESIBONELO AREA, AND RETURN TO NONGOMA OR TURN LEFT ALONG ROAD D1803 VIA ESIXENI AREA TO NJOKWE COMMUNITY TAXI STOP AND RETURN ALONG THE SAME ROUTE.						
	ALTERNATIVELY, ALONG THE ROAD P234 AT NGXONGWANE AREA, PROCEED TO NJOKWE AREA WHERE THE TAXI STOP IS. ON RETURN, FROM NJOKWE CLINIC TURN RIGHT ALONG ROAD D1814 VIA SINQANDA, ESHESHI AND JOIN ROAD D1815 FROM SOVANE AREA AND JOIN ROAD P234 TO NONGOMA TOWN.						
	(PICK AND DRO	P WILL BE MADE ALL THE WAY).	RN LEFT ALON	G ROAD D1815 TO SOVANE AND RETURN ALONG THE SAME ROAD.			
12.10	22076I2206YH10	0151386 - NONGOMA TO ULUNDI.					
	FROM THE TAXI RANK, TURN RIGHT TO THE MAIN ROAD AND JOIN R66 AND PROCEED TO ULUNDI, AT THE SECOND ROBOT, TURN LEFT INTO APPROVED TAXI RANK IN ULUNDI WHERE LOAD OFF PASSENGERS WILL BE PICKED UP AT THE RANK IN RETURN (DROP AND PICK UP WILL BE MADE ALONG THE ROUTE).						
12.11	22076122074410	151388 - NONGOMA TO MTUBATUBA:					
	FROM NONGOMA TAXI RANK TURN LEFT TO MAIN ROAD AND TURN RIGHT ALONG R618 VIA HLABISA, DROP IS MADE (NO PICK-UPS) AND PROCEED ALONG ROAD R618, CROSS OVER N2 TO MTUBATUBA TAXI RANK WHERE OFF-LOADING AND LOADING IS DONE ON RETURN. (NO PICK-UPS SHALL BE MADE ON RETURN)						

		transport Department: Transport Province of KwaZulu-Nata	ıl	GAZETTE LGKZNG41-2024-JAN REGION: ALL
12.12	FROM AN APPR MELMOTH (NO I ESHOWE TOWN PASS GINGINDL PASS THROUGH TO DURBAN INT REACHING WAF	DROP OR PICK UP WILL BE MADE). PR I TURN LEFT TO TOTAL GARAGE (WHI I OVU (NO DROP OR PICK UP WILL BE I H UMVOTI PLAZA AND PASS BALLITO A O ORDINANCE ROAD, TURN LEFT INT WIICK AVENUE, TURN RIGHT AND (DR	CH IS REFRESHMENT AREA. NO DROP OR PICK MADE), AND PROCEED TO DOKODWENI N2 ON- AND TURN INTO RIGHT INTO M4 (DROP MAY BE O SOLDIERS WAY (DROP OFF AT THE KINGS G, OP CAN BE MADE AT MARKET, NO PICK-UPS. P	URN RIGHT INTO R66 AND PASS ESHOWE. FROM (UP WILL BE MADE). PROCEED ALONG R66 AND RAMP TURN RIGHT AND JOIN N2 TOLL ROAD, MADE. NO PICKUPS), AND PROCEED ALONG M4
	UMVOTI PLAZA LEOPOLD ROAE ALTERNATIVE F FROM APPROVI ENGEN GARAGI	ED TAXI RANK IN NONGOMA FOLLOW' AND EXIT TO R102 AT THE GATEWAY) AND DROP OFF AT KING'S GATE AND 20UTE ED TAXI RANK IN NONGOMA, PROCEE!	D PROCEED ALONG AS DETAILED ABOVE. D TO N2 TOLL ROAD, EXITING LEFT INTO N3. PF E, INTO ALICE ROAD (DROP WILL BE MADE AT (OP OFF AT THE DURBAN STATION, PROCEED TO ROCEED ALONG N3, EXIT TO M13. DROP-OFF AT
12.13	22076I2202BQ10 FROM NONGOM TO R33 ALONG CAN BE MADE O	050359 - NONGOMA TO NEWCASTLE IA TAXI RANK, TURN LEFT INTO R618, VRYHEID. PROCEED ALONG R33 AND NNLY). PROCEED ALONG R34 AND PAS	PROCEED ALONG R618 TO NGOME (DROP ONL	
12.14	FROM NONGOM TURN LEFT INTO	D R69, PROCEED ALONG TO VRYHEID	PROCEED ALONG R618 TO NGOME (DROP CAN TAXI RANK. OFFLOAD, LOAD AND RETURN ALC	
12.15	FROM NONGON MAGUDU ALON		PROCEED ALONG R66 AND PASS MAHLANGAS T ALONG N2 ROAD, ENTERING TOWN, AND TUR RWARD ROUTE IN REVERSE.	
12.16	FROM NONGON	34, AND PASS EKUTHOKOZENI (PICK MKHUZE MAIN ROAD AND TURN LEFT	-UPS IS MADE SUBJECT TO CONDITION 5 BELC	KE RIGHT ALONG R618 AT SIPHAMBANWENI, TURN WV), PROCEED ALONG P234 TO N2 AND CROSS DAD AND LOAD RETURN ALONG THE FORWARD
12.17	22076l2207XJ10 FROM NONGOM (NO PICK AND E MADE, NO PICK	050363 - NONGOMA TO EMPANGENI IA TAXI RANK TURN LEFT TO THE MAII DROP MADE), PROCEED TO MATUBATI	UBA, AT THE N2 JUNCTION, TURN RIGHT INTO N ANGENI AND DROP OFF ONLY PASSENGERS AT	6 R618, AND PASS ALONG BUXEDEN AND HLABISA 12 AND PROCEED TO RICHARDS BAY (DROP IS "B" RANK AND PROCEED TO 'A' RANK. OFF-LOAD,
	WILL BE MADE	IA TAXI RANK, TURN RIGHT ALONG R6	NDULU (DROP ONLY), AND PROCEED ALONG R	PROCEED TO MELMOTH ALONG R66 AND DROP 34 TO EMPANGENI. OFFLOAD AND LOAD AT
12.18	FROM APPROVE L428 TO EZIMPI D1819 TO KWA- D1818 AND PRC PHANGODE ANI	SINI AREA (DROPPING ONLY) AND RE MINYA AREA, INTO R618, TURN RIGHT ICEED TO KWAMPUNZA AREA AND RE D RETURN TO R66. PROCEED ALONG I	TURN TO R66, PROCEEDING ALONG R66 TO DE TO NONGOMA TOWN 2 INTO R66 AND PROCEE TURN TO R66. PROCEED ALONG R66 TO ESIGA	ED TO KWA-GOMONDO AREA, TURN LEFT ALONG INGENI AREA AND TURN RIGHT INTO D1821 TO 3 TO MATHENI AREA AND UKHUKHO AND RETURN
12.19	FROM APPROVI LEFT INTO D185 PASS MPUMALA BACK INTO D18	5 TO EKUVUKENI AREA AND RETURN NGA AREA AND RETURN BACK INTO I 10. PROCEED ALONG D1810 AND PAS		T INTO D1903 TO DABHAZI AREA AND RETURN
12.20	FROM APPROVI R618. AT ODUSI MAIN ROAD. ALTERNATIVE F FROM APPROVI	HWINI AREA TURN RIGHT INTO D1856 ROUTE ED TAXI RANK IN NONGOMA UP TO R6	18 PROCEED TO DUSHWINI, TURN LEFT INTO D	O D1810, TURN RIGHT INTO R66 INTO NONGOMA 01857 TO DONGOTHULI AREA, AND RETURN BACK
12.21	RANK. OFFLOAD 220761220761000 FROM APPROVI	D, LOAD AND RETURN ALONG THE FOI 150368 - NONGOMA TO USUTHU ED TAXI RANK IN NONGOMA TURN LEF		



transport

Department: Transport **Province of KwaZulu-Natal**

GAZETTE LGKZNG41-2024-JAN REGION: ALL

12.22 22076I22076I00050373 - CONDITIONS/RESTRICTIONS

1. PASSENGERS MAY BE PICKED UP AND/OR SET DOWN ONLY AT DESIGNATED TAXI RANK OR TAXI STOP, WHICH SHALL EXCLUDE BUS STOPS.

2. ON THE INBOUND TRIP TO DURBAN, VOSLOORUS, NEWCASTLE, LADYSMITH, EMPANGENI, MANDINI AND ULUNDI, NO PASSENGERS MAY BE PICKED UP END ROUTE FROM LEAVING THE MAGISTERIAL OF NONGOMA UNTIL REACHING THE DESTINATION RANK.

3. ON THE RETURN TRIP TO NONGOMA, NO PASSENGERS MAY BE SET DOWN UNTIL REACHING THE MAGISTERIAL DISTRICT OF NONGOMA.

4. ENTRY OR RANKING ON PRIVATE PROPERTY IS NOT PERMITTED WITHOUT PERMISSION OF THE LANDLORD, A COPY OF WHICH MUST BE SUPPLIED TO THE BOARD BEFORE ISSUE OPERATING LICENCE.

5. WITHOUT HAVING ENTERED INTO AN AGREEMENT WITH OTHER OPERATORS ON A COMMON ROUTE, AS CONTEMPLATED BY SECTION 88 (2) (B) OF ACT 22 OF 2000, THE PICKING UP OR SETTING DOWN OF PASSENGERS ON SUCH ROUTE IS NOT PERMITTED. A COPY OF SUCH AGREEMENT MUST BE SUPPLIED TO THE BOARD.

6. AT RANKS, WHETHER ON -STREET OR OFF-STREET, ONLY THE TAXIS THAT CAN BE ACCOMMODATED IN THE DEMARCATED AREA MAY OCCUPY THE RANK, EXCESS VEHICLES MUST HOLD ELSEWHERE AT DESIGNATED HOLDING AREAS.

7. RANK PERMITS OR LETTERS OF AUTHORITY MUST BE PRODUCED IN RESPECT OF ALL RANKS IN MUNICIPAL ARREARS, IN PARTICULAR MAJOR TOWNS AND CITIES.

8. THE ALLOCATION OF ANY ROUTE OR PORTION OF A ROUTE IS SUBJECT TO THE CONDITION THAT IT HAS BEEN APPROVED AND ALLOCATED IN GOOD FAITH AND THAT SUCH ROUTE WILL BE INVALID SHOULD IT TRANSPIRE THAT THE ROUTE OR PORTION THEREOF WILL, OR HAS CAUSED CONFLICT DUE TO IT HAVING BEEN APPROVED BASED ON INCORRECT OR FALSE INFORMATION SUPPLIED TO THE BOARD OR AS A RESULT OF AN ERROR. IN SUCH INSTANCE THE OPERATING LICENCE MUST BE RETURNED TO THE BOARD FOR CORRECTION.

9. THE VEHICLE MUST BE COVERED BY MOTOR VEHICLE INSURANCE AS WELL AS PERSONAL LIABILITY INSURANCE.

×.		transport		CAZETTE	
2		transport		GAZETTE	
5		Department:		LGKZNG41-2024-JAN	
-		Transport Province of KwaZulu-Natal		REGION: ALL	
1)	Application Nur	nber: APP0166352	2)	Gazette Number: LGKZNG41-2024-JAN	
3)	Applicant: BC M ID NO. 7701155 Association: VF		4)	Applicant Address: P O BOX 265 LOUWSBURG	
5)	Existing Licenc ID NO. NOT APP	e Holder: NOT APPLICABLE PLICABLE	6)	3150 Existing Licence Holder Address: NOT APPLICABLE	
7)	Type of applica	tion: ADD AUTHORISATIONS/ROUTES	8)	Operating Licence Number: LGKZN0803000105	
9)	Vehicle Type: N	IINIBUS	10)	1 X 15 (SEATED) + 0 (STANDING)	
11)	Region: ZULUL	AND			
12.1	2207J52202DH1	0121011 - VRYHEID TO LADYSMITH			
	PASS GLENCOE			OME R33 CONTINUE WITH SAME ROAD PASS DUNDEE JOIN R602 WITH THE SAME ROAD UNTIL REACHING LADYSMITH TAXI RANK,	
12.2				AD TURN LEFT INTO R69 LEFT INTO P34/4 CONTINUE WITH THE JE WITH N2 TURN LEFT INTO PIET RITIEF TAXI RANK AND RETURN	
12.3	3 KZN601NS10160 - VRYHEID TO ERMELO				
	FROM VRYHEID TAXI RANK INTO STRECH CRESCENT ROAD, TURN LEFT INTO R69, TURN LEFT INTO P34/4 CONTINUE WITH PAULPIETERSBURGH PROCEED WITH R33 AND TURN LEFT INTO N2,CONTINUE WITH N2 INTO PIET RETIEF, CONTINUE WITH N2 INTO ERMELO, VOORTREKKER (N2) AND TURN LEFT TO BORDER STREET AND STRAIGHT TO THE END OF THAT STREET AND TURN RIGHT, THEN TURN LEFT WITH SLUITER STREET, THEN INTO ERMELO TAXI RANK AND RETURN.				
12.4	2207J52100M10	0047988 - VRYHEID PLAZA TO HLOBANE.			
	FROM VRYHEID TAXI RANK.	PLAZA TAXI RANK INTO STRETCH CRESCENT ROAD	D, TURN LEFT IN	ITO R69 AND TURN RIGHT INTO P49 AND PROCEED TO HLOBANE	
12.5	2100M12100F51	0047694 - VRYHEID PLAZA TAXI RANK TO NEWCAST	LE.		
		TAXI RANK INTO CHURCH STREET,INTO R33 TURN NING ALLEN STREET, PROCEED INTO NEWCASTLE T		D RIVER, PASS UTRCHT, THEN TURN LEFT INTO R23 THEN TURN RETURN.	
	RETURN JOURN	EY: SAME AS FORWARD JOURNEY.			
12.6	2100M12100HB1	0047698 - VRYHEID PLAZA TO PONGOLA			
		PLAZA TAXI RANK INTO STRETCH CRESCENT, TURI I LEFT INTO N2 AND PROCEED UNTIL REACHING PO		9, CONTINUE ALONG R69, PASS LOUWSBURG, CONTINUE ALONG INK, AND RETURN.	
	RETURN JOURN	IEY: SAME AS FORWARD.			
12.7	2207J52100FK10	0047693 - VRYHEID PLAZA TAXI RANK TO NONGOMA			
				ITO R66, CONTINUE WITH THE SAME ROAD, TURN RIGHT INTO NG R66 INTO NONGOMA TAXI RANK AND RETURN USING THE SAME	
12.8		0121010 - VRYHEID TO NQUTHU.			
		TAXI RANK INTO CHURCH STREET AND JOIN R34,C WITH THE SAME ROAD AND TURN LEFT INTO NQUTI		THE SAME ROAD AND TURN LEFT AT BLOOD RIVER INTO	
	RETURN JOURN	IEY: SAME AS FORWARD JOURNEY.			
	TURN RIGHT IN			AST STREET AND JOIN R34 CONTINUE WITH THE SAME ROAD AND NTINUE PASS MONDLO AND TURN LEFT INTO P54 CONTINUE WITH	
	RETURN JOURN	IEY SAME AS FORWARD JOURNEY.			

		transport Department: Transport Province of KwaZulu-Natal		GAZETTE LGKZNG41-2024-JAN REGION: ALL	
1)	Application Nun	nber: APP0168266	2)	Gazette Number: LGKZNG41-2024-JAN	
3)	Applicant: MA B ID NO. 82042153 Association: HL		4)	Applicant Address: P.O BOX 1019 EMONDLO 3105	
5)	Existing Licence ID NO. NOT APF	e Holder: NOT APPLICABLE PLICABLE	6)	Existing Licence Holder Address: NOT APPLICABLE	
7)	Type of applicat	tion: NEW OPERATING LICENCE	8)	Operating Licence Number: NOTAVAILABLE	
9)	Vehicle Type: M	INIBUS	10)	1 X 15 (SEATED) + 0 (STANDING)	
11)	Region: ZULULA	AND			
12.2	FROM MVUNYANE TAXI RANK, JOIN P199 TO P258, TURN LEFT PROCEED AND JOIN NQUTU, BLOODRIVER ROAD, TURN RIGHT AND PASS BLOODRIVER TAKE R34, PASS UTRECHT, UNTIL YOU REACH N11, TURN RIGHT TO VOLKSRUST, USING R23, CONTINUE ON P4/6, THAT BECOMES P4/5, CONTINUE STANDERTON, TURN RIGHT USING P4/4 TO N3 TO HEIDELBERG, TURN TO VOSLOORUS TAXI RANK, OFF LOAD PASSENGERS AND PROCEED ALONG N3 AND PROCEED TO JOHANNESBURG TAXI RANK, OFF LOAD AND PICK UP AND RETURN ALONG THE SAME ROUTE. 2207XJ2202BQ10054640 - MVUNYANE TO NEWCASTLE FROM MVUNYANE TAXI RANK, JOIN P199, TURN LEFT INTO P258 TO MEET P54, AT THE INTERSECTION OF NQUTU TO BLOOD RIVER, PROCEED ALONG R34, AND PASS UTRECHT. TURN LEFT INTO P37. INTO OSIZWENI ROAD. TURN LEFT INTO N11 TURN LEFT SHORTLY AND TURN RIGHT INTO R84 INTO				
12.3	ALLÉN STREET, PROCEED TO NEWCASTLE TAXI RANK AND RETURN ALONG THE SAME ROUTE. 2207XJ2206LS10054644 - MVUNYANE TO DURBAN FROM MNUVYANE TAXI RANK, JOIN P199 AT THE STOP SIGN, TURN RIGHT USING P258 AND PASS MONDLO, TURN RIGHT INTO R14 AND PASS VRYHEID INTO R34 AND PASS MELMOTH, TURN RIGHT INTO R34, PASS MELMOTH INTO R32 AND PASS ESHOWE INTO R20, PASS GINGINDLOVU INTO R23 INTO STANGER AND PASS INTO R15 INTO FREEWAY R28, OFF RAMP BALLITO, INTO UMGENI ROAD, PASS DURBAN STATION INTO SOLDIERS WAY, PROCEED TO BEREA MARKET AND INTO UNIVERSITY PARK TAXI RANK AND RETURN ALONG THE SAME ROUTE.				
12.4	4 2207XJ2207BP10054641 - MVUNYANE TO DUNDEE FROM MVUNYANE TAXI RANK, JOIN P199 AT THE INTERSECTION TURN LEFT INTO P258, TURN RIGHT MONDLO, AND PROCEED AND PASS NKANDE PASS GRACE INTO P54, TURN RIGHT TO BLOODRIVER, INTO R33, TURN LEFT DUNDEE TAXI RANK AND PROCEED TO, TURN TO THE RANK, OFF LOAD AND PICK UP AND RETURN ALONG THE SAME ROUTE				
12.5	FROM MVUNYA	0054642 - MVUNYANE TO NQUTU NE TAXI RANK JOIN P199, AT THE INTERSECTION, TI PICK UP PASSENGERS AND RETURN ALONG THE S) P258 INTO R9, TURN LEFT AND PROCEED TO NQUTU TAXI RANK,	
12.6	FROM MVUHYAI REACH EMONDI		NSIMBI ROAD, T	ET P258 WHICH IS MONDLO, NQUTU ROAD, TURN RIGHT UNTIL YOU JRN LEFT R14 TO VRYHEID INTO VRYHEID ROAD, INTO R34, TURN UP AND RETURN,	

		transport Department: Transport Province of KwaZulu-Natal		GAZETTE LGKZNG41-2024-JAN REGION: ALL	
1)	Application Nun	nber: APP0168489	2)	Gazette Number: LGKZNG41-2024-JAN	
3)	Applicant: NW M ID NO. 74050516 Association: MC		4)	Applicant Address: P .O. BOX 1336 MONDLO KWAZULU- NATAL	
5)	Existing Licence ID NO. NOT APF	e Holder: NOT APPLICABLE PLICABLE	6)	3105 Existing Licence Holder Address: NOT APPLICABLE	
7)	Type of applicat	tion: NEW OPERATING LICENCE	8)	Operating Licence Number: LGKZN0803001344	
9)	Vehicle Type: M		-, 10)	1 X 15 (SEATED) + 0 (STANDING)	
11)	Region: ZULULA		,		
, 12.1	2207I02207BP10	052178 - MONDLO TO DUNDEE			
	GRACE, RIGHT 1			SSENGERS, JOINING P411 ROAD, PASS POLICE STATION TO AYSIDE, PROCEED WITH R33 / R68 TO DUNDEE TAXI RANK AND	
12.2	2207101205GJ10	052176 - MONDLO TO JOHANNESBURG			
	P411 ROAD TO C SAME NATIONAL REFRESHMENTS ALBERTON TO F DEVILLIERS STF TO N2, OFF TO N	GRACE, TURN RIGHT TO P54 TO BLOOD RIVER, R34, PASS I L ROAD TO CHARLESTOWN, VOLKSRUST, RIGHT TO R23 TG S, START TO R23 GREYLING STAD TO BALFOUR TO HEIDEL 223 TO GERMISTON TAXI RANK, BACK TO N3, LEFT TO COM REET TO PARK TAXI RANK, PARK TAXI RANK TO BARA CITY V11 TO PARK TAXI RANK, PICK UP AND BACK THE SAME R	UTRECHT D PEREK BERG, LI IMISSION SOWET	BINSIMBI STREET, PASS MONDLO POLICE STATION, PROCEED TO T, TURN RIGHT TO N11, PROCEED TO MAJUBA PASS, ALONG THE DP, PASS PLATRAND TO STANDERTON, STOP FOR EFT TO N3 TO VOSLOORUS TAXI RANK, BACK TO N3, PASS IER STREET, JEPPE STREET, RISSIK STREET, TO ELOFF TO D, FROM BLOEMFONTEIN ROAD, PORT SHEPSTONE ROAD, BACK	
12.3	2207102206LS100	052177 - MONDLO TO DURBAN			
	GLUCKSTADT TO ULTRA CITY STO ARGYLE, LEFT T	OP FOR REFRESHMENTS, START BACK TO N2, PASS STAND	ESHOW	E, TO GINGINDLOVU, RIGHT TO DOKODWENI TO N2, MANDINI TO T TO BALLITO, RIGHT TO M4, PASS UMHLANGA ROCKS, RIGHT TO PROCEED AND TURN RIGHT TO BEREA ROAD TO N3, RIGHT OLD	
12.4	2207102207J5000	052179 - MONDLO TO VRYHEID			
	STARTING POINT: MONDLO TAXI RANK, TURN RIGHT TO 3RD AVENUE, PROCEED TO P463, PICK UP PASSENGERS ON ALL WARDS, TURN LEFT TO R34 TURN RIGHT TO CRESCENT STREET, PASS MPOFINI SECONDARY SCHOOL, PASS VRYHEID STATION, PROCEED TO CHURCH STREET, DEIVERING PASSENGERS TO MASONS STREET, EAST STREET, HIGH STREET, PRESIDENT STREET, LANDROS STREET, DEPUTASIE STREET, WEST STREET, EMNET STREET, PARK STREET, EDWARD STREET, BACK TO CHURCH STREET AND CROSS UTRECHT STREET, TURN RIGHT TO SHOPRITE TAXI RANK SECOND ROUTE ENTERING VRYHEID, FROM R34, PASS LAKE SIDE, PROCEEDED TO EAST CROSS SOUTH STREET, UITLANDER, HEREN, AFRIKANER, BOREN, MARKET STREET, UTRECHT TO VRYHEID HOSPITAL AND PRISON, BACK TO EAST STREET, TURN RIGHT TO HLOBANE STREET, SMALL STREET, LANDROS STREET, LEFT TO UTRECHT STREET, RIGHT SHOPRITE TAXI RANK, BACK TO MONDLO ALONG THE SAME ROUTE.				
12.5		052180 - MONDLO TO NEWCASTLE			
	RIVER STORE, C RIGHT TO NEWC	CROSS R33 TO R34, TURN LEFT TO R37, PASS NINE MILE, L CASTLE TAXI RANK AND RETURN WITH PASSENGERS THE	EFT TO N	POLICE STATION, PROCEED TO P411, RIGHT TO P54, PASS BLOOD 111, TURN TO ALLEN STREET AT THE LAST ROBOT, TURN LEFT AND DUTE.	
12.6	220710220710000	52182 - MONDLO TO NCOME PRISON			
	FROM MONDLO TAXI RANK, PICK UP PASSENGERS, TURN RIGHT TO 3RD AVENUE, RIGHT TO GOBINSIMBI STREET, PASS MONDLO POLICE STATION TO P258, RIGHT P54, RIGHT TO D1311, OFF LOAD AND LOAD PASSENGERS, BACK TO P54 TO BLOOD RIVER STORE, OFF LOAD AND LOAD PASSENGERS, RIGHT TO R34, JOIN CHURCH STREET, LEFT TO LANDROS STREET, RIGHT TO SHOPRITE TAXI RANK, OFF LOAD PASSENGERS AND LOAD PASSENGERS, RETURN TO MONDLO TAXI RANK, THE SAME ROUTE.				
12.7	2207102207J5000	052183 - MVUZINI TO VRYHEID			
	FROM MVUZINI TAXI RANK, TURN LEFT TO UNNAMED DIRT ROAD, PASS EMADRESINI, PASS KWA MCHINSWAQNE CEMETRY, PROCEED TO 3RD AVENUE TO P463, PICKING UP PASSENGERS ON ALL MONDLO WARDS, LEFT TO R34, RIGHT TO CRESCENT STREET, PASS MPOFINI SECONDARY SCHOOL, PASS VRYHEID STATION, PROCEED TO CHURCH STREET, RIGHT TO LANDROS STREET, RIGHT TO SHOPRITE TAXI RANK, BACK TO MVUZINI TAXI RANK THE SAME ROUTES.				
12.8	2207102207J5000	052184 - MONDLO TO MHLONGO FARM			
	D238, CONTINUE	E TO MHLONGO FARM TAXI RANK, OFF LOAD AND LOAD PA		LEFT TO GOBINSIMBI STREET, JOIN P258, LEFT D1360, LEFT TO RS, RETURN TO MONDLO THE SAME ROUTES.	
12.9	220710220710000	52186 - MONDLO TO MVUNYANE			
	D1303, TURN RIG ROUTES.	GHT TO D1309, LEFT A3470 TO MVUNYANE, OFF LOAD AND		FT TO GOBINSIMBI STREET, JOIN P258, LEFT TO P199, LEFT TO ASSENGERS, RETURN TO MONDLO TAXI RANK VIA THE SAME	
12.10	2207102206YH10	052187 - MONDLO TO ULUNDI			
	MONDLO TAXI RANK, RIGHT TO 3RD AVENUE, PROCEED TO P463, RIGHT TO R34, LEFT TO R68 TO ULUNDI TAXI RANK, OFF LOAD PASSENGERS AND RETURN.				

		transport Department: Transport Province of KwaZulu-Natal		GAZETTE LGKZNG41-2024-JAN REGION: ALL	
1)	Application Nur	nber: APP0168434	2)	Gazette Number: LGKZNG41-2024-JAN	
3)	Applicant: ET C ID NO. 69102603 Association: SIG		4)	Applicant Address: 109 WATSONIA DRIVE TONGAAT 4399	
5)	Existing Licence ID NO. NOT APP	e Holder: NOT APPLICABLE PLICABLE	6)	Existing Licence Holder Address: NOT APPLICABLE	
7)	Type of applicat	tion: NEW OPERATING LICENCE	8)	Operating Licence Number: LGKZN0903000446	
9)	Vehicle Type: M	INIBUS TAXI	10)	1 X 9-16 (SEATED) + 0 (STANDING)	
11)	Region: ILEMBE				
12.1	FROM TONGAA	047542 - TONGAAT CBD TO BELVERDERE T TAXI RANK TO BELVEDERE NE TURN RIGHT INTO MAIN ROAD R102 TURN RIGHT	INTO DAHLJA R	OAD TO STATION AND PROCEED TO RANK.	
12.2	FROM TONGAA	0047543 - TONGAAT CBD TO BHAMSHELA I TO BHAMSHELA NE TURN LEFT AT ROBOT TO R102 MAIN ROAD TURN	NLEFT R614 TAK	E NOORDSBURG ROAD AND PROCEED TO BHAMSHELA TAXI	
12.3	2202H12202LC00047547 - TONGAAT TO PINETOWN FROM TONGAAT TAXI RANK ON MARKET LANE TURN INTO R102 MAIN ROAD INTO MAIN ROAD (R102) INTOM41 SOUTH ONTO N2 WEST INTO N3 ONTO M13 JS MRWICK HIGHWAY TAKE OLD MAIN ROAD OFF-RAMP RIGHT INTO OLD MAIN ROAD INTO ANDERSON STREET TO PINETOWN TAXI RANK AND RETURN ALONG THE SAME ROUTE.				
12.4	2202H121005B10047549 - TONGAAT AT EMPANGENI TONGAAT TAXI RANK TO EMPANGENI TONGAAT TAXI RANK ON MARKET LANE TURN LEFT INTO R102 MAIN ROAD PASS GINGINDLOVU PASS FELIXTON TO R34 TURN LEFT AND PROCEED TO THE EMPANGENI TAXI RANK NEAR BOXER SUPERMARKET AND RETURN ALONG THE SAME ROUTE.				
12.5	FROM CHIBINI T			BHAMSHELA PASS NSUZE POLICE STATION PASS KWAMAZIBUKO NGAAT TAXI RANK AND RETURN ALONG THE SAME ROUTE.	
12.6	FROM BHAMSHI	0047554 - BHAMSHELA TO KWA-MAPHUMULO ELA TAXI RANK ROAD R614 PASS NSUZE POLICE ST. URN TOWARDS KWA-MAPHUMULO TAXI.	ATION LEFT TUR	IN TO QINISANI SCHOOL CROSS THE BRIDGE TO UMVOTI T	
12.7	FROM TAXI RAN	0047528 - BHAMSHELA TO TONGAAT IK TO R614,PASS NSUZE POLICE STATION PICKING L IGHT INTO R102 PROCEED TO TONGAAT WITH MAIN	JP AND DROPPII ROAD, TURN RI	NG OFF, PASS QINISANI SCHOOL UP TO FAIRBREEZE GHT INTO MARKET LANE TO TONGAAT TAXI RANK.	
12.8	FROM TONGAA	NTO IRELAND STREET AND PROCEED TO THE TAXI I	2 MAIN ROAD, TI RANK ON IRELAI	JRN LEFT INTO VINCENT DICKSON STREET, TURN LEFT INTO WICK ND STREET AND FROM VERULAM TO TONGAAT TAXI RANK ALONG	
12.9	FROM TONGAA	0047534 - TONGAAT TO WEWE T TAXI RANK ON MARKET LANE TURN LEFT TO R102 DEPOT, MAZIBUKO, MARY GREY, MSENGENI TO WE\	MAIN ROAD, TU WE TAXI RANK, F	RN LEFT AT NOORDSBURG ROAD,R614,PASS NEWTOWN, SBHUDU, RETURN TO TONGAAT TAXI RANK ALONG THE SAME ROUTE.	
12.10	2202H12202H100047539 - TONGAAT TO BALLITO FROM TONGAAT TAXI RANK ON MARKET LANE TURN LEFT TO THE MAIN ROAD R102 TURN LEFT ONTO WATSON HIGHWAY (M43) TURN LEFT ON LEO BOYD HIGHWAY (M4) TURN RIGHT INTO BALLITO DRIVE (M4),LEFT INTO COMPENSATION BEACH ROAD TO DRIEFONTEIN TAXI RANK .FROM DRIEFONTEIN TAXI RANK ALONG COMPENSATION BEACH ROAD RIGHT INTO HAWKINS ROAD BALLITO DRIVE (M4) ACROSS N2 LEFT INTO R102 TO MAIN ROAD TONGGAT, RIGHT INTO MARKET ROAD TO TONGAAT TAXI RANK				
12.11	FROM TONGAA	0047541 - TONGAAT TO LA MERCY T TAXI RANK ON MARKET LANE TURN LEFT AT MAIN IN AVENUE, LEFT AT SOUTH BEACH ROAD TO RANK	ROAD (R102) RI AT LA MERCY, I	GHT AT WATSON HIGHWAY (M43)RIGHT AT GENAZZANO ROAD, RETURN ALONG THE SAME ROUTE.	
12.12	2202H12100CV10047545 - TONGAAT TO MAPHUMULO FROM TONGAAT TAXI RANK ON MARKET LANE TO R102 MAIN ROAD TURN LEFT TO NOODSBURG ROAD R614,TURN RIGHT INTO KWAMAZIBUKO, PASS QINISANI HIGH SCHOOL PROCEED INTO CROSS THE BRIDGE PASS UMVOTI AND PROCEED TO KWA-MAPHUMULO TAXI RANK AND RETURN ALONG THE SAME ROUTE.				
12.13					

3		transport		GAZETTE	
9		Department:		LGKZNG41-2024-JAN	
4		Transport Province of KwaZulu-Natal		REGION: ALL	
1)	Application Nur	nber: APP0168436	2)	Gazette Number: LGKZNG41-2024-JAN	
3)	Applicant: ET C ID NO. 69102603 Association: Sig		4)	Applicant Address: 109 WATSONIA DRIVE TONGAAT 4399	
5)	Existing Licenc ID NO. NOT APP	e Holder: NOT APPLICABLE PLICABLE	6)	Existing Licence Holder Address: NOT APPLICABLE	
7)	Type of applicat	tion: NEW OPERATING LICENCE	8)	Operating Licence Number: LGKZN0903000447	
9)	Vehicle Type: M	IINIBUS TAXI	10)	1 X 9-16 (SEATED) + 0 (STANDING)	
11)	Region: ILEMBE				
12.1	FROM TONGAA	047542 - TONGAAT CBD TO BELVERDERE T TAXI RANK TO BELVEDERE NE TURN RIGHT INTO MAIN ROAD R102 TURN RIC	GHT INTO DAHLJA R	COAD TO STATION AND PROCEED TO RANK.	
12.2	2202H12202H100047543 - TONGAAT CBD TO BHAMSHELA FROM TONGAAT TO BHAMSHELA ON MARKET LANE TURN LEFT AT ROBOT TO R102 MAIN ROAD TURN LEFT R614 TAKE NOORDSBURG ROAD AND PROCEED TO BHAMSHELA TAXI RANK.				
12.3	2202H12202LC00047547 - TONGAAT TO PINETOWN FROM TONGAAT TAXI RANK ON MARKET LANE TURN INTO R102 MAIN ROAD INTO MAIN ROAD (R102) INTOM41 SOUTH ONTO N2 WEST INTO N3 ONTO M13 JS MRWICK HIGHWAY TAKE OLD MAIN ROAD OFF-RAMP RIGHT INTO OLD MAIN ROAD INTO ANDERSON STREET TO PINETOWN TAXI RANK AND RETURN ALONG THE SAME ROUTE.				
12.4	2202H121005B10047549 - TONGAAT AT EMPANGENI TONGAAT TAXI RANK TO EMPANGENI TONGAAT TAXI RANK ON MARKET LANE TURN LEFT INTO R102 MAIN ROAD PASS GINGINDLOVU PASS FELIXTON TO R34 TURN LEFT AND PROCEED TO THE EMPANGENI TAXI RANK NEAR BOXER SUPERMARKET AND RETURN ALONG THE SAME ROUTE.				
12.5	2202H12202H100047551 - CHIBINI TO TONGAAT FROM CHIBINI TAXI RANK PASS QALAKAHLE HIGH SCHOOL VIA NAMBITHANE PASS BHAMSHELA PASS NSUZE POLICE STATION PASS KWAMAZIBUKO PROCEEDING WITH R614 TO FAIRBREEZE TURN RIGHT TO R102 MAIN ROAD TO TONGAAT TAXI RANK AND RETURN ALONG THE SAME ROUTE.				
12.6	2202H12202H100047554 - BHAMSHELA TO KWA-MAPHUMULO FROM BHAMSHELA TAXI RANK ROAD R614 PASS NSUZE POLICE STATION LEFT TURN TO QINISANI SCHOOL CROSS THE BRIDGE TO UMVOTI T JUCTION AND TURN TOWARDS KWA-MAPHUMULO TAXI.				
12.7	2202H12202H100047528 - BHAMSHELA TO TONGAAT FROM TAXI RANK TO R614,PASS NSUZE POLICE STATION PICKING UP AND DROPPING OFF, PASS QINISANI SCHOOL UP TO FAIRBREEZE ROBOT,TURN RIGHT INTO R102 PROCEED TO TONGAAT WITH MAIN ROAD, TURN RIGHT INTO MARKET LANE TO TONGAAT TAXI RANK.				
12.8	2202H12206U200047533 - TONGAAT TO VERULAM FROM TONGAAT TAXI RANK ON MARKET LANE TURN RIGHT TO R102 MAIN ROAD, TURN LEFT INTO VINCENT DICKSON STREET, TURN LEFT INTO WICK STREET, LEFT INTO IRELAND STREET AND PROCEED TO THE TAXI RANK ON IRELAND STREET AND FROM VERULAM TO TONGAAT TAXI RANK ALONG THE SAME ROUTE.				
12.9	2202H12202H100047534 - TONGAAT TO WEWE FROM TONGAAT TAXI RANK ON MARKET LANE TURN LEFT TO R102 MAIN ROAD, TURN LEFT AT NOORDSBURG ROAD,R614,PASS NEWTOWN, SBHUDU, FLYING LOTUS DEPOT, MAZIBUKO, MARY GREY, MSENGENI TO WEWE TAXI RANK, RETURN TO TONGAAT TAXI RANK ALONG THE SAME ROUTE.				
12.10					
12.11	2202H12202H10 FROM TONGAA	2202H12202H100047541 - TONGAAT TO LA MERCY FROM TONGAAT TAXI RANK ON MARKET LANE TURN LEFT AT MAIN ROAD (R102) RIGHT AT WATSON HIGHWAY (M43)RIGHT AT GENAZZANO ROAD, LEFT AT DOLPHIN AVENUE, LEFT AT SOUTH BEACH ROAD TO RANK AT LA MERCY, RETURN ALONG THE SAME ROUTE.			
12.12	2202H12100CV10047545 - TONGAAT TO MAPHUMULO FROM TONGAAT TAXI RANK ON MARKET LANE TO R102 MAIN ROAD TURN LEFT TO NOODSBURG ROAD R614,TURN RIGHT INTO KWAMAZIBUKO, PASS QINISANI HIGH SCHOOL PROCEED INTO CROSS THE BRIDGE PASS UMVOTI AND PROCEED TO KWA-MAPHUMULO TAXI RANK AND RETURN ALONG THE SAME ROUTE.				
12.13	FROM TONGAA	0047562 - TONGAAT TO UMVOTI T TAXI RANK ON MARKET LANE TURN LEFT INTO HIGH SCHOOL STRAIGHT AND CROSS THE BRID		URN LEFT NOODSBURG ROAD R614 TURN RIGHT KWAMAZIBUKO	

		transport Department: Transport Province of KwaZulu-Natal		GAZETTE LGKZNG41-2024-JAN REGION: ALL
1)	Application Nur	nber: APP0168437	2)	Gazette Number: LGKZNG41-2024-JAN
3)	Applicant: ET C ID NO. 69102603 Association: SIG		4)	Applicant Address: 109 WATSONIA DRIVE TONGAAT 4399
5)	Existing Licence ID NO. NOT APP	e Holder: NOT APPLICABLE PLICABLE	6)	Existing Licence Holder Address: NOT APPLICABLE
7)	Type of applicat	tion: NEW OPERATING LICENCE	8)	Operating Licence Number: LGKZN0903000445
9)	Vehicle Type: M	INIBUS TAXI	10)	1 X 9-16 (SEATED) + 0 (STANDING)
11)	Region: ILEMBE	E	,	
12.1	FROM TONGAA	047542 - TONGAAT CBD TO BELVERDERE I TAXI RANK TO BELVEDERE NE TURN RIGHT INTO MAIN ROAD R102 TURN RIGHT	INTO DAHLJA R	OAD TO STATION AND PROCEED TO RANK.
12.2	FROM TONGAA	0047543 - TONGAAT CBD TO BHAMSHELA I TO BHAMSHELA NE TURN LEFT AT ROBOT TO R102 MAIN ROAD TURN	NLEFT R614 TAK	E NOORDSBURG ROAD AND PROCEED TO BHAMSHELA TAXI
12.3	2202H12202LC00047547 - TONGAAT TO PINETOWN FROM TONGAAT TAXI RANK ON MARKET LANE TURN INTO R102 MAIN ROAD INTO MAIN ROAD (R102) INTOM41 SOUTH ONTO N2 WEST INTO N3 ONTO M13 JS MRWICK HIGHWAY TAKE OLD MAIN ROAD OFF-RAMP RIGHT INTO OLD MAIN ROAD INTO ANDERSON STREET TO PINETOWN TAXI RANK AND RETURN ALONG THE SAME ROUTE.			
12.4	2202H121005B10047549 - TONGAAT AT EMPANGENI TONGAAT TAXI RANK TO EMPANGENI TONGAAT TAXI RANK ON MARKET LANE TURN LEFT INTO R102 MAIN ROAD PASS GINGINDLOVU PASS FELIXTON TO R34 TURN LEFT AND PROCEED TO THE EMPANGENI TAXI RANK NEAR BOXER SUPERMARKET AND RETURN ALONG THE SAME ROUTE.			
12.5	2202H12202H100047551 - CHIBINI TO TONGAAT FROM CHIBINI TAXI RANK PASS QALAKAHLE HIGH SCHOOL VIA NAMBITHANE PASS BHAMSHELA PASS NSUZE POLICE STATION PASS KWAMAZIBUKO PROCEEDING WITH R614 TO FAIRBREEZE TURN RIGHT TO R102 MAIN ROAD TO TONGAAT TAXI RANK AND RETURN ALONG THE SAME ROUTE.			
12.6	2202H12202H100047554 - BHAMSHELA TO KWA-MAPHUMULO FROM BHAMSHELA TAXI RANK ROAD R614 PASS NSUZE POLICE STATION LEFT TURN TO QINISANI SCHOOL CROSS THE BRIDGE TO UMVOTI T JUCTION AND TURN TOWARDS KWA-MAPHUMULO TAXI.			
12.7	2202H12202H100047528 - BHAMSHELA TO TONGAAT FROM TAXI RANK TO R614, PASS NSUZE POLICE STATION PICKING UP AND DROPPING OFF, PASS QINISANI SCHOOL UP TO FAIRBREEZE ROBOT, TURN RIGHT INTO R102 PROCEED TO TONGAAT WITH MAIN ROAD, TURN RIGHT INTO MARKET LANE TO TONGAAT TAXI RANK.			
12.8	2202H12206U200047533 - TONGAAT TO VERULAM FROM TONGAAT TAXI RANK ON MARKET LANE TURN RIGHT TO R102 MAIN ROAD, TURN LEFT INTO VINCENT DICKSON STREET, TURN LEFT INTO WICK STREET, LEFT INTO IRELAND STREET AND PROCEED TO THE TAXI RANK ON IRELAND STREET AND FROM VERULAM TO TONGAAT TAXI RANK ALONG THE SAME ROUTE.			
12.9	FROM TONGAA	0047534 - TONGAAT TO WEWE T TAXI RANK ON MARKET LANE TURN LEFT TO R102 DEPOT, MAZIBUKO, MARY GREY, MSENGENI TO WE\	MAIN ROAD, TU WE TAXI RANK, F	RN LEFT AT NOORDSBURG ROAD,R614,PASS NEWTOWN, SBHUDU, RETURN TO TONGAAT TAXI RANK ALONG THE SAME ROUTE.
12.10	2202H12202H100047539 - TONGAAT TO BALLITO FROM TONGAAT TAXI RANK ON MARKET LANE TURN LEFT TO THE MAIN ROAD R102 TURN LEFT ONTO WATSON HIGHWAY (M43) TURN LEFT ON LEO BOYD HIGHWAY (M4) TURN RIGHT INTO BALLITO DRIVE (M4),LEFT INTO COMPENSATION BEACH ROAD TO DRIEFONTEIN TAXI RANK .FROM DRIEFONTEIN TAXI RANK ALONG COMPENSATION BEACH ROAD RIGHT INTO HAWKINS ROAD BALLITO DRIVE (M4) ACROSS N2 LEFT INTO R102 TO MAIN ROAD TONGGAT, RIGHT INTO MARKET ROAD TO TONGAAT TAXI RANK			
12.11	2202H12202H100047541 - TONGAAT TO LA MERCY FROM TONGAAT TAXI RANK ON MARKET LANE TURN LEFT AT MAIN ROAD (R102) RIGHT AT WATSON HIGHWAY (M43)RIGHT AT GENAZZANO ROAD, LEFT AT DOLPHIN AVENUE, LEFT AT SOUTH BEACH ROAD TO RANK AT LA MERCY, RETURN ALONG THE SAME ROUTE.			
12.12	2202H12100CV10047545 - TONGAAT TO MAPHUMULO FROM TONGAAT TAXI RANK ON MARKET LANE TO R102 MAIN ROAD TURN LEFT TO NOODSBURG ROAD R614, TURN RIGHT INTO KWAMAZIBUKO, PASS QIINSANI HIGH SCHOOL PROCEED INTO CROSS THE BRIDGE PASS UMVOTI AND PROCEED TO KWA-MAPHUMULO TAXI RANK AND RETURN ALONG THE SAME ROUTE.			
12.13	FROM TONGAA	0047562 - TONGAAT TO UMVOTI I TAXI RANK ON MARKET LANE TURN LEFT INTO R11 HIGH SCHOOL STRAIGHT AND CROSS THE BRIDGE I	2 MAIN ROAD T PROCEED TO UN	URN LEFT NOODSBURG ROAD R614 TURN RIGHT KWAMAZIBUKO AVOTI TAXI RANK RETURN ALONG THE SAME ROUTE.

		transport Department:		GAZETTE LGKZNG41-2024-JAN	
4		Transport Province of KwaZulu-Natal		REGION: ALL	
1)	Application Nur	nber: APP0168445	2)	Gazette Number: LGKZNG41-2024-JAN	
3)	Applicant: ET C ID NO. 69102603 Association: SIG		4)	Applicant Address: 109 WATSONIA DRIVE TONGAAT 4399	
5)	Existing Licence ID NO. NOT APP	e Holder: NOT APPLICABLE PLICABLE	6)	Existing Licence Holder Address: NOT APPLICABLE	
7)	Type of applicat	ion: NEW OPERATING LICENCE	8)	Operating Licence Number: LGKZN0903000184	
9) 11)	Vehicle Type: M Region: ILEMBE		10)	1 X 9-16 (SEATED) + 0 (STANDING)	
11)		047542 - TONGAAT CBD TO BELVERDERE			
12.1	FROM TONGAA	TAXI RANK TO BELVEDERE NE TURN RIGHT INTO MAIN ROAD R102 TURN RIGH	r into dahlja f	ROAD TO STATION AND PROCEED TO RANK.	
12.2	FROM TONGAA	0047543 - TONGAAT CBD TO BHAMSHELA I TO BHAMSHELA NE TURN LEFT AT ROBOT TO R102 MAIN ROAD TUR	N LEFT R614 TAK	KE NOORDSBURG ROAD AND PROCEED TO BHAMSHELA TAXI	
12.3	FROM TONGAA	0047544 - TONGAAT TO CHIBINI I TAXI RANK ON MARKET LANE TURN LEFT INTO R1 HT PASS DEDA SCHOOL AND PROCEED TO THE CH		URN LEFT INTO NOODSBURG ROAD (R614),PASS BHAMSHELA TAXI AND RETURN ALONG THE SAME ROUTE.	
12.4	2202H12202LC00047547 - TONGAAT TO PINETOWN FROM TONGAAT TAXI RANK ON MARKET LANE TURN INTO R102 MAIN ROAD INTO MAIN ROAD (R102) INTOM41 SOUTH ONTO N2 WEST INTO N3 ONTO M13 JS MRWICK HIGHWAY TAKE OLD MAIN ROAD OFF-RAMP RIGHT INTO OLD MAIN ROAD INTO ANDERSON STREET TO PINETOWN TAXI RANK AND RETURN ALONG THE SAME ROUTE.				
12.5	2202H121005B10047549 - TONGAAT AT EMPANGENI TONGAAT TAXI RANK TO EMPANGENI TONGAAT TAXI RANK ON MARKET LANE TURN LEFT INTO R102 MAIN ROAD PASS GINGINDLOVU PASS FELIXTON TO R34 TURN LEFT AND PROCEED TO THE EMPANGENI TAXI RANK NEAR BOXER SUPERMARKET AND RETURN ALONG THE SAME ROUTE.				
12.6	2202H12202H100047556 - BHAMSHELA TO DALTON FROM R614 ROAD PASS GLENSIDE FAWN LEAS STRAIGHT TO DALTON TAXI RANK AND RETURN ALONG THE SAME ROUTE. RANK RETURN ALONG THE SAME ROUTE.				
12.7	2202H12202H100047528 - BHAMSHELA TO TONGAAT FROM TAXI RANK TO R614,PASS NSUZE POLICE STATION PICKING UP AND DROPPING OFF, PASS QINISANI SCHOOL UP TO FAIRBREEZE ROBOT,TURN RIGHT INTO R102 PROCEED TO TONGAAT WITH MAIN ROAD, TURN RIGHT INTO MARKET LANE TO TONGAAT TAXI RANK.				
12.8	2202H12202H100047534 - TONGAAT TO WEWE FROM TONGAAT TAXI RANK ON MARKET LANE TURN LEFT TO R102 MAIN ROAD, TURN LEFT AT NOORDSBURG ROAD,R614,PASS NEWTOWN, SBHUDU FLYING LOTUS DEPOT, MAZIBUKO, MARY GREY, MSENGENI TO WEWE TAXI RANK, RETURN TO TONGAAT TAXI RANK ALONG THE SAME ROUTE.				
12.9	2202H12202H100047539 - TONGAAT TO BALLITO FROM TONGAAT TAXI RANK ON MARKET LANE TURN LEFT TO THE MAIN ROAD R102 TURN LEFT ONTO WATSON HIGHWAY (M43) TURN LEFT ON LEO BOYD HIGHWAY (M4) TURN RIGHT INTO BALLITO DRIVE (M4),LEFT INTO COMPENSATION BEACH ROAD TO DRIEFONTEIN TAXI RANK DRIEFONTEIN TAXI RANK ALONG COMPENSATION BEACH ROAD RIGHT INTO HAWKINS ROAD BALLITO DRIVE (M4) ACROSS N2 LEFT INTO R102 TO MAIN ROAD TONGGAT, RIGHT INTO MARKET ROAD TO TONGAAT TAXI RANK				
12.10	FROM TONGAA	2202H12202H100047541 - TONGAAT TO LA MERCY FROM TONGAAT TAXI RANK ON MARKET LANE TURN LEFT AT MAIN ROAD (R102) RIGHT AT WATSON HIGHWAY (M43)RIGHT AT GENAZZANO ROAD, LEFT AT DOLPHIN AVENUE, LEFT AT SOUTH BEACH ROAD TO RANK AT LA MERCY, RETURN ALONG THE SAME ROUTE.			
12.11	2202H12100CV10047545 - TONGAAT TO MAPHUMULO FROM TONGAAT TAXI RANK ON MARKET LANE TO R102 MAIN ROAD TURN LEFT TO NOODSBURG ROAD R614,TURN RIGHT INTO KWAMAZIBUKO, PASS QINISANI HIGH SCHOOL PROCEED INTO CROSS THE BRIDGE PASS UMVOTI AND PROCEED TO KWA-MAPHUMULO TAXI RANK AND RETURN ALONG THE SAMBE ROUTE.				
12.12	2202H12100H310047546 - TONGAAT TO PIETERMARITZBURG FROM TONGAAT TAXI RANK ON MARKET LANE TURN RIGHT ONTO MAIN ROAD (R102)INTO M41 TURN SOUTH ON THE N2 TURN WEST ON N3 TAKE CHURCH STREET OFF- RAMP INTO PIETERMARITZBURG ALONG CHURCH STREET RIGHT INTO EAST STREET, LEFT INTO PIETERMARITZ STREET (M80) TO PIETERMARITZ STREET TAXI RANK, LEFT INTO CHURCH STREET TO N3 RETURN ALONG THE SAME ROUTE.				
12.13	2202H12202H100047559 - CONDITIONS 1.PASSENGERS MAY BE PICKED UP AND/ OR SET DOWN ONLY AT DESIGNATED TAXI RANKS OR TAXI STOPS, WHICH SHALL EXCLUDE BUS STOPS. 2. ENTRY OR RANKING ON PRIVATE PROPERTY IS NOT PERMITTED WITHOUT THE WRITTEN PERMISSION OF THE LANDLORD, A COPY OF WHICH MUST BE SUPPLIED TO THE BOARD. 3. WITHOUT HAVING ENTERED INTO AN AGREEMENT WITH OTHER OPERATORS ON A COMMON ROUTE AS CONTEMPLATED BY SECTION 88(2)(B) OF ACT22 OF 2000 THE PICKING UP OR SETTING DOWN OF PASSENGERS ON SUCH ROUTE IS NOT PERMITTED. A COPY OF SUCH AGREEMENT MUST BE				
	RANK. EXCESS	IETHER ON-STREET OR OFF-STREET ONLY THE TA VEHICLES MUST HOLD ELSEWHERE.	XIS THAT CAN B	E ACCOMMODATED IN THE DEMARCATED AREA MAY OCCUPY THE	
12.14	FROM TONGAA			URN LEFT NOODSBURG ROAD R614 TURN RIGHT KWAMAZIBUKO MVOTI TAXI RANK RETURN ALONG THE SAME ROUTE.	

		transport		GAZETTE	
2		Transport Province of KwaZulu-Natal		LGKZNG41-2024-JAN REGION: ALL	
4)	Application Nur	nber: APP0168181	2)	Gazette Number: LGKZNG41-2024-JAN	
1) 3)	Applicant: MK S ID NO. 6308025	SHOZI	2) 4)	Applicant Address: PO BOX 310901 UMZUMBE	
5)	Existing Licence Holder: NOT APPLICABLE ID NO. NOT APPLICABLE		6)	4226 Existing Licence Holder Address: NOT APPLICABLE	
7)	Type of applicat	tion: NEW OPERATING LICENCE	8)	Operating Licence Number: LGKZN1003000601	
9)	Vehicle Type: M	IINIBUS	10)	1 X 15 (SEATED) + 0 (STANDING)	
11)	Region: UGU-O	GWINI			
12.1	22063U22063V0	0165427 - UMZUMBE TO HIBBERDENE			
	MORRISION,MS DROP PASSENO PROCEED STRA	IE TAXI RANK TO ALL VILLAGES WITHIN UMZUMBE WILILI,PEAK,STORE,ODEKE,MAGOG,QWABE,MAHL SERS AND EXIST TO DIFFERENT DESTINATION.PR AIGHT INTO BROOK STREET RANK NO 90. OFFLOA	AHLANE, KWAMDA	VILLAGES: KWAHLONGWA FAIRVIEW, XKA,TRIBIAL COURT,COMMUNITY HALL,KWAMADLALA, PICK AND) PASSING FAIRVIEW MISSION, TURN LEFT JOINING M4 TO DURBAN SENGERS AND RETURN TO UMZUMBE RANK IN REVERSE OERDER.	
12.2	22063U220B560	0165434 - UMZUMBE TO MAGISTRATE COURT			
	EXIT 3 TO MAGISTRATE COURT FROM UMZUMBE TAXI RANK TO ALL VILLAGES WITHIN UMZUMBE, NAMES OF THE VILLAGES: KWAHLONGWA FAIRVIEW, MORRISION, MSWILILI,PEAK,STORE,ODEKE,MAGOG,QWABE,MAHLAHLANE,KWAAMDAKA,TRIBIAL COURT,COMMUNITY HALL,KWAMADLALA, PICK AND DROP PASSENGERS AND EXIST TO DIFFERENT DESTINATION.PROCEED WITH D150,PASSING FAIRIEW MISSION TURN LEFT JOINING R102,ISIPHOFU ROAD TURN LEFT OR RIGHT INTO MAGISTRATE COURT DROP.PICK AND RETURN IN REVERSE TO UMZUMBE.				
12.3	22063U22066V1	0165435 - UMZUMBE TO UMZINTO			
	EXIT 4 TO UMZINTO FROM UMZUMBE TAXI RANK TO ALL VILLAGES WITHIN UMZUMBE, NAMES OF THE VILLAGES: KWAHLONGWA FAIRVIEW, MORRISION, MSWILILI,PEAK,STORE,ODEKE,MAGOG,QWABE,MAHLAHLANE,KWAAMDAKA,TRIBIAL COURT,COMMUNITY HALL,KWAMADLALA, PICK AND DROP PASSENGERS AND EXIST TO DIFFERENT DESTINATION.PROCEED WITHIN D150 PASSING FAIRVIEW MISSION TURN LEFT JOINING R102 PROCEED STRAIGHT WITH R102 TURN RIGHT JOINING FREEWAY N2 NORTH, TURN LEFT UMZINTO NORTH R612,TURN LEFT INTO R612. UMZINTO NRTH PROCEED WITH R612, RIGHT INTO UMZINTO PASS SET OF ROBOTS TURN RIGHT INTO MAIN ROAD, RIGHT INTO UMZINTO TAXI RANK DROP OFF LOAD RETURN TO THE UMZUMBE ON THE SAME ROUTE.				
12.4	22063U22067A0	0165443 - UMZUMBE TO PORT SHEPSTONE			
	EXIT 5 TO PORT SHEPSTONE. FROM UMZUMBE TAXI RANK TO ALL VILLAGES WITHIN UMZUMBE, NAMES OF THE VILLAGES: KWAHLONGWA FAIRVIEW, MORRISION, MSWILILI,PEAK,STORE,ODEKE,MAGOG,QWABE,MAHLAHLANE,KWAAMDAKA,TRIBIAL COURT,COMMUNITY HALL,KWAMADLALA, PICK AND DROP PASSENGERS AND EXIST TO DIFFERENT DESTINATION.PROCEED WITH D150 PASSING FAIRVIEW MISSION TURN RIGHT JOINING R102 PROCEED STRAIGHT,ROBOT TURN RIGHT IMMEDIATE LEFT,RIGHT STRAIGHT TO THE TAXI RANK OFF LOAD AND BACK TO UMZUMBE.				
12.5	22063U220B570	0165444 - UMZUMBE TO WEMA			
	EXIT 6 TO WEMA FROM UMZUMBE TAXI RANK TO ALL VILLAGES WITHIN UMZUMBE, NAMES OF THE VILLAGES: KWAHLONGWA FAIRVIEW, MORRISION, MSWILILI,PEAK,STORE,ODEKE,MAGOG,QWABE,MAHLAHLANE,KWAAMDAKA,TRIBIAL COURT,COMMUNITY HALL,KWAMADLALA, PICK AND DROP PASSENGERS AND EXIST TO DIFFERENT DESTINATION. PROCEED WITH D150 PASSING FAIRVIEW MISSION TURN LEFT JOINING R102 PROCEED WITH R102,TURN RIGHT JOINING FREEWAY N2 NORTH, PROCEED STRAIGHT TURN AT ISIPINGO LEFT TO JOYNER ROAD AND AT INTERSECTION TURN LEFT INTO WEMA TAXI RANK OFFLOAD AND LOAD BACK TO UMZUMBE.				
12.6	22063U22067A0	0165445 - UMZUMBE TO PORT SHEPSTONE			
	EXIT 7 TO PORT SHEPSTONE FROM UMZUMBE TAXI RANK TO ALL VILLAGES WITHIN UMZUMBE, NAMES OF THE VILLAGES: KWAHLONGWA FAIRVIEW, MORRISION, MSWILILI,PEAK,STORE,ODEKE,MAGOG,QWABE,MAHLAHLANE,KWAAMDAKA,TRIBIAL COURT,COMMUNITY HALL,KWAMADLALA, PICK AND DROP PASSENGERS AND EXIST TO DIFFERENT DESTINATION,QWABE PROCEED WITH D195 PASS ASSISI CLINIC STRAIGHT TO OSHABENI AND TAKE RIGHT TURN TO BATSTONES DRIFT CROSS UMZIMKHULU BRIDGE TURN LEFT TO SUGSRMILL ROAD AND JOIN NELSON MANDELA DRIVE AND PROCEED TO PORT SHEPSTONE TAXI RANK.				
12.7	22063U2206LS1	0165446 - UMZUMBE TO DURBAN AND WEMA			
	ALTERNATIVE EXIT. FROM UMZUMBE JOINING FREEWAY TO DURBAN AND WEMAFROM UMZUMBE TAXI RANK TO ALL VILLAGES WITHIN UMZUMBE, NAMES OF THE VILLAGES: KWAHLONGWA FAIRVIEW, MORRISION, MSWILILI,PEAK,STORE,ODEKE,MAGOG,QWABE,MAHLAHLANE,KWAAMDAKA,TRIBIAL COURT,COMMUNITY HALL,KWAMADLALA, PICK AND DROP PASSENGERS AND EXIST TO DIFFERENT DESTINATION.PROCEED WITH D195, RIGHT LOISIANA ROAD PROCEED WITH LOISIANA INTERSECTION TURN LEFT, IMMEDIATE LEFT INTO FREEWAY N2 NORTH PASS TOLLGATE CALLED UMTENTWENI JOIN FREEWAY N2 AND PROCEED TO NORMAL DESCRIPTION TO DURBAN AND WEMA.				
12.8	22063U22067A0	0165459 - UMZUMBE QWABE TO PORT SHEPSTON	E		
	ALTERNATIVE EXIT. FROM UMZUMBE, QWABE TO PORT SHEPSTONEFROM UMZUMBE TAXI RANK TO ALL VILLAGES WITHIN UMZUMBE, NAMES OF THE VILLAGES: KWAHLONGWA FAIRVIEW, MORRISION, MSWILILI,PEAK,STORE,ODEKE,MAGOG,QWABE,MAHLAHLANE,KWAAMDAKA,TRIBIAL COURT,COMMUNITY HALL,KWAMADLALA, PICK AND DROP PASSENGERS AND EXIST TO DIFFERENT DESTINATION.PROCEED WITH D195 RIGHT TO LOISIANA ROAD PROCEED LOUISIANA INTERSECTION CROSS ST FAITS ROAD TO BATSTONES DRIFT ROAD UMZIMKHULU BRIDGE LEFT TO SUGARMILL ROAD AND JOIN NELSON MANDELA DRIVE AND PROCEED TO PORT SHEPSTONE.				



transport

Department: Transport Province of KwaZulu-Natal

GAZETTE LGKZNG41-2024-JAN **REGION: ALL**

12.9 22063U2206LS10165425 - UMZUMBE TO DURBAN

EXIT 1 TO DURBAN: FROM UMZUMBE TAXI RANK TO ALL VILLAGES WITHIN UMZUMBE, NAMES OF THE VILLAGES: KWAHLONGWA FAIRVIEW, MORRISION, MSWILILI,PEAK,STORE,ODEKE,MAGOG,QWABE,MAHLAHLANE,KWAAMDAKA,TRIBIAL COURT,COMMUNITY HALL,KWAMADLALA, PICK AND DROP PASSENGERS AND EXIST TO DIFFERENT DESTINATION.PROCEED TO D150 PASSING FAIRVIEW MISSION,TURN LEFT JOINING R102 PROCEED WITH R102 TURN RIGHT JOINING FREEWAY N2 NORTH,TURN LEFT EXIT 51 JOINING M4 TO DURBAN PROCEED STRAIGHT INTO BROOK STREET RANK NO 9 OFF LOAD AND LOAD PASSENGERS AND RETURN TO UMZUMBE RANK REVERSE ORDER.

		transport		CAZETTE	
2		transport Department:		GAZETTE	
		Transport		LGKZNG41-2024-JAN	
	ALLER ALLER	Province of KwaZulu-Natal		REGION: ALL	
1)	Application Nur	nber: APP0168207	2)	Gazette Number: LGKZNG41-2024-JAN	
3)	Applicant: MM H ID NO. 43082703 Association: BA		4)	Applicant Address: P.O BOX 942 MARGATE 4275	
5)	Existing Licence ID NO. NOT APP	e Holder: NOT APPLICABLE PLICABLE	6)	Existing Licence Holder Address: NOT APPLICABLE	
7)	Type of applicat	tion: NEW OPERATING LICENCE	8)	Operating Licence Number: LGKZN1003001027	
9)	Vehicle Type: M		10)	1 X 15 (SEATED) + 0 (STANDING)	
11)	Region: UGU-O				
12.1		0055162 - MARGATE TO PORT EDWARD			
	ROAD,PROCEER EDWARD,PICK U THE R620 TOWA	D WITH TOLL THROUGH SOUTHBHROOM,PICK UP AND DF JP AND DROPOFF AT SAN LAMEER,PROCEED ON THE R6	ROP OFF SO 20 TOWAR ROCEED O	DS TRAFALGAR,PICK AND DROP OFF AT TRAFALGAR PROCEED ON N THE R620 PICK UP AND DROP OFF AT IZINGOLWENI TURN	
12.2	2206FG2206FK0	0055163 - 2. PORT EDWARD /IZINGOLWENI/BRAEMER/MA	RGATE RO	UTE.	
	FROM BRAEMAR ROAD, IZINGOLWENI, PORT EDWARD, TURN LEFT INTO BRAEMAR ROAD, PROCEED ALONG BRAEMAR ROAD TOWARDS IZINGOLWENI, TURN RIGHT - GRAVEL ROAD BRAEMAR/ NZIMANDE ROAD, ENKONENI STORE-DROP OFF AND PICK UP, PROCEED ALONG GRAVEL ROAD- ENKOMENI TOWARDS NZIMANDE, PROCEED ALONG PASS ENTABENI SCHOOL, PROCEED SOMBISI STORE, TURN LEFT D861 TO WOZA PROCEED TO BAMBULA TAXI RANK TONGAAT ROAD TOWARDS PORT EDWARD PROCEED PAST TONGASI SCHOOL, TONGASI TAXI RANK,BALUNA ROAD TURN RIGHT TOWARDS PORT EDWARD TAXI RANK SAME ROUTE BACK.				
12.3	PORT EDWARD GCILIMA AND TO STORE D1095 G LEFT TO D1092	2206E02206E220055165 - 4 PORT EDWARD / XOLO / GCILIMA ROUTE PORT EDWARD TAXI RANK TOWARDS XOLO ROUTE TRIBAL AREA, PORT EDWARD / IZINGOLWENI TAR ROAD, TURN RIGHT PENDUKA TOWARDS GCILIMA AND TOWARDS MARGATE TAXI RANK PROCEED WITH GRAVEL ROAD -PENDUKA MANZAMHLOPHE GRAVEL ROAD PROCEED PASS JABULANI STORE D1095 GRAVEL XOLO SERVICE GRAVEL ROAD PROCEED ALONG TOWARDS GDILIMA, KWAMKHIZA STORE - DROP OFF AND PICK UP TURN LEFT TO D1092 NKONENI, TURN AROUND AT NKONENI / TUTUKA TAXI RANK, TURN RIGHT - OKHUSHWINI GRAVEL ROAD - THOKOTHE ROAD - SERVICE ROAD, DELIHLAZO TAXI RANK, TURN AROUND SAME ROUTE BACK.			
12.4	2206EV2206EZ0	0055166 - GCILIMA TO MARGATE			
	GCILIMA TAXI RANK, GCILIMA ROAD, MARGATE, SERVICE - TURN LEFT NKAMPINI - MBAMBI HIGH SCHOOL PICK UP AND DROP OFF, MQADI STOPPING ZONE, TURN RIGHT D203 - BHODISA, STOP AT MHLABULUNGILE SCHOOL, THANDOKUHLE / SHAKA STORE DROP OFF AND PICK UP PROCEED ALONG D203, TURN LEFT R61 TOWARDS MARGATE, TURN LEFT AT RAMSGATE TURN OFF, TURN RIGHT AT ALFORD AVENUE, TURN LEFT IN MARINE DRIVE, TURN RIGHT INTO EMOYENI TAXI RANK, RETURN OPPOSITE ROUTE BACK.				
12.5	2206EZ2100CY00055167 - GCILIMA TO MARGATE TAXI RANK FROM MARGATE TAXI RANK TURN LEFT IN R61 MARINE DRIVE PROCEED ON THE R61 TOWARDS RAMSGATE, USE OLD RAMSGATE ROAD - ROAD AT SOUTHBROOM, TURN RIGHT INTO BUSHY VALE NO.1 PROCEED ON GRAVEL ROAD COME OUT AT BUSHY VALE NO.3 D337 - MARINA BEACH, PICK UP AT GCILIMA PHATHWA HIGH SCHOOL, TURN ON THE R102MARINA BEACH, PICK AND DROP OFF ZONE AT SOUTHBROOM, TURN LEFT ON THE R102 TO RAMSGATE, TAKE RAMSGATE TURN OFF ON TOLL ROAD, TURN RIGHT AT ALFORD AVENUE, TURN LEFT IN R61 MARINE DRIVE TURN RIGHT INTO EMOYENI TAXI RANK.				
12.6	2206EZ22067A0	0055168 - MVUSHINI TO MARGATE			
	MVUSHINI ROUTE TURN LEFT INTO MARINE DRIVE, PROCEED STRAIGHT INTO MARINE DRIVE, TURN RIGHT INTO FASCADALE ROAD TURN RIGHT INTO GRAVEL ROAD - OATSLANDS - TOWARDS GAMALAKHE, TURN RIGHT INTO D1097,TURN LEFT INTO D1091 AT BUNGANI STORE PROCEED STRAIGHT INTO GRAVEL ROAD, PICK UP AND DROP OFF AT THE STAR POINTS RANK, MVUTSHINI STOP - OFF AND PICK UP, WILTON ROAD - PROCEED LEFT STOP AT MBHELE STOP - PICK UP AND DROP OFF POINTS, TURN RIGHT MANKUTSHANE ROAD GRAVEL,TURN AROUND AT MANKUTSHANE RANK SAME ROUTE BACK TO MARGATE.				
12.7	2206FG21008S1	0055171 - PORT EDWARD TO PORT SHEPSTONE			
	DRIVE - GOLDEI SEA PROCEED WITH MARINE D MCDONALDS FA INTERSECTION, SHEPSTONE, TU	FROM TAXI RANK TURN RIGHT IN MARINE DRIVE - R61, PROCEED WITH MARINE DRIVE TOWARDS SHELLEY BEACH, MANABA PICK UP ON MARINE DRIVE - GOLDEN MOON, DROP OFF IN MARINE DRIVE - UVONGO BUS STOP UVONGO - MARINE DRIVE PICK UP AND DROP OFF AT ST. MICHAEL-ON- SEA PROCEED MARINE DRIVE R61 TOWARDS SHELLY BEACH, STOP AT ABRIE SPIES MARINE DRIVE PICK UP AND DROP OFF AT DRE WITH MARINE DRIVE, STOP AND PICK UP IN MARINE DRIVE (OLD DRIVE-IN), PROCEED WITH MARINE DRIVE-PICK UP AND DROP OFF AT OLD MCDONALDS FARM, STOP AND DROP OFF AT PORT SHEPSTONE TECHNIKON PROCEED WITH THE R61 - TURN RIGHT AT QUARRY ROAD INTERSECTION, TURN LEFT IN BAZELY ROAD, TURN LEFT IN CONNER STREET, TURN RIGHT IN MCRINTS SHEPSTONE, TURN LEFT IN RYDER STREET ACROSS NELSON MANDELA DRIVE INTO PORT SHEPSTONE TAXI RANK SAME ROUTE BACK.			
12.8	2206FG2206LS1	0055170 - 8. LAMONT ROUTE - MARGATE.			
	FROM MANKUTSHANE RANK, TURN RIGHT GRAVEL ROAD D1091, STOP MONDE HIGH SCHOOL PROCEED ALONG D1091 GRAVEL ROAD, DLAMINI STOP PICK AND DROP OFF,MTHOMBOTHI SCHOOL STOPPING ZONE PROCEED ALONG TO LUDIMOLA CLINIC – PICK AND DROP OFF ZONE, LAMONG BIG STOP - STOP OFF AND PICK UP - DIP TANK, TURN OFF TO SERVICE ROAD NQMWEMABALA, TURN RIGHT TOWARDS SUNDUZA ROAD PROCEED STRAIGHT WITH DINGSTONE GRAVEL ROAD, TURN AROUND AT SUNDUZA TAXI RANK USE THE SAME ROUTE BACK TO MARGATE TAXI RANK AND RETURN.				

		transport Department: Transport Province of KwaZulu-Natal		GAZETTE LGKZNG41-2024-JAN REGION: ALL	
1)	Application Nun	nber: APP0167563	2)	Gazette Number: LGKZNG41-2024-JAN	
3)	Applicant: M KH ID NO. 63041057 Association: VU		4)	Applicant Address: 90 MULBERRY ROAD QUEENBURG KWAZULU NATAL 4018	
5)	Existing Licence ID NO. NOT APP	e Holder: NOT APPLICABLE [•] LICABLE	6)	Existing Licence Holder Address: NOT APPLICABLE	
7)	Type of applicat	ion: NEW OPERATING LICENCE	8)	Operating Licence Number: NOTAVAILABLE	
9)	Vehicle Type: M	INIBUS	10)	1 X 15 (SEATED) + 0 (STANDING)	
11)	Region: UGU-OG	GWINI			
12.1	22066O2206SW1	0055314 - UMZINTO TO UMKOMAAS			
	FROM UMZINTO TAXI RANK TURN RIGHT INTO ROAD NUMBER P197/ 3 PASS AMANDAWE JUNCTION AND PROCEED ONTO AMAHLONGWA AREA STILL TRAVELLING ALONG THE SAME ROAD, TURN RIGHT INTO ROAD NUMBER P78. CONTINUE ALONG AND PASS CRAIGIEBURN AND ON ARRIVAL AT UMKOMAAS P78 BECOMES MACLEAN STREET THEN TURN RIGHT INTO ROBINSON STREET AND THEN LEFT INTO BISSET STREET AND PARK IN THE TAXI RANK AT THE CORNER OF PATTERSON STREET AND BISSET STREET. REVERSE ROUTE: FROM THE RANK IN UMKOMAAS PROCEED ALONG PATTERSON STREET BECOMING MACLEAN STREET THEN JOIN ROAD NUMBER P78 AND DRIVE BACKWARDS TO THE STARTING POINT USING THE SAME FORWARD ROUTE.				
12.2	22067422066O00	0055312 - MKHUNYA TO UMZINTO			
	FROM ALL PICK-UP POINTS ALONG ALL MARKED AND UNMARKED ROARDS PROCEED ALONG P197/ 3 TURN BACK AT AMANDAWE JUCTION CORNER OF P197/ 3 AND P188 THEN PROCEED ALONG P197/ 3 UNTIL ARRIVING AT A DESTINATION POINT. REVERSE ROUTE:				
12.3	-	RANK IN UMZINTO DRIVE BACKWARDS THEN PROCEED 0055313 - JONNY TO UMZINTO	ALONG TO	ALL THE PICK-UP POINTS.	
12.0	FROM ALL PICK-UP POINTS ALONG ALL MARKED AND UNMARKED ROADS PROCEED ALONG P197/ 3 THEN FOLLOW THE ROUTE TO THE DESTINATION POINTS.				
	REVERSE ROUT	'E REVERSE ROUTE THEN PROCEED ALONG TO ALL THE P	ICK-UP PO	NTS.	
12.4	_	0055288 - TSHEKOMBE TO UMZINTO			
	FROM PICK-UP POINTS IN SETTLEMENTS SUCH AS ESIKEBHENI, QIKO, LEMBE, MANDLAKAPHELI, ETC, THEN TRAVEL ALONG MARKED AND UNMARKED ROADS SUCH AS D1109, D1068, D1069, ETC, PROCEED ALONG ROAD NUMBER P77 AND PICK-UP PASSENGERS AT EMSAHWENI TAXI RANK THEN DRIVE ALONG ROAD NUMBER P77/0 AND JOIN ROAD NUMBER P197/3 WHICH LEADS TO AMANDAWE JUCTION TAXI RANK AT THE CORNER PF P197/3 AND P188 THEN SET DOWN PASSENGERS OF DERPARTING TO UMZINTO. DRIVE ALONG P197 /3 BECOMING MAIN ROAD IN UMZINTO AND TURN RIGHT INTO ROAD NUMBER R16 AND DRIVE BACK USING MAIN ROAD AND THEN RIGHT INTO THE TAXI RANK IN UMZINTO.				
	REVERSE ROUT	E.			
	FROM UMZINTO ROUTE.	TAXI RANK TURN RIGHT INTO MAIN ROAD BECOMING R	OAD NUMB	ER P197 /3 THEN DRIVE BACKWARDS USING THE SAME FORWARD	

K		<i>tuanan aut</i>		0.4.35775
2		transport Department:		GAZETTE
2		Transport		LGKZNG41-2024-JAN
	AND AND A DESCRIPTION OF A DESCRIPTION O	Province of KwaZulu-Natal		REGION: ALL
1)	Application Nur	nber: APP0167823	2)	Gazette Number: LGKZNG41-2024-JAN
3)	Applicant: BW L ID NO. 72091653		4)	Applicant Address: 24 68 KWAMAKHUTHA
		VAMAKHUTHA UTD TAXI OWNERS ASSOCIATION		AMANZIMTOTI 4126
5)	Existing Licence ID NO. 41031302	e Holder: NE LUTHULI 253089	6)	Existing Licence Holder Address: P O BOX 11462 UMZINTO KWAZULU NATAL KWA-ZULU NATAL
7)		tion: DECEASED TRANSFER AND NEW OPERATING	8)	4200 Operating Licence Number: LKNKZN0117947
9)	LICENCE Vehicle Type: M	IINIBUS TAXI	10)	1 X 9-16 (SEATED) + 0 (STANDING)
11)	Region: NINGIZ		10)	
12.1	2206Q02209WC00050300 - KWAMAKHUTHA TO ISIPINGO FROM KWAMAKHUTHA TAXI RANK MTHAMBO ROAD PASSING KWAMAKHUTHA WASTE WATER TURN RIGHT TO SECTION 9,10,11 TURN LEFT TO KWAMAKHUTHA COMPREHENSIVE HIGH SCHOOL PASSING SIFISO SUPERMARKET TO KWAMAKHUTHA COMPREHENSIVE HIGH SCHOOL PASSING KWAMAKHUTHA SPORTS GROUND PROCEED TO SECTION 19,20,21,22,23 PASSING GOSPEL CHURCH TURN RIGHT USING SOMPUKANE ROAD TO TIOXIDE, EZIMBOKODWENI PASSING KUSAKUSA PRIMARY SCHOOL, ZUZUMQHUELE HIGH SCHOOL, PASSING EKUHLENGI HOSPITAL, ORIENT PRIMARY SCHOOL LEFT INTO OLD MAIN ROAD, LEFT INTO PARDY ROAD AND PROCEED TO THE TAXI RANK IN PARDY ROAD, ISIPINGO, AND RETUF ALONG THE SAME ROUTE IN REVERSE.			
12.2	2206QO2209WC00050301 - MAKHUTHA TO ISIPINGO FROM WADE ROAD EZIMANGWENI TURN RIGHT TO ADAMS ROAD STRAIGHT TO WOODHOUSE SUPERMARKET THEN TURN RIGHT M35, PASSING KWAMAKHUTHA CEMETERY, KWAMBONWA, TIOXIDE, EKHLENGENI HOSPITAL, ORIENT PRIMARY SCHOOL IN LOTUS PARK STRAIGHT TO ISIPINGO PARDY ROAD TAXI RANK DIRECT AND RETURN.			
12.3	2206QO2209WC00050303 - KWAMAKHUTHA TO ISIPINGO FROM KWAMAKHUTHA TAXI RANK, MTHAMBO ROAD TO KWASHABALALA USING OLD MAIN ROAD (M35), TURN TO AMANZIMTOTI ROAD TURN LEFT TO M37 PROCEED TO MOSS KOLNICK ROAD TURN LEFT TO LAVENDER GATE DRIVE TO INDUSTRIAL PARK AUNDE FACTORY AND RETURN ALONG THE SAME ROUTE IN REVERSE.			
12.4	2209WC2206LS00148155 - FROM KWAMAKHUTHA TO DURBAN VIA ABOURTOWN.			
	FROM A REGISTERED TAXI RANK IN KWAMAKHUTHA TURN RIGHT INTO M14N, PASS COASTAL COLLEGE ON THE LEFT, PASS KWAMAKHUTHA CLINICON THE RIGHT, PASS KWASHABALALA ON THE RIGHT, PASS KWAMAKHUTHA SERVICE STATION ON THE LEFT, TURN RIGHT INTO MASON ROADTURN LEFT TO JOIN M37 PASS SOUTHGATE INDUSTRIAL AREA, PROCEED TO CROSS THE FREEWAY OVER THE BRIDGE PASS MOSSKOLNIK ON RAMP, TURN LEFT TO JOIN KINGSWAY ROAD, (PROCEED TO PASS KINGSWAY HOSPITAL) TURN LEFT IN TO OPPENHEIMER ROAD AND PROCEED STRAIGHT INTO THE TAXI RANK IN ABOURTOWN. FROM ABOURTOWN MALL TURN LEFT INTO ABOUR ROAD, TURN RIGHT INTO DICKENS ROAD, TURN LEFT INTO M4 FREEWAYNORTH BOUND, PROCEED AND TURN LEFT INTO JACOBS OFF RAMP (DROP ONLY) BACK TO FREEWAY, TURN LEFT INTO MOORE ROAD, RIGHT INTO WARWICK AVENUE, RIGHT INTO ALICE STREET, RIGHT INTO GREY STREET, RIGHT INTO SMITH STREET, RIGHT INTO RUSSEL STREET, LEFT INTO ALEXANDRA STREET, AND PROCEED TO THE TAXI RANK IN NO: 108 AND RETURN USING THE SAME APPROVED ROUTE.			
12.5	2209WC2209WC	200148158 - FROM KWAMAKHUTHA TO ISIPINGO VIA ARBOUF	RTOWN.	
	FROM AN APPROVED TAXI RANK IN KWAMAKHUTHA TURN RIGHT INTO M14N PASS COASTAL COLLEGE ON THE LEFT PASS KWAMAKHUTHA CLINIC ON THE RIGHT, PASS KWASHABALALA, TURN LEFT INTO SOMPUKANE ROAD, PASS KWAMAKHUTHA SERVICE STATION ON THE RIGHT, TURN RIGHT NEXT TO THE FULL GOSPEL CHURCH (KWAMAKHUTHA CEMETERY ON THE RIGHT), PROCEED STRAIGHT TILL PASSING ZUZUMQHELE HIGH SCHOOL ON THE LEFT JOIN M37, TURN RIGHT INTO PARKS BRIDGE INTO KYNOCHROAD, PASS SIYADUMA DEPOT ON THE RIGHT, TURN LEFT INTO DICKEN ROAD, TURN RIGHT INTO OPPENHEIMER, PASS EZIMBOKODWEN RAILWAY STATION, TURN RIGHT INTO ARBOUR ROAD, AND PROCEED T TAXI RANK IN ARBOUR TOWN. FROM ARBOUR TOWN TAXI RANK CROSS ARBOUR ROAD TO JOIN OPPENHEIMER ROAD, PASS CHICKEN LICKEN ON THE RIGHT, PASS SHELL GARAGE (GRANTS), ON THE LEFT, CROSS OVER THE FREEWAY, TURN LEFT INTO KINGS WAY ROAD, PROCEED TO PROSPECTOON ROAD, PASS DEPT OF HOME AFFAIRS ON THE LEFT, PASS TRADE CENTRE ON THE LEFT, TURN INTO ISIPINGO OLD MAIN ROAD, TURN RIGHT TO PARDY ROAD INTO KWAMAKHUTHA TAXI RANK RO:610. AND RETURN USING THE SAME ROUTE. NO PICKING UP OF PASSENGERS BETWEEN PROSPECTON ROAD AND PARDY ROAD ON THE ROUTE TO ISIPINGO.APPROVED.			
12.6	2209WC2209WC	00148159 - ARBOURTOWN TO KWAMAKHUTHA.		
	PROCEED STRA			FACTORY PROCEED STRAIGHT, PASS WOODHOUSE USING M37 JRN LEFT TO MAIN ROAD AND PROCEED TO KWA MAKHUTHA TAXI
12.7	2209WC2206ME	00148160 - KWAMAKHUTHA TO ATHLONE PARK VIA ARBOUF	RTOWN.	
	FROM A REGISTERED TAXI RANK IN KWAMAKHUTHA TURN LEFT INTO M14S, TURN LEFT INTO M37E, PROCEED STRAIGHT PASS WOODHOUSE GARAGE, PASS THE SOUTH GATE INDUSTRIAL AREA ON THE RIGHT HAND SIDE, TURN LEFT TO CROSS OVER THE FREEWAY AND TURN LEFT INTO KINGSWAY ROAD, PASSKINGSWAY HOSPITAL ON THE LEFT. TURN LEFT INTO KING ROAD TURN LEFT INTO WARNER ROAD, TO ATHLONE PARK CENTRE IN RANK 66.FROM ATHLONE PARK CENTRE RANK 66, TURN LEFT INTO KING ROAD TURN LEFT INTO DICKING ROAD, CROSS OVER THE FREEWAY, TURN RIGHT INTO ABOUR ROAD AND PROCEED TO TAXI RANK IN ARBOUTOWN, TURN TO KWAMAKHUTHA USING THE SAME ROUTEAPPROVEDCONDITIONS:THE APPLICANTS ARE ALLOWED TO RANK/PARK VEHICLES ACCORDING TO THE NUMBER OF BAYS ALLOCATED BY ARBOURTOWN MALL.			

M.				~ ·
1		transport		GAZETTE
5		Department: Transport		LGKZNG41-2024-JAN
4	AND AND A CANADA	Province of KwaZulu-Natal		REGION: ALL
1)	Application Nun	nber: APP0167827	2)	Gazette Number: LGKZNG41-2024-JAN
3)	Applicant: BW L ID NO. 72091653 Association: KV		4)	Applicant Address: 2488 KWAMAKHUTHA T/SHIP AMANZIMTOTI 4126
5)	Existing Licence ID NO. 41031302	e Holder: NE LUTHULI 253089	6)	Existing Licence Holder Address: P O BOX 11462 UMZINTO KWAZULU NATAL KWA-ZULU NATAL 4200
7)	Type of applicat	tion: DECEASED TRANSFER AND NEW OPERATING	8)	Operating Licence Number: LKNKZN0129457
9) 11)	Vehicle Type: M Region: NINGIZ		10)	1 X 9-16 (SEATED) + 0 (STANDING)
12.1	FROM KWAMAK KWAMAKHUTHA KWAMAKHUTHA TIOXIDE, EZIMB ^I PRIMARY SCHO	A COMPREHENSIVE HIGH SCHOOL PASSING SIFISO SUPERN A SPORTS GROUND PROCEED TO SECTION 19,20,21,22,23 PA OKODWENI PASSING KUSAKUSA PRIMARY SCHOOL, ZUZUM	ARKET SSING QHUEL	TE WATER TURN RIGHT TO SECTION 9,10,11 TURN LEFT TO TO KWAMAKHUTHA COMPREHENSIVE HIGH SCHOOL PASSING GOSPEL CHURCH TURN RIGHT USING SOMPUKANE ROAD TO E HIGH SCHOOL, PASSING EKUHLENGI HOSPITAL, ORIENT SEED TO THE TAXI RANK IN PARDY ROAD, ISIPINGO, AND RETURN
12.2	FROM WADE RO			OODHOUSE SUPERMARKET THEN TURN RIGHT M35, PASSING ENT PRIMARY SCHOOL IN LOTUS PARK STRAIGHT TO ISIPINGO
12.3	FROM KWAMAK	TO MOSS KOLNICK ROAD TURN LEFT TO LAVENDER GATE D	SING OL RIVE TO	D MAIN ROAD (M35), TURN TO AMANZIMTOTI ROAD TURN LEFT TO D INDUSTRIAL PARK AUNDE FACTORY AND RETURN ALONG THE
12.4	FROM A REGIST CLINICON THE F ROADTURN LEF RAMP, TURN LE STRAIGHT INTO LEFT INTO M4 F MOORE ROAD, F	T TO JOIN M37 PASS SOUTHGATE INDUSTRIAL AREA, PROC FT TO JOIN KINGSWAY ROAD, (PROCEED TO PASS KINGSW THE TAXI RANK IN ABOURTOWN. FROM ABOURTOWN MALL REEWAYNORTH BOUND, PROCEED AND TURN LEFT INTO J RIGHT INTO WARWICK AVENUE, RIGHT INTO ALICE STREET,	N, PASS KHUTH/ EED TC AY HOS TURN I ACOBS (RIGHT	S COASTAL COLLEGE ON THE LEFT, PASS KWAMAKHUTHA A SERVICE STATION ON THE LEFT, TURN RIGHT INTO MASON CROSS THE FREEWAY OVER THE BRIDGE PASS MOSSKOLNIK ON PITAL) TURN LEFT IN TO OPPENHEIMER ROAD AND PROCEED LEFT INTO ABOUR ROAD, TURN RIGHT INTO DICKENS ROAD, TURN DFF RAMP (DROP ONLY) BACK TO FREEWAY, TURN LEFT INTO INTO GREY STREET, RIGHT INTO SMITH STREET, RIGHT INTO NK IN NO: 108 AND RETURN USING THE SAME APPROVED ROUTE.
12.5	2209WC2209WC	:00148158 - FROM KWAMAKHUTHA TO ISIPINGO VIA ARBOUR	TOWN.	
	ON THE RIGHT, NEXT TO THE FI ON THE LEFT JC ROAD, TURN RIC RANK IN ARBOU RIGHT, PASS SH PROSPECTOON TURN RIGHT TO BETWEEN PROS	PASS KWASHABALALA, TURN LEFT INTO SOMPUKANE ROAL ULL GOSPEL CHURCH (KWAMAKHUTHA CEMETERY ON THE DIN M37, TURN RIGHT INTO PARKS BRIDGE INTO KYNOCHRO GHT INTO OPPENHEIMER, PASS EZIMBOKODWENI RAILWAY IR TOWN. FROM ARBOUR TOWN TAXI RANK CROSS ARBOU IELL GARAGE (GRANTS), ON THE LEFT, CROSS OVER THE F ROAD, PASS DEPT OF HOME AFFAIRS ON THE LEFT, PASS PARDY ROAD INTO KWAMAKHUTHA TAXI RANK NO:610. AN SPECTON ROAD AND PARDY ROAD ON THE ROUTE TO ISIPII	D, PASS RIGHT) DAD, PA STATIC R ROAD REEWA TRADE D RETU	CENTRE ON THE LEFT, TURN INTO ISIPINGO OLD MAIN ROAD, RN USING THE SAME ROUTE. NO PICKING UP OF PASSENGERS
12.6	2209WC2209WC	00148159 - ARBOURTOWN TO KWAMAKHUTHA.		
	PROCEED STRA			FACTORY PROCEED STRAIGHT, PASS WOODHOUSE USING M37 JRN LEFT TO MAIN ROAD AND PROCEED TO KWA MAKHUTHA TAXI
12.7	2209WC2206ME	00148160 - KWAMAKHUTHA TO ATHLONE PARK VIA ARBOUF	RTOWN.	
	GARAGE, PASS KINGSWAY ROA CENTRE IN RAN FREEWAY, TURI	D, PASSKINGSWAY HOSPITAL ON THE LEFT. TURN LEFT INT K 66. FROM ATHLONE PARK CENTRE RANK 66, TURN LEFT IN N RIGHT INTO ABOUR ROAD AND PROCEED TO TAXI RANK II EDCONDITIONS:THE APPLICANTS ARE ALLOWED TO RANK/I	SIDE, TU O KING NTO LIN N ARBO	JRN LEFT TO CROSS OVER THE FREEWAY AND TURN LEFT INTO ROAD TURN LEFT INTO WARNER ROAD, TO ATHLONE PARK XOUT ROAD, TURN RIGHT INTO DICKING ROAD, CROSS OVER THE

		transport Department: Transport Province of KwaZulu-Natal		GAZETTE LGKZNG41-2024-JAN REGION: ALL
1)	Application Nun	nber: APP0167829	2)	Gazette Number: LGKZNG41-2024-JAN
3)	Applicant: BW L ID NO. 72091653 Association: KW		4)	Applicant Address: 2468 KWAMAKHUTHA T/SHIP AMANZIMTOTI 4126
5)	Existing Licence ID NO. 41031302	9 Holder: NE LUTHULI 253089	6)	Existing Licence Holder Address: P O BOX 11462 UMZINTO KWAZULU NATAL KWA-ZULU NATAL 4200
7)	Type of applicat LICENCE	ion: DECEASED TRANSFER AND NEW OPERATING	8)	Operating Licence Number: LKNKZN0126883
9)	Vehicle Type: M	INIBUS TAXI	10)	1 X 9-16 (SEATED) + 0 (STANDING)
11)	Region: NINGIZI	MU 1		
12.1	FROM KWAMAKI KWAMAKHUTHA KWAMAKHUTHA TIOXIDE, EZIMBO PRIMARY SCHO	COMPREHENSIVE HIGH SCHOOL PASSING SIFISO SUPERI SPORTS GROUND PROCEED TO SECTION 19,20,21,22,23 P OKODWENI PASSING KUSAKUSA PRIMARY SCHOOL, ZUZUM	MARKET ASSING MQHUEL	TE WATER TURN RIGHT TO SECTION 9,10,11 TURN LEFT TO TO KWAMAKHUTHA COMPREHENSIVE HIGH SCHOOL PASSING GOSPEL CHURCH TURN RIGHT USING SOMPUKANE ROAD TO E HIGH SCHOOL, PASSING EKUHLENGI HOSPITAL, ORIENT CEED TO THE TAXI RANK IN PARDY ROAD, ISIPINGO, AND RETURN
12.2	FROM WADE RC KWAMAKHUTHA			OODHOUSE SUPERMARKET THEN TURN RIGHT M35, PASSING ENT PRIMARY SCHOOL IN LOTUS PARK STRAIGHT TO ISIPINGO
12.3	FROM KWAMAK	O MOSS KOLNICK ROAD TURN LEFT TO LAVENDER GATE I		D MAIN ROAD (M35), TURN TO AMANZIMTOTI ROAD TURN LEFT TO O INDUSTRIAL PARK AUNDE FACTORY AND RETURN ALONG THE

		transport Department: Transport Province of KwaZulu-Natal		GAZETTE LGKZNG41-2024-JAN REGION: ALL	
1)	Application Nun	nber: APP0168057	2)	Gazette Number: LGKZNG41-2024-JAN	
3)	Applicant: V PIL ID NO. 74090952 Association: ISI		4)	Applicant Address: 17 SAUNDERS AVENUE ISIPINGO DURBAN 4133	
5)	Existing Licence ID NO. NOT APF	9 Holder: NOT APPLICABLE 2LICABLE	6)	Existing Licence Holder Address: NOT APPLICABLE	
7)	Type of applicat	ion: NEW OPERATING LICENCE	8)	Operating Licence Number: NOTAVAILABLE	
9)	Vehicle Type: M	INIBUS	10)	1 X 13 (SEATED) + 0 (STANDING)	
11)	Region: NINGIZ	MU 1			
12.1	2206LS2206LS00053499 - ISIPINGO TO MOBENI ISIPINGO TO MOBENI RANK 32 FROM APPROVED MUNICIPALI RANK A IN ISIPINGO NORTH ONTO OLD MAIN ROAD ISIPINGO, RIGHT ONTO OLD SOUTH COAST ROAD, RIGHT ONTO SOUTH COAST ROAD DIRECT TO APPROVED MUNICIPAL RANK ?32? IN MOBENI DROPPING AND PICKING PASSENGERS AND RETURN.ALTERNATIVE ROUTE:1.2. FROM APPROVED MUNICIPAL RANK ?A? IN ISIPINGO NORTH ONTO OLD MAIN ROAD ISIPINGO RIGHT ONTO POROSPECTON ROAD, LEFT ONTO SOUTH COAST ROAD, DIRECT TO APPROVED MUNICIPAL RANK ?32? IN MOBENI DROPPING AND PICKING PASSENGERS AND RETURN.				
12.2		053502 - CHARTER SERVICE MOBENI TO POINT WITHIN THE PROVINCE OF KZN	ONLY. NOPICKIN	G UP OR SETTING DOWN OF PASSENGERS EN ROUTE.	
12.3	FROM APPROVE COAST ROAD, L			SIPINGO, RIGHT ONTO PROSPECTON ROAD, LEFT ONTO SOUTH TO CROWE ROAD TO CLAIRWOOD HOSPITAL DROPPING AND	

		transport Department: Transport Province of KwaZulu-Natal		GAZETTE LGKZNG41-2024-JAN REGION: ALL
1)	Application Num	ber: APP0168059	2)	Gazette Number: LGKZNG41-2024-JAN
3)	Applicant: V PIL ID NO. 74090952 Association: ISI		4)	Applicant Address: 17 SAUNDERS AVENUE ISIPINGO DURBAN 4133
5)	Existing Licence ID NO. NOT APP	• Holder: NOT APPLICABLE LICABLE	6)	Existing Licence Holder Address: NOT APPLICABLE
7)	Type of applicat	ion: NEW OPERATING LICENCE	8)	Operating Licence Number: NOTAVAILABLE
9)	Vehicle Type: M	INIBUS	10)	1 X 15 (SEATED) + 0 (STANDING)
11)	Region: NINGIZI	MU 1		
12.1	ISIPINGO TO MC FROM APPROVE SOUTH COAST F ROUTE:1.2. FRO	D MUNICIPALI RANK A IN ISIPINGO NORTH ONTO O ROAD DIRECT TO APPROVED MUNICIPAL RANK ?32' M APPROVED MUNICIPAL RANK ?A? IN ISIPINGO NO	? IN MOBENI DRO DRTH ONTO OLD	SIPINGO, RIGHT ONTO OLD SOUTH COAST ROAD, RIGHT ONTO)PPING AND PICKING PASSENGERS AND RETURN.ALTERNATIVE MAIN ROAD ISIPINGO RIGHT ONTO POROSPECTON ROAD, LEFT ENI DROPPING AND PICKING PASSENGERS AND RETURN.
12.2		053502 - CHARTER SERVICE MOBENI TO POINT WITHIN THE PROVINCE OF KZN	ONLY. NOPICKIN	G UP OR SETTING DOWN OF PASSENGERS EN ROUTE.
12.3	FROM APPROVE COAST ROAD, L			SIPINGO, RIGHT ONTO PROSPECTON ROAD, LEFT ONTO SOUTH TO CROWE ROAD TO CLAIRWOOD HOSPITAL DROPPING AND

		transport Department: Transport Province of KwaZulu-Natal		GAZETTE LGKZNG41-2024-JAN REGION: ALL
1)	Application Nur	nber: APP0168472	2)	Gazette Number: LGKZNG41-2024-JAN
3)	Applicant: PW N ID NO. 67020355 Association: ISI		4)	Applicant Address: 26 UMDONI GROVE KINGSBURG AMANZIMTOTI 4126
5)	Existing Licence ID NO. 61070655	e Holder: EZN DLUDLU 588086	6)	Existing Licence Holder Address: 31 DICKS AVENUE SEAVIEW
				4001
7)		ion: NORMAL TRANSFER	8)	Operating Licence Number: LGKZN1103000231
9)	Vehicle Type: M		10)	1 X 15 (SEATED) + 0 (STANDING)
11)	Region: NINGIZ	MU 1		
12.1	FROM ISIPINGO LANE, LEFT INT SYDNEY ROAD, FIELD STREET, PROCEED TO M MARKET ROAD, AVENUE, LEFT I ALTERNATE: FF TOYOTA MAIN C DRIVE, TURN AF PROSPECTON F	D OLD MAIN ROAD, RIGHT INTO PROSPECTION ROAD INTO WARWICK AVENUE, RIGHT WEST STREET TO T RIGHT INTO COMMERCIAL ROAD. LEFT INTO ALIWAL ARKET ROAD: RANK 49- OFFLOAD.1.1. RETURN ROU PROCEED TO JOIN M4, LEFT N2, RIGHT INTO PROSP NTO ISIPINGO TAXI RANK.1.2. ROM ISIPINGO TAXI RANK, ALEXANDRA AVENUE PRO IATE, PROCEED ON PROSPECTON ROAD, LEFT INTO IOUND AT SAPREF REFINERY GATES, AND PROCEED	D (R102). LEFT II THEATRE LANE STREET, LEFT TEDURBAN TO I YECTON ROAD (DECEED AS PER F JOYNER ROAD D ON REFINERY	R AVENUE TURN LEFT INTO THOMAS LANE. RIGHT INTO CHURCH NTO N2, LEFT INTO M4, LEFT INTO MOORE ROAD, RIGHT INTO TAXI RANK (Z) OR PROCEED ALONG WEST STREET, LEFT INTO INTO ORDINANCE ROAD, STRAIGHT INTO LEOPOLD STREET, ISIPINGO FROM RANK 49 ON MARKET ROAD PROCEED ON R102), LEFT INTO OLD MAIN ROAD, RIGHT INTO ALEXANDRA ROUTE ONE TO TAXI RANK ON PROSPECTON ROAD OUTSIDE , LEFT INTO THE EAST AVENUE ROAD. RIGHT INTO REFINERY DRIVE. RIGHT INTO THE EAST AVENUE, RIGHT INTO REFINERY AND RETURN ALONG THE SAME ROUTE TO ISIPINGO TAXI
		E DURBAN TO ISIPINGO: FROM TAXI RANK ON THEAT ET, LEFT INTO MARKET ROAD, JOIN M4, AND PROCE		INTO WEST STREET, LEFT INTO FIELD STREET, LEFT INTO TO ISIPINGO TAXI RANK.

		transport		GAZETTE	
Q		Department:		LGKZNG41-2024-JAN	
4		Transport Province of KwaZulu-Natal		REGION: ALL	
1)	Application Nur	nber: APP0168326	2)	Gazette Number: LGKZNG41-2024-JAN	
3)	Applicant: M DL ID NO. 7801145 Association: UN		4)	Applicant Address: W176 NHLWATHI CIRCLE UMLAZI DURBAN 4066	
5)	Existing Licenc ID NO. 4712250	e Holder: TL CIBANE 784085	6)	Existing Licence Holder Address: U 590 UMLAZI TOWNSHIP UMLAZI DURBAN KWA-ZULU NATAL 4031	
7)	Type of applicat	tion: NORMAL TRANSFER	8)	Operating Licence Number: LGKZN1203001333	
9)	Vehicle Type: M	IINIBUS	10)	1 X 15 (SEATED) + 0 (STANDING)	
11)	Region: NINGIZ	MU 2			
12.1	2202IR21004R00049309 - EMAWELENI TO DURBAN METRO FROM EMAWELENI TAXI RANK ALONG ANY OF THE ROUTES TO MANGOSUTHU HIGHWAY, ALONG MANGOSUTHU HIGHAY, INTO R102, LEFT INTO HIMALAYAS ROAD OFF RAMP, RIGHT INTO HIMALAYAS ROAD, LEFT INTO CHIEF ALBERT LUTHULI FREEWAY (M4), RIGHT INTO WEST STREET, RITO POINT ROAD, RIGHT INTO BAY TERRACE, RIGHT INTO SHEPSTONE ROAD, LEFT INTO PINE STREET, INTO RUSSELL STREET, AND PROCEE THE RANK IN RUSSELL STREET FROM EMAWELWENI TAXI RANK ALONG ANY OF THE ROUTES INTO AND ALONG MANGOSUTHU HIGHWAY, LEFT INTO PRINCE MSHIYENI HOSPI' AND RETURN, TURNING RIGHT INTO MANGOSUTHU HIGHWAY, LEFT INTO SIBUSISO MDAKANE ROAD, INTO PRINCE MCWAYIZENI ROAD, PROCE EZIMBUZINI TAXI RANK AND RETURN TO EMAWELWENI TAXI RANK AND RETURN, TO MANGOSUTHU HIGHWAY, LEFT INTO SIBUSISO MDAKANE ROAD, INTO PRINCE MCWAYIZENI ROAD, PROCE EZIMBUZINI TAXI RANK AND RETURN TO EMAWELWENI TAXI RANK ALONG THE SAME ROUTE IN REVERSE."4. RETURN JOURNEY: DURBAN TO UMLAZI (A,B,C & W) "FROM THE TAXI RANK NO RUSSELL STREET, ALONG RUSSELL STREET, LEFT INTO LEOPOLD STREET, INTO ROAD, INTO CHIEF ALBERT LUTHULI FREEWAY (M4). INTO MANGOSUTHU HIGHWAY (M30) OFF RAMP, INTO MANGOSUTHU HIGHWAY, RIGHT INTO SOLOMON MAHLANGU ROAD, AND PROCEED ALONG ANY OF ROUTES IN REVERSE TO THE STARTING POINT. FROM EZIMBUZINI TAXI RANK, RIGHT INTO PRINCE MCWAYIZENI ROAD, INTO SIBUSISO MDAKANE ROAD, LEFT INTO MANGOSUTHU HIGHWAY, RIGHT INTO SOLOMON MAHLANGU ROAD, LEFT INTO PRINCE MCWAYIZENI ROAD, ND PROCEED ALONG ROUTES (1) OR (2) TO THE STARTING POINT.				
12.2	2202IR238ZQM00049307 - UMLAZI TO MANGOSUTHU HIGHWAY FROM EMAWELENI TAXI RANK (ON ROAD 2003), ALONG ROAD 2003, RIGHT INTO BLESSING MABASO ROAD, RIGHT INTO ROAD 336, RIGHT INTO ROAI NO.304, RIGHT INTO VENIYENI, RIGHT INTO SOLOMON MAHLANGU, LEFT INTO MANGOSUTHU HIGHWAY.				
12.3	FROM EMAWEL)049308 - EMAWELENI TO MANGOSUTHU HIGHWAY WENI TAXI RANK (ON ROAD 2003) ALONG ROAD 2003, LEFT LANGU, LEFT INTO MANGOSUTHU HIGHWAY.	INTO VE	NIYENI ROAD, RIGHT INTO ROAD NO.403 AND RETURN, RIGHT INTO	
12.4	21004R2202IR00049310 - DURBAN TO UMLAZI (A,B,C & W) FROM THE TAXI RANK ON RUSSELL STREET, ALONG RUSSELL STREET, LEFT INTO LEOPOLD STREET, INTO MARKET ROAD, INTO CHIEF ALBERT LUTHULI FREEWAY (M4), INTO MANGOSUTHU HIGHWAY (M30) OFF RAMP, INTO MANGOSUTHU HIGHWAY, RIGHT INTO SOLOMON MAHLANGU ROAD, AND PROCEED ALONG ANY OF ROUTES (1) OR (2) IN REVERSE TO THE STARTING POINT. EZINMBUZINI TO UMLAZI (A, B, C & W) FROM EZIMBUZINI TAXI RANK, RIGHT INTO PRINCE MCWAYIZENI ROAD, INTO SIBUSISO MADAKANE ROAD, LEFT INTO MANGOSUTHU HIGHWAY, RIGHT INTO SOLOMON MAHLANGU ROAD, LEFT INTO VENIYENI ROAD AND PROCEED ALONG ROUTES (1) OR (2) TO THE STARTING POINT.				
12.5	2202IR2202IR00	049311 - CONDITIONS:			
	1. PASSENGERS	S MAY BE PICKED UP AND/OR SET DOWN ONLY AT DESIGN	ATED TA	XI RANK OR TAXI STOP, WHICH SHALL EXCLUDE BUS STOPS.	
		UND TRIP TO DURBAN, NO PASSENGERS MAY BE PICKED U G RUSSELL STREET TAXI RANK	JP EN RO	DUTE FROM ENTERING (M4) CHIEF ALBERT LUTHULI FREEWAY	
	3. ON THE RETU	JRN TRIP TO UMLAZI, NO PASSENGERS MAY BE SET DOWN	UNTIL F	EACHING MANGOSUTHU HIGHWAY.	
	4. ENTRY OR RA SUPPLIED TO T		UT WRIT	TEN PERMISSION OF THE LANDLORD, A COPY OF WHICH MUST BE	
	ACT 22 OF 2000	5. WITHOUT HAVING ENTERED INTO AN AGREEMENT WITH OTHER OPERATORS ON A COMMON ROUTE, AS CONTEMPLATED BY SECTION 88(2)(B) OF ACT 22 OF 2000, THE PICKING UP OR SETTING DOWN OF PASSENGERS ON SUCH ROUTE IS NOT PERMITTED. A COPY OF SUCH AGREEMENT MUST BE SUPPLIED TO THE BOARD.			
		HETHER ON – STREET OR OFF – STREET, ONLY THE TAXIS ESS VEHICLES MUST HOLD ELSEWHERE AT DESIGNATED H		AN BE ACCOMODATED IN THE DEMARCATED AREA MAY OCCUPY 5 AREAS.	
		TS OR LETTERS OF AUTHORITY MUST BE PRODUCED IN RE TIES AND IN PARTICULAR INTER-PROVINCIAL DESTINATION		OF ALL RANKS IN MUNICIPAL AREAS, IN PARTICULAR MAJOR	
	GOOD FAITH AN CONFLICT DUE ERROR. IN SUC	ID THAT SUCH ROUTE WILL BE INVALID SHOULD IT TRANSF TO IT HAVING BEEN APPROVED BASED ON INCORRECT OR H INSTANCE THE OPERATING LICENCE MUST BE RETURNE	PIRE THA R FALSE D TO TH		
	9. THE VEHICLE	MUST BE COVERED BY MOTOR VEHICLE INSURANCE AS W	VELL AS	PERSONAL LIABILITY INSURANCE	

		transport Department: Transport Province of KwaZulu-Natal		GAZETTE LGKZNG41-2024-JAN REGION: ALL
	Annalis ations New			
1) 3)	Applicant: Y KH ID NO. 6209195		2) 4)	Gazette Number: LGKZNG41-2024-JAN Applicant Address: 175 NORTHLYN 84 SOMTSEU ROAD DURBAN 4001
5)	Existing Licenc ID NO. NOT APP	e Holder: NOT APPLICABLE PLICABLE	6)	Existing Licence Holder Address: NOT APPLICABLE
7)	Type of applica	tion: NEW OPERATING LICENCE	8)	Operating Licence Number: LGKZN1303001204
9)	Vehicle Type: N		10)	1 X 9-16 (SEATED) + 0 (STANDING)
11)	Region: DURBA		,	
12.1	FROM RANK (1 STREET PICK U SIMELANE PICK PICK UP AND DI TRIP FROM BEF PIXLEY KASEME	P DROP, LEFT INTO BOSCOMBE PLACE AND ONTO MONTY UP AND DROP OFF, ONTO DAVID WEBSTER, INTO STEVE E ROP OFF, LEFT INTO KING DINIZULU ROAD PICK UP AND DF LEA ROAD TO RANK 112 A ADDINGTON HOSPITAL FROM BE	NTO RUT NAICKEF BIKO ROA ROP OFF REA ROA D BELL S	HERFORD STREET PICK AND DROP, RIGHT INTO GILLESPIE R, PICK UP AND DROP ALONG THE WAY. RIGHT INTO STALWART AD, PICK UP AND DROP OFF. LEFT INTO BOTANIC GARDENS ROAD OPPOSITE BEREA CENTRE ON KING DINIZULU ROAD. RETURN AD (KING DINIZULU ROAD) OPPOSITE BEREA CENTRE, ONTO TREET, LEFT INTO PRINCE STREET RIGHT INTO SOUTH BEACH AL. PICKING UP AND DROPPING OFF ALONG THE WAY.
12.2	FROM RANK 11 INTO ARGYLE, I SOMTSEU ROAI PLAYFAIR, RIGH INTO ST ANDRE RANK 112B. PIC RETURN: FROM RIGHT INTO PAI STOP FOR PICK WAY, LEFT INTO SOMTSEU ROAI INTO SNELL PA AND DROPPING ALTERNATIVE F FROM 112C BLI CASINO THE DE SANDOWN ROA MASINGA ROAE RIGHT INTO JUL KING DINIZULU, RETURN: FROM	LEFT INTO PLAYFAIR ROAD, RIGHT INTO SANDOWN ROAD, D, RIGHT INTO PLAYFAIR ROAD, RIGHT INTO K E MASINGA ROAD, R TI INTO DR. PRIXLEY KASEME ROAD, LEFT INTO MAHATMA W?S STREET, STOP AT THE DESIGNATED STOP AREA, THE KING UP AND DROPPING OFF ALONG THE WAY ON DESIGN RANK 112B IN BEREA ROAD (KING DINIZULU ROAD), PICK I K STREET PICK UP AND DROP OFF, RIGHT INTO ALEXAND UP?S AND DROP OFF?S, LEFT INTO JOSEPH NDULI STREED O GILLESPIE STREET, RIGHT INTO BOSCOMBE PLACE, LEFT O GILLESPIE STREET, RIGHT INTO BOSCOMSE PLACE, LEFT D GILLESPIE STREET, RIGHT INTO BOSCOMSE PLACE, LEFT INTO SOL HARRIS CRESCENT, RIGHT INTO SOL MARRIS CRESC OFF ALONG THE WAY. NOUTE JE LAGOON THROUGH PINE STREET TO BEREA ROAD (KIN SIGNATED STOP, PICK UP AND DROP OFF, LEFT INTO SOL D, PICK UP AND DROP OFF, LEFT INTO SOL HARRIS CRESC , RIGHT INTO BOSCOMBE, ONTO MONTY NAICKER STREET INS NYERRER AVENUE, ONTO CENTENARY ROAD, LEFT IN DROPPING OFF ALONG THE WAY. KING DINIZULU ROAD, OPPOSITE BEREA CENTRE ONTO D	GNATED PICK UP IGHT INT GHANDI IN LEFT I IATED AF JP AND I ER STRE T, RIGHT INTO K. JWN ROJ NO, THE G DINIZL LL PARA ENT, LE , RIGHT TO STE	STOP, PICK UP AND DROP OFF, LEFT INTO SNELL PARADE, RIGHT AND DROP OFF, LEFT INTO SOL HARRIS CRESCENT, LEFT INTO O BOSCOMBE, LEFT INTO GILLESPIE STREET, RIGHT INTO , RIGHT INTO ANTON LEMBEDE, LEFT INTO BROAD STREET, RIGHT INTO JOSEPH NDULI, LEFT INTO ANTO LEMBEDE STREET, ONTO
12.3		0142041 - RANK 112B BEREA ROAD TO 112A ADDINGTON H	OSPITAL	
	ALEXANDER ST STREET, RIGHT LEFT INTO PRIN AND DROP OFF RETURN: FROM	REET, LEFT INTO ST ANDREWS STREET, STOP AT THE DES INTO DR. PIXLEY KASEME DROP OFF AND PICK UP ALONG CE STREET, RIGHT INTO SOUTH BEACH AVENUE, LEFT INT ALONG THE WAY RANK 112A ON ERSKINE TERRACE ADDINGTON HOSPITAL	GIGNATE THE WA O ERSK	HT INTO PARK STREET PICK UP AND DROP OFF, RIGHT INTO D STOP FOR PICK UPS AND DROP OFFS, LEFT INTO JOSEPH NDULI Y, RIGHT INTO MAHATMA GHANDI ROAD, THEN LEFT BELL STREET INE TERRACE, ONTO RANK 112A ADDINGTON HOSPITAL. PICK UP
	AVENUE, PICK U LEFT INTO KING	JP AND DROP OFF, LEFT INTO M.L SULTAN, LEFT INTO STE DINIZULU ROAD PICK UP AND DROP OFF OPPOSITE BERE	VE BIKO	IANDI, RIGHT INTO ANTON LEMBEDE, RIGHT INTO JULIUS NYERERE LEFT INTO BOTANIC GARDENS ROAD PICK UP AND DROP OFF, RE ON BEREA ROAD (KING DINIZULU ROAD).
12.4	FROM RANK 11: ALEXANDER ST RIGHT INTO DR K.E MASINGA R LEFT INTO PLAY RIGHT INTO SN	REET, LEFT INTO ST ANDREWS STOP AT THE DESIGNATED PIXLEY KASEME DROP OFF AND PICK UP ALONG THE WAY DAD, RIGHT INTO PLAYFAIR ROAD, LEFT INTO SOMTSEU R	ROP OFF STOP F , LEFT IN OAD, RIG	, RIGHT INTO PARK STREET PICK UP AND DROP OFF, RIGHT INTO OR PICK UPS AND DROP OFFS, LEFT INTO JOSEPH NDULI STREET, ITO GILLESPIE STREET, RIGHT INTO BOSCOMBE PLACE, LEFT INTO SHT INTO SOL HARRIS CRESCENT, RIGHT INTO SANDOWN ROAD, E, RIGHT INTO DESIGNATED STOP AT SUNCOAST CASINO, THEN
	INTO ARGYLE, I SOMTSEU ROAI PLAYFAIR RIGH INTO ST ANDRI	.EFT INTO PLAYFAIR ROAD, RIGHT INTO SANDOWN ROAD, D, RIGHT INTO PLAYFAIR, LEFT INTO K.E MASINGA ROAD, R T INTO DR. PIXLEY KASEME ROAD, LEFT INTO MAHATMA G	PICK UP RIGHT INT HANDI, F FT INTO	STOP, PICK UP AND DROP OFF, LEFT INTO SNELL PARADE, RIGHT AND DROP OFF, LEFT INTO SOL HARRIS CRESCENT LEFT INTO TO BOSCOMBE, LEFT INTO GILLESPIE STREET, RIGHT INTO RIGHT INTO ANTON LEMBEDE, LEFT INTO BROAD STREET, RIGHT JOSEPH NDULI, LEFT INTO ANTON LEMBEDE STREET, RIGHT INTO 112B.

		transport Department: Transport Province of KwaZulu-Natal		GAZETTE LGKZNG41-2024-JAN REGION: ALL		
1)	Application Nur	nber: APP0168171	2)	Gazette Number: LGKZNG41-2024-JAN		
3)	Applicant: CJ G ID NO. 61100153 Association: CH		4)	Applicant Address: 962 ROAD MVELASE ROAD CHESTERVILLE DURBAN KWA-ZULU NATAL 4091		
5)	Existing Licenc ID NO. NOT APP	e Holder: NOT APPLICABLE PLICABLE	6)	Existing Licence Holder Address: NOT APPLICABLE		
7)	Type of applicat	tion: NEW OPERATING LICENCE	8)	Operating Licence Number: LGKZN1303001143		
9)	Vehicle Type: M	IINIBUS TAXI	10)	1 X 9-16 (SEATED) + 0 (STANDING)		
11)	Region: DURBA	N CENTRAL				
12.1	2206P92206P90	0047454 - CHESTERVILLE TO DURBAN				
	INWARD JOURNEY FROM CHERVILLE EXTENSION 3 TO CHESTERVILLE TOWNSHIP ALONG MAHLATHI ROAD INTO NETLLETON ROAD, INTO WIGGINS ROPAD, TURN RIGHT INTO WIGGINS ROAD, LEFT INTO BELLAIR ROAD, INTO JAN SMUTS HIGHWAY, TURN LEFT INTO BRICKFIELD ROAD, TURN LEFT INTO N3 TURN LEFT INTO BEREA ROAD NORTH, PROCEED TO OLD DUTCH ROAD, INTO ALICE STREET (RIGHT INTO MARKET ROAD OR RIGHT INTO A SRVICE ROAD BEHIND ENGLISH MARKET) INTO TOMATO HALL TAXI RANK AND RETURN AS FOLLOWS: FROM TOMATO HALL TAXI RANK INTO WARWICK AVENUE, TURN LEFT INTO BRICKFIELD, TURN RIGHT INTO JAN SMUTS HIGHWAY, TURN LEFT INTO BRICKFIELD ROAD OFF-RAMP, TURN LEFT INTO BRICKFIELD, TURN RIGHT INTO JAN SMUTS HIGHWAY, TURN LEFT INTO BRICKFIELD ROAD OFF-RAMP, TURN LEFT INTO BRICKFIELD, TURN RIGHT INTO JAN SMUTS HIGHWAY, TURN LEFT INTO BLIAIR ROAD, NICH STANK AND ROAD, INTOMAHLATHI ROAD AND PROCEED ALONG MAHLATHI TO CHESTERVILLE TOWNSHIP AND TO CHESERVILLE EXTENSION 3 TAXI RANK.					
12.2	21004R21004R0	0047433 - CHESTERVILLE TO DURBAN				
	FROM CHESTER	RVILLE TOWNSHIP, CHESTERVILLE EXTENSION 1&2 TO	O DURBAN (TO	MATOHALL TAXI RANK).		
	INWARD ROUTE	8				
	FROM CHESTERVILLE, CHESTERVILLE EXTENSION 2, TURN INTO INGWENYA ROAD, INTO DENIS SHEPSTONE ROAD, INTO CHESTERVILLE EXTENSION 1, RETURN ALONG DENI SHEPTONE ROAD, TURN RIGHT INTO BOOTH ROAD, LEFT TO BELLAIR ROAD RIGHT INTO UMBILO RIGHT INTO FRANCOIS ROAD, TURN LEFT INTO UMBILO ROAD, TURN RIGHT INTO BEREA ROAD (LEFT INTO WARWICK AVENUE, RIGHT INTO ALICE STREET, RIGHT INTO SOLDIERS' WAY, RIGHT INTO PINE STREET) OR(LEFT INTO WEST STREET, TURN LEFT INTO ALIWAL STREET, TURN LEFT INTO PINE STREET) TURN RIGHT INTO RUSSELL STREET, TURN LEFT INTO LEOPOLD STREET, LEFT INTO MARKET ROAD RIGHT INTO SERVICE ROAD BEHIND THE ENGLISH MARKET, TO TOMATO HALL TAXI RANK AND RETURN AS FOLLOWS.					
	RETURN.					
	FROM WARWICK AVENUE (TOMATO HALL TAXI RANK) TURN LEFT INTO WEST STREET, TURN RIGHT INTO SYDNEY ROAD, TURN RIGHT INTO FRANCOIS ROAD, LEFT INTO BELLAIR ROAD RIGHT INTO BOOTH ROAD, TURN LEFT INTO DENIS SHEPSTONE INTO CHESTERVILLE EXTENSION AND RETURN ALONG DENIS SHEPSTONE ROAD, INTO NGWENYA ROAD, TURN LEFT INTO A ROAD LEADING TO CHESTERVILLE EXTENSION 2 AND PROCEED TO CHESTERVILLE TOWNSHIP.					
	NB: NO PASSEN	IGERS TO BE PICKED ALONG WEST STREET.				
12.3	2206KN2A6H1X0	00047435 - CHESTERVILLE TO INKOSI ALBERT LUTHUL	_1.			
	FROM CHESTER	RVILLE EXTENSION 1, 2 & 3 TO INKOSI ALBERT LUTHU	LI (CATO MAN	DR) HOSPITAL		
	SHEPSTONE RC	RVILLE EXTENSION 3 INTO CHESTERVILLE TOWNSHIP	NG DENNIS SH	ERVILLE EXTENSION 2 INTO NGWENYA ROAD, INTO DENNIS IEPSTONE TURN RIGHT INTO BOOTH ROAD, RIGHT INTO BELLAIR NOR) HOSPITAL.		
	BOOTH ROAD, L	I RANK ON BELLAIR ROAD OPPOSITE INKOSI ALBERT .EFT INTO DENNIS SHEPSTONE ROAD INTO CHESTER	RVILLE EXTENS	D MANOR) HOSPITAL, RIGHT INTO BELLAIR ROAD, LEFT INTO ION RETURN ALONG DENNIS SHEPSTONE ROAD INTO NGWENYA VILLE TOWNSHIP THEN INTO CHESTERVILLE EXTENSION 3 TAXI		

 3) Applicant: SMC NCUBE 10 NO. 8208286117081 42 Association: LINDELANI TAXI ASSOCIATION 5) Existing Licence Holder: SD RADEBE 10 NO. 7605115568080 7) Type of application: RENEWAL AND NORMAL TRANSFER 83 9) Vehicle Type: MINIBUS 10 	
Transport Province of KwaZulu-Natal 1) Application Number: APP0168062 2 3) Applicant: SMC NCUBE 4 ID NO. 8208286117081 4 Association: LINDELANI TAXI ASSOCIATION 4 5) Existing Licence Holder: SD RADEBE 6 ID NO. 7605115568080 6 7) Type of application: RENEWAL AND NORMAL TRANSFER 8 9) Vehicle Type: MINIBUS 1	 REGION: ALL Gazette Number: LGKZNG41-2024-JAN Applicant Address: 149 JACK CASTLE AVENUE NEWLANDS WEST 4037 Existing Licence Holder Address: 152 WANDSBECK ROAD CLARE ESTATE DURBAN 4091 Operating Licence Number: LGKZN1403002276 1 X 15 (SEATED) + 0 (STANDING)
Province of KwaZulu-Natal 1) Application Number: APP0168062 27 3) Applicant: SMC NCUBE 47 ID NO. 8208286117081 47 Association: LINDELANI TAXI ASSOCIATION 47 5) Existing Licence Holder: SD RADEBE 67 ID NO. 7605115568080 67 7) Type of application: RENEWAL AND NORMAL TRANSFER 87 9) Vehicle Type: MINIBUS 10	 2) Gazette Number: LGKZNG41-2024-JAN 4) Applicant Address: 149 JACK CASTLE AVENUE NEWLANDS WEST 4037 6) Existing Licence Holder Address: 152 WANDSBECK ROAD CLARE ESTATE DURBAN 4091 8) Operating Licence Number: LGKZN1403002276 10) 1 X 15 (SEATED) + 0 (STANDING)
 3) Applicant: SMC NCUBE 4) ID NO. 8208286117081 Association: LINDELANI TAXI ASSOCIATION 5) Existing Licence Holder: SD RADEBE 6) ID NO. 7605115568080 7) Type of application: RENEWAL AND NORMAL TRANSFER 8) Vehicle Type: MINIBUS 10 	 Applicant Address: 149 JACK CASTLE AVENUE NEWLANDS WEST 4037 Existing Licence Holder Address: 152 WANDSBECK ROAD CLARE ESTATE DURBAN 4091 Operating Licence Number: LGKZN1403002276 1 X 15 (SEATED) + 0 (STANDING)
 ID NO. 8208286117081 Association: LINDELANI TAXI ASSOCIATION 5) Existing Licence Holder: SD RADEBE ID NO. 7605115568080 7) Type of application: RENEWAL AND NORMAL TRANSFER 8) Vehicle Type: MINIBUS 10 	 149 JACK CASTLE AVENUE NEWLANDS WEST 4037 6) Existing Licence Holder Address: 152 WANDSBECK ROAD CLARE ESTATE DURBAN 4091 8) Operating Licence Number: LGKZN1403002276 10) 1 X 15 (SEATED) + 0 (STANDING)
 7) Type of application: RENEWAL AND NORMAL TRANSFER 8) Vehicle Type: MINIBUS 10 	 6) Existing Licence Holder Address: 152 WANDSBECK ROAD CLARE ESTATE DURBAN 4091 8) Operating Licence Number: LGKZN1403002276 1 X 15 (SEATED) + 0 (STANDING)
9) Vehicle Type: MINIBUS 1	 8) Operating Licence Number: LGKZN1403002276 10) 1 X 15 (SEATED) + 0 (STANDING) IGHT INTO ITHENDELE DRIVE, LEFT INTO NTUZUMA ACCESS ROAD, INTO
9) Vehicle Type: MINIBUS 1	10) 1 X 15 (SEATED) + 0 (STANDING)
(4) Bagian CREATER NORTH	
11) Region: GREATER NORTH	
12.1 2206MK2206SA00049184 - LINDELANI TO PHOENIX TAXI RANK	
FORWARD INTO DUKUZA STREET, INTO VXAMU DRIVE, RIGHT INTO IHOLBHE DRIVE, RIGH INDUSTRIAL PARK ROAD, LEFT INTO PHOENIX HIGHWAY, RIGHT INTO PARTHEI AND RETURN ALONG THE SAME ROUTE IN REVERSE.	
12.2 21004R21004R00049190 - DURBAN METRO TO DURBAN METRO	
ALTERNATIVELY FROM SOLDIERS WAY TAXI RANK, RIGHT INTO FIELD STREET, LEFT INTO LEOF INTO THE N3, WESTBOUND, ALONG THE N3, INTO THE ON- RAMP TO THE N2, A ROAD (M21), INTO INANDA HIGHWAY AND CONTINUE AS PER ANY OF THE ABO	2, ALONG THE N2, LEFT INTO INANDA ROAD OFF RAMP, LEFT INTO INANDA
12.3 2206MK21004R00049182 - LINDELANI TO DURBAN FORWARD ROUTE A	
FROM AN INFORMAL RANK (KWANDLANZI) ON NEW ROAD, ALONG NEW ROAD, INTO STREET NO. 106604), RIGHT INTO STREET NO. 106487, ALONG STREET NO. NO. 106583, RIGHT INTO INGCEBO DRIVE, LEFT INTO NEWLANDS EXPRESS WAY INTO NEWLANDS EXPRESS WAY, LEFT INTO CASTLEHILL DRIVE, LEFT INTO HI ROAD (M21).	NO 106487, TURN RIGHT INTO STREET NO 106585, INTO STREET WAY, RIGHT INTO KHANGELA STREET, ALONG KHANGELA STREET, RIGHT
1.2 FROM AN INFORMAL RANK (KWANDLANZI) LINDELANI ON NEW ROAD, ALON INTO AN UNNAMED ROAD TO THE QUARRY, ALONG THIS ROAD PASSING THE F RETURN ALONG THE SAME ROUTE TO NEWLANDS EXPRESS WAY, TURN RIGH TURN RIGHT INTO NEWLANDS EXPRESS WAY, LEFT INTO KHANGELA STREET, LEFT INTO CASTLEHILL DRIVE, LEFT INTO HILLDALE DRIVE, RIGHT INTO BRIAD.	HE ROAD TO EMOLWENI CEMETERY, CONTINUE UNTIL THE QUARRY AND IGHT INTO NEWLANDS EXPRESS WAY, TURN RIGHT INTO DUKUZA ROAD, ET, ALONG KHANGELA STREET, RIGHT INTO NEWLANDS EXPRESS WAY,
1.3 FORWARD ROUTE FROM INFORMAL TAXI RANK ON DUKUZA STREET LINDE STREET, INTO VXAMU AVENUE, RIGHT INTO STREET NO 106487, ALONG STREE 106583, RIGHT INTO INGCEBO DRIVE, LEFT INTO NEWLANDS EXPRESS WAY, RI INTO NEWLANDS EXPRESS WAY, LEFT INTO CASTLEHILL DRIVE, LEFT INTO HI ROAD (21).	REET NO 106487, TURN RIGHT INTO STREET NO 106585, INTO STREET NO /, RIGHT INTO KHANGELA STREET, ALONG KHANGELA STREET, RIGHT
NB ALL THE ROUTES BELOW ORIGINATE FROM THE ABOVE STARTING POINTS	ITS.
ALTERNATE ROUTE: 1.4. FORWARD ROUTE INANDA ROAD (M21), INTO INANDA HIGHWAY, BACK INTO INANDA ROAD (M21), UMGENI ROAD (R102), INTO SOLDIERS WAY TAXIRANK, OR FIELD STREET, LEF ETNA LANE PROCEEDING TO WARWICK AVENUE/CANONGATE ROAD TAXI RAN	LEFT INTO LEOPOLD STREET, RIGHT INTO WARWICK AVENUE, LEFT INTO
1.5 FORWARD ROUTE INANDA ROAD (M21), INTO INANDA HIGHWAY, BACK INTO INANDA ROAD (M21), (M19), ALONG M19, RIGHT INTO ALPINE ROAD (M10), INTO BRICKFIELD ROAD, F EASTBOUND, ALONG THE N3, INTO COMMERCIAL RAO, LEFT INTO FIELD STREI STREET, LEFT INTO LEOPOLD STREET, RIGHT INTO WARWICK AVENUE, LEFT II TAXI RANK.	D, RIGHT INTO RANDLES ROAD, LEFT INTO AN ON RAMP TO THE N3, REET, AND PROCEED TO SOLDIERS WAY TAXI RANK, OR ALONG FIELD
1.6 FORWARD ROUTE INANDA ROAD (21), INTO INANDA HIGHWAY, BACK INTO INANDA ROAD (M21), R OFF-RAMP, ALONG THE N3, INTO COMMERCIAL ROAD, LEFT INTO FIELD STREE INTO LEOPOLD STREET, RIGHT INTO WARWICK AVENUE, LEFT INTO ETNA LAN RANK.	REET AND PROCEED TO SOLDIERS WAY, OR ALONG FIELD STREET, LEFT
N.B. ALL THE ROUTES BELOW (ROUTES 1-7) ORIGINATE FROM THE ABOVE ROU	ROUTES. A, B OR C.
FORWARD ROUTE 1A INANDA ROAD (M21), INTO INANDA HIGHWAY, BACK INTO INANDA ROAD (M21) I UMGENI ROAD, INTO SOLDIERS WAY, RIGHT INTO FIELD STREET AND PROCEE LEOPOLD STREET, RIGHT INTO WARWICK AVENUE, LEFT INTO ETNA LANE PRO OR C.	CEED TO SOLDIERS WAY TAXI RANK, OR ALONG FIELD STREET, LEFT INTO
FORWARD ROUTE 1B INANDA ROAD (M21) INTO INANDA HIGHWAY, BACK INTO INANDA ROAD (M21), I (M19), ALONG M19, RIGHT INTO ALPINE ROAD (M10), INTO BRICKFIELAD ROAD EASTBOUND, ALONG THE N5, INTO COMMERCIAL ROAD, LEFT INTO FIELD STRI STREET, LEFT INTO LEOPOLD STREET, RIGHT INTO WARWICK AVENUE, LEFT ROAD TAXI RANK. EODWARD ROUTE 1C	AD, RIGHT INTO RANDLES ROAD, LEFT INTO AN ON-RAMPT O THE N3, STREET AND PROCEED TO SOLDIERS WAY TAXI RANK, OR ALONG FIELD
FORWARD ROUTE 1C INANDA ROAD (M21) INTO INANDA HIGHWAY, BACK INTO INANDA ROAD (M21), F N3 OFF-RAMP, ALONG THE N3, INTO COMMERCIAL ROAD, LEFT INTO FIELD STF LEFT INTO LEOPOLD STREET, RIGHT INTO WARWICK AVENUE, LEFT INTO ETN/ RANK	STREET AND PROCEED TO SOLDIERS WAY, OR. ALONG FIELD STREET,

Department: Transport Province of KwaZulu-Natal	LGKZNG41-2024-JAN REGION: ALL
12.4 2206MK2206RK00049180 - LINDELANI TO PINETOWN.	
ROAD (M19), ALONG M19,, TURN RIGHT INTO BLAIR ATHO	CK INTO INANDA ROAD (M21), RIGHT INTO THE ON-RAMP TO THE N2, RIGHT INTO UMGENI DLL ROAD (M32), INTO SHEPSTONE ROAD (M32), OR LEFT INTO CHELSEA AVENUE. LEFT INTO NTO OLD MAIN ROAD, LEFT INTO CROMPTON ROAD, RIGHT INTO HILL STREET AND PROCEED
	NTO RICHMOND ROAD, RIGHT INTO ALEXANDER ROAD, LEFT INTO ALBERT STREET, RIGHT KYALAMI ROAD, RIGHT INTO HILLCLIMB ROAD, LEFT INTO TRAFFORD ROAD, RIGHT INTO ROAD DIRECT AND RETURN.
12.5 2206MK2206MK00049195 - DURBAN CBD TO LINDELANI	
FROM SOLDIERS WAY TAXI RANK, RIGHT INTO FIELD STI INTO SEA COW LAKE ROAD, INTO INANDA ROAD (21), ALI 7.1 OR 7.3 ABOVE.	REET, INTO ALBERT STREET, INTO UMGENI ROAD (R102), INTO NORTH COAST ROAD, LEFT DNG INANDA ROAD, INTO INANDA HIGHWAY AND CONTINUE AS PER THE RETURN ROUTES IN
12.6 2206MK2206M100049179 - LINDELANI TO POINT	
INTO UMGENI ROAD, LEFT INTO ARGYLE ROAD, RIGHT IN STREET, LEFT INTO ORDINANCE ROAD, LEFT INTO SOLD	K INTO INANDA ROAD (M21), INTO SEA COW LAKE ROAD, RIGHT ITNO NORTH COAST ROAD, ITO BRICKHILL ROAD, INTO POINT ROAD, RIGHT INTO BAY TERRACE, RIGHT INTO STANGER IERS WAY, RIGHT INTO QUEEN STREET, RIGHT INTO FIELD STREET, AND PROCEED TO REET, RIGHT INTO WARWICK AVENUE, LEFT INTO ETNA LANE AND PROCEED TO WARWICK
12.7 2206MK2206S900049181 - LINDELANI TO KWAMASHU STA	TION -TOWN CENTRE.
	NI AREA (A, B OR C), INTO NEWLANDS EXPRESS WAY, LEFT INTO MPANGELE ROAD, LEFT ELA ROAD TO KWAMASHU MAIN / MALANDELA ROAD TAXI RANK AT THE TOWN CENTRE RSE.
12.8 2206MK2206U800049183 - LINDELANI TO UMHLANGA ROO	ĸs
LEFT INTO MALANDELA ROAD, ALONG MALANDELA ROA	NTO NEWLANDE EXPRESS WAY, LEFT INTO MPANGELE ROAD, ALONG MPANGELE ROAD, D, RIGHT INTO THE ON-RAMP TO KWAMASHU HIGHWAY (M25), ALONG M25 INTO R102, LEFT VE (M12), INTO LIGHTHOUSE ROAD TO AN APPROVED TAXI RANK ON TANAGER WAY.
ALTERNATIVE ROUTE.	
RIGHT ITNO M41, ALONG M41, LEFT INTO UMHLANGA RO	AMP TO THE NATIONAL ROUTE (N2), ALONG THE N2, LEFT INTO THE OFF-RAMP TO M41, CKS DRIVE OFF-RAMP, TURN LEFT INTO UMHLANGA ROCKS DRIVE, ALONG UMHLANGA EFT INTO TANAGER WAY AND PROCEED TO THE END POINT ON TANAGER WAY DIRECT AND
12.9 21004R2206MK00049186 - DURBAN METRO TO LINDELAN	
7.1. DURBAN TO LINDELANI FROM CANONGATE ROAD / V	ARWICK AVENUE TAXI RANK.
UMGENI ROAD, INTO NORTH COAST ROAD, LEFT INTO S	RIGHT INTO ALICE STREET, LEFT INTO ALBERT STREET, INTO UMGENI ROAD, ALONG EA COW LAKE ROAD, INTO INANDA ROAD (M21), INTO INANDA HIGHWAY, LEFT INTO /E, RIGHT INTO CASTLEHILL DRIVE, LEFT INTO NEWLANDS EXPRESS WAY AND PROCEED TO N REVERSE DIRECTION.
7.2 ALTERNATIVELY.	
INANDA ROAD (M21), LEFT INTO BRIADALE DRIVE, LEFT WAY AND PROVED TO LINDELANI USING ANY OF ROUTE	NTO HILLDALE DRIVE, RIGHT INTO CASTLEHILL DRIVE, RIGHT INTO NEWLANDS EXPRESS S 1.1, 1.2 OR 1.3 IN REVERSE.
12.10 239J992206MK00049187 - WARWICK AVENUE TO LINDELA	NI
7.3 FROM CANONGATE ROAD / WARWICK AVENUE TAXI I	RANK.
INTO LEOPOLD STREET, INTO CANONGATE ROAD, INTO	RIGHT INTO ALICE STREET, RIGHT INTO ALICE STREET, RIGHT INTO MARKET ROAD, RIGHT THE WESTERN FREEWAY (N3), INTO THE ON- RAMP TO THE N2, ALONG THE N2, LEFT INTO IAD (M21, INTO INANDA HIGHWAY, AND PROCEED AS PER THE RETURN ROUTE 7.1 AND

		transport Department: Transport		GAZETTE LGKZNG41-2024-JAN	
	AND STORE AND STORE	Province of KwaZulu-Natal		REGION: ALL	
1) 3)	Applicant: BL M ID NO. 69062756		2) 4)	Gazette Number: LGKZNG41-2024-JAN Applicant Address: 902 INANDA INANDA GLEBE KWAZULU NATAL	
5)	Existing Licenc ID NO. NOT APP	e Holder: NOT APPLICABLE PLICABLE	6)	4037 Existing Licence Holder Address: NOT APPLICABLE	
7)	Type of applicat	tion: NEW OPERATING LICENCE	8)	Operating Licence Number: LGKZN1403002065	
9)	Vehicle Type: M		10)	1 X 9-16 (SEATED) + 0 (STANDING)	
11)	Region: GREAT				
12.1	FROM EMTSHE	0054647 - EMTSHEBHENI TO KWA-MASHU CROSSROAD BENI TAXI, RIGHT ALONG M25, RIGHT MALANDELA ROAI	D RIGHT TO	CROSSROADS TAXI RANK.	
12.2	FROM: EMTSHE	0054662 - EMTSHEBHENI TO KWA-MASHU MENS HOSTE BENI TAXI RANK TO KWAMASHU MENS HOSTEL RIGHT HE END POINT AT THE INTERSECTION OF JABULA ROAD	TO MALANDE	ELA ROAD, LEFT INTO MUSA ROAD, LEFT INTO JABULA ROAD AND DZO ROAD.	
12.3	3 22060A22060A00054664 - FROM EMTSHEBENI TAXI RANK USING ROUTE TO M25 EMTSHEBHENI TAXI RANK AND TO AREAS DESCRIBED ABOVE TO TONGAAT TAXI RANK PROCEED ALONG NTOKOZO ROAD, RIGHT MUSA ROAD, RIGHT MALANDELA ROAD, INTO HANSLET ROAD, RIGHT ABERDARE DRIVE, RIGHT PHOENIX HIGHWAY, PASS MAHATMA GHANDI MEMORIAL HOSP LEFT R102, TURN RIGHT PHOENIX HIGHWAY, LEFT R102, RIGHT INANDA ROAD, LEFT IRELAND STREET, DROP OFF AT VERULAM TAXI RANK, TURN AROUND AT THE RANK AND PROCEED ON IRELAND STREET, RIGHT INANDA ROAD, LEFT INTO MARKET LANE AND PROCEED TO TONGAAT RANK AND RETURN BACK ON THE SAME ROUTE TO VERULAM TAXI RANK PROCEED ALONG NTOKOZO ROAD, RIGHT MUSA ROAD, RIGHT MALAND ROAD, RIGHT INTO M25 ALONG M25, LEFT NTO R102, TURN RIGHT PHOENIX HIGHWAY, LEFT INTO R102, RIGHT INANDA ROAD, LEFT TURN IRELAN STREET DROP OFF AT VERULAM TAXI RANK AND RETURN THE SAME ROUTE.				
12.4	FROM EMTSHE			T TO RAILWAY ROAD,LEFT TO RAILWAY ROAD TO BRIDGE CITY ROAD TAKE LEFT TO M25 BACK TO EMTSHEBHENI TAXI RANK.	
12.5		00194094 - EMTSHEBHENI PICK UP POINTS.			
	PICK UP POINT				
		BHENI TAXI RANK ON M25 PROCEED TO P138 LEFT TO K DAD, JOIN P138, TURN RIGHT TO M25 AND BACK EMTSHE		ZULU ROAD, PROCEED TO NAMIBIA FROM NAMIBIA BACK TO RANK.	
	PICK UP POINT	TWO.			
		BHENI TAXI RANK ON M25,STRAIGHT TO P138, LEFT TO I ROAD TURN RIGHT TO P138 JOIN M25 BACK TO EMTSH		AIN ROAD UNTIL EMEPHINI DAM, FROM EMEPHINI DAM BACK TO I RANK.	
	PICK UP POINT	THREE.			
		BHENI TAXI RANK ON M25, STRAIGHT TO P138 TURNING 25 BACK TO EMTSHEBHENI TAXI RANK.	AT THE INTE	ERSECTION P138 AND MOLWENI ROAD AT GWALA'S HOUSE BACK	
12.6	220BGR220BGR	00194096 - EMTSHEBHENI TO EMTSHEBHENI			
		3HENI TAXI RANK ON M25, STRAIGHT TO P138, TURN RIC RIGHT M27, LEFT M25 AND RIGHT INTO EMTSHEBHENI 1		AMED ROAD, PASS OLD POST OFFICE UNTIL GOGO VUMA STORE,	
	PICK UP POINT				
	FROM EMTSHE		O CONGO AI	ND RETURN BACK UNNAMED ROAD TURN RIGHT TO M27 RIGHT TO	
	PICK UP POINT				
		3HENI TAXI RANK ON M25, RIGHT TO M27, LEFT ON UNN DIN M25 BACK TO EMTSHEBHENI TAXI RANK.	AMED ROAD	UNTIL NYONITHWELENYE AND RETURN TO UNNAMED ROAD	
	PICK UP POINT	FOUR.			
				E EXTENSION, PASS MBONAMBI GENERAL DEALER UNTIL SS R, LEFT TO M27 JOIN M25 BACK TO EMTSHEBHENI TAXI RANK.	
	PICK UP POINT				
	EMTSHEBHENI	TAXI RANK.	O ETAFULEI	NI/ EKUKHANYENI AND RETURN BACK TO M27 JOIN M25 BACK TO	
	PICK UP POINT				
	FROM NGOQOK	AZI JOIN UNNAMED ROAD LEFT TO M27 JOIN M25 BACK	EMTSHEBH		
12.7	2206OA2206OA00054665 - EMTSHEBENI TO MOLWENI VIA EMEPHINI & GWALA 'S HOUSE FROM EMTSHEBHENI TAXI RANK ON M25, STRAIGHT TO P138, LEFT DALMEY MAIN ROAD UNTIL EMEPHINI DAM AND RETURN BACK ON THE SAME ROUTE. FROM EMTSHEBHENI TAXI RANK M25, STRAIGHT TO P138 TURNING AT THE INTERSECTION P138 AND MOLWENI ROAD AT GWALA'S HOUSE AND RETURN BACK ON THE SAME ROUTE.				

		transport Department: Transport Province of KwaZulu-Natal		GAZETTE LGKZNG41-2024-JAN REGION: ALL
12.8	KZPRERC27160	82 - EMTSHEBHENI TO KWAMASHU TAXI RANK		
	TO 108466 PICK PASSENGERS, I SET DOWN PAS	BHENI TAXI RANK INTO M25 (CURNICK NDLOVU UP PASSENGERS, THEN LEFT TO CURNICK ND LEFT TO XOLANI MNGADI AVENUE PICK UP PAS SENGERS, RIGHT TO ABERDARE DRIVE SET DC OSSROADS TAXI RANK AND RETURN ON THE S	LOVU HIGHWAY PICK UP PASSENGERS, L SENGERS, LEFT TO NTOMBI STREET, LEF WN PASSENGERS, INTO HUNSLET DRIVE	EFT TO NTOMBI BIKO STREET PICK UP T TO M25, LEFT TO INDUSTRIAL PARK ROAD
12.9	KZPRERC27161	31 - EMTSHEBHENI TO KWA MASHU HOSTEL		
	108466 PICK UP LEFT TO XOLAN MALANDELA RC	BHENI TAXI RANK INTO M25 (CURNICK NDLOVU PASSENGERS, LEFT TO CURNICK NDLOVU HIG II MNGADI AVENUE PICK UP PASSENGERS, LEF JAD SET DOWN PASSENGERS, JOIN MUSA ROAI ISTEL AND RETURN ON THE SAME ROUTE.	HWAY PICK UP PASSENGERS, LEFT TO N TO NTOMBI STREET, LEFT TO M25 PICK	TOMBI BIKO STREET PICK UP PASSENGERS, UP AND SET DOWN PASSENGERS, LEFT TO
12.10	KZPRERC27161	80 - EMTSHEBHENI TO MOUNT EDGECOMBE		
	108466 PICK UP LEFT TO XOLAN SIPHOSETHU R	BHENI TAXI RANK INTO M25 (CURNICK NDLOVU PASSENGERS, LEFT TO CURNICK NDLOVU HIG II MNGADI AVENUE PICK UP PASSENGERS, LEF OAD SET DOWN PASSENGERS, LEFT TO HILLHE /N PASSENGERS, BACK TO R102, INTO N103 ON	HWAY PICK UP PASSENGERS, LEFT TO N TO NTOMBI STREET, LEFT TO M25, TO R AD DRIVE SET DOWN PASSENGERS TO C	TOMBI BIKO STREET PICK UP PASSENGERS, R102, PASS WHITEHOUSE, RIGHT TO GOLF COURSE DRIVE, LEFT TO SIPHOSETHU
12.11	KZPRERC27162	29 - EMTSHEBHENI TO PHOENIX PLAZA		
	108466 PICK UP LEFT TO XOLAN RIGHT TO FERN	BHENI TAXI RANK INTO M25 (CURNICK NDLOVU PASSENGERS, LEFT TO CURNICK NDLOVU HIG II MNGADI AVENUE PICK UP PASSENGERS, RIG I DRIVE, RIGHT TO FARNHAM DRIVE SET DOWN REET, LEFT TO PANDORA STREET TO RANK 47	HWAY PICK UP PASSENGERS, LEFT TO N IT TO JUBA BLOSE STREET PICK UP PAS PASSENGERS, LEFT TO LENHAM DRIVE,	TOMBI BIKO STREET PICK UP PASSENGERS, SENGERS, RIGHT TO PAT MARSHALL STREET, LEFT TO PHOENIX HIGHWAY, RIGHT TO

K		transport		CAZETTE	
2		Department:		GAZETTE	
		Transport		LGKZNG41-2024-JAN	
	AUGUSTALINE SUCH	Province of KwaZulu-Natal		REGION: ALL	
1)	Application Nun	nber: APP0168510	2)	Gazette Number: LGKZNG41-2024-JAN	
3)	Applicant: SH N ID NO. 83092256		4)	Applicant Address: P O BOX 43762	
	Association: IN/	ANDA TAXI OWNERS ASSOCIATION		INANDA KWAZULU NATAL	
5)	Existing Licence	e Holder: NOT APPLICABLE	6)	4310 Existing Licence Holder Address:	
5)	ID NO. NOT APP		6)	NOT APPLICABLE	
7) 9)	Type of applicat Vehicle Type: M	tion: NEW OPERATING LICENCE	8) 10)	Operating Licence Number: LGKZN1403001388 1 X 9-16 (SEATED) + 0 (STANDING)	
3) 11)	Region: GREAT		10)		
12.1	2206OA2206LS0 CONGO TO DUR	0049212 - 1.5 EMTSHEBHENI TO DURBAN VIA	CONGO INANDA:		
	FROM THE STAF	RTING POINT AT EMSTHEBHENI TAXI RANK OI		R93 AROUND THE CIRCLE, TURNING RIGHT INTO M27, ALONG M27, LONG THE SAME ROUTE TURNING LEFT INTO M27, ALONG M27,	
	TURN LEFT INTO	O MR93, ALONG MR93, INTO KWAMASHU HIGH	HWAY (M25), INTO NOR	TH COAST ROAD (R12), INTO UMGENI ROAD, (INTO SOLDIER'S WAY RIGHT INTO WARWICK AVENUE, INTO CENTENARY ROAD, AND	
		ENTENARY ROAD TAXI RANK).			
	STREET, LEFT I	NTO ORDNANCE ROAD, LEFT INTO SOLDIER'S	S WAY, RIGHT INTO QU	NT ROAD, RIGHT INTO BAY TERRACE, RIGHT INTO STANGER IEEN STREET, RIGHT INTO FIELD STREET AND PROCEED TO	
	WARWICK AVEN	UE, INTO CENTENARY ROAD AND PROCEED	TO CENTENARY ROAD	JSSEL STREET, LEFT INTO LEOPOLD STREET, RIGHT INTO) TAXI RANK, SOLDIER'S WAY, RIGHT INTO PINE STREET, INTO	
		TO LEOPOLD STREET, RIGHT INTO WARWICK		O CENTENARY ROAD AND PROCEED TO CENTENARY ROAD TAXI ALICE STREET, RIGHT INTO SOLDIER'S WAY AND PROCEED TO	
12.2	2206OA21004R0	0049215 - EMTSHEBHENI TO DURBAN VIA NAI	MIBIA (INANDA):		
		RTING POINT AT EMTSHEBHENI TAXI RANK OI		R93 AROUND THE CIRCLE, PROCEED STRAIGHT PASSING INANDA	
	POLICE STATION, ALONG NEWLANDS EXPRESS WAY, TURNING INTO F16 TREE ROAD, ALONG F16 TREE ROAD, TURNING LEFT INTO AN UN-NAMED ROAD TO NAMIBIA, CONTINUE ALONG AN UN-NAMED ROAD, TURN RIGHT INTO F16 TREE ROAD, RIGHT INTO NEWLANDS EXPRESS WAY, ALONG NEWLANDS EXPRESS WAY, INTO MR93, ALONG MR93, INTO KWAMASHU HIGHWAY (M25), ALONG M25, TURN RIGHT INTO N2, ALONG M2, LEFT INTO				
	M21 OFF-RAMP,		NTERSECTION WITH M	19 (UMGENI ROAD), LEFT INTO M19, INTO UMGENI ROAD (R102),	
12.3	2206OA21004R0	0049216 - INANDA TO DURBAN			
	TRAFFIC CIRCLE	E, INTO NEWLANDS EXPRESS WAY (P138), PA	SSING INANDA POLICE	NI TAXI RANK ON M25/MR93, ALONG THE M25, PASSING THE E STATION-(INTO EMASTEBHISINI OR TURN LEFT INTO BHEKUZULU	
	INTO ITHENDE D	DRIVE PASSING THE FIRST LEFT, TURNING LE	EFT JUST BEFORE ETH	AND RETURN TURNING TO BHEKUZULU DRIVE OR TURNING LEFT EMBENI BUTCHERY, ALONG THIS ROAD UNTIL THE T-JUNCTION ND PROCEED TO TAXI RANK IN EMTSHEBHENI ON M25/MR93.	
12.4	2206OA21004R0	0049217 - EMTSHEBHENI TO UMHLANGA ROC	CKS :		
	LEFT INTO AN O	FF-RAMP TO THE M41, RIGHT INTO THE M41,	ALONG THE M41, LEF	GHWAY (M25), ALONG THE M25, LEFT INTO THE N2, ALONG THE N2, I INTO AN OFF-RAMP TO UMHLANGA ROCKS DRIVE, LEFT INTO) AN APPROVED TAXI RANK ON TANAGER WAY.	
12.5	2206OA21004R0	0049218 - INANDA TO DURBAN		AN AFFROVED TAXI RAINE ON TAINAGER WAT.	
	INTO MR93, ALC		ALONG M25 TURN RIG	SHT INTO THE N2, ALONG THE N2, LEFT INTO THE N3 ON RAMP,	
		LDIERS WAY AND PROCEED TO SOLDIERS W/		CEED TO CENTENARY ROAD TAXI RANK) OR (INTO ALICE STREET, TURN AS FOLLOWS:	
			ERN FREEWAY, M3 ANI	D RETURN TO STARTING POINT ALONG THE SAME ROUTE IN	
		IERS WAY TAXI RANK INTO PINE STREET ANI	D PROCEED TO THE W	ESTERN FREEWAY (N3) AND RETURN TO THE STARTING POINT AS	
	INTO MR93, ALC			OAD:) NORTH COAST ROAD, INTO UMGENI ROAD AND CONTINUE AS	
12.6	PER(1.4) OR (1.5 2206OA21004R0	5) ABOVE. 10049219 - EMTSHEBHENI TO DURBAN.			
	LEFT INTO AN O	FF-RAMP TO THE M41, RIGHT INTO THE M41,	ALONG THE M41, LEFT	GHWAY (M25), ALONG THE M25, LEFT INTO THE N2, ALONG THE N2, IT INTO AN OFF-RAMP TO UMHLANGA ROCKS DRIVE, LEFT INTO	
	RETURN ROUTE	8	NTO TANAGER WAY TO	THE APPROVED TAXI RANK IN TANAGER WAY.	
	FROM AN APPR		TANAGER WAY, RIGHT	INTO LAGOON DRIVE, RIGHT INTO LIGHTHOUSE ROAD, INTO	
	UMHLANGA ROO ALTERNATE 1	•		G THE N2, LEFT INTO THE OFF-RAMP TO KWAMASHU HIGHWAY	
		TO KWAMASHU HIGHWAY, ALONG M25, INTO			
		CKS DRIVE, RIGHT INTO BLACKBURN ROAD, F PROCEED TO EMTSHEBHENI TAXI RANK ON		AST ROAD, INTO KWAMASHU HIGHWAY (M25), ALONG THE M25,	
	RESTRICTION NO SETTING DO	WN OF PASSENGERS ON UMHLANGA ROCKS		RN ROAD ON RETURN LEG, PASSENGERS TO BE DROPPED OFF	
12.7	ONLY ON FORW 2206OA21004R0	/ARD LEG. 0049220 - PUTCO DEPORT TO DURBAN VIA M	SHAYAZAFE.		
	FROM EMTSHEE	3 BHENI TAXI RANK ON M25/MR93, ALONG M25,	, TURN RIGHT INTO KW	/AMSHAYAZAFE (OLD CASSIM STORE), PROCEED ALONG THAT	
		S RIGHT BEFORE DEPART, PROCEED ALONG		ND RETURN TURNING RIGHT INTO M25 AND PROCEED AS IN (1.4)	

		tuananaut		0 A 7ETTE
M		transport	_	GAZETTE
S.		Department: Transport		LGKZNG41-2024-JAN
		Province of KwaZulu-Nat	tal	REGION: ALL
12.8	PUTCO DEPORT MEMEORIAL/KW JUST AFTER TH	'AMAWULA, TURN LEFT INTO A ROA E SPORTS GROUND, CONTINEU PAS	EMTSHEBHENI TAXI RANK ON M25/MR93, ALONO	PUTCO DEPORT, ALONG THIS ROAD TURNING LEFT RIGHT PROCEEDING UNTIL THE T-JUNCTION
12.9	FROM EMTSHEE AMATIKWE(SS), ALONG N2, LEF	AND RETURN ALONG M27, TURN LE	LONG MR93, AROUND THE CIRCLE, PROCEED T EFT INTO MR93, ALONG MR93, INTO KWAMASHU MP, LEFT INT INTO INANDA ROAD, ALONG INANI	
12.10	2206OA21004R0	0049210 - NYONI THWELENYE TO DI	URBAN	
	PROCEED ALON KWAMASHU HIG ROAD, INTO SEA	IG ALONG ROAD TO NYONI THWELE SHWAY(M25), ALONG M25, RIGHT INT A COW LAKE ROAD, RIGHT INTO NO	RTH COAST ROAD, INTO UMGENI ROAD AND CO	INTO MR93, ALONG MR93, INTO MR936, INTO RAMP, LEFT INTO INANDA ROAD, ALONG INANDA DNTINUE AS PER (1.4) OR (1.5) BELOW.
12.11	2206OA21004R0	0049213 - EMSTHEBHENI TO DURBA	AN VIA EMACHOBENI (INANDA) / GWALA'S HOUS	E
	POLICE STATIO			HE CIRCLE, PROCEED STRAIGHT PASSING INANDA JRNING LEFT INTO DALMENY ROAD, CONTINUE
	RETURN.			
	RETURN ALONG N2,LEFT INTO M INTO NORTH CO	NEWLANDS EXPRESS WAY, INTO M 25 OFF-RAMP, (LEFT INTO M21 (INAI	MR93, ALONG MR93, INTO KWAMASHU HIGHWA NDA ROAD), ALONG M21, INTO SEA COW LAKE I	VLANDS EXPRESS WAY TO GWALA'S HOUSE AND Y (M25), ALONG M25, RIGHT INTO N2, ALONG ROAD, RIGHT INTO NORTH COAST ROAD, RIGHT ROAD) INTO UMGENI ROAD (R102), ALONG UMGENI
12.12	2206OA21004R0	0049214 - NGONGWENI TO DURBAN	I	
	P138, TURING R CONTINUE ALOI OFFICE BUILDIN	IGHT AFTER PASSING EMASTEBHEN NG THE ROAD TURNING RIGHT INTO IG AND CONTINUE PASSING ZIMELE	NI, CONTINUE ALONG THE ROADP138, TURNING O OLD MACHOBENI ROAD, ALONG OLD MACHOB	SENI ROAD, TURN LEFT NEAR THE OLD POST A PRIMARY SCHOOL. AT THE T-JUNCTION WITH M27
12.13	2206LS2206OA0	0049231 - RETURN ROUTES: DURBA	N TO INANDA (EMTSHEBHENI TAXI RANK)	
		U HIGHWAY (M25), INTO MR93 AND		IGENI ROAD (R102) INTO NORTH COAST ROAD, TO ANY OF THE STARTING POINTS MENTIONED IN
	OR			
				E N3, ALONG THE N3 (WEST BOUND), INTO THE N2, .) ABOVE IN REVERSE TO THE STARTING POINT.
12.14	2206LS2206OA0	0049232 - FROM CENTENARY ROAD	TAXI RANK.	
				ROAD, INTO NORTH COAST ROAD, INTO KWAMASHU G POINTS MENTIONED ON THE FORWARD JOURNEY
	OR			
	BOUND), INTO T STARTING.	HE N2 ALONG THE N2, LEFT INTO K	WAMASHU HIGHWAY (M25), ALONG THE M25 AN	GATE ROAD, INTO THE N3 ALONG THE N3 (WEST ND PROCEED A IN (1.5) ABOVE IN REVERSE TO THE
12.15	FROM ANY OF T ALONG M25,INT	O NORTH COAST ROAD, INTO UMGE	URBAN:VIA NORTH COAST ROAD:INTO MR93,AL ENI ROAD AND CONTINUE AS PER (1.4)OR(1.5).	ONG THE MR93, INTO KWAMASUH HIGHWAY (M25)
12.16	2206OA21004R0	0049208 - 1. MTSEBHENI TO DURBAI	N VIA EKUKHANYENI.	
	ALONG M27 AND ALONG M25, RIC	BHENI TAXI RANK(DESPATCHING PC D PROCEED INTO EKUKHANYENI, RE GHT INTO N2, ALONG THE N2, TURNI	ETUŔN ALONG M27, TURNING LEFT INTO MR93, ING LEFT AT THE OFF-RAMP TO M21(INANDA RO	CIRCLE, PROCEED AND TURNING RIGHT INTO M27, ALONG MR93, INTO KWAMASHU HIGHWAY(M25), OAD), LEFT INTO INANDA ROAD, INTO SEA COW PR (1.5)BELOW, PICKING UP AND DROPPING OFF EN
12.17	2206OA2206LS0	0049211 - 1.4 MTSHEBHENI TO DURE	BAN VIA NGOQOKAZI.	
	M27, LEFT INTO ROAD)OFF-RAM	RTING POINT AT EMTSHEBHENI TAX MR93/M25, ALONG M25, INTO KWA-I P, LEFT INTO M21, INTO SEA COW L	MASHU HIGHWAY(M25), TURN RIGHT INTO N2, A AKE ROAD, RIGHT INTO NORTH COAST ROAD, I	THE CIRCLE, TURNING RIGHT INTO M27, ALONG ALONG THE N2, TURN LEFT INTO THE M21 (INANDA INTO SOLDIER'S WAY AND PROCEED TO SOLDIER'S NARY ROAD AND PROCEED TO CENTENARY ROAD

		transport Department: Transport Province of KwaZulu-Natal		GAZETTE LGKZNG41-2024-JAN REGION: ALL
1)	Application Nun	nber: APP0168361	2)	Gazette Number: LGKZNG41-2024-JAN
3)	Applicant: BM P ID NO. 83092657 Association: QA		4)	Applicant Address: P.O BOX 14471 BOTHAS HILL 3660
5)	Existing Licence ID NO. 44091754	9 Holder: D PEWA 29082	6)	Existing Licence Holder Address: PO BOX 14471 BOTHAS HILL KWA ZULU NATAL
				3660
7)	Type of applicat LICENCE	ion: DECEASED TRANSFER AND NEW OPERATING	8)	Operating Licence Number: LGKZN1503000171
9)	Vehicle Type: M	INIBUS TAXI	10)	1 X 9-16 (SEATED) + 0 (STANDING)
11)	Region: DURBA	NWEST		
12.1	FROM QADI/NYL MATHEBETHU, M HILL STATION, P RETURN TO THE	ASS KEARSNEY COLLEGE, INTO MKHIZE ROAD, ASSAGAY	N ROAD ROAD, A LETS,MA	PASS VALLEY TRUST, QADI EXTENSION, BOTHA'S HILL, BOTHA'S LONG THE M13 TO HILLCREST TAXI RANK IN INANDA ROAD, YYTIME CENTRE, KLOOF SHOPPING CENTRE, PROCEED ALONG
		O OLD MAIN ROAD IN PINETOWN AND PROCEED TO ANDER TE IN THE OPPOSITE DIRECTION.	SON STI	REET TAXI RANK AND RETURN TO THE STARTING POINT ALONG
	ROAD, CLARK R		OND RO/	D, SUZUKA ROAD, KYALAMI ROAD, CIRCUIT ROAD, MALCOLM AD, INTO OLD MAIN ROAD, LEFT INTO ANDERSON STREET INTO ROUTE IN THE OPPOSITE DIRECTION.

		transport Department: Transport Province of KwaZulu-Natal		GAZETTE LGKZNG41-2024-JAN REGION: ALL	
1)	Application Nur	nber: APP0166251	2)	Gazette Number: LGKZNG41-2024-JAN	
3)	Applicant: SZ S ID NO. 46030455 Association: MF		4)	Applicant Address: B 1293 NGUNEZI ROAD MPUMALANGA TOWNSHIP HAMMERSDALE KWAZULU NATAL	
				3699	
5)	Existing Licence ID NO. NOT APP	e Holder: NOT APPLICABLE PLICABLE	6)	Existing Licence Holder Address: NOT APPLICABLE	
7)	Type of applicat	tion: NEW OPERATING LICENCE	8)	Operating Licence Number: LGKZN1503001853	
9)	Vehicle Type: M	INIBUS TAXI	10)	1 X 9-16 (SEATED) + 0 (STANDING)	
11)	Region: DURBA	N WEST			
12.1	22065P22065F10	0052033 - MPUMALANGA – CAMPERDOWN.			
	INBOUND: FROM MPUMALANGA. ROUTE: P385, N3, P418, CHURCH STREET, VR PLANK SQUARE TO CAMPERDOWN TAXI RANK – ADJACENT TO CAMPERDOWN STATION (KPC 0021). OUTBOUND: FROM CAMPERDOWN TAXI RANK – ADJACENT TO CAMPERDOWN STATION (KPC0021)				
12.2		NK SQUARE, SHEPSTONE, BISHOP, P418, N3, P385 TO MPU 2052050 - CHARTER SERVICE.	JMALANG	A.	
12.2					
12.3		ANGA TAXI RANK TO POINT WITHIN THE PROVINCE OF KZI)052032 - MPUMALANGA - PIETERMARITZBURG (VIA CHUR		O PICKING UP OR SETTING DOWN OF PASSENGERS EN ROUTE.	
12.5	INBOUND: FROM		CHANGE	, N3, MARKET ROAD INTERCHANGE, N3, BHAMBATHA (GREYTOWN),	
		OM BOOM / TAXI TERMINAL (KPC0013), BOOM STREET, MA HANGE, N3, P385.	SUKWAN	A STREET (EAST), ECHO ROAD, ORTHMANN, N3, N3/P338 (UMLAAS	
	ALTERNATIVE -	INBOUND			
	 (A) P385, N3, P418, CHURCH STREET, VR PLANK SQUARE (CAMPERDOWN TAXI RANK KPX0021, VR PLANK SQUARE, SHEPSTONE, BISHOP, P418, N3 / P338 (UMLAAS ROAD) INTERCHANGE, N3, MARKET ROAD INTERCHANGE, N3, BHAMBATHA (GREYTOWN), CHURCH STREET, MASUKWANA (EAST), BOOM. (B) P385, N3, P418, CHURCH STREET, VR PLANK SQUARE (CAMPERDOWN TAXI RANK KPX 0021), VR PLANK SQUARE, SHEPSTONE, BISHOP, P418, N3 / P338 (UMLAAS ROAD), INTERCHANGE, N3, MARKET ROAD INTERCHANGE, N3, ARMITAGE, CHATTERTON, BOSHOFF, BOOM STREET, RETIEF STREET, 				
		STREËT, PINE STREET, BOOM STREET.			
	ALTERNATIVE -	OUTBOUND,			
		ET, MASUKWANA (EAST), ECHO, ORTHMANN, N3, N3 / P338 STONE, BISHOP, P418, N3, P385.	(UMLAAS	S ROAD) INTERCHANGE, P418, CHURCH STREET, VR PLANK	
		ROAD, OFF-RAMP TO MARKET ROAD, ON-RAMP, ONLY O LONG THIS SECTION OF THE ROUTE IS NOT PERMITTED.	FFLOADIN	IG OF PASSENGERS IS PERMITTED. THE LOADING OF	

1		transport		GAZETTE	
2		Department:			
		Transport		REGION: ALL	
	ALL STATE	Province of KwaZulu-Natal		REGION. ALL	
1)	••	nber: APP0167557	2)	Gazette Number: LGKZNG41-2024-JAN	
3)	Applicant: CL D ID NO. 63113002 Association: Pli		4)	Applicant Address: 9 TULIP PLACE NAGINA 3604	
5)	Existing Licence ID NO. 50021752	e Holder: KP DONGWE 258087	6)	Existing Licence Holder Address: NO 9 TULLIP PLACE	
				PINETOWN	
				3610	
7)			8)	Operating Licence Number: LGKZN1503000162	
9) 11)	Vehicle Type: M Region: DURBA		10)	1 X 15 (SEATED) + 0 (STANDING)	
12.1		00049689 - PINETOWN TO ISIPINGO			
	TAXI STOP, DRC COAST ROAD, L RANK AT THE IN LEFT INTO N2 A RIGHT INTO ESC STREET DROPP RANK.	OPPING PASSENGERS-TAKE RIGHT INTO M30/SOUTH COA EFT INTO R102 DROPPING PASSENGERS, BECOMING JEF TIERSECTION OF OLD MAIN ROAD AND PARDY ROAD. RE' ND TAKE LEFT TO N3 TAKE LEFT INTO M13, TAKE LEFT ED COMBE ROAD, DROPPING PASSENGERS AT FRAME TAXI S ING PASSENGERS –TURN RIGHT INTO OLD MAIN ROAD, L	ST ROAD, FELS ROA TURN TRII DEN ROAD STOP, TUP	EXIT 154 LEFT INTO GRIMSBY ROAD, PASS CLAIRWOOD HOSPITAL LEFT INTO PRINCE MCWAYIZENI DRIVE, LEFT INTO OLD SOUTH AD, LEFT ALONG JEFFELS ROAD, RIGHT INTO OLD MAIN ROAD AND P: RETURN TO M35/OLD MAIN ROAD, TURN RIGHT INTO R102 AND I, RIGHT M5/ STAPLETON ROAD, LEFT M31/OLD MAIN ROAD, TURN RN LEFT TAKE SHEPSTONE ROAD, TURN RIGHT INTO CROMPTON RRSON ROAD, LEFT STANFIELD LANE, RIGHT HILL STREET TAXI	
12.2	2206RK21004R0	0049691 - PINETOWN TO DURBAN.			
	5.1. FROM HILL STREET TAXI RANK, INTO HILL STREET, INTO ANDERSON ROAD, LEFT INTO OLD MAIN ROAD (M31) AN PROCEED TO JOIN INTO M13 AND PROCEED TO JOIN N3 TO DURBAN. UPON ENTERING DURBAN PROCEED LET TO BRICK FIELD ROAD TO DROP OFF ONLY AND RETURN INTO N3 AND TURN LEFT OFF THE N3 AT TOLLGATE TO DROP OFF ONLY. RETURN ONTO N3 AND PROCEED TO OLD DUTCH ROAD, TURN RIGHT INTO MARKET ROAD AND PROCEED TO RANK 122 TO DROP OFF AND PICK UP PASSENGERS. RETURN TO N3 AND PROCEED ALONG BEREA ROAD SOUTH TO JAN SMUTS HIGHWAY AND PROCEED ALONG M13 INTO OLD MAIN ROAD (M31)AND TURN LEFT INTO ANDERSON STREET OR MOODIE STREET TO THE RANK IN HILL STREET. ALTERNATIVE 1.				
	BECOMING JAN			HT INTO OLD MAIN ROAD (M31) AND PROCEED ALONG (M31 TO M13 TO OLD DUTCH ROAD, RIGHT INTO MARKET ROAD TO RANK 122	
12.3	2206RK22065P0	0049688 - PINETOWN TO HAMMERSDALE			
	1.1. FROM PINETOWN HILL STREET TAXI RANK TURN RIGHT HILL STREET THEN JOINING ANDERSON ROAD - TURN LEFT AT THE ROBOT INTO OLD MAIN RD, RIGHT INTO M13 PROCEED TO KLOOF TAXI STOP-DROPPING -TO GILLITS TAXI STOP DROPPING AND PICKING UP PASSENGERS. TO EMBERTON TAXI STOP DROPPING AND PICKING UP PASSENGERS -TO POLO PONY TAXI STOP DROPPING AND PICKING UP PASSENGERS JOIN N3- TO CLIFFDALE TAXI STOP DROPPING AND PICKING UP PASSENGERS -ON THE N3 AT THE HAMMARSDALE INTERCHANGE TURN LEFT INTO P385 PASS WALLERS GARAGE TAXI STOP DROPPING AND PICKING UP PASSENGERS -HAMMARSDALE (WEBBER) TAXI STOP DROPPING AND PICKING UP PASSENGERS-CROSS THE BRIDGE TOWARDS MPUMALANGA T/SHIP TURN LEFT TO UNIT 6(H) TAXI STOP DROPPING AND PICKING UP PASSENGERS- TO UNIT 3 (C) TAXI STOP DROPPING AND PICKING UP PASSENGERS UNIT 4(D) TAXI STOP DROPPING AND PICKING UP PASSENGERS- TO UNIT 3 (C) TAXI STOP DROPPING AND PICKING UP PASSENGERS UNIT 4(D) TAXI STOP DROPPING AND PICKING UP PASSENGERS- TO MUMALANGA TAXI RANK DROPPING AND PICKING UP PASSENGERS AND RETURN TO PINETOWN TAXI RANK ALONG THE SAME ROUTE.				
	NB : ROUTE TO PER DAY.	BE OPERATED STRICTLY IN ACCORDANCE WITH AGREEN	IENT WITH	HMPUMALANGA TAXI ASSOCIATION – LIMITED TO 37 VEHICLES	
	1.2 PINETOWN 1	AXI RANK TO HAMMARSDALE INDUSTRIAL AREA.			
	FROM PINETOWN HILL STREET TAXI RANK, RIGHT HILL STREET THEN JOINING ANDERSON ROAD TURN LEFT INTO OLD MAIN RD PROCEED AND TURN RIGHT INTO M13 PASS KLOOF, DROOPING AND PICKING UP PASSENGERS, TO MAYTIME, DROPPING AND PICKING UP PASSENGERS, TO GILLITS DROPPING AND PICKING UP PASSENGERS, TO EMBERTON DROPPING AND PICKING UP PASSENGERS, TO POLO PONY DROPPING AND PICKING UP PASSENGERS- JOINING N3 CLIFFDALE TAXI STOP DROPPING AND PICKING UP PASSENGERS, AND RETURN TO N3 AND PROCEED TO HAMMARSDALE INTERCHANGE, LEFT INTO P385 DROPPING AND PICKING UP PASSENGERS, TO WALLERS GARAGE, DROPPING AND PICKING UP PASSENGERS, TURN LEFT TOWARDS HAMMARSDALE INDUSTRIAL AREA, DROPPING AND PICKING UP PASSENGERS, TURN RIGHT TO HAMMARSDALE SHOPPING CENTRE DROPPING AND PICKING UP PASSENGERS, TURN RIGHT TO UMLABA VILLAGE, DROPPING AND PICKING UP PASSENGERS, RETURN BACK TO PINETOWN ALONG THE SAME ROUTE DROPPING AND PICKING UP PASSENGERS AND RETURN ALONG THE SAME ROUTE IN REVERSE.				
	NB : ROUTE TO PER DAY.	BE OPERATED STRICTLY IN ACCORDANCE WITH AGREEN	IENT WITH	H MPUMALANGA TAXI ASSOCIATION – LIMITED TO 37 VEHICLES	
12.4	2206RK2206SA0	0049693 - PINETOWN TO PHOENIX			
	PASSENGERS,			G ANDERSON ROAD, RIGHT INTO OLD MAIN ROAD PICKING UP THE M41 OFF-RAMP INTO PHOENIX HIGHWAY AND PROCEED TO	
12.5	2206RK2206L70	0049690 - 4. PINETOWN TO SPRINGFIELD PARK.			
	PROCEED ALON		RVICE RO	INTO OLD MAIN ROAD (M31) LEFT INTO ST. JOHNS AVENUE (M19), AD, RIGHT INANDA ROAD (M21) AND PROCEED TO SPRINGFIELD IN ALONG THE SAME ROUTE TO PINETOWN IN REVERSE.	
12.6		G IS PERMITTED IN SPRINGFIELD AND PASSENGERS MAY 1 - PINETOWN TO WESTVILLE PRISON	ONLY BE	PICKED UP AND OR SET AT DESIGNATED TAXI STOPS.	
	N3, OFF RAMP T			DLD MAIN ROAD, RIGHT TO STAPLETON ROAD, LEFT TO M13, INTO WESTVILLE PRISON AND RETURN ON THE SAME ROUTE TO	





12.7 KZN601NS116732 - PINETOWN TO WESTMEAD INDUSTRIAL AREA.

ROUTE 4: FROM PINETOWN HILL STREET TAXI RANK RIGHT TO ANDERSON ROAD LEFT TO OLD MAIN ROAD RIGHT TO GILLITS ROAD PROCEEDING AND SETTING DOWN PASSENGERS ON THE INDUSTRIES PROCEED TO MOTALA FARM WHICH IS SITUATED ALONG FACTORIES PICK UP AND SET DOWN PASSENGERS DOWN TO ALEXANDER ROAD TO EDGEWOOD COLLEGE RETURN TO OLD MAIN ROAD RIGHT TO ANDERSON ROAD LEFT TO STANFIELD LANE TO PINETOWN HILL STREET TAXI RANK.

		transport Department: Transport Province of KwaZulu-Natal		GAZETTE LGKZNG41-2024-JAN REGION: ALL		
1) 3)	Applicant: NP C ID NO. 77062904		2) 4)	Gazette Number: LGKZNG41-2024-JAN Applicant Address: P.O BOX 4036 DUNDEE 3000		
5)	Existing Licenc ID NO. 7610215	e Holder: RSN MTHEMBU 230086	6)	Existing Licence Holder Address: P.O BOX 4036 DUNDEE 3000		
7)	Type of applicat	tion: DECEASED TRANSFER	8)	Operating Licence Number: LGKZN0203000870		
9)	Vehicle Type: M	INIBUS	10)	1 X 15 (SEATED) + 0 (STANDING)		
11)	Region: UMZINYATHI					
12.1	21004P21003Q10047348 - DUNDEE TO POMEROY (VIA HELPMEKAAR)					
	PROCEED ALON R33 TO POMER	IG VICTORIA STREET, LEFT INTO WILSON STREET (R:	33), PROCEED	ITH STREET, TURN RIGHT INTO VICTORIA STREET (R68), ALONG WILSON STREET, FOLLOW R33 TO HELPMEKAAR, FOLLOW E STREET, TURN LEFT INTO POMEROY TAXI RANK AND RETURN		
12.2	21004P2100FF1	0047594 - DUNDEE TO LADYSMITH				
	FROM DUNDEE TAXI RANK TURN RIGHT INTO SMITH STREET, PROCEED ALONG SMITH STREET, TURN RIGHT INTO VICTORIA STREET (R68), PROCEED ALONG VICTORIA STREET (R68), TURN RIGHT INTO KARL LANDMAN STREET, PROCEED ALONG KARL LANDMAN STREET, TURN LEFT INTO R614, PROCEED ALONG R614, TURN LEFT INTO R602, PROCEED ALONG R602, TURN LEFT INTO NIT TO LADYSMITH, PROCEED ALONG N11 STRAIGHT TO NEWCASTLE ROAD, PROCEED ALONG NEWCASTLE ROAD, TURN LEFT INTO WILLIS STREET, PROCEED WILLIS STREET, TURN RIGHT INTO ILLING STREET TAXI RANK, OFFLOAD ONLY. PROCEED ALONG ILLING STREET, TURN RIGHT INTO ALFRED STREET, TURN LEFT INTO CROWSHAW ROAD, PROCEED ALONG CROWSHAW ROAD, STRAIGHT INTO LYELL ROAD, PROCEED ALONG LYELL ROAD, AND TURN LEFT INTO LADYSMITH TAXI RANK, OFFLOAD, LOAD AND RETURN ALONG THE FORWARD ROUTE IN REVERSE.					
12.3	21004P2100FF10047595 - DUNDEE TO SITHEMBILE TOWNSHIP, GLENCOE					
	FROM DUNDEE TAXI RANK TURN RIGHT INTO SMITH STREET, PROCEED ALONG SMITH STREET, TURN RIGHT INTO VICTORIA STREET (R68), PROCEED ALONG VICTORIA STREET (R68), TURN RIGHT INTO KARL LANDMAN STREET, PROCEED ALONG KARL LANDMAN STREET, TURN LEFT INTO R614, PROCEED ALONG R614 INTO GLENCOE, TURN LEFT INTO BIGGAR STREET OR UITHOEK STREET, ACROSS MAIN STREET TO SITHEMBILE, OFFLOAD, LOAD AND RETURN ALONG THE FORWARD ROUTE IN REVERSE.					
12.4	4 21004P21004R10047609 - DUNDEE TO PIETERMARITZBURG FROM DUNDEE TAXI RANK TURN RIGHT INTO SMITH STREET, PROCEED ALONG SMITH STREET, TURN RIGHT INTO VICTORIA STREET (R68), PROCEED ALONG VICTORIA STREET (R68), TURN RIGHT INTO KARL LANDMAN STREET, PROCEED ALONG KARL LANDMAN, TURN LEFT INTO R614, PROCEED ALONG R614, TURN LEFT INTO R602, FOLLOW R602 TO WASBAMK, FOLLOW R602 TO WESSESNEK, FOLLOW R602 TO ELANDSLAAGTE, PROCEED ALONG R614, TURN LEFT INTO N11, FOLLOW N11 TO LADYSMITH, TURN LEFT INTO P32, TURN RIGHT INTO P325, PROCEED TO P544, PROCEED ALONG R602, TURN LEFT INTO N11, FOLLOW N11 TO LADYSMITH, TURN LEFT INTO P32, TURN RIGHT INTO P325, PROCEED TO P544, PROCEED TO COLENSO, BVPASSING COLENSO, TURN LEFT INTO R103, PROCEED TO FRERE, TURN LEFT INTO N3, PROCEED WITH N3 TO PIETERMARITZBURG, TURN RIGHT AT BHAMBATHA (GREYTOWN ROAD) INTO CHURCH STREET, TURN LEFT INTO MASUKWANA (EAST STREET), TURN RIGHT INTO JABU NDLOVU (LOOP STREET), TURN RIGHT INTO BOSHOFF STREET, TURN LEFT INTO PIET-MARITZ STREET, TURN LEFT INTO PINE STREET TO CHURCH STREET TERMINAL NO1 (CHURCH/ PINE) (KPC0031).					
	JABU NDLOVU (TERMINAL NO1	LOOP) STREET, RIGHT INTO BOSHOFF STREET, LEFT (CHURCH / PINE) (KPC0031), AND RETURN INTO CHUF	INTO PIET- MA	I STREET, LEFT INTO MASUKWANA (EAST STREET), RIGHT INTO RITZ STREET, LEFT INTO PINE STREET, TO CHURCH STREET LEFT INTO WEST STREET, RIGHT INTO BERG STREET, RIGHT INTO D PROCEED ALONG THE REMAINDER OF THE FORWARD ROUTE IN		
12.5	2202DH21004R1	0050923 - DUNDEE TO DURBAN ALTERNATIVE ROUTE				
	FROM DUNDEE TAXI RANK FOLLOW ROUTE UP TO THE N3, PROCEED WITH N3 TO CATO RIDGE, ALONG N3 OFF RAMP INTO M13, PROCEED WITH OLD MAIN ROAD (M31), TURN RIGHT INTO MOODLE STREET PINETOWN, AND OFFLOAD ONLY. PROCEED WITH MOODLE STREET, TURN RIGHT INTO OLD MAIN ROAD (M31, PROCEED WITH OLD MAIN ROAD, TURN RIGHT INTO STAPPLETON ROAD (M5) PROCEED WITH STAPPLETON ROAD (M5), TURN LEFT INTO J. S. MARWICK HIGHWAY (M13), PROCEED WITH J. S. MARWICK HIGHWAY (M13) ONRAMP, INTO N3, PROCEED WITH N3 OFFRAMP INTO OLD DUTCH ROAD (M13), PROCEED WITH OLD DUTCH ROAD STRAIGHT INTO ALICE STREET, OFFLOAD ONLY AT YMCA. PROCEED WITH ALICE STREET (M4) TURN LEFT INTO ALBERT STREET, THEN UMGENI ROAD, TURN LEFT INTO CRABBLE STREET, TURN LEFT INTO OSBORNE STREET, OFFLOAD AND LOAD AND RETURN AS PER RETURN ROUTE BELOW AND THE REMAINDER OF THE FORWARD ROUTE IN REVERSE.					
	ALTERNATIVE ROUTE FROM DUNDEE TAXI RANK FOLLOW THE SAME ROUTE UP TO POMEROY, PROCEED TO TUGELA FERRY, PROCEED TO KEATS DRIFT, PROCEED TO GREYTOWN, PROCEED TO NEW HANOVER, AND PROCEED TO PIETERMARITZBURG, ENTERING ALONG NEW GREYTOWN ROAD, PROCEED WITH NEW GREYTOWN, PROCEED TO NEW HANOVER, AND PROCEED TO PIETERMARITZBURG, ENTERING ALONG NEW GREYTOWN ROAD, PROCEED WITH NEW GREYTOWN, PROCEED WITH OLD MAIN ROAD (M31), TURN RIGHT INTO MODDLE STREET PINETOWN, OFFLOAD ONLY. PROCEED WITH MOODLE STREET, TURN RIGHT INTO OLD MAID ROAD (M31), PROCEED WITH OLD MAIN ROAD M31, TURN RIGHT INTO STAPPLETON ROAD (M5) PROCEED WITH STAPPLETON ROAD (M5), TURN LEFT INTO J. S. MARWICK HIGHWAY (M13), PROCEED WITH J. S. MARWICK HIGHWAY (M13), INTO N3, PROCEED WITH STAPPLETON ROAD (M5), TURN LEFT INTO J. S. MARWICK HIGHWAY (M13), PROCEED WITH J. S. MARWICK HIGHWAY (M13), INTO N3, PROCEED WITH STAPPLETON ROAD (M5), TURN LEFT INTO J. S. MARWICK HIGHWAY (M13), PROCEED WITH J. S. MARWICK HIGHWAY (M13), INTO N3, PROCEED WITH STAPPLETON ROAD (M5), TURN LEFT INTO J. S. MARWICK HIGHWAY (M13), PROCEED WITH J. S. MARWICK HIGHWAY (M13), NTO N3, PROCEED WITH STAPPLETON ROAD (M5), TURN LEFT INTO J. S. MARWICK HIGHWAY (M13), PROCEED WITH J. S. MARWICK HIGHWAY (M13), NTO N3, PROCEED WITH STAPPLETON ROAD (M5), TURN LEFT INTO J. S. MARWICK HIGHWAY (M13), NTO N3, PROCEED WITH STAPPLETON ROAD (M5), TURN LEFT INTO J. S. MARWICK HIGHWAY (M13), NTO N3, PROCEED WITH STAPPLETON ROAD (M13), PROCEED WITH OLD DUTCH ROAD STRAIGHT INTO ALICE STREET, OFFLOAD ONLY AT YMCA. PROCEED WITH ALICE STREET (M4) TURN LEFT INTO ALBERT STREET, THEN INTO UMGENI ROAD, TURN LEFT INTO CRABBLE STREET, TURN LEFT INTO OSBORNE STREET TO OSBORNE TAXI RANK, OFFLOAD AND LOAD AND RETURN AS PER RETURN ROUTE AND THE REMAINDER OF THE FORWARD ROUTE IN REVERSE. CONDITIONS/RESTRICTIONS NO PICKING UP OF PASSENGERS IS ALLOWED ON THE FORWARD JOURNEY, NO SETTING DOWN OF PASSENGERS IS PERMITTED ON THE RETURN JOURNEY BETWEEN DUNDEE AND DURBAN. RETURN ROUTE FROM DUNBAN TO DUNDEE FROM OSBOURNE STREET TAXI					
	LEOPOLD STRE ROUTE IN REVE		ay (N3) and Pf	ROCEED ALONG N3 AND THE REMAINDER OF THE FORWARD		
12.6	2207BP2207BP0	0050946 - DUNDEE TO SIBONGILE TOWNSHIP				
	VICTORIA STRE			NTH STREET, PROCEED ALONG SMITH STREET, TURN RIGHT INTO NG CORNHILL STREET STRAIGHT INTO SIBONGILE. OFFLOAD, LOAD		

1	194			
		transport	_	GAZETTE
Q		Department:		LGKZNG41-2024-JAN
		Transport		REGION: ALL
	ASSISTATION SUCHE	Province of KwaZulu-Na	Ital	REGION. ALL
12.7	2207BP2207BP0	0050947 - DUNDEE TO RORKE'S DR	IFT (VIA BON DOU/DE WAAL).	
	PROCEED ALON	NG VICTORIA STREET (R68), TURN L	H STREET, PROCEED ALONG SMITH STREET, TU LEFT INTO WILSON STREET (R33), PROCEED ALO FO RORKE DRIFT, SHIYANE MISSION, OFF LOAD, I	
12.8	2207BP2207BP0	0050948 - DUNDEE TO WASBANK		
	ALONG VICTOR	IA STREET (R68), FOLLOW P33-2, PF	EET, PROCEED ALONG SMITH STREET, TURN RIC ROCEED ALONG P33-2 TO WASBANK, PROCEED A LONG THE FORWARD ROUTE IN REVERSE.	GHT INTO VICTORIA STREET (R68), PROCEED ALONG P33-2, TURN LEFT INTO STATION STREET,
12.9	2207BP2207BP0	0050950 - DUNDEE TO VRYHEID		
	WITH R68/33 BE RANK, OFFLOAI CRESCENT, TUI CRESCENT, PR	COMING R33, PROCEED WITH R33(I D ONLY. FROM VRYHEID TAXI RANK RN LEFT INTO RAILWAY STATION TA	P34-3) TO VRYHEID TOWN STRAIGHT INTO CHUR (TURN LEFT INTO CHURCH STREET, PROCEED A AXI RANK, AND OFFLOAD ONLY. FROM RAILWAY 3 NR RIGHT INTO VRYHEID TAXI RANK, LOAD ONLY	LONG CHURCH STREET STRAIGHT INTO STRETCH
12.10	21004P2100F61	0047346 - DUNDEE TO NEWCASTLE		
	PROCEED ALON INTO R621 PRO TO NEWCASTLE	NG VICTORIA STREET (R68), TURN F CEED ALONG R621 TO HATTINGSPF E OFF RAMP, LEFT TO NEWCASTLE		ALONG KARL LANDMAN, FOLLOW R68 TÚRN RIGHT R621 TO N11, TURN RIGHT INTO N11, FOLLOW N11 EET TURN LEFT INTO TERMINUS STREET,
12.11	21004P21006800	0047601 - CONDITIONS/RESTRICTIO	NS	
	1. PASSENGER	S MAY BE PICKED UP AND / OR SET	DOWN ONLY DESIGNATED TAXI RANKS OR TAXI	STOPS, WHICH SHALL EXCLUDE BUS STOPS.
			RITZBURG, EMPANGENI, GERMISTON, VRYHEID, L I LEAVING THE MAGISTERIAL OF DUNDEE UNTIL	
	3. ON THE RETU	JRN TRIP TO DUNDEE, NO PASSENO	GERS MAY BE SET DOWN UNTIL REACHING THE N	MAGISTERIAL DISTRICT OF DUNDEE.
		ANKING ON PRIVATE PROPERTY IS LIED TO THE BOARD BEFORE UPLIF	NOT PERMITTED WITHOUT THE WRITTEN PERMIS TING THE OPERATING LICENCE	SSION OF THE LANDLORD, A COPY OF WHICH
		F 2000, PICKING UP OR SETTING DO		N ROUTE, AS CONTEMPLATED BY SECTION 88 (2) PERMITTED. A COPY OF SUCH AGREEMENT MUST
			ET, ONLY THE TAXIS THAT CAN BE ACCOMMODA HERE AT DESIGNATED HOLDING ARREARS.	TED IN THE DEMARCATED AREA MAY OCCUPY
			ST BE PRODUCED WHEN UPLIFTING, IN RESPEC ARTICULAR IN RESPECT OF INTER-PROVINCIAL D	
	8. THE VEHICLE	MUST BE COVERED BY MOTOR VE	HICLE INSURANCE AS WELL AS PERSONAL LIABI	LITY INSURANCE.
	GOOD FAITH AN DUE TO IT HAVI	ND SUCH ROUTE WILL BE INVALID S NG BEEN APPROVED BASED ON ING		TION THEREOF WILL, OR HAS CAUSED CONFLICT THE BOARD, OR AS A RESULT OF AN ERROR. IN

K					
		transport			GAZETTE
9		Department: Transport			LGKZNG41-2024-JAN
~		Province of KwaZulu-Natal			REGION: ALL
1)	Application Nun	nber: APP0168353	2)	Gazet	te Number: LGKZNG41-2024-JAN
3)	Applicant: NP C ID NO. 77062904		4)		c <mark>ant Address:</mark> OX 4036
		INDEE TRANSPORT ASSOCIATION		DUNE 3000	
5)	Existing Licence ID NO. 76102152	e Holder: RSN MTHEMBU 230086	6)	Existi	ng Licence Holder Address: OX 4036 EE
7)	Type of applicat	ion: DECEASED TRANSFER	8)	Opera	ting Licence Number: LGKZN0203000856
9)	Vehicle Type: M		10)	1 X 15	i (SEATED) + 0 (STANDING)
11)	Region: UMZIN				
12.1		0047597 - DUNDEE TO NQUTU			
	PROCEED ALON	IG VICTORIA STREET (R68), FOLLOW R68/	R33, TURN RIGHT INTO F	868 FOLLO	EET, TURN RIGHT INTO VICTORIA STREET (R68), W R68 TO NQUTHU, TURN RIGHT AT NQUTHU (R68/P54), OAD, LOAD AND ALONG THE FORWARD ROUTE IN
	BETWEEN DUND	P AND SETTING DOWN OF PASSENGERS C DEE TAXI ASSOCIATION AND NOUTHU TAX Y ONLY BE ALLOCATED TO THOSE MEMBE	ASSOCIATION DATED	2006. 01. 0	TED STRICTLY AND IN ACCORDANCE WITH AGREEMENT 3. CIFICALLY APPLICATION HAVE BEEN MADE AND
12.2	21004P2207CF00047599 - DUNDEE TO ANNIEVILLE				
	ALTERANTIVE 1 FROM DUNDEE TAXI RANK TURN RIGHT INTO SMITH STREET, PROCEED ALONG SMITH STREET, TURN RIGHT INTO VICTORIA STREET (R68), PROCEED ALONG VICTORIA STREET (R68), TURN RIGHT INTO KARL LANDMAN STREET, PROCEED ALONG KARL LANDMAN STREET, FOLLOW R68 TURN RIGHT INTO R621 PROCEED ALONG R621 TO HATTINGSPRUIT, FOLLOW R621 TO DANNHAUSER, FOLLOW R621, TURN RIGHT INTO P38, PROCEED ALONG P38 TO ANNIEVILLE, KWAMDAKANE TAXI RANK, OFFLOAD, LOAD AND RETURN ALONG THE FORWARD ROUTE IN REVERSE. CONDITIONS: NO PICK UP ALLOWED AT ANNIVILLE AS PER THE INSTRUCTION OF DUNDEE TAXI ASSOCIATION.				
			R THE INSTRUCTION OF	DUNDEE	AXI ASSOCIATION.
	PROCEED ALON STREET, PROCE	TAXI RANK TURN RIGHT INTO SMITH STRE IG VICTORIA STREET (R68), TURN LEFT IN	TO BROWNING STREET, ITO ARGYLL STREET, PF	PROCEED	EET, TURN RIGHT INTO VICTORIA STREET (R68),) ALONG BROWNING STREET, TURN RIGHT INTO UNION .ONG ARGYLL STREET TO P272 FOLLOW P272 TO OUTE IN REVERSE.
12.3	21004P2100M11	0047600 - DUNDEE TO GERMISTON			
	(R68), PROCEED FOLLOW R68, TI INTO N11, FOLLO FOLLOW R34 TO INTO N3, FOLLO (R21/MET43), PR WITH N3, TO N1) ALONG VICTORIA STREET (R68), TURN R JRN RIGHT INTO R621, FOLLOW TO N11 T(DW N11 TO NEWCASTLE, PROCEED THOU) VREDE, FOLLOW R34 TO CORNELIA (R1(W N3 TO HEIDELBERG, PROCEED AND AL SOCEED TO BOKSBURG/VOSLOORUS TAX	UGHT INTO KARL LANDM D HATTINGSPRUIT, FOLL IGH NEWCASTLE TURN I 03), FOLLOW R103, FOLL ONG N3 TO VOSLOORUS I RANK PROCEED ALONI	AN STREE OW R621 EFT INTO OW R103 S, PROCEE BARRY M	ONG SMITH STREET, TURN RIGHT INTO VICTORIA STREET T, PROCEED ALONG KARL LANDMAN STREET (R68), TO DANNHAUSER, FOLLOW R621 TO N11, TURN RIGHT R34 TOWARD (MEMEL), PROCEED ALONG R34 TO MEMEL, TO VILLIERS, PROCEED ALONG R103 AND TURN RIGHT D WITH N3 OFF RAMP INTO BARRY MARAIS ROAD IARAIS ROAD (R21/MET 43) ON RAMP, INTO N3, PROCEED I RAILWAY STATION TAXI RANK, OFFLOAD, LOAD AND
	ALTERNATIVE FROM DUNDEE TAXI RANK PROCEED AS PER ROUTE 14.1 ABOVE UP TO NEWCASTLE. BYPASS NEWCASTLE AND PROCEED ALONG N11 TO VOLKSRUS INTO LAINGSNEK STREET, PROCEED ALONG LAINGSNEK STREET, TURN LEFT INTO JOUBERT STREET, PROCEED ALONG JOUBERT STREET, TURN RIGHT INTO DAN PIENAAR STREET (R543), PROCEED ALONG DAN PIENAAR STREET, TURN LEFT INTO R23, FOLLOW R23 TO STANDERTON (BOTHA STREET), PROCEED ALONG BOTHA STREET, TURN LEFT INTO LOMBAARD STREET, PROCEED ALONG LOMBAARD STREET, TURN LEFT INTO KROG STREET, PROCEED ALONG KROG STREET, TURN LEFT INTO LOMBAARD STREET, PROCEED ALONG LOMBAARD STREET, TURN LEFT INTO KROG STREET, PROCEED ALONG KROG STREET, EXIT STANDERTON ON R23, FOLLOW R23 PAST GREYLINGSTAD, FOLLOW R23 PAST BALFOUR, FOLLOW R23 TO HEIDELBERG, AT HEIDELBERG TURN RIGHT INTO N3 TOWARDS JOHANNESBURG, FOLLOW N3 TO VOSLOORUS, PROCEED WITH N3 OFF RAMP INTO BARRY MARAIS ROAD (R21/MET43), PROCEED TO BOKSBURG/VOKSLOORUS TAXI RANK, PROCEED ALONG BARRY MARAIS ROAD (R21/MET 43), ONRAMP INTO N3, PROCEED WITH N3 TO N17 INTERCHANGE, PROCEED WITH N3 RIGHT TO GERMISTON (N17 EAST), PROCEED WITH N17 OFF RAMP INTO OLIVIER ROAD (M53), PROCEED WITH M53 TO GERMISTON RAILWAY STATION TAXI RANK, OFFLOAD, LOAD AND RETURN ALONG THE FORWARD ROUTE IN REVERSE.				
12.4	21004P21003Q10	0047348 - DUNDEE TO POMEROY (VIA HEL	PMEKAAR)		
	PROCEED ALON R33 TO POMERO	IG VICTORIA STREET, LEFT INTO WILSON	STREET (R33), PROCEE	D ALONG \	EET, TURN RIGHT INTO VICTORIA STREET (R68), VILSON STREET, FOLLOW R33 TO HELPMEKAAR, FOLLOW T, TURN LEFT INTO POMEROY TAXI RANK AND RETURN
12.5	21004P2100F510	0047349 - DUNDEE TO DANNHAUSER			
	PROCEED ALON R621, PROCEED	IG VICTORIA STREET (R68), TURN INTO KA	ARL LANDMAN, PROCEED W R621 TO DANNHAUSE	D ALONG H R, ACROS	EET, TURN RIGHT INTO VICTORIA STREET (R68), IARL LANDMAN STREET, FOLLOW R68 TURN RIGHT INTO S THE BRIDGE INTO DANNHAUSER, TURN LEFT INTO MAIN G THE FORWARD ROUTE IN REVERSE.
12.6	21004P2100FF10	0047594 - DUNDEE TO LADYSMITH			
	PROCEED ALON R614, PROCEED N11 STRAIGHT RIGHT INTO ILLI CROWSHAW RC	IG VICTORIA STREET (R68), TURN RIGHT I ALONG R614, TURN LEFT INTO R602, PRC FO NEWCASTLE ROAD, PROCEED ALONG NG STREET TAXI RANK, OFFLOAD ONLY. I	NTO KARL LANDMAN ST DCEED ALONG R602, TUI NEWCASTLE ROAD, TUF PROCEED ALONG ILLING D, STRAIGHT INTO LYELL	REET, PRO RN LEFT IN SN LEFT IN STREET, ROAD, PR	EET, TURN RIGHT INTO VICTORIA STREET (R68), ICEED ALONG KARL LANDMAN STREET, TURN LEFT INTO ITO N11, FOLLOW N11 TO LADYSMITH, PROCEED ALONG TO WILLIS STREET, PROCEED WILLIS STREET, TURN TURN RIGHT INTO ALFRED STREET, TURN LEFT INTO OCEED ALONG LYELL ROAD, AND TURN LEFT INTO VERSE.

		transport	
210		transport	GAZETTE
1	N.A.	Transport	LGKZNG41-2024-JAN
	Station of Station	Province of KwaZulu-Natal	REGION: ALL
12.7	21004P2100FF1	0047595 - DUNDEE TO SITHEMBILE TOWN	ISHIP, GLENCOE
	PROCEED ALON R614, PROCEED	IG VICTORIA STREET (R68), TURN RIGHT	REET, PROCEED ALONG SMITH STREET, TURN RIGHT INTO VICTORIA STREET (R68), INTO KARL LANDMAN STREET, PROCEED ALONG KARL LANDMAN STREET, TURN LEFT INTO T INTO BIGGAR STREET OR UITHOEK STREET, ACROSS MAIN STREET TO SITHEMBILE, DUTE IN REVERSE.
12.8	21004P2100BF1	0047596 - DUNDEE TO NKANDLA	
	PROCEED ALON INTO P50/3, PRO	NG VICTORIA STREET (R68), FOLLOW R68 DCEED ALONG P50/3 TO NKANDLA TAXI F	REET, PROCEED ALONG SMITH STREET, TURN RIGHT INTO VICTORIA STREET (R68), /R33, TURN RIGHT INTO R68 FOLLOW R68 TO NQUTHU, TURN RIGHT AT NQUTHU (R68), RIGHT ANK, OFFLOAD, LOAD, AND RETURN ALONG THE FORWARD ROUTE IN REVERSE.
12.9		0047605 - DUNDEE TO JOHANNESBURG:	
	JOHANNESBUR STREET, PROCI STREET, TURN INTO WANDERE FORWARD ROU	G, TURN RIGHT INTO M2, PROCEED WIT EED WITH END STREET OFFRAMP INTO A LEFT INTO COMMISSIONER STREET (R24 RS STREET, TURN LEFT INTO NOORD ST TE IN REVERSE.	N PROCEED AS PER ROUTE ABOVE UP TO N3 AT HEIDELBERG, FOLLOW N3 TO H2 OFFRAMP INTO SIEMERT ROAD (M31), PROCEED WITH SIEMERT ROAD, INTO END NDERSON STREET, PROCEED WITH ANDERSON STREET, TURN RIGHT INTO NUGGET), TURN RIGHT INTO RISSIK STREET (M9), TURN RIGHT INTO DE VILLIERS STREET, TURN LEFT REET (JOHANNESBURG RAILWAY TAXI RANK), OFFLOAD, LOAD AND RETURN ALONG THE
	N3 TOWARDS JO PROCEED WITH COMMISSIONER	OHANNESBURG, FOLLOW N3 TO JOHANN I SIEMERT ROAD, INTO END STREET, INT & STREET (R24), TURN RIGHT INTO RISSI	CEED AS PER ROUTE ABOVE UP TO N3 AT HEIDELBERG. AT HEIDELBERG TURN RIGHT INTO IESBURG, TURN RIGHT INTO M2, PROCEED WITH M2 OFFRAMP INTO SIEMERT ROAD (M31), O ANDERSON STREET, TURN RIGHT INTO NUGGET STREET, TURN RIGHT INTO (STREET (M9), TURN RIGHT INTO DE VILLIERS STREET, TURN LEFT WANDERERS STREET, WAY STATION TAXI RANK), OFFLOAD, LOAD AND RETURN ALONG FORWARD ROUTE
12.10		0047608 - CHARTER SERVICE FROM DUN I OF PASSENGERS ON ROUTES.	DEE TAXI ASSOCIATION TO POINT WITHIN PROVINCE OF KZN ONLY. NO PICKING UP OR
12.11	FROM DUNDEE PROCEED ALON PROCEED ALON PROCEED ALON PROCEED TO C PIETERMARITZI RIGHT INTO JAE	IG VICTORIA STREET (R68), TURN RIGHT IG R614, TURN LEFT INTO R602, FOLLOW IG R602, TURN LEFT INTO N11, FOLLOW OLENSO, BYPASSING COLENSO, TURN L BURG, TURN RIGHT AT BHAMBATHA (GRI	REET, PROCEED ALONG SMITH STREET, TURN RIGHT INTO VICTORIA STREET (R68), INTO KARL LANDMAN STREET, PROCEED ALONG KARL LANDMAN, TURN LEFT INTO R614, R602 TO WASBANK, FOLLOW R602 TO WESSESNEK, FOLLOW R602 TO ELANDSLAAGTE, N11 TO LADYSMITH, TURN LEFT INTO P32, TURN RIGHT INTO P325, PROCEED TO P544, EFT INTO R103, PROCEED TO FRERE, TURN LEFT INTO N3, PROCEED WITH N3 TO EYTOWN ROAD) INTO CHURCH STREET, TURN LEFT INTO MASUKWANA (EAST STREET), TURN INTO BOSHOFF STREET, TURN LEFT INTO PIET-MARITZ STREET, TURN LEFT INTO PINE
	NEW GREYTOW JABU NDLOVU (TERMINAL NO1	LOOP) STREET, RIGHT INTO BOSHOFF S (CHURCH / PINE) (KPC0031), AND RETUR	OWN ROAD) INTO CHURCH STREET, LEFT INTO MASUKWANA (EAST STREET), RIGHT INTO TREET, LEFT INTO PIET- MARITZ STREET, LEFT INTO PINE STREET, TO CHURCH STREET N INTO CHURCH STREET, LEFT INTO WEST STREET, RIGHT INTO BERG STREET, RIGHT INTO OLD GREYTOWN ROAD AND PROCEED ALONG THE REMAINDER OF THE FORWARD ROUTE IN
12.12	2207BP2207BP0	0050962 - DUNDEE TO PEACEVALE/FORE	STDALE
	RIGHT INTO HA WITH HAJEE JAI COMMERCIAL S ALONG VICTOR	JEE JAMAL STREET, PROCEED ALONG H. MAL STREET INTO FORESTDALE, OFFLO. ITREET STRAIGHT INTO WILSON STREET IA STREET (R68), AND TURN LEFT INTO T	
12.13	FROM DUNDEE INTO BROWNIN RIGHT INTO UN	G STREET, AND PROCEED ALONG BROW	ESTDALE REET, PROCEED ALONG SMITH STREET, TURN LEFT INTO VICTORIA STREET (R68), TURN LEFT NING STREET STRAIGHT INTO MPATI ROAD, OFFLOAD, LOAD. FROM MPATI ROAD TURN IREET, TURN LEFT INTO KARL LANDMAN STREET TO PICK N PAY CENTRE, OFFLOAD, LOAD. NTO BEACONSFIELD STREET TO SPAR, OFFLOAD, LOAD.
12.14	2207BP2207BP0	0050579 - DUNDEE TO LIMEHILL	
	PROCEED ALON FOLLOW P359 T	NG VICTORIA STREET (R68), FOLLOW P33 O LIMEHILLE, UITVAL TAXI RANK, OFFLO	REET, PROCEED ALONG SMITH STREET, TURN RIGHT INTO VICTORIA STREET (R68), -2, PROCEED ALONG P33-2 TURN LEFT INTO P192, PROCEED ALONG P192 TURN INTO P359, AD, LOAD ALONG THE FORWARD ROUTE IN REVERSE.
12.15		0050582 - DUNDEE TO EMPANGENI	
	PROCEED ALON BABANANGO, F EMPANGENI (R	IG VICTORIA STREET (R68), FOLLOW R68 OLLOW R68 UP TO R34, TURN RIGHT INT	KET, PROCEED ALONG SMITH STREET, TURN RIGHT INTO VICTORIA STREET (R68), /R33, TURN RIGHT INTO R68, FOLLOW R68 TO NQUTHU, PROCEED ALONG R68 TO D R34, FOLLOW R34 TO MELMOTH, FOLLOW R34 TO NKWALENI, TURN LEFT TOWARDS II, STRAIGHT INTO MAIN ROAD, TURN RIGHT INTO WEIGHTMAN STREET TAXI RANK, DUTE IN REVERSE.
	ALONG VICTOR (R34), INTO R66 FOLLOW R34 TO	IA STREET (R68), FOLLOW R68/R33 TO VI , AND PROCEED TO ULUNDI TAXI RANK,) NKWALENI, TURN LEFT TOWARDS EMP	REET, PROCEED ALONG SMITH STREET, TURN LEFT INTO VICTORIA STREET (R68), PROCEED RYHEID, TURN RIGHT INTO VRYHEID BYPASS (R34) PROCEED ALONG R34 TOWARDS ULUNDI OFFLOAD ONLY. FROM ULUNDI TAXI RANK RETURN TO R34, FOLLOW R34 TO MELMOTH, ANGENI (R34), PROCEED ALONG R34 TO EMPANGENI STRAIGHT INTO MAIN ROAD, TURN LOAD AND RETURN ALONG THE FORWARD ROUTE IN REVERSE.

		transport		GAZETTE
22		Department:		LGKZNG41-2024-JAN
		Transport		
	States - State	Province of KwaZulu-Natal		REGION: ALL
12.16	2202DH21004R1	0050923 - DUNDEE TO DURBAN ALTER	NATIVE ROUTE	
	MAIN ROAD (M3 MAIN ROAD M31 INTO J. S. MARV DUTCH ROAD (M (M4) TURN LEFT	1), TURN RIGHT INTO MOODLE STREEI , PROCEED WITH OLD MAIN ROAD, TU VICK HIGHWAY (M13), PROCEED WITH . A13), PROCEED WITH OLD DUTCH ROA I INTO ALBERT STREET, THEN UMGENI IRN AS PER RETURN ROUTE BELOW A	E N3, PROCEED WITH N3 TO CATO RIDGE, ALONG PINETOWN, AND OFFLOAD ONLY. PROCEED WI RN RIGHT INTO STAPPLETON ROAD (M5) PROCE I. S. MARWICK HIGHWAY (M13) ONRAMP, INTO N. D STRAIGHT INTO ALICE STREET, OFFLOAD ONL ROAD, TURN LEFT INTO CRABBLE STREET, TUR ND THE REMAINDER OF THE FORWARD ROUTE I	TH MOODLE STREET, TURN RIGHT INTO OLD ED WITH STAPPLETON ROAD (M5), TURN LEFT 3, PROCEED WITH N3 OFFRAMP INTO OLD Y AT YMCA. PROCEED WITH ALICE STREET N LEFT INTO OSBORNE STREET, OFFLOAD AND
	GREYTOWN, PR GREYTOWN RO, ROAD (M31), PR STREET, TURN I STAPPLETON R N3 OFFRAMP IN WITH ALICE STF OSBORNE STRE	OCEED TO NEW HANOVER, AND PROC AD TO ONRAMP TO N3, PROCEED WITH OCEED WITH OLD MAIN ROAD (M31), T RIGHT INTO OLD MAID ROAD (M31), PR OAD (M5), TURN LEFT INTO J. S. MARW TO OLD DUTCH ROAD (M13), PROCEEL REET (M4) TURN LEFT INTO ALBERT ST REET TO OSBORNE TAXI RANK, OFFLOAI	UP TO POMEROY, PROCEED TO TUGELA FERRY EED TO PIETERMARITZBURG, ENTERING ALONG N N3, BYPASS CATO RIDGE, PROCEED ALONG N JRN RIGHT INTO MODDLE STREET PINETOWN, O CCEED WITH OLD MAIN ROAD M31, TURN RIGHT ICK HIGHWAY (M13), PROCEED WITH J. S. MARW WITH OLD DUTCH ROAD STRAIGHT INTO ALICE REET, THEN INTO UMGENI ROAD, TURN LEFT IN D AND LOAD AND RETURN AS PER RETURN ROU	NEW GREYTOWN ROAD, PROCEED WITH NEW 3- OFF RAMP INTO M13, LEFT INTO OLD MAIN 0FFLOAD ONLY, PROCEED WITH MOODLE INTO STAPPLETON ROAD (M5) PROCEED WITH ICK HIGHWAY (M13), INTO N3, PROCEED WITH STREET, OFFLOAD ONLY AT YMCA. PROCEED 0 CRABBLE STREET, TURN LEFT INTO
	PERMITTED ON RETURN ROUTE	ESTRICTIONS NO PICKING UP OF PASS THE RETURN JOURNEY BETWEEN DU FROM DURBAN TO DUNDEE FROM OS ET, CANONGATE ROAD, INTO THE WES	ENGERS IS ALLOWED ON THE FORWARD JOURN NDEE AND DURBAN. IBOURNE STREET TAXI RANK INTO FIRST AVENL ITERN FREEWAY (N3) AND PROCEED ALONG N3	IE JOIN EPSON ROAD, UMGENI ROAD INTO
12.17	2207BP2207BP0	0050946 - DUNDEE TO SIBONGILE TOW	NSHIP	
	VICTORIA STRE		TREET, PROCEED ALONG SMITH STREET, PROC TREET, AND PROCEED ALONG CORNHILL STREE SE.	
12.18	2207BP2207BP0	0050947 - DUNDEE TO RORKE'S DRIFT	(VIA BON DOU/DE WAAL).	
	PROCEED ALON	IG VICTORIA STREET (R68), TURN LEFT	TREET, PROCEED ALONG SMITH STREET, TURN INTO WILSON STREET (R33), PROCEED ALONG ORKE DRIFT, SHIYANE MISSION, OFF LOAD, LOA	WILSON STREET, FOLLOW R33, TURN LEFT
12.19	2207BP2207BP0	0050948 - DUNDEE TO WASBANK		
	ALONG VICTORI	A STREET (R68), FOLLOW P33-2, PROC	, PROCEED ALONG SMITH STREET, TURN RIGHT EED ALONG P33-2 TO WASBANK, PROCEED ALO IG THE FORWARD ROUTE IN REVERSE.	
12.20	2207BP2207BP0	0050950 - DUNDEE TO VRYHEID		
	WITH R68/33 BE RANK, OFFLOAE CRESCENT, TUF CRESCENT, PRO	COMING R33, PROCEED WITH R33(P34 O ONLY. FROM VRYHEID TAXI RANK TU RN LEFT INTO RAILWAY STATION TAXI	TREET, PROCEED ALONG SMITH STREET, TURN 3) TO VRYHEID TOWN STRAIGHT INTO CHURCH RN LEFT INTO CHURCH STREET, PROCEED ALOI AGNK, AND OFFLOAD ONLY. FROM RAILWAY STA IGHT INTO VRYHEID TAXI RANK, LOAD ONLY AN JARD ROUTE IN REVERSE	STREET, TURN RIGHT INTO VRYHEID TAXI NG CHURCH STREET STRAIGHT INTO STRETCH TION TAXI RANK TURN RIGHT INTO STRECH
12.21	2207BP2207BP0	0050958 - DUNDEE TO DUNDEE HOSPI	AL	
	VICTORIA STRE		TREET, PROCEED ALONG SMITH STREET, PROC ON STREET, PROCEED STRAIGHT INTO DUNDEE	
12.22	2207BP2207BP0	0050960 - DUNDEE TO STRATHMORE P	ARK	
			TREET, PROCEED ALONG SMITH STREET, TURN D RETURN ALONG FORWARD ROUTE IN REVERS	
12.23	21004P2100F610	0047346 - DUNDEE TO NEWCASTLE		
	PROCEED ALON INTO R621 PROC TO NEWCASTLE	IG VICTORIA STREET (R68), TURN RIGH CEED ALONG R621 TO HATTINGSPRUIT OFF RAMP, LEFT TO NEWCASTLE (AL	TREET, PROCEED ALONG SMITH STREET, TURN IT INTO KARL LANDMAN STREET, PROCEED ALO , FOLLOW R621 TO DANNHAUSER, FOLLOW R62 LEN STREET), PROCEED ALONG ALLEN STREET O NEWCASTLE TAXI RANK, OFFLOAD, LOAD AN	NG KARL LANDMAN, FOLLOW R68 TÜRN RIGHT 1 TO N11, TURN RIGHT INTO N11, FOLLOW N11 TURN LEFT INTO TERMINUS STREET,



transport

Department: Transport **Province of KwaZulu-Natal**



12.24 21004P21006800047601 - CONDITIONS/RESTRICTIONS

1. PASSENGERS MAY BE PICKED UP AND / OR SET DOWN ONLY DESIGNATED TAXI RANKS OR TAXI STOPS. WHICH SHALL EXCLUDE BUS STOPS.

2. ON THE INBOUND TRIP TO DURBAN, PIETERMARITZBURG, EMPANGENI, GERMISTON, VRYHEID, LADYSMITH, AND JOHANNESBURG NO PASSENGERS MAY BE PICKED UP ENROUTE FROM LEAVING THE MAGISTERIAL OF DUNDEE UNTIL REACHING THE DESTINATION RANK.

3. ON THE RETURN TRIP TO DUNDEE, NO PASSENGERS MAY BE SET DOWN UNTIL REACHING THE MAGISTERIAL DISTRICT OF DUNDEE.

4. ENTRY OR RANKING ON PRIVATE PROPERTY IS NOT PERMITTED WITHOUT THE WRITTEN PERMISSION OF THE LANDLORD, A COPY OF WHICH MUST BE SUPPLIED TO THE BOARD BEFORE UPLIFTING THE OPERATING LICENCE

5. WITHOUT HAVING ENTERED INTO AN AGREEMENT WITH THE OTHER OPERATORS ON A COMMON ROUTE, AS CONTEMPLATED BY SECTION 88 (2) (B) OF ACT 22 OF 2000, PICKING UP OR SETTING DOWN OF PASSENGERS ON SUCH ROUTE IS NOT PERMITTED. A COPY OF SUCH AGREEMENT MUST BE SUPPLIED TO THE BOARD.

6. AT RANKS, WHETHER ON-STREET OR OFF-STREET, ONLY THE TAXIS THAT CAN BE ACCOMMODATED IN THE DEMARCATED AREA MAY OCCUPY THE RANK, EXCESS VEHICLES MUST HOLD ELSEWHERE AT DESIGNATED HOLDING ARREARS.

7. RANK PERMITS OR LETTERS OF AUTHORITY MUST BE PRODUCED WHEN UPLIFTING, IN RESPECT OF ALL RANKS IN MUNICIPAL ARREARS, IN PARTICULAR MAJOR TOWNS AND CITIES AND IN PARTICULAR IN RESPECT OF INTER-PROVINCIAL DESTINATIONS.

8. THE VEHICLE MUST BE COVERED BY MOTOR VEHICLE INSURANCE AS WELL AS PERSONAL LIABILITY INSURANCE.

9. THE ALLOCATION OF ANY ROUTE OR PORTION OF HE ROUTE IS SUBJECT TO THE CONDITION THAT HAS BEEN APPROVED AND ALLOCATED IN GOOD FAITH AND SUCH ROUTE WILL BE INVALID SHOULD IT TRANSPIRE THAT THE ROUTE OR PORTION THEREOF WILL, OR HAS CAUSED CONFLICT DUE TO IT HAVING BEEN APPROVED BASED ON INCORRECT OR FALSE INFORMATION SUPPLIED TO THE BOARD, OR AS A RESULT OF AN ERROR. IN SUCH INSTANCE THE OPERATING LICENCE MUST BE RETURNED TO THE BOARD FOR CORRECTION.

		transport Department: Transport Province of KwaZulu-Natal		GAZETTE LGKZNG41-2024-JAN REGION: ALL
1)	Application Nun	nber: APP0168427	2)	Gazette Number: LGKZNG41-2024-JAN
3)	Applicant: VM N ID NO. 70070953 Association: NC		4)	Applicant Address: P.O BOX 436 NQUTHU 3135
5)	Existing Licence ID NO. 72082306	9 Holder: TH NGOBESE 17088	6)	Existing Licence Holder Address: P.O BOX 436 NQUTHU 3135
7)	Type of applicat	ion: NORMAL TRANSFER	8)	Operating Licence Number: LGKZN0203001092
9)	Vehicle Type: M		10)	1 X 15 (SEATED) + 0 (STANDING)
<u>11)</u> 12.1	1. PASSENGERS 2. ON THE INBOI PASSENGERS M 3. ON THE RETU 4. ENTRY OR RA MUST BE SUPPL 5. WITHOUT HAV (B) OF ACT 22 O BE SUPPLIED TC 6. AT RANKS, W THE RANK, EXC 7. RANK PERMIT PARTICULAR MA	0050419 - CONDITIONS/RESTRICTIONS MAY BE PICKED UP AND / OR SET DOWN ONLY DES JND TRIP TO DURBAN, PIETERMARITZBURG, EMPAN AY BE PICKED UP ON ROUTE FROM LEAVING THE M RN TRIP TO NQUTHU, NO PASSENGERS MAY BE SE' NKING ON PRIVATE PROPERTY IS NOT PERMITTED JED TO THE BOARD BEFORE UPLIFTING THE OPERA 'ING ENTERED INTO AN AGREEMENT WITH THE OTH F 2000, PICKING UP OR SETTING DOWN OF PASSEN') THE BOARD. HETHER ON-STREET OR OFF-STREET, ONLY THE TA ESS VEHICLES MUST HOLD ELSEWHERE AT DESIGN	NGENI, NEWCAS AAGISTERIAL OT T DOWN UNTILL WITHOUT THE V ATING LICENCE HER OPERATOR GERS ON SUCH AXIS THAT CAN NATED HOLDING D WHEN UPLIFT SPECT OF INTE	ING, IN RESPECT OF ALL RANKS IN MUNICIPAL ARREARS, IN R-PROVINCIAL DESTINATIONS.
12.2	9. THE ALLOCAT GOOD FAITH AN DUE TO IT HAVII SUCH INSTANCE	ION OF ANY ROUTE OR PORTION OF HE ROUTE IS S D SUCH ROUTE WILL BE INVALID SHOULD IT TRANS NG BEEN APPROVED BASED ON INCORRECT OR FAI THE OPERATING LICENCE MUST BE RETURNED TO	SUBJECT TO TH PIRE THAT THE LSE INFORMATI	E CONDITION THAT HAS BEEN APPROVED AND ALLOCATED IN : ROUTE OR PORTION THEREOF WILL, OR HAS CAUSED CONFLICT ON SUPPLIED TO THE BOARD, OR AS A RESULT OF AN ERROR. IN
	2207GY2207GY00050412 - GRACE SUB TO NZIMANDE FROM GRACE SUB RANK, INTO AND ALONG P54, INTO R34, RIGHT INTO P251 AND PROCEED TO NZIMANDE MINE AND RETURN.			
12.3		0050413 - GRACE SUB TO NZIMANDE UB RANK, INTO AND ALONG P54, INTO R34, RIGHT IN	NTO P251 AND P	PROCEED TO NZIMANDE MINE AND RETURN.
12.4	FROM NQUTHU THROUGH ESHO STANGER AND T STATION AND PI SMITH STREET,I	DWE, PROCEED ALONG R66,RIGHT INTO R102 TO NG TO N2,RIGHT INTO R1020/N2 AND PROCEED DIRECT ROCEED ALONG UMNGENI ROAD INTO SOLDIERS W RIGHT INTO WARWICK AVENUE, INTO UNIVERSITY A	GINGINDLOVU A TO DURBAN IN AY, RIGHT INTC VENUE TAXI RA	PASSING THROUGH MELMOTH, RIGHT INTO R66 PASSING ND PROCEED TO STANGER ALONG R102,PASSING THROUGH TO R102 INTO UMNGENI ROAD (R102) SETTING DOWN AT DURBAN D LEOPOLD STREET, LEFT INTO MARKET STREET,RIGHT INTO NK AND RETURN ALONG WARWICK AVENUE, RIGHT INTO ALICE D NQUTHU ALONG THE FORWARD ROUTE IN REVERSE.
12.5	FROM NQUTHU	O ALLEN STREET AT THE LAST ROBOT TURN LEFT.	TO BLOOD RIVE AND RIGHT TO	ER,INTO R34(P41),INTO R37,LEFT INTO N11 AND PROCEED TO NEWCASTLE TAXI RANK RETURN TO NQUTHU ALONG THE
12.6	FROM NQUTHU	1047669 - NQUTHU TO EMONDLO TO EMONDLO TAXI RANK ALONG P54,TURN OFF AT FURN ALONG THE FORWARD ROUTE IN REVERSE.	MASONDO CRO	DSSING WHICH BECOMES R9 PICKING UP AND DROPPING OFF EN
12.7	FROM NQUTHU BECOMES R14 A	ND PROCEED TO JUNCTION OF VRYHEID AND MEL	MOTH ROADS W	BECOMES R9,PROCEED ALONG MONDLO/GOBINSIMBI WHICH VHICH BECOMES R43 AND PROCEED TO UTRECHT STREET IN K AND RETURN ALONG THE FORWARD ROUTE IN REVERSE.
12.8	2207GY2207EP1 FROM NQUTHU	0047677 - NQUTHU TO NKANDLA		9 P50-3 STRAIGHT TO NKANDLA TAXI RANK AND RETURN ALONG
12.9	FROM NQUTHU LANDMAN, JOIN DAN PIENAAR S KROG STREET I VOSLOORUS TA	ING R68, RIGHT INTO AND LONG N11, BY PASS NEW TREET (R543) INTO AND ALONG R23 TO STANDERTC NTO R23 BY PASSING GREYLINGSTAD AND BALFOU	CASTLE AND PF DN,PASSING THI R TOWARDS HE ERMISTON TAX	R33/R68 BYPASS DUNDEE ALONG VICTORIA STREET, INTO KAREL ROCEEDING THROUGH VOLKRUST ALONG JOUBERT STREET INTO ROUGH STANDERTON, ALONG BOTHA STREET, LOMBARD STREET, IDELBERG, TURN RIGHT INTO N3, PROCEED DIRECT INTO 31 RANK, OFF LOADING ONLY AND PROCEED DIRECT TO M2 INTO JTHU ALONG THE FORWARD ROUTE IN REVERSE.
12.10		0047655 - NQUTU TO JOHANNESBURG CBD AXI RANK INTO R34 TO BLOODRIVER, BYPASSING U	TRECHT,RIGHT	INTO N11 AND PROCEED AS IN ROUTE (JOHANNESBURG)
12.11	FROM NQUTHU			INI ALONG R66 AT KWALINI TURN LEFT INTO AND ALONG NK AND RETURN THE FORWARD ROUTE IN REVERSE.
12.12	2207GY2207BP1	0047658 - NQUTHU TO DUNDEE		
	RETURN TO NO	JTHU ALONG THE FORWARD ROUTE IN REVERSE.	TO VICTORIA ST	REET, RIGHT INTO SMITH STREET INTO DUNDEE TAXI RANK AND
12.13	FROM NQUTHU	1047659 - NQUTU TO NONDWENI TAXI RANK TO NONDWENI TAXI RANK ALONG MAIN I G DOWN PASSENGERS EN ROUTE.	ROAD (P36-2 AN	ID RETURN ALONG THE FORWARD ROUTE IN REVERSE.(PICKING

ð		transport Department:	GAZETTE LGKZNG41-2024-JAN		
R		Transport Province of KwaZulu-Natal	REGION: ALL		
12.14	FROM NONDWE R34 AND PROCI		DCEED TO MONDLO - VRYHEID ROAD CROSSING WHICH IS R17, TURN LEFT INTO RCH STREET AND TURN LEFT INTO VRYHEID TAXI RANK AND RETURN ALONG		
12.15	2207GY2206YH	10047661 - NQUTHU TO ULUNDI			
	T-JUNCTION FR		R68 TO BABANANGO ALONG R68, TURN LEFT TO GRAVEL ROAD P432 DOWN TO A 34, LEFT INTO AND ALONG R66 INTO ULUNDI TAXI RANK AND RETURN WITH SOME		
12.16	2207GY2202DH	10047662 - NQUTHU TO LADYSMITH			
	KAREL LANDMA	N STREET, JOINING R68 AND PROCEED ALONG R68,	R33 TO DUNDEE, PASSING THROUGH DUNDEE ALONG VICTORIA STREET, INTO BYPASSING GLENCOE, LEFT INTO ALONG N11-2 TO LADYSMITH. AT THE FIRST ROAD TAXI RANK AND RETURN ALONG THE FORWARDS ROUTE IN REVERSE		
12.17	2207GY22068T1	0047663 - NQUTHU TO PIETERMARITZBURG			
	BECOMES R33/I BYPASSING CO OFF-RAMP, RIG	R68 VIA GLENCOE R1YSMITH TURN LEFT AT THE FIR LENSO INTO N3 AND PROCEED DIRECT TO PIETERM	IITH. UPON ENTERING LAD TO PIETERMARITZBURG VIA DUNDEE VIA WHICH ST TRAFFIC LIGHT INTO AND ALONG R44 INTO P325 BECOMING P544,INTO R103 ARITZBURG. ENTERING PIETERMARITZBURG LEFT INTO THE CHURCH STREET E APPROVED TAXI RANK OFF CHURCH STREET AND RETURN ALONG THE		
12.18	FROM NQUTHU	00047664 - NQUTU TO QHUDENI TAXI RANK INTO AND ALONG R68 AND AND TURN R WARD ROUTE IN REVERSE.	GHT INTO P16/3 TO P32 KWABALOYI QHUDENI AND RETURN TO NQUTHU WITH		
12.19		0047665 - SIBONGILE TO NQUTU LE ALONG L1993 INTO R68 AND PROCEED INTO NQU	THU TAXI RANK AND RETURN.		
12.20		00047666 - MABULULWANE TO NQUTU WANE SUB TAXI RANK INTO AND ALONG D1297 INTO	R68 AND PROCEED TO NOUTHU TAXI RANK AND RETURN		
12.21	FROM MABULULWANE SUB TAXI RANK INTO AND ALONG D1297 INTO R68 AND PROCEED TO NQUTHU TAXI RANK AND RETURN. 2207GY2207GY00047672 - ZICOLE TO NQUTU FROM KWAMBATHA TRADING STORE INTO AND ALONG D1347, RIGHT INTO P54 AND PROCEED TO NQUTHU TAXI RANK AND RETURN ALONG THE FORWARD ROUTE IN REVERSE.				
12.22			268 AND PROCEED TO NQUTHU TAXI RANK AND RETURN ALONG THE FORWARD		
12.23		0047674 - SILUTSHANA TO NQUTU ANA SUB RANK INTO AND ALONG R68 TO NQUTHU T/	XI RANK AND RETURN ALONG THE FORWARD ROUTE IN RESERVE		
12.24		0047675 - HLATHI DAM TO NQUTU DAM SUB RANK INTO AND ALONG R68 TO NQUTHU TA	XI RANK AND RETURN ALONG THE FORWARD ROUTE IN RESERVE.		
12.25	FROM ISANDLW	00047676 - ISANDLWANA TO NQUTHU /ANA SUB RANK INTO AND ALONG P58,TURN LEFT IN /TE IN REVERSE.	TO R68 AND PROCEED TO NQUTHU TAXI RANK AND RETURN ALONG THE		
12.26			R68 AND PROCEED TO NQUTHU TAXI RANK AND RETURN ALONG THE FORWARD		
12.27		00050375 - MABULULWANE TO NQUTU LWANE SUB TAXI RANK INTO AND ALONG D1297 INTO) R68 AND PROCEED TO NQUTHU TAXI RANK AND RETURN.		
12.28		00050409 - HLAZAKAZI TO NQUTHO IZI SUB TAXI RANK INTO AND ALONG D1362, INTO R6	3 AND PROCEED TO NQUTHU TAXI RANK AND RETURN.		
12.29		00050410 - MBOKODWENI TO NQUTU WE TO NQUTHU INTO AND ALONG L1992, INTO R68 F	ROCEED TO NQUTHU TAXI RANK AND RETURN.		
12.30		00050411 - GRACE SUB TO NQUTU SUB RANK INTO AND ALONG P53 TO NQUTHU TAXI RA	NK AND RETURN.		
12.31		00050414 - GRACE SUB TO MONDLO SUB RANK TO MONDLO ALONG P411 AND RETURN.			
12.32	FROM GRACE S	2207GY2005GY20050415 - GRACE SUB TO DUNDEE FROM GRACE SUB RANK TO DUNDEE, INTO AND ALONG P54, LEFT INTO AND ALONG P34-2, INTO P33 INTO VICTORIA STREET, RIGHT INTO SMITH STREET, INTO THE DUNDEE TAXI RANK AND RETURN.			
12.33			INTO AND ALONG P34-2, INTO KERK -CHURCH STREET, TO THE VRYHEID TAXI		
12.34	FROM GRACE S)0050417 - GRACE SUB TO KINGSLEY SUB RANK TO KINGSLEY, INTO AND ALONG P54 TO BL SI RANK AND RETURN.	OODRIVER, LEFT INTO P34-2, INTO P33, LEFT INTO KINGSLEY, INTO AN		
12.35), AND PROCEED TO UTRECHT, LEFT INTO UTRECHT TAXI RANK AND RETURN.		

		transport Department: Transport Province of KwaZulu-Natal		GAZETTE LGKZNG41-2024-JAN REGION: ALL
1)	Application Num	iber: APP0168428	2)	Gazette Number: LGKZNG41-2024-JAN
3)	Applicant: CO M ID NO. 82091413 Association: NC		4)	Applicant Address: PO. BOX 436 NQUTHU 3135
5)	Existing Licence ID NO. NOT APP	e Holder: NOT APPLICABLE LICABLE	6)	Existing Licence Holder Address: NOT APPLICABLE
7)	Type of applicat	ion: NEW OPERATING LICENCE	8)	Operating Licence Number: LGKZN0203000196
9)	Vehicle Type: M	INIBUS	10)	1 X 15 (SEATED) + 0 (STANDING)
11)	Region: UMZINY	ΆΤΗΙ		
12.1	1. PASSENGERS 2. ON THE INBOI PASSENGERS M 3. ON THE RETU 4. ENTRY OR RA MUST BE SUPPL 5. WITHOUT HAN (B) OF ACT 22 0) BE SUPPLIED TC 6. AT RANK, SW THE RANK, EXCI 7. RANK PERMIT PARTICULAR MA 8. THE VEHICLE 9. THE ALLOCAT GOOD FAITH AN DUE TO IT HAVIN	JND TRIP TO DURBAN, PIETERMARITZBURG, EMPANGE AY BE PICKED UP ON ROUTE FROM LEAVING THE MAC RN TRIP TO NOUTHU, NO PASSENGERS MAY BE SET LO NKING ON PRIVATE PROPERTY IS NOT PERMITTED WI IED TO THE BOARD BEFORE UPLIFTING THE OPERATI ING ENTERED INTO AN AGREEMENT WITH THE OTHER 5000, PICKING UP OR SETTING DOWN OF PASSENGE D THE BOARD. HETHER ON-STREET OR OFF-STREET, ONLY THE TAXI SS VEHICLES MUST HOLD ELSEWHERE AT DESIGNAT S OR LETTERS OF AUTHORITY MUST BE PRODUCED V JOR TOWNS AND CITIES AND IN PARTICULAR IN RESP MUST BE COVERED BY MOTOR VEHICLE INSURANCE . ION OF ANY ROUTE OR PORTION OF HE ROUTE IS SUE D SUCH ROUTE WILL BE INVALID SHOULD IT TRANSPI	ENI, NEWCAS GISTERIAL OF JOWN UNTIL I THOUT THE V NG LICENCE R OPERATOR RS ON SUCH IS THAT CAN FED HOLDING VHEN UPLIFT PECT OF INTE AS WELL AS I BJECT TO TH RE THAT THE E INFORMATI	REACHING THE MAGISTERIAL DISTRICT OF NQUTHU. WRITTENPERMISSION OF THE LANDLORD, A COPY OF WHICH S ON A COMMON ROUTE, AS CONTEMPLATED BY SECTION 88 (2) ROUTE IS NOT PERMITTED. A COPY OF SUCH AGREEMENT MUST BE ACCOMMODATED IN THE DEMARCATED AREA MAY OCCUPY ARREARS. ING, IN RESPECT OF ALL RANKS IN MUNICIPAL ARREARS, IN R-PROVINCIAL DESTINATIONS. PERSONAL LIABILITY INSURANCE. E CONDITION THAT HAS BEEN APPROVED AND ALLOCATED IN ROUTE OR PORTION THEREOF WILL, OR HAS CAUSED CONFLICT ON SUPPLIED TO THE BOARD, OR AS A RESULT OF AN ERROR. IN
12.2	FROM NQUTHU	0047658 - NQUTHU TO DUNDEE TAXI RANK, INTO P36/2 INTO R68, LEFT INTO R33 INTO JTHU ALONG THE FORWARD ROUTE IN REVERSE.	VICTORIA ST	REET, RIGHT INTO SMITH STREET INTO DUNDEE TAXI RANK AND
12.3		0050409 - HLAZAKAZI TO NQUTHO ZI SUB TAXI RANK INTO AND ALONG D1362, INTO R68 A	AND PROCEE	D TO NQUTHU TAXI RANK AND RETURN.

		transport		GAZETTE
- 9		Department:		LGKZNG41-2024-JAN
5		Transport Province of KwaZulu-Natal		REGION: ALL
1)	Application Nu	mber: APP0168302	2)	Gazette Number: LGKZNG41-2024-JAN
3)	Applicant: LR M ID NO. 7309090 Association: ES		4)	Applicant Address: P.O BOX 1921 ESTCOURT 3310
5)	Existing Licence ID NO. NOT API	e Holder: NOT APPLICABLE PLICABLE	6)	Existing Licence Holder Address: NOT APPLICABLE
7)	Type of applica	tion: NEW OPERATING LICENCE	8)	Operating Licence Number: NOTAVAILABLE
9)	Vehicle Type: N		10)	1 X 15 (SEATED) + 0 (STANDING)
11)	Region: UTHUK	KELA		
12.1	2202EK2202EN	00050211 - WEMBEZI TO ESCOURT		
	Q. DEPO, FIVE I OFFLOADING T STREET INTO T	ROOM, NKWEZELA, TURN LEFT TO LOCKSLOY, NEWLAN URN RIGHT INTO P29 NTABAMHLOPHE ROAD INTO MAF AXI RANK, OFFLOADING AND LOADING AND RETURN A	NDS, LOADIN RTIN ROAD, H	AND WEMBEZI RANK, INTO LONGHOMES, MAHHASHINI, KHWEZI, V. 3 AND OFFLOADING AND TURN INTO C SECTION LOADING AND ELLET ROAD, CONNOR STREET AND TURN LEFT INTO ALEXANDRA JRWARD ROUTE IN REVERSE.
	ALTERNATIVE F			
		BAMHLOPHE ROAD, INTO HARRY MILLER ROAD, SUBW/ REET INTO TAXI RANK. OFFLOADING, LOADING AND RE		BERT STREET, PHILLIP STREET, AND TURN RIGHT INTO ORWARD ROUTE IN REVERSE.
	SETTING DOWN AND PICKING UP PASSENGERS:			
	1. BACON FACTORY ROAD R103 INTO CONNOR STREET INTO ALEXANDRA STREET INTO TAXI RANK. 2. NARROWTEX INTO LOSKOP ROAD. 3. MASONITE INTO BROOMCLIFFE ROAD. 4. MASONITE INTO BANK ROAD. 5. MOSAIC INTO BANK ROAD.			INTO TAXI RANK.
12.2	2202EN2202EN00050181 - CORNFIELDS TO ESCOURT FROM APPROVED TAXI RANK IN CORNFIELDS ALONG D489 LEFT INTO R74, LEFT INTO R103, INTO LORNE STREET, INTO HARDING STREET, INTO ALEXANDRA STREET TO APPROVED TAXI RANK IN ALEXANDRA STREET AND RETURN ALONG THE FORWARD ROUTE IN REVERSE (SUBJECT TO RESTRICTION NUMBER 5, PICKING UP AND SETTING DOWN ENROUTE).			
	ALTERNATIVE ROUTE. FROM APPROVED TAXI RANK IN FRERE, TURN RIGHT INTO R103, INTO LORNE STREET, INTO HARDING STREET, TURN INTO ALEXANDRA STREET INTO APPROVED TAXI RANK IN ALEXANDRA STREET AND RETURN ALONG FORWARD ROUTE IN REVERSE. SETTING DOWN AND PICKING UP PASSENGERS. 1. BACON FACTORY ROAD R103 INTO CONNOR STREET INTO ALEXANDRA STREET INTO TAXI RANK. 2. NARROWTEX INTO LOSKOP ROAD. 3. MASONITE INTO BROMCLIFFE ROAD. 4. MASONITE INTO BANK ROAD. 5. MOSANIC INTO BANK ROAD.			
12.3	FROM APPROV PROCEED ALOI ROAD, RICHMO	2202EN2202EN00050182 - DUTCH GOODHOME - ESTCOURT FROM APPROVED TAXI RANK IN D1246, DUTCH GOODHOME TURN RIGHT TO P29 LOADING TOWARDS ESCOURT PASS UMTSHEZI HIGH SCHOOL, PROCEED ALONG P29 OFFLOADING, PASS SHAYAMOYA, NEWLANDS, LOCKSLOY, WEMBEZI TOWNSHIP ALONG P29 INTO MARTIN ROAD, HELLET ROAD, RICHMOND ROAD, CONNOR STREET, TURN LEFT TO ALEXANDRA STREET INTO TAXI RANK OFFLOAD AND LOAD AND RETURN ALONG FORWARD ROUTE IN REVERSE.		
	ALTERNATIVE F FROM P29 INTO	ROUTE) HARRY MILLER ROAD, ALBERT STREET, INTO PHILLIP	STREET ANI	D ALONG ALEXANDRA STREET, INTO TAXI RANK.
12.4	FROM APPROV	2202EN2202EN00050183 - ESTCOURT TO MABHALONINI FROM APPROVED TAXI RANK IN MABHALONINI, INTO AND ALONG R103, INTO DRUMMOND ROAD, LEFT INTO ALBERT STREET, RIGHT INTO PHILLIP STREET, INTO ALEXANDRA STREET, INTO ALEXANDRA STREET TAXI RANK AND RETURN ALONG THE FORWARD ROUTE IN REVERSE.		
12.5	2202EN2202EN00050184 - ESIGODLWENI TO ESTCOURT FROM APPROVED TAXI RANK IN ESIGODLWENI, INTO R17, INTO AND ALONG R103, INTO LORNE STREET, INTO HARDING STREET, INTO ALEXANDRA STREET, INTO ALEXANDRA TAXI RANK AND RETURN ALONG FORWARD ROUTE IN REVERSE.			

		transport Department:	_	GAZETTE LGKZNG41-2024-JAN
4		Transport Province of KwaZulu-N	atal	REGION: ALL
12.6	2202EN2202EN0	0050198 - HLATHIKHULU TO ESCO	DURT	
	POLICE STATION ROAD, RICHMON	N, TURN TO P29 LOADING ALONG	ITO C1326, INTO P391, ALONG D1240, PROCEED A THE ROUTE UP DUTCH GOODHOME, OFFLOADIN N LET INTO ALEXANDRA STREET INTO TAXI RANK	
	ALEXANDRA STI	ED TAXI RANK IN HLATHIKHULU P' REET RANK ESCOURT, DIRECT AI	170, INTO R103, INTO DRUMMOND ROAD, INTO ALI ND RETURN .	BERT STREET INTO HARDING STREET, INTO
	ALONG ALEXAN	ED TAXI RANK IN HLATHIKHULU P' DRA STREET INTO TAXI RANK ES		UBWAY ROAD, ALBERT STREET, PHILLIP STREET,
			ITO P28 JOIN P379, PASSING KWADLAMINI, KWANI IILLIP STREET, ALEXANDRA STREET, INTO TAXI R	
	SETTING DOWN	AND PICKING UP PASSENGERS:		
	2. NARROWTEX 3. MASONITE IN	INTO LOSKOP ROAD; TO BROOMCLIFFE ROAD; TO BANK ROAD; AND	TREET INTO ALEXANDRA STREET INTO TAXI RANI	Κ.
12.7	2202EN2202EN0	0050200 - ESCOURT TO HOSPITAI	L.	
			DING STREET, LEFT INTO ALBERT STREET, RIGHT ONG R103, INTO LORNE STREET, INTO HARDING	INTO DRUMMOND ROAD, INTO LORNE STREET STREET, INTO ALEXANDRA STREET INTO THE TAXI
		RANK INTO ALEXANDRA STREET,	LEFT INTO HARDING STREET, INTO THE R103 AN	D PROCEED TO COLITA AND RETURN ALONG THE
12.8	FORWARD ROU	TE IN REVERSE. 0050203 - ESTCOURT TO KWA-DL	AMINI	
12.0	FROM APPROVE	ED TAXI RANK IN KWA-DLAMINI IN E ROAD, OFFLOADING ONLY, PAS	TO P379 LOADING AND OFFLOADING INTO EMTSH S SHAYAMOYA, NEWLANDS, LOCKSLOY AND WEM INTO ALEXANDRA STREET INTO TAXI RANK AND	MBEZI, INTO MARTIN ROAD, HELLET ROAD,
		HARRY MILLER ROAD, SUBWAY F DADING AND RETURN.	ROAD, ALBERT STREET, PHILLIP STREET, ALONG	ALEXANDRA STREET INTO TAXI RANK
		HARRY MILLER ROAD, SUBWAY F DADING AND RETURN.	ROAD, ALBERT STREET, PHILLIP STREET, ALONG	ALEXANDRA STREET INTO TAXI RANK
12.9	FROM MHUBHEN AND TURN RIGH TURN LEFT INTO FROM MHUBHEN	IT INTO P29 NTABAMHLOPHE ROA DALEXANDRA STREET INTO TAXI NI ALONG P17, DALTON, LOADING	G AND OFFLOADING ALONG THE WAY. PASS GRE D), OFFLOADING, INTO MARTIN ROAD, HELLET RC RANK AND RETURN ALONG THE FORWARD ROUT AND OFFLOADING ALONG THE WAY, PASS GREY	DAD, RICHMOND ROAD, CONNOR STREET, AND TE IN REVERSE.
		HARRY MILLER ROAD, RIGHT INT HE TAXI RANK AND RETURN.	O SUBWAY ROAD, RIGHT INTO ALBERT STREET, I	LEFT INTO PHILLIP STREET, INTO ALEXANDRA
	FROM P29. INTO AND RETURN.	HARY MILLER ROAD, INTO SUBW	AY ROAD, INTO ALBERT STREET INTO PHILLIPS S	TREET INTO ALEXANDRA STREET INTO TAXI RANK
12.10		0050205 - MDWEBU TO ESCOURT		
	LOCHSLOY, WEI		ND ALONG D1382, LEFT INTO P29, PASS EMTSHEZ ET ROAD, RICHMOND ROAD, CONNOR STREET, LI E.	
12.11	2202EN2202EN0	0050206 - PHAPHAKHULU TO ESC	OURT	
40.40	LOADING AND C ALEXANDRA STI	FFLOADING AND TURN RIGHT IN REET INTO THE TAXI RANK, OFFL	TO R74, INTO R103, INTO LORNE STREET, INTO HA OADING, LOADING AND RETURN ALONG THE FOR	D R74, WEENEN ROAD AND LEFT TO ESIGODLWENI, ARDING STREET AND TURN RIGHT INTO WARD ROUTE IN REVERSE.
12.12	FROM APPROVE LOADING AND C INTO MARTIN RO	FFLOADING, PASS SHAYAMOYA,	RE, INTO BOSHI, INTO SHAYAMOYA A, INTO SHAYA NEWLANDS, LOCHSLOY, WEMBEZI, OFFLOADING OND ROAD, CONNOR STREET, INTO ALEXANDRA S	
	ALTERNATIVE R	OUTE		
		HARRY MILLER ROAD, SUBWAY F THE FORWARD ROUTE IN REVER	ROAD, ALBERT STREET, ALONG ALEXANDRA STRI RSE.	EET INTO THE TAXI RANK AND
	SETTING DOWN	AND PICKING UP PASSENGERS:		
	STREET INTO 1 2.NARROWTEX	NTO LOSKOP ROAD. O BROOMCLIFFE ROAD. O BANK ROAD.	REET INTO ALEXANDRA	

		transport Department: Transport Province of KwaZulu-Natal	GAZETTE LGKZNG41-2024-JAN REGION: ALL
12.13	FROM APPROVE SCHOOL, INTO HELLET ROAD, F	P29, NTABAMHLOPHE ROAD, OFFLOADING ON	HLUNGWINI SCHOOL, A 1416, LOADING AND OFFLOADING INTO EMTSHEZI HIGH LY PASS SHAYAMOYA, NEWLANDS, LOCKSLOY, WEMBEZI INTO A MARTIN ROAD, I LEFT INTO ALEXANDRA STREET INTO THE TAXI RANK, OFFLOADING AND LOADING
	ALTERNATIVE FROM P29 INTO AND RETURN.	HARRY MILLER ROAD, SUBWAY ROAD, ALBER	T STREET ALONG ALEXANDRA STREET, INTO THE TAXI RANK, OFFLOADING, LOADING
12.14	2202EN2202EN0	0050210 - SOBABILI TO ESCOURT	
	EMTSHEZI HIGH	SCHOOL, SHAYAMOYA, NEWLANDS, LOCHSLO	1241, LEFT INTO P29 NTABAMHLOPHE ROAD LOADING AND OFFLOADING. PASS YY, WEMBEZI INTO MARTIN ROAD, HELLET ALEXANDRA STREET INTO THE TAXI RANK AND RETURN ALONG THE FORWARD ROUTE
	ALTRERANTIVE	ROUTE	
	FROM P29 INTO RETURN.	HARRY MILLER ROAD, SUBWAY ROAD, ALBER	T STREET, PHILLIP STREET ALONG ALEXANDRA STREET INTO THE TAXI RANK AND
	SETTING DOWN	AND PICKING UP PASSENGERS:	
	STREET INTO 1 2.NARROWTEX	INTO LOSKOP ROAD. TO BROOMCLIFFE ROAD. TO BANK ROAD.	LEXANDRA
12.15	2202EN2202EN0	0050216 - ESTCOURT TO FORDEVILLE.	
	AVENUE, STRAI	GHT TO 8TH AVENUE, LEFT TO 9TH AVENUE, L	TREET, LEFT BOUGINVILLEA AND TURN RIGHT INTO 1ST AVENUE STRAIGHT TO 5TH EFT TO 6TH AVENUE, RIGHT TO 4TH AVENUE, LEFT TO 3RD AVENUE STREET, LEFT TO HIBISCUS AVENUES, LEFT INTO CANNA AVENUE, PASS THE FORDEVILLE HALL TO RWARD ROUTE IN REVERSE
12.16	FROM APPROVE WAY. UP TO WE		JRN LEFT INTO P29 NTABAMHLOPHE ROAD LOADING AND OFFLOADING ALONG THE OAD, HELLET ROAD, RICHMOND ROAD, CONNOR STREET ,TURN INTO ALEXANDRA ROUTE IN REVERSE.
12.17	FROM APPROVE STREET, LEFT IN ROAD, PROCEE REVERSE ROUT ALTERNATIVE B FROM KHWEZI U STRAIGHT TILL I	NTO ALBERT STREET DROP/PICK ALONG LEFT D STRAIGHT THEN RIGHT UNNAMED ROAD TO 'ES TO ESTCOURT TAXI RANK. ACKWARD ROUTE: JNNMAED ROADS WITH PASSENGERS INTO LE	RS TURN RIGHT INTO ALEXANDRA STREET CROSSING ROBOTS TURN RIGHT PATERSON LORNE STREET CROSSING THE BRIDGE DROP/PICK PROCEED, TURN LEFT KEMPS KHWEZI DROPPING OFF PASSENGERS AND PICKING UP PASSENGERS ALONG ROAD IN FT KEMPS ROAD, TURN RIGHT R103 CROSSING THE BRIDGE BECOMES LORNE STREET T PHILIP STREET THEN RIGHT INTO APPROVED TAXI RANK IN ESTCOURT

		transport Department: Transport Province of KwaZulu-Natal		GAZETTE LGKZNG41-2024-JAN REGION: ALL	
1)	Application Num	1ber: APP0168383	2)	Gazette Number: LGKZNG41-2024-JAN	
3)	Applicant: TP DI ID NO. 50080907	JMISA	2) 4)	Applicant Address: P O BOX 444 PAULPIETERSBURG KWA ZULU NATAL	
5)	Existing Licence ID NO. NOT APP	B Holder: NOT APPLICABLE	6)	3180 Existing Licence Holder Address: NOT APPLICABLE	
7)	Type of applicat	ion: NEW OPERATING LICENCE	8)	Operating Licence Number: LGKZN0303001381	
9)	Vehicle Type: M	INIBUS TAXI	10)	1 X 9-16 (SEATED) + 0 (STANDING)	
11)	Region: UTHUK	ELA			
12.1	FROM APPROVE)052995 - LUNERBURG TO PAULPIETERSBURG ED TAXI RANK AT LUNERBURG TO APPROVED TAXI IN PAU EET, TURN LEFT STRAIGHT TO KRUGER STREET, STRAIG		SBURG FROM LUNERBURG TO JOIN MARK STREET, TURN RIGHT HE RANK, DROP AND PICK PASSENGERS.	
12.2	FROM APPROVE)052998 - LUTHILUNYE TO PAULPIETERSBURG ED TAXI RANK AT LUNTHILUNYE TO APPROVED TAXI RAN LE STREET, TURN LEFT STRAIGHT TO KRUGER STREET, '		PIETTERSBURG FROM LUTHILUNYE TO JOIN MARK STREET, TURN INTO THE RANK,	
12.3	FROM PAULPIET STREET, JOIN R PASSENGERS, S	33, STRAIGHT ON WITH R33, TURN RIGHT TO R34, PASS (OSIZWENI,	BERT STREET, TURN RIGHT TO KERK STREET, TURN LEFT TO HIGH AND DROP PASSENGERS, PASS MADADENI AND DROP IREET AND TURN RIGHT WITH ALLEN STREET, STRAIGHT TO	
12.4	2100GN21004R10053000 - PAULPIETTERSBURG TO DURBAN FROM PAULPIETTERSBURG TAXI RANK AT KRUGER STREET TO DURBAN, TURN RIGHT TO JOUBERT STREET, TURN RIGHT TO KERK STREET, TURN LEFT TO HIGH STREET TO JOIN R33, PASS STILWATER, STRAIGHT INTO R33 TO DUNDEE, TURN RIGHT INTO R33, PASS POMEROY AND DROP PASSENGERS, PASS TUGELA FERRY TAXI RANK AND DROP PASSENGERS, PASS COLENSO ROAD INTO R74, TURN LEFT R33, INTO COKEY STREET, STRAIGHT INTO THE RANK AND DROP PASSENGERS PASS COLENSO STREET INTO R74, TURN LEFT R33, THROUGH TO NEW HANOVER AND DROP PASSENGERS, PASS PIETERMARITZBURG AND DROP PASSENGERS, PASS MARIANHILL TOLL PLAZA, INTO N3, STRAIGHT TO DURBAN PASS N3 OR M4 AND R102, PASS NORTH COAST, STRAIGHT TO ALICE STREET, TURN LEFT TO UMNGENI ROAD, INTO R102, STRAIGHT INTO FYNN STREET, THROUGH INTO NEW DURBAN STATION, DROP AND PICK PASSENGERS.				
12.5	FROM PIENSRAM	052972 - BILANYONI TO PAULPIETERSBURG. ND ROAD P271, VIA NGWANYA, TURN LEFT TO JOINR33, S TREET RIGHT INTO TAXI RANK, PICK AND DROP PASSEN		NTO MARK STREET, TURN LEFT INTO HIGH STREET, TURN LEFT	
12.6	2207J92207J9000	052976 - APPROVED TAXI RANK AT LUJOJWANA TO APPR	OVED TAX	I RANK IN PAULPIETTERSBURG.	
		NA, PIENSRAND ROAD P271, TURN LEFT TO JOIN R33, ST TAXI RANK, DROP AND PICK PASSENGERS.	RAIGHT IN	ITO MARK STREET, TURN LEFT INTO JOUBERT STREET, TURN	
12.7		052969 - BHADENI TO PAULPIETERSBURG ND ROAD P271, TURN LEFT INTO HIGH STREET, TURN LEI	FT INTO KF	RUGER STREET INTO THE TAXI RANK, PICK AND DROP	
		ND ROAD P271, TURN LEFT TO JOIN R33, STRAIGHT TO M RIGHT INTO THE TAXI RANK AT KRUGER STREET, DROP A		ET, TURN LEFT INTO JOUBERT STREET, TURN RIGHT INTO KERK PASSENGERS.	
12.8		052970 - MDWADLAZA TO PAULPIETERSBURG AZA INTO PIENSRAND P271,TURN LEFT TO JOIN R33, STR	AIGHT INT	O MARK STREET TURN INTO JOUBERT	
12.9	FROM DUMBE L	052973 - DUMBE TO PAULPIETERSBURG OCATION TURN RIGHT TO JOIN R33, STRAIGHT INTO MAR INTO THE TAXI RANK, PICK AND DROP PASSENGERS	RK STREET	, TURN LEFT INTO HIGH STREET, TURN LEFT INTO KRUGER	
12.10	FROM APPROVE		ROM THO	TERSBURG LAKELE JOIN PIENSRAND ROAD P271, TURN LEFT TO JOIN R33, R STREET, RIGHT INTO THE TAXI RANK, DROP AND PICK	
		ND ROAD P271, TURN LEFT TO JOIN R33, STRAIGHT TO M RIGHT INTO THE TAXI RANK, PICK AND DROP PASSENGEI		ET, TURN INTO JOUBERT STREET, TURN RIGHT INTO KERK	
12.11	FROM APPROVE	2207 J92207 J920052975 - LONGRIDGE TO PAULPIETERSBURG FROM APPROVED TAXI RANK AT LONGRIDGE TURN LEFT TO JOIN R33, STRAIGHT TO PAULPIETTERSBURG, TURN LEFT TO HIGH STREET, TURN RIGHT INTO KRUGER STREET, STRAIGHT INTO THE RANK, DROP AND PICK PASSENGERS			
12.12	FROM MANGOS	2207J92207J900052977 - MANGOSUTHU TO PAULPIETERSBURG FROM MANGOSUTHU INTO PIENSRANS ROAD P271, TURN LEFT TO R33, STRAIGHT INTO MARK STREET, TURN INTO JOUBERT STREET, TURN RIGHT INTO TAXI RANK, DROP AND PICK PASSENGERS			
12.13	FROM OPHUZAN	2207J92207J90052978 - OPHUZANE TO PAULPIETERSBURG FROM OPHUZANE, JOIN PIENSRAND ROAD P271, TURN LEFT TO JOIN R33, STRAIGHT INTO MARK STREET, TURN INTO JOUBERT STREET, TURN RIGHT INTO KERK STREET, TURN RIGHT INTO THE TAXI RANK, DROP AND PICK PASSENGERS			
12.14	FROM APPROVE)52979 - THOLAKELE TO PAULPIETERSBURG ED TAXI RANK IN THOLAKELE, JOIN PIENSRAND ROAD P2 URN LEFT INTO KRUGER STREET, INTO THE RANK, PICK		LEFT TO JOIN R33 STRAIGHT INTO MARK STREET, TURN LEFT INTO P PASSENGERS	
12.15	FROM UBIVANY	2207J92207J900052980 - UBIVANYANA TO PAULPIETERSBURG FROM UBIVANYANA TURN LEFT TO JOIN R33, STRAIGHT TO PAULPIETTERSBURG, TURN LEFT TO HIGH STREET, TURN RIGHT INTO KRUGER STREET, STRAIGHT INTO THE RANK, PICK AND DROP PASSENGERS			
12.16	2207J92207J900052981 - KLEMPSLUST TO PAULPIETERSBURG FROM APPROVED TAXI RANK KLEMPSLUST TURN LEFT TO JOIN R33, STRAIGHT TO PAULPIETTERSBURG, TURN LEFT TO HIGH STREET, TURN RIGHT INTO KRUGER STREET, STRAIGHT INTO THE RANK, DROP AND PICK PASSENGERS				





12.17 2100GN2207J510055221 - PAULPIETERSBURG TO VRYHEID

FROM TAXI RANK PAULPIETERSBURG TO VRYHEID, STRAIGHT TO NATAL SPAR, TURN RIGHT INTO R33, RIGHT INTO TAXI RANK IN VRYHEID.

	transport Department: Transport Province of KwaZulu-Natal		GAZETTE LGKZNG41-2024-JAN REGION: ALL
1)	Application Number: APP0168267	2)	Gazette Number: LGKZNG41-2024-JAN
3)	Applicant: CZ MTSHALI ID NO. 5808265623083 Association: COMPLEX OF LIMEHILL TAXI ASSOCIATION	4)	Applicant Address: PRIVATE BAG X70175 WASBANK KWAZULU-NATAL
5)	Existing Licence Holder: NOT APPLICABLE ID NO. NOT APPLICABLE	6)	2920 Existing Licence Holder Address: NOT APPLICABLE
7)	Type of application: NEW OPERATING LICENCE	8)	Operating Licence Number: LGKZN0303000562
9)	Vehicle Type: MINIBUS	10)	1 X 13 (SEATED) + 0 (STANDING)
11)	Region: UTHUKELA		
12.1	2207BP2207BP00053195 - UITVAL - POMEROY FROM UITVAL TAXI RANK TURN RIGHT AND TURN LEFT INTO HELPMEI INTO TAXI RANK AND RETURN.	KAAR ROAD, I	NTO MAZANE, TURN RIGHT INTO POMEROY ROAD, TURN LEFT
12.2	2 2207BP2207BP00053196 - SOMSHOEK TO DUNDEE FROM SOMSHOEK INTO NAZARETH, TURN LEFT INTO SPANDIKRON INTO VALLKOP, TURN RIGHT INTO LADYSMITH ROAD, TURN LEFT INTO EKUVUKENI, FROM EKUVUKENI TURN RIGHT INTO HELPMEKAAR ROAD, TURN LEFT INTO WASBANK ROAD, FROM WASBANK LEFT INTO GLENCOE ROAD, TURN LEFT INTO UITHOEK STREET, TURN LEFT INTO RANK, FROM RANK TURN LEFT INTO DUNDEE ROAD, TURN RIGHT INTO KARALLAND STREET, TURN LEFT INTO VICTORIA TURN LEFT INTO DUNDEE RANK AND RETURN.		
	ALTERNATIVE ROUTE FROM SOMSHOEK INTO NAZARETH INTO VALLKOP, TURN LEFT INTO I HELPMEKAAR ROAD, TURN LEFT WASBANK ROAD FROM WASBANK TI RANK.		
12.3	2207BP2207BP00053197 - WASBANK TO LADYSMITH FROM WASBANK TAXI RANK, TURN LEFT INTO GLENCOE ROAD, TURN NEWCASTLE ROAD INTO LYELL STREET, TURN LEFT INTO PLAZA TAXI		
12.4	2207BP2207BP00053198 - NKUZI TO DUNDEE FROM NKUNZI TURN RIGHT INTO WASBANK ROAD, TURN RIGHT INTO WASBANK, FROM WASBANK TURN LEFT INTO GLENCOE ROAD, TURN INTO UITHOEK STREET, TURN LEFT INTO GLENCOE TAXI RANK, INTO DUNDEE ROAD, TURN RIGHT INTO KARALLAND STREET, TURN LEFT INTO VICTORIA STREET, TURN LEFT INTO DUNDEE TAXI RANK AND RETURN.		
12.5	2207BP2207BP00053193 - DOUGLAS TO DUNDEE FROM DOUGLAS INTO HLATHI, TURN LEFT INTO UITVAL ROAD, INTO L DUNDEE ROAD, INTO VICTORIA STREET, TURN LEFT INTO DUNDEE TA		
12.6	2207BP2207BP00053194 - UITVAL TO DUNDEE: FROM UITVAL TAXI RANK TURN LEFT, TURN RIGHT INTO DIVAL FROM ROAD, TURN RIGHT INTO DUNDEE ROAD, INTO VICTORIA STREET, TU ALTERNATIVE ROUTE FROM UITVAL TAXI RANK, TURN RIGHT INTO LADYSMITH ROAD, TURN INTO THOLENI ROAD, TURN LEFT INTO WASBANK ROAD, TURN RIGHT RANK AND RETURN.	RN LEFT INTO) DUNDEE RANK AND RETURN. STANFORD ROAD, TURN RIGHT INTO STANFORD ROAD, TURN LEFT

No.	transport Department: Transport Province of KwaZulu-Natal		GAZETTE LGKZNG41-2024-JAN REGION: ALL		
1)	Application Number: APP0168141	2)	Gazette Number: LGKZNG41-2024-JAN		
3)	Applicant: MJ MKHONZA ID NO. 5907055755087 Association: ESTCOURT DISTRICT TAXI ASSOCIATION	4)	Applicant Address: PO BOX 599 ESTCOURT KWAZULU NATAL 3310		
5)	Existing Licence Holder: NOT APPLICABLE ID NO. NOT APPLICABLE	6)	Existing Licence Holder Address: NOT APPLICABLE		
7)	Type of application: NEW OPERATING LICENCE	8)	Operating Licence Number: NOTAVAILABLE		
9)	Vehicle Type: MINIBUS	10)	1 X 15 (SEATED) + 0 (STANDING)		
11)	Region: UTHUKELA				
12.1	2202EK2202EN00050211 - WEMBEZI TO ESCOURT				
	Q. DEPO, FIVE ROOM, NKWEZELA, TURN LEFT TO LOCKSLOY, NE	EWLANDS, LOADIN O MARTIN ROAD, H	IELLET ROAD, CONNOR STREET AND TURN LEFT INTO ALEXANDRA		
	ALTERNATIVE ROUTE				
	FROM P29 NTABAMHLOPHE ROAD, INTO HARRY MILLER ROAD, S ALEXANDRA STREET INTO TAXI RANK. OFFLOADING, LOADING A				
	SETTING DOWN AND PICKING UP PASSENGERS:				
	1. BACON FACTORY ROAD R103 INTO CONNOR STREET INTO ALEXANDRA STREET INTO TAXI RANK. 2. NARROWTEX INTO LOSKOP ROAD. 3. MASONITE INTO BROOMCLIFFE ROAD. 4. MASONITE INTO BANK ROAD. 5. MOSAIC INTO BANK ROAD.				
12.2	2202EN2202DR10050199 - HLATHIKHULU TO MOOI RIVER				
	FROM HLATHIKHULU TAXI RANK, INTO P169, PROCEED TO P1-7, INTO K. P. X. 0088 MOOI RIVER TAXI RANK AND RETURN ALONG THE FORWARD ROUTE IN REVERSE.				
12.3	2202EN2202EN00050177 - CHARTER: FROM ESTCOURT TAXI RANK TO POINT WITHIN THE PROVINCE KZN ONLY. NO PICKING OR SETTING DOWN OF PASSENGERS EN ROUTE.				
12.4	2202EN2202EN00050181 - CORNFIELDS TO ESCOURT FROM APPROVED TAXI RANK IN CORNFIELDS ALONG D489 LEFT INTO R74, LEFT INTO R103, INTO LORNE STREET, INTO HARDING STREET, INTO ALEXANDRA STREET TO APPROVED TAXI RANK IN ALEXANDRA STREET AND RETURN ALONG THE FORWARD ROUTE IN REVERSE (SUBJECT TO RESTRICTION NUMBER 5, PICKING UP AND SETTING DOWN ENROUTE).				
	ALTERNATIVE ROUTE. FROM APPROVED TAXI RANK IN FRERE, TURN RIGHT INTO R103, INTO LORNE STREET, INTO HARDING STREET, TURN INTO ALEXANDRA STREET INTO APPROVED TAXI RANK IN ALEXANDRA STREET AND RETURN ALONG FORWARD ROUTE IN REVERSE. SETTING DOWN AND PICKING UP PASSENGERS. 1. BACON FACTORY ROAD R103 INTO CONNOR STREET INTO ALEXANDRA STREET INTO TAXI RANK. 2. NARROWTEX INTO LOSKOP ROAD. 3. MASONITE INTO BROOMCLIFFE ROAD. 4. MASONITE INTO BRONK ROAD.				
12.5	PROCEED ALONG P29 OFFLOADING, PASS SHAYAMOYA, NEWLA	FROM APPROVED TAXI RANK IN D1246, DUTCH GOODHOME TURN RIGHT TO P29 LOADING TOWARDS ESCOURT PASS UMTSHEZI HIGH SCHOOL, PROCEED ALONG P29 OFFLOADING, PASS SHAYAMOYA, NEWLANDS, LOCKSLOY, WEMBEZI TOWNSHIP ALONG P29 INTO MARTIN ROAD, HELLET ROAD, RICHMOND ROAD, CONNOR STREET, TURN LEFT TO ALEXANDRA STREET INTO TAXI RANK OFFLOAD AND LOAD AND RETURN ALONG			
	ALTERNATIVE ROUTE FROM P29 INTO HARRY MILLER ROAD, ALBERT STREET, INTO PH	HILLIP STREET AN	D ALONG ALEXANDRA STREET, INTO TAXI RANK.		
12.6		2202EN2202EN00050183 - ESTCOURT TO MABHALONINI FROM APPROVED TAXI RANK IN MABHALONINI, INTO AND ALONG R103, INTO DRUMMOND ROAD, LEFT INTO ALBERT STREET, RIGHT INTO PHILLIP STREET, INTO ALEXANDRA STREET, INTO ALEXANDRA STREET TAXI RANK AND RETURN ALONG THE FORWARD ROUTE IN REVERSE.			
12.7	2202EN2202EN00050184 - ESIGODLWENI TO ESTCOURT FROM APPROVED TAXI RANK IN ESIGODLWENI, INTO R17, INTO AND ALONG R103, INTO LORNE STREET, INTO HARDING STREET, INTO ALEXANDRA STREET, INTO ALEXANDRA TAXI RANK AND RETURN ALONG FORWARD ROUTE IN REVERSE.				

*		transport		GAZETTE
R		Transport Province of KwaZulu-Nata	ıl	REGION: ALL
12.8	2202EN2202EN0	0050197 - GCINUSIZI TO ESCOURT		
	SCHOOL, PROC			TOWARDS ESCOURT PASS MTSHEZI HIGH EFT INTO ALEXANDRA STREET, INTO TAXI RANK
	ALTERNATIVE R	OUTE.		
FROM P29 LEFT INTO HARRY MILLER ROAD, RIGHT INTO SUBWAY ROAD, RIGHT INTO ALBERT STREET, LEFT INTO PHILLIP STREI STREET TAXI RANK AND RETURN ALONG FORWARD ROTE IN REVERSE.				ET, LEFT INTO PHILLIP STREET INTO ALEXANDRA
	SETTING DOWN	AND PICKING UP PASSENGERS:		
	2. NARROWTEX	INTO LOSKOP ROAD; TO BROOMCLIFFE ROAD;	ET INTO ALEXANDRA STREET INTO TAXI RANK.	
12.9	2202EN2202EN0	0050198 - HLATHIKHULU TO ESCOUR	Т	
	POLICE STATIO ROAD, RICHMO IN REVERSE. OR	N, TURN TO P29 LOADING ALONG THE ND ROAD, CONNOR STREET, TURN LE	E ROUTE UP DUTCH GOODHOME, OFFLOADING ET INTO ALEXANDRA STREET INTO TAXI RANK E	ONG P28-9 VIA NHLALAKAHLE NTABAMHLOPHE ONLY ALONG P29 INTO MARTIN ROAD, HELLET ESCOURT AND RETURN ALONG FORWARD ROUTE
		ED TAXI RANK IN HLATHIKHULU P170, REET RANK ESCOURT, DIRECT AND F	INTO R103, INTO DRUMMOND ROAD, INTO ALBE RETURN .	ERT STREET INTO HARDING STREET, INTO
		ED TAXI RANK IN HLATHIKHULU P171 I DRA STREET INTO TAXI RANK ESCOU		BWAY ROAD, ALBERT STREET, PHILLIP STREET,
	FROM APPROVE		P28 JOIN P379, PASSING KWADLAMINI, KWAND/ P STREET, ALEXANDRA STREET, INTO TAXI RAI	
	SETTING DOWN	AND PICKING UP PASSENGERS:		
	2. NARROWTEX 3. MASONITE IN	INTO LOSKOP ROAD; TO BROOMCLIFFE ROAD; TO BANK ROAD; AND	ET INTO ALEXANDRA STREET INTO TAXI RANK.	
12.10	2202EN2202EN0	0050201 - ESCOURT HOSTEL TO ESCO	OURT	
	DRUMMOND RC		ET, RIGHT INTO HARDING STREET, LEFT INTO A R103, LEFT INTO KEMPS ROAD AND PROCEED	ALBERT STREET, INTO EXTENSION ROAD, INTO TO THE HOSTEL TAXI RANK AND RETURN ALONG
12.11	FROM APPROVE NTABAMHLOPH	E ROAD, OFFLOADING ONLY, PASS SI	NI 379 LOADING AND OFFLOADING INTO EMTSHE AYAMOYA, NEWLANDS, LOCKSLOY AND WEMI O ALEXANDRA STREET INTO TAXI RANK AND R	BEZI, INTO MARTIN ROAD, HELLET ROAD,
		HARRY MILLER ROAD, SUBWAY ROA OADING AND RETURN.	D, ALBERT STREET, PHILLIP STREET, ALONG A	LEXANDRA STREET INTO TAXI RANK
		HARRY MILLER ROAD, SUBWAY ROA OADING AND RETURN.	D, ALBERT STREET, PHILLIP STREET, ALONG A	LEXANDRA STREET INTO TAXI RANK
12.12	FROM MHUBHE AND TURN RIGH TURN LEFT INTO FROM MHUBHE	IT INTO P29 NTABAMHLOPHE ROAD, (D ALEXANDRA STREET INTO TAXI RAN NI ALONG P17, DALTON, LOADING ANI	DFFLOADING, INTO MARTIN ROAD, HELLET ROA NK AND RETURN ALONG THE FORWARD ROUTE D OFFLOADING ALONG THE WAY, PASS GREYS	E IN REVERSE.
		HARRY MILLER ROAD, RIGHT INTO S HE TAXI RANK AND RETURN.	UBWAY ROAD, RIGHT INTO ALBERT STREET, LE	EFT INTO PHILLIP STREET, INTO ALEXANDRA
	FROM P29. INTO AND RETURN.) HARY MILLER ROAD, INTO SUBWAY	ROAD, INTO ALBERT STREET INTO PHILLIPS STI	REET INTO ALEXANDRA STREET INTO TAXI RANK
12.13	2202EN2202EN0	0050205 - MDWEBU TO ESCOURT		
	LOCHSLOY, WE		ALONG D1382, LEFT INTO P29, PASS EMTSHEZI ROAD, RICHMOND ROAD, CONNOR STREET, LEF	HIGH SCHOOL, SHAYAMOYA, NEWLANDS, FT INTO ALEXANDRA STREET, INTO TAXI RANK
12.14	2202EN2202EN00050206 - PHAPHAKHULU TO ESCOURT			
	LOADING AND C	FFLOADING AND TURN RIGHT INTO F	D SAGITTARIUS AVENUE, PHAPHAKHULU INTO I 874, INTO R103, INTO LORNE STREET, INTO HAR 11NG, LOADING AND RETURN ALONG THE FORW	

		transport Department: Transport Province of KwaZulu-Natal	GAZETTE LGKZNG41-2024-JAN REGION: ALL
12.15	2202EN2202EN0	0050207 - SHAYAMOYA TO ESCOURT.	
	LOADING AND C	FFLOADING, PASS SHAYAMOYA, NEWLANI	DSHI, INTO SHAYAMOYA A, INTO SHAYAMOYA B , RIGHT INTO P29, NTABAMHLOPHE ROAD, DS, LOCHSLOY, WEMBEZI, OFFLOADING ONLY, , CONNOR STREET, INTO ALEXANDRA STREET INTO THE TAXI RANK. OFFLOADING, EVERSE.
	ALTERNATIVE R	OUTE	
		HARRY MILLER ROAD, SUBWAY ROAD, ALE THE FORWARD ROUTE IN REVERSE.	ERT STREET, ALONG ALEXANDRA STREET INTO THE TAXI RANK AND
	SETTING DOWN	AND PICKING UP PASSENGERS:	
	STREET INTO 1 2.NARROWTEX	INTO LOSKOP ROAD. TO BROOMCLIFFE ROAD. TO BANK ROAD.	D ALEXANDRA
12.16	FROM APPROVE SCHOOL, INTO HELLET ROAD, F	P29, NTABAMHLOPHE ROAD, OFFLOADING	MHLUNGWINI SCHOOL, A 1416, LOADING AND OFFLOADING INTO EMTSHEZI HIGH ONLY PASS SHAYAMOYA, NEWLANDS, LOCKSLOY, WEMBEZI INTO A MARTIN ROAD, JRN LEFT INTO ALEXANDRA STREET INTO THE TAXI RANK, OFFLOADING AND LOADING
	ALTERNATIVE FROM P29 INTO AND RETURN.	HARRY MILLER ROAD, SUBWAY ROAD, ALE	ERT STREET ALONG ALEXANDRA STREET, INTO THE TAXI RANK, OFFLOADING, LOADING
12.17	2202EN2202EN0	0050210 - SOBABILI TO ESCOURT	
	EMTSHEZI HIGH	SCHOOL, SHAYAMOYA, NEWLANDS, LOCH	G D1241, LEFT INTO P29 NTABAMHLOPHE ROAD LOADING AND OFFLOADING. PASS SLOY, WEMBEZI INTO MARTIN ROAD, HELLET TO ALEXANDRA STREET INTO THE TAXI RANK AND RETURN ALONG THE FORWARD ROUTE
	ALTRERANTIVE	ROUTE	
	FROM P29 INTO RETURN.	HARRY MILLER ROAD, SUBWAY ROAD, ALE	ERT STREET, PHILLIP STREET ALONG ALEXANDRA STREET INTO THE TAXI RANK AND
	SETTING DOWN	AND PICKING UP PASSENGERS:	
	1.BACON FACTO STREET INTO 1	DRY ROAD R103 INTO CONNOR STREET INT TAXI RANK.	D ALEXANDRA
12.18	FROM APPROVE WAY. UP TO WE		D TURN LEFT INTO P29 NTABAMHLOPHE ROAD LOADING AND OFFLOADING ALONG THE N ROAD, HELLET ROAD, RICHMOND ROAD, CONNOR STREET ,TURN INTO ALEXANDRA RD ROUTE IN REVERSE.
12.19	FROM APPROVE STREET, LEFT IN ROAD, PROCEE REVERSE ROUT ALTERNATIVE B FROM KHWEZI U STRAIGHT TILL I	NTO ALBERT STREET DROP/PICK ALONG LE D STRAIGHT THEN RIGHT UNNAMED ROAD 'ES TO ESTCOURT TAXI RANK. ACKWARD ROUTE: JNNMAED ROADS WITH PASSENGERS INTC	SERS TURN RIGHT INTO ALEXANDRA STREET CROSSING ROBOTS TURN RIGHT PATERSON FT LORNE STREET CROSSING THE BRIDGE DROP/PICK PROCEED, TURN LEFT KEMPS TO KHWEZI DROPPING OFF PASSENGERS AND PICKING UP PASSENGERS ALONG ROAD IN LEFT KEMPS ROAD, TURN RIGHT R103 CROSSING THE BRIDGE BECOMES LORNE STREET GHT PHILIP STREET THEN RIGHT INTO APPROVED TAXI RANK IN ESTCOURT

	transport Department: Transport Province of KwaZulu-Natal		GAZETTE LGKZNG41-2024-JAN REGION: ALL
1)	Application Number: APP0166346	2)	Gazette Number: LGKZNG41-2024-JAN
3)	Applicant: ID HADEBE ID NO. 6202085865083 Association: AMANGWE-BHEKUZULU TAXI ASSOCIATION	4)	Applicant Address: PO BOX 214 LOSKOP
5)	Existing Licence Holder: NOT APPLICABLE ID NO. NOT APPLICABLE	6)	3330 Existing Licence Holder Address: NOT APPLICABLE
7)	Type of application: ADD AUTHORISATIONS/ROUTES	8)	Operating Licence Number: LGKZN0303000134
9)	Vehicle Type: MINIBUS	10)	1 X 15 (SEATED) + 0 (STANDING)
11)	Region: UTHUKELA		
12.1	2202EN2202EN00053932 - CHARTER SERVICE FROM AMANGWE TAXI RANK TO POINTS WITHIN THE PROVINCE O	OF KZN ONLY. NO	PICKING UP OR SETTING DOWN OF PASSENGERS EN ROUTE.

1		transport		GAZETTE	
2		Department:			
2		Transport		REGION: ALL	
	STREAM STREAM	Province of KwaZulu-Natal		REGION. ALL	
1)	Application Nur	mber: APP0168268	2)	Gazette Number: LGKZNG41-2024-JAN	
3)	Applicant: SEN ID NO. 5910245 Association: SV		4)	Applicant Address: P O BOX 670 WARTBURG	
5)	Existing Licenc ID NO. NOT APF	e Holder: NOT APPLICABLE PLICABLE	6)	3233 Existing Licence Holder Address: NOT APPLICABLE	
7)	Type of applica	tion: NEW OPERATING LICENCE	8)	Operating Licence Number: NOTAVAILABLE	
9)	Vehicle Type: N		10)	1 X 15 (SEATED) + 0 (STANDING)	
11)	Region: UMGUN				
12.1	2100M921004R1	0049475 - SWAYIMANE TO DURBAN VIA HAMMERSDALE AN	D PINET	OWN.	
	OUTBOUND FROM: APPROVED TAXI RANK AT SWAYIMANE, LEFT INTO P423 LEFT INTO NAGEL DAM RD (MR1-3), RIGHT INTO R 103 INTO KELLY RD TO APPROVED TAXI RANK AT HAMMERSDALE DROP OFF PASSENGERS. NO PICKING UP AT HAMMERSDALE. RETURN TO R 103 RIGHT ONTO N3, LEFT AT M13 TAKE PINETOWN / WESTMEAD OFF RAMP, LEFT INTO OLD MAIN RD, RIGHT INTO MOODIE ST, RIGHT INTO HILS T, LEFT INTO LINK RD TO APPROVED TAXI RANK AT PINETOWN, DROP OFF ONLY NO PICKING UP AT PINETOWN. INTO CHAPEL ST, RIGHT INTO CROMPTON ST, LEFT INTO M12 INTO N3, LEFT INTO M4, RIGHT INTO MARKET RD, RIGHT INTO UNIVERSITY AVE, RIGHT INTO LANCERS RD TO APPROVED RANK IN DURBAN, LANCER RD RANK.				
	INBOUND FROM 103, LEFT INTO SWAYIMANE PE	NAGEL DAM RD, RIGHT INTO P423 TO APPROVED TAXI RAM	LEFT ON NK IN SW	TO N3 NORTHBOUND, TAKE CATO RIDGE OFF RAMP, RIGHT INTO R AYIMANE. DROP OFF ON ROADS D1017, D457, D 1019 AND D1013 IN	
	ALTERNATIVE II	NBOUND ROUTE:			
		S RD RANK DURBAN, LEFT INTO WARWICK AVE INTO N3 NC) R614 RIGHT INTO WINDYHILL RD LEFT INTO D599 TO APPI		ND, TAKE OFF RAMP AT GREYTOWN RD PIETERMARITZBURG INTO AXI RANK AT SWAYIMANE.	
12.2	2100M921006S1	0049477 - WARTBURG TO GREYTOWN.			
		OM: APPROVED TAXI RANK IN WARTBURG INTO MILL RD, R 3, RIGHT ONTO SERGEANT ST, TO APPROVED TAXI RANK II		O R614, RIGHT INTO NOODSBURG RD, LEFT INTO KHAMANZI RD, OWN.	
		I: APPROVED TAXI RANK IN GREYTOWN, INTO SERGEANT S _ RD TO APPROVED TAXI RANK IN WARTBURG.	ST INTO I	R 33 INTO KHAMANZI RD, INTO NOODSBURG RD, INTO D681, INTO	
12.3	2100M92100H31	0049476 - WARTBURG TO DALTON.			
		ED TAXI RANK IN WARTBURG INTO MILL RD, RIGHT INTO R (I RANK AT DALTON.	614, LEF	T INTO D681 INTO NOODSBURG RD LEFT INTO DALTON TO	
	INBOUND ROUT	E.			
	FROM APPROV	ED TAXI RANK AT DALTON, INTO NOODSBURG RD INTO D68	31INTO R	614 INTO MILL RD TO APPROVED TAXI RANK AT WARTBURG.	
12.4	2100M92100H31	0049478 - WARTBURG TO NEW HANOVER			
		UTE: FROM APPROVED TAXI RANK AT WARTBURG INTO MI DVED TAXI RANK AT NEW HANOVER.	ll RD, LE	EFT INTO R 614, RIGHT INTO SCHROEDER'S RD, LEFT INTO R 33	
	INBOUND ROUT RANK AT WART		33 INTO	SCHROEDER RD INTO R 614, INTO MILL RD TO APPROVED TAXI	
12.5	2100M92100H31	0049479 - WARTBURG TO PIETERMARITZBURG			
	CHURCH ST, LE TO CHURCH ST INTO R33 RIGHT	ET INTO MARKET ST RANK DROP OFF AT MARKET RANK, L RANK NO 5 BELOW EAST ST. INBOUND ROUTE: FROM CHL I INTO R614 TO APPROVED TAXI RANK AT WARTBURG.	EFT INTO	EFT INTO R614, LEFT INTO R33 INTO OLD GREYTOWN RD, INTO D LONG MARKET ST, LEFT INTO RETIEF ST, RIGHT INTO BERG ST RANK NO 5 INTO EAST ST, INTO CHURCH ST, INTO GREYTOWN RD,	
12.6		0049474 - SWAYIMANE TO PIETERMARITZBURG.			
		UTE: FROM APPROVED TAXI RANK AT SWAYIMANE INTO P4 RIGHT INTO RETIEF ST, RIGHT INTO BERG ST TO CHURCH		FINTO R614, LEFT INTO R33 INTO GREYTOWN RD, INTO CHURCH K NO.5.	
		INBOUND ROUTE: FROM CHURCH ST RANK NO 5 INTO EAST ST, INTO CHURCH ST, INTO GREYTOWN RD, INTO R33 RIGHT INTO R614 INTO P423 TO APPROVED TAXI RANK AT SWAYIMANE.			

		transport		GAZETTE	
2		Department:			
		Transport		LGKZNG41-2024-JAN	
	States and States	Province of KwaZulu-Natal		REGION: ALL	
1)	Application Nur	nber: APP0168303	2)	Gazette Number: LGKZNG41-2024-JAN	
3)	Applicant: JZ M ID NO. 55070255		4)	Applicant Address: P O BOX 41700	
		AFUNZE MPUMUZA INADI INCWADI T.O.A		ELANDSKOP	
5)		e Holder: NOT APPLICABLE	6)	3220 Existing Licence Holder Address:	
	ID NO. NOT APP	'LICABLE		NOT APPLICABLE	
7)	Type of applicat	tion: NEW OPERATING LICENCE	8)	Operating Licence Number: LGKZN0403002490	
9)	Vehicle Type: M		0, 10)	1 X 9-16 (SEATED) + 0 (STANDING)	
11)	Region: UMGUN	IGUNDLOVU			
12.1	22068T22068T00	0053561 - DINDI TO PIETERMARITZBURG			
		/I DINDI TERMINUS – D1126 (KPV0068) TO EAST STREE MR7, MOSES MABHIDA (EDENDALE), LANGALIBALELE		K – EAST OFF BOOM (KPC0084). T), RETIEF, HOOSEN HAFFEJEE (BERG), MASUKWANA (EAST).	
		OM EAST STREET CLINIC RANK – EAST OFF BOOM (K WANA (EAST), BOON, PINE, MOSES MABHIDA (EDEND			
	ALTERNATIVE R	OUTINGS			
	NONE				
	RESTRICTION				
	NONE				
	SPECIAL CONDI	TIONS			
	NONE				
	DISPUTES AGAI	NST MAFUNZE, MPUMUZA, INADI, INCWADI TAXI ASSO	OCIATION		
	NONE.				
12.2					
		M ELANDSKOP – ZONDI STORE TAXI TERMINUS MR7/1 MR7, MOSES MABHIDA (EDENDALE), LANGALIBALELE		3) TO BERG STREET RANK – BELOW EAST (KPC0028). T), RETIEF, HOOSEN HAFFEJEE (BERG).	
		N HAFFEJEE (BERG), MASUKWANA (EAST), BOOM, PIE		KOP – ZONDI STORE TAXI TERMINUS MR &/D1122(KPV0023). PINE, MOSES MABHIDA (EDENDALE), MR7, D1122.	
	RESTRICTION. NONE.				
	SPECIAL CONDI	TIONS			
	DISPUTES AGAI	NST MAFUNZE, MPUMUZA, INADI, INCWADI TAXI ASSO	OCIATION.		
12.3)053559 - MAGWAGWA TO PIETERMARITZBURG / MAGWAGWA TERMINUS – P390 (KPV0016).			
	ROUTE: VIA P39	0, P399, MR7, EDENDALE, LONGMARKET, RETIEF, BEF		FREET CLINIC RANK – EAST OF BOOM (KPC0084).	
		OM EAST STREET CLINIC RANK- EAST OFF BOOM (KP ST, BOOM, PINE, KEATE, EDENDALE, MR7, P390, P399		/A TERMINUS – P390 (KPV0016).	
12.4	22068T22068T00	0053560 - TAFULENI TO PIETERMARITZBURG			
		/I TAFULENI TERMINUS – D1128 (KPV0062) 28, MR7, EDENDALE, LONGMARKET, RETIEF, BERG, E	AST TO EAST S	STREET CLINIC RANK – EAST OF BOOM (KPC0084).	
		DM EAST STREET CLINIC RANK- EAST OFF BOOM (KPC T, BOOM, PINE, KEATE, EDENDALE, MR7, D1128 TO TA		INUS – D1128 (KPV0062).	
12.5	22068T22068T00	053564 - 9. DEEPDALE TO PIETERMARITZBURG			
	INBOUND FRO	M: DEEPDALE TO BERG STREET RANK NO9.5 – BELOV	N EAST (KPCO	028).	
	ROUTE: P124, M	R7, MOSES MABHIDA (EDENDALE), LANGALIBALELE (LONGMARKET), RETIEF, HOOSEN HAFFEJEE (BERG).	
	OUTBOUND FR	OM: BERG STREET RANK NO.5 – BELOW EAST (KPC00	028) TO DEEPD	ALE.	
	ROUTE: HOOSE	EN HAFFEJEE (BERG), MASUKWANA (EAST), PIETERM	ARITZ, PINE, M	OSES MABHIDA(EDENDALE), MR7, P124.	
	ALTERNATIVE F	ROUTINGS			
	RESTRICTION NONE				
	SPECIAL COND NONE				
	DISPUTES AGAINST MAFUNZE, MPUMUZA, INADI, INCWADI TAXI ASSOCIATION NONE.				

		transport Department: Transport Province of KwaZulu-Natal	GAZETTE LGKZNG41-2024-JAN REGION: ALL
12.6	22068T22068T00	053565 - 10. NCWADI TO PIETERMARITZB	URG
	INBOUND FROM	I: NCWADI TO BERG STREET RANK NO.5	- BELOW EAST (KPC0028).
	ROUTE: P121, M	R7, MOSES MABHIDA (EDENDALE), LANG	ALIBALELE (LONGMARKET), RETIEF, HOOSEN HAFFEJEE (BERG).
	OUTBOUND FRO	OM: BERG STREET RANK NO.5 – BELOW B	EAST (KPC0028) TO NCWADI.
	ROUTE: HOOSE	N HAFFEJEE (BERG), MASUKWANA (EAS	I), PIETERMARITZ, PINE, MOSES MABHIDA (EDENDALE), MR7, P121.
	DISPUTES AGAI	NST MAFUNZE, MPUMUZA, INADI, INCWA	DI TAXI ASSOCIATION
12.7	22068T22068T00	053566 - 11. QANDA TO PIETERMARITZBL	RG
	INBOUND FROM ROUTE: D1127,	: QANDA TERMINUS – D1127 (KPV0065) T(MR7, MOSES MABHIDA (EDENDALE), LAN	D EAST STREET CLINIC RANK – EAST OFF BOOM (KPC0084). GALIBALELE (LONGMARKET), RETIEF, HOOSEN HAFFEJEE (BERG), MASUKWANA (EAST).
		DM: EAST STREET CLINIC RANK – EAST O WANA (EAST), BOOM, PINE, MOSES MABI	FF BOOM (KPC0084) TO QANDA TERMINUS – D1127 (KPV0065). HIDA (EDENDALE) MR7, D1127.
	ALTERNATIVE R NONE RESTRICTION NONE SPECIAL CONDI NONE DISPUTES AGAI NONE.		DI TAXI ASSOCIATION
12.8	22068T22068T00	053555 - 1. MAFUNZE TO PIETERMARITZE	URG
	OUTBOUND. FROM BERG ST	REET RANK NO. 5 - BELOW EAST (KPC002	ALE, LONGMARKET, RETIEF, BERG TO BERG STREET RANK NO. 5 – BELOW EAST (KPC0028). 8)" DENDALE, MR 7, D1124, D1123 TO MAFUNZE – D1123(KPV0036).
12.9		053556 - 2. GIBSON GATE TO PITERMARI	
	ROUTE: VIA UNN	: GIBSON GATE TERMINUS – SEVONTEIN IAMED ROAD, D1124, MR7, EDENDALE, LO IT RANK NO.5 – BELOW EAST (KPC0028).	
	ROUTE VIA BER	DM: BERG STREET RANK, NO. 5 BELOW E/ G, EAST, PIETERMARITZ, PINE, KEATE, EI E TERMINUS – SEVONTEIN PRISON (KPV	DENDALE, MR 7, D1124, UNNAMED ROAD
12.10	22068T22068T00	053557 - 3. ZONDI STORE TO PIETERMAR	ITZBURG .
		: MAFAKATHINI – ZONDI STORE – D1122/F 22, MR7, EDENDALE, LONGMARKET, RETII	2 402 (KPV0012). EF, BERG TO BERG STREET RANK NO.5 – BELOW EAST (KPC0028).
		DM:BERG STREET RANK NO.5 BELOW EAS G, EAST, PIETERMARITZ, PINE, KEATE, E	ST (KPC0028). DENDALE, MR7, D112 TO MAFAKATHINI – ZONDI STORE – D1122/P402 (KPV0012).
12.11	22068T22068T00	053558 - 4. MASWAZINI TO PIETERMARITZ	ZBURG
	ROUTE VIA D113		RETIEF, BERG TO BERG STREET RANK NO.5 – BELOW EAST (KPC0028).
		DM: BERG STREET RANK NO.5 BELOW EA RG, EAST, PIETERMARITZ, PINE, KEATE, B	ST (KPC0028) DENDALE, MR7, D1139 TO MASWAZINI TERMINUS – D1139 (KPV0084).

		transport Department: Transport Province of KwaZulu-Natal		GAZETTE LGKZNG41-2024-JAN REGION: ALL
1)	Application Numb	per: APP0168360	2)	Gazette Number: LGKZNG41-2024-JAN
3)	Applicant: BS MA ID NO. 790228549 Association: UZIM		4)	Applicant Address: P O BOX 268 MARRIVALE 3291
5)	Existing Licence ID NO. NOT APPL	Holder: NOT APPLICABLE ICABLE	6)	Existing Licence Holder Address: NOT APPLICABLE
7)	Type of application	on: NEW OPERATING LICENCE	8)	Operating Licence Number: LGKZN0403001581
9)	Vehicle Type: MIN		10)	1 X 14 (SEATED) + 0 (STANDING)
11) 12.1	Region: UMGUNG	SUNDLOVU 51236 - HOWICK TO MPOPHOMENI		
	PASS THE FOLLO' ROAD, TURN RIG STORES, TUMBLE CHRIS HANI HIGH PASS MPOPHOME EBUMNANDINI, MI FROM WARD 8 (E RANK AND EMHLA THEN TURN LEFT STREET AND THE LEFT INTO GREEN INTO MARE STREE TURN INTO SOMM	WING LOCATIONS SARMCOL, MIDLANDS HOSPITAL (ENK IT AT TRAFFIC LIGHTS AT MERRIVALE SHELL SERVICE S ROAD, EMAKANINI, N.P. B. AND THEN TURN RIGHT INTO WAY THEN TURN LEFT INTO MHLONGO ROAD AT ST. ANY INI TAXI RANK PROCEED ALONG THE SAME ROAD TILL P OPOHOMENI CEMENTARY AND WARD 8 (EMASHINGENI). MASHINGENI), MPOPHOMENI CEMENTARY AND EBUMNA MIGENI THEN TURN RIGHT INTO (R617) BOSTON ROAD AI INTO MORLING STREET, TURN RIGHT INTO SOMME STRI N TURN LEFT INTO MAIN STREET PASS HALFWAY TOYOT JDALE SHOPPING CENTRE AND THEN RETURN ALONG M ET, TURN RIGHT INTO KARKLOOF ROAD AND PROCEED IE STREET TAXI RANK.	CAMBINI), TATION, MANDEL NE TRAN ASS TRA NDINI OF ND THEN EET TAXI FA, MINI MAIN STRE	ARD STREET, TURN RIGHT INTO R103 MAIN STREET AND THEN GREENFIELD, ESOKENI AND THEN PROCEED INTO ZEEDERBERG TURN RIGHT INTO R617 BOSTON ROAD AND THEN PASS SATAN A HIGHWAY, TURN RIGHT INTO TAMBO ROAD, TURN LEFT INTO SITS TAXI RANK, TURN RIGHT INTO MANDELA HIGHWAY THEN NSITS TAXI RANK, TAN RIGHT INTO MANDELA HIGHWAY THEN NSITS TAXI RANK, AT ANGLICAN CHURCH THEN PROCEED TO PERATE ALONG MANDELA HIGHWAY TILL PASS MPOPHOMENI TAXI I FOLLOW FORWARD ROUTE TILL CROSS UMNGENI BRIDGE AND RANK THEN PROCEED STRAIGHT CROSS HARVARD STREET, BELL WARKET, ROMAN CATHOLIC CHURCH, SUNFIELD AND THEN TURN EET TILL TURN LEFT INTO GUSH AVE AT MINI MARKET, TURN RIGHT O MAIN STREET AND TURN RIGHT INTO MORLING STREET AND
12.2	FROM MPOPHOM RIGHT TO JOIN (N FROM MASUKWAI TILL HOWICK AND ROUTE BACK TO I NB: RESTRICTED BOSHOFF STREE	3) FREEWAY (EAST BOUND) AND THEN OPERATE AS PEF NE TAXI RANK, TURN LEFT INTO (M70) CHURCH STREET, I UNDERBERG OFF RAMP, AT THE STOP SIGN, TURN LEF MPOPHOMENI. FROM PICKING UP ON FORWARD ROUTE BETWEEN CHA	R ROUTE TURN LE T INTO (F TTERTO GERS ON	INTO (R617) BOSTON ROAD AND THEN PROCEED TILL TURN (2) TO MASUKWANE TAXI RANK IN PIETERMARITZBURG. IFT TO JOIN (N3) FREEWAY (WEST BOUND) AND THEN PROCEED R617) BOSTON ROAD AND THEN OPERATE AS PER FORWARD IN ROAD AND CHURCH STREET, BUT AT SELGRO CENTRE ALONG ILY AND CONVEY THEM TO MASUKWANE TAXI RANK FREE OF HE TAXI STOPS DESIGNATED BY THE MUNICIPALITY.
12.3	FROM SOMME ST ROUTE (2) TILL CE CENTRE AND PRC FROM HILTON CO LEFT TO JOIN (N3 ZEERDERBERG R	EDARA INTERCHANGE AND TURN INTO (R103) OLD HOWIG DCEED TILL HILTON COLLEGE MAIN ENTRANCE. LLEGE (MAIN ENTRANCE) PROCEED ALONG (M80) HILTO) FREEWAY (WEST BOUND) AND THE PROCEED TILL HOV	CK ROAD N AVENL VICK AN L CROSS	T, TURN RIGHT INTO (R103) MAIN STREET AND THEN OPERATE AS AND TURN LEFT INTO (M80) HILTON AVENUE PASS HILTON JE TILL TURN RIGHT INTO (R103) OLD HOWICK ROAD AND TURN D UNDERBERG OFF RAMP AT THE STOP SIGN TURN RIGHT INTO UMNGENI BRIDGE AND TURN LEFT INTO MORLING STREET, TURN UTE OF (1.1) TO THE AFFECTED AREAS

		transport		GAZETTE	
0		Department:		LGKZNG41-2024-JAN	
4		Transport Province of KwaZulu-Natal		REGION: ALL	
1)	Application Nur	nber: APP0168481	2)	Gazette Number: LGKZNG41-2024-JAN	
3)	Applicant: NI MI ID NO. 70011209 Association: ZV		4)	Applicant Address: PO BOX 12015 DORPSPRUIT PIETERMARITZBURG 3206	
5)	Existing Licenc ID NO. NOT APP	e Holder: NOT APPLICABLE PLICABLE	6)	Existing Licence Holder Address: NOT APPLICABLE	
7) 9)	Type of applicative Vehicle Type: M	tion: NEW OPERATING LICENCE	8) 10)	Operating Licence Number: LGKZN0403000075 1 X 9-16 (SEATED) + 0 (STANDING)	
3) 11)	Region: UMGUN		10)		
12.1	2202GM238N1W	/00051170 - ZWARTKOP TAXI ASSOCIATION.			
	1.1 FROM GUBE	SHE TO RETIEF STREET TERMINAL.			
		M GUBESHE TERMINUS INTO AND ALONG P399 II (M80), INTO AND ALONG BERG STREET TO THE		R139, INTO SWEETWATERS ROAD, INTO SWARTKOP ROAD, INTO NER OF RETIEF AND BERG STREET.	
	1.2 FROM RETIE	EF STREET TERMINAL TO GUBESHE			
	LEFT INTO VICT		AND RIGHT INTO MA	T STREET, LEFT INTO BOOM STREET, RIGHT INTO RETIEF STREET, YORS WALK WHICH BECOMES SWARTKOP ROAD AND INTO O GUBESHE TERMINUS.	
12.2	22068T22068T00	0051191 - HILTON COLLEGE TO PIETERMARITZB	URG		
				RETURN TO N3 INTERSECTION AND RIGHT INTO N3, INTO DUNCAN NGMARKET STREET AND LEFT INTO FREEDOM SQUARE(NEW TAXI	
				NTO BOSHOFF STREET, INTO CHATTERTON ROAD, INTO THE N3, O HILTON COLLEGE; AS PER THE FORWARD ROUTE IN REVERSE;	
12.3	RETURN TO HIL	MINAL (FREEDOM SQUARE), RIGHT INTO CHUR TON AND PROCEED TO HILTON COLLEGE AS PE 0051192 - ZAYEKA TO PIETERMARITZBURG		EFT INTO N3, INTO HILTON (QUARRY SHOPPING CENTRE), COUTE IN REVERSE.	
12.5			2 P399 INTO 7M109	INTO MR139, INTO SWEETWATERS ROAD, INTO SWARTKOP ROAD,	
		WALK (M80), INTO AND ALONG BERG STREET TO			
	VICTORIA ROAD		INTO MAYORS WAL	EFT INTO BOOM STREET, RIGHT INTO RETIEF STREET, LEFT INTO K WHICH BECOMES SWARTKOP ROAD AND INTO SWEETWATERS ZIZWE SCHOOL (D1132).	
12.4	22068T22068T00	0051193 - 4.1 FROM BHOBHONOMA (D1130) TO P	IETERMARITZBURG	H, RETIEF STREET TERMINAL.	
	MAYORS WALK	(M80), INTO AND ALONG BERG STREET TO THE	RANK AT THE COR	INTO SWEETWATERS ROAD, INTO SWARTKOP ROAD, INTO NER OF RETIEF AND BERG STREET.	
		EF STREET TERMINAL TO BHOBHONOMA (D1130)			
	LEFT INTO VICT SWEETWATERS	ORIA ROAD WHICH BECOMES WINSTON ROAD A S ROAD (M80), INTO M139, INTO ZM109, INTO P39	AND RIGHT INTO MA	T STREET, LEFT INTO BOOM STREET, RIGHT INTO RETIEF STREET, YORS WALK WHICH BECOMES SWARTKOP ROAD AND INTO) BHOBHONOMA.	
12.5		00051194 - 5.1 FROM EZIBONIVINI TO RETIEF STF			
	WALK (M80), IN	TO AND ALONG BERG STREET TO THE RANK AT		O SWEETWATERS ROAD, INTO SWARTKOP ROAD, INTO MAYORS ETIEF AND BERG STREET.	
	5.2 FROM RETIE	EF STREET TERMINAL TO EZIBONIVINI (P142).			
	LEFT INTO VICT		AND RIGHT INTO MA	T STREET, LEFT INTO BOOM STREET, RIGHT INTO RETIEF STREET, YORS WALK WHICH BECOMES SWARTKOP ROAD AND INTO) EZIBONIVINI.	
12.6	22068T22068T00	0051197 - 6.1. FROM MBUTSHANA (A3683) TO HIL	TON HOTEL.		
	INBOUND: FROM	M MBUTSHANA, INTO P139 AND PROCED TO HILT	TON HOTEL DIRECT.		
	6.2. FROM HILT	ON HOTEL TO MBUTSHANA (A3683).			
		OM HILTON HOTEL, INTO P 139 AND PROCEED T			
12.7		00051200 - 7.1. FROM GUBESHE TERMINUS TO S		. ,	
	ROAD, INTO ZEI	EDERBURGH ROAD WHICH BECOMES MAIN ROA		AREL ORHTMANN ROAD, INTO DISTRICT ROAD, INTO WILSON STREET AND PROCEED TO SOMME STREET RANK.	
		ME STREET RANK TO GUBESHE.			
	OUTBOUND: FROM SOMME STREET RANK, INTO MAIN ROAD WHICH BECOMES ZEEDERBURGH, INTO WILSON ROAD, DISTRICT ROAD, INTO CAREL OHRTMANN ROAD, INTO P367 INTO M139 AND PROCEED TO GUBESHE TERMINUS.				



transport

Department: Transport **Province of KwaZulu-Natal**

GAZETTE LGKZNG41-2024-JAN REGION: ALL

12.8 22068T238N1W00051202 - MBUTSHANA TO RETIEF STREET (PIETERMARITZBURG)

FROM MBUTSHANA, INTO AND ALONG P399 INTO ZM109, INTO MR139, INTO SWEETWATERS ROAD, INTO SWARTKOP ROAD, INTO MAYORS WALK (M80), INTO AND ALONG BERG STREET TO THE RANK AT THE CORNER OF RETIEF AND BERG STREET.

OUTBOUND FROM RETIEF STREET TERMINAL INTO BERG STREET, LEFT INTO EAST STREET, LEFT INTO BOOM STREET, RIGHT INTO RETIEF STREET, LEFT INTO VICTORIA ROAD WHICH BECOMES WINSTON ROAD AND RIGHT INTO MAYORS WALK WHICH BECOMES SWARTKOP ROAD AND INTO SWEETWATERS ROAD (M80), INTO M139, INTO ZM109, INTO P399 AND PROCEED TO MBUTSHANA.

		Cransport Department: Transport Province of KwaZulu-Natal		GAZETTE LGKZNG41-2024-JAN REGION: ALL
1)	Application Numb	er: APP0168447	2)	Gazette Number: LGKZNG41-2024-JAN
3)	Applicant: MP SHI ID NO. 8306055919 Association: HIGH		4)	Applicant Address: JACOBS MENS HOSTEL 152 BALFOUR ROOM 41 BLOCK D JACOBS DURBAN 4052
5)	Existing Licence F ID NO. NOT APPLI	Iolder: NOT APPLICABLE CABLE	6)	Existing Licence Holder Address: NOT APPLICABLE
7)	Type of applicatio	n: NEW OPERATING LICENCE	8)	Operating Licence Number: LGKZN0503000055
9)	Vehicle Type: MIN	BUS	10)	1 X 15 (SEATED) + 0 (STANDING)
11)	Region: HARRY G	WALA		
12.1		18952 - HIGHFLATS TO HLOKOZI TAXI RANK INTO R612, TURN INTO AND ALONG P73 ⁻	TO HLOKOZI	TAXI RANK AND RETURN ALONG THE SAME ROUTE.
12.2	FROM HIGHFLATS ALONG THE (M4) S TAXI RANK AS FOL FROM SYDNEY RC	OUTHERN FREEWAY, TURN LEFT INTO MOORE ROA LOWS:	D AND PROC	E, LEFT INTO N2 AND PROCEED TO DURBAN, ENTERING DURBAN EED TO RANK 100A IN SYDNEY ROAD AND RETURN TO HIGHFLATS DAD, RIGHT INTO GALE STREET AND PROCEED AS PER ROUTE 1
		UP TO M4 THEN: LEFT INTO SMITH STREET OR LEF ETNA ROAD TAXI RANK, AND RETURN SUBSTANTIA		RE ROAD, RIGHT INTO WARWICK AVENUE, LEFT INTO ETNA LANE HE SAME ROUTES TO HIGHFLATS.
12.3	2100HE2100H310048949 - HIGHFLATS TO PIETERMARITZBURG FROM HIGH FLATS TAXI RANK, RIGHT INTO AND ALONG R612, TURN RIGHT INTO R56 AND PROCEED TO PORT SHEPSTONE ROAD TAXI RANK IN RICHMOND AND RETURN TO R56 AND PROCEED TO PIETERMARITZBURG, ENTERING PIETERMARITZBURG ALONG RICHMOND ROAD, ALEXANDRA ROAD, LEFT INTO COMMERCIAL ROAD, RIGHT INTO LONGMARKET STREET, LEFT INTO OLD MARKET TAXI RANK AND RETURN ALONG LONGMARKET STREET, RIGHT INTO BOSCHOFF STREET, RIGHT INTO LOOP STREET, LEFT INTO COMMERCIAL ROAD AND RETURN TO HIGHFLATS ALONG THE SAME ROUTE IN THE OPPOSITE DIRECTION.			
12.4	FROM HIGHFLATS	18950 - HIGHFLATS TO IXOPO TAXI RANK INTO ALONG R612 TO IXOPO, LEFT INTO ANK ALONG THE SAME ROUTE.	MAIN STREE	T TO THE IXOPO TAXI RANK IN MAIN STREET AND RETURN TO
12.5	2100HE22066O100	48951 - HIGHFLATS TO UMZINTO		
	FROM HIGHFLATS	TAXI RANK, TURNS LEFT INTO R612 AND PROCEED	TO UMZINTO	TAXI RANK AND RETURN ALONG THE SAME ROUTE.
12.6		18953 - HIGHFLATS TO ST FAITHS. TAXI RANK TO ST FAITHS TAXI RANK ALONG P68 AN	D RETURN.	

	transport Department: Transport Province of KwaZulu-Nata	GAZETTE LGKZNG41-2024-JAN REGION: ALL
1)	Application Number: APP0168387	2) Gazette Number: LGKZNG41-2024-JAN
3)	Applicant: AL THOBELA ID NO. 9809151295081 Association: UMZIMKULU UNCEDO SERVICE TAX	4) Applicant Address: P O BOX773 ASSOCIATION UMZIMKHULU 3297
5)	Existing Licence Holder: NOT APPLICABLE ID NO. NOT APPLICABLE	6) Existing Licence Holder Address: NOT APPLICABLE
7)	Type of application: NEW OPERATING LICENCE	8) Operating Licence Number: NOTAVAILABLE
9)	Vehicle Type: MINIBUS	10) 1 X 15 (SEATED) + 0 (STANDING)
11)	Region: HARRY GWALA	
12.1	2100LL11002P10175687 - UMZIMKHHULU TO CARLETO	/ILLE.
	WARDEN, TOLL PLAZA PROCEED AND TURN LEFT JOI TO BEKKESDAL TAXI RANK (DROP OFFS) AND RETURI	856 PASS IXOPO, RICHMOND, PIETERMARITZBURG, JOIN N3 PASS MOOI RIVER, HARRISMITH, R54 PROCEED AND TURN RIGHT JOIN R28 PROCEED AND CROSS N12 PROCEED TURN RIGHT TO R28 AND RETURN LEFT PROCEED AND TURN RIGHT AND JOIN N12 PROCEED AND PASS ROAD AND TURN LEFT TO ONYX STREET TO CARLETONVILLE TAXI RANK AND BACK ON THE
12.2	2202D4220B7500175689 - UMZIMKHULU TO SEKALANI.	
	PROCEED AND PASS RIETVLEI PROCEED AND PASS M JOIN P750 PROCEED LANGEWANGHT OFFICES PROCE	(R56) PROCEED AND PASS CLYDESDALE PROCEED AND PASS ETEMBI AND PASS IBISI GLELA (MABER) PROCEED AND PASS INGELI FOREST MOTEL PROCEED AND TURN RIOGHT D AND PASS KWAFILE LOCATION PROCEED AND PASS REEDSDALE LOCATION PROCEED AND IBLE LOCATION TO UMZIMKHULU SEKALANI TAXI RANK (ON THE RIGHT) AND RETURN ON THE A LONG THE WAY.
12.3	RICHMOND PROCEED AND JOIN ALEXANDER ROAD TI PROCEED JOIN HOWICK ROAD JOIN N3 PROCEED ANI RENEEN PROCEED AND PASS MENTROSE PROCEED AND TO WARDEN PROCEED AND PASS VILLIERS TOLL PLA THERE ARE DROP-OFFS AND JOIN N3 PROCEED AND HARROW ROAD THROUGH COMMISIONER STREET PR STREET, TRUMPH STREET TURN RIGHT TO (WEST GA PILISO STREET PROCEED AND JOIN BRE STREET TH	ESBURG: FROM UMZIMKULU TAXI RANK TURN LEFT JOIN R56 PASS IXOPO PROCEED AND NN LEFT AND JOIN CHIEF ALBERT LUTHULI STREET PROCEED JOIN HOWICK ROAD JOIN N3 PASS HOWICK, MOOI RIVER PROCEED AND PASS TUGELA PLAZA PROCEED AND PASS VAN NIN N5 TURN RIGHT TO HARRISMITH TAXI RANK, THERE ARE DROP-OFFS PROCEED JOIN N3 A PROCEED AND PASS HILDELBURG PROCEED AND TURN LEFT TO VOLSRORUS TAXI RANK JIRN LEFT JOIN M2 TURN LEFT TO CITYDEEP. THERE ARE DROP-OFFS PROCEED JOIN CEED AND TURN RIGHT JOIN RISSIK STREET PROCEED TURN RIGHT JOIN DEVILLIERS E) SELBY, MARTIN STREET. THERE ARE DROP-OFFS PROCEED AND TURN LEFT JOIN MTEMI RE ARE DROP-OFFS PROCEED TURN LEFT JOIN RISSIK STREET PROCEED TURN RIGHT JOIN LEET PROCEED AND TURN LEFT TO JOHANNESBURG PARK CITY TAXI RANK AND RETURN ON
12.4	CLYDESDALE PROCEED AND PASS IBISI TOWNSHIP F RIGHT TO RIETVLEI TAXI RANK AND HOSPITAL THERE TURN LEFT AT MAGALELA JOIN N2 DROP -OFF AND PI	TION :HARDING FROM UMZIMKULU TAXI RANK TURN RIGHT JOIN R56 PROCEED AND PASS OCEED AND PASS RIETVLEI SECONDARY SENIOR SECONDARY SCHOOL PROCEED AND TURN RE DROP-OFF AND PICK-UPS RETURN BACK AND TURN RIGHT JOIN R56 PROCEED ABND (-UPS PROCEED AND TURN RIGHT JOIN MARCHISON STREET AND CROSS MASGRAVE TO HARDING TAXI RANK AND RETURN ON THE SAME ROUTE.
12.5	PROCEED AND PASS RIETVLEI LOCATION PROCEED A	TURN RIGHT JOIN R576 PROCEED PASS CLYDSDALE J.S.S. PROCEED AND PASS IBISI/ SHIP D PASS NGQUMARHENI JUCTION PROCEED AND TURN RIGHT JOIN R56, PASS WIMPY OWER STREET TO KOKSTAD TAXI RANK AND RETURN ON THE SAME ROUTE.
12.6		SS CLYDESDALE PROCEED AND PASS IBISI TOWNSHIP, RIETVLEI LOCATION PROCEED AND PE STREET PROCEED AND TURN LEFT JOIN R56 PASS CEDAVILLE PROCEED AND TURN RIGHT IETURN ON THE SAME ROUTE.
12.7	3100LL3100LL00047956 - UMZIMKULU - RIETVLEI	
	PICK-UPS PASS STRAL HOEK BRANCH (DROP-OFF & F KWAZULU AND SLOVAS (DROP-OFFS & PICK-UPS) PR MATUGULU BRIDGE, TO MLOZANA (DROP-OFFS & PICK & PICK-UPS) PROCEED & CROSS ELUCINGWENI BRID PICKUPS) PROCEED TO KWANKOSI STOP (DROP-OFF3	PROCEED AND PASS CLYDESDALE PASS MABHOLIDI BRANCH AND THERE ARE DROP-OFFS & CK-UPS) PROCEED TO ELUTHUMENI THERE ARE (DROP-OFFS & PICK UPS) PROCESS TO JESS TO DUZE & S.DAMOYI THERE ARE (DROP-OFFS & PICK-UPS) PROCEED AND CROSS PS) PROCEED AND CROSS IBISI LOCATION TO ESIMPINTSHWENI & ESIHLAHLENI (DROP-OFFS E TO KOKSHILL STOP (DROP-OFF & PICKUPS) PROCEED TO KWANKOSI STOP (DROP-OFF & & PICK-UPS) PROCESS & PASS GRAVE YARD TO PHOLAPAKI & MAHOBE BRANCH (DROP-OFFS & RIETVLEI J.S.S. PROCEED AND CROSS DONKERHOEK BRIDGE & PASS BRIDGE PASS JRN ON THE SAME ROUTE.
12.8	AND JOIN ALEXANDER ROAD TURN LEFT JOIN CHIEF A PROCEED AND PASS HARRISMITH, WARDEN PROCEE	RTON (SECUNDA) PO PROCEED AND PASS RICHMOND PROCEED AND UMLAZI ROAD,THORNVILLE PROCEED BERT STREET PROCEED AND JOIN HOWICK ROAD JOIN N3 PASS HOWICK,MOOI RIVER TURN LEFT JOIN R103 PROCEED TURN RIGHT JOIN R34 PASS VREDE STANDERTON AND JOIN D TURN LEFT JOIN NXIMENI STREET PROCEED AND TURN RIGHT TO MBALENTLE TAXI RANK
12.9	CREIGHTON AND JOIN R612 TURN RIGHT PROCEED P PROCEED AND TURN TO UMLAZI ROAD PROCEED AN	TO DESTINATION: DURBAN FROM UMZIMKULU RIVERSIDE TAXI RANK JOIN T8 PROCEED PASS SS R612 TURN RIGHT PROCEED PASS IXOPO TURN LEFT JOIN R56 PROCEED PASS RICHMOND JOIN N3 AND PASS COMPERDOWN PROCEED AND TURN LEFT TO RICHMOND ROAD DROP- TURN LEFT TO M13 PROCEED TO JOIN N3 PROCEED TURN RIGHT TO BEREA ROAD AND TURN TRE LANE AND RETURN ON THE SAME ROUTE.

		transport Department:		GAZETTE LGKZNG41-2024-JAN	
4		Transport Province of KwaZulu-Natal		REGION: ALL	
1)	Application Nur	nber: APP0168294	2)	Gazette Number: LGKZNG41-2024-JAN	
3)	Applicant: LZ M ID NO. 4912245: Association: BU		4)	Applicant Address: P O BOX 108 DONNYBROOK	
5)	Existing Licenc ID NO. NOT APP	e Holder: NOT APPLICABLE PLICABLE	6)	3237 Existing Licence Holder Address: NOT APPLICABLE	
7)	Type of applica	tion: NEW OPERATING LICENCE	8)	Operating Licence Number: LGKZN0503000810	
9)	Vehicle Type: N	IINIBUS TAXI	10)	1 X 9-16 (SEATED) + 0 (STANDING)	
11)	Region: HARRY	' GWALA			
12.1	22068T22068T00	0051145 - DONNYBROOK TO PIETERMARITZBURG			
	INBOUND				
		BROOK, ROUTE - PASSING: (MR23), MR7, MOSES MABHIL MARITZ STREET, HAVELOCK STREET TO BAVERSTOCK		LE) ROAD, LANGALIBALELE (LONGMARKET) STREET,RETIEF NAL-OFF PINE/HAVELOCK (KPC0037).	
	OUTBOUND:				
	(EDENDALE) RC	DAD, MR7, (MR23) TO DONNYBROOK.	ROUTE - PA	SSING:HAVELOCK STREET, PINE STREET, MOSES MABHIDA	
12.2	2206L021004R00051147 - BULWER TO DURBAN INBOUND FROM: BULWER, ROUTE - PASSING: D782,MR23, MR7, MOSES MABHIDA (EDENDALE) ROAD, ARCHIE GUMEDE (NEWPORT) ROAD, GLADYS				
	OUTBOUND:	Y) ROAD, CB DOWNES, MARKET, N3, M13, OLD MAIN RO.	AD, CROIMP	ION ROAD, MIIS, NS TO DURBAN.	
		ROUTE - PASSING' N3 MARKET ROAD CB DOWNES O		IZI (MURRAY)ROAD, ARCHIE GUMEDE (NEWPRT), MOSES MABHIDA	
	(EDENDALE) RC	DAD, MR7, MR23,D782 TO BULWER.			
	RESTRICTIONS				
12.3		DNLY OFF-LOADING OF PASSENGERS IS PERMITTED. TH 2051149 - BULWER TO IXOPO.	HE LOADING	OF PASSENGERS IN PINETOWN IS NOT PERMITTED.	
		1: BULWER ROUTE - PASSING: MR7, MR23 TO IXOPO.			
	OUTBOUND FRO	OM: IXOPO ROUTE - PASSING: MR23,MR7 TO BULWER.			
12.4	2206L02202B910	0051150 - BULWER TO UNDERBERG			
	INBOUND FROM	1: BULWER ROUTE - PASSING: MR7.P126 TO UNDERBER	G.		
		DM: UNDERBERG ROUTE - PASSING: P126,MR7 TO BULV	VER.		
12.5		0051152 - CENTECOW MISSION TO IXOPO.			
	INBOUND FROM TO IXOPO.	1: CENTECOW MISSION ROUTE - PASSING: D1349, D1345	5, P427,MR8,	MR23	
	OUTBOUND: FR TO CENTOCOW	OM: IXOPO ROUTE - PASSING: MR23, MR8,P427,D1345,D MISSION.	01349		
12.6	22068T2100H30	0051144 - BULWER TO PIETERMARITZBURG.			
				T) STREET, RETIEF STREET, PIETERMARITZ STREET, HAVELOCK	
		OM BAVERSTOCK TAXI TERMINAL-OFF PINE/HAVELOCK IG: HAVELOCK STREET,PINE STREET,MOSES MABHIDA(ROAD, MR7 TO BULWER.	
12.7	2206SC2100H31	0051146 - CENTECOW TO PIETEMARITZBURG.			
	ROUTE - PASSII	M CENTECOW MISSION. NG: (D1349, D1345, P427, P422), MR7 MOSES MABHIDA (E MARITZ STREET,HAVELOCK STREET TO (DESTINATION		ROAD, LANGALIBALELE (LONGMARKET) STREET, RETIEF OCK TAXI TERMINAL- OFF PINE/HAVELOCK (KPC0037).	
	ROUTE - PASSII			E) ROAD, MR7, (P422, P427, D1345, D1349) TO CENTECOW MISSION.	
12.8	2206L022068T10	0051148 - BULWER TO HLANGANANI. M BULWER			
	ROUTE: MR23, M	MR7, D1220, MR7, P419,D1208, RETURN P419, D1208,TO I	HLANGANAN	N.	
	OUTBOUND: FROM HLANGANANI ROUTE - PASSING: P419, MR7 D1220,RETURN D1220, MR7,MR23 TO BULWER.				



transport

Department: Transport **Province of KwaZulu-Natal** **GAZETTE** LGKZNG41-2024-JAN REGION: ALL

12.9 22068T22068T00051151 - DONNYBROOK TO CREIGHTON.

INBOUND: FROM DONNYBROOK ROUTE - PASSING: MR23,MR8,P246 TO CREIGHTON.

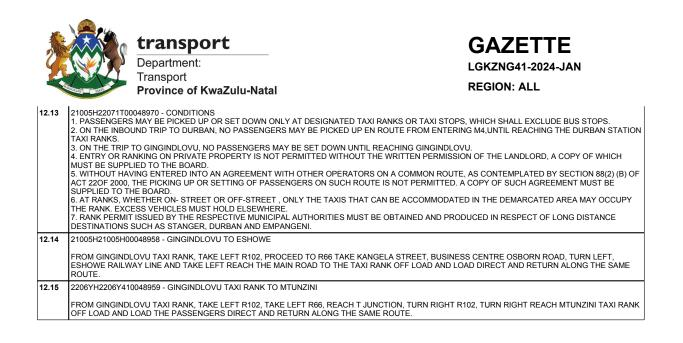
OUTBOUND: FROM UNDERBERG ROUTE - PASSING: P246, MR8,P89,MR23 TO BULWER.

	Department: Transport Province of KwaZulu-Natal		LGKZNG41-2024-JAN REGION: ALL		
1)	Application Number: APP0168021	2)	Gazette Number: LGKZNG41-2024-JAN		
3)	Applicant: WZ MJADU ID NO. 6004100631080 Association: GINGINDLOVU TAXI ASSOCIATION	4)	Applicant Address: P O BOX 813 GINGINDLOVU 3800		
5)	Existing Licence Holder: RB DINDI ID NO. 7012205827080	6)	Existing Licence Holder Address: P O BOX 600 GINGINDLOVU		
			3800		
7)	Type of application: NORMAL TRANSFER	8)	Operating Licence Number: LGKZN0703001584		
9) 1 1 \	Vehicle Type: MINIBUS Region: KING CETSHWAYO	10)	1 X 15 (SEATED) + 0 (STANDING)		
11) 12.1	2206WA2100CQ00048955 - GINGINDLOVU TO MANDINI				
12.1	FROM GINGINDLOVU TAXI RANK TAKE RIGHT REACH R102 PROCEED I PROCEED TURN RIGHT TO GCALEKA, PROCEED TAKE RIGHT UNTIL YO PASSENGERS DIRECT AND RETURN ALONG THE SAME ROUTE.				
12.2	21005H2100JU10048956 - GINGINDLOVU TO STANGER				
	FROM GINGINDLOVU TAXI RANK R102, TAKE RIGHT OFF RAMP PROCE TUGELA RIVER, TAKE GREYTOWN ROAD R74, TAKE RIGHT, REACH KIN LOAD THE PASSENGERS DIRECT AND RETURN ALONG THE SAME ROU	IG SHAKA RC	MOUTH, MANDINI 25, TURN LEFT, TURN RIGHT, R102, CROSS DAD, TURN LEFT REACH STANGER TAXI RANK, OFF LOAD AND		
12.3	22071T21005B10048960 - GINGINDLOVU TO EMPANGENI FROM GINGINDLOVU TAXI RANK, R102 TAKE LEFT R66, REACH T JUNC				
	TAKE R102, TAKE RIGHT REACH EMPANGENI TAXI RANK OFF LOAD AN				
12.4	22071T2206Y410048962 - GINGINDLOVU TO MELMOTH				
	FROM GINGINDLOVU TAXI RANK, TAKE LEFT R102 AND TAKE LEFT R66, GO STRAIGHT AND REACH THE RIGHT, TURN REINHOLD STREET, PIET RETIEF STREET, TAKE RIGHT TO VICTORIA STREET, GO STRAIGHT, REACH MELOMOTH TAXI RANK OFF LOAD AND LOAD THE PASSENGERS DIRECT AND RETURN ALONG THE SAME ROUTE.				
12.5	22071T21005H00048963 - GINGINDLOVU TO ESHOWE HOSPITAL				
	FROM GINGINDLOVU TAXI RANK, TAKE R102 TURN LEFT R66, PROCEE ROAD, TURN LEFT REACH ESHOWE HOSPITAL OFF LOAD AND LOAD P				
12.6	22071T22071T00048964 - GINGINDLOVU TO EMABHOKWENI				
	FROM GINGINDLOVU TAXI RANK, TAKE LEFT TO R102, PROCEED TO S INTO D1656, PROCEED TO EMABHOKWENI OFF LOAD AND LOAD THE F				
12.7	22071T22071T00048965 - GINGINDLOVU TO ENHLANGENYUKE				
	FROM GINGINDLOVU TAXI RANK, TURN LEFT INTO R102, REACH STOP PROCEED PASS INYEZANE RIVER MASUNDWINI PROCEED TURN LEFT ENHLANGENYUKE OFFLOAD, AND LOAD THE PASSENGERS DIRECT AI	TO P240 PR	DCEED REACH D1553 PROCEED UNTIL YOU REACH D1552 TO		
12.8	22071T22072Z00048966 - GINGINDLOVU TO OBANJENI				
	FROM GINGINDLOVU TAXI RANK TURN LEFT TO R102 PROCEED REAC RIGHT TO R102 PROCEED PASS INYEZANE RIVER PASS AMASUNDWIN OFFLOAD AND LOAD THE PASSENGERS DIRECT AND RETURN ALONG	II PROCEED F	REACH P240 PROCEED TURN LEFT REACH D1659 TO OBANJENI		
12.9	21005H2206XI00048967 - GINGINDLOVU TO SALVESHE				
	FROM GINGINDLOVU TAXI RANK TURN RIGHT TO R102 PROCEED TUR RIGHT TO D134 TO SALVESHE OFF LOAD AND LOAD THE PASSENGER				
12.10	21005H2206XI00048968 - GINGINDLOVU TO EMHLUBULWENI				
	FROM GINGINDLOVU TAXI RANK TURN RIGHT R102 PROCEED TO AMA KWAMHLONGO STOP TURN LEFT REACH 0719 PROCEED REACH A253 ALONG THE SAME ROUTE.				
12.11	21005H22071T00048969 - GINGINDLOVU TO DOKODWENI NQUTSHINING	GULULE MBIZ	IBELWE		
	FROM GINGINDLOVU TAXI RANK MAIN STREET TURN LEFT TO R102 RE TOLL PLAZA OFF LOAD AND LOAD PASSENGERS DIRECT AND RETURN				
12.12	21005H21005H00048958 - GINGINDLOVU TO ESHOWE				
	FROM GINGINDLOVU TAXI RANK, TAKE LEFT R102, PROCEED TO R66 T ESHOWE RAILWAY LINE AND TAKE LEFT REACH THE MAIN ROAD TO T ROUTE.				
12.13					
	FROM GINGINDLOVU TAXI RANK, TAKE LEFT R102, TAKE LEFT R66, RE	ACH T JUNCI	TION, TURN RIGHT R102, TURN RIGHT REACH MTUNZINI TAXI RANI		

		transport Department: Transport Province of KwaZulu-Natal		GAZETTE LGKZNG41-2024-JAN REGION: ALL
1)	Application Num	iber: APP0167722	2)	Gazette Number: LGKZNG41-2024-JAN
-,	Applicant: FA KU ID NO. 56031157 Association: TH		4)	Applicant Address: P O BOX 8800 EMPANGENI 3880
	Existing Licence ID NO. NOT APP	Holder: NOT APPLICABLE LICABLE	6)	Existing Licence Holder Address: NOT APPLICABLE
7)	Type of applicat	ion: NEW OPERATING LICENCE	8)	Operating Licence Number: NOTAVAILABLE
9)	Vehicle Type: MI	NIBUS	10)	1 X 15 (SEATED) + 0 (STANDING)
11)	Region: KING CE	ETSHWAYO		
12.1	FROM DONDOTH PICK UP AND DR	054668 - DONDOTHA TO MTUBATUBA 1A TAXI RANK, ALONG WITH GRAVEL ROAD TO NKANYEZI OP OFF PASSENGERS, SHWASHWENI STORE, PICK AND OIN N2 NORTH, STRAIGHT TO MTUBATUBA AND BACK ON	DROP OF	
12.2	FROM DONDOTH GRAVEL ROAD, F	PASS THANDAZA STORE, PICK UP AND DROP OFF PASSE	NGERS, P	HU SCHOOL, PICK UP AND DROP OFF PASSENGERS, ALONG PROCEED TO KWAMBONAMBI VILLAGE AND ENTER TO N2 AT TO NSELENI AND RICHARDS BAY INTERSECTION, TURN TO
12.3				
12.4	2207XJ2207XJ00054695 - EFUYENI TO EMPANGENI FROM EFUYENI WARD 13 VILLAGE TO EMPANGENI LOT 63 RANK, PASS MAKHWEZINI STORE, PICK UP AND DROP OFF PASSENGERS, SHAYAMOYA VILLAGE, PICK UP AND DROP OFF PASSENGERS, NTUTHUNGA VILLAGE, DONDOTHA TAXI RANK, PICK UP AND DROP OFF PASSENGERS AND BACK AT THE SAME ROUTE LOAD.			
12.5	FROM PHATHAN AND DROP OFF		ASSENGE	K UP AND DROP OFF PASSENGERS, BHUBHUBHU SCHOOL, PICK FRS, ZONZA, PICK UP AND DROP OFF ALONG WIOTH OLD DT 63 TAXI RANK, BACK WITH SAME ROUTE WITH LOAD.
12.6	FROM PHATHAN AND DROP OFF		ASSENGE	ICK UP AND DROP OFF PASSENGERS, BHUBHUBHU SCHOOL, PICK IRS, ZONZA, PICK UP AND DROP OFF ALONG WIOTH OLD DT 63 TAXI RANK, BACK WITH SAME ROUTE WITH LOAD.

		transport		GAZETTE	
9		Department:		LGKZNG41-2024-JAN	
4		Transport Province of KwaZulu-Natal		REGION: ALL	
1)	Application Nu	mber: APP0168071	2)	Gazette Number: LGKZNG41-2024-JAN	
3)	Applicant: SV S ID NO. 9004145 Association: KV		4)	Applicant Address: P O BOX 04 KWAMBONAMBI 3915	
5)	Existing Licenc ID NO. NOT API	e Holder: NOT APPLICABLE PLICABLE	6)	Existing Licence Holder Address: NOT APPLICABLE	
7)	Type of applica	tion: NEW OPERATING LICENCE	8)	Operating Licence Number: NOTAVAILABLE	
9)	Vehicle Type: N		10)	1 X 15 (SEATED) + 0 (STANDING)	
11)	Region: KING C	ETSHWAYO			
12.1	2207UV2206LS1	0055887 - KWAMBONAMBI TO DURBAN STATION.			
	P232, GO DOWN	DNAMBI TAXI RANK (LOT NO. 15977) IN REGIA STREET AT N, TURN LEFT TO N2 FREEWAY, TURN LEFT TO M4, GO D BAN STATION, OFFLOAD AND RETURN WITHOUT PASSE	OWN THE R	AMBI, GO DOWN THE ROAD (REGIA STREET), TURN RIGHT TO OAD, TURN RIGHT TO M17, GO DOWN THEN TURN LEFT TO R102,	
12.2	2207UV2207441	0055893 - KWAMBONAMBI TO MTUBATUBA			
	FROM KWAMBO THE ROAD, TUP	ONAMBI TAXI RANK IN REGIA STREET AT KWAMBONAMB RN LEFT INTO N2 FREEWAY, PASS PENICUICK, TEZA, SA	I, GO DOWN FARI, KWAM	THE ROAD (REGIA STREET), TURN RIGHT INTO P232, GO DOWN SANI.	
	THE ROAD, TUP	DNAMBI TAXI RANK IN REGIA STREET AT KWAMBONAMB RN LEFT ONTO N2 FREEWAY, PASS PENICUICK, TEZA, S/ RETURN WITHOUT PASSENGERS.	I, GO DOWN AFARI, KWAN	THE ROAD (REGIA STREET), TURN RIGHT INTO P232, GO DOWN ISANI, TURN RIGHT INTO R618, RIGHT INTO THE PLATZA RANK,	
12.3	2207UV2207UV	00055883 - GOINTETHE TO KWA MBONAMBI,			
	(MAPHELANE R	OAD), GO ACROSS N2 FREEWAY, TO P232, TURN LEFT 1	ANCNI TO MA TO REGIA ST	NAZARETHEN, BACK TO VELA, PASS CASOLINE TO P232 REET, GO DOWN TO KWAMBONAMBI TAXI RANK.	
12.4	2207UV2207UV0	00055889 - KWAMBONAMBI TO KWANGWANASE			
	FROM KWAMBO TURN LEFT TO PASSENGERS.	DNAMBI TAXI RANK IN REGIA STREET AT KWAMBONAMB N2 FREEWAY, GO DOWN JOZINI 19 ROAD TO R22, DOWN	I GO DOWN N TO ITHALA	THE ROAD (REGIA STREET), TURN RIGHT TO P231, GO DOWN, COMPLEX TAXI RANK, OFFLOAD AND RETURN WITHOUT	
12.5	2207UV2207UV	00055891 - SOKHULU TO KWAMBONAMBI			
		U TAXI RANK, GO DOWN MAPHELANE ROAD, PASS CAS(EEWAY, GO UP P232 ROAD, TURN LEFT TO REGIA STRE		MIL, PASS MALANGA PAN, PASS QEDUSIZI BOTTLE STORE, GO N THE ROAD TO KWAMBONAMBI TAXI RANK.	
12.6	2207UV2207UV0	00055892 - KWAMBONAMBI TO DONDOTHA			
	CROSS JUNCTI	DNAMBI IN REGIA STREET AT KWAMBONAMBI, GO DOWN ON (OLD MTUBATUBA ROAD), GO STRAIGHT ACROSS TO IL YOU REACH DONDITHA TAXI RANK, OFFLOAD AND RE	D P497, PASS	(REGIA STREET), TURN LEFT INTO P232, GO UP THE ROAD, AT THE S TANDAZA STORE, TURN RIGHT INTO P499, PASS ESIGAGANENI, OUT PASSENGERS.	
12.7	2207UV2207W3	10055890 - KWAMBONAMBI TO RICHARDS BAY			
	FROM KWAMBONAMBI TAXI RANK IN REGIA STREET AT KWAMBONAMBI, GO DOWN THE ROAD (REGIA STREET), TURN RIGHT TO P232, GO DOWN TURN LEFT TO N2 FREEWAY, GO DOWN PASS MPOSA, PASS ENSELENI, TURN LEFT TO D249, GO UP THE ROAD TURNING LEFT TO KRUGERRAND ROAD, GO DOWN TO CBD TAXI RANK AT RICHARDS BAY, OFFLOAD AND RETURN WITH PASSENGERS				
12.8	2207UV2207XJ1	0055888 - KWAMBONAMBI TO EMPANGENI			
	ROAD TO P497, AND TURN TO F OFFLOAD AND	TURN RIGHT TO P511 TO BHUBHUBHU & MTHWANA THI 334, GO DOWN UKULA STREET, TURN RIGHT TO BIYELA RETURN WITH PASSENGERS.	EN TURN BA	THE ROAD (REGIA STREET), TURN LEFT TO P232, GO UP THE CK TO P497, AGAIN PASS ZONZA, MBABE & MABHUYENI, GO DOWN RN RIGHT TO MAIN STREET, GO TO A-RANK EMPANGENI,	
12.9	2207UV2209Q91	10055894 - KWAMBONAMBI TO NHLABANE RESERVE			
	FROM KWAMBONAMBI TAXI RANK IN REGIA STREET, GO DOWN THE ROAD (REGIA STREET), TURN RIGHT INTO P232, GO DOWN, TURN LEFT ONTO N2 FREEWAY, TURN RIGHT INTO TANER ROAD, GO DOWN TO B-RANK, OFFLOAD AND RETURN WITHOUT PASSENGERS.				

4	Image: style="text-align: center;">transport Department: Transport Province of KwaZulu-Natal		GAZETTE LGKZNG41-2024-JAN REGION: ALL			
1)	Application Number: APP0168119	2)	Gazette Number: LGKZNG41-2024-JAN			
3)	Applicant: RB DINDI ID NO. 7012205827080 Association: GINGINDLOVU TAXI ASSOCIATION	4)	Applicant Address: P O BOX 600 GINGINDLOVU 3800			
5)	Existing Licence Holder: M NKOSI ID NO. 8101285543086	6)	Existing Licence Holder Address: P O BOX 53 GINGINDLOVU 3800			
7)	Type of application: NORMAL TRANSFER	8)	Operating Licence Number: LGKZN0703001107			
9) 11)	Vehicle Type: MINIBUS Region: KING CETSHWAYO	10)	1 X 15 (SEATED) + 0 (STANDING)			
12.1	2206WA2100CQ00048955 - GINGINDLOVU TO MANDINI					
	FROM GINGINDLOVU TAXI RANK TAKE RIGHT REACH R102 PROCEED PROCEED TURN RIGHT TO GCALEKA, PROCEED TAKE RIGHT UNTIL Y PASSENGERS DIRECT AND RETURN ALONG THE SAME ROUTE.	PASS AMATIK OU REACH M	ULU SUGAR MILL UNTIL P224 PROCEED PASS ISITHEBE INDUSTRY ANDINI SUNDUMBILI TAXI RANK OFF LOAD AND LOAD THE			
12.2	21005H2100JU10048956 - GINGINDLOVU TO STANGER					
	FROM GINGINDLOVU TAXI RANK R102, TAKE RIGHT OFF RAMP PROC TUGELA RIVER, TAKE GREYTOWN ROAD R74, TAKE RIGHT, REACH KI LOAD THE PASSENGERS DIRECT AND RETURN ALONG THE SAME RC	ING SHAKA RC				
12.3	21005H21004R10048957 - GINGINDLOVU TO DURBAN					
	FROM GINGINDLOVU TAXI RANK, TAKE RIGHT TO R102 PROCEED UN NORTH COAST, N3 DURBAN, TURN LEFT REACH DURBAN CITY TAKE KOLLING STREET, TURN LEFT, TAKE R102, TURN RIGHT TO FIRST AV BEACHES N3, LEOPOLD STREET, TURN RIGHT WARWICK AVEUNUE, B RETURN.	M4 REACH TAI ENUE, LOAD, 1	KE LEFT, ALBERT STREET, PROCEED REACH R102 MNGENI ROAD, TAKE RIGHT ARGLE ROAD, READ ROAD, M17, M4 NORTH COAST			
12.4	22071T21005B10048960 - GINGINDLOVU TO EMPANGENI					
	FROM GINGINDLOVU TAXI RANK, R102 TAKE LEFT R66, REACH T JUN TAKE R102, TAKE RIGHT REACH EMPANGENI TAXI RANK OFF LOAD A	CTION, TURN I ND LOAD THE	RIGHT PROCEED, CROSS UMLALAZI BRIDGE, GO STRAIGHT TO PASSENGERS DIRECT AND RETURN ALONG THE SAME ROUTE.			
12.5	22071T2206Y410048962 - GINGINDLOVU TO MELMOTH FROM GINGINDLOVU TAXI RANK, TAKE LEFT R102 AND TAKE LEFT R6 STREET, TAKE RIGHT TO VICTORIA STREET, GO STRAIGHT, REACH M RETURN ALONG THE SAME ROUTE.					
12.6	22071T21005H00048963 - GINGINDLOVU TO ESHOWE HOSPITAL					
	FROM GINGINDLOVU TAXI RANK, TAKE R102 TURN LEFT R66, PROCE ROAD, TURN LEFT REACH ESHOWE HOSPITAL OFF LOAD AND LOAD					
	22071T22071T00048964 - GINGINDLOVU TO EMABHOKWENI					
12.7	FROM GINGINDLOVU TAXI RANK, TAKE LEFT TO R102, PROCEED TO S INTO D1656, PROCEED TO EMABHOKWENI OFF LOAD AND LOAD THE					
	22071T22071T00048965 - GINGINDLOVU TO ENHLANGENYUKE					
	22071T22071T00048965 - GINGINDLOVU TO ENHLANGENYUKE	PASSENGER	DIRECT AND RETURN ALONG THE SAME ROUTE.			
	22071T22071T00048965 - GINGINDLOVU TO ENHLANGENYUKE FROM GINGINDLOVU TAXI RANK, TURN LEFT INTO R102, REACH STOI PROCEED PASS INYEZANE RIVER MASUNDWINI PROCEED TURN LEF ENHLANGENYUKE OFFLOAD, AND LOAD THE PASSENGERS DIRECT A	P STREET, TUI T TO P240 PRO	RN LEFT TO R66, REACH T-JUNCTION TURN RIGHT TO R102 CEED REACH D1553 PROCEED UNTIL YOU REACH D1552 TO			
12.8	FROM GINGINDLOVU TAXI RANK, TURN LEFT INTO R102, REACH STOI PROCEED PASS INYEZANE RIVER MASUNDWINI PROCEED TURN LEF	P STREET, TUI T TO P240 PRO	RN LEFT TO R66, REACH T-JUNCTION TURN RIGHT TO R102 CEED REACH D1553 PROCEED UNTIL YOU REACH D1552 TO			
12.8	FROM GINGINDLOVU TAXI RANK, TURN LEFT INTO R102, REACH STOI PROCEED PASS INYEZANE RIVER MASUNDWINI PROCEED TURN LEF ENHLANGENYUKE OFFLOAD, AND LOAD THE PASSENGERS DIRECT A	P STREET, TUI T TO P240 PR AND RETURN A CH STOP STRE NI PROCEED F	RN LEFT TO R66, REACH T-JUNCTION TURN RIGHT TO R102 DCEED REACH D1553 PROCEED UNTIL YOU REACH D1552 TO LONG THE SAME ROUTE. EET, TURN LEFT TO R66 PROCEED REACH T JUNCTION TURN REACH P240 PROCEED TURN LEFT REACH D1659 TO OBANJENI			
12.8	FROM GINGINDLOVU TAXI RANK, TURN LEFT INTO R102, REACH STO PROCEED PASS INYEZANE RIVER MASUNDWINI PROCEED TURN LEF ENHLANGENYUKE OFFLOAD, AND LOAD THE PASSENGERS DIRECT A 22071T22072Z00048966 - GINGINDLOVU TO OBANJENI FROM GINGINDLOVU TAXI RANK TURN LEFT TO R102 PROCEED REAC RIGHT TO R102 PROCEED PASS INYEZANE RIVER PASS AMASUNDWI OFFLOAD AND LOAD THE PASSENGERS DIRECT AND RETURN ALONG 21005H2206X100048967 - GINGINDLOVU TO SALVESHE	P STREET, TUI T TO P240 PRO AND RETURN A CH STOP STRE NI PROCEED F G THE SAME R	RN LEFT TO R66, REACH T-JUNCTION TURN RIGHT TO R102 DCEED REACH D1553 PROCEED UNTIL YOU REACH D1552 TO LONG THE SAME ROUTE. EET, TURN LEFT TO R66 PROCEED REACH T JUNCTION TURN REACH P240 PROCEED TURN LEFT REACH D1659 TO OBANJENI OUTE.			
12.7 12.8 12.9 12.10	FROM GINGINDLOVU TAXI RANK, TURN LEFT INTO R102, REACH STOI PROCEED PASS INYEZANE RIVER MASUNDWINI PROCEED TURN LEF ENHLANGENYUKE OFFLOAD, AND LOAD THE PASSENGERS DIRECT A 22071T22072Z00048966 - GINGINDLOVU TO OBANJENI FROM GINGINDLOVU TAXI RANK TURN LEFT TO R102 PROCEED REAM RIGHT TO R102 PROCEED PASS INYEZANE RIVER PASS AMASUNDWI OFFLOAD AND LOAD THE PASSENGERS DIRECT AND RETURN ALONG	P STREET, TUI T TO P240 PR AND RETURN A CH STOP STRE NI PROCEED F 3 THE SAME R RN RIGHT PRC	RN LEFT TO R66, REACH T-JUNCTION TURN RIGHT TO R102 DCEED REACH D1553 PROCEED UNTIL YOU REACH D1552 TO LONG THE SAME ROUTE. EET, TURN LEFT TO R66 PROCEED REACH T JUNCTION TURN REACH P240 PROCEED TURN LEFT REACH D1659 TO OBANJENI OUTE. CEED TO AMATIKULU SUBURBS REACH THE CROSSING TURN			
12.8	FROM GINGINDLOVU TAXI RANK, TURN LEFT INTO R102, REACH STO PROCEED PASS INYEZANE RIVER MASUNDWINI PROCEED TURN LEF ENHLANGENYUKE OFFLOAD, AND LOAD THE PASSENGERS DIRECT A 22071T22072Z00048966 - GINGINDLOVU TO OBANJENI FROM GINGINDLOVU TAXI RANK TURN LEFT TO R102 PROCEED REAC RIGHT TO R102 PROCEED PASS INYEZANE RIVER PASS AMASUNDWI OFFLOAD AND LOAD THE PASSENGERS DIRECT AND RETURN ALONG 21005H2206X100048967 - GINGINDLOVU TO SALVESHE FROM GINGINDLOVU TAXI RANK TURN RIGHT TO R102 PROCEED TUFR RIGHT TO D134 TO SALVESHE OFF LOAD AND LOAD THE PASSENGER	P STREET, TUI T TO P240 PR AND RETURN A CH STOP STRE NI PROCEED F 3 THE SAME R RN RIGHT PRC	RN LEFT TO R66, REACH T-JUNCTION TURN RIGHT TO R102 DCEED REACH D1553 PROCEED UNTIL YOU REACH D1552 TO LONG THE SAME ROUTE. EET, TURN LEFT TO R66 PROCEED REACH T JUNCTION TURN REACH P240 PROCEED TURN LEFT REACH D1659 TO OBANJENI OUTE. CEED TO AMATIKULU SUBURBS REACH THE CROSSING TURN			
12.8 12.9 12.10	FROM GINGINDLOVU TAXI RANK, TURN LEFT INTO R102, REACH STO PROCEED PASS INYEZANE RIVER MASUNDWINI PROCEED TURN LEF ENHLANGENYUKE OFFLOAD, AND LOAD THE PASSENGERS DIRECT A 22071T22072Z00048966 - GINGINDLOVU TO OBANJENI FROM GINGINDLOVU TAXI RANK TURN LEFT TO R102 PROCEED REAC RIGHT TO R102 PROCEED PASS INYEZANE RIVER PASS AMASUNDWI OFFLOAD AND LOAD THE PASSENGERS DIRECT AND RETURN ALONG 21005H2206X100048967 - GINGINDLOVU TO SALVESHE FROM GINGINDLOVU TAXI RANK TURN RIGHT TO R102 PROCEED TUFR RIGHT TO D134 TO SALVESHE OFF LOAD AND LOAD THE PASSENGER	P STREET, TUI T TO P240 PRO ND RETURN A CH STOP STRE NI PROCEED P 3 THE SAME R RN RIGHT PRO RN RIGHT PRO RS DIRECT AN	RN LEFT TO R66, REACH T-JUNCTION TURN RIGHT TO R102 DCEED REACH D1553 PROCEED UNTIL YOU REACH D1552 TO LONG THE SAME ROUTE. RET, TURN LEFT TO R66 PROCEED REACH T JUNCTION TURN REACH P240 PROCEED TURN LEFT REACH D1659 TO OBANJENI OUTE. CEED TO AMATIKULU SUBURBS REACH THE CROSSING TURN D RETURN ALONG THE SAME ROUTE. GE TURN LEFT REACH P23 GO UP STRAIGHT REACH			
12.8 12.9 12.10	FROM GINGINDLOVU TAXI RANK, TURN LEFT INTO R102, REACH STOP PROCEED PASS INYEZANE RIVER MASUNDWINI PROCEED TURN LEF ENHLANGENYUKE OFFLOAD, AND LOAD THE PASSENGERS DIRECT A 22071T22072Z00048966 - GINGINDLOVU TO OBANJENI FROM GINGINDLOVU TAXI RANK TURN LEFT TO R102 PROCEED REAC RIGHT TO R102 PROCEED PASS INYEZANE RIVER PASS AMASUNDWI OFFLOAD AND LOAD THE PASSENGERS DIRECT AND RETURN ALONG 21005H2206X100048967 - GINGINDLOVU TO SALVESHE FROM GINGINDLOVU TAXI RANK TURN RIGHT TO R102 PROCEED TUR RIGHT TO D134 TO SALVESHE OFF LOAD AND LOAD THE PASSENGER 21005H2206X100048968 - GINGINDLOVU TO SALVESHE FROM GINGINDLOVU TAXI RANK TURN RIGHT TO R102 PROCEED TUR RIGHT TO D134 TO SALVESHE OFF LOAD AND LOAD THE PASSENGER 21005H2206X100048968 - GINGINDLOVU TO EMHLUBULWENI FROM GINGINDLOVU TAXI RANK TURN RIGHT R102 PROCEED TO AM KWAMHLONGO STOP TURN LEFT REACH 0719 PROCEED TO AMA KWAMHLONGO STOP TURN LEFT REACH 0719 PROCEED REACH A25 ALONG THE SAME ROUTE.	P STREET, TUI T TO P240 PR AND RETURN A CH STOP STRE NI PROCEED P 3 THE SAME R RN RIGHT PRC RN RIGHT PRC RS DIRECT AN ATIKULU BRID 39 TO EMHLUI	RN LEFT TO R66, REACH T-JUNCTION TURN RIGHT TO R102 DCEED REACH D1553 PROCEED UNTIL YOU REACH D1552 TO ALONG THE SAME ROUTE. EET, TURN LEFT TO R66 PROCEED REACH T JUNCTION TURN REACH P240 PROCEED TURN LEFT REACH D1659 TO OBANJENI OUTE. CEED TO AMATIKULU SUBURBS REACH THE CROSSING TURN D RETURN ALONG THE SAME ROUTE. GE TURN LEFT REACH P23 GO UP STRAIGHT REACH BULWENI OFF LOAD THE PASSENGERS DIRECT AND RETURN			



		transport		GAZETTE
2		Department: Transport		LGKZNG41-2024-JAN
	AND REAL PROPERTY AND REAL PRO	Province of KwaZulu-Natal		REGION: ALL
1)	••	nber: APP0168124	2)	Gazette Number: LGKZNG41-2024-JAN
3)	Applicant: TH N ID NO. 8112155 Association: NK		4)	Applicant Address: P O BOX 03 NKANDLA
5)	Existing Licence ID NO. NOT APP	e Holder: NOT APPLICABLE PLICABLE	6)	3855 Existing Licence Holder Address: NOT APPLICABLE
7)	Type of applicat	tion: NEW OPERATING LICENCE	8)	Operating Licence Number: NOTAVAILABLE
9)	Vehicle Type: M		10)	1 X 15 (SEATED) + 0 (STANDING)
11)	Region: KING C	ETSHWAYO		
12.1	FROM APPROVE TURN RIGHT IN LEFT ANDERSO	TO N3 AND PROCEED TO JOHANNESBURG, INT N ROAD THEN TURN RIGHT INTO TROY STREE	O TURN LEFT TO M2 T. PROCEED STRAIGI	TRECHT, INTO N22, PASS VOLKRUST, STANDERTON, BULTO, MAIN ROAD AND TURN LEFT TO HARROW ROAD AND THEN TURN IT TO PARK CITY TAXI RANK DIRECT AND RETURN ALONG WITH S STREET STRAIGHT TO PARK CITY TAXI RANK DIRECT AND
12.2	PROCEED TO A	PPROVED TAXI RANK IN DURBAN AND RETURN		E AND PROCEED INTO P226, INTO R34, INTO R66, INTO N2 AND STANGER, TONGAAT AND PROCEED TO DURBAN TAXI RANK AND
12.3		0053506 - NKANDLA TO MELMOTH ED TAXI RANK AT NAKANDLA INTO P50/3, INTO	R34, INTO P50/2 AND	PROCEED TO MELMOTH TAXI RANK RETURN.
12.4		0053507 - NKANDLA TO ULUNDI ED TAXI RANK AT NKANDLA INTO P50/3 R34. INT	O R34. INTO R66 (P5)	2/1) AND PROCEEDTO ULUNDI TAXI RANK AND RETURN.
12.5	2207EP22071T1 FROM APPROVE	0053508 - NKANDLA TO ESHOWE ED TAXI RANK AT NAKANDLA INTO P50/3 INTO F OUTE: FROM APROVED TAXI RANK AT NKANDL	R66 AND PROCEEDTO	
12.6	2207EP2207BP1	0053510 - NKANDLA TO DUNDEE	ITO R68. LEFT INTO F	34. PROCEED TO DUNDEE TAXI RANK AND RETURN.
12.7	_	0053515 - NKANDLA TO KWA – DLOMO		
	FROM APPROVE	ED TAXI RANK AT NKANDLA, INTO P50/3, TURN I	LEFT TO P707, RIGHT	INTO P708 AND PROCEED TO ENDUNGA STORE/CLINIC AXI RANK
12.8		0053519 - NKANDLA TO FORT LOUIS		
40.0	_	ED TAXI RANK AT NKANDLA INTO P50/3, AND PF	ROCEED TO FORT LO	UIS TAXI RANK AND RETURN.
12.9		0053522 - NKANDLA TO VUMANHLAMVU ED TAXI RANK AT NKANDLA P50/3, TURN RIGHT	AND PROCEED TO V	UMANHI AMVI I TAXI RANK AND RETURN
12.10	2207EP2207EP0	0053523 - NKANDLA TO KWA-JELE		
12.11	2207EP2207GY1	0053511 - NKANDLA TO NQUTHU		ED TO KWA-JELE TAXI RANK TAXI RANK AND RETURN.
12.12	2207EP2207J510 FROM APPROVE	0053512 - NKANDLA TO VRYHEID		INTO R68, PROCEED TO NQUTHU TAXI RANK AND RETURN.
12.13		0053509 - NKANDLA TO EMPANGENI		
12.14	KZPRERC27822 FROM NKANDLA STRAIGHT, TUR		AND DROP TURN LEF	T TO P707 PROCEED STRAIGHT, TURN LEFT TO P707 PROCEED JRN RIGHT TO D2309 THALENI AND RETURN WITH PASSENGERS
12.15	KZPRERC27823 FROM NKANDLA TURN LEFT INT	30 - NKANDLA TO QHUDENI A TAXI RANK TURN LEFT INTO P50/3 AND PROCI	EED STRAIGHT, TURI TO QHUDENI TAXI RA	N LEFT INTO P707 PICK AND DROP AT MASANGWENI AMNYAMA, NK DROP OFF AND RETURN USING THE SAME ROUTE WITH
12.16	KZPRERC27823 FROM NKANDLA	79 - NKANDLA TO LINDELA A TAXI RANK TURN LEFT TO P50/3 STRAIGHT TO		ENI, CETSHWAYO, MAWANE ALONG ALL PICK AND DROP THEN THE SAME ROUTE WITH PASSENGERS ALL PICK AND DROP.
12.17	KZPRERC27824 FROM NKANDLA	28 - NKANDLA TO KHOTHAMANI	STRAIGHT TO P707 S	TRAIGHT TO NDIKWE A/508 UP TO KHOTHAMANI TUCK SHOP AT
12.18	FROM NKANDLA	77 - NKANDLA TO FORTLOUIS A TAXI RANK TURN LEFT INTO P50/3 STRAIGHT D RETURN WITH PASSENGERS TO NKANDLA TA		7 PROCEED STRAIGHT TURN RIGHT INTO P708 STRAIGHT INTO ND DROP.
12.19	FROM NKANDLA TURN RIGHT IN USING THE SAM	TO P708 THAN TURN LEFT INTO D2229 UP TO M IE ROUTE TO NKANDLA TAXI RANK.		DROP TURN LEFT TO P707 PROCEED STRAIGHT PICK AND DROP AHLE NGEMVELO SCHOOL AND RETURN WITH PASSENGERS
12.20	FROM NKANDLA P708 PROCEED		LEFT INTO P16/3 MA	MO TURN LEFT INTO P707 PROCEED STRAIGHT TURN RIGHT INTO BHUQHINI NEXT TO KWAMQAPHELENI STORE AND RETURN WITH IK.

		transport		GAZETTE	
9		Department:		LGKZNG41-2024-JAN	
4		Transport Province of KwaZulu-Natal		REGION: ALL	
1)	Application Nu	mber: APP0168074	2)	Gazette Number: LGKZNG41-2024-JAN	
3)	Applicant: SV S ID NO. 9004145 Association: KV		4)	Applicant Address: P O BOX 04 KWAMBONAMBI 3915	
5)	Existing Licenc ID NO. NOT API	e Holder: NOT APPLICABLE PLICABLE	6)	Existing Licence Holder Address: NOT APPLICABLE	
7)	Type of applica	tion: NEW OPERATING LICENCE	8)	Operating Licence Number: NOTAVAILABLE	
9)	Vehicle Type: N		10)	1 X 15 (SEATED) + 0 (STANDING)	
11)	Region: KING C				
12.1		0055887 - KWAMBONAMBI TO DURBAN STATION.			
	P232, GO DOWN	DNAMBI TAXI RANK (LOT NO. 15977) IN REGIA STREET AT N, TURN LEFT TO N2 FREEWAY, TURN LEFT TO M4, GO D BAN STATION, OFFLOAD AND RETURN WITHOUT PASSE	OWN THE R	AMBI, GO DOWN THE ROAD (REGIA STREET), TURN RIGHT TO OAD, TURN RIGHT TO M17, GO DOWN THEN TURN LEFT TO R102,	
12.2	2207UV2207441	0055893 - KWAMBONAMBI TO MTUBATUBA			
	FROM KWAMBO THE ROAD, TUP	ONAMBI TAXI RANK IN REGIA STREET AT KWAMBONAMB RN LEFT INTO N2 FREEWAY, PASS PENICUICK, TEZA, SA	I, GO DOWN FARI, KWAM	THE ROAD (REGIA STREET), TURN RIGHT INTO P232, GO DOWN SANI.	
	ALTERNATIVE: FROM KWAMBONAMBI TAXI RANK IN REGIA STREET AT KWAMBONAMBI, GO DOWN THE ROAD (REGIA STREET), TURN RIGHT INTO P232, GO DOWN THE ROAD, TURN LEFT ONTO N2 FREEWAY, PASS PENICUICK, TEZA, SAFARI, KWAMSANI, TURN RIGHT INTO R618, RIGHT INTO THE PLATZA RANK, OFFLOAD AND RETURN WITHOUT PASSENGERS.				
12.3	2207UV2207UV	00055883 - GOINTETHE TO KWA MBONAMBI,			
	(MAPHELANE R	OAD), GO ACROSS N2 FREEWAY, TO P232, TURN LEFT T	NCNI TO MA O REGIA ST	NAZARETHEN, BACK TO VELA, PASS CASOLINE TO P232 REET, GO DOWN TO KWAMBONAMBI TAXI RANK.	
12.4	2207UV2207UV0	00055889 - KWAMBONAMBI TO KWANGWANASE			
	FROM KWAMBO TURN LEFT TO PASSENGERS.	DNAMBI TAXI RANK IN REGIA STREET AT KWAMBONAMB N2 FREEWAY, GO DOWN JOZINI 19 ROAD TO R22, DOWN	I GO DOWN N TO ITHALA	THE ROAD (REGIA STREET), TURN RIGHT TO P231, GO DOWN, COMPLEX TAXI RANK, OFFLOAD AND RETURN WITHOUT	
12.5	2207UV2207UV	00055891 - SOKHULU TO KWAMBONAMBI			
		U TAXI RANK, GO DOWN MAPHELANE ROAD, PASS CASC EEWAY, GO UP P232 ROAD, TURN LEFT TO REGIA STRE		MIL, PASS MALANGA PAN, PASS QEDUSIZI BOTTLE STORE, GO N THE ROAD TO KWAMBONAMBI TAXI RANK.	
12.6	2207UV2207UV	00055892 - KWAMBONAMBI TO DONDOTHA			
	CROSS JUNCTI	DNAMBI IN REGIA STREET AT KWAMBONAMBI, GO DOWN ON (OLD MTUBATUBA ROAD), GO STRAIGHT ACROSS TO IL YOU REACH DONDITHA TAXI RANK, OFFLOAD AND RE	D P497, PASS	(REGIA STREET), TURN LEFT INTO P232, GO UP THE ROAD, AT THE S TANDAZA STORE, TURN RIGHT INTO P499, PASS ESIGAGANENI, OUT PASSENGERS.	
12.7	2207UV2207W3	10055890 - KWAMBONAMBI TO RICHARDS BAY			
	FROM KWAMBONAMBI TAXI RANK IN REGIA STREET AT KWAMBONAMBI, GO DOWN THE ROAD (REGIA STREET), TURN RIGHT TO P232, GO DOWN TURN LEFT TO N2 FREEWAY, GO DOWN PASS MPOSA, PASS ENSELENI, TURN LEFT TO D249, GO UP THE ROAD TURNING LEFT TO KRUGERRAND ROAD, GO DOWN TO CBD TAXI RANK AT RICHARDS BAY, OFFLOAD AND RETURN WITH PASSENGERS				
12.8	2207UV2207XJ1	0055888 - KWAMBONAMBI TO EMPANGENI			
	ROAD TO P497, AND TURN TO F OFFLOAD AND	TURN RIGHT TO P511 TO BHUBHUBHU & MTHWANA THE 334, GO DOWN UKULA STREET, TURN RIGHT TO BIYELA RETURN WITH PASSENGERS.	EN TURN BA	THE ROAD (REGIA STREET), TURN LEFT TO P232, GO UP THE CK TO P497, AGAIN PASS ZONZA, MBABE & MABHUYENI, GO DOWN RN RIGHT TO MAIN STREET, GO TO A-RANK EMPANGENI,	
12.9	2207UV2209Q91	10055894 - KWAMBONAMBI TO NHLABANE RESERVE			
	FROM KWAMBONAMBI TAXI RANK IN REGIA STREET, GO DOWN THE ROAD (REGIA STREET), TURN RIGHT INTO P232, GO DOWN, TURN LEFT ONTO N2 FREEWAY, TURN RIGHT INTO TANER ROAD, GO DOWN TO B-RANK, OFFLOAD AND RETURN WITHOUT PASSENGERS.				

	transport Department: Transport		GAZETTE LGKZNG41-2024-JAN		
	Province of KwaZulu-Natal		REGION: ALL		
1)	Application Number: APP0141825	2)	Gazette Number: LGKZNG41-2024-JAN		
3)	Applicant: KHAWULEZA NDIVIWE DANDALA ID NO. 7410245443084 Association: UMLAZI A B C AND W TAXI OWNERS ASSOCIATION	4)	Applicant Address: A 126 BHEKANI DLAMINI UMLAZI T/SHIP UMLAZI 4031		
5)	Existing Licence Holder: NOT APPLICABLE ID NO. NOT APPLICABLE	6)	Existing Licence Holder Address: NOT APPLICABLE		
7)	Type of application: NEW OPERATING LICENCE	8)	Operating Licence Number: NOTAVAILABLE		
9)	Vehicle Type: MINIBUS	10)	1 X 15 (SEATED) + 0 (STANDING)		
11)	Region: NINGIZMU 2				
12.1	21004R2202IR00049310 - DURBAN TO UMLAZI (A,B,C & W) FROM THE TAXI RANK ON RUSSELL STREET, ALONG RUSSELL STREET, LUTHULI FREEWAY (M4), INTO MANGOSUTHU HIGHWAY (M30) OFF RAMF AND PROCEED ALONG ANY OF ROUTES (1) OR (2) IN REVERSE TO THE S EZINMBUZINI TO UMLAZI (A, B, C & W) FROM EZIMBUZINI TAXI RANK, RIGHT INTO PRINCE MCWAYIZENI ROAD, RIGHT INTO SOLOMON MAHLANGU ROAD, LEFT INTO VENIYENI ROAD AI	P, INTO MAN STARTING F INTO SIBUS	IGOSUTHU HIGHWAY, RIGHT INTO SOLOMON MAHLANGU ROAD, 'OINT. SISO MADAKANE ROAD, LEFT INTO MANGOSUTHU HIGHWAY,		
12.2	FROM EMAWELENI TAXI RANK ALONG ANY OF THE ROUTES TO MANGOSUTHU HIGHWAY, ALONG MANGOSUTHU HIGHAY, INTO R102, LEFT INTO HIMALAYAS ROAD OFF RAMP, RIGHT INTO HIMALAYAS ROAD, LEFT INTO CHIEF ALBERT LUTHULI FREEWAY (M4), RIGHT INTO WEST STREET, RIGH INTO POINT ROAD, RIGHT INTO BAY TERRACE, RIGHT INTO SHEPSTONE ROAD, LEFT INTO PINE STREET, INTO RUSSELL STREET, AND PROCEED THE RANK IN RUSSELL STREET FROM EMAWELWENI TAXI RANK ALONG ANY OF THE ROUTES INTO AND ALONG MANGOSUTHU HIGHWAY, LEFT INTO PRINCE MSHIYENI HOSPITAI AND RETURN, TURNING RIGHT INTO MANGOSUTHU HIGHWAY, LEFT INTO SIBUSISO MDAKANE ROAD, INTO PRINCE MCWAYIZENI ROAD, PROCEED EZIMBUZINI TAXI RANK AND RETURN TO EMAWELWENI TAXI RANK ALONG THE SAME ROUTE IN REVERSE."4. RETURN JOURNEY: DURBAN TO UMLAZI (A,B,C & W) "FROM THE TAXI RANK ON RUSSELL STREET, ALONG RUSSELL STREET, LEFT INTO LEOPOLD STREET, INTO MARGOSUTHU HIGHWAY, RIGHT INTO ROAD, INTO CHIEF ALBERT LUTHULI FREEWAY (M4), INTO MANGOSUTHU HIGHWAY (M30) OFF RAMP, INTO MANGOSUTHU HIGHWAY, RIGHT INTO				
12.3	SOLOMON MAHLANGU ROAD, AND PROCEED ALONG ANY OF ROUTES IN FROM EZIMBUZINI TAXI RANK, RIGHT INTO PRINCE MCWAYIZENI ROAD, RIGHT INTO SOLOMON MAHLANGU ROAD, LEFT INTO VENIYENI ROAD AI 2202IR2202IR00049311 - CONDITIONS:	INTO SIBUS	SISO MADAKANE ROAD, LEFT INTO MANGOSUTHU HIGHWAY,		
12.3	1. PASSENGERS MAY BE PICKED UP AND/OR SET DOWN ONLY AT DESIG				
	2. ON THE INBOUND TRIP TO DURBAN, NO PASSENGERS MAY BE PICKEI UNTIL REACHING RUSSELL STREET TAXI RANK				
	3. ON THE RETURN TRIP TO UMLAZI, NO PASSENGERS MAY BE SET DOW	WN UNTIL R	EACHING MANGOSUTHU HIGHWAY.		
	4. ENTRY OR RANKING ON PRIVATE PROPERTY IS NOT PERMITTED WITH SUPPLIED TO THE BOARD.	HOUT WRIT	TEN PERMISSION OF THE LANDLORD, A COPY OF WHICH MUST BE		
	5. WITHOUT HAVING ENTERED INTO AN AGREEMENT WITH OTHER OPER ACT 22 OF 2000, THE PICKING UP OR SETTING DOWN OF PASSENGERS BE SUPPLIED TO THE BOARD.				
	6. AT RANKS, WHETHER ON – STREET OR OFF – STREET, ONLY THE TAX THE RANK, EXCESS VEHICLES MUST HOLD ELSEWHERE AT DESIGNATE				
	7. RANK PERMITS OR LETTERS OF AUTHORITY MUST BE PRODUCED IN TOWNS AND CITIES AND IN PARTICULAR INTER-PROVINCIAL DESTINATION	ONS.			
	8. THE ALLOCATION OF ANY ROUTE OR PORTION OF A ROUTE IS SUBJE GOOD FAITH AND THAT SUCH ROUTE WILL BE INVALID SHOULD IT TRAN CONFLICT DUE TO IT HAVING BEEN APPROVED BASED ON INCORRECT ERROR. IN SUCH INSTANCE THE OPERATING LICENCE MUST BE RETUR	NSPIRE THA OR FALSE I NED TO TH	T THE ROUTE OR PORTION THEREOF WILL, OR HAS CAUSED NFORMATION SUPPLIED TO THE BOARD OR AS A RESULT OF AN E BOARD FOR CORRECTION.		
12.4	9. THE VEHICLE MUST BE COVERED BY MOTOR VEHICLE INSURANCE AS 2202IR238Z2U00049308 - EMAWELENI TO MANGOSUTHU HIGHWAY	S WELL AS	PERSONAL LIABILITY INSURANCE		
	FROM EMAWELWENI TAXI RANK (ON ROAD 2003) ALONG ROAD 2003, LEI SOLOMON MAHLANGU, LEFT INTO MANGOSUTHU HIGHWAY.	FT INTO VE	NIYENI ROAD, RIGHT INTO ROAD NO.403 AND RETURN, RIGHT INTO		
12.5	2202IR238ZQM00049307 - UMLAZI TO MANGOSUTHU HIGHWAY FROM EMAWELENI TAXI RANK (ON ROAD 2003), ALONG ROAD 2003, RIGI NO.304, RIGHT INTO VENIYENI, RIGHT INTO SOLOMON MAHLANGU, LEFT				
12.6	220BG52206LS00192231 - EMAWELENI – DURBAN FROM EMAWELENI TAXI RANK ON ROAD 203 ALONG ROAD 203, RIGHT IN INTO VEN YENI, RIGHT INTO SOLOM MAHLANGU, LEFT INTO MANGOSUT HIMALAYA ROAD OFF RAMP, RIGHT INTO HIMALAYA ROAD, LEFT INTO C POINT ROAD, RIGHT INTO BAY TERRISE, RIGHT INTO SHEPSTONE ROAL RUSSELL STREET, RETURN AS FELLOW FROM TAXI RANK RUSSELL ALC CHIEF ALBERT LUTHULI FREEWAY (M4) OFF RAMP INTO MANGOSUTHUI ROAD 304, ROAD 336, INTO BLESSING MABASO ROAD INTO ROAD 203 E1	THU HIGHW/ CHIEF ALBEF D, LEFT INTO DNG RUSSE HIGH WAY,	AY ALONG MANGOSUTHU HIGH WAY INTO R102, LEFT INTO RT LUTHULI HIGHWAY (M4), RIGHT INTO WEST STREET, RIGHT D PINE STREET, INTO RUSSELL STREET AND PROCEED TO LL STREET, LEFT INTO LEPORD STREET INTO MARKET ROAD, INTO RIGHT INTO SOLOMON MAHLANGU ROAD, INTO VEN YENI INTO		
12.7	220BG5220BG600192232 - EMAWELENI – EZIMBUZINI				
	FROM EMAWELENI TAXI RANK ON ROAD 203 ALONG ROAD 203, LEFT INT SOLOMON MAHALANGU, LEFT INTO MANGOSUTHU HIGHWAY ALONG MA TURNING RIGHT INTO MANGOUSUTHU HIGHWAY, LEFT INTO SIBUSISO M AND RETURN TO EMAWELENI TAXI RANK ALONG THE SAME ROUTE IN R	ANGOSUTH MDAKANE F	U HIGHWAY, LEFT INTO PRINCE MSHIYENI HOSPITAL AND RETURN		

		transport Department: Transport Province of KwaZulu-Natal		GAZETTE LGKZNG41-2024-JAN REGION: ALL
1)	Application Num	iber: APP0167605	2)	Gazette Number: LGKZNG41-2024-JAN
3)	Applicant: TB M ID NO. 69020156 Association: NG		4)	Applicant Address: P O BOX 516 KWAMBONAMBI 3880
5)	Existing Licence ID NO. NOT APP	Holder: NOT APPLICABLE LICABLE	6)	Existing Licence Holder Address: NOT APPLICABLE
7)	Type of applicat	ion: NEW OPERATING LICENCE	8)	Operating Licence Number: LGKZN0703000538
9)	Vehicle Type: M	NIBUS	10)	1 X 15 (SEATED) + 0 (STANDING)
11)	Region: KING CI	ETSHWAYO		
12.1	FROM NGWELEZ GELEIRGANG AN OR RIGHT INTO	ID TURN INTO ALLUMINA ALLE TO CHACKLINE TURN	RIGHT INTO G	O MAIN ROAD R34 (JOHN ROSS HIGHWAY) TURN LEFT INTO JIDEN GRACHT TURN LEFT INTO BULLION BOULAVARD TURN LEFT RAND AND TURN RIGHT INTO R34 (MTUBA ROAD) TURN RIGHT
12.2	2207XF2207XE00 FROM NGWELEZ NGWELEZANE H		DLD N2) R102 T	URN RIGHT INTO D1557 AND RETURN OR PROCEED TO
12.3		057779 - NGWELEZANE TO MATSHANA ANE INTO AMANGWE HIGHWAY PROCEED TO D880 /	AND RETURN C	R TURN LEFT INTO MADLEBE ROAD AND RETURN.
12.4	2207XF2207XJ00052134 - NGWELEZANE TO EMPANGENI AND EMPANGENI RAIL FROM NGWELEZANE INTO NGWELEZANE ROAD TURN LEFT INTO TANNER ROAD AND TURN RIGHT INTO RANK B AND RETURN OR PROCEED TO TANNER ROAD AND TURN RIGHT THEN TURN LEFT INTO MAIN ROAD(ESHOWE ROAD) AND LEFT INTO FRANK BULL AND RIGHT INTO OLD MAIN ROAD, TURN RIGHT OXLAND ROAD TO MAXWELL ROAD AND TURN LEFT INTO LOT 63 OR PROCEED TO COMMERCIAL ROAD AND TURN RIGHT THEN LEFT INTO UNION STREET TO NPA (WAR MEMORIAL HOSPITAL) AND LEFT INTO LOT 63 OR PROCEED TO COMMERCIAL ROAD AND TURN RIGHT THEN LEFT INTO UNION STREET AND TURN LEFT INTO SMITH STREET AND RIGHT TO COMMERCIAL ROAD OR TURN LEFT FROM NGWELEZANE INTO MAXWELL STREET AND TURN LEFT INTO SMITH STREET AND RIGHT TO COMMERCIAL ROAD OR TURN LEFT FROM NGWELEZANE INTO WESTERN BYPASS MR 166 (MELMOTH ROAD) AND PROCEED TO UKHULA STREET OR TURN RIGHT INTO MAIN ROAD R34 (ESHOWE ROAD) AND TURN LEFT INTO MAXWELL STREET AND RETURN OR FROM NGWELEZANE ROAD TURN LEFT INTO DUNFORD ROAD AND TURN LEFT INTO GEMIN ROAD AND LEFT INTO SIGMA CRESCENT PROCEED TO GEMIN ROAD TURN LEFT INTO DUNFORD ROAD AND TURN LEFT INTO GEMIN ROAD AND LEFT INTO SIGMA CRESCENT PROCEED TO GEMIN ROAD TURN RIGHT INTO DUNFORD ROAD AND TURN SWART AND LEFT INTO MAIN ROAD OR TURN LEFT INTO PRESIDENT SWART TURN RIGHT INTO DUNFORD ROAD AND LEFT OR FROM SWART AND LEFT INTO MAIN			
12.5		052135 - NGWELEZANE TO KWADLANGWEZWA ANE INTO NGWELEZANE ROAD TURN RIGHT INTO (C	DLD N3) R102 T	JRN RIGHT INTO UNIVERSITY PARK AND RETURN.

	transport Department: Transport Province of KwaZulu-Natal		GAZETTE LGKZNG41-2024-JAN REGION: ALL
1)	Application Number: APP0167942	2)	Gazette Number: LGKZNG41-2024-JAN
3)	Applicant: Z DLAMINI ID NO. 5902285467082 Association: NOT AVAILABLE	4)	Applicant Address: P O BOX 44 HIGHFLATS
5)	Existing Licence Holder: NOT APPLICABLE ID NO. NOT APPLICABLE	6)	3306 Existing Licence Holder Address: NOT APPLICABLE
7)	Type of application: NEW OPERATING LICENCE	8)	Operating Licence Number: NOTAVAILABLE
9)	Vehicle Type: MINIBUS	10)	1 X 15 (SEATED) + 0 (STANDING)
11)	Region: UMGUNGUNDLOVU		
12.1	KZPRERC2953340 - SCHOLARS AND THEIR PERSONAL EFFECTS: DLAMINI RESIDENCE ENDWEBU LOCATION TO INKOSI UMDIBANISO COMP THE VEHICLE START AT HOME ENDWEBU LOCATION AT DLAMINI RESIDEN P68 ST FAITH ROAD PROCEED TURN LEFT TO JOIN THATHANI ROAD PRO STRAIGHT PICK UP 2 LEARNERS AT MBANJWA RESIDENCE PROCEED STF PICK UP 2 LEARNERS AT PHUN LULA RESIDENCE PICK UP 2 AT VEZI RESI PROCEED STRAIGHT TURN LEFT TO JOIN P68 PROCEED STRAIGHT TURN ALL LEARNERS.	NCE TURN CEED STR RAIGHT PI DENCE PR	I LEFT TO JOIN D168 PROCEED STRAIGHT TURN RIGHT TO JOIN AIGHT PICK UP 2 LEARNERS AT MNGUNI RESIDENCE PROCEED CK 3 LEARNERS AT MEMELA RESIDENCE PROCEED STRAIGHT ROCEED STRAIGHT PICK UP 1 LEARNER AT KHUBONI RESIDENCE

	transport Department: Transport Province of KwaZulu-Natal		GAZETTE LGKZNG41-2024-JAN REGION: ALL
1)	Application Number: APP0167941	2)	Gazette Number: LGKZNG41-2024-JAN
3)	Applicant: MS SHELEMBE ID NO. 5103125245081 Association: NOT AVAILABLE	4)	Applicant Address: P O BOX 626 IXOPO 3276
5)	Existing Licence Holder: NOT APPLICABLE ID NO. NOT APPLICABLE	6)	Existing Licence Holder Address: NOT APPLICABLE
7)	Type of application: NEW OPERATING LICENCE	8)	Operating Licence Number: NOTAVAILABLE
9)	Vehicle Type: MINIBUS	10)	1 X 15 (SEATED) + 0 (STANDING)
11)	Region: UMGUNGUNDLOVU		
12.1	KZPRERC2953389 - SCHOLARS AND THEIR PERSONAL EFFECTS: 99 CIRCLE IXOPO, MORNINGSIDE TO IXOPO PRIMARY SCHOOL THE VEHICLE START AT HOME AT 99 CIRCLE IXOPO, MORNINGSIDE PROCEED STRAIGHT TURN LEFT TO JOIN ALOE ROAD PROCEED ST TURN LEFT TO JOIN R56 PROCEED STRAIGHT TURN RIGHT TO JOIN STRAIGHT TURN RIGHT JOIN MORNINGVIEW STREET AT IXOPO PRIM	RAIGHT PICK UI MARGATE STRI	P (7) LEARNERS AT BERNES RESIDENCE PROCEED STRAIGHT EET PROCEED STRAIGHT PASS ENGEN GARAGE PROCEED

	transport Department: Transport Province of KwaZulu-Natal		GAZETTE LGKZNG41-2024-JAN REGION: ALL
1)	Application Number: APP0167665	2)	Gazette Number: LGKZNG41-2024-JAN
3)	Applicant: BE ZUMA ID NO. 7702095572081 Association: NOT AVAILABLE	4)	Applicant Address: PO BOX 3167 LADYSMITH 3370
5)	Existing Licence Holder: NOT APPLICABLE ID NO. NOT APPLICABLE	6)	Existing Licence Holder Address: NOT APPLICABLE
7)	Type of application: NEW OPERATING LICENCE	8)	Operating Licence Number: NOTAVAILABLE
9)	Vehicle Type: MINIBUS	10)	1 X 15 (SEATED) + 0 (STANDING)
11)	Region: UTHUKELA		
12.1	KZPRERC2953291 - SCHOLARS AND THEIR PERSONAL EFFECTS: HOUSE NO.C22 UMBULWANE TO LIMITHILL COMBINED SCHOOL TRIP START AT 06:30AM AT HOUSE NO.C22 UMBULWANE PICK UP ONE (CONGO STREET THEN GO TO ONE ROOMS PICK UP ONE (1) CHILD AT R AREA PICK UP THREE (3) CHILDREN TURN TO TSAKANE AREA HOUSE N NO.11510 SAME SHOSHOLOZA STREET PICK UP ONE (1) CHILD TURN LE HOUSE NO.2278 KHUMALO STREET PICK UP TWO (2) CHILDREN THEN G CHILDREN DRIVE STRAIGHT TO LIMITHILL COMBINED SCHOOL I DROP A IN THE AFTERNOON FROM 12:30PM TO 14:30PM USE THE SAME ROUTE	00M NO.11 0.11504 SH FT GO TO C 0 TO SHAY LL 15 CHILI	671 MJAJI STREET TURN LEFT TO HOUSE NO.1170 SAME 1 ROOM OSHOLOZA STREET PICK UP ONE (1) CHILD THEN GO TO HOUSE CHONO STREET HOUSE NO.11102 PICK UP ONE (1) CHILD GO TO AMOYA AREA QWABE STREET HOUSE NO.45 PICK UP TWO (2) JREN AT LIMITHILL COMBINED SCHOOL.

		transport Department: Transport Province of KwaZulu-Natal		GAZETTE LGKZNG41-2024-JAN REGION: ALL
1)	Application Nun	nber: APP0168072	2)	Gazette Number: LGKZNG41-2024-JAN
3)	Applicant: JC M ID NO. 58011854 Association: OS		4)	Applicant Address: P O BOX 2247 NEWCASTLE
				2940
5)	Existing Licence ID NO. NOT APP	Bit Holder: NOT APPLICABLE	6)	Existing Licence Holder Address: NOT APPLICABLE
7)	Type of applicat	ion: NEW OPERATING LICENCE	8)	Operating Licence Number: LGKZN0103000186
9)	Vehicle Type: M	INIBUS	10)	1 X 15 (SEATED) + 0 (STANDING)
11)	Region: AMAJUI	ЗА		
12.1	2100F62100F500	047417 - GROOTGELUK SCHOOL TO NEWCASTLE (TE	ERMINUS STREE	ET TAXI RANK)
				TURN LEFT INTO MR483, LEFT INTO N11 ROAD, RIGHT INTO ALLEN IT TO TERMINUS STREET TAXI RANK NEWCASTLE AND RETURN.
12.2	2202BS2100F500	047413 - OSIZWENI POST OFFICE TO NEWCASTLE (T	ERMINUS STRE	ET TAXI RANK)
	STREET, TURN I		EFT INTO N11, 1	ET, TURN RIGHT INTO OB2 STREET, TURN LEFT INTO OSIZ1 TURN RIGHT INTO ALLEN STREET, LEFT INTO KIRKLAND STREET, E AND RETURN.
12.3	2100F62100F500	047414 - DICKS FARM (MR483) TO NEWCASTLE (TER	MINUS STREET	TAXI RANK)
	FROM DICKS FARM IN OSIZWENI ALONG MR483, TURN RIGHT INTO ALBERT WESSELS STREET, TURN RIGHT INTO HARDWICK STREET, TURN LEFT INTO HARDING STREET, RIGHT INTO ALLEN STREET, LEFT INTO KIRKLAND STREET, RIGHT INTO VOORTREKKER STREET, RIGHT INTO TERMINUS STREET TAXI RANK NEWCASTLE AND RETURN			
12.4	2100F57100LX10	047419 - OSIZWENI TO MADADENI		
	FROM OSIZWEN	I TOWNSHIP ALL UNITS TO MADADENI TOWNSHIP AL	L SECTIONS AN	ID RETURN.

	transport Department: Transport Province of KwaZulu-N	latal	GAZETTE LGKZNG41-2024-JAN REGION: ALL
1)	Application Number: APP0125010	2)	Gazette Number: LGKZNG41-2024-JAN
3)	Applicant: SP KUBHEKA ID NO. 6708075455081 Association: OSIZWENI UTRECHT B.TAXI ASS	4) SOCIATION	Applicant Address: P.O.BOX 99 INGOGO NEWCASTLE
5)	Existing Licence Holder: NOT APPLICABLE ID NO. NOT APPLICABLE	6)	2944 Existing Licence Holder Address: NOT APPLICABLE
7)	Type of application: ADD AUTHORISATIONS/F	ROUTES 8)	Operating Licence Number: LGKZN0103000891
9)	Vehicle Type: MINIBUS	10)	1 X 15 (SEATED) + 0 (STANDING)
11)	Region: AMAJUBA		
12.1		EET PROCEED STRAIGHT INTO V LEFT INTO GENERAL HERTZOG F	NO 44) OORTREKKER STREET TURN LEFT INTO KIRKLAND TURN RIGHT ROAD TURN LEFT INTO UNION STREET TURN LEFT INTO
12.2	INTO ALLEN STREET TURN LEFT ONTO N11 ROAD	REET PROCEED STRAIGHT INTO V O TO JOIN VOLKRUST ENTER TO V TURN RIGHT INTO JOUBERT STRI	5) /OORTREKKER STREET TURN LEFT INTO KIRKLAND TURN RIGHT /OLKRUST WITH LAINGSNEK STREET AMERSFOORT ENTER WITH EET TURN LEFT INTO ENNIS STREET TURN RIGHT INTO NAUDE
12.3	INTO ALLEN STREET TURN LEFT TO N11 PASS CH TOWNSHIP INTO VAN RIEBIEK STREET AT WAKKE	REET PROCEED STRAIGHT INTO V HARLESTOWN INTO LANGSNEK S ERSTROOM TURN LEFT TO KRUG	O 46) /OORTREKKER STREET TURN LEFT INTO KIRKLAND TURN RIGHT TREET AT VOLKRUST, TURN RIGHT INTO R543 PASS VUKUZAKHE ER STREET INTO R543 PASS DURKES DROP (MAPOLA) INTO KERK T END STREET INTO POET RETIEF TAXI RANK AND RETURN.
12.4		EET LEFT KIRKLAND STREET TUI	RN LEFT ALLEN STREET LEFT JOINING N11 PROCEED STRAIGHT RIGHT TO A LUTHULI STREET SOEKODIBENG STREET TO SECUNDA
12.5		EET PROCEED STRAIGHT INTO V NRIGHT ONTO CROWSHOW STRE	OORTREKKER STREET TURN LEFT INTO KIRKLAND TURN RIGHT EET TURN LEFT INTO ALEXANDRA STREET TURN RIGHT INTO
12.6		EET PROCEED STRAIGHT INTO V RIGHT INTO R103 TURN LEFT INT	O 58) /OORTREKKER STREET TURN LEFT INTO KIRKLAND TURN RIGHT /O R34 ENTER WITH BACK STREET IN FRANKFORT TURN RIGHT INTO
12.7	RIGHT INTO ALLEN STREET LEFT INTO N11 TURN	REET PROCEED STRAIGHT INTO V) OORTREKKER STREET TURN LEFT INTO KIRKLAND STREET TURN T INTO R34 TURN LEFT AT BLOOD RIVER INTO R34 TOWARDS H ROAD LEFT INTO ULUNDI TURN OFF PROCEED UNTIL ULUNDI TAXI

		transport Department: Transport Province of KwaZulu-Natal		GAZETTE LGKZNG41-2024-JAN REGION: ALL	
1)	Application Nun	nber: APP0122796	2)	Gazette Number: LGKZNG41-2024-JAN	
	Applicant: OS N ID NO. 75030603 Association: OS		4)	Applicant Address: P.O BOX 621 NEWCASTLE 2940	
5)	Existing Licence ID NO. NOT APP	B HOIder: NOT APPLICABLE LICABLE	6)	Existing Licence Holder Address: NOT APPLICABLE	
7)	Type of applicat	ion: ADD AUTHORISATIONS/ROUTES	8)	Operating Licence Number: LGKZN0103000370	
9)	Vehicle Type: M	INIBUS	10)	1 X 15 (SEATED) + 0 (STANDING)	
11)	Region: AMAJUI	3A			
12.1	FROM NEWCAS	19 - NEWCASTLE TAXI RANK TO VEREENIGING TAX I'LE TAXI RANK IN TERMINUS STREET PROCEED SI LEET TURN LEFT INTO R34 TURN LEFT INTO GENEF DRANGE VAAL) TAXI RANK AND RETURN.	FRAIGHT INTO VO	IO 44) JORTREKKER STREET TURN LEFT INTO KIRKLAND TURN RIGHT JAD TURN LEFT INTO UNION STREET TURN LEFT INTO	
12.2	FROM NEWCAS INTO ALLEN STF N11 ROAD TO EI	EET TURN LEFT ONTO N11 ROAD TO JOIN VOLKRU	TRAIGHT INTO VO	OORTREKKER STREET TURN LEFT INTO KIRKLAND TURN RIGHT OLKRUST WITH LAINGSNEK STREET AMERSFOORT ENTER WITH ET TURN LEFT INTO ENNIS STREET TURN RIGHT INTO NAUDE	
12.3	FROM NEWCAS INTO ALLEN STR TOWNSHIP INTO	EET TURN LEFT TO N11 PASS CHARLESTOWN INT VAN RIEBIEK STREET AT WAKKERSTROOM TURN	TRAIGHT INTO VO O LANGSNEK ST LEFT TO KRUGE	146) DORTREKKER STREET TURN LEFT INTO KIRKLAND TURN RIGHT REET AT VOLKRUST, TURN RIGHT INTO R543 PASS VUKUZAKHE R STREET INTO R543 PASS DURKES DROP (MAPOLA) INTO KERK END STREET INTO POET RETIEF TAXI RANK AND RETURN.	
12.4	KZPRERC27947 FROM NEWCAS	6 - NEWCASTLE TAXI RANK TO SECUNDA (ROUTE TLE TAXI RANK IN TERMINUS STREET LEFT KIRKLA TON PROCEED STRAIGHT TURN LEFT R23 RIGHT II	NO 49) ND STREET TUR	N LEFT ALLEN STREET LEFT JOINING N11 PROCEED STRAIGHT RIGHT TO A LUTHULI STREET SOEKODIBENG STREET TO SECUND.	
12.5	ITAAI RAING AND RETURN. KZPRERC2794825 - NEWCASTLE TAXI RANK TO LADYSMITH TAXI RANK (ROUTE NO 56) FROM NEWCASTLE TAXI RANK IN TERMINUS STREET PROCEED STRAIGHT INTO VOORTREKKER STREET TURN LEFT INTO KIRKLAND TURN RIGHT INTO ALLEN STREET TURN RIGHT INTO N11 TURN RIGHT ONTO CROWSHOW STREET TURN LEFT INTO ALEXANDRA STREET TURN RIGHT INTO FORBES STREET TURN RIGHT INTO QUEEN STREET INTO APPROVED TAXI RANK IN LADYSMITH AND RETURN.				
12.6	KZPRERC2794874 - NEWCASTLE TAXI RANK TO FRANKFORT TAXI RANK (ROUTE NO 58) FROM NEWCASTLE TAXI RANK IN TERMINUS STREET PROCEED STRAIGHT INTO VOORTREKKER STREET TURN LEFT INTO KIRKLAND TURN RIGHT INTO ALLEN STREET TURN LEFT INTO R34 TURN RIGHT INTO R103 TURN LEFT INTO R34 ENTER WITH BACK STREET IN FRANKFORT TURN RIGHT INTO NAMAHADI STREET INTO APPROVED TAXI RANK IN FRANKFORT AND RETURN.				
12.7	FROM UTRECHT TURN LEFT TO J	OHANNESBURG INTO M2 WEST OFF RAMP LEFT H	STREET LEFT VO ARROW ROAD LE	O 57))OR STREET RIGHT R84 MEMEL ROAD PROCEED AND JOIN N3 :FT MOSLEY STREET 6 RIGHT END STREET LEFT JOBBE STREET REET LEFT WANDERER LEFT TO PARK CITY TAXI RANK AND	
12.8	FROM UTRECHT TURN RIGHT R3	9 - UTRECHT TAXI RANK TO VEREENIGING TAXI R TAXI RANK HOOK STREET TURN RIGHT TO VAN R \$ RIGHT R103 TURN R51 TURN RIGHT INTO N3 TUR TURN LEFT TO VEREENIGING (ORANGE VAAL TAXI	OYEN STREET TO N LEFT R54 TO V	JRN LEFT VOOR STREET TURN RIGHT TO R34 TURN RIGHT TO N11 EREENIGING INTO GENERAL HERTZOG STREET TURN LEFT TO	
12.9	FROM UTRECHT		OYEN STREET TO LEFT ONTO N3 LI	JRN LEFT VOOR STREET TURN RIGHT TO R34 TURN RIGHT TO N11 EFT INTO M2 WEST TURN LEFT INTO M1 SOUTH ONTO VAN DER	
12.10	FROM UTRECHT AMERSFOORT S TO BETHEL R54	CHOENING STREET TURN LEFT TO SYBRAND VAN	OYEN STREET TI NIEKERK STREE ET TURN R545 TU	JRN LEFT VOOR STREET TURN RIGHT TO R34 TURN RIGHT TO N11 IT R39 TO MARGEZON R39 TURN RIGHT TO R17 TURN LEFT TO R39 IRN LEFT TO PROVINCIAL ROAD TURN RIGHT TO VOORTREKKER	
12.11	UTRECHT TAXI I	R103 TURN LEFT INTO R34 WITH BACK STREET IN	N STREET TURN	i) LEFT VOOR STREET TURN RIGHT R34 TURN LEFT N11 RIGHT R34 RN RIGHT INTO NAMAHADI STREET INTO APPROVED TAXI RANK IN	
12.12	FROM NEWCAS	EN STREET LEFT INTO N11 TURN RIGHT TO JOIN P NTINUE TOWARDS VRYHEID AND TURN RIGHT TO	TRAIGHT INTO VO 483 TURN RIGHT	DORTREKKER STREET TURN LEFT INTO KIRKLAND STREET TURN INTO R34 TURN LEFT AT BLOOD RIVER INTO R34 TOWARDS ROAD LEFT INTO ULUNDI TURN OFF PROCEED UNTIL ULUNDI TAX	
12.13	2100F521005B10	047394 - NEWCASTLE TO NONGOMA			
		ILE TAXI RANK, LEFT KIRKLAND, RIGHT ALLEN STR RANK AND RETURN.	REET, LEFT N11, F	RIGHT MR483, RIGHT R34 LEFT R33 ONTO R69 RIGHT INTO R618 TC	
12.14		047414 - DICKS FARM (MR483) TO NEWCASTLE (TE	RMINUS STREET	TAXI RANK)	
	INTO HARDING S			LS STREET, TURN RIGHT INTO HARDWICK STREET, TURN LEFT , RIGHT INTO VOORTREKKER STREET, RIGHT INTO TERMINUS	

		transport Department:		GAZETTE LGKZNG41-2024-JAN	
4		Transport Province of KwaZulu-Natal		REGION: ALL	
1)	Application Nur	nber: APP0122794	2)	Gazette Number: LGKZNG41-2024-JAN	
3)	Applicant: OS N ID NO. 75030603 Association: OS		4)	Applicant Address: P.O BOX 621 NEWCASTLE 2940	
5)	Existing Licence ID NO. NOT APP	e Holder: NOT APPLICABLE PLICABLE	6)	Existing Licence Holder Address: NOT APPLICABLE	
7)	Type of applicat	ion: ADD AUTHORISATIONS/ROUTES	8)	Operating Licence Number: LGKZN0103001013	
9)	Vehicle Type: M		10)	1 X 14 (SEATED) + 0 (STANDING)	
11)	Region: AMAJU				
12.1	FROM NEWCAS		AGHŤ INTO VO	IO 44) OORTREKKER STREET TURN LEFT INTO KIRKLAND TURN RIGHT DAD TURN LEFT INTO UNION STREET TURN LEFT INTO	
12.2	FROM NEWCAS INTO ALLEN STE N11 ROAD TO E	REET TURN LEFT ONTO N11 ROAD TO JOIN VOLKRUST	IGHT INTO VO) OORTREKKER STREET TURN LEFT INTO KIRKLAND TURN RIGHT OLKRUST WITH LAINGSNEK STREET AMERSFOORT ENTER WITH ET TURN LEFT INTO ENNIS STREET TURN RIGHT INTO NAUDE	
12.3	FROM NEWCAS INTO ALLEN STE TOWNSHIP INTO	REET TURN LEFT TO N11 PASS CHARLESTOWN INTO L) VAN RIEBIEK STREET AT WAKKERSTROOM TURN LE	AIGHT INTO VO ANGSNEK ST FT TO KRUGE	0.46) DORTREKKER STREET TURN LEFT INTO KIRKLAND TURN RIGHT REET AT VOLKRUST, TURN RIGHT INTO R543 PASS VUKUZAKHE IR STREET INTO R543 PASS DURKES DROP (MAPOLA) INTO KERK END STREET INTO POET RETIEF TAXI RANK AND RETURN.	
12.4	KZPRERC2794776 - NEWCASTLE TAXI RANK TO SECUNDA (ROUTE NO 49) FROM NEWCASTLE TAXI RANK IN TERMINUS STREET LEFT KIRKLAND STREET TURN LEFT ALLEN STREET LEFT JOINING N11 PROCEED STRAIGHT PASS STANDERTON PROCEED STRAIGHT TURN LEFT R23 RIGHT INTO R546 TURN RIGHT TO A LUTHULI STREET SOEKODIBENG STREET TO SECUNDA TAXI RANK AND RETURN.				
12.5	KZPREAC794874 - NEWCASTLE TAXI RANK TO FRANKFORT TAXI RANK (ROUTE NO 58) FROM NEWCASTLE TAXI RANK IN TERMINUS STREET PROCEED STRAIGHT INTO VOORTREKKER STREET TURN LEFT INTO KIRKLAND TURN RIGHT INTO ALLEN STREET TURN LEFT INTO R34 TURN RIGHT INTO R103 TURN LEFT INTO R34 ENTER WITH BACK STREET IN FRANKFORT TURN RIGHT INTO NAMAHADI STREET TINO APPROVED TAXI RANK IN FRANKFORT AND RETURN.				
12.6	FROM UTRECHT	IOHANNESBURG INTO M2 WEST OFF RAMP LEFT HAR	REET LEFT VO ROW ROAD LI	O 57) DOR STREET RIGHT R84 MEMEL ROAD PROCEED AND JOIN N3 EFT MOSLEY STREET 6 RIGHT END STREET LEFT JOBBE STREET REET LEFT WANDERER LEFT TO PARK CITY TAXI RANK AND	
12.7	FROM UTRECHT TURN RIGHT R3		EN STREET T EFT R54 TO V	URN LEFT VOOR STREET TURN RIGHT TO R34 TURN RIGHT TO N11 (EREENIGING INTO GENERAL HERTZOG STREET TURN LEFT TO	
12.8	FROM UTRECHT		EN STREET T T ONTO N3 L	URN LEFT VOOR STREET TURN RIGHT TO R34 TURN RIGHT TO N11 EFT INTO M2 WEST TURN LEFT INTO M1 SOUTH ONTO VAN DER	
12.9	FROM UTRECHT AMERSFOORT S TO BETHEL R54	CHOENING STREET TURN LEFT TO SYBRAND VAN NI	EN STREET T EKERK STREE TURN R545 TU	URN LEFT VOOR STREET TURN RIGHT TO R34 TURN RIGHT TO N11 ET R39 TO MARGEZON R39 TURN RIGHT TO R17 TURN LEFT TO R39 JRN LEFT TO PROVINCIAL ROAD TURN RIGHT TO VOORTREKKER	
12.10	UTRECHT TAXI	R103 TURN LEFT INTO R34 WITH BACK STREET IN FR	TREET TURN	3) LEFT VOOR STREET TURN RIGHT R34 TURN LEFT N11 RIGHT R34 RN RIGHT INTO NAMAHADI STREET INTO APPROVED TAXI RANK IN	
12.11	FROM NEWCAS		NGHT INTO VO	DORTREKKER STREET TURN LEFT INTO KIRKLAND TURN RIGHT ET TURN LEFT INTO ALEXANDRA STREET TURN RIGHT INTO	
12.12	FROM NEWCAS	EN STREET LEFT INTO N11 TURN RIGHT TO JOIN P483 ONTINUE TOWARDS VRYHEID AND TURN RIGHT TO JO	AIGHT INTO ÝO 3 TURN RIGHT	DORTREKKER STREET TURN LEFT INTO KIRKLAND STREET TURN INTO R34 TURN LEFT AT BLOOD RIVER INTO R34 TOWARDS ROAD LEFT INTO ULUNDI TURN OFF PROCEED UNTIL ULUNDI TAXI	
12.13	2202BS2100F60	0047418 - OSIZWENI TOP RANK P209 TO KWA-MDAKAN	E TAXI RANK		
		II TOP RANK P209 ROAD TO KWA-MDAKANE TAXI RAN			
12.14	FROM DICKS FA		BERT WESSE	TAXI RANK) LS STREET, TURN RIGHT INTO HARDWICK STREET, TURN LEFT , RIGHT INTO VOORTREKKER STREET, RIGHT INTO TERMINUS	
12.15		0047400 - NEWCASTLE TO PIETERMARITZBURG			
		TLE TAXI RANK, LEFT KIRKLAND, RIGHT ALLEN STREE BURG TAXI RANK AND RETURN.	T, RIGHT N11	LEFT INTO N3 RIGHT INTO CHURCH STREET TO	



transport

Department: Transport **Province of KwaZulu-Natal**

GAZETTE LGKZNG41-2024-JAN

REGION: ALL

12.16 2100F52100H310047399 - NEWCASTLE TO DURBAN

FROM NEWCASTLE TAXI RANK, LEFT KIRKLAND, RIGHT ALLEN STREET, RIGHT N11, LEFT N3, LEFT INTO ALICE STREET LEFT INTO ALBERT STREET RIGHT TO UMGENI ROAD DURBAN TAXI RANK AND RETURN.
2100F521004R10047398 - NEWCASTLE TO VRYHEID
FROM NEWCASTLE TAXI RANK, LEFT INTO KIRKLAND RIGHT ALLEN STREET LEFT MR483 RIGHT R34 LEFT R33 LEFT TO R33 VRYHEID TAXI RANK AND RETURN.
2100F52100M110047397 - NEWCASTLE TO DUMBE
FROM NEWCASTLE TAXI RANK, LEFT KIRKLAND RIGHT ALLEN LEFT N11 LEFT MR483 RIGHT R34 LEFT R33 RIGHT DUMBE TAXI RANK IN PAULPIETERSBURG AND RETURN.
2202BQ2207XJ10189246 - NEWCASTLE TO EMPANGENI
FROM NEWCASTLE TAXI RANK, TURN LEFT INTO KIRKLAND STREET THEN TURN RIGHT INTO ALLEN STREET THEN TURN LEFT INTO N11 THEN TURN RIGHT INTO MR483 THEN TURN RIGHT INTO R34 THEN TO THE TAXI RANK IN EMPANGENI AND RETURN.
K2NPR32000882OL98665 - OSIZWENI TO NEWCASTLE MALL.
FROM OSIZWENI TAXI RANK PICK UP PASSENGERS AT OBI STREET, LEFT TO P483, PICK UP PASSENGERS REACH THE PLACE CALLED NINE MILES, PICK UP PASSENGERS, PASS MADADENI INTERSECTION, LEFT TO N11, PICK AND DROP UP PASSENGERS, RIGHT TO ALLEN STREET, LEFT TO NEWCASTLE MALL AND RETURN ON THE SAME ROUTE.
2100F521005B10047394 - NEWCASTLE TO NONGOMA
FROM NEWCASTLE TAXI RANK, LEFT KIRKLAND, RIGHT ALLEN STREET, LEFT N11, RIGHT MR483, RIGHT R34 LEFT R33 ONTO R69 RIGHT INTO R618 TO NONGOMA TAXI RANK AND RETURN.
2202BQ2207J810189248 - NEWCASTLE TO PAULPIETERSBURG
FROM NEWCASTLE TAXI RANK TURN LEFT INTO KIRKLAND THEN TURNS RIGHT INTO ALLEN THEN TURNS LEFT INTO N11 THEN TURN LEFT INTO MR483 THEN TURN RIGHT INTO R34 THEN TURN LEFT INTO R33 THEN TURN RIGHT INTO DUMBE TAXI RANK IN PAUL PIETERSBURG AND RETURN.
2100F52100GN10047396 - NEWCASTLE TO NQUTHU
FROM NEWCASTLE TAXI RANK LEFT KIRKLAND RIGHT ALLEN STREET LEFT N11 RIGHT MR483 RIGHT R34 ONTO NKANDE ROAD TO NQUTHU TAXI RANK AND RETURN.
2100F52100FK10047393 - CHARTER SERVICE
FROM OSIZWENI/ NEWCASTLE TAXI RANK TO POINTS WITHIN THE PROVINCE OF KWAZULU-NATAL ONLY.

2		transport Department: Transport Province of KwaZulu-Natal		GAZETTE LGKZNG41-2024-JAN REGION: ALL
1)	Application Nu	mber: APP0120482	2)	Gazette Number: LGKZNG41-2024-JAN
3)	Applicant: EM I ID NO. 5209240 Association: O		4)	Applicant Address: P.O. BOX 1355 NEWCASTLE KWAZULU- NATAL 2940
5)	Existing Licence ID NO. NOT AP	e Holder: NOT APPLICABLE PLICABLE	6)	Existing Licence Holder Address: NOT APPLICABLE
7)	Type of applica	tion: ADD AUTHORISATIONS/ROUTES	8)	Operating Licence Number: LGKZN0103000545
9)	Vehicle Type: N	/INIBUS	10)	1 X 13 (SEATED) + 0 (STANDING)
11)	Region: AMAJL	IBA		
12.1	2202BS2100F50	0047413 - OSIZWENI POST OFFICE TO NEWCASTLE (T	ERMINUS STR	EET TAXI RANK)
	STREET, TURN		EFT INTO N11,	EET, TURN RIGHT INTO OB2 STREET, TURN LEFT INTO OSIZ1 TURN RIGHT INTO ALLEN STREET, LEFT INTO KIRKLAND STREET, .E AND RETURN.
12.2		0047418 - OSIZWENI TOP RANK P209 TO KWA-MDAKA		
		NI TOP RANK P209 ROAD TO KWA-MDAKANE TAXI RAN	-	
12.3	2100F62100F50	0047414 - DICKS FARM (MR483) TO NEWCASTLE (TERI	MINUS STREET	TAXI RANK)
	INTO HARDING			LS STREET, TURN RIGHT INTO HARDWICK STREET, TURN LEFT , RIGHT INTO VOORTREKKER STREET, RIGHT INTO TERMINUS
12.4	2202BS2100F60	0047408 - OSIZWENI TAXI RANK TO UTRECHT TAXI RA	NK	
	FROM OSIZWE	NI TAXI RANK, RIGHT INTO MR483, LEFT R34, RIGHT T	O UTRECHT TA	XI RANK AND RETURN.
12.5	2100F52100F50	0047405 - NEWCASTLE (TERMINUS STREET) TO NEWC	CASTLE (ALLEN	I STREET TAXI RANK)
	TUGELA STREE		, LEFT INTO AC	LEFT INTO ALLEN STREET, RIGHT INTO DRAKENSBERG, LEFT INTO QUAMARINE STREET, RIGHT AMETHYST STREET, RIGHT AXI RANK
12.6	2100F52100F50	0047404 - NEWCASTLE TO NEWCASTLE (TERMINUS S	TREET TAXI RA	NK)
	DRIVE, LEFT BO	STLE TAXI RANK, RIGHT INTO SUTHERLAND STREET, F DUNDRY ROAD (LENNOXTON), RIGHT INTO LINK STRE LEET TAXI RANK NEWCASTLE AND RETURN.	RIGHT INTO KIF ET, INTO HOSF	RKLAND STREET, ONTO HATHORN STREET, LEFT PANORAMA ITAL STREET, LEFT INTO SUTHERLAND STREET, RIGHT INTO
12.7	2100F521004P1	0047400 - NEWCASTLE TO PIETERMARITZBURG		
		STLE TAXI RANK, LEFT KIRKLAND, RIGHT ALLEN STRE BURG TAXI RANK AND RETURN.	ET, RIGHT N11	LEFT INTO N3 RIGHT INTO CHURCH STREET TO
12.8	_	0047399 - NEWCASTLE TO DURBAN		
	FROM NEWCASTLE TAXI RANK, LEFT KIRKLAND, RIGHT ALLEN STREET, RIGHT N11, LEFT N3, LEFT INTO ALICE STREET LEFT INTO ALBERT STREET RIGHT TO UMGENI ROAD DURBAN TAXI RANK AND RETURN.			
12.9	2100F52100M11	0047397 - NEWCASTLE TO DUMBE		
		TLE TAXI RANK, LEFT KIRKLAND RIGHT ALLEN LEFT N BURG AND RETURN.	N11 LEFT MR48	3 RIGHT R34 LEFT R33 RIGHT DUMBE TAXI RANK IN
12.10	2100F521005B1	0047394 - NEWCASTLE TO NONGOMA		
		STLE TAXI RANK, LEFT KIRKLAND, RIGHT ALLEN STRE II RANK AND RETURN.	ET, LEFT N11, F	RIGHT MR483, RIGHT R34 LEFT R33 ONTO R69 RIGHT INTO R618 TO
12.11	2100F62100F50	0047392 - OSIZWENI POST OFFICE TO NEWCASTLE (T	ERMINUS STRE	EET TAXI RANK)
	LEFT INTO MR4			TURN RIGHT INTO OB 2 STREET, TURN LEFT OSIZ 1 STREET, TURN NTO KIRKLAND STREET, TURN RIGHT INTO VOORTREKKER STREET
12.12	KZNNRCB601N			RKLAND STREET RIGHT INTO ALLEN LEFT OAK STREET (ARBOR DTAXI RANK.
12.13	3 2202BQ2207BP10189241 - NEWCASTLE TO DUNDEE			

	Department: Transport Province of KwaZulu-Natal		GAZETTE LGKZNG41-2024-JAN REGION: ALL		
1)	Application Number: APP0091987	2)	Gazette Number: LGKZNG41-2024-JAN		
3)	Applicant: FK KHANYE ID NO. 6909200560080 Association: SIZWE TAXI ASSOCIATION	4)	Applicant Address: P O BOX 866 NEWCASTLE KWAZULU-NATAL 2940		
5)	Existing Licence Holder: NOT APPLICABLE ID NO. NOT APPLICABLE	6)	Existing Licence Holder Address: NOT APPLICABLE		
7)	Type of application: ADD AUTHORISATIONS/ROUTES	8)	Operating Licence Number: LGKZN0103000843		
9)	Vehicle Type: MINIBUS	10)	1 X 15 (SEATED) + 0 (STANDING)		
11)	Region: AMAJUBA				
12.1	BOXER SHOPPING CENTRE 'A' TAXI RANK EMPANGENI.	BLAUCHBOSCH 34 VIA STILWATE	TO UTRECHT, TURN RIGHT TO UTRECHT ROAD, INTERSECTION		
12.2	2202BQ2202BQ00047496 - NEWCASTLE TO PONGOLA FROM NEWCASTLE TAXI RANK, PROCEED STRAIGHT ACROSS TER TURN RIGHT TO ALLEN STREET, VIA ARBOR PARK SURBURB, TURN UTRECHT ROAD INTERSECTION ENTER P41(R34), TURN LEFT AT BI RIGHT AT CROSS ROAD BEFORE VRYHEID INTO P523(R33) VIA BHE INTERSECTION INTO P52-3 (R66), VIA MAGUDU, TURN LEFT TO N2 I	N LEFT TO N11 T LOOD RIVER INT KUZULU TOWNS	URN RIGHT TO P466, VIA OSIZWENI TO UTRECHT, TURN RIGHT TO ERSECTION INTO P34-3(R33), VIA STILLWATER BP GARAGE,TURN HIP INTO P46(R69), VIA LOUWSBURG, TURN LEFT AT ROASD		
12.3	2202BQ2202BQ00047497 - NEWCASTLE TO JOHANNESBURG FROM NEWCASTLE TAXI RANK, JOIN VOORTREKKER STREET, LEFT TO KIRKLAND STREET, TURN LEFT TO ALLEN STREET, TURN LEFT TO N11 TO R23 UNTIL PIENAAR STREET, TURN LEFT TO ALLEN STREET, TURN LEFT TO N11 TO R23 UNTIL PIENAAR STREET IN VOLKRUST TURN LEFT INTO R23, PASS GREVLINGSTRAD, BALFOUR, TURN RIGHT INTO N3, TURN INTO M2, OFF TO HARROW, INTO ANDERSON, TURN RIGHT TO RISSIK STREET, TURN RIGHT TO DEVILLIERS, TURN LEFT INTO WANDERERS, INTO PARK CITY RANK. RETURN JOUNEY DEPART FROM ARK CITY RANK, DEVILLIERS STREET, TURN LEFT HARRISON STREET, TURN RIGHT INTO COMMISSIONER STREET, TURN LEFT INTO				
12.4	SIMMOND STREET, INTO M2 EAST INTO N3 AND THEN CONTINUE W 2202BQ2202BQ00047498 - NEWCASTLE TO VRYHEID				
	SIZWE TAXI RANK IN NEWCASTLE TO JOIN VOORTRKKER STREET TURN LEFT INTO MARRCHISON STREET, RIGHT INTO ALLEN STREET CONTINUE WITH N11,TURN RIGHT P483 ROAD,TURN RIGHT TO R34 ROAD,TURN LEFT AT BLLOD RIVER TO R34 ROAD INTO VRYHEID JOIN KERK STREET UP TO VRYHEID STATION TAXI RANK AND RETURN OVER THE SAME ROUTE. RESTRICTION: PASSENGER TO BE PICKED AND DROPPED OF AT BLOOD RIVER IONLY.				
12.5	2202BQ2202BQ00047499 - NEWCASTLE TO PAULPIETERSBURG FROM NEWCASTLE TAXI RANK JOIN VOORTREKKER STREET TURN TURN RIGHT TO JOIN P483 TURN RIGHT R34 TURN LEFT AT BLOOE PAULPIETERSBURG TAXI RANK, RETURN OVER SAME ROUTE.	I LEFT INTO MAR RIVER TO R34	CHISON STREET RIGHT INTO ALLEN STREET, TURN LEFT INTO N11 TOWARDS STILL WATER, FROM STILL WATER TURN LEFT INTO		
12.6	2202BQ2206YH10047500 - NEWCASTLE TO ULUNDI FROM NEWCASTLE TAXI RANK JOIN VOORTREKKER STREET, TURN N11, TURN RIGHT TO JOIN P483, TURN RIGHT R34, TURN LEFT AT BL TURN RIGHT TO JOIN MEMOTH ROAD UNTIL INTO ULUNDI TURN OF	OOD RIVER TO F	34 TOWARDS STILL WATER CONTINUE TOWARDS VRYHEID AND		
12.7	2202BQ2202BQ200047503 - NEWCASTLE TO PIET RETIEF FROM NEWCASTLE TAXI RANK, INTO TERMINUS STREET, TURN RIGHT TO VOORTRKKER STREET, TURN LEFT TO KIRKLAND STREET, TURN LEFT TO ALLEN STREET, TURN LEFT TO N11, PASS CHARLESTORM, INTO LANGSNEK STREET AT VOLKRUST, TURN RIGHT AT DE KOCK STREET INTO R543, PASS VUKUZAKHE TOWNSHIP INTO VAN REBECK STREET AT WAKKERSTROOM, TURN LEFT TO KRUGER STREET INTO R543, PASS DURKERS DORP (MAPOLA) INTO KERK STREET AT PIET RETIEF, TURN RIGHT TO ZUIDEND STREET, TURN LEFT INTO WESTEND STREET, INTO PIET RETIEF TAXI RANK.				
12.8	2202BQ2202BQ00047504 - NEWCASTLE TO DURBAN FROM NEWCASTLE TAXI RANK VOORTREKKER STREET TURN TO K ESTCOURT, MOOIRIVER, PIETERMARITZBURG DROP PASSENGER	(IRKLAND STREE AT PINETOWN.	ET, TURN TO ALLEN STREET TURN TO N11, BYPASS LADYSMITH,		
12.9	2202BQ2207BP10047506 - NEWCASTLE TO DUNDEE FROM TAXI RANK INTO VOORTREKKER SRTEET, TURN TO ALLEN S PICKING UP EN ROUTE ON FORWARD JOURNEY, NO PICKING UP O				
12.10	2202BQ2202DH10047507 - NEWCASTLE TO LADYSMITH FROM TAXI RANK INTO VOORTREKKER STREET, TURN ALLEN STREET TO N11, TO LADYSMITH TAXI RANK AND RETURN WITH PASSENGER VIA SAME ROUTE. NO PICKING UP EN ROUTE ON FORWARD JOURNEY, NO PICKING UP OR DROPING OFF EN ROUTE ON RETURN JOURNEY.				
12.11	2202BQ22068T10047509 - NEWCASTLE TO PIETERMARITZBURG FROM NEWCASTLE TAXI INTO VOORTREKKER STREET TURN KIRKLAND STREET, TURN ALLEN STREET TAKE N11 BYPASS LADYSMITH, ESTCOURT TO N3 BYPASS MOORIVER, HOWICK TO PITERMARITZBURG AND RETURN WITH PASSENGERS VIA SAME ROUTE.NO PICKING UP EN ROUTE ON FORWARD, JOURNEY, NO PICKING UP OR DROPPING OFF EN ROUTE ON RETURN JOURNEY.				
12.12	2202BQ2202BQ00047536 - NEWCASTLE TO SPRINGS FROM SIZWE TAXI RANK NEWCASTLE INTO VOORTREKKER STREE VOLKRUS UNTIL PIENAAR STREET, THEN LEFT INTO R23 AGAIN PA SPRINGS INTO SECOND STREET THEN TO LONG DISTANCE TAXI A EN ROUTE ON FORWARD JOURNEY NO PICKING UP OR DROPPING OFF EN ROUTE ON RETURN JOURN	SSING GREYLIN T MODEL TRANS	GSTAD, TURN RIGHT INTO R51 PASSING BALFOUR NIGEL UP TO		

		transport Department: Transport Province of KwaZulu-Natal		GAZETTE LGKZNG41-2024-JAN REGION: ALL
1)	Application Num	nber: APP0090655	2)	Gazette Number: LGKZNG41-2024-JAN
3)	Applicant: BM M ID NO. 74051855 Association: SIZ		4)	Applicant Address: P O BOX 2409 OSIZWENI 2952
5)	Existing Licence ID NO. NOT APP	• Holder: NOT APPLICABLE LICABLE	6)	Existing Licence Holder Address: NOT APPLICABLE
7)	Type of applicat	ion: ADD AUTHORISATIONS/ROUTES	8)	Operating Licence Number: LGKZN0103000390
9)	Vehicle Type: M	INIBUS	10)	1 X 15 (SEATED) + 0 (STANDING)
11)	Region: AMAJUE	3A		
12.1	FROM NEWCAST	0047504 - NEWCASTLE TO DURBAN ILE TAXI RANK VOORTREKKER STREET TURN TO K DIRIVER, PIETERMARITZBURG DROP PASSENGER A		T, TURN TO ALLEN STREET TURN TO N11, BYPASS LADYSMITH,

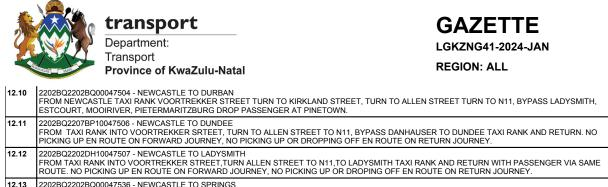
		transport Department: Transport Province of KwaZulu-Natal		GAZETTE LGKZNG41-2024-JAN REGION: ALL
1) 3)	Applicant: MJ M ID NO. 82100354		2) 4)	Gazette Number: LGKZNG41-2024-JAN Applicant Address: P.O BOX 1861 NEWCASTLE 2940
5)	Existing Licence ID NO. NOT APP	e Holder: NOT APPLICABLE PLICABLE	6)	Existing Licence Holder Address: NOT APPLICABLE
7)		tion: ADD AUTHORISATIONS/ROUTES	8)	Operating Licence Number: LGKZN0103000532
9) 11)	Vehicle Type: M Region: AMAJU		10)	1 X 15 (SEATED) + 0 (STANDING)
, 12.1	FROM NEWCAS SURBURBS, TUI ENTER P41(R34 PP523(R34) VAI- BOXER SHOPPI	RN LEFT INTO N11 ROAD, TURN RIGHT TO P486 VIA BL), TURN LEFT AT BLOOD RIVER ON P41(R33) AND R34 VRYHEID, PASS MELMOTH, TURN LEFT TO ENKWALIN NG CENTRE 'A' TAXI RANK EMPANGENI.	AUCHBOSCH	LAND STREET, TURN RIGHT TO ALLEN STREET VIA ARBOR PARK TO UTRECHT, TURN RIGHT TO UTRECHT ROAD, INTERSECTION R BP GARAGE TO VRYHEID, TURN RIGHT AT CROSS ROADS TO AREA,INTO P47(R34) INTO EMPANGENI MAIN ROAD,TURN RIGHT AT
12.2	SIZWE TAXI RAN WITH N11,TURN	RIGHT P483 ROAD, TURN RIGHT TO R34 ROAD, TURN I	EFT AT BLLO	MARRCHISON STREET, RIGHT INTO ALLEN STREET CONTINUE D RIVER TO R34 ROAD INTO VRYHEID JOIN KERK STREET UP TO N: PASSENGER TO BE PICKED AND DROPPED OF AT BLOOD RIVER
12.3	FROM NEWCAS			CHISON STREET RIGHT INTO ALLEN STREET, TURN LEFT INTO N11 FOWARDS STILL WATER, FROM STILL WATER TURN LEFT INTO
12.4	FROM NEWCAS ALLEN STREET, PASS VUKUZAK	2202B0202B000047503 - NEWCASTLE TO PIET RETIEF FROM NEWCASTLE TAXI RANK, INTO TERMINUS STREET, TURN RIGHT TO VOORTRKKER STREET, TURN LEFT TO KIRKLAND STREET, TURN LEFT TO ALLEN STREET, TURN LEFT TO N11, PASS CHARLESTORM, INTO LANGSNEK STREET AT VOLKRUST, TURN RIGHT AT DE KOCK STREET INTO R543, PASS VUKUZAKHE TOWNSHIP INTO VAN REBECK STREET AT WAKKERSTROOM, TURN LEFT TO KRUGER STREET INTO R543, PASS DURKERS DORP (MAPOLA) INTO KERK STREET AT PIET RETIEF, TURN RIGHT TO ZUIDEND STREET, TURN LEFT INTO WESTEND STREET, INTO PIET RETIEF TAXI RANK.		
12.5	FROM NEWCAS	0047504 - NEWCASTLE TO DURBAN TLE TAXI RANK VOORTREKKER STREET TURN TO KIR OIRIVER, PIETERMARITZBURG DROP PASSENGER AT		T, TURN TO ALLEN STREET TURN TO N11, BYPASS LADYSMITH,
12.6	FROM TAXI RAN	0047506 - NEWCASTLE TO DUNDEE IK INTO VOORTREKKER SRTEET, TURN TO ALLEN STF ROUTE ON FORWARD JOURNEY, NO PICKING UP OR I		BYPASS DANHAUSER TO DUNDEE TAXI RANK AND RETURN. NO F EN ROUTE ON RETURN JOURNEY.
12.7	FROM TAXI RAN	0047507 - NEWCASTLE TO LADYSMITH K INTO VOORTREKKER STREET,TURN ALLEN STREET KING UP EN ROUTE ON FORWARD JOURNEY, NO PICK		ADYSMITH TAXI RANK AND RETURN WITH PASSENGER VIA SAME ROPING OFF EN ROUTE ON RETURN JOURNEY.
12.8	FROM NEWCAS N3 BYPASS MO	2202BQ22068T10047509 - NEWCASTLE TO PIETERMARITZBURG FROM NEWCASTLE TAXI INTO VOORTREKKER STREET TURN KIRKLAND STREET, TURN ALLEN STREET TAKE N11 BYPASS LADYSMITH, ESTCOURT TO N3 BYPASS MOOIRIVER, HOWICK TO PITERMARITZBURG AND RETURN WITH PASSENGERS VIA SAME ROUTE.NO PICKING UP EN ROUTE ON FORWARD, JOURNEY, NO PICKING UP OR DROPPING OFF EN ROUTE ON RETURN JOURNEY.		
12.9	FROM SIZWE TA VOLKRUS UNTIL SPRINGS INTO S EN ROUTE ON F	PIENAAR STREET, THEN LEFT INTO R23 AGAIN PASS	ING GREYLING	TO KIRKLAND STREET LEFT INTO ALLEN STREET INTO N11 R23 SSTAD, TURN RIGHT INTO R51 PASSING BALFOUR NIGEL UP TO FER CENTRE AND RETURN ON THE SAME ROUTE.NO PICKING UP

		transport Department: Transport Province of KwaZulu-Natal		GAZETTE LGKZNG41-2024-JAN REGION: ALL	
1)	••	nber: APP0088388	2)	Gazette Number: LGKZNG41-2024-JAN	
3)	Applicant: SA S ID NO. 4909145 Association: SI		4)	Applicant Address: P O BOX 1677 NEWCASTLE KWAZULU-NATAL 2940	
5)	Existing Licenc ID NO. NOT APP	e Holder: NOT APPLICABLE PLICABLE	6)	Existing Licence Holder Address: NOT APPLICABLE	
7)	Type of applica	tion: ADD AUTHORISATIONS/ROUTES	8)	Operating Licence Number: LGKZN0103000796	
9)	Vehicle Type: N	IINIBUS	10)	1 X 14 (SEATED) + 0 (STANDING)	
11)	Region: AMAJU	BA			
12.1	FROM NEWCAS P354T,INTO N11	00047494 - NEWCASTLE TO ERMELO ITLE TERMINUS TAXI RANK, INTO VOORTREKAA I-4, PASS CHARLESTOWN, PASS VOLKRUST, PA MELO TAXI RANK	R, TURN LEFT INTO I SS AMERSFORT ENT	KIRKLAND STREET, TURN LEFT INTO ALLEN STREET, INTO R WITH N11 ROAD TO ERMELO WITH KERK STREET AND TURN	
12.2	FROM NEWCAS UNTIL PIENAAR PASS GREYLING RIGHT TO DEVII RETURN JOUNE DEPART FROM	STREET, TURN LEFT TO ALLEN STREET, TURN GSTRAD, BALFOUR, TURN RIGHT INTO N3, TURN LLIERS, TURN LEFT INTO WANDERERS, INTO PA Y	LEFT TO N11 TO R23 N INTO M2, OFF TO H ARK CITY RANK.	STREET, TURN LEFT TO ALLEN STREET, TURN LEFT TO N11 TO R23 I UNTIL PIENAAR STREET IN VOLKRUST TURN LEFT INTO R23, ARROW, INTO ANDERSON, TURN RIGHT TO RISSIK STREET, TURN ET, TURN RIGHT INTO COMMISSIONER STREET, TURN LEFT INTO E.	
12.3	2202BQ2202BQ	00047498 - NEWCASTLE TO VRYHEID			
	WITH N11, TURN	RIGHT P483 ROAD, TURN RIGHT TO R34 ROAD,	TURN LEFT AT BLLO	MARRCHISON STREET,RIGHT INTO ALLEN STREET CONTINUE D RIVER TO R34 ROAD INTO VRYHEID JOIN KERK STREET UP TO N: PASSENGER TO BE PICKED AND DROPPED OF AT BLOOD RIVER	
12.4	FROM NEWCAS	00047499 - NEWCASTLE TO PAULPIETERSBURG ITLE TAXI RANK JOIN VOORTREKKER STREET T JOIN P483 TURN RIGHT R34 TURN LEFT AT BL URG TAXI RANK, RETURN OVER SAME ROUTE.	URN LEFT INTO MAR	CHISON STREET RIGHT INTO ALLEN STREET, TURN LEFT INTO N11 IOWARDS STILL WATER, FROM STILL WATER TURN LEFT INTO	
12.5	FROM NEWCAS N11,TURN RIGH	IT TO JOIN P483, TURN RIGHT R34, TURN LEFT AT	T BLOOD RIVER TO F	CHISON STREET, RIGHT INTO ALLEN STREET, TURN LEFT INTO 34 TOWARDS STILL WATER CONTINUE TOWARDS VRYHEID AND FIL ULUNDI TAXI RANK AND RETURN ALONG THE SAME ROUTE.	
12.6	2202BQ2202BQ00047502 - OSIZWENI TO NEWCASTLE - UTRECHT (A) FROM OSIZWENI SECTION C,D&E VIA TOP RANK TOWARDS EMPOMPINI JOIN P483 ROAD VIA KUBEKA STAND ESHLAHLENI JACKALASPAN, DICKS TURN OFF MNDOZO SCHOOL KHUMALO STAND, ESITESHINI, RAUTMANS DAIRY STOP, ZIMBUTHU AREA STOP, KWACELE STOP VIA EITHER WHITE CITY EMADALENI TO UTRECHT TAXI RANK. RETURN AS SAME AS FORWARD ROUTE. RESTRICTION: NO RESTRICTION TO AND FROM. (B) FROM OSIZWENI SECTION VIA MAKHANYA,EMA FOUR P483 ROAD VIA ENYONINI STOP,EMASANGWENI STOP DICKS BUS STOP,ZIMBUTB AREA VIA EITHER WHITE CITY OR EMADELENI UNTIL UTRECHT TAXI RANK. RETURN: SAME AS FORWARD ROUTE.				
	(C) FROM OSIZV TURN OFF MND RETURN: SAME RESTRICTION: 1 (D)FROM OSIZW AREA,KWACELE RETURN:SAME	OZO BUS STOP TO MADELENI UNTIL UTRECHT AS FORWARD ROUTE. NO RESTRICTION TO AND FROM.	TAXI RANK.	SIBOMVU XOLANI TOWARDS EMPOMPINI VIA P483 ROAD TO DICK P483 DICKS TURN OFF MNDOZO BUS STOP ZIMBUTHU	
12.7	FROM TAXI RAN	10047507 - NEWCASTLE TO LADYSMITH IK INTO VOORTREKKER STREET,TURN ALLEN S KING UP EN ROUTE ON FORWARD JOURNEY, N		ADYSMITH TAXI RANK AND RETURN WITH PASSENGER VIA SAME ROPING OFF EN ROUTE ON RETURN JOURNEY.	
12.8	FROM SIZWE TA VOLKRUS UNTIL SPRINGS INTO EN ROUTE ON F	L PIENAAR STREET, THEN LEFT INTO R23 AGAIN	N PASSING GREYLING XI AT MODEL TRANS	TO KIRKLAND STREET LEFT INTO ALLEN STREET INTO N11 R23 SSTAD, TURN RIGHT INTO R51 PASSING BALFOUR NIGEL UP TO FER CENTRE AND RETURN ON THE SAME ROUTE.NO PICKING UP	

		transport Department: Transport Province of KwaZulu-Natal		GAZETTE LGKZNG41-2024-JAN REGION: ALL
1)	Application Nun	nber: APP0086483	2)	Gazette Number: LGKZNG41-2024-JAN
3)	Applicant: KE D ID NO. 49102853 Association: SIZ		4)	Applicant Address: P O BOX 52023 OSIZWENI KWAZULU-NATAL
				2952
5)	Existing Licence ID NO. NOT APP	e Holder: NOT APPLICABLE PLICABLE	6)	Existing Licence Holder Address: NOT APPLICABLE
7)	Type of applicat	tion: ADD AUTHORISATIONS/ROUTES	8)	Operating Licence Number: LGKZN0103000692
9)	Vehicle Type: M	INIBUS	10)	1 X 15 (SEATED) + 0 (STANDING)
11)	Region: AMAJUI	BA		
12.1	2202BQ2202BQ00047494 - NEWCASTLE TO ERMELO FROM NEWCASTLE TERMINUS TAXI RANK, INTO VOORTREKAAR, TURN LEFT INTO KIRKLAND STREET, TURN LEFT INTO ALLEN STREET, INTO P354T,INTO N11-4, PASS CHARLESTOWN, PASS VOLKRUST, PASS AMERSFORT ENTR WITH N11 ROAD TO ERMELO WITH KERK STREET AND TURN RIGHT INTO ERMELO TAXI RANK			
12.2	2202BQ2202BQ00047495 - NEWCASTLE TO EMPANGENI FROM NEWCASTLE TAXI RANK, INTO VOORTREKKER STREET, TURN LEFT TO KIRKLAND STREET, TURN RIGHT TO ALLEN STREET VIA ARBOR PARK SURBURS, TURN LEFT INTO N11 ROAD, TURN RIGHT TO P486 VIA BLAUCHBOSCH TO UTRECHT, TURN RIGHT TO UTRECHT ROAD, INTERSECTION ENTER P41(R34), TURN LEFT AT BLOOD RIVER ON P41(R33) AND R34 VIA STILWATER BP GARAGE TO VRYHEID, TURN RIGHT AT CROSS ROADS TO PP523(R34) VAI-VRYHEID, PASS MELMOTH, TURN LEFT TO ENKWALINI NDUNDULU AREA,INTO P47(R34) INTO EMPANGENI MAIN ROAD,TURN RIGHT AT BOXER SHOPPING CENTRE' A TAXI RANK EMPANGENI.			
12.3	2202BQ2202BQ00047496 - NEWCASTLE TO PONGOLA FROM NEWCASTLE TAXI RANK, PROCEED STRAIGHT ACROSS TERMINUS STREET, INTO VOORTEKKER STREET, TURN LEFT TO KIRKLAND STREET, TURN RIGHT TO ALLEN STREET, VIA ARBOR PARK SURBURB, TURN LEFT TO N11 TURN RIGHT TO P486, VIA OSIZWENI TO UTRECHT, TURN RIGHT TO UTRECHT ROAD INTERSECTION ENTER P41(R34), TURN LEFT AT BLOOD RIVER INTERSECTION INTO P34-3(R33), VIA STILLWATER BP GARAGE,TURN RIGHT AT CROSS ROAD BEFORE VRYHEID INTO P523(R33) VIA BHEKUZULU TOWNSHIP INTO P46(R69), VIA LOUWSBURG, TURN LEFT AT ROASD INTERSECTION INTO P52-3 (R66), VIA MAGUDU, TURN LEFT TO N2 INTO PONGOLA TAXI RANK.			
12.4	2202BQ2202BQ00047497 - NEWCASTLE TO JOHANNESBURG FROM NEWCASTLE TAXI RANK, JOIN VOORTREKKER STREET, LEFT TO KIRKLAND STREET, TURN LEFT TO ALLEN STREET, TURN LEFT TO N11 TO R23 UNTIL PIENAAR STREET, TURN LEFT TO ALLEN STREET, TURN LEFT TO N11 TO R23 UNTIL PIENAAR STREET IN VOLKRUST TURN LEFT INTO R23, PASS GREYLINGSTRAD, BALFOUR, TURN RIGHT INTO N3, TURN INTO M2, OFF TO HARROW, INTO ANDERSON, TURN RIGHT TO RISSIK STREET, TURN RIGHT TO DEVILLIERS, TURN LEFT INTO WANDERERS, INTO PARK CITY RANK. RETURN JOUNEY DEPART FROM ARK CITY RANK, DEVILLIERS STREET, TURN LEFT HARRISON STREET, TURN RIGHT INTO COMMISSIONER STREET, TURN LEFT INTO SIMMOND STREET, INTO M2 EAST INTO N3 AND THEN CONTINUE WITH SAME ROUTE.			

	transport Department: Transport Province of KwaZulu-Natal		GAZETTE LGKZNG41-2024-JAN REGION: ALL	
1)	Application Number: APP0086480	2)	Gazette Number: LGKZNG41-2024-JAN	
3)	Applicant: N.T. TSHABANGU ID NO. 4211195271084 Association: SIZWE TAXI ASSOCIATION	4)	Applicant Address: P O BOX 52131 OSIZWENI	
5)	Existing Licence Holder: NOT APPLICABLE ID NO. NOT APPLICABLE	6)	2952 Existing Licence Holder Address: NOT APPLICABLE	
7)	Type of application: ADD AUTHORISATIONS/ROUTES	8)	Operating Licence Number: LGKZN0103000769	
9)	Vehicle Type: MINIBUS	c, 10)	1 X 15 (SEATED) + 0 (STANDING)	
11)	Region: AMAJUBA	,		
12.1	2202BQ2202BQ00047494 - NEWCASTLE TO ERMELO FROM NEWCASTLE TERMINUS TAXI RANK, INTO VOORTREKAAR, TUI P354T,INTO N11-4, PASS CHARLESTOWN, PASS VOLKRUST, PASS AN RIGHT INTO ERMELO TAXI RANK			
12.2	2 2202BQ2202BQ00047497 - NEWCASTLE TO JOHANNESBURG FROM NEWCASTLE TAXI RANK, JOIN VOORTREKKER STREET, LEFT TO KIRKLAND STREET, TURN LEFT TO ALLEN STREET, TURN LEFT TO N11 TO R23 UNTIL PIENAAR STREET, TURN LEFT TO ALLEN STREET, TURN LEFT TO N11 TO R23 UNTIL PIENAAR STREET IN VOLKRUST TURN LEFT INTO R23, PASS GREYLINGSTRAD, BALFOUR, TURN RIGHT INTO N3, TURN INTO M2, OFF TO HARROW, INTO ANDERSON, TURN RIGHT TO RISSIK STREET, TURN RIGHT TO DEVILLIERS, TURN LEFT INTO WANDERERS, INTO PARK CITY RANK. RETURN JOUNEY DEPART FROM ARK CITY RANK, DEVILLIERS STREET, TURN LEFT HARRISON STREET, TURN RIGHT INTO COMMISSIONER STREET, TURN LEFT INTO SIMMOND STREET, INTO M2 EAST INTO N3 AND THEN CONTINUE WITH SAME ROUTE.			
12.3	2202BQ2202BQ00047503 - NEWCASTLE TO PIET RETIEF FROM NEWCASTLE TAXI RANK, INTO TERMINUS STREET, TURN RIGHT TO VOORTRKKER STREET, TURN LEFT TO KIRKLAND STREET,TURN LEFT TO ALLEN STREET, TURN LEFT TO N11, PASS CHARLESTORM, INTO LANGSNEK STREET AT VOLKRUST, TURN RIGHT AT DE KOCK STREET INTO R543, PASS VUKUZAKHE TOWNSHIP INTO VAN REBECK STREET AT WAKKERSTROOM, TURN LEFT TO KRUGER STREET INTO R543, PASS DURKERS DORP (MAPOLA) INTO KERK STREET AT PIET RETIEF, TURN RIGHT TO ZUIDEND STREET, TURN LEFT INTO WESTEND STREET, INTO PIET RETIEF TAXI RANK.			
12.4	2202BQ2202BQ00047536 - NEWCASTLE TO SPRINGS FROM SIZWE TAXI RANK NEWCASTLE INTO VOORTREKKER STREET, VOLKRUS UNTIL PIENAAR STREET, THEN LEFT INTO R23 AGAIN PASS SPRINGS INTO SECOND STREET THEN TO LONG DISTANCE TAXI AT EN ROUTE ON FORWARD JOURNEY NO PICKING UP OR DROPPING OFF EN ROUTE ON RETURN JOURNEY	SING GREYLIN MODEL TRANS	GSTAD, TURN RIGHT INTO R51 PASSING BALFOUR NIGEL UP TO	
12.5	2202BQ2206YH10047500 - NEWCASTLE TO ULUNDI FROM NEWCASTLE TAXI RANK JOIN VOORTREKKER STREET,TURN L N11,TURN RIGHT TO JOIN P483,TURN RIGHT R34,TURN LEFT AT BLOC TURN RIGHT TO JOIN MEMOTH ROAD UNTIL INTO ULUNDI TURN OFF	OD RIVER TO F	R34 TOWARDS STILL WATER CONTINUE TOWARDS VRYHEID AND	

		transport		GAZETTE
2		Department:		
4		Transport Province of KwaZulu-Natal		REGION: ALL
1)	Application Nur	nber: APP0082716	2)	Gazette Number: LGKZNG41-2024-JAN
3)	Applicant: JS M ID NO. 4603215 Association: SI		4)	Applicant Address: P O BOX 51602 OSIZWENI NEWCASTLE KWA-ZULU NATAL 2952
5)	Existing Licenc ID NO. NOT APF	e Holder: NOT APPLICABLE PLICABLE	6)	Existing Licence Holder Address: NOT APPLICABLE
7)		tion: ADD AUTHORISATIONS/ROUTES	8)	Operating Licence Number: LGKZN0103000562
9) 11)	Vehicle Type: N Region: AMAJU		10)	1 X 14 (SEATED) + 0 (STANDING)
12.1	2202BQ2202BQ	00047492 - OSIZWENI TO NEWCASTLE - MADAD	ENI	
	MADADENI PAS		RISED PUBLIC TRANS	POMPINI TEKU,KHUZANI THEN TURN RIGHT TO JOIN BR2 INTO SPORT ROUTE VIA MADADENI SHOPPING CENTER,AMAJUBA
12.2	 2202020202000047493 - OSIZWENI TO NEWCASTLE OSIZWENI TO NEWCASTLE AND RETURN FROM OSIZWENI SECTION A, D&F VIA TOP RANK, WARD FIVE TOWARDS EMPOMPINI AND JOIN MAIN ROAD P483 JOIN N11 TURN RIGHT INTO ALLEN STREET TURN LEFT INTO KIRKLANDS STREET, TURN INTO VOORTREKKER STREET INTO NEWCASTLE TAXI RANK. RETURN: SAME AS FORWARD ROUTE RESTRICTION: NO RESTRICTION TO AND FROM B. FROM OSIZWENI SECTION C, D & F PASS MAKHANYA EMAFOUR, JAKKALSPAN AND JOIN P483 TURN N11, TURN RIGHT INTO ALLEN STREET LEFT INTO KIRKLAND STREET, TURN RIGHT INTO VOORTREKKER STREET INTO NEWCASTLE TAXI RANK. RETURN: SAME AS FORWARD ROUTE RESTRICTION: NO RESTRICTION TO AND FROM. C. FROM OSIZWENI SECTION C, D & F PASS MAKHANYA EMAFOUR, ESITOLO, ESIMBOMVINI, XOLANI TOWARDS EMPOMPINI AND JOIN P483, TURN RIGHT INTO HARDWICK STREET, LEFT INTO HARDING STREET, RIGHT INTO ALLEN STREET, LEFT INTO SUTHERLAND, TURN RIGHT INTO VOORTREKKER STREET INTO NEWCASTLE TAXI RANK. RETURN: SAME AS FORWARD ROUTE RESTRICTION TO AND FROM. C. FROM OSIZWENI SECTION C, D & F PASS KHUZANI, MANZANA , AND JOIN P483, TURN RIGHT INTO ASIPHEPE ROAD, ALBERT WESSELS ROAD, TURN RIGHT INTO HARDWICK STREET, LEFT INTO MURCHISON STREET, TURN RIGHT INTO ASIPHEPE ROAD, ALBERT WESSELS ROAD, TURN RIGHT INTO HARDWICK STREET, LEFT INTO MURCHISON STREET, TURN RIGHT INTO VOORTREKKER STREET INTO NEWCASTLE TAXI RANK. RETURN: SAME AS FORWARD ROUTE RESTRICTION: NO RESTRICTION TO AND FROM D.FROM OSIZWENI SECTION TO AND FROM E.FROM NDOZO VIA DICKS, JOIN P483, TURN RIGHT INTO ASIPHEPE ROAD, ALBERT WESSELS ROAD, TURN RIGHT INTO HARDWICK STREET, LEFT INTO MURCHISON STREET, TURN RIGHT INTO VOORTREKKER STREET, TURN RIGHT INTO FARRADAY STREET, RIGHT INTO HARDWICK STREET, LEFT INTO MURCHISON STREET, TURN R			
12.3	FROM NEWCAS SURBURBS, TU ENTER P41(R34 PP523(R34) VAI-	RN LEFT INTO N11 ROAD, TURN RIGHT TO P486), TURN LEFT AT BLOOD RIVER ON P41(R33) AN	VIA BLAUCHBOSCH ND R34 VIA STILWATE	LAND STREET, TURN RIGHT TO ALLEN STREET VIA ARBOR PARK TO UTRECHT, TURN RIGHT TO UTRECHT ROAD, INTERSECTION IR BP GARAGE TO VRYHEID, TURN RIGHT AT CROSS ROADS TO AREA,INTO P47(R34) INTO EMPANGENI MAIN ROAD,TURN RIGHT AT
12.4	FROM NEWCAS TURN RIGHT TO UTRECHT ROAL RIGHT AT CROS) ALLEN STREET, VIA ARBOR PARK SURBURB,) INTERSECTION ENTER P41(R34), TURN LEFT /	TURN LEFT TO N11 T AT BLOOD RIVER INT BHEKUZULU TOWNS	INTO VOORTEKKER STREET, TURN LEFT TO KIRKLAND STREET, URN RIGHT TO P486, VIA OSIZWENI TO UTRECHT, TURN RIGHT TO ERSECTION INTO P34-3(R33), VIA STILLWATER BP GARAGE,TURN HIIP INTO P46(R69), VIA LOUWSBURG, TURN LEFT AT ROASD 'AXI RANK.
12.5	FROM NEWCAS UNTIL PIENAAR PASS GREYLING RIGHT TO DEVII RETURN JOUNE DEPART FROM	STREET, TURN LEFT TO ALLEN STREET, TURN GSTRAD, BALFOUR, TURN RIGHT INTO N3, TUR LIJERS, TURN LEFT INTO WANDERERS, INTO P, Y	I LEFT TO N11 TO R23 N INTO M2, OFF TO H ARK CITY RANK. EFT HARRISON STREI	STREET, TURN LEFT TO ALLEN STREET, TURN LEFT TO N11 TO R23 3 UNTIL PIENAAR STREET IN VOLKRUST TURN LEFT INTO R23, ARROW, INTO ANDERSON, TURN RIGHT TO RISSIK STREET, TURN ET, TURN RIGHT INTO COMMISSIONER STREET, TURN LEFT INTO 'E.
12.6	2202BQ2202BQ	00047498 - NEWCASTLE TO VRYHEID		
	WITH N11,TURN VRYHEID STATI ONLY.	I RIGHT P483 ROAD,TURN RIGHT TO R34 ROAD ON TAXI RANK AND RETURN OVER THE SAME I	,TURN LEFT AT BLLO ROUTE. RESTRICTIOI	MARRCHISON STREET,RIGHT INTO ALLEN STREET CONTINUE D RIVER TO R34 ROAD INTO VRYHEID JOIN KERK STREET UP TO N: PASSENGER TO BE PICKED AND DROPPED OF AT BLOOD RIVER
12.7	FROM NEWCAS TURN RIGHT TO PAULPIETERSB	D JOIN P483 TURN RIGHT R34 TURN LEFT AT BI URG TAXI RANK, RETURN OVER SAME ROUTE.	TURN LEFT INTO MAR LOOD RIVER TO R34	CHISON STREET RIGHT INTO ALLEN STREET, TURN LEFT INTO N11 TOWARDS STILL WATER, FROM STILL WATER TURN LEFT INTO
12.8	FROM NEWCAS N11,TURN RIGH TURN RIGHT TO	IT TO JOIN P483, TURN RIGHT R34, TURN LEFT A) JOIN MEMOTH ROAD UNTIL INTO ULUNDI TUR	T BLOOD RIVER TO F	ICHISON STREET, RIGHT INTO ALLEN STREET, TURN LEFT INTO 134 TOWARDS STILL WATER CONTINUE TOWARDS VRYHEID AND TIL ULUNDI TAXI RANK AND RETURN ALONG THE SAME ROUTE.
12.9	FROM NEWCAS ALLEN STREET, PASS VUKUZAK	, TURN LEFT TO N11, PASS CHARLESTORM, INT HE TOWNSHIP INTO VAN REBECK STREET AT V	TO LANGSNEK STREE WAKKERSTROOM, TU	KKER STREET, TURN LEFT TO KIRKLAND STREET,TURN LEFT TO TAT VOLKRUST, TURN RIGHT AT DE KOCK STREET INTO R543, IRN LEFT TO KRUGER STREET INTO R543, PASS DURKERS DORP TURN LEFT INTO WESTEND STREET, INTO PIET RETIEF TAXI RANK.



 2020BQ2202BQ00047536 - NEWCASTLE TO SPRINGS
 2020BQ2202BQ00047536 - NEWCASTLE INTO VOORTREKKER STREET, TURN LEFT INTO KIRKLAND STREET LEFT INTO ALLEN STREET INTO N11 R23
 VOLKRUS UNTIL PIENAAR STREET, THEN LEFT INTO R23 AGAIN PASSING GREYLINGSTAD, TURN RIGHT INTO R51 PASSING BALFOUR NIGEL UP TO SPRINGS INTO SECOND STREET THEN TO LONG DISTANCE TAXI AT MODEL TRANSFER CENTRE AND RETURN ON THE SAME ROUTE.NO PICKING UP EN ROUTE ON FORWARD JOURNEY
 NO PICKING UP OR DROPPING OFF EN ROUTE ON RETURN JOURNEY.

		transport		GAZETTE
Q		Department:		LGKZNG41-2024-JAN
4		Transport Province of KwaZulu-Natal		REGION: ALL
1)	Application Num	1ber: APP0168191	2)	Gazette Number: LGKZNG41-2024-JAN
3)	Applicant: FP Z/ ID NO. 56070603 Association: GR		4)	Applicant Address: E335 KHOMBA ROAD GREYTOWN
5)	Existing Licence ID NO. NOT APP	B Holder: NOT APPLICABLE LICABLE	6)	3250 Existing Licence Holder Address: NOT APPLICABLE
7)	Type of applicat	ion: NEW OPERATING LICENCE	8)	Operating Licence Number: LGKZN0403002580
9)	Vehicle Type: M	INIBUS	10)	1 X 15 (SEATED) + 0 (STANDING)
11)	Region: UMGUN	IGUNDLOVU		
12.1	DESCRIPTION: F PASSENGERS A ESTCOURT, JOI	ROM TAXI RANK IN GREYTOWN, BELL STREET, TU LONG THE ROUTE, TURN RIGHT INTO R103 ROAD,	JRN LEFT INTO DU , PASS MOOI-RIVEI EET, TURN RIGHT	N GREYTOWN TO APPROVED TAXI RANK IN ESTCOURT RBAN STREET, PROCEED ALONG, OFFLOADING AND LOADING R, OFFLOADING AND LOADING ALONG TO R103, CONTINUE TO TO CONNOR STREET, TURN LEFT INTO ALEXANDRA STREET, INTO REYTOWN, SARGEANT STREET TAXI RANK.
12.2	2202C722068T10 PIETERMARITZE	054519 - GREYTOWN TO PIETERMARITZBURG APF URG.	PROVED TAXI RAN	K IN GREYTOWN TO APPROVED TAXI RANK IN
	OAKS, LOADING PIETERMARITZB	AND OFFLOADING PASSENGERS ONLY, CONTINU URG, JOIN CHURCH STREET TO MARKET SQUARE	JE TO MPOLWENI, E, OFFLOADING PA	STRET, PROCEED ALONG THE ROUTE TO JOIN R33, PASS SEVEN OFFLOADING ONLY, CONTINUE ALONG THE R33 TO ISSENGERS, RETURN TO MASUKWANA TAXI RANK, DORPSPRUIT IDING PASSENGERS TO GREYTOWN, SARGEANT STREET TAXI
12.3	2202C72202C700	0054521 - APPROVED TAXI RANK IN GREYTOWN TO	O APPROVED TAXI	RANK IN DALTON
	DESCRIPTION: FROM TAXI RANK IN GREYTOWN, PROCEED ALONG SARGEANT STREET, TURN LEFT INTO SHEPSTONE STREET, PROCEED ALONG THE ROUTE, JOIN R33, PASS SEVEN OAKS, ALONG R33, TURN LEFT INTO DALTON 63, JOIN R614, TURN RIGHT TO R614 TO DALTON TAXI RANK, OFFLOADING AND LOADING PASSENGERS, RETURN TO R614 TO NEW HANOVER, OFFLOADING PASSENGERS ONLY, RETURN TO R33 TO GREYTOWN, SARGEANT STREET TAXI RANK.			
12.4	2202C72207KA00054525 - GREYTOWN TO KRANSKOP			
	FROM TAXI RANK IN GREYTOWN, BELL STREET, TURN RIGHT INTO DURBAN STREET, PROCEED ALONG TO R74, PASS AHRENS, OFFLOADING AND LOADING PASSENGERS, CONTINUE ALONG WITH R74, TURN LEFT AGAIN TO KRANSKOP TAXI RANK, OFFLOADING AND LOADING PASSENGERS, RETURN WITH THE SAME ROUTE TO SERGEANT STREET TAXI RANK			
12.5	2202C71205GJ10054530 - GREYTOWN TO JOHANNESBURG			
	FROM TAXI RANK IN GREYTOWN, BELL STREET, TURN LEFT TO DURBAN STREET, PROCEED ALONG TO R74, CONTINUE TO MUDEN P12-1, ALONG TO WEENEN R12-2, ALONG TO COLENSO 12-3, CONTINUE ALONG TO JOIN R103, ALONG R103, JOIN N3, CONTINUE ALONG N3, JOIN M2, TURN RIGHT TO BREE STREET, ALONG TO KING GEORGE TAXI RANK NO.25B, KING GEORGE STREET, JOHANNESBURG, OFFLOADING AND LOADING PASSENGERS, RETURN WITH SAME ROUTE			
	POMEROY, DUN AND CONTINUE PASSENGERS R FROM TAXI RAN	K IN GREYTOWN, BELL STREET TURN RIGHT TO D DEE PROCEED ALONG TO JOIN R26 NEWCASTLE / TO JOIN M2 AND TURN RIGHT TO BREE STREET A ETURN WITH THE SAME R IK IN GREYTOWN, PROCEED ALONG SERGEANT S	ALONG TO R26 PA LONG TO KING GE STREET, TURN LEF	ROCEED ALONG TO TURN LEFT TO R33 CONTINUE ALONG SSED STANDERTON AND HEILBURG ALONG TO R26 AND JOIN N3 CORGE STREET, JOHANNESBURG, OFFLOADING AND LOADING T TO SHEPSTONE STREET, ALONG FAIL ROUTE, TO JOIN R33,
	GREYTOWN WIT		งวง, UFFLUADING /	AND LOADING, RETURN TO SARGEANT STREET TAXI RANK TO
	FROM TAXI RAN D77, CONTINUE	K IN GREYTOWN, BELL STREET, TURN RIGHT INTO TO ENTEMBISWENI, OFFLOADING AND LOADING, I	D DURBAN STREET RETURN TO GREY	T, PROCEED ALONG TO R74, PASS WELGEGIND, TURN RIGHT TO TOWN TAXI RANK WITH SAME ROUTE
12.6	21006S21004R10	0054506 - GREYTOWN TO DURBAN		
	JUMP THE ROBO)T, OFFLOADING PASSENGERS, CONTINUE, TURN 22, OFFLOADING AND LOADING PASSENGERS, TU	RIGHT TO LEOPO	RITZBURG, TURN LEFT TO M13A TO PINETOWN, JOIN CITY M.31, LD STREET, TURN LEFT M.13, JOIN N3, PROCEED ALONG TO STREET, TURN RIGHT AGAIN TO JOIN N3 TO GREYTOWN,
12.7	2202C72202C700	0054533 - GREYTOWN TO MHLANGANI		
	FROM TAXI RANK IN GREYTOWN, BELL STREET, TURN LEFT, DURBAN STREET, ALONG TO R74, CONTINUE, PASS MUDEN, OFFLOADING AND LOADING, ALONG TO MHLANGANI, OFFLOADING AND LOADING PASSENGERS, AND RETURN TO GREYTOWN WITH SAME ROUTE TO SARGEANT STREET TAXI RANK			

		transport Department: Transport Province of KwaZulu-Natal		GAZETTE LGKZNG41-2024-JAN REGION: ALL
1)	Application Nur	nber: APP0168193	2)	Gazette Number: LGKZNG41-2024-JAN
3)	Applicant: SI NE ID NO. 70073153 Association: EE		4)	Applicant Address: 28 LOUISA CIRCLE GRANGE PIETERMARITZBURG
5)	Existing Licenc ID NO. NOT APF	e Holder: NOT APPLICABLE PLICABLE	6)	3200 Existing Licence Holder Address: NOT APPLICABLE
7)	Type of applicat	tion: NEW OPERATING LICENCE	8)	Operating Licence Number: LGKZN0403000712
9)	Vehicle Type: M	INIBUS	10)	1 X 15 (SEATED) + 0 (STANDING)
11)	Region: UMGUN	IGUNDLOVU		
12.1	2202GR2100H300049114 - ESIGODINI TO PIETERMARITZBURG ESIGODINI ROUTE FROM ESIGODINI TERMINUS THROUGH GEORGETOWN ROAD 6 TO MUNICIPAL ROAD 7 INTO EDENDALE ROAD RIGHT INTO LONGMARKET STREET LEFT INTO RETIEF STREET TO DESTINATION AT RETEIF STREET TERMINAL. FROM DESTINATION ALONG PIETERMARITZ STREET LEFT INTO WEST STREET RIGHT INTO LOOP STREET LEFT INTO EDENDALE ROAD TO MUNICIPAL ROAD 7 THROUGH GEORGETOWN ROAD 6 TO ESIGODENI TERMINUS.			
12.2	22069B2100H300049115 - EDENDALE TO PIETERMARITZBURG EDENDALE ROUTE FROM GEORGETOWN LIBRARY TERMINUS THROUGH GEORGETOWN ROAD 6 TO MUNICIPAL ROAD 7 TO EDENDALE ROAD. RIGHT INTO LONGMARKET STREET LEFT AT RETIEF STREET LEFT AT PIETERMARITZ STREET TO DESTINATION AT ASMALLS CAR PARK SITE OFF PIETERMARITZ STREET. FROM DESTINATION ALONG PIETERMARITZ STREET LEFT INTO WEST STREET. RIGHT INTO LOOP STREET LEFT INTO EDENDALE TO MUNICIPAL ROAD 7 THROUGH GEORGETOWN ROAD 6 TO ORIGIN AT GEORGETOWN LIBRARY TERMINUS.			
12.3	2206952100H300049117 - EDENDALE TO PIETERMARITZBURG ENHLAZATSHE ROUTE FROM TERMINUS AT ENHLAZATSHE THROUGH GEORGETOWN ROAD 5 TO MUNICIPAL ROAD 7 LEFT INTO EDENDALE ROAD RIGHT AT LONGMARKET STREET LEFT AT RETIEF STREET LEFT AT PIETERMARITZ STREET TO DESTINATION POINT AT ASMALLS CAR PARK OFF PIETERMARITZ STREET. FROM DESTINATION ALONG PIETERMARITZ STREET LEFT INTO WEST STREET RIGHT AT LOOP STREET LEFT AT EDENDALE ROAD TO MUNICIPAL ROAD 7 THROUGH GEORGETOWN ROAD 5 TO ENHLAZATSHE TERMINUS.			
12.4	2206952100H300049113 - SMERO TO PIETERMARITZBURG SMERO ROUTE FROM SMERO TERMINUS AT WATERWORKS THROUGH GEORGETOWN ROADS, 9, 8, 6 TURN RIGHT TO MUNICIPAL ROAD 7 TO EDENDALE ROAD RIGHT AT LONGMARKET STREET LEFT AT RETIEF STREET LEFT AT PIETERMARITZ STREET TO DESTINATION AT ASMAL'S CAR PARK OFF PIETERMARITZ STREET FROM DESTINATION ALONG PIETERMARITZ STREET LEFT INTO WEST STREET RIGHT AT LOOP STREET LEFT INTO EDENDALE ROAD TO MUNICIPAL ROAD 7 GEORGETOWN ROADS 6, 8, 8 9 TO SMERO TERMINUS AT WATERWORKS.			

	transport Department: Transport Province of KwaZulu-Natal		GAZETTE LGKZNG41-2024-JAN REGION: ALL
1)	Application Number: APP0168228	2)	Gazette Number: LGKZNG41-2024-JAN
3)	Applicant: RM NGCOBO ID NO. 7710185811087 Association: NOT AVAILABLE	4)	Applicant Address: PO. BOX 33254 BULWER 3244
5)	Existing Licence Holder: NOT APPLICABLE ID NO. NOT APPLICABLE	6)	Existing Licence Holder Address: NOT APPLICABLE
7)	Type of application: NEW OPERATING LICENCE	8)	Operating Licence Number: LGKZN0404000193
9)	Vehicle Type: METERED TAXI	10)	1 X 0-8 (SEATED) + 0 (STANDING)
11)	Region: UMGUNGUNDLOVU		
12.1	KZPRERC2770570 - FROM R647 BULWER MAIN ROAD STAVCOM CENTRE TO PRE ARRANGED PICK UP POINTS WITHIN THE RADIUS OF 50 (FIFTY) KILOMETERS THERE FROM AND RETURN. CHARTER SERVICE WITHIN KWAZULU NATAL AND RETURN.		

		transport Department: Transport Province of KwaZulu-Natal		GAZETTE LGKZNG41-2024-JAN REGION: ALL
1)	Application Num	nber: APP0167812	2)	Gazette Number: LGKZNG41-2024-JAN
3)	Applicant: F SA ID NO. 72121800 Association: NC	91088	4)	Applicant Address: 168 DECCAN ROAD NORTHDALE 3200
5)	Existing Licence ID NO. NOT APP	• Holder: NOT APPLICABLE LICABLE	6)	Existing Licence Holder Address: NOT APPLICABLE
7)	Type of applicat	ion: NEW OPERATING LICENCE	8)	Operating Licence Number: LGKZN0404000255
9)	Vehicle Type: M	ETERED TAXI	10)	1 X 0-8 (SEATED) + 0 (STANDING)
11)	Region: UMGUN	GUNDLOVU		
12.1	KZPRERC2786250 - FROM 168 DECCAN ROAD NORTHDALE PIETERMARITZBURG TO POINTS WITHIN A RADIUS OF 50 (FIFTY) KILOMETERES THEREFROM AND RETURN TO 168 DECCAN ROAD.			

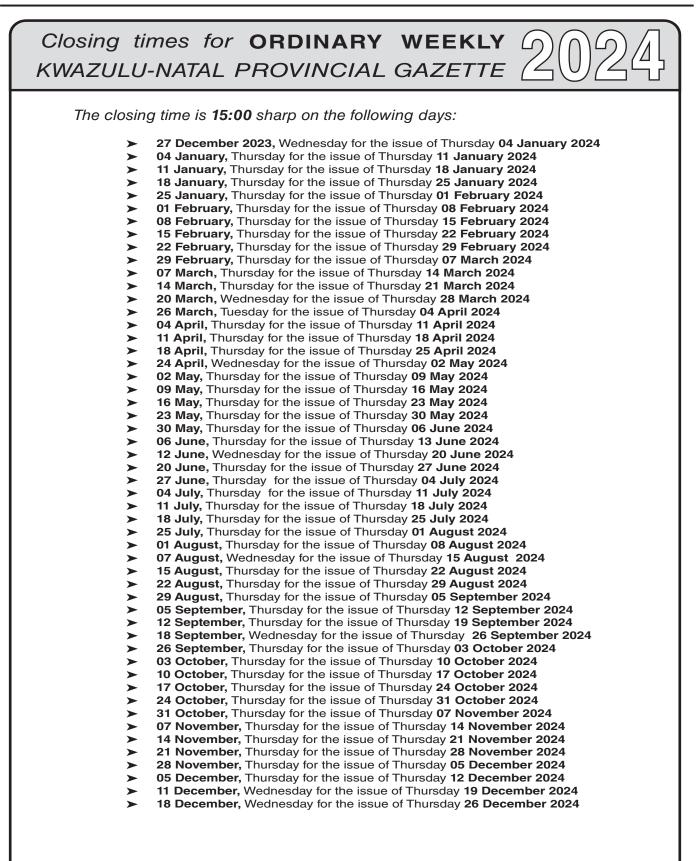
	transport Department: Transport Province of KwaZulu-Natal		GAZETTE LGKZNG41-2024-JAN REGION: ALL
1)	Application Number: APP0167811	2)	Gazette Number: LGKZNG41-2024-JAN
3)	Applicant: F SAYED ID NO. 7212180091088 Association: NOT AVAILABLE	4)	Applicant Address: 168 DECCAN ROAD NORTHDALE 3200
5)	Existing Licence Holder: NOT APPLICABLE ID NO. NOT APPLICABLE	6)	Existing Licence Holder Address: NOT APPLICABLE
7)	Type of application: NEW OPERATING LICENCE	8)	Operating Licence Number: LGKZN0404000260
9)	Vehicle Type: METERED TAXI	10)	1 X 0-8 (SEATED) + 0 (STANDING)
11)	Region: UMGUNGUNDLOVU		
12.1	1 KZPRERC2786005 - CHARTER SERVICE FROM 168 DECCAN ROAD TO PRE ARRANGED PICK UP POINTS WITHIN THE PROVINCE OF KWAZULU-NATAL AND RETURN.		

		transport Department: Transport Province of KwaZulu-Natal		GAZETTE LGKZNG41-2024-JAN REGION: ALL
1)	Application Nun	nber: APP0167808	2)	Gazette Number: LGKZNG41-2024-JAN
3)	Applicant: F SA ID NO. 72121800 Association: NC	091088	4)	Applicant Address: 168 DECCAN ROAD NORTHDALE 3200
5)	Existing Licence ID NO. NOT APP	e Holder: NOT APPLICABLE PLICABLE	6)	Existing Licence Holder Address: NOT APPLICABLE
7)	Type of applicat	ion: NEW OPERATING LICENCE	8)	Operating Licence Number: LGKZN0404000246
9)	Vehicle Type: M	ETERED TAXI	10)	1 X 0-8 (SEATED) + 0 (STANDING)
11)	Region: UMGUN	IGUNDLOVU		
12.1	KZPRERC2786005 - CHARTER SERVICE FROM 168 DECCAN ROAD TO PRE ARRANGED PICK UP POINTS WITHIN THE PROVINCE OF KWAZULU-NATAL AND RETURN.			

	transport Department: Transport Province of KwaZulu-Natal		GAZETTE LGKZNG41-2024-JAN REGION: ALL
1)	Application Number: APP0167806	2)	Gazette Number: LGKZNG41-2024-JAN
3)	Applicant: F SAYED ID NO. 7212180091088 Association: NOT AVAILABLE	4)	Applicant Address: 168 DECCAN ROAD NORTHDALE 3200
5)	Existing Licence Holder: NOT APPLICABLE ID NO. NOT APPLICABLE	6)	Existing Licence Holder Address: NOT APPLICABLE
7)	Type of application: NEW OPERATING LICENCE	8)	Operating Licence Number: LGKZN0404000268
9)	Vehicle Type: METERED TAXI	10)	1 X 0-8 (SEATED) + 0 (STANDING)
11)	Region: UMGUNGUNDLOVU		
12.1	1 KZPRERC2786005 - CHARTER SERVICE FROM 168 DECCAN ROAD TO PRE ARRANGED PICK UP POINTS WITHIN THE PROVINCE OF KWAZULU-NATAL AND RETURN.		

	transport Department: Transport Province of KwaZulu-N	latal	GAZETTE LGKZNG41-2024-JAN REGION: ALL
1)	Application Number: APP0168254	2)	Gazette Number: LGKZNG41-2024-JAN
3)	Applicant: CS KHAWULA ID NO. 6912215270083 Association: NOT AVAILABLE	4)	Applicant Address: P O BOX 176 BULWER
5)	Existing Licence Holder: NOT APPLICABLE ID NO. NOT APPLICABLE	6)	3244 Existing Licence Holder Address: NOT APPLICABLE
7)	Type of application: NEW OPERATING LICEN	CE 8)	Operating Licence Number: LGKZN0404000192
9)	Vehicle Type: METERED TAXI	10)	1 X 0-8 (SEATED) + 0 (STANDING)
11)	Region: UMGUNGUNDLOVU		
12.1	KZPRERC2767336 - FROM STAVCOM CENTRE AT BULWER TO POINTS WITHIN A RADIUS OF 50 (KILOMETERS) THEREFROM AND RETURN.		

This gazette is also available free online at www.gpwonline.co.za



Printed by and obtainable from the Government Printer, Bosman Street, Private Bag X85, Pretoria, 0001. Contact Centre Tel: 012-748 6200. eMail: info.egazette@gpw.gov.za Publications: Tel: (012) 748 6053, 748 6061, 748 6065