

KwaZulu-Natal Province KwaZulu-Natal Provinsie

ISIFUNDAZWE SAKWAZULU-NATALI

Provincial Gazette • Provinsiale Koerant • Igazethi Yesifundazwe


(Registered at the post office as a newspaper) • (As 'n nuusblad by die poskantoor geregistreer) (Irejistiwee njengephephandaba eposihhovisi)

Vol: 18

PIETERMARITZBURG 22 FEBRUARY 2024 22 FEBRUARIE 2024

No: 2661

Part 1 of 2



IMPORTANT NOTICE:

THE GOVERNMENT PRINTING WORKS WILL NOT BE HELD RESPONSIBLE FOR ANY ERRORS THAT MIGHT OCCUR DUE TO THE SUBMISSION OF INCOMPLETE / INCORRECT / ILLEGIBLE COPY.

NO FUTURE QUERIES WILL BE HANDLED IN CONNECTION WITH THE ABOVE.

Contents

	Ga	zette	Page
No.	Ι	Vo.	No.
	MUNICIPAL NOTICES • MUNISIPALE KENNISGEWINGS		
383	Local Government Municipal Property Rates Act 2004 (Act no 6 of 2004) as amended: Public notice calling for inspection of the General Valuation Roll and lodging of objections	r 2661	3
384	Local Government Municipal Property Rates Act 2004 (Act No. 6 of 2004): Public notice: Public notice calling for inspection of General Valuation Roll and lodging of objections	2661	4
385	Local Government: Municipal Property Rates Act, 2004 (Act No. 6 of 2004): Public notice: Calling for inspection of General Valuation Roll 2024/2029 and lodging of objections	2661	5
	PROVINCIAL NOTICES • PROVINSIALE KENNISGEWINGS		
660	Road Carrier Permits: KwaZulu-Natal	2661	6

MUNICIPAL NOTICES • MUNISIPALE KENNISGEWINGS

MUNICIPAL NOTICE 383 OF 2024



PUBLIC NOTICE CALLING FOR INSPECTION OF THE GENERAL VALUATION ROLL AND LODGING OF OBJECTIONS

Notice is hereby given in terms of Section 49(1)(a)(i) of the Local Government Municipal Property Rates Act 2004 (Act no 6 of 2004) as amended by the Local Government: Municipal Property Rates Amendment Act 29 of 2014 hereinafter referred to as the "Act" that the General Valuation Roll prepared for the financial years 1 JULY 2024 TO 30 JUNE 2029 is open for public inspection at the <u>JOZINI</u> MUNICIPAL OFFICES, INGWAVUMA MUNICIPAL OFFICES AND THE MKUZE TRAFFIC OFFICES FROM 15 FEBRUARY 2024 TO 22 APRIL 2024. In addition, the General Valuation Roll is available at the municipal website: www.jozini.gov.za.

The CLOSING DATE FOR OBJECTIONS is MONDAY 22 APRIL 2024.

An invitation is hereby made in terms of **Section 49(1)(a)(ii) of the Act** that any owner of property or other person who so desires should lodge an objection with the Municipal Manager in respect of any matter reflected in or omitted from the General valuation roll within the abovementioned period.

Attention is specifically drawn to the fact that in terms of Section 50(2) of the Act an objection must be in relation to a specific individual property and not against the General valuation roll as such.

The relevant form for lodging of an objection is obtainable at the following address: JOZINI MUNICIPAL OFFICE (MAIN OFFICE) situated in Circle Street, Bottom Town, Jozini or website: www.jozini.gov.za.

The completed forms **must be returned within the period specified above** to the following **address** JOZINI MUNICIPAL OFFICE (MAIN OFFICE) situated in Circle Street, Bottom Town, Jozini or email to <u>mmgumede@jozini.gov.za</u> and nmthethwa@jozini.gov.za

For enquiries, please contact the Assistant Revenue Manager: Mrs Ntombi Dube on 035 572 1292 during office hours and email address on nmgumede@jozini.gov.za or alternatively Rates Accountant: Mrs Nomndeni Mkhabela on 072 717 0472 during office hours or email address nmthethwa@jozini.gov.za.

Mr. J.A Mngomezulu Municipal Manager Date



MUNICIPAL NOTICE 384 OF 2024



NDWEDWE LOCAL MUNICIPALITY UMASIPALA WASENDWEDWE

Private Bag x 503 Ndwedwe, 4342 KwaZulu-Natal Republic of South Africa Tel: (032) 532 5000 Fax: (032) 532 5032 E-mail: mm@ndwedwe.gov.za

Notice

PUBLIC NOTICE : PUBLIC NOTICE CALLING FOR INSPECTION OF GENERAL VALUATION ROLL AND LODGING OF OBJECTIONS

Notice is hereby given in terms of Section 49(1)(a)(i) of the Local Government Municipal Property Rates Act 2004(Act No. 6 of 2004) hereinafter referred to as the "Act" that the General Valuation Roll for the financial period 1st July 2024 to the 30 June 2029, is open for public inspection at the Municipal Offices, at Ndwedwe as from 05 February 2024. The Valuation Roll will also be placed on the municipal website (www.ndwedwe.gov.za).

An invitation is hereby made in terms of Section 49(1)(a)(ii) and Section 50(i) of the Act that any owner of property or other person who so desires should lodge an objection with the Municipal Manager in respect of any matter reflected in, or omitted from the valuation roll. Public is hereby invited to inspect the valuation roll during office hours (07h30am -16h00) and lodge objections if relevant.

Attention is specifically drawn to fact that, in terms of Section 50(2) of the Act, an objection must be in relation to a specific individual property and not against the valuation roll as such.

Furthermore, as per Section 50(6) of the Act, it should be noted that a lodging of an objection does not defer liability for payment of rates beyond date determined for payment. Objection forms are obtainable from the Municipal Offices, Finance Department and municipal website, which must be completed and returned before or on the closing date. The closing date for objection is 05 April 2024.

For enquiries please contact The Chief Financial Officer Mr XNE Hlekwane on Tel. No. 032 532 5000.

SDG KHUZWAYO MUNICIPAL MANAGER

MUNICIPAL NOTICE 385 OF 2024



PUBLIC NOTICE: CALLING FOR INSPECTION OF GENERAL VALUATION ROLL 2024/2029 AND LODGING OF OBJECTIONS

Notice is hereby given in terms of Section 49 (1) (a) (i) read together with section 78(2) of the Local Government: Municipal Property Rates Act, 2004 (Act No. 6 of 2004), hereinafter referred to as the "Act", that the general valuation roll for the financial years 2024/2029 is open for public inspection at Mkhambathini Local Municipality from 15th February 2024 to 15th April 2024.

In addition, the general valuation roll is available at website www.mkhambathini.gov.za. Registered owners who are not in possession of a postal address may collect their section 49 notices pertaining to their properties directly from the municipality's offices during office hours. The responsible official is Ms. Zodwa Ngongoma, Finance Department.

An invitation is hereby made in terms of section 49(1)(a)(ii) read together with section 78(2) of the Act that any owner of property or other person who so desires should lodge an objection with the municipal manager in respect of any matter reflected in, or omitted from, the general valuation roll within the above-mentioned period.

Attention is specifically drawn to the fact that in terms of section 50(2) of the Act an objection must be in relation to a specific individual property and not against the general valuation roll as such. The form for the lodging of an objection is obtainable at Mkhambathini municipality offices.

For enquiries, please contact the revenue office at (031) 785 9300 or by email to **income@mkhambathini.gov.za**

Mr S Mngwengwe Municipal Manager

PROVINCIAL NOTICES • PROVINSIALE KENNISGEWINGS

PROVINCIAL NOTICE 660 OF 2024

	transport Department: Transport Province of KwaZulu-Natal		GAZETTE LGKZNG42-2024-JAN REGION: ALL			
1)	Application Number: APP0168801	2)	Gazette Number: LGKZNG42-2024-JAN			
3)	Applicant: VM LANGA ID NO. 6108175711089 Association: GREYS CHASEVALLEY WOODLANDS TAXI ASSOCIATION	4)	Applicant Address: PO BOX 97 LUXM 3233			
5)	Existing Licence Holder: NOT APPLICABLE ID NO. NOT APPLICABLE	6)	Existing Licence Holder Address: NOT APPLICABLE			
7)	Type of application: NEW OPERATING LICENCE	8)	Operating Licence Number: NOTAVAILABLE			
9)	Vehicle Type: MIDIBUS	10)	1 X 22 (SEATED) + 0 (STANDING)			
11)	Region: UMGUNGUNDLOVU					
12.1	2100GG2100GG00047282 - OAK PARK TO FREEDOM SQUARE					
	OAK PARK FROM (ORIGIN): OAK PARK TERMINUS - TOWN BUSH/IRELAND (KPR0083). TO (DESTINATION): FREEDOM SQUARE TAXI TERMINUS NO.1-OFF LONGMARKET (KPC0007). FORWARD ROUTE: IRELAND, L.KENNETH, R.MATHEW BARON, R.IRELAND, L.TOWN BUSH, L.MCCARTHY (CASCADES SHOPPING CENTER), RETURN MCCARTHY, L.TOWN BUSH, BECOMES CHATTERTON, L.VICTORIA, R.RETIEF, R.PIETERMARITZ, L.BOSHOF, R.CHURCH, L.OLD MARKET. RETURN NOUTE: LONGMARKET, L.BOSHOF, BECOMES CHATTERTON, BECOMES TOWN BUSH, R.MCCARTHY (CASCADES SHOPPING CENTER), RETURN MCCARTHY, R.TOWN BUSH.					
12.2	2100GG2100GG00047283 - CHASE VALLEY TO FREEDOM SQUARE					
	CHASE VALLEY TERMINUS - OLD TOM MORRIS (KPR0046) TO FREEDO	M SQUARE TA	AXI TERMINUS NO.1-OFF LONGMARKET STREET.			
	FOWARD ROUTE:					
	OLD TOM MORRIS, LEFT CHASE VALLEY, RIGHT MCCARTHY (CASCADE VICTORIA, RIGHT RETIEF, RIGHT PIETERMARITZ, LEFT BOSHOFF, RIGH					
	RETURN ROUTE: LONGMARKET, LEFT BOSHOFF, BECOMES CHATTER VALLEY, RIGHT OLD TOM MORRIS.	TON, RIGHT /	ARMITAGE, LEFT SANCTUARY, LEFT CONNOR, RIGHT CHASE			
12.3	2100GG2100GG00047284 - MONTROSE TO FREEDOM SQUARE					
	MONTROSE FROM (ORIGIN): MONTROSE TERMINUS - DUNCAN MCKEN TERMINUS NO.1 - OFF LONGMARKET (KPC0007).	IZIE/COUNTR	Y CLUB (KPR0186). TO (DESTINATION): FREEDOM SQUARE TAXI			
	FOWARD ROUTE: DUNCAN MCKENZIE, L.FRANCES STANILAND - PROC NEEDEN, TOWN BUSH, BECOMES CHATTERTON, VICTORIA, RETIEF, PI	IETERMARITZ	Z, BOSHOFF, CHURCH, OLD MARKET.			
	RETURN ROUTE: LONGMARKET, L.BOSHOFF, BECOMES CHATTERTON MCKENZIE.	I, BECOMES	TOWN BUSH, L.CRAIGIE, R.FANCES STANILAND, R.DUNCAN			
12.4	2100GG2100GG00047285 - ATHLONE TO FREEDOM SQUARE					
	ATHLONE FROM (ORIGIN): TOWN BUSH ROAD - VICINITY GREYS HOSP OFF LONGMARKET (KPC007)	ITAL (KPR005	50). TO (DESTINATION): FREEDOM SQURE TAXI TERMINAL NO.1 -			
	FORWARD ROUTE: TOWN BUSH, LEFT MONTGOMERY, LEFT CATER (CATER HIGH SCHOO) RETURN MONTGOMERY, LEFT TOWN BUSH, BECOMES CHATTERTON, CHURCH, LEFT OLD MARKET.					
		0.000				
12.5	LONGMARKET, LEFT BOSHOFF, BECOMES CHATTERTON, BECOMES T 2100GG2100GG00047286 - TOWN HILL HOSPITAL TO FREEDOM SQUAR					
12.0			TERMINAL NO 1 OFF LONGMARKET (KPC0007)			
	FORWARD ROUTE:	UN-NAMED ROAD, LEFT HYSLOP, RIGHT CHATTERTON, LEFT VICTORIA, RIGHT RETIEF, RIGHT PIETERMARITZ, LEFT BOSHOFF, RIGHT CHURCH, LEFT				
	RETURN ROUTE: LONGMARKET, LEFT BOSHOFF, BECOMES CHATTERTON, LEFT HYSLO	P, RIGHT UN	-NAMED ROAD.			

		transport Department: Transport Province of KwaZulu-Natal		GAZETTE LGKZNG42-2024-JAN REGION: ALL
1)	Application Nur	mber: APP0168806	2)	Gazette Number: LGKZNG42-2024-JAN
3)	Applicant: VM L ID NO. 6108175 Association: GF ASSOCIATION		4)	Applicant Address: PO BOX 97 LUXMI 3207
5)	Existing Licenc ID NO. NOT APP	e Holder: NOT APPLICABLE PLICABLE	6)	Existing Licence Holder Address: NOT APPLICABLE
7)	Type of applica	tion: NEW OPERATING LICENCE	8)	Operating Licence Number: NOTAVAILABLE
9)	Vehicle Type: N	NDIBUS	10)	1 X 22 (SEATED) + 0 (STANDING)
11)	Region: UMGUN	NGUNDLOVU		
12.1	OAK PARK FRO LONGMARKET (FORWARD ROU MCCARTHY, LT RETURN ROUTE RETURN MCCA	(KPC0007). ITE: IRELAND, L.KENNETH, R.MATHEW BARON, R.IRE OWN BUSH, BECOMES CHATTERTON, L.VICTORIA, I E: LONGMARKET, L.BOSHOF, BECOMES CHATTERTC RTHY, R.TOWN BUSH.	ELAND, L.TOWN E R.RETIEF, R.PIET	D. TO (DESTINATION): FREEDOM SQUARE TAXI TERMINUS NO.1-OFF BUSH, L.MCCARTHY (CASCADES SHOPPING CENTER), RETURN TERMARITZ, L.BOSHOF, R.CHURCH, L.OLD MARKET. JWN BUSH, R.MCCARTHY (CASCADES SHOPPING CENTER),
12.2	2100GG2100GG	00047283 - CHASE VALLEY TO FREEDOM SQUARE		
	CHASE VALLEY	TERMINUS - OLD TOM MORRIS (KPR0046) TO FREE	DOM SQUARE TA	XI TERMINUS NO.1-OFF LONGMARKET STREET.
	FOWARD ROUT	E:		
	VICTORIA, RIGH	IT RETIEF, RIGHT PIETERMARITZ, LEFT BOSHOFF, R	IGHT CHURCH, I	
		E: LONGMARKET, LEFT BOSHOFF, BECOMES CHATT OLD TOM MORRIS.	ERTON, RIGHT A	RMITAGE, LEFT SANCTUARY, LEFT CONNOR, RIGHT CHASE
12.3	2100GG2100GG	00047284 - MONTROSE TO FREEDOM SQUARE		
		OM (ORIGIN): MONTROSE TERMINUS - DUNCAN MCK 1 - OFF LONGMARKET (KPC0007).	(ENZIE/COUNTR'	Y CLUB (KPR0186). TO (DESTINATION): FREEDOM SQUARE TAXI
	NEEDEN, TOWN	N BUSH, BECOMES CHATTERTON, VICTORIA, RETIEF	, PIETERMARITZ	
	RETURN ROUTE MCKENZIE.	E: LONGMARKET, L.BOSHOFF, BECOMES CHATTERT	ON, BECOMES T	OWN BUSH, L.CRAIGIE, R.FANCES STANILAND, R.DUNCAN
12.4	2100GG2100GG	00047285 - ATHLONE TO FREEDOM SQUARE		
	ATHLONE FROM OFF LONGMARI		OSPITAL (KPR005	0). TO (DESTINATION): FREEDOM SQURE TAXI TERMINAL NO.1 -
		EFT MONTGOMERY, LEFT CATER (CATER HIGH SCH GOMERY, LEFT TOWN BUSH, BECOMES CHATTERT(ATER, LEFT MONTGOMERY (TOWN HILL POLICE STATION), NA, RIGHT RETIEF, RIGHT PIETERMARITZ, LEFT BOSHOFF, RIGHT
	RETURN ROUTE	E: LEFT BOSHOFF, BECOMES CHATTERTON, BECOME:	S TOWN BUSH	
12.5		00047286 - TOWN HILL HOSPITAL TO FREEDOM SQU		
	FROM TOWN HI	LL HOSPITAL - OFF HYSLOP (KPR0187). TO FREEDO	M SQUARE TAXI	TERMINAL NO.1, OFF LONGMARKET (KPC0007).
	FORWARD ROU	ITE:		IEF, RIGHT PIETERMARITZ, LEFT BOSHOFF, RIGHT CHURCH, LEFT
	RETURN ROUTE LONGMARKET,	E: LEFT BOSHOFF, BECOMES CHATTERTON, LEFT HYS	SLOP, RIGHT UN-	NAMED ROAD.

		transport Department: Transport Province of KwaZulu-Natal		GAZETTE LGKZNG42-2024-JAN REGION: ALL
1)	Application Num	Iber: APP0168834	2)	Gazette Number: LGKZNG42-2024-JAN
3)	Applicant: FG N2 ID NO. 57080103 Association: ED		4)	Applicant Address: 19 KINGFISHER AVENUE LYNFIELD PARK PMB 3201
5)	Existing Licence ID NO. 52062453	Holder: BS NXELE 92087	6)	Existing Licence Holder Address: P O BOX 4 EDENDALE PIETEMARTZBURG KWA-ZULU NATAL 3201
7)	Type of applicati	ion: RENEWAL AND DECEASED TRANSFER	8)	Operating Licence Number: LGKZN0403002639
9)	Vehicle Type: M	NIBUS	10)	1 X 12 (SEATED) + 0 (STANDING)
11)	Region: UMGUN	GUNDLOVU		
	LEFT INTO RETIE FROM DESTINAT	II TERMINUS THROUGH GEORGETOWN ROAD 6 TO MUN EF STREET TO DESTINATION AT RETEIF STREET TERMIN	NAL.	AD 7 INTO EDENDALE ROAD RIGHT INTO LONGMARKET STREET HT INTO LOOP STREET LEFT INTO EDENDALE ROAD TO MUNICIPAL
12.2	EDENDALE ROU FROM GEORGET STREET LEFT AT DESTINATION AL	OWN LIBRARY TERMINUS THROUGH GEORGETOWN RC RETIEF STREET LEFT AT PIETERMARITZ STREET TO D	ESTINATIO	UNICIPAL ROAD 7 TO EDENDALE ROAD. RIGHT INTO LONGMARKET N AT ASMALLS CAR PARK SITE OFF PIETERMARITZ STREET. FROM O LOOP STREET LEFT INTO EDENDALE TO MUNICIPAL ROAD 7 JS.
12.3	2206952100H300 ENHLAZATSHE F FROM TERMINUS STREET LEFT AT FROM DESTINAT	049117 - EDENDALE TO PIETERMARITZBURG ROUTE 8 AT ENHLAZATSHE THROUGH GEORGETOWN ROAD 5 ⁻ RETIEF STREET LEFT AT PIETERMARITZ STREET TO D	TO MUNICIF ESTINATIOI TREET RIGI	PAL ROAD 7 LEFT INTO EDENDALE ROAD RIGHT AT LONGMARKET N POINT AT ASMALLS CAR PARK OFF PIETERMARITZ STREET. HT AT LOOP STREET LEFT AT EDENDALE ROAD TO MUNICIPAL
12.4	SMERO ROUTE FROM SMERO TI RIGHT AT LONGI PIETERMARITZ S	MARKET STREET LEFT AT RETIEF STREET LEFT AT PIET	ERMARITZ	INTO WEST STREET RIGHT AT LOOP STREET LEFT INTO EDENDALE

1)	transport Department: Transport Province of KwaZulu-Natal	2)	GAZETTE LGKZNG42-2024-JAN REGION: ALL Gazette Number: LGKZNG42-2024-JAN		
1	IL	2)			
3)	Applicant: JR MSELEKU ID NO. 5908285463088 Association: MTWALUME TAXI ASSOCIATION	4)	Applicant Address: PO BOX 934 HIBBERDENE 4220		
5)	Existing Licence Holder: MSIZI PATRICK MALULEKA ID NO. 6108145510082	6)	Existing Licence Holder Address: PO BOX 563 MONTCLARE DURBAN 4004		
7)	Type of application: NORMAL TRANSFER	8)	Operating Licence Number: LGKZN1003000437		
9)	Vehicle Type: MINIBUS	10)	1 X 15 (SEATED) + 0 (STANDING)		
11)	Region: UGU-OGWINI				
12.1	2206LS22067A10047684 - MTWALUME TO PORT SHEPSTONE				
	1.2 FROM MTWALUME TAXI RANK, ALONG OLD MAIN ROAD PORT SH DROP AND PICK UP THEN TURN LEFT INTO PORT SHEPSTONE OLD I STREET ALONG LEFT TURN INTO REYNOLD STREET ALONG LEFT TU SHEPSTONE TAXI RANK.	MAIN ROAD ALC	ONG RIGHT TURN INTO BAISLY STREET RIGHT TURN INTO CONNOR		
	-OR-				
	ALONG OLD MAIN ROAD, RIGHT TURN INTO ANGLICAN CHURCH ROA PORT SHEPSTONE TAXI RANK OR ALONG MARBURGH ROAD INTO F.				
12.2	2206LS22066V10047685 - MTWALUME TO UMZINTO				
	FROM MTWALUME ALONG OLD MAIN ROAD UMZINTO RIGHT TURN IN IFAFA BEACH NO.84 DROP AND PICK UP BACK TO N2 FREEWAY ALO UMZINTO, RIGHT TURN INTO UMZINTO ALONG LEFT TURN INTO UMZ	NG LEFT TURN	INTO PARK RYNIE UMZINTO 104 ALONG WEST OF PARK RYNIE TO		
	-OR-				
	FROM MTWALUME TAXI RANK LEFT TURN INTO UMZINTO OLD MAIN RIGHT INTO UMZINTO MAIN ROAD ALONG RIGHT TURN INTO UMZINT SCOTTBURGH HOSPITAL RIGHT TURN INTO SCOTTBURGH HOSPITA PENNINGTON DROP OFF RENISHAW STATION BACK TO UMZINTO TA	O TAXI RANK C L RIGHT TURN	R RIGHT TURN INTO PARK RYNIE OLD MAIN ROAD ALONG		
	RETURN JOURNEY ALONG MAIN ROAD UMZINTO LEFT TURN INTO PARK RYNIE ROAD R BACK INTO N2 FREEWAY LEFT TURN INTO UMZUMBE RIGHT TURN A ALONG RIGHT TURN INTO MTWALUME TAXI RANK.				
	-OR-				
	RETURN FROM UMZINTO TAXI RANK ALONG MAIN ROAD RIGHT TUR RANK.	N INTO HIBBER	DENE OLD MAIN ROAD ALONG RIGHT TURNS MTWALUME TAXI		
12.3	22064C22063V00047687 - MTWALUME TO HIBBERDENE				
	ALONG MTWALUME TAXI RANK TO HIBBERDENE LEFT TURN INTO UI INTO № FREEWAY ALONG LEFT TURN INTO HIBBERDENE SPAR TAX	MZINTO OLD MA	NN ROAD, RIGHT TURN INTO MTWALUME STATION 79 RIGHT TURN		
12.4	22064C22063U00047688 - 1.7 FROM MTWALUME TAXI RANK TO UMZU	IMBE			
	ALONG ISIPOFU ROAD P73 ALONG LEFT TURN INTO PEAKSTONE D895, ALONG LEFT TURN MSWILILI D946, ALONG RETURN FROM KWAHLONGWA STORE PICK AND DROP BACK TO MORRISONS CLINIC TAXI RANK D949 LEFT TURN INTO ETSHENI D950 PICK AND DROP ALONG KWAHLONGWA TRIBAL AUTHORITY TO HIBBERDENE. -OR-				
	ALONG KWAHLONGWA TRIBAL AUTHORITY ROAD RIGHT TURN INTO LEFT TURN INTO CONNOR STREET ALONG RIGHT TURN TO REYNOL				
	RETURN JOURNEY USE THE SAME ROUTES AS ABOVE. ALL LOCAL ROUTES DROP AND	PICK UPS.			
12.5	22064C21004R10049099 - MTWALUME TO DURBAN METRO				
	FROM MTWALUME TAXI RANK, TURTON, ALONG ISIPOFU ROAD UP T MOORE ROAD OFF-RAMP, RIGHT INTO WARWICK AVENUE, LEFT INT CANONGATE ROAD AND WARWICK AVENUE AND RETURN AS PER 1.	O ETNA LANE A			
	FROM AN APPROVED TAXI RANK AT THE CORNER OF WARWICK AVE STREET, RIGHT INTO MARKET ROAD, LEFT INTO MOORE ROAD, INTO AS DESCRIBED IN 1, TO THE MTWALUME TAXI RANK.				

		transport Department: Transport Province of KwaZulu-Natal	GAZETTE LGKZNG42-2024-JAN REGION: ALL
12.6	22064C2100HE0	0049100 - MTWALUME TO PORT SHEPSTONE	
	RANK (DROP AN INTO REYNOLD OR	ND PICK UP) LEFT INTO PORT SHEPSTONE OLD M STREET, LEFT INTO NELSON MANDELA AVENUE,	IN ROAD (PORT SHEPSTONE AND HIBBERDENE) LEFT INTO HIBBERDENE SPAR TAXI AIN ROAD, TURN RIGHT INTO BAISLY STREET, RIGHT INTO CONNOR STREET, LEFT RIGHT INTO PORT SHEPSTONE TAXI RANK.
	OR	, ,	
			CK AND RETURN INTO PORT SHEPSTONE TAXI RANK ALONG THE SAME ROUTE.
		MANDELA AVENUE RIGHT INTO REYNOLD STRE	ET, LEFT INTO ACKEN STREET LEFT INTO DURBAN OLD MAIN ROAD TO HIBBERDENE DISTRICT COURT AT TURTON INTO MTWALUME TAXI RANK.
		OFU ROAD TO MABHELENI SHAYA MOYA TAXI RAI	NK, DROP AND PICK UP, AND RETURN TO MTWALUME TAXI RANK.
	FROM MTWALU	, LEFT INTO CONNOR STREET ALONG RIGHT INTO	THORITY ROAD, RIGHT INTO PORT SHEPSTONE OLD MAIN ROAD, RIGHT INTO D REYNOLD STREET INTO PORT SHEPSTONE TAXI RANK AND RETURN ALONG SAME
12.7	22064C22066V10	0049101 - MTWALUME TO UMZINTO	
	INTO IFAFA BEA		O UMZINTO, RIGHT INTO MTWALUME STATION, NO 79, LEFT INTO N2 FREEWAY, LEFT O N2 FREEWAY, ALONG N2, LEFT INTO PARK RYNIE AND PROCEED TO UMZINTO ZINTO TAXI RANK.
	FROM MTWALU	ME TAXI RANK LEFT INTO AND ALONG UMZINTO (ROAD AND PROCEED RIGHT INTO UMZINTO TAXI	DLD MAIN ROAD, LEFT INTO ESPERANZA MAIN ROAD TO UMZINTO, RIGHT INTO RANK.
	RIGHT INTO PAR	RK RYNIE OLD MAIN ROAD AND PROCEED TO SCO IG THE SAME ROUTE TO UMZINTO.	DTTBURGH HOSPITAL, RIGHT TURN INTO SCOTTBURGH TAXI RANK, DROP OFF, AND
	INTO N2 FREEW	DAD, R104 FROM UMZINTO, LEFT INTO PARK RYN	E ROAD RIGHT INTO N2 FREEWAY, LEFT INTO IFAFA BEACH, R84 DROP AND RETURN TWALUME WEST SIDE OF MTWALUME R79 LEFT INTO PORT SHESPTONE OLD MAIN K.
		TAXI RANK ALONG MAIN ROAD RIGHT TURN INT	D HIBBERDENE OLD MAIN RIGHT INTO MTWALUME TAXI RANK.

2	Department:		GAZETTE
2	Transport		LGKZNG42-2024-JAN
	Province of KwaZulu-Natal		REGION: ALL
1)	Application Number: APP0168847	2)	Gazette Number: LGKZNG42-2024-JAN
3)	Applicant: A HAFFEJEE ID NO. 9106105520080 Association: INANDA-CROSSROADS TAXI ASSOCIATION	4)	Applicant Address: 8 120057 STREET INANDA CONGO DURBAN 4309
5)	Existing Licence Holder: NOT APPLICABLE ID NO. NOT APPLICABLE	6)	Existing Licence Holder Address: NOT APPLICABLE
7)	Type of application: NEW OPERATING LICENCE	8)	Operating Licence Number: LGKZN1403002075
9)	Vehicle Type: MINIBUS TAXI	10)	1 X 9-16 (SEATED) + 0 (STANDING)
11)	Region: GREATER NORTH		
12.1	2206OA2206MY00181490 - INANDA TO BRIDGE CITY FROM EMTSHEBHENI TAXI RANK ALONG M25 TURN RIGHT TO DALME OFF-LOADAND PICK UP PASSENGERS BACK TO RAILWAY ROAD RIGH		
12.2	220BGR220BGR00194094 - EMTSHEBHENI PICK UP POINTS.		
	PICK UP POINT ONE.		
	FROM EMTSHEBHENI TAXI RANK ON M25 PROCEED TO P138 LEFT TO BHEKUZULU ROAD, JOIN P138, TURN RIGHT TO M25 AND BACK EMTS		
	PICK UP POINT TWO.		
	FROM EMTSHEBHENI TAXI RANK ON M25,STRAIGHT TO P138, LEFT TO DALMENY MAIN ROAD TURN RIGHT TO P138 JOIN M25 BACK TO EMTS	D DALMENY M SHEBHENI TAX	AIN ROAD UNTIL EMEPHINI DAM, FROM EMEPHINI DAM BACK TO (1 RANK.
	PICK UP POINT THREE.		
	FROM EMTSHEBHENI TAXI RANK ON M25, STRAIGHT TO P138 TURNIN TO P138 JOIN M25 BACK TO EMTSHEBHENI TAXI RANK.	IG AT THE INT	ERSECTION P138 AND MOLWENI ROAD AT GWALA'S HOUSE BACK
12.3	220BGR220BGR00194096 - EMTSHEBHENI TO EMTSHEBHENI		
	FROM EMTSHEBHENI TAXI RANK ON M25, STRAIGHT TO P138, TURN H RIGHT TO P100 RIGHT M27, LEFT M25 AND RIGHT INTO EMTSHEBHEN	RIGHT ON UNI II TAXI RANK.	VAMED ROAD, PASS OLD POST OFFICE UNTIL GOGO VUMA STORE,
	PICK UP POINT TWO.		
	FROM EMTSHEBHENI TAXI RANK ON M25, RIGHT TO UNNAMED ROAD M25 BACK TO EMTSHEBHENI.	TO CONGO A	ND RETURN BACK UNNAMED ROAD TURN RIGHT TO M27 RIGHT TO
	PICK UP POINT THREE.		
	FROM EMTSHEBHENI TAXI RANK ON M25, RIGHT TO M27, LEFT ON UN BACK TO M27 JOIN M25 BACK TO EMTSHEBHENI TAXI RANK.	INAMED ROAI	D UNTIL NYONITHWELENYE AND RETURN TO UNNAMED ROAD
	PICK UP POINT FOUR.		
	FROM EMTSHEBHENI TAXI RANK ON M25, RIGHT TO UNNAMED ROAD STORE AND RETURN BACK TO UNNAMED ROAD PASS MBONAMBI GE		
	PICK UP POINT FIVE.		
	FROM EMTSHEBHENI TAXI RANK ON M25, RIGHT INTO M27, PROCEEL EMTSHEBHENI TAXI RANK.	TO ETAFULE	NI/ EKUKHANYENI AND RETURN BACK TO M27 JOIN M25 BACK TO
	PICK UP POINT SIX.		
	FROM EMTSHEBHENI TAXI RANK ON M25.RIGHT INTO M27. TURN RIG		

		transport Department: Transport Province of KwaZulu-Natal		GAZETTE LGKZNG42-2024-JAN REGION: ALL
1)	Application Nun	nber: APP0168877	2)	Gazette Number: LGKZNG42-2024-JAN
3)	Applicant: MA S ID NO. 66060355 Association: HL		4)	Applicant Address: P.O BOX 849 EMONDLO 3150
5)	Existing Licence ID NO. NOT APP	e Holder: NOT APPLICABLE PLICABLE	6)	Existing Licence Holder Address: NOT APPLICABLE
7)	Type of applicat	ion: NEW OPERATING LICENCE	8)	Operating Licence Number: NOTAVAILABLE
9)	Vehicle Type: M	INIBUS	10)	1 X 15 (SEATED) + 0 (STANDING)
11)	Region: ZULULA	AND		
12.1	FROM MVUNYAI TAKE R34, PASS STANDERTON, 1	UTRECHT, UNTIL YOU REACH N11, TURN RIGHT TO FURN RIGHT USING P4/4 TO N3 TO HEIDELBERG, TU	O VOLKSRUST, U JRN TO VOSLOOI	NQUTU, BLOODRIVER ROAD, TURN RIGHT AND PASS BLOODRIVER SING R23, CONTINUE ON P4/6, THAT BECOMES P4/5, CONTINUE RUS TAXI RANK, OFF LOAD PASSENGERS AND PROCEED ALONG
12.2		ED TO JOHANNESBURG TAXI RANK, OFF LOAD AND 0054640 - MVUNYANE TO NEWCASTLE	PICK UP AND RE	TURN ALONG THE SAME ROUTE.
12.2	FROM MVUNYAI R34, AND PASS	NE TAXI RANK, JOIN P199, TURN LEFT INTO P258 TO	OAD, TURN LEFT	HE INTERSECTION OF NQUTU TO BLOOD RIVER, PROCEED ALONG INTO N11 TURN LEFT SHORTLY AND TURN RIGHT INTO R84 INTO AME ROUTE.
12.3	FROM MNUVYAI VRYHEID INTO F R23 INTO STANO	R34 AND PASS MELMOTH, TURN RIGHT INTO R34, P	ASS MELMOTH IN RAMP BALLITO, I	258 AND PASS MONDLO, TURN RIGHT INTO R14 AND PASS NTO R32 AND PASS ESHOWE INTO R20, PASS GINGINDLOVU INTO NTO UMGENI ROAD, PASS DURBAN STATION INTO SOLDIERS WAY, N ALONG THE SAME ROUTE.
12.4	FROM MVUNYAI PASS GRACE IN			258, TURN RIGHT MONDLO, AND PROCEED AND PASS NKANDE EE TAXI RANK AND PROCEED TO, TURN TO THE RANK, OFF LOAD
12.5	FROM MVUNYA	2054642 - MVUNYANE TO NQUTU NE TAXI RANK JOIN P199, AT THE INTERSECTION, T PICK UP PASSENGERS AND RETURN ALONG THE S		P258 INTO R9, TURN LEFT AND PROCEED TO NQUTU TAXI RANK,
12.6	FROM MVUHYAI REACH EMONDI	054638 - MVUNYANE TO VRYHEID NE TAXI RANK JOIN P199, PROCEED TO THE INTER: O, AT THE FOUR WAY STOP, TURN RIGHT AT GOBI STREET, AND PROCEED INTO THE VRYHEID PLAZA	NSIMBI ROAD, T	T P258 WHICH IS MONDLO, NQUTU ROAD, TURN RIGHT UNTIL YOU JRN LEFT R14 TO VRYHEID INTO VRYHEID ROAD, INTO R34, TURN UP AND RETURN,
12.7	FROM MNVUNY UTRECHT, TURN HEIDELBERG PR	N RIGHT TO N11 PROCEED PASS VOLKSRUST USIN ROCEED ON N3 PASS VOSLOORUS PROCEED AND	G R23 CONTINUE TAKE REFINERY	GHT TO JOIN BLOODRIVER ROAD, CROSS R33 AND JOIN R34 PASS PASS STANDERTON PASS BALFOUR TURN RIGHT TO JOIN N3 IN ROAD OFFRAMP JOIN ALBANY ROAD, TURN LEFT TO JOIN JACK (PASSENGERS AND RETURN TO MVUNYANE TAXI RANK.

		transport Department: Transport Province of KwaZulu-Natal		GAZETTE LGKZNG42-2024-JAN REGION: ALL	
1)	Application Nur	nber: APP0168890	2)	Gazette Number: LGKZNG42-2024-JAN	
3)	Applicant: T BU ID NO. 7506065 Association: HL		4)	Applicant Address: P.O BOX 2540 EMONDLO 3105	
5)	Existing Licenc ID NO. NOT APP	e Holder: NOT APPLICABLE PLICABLE	6)	Existing Licence Holder Address: NOT APPLICABLE	
7)	Type of applicat	tion: NEW OPERATING LICENCE	8)	Operating Licence Number: NOTAVAILABLE	
9)	Vehicle Type: M	IINIBUS	10)	1 X 15 (SEATED) + 0 (STANDING)	
11)	Region: ZULUL/	AND			
12.1	1 2207W31205GJ10054643 - MVUNYANE TO JOHANNESBURG FROM MVUNYANE TAXI RANK, JOIN P199 TO P258, TURN LEFT PROCEED AND JOIN NQUTU, BLOODRIVER ROAD, TURN RIGHT AND PASS BLOODRIVER TAKE R34, PASS UTRECHT, UNTIL YOU REACH N11, TURN RIGHT TO VOLKSRUST, USING R23, CONTINUE ON P4/6, THAT BECOMES P4/5, CONTINUE STANDERTON, TURN RIGHT USING P4/4 TO N3 TO HEIDELBERG, TURN TO VOSLOORUS TAXI RANK, OFF LOAD PASSENGERS AND PROCEED ALONG N3 AND PROCEED TO JOHANNESBURG TAXI RANK, OFF LOAD AND PICK UP AND RETURN ALONG THE SAME ROUTE.				
12.2		0054640 - MVUNYANE TO NEWCASTLE			
	R34, AND PASS		OAD, TURN LEFT	HE INTERSECTION OF NQUTU TO BLOOD RIVER, PROCEED ALONG INTO N11 TURN LEFT SHORTLY AND TURN RIGHT INTO R84 INTO AME ROUTE.	
12.3	FROM MNUVYA VRYHEID INTO I R23 INTO STAN	R34 AND PASS MELMOTH, TURN RIGHT INTO R34, P	ASS MELMOTH IN RAMP BALLITO, I	258 AND PASS MONDLO, TURN RIGHT INTO R14 AND PASS NTO R32 AND PASS ESHOWE INTO R20, PASS GINGINDLOVU INTO NTO UMGENI ROAD, PASS DURBAN STATION INTO SOLDIERS WAY, N ALONG THE SAME ROUTE.	
12.4	FROM MVUNYA PASS GRACE IN			258, TURN RIGHT MONDLO, AND PROCEED AND PASS NKANDE EE TAXI RANK AND PROCEED TO, TURN TO THE RANK, OFF LOAD	
12.5	FROM MVUNYA	0054642 - MVUNYANE TO NQUTU NE TAXI RANK JOIN P199, AT THE INTERSECTION, T PICK UP PASSENGERS AND RETURN ALONG THE S		P258 INTO R9, TURN LEFT AND PROCEED TO NQUTU TAXI RANK,	
12.6	FROM MVUHYA REACH EMOND		INSIMBI ROAD, TU	T P258 WHICH IS MONDLO, NQUTU ROAD, TURN RIGHT UNTIL YOU JRN LEFT R14 TO VRYHEID INTO VRYHEID ROAD, INTO R34, TURN UP AND RETURN,	
12.7	FROM MNVUNY UTRECHT, TURI HEIDELBERG PI	N RIGHT TO N11 PROCEED PASS VOLKSRUST USIN ROCEED ON N3 PASS VOSLOORUS PROCEED AND	G R23 CONTINUE TAKE REFINERY	GHT TO JOIN BLOODRIVER ROAD, CROSS R33 AND JOIN R34 PASS PASS STANDERTON PASS BALFOUR TURN RIGHT TO JOIN R3 IN ROAD OFFRAMP JOIN ALBANY ROAD, TURN LEFT TO JOIN JACK (PASSENGERS AND RETURN TO MVUNYANE TAXI RANK.	

	transport Department: Transport Province of KwaZulu-Natal		GAZETTE LGKZNG42-2024-JAN REGION: ALL
1)	Application Number: APP0168892	2)	Gazette Number: LGKZNG42-2024-JAN
3)	Applicant: T BUTHELEZI ID NO. 7506065548082 Association: HLAHLINDLELA TAXI ASSOCIATION	4)	Applicant Address: P.O BOX 2540 EMONDLO 3105
5)	Existing Licence Holder: NOT APPLICABLE ID NO. NOT APPLICABLE	6)	Existing Licence Holder Address: NOT APPLICABLE
7)	Type of application: NEW OPERATING LICENCE	8)	Operating Licence Number: NOTAVAILABLE
9)	Vehicle Type: MINIBUS	10)	1 X 15 (SEATED) + 0 (STANDING)
11)	Region: ZULULAND		
12.1	2207W31205GJ10054643 - MVUNYANE TO JOHANNESBURG		
	FROM MVUNYANE TAXI RANK, JOIN P199 TO P258, TURN LEFT PRO TAKE R34, PASS UTRECHT, UNTIL YOU REACH N11, TURN RIGHT TI STANDERTON, TURN RIGHT USING P4/4 TO N3 TO HEIDELBERG, TU N3 AND PROCEED TO JOHANNESBURG TAXI RANK, OFF LOAD AND	O VOLKSRUST, U JRN TO VOSLOO	RUS TAXI RANK, OFF LOAD PASSENGERS AND PROCEED ALONG
12.2	2207XJ2202BQ10054640 - MVUNYANE TO NEWCASTLE FROM MVUNYANE TAXI RANK, JOIN P199, TURN LEFT INTO P258 TO R34, AND PASS UTRECHT, TURN LEFT INTO R37, INTO OSIZWENI R ALLEN STREET, PROCEED TO NEWCASTLE TAXI RANK AND RETUR	OAD, TURN LEFT	
12.3	2207XJ2206LS10054644 - MVUNYANE TO DURBAN FROM MNUVYANE TAXI RANK, JOIN P199 AT THE STOP SIGN, TURN VRYHEID INTO R34 AND PASS MELMOTH, TURN RIGHT INTO R34, P R23 INTO STANGER AND PASS INTO R15 INTO FREEWAY R28, OFF PROCEED TO BEREA MARKET AND INTO UNIVERSITY PARK TAXI R	ASS MELMOTH II RAMP BALLITO, I	NTO R32 AND PASS ESHOWE INTO R20, PASS GINGINDLOVU INTO INTO UMGENI ROAD, PASS DURBAN STATION INTO SOLDIERS WAY,
12.4	2207XJ2207BP10054641 - MVUNYANE TO DUNDEE FROM MVUNYANE TAXI RANK, JOIN P199 AT THE INTERSECTION TI PASS GRACE INTO P54, TURN RIGHT TO BLOODRIVER, INTO R33, T AND PICK UP AND RETURN ALONG THE SAME ROUTE		
12.5	2207XJ2207GY10054642 - MVUNYANE TO NQUTU FROM MVUNYANE TAXI RANK JOIN P199, AT THE INTERSECTION, T OFF LOAD AND PICK UP PASSENGERS AND RETURN ALONG THE S		P258 INTO R9, TURN LEFT AND PROCEED TO NOUTU TAXI RANK,
12.6	2207XJ2207J510054638 - MVUNYANE TO VRYHEID FROM MVUHYANE TAXI RANK JOIN P199, PROCEED TO THE INTER: REACH EMONDLO, AT THE FOUR WAY STOP, TURN RIGHT AT GOBI INTO CHURCH STREET, AND PROCEED INTO THE VRYHEID PLAZA	INSIMBI ROAD, T	
12.7	KZPRERC2728675 - MVUNYANE TO GERMISTON FROM MNVUNYANE TAXI RANK JOIN P199 BECOMING P258 PROCE UTRECHT, TURN RIGHT TO N11 PROCEED PASS VOLKSRUST USIN HEIDELBERG PROCEED ON N3 PASS VOSLOORUS PROCEED AND STREET AND PROCEED STRAIGHT TO RAILWAY STREET. DROP PA	G R23 CONTINUE TAKE REFINERY	ROAD OFFRAMP JOIN ALBANY ROAD ,TURN LEFT TO JOIN JACK

	De Tra	partment: nsport vvince of KwaZulu-Natal		GAZETTE LGKZNG42-2024-JAN REGION: ALL
1)	Application Number:	APP0168913	2)	Gazette Number: LGKZNG42-2024-JAN
3)	TRUST ID NO. IT020397/2014	MBA FAMILY TRUST LONATHEMBA FAMILY ALE ESIGODINI TAXI ASSOCIATION	4)	Applicant Address: P O BOX 69 EDENDALE PMB 3201
5)	Existing Licence Hol ID NO. 720327560108		6)	Existing Licence Holder Address: P O BOX 69 EDENDALE PIETERMARITZBURG
				3201
7)	Type of application:	NORMAL TRANSFER	8)	Operating Licence Number: LGKZN0403002895
9)	Vehicle Type: MINIBU		10)	1 X 15 (SEATED) + 0 (STANDING)
11) 12.1	Region: UMGUNGUN	DLOVU 14 - ESIGODINI TO PIETERMARITZBURG		
	LEFT INTO RETIEF ST FROM DESTINATION	REET TO DESTINATION AT RETEIF STREET TERMIN	AL.	ND 7 INTO EDENDALE ROAD RIGHT INTO LONGMARKET STREET HT INTO LOOP STREET LEFT INTO EDENDALE ROAD TO MUNICIPAL
12.2	EDENDALE ROUTE FROM GEORGETOWN STREET LEFT AT RET DESTINATION ALONG	IEF STREET LEFT AT PIETERMARITZ STREET TO DE	STINATIO	UNICIPAL ROAD 7 TO EDENDALE ROAD. RIGHT INTO LONGMARKET N AT ASMALLS CAR PARK SITE OFF PIETERMARITZ STREET. FROM O LOOP STREET LEFT INTO EDENDALE TO MUNICIPAL ROAD 7 JS.
12.3	2206952100H300049117 - EDENDALE TO PIETERMARITZBURG ENHLAZATSHE ROUTE FROM TERMINUS AT ENHLAZATSHE THROUGH GEORGETOWN ROAD 5 TO MUNICIPAL ROAD 7 LEFT INTO EDENDALE ROAD RIGHT AT LONGMARKET STREET LEFT AT RETIEF STREET LEFT AT PIETERMARITZ STREET TO DESTINATION POINT AT ASMALLS CAR PARK OFF PIETERMARITZ STREET. FROM DESTINATION ALONG PIETERMARITZ STREET LEFT INTO WEST STREET RIGHT AT LOOP STREET LEFT AT DEDEDDALE ROAD TO MUNICIPAL			
12.4	2206952100H3000491	ORGETOWN ROAD 5 TO ENHLAZATSHE TERMINUS		
	RIGHT AT LONGMAR	ET STREET LEFT AT RETIEF STREET LEFT AT PIETE	RMARITZ), 6 TURN RIGHT TO MUNICIPAL ROAD 7 TO EDENDALE ROAD STREET TO DESTINATION AT ASMAL'S CAR PARK OFF NTO WEST STREET RIGHT AT LOOP STREET LEFT INTO EDENDALE S AT WATERWORKS.

		transport Department: Transport Province of KwaZulu-Natal		GAZETTE LGKZNG42-2024-JAN REGION: ALL
1)	Application Nun	nber: APP0168118	2)	Gazette Number: LGKZNG42-2024-JAN
3)	Applicant: R DU ID NO. 94061355 Association: NC	589083	4)	Applicant Address: 31 KITTY BOYD ROAD RAISETHORPE PIETERMARITZBURG 3201
5)	Existing Licence ID NO. NOT APP	• Holder: NOT APPLICABLE •LICABLE	6)	Existing Licence Holder Address: NOT APPLICABLE
7)	Type of applicat	ion: NEW OPERATING LICENCE	8)	Operating Licence Number: NOTAVAILABLE
9)	Vehicle Type: M	INIBUS	10)	1 X 5 (SEATED) + 0 (STANDING)
11)	Region: UMGUN	IGUNDLOVU		
12.1			RG TO PRE-ARRAN	IGED PICK-UP POINTS WITHIN THE PROVINCE OF KWAZULU NATAL

4	Department: Transport Province of KwaZulu-Natal		LGKZNG42-2024-JAN REGION: ALL			
)	Application Number: APP0168136	2)	Gazette Number: LGKZNG42-2024-JAN			
)	Applicant: MM SHANGE ID NO. 5301225232088 Association: DURBAN LONG DISTANCE TAXI ASSOCIATION	4)	Applicant Address: 32 UMNGENI RD 273 UMNGENI CENTRE DURBAN KWA ZULU NATAL 4001			
)	Existing Licence Holder: NOT APPLICABLE ID NO. NOT APPLICABLE	6)	Existing Licence Holder Address: NOT APPLICABLE			
)	Type of application: NEW OPERATING LICENCE	8)	Operating Licence Number: LGKZN1303001171			
)	Vehicle Type: MINIBUS Region: DURBAN CENTRAL	10)	1 X 15 (SEATED) + 0 (STANDING)			
1) 2.1	21004R2207FP10049745 - DURBAN TO BABANANGO					
	FROM APPROVED TAXI RANK IN DURBAN TO APPROVED TAXI RANK IN E	BABANANG	D DIRECT AND RETURN.			
	FROM CARTWRIGHT FLATS TAXI RANK INTO UMGENI ROAD TURN INTO THE N2 TO R66, INTO AND ALONG R66, LEFT INTO AND ALONG R68 TO T					
	RETURN TRIP					
	FROM BABANANGO TAXI RANK INTO AND ALONG R68, INTO AND ALONG INTO ARGYLE ROAD, LEFT INTO UMGENI ROAD, RIGHT INTO LEOPOLD S INTO ALBERT STREET, TO CARTWRIGHT FLATS TAXI RANK.					
2.2	21004R21004R00049746 - DURBAN TO MANGUZA FROM APPROVED TAXI RANKS IN DURBAN TO APPROVED TAXI RANKS I	IN MANGUZ	A DIRECT AND RETURN.			
	FROM CARTWRIGHT FLATS TAXI RANK INTO UMGENI ROAD TURN INTO ARGYLE ROAD AND JOIN M4 PROCEED TO N2 AT BALLITO, INTO AND ALONG N2, INTO AND ALONG R38, INTO AND ALONG R38 BY PASSING JOZINI INTO AND ALONG R22 TO KWANGWANASE, INTO MAIN ROAD KWANGWANASE TO KWANGWANASE TAXI RANK AND RETURN.					
	RETURN					
	FROM KWANGWANASE TAXI RANK INTO MAIN ROAD, INTO AND ALONG R22, INTO AND ALONG R38 PASSING JOZINI, INTO AND ALONG N2, JOIN M4 AT BALLITO, PROCEED ALONG M4 TO DURBAN, RIGHT INTO ARGYLE STREET, LEFT INTO UMGENI ROAD, RIGHT INTO LEOPOLD STREET, RIGHT INTO WARWICK AVENUE, RIGHT INTO ALICE STREET, LEFT INTO ALBERT STREET, TO CARTWRIGHT FLATS TAXI RANK.					
	WARWICK AVENUE, RIGHT INTO ALICE STREET, LEFT INTO ALBERT STR	REET, TO CA	RTWRIGHT FLATS TAXI RANK.			
2.3	WARWICK AVENUE, RIGHT INTO ALICE STREET, LEFT INTO ALBERT STP 2206LS22071T10049748 - DURBAN TO ESHOWE FROM APPROVED TAXI RANK IN DURBAN TO APPROVED TAXI RANK IN E		RTWRIGHT FLATS TAXI RANK.			
2.3	2206LS22071T10049748 - DURBAN TO ESHOWE	ESHOWE DI FIRST AVE	RTWRIGHT FLATS TAXI RANK. RECT AND RETURN. NUE / STAMFORDHILL ROAD INTO ARGYLE ROAD JOIN M4			
2.3	2206LS22071T10049748 - DURBAN TO ESHOWE FROM APPROVED TAXI RANK IN DURBAN TO APPROVED TAXI RANK IN E FROM CRABBE STREET TAXI RANK, LEFT INTO OSBORNE STREET INTO PROCEED TO N2 AT BALLITO, CONTINUE ALONG N2 TO R66, INTO AND A	ESHOWE DI FIRST AVE	RTWRIGHT FLATS TAXI RANK. RECT AND RETURN. NUE / STAMFORDHILL ROAD INTO ARGYLE ROAD JOIN M4			
2.3	2206LS22071T10049748 - DURBAN TO ESHOWE FROM APPROVED TAXI RANK IN DURBAN TO APPROVED TAXI RANK IN E FROM CRABBE STREET TAXI RANK, LEFT INTO OSBORNE STREET INTO PROCEED TO N2 AT BALLITO, CONTINUE ALONG N2 TO R66, INTO AND A OSBORNE ROAD TO ESHOWE TAXI RANK AND RETURN.	ESHOWE DI FIRST AVE ALONG R66, HN ROSS H	RTWRIGHT FLATS TAXI RANK. RECT AND RETURN. NUE / STAMFORDHILL ROAD INTO ARGYLE ROAD JOIN M4 TO ESHOWE, INTO AND ALONG JOHN ROSS HIGHWAY, INTO IGHWAY, INTO AND ALONG R66, INTO AND ALONG N2, JOIN M4 A UMGENI ROAD, RIGHT INTO LEOPOLD STREET, RIGHT INTO			
_	2206LS22071T10049748 - DURBAN TO ESHOWE FROM APPROVED TAXI RANK IN DURBAN TO APPROVED TAXI RANK IN E FROM CRABBE STREET TAXI RANK, LEFT INTO OSBORNE STREET INTO PROCEED TO N2 AT BALLITO, CONTINUE ALONG N2 TO R66, INTO AND A OSBORNE ROAD TO ESHOWE TAXI RANK AND RETURN. RETURN FROM ESHOWE TAXI RANK INTO OSBORNE ROAD, INTO AND ALONG JO BALLITO, PROCEED ALONG M4 TO DURBAN, RIGHT INTO ARGYLE ROAD	ESHOWE DI FIRST AVE ALONG R66, HN ROSS H , LEFT INTC REET, UMGE	RTWRIGHT FLATS TAXI RANK. RECT AND RETURN. NUE / STAMFORDHILL ROAD INTO ARGYLE ROAD JOIN M4 TO ESHOWE, INTO AND ALONG JOHN ROSS HIGHWAY, INTO IGHWAY, INTO AND ALONG R66, INTO AND ALONG N2, JOIN M4 A UMGENI ROAD, RIGHT INTO LEOPOLD STREET, RIGHT INTO NI ROAD TO CRABBE STREET TAXI RANK.			
_	2206LS22071T10049748 - DURBAN TO ESHOWE FROM APPROVED TAXI RANK IN DURBAN TO APPROVED TAXI RANK IN I FROM CRABBE STREET TAXI RANK, LEFT INTO OSBORNE STREET INTO PROCEED TO N2 AT BALLITO, CONTINUE ALONG N2 TO R66, INTO AND A OSBORNE ROAD TO ESHOWE TAXI RANK AND RETURN. RETURN FROM ESHOWE TAXI RANK INTO OSBORNE ROAD, INTO AND ALONG JO BALLITO, PROCEED ALONG M4 TO DURBAN, RIGHT INTO AND ALONG JO WARWICK AVENUE, RIGHT INTO ALICE STREET, LEFT INTO ALBERT STR 21004R2206LS00049749 - DURBAN TO MKUZE	ESHOWE DI FIRST AVE ALONG R66, HN ROSS H , LEFT INTC REET, UMGE MKUZE DIRI ARGYLE R0	RTWRIGHT FLATS TAXI RANK. RECT AND RETURN. NUE / STAMFORDHILL ROAD INTO ARGYLE ROAD JOIN M4 TO ESHOWE, INTO AND ALONG JOHN ROSS HIGHWAY, INTO IGHWAY, INTO AND ALONG R66, INTO AND ALONG N2, JOIN M4 A UMGENI ROAD, RIGHT INTO LEOPOLD STREET, RIGHT INTO NI ROAD TO CRABBE STREET TAXI RANK. ECT AND RETURN.			
_	2206LS22071T10049748 - DURBAN TO ESHOWE FROM APPROVED TAXI RANK IN DURBAN TO APPROVED TAXI RANK IN E FROM CRABBE STREET TAXI RANK, LEFT INTO OSBORNE STREET INTO PROCEED TO N2 AT BALLITO, CONTINUE ALONG N2 TO R66, INTO AND A OSBORNE ROAD TO ESHOWE TAXI RANK AND RETURN. RETURN FROM ESHOWE TAXI RANK INTO OSBORNE ROAD, INTO AND ALONG JO BALLITO, PROCEED ALONG M4 TO DURBAN, RIGHT INTO ARGYLE ROAD WARWICK AVENUE, RIGHT INTO ALICE STREET, LEFT INTO ALBERT STF 21004R2206LS00049749 - DURBAN TO MKUZE FROM APPROVED TAXI RANK IN DURBAN TO APPROVED TAXI RANK IN F	ESHOWE DI FIRST AVE ALONG R66, HN ROSS H , LEFT INTC REET, UMGE MKUZE DIRI ARGYLE R0	RTWRIGHT FLATS TAXI RANK. RECT AND RETURN. NUE / STAMFORDHILL ROAD INTO ARGYLE ROAD JOIN M4 TO ESHOWE, INTO AND ALONG JOHN ROSS HIGHWAY, INTO IGHWAY, INTO AND ALONG R66, INTO AND ALONG N2, JOIN M4 A UMGENI ROAD, RIGHT INTO LEOPOLD STREET, RIGHT INTO NI ROAD TO CRABBE STREET TAXI RANK. ECT AND RETURN.			
_	2206LS22071T10049748 - DURBAN TO ESHOWE FROM APPROVED TAXI RANK IN DURBAN TO APPROVED TAXI RANK IN E FROM CRABBE STREET TAXI RANK, LEFT INTO OSBORNE STREET INTO PROCEED TO N2 AT BALLITO, CONTINUE ALONG N2 TO R66, INTO AND A OSBORNE ROAD TO ESHOWE TAXI RANK AND RETURN. RETURN FROM ESHOWE TAXI RANK INTO OSBORNE ROAD, INTO AND ALONG JO BALLITO, PROCEED ALONG MA TO DURBAN, RIGHT INTO ARGYLE ROAD WARWICK AVENUE, RIGHT INTO ALICE STREET, LEFT INTO ALBERT STF 21004R2206LS00049749 - DURBAN TO MKUZE FROM APPROVED TAXI RANK IN DURBAN TO APPROVED TAXI RANK IN I FROM CARTWRIGHT FLATS TAXI RANK INTO UMGENI ROAD TURN INTO N2 RIGHT INTO MKUZE MAIN ROAD, INTO EAGLE AVENUE TO MKUZE TA	ESHOWE DI FIRST AVE LONG R66, I, LEFT INTO LEET, UMGE WKUZE DIRI ARGYLE RC XI RANK AN AND ALONO	RTWRIGHT FLATS TAXI RANK. RECT AND RETURN. NUE / STAMFORDHILL ROAD INTO ARGYLE ROAD JOIN M4 TO ESHOWE, INTO AND ALONG JOHN ROSS HIGHWAY, INTO IGHWAY, INTO AND ALONG R66, INTO AND ALONG N2, JOIN M4 A UMGENI ROAD, RIGHT INTO LEOPOLD STREET, RIGHT INTO NI ROAD TO CRABBE STREET TAXI RANK. ECT AND RETURN. DAD AND JOIN M4 PROCEED TO N2 AT BALLITO, INTO AND ALONG D RETURN.			
2.4	2206LS22071T10049748 - DURBAN TO ESHOWE FROM APPROVED TAXI RANK IN DURBAN TO APPROVED TAXI RANK IN E FROM CRABBE STREET TAXI RANK, LEFT INTO OSBORNE STREET INTO PROCEED TO N2 AT BALLITO, CONTINUE ALONG N2 TO R66, INTO AND A OSBORNE ROAD TO ESHOWE TAXI RANK AND RETURN. RETURN FROM ESHOWE TAXI RANK INTO OSBORNE ROAD, INTO AND ALONG JO BALLITO, PROCEED ALONG M4 TO DURBAN, RIGHT INTO ARGYLE ROAD WARWICK AVENUE, RIGHT INTO ALICE STREET, LEFT INTO ALBERT STF 21004R2206LS00049749 - DURBAN TO MKUZE FROM APPROVED TAXI RANK IN DURBAN TO APPROVED TAXI RANK IN I FROM CARTWRIGHT FLATS TAXI RANK INTO UMGENI ROAD TURN INTO N2 RIGHT INTO MKUZE MAIN ROAD, INTO EAGLE AVENUE TO MKUZE TA RETURN FROM MKUZE TAXI RANK INTO EAGLE AVENUE, INTO MAIN ROAD, INTO RIGHT INTO ARGYLE ROAD, LEFT INTO AUGENI ROAD, RIGHT INTO LEO	ESHOWE DI FIRST AVE LLONG R66, ILEFT INTC EEET, UMGE WKUZE DIRI ARGYLE RC XI RANK AN AND ALON(POLD STRE	RTWRIGHT FLATS TAXI RANK. RECT AND RETURN. NUE / STAMFORDHILL ROAD INTO ARGYLE ROAD JOIN M4 TO ESHOWE, INTO AND ALONG JOHN ROSS HIGHWAY, INTO IGHWAY, INTO AND ALONG R66, INTO AND ALONG N2, JOIN M4 A UMGENI ROAD, RIGHT INTO LEOPOLD STREET, RIGHT INTO NI ROAD TO CRABBE STREET TAXI RANK. ECT AND RETURN. DAD AND JOIN M4 PROCEED TO N2 AT BALLITO, INTO AND ALONG D RETURN. AN2, JOIN M4 AT BALLITO, PROCEED ALONG M4 TO DURBAN, ET, RIGHT INTO WARWICK AVENUE, RIGHT INTO ALICE STREET,			
2.4	2206LS22071T10049748 - DURBAN TO ESHOWE FROM APPROVED TAXI RANK IN DURBAN TO APPROVED TAXI RANK IN E FROM CRABBE STREET TAXI RANK, LEFT INTO OSBORNE STREET INTO PROCEED TO N2 AT BALLITO, CONTINUE ALONG N2 TO R66, INTO AND A OSBORNE ROAD TO ESHOWE TAXI RANK AND RETURN. RETURN FROM ESHOWE TAXI RANK INTO OSBORNE ROAD, INTO AND ALONG JO BALLITO, PROCEED ALONG MA TO DURBAN, RIGHT INTO ARGYLE ROAD WARWICK AVENUE, RIGHT INTO ALICE STREET, LEFT INTO ALBERT STF 21004R2206LS00049749 - DURBAN TO MKUZE FROM APPROVED TAXI RANK IN DURBAN TO APPROVED TAXI RANK IN I FROM CARTWRIGHT FLATS TAXI RANK INTO UMGENI ROAD TURN INTO N2 RIGHT INTO MKUZE MAIN ROAD, INTO EAGLE AVENUE TO MKUZE TA RETURN FROM MKUZE TAXI RANK INTO EAGLE AVENUE, INTO MAIN ROAD, INTO RIGHT INTO ARGYLE ROAD, LEFT INTO UMGENI ROAD, RIGHT INTO LE ROM MKUZE TAXI RANK INTO EAGLE AVENUE, INTO MAIN ROAD, INTO RIGHT INTO ALBERT STREET TO CARTWRIGHT FLATS TAXI RANK. 21004R21004R00049751 - DURBAN TO PONGOLA	ESHOWE DI FIRST AVE LONG R66, ILEFT INTC EET, UMGE WKUZE DIRI ARGYLE RC XI RANK AN AND ALONG POLD STRE	RTWRIGHT FLATS TAXI RANK. RECT AND RETURN. NUE / STAMFORDHILL ROAD INTO ARGYLE ROAD JOIN M4 TO ESHOWE, INTO AND ALONG JOHN ROSS HIGHWAY, INTO IGHWAY, INTO AND ALONG R66, INTO AND ALONG N2, JOIN M4 A UMGENI ROAD, RIGHT INTO LEOPOLD STREET, RIGHT INTO NI ROAD TO CRABBE STREET TAXI RANK. ECT AND RETURN. DAD AND JOIN M4 PROCEED TO N2 AT BALLITO, INTO AND ALONG D RETURN. AN2, JOIN M4 AT BALLITO, PROCEED ALONG M4 TO DURBAN, ET, RIGHT INTO WARWICK AVENUE, RIGHT INTO ALICE STREET, CT AND RETURN.			
2.4	2206LS22071T10049748 - DURBAN TO ESHOWE FROM APPROVED TAXI RANK IN DURBAN TO APPROVED TAXI RANK IN E FROM CRABBE STREET TAXI RANK, LEFT INTO OSBORNE STREET INTO PROCEED TO N2 AT BALLITO, CONTINUE ALONG N2 TO R66, INTO AND A OSBORNE ROAD TO ESHOWE TAXI RANK AND RETURN. RETURN FROM ESHOWE TAXI RANK INTO OSBORNE ROAD, INTO AND ALONG JO BALLITO, PROCEED ALONG M4 TO DURBAN, RIGHT INTO ARGYLE ROAD WARWICK AVENUE, RIGHT INTO ALICE STREET, LEFT INTO ALBERT STF 21004R2206LS00049749 - DURBAN TO MKUZE FROM APPROVED TAXI RANK IN DURBAN TO APPROVED TAXI RANK IN 1 FROM CARTWRIGHT FLATS TAXI RANK INTO UMGENI ROAD TURN INTO N2 RIGHT INTO MKUZE MAIN ROAD, INTO EAGLE AVENUE, INTO MAIN ROAD, INTO RETURN FROM MKUZE TAXI RANK INTO EAGLE AVENUE, INTO MAIN ROAD, INTO RIGHT INTO MKUZE MAIN ROAD, INTO EAGLE AVENUE TO MKUZE TA RETURN FROM MKUZE TAXI RANK INTO EAGLE AVENUE, INTO MAIN ROAD, INTO RIGHT INTO ARGYLE ROAD, LEFT INTO UMGENI ROAD, RIGHT INTO LEO LEFT INTO ALBERT STREET TO CARTWRIGHT FLATS TAXI RANK. 21004R21004R0049751 - DURBAN TO APPROVED TAXI RANKS IN PON FROM CARTWRIGHT FLATS TAXI RANK IN DURBAN TO APPROVED TAXI RANKS IN PON FROM CARTWRIGHT FLATS TAXI RANK INTO UMGENI ROAD, INTO RIGHT INTO ALBERT STREET TO CARTWRIGHT FLATS TAXI RANK.	ESHOWE DI FIRST AVE LONG R66, ILEFT INTC EET, UMGE WKUZE DIRI ARGYLE RC XI RANK AN AND ALONG POLD STRE	RTWRIGHT FLATS TAXI RANK. RECT AND RETURN. NUE / STAMFORDHILL ROAD INTO ARGYLE ROAD JOIN M4 TO ESHOWE, INTO AND ALONG JOHN ROSS HIGHWAY, INTO IGHWAY, INTO AND ALONG R66, INTO AND ALONG N2, JOIN M4 A UMGENI ROAD, RIGHT INTO LEOPOLD STREET, RIGHT INTO NI ROAD TO CRABBE STREET TAXI RANK. ECT AND RETURN. DAD AND JOIN M4 PROCEED TO N2 AT BALLITO, INTO AND ALONG D RETURN. AN2, JOIN M4 AT BALLITO, PROCEED ALONG M4 TO DURBAN, ET, RIGHT INTO WARWICK AVENUE, RIGHT INTO ALICE STREET, CT AND RETURN.			
2.4	2206LS22071T10049748 - DURBAN TO ESHOWE FROM APPROVED TAXI RANK IN DURBAN TO APPROVED TAXI RANK IN E FROM CRABBE STREET TAXI RANK, LEFT INTO OSBORNE STREET INTO PROCEED TO N2 AT BALLITO, CONTINUE ALONG N2 TO R66, INTO AND A OSBORNE ROAD TO ESHOWE TAXI RANK AND RETURN. RETURN FROM ESHOWE TAXI RANK INTO OSBORNE ROAD, INTO AND ALONG JO BALLITO, PROCEED ALONG MA TO DURBAN, RIGHT INTO ARGYLE ROAD WARWICK AVENUE, RIGHT INTO ALICE STREET, LEFT INTO ALBERT STF 21004R2206LS00049749 - DURBAN TO MKUZE FROM APPROVED TAXI RANK IN DURBAN TO APPROVED TAXI RANK IN 1 FROM CARTWRIGHT FLATS TAXI RANK INTO UMGENI ROAD TURN INTO N2 RIGHT INTO MKUZE MAIN ROAD, INTO EAGLE AVENUE TO MKUZE TA RETURN FROM MKUZE TAXI RANK INTO EAGLE AVENUE, INTO MAIN ROAD, INTO RIGHT INTO ARGYLE ROAD, LEFT INTO ALGENI ROAD, RIGHT INTO LEO LEFT INTO ALBERT STREET TO CARTWRIGHT FLATS TAXI RANK. 21004R21004R00049751 - DURBAN TO PONGOLA APPROVED TAXI RANKS IN DURBAN TO APPROVED TAXI RANK.	ESHOWE DI FIRST AVE ALONG R66, HIN ROSS H I, LEFT INTO LEFT, UMGE WKUZE DIRI ARGYLE RC XI RANK AN AND ALONG POLD STRE GOLA DIRE YLE ROAD J	RTWRIGHT FLATS TAXI RANK. RECT AND RETURN. NUE / STAMFORDHILL ROAD INTO ARGYLE ROAD JOIN M4 TO ESHOWE, INTO AND ALONG JOHN ROSS HIGHWAY, INTO IGHWAY, INTO AND ALONG R66, INTO AND ALONG N2, JOIN M4 A UMGENI ROAD, RIGHT INTO LEOPOLD STREET, RIGHT INTO NI ROAD TO CRABBE STREET TAXI RANK. ECT AND RETURN. DAD AND JOIN M4 PROCEED TO N2 AT BALLITO, INTO AND ALONG D RETURN. SN2, JOIN M4 AT BALLITO, PROCEED ALONG M4 TO DURBAN, ET, RIGHT INTO WARWICK AVENUE, RIGHT INTO ALICE STREET, CT AND RETURN. OIN M4 PROCEED TO N2 AT BALLITO, INTO AND ALONG N2 TO ALONG M4 TO DURBAN, RIGHT INTO ARGYLE ROAD, LEFT INTO			
2.3	2206LS22071T10049748 - DURBAN TO ESHOWE FROM APPROVED TAXI RANK IN DURBAN TO APPROVED TAXI RANK IN E FROM CRABBE STREET TAXI RANK, LEFT INTO OSBORNE STREET INTO PROCEED TO N2 AT BALLITO, CONTINUE ALONG N2 TO R66, INTO AND A OSBORNE ROAD TO ESHOWE TAXI RANK AND RETURN. RETURN FROM ESHOWE TAXI RANK INTO OSBORNE ROAD, INTO AND ALONG JO BALLITO, PROCEED ALONG M4 TO DURBAN, RIGHT INTO ARGYLE ROAD WARWICK AVENUE, RIGHT INTO ALICE STREET, LEFT INTO ALBERT STF 21004R2206LS00049749 - DURBAN TO MKUZE FROM APPROVED TAXI RANK IN DURBAN TO APPROVED TAXI RANK IN I PROM CARTWRIGHT FLATS TAXI RANK INTO MGENI ROAD TURN INTO N2 RIGHT INTO MKUZE MAIN ROAD, INTO EAGLE AVENUE TO MKUZE TA RETURN FROM MKUZE TAXI RANK INTO EAGLE AVENUE, INTO MAIN ROAD, INTO N2 RIGHT INTO ARGYLE ROAD, LEFT INTO UMGENI ROAD, RIGHT INTO LEO LEFT INTO ALBERT STREET TO CARTWRIGHT FLATS TAXI RANK. 21004R21004R00049751 - DURBAN TO PONGOLA APPROVED TAXI RANKS IN DURBAN TO APPROVED TAXI RANK. 21004R21004R00049751 - DURBAN TO PONGOLA APPROVED TAXI RANKS IN DURBAN TO APPROVED TAXI RANKS IN PON FROM CARTWRIGHT FLATS TAXI RANK, INTO UMGENI ROAD, INTO ARGY PONGOLA, TURNING INTO PONGOLA TAXI RANKS IN DONGOLA TAXI RANKS IN DORGAL TAXI RANKS IN PON FROM CARTWRIGHT FLATS TAXI RANK, INTO UMGENI ROAD, INTO ARGY PONGOLA, TURNING INTO PONGOLA TAXI RANK AND RETURN. RETURN FROM PONGOLA TAXI RANK, INTO AND ALONG N2, JOIN M4 AT BALLITO, UMGENI ROAD, RIGHT INTO LEOPOLD STREET, RIGHT INTO WARWICK A	SHOWE DI FIRST AVE LONG R66, HIN ROSS H , LEFT INTC EET, UMGE WKUZE DIRI ARGYLE RCA XI RANK AN AND ALONG POLD STRE GOLA DIRE YLE ROAD J PROCEED VENUE, RIG FIRST AVE	RTWRIGHT FLATS TAXI RANK. RECT AND RETURN. NUE / STAMFORDHILL ROAD INTO ARGYLE ROAD JOIN M4 TO ESHOWE, INTO AND ALONG R66, INTO AND ALONG N2, JOIN M4 A UMGENI ROAD, RIGHT INTO LEOPOLD STREET, RIGHT INTO NI ROAD TO CRABBE STREET TAXI RANK. ECT AND RETURN. DAD AND JOIN M4 PROCEED TO N2 AT BALLITO, INTO AND ALONG D RETURN. S N2, JOIN M4 AT BALLITO, PROCEED ALONG M4 TO DURBAN, ET, RIGHT INTO WARWICK AVENUE, RIGHT INTO ALICE STREET, CT AND RETURN. OIN M4 PROCEED TO N2 AT BALLITO, INTO AND ALONG N2 TO ALONG M4 TO DURBAN, RIGHT INTO ARGYLE ROAD, LEFT INTO BALLITO ALICE STREET LEFT INTO ALBERT STREET, INTO SHORD ALICE STREET LEFT INTO ALBERT STREET, INTO STAMFORDHILL ROAD INTO ARGYLE ROAD JOIN M4			

		epartment: ansport	GAZETTE LGKZNG42-2024-JAN				
	Pi	rovince of KwaZulu-Nata	al REGION: ALL				
12.7	FROM CRABBE STR PROCEED TO N2 AT	BALLITO, INTO AND ALONG N2 T	II STREET, INTO FIRST AVENUE / STAMFORDHILL ROAD INTO ARGYLE ROAD AND JOIN M4 O R66, INTO AND ALONG R66 BY PASSING ESHOWE, INTO AND ALONG R34, RIGHT INTO AND TREET TO ULUNDI TAXI RANK AND RETURN.				
	ESHOWE, INTO AND	ALONG N2, JOIN M4 AT BALLITO EET, RIGHT INTO WARWICK AVE	TREET, INTO AND ALONG R66, INTO AND ALONG R34, INTO AND ALONG R66 BY PASSING , PROCEED ALONG M4 TO DURBAN, RIGHT INTO ARGYLE ROAD, LEFT INTO UMGENI ROAD, RIGHT NUE, RIGHT INTO ALICE STREET, LEFT INTO ALBERT STREET, INTO UMGENI ROAD TO CRABBE				
12.8	FROM CARTWRIGHT	732 - DURBAN TO KRANSKOP F FLATS TAXI RANK, INTO UMGEI R74 BY PASSING STANGER TO	NI ROAD TURN INTO ARGYLE ROAD AND JOIN M4 PROCEED TO N2 AT BALLITO, PROCEED ALONG KRANSKOP, RIGHT INTO MAIN ROAD KRANSKOP TO KRANSKOP TAXI RANK AND RETURN.				
	ALONG M4 TO DURE	BAN, RIGHT INTO ARGYLE ROAD,	D AND ALONG R74 BY PASSING STANGER, INTO AND ALONG N2, JOIN M4 AT BALLITO, PROCEED LEFT INTO UMGENI ROAD, RIGHT INTO LEOPOLD STREET, RIGHT INTO WARWICK AVENUE, RIGHT CARTWRIGHT FLATS TAXI RANK.				
12.9	21004R2207BP10049	733 - DURBAN TO DUNDEE					
	N3 AND PROCEED A		STREET, INTO FIRST AVENUE JOIN EPSOME ROAD, UMGENI ROAD INTO LEOPOLD STREET JOIN ALONG R103, JOIN N11 PROCEED TO R692 TO DUNDEE INTO AND ALONG R68, INTO DUNDEE DEE AND RETURN.				
	FROM VICTORIA STI COLENSO, INTO ANI TAXI RANK.	REET TAXI RANK INTO AND ALON D ALONG N3 TO DURBAN, OLD DU	IG R68, INTO AND ALONG R692, INTO AND ALONG N11, INTO AND ALONG R103, JOIN N3 AT JTCH ROAD, ALICE STREET, LEFT INTO ALBERT STREET, UMGENI ROAD TO CRABBE STREET				
12.10	21004R2207W310049	9734 - DURBAN TO RICHARDS BA	Y				
	N2 AT BALLITO, INTO		STREET, INTO FIRST AVENUE / STAMFORDHILL ROAD INTO ARGYLE ROAD JOIN M4 PROCEED TO ND ALONG R34 (JOHN ROSS HIGHWAY), INTO AND ALONG BULLION ROAD, INTO KRUGER RAND				
	ALONG N2, JOIN M4	AT BALLITO, PROCEED ALONG N	ID ROAD, INTO AND ALONG BULLION ROAD, ALONG R34 (JOHN ROSS HIGHWAY), INTO AND 14 TO DURBAN, RIGHT INTO ARGYLE ROAD, LEFT INTO UMGENI ROAD, RIGHT INTO LEOPOLD 0 ALICE STREET, LEFT INTO ALBERT STREET, INTO UMGENI ROAD INTO CRABBE STREET TAXI				
2.11	21004R2207TM10049	9736 - DURBAN TO HLUHLUWE					
	FROM CRABBE STREET TAXI RANK, INTO OSBORNE STREET, INTO FIRST AVENUE / STAMFORDHILL ROAD INTO ARGYLE ROAD JOIN M4 PROCEED TO N2 AT BALLITO, INTO AND ALONG N2 TO R22 AT HLUHLUWE INTO MAIN ROAD HLULUWE, INTO HLULUWE TAXI RANK AND RETURN.						
	RETURN FROM HLULUWE TAXI RANK, INTO MAIN ROAD, INTO AND ALONG R22, INTO AND ALONG N2, JOIN M4 AT BALLITO; PROCEED ALONG M4 TO DURBAN, RIGHT INTO ARGYLE ROAD, LEFT INTO UMGENI ROAD, RIGHT INTO LEOPOLD STREET, RIGHT INTO WARWICK AVENUE, RIGHT INTO ALICE STREET, LEFT INTO ALBERT STREET, INTO UMGENI ROAD TO CRABBE STREET TAXI RANK						
12.12	21004R2100F510049	737 - DURBAN TO NEWCASTLE					
	ALONG N3 AND PRC	CEED TO R103 AT COLENSO INT	STREET, INTO FIRST AVENUE INTO EPSOME ROAD AND TURN INTO LEOPOLD STREET, INTO AND O AND ALONG R103, INTO AND ALONG N11 TO NEWCASTLE, TURN INTO ALLEN STREET, INTO /CASTLE TAXI RANK AND RETURN.				
	RETURN FROM NEWCASTLE R103, JOIN N3 AT CO	TAXI RANK INTO VOORTREKKER DLENSO, INTO AND ALONG N3 TO	STREET, INTO KIRKLAND STREET, INTO ALLEN STREET, INTO AND ALONG N11, INTO AND ALONG DURBAN, INTO OLD DUTCH ROAD, ALICE STREET				
12.13		739 - DURBAN TO LADYSMITH/ EI					
	FROM CRABBE STREET TAXI RANK, INTO OSBORNE STREET INTO FIRST AVENUE, JOIN EPSOME ROAD, UMGENI ROAD INTO LEOPOLD STREET, JOIN N3 AND PROCEED ALONG N3, FROM N3 ONTO R103 AT COLENSO JOIN N11 INTO LADYSMITH AND TURN AT QUEEN STREET TO LADYSMITH TAXI RANK AND RETURN.						
	OLD DUTCH ROAD, A	ALICE STREET, LEFT INTO ALBEP	INTO N11, INTO AND ALONG R103, JOIN N3 AT COLENSO, INTO AND ALONG N3 TO DURBAN, INTO AT STREET, UMGENI ROAD TO CRABBE STREET TAXI RANK.				
2.14		741 - DURBAN TO EMPANGENI AXI RANK IN DURBAN TO APPRO	VED TAXI RANKS IN EMPANGENI DIRECT AND RETURN.				
	FROM CRABBE STREET TAXI RANK, INTO OSBORNE STREET, INTO FIRST AVENUE / STAMFORDHILL ROAD INTO ARGYLE ROAD JOIN M4 PROCEED TO N2 AT BALLITO, INTO AND ALONG N2 TO R66, INTO AND ALONG R66 BY PASSING GINGINDLOVU, INTO ALONG R102 TO EMPANGENI, LEFT INTO AND ALONG R60 BY PASSING GINGINDLOVU, INTO ALONG R102 TO EMPANGENI, LEFT INTO AND ALONG N2 TO RAVE AND RETURN.						
	RETURN	RETURN					
	AND ALONG N2, JOI	FROM EMPANGENI "A" TAXI RANK INTO AND ALONG JOHN ROSS HIGHWAY, RIGHT INTO R102, INTO AND ALONG R66 BY PASSING GINGINDLOVU, INTO AND ALONG N2, JOIN M4 AT BALLITO, PROCEED ALONG M4 TO DURBAN, RIGHT INTO ARGYLE ROAD, LEFT INTO UMGENI ROAD, RIGHT INTO LEOPOLD STREET, RIGHT INTO WARWICK AVENUE, RIGHT INTO ALICE STREET, LEFT INTO ALBERT STREET, INTO UMGENI ROAD TO CRABBE STREET TAXI					
	N2 AT BALLITO, INTO		STREET, INTO FIRST AVENUE / STAMFORDHILL ROAD INTO ARGYLE ROAD JOIN M4 PROCEED TO ND ALONG R66 BY PASSING GINGINDLOVU INTO AND ALONG R102, INTO AND ALONG TANNER RAIL AND RETURN.				
	RETURN						
	N2, JOIN M4 AT BALI	LITO, PROCEED ALONG M4 TO DU	TANNER ROAD, INTO AND ALONG R102, INTO AND ALONG R66 BY PASSING GINGINDLOVU, INTO JRBAN, RIGHT INTO ARGYLE ROAD, INTO UMGENI ROAD, RIGHT INTO LEOPOLD STREET, RIGHT , LEFT INTO ALBERT STREET, INTO UMGENI ROAD TO CRABBE STREET TAXI RANK.				

		transport Department: Transport Province of KwaZulu-Natal	GAZETTE LGKZNG42-2024-JAN REGION: ALL			
12.15		0049743 - DURBAN TO MELMOTH ED TAXI RANKS IN DURBAN TO APPROVED 1	AXI RANK IN MELMOTH DIRECT AND RETURN.			
	AT BALLITO, INT		NTO FIRST AVENUE / STAMFORDHILL ROAD INTO ARGYLE ROAD JOIN M4 PROCEED TO N2 & R66 TO MELMOTH, INTO AND VICTORIA STREET TO MELMOTH TAXI RANK AND RETURN.			
	DURBAN, RIGHT	INTO ARGYLE ROAD, LEFT INTO UMGENI R	AND ALONG R66, INTO AND ALONG N2, JOIN M4 AT BALLITO; PROCEED ALONG M4 TO OAD, RIGHT INTO LEOPOLD STREET, RIGHT IN TO WARWICK AVENUE, RIGHT INTO ALICE			
12.16	21004R2100CQ1	NTO ALBERT STREET, INTO UMGENI ROAD 0049742 - DURBAN TO MANDENI ED TAXI RANK IN DURBAN TO APPROVED TA				
	ALONG N2 UNTI		NI ROAD TURN INTO ARGYLE ROAD AND JOIN M4 PROCEED TO N2 AT BALLITO, INTO AND L TO R102, INTO AND ALONG R102 TO R258 INTO MANDINI, INTO AND ALONG MAIN ROAD INK AND RETURN.			
	RETURN TRIP.					
	ALONG R245, IN	TO N2, JOIN M4 AT BALLITO, PROCEED ALO	ROAD FROM AMATIKULU, INTO R258, INTO AND ALONG R102 VIA DARNALL INTO AND NG M4 TO DURBAN, RIGHT INTO ARGYLE ROAD, LEFT INTO UMGENI ROAD, RIGHT INTO INTO ALICE STREET, LEFT INTO ALBERT STREET TO CARTWRIGHT FLATS TAXI RANK.			
12.17			IXI RANK IN MTUBATUBA DIRECT AND RETURN			
	ROUTE: FROM CRABBE STREET TAXI RANK, LEFT INTO OSBORNE STREET INTO FIRST AVENUE / STAMFORDHILL ROAD INTO ARGYLE ROAD JOIN M4 PROCEED TO N2 AT BALLITO, INTO AND ALONG N2 TO BHOBOZA ROAD (MTUBATUBA) INTO AND ALONG BHOBOZA ROAD, INTO AND ALONG RIVERVIEW ROAD, INTO AND ALONG JOHN ROSS ROAD, INTO AND ALONG NYATHI ROAD TO MTUBATUBA TAXI RANK AND RETURN.					
	RETURN TRIP.					
	INTO AND ALON INTO UMGENI R	G BHOBOZA ROAD, INTO AND ALONG N2, JO	IYATHI ROAD, INTO AND ALONG JOHN ROSS ROAD, INTO AND ALONG RIVERVIEW ROAD, DIN M4 AT BALLITO, PROCEED ALONG M4 TO DURBAN, RIGHT INTO ARGYLE ROAD, LEFT INTO WARWICK AVENUE, RIGHT INTO ALICE STREET, LEFT INTO ALBERT STREET,			
12.18	21004R22027Q10049750 - DURBAN TO STANGER FROM APPROVED TAXI RANK IN DURBAN TO APPROVED TAXI RANK IN STANGER DIRECT AND RE TURN FORWARD TRIP.					
			NI ROAD TURN INTO ARGYLE ROAD AND JOIN M4, INTO AND ALONG M4, INTO R214 VIA ALBERT LUTHULI STREET INTO BALCOMBE ROAD TO KWA DUKUZA/STANGER TAXI RANK			
	RETURN TRIP.	RETURN TRIP.				
	ROUTE: FROM KWADUKUZA / STANGER TAXI RANK INTO BALCOMBE ROAD, INTO CHIEF ALBERT LUTHULI STREET, JOIN THE R102 VIA SHAKASKRAAL INTO R214 VIA UMHLALI , INTO AND ALONG M4 TO DURBAN, INTO ARGYLE ROAD, LEFT INTO UMGENI ROAD, RIGHT INTO LEOPOLD STREET, RIGHT INTO WARWICK AVENUE, RIGHT INTO ALICE STREET LEFT INTO ALBERT STREET, INTO CARTWRIGHT FLATS TAXI RANK.					
12.19		049752 - DURBAN TO NONGOMA ED TAXI RANK IN DURBAN TO APPROVED TA	IXI RANK IN NONGOMA .			
	FORWARD TRIP					
	M4 PROCEED T	CRABBE STREET TAXI RANK LEFT INTO OSB D N2 AT BALLITO, INTO AND ALONG N2 TO F ASSING ULUNDI TO NONGOMA TAXI RANK (ORNE STREET, INTO FIRST AVENUE / STAMFORDHILL ROAD INTO ARGYLE ROAD AND JOIN 166, INTO AND ALONG R66 BY PASSING ESHOWE, INTO AND ALONG R34, TURN TO R66 TO AND RETURN.			
	RETURN TRIP.					
	AND ALONG N2,	JOIN M4 AT BALLITO, PROCEED ALONG M4	ASSING ULUNDI, INTO AND ALONG R34, INTO AND ALONG R66 BY PASSING ESHOWE, INTO TO DURBAN, RIGHT INTO ARGYLE ROAD, LEFT INTO UMGENI ROAD, RIGHT INTO LEOPOLD 5 STREET, LEFT INTO ALBERT STREET, UMGENI ROAD, TO CRABBE STREET TAXI RANK.			
12.20	21004R2207J510	049756 - DURBAN TO VRYHEID ED TAXI RANK IN DURBAN TO APPROVED TA	XI RANK IN VRYHEID DIRECT AND RETURN			
	ROUTE: FROM CRABBE STREET TAXI RANK LEFT INTO OSBORNE STREET, INTO FIRST AVENUE, STAMFORDHILL ROAD JOIN M4 PROCEED TO N2 AT BALLITO INTO AND ALONG N2, TO R66 VIA GINGINDLOVU INTO AND ALONG R34 VIA MELMOTH AND CONTINUE TO VRYHEID EAST ON R34 JOIN STRETCH STREET AND TURN AT BOCRET STREET TO VRYHEID TAXI RANK AND RETURN.					
	RETURN TRIP.					
	ALONG R66 VIA UMGENI ROAD,	GINGINDLOVU, INTO AND ALONG N2, JOIN	INTO STRETCH STREET, INTO R34 WEST, INTO AND ALONG R34 VIA MELMOTH, INTO AND A4 AT BALLITO, PROCEED ALONG M4 TO DURBAN, RIGHT INTO ARGYLE ROAD, LEFT INTO WARWICK AVENUE, RIGHT INTO ALICE STREET, LEFT INTO ALBERT STREET, UMGENI			
		RIP IS THE FORWARD TRIP IN REVERSE SAV	YE AND EXCEPT WHERE ONE WAY STREETS IN CITY AREAS DO NOT ALLOW THIS LE TO THAT OF THE FORWARD TRIP AND AS PRESCRIBED BY THE RELEVANT LOCAL			

		transport Department: Transport Province of KwaZulu-Natal	GAZETTE LGKZNG42-2024-JAN REGION: ALL			
12.21		0049757 - DURBAN TO FICKSBURG ED TAXI RANK IN DURBAN TO APPROVED TAXI RANK IN FIC	KSBURG DIRECT AND RETURN			
	ROUTE: FROM CARTWRIGHT FLATS TAXI RANK INTO AND ALONG UMGENI ROAD RIGHT INTO AND ALONG LEOPOLD STREET INTO AND ALONG N3 TO HARRISMITH INTO AND ALONG R712, INTO AND ALONG R711 VIA FOURIESBERG, INTO AND ALONG R26 TO FICKSBURG, INTO MC CABE STREET, INTO AND ALONG TOORN STREET TO TAXI RANK IN FICKSBURG AND RETURN.					
	RETURN TRIP.					
	ROUTE: FROM FICKSBURG TAXI RANK INTO AND ALONG TOORN STREET, INTO MCCABE STREET INTO AND ALONG R26, INTO AND ALONG R711 VIA FICKSBURG, INTO AND ALONG R712 TO HARRISMITH INTO AND ALONG N3 TO DURBAN, INTO OLD DUTCH ROAD, ALICE STREET, LEFT INTO ALBERT STREET, INTO CARTWRIGHT FLATS TAXI RANK.					
	FROM FICKSBUR M13, JOIN N3 AT CARTWRIGHT FI		ASSENGERS ONLY): N INTO AND ALONG OLD MAIN ROAD RIGHT INTO CROMPTON STREET TO D OLD DUTCH ROAD, ALICE STREET LEFT INTO ALBERT STREET TO			
12.22	2206LS22071P10	0053699 - DURBAN TO GINGINDLOVU				
	FROM APPROVED TAXI RANK IN DURBAN TO APPROVED TAXI RANK IN GINGINDLOVU DIRECT AND RETURN.					
	ROUTE: FROM CRABBE STREET TAXI RANK, INTO OSBORNE STREET, INTO FIRST AVENUE/STAMFORDHILL ROAD INTO ARGYLE ROAD JOIN M4 PROCEED TO N2 AT BALLITO, PROCEED ALONG THE N2 TO R258, INTO AND ALONG R258, INTO AND ALONG ROAD R102 TO MAIN STREET, GINGINDLOVU, CONTINUE ALONG MAIN STREET TO GINGINDLOVU TAXI RANK AND RETURN.					
	RETURN TRIP.					
	DURBAN, RIGHT		ONG R258, INTO N2, JOIN M4 AT BALLITO; PROCEED ALONG M4 TO TO LEOPOLD STREET, RIGHT INTO WARWICK AVENUE, RIGHT INTO ALICE 3FET TAXI RANK			

		transport Department: Transport Province of KwaZulu-Natal		GAZETTE LGKZNG42-2024-JAN REGION: ALL	
1)	Application Num	nber: APP0168138	2)	Gazette Number: LGKZNG42-2024-JAN	
3)	Applicant: K DUI ID NO. 80032451 Association: ISII		4)	Applicant Address: 18 SWIFT CRESCENT LOTUS PARK ISIPINGO 4133	
5)	Existing Licence ID NO. 35030550	e Holder: M DUKHIPERSAD 193082	6)	Existing Licence Holder Address: 18 SWIFT CRESCENT LOTUS PARK ISIPINGO 4133	
7)	Type of applicat	ion: DECEASED TRANSFER AND NEW OPERATING	8)	Operating Licence Number: 1259368	
9)	Vehicle Type: M	INIBUS TAXI	10)	1 X 9-16 (SEATED) + 0 (STANDING)	
11)	Region: NINGIZ	MU 1			
12.1		050673 - CHARTER SERVICE JACOBS TAXI RANKS TO POINTS WITHIN KZN ONLY. NO PIC	KING U	P OR SETTING DOWN OF PASSENGERS EN ROUTE.	
12.2	2209WC2202JB0 FROM ALEXAND INTO PROSPECT	0050599 - ISIPINGO TO JACOBS IRA AVENUE TAXI RANK, ISIPINGO INTO AND ALONG THOM/ ION ROAD, LEFT INTO THE N2, INTO THE M4, RIGHT INTO Q OUR ROAD, RIGHT INTO QUALITY STREET, LEFT INTO THE	AS LANE UALITY	, RIGHT INTO CHURCH LANE, LEFT INTO OLD MAIN ROAD, RIGHT STREET, LEFT INTO CHAMBERLIN ROAD, LEFT INTO BLUFF ROAD, PROCEED TO THE STARTING POINT AS PER THE FORWARD	
12.3					
12.4	FROM TAXI RAN RIGHT ONTO PR LEFT INTO TIGEI RIGHT INTO MAC	IOSPECTON ROAD AND LEFT INTO JOYNER ROAD, RIGHT IN R ROCKS DRIVE AND RIGHT INTO OUTER CIRCUIT ROAD IN CK ROAD TURNING LEFT INTO JOYNER ROAD AND LEFT AT	ITO THE TO JOY PROSP	TO INWABI ROAD AND LEFT INTO ISIPINGO OLD MAIN ROAD. TURN AVENUE EAST, LEFT INTO BEACH ROAD, BECOMING DELTA ROAD, NER ROAD (LEFT OR RIGHT), OR LEFT INTO ERNEST CLOCKIE, ECTON ROAD TO HOME AFFAIRS AND RETURN ALONG WILCOX ROAD. LEFT INTO PROSPECTON ROAD. LEFT INTO	
12.5	ISIPINGO OLD M CHURCH LANE T 2209WC2209WC2 FROM TAXI RAN TURN RIGHT INT TURN AROUND /	AIN ŔOAD, RIGHT INTO ALEXANDRA AVENUE, TO TAXI RAN FAXI RANK. 00050598 - ISIPINGO TO ISIPINGO OLD MAIN ROAD K ALEXANDRA AVENUE, TURN LEFT INTO THOMAS AVENUE O PROSPECTON ROAD INTO PROSPECTON, LEFT INTO TH	K, OR F E, RIGHT E AVENI NTO JO	ROM ALEXANDRA AVENUE RIGHT INTO THOMAS LANE, RIGHT INTO 'INTO INWABI ROAD AND LEFT INTO ISIPINGO OLD MAIN ROAD. JE EAST, AND LEFT INTO REFINERY DRIVE TO SAPREF GATES, YNER ROAD OR RIGHT INTO THE AVENUE EAST, TURN RIGHT OR	

	transport Department: Transport Province of KwaZulu-Natal		GAZETTE LGKZNG42-2024-JAN REGION: ALL			
I)	Application Number: APP0168140	2)	Gazette Number: LGKZNG42-2024-JAN			
3)	Applicant: G J NGUBANE ID NO. 5511210678083 Association: DURBAN LONG DISTANCE TAXI ASSOCIATION	4)	Applicant Address: 32 UMNGENI RD 273 UMNGENI CENTRE DURBAN			
5)	Existing Licence Holder: G NGUBANE ID NO. 4101175146085	6)	4001 Existing Licence Holder Address: 32 UMNGENI ROAD 273 UMGENI ROAD DURBAN KWA-ZULU NATAL 4001			
7)	Type of application: DECEASED TRANSFER AND NEW OPERATING LICENCE	8)	Operating Licence Number: LGKZN1303001346			
9) 1)	Vehicle Type: MINIBUS Region: DURBAN CENTRAL	10)	1 X 15 (SEATED) + 0 (STANDING)			
2.1	21004R21004R00049761 - CHARTER SERVICE:	00.05				
2.2	DURBAN TO POINTS WITHIN THE PROVINCE OF KZN ONLY. NO PICKING UP 21004R2207FP10049745 - DURBAN TO BABANANGO					
	FROM APPROVED TAXI RANK IN DURBAN TO APPROVED TAXI RANK IN BAB. FROM CARTWRIGHT FLATS TAXI RANK INTO UMGENI ROAD TURN INTO ARC THE N2 TO R66, INTO AND ALONG R66, LEFT INTO AND ALONG R68 TO TAXI RETURN TRIP FROM BABANANGO TAXI RANK INTO AND ALONG R68, INTO AND ALONG R6 INTO ARGYLE ROAD, LEFT INTO UMGENI ROAD, RIGHT INTO LEOPOLD STRI	GYLE R RANK / 6, INTO	OAD AND JOIN M4 PROCEED TO N2 AT BALLITO, INTO AND ALONG AT BABANANGO AND RETURN. N2, JOIN M4 AT BALLITO; PROCEED ALONG M4 TO DURBAN, RIGHT			
2.3	INTO ALBERT STREET, TO CARTWRIGHT FLATS TAXI RANK. 21004R21004R00049746 - DURBAN TO MANGUZA					
	FROM APPROVED TAXI RANKS IN DURBAN TO APPROVED TAXI RANKS IN M FROM CARTWRIGHT FLATS TAXI RANK INTO UMGENI ROAD TURN INTO ARC N2, INTO AND ALONG R38, INTO AND ALONG R38 BY PASSING JOZINI INTO A TO KWANGWANSE TAXI RANK AND RETURN. RETURN FROM KWANGWANASE TAXI RANK INTO MAIN ROAD, INTO AND ALONG R22 BALLITO, PROCEED ALONG MA TO DURBAN, RIGHT INTO ARGYLE STREET, INTO AND ALONG R40 AND RETURN	GYLE RO AND ALC , INTO A LEFT IN	OAD AND JOIN M4 PROCEED TO N2 AT BALLITO, INTO AND ALONG ONG R22 TO KWANGWANASE, INTO MAIN ROAD KWANGWANASE AND ALONG R38 PASSING JOZINI, INTO AND ALONG N2, JOIN M4 AT ITO UMGENI ROAD, RIGHT INTO LEOPOLD STREET, RIGHT INTO			
2.4	WARWICK AVENUE, RIGHT INTO ALICE STREET, LEFT INTO ALBERT STREET, TO CARTWRIGHT FLATS TAXI RANK. 2206LS22071T10049748 - DURBAN TO ESHOWE FROM APPROVED TAXI RANK IN DURBAN TO APPROVED TAXI RANK IN ESHOWE DIRECT AND RETURN.					
	FROM APPROVED TAXI HANK IN DURBAN TO APPROVED TAXI HANK IN ESH FROM CRABBE STREET TAXI RANK, LEFT INTO OSBORNE STREET INTO FIR PROCEED TO N2 AT BALLITO, CONTINUE ALONG N2 TO R66, INTO AND ALOI OSBORNE ROAD TO ESHOWE TAXI RANK AND RETURN.	ST AVE	NUE / STAMFORDHILL ROAD INTO ARGYLE ROAD JOIN M4			
	RETURN FROM ESHOWE TAXI RANK INTO OSBORNE ROAD, INTO AND ALONG JOHN BALLITO, PROCEED ALONG M4 TO DURBAN, RIGHT INTO ARGYLE ROAD, LE WARWICK AVENUE, RIGHT INTO ALICE STREET, LEFT INTO ALBERT STREET	FT INTO	D UMGENI ROAD, RIGHT INTO LEOPOLD STREET, RIGHT INTO			
2.5	21004R2206LS00049749 - DURBAN TO MKUZE FROM APPROVED TAXI RANK IN DURBAN TO APPROVED TAXI RANK IN MKU	ZE DIR	ECT AND RETURN.			
	FROM CARTWRIGHT FLATS TAXI RANK INTO UMGENI ROAD TURN INTO ARC N2 RIGHT INTO MKUZE MAIN ROAD, INTO EAGLE AVENUE TO MKUZE TAXI R					
	RETURN FROM MKUZE TAXI RANK INTO EAGLE AVENUE, INTO MAIN ROAD, INTO ANE RIGHT INTO ARGYLE ROAD, LEFT INTO UMGENI ROAD, RIGHT INTO LEOPOL LEFT INTO ALBERT STREET TO CARTWRIGHT FLATS TAXI RANK.					
2.6	21004R21004R00049751 - DURBAN TO PONGOLA APPROVED TAXI RANKS IN DURBAN TO APPROVED TAXI RANKS IN PONGOL					
	FROM CARTWRIGHT FLATS TAXI RANK, INTO UMGENI ROAD, INTO ARGYLE PONGOLA, TURNING INTO PONGOLA TAXI RANK AND RETURN.					
	RETURN					
	FROM PONGOLA TAXI RANK, INTO AND ALONG N2, JOIN M4 AT BALLITO, PR UMGENI ROAD, RIGHT INTO LEOPOLD STREET, RIGHT INTO WARWICK AVER CARTWRIGHT FLATS TAXI RANK.	OCEED NUE, RI	ALONG M4 TO DURBAN, RIGHT INTO ARGYLE ROAD, LEFT INTO GHT INTO ALICE STREET LEFT INTO ALBERT STREET, INTO			
2.7	21004R21007X10049753 - DURBAN TO HLABISA FROM CRABBE STREET TAXI RANK LEFT INTO OSBORNE STREET, INTO FIR PROCEED TO N2 AT BALLITO, INTO AND ALONG N2 TO R618 AT MTUBATUBA					
	FROM HLABISA TAXI RANK INTO AND ALONG R618, INTO AND ALONG N2, JC ROAD, LEFT INTO UMGENI ROAD, RIGHT INTO LEOPOLD STREET, RIGHT INT					

		transport	GAZETTE
25		Department:	
		Transport	
2		Province of KwaZulu-Na	tal REGION: ALL
12.8	FROM CRABBE PROCEED TO N	2 AT BALLITO, INTO AND ALONG N2	HINI IE STREET, INTO FIRST AVENUE / STAMFORDHILL ROAD INTO ARGYLE ROAD AND JOIN M4 2 TO R66, INTO AND ALONG R66 BY PASSING ESHOWE, INTO AND ALONG R34, RIGHT INTO AND STREET TO ULUNDI TAXI RANK AND RETURN.
	ESHOWE, INTO	AND ALONG N2, JOIN M4 AT BALLIT STREET, RIGHT INTO WARWICK AV) STREET, INTO AND ALONG R66, INTO AND ALONG R34, INTO AND ALONG R66 BY PASSING 'O, PROCEED ALONG M4 TO DURBAN, RIGHT INTO ARGYLE ROAD, LEFT INTO UMGENI ROAD, RIGHT 'ENUE, RIGHT INTO ALICE STREET, LEFT INTO ALBERT STREET, INTO UMGENI ROAD TO CRABBE
12.9	FROM CARTWR	0049732 - DURBAN TO KRANSKOP IGHT FLATS TAXI RANK, INTO UMG ONG R74 BY PASSING STANGER T	ENI ROAD TURN INTO ARGYLE ROAD AND JOIN M4 PROCEED TO N2 AT BALLITO, PROCEED ALONG O KRANSKOP, RIGHT INTO MAIN ROAD KRANSKOP TO KRANSKOP TAXI RANK AND RETURN.
	ALONG M4 TO D INTO ALICE STR	URBAN, RIGHT INTO ARGYLE RÓA EET, LEFT INTO ALBERT STREET 1	ITO AND ALONG R74 BY PASSING STANGER, INTO AND ALONG N2, JOIN M4 AT BALLITO, PROCEED D, LEFT INTO UMGENI ROAD, RIGHT INTO LEOPOLD STREET, RIGHT INTO WARWICK AVENUE, RIGHT O CARTWRIGHT FLATS TAXI RANK.
12.10		0049733 - DURBAN TO DUNDEE	
	N3 AND PROCE		IE STREET, INTO FIRST AVENUE JOIN EPSOME ROAD, UMGENI ROAD INTO LEOPOLD STREET JOIN O, ALONG R103, JOIN N11 PROCEED TO R692 TO DUNDEE INTO AND ALONG R68, INTO DUNDEE NDEE AND RETURN.
			DNG R68, INTO AND ALONG R692, INTO AND ALONG N11, INTO AND ALONG R103, JOIN N3 AT DUTCH ROAD, ALICE STREET, LEFT INTO ALBERT STREET, UMGENI ROAD TO CRABBE STREET
12.11	21004R2207W31	0049734 - DURBAN TO RICHARDS E	ЗАУ
	N2 AT BALLITO,		IE STREET, INTO FIRST AVENUE / STAMFORDHILL ROAD INTO ARGYLE ROAD JOIN M4 PROCEED TO AND ALONG R34 (JOHN ROSS HIGHWAY), INTO AND ALONG BULLION ROAD, INTO KRUGER RAND
	ALONG N2, JOIN	I M4 AT BALLITO, PROCEED ALONG	AND ROAD, INTO AND ALONG BULLION ROAD, ALONG R34 (JOHN ROSS HIGHWAY), INTO AND I M4 TO DURBAN, RIGHT INTO ARGYLE ROAD, LEFT INTO UMGENI ROAD, RIGHT INTO LEOPOLD ITO ALICE STREET, LEFT INTO ALBERT STREET, INTO UMGENI ROAD INTO CRABBE STREET TAXI
12.12	21004R2207TM1	0049736 - DURBAN TO HLUHLUWE	
	N2 AT BALLITO,		E STREET, INTO FIRST AVENUE / STAMFORDHILL ROAD INTO ARGYLE ROAD JOIN M4 PROCEED TO .UHLUWE INTO MAIN ROAD HLULUWE, INTO HLULUWE TAXI RANK AND RETURN.
	RIGHT INTO ARC		O AND ALONG R22, INTO AND ALONG N2, JOIN M4 AT BALLITO; PROCEED ALONG M4 TO DURBAN, DAD, RIGHT INTO LEOPOLD STREET, RIGHT INTO WARWICK AVENUE, RIGHT INTO ALICE STREET, O CRABBE STREET TAXI RANK
12.13	21004R2100F510	0049737 - DURBAN TO NEWCASTLE	
	ALONG N3 AND	PROCEED TO R103 AT COLENSO II	E STREET, INTO FIRST AVENUE INTO EPSOME ROAD AND TURN INTO LEOPOLD STREET, INTO AND NTO AND ALONG R103, INTO AND ALONG N11 TO NEWCASTLE, TURN INTO ALLEN STREET, INTO EWCASTLE TAXI RANK AND RETURN.
			ER STREET, INTO KIRKLAND STREET, INTO ALLEN STREET, INTO AND ALONG N11, INTO AND ALONG TO DURBAN, INTO OLD DUTCH ROAD, ALICE STREET
12.14		0049739 - DURBAN TO LADYSMITH/	
			IE STREET INTO FIRST AVENUE, JOIN EPSOME ROAD, UMGENI ROAD INTO LEOPOLD STREET, JOIN 3 AT COLENSO JOIN N11 INTO LADYSMITH AND TURN AT QUEEN STREET TO LADYSMITH TAXI RANK
			T, INTO N11, INTO AND ALONG R103, JOIN N3 AT COLENSO, INTO AND ALONG N3 TO DURBAN, INTO ERT STREET, UMGENI ROAD TO CRABBE STREET TAXI RANK.
12.15		0049741 - DURBAN TO EMPANGENI ED TAXI RANK IN DURBAN TO APPF	ROVED TAXI RANKS IN EMPANGENI DIRECT AND RETURN.
	N2 AT BALLITO,		E STREET, INTO FIRST AVENUE / STAMFORDHILL ROAD INTO ARGYLE ROAD JOIN M4 PROCEED TO AND ALONG R66 BY PASSING GINGINDLOVU, INTO ALONG R102 TO EMPANGENI, LEFT INTO AND TAXI RANK AND RETURN.
	RETURN		
	AND ALONG N2,	JOIN M4 AT BALLITO, PROCEED A	G JOHN ROSS HIGHWAY, RIGHT INTO R102, INTO AND ALONG R66 BY PASSING GINGINDLOVU, INTO ONG M4 TO DURBAN, RIGHT INTO ARGYLE ROAD, LEFT INTO UMGENI ROAD, RIGHT INTO LEOPOLD ITO ALICE STREET, LEFT INTO ALBERT STREET, INTO UMGENI ROAD TO CRABBE STREET TAXI
	N2 AT BALLITO,		E STREET, INTO FIRST AVENUE / STAMFORDHILL ROAD INTO ARGYLE ROAD JOIN M4 PROCEED TO AND ALONG R66 BY PASSING GINGINDLOVU INTO AND ALONG R102, INTO AND ALONG TANNER NI RAIL AND RETURN.
	RETURN		
	N2, JOIN M4 AT	BALLITO, PROCEED ALONG M4 TO	G TANNER ROAD, INTO AND ALONG R102, INTO AND ALONG R66 BY PASSING GINGINDLOVU, INTO DURBAN, RIGHT INTO ARGYLE ROAD, INTO UMGENI ROAD, RIGHT INTO LEOPOLD STREET, RIGHT ET, LEFT INTO ALBERT STREET, INTO UMGENI ROAD TO CRABBE STREET TAXI RANK.

		transport Department: Transport	GAZETTE LGKZNG42-2024-JAN					
		Province of KwaZulu-Natal	REGION: ALL					
12.16		0049743 - DURBAN TO MELMOTH ED TAXI RANKS IN DURBAN TO APPROVED TAXI RA	NK IN MELMOTH DIRECT AND RETURN.					
			RST AVENUE / STAMFORDHILL ROAD INTO ARGYLE ROAD JOIN M4 PROCEED TO N2 D MELMOTH, INTO AND VICTORIA STREET TO MELMOTH TAXI RANK AND RETURN.					
	RETURN							
	DURBAN, RIGH	FROM MELMOTH TAXI RANK INTO VICTORIA STREET, INTO AND ALONG R6, INTO AND ALONG R2, JOIN MA AT BALLITO; PROCEED ALONG MA TO DURBAN, RIGHT INTO ARGYLE ROAD, LEFT INTO UMGENI ROAD, RIGHT INTO LEOPOLD STREET, RIGHT IN TO WARWICK AVENUE, RIGHT INTO ALICE STREET, LEFT INTO ALBERT STREET, INTO UMGENI ROAD TO CRABBE STREET TAXI RANK.						
12.17		10049742 - DURBAN TO MANDENI ED TAXI RANK IN DURBAN TO APPROVED TAXI RAN o.	K IN MANDINI DIRECT AND RETURN					
	ALONG N2 UNT	CARTWRIGHT FLATS TAXI RANK INTO UMGENI ROA IL R245, INTO AND ALONG R245 VIA DARNALL TO R [.] IATIKULU RANKING AT THE MANDINI TAXI RANK AN	D TURN INTO ARGYLE ROAD AND JOIN M4 PROCEED TO N2 AT BALLITO, INTO AND 102, INTO AND ALONG R102 TO R258 INTO MANDINI, INTO AND ALONG MAIN ROAD D RETURN.					
	RETURN TRIP.							
	ALONG R245, IN	TO N2, JOIN M4 AT BALLITO, PROCEED ALONG M4	FROM AMATIKULU, INTO R258, INTO AND ALONG R102 VIA DARNALL INTO AND TO DURBAN, RIGHT INTO ARGYLE ROAD, LEFT INTO UMGENI ROAD, RIGHT INTO LICE STREET, LEFT INTO ALBERT STREET TO CARTWRIGHT FLATS TAXI RANK.					
12.18		0049747 - DURBAN TO MTUBATUBA ED TAXI RANK IN DURBAN TO APPROVED TAXI RAN 9.	K IN MTUBATUBA DIRECT AND RETURN					
	PROCEED TO N	ROUTE: FROM CRABBE STREET TAXI RANK, LEFT INTO OSBORNE STREET INTO FIRST AVENUE / STAMFORDHILL ROAD INTO ARGYLE ROAD JOIN M4 PROCEED TO N2 AT BALLITO, INTO AND ALONG N2 TO BHOBOZA ROAD (MTUBATUBA) INTO AND ALONG BHOBOZA ROAD, INTO AND ALONG RIVERVIEW ROAD, INTO AND ALONG JOHN ROSS ROAD, INTO AND ALONG NYATHI ROAD TO MTUBATUBA TAXI RANK AND RETURN.						
	RETURN TRIP.							
	ROUTE: FROM MTUBATUBA TAXI RANK, INTO AND ALONG NYATHI ROAD, INTO AND ALONG JOHN ROSS ROAD, INTO AND ALONG RIVERVIEW ROAD, INTO AND ALONG BHOBOZA ROAD, INTO AND ALONG N2, JOIN M4 AT BALLITO, PROCEED ALONG M4 TO DURBAN, RIGHT INTO ARGYLE ROAD, LEFT INTO UMGENI ROAD, RIGHT INTO LEOPOLD STREET, RIGHT INTO WARWICK AVENUE, RIGHT INTO ALICE STREET, LEFT INTO ALBERT STREET, UMGENI ROAD TO CRABBE STREET TAXI RANK							
12.19	21004R22027Q10049750 - DURBAN TO STANGER FROM APPROVED TAXI RANK IN DURBAN TO APPROVED TAXI RANK IN STANGER DIRECT AND RE TURN FORWARD TRIP.							
			D TURN INTO ARGYLE ROAD AND JOIN M4, INTO AND ALONG M4, INTO R214 VIA LUTHULI STREET INTO BALCOMBE ROAD TO KWA DUKUZA/STANGER TAXI RANK					
	RETURN TRIP.							
	INTO R214 VIA	UMHLALI , INTO AND ALONG M4 TO DURBAN, INTO A	BE ROAD, INTO CHIEF ALBERT LUTHULI STREET, JOIN THE R102 VIA SHAKASKRAAL, ARGYLE ROAD, LEFT INTO UMGENI ROAD, RIGHT INTO LEOPOLD STREET, RIGHT BERT STREET, INTO CARTWRIGHT FLATS TAXI RANK.					
12.20		0049752 - DURBAN TO NONGOMA ED TAXI RANK IN DURBAN TO APPROVED TAXI RAN	IK IN NONGOMA .					
	FORWARD TRIF							
	M4 PROCEED T		STREET, INTO FIRST AVENUE / STAMFORDHILL ROAD INTO ARGYLE ROAD AND JOIN O AND ALONG R66 BY PASSING ESHOWE, INTO AND ALONG R34, TURN TO R66 TO TURN.					
	RETURN TRIP.							
	AND ALONG N2	, JOIN M4 AT BALLITO, PROCEED ALONG M4 TO DU	I ULUNDI, INTO AND ALONG R34, INTO AND ALONG R66 BY PASSING ESHOWE, INTO RBAN, RIGHT INTO ARGYLE ROAD, LEFT INTO UMGENI ROAD, RIGHT INTO LEOPOLD ET, LEFT INTO ALBERT STREET, UMGENI ROAD, TO CRABBE STREET TAXI RANK.					
12.21		0049756 - DURBAN TO VRYHEID ED TAXI RANK IN DURBAN TO APPROVED TAXI RAN	K IN VRYHEID DIRECT AND RETURN					
	BALLITO INTO A	ROUTE: FROM CRABBE STREET TAXI RANK LEFT INTO OSBORNE STREET, INTO FIRST AVENUE, STAMFORDHILL ROAD JOIN M4 PROCEED TO N2 AT BALLITO INTO AND ALONG N2, TO R66 VIA GINGINDLOVU INTO AND ALONG R34 VIA MELMOTH AND CONTINUE TO VRYHEID EAST ON R34 JOIN STRETCH STREET AND TURN AT BOCRET STREET TO VRYHEID TAXI RANK AND RETURN.						
	RETURN TRIP.							
	ALONG R66 VIA UMGENI ROAD,	GINGINDLOVU, INTO AND ALONG N2, JOIN M4 AT B	TRETCH STREET, INTO R34 WEST, INTO AND ALONG R34 VIA MELMOTH, INTO AND ALLITO, PROCEED ALONG M4 TO DURBAN, RIGHT INTO ARGYLE ROAD, LEFT INTO IICK AVENUE, RIGHT INTO ALICE STREET, LEFT INTO ALBERT STREET, UMGENI					
		RIP IS THE FORWARD TRIP IN REVERSE SAVE AND	EXCEPT WHERE ONE WAY STREETS IN CITY AREAS DO NOT ALLOW THIS HAT OF THE FORWARD TRIP AND AS PRESCRIBED BY THE RELEVANT LOCAL					

		transport		GAZETTE
2		Department:		
		Transport		
		Province of KwaZulu-Natal		REGION: ALL
12.22			D TAXI RANK IN FICKSBURG DIRECT AND RETUI	RN
	HARRISMITH IN			NG LEOPOLD STREET INTO AND ALONG N3 TO 6 TO FICKSBURG, INTO MC CABE STREET, INTO
	RETURN TRIP.			
	FICKSBURG, IN		G TOORN STREET, INTO MCCABE STREET INTO NTO AND ALONG N3 TO DURBAN, INTO OLD DUTO	
	FROM FICKSBU M13, JOIN N3 A CARTWRIGHT F) DURBAN (DROP PASSENGERS ONLY): G M13 TO PINETOWN INTO AND ALONG OLD MAI N3 TO DURBAN, INTO OLD DUTCH ROAD, ALICE \$	
12.23		0049758 - DURBAN TO JOHANNESBURG ED TAXI RANK IN DURBAN TO WANDERI	ERS STREET, JOHANNESBURG TO PARK CITY TA	AXI RANK NO. 2 DIRECT AND RETURN.
	ROUTE: FROM (ALONG N3 BY F	CRABBE STREET / OSBORNE STREET TA PASSING PIETERMARTIZBURG, HARRISN	AXI RANK INTO FIRST AVENUE, EPSOME ROAD, NITH TO M2 WEST JOHANNESBURG, INTO AND A TO WANDERERS STREET TAXI RANK JOHANNES	UMGENI ROAD, LEOPOLD STREET, INTO AND LONG HARROW ROAD, ANDERSON STREET,
	RETURN TRIP.			
	AND ALONG M2	EAST, INTO AND ALONG N3 PASSING H	PLAIN STREET, TROY STREET, ANDERSON STRE IARRISMITH, AND PIETERMARITZBURG TO DURE BBE STREET / OSBORNE STREET TAXI RANK.	
12.24			D TAXI RANK IN QWAQWA DIRECT AND RETURN	1
	HARRISMITH FF AND RETURN. ALTERNATIVEL	ROM HARRISMITH ALONG R712, INTO AN	AND ALONG R74, TO R712, INTO AND ALONG R71	LONG MAMPOI STREET TO QWAQWA TAXI RANK
	RETURN TRIP.			
	ROUTE: FROM (ALONG N3 TO E	QWAQWA TAXI RANK INTO AND ALONG DURBAN, INTO OLD DUTCH ROAD, ALICE	MAMPOI STREET, INTO AND ALONG R57, INTO A STREET, LEFT INTO ALBERT STREET, INTO CAF	ND ALONG R712 TO HARRISMITH, INTO AND RTWRIGHT FLATS TAXI RANK.
		Y: VIA PINETOWN ON RETURN TRIPS TO	, , , , , , , , , , , , , , , , , , ,	
	M13, JOIN N3 A CARTWRIGHT F		M13 TO PINETOWN INTO AND ALONG OLD MAIN v3 TO DURBAN INTO OLD DUTCH ROAD, ALICE S	
12.25	21004R7100MF1	10049760 - DURBAN TO WELKOM.		
	HARRISMITH, IN	TO AND ALONG N5 VIA BETHLEHEM, SE	ND ALONG UMGENI ROAD, RIGHT INTO AND ALC INEKAL, INTO AND ALONG R70 VIA VENTERSBEF I ROAD TO TAXI RANK IN WELKOM AND RETURN	RG, INTO AND ALONG R73 VIA VIRGINIA INTO
	RETURN TRIP.			
	AND ALONG R7	0 VIA VENTERSBERG, INTO AND ALONG	/ MOTHUSI ROAD, INTO AND ALONG POWER RO NS VIA SENEKAL AND BETHLEHEM, INTO HARR STREET, INTO CARTWRIGHT FLATS TAXI RANK.	ISMITH, INTO AND ALONG N3 TO DURBAN, INTO
	ALTERNATIVEL	Y: VIA PINETOWN ON RETURN TRIPS TO	DURBAN (DROP PASSENGERS ONLY).	
	PARADISE VAL	LEY INTO AND ALONG N3 TO DURBAN IN	TOWN INTO AND ALONG OLD MAIN ROAD RIGH ITO OLD DUTCH ROAD, ALICE STREET TO CARTY	T INTO CROMPTON STREET TO M13, JOIN N3 AT WRIGHT FLATS TAXI RANK.
	NB: RETURN JC THE RETURN T	RIP IS THE FORWARD TRIP IN REVERSE	SAVE AND EXCEPT WHERE ONE WAY STREETS TO THAT OF THE FORWARD TRIP AND AS PRES	S IN CITY AREAS DO NOT ALLOW THIS WHER SCRIBED BY THE RELEVANT LOCAL AUTHORITY.
12.26		0053699 - DURBAN TO GINGINDLOVU		
			D TAXI RANK IN GINGINDLOVU DIRECT AND RET	
	PROCEED TO N		DRNE STREET, INTO FIRST AVENUE/STAMFORD 2 TO R258, INTO AND ALONG R258, INTO AND AL NGINDLOVU TAXI RANK AND RETURN.	
	RETURN TRIP.			
	DURBAN, RIGH		REET, INTO AND ALONG R258, INTO N2, JOIN M4 ENI ROAD, RIGHT INTO LEOPOLD STREET, RIGHT DAD TO CRABBE STREET TAXI RANK.	

		transport Department: Transport Province of KwaZulu-Natal		GAZETTE LGKZNG42-2024-JAN REGION: ALL
12.27	KZPRERC27280	38 - DURBAN TO STANDERTON.		
	STREET), INTO I INTO LYELL STR MBEKI DRIVE, IN	N3, PASS MOOI RIVER OFF RAMP AND TUR REET, LYELL STREET BECOMES N11, PASS	N RIGHT TO R103, PASS COLENSO, PASS R NEWCASTLE, LEFT TO ADELADE TAMBO ST	ES INGUCE, RIGHT DAVID WEBSTER (LEOPOLD OOSBOM OFF RAMP AND TURN RIGHT TO N11, REET, PASS VOLKSRUST, RIGHT TO GOVAN RGER STREET INTO BURGER STREET INTO
	RETURN ROUTE	Ξ.		
	TAMBO STREET MENTIONED BE	, LEFT TO N11 OFF RAMP AND TURN LEFT		STREET, LEFT TO R23, RIGHT TO ADELADE FF RAMP AND LEFT TO N3, PASS ALL PLACES FT TO INGCUCE (ALBERT STREET), INTO
12.28	KZPRERC272828	83 - DURBAN TO WITBANK.		
	STREET), INTO I INTO LYELL STR	N3, PASS MOOI RIVER OFF RAMP AND TUR REET, LYELL STREET BECOMING N11, PASS	N RIGHT TO R103, PASS COLENSO, PASS R S LADYSMITH, PASS NEWCASTLE, PASS CH	ES INGUCE, RIGHT DAVID WEBSTER (LEOPOLD OOSBOM OFF RAMP AND TURN RIGHT TO N11, ARLESTOWN, PASS VOLKSRUST, PASS TO BEAUTY AVENUE, TO DUVAN TAXI RANK IN
	RETURN ROUTE	Ε.		
	AND LEFT TO R	103, PASS ROOSBOM AND COLENSO OFF F	TREET, LEFT TO R544, RIGHT TO M35, LEFT IAMP AND LEFT TO N3, LEFT TO OLD DUTCH GENI ROAD, LEFT TO CRABBE STREET TAX	
12.29	KZPRERC27285	77 - DURBAN TO VEREENIGING		
	STREET), INTO I	N3, PASS PIETERMARITZBURG, PASS MOO	E, BECOMES EPSOM ROAD, WHICH BECOM I RIVER, PASS HARRISMITH, PASS WARDEN VEREENIGING TAXI RANK (RS022) AND RET	
	RETURN ROUTE	1		
		EFT TO OLD DUTCH ROAD, INTO JOHANNE		ABOVE MENTIONED PLACES THAT ARE ON THE (ALBERT STREET), INTO UMGENI ROAD, LEFT TO

	transport Department: Transport Province of KwaZulu-Natal		GAZETTE LGKZNG42-2024-JAN REGION: ALL
1)	Application Number: APP0167935	2)	Gazette Number: LGKZNG42-2024-JAN
3)	Applicant: NE DLAMINI ID NO. 6602105347089 Association: NOT AVAILABLE	4)	Applicant Address: PO BOX 44 HIGHFLATS
5)	Existing Licence Holder: NOT APPLICABLE ID NO. NOT APPLICABLE	6)	3306 Existing Licence Holder Address: NOT APPLICABLE
7)	Type of application: NEW OPERATING LICENCE	8)	Operating Licence Number: NOTAVAILABLE
9) 11)	Vehicle Type: MINIBUS Region: UMGUNGUNDLOVU	10)	1 X 15 (SEATED) + 0 (STANDING)
12.1	KZPRERC2953487 - SCHOLARS AND THEIR PERSONAL EFFECTS: DLAMINI RESIDENCE ENDWEBU LOCATION TO INKOSI UMDIBANISO CO ENDWEBU LOCATION AT DLAMINI TURN LEFT TO JOIN D 168 PROCEED LEFT TO JOIN THATHANI ROAD PROCEED STRAIGHT PICK UP 4 LEARNE ZONDI RESIDENCE PROCEED STRAIGHT PICK UP 4 LEARNERS AT BIYA: RESIDENCE PROCEED STRAIGHT PICK UP 2 LEARNERS PROCEED TUR COMPREHENSIVE HIGH SCHOOL DROP OFF ALL LERANERS.	STRAIGHT T ERS AT MALI SE RESIDEN	URN RIGHT TO JOIN P68 ST FAITHS PROCEED STRAIGHT TURN NGA RESIDENCE PROCEED STRAIGHT PICK UP 3 LEARNERS AT CE PROCEED STRAIGHT PICK UP 2 LEARNERS AT SONI

	transport Department: Transport Province of KwaZulu-Natal		GAZETTE LGKZNG42-2024-JAN REGION: ALL
1)	Application Number: APP0167937	2)	Gazette Number: LGKZNG42-2024-JAN
3)	Applicant: Z DLAMINI ID NO. 5902285467082 Association: NOT AVAILABLE	4)	Applicant Address: PO BOX 44 HIGHFLATS
			3306
5)	Existing Licence Holder: NOT APPLICABLE ID NO. NOT APPLICABLE	6)	Existing Licence Holder Address: NOT APPLICABLE
7)	Type of application: NEW OPERATING LICENCE	8)	Operating Licence Number: NOTAVAILABLE
9)	Vehicle Type: MINIBUS	10)	1 X 15 (SEATED) + 0 (STANDING)
11)	Region: UMGUNGUNDLOVU		
12.1	KZPRERC2953438 - SCHOLARS AND THEIR PERSONAL EFFECTS: DLAMINI RESIDENCE ENDWEBU LOCATION TO INKOSI UMDIBANISO T THE VEHICLE START AT HOME ENDWEBU LOCATION AT DLAMINI RE D2912 PROCEED STRAIGHT PICK UP 3 LEARNERS AT MCHUNU RESI PROCEED PICK UP 3 LEAMERS PROCEED STRAIGHT PICK UP LEARN PROCEED STRAIGHT TURN RIGHT TO JOIN INKOSI UMDIBANISO COM	SIDENCE TURN DENCE PROCEI NERS AT MBAN	LEFT TO JOIN D168 PROCEED STRAIGHT TURN LEFT TO JOIN ED STRAIGHT PICK UP 4 LEARNERS AT DUNL R RESIDENCE WA RESIDENCE PROCEED STRAIGHT TURN RIGHT TO JOIN D168

	transport Department: Transport Province of KwaZulu-Natal		GAZETTE LGKZNG42-2024-JAN REGION: ALL	
1)	Application Number: APP0167985	2)	Gazette Number: LGKZNG42-2024-JAN	
3)	Applicant: NY MTSHALI ID NO. 6112310582082 Association: THUTHUKANI TAXI ASSOCIATION (HARDING)	4)	Applicant Address: P.O BOX 323 HARDING 4680	
5)	Existing Licence Holder: NOT APPLICABLE ID NO. NOT APPLICABLE	6)	Existing Licence Holder Address: NOT APPLICABLE	
7) 9)	Type of application: NEW OPERATING LICENCE Vehicle Type: MINIBUS Region: UGU-OGWINI	8) 10)	Operating Licence Number: NOTAVAILABLE 1 X 15 (SEATED) + 0 (STANDING)	
11)				
12.1	22026D22026D00052007 - HARDING TAXI RANK TO IZINGOLWENI. FROM APPROVED TAXI RANK IN HARDING, TURN LEFT INTO FIELD STR STREET UNTIL YOU APPROACH THE LIVINGSTONE / HAWKINS STREET PROCEED ALONG N2AND TURN TO THE RIGHT (EAST) PROCEED UNTIL OFFLOAD, LOAD AND RETURN ALONG THE FORWARD ROUTE IN REVEI	INTERSECT YOU TURN	ON; TURN RIGHT INTO HAWKINS STREET LEADING TO N2.	
12.2	22026D22026D00052010 - HARDING TAXI RANK TO EGUGWINI. FROM APPROVED TAXI RANK IN HARDING TURN LEFT TO FIELD STREE STREET UNTIL APPROACHING THE LIVINGSTONE / HAWKINS STREET II PROCEED ALONG N2 AND TURN TO THE RIGHT, PROCEED UNTIL YOU TAXI RANK IN GUGWINI. OFFLOAD, LOAD AND RETURN ALONG THE FO	NTERSECTIC	N; TURN RIGHT INTO HAWKINS STREET LEADING TO N2. E LEFT TO UMZIMKULU ROAD AND PROCEED INTO APPROVED	
12.3	22026D22026D00052011 - HARDING TO KWA-JALI			
	FROM APPROVED TAXI RANK IN HARDING TURN LEFT TO FIELD STREE STREET UNTIL APPROACHING THE LIVINGSTONE / HAWKINS STREET II PROCEED ALONG N2 AND TURN LEFT (WEST), PROCEED UNTIL TURNII IN KWA-JALI (D862). OFFLOAD, LOAD AND RETURN ALONG THE FORWA	NTERSECTIC	N; AND TURN RIGHT INTO HAWKINS STREET LEADING TO N2. EFT (WEZA ROAD), PROCEED AGAIN INTO APPROVED TAXI RANK	
12.4	22026D22026D00052012 - HARDING TO EKHWEZI FROM APPROVED TAXI RANK IN HARDING TURN LEFT TO FIELD STREE STREET UNTIL APPROACHING THE LIVINGSTONE / HAWKINS STREET II ALONG N2 AND TURN LEFT (WEST) PROCEEDS INTO APPROVED TAXI FORWARD ROUTE IN REVERSE.	NTERSECTIC	N; TURN RIGHT INTO HAWKINS STREET LEADING TO N2. PROCEED	
12.5	22026D22026D00052013 - HARDING TAXI RANK TO WEZA SAWMILL.			
	FROM APPROVED TAXI RANK IN HARDING TURN LEFT TO FIELD STREE STREET UNTIL YOU APPROACH THE LIVINGSTONE / HAWKINS STREET PROCEED ALONG N2 AND TURN LEFT (WEZA ROAD) INTO APPROVED T ROUTE IN REVERSE.	INTERSECT	ON; TURN RIGHT INTO HAWKINS STREET LEADING TO N2.	
12.6	22026D22026D00052014 - HARDING TAXI RANK TO KWA MBOTHO.			
	FROM APPROVED TAXI RANK IN HARDING TURN LEFT TO FIELD STREE STREET UNTIL APPROACHING THE LIVINGSTONE / HAWKINS STREET II ALONG N2 AND TURN RIGHT (EAST), PROCEED INTO APPROVED TAXI F ROUTE IN REVERSE.	NTERSECTIC	IN, TURN RIGHT INTO HAWKINS STREET LEADING TO N2. PROCEED	
12.7	22026D22026D00052015 - HARDING TO SANTOMBE			
	FROM APPROVED TAXI RANK IN HARDING TURN LEFT TO FIELD STREE STREET UNTIL APPROACHING LIVINGSTONE / HAWKINS STREET INTEF ALONG N2 AND TURN RIGHT (EAST), PROCEED INTO APPROVED TAXI F ROUTE IN REVERSE.	RSECTION, T	URN RIGHT INTO HAWKINS STREET LEADING TO N2. PROCEED	
12.8	22026D22026D00052016 - HARDING TAXI RANK TO NYUSWA.			
	FROM APPROVED TAXI RANK IN HARDING TURN LEFT TO FIELD STREE STREET UNTIL YOU APPROACH THE LIVINGSTONE / HAWKINS STREET PROCEED ALONG N2 AND TURN RIGHT (EAST), PROCEED INTO APPRO FORWARD ROUTE IN REVERSE.	INTERSECT	ON; TURN RIGHT INTO HAWKINS STREET LEADING TO N2.	
12.9	22026D22026D00052018 - HARDING TO NGUNJINI			
	FROM APPROVED TAXI RANK IN HARDING TURN LEFT TO FIELD STREET UPON REACHING THE INTERSECTION, YOU TURN LEFT INTO LIVINGSTONE STREET UNTIL YOU APPROACH THE LIVINGSTONE / HAWKINS STREET INTERSECTION; TURN RIGHT INTO HAWKINS STREET LEADING TO N2. PROCEED ALONG N2 AND TURN LEFT AND PROCEED UNTIL YOU TURN TO THE RIGHT AT SINGISI ROAD AND PROCEED INTO APPROVED TAXI RANK IN NGUNGINI. OFFLOAD, LOAD AND RETURN ALONG THE FORWARD ROUTE IN REVERSE.			
12.10	22026D22026D00052019 - HARDING TO KWA-GQIGQA			
	FROM APPROVED TAXI RANK IN HARDING TURN LEFT TO FIELD STREE UNTIL APPROACHING THE LIVINGSTONE / HAWKINS STREET INTERSEC STREET TURN LEFT AND PROCEED ALONG BIZANA ROAD UNTIL YOU ' APPROVED TAXI RANK. OFFLOAD, LOAD AND RETURN ALONG THE FOF	CTION, TURN	RIGHT INTO HAWKINS STREET LEADING TO N2. AT HAWKINS E LEFT TO KWA-GQIGQA ROAD P327 AND PROCEED INTO	
12.11	22026D22026D00052020 - HARDING TO KWAMACHI			
	FROM APPROVED TAXI RANK IN HARDING TURN TO FIELD STREET UPO LEFT INTO LIVINGSTONE STREET UNTIL YOU APPROACH THE LIVINGS' ROAD UNTIL YOU TURN TO THE LEFT TO KWAMACHI ROAD P58 AND PF THE FORWARD ROUTE IN REVERSE.	TONE / HAW	KINS STREET YOU TURN TO THE LEFT AND PROCEED WITH BIZANA	

2		transport Department: Transport Province of KwaZulu-Natal		GAZETTE LGKZNG42-2024-JAN REGION: ALL
1)	Application Nun	nber: APP0167365	2)	Gazette Number: LGKZNG42-2024-JAN
3)	Applicant: SP M ID NO. 95022205 Association: NC	549089	4)	Applicant Address: HOUSE NO: F1354 SETION 6 MADADENI 2951
5)	Existing Licence ID NO. NOT APF	e Holder: NOT APPLICABLE PLICABLE	6)	Existing Licence Holder Address: NOT APPLICABLE
7)	Type of applicat	ion: NEW OPERATING LICENCE	8)	Operating Licence Number: NOTAVAILABLE
9)	Vehicle Type: M	INIBUS	10)	1 X 15 (SEATED) + 0 (STANDING)
11)	Region: AMAJU	BA		
12.1	1 KZPRERC2953634 - SCHOLARS AND THEIR PERSONAL EFFECTS: MADADENI UNIT F HOUSE NO.F1354 STREET MF50 SECTION 6 TO KIDZ SPACE EDC CENTRE ROUTE START AT MADADENI UNIT F HOUSE NO.F1354 STREET MF50 SECTION 6, STARTING AT 05H00 DRIVE STRAIGHT AND TURN LEFT TO MF21 AND PICK UP 1 LEARNER AT HOUSE NO.F557 PROCEED AND TURN RIGHT ISOLO UDINIZULU ROAD, TURN RIGHT TO HOUSE NO.MF15 AND PICK UP 1 LEARNER AT HOUSE NO.D440, PROCEED AND TURN RIGHT MD54, TURN RIGHT PROCEED NANDI ROAD AND PICK UP 1 LEARNER AT HOUSE NO.D4557 PROCEED AND TURN RIGHT MD54, TURN RIGHT PROCEED NANDI ROAD AND PICK UP 1 LEARNER AT HOUSE NO.D400, PROCEED AND TURN RIGHT MD54, TURN RIGHT PROCEED NANDI ROAD AND PICK UP 1 LEARNERS AT HOUSE NO.D624 PROCEED AND PICK UP 2 LEARNERS AT HOUSE NO.D10233 TURN RIGHT MD30 AND TURN LEFT MD100 TURN LEFT MASHOBANE ROAD, TURN RIGHT INKOSI UBHAMBATHA ROAD TURN LEFT INKOSI ALBERT LUTHULI ROAD TURN RIGHT MD30 TURN LEFT MB33, TURN LEFT DR F.T MDLALOSE ROAD AND PICK UP 3 LEARNERS AT HOUSE NO.C4625, PROCEED AND TURN RIGHT ASIPHEPHE ROAD PROCEED TO ALBERT WESSEL ROAD, TURN RIGHT INKOSI UBHAMBATHA ROAD TURN LEFT INKOSI ALBERT LUTHULI ROAD TURN RIGHT MS30, TURN LEFT MB33, TURN LEFT DR F.T MDLALOSE ROAD AND PICK UP 3 LEARNERS AT HOUSE NO.C4625, PROCEED AND TURN RIGHT ASIPHEPHE ROAD PROCEED TO ALBERT WESSEL ROAD, TURN RIGHT TO M500 TURN LEFT MB29 TURN LEFT DR F.T MDLALOSE ROAD, LAST PICK UP 3 LEARNERS AT HOUSE NO.C4525, PROCCED AND TURN RIGHT TO M500 TURN LEFT MD20 TURN LEFT TO HOSPITAL STREET THEN DRIVE TULLY OU TURN RIGHT TO ALLEN STREET THEN GO STRAIGHT DOWN TO TOWN THEN TURN LEFT TO HOSPITAL STREET THEN DRIVE TULLY OU TURN LEFT TO BRID STREET THEN DRIVE 800M THEN STOP AT KLEIN SPOORTJIES CHILD CARE AND DROP OFF 7 LEARNERS FTHEN MAKE A UTURN TO BRID STREET THEN CROSSING HOSPITAL STREET TILL YOU TURN RIGHT TO PETERSON STREET THEN DRIVE TILL STOP AT KIDZ SPACE EDC CENTRE AT SUTHERLAND STREET AND DROP OFF LAST 8 LEARNERS. THEN WAIT THERE FOR THE SCHOOL TO COME OUT IN THE AFTERNOON THE TRIPS IS THE REVERSE ROUTE OF THE MO			

		transport Department: Transport Province of KwaZulu-Natal		GAZETTE LGKZNG42-2024-JAN REGION: ALL
1)	Application Nun	nber: APP0167926	2)	Gazette Number: LGKZNG42-2024-JAN
3)	Applicant: NE D ID NO. 66021053 Association: NC	347089	4)	Applicant Address: PO BOX 44 HIGHFLATS
5)	Existing Licence ID NO. NOT APF	9 Holder: NOT APPLICABLE LICABLE	6)	3306 Existing Licence Holder Address: NOT APPLICABLE
7)	Type of applicat	ion: NEW OPERATING LICENCE	8)	Operating Licence Number: NOTAVAILABLE
9)	Vehicle Type: M	INIBUS	10)	1 X 15 (SEATED) + 0 (STANDING)
11)	Region: UMGUNGUNDLOVU			
12.1	KZPRERC2953536 - SCHOLARS AND THEIR PERSONAL EFFECTS: D168 ENDWEBU LOCATION TO MARIATHAL COMBINED SCHOOL VEHICLE START AT D168 ENDWEBU LOCATION TURN RIGHT TO JOIN ENDWEBU ROAD PROCEED STRAIGHT PICK UP 3 LEARNERS AT SOSIBO RESIDENCE PROCEED STRAIGHT PICK UP 2 LEARNERS AT SIBIYA RESIDENCE PROCEED STRAIGHT PICK UP 3 LEARNERS AT MBANJWA RESIDENCE PROCEED STRAIGHT PICK UP 2 LEARNERS AT DLAMINI RESIDENCE PROCEED STRAIGHT PICK UP 3 LEARNERS AT MBANJWA RESIDENCE STRAIGHT TURN RIGHT TO JOIN 068 PROCEED STRAIGHT TURN LEFT TO JOIN R612 PROCEED STRAIGHT PASS HIGHFLATS POLICE STATION PROCEED TURN RIGHT TO JOIN 656 PROCEED STRAIGHT TURN RIGHT TO JOIN MAKHOLWENI ROAD PROCEED STRAIGHT AT MARIATHAL COMBINED SCHOOL DROP OFF ALL LEARNERS.			

	transport Department: Transport Province of KwaZulu-Natal		GAZETTE LGKZNG42-2024-JAN REGION: ALL
1)	Application Number: APP0167991	2)	Gazette Number: LGKZNG42-2024-JAN
3)	Applicant: NY MTSHALI ID NO. 6112310582082 Association: THUTHUKANI TAXI ASSOCIATION (HARDING)	4)	Applicant Address: P.O BOX 323 HARDING 4680
5)	Existing Licence Holder: NOT APPLICABLE ID NO. NOT APPLICABLE	6)	Existing Licence Holder Address: NOT APPLICABLE
7) 9)	Type of application: NEW OPERATING LICENCE Vehicle Type: MINIBUS	8) 10)	Operating Licence Number: NOTAVAILABLE 1 X 15 (SEATED) + 0 (STANDING)
11)	Region: UGU-OGWINI		
12.1	22026D22026D00052007 - HARDING TAXI RANK TO IZINGOLWENI.		
	FROM APPROVED TAXI RANK IN HARDING, TURN LEFT INTO FIELD STF STREET UNTIL YOU APPROACH THE LIVINGSTONE / HAWKINS STREET PROCEED ALONG N2AND TURN TO THE RIGHT (EAST) PROCEED UNTIL OFFLOAD, LOAD AND RETURN ALONG THE FORWARD ROUTE IN REVE	INTERSECT YOU TURN	ION; TURN RIGHT INTO HAWKINS STREET LEADING TO N2.
12.2	22026D22026D00052010 - HARDING TAXI RANK TO EGUGWINI. FROM APPROVED TAXI RANK IN HARDING TURN LEFT TO FIELD STREE STREET UNTIL APPROACHING THE LIVINGSTONE / HAWKINS STREET I PROCEED ALONG NZ AND TURN TO THE RIGHT, PROCEED UNTIL YOU TAXI RANK IN GUGWINI. OFFLOAD, LOAD AND RETURN ALONG THE FO	NTERSECTIC TURN TO TH	DN; TURN RIGHT INTO HAWKINS STREET LEADING TO N2. E LEFT TO UMZIMKULU ROAD AND PROCEED INTO APPROVED
12.3	22026D22026D00052011 - HARDING TO KWA-JALI		
	FROM APPROVED TAXI RANK IN HARDING TURN LEFT TO FIELD STREE STREET UNTIL APPROACHING THE LIVINGSTONE / HAWKINS STREET I PROCEED ALONG N2 AND TURN LEFT (WEST), PROCEED UNTIL TURNI IN KWA-JALI (D862). OFFLOAD, LOAD AND RETURN ALONG THE FORWA	NTERSECTION NG TO THE L	DN; AND TURN RIGHT INTO HAWKINS STREET LEADING TO N2.
12.4	22026D22026D00052012 - HARDING TO EKHWEZI FROM APPROVED TAXI RANK IN HARDING TURN LEFT TO FIELD STREE STREET UNTIL APPROACHING THE LIVINGSTONE / HAWKINS STREET II ALONG N2 AND TURN LEFT (WEST) PROCEEDS INTO APPROVED TAXI FORWARD ROUTE IN REVERSE.	NTERSECTIC	DN; TURN RIGHT INTO HAWKINS STREET LEADING TO N2. PROCEED
12.5	22026D22026D00052013 - HARDING TAXI RANK TO WEZA SAWMILL.		
	FROM APPROVED TAXI RANK IN HARDING TURN LEFT TO FIELD STREE STREET UNTIL YOU APPROACH THE LIVINGSTONE / HAWKINS STREET PROCEED ALONG N2 AND TURN LEFT (WEZA ROAD) INTO APPROVED ' ROUTE IN REVERSE.	INTERSECT	ION; TURN RIGHT INTO HAWKINS STREET LEADING TO N2.
12.6	22026D22026D00052014 - HARDING TAXI RANK TO KWA MBOTHO.		
	FROM APPROVED TAXI RANK IN HARDING TURN LEFT TO FIELD STREE STREET UNTIL APPROACHING THE LIVINGSTONE / HAWKINS STREET I ALONG N2 AND TURN RIGHT (EAST), PROCEED INTO APPROVED TAXI I ROUTE IN REVERSE.	NTERSECTIC	DN, TURN RIGHT INTO HAWKINS STREET LEADING TO N2. PROCEED
12.7	22026D22026D00052015 - HARDING TO SANTOMBE		
	FROM APPROVED TAXI RANK IN HARDING TURN LEFT TO FIELD STREE STREET UNTIL APPROACHING LIVINGSTONE / HAWKINS STREET INTEF ALONG N2 AND TURN RIGHT (EAST), PROCEED INTO APPROVED TAXI I ROUTE IN REVERSE.	RSECTION, T	URN RIGHT INTO HAWKINS STREET LEADING TO N2. PROCEED
12.8	22026D22026D00052016 - HARDING TAXI RANK TO NYUSWA.		
	FROM APPROVED TAXI RANK IN HARDING TURN LEFT TO FIELD STREE STREET UNTIL YOU APPROACH THE LIVINGSTONE / HAWKINS STREET PROCEED ALONG NZ AND TURN RIGHT (EAST), PROCEED INTO APPRO FORWARD ROUTE IN REVERSE.	INTERSECT	ION; TURN RIGHT INTO HAWKINS STREET LEADING TO N2.
12.9	22026D22026D00052018 - HARDING TO NGUNJINI		
	FROM APPROVED TAXI RANK IN HARDING TURN LEFT TO FIELD STREE STREET UNTIL YOU APPROACH THE LIVINGSTONE / HAWKINS STREET PROCEED ALONG N2 AND TURN LEFT AND PROCEED UNTIL YOU TURN IN NGUNGINI. OFFLOAD, LOAD AND RETURN ALONG THE FORWARD RO	INTERSECT	ION; TURN RIGHT INTO HAWKINS STREET LEADING TO N2. AHT AT SINGISI ROAD AND PROCEED INTO APPROVED TAXI RANK
12.10	22026D22026D00052019 - HARDING TO KWA-GQIGQA		
	FROM APPROVED TAXI RANK IN HARDING TURN LEFT TO FIELD STREE UNTIL APPROACHING THE LIVINGSTONE / HAWKINS STREET INTERSEC STREET TURN LEFT AND PROCEED ALONG BIZANA ROAD UNTIL YOU APPROVED TAXI RANK. OFFLOAD, LOAD AND RETURN ALONG THE FO	CTION, TURN TURN TO TH	I RIGHT INTO HAWKINS STREET LEADING TO N2. AT HAWKINS E LEFT TO KWA-GQIGQA ROAD P327 AND PROCEED INTO
12.11	22026D22026D00052020 - HARDING TO KWAMACHI		
	FROM APPROVED TAXI RANK IN HARDING TURN TO FIELD STREET UP LEFT INTO LIVINGSTONE STREET UNTIL YOU APPROACH THE LIVINGS ROAD UNTIL YOU TURN TO THE LEFT TO KWAMACHI ROAD P58 AND PI THE FORWARD ROUTE IN REVERSE.	TONE / HAW	KINS STREET YOU TURN TO THE LEFT AND PROCEED WITH BIZANA

	transport Department: Transport Province of KwaZulu-Natal		GAZETTE LGKZNG42-2024-JAN REGION: ALL
1)	Application Number: APP0168003	2)	Gazette Number: LGKZNG42-2024-JAN
3)	Applicant: Z NDLOVU ID NO. 6409030359084 Association: DURBAN LONG DISTANCE TAXI ASSOCIATION	4)	Applicant Address: 32 UMNGENI CENTRE 273 UMNGENI ROAD DURBAN 4001
5)	Existing Licence Holder: NOT APPLICABLE ID NO. NOT APPLICABLE	6)	Existing Licence Holder Address: NOT APPLICABLE
7)	Type of application: NEW OPERATING LICENCE	8)	Operating Licence Number: LGKZN1303001145
9)	Vehicle Type: MINIBUS	10)	1 X 15 (SEATED) + 15 (STANDING)
11)	Region: DURBAN CENTRAL		
12.1	21004R2207FP10049745 - DURBAN TO BABANANGO FROM APPROVED TAXI RANK IN DURBAN TO APPROVED TAXI RANK IN	BABANANG	D DIRECT AND RETURN.
	FROM CARTWRIGHT FLATS TAXI RANK INTO UMGENI ROAD TURN INTO		
	THE N2 TO R66, INTO AND ALONG R66, LEFT INTO AND ALONG R68 TO RETURN TRIP	I AXI RANK A	NI BABANANGO AND HETURN.
	RETURN TRIP		
	INTO ARGYLE ROAD, LEFT INTO UNGENI ROAD, RIGHT INTO LEOPOLD INTO ALBERT STREET, TO CARTWRIGHT FLATS TAXI RANK.		
12.2	21004R21004R00049746 - DURBAN TO MANGUZA FROM APPROVED TAXI RANKS IN DURBAN TO APPROVED TAXI RANKS		
	FROM CARTWRIGHT FLATS TAXI RANK INTO UMGENI ROAD TURN INTO		
	N2, INTO AND ALONG R38, INTO AND ALONG R38 BY PASSING JOZINI II TO KWANGWANSE TAXI RANK AND RETURN.		
	RETURN		
	FROM KWANGWANASE TAXI RANK INTO MAIN ROAD, INTO AND ALONG BALLITO, PROCEED ALONG M4 TO DURBAN, RIGHT INTO ARGYLE STR WARWICK AVENUE, RIGHT INTO ALICE STREET, LEFT INTO ALBERT ST	EET, LEFT IN	TO UMGENI ROAD, RIGHT INTO LEOPOLD STREET, RIGHT INTO
12.3	2206LS22071T10049748 - DURBAN TO ESHOWE FROM APPROVED TAXI RANK IN DURBAN TO APPROVED TAXI RANK IN	I ESHOWE DI	RECT AND RETURN.
	FROM CRABBE STREET TAXI RANK, LEFT INTO OSBORNE STREET INT PROCEED TO N2 AT BALLITO, CONTINUE ALONG N2 TO R66, INTO AND OSBORNE ROAD TO ESHOWE TAXI RANK AND RETURN.		
	RETURN		
	FROM ESHOWE TAXI RANK INTO OSBORNE ROAD, INTO AND ALONG J BALLITO, PROCEED ALONG M4 TO DURBAN, RIGHT INTO ARGYLE ROA WARWICK AVENUE, RIGHT INTO ALICE STREET, LEFT INTO ALBERT ST	D, LEFT INTO	UMGENI ROAD, RIGHT INTO LEOPOLD STREET, RIGHT INTO
12.4	21004R2206LS00049749 - DURBAN TO MKUZE FROM APPROVED TAXI RANK IN DURBAN TO APPROVED TAXI RANK IN	I MKUZE DIRI	ECT AND RETURN.
	FROM CARTWRIGHT FLATS TAXI RANK INTO UMGENI ROAD TURN INTO N2 RIGHT INTO MKUZE MAIN ROAD, INTO EAGLE AVENUE TO MKUZE T		
	RETURN		
	FROM MKUZE TAXI RANK INTO EAGLE AVENUE, INTO MAIN ROAD, INTO RIGHT INTO ARGYLE ROAD, LEFT INTO UMGENI ROAD, RIGHT INTO LE LEFT INTO ALBERT STREET TO CARTWRIGHT FLATS TAXI RANK.		
12.5	21004R21004R00049751 - DURBAN TO PONGOLA APPROVED TAXI RANKS IN DURBAN TO APPROVED TAXI RANKS IN PO	NGOLA DIRE	CT AND RETURN.
	FROM CARTWRIGHT FLATS TAXI RANK, INTO UMGENI ROAD, INTO ARC PONGOLA, TURNING INTO PONGOLA TAXI RANK AND RETURN.	GYLE ROAD J	OIN M4 PROCEED TO N2 AT BALLITO, INTO AND ALONG N2 TO
	RETURN		
	FROM PONGOLA TAXI RANK, INTO AND ALONG N2, JOIN M4 AT BALLITO UMGENI ROAD, RIGHT INTO LEOPOLD STREET, RIGHT INTO WARWICK CARTWRIGHT FLATS TAXI RANK.		
12.6	21004R21007X10049753 - DURBAN TO HLABISA FROM CRABBE STREET TAXI RANK LEFT INTO OSBORNE STREET, INT PROCEED TO N2 AT BALLITO, INTO AND ALONG N2 TO R618 AT MTUBA		
	FROM HLABISA TAXI RANK INTO AND ALONG R618, INTO AND ALONG N ROAD, LEFT INTO UMGENI ROAD, RIGHT INTO LEOPOLD STREET, RIGH STREET, UMGENI ROAD TO CRABBE STREET TAXI RANK.		

		transport Department: Transport Province of KwaZulu-Natal	GAZETTE LGKZNG42-2024-JAN REGION: ALL
12.7	FROM CRABBE	2 AT BALLITO, INTO AND ALONG N2 TO F	REET, INTO FIRST AVENUE / STAMFORDHILL ROAD INTO ARGYLE ROAD AND JOIN M4 866, INTO AND ALONG R66 BY PASSING ESHOWE, INTO AND ALONG R34, RIGHT INTO AND EET TO ULUNDI TAXI RANK AND RETURN.
	ESHOWE, INTO	AND ALONG N2, JOIN M4 AT BALLITO, PF STREET, RIGHT INTO WARWICK AVENUE	EET, INTO AND ALONG R66, INTO AND ALONG R34, INTO AND ALONG R66 BY PASSING ROCEED ALONG M4 TO DURBAN, RIGHT INTO ARGYLE ROAD, LEFT INTO UMGENI ROAD, RIGHT E, RIGHT INTO ALICE STREET, LEFT INTO ALBERT STREET, INTO UMGENI ROAD TO CRABBE
12.8	FROM CARTWRI	0049732 - DURBAN TO KRANSKOP IGHT FLATS TAXI RANK, INTO UMGENI F ONG R74 BY PASSING STANGER TO KR/	ROAD TURN INTO ARGYLE ROAD AND JOIN M4 PROCEED TO N2 AT BALLITO, PROCEED ALONG ANSKOP, RIGHT INTO MAIN ROAD KRANSKOP TO KRANSKOP TAXI RANK AND RETURN.
	ALONG M4 TO D	DP TAXI RANK, INTO MAIN ROAD, INTO A URBAN, RIGHT INTO ARGYLE ROAD, LEF EET, LEFT INTO ALBERT STREET TO CA	ND ALONG R74 BY PASSING STANGER, INTO AND ALONG N2, JOIN M4 AT BALLITO, PROCEED FT INTO UMGENI ROAD, RIGHT INTO LEOPOLD STREET, RIGHT INTO WARWICK AVENUE, RIGHT RTWRIGHT FLATS TAXI RANK.
12.9	21004R2207BP10	0049733 - DURBAN TO DUNDEE	
	N3 AND PROCEE		REET, INTO FIRST AVENUE JOIN EPSOME ROAD, UMGENI ROAD INTO LEOPOLD STREET JOIN ONG R103, JOIN N11 PROCEED TO R692 TO DUNDEE INTO AND ALONG R68, INTO DUNDEE AND RETURN.
	FROM VICTORIA COLENSO, INTO TAXI RANK.	A STREET TAXI RANK INTO AND ALONG F AND ALONG N3 TO DURBAN, OLD DUTC	R68, INTO AND ALONG R692, INTO AND ALONG N11, INTO AND ALONG R103, JOIN N3 AT H ROAD, ALICE STREET, LEFT INTO ALBERT STREET, UMGENI ROAD TO CRABBE STREET
12.10	21004R2207W31	0049734 - DURBAN TO RICHARDS BAY	
	N2 AT BALLITO,		REET, INTO FIRST AVENUE / STAMFORDHILL ROAD INTO ARGYLE ROAD JOIN M4 PROCEED TO ALONG R34 (JOHN ROSS HIGHWAY), INTO AND ALONG BULLION ROAD, INTO KRUGER RAND
	ALONG N2, JOIN	I M4 AT BALLITO, PROCEED ALONG M4 T	ROAD, INTO AND ALONG BULLION ROAD, ALONG R34 (JOHN ROSS HIGHWAY), INTO AND 'O DURBAN, RIGHT INTO ARGYLE ROAD, LEFT INTO UMGENI ROAD, RIGHT INTO LEOPOLD LICE STREET, LEFT INTO ALBERT STREET, INTO UMGENI ROAD INTO CRABBE STREET TAXI
12.11	21004R2207TM1	0049736 - DURBAN TO HLUHLUWE	
	N2 AT BALLITO,		REET, INTO FIRST AVENUE / STAMFORDHILL ROAD INTO ARGYLE ROAD JOIN M4 PROCEED TO JWE INTO MAIN ROAD HLULUWE, INTO HLULUWE TAXI RANK AND RETURN.
	RIGHT INTO ARC	E TAXI RANK, INTO MAIN ROAD, INTO AN GYLE ROAD, LEFT INTO UMGENI ROAD, F RT STREET, INTO UMGENI ROAD TO CR	D ALONG R22, INTO AND ALONG N2, JOIN M4 AT BALLITO; PROCEED ALONG M4 TO DURBAN, RIGHT INTO LEOPOLD STREET, RIGHT INTO WARWICK AVENUE, RIGHT INTO ALICE STREET, IABBE STREET TAXI RANK
12.12	21004R2100F510	049737 - DURBAN TO NEWCASTLE	
	ALONG N3 AND		REET, INTO FIRST AVENUE INTO EPSOME ROAD AND TURN INTO LEOPOLD STREET, INTO AND IND ALONG R103, INTO AND ALONG N11 TO NEWCASTLE, TURN INTO ALLEN STREET, INTO ISTLE TAXI RANK AND RETURN.
			REET, INTO KIRKLAND STREET, INTO ALLEN STREET, INTO AND ALONG N11, INTO AND ALONG JRBAN, INTO OLD DUTCH ROAD, ALICE STREET
12.13	21004R2100BF10	0049739 - DURBAN TO LADYSMITH/ EMN/	AMBITHI
			REET INTO FIRST AVENUE, JOIN EPSOME ROAD, UMGENI ROAD INTO LEOPOLD STREET, JOIN COLENSO JOIN N11 INTO LADYSMITH AND TURN AT QUEEN STREET TO LADYSMITH TAXI RANK
			TO N11, INTO AND ALONG R103, JOIN N3 AT COLENSO, INTO AND ALONG N3 TO DURBAN, INTO STREET, UMGENI ROAD TO CRABBE STREET TAXI RANK.
12.14		0049741 - DURBAN TO EMPANGENI ED TAXI RANK IN DURBAN TO APPROVED	D TAXI RANKS IN EMPANGENI DIRECT AND RETURN.
	N2 AT BALLITO,		REET, INTO FIRST AVENUE / STAMFORDHILL ROAD INTO ARGYLE ROAD JOIN M4 PROCEED TO ALONG R66 BY PASSING GINGINDLOVU, INTO ALONG R102 TO EMPANGENI, LEFT INTO AND RANK AND RETURN.
	RETURN		
	FROM EMPANGE AND ALONG N2,	JOIN M4 AT BALLITO, PROCEED ALONG	IN ROSS HIGHWAY, RIGHT INTO R102, INTO AND ALONG R66 BY PASSING GINGINDLOVU, INTO M4 TO DURBAN, RIGHT INTO ARGYLE ROAD, LEFT INTO UMGENI ROAD, RIGHT INTO LEOPOLD LICE STREET, LEFT INTO ALBERT STREET, INTO UMGENI ROAD TO CRABBE STREET TAXI
	N2 AT BALLITO,		REET, INTO FIRST AVENUE / STAMFORDHILL ROAD INTO ARGYLE ROAD JOIN M4 PROCEED TO ALONG R66 BY PASSING GINGINDLOVU INTO AND ALONG R102, INTO AND ALONG TANNER L AND RETURN.
	RETURN		
	N2, JOIN M4 AT I	BALLITO, PROCEED ALONG M4 TO DURE	NNER ROAD, INTO AND ALONG R102, INTO AND ALONG R66 BY PASSING GINGINDLOVU, INTO 3AN, RIGHT INTO ARGYLE ROAD, INTO UMGENI ROAD, RIGHT INTO LEOPOLD STREET, RIGHT FT INTO ALBERT STREET, INTO UMGENI ROAD TO CRABBE STREET TAXI RANK.

		transport Department: Transport Province of KwaZulu-Natal	GAZETTE LGKZNG42-2024-JAN REGION: ALL
12.15		0049743 - DURBAN TO MELMOTH ED TAXI RANKS IN DURBAN TO APPROVE	ED TAXI RANK IN MELMOTH DIRECT AND RETURN.
			E, INTO FIRST AVENUE / STAMFORDHILL ROAD INTO ARGYLE ROAD JOIN M4 PROCEED TO N2 NG R66 TO MELMOTH, INTO AND VICTORIA STREET TO MELMOTH TAXI RANK AND RETURN.
	RETURN		
	DURBAN, RIGHT		TO AND ALONG R66, INTO AND ALONG N2, JOIN M4 AT BALLITO; PROCEED ALONG M4 TO VI ROAD, RIGHT INTO LEOPOLD STREET, RIGHT IN TO WARWICK AVENUE, RIGHT INTO ALICE D TO CRABBE STREET TAXI RANK.
12.16) TAXI RANK IN MANDINI DIRECT AND RETURN
	ALONG N2 UNTI		IGENI ROAD TURN INTO ARGYLE ROAD AND JOIN M4 PROCEED TO N2 AT BALLITO, INTO AND IALL TO R102, INTO AND ALONG R102 TO R258 INTO MANDINI, INTO AND ALONG MAIN ROAD I RANK AND RETURN.
	RETURN TRIP.		
	ALONG R245, IN LEOPOLD STRE	TO N2, JOIN M4 AT BALLITO, PROCEED A ET, RIGHT INTO WARWICK AVENUE, RIG	AIN ROAD FROM AMATIKULU, INTO R258, INTO AND ALONG R102 VIA DARNALL INTO AND ALONG M4 TO DURBAN, RIGHT INTO ARGYLE ROAD, LEFT INTO UMGENI ROAD, RIGHT INTO HT INTO ALICE STREET, LEFT INTO ALBERT STREET TO CARTWRIGHT FLATS TAXI RANK.
12.17) TAXI RANK IN MTUBATUBA DIRECT AND RETURN
	PROCEED TO N	2 AT BALLITO, INTO AND ALONG N2 TO E	OSBORNE STREET INTO FIRST AVENUE / STAMFORDHILL ROAD INTO ARGYLE ROAD JOIN M4 HOBOZA ROAD (MTUBATUBA) INTO AND ALONG BHOBOZA ROAD, INTO AND ALONG INTO AND ALONG NYATHI ROAD TO MTUBATUBA TAXI RANK AND RETURN.
	RETURN TRIP.		
	INTO AND ALON INTO UMGENI R	G BHOBOZA ROAD, INTO AND ALONG N	G NYATHI ROAD, INTO AND ALONG JOHN ROSS ROAD, INTO AND ALONG RIVERVIEW ROAD, 2, JOIN M4 AT BALLITO, PROCEED ALONG M4 TO DURBAN, RIGHT INTO ARGYLE ROAD, LEFT SHT INTO WARWICK AVENUE, RIGHT INTO ALICE STREET, LEFT INTO ALBERT STREET,
12.18) TAXI RANK IN STANGER DIRECT AND RE TURN
			IGENI ROAD TURN INTO ARGYLE ROAD AND JOIN M4, INTO AND ALONG M4, INTO R214 VIA EF ALBERT LUTHULI STREET INTO BALCOMBE ROAD TO KWA DUKUZA/STANGER TAXI RANK
	RETURN TRIP.		
	INTO R214 VIA U	JMHLALI , INTO AND ALONG M4 TO DURE) BALCOMBE ROAD, INTO CHIEF ALBERT LUTHULI STREET, JOIN THE R102 VIA SHAKASKRAAL, AN, INTO ARGYLE ROAD, LEFT INTO UMGENI ROAD, RIGHT INTO LEOPOLD STREET, RIGHT FT INTO ALBERT STREET, INTO CARTWRIGHT FLATS TAXI RANK.
12.19		049752 - DURBAN TO NONGOMA ED TAXI RANK IN DURBAN TO APPROVEI) TAXI RANK IN NONGOMA .
	FORWARD TRIP		
	M4 PROCEED T	CRABBE STREET TAXI RANK LEFT INTO (O N2 AT BALLITO, INTO AND ALONG N2 T VASSING ULUNDI TO NONGOMA TAXI RAI	DSBORNE STREET, INTO FIRST AVENUE / STAMFORDHILL ROAD INTO ARGYLE ROAD AND JOIN O R66, INTO AND ALONG R66 BY PASSING ESHOWE, INTO AND ALONG R34, TURN TO R66 TO IK AND RETURN.
	RETURN TRIP.		
	AND ALONG N2,	JOIN M4 AT BALLITO, PROCEED ALONG	Y PASSING ULUNDI, INTO AND ALONG R34, INTO AND ALONG R66 BY PASSING ESHOWE, INTO M4 TO DURBAN, RIGHT INTO ARGYLE ROAD, LEFT INTO UMGENI ROAD, RIGHT INTO LEOPOLD LICE STREET, LEFT INTO ALBERT STREET, UMGENI ROAD, TO CRABBE STREET TAXI RANK.
12.20	21004R2207J510	049756 - DURBAN TO VRYHEID ED TAXI RANK IN DURBAN TO APPROVEI) TAXI RANK IN VRYHEID DIRECT AND RETURN
	BALLITO INTO A		SBORNE STREET, INTO FIRST AVENUE, STAMFORDHILL ROAD JOIN M4 PROCEED TO N2 AT J INTO AND ALONG R34 VIA MELMOTH AND CONTINUE TO VRYHEID EAST ON R34 JOIN RYHEID TAXI RANK AND RETURN.
	RETURN TRIP.		
	ALONG R66 VIA UMGENI ROAD,	GINGINDLOVU, INTO AND ALONG N2, JO	ET, INTO STRETCH STREET, INTO R34 WEST, INTO AND ALONG R34 VIA MELMOTH, INTO AND IN M4 AT BALLITO, PROCEED ALONG M4 TO DURBAN, RIGHT INTO ARGYLE ROAD, LEFT INTO ITO WARWICK AVENUE, RIGHT INTO ALICE STREET, LEFT INTO ALBERT STREET, UMGENI
		RIP IS THE FORWARD TRIP IN REVERSE	SAVE AND EXCEPT WHERE ONE WAY STREETS IN CITY AREAS DO NOT ALLOW THIS SIBLE TO THAT OF THE FORWARD TRIP AND AS PRESCRIBED BY THE RELEVANT LOCAL

		transport		GAZETTE
R		Transport Province of KwaZulu-Nata	I	REGION: ALL
12.21			ED TAXI RANK IN FICKSBURG DIRECT AND RET	JRN
	HARRISMITH IN			DNG LEOPOLD STREET INTO AND ALONG N3 TO 26 TO FICKSBURG, INTO MC CABE STREET, INTO
	RETURN TRIP.			
	FICKSBURG, IN		NG TOORN STREET, INTO MCCABE STREET INTO INTO AND ALONG N3 TO DURBAN, INTO OLD DU	
	FROM FICKSBU M13, JOIN N3 AT CARTWRIGHT F	RG TAXI RANKTO N3 INTO AND ALOI	O DURBAN (DROP PASSENGERS ONLY): NG M13 TO PINETOWN INTO AND ALONG OLD M/ N3 TO DURBAN, INTO OLD DUTCH ROAD, ALICE	
12.22		0049758 - DURBAN TO JOHANNESBUR ED TAXI RANK IN DURBAN TO WANDEF	G RERS STREET, JOHANNESBURG TO PARK CITY 1	FAXI RANK NO. 2 DIRECT AND RETURN.
	ALONG N3 BY P	ASSING PIETERMARTIZBURG, HARRIS	TAXI RANK INTO FIRST AVENUE, EPSOME ROAD MITH TO M2 WEST JOHANNESBURG, INTO AND . TO WANDERERS STREET TAXI RANK JOHANNE	ALONG HARROW ROAD, ANDERSON STREET,
	RETURN TRIP.			
	AND ALONG M2	EAST, INTO AND ALONG N3 PASSING	PLAIN STREET, TROY STREET, ANDERSON STF HARRISMITH, AND PIETERMARITZBURG TO DUR BBE STREET / OSBORNE STREET TAXI RANK.	EET, INTO AND ALONG HARROW ROAD, INTO BAN, INTO OLD DUTCH ROAD, ALICE STREET,
12.23			ED TAXI RANK IN QWAQWA DIRECT AND RETUR	N
	HARRISMITH FF AND RETURN. ALTERNATIVEL	ROM HARRISMITH ALONG R712, INTO A	AND ALONG R74, TO R712, INTO AND ALONG R7	ALONG MAMPOI STREET TO QWAQWA TAXI RANK
	RETURN TRIP.			
	ALONG N3 TO D	URBAN, INTO OLD DUTCH ROAD, ALIC	A MAMPOI STREET, INTO AND ALONG R57, INTO E STREET, LEFT INTO ALBERT STREET, INTO CA	
			O DURBAN (DROP PASSENGERS ONLY).	
	M13, JOIN N3 A1 CARTWRIGHT F		3 M13 TO PINETOWN INTO AND ALONG OLD MAI N3 TO DURBAN INTO OLD DUTCH ROAD, ALICE	
12.24	21004R7100MF1	0049760 - DURBAN TO WELKOM.		
	HARRISMITH, IN	ITO AND ALONG N5 VIA BETHLEHEM, S	AND ALONG UMGENI ROAD, RIGHT INTO AND AL SENEKAL, INTO AND ALONG R70 VIA VENTERSBE SI ROAD TO TAXI RANK IN WELKOM AND RETUR	
	RETURN TRIP.			
	AND ALONG R7	VIA VENTERSBERG, INTO AND ALON	A / MOTHUSI ROAD, INTO AND ALONG POWER R G N5 VIA SENEKAL AND BETHLEHEM, INTO HARI I STREET, INTO CARTWRIGHT FLATS TAXI RANK	RISMITH, INTO AND ALONG N3 TO DURBAN, INTO
	ALTERNATIVEL	Y: VIA PINETOWN ON RETURN TRIPS T	O DURBAN (DROP PASSENGERS ONLY).	
			ETOWN INTO AND ALONG OLD MAIN ROAD RIGH NTO OLD DUTCH ROAD, ALICE STREET TO CAR	HT INTO CROMPTON STREET TO M13, JOIN N3 AT TWRIGHT FLATS TAXI RANK.
	NB: RETURN JO THE RETURN TH	RIP IS THE FORWARD TRIP IN REVERS	E SAVE AND EXCEPT WHERE ONE WAY STREET E TO THAT OF THE FORWARD TRIP AND AS PRE	'S IN CITY AREAS DO NOT ALLOW THIS WHER SCRIBED BY THE RELEVANT LOCAL AUTHORITY.
12.25		0053699 - DURBAN TO GINGINDLOVU		
			ED TAXI RANK IN GINGINDLOVU DIRECT AND RE	
	PROCEED TO N	2 AT BALLITO, PROCEED ALONG THE	30RNE STREET, INTO FIRST AVENUE/STAMFORI N2 TO R258, INTO AND ALONG R258, INTO AND A INGINDLOVU TAXI RANK AND RETURN.	DHILL ROAD INTO ARGYLE ROAD JOIN M4 LONG ROAD R102 TO MAIN STREET,
	RETURN TRIP.			
	DURBAN, RIGHT		TREET, INTO AND ALONG R258, INTO N2, JOIN N ENI ROAD, RIGHT INTO LEOPOLD STREET, RIGH OAD TO CRABBE STREET TAXI RANK.	

		transport Department: Transport Province of KwaZulu-Natal		GAZETTE LGKZNG42-2024-JAN REGION: ALL
1)	Application Nun	nber: APP0168028	2)	Gazette Number: LGKZNG42-2024-JAN
3)	Applicant: NA S ID NO. 79100553 Association: NE		4)	Applicant Address: LOT 4807 EASTERN BUFFER CLERMONT 3610
5)	Existing Licence ID NO. 67050256	e Holder: F NSELE 660083	6)	Existing Licence Holder Address: LOT 4807 EASTERN BOFFOR CLERMONT, PINETOWN KWA ZULU NATAL 3610
7)	Type of applicat	ion: NORMAL TRANSFER	8)	Operating Licence Number: LGKZN1403001770
9)	Vehicle Type: M	INIBUS	10)	1 X 15 (SEATED) + 0 (STANDING)
11)	Region: GREAT	ER NORTH		
12.1	FROM NEWLANI WEST DRIVE RIC AND PROCEDO - FIELD STREET A (RESTRICTED FI RETURN LEG BE II. RIGHT INTO T UMGENI ROAD, PROCEED ALON NO.69 ON ALOCE (RESTRICTED FI ROAD).	SHT INTO INANDA ROÁD (M21)AND ALONG ANY OF THE FO JAD INTO BRICKFIELD ROAD LEFT INTO RAMSAY AVENUE, TO RANK NO.69 ON ALICE STREET OR ALONG ALICE STRE IND PROCEED TO THE TAXI STOP ON FIELD STREET. ROM PICKING UP ON FORWARD LEG BETWEEN ALPINE RC STWEEN ALPINE AND BRICKFIELD ROAD). HE N2 LEFT INTO UMGENI ROAD (M19) OR ALONG INANDA SOLDIERS WAY, RIGHT INTO PINE STREET, RIGHT INTO IG FIELD STREET, LEFT INTO QUEEN STREET, RIGHT INTO STREET. ROM PICKING UP ON FORWARD LEG ALONG UMGENI ROA	LLOWING INTO BEF ET RIGHT DAD AND E ROAD, IN ELD STRE RUSSEL D. RE RES	OUTES WITHIN THE NEWLANDS WEST AREA INTO NEWLANDS I ROUTES: I. RIGHT INTO THE N2 LEFT INTO UMGENI ROAD, RIGHT REA ROAD NORTH INTO OLD DUTCH ROAD INTO ALICE STREET INTO SOLDIERS WAY, RIGHT INTO PINE STREET, RIGHT INTO BRICKFIELD ROAD) (RE RESTRICTED FROM SETTING DOWN ON TO SEA COW ROAD, RIGHT INTO NORTH COAST ROAD, INTO EET, AND PROCEED TO THE TAXI STOP ON FIELD STREET OR STREET, RIGHT INTO ALICE STREET AND PROCEED TO RANK STRICTED FROM SETTING DOWN ON RETURN LEG ALONG UMGENI UNTIL REACHING NEWLANDS WEST DRIVE OR BRIARDALE DRIVE.

	transport Department: Transport Province of KwaZulu-Natal		GAZETTE LGKZNG42-2024-JAN REGION: ALL
1)	Application Number: APP0168053	2)	Gazette Number: LGKZNG42-2024-JAN
3)	Applicant: BM MKHIZE ID NO. 8812100689082 Association: NOT AVAILABLE	4)	Applicant Address: D2172 NTWEKA AREA CAMPERDOWN 3720
5)	Existing Licence Holder: NOT APPLICABLE ID NO. NOT APPLICABLE	6)	Existing Licence Holder Address: NOT APPLICABLE
7)	Type of application: NEW OPERATING LICENCE	8)	Operating Licence Number: NOTAVAILABLE
9)	Vehicle Type: MINIBUS	10)	1 X 15 (SEATED) + 0 (STANDING)
11)	Region: UMGUNGUNDLOVU		
12.1	KZPRERC2953732 - SCHOLARS AND THEIR PERSONAL EFFECTS: D2172 NTWEKA AREA TO NKANYEZINI PRIMARY SCHOOL I WAKE UP IN THE MORNING, I START MY TAXI AT 6:30M I DRIVE UP FRC RIGHT AND DRIVE UP AT D2172, I PICK SCHOLARS AT D2172 ROAD AND PRIMARY SCHOOL AND DROP OF SCHOLARS AND TURN BACK TO JOIN I DROP OFF AND I PARK MY TAXI. AT 13:30PM I START MY TAXI AND PICK SCHOLARS AND DROP AT THEIR NKANYEZINI PRIMARY SCHOOL, TO PICK SCHOLARS AND DROP AT THEI TURN BACK TO MY HOUSE.	TURN BACK P566 TO PIC HOUSES, I	AT RINGINI BUS STOP AND I GO STRAIGHT TO NKANYEZINI X UP EMASANGWENI AREA AND TURN BACK TO NKANYEZINI TO START FROM EMASANGWENI TO DROP OFF AND COME BACK TO

	transport Department: Transport Province of KwaZulu-Natal		GAZETTE LGKZNG42-2024-JAN REGION: ALL
1)	Application Number: APP0168091	2)	Gazette Number: LGKZNG42-2024-JAN
3)	Applicant: BJ NDLOVU ID NO. 6202025587086 Association: NOT AVAILABLE	4)	Applicant Address: P.O.BOX 55 LADYSMITH 3370
5)	Existing Licence Holder: NOT APPLICABLE ID NO. NOT APPLICABLE	6)	Existing Licence Holder Address: NOT APPLICABLE
7)	Type of application: NEW OPERATING LICENCE	8)	Operating Licence Number: NOTAVAILABLE
9)	Vehicle Type: MINIBUS	10)	1 X 15 (SEATED) + 0 (STANDING)
11)	Region: UTHUKELA		
12.1	KZPRERC2954124 - SCHOLARS AND THEIR PERSONAL EFFECTS: NDLOVU HOUSE KWAMANZINI TO ALOE PARK PRIMARY SCHOOL I LEFT HOME AT 05:30AM NDLOVU HOUSE KWAMANZINI AND START LC SECOND STOP IS KWAMLOTSHWA WHEREBY I LOAD 4 OF MY STUDEN MY SECOND LAST STOP IS KWAMPLUC WHEREBY I LOAD 4 OF MY STU STUDENTS THEN FROM THERE I DRIVE STRAIGHT TO TOWN USING DX STRAIGHT AT FAIRCLOUGH STOP SIGN I TURN RIGHT TO COCHRANE PROCEEDING AND JOIN FRANCAS ROAD, ON THE ROBOT WE TURN R JOSEPH SHABARALA SECONDARY SCHOOL FROM THERE I TURN RIGH AND JOIN CONVENT ROAD AND DROP 1 OF MY STUDENTS AT NEW LIF ROAD, THEN TURN RIGHT TO MURCHISON STREET, THEN AT THE 4TH TURN LEFT AND JOIN KEATES STREET AND THAT'S WHERE I DROP 4 (KING STREET ON THE LEFT ROBOT THEN TURN RIGHT ON FORBES ST RIGHT AND JOIN KANDAHAR ROAD AND TURN LEFT TO JOIN TJUNCTI'S SPECIAL OPPORTUNITY SCHOOL.FROM THERE I TURN LEFT WITH BU FROM THERE I MAKE A U-TURN AND GO BACK TO BURMA ROAD AND ' JOIN DRIVING ROAD AND DROP 3 OF MY STUDENTS AT ALOE PARK PF IN THE AFTERNOON I RETURN THE SAME ROUTE IN REVERSE	ITS AND MY TI JDENTS AND 345 GRAVEL R STREET AND J IIGHT AND JOI IIGHT AND GO BA E CHRISTIAN ROBOT, WE T JOF MY STUDEI TREET AND TU ION AT QUALIT TWA ROAD AN TURN LEFT ON	HIRD STOP IS KWAMTSHALI WHEREBY I LOAD 2 OF MY STUDENTS MY LAST STOP IS KWASHABANGU WHEREBY I LOAD 3 OF MY IOAD UNTIL I JOIN THE TAR ROAD HYDE ROAD PROCEED DROP 2 OF MY STUDENTS AT EGERTON PRIMARY SCHOOL, N FARQUHAR ROAD AND DROP 2 OF MY STUDENTS AT DR. NCK TO FARQUHAR ROAD, THEN AT THE STOP SIGN TURN LEFT ACADEMY AT THE ROBOT WE TURN RIGHT AND TAKE EGERTON TURN RIGHT AND JOIN QUEENS STREET THEN ON THE ROBOT NTS AT KEATES STREETS PRIMARY SCHOOL, FROM THERE I JOIN IYN LEFT ON THE CIRCLE TO JOIN PRINCESS STREET TURN IYN STUDENTS AT MY STUDENTS AT THUBELIHLE ND DROP 2 OF MY STUDENTS AT MORAL AND AND AND TURN RIGHT AND DORD 2 OF MY STUDENTS AT MORAL AND TURN RIGHT AND

		transport Department:	-				
4		Transport Province of KwaZulu-Na	tal			REGION: ALL	
1)	Application Nun	1ber: APP0168150		2)	Gazette Number	: LGKZNG42-2024-	JAN
3)	Applicant: SF BI ID NO. 85081858 Association: BA			4)	Applicant Addre P O BOX 474 MAHLABATHINI 3865	ss:	
5)	Existing Licence ID NO. NOT APP	e Holder: NOT APPLICABLE PLICABLE		6)		e Holder Address: E	
7) 9)	Type of applicat Vehicle Type: M	ion: NEW OPERATING LICENCE	E	8) 10)		ce Number: NOTA\) + 0 (STANDING)	VAILABLE
11)	Region: ZULULA	ND					
12.1	KZPRERC272622	25 - DENNY DALTON TO ULUNDI VIA	MBAMBO				
	UNNAMED GRAV PICK AND DROP SAME GRAVEL F	ALTON RANK ALONG P573 PICK UP /EL ROAD LEADING TO MBAMBO PI AT KWA MBAMBO STORE PROCEE ROAD, TURN LEFT TO R34 TURN LE I TAXI RANK. DROP PASSENGERS /	ICK AND DROP AT ESIGOD ED CROSS MPEMBENI RIVE FT TO R66 BECOMING KIN	iphol/ R Pro G Dinu	A, PICK AND DROP N CEED AND TURN BA ZULU STREET TURN	IEXT TO LWANDULAN ACK AT THE END OF IN I LEFT TO PRINCESS	WAZI PRIMARY SCHOOL KWA MBAMBO USING THE MAGOGO STREET TURN
12.2		21 - DENNY DALTON TO JOHANNES					
	LEFT TO R33 TU PASS VOLKRUS	ALTON RANK ALONG P573 PICK UP RN LEFT AGAIN USING R33, TURN 1 T TAKE R23 PASS STANDERTON P IELLIGH STREET, PLEIN STREET R	RIGHT TO JOIN R34 AT BLO ASS BALFOUR TAKE N3 LN	ODRIV HEIDE	ER PASS UTRECHT LBERG, TAKE M2 OF	PROCEED AND TUR F RAMP TO HARROV	N RIGHT TO JOIN N11 V ROAD, ANDERSON
12.3	KZPRERC272647	70 - DENNY DALTON TO EMPANGEN	11				
	MELMOTH PROC	ALTON RANK ALONG P573 PICK UP CEED AND TURN LEFT AT NKWALIN SERS, PICK PASSENGERS AND RET	I USING R34 TO EMPANGE	and P NI PRC	ROCEED WITH P573, ICEED AND TURN RI	, TURN LEFT TO R34 GHT TO A- RANK TA)	PROCEED AND PASS XI RANK IN EMPANGENI.
12.4	KZPRERC27265	19 - DENNY DALTON TO ULUNDI					
	TO R66 BECOMI	ALTON RANK ALONG P573 PICK UP NG KING DINUZULU AND TURN RIG S AND RETURN TO DENNY DALTON	HT TO PRINCESS MAGOG	D AND			
12.5	KZPRERC272656	68 - DENNY DALTON TO NQUTHU					
	PROCEED USING	ALTON RANK ALONG P573 PICK UP G R6B TO NQUTHU AND TURN RIGH ERS TO DENNY DALTON USING THE	IT TO MANZOLWANDLE RO				
12.6	KZPRERC27266	17 - DENNY DALTON TO MELMOTH					
		ALTON RANK ALONG P573 PICK UP FT TO MELMOTH TAXI RANK. DROF					
12.7	KZPRERC27267	15 - DENNY DALTON TO DUNDEE					
	PROCEED AND	ALTON RANK ALONG P573 PICK UP TURN LEFT TO R33 TOWARDS DUN PICK PASSENGERS AND RETURN TO	DEE PASS BLOOD RIVER F				
12.8	FROM DENNY D. UNNAMED GRAV	34 - DENNY DALTON TO ENKAMPAN ALTON TAXI RANK ALONG P573 PIC /EL ROAD LEADING TO ENKAMPAN) DENNY DARTON TAXI RANK USIN	X AND DROP PASSENGEF				
12.9		13 - DENNY DALTON TO MPUNGAM					
	MPUNGAMHLOP	ALTON RANK ALONG P573 PICK UP HE SAPS , PICK AND DROP ENKWA NY DALTON TAXI RANK.	PASSENGERS, JOIN P573 LINI, PROCEED WITH P705	AND P 5 TO Plo	ROCEED WITH P573, CK AND DROP AT DF	, TURN RIGHT TO P7 RAAIHOEK AND TURN	05 PICK AND DROP NEAR N BACK USING THE SAME
12.10	KZPRERC272686	62 - DENNY DALTON TO KWEYEZUL	U				
	R34 TURN RIGH THE UNNAMED JONGIMFUNDO	ALTON RANK ALONG P573 PICK UP T TO P250 PICK AND DROP KWAME GRAVEL ROAD AND PICK PASSENG PRIMARY AND TURN BACK USING 1	HLOMANE PROCEED AND BERS NEXT TO MUZIWENG	TURN QOND(LEFT NEXT TO HLUN D SECONDARY SCHO	GULWANE PRIMARY	SCHOOL PROCEED WITH
12.11	FROM DENNY D	50 - DENNY DALTON TO VRYHEID ALTON RANK ALONG P573 PICK UP GHT TO KERK STREET AND LEFT TO					
	DALTON USING	THE SAME ROUTE IN REVERSE.					
12.12	FROM DENNY D. BECOMES R66 F JUNCTION AND	39 - DENNY DALTON TO PINETOWN ALTON RANK ALONG P573 PICK UP PROCEED PASS GINGINDLOVU PRO TURN LEFT TO M13 PROCEED TURI NK DROP PASSENGERS, PICK PAS	PASSENGERS, JOIN P573 DCEED TURN RIGHT TO DC N RIGHT INTO OLD MAIN R	KODW OAD, T	ENI PLAZA JOIN N2 F URN RIGHT INTO M	PROCEED AND TAKE DODIE STREET, TUR	N3 AT SPAGHETTI

		transport Department: Transport Province of KwaZulu-Nata	GAZETTE LGKZNG42-2024-JAN REGION: ALL
12.13	KZPRERC272705	58 - DENNY DALTON TO DURBAN	
	BECOMES R66 P	ROCEED PASS GINGINDLOVU PROC	PASSENGERS, JOIN P573 AND PROCEED WITH P573,TURN LEFT TO R34 PASS MELMOTH R34 EED TURN RIGHT TO DOKODWENI PLAZA JOIN N2 LEFT TO BALLITO OFF RAMP RIGHT TO M4, TO ALBERT INTO TEACHERS CENTRE TAXI RANK.
	ALTERNATIVE:		
	CENTRE AND RE	TURN ALONG THE SAME	RIGHT INTO ORDINANCE ROAD, RIGHT INTO ALBERT STREET, INTO TAXI RANK AT TEACHERS'
			VE. ALICE STREET, LEFT ALBERT STREET INTO TAXI RANK AT TEACHERS CENTRE AND RETURN
12.14	KZPRERC272715	6 - DENNY DALTON TO MANDENI	
	PASS ESHOWE	PROCEED AND TURN RIGHT TO R102	ASSENGERS, JOIN P573 AND PROCEED WITH P573, TURN LEFT TO R34 PASS MELMOTH JOIN R66 PASS GINGINDLOVU PROCEED AND TURN LEFT AND TURN RIGHT TO P415 TO MANDENI, TURN TO MANDENI TAXI RANK. DROP PASSENGERS, PICK PASSENGERS AND RETURN TO DENNY
12.15	KZPRERC272720	05 - DENNY DALTON TO EZIBOMVU	
	TAKE THE RIGH	T UNNAMED GRAVEL ROAD TO EZIBO	AND DROP PASSENGERS ALONG THE ROAD TURN RIGHT TO P705, WHERE THE ROAD CURVES DMVU, PICK AND DROP NEXT TO EZIBINDIN PRIMARY SCHOOL PROCEED WITH THE ROAD AND ALTON TAXI RANK USING THE SAME ROUTE.
12.16	KZPRERC272725	54 - DENNY DALTON TO NKANDLA	
		P50 PROCEED AND TURN RIGHT TO	ASSENGERS, JOIN P573 AND PROCEED WITH P573, TURN LEFT TO R34, TURN RIGHT LO NKANDLA TAXI RANK, DROP PASSENGERS, PICK PASSENGERS AND RETURN TO DENNY DALTON

		transport Department: Transport Province of KwaZulu-Natal		GAZETTE LGKZNG42-2024-JAN REGION: ALL
1)	Application Nun	nber: APP0168151	2)	Gazette Number: LGKZNG42-2024-JAN
3)	Applicant: NM X ID NO. 67112006 Association: NC	319084	4)	Applicant Address: VAALBANK FARM UTRECHT 2951
5)	Existing Licence ID NO. NOT APF	e Holder: NOT APPLICABLE LICABLE	6)	Existing Licence Holder Address: NOT APPLICABLE
7)	Type of applicat	ion: NEW OPERATING LICENCE	8)	Operating Licence Number: NOTAVAILABLE
9) 11)	Vehicle Type: M Region: AMAJU		10)	1 X 15 (SEATED) + 0 (STANDING)
12.1	KWA XABA HOU STARTING POIN FARM PICK UP 1 TURN RIGHT TO VAALBANK FARI TURN LEFT DRIV FARM PICK UP 1 STRAIGHT TURN DRIVE STRAIGH VAALBANK FARI 1 CHILD, DRIVE	CHILD, DRIVE STRAIGHT TURN LEFT TO KWA VIL. VILANE HOUSE AT VAALBANK FARM PICK UP 1 CI M PICK UP 1 CHILD, TURN LEFT DRIVE STRAIGHT TE STRAIGHT TO MSOMI HOUSE AT VAALBANK FA CHILD, TURN LEFT DRIVE STRAIGHT TURN LEFT I I LEFT DRIVE STRAIGHT TO NDAWONDE HOUSE A T TO MBATHA HOUSE AT VAALBANK FARM PICK U M PICK UP 1 CHILD, DRIVE STRAIGHT TURN LEFT I	TI WITH 2 CHILDRE AKAZI HOUSE AT V HILD, DRIVE STRAIG TO MSIBI HOUSE A RM PICK UP 1 CHIL DRIVE STRAIGHT T TI VAALBANK FARM P 1 CHILD, MAKE A DRIVE STRAIGHT T JIKAZI SS SCHOOL	EN, TURN LEFT DRIVE STRAIGHT TO DLOZI HOUSE AT VAALBANK IAALBANK FARM PICK UP 1 CHILD, TURN LEFT DRIVE STRAIGHT GHT TURN RIGHT DRIVE STRAIGHT TO MALINDI HOUSE AT I VAALBANK FARM PICK UP 1 CHILD, TURN LEFT DRIVE STRAIGHT D, TURN LEFT DRIVE STRAIGHT TO GULIWE HOUSE AT VAALBANK O MTHANTI HOUSE AT VAALBANK FARM PICK UP 1 CHILD, DRIVE M TO PICK UP 1 CHILD, TURN RIGHT DRIVE STRAIGHT TURN LEFT A U-TURN DRIVE STRAIGHT TURN LEFT DRIVE TO MADI HOUSE AT URN RIGHT TO SHABALALA HOUSE AT VAALBANK FARM PICK UP GATE DROP OFF ALL LEARNERS. THEN DRIVE BACK HOME. IEM AT THEIR HOUSES.

	transport Department: Transport Province of KwaZulu-Natal		GAZETTE LGKZNG42-2024-JAN REGION: ALL
1)	Application Number: APP0168157	2)	Gazette Number: LGKZNG42-2024-JAN
3)	Applicant: MJ DUBE ID NO. 8805255480083 Association: NOT AVAILABLE	4)	Applicant Address: 536 DICKS HALT OSIZWENI 2951
5)	Existing Licence Holder: NOT APPLICABLE ID NO. NOT APPLICABLE	6)	Existing Licence Holder Address: NOT APPLICABLE
7)	Type of application: NEW OPERATING LICENCE	8)	Operating Licence Number: NOTAVAILABLE
9)	Vehicle Type: MINIBUS	10)	1 X 15 (SEATED) + 0 (STANDING)
11)	Region: AMAJUBA		
12.1	KZPRERC2953879 - SCHOLARS AND THEIR PERSONAL EFFECTS: HOUSE NO.536 DICK HALT OSIZWENI TOWNSHIP TO SURPAVILLE PRIM STARTING POINT HOUSE NO.536 DICK HALT OSIZWENI TOWNSHIP WIT HOUSE NO.371 DICK HALT OSIZWENI TOWNSHIP PICK UP 1 CHILD, DRIVE STARTING POINT HOUSE NO.536 DICK HALT OSIZWENI TOWNSHIP WIT HOUSE NO.371 DICK HALT OSIZWENI TOWNSHIP PICK UP 1 CHILD, DRIVE STRA TOWNSHIP PICK UP 1 CHILD DRIVE STRAIGHT TURN RIGHT DRIVE STRA 1 CHILD, DRIVE STRAIGHT TO HOUSE NO.1174 MNDOZO FARM OSIZWE TO HOUSE NO.317 MNDOZO FARM OSIZWENI TOWNSHIP PICK UP 2 CHIL NO.35100 MNDOZO FARM OSIZWENI TOWNSHIP PICK UP 2 CHIL NO.35100 MNDOZO FARM OSIZWENI TOWNSHIP PICK UP 1 CHILD, DRIVE TO HOUSE NO.317 USIZWENI TOWNSHIP PICK UP 1 CHILD, MAKE A U- OSIZWENI TOWNSHIP PICK UP 1 CHILD DRIVE STRAIGHT TURN LEFT D DRIVE TO HOUSE NO.172 OSIZWENI TOWNSHIP PICK UP 2 CHILDREN, I LEFT DRIVE STRAIGHT TURN LEFT DRIVE STRAIGHT TREACH 9 MILES, T ROBOT, TURN RIGHT DRIVE STRAIGHT PASS TWO ROBOTS DRIVE STR TURN RIGHT DRIVE STRAIGHT TURN LEFT DRIVE STRAIGHT TO SURY/ HOME. IN THE AFTERNOON I USE SAME ROUTE TO PICK UP ALL LEARM	H 1 CHILD, TI KKE A U-TURI AIGHT TURN I AIGHT TO HO INI TOWNSHI DERN, TURN E STRAIGHT TURN DRIVE RIVE STRAIG DRIVE STRAIG DRIVE STRAIG DRIVE STRAIG AVILLE PRIM.	JRN LEFT DRIVE STRAIGHT, TURN RIGHT DRIVE STRAIGHT TO N DRIVE STRAIGHT PASS TWO STREET, TURN RIGHT TO HOUSE LEFT DRIVE STRAIGHT TO HOUSE NO.27 DICKS HALT OSIZWENI JUSE NO.1811 MNDOZO FARM OSIZWENI TOWNSHIP PICK UP ONE P PICK UP 2 CHILDREN, DRIVE STRAIGHT TURN RIGHT TURN LEFT I RIGHT DRIVE STRAIGHT TURN LEFT DRIVE STRAIGHT TO HOUSE TURN LEFT DRIVE STRAIGHT TOHN LEFT DRIVE STRAIGHT TO HOUSE STRAIGHT TURN LEFT DRIVE STRAIGHT TO HOUSE NO.2991 HT REACH STOP SIGN TURN RIGHT DRIVE STRAIGHT TURN LEFT GHT TURN RIGHT, DRIVE STRAIGHT TURN LEFT GHT TURN RIGHT, DRIVE STRAIGHT REACH A STOP SIGN TURN RIVE STRAIGHT REACH MATHUKUZ FILLING STATION REACH A ZAMA GARAGE DRIVE STRAIGHT PASS ROBOT DRIVE STRAIGHT ARY SCHOOL GATE DROP OFF ALL CHILDREN THEN DRIVE BACK

		transport Department: Transport Province of KwaZulu-Natal		GAZETTE LGKZNG42-2024-JAN REGION: ALL
1)	Application Nun	nber: APP0168160	2)	Gazette Number: LGKZNG42-2024-JAN
3)	Applicant: TN N ID NO. 62021207 Association: NC	73086	4)	Applicant Address: E31 LONGHOMES OSIZWENI 2940
5)	Existing Licence ID NO. NOT APP	• Holder: NOT APPLICABLE LICABLE	6)	Existing Licence Holder Address: NOT APPLICABLE
7)	Type of applicat	ion: NEW OPERATING LICENCE	8)	Operating Licence Number: NOTAVAILABLE
9) 11)	Vehicle Type: M Region: AMAJUI		10)	1 X 15 (SEATED) + 0 (STANDING)
12.1	HOUSE NO.E31 STARTING POIN TOWNSHIP PICK UP 3 CHILDREN RIGHT, DRIVE S' UP 1 CHILD DRIN TURN LEFT, DRI REACH STOP SI STRAIGHT TO H TURN RIGHT DR REACH 9 MILES ENASOTSHENI T DRIVE STRAIGH	: UP 2 CHILDREN, MAKE A U-TURN DRIVE STRAIG DRIVE STRAIGHT TURN LEFT, DRIVE STRAIGHT T TRAIGHT TO HOUSE NO.F565 OSIZWENI TOWNSH KE STRAIGHT TURN RIGHT, TURN LEFT TO HOUSE VE STRAIGHT TURN TO HOUSE NO.F573 OSIZWEI GN DRIVE STRAIGHT TO HOUSE NO.F3500 OSIZW DUSE NO.74885 OSIZWENI TOWNSHIP PICK UP 3 I IVE STRAIGHT TURN LEFT DRIVE STRAIGHT TURI VIRN LEFT DRIVE STRAIGHT REACH MATHUKUZ	T DRIVE STRAIGH TT PASS TWO STRAIGH IP PICK UP 1 CHLIE IP PICK UP 1 CHLIE IP OF 10 STRAIGH IT OWNSHIP PICK ENI TOWNSHIP PICK CHILDREN, DRIVE 3 A FILLING STATION IS STATORD IS STATORD 8 CHLIE IS TRAIGHT TO ST	

	transport Department: Transport Province of KwaZulu-	latal	GAZETTE LGKZNG42-2024-JAN REGION: ALL
1)	Application Number: APP0168163	2)	Gazette Number: LGKZNG42-2024-JAN
3)	Applicant: JE BHENGU ID NO. 6802010672080 Association: NOT AVAILABLE	4)	Applicant Address: 99 MNDOZO OSIZWENI
5)	Existing Licence Holder: NOT APPLICABLE ID NO. NOT APPLICABLE	6)	2952 Existing Licence Holder Address: NOT APPLICABLE
7)	Type of application: NEW OPERATING LICEN	CE 8)	Operating Licence Number: NOTAVAILABLE
9)	Vehicle Type: MINIBUS	10)	1 X 14 (SEATED) + 0 (STANDING)
11)	Region: AMAJUBA		
12.1	HOUSE NO.99H1 MNDOZO FARM (OSIZWENI TO) STARTING POINT HOUSE NO.99H1 MNDOZO FAR (OSIZWENI TOWNSHIP) PICK UP ONE CHILD, DR (1) CHILD, TURN LEFT DRIVE TO HOUSE NO.99H NO.99H23 MNDOZO FARM (OSIZWENI TOWNSHII TOWNSHIP) PICK UP ONE (1) CHILD, U-TURN DR TOWNSHIP) PICK UP ONE (1) CHILD, PROCEED HOUSE NO.99H49 MNDOZO FARM (OSIZWENI TO (OSIZWENI TOWNSHIP) PICK UP ONE CHILD. U- TO HOUSE NO.99H482 MNDOZO FARM (OSIZWEN STRAIGHT PASS THEKU PLAZA MALL (OSIZWEN DRIVE STRAIGHT REACH MATHUKUZA GARAGE TWO ROBOTS DRIVE STRAIGHT, TURN RIGHT D	INSHIP) TO SURYAVILLE PRIMARY S (OSIZWENI TOWNSHIP) WITH ONI VE STRAIGHT TURN LEFT TO HOUS 8 MNDOZO FARM (OSIZWENI TOWN 9 PICK UP ONE (1 CHILD), PROCEEL VE STRAIGHT TURN LEFT, DRIVE S' 5 D HOUSE NO.99H37 MNDOZO FARM WNSHIP) PICK UP ONE (1) CHILD, TI URN TURN LEFT DRIVE STRAIGHT TOWNSHIP) PICK UP TWO CHILDRE TOWNSHIP) PICK UP TWO CHILDRE TOWNSHIP) PICK UP TWO CHILDRE TOWNSHIP) PICK UP STRAIGHT REA URN RIGHT, DRIVE STRAIGHT REA IVEN STRAIGHT PASS NEWCASTLE I RIGHT, DRIVE STRAIGHT AND TURI LEARNERS AT THE SCHOOL GATE.	E CHILD, DRIVE STRAIGHT TO HOUSE NO.99H4 MNDOZO FARM E NO.99H12 MNDOZO FARM (OSIZWENI TOWNSHIP) PICK UP ONE (SHIP) PICK UP THREE (3) CHILDREN, DRIVE STRAIGHT TO HOUSE D STRAIGHT TO HOUSE NO.99H28 MNDOZO FARM (OSIZVENI TRAIGHT TO HOUSE NO.99H30 MNDOZO FARM (OSIZVENI (OSIZWENI TOWNSHIP) UP ONE (1) CHILD, DRIVE STRAIGHT TO URN LEFT DRIVE STRAIGHT TO HOUSE NO.99H64 MNDOZO FARM TURN RIGHT PROCEED STRAIGHT TURN LEFT, DRIVE STRAIGHT EN, DRIVE STRAIGHT JOIN MAIN ROAD TURN LEFT, DRIVE STRAIGHT S, DRIVE STRAIGHT JOIN MAIN ROAD TURN LEFT, DRIVE CH NINEMILE ROBOT, DRIVE STRAIGHT FASS TWO ROBOTS, IS TWO ROBOTS DRIVE STRAIGHT FASS TWO ROBOTS, IS TWO ROBOTS DRIVE STRAIGHT, TURN LEFT DRIVE STARIGHT N LEFT, DRIVE STRAIGHT TURN RIGHT DRIVE STRAIGHT TO

	transport Department: Transport Province of KwaZulu-Natal		GAZETTE LGKZNG42-2024-JAN REGION: ALL	
1)	Application Number: APP0168186	2)	Gazette Number: LGKZNG42-2024-JAN	
3)	Applicant: G J NGUBANE ID NO. 5511210678083 Association: DURBAN LONG DISTANCE TAXI ASSOCIATION	4)	Applicant Address: 32 UMNGENI RD 273 UMNGENI CENTRE DURBAN	
5)	Existing Licence Holder: G NGUBANE ID NO. 4101175146085	6)	4001 Existing Licence Holder Address: 32 UMNGENI ROAD 273 UMGENI ROAD DURBAN KWA-ZULU NATAL 4001	
7)	Type of application: DECEASED TRANSFER	8)	Operating Licence Number: LGKZN1303000333	
9)	Vehicle Type: MINIBUS	10)	1 X 15 (SEATED) + 0 (STANDING)	
11)	Region: DURBAN CENTRAL			
12.1	21004R22071P10049740 - DURBAN TO GINGINDLOVU			
	FROM APPROVED TAXI RANK IN DURBAN TO APPROVED TAXI RANK IN O	GINGINDLO	/U DIRECT AND RETURN	
	FORWARD TRIP ROUTE: FROM CRABBE STREET TAXI RANK, INTO OSBORNE STREET, INTO FIRST AVENUE / STAMFORDHILL ROAD INTO ARGYLE ROAD JOIN M4 PROCEED TO N2 AT BALLITO, PROCEED ALONG THE N2 TO R258, INTO AND ALONG R258, INTO AND ALONG ROAD R102 TO MAIN STREET, GINGINDLOVU, CONTINUE ALONG MAIN STREET TO GINGINDLOVU TAXI RANK AND RETURN.			
	RETURN TRIP ROUTE: FROM GINGINDLOVU TAXI RANK INTO MAIN STREET, INTO AND ALONG R102, INTO AND ALONG R258, INTO N2, JOIN M4 AT BALLITO, PROCEED ALONG M4 TO DURBAN, RIGHT INTO ARGYLE ROAD, LEFT INTO UMGENI ROAD, RIGHT INTO LEOPOLD STREET, RIGHT INTO WARWICK AVENUE, RIGHT INTO ALICE STREET, LEFT INTO ALBERT STREET, INTO UMGENI ROAD TO CRABBE STREET TAXI RANK.			
12.2	21004R2207FP10049745 - DURBAN TO BABANANGO FROM APPROVED TAXI RANK IN DURBAN TO APPROVED TAXI RANK IN F	BABANANGO	D DIRECT AND RETURN.	
	FROM CARTWRIGHT FLATS TAXI RANK INTO UMGENI ROAD TURN INTO THE N2 TO R66, INTO AND ALONG R66, LEFT INTO AND ALONG R68 TO T			
	RETURN TRIP			
	FROM BABANANGO TAXI RANK INTO AND ALONG R68, INTO AND ALONG INTO ARGYLE ROAD, LEFT INTO UMGENI ROAD, RIGHT INTO LEOPOLD S INTO ALBERT STREET, TO CARTWRIGHT FLATS TAXI RANK.	a R66, INTO STREET, RIG	N2, JOIN M4 AT BALLITO; PROCEED ALONG M4 TO DURBAN, RIGHT SHT INTO WARWICK AVENUE, RIGHT INTO ALICE STREET, LEFT	
12.3	21004R21004R00049746 - DURBAN TO MANGUZA FROM APPROVED TAXI RANKS IN DURBAN TO APPROVED TAXI RANKS I	IN MANGUZ	A DIRECT AND RETURN.	
	FROM CARTWRIGHT FLATS TAXI RANK INTO UMGENI ROAD TURN INTO N2, INTO AND ALONG R38, INTO AND ALONG R38 BY PASSING JOZINI IN TO KWANGWANSE TAXI RANK AND RETURN.	ARGYLE RC TO AND ALC	DAD AND JOIN M4 PROCEED TO N2 AT BALLITO, INTO AND ALONG ING R22 TO KWANGWANASE, INTO MAIN ROAD KWANGWANASE	
	RETURN			
	FROM KWANGWANASE TAXI RANK INTO MAIN ROAD, INTO AND ALONG BALLITO, PROCEED ALONG M4 TO DURBAN, RIGHT INTO ARGYLE STREI WARWICK AVENUE, RIGHT INTO ALICE STREET, LEFT INTO ALBERT STF	ET, LEFT IN	TO UMGENI ROAD, RIGHT INTO LEOPOLD STREET, RIGHT INTO	
12.4	2206LS22071T10049748 - DURBAN TO ESHOWE FROM APPROVED TAXI RANK IN DURBAN TO APPROVED TAXI RANK IN E	ESHOWE DI	RECT AND RETURN.	
	FROM CRABBE STREET TAXI RANK, LEFT INTO OSBORNE STREET INTO PROCEED TO N2 AT BALLITO, CONTINUE ALONG N2 TO R66, INTO AND A OSBORNE ROAD TO ESHOWE TAXI RANK AND RETURN.			
	RETURN			
	FROM ESHOWE TAXI RANK INTO OSBORNE ROAD, INTO AND ALONG JO BALLITO, PROCEED ALONG M4 TO DURBAN, RIGHT INTO ARGYLE ROAD WARWICK AVENUE, RIGHT INTO ALICE STREET, LEFT INTO ALBERT STR	, LEFT INTO	UMGENI ROAD, RIGHT INTO LEOPOLD STREET, RIGHT INTO	
12.5	21004R2206LS00049749 - DURBAN TO MKUZE FROM APPROVED TAXI RANK IN DURBAN TO APPROVED TAXI RANK IN I	MKUZE DIRE	ECT AND RETURN.	
	FROM CARTWRIGHT FLATS TAXI RANK INTO UMGENI ROAD TURN INTO N2 RIGHT INTO MKUZE MAIN ROAD, INTO EAGLE AVENUE TO MKUZE TA			
	RETURN			
	FROM MKUZE TAXI RANK INTO EAGLE AVENUE, INTO MAIN ROAD, INTO RIGHT INTO ARGYLE ROAD, LEFT INTO UMGENI ROAD, RIGHT INTO LEO LEFT INTO ALBERT STREET TO CARTWRIGHT FLATS TAXI RANK.			
	EET HINTO AEBEITT OTTIEET TO GATTWINDITT FEATO TAXITIANIC.			

		transport Department: Transport Province of KwaZulu-Natal		GAZETTE LGKZNG42-2024-JAN REGION: ALL
12.6		0049751 - DURBAN TO PONGOLA KI RANKS IN DURBAN TO APPROVED TAXI	RANKS IN PONGOLA DIRECT AND RETURN.	
	FROM CARTWR PONGOLA, TUR	IGHT FLATS TAXI RANK, INTO UMGENI RO NING INTO PONGOLA TAXI RANK AND RE	DAD, INTO ARGYLE ROAD JOIN M4 PROCEED TURN.	TO N2 AT BALLITO, INTO AND ALONG N2 TO
	UMGENI ROAD,		M4 AT BALLITO, PROCEED ALONG M4 TO DU TO WARWICK AVENUE, RIGHT INTO ALICE S	RBAN, RIGHT INTO ARGYLE ROAD, LEFT INTO TREET LEFT INTO ALBERT STREET, INTO
12.7	FROM CRABBE		STREET, INTO FIRST AVENUE / STAMFORD 518 AT MTUBATUBA, INTO AND ALONG R618	
	ROAD, LEFT INT		STREET, RIGHT INTO WARWICK AVENUE, RI	EED ALONG M4 TO DURBAN, RIGHT INTO ARGYLE GHT INTO ALICE STREET, LEFT INTO ALBERT
12.8	FROM CRABBE PROCEED TO N			ROAD INTO ARGYLE ROAD AND JOIN M4 WE, INTO AND ALONG R34, RIGHT INTO AND
	ESHOWE, INTO	AND ALONG N2, JOIN M4 AT BALLITO, PR STREET, RIGHT INTO WARWICK AVENUE		3 R34, INTO AND ALONG R66 BY PASSING ARGYLE ROAD, LEFT INTO UMGENI ROAD, RIGHT ERT STREET, INTO UMGENI ROAD TO CRABBE
12.9	FROM CARTWR	0049732 - DURBAN TO KRANSKOP IGHT FLATS TAXI RANK, INTO UMGENI R LONG R74 BY PASSING STANGER TO KRA	DAD TURN INTO ARGYLE ROAD AND JOIN M4 NSKOP, RIGHT INTO MAIN ROAD KRANSKOP	4 PROCEED TO N2 AT BALLITO, PROCEED ALONG P TO KRANSKOP TAXI RANK AND RETURN.
	ALONG M4 TO D		T INTO UMGENI ROAD, RIGHT INTO LÉOPOLE	AND ALONG N2, JOIN M4 AT BALLITO, PROCEED D STREET, RIGHT INTO WARWICK AVENUE, RIGHT
12.10	FROM CRABBE N3 AND PROCE AND TURN TO V	ED ALONG N3 TO R103 AT COLENSO, ALC /ICTORIA STREET TAXI RANK IN DUNDEE A STREET TAXI RANK INTO AND ALONG R	NG R103, JOIN N11 PROCEED TO R692 TO D AND RETURN. 68, INTO AND ALONG R692, INTO AND ALONG	AD, UMGENI ROAD INTO LEOPOLD STREET JOIN JUNDEE INTO AND ALONG R68, INTO DUNDEE G N11, INTO AND ALONG R103, JOIN N3 AT
10.11	COLENSO, INTO TAXI RANK.) AND ALONG N3 TO DURBAN, OLD DUTCI	H ROAD, ALICE STREET, LEFT INTO ALBERT	STREET, UMGENI ROAD TO CRABBE STREET
12.11	FROM CRABBE N2 AT BALLITO,			ROAD INTO ARGYLE ROAD JOIN M4 PROCEED TO ID ALONG BULLION ROAD, INTO KRUGER RAND
	ALONG N2, JOIN	N M4 AT BALLITO, PROCEED ALONG M4 TO		NG R34 (JOHN ROSS HIGHWAY), INTO AND T INTO UMGENI ROAD, RIGHT INTO LEOPOLD ITO UMGENI ROAD INTO CRABBE STREET TAXI
12.12	21004R2207TM1	0049736 - DURBAN TO HLUHLUWE		
	N2 AT BALLITO,		EET, INTO FIRST AVENUE / STAMFORDHILL F WE INTO MAIN ROAD HLULUWE, INTO HLULU	ROAD INTO ARGYLE ROAD JOIN M4 PROCEED TO JWE TAXI RANK AND RETURN.
	RIGHT INTO AR		IGHT INTO LEOPOLD STREET, RIGHT INTO W	AT BALLITO; PROCEED ALONG M4 TO DURBAN, VARWICK AVENUE, RIGHT INTO ALICE STREET,
12.13	21004R2100F51	0049737 - DURBAN TO NEWCASTLE		
	ALONG N3 AND	STREET TAXI RANK, INTO OSBORNE STR PROCEED TO R103 AT COLENSO INTO AI EET, VOORTREKKER STREET TO NEWCAS	ND ALONG R103, INTO AND ALONG N11 TO N	AD AND TURN INTO LEOPOLD STREET, INTO AND EWCASTLE, TURN INTO ALLEN STREET, INTO
	R103, JOIN N3 A	AT COLENSO, INTO AND ALONG N3 TO DU	RBAN, INTO OLD DUTCH ROAD, ALICE STREE	STREET, INTO AND ALONG N11, INTO AND ALONG ET
12.14		0049739 - DURBAN TO LADYSMITH/ EMNA		
	FROM CRABBE N3 AND PROCE AND RETURN.	STREET TAXI RANK, INTO OSBORNE STR ED ALONG N3, FROM N3 ONTO R103 AT C	EET INTO FIRST AVENUE, JOIN EPSOME ROA OLENSO JOIN N11 INTO LADYSMITH AND TU	AD, UMGENI ROAD INTO LEOPOLD STREET, JOIN IRN AT QUEEN STREET TO LADYSMITH TAXI RANK
			O N11, INTO AND ALONG R103, JOIN N3 AT CO TREET, UMGENI ROAD TO CRABBE STREET	OLENSO, INTO AND ALONG N3 TO DURBAN, INTO TAXI RANK.

		transport Department: Transport		GAZETTE LGKZNG42-2024-JAN
		Province of KwaZulu-Nata	I	REGION: ALL
12.15		0049741 - DURBAN TO EMPANGENI ED TAXI RANK IN DURBAN TO APPROV	ED TAXI RANKS IN EMPANGENI DIRECT AND RE	TURN.
	N2 AT BALLITO,		D ALONG R66 BY PASSING GINGINDLOVU, INTO	OAD INTO ARGYLE ROAD JOIN M4 PROCEED TO ALONG R102 TO EMPANGENI, LEFT INTO AND
	RETURN			
	AND ALONG N2,	JOIN M4 AT BALLITO, PROCEED ALON	DHN ROSS HIGHWAY, RIGHT INTO R102, INTO AI IG M4 TO DURBAN, RIGHT INTO ARGYLE ROAD, I ALICE STREET, LEFT INTO ALBERT STREET, INT	ND ALONG R66 BY PASSING GINGINDLOVU, INTO LEFT INTO UMGENI ROAD, RIGHT INTO LEOPOLD TO UMGENI ROAD TO CRABBE STREET TAXI
	N2 AT BALLITO,	STREET TAXI RANK, INTO OSBORNE S INTO AND ALONG N2 TO R66, INTO AN IENI RAIL), TO "B" RANK EMPANGENI R	D ALONG R66 BY PASSING GINGINDLOVU INTO	ROAD INTO ARGYLE ROAD JOIN M4 PROCEED TO AND ALONG R102, INTO AND ALONG TANNER
	RETURN			
	N2, JOIN M4 AT	BALLITO, PROCEED ALONG M4 TO DUI	ANNER ROAD, INTO AND ALONG R102, INTO ANE RBAN, RIGHT INTO ARGYLE ROAD, INTO UMGEN LEFT INTO ALBERT STREET, INTO UMGENI ROA	II ROAD, RIGHT INTO LEOPOLD STREET, RIGHT
12.16		0049743 - DURBAN TO MELMOTH ED TAXI RANKS IN DURBAN TO APPRO	VED TAXI RANK IN MELMOTH DIRECT AND RETU	JRN.
	FROM CRABBE AT BALLITO, INT	STREET TAXI RANK, LEFT INTO OSBOR O AND ALONG N2 TO R66, INTO AND A	RNE, INTO FIRST AVENUE / STAMFORDHILL ROA LONG R66 TO MELMOTH, INTO AND VICTORIA S	D INTO ARGYLE ROAD JOIN M4 PROCEED TO N2 TREET TO MELMOTH TAXI RANK AND RETURN.
	RETURN			
	DURBAN, RIGHT		INTO AND ALONG R66, INTO AND ALONG N2, JO ENI ROAD, RIGHT INTO LEOPOLD STREET, RIGH OAD TO CRABBE STREET TAXI RANK.	
12.17			ED TAXI RANK IN MANDINI DIRECT AND RETURN	N
	ALONG N2 UNTI		RNALL TO R102, INTO AND ALONG R102 TO R258	OIN M4 PROCEED TO N2 AT BALLITO, INTO AND 8 INTO MANDINI, INTO AND ALONG MAIN ROAD
	RETURN TRIP.			
	ALONG R245, IN	TO N2, JOIN M4 AT BALLITO, PROCEED	MAIN ROAD FROM AMATIKULU, INTO R258, INTO D ALONG M4 TO DURBAN, RIGHT INTO ARGYLE F IGHT INTO ALICE STREET, LEFT INTO ALBERT S	ROAD, LEFT INTO UMGENI ROAD, RIGHT INTO
12.18			ED TAXI RANK IN MTUBATUBA DIRECT AND RET	URN
	PROCEED TO N	2 AT BALLITO, INTO AND ALONG N2 TO	O OSBORNE STREET INTO FIRST AVENUE / STAI) BHOBOZA ROAD (MTUBATUBA) INTO AND ALOI \D, INTO AND ALONG NYATHI ROAD TO MTUBAT	MFORDHILL ROAD INTO ARGYLE ROAD JOIN M4 NG BHOBOZA ROAD, INTO AND ALONG UBA TAXI RANK AND RETURN.
	RETURN TRIP.			
	INTO AND ALON INTO UMGENI R	G BHOBOZA ROAD, INTO AND ALONG	DNG NYATHI ROAD, INTO AND ALONG JOHN ROS N2, JOIN M4 AT BALLITO, PROCEED ALONG M4 T RIGHT INTO WARWICK AVENUE, RIGHT INTO ALI	TO DURBAN, RIGHT INTO ARGYLE ROAD, LEFT
12.19			ED TAXI RANK IN STANGER DIRECT AND RE TUP	RN
			JMGENI ROAD TURN INTO ARGYLE ROAD AND J HIEF ALBERT LUTHULI STREET INTO BALCOMBE	
	RETURN TRIP.			
	INTO R214 VIA L	JMHLALI , INTO AND ALONG M4 TO DUI	TO BALCOMBE ROAD, INTO CHIEF ALBERT LUTH RBAN, INTO ARGYLE ROAD, LEFT INTO UMGENI LEFT INTO ALBERT STREET, INTO CARTWRIGHT	
12.20		049752 - DURBAN TO NONGOMA ED TAXI RANK IN DURBAN TO APPROV	ED TAXI RANK IN NONGOMA .	
	FORWARD TRIP			
	M4 PROCEED T		2 TO R66, INTO AND ALONG R66 BY PASSING ES	MFORDHILL ROAD INTO ARGYLE ROAD AND JOIN HOWE, INTO AND ALONG R34, TURN TO R66 TO
	RETURN TRIP.			
	AND ALONG N2,	JOIN M4 AT BALLITO, PROCEED ALON		TO AND ALONG R66 BY PASSING ESHOWE, INTO LEFT INTO UMGENI ROAD, RIGHT INTO LEOPOLD /GENI ROAD, TO CRABBE STREET TAXI RANK.

		transport		GAZETTE
22		Department:		
1		Transport		LGKZNG42-2024-JAN
		Province of KwaZulu-Natal	I	REGION: ALL
12.21	21004R2207J510 FROM APPROVI FORWARD TRIP	0049756 - DURBAN TO VRYHEID ED TAXI RANK IN DURBAN TO APPROVI 2.	ED TAXI RANK IN VRYHEID DIRECT AND RETUR	N
	BALLITO INTO A		VU INTO AND ALONG R34 VIA MELMOTH AND C	MFORDHILL ROAD JOIN M4 PROCEED TO N2 AT ONTINUE TO VRYHEID EAST ON R34 JOIN
	RETURN TRIP.			
	ALONG R66 VIA UMGENI ROAD,	GINGINDLOVU, INTO AND ALONG N2, J	REET, INTO STRETCH STREET, INTO R34 WEST, JOIN M4 AT BALLITO, PROCEED ALONG M4 TO D I INTO WARWICK AVENUE, RIGHT INTO ALICE S	INTO AND ALONG R34 VIA MELMOTH, INTO AND JURBAN, RIGHT INTO ARGYLE ROAD, LEFT INTO TREET, LEFT INTO ALBERT STREET, UMGENI
	WHEREUPON T AUTHORITY.	RIP IS THE FORWARD TRIP IN REVERSE HE ROUTE SHALL BE AS CLOSE AS PO	E SAVE AND EXCEPT WHERE ONE WAY STREE' SSIBLE TO THAT OF THE FORWARD TRIP AND /	TS IN CITY AREAS DO NOT ALLOW THIS AS PRESCRIBED BY THE RELEVANT LOCAL
12.22		0049757 - DURBAN TO FICKSBURG ED TAXI RANK IN DURBAN TO APPROVI	ED TAXI RANK IN FICKSBURG DIRECT AND RET	URN
	HARRISMITH IN	CARTWRIGHT FLATS TAXI RANK INTO A TO AND ALONG R712, INTO AND ALON ORN STREET TO TAXI RANK IN FICKSB	IG R711 VIA FOURIESBERG, INTO AND ALONG R	ONG LEOPOLD STREET INTO AND ALONG N3 TO 26 TO FICKSBURG, INTO MC CABE STREET, INTO
	RETURN TRIP.			
	FICKSBURG, IN		NG TOORN STREET, INTO MCCABE STREET INT INTO AND ALONG N3 TO DURBAN, INTO OLD DU	
	FROM FICKSBU M13, JOIN N3 AT CARTWRIGHT F	RG TAXI RANKTO N3 INTO AND ALON	O DURBAN (DROP PASSENGERS ONLY): NG M13 TO PINETOWN INTO AND ALONG OLD M N3 TO DURBAN, INTO OLD DUTCH ROAD, ALICE	AIN ROAD RIGHT INTO CROMPTON STREET TO E STREET LEFT INTO ALBERT STREET TO
12.23		0049758 - DURBAN TO JOHANNESBURG ED TAXI RANK IN DURBAN TO WANDER	G RERS STREET, JOHANNESBURG TO PARK CITY '	TAXI RANK NO. 2 DIRECT AND RETURN.
	ALONG N3 BY P	ASSING PIETERMARTIZBURG, HARRISI	TAXI RANK INTO FIRST AVENUE, EPSOME ROAD MITH TO M2 WEST JOHANNESBURG, INTO AND TO WANDERERS STREET TAXI RANK JOHANNE	ALONG HARROW ROAD, ANDERSON STREET,
	RETURN TRIP.			
	AND ALONG M2	EAST, INTO AND ALONG N3 PASSING H	PLAIN STREET, TROY STREET, ANDERSON STF HARRISMITH, AND PIETERMARITZBURG TO DUF BBE STREET / OSBORNE STREET TAXI RANK.	
12.24			ED TAXI RANK IN QWAQWA DIRECT AND RETUR	N
	HARRISMITH FF AND RETURN. ALTERNATIVEL	ROM HARRISMITH ALONG R712, INTO A YINTO AND ALONG N3 TO R74, INTO	AND ALONG R74, TO R712, INTO AND ALONG R	EOPOLD STREET, INTO AND ALONG N3 TO ALONG MAMPOI STREET TO QWAQWA TAXI RANK 712, INTO AND ALONG R57 TO PHUTHADITJABA,
	RETURN TRIP.	T TO QWAQWA TAXI RANK AND RETUF	HN.	
	ROUTE: FROM O ALONG N3 TO D	QWAQWA TAXI RANK INTO AND ALONG DURBAN, INTO OLD DUTCH ROAD, ALICI	S MAMPOI STREET, INTO AND ALONG R57, INTO E STREET, LEFT INTO ALBERT STREET, INTO C/	AND ALONG R712 TO HARRISMITH, INTO AND ARTWRIGHT FLATS TAXI RANK.
	ALTERNATIVEL	Y: VIA PINETOWN ON RETURN TRIPS TO	O DURBAN (DROP PASSENGERS ONLY).	
	M13, JOIN N3 A1 CARTWRIGHT F		3 M13 TO PINETOWN INTO AND ALONG OLD MAI N3 TO DURBAN INTO OLD DUTCH ROAD, ALICE	



Department: Transport Province of KwaZulu-Natal GAZETTE

LGKZNG42-2024-JAN

REGION: ALL

12.25 21004R7100MF10049760 - DURBAN TO WELKOM.

> ROUTE: FROM CARTWRIGHT FLATS TAXI RANK INTO AND ALONG UMGENI ROAD, RIGHT INTO AND ALONG LEOPOLD STREET INTO AND ALONG N3 TO HARRISMITH, INTO AND ALONG N5 VIA BETHLEHEM, SENEKAL, INTO AND ALONG R70 VIA VENTERSBERG, INTO AND ALONG R73 VIA VIRGINIA INTO AND ALONG POWER ROAD TO CONSTANTIA / MOTHUSI ROAD TO TAXI RANK IN WELKOM AND RETURN.

RETURN TRIP.

ROUTE: FROM WELKOM TAXI RANK INTO CONSTANTIA / MOTHUSI ROAD, INTO AND ALONG POWER ROAD, INTO AND ALONG R73 VIA VIRGINIA, INTO AND ALONG R70 VIA VENTERSBERG, INTO AND ALONG N5 VIA SENEKAL AND BETHLEHEM, INTO HARRISMITH, INTO AND ALONG N3 TO DURBAN, INTO OLD DUTCH ROAD, ALICE STREET, LEFT INTO ALBERT STREET, INTO CARTWRIGHT FLATS TAXI RANK.

ALTERNATIVELY: VIA PINETOWN ON RETURN TRIPS TO DURBAN (DROP PASSENGERS ONLY).

FROM WELKOM...TO N3 INTO AND ALONG M13 TO PINETOWN INTO AND ALONG OLD MAIN ROAD RIGHT INTO CROMPTON STREET TO M13, JOIN N3 AT PARADISE VALLEY INTO AND ALONG N3 TO DURBAN INTO OLD DUTCH ROAD, ALICE STREET TO CARTWRIGHT FLATS TAXI RANK.

NO PASSENGERS TO BE PICKED UP IN PINETOWN. NB: RETURN JOURNEY THE RETURN TRIP IS THE FORWARD TRIP IN REVERSE SAVE AND EXCEPT WHERE ONE WAY STREETS IN CITY AREAS DO NOT ALLOW THIS WHER EUPON THE ROUTE SHALL BE AS CLOSE AS POSSIBLE TO THAT OF THE FORWARD TRIP AND AS PRESCRIBED BY THE RELEVANT LOCAL AUTHORITY.

	EXP	Cransport Department: Transport Province of KwaZulu-Natal		GAZETTE LGKZNG42-2024-JAN REGION: ALL
1)	Application Numb	er: APP0168188	2)	Gazette Number: LGKZNG42-2024-JAN
3)	Applicant: MKHIZE ID NO. 8412256858 Association: VULA		4)	Applicant Address: P.O BOX1210 UMKOMAAS 410
5)	Existing Licence H ID NO. NOT APPLI	IOIDET: NOT APPLICABLE CABLE	6)	Existing Licence Holder Address: NOT APPLICABLE
7)	Type of applicatio	n: NEW OPERATING LICENCE	8)	Operating Licence Number: NOTAVAILABLE
9)	Vehicle Type: MIN	BUS	10)	1 X 15 (SEATED) + 0 (STANDING)
11)	Region: UGU-OGV	/INI	-	
12.1	22066O2206SW100	55314 - UMZINTO TO UMKOMAAS		
	TRAVELLING ALON UMKOMAAS P78 B TAXI RANK AT THE REVERSE ROUTE: FROM THE RANK II	IG THE SAME ROAD, TURN RIGHT INTO ROA ECOMES MACLEAN STREET THEN TURN RIG CORNER OF PATTERSON STREET AND BIS N UMKOMAAS PROCEED ALONG PATTERSO	D NUMBER P78. CON HT INTO ROBINSON SET STREET. N STREET BECOMIN	DAWE JUNCTION AND PROCEED ONTO AMAHLONGWA AREA STILL ITINUE ALONG AND PASS CRAIGIEBURN AND ON ARRIVAL AT STREET AND THEN LEFT INTO BISSET STREET AND PARK IN THE G MACLEAN STREET THEN JOIN ROAD NUMBER P78 AND DRIVE
12.2		HE STARTING POINT USING THE SAME FOR ¹ 5280 - MKHUNYA TO DURBAN	WARD ROUTE.	
12.2	FROM PICK-UP PO	INTS IN SETTLEMENTS SUCH AS VISHAVISH		NI TAXI RANK ETC., DRIVE ALONG MARKED AND UNMARKED ROADS DRIVE ALONG AS STATED IN ROUTE 2 ABOVE TO THE DESTINATION
			STATED IN THE REVI	ERSE ROUTE2 ABOVE THEN PROCEED BACK TO THE DIFFERENT
12.3	22067422066O0005	5312 - MKHUNYA TO UMZINTO		
		POINTS ALONG ALL MARKED AND UNMARK 88 THEN PROCEED ALONG P197/3 UNTIL AF		ED ALONG P197/ 3 TURN BACK AT AMANDAWE JUCTION CORNER IATION POINT.
	REVERSE ROUTE: FROM THE TAXI R	ANK IN UMZINTO DRIVE BACKWARDS THEN I	PROCEED ALONG TO) ALL THE PICK-UP POINTS.
12.4	22067422066O0005	5313 - JONNY TO UMZINTO		
	FROM ALL PICK-UP POINTS.	POINTS ALONG ALL MARKED AND UNMARK	KED ROADS PROCEE	D ALONG P197/ 3 THEN FOLLOW THE ROUTE TO THE DESTINATION
	REVERSE ROUTE	VERSE ROUTE THEN PROCEED ALONG TO	ALL THE PICK-UP PO	INTS.
12.5	22067422066V1005	5288 - TSHEKOMBE TO UMZINTO		
	UNMARKED ROAD RANK THEN DRIVE PF P197/3 AND P18	S SUCH AS D1109, D1068, D1069, ETC, PROC ALONG ROAD NUMBER P77/0 AND JOIN RO/ 8 THEN SET DOWN PASSENGERS OF DERP/	EED ALONG ROAD N AD NUMBER P197/3 V ARTING TO UMZINTC	NDLAKAPHELI, ETC, THEN TRAVEL ALONG MARKED AND IUMBER P77 AND PICK-UP PASSENGERS AT EMSAHWENI TAXI VHICH LEADS TO AMANDAWE JUCTION TAXI RANK AT THE CORNER). DRIVE ALONG P197 / 3 BECOMING MAIN ROAD IN UMZINTO AND HEN RIGHT INTO THE TAXI RANK IN UMZINTO.
	REVERSE ROUTE.	XI BANK TUBN BIGHT INTO MAIN BOAD BEO	COMING BOAD NUMB	ER P197 /3 THEN DRIVE BACKWARDS USING THE SAME FORWARD
	ROUTE.			
12.6	FROM PICK-UP PO	5286 - JONNY RURAL TO DURBAN INTS IN MARKED AND UNMARKED ROADS SI ONG AS STATED IN ROUTE 2 ABOVE TO THE		TWO STICKS ROAD, ETC. AND PROCEED ALONG ROAD NUMBER TS.
			AS STATED IN THE RI	EVERSE ROUTE 2 ABOVE THEN FOLLOW THE DIRECTION AS GIVEN
12.7		55290 - VULINDLELA RURAL AREA TO UMKO	MAAS	
	D736, ETC THEN P EMSAHWENI TAXI /3 THEN LEFT INTO	ROCEED ALONG CROWDER MAIN ROAD AND RANK THEN DRIVE BACKWARDS ALONG THE) / OR D1112 TOWAR E SAME ROADS. FRO AT THEN RIGHT INT	LONG MARKED AND UNMARKED ROADS SUCH AS D963, D152, DS DUDUDU PICK-UP PASSENGERS AT TSHENKOMBE AREA AND DM CROWDER MAIN ROAD TURN RIGHT INTO ROAD NUMBER P197 O ROBINSON STREET AND LEFT INTO BISSET STREET THEN PARK ANK.
	EITHER TURN RIGI			REET AND THEN PROCEED ALONG JOINING ROAD NUMBER P78
		THE SAME FORWARD ROUTE IN REVERSE.	ED ALONG ROAD NU	MBER P78 AND TURN RIGHT INTO P197/ 3 THEN JOIN CROWDER

		transport		GAZETTE
		Department:		LGKZNG42-2024-JAN
		Transport		
1	States - State	Province of KwaZulu-Nata		REGION: ALL
12.9	2206SH2209WC	10055319 - SCOTTBURGH TO ISIPINGO		
	UMKOMAAS THE RYNE TURN LEF AMAHLONGWA DIRECTION AS I INTO PROSPEC	EN IIFRACOMBE AND CONTINUED ALO TT INTO R102 SCOTTBURGH BECOMIN AREA THEN TURN RIGHT INTO P78 AN N ROUTE 1 ABOVE. ALONG N2 FREEW	RTH STREET THEN TURN RIGHT INTO R102 FROI NG R102 USING THE SAME FORWARD ROUTE IN 5 P188 DRIVE STRAIGHT AND TURN RIGHT INTO D LEFT INTO N2 FREEWAY NORTH TOWARDS AN AY TURN LEFT INTO JOYNER ROAD (PROSPECT MAIN ROAD THEN RIGHT INTO ALEXANDER RO,	I 1 OR ALTERNATIVELY, ALONG ON R102 PARK ROAD NUMBER P197/3 PASSING JANZIMTOTI THEN FOLLOW THE SAME ON WEST) RIGHT INTO WILCOX ROAD M35 LEFT
	REVERSE ROUT	ſE.		
	FROM ISIPINGO INTO OLD MAIN REVERSE.	TAXI RANK PROCEED ONTO ALEXANE ROAD AND THEN RIGHT INTO PROCPE	ER AVENUE AND LEFT INTO THOMAS AVENUE T CTON ROAD AND DRIVE BACK TO THE STARTIN	THEN RIGHT INTO INWABI ROAD AND TURN LEFT IG POINT USING THE SAME FORWARD ROUTE IN
12.10	2206SL2206LS10	0055295 - AMANDAWE TO DURBAN		
	FROM AMANDA		DNG R102 / P188 TURN LEFT INTO N2 FREEWAY	TOWARDS NORTH AND DRIVE ALONG AS
	FREEWAY NOR	WE JUNCTION TAXI RANK PROCEED A TH AND THEN PROCEED AS STATED IN Y:	LONG ROAD NUMBER P197 / 3 TURN RIGHT INTO I ROUTE 1. LONG ROAD NUMBER P197/ 3 DRIVE STRAIGHT .	
12.11	2206SL2206LS10	0055308 - AMANDAWE TO DURBAN		
			ONG P188 BECOMING R102 SCOTTSBURGH DIRE DRIVE TO THE DESTINATION POINTS USING THE	
	ALTERNATIVEL	Υ.		
	STATED ABOVE STREET, TURN ALONG AND FOU REVERSE ROUT TAKE AN OFF R	IN ROUTE 1 CARRY ON WITH P78 BEC LEFT INTO MOODIE STREET THE RIGH LLOW THE SAME FORWARD ROUTE IN TE FROM RANK NUMBER 68A IN DURB/ AMP AT UMKOMAAS AND JOIN P78 THI	OMING MACLEAN STREET THEN TURN RIGHT IN T INTO R102 FROM SCOTTBURGH. AFTER PASS	SING IIFRACOMBE THEN UMGABABA CONTINUED N 1 ABOVE THEN ALONG N2 FREEWAY EITHER ARD ROUTE IN REVERSE TO THE STARTING
12.12	2206SL2206SH0	0055297 - AMANDAWE TO SCOTTBURG	H	
	THEN PARK IN 1 REVERSE ROUT FOR PURPOSE STREET TRAFFI FORWARS ROU PARK RYNE, PR	THE TAXI RANK IN SCOTTBURGH. TE: OF SETTING DOWN PASSENGERS WH IC CIRCLE THEN DRIVE BACK INTO AIR TE IN REVERSE, AS STATED ABOVE IN	ONG R102/ P188 TURN RIGHT INTO R102 SCOTTE DSE DESTINATION POINTS IS PARK RYNE, PROO TH STREET AND DRIVE STRAIGHT THEN TURN L 12. THE DIRECTION WILL LEAD BACK TO THE S' STRAIGHT INTO PARK RYNE TAXI RANK ON THE NG POINT.	CEED ALONG AIRTH STREET TOWARDS SCOTT LEFT INTO R102 AND FOLLOW THE SAME TARTING POINT IN AMANDAWE JUNCTION. TO
12.13	2206SP2206SH1	0055299 - AMAHLONGWA TO SCOTTBL	IRGH	
	LEFT INTO ROA DESTINATION P REVERSE ROUT	D NUMBER P188 BECOMING R102 SCO OINTS rE:	A ALONG ALL UNMARKED ROADS WHICH LEAD T TTBURGH DIRECTION THEN FOLLOW THR ROUT	TE AS STATED IN ROUTE 12 ABOVE TO BOTH
		WERE USE IN 12 ABOVE, THEN A	LONG HOAD NUMBER F 19// 3 DRIVE BACK TO AL	LL PICK-UP POINTS USING THE SAME FORWARD

	<u>_</u>	transport	
M		transport	GAZETTE
4		Department:	LGKZNG42-2024-JAN
- 43		Transport	REGION: ALL
	2000 - 2000	Province of KwaZulu-Natal	
12.14		00055270 - UMKOMAAS TO DURBAN	
	CONTINUE AND		ATTERSON STREET BECOMING HARVEY ROAD TURN LEFT INTO MOODIE STREET THEN 3URGH, AND PROCEED STRAIGHT ALONG R102 NORTH PASSING IIFRACOMBE, AND EITHER TOWARDS NORTH.
	ALTERNATIVEL	Υ.	
	RIGHT INTO N2 PASSENGERS A	ON RAMP PROCEED ALONG N2 FREEV T A DESIGNATED AREA DRIVE BACK T FT AGAIN INTO ADAMS ROAD IN AMAN.	S EN ROUTE CONTINUE ALONG R102. TURN LEFT INTO R603 (KINGSWAY/WINKLESPRUIT) AND IAY THEN LEFT INTO SEADOONE ROAD DOONSIDE OFF RAMP AFTER SETTING DOWN O N2 FREEWAY NORTHWADS. TURN LEFT INTO ADAMS ROAD OFF RAMP AND LEFT INTO LEWIS ZIMTOTI. TURN RIGHT INTO KINGSWAY R102 AND LEFT INTO ADAMS ROAD AND THEN DRIVE
	ALTERNATIVEL	ί,	
	HEATHER ROAD) AND LEFT AGAIN INTO DICKENS ROA ARRIVAL AT PROSPECTON TURN LEFT M35 AND THEN TURN RIGHT INTO PRO	02 KINGSWAY AND THEN PROCEED ALONG R102 PASSING KINGSWAY HISPITAL. LEFT INTO D THEN RIGHT INTO N2 FREEWAY NORTHWARDS AND CONTINUED DRIVING ALONG THE INTO JOYNER ROAD BECOMING JEFFELS ROAD AND PROCEED ALONG THEN TURN RIGHT INTO SPECTON ROAD THEN LEFT INTO N2 FREEWAY NORTHWARDS AND PROCEED ALONG
	ALTERNATIVEL	Υ.	
		D PROSPECTON ROAD AND RIGHT INT TH COAST ROAD TOWARDS MEREBAN	O OLD MAIN ROAD AND RIGHT INTO PRINCE MCWAYIZENI DRIVE. TURN RIGHT INTO M30 THEN K THEN DURBAN.
	ALTERNATEVE	LY,	
	JOIN M4 INKOSI	ALBERT LUTHULI AND CONTINUE DRIV	T INTO RANA ROAD THEN THEN LEFT INTO R102 TOWARDS DURBAN. PROCEED ALONG AND /ING ALONG M4, OR TURN LEFT INTO AN OFF RAMP NEAR CLAIRWOOD HORSE RACE COURSE RIGHT INTO R102 SOUTH COAST ROAD THEN CARRY ON ALONG R102 SOUTH COAST ROAD.
	ALTERNATIVEL	ί,	
	INTO BALFOR R R102 EITHER. (A) TURN LEFT I AND FINALLY TU (B) PROCEED A	OAD BECOMING JACOBS ROAD THEN NTO M7 / EDWIN SWALES DRIVE THEN JRN RIGHT INTO BEREA AND JOIN WES ND JOIN WISLEY ROAD TOWARDS MA' N RIGHT ON M5 TOWARDS UMBILO DIR	R TURN LEFT INTO M4 INKOSI ALBERT OR PRECEED ALONG QUALITY STREET THEN TURN LEFT RIGHT INTO M4 ON RAMP AND DRIVE ALONG TOWARDS DURBAN. ALONG SOUTH COAST ROAD RIGHT INTO R102 UMBILO DIRECTION AND PROCEED ALONG R102N BECOMING UMBILO ROAD IT STREET (ZON WARF THEN JOIN MYDON ROAD AND TURN LEFT INTO M11 / MOORE ROAD. ECTION AGAIN INTO UMBILO ROAD BECOMING THEN DRIVE FORWARD AS STATED IN
12.15	2206SW2206LS0	0055277 - DUDUDU TO DURBAN	
	NUMBER P77 BE		DM ALL MAIN SUCH AS D1112 AND OTHER UNMARKED ROADS, THEN DRIVE ALONG ROAD /3 TURN RIGHT INTO ROAD NUMBER P78 THEN LEFT INTO N2 FREEWAY TOWARDS NORTH AND
	ALTERNATIVEL ALONG P197/3		O N2 FREEWAY NORTH AND PROCEED AS STATED IN ROUTE 1 ABOUVE.
	NUMBER P188 C	68A IN DURBAN DRIVE BACKWARDS A	S STATED ABOVE ROUTE 1 THEN ALONG N2 FREEWAY EITHER TURN RIGHT INTO ROAD AND JOIN ROAD NUMBER P78 TOWARDS THE LEFT THEN DRIVE BACK TO THE STARTING
12.16	2206SW2209WC	00055311 - UMKOMAAS TO UMGABABA	
			ATTERSON STREET BECOMING HARVEY STREET THEN TURN LEFT INTO MOODIE STREET AND LONG PASSING IIFRACOMBE THEN ARRIVE AT UMGABABA.
	REVERSE ROUT FROM A TAXI RA		IVE ALONG BACK TO THE STARTING POINT.

	transport Department: Transport Province of KwaZulu-Natal		GAZETTE LGKZNG42-2024-JAN REGION: ALL
1)	Application Number: APP0168189	2)	Gazette Number: LGKZNG42-2024-JAN
3)	Applicant: MKHIZE L ID NO. 8412256858084 Association: VULAMEHLO TAXI OWNERS ASSOCIATION	4)	Applicant Address: P.O BOX1210 UMKOMAAS 410
5)	Existing Licence Holder: NOT APPLICABLE ID NO. NOT APPLICABLE	6)	Existing Licence Holder Address: NOT APPLICABLE
7) 9) 11)	Type of application: NEW OPERATING LICENCE Vehicle Type: MINIBUS Region: UGU-OGWINI	8) 10)	Operating Licence Number: NOTAVAILABLE 1 X 15 (SEATED) + 0 (STANDING)
12.1	22066O2206SW10055314 - UMZINTO TO UMKOMAAS		
	FROM UMZINTO TAXI RANK TURN RIGHT INTO ROAD NUMBER P197/3 TRAVELLING ALONG THE SAME ROAD, TURN RIGHT INTO ROAD NUM UMKOMAAS P78 BECOMES MACLEAN STREET THEN TURN RIGHT INT TAXI RANK AT THE CORNER OF PATTERSON STREET AND BISSET ST REVERSE ROUTE:	BER P78. CON O ROBINSON	ITINUE ALONG AND PASS CRAIGIEBURN AND ON ARRIVAL AT
12.2	FROM THE RANK IN UMKOMAAS PROCEED ALONG PATTERSON STRE BACKWARDS TO THE STARTING POINT USING THE SAME FORWARD I 22067421004R10055280 - MKHUNYA TO DURBAN		G MACLEAN STREET THEN JOIN ROAD NUMBER P78 AND DRIVE
12.2	FROM PICK-UP POINTS IN SETTLEMENTS SUCH AS VISHAVISHA, MOS SUCH AS D965, D970, D1101, ETC PROCEED ALONG INTO RAD NUMBE POINT.		
	REVERSE ROUTE : FROM RANK NUMBER 68A IN DURBAN DRIVE BACKWARDS AS STATEI PICK-UP POINTS MENTIONED TO THE DESTINATION POINTS.	D IN THE REVI	ERSE ROUTE2 ABOVE THEN PROCEED BACK TO THE DIFFERENT
12.3	22067422066O00055312 - MKHUNYA TO UMZINTO		
	FROM ALL PICK-UP POINTS ALONG ALL MARKED AND UNMARKED RO OF P197/3 AND P188 THEN PROCEED ALONG P197/3 UNTIL ARRIVING		
	REVERSE ROUTE: FROM THE TAXI RANK IN UMZINTO DRIVE BACKWARDS THEN PROCE	ED ALONG TO	ALL THE PICK-UP POINTS.
12.4	22067422066O00055313 - JONNY TO UMZINTO		
	FROM ALL PICK-UP POINTS ALONG ALL MARKED AND UNMARKED RO POINTS.	ADS PROCEE	D ALONG P197/ 3 THEN FOLLOW THE ROUTE TO THE DESTINATION
	REVERSE ROUTE USE THE SAME REVERSE ROUTE THEN PROCEED ALONG TO ALL THI	E PICK-UP PO	INTS.
12.5	22067422066V10055288 - TSHEKOMBE TO UMZINTO		
	FROM PICK-UP POINTS IN SETTLEMENTS SUCH AS ESIKEBHENI, QIKC UNMARKED ROADS SUCH AS D1109, D1068, D1069, ETC, PROCEED AL RANK THEN DRIVE ALONG ROAD NUMBER P77/0 AND JOIN ROAD NUM PF P1973 AND P188 THEN SET DOWN PASSENGERS OF DERPARTING TURN RIGHT INTO ROAD NUMBER R16 AND DRIVE BACK USING MAIN	LONG ROAD N MBER P197/3 V & TO UMZINTC	IUMBER P77 AND PICK-UP PASSENGERS AT EMSAHWENI TAXI VHICH LEADS TO AMANDAWE JUCTION TAXI RANK AT THE CORNER). DRIVE ALONG P197 /3 BECOMING MAIN ROAD IN UMZINTO AND
	REVERSE ROUTE. FROM UMZINTO TAXI RANK TURN RIGHT INTO MAIN ROAD BECOMING		ER P197 /3 THEN DRIVE BACKWARDS LISING THE SAME FORWARD
	ROUTE.		
12.6	2206742206LS10055286 - JONNY RURAL TO DURBAN		
	FROM PICK-UP POINTS IN MARKED AND UNMARKED ROADS SUCH AS P77 AND DRIVE ALONG AS STATED IN ROUTE 2 ABOVE TO THE DEST		
	REVERSE ROUTE : FROM PICK-UP NUMBER 68A IN DURBAN DRIVE BACKWARDS AS STA' IN ROUTE 4 BACK TO ALL THE PICK-UP POINTS.	TED IN THE R	EVERSE ROUTE 2 ABOVE THEN FOLLOW THE DIRECTION AS GIVEN
12.7	2206742206SW10055290 - VULINDLELA RURAL AREA TO UMKOMAAS		
	FROM PICK-UP POINTS IN ALL SETTLEMENTS IN VULINDLELA AREA A D736, ETC THEN PROCEED ALONG CROWDER MAIN ROAD AND / OR I EMSAHWENI TAXI RANK THEN DRIVE BACKWARDS ALONG THE SAME /3 THEN LEFT INTO ROAD NUMBERP78 AND PROCEED STRAIGHT THI AT A CORNER OF PATTERSON STREET AND BISSET STREEET IN UMK	01112 Towar Roads. Fro En right int	DS DUDUDU PICK-UP PASSENGERS AT TSHENKOMBE ÅREA ÅND DM CROWDER MAIN ROAD TURN RIGHT INTO ROAD NUMBER P197 O ROBINSON STREET AND LEFT INTO BISSET STREET THEN PARK
	REVERSE ROUTE: FROM UMKOMAAS TAXI RANK JOIN PATTERSON STREET BECOMING EITHER TURN RIGHT INTO CALENDULA AVENUE THEN PROCEED ALC MAIN ROAD USING THE SAME FORWARD ROUTE IN REVERSE.		
	2206LS2206LS00055321 - FROM VULAMEHLO TAXI RANK TO POINT WI		ONLY NO PICKING UP OF SETTING DOWN OF PASSENGERS EN

		transport	GAZETTE
25		Department:	
1		Transport	LGKZNG42-2024-JAN
		Province of KwaZulu-Natal	REGION: ALL
400			
12.9		10055319 - SCOTTBURGH TO ISIPINGO	
	UMKOMAAS THE RYNE TURN LEF AMAHLONGWA DIRECTION AS I	EN IIFRACOMBE AND CONTINUED ALONG I ET INTO R102 SCOTTBURGH BECOMING P1 AREA THEN TURN RIGHT INTO P78 AND LE IN ROUTE 1 ABOVE. ALONG N2 FREEWAY 1 TON ROAD AND LEFT AGAIN INTO OLD MA	STREET THEN TURN RIGHT INTO R102 FROM PARK RYNE CONTINUE ALONG PASSING R102 USING THE SAME FORWARD ROUTE IN 1 OR ALTERNATIVELY, ALONG ON R102 PARK 88 DRIVE STRAIGHT AND TURN RIGHT INTO ROAD NUMBER P197/3 PASSING FT INTO N2 FREEWAY NORTH TOWARDS AMANZIMTOTI THEN FOLLOW THE SAME URN LEFT INTO JOYNER ROAD (PROSPECTON WEST) RIGHT INTO WILCOX ROAD M35 LEFT N ROAD THEN RIGHT INTO ALEXANDER ROAD THEN PROCEED STRAIGHT TO THE TAXI
	REVERSE ROUT	ſE.	
			AVENUE AND LEFT INTO THOMAS AVENUE THEN RIGHT INTO INWABI ROAD AND TURN LEFT IN ROAD AND DRIVE BACK TO THE STARTING POINT USING THE SAME FORWARD ROUTE IN
12.10	2206SL2206LS10	0055295 - AMANDAWE TO DURBAN	
	FROM AMANDA		R102 / P188 TURN LEFT INTO N2 FREEWAY TOWARDS NORTH AND DRIVE ALONG AS
	FREEWAY NOR ALTERNATIVEL DROM AMANDA	WE JUNCTION TAXI RANK PROCEED ALON TH AND THEN PROCEED AS STATED IN RO Y:	G ROAD NUMBER P197 / 3 TURN RIGHT INTO ROAD NUMBER P78 THEN LEFT INTO N2 UTE 1. G ROAD NUMBER P197/ 3 DRIVE STRAIGHT AND AFTER PASSING SAPPI THEN MAGABHENI
12.11	2206SL2206LS10	0055308 - AMANDAWE TO DURBAN	
			P188 BECOMING R102 SCOTTSBURGH DIRECTION TURN LEFT INTO R102 UMKOMAAS E TO THE DESTINATION POINTS USING THE SAME FORWARD ROUTE IN 1 ABOVE.
	ALTERNATIVEL	Υ.	
	STATED ABOVE STREET, TURN ALONG AND FO REVERSE ROUT TAKE AN OFF R	IN ROUTE 1 CARRY ON WITH P78 BECOMI LEFT INTO MOODIE STREET THE RIGHT IN LLOW THE SAME FORWARD ROUTE IN 1 A IFE FROM RANK NUMBER 68A IN DURBAN F AMP AT UMKOMAAS AND JOIN P78 THEN E	P197/3 TURN RIGHT INTO P78 THEN LEFT INTO N2 FREEWAY NORTH AND DRIVE ALONG AS NG MACLEAN STREET THEN TURN RIGHT INTO PATTERSON STREET BECOMING HARVEY TO R102 FROM SCOTTBURGH. AFTER PASSING IIFRACOMBE THEN UMGABABA CONTINUED 30VE. DLLOW THE REVERSE ROUTE AS STATED IN 1 ABOVE THEN ALONG N2 FREEWAY EITHER RIVE BACKWARDS USING THE SAME FORWARD ROUTE IN REVERSE TO THE STARTING HT INTO P188 AND DRIVE BACK TO THE STARTING POINT.
12.12	2206SL2206SH0	0055297 - AMANDAWE TO SCOTTBURGH	
	THEN PARK IN 1 REVERSE ROUT FOR PURPOSE STREET TRAFFI FORWARS ROU PARK RYNE, PR	THE TAXI RANK IN SCOTTBURGH. TE: OF SETTING DOWN PASSENGERS WHOSE IC CIRCLE THEN DRIVE BACK INTO AIRTH (TE IN REVERSE, AS STATED ABOVE IN 12.	R102/ P188 TURN RIGHT INTO R102 SCOTTBURGH DIRECTION THEN LEFT AIRTH STREET DESTINATION POINTS IS PARK RYNE, PROCEED ALONG AIRTH STREET TOWARDS SCOTT STREET AND DRIVE STRAIGHT THEN TURN LEFT INTO R102 AND FOLLOW THE SAME THE DIRECTION WILL LEAD BACK TO THE STARTING POINT IN AMANDAWE JUNCTION. TO AIGHT INTO PARK RYNE TAXI RANK ON THE LEFT HAND SIDE. AFTER SETTING DOWN POINT.
12.13	2206SP2206SH1	0055299 - AMAHLONGWA TO SCOTTBURG	1
	LEFT INTO ROA DESTINATION P REVERSE ROUT	D NUMBER P188 BECOMING R102 SCOTTB OINTS FE:	ONG ALL UNMARKED ROADS WHICH LEAD TO THE MAIN ROAD NUMBER P197/3, TURN URGH DIRECTION THEN FOLLOW THR ROUTE AS STATED IN ROUTE 12 ABOVE TO BOTH
		EVERSE ROUTE IN 12 ABOVE, THEN ALON WERE USE IN 12 ABOVE.	G ROAD NUMBER P197/ 3 DRIVE BACK TO ALL PICK-UP POINTS USING THE SAME FORWARD

		transport	C 4 7	
2		Department:	GAZE	
R		Transport	LGKZNG4	2-2024-JAN
		Province of KwaZulu-Natal	REGION: A	ALL
				1
12.14		0055270 - UMKOMAAS TO DURBAN		
	CONTINUE AND		RSON STREET BECOMING HARVEY ROAD TURN LEFT INTO 3H, AND PROCEED STRAIGHT ALONG R102 NORTH PASSING VARDS NORTH.	
	ALTERNATIVEL	Υ.		
	RIGHT INTO N2 PASSENGERS A	ON RAMP PROCEED ALONG N2 FREEWAY 1 T A DESIGNATED AREA DRIVE BACK TO N2 FT AGAIN INTO ADAMS ROAD IN AMANZIMT	ROUTE CONTINUE ALONG R102. TURN LEFT INTO R603 (KIN THEN LEFT INTO SEADOONE ROAD DOONSIDE OFF RAMP AF FREEWAY NORTHWADS. TURN LEFT INTO ADAMS ROAD OF OTI. TURN RIGHT INTO KINGSWAY R102 AND LEFT INTO ADA	TER SETTING DOWN
	ALTERNATIVEL	<i>Ι</i> ,		
	HEATHER ROAD FREEWAY. ON A) AND LEFT AGAIN INTO DICKENS ROAD TH RRIVAL AT PROSPECTON TURN LEFT INTO M35 AND THEN TURN RIGHT INTO PROSPEC	INGSWAY AND THEN PROCEED ALONG R102 PASSING KING EN RIGHT INTO N2 FREEWAY NORTHWARDS AND CONTINUE JOYNER ROAD BECOMING JEFFELS ROAD AND PROCEED / CTON ROAD THEN LEFT INTO N2 FREEWAY NORTHWARDS A	ED DRIVING ALONG THE ALONG THEN TURN RIGHT INTO
	ALTERNATIVEL	Υ.		
		D PROSPECTON ROAD AND RIGHT INTO OL TH COAST ROAD TOWARDS MEREBANK TH	D MAIN ROAD AND RIGHT INTO PRINCE MCWAYIZENI DRIVE EN DURBAN.	. TURN RIGHT INTO M30 THEN
	ALTERNATEVEL	_Y,		
	JOIN M4 INKOSI	ALBERT LUTHULI AND CONTINUE DRIVING	O RANA ROAD THEN THEN LEFT INTO R102 TOWARDS DURI ALONG M4, OR TURN LEFT INTO AN OFF RAMP NEAR CLAIR IT INTO R102 SOUTH COAST ROAD THEN CARRY ON ALONG	WOOD HORSE RACE COURSE
	ALTERNATIVEL	(,		
	INTO BALFOR R R102 EITHER.	OAD BECOMING JACOBS ROAD THEN RIGH	RN LEFT INTO M4 INKOSI ALBERT OR PRECEED ALONG QUA IT INTO M4 ON RAMP AND DRIVE ALONG TOWARDS DURBAN	. ALONG SOUTH COAST ROAD
	ÀŃD FINALLY TU	JRN RIGHT INTO BEREA AND JOIN WEST ST		
		7 RIGHT ON M5 TOWARDS UMBILO DIRECT	NWARF THEN JOIN MYDON ROAD AND TURN LEFT INTO M11 ION AGAIN INTO UMBILO ROAD BECOMING THEN DRIVE FOR	
12.15	2206SW2206LS0	0055277 - DUDUDU TO DURBAN		
	NUMBER P77 BE		LL MAIN SUCH AS D1112 AND OTHER UNMARKED ROADS, TI URN RIGHT INTO ROAD NUMBER P78 THEN LEFT INTO N2 FF	
	ALTERNATIVEL ALONG P197/3		PREEWAY NORTH AND PROCEED AS STATED IN ROUTE 1 A	ABOUVE.
	NUMBER P188 C	68A IN DURBAN DRIVE BACKWARDS AS ST	ATED ABOVE ROUTE 1 THEN ALONG N2 FREEWAY EITHER T JOIN ROAD NUMBER P78 TOWARDS THE LEFT THEN DRIVE	
12.16	2206SW2209WC	00055311 - UMKOMAAS TO UMGABABA.		
			RSON STREET BECOMING HARVEY STREET THEN TURN LEI 3 PASSING IIFRACOMBE THEN ARRIVE AT UMGABABA.	FT INTO MOODIE STREET AND
	REVERSE ROUT FROM A TAXI RA	'E: ANK IN UMGABABA JOIN R102 THEN DRIVE /	ALONG BACK TO THE STARTING POINT.	

2	bepartment Transport Province of			GAZETTE LGKZNG42-2024-JAN REGION: ALL
)	Application Number: APP01682	79	2)	Gazette Number: LGKZNG42-2024-JAN
	Applicant: GN MDLETSHE ID NO. 6402010524082 Association: DURBAN LONG DI	STANCE TAXI ASSOCIATION	4)	Applicant Address: 32 UMGENI CENTRE 273 UMGENI ROAD DURBAN KWA-ZULU NATAL 4001
	Existing Licence Holder: NOT A ID NO. NOT APPLICABLE	PPLICABLE	6)	Existing Licence Holder Address: NOT APPLICABLE
	Type of application: NEW OPER	RATING LICENCE	8)	Operating Licence Number: LGKZN1303001284
)	Vehicle Type: MINIBUS Region: DURBAN CENTRAL		10)	1 X 12 (SEATED) + 0 (STANDING)
.1	21004R2207FP10049745 - DURBAN FROM APPROVED TAXI RANK IN I	N TO BABANANGO DURBAN TO APPROVED TAXI RANK	IN BABANANG	O DIRECT AND RETURN.
	FROM CARTWRIGHT FLATS TAXI		TO ARGYLE R	DAD AND JOIN M4 PROCEED TO N2 AT BALLITO, INTO AND ALON
	RETURN TRIP			
		JMGENI ROAD, RIGHT INTO LEOPO		N2, JOIN M4 AT BALLITO; PROCEED ALONG M4 TO DURBAN, RIG GHT INTO WARWICK AVENUE, RIGHT INTO ALICE STREET, LEFT
.2	21004R21004R00049746 - DURBAN FROM APPROVED TAXI RANKS IN	N TO MANGUZA I DURBAN TO APPROVED TAXI RAN	IKS IN MANGUZ	A DIRECT AND RETURN.
		AND ALONG R38 BY PASSING JOZIN		DAD AND JOIN M4 PROCEED TO N2 AT BALLITO, INTO AND ALON NG R22 TO KWANGWANASE, INTO MAIN ROAD KWANGWANASE
	RETURN			
	FROM KWANGWANASE TAXI RAN BALLITO, PROCEED ALONG M4 TO		TREET, LEFT IN	TO UMGENI ROAD, RIGHT INTO LEOPOLD STREET, RIGHT INTO
2.3	FROM KWANGWANASE TAXI RAN BALLITO, PROCEED ALONG M4 TO WARWICK AVENUE, RIGHT INTO J 2206LS22071T10049748 - DURBAN	O DURBAN, RIGHT INTO ARGYLE S ALICE STREET, LEFT INTO ALBERT	TREET, LEFT IN STREET, TO C	TO UMGENI ROAD, RIGHT INTO LEOPOLD STREET, RIGHT INTO ARTWRIGHT FLATS TAXI RANK.
2.3	FROM KWANGWANASE TAXI RAN BALLITO, PROCEED ALONG M4 TI WARWICK AVENUE, RIGHT INTO 2206LS22071T10049748 - DURBAN FROM APPROVED TAXI RANK IN I FROM CRABBE STREET TAXI RAN	D DURBAN, RIGHT INTO ARGYLE S ALICE STREET, LEFT INTO ALBERT I TO ESHOWE DURBAN TO APPROVED TAXI RANK IK, LEFT INTO OSBORNE STREET II NTINUE ALONG N2 TO R66, INTO A	TREET, LEFT IN STREET, TO C/ IN ESHOWE DI	TO UMGENI ROAD, RIGHT INTO LEOPOLD STREET, RIGHT INTO ARTWRIGHT FLATS TAXI RANK.
2.3	FROM KWANGWANASE TAXI RAN BALLITO, PROCEED ALONG M4 TI WARWICK AVENUE, RIGHT INTO J 2206LS22071T10049748 - DURBAN FROM APPROVED TAXI RANK IN I FROM CRABBE STREET TAXI RAN PROCEED TO N2 AT BALLITO, CO	D DURBAN, RIGHT INTO ARGYLE S ALICE STREET, LEFT INTO ALBERT I TO ESHOWE DURBAN TO APPROVED TAXI RANK IK, LEFT INTO OSBORNE STREET II NTINUE ALONG N2 TO R66, INTO A	TREET, LEFT IN STREET, TO C/ IN ESHOWE DI	TO UMGENI ROAD, RIGHT INTO LEOPOLD STREET, RIGHT INTO NRTWRIGHT FLATS TAXI RANK. RECT AND RETURN. NUE / STAMFORDHILL ROAD INTO ARGYLE ROAD JOIN M4
2.3	FROM KWANGWANASE TAXI RAN BALLITO, PROCEED ALONG M4 TI WARWICK AVENUE, RIGHT INTO 2206LS22071T10049748 - DURBAN FROM APPROVED TAXI RANK IN I FROM CRABBE STREET TAXI RAN PROCEED TO N2 AT BALLITO, CO OSBORNE ROAD TO ESHOWE TA RETURN FROM ESHOWE TAXI RANK INTO BALLITO, PROCEED ALONG M4 TI	D DURBAN, RIGHT INTO ARGYLE S ALICE STREET, LEFT INTO ALBERT I TO ESHOWE DURBAN TO APPROVED TAXI RANK IK, LEFT INTO OSBORNE STREET II NTINUE ALONG N2 TO R66, INTO A XI RANK AND RETURN. OSBORNE ROAD, INTO AND ALONG D DURBAN, RIGHT INTO ARGYLE R	TREET, LEFT IN STREET, TO C/ IN ESHOWE DI NTO FIRST AVE ND ALONG R66 G JOHN ROSS H DAD, LEFT INT(TO UMGENI ROAD, RIGHT INTO LEOPOLD STREET, RIGHT INTO ARTWRIGHT FLATS TAXI RANK. RECT AND RETURN. NUE / STAMFORDHILL ROAD INTO ARGYLE ROAD JOIN M4 TO ESHOWE, INTO AND ALONG JOHN ROSS HIGHWAY, INTO
	FROM KWANGWANASE TAXI RAN BALLITO, PROCEED ALONG M4 TI WARWICK AVENUE, RIGHT INTO J 2206LS22071T10049748 - DURBAN FROM APPROVED TAXI RANK IN I FROM CRABBE STREET TAXI RAN PROCEED TO N2 AT BALLITO, CO OSBORNE ROAD TO ESHOWE TA RETURN FROM ESHOWE TAXI RANK INTO BALLITO, PROCEED ALONG M4 TI WARWICK AVENUE, RIGHT INTO J 21004R2206LS00049749 - DURBAN	D DURBAN, RIGHT INTO ARGYLE S ALICE STREET, LEFT INTO ALBERT I TO ESHOWE DURBAN TO APPROVED TAXI RANK IK, LEFT INTO OSBORNE STREET II NTINUE ALONG N2 TO R66, INTO A XI RANK AND RETURN. OSBORNE ROAD, INTO AND ALONK O DURBAN, RIGHT INTO ARGYLE R ALICE STREET, LEFT INTO ALBERT	TREET, LEFT IN STREET, TO C/ IN ESHOWE DI NTO FIRST AVE ND ALONG R66 3 JOHN ROSS H OAD, LEFT INTO STREET, UMGE	TO UMGENI ROAD, RIGHT INTO LEOPOLD STREET, RIGHT INTO ARTWRIGHT FLATS TAXI RANK. RECT AND RETURN. NUE / STAMFORDHILL ROAD INTO ARGYLE ROAD JOIN M4 TO ESHOWE, INTO AND ALONG JOHN ROSS HIGHWAY, INTO IIGHWAY, INTO AND ALONG R66, INTO AND ALONG N2, JOIN M4 / D UMGENI ROAD, RIGHT INTO LEOPOLD STREET, RIGHT INTO INI ROAD TO CRABBE STREET TAXI RANK.
	FROM KWANGWANASE TAXI RAN BALLITO, PROCEED ALONG M4 TI WARWICK AVENUE, RIGHT INTO J 2206LS22071T10049748 - DURBAM FROM APPROVED TAXI RANK IN I FROM CRABBE STREET TAXI RAN PROCEED TO N2 AT BALLITO, CO OSBORNE ROAD TO ESHOWE TA RETURN FROM ESHOWE TAXI RANK INTO BALLITO, PROCEED ALONG M4 TI WARWICK AVENUE, RIGHT INTO 21004R2206LS00049749 - DURBAN FROM APPROVED TAXI RANK IN I FROM CARTWRIGHT FLATS TAXI	D DURBAN, RIGHT INTO ARGYLE S ALICE STREET, LEFT INTO ALBERT ITO ESHOWE DURBAN TO APPROVED TAXI RANK IK, LEFT INTO OSBORNE STREET II NTINUE ALONG N2 TO R66, INTO A XI RANK AND RETURN. OSBORNE ROAD, INTO AND ALONK O DURBAN, RIGHT INTO ARGYLE R ALICE STREET, LEFT INTO ALBERT I TO MKUZE DURBAN TO APPROVED TAXI RANK	TREET, LEFT IN STREET, TO C/ IN ESHOWE DI NTO FIRST AVE ND ALONG R66 AD ALONG R66 AD ALONG R66 AD LEFT INTO STREET, UMGE IN MKUZE DIR	TO UMGENI ROAD, RIGHT INTO LEOPOLD STREET, RIGHT INTO ARTWRIGHT FLATS TAXI RANK. RECT AND RETURN. NUE / STAMFORDHILL ROAD INTO ARGYLE ROAD JOIN M4 TO ESHOWE, INTO AND ALONG JOHN ROSS HIGHWAY, INTO IIGHWAY, INTO AND ALONG R66, INTO AND ALONG N2, JOIN M4 / D UMGENI ROAD, RIGHT INTO LEOPOLD STREET, RIGHT INTO ENI ROAD TO CRABBE STREET TAXI RANK. ECT AND RETURN. DAD AND JOIN M4 PROCEED TO N2 AT BALLITO, INTO AND ALON
	FROM KWANGWANASE TAXI RAN BALLITO, PROCEED ALONG M4 TI WARWICK AVENUE, RIGHT INTO J 2206LS22071T10049748 - DURBAM FROM APPROVED TAXI RANK IN I FROM CRABBE STREET TAXI RAN PROCEED TO N2 AT BALLITO, CO OSBORNE ROAD TO ESHOWE TA RETURN FROM ESHOWE TAXI RANK INTO BALLITO, PROCEED ALONG M4 TI WARWICK AVENUE, RIGHT INTO 21004R2206LS00049749 - DURBAN FROM APPROVED TAXI RANK IN I FROM CARTWRIGHT FLATS TAXI	D DURBAN, RIGHT INTO ARGYLE S ALICE STREET, LEFT INTO ALBERT I TO ESHOWE DURBAN TO APPROVED TAXI RANK IK, LEFT INTO OSBORNE STREET II NTINUE ALONG N2 TO R66, INTO A XI RANK AND RETURN. OSBORNE ROAD, INTO AND ALONG D DURBAN, RIGHT INTO ARGYLE R ALICE STREET, LEFT INTO ALBERT I TO MKUZE DURBAN TO APPROVED TAXI RANK RANK INTO UMGENI ROAD TURN II	TREET, LEFT IN STREET, TO C/ IN ESHOWE DI NTO FIRST AVE ND ALONG R66 AD ALONG R66 AD ALONG R66 AD LEFT INTO STREET, UMGE IN MKUZE DIR	TO UMGENI ROAD, RIGHT INTO LEOPOLD STREET, RIGHT INTO ARTWRIGHT FLATS TAXI RANK. RECT AND RETURN. NUE / STAMFORDHILL ROAD INTO ARGYLE ROAD JOIN M4 TO ESHOWE, INTO AND ALONG JOHN ROSS HIGHWAY, INTO IIGHWAY, INTO AND ALONG R66, INTO AND ALONG N2, JOIN M4 D UMGENI ROAD, RIGHT INTO LEOPOLD STREET, RIGHT INTO ENI ROAD TO CRABBE STREET TAXI RANK. ECT AND RETURN. DAD AND JOIN M4 PROCEED TO N2 AT BALLITO, INTO AND ALON
	FROM KWANGWANASE TAXI RAN BALLITO, PROCEED ALONG M4 TI WARWICK AVENUE, RIGHT INTO J 2206LS22071110049748 - DURBAN FROM APPROVED TAXI RANK IN I FROM CRABBE STREET TAXI RAN PROCEED TO N2 AT BALLITO, CO OSBORNE ROAD TO ESHOWE TA RETURN FROM ESHOWE TAXI RANK INTO BALLITO, PROCEED ALONG M4 TI WARWICK AVENUE, RIGHT INTO, 21004R2206LS00049749 - DURBAN FROM APPROVED TAXI RANK IN I FROM CARTWRIGHT FLATS TAXI N2 RIGHT INTO MKUZE MAIN ROA RETURN FROM MKUZE TAXI RANK INTO EJ	D DURBAN, RIGHT INTO ARGYLE S ALICE STREET, LEFT INTO ALBERT ITO ESHOWE DURBAN TO APPROVED TAXI RANK NK, LEFT INTO OSBORNE STREET II NTINUE ALONG N2 TO R66, INTO A XI RANK AND RETURN. OSBORNE ROAD, INTO AND ALONG D DURBAN, RIGHT INTO ALBERT N TO MKUZE DURBAN TO APPROVED TAXI RANK RANK INTO UMGENI ROAD TURN II ID, INTO EAGLE AVENUE TO MKUZI AGLE AVENUE, INTO MAIN ROAD, II INTO UMGENI ROAD, RIGHT INTO	TREET, LEFT IN STREET, TO C/ IN ESHOWE DI NTO FIRST AVE ND ALONG R66 3 JOHN ROSS H DAD, LEFT INTO STREET, UMGE IN MKUZE DIR NTO ARGYLE R0 E TAXI RANK AN	TO UMGENI ROAD, RIGHT INTO LEOPOLD STREET, RIGHT INTO ARTWRIGHT FLATS TAXI RANK. RECT AND RETURN. NUE / STAMFORDHILL ROAD INTO ARGYLE ROAD JOIN M4 TO ESHOWE, INTO AND ALONG JOHN ROSS HIGHWAY, INTO IIGHWAY, INTO AND ALONG R66, INTO AND ALONG N2, JOIN M4 TO ESHOWE, INTO AND ALONG R66, INTO AND ALONG N2, JOIN M4 TO ESHOWE, INTO AND ALONG R66, INTO AND ALONG N2, JOIN M4 TO ESHOWE, INTO AND ALONG R66, INTO AND ALONG N2, JOIN M4 TO ESHOWE, INTO AND ALONG R66, INTO AND ALONG N2, JOIN M4 TO ESHOWE, INTO AND ALONG R66, INTO AND ALONG N2, JOIN M4 TO ESHOWE, INTO AND ALONG R66, INTO AND ALONG N2, JOIN M4 TO ESHOWE, INTO AND ALONG R66, INTO AND ALONG N2, JOIN M4 TO ESHOWE, INTO AND ALONG R66, INTO AND ALONG N2, JOIN M4 TO ESHOWE, INTO AND ALONG R66, INTO AND ALONG N2, JOIN M4 TO ESHOWE, INTO AND ALONG R66, INTO AND ALONG N2, JOIN M4 TO ESHOWE, INTO AND ALONG R66, INTO AND ALONG N2, JOIN M4 TO ESHOWE, INTO AND ALONG R66, INTO AND ALONG N2, JOIN M4 TO ESHOWE, INTO AND ALONG R66, INTO AND ALONG N2, JOIN M4 TO ESHOWE, INTO AND ALONG R66, INTO AND ALONG N2, JOIN M4 TO ESHOWE, INTO AND ALONG R66, INTO AND ALONG N2, JOIN M4 TO ESHOWE, INTO AND ALONG R66, INTO AND ALONG N2, JOIN M4 AT BALLITO, PROCEED TO N2 AT BALLITO, INTO AND ALON ID RETURN.
2.4	FROM KWANGWANASE TAXI RAN BALLITO, PROCEED ALONG M4 TI WARWICK AVENUE, RIGHT INTO J 2206LS22071T10049748 - DURBAN FROM APPROVED TAXI RANK IN I FROM CRABBE STREET TAXI RAN PROCEED TO N2 AT BALLITO, CO OSBORNE ROAD TO ESHOWE TA RETURN FROM ESHOWE TAXI RANK INTO BALLITO, PROCEED ALONG M4 TI WARWICK AVENUE, RIGHT INTO J 21004R2206LS00049749 - DURBAN FROM CARTWRIGHT FLATS TAXI N2 RIGHT INTO MKUZE MAIN ROA RETURN FROM KUZE TAXI RANK INTO EJ RETURN FROM MKUZE TAXI RANK INTO EJ RETURN FROM MKUZE TAXI RANK INTO EJ RETURN	D DURBAN, RIGHT INTO ARGYLE S ALICE STREET, LEFT INTO ALBERT ITO ESHOWE DURBAN TO APPROVED TAXI RANK NK, LEFT INTO OSBORNE STREET II NTINUE ALONG N2 TO R66, INTO A XI RANK AND RETURN. OSBORNE ROAD, INTO AND ALONG D DURBAN, RIGHT INTO AND ALONG D DURBAN TO APPROVED TAXI RANK RANK INTO UMGENI ROAD TURN II ID, INTO EAGLE AVENUE TO MKUZI AGLE AVENUE, INTO MAIN ROAD, II 'INTO UMGENI ROAD, RIGHT INTO ARTWRIGHT FLATS TAXI RANK.	TREET, LEFT IN STREET, TO C/ INTO FIRST AVE ND ALONG R66 3 JOHN ROSS H OAD, LEFT INTG STREET, UMG TO ARGYLE R TO ARGYLE R TO ARGYLE R TO ARGYLE R TO ARGYLE R TO AND ALONI LEOPOLD STRE	TO UMGENI ROAD, RIGHT INTO LEOPOLD STREET, RIGHT INTO ARTWRIGHT FLATS TAXI RANK. RECT AND RETURN. NUE / STAMFORDHILL ROAD INTO ARGYLE ROAD JOIN M4 TO ESHOWE, INTO AND ALONG R66, INTO AND ALONG N2, JOIN M4 TO ESHOWE, INTO AND ALONG R66, INTO AND ALONG N2, JOIN M4 D UMGENI ROAD, RIGHT INTO LEOPOLD STREET, RIGHT INTO NI ROAD TO CRABBE STREET TAXI RANK. ECT AND RETURN. DAD AND JOIN M4 PROCEED TO N2 AT BALLITO, INTO AND ALON ID RETURN. G N2, JOIN M4 AT BALLITO, PROCEED ALONG M4 TO DURBAN, ECT, RIGHT INTO WARWICK AVENUE, RIGHT INTO ALICE STREET
2.4	FROM KWANGWANASE TAXI RAN BALLITO, PROCEED ALONG M4 TI WARWICK AVENUE, RIGHT INTO J 2206LS22071T10049748 - DURBAN FROM APPROVED TAXI RANK IN I FROM CRABBE STREET TAXI RAN PROCEED TO N2 AT BALLITO, CO OSBORNE ROAD TO ESHOWE TA RETURN FROM ESHOWE TAXI RANK INTO BALLITO, PROCEED ALONG M4 TI WARWICK AVENUE, RIGHT INTO J 21004R2206LS00049749 - DURBAN FROM CAPTRVIED TAXI RANK IN TO FROM CARTWRIGHT FLATS TAXI N2 RIGHT INTO MKUZE MAIN ROA RETURN FROM MKUZE TAXI RANK INTO EJ RIGHT INTO ARGYLE ROAD, LEFT ILEFT INTO ALBERT STREET TO C 21004R21004R00049751 - DURBAN APPROVED TAXI RANKS IN DURB FROM CARTWRIGHT FLATS TAXI PONGOLA, TURNING INTO PONG	D DURBAN, RIGHT INTO ARGYLE S ALICE STREET, LEFT INTO ALBERT I TO ESHOWE DURBAN TO APPROVED TAXI RANK IK, LEFT INTO OSBORNE STREET II NTINUE ALONG N2 TO R66, INTO A XI RANK AND RETURN. OSBORNE ROAD, INTO AND ALONG D DURBAN, RIGHT INTO ARGYLE R ALICE STREET, LEFT INTO ALBERT I TO MKUZE DURBAN TO APPROVED TAXI RANK RANK INTO UMGENI ROAD, II INTO EAGLE AVENUE TO MKUZI ARTWRIGHT FLATS TAXI RANK. IN TO PONGOLA AN TO APPROVED TAXI RANKS IN I RANK, INTO UMGENI ROAD, INTO A	TREET, LEFT IN STREET, TO C/ IN ESHOWE DI NTO FIRST AVE ND ALONG R66 3 JOHN ROSS I DAD, LEFT INTO STREET, UMGE IN MKUZE DIR NTO ARGYLE RC E TAXI RANK AN NTO AND ALONI LEOPOLD STREE PONGOLA DIRE	ARTWRIGHT FLATS TAXI RANK. RECT AND RETURN. NUE / STAMFORDHILL ROAD INTO ARGYLE ROAD JOIN M4 TO ESHOWE, INTO AND ALONG JOHN ROSS HIGHWAY, INTO IIGHWAY, INTO AND ALONG R66, INTO AND ALONG N2, JOIN M4 A 9 UMGENI ROAD, RIGHT INTO LEOPOLD STREET, RIGHT INTO ENI ROAD TO CRABBE STREET TAXI RANK. ECT AND RETURN. DAD AND JOIN M4 PROCEED TO N2 AT BALLITO, INTO AND ALON ID RETURN. G N2, JOIN M4 AT BALLITO, PROCEED ALONG M4 TO DURBAN, ECT, RIGHT INTO WARWICK AVENUE, RIGHT INTO ALICE STREET
2.4	FROM KWANGWANASE TAXI RAN BALLITO, PROCEED ALONG M4 TI WARWICK AVENUE, RIGHT INTO J 2206LS22071110049748 - DURBAN FROM APPROVED TAXI RANK IN I FROM CRABBE STREET TAXI RAN PROCEED TO N2 AT BALLITO, CO OSBORNE ROAD TO ESHOWE TA RETURN FROM ESHOWE TAXI RANK INTO BALLITO, PROCEED ALONG M4 TI WARWICK AVENUE, RIGHT INTO, 21004R2206LS00049749 - DURBAN FROM APPROVED TAXI RANK INTO FROM CARTWRIGHT FLATS TAXI N2 RIGHT INTO MKUZE MAIN ROA RETURN FROM MKUZE TAXI RANK INTO EJ RIGHT INTO ARGYLE ROAD, LEFT LEFT INTO ALBERT STREET TO C 21004R21004R00049751 - DURBAN APPROVED TAXI RANKS IN DURB FROM CARTWRIGHT FLATS TAXI PONGOLA, TURNING INTO PONGO RETURN FROM CARTWRIGHT FLATS TAXI PONGOLA, TURNING INTO PONGO	D URBAN, RIGHT INTO ARGYLE S ALICE STREET, LEFT INTO ALBERT ITO ESHOWE DURBAN TO APPROVED TAXI RANK NK, LEFT INTO OSBORNE STREET II NTINUE ALONG N2 TO R66, INTO A XI RANK AND RETURN. OSBORNE ROAD, INTO AND ALONG D URBAN, RIGHT INTO AND ALONG D URBAN TO APPROVED TAXI RANK RANK INTO UMGENI ROAD TURN II INTO UMGENI ROAD, RIGHT INTO ARTWRIGHT FLATS TAXI RANK. N TO POADGUA AN TO APPROVED TAXI RANKS IN I RANK, INTO UMGENI ROAD, INTO A DIA TAXI RANK AND RETURN.	TREET, LEFT IN STREET, TO C/ IN ESHOWE DI NTO FIRST AVE ND ALONG R66 3 JOHN ROSS H OAD, LEFT INTO STREET, UMGE IN MKUZE DIR ITO ARGYLE RO ITO AND ALON- LEOPOLD STRE PONGOLA DIRE RGYLE ROAD	TO UMGENI ROAD, RIGHT INTO LEOPOLD STREET, RIGHT INTO ARTWRIGHT FLATS TAXI RANK. RECT AND RETURN. NUE / STAMFORDHILL ROAD INTO ARGYLE ROAD JOIN M4 TO ESHOWE, INTO AND ALONG R06, INTO AND ALONG N2, JOIN M4 TO ESHOWE, INTO AND ALONG R06, INTO AND ALONG N2, JOIN M4 / D UMGENI ROAD, RIGHT INTO LEOPOLD STREET, RIGHT INTO IN ROAD TO CRABBE STREET TAXI RANK. ECT AND RETURN. DAD AND JOIN M4 PROCEED TO N2 AT BALLITO, INTO AND ALON ID RETURN. G N2, JOIN M4 AT BALLITO, PROCEED ALONG M4 TO DURBAN, EET, RIGHT INTO WARWICK AVENUE, RIGHT INTO ALICE STREET CT AND RETURN.
2.3 2.4 2.5 2.6	FROM KWANGWANASE TAXI RAN BALLITO, PROCEED ALONG M4 TI WARWICK AVENUE, RIGHT INTO J 2206LS22071T10049748 - DURBAN FROM APPROVED TAXI RANK IN I FROM CRABBE STREET TAXI RAN PROCEED TO N2 AT BALLITO, CO OSBORNE ROAD TO ESHOWE TA RETURN FROM ESHOWE TAXI RANK INTO BALLITO, PROCED ALONG M4 TI WARWICK AVENUE, RIGHT INTO J 21004R2206LS00049749 - DURBAN FROM APPROVED TAXI RANK INTO EROM APPROVED TAXI RANK INTO EROM APPROVED TAXI RANK INTO FROM CARTWRIGHT FLATS TAXI N2 RIGHT INTO MKUZE MAIN ROA RETURN FROM CARTWRIGHT FLATS TAXI APPROVED TAXI RANK INTO EJ RIGHT INTO ALBERT STREET TO C 21004R21004R00049751 - DURBAN FROM CARTWRIGHT FLATS TAXI PONGOLA, TURNING INTO PONG RETURN FROM CARTWRIGHT FLATS TAXI PONGOLA, TURNING INTO PONG RETURN FROM PONGOLA TAXI RANK, INTO LEGT INTO ALBERT STREET TO C 21004R21007X10049753 - DURBAN FROM CRABES STREET TAXI RANK.	D URBAN, RIGHT INTO ARGYLE S ALICE STREET, LEFT INTO ALBERT ITO ESHOWE DURBAN TO APPROVED TAXI RANK NK, LEFT INTO OSBORNE STREET II NTINUE ALONG N2 TO R66, INTO A XI RANK AND RETURN. OSBORNE ROAD, INTO AND ALONG D URBAN, RIGHT INTO AND ALONG D URBAN TO APPROVED TAXI RANK RANK INTO UMGENI ROAD TURN II ID, INTO EAGLE AVENUE TO MKUZI AGLE AVENUE, INTO MAIN ROAD, II 'INTO UMGENI ROAD, RIGHT INTO ARTWRIGHT FLATS TAXI RANK. N TO POADGOLA AN TO APPROVED TAXI RANKS IN I RANK, INTO UMGENI ROAD, INTO A DLA TAXI RANK AND RETURN. D AND ALONG N2, JOIN M4 AT BALL POLD STREET, RIGHT INTO WARWI INTO HLABISA IK LEFT INTO OSBORNE STREET, II	TREET, LEFT IN STREET, TO C/ IN ESHOWE DI NTO FIRST AVE ND ALONG R66, 3 JOHN ROSS H ADD, LEFT INTO STREET, UMGE IN MKUZE DIR ITO ARGYLE RC TO AND ALONI- LEOPOLD STRE PONGOLA DIRE INTO AND ALONI- LEOPOLD STRE PONGOLA DIRE INTO, PROCEED CK AVENUE, RI	TO UMGENI ROAD, RIGHT INTO LEOPOLD STREET, RIGHT INTO ARTWRIGHT FLATS TAXI RANK. RECT AND RETURN. NUE / STAMFORDHILL ROAD INTO ARGYLE ROAD JOIN M4 TO ESHOWE, INTO AND ALONG R66, INTO AND ALONG N2, JOIN M4 TO ESHOWE, INTO AND ALONG R66, INTO AND ALONG N2, JOIN M4 TO ESHOWE, INTO AND ALONG R66, INTO AND ALONG N2, JOIN M4 TO ESHOWE, INTO AND ALONG R66, INTO AND ALONG N2, JOIN M4 TO ESHOWE, INTO AND ALONG R66, INTO AND ALONG N2, JOIN M4 TO ESHOWE, INTO AND ALONG R66, INTO AND ALONG N2, JOIN M4 TO ESHOWE, INTO AND ALONG R66, INTO AND ALONG N2, JOIN M4 TO ESHOWE, INTO AND ALONG R66, INTO AND ALONG N2, JOIN M4 TO ESHOWE, INTO LEOPOLD STREET, RIGHT INTO INI ROAD TO CRABBE STREET TAXI RANK. ECT AND RETURN. DAD AND JOIN M4 PROCEED TO N2 AT BALLITO, INTO AND ALON ID RETURN. IOIN M4 AT BALLITO, PROCEED ALONG M4 TO DURBAN, IET, RIGHT INTO WARWICK AVENUE, RIGHT INTO ALICE STREET CT AND RETURN. IOIN M4 PROCEED TO N2 AT BALLITO, INTO AND ALONG N2 TO ALONG M4 TO DURBAN, RIGHT INTO ARGYLE ROAD, LEFT INTO

		epartment: ansport	GAZETTE LGKZNG42-2024-JAN
	Pi	rovince of KwaZulu-Nata	al REGION: ALL
12.7	FROM CRABBE STR PROCEED TO N2 AT	BALLITO, INTO AND ALONG N2 T	II STREET, INTO FIRST AVENUE / STAMFORDHILL ROAD INTO ARGYLE ROAD AND JOIN M4 O R66, INTO AND ALONG R66 BY PASSING ESHOWE, INTO AND ALONG R34, RIGHT INTO AND TREET TO ULUNDI TAXI RANK AND RETURN.
	ESHOWE, INTO AND	ALONG N2, JOIN M4 AT BALLITO EET, RIGHT INTO WARWICK AVE	TREET, INTO AND ALONG R66, INTO AND ALONG R34, INTO AND ALONG R66 BY PASSING , PROCEED ALONG M4 TO DURBAN, RIGHT INTO ARGYLE ROAD, LEFT INTO UMGENI ROAD, RIGHT NUE, RIGHT INTO ALICE STREET, LEFT INTO ALBERT STREET, INTO UMGENI ROAD TO CRABBE
12.8	FROM CARTWRIGHT	732 - DURBAN TO KRANSKOP F FLATS TAXI RANK, INTO UMGEI R74 BY PASSING STANGER TO	NI ROAD TURN INTO ARGYLE ROAD AND JOIN M4 PROCEED TO N2 AT BALLITO, PROCEED ALONG KRANSKOP, RIGHT INTO MAIN ROAD KRANSKOP TO KRANSKOP TAXI RANK AND RETURN.
	ALONG M4 TO DURE	BAN, RIGHT INTO ARGYLE ROAD,	D AND ALONG R74 BY PASSING STANGER, INTO AND ALONG N2, JOIN M4 AT BALLITO, PROCEED LEFT INTO UMGENI ROAD, RIGHT INTO LEOPOLD STREET, RIGHT INTO WARWICK AVENUE, RIGHT CARTWRIGHT FLATS TAXI RANK.
12.9	21004R2207BP10049	733 - DURBAN TO DUNDEE	
	N3 AND PROCEED A		STREET, INTO FIRST AVENUE JOIN EPSOME ROAD, UMGENI ROAD INTO LEOPOLD STREET JOIN ALONG R103, JOIN N11 PROCEED TO R692 TO DUNDEE INTO AND ALONG R68, INTO DUNDEE DEE AND RETURN.
	FROM VICTORIA STI COLENSO, INTO ANI TAXI RANK.	REET TAXI RANK INTO AND ALON D ALONG N3 TO DURBAN, OLD DU	IG R68, INTO AND ALONG R692, INTO AND ALONG N11, INTO AND ALONG R103, JOIN N3 AT JTCH ROAD, ALICE STREET, LEFT INTO ALBERT STREET, UMGENI ROAD TO CRABBE STREET
12.10	21004R2207W310049	9734 - DURBAN TO RICHARDS BA	Y
	N2 AT BALLITO, INTO		STREET, INTO FIRST AVENUE / STAMFORDHILL ROAD INTO ARGYLE ROAD JOIN M4 PROCEED TO ND ALONG R34 (JOHN ROSS HIGHWAY), INTO AND ALONG BULLION ROAD, INTO KRUGER RAND
	ALONG N2, JOIN M4	AT BALLITO, PROCEED ALONG N	ID ROAD, INTO AND ALONG BULLION ROAD, ALONG R34 (JOHN ROSS HIGHWAY), INTO AND 14 TO DURBAN, RIGHT INTO ARGYLE ROAD, LEFT INTO UMGENI ROAD, RIGHT INTO LEOPOLD 0 ALICE STREET, LEFT INTO ALBERT STREET, INTO UMGENI ROAD INTO CRABBE STREET TAXI
2.11	21004R2207TM10049	9736 - DURBAN TO HLUHLUWE	
	N2 AT BALLITO, INTO		STREET, INTO FIRST AVENUE / STAMFORDHILL ROAD INTO ARGYLE ROAD JOIN M4 PROCEED TO HLUWE INTO MAIN ROAD HLULUWE, INTO HLULUWE TAXI RANK AND RETURN.
	RIGHT INTO ARGYLE		AND ALONG R22, INTO AND ALONG N2, JOIN M4 AT BALLITO; PROCEED ALONG M4 TO DURBAN, D, RIGHT INTO LEOPOLD STREET, RIGHT INTO WARWICK AVENUE, RIGHT INTO ALICE STREET, CRABBE STREET TAXI RANK
12.12	21004R2100F510049	737 - DURBAN TO NEWCASTLE	
	ALONG N3 AND PRC	CEED TO R103 AT COLENSO INT	STREET, INTO FIRST AVENUE INTO EPSOME ROAD AND TURN INTO LEOPOLD STREET, INTO AND O AND ALONG R103, INTO AND ALONG N11 TO NEWCASTLE, TURN INTO ALLEN STREET, INTO /CASTLE TAXI RANK AND RETURN.
	RETURN FROM NEWCASTLE R103, JOIN N3 AT CO	TAXI RANK INTO VOORTREKKER DLENSO, INTO AND ALONG N3 TO	STREET, INTO KIRKLAND STREET, INTO ALLEN STREET, INTO AND ALONG N11, INTO AND ALONG DURBAN, INTO OLD DUTCH ROAD, ALICE STREET
12.13		739 - DURBAN TO LADYSMITH/ EI	
			STREET INTO FIRST AVENUE, JOIN EPSOME ROAD, UMGENI ROAD INTO LEOPOLD STREET, JOIN AT COLENSO JOIN N11 INTO LADYSMITH AND TURN AT QUEEN STREET TO LADYSMITH TAXI RANK
	OLD DUTCH ROAD, A	ALICE STREET, LEFT INTO ALBEP	INTO N11, INTO AND ALONG R103, JOIN N3 AT COLENSO, INTO AND ALONG N3 TO DURBAN, INTO AT STREET, UMGENI ROAD TO CRABBE STREET TAXI RANK.
2.14		741 - DURBAN TO EMPANGENI AXI RANK IN DURBAN TO APPRO	VED TAXI RANKS IN EMPANGENI DIRECT AND RETURN.
	N2 AT BALLITO, INTO	EET TAXI RANK, INTO OSBORNE D AND ALONG N2 TO R66, INTO A HIGHWAY TO EMPANGENI "A" TA	STREET, INTO FIRST AVENUE / STAMFORDHILL ROAD INTO ARGYLE ROAD JOIN M4 PROCEED TO ND ALONG R66 BY PASSING GINGINDLOVU, INTO ALONG R102 TO EMPANGENI, LEFT INTO AND XI RANK AND RETURN.
	RETURN		
	AND ALONG N2, JOI	N M4 AT BALLITO, PROCEED ALO	JOHN ROSS HIGHWAY, RIGHT INTO R102, INTO AND ALONG R66 BY PASSING GINGINDLOVU, INTO NG M4 TO DURBAN, RIGHT INTO ARGYLE ROAD, LEFT INTO UMGENI ROAD, RIGHT INTO LEOPOLD O ALICE STREET, LEFT INTO ALBERT STREET, INTO UMGENI ROAD TO CRABBE STREET TAXI
	N2 AT BALLITO, INTO		STREET, INTO FIRST AVENUE / STAMFORDHILL ROAD INTO ARGYLE ROAD JOIN M4 PROCEED TO ND ALONG R66 BY PASSING GINGINDLOVU INTO AND ALONG R102, INTO AND ALONG TANNER RAIL AND RETURN.
	RETURN		
	N2, JOIN M4 AT BALI	LITO, PROCEED ALONG M4 TO DU	TANNER ROAD, INTO AND ALONG R102, INTO AND ALONG R66 BY PASSING GINGINDLOVU, INTO JRBAN, RIGHT INTO ARGYLE ROAD, INTO UMGENI ROAD, RIGHT INTO LEOPOLD STREET, RIGHT , LEFT INTO ALBERT STREET, INTO UMGENI ROAD TO CRABBE STREET TAXI RANK.

		transport Department: Transport Province of KwaZulu-Natal	GAZETTE LGKZNG42-2024-JAN REGION: ALL
12.15		0049743 - DURBAN TO MELMOTH ED TAXI RANKS IN DURBAN TO APPROVED TA	AXI RANK IN MELMOTH DIRECT AND RETURN.
			ITO FIRST AVENUE / STAMFORDHILL ROAD INTO ARGYLE ROAD JOIN M4 PROCEED TO N2 R66 TO MELMOTH, INTO AND VICTORIA STREET TO MELMOTH TAXI RANK AND RETURN.
	RETURN	H TAYI BANK INTO VICTORIA STREET, INTO A	ND ALONG R66, INTO AND ALONG N2, JOIN M4 AT BALLITO; PROCEED ALONG M4 TO
	DURBAN, RIGHT		DAD, RIGHT INTO LEOPOLD STREET, RIGHT IN TO WARWICK AVENUE, RIGHT INTO ALICE
12.16		0049742 - DURBAN TO MANDENI ED TAXI RANK IN DURBAN TO APPROVED TA:	(I RANK IN MANDINI DIRECT AND RETURN
	ALONG N2 UNTI		II ROAD TURN INTO ARGYLE ROAD AND JOIN M4 PROCEED TO N2 AT BALLITO, INTO AND TO R102, INTO AND ALONG R102 TO R258 INTO MANDINI, INTO AND ALONG MAIN ROAD NK AND RETURN.
	RETURN TRIP.		
	ALONG R245, IN LEOPOLD STRE	TO N2, JOIN M4 AT BALLITO, PROCEED ALON ET, RIGHT INTO WARWICK AVENUE, RIGHT II	IOAD FROM AMATIKULU, INTO R258, INTO AND ALONG R102 VIA DARNALL INTO AND IG M4 TO DURBAN, RIGHT INTO ARGYLE ROAD, LEFT INTO UMGENI ROAD, RIGHT INTO NTO ALICE STREET, LEFT INTO ALBERT STREET TO CARTWRIGHT FLATS TAXI RANK.
12.17			KI RANK IN MTUBATUBA DIRECT AND RETURN
	PROCEED TO N	2 AT BALLITO, INTO AND ALONG N2 TO BHOE	ORNE STREET INTO FIRST AVENUE / STAMFORDHILL ROAD INTO ARGYLE ROAD JOIN M4 IOZA ROAD (MTUBATUBA) INTO AND ALONG BHOBOZA ROAD, INTO AND ALONG O AND ALONG NYATHI ROAD TO MTUBATUBA TAXI RANK AND RETURN.
	RETURN TRIP.		
	INTO AND ALON INTO UMGENI R	G BHOBOZA ROAD, INTO AND ALONG N2, JO	(ATHI ROAD, INTO AND ALONG JOHN ROSS ROAD, INTO AND ALONG RIVERVIEW ROAD, IN M4 AT BALLITO, PROCEED ALONG M4 TO DURBAN, RIGHT INTO ARGYLE ROAD, LEFT INTO WARWICK AVENUE, RIGHT INTO ALICE STREET, LEFT INTO ALBERT STREET,
12.18		0049750 - DURBAN TO STANGER ED TAXI RANK IN DURBAN TO APPROVED TA:	(I RANK IN STANGER DIRECT AND RE TURN
			II ROAD TURN INTO ARGYLE ROAD AND JOIN M4, INTO AND ALONG M4, INTO R214 VIA LBERT LUTHULI STREET INTO BALCOMBE ROAD TO KWA DUKUZA/STANGER TAXI RANK
	RETURN TRIP.		
	INTO R214 VIA U	JMHLALI, INTO AND ALONG M4 TO DURBAN,	.COMBE ROAD, INTO CHIEF ALBERT LUTHULI STREET, JOIN THE R102 VIA SHAKASKRAAL, INTO ARGYLE ROAD, LEFT INTO UMGENI ROAD, RIGHT INTO LEOPOLD STREET, RIGHT ITO ALBERT STREET, INTO CARTWRIGHT FLATS TAXI RANK.
12.19		049752 - DURBAN TO NONGOMA ED TAXI RANK IN DURBAN TO APPROVED TA:	KI RANK IN NONGOMA .
	FORWARD TRIP		
	M4 PROCEED T	CRABBE STREET TAXI RANK LEFT INTO OSBO O N2 AT BALLITO, INTO AND ALONG N2 TO RE ASSING ULUNDI TO NONGOMA TAXI RANK A)RNE STREET, INTO FIRST AVENUE / STAMFORDHILL ROAD INTO ARGYLE ROAD AND JOIN 36, INTO AND ALONG R66 BY PASSING ESHOWE, INTO AND ALONG R34, TURN TO R66 TO ND RETURN.
	RETURN TRIP.		
	AND ALONG N2,	JOIN M4 AT BALLITO, PROCEED ALONG M4	SSING ULUNDI, INTO AND ALONG R34, INTO AND ALONG R66 BY PASSING ESHOWE, INTO IO DURBAN, RIGHT INTO ARGYLE ROAD, LEFT INTO UMGENI ROAD, RIGHT INTO LEOPOLD STREET, LEFT INTO ALBERT STREET, UMGENI ROAD, TO CRABBE STREET TAXI RANK.
12.20	21004R2207J510	049756 - DURBAN TO VRYHEID ED TAXI RANK IN DURBAN TO APPROVED TAX	
	BALLITO INTO A		ORNE STREET, INTO FIRST AVENUE, STAMFORDHILL ROAD JOIN M4 PROCEED TO N2 AT TO AND ALONG R34 VIA MELMOTH AND CONTINUE TO VRYHEID EAST ON R34 JOIN EID TAXI RANK AND RETURN.
	RETURN TRIP.		
	ALONG R66 VIA UMGENI ROAD,	GINGINDLOVU, INTO AND ALONG N2, JOIN M	NTO STRETCH STREET, INTO R34 WEST, INTO AND ALONG R34 VIA MELMOTH, INTO AND 4 AT BALLITO, PROCEED ALONG M4 TO DURBAN, RIGHT INTO ARGYLE ROAD, LEFT INTO WARWICK AVENUE, RIGHT INTO ALICE STREET, LEFT INTO ALBERT STREET, UMGENI
	NB: RETURN JO THE RETURN TF WHEREUPON TI AUTHORITY.	RIP IS THE FORWARD TRIP IN REVERSE SAVI	E AND EXCEPT WHERE ONE WAY STREETS IN CITY AREAS DO NOT ALLOW THIS TO THAT OF THE FORWARD TRIP AND AS PRESCRIBED BY THE RELEVANT LOCAL

		transport		GAZETTE
2		Transport Province of KwaZulu-Nata	1	LGKZNG42-2024-JAN REGION: ALL
12.21			ED TAXI RANK IN FICKSBURG DIRECT AND RETU	RN
	ROUTE: FROM C	CARTWRIGHT FLATS TAXI RANK INTO	AND ALONG UMGENI ROAD RIGHT INTO AND ALO IG R711 VIA FOURIESBERG, INTO AND ALONG R2 3URG AND RETURN.	NG LEOPOLD STREET INTO AND ALONG N3 TO 6 TO FICKSBURG, INTO MC CABE STREET, INTO
	RETURN TRIP.			
	FICKSBURG, INT		NG TOORN STREET, INTO MCCABE STREET INTO INTO AND ALONG N3 TO DURBAN, INTO OLD DUT	
	FROM FICKSBU M13, JOIN N3 AT CARTWRIGHT F	RG TAXI RANKTO N3 INTO AND ALO	O DURBAN (DROP PASSENGERS ONLY): NG M13 TO PINETOWN INTO AND ALONG OLD MA N3 TO DURBAN, INTO OLD DUTCH ROAD, ALICE :	
12.22		0049758 - DURBAN TO JOHANNESBUR ED TAXI RANK IN DURBAN TO WANDEF	G RERS STREET, JOHANNESBURG TO PARK CITY TA	AXI RANK NO. 2 DIRECT AND RETURN.
	ALONG N3 BY P	ASSING PIETERMARTIZBURG, HARRIS	TAXI RANK INTO FIRST AVENUE, EPSOME ROAD, MITH TO M2 WEST JOHANNESBURG, INTO AND A TO WANDERERS STREET TAXI RANK JOHANNES	LONG HARROW ROAD, ANDERSON STREET,
	RETURN TRIP.			
	AND ALONG M2	EAST, INTO AND ALONG N3 PASSING	PLAIN STREET, TROY STREET, ANDERSON STRE HARRISMITH, AND PIETERMARITZBURG TO DURB BBE STREET / OSBORNE STREET TAXI RANK.	
12.23			ED TAXI RANK IN QWAQWA DIRECT AND RETURM	N
	HARRISMITH FR AND RETURN. ALTERNATIVEL	OM HARRISMITH ALONG R712, INTO A	AND ALONG UMGENI ROAD, INTO AND ALONG LE IND ALONG R57 TO PHUTHADITJABA INTO AND AI AND ALONG R74, TO R712, INTO AND ALONG R7 RN.	LONG MAMPOI STREET TO QWAQWA TAXI RANK
	RETURN TRIP.			
	ALONG N3 TO D	URBAN, INTO OLD DUTCH ROAD, ALIC	MAMPOI STREET, INTO AND ALONG R57, INTO A E STREET, LEFT INTO ALBERT STREET, INTO CAI	ND ALONG R712 TO HARRISMITH, INTO AND RTWRIGHT FLATS TAXI RANK.
			O DURBAN (DROP PASSENGERS ONLY).	
	M13, JOIN N3 AT CARTWRIGHT F	A TAXI RANKTO N3 INTO AND ALONG PARADISE VALLEY INTO AND ALONG LATS TAXI RANK. RS TO BE PICKED UP IN PINETOWN.	3 M13 TO PINETOWN INTO AND ALONG OLD MAIN N3 TO DURBAN INTO OLD DUTCH ROAD, ALICE S	I ROAD RIGHT INTO CROMPTON STREET TO STREET LEFT INTO ALBERT STREET TO
12.24	21004R7100MF1	0049760 - DURBAN TO WELKOM.		
	HARRISMITH, IN	TO AND ALONG N5 VIA BETHLEHEM, S	AND ALONG UMGENI ROAD, RIGHT INTO AND ALC SENEKAL, INTO AND ALONG R70 VIA VENTERSBEI SI ROAD TO TAXI RANK IN WELKOM AND RETURN	RG, INTO AND ALONG R73 VIA VIRGINIA INTO
	RETURN TRIP.			
	AND ALONG R70) VIA VENTERSBERG, INTO AND ALON	A / MOTHUSI ROAD, INTO AND ALONG POWER RC G N5 VIA SENEKAL AND BETHLEHEM, INTO HARR I STREET, INTO CARTWRIGHT FLATS TAXI RANK.	ISMITH, INTO AND ALONG N3 TO DURBAN, INTO
	ALTERNATIVEL	Y: VIA PINETOWN ON RETURN TRIPS T	O DURBAN (DROP PASSENGERS ONLY).	
	PARADISE VALL	EY INTO AND ALONG N3 TO DURBAN	IETOWN INTO AND ALONG OLD MAIN ROAD RIGH INTO OLD DUTCH ROAD, ALICE STREET TO CART	
	NB: RETURN JO THE RETURN THE EUPON THE RO	RIP IS THE FORWARD TRIP IN REVERS UTE SHALL BE AS CLOSE AS POSSIBL	E SAVE AND EXCEPT WHERE ONE WAY STREETS E TO THAT OF THE FORWARD TRIP AND AS PRES	
12.25				TUDN
	ROUTE: FROM C PROCEED TO N	CRABBE STREET TAXI RANK, INTO OSI 2 AT BALLITO, PROCEED ALONG THE	ED TAXI RANK IN GINGINDLOVU DIRECT AND RE BORNE STREET, INTO FIRST AVENUE/STAMFORD N2 TO R258, INTO AND ALONG R258, INTO AND AL	HILL ROAD INTO ARGYLE ROAD JOIN M4
		CONTINUE ALONG MAIN STREET TO G	INGINDLOVU TAXI RANK AND RETURN.	
	RETURN TRIP.	SINGINDLOVU TAXI RANK INTO MAIN S	TREET, INTO AND ALONG R258, INTO N2, JOIN M4	
	DURBAN, RIGHT	INTO ARGYLE ROAD, LEFT INTO UMO	ENI ROAD, RIGHT INTO LEOPOLD STREET, RIGH OAD TO CRABBE STREET TAXI RANK.	

		transport Department: Transport Province of KwaZulu-Natal		GAZETTE LGKZNG42-2024-JAN REGION: ALL
1)	Application Nun	nber: APP0167364	2)	Gazette Number: LGKZNG42-2024-JAN
3)	Applicant: WJP ID NO. 72061506 Association: NC	34083	4)	Applicant Address: 16 NAPIER PARK NEWCASTLE 2940
5)	Existing Licence ID NO. NOT APF	e Holder: NOT APPLICABLE 'LICABLE	6)	Existing Licence Holder Address: NOT APPLICABLE
7)	Type of applicat	ion: NEW OPERATING LICENCE	8)	Operating Licence Number: NOTAVAILABLE
9)	Vehicle Type: M	INIBUS	10)	1 X 15 (SEATED) + 0 (STANDING)
11)	Region: AMAJU	ЗА		
12.1	HOUSE NO.16 N THE ROUTE STA UP 1 LEARNER T TILL TURN RIGH HOUTKOPER TC VICTORIA STRA LINCOLN HEIGH TURN LEFT TO (CARRY ON TO F LEARNERS AT O	THEN PROCEED TO HOUSE NO.20 TO PICK UP 2 LEA T JOINING VICTORIA ROAD, I CARRY ON TILL JOIN D PICK UP 1 LEARNER, THEN DRIVE TURN RIGHT TO IGHT TILL ALLEN STREET TURNING RIGHT TO KIKLA T SECONDARY SCHOOL TO DROP OFF 2 LEARNERS DSBORNE STREET TO HOUSE NO.11C AND 20 TO PIC IOSPITAL ROAD AND TURN RIGHT TO JOIN CENTRE	CASTLE AT 6:50A NERS, I THEN DF RAKENSBURG B HOUSE NO.8 KO ND DRIVE STRAI , I THEN JOIN DF CK UP 2 LEARNEI ROAD I DRIVE TO	DOL MW WITH 5 LEARNERS AND PROCEED TO HOUSE NO:15 TO PICK RIVE STRAIGHT TO TURN ON CORONATION STREET CARRY ON YY TURNING TO THE LEFT AND SHORT LEFT TO HOUSE NO.18 RHAAN TO PICK UP 2 LEARNERS, I THEN DRIVE BACK TO GHT TILL TURN RIGHT ON ST DOMENIC THEN DRIVE TILL STOP AT IAPER STREET HOUSE NO.24 TO PICK UP 2 LEARNERS THEN I RS THEN MAKE A U-TURN DRIVE TO JOIN LINK STREET AND D JOIN CARNE LANE ON THE LEFT AND DROP OFF 13 OF MY DL TO COME OUT THEN THE AFTERNOON TRIP IS THE REVERSE

	transport Department: Transport Province of KwaZulu-Natal		GAZETTE LGKZNG42-2024-JAN REGION: ALL		
1)	Application Number: APP0168287	2)	Gazette Number: LGKZNG42-2024-JAN		
3)	Applicant: GG NAIDOO ID NO. 8412245046080 Association: NEWLANDS-WEST TAXI ASSOCIATION	4)	Applicant Address: 17 PENCASTLE GROVE CASTLEHILL NEWLANDS WEST 4037		
5)	Existing Licence Holder: NOT APPLICABLE ID NO. NOT APPLICABLE	6)	Existing Licence Holder Address: NOT APPLICABLE		
7)	Type of application: NEW OPERATING LICENCE	8)	Operating Licence Number: LGKZN1403000739		
9)	Vehicle Type: MINIBUS	10)	1 X 14 (SEATED) + 0 (STANDING)		
11)	Region: GREATER NORTH				
12.1	2206LA21004R00049135 - NEWLANDS WEST TO DURBAN FROM NEWLANDS WEST/WESTRIDGE(INEWLANDS WEST)TO DURBAN TO ALL THE ROUTES WITHIN THE NEWLANDS WEST AREA INTO NEWLANDS WEST DRIVE RIGHT INTO INANDA ROAD (M21)AND ALONG ANY OF THE FOLLOWING ROUTES: I. RIGHT INTO THE N2 LEFT INTO UMGENI ROAD, RIGHT INTO ALPINE ROAD INTO BRICKFIELD ROAD LEFT INTO RAMSAY AVENUE, INTO BEREA ROAD NORTH INTO OLD DUTCH ROAD INTO ALICE STREET AND PROCEED TO RANK NO.69 ON ALICE STREET OR ALONG ALICE STREET RIGHT INTO SOLDIERS WAY, RIGHT INTO PINE STREET, RIGHT INTO FIELD STREET AND PROCEED TO THE TAXI STOP ON FIELD STREET. (RESTRICTED FROM PICKING UP ON FORWARD LEG BETWEEN ALPINE ROAD AND BRICKFIELD ROAD) (RE RESTRICTED FROM SETTING DOWN ON RETURN LEG BETWEEN ALPINE AND BRICKFIELD ROAD).				
	II. RIGHT INTO THE N2 LEFT INTO UMGENI ROAD (M19) OR ALONG INANDA ROAD, INTO SEA COW ROAD, RIGHT INTO NORTH COAST ROAD, INTO UMGENI ROAD, SOLDIERS WAY, RIGHT INTO PINE STREET, RIGHT INTO FIELD STREET, AND PROCEED TO THE TAXI STOP ON FIELD STREET OR PROCEED ALONG FIELD STREET, LEFT INTO QUEEN STREET, RIGHT INTO RUSSEL STREET, RIGHT INTO ALICE STREET AND PROCEED TO RANK NO.69 ON ALICE STREET.				
	(RESTRICTED FROM PICKING UP ON FORWARD LEG ALONG UMGENI RO. ROAD).				
12.2	ON THE RETURN TRIP TO NEWLANDS WEST, NO PASSENGERS MAY BE S 2206LA21004R00049136 - DURBAN TO NEWLANDS.	SET DOWN	UNTIL REACHING NEWLANDS WEST DRIVE OR BRIARDALE DRIVE.		
	FROM RANK NO.69 ALICE STREET, RIGHT INTO SOLDIERS WAY, RIGHT IN N2,LEFT INTO THE M19 OFF RAMP, LEFT INTO INANDA ROAD, LEFT INTO OF THE NEWLANDS WEST ROUTE TO NEWLANDS/WESTRIDGE.				
	ALTERNATIVE FROM THE TAXI STOP ON FIELD SREET, ALONG FIELD STREET, LEFT INT N2LEFT INTO THE M19 OFF RAMP LEFT INTO INANDA ROAD, LEFT INTO N OF THE NEWLANDS WEST ROUTES TO NEWLANDS/WESTRIDGE.	O LEOPON EWLANDS	ND STREET, INTO CANONGATE ROAD, INTO THE N3INTO THE WEST DRIVE OR BRIARDALE DRIVE AND CONTINUE ALONG ANY		
	ALTERNATIVELY.				
	FROM THE TAXI STOP ON FIELD STREET, ALONG FIELD STREET LEFT IN INTO THE M19 OFF - RAMP, LEFT INTO INANDA ROAD, LEFT INTO NEWLA OR				
	BRIARDALE DRIVE AND CONTINUE ALONG ANY OF THE NEWLANDS WES	T ROUTES	TO NEWLANDS WEST /WESTRIDGE.		
	ALTERNATIVELY				
	FROM THE TAXI STOP ON FIELD STREET, ALONG FIELD STREET INTO AL UMGENI ROAD (M19), RIGHT INTO THE N2 OFF – RAMP OR	_BERT STF	REET, INTO UMGENI ROAD INTO NORTH COAST ROAD [INTO		
	INTO NORTH COAST ROAD, RIGHT INTO SEA COW LAKE ROAD, INTO INA	NDA ROAD	AND PROCEED AS IN (1.3).		
12.3	2206LA21004R00049137 - NEWLANDS WEST TO DURBAN METRO FROM NEWLANDS WEST (CASTLEHILL AREA/MILARINA DRIVE, VIA NEWLANDS WEST PARK REHABILITATION CENTRE(KHULULA HOUSING PROJECT),INTO BRIARDALE DRIVE, ALONG BRIARDALE DRIVE, RIGHT INTO INANDA ROAD, RIGHT INTO THE N2,INTO N3,INTO BEREA ROAD NORTH, INTO OLD DUTCH ROAD, INTO ALICE STREET AND PROCEED TO RANK NO.69 ON ALICE STREET.				

		transport			GAZETTE	
1		Department: Transport			LGKZNG42-2024-JAN	
		Province of KwaZulu-Natal			REGION: ALL	
1)	Application Nun	nber: APP0167804	2)	Gazette Numb	er: LGKZNG42-2024-JAN	
1 Y	Applicant: JT No D NO. 72111556 Association: MI		4)	Applicant Add P O BOX 1108 HOWICK 3290	ress:	
	Existing Licence D NO. NOT APF	e Holder: NOT APPLICABLE PLICABLE	6)	Existing Licen	ce Holder Address: BLE	
7)	Type of applicat	ion: NEW OPERATING LICENCE	8)	Operating Lice	ence Number: NOTAVAILABLE	
-,	/ehicle Type: M		10)	1 X 15 (SEATE	D) + 0 (STANDING)	
	Region: UMGUN					
12.1		051237 - MPOPHOMENI TO PIETERMARITZBU				
	RIGHT TO JOIN	MENI TAXI RANK PROCEED INTO MANDELA HI (N3) FREEWAY (EAST BOUND) AND THEN OPE	RATE AS PER ROUTE	E (2) TO MASUKWAN	NE TAXI RANK IN PIETERMARITZBURG.	
	TILL HOWICK AN	ANE TAXI RANK, TURN LEFT INTO (M70) CHUF ID UNDERBERG OFF RAMP, AT THE STOP SIG) MPOPHOMENI.			REEWAY (WEST BOUND) AND THEN PROCEED AD AND THEN OPERATE AS PER FORWARD	
	BOSHOFF STRE	D FROM PICKING UP ON FORWARD ROUTE BE ET, ONLY PICK UP MPOPHOMENI AND INTENE ASSENGERS TO BE DROPPED OFF ALONG TH	DED PASSENGERS O	NLY AND CONVEY T		
12.2	22068A22068300	051236 - HOWICK TO MPOPHOMENI				
	PASS THE FOLL ROAD, TURN RIG STORES, TUMBI CHRIS HANI HIG PASS MPOPHON	OWING LOCATIONS SARMCOL, MIDLANDS HO	SPITAL (ENKAMBINI) L SERVICE STATION RIGHT INTO MANDEI AD AT ST. ANNE TRAM ROAD TILL PASS TRA), GREENFIELD, ESC , TURN RIGHT INTO LA HIGHWAY, TURN NSITS TAXI RANK, T	URN RIGHT INTO MANDELA HIGHWAY THEN	
	RANK AND EMH THEN TURN LEF STREET AND TH LEFT INTO GREE INTO MARE STR	LANGENI THEN TURN RIGHT INTO (R617) BOS T INTO MORLING STREET, TURN RIGHT INTO IEN TURN LEFT INTO MAIN STREET PASS HAL	TON ROAD AND THE SOMME STREET TAX FWAY TOYOTA, MINI RN ALONG MAIN STF	N FOLLOW FORWAF (I RANK THEN PROC MARKET, ROMAN C REET TILL TURN LEF	NDELA HIGHWAY TILL PASS MPOPHOMENI TAXI RD ROUTE TILL CROSS UMNOENI BRIDGE AND ZEED STRAIGHT CROSS HARVARD STREET, BELL XATHOLIC CHURCH, SUNFIELD AND THEN TURN TINTO GUSH AVE AT MINI MARKET, TURN RIGHT ND TURN RIGHT INTO MORLING STREET AND	
12.3	22068A22068A00	0051242 - HOWICK TO DARGLE OLD POLICE S	STATION:			
		TREET TAXI RANK PROCEED STRAIGHT CRO ROUTE BACK TO DARGLE OLD POLICE STATH		D TURN LEFT INTO	(R103) MAIN STREET AND THEN OPERATE AS	
	RETURN ROUTE: FROM DARGLE OLD POLICE STATION OPERATE ALONG (P134) DARGLE ROAD AND THEN PASS THE FOLLOWING LOCATIONS: ENTRANCE TO (D666), FINCHLY NURSEY, SALGADES FARM, (D17), DARGLE SUPPLY STORE, LIONS RIVER POLO GROUND, HEBRON HAVEN TURN OF AND THEN TURN RIGHT INTO (R103) PASS LIONS RIVER CATTLE SALE YARD, THOKANS STORE, LIONS RIVER CEMENTERY, MANDELA MANUMENT AND TURN LEFT INTO (R103) MAIN STREET PASS TWEEDIE STORE, PALLET LINK, LEMAC TIMBERS, SUNFIELD, ROMAN CATHOLIC CHURCH, MINI MARKET, TOYOTA HALFWAY AND THEN TURN RIGHT INTO SOMME STREET AND PROCED TO SOMME TAXI RANK.					
12.4	22068A22068G0	0051239 - HOWICK TO MOUNT WEST.				
	FROM BELL STF SERVICE STATIO	REET TAXI RANK, TURN LEFT INTO (R103) MAIN DN.	N STREET AND THEN	OPERATE AS PER I	FORWARD ROUTE BACK TO MOUNT WEST BP	
	ARLINGTON SAV LODGE, MULBER (R103) MAIN STR	NMILL, AND THEN PROCEED INTO (P165) CUR RRY HILL GUEST HOUSE, FAIR FIELD TURN OF	RY POST ROAD PASS FF, OLD HALLIWEL HO	S BÁLGOWAN TURN DTEL, GROUNDCOV		
		CTION FROM PICKING UP AND SETTING DOWN E ROUTE ONLY AT TAXI STOPS DESIGNATED B			, BUT PASSENGERS TO BE PICKED UP DROPPED	
12.5	22068A22068T10	0051238 - HOWICK TO HILTON COLLEGE				
	ROUTE (2) TILL (STREET TAXI RANK IN HOWICK TURN RIGHT IN CEDARA INTERCHANGE AND TURN INTO (R10 ROCEED TILL HILTON COLLEGE MAIN ENTRAN	3) OLD HOWICK ROA	ET, TURN RIGHT INT D AND TURN LEFT I	O (R103) MAIN STREET AND THEN OPERATE AS NTO (M80) HILTON AVENUE PASS HILTON	
	LEFT TO JOIN (N ZEERDERBERG	13) FREEWAY (WEST BOUND) AND THE PROCI	EÈD TÍLL HOWICK AN D ROUTE TILL CROS	ND UNDERBERG OF S UMNGENI BRIDGE	T INTO (R103) OLD HOWICK ROAD AND TURN F RAMP AT THE STOP SIGN TURN RIGHT INTO S AND TURN LEFT INTO MORLING STREET, TURN IE AFFECTED AREAS	

		transport Department: Transport Province of KwaZulu-Natal		GAZETTE LGKZNG42-2024-JAN REGION: ALL
1)	Application Nun	nber: APP0167682	2)	Gazette Number: LGKZNG42-2024-JAN
3)	Applicant: ZF M ID NO. 76091705 Association: NC	575089	4)	Applicant Address: 229 VICTORIA STREET CHARLESTOWN NEWCASTLE 2940
5)	Existing Licence ID NO. NOT APP	• Holder: NOT APPLICABLE •LICABLE	6)	Existing Licence Holder Address: NOT APPLICABLE
7)	Type of applicat	ion: NEW OPERATING LICENCE	8)	Operating Licence Number: NOTAVAILABLE
9) 11)	Vehicle Type: M Region: AMAJUI		10)	1 X 15 (SEATED) + 0 (STANDING)
12.1	229 VICTORIA S LEAVING THE H HOUSE NO.257 I BY TURNING LE TO LODY STREE LEFT DRIVE TIL ROAD DRIVE AN ESCOMBE ROAL 2 LEARNERS, I C FRF IF UY TURN STOP AT VOLKR	PICK UP 1 LEARNER THEN DRIVE DOWN TO HOUS FT THEN DRIVE STRAIGHT TILL TURN RIGHT TO V THOUSE NO.712 AND HOUSE.720 TO PICK UP 1 L TURN RIGHT TO BOND STREET STOP AT HOUSE D TURN RIGHT TO WOODWARD STREET AT HOUS D ENTERING LINDELANI SECTION TO HOUSE NO.1 ARRY ON TO WOODWARD TO PICK UP 2 LEARNE ING TO THE RIGHT, FROM THERE I DRIVE STRAIC	STOWN TURN LEFT SE NO. 187 TO PICK VECK STREET THEI LEARNERS, FROM T NO. 439 PICK UP 2 SE NO. 78 TO PICK UP 2 STO PICK UP 2 LRS, I THEN MAKE A SHT ENTERING TOW MY LEARNERS. I T	TO HOUSE NO.242 PICK UP THE 1 LEARNER THEN CARRY ON TO UP LEARNER THEN DRIVE STRAIGHT TO JOIN CEMENTRY ROAD N PICK UP THE 1 LEARNER AT HOUSE NO.814 THEN CRARRY ON THERE I MAKE A U-TURN BACK TO CEMENTRY ROAD AND TURN LEARNERS, I THEN MAKE A U-TURN, TURN RIGHT TO CEMENRTY JP 2 LEARNERS THEN DRIVE STRAIGHT TO TURN RIGHT TO, LEARNERS THEN DRIVE TO HOUSE NO.C14 LINDELANI TO PICK UP A U-TURN TO ESCOMBE ROAD THEN DRIVE STRAIGHT TILL JOIN VN TILL TURN LEFT TO PENDORING STRAET THEN DRIVE TILL HEN WAIT FOR THE SCHOOL TO COME OUT, THEN AFTERNOON

		transport Department: Transport Province of KwaZulu-Natal		GAZETTE LGKZNG42-2024-JAN REGION: ALL
1)	Application Nun	nber: APP0167564	2)	Gazette Number: LGKZNG42-2024-JAN
3)	Applicant: M KH ID NO. 63041057 Association: VU		4)	Applicant Address: 90 MULBERRY ROAD QUEENBURG KWAZULU NATAL 4018
5)	Existing Licence ID NO. NOT APP	• Holder: NOT APPLICABLE LICABLE	6)	Existing Licence Holder Address: NOT APPLICABLE
7)	Type of applicat	ion: NEW OPERATING LICENCE	8)	Operating Licence Number: NOTAVAILABLE
9)	Vehicle Type: M	INIBUS	10)	1 X 15 (SEATED) + 0 (STANDING)
11)	Region: UGU-O	GWINI		
12.1	FROM UMZINTO TRAVELLING AL UMKOMAAS P78 TAXI RANK AT T REVERSE ROUT FROM THE RAN	ONG THE SAME ROAD, TURN RIGHT INTO ROAD NUM BECOMES MACLEAN STREET THEN TURN RIGHT IN HE CORNER OF PATTERSON STREET AND BISSET S E:	MBER P78. CON TO ROBINSON S TREET. EET BECOMING	AWE JUNCTION AND PROCEED ONTO AMAHLONGWA AREA STILL TINUE ALONG AND PASS CRAIGIEBURN AND ON ARRIVAL AT STREET AND THEN LEFT INTO BISSET STREET AND PARK IN THE
12.2	FROM PICK-UP F UNMARKED RO/ RANK THEN DRI PF P197/3 AND F TURN RIGHT INT REVERSE ROUT	NDS SUCH AS D1109, D1068, D1069, ETC, PROCÉED A VE ALONG ROAD NUMBER P77/0 AND JOIN ROAD NU 188 THEN SET DOWN PASSENGERS OF DERPARTIN O ROAD NUMBER R16 AND DRIVE BACK USING MAIN E.	LÓNG ROÁD NI MBER P197/3 W G TO UMZINTO N ROAD AND TH	IDLAKAPHELI, ETC, THEN TRAVEL ALONG MARKED AND UMBER P77 AND PICK-UP PASSENGERS AT EMSAHWENI TAXI (HICH LEADS TO AMANDAWE JUCTION TAXI RANK AT THE CORNER DRIVE ALONG P197 /3 BECOMING MAIN ROAD IN UMZINTO AND IEN RIGHT INTO THE TAXI RANK IN UMZINTO. ER P197 /3 THEN DRIVE BACKWARDS USING THE SAME FORWARD

		transport Department: Transport Province of KwaZulu-Natal		GAZETTE LGKZNG42-2024-JAN REGION: ALL	
1)	Application Nun	nber: APP0161690	2)	Gazette Number: LGKZNG42-2024-JAN	
3)	Applicant: ZS LE ID NO. 65022153 Association: TH		4)	Applicant Address: P O BOX 390 EMPANGENI 3880	
5)	Existing Licence ID NO. NOT APP	e Holder: NOT APPLICABLE PLICABLE	6)	Existing Licence Holder Address: NOT APPLICABLE	
7)	Type of applicat	ion: NEW OPERATING LICENCE	8)	Operating Licence Number: NOTAVAILABLE	
9)	Vehicle Type: M	INIBUS	10)	1 X 15 (SEATED) + 0 (STANDING)	
11)	Region: KING C	ETSHWAYO			
12.1	FROM DONDOTH	054668 - DONDOTHA TO MTUBATUBA HA TAXI RANK, ALONG WITH GRAVEL ROAD TO NKANYEZ ROP OFF PASSENGERS, SHWASHWENI STORE, PICK ANE IOIN N2 NORTH, STRAIGHT TO MTUBATUBA AND BACK O	DROP OF		
12.2	2207XJ2207W300054694 - DONDOTHA TO RICHARDS BAY FROM DONDOTHA TAXI RANK TO RICHARDS BAY CBD TAXI RANK, PASS BHUBHUBHU SCHOOL, PICK UP AND DROP OFF PASSENGERS, ALONG GRAVEL ROAD, PASS THANDAZA STORE, PICK UP AND DROP OFF PASSENGERS, PROCEED TO KWAMBONAMBI VILLAGE AND ENTER TO N2 AT INTERSECTION OF MTUBATUBA AND SLOVO VILLAGE AND EMPANGENI, PROCEED TO NSELENI AND RICHARDS BAY INTERSECTION, TURN TO RICHARDS BAY TAXI RANK, PICK UP AND DROP OFF PASSENGERS.				
12.3	2207X12207W300054698 - PHATHANE TO RICHARDS BAY FROM PHATHANE STORE TO RICHARDS BAY FROM PHATHANE STORE TO RICHARDSBAY, PASS NKANYEZI STORE, PICK UP AND DROP OFF PASSENGERS AT DONDOTHA TAXI RANK, ALONG WITH GRAVEL ROAD, PASS LAMULA VILLAGE, PICK UP AND DROP OFF PASSENGERS, CROSS TO NSELENI TOWNSHIP, PASS NSELENI TAXI RANK, STRAIGHT TO RICHARDSBAY RANK AND BACK ON THE SAME ROUTE WITH LOAD.				
12.4	2207XJ2207XJ00054695 - EFUYENI TO EMPANGENI FROM EFUYENI WARD 13 VILLAGE TO EMPANGENI LOT 63 RANK, PASS MAKHWEZINI STORE, PICK UP AND DROP OFF PASSENGERS, SHAYAMOYA VILLAGE, PICK UP AND DROP OFF PASSENGERS, NTUTHUNGA VILLAGE, DONDOTHA TAXI RANK, PICK UP AND DROP OFF PASSENGERS AND BACK AT THE SAME ROUTE LOAD.				
12.5	FROM PHATHAN AND DROP OFF		PASSENGE	K UP AND DROP OFF PASSENGERS, BHUBHUBHU SCHOOL, PICK RS, ZONZA, PICK UP AND DROP OFF ALONG WIOTH OLD T 63 TAXI RANK, BACK WITH SAME ROUTE WITH LOAD.	
12.6	FROM PHATHAN AND DROP OFF		PASSENGE	CK UP AND DROP OFF PASSENGERS, BHUBHUBHU SCHOOL, PICK RS, ZONZA, PICK UP AND DROP OFF ALONG WIOTH OLD T 63 TAXI RANK, BACK WITH SAME ROUTE WITH LOAD.	

		transport Department: Transport Province of KwaZulu-Natal		GAZETTE LGKZNG42-2024-JAN REGION: ALL		
1)	Application Nun	nber: APP0168288	2)	Gazette Number: LGKZNG42-2024-JAN		
3)	Applicant: FE M ID NO. 65012354 Association: ME		4)	Applicant Address: P.O. BOX 207 MBAZWANA KWAZULU-NATAL 3974		
5)	Existing Licence ID NO. NOT APP	e Holder: NOT APPLICABLE PLICABLE	6)	Existing Licence Holder Address: NOT APPLICABLE		
7)	Type of applicat	ion: NEW OPERATING LICENCE	8)	Operating Licence Number: LGKZN0603000705		
9)	Vehicle Type: M	INIBUS	10)	1 X 15 (SEATED) + 0 (STANDING)		
11)	Region: UMKHA	NYAKUDE				
12.1	22079A2207TM1	0053140 - MBAZWANA TO HLUHLUWE				
	FROM MBAZWA	NA TAXI RANK TO HLUHLUWE TAXI RANK : TURN L	EFT INTO R22 ALC	DNG HLUHLUWE TAXI RANK.		
12.2	-	0053147 - FROM MBAZWANA TAXI RANK TO POINT	-	VINCE OF KZN ONLY.NO PICKING UP OR SETTIGN DOWN OF		
12.3	TURN LEFT INTO	22079A2207XJ10053132 - 2. FROM MBAZWANA TAXI RANK EMPANGENI TAXI RANK. TURN LEFT INTO R22, THEN LEFT INTO N2 PROCEED ALONG N2, TURN RIGHT INTO R102, THEN LEFT INTO TANNER ROAD AND TURN RIGHT AND ALONG MORRIS ROAD AND TURN LEFT INTO EMPANGENI TAXI RANK.				
12.4	22079A11008Z10151378 - MBAZWANA TO JOHANNESBURG MBAZWANA TAXI ASSOCIATION TO GP RANK, GAUTENG. FROM MBAZWANA TAXI ASSOCIATION TURN LEFT D447 INTO JOZINI, WE PROCEED STRAIGHT ONTO R522/58 VIA NKONKONI AND TURN RIGHT ONTO N2 NORTH VIA PHONGOLA VIA TSHELEJUBA HOSPITAL, VIA MAHAMBA AND THE END OF N2/START N17 VIA EMELO PROCEED TO N17 BETHAL VIA TRICHARDT VIA KING ROASE VIA LESLEY, VIA SPRINGS VIA BENONI VIA GERMISTON, TAKE COMMERCIAL STREET STRAIGHT AND RIGHT TO WALMARUS STREET AND TURN TO WANDERERS STREET TO THE PARK CITY RANK NO 1 AND RETURN THE SAME WAY.					
12.5	FROM TAXI RAN)053130 - MBAZWANA TAXI RANK TO DURBAN K TURN LEFT TO R22 ALONG N2 DIRECT TO TURN 1102 DROP THE PASSENGER AT YMCA	I LEFT TO M41 ALC	ONG TURN LEFT TO M4 ALONG TURN RIGHT TO M17 W GRAY ROAD		
12.6		0053134 - MBAZWANA TO MSELENI HOSPITAL				
		NA TAXI RANK TO MSELENI HOSPITAL, TURN RIGH	T TO R22 ALONG ⁻	TURN RIGHT TO D 1885 TO MSELENI HOSPITAL AND RETURN TO		
12.7	22079A22074410	053136 - MBAZWANA TO MTUBATUBA				
	FROM MBAZWAI TAXI RANK.	NA TAXI RANK TO MTUBATUBA TAXI RANK, TURN I	LEFT TO R22 ALO	NG TO R543 TURN LEFT TO N2 AND LEFT TO SOMKHELE ROAD TO		
12.8	22079A2201EM0	0053138 - MBAZWANA TO MANGUZI				
	FROM MBAZWA	NA TAXI RANK TO MANGUZI TAXI RANK, TURN RIG	HT TO R22 ALONG	TO MANGUZI TAXI RANK AND RETURN TO THE SAME ROUTE.		
12.9		0053141 - MBAZWANA TO UMKUZE				
	FROM MBAZWA	NA TAXI RANK TO MKHUZE TAXI RANK, TURN RIGH	HT AND TURN LEF	T TO D234 ALONG TO MKHUZE.		
12.10		0053145 - MBAZWANA TO SODWANA BAY				
	FROM MBAZWAI	NA TAXI RANK, TURN LEFT TO AN UNNUMBERED R	IOAD TO SODWAN	А		

		transport Department: Transport Province of KwaZulu-Natal		GAZETTE LGKZNG42-2024-JAN REGION: ALL
1)	Application Nun	nber: APP0168292	2)	Gazette Number: LGKZNG42-2024-JAN
3)	Applicant: F NS ID NO. 67050256 Association: NE		4)	Applicant Address: LOT 4807 EASTERN BUFFER CLERMONT 3610
5)	Existing Licence ID NO. NOT APF	B Holder: NOT APPLICABLE LICABLE	6)	Existing Licence Holder Address: NOT APPLICABLE
7)	Type of applicat	ion: NEW OPERATING LICENCE	8)	Operating Licence Number: LGKZN1403001626
9)	Vehicle Type: M	INIBUS TAXI	10)	1 X 9-16 (SEATED) + 0 (STANDING)
11)	Region: GREAT	ER NORTH		
12.1	FROM NEWLANI WEST DRIVE RIG INTO ALPINE RC AND PROCEED FIELD STREET A	GHT INTO INANDA ROAD (M21)AND ALONG ANY OF IAD INTO BRICKFIELD ROAD LEFT INTO RAMSAY & TO RANK NO.69 ON ALICE STREET OR ALONG ALI(IND PROCEED TO THE TAXI STOP ON FIELD STRE	THE FOLLOWING VENUE, INTO BER CE STREET RIGHT ET.	DUTES WITHIN THE NEWLANDS WEST AREA INTO NEWLANDS ROUTES: I. RIGHT INTO THE N2 LEFT INTO UMGENI ROAD, RIGHT EA ROAD NORTH INTO OLD DUTCH ROAD INTO ALICE STREET INTO SOLDIERS WAY, RIGHT INTO PINE STREET, RIGHT INTO
		ROM PICKING UP ON FORWARD LEG BETWEEN AL TWEEN ALPINE AND BRICKFIELD ROAD).	PINE ROAD AND B	RICKFIELD ROAD) (RE RESTRICTED FROM SETTING DOWN ON
	UMGENI ROAD,	SOLDIERS WAY, RIGHT INTO PINÈ STŔEET, RIGHT IG FIELD STREET, LEFT INTO QUEEN STREET, RIG	INTO FIELD STRE	TO SEA COW ROAD, RIGHT INTO NORTH COAST ROAD, INTO ET, AND PROCEED TO THE TAXI STOP ON FIELD STREET OR STREET, RIGHT INTO ALICE STREET AND PROCEED TO RANK
	ROAD).			TRICTED FROM SETTING DOWN ON RETURN LEG ALONG UMGENI JNTIL REACHING NEWLANDS WEST DRIVE OR BRIARDALE DRIVE.

		transport Department: Transport		GAZETTE LGKZNG42-2024-JAN
	States - State	Province of KwaZulu-Natal		REGION: ALL
1) 3)	Applicant: SSK M ID NO. 79072155		2) 4)	Gazette Number: LGKZNG42-2024-JAN Applicant Address: 82 GRUNDLE RD 55 DAVIES STREET CARRINGTON HEIGHTS DURBAN 4001
5)	Existing Licence ID NO. 69100304	Holder: ATN KWEYAMA 21089	6)	Existing Licence Holder Address: PO BOX 569 HAMMERSDALE 3700
7)	Type of applicati	on: NORMAL TRANSFER	8)	Operating Licence Number: LGKZN1303000188
9) 11)	Vehicle Type: MI Region: DURBAN		10)	1 X 15 (SEATED) + 0 (STANDING)
12.1	1. ON THE INWAF PASSENGERS M. ALIWAL STREET, ROUTE IS SUBJE FORWARD JOUR (EGGUMENI) UNT 4. PASSENGERS USED. 5. ENTRY MUST BE SUPPL CONTEMPLATED PERMITTED. A C TAXIS THAT CAN DESIGNATED HC AREAS, IN PARTI PORTION OF A R BE INVALID SHO BASED ON INCO LICENCE MUST E PERSONAL LIAB	AY BE SET DOWN IN THE CBD (TAKE CBD BEING B RUSSEL STREFT, LEOPOLD STREET, SYDNEY RO ICT TO AGREEMENT WITH AFFECTED TAXI ASSOC NEY NO PASSENGERS MAY BE PICKED UP ALONG TIL REACHING BELLAIR ROAD AND ON THE RETUR MAY ONLY BE PICKED OR SET DOWN AT DESIGN. OR RANKING ON PRIVATE PROPERTY IS NOT PER IED TO THE BOARD. 6. WITHOUT HAVING ENTERED BY SECTION 88(2) (B) OF ACT 22 OF 2000, THE PIC OPY OF SUCH AGREEMENT MUST BE SUPPLIED TO BE ACCOMODATED IN THE DEMARCATED AREA N LDING AREAS. 8. RANK PERMITS ON LETTERS OF CULAR MAJORTOWNS AND CITIES AND IN PARTIC OUTE IS SUBJECT TO THE CONDITION THAT IT HA ULD IT TRANSPIRE THAT THE ROUTE OR PORTION RRECT OR FALSE INFORMATION SUPPLIED TO THI 8E RETURNED TO THE BOARD FOR CORRECTION : LITY INSURANCE	EREA STREET, AI AG, UMBILO ROA IATION AS CONTE WIGGINS ROAD N JOURNEY NO F ATED TAXI STOPS MITTED WITHOUT J INTO AN AGREE XXING UP OR SET XING UP OR SET AUTHORITY MUS O THE BOARD. 7. AAY OCCUPY THE AUTHORITY MUS ULAR INTER-PRO S BEEN APPROVU I THERE OF WILL, E BOARD OR AS <i>b</i>	BE PICKED UP IN THE CBD AND ON THE RETURN JOURNEY NO LICE STREET, SOLDIERS WAY, PINE STREET, WEST STREET, D, PRAUCOIS AND LIKE) 2. PICKING UP OF PASSENGERS EN EMPLATED BY SECTION 88(2) (6) OF ACT 22 OF 2000.3. ON FROM THE CORNER OF WIGGINS AND NEW DUNBAR ROADS PASSENGERS MAY BE SET DOWN ON THE SAME STRECH OFROAD. S OR TAXI RANK AND BUS RANK OR BUS STOPS MAY NOT BE T WRITTEN PERMISSION OF THE LANDLORD, A COPY OF WHICH EMENT WITH OTHER OPERATORS ON A COMMON ROUTE, AS TING DOWN OF PASSENGERS ON SUCH ROUTE IS NOT AT RANKS, WHETHER ON STREET OR OFF STREET, ONLY THE E RANK, EXCESS VEHICLES MUST HOLD ELSEWHERE AT IT BE PRODUCED INRESPECT OF ALL RANKS IN MUNICIPAL VINCIAL DESTINATIONS. 9. THE ALLOCATION OF ANY ROUTE OR ED AND ALLOCATED IN GOOD FAITH AND THAT SUCH ROUTE WILL OR HAS CAUSED CONFLICT DUE TO IT HAVING BEEN APPROVED ARESULT OF AN ERROR. IN SUCH INSTANCE THE OPERATING MUST BE COVERED BY MOTOR VEHICLE INSURANCE ASWELL AS
12.2	INWARD JOURNE ROPAD, TURN RI INTO N3 TURN LE SRVICE ROAD BE WARWICK AVEN OFF-RAMP, TURI	GHT INTO WIGGINS ROAD, LEFT INTO BELLAIR RO EFT INTO BEREA ROAD NORTH, PROCEED TO OLD EHIND ENGLISH MARKET) INTO TOMATO HALL TAX UE, TURN LEFT INTO CANONGATE ROAD, PROCEE V LEFT INTO BRICKFIELD, TURN RIGHT INTO JAN S	AD, INTO JAN SM DUTCH ROAD, IN I RANK AND RETU D THE WESTERN MUTS HIGHWAY,	ALONG MAHLATHI ROAD INTO NETLLETON ROAD, INTO WIGGINS IUTS HIGHWAY, TURN LEFT INTO BRICKFIELD ROAD, TURN LEFT ITO ALICE STREET (RIGHT INTO MARKET ROAD OR RIGHT INTO A URN AS FOLLOWS: FROM TOMATO HALL TAXI RANK INTO I FREEWAY (N3), WESTBOUND, TURN LEFT INTO BRICKFIELD ROAD TURN LEFT INTO BELLAIR ROAD, TURN RIGHT INTO WIGGINS TOWNSHIP AND TO CHESERVILLE EXTENSION 3 TAXI RANK.
12.3	INWARD JOURNE (N3), LEFT INTO / RETURN. FROM WESTVILL INTO MARKET RO UNIVERSITY AVE CONDITION SPEI IN TERM OF SEC THE DURBAN PA 2.1 THE ROUTE 1 RECOMMEND/ 2.2 THAT NO PIC CENTRE OR NO PIC CENTRE OR NO ASSOCIATION BY THE OWNE	AN OFF-RAMP INTO SPINE ROAD RIGHT INTO SPIN E PRISON INTO SPINE ROAD LEFT INTO ON RAMP DAD, RIGHT INTO SERVICE STATION ROAD BEHINI INUE TAXI RANK. CIFIC TO ROUTE 4 TION 25(1)(C) THE PERMITS OF MEMBERS OF CHA VILLION/WESTVILLE PRISON ROUTE AS AT20/11/20 CO BE USED IS THAT AS GIVEN AS PER THE ATION OF ETHEKWINI MUNICIPALITY AND KING UP OR DROPPING AT THE PAVILLION SHOPP N SPINE ROAD, IS PERMITTED UNTIL SUCH TIME AX IS AUTHORIZED TO RANK ON THE PAVILLION PRO R OF THE PAVILION COMPLEX.	E ROAD EXTENSI INTO THE WESTE D THE ENGLISH N STERVILLE WEST 003 ARE AMENDE ING S THE IPERTY	E LEFT INTO CANONGATE ROAD INTO THE WESTERN FREEWAY ION LEADING TO THE WESTVILLE PRISON TAXI RANK. ERN FREEWAY (N3)EASTBOUND, INTO OLD DUTCH ROAD, RIGHT MARKET, RIGHT INTO AGAIN INTO SERVICE ROAD INTO IVILLE TAXI ASSOCIATION WHO ARE PERMITTED TO OPERATE D AS FOLLOWS:
	RANK. 3. THAT THIS DE WHEN THE ET AS REGARDS COMMUTER D	SOCIATION UTILIZES THE UNIVERSITY AVENUE TA CISION IS REVIEWABLE BY THE BOARD AT THE ST HEKWINI MUNICIPALITY HAS MADE RECOMMENDA THE NUMBERS OF VEHICLES NEEDED TO SATIFY EMAND ON THE ROUTE.	TAGE ITIONS ARE THE	
12.4	3 B: FROM CHES INWARD JOURNE FROM CHESTER SHEPSTONE RO, ROAD TAXI RANF RETURN. FROM THE TAXI BOOTH ROAD, LI	VILLE EXTENSION 3 INTO CHESTERVILLE TOWNSH AD, INTO CHESTERVILLE EXTENSION 1, RETURN A K ON BELLAIR ROAD OPPOSITE INKOSI ALBERT LU RANK ON BELLAIR ROAD OPPOSITE INKOSI ALBER EFT INTO DENNIS SHEPSTONE ROAD INTO CHESTI	LUTHULI(CATO M. IIP, INTO CHESTE LONG DENNIS SI THULI (CATO MAI RT LUTHULI (CATC ERVILLE EXTENS	RVILLE EXTENSION 2 INTO NGWENYA ROAD , INTO DENNIS HEPSTONE, TURN RIGHT INTO BOOTH ROAD, RIGHT INTO BELLAIR



GAZETTE

LGKZNG42-2024-JAN

REGION: ALL

ROUTE 1B FROM CHERSTERVILLE EXTENSION 2, TURN INTO NGWENYA ROAD, INTO DENIS SHEPSTONE ROAD, INTO CHESTERVILLE EXTENSION1, RETURN FROM CHEASTERVILLE EXTENSION 2, JOHN INTO INGVENYA ROAD, INTO DENIS SHEPSTORE ROAD, INTO CHESTERVILLE EXTENSION, HE TURN ALONG DENNIS SHEPSTONE ROAD, TURN RIGHT INTO BOTH ROAD, LEFT INTO BELLAIR ROAD RIGHT INTO UMBILO ROAD RIGHT INTO FRANCOIS ROAD, TURN LEFT INTO UMBILO ROAD, TURN RIGHT INTO BEREA ROAD (LEFT INTO WARWICK AVENUE RIGHT INTO ALICE STREET, RIGHT INTO SOLDIER WAY, RIGHT INTO PINE STREET. OR (LEFT INTO WEST STREET, TURN LEFT INTO ALIWAL STREET, TURN LEFT INTO PINE STREET), TURN RIGHT INTO RUSSELL STREET, TURN LEFT INTO LEOPOLD, LEFT INTO MARKET ROAD, RIGHT INTO SERVICE ROAD BEHIND THE ENGLISH MARKET TO TOMATO HALL TAXI AND RETURN.

FROM WARWICK AVENUE (TOMATO HALL TAXI RANK) TURN LEFT INTO WEST STREET, TURN RIGHT INTO SYDNEY ROAD, TURN RIGHT INTO FRANCOIS ROAD, LEFT INTO BELLAIR ROAD, RIGHT INTO BOOTH ROAD, TURN LEFT INTO DENNIS SHEPSTONE, INTO CHESTERVILLE EXTENSION AND RETURN ALONG DENNIS SHEPSTONE, INTO NGWENYA ROAD, TURN LEFT INTO A ROAD LEADING TO CHESTERVILLE EXTENSION 2 AND PROCEED TO CHESTERVILLE TOWNSHIP.

NB: NO PASSENGERS TO BE PICKED ALONG WEST STREET

	Image: style="text-align: center;">transport Department: Transport Province of KwaZulu-Natal		GAZETTE LGKZNG42-2024-JAN REGION: ALL			
1)	Application Number: APP0168375	2)	Gazette Number: LGKZNG42-2024-JAN			
3)	ID NO. 9103056489084 Association: BAMBANANI TAXI ASSOCIATION(KZN)	4)	Applicant Address: PO BOX 59428 MUNSTER 4275			
5)	Existing Licence Holder: TG MC DONALD ID NO. 7507115251081	6)	Existing Licence Holder Address: 39 TUCKER AVENUE MARGATE 4275			
7)	Type of application: NORMAL TRANSFER	8)	Operating Licence Number: LGKZN1003000067			
9)	Vehicle Type: MINIBUS	10)	1 X 15 (SEATED) + 0 (STANDING)			
11)	Region: UGU-OGWINI					
12.1	2206FG220BGG00194259 - PORT EDWARD TO WOZA / NZIMAKWE RC	DUTE.				
12.2	DROP OFF AND PICK UP, TURN LEFT TO D1092 NKOTHANENI, TURN	AD, PROCEED T AND DROP OFF FT TO PORT ED RANK TOWARD AXI RANK, PRO VICE GRAVEL F AROUND AT NH	O MUNSTER ROAD ?MUNSTER SHOPPING CENTRE, TURN RIGHT AT GATE STORE, THONGASI ROAD D1097, TURN RIGHT D0861- WARD TAXI RANK. S XOLO ROUTE TRIBAL AREA, PORT EDWARD/ IZINGOLWENI TARR CEED WITH GRAVEL ROAD PENDUKA MANZAMHLOPHE GRAVEL ROAD, PROCEED ALONG TOWARDS GCILIMA, KWA MKHIZE STORE ? KOTHANENI/THUTHUKA TAXI RANK, TURN RIGHT OKHUSHWINI			
12.3	GRAVEL ROAD, THOKOTHE ROAD SERVICE DELIHLAZO TAXI RANK, 2206FG22067A00194261 - PORT EDWARD TO PORT SHEPSTONE	TURN AROUND	SAME BACK.			
	PICK UP AND DROP OFF AT MUNSTER, PROCEED TO TRAFALGAR PICK UP AND DROP OFF AND PROCEED TOWARDS SAN LAMEER PICK UP AND DROP OFF MARINA BEACH PROCEED TOWARDS SOUTHBROOM BUS STOP PICK UP AND DROP. PROCEED STRAIGHT WITH R61, TURN LEFT TO ALFORD ROAD AND TURN RIGHT WITH ALFORD TO R620, PROCEED WITH R620 MARINE DRIVE TO MANABA PICK UP AND DROP OFF AT MANABA BUS STOP, PROCEED WITH MARINE DRIVE UVONGO PICK UP AND DROP OFF UVONGO BUS STOP, PROCEED TO ST MICHAELS PICK UP AND DROP OFF AT ST MICHAELS, PROCEED TO SHELLY BEACH STOP AT ABRI SPIES PICK UP AND DROP OFF, PROCEED TO ST MICHAELS PICK UP AND DROP OFF DONALDS FARM STOP AND DROP OFF PORT SHEPSTONE TECHNIKON PROCEED WITH R61TURN RIGHT AT QUARRY ROAD INTERSECTION TURN LEFT IN BAZLEY ROAD TURN LEFT INTO CORNNER ROAD TURN RIGHT IN MC ARTHUR STREET TURN RIGHT IN DENNIS SHEPSTONE TURN LEFT IN RYDER STREET ACROSS NELSON MANDELA INTO PORT SHEPSTONE TAXI RANK SAME ROUTE BACK TO PORT EDWARD.(CHANGE OF STARTING POINT) AS PER THE DECISION OF THE BOARD.					
12.4	2206EV2206EZ00194264 - MVUTSHINI TO MARGATE.					
	FROM MVUTSHINI STAR POINTS TAXI RANK, PROCEED WITH GRAV D1091 AT BANGUNI STORE PICK UP BANGUNI STORE, PROCEED TH RIGHT INTO FASCADALE ROAD TO RAMSGATE PICK UP AND DROP DRIVE TURN RIGHT TO MARGATE TAXI RANK, SAME ROUTE BACK	EN TURN LEFT OFF RAMSGATE	INTO GRAVEL ROAD OATLANDS TOWARDS GAMALAKHE, TURN			
12.5	2206EO2206EZ0194265 - 8.GCILIMA ROUTE TO MARGATE. FROM GCILIMA TAXI RANK, GCILIMA ROAD, MARGATE SERVICE TURN LEFT NKAMPINI MBAMBI HIGH SCHOOL PICK UP AND DROP OFF, MQADI STOPPING ZONE TURN RIGHT D203 BHOKODISA, STOP AT MHLABULUNGILE SCHOOL, THANDOKUHLE / SHAKA STORE DROP OFF AND PICK UP, PROCEED ALONG D203, TURN LEFT AT R61 TOWARDS MARGATE, TURN LEFT AT RAMSGATE TURN OFF, TURN LEFT IN MARINE DRIVE, TURN RIGHT INTO EMOYENI TAXI RANK, AND RETURN OPPOSITE ROUTE BACK.					
12.6	220BGY2206EZ00194266LAMONT ROUTE- MARGATE .					
	STOP PICK UP AND DROP OFF, MTHOMBOTHI SCHOOL STOPPING Z	FROM MANKUNTSHANE RANK, TURN RIGHT GRAVEL ROAD D1091, STOP MLONDE HIGH SCHOOL, PROCEED ALONG D1091 GRAVEL ROAD, DLAMINI STOP PICK UP AND DROP OFF, MTHOMBOTHI SCHOOL STOPPING ZONE, PROCEED ALONG TO LUDIMALA CLINIC PICK UP AND DROP OFF ZONE, LAMONT BIG STOP ? DROP OFF AND PICK UP ? DIP TANK, TURN OFF TO SERVICE ROAD NGWEMABALA, TURN TOWARDS SUNDUZA TAXI RANK. USE				
12.7	220BGG2206EZ00194262 - PORT EDWARD TO MARGATE.					
	FROM PORT EDWARD TAXI RANK TURN RIGHT TO THE ROBOT, AT THE ROBOT TURN LEFT TO R61 AND PROCEED WITH R61 TOWARDS MUNSTER PICK UP AND DROP OFF AT MUNSTER, PROCEED TO TRAFALGAR PICK UP AND DROP OFF AND PROCEED TOWARDS SAN LAMEER PICK UP AND DROP OFF MARINA BEACH PROCEED TOWARDS SOUTHBROOM BUS STOP PICK UP AND DROP OFF, PROCEED STRAIGHT WITH R61, TURN LEFT TO ALFORD ROAD AND TURN RIGHT WITH ALFORD TO RE20, PROCEED WITH RE20 TO EMOYENI TAXI RANK, SAME ROUTE BACK TO THE RANK.					
12.8	2206EO2206EZ00194263 - GCILIMA TO MARGATE GCILIMA TAXI RAN	κ.				
	FROM GCILIMA R-D MARGATE, SERVICE TURN LEFT NKAMPINI-MBA D203- BHOKODISA, STOP AT MHLABULUNGILE SCHOOL, THANDOKU TURN LEFT R61 TOWARDS MARGATE, TURN LEFT AT RAMSGATE TU INTO EMOYENI TAXI RANK, RETURN SAME BACK TO GCILIMA.	HLE STORE/SH	AKA STORE DROP OFF AND PICK UP, PROCEED ALONG D203,			
12.9	220BGG2206FG00194258 - PORT EDWARD / BRAEMAR/IZINGOLWEN	/ MARGATE RO	JTE			
	STARTING POINT – BREAMER ROAD, IZINGOLWENI, PORT EDWARD IZINGOLWENI, TURN RIGHT- GRAVEL ROAD BREAMER /NZIMAKWE F ROAD – ENKONENI TOWARDS NZIMAKWE, PROCEED ALONG, PASS PROCEED TO BHAMBULA TAXI RANK, THONGASI ROAD TOWARDS F BALULA ROAD, TURN RIGHT TOWARDS PORT EDWARD TAXI RANK,	ROAD, ENKONEI ENTABENI SCH PORT EDWARD,	NI STORE- DROP OFF AND PICK UP, PROCEED ALONG GRAVEL IOOL, PROCEED SOMPISI STORE, TURN LEFT D861 TO WOZA, PROCEED PASS THONGASI SCHOOL, THONGASI TAXI RANK,			

	transport Department: Transport Province of KwaZulu-Natal		GAZETTE LGKZNG42-2024-JAN REGION: ALL
1)	Application Number: APP0168391	2)	Gazette Number: LGKZNG42-2024-JAN
3)	Applicant: NG MAPHANGA	4)	Applicant Address:
-	ID NO. 7303010535087 Association: BULWER & DONNYBROOK TAXI ASSOCIATION		P O BOX 194 BULWER
			3244
5)	Existing Licence Holder: NOT APPLICABLE ID NO. NOT APPLICABLE	6)	Existing Licence Holder Address: NOT APPLICABLE
7)	Type of application: NEW OPERATING LICENCE	8)	Operating Licence Number: LGKZN0503000755
9)	Vehicle Type: MINIBUS	10)	1 X 15 (SEATED) + 0 (STANDING)
11)	Region: HARRY GWALA		
12.1	2206L021004R00051147 - BULWER TO DURBAN		
	INBOUND FROM: BULWER, ROUTE - PASSING: D782,MR23, MR7, MOS MANZI (MURRAY) ROAD, CB DOWNES, MARKET, N3, M13, OLD MAIN F	ES MABHIDA (I ROAD, CROMP	EDENDALE) ROAD, ARCHIE GUMEDE (NEWPORT) ROAD, GLADYS TON ROAD, M13, N3 TO DURBAN.
	OUTBOUND:		
	FROM: DURBAN ROUTE - PASSING: N3, MARKET ROAD, CB DOWNES (EDENDALE) ROAD, MR7, MR23,D782 TO BULWER.	, GLADYS MAN	IZI (MURRAY)ROAD, ARCHIE GUMEDE (NEWPRT), MOSES MABHIDA
	RESTRICTIONS:		
12.2	IN PINETOWN, ONLY OFF-LOADING OF PASSENGERS IS PERMITTED. 2206L022069U10051149 - BULWER TO IXOPO.	THE LOADING	OF PASSENGERS IN PINETOWN IS NOT PERMITTED.
12.2			
	INBOUND FROM: BULWER ROUTE - PASSING: MR7, MR23 TO IXOPO.		
	OUTBOUND FROM: IXOPO ROUTE - PASSING: MR23,MR7 TO BULWER	l.	
12.3	2206L02202B910051150 - BULWER TO UNDERBERG		
	INBOUND FROM: BULWER ROUTE - PASSING: MR7.P126 TO UNDERBE	ERG.	
	OUTBOUND FROM: UNDERBERG ROUTE - PASSING: P126,MR7 TO BU	LWER.	
12.4	22068T22069U10051152 - CENTECOW MISSION TO IXOPO.		
	INBOUND FROM: CENTECOW MISSION ROUTE - PASSING: D1349, D13 TO IXOPO.	845, P427,MR8,	MR23
	OUTBOUND: FROM: IXOPO ROUTE - PASSING: MR23, MR8,P427,D1345 TO CENTOCOW MISSION.	5,D1349	
12.5	22068T2100H300051144 - BULWER TO PIETERMARITZBURG.		
	INBOUND: FROM BULWER. ROUTE: MR7, MOSES MABHIDA (EDENDALE) ROAD, LANGALIBALELE STREET TO BAVERSTOCK TAXI TERMINAL-OFF PINE/HAVELOCK (KPC		T) STREET, RETIEF STREET, PIETERMARITZ STREET, HAVELOCK
	OUTBOUND: FROM BAVERSTOCK TAXI TERMINAL-OFF PINE/HAVELO		
12.6	ROUTE -PASSING: HAVELOCK STREET, PINE STREET, MOSES MABHID 2206SC2100H310051146 - CENTECOW TO PIETEMARITZBURG.		NUAU, IVIN/ TU DULIVEN.
	INBOUND: FROM CENTECOW MISSION.		
	ROUTE - PASSING: (D1349, D1345, P427, P422), MR7 MOSES MABHIDA STREET, PIETERMARITZ STREET, HAVELOCK STREET TO (DESTINATIO	ON): BAVERST	TOAD, LANGALIBALELE (LUNGMARKET) STREET, RETIEF TOCK TAXI TERMINAL- OFF PINE/HAVELOCK (KPC0037).
	OUTBOUND: FROM BAVERSTOCK TAXI TERMINAL-OFF PINE/HAVELO ROUTE - PASSING: HAVELOCK STREET, PINE STREET, MOSES MABHI	CK (KPC0037).	
12.7	2206L022068T10051148 - BULWER TO HLANGANANI.		-, 1010, 111, (1 42, 1 42, 1 61, 0104) TO GENTEOOW MISSION.
	INBOUND: FROM BULWER ROUTE: MR23, MR7, D1220, MR7, P419,D1208, RETURN P419, D1208, T		JI
	OUTBOUND: FROM HLANGANANI		••
12.8	ROUTE - PASSING: P419, MR7 D1220,RETURN D1220, MR7,MR23 TO B 22068T22068T00051151 - DONNYBROOK TO CREIGHTON.	ULWER.	
	INBOUND: FROM DONNYBROOK ROUTE - PASSING: MR23,MR8,P246 TO CREIGHTON.		
	OUTBOUND: FROM UNDERBERG ROUTE - PASSING: P246, MR8,P89,MR23 TO BULWER.		

2		transport Department: Transport Province of KwaZulu-Natal		GAZETTE LGKZNG42-2024-JAN REGION: ALL
1)	Application Nur	nber: APP0168410	2)	Gazette Number: LGKZNG42-2024-JAN
3)	Applicant: SA G ID NO. 56091559 Association: BA		4)	Applicant Address: PO BOX 22868 MARGATE 4275
5)	Existing Licence ID NO. 59053054	e Holder: ZE LANGAZANE 405081	6)	Existing Licence Holder Address: PO BOX 1687 MARGATE
7)	Type of applicat	tion: NORMAL TRANSFER	8)	4275 Operating Licence Number: LGKZN1003001453
7) 9)	Vehicle Type: M		8) 10)	1 X 15 (SEATED) + 0 (STANDING)
3, 11)	Region: UGU-O		10)	
12.1	2206FG220BGG	00194259 - PORT EDWARD TO WOZA / NZIMA	KWE ROUTE.	
	TURN LEFT TOV INTO IZINGOLW WOZA ROAD, PF	VARDS IZINGOLWENI. NZIMAKWE ROADTA ENI GRAVEL ROAD PASS JERICHO STORE PIO ROCEED STRAIGHT ALONG WOZA ROADD, TU	RR ROAD, PROCEED T CK UP AND DROP OFF JRN LEFT TO PORT ED	9 R61 TOLL TOWARDS MARGATE , PROCEED R61 PALM BEACH, O MUNSTER ROAD ?MUNSTER SHOPPING CENTRE, TURN RIGHT AT GATE STORE, THONGASI ROAD D1097, TURN RIGHT D0861- WARD TAXI RANK.
12.2	FROM PORT ED ROAD, TURN RIG ROAD, PROCEE DROP OFF AND	GHT PENDUKA TOWARDS GCILIMA AND MAR D PASS JABULANI STORE D1095 GRAVEL XO	ID TAXI RANK TOWARD GATE TAXI RANK, PRO LO SERVICE GRAVEL F I, TURN AROUND AT NH	S XOLO ROUTE TRIBAL AREA, PORT EDWARD/ IZINGOLWENI TARR CEED WITH GRAVEL ROAD PENDUKA MANZAMHLOPHE GRAVEL IOAD, PROCEED ALONG TOWARDS GCILIMA, KWA MKHIZE STORE ? IOTHANENUTHUTHUKA TAXI RANK, TURN RIGHT OKHUSHWINI SAME BACK.
12.3	2206FG22067A0	0194261 - PORT EDWARD TO PORT SHEPSTO	DNE	
	DROP OFF MAR ALFORD ROAD J STOP, PROCEEJ AT ST MICHAEL DONALDS FARM LEFT IN BAZLEY RYDER STREET POINT) AS PER	INA BEACH PROCEED TOWARDS SOUTHBRO AND TURN RIGHT WITH ALFORD TO R620, PR D WITH MARINE DRIVE UVONGO PICK UP AN S, PROCEED TO SHELLY BEACH STOP AT ABI A STOP AND DROP OFF PORT SHEPSTONE TE Y ROAD TURN LEFT INTO CORNNER ROAD TU ACROSS NELSON MANDELA INTO PORT SHE THE DECISION OF THE BOARD.	OOM BUS STOP PICK UF OCEED WITH R620 MAI D DROP OFF UVONGC RI SPIES PICK UP AND ECHNIKON PROCEED V I'RN RIGHT IN MC ARTH	OP OFF AND PROCEED TOWARDS SAN LAMEER PICK UP AND > AND DROP. PROCEED STRAIGHT WITH R61, TURN LEFT TO RINE DRIVE TO MANABA PICK UP AND DROP OFF AT MANABA BUS) BUS STOP, PROCEED TO ST MICHAELS PICK UP AND DROP OFF DROP OFF, PROCEED WITH MARINE DRIVE TOWARDS MC VITH R61TURN RIGHT AT QUARRY ROAD INTERSECTION TURN UR STREET TURN RIGHT IN DENNIS SHEPSTONE TURN LEFT IN AME ROUTE BACK TO PORT EDWARD, CHANGE OF STARTING
12.4	2206EV2206EZ0	0194264 - MVUTSHINI TO MARGATE.		
	D1091 AT BANG RIGHT INTO FAS	UNI STORE PICK UP BANGUNI STORE, PROCI	EED THEN TURN LEFT DROP OFF RAMSGATE	ANKUNTSHANE PICK UP AT MBHELE BUS STOP, TURN RIGHT TO INTO GRAVEL ROAD OATLANDS TOWARDS GAMALAKHE, TURN E TURN LEFT WITH R620 TO MARGATE-PROCEED WITH MARINE
12.5	2206EO2206EZ0	0194265 - 8.GCILIMA ROUTE TO MARGATE.		
	STOPPING ZON PROCEED ALON	E TURN RIGHT D203 BHOKODISA, STOP AT M	HLABULUNGILE SCHO	PINI MBAMBI HIGH SCHOOL PICK UP AND DROP OFF, MQADI DL, THANDOKUHLE / SHAKA STORE DROP OFF AND PICK UP, AMSGATE TURN OFF, TURN LEFT IN MARINE DRIVE, TURN RIGHT
12.6	220BGY2206EZ0	00194266LAMONT ROUTE- MARGATE .		
	STOP PICK UP A LAMONT BIG ST	AND DROP OFF, MTHOMBOTHI SCHOOL STOP	PPING ZONE, PROCEED	HIGH SCHOOL, PROCEED ALONG D1091 GRAVEL ROAD, DLAMINI) ALONG TO LUDIMALA CLINIC PICK UP AND DROP OFF ZONE, ROAD NGWEMABALA, TURN TOWARDS SUNDUZA TAXI RANK. USE
12.7	220BGG2206EZ0	00194262 - PORT EDWARD TO MARGATE.		
	PICK UP AND DE DROP OFF MAR	ROP OFF AT MUNSTER, PROCEED TO TRAFAI	LGAR PICK UP AND DR DOM BUS STOP PICK U	RN LEFT TO R61 AND PROCEED WITH R61 TOWARDS MUNSTER OP OFF AND PROCEED TOWARDS SAN LAMEER PICK UP AND P AND DROP OFF, PROCEED STRAIGHT WITH R61, TURN LEFT TO EMOYENI TAXI RANK, SAME ROUTE BACK TO THE RANK.
12.8	2206EO2206EZ0	0194263 - GCILIMA TO MARGATE GCILIMA TA	XI RANK.	
	D203- BHOKODI TURN LEFT R61	SA, STOP AT MHLABULUNGILE SCHOOL, THA	NDOKUHLE STORE/SH GATE TURN OFF, TURN	OL PICK UP DROP OFF MQADI STOPPING ZONE, TURN RIGHT AKA STORE DROP OFF AND PICK UP, PROCEED ALONG D203, RIGHT AT ALFORD AVENUE, TURN LEFT IN MARINE DRIVE, TURN
	2206FG2206EZ0	0055162 - MARGATE TO PORT EDWARD		
12.9	ROAD, PROCEEL EDWARD, PICK U			SOL, TURN RIGHT ALFORD AVENUE 61 - TURN LEFT R61 TOLL
12.9		D WITH TOLL THROUGH SOUTHBHROOM,PIC JP AND DROPOFF AT SAN LAMEER,PROCEED	O ON THE R620 TOWAR MUNSTER, PROCEED O	DS TRAFALGÁR, PICK AND DROP OFF AT TRAFALGAR PROCEED ON N THE R620 PICK UP AND DROP OFF AT IZINGOLWENI TURN
12.9	OFF,PROCEED	D WITH TOLL THROUGH SOUTHBHROOM,PICH JP AND DROPOFF AT SAN LAMEER,PROCEEE ARDS MUNSTER,PICK UP AND DROP OFF AT N	O ON THE R620 TOWAR MUNSTER,PROCEED O TE BACK TO MARGATE	DS TRAFALGÁR, PICK AND DROP OFF AT TRAFALGAR PROCEED ON N THE R620 PICK UP AND DROP OFF AT IZINGOLWENI TURN

	transport Department: Transport Province of KwaZulu-Natal	GAZETTE LGKZNG42-2024-JAN REGION: ALL			
12.11	2206FG2206FQ00055164 - PORT EDWARD TO WOZA FROM PORT EDWARD TAXI RANK TURN RIGHT INTO MAIN ROAD ROBOTS BEACH, TURN LEFT TOWARDS IZINGOLWENI, NZIMAKWE ROAD - TAR RO.	AD PROCEED TO THE OLD MUNSTER ROAD – MUNSTER SHOPPING CENTRE, XK UP AND DROP OFF AT GATE STORE, TONGASI ROAD D1097,TURN RIGHT			
12.12	2206EO2206EZ00055165 - 4 PORT EDWARD / XOLO / GCILIMA ROUTE PORT EDWARD TAXI RANK TOWARDS XOLO ROUTE TRIBAL AREA, PORT EDWARD / IZINGOLWENI TAR ROAD, TURN RIGHT PENDUKA TOWARDS GCILIMA AND TOWARDS MARGATE TAXI RANK PROCEED WITH GRAVEL ROAD -PENDUKA MANZAMHLOPHE GRAVEL ROAD PROCEED PASS JABULANI STORE D1095 GRAVEL XOLO SERVICE GRAVEL ROAD PROCEED ALONG TOWARDS GDILIMA, KWAMKHIZA STORE - DROP OFF AND PICK UP TURN LEFT TO D1092 NKONENI, TURN AROUND AT NKONENI / TUTUKA TAXI RANK, TURN RIGHT - OKHUSHWINI GRAVEL ROAD - THOKOTHE ROAD - SERVICE ROAD. DELIHLAZO TAXI RANK. TURN AROUND SAME ROUTE BACK.				
12.13	2206EV2206EZ00055166 - GCILIMA TO MARGATE GCILIMA TAXI RANK, GCILIMA ROAD, MARGATE, SERVICE - TURN LEFT NKAMPINI - MBAMBI HIGH SCHOOL PICK UP AND DROP OFF, MQADI STOPPING ZONE, TURN RIGHT D203 - BHODISA, STOP AT MHLABULUNGILE SCHOOL, THANDOKUHLE / SHAKA STORE DROP OFF AND PICK UP PROCEED ALONG D203, TURN LEFT R61 TOWARDS MARGATE, TURN LEFT AT RAMSGATE TURN OFF, TURN RIGHT AT ALFORD AVENUE, TURN LEFT IN MARINE DRIVE, TURN RIGHT INTO EMOYENI TAXI RANK, RETURN OPPOSITE ROUTE BACK.				
12.14	SOUTHBROOM, TURN RIGHT INTO BUSHY VALE NO.1 PROCEED ON GRAV	ON THE R61 TOWARDS RAMSGATE, USE OLD RAMSGATE ROAD - ROAD AT EL ROAD COME OUT AT BUSHY VALE NO.3 D337 - MARINA BEACH, PICK UP , PICK AND DROP OFF ZONE AT SOUTHBROOM, TURN LEFT ON THE R102 TO ALFORD AVENUE, TURN LEFT IN R61 MARINE DRIVE TURN RIGHT INTO			
12.15	2206EZ22067A00055168 - MVUSHINI TO MARGATE				
12.16	2206FG21008S10055171 - PORT EDWARD TO PORT SHEPSTONE				
	FROM TAXI RANK TURN RIGHT IN MARINE DRIVE - R61, PROCEED WITH M DRIVE - GOLDEN MOON, DROP OFF IN MARINE DRIVE - UVONGO BUS STO SEA PROCEED MARINE DRIVE R61 TOWARDS SHELLY BEACH, STOP AT A WITH MARINE DRIVE, STOP AND PICK UP IN MARINE DRIVE (OLD DRIVE-I MCDONALDS FARM, STOP AND DROP OFF AT PORT SHEPSTONE TECHNI INTERSECTION, TURN LEFT IN BAZELY ROAD, TURN LEFT IN CONNER ST SHEPSTONE, TURN LEFT IN RYDER STREET ACROSS NELSON MANDELA	OP UVONGO - MARINE DRIVE PICK UP AND DROP OFF AT ST. MICHAEL-ON- BRIE SPIES MARINE DRIVE AT PICK UP AND DROP OFF ZONE PROCEED I), PROCEED WITH MARINE DRIVE-PICK UP AND DROP OFF AT OLD KON PROCEED WITH THE R61 - TURN RIGHT AT QUARRY ROAD REET, TURN RIGHT IN MCARTHUR STREET, TURN RIGHT IN DENNIS			
12.17	2206FG2206LS10055170 - 8. LAMONT ROUTE - MARGATE.				
	FROM MANKUTSHANE RANK, TURN RIGHT GRAVEL ROAD D1091, STOP M PICK AND DROP OFF, MTHOMBOTHI SCHOOL STOPPING ZONE PROCEED STOP - STOP OFF AND PICK UP - DIP TANK, TURN OFF TO SERVICE ROAD STRAIGHT WITH DINGSTONE GRAVEL ROAD, TURN AROUND AT SUNDUZ RETURN.	NQMWEMABALA, TURN RIGHT TOWARDS SUNDUZA ROAD PROCEED			
12.18	220BGG2206FG00194258 - PORT EDWARD / BRAEMAR/IZINGOLWENI/ MAR	GATE ROUTE			
	STARTING POINT – BREAMER ROAD, IZINGOLWENI, PORT EDWARD TURI IZINGOLWENI, TURN RIGHT- GRAVEL ROAD BREAMER /NZIMAKWE ROAD ROAD – ENKONENI TOWARDS NZIMAKWE, PROCEED ALONG, PASS ENT/ PROCEED TO BHAMBULA TAXI RANK, THONGASI ROAD TOWARDS PORT BALULA ROAD, TURN RIGHT TOWARDS PORT EDWARD TAXI RANK, SAME	BENI SCHOOL, PROCEED SOMPISI STORE, TURN LEFT D861 TO WOZA, EDWARD, PROCEED PASS THONGASI SCHOOL, THONGASI TAXI RANK,			

	transport Department: Transport Province of KwaZulu-Natal		GAZETTE LGKZNG42-2024-JAN REGION: ALL			
1)	Application Number: APP0168465	2)	Gazette Number: LGKZNG42-2024-JAN			
3)	Applicant: T NAIDOO ID NO. 9612080051082 Association: NORTHERN SUBURBS TAXI ASSOCIATION	4)	Applicant Address: 56 JUPITER ROAD NORTHDALE 3201			
5)	Existing Licence Holder: M GOUNDEN ID NO. 5910150264088	6)	Existing Licence Holder Address: 55 BRIXHAM ROAD ORIENT HEIGHTS KWAZULU-NATAL KWA-ZULU NATAL 3201			
7)	Type of application: DECEASED TRANSFER AND NEW OPERATING LICENCE	8)	Operating Licence Number: LKNKZN0126854			
9) 11)	Vehicle Type: MINIBUS TAXI Region: UMGUNGUNDLOVU	10)	1 X 9-16 (SEATED) + 0 (STANDING)			
12.1	22068T22068T00053106 - NORTHDALE N0.4 - OLYMPIA WAY TO FREEDOM	SQUARE	TERMINAL			
	INBOUND FROM: REGINA/RESERVOIR- NORTHDALE PRIMARY SCHOOL (K	PR0017)	TO FREEDOM SQUARE TERMINAL NO2-OFF CHURCH (KPC0001).			
	FROM REGINA, OLYMPIA, DECCAN, BALHAMBRA, NAIDOO, CHOTA MOTALA	A (OLD G	REYTOWN), BHAMBATHA (GREYTOWN), CHURCH.			
	OUTBOUND FROM: FREEDOM SQUARE TERMINAL NO2 -OFF CHURCH (KF (KPR00017)	PC0001) T	O REGINA/RESERVOIR – NORTHDALE PRIMARY SCHOOL			
	FROM OLD MARKET, LANGALIBALELE (LONGMARKET), MURPHY, CHURCH, BHAMBATHA (GREYTOWN), CHOTA MOTALA (OLD GREYTOWN), NAIDOO, BALHAMBRA, DECCAN, OLYMPIA, REGINA, RESERVOIR, RETURN REGINA.					
	ALTERNATIVE ROUTING					
	OUTBOUND A CHURCH, NEW GREYTOWN, OLD GREYTOWN.					
	RESTRICTIONS ONLY OFF-LOADING OF PASSENGERS PERMITTED ALONG GREYTOWN RC OHRTMAN ROAD FROM MANNING AVENUE TO ECHO ROAD. ALONG THIS S PERMITTED. SECONDARY ROUTES: ALLANDALE : KHAN - OLD GREYTOWN BAJJOO : ALLANDALE - NAIDOO BOSHOP: CHURCH LOOP CORA : DECCAN _ LORNELIA DAPHINE DECCAN : JUDITH - OLYMPIA DRESDA : MARION OLYMPIA DRESDA : MARION OLYMPIA EAST : CHURCH _ LOOP EAST : LONGMARKET _ CHURCH FAILSWORTH JUDITH KHAN : LONGMARKET _ CHURCH OLD GREYTOWN: MANCHESTER - NEW GREYTOWN MANNING: EAST - ORTHMANN LONGMARKET : MURPHY - EAST LORNELIA MAINING: EAST ORTHMANN MARTHA : MINERVA - MINERVA MININGY MARTHA : MINERVA - MININGY MARTHA : MINERVA - MININGY MARTHA : MINERVA - MININGY MARTHA : MININGY MARTHA : MININGY M	DAD FROI	M MANCHESTER ROAD TO OLD GREYTOWN ROAD, AND IN OF THE ROUTE, THE LOADING OF PASSENGERS IS NOT			

pplication Number: APP0168474 pplicant: T NAIDOO NO. 9612080051082 ssociation: NORTHERN SUBURBS TAXI ASSOCIATION xisting Licence Holder: M GOUNDEN NO. 5910150264088 ype of application: DECEASED TRANSFER AND NEW OPERATING CENCE ehicle Type: MINIBUS TAXI egion: UMGUNGUNDLOVU 22068722068700053104 - NORTHDALE N0.3 – BALHAMBRA WAY TO FREEDO INBOUND: BOMBAY/SHAMROCK – IN BOMBAY (KPC0001) TO FREEDOM SQU FROM BOMBAY, GANGEA, HIMALAYA, CACTUS, BOMBAY, BALHAMBRA, NAIL CHURCH. OUTBOUND: FREEDOM SQUARE TERMINAL NO2 – OFF CHURCH (KPC0001) FROM OLD MARKET, LANGALIBALELE (LONGMARKET), MURPH, CHURCH, BI BOMBAY. ALTERNATIVE ROUTING. OUTBOUND. A. CHURCH, GREYTOWN, OLD GREYTOWN. RESTRICTIONS.	ARE TE DOO, CH TO BOM	RMINAL NO2 – OFF CHURCH (KPC0001). HOTA MOTALA (OLD GREYTOWN), BHAMBATHA (GREYTOWN). NBAY/SHAMROCK - IN BOMBAY (KPC00031).				
 j NO. 9612080051082 ssociation: NORTHERN SUBURBS TAXI ASSOCIATION xisting Licence Holder: M GOUNDEN J NO. 5910150264088 ype of application: DECEASED TRANSFER AND NEW OPERATING CENCE ehicle Type: MINIBUS TAXI egion: UMGUNGUNDLOVU 22068722068700053104 - NORTHDALE N0.3 - BALHAMBRA WAY TO FREEDO INBOUND: BOMBAY/SHAMROCK - IN BOMBAY (KPC0001) TO FREEDOM SQU FROM BOMBAY, GANGEA, HIMALAYA, CACTUS, BOMBAY, BALHAMBRA, NAIL CHURCH. OUTBOUND: FREEDOM SQUARE TERMINAL NO2 - OFF CHURCH (KPC0001) FROM OLD MARKET, LANGALIBALELE (LONGMARKET), MURPH, CHURCH, BI BOMBAY. ALTERNATIVE ROUTING. OUTBOUND. A. CHURCH, GREYTOWN, OLD GREYTOWN. 	4) 6) 8) 10) M SQUA ARE TE DOO, CH TO BOM	56 JUPITER ROAD NORTHDALE 3201 Existing Licence Holder Address: 55 BRIXHAM ROAD ORIENT HEIGHTS KWAZULU-NATAL KWA-ZULU NATAL 3201 Operating Licence Number: LKNKZN0119064 1 X 9-16 (SEATED) + 0 (STANDING) ARE TERMINAL RMINAL NO2 – OFF CHURCH (KPC0001). HOTA MOTALA (OLD GREYTOWN), BHAMBATHA (GREYTOWN).				
 NO. 5910150264088 ype of application: DECEASED TRANSFER AND NEW OPERATING (CENCE ehicle Type: MINIBUS TAXI egion: UMGUNGUNDLOVU 22068722068700053104 - NORTHDALE N0.3 - BALHAMBRA WAY TO FREEDOM SQU PROM BOMBAY, GANGEA, HIMALAYA, CACTUS, BOMBAY, BALHAMBRA, NAIL CHURCH. OUTBOUND: FREEDOM SQUARE TERMINAL NO2 - OFF CHURCH (KPC0001) FROM OLD MARKET, LANGALIBALELE (LONGMARKET), MURPH, CHURCH, BI BOMBAY. ALTERNATIVE ROUTING. OUTBOUND. A. CHURCH, GREYTOWN, OLD GREYTOWN. 	8) 10) M SQUA ARE TE DOO, CH TO BOM	Existing Licence Holder Address: 55 BRIXHAM ROAD ORIENT HEIGHTS KWAZULU-NATAL KWA-ZULU NATAL 3201 Operating Licence Number: LKNKZN0119064 1 X 9-16 (SEATED) + 0 (STANDING) ARE TERMINAL RMINAL NO2 – OFF CHURCH (KPC0001). HOTA MOTALA (OLD GREYTOWN), BHAMBATHA (GREYTOWN). MBAY/SHAMROCK - IN BOMBAY (KPC00031).				
GENCE ^{TT} ehicle Type: MINIBUS TAXI egion: UMGUNGUNDLOVU 22068T22068T00053104 - NORTHDALE N0.3 – BALHAMBRA WAY TO FREEDO INBOUND: BOMBAY/SHAMROCK – IN BOMBAY (KPC0001) TO FREEDOM SQU FROM BOMBAY, GANGEA, HIMALAYA, CACTUS, BOMBAY, BALHAMBRA, NAIG CHURCH. OUTBOUND: FREEDOM SQUARE TERMINAL NO2 – OFF CHURCH (KPC0001) FROM OLD MARKET, LANGALIBALELE (LONGMARKET), MURPH, CHURCH, BI BOMBAY. ALTERNATIVE ROUTING. OUTBOUND. A. CHURCH, GREYTOWN, OLD GREYTOWN.	10) M SQUA ARE TE DOO, CH TO BOM	Operating Licence Number: LKNKZN0119064 1 X 9-16 (SEATED) + 0 (STANDING) RE TERMINAL RMINAL NO2 – OFF CHURCH (KPC0001). HOTA MOTALA (OLD GREYTOWN), BHAMBATHA (GREYTOWN). MBAY/SHAMROCK - IN BOMBAY (KPC00031).				
egion: UMGUNGUNDLOVU 22068722068700053104 - NORTHDALE N0.3 – BALHAMBRA WAY TO FREEDO INBOUND: BOMBAY/SHAMROCK – IN BOMBAY (KPC0001) TO FREEDOM SQU FROM BOMBAY, GANGEA, HIMALAYA, CACTUS, BOMBAY, BALHAMBRA, NAIG CHURCH. OUTBOUND: FREEDOM SQUARE TERMINAL NO2 – OFF CHURCH (KPC0001) FROM OLD MARKET, LANGALIBALELE (LONGMARKET), MURPH, CHURCH, BI BOMBAY. ALTERNATIVE ROUTING. OUTBOUND. A. CHURCH, GREYTOWN, OLD GREYTOWN.	M SQUA IARE TE DOO, CH TO BOM	ARE TERMINAL RMINAL NO2 – OFF CHURCH (KPC0001). HOTA MOTALA (OLD GREYTOWN), BHAMBATHA (GREYTOWN). WBAY/SHAMROCK - IN BOMBAY (KPC00031).				
22068722068T00053104 - NORTHDALE N0.3 – BALHAMBRA WAY TO FREEDO INBOUND: BOMBAY/SHAMROCK – IN BOMBAY (KPC0001) TO FREEDOM SQU FROM BOMBAY, GANGEA, HIMALAYA, CACTUS, BOMBAY, BALHAMBRA, NAIL CHURCH. OUTBOUND: FREEDOM SQUARE TERMINAL NO2 – OFF CHURCH (KPC0001) FROM OLD MARKET, LANGALIBALELE (LONGMARKET), MURPH, CHURCH, BI BOMBAY. ALTERNATIVE ROUTING. OUTBOUND. A. CHURCH, GREYTOWN, OLD GREYTOWN.	ARE TE DOO, CH TO BOM	RMINAL NO2 – OFF CHURCH (KPC0001). HOTA MOTALA (OLD GREYTOWN), BHAMBATHA (GREYTOWN). NBAY/SHAMROCK - IN BOMBAY (KPC00031).				
INBOUND: BOMBAY/SHAMROCK – IN BOMBAY (KPC0001) TO FREEDOM SQU FROM BOMBAY, GANGEA, HIMALAYA, CACTUS, BOMBAY, BALHAMBRA, NAIL CHURCH. OUTBOUND: FREEDOM SQUARE TERMINAL NO2 – OFF CHURCH (KPC0001) FROM OLD MARKET, LANGALIBALELE (LONGMARKET), MURPH, CHURCH, BI BOMBAY. ALTERNATIVE ROUTING. OUTBOUND. A. CHURCH, GREYTOWN, OLD GREYTOWN.	ARE TE DOO, CH TO BOM	RMINAL NO2 – OFF CHURCH (KPC0001). HOTA MOTALA (OLD GREYTOWN), BHAMBATHA (GREYTOWN). NBAY/SHAMROCK - IN BOMBAY (KPC00031).				
FROM BOMBAY, GANGEA, HIMALAYA, CACTUS, BOMBAY, BALHAMBRA, NAIL CHURCH. OUTBOUND: FREEDOM SQUARE TERMINAL NO2 – OFF CHURCH (KPC0001) FROM OLD MARKET, LANGALIBALELE (LONGMARKET), MURPH, CHURCH, BI BOMBAY. ALTERNATIVE ROUTING. OUTBOUND. A. CHURCH, GREYTOWN, OLD GREYTOWN.	000, CH TO BON	HOTA MOTALA (OLD GREYTOWN), BHAMBATHA (GREYTOWN). MBAY/SHAMROCK - IN BOMBAY (KPC00031).				
CHURCH. OUTBOUND: FREEDOM SQUARE TERMINAL NO2 – OFF CHURCH (KPC0001) FROM OLD MARKET, LANGALIBALELE (LONGMARKET), MURPH, CHURCH, B BOMBAY. ALTERNATIVE ROUTING. OUTBOUND. A. CHURCH, GREYTOWN, OLD GREYTOWN.	TO BON	NBAY/SHAMROCK - IN BOMBAY (KPC00031).				
FROM OLD MARKET, LANGALIBALELE (LONGMARKET), MURPH, CHURCH, BI BOMBAY. ALTERNATIVE ROUTING. OUTBOUND. A. CHURCH, GREYTOWN, OLD GREYTOWN.						
BOMBAY. ALTERNATIVE ROUTING. OUTBOUND. A. CHURCH, GREYTOWN, OLD GREYTOWN.	HAMBAT	THA (GREYTOWN), CHOTA MOTALA (OLD GREYTOWN), NAIDOO				
OUTBOUND. A. CHURCH, GREYTOWN, OLD GREYTOWN.						
A. CHURCH, GREYTOWN, OLD GREYTOWN.						
RESTRICTIONS.						
	RESTRICTIONS.					
OHRTMANN ROAD FROM MANNING AVENUE TO ECHO ROAD. SECONDARY ROUTES: ADMIRAL AINTREE ALLANDALE : KHAN – OLD GREYTOWN AMRITSAR AUGUSTA BALIOO : ALLANDALE - NAIDOO BALHAMBRA : BOMBAY BELFORT – FAIRBREEZE BERTHA BOMBAY : BALHAMBRA – BALHAMBRA BOSHOF: CHURCH -LOOP BOUNDARY : BALHAMBRA – BALHAMBRA BOSHOF: CHURCH -LOOP BOUNDARY : BALHAMBRA – BALHAMBRA BOSHOF: CHURCH -LOOP BOUNDARY : BALFORT FAIRBREEZE DEHLI : BOMBAY MYSORE DRESDA : JUPITER –NORTHDALE PRIMARY EAST : CHURCH - LOOP EAST : DINGMARKET – CHURCH FAILSWORTH FAIBREEZE FLAMINGO GLADIOLA : BERTHA – LARKSPUR HEATHER HIMALAYA : CACTUS FAIBREEZE JUPITER : DRESDA – GHANDI KHAN : ALLANDALE – OLD GREYTOWN LARKSPUR : BERTHA GLADIOLA LARKSPUR : BERTHA GLADIOLA LARKSPUR : MARITSAR – BOMBAY MYSORE NAIDOO : KHAN – OLD GREYTOWN OLD GREYTOWN: KHAN – NAIDOO OLD GREYTOWN: KHAN – NAIDOO OLD GREYTOWN: KHAN – NAIDOO OLD GREYTOWN: KHAN – DAHLIA SEAGULL : ADMIRAL – AMRITSAR						
WREN.						
	MRITSAR UGUSTA ALJAOC : ALLANDALE – NAIDOO ALHAMBRA : BOMBAY – BOMBAY ELFORT : BOUNDARY BELFORT – FAIRBREEZE ERTHA OMBAY : BALHAMBRA – BALHAMBRA OSHOF: CHURCH -LOOP OUNDARY : BELFORT FAIRBREEZE IELL : BOMBAY MYSORE RESDA : JUPITER –NORTHDALE PRIMARY AST : CHURCH - LOOP AST : LONGMARKET – CHURCH ALSWORTH ARBREEZE LAMINGO INAGES : BOUNDARY – HILALAYA HANDHI : BALHAMBRA – MYSORE ILADIOLA : BERTHA – LARKSPUR ILADIOLA : BERTHA – LARKSPUR ILADIOLA : DEGTHA – LARKSPUR ILANDALE – OLD GREYTOWN ARKSPUR : BERTHA GLADIOLA ONGMARKET : MURPHY – EAST IANNING: EAST ORTHMANN IEDINA : AMRITSAR – BOMBAY IYSORE IAIDOO : KHAN – OLD GREYTOWN JLD GREYTOWN : KHAN – NAIDOO JLD GREYTOWN : KHAN – NAIDOO JLD GREYTOWN : KHAN – AMRITSAR WALLOW UJSHI	MRITSAR UGUSTA ALJAO' ALLANDALE – NAIDOO ALHAMBRA : BOMBAY – BOMBAY ELFORT : BOUNDARY BELFORT – FAIRBREEZE ERTHA OMBAY : BALHAMBRA – BALHAMBRA OSHOF: CHURCH -LOOP OUNDARY : BELFORT FAIRBREZE IELL : BOMBAY MYSORE RESDA : JUPITER – NORTHDALE PRIMARY AST: CHURCH - LOOP AST : LONGMARKET – CHURCH ALSWORTH ARBREEZE LAMINGO IANGES : BOUNDARY – HILALAYA HANDHI : BALHAMBRA – MYSORE ILADIOLA : BERTHA – LARKSPUR IEATHER IMALAYA : CACTUS FAIBREEZE UPITER : DRESDA – GHANDI HAN : ALLANDALE – OLD GREYTOWN ARKSPUR : BERTHA GLADIOLA ONGMARKET : MURPHY – EAST IANING: EAST ORTHMANN IEDINA : AMRITSAR – BOMBAY IYSORE IAIDOO : KHAN – OLD GREYTOWN JLD GREYTOWN: KHAN – NAIDOO ILD GREYTOWN: KHAN – AMRITSAR WALLOW ULSHI /REN.				

	transport Department: Transport Province of KwaZulu-Natal		GAZETTE LGKZNG42-2024-JAN REGION: ALL			
1)	Application Number: APP0168527	2)	Gazette Number: LGKZNG42-2024-JAN			
3)	Applicant: TA MBHELE ID NO. 8705051491088 Association: IZINGOLWENI TAXI OWNERS ASSOCIATION	4)	Applicant Address: PO BOX 7 MQABENI 4682			
5)	Existing Licence Holder: TP MTSHALI ID NO. 7401160730084	6)	Existing Licence Holder Address: BOX 133 IZINGOLWENI			
7)	Type of application: NORMAL TRANSFER	8)	4260 Operating Licence Number: LGKZN1003000302			
9)	Vehicle Type: MINIBUS	10)	1 X 13 (SEATED) + 0 (STANDING)			
11)	Region: UGU-OGWINI	-				
12.1	21008S21008S00050687 - IZINGOLWENI TO EDEN STORE					
	FROM IZINGOLWENI TAXI RANK TAKE P284 TO EDEN STORE APPROREVERSE.	OVED TAXI RANK	. OFFLOAD, LOAD AND RETURN ALONG THE FORWARD ROUTE IN			
12.2	21008S21008S00050732 - FROM IZINGOLWENI TAXI RANK TAKE P284, TURN LEFT TO P57 ROAD AND INTO BIZANA TAXI RANK. OFFLOAD, LOAD AND RETURN ALONG THE FORWARD ROUTE IN REVERSE.					
12.3	21008S21008S00050736 - IZINGOLWENI TO ORIBI FLATS					
	FROM IZINGOLWENI TAXI RANK TURN TO N2-22 ORIBI FLATS AND RETURN ALONG THE SAME ROUTE.					
12.4	21008S2100HE10050765 - IZINGOLWENI TO PORT SHEPSTONE TAXI RANK.					
	FROM IZINGOLWENI TAXI RANK TAKE P284, THEN TURN LEFT TO N THE SAME ROUTE.	12-22 STRAIGHT 1	TROUGH TO PORT SHEPSTONE TAXI RANK AND RETURN ALONG			
12.5	21008S21008S00050769 - IZINGOLWENI TO THONJENI / MAHLABATI	HINI.				
	FROM IZINGOLWENI TAXI RANK, TURN LEFT TO N2-22, TURN RIGHT	T TO D860 TO TH	ONJENI / MAHLABATHINI AND RETURN ALONG THE SAME ROUTE.			
12.6	21008S21008S00050773 - IZINGOLWENI TO THUNGWA TAXI RANK.					
	FROM IZINGOLWENI TAXI RANK TURN LEFT TO N2-22, TURN RIGHT FORWARD ROUTE IN REVERSE.	TO D1084 TO T⊢	UNGWA TAXI RANK. OFFLOAD, LOAD AND RETURN ALONG THE			
12.7	2209WC2209WC00050609 - IZINGOLWENI TO GCILIMA BAMBULA					
	FROM APPROVED TAXI RANK IN IZINGOLWENI, INTO P284. PROCEE P732 ROAD TO GCILIMA TAXI RANK, OFFLOAD, LOAD AND RETURN	ED ALONG P284 I ALONG THE FOR	NTO APPROVED TAXI RANK BAMBULA TAXI RANK, TURN LEFT TO RWARD ROUTE IN REVERSE.			
12.8	22064C2206LS10050681 - IZINGOLWENI TO CHIBINI					
	FROM APPROVED TAXI RANK IN IZINGOLWENI TURN RIGHT INTO P RETURN ALONG THE FORWARD ROUTE IN REVERSE.	284,INTO N2,TUF	IN LEFT INTO P58, TO CHIBINI TAXI RANK. OFF LOAD, LOAD AND			
12.9	21008S21004R10050684 - IZINGOLWENI TO DURBAN					
	FROM APPROVED TAXI RANK IN IZINGOLWENI, TURN LEFT INTO NZ RANK. OFFLOAD, LOAD AND RETURN ALONG THE FORWARD ROUT		LEFT INTO M4. PROCEED ALONG M4 TO DURBAN APPROVED TAXI			
12.10	21008S21008S00050709 - IZINGOLWENI RURAL TO HARDING					
	FROM IZINGOLWENI TAXI RANK TURN LEFT TO N2-22.PROCEED AL FORWARD ROUTE IN REVERSE.	ONG N2-22 INTO	HARDING TAXI RANK.OFFLOAD, LOAD AND RETURN ALONG THE			
12.11	21008S21008S00050719 - IZINGOLWENI TO MARGATE					
	FROM IZINGOLWENI TAXI RANK TAKE P284 AND TURN LEFT TO P73 ROUTE.	32 AND STRAIGH	T TO MARGATE TAXI RANK AND RETURN ALONG THE SAME			

2	Department: Transport Province of KwaZulu-Natal		GAZETTE LGKZNG42-2024-JAN REGION: ALL		
)	Application Number: APP0168531	2)	Gazette Number: LGKZNG42-2024-JAN		
3)	Applicant: DX VEZI ID NO. 8901030498084 Association: UMZINTO TAXI OWNERS ASSOCIATION	4)	Applicant Address: PO BOX 334 UMZINTO 4200		
5)	Existing Licence Holder: MP VEZI ID NO. 6407205417083	6)	Existing Licence Holder Address: PO BOX10692 UMZINTO KWA ZULU-NATAL KWA-ZULU NATAL 4200		
7)	Type of application: DECEASED TRANSFER AND NEW OPERATING LICENCE	8)	Operating Licence Number: LKNKZN0114580		
9) 11)	Vehicle Type: MINIBUS TAXI Region: UGU-OGWINI	10)	1 X 9-16 (SEATED) + 0 (STANDING)		
12.1	2209WC21004R00053648 - UMZINTO TO DURBAN DEPART FROM UMZINTO TAXI RANK, TURN LEFT INTO UMZINTO OLD MAIN ROAD, TURN LEFT INTO PARK RYNIE – UMZINTO ROAD, TURN LEFT INTO R6129 (PARK RYNIE IXOPO ROAD), TURN LEFT INTO 104, THEN INTO N2 FREEWAY NORTH BOUND, TURN LEFT INTO JOYNER ROAD, TURN RIGHT INTO JEFFLS ROAD, DROP OFF POINT AT THE INTERSECTION OF PROSPECTION ROAD, TURN RIGHT INTO OLD SOUTH COAST ROAD, TURN RIGHT INTO PRINCE MCWAYLZENI DRICE, DROP OFF POINT AT THE UMLAZI TEHUIS HOTEL ENTRANCE, PROCEED ALONG PRINCE MCWAYLZENI DRIVE, TURN RIGHT INTO MANGOSUTHU HIGHWAY, DROP OFF POINT AT THE UMLAZI TEHUIS HOTEL ENTRANCE, PROCEED ALONG SOUTH COAST ROAD, TURN LEFT INTO JEFT INTO DEWIN SWALES VC DRIVE, PROCEED TO UMBILO ROAD DROP OFF POINT AT KING EDWARD ENTRANCE, PROCEED ALONG UMBILO ROAD THEN TURN RIGHT INTO GALE STREET, TURN LEFT INTO WARWICK AVENUE, TURN RIGHT INTO THE RANK NO 2900- 293 AND OFFLOAD PASSENGERS. (RETURN JOURNEY) DEPART FROM THE TAXI RANK 290-293 WARWICK AVENUE, DURBAN, TURN LEFT INTO WEST STREET, TURN RIGHT INTO PARK STREET AT THE INTERSECTION WITH SMITH STREET, TURN RIGHT INTO SOUTHERN FREEWAY (M4), LEFT INTO THE N2 SOUTH BOUND, PROCEED STRAIGHT, TURN LEFT INTO THE R100, TURN RIGHT INTO R120, DROP OFF POINT AT THE 23 CROOKES HOSPITAL ENTRANCE, PROCEED STRAIGHT, TURN RIGHT INTO SOUTH SMITH STREET, TURN RIGHT INTO SOUTHERN FREEWAY (M4), LEFT INTO THE N2 SOUTH BOUND, PROCEED STRAIGHT, TURN LEFT INTO THE R100, TURN RIGHT INTO R120, DROP OFF POINT AT THE 23 CROOKES HOSPITAL ENTRANCE, PROCEED ALONG THE R102, TURN RIGHT INTO THE N120, TURN RIGHT INTO R120, TURN RIGHT INTO R120, TURN RIGHT INTO PRISON THE SUTHOR POR SOUTH BOUND, PROCEED STRAIGHT, TURN LEFT INTO THE R100, TURN RIGHT INTO R120, DROP OFF POINT AT THE R100, TURN RIGHT INTO R120, TURN RIGHT INTO PRISON R110, PRINCE MARK R102, TURN RIGHT INTO R120, TURN RIGHT INTO R110, R110, R110,				
2.2	UMZINTO OLD MAIN ROAD, TURN RIGHT INTO UMZINTO TAXI RANK AND OF 2209WC2209WC00053651 - 4. UMZINTO TO MALANGENI AREA (FORWARD JOURNEY)	FLOAD	HIE FAGENOENS.		
	DEPART FROM THE UMZINTO TAXI RANK, TURN LEFT INTO THE UMZINTO C FIRST NATIONAL BANKS, TURN LEFT INTO ESPERANZA SEZELA ROAD, DRC THE SAME ROAD, DROP AND PICK UP PASSENGERS AT ESPERANZA OLD M PICK UP PASSENGERS AT DRIFT STORE, PROCEED ALONG THE SAME ROA PROCEED ALONG THE SAME ROAD, DROP AND PICK UP PASSENGERS AT I INTERSECTION, DROP AND PICK UP PASSENGERS AT AMAHLUBI STORE (K INTERSECTION, DROP AND PICK UP PASSENGERS AT AMAHLUBI STORE (K INTERSECTION, DROP AND PICK UP PASSENGERS AT AMAHLUBI STORE (K INTERSECTION, DROP AND PICK UP PASSENGERS AT AMAHLUBI STORE (K INTERSECTION, DROP AND PICK UP PASSENGERS AT AMAHLUBI STORE (K INTERSECTION, DROP AND PICK UP PASSENGERS AT AMAHLUBI STORE (K INTERSECTION, DROP AND PICK UP PASSENGERS AT AMAHLUBI STORE (K INTERSECTION, DROP ON THE DIS ROAD INTERSECTION, THRN LEFT INTO DIS. ALONG D13 ROAD, DROP OFF AND PICK UP AT NKOMBO INTERSECTION TH ROAD, DROP OFF AND PICK UP AT KWAMNGOMA TURN RIGHT INTO DI3 RC MHANGAMKHULU SCHOOL, PROCEED ALONG DI3 ROAD UNTIL THE INTERSE UNNAMED ROAD. DROP OFF AND PICK UP AT KWATHUSI, DROP OFF AND PICK UP AT KWAMTHIYANE. PROCEED ALONG THE UNNAMED ROAD L INTO ESPERANZA SEZELA ROAD, DROP OFF AND PICK UP AT EZIMANGWEI ROAD INTERSECTION (PLANGWENI), DROP OFF AND PICK UP AT EZIMANGWEI ROAD INTERSECTION (PLANGWENI), DROP OFF AND PICK UP AT ECHIBINI, THE SAME ROAD, DROP OFF AND PICK UP AT KWATHUSI, DROP OFF AND ROAD UNTERSECTION (PLANGWENI), DROP OFF AND PICK UP AT ECHIBINI, THE SAME ROAD, DROP OFF AND PICK UP AT ESPERANZA LD SUGAR MILL, PICK UP AT UMZINTO STATION, TURN RIGHT INTO UMZINTO OLD MAIN ROA BANK. DROP OFF AND PICK UP AT KISMET TRADING STORE, DROP OFF AND PROCEED ALONG THE SAME ROAD THEN TURN RIGHT INTO UMZINTO AXI	DP AND (IIILL, DR: IIILL, DR: D, DRO EZIMANU WAHLAI F AND F E ROAD, ND PICK DROP (EN TUR DAD. PF SECTION ICK UP VA CON UNTIL BE INTIL BE	PICK UP PASSENGERS AT UMZINTO STATION, PROCEED ALONG OP AND P AND PICK UP PASSENGERS AT D13 INTERSECTION (PLANGWEN 3WENI, DROP OFF AND PICK UP PASSENGERS AT BENEVA VITI), DROP OFF AND DICK UP PASSENGERS AT KWAJJJI 10CK UP PASSENGERS AT GLIBENI INTERSECTION, DROP OFF AND DROP AND PICK UP AT N2 ON RAMP. PROCEED INTO R102 ROAD, 4 UP PASSENGERS AT OLD SEZELA ROAD INTERSECTION, DROP NR IGHT INTO AN UNNAMED ROAD, PROCEED ALONG THE SAME 10CED ALONG THE SAME ROAD, PICK UP AND DROP OFF AT WITH ESPERANZA SEZELA ROAD, CROSS OVER TO THE AT MNGQUBUZENI CIRCLE, PROCEED ALONG THE SAME 10 WITH ESPERANZA SEZELA ROAD, CROSS OVER TO THE AT MNGQUBUZENI CIRCLE, PROCEED ALONG THE UNNAMED POFF AND PICK UP AT FLANGWENI AND ESPERANZA SEZELA 10 FF AND PICK UP AT TANDARD INTERSECTION, UNN LEFT 2 OFF AND PICK UP AT STANDARD BANK AND FIRST NATIONAL 19 OFF AND PICK UP AT STANDARD BANK AND FIRST NATIONAL 19 AT CURRY BAR, DROP OFF AD PICK UP AT CHCRKOUT.		
2.3	2209WC2209WC20053652 - UMZINTO TO KELSO DEPART FROM UMZINTO TAXI RANK, TURN LEFT UMZINTO OLD MAIN ROAD D13 ROAD, PROCEED, TURN LEFT INTO R102, DROP OFF AND PICK UP AT S ENTRANCE, PROCEED AT TEA GARDEN, DROP OFF AND PICK UP AT AIRES KELSO CLINIC SHELTER, PROCEED AND TURN RIGHT INTO KELSO STATION SAME ROAD AT HAPPY WANDERERS CARAVAN PARK CIRCLE, DROP OFF A RIGHT INTO R102, DROP OFF AND PICK UP AT ABRAMS FARM, TURN OFF, P HOLIDAY RESORT, PROCEED DROP UCK UP AT ABRAMS FARM, TURN OFF, P	ELBOUI NURSE NOAD, ND PICI ROCEE	RNE HOTEL GOLF CLUB, DROP AND PICK UP AT UMDONI PARK RY TURN OFF, PROCEED ALONG R102, DROP OFF AND PICK UP A' DROP OFF AND PICK UP AT THE STATION, PROCEED ALONG THE (UP PASSENGERS, TURN BACK ALONG STATION ROAD, TURN D ALONG R102, DROP OFF AND PICK UP AT ELLINGHAM ESTATE		
	RETURN JOURNEY) DEPART FROM PARK RYNIE STATION, TURN LEFT INTO R612, DROP OFF AN INTO R102, DROP OFF AND PICK UP PASSENGERS AT ABRAMS FARMS, PRO STATION ROAD, TURN OFF PROCEED ALONG R102, DROP OFF AND PICK UI PASSENGERS AT PENNINGTON TEA GARDENS, TURN OFF, PROCEED, TUR NKOMBO POINT, PROCEED ALONG D13 ROAD, AT INTERSECTION, TURN RIV ROAD UMZINTO AND TURN RIGHT INTO UMZINTO TAXI RANK	P PASSE N RIGH	ALONG R102, DROP OFF AND PICK UP PASSENGERS AT KELSO ENGERS AT THE CLINIC SHELTER, DROP OFF AND PICK UP T INTO D13 ROAD, DROP OFF AND PICK UP PASSENGERS AT		

		transport Department: Transport Province of KwaZulu-Natal	L	GAZETTE gkzng42-2024-jan egion: all
12.4	FROM UMZINTO BOUNDARY, TUP MISSION UMZUM INTERSECTION	RN LEFT INTO R102, DROP OFF ONLY AT HIBB IBE ROAD, DROP OFF ONLY AT THE INTERSE AND R102, DROP OFF ONLY AT SOUTH PORT,	, TURN LEFT INTO ESPERANZA TO SEZELA R ERDENE ALONG R102, DROP OFF ONLY, AT TI CTION OF R102 AND UMZUMBE STATION ROA TURN OFF ALONG R102, DROP OFF ONLY AT VE, TURN RIGHT INTO RYDER ROAD, PROCE	HE INTERSECTION OF R102 PAIRVIEW D, DROP OFF MELVILLE ROAD THE SEA PARK ALONG R102, TURN RIGHT
	INTO COLLEY ST LEFT INTO ESPE SHABALALA, DR	EPSTONE TAXI RANK, INTO RYDER ROAD, TU TREET, TURN LEFT INTO BAZLEY STREET, LEI RANZA SEZELA RAOD, DROP OF AT BURTON	IN LEFT INTO SHEPSTONE STREET, TURN RIC T AGAIN INTO R102, TURN RIGHT AGAIN IN N2 INTERSECTION OF ESPERANZA SEZELA AND JNCTION, TURN RIGHT INTO UMZINTO OLD M. OFF LOAD PASSENGERS.	2 FREEWAY NORTH BOUNDARY, TURN R102, DROP OFF AT KWA NYUSWA AT
12.5	DEPART FROM L UP AT UMZINTO LEFT INTO R612 PROCEED PICK I ALONG R612, PIC LANE, PICK UP A PICK UP AT RAIL INTO MAIN STRE INTO R102 DROF	SECONDARY SCHOOL POINT, TURN LEFT INT DROP OFF AND PICK UP AT UMZINTO PRISO UP AND DROP OFF AT KWA SMITH TURN OFF CK UP AND DROP OFF AT PENNY ROAD (PARI IND DROP OFF AT HOME AFFAIRS TURN OFF, WAY STATION, DROP OFF AND PICK UP AT C IET, BEACH ROAD, DROP OFF AND PICK AT TI	TO OLD MAIN ROAD, TURN LEFT INTO UMZINT O COURT ROAD DROP OFF AND PICK UP AT (I, PROCEED ALONG R612 PICK UP AND DROP PROCEED PICK UP AND DROP OFF AT ELLIN I HILL GARAGE) PROCEED ALONG THE SAME DROP OFF AND PICK UP AT CAFÉ ERICA AND ONVENT ROAD TURN OFF, PROCEED ALONG IE PILLAY MARKET, PROCEED ALONG MAIN S CEED ALONG R102 DROP OFF AT SCOTTBUR	OK FOOD MARKET PROCEED AND TURN OFF AT KWAMELHLOENTOMBI POINT, GHAM ESTATES TURN OFF, PROCEED ROAD PICK UP AND DROP OFF AT KARIMS I TOTAL GARAGE POINT, DROP OFF AND FIRST STREET PARK RYNIE TURN LEFT TREET AT THE INTERSECTION TURN RIGHT
12.6	2209WC2209WC FORWARD JOUF FROM UMZINTO PARKING AREA, TEMPLE ROAD, I PROCEED ALON PROCEED ALON DROP OFF AND ON THE SAME R ALONG THE SAM	20053658 - UMZINTO TO DUMISA. INEY. TAXI RANK, TURN RIGHT INTO UMZINTO OLD PROCEED TO THE UMZINTO OLD MAIN ROAD SROP OFF AND PICK UP PASSENGERS AT HA G THE D153 ROAD, THEN DROP OFF AND PIC G THE D153 ROAD, THEN DROP OFF AND PIC G THE D153 ROAD THEN DROP OFF AND PIC PICK UP PASSENGERS AT KWA MAKHANYA, F OAD, DROP OFF AND PICK UP AT KWANTOBE IE ROAD, DROP AND PICK UP PASSENGERS /	MAIN, TURN LEFT INTO RIVERSIDE PARK, DR AND TURN LEFT, ALONG THE MAIN ROAD, DF ZELWOOD STORE, PROCEED ALONG THE OLI (UP AT KARIMS, PROCEED ALONG D153 ROA UP PASSENGERS AT GODENI, DROP OFF AN ROCEED ALONG THE SAME D153, DROP OFF A STORE, DROP OFF AND PICK UP PASSENG	ROP OFF AND PICK UP PASSENGERS AT D MAIN ROAD, TURN LEFT INTO D153 ROAD, ID, DROP OFF AND PICK UP AT OQALWENI, ID PICK UP PASSENGERS AT MALUNGISA, AND PICK UP AT KWA NGCOBO, PROCEED
	PROCEED ALON PASSENGERS A ALONG THE SAM KWAMALUNGISA ROAD (D153), TU SAME ROAD, PIC	OP OFF PASSENGERS AT KWADUMISA ERIN G THE SAME ROAD, PICK UP AND DROP OFF T KWANGCOBO STORE, PROCEED ALONG TH IE ROAD, PICK UP AND DROP OFF PASSENGE N, PROCEED PICK UP AND DROP OFF AT OQA IRN RIGHT INTO UMZINTO OLD MAIN ROAD, P X UP AND DROP OFF PASSENGERS AT TEMP	SINI, PROCEED ALONG D153 ROAD, PICK UP A PASSENGERS AT KWANTOBELA STORE PROC E SAME ROAD, PICK UP AND DROP OFF PASS RS AT KWAMAKHANYA, PROCEED PICK UP AI WENI, PROCEED AND PICK PASSENGERS AT KU P AND DROP OFF PASSENGERS AT HAZ LE ROAD, PROCEED ALONG THE OLD MAIN R ETURN INTO UMZINTO OLD MAIN ROAD, TUR	SEED, PICK UP AND DROP OFF SENGERS AT EDIPHWINI RANK, PROCEED ND DROP OFF PASSENGERS AT KARIMS, PROCEED ALONG THE SAME ELWOOD STORE, PROCEED ALONG THE IOAD, TURN RIGHT INTO RIVERSIDE PARK

		transport Department: Transport Province of KwaZulu-Natal		GAZETTE LGKZNG42-2024-JAN REGION: ALL
1)	Application Nur	nber: APP0168543	2)	Gazette Number: LGKZNG42-2024-JAN
3)	Applicant: FW 0 ID NO. 9005135 Association: M		4)	Applicant Address: P.O.BOX 1012 HIBBERDENE 4220
5)	Existing Licenc ID NO. 63122514	e Holder: NA CELE I81084	6)	Existing Licence Holder Address: P.O.BOX 1012 HIBBERDENE 4220
7)	Type of applicat	ion: DECEASED TRANSFER	8)	Operating Licence Number: LGKZN1003001691
9)	Vehicle Type: M	INIBUS	10)	1 X 15 (SEATED) + 0 (STANDING)
11)	Region: UGU-O	GWINI		
12.1	2206LS22067A1	0047684 - MTWALUME TO PORT SHEPSTONE		
	DROP AND PICH STREET ALONG SHEPSTONE TA	UP THEN TURN LEFT INTO PORT SHEPSTONE OLD LEFT TURN INTO REYNOLD STREET ALONG LEFT	MAIN ROAD ALC	HIBBERDENE TURN LEFT INTO HIBBERDENE SPAR TAXI RANK DNG RIGHT TURN INTO BAISLY STREET RIGHT TURN INTO CONNOR ON MANDELA AVENUE ALONG RIGHT TURN INTO PORT
	-OR-			
				TURN INTO NELSON MANDELA AVENUE ALONG RIGHT TURN INTO P AND PICK BACK INTO PORT SHEPSTONETAXI RANK.
12.2	2206LS22066V1	0047685 - MTWALUME TO UMZINTO		
	IFAFA BEACH N	VE ALONG OLD MAIN ROAD UMZINTO RIGHT TURN D.84 DROP AND PICK UP BACK TO N2 FREEWAY ALI T TURN INTO UMZINTO ALONG LEFT TURN INTO UM	ONG LEFT TURN	E STATION NO.79,LEFT TURN INTO N2 FREEWAY LEFT TURN INTO INTO PARK RYNIE UMZINTO 104 ALONG WEST OF PARK RYNIE TO K.
	-OR-			
	RIGHT INTO UM SCOTTBURGH H	ZINTO MAIN ROAD ALONG RIGHT TURN INTO UMZIN	ITO TAXI RANK C AL RIGHT TURN	EFT TURN INTO ESPERANZA MAIN ROAD TO UMZINTO ALONG IR RIGHT TURN INTO PARK RYNIE OLD MAIN ROAD ALONG NTO SCOTTBURGH TAXI RANK DROP OFF OR ALONG
	BACK INTO N2 F	DAD UMZINTO LEFT TURN INTO PARK RYNIE ROAD		O N2 FREEWAY ALONG LEFT TURN INTO IFAFA BEACH 84 DROP ME 79 LEFT TURN INTO PORT SHEPSTONE OLD MAIN ROAD
	-OR-			
		UMZINTO TAXI RANK ALONG MAIN ROAD RIGHT TU	RN INTO HIBBER	DENE OLD MAIN ROAD ALONG RIGHT TURNS MTWALUME TAXI
10.0	RANK.			
12.3				
	INTO N2 FREEW	JME TAXI RANK TO HIBBERDENE LEFT TURN INTO (AY ALONG LEFT TURN INTO HIBBERDENE SPAR TA	XI RANK.	NN ROAD, RIGHT TURN INTO MTWALUME STATION 79 RIGHT TURN
12.4	22064C22063U0	0047688 - 1.7 FROM MTWALUME TAXI RANK TO UMZ	UMBE	
	STORE PICK AN			T TURN MSWILILI D946, ALONG RETURN FROM KWAHLONGWA NTO ETSHENI D950 PICK AND DROP ALONG KWAHLONGWA
	ALONG KWAHLO	O CONNOR STREET ALONG RIGHT TURN TO REYNC		ONE OLD MAIN ROAD RIGHT TURN INTO BAISLY STREET ALONG NG LEFT TURN TO PORT SHEPSTONE TAXI RANK.
	RETURN JOURN	IEY ROUTES AS ABOVE. ALL LOCAL ROUTES DROP ANI	D PICK UPS.	
12.5	22064C21004R1	0049099 - MTWALUME TO DURBAN METRO		
	MOORE ROAD O		TO ETNA LANE A	IG THE N2, INTO M4 (ALBERT LUTHULI FREEWAY), LEFT INTO ND PROCEED TO AN APPROVED TAXI RANK AT THE CORNER OF
	STREET, RIGHT	OVED TAXI RANK AT THE CORNER OF WARWICK AN INTO MARKET ROAD, LEFT INTO MOORE ROAD, INT IN 1, TO THE MTWALUME TAXI RANK.	/ENUE AND CAO TO M4 (ALBERT L	NGATE ROAD, LEFT INTO WARWICK AVENUE, RIGHT INTO ALICE UTHULI FREEWAY) ALONG THE M4, INTO THE M2 AND PROCEED

GAZETTE

REGION: ALL

LGKZNG42-2024-JAN



ALONG NELSON MANDELA AVENUE RIGHT INTO REYNOLD STREET. LEFT INTO ACKEN STREET LEFT INTO DURBAN OLD MAIN ROAD TO HIBBERDENE AND INTO ISIPOFU OLD MAIN ROAD TO UMZUMBE MAGESTERIAL DISTRICT COURT AT TURTON INTO MTWALUME TAXI RANK. AND INTO ISIPOPO OLD MAIN ROAD TO UMZUMBE MAGESTERIAL DISTRICT COURT AT TOTION INTO MIWALUME TAXI RAINA. OR LEFT INTO ISIPOPU ROAD TO MABHELENI SHAYA MOYA TAXI RANK, DROP AND PICK UP, AND RETURN TO MTWALUME TAXI RAINK.

OR FROM MTWALUME TAXI RANK ALONG KWAHLONGWA TRIBAL AUTHORITY ROAD, RIGHT INTO PORT SHEPSTONE OLD MAIN ROAD, RIGHT INTO BAISLY STREET, LEFT INTO CONNOR STREET ALONG RIGHT INTO REYNOLD STREET INTO PORT SHEPSTONE TAXI RANK AND RETURN ALONG SAME ROUTE INTO REVERSE.

12.7 22064C22066V10049101 - MTWALUME TO UMZINTO

FROM MTWALUME TAXI RANK ALONG ISIPOFU OLD MAIN ROAD TO UMZINTO, RIGHT INTO MTWALUME STATION, NO 79, LEFT INTO N2 FREEWAY, LEFT INTO IFAFA BEACH, NO R84 (DROP AND PICK UP) AND RETURN TO N2 FREEWAY, ALONG N2, LEFT INTO PARK RYNIE AND PROCEED TO UMZINTO ALONG R104 WEST, RIGHT INTO UMZINTO AND PROCEED TO UMZINTO TAXI RANK. OR

FROM MTWALUME TAXI RANK LEFT INTO AND ALONG UMZINTO OLD MAIN ROAD, LEFT INTO ESPERANZA MAIN ROAD TO UMZINTO, RIGHT INTO UMZINTO MAIN ROAD AND PROCEED RIGHT INTO UMZINTO TAXI RANK.

OH RIGHT INTO PARK RYNIE OLD MAIN ROAD AND PROCEED TO SCOTTBURGH HOSPITAL, RIGHT TURN INTO SCOTTBURGH TAXI RANK, DROP OFF, AND PROCEED ALONG THE SAME ROUTE TO UMZINTO.

RETURN JOURNEY: ALONG MAIN ROAD, R104 FROM UMZINTO, LEFT INTO PARK RYNIE ROAD RIGHT INTO N2 FREEWAY, LEFT INTO IFAFA BEACH, R84 DROP AND RETURN INTO N2 FREEWAY, LEFT INTO UMZUMBE RIGHT TURN ALONG MTWALUME WEST SIDE OF MTWALUME R79 LEFT INTO PORT SHESPTONE OLD MAIN ROAD ALONG ISIPOFU ROAD, RIGHT INTO MTWALUME TAXI RANK.

FROM UMZINTO TAXI RANK ALONG MAIN ROAD RIGHT TURN INTO HIBBERDENE OLD MAIN RIGHT INTO MTWALUME TAXI RANK.

		transport Department: Transport Province of KwaZulu-Natal		GAZETTE LGKZNG42-2024-JAN REGION: ALL
1)	Application Nur	nber: APP0168544	2)	Gazette Number: LGKZNG42-2024-JAN
3)	Applicant: FW 0 ID NO. 9005135 Association: M		4)	Applicant Address: P.O.BOX 1012 HIBBERDENE 4220
5)	Existing Licenc ID NO. 63122514	e Holder: NA CELE I81084	6)	Existing Licence Holder Address: P.O.BOX 1012 HIBBERDENE 4220
7)	Type of applicat	ion: DECEASED TRANSFER	8)	Operating Licence Number: LGKZN1003001656
9)	Vehicle Type: N	INIBUS	10)	1 X 15 (SEATED) + 0 (STANDING)
11)	Region: UGU-O	GWINI		
12.1	2206LS22067A1	0047684 - MTWALUME TO PORT SHEPSTONE		
	DROP AND PICH STREET ALONG SHEPSTONE TA	UP THEN TURN LEFT INTO PORT SHEPSTONE OLD LEFT TURN INTO REYNOLD STREET ALONG LEFT T	MAIN ROAD ALC	HIBBERDENE TURN LEFT INTO HIBBERDENE SPAR TAXI RANK ING RIGHT TURN INTO BAISLY STREET RIGHT TURN INTO CONNOR ON MANDELA AVENUE ALONG RIGHT TURN INTO PORT
	-OR-			
				TURN INTO NELSON MANDELA AVENUE ALONG RIGHT TURN INTO P AND PICK BACK INTO PORT SHEPSTONETAXI RANK.
12.2	2206LS22066V1	0047685 - MTWALUME TO UMZINTO		
	IFAFA BEACH N	ME ALONG OLD MAIN ROAD UMZINTO RIGHT TURN 0.84 DROP AND PICK UP BACK TO N2 FREEWAY ALC T TURN INTO UMZINTO ALONG LEFT TURN INTO UM	ONG LEFT TURN	E STATION NO.79,LEFT TURN INTO N2 FREEWAY LEFT TURN INTO INTO PARK RYNIE UMZINTO 104 ALONG WEST OF PARK RYNIE TO K.
	-OR-			
	RIGHT INTO UM SCOTTBURGH H	ZINTO MAIN ROAD ALONG RIGHT TURN INTO UMZIN	ITO TAXI RANK C AL RIGHT TURN	EFT TURN INTO ESPERANZA MAIN ROAD TO UMZINTO ALONG IR RIGHT TURN INTO PARK RYNIE OLD MAIN ROAD ALONG INTO SCOTTBURGH TAXI RANK DROP OFF OR ALONG
	BACK INTO N2 F	DAD UMZINTO LEFT TURN INTO PARK RYNIE ROAD I		O N2 FREEWAY ALONG LEFT TURN INTO IFAFA BEACH 84 DROP ME 79 LEFT TURN INTO PORT SHEPSTONE OLD MAIN ROAD
1	-OR-			
		UMZINTO TAXI RANK ALONG MAIN ROAD RIGHT TUI	RN INTO HIBBER	DENE OLD MAIN ROAD ALONG RIGHT TURNS MTWALUME TAXI
12.3	RANK. 22064C22063\/0	0047687 - MTWALUME TO HIBBERDENE		
	ALONG MTWAL	JME TAXI RANK TO HIBBERDENE LEFT TURN INTO U	JMZINTO OLD MA	NN ROAD, RIGHT TURN INTO MTWALUME STATION 79 RIGHT TURN
12.4		AY ALONG LEFT TURN INTO HIBBERDENE SPAR TA 2047688 - 1.7 FROM MTWALUME TAXI RANK TO UMZ		
	ALONG ISIPOFU STORE PICK AN TRIBAL AUTHOR	ROAD P73 ALONG LEFT TURN INTO PEAKSTONE D	895, ALONG LEF	TURN MSWILILI D946, ALONG RETURN FROM KWAHLONGWA NTO ETSHENI D950 PICK AND DROP ALONG KWAHLONGWA
	LEFT TURN INT	O CONNOR STREET ALONG RIGHT TURN TO REYNC		ONE OLD MAIN ROAD RIGHT TURN INTO BAISLY STREET ALONG NG LEFT TURN TO PORT SHEPSTONE TAXI RANK.
	RETURN JOURN USE THE SAME	IEY ROUTES AS ABOVE. ALL LOCAL ROUTES DROP ANI	D PICK UPS.	
12.5	22064C21004R1	0049099 - MTWALUME TO DURBAN METRO		
	MOORE ROAD O		TO ETNA LANE A	IG THE N2, INTO M4 (ALBERT LUTHULI FREEWAY), LEFT INTO ND PROCEED TO AN APPROVED TAXI RANK AT THE CORNER OF
	STREET, RIGHT	OVED TAXI RANK AT THE CORNER OF WARWICK AV INTO MARKET ROAD, LEFT INTO MOORE ROAD, INT IN 1, TO THE MTWALUME TAXI RANK.	/ENUE AND CAO TO M4 (ALBERT L	NGATE ROAD, LEFT INTO WARWICK AVENUE, RIGHT INTO ALICE UTHULI FREEWAY) ALONG THE M4, INTO THE M2 AND PROCEED

		transport Department: Transport Province of KwaZulu-Natal	GAZETTE LGKZNG42-2024-JAN REGION: ALL
12.6	22064C2100HE0	0049100 - MTWALUME TO PORT SHEPSTONE	
	RANK (DROP AN INTO REYNOLD OR ALONG MAIN RO	ND PICK UP) LEFT INTO PORT SHEPSTONE OLD MAIN R STREET, LEFT INTO NELSON MANDELA AVENUE, RIGH	DAD (PORT SHEPSTONE AND HIBBERDENE) LEFT INTO HIBBERDENE SPAR TAXI OAD, TURN RIGHT INTO BAISLY STREET, RIGHT INTO CONNOR STREET, LEFT T INTO PORT SHEPSTONE TAXI RANK. D NELSON MANDELA AVENUE, RIGHT INTO PORT SHEPSTONE TAXI RANK.
	OR ALONG MARBUR	RGH ROAD INTO INDUSTRIAL AREA, DROP AND PICK A	ND RETURN INTO PORT SHEPSTONE TAXI RANK ALONG THE SAME ROUTE.
		N MANDELA AVENUE RIGHT INTO REYNOLD STREET, LE	EFT INTO ACKEN STREET LEFT INTO DURBAN OLD MAIN ROAD TO HIBBERDENE RICT COURT AT TURTON INTO MTWALUME TAXI RANK.
	LEFT INTO ISIPO	OFU ROAD TO MABHELENI SHAYA MOYA TAXI RANK, DI	ROP AND PICK UP, AND RETURN TO MTWALUME TAXI RANK.
	FROM MTWALU		ITY ROAD, RIGHT INTO PORT SHEPSTONE OLD MAIN ROAD, RIGHT INTO YNOLD STREET INTO PORT SHEPSTONE TAXI RANK AND RETURN ALONG SAME

RIGHT INTO PORT SHEPSTONE OLD MAIN ROAD, RIGHT INTO EET INTO PORT SHEPSTONE TAXI RANK AND RETURN ALONG SAME ROUTE INTO REVERSE.

12.7 22064C22066V10049101 - MTWALUME TO UMZINTO

FROM MTWALUME TAXI RANK ALONG ISIPOFU OLD MAIN ROAD TO UMZINTO, RIGHT INTO MTWALUME STATION, NO 79, LEFT INTO N2 FREEWAY, LEFT INTO IFAFA BEACH, NO R84 (DROP AND PICK UP) AND RETURN TO N2 FREEWAY, ALONG N2, LEFT INTO PARK RYNIE AND PROCEED TO UMZINTO ALONG R104 WEST, RIGHT INTO UMZINTO AND PROCEED TO UMZINTO TAXI RANK. OR

ON FROM MTWALUME TAXI RANK LEFT INTO AND ALONG UMZINTO OLD MAIN ROAD, LEFT INTO ESPERANZA MAIN ROAD TO UMZINTO, RIGHT INTO UMZINTO MAIN ROAD AND PROCEED RIGHT INTO UMZINTO TAXI RANK.

OH RIGHT INTO PARK RYNIE OLD MAIN ROAD AND PROCEED TO SCOTTBURGH HOSPITAL, RIGHT TURN INTO SCOTTBURGH TAXI RANK, DROP OFF, AND PROCEED ALONG THE SAME ROUTE TO UMZINTO.

RETURN JOURNEY: ALONG MAIN ROAD, R104 FROM UMZINTO, LEFT INTO PARK RYNIE ROAD RIGHT INTO N2 FREEWAY, LEFT INTO IFAFA BEACH, R84 DROP AND RETURN INTO N2 FREEWAY, LEFT INTO UMZUMBE RIGHT TURN ALONG MTWALUME WEST SIDE OF MTWALUME R79 LEFT INTO PORT SHESPTONE OLD MAIN ROAD ALONG ISIPOFU ROAD, RIGHT INTO MTWALUME TAXI RANK. OB

FROM UMZINTO TAXI RANK ALONG MAIN ROAD RIGHT TURN INTO HIBBERDENE OLD MAIN RIGHT INTO MTWALUME TAXI RANK.

		transport Department: Transport Province of KwaZulu-Natal		GAZETTE LGKZNG42-2024-JAN REGION: ALL	
1)	Application Nun	iber: APP0168546	2)	Gazette Number: LGKZNG42-2024-JAN	
3)	Applicant: FW C ID NO. 90051357 Association: ZA		4)	Applicant Address: P.O BOX 1012 HIBBERDENE 4220	
5)	Existing Licence ID NO. 63122514	e Holder: NA CELE 81084	6)	Existing Licence Holder Address: P.O BOX 1012 HIBBERDENE 4220	
7)	Type of applicat	ion: DECEASED TRANSFER	8)	Operating Licence Number: LGKZN1003001733	
9)	Vehicle Type: M	INIBUS	10)	1 X 15 (SEATED) + 0 (STANDING)	
11)	Region: UGU-OG	GWINI			
12.1	22067A22066O10	0054977 - 2. PORT SHEPSTONE TO UMZINTO			
		NE TAXI RANK ALONG RYDER STREET JOINING R102 TO NE TAXI RANK OFF LOAD FAFA, HIBBERDENE DIRECT TO		EN JOINING SEZELA ROAD TO UMZINTO TAXI RANK RETURN TO EPSTONE TAXI RANK.	
12.2	2100HE3202US1	0054979 - PORT SHEPSTONE TO MTATA			
	PORT SHEPSTONE TAXI RANK TO MANDELA DRIVE ALONG N2 IZINGOLWENI- HARDING- KOKSTAD OFF LOAD MT AYLIFF, QUMBU, TSOLO, MT FREE TO UMTATA TO MADERIA STREET, AND RETURN TO PORT SHEPSTONE. OFF LOAD PADDOCK, MURCHISON, BOBOYI, MARBURG BATES DIRECT TO PORT SHEPSTONE TAXI RANK.				
12.3	2100HE11008Z10	0054980 - 4. PORT SHEPSTONE TO JOHANNESBURG.			
				TURN WINKELSPRUIT TO UMBUMBULU TO PIETERMARITZBURG TO TO WANDERERS STREET TAXI RANK JOHANNESBURG AND	

		transport Department: Transport Province of KwaZulu-Natal		GAZETTE LGKZNG42-2024-JAN REGION: ALL
1)	Application Nun	iber: APP0168560	2)	Gazette Number: LGKZNG42-2024-JAN
3)	Applicant: JJ JA ID NO. 76042456 Association: FO		4)	Applicant Address: M948 MTHETHWENI ROAD UMLAZI DURBAN 4066
5)	Existing Licence ID NO. 75100956	e Holder: MS MAKHANYA 37089	6)	Existing Licence Holder Address: P.O. BOX 1021 UMBUMBULU KZN 4105
7)	Type of applicat	ion: NORMAL TRANSFER	8)	Operating Licence Number: LGKZN1103000352
9)	Vehicle Type: M	INIBUS	10)	1 X 15 (SEATED) + 0 (STANDING)
11)	Region: NINGIZI	MU 1		
12.1	FROM ISIPINGO PASSING MBHO POLICE STATIO	KODWENI BRIDGE, DROPPING AND PICKING OF	PASSENGERS GOIN	O M35, PROCEED TOWARDS MALUKAZI TOWNSHIP. AFTER IG TO FOLWENI, PASSING EMATSHENI AMHLOPHE, NSIMBINI, VENI POLICE STATION, TURN LEFT NDABEZITHA ROAD, INTO
12.2	2206PT2202JB00051019 - 2. FOLWENI TO JACOBS. FROM FOLWENI TAXI RANK ON NDABEZITHA ROAD, PROCEED ALONG NDABEZITHA ROAD, TURN RIGHT M35, TURN LEFT TO OLD MAIN ROAD, INTO JEFFELS ROAD, INTO WILCOX ROAD, PASS TRADE CENTRE, TURN RIGHT TO PROSPECTON ROAD, TURN LEFT INTO N2, PASS DURBAN INTERNATIONAL AIRPORT, LEFT INTO INKOSI ALBERT LUTHULI HIGHWAY, TURN OFF MEREWENT, RIGHT DURANTA ROAD, TURN LEFT LANSDOWNE ROAD, RIGHT LERWICK ROAD, LEFT CHAMBERLAIN ROAD, LEFT BLUFF ROAD, TURN RIGHT BLAFOUR ROAD, PROCEED STRAIGHT THEN TURN LEFT INTO TEAKWOOD ROAD, INTO JACOBS ROAD, TURN AROUND AT THE M4 INTERCHANGE, BACK ALONG BALFOUR ROAD, RIGHT INTO QUALITY STREET, LEFT M4/ INKOSI ALBERT LUTHULI HIGHWAY, LEFT N2, RIGHT PROSPECTON ROAD, LEFT OLD MAIN ROAD, RIGHT TO JADWAT STREET, INTO ISIPINGO TAXI RANK. 2206PT2206MF00051020 - 3. FOLWENI TO PROSPECTON. FROM AN APPROVED TAXI RANK IN FOLWENI, PROCEED ALONG NDABEZITHA ROAD, TURN RIGHT M35, PROCEED ALONG M35, LEFT INTO OLD MAIN ROAD, TURN RIGHT JEFFELS ROAD, INTO JOYNER ROAD, PROSED ALONG NDABEZITHA ROAD, TURN RIGHT M35, PROCEED ALONG M35, LEFT INTO OLD MAIN ROAD, TURN RIGHT JEFFELS ROAD, INTO JOYNER ROAD, PROVED RANK AT ISIPINGO.			

		transport Department: Transport Province of KwaZulu-Natal		GAZETTE LGKZNG42-2024-JAN REGION: ALL
1)	Application Nur	nber: APP0168573	2)	Gazette Number: LGKZNG42-2024-JAN
3)	Applicant: L ZW ID NO. 98061800 Association: UN		4)	Applicant Address: P O BOX 191 UMZIMKHULU 3297
5)	Existing Licenc ID NO. NOT APP	e Holder: NOT APPLICABLE PLICABLE	6)	Existing Licence Holder Address: NOT APPLICABLE
7)	Type of applicat	tion: NEW OPERATING LICENCE	8)	Operating Licence Number: NOTAVAILABLE
9)	Vehicle Type: M	IINIBUS	10)	1 X 15 (SEATED) + 0 (STANDING)
11)	Region: HARRY	GWALA	-	
12.1	2100LL11002P10175687 - UMZIMKHHULU TO CARLETONVILLE. FROM UMZIMKHULU TAXI RANK TURN LEFT AND JOIN R56 PASS IXOPO, RICHMOND, PIETERMARITZBURG, JOIN N3 PASS MOOI RIVER, HARRISMITH, WARDEN, TOLL PLAZA PROCEED AND TURN LEFT JOIN R54 PROCEED AND TURN RIGHT JOIN R28 PROCEED AND CROSS N12 PROCEED TURN RIGHT TO BEKKESDAL TAXI RANK (DROP OFFS) AND RETURN TO R28 AND RETURN LEFT PROCEED AND TURN RIGHT AND JOIN N12 PROCEED AND PASS LIBANON MINE PROCEED AND TURN RIGHT JOIN NEW ROAD AND TURN LEFT TO ONYX STREET TO CARLETONVILLE TAXI RANK AND BACK ON THE SAME ROUTE.			
12.2	2202D4220B7500175689 - UMZIMKHULU TO SEKALANI. FROM UMZIMKHULU TAXI RANK TURN RIGHT JOIN P416 (R56) PROCEED AND PASS CLYDESDALE PROCEED AND PASS ETEMBI AND PASS IBISI PROCEED AND PASS RIETVLEI PROCEED AND PASS MAGLELA (MABER) PROCEED AND PASS INGELI FOREST MOTEL PROCEED AND TURN RIOGHT JOIN P750 PROCEED LANGEWANGHT OFFICES PROCEED AND PASS KWAFILE LOCATION PROCEED AND PASS REEDSDALE LOCATION PROCEED AND PASS KWAMADLATHU FARM PROCEED AND PASS NCAMBLE LOCATION TO UMZIMKHULU SEKALANI TAXI RANK (ON THE RIGHT) AND RETURN ON TH SAME ROUTE.NB.THERE ARE PICK UPS AND DROPOFFS ALONG THE WAY.			
12.3	3100LL12059J10047959 - FROM:UMZIMKULU TO JOHANNESBURG: FROM UMZIMKULU TAXI RANK TURN LEFT JOIN R56 PASS IXOPO PROCEED AND RICHMOND PROCEED AND JOIN ALEXANDER ROAD TURN LEFT AND JOIN CHIEF ALBERT LUTHULI STREET PROCEED JOIN HOWICK ROAD JOIN N3 PROCEED JOIN HOWICK ROAD JOIN N3 PROCEED AND PASS HOWICK, MOOI RIVER PROCEED AND PASS TUGELA PLAZA PROCEED AND PASS WAN RENEEN PROCEED AND PASS MENTROSE PROCEED JOIN N5 TURN RIGHT TO HARRISMITH TAXI RANK, THERE ARE DROP-OFFS PROCEED JOIN N3 TO WARDEN PROCEED AND PASS VILLIERS TOLL PLAZA PROCEED AND PASS HOULD PLAZA PROCEED AND PASS VAN THERE ARE DROP-OFFS AND JOIN N3 PROCEED AND TURN LEFT TO CITYDEEP. THERE ARE DROP-OFFS PROCEED JOIN HARROW ROAD THROUGH COMMISIONER STREET PROCEED AND TURN LEFT TO CITYDEEP. THERE ARE DROP-OFFS PROCEED JOIN STREET, TRUMPH STREET TURN RIGHT JOIN STREET, STREET, THERE ARE DROP-OFFS PROCEED JOIN MEMI PLILSO STREET PROCEED AND JOIN STREET STREET THERE ARE DROP-OFFS PROCEED JOIN DEVILLIERS STREET TURN LEFT JOIN M2 TURN LEFT TO CITYDEP. THERE ARE DROP-OFFS PROCEED JOIN MARROW ROAD THROUGH COMMISIONER STREET PROCEED AND TURN RIGHT JOIN RISSIK STREET PROCEED TURN RIGHT JOIN MEMI STREET, TRUMPH STREET TURN RIGHT TO WEST GATE) SELBY, MARTIN STREET. THERE ARE DROP-OFFS PROCEED AND TURN LEFT JOIN MEMI PULLSO STREET PROCEED AND JOIN WANDERER STREET PROCEED AND TURN LEFT TO JOHANNESBURG PARK CITY TAXI RANK AND RETURN ON THE SAME ROUTE.			
12.4	CLYDESDALE P RIGHT TO RIET TURN LEFT AT N	ROCEED AND PASS IBISI TOWNSHIP PROCEED AND PASS /LEI TAXI RANK AND HOSPITAL THERE ARE DROP-OFF AND	RIETVLE PICK-U ND TURN	ZIMKULU TAXI RANK TURN RIGHT JOIN R56 PROCEED AND PASS EI SECONDARY SENIOR SECONDARY SCHOOL PROCEED AND TURN PS RETURN BACK AND TURN RIGHT JOIN R56 PROCEED ABND N RIGHT JOIN MARCHISON STREET AND CROSS MASGRAVE ND RETURN ON THE SAME ROUTE.
12.5	PROCEED AND		RHENI JU	OCEED PASS CLYDSDALE J.S.S. PROCEED AND PASS IBISI/ SHIP JCTION PROCEED AND TURN RIGHT JOIN R56, PASS WIMPY ND TAXI RANK AND RETURN ON THE SAME ROUTE.
12.6	FROM UMZIMKU TURN RIGHT JO	0047050 - UMZIMKULU TO MATATIELE JLU TAXI RANK TURN RIGHT JOIN R56 PASS CLYDESDALE F IN R56 PASS WIMPY,PROCEED JOIN HOPE STREET PROCE TREET TO MATATIELE TAXI RANK AND RETURN ON THE SA	ED AND	D AND PASS IBISI TOWNSHIP, RIETVLEI LOCATION PROCEED AND TURN LEFT JOIN R56 PASS CEDAVILLE PROCEED AND TURN RIGHT ITE.
12.7	_	047956 - UMZIMKULU - RIETVLEI		
	PICK-UPS PASS KWAZULU AND MATUGULU BRI & PICK-UPS) PF PICKUPS) PROC & PICK-UPS) PRO	STRAL HOEK BRANCH (DROP-OFF & PICK-UPS) PROCEED SLOVAS (DROP-OFFS & PICK-UPS) PROCESS TO DUZE & S. DGE, TO MLOZANA (DROP-OFFS & PICK-UPS) PROCEED AND OCEED & CROSS ELUCINGWENI BRIDGE TO KOKSHILL ST CEED TO KWANKOSI STOP (DROP-OFFS & PICK-UPS) PROC	TO ELUT DAMOYI O CROSS OP (DRO ESS & P/ PROCEE	ESDALE PASS MABHOLIDI BRANCH AND THERE ARE DROP-OFFS & THUMENI THERE ARE (DROP-OFFS & PICK-UPS) PROCESS TO THERE ARE (DROP-OFFS & PICK-UPS) PROCEED AND CROSS IBISI LOCATION TO ESIMPINTSHWENI & ESIHLAHLENI (DROP-OFFS IP-OFF & PICKUPS) PROCEED TO KWANKOSI STOP (DROP-OFF & ASS GRAVE YARD TO PHOLAPAKI & MAHOBE BRANCH (DROP-OFFS D AND CROSS DONKERHOEK BRIDGE & PASS BRIDGE PASS
12.8	FROM UMZIMKU AND JOIN ALEX PROCEED AND R546 PROCEED	ANDER ROAD TURN LEFT JOIN CHIEF ALBERT STREET PRO PASS HARRISMITH, WARDEN PROCEED TURN LEFT JOIN R	DCEED A	CHMOND PROCEED AND UMLAZI ROAD, THORNVILLE PROCEED ND JOIN HOWICK ROAD JOIN N3 PASS HOWICK, MOOI RIVER ICEED TURN RIGHT JOIN R34 PASS VREDE STANDERTON AND JOIN I STREET PROCEED AND TURN RIGHT TO MBALENTLE TAXI RANK

		transport		GAZETTE
2		Transport		LGKZNG42-2024-JAN
		Province of KwaZulu-Natal		REGION: ALL
1)	Application Nu	nber: APP0168582	2)	Gazette Number: LGKZNG42-2024-JAN
3)	LŤĎ ID NO. 2013/055	GON TRADING(PTY) LTD GRAGON TRADING(PTY) 5927/07 IPENDLE TAXI ASSOCIATION	4)	Applicant Address: 3 MASJID ROAD HOWICK WEST HOWICK 3290
5)	Existing Licenc ID NO. 6302035	e Holder: AS ZUMA 539083	6)	Existing Licence Holder Address: PO BOX 1463 HOWICK KWAZULU-NATAL KWA-ZULU NATAL 3290
7)	Type of applica	tion: RENEWAL AND DECEASED TRANSFER	8)	Operating Licence Number: LGKZN0403000347
9)	Vehicle Type: N		10)	1 X 15 (SEATED) + 0 (STANDING)
11)	Region: UMGUI			
12.1	1 22068T22068T00051028 - IMPENDLE TO BULWER (VIA NEW FOUR CENT). FROM IMPENDLE TAXI RANK, TURN RIGHT INTO MAFAHLENI STREET, TURN RIGHT INTO (P130), THEN OPERATE AS PER ROUTE (1), TURN RIGHT INTO (R617) BULWER ROAD AT NEW FOUR CENT, PASS NCWADI TURN OFF, KWA-MBOKODO, KWA-HLANGANANI, TURN LEFT INTO UNNAMED ROAD, LEADING TO KWA-HLANGANANI CLINIC, DROP OFF ONLY PASSENGERS, RETURN ALONG THE SAME ROUTE, TURN LEFT TO REJOIN (R617) BULWER ROAD, THEN PROCEED TURN LEFT INTO BULWER TAXI RANK.			DO, KWA-HLANGANANI, TURN LEFT INTO UNNAMED ROAD,
	RETURN.			
	FROM BULWER		THEN OF	ERATE AS PER FORWARD ROUTE, BACK TO IMPENDLE DISTRICTS
	RETURN ROUT	ROM PICKING UP BETWEEN (R617) BULWER ROAD, NCWAE E PICK UP ALL COMMUTERS INTENDED TO BE CONVEYED T IFF ALONG THE ROUTE, ONLY AT THE TAXI STOPS DESIGN	TO IMPEN	DFF AND BULWER TAXI RANK, ON FORWARD ROUTE, BUT ON THE IDLE TAXI RANK AND IMPENDLE DISTRICTS. BUT PASSENGERS TO THE MUNICIPALITY.
12.2	22068T22068T0	0051027 - IMPENDLE AND DISTRICT TO BULWER (VIA SOLO	KOHLO)	
	FROM IMPENDLE TAXI RANK, TURN RIGHT INTO MAFAHLENI STREET, TURN RIGHT INTO (P130), TURN RIGHT INTO (P127), PROCEED, THEN OPERATI AS PER ROUTE (29), CROSS INZINGA BRIDGE, TURN LEFT AND PROCEED ALONG (P127), TILL PASS UMKHOMAZI LOCATION, CROSS UMKHOMAZI BRIDGE, TURN LEFT INTO (P128), LEADING TO INGWE MUNICIPALITY (BULWER), PICK UP AT LOWER MAKHUZENI, THEN RETURN ALONG THE SAME ROAD TILL TURN LEFT INTO (P127), PROCEED TO PICK UP AT HALFDEAL, UPPER – MAKHUZENI, BROTHENI, TURN LEFT INTO (P247) CROSS UMKHOMAZANE RIVER, PASS D1356, THEN TURN RIGHT TO REJOIN (P128), PROCEED TO PICK UP AT SOLOKOHLO LOCATION, ALONG THE ROUTE, TURN LEFT INTO (R617) BULWER ROAD AND PROCEED, TURN RIGHT INTO UNNAMED ROAD LEADING TO KWAHLANGANANI CLINIC, DROP OF PASSENGERS ONLY, RETURN ALONG THE SAME ROAD, TURN LEFT INTO (R617) BULWER ROAD, PROCEED, TO PICK UP AT ANAL.			2127), TILL PASS UMKHOMAZI LOCATION, CROSS UMKHOMAZI XK UP AT LOWER MAKHUZENI, THEN RETURN ALONG THE SAME MAKHUZENI, BROTHENI, TURN LEFT INTO (P247) CROSS ED TO PICK UP AT SOLOKOHLO LOCATION, ALONG THE ROUTE, ED ROAD LEADING TO KWAHLANGANANI CLINIC, DROP OFF
				PER FORWARD BACK TO IMPENDLE DISTRICT AND IMPENDLE TAXI D).
12.3	22068T21004R1	0051026 - INGUGA TO DURBAN.		
	FROM SAWONGO, INGUGA LOCATION OPERATE AS PER ROUTE (1) ALL THE WAY TO PIETERMARITZBURG, TURN RIGHT INTO (M50), NEWPORT DRIVE FROM (M70) EDENDALE ROAD, THE PROCEED INTO RING ROAD, PROCEED TO MURRAY ROAD, TURN LEFT INTO CB DOWNES ROAD, TURN RIGHT INTO MARKET ROAD, PROCEED INTO (N3) FREEWAY (EAST BOUND) AND PASS THE FOLLOWING LOCATIONS: ASHBURTON, UNLAAS ROAD, CAMPERDOWN, CATO-RIDGE, PEACE VALLEY, TURN LEFT INTO (M13) FREEWAY, PROCEED TILL PASS POLO PONY, HILLCREST TURN OFF, GILLITS, KLOOF, DROP OFF PASSENGERS ONLY, TURN LEFT INTO (M31) OLD MAIN ROAD IN PINETOWN, DROP OFF PASSENGERS ONLY, TURN RIGHT INTO CROMPTON STREET, TURN LEFT TO REJOIN (M13) FREEWAY TOWARDS EAST THEN PROCEED LEFT INTO (N3) DUBBAN, PROCEED, PASS WESTVILLE PAVILLION, SHERWOOD, TURN LEFT INTO (M13) BEREA ROAD NORTH TO OFF-LOAD ONLY ALONG THE ROUTE, PROCEED INTO (M13), OLD DUTCH ROAD, OFFLOAD PASSENGERS AT ENGEN SERVICE STATION, TURN RIGHT INTO MARKET ROAD, TURN RIGHT INTO SMITH STREET, LEFT INTO SYDNEY ROAD, TURN LEFT INTO MORE ROAD, TURN LEFT INTO RANK (59B), IN DUBBAN.			
	RETURN.			
	AND PROCEED	9B) IN DURBAN, TURN LEFT INTO MOORE ROAD, TURN RIGH INTO WARWICK AVENUE, PASS MARKET AND TURN LEFT II HILL TOLL PLAZA, FOLLOW FORWARD ROUTE ALL THE WA'	NTO CAN	VILLIAMS ROAD, TURN RIGHT INTO MOORE ROAD, TURN RIGHT NONGATE ROAD, PROCEED INTO (N3) FREEWAY (WEST BOUND), 'O IMPENDLE TAXI RANK TO INGUGA LOCATION.
12.4	22068T22068T0	0051031 - INZINGA TO IMPENDLE		
	TURN RIGHT IN PROCEED STR/ THE FOLLOWIN STRAIGHT ALO	TO (P129), AT THE INTERSECTION OF (A1891) AND (P129), T AIGHT INTO (A1887), LEADING TO PANINKUKHU AND KWA-N G LOCATIONS: EMAROMENI, NXAMALALA TRIBAL COURT, N	THEN PRO ZAMA ST NXAMALA	1897), TURN RIGHT INTO (P129) AT THE INTERSECTION OF (A1897, JCEED, TURN LEFT INTO (A1890), LEADING THE ESKHALENI, ORE, PROCEED TILL TURN RIGHT TO REJOIN (P129), THEN PASS LA CLINIC AND LAGAJU SECONDARY SCHOOL, THE PROCEED CROSS INZINGA BRIDGE, THEN PROCEED STRAIGHT INTO (P127)
		E TAXI RANK, TURN RIGHT INTO MAFAHLENI STREET, TURI ITE BACK TO IZINGA LOCATION.	N RIGHT	INTO (P130), TURN RIGHT INTO (P127), THEN OPERATE AS PER

		transport Department: Transport Province of KwaZulu-Natal		GAZETTE LGKZNG42-2024-JAN REGION: ALL
1)	Application Nur	nber: APP0168585	2)	Gazette Number: LGKZNG42-2024-JAN
3)	(PTY)LTD ID NO. 2013/055	GON TRADING (PTY)LTD GRAGON TRADING 927/07 PENDLE TAXI ASSOCIATION	4)	Applicant Address: 3 MASJID ROAD HOWICK WEST HOWICK 3290
5)	Existing Licenc ID NO. 6302035	e Holder: AS ZUMA 539083	6)	Existing Licence Holder Address: PO BOX 1463 HOWICK KWAZULU-NATAL KWA-ZULU NATAL 3290
7)	Type of applica LICENCE	tion: DECEASED TRANSFER AND NEW OPERATING	8)	Operating Licence Number: LGKZN0403001855
9)	Vehicle Type: N		10)	1 X 9-16 (SEATED) + 0 (STANDING)
11)	Region: UMGUN			
12.1	22068T22068T0	0051052 - CHARTER SERVICE		
		E TAXI RANK TO POINT WITHIN PROVINCE OF KZN ONLY. NO		NG UP OR SETTING DOWN OF PASSENGERS EN ROUTES.
12.2	22068T2100H30	0051024 - 1. INGUGA TO PIETERMARITZBURG		
	FORWARD ROU	TE.		
	PRIMARY SCHO PASS EQUTSHII EQUTSHINI BRII THEN TURN LEF	NI LOCATION CROSS KWA-NGIVI RIVER AND THEN PASS KW	HALWEN A-K.ZUL D1227)	II TURN RIGHT INTO (A1881) CROSS EQUTSHINI RIVER AND THEN U THEN TURN LEFT INTO (D1226) THEN PROCEED TILL CROSS AT EBHALEKISI AND THEN PROCEED PASS KWAMHLAKUVANA
	RETURN.			
	LEADING TO SH PROCEED UNTI LOCATIONS: EP BRIDGE, ENTOR	IALLFISH TO PICK UP AND SETTING DOWN AND THEN RETUR L TURN LEFT INTO (P127) AT THE INTERSECTION OF (D1226) AYIPINI AND (D1234),EMBALIYEZWE STORE, KWA-BHENCE,K	rn aloi) and (f (waqw)	IN LEFT TO REJOIN (D1226) AND THEN PROCEED INTO (A1880) NG THE SAME ROAD TILL TURN LEFT TO REJOIN (D1226) THEN 127)THEN PROCEED TILL PASS THE FOLLOWING DISTRICTS OR EBEDE, BRINGTON, STHUNJWANA, MOABULAGUDU, KWA-KHETHA FT INTO MAFAHLENI STREET AND THEN LEFT INTO IMPENDLE TAXI
	ALTERNATIVE.			
	AND (P127), THE ROAD, TURN LE GEBHASI STOR FOLLOWING LO EDENDALE ROA HAVELOCK TAX TAXI RANK TO L DROP OFF PAS	EN PROCEED STRAIGHT INTO (P127), PASS KWA-GOMANE, (I FFI INTO (R617) BULWER ROAD, THEN PROCEED PASS THE I E, BOSTON FARMERS EXCHANGE AND BOSTON POLICE STA CATIONS: KWASANTI CLINIC, ELANDSKOP, TAYLORS HALL, I D, DAMBUZA, EDENDALE HOSPITAL, PLESSISLAER AND PLE I RANK TO DROP OFF AND THEN PROCEED INTO PINE STRE DROP OFF AND THEN TURN RIGHT INTO HAVELOCK STREET SENGERS ALONG THE ROUTE, TURN RIGHT INTO CHAPEL S	D14), PF FOLLOV ATION, T KWA-GE ESSISLA EET, TUF , TURN TREET,	RIGHT INTO (P130), PROCEED TILL THE INTERSECTION OF (P130) NOCEED TILL THE INTERSECTION OF (P127) AND (R617) BULWER VING LOCATIONS: BOSTON CALTEX SERVICE STATION, KWA- URN RIGHT INTO (P7), ELANDSKOP, ELANDSKOP ROAD, PASS THE ZUBUSO, KWA-VULISAKA, HENLY DAM, PROCEEED INTO (M70), ER INDUSTRIAL, MASONS MILL, CAMPS DRIFT, TURN INTO NI LEFT INTO HAVELOCK STREET, TURN LEFT INTO HAVELOCK RIGHT INTO PINE STREET, TURN LEFT INTO CHURCH STREET, TO LEFT INTO (M70) LONGMARKET STREET, PROCEED TILL TURN TO HAVELOCK STREET, TIRTO HAVELOCK TAXI RANK TO
	RETURN ROUTE	Ξ.		
		CK TAXI RANK, PICK UP , TURN LEFT INTO HAVELOCK STREE RIGHT INTO (M70), EDENDALE ROAD, THEN OPERATE AS PE		N LEFT INTO BAVERSTOCK STREET, TURN LEFT ITO RAILWAY VARD ROUTE ALL THE WAY BACK TO IMPENDLE TAXI RANK.
12.3	22068T21004R1	0051026 - INGUGA TO DURBAN.		
	FROM (M70) ED INTO MARKET F CAMPERDOWN KLOOF, DROP C CROMPTON STI PAVILLION, SHE ROAD, OFFLOA	ENDALE ROAD, THE PROCEED INTO RING ROAD, PROCEED NOAD, PROCEED INTO (N3) FREEWAY (EAST BOUND) AND PA CATO-RIDGE, PEACE VALLEY, TURN LEFT INTO (M13) FREE FF PASSENGERS ONLY, TURN LEFT INTO (M13) OLD MAIN F REET, TURN LEFT TO REJOIN (M13) FREEWAY TOWARDS EA RWOOD, TURN LEFT INTO (M13) BEREA ROAD NORTH TO O	TO MUF ASS THE WAY, P OAD IN ST THE FF-LOAI INTO M	ROCEED TILL PASS POLO PONY, HILLCREST TURN OFF, GILLITS, PINETOWN, DROP OFF PASSENGERS ONLY, TURN RIGHT INTO N PROCEED LEFT INTO (N3) DURBAN, PROCEED, PASS WESTVILLE, D ONLY ALONG THE ROUTE, PROCEED INTO (M13), OLD DUTCH ARKET ROAD, TURN RIGHT INTO SMITH STREET, LEFT INTO
	RETURN.			
	AND PROCEED		TO CAN	VILLIAMS ROAD, TURN RIGHT INTO MOORE ROAD, TURN RIGHT NONGATE ROAD, PROCEED INTO (N3) FREEWAY (WEST BOUND), O IMPENDLE TAXI RANK TO INGUGA LOCATION.

		transport Department: Transport Province of KwaZulu-Natal		GAZETTE LGKZNG42-2024-JAN REGION: ALL
1)	Application Nun	nber: APP0168586	2)	Gazette Number: LGKZNG42-2024-JAN
3)	(PTY)LTD ID NO. 2013/055	GON TRADING (PTY)LTD GRAGON TRADING 927/07 PENDLE TAXI ASSOCIATION	4)	Applicant Address: 3 MASJID ROAD HOWICK WEST HOWICK 3290
5)	Existing Licence ID NO. 63020355	e Holder: AS ZUMA 539083	6)	Existing Licence Holder Address: PO BOX 1463 HOWICK KWAZULU-NATAL KWA-ZULU NATAL 3290
7)	Type of applicat	ion: DECEASED TRANSFER AND NEW OPERATING	8)	Operating Licence Number: LGKZN0403001286
9)	Vehicle Type: M	INIBUS TAXI	10)	1 X 9-16 (SEATED) + 0 (STANDING)
11)	Region: UMGUN	IGUNDLOVU		
12.1	FORWARD ROU FROM NHLABAN PROCEED TILL T TAXI RANK TO P FOLLOW ROUTE RETURN ROUTE FROM HAVELOC	IKHOSI – GOMANE OPERATE ALONG (D1351), TILL PROCEE TURN RIGHT INTO (P127), THEN PROCEED STRAIGHT INTO (ICK UP AND DROP OFF, TURN RIGHT INTO MAFAHLENI STR E (1) ALL THE WAY TO PIETERMARITZBURG. E.	P130), T EET, TU	A1852), THEN CROSS THE RIVER, TURN LEFT INTO (D1224), URN LEFT INTO MAFAHLENI STREET, TURN LEFT INTO IMPENDLE IRN RIGHT INTO (P130), THEN PROCEED INTO (P127), THEN IMPENDLE TAXI RANK AND FROM IMPENDLE TAXI RANK FOLLOW
12.2	INZINGA LOCAT TURN RIGHT INT PROCEED STRA THE FOLLOWING STRAIGHT ALON AND THEN OPEF FROM IMPENDLI	TO (P129), AT THE INTERSECTION OF (A1891) AND (P129), TH IGHT INTO (A1887), LEADING TO PANINKUKHU AND KWA-NZ 3 LOCATIONS: EMAROMENI, NXAMALALA TRIBAL COURT, N IG (P129), TILL THE INTERSECTION OF (P129) AND (P127), PI RATE AS PER ROUTE (34) TO IMPENDLE TAXI RANK	IEN PRO AMA ST XAMALA RIOR TO	A1897), TURN RIGHT INTO (P129) AT THE INTERSECTION OF (A1897, DCEED, TURN LEFT INTO (A1890), LEADING THE ESKHALENI, ORE, PROCEED TILL TURN RIGHT TO REJOIN (P129), THEN PASS LA CLINIC AND LAGAJU SECONDARY SCHOOL, THE PROCEED D CROSS INZINGA BRIDGE, THEN PROCEED STRAIGHT INTO (P127) INTO (P130), TURN RIGHT INTO (P127), THEN OPERATE AS PER

		transport Department: Transport Province of KwaZulu-Natal		GAZETTE LGKZNG42-2024-JAN REGION: ALL
1)	Application Nun	nber: APP0168592	2)	Gazette Number: LGKZNG42-2024-JAN
3)	Applicant: STI N ID NO. 85071660 Association: GF		4)	Applicant Address: 02 BURGUNDY PLACE GLENWOOD PIETERMARITZBURG 3201
5)	Existing Licence ID NO. 59041457	e Holder: MP SIBISI 770085	6)	Existing Licence Holder Address: PO BOX 100808 SCOTTSVILLE 3209
7)	Type of applicat	ion: NORMAL TRANSFER	8)	Operating Licence Number: LGKZN0403003516
9)	Vehicle Type: M	INIBUS	10)	1 X 15 (SEATED) + 0 (STANDING)
11)	Region: UMGUN	IGUNDLOVU		
12.1	22068T22068T00	051996 - TAMBOVILLE TERMINUS TO FREEDOM SO	QUARE TERMINUS	NO.2 PMB.
	INWARD ROUTE	Ξ.		
		LLE TERMINUS INTO GL11-18,G11-19, INTO GL11-4 INTO EAST STREET, LEFT INTO CHURCH STREET,		11-39 INTO GL1-31 ONTO BISHOPSTOWE ROAD INTO MANNING UARE TERMINAS NO.2.
	OUTWARD ROU	TE.		
	CHURCH STREE	Y SQUARE TERMINUS NO.2 INTO OLD MARKET STF ET, RIGHT INTO EAST STREET, LEFT INTO MANNING ILLE TERMINUS AT GL11-18	REET LEFT INTO L G AVENUE INTO B	ONG MARKET STREET, LEFT INTO MURPHY STREET, RIGHT INTO ISHOPSTOWE ROAD, INTO GL 11-31,GL11-35,GL11-41,GL11-31,GL11
12.2	22068T22068T00	051998 - GLENWOOD TERMINUS - LES VAN WYK T	O FREEDOM SQU	ARE NO.2 PMB.
	INWARD ROUTE	<u>.</u>		
		OD TERMINUS ON LES VAN WYK INTO BISHOPSTC EEDOM SQUARE TERMINUS NO.2.	WE ROAD INTO M	ANNING AVENUE RIGHT INTO EAST STREET, LEFT INTO CHURCH
	OUTWARD ROU	TE.		
				ONG MARKET STREET, LEFT INTO MURPHY STREET, RIGHT INTO ISHOPSTOWE ROAD TO TERMINUS AT LES VAN WYK, GLENWOOD.

		transport Department: Transport Province of KwaZulu-Natal		GAZETTE LGKZNG42-2024-JAN REGION: ALL
1)	Application Nun	nber: APP0168594	2)	Gazette Number: LGKZNG42-2024-JAN
3)	Applicant: STI N ID NO. 85071660 Association: GF		4)	Applicant Address: 02 BURGUNDY PLACE GLENWOOD PIETERMARITZBURG 3201
5)	Existing Licence ID NO. 59041457	e Holder: MP SIBISI 770085	6)	Existing Licence Holder Address: PO BOX 100808 SCOTTSVILLE 3209
7)	Type of applicat	ion: NORMAL TRANSFER	8)	Operating Licence Number: LGKZN0403003517
9)	Vehicle Type: M	INIBUS	10)	1 X 15 (SEATED) + 0 (STANDING)
11)	Region: UMGUN	IGUNDLOVU		
12.1	22068T22068T00	051996 - TAMBOVILLE TERMINUS TO FREEDOM S	QUARE TERMINUS	S NO.2 PMB.
	INWARD ROUTE	Ξ.		
		LLE TERMINUS INTO GL11-18,G11-19, INTO GL11-4 INTO EAST STREET, LEFT INTO CHURCH STREET		.11-39 INTO GL1-31 ONTO BISHOPSTOWE ROAD INTO MANNING WARE TERMINAS NO.2.
	OUTWARD ROUT	TE.		
	CHURCH STREE	Y SQUARE TERMINUS NO.2 INTO OLD MARKET ST T, RIGHT INTO EAST STREET, LEFT INTO MANNIN ILLE TERMINUS AT GL11-18	REET LEFT INTO L IG AVENUE INTO B	ONG MARKET STREET, LEFT INTO MURPHY STREET, RIGHT INTO ISHOPSTOWE ROAD, INTO GL 11-31,GL11-35,GL11-41,GL11-31,GL11
12.2	22068T22068T00	051998 - GLENWOOD TERMINUS - LES VAN WYK	TO FREEDOM SQU	ARE NO.2 PMB.
	INWARD ROUTE			
		OD TERMINUS ON LES VAN WYK INTO BISHOPST(EEDOM SQUARE TERMINUS NO.2.	OWE ROAD INTO N	IANNING AVENUE RIGHT INTO EAST STREET, LEFT INTO CHURCH
	OUTWARD ROU	TE.		
				ONG MARKET STREET, LEFT INTO MURPHY STREET, RIGHT INTO IISHOPSTOWE ROAD TO TERMINUS AT LES VAN WYK, GLENWOOD.

		transport Department: Transport Province of KwaZulu-Natal		GAZETTE LGKZNG42-2024-JAN REGION: ALL
1)	Application Nun	nber: APP0168630	2)	Gazette Number: LGKZNG42-2024-JAN
3)	Applicant: SP G ID NO. 85051753 Association: KL		4)	Applicant Address: P.O BOX 2082 LADYSMITH 3370
5)	Existing Licence ID NO. 53051202	e Holder: QJ GAMEDE 59088	6)	Existing Licence Holder Address: PO BOX 2082 LADYSMITH 3370
7)	Type of applicat	ion: NORMAL TRANSFER	8)	Operating Licence Number: LGKZN0303001592
9)	Vehicle Type: M	INIBUS	10)	1 X 15 (SEATED) + 0 (STANDING)
11)	Region: UTHUK	ELA		
	 2202DF2100BF00051108 - WATERSMEET TO LADYSMITH / LYELL STREET TAXI RANK. INBOUND. FROM APPROVED WATERSMEET TAXI RANK INTO WATERSMEET ROAD, LOAD, HLATHINI LOAD, GCABHANE LOAD, GCIZELA LOAD, PROCEED WITI WATERSMEET ROAD, TO PEACE TOWN, OFF LOAD PASSENGERS AND PROCEED WITH WATERSMEET ROAD, TURN LEFT INTO R103 HARRISMITH ROAD, ALONG HARRISMITH ROAD, ALONG HARRISMITH ROAD, TURN LEFT INTO PORT ROAD, ALONG PORT ROAD TURN LEFT INTO KEATE STREET, PROCEED INTO ALEXAND STREET, ALONG ALEXANDRA STREET, TURN RIGHT INTO LYELL STREET, ALONG LYELL STREET, TURN LEFT INTO KEATE STREET, TURN RIGHT INTO LYELL STREET, ALONG LYELL STREET, ALONG LYELL STREET, TURN RIGHT INTO LYELL STREET TAXI RANK. OR. FROM HARRISMITH ROAD INTO KING STREET ALONG KING STREET, TURN LEFT LYELL STREET, ALONG LYELL STREET, TURN RIGHT INTO LYELL STREET TAXI RANK. OUTBOUND. FROM LYELL STREET TAXI RANK, TURN LEFT INTO QUEEN STREET, LEFT INTO LYELL STREET, ALONG LYELL STREET, TURN RIGHT INTO KING STREET, INTO PORT ROAD, INTO HARRISMITH ROAD, INTO GCABHANE OFF LOAD AND LO			THINI LOAD, GCABHANE LOAD, GCIZELA LOAD, PROCEED WITH THINI LOAD, GCABHANE LOAD, TURN LEFT INTO R103 HARRISMITH AD TURN LEFT INTO KEATE STREET, PROCEED INTO ALEXANDRA YELL STREET, TURN LEFT INTO LYELL STREET TAXI RANK. YELL STREET, ALONG LYELL STREET, TURN RIGHT INTO LYELL LL STREET, ALONG LYELL STREET, TURN RIGHT INTO KING WATERSMEET ROAD, PROCEED TO PEACETOWN LOAD,
	ROAD INTO HAP	RISMITH ROAD, INTO R103, TURN RIGHT WATERS ROAD, INTO GCIZELA, OFF LOAD AND LOAD PASSI	SMEET ROAD, PRC	STREET, TURN LEFT INTO KEAT STREET, TURN RIGHT INTO PORT CEED TO PEACE TOWN, LOAD PASSENGERS, PROCEED INTO ABHANE OFF LOAD AND LOAD PASSENGERS TO HLATHINI OFF

		transport Department: Transport Province of KwaZulu-Natal		GAZETTE LGKZNG42-2024-JAN REGION: ALL
1)	Application Nur	nber: APP0168636	2)	Gazette Number: LGKZNG42-2024-JAN
3)	Applicant: SA M ID NO. 77092553	ABASO	4)	Applicant Address: P.O BOX 1451 ESTCOURT
5)	Existing Licence ID NO. NOT APP	e Holder: NOT APPLICABLE 'LICABLE	6)	3310 Existing Licence Holder Address: NOT APPLICABLE
7)	Type of applicat	ion: NEW OPERATING LICENCE	8)	Operating Licence Number: NOTAVAILABLE
9)	Vehicle Type: M	INIBUS	10)	1 X 15 (SEATED) + 0 (STANDING)
11)	Region: UTHUK	ELA		
12.1	2202EK2202EN0	0050211 - WEMBEZI TO ESCOURT		
	O., DEPO, FIVE F OFFLOADING TU STREET INTO T. ALTERNATIVE F FROM P29 NTAE ALEXANDRA ST SETTING DOWN 1. BACON FACT 2. NARROWTEX 3. MASONITE IN 4. MASONITE IN	KOOM, NKWEZELA, TURN LEFT TO LOCKSLOY, N JRN RIGHT INTO P29 NTABAMHLOPHE ROAD IN XXI RANK, OFFLOADING AND LOADING AND RET OUTE BAMHLOPHE ROAD, INTO HARRY MILLER ROAD, REET INTO TAXI RANK. OFFLOADING, LOADING AND PICKING UP PASSENGERS: DRY ROAD R103 INTO CONNOR STREET INTO A INTO LOSKOP ROAD. TO BROOMCLIFFE ROAD. TO BANK ROAD.	NEWLANDS, LOADIN TO MARTIN ROAD, F I'URN ALONG THE F SUBWAY ROAD, AL AND RETURN THE F	BERT STREET, PHILLIP STREET, AND TURN RIGHT INTO ORWARD ROUTE IN REVERSE.
10.0	5. MOSAIC INTO BANK ROAD. 2 2202EN2202DR10050199 - HLATHIKHULU TO MOOI RIVER			
12.2				
	FROM HLATHIKI ROUTE IN REVE		7, INTO K. P. X. 0088 I	MOOI RIVER TAXI RANK AND RETURN ALONG THE FORWARD
12.3	FROM APPROVE ALEXANDRA ST RESTRICTION N ALTERNATIVE F	REET TO APPROVED TAXI RANK IN ALEXANDRA UMBER 5, PICKING UP AND SETTING DOWN EN OUTE.	A STREET AND RETU ROUTE).	TO R103, INTO LORNE STREET, INTO HARDING STREET, INTO IRN ALONG THE FORWARD ROUTE IN REVERSE (SUBJECT TO
	APPROVED TAX SETTING DOWN 1. BACON FACT 2. NARROWTEX	I RANK IN ALEXANDRA STREET AND RETURN A AND PICKING UP PASSENGERS. DRY ROAD R103 INTO CONNOR STREET INTO A INTO LOSKOP ROAD. TO BROOMCLIFFE ROAD. TO BANK ROAD.	LONG FORWARD RO	
12.4	2202EN2202EN0 FROM APPROVE PROCEED ALON ROAD, RICHMOD	0050182 - DUTCH GOODHOME - ESTCOURT ED TAXI RANK IN D1246, DUTCH GOODHOME TU IG P29 OFFLOADING, PASS SHAYAMOYA, NEWL	ANDS, LOCKSLOY, N	DADING TOWARDS ESCOURT PASS UMTSHEZI HIGH SCHOOL, VEMBEZI TOWNSHIP ALONG P29 INTO MARTIN ROAD, HELLET ITO TAXI RANK OFFLOAD AND LOAD AND RETURN ALONG
	ALTERNATIVE P			D ALONG ALEXANDRA STREET, INTO TAXI RANK.
12.5	2202EN2202EN0 FROM APPROVE	0050183 - ESTCOURT TO MABHALONINI ED TAXI RANK IN MABHALONINI, INTO AND ALON	NG R103, INTO DRUN	MOND ROAD, LEFT INTO ALBERT STREET, RIGHT INTO PHILLIP
12.6	FROM APPROVE	0050184 - ESIGODLWENI TO ESTCOURT ED TAXI RANK IN ESIGODLWENI, INTO R17, INTC LEXANDRA TAXI RANK AND RETURN ALONG FO		INTO LORNE STREET, INTO HARDING STREET, INTO ALEXANDRA REVERSE.
12.7		0050197 - GCINUSIZI TO ESCOURT		
	SCHOOL, PROC			ND OFFLOADING TOWARDS ESCOURT PASS MTSHEZI HIGH NNOR STREET, LEFT INTO ALEXANDRA STREET, INTO TAXI RANK
	ALTERNATIVE F	OUTE.		
		INTO HARRY MILLER ROAD, RIGHT INTO SUBW ANK AND RETURN ALONG FORWARD ROTE IN R		TO ALBERT STREET, LEFT INTO PHILLIP STREET INTO ALEXANDRA
	SETTING DOWN	AND PICKING UP PASSENGERS:		
	2. NARROWTEX	DRY ROAD R103 INTO CONNOR STREET INTO A INTO LOSKOP ROAD; TO BROOMCLIFFE ROAD; DAMIC DOCLIFFE ROAD;	LEXANDRA STREET	INTO TAXI RANK.

		transport Department: Transport Province of KwaZulu-Natal		GAZETTE LGKZNG42-2024-JAN REGION: ALL
12.8	2202EN2202EN0	0050198 - HLATHIKHULU TO ESCOURT		
	POLICE STATIO	N, TURN TO P29 LOADING ALONG THE R		NG P28-9 VIA NHLALAKAHLE NTABAMHLOPHE DNLY ALONG P29 INTO MARTIN ROAD, HELLET SCOURT AND RETURN ALONG FORWARD ROUTE
		ED TAXI RANK IN HLATHIKHULU P170, IN REET RANK ESCOURT, DIRECT AND RE	fo R103, into drummond road, into Albef "URN .	RT STREET INTO HARDING STREET, INTO
	ALONG ALEXAN OR	DRA STREET INTO TAXI RANK ESCOUR	AND RETURN.	WAY ROAD, ALBERT STREET, PHILLIP STREET,
			3 JOIN P379, PASSING KWADLAMINI, KWANDAE STREET, ALEXANDRA STREET, INTO TAXI RANI	
		AND PICKING UP PASSENGERS:		
	2. NARROWTEX 3. MASONITE IN	INTO LOSKOP ROAD; TO BROOMCLIFFE ROAD; TO BANK ROAD; AND	INTO ALEXANDRA STREET INTO TAXI RANK.	
12.9		0050201 - ESCOURT HOSTEL TO ESCOU	RT	
	DRUMMOND RO	T TAXI RANK INTO ALEXANDRA STREET, AD, LEFT INTO LORNE STREET, INTO R ROUTE IN REVERSE	RIGHT INTO HARDING STREET, LEFT INTO AL 03, LEFT INTO KEMPS ROAD AND PROCEED T	BERT STREET, INTO EXTENSION ROAD, INTO O THE HOSTEL TAXI RANK AND RETURN ALONG
12.10	FROM APPROVE	E ROAD, OFFLOADING ONLY, PASS SHA	9 LOADING AND OFFLOADING INTO EMTSHEZ YAMOYA, NEWLANDS, LOCKSLOY AND WEMBB ALEXANDRA STREET INTO TAXI RANK AND RE	EZI, INTO MARTIN ROAD, HELLET ROAD,
		HARRY MILLER ROAD, SUBWAY ROAD, OADING AND RETURN.	ALBERT STREET, PHILLIP STREET, ALONG ALE	EXANDRA STREET INTO TAXI RANK
		HARRY MILLER ROAD, SUBWAY ROAD, OADING AND RETURN.	ALBERT STREET, PHILLIP STREET, ALONG ALE	EXANDRA STREET INTO TAXI RANK
12.11	FROM MHUBHEI AND TURN RIGH TURN LEFT INTO FROM MHUBHEI	IT INTO P29 NTABAMHLOPHE ROAD, OF D ALEXANDRA STREET INTO TAXI RANK NI ALONG P17, DALTON, LOADING AND (OFFLOADING ALONG THE WAY. PASS GREYS "LOADING, INTO MARTIN ROAD, HELLET ROAD AND RETURN ALONG THE FORWARD ROUTE I OFFLOADING ALONG THE WAY, PASS GREYST REET, AND TURN LEFT INTO ALEXANDRA STR	D, RICHMOND ROAD, CONNOR STREET, AND
		HARRY MILLER ROAD, RIGHT INTO SUE HE TAXI RANK AND RETURN.	WAY ROAD, RIGHT INTO ALBERT STREET, LEF	T INTO PHILLIP STREET, INTO ALEXANDRA
	AND RETURN.		AD,INTO ALBERT STREET INTO PHILLIPS STRI	EET INTO ALEXANDRA STREET INTO TAXI RANK
12.12	2202EN2202EN0	0050205 - MDWEBU TO ESCOURT		
	LOCHSLOY, WE AND RETURN A	MBEZI, INTO MARTIN ROAD, HELLET RO LONG THE FORWARD IN REVERSE.	ONG D1382, LEFT INTO P29, PASS EMTSHEZI H AD, RICHMOND ROAD, CONNOR STREET, LEFT	
12.13		0050206 - PHAPHAKHULU TO ESCOURT		
	LOADING AND C	FFLOADING AND TURN RIGHT INTO R74	AGITTARIUS AVENUE, PHAPHAKHULU INTO R; , INTO R103, INTO LORNE STREET, INTO HARE G, LOADING AND RETURN ALONG THE FORWA	
12.14	2202EN2202EN0	0050207 - SHAYAMOYA TO ESCOURT.		
	LOADING AND C	FFLOADING, PASS SHAYAMOYA, NEWL	ANDS, LOCHSLOY, WEMBEZI, OFFLOADING OF DAD, CONNOR STREET, INTO ALEXANDRA STF	
	ALTERNATIVE R	OUTE		
		HARRY MILLER ROAD, SUBWAY ROAD, THE FORWARD ROUTE IN REVERSE.	ALBERT STREET, ALONG ALEXANDRA STREET	FINTO THE TAXI RANK AND
	SETTING DOWN	AND PICKING UP PASSENGERS:		
	1.BACON FACTO STREET INTO 1	DRY ROAD R103 INTO CONNOR STREET	INTO ALEXANDRA	
	2.NARROWTEX	INTO LOSKOP ROAD. TO BROOMCLIFFE ROAD. TO BANK ROAD.		

		transport Department: Transport Province of KwaZulu-Nata	1	GAZETTE LGKZNG42-2024-JAN REGION: ALL
12.15	FROM APPROVE SCHOOL, INTO HELLET ROAD, F	P29, NTABAMHLOPHE ROAD, OFFLOA	IDABA, MHLUNGWINI SCHOOL, A 1416, LOADING DING ONLY PASS SHAYAMOYA, NEWLANDS, LO AND TURN LEFT INTO ALEXANDRA STREET INTO FRSE.	CKSLOY, WEMBEZI INTO A MARTIN ROAD,
	ALTERNATIVE FROM P29 INTO AND RETURN.	HARRY MILLER ROAD, SUBWAY ROA	D, ALBERT STREET ALONG ALEXANDRA STREET	T, INTO THE TAXI RANK, OFFLOADING, LOADING
12.16	2202EN2202EN0	0050210 - SOBABILI TO ESCOURT	-	
	EMTSHEZI HIGH	SCHOOL, SHAYAMOYA, NEWLANDS,	ALONG D1241, LEFT INTO P29 NTABAMHLOPHE LOCHSLOY, WEMBEZI INTO MARTIN ROAD, HELL EFT INTO ALEXANDRA STREET INTO THE TAXI RA	
	ALTRERANTIVE	ROUTE		
	FROM P29 INTO RETURN.	HARRY MILLER ROAD, SUBWAY ROA	D, ALBERT STREET, PHILLIP STREET ALONG ALE	EXANDRA STREET INTO THE TAXI RANK AND
	SETTING DOWN	AND PICKING UP PASSENGERS:		
	STREET INTO 1 2.NARROWTEX	DRY ROAD R103 INTO CONNOR STREI FAXI RANK. INTO LOSKOP ROAD. TO BROOMCLIFFE ROAD.	ET INTO ALEXANDRA	
	4.MASONITE INT 5.MOSAIC INTO	O BANK ROAD.		
12.17	2202EN2203BL10 FROM APPROVE WAY. UP TO WE	0050215 - ESTCOURT TO ZWELISHA: ED TAXI RANK IN ZWELITSHA LOCATIO	ON AND TURN LEFT INTO P29 NTABAMHLOPHE R MARTIN ROAD, HELLET ROAD, RICHMOND ROAD ORWARD ROUTE IN REVERSE.	
12.18	FROM APPROVE STREET, LEFT II ROAD, PROCEE REVERSE ROUT ALTERNATIVE B FROM KHWEZI U STRAIGHT TILL	NTO ALBERT STREET DROP/PICK ALC D STRAIGHT THEN RIGHT UNNAMED TES TO ESTCOURT TAXI RANK. ACKWARD ROUTE: JNNMAED ROADS WITH PASSENGER: HARDING STREET LEFT ALBERT STRI	ONG LEFT LORNE STREET CROSSING THE BRIDG ROAD TO KHWEZI DROPPING OFF PASSENGERS	S AND PICKING UP PASSENGERS ALONG ROAD IN ROSSING THE BRIDGE BECOMES LORNE STREET
	DROPPING/PICK	KING PASSENGERS.		

		transport Department: Transport Province of KwaZulu-Natal		GAZETTE LGKZNG42-2024-JAN REGION: ALL
1)	Application Nu	mber: APP0168638	2)	Gazette Number: LGKZNG42-2024-JAN
3)	Applicant: SA M ID NO. 7709255 Association: ES		4)	Applicant Address: P.O BOX 1451 ESTCOURT 3310
5)	Existing Licenc ID NO. NOT API	e Holder: NOT APPLICABLE PLICABLE	6)	Existing Licence Holder Address: NOT APPLICABLE
7)	Type of applica	tion: NEW OPERATING LICENCE	8)	Operating Licence Number: NOTAVAILABLE
9) 11)	Vehicle Type: M Region: UTHUK		10)	1 X 15 (SEATED) + 0 (STANDING)
12.1	2202EK2202EN0	00050211 - WEMBEZI TO ESCOURT		
	Q. DEPO, FIVE F OFFLOADING T	ROOM, NKWEZELA, TURN LEFT TO LOCKSLOY, NEWL	ANDS, LOADIN ARTIN ROAD, H	AND WEMBEZI RANK, INTO LONGHOMES, MAHHASHINI, KHWEZI, V. G AND OFFLOADING AND TURN INTO C SECTION LOADING AND IELLET ROAD, CONNOR STREET AND TURN LEFT INTO ALEXANDRA ORWARD ROUTE IN REVERSE.
	ALTERNATIVE F	ROUTE		
		BAMHLOPHE ROAD, INTO HARRY MILLER ROAD, SUB REET INTO TAXI RANK. OFFLOADING, LOADING AND		BERT STREET, PHILLIP STREET, AND TURN RIGHT INTO ORWARD ROUTE IN REVERSE.
	SETTING DOWN	AND PICKING UP PASSENGERS:		
	2. NARROWTEX 3. MASONITE IN	ORY ROAD R103 INTO CONNOR STREET INTO ALEXA INTO LOSKOP ROAD. ITO BROOMCLIFFE ROAD. ITO BANK ROAD. BANK ROAD.	NDRA STREET	INTO TAXI RANK.
12.2	2202EN2202BQ	10050194 - ESCOURT TO NEWCASTLE.		
	R103, TURN RIG		L STREET, CRA	T, LEFT INTO ALBERT STREET, RIGHT INTO DRUMMOND LEFT INTO WSHAW ROAD INTO NEWCASTLE ROAD (N11) INTO APPROVED
12.3	2202EN2202DR	10050199 - HLATHIKHULU TO MOOI RIVER		
	ROUTE IN REVE	ERSE.		MOOI RIVER TAXI RANK AND RETURN ALONG THE FORWARD
12.4	2202EN2202EN0 PASSENGERS E		O POINT WITHI	N THE PROVINCE KZN ONLY. NO PICKING OR SETTING DOWN OF
12.5	FROM APPROV ALEXANDRA ST		EET AND RETU	TO R103, INTO LORNE STREET, INTO HARDING STREET, INTO RN ALONG THE FORWARD ROUTE IN REVERSE (SUBJECT TO
	APPROVED TAX SETTING DOWN 1. BACON FACT 2. NARROWTEX 3. MASONITE IN	ED TAXI RANK IN FRERE, TURN RIGHT INTO R103, INT (I RANK IN ALEXANDRA STREET AND RETURN ALONG I AND PICKING UP PASSENGERS. ORY ROAD R103 INTO CONNOR STREET INTO ALEXA INTO LOSKOP ROAD. ITO BROOMCLIFFE ROAD. ITO BANK ROAD.	G FORWARD RC	
12.6	FROM APPROV PROCEED ALO ROAD, RICHMO	NG P29 OFFLOADING, PASS SHAYAMOYA, NEWLANDS	S, LOCKSLOY, V	DADING TOWARDS ESCOURT PASS UMTSHEZI HIGH SCHOOL, VEMBEZI TOWNSHIP ALONG P29 INTO MARTIN ROAD, HELLET ITO TAXI RANK OFFLOAD AND LOAD AND RETURN ALONG
	ALTERNATIVE F FROM P29 INTC	ROUTE 9 HARRY MILLER ROAD, ALBERT STREET, INTO PHILLI	IP STREET ANI	D ALONG ALEXANDRA STREET, INTO TAXI RANK.
12.7	FROM APPROV	00050183 - ESTCOURT TO MABHALONINI ED TAXI RANK IN MABHALONINI, INTO AND ALONG R1 ALEXANDRA STREET, INTO ALEXANDRA STREET TAXI		IMOND ROAD, LEFT INTO ALBERT STREET, RIGHT INTO PHILLIP TURN ALONG THE FORWARD ROUTE IN REVERSE.
12.8	FROM APPROV	00050184 - ESIGODLWENI TO ESTCOURT ED TAXI RANK IN ESIGODLWENI, INTO R17, INTO AND ALEXANDRA TAXI RANK AND RETURN ALONG FORWA	ALONG R103, I	INTO LORNE STREET, INTO HARDING STREET, INTO ALEXANDRA

		transport Department: Transport Province of KwaZulu-Nata	GAZETTE LGKZNG42-2024-JAN REGION: ALL
12.9	FROM APPROVI SCHOOL, PROC		RIGHT INTO P29, LOADING AND OFFLOADING TOWARDS ESCOURT PASS MTSHEZI HIGH NTO HELLET ROAD, INTO CONNOR STREET, LEFT INTO ALEXANDRA STREET, INTO TAXI RANK ISE.
			O SUBWAY ROAD, RIGHT INTO ALBERT STREET, LEFT INTO PHILLIP STREET INTO ALEXANDRA OTE IN REVERSE.
	1. BACON FACT 2. NARROWTEX	INTO LOSKOP ROAD; TO BROOMCLIFFE ROAD;	T INTO ALEXANDRA STREET INTO TAXI RANK.
12.10	FROM APPROVI POLICE STATIO ROAD, RICHMO IN REVERSE. OR FROM APPROVI ALEXANDRA ST OR FROM APPROVI ALONG ALEXAN OR FROM APPROVI ROAD, SUBWAY RETURN. SETTING DOWN 1. BACON FACT 2. NARROWTEX 3. MASONITE IN	N, TURN TO P29 LOADING ALONG THE ND ROAD, CONNOR STREET, TURN LE ED TAXI RANK IN HLATHIKHULU P170, REET RANK ESCOURT, DIRECT AND R ED TAXI RANK IN HLATHIKHULU P171 II DRA STREET INTO TAXI RANK ESCOU ED TAXI RANK IN HLATHIKHULU INTO F ROAD, INTO ALBERT STREET, PHILLIF I AND PICKING UP PASSENGERS: ORY ROAD R103 INTO CONNOR STREE INTO LOSKOP ROAD; TO BROOMCLIFFE ROAD; TO BANK ROAD; AND	TO R103, INTO P29, HARRY MILLER ROAD, SUBWAY ROAD, ALBERT STREET, PHILLIP STREET,
12.11	FROM ESCOUR		URT T, RIGHT INTO HARDING STREET, LEFT INTO ALBERT STREET, INTO EXTENSION ROAD, INTO 1103, LEFT INTO KEMPS ROAD AND PROCEED TO THE HOSTEL TAXI RANK AND RETURN ALONG
12.12	2202EN2202ENC FROM APPROVI NTABAMHLOPH RICHMOND RO/ FROM P29 INTO OFFLOADING, L FROM P29 INTO	0050203 - ESTCOURT TO KWA-DLAMIN ED TAXI RANK IN KWA-DLAMINI INTO P E ROAD, OFFLOADING ONLY, PASS SH ID, CONNOR STREET, TURN LEFT INTO HARRY MILLER ROAD, SUBWAY ROAD OADING AND RETURN.	79 LOADING AND OFFLOADING INTO EMTSHEZI HIGH SCHOOL AND TURN RIGHT INTO P29 AYAMOYA, NEWLANDS, LOCKSLOY AND WEMBEZI, INTO MARTIN ROAD, HELLET ROAD, ALEXANDRA STREET INTO TAXI RANK AND RETURN THE FORWARD ROUTE IN REVERSE. , ALBERT STREET, PHILLIP STREET, ALONG ALEXANDRA STREET INTO TAXI RANK , ALBERT STREET, PHILLIP STREET, ALONG ALEXANDRA STREET INTO TAXI RANK
12.13	FROM MHUBHE AND TURN RIGH TURN LEFT INTO FROM MHUBHE ROAD, INTO MA AND RETURN. FROM P29 INTO STREET, INTO T	IT INTO P29 NTABAMHLOPHE ROAD, C D ALEXANDRA STREET INTO TAXI RAN IN ALONG P17, DALTON, LOADING AND RTIN ROAD, HELLET ROAD, CONNOR S HARRY MILLER ROAD, RIGHT INTO SU HE TAXI RANK AND RETURN.	D OFFLOADING ALONG THE WAY. PASS GREYSTONE, HILTON FARM, WEMBEZI OFFLOADING FFLOADING, INTO MARTIN ROAD, HELLET ROAD, RICHMOND ROAD, CONNOR STREET, AND (AND RETURN ALONG THE FORWARD ROUTE IN REVERSE. OFFLOADING ALONG THE WAY, PASS GREYSTONE, BLUE HAZE, INTO P29 NTABAMHLOPHE TREET, AND TURN LEFT INTO ALEXANDRA STREET, INTO TAXI RANK, OFFLOADING, LOADING BWAY ROAD, RIGHT INTO ALBERT STREET, LEFT INTO PHILLIP STREET, INTO ALEXANDRA OAD,INTO ALBERT STREET INTO PHILLIPS STREET INTO ALEXANDRA STREET INTO TAXI RANK
12.14	2202EN2202EN0 FROM APPROVI LOCHSLOY, WE		LONG D1382, LEFT INTO P29, PASS EMTSHEZI HIGH SCHOOL, SHAYAMOYA, NEWLANDS, DAD, RICHMOND ROAD, CONNOR STREET, LEFT INTO ALEXANDRA STREET, INTO TAXI RANK
12.15	FROM APPROVI	FFLOADING AND TURN RIGHT INTO R	T SAGITTARIUS AVENUE, PHAPHAKHULU INTO R74, WEENEN ROAD AND LEFT TO ESIGODLWENI, 4, INTO R103, INTO LORNE STREET, INTO HARDING STREET AND TURN RIGHT INTO NG, LOADING AND RETURN ALONG THE FORWARD ROUTE IN REVERSE.

	1				
		transport		GAZETTE	
		Department:	I	_GKZNG42-2024-JAN	
		Transport		REGION: ALL	
	and a second	Province of KwaZulu-Natal		AEGION. ALL	
12.16	2202EN2202EN0	0050207 - SHAYAMOYA TO ESCOURT.			
	LOADING AND C	OFFLOADING, PASS SHAYAMOYA, NEWL	O BOSHI, INTO SHAYAMOYA A, INTO SHAYAMOYA ANDS, LOCHSLOY, WEMBEZI, OFFLOADING ONLY, OAD, CONNOR STREET, INTO ALEXANDRA STREET IN REVERSE.		
	ALTERNATIVE R	IOUTE			
		HARRY MILLER ROAD, SUBWAY ROAD, THE FORWARD ROUTE IN REVERSE.	ALBERT STREET, ALONG ALEXANDRA STREET INT	O THE TAXI RANK AND	
	SETTING DOWN	AND PICKING UP PASSENGERS:			
	1.BACON FACTO STREET INTO	DRY ROAD R103 INTO CONNOR STREET	INTO ALEXANDRA		
	2.NARROWTEX	INTO LOSKOP ROAD. TO BROOMCLIFFE ROAD.			
	4.MASONITE INT 5.MOSAIC INTO	fo bank road.			
12.17	2202EN2202EN0 FROM APPROVE SCHOOL, INTO HELLET ROAD, I	0050208 - ESTCOURT TO ESTCOURT ED TAXI RANK IN MVUNDLWENI KWAND. P29, NTABAMHLOPHE ROAD, OFFLOAD	ABA, MHLUNGWINI SCHOOL, A 1416, LOADING ANE ING ONLY PASS SHAYAMOYA, NEWLANDS, LOCKSI D TURN LEFT INTO ALEXANDRA STREET INTO THE SE.	_OY, WEMBEZI INTO A MARTIN ROAD,	
	ALTERNATIVE FROM P29 INTO AND RETURN.	HARRY MILLER ROAD, SUBWAY ROAD,	ALBERT STREET ALONG ALEXANDRA STREET, INT	O THE TAXI RANK, OFFLOADING, LOADING	
12.18	2202EN2202EN00050209 - ESCOURT TO EMMAUS				
	R74, INTO WINT		RA STREET, INTO PHILLIP STREET, INTO ALBERT S DSKOP ROAD AND PROCEED TO EMMAUS MISSION SKOP ROAD.		
12.19	2202EN2202EN0	0050210 - SOBABILI TO ESCOURT			
	FROM APPROVED TAXI RANK IN SOBABILI, INTO AND ALONG D1241, LEFT INTO P29 NTABAMHLOPHE ROAD LOADING AND OFFLOADING. PASS EMTSHEZI HIGH SCHOOL, SHAYAMOYA, NEWLANDS, LOCHSLOY, WEMBEZI INTO MARTIN ROAD, HELLET ROAD, RICHMOND ROAD, CONNOR STREET, TURN LEFT INTO ALEXANDRA STREET INTO THE TAXI RANK AND RETURN ALONG THE FORWARD ROI IN REVERSE.				
	ALTRERANTIVE	ROUTE			
	FROM P29 INTO RETURN.	HARRY MILLER ROAD, SUBWAY ROAD,	ALBERT STREET, PHILLIP STREET ALONG ALEXAN	IDRA STREET INTO THE TAXI RANK AND	
	SETTING DOWN	AND PICKING UP PASSENGERS:			
	STREET INTO 2.NARROWTEX	INTO LOSKOP ROAD. FO BROOMCLIFFE ROAD. FO BANK ROAD.	INTO ALEXANDRA		
12.20	FROM APPROVE WAY. UP TO WE STREET INTO TA	MBEZI, PROCEED ALONG P29, INTO MA AXI RANK AND RETURN ALONG THE FO	AND TURN LEFT INTO P29 NTABAMHLOPHE ROAD RTIN ROAD, HELLET ROAD, RICHMOND ROAD, CO RWARD ROUTE IN REVERSE.		
12.21	FROM APPROVE STREET, LEFT II ROAD, PROCEE REVERSE ROUT ALTERNATIVE B FROM KHWEZI I STRAIGHT TILL	NTO ALBERT STREET DROP/PICK ALON D STRAIGHT THEN RIGHT UNNAMED RC I'ES TO ESTCOURT TAXI RANK. JACKWARD ROUTE: JNNMAED ROADS WITH PASSENGERS I	SENGERS TURN RIGHT INTO ALEXANDRA STREET (G LEFT LORNE STREET CROSSING THE BRIDGE D DAD TO KHWEZI DROPPING OFF PASSENGERS AND NTO LEFT KEMPS ROAD, TURN RIGHT R103 CROSS T RIGHT PHILIP STREET THEN RIGHT INTO APPRO	OOP/PICK PROCEED, TURN LEFT KEMPS D PICKING UP PASSENGERS ALONG ROAD IN SING THE BRIDGE BECOMES LORNE STREET	

		transport Department: Transport Province of KwaZulu-Natal		GAZETTE LGKZNG42-2024-JAN REGION: ALL	
1)	Application Nur	nber: APP0168641	2)	Gazette Number: LGKZNG42-2024-JAN	
3)	Applicant: SD N ID NO. 85110154 Association: DA		4)	Applicant Address: 8749 CINDERELLA PARK PMB 3201	
5)	Existing Licence ID NO. 62033002	e Holder: TC NDLOVU 295080	6)	Existing Licence Holder Address: P O BOX 646 WARTBURG 3233	
7)	Type of applicat	ion: NORMAL TRANSFER	8)	Operating Licence Number: LGKZN0403001875	
9)	Vehicle Type: M		10)	1 X 15 (SEATED) + 0 (STANDING)	
11)	Region: UMGUN	IGUNDLOVU			
12.1	2100H321004R1	0049464 - DALTON TO DURBAN			
		/I DALTON RANK NO.1 (KPX0051) VIA P503, P63, P OM DURBAN VIA N3, OHRTMANN, GREYTOWN, M			
12.2		0049466 - WARTBURG TO DALTON	R6, P424, MR25, P6	3, P503 TO DALTON RANK NO.1 (KP20051).	
	INBOUND: FROM	/ WARTBURG RANK NO.1 - MR25 (KPX0054) VIA N OM DALTON RANK NO.1 (KPX0054) VIA P503, P63			
12.3		049467 - NEW HANOVER TO PIETERMARITZBUR	,		
INBOUND: FROM NEW HANOVER RANK - MR6 (KPX0050) VIA MR6, GREYTOWN, CHURCH, OLD MARKET, TO LONGMA ADJACENT CAPITAL CENTRE CAR PARK (KPC0083).		RCH, OLD MARKET, TO LONGMARKET STREET RANK NO. 4			
	OUTBOUND FRO GREYTOWN, MF	DM: LONGMARKET STREET RANK NO.4 ADJACEN 16 TO (DESTINATION): NEW HANOVER RANK MR6	NT CAPITAL CENTR 6 (KPX0050).	E CAR PARK (KPC0083) VIA: LONGMARKET, EAST, CHURCH,	
12.4	2100H32202C71	0049468 - NEW HANOVER TO GREYTOWN			
		/I NEW HANOVER RANK MR6 (KPX0060) VIA MR6 ⁻ OM GREYTOWN VIA MR6 TO NEW HANOVER RAN			
12.5	2100H32100H30	0049469 - NEW HANOVER TO DALTON			
		/I NEW HANOVER RANK- MR6 (KPX0050) VIA MR6, OM DALTON RANK NO.1 (KPX0050) VIA: P156, MR			
12.6	2100M92202KP0	0049473 - WARTBURG TO NEW HANOVER			
		/I WARTBURG RANK NO. 1 MR25 (KPX0054) VIA P [.] OM NEW HANOVER RANK MR6 (KPX0054) VIA MR			
12.7	238O0Y2100H30	0049462 - DALTON TO PIETERMARITZBURG			
	INBOUND FROM: DALTON – RANK NO.1 (KPX0051) VIA P503, P36, MR52, P424, MR6, GREYTOWN, CHURCH, OLD MARKET TO LONGMARKET - ADJACENT CAPITAL CENTRE CAR PARK RANK NO.4, (KPC0083). OUTBOUND: FROM LONGMARKET STREET - ADJACENT CAPITAL CENTRE CAR PARK NO.4 (KPC0083), VIA LONGMARKET, EAST, CHURCH, GREYTOWN, MR6, P424, MR25, P36, P503 TO DALTON RANK NO.4 (KPX0051).				
12.8	2100H32202C71	0049463 - DALTON TO GREYTOWN			
	INBOUND: FROM OUTBOUND: FR	I GREYTOWN AND JOHANNESBURG VIA P342, P1 OM GREYTOWN AND JOHANNESBURG VIA (N3, P	159, MR6, (GREYTO 294, P12 – GREYTO	WN - P12, P294, N3) TO GREYTOWN AND JOHANNESBURG. WN) MR6, P159, P342 TO DALTON (KPX0051).	
12.9	2100H321004R1	0049465 - DALTON TO TONGAAT			
		/ DALTON RANK NO.1 (KPX0051) VIA P581, P156, J OM TONGAAT VIA (P2-2), MR25, P181 TO DALTON			
12.10	2100H32100H30	0049470 - NJENGABANTU TO DALTON			
	INBOUND: FROM NJENGABANTU VIA P278, P158, P156 TO DALTON RANK NO.1 (KPX0051). OUTBOUND: FROM DALTON RANK NO.1 (KPX0051) VIA P156, P158, P278 TO NJENGABANTU (KPX0080).				

	transport Department: Transport Province of KwaZulu-Natal		GAZETTE LGKZNG42-2024-JAN REGION: ALL			
1)	Application Number: APP0168648	2)	Gazette Number: LGKZNG42-2024-JAN			
3)	Applicant: SP MKIZE ID NO. 8203031229083 Association: KWAMNYANDU TAXI OWNERS ASSOCIATION	4)	Applicant Address: WARD 6 NYAVINI LOCATION IXOPO HIGHLATS 3306			
5)	Existing Licence Holder: ZJ MBELU ID NO. 8804140472082	6)	Existing Licence Holder Address: 129 WINSTON ROAD WESTVILLE DURBAN KWA-ZULU NATAL 3629			
7)	Type of application: DECEASED TRANSFER AND NEW OPERATING LICENCE	8)	Operating Licence Number: LGKZN1203000546			
9)	Vehicle Type: MINIBUS TAXI	10)	1 X 9-16 (SEATED) + 0 (STANDING)			
11)	Region: NINGIZMU 2					
12.1	2206QB21004R00049767 - UMLAZI SECTION Z TO DURBAN METRO FROM Z RANK JOIN ROAD 2403 TO PHASE 4.5.6.7.8, LEFT INTO ROAD 2456 II RIGHT INTO 107159, RIGHT INTO SOUTH SPINAL ROAD, TURN INTO (MR60), LEFT INTO MR60, RIGHT INTO ROAD 2103 U SECTION, TURN LEFT INTO ROA CRESCENT, JOIN MAYIBUYE DRIVE AND PROCEED AS PER ROUTE 5.	UMBUM	BULU ROAD TO Y SECTION PHILANI AREA AND RETURN, TURN			
12.2	2206QB21004R00049768 - UMLAZI SECTION Z TO DURBAN METRO					
	FROM Z RANK JOIN MKHIWANE STREET, LEFT INTO MAYIBUYE DRIVE, TURN RIGHT INTO ROAD 1603, TURN RIGHT INTO UMDLEBE ROAD, RIGHT INTO BANANA ROAD, LEFT JOIN UMDLEBE ROAD, RIGHT INTO ROAD 1603 INTO ROAD 1703, 1702, UNIT 17, TURN RIGHT, JOIN MANGOSUTHU HIGHWAY AND PROCEED AS PER ROUTE 5.					
12.3	2206QB21004R00049765 - UMLAZI SECTION Z TO DURBAN METRO FROM Z RANK, JOIN SPINAL ROAD, TURN RIGHT INTO SIMELNANE ROAD, TI TURN RIGHT INTO NGWENYA GROVE, TURN RIGHT INTO BOYI SIMELANE A' PROCEED AS PER ROUTE 5.					
12.4	2206QB21004R00049766 - UMLAZI SECTION Z TO DURBAN METRO					
	FROM Z RANK, JOIN SOUTH SPINAL ROAD, TURN RIGHT INTO CHICAGO CR SECTION, SOUTH SPINAL ROAD, TURN INTO BHAMBATHA STREET, TURN IN LEFT INTO JEOE LN, TURN RIGHT INTO MAFUKUZELA STREET, TURN LEFT RIGHT INTO NANDI ROAD, LEFT INTO MAFUKUZELA STREET, RIGHT INTO JE PER ROUTE 5.	ITO SHA NTO MS	KA CIRCLE (BB). TURN RIGHT INTO BHAMBATHA STREET, TURN SQHOBOZA CRESCENT, TURN LEFT INTO MNYANDU ROAD, TURN			
12.5	2206QB21004R00049769 - UMLAZI SECTION Z TO DURBAN METRO					
	5.1. FROM Z RANK, JOIN SOUTH SPINAL ROAD, LEFT INTO ROAD 2631 INTO ROAD, TURN RIGHT INTO ROAD 2403, INTO MAYIBUYE STREET, TURN LEFT TURN LEFT INTO ROAD 421 AND JOIN MANGOSUTHU HIGHWAY, V ROBOT, I JOIN M4 FREEWAY TO DURBAN INTO WEST STREET TO POINT ROAD, TURI KINGSGATE TO MARKET, TO RANK 101/50 AND RETURN ALONG THE SAME	INTO PI PASS EZ N LEFT I	HAMBILI ROAD, P SECTION, TURN RIGHT INTO MAYIBUYE DRIVE, ZIMBUZINI, PASS MSHIYENI HOSPITAL, PASS REUNION, JOIN M30, INTO FIELD STREET, TURN LEFT INTO PINE STREET, ALONG			
	5.2. FROM Z RANK JOIN MKHIWANE STREET, LEFT INTOMAYIBUYE DRIVE, T ROAD, RIGHT INTOMANGOSUTHU HIGHWAY TO SOUTH COAST ROAD PASS INTO SARNIA ROAD, INTO UMBILO ROAD, RIGHTINTO BEREA ROAD, LEFT IN ROAD AND PROCEED TO MARKET RANK 101/50, AND RETURN.	WEMA,	MOBENI, CLAIRWOOD, LEFT INTO EDWIN SWALES VCDRIVE RIGHT			
	5.3. FROM MANGOSUTHU HIGHWAY, RIGHT INTO ROAD NO.12 AND PROCED SOUTH COAST ROAD, RIGHT INTO SOUTH COAST ROAD, PROCEED TO JOIN	ED TURI N M4 INF	NING LEFT INTO EZIMBUZINI TAXI RANK OR PROCEED JOINING OLD (OSI ALBERTLUTHULI FREEWAY AND PROCEED TO RANK 101/50.			
	5.4. FROM MANGOSUTHU HIGHWAY TURN LEFT INTO OFF RAMP "TO MSHIYENI HOSPITAL AND TURNING LEFT INTO AN ONRAMP TO MANGOSUTHU HIGHWAY INTO SOUTH COAST ROAD AND PROCEED TO THE M4 (INKOSI ALBERT LUTHULI FREEWAY). LEFT INTO MOORE ROAD OFF RAMP INTO WARWICK AVENUE, RIGHT INTO ALICE STREET, RIGHT INTO MARKET ROAD AND PROCEED TO RANK 101/50 ON MARKET ROAD.					
	ALTERNATIVE					
	5.5. FROM M4 RIGHT INTO WEST STREET INTO POINT ROAD, RIGHT "INTO E ROAD, INTO LEOPARD STREET, INTO WARWICK AVENUE, RIGHT INTO ALIC MARKET ROAD AND RETURN SUBSTANTIALLY ALONG THE SAME ROUTE IN	E STREE	ET, RIGHT INTO MARKET ROAD AND PROCEED TO RANK 101/50 ON			
	5.6. FROM M4 LEFT INTO MOORE ROAD OFF RAMP INTO WARWICK "AVENU QUEEN STREET AND PROCEED TO RANK ON QUEEN OUTSIDE THE CATHEI IN REVERSE.					

		transport Department: Transport Province of KwaZulu-Natal		GAZETTE LGKZNG42-2024-JAN REGION: ALL
1)	Application Nur	nber: APP0168655	2)	Gazette Number: LGKZNG42-2024-JAN
3)	Applicant: NE M ID NO. 72031854 Association: NT		4)	Applicant Address: 362 CARR STREET MEADOWLANDS ZONE 4 SOWETO 1852
5)	Existing Licence ID NO. 51070655	e Holder: ME MHLONGO 583088	6)	Existing Licence Holder Address: LOT 2218 WESTRICH, NEWLANDS WEST KWAZULU-NATAL KWA-ZULU NATAL 4037
7)	Type of applicat	tion: DECEASED TRANSFER AND NEW OPERATING	8)	Operating Licence Number: LKNKZN0144656
9)	Vehicle Type: M	IINIBUS TAXI	10)	1 X 9-16 (SEATED) + 0 (STANDING)
11)	Region: GREAT	ER NORTH		
12.1	 2206MY21004R00050292 - NTUZUMA A&B TO DURBAN 1.1. FROM NTINI TAXI STOP ON INGCEBO DRIVE, ALONG INGCEBO DRIVE TO INTUZUMA BUS DEPORT AND RETURN, TURNING LEFT INTO MQHAW ROAD, LEFT INTO EGUGWINI STREET, RIGHT INTO MPALA ROAD, LEFT INTO MQHAWE ROAD, RIGHT INTO MNCAKA ROAD, LEFT INTO MPANGELE ROAD, RIGHT INTO MALANDELA ROAD, INTO INANDA ROAD (M21). 1.2. FROM NTINI TAXI STOP ON INGCEBO DRIVE, ALONG INGCEBO DRIVE TO NTUZUMA BUS DEPOT AND RETURN, TURNING LEFT INTO MQHAWE ROAD, LEFT INTO EGUGWINI STREET, RIGHT INTO MPALA ROAD, RIGHT INTO MQHAWE ROAD, LEFT INTO INGCEBO DRIVE LEFT INTO NKASA ROAD, LEFT INTO EGUGWINI STREET, RIGHT INTO MPALA ROAD, RIGHT INTO MQHAWE ROAD, LEFT INTO INGCEBO DRIVE LEFT INTO NKASA ROAL LEFT INTO MPANGELE ROAD, RIGHT INTO BHEJANE ROAD, RIGHT MPISI ROAD, LEFT INTO NTUZUMA MAIN, LEFT INTO CASTLEHILL DRIVE, LEFT I HILLDALE DRIVE, RIGHT INTO BRIARDALE DRIVE, RIGHT INTO INANDA ROAD (M21). 1.3. FROM NTINI TAXI STOP ON INGCEBO DRIVE TO NTUZUMA BUS DEPOT AND RETURN, TURNING LEFT INTO MOHAWE ROAD, LEFT INTO MAMAWE ROAD, LEFT INTO MAMAWE ROAD, RIGHT INTO MAMAWE ROAD, RIGHT INTO MAMAWE ROAD, RIGHT INTO MALA ROAD, RIGHT INTO KASA ROAD, RIGHT INTO MHAWE ROAD, LEFT INTO INACEBO DRIVE, LEFT INTO NKASA ROAD, RIGHT INTO KASA ROAD, RIGHT INTO MOHAWE ROAD, LEFT INTO INGCEBO DRIVE, LEFT INTO NKASA ROAD, RIGHT INTO KASA STREET, RIGHT INTO PALA ROAD, RIGHT INTO MQHAWE ROAD, LEFT INTO INGCEBO DRIVE, LEFT INTO NKASA ROAD, RIGHT INTO KHWEZI ROA RIGHT INTO ZAZI ROAD, INTO PHEPHENS ROAD, LEFT INTO SIGODI ROAD, LEFT INTO MALANDELA ROAD, INTO INANDA ROAD (M21). ALTERNATIVE ROUTE. 1.4. FROM ANY OF THE ABOVE ROUTES WITHIN NTUZUMA A & B, INTO INANDA ROAD (M21) ALONG M21 INTO INANDA HIGHWAY, INTO INANDA ROA (M21), INTO UMGENI ROAD (R102), INTO SOLDIERS WAY, RIGHT INTO GUEEN STREET, RIGHT INTO FIELD STREET AND PROCEED TO RANK 251 OI FIELD STREET. 			
	DUTCH ROAD T	AXI RANK.	ROCEED	TO RANK 251 IN WARWICK AVENUE {WARWICK AVENUE/OLD
12.2	21004R2206MY0	0050293 - DURBAN TO NTUZUMA A & B: RETURN ROUTE:		
	SEACOW LAKE	ROAD, INTO INANDA ROAD (M21).) UMGENI ROAD (R102), INTO NORTH COAST ROAD, LEFT INTO
	INANDA ROAD (EXPRESSWAY (INTO INGCEBO	M21) ALONG M21 INTO INANDA HIGHWAY, LEFT INTO NEWL/ NTUZUMA MAIN), RIGHT INTO MPISI ROAD, LEFT INTO BHEJ	ANDS WI	IRN RIGHT INTO OFF-RAMP FROM THE N2 TO M21, LEFT INTO EST DRIVE, RIGHT INTO CASTLEHILL DRIVE, LEFT INTO NEWLANDS AD, LEFT INTO MPANGELE ROAD, RIGHT INTO NKASA ROAD, LEFT DRIVE TO THE BUS DEPOT AND RETURN ALONG INGCEBO DRIVE
	2.3. FROM RANK 251 IN WARWICK AVENUE, RIGHT INTO ALICE STREET, LEFT INTO ALBERT STREET AND PROCEED AS PER 2.2 OR 2.1 TO NTUZUMA NB: ALL RESTRICTION IMPOSED DURING PROVISIONAL REGISTRATION STILL APPLY.			



transport Department: Transport

Province of KwaZulu-Natal

12.3 2206MY2206MY00050294 - CONDITIONS / RESTRICTIONS:

1.PASSENGERS MAY BE PICKED UP AND/OR SET DOWN ONLY AT DESIGNATED TAXI RANK OR TAXI STOP, WHICH SHALL EXCLUDE BUS STOPS.

2.RESTRICTION AND CONDITIONS IMPOSED BY THE TAXI APPEAL TRADITIONAL ON 04/02/2000 TO REMAIN IN FORCE.

3.THE HOLDER IS RESTRICTED FROM PICKING UP OR SETTING DOWN SHELENE AND THE SCHOOL, EITHER WAY.

4.ON THE FORWARD LEG TO DURBAN THE HOLDER IS RESTRICTED FROM PICKING UP PASSENGERS FROM LEAVING MALANDELA ROAD - OR NTUZUMA MAIN ROAD UNTIL REACHING THE DURBAN TAXI RANK.

5. ON THE RETURN JOURNEY TO NTUZUMA THE HOLDER IS RESTRICTED FROM SETTING DOWN PASSENGERS UNTIL REACHING MALANDELA ROAD OR NTUZUMA MAIN ROAD, REPECTIVELY.

6.ENTRY OR RANKING ON PRIVATE PROPERTY IS NOT PERMITTED WITHOUT WRITTEN PERMISSION OF THE LANDLORD, A COPY OF WHICH MUST BE SUPPLIED TO THE BOARD.

7. WITHOUT HAVING ENTERED INTO AN AGREEMENT WITH OTHER OPERATORS ON A COMMON ROUTE, AS CONTEMPLATED BY SECTION 88(2)(B) OF ACT 22 OF 2000, THE PICKING UP OR SETTING DOWN OF PASSENGERS ON SUCH ROUTE IS NOT PERMITTED. A COPY OF SUCH AGREEMENT MUST BE SUPPLIED TO THE BOARD.

8.AT RANKS, WHETHER ON – STREET OR OFF – STREET, ONLY THE TAXIS THAT CAN BE ACCOMODATED IN THE DEMARCATED AREA MAY OCCUPY THE RANK, EXCESS VEHICLES MUST HOLD ELSEWHERE AT DESIGNATED HOLDING AREAS.

9.RANK PERMITS OR LETTERS OF AUTHORITY MUST BE PRODUCED IN RESPECT OF ALL RANKS IN MUNICIPAL AREAS, IN PARTICULAR MAJOR TOWNS AND CITIES AND IN PARTICULAR INTER-PROVINCIAL DESTINATIONS.

10. THE ALLOCATION OF ANY ROUTE OR PORTION OF A ROUTE IS SUBJECT TO THE CONDITION THAT IT HAS BEEN APPROVED AND ALLOCATED IN GOOD FAITH AND THAT SUCH ROUTE WILL BE INVALID SHOULD IT TRANSPIRE THAT THE ROUTE OR PORTION THEREOF WILL, OR HAS CAUSED CONFLICT DUE TO IT HAVING BEEN APPROVED BASED ON INCORRECT OR FALSE INFORMATION SUPPLIED TO THE BOARD OR AS A RESULT OF AN ERROR. IN SUCH INSTANCE THE OPERATING LICENCE MUST BE RETURNED TO THE BOARD FOR CORRECTION.

11.THE VEHICLE MUST BE COVERED BY MOTOR VEHICLE INSURANCE AS WELL AS PERSONAL LIABILITY INSURANCE.

GAZETTE

LGKZNG42-2024-JAN REGION: ALL

		transport Department: Transport Province of KwaZulu-Natal		GAZETTE LGKZNG42-2024-JAN REGION: ALL			
1)	Application Num	ber: APP0168677	2)	Gazette Number: LGKZNG42-2024-JAN			
3)	Applicant: HT CE ID NO. 750914582 Association: MPU		4)	Applicant Address: D358 MPUMALANGA TOWN SHIP HAMMARSDALE 3699			
5)	Existing Licence ID NO. 570914071	Holder: PN CELE 3083	6)	Existing Licence Holder Address: D 358 MPUMALANGA T/SHIP HAMMARSDALE 3699			
7)	Type of application	on: DECEASED TRANSFER	8)	Operating Licence Number: LGKZN1503002915			
9)	Vehicle Type: MI	NIBUS	10)	1 X 15 (SEATED) + 0 (STANDING)			
11)	Region: DURBAN	WEST					
12.1	22065P22065Q000	052034 - MPUMALANGA TAXI RANK TO CATO RIDGE AN	ID ABBATOIF	······			
	3, TURN LEFT P42	23 / EDDY HAGAN, DRIVE INTO CATO RIDGE ABBATTOI		TURN RIGHT 74095 STREET, TURN LEFT P385 BECOMING R103/P1- (AND RETURN BACK ON THE SAME ROUTE.			
12.2	22065P22065F100	52033 - MPUMALANGA – CAMPERDOWN.					
	INBOUND: FROM ROUTE: P385, N3		PERDOWN T	AXI RANK – ADJACENT TO CAMPERDOWN STATION (KPC 0021).			
	OUTBOUND: FROM CAMPERDOWN TAXI RANK – ADJACENT TO CAMPERDOWN STATION (KPC0021) ROUTE: VR PLANK SQUARE, SHEPSTONE, BISHOP, P418, N3, P385 TO MPUMALANGA.						
12.3		52035 - MPUMALANGA TAXI RANK TO UMLAAS ROAD.					
	P385, TURN LEFT			URN LEFT 2011 STREET, TURN RIGHT 74095 STREET, TURN LEFT			
	MEYIWA MAIN RC	DAD.		DGE OFF-RAMP – JOIN R103, TURN RIGHT GEORGEDALE ROAD, TOWNSHIP (ALL SECTIONS INCLUDING EMALANGENI).			
12.4		052039 - MPUMALANGA TAXI RANK TO ESTCOURT.					
		MPUMALANGA TAXI RANK, TURN RIGHT TO MEYIWA M T, ALEXANDRA STREET TO ESTCOURT TAXI RANK.	iain road, (SEORGEDALE ROAD, JOIN R103,N3, OFF RAMP ESTCOURT,			
				EET TO R103, JOIN N3 DURBAN, MPUMALANGA, INCHANGA, CATO ROAD TO MPUMALANGA TOWNSHIP (ALL SECTIONS AND			
12.5	22065P22019O100	052040 - MPUMALANGA TAXI RANK TO MATATIELE.					
	PIETERMARITZBU	MPUMALANGA TAXI RANK, TURN RIGHT TO MEYIWA R JRG, AND TURN OFF TO R56 UMLAAS ROAD. ND. IXOPO. UMZIMKHULU, KOSTAD TO OFFLOAD MATA		LEFT TO GEORGEDALE ROAD, JOIN R103, N3 TO KET STREET, STATION ROAD, INTO MATATIELE TAXI RANK.			
	OUTBOUND: FRO	M MATATIELE TAXI RANK, STATION ROAD, MARKET RO ROAD, CAMPERDOWN, CATO RIDGE GEORGEDALE TO	DAD, 56 TO L	IMLAAS ROAD			
12.6		52047 - MPUMALANGA TO WESTMEAD.					
	PASS MARIANHIL	L TOLL PLAZA, LEFT RICHMOND ROAD, LEFT WESTME	AD ROAD, L	, TURN RIGHT 74095 STREET, TURN RIGHT P385, TURN RIGHT N3, EFT ALEXANDER ROAD, RIGHT TRAFFORD ROAD, LEFT RICHMOND AND RETURN BACK ON THE SAME ROUTE TO ALL UNITS WITHIN			
12.7	22065K2206LS000	52048 - MPUMALANGA TAXI RANK TO DURBAN.					
	PASS MARRIANH BEREA ROAD NO	FROM MPUMALANGA TAXI RANK ON MEYIWA MAIN ROAD, TURN LEFT 2011 STREET, TURN RIGHT 74095 STREET, TURN RIGHT P385, TURN RIGHT N3, PASS MARRIANHILL TOLL PLAZA, OR N3, LEFT M13, LEFT OLD MAIN ROAD PINETOWN, RIGHT STAPLETON ROAD, LEFT M13, LEFT N3, TURN LEFT INTO BEREA ROAD NORTH, RIGHT INTO BEREA ROAD, INTO WEST STREET, LEFT TURN RUSSELL STREET AND RANK AT THE INTERSECTION OF RUSSELL STREET AND PINE STREET.					
	ALTERNATIVE RC	ALTERNATIVE ROUTE.					
	TURN SMITH STR		O RANK AS	GHT INTO GREY STREET, BECOMING BROAD STREET, RIGHT ABOVE, RETURN TRIP – FROM RANK AT THE INTERSECTION OF E ROUTE AS THE FORWARD TRIP.			

2		transport Department:	GAZETTE LGKZNG42-2024-JAN				
Z		Transport Province of KwaZulu-Natal	REGION: ALL				
2.8	22065P22068T1	0052032 - MPUMALANGA - PIETERMARITZBURG (VIA CHURC	H STREET).				
		M MPUMALANGA, P385, N3, N3/P338 (UMLAAS ROAD) INTERO JKWANA (EAST), BOOM STREET TO BOOM / RETIEF TAXI TEF	CHANGE, N3, MARKET ROAD INTERCHANGE, N3, BHAMBATHA (GREYTOWN) RMINAL (KPC0013).				
		IOM BOOM / TAXI TERMINAL (KPC0013), BOOM STREET, MAS HANGE, N3, P385.	UKWANA STREET (EAST), ECHO ROAD, ORTHMANN, N3, N3/P338 (UMLAAS				
	ALTERNATIVE -	- INBOUND					
	(A) P385, N3, P4 P338 (UMLAAS BOOM.	18, CHURCH STREET, VR PLANK SQUARE (CAMPERDOWN T ROAD) INTERCHANGE, N3, MARKET ROAD INTERCHANGE, N	AXI RANK KPX0021, VR PLANK SQUARE, SHEPSTONE, BISHOP, P41B, N3 / 3, BHAMBATHA (GREYTOWN), CHURCH STREET, MASUKWANA (EAST),				
	(B) P385, N3, P4 P338 (UMLAAS		AXI RANK KPX 0021), VR PLANK SQUARE, SHEPSTONE, BISHOP, P418, N3 / k3, ARMITAGE, CHATTERTON, BOSHOFF, BOOM STREET, RETIEF STREET,				
	ALTERNATIVE -	- OUTBOUND,					
	(A) BOOM STRE SQUARE, SHEP	ET, MASUKWANA (EAST), ECHO, ORTHMANN, N3, N3 / P338 (STONE, BISHOP, P418, N3, P385.	(UMLAAS ROAD) INTERCHANGE, P418, CHURCH STREET, VR PLANK				
	ALONG MARKE	RESTRICTIONS: ALONG MARKET ROAD, OFF-RAMP TO MARKET ROAD, ON-RAMP, ONLY OFFLOADING OF PASSENGERS IS PERMITTED. THE LOADING OF PASSENGERS ALONG THIS SECTION OF THE ROUTE IS NOT PERMITTED.					
2.9	22065P22065P0	22065P22065P00052043 - MPUMALANGA TO HAMMERSDALE					
	TURN KELY RO		LEFT 2011 STREET, TURN RIGHT 74095 STREET, TURN RIGHT P385, RIGHT ND RETURN BACK ON THE SAME ROUTE TO ALL UNITS WITHIN				
12.10	22065P2206RK0	00052046 - MPUMALANGA TAXI RANK TO PINETOWN.					
	N3, LEFT M13, F	ALANGA TAXI RANK ON MEYIWA MAIN ROAD, TURN LEFT 20 "ASS EVERTON, MAYTIME STORES, KLOOF, LEFT TURN OLD .L STREET BUS RANK AND RETURN BACK ON THE SAME RO	11 STREET, TURN RIGHT 74095 STREET, TURN RIGHT P385, TURN RIGHT MAIN ROAD, RIGHT ANDERSON ROAD, LEFT TURN STANFIELD LANE, UTE TO ALL UNITS WITHIN MPUMALANGA.				
12.11	MPUMALANGA	TAXI RANK TO EMALANGENI					
	SHEZI STREET, TO P385. PICK	PICK UP PASSENGERS, RIGHT TO MEYIWA STREET, LEFT T	SSENGERS, RIGHT TO MEYIWA ROAD, PICK UP PASSENGERS, LEFT TO O SHEZI MAIN ROAD, PICK AND DROP PASSENGERS, RIGHT TO 74085IGHT P, RIGHT TO LUBEX ROAD, PICK AND DROP, RIGHT TO SIBISI ROAD, PICK LANGA TAXI RANK(KWAMCOYI).				
2.12	MPUMALANGA	TAXI RANK TO HILLCREST					
	RIGHT TO MEYI AND DROP PAS TO P385, PICK I RIGHT TO OLD	WA ROAD, PICK AND DROP PÁSSENGERS, LEFT TO SHEZI S SENGERS, LEFT TO SHEZI STREET, PICK AND DROP PASSE JP PASSENGERS, JOIN N3 (NO PICKING UP OF PASSENGER:	DROP, PASSENGERS, RIGHT TO MEYIWA ROAD, PICK UP PASSENGERS, TREET, PICK AND DROP PASSENGERS, RIGHT TO MEYIWA STREET, PICK NGERS, RIGHT TO 74065 STREET, PICK AND DROP PASSENGERS, RIGHT S), LEFT TO M13, OFF-RAMP AND TURN LEFT KASSIER ROAD ROAD(M46), LEFT TO INANDA ROAD, DROP OFF PASSENGERS, TURN RIGHT TO				
12.13	MPUMALANGA	MPUMALANGA TAXI RANK TO MPUMALANGA MALL					
	SHEZI MAIN RO	FROM MPUMALANGA TAXI RANK (KWAMCOYI), TO 3001 STREET, PICK UP PASSENGERS, RIGHT TO MEYIWA ROAD, PICK UP PASSENGERS, LEFT TO SHEZI MAIN ROAD, PICK UP PASSENGERS, RIGHT TO 74095 STREET, PICK UP PASSENGERS, RIGHT TO KUNENE STREET, PICK UP PASSENGERS, RIGHT TO HAMMARSDALE MALL AND RETURN ON THE SAME ROUTE TO MPUMALANGA TAXI RANK (KWAMCOYI)					
12.14	MPUMALANGA	TAXI RANK TO MLABA VILLAGE					
	UP PASSENGE	RS, RIGHT TO 74095 STREET, PICK AND DROP PASSENGERS	ASSENGERS, RIGHT TO MEYIWA ROAD, PICK UP TO SHEZI STREET, PICK 5, CROSS P385 HEADING MLABA VILLAGE MAIN ROAD, PICK AND DROP ALANGA TAXI RANK ON THE SAME ROUTE TO MPUMALANGA TAXI RANK				

2	Tran	artment: sport ince of KwaZulu-Natal			LGKZNG42-2024-JAN REGION: ALL			
1)	Application Number: A	PP0168680	2)	Gazette Number:	LGKZNG42-2024-JAN			
3)	Applicant: LD MCHUNU ID NO. 6803060408086		4)	Applicant Addres 11 SOMERSET R RICHMOND CRES PIETERMARITZB	ss: OAD ST			
5)	Existing Licence Holde ID NO. NOT APPLICABI		6)	3201 Existing Licence NOT APPLICABLE				
7)	Type of application: NE	EW OPERATING LICENCE	8)	Operating Licenc	e Number: LGKZN0403001940			
ý 9)	Vehicle Type: MINIBUS		10)	1 X 15 (SEATED)	+ 0 (STANDING)			
11)	Region: UMGUNGUND							
12.1	22069M22068T00049291	- GRANGE / WESTGATE TO CITY TERMINAL	- PMB					
	JEFFRIES ROAD, LEFT I	IUS OFF WHITE AND TURNBULL ROAD INTO NTO WHITE ROAD, RIGHT INTO TRELAWNE VEST STREET, RIGHT INTO LONGMARKET S TY TERMINUS.	Y ROAD, LEFT IN	TO RICHMOND ROAD,	INTO ALEXANDRA ROAD, LEFT INTO			
		NTO CEMMERICIAL ROAD, RIGHT INTO LOO ROAD, RIGHT INTO TRELAWNEY ROAD, RI						
12.2		- GRANGE TERMINUS TO CITY TERMINUS (
	INTO PENTRITCH ROAD LONGMARKET STREET,	US AT WHITE ROAD / TURNBULL ROAD, IN' , LEFT INTO CAMPS DRIFT ROAD, LEFT INT LEFT TO RETIEF STREET, LEFT INTO PIETE FROAD TO CITY TERMINUS.	O BARNSLEY RE	TURN TO CAMPS DRIF	T, RIGHT INTO EDENDALE ROAD, RIGHT			
	BARNSLEY ROAD, RETU ROAD TO TERMINUS AT TO WHITE ROAD, LEFT BARNSLEY RETURN TO	NTO COMMERCIAL ROAD, RIGHT INTO LOC IRN TO CAMPS DRIFT ROAD, RIGHT INTO P WHITE / TURNBULL ROAD. NTO HARTFORD ROAD, RIGHT INTO SLANC CAMPS DRIFT, RIGHT INTO EDENDALE RO , LEFT INTO BOSHOFF STREET, RIGHT INTO	ENTRITCH ROAD SSPRUIT ROAD, II AD, RIGHT INTO I	INTO SLANGSPRUIT, NTO PENTRITCH ROA LONGMARKET STREE	LEFT INTO HARTFORD, RIGHT INTO WHIT D, LEFT INTO CAMPS DRIFT ROAD, LEFT I T, LEFT TO RITIEF STREET, LEFT INTO			
	BARNSLEY ROAD, RETU	NTO COMMERCIAL ROAD, RIGHT INTO LOC JRN TO CAMPS DRIFT ROAD, RIGHT INTO P WHITE / TURNBULL ROAD.						
12.3	22068O22068T00049294	- NAPIERVILLE TO CITY TERMINUS PMB (VI	IA EDENDALE RO	AD)				
	ARUM ROAD, RIGHT INT	W PRISON PMB INTO EUGENE MARAIS RO, O ROY CAMPBELL DR, RIGHT INTO EUGEN ROAD, RIGHT INTO LONGMARKET STREET,	E MARAIS ROAD,	RIGHT INTO SHERWO	OOD ROAD, RIGHT INTO DEVONSHIRE RO			
	FROM CITY TERMINUS	FROM CITY TERMINUS INTO COMMERCIAL ROAD, RIGHT INTO LOOP STREET, LEFT INTO EDENDALE ROAD, RIGHT INTO DEVONSHIRE, INTO EUGENE MARAIS TO TERMINUS AT NEW PRISON PMB.						
12.4		- NAPIERVILLE TO CITY TERMINUS (VIA MA	AYOR'S WALK).					
	ROAD, RIGHT INTO ARU LEFT INTO GARDENS R	I TERMINUS AT NEW PRISON PMB INTO EU M ROAD LEFT INTO ROY CAMPBELL DR, LE DAD, RIGHT INTO BEVERLEY ROAD, RIGHT NTO RETIEF STREET, RIGHT INTO PIETERM INUS.	FT INTO NEVILLE INTO LAFFAN RO	E ROAD, RIGHT INTO N DAD, LEFT INTO NEVIL	NENABER ROAD, LEFT INTO NEVILLE ROA LE ROAD, RIGHT INTO MAYOR'S WALK, IN			
	OUTBOUND ROUTE:							
		NTO COMMERCIAL ROAD, RIGHT INTO LOC TO TERMINUS AT NEW PRISON PMB.	OP STREET LEFT	INTO EDENDALE ROA	D, RIGHT INTO DEVONSHIRE ROAD, INTO			
12.5		- 5. SLANGSPRUIT TO CITY TERMINUS (PM	1B).					
	INBOUND ROUTE:FROM SLANGSPRUIT TERMINUS AT MATHUNGA ROAD, INTO SLANGSPRUIT ROAD, INTO BAKEWELL ROAD, LEFT INTO TURNBULL ROAD, INTO WHITE ROAD, TO GRANGE SCHOOL, RETURN TO TURNBULL ROAD, RIGHT INTO BAKEWELL ROAD, RIGHT INTO SLANGSPRUIT ROAD, INTO PENTRICH ROAD LEFT INTO CAMPS DRIFT ROAD, RIGHT INTO EDENDALE, RIGHT INTO LONGMARKET STREET, LEFT INTO RETIEF STREET, LEFT INTO CHURCH STREET, LEFT INTO OLD MARKET ROAD TO CITY TERMINUS.							
	DRIFT ROAD, RIGHT INT	OM CITY TERMINUS INTO COMMERCIAL RC O PENTRICH ROAD, INTO SLANGSPRUIT R JRN TO TURNBULL ROAD, INTO BAKEWELL	OAD, LEFT INTO I	BAKEWELL, INTO TUR	NBULL ROAD, INTO WHITE ROAD, TO			
12.6	22069M22069M00052175	6 - 6. RICHMOND CREST TO CITY TERMINUS	G (PMB).					
		N SOUTHGATE SHOPPING CENTRE / RICHM DNGMARKET STREET, LEFT AT RETIEF STR						
		OM CITY TERMINUS INTO COMMERCIAL RC						

		transport Department: Transport Province of KwaZulu-Natal	L	GAZETTE gkzng42-2024-jan egion: all
12.7	22068T22068T00	136928 - 7. FRANCE/NANAZANE/MPUME	ELO.	
	ROUTE: WHITE, UNNAMED (MPU WEST, LANGALI OUTBOUND: FRO ROOUTE: CHIE RETURN REGGII	TURNBULL, BAKEWELL, SIKHUMBUSO N MELELO AREA),ROUTE 9CREGGIE HADI SALELE(LONGMARKET)RETIEF, PIETER DM:CITY TERMINAL-BUS TAXI SERVICE (F ALBERT LUTHULI(COMMERCIAL),JABI	BULL (KPR0160) TO CITY TERMINAL-TAXI SERVICE (GWENYA (SLANGSPRUIT), UNNAMED ROAD (NANAZ BE(RICHMOND)FOXHILL, RETURN REGGIE HADEBE MARITZ, BOSHOFF, CHURCH, OLD MARKET. KPC0003) TO GRANGE TERMINUS-OFF WHITE TURN NDLOVU(LOOP), WEST, COLLEGE, ALEXANDRA, RE WED ROADS(FRANCE AREA)ROUTE9C ROUTE 7RET RUIT, BAKEWELL, TURNBULL WHITE.	ANE ARÉA),CORBETT, JORDAAN, E(RICHMOND),ALEXANDRA, COLLEGE, NBULL (KPR0160) EGGIE HADEBE(RICHMOND), FOXHILL,
	ALTERNATE RO	JTINGS.		
	JORDAAN, UNNA HADEBE(RICHM	MED ROADS(MPUMELELO AREA, ROUT	IYA(SIKHUMBUZO NGWENYA(SLANGSPRUIT),UNNA E 9C,ROUTE 7 RETURN ROUTE 9C,UNNAMED ROAD E(RICHMOND) ALEXANDRA, ALAN PATON (DURBAN)	S(FRANCE AREA), ROUTE 9C REGGIE
	(RICHMOND),RO		(DURBAN)ALEXANDRA, REGGIE HADEBE(RICHMON) A) ROUTE 9C, ROUTE 7, RETURNROUTE 9C, UNNAM ELL, TURNBULL, WHITE.	
	RESTRICTIONS NONE. SPECIAL CONDI' NONE DISPUTES AGAII NONE.	TIONS NST GRANGE &WESTGATE TAXI ASSOC	ATION	

	De Tra Pr	ransport epartment: ansport ovince of KwaZulu-Natal		GAZETTE LGKZNG42-2024-JAN REGION: ALL		
1)	Application Number		2)	Gazette Number: LGKZNG42-2024-JAN		
3)	Applicant: X LANGA ID NO. 71020155240 Association: NQUTH		4)	Applicant Address: P.O BOX 436 NQUTHU 3135		
5)	Existing Licence Ho ID NO. NOT APPLIC	Ider: NOT APPLICABLE ABLE	6)	Existing Licence Holder Address: NOT APPLICABLE		
7)	Type of application:	NEW OPERATING LICENCE	8)	Operating Licence Number: LGKZN0203000771		
9)	Vehicle Type: MINIB	US	10)	1 X 14 (SEATED) + 0 (STANDING)		
11) 12.1	Region: UMZINYATH	1				
	2. ON THE INBOUND PASSENGERS MAY E 3. ON THE RETURN T 4. ENTRY OR RANKIN MUST BE SUPPLIED 5. WITHOUT HAVING (B) OF ACT 22 OF 200 BE SUPPLIED TO TH 6. AT RANKS, WHET THE RANK, EXCESS 7. RANK PERMITS OF PARTICULAR MAJOF 8. THE VEHICLE MUS 9. THE ALLOCATION GOOD FAITH AND SL DUE TO IT HAVING B	TRIP TO DURBAN, PIETERMARITZBURG, EMPANGE SE PICKED UP ON ROUTE FROM LEAVING THE MAG RIP TO NQUTHU, NO PASSENGERS MAY BE SET DI IG ON PRIVATE PROPERTY IS NOT PERMITTED WIT TO THE BOARD BEFORE UPLIFTING THE OPERATIN ENTERED INTO AN AGREEMENT WITH THE OTHER O, PICKING UP OR SETTING DOWN OF PASSENGEF E BOARD. HER ON-STREET OR OFF-STREET, ONLY THE TAXIS VEHICLES MUST HOLD ELSEWHERE AT DESIGNATI 3 LETTERS OF AUTHORITY MUST BE PRODUCED W TOWNS AND CITIES AND IN PARTICULAR IN RESPI IT DE COVERED BY MOTOR VEHICLE INSURANCE A OF ANY ROUTE OR PORTION OF HE ROUTE IS SUB OCH ROUTE WILL BE INVALID SHOULD IT TRANSPIR	INI, NEWCAS ISTERIAL OF OWN UNTIL I FHOUT THE I OFERATOR SON SUCH STHAT CAN ED HOLDING HEN UPLIFT ECT OF INTE SWELL AS I JECT TO TH IE THAT THE INFORMATI	ING, IN RESPECT OF ALL RANKS IN MUNICIPAL ARREARS, IN R-PROVINCIAL DESTINATIONS. PERSONAL LIABILITY INSURANCE. E CONDITION THAT HAS BEEN APPROVED AND ALLOCATED IN ROUTE OR PORTION THEREOF WILL, OR HAS CAUSED CONFLICT ON SUPPLIED TO THE BOARD, OR AS A RESULT OF AN ERROR. IN		
12.2	2207GY2207GY00050 PASSENGERS EN RO		THE PROVIN	ICE OF KZN ONLY. NO PICKING UP OR SETTING DOWN OF		
12.3	2207GY207GY00050412 - GRACE SUB TO NZIMANDE FROM GRACE SUB RANK, INTO AND ALONG P54, INTO R34, RIGHT INTO P251 AND PROCEED TO NZIMANDE MINE AND RETURN.					
12.4	2207GY2027GY20050413 - GRACE SUB TO NZIMANDE FROM GRACE SUB RANK, INTO AND ALONG P54, INTO R34, RIGHT INTO P251 AND PROCEED TO NZIMANDE MINE AND RETURN.					
12.5	2207GY2206KU10047656 - NQUTU TO DURBAN FROM NOUTHU TAXI RANK INTO AND ALONG P34, INTO R34, RIGHT INTO P231 AND PROCEED TO NZIMANDE MINE AND RETURN. 2207GY2206KU10047656 - NQUTU TO DURBAN FROM NOUTHU TAXI RANK INTO AND ALONG R68 TO BABANANGO, RIGHT INTO R34,PASSING THROUGH MELMOTH, RIGHT INTO R66 PASSING THROUGH ESHOWE, PROCEED ALONG R66, RIGHT INTO R102 TO NGINGINDLOVU AND PROCEED TO STANGER ALONG R102,PASSING THROUGH STANGER AND TO NZ, RIGHT INTO R1020/NZ AND PROCEED DIRECT TO DURBAN INTO R102 INTO UMIGENI ROAD (R102) SETTING DOWN AT DURBAN STATION AND PROCEED ALONG UMNGENI ROAD INTO SOLDIERS WAY, RIGHT INTO LEOPOLD STREET, LEFT INTO MARKET STREET, RIGHT INTO SMITH STREET, RIGHT INTO WARWICK AVENUE, INTO UNIVERSITY AVENUE TAXI RANK AND RETURN ALONG WARWICK AVENUE, RIGHT INTO ALICE STREET, LEFT INTO ALBERT STREET, RIGHT INTO UMIGENI ROAD AND RETURN TO NQUTHU ALONG THE FORWARD ROUTE IN REVERSE.					
12.6	FROM NQUTHU TAXI	LEN STREET AT THE LAST ROBOT TURN LEFT AND		R,INTO R34(P41),INTO R37,LEFT INTO N11 AND PROCEED TO VEWCASTLE TAXI RANK RETURN TO NQUTHU ALONG THE		
12.7	FROM NQUTHU TO E	369 - NQUTHU TO EMONDLO MONDLO TAXI RANK ALONG P54,TURN OFF AT MAS I ALONG THE FORWARD ROUTE IN REVERSE.	SONDO CRO	SSING WHICH BECOMES R9 PICKING UP AND DROPPING OFF EN		
12.8	2207GY2207J5100476	71 - NQUTHU TO VRYHEID				
	BECOMES R14 AND I	PROCEED TO JUNCTION OF VRYHEID AND MELMOT	TH ROADS W	BECOMES R9,PROCEED ALONG MONDLO/GOBINSIMBI WHICH HICH BECOMES R43 AND PROCEED TO UTRECHT STREET IN & AND RETURN ALONG THE FORWARD ROUTE IN REVERSE.		
12.9	2207GY2207EP10047	677 - NQUTHU TO NKANDLA				
	FROM NQUTHU TAXI THE FORWARD ROU		AND ALONG	P50-3 STRAIGHT TO NKANDLA TAXI RANK AND RETURN ALONG		
12.10	2207GY1205GJ10047654 - NOUTU TO JOHANNESBURG FROM NOUTHU TAXI RANK R66 PROCEED TO MNYANDU CROSSING TURN LEFT TO R33/R68 BYPASS DUNDEE ALONG VICTORIA STREET, INTO KAREL LANDMAN, JOINING R68, RIGHT INTO AND LONG N11, BY PASS NEWCASTLE AND PROCEEDING THROUGH VOLKRUST ALONG JOUBERT STREET INTO DAN PIENAAR STREET (R543) INTO AND ALONG R23 TO STANDERTON, PASSING THROUGH STANDERTON, ALONG BOTHA STREET, LOMBARD STREET, KROG STREET INTO R23 BY PASSING GREYLINGSTAD AND BALFOUR TOWARDS HEIDELBERG, TURN RIGHT INTO N3, PROCEED DIRECT INTO VOSLOORUS TAXI RANK AND PROCEED INTO AND ALONG N17 TO GERMISTON TAXI RANK, OFF LOADING ONLY AND PROCEED DIRECT TO M2 INTO AND ALONG N12, PEASE ROAD INTO BARA CITY TAXI RANK AND RETURN INTO NQUTHU ALONG THE FORWARD ROWERSE.					
12.11		2207GY1205GJ10047655 - NQUTU TO JOHANNESBURG CBD FROM NQUTU TAXI RANK INTO R34 TO BLOODRIVER, BYPASSING UTRECHT, RIGHT INTO N11 AND PROCEED AS IN ROUTE (JOHANNESBURG)				
12.12	FROM NQUTHU TAXI			NI ALONG R66 AT KWALINI TURN LEFT INTO AND ALONG NK AND RETURN THE FORWARD ROUTE IN REVERSE.		
12.13		658 - NQUTHU TO DUNDEE				
		RANK, INTO P36/2 INTO R68, LEFT INTO R33 INTO V J ALONG THE FORWARD ROUTE IN REVERSE.	/ICTORIA ST	REET, RIGHT INTO SMITH STREET INTO DUNDEE TAXI RANK AND		
12.14	FROM NQUTHU TAXI	359 - NQUTU TO NONDWENI RANK TO NONDWENI TAXI RANK ALONG MAIN ROA WN PASSENGERS EN ROUTE.	AD (P36-2 AN	D RETURN ALONG THE FORWARD ROUTE IN REVERSE.(PICKING		

		transport	GAZETTE		
25		Department:	_		
1		Transport	LGKZNG42-2024-JAN		
		Province of KwaZulu-Natal	REGION: ALL		
12.15	FROM NONDWE R34 AND PROCE		AND PROCEED TO MONDLO - VRYHEID ROAD CROSSING WHICH IS R17, TURN LEFT INTO NTO CHURCH STREET AND TURN LEFT INTO VRYHEID TAXI RANK AND RETURN ALONG		
12.16	2207GY2206YH1	0047661 - NQUTHU TO ULUNDI			
	T-JUNCTION FR		D ALONG R68 TO BABANANGO ALONG R68, TURN LEFT TO GRAVEL ROAD P432 DOWN TO A O AND R34, LEFT INTO AND ALONG R66 INTO ULUNDI TAXI RANK AND RETURN WITH SOME		
12.17	2207GY2202DH1	10047662 - NQUTHU TO LADYSMITH			
	KAREL LANDMA ROBOT, TURN L	N STREET, JOINING R68 AND PROCEED AL EFT INTO ILLING ROAD, AND PROCEEDS TO	LEFT INTO R33 TO DUNDEE, PASSING THROUGH DUNDEE ALONG VICTORIA STREET, INTO DNG R68, BYPASSING GLENCOE, LEFT INTO ALONG N11-2 TO LADYSMITH. AT THE FIRST) ILLING ROAD TAXI RANK AND RETURN ALONG THE FORWARDS ROUTE IN REVERSE		
12.18	2207GY22068T1	0047663 - NQUTHU TO PIETERMARITZBURG			
	BECOMES R33/I BYPASSING CO OFF-RAMP, RIG	R68 VIA GLENCOE R1YSMITH TURN LEFT AT LENSO INTO N3 AND PROCEED DIRECT TO	D LADYSMITH. UPON ENTERING LAD TO PIETERMARITZBURG VIA DUNDEE VIA WHICH THE FIRST TRAFFIC LIGHT INTO AND ALONG R44 INTO P325 BECOMING P544,INTO R103 PIETERMARITZBURG. ENTERING PIETERMARITZBURG LEFT INTO THE CHURCH STREET INTO THE APPROVED TAXI RANK OFF CHURCH STREET AND RETURN ALONG THE		
12.19	FROM NQUTHU)0047664 - NQUTU TO QHUDENI TAXI RANK INTO AND ALONG R68 AND ANI WARD ROUTE IN REVERSE.) TURN RIGHT INTO P16/3 TO P32 KWABALOYI QHUDENI AND RETURN TO NQUTHU WITH		
12.20		00047665 - SIBONGILE TO NQUTU LE ALONG L1993 INTO R68 AND PROCEED II	NTO NQUTHU TAXI RANK AND RETURN.		
12.21	2207GY2207GY00047666 - MABULULWANE TO NQUTU FROM MABULULWANE SUB TAXI RANK INTO AND ALONG D1297 INTO R68 AND PROCEED TO NQUTHU TAXI RANK AND RETURN.				
12.22	2207GY2007GY00047672 - ZICOLE TO NUTU TANDALONG D1247, RIGHT INTO P54 AND PROCEED TO NQUTHU TAXI RANK AND RETURN ALONG THE FROM KWAMBATHA TRADING STORE INTO AND ALONG D1347, RIGHT INTO P54 AND PROCEED TO NQUTHU TAXI RANK AND RETURN ALONG THE FORWARD ROUTE IN REVERSE.				
12.23	2207GY2207GY00047673 - ST. AUGUSTINE TO NQUTU FROM AUGUSTINE'S SCHOOL INTO AND ALONG D1361,RIGHT INTO R68 AND PROCEED TO NQUTHU TAXI RANK AND RETURN ALONG THE FORWARD ROUTE IN RESERVE.				
12.24		00047674 - SILUTSHANA TO NQUTU ANA SUB RANK INTO AND ALONG R68 TO N	QUTHU TAXI RANK AND RETURN ALONG THE FORWARD ROUTE IN RESERVE		
12.25		00047675 - HLATHI DAM TO NQUTU DAM SUB RANK INTO AND ALONG R68 TO NO	OUTHU TAXI RANK AND RETURN ALONG THE FORWARD ROUTE IN RESERVE.		
12.26	FROM ISANDLW	00047676 - ISANDLWANA TO NQUTHU /ANA SUB RANK INTO AND ALONG P58,TURI TE IN REVERSE.	N LEFT INTO R68 AND PROCEED TO NQUTHU TAXI RANK AND RETURN ALONG THE		
12.27			RN INTO R68 AND PROCEED TO NQUTHU TAXI RANK AND RETURN ALONG THE FORWARD		
12.28		00050375 - MABULULWANE TO NQUTU WANE SUB TAXI RANK INTO AND ALONG D	1297 INTO R68 AND PROCEED TO NQUTHU TAXI RANK AND RETURN.		
12.29		00050409 - HLAZAKAZI TO NQUTHO ZI SUB TAXI RANK INTO AND ALONG D1362	, INTO R68 AND PROCEED TO NQUTHU TAXI RANK AND RETURN.		
12.30		00050410 - MBOKODWENI TO NQUTU WE TO NQUTHU INTO AND ALONG L1992, IN	ITO R68 PROCEED TO NOUTHU TAXI RANK AND RETURN.		
12.31		00050411 - GRACE SUB TO NQUTU SUB RANK INTO AND ALONG P53 TO NQUTH	U TAXI RANK AND RETURN.		
12.32	2207GY2207GY00050414 - GRACE SUB TO MONDLO FROM GRACE SUB RANK TO MONDLO ALONG P411 AND RETURN.				
12.33	2207GY2207GY00050415 - GRACE SUB TO DUNDEE FROM GRACE SUB RANK TO DUNDEE, INTO AND ALONG P54, LEFT INTO AND ALONG P34-2, INTO P33 INTO VICTORIA STREET, RIGHT INTO SMITH STREET, INTO THE DUNDEE TAXI RANK AND RETURN.				
12.34	FROM GRACE S	2207GY2007GY00050416 - GRACE SUB TO VRYHEID FROM GRACE SUB RANK TO VRYHEID, INTO AND ALONG P54, RIGHT INTO AND ALONG P34-2, INTO KERK –CHURCH STREET, TO THE VRYHEID TAXI RANK AND RETURN,			
12.35	FROM GRACE S	00050417 - GRACE SUB TO KINGSLEY UB RANK TO KINGSLEY, INTO AND ALONG II RANK AND RETURN.	254 TO BLOODRIVER, LEFT INTO P34-2, INTO P33, LEFT INTO KINGSLEY, INTO AN		
12.36		00050418 - GRACE SUB TO UTRECHT SUB TAXI RANK, INTO AND ALONG P54, INTC	R34 (P41), AND PROCEED TO UTRECHT, LEFT INTO UTRECHT TAXI RANK AND RETURN.		

	transport Department: Transport Province of KwaZu		GAZETTE LGKZNG42-2024-JAN REGION: ALL			
1)	Application Number: APP0168687	2)	Gazette Number: LGKZNG42-2024-JAN			
3)	Applicant: X LANGA ID NO. 7102015524082 Association: NQUTHU DISTRICT PIONE	4) ERS TAXI ASSOC.	Applicant Address: P.O BOX 436 NQUTHU 3135			
5)	Existing Licence Holder: NOT APPLICAE ID NO. NOT APPLICABLE	3LE 6)	Existing Licence Holder Address: NOT APPLICABLE			
7)	Type of application: NEW OPERATING L	ICENCE 8)	Operating Licence Number: LGKZN0203000918			
9)	Vehicle Type: MINIBUS	10)	1 X 15 (SEATED) + 0 (STANDING)			
11)	Region: UMZINYATHI					
	 ON THE INBOUND TRIP TO DURBAN, PIE PASSENGERS MAY BE PICKED UP ON ROU ON THE RETURN TRIP TO NOUTHU, NO F ENTRY OR RANKING ON PRIVATE PROPI MUST BE SUPPLIED TO THE BOARD BEFOR WITHOUT HAVING ENTERED INTO AN AG (B) OF ACT 22 OF 2000, PICKING UP OR SE' BE SUPPLIED TO THE BOARD. AT RANKS, WHETHER ON-STREET OR C THE RANKS, WHETHER ON-STREET OR C THE RANKK, EXCESS VEHICLES MUST HOLL 7. RANK PERMITS OR LETTERS OF AUTHOL PARTICULAR MAJOR TOWNS AND CITIES A 8. THE VEHICLE MUST BE COVERED BY MO 9. THE ALLOCATION OF ANY ROUTE OR PC GOOD FAITH AND SUCH ROUTE WILL BE IN 	TERMARITZBURG, EMPANGENI, NEWCZ, ITE FROM LEAVING THE MAGISTERIAL (ASSENGERS MAY BE SET DOWN UNTIL ENTY IS NOT PERMITTED WITHOUT THE EUPLIFTING THE OPERATING LICENCI IREEMENT WITH THE OTHER OPERATO TITING DOWN OF PASSENGERS ON SUC FF-STREET, ONLY THE TAXIS THAT CAI DELSEWHERE AT DESIGNATED HOLDIN RITY MUST BE PRODUCED WHEN UPLIF IND IN PARTICULAR IN RESPECT OF INT TOR VEHICLE INSURANCE AS WELL AS INTION OF HE ROUTE IS SUBJECT TO T IVALID SHOULD IT TRANSPIRE THAT TH O NI NCORRECT OR FALSE INFORMA'	ORS ON A COMMON ROUTE, AS CONTEMPLATED BY SECTION 88 (ICH ROUTE IS NOT PERMITTED. A COPY OF SUCH AGREEMENT MU AN BE ACCOMMODATED IN THE DEMARCATED AREA MAY OCCUP' ING ARREARS. IFTING, IN RESPECT OF ALL RANKS IN MUNICIPAL ARREARS, IN YTER-PROVINCIAL DESTINATIONS. SPERSONAL LIABILITY INSURANCE. THE CONDITION THAT HAS BEEN APPROVED AND ALLOCATED IN 'HE ROUTE OR PORTION THEREOF WILL, OR HAS CAUSED CONFLI ATION SUPPLIED TO THE BOARD, OR AS A RESULT OF AN ERROR.			
12.2	2207GY2207GY00050420 - FROM NQUTHU T PASSENGERS EN ROUTE.	AXI RANK TO POINT WITHIN THE PROV	VINCE OF KZN ONLY. NO PICKING UP OR SETTING DOWN OF			
12.3	2207GY2207GY00050412 - GRACE SUB TO I		D PROCEED TO NZIMANDE MINE AND RETURN.			
12.4	2207GY2207GY00050413 - GRACE SUB TO I	NZIMANDE				
12.5	FROM GRACE SUB RANK, INTO AND ALONG P54, INTO R34, RIGHT INTO P251 AND PROCEED TO NZIMANDE MINE AND RETURN. 2207GY2206KU10047656 - NQUTU TO DURBAN FROM NQUTHU TAXI RANK INTO AND ALONG R68 TO BABANANGO, RIGHT INTO R34, PASSING THROUGH MELMOTH, RIGHT INTO R66 PASSING THROUGH ESHOWE, PROCEED ALONG R66, RIGHT INTO R102 TO NGINGINDLOVU AND PROCEED TO STANGER ALONG R102, PASSING THROUGH STANGER AND TO N2, RIGHT INTO R102/N2 AND PROCEED DIRECT TO DURBAN INTO R102 INTO UMNGENI ROAD (R102) SETTING DOWN AT DURB/ STATION AND PROCEED ALONG UMNGENI ROAD INTO SOLDIERS WAY, RIGHT INTO LEOPOLD STREET, LEFT INTO MARKET STREET, RIGHT INTO SMITH STREET, RIGHT INTO WARWICK AVENUE, INTO UNIVERSITY AVENUE TAXI RANK AND RETURN ALONG WARWICK AVENUE, RIGHT INTO AND RACE STREET, LEFT INTO ALBERT STREET, RIGHT INTO UMNGENI ROAD AND RADA ND ROUTH TO NOUTHU ALONG THE FORWARD ROUTE IN REVERSE.					
12.6		IG INTO AND ALONG P54 TO BLOOD RIV	IVER,INTO R34(P41),INTO R37,LEFT INTO N11 AND PROCEED TO TO NEWCASTLE TAXI RANK RETURN TO NQUTHU ALONG THE			
12.7	2207GY2207J510047669 - NQUTHU TO EMO FROM NQUTHU TO EMONDLO TAXI RANK A ROUTE AND RETURN ALONG THE FORWAR	LONG P54, TURN OFF AT MASONDO CR	ROSSING WHICH BECOMES R9 PICKING UP AND DROPPING OFF E			
12.8	2207GY2207J510047671 - NQUTHU TO VRY	HEID				
	BECOMES R14 AND PROCEED TO JUNCTIC	IN OF VRYHEID AND MELMOTH ROADS	H BECOMES R9, PROCEED ALONG MONDLO/GOBINSIMBI WHICH S WHICH BECOMES R43 AND PROCEED TO UTRECHT STREET IN ANK AND RETURN ALONG THE FORWARD ROUTE IN REVERSE.			
12.9	2207GY2207EP10047677 - NQUTHU TO NKA					
	FROM NQUTHU TAXI RANK INTO AND ALON THE FORWARD ROUTE IN REVERSE.	IG R68 TO FORT LOUIS,INTO AND ALON	ING P50-3 STRAIGHT TO NKANDLA TAXI RANK AND RETURN ALON			
12.10	FROM NQUTHU TAXI RANK R66 PROCEED LANDMAN, JOINING R68, RIGHT INTO AND J DAN PIENAAR STREET (R543) INTO AND AL KROG STREET INTO R23 BY PASSING GRE VOSLOORUS TAXI RANK AND PROCEED IN	2207GY1205GJ10047654 - NQUTU TO JOHANNESBURG FROM NQUTHU TAXI RANK R66 PROCEED TO MNYANDU CROSSING TURN LEFT TO R33/R68 BYPASS DUNDEE ALONG VICTORIA STREET, INTO KAREL LANDMAN, JOINING R68, RIGHT INTO AND LONG N11, BY PASS NEWCASTLE AND PROCEEDING THROUGH VOLKRUST ALONG JOUBERT STREET INTO DAN PIENAAR STREET (R543) INTO AND ALONG R23 TO STANDERTON,PASSING THROUGH STANDERTON, ALONG BOTHA STREET, LOMBARD STREET, KROG STREET INTO R23 BY PASSING GREYLINGSTAD AND BALFOUR TOWARDS HEIDELBERG, TURN RIGHT INTO N3, PROCEED DIRECT INTO VOSLOORUS TAXI RANK AND PROCEED INTO AND ALONG N17 TO GERMISTON TAXI RANK, OFF LOADING ONLY AND PROCEED DIRECT TO M2 INTO AND ALONG N12, PEASE ROAD INTO BARA CITY TAXI RANK AND RETURN INTO NQUTHU ALONG THE FORWARD ROUTE IN REVERSE.				
12.11	2207GY1205GJ10047655 - NQUTU TO JOHA FROM NQUTU TAXI RANK INTO R34 TO BLC		HT INTO N11 AND PROCEED AS IN ROUTE (JOHANNESBURG)			
12.12	FROM NQUTHU TAXI RANK ALONG THE SA	ME ROUTE AS IN 3ABOVE, UP TO NKWA	ALINI ALONG R66 AT KWALINI TURN LEFT INTO AND ALONG RANK AND RETURN THE FORWARD ROUTE IN REVERSE.			
12.13						
	FROM NQUTHU TAXI RANK, INTO P36/2 INT RETURN TO NQUTHU ALONG THE FORWAR		STREET, RIGHT INTO SMITH STREET INTO DUNDEE TAXI RANK AN			
12.14		TAXI RANK ALONG MAIN ROAD (P36-2 A	AND RETURN ALONG THE FORWARD ROUTE IN REVERSE.(PICKIN			

		transport Department:	GAZETTE LGKZNG42-2024-JAN
Ę		Transport Province of KwaZulu-Natal	REGION: ALL
12.15	FROM NONDWE R34 AND PROCE		D PROCEED TO MONDLO - VRYHEID ROAD CROSSING WHICH IS R17, TURN LEFT INTO CHURCH STREET AND TURN LEFT INTO VRYHEID TAXI RANK AND RETURN ALONG
12.16	2207GY2206YH1	0047661 - NQUTHU TO ULUNDI	
	T-JUNCTION FR		ONG R68 TO BABANANGO ALONG R68, TURN LEFT TO GRAVEL ROAD P432 DOWN TO A ND R34, LEFT INTO AND ALONG R66 INTO ULUNDI TAXI RANK AND RETURN WITH SOME
12.17	2207GY2202DH1	0047662 - NQUTHU TO LADYSMITH	
	KAREL LANDMA	N STREET, JOINING R68 AND PROCEED ALONG	INTO R33 TO DUNDEE, PASSING THROUGH DUNDEE ALONG VICTORIA STREET, INTO R68, BYPASSING GLENCOE, LEFT INTO ALONG N11-2 TO LADYSMITH. AT THE FIRST ING ROAD TAXI RANK AND RETURN ALONG THE FORWARDS ROUTE IN REVERSE
12.18	2207GY22068T1	0047663 - NQUTHU TO PIETERMARITZBURG	
	BECOMES R33/F BYPASSING CO OFF-RAMP, RIG	R68 VIA GLENCOE R1YSMITH TURN LEFT AT THI LENSO INTO N3 AND PROCEED DIRECT TO PIET	DYSMITH. UPON ENTERING LAD TO PIETERMARITZBURG VIA DUNDEE VIA WHICH E FIRST TRAFFIC LIGHT INTO AND ALONG R44 INTO P325 BECOMING P544,INTO R103 ERMARITZBURG. ENTERING PIETERMARITZBURG LEFT INTO THE CHURCH STREET D THE APPROVED TAXI RANK OFF CHURCH STREET AND RETURN ALONG THE
12.19	FROM NQUTHU	0047664 - NQUTU TO QHUDENI TAXI RANK INTO AND ALONG R68 AND AND TU WARD ROUTE IN REVERSE.	RN RIGHT INTO P16/3 TO P32 KWABALOYI QHUDENI AND RETURN TO NQUTHU WITH
12.20		0047665 - SIBONGILE TO NQUTU E ALONG L1993 INTO R68 AND PROCEED INTO	NQUTHU TAXI RANK AND RETURN.
12.21	2207GY2207GY0	00047666 - MABULULWANE TO NQUTU	INTO R68 AND PROCEED TO NQUTHU TAXI RANK AND RETURN.
12.22	FROM KWAMBA	0047672 - ZICOLE TO NQUTU THA TRADING STORE INTO AND ALONG D1347,I TE IN REVERSE.	RIGHT INTO P54 AND PROCEED TO NQUTHU TAXI RANK AND RETURN ALONG THE
12.23		0047673 - ST. AUGUSTINE TO NQUTU NE'S SCHOOL INTO AND ALONG D1361,RIGHT II RVE.	ITO R68 AND PROCEED TO NQUTHU TAXI RANK AND RETURN ALONG THE FORWARD
12.24		0047674 - SILUTSHANA TO NQUTU ANA SUB RANK INTO AND ALONG R68 TO NQUT	HU TAXI RANK AND RETURN ALONG THE FORWARD ROUTE IN RESERVE
12.25		0047675 - HLATHI DAM TO NQUTU AM SUB RANK INTO AND ALONG R68 TO NQUTH	IU TAXI RANK AND RETURN ALONG THE FORWARD ROUTE IN RESERVE.
12.26	FROM ISANDLW	0047676 - ISANDLWANA TO NQUTHU ANA SUB RANK INTO AND ALONG P58,TURN LE TE IN REVERSE.	FT INTO R68 AND PROCEED TO NQUTHU TAXI RANK AND RETURN ALONG THE
12.27			NTO R68 AND PROCEED TO NQUTHU TAXI RANK AND RETURN ALONG THE FORWARD
12.28		0050375 - MABULULWANE TO NQUTU WANE SUB TAXI RANK INTO AND ALONG D1297	INTO R68 AND PROCEED TO NQUTHU TAXI RANK AND RETURN.
12.29	2207GY2207GY0	00050409 - HLAZAKAZI TO NQUTHO	O R68 AND PROCEED TO NQUTHU TAXI RANK AND RETURN.
12.30	2207GY2207GY0 FROM MBOKOD	0050410 - MBOKODWENI TO NQUTU WE TO NQUTHU INTO AND ALONG L1992, INTO	R68 PROCEED TO NQUTHU TAXI RANK AND RETURN.
12.31		0050411 - GRACE SUB TO NQUTU UB RANK INTO AND ALONG P53 TO NQUTHU TA	XI RANK AND RETURN.
12.32		0050414 - GRACE SUB TO MONDLO UB RANK TO MONDLO ALONG P411 AND RETUF	IN
12.33	FROM GRACE S	0050415 - GRACE SUB TO DUNDEE UB RANK TO DUNDEE, INTO AND ALONG P54, L HE DUNDEE TAXI RANK AND RETURN.	EFT INTO AND ALONG P34-2, INTO P33 INTO VICTORIA STREET, RIGHT INTO SMITH
12.34			IGHT INTO AND ALONG P34-2, INTO KERK –CHURCH STREET, TO THE VRYHEID TAXI
12.35	FROM GRACE S	0050417 - GRACE SUB TO KINGSLEY UB RANK TO KINGSLEY, INTO AND ALONG P54 ⁻ I RANK AND RETURN.	TO BLOODRIVER, LEFT INTO P34-2, INTO P33, LEFT INTO KINGSLEY, INTO AN
12.36		00050418 - GRACE SUB TO UTRECHT UB TAXI RANK, INTO AND ALONG P54, INTO R34	(P41), AND PROCEED TO UTRECHT, LEFT INTO UTRECHT TAXI RANK AND RETURN.

	transport Department: Transport Province of KwaZulu-Natal		GAZETTE LGKZNG42-2024-JAN REGION: ALL		
1)	Application Number: APP0168700	2)	Gazette Number: LGKZNG42-2024-JAN		
3)	Applicant: MR DLAMINI ID NO. 7808055391089 Association: MOLWENI WYEBANK TAXI ASSOCIATION	4)	Applicant Address: 6 ALMOND AVENUE WYEBANK PINETOWN 3610		
5)	Existing Licence Holder: NOT APPLICABLE ID NO. NOT APPLICABLE	6)	Existing Licence Holder Address: NOT APPLICABLE		
7)	Type of application: NEW OPERATING LICENCE	8)	Operating Licence Number: LGKZN1503000655		
9)	Vehicle Type: MINIBUS TAXI	10)	1 X 9-16 (SEATED) + 0 (STANDING)		
11)	Region: DURBAN WEST				
12.1	2206O52206OY00047572 - MOLWENI TO HILLCREST.				
	FROM MOLWENI TAXI RANK TURN RIGHT TO INANDA ROAD AND AND THEN TURN BACK AT ASHLEY DRIVE TO HILLCREST TAXI RA				
12.2	2206O52206PE00047575 - MOLWENI TO WATERFALL.				
	FROM MOLWENI TAXI RANK, TURN RIGHT TO INANDA ROAD AND RIGHT INTO INANDA ROAD AND DRIVE INTO WATERFALL TAXI RA				
12.3	2206O52206LS00047579 - MOLWENI TO DURBAN.				
	FROM MOLWENI TAXI RANK TURN RIGHT TO INANDA ROAD, LEF VALLEY AND PROCEED INTO DURBAN, TURN LEFT INTO BEREA INTO UNIVERSITY AVENUE, RIGHT TO LANCERS ROAD, RIGHT IN	ROAD NORTH, INT	O OLD DUTCH ROAD, TURN RIGHT INTO MARKET ROAD, RIGHT		
	RETURN.				
	FROM WILLS ROAD TAXI RANK, RIGHT INTO WARWICK AVENUE PROCEED DIRECTLY TO THE WESTERN FREEWAY (N3) AND RET DIRECTION.				
12.4	2206OZ21004R00049197 - WYEBANK TO DURBAN.				
	FROM MOLWENI TAXI RANK PROCEED BY WYBANK ROAD, TURN LEFT INTO GLAMIS ROAD, CROSS TO SANDER ROAD, TURN LEFT INTO CONVENTRY AVENUE, TURN RIGHT INTO SHEPSTONE ROAD, TURN LEFT INTO OLD MAIN ROAD, TURN RIGHT INTO STAPLETON ROAD, LEFT INTO M13 JOIN N3 TOWARDS DURBAN, LEFT INTO BEREA ROAD NORTH, PROCEED TO JOIN OLD DUTCH ROAD, RIGHT INTO MARKET ROAD, RIGHT INTO UNIVERSITY AVENUE, RIGHT INTO LANCERS LANE, RIGHT INTO WILLS ROAD AND RANK AT WILLS ROAD TAXI RANK. RETURN ALONG WARWICK AVENUE/MARKET ROAD, LEFT INTO WEST STREET, LEFT INTO RUSSEL STREET AND PROCEED DIRECTLY INTO WESTERN FREEWAY (N3)AND RETURN TO MOLWENI TAXI RANKALONG THE SAME ROUTE IN THE OPPOSITE DIRECTION.				
12.5	2206RK2206RK00047568 - MOLWENI TO PINETOWN				
	FROM MOLWENI TAXI RANK TURN RIGHT TO INANDA ROAD AND AND LEFT TO M13 PROCEED AND TURN LEFT INTO OLD MAIN RO RETURN TO MOLWENI.				
12.6	2206RK2206RK00047569 - MOLWENI TO NEW GERMANY				
	FROM MOLWENI TAXI RANK TURN RIGHT TO INANDA ROAD PROG MAIN ROAD IN PINETOWN AND TURN LEFT TO GLENUGIE RD. AN THEN LEFT TO SHEPSTONE RD. TO NEW GERMANY AND TURN A	D THEN TURN RIG	HT TO LAUTH ROAD AND TURN LEFT TO CROMPTON STREET AND		
12.7	2206RK2206R400047571 - MOLWENI TO WESTMEAD.				
	FROM MOLWENI TAXI RANK TURN RIGHT TO INANDA RD. TURN L LEFT TO TRAFFORD ROAD LEFT TO ALEXANDER ROAD, LEFT ALI				

	transport Department: Transport Province of KwaZulu-Natal		GAZETTE LGKZNG42-2024-JAN REGION: ALL		
1)	Application Number: APP0168702	2)	Gazette Number: LGKZNG42-2024-JAN		
3)	Applicant: AB BIYASE ID NO. 7206260391087 Association: PINETOWN TAXI OWNERS ASSOC.(HILL STREET)	4)	Applicant Address: 11 WALNUT GROVE 50 ANNERLY ROAD PINETOWN 3610		
5)	Existing Licence Holder: NOT APPLICABLE ID NO. NOT APPLICABLE	6)	Existing Licence Holder Address: NOT APPLICABLE		
7)	Type of application: NEW OPERATING LICENCE	8)	Operating Licence Number: LGKZN1503000431		
9)	Vehicle Type: MINIBUS	10)	1 X 15 (SEATED) + 0 (STANDING)		
11)	Region: DURBAN WEST				
12.1	2206RK2206RK00144121 - PINETOWN TO WESTWOOD MALL VIA WESTV	ILLE NORTH			
	FROM PINETOWN HILL STREET NO 580 RIGHT INTO ANDERSON ROAD I AND DROP OFF ALONG THE ROUTE E.G. WESTVILLE CENTRE AND RET MALL RANK AND RETURN.				
12.2	2206RK2206RK00144122 - PINETOWN TO UNIVERSITY OF KWAZULU NA	TAL VIA WES	ITVILLE.		
	FROM HILL STREET TAXI RANK, RIGHT INTO ANDERSON, RIGHT INTO C PASSENGERS AT WESTVILLE CENTRE AND PROCEED STRAIGHT TO UI CONDITIONS NO DROPPING OR PICKING UP OF PASSENGERS OUTSID	NIVERSITY W	ESTVILLE CAMPUS AND RETURN USING THE SAME ROUTE.		
12.3	2206RK2209WC00049689 - PINETOWN TO ISIPINGO				
	TAXI STOP, DROPPING PASSENGERS-TAKE RIGHT INTO M30/SOUTH CC COAST ROAD, LEFT INTO R102 DROPPING PASSENGERS, BECOMING J RANK AT THE INTERSECTION OF OLD MAIN ROAD AND PARDV ROAD. F LEFT INTO N2 AND TAKE LEFT TO N3 TAKE LEFT INTO M13, TAKE LEFT RIGHT INTO ESCOMBE ROAD, DROPPING PASSENGERS AT FRAME TAX STREET DROPPING PASSENGERS –TURN RIGHT INTO OLD MAIN ROAD RANK.	EFFELS ROA RETURN TRIF EDEN ROAD KI STOP, TUR	D, LEFT ALONG JEFFELS ROAD, RIGHT INTO OLD MAIN ROAD AND 2: RETURN TO M35/OLD MAIN ROAD, TURN RIGHT INTO R102 AND , RIGHT M5/ STAPLETON ROAD, LEFT M31/OLD MAIN ROAD, TURN IN LEFT TAKE SHEPSTONE ROAD, TURN RIGHT INTO CROMPTON		
	 2206RK21004R00049691 - PINETOWN TO DURBAN. 5.1. FROM HILL STREET TAXI RANK, INTO HILL STREET, INTO ANDERSON ROAD, LEFT INTO OLD MAIN ROAD (M31) AN PROCEED TO JOIN INTO M13 AND PROCEED TO JOIN N3 TO DURBAN. UPON ENTERING DURBAN PROCEED LEFT TO BRICK FIELD ROAD TO DROP OFF ONLY AND RETURN INTO M3 AND TURN LEFT OFF THE N3 AT TOLLGATE TO DROP OFF ONLY. RETURN ONTO N3 AND PROCEED TO OLD DUTCH ROAD, TURN RIGHT INTO MARKET ROAD AND PROCEED TO RANK 122 TO DROP OFF AND PICK UP PASSENGERS. RETURN TO N3 AND PROCEED ALONG BEREA ROAD SOUTH TO JAN SMUTS HIGHWAY AND PROCEED ALONG M13 INTO OLD MAIN ROAD (M31)AND TURN LEFT INTO ANDERSON STREET OR MOODIE STREET TO THE RANK IN HILL STREET. ALTERNATIVE 1. 5.2. FROM PINETOWN TAXI RANK, INTO HILL STREET, INTO ANDERSON ROAD, RIGHT INTO OLD MAIN ROAD (M31) AND PROCEED ALONG (M31 TO M13 BECOMING JAN SMUTS HIGHWAY, LEFT INTO BEREA ROAD NORTH AND PROCEED TO OLD DUTCH ROAD, RIGHT INTO MARKET ROAD TO RANK 122 				
12.5	AND RETURN ALONG THE SAME ROUTE IN REVERSE. 2206RK22065P00049688 - PINETOWN TO HAMMERSDALE				
	2206HK22065P00049688 - PINE TOWN TO HAMMEHSDALE 1.1. FROM PINETOWN HILL STREET TAXI RANK TURN RIGHT HILL STREET THEN JOINING ANDERSON ROAD - TURN LEFT AT THE ROBOT INTO OLD MAIN RD, RIGHT INTO M13 PROCEED TO KLOOF TAXI STOP-DROPPING -TO GILLITS TAXI STOP DROPPING AND PICKING UP PASSENGERS- TO EMBERTON TAXI STOP DROPPING AND PICKING UP PASSENGERS –TO POLO PONY TAXI STOP DROPPING AND PICKING UP PASSENGERS JOIN N3- TO CLIFFDALE TAXI STOP DROPPING AND PICKING UP PASSENGERS –TO POLO PONY TAXI STOP DROPPING AND PICKING UP PASSENGERS JOIN N3- TO CLIFFDALE TAXI STOP DROPPING AND PICKING UP PASSENGERS –TO THE N3 AT THE HAMMARSDALE INTERCHANGE TURN LEFT INTO P385 PASS WALLERS GARAGE TAXI STOP DROPPING AND PICKING UP PASSENGERS-HAMMARSDALE (WEBBER) TAXI STOP DROPPING AND PICKING UP PASSENGERS-CROSS THE BRIDGE TOWARDS MPUMALANGA T/SHIP TURN LEFT TO UNIT 6(H) TAXI STOP DROPPING AND PICKING UP PASSENGERS- TO UNIT 3 (C) TAXI STOP DROPPING AND PICKING UP PASSENGERS SND RETURN TO PDROPPING AND PICKING UP PASSENGERS- TO UNIT 3 (C) TAXI STOP DROPPING AND PICKING UP PASSENGERS ND RETURN TO PDROPPING AND PICKING UP PASSENGERS-UNIT 1 (A), BACK				
	NB : ROUTE TO BE OPERATED STRICTLY IN ACCORDANCE WITH AGRE PER DAY.	EMENT WITH	I MPUMALANGA TAXI ASSOCIATION – LIMITED TO 37 VEHICLES		
	1.2 PINETOWN TAXI RANK TO HAMMARSDALE INDUSTRIAL AREA.				
	FROM PINETOWN HILL STREET TAXI RANK, RIGHT HILL STREET THEN, RIGHT INTO M13 PASS KLOOF, DROOPING AND PICKING UP PASSENGE DROPPING AND PICKING UP PASSENGERS, TO EMBERTON DROPPING PASSENGERS- JOINING N3 CLIFFDALE TAXI STOP DROPPING AND PIC INTERCHANGE, LEFT INTO P385 DROPPING AND PICKING UP PASSENG LEFT TOWARDS HAMMARSDALE INDUSTRIAL AREA, DROPPING AND PI DROPPING AND PICKING UP PASSENGERS, TURN RIGHT TO UMLABA V PINETOWN ALONG THE SAME ROUTE DROPPING AND PICKING UP PASS	ERS, TO MAY AND PICKIN KING UP PAS BERS, TO WA ICKING UP P/ /ILLAGE, DRO	TIME, DROPPING AND PICKING UP PASSENGERS, TO GILLITS G UP PASSENGERS, TO POLO PONY DROPPING AND PICKING UP SENGERS, AND RETURN TO N3 AND PROCEED TO HAMMARSDALE LLERS GARAGE, DROPPING AND PICKING UP PASSENGERS, TURN ASSENGERS, TURN RIGHT TO HAMMARSDALE SHOPPING CENTRE DPPING AND PICKING UP PASSENGERS, RETURN BACK TO		
	NB : ROUTE TO BE OPERATED STRICTLY IN ACCORDANCE WITH AGRE PER DAY.	EMENT WITH	HMPUMALANGA TAXI ASSOCIATION – LIMITED TO 37 VEHICLES		
12.6	2206RK2206SA00049693 - PINETOWN TO PHOENIX				
	FROM PINETOWN HILL STREET TAXI RANK TURN RIGHT INTO HILL STR PASSENGERS, TURN LEFT AT ST. JOHNS AVENUE (M19), TURN LEFT IN HILL STREET TAXI RANK IN REVERSE.				



GAZETTE

LGKZNG42-2024-JAN

REGION: ALL

12.7 2206RK2206L700049690 - 4. PINETOWN TO SPRINGFIELD PARK.

FROM HILL STREET TAXI RANK INTO HILL STREET, INTO ANDERSON ROAD, RIGHT INTO OLD MAIN ROAD (M31) LEFT INTO ST. JOHNS AVENUE (M19), PROCEED ALONG M19 TO THE INTERSECTION WITH N2. TURNS LEFT SERVICE ROAD, RIGHT INANDA ROAD (M21) AND PROCEED TO SPRINGFIELD INDUSTRIAL PARK ALONG PALMFIELD ROAD (PICK UP AND DROP OFF) AND RETURN ALONG THE SAME ROUTE TO PINETOWN IN REVERSE.

NB: NO RANKING IS PERMITTED IN SPRINGFIELD AND PASSENGERS MAY ONLY BE PICKED UP AND OR SET AT DESIGNATED TAXI STOPS.

	transport Department: Transport Province of KwaZulu-Natal		GAZETTE LGKZNG42-2024-JAN REGION: ALL
1)	Application Number: APP0168719	2)	Gazette Number: LGKZNG42-2024-JAN
3)	Applicant: ZP JOBE ID NO. 8408040797083 Association: UMZIMKHULU TAXI OWNERS ASSOCIATION	4)	Applicant Address: ERF 990 NEW CITY UMZIMKHLU 3297
5)	Existing Licence Holder: ZD KESWA ID NO. 6009255182086	6)	Existing Licence Holder Address: P O BOX 807 UMZIMKHULU 3297
7)	Type of application: RENEWAL AND NORMAL TRANSFER	8)	Operating Licence Number: LGKZN0503000215
9)	Vehicle Type: MINIBUS	10)	1 X 15 (SEATED) + 0 (STANDING)
11)	Region: HARRY GWALA		
12.1	3100LL2100D510047050 - UMZIMKULU TO MATATIELE FROM UMZIMKULU TAXI RANK TURN RIGHT JOIN R56 PASS CLYDESD TURN RIGHT JOIN R56 PASS WIMPY,PROCEED JOIN HOPE STREET PI JOIN MARKET STREET TO MATATIELE TAXI RANK AND RETURN ON TI	ROCEED AND	TURN LEFT JOIN R56 PASS CEDAVILLE PROCEED AND TURN RIGHT
12.2	3100LL21009Z10047056 - FROM UMZIMKULU TAXI RANK TURN RIGHT . PROCEED AND PASS RIETVLEI LOCATION PROCEED AND PASS NGQ PROCEED AND JOIN HOPE STREET TURN RIGHT JOIN DOWER STREE	UMARHENI JU	CTION PROCEED AND TURN RIGHT JOIN R56, PASS WIMPY
12.3	3100LL2206LS10047062 - UMZIMKHULU TO DURBAN UMZIMKHULU TAXI RANK TURN LEFT JOIN R56 PROCEED PASS IXOPY N3 PASS CAMPERDOWN PASS MARIAN HILL TOLL PLAZA PROCEED A ROAD PROCEED JOIN M31 OLD MAIN ROAD (DROP OFF) AND PROCEE TURN RIGHT TO BEREA ROAD JOIN WEST STREET AND TURN LEFT TO	ND TURN LEF	T TO M1 RICHMOND ROAD OFF RAMP TURN LEFT TO RICHMOND RIGHT TO CROMPTON ROAD TURN LEFT TO M13 PROCEED AND
	PINETOWN ALTERNATIVE ROUTE:FROM UMZIMKULU TAXI RANK TURI JOIN N3 TAKE M13 OFF RAMP PROCEED ON M13 TURN LEFT TO M31 (LEFT TO M13 JOIN N3 PROCEED TURN RIGHT TO BEREA ROAD JOIN N THEATRE LANE TAXI RANK.	OLD MAIN ROA WEST STREET	D (DROP OFF PROCEED AND TURN RIGHT TO CROMPTON TURN AND TURN LEFT TO BROOK ROAD AND TURN RIGHT TO DURBAN
	RETURN ROUTE:FROM THEATRE LANE TAXI RANK JOIN WEST STREE MARIAN HILL,PASS CAMPER DOWN TURN LEFT TO UMLAAS ROAD TU UMZIMKHULU TAXI RANK.		
12.4	3100LL3100LI10047063 - UMZIMKULU - UMTATA		
	FROM UMZIMKULU TAXI RANK TURN RIGHT JOIN R56 PASS CLYDESD RIETVLEI LOCATION AND HOSPITAL PROCEED AND TURN LEFT JOIN THERE ARE DROP OFFS PROCEED AND PASS TSOLO BRANCH PROC JOIN EAGLE STREET TO UMTATA MAIN TAXI RANK AND RETURN ON T	N2 PASS MT. A EED PASS NO	YLIFF PASS MT. FRERE. THERE ARE DROP OFFS, PASS QUMBU. RTH CREST CROSS UMTATA BRIDGE PROCEED AND TURN RIGHT.
12.5	3100LL31000500047954 - FROM UMZIMKHULU TAXI RANK TURN LEFT HOPEWELL BRANCH AND TURN LEFT JOIN MARGARET STREET PASS TAXI RANK AND RETURN ONTHE ROUTE. N.B:THERE ARE PICK-UPS AND DROP-OFFS ALONG THE WAY.		
12.6	3100LL21007710047955 - FROM UMZIMKULU TO DESTINATION :HARDII CLYDESDALE PROCEED AND PASS IBISI TOWNSHIP PROCEED AND F RIGHT TO RIETVLEI TAXI RANK AND HOSPITAL THERE ARE DROP-OFF TURN LEFT AT MAGALELA JOIN N2 DROP -OFF AND PICK-UPS PROCE STREET PROCEED AND TURN LEFT JOIN FIELD STREET TO HARDING	PASS RIETVLE F AND PICK-UF ED AND TURN	I SECONDARY SENIOR SECONDARY SCHOOL PROCEED AND TURN 'S RETURN BACK AND TURN RIGHT JOIN R56 PROCEED ABND RIGHT JOIN MARCHISON STREET AND CROSS MASGRAVE
12.7	3100LL3100LL00047956 - UMZIMKULU - RIETVLEI FROM UMZIMKHULU TAXI RANK TURN RIGHT JOIN R56 PROCEED AND PICK-UPS PASS STRAL HOEK BRANCH (DROP-OFF & PICK-UPS) PROC KWAZULU AND SLOVAS (DROP-OFFS & PICK-UPS) PROCESS TO DUZI MATUGULU BRIDGE, TO MLOZANA (DROP-OFFS & PICK-UPS) PROCEED & PICK-UPS) PROCEED & CROSS ELUCINGWENI BRIDGE TO KOKSHIL PICK-UPS) PROCEED TO KWANKOSI STOP (DROP-OFFS & PICK-UPS) F & PICK-UPS) PROCESS AND PASS KWANOBILA SCHOOL & RIETVLEI J ERHAWUKA BRANCH TURN RIGHT TAXI RANK AND RETURN ON THE S	D PASS CLYDE EED TO ELUT E & S.DAMOYI I D AND CROSS L STOP (DROF ROCESS & PA S.S. PROCEEI	SDALE PASS MABHOLIDI BRANCH AND THERE ARE DROP-OFFS & HUMENI THERE ARE (DROP-OFFS & PICK UPS) PROCESS TO THERE ARE (DROP-OFFS & PICK-UPS) PROCEED AND CROSS IBISI LOCATION TO ESIMPINTSHWENI & ESIHLAHLENI (DROP-OFFS 2-OFF & PICKUPS) PROCEED TO KWANKOSI STOP (DROP-OFF & SS GRAVE YARD TO PHOLAPAKI & MAHOBE BRANCH (DROP-OFFS
12.8	3100LL22068T10047952 - UMZIMKULU - PIETERMARITZBURG	2L 11001E.	
	FROM UMZIMKHULU TAXI RANK TURN LEFT JOIN R56 PASS IXOPO PF JOIN ALEXANDER PROCEED TURN LEFT JOIN CHIEF ALBERT STREET JOIN BOSCHOF TURN LEFT TO SHOPRITE PIETERMARITZBURG TAXI	PROCEED TU	RN RIGHT JOIN LANGALIBALELE STREET PROCEED TURN LEFT

		transport Department: Transport Province of KwaZulu-Natal		GAZETTE LGKZNG42-2024-JAN REGION: ALL
1)	Application Nun	nber: APP0168722	2)	Gazette Number: LGKZNG42-2024-JAN
3)	Applicant: F KH ID NO. 77021454 Association: BE		4)	Applicant Address: P.O.BOX 397 BERGVILLE 3350
5)	Existing Licence ID NO. 72061005	e Holder: LS MKHIZE 95087	6)	Existing Licence Holder Address: P O BOX 397 BERGVILLE 3350
7)	Type of applicat	ion: NORMAL TRANSFER	8)	Operating Licence Number: LGKZN0303001639
9)	Vehicle Type: M	INIBUS	10)	1 X 15 (SEATED) + 0 (STANDING)
11)	Region: UTHUK	ELA		
12.1	FROM BERGVILI KINGSWAY, AND TO UNDERSON	TURN RIGHT TO P340. TURN RIGHT TO R74, T	URN RIGHT TO N5, TI O JEPPE STREET,RIG	RAT STREET, TURN RIGHT TO TATHAM ROAD, TURN TO JRN LEFT N3, STRAIGHT JOIN M2, LEFT TO HORROW ROAD, LEFT IHT INTO RISSIK STREET, TURN RIGHT TO DEVILLIERS STREET, I TO THE SAME ROUTE.

4	Eventson to the second	Natal	GAZETTE LGKZNG42-2024-JAN REGION: ALL
1)	Application Number: APP0168739	2)	Gazette Number: LGKZNG42-2024-JAN
3)	Applicant: BE MSOMI ID NO. 7212055421089 Association: KWAMNYANDU TAXI OWNERS	4) S ASSOCIATION	Applicant Address: B 339 ENGONYAMENI INWABI ROAD UMLAZI 4066
5)	Existing Licence Holder: NOT APPLICABLE ID NO. NOT APPLICABLE	6)	Existing Licence Holder Address: NOT APPLICABLE
7)	Type of application: NEW OPERATING LICE	NCE 8)	Operating Licence Number: NOTAVAILABLE
9)	Vehicle Type: MINIBUS	10)	1 X 15 (SEATED) + 0 (STANDING)
11)	Region: NINGIZMU 2	,	
12.1	21004R21004R00049788 - CAHRTER SERVICE FROM KWAMNYANDU TAXI RANK TO POINTS V EN ROUTE.	ITHIN THE PROVINCE OF KWAZULI	LU-NATAL ONLY. NO PICKING UP OR SETTING DOWN OF PASSENGER
12.2	2206QB21004R00049765 - UMLAZI SECTION Z T FROM Z RANK, JOIN SPINAL ROAD, TURN RIGH TURN RIGHT INTO NGWENYA GROVE, TURN RI PROCEED AS PER ROUTE 5.	T INTO SIMELNANE ROAD, TURN R	RIGHT INTO DINIZULU GROVE, TURN RIGHT INTO BHUBESI PLACE AA, JE, LEFT INTO MUGABE ROAD, LEFT INTO SOUTH SPINAL ROAD AND
12.3	2206QB21004R00049766 - UMLAZI SECTION Z T	O DURBAN METRO	
	SECTION, SOUTH SPINAL ROAD, TURN INTO BI LEFT INTO JEQE LN, TURN RIGHT INTO MAFUK	HAMBATHA STREET, TURN INTO SH UZELA STREET, TURN LEFT INTO N	ENT AA AND RETURN RIGHT INTO SOUTH SPINAL ROAD TO CC SHAKA CIRCLE (BB). TURN RIGHT INTO BHAMBATHA STREET, TURN MSQHOBOZA CRESCENT, TURN LEFT INTO MNYANDU ROAD, TURN LN, LEFT INTO SOUTH SPINAL ROAD AND PROCEED AND PROCEED AS
12.4	2206QB21004R00049767 - UMLAZI SECTION Z T		
12.4	2200QB21004R00049767 - UNILAZI SECTION 2 1	O DURBAN METRO	
12.4	FROM Z RANK JOIN ROAD 2403 TO PHASE 4.5.6 RIGHT INTO 107159, RIGHT INTO SOUTH SPINA	3.7.8, LEFT INTO ROAD 2456 INTO R L ROAD, TURN INTO (MR60), UMBU CTION, TURN LEFT INTO ROAD 210	ROAD 2474 AND RETURN ALONG ROAD 2456, RIGHT INTO ROAD 2403, UMBULU ROAD TO Y SECTION PHILANI AREA AND RETURN, TURN 08, RIGHT INTO MAYIBUYE DRIVE, TURN LEFT INTO GUM TREE
12.4	FROM Z RANK JOIN ROAD 2403 TO PHASE 4.5.6 RIGHT INTO 107159, RIGHT INTO SOUTH SPINA LEFT INTO MR60, RIGHT INTO ROAD 2103 U SE	5.7.8, LEFT INTO ROAD 2456 INTO R L ROAD, TURN INTO (MR60), UMBU CTION, TURN LEFT INTO ROAD 210 EED AS PER ROUTE 5.	UMBULU ROAD TO Y SECTION PHILANI AREA AND RETURN, TURN
	FROM Z RANK JOIN ROAD 2403 TO PHASE 4.5.6 RIGHT INTO 107159, RIGHT INTO SOUTH SPINA LEFT INTO MR60, RIGHT INTO ROAD 2103 U SE CRESCENT, JOIN MAYIBUYE DRIVE AND PROC 2206QB21004R00049768 - UMLAZI SECTION Z T FROM Z RANK JOIN MKHIWANE STREET, LEFT	0.7.8, LEFT INTO ROAD 2456 INTO R L ROAD, TURN INTO (MR60), UMBU CTION, TURN LEFT INTO ROAD 210 EED AS PER ROUTE 5. O DURBAN METRO INTO MAYIBUYE DRIVE, TURN RIGH	UMBULU ROAD TO Y SECTION PHILANI AREA AND RETURN, TURN
	FROM Z RANK JOIN ROAD 2403 TO PHASE 4.5.6 RIGHT INTO 107159, RIGHT INTO SOUTH SPINA LEFT INTO MR60, RIGHT INTO ROAD 2103 U SE CRESCENT, JOIN MAYIBUYE DRIVE AND PROC 2206QB21004R00049768 - UMLAZI SECTION Z T FROM Z RANK JOIN MKHIWANE STREET, LEFT BANANA ROAD, LEFT JOIN UMDLEBE ROAD, RI	5.7.8, LEFT INTO ROAD 2456 INTO R L ROAD, TURN INTO (MR60), UMBU CTION, TURN LEFT INTO ROAD 210 EED AS PER ROUTE 5. O DURBAN METRO INTO MAYIBUYE DRIVE, TURN RIGH GHT INTO ROAD 1603 INTO ROAD 1	UMBULU ROAD TO Y SECTION PHILANI AREA AND RETURN, TURN 08, RIGHT INTO MAYIBUYE DRIVE, TURN LEFT INTO GUM TREE 3HT INTO ROAD 1603, TURN RIGHT INTO UMDLEBE ROAD, RIGHT INTO
12.5	FROM Z RANK JOIN ROAD 2403 TO PHASE 4.5.6 RIGHT INTO 107159, RIGHT INTO SOUTH SPINA LEFT INTO MR60, RIGHT INTO ROAD 2103 U SE CRESCENT, JOIN MAYIBUYE DRIVE AND PROC 2206QB21004R00049768 - UMLAZI SECTION Z T FROM Z RANK JOIN MKHIWANE STREET, LEFT BANANA ROAD, LEFT JOIN UMDLEBE ROAD, RI PROCEED AS PER ROUTE 5. 2206QB21004R00049769 - UMLAZI SECTION Z T 5.1. FROM Z RANK, JOIN SOUTH SPINAL ROAD, ROAD, TURN RIGHT INTO ROAD 2403, INTO MA TURN LEFT INTO ROAD 421 AND JOIN MANGOS	3.7.8, LEFT INTO ROAD 2456 INTO R L ROAD, TURN INTO (MR60), UMBU CTION, TURN LEFT INTO ROAD 210 EED AS PER ROUTE 5. O DURBAN METRO INTO MAYIBUYE DRIVE, TURN RIGF GHT INTO ROAD 1603 INTO ROAD 1 O DURBAN METRO LEFT INTO ROAD 2631 INTO KING 5 YIBUYE STREET, TURN LEFT INTO I SUTHU HIGHWAY, V ROBOT, PASS E REET TO POINT ROAD, TURN LEFT I	UMBULU ROAD TO Y SECTION PHILANI AREA AND RETURN, TURN 08, RIGHT INTO MAYIBUYE DRIVE, TURN LEFT INTO GUM TREE SHT INTO ROAD 1603, TURN RIGHT INTO UMDLEBE ROAD, RIGHT INTO 1703, 1702, UNIT 17, TURN RIGHT, JOIN MANGOSUTHU HIGHWAY AND SENZANGAKHONA CLOSE AND RETURN RIGHT INTO SOUTH SPINAL D PHAMBILI ROAD, P SECTION, TURN RIGHT INTO MAYIBUYE DRIVE, EZIMBUZINI, PASS MEHIYENI HOSPITAL, PASS REUNION, JOIN M30, T INTO FIELD STREET, TURN LEFT INTO PINE STREET, ALONG
12.5	FROM Z RANK JOIN ROAD 2403 TO PHASE 4.5.6 RIGHT INTO 107159, RIGHT INTO SOUTH SPINA LEFT INTO MR60, RIGHT INTO ROAD 2103 U SE CRESCENT, JOIN MAYIBUYE DRIVE AND PROC 2206QB21004R00049768 - UMLAZI SECTION Z T FROM Z RANK JOIN MKHIWANE STREET, LEFT BANANA ROAD, LEFT JOIN UMDLEBE ROAD, RI PROCEED AS PER ROUTE 5. 2206QB21004R00049769 - UMLAZI SECTION Z T 5.1. FROM Z RANK, JOIN SOUTH SPINAL ROAD, ROAD, TURN RIGHT INTO ROAD 2403, INTO MA TURN LEFT INTO ROAD 2403, INTO MA TURN LEFT INTO ROAD 2403, INTO WEST ST KINGSGATE TO MARKET, TO RANK 101/50 AND 5.2. FROM Z RANK JOIN MKHIWANE STREET, LI ROAD, RIGHT INTO MANGOSUTHU HIGHWAY TO	A.7.8, LEFT INTO ROAD 2456 INTO R L ROAD, TURN INTO (MR60), UMBU CTION, TURN LEFT INTO ROAD 210 EED AS PER ROUTE 5. O DURBAN METRO INTO MAYIBUYE DRIVE, TURN RIGH GHT INTO ROAD 1603 INTO ROAD 1 O DURBAN METRO LEFT INTO ROAD 2631 INTO KING 5 YIBUYE STREET, TURN LEFT INTO 1 YIBUYE STREET, TURN LEFT INTO 1 YIBUYE STREET, TURN LEFT INTO 1 YIBUYE STREET, TURN LEFT INTO 1 SUTHU HIGHWAY, V ROBOT, PASS E REET TO POINT ROAD, TURN LEFT RETURN ALONG THE SAME ROUTE EFT INTOMAYIBUYE DRIVE, TURN F D SOUTH COAST ROAD PASS WEM, TINTO BEREA ROAD, LEFT INTO W	UMBULU ROAD TO Y SECTION PHILANI AREA AND RETURN, TURN 08, RIGHT INTO MAYIBUYE DRIVE, TURN LEFT INTO GUM TREE SHT INTO ROAD 1603, TURN RIGHT INTO UMDLEBE ROAD, RIGHT INTO 1703, 1702, UNIT 17, TURN RIGHT, JOIN MANGOSUTHU HIGHWAY AND SENZANGAKHONA CLOSE AND RETURN RIGHT INTO SOUTH SPINAL D PHAMBILI ROAD, P SECTION, TURN RIGHT INTO MAYIBUYE DRIVE, EZIMBUZINI, PASS MEHIYENI HOSPITAL, PASS REUNION, JOIN M30, T INTO FIELD STREET, TURN LEFT INTO PINE STREET, ALONG
12.5	 FROM Z RANK JOIN ROAD 2403 TO PHASE 4.5.6 RIGHT INTO 107159, RIGHT INTO SOUTH SPINA LEFT INTO MR60, RIGHT INTO ROAD 2103 U SE CRESCENT, JOIN MAYIBUYE DRIVE AND PROC 2206QB21004R00049768 - UMLAZI SECTION Z T FROM Z RANK JOIN MKHIWANE STREET, LEFT BANANA ROAD, LEFT JOIN UMDLEBE ROAD, RI PROCEED AS PER ROUTE 5. 2206QB21004R00049769 - UMLAZI SECTION Z T 5.1. FROM Z RANK, JOIN SOUTH SPINAL ROAD, ROAD, TURN RIGHT INTO ROAD 2403, INTO MA TURN LEFT INTO ROAD 241 AND JOIN MANGOS JOIN M4 FREEWAY TO DURBAN INTO WEST ST KINGSGATE TO MARKET, TO RANK 101/50 AND 5.2. FROM Z RANK JOIN MKHIWANE STREET, LI ROAD, RIGHT INTOMROGSUTHU HIGHWAY TO INTO SARNIA ROAD, INTO UMBLIO ROAD, RIGH ROAD AND PROCEED TO MARKET RANK 101/50 	37.8, LEFT INTO ROAD 2456 INTO R L ROAD, TURN INTO (MR60), UMBU CTION, TURN LEFT INTO ROAD 210 EED AS PER ROUTE 5. O DURBAN METRO INTO MAYIBUYE DRIVE, TURN RIGH GHT INTO ROAD 1603 INTO ROAD 1 O DURBAN METRO LEFT INTO ROAD 2631 INTO KING 5 YIBUYE STREET, TURN LEFT INTO 1 UTHU HIGHWAY, V ROBOT, PASS E REET TO POINT ROAD, TURN LEFT RETURN ALONG THE SAME ROUTE EFT INTOMAYIBUYE DRIVE, TURN F D SOUTH COAST ROAD PASS WEM, TINTO BERER ROAD, LEFT INTO W, D, AND RETURN.	UMBULU ROAD TO Y SECTION PHILANI AREA AND RETURN, TURN 08, RIGHT INTO MAYIBUYE DRIVE, TURN LEFT INTO GUM TREE SHT INTO ROAD 1603, TURN RIGHT INTO UMDLEBE ROAD, RIGHT INTO 1703, 1702, UNIT 17, TURN RIGHT, JOIN MANGOSUTHU HIGHWAY AND SENZANGAKHONA CLOSE AND RETURN RIGHT INTO SOUTH SPINAL D PHAMBILI ROAD, P SECTION, TURN RIGHT INTO MAYIBUYE DRIVE, EZIMBUZINI, PASS MSHIYENI HOSPITAL, PASS REUNION, JOIN M30, TT INTO FIELD STREET, TURN LEFT INTO PINE STREET, ALONG TE IN REVERSE. RIGHT INTO ROAD 1603, INTOEPHRAIM MDALA INTO MAPHUMULO MA, MOBENI, CLAIRWOOD, LEFT INTO EDWIN SWALES VCDRIVE RIGHT
12.5	 FROM Z RANK JOIN ROAD 2403 TO PHASE 4.5.6 RIGHT INTO 107159, RIGHT INTO SOUTH SPINA LEFT INTO MR60, RIGHT INTO ROAD 2103 U SE CRESCENT, JOIN MAYIBUYE DRIVE AND PROC 2206QB21004R00049768 - UMLAZI SECTION Z T FROM Z RANK JOIN MKHIWANE STREET, LEFT BANANA ROAD, LEFT JOIN UMDLEBE ROAD, RI PROCEED AS PER ROUTE 5. 2206QB21004R00049769 - UMLAZI SECTION Z T 5.1. FROM Z RANK, JOIN SOUTH SPINAL ROAD, ROAD, TURN RIGHT INTO ROAD 2430, INTO MA URN LEFT INTO ROAD 421 AND JOIN MANGOS JOIN M4 FREEWAY TO DURBAN INTO WEST ST KINGSGATE TO MARKET, TO RANK 101/50 AND 5.2. FROM Z RANK JOIN MKHIWANE STREET, LI ROAD, RIGHT INTO MARGENTHU HIGHWAY TO INTO SARNIA ROAD, INTO UMBILO ROAD, RIGH ROAD AND PROCEED TO MARKET RANK 101/50 5.3. FROM MANGOSUTHU HIGHWAY, RIGHT INT SOUTH COAST ROAD, RIGH INTO SOUTH COAST ROAD AND PROCEED TO MARKET ROAD AND PROCEST INTO S.4. FROM MANGOSUTHU HIGHWAY TURN LEFT HIGHWAY INTO SOUTH COAST ROAD AND PROCE 	3.7.8, LEFT INTO ROAD 2456 INTO R L ROAD, TURN INTO (MR60), UMBU CTION, TURN LEFT INTO ROAD 210 EED AS PER ROUTE 5. O DURBAN METRO INTO MAYIBUYE DRIVE, TURN RIGH GHT INTO ROAD 1603 INTO ROAD 1 O DURBAN METRO LEFT INTO ROAD 2631 INTO KING 5 YIBUYE STREET, TURN LEFT INTO 1 JUTHU HIGHWAY, V ROBOT, PASS E REET TO POINT ROAD, TURN LEFT RETURN ALONG THE SAME ROUTE EFT INTO MAYIBUYE DRIVE, TURN F D SOUTH COAST ROAD PASS WEM. TINTO BEREA ROAD, LEFT INTO W. D, AND RETURN. TO ROAD NO.12 AND PROCEED TUF SST ROAD, PROCEED TO JOIN M4 IN T INTO OFF RAMP "TO MSHIYENI HC COEED TO THE M4 (INKOSI ALBERT	UMBULU ROAD TO Y SECTION PHILANI AREA AND RETURN, TURN 08, RIGHT INTO MAYIBUYE DRIVE, TURN LEFT INTO GUM TREE SHT INTO ROAD 1603, TURN RIGHT INTO UMDLEBE ROAD, RIGHT INTO 1703, 1702, UNIT 17, TURN RIGHT, JOIN MANGOSUTHU HIGHWAY AND SENZANGAKHONA CLOSE AND RETURN RIGHT INTO SOUTH SPINAL PHAMBILI ROAD, P SECTION, TURN RIGHT INTO MAYIBUYE DRIVE, EZIMBUZINI, PASS MSHIYENI HOSPITAL, PASS REUNION, JOIN M30, T INTO FILD STREET, TURN LEFT INTO PINE STREET, ALONG TE IN REVERSE. RIGHT INTO ROAD 1603, INTOEPHRAIM MDALA INTO MAPHUMULO MA, MOBENI, CLAIRWOOD, LEFT INTO EDWIN SWALES VCDRIVE RIGHT WARWICK AVENUE, RIGHT INTO ALICE STREET, RIGHT INTO MARKET JRNING LEFT INTO EZIMBUZINI TAXI RANK OR PROCEED JOINING OLD
12.5	 FROM Z RANK JOIN ROAD 2403 TO PHASE 4.5.6 RIGHT INTO 107159, RIGHT INTO SOUTH SPINA LEFT INTO MR60, RIGHT INTO ROAD 2103 U SE CRESCENT, JOIN MAYIBUYE DRIVE AND PROC 2206QB21004R00049768 - UMLAZI SECTION Z T FROM Z RANK JOIN MKHIWANE STREET, LEFT BANANA ROAD, LEFT JOIN UMDLEBE ROAD, RI PROCEED AS PER ROUTE 5. 2206QB21004R00049769 - UMLAZI SECTION Z T 5.1. FROM Z RANK, JOIN SOUTH SPINAL ROAD, ROAD, TURN RIGHT INTO ROAD 2430, INTO MA URN LEFT INTO ROAD 421 AND JOIN MANGOS JOIN M4 FREEWAY TO DURBAN INTO WEST ST KINGSGATE TO MARKET, TO RANK 101/50 AND 5.2. FROM Z RANK JOIN MKHIWANE STREET, LI ROAD, RIGHT INTO MARGENTHU HIGHWAY TO INTO SARNIA ROAD, INTO UMBILO ROAD, RIGH ROAD AND PROCEED TO MARKET RANK 101/50 5.3. FROM MANGOSUTHU HIGHWAY, RIGHT INT SOUTH COAST ROAD, RIGH INTO SOUTH COAST ROAD AND PROCEED TO MARKET ROAD AND PROCEST INTO S.4. FROM MANGOSUTHU HIGHWAY TURN LEFT HIGHWAY INTO SOUTH COAST ROAD AND PROCE 	3.7.8, LEFT INTO ROAD 2456 INTO R L ROAD, TURN INTO (MR60), UMBU CTION, TURN LEFT INTO ROAD 210 EED AS PER ROUTE 5. O DURBAN METRO INTO MAYIBUYE DRIVE, TURN RIGH GHT INTO ROAD 1603 INTO ROAD 1 O DURBAN METRO LEFT INTO ROAD 2631 INTO KING 5 YIBUYE STREET, TURN LEFT INTO 1 JUTHU HIGHWAY, V ROBOT, PASS E REET TO POINT ROAD, TURN LEFT RETURN ALONG THE SAME ROUTE EFT INTO MAYIBUYE DRIVE, TURN F D SOUTH COAST ROAD PASS WEM. TINTO BEREA ROAD, LEFT INTO W. D, AND RETURN. TO ROAD NO.12 AND PROCEED TUF SST ROAD, PROCEED TO JOIN M4 IN T INTO OFF RAMP "TO MSHIYENI HC COEED TO THE M4 (INKOSI ALBERT	UMBULU ROAD TO Y SECTION PHILANI AREA AND RETURN, TURN 08, RIGHT INTO MAYIBUYE DRIVE, TURN LEFT INTO GUM TREE SHT INTO ROAD 1603, TURN RIGHT INTO UMDLEBE ROAD, RIGHT INTO 1703, 1702, UNIT 17, TURN RIGHT, JOIN MANGOSUTHU HIGHWAY AND SEXTANGAKHONA CLOSE AND RETURN RIGHT INTO SOUTH SPINAL D PHAMBILI ROAD, P SECTION, TURN RIGHT INTO MAYIBUYE DRIVE, EZIMBUZINI, PASS MSHIYENI HOSPITAL, PASS REUNION, JOIN M30, TT INTO FIELD STREET, TURN LEFT INTO PINE STREET, ALONG TE IN REVERSE. RIGHT INTO ROAD 1603, INTOEPHRAIM MDALA INTO MAPHUMULO WA, MOBENI, CLAIRWOOD, LEFT INTO EDWIN SWALES VCDRIVE RIGHT WARWICK AVENUE, RIGHT INTO ALICE STREET, RIGHT INTO MARKET JRNING LEFT INTO EZIMBUZINI TAXI RANK OR PROCEED JOINING OLD INKOSI ALBERTLUTHULI FREEWAY AND PROCEED TO RANK 101/50. HOSPITAL AND TURNING LEFT INTO AN ONRAMP TO MANGOSUTHU T LUTHULI FREEWAY). LEFT INTO AN ONRAMP TO MANGOSUTHU
12.5	 FROM Z RANK JOIN ROAD 2403 TO PHASE 4.5.6 RIGHT INTO 107159, RIGHT INTO SOUTH SPINA LEFT INTO MR60, RIGHT INTO ROAD 2103 U SE CRESCENT, JOIN MAYIBUYE DRIVE AND PROC 2206QB21004R00049768 - UMLAZI SECTION Z T FROM Z RANK JOIN MKHIWANE STREET, LEFT BANANA ROAD, LEFT JOIN UMDLEBE ROAD, RI PROCEED AS PER ROUTE 5. 2206QB21004R00049769 - UMLAZI SECTION Z T 5.1. FROM Z RANK, JOIN SOUTH SPINAL ROAD, ROAD, TURN RIGHT INTO ROAD 2403, INTO MA TURN LEFT INTO ROAD 2403, INTO MA URN RIGHT INTO ROAD 2403, INTO WEST ST KINGSGATE TO MARKET, TO RANK 101/50 AND 5.2. FROM Z RANK JOIN MKHIWANE STREET, LI ROAD, RIGHT INTO MANGOSUTHU HIGHWAY TO INTO SARNIA ROAD, INTO UMBILO ROAD, RIGH ROAD, AND PROCEED TO MARKET RANK 101/50 5.3. FROM MANGOSUTHU HIGHWAY, RIGHT INTO SOUTH COAST ROAD, RIGHT INTO SOUTH COAST S.4. FROM MANGOSUTHU HIGHWAY TO UNH LEFT HIGHWAY INTO SOUTH COAST ROAD AND PROC WARWICK AVENUE, RIGHT INTO ALICE STREET ALTERNATIVE 5.5. FROM MA RIGHT INTO WEST STREET INTO 	3.7.8, LEFT INTO ROAD 2456 INTO R L ROAD, TURN INTO (MR60), UMBU CTION, TURN LEFT INTO ROAD 210 EED AS PER ROUTE 5. O DURBAN METRO INTO MAYIBUYE DRIVE, TURN RIGH GHT INTO ROAD 1603 INTO ROAD 1 O DURBAN METRO LEFT INTO ROAD 2631 INTO KING 5 YIBUYE STREET, TURN LEFT INTO 1 UDH HIGHWAY, V ROBOT, PASS E REET TO POINT ROAD, TURN LEFT RETURN ALONG THE SAME ROUTE ST INTOMAYIBUYE DRIVE, TURN F D SOUTH COAST ROAD PASS WEM. TINTO BEREA ROAD, LEFT INTO W. , AND RETURN. TO ROAD NO.12 AND PROCEED TUP IST ROAD, PROCEED TO JOIN M4 IN T INTO OFF RAMP 'TO MSHIYENI HO (CEED TO THE M4 (INKOSI ALBERT T, RIGHT INTO MARKET ROAD AND POINT ROAD, RIGHT "INTO BAY TEK KAVENUE, RIGHT INTO BAY TEK	UMBULU ROAD TO Y SECTION PHILANI AREA AND RETURN, TURN 08, RIGHT INTO MAYIBUYE DRIVE, TURN LEFT INTO GUM TREE SHT INTO ROAD 1603, TURN RIGHT INTO UMDLEBE ROAD, RIGHT INTO 1703, 1702, UNIT 17, TURN RIGHT, JOIN MANGOSUTHU HIGHWAY AND 3 SENZANGAKHONA CLOSE AND RETURN RIGHT INTO SOUTH SPINAL 0 PHAMBILI ROAD, P SECTION, TURN RIGHT INTO MAYIBUYE DRIVE, 1 EZIMBUZINI, PASS MSHIYENI HOSPITAL, PASS REUNION, JOIN M30, 7 TINTO FILD STREET, TURN LEFT INTO PINE STREET, ALONG TE IN REVERSE. RIGHT INTO ROAD 1603, INTOEPHRAIM MDALA INTO MAPHUMULO WA, MOBENI, CLAIRWOOD, LEFT INTO EDWIN SWALES VCDRIVE RIGHT WARWICK AVENUE, RIGHT INTO ALICE STREET, RIGHT INTO MARKET JRNING LEFT INTO EZIMBUZINI TAXI RANK OR PROCEED JOINING OLD INKOSI ALBERTLUTHULI FREEWAY AND PROCEED TO RANK 101/50. HOSPITAL AND TURNING LEFT INTO AN ONRAMP TO MANGOSUTHU 1 LUTHULI FREEWAY). LEFT INTO MOORE ROAD OFF RAMP INTO D PROCEED TO RANK 101/50 ON MARKET ROAD.

		twononout			0 A 7FTTF
- 3		transport	-		GAZETTE
- 54		Department:			LGKZNG42-2024-JAN
4		Transport Province of KwaZulu-Nat	al		REGION: ALL
1)	••	nber: APP0168742		2)	Gazette Number: LGKZNG42-2024-JAN
3)	Applicant: M NO ID NO. 5812105			4)	Applicant Address: 292 MOLEFE ROAD
	Association: CH	ESTERVILLE WESTVILLE TA			CHESTERVILLE 4001
5)	Existing Licenc ID NO. NOT APP	e Holder: NOT APPLICABLE PLICABLE		6)	Existing Licence Holder Address: NOT APPLICABLE
7)	Type of applicat	tion: NEW OPERATING LICENCE		8)	Operating Licence Number: LGKZN1303001183
7) 9)	Vehicle Type: M			10)	1 X 9-16 (SEATED) + 0 (STANDING)
11)	Region: DURBA			,	
12.1	2206P92206P90	0047454 - CHESTERVILLE TO DURBA	N		
	ROPAD, TURN F INTO N3 TURN L SRVICE ROAD E WARWICK AVEN OFF-RAMP, TUF	RIGHT INTO WIGGINS ROAD, LEFT IN LEFT INTO BEREA ROAD NORTH, PR BEHIND ENGLISH MARKET) INTO TOM VUE, TURN LEFT INTO CANONGATE I NI LEFT INTO BRICKFIELD, TURN RIC	TO BELLAIR ROAD, INTO OCEED TO OLD DUTCH R MATO HALL TAXI RANK AN ROAD, PROCEED THE WE GHT INTO JAN SMUTS HIG	JAN SM DAD, IN ID RETI STERN HWAY,	ALONG MAHLATHI ROAD INTO NETLLETON ROAD, INTO WIGGINS NUTS HIGHWAY, TURN LEFT INTO BRICKFIELD ROAD, TURN LEFT NTO ALICE STREET (RIGHT INTO MARKET ROAD OR RIGHT INTO A URN AS FOLLOWS: FROM TOMATO HALL TAXI RANK INTO I FREEWAY (N3), WESTBOUND, TURN LEFT INTO BRICKFIELD ROAD TURN LEFT INTO BELLAIR ROAD, TURR NIGHT INTO WIGGINS TOWNSHIP AND TO CHESERVILLE EXTENSION 3 TAXI RANK.
12.2	2206LS2206P90	0161070 - DURBAN TO DURBAN WES	TVILLE UNIVERSITY		
	HIGHWAY, TURI ETHEMBENI RE UNIVERSITY RC	OAD TAXI RANK, TURN LEFT INTO WANN LEFT INTO JAN SMUTS HIGHWAY (SIDENTIAL AREA, RETURN ALONG F	OFF RAMP, TURN RIGHT I ORTY FIFTH ROAD, TURN NIVERSITY ROAD AND PR	NTO JA	TO CANONGATE ROAD, PROCEED INTO N3 WESTBOUND N SMUTS HIGHWAY TURN LEFT INTO FORTY FIFTH ROAD VIA NTO JAN SMUTS HIGHWAY, TURN LEFT INTO LEFT INTO D TO THE UNIVERSITY OF DURBAN WESTVILLE CAMPUS. FROM
	INTO FORTY FIF HIGHWAY,TURN SOLDIERS WAY VIA PINE STREE INTO THE FEED	ITY OF DURBAN WESTVILLE CAMPU TH ROAD VIA ETHEMBENI RESIDEN I LEFT INTO N3 HIGHWAY ON RAMP, INTO GARDINER STREET, TURN LEF T TAXI RANK, PROCEED ALONG PIN ER ROAD LEADING TO WARWICK AV	TIAL AREA,AND RETURN / JOIN N3 EASTBOUND HIG FT INTO COMMERCIAL RO IE STREET TURN RIGHT IN /ENUE (TOMATO HALL TA)	ALONG HWAY AD, TU NTO RU	RN LEFT AND ON RAMP INTO JAN SMUTS HIGHWAY, TURN RIGHT FORTY FIFTH ROAD, TURN RIGHT INTO JAN SMUTS , OLD DUTCH ROAD, INTO ALICE STREET, TURN RIGHT INTO RN RIGHT INTO WALNUT ROAD, TURN RIGHT INTO PINE STREET SSELL STREET, TURN LEFT INTO LEOPOLD STREET, TURN RIGHT K).
12.3	21004R21004R0	0047433 - CHESTERVILLE TO DURBA	N		
	FROM CHESTER	RVILLE TOWNSHIP, CHESTERVILLE E	EXTENSION 1&2 TO DURB	AN (TO	MATOHALL TAXI RANK).
	INWARD ROUTE	8			
	1, RETURN ALO ROAD, TURN LE SOLDIERS' WAY RIGHT INTO RU	NG DENI SHEPTONE ROAD, TURN RI FT INTO UMBILO ROAD, TURN RIGH ′, RIGHT INTO PINE STREET) OR{ LEI	IGHT INTO BOOTH ROAD, T INTO BEREA ROAD (LEF FT INTO WEST STREET, T OPOLD STREET, LEFT INT	LEFT T T INTO URN LE	, INTO DENIS SHEPSTONE ROAD, INTO CHESTERVILLE EXTENSION TO BELLAIR ROAD RIGHT INTO UMBILO RIGHT INTO FRANCOIS WARWICK AVENUE, RIGHT INTO ALICE STREET, RIGHT INTO FIT INTO ALIWAL STREET, TURN LEFT INTO PINE STREET) TURN IKET ROAD RIGHT INTO SERVICE ROAD BEHIND THE ENGLISH
	RETURN.				
	FRANCOIS ROA RETURN ALONG	D, LEFT INTO BELLAIR ROAD RIGHT	INTO BOOTH ROAD, TURI	LEFT	ET, TURN RIGHT INTO SYDNEY ROAD, TURN RIGHT INTO INTO DENIS SHEPSTONE INTO CHESTERVILLE EXTENSION AND D A ROAD LEADING TO CHESTERVILLE EXTENSION 2 AND
10 :	_	IGERS TO BE PICKED ALONG WEST			
12.4		0047449 - DURBAN TO WESTVILLE P			
					E LEFT INTO CANONGATE ROAD INTO THE WESTERN FREEWAY ION LEADING TO THE WESTVILLE PRISON TAXI RANK.
	RETURN.				
	INTO MARKET F				ERN FREEWAY (N3)EASTBOUND, INTO OLD DUTCH ROAD, RIGHT MARKET, RIGHT INTO AGAIN INTO SERVICE ROAD INTO
	IN TERM OF SEC THE DURBAN P. 2.1 THE ROUTE RECOMMEND 2.2 THAT NO PIC CENTRE OR C ASSOCIATION	CIFIC TO ROUTE 4 CTION 25(1)(C) THE PERMITS OF MEI AVILLION/WESTVILLE PRISON ROUT TO BE USED IS THAT AS GIVEN AS F ATION OF ETHEKWINI MUNICIPALIT XING UP OR DROPPING AT THE PA' DN SPINE ROAD,IS PERMITTED UNTI I IS AUTHORIZED TO RANK ON THE I ER OF THE PAVILION COMPLEX.	E AS AT20/11/2003 ARE AM PER THE Y AND VILLION SHOPPING L SUCH TIME AS THE		TVILLE TAXI ASSOCIATION WHO ARE PERMITTED TO OPERATE D AS FOLLOWS:
		SSOCIATION UTILIZES THE UNIVERS	BITY AVENUE TAXI		
	WHEN THE E AS REGARDS	ECISION IS REVIEWABLE BY THE BC THEKWINI MUNICIPALITY HAS MADE THE NUMBERS OF VEHICLES NEED DEMAND ON THE ROUTE.	RECOMMENDATIONS AR	E	

		transport Department: Transport Province of KwaZulu-Natal	GAZETTE LGKZNG42-2024-JAN REGION: ALL
12.5	21004R2206LS00	0047453 - CHESTERVILLE TO INKOSI ALBERT LUTHULI HOSPITAL	
	3 B: FROM CHES	STERVILLE EXTENSION 1, 2 & 3 TO INKOSI ALBERT LUTHULI(CATO	MANOR) HOSPITAL.
	SHEPSTONE RC	IVILLE EXTENSION 3 INTO CHESTERVILLE TOWNSHIP, INTO CHEST	SHEPSTONE, TURN RIGHT INTO BOOTH ROAD, RIGHT INTO BELLAIR
	BOOTH ROAD, L		ATO MANOR) HOSPITAL, RIGHT INTO BELLAIR ROAD, LEFT INTO NSION RETURN ALONG DENNIS SHEPSTONE ROAD INTO NGWENYA ERVILLE TOWNSHIP THEN INTO CHESTERVILLE EXTENSION 3 TAXI
12.6	ROUTE 1B FROM CHERSTE ALONG DENNIS ROAD, TURN LE SOLDIER WAY, I RIGHT INTO RUS	FT INTO UMBILO ROAD, TURN RIGHT INTO BEREA ROAD (LEFT IN RIGHT INTO PINE STREET. OR (LEFT INTO WEST STREET, TURN L	BELLAIR ROAD RIGHT INTO UMBILO ROAD RIGHT INTO FRANCOIS
	FRANCOIS ROA	DENNIS SHEPSTONE, INTO NGWENYA ROAD, TURN LEFT INTO A	REET, TURN RIGHT INTO SYDNEY ROAD, TURN RIGHT INTO EFT INTO DENNIS SHEPSTONE, INTO CHESTERVILLE EXTENSION AND A ROAD LEADING TO CHESTERVILLE EXTENSION 2 AND PROCEED TO
	NB: NO PASSEN	GERS TO BE PICKED ALONG WEST STREET	
12.7	2206KN2A6H1X0	0047435 - CHESTERVILLE TO INKOSI ALBERT LUTHULI.	
	FROM CHESTER	IVILLE EXTENSION 1, 2 & 3 TO INKOSI ALBERT LUTHULI (CATO MA	NOR) HOSPITAL
	SHEPSTONE RC	IVILLE EXTENSION 3 INTO CHESTERVILLE TOWNSHIP, INTO CHEST	SHEPSTONE TURN RIGHT INTO BOOTH ROAD, RIGHT INTO BELLAIR
	BOOTH ROAD, L	RANK ON BELLAIR ROAD OPPOSITE INKOSI ALBERT LUTHULI (C/ EFT INTO DENNIS SHEPSTONE ROAD INTO CHESTERVILLE EXTE	ATO MANOR) HOSPITAL, RIGHT INTO BELLAIR ROAD, LEFT INTO NSION RETURN ALONG DENNIS SHEPSTONE ROAD INTO NGWENYA RVILLE TOWNSHIP THEN INTO CHESTERVILLE EXTENSION 3 TAXI

K		4			~ ·
-		transport			GAZETTE
9		Department: Transport			LGKZNG42-2024-JAN
-		Province of KwaZul	u-Natal		REGION: ALL
1)	Application Nun	nber: APP0168743		2)	Gazette Number: LGKZNG42-2024-JAN
3)	Applicant: M NG			_, 4)	Applicant Address:
	ID NO. 58121057 Association: CH	751088 HESTERVILLE WESTVILLE	ТА		292 MOLEFE ROAD CHESTERVILLE
_				0)	4001 Existing Licence Holder Address:
5)	ID NO. NOT APP	e Holder: NOT APPLICABL PLICABLE	-	6)	NOT APPLICABLE
7)	Type of applicat	tion: NEW OPERATING LIC	ENCE	8)	Operating Licence Number: LGKZN1303001180
9)	Vehicle Type: M	IINIBUS TAXI		10)	1 X 9-16 (SEATED) + 0 (STANDING)
11)	Region: DURBA				
12.1		0047454 - CHESTERVILLE TO I			
	ROPAD, TURN F INTO N3 TURN L SRVICE ROAD B WARWICK AVEN OFF-RAMP, TUR	RIGHT INTO WIGGINS ROAD, L LEFT INTO BEREA ROAD NOR BEHIND ENGLISH MARKET) IN JUE, TURN LEFT INTO CANON IN LEFT INTO BRICKFIELD, TU	EFT INTO BELLAIR ROAD, IN TH, PROCEED TO OLD DUTCI TO TOMATO HALL TAXI RANK GATE ROAD, PROCEED THE RN RIGHT INTO JAN SMUTS	TO JAN SM H ROAD, IN (AND RETU WESTERN HIGHWAY,	ALONG MAHLATHI ROAD INTO NETLLETON ROAD, INTO WIGGINS INTS HIGHWAY, TURN LEFT INTO BRICKFIELD ROAD, TURN LEFT ITO ALICE STREET (RIGHT INTO MARKET ROAD OR RIGHT INTO A URN AS FOLLOWS: FROM TOMATO HALL TAXI RANK INTO I FREEWAY (N3), WESTBOUND, TURN LEFT INTO BRICKFIELD ROAE TURN LEFT INTO BELLAIR ROAD, TURN RIGHT INTO WIGGINS TOWNSHIP AND TO CHESERVILLE EXTENSION 3 TAXI RANK.
12.2	2206LS2206P900	0161070 - DURBAN TO DURBA	N WESTVILLE UNIVERSITY		
	HIGHWAY, TURN ETHEMBENI RES UNIVERSITY RO	DAD TAXI RANK, TURN LEFT IN N LEFT INTO JAN SMUTS HIGH SIDENTIAL AREA, RETURN AL	IWAY OFF RAMP, TURN RIGH ONG FORTY FIFTH ROAD, TU NTO UNIVERSITY ROAD AND	IT INTO JA JRN LEFT I	TO CANONGATE ROAD, PROCEED INTO N3 WESTBOUND IN SMUTS HIGHWAY TURN LEFT INTO FORTY FIFTH ROAD VIA INTO JAN SMUTS HIGHWAY, TURN LEFT INTO LEFT INTO D TO THE UNIVERSITY OF DURBAN WESTVILLE CAMPUS. FROM
	INTO FORTY FIF HIGHWAY,TURN SOLDIERS WAY VIA PINE STREE INTO THE FEED	ITY OF DURBAN WESTVILLE (TH ROAD VIA ETHEMBENI RE I LEFT INTO N3 HIGHWAY ON INTO GARDINER STREET, TU ET TAXI RANK, PROCEED ALO ER ROAD LEADING TO WARW	SIDENTIAL AREA,AND RETU RAMP, JOIN N3 EASTBOUND RN LEFT INTO COMMERCIAL NG PINE STREET TURN RIGH ICK AVENUE (TOMATO HALL	RN ALONG HIGHWAY ROAD, TU IT INTO RU	RN LEFT AND ON RAMP INTO JAN SMUTS HIGHWAY,TURN RIGHT FORTY FIFTH ROAD,TURN RIGHT INTO JAN SMUTS , OLD DUTCH ROAD, INTO ALICE STREET,TURN RIGHT INTO JRN RIGHT INTO WALNUT ROAD, TURN RIGHT INTO PINE STREET JSSELL STREET, TURN LEFT INTO LEOPOLD STREET, TURN RIGHT K).
12.3	21004R21004R0	0047433 - CHESTERVILLE TO	DURBAN		
	FROM CHESTER	RVILLE TOWNSHIP, CHESTER	/ILLE EXTENSION 1&2 TO DU	IRBAN (TO	MATOHALL TAXI RANK).
	INWARD ROUTE				
	1, RETURN ALOI ROAD, TURN LE SOLDIERS' WAY RIGHT INTO RUS	NG DENI SHEPTONE ROAD, T FT INTO UMBILO ROAD, TURN 7, RIGHT INTO PINE STREET) (URN RIGHT INTO BOOTH RO. I RIGHT INTO BEREA ROAD (DR{ LEFT INTO WEST STREE ITO LEOPOLD STREET, LEFT	AD, LEFT T LEFT INTO T, TURN LE	, INTO DENIS SHEPSTONE ROAD, INTO CHESTERVILLE EXTENSION TO BELLAIR ROAD RIGHT INTO UMBILO RIGHT INTO FRANCOIS IV WARWICK AVENUE, RIGHT INTO ALICE STREET, RIGHT INTO EFT INTO ALIWAL STREET, TURN LEFT INTO PINE STREET) TURN IXET ROAD RIGHT INTO SERVICE ROAD BEHIND THE ENGLISH
	RETURN.				
	FRANCOIS ROAL RETURN ALONG PROCEED TO C	D, LEFT INTO BELLAIR ROAD à DENIS SHEPSTONE ROAD, II HESTERVILLE TOWNSHIP.	RIGHT IŃTO BOOTH ROAD, T NTO NGWENYA ROAD, TURN	URN LEFT	ET, TURN RIGHT INTO SYDNEY ROAD, TURN RIGHT INTO INTO DENIS SHEPSTONE INTO CHESTERVILLE EXTENSION AND D A ROAD LEADING TO CHESTERVILLE EXTENSION 2 AND
12.4		IGERS TO BE PICKED ALONG 0047449 - DURBAN TO WESTV			
	INWARD JOURN	IEY: FROM UNIVERSITY AVEN	UE TAXI RANK INTO WARWIC		E LEFT INTO CANONGATE ROAD INTO THE WESTERN FREEWAY ION LEADING TO THE WESTVILLE PRISON TAXI RANK.
	RETURN.				
	INTO MARKET R				ERN FREEWAY (N3)EASTBOUND, INTO OLD DUTCH ROAD, RIGHT MARKET, RIGHT INTO AGAIN INTO SERVICE ROAD INTO
	IN TERM OF SEC THE DURBAN P/ 2.1 THE ROUTE RECOMMEND 2.2 THAT NO PIC CENTRE OR C ASSOCIATION	ECIFIC TO ROUTE 4 CTION 25(1)(C) THE PERMITS 1 AVILLION/WESTVILLE PRISON TO BE USED IS THAT AS GIVE VATION OF ETHEKWINI MUNIC KING UP OR DROPPING AT T DN SPINE ROAD, IS PERMITTE! I S AUTHORIZED TO RANK OI ER OF THE PAVILION COMPLE	ROUTE AS AT20/11/2003 ARI IN AS PER THE IPALITY AND HE PAVILLION SHOPPING D UNTIL SUCH TIME AS THE N THE PAVILLION PROPERTY	E AMENDE	TVILLE TAXI ASSOCIATION WHO ARE PERMITTED TO OPERATE D AS FOLLOWS:
		SSOCIATION UTILIZES THE UN	VIVERSITY AVENUE TAXI		
	WHEN THE ET AS REGARDS	ECISION IS REVIEWABLE BY T THEKWINI MUNICIPALITY HAS THE NUMBERS OF VEHICLES DEMAND ON THE ROUTE.	MADE RECOMMENDATIONS	ARE	

		transport Department: Transport Province of KwaZulu-Natal	GAZETTE LGKZNG42-2024-JAN REGION: ALL
12.5	21004R2206LS00	0047453 - CHESTERVILLE TO INKOSI ALBERT LUTHULI HOSPITAL	
	3 B: FROM CHES	STERVILLE EXTENSION 1, 2 & 3 TO INKOSI ALBERT LUTHULI(CATO	MANOR) HOSPITAL.
	SHEPSTONE RC	IVILLE EXTENSION 3 INTO CHESTERVILLE TOWNSHIP, INTO CHEST	SHEPSTONE, TURN RIGHT INTO BOOTH ROAD, RIGHT INTO BELLAIR
	BOOTH ROAD, L		ATO MANOR) HOSPITAL, RIGHT INTO BELLAIR ROAD, LEFT INTO NSION RETURN ALONG DENNIS SHEPSTONE ROAD INTO NGWENYA ERVILLE TOWNSHIP THEN INTO CHESTERVILLE EXTENSION 3 TAXI
12.6	ROUTE 1B FROM CHERSTE ALONG DENNIS ROAD, TURN LE SOLDIER WAY, I RIGHT INTO RUS	FT INTO UMBILO ROAD, TURN RIGHT INTO BEREA ROAD (LEFT IN RIGHT INTO PINE STREET. OR (LEFT INTO WEST STREET, TURN L	BELLAIR ROAD RIGHT INTO UMBILO ROAD RIGHT INTO FRANCOIS
	FRANCOIS ROA	DENNIS SHEPSTONE, INTO NGWENYA ROAD, TURN LEFT INTO A	REET, TURN RIGHT INTO SYDNEY ROAD, TURN RIGHT INTO EFT INTO DENNIS SHEPSTONE, INTO CHESTERVILLE EXTENSION AND A ROAD LEADING TO CHESTERVILLE EXTENSION 2 AND PROCEED TO
	NB: NO PASSEN	GERS TO BE PICKED ALONG WEST STREET	
12.7	2206KN2A6H1X0	0047435 - CHESTERVILLE TO INKOSI ALBERT LUTHULI.	
	FROM CHESTER	IVILLE EXTENSION 1, 2 & 3 TO INKOSI ALBERT LUTHULI (CATO MA	NOR) HOSPITAL
	SHEPSTONE RC	IVILLE EXTENSION 3 INTO CHESTERVILLE TOWNSHIP, INTO CHEST	SHEPSTONE TURN RIGHT INTO BOOTH ROAD, RIGHT INTO BELLAIR
	BOOTH ROAD, L	RANK ON BELLAIR ROAD OPPOSITE INKOSI ALBERT LUTHULI (C/ EFT INTO DENNIS SHEPSTONE ROAD INTO CHESTERVILLE EXTE	ATO MANOR) HOSPITAL, RIGHT INTO BELLAIR ROAD, LEFT INTO NSION RETURN ALONG DENNIS SHEPSTONE ROAD INTO NGWENYA RVILLE TOWNSHIP THEN INTO CHESTERVILLE EXTENSION 3 TAXI

K		transport			0 A 7 F T F
2		transport			GAZETTE
4		Department: Transport			LGKZNG42-2024-JAN
4		Province of KwaZulu-Na	atal		REGION: ALL
1)	Application Nur	nber: APP0168744	:	2)	Gazette Number: LGKZNG42-2024-JAN
3)	Applicant: M NG			4)	Applicant Address:
	ID NO. 58121057 Association: CH	ESTERVILLE WESTVILLE TA			292 MOLIFE ROAD CHESTERVILLE
5)		e Holder: NOT APPLICABLE		6)	4091 Existing Licence Holder Address:
	ID NO. NOT APP	PLICABLE		,	NOT APPLICABLE
7)	Type of applicat	tion: NEW OPERATING LICENC	Œ	8)	Operating Licence Number: LGKZN1303001181
9)	Vehicle Type: M			-, 10)	1 X 9-16 (SEATED) + 0 (STANDING)
11)	Region: DURBA	N CENTRAL			
12.1	2206P92206P900	0047454 - CHESTERVILLE TO DURE	BAN		
	ROPAD, TURN F INTO N3 TURN L SRVICE ROAD E WARWICK AVEN OFF-RAMP, TUR	RIGHT INTO WIGGINS ROAD, LEFT LEFT INTO BEREA ROAD NORTH, P BEHIND ENGLISH MARKET) INTO TO JUE, TURN LEFT INTO CANONGATI IN LEFT INTO BRICKFIELD, TURN F	INTO BELLAIR ROAD, INTO J ROCEED TO OLD DUTCH RO DMATO HALL TAXI RANK ANI E ROAD, PROCEED THE WES RIGHT INTO JAN SMUTS HIGI	IAN SM DAD, IN D RETU STERN HWAY,	ALONG MAHLATHI ROAD INTO NETLLETON ROAD, INTO WIGGINS MUTS HIGHWAY, TURN LEFT INTO BRICKFIELD ROAD, TURN LEFT NTO ALICE STREET (RIGHT INTO MARKET ROAD OR RIGHT INTO A 'URN AS FOLLOWS: FROM TOMATO HALL TAXI RANK INTO N FREEWAY (N3), WESTBOUND, TURN LEFT INTO BRICKFIELD ROAD , TURN LEFT INTO BELLAIR ROAD, TURN RIGHT INTO WIGGINS TOWNSHIP AND TO CHESERVILLE EXTENSION 3 TAXI RANK.
12.2	2206LS2206P900	0161070 - DURBAN TO DURBAN WE	ESTVILLE UNIVERSITY		
	HIGHWAY, TURI ETHEMBENI RE UNIVERSITY RO	OAD TAXI RANK, TURN LEFT INTO \ N LEFT INTO JAN SMUTS HIGHWA\ SIDENTIAL AREA, RETURN ALONG	Y OFF RAMP, TURN RIGHT IN FORTY FIFTH ROAD, TURN UNIVERSITY ROAD AND PRO	ITO JAI	ITO CANONGATE ROAD, PROCEED INTO N3 WESTBOUND AN SMUTS HIGHWAY TURN LEFT INTO FORTY FIFTH ROAD VIA INTO JAN SMUTS HIGHWAY, TURN LEFT INTO LEFT INTO D TO THE UNIVERSITY OF DURBAN WESTVILLE CAMPUS. FROM
	INTO FORTY FIF HIGHWAY,TURN SOLDIERS WAY VIA PINE STREE INTO THE FEED	ITY OF DURBAN WESTVILLE CAMF TH ROAD VIA ETHEMBENI RESIDE I LEFT INTO N3 HIGHWAY ON RAM INTO GARDINER STREET, TURN L TT TAXI RANK, PROCEED ALONG P ER ROAD LEADING TO WARWICK /	NTIAL AREA,AND RETURN A P, JOIN N3 EASTBOUND HIG EFT INTO COMMERCIAL RO INE STREET TURN RIGHT IN AVENUE (TOMATO HALL TA)	ALONGI HWAY, AD, TU ITO RU	JRN LEFT AND ON RAMP INTO JAN SMUTS HIGHWAY,TURN RIGHT SFORTY FIFTH ROAD,TURN RIGHT INTO JAN SMUTS (, OLD DUTCH ROAD, INTO ALICE STREET,TURN RIGHT INTO JRN RIGHT INTO WALNUT ROAD, TURN RIGHT INTO PINE STREET USSELL STREET, TURN LEFT INTO LEOPOLD STREET, TURN RIGHT IK).
12.3	21004R21004R0	0047433 - CHESTERVILLE TO DURE	BAN		
		RVILLE TOWNSHIP, CHESTERVILLE	E EXTENSION 1&2 TO DURBA	AN (TOP	DMATOHALL TAXI RANK).
	INWARD ROUTE				
	1, RETURN ALO ROAD, TURN LE SOLDIERS' WAY RIGHT INTO RU	NG DENI SHEPTONE ROAD, TURN FT INTO UMBILO ROAD, TURN RIG ', RIGHT INTO PINE STREET) OR{ L	RIGHT INTO BOOTH ROAD, HT INTO BEREA ROAD (LEF EFT INTO WEST STREET, TU EOPOLD STREET, LEFT INT	LEFT T T INTO JRN LE	INTO DENIS SHEPSTONE ROAD, INTO CHESTERVILLE EXTENSION TO BELLAIR ROAD RIGHT INTO UNBILO RIGHT INTO FRANCOIS WARWICK AVENUE, RIGHT INTO ALICE STREET, RIGHT INTO EFT INTO ALIWAL STREET, TURN LEFT INTO PINE STREET) TURN RKET ROAD RIGHT INTO SERVICE ROAD BEHIND THE ENGLISH
	RETURN.				
	FRANCOIS ROA RETURN ALONG	D, LEFT INTO BELLAIR ROAD RIGH	IT INTO BOOTH ROAD, TURN	LEFT	EET, TURN RIGHT INTO SYDNEY ROAD, TURN RIGHT INTO F INTO DENIS SHEPSTONE INTO CHESTERVILLE EXTENSION AND O A ROAD LEADING TO CHESTERVILLE EXTENSION 2 AND
12.4	_	GERS TO BE PICKED ALONG WES 0047449 - DURBAN TO WESTVILLE			
.	INWARD JOURN	EY: FROM UNIVERSITY AVENUE T	AXI RANK INTO WARWICK A		E LEFT INTO CANONGATE ROAD INTO THE WESTERN FREEWAY SION LEADING TO THE WESTVILLE PRISON TAXI RANK.
1	RETURN.				
	INTO MARKET R				ERN FREEWAY (N3)EASTBOUND, INTO OLD DUTCH ROAD, RIGHT MARKET, RIGHT INTO AGAIN INTO SERVICE ROAD INTO
	IN TERM OF SEC THE DURBAN P/ 2.1 THE ROUTE RECOMMEND 2.2 THAT NO PIC CENTRE OR C ASSOCIATION	CIFIC TO ROUTE 4 TION 25(1)(C) THE PERMITS OF M AVILLION/WESTVILLE PRISON ROU TO BE USED IS THAT AS GIVEN AS ATION OF ETHEKWINI MUNICIPALI XING UP OR DROPPING AT THE P DN SPINE ROAD.IS PERMITTED UN I S AUTHORIZED TO RANK ON THI EN OF THE PAVILION COMPLEX.	JTE AS AT20/11/2003 ARE AN S PER THE ITY AND AVILLION SHOPPING TIL SUCH TIME AS THE		TVILLE TAXI ASSOCIATION WHO ARE PERMITTED TO OPERATE ED AS FOLLOWS:
1		SSOCIATION UTILIZES THE UNIVER	RSITY AVENUE TAXI		
	WHEN THE ET AS REGARDS	ECISION IS REVIEWABLE BY THE E THEKWINI MUNICIPALITY HAS MAD THE NUMBERS OF VEHICLES NEE DEMAND ON THE ROUTE.	E RECOMMENDATIONS ARE	≣	

		transport Department: Transport Province of KwaZulu-Natal	GAZETTE LGKZNG42-2024-JAN REGION: ALL
12.5	21004R2206LS00	0047453 - CHESTERVILLE TO INKOSI ALBERT LUTHULI HOSPITAL	
	3 B: FROM CHES	STERVILLE EXTENSION 1, 2 & 3 TO INKOSI ALBERT LUTHULI(CATO	MANOR) HOSPITAL.
	SHEPSTONE RC	IVILLE EXTENSION 3 INTO CHESTERVILLE TOWNSHIP, INTO CHEST	SHEPSTONE, TURN RIGHT INTO BOOTH ROAD, RIGHT INTO BELLAIR
	BOOTH ROAD, L		ATO MANOR) HOSPITAL, RIGHT INTO BELLAIR ROAD, LEFT INTO NSION RETURN ALONG DENNIS SHEPSTONE ROAD INTO NGWENYA ERVILLE TOWNSHIP THEN INTO CHESTERVILLE EXTENSION 3 TAXI
12.6	ROUTE 1B FROM CHERSTE ALONG DENNIS ROAD, TURN LE SOLDIER WAY, I RIGHT INTO RUS	FT INTO UMBILO ROAD, TURN RIGHT INTO BEREA ROAD (LEFT IN RIGHT INTO PINE STREET. OR (LEFT INTO WEST STREET, TURN L	BELLAIR ROAD RIGHT INTO UMBILO ROAD RIGHT INTO FRANCOIS
	FRANCOIS ROA	DENNIS SHEPSTONE, INTO NGWENYA ROAD, TURN LEFT INTO A	REET, TURN RIGHT INTO SYDNEY ROAD, TURN RIGHT INTO EFT INTO DENNIS SHEPSTONE, INTO CHESTERVILLE EXTENSION AND A ROAD LEADING TO CHESTERVILLE EXTENSION 2 AND PROCEED TO
	NB: NO PASSEN	GERS TO BE PICKED ALONG WEST STREET	
12.7	2206KN2A6H1X0	0047435 - CHESTERVILLE TO INKOSI ALBERT LUTHULI.	
	FROM CHESTER	IVILLE EXTENSION 1, 2 & 3 TO INKOSI ALBERT LUTHULI (CATO MA	NOR) HOSPITAL
	SHEPSTONE RC	IVILLE EXTENSION 3 INTO CHESTERVILLE TOWNSHIP, INTO CHEST	SHEPSTONE TURN RIGHT INTO BOOTH ROAD, RIGHT INTO BELLAIR
	BOOTH ROAD, L	RANK ON BELLAIR ROAD OPPOSITE INKOSI ALBERT LUTHULI (C/ EFT INTO DENNIS SHEPSTONE ROAD INTO CHESTERVILLE EXTE	ATO MANOR) HOSPITAL, RIGHT INTO BELLAIR ROAD, LEFT INTO NSION RETURN ALONG DENNIS SHEPSTONE ROAD INTO NGWENYA RVILLE TOWNSHIP THEN INTO CHESTERVILLE EXTENSION 3 TAXI

		transport		GAZETTE		
2		Department:				
4		Transport Province of KwaZulu-Natal		REGION: ALL		
1)	Application Nur	nber: APP0168745	2)	Gazette Number: LGKZNG42-2024-JAN		
3)	Applicant: M NO ID NO. 5812105 Association: Ch		4)	Applicant Address: 292 MOLIFE ROAD CHESTERVILLE		
5)	Existing Licenc ID NO. NOT APP	e Holder: NOT APPLICABLE PLICABLE	6)	4091 Existing Licence Holder Address: NOT APPLICABLE		
7)	Type of applicat	tion: NEW OPERATING LICENCE	8)	Operating Licence Number: LGKZN1303001182		
9)	Vehicle Type: M	IINIBUS TAXI	10)	1 X 9-16 (SEATED) + 0 (STANDING)		
11)	Region: DURBA	N CENTRAL				
12.1	2206P92206P90	0047454 - CHESTERVILLE TO DURBAN				
	INWARD JOURNEY FROM CHERVILLE EXTENSION 3 TO CHESTERVILLE TOWNSHIP ALONG MAHLATHI ROAD INTO NETLLETON ROAD, INTO WIGGINS ROPAD, TURN RIGHT INTO WIGGINS ROAD, LEFT INTO BELLAIR ROAD, INTO JAN SMUTS HIGHWAY, TURN LEFT INTO BRICKFIELD ROAD, TURN LEFT INTO N3 TURN LEFT INTO BEREA ROAD NORTH, PROCEED TO OLD DUTCH ROAD, INTO ALICE STREET (RIGHT INTO BRICKFIELD ROAD, TURN LEFT INTO N3 TURN LEFT INTO BEREA ROAD NORTH, PROCEED TO OLD DUTCH ROAD, INTO ALICE STREET (RIGHT INTO MARKET ROAD OR RIGHT INTO SRVICE ROAD BEHIND ENGLISH MARKET) INTO TOMATO HALL TAXI RANK AND RETURN AS FOLLOWS: FROM TOMATO HALL TAXI RANK INTO WARWICK AVENUE, TURN LEFT INTO CANONGATE ROAD, PROCEED THE WESTERN FREEWAY (N3), WESTBOUND, TURN LEFT INTO BRICKFIELD, TURN RIGHT INTO JAN SMUTS HIGHWAY, TURN LEFT INTO BELLAIR ROAD, TURN RIGHT INTO JANS MUTS HIGHWAY, TURN LEFT INTO BRICKFIELD, TURN RIGHT INTO JAN SMUTS HIGHWAY, TURN LEFT INTO BELLAIR ROAD, TURN RIGHT INTO WIGGINS ROAD, INTOMAHLATHI ROAD AND PROCEED ALONG MAHLATHI TO CHESTERVILLE TOWNSHIP AND TO CHESERVIULE EXTENSION 3 TAXI RANK.					
12.2	2206LS2206P90	0161070 - DURBAN TO DURBAN WESTVILLE UNIVERSITY				
	INWARD JOURNEY: FROM WILLS ROAD TAXI RANK, TURN LEFT INTO WARWICK AVENUE, TURN LEFT INTO CANONGATE ROAD, PROCEED INTO N3 WESTBOUND HIGHWAY, TURN LEFT INTO JAN SMUTS HIGHWAY OFF RAMP, TURN RIGHT INTO JAN SMUTS HIGHWAY TURN LEFT INTO FORTY FIFTH ROAD VIA ETHEMBENI RESIDENTIAL AREA, RETURN ALONG FORTY FIFTH ROAD, TURN LEFT INTO JAN SMUTS HIGHWAY, TURN LEFT INTO LEFT INTO UNIVERSITY ROAD OFF RAMP, TURN RIGHT INTO UNIVERSITY ROAD AND PROCEED TO THE UNIVERSITY OF DURBAN WESTVILLE CAMPUS. FROM DURBAN WESTVILLE UNIVERSITY CAMPUS TO DURBAN:					
	OUTWARD JOURNEY: FROM UNIVERSITY OF DURBAN WESTVILLE CAMPUS ALONG UNIVERSITY ROAD, TURN LEFT AND ON RAMP INTO JAN SMUTS HIGHWAY, TURN INTO FORTY FIFTH ROAD VIA ETHEMBENI RESIDENTIAL AREA, AND REFURN ALONGFORTY FIFTH ROAD, TURN RIGHT INTO JAN SMUTS HIGHWAY, TURN LEFT INTO N3 HIGHWAY ON RAMP, JOIN N3 EASTBOUND HIGHWAY, OLD DUTCH ROAD, INTO ALICE STREET, TURN RIGHT INT SOLDIERS WAY INTO GARDINER STREET, TURN LEFT INTO COMMERCIAL ROAD, TURN RIGHT INTO WALNUT ROAD, TURN RIGHT INTO PINE S VIA PINE STREET TAXI RANK, PROCEED ALONG PINE STREET TURN RIGHT INTO RUSSELL STREET, TURN LEFT INTO LEOPOLD STREET, TUR INTO THE FEEDER ROAD LEADING TO WARWICK AVENUE (TOMATO HALL TAXI RANK).					
12.3	21004R21004R0	0047433 - CHESTERVILLE TO DURBAN				
	FROM CHESTER	RVILLE TOWNSHIP, CHESTERVILLE EXTENSION 1&2 TO DU	JRBAN (TC	MATOHALL TAXI RANK).		
	INWARD ROUTE	8				
	1, RETURN ALO ROAD, TURN LE SOLDIERS' WAY RIGHT INTO RU	NG DENI SHEPTONE ROAD, TURN RIGHT INTO BOOTH RO. FT INTO UMBILO ROAD, TURN RIGHT INTO BEREA ROAD (′, RIGHT INTO PINE STREET) OR{ LEFT INTO WEST STREE	AD, LEFT 1 LEFT INTC T, TURN LE	, INTO DENIS SHEPSTONE ROAD, INTO CHESTERVILLE EXTENSION TO BELLAIR ROAD RIGHT INTO UMBILO RIGHT INTO FRANCOIS WARWICK AVENUE, RIGHT INTO ALICE STREET, RIGHT INTO EFT INTO ALIWAL STREET, TURN LEFT INTO PINE STREET) TURN RKET ROAD RIGHT INTO SERVICE ROAD BEHIND THE ENGLISH		
	RETURN.					
	FRANCOIS ROA RETURN ALONG	K AVENUE (TOMATO HALL TAXI RANK) TURN LEFT INTO W D, LEFT INTO BELLAIR ROAD RIGHT INTO BOOTH ROAD, T 3 DENIS SHEPSTONE ROAD, INTO NGWENYA ROAD, TURN HESTERVILLE TOWNSHIP.	URN LEFT	INTO DENIS SHEPSTONE INTO CHESTERVILLE EXTENSION AND		
	NB: NO PASSEN	NB: NO PASSENGERS TO BE PICKED ALONG WEST STREET.				

		transport	GAZETTE
2		Department:	
1		Transport	LGKZNG42-2024-JAN
		Province of KwaZulu-Natal	REGION: ALL
12.4	21004R21004R0	0047449 - DURBAN TO WESTVILLE PRISON.	
			ITO WARWICK AVENUE LEFT INTO CANONGATE ROAD INTO THE WESTERN FREEWAY SPINE ROAD EXTENSION LEADING TO THE WESTVILLE PRISON TAXI RANK.
	RETURN.		
	INTO MARKET R		AMP INTO THE WESTERN FREEWAY (N3)EASTBOUND, INTO OLD DUTCH ROAD, RIGHT EHIND THE ENGLISH MARKET, RIGHT INTO AGAIN INTO SERVICE ROAD INTO
	IN TERM OF SEC THE DURBAN P/ 2.1 THE ROUTE RECOMMEND 2.2 THAT NO PIC CENTRE OR C ASSOCIATION	ECIFIC TO ROUTE 4 CTION 25(1)(C) THE PERMITS OF MEMBERS OF AVILLION/WESTVILLE PRISON ROUTE AS AT20 TO BE USED IS THAT AS GIVEN AS PER THE DATION OF ETHEKWINI MUNICIPALITY AND XING UP OR DROPPING AT THE PAVILLION SI ON SPINE ROAD.IS PERMITTED UNTIL SUCH TI I SA UTHORIZED TO RANK ON THE PAVILLION ER OF THE PAVILION COMPLEX.	HOPPING ME AS THE
	RANK. 3. THAT THIS DI WHEN THE ET AS REGARDS	SSOCIATION UTILIZES THE UNIVERSITY AVEN ECISION IS REVIEWABLE BY THE BOARD AT T THEKWINI MUNICIPALITY HAS MADE RECOMM I THE NUMBERS OF VEHICLES NEEDED TO SA DEMAND ON THE ROUTE.	HE STAGE ENDATIONS ARE
12.5	21004R2206LS00	0047453 - CHESTERVILLE TO INKOSI ALBERT L	UTHULI HOSPITAL
	3 B: FROM CHES	STERVILLE EXTENSION 1, 2 & 3 TO INKOSI ALB	ERT LUTHULI(CATO MANOR) HOSPITAL.
	SHEPSTONE RC	RVILLE EXTENSION 3 INTO CHESTERVILLE TO	WNSHIP, INTO CHESTERVILLE EXTENSION 2 INTO NGWENYA ROAD , INTO DENNIS JRN ALONG DENNIS SHEPSTONE, TURN RIGHT INTO BOOTH ROAD, RIGHT INTO BELLAIR RT LUTHULI (CATO MANOR) HOSPITAL.
	BOOTH ROAD, L	EFT INTO DENNIS SHEPSTONE ROAD INTO CI	LBERT LUTHULI (CATO MANOR) HOSPITAL, RIGHT INTO BELLAIR ROAD, LEFT INTO HESTERVILLE EXTENSION RETURN ALONG DENNIS SHEPSTONE ROAD INTO NGWENYA SION 2 INTO CHESTERVILLE TOWNSHIP THEN INTO CHESTERVILLE EXTENSION 3 TAXI
12.6	ROUTE 1B FROM CHERSTE ALONG DENNIS ROAD, TURN LE SOLDIER WAY, I RIGHT INTO RUS	SHEPSTONE ROAD, TURN RIGHT INTO BOOTH FT INTO UMBILO ROAD, TURN RIGHT INTO BE RIGHT INTO PINE STREET. OR (LEFT INTO WE	ROAD, INTO DENIS SHEPSTONE ROAD, INTO CHESTERVILLE EXTENSION1, RETURN H ROAD, LEFT INTO BELLAIR ROAD RIGHT INTO UMBILO ROAD RIGHT INTO FRANCOIS REA ROAD (LEFT INTO WARWICK AVENUE RIGHT INTO ALICE STREET, RIGHT INTO ST STREET, TURN LEFT INTO ALIWAL STREET, TURN LEFT INTO PINE STREET), TURN SFT INTO MARKET ROAD, RIGHT INTO SERVICE ROAD BEHIND THE ENGLISH MARKET TO
	FRANCOIS ROA	D, LEFT INTO BELLAIR ROAD, RIGHT INTO BOO DENNIS SHEPSTONE, INTO NGWENYA ROAD	EFT INTO WEST STREET, TURN RIGHT INTO SYDNEY ROAD, TURN RIGHT INTO DTH ROAD, TURN LEFT INTO DENNIS SHEPSTONE, INTO CHESTERVILLE EXTENSION AND , TURN LEFT INTO A ROAD LEADING TO CHESTERVILLE EXTENSION 2 AND PROCEED TO
		IGERS TO BE PICKED ALONG WEST STREET	
12.7		00047435 - CHESTERVILLE TO INKOSI ALBERT	
	FROM CHESTER	RVILLE EXTENSION 1, 2 & 3 TO INKOSI ALBERT	LUTHULI (CATO MANOR) HOSPITAL
	SHEPSTONE RC	RVILLE EXTENSION 3 INTO CHESTERVILLE TO	WNSHIP, INTO CHESTERVILLE EXTENSION 2 INTO NGWENYA ROAD, INTO DENNIS RN ALONG DENNIS SHEPSTONE TURN RIGHT INTO BOOTH ROAD, RIGHT INTO BELLAIR RT LUTHULI(CATO MANOR) HOSPITAL.
	BOOTH ROAD, L	I RANK ON BELLAIR ROAD OPPOSITE INKOSI A LEFT INTO DENNIS SHEPSTONE ROAD INTO CI	LBERT LUTHULI (CATO MANOR) HOSPITAL, RIGHT INTO BELLAIR ROAD, LEFT INTO HESTERVILLE EXTENSION RETURN ALONG DENNIS SHEPSTONE ROAD INTO NGWENYA SION 2 INTO CHESTERVILLE TOWNSHIP THEN INTO CHESTERVILLE EXTENSION 3 TAXI

2	transport Department: Transport Province of KwaZulu-Natal		GAZETTE LGKZNG42-2024-JAN REGION: ALL		
1)	Application Number: APP0168751	2)	Gazette Number: LGKZNG42-2024-JAN		
3)	Applicant: NP MBUTHUMA ID NO. 6201080783085 Association: ISIPINGO-DURBAN TAXI ASSOCIATION	4)	Applicant Address: G209 UMUNGA ROAD UMLAZI DURBAN 4066		
5)	Existing Licence Holder: NOT APPLICABLE ID NO. NOT APPLICABLE	6)	Existing Licence Holder Address: NOT APPLICABLE		
7)	Type of application: NEW OPERATING LICENCE	8)	Operating Licence Number: NOTAVAILABLE		
9)	Vehicle Type: MINIBUS	-, 10)	1 X 15 (SEATED) + 0 (STANDING)		
11)	Region: NINGIZMU 1	/	. , , , ,		
12.1	 21004R21004R00049471 - CONDITIONS 1.PASSENGERS MAY BE PICKED UP AND/OR SET DOWN ONLY AT DESIGNATED TAXI RANK OR TAXI STOP, WHICH SHALL EXCLUDE BUS STOPS. 2.ON THE IN BOUND TRIP TO DURBAN, NO PASSENGERS MAY BE PICKED UP EN ROUTE FROM ENTERING THE N2, UNTIL REACHING RANK 49 AND Z TAXI RANKS. 3.ON THE RETURN TRIP TO ISIPINGO, NO PASSENGERS MAY BE SET DOWN UNTIL REACING PROSPECTION OR ISIPINGO. 4.ENTRY OR RANKING ON PRIVATE PROPERTY IS NOT PERMITTED WITHOUT WRITTEN PERMISSION OF THE LANDLORD, A COPY OF WHICH MUST BE SUPPLIED TO THE BOARD. 5.WITHOUT HAVING ENTERED INTO AN AGREEMENT WITH OTHER OPERATORS ON A COMMON ROUTE, AS CONTEMPLATED BY SECTION 88(2)(B) OF ACT 22 OF 2000, THE FICKING UP OR SETTING DOWN OF PASSENGERS ON SUCH ROUTE IS NOT PERMITTED. A COPY OF SUCH AGREEMENT MUST BE SUPPLIED TO THE BOARD. 6.AT RANKS, WHETHER ON – STREET OR OFF – STREET, ONLY THE TAXIS THAT CAN BE ACCOMODATED IN THE DEMARCATED AREA MAY OCCUPY THE RANK, EXCESS VEHICLES MUST HOLD ELSEWHERE AT DESIGNATED HOLDING AREAS. 7.RANK PERMITS OR LETTERS OF AUTHORITY MUST BE PRODUCED IN RESPECT OF ALL RANKS IN MUNICIPAL AREAS, IN PARTICULAR MAJOR TOWNS AND CITIES. 8.THE ALLOCATION OF ANY ROUTE OR PORTION OF A ROUTE IS SUBJECT TO THE CONDITION THAT IT HAS BEEN APPROVED AND ALLOCATED IN GOOD FAITH AND THAY SUCH ROUTE WILL BE INVALID SHOULD IT TRANSPIRE THAT THE ROUTE OR PORTION THEREOF WILL, OR HAS CAUSED CONFLICT DUE TO IT HAVING BEEN APPROVED BASED ON INCORRECT OF FALSE INFORMATION SUPPLIED TO THE BOARD OR AS A RESULT OF AN ERROR. IN SUCH INSTANCE HE OPERATING LICENCE MUST BE RETURNED TO THE BOARD FOR CORRECTION. 9.THE VEHICLE MUST BE COVERED BY MOTOR VEHICLE INSURANCE AS WELL AS PERSONAL LIABILITY INSURANCE. 				
12.2	21004R2206LS00049744 - CHARTER SERVICE FROM APPROVED TAXI RANK IN ISIPINGO DURBAN TO POINTS WITHIN OF PASSENGERS EN ROUTE.	THE PROVIN	CE OF KWAZULU NATAL ONLY.NO PICKING UP OR SETTING DOWN		
12.3	2209WC21004R00049472 - ISIPINGO TO DURBAN FROM ISIPINGO TAXI RANK ON ALEXANDER AVENUE, TURN RIGHT INTU LANE, LEFT INTO OLD MAIN ROAD, RIGHT INTO PROSPECTION ROAD (I SYDNEY ROAD, INTO WARWICK AVENUE, RIGHT WEST STREET TO THE FIELD STREET, RIGHT INTO COMMERCIAL ROAD. LEFT INTO ALIWAL ST PROCEED TO MARKET ROAD: RANK 49- OFFLOAD.1.1. RETURN ROUTE MARKET ROAD, PROCEED TO JOIN M4, LEFT N2, RIGHT INTO PROSPEC AVENUE, LEFT INTO ISIPINGO TAXI RANK, ALEXANDRA AVENUE PROCE TOYOTA MAIN GATE, PROCEED ON PROSPECTON ROAD, LEFT INTO JO DRIVE, TURN AROUND AT SAPREF REFINERY GATES, AND PROCEED C PROSPECTON ROAD, RIGHT INTO N2- AND PROCEED TO RANK 49 AS F RANK1.3. RETURN ROUTE DURBAN TO ISIPINGO: FROM TAXI RANK ON THEATRE	R102). LEFT II EATRE LANE IREET, LEFT DURBAN TO CTON ROAD (EED AS PER F DYNER ROAD DN REFINERY PER ROUTE 1	NTO N2, LEFT INTO M4, LEFT INTO MOORE ROAD, RIGHT INTO TAXI RANK (Z) OR PROCEED ALONG WEST STREET, LEFT INTO INTO ORDINANCE ROAD, STRAIGHT INTO LEOPOLD STREET, ISIPINGO FROM RANK 49 ON MARKET ROAD PROCEED ON R102), LEFT INTO OLD MAIN ROAD, RIGHT INTO ALEXANDRA ROUTE ONE TO TAXI RANK ON PROSPECTON ROAD OUTSIDE , LEFT INTO THE EAST AVENUE ROAD. RIGHT INTO REFINERY DRIVE. RIGHT INTO THE EAST AVENUE ROAD. RIGHT INTO AND RETURN ALONG THE SAME ROUTE TO ISIPINGO TAXI		

1) 3) 5) 7) 9) 11) 12.1 12.2	Application Number: APP0168779 Applicant: BT KHUMALO ID NO. 5802045718081 Association: GRANGE AND WESTGATE TAXI ASSOCIATION Existing Licence Holder: BAPHATHEMVUSENI (PTY) LTD ID NO. 2014/127211/07 Type of application: NORMAL TRANSFER Vehicle Type: MINIBUS Region: UMGUNGUNDLOVU 22069M22069L00049772 - CHARTER SERVICE FROM GRANGE AND WESTGATE TO POINT WITHIN PROVINCE OF KZN O 22069M22069L00049772 - CHARTER SERVICE FROM GRANGE AND WESTGATE TO POINT WITHIN PROVINCE OF KZN O 22069M22068T00049291 - GRANGE / WESTGATE TO CITY TERMINAL - PM FROM GRANGE TERMINUS OFF WHITE AND TURNBULL ROAD INTO WHIT JEFFRIES ROAD, LEFT INTO WHITE ROAD, RIGHT INTO TRELAWNEY RO/ COLLEGE ROAD, LEFT INTO WHITE ROAD, RIGHT INTO LOOP ST ROAD, INTO RICHMOND ROAD, RIGHT INTO TRELAWNEY ROAD, RIGHT INTO LOOP ST ROAD, INTO RICHMOND ROAD, RIGHT INTO TRELAWNEY ROAD, RIGHT INTO LOOP ST ROAD, INTO RICHMOND ROAD, RIGHT INTO TRELAWNEY ROAD, RIGHT INTO LOOP ST ROAD, INTO RICHMOND ROAD, RIGHT INTO TRELAWNEY ROAD, RIGHT INTO LOOP ST ROAD, INTO RICHMOND ROAD, RIGHT INTO TRELAWNEY ROAD, RIGHT INTO LOOP ST ROAD, INTO RICHMOND ROAD, RIGHT INTO TRELAWNEY ROAD, RIGHT INTO LOOP ST ROAD, INTO RICHMOND ROAD, RIGHT INTO TRELAWNEY ROAD, RIGHT INTO LOOP ST ROAD, INTO RICHMOND ROAD, RIGHT INTO TRELAWNEY ROAD, RIGHT INTO LOOP ST ROAD, RIANGE TERMINUS AT WHITE ROAD / TURNBULL ROAD, INTO WHB	IB ITE ROAD, R IAD, LEFT IN ET, LEFT IN IREET, LEFT INTO WHITE	NGHT INTO JORDAN ROAD, RIGHT INTO CORBETT, LEFT INTO ITO RICHMOND ROAD, INTO ALEXANDRA ROAD, LEFT INTO TO RETIEF STREET, LEFT INTO CHURCH STREET, LEFT INTO OLD IT INTO WEST STREET, INTO COLLEGE, RIGHT INTO ALEXANDRA		
5) 7) 9) 11) 12.1	ID NO. 5802045718081 Association: GRANGE AND WESTGATE TAXI ASSOCIATION Existing Licence Holder: BAPHATHEMVUSENI (PTY) LTD ID NO. 2014/127211/07 Type of application: NORMAL TRANSFER Vehicle Type: MINIBUS Region: UMGUNGUNDLOVU 22069M22069L00049772 - CHARTER SERVICE FROM GRANGE AND WESTGATE TO POINT WITHIN PROVINCE OF KZN O 22069M22068T00049291 - GRANGE / WESTGATE TO CITY TERMINAL - PM FROM GRANGE TERMINUS OFF WHITE AND TURNBULL ROAD INTO WHI JEFFRIES ROAD, LEFT INTO WHITE ROAD, RIGHT INTO LONGMARKET STREET MARKET STREET TO CITY TERMINUS. FROM CITY TERMINUS INTO CEMMERICIAL ROAD, RIGHT INTO LOOP ST ROAD, INTO RICHMOND ROAD, RIGHT INTO TRELAWNEY ROAD, INTO WHIT	6) 8) 10) DNLY. NO P 8B TE ROAD, R MAD, LEFT IN ET, LEFT IN REET, LEFT IN REET, LEFT IN	P O BOX 852 PIETERMARITZBURG 3201 Existing Licence Holder Address: P O BOX 857 PIETERMARITZBURG 3201 Operating Licence Number: LGKZN0403003171 1 X 15 (SEATED) + 0 (STANDING) ICKING UP OR SETTINH DOWN OF PASSENGERS EN ROUTE. NIGHT INTO JORDAN ROAD, RIGHT INTO CORBETT, LEFT INTO TITO RICHMOND ROAD, INTO ALEXANDRA ROAD, LEFT INTO TO RETIEF STREET, LEFT INTO CHURCH STREET, LEFT INTO OLD FINTO WEST STREET, INTO COLLEGE, RIGHT INTO ALEXANDRA		
7) 9) 11) 12.1	ID NO. 2014/127211/07 Type of application: NORMAL TRANSFER Vehicle Type: MINIBUS Region: UMGUNGUNDLOVU 22069M22069L00049772 - CHARTER SERVICE FROM GRANGE AND WESTGATE TO POINT WITHIN PROVINCE OF KZN O 22069M22068T00049291 - GRANGE / WESTGATE TO CITY TERMINAL - PM FROM GRANGE TERMINUS OFF WHITE AND TURNBULL ROAD INTO WHI JEFFRIES ROAD, LETT INTO WHITE ROAD, RIGHT INTO LOOP STI ROAD, INTO RICHMOND ROAD, RIGHT INTO TRELAWNEY ROAD, RIGHT INTO TRELAWNE	8) 10) DNLY. NO P AB TE ROAD, F AD, LEFT IN ET, LEFT IN TREET, LEFT INTO WHITE	P O BOX 857 PIETERMARITZBURG 3201 Operating Licence Number: LGKZN0403003171 1 X 15 (SEATED) + 0 (STANDING) ICKING UP OR SETTINH DOWN OF PASSENGERS EN ROUTE. NIGHT INTO JORDAN ROAD, RIGHT INTO CORBETT, LEFT INTO TITO RICHMOND ROAD, INTO ALEXANDRA ROAD, LEFT INTO TO RETIEF STREET, LEFT INTO CHURCH STREET, LEFT INTO OLD IT INTO WEST STREET, INTO COLLEGE, RIGHT INTO ALEXANDRA		
9) 11) 12.1	Vehicle Type: MINIBUS Region: UMGUNGUNDLOVU 22069M22069L00049772 - CHARTER SERVICE FROM GRANGE AND WESTGATE TO POINT WITHIN PROVINCE OF KZN O 22069M22068T00049291 - GRANGE / WESTGATE TO CITY TERMINAL - PM FROM GRANGE TERMINUS OFF WHITE ROAD, RIGHT INTO TRELAWNEY RO/ COLLEGE ROAD, LEFT INTO WHITE ROAD, RIGHT INTO LONGMARKET STREET MARKET STREET TO CITY TERMINUS. FROM CITY TERMINUS INTO CEMMERICIAL ROAD, RIGHT INTO LOOP ST ROAD, INTO RICHMOND ROAD, RIGHT INTO TRELAWNEY ROAD, RIGHT I 22069M22068T00049293 - GRANGE TERMINUS TO CITY TERMINUS (PMB) FROM GRANGE TERMINUS AT WHITE ROAD / TURNBULL ROAD, INTO WHI	10) DNLY. NO P IB ITE ROAD, F IAD, LEFT IN ET, LEFT IN INTO WHITE	1 X 15 (SEATED) + 0 (STANDING) ICKING UP OR SETTINH DOWN OF PASSENGERS EN ROUTE. NIGHT INTO JORDAN ROAD, RIGHT INTO CORBETT, LEFT INTO ITO RICHMOND ROAD, INTO ALEXANDRA ROAD, LEFT INTO TO RETIEF STREET, LEFT INTO CHURCH STREET, LEFT INTO OLD IT INTO WEST STREET, INTO COLLEGE, RIGHT INTO ALEXANDRA		
11) 12.1	Region: UMGUNGUNDLOVU 22069M22069L00049772 - CHARTER SERVICE FROM GRANGE AND WESTGATE TO POINT WITHIN PROVINCE OF KZN O 22069M22068T00049291 - GRANGE / WESTGATE TO CITY TERMINAL - PM FROM GRANGE TERMINUS OFF WHITE AND TURNBULL ROAD INTO WHIT JEFFRIES ROAD, LEFT INTO WHITE ROAD, RIGHT INTO LONGMARKET STREET MARKET STREET TO CITY TERMINUS. FROM CITY TERMINUS INTO CEMMERICIAL ROAD, RIGHT INTO LOOP ST ROAD, INTO RICHMOND ROAD, RIGHT INTO TRELAWNEY ROAD, RIGHT INTO TRE	DNLY. NO P 18 TE ROAD, F AD, LEFT IN ET, LEFT IN TREET, LEFT INTO WHITE	ICKING UP OR SETTINH DOWN OF PASSENGERS EN ROUTE. RIGHT INTO JORDAN ROAD, RIGHT INTO CORBETT, LEFT INTO ITO RICHMOND ROAD, INTO ALEXANDRA ROAD, LEFT INTO TO RETIEF STREET, LEFT INTO CHURCH STREET, LEFT INTO OLD IT INTO WEST STREET, INTO COLLEGE, RIGHT INTO ALEXANDRA		
12.1	22069M22069L00049772 - CHARTER SERVICE FROM GRANGE AND WESTGATE TO POINT WITHIN PROVINCE OF KZN O 22069M22068T00049291 - GRANGE / WESTGATE TO CITY TERMINAL - PM FROM GRANGE TERMINUS OFF WHITE AND TURNBULL ROAD INTO WHIT JEFFRIES ROAD, LEFT INTO WHITE ROAD, RIGHT INTO TRELAWNEY RO/ COLLEGE ROAD, INTO WEST STREET, RIGHT INTO LONGMARKET STREE MARKET STREET TO CITY TERMINUS. FROM CITY TERMINUS INTO CEMMERICIAL ROAD, RIGHT INTO LOOP ST ROAD, INTO RICHMOND ROAD, RIGHT INTO TRELAWNEY ROAD, RIGHT I 22069M22068T00049293 - GRANGE TERMINUS TO CITY TERMINUS (PMB) FROM GRANGE TERMINUS AT WHITE ROAD / TURNBULL ROAD, INTO WH	IB ITE ROAD, R IAD, LEFT IN ET, LEFT IN IREET, LEFT INTO WHITE	NGHT INTO JORDAN ROAD, RIGHT INTO CORBETT, LEFT INTO ITO RICHMOND ROAD, INTO ALEXANDRA ROAD, LEFT INTO TO RETIEF STREET, LEFT INTO CHURCH STREET, LEFT INTO OLD IT INTO WEST STREET, INTO COLLEGE, RIGHT INTO ALEXANDRA		
	FROM GRANGE AND WESTGATE TO POINT WITHIN PROVINCE OF KZN O 22069M22068T00049291 - GRANGE / WESTGATE TO CITY TERMINAL - PM FROM GRANGE TERMINUS OFF WHITE AND TURNBULL ROAD INTO WHI JEFFRIES ROAD, LEFT INTO WHITE ROAD, RIGHT INTO TRELAWNEY RO/ COLLEGE ROAD, INTO WEST STREET, RIGHT INTO LONGMARKET STREE MARKET STREET TO CITY TERMINUS. FROM CITY TERMINUS INTO CEMMERICIAL ROAD, RIGHT INTO LOOP ST ROAD, INTO RICHMOND ROAD, RIGHT INTO TRELAWNEY ROAD, RIGHT I 22069M22068T00049293 - GRANGE TERMINUS TO CITY TERMINUS (PMB) FROM GRANGE TERMINUS AT WHITE ROAD / TURNBULL ROAD, INTO WHI	IB ITE ROAD, R IAD, LEFT IN ET, LEFT IN IREET, LEFT INTO WHITE	NGHT INTO JORDAN ROAD, RIGHT INTO CORBETT, LEFT INTO ITO RICHMOND ROAD, INTO ALEXANDRA ROAD, LEFT INTO TO RETIEF STREET, LEFT INTO CHURCH STREET, LEFT INTO OLD IT INTO WEST STREET, INTO COLLEGE, RIGHT INTO ALEXANDRA		
12.2	22069M22068T00049291 - GRANGE / WESTGATE TO CITY TERMINAL - PM FROM GRANGE TERMINUS OFF WHITE AND TURNBULL ROAD INTO WHIT JEFFRIES ROAD, LEFT INTO WHITE ROAD, RIGHT INTO TRELAWNEY RO/ COLLEGE ROAD, INTO WEST STREET, RIGHT INTO LONGMARKET STREET MARKET STREET TO CITY TERMINUS. FROM CITY TERMINUS INTO CEMMERICIAL ROAD, RIGHT INTO LOOP ST ROAD, INTO RICHMOND ROAD, RIGHT INTO TRELAWNEY ROAD, RIGHT I 22069M22068T00049293 - GRANGE TERMINUS TO CITY TERMINUS (PMB) FROM GRANGE TERMINUS AT WHITE ROAD / TURNBULL ROAD, INTO WH	IB ITE ROAD, R IAD, LEFT IN ET, LEFT IN IREET, LEFT INTO WHITE	NGHT INTO JORDAN ROAD, RIGHT INTO CORBETT, LEFT INTO ITO RICHMOND ROAD, INTO ALEXANDRA ROAD, LEFT INTO TO RETIEF STREET, LEFT INTO CHURCH STREET, LEFT INTO OLD IT INTO WEST STREET, INTO COLLEGE, RIGHT INTO ALEXANDRA		
12.2	FROM GRANGE TERMINUS OFF WHITE AND TURNBULL ROAD INTO WHIT JEFFRIES ROAD, LEFT INTO WHITE ROAD, RIGHT INTO TRELAWNEY RO/ COLLEGE ROAD, INTO WEST STREET, RIGHT INTO LONGMARKET STREE MARKET STREET TO CITY TERMINUS. FROM CITY TERMINUS INTO CEMMERICIAL ROAD, RIGHT INTO LOOP ST ROAD, INTO RICHMOND ROAD, RIGHT INTO TRELAWNEY ROAD, RIGHT I 22069M22068T00049293 - GRANGE TERMINUS TO CITY TERMINUS (PMB) FROM GRANGE TERMINUS AT WHITE ROAD / TURNBULL ROAD, INTO WH	ITE ROAD, F IAD, LEFT IN ET, LEFT IN IREET, LEFT INTO WHITE	ITO RICHMOND ROAD, INTÓ ALEXANDRA ROAD, LÉFT INTO TO RETIEF STREET, LEFT INTO CHURCH STREET, LEFT INTO OLD IT INTO WEST STREET, INTO COLLEGE, RIGHT INTO ALEXANDRA		
	ROAD, INTO RICHMOND ROAD, RIGHT INTO TRELAWNEY ROAD, RIGHT II 22069M22068T00049293 - GRANGE TERMINUS TO CITY TERMINUS (PMB) FROM GRANGE TERMINUS AT WHITE ROAD / TURNBULL ROAD, INTO WH	INTO WHITE			
	FROM GRANGE TERMINUS AT WHITE ROAD / TURNBULL ROAD, INTO WH) VIA CAMPS			
12.3	Provide and the street into comparison of the street into a comparison of the street into the street into comparison of the street into a street into comparison of the street into comparison of the street into a street into comparison of the street into a street a street into a street into a street into a street a street a street a street into a street into a street a street a street a street a street into a street a street into a street a street a street into a street a street into a street a street a street a street a street a				
12.4	FROM TERMINUS AT NEW PRISON PMB INTO EUGENE MARAIS ROAD, LEFT INTO ROY CAMPBELL DR, LEFT INTO LANGENHOVEN ROAD, RIGHT INTO ARUM ROAD, RIGHT INTO ROY CAMPBELL DR, RIGHT INTO EUGENE MARAIS ROAD, RIGHT INTO SHERWOOD ROAD, RIGHT INTO DEVONSHIRE ROAD, LEFT INTO EDENDALE ROAD, RIGHT INTO LONGMARKET STREET, LEFT INTO RETIEF STREET, LEFT INTO CHURCH STREET, LEFT INTO OLD MARKET TO CITY TERMINUS. FROM CITY TERMINUS INTO COMMERCIAL ROAD, RIGHT INTO LOOP STREET, LEFT INTO EDENDALE ROAD, RIGHT INTO DEVONSHIRE, INTO EUGENE				
12.5	MARAIS TO TERMINUS AT NEW PRISON PMB. 22069M22069M00052173 - NAPIERVILLE TO CITY TERMINUS (VIA MAYOR'	S WALK).			
	22069M22069M00052173 - NAPIERVILLE TO CITY TERMINUS (VIA MAYOR'S WALK). INBOUND ROUTE: FROM TERMINUS AT NEW PRISON PMB INTO EUGENE MARAIS ROAD, LEFT INTO ROY CAMPBELL DR, LEFT INTO LANGENHOVEN ROAD, RIGHT INTO ARUM ROAD LEFT INTO ROY CAMPBELL DR, LEFT INTO NEVILLE ROAD, RIGHT INTO NIENABER ROAD, LEFT INTO NEVILLE ROAD, LEFT INTO GARDENS ROAD, RIGHT INTO BEVERLEY ROAD, RIGHT INTO LAFFAN ROAD, LEFT INTO NEVILLE ROAD, RIGHT INTO MAYOR'S WALK, INTO BERG STREET, RIGHT INTO RETIEF STREET, RIGHT INTO PIETERMARITZ STREET, LEFT INTO BOSHOFF, RIGHT INTO CHURCH STREET, LEFT INTO MARKET TO CITY TERMINUS. OUTBOUND ROUTE:				
	FROM CITY TERMINUS INTO COMMERCIAL ROAD, RIGHT INTO LOOP ST	REET LEFT	INTO EDENDALE ROAD, RIGHT INTO DEVONSHIRE ROAD, INTO		
12.6	EUGENE MARAIS ROAD TO TERMINUS AT NEW PRISON PMB. 22069M22069M00052174 - 5. SLANGSPRUIT TO CITY TERMINUS (PMB).				
.2.0	22069M22069M00052174 - 5. SLANGSPRUIT TO CITY TERMINUS (PMB). INBOUND ROUTE:FROM SLANGSPRUIT TERMINUS AT MATHUNGA ROAD, INTO SLANGSPRUIT ROAD, INTO BAKEWELL ROAD, LEFT INTO TURNBULL ROAD, INTO WHITE ROAD, TO GRANGE SCHOOL, RETURN TO TURNBULL ROAD, RIGHT INTO BAKEWELL ROAD, RIGHT INTO SLANGSPRUIT ROAD, INTO PENTRICH ROAD LEFT INTO CAMPS BRIFT ROAD, RIGHT INTO EDENDALE, RIGHT INTO DAKEWELL ROAD, RIGHT INTO SLANGSPRUIT ROAD, INTO CHURCH STREET, LEFT INTO OLD MARKET ROAD TO CITY TERMINUS. OUTBOUND ROUTE: FROM CITY TERMINUS INTO COMMERCIAL ROAD, RIGHT INTO LOOP STREET, LEFT INTO EDENDALE ROAD, LEFT INTO CAMPS DRIFT ROAD, RIGHT INTO PENTRICH ROAD, INTO SLANGSPRUIT ROAD, RIGHT INTO LOOP STREET, LEFT INTO BAKEWELL ROAD, LEFT INTO CAMPS DRIFT ROAD, RIGHT INTO PENTRICH ROAD, INTO SLANGSPRUIT ROAD, LEFT INTO BAKEWELL, INTO TURNBULL ROAD, INTO WHITE ROAD, TO GRANGE SCHOOL RETURN TO TURNBULL ROAD, INTO BAKEWELL INTO SLANGSPRUIT ROAD TO TERMINUS AT MATHUNGA ROAD.				
12.7	22069M22069M00052175 - 6. RICHMOND CREST TO CITY TERMINUS (PME				
	INBOUND ROUTE: FROM SOUTHGATE SHOPPING CENTRE / RICHMOND I STREET, RIGHT INTO LONGMARKET STREET, LEFT AT RETIEF STREET, I TERMINUS. OUTBOUND ROUTE: FROM CITY TERMINUS INTO COMMERCIAL ROAD, R RIGHT INTO ALEXANDRA ROAD, INTO RICHMOND ROAD TO CORNER MU ROAD TERMINUS.	LEFT INTO	CHURCH STREET, LEFT INTO OLD MARKET ROAD TO CITY		

		transport Department: Transport Province of KwaZulu-Natal		GAZETTE LGKZNG42-2024-JAN REGION: ALL
1)	Application Nur	nber: APP0168783	2)	Gazette Number: LGKZNG42-2024-JAN
3)	Applicant: GB Z ID NO. 62030708 Association: NE		4)	Applicant Address: 44 STRAWBERRY ROAD NEWLANDS WEST
5)	Existing Licenc ID NO. NOT APP	e Holder: NOT APPLICABLE PLICABLE	6)	4037 Existing Licence Holder Address: NOT APPLICABLE
7)	Type of application	tion: NEW OPERATING LICENCE	8)	Operating Licence Number: LKNKZN0123381
9)	Vehicle Type: N	IINIBUS TAXI	10)	1 X 9-16 (SEATED) + 0 (STANDING)
11)	Region: GREAT	ER NORTH		
12.1	12.1 2206LA21004R00049135 - NEWLANDS WEST TO DURBAN FROM NEWLANDS WEST/WESTRIDGE(NEWLANDS WEST)TO DURBAN TO ALL THE ROUTES WITHIN THE NEWLANDS WEST AREA INTO NEWLAN WEST DRIVE RIGHT INTO INANDA ROAD (M21)AND ALONG ANY OF THE FOLLOWING ROUTES: I. RIGHT INTO THE N2 LEFT INTO UMGENI ROAD, INTO ALPINE ROAD INTO BRICKFIELD ROAD (M21)AND ALONG ANY OF THE FOLLOWING ROUTES: I. RIGHT INTO THE N2 LEFT INTO UMGENI ROAD, INTO ALPINE ROAD INTO BRICKFIELD ROAD LEFT INTO RAMSAY AVENUE, INTO BEREA ROAD NORTH INTO OLD DUTCH ROAD INTO ALICE STR AND PROCEED TO RANK NO.69 ON ALICE STREET OR ALONG ALICE STREET RIGHT INTO SOLDIERS WAY, RIGHT INTO PINE STREET, RIGHT IN FIELD STREET AND PROCEED TO THE TAXI STOP ON FIELD STREET.			
		ROM PICKING UP ON FORWARD LEG BETWEEN ALPINE RO. ETWEEN ALPINE AND BRICKFIELD ROAD).	AD AND I	BRICKFIELD ROAD) (RE RESTRICTED FROM SETTING DOWN ON
	II. RIGHT INTO THE N2 LEFT INTO UMGENI ROAD (M19) OR ALONG INANDA ROAD, INTO SEA COW ROAD, RIGHT INTO NORTH COAST ROAD, IN UMGENI ROAD, SOLDIERS WAY, RIGHT INTO PINE STREET, RIGHT INTO FIELD STREET, AND PROCEED TO THE TAXI STOP ON FIELD STREET PROCEED ALONG FIELD STREET. LEFT INTO QUEEN STREET, RIGHT INTO RUSSEL STREET, RIGHT INTO ALICE STREET AND PROCEED TO RA NO.69 ON ALICE STREET.			
	ROAD).			STRICTED FROM SETTING DOWN ON RETURN LEG ALONG UMGENI
12.2			T DOWN	UNTIL REACHING NEWLANDS WEST DRIVE OR BRIARDALE DRIVE.
12.2	2 2206LA21004R00049136 - DURBAN TO NEWLANDS. FROM RANK NO.69 ALICE STREET, RIGHT INTO SOLDIERS WAY, RIGHT INTO LEOPOLD STREET, INTO CANONGATE ROAD, INTO THE N3,INTO THE N2,LEFT INTO THE M19 OFF RAMP, LEFT INTO INANDA ROAD, LEFT INTO NEWLANDS WEST DRIVE OR BRIARDALE DRIVE AND CONTINUE ALONG OF THE NEWLANDS WEST ROUTE TO NEWLANDSWESTRIDGE.			
	ALTERNATIVE			
	N2LEFT INTO TH	STOP ON FIELD SREET, ALONG FIELD STREET, LEFT INTO HE M19 OFF RAMP LEFT INTO INANDA ROAD, LEFT INTO NE' NDS WEST ROUTES TO NEWLANDS/WESTRIDGE.	LEOPON WLANDS	D STREET, INTO CANONGATE ROAD, INTO THE N3INTO THE WEST DRIVE OR BRIARDALE DRIVE AND CONTINUE ALONG ANY
	ALTERNATIVEL	Υ.		
	FROM THE TAX INTO THE M19 C OR	STOP ON FIELD STREET, ALONG FIELD STREET LEFT INTO OFF – RAMP, LEFT INTO INANDA ROAD, LEFT INTO NEWLANI	D LEOPO DS WEST	LD STREET, INTO CANONGATE ROAD, INTO N3, INTO N2, LEFT DRIVE.
		VE AND CONTINUE ALONG ANY OF THE NEWLANDS WEST	ROUTES	TO NEWLANDS WEST /WESTRIDGE.
	ALTERNATIVEL	Y		
	FROM THE TAX UMGENI ROAD	II STOP ON FIELD STREET, ALONG FIELD STREET INTO ALB (M19), RIGHT INTO THE N2 OFF – RAMP	ERT STR	EET, INTO UMGENI ROAD INTO NORTH COAST ROAD [INTO
		DAST ROAD, RIGHT INTO SEA COW LAKE ROAD, INTO INANI	DA ROAD	AND PROCEED AS IN (1.3).
12.3	FROM NEWLAN PROJECT), INTO	00491837 - NEWLANDS WEST TO DURBAN METRO DS WEST (CASTLEHILL AREA/MILARINA DRIVE, VIA NEWLAN BRIARDALE DRIVE, ALONG BRIARDALE DRIVE, RIGHT INTO H ROAD, INTO ALICE STREET AND PROCEED TO RANK NO.	NDS WES) INANDA 69 ON AL	T PARK REHABILITATION CENTRE(KHULULA HOUSING ROAD, RIGHT INTO THE N2,INTO N3,INTO BEREA ROAD NORTH, ICE STREET.
12.4				

CONTINUES ON PAGE 130 OF BOOK 2

Printed by and obtainable from the Government Printer, Bosman Street, Private Bag X85, Pretoria, 0001. Contact Centre Tel: 012-748 6200. eMail: info.egazette@gpw.gov.za Publications: Tel: (012) 748 6053, 748 6061, 748 6065

This gazette is also available free online at www.gpwonline.co.za



KwaZulu-Natal Province KwaZulu-Natal Provinsie

ISIFUNDAZWE SAKWAZULU-NATALI

Provincial Gazette • Provinsiale Koerant • Igazethi Yesifundazwe

(Registered at the post office as a newspaper) • (As 'n nuusblad by die poskantoor geregistreer) (Irejistiwee njengephephandaba eposihhovisi)


Vol: 18

submitted for publication purposes

PIETERMARITZBURG 22 FEBRUARY 2024 22 FEBRUARIE 2024

No: 2661

PART 2 OF 2



a

		transport		GAZETTE		
2		Department:				
2		Transport		REGION: ALL		
	1000 and 1000	Province of KwaZulu-Natal		REGION. ALL		
1)	••	nber: APP0168789	2)	Gazette Number: LGKZNG42-2024-JAN		
3)	Applicant: ES ID NO. 2023/589	IBUSILE HOLDINGS(PTY)LTD 098/07	4)	Applicant Address: P.O BOX 354		
	Association: VF	RYHEID TAXI ASSOCIATION		CORONATION 3107		
5)	Existing Licence ID NO. 67060802	e Holder: PHIWANGUBANI DOREEN NDWANDWE 235084	6)	Existing Licence Holder Address: PO BOX 354 CORANATION VRYHEID		
7)	Type of applicat	tion: RENEWAL AND NORMAL TRANSFER	8)	3107 Operating Licence Number: LGKZN0803000036		
, 9)	Vehicle Type: M	IINIBUS	10)	1 X 15 (SEATED) + 0 (STANDING)		
11)	Region: ZULUL/	AND				
12.1	2100M12206KG1	0047701 - VRYHEID PLAZA TAXI RANK TO MSAHWENI TAX	I RANK			
	FROM VRYHEID PLAZA TAXI RANK TO MSAHWENI TAXI RANK FROM VRYHEID PLAZA TAXI RANK IN VRYHEID INTO STRETCH CRESCENT ROAD, TURN LEFT INTO R69, CONTINUE AND TURN RIGHT INTO P274, CONTINUE AND PASS MNYATHI POST OFFICE AND CONTINUE TO MSAHWENI STORE TAXI RANK AND RETURN.					
12.2	2100M12100M10	0047987 - VRYHEID PLAZA TO SKOLBERG				
		PLAZA TAXI RANK INTO CHURCH STREET, TURN RIGHT IN LEERG TAXI RANK AND RETURN.		ET STREET, JOIN R33, CONTINUE WITH THE SAME ROAD AND TURN		
12.3		047989 - BHEKUZULU TO VRYHEID				
	THE SAME ROA	D AND JOIN CHURCH STREET,CONTINUE WITH SAME ROA I INTO SOUTH STREET, CONTINUE WITH THE SAME ROAD	AD AND TU	NTO R69, TURN RIGHT INTO STRETCH CRESCENT , CONTINUE WITH IRN LEFT INTO WEST STREET, CONTINUE WITH THE SAME ROAD N RIGHT INTO STRETCH CRESCENT AND TURN LEFT INTO		
12.4	2100M12207J500	0047986 - VRYHEID PLAZA TO DANNY DALTON				
	FROM VRYHEID PLAZA TAXI RANK INTO CHURCH STREET, CONTINUE WITH THE SAME ROAD, JOIN R34, CONTINUE WITH THE SAME ROAD, TO DALTON AND RETURN ALONG THE SAME ROUTE.					
12.5	2207J52207J500	047993 - VRYHEID TO SKHWEBEZI				
	FROM VRYHEID PLAZA TAXI RANK INTO CRESCENT ROAD TURN LEFT INTO R69 CONTINUE WITH THE SAME ROAD THEN TURN RIGHT INTO R618 THEN TURN RIGHT INTO SKHWEBEZI TAXI RANK DIRECT AND RETURN.					
12.6	2100M11000FT1	0047692 - VRYHEID TO WANDERERS & WOLMARANS (WAN	DERERS	& WOLMARANS)		
	STREET, LEFT II PASSING GREY	NTO JOUBERT STREET, THEN RIGHT AGAIN INTO PIENAAF	R STREET	REET, INTO R34 AND TURN RIGHT INTO N11 INTO LAINGSNEK IN VOLKRUST, THEN CONTINUE WITH R32 PAST STANDERTON, SING HEIDELBERG TURN LEFT TO M2 WEST,TURN INTO RISSIK URG, AND RETURN USING THE SAME ROUTE		
12.7	2207J52202DH10	0121011 - VRYHEID TO LADYSMITH				
	PASS GLENCOE			OME R33 CONTINUE WITH SAME ROAD PASS DUNDEE JOIN R602 WITH THE SAME ROAD UNTIL REACHING LADYSMITH TAXI RANK,		
12.8	2207J52100FK10	0047693 - VRYHEID PLAZA TAXI RANK TO NONGOMA				
				ITO R66, CONTINUE WITH THE SAME ROAD, TURN RIGHT INTO NG R66 INTO NONGOMA TAXI RANK AND RETURN USING THE SAME		
12.9	2100M12206YW	10047695 - VRYHEID PLAZA TAXI RANK TO MAHLABATHINI				
		XI RANK INTO CHURCH STREET, INTO R34 CONTINUE WI TO MAHLABATHINI THEN PROCEED TO MASHONA TAXI RA		ME ROAD TURN LEFT INTO R66 AND CONTINUE WITH R66, THEN		
12.10	_	0047696 - VRYHEID PLAZA TAXI RANK TO EMPANGENI				
	ROAD, PASS ME			EFT INTO EAST STREET INTO R34 AND CONTINUE WITH THE SAME TURN RIGHT INTO EMPANGENI TAXI RANK AND RETURN.		
12.11	2100M12206LS1	0047697 - VRYHEID PLAZA TAXI RANK TO DURBAN				
	PASS GINGINDL AND TURN RIGH INTO UMGENI R	OVU TILL JOIN N2 PROCEED ALONG N2, PASS BALLITO TH	HEN CONT	UE ALONG R34, PASS MELMOTH JOINING R66, PASS ESHOWE, INUE ALONG THE COAST THEN TURN LEFT INTO UMGENI ROAD O NEW MARKET TURN INTO OLD FORT ROAD THEN TURN LEFT		
12.12	2100M12100HB1	0047698 - VRYHEID PLAZA TO PONGOLA				
	R69 THEN TURN	I LEFT INTO N2 AND PROCEED UNTIL REACHING PONGOL	T INTO R6 A TAXI RA	9, CONTINUE ALONG R69, PASS LOUWSBURG, CONTINUE ALONG NK, AND RETURN.		
	RETURN JOURN	IEY: SAME AS FORWARD.				

		transport Department: Transport Province of KwaZulu-Natal	GAZETTE LGKZNG42-2024-JAN REGION: ALL
12.13	2100M12207J810	0047699 - VRYHEID PLAZA TO PAULPIET	TERSBURG.
		PLAZA TAXI RANK INTO STRETCH CRES IT INTO PAULPIETTERSBURG TAXI RAN	CENT ROAD, TURN LEFT INTO R69, TURN LEFT INTO P34/4, CONTINUE WITH THE SAME ROAD K.
	RETURN.		
	TURN RIGHT INT	PLAZA TAXI RANK, INTO CHURCH STRE TO PAULPIETTERSBURG TAXI RANK AN IEY: SAME AS FORWARD JOURNEY.	ET, TURN RIGHT INTO EMMET STREET, JOIN R33, CONTINUE WITH THE SAME ROAD AND D RETURN.
12.14	2100M121004P1	0047700 - VRYHEID PLAZA TAXI RANK T	O DUNDEE.
		PLAZA TAXI RANK, TURN RIGHT INTO C RN RIGHT INTO DUNDEE TAXI RANK ANI	HURCH STREET, CONTINUE ALONG CHURCH STREET, JOIN R34 BECOMING R33, INTO AND PRETURN.
	RETURN JOURN	EY: SAME AS FORWARD JOURNEY.	
12.15	2207J52100M100	0047988 - VRYHEID PLAZA TO HLOBANE.	
	FROM VRYHEID TAXI RANK.	PLAZA TAXI RANK INTO STRETCH CRES	CENT ROAD, TURN LEFT INTO R69 AND TURN RIGHT INTO P49 AND PROCEED TO HLOBANE
12.16	2207J52207GY10	0121010 - VRYHEID TO NQUTHU.	
		TAXI RANK INTO CHURCH STREET AND WITH THE SAME ROAD AND TURN LEFT	JOIN R34,CONTINUE WITH THE SAME ROAD AND TURN LEFT AT BLOOD RIVER INTO NOUTHU TAXI RANK.
	RETURN JOURN	IEY: SAME AS FORWARD JOURNEY.	
	TURN RIGHT INT		ET THEN TURN LEFT INTO EAST STREET AND JOIN R34 CONTINUE WITH THE SAME ROAD AND AD INTO EMONDLO AND CONTINUE PASS MONDLO AND TURN LEFT INTO P54 CONTINUE WITH ANK.
	RETURN JOURN	IEY SAME AS FORWARD JOURNEY.	
12.17	2207J52207EP10	121012 - VRYHEID TO NKANDLA.	
	BLOODRIVER,CO		ET,AND JOIN R34,CONTINUE WITH THE SAME ROAD AND TURN LEFT INTO P54 AT IQUTHU CONTINUE WITH THE SAME ROAD AND TURN RIGHT INTO FORT LUWIS,CONTINUE
	RETURN JOURN	IEY: SAME AS FORWARD JOURNEY.	
12.18	2100M12100F510	0047694 - VRYHEID PLAZA TAXI RANK TO) NEWCASTLE.
		TAXI RANK INTO CHURCH STREET,INTO ING ALLEN STREET, PROCEED INTO NE) R33 TURN RIGHT AT BLOOD RIVER, PASS UTRCHT, THEN TURN LEFT INTO R23 THEN TURN WCASTLE TAXI RANK AND RETURN.
	RETURN JOURN	IEY: SAME AS FORWARD JOURNEY.	

2	Department: Transport		LGKZNG42-2024-JAN REGION: ALL		
	Province of KwaZulu-Natal		REGION. ALL		
)	Application Number: APP0168791	2)	Gazette Number: LGKZNG42-2024-JAN		
5)	Applicant: MN JALI ID NO. 7507035301081 Association: THUTHUKANI TAXI ASSOCIATION (HARDING)	4)	Applicant Address: PO BOX 39184 HARDING		
i)	Existing Licence Holder: NOT APPLICABLE ID NO. NOT APPLICABLE	6)	4680 Existing Licence Holder Address: NOT APPLICABLE		
7)	Type of application: NEW OPERATING LICENCE	8)	Operating Licence Number: NOTAVAILABLE		
)) 1)	Vehicle Type: MINIBUS Region: UGU-OGWINI	10)	1 X 15 (SEATED) + 0 (STANDING)		
, 2.1	22026D22026D00052010 - HARDING TAXI RANK TO EGUGWINI.				
	FROM APPROVED TAXI RANK IN HARDING TURN LEFT TO FIELD S STREET UNTIL APPROACHING THE LIVINGSTONE / HAWKINS STRI PROCEED ALONG N2 AND TURN TO THE RIGHT, PROCEED UNTIL TAXI RANK IN GUGWINI. OFFLOAD, LOAD AND RETURN ALONG TH	EET INTERSECTIC	ON; TURN RIGHT INTO HAWKINS STREET LEADING TO N2. IE LEFT TO UMZIMKULU ROAD AND PROCEED INTO APPROVED		
2.2	22026D22026D00052011 - HARDING TO KWA-JALI FROM APPROVED TAXI RANK IN HARDING TURN LEFT TO FIELD STREET UPON REACHING THE INTERSECTION, TURN LEFT INTO LIVINGSTONE STREET UNTIL APPROACHING THE LIVINGSTONE / HAWKINS STREET INTERSECTION; AND TURN RIGHT INTO HAWKINS STREET LEADING TO N2. PROCEED ALONG N2 AND TURN LEFT (WEST), PROCEED UNTIL TURNING TO THE LEFT (WEZA ROAD), PROCEED AGAIN INTO APPROVED TAXI RANK IN KWA-JALI (D862). OFFLOAD, LOAD AND RETURN ALONG THE FORWARD ROUTE IN REVERSE.				
2.3	22026D22026D00052012 - HARDING TO EKHWEZI FROM APPROVED TAXI RANK IN HARDING TURN LEFT TO FIELD S STREET UNTIL APPROACHING THE LIVINGSTONE / HAWKINS STRI ALONG N2 AND TURN LEFT (WEST) PROCEEDS INTO APPROVED FORWARD ROUTE IN REVERSE.		ACHING THE INTERSECTION, YOU TURN LEFT INTO LIVINGSTON		
2.4	22026D22026D00052013 - HARDING TAXI RANK TO WEZA SAWMILL				
	FROM APPROVED TAXI RANK IN HARDING TURN LEFT TO FIELD STREET UPON REACHING THE INTERSECTION, TURN LEFT INTO LIVINGSTONE STREET UNTIL YOU APPROACH THE LIVINGSTONE / HAWKINS STREET INTERSECTION; TURN RIGHT INTO HAWKINS STREET LEADING TO N2. PROCEED ALONG N2 AND TURN LEFT (WEZA ROAD) INTO APPROVED TAXI RANK IN SAWMILL. OFFLOAD, LOAD AND RETURN ALONG THE FORWARD ROUTE IN REVERSE.				
2.5	22026D22026D00052014 - HARDING TAXI RANK TO KWA MBOTHO.				
	FROM APPROVED TAXI RANK IN HARDING TURN LEFT TO FIELD S STREET UNTIL APPROACHING THE LIVINGSTONE / HAWKINS STRI ALONG NZ AND TURN RIGHT (EAST), PROCEED INTO APPROVED T ROUTE IN REVERSE.	EET INTERSECTIO	ON, TURN RIGHT INTO HAWKINS STREET LEADING TO N2. PROCE		
2.6	22026D22026D00052015 - HARDING TO SANTOMBE				
	FROM APPROVED TAXI RANK IN HARDING TURN LEFT TO FIELD S STREET UNTIL APPROACHING LIVINGSTONE / HAWKINS STREET I ALONG N2 AND TURN RIGHT (EAST), PROCEED INTO APPROVED T ROUTE IN REVERSE.	NTERSECTION, T	URN RIGHT INTO HAWKINS STREET LEADING TO N2. PROCEED		
2.7	22026D22026D00052016 - HARDING TAXI RANK TO NYUSWA.				
	FROM APPROVED TAXI RANK IN HARDING TURN LEFT TO FIELD STREET UPON REACHING THE INTERSECTION, YOU TURN LEFT INTO LIVINGSTONE STREET UNTIL YOU APPROACH THE LIVINGSTONE / HAWKINS STREET INTERSECTION; TURN RIGHT INTO HAWKINS STREET LEADING TO N2. PROCEED ALONG N2 AND TURN RIGHT (EAST), PROCEED INTO APPROVED TAXI RANK IN NYUSWA. OFFLOAD, LOAD AND RETURN ALONG THE FORWARD ROUTE IN REVERSE.				
2.8	22026D22026D00052018 - HARDING TO NGUNJINI				
	FROM APPROVED TAXI RANK IN HARDING TURN LEFT TO FIELD S STREET UNTIL YOU APPROACH THE LIVINGSTONE / HAWKINS ST PROCEED ALONG N2 AND TURN LEFT AND PROCEED UNTIL YOU J IN NGUNGINI. OFFLOAD, LOAD AND RETURN ALONG THE FORWAF	REET INTERSECT TURN TO THE RIG	TION; TURN RIGHT INTO HAWKINS STREET LEADING TO N2. GHT AT SINGISI ROAD AND PROCEED INTO APPROVED TAXI RAN		
2.9	22026D22026D00052019 - HARDING TO KWA-GQIGQA				
	FROM APPROVED TAXI RANK IN HARDING TURN LEFT TO FIELD S UNTIL APPROACHING THE LIVINGSTONE / HAWKINS STREET INTE STREET TURN LEFT AND PROCEED ALONG BIZANA ROAD UNTIL APPROVED TAXI RANK. OFFLOAD, LOAD AND RETURN ALONG THI	RSECTION, TURN YOU TURN TO TH	N RIGHT INTO HAWKINS STREET LEADING TO N2. AT HAWKINS IE LEFT TO KWA-GQIGQA ROAD P327 AND PROCEED INTO		
2.10	22026D22026D00052020 - HARDING TO KWAMACHI				
	FROM APPROVED TAXI RANK IN HARDING TURN TO FIELD STREE LEFT INTO LIVINGSTONE STREET UNTIL YOU APPROACH THE LIVI ROAD UNTIL YOU TURN TO THE LEFT TO KWAMACHI ROAD P58 AI	NGSTONE / HAW	KINS STREET YOU TURN TO THE LEFT AND PROCEED WITH BIZA		

		transport		GAZETTE	
2		Department: Transport Province of KwaZulu-Natal		LGKZNG42-2024-JAN REGION: ALL	
	Appliestion Nur	nber: APP0168799	•	Gazette Number: LGKZNG42-2024-JAN	
1)			2)		
3)	Applicant: S ME ID NO. 95102600 Association: PA		4)	Applicant Address: P O BOX 198 PIETERMARITZBURG 3200	
5)	Existing Licenc ID NO. 54092156	e Holder: MA KHUMALO 689082	6)	Existing Licence Holder Address: 21 CHARLES BAXTER RD GRANGE, PMBURG KWA ZULU NATAL 3201	
7)	Type of applicat	tion: DECEASED TRANSFER AND NEW OPERATING	8)	Operating Licence Number: LGKZN0403000727	
9)	Vehicle Type: M		10)	1 X 9-16 (SEATED) + 0 (STANDING)	
11)	Region: UMGUN				
12.1	 22068T22068T20052500 - MALUKAZI. INBOUND: FROM PATA TAXI TERMINAL/S1 (KPE0153) TO PIETERMARITZ:BOURKE-SLATTER (KPC0018) ROUTE: POLITIQUE, V680, V686, RETURN V686, V680 (TO BRIDGE), RETURN V680, POLITIQUE, H1, RETURN H1, POLITIQUE, MOUNTPATRIDGE, ROUTE 13, MR7,MOSES MABHIDA (EDENDALE),LANGALIBALELE(LONGMARKET),RETIEF,PIETERMARITZ,SLATTER STREET. OUTBOUND: FROM PIETERMARITZ:BOURKE-SLATTER(KPC0018) TO PATATAXITERMINAL/S1 (KPE0153) ROUTE: PIETERMARITZ,PIME,MOSES MABHIDA(EDENDALE),MR7,ROUTE13, MOUNT PATRIDGE, POLITIQUE, V680 (TO BRIDGE)RETURN V680, V686, RETURN V686, V680, POLITIQUE, H1,POLITIQUE. ALTERNATIVE ROUTINGS OUTBOUND A.PIETERMARITZ,WEST STREET BUS/TAXI STATION,WEST,LOOP,MOSES MABHIDA(EDENDALE), MR7, ROUTE 13, MOUNT PATRIDGE, POLITIQUE, V680 (TO BRIDGE)RETURN V680, V686, RETURN V686, V680, POLITIQUE, H1, RETURN H1, POLITIQUE B.PIETERMARITZ,WEST STREET BUS/TAXI STATION,WEST,LOOP,MOSES MABHIDA(EDENDALE), MR7, ROUTE 13, MOUNT PATRIDGE, POLITIQUE, V680 (TO BRIDGE)RETURN V680, V686, RETURN V686, V680, POLITIQUE, H1, RETURN H1, POLITIQUE B.PIETERMARITZ,WEST STREET BUS/TAXI STATION,WEST,BURGER,MOSES MABHIDA(EDENDALE), MR7, ROUTE 13, MOUNT PATRIDGE, POLITIQUE, V680 (TO BRIDGE)RETURN V680, V686, RETURN V686, V680, POLITIQUE, H1, RETURN H1, POLITIQUE C.PIETERMARITZ,WESTSTREET TAXISTATION, WEST,PUROCE ALFRED, CAMPSORIFT,MOSES MABHIDA(EDENDALE), MR7, ROUTE 13, MOUNT PATRIDGE, POLITIQUE, V680 (TO BRIDGE)RETURN V680, V680, FETURN V686, V680, POLITIQUE, H1, RETURN H1, POLITIQUE RESTRICTIONS: ALONG ROUTE 13, ONLY OFF-LOADING OF PASSENGERS IS PERMITTED. THE LOADING OF PASSENGERS ALONG THIS SECTION OF THE ROUTE IS NOT PERMITTED. SPECIAL CONDITIONS: NOVE 				
12.2	22068T22068T00	AXI ASSOCIATION. D052496 - FLATS .			
	ROUTE: POLITIC	M PATA TAXI TERMINAL/S1 (KPE0153) TO PIETERMARTZ: BOL 2UE, S1, S18, S108, RETURN S18, S1, POLITIQUE, MOUNT P/ 1, RETIEF, PIETERMARITZ, SLATTER STREET.		LATTER (KPC0018) E, ROUTE 13, MR7, MOSES MABHIDA (EDENDALE), LANGALIBALELE	
		OM PIETERMARITZ, BOURKE-SLATTER (KPC0018) TO PATA 1 MARITZ, PINE, MOSES MABHIDA (EDENDALE) MR7, ROUTE 1			
	B:PIETERMARIT	TZ, WEST STREET BUS/TAXISTATION, WEST, LOOP.MOSES N Z,WEST STREET BUS/TAXI STATION,WEST,BURGER,MOSES Z,WEST STREET BUS/TAXI STATION, WEST, PRINCE ALFREI	MABHID	A (EDENDALE), MR7, ROUTE13, MOUNT PARTRIDGE, POLITIQUE DA(EDENDALE), MR7, ROUTE 13, MOUNT PARTRIDGE,POLITIQUE SDRIFT,MOSES MABHIDA (EDENDALE), MR7, ROUTE13, MOUNT	
	THE ROUTE IS N SPECIAL CONDINING	NOT PERMITTED. ITIONS INST PATA TAXI ASSOCIATION	PERMIT	TED. THE LOADING OF PASSENGERS ALONG THIS SECTION OF	

		transport Department: Transport Province of KwaZulu-Natal		GAZETTE LGKZNG42-2024-JAN REGION: ALL
12.3		132132 - WATERCAN.		
		/I PATA TAXI TERMINAUS/S1 (KPE0153) QUE TO AZALEA UNIT S (WATERCAN) –I	TO PITERMARITZ:BOURKE-SLATTER (KPC0018) POLITIQUE ROAD (KPE0162).)
	RETURN. POLITIQUE, MO STREET.	UNT PATRIDGE, ROUTE 13, MR7, MOSE	S MABHIDA (EDENDALE),LANGALIBALELE(LON	IGMARKET),RETIEF, PIETERMARITZ, SLATTER
			(KPC0018) TO PATA TAXI TERMINAL/S1 (KPE01 DALE),MR7, ROUTE 13, MOUNT PATRIDGE,POL	
	POLITIQUE ROA ROUTE 13, MR7, (LONGMARKET) OUTBOUND A:PIETERMARIT, MABHIDA (EDEN B:PIETERMARIT, MABHIDA(EDEN)	I, Y957, POLITIQUE TO AZALEA UNIT S D (KPE 0162), RETURN POLITIQUE,MOI MOSES MABHIDA(EDENDALE),LANGAI RETIEF,PIETERMARITZ,SLATTER Z WEST STREET BUS/TAXI STATION, W IDALE) MR7 ROUTE 13,MOUNT PATRIDGE,P DALE) ROUTE 13,MOUNT PARTRIDGE,P	INT PATRIDĠE, IBALELE EST,LOOP,MOSES JE,POLITIQUE VEST,BURGER,MOSES OLITIQUE	
	CAMPSDRIFT,MC PATRIDGE,POLI RESTRICTIONS: ALONG ROUTE - NOT PERMITTEL SPECIAL CONDI NONE	13, ONLY OFF-LOADING OF PASSENGE D.		ERS ALONG THIS SECTION OF THE ROUTE IS
12.4	22068T22068T00	132134 - VUBAMASI.		
	INBOUND: FROM	/I PATA TAXI TERMINUS/S1 (KPE0153) T	O BOURKE-SLATTER (KPC0018).	
		QUE, S1, Y911, Y912, Y910, Y906, S1, PO RETIEF,PIETERMARIZ,SLATTER STREE	LITIQUE, MOUNT PATRIDGE, ROUTE 13, MR7, M T	10SES MABHIDA (EDENDALE) ANGALIBALELE
	OUTBOUND: FR	OM PIETERMARITZ: BOURKE-SLATTER	(KPC0018) TO PATA TAXI TERMINUS/S1 (KPE01	153).
	ROUTE: PIETERI	MARITZ, PINE, MOSES MABHIDA (EDENI	DALE),MR7 ROUTE 13,MOUNT PATRIDGE,POLIT	IQUE.
	(LONGMARKET) OUTBOUND: A:PIETERMARIT: MABHIDA(EDENI B:PIETERMARIT: MABHIDA(EDENI C:PIETERMARIT:	, Y957, POLITIQUE, MOUNT PATRIDGE, R RETIEF, PIETERMARITZ, SLATTER Z, WEST STREET BUS/TAXI STATION, W DALE), MR7ROUTE 13, MOUT PARTRIDG Z, WEST STREET BUS/TAXI STATION, W DALE), MR7, ROUTE 13, MOUNT PARTRID DALE), MR7, ROUTE 13, MOUNT PARTRID	e,politique Est,burger,moses Jge,politique	NGALIBALELE FT,MOSES MMABHIDA (EDENDALE),MR7,ROUTE
12.5	22068T22068T00	132135 - BONGUDUNGA.		
	ROUTE. POLITIQUE, S1H	· · · · · · · · · · · · · · · · · · ·	O PIETERMARITZ: BOURKE-SLATTER (KPC0018 QUE, MOUNT PATRIDGE,ROUTE 13,MR7,MOSES ET.	,
	OUTBOUND: FRO	OM PIETERMARITZ:BOURKE-SLATTER(KPC0018) TO PATA TAXI TERMINUS/S (KPE0153 87,ROUTE 13, MOUNT PATRIDGE,POLITIQUE	3)
	ALTERNATIVE R OUTBOUND A:PITERMARITZ, B:PIETERMARITZ C:PIETERMARIT	OUTING: PINE,MOSES MABHIDA (EDENDALE),N	R7, ROUTE13 MOUNT PATRIDGE, POLITIQUE ST, BURGER, MOSES MABHIDA(EDENDALE), MR7 EST, PRINCE ALFRED,	7,ROUTE13,MOUNT PARTRIDGE,POLITIQUE
	RESTRICTIONS:			
	NOT PERMITTED SPECIAL CONDI NONE	D.	RS IS PERMITTED. THE LOADING OF PASSENG	ERS ALONG THIS SECTION OF THE ROUTE IS
	NONE.			

		transport Department: Transport Province of KwaZulu-Natal		GAZETTE LGKZNG42-2024-JAN REGION: ALL
1)	Application Nun	nber: APP0168558	2)	Gazette Number: LGKZNG42-2024-JAN
3)	Applicant: DBC ID NO. 2017/430 Association: NC		4)	Applicant Address: 161 DRAKENSBURG DRIVE BARRY HERTZORG PARK NEWCASTLE 2940
5)	Existing Licence ID NO. 86070656	e Holder: SS SITHOLE 511083	6)	Existing Licence Holder Address: P.O BOX 2222 NEWCASTLE 2940
7)	Type of applicat	ion: NORMAL TRANSFER	8)	Operating Licence Number: LGKZN0304000236
9)	Vehicle Type: M	OTORCAR	10)	1 X 4 (SEATED) + 0 (STANDING)
11)	Region: AMAJUI	ВА		
12.1	KZPRERC289253	81 - STARTING POINT 80 SCOTT STREET MALL (PIC	CK AND PAY) PAR	KING LOT TO 50KM RADIUS AND RETURN.

		transport Department: Transport Province of KwaZulu-Natal		GAZETTE LGKZNG42-2024-JAN REGION: ALL
1)	Application Nun	nber: APP0168095	2)	Gazette Number: LGKZNG42-2024-JAN
3)	Applicant: SP ZI ID NO. 82072009 Association: NC	916081	4)	Applicant Address: 161 DRAKENSBURG DRIVE BARRYHETZORG PARK NEWCASTLE 2952
5)	Existing Licence ID NO. NOT APP	Beholder: NOT APPLICABLE CLICABLE	6)	Existing Licence Holder Address: NOT APPLICABLE
7)	Type of applicat	ion: NEW OPERATING LICENCE	8)	Operating Licence Number: NOTAVAILABLE
9)	Vehicle Type: O	THER	10)	1 X 6 (SEATED) + 0 (STANDING)
11)	Region: AMAJUI	ЗА		
12.1	KZPRERC295407 KZN AND RETUR		LE TO THE POINTS	WITHIN 50KM RADIUS AND CHARTER WITHIN THE PROVINCE OF

		transport Department: Transport Province of KwaZulu-Natal		GAZETTE LGKZNG42-2024-JAN REGION: ALL
1)	Application Num	iber: APP0168100	2)	Gazette Number: LGKZNG42-2024-JAN
3)	Applicant: BIG ID NO. 2017/4309 Association: NO		4)	Applicant Address: 161 DRAKENSBURG DRIVE BARRY HERTZOG PARK NEWCASTLE 2940
5)	Existing Licence 108 CC ID NO. 2011/014	e Holder: □ SIYAKHA-ISIZWE TRADING ENTERPRISE 574/23	6)	Existing Licence Holder Address: P.O BOX 52126 OSIZWENI 2952
7)	Type of applicat	ion: NORMAL TRANSFER	8)	Operating Licence Number: LGKZN0104000209
9)	Vehicle Type: M	OTORCAR	10)	1 X 4 (SEATED) + 0 (STANDING)
11)	Region: AMAJUE	3A		
12.1	KZPRERC283436 RETURN.	8 - FROM 80 SCOTT STREET MALL, NEWCASTLE PARKING I	BAYS TO) ARRANGED PICKUP POINTS WITHIN 50 KM RADIUS DIRECT AND

		transport Department: Transport Province of KwaZulu-Natal		GAZETTE LGKZNG42-2024-JAN REGION: ALL
1)	Application Num	nber: APP0168105	2)	Gazette Number: LGKZNG42-2024-JAN
3)	Applicant: M MA ID NO. 89030305 Association: NC	541087	4)	Applicant Address: 11 BMQ INGAGANE NEWCASTLE 2940
5)	Existing Licence ID NO. NOT APP	• Holder: NOT APPLICABLE ·LICABLE	6)	Existing Licence Holder Address: NOT APPLICABLE
7)	Type of applicat	ion: NEW OPERATING LICENCE	8)	Operating Licence Number: NOTAVAILABLE
9)	Vehicle Type: M	OTORCAR	10)	1 X 4 (SEATED) + 0 (STANDING)
11)	Region: AMAJUE	ВА		
12.1	KZPRERC295402	26 - 11 BMQ BUTHELELZI STREET, INGAGENE TO I	POINTS 50KM RAD	UIS WITHIN THE AREA AND RETURN.

		transport Department: Transport Province of KwaZulu-Natal		GAZETTE LGKZNG42-2024-JAN REGION: ALL
1)	Application Num	nber: APP0168108	2)	Gazette Number: LGKZNG42-2024-JAN
3)	Applicant: BIG ID NO. 2017/4309 Association: NO		4)	Applicant Address: 161 DRAKENSBURG DRIVE BARRY HERTZOG PARK NEWCASTLE 2940
5)	Existing Licence 108 CC ID NO. 2011/014	e Holder: □ SIYAKHA-ISIZWE TRADING ENTERPRISE 574/23	6)	Existing Licence Holder Address: P.O BOX 52126 OSIZWENI 2952
7)	Type of applicat	ion: NORMAL TRANSFER	8)	Operating Licence Number: LGKZN0104000225
9)	Vehicle Type: M	OTORCAR	10)	1 X 6 (SEATED) + 0 (STANDING)
11)	Region: AMAJUE	ВА		
12.1	KZPRERC283436 RETURN.	38 - FROM 80 SCOTT STREET MALL, NEWCASTLE PARKING I	BAYS TO) ARRANGED PICKUP POINTS WITHIN 50 KM RADIUS DIRECT AND

		transport Department: Transport Province of KwaZulu-Natal		GAZETTE LGKZNG42-2024-JAN REGION: ALL
1)	Application Nun	nber: APP0168060	2)	Gazette Number: LGKZNG42-2024-JAN
3)	Applicant: M NY ID NO. 60021704 Association: NC	142081	4)	Applicant Address: PO BOX 16173 ARBOR PARK NEWCASTLE 2940
5)	Existing Licence ID NO. NOT APP	Beneficial Holder: NOT APPLICABLE	6)	Existing Licence Holder Address: NOT APPLICABLE
7)	Type of applicat	ion: NEW OPERATING LICENCE	8)	Operating Licence Number: NOTAVAILABLE
9)	Vehicle Type: M	ETERED TAXI	10)	1 X 0-8 (SEATED) + 0 (STANDING)
11)	Region: AMAJUI	ЗА		
12.1	KZPRERC295417 DIRECT AND RE		RK TO PRE-ARRAN	NGED PICK-UP POINTS WITHIN THE RADIUS OF 50KM RADIUS

2		transport Department: Transport Province of KwaZulu-Natal		GAZETTE LGKZNG42-2024-JAN REGION: ALL
1)	Application Num	nber: APP0167993	2)	Gazette Number: LGKZNG42-2024-JAN
3)	Applicant: ZM S ID NO. 83050361 Association: NC	38084	4)	Applicant Address: 1310 MPUMELELO TOWNSHIP PIETERMARITZBURG 3201
5)	Existing Licence ID NO. NOT APP	• Holder: NOT APPLICABLE LICABLE	6)	Existing Licence Holder Address: NOT APPLICABLE
7)	Type of applicat	ion: NEW OPERATING LICENCE	8)	Operating Licence Number: NOTAVAILABLE
9)	Vehicle Type: M	OTORCAR	10)	1 X 5 (SEATED) + 0 (STANDING)
11)	Region: UMGUN	IGUNDLOVU		
12.1	KZPRERC294628	34 - FROM GREATER EDENDALE MALL IN PIETERM	IARITZBURG TO A	RADIUS OF 50 (FIFTY) KILOMETERS DIRECT AND RETURN.

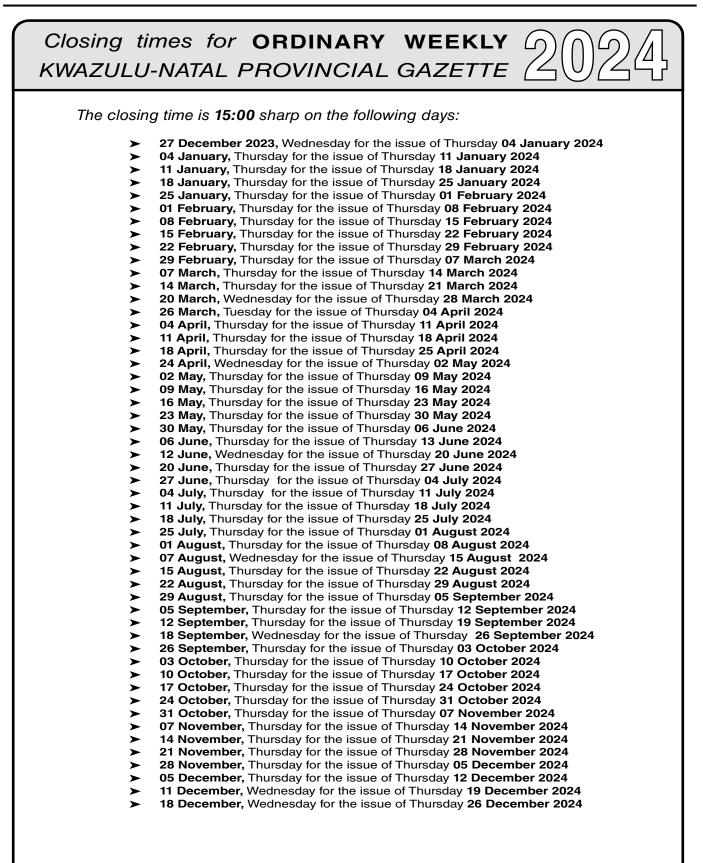
		transport Department: Transport Province of KwaZulu-Natal		GAZETTE LGKZNG42-2024-JAN REGION: ALL
1)	Application Nun	nber: APP0167928	2)	Gazette Number: LGKZNG42-2024-JAN
3)	Applicant: TW M ID NO. 81040554 Association: NC	70084	4)	Applicant Address: P O BOX 33254 BULWER KWAZULU NATAL 3244
5)	Existing Licence ID NO. NOT APP	• Holder: NOT APPLICABLE LICABLE	6)	Existing Licence Holder Address: NOT APPLICABLE
7)	Type of applicat	ion: NEW OPERATING LICENCE	8)	Operating Licence Number: NOTAVAILABLE
9)	Vehicle Type: M	OTORCAR	10)	1 X 5 (SEATED) + 0 (STANDING)
11)	Region: UMGUN	IGUNDLOVU		
12.1	CHARTER SERV		DINTS WITHIN A RAI	DUS OF 50 (FIFTY) KILOMETRES THEREFROM AND RETURN.

		transport Department: Transport Province of KwaZulu-Natal		GAZETTE LGKZNG42-2024-JAN REGION: ALL
1)	Application Num	nber: APP0167990	2)	Gazette Number: LGKZNG42-2024-JAN
3)	Applicant: NP M ID NO. 72102006 Association: NC	72085	4)	Applicant Address: 2525 MTALIYANE PMB 3201
5)	Existing Licence ID NO. NOT APP	• Holder: NOT APPLICABLE LICABLE	6)	Existing Licence Holder Address: NOT APPLICABLE
7)	Type of applicat	ion: NEW OPERATING LICENCE	8)	Operating Licence Number: NOTAVAILABLE
9)	Vehicle Type: M	ETERED TAXI	10)	1 X 0-8 (SEATED) + 0 (STANDING)
11)	Region: UMGUN	IGUNDLOVU		
12.1	KZPRERC294628	4 - FROM GREATER EDENDALE MALL IN PIETERM	MARITZBURG TO A	RADIUS OF 50 (FIFTY) KILOMETERS DIRECT AND RETURN.

		transport		GAZETTE
9		Department:		LGKZNG42-2024-JAN
5		Transport Province of KwaZulu-Natal		REGION: ALL
)	Application Nun	iber: APP0104660	2)	Gazette Number: LGKZNG42-2024-JAN
3)	Applicant: TW M ID NO. 81040554 Association: NC	70084	4)	Applicant Address: P O BOX 33254 BULWER KWAZULU NATAL 3244
)	Existing Licence ID NO. NOT APF	Beneficial Holder: NOT APPLICABLE	6)	Existing Licence Holder Address: NOT APPLICABLE
7)	Type of applicat	ion: NEW OPERATING LICENCE	8)	Operating Licence Number: NOTAVAILABLE
)	Vehicle Type: M	ETERED TAXI	10)	1 X 0-8 (SEATED) + 0 (STANDING)
1)	Region: HARRY	GWALA		

	transport Department: Transport Province of KwaZulu-Natal		GAZETTE LGKZNG42-2024-JAN REGION: ALL
1)	Application Number: APP0168149	2)	Gazette Number: LGKZNG42-2024-JAN
3)	Applicant: RM NTOMBELA ID NO. 7407040761082 Association: NOT AVAILABLE	4)	Applicant Address: D209 OSIZWENI 2951
5)	Existing Licence Holder: NOT APPLICABLE ID NO. NOT APPLICABLE	6)	Existing Licence Holder Address: NOT APPLICABLE
7)	Type of application: NEW OPERATING LICENCE	8)	Operating Licence Number: NOTAVAILABLE
9)	Vehicle Type: OTHER	10)	1 X 6 (SEATED) + 0 (STANDING)
11)	Region: AMAJUBA		
12.1	KZPRERC2953977 - SCHOLARS AND THEIR PERSONAL EFFECTS: HOUSE NO.D209 OSIZWENI TOWNSHIP TO MASIHAMBISANE HIGH SC STARTING POINT HOUSE NO.D209 OSIZWENI TOWNSHIP TURN LEFT, CHILD, DRIVE STRAIGHT TURN RIGHT TO HOUSE NO.D2980 COSIZWENI TURN LEFT DRIVE STRAIGHT TO HOUSE NO.D2980 COSIZWENI TOWNS OSIZWENI TOWNSHIP PICK UP ONE (1) CHILD, DRIVE STRAIGHT TURN TOWNSHIP PICK UP ONE (1) CHILD, DRIVE STRAIGHT TURN ZITHUTHUKISE PRIMARY SCHOOL GATE BROP THREE CHILDREN. MA STRAIGHT TURN RIGHT, DRIVE STRAIGHT TO MASIHAMBISANE HIGH AFTERNOON I USE THE SAME ROUTE TO PICK UP ALL LEARNERS AN	DRIVE STRAIG NI TOWNSHIP PI SHIP PICK UP T N RIGHT DRIVE ACH STOP SIGN AKE U-TURN DR SCHOOL GATE	ICK UP ONE (1), DRIVE STRAIGHT TURN RIGHT, DRIVE STRAIGHT WO (2) CHILDREN, DRIVE STRAIGHT TO HOUSE NUMBER E1L0 STRAIGHT TURN LEFT TO HOUSE NUMBER E 765 OSIZWENI I TURN LEFT, DRIVE STRAIGHT TURN LEFT DRIVE TO IIVE STRAIGHT TURN LEFT, DRIVE STRAIGHT TURN LEFT DRIVE DROP THREE CHILDREN, THEN DRIVE BACK HOME. IN THE

		transport Department: Transport Province of KwaZulu-Natal		GAZETTE LGKZNG42-2024-JAN REGION: ALL
1)	Application Nun	nber: APP0163285	2)	Gazette Number: LGKZNG42-2024-JAN
3)	Applicant: VW N ID NO. 85121061 Association: NC	39088	4)	Applicant Address: PO BOX 1633 NONGOMA 3950
5)	Existing Licence ID NO. NOT APF	e Holder: NOT APPLICABLE ² LICABLE	6)	Existing Licence Holder Address: NOT APPLICABLE
7)	Type of applicat	ion: NEW OPERATING LICENCE	8)	Operating Licence Number: NOTAVAILABLE
9)	Vehicle Type: O	THER	10)	1 X 0 (SEATED)
11)	Region: ZULULA	AND		
12.1	NDWANDWE RE FROM NDWAND PICK UP 2 LEAR MPANZA RESIDI TO UNNAMED R JUNCTION TURR SCHOOL AND DI PROCEED TO RI PASS TOURISM PROCEED STRA	NERS PROCEED AT T-JUNCTION PROCEED TO SIME SNCE PICK UP 3 LEARNERS PROCEED STILL ON UN OAD PROCEED TO NGCOBO RESIDENCE PICK UP 3 N RIGHT TO JOIN D1819 PROCEED STRAIGHT PASS 1 ROP OFF 3 LEARNERS THEN MAKE A U-TURN PROCE E-JOIN D1819 THEN PASS CROSS ROADS PROCEED KWAZULU NATAL-NONGOMA PROCEED THEN TURN	TURN RIGHT TO ELANE RESIDENC NAMED ROAD TO LEARNERS PROU THE CROSS ROA EED TO PRINCE STRAIGHT AT TH I LEFT TO JOIN R	JOIN UNNAMED ROAD PROCEED TO LUKHELE RESIDENCE AND E PICK UP 4 LEARNERS PROCEED STRAIGHT TURN LEFT TO 0 GUMEDE RESIDENCE PICK UP 2 LEARNERS PROCEED STRAIGHT CEED STRAIGHT TO JOIN R66 PROCEED STRAIGHT AT THE T- DS PROCEED STRAIGHT TILL I REACH KWAZIPHETHE HIGH LAYUKONA FULI SERVICE SCHOOL AND DROP OFF 5 LEARNERS HE T-JUNCTION TURN RIGHT TO JOIN R66 PROCEED STRAIGHT 1618 PROCEED STRAIGHT AT THE T-JUNCTION TURN RIGHT 1618 PROCEED STRAIGHT PROCEED STRAIGHT TILL I REACH KING



Printed by and obtainable from the Government Printer, Bosman Street, Private Bag X85, Pretoria, 0001. Contact Centre Tel: 012-748 6200. eMail: info.egazette@gpw.gov.za Publications: Tel: (012) 748 6053, 748 6061, 748 6065