

IMPORTANT NOTICE

The Government Printing Works will not be held responsible for faxed documents not received due to errors on the fax machine or faxes received which are unclear or incomplete. Please be advised that an "OK" slip, received from a fax machine, will not be accepted as proof that documents were received by the GPW for printing. If documents are faxed to the GPW it will be the sender's responsibility to phone and confirm that the documents were received in good order.

Furthermore the Government Printing Works will also not be held responsible for cancellations and amendments which have not been done on original documents received from clients.

CONTENTS			INHOUD			
No.	Page No.	Gazette No.	No.	Ε	Bladsy No.	Koerant No.
Transport, Department of			Vervoer, Departeme	nt van		
Cross Border Road Transport Agenc Applications for permits:	y:		Oorgrenspa permitte:	advervoeragentskap aansoek-		
Menlyn	3	35652	Menlyn		. 3	35652
Applications concerning Operating Licences:			Aansoeke a	aangaande Bedryfslisensies:		
Goodwood Johannesburg Kokstad	246	35652	Johannesb	urg	. 246	

CROSS-BORDER ROAD TRANSPORT AGENCY

APPLICATIONS FOR PERMITS

Particulars in respect of applications for permits as submitted to the Cross-Border Road Transport Agency, indicating, firstly, the reference number, and then-

- (i) the name of the applicant and the name of the applicant's representative, if applicable;
- (ii) the country of departure, destination and, where applicable, transit;
- (iii) the applicant's postal address or, in the case of a representative applying on behalf of the applicant, the representative's postal address;
- (iv) the number and type of vehicles, including the carrying capacity of each vehicle; and
- (v) a full route description

Particulars concerning any existing authorization of the applicant must be available for scrutiny at the offices of the Agency,

In terms of the regulation 3 of the Cross-Border Road Transport Regulations, 1998, if any interested party wants to object to an application being granted, he or she has to do so by putting the reasons therefor in writing and handing over five copies thereof personally, or by posting them by registered post, to the Regulatory Committee, and so handing over or posting one copy thereof to the applicant or his or her representative, within 21 days of the publication in the Gazette.

MENLYN

Address to which representations must be submitted:

The Chief Executive Officer, PO Box 560, Menlyn, 0063 and the respective applicant.

Full particulars in respect of each applicant are open to inspection at the Regulatory Committee, Glen Manor Office Block, Building No 3, Frikkie de Beer Street, Menlyn, Pretoria, 0063.

O.P. 593584(2) APHANE A S I.N. 7004255511086(3) Regions: Republic of South Africa/Zimbabwe (4) P O BOX 576 DENNEBOOM 0160(5) **New Permit** (6) 1 x 16 passenger Micro bus (7) Taxi Passengers and their personal effects from Belle-Ombre Taxi Rank, Marabastad, Tshwane, right into Boom Street, left in Voortrekker Road, into Fred Nicholson Street, right into Michael Brink Street, that becomes Stormvoël Road onto the N1 North pass Carousel Tollgate, Kranskop, Naboomspruit Tollgate, Makhado Tollgate, Musina to the RSA/Zimbabwe Border at Beit Bridge Border Post pass the Total Garage in Beitbridge onto the A4 pass Bubi, Rutenga, Ngundu, right onto the A10 pass Triangle to Chiredzi Taxi Rank in Chiredzi, Zimbabwe. Return via the same route. Subject to the condition that on the forward journey passengers may be picked up only from Belle-Ombre Taxi Rank in Tshwane and set down at Chiredzi Taxi Rank in Zimbabwe and that on the return journey passengers may be picked up only from Chiredzi Taxi Rank in Zimbabwe and set down at Belle-Ombre Taxi Rank in Tshwane. No intermediate passengers may be conveyed.

O.P. 593635(2) MUDAU R A I.N. 8206156170081(3) Regions: Republic of South Africa/Zimbabwe (4) NO 13 NATIONAL ROAD MUSINA 0900(5) **New Permit** (6) 1 x 16 passenger Micro bus (7) Taxi passengers and their personal effects from Musina pass Nancefield Township, through the RSA/Zimbabwe border at Beit Bridge border post to Beitbridge, Dulubadzimu Taxi Rank. Return via the same route in reverse. Subject to the condition that on the forward journey passengers may be picked up only from Musina Taxi Rank and only set down at Dulubadzimu Taxi Rank and that on the return journey passengers may only be picked up from Dulubadzimu Taxi Rank and set down only at Musina Taxi Rank. No intermediate passengers may be conveyed on the route.

O.P. 593743(2) MASANGO MP I.N. 5204180153085(3) Regions: Republic of South Africa/Mozambique (4) C/O N4 CROSS BORDER TAXI ASSOCIATION P O BOX 5131 EMALAHLENI 1039(5) **New Permit** (6) 1 x 16 passenger Micro bus (7) Taxi passengers and their personal effects from Witbank Taxi Rank, Diederik Street into Oliver Tambo Street onto the N4 pass Middelburg, Belfast Machadodorp, Nelspruit, Malelane and Komatipoort to the RSA/Mozambique Border at Lebombo Border Post continue on the N4 pass Maputo onto the N1 pass Manhica, Macia, Chibuto, Chokwe, Xai-Xai, Zandamela, Inharrime, Maxixe to Massinga Taxi Rank. Return via the same route in reverse. Subject to the condition that on the forward journey passengers may only be picked up at Witbank Taxi Rank in Diederik Street and set down at Massinga Taxi Rank and on the return journey passengers may be picked up only at Massinga Taxi Rank and set down at Witbank Taxi Rank in Diederik Street. No intermediate passengers may be conveyed on the route.

O.P. 593745(2) DUBA SP I.N. 7504275282089(3) Regions: Republic of South Africa/Mozambique (4) C/O N4 CROSS BORDER TAXI ASSOCIATION 2498 MBETHE STREET ACKERVILLE EMALAHLENI 1039(5) **New Permit** (6) 1 x 16 passenger Micro bus (7) Taxi passengers and their personal effects from Witbank Taxi Rank, Diederik Street into Oliver Tambo Street onto the N4 pass Middelburg, Belfast Machadodorp, Nelspruit, Malelane and Komatipoort to the RSA/Mozambique Border at Lebombo Border Post continue on the N4 pass Maputo onto the N1 pass Manhica, Macia, Chibuto, Chokwe, Xai-Xai, Zandamela, Inharrime, Maxixe to Massinga Taxi Rank. Return via the same route in reverse. Subject to the condition that on the forward journey passengers may only be picked up at Witbank Taxi Rank in Diederik Street and set down at Massinga Taxi Rank and on the return journey passengers may be picked up only at Massinga Taxi Rank and set down at Witbank Taxi Rank in Diederik Street. No intermediate passengers may be conveyed on the route.

O.P. 593789(2) MUTOLA AA I.N. 5602085847083(3) Regions: Republic of South Africa/Mozambique (4) C/O RUNGULANI-SALANI GAZA LONG DISTANCE TAXI ASSOCIATION (5) **New Permit** (6) 4 x 15 passenger Micro bus (7) Taxi Passengers and their personal effects from Mogwase Taxi Rank, left into Station Road, left into President Avenue, Mabelapodi, Sun Village, left onto R556, left onto N4, right onto N1, left onto N4 pass Bronkhorstspruit, Witbank, Middelburg, Watervalboven, Ngodwana, Nelspruit, Kaapmuiden, Malelane, Hectorspruit and Komatipoort to the RSA/Mozambique border at Lebombo/Ressano Garcia border post onto EN4 pass Maputo, Marraquene, Manhica, Palmeira, Macia, Xai-Xai, Nhamvila, Madendere, Zandamela, Zavala, Chibuto, Inharrime, Nhaokovonko, Inhambane, Maxixe, Marombene to Massinga Taxi Rank. Return via the same route in reverse. Subject to the condition that on the forward journey passengers may be picked up only from Massinga Taxi Rank in Mozambique and that on the return journey passengers may be picked up only from Massinga Taxi Rank in Mozambique and set down at the Mogwase Taxi Rank. No intermediate passengers may be conveyed on the route.

O.P. 594027(2) SIMANGO P J I.N. 5906075160088(3) Regions: Republic of South Africa/Mozambique (4) C/O BOKSBURG CROSS BORDER TAXI ASSOCIATION 10090 JONE WINNIE MANDELA THEMBISA 1632(5) New **Permit** (6) 1 x 15 passenger Micro bus (7) Taxi Passengers and their personal effects from the Market Street Taxi Rank, Boksburg into R21, onto the N12 pass Benoni, Springs, Delmas, Ogies, join the N4 at Witbank, pass Middelburg, Belfast, Machadodorp, Waterval Boven, Ngodwana, Nelspruit, Kaapmuiden, Malelane, Hectorspruit and Komatipoort to the RSA/Mozambique Border at Lebombo/Ressano Garcia Border Post onto EN4 pass Matola and Maputo, onto EN1 pass Macia, Xai-Xai, Massinga, Inguana, Inhafenga, Mavenga, Cheline, Mapinhane, Vilanculos, Pambara, Mashungu, Nhamatanda, Tica and Dondo to Beira Taxi Rank in Mozambique. Return via the same route in reverse. Subject to the condition that on the forward journey passengers may be picked up only from Market Street Taxi Rank, Boksburg and set down at Beira Taxi Rank, Mozambique and set down at Market Street Taxi Rank, Boksburg. No intermediate passengers may be conveyed on the route.

O.P. 594031(2) MACAMO AJ I.N. 4055014WB0002(3) Regions: Republic of South Africa/Mozambique (4) C/O BOKSBURG CROSS BORDER TAXI ASSOCIATION ROOM 16 GROOTVLEI HOSTEL SPRINGS 1559(5) New Permit (6) 1 x 16 passenger Micro bus (7) Taxi Passengers and their personal effects from the Market Street Taxi Rank in Boksburg onto the R21 connect with N4 pass Benoni, Springs Delmas, Ogies, join N4 Witbank, continue with the N4 pass Middelburg, Hectorspruit and Komatipoort through the RSA/Mozambique border at Lebombo/Ressano Garcia border post, continue onto the EN4 pass Ressano Garcia, Matola onto Brigada Montada onto EN1 pass Macia and Xai-Xai to Massinga Taxi Rank and return via the same route in reverse. Subject to the condition that on the forward journey passengers will be picked up from Market Street Taxi Rank and set down at Market Street Taxi Rank and set down at Market Street Taxi Rank. No intermediate passengers may be conveyed on the route.

O.P. 594033(2) MATUSSE S S I.N. 7212026276182(3) Regions: Republic of South Africa/Mozambique (4) C/O BOKSBURG CROSS BORDER TAXI ASSOCIATION P O BOX 3380 HOUGHTON 2041(5) **New Permit** (6) 1 x 22 passenger Midi-Bus (7) Taxi passengers and their personal effects from Market Street Taxi Rank onto R21, onto N4 pass Benoni, Springs, Delmas, Ogies join N4 at Witbank continue with the N4 pass Middleburg through the RSA/Mozambique Border at Lebombo Border Post pass Ressano Garcia, Matola, corner Junta, Jardim, Misano, Rougue, Marraquene, Manhica, Palmeira, Incoluane, Magure, Macia Cornea, Mapapa, Inconyani, Masavansi, Lionde to Chokwe and return via the same route in reverse. Subject to the condition that passengers will only be picked up from Market Street Taxi Rank and set down at Chokwe Taxi Rank on the forward journey and that passengers will be picked up from Chokwe Taxi Rank and set down at Market Street Taxi Rank on the return journey. No intermediate passengers will be conveyed on the route.

O.P. 594036(2) MADIDA TA I.N. 6704085875087(3) Regions: Republic of South Africa/Mozambique (4) C/O BOKSBURG CROSS BORDER TAXI ASSOCIATION 6366 EXT 9 DIEPSLOOT RANDBURG 2194(5) **New Permit** (6) 1 x 14 passenger Micro bus (7) Taxi passengers and their personal effects from Market Street Taxi Rank via ERPM Cinderella Mine Hostel in M36 Esprit Avenue in Boksburg via R21 and N12 Benoni, Springs, Delmas, Ogies, Witbank, N4 Middelburg, Belfast, Machadodorp, Waterval Boven, Ngodwana, Nelspruit, Kaapmuiden, Hectorspruit, Malelane and Komatipoort through the RSA/Mozambique border at Lebombo/Ressano Garcia border post to Ressano Garcia, Matola, Maputo, Marraquene, Manhica, Chissano, Xai-Xai, Chidenguele, Madender, Zandamela, Quissico, Inharrime, Cumbana, Lundela, Inhambane, Maxixe, Marombene, Massinga, Inguana, Inhafenga, Mavenga Save, Nhachengue, Cheline, Mapinhane, Vilanculos, Pambara, Macovane, Mavanga, Chiboma, Inchope, Nhamatanda, Tica and Dondo to Beira Taxi Rank Manhica Sofala in rep of Mozambique. Return via the same route in reverse. Subject to the condition that passengers will be picked up from Market Street Taxi Rank and set down at Beira Taxi Rank on the forward journey and that passengers will be picked up from Beira Taxi Rank and set down at Market Street on the return journey. No intermediate passengers may be conveyed.

O.P. 594169(2) KHOZA M E I.N. 5611205541088(3) Regions: Republic of South Africa/Mozambique (4) C/O LEBOMBO TAXI ASSOCIATION PO BOX 565 KOMATIPOORT 1340(5) **New Permit** (6) 1 x 16 passenger Micro bus (7) Taxi passengers and their personal effects from Lourens Street Taxi Rank in Komatipoort, turn into Rissik Street, onto the N4 through the RSA/Mozambique Border at Lebombo/Ressano Garcia Border Post onto EN4 via Ressano Garcia, Moamba Tollgate, Morzal Industrial Area, Matola Town, Matola Tollgate, join 24 De Julho Street to Olvero Street, join Juta Street to the Basha Taxi Rank, Maputo. Return via the same route in reverse. Subject to the condition that on the forward journey passengers will be picked up at Lourens Street Taxi Rank in Komatipoort and set down at Basha Taxi Rank, Maputo and set down at Lourens Street Taxi Rank in Komatipoort.

O.P. 594172(2) NKOSI M I I.N. 6210235491080(3) Regions: Republic of South Africa/Mozambique (4) C/O LEBOMBO TAXI ASSOCIATION PO BOX 565 KOMATIPOORT 1340(5) **New Permit** (6) 1 x 15 passenger Micro bus 1 x 17 passenger Midi-Bus (7) Taxi passengers and their personal effects from Lourens Street Taxi Rank in Komatipoort, turn into Rissik Street, onto the N4 through the RSA/Mozambique Border at Lebombo/Ressano Garcia Border Post onto EN4 via Ressano Garcia, Moamba Tollgate, Morzal Industrial Area, Matola Town, Matola Tollgate, join 24 De Julho Street to Olvero Street, join Juta Street to the Basha Taxi Rank, Maputo. Return via the same route in reverse. Subject to the condition that on the forward journey passengers will be picked up at Lourens Street Taxi Rank in Komatipoort.

O.P. 594173(2) MKHABELA J E I.N. 6010315370083(3) Regions: Republic of South Africa/Mozambique (4) C/O LEBOMBO TAXI ASSOCIATION PO BOX 565 KOMATIPOORT 1340(5) **New Permit** (6) 1 x 16 passenger Micro bus (7) Taxi passengers and their personal effects from Lourens Street Taxi Rank in Komatipoort, turn into Rissik Street, onto the N4 through the RSA/Mozambique Border at Lebombo/Ressano Garcia Border Post onto EN4 via Ressano Garcia, Moamba Tollgate, Morzal Industrial Area, Matola Town, Matola Tollgate, join 24 De Julho Street to Olvero Street, join Juta Street to the Basha Taxi Rank, Maputo. Return via the same route in reverse. Subject to the condition that on the forward journey passengers will be picked up at Lourens Street Taxi Rank in Komatipoort and set down at Basha Taxi Rank, Maputo and on the return journey passengers will be picked up at Basha Taxi Rank, Maputo and set down at Lourens Street Taxi Rank in Komatipoort. **O.P. 594318**(2) SD THSIOMA I.N. 6311275800089(3) Regions: Republic of South Africa/Zimbabwe (4) C/O MAKHADO CROSS BORDER TRANSPORT SERVICES PO BOX 152 MAKHADO 0920(5) **New Permit** (6) 1 x 22 passenger Midi-Bus (7) Taxi passengers and their personal effects from Eltivilas Taxi Rank, corner Orange Street and Vaal Street in Makhado, turn into Orient Street, turn right onto N1 pass Musina to the RSA/Zimbabwe border at Beit Bridge border post into Bulawayo Road, turn right onto N1 pass Bubi, Rutenga and Ngundu, proceed to Robert Mugabe Road, turn left into Charumbira Street, turn right into Mucheke Bus and Taxi Rank in Masvingo, Zimbabwe. Return via the same route in reverse. Subject to the condition that on the forward journey passengers will only be picked up from Eltivilas Taxi Rank, Makhado and set down at Mucheke Bus and Taxi Rank in Masvingo, Zimbabwe and that on the return journey passengers will only be picked up from Mucheke Bus and Taxi Rank in Masvingo, Zimbabwe and that on the return journey passengers will only be picked up from Mucheke Bus and Taxi Rank in Masvingo, Zimbabwe and taxi Rank, Makhado. No intermediate passengers may be conveyed on the route.

O.P. 594320(2) NP MAGIDI I.N. 6404080937087(3) Regions: Republic of South Africa/Zimbabwe (4) C/O MAKHADO CROSS BORDER TRANSPORT SERVICES PO BOX 152 MAKHADO 0920(5) **New Permit** (6) 1 x 22 passenger Midi-Bus (7) Taxi passengers and their personal effects from Eltivilas Taxi Rank, corner Orange Street and Vaal Street in Makhado, turn into Orient Street, turn right onto N1 pass Musina to the RSA/Zimbabwe border at Beit Bridge border post into Bulawayo Road, turn right onto N1 pass Bubi, Rutenga and Ngundu, proceed to Robert Mugabe Road, turn left into Charumbira Street, turn right into Mucheke Bus and Taxi Rank in Masvingo, Zimbabwe. Return via the same route in reverse. Subject to the condition that on the forward journey passengers will only be picked up from Eltivilas Taxi Rank, Makhado and set down at Mucheke Bus and Taxi Rank in Masvingo, Zimbabwe and that on the return journey passengers will only be picked up from Mucheke Bus and Taxi Rank in Masvingo, Zimbabwe and taxi Rank, Makhado. No intermediate passengers may be conveyed on the route.

O.P. 594324(2) TM NKHUMELENI I.N. 6310200143086(3) Regions: Republic of South Africa/Zimbabwe (4) C/O MAKHADO CROSS BORDER TRANSPORT SERVICES PO BOX 152 MAKHADO 0920(5) **New Permit** (6) 1 x 22 passenger Midi-Bus (7) Taxi passengers and their personal effects from Eltivilas Taxi Rank, corner Orange Street and Vaal Street in Makhado, turn into Orient Street, turn right onto N1 pass Musina to the RSA/Zimbabwe border at Beit Bridge border post into Bulawayo Road, turn right onto N1 pass Bubi, Rutenga and Ngundu, proceed to Robert Mugabe Road, turn left into Charumbira Street, turn right into Mucheke Bus and Taxi Rank in Masvingo, Zimbabwe. Return via the same route in reverse. Subject to the condition that on the forward journey passengers will only be picked up from Eltivilas Taxi Rank, Makhado and set down at Eltivilas Taxi Rank, Makhado. No intermediate passengers may be conveyed on the route.

O.P. 594335(2) MOROMPE A I.N. 5502155910086(3) Regions: Republic of South Africa/Zimbabwe (4) C/O RUSTENBURG-SWAZILAND-MOZAMBIQUE TAXI ASSOCIATION PO BOX 979 RUSTENBURG 0300(5) **New Permit** (6) 1 x 23 passenger Midi-Bus (7) Taxi passengers and their personal effects from Rustenburg Taxi Rank, Rustenburg, turn left into Bethlehem Drive, onto R510 pass Beestekraal, turn left onto R511 pass Leeukop, turn right onto R516 and pass Bela-Bela (Warmbaths), turn left onto R101 and pass Modimolle (Nylstroom), Mookgophong (Naboomspruit), Mokopane (Potgietersrus) and Polokwane (Pietersburg), follow N1 pass Makhado (Louis Trichardt) and Musina (Messina) to the Republic of South Africa/Zimbabwe border at Beitbridge and proceed with the following routes:-

Along route A4 through Bubi, Mwenzi, Rutenga, and Ngundu to Masvingo. Proceed along A4 through Chirumanzi, Mvuma Chivu, New Featherstone and Beatrice to Monomutapa Taxi Rank, Harare. ROUTE 2

Along route A4 through Bubi, Mwenzi, Rutenga, and Ngundu to Masvingo. Proceed along A9 through and pass Clement, Bichenough Bridge, Hot Springs, and Vumba to Miekles Park Taxi Rank, Mutare. ROUTE 3

Along route A4 through Bubi, Mwenzi, Rutenga, and Ngundu to Masvingo. Proceed along A9 through and pass Clement Bichenough Bridge, and turn right onto Tanganda Tea Estates and proceed to Chipinge Bus Terminus, Chipinge. From Chipinge proceed on through on through to Chimanimani. ROUTE 4

Along route A4 through Bubi, Mwenzi, Rutenga, and Ngundu to Masvingo. Proceed along A4 through Chirumanzi, Mvuma to Chivu. At Chivu, turn right enroute to Murambinda along through Dorowa Mine, Nyazura to Rusape. Follow the route back through Nyazura to Miekles Park Taxi Rank, Mutare.

ALTERNATIVE ROUTE: ROUTE 5

Along route A4 through Bubi, Mwenzi, Rutenga, and Ngundu to Masvingo. At Masvingo follow route A4 through Chirumbuzu to Mvuma, turn left at Mvuma en route to Kwekwe and at Kwekwe turn right onto A5 and proceed through Kadoma, Chegutu, Swlous and Norton to Monomutapa Taxi Rank, Harare.

ROUTE 6 AS AN ALTERNATIVE

At Harare to alternative the route along A3 through and pass Ruwa, Marondera, Headlands, Rusape, Nyazura to Mutare. The return route to be the forward route in reverse.

O.P. 594392(2) PROTOSCAPE 65 CC T/A RUMADANI TOURS I.N. 200907244423 (3) Regions: Republic of South Africa - Tourism (4) 39 ZAMBESI ROAD BONNIE BROOK KRAAIFONTEIN 7570(5) **New Permit** (6) 1 x 14 passenger Micro bus (7) **BOTSWANA:** Tourists and their personal effects touring or transiting through the Republic of Botswana. 1. From a point within the Republic of South

Africa touring or transiting the Republic of Botswana via the RSA/Botswana border post at: a) Ramatlabama or: b) Kopfontein, c) Skilpadshek, d) Groblersbrug, e) Stockpoort and f) Pontdrift 2. From a point within the Republic of Botswana to a point within the Republic of South Africa via the Botswana/RSA border post at: a) Pontdrift or: b) Martin's Drift c) Parr's Halt d) Tlokweng, e) Pioneer Gate and f) Ramatlabama. LESOTHO: Tourists and their personal effects on tours into the Kingdom of Lesotho: 1. From a point within the Republic of South Africa touring the Kingdom of Lesotho via the RSA/Lesotho border post at: a) Caledonspoort or: b) Ficksburg Bridge, c) Maseru Bridge, d) Van Rooyen's Gate, e) Qacha's Nek f) Ramatseliso's Gate g) Tele Bridge h) Sepapu's Gate i) Peka Bridge j) Monantsa's Pass k) Sani Pass l) Ongeluksnek and m) Bushman's Nek 2. From a point within the Kingdom of Lesotho to a point within the Republic of South Africa via the Lesotho/RSA border post at: a) Caledonspoort or: b) Maputsoe, c) Maseru Bridge, d) Makhaleng Bridge e) Qacha's Nek f) Ramatseliso's Gate g) Tele Bridge h) Sephapu's Gate i) Peka Bridge j) Monontsa's Pass k) Sanipass l) Ongeluksnek and m) Nkonkoana. NAMIBIA: Tourists and their personal effects touring or transiting through the Republic of Namibia. 1. From a point within the Republic of South Africa touring or transiting the Republic of Namibia via the RSA/Namibia border post at: a) Vioolsdrift or b) Onseepkans and c) Nakop d) Rietfontein/Klein Menasse or the RSA/Botswana border gate at d) Ramatlabama or: e) Skilpadshek, f) Kopfontein and g) Grobler's Bridge in transit or touring through the Republic of Botswana to the Botswana/Namibia border post at h) Buitepos or: i) Mohembo and j) Ngoma i) Mata-Mata 2. From a point within the Republic of Namibia to a point within the Republic of South Africa via the Namibia/RSA border post at: a) Noordoewer or: b) Vioolsdrift or c) Ariamsvlei d) Rietfontein/Klein Menasse, or the Namibia/Botswana border gate at: e) Buitepos, f) Muhembo g) Mata-Mata and h) Ngoma Bridge touring or transiting through the Republic of Botswana to the Botswana/RSA border post at i) Ramatlabama or: j) Pioneer Gate, k) Tlokweng and 1) Martin's Drift. SWAZILAND: Tourists and their personal effects touring or transiting through the Kingdom of Swaziland: 1. From a point within the Republic of South Africa touring or transiting within the Kingdom of Swaziland via the RSA/Swaziland border post at: a) Border Gate or: b) Jeppe's Reef, c) Josefsdal, d) Oshoek, e) Nerston, f) Houtkop g) Mahamba and h) Golela or the Swaziland/Mozambique border at i) Mhlumeni or j) Namaacha. 2. From a point within the Kingdom or Swaziland to a point within the Republic of South Africa via the Swaziland/RSA border post at: a) Mananga or: b) Matsamo, c) Bulembu, d) Ngwenya, e) Sandlane, f) Sicunusa, g) Mahamba and h) Lavumisa or the Mozambique/Swaziland border at i) Goba Fronteira or j) Lomahasha. ZIMBABWE: Tourists and their personal effects on tours into or through Zimbabwe: 1. From a point situated within the Republic of South Africa touring or transiting the Republic of Zimbabwe via the RSA/Zimbabwe border post at: a) Beit Bridge or the RSA/Botswana border post at: b) Ramatlabama or: c) Skilpadshek, d) Kopfontein, e) Groblersbrug, f) Stockpoort and g) Pontdrift touring or transiting through the Republic of Botswana to the Botswana/Zimbabwe border post at h) Kazungula or i) Plumtree or through the Zimbabwe/Mozambique border post at j) Mutare or: k) Mt Selinda, l) Nyamapanda 2. From a point within the Republic of Zimbabwe touring or transiting within the Republic of South Africa, via the Zimbabwe/RSA border post at a) Beit Bridge, or the Zimbabwe/Botswana border post at b) Plumtree or c) Kazungula, touring or transiting through the Republic of Botswana to the Botswana/RSA border at: d) Pontdrift or: e) Martin's Drift, f) Parr's Halt, g) Tlokweng, h) Pioneer Gate and i) Ramatlabama or the Zimbabwe/Mozambique border post at j) Machipanda or: k) Espungabera, 1) Cochemane. MOZAMBIQUE: Tourists and their personal effects on tours into or through the Republic of Mozambique: 1. From a point within the Republic of South Africa touring or transiting within the Republic of Mozambique via the RSA/Mozambique border post at a) Lebombo or the RSA/Swaziland border post at: b) Golela or: c) Mahamba, d) Nerston, e) Oshoek, f) Josefsdal and g) Jeppe's Reef touring or transiting through the Kingdom of Swaziland to the Swaziland/Mozambique border at h) Lomahasha or through the Mozambique/Zimbabwe border at: i) Mutare or j) Mt Selinda and k) Nyamapanda. 2. From a point situated within the Republic of Mozambique to a point within the Republic of South Africa via the Mozambique/RSA border post at: a) Ressano Garcia or the Mozambique/Swaziland border at b) Namaacha touring or transiting through the Kingdom of Swaziland to the Swaziland/RSA border at: c) Lavumisa or: d) Mahamba, e) Sandlane, f) Ngwenya, g) Bulembu and h) Matsamo or through the Mozambique/Zimbabwe border post at: i) Mutare or: j) Espungabera and k) Cochemane. ZAMBIA: Tourists and their personal effects on tours into and through the Republic of Zambia. 1. From a point within the Republic of South Africa touring or transiting within the Republic of Zambia via the RSA/Zimbabwe border at: a) Beit Bridge, touring or transiting through Zimbabwe to the Zimbabwe/Zambia border post at: b) Chirundu or: c) Kariba, d) Kazungula and e) Victoria Falls, or via the RSA/Botswana border post at: f) Ramatlabama or: g) Skilpadshek, h) Kopfontein, i) Grobler's Bridge, j) Stockpoort and k) Pontdrift touring or transiting through the Republic of Botswana to the Botswana/Zambia border at: 1) Kazungula, or through the Botswana/Zimbabwe border post at: m) Kazungula Road or: n) Padamatenga and o) Plumtree. 2. From a point within the Republic of Zambia to a point within the Republic of South Africa via the Zambia/Zimbabwe border post at: a) Chirundu or: b) Siavonga, c) Livingstone and d) Kazungula in transit or touring through the Republic of Zimbabwe to the Zimbabwe/RSA border post at: e) Beit Bridge, or in transit or touring through the Republic of Zimbabwe to the Zimbabwe/Botswana border post at: f) Ramokawebana or: g) Padamatenga and h) Kazungula Road, in transit or touring through the Republic of Botswana to the Botswana/RSA border post at: i) Pontdrift or: j) Martin's Drift, k) Parr's halt, l) Tlokweng, m) Pioneer Gate and n) Ramatlabama or through the Zambia/Botswana border post at: o) Kazungula Ferry. MALAWI: Tourists and their personal effects touring or transiting through the Republic of Malawi. 1. From a point within the Republic of South Africa to a point within the Republic of Malawi via the RSA/Zimbabwe border at a) Beit Bridge in transit or touring through Zimbabwe to

the Zimbabwe/Mozambique border at: b) Nyamapanda or: c) Mt Selinda d) Mutare and e) Sango, in transit or touring through Mozambique to the Mozambique/Malawi border at: f) Zobue or: g) Milange, h) Ulongwe and i) Mandimba, or from a point within the RSA to the RSA/Mozambique border post at: j) Lebombo touring or transiting through Mozambique to the Mozambique/Malawi border post at: k) Zobue, or to the RSA/Swaziland border post at: 1) Border Gate or: m) Jeppe's Reef, n) Josefsdal, o) Oshoek, p) Nerston q) Mahamba or r) Golela touring or transiting through Swaziland to the Swaziland/Mozambique border post at: s) Lomahasha or t) Goba Fronteira in transit to the Mozambique/Malawi border post at u) Zobue. 2. From a point within the Republic of Malawi to a point within the Republic of South Africa via the Malawi/Mozambique border post at: a) Mwanza, touring or transiting Mozambique to the Mozambique/RSA border post at: b) Ressano Garcia, touring or transiting Mozambique to the Mozambique/Zimbabwe border post at c) Cochemane or: d) Chicualacuala, e) Espungabera and f) Machipanda, touring or transiting Zimbabwe to the Zimbabwe/RSA border at g) Beit Bridge or from Mwanza to the Mozambique/Swaziland border post at h) Lomahasha or i) Mhlumeni, touring or transiting Swaziland to the Swaziland/RSA border post at: j) Mananga or: k) Matsamo, l) Bulembu, m) Ngwenya, n) Sandlane, o) Mahamba and p) Lavumisa. NOTE: Subject to the condition that no scheduled inter-city or inter-town services may be operated in terms of this permit.

O.P. 594538(2) GROVE F T/A SAFARIS DIRECT I.N. 6009265054085 (3) Regions: Republic of South Africa - Tourism (4) PO BOX 1127 HAZYVIEW 1242(5) New Permit (6) 1 x 8 passenger Micro bus (7) BOTSWANA: Tourists and their personal effects touring or transiting through the Republic of Botswana. 1. From a point within the Republic of South Africa touring or transiting the Republic of Botswana via the RSA/Botswana border post at: a) Ramatlabama or: b) Kopfontein, c) Skilpadshek, d) Groblersbrug, e) Stockpoort and f) Pontdrift 2. From a point within the Republic of Botswana to a point within the Republic of South Africa via the Botswana/RSA border post at: a) Pontdrift or: b) Martin's Drift c) Parr's Halt d) Tlokweng, e) Pioneer Gate and f) Ramatlabama. LESOTHO: Tourists and their personal effects on tours into the Kingdom of Lesotho: 1. From a point within the Republic of South Africa touring the Kingdom of Lesotho via the RSA/Lesotho border post at: a) Caledonspoort or: b) Ficksburg Bridge, c) Maseru Bridge, d) Van Rooyen's Gate, e) Qacha's Nek f) Ramatseliso's Gate g) Tele Bridge h) Sepapu's Gate i) Peka Bridge j) Monantsa's Pass k) Sani Pass l) Ongeluksnek and m) Bushman's Nek 2. From a point within the Kingdom of Lesotho to a point within the Republic of South Africa via the Lesotho/RSA border post at: a) Caledonspoort or: b) Maputsoe, c) Maseru Bridge, d) Makhaleng Bridge e) Qacha's Nek f) Ramatseliso's Gate g) Tele Bridge h) Sephapu's Gate i) Peka Bridge j) Monontsa's Pass k) Sanipass l) Ongeluksnek and m) Nkonkoana. NAMIBIA: Tourists and their personal effects touring or transiting through the Republic of Namibia. 1. From a point within the Republic of South Africa touring or transiting the Republic of Namibia via the RSA/Namibia border post at: a) Vioolsdrift or b) Onseepkans and c) Nakop d) Rietfontein/Klein Menasse or the RSA/Botswana border gate at d) Ramatlabama or: e) Skilpadshek, f) Kopfontein and g) Grobler's Bridge in transit or touring through the Republic of Botswana to the Botswana/Namibia border post at h) Buitepos or: i) Mohembo and j) Ngoma i) Mata-Mata 2. From a point within the Republic of Namibia to a point within the Republic of South Africa via the Namibia/RSA border post at: a) Noordoewer or: b) Vioolsdrift or c) Ariamsvlei d) Rietfontein/Klein Menasse, or the Namibia/Botswana border gate at: e) Buitepos, f) Muhembo g) Mata-Mata and h) Ngoma Bridge touring or transiting through the Republic of Botswana to the Botswana/RSA border post at i) Ramatlabama or: j) Pioneer Gate, k) Tlokweng and l) Martin's Drift. **SWAZILAND:** Tourists and their personal effects touring or transiting through the Kingdom of Swaziland: 1. From a point within the Republic of South Africa touring or transiting within the Kingdom of Swaziland via the RSA/Swaziland border post at: a) Border Gate or: b) Jeppe's Reef, c) Josefsdal, d) Oshoek, e) Nerston, f) Houtkop g) Mahamba and h) Golela or the Swaziland/Mozambique border at i) Mhlumeni or j) Namaacha. 2. From a point within the Kingdom or Swaziland to a point within the Republic of South Africa via the Swaziland/RSA border post at: a) Mananga or: b) Matsamo, c) Bulembu, d) Ngwenya, e) Sandlane, f) Sicunusa, g) Mahamba and h) Lavumisa or the Mozambique/Swaziland border at i) Goba Fronteira or j) Lomahasha. ZIMBABWE: Tourists and their personal effects on tours into or through Zimbabwe: 1. From a point situated within the Republic of South Africa touring or transiting the Republic of Zimbabwe via the RSA/Zimbabwe border post at: a) Beit Bridge or the RSA/Botswana border post at: b) Ramatlabama or: c) Skilpadshek, d) Kopfontein, e) Groblersbrug, f) Stockpoort and g) Pontdrift touring or transiting through the Republic of Botswana to the Botswana/Zimbabwe border post at h) Kazungula or i) Plumtree or through the Zimbabwe/Mozambique border post at j) Mutare or: k) Mt Selinda, 1) Nyamapanda 2. From a point within the Republic of Zimbabwe touring or transiting within the Republic of South Africa, via the Zimbabwe/RSA border post at a) Beit Bridge, or the Zimbabwe/Botswana border post at b) Plumtree or c) Kazungula, touring or transiting through the Republic of Botswana to the Botswana/RSA border at: d) Pontdrift or: e) Martin's Drift, f) Parr's Halt, g) Tlokweng, h) Pioneer Gate and i) Ramatlabama or the Zimbabwe/Mozambique border post at j) Machipanda or: k) Espungabera, 1) Cochemane. MOZAMBIQUE: Tourists and their personal effects on tours into or through the Republic of Mozambique: 1. From a point within the Republic of South Africa touring or transiting within the Republic of Mozambique via the RSA/Mozambique border post at a) Lebombo or the RSA/Swaziland border post at: b) Golela or: c) Mahamba, d) Nerston, e) Oshoek, f) Josefsdal and g) Jeppe's Reef touring or transiting through the Kingdom of Swaziland to the Swaziland/Mozambique border at h) Lomahasha or through the Mozambique/Zimbabwe border at: i) Mutare or j) Mt Selinda and k) Nyamapanda. 2. From a point situated within the Republic of Mozambique to a point within the Republic of South Africa via the Mozambique/RSA border post at: a) Ressano Garcia or the Mozambique/Swaziland border at b)

Namaacha touring or transiting through the Kingdom of Swaziland to the Swaziland/RSA border at: c) Lavumisa or: d) Mahamba, e) Sandlane, f) Ngwenya, g) Bulembu and h) Matsamo or through the Mozambique/Zimbabwe border post at: i) Mutare or: j) Espungabera and k) Cochemane. **ZAMBIA**: Tourists and their personal effects on tours into and through the Republic of Zambia. 1. From a point within the Republic of South Africa touring or transiting within the Republic of Zambia via the RSA/Zimbabwe border at: a) Beit Bridge, touring or transiting through Zimbabwe to the Zimbabwe/Zambia border post at: b) Chirundu or: c) Kariba, d) Kazungula and e) Victoria Falls, or via the RSA/Botswana border post at: f) Ramatlabama or: g) Skilpadshek, h) Kopfontein, i) Grobler's Bridge, j) Stockpoort and k) Pontdrift touring or transiting through the Republic of Botswana to the Botswana/Zambia border at: 1) Kazungula, or through the Botswana/Zimbabwe border post at: m) Kazungula Road or: n) Padamatenga and o) Plumtree. 2. From a point within the Republic of Zambia to a point within the Republic of South Africa via the Zambia/Zimbabwe border post at: a) Chirundu or: b) Siavonga, c) Livingstone and d) Kazungula in transit or touring through the Republic of Zimbabwe to the Zimbabwe/RSA border post at: e) Beit Bridge, or in transit or touring through the Republic of Zimbabwe to the Zimbabwe/Botswana border post at: f) Ramokawebana or: g) Padamatenga and h) Kazungula Road, in transit or touring through the Republic of Botswana to the Botswana/RSA border post at: i) Pontdrift or: j) Martin's Drift, k) Parr's halt, l) Tlokweng, m) Pioneer Gate and n) Ramatlabama or through the Zambia/Botswana border post at: o) Kazungula Ferry. MALAWI: Tourists and their personal effects touring or transiting through the Republic of Malawi. 1. From a point within the Republic of South Africa to a point within the Republic of Malawi via the RSA/Zimbabwe border at a) Beit Bridge in transit or touring through Zimbabwe to the Zimbabwe/Mozambique border at: b) Nyamapanda or: c) Mt Selinda d) Mutare and e) Sango, in transit or touring through Mozambique to the Mozambique/Malawi border at: f) Zobue or: g) Milange, h) Ulongwe and i) Mandimba, or from a point within the RSA to the RSA/Mozambique border post at: j) Lebombo touring or transiting through Mozambique to the Mozambique/Malawi border post at: k) Zobue, or to the RSA/Swaziland border post at: l) Border Gate or: m) Jeppe's Reef, n) Josefsdal, o) Oshoek, p) Nerston q) Mahamba or r) Golela touring or transiting through Swaziland to the Swaziland/Mozambique border post at: s) Lomahasha or t) Goba Fronteira in transit to the Mozambique/Malawi border post at u) Zobue. 2. From a point within the Republic of Malawi to a point within the Republic of South Africa via the Malawi/Mozambique border post at: a) Mwanza, touring or transiting Mozambique to the Mozambique/RSA border post at: b) Ressano Garcia, touring or transiting Mozambique to the Mozambique/Zimbabwe border post at c) Cochemane or: d) Chicualacuala, e) Espungabera and f) Machipanda, touring or transiting Zimbabwe to the Zimbabwe/RSA border at g) Beit Bridge or from Mwanza to the Mozambique/Swaziland border post at h) Lomahasha or i) Mhlumeni, touring or transiting Swaziland to the Swaziland/RSA border post at: j) Mananga or: k) Matsamo, l) Bulembu, m) Ngwenya, n) Sandlane, o) Mahamba and p) Lavumisa. NOTE: Subject to the condition that no scheduled inter-city or inter-town services may be operated in terms of this permit.

APPLICATIONS CONCERNING OPERATING LICENCES

Particulars in respect of applications concerning operating licences and permits (as submitted to the respective Provincial Regulatory Entities/Operating Licensing Boards or the National Public Transport Regulator) indicating, firstly, the reference number, and then—

- (a) the name of the applicant;
- (b) the place where the applicant conducts his/her/its business or wishes to conduct such business, as well as his/her/its postal address;
- (c) the nature of the application, that is whether it is an application for-
 - (i) the granting of an operating licence;
 - (ii) the granting of additional authority;
 - (iii) the amendment of a route;
 - (iv) the amendment of a time-table;
 - (v) the amendment of tariffs;
 - (vi) the transfer of an operating licence or permit;
 - (vii) the change of the name of the undertaking concerned;
 - (viii) an additional vehicle with existing authorisation; or,
 - (ix) the conversion of a permit to an operating licence (conversion from radius/area based permit to route specific operating licence in case of a minibus taxi-type or scheduled service);

as well as, in the case of an application contemplated in (ii) to (ix)-

- (x) the number of the operating licence or permit concerned.
- (d) the number and type of the vehicle or vehicles, including the passenger carrying capacity of the vehicle or vehicles involved in the application;
- (e) the nature of the public transport or proposed public transport; and
- (f) the points between or the route or routes along or the area or areas within which the public transport is conducted or the proposed public transport is to be conducted,

where any of (a) to (f) above are applicable, are published below in terms of section 59 of the National Land Transport Act, 2009 (Act No. 5 of 2009).

In terms of regulation 17 (4) of the National Land Transport Regulations, 2009, written representations supporting or opposing these applications must be lodged by hand with, or sent by registered post, electronic mail (e-mail) or fax to, the Provincial Regulatory Entity/Operating Licensing Board concerned/Public Transport Regulatory Entity, in quadruplicate and lodged by hand with, or sent by registered post, e-mail or fax to, the applicant at his/her/its advertised address [see (b) above], in single copy, within 21 (twenty-one) days from the date of this publication.

AANSOEKE AANGAANDE BEDRYFSLISENSIES

Besonderhede ten opsigte van aansoeke om bedryfslisensies en permitte (soos by die onderskeie Provinsiale Reguleringsentiteite/Bedryfslisensierade of die Nasionale Openbare Vervoerreguleerder), met aanduiding van, eerstens die verwysingsnommer, en dan-

- (a) die naam van die aansoeker;
- (b) die plek waar die aansoeker sy/haar besigheid dryf of wil dryf, asook sy/haar posadres;
- (c) die aard van die aansoek, dit wil sê of dit 'n aansoek is om-
 - (i) die toestaan van 'n bedryfslisensie;
 - (ii) die toestaan van bykomende magtiging;
 - (iii) die wysiging van 'n roete;

- (iv) die wysiging van 'n tydtafel;
- (v) die wysiging van tariewe;
- (vi) die oordrag van 'n bedryfslisensie of permit;
- (vii) die verandering van die naam van die betrokke onderneming;
- (viii) 'n bykomende voertuig met bestaande magtiging; of
- (ix) die omskakeling van 'n permit in 'n bedryfslisensie (omskakeling van radius/gebiedgebaseerde permit na roetespesifieke bedryfslisensie in die geval van 'n minibus taxitipe of geskeduleerde diens);

asook in die geval van 'n aansoek in (ii) tot (ix) bedoel-

- (x) die nommer van die betrokke bedryfslisensie of permit;
- (d) die getal en tipe voertuig of voertuie, met inbegrip van die passasierdravermoë van die voertuig of voertuie wat by die aansoek betrokke is;
- (e) die aard van die openbare vervoer of voorgenome openbare vervoer; en,
- (f) die punte waartussen, die roete of roetes waaroor, of die gebied of geiede waarbinne die openbare vervoer of voorgestelde openbare vervoer onderneem word of staan te word,

waar enige van (a) tot (f) hierbo van toepassing is, word ingevolge artikel 59 van die Wet op Nasionale Landvervoer, 2009 (Wet No. 5 van 2009), hieronder gepubliseer.

Ingevolge regulasie 17 (4) van die Nasionale Landvervoerregulasies, 2009, moet skriftelike vertoë ter ondersteuning of bestryding van hierdie aansoeke, binne 21 (een-en-twintig) dae vanaf die datum van hierdie publikasie, in viervoud, óf per hand ingedien word by, óf per geregistreerde pos gestuur word aan, die betrokke Provinsiale Reguleringsentiteit/Bedryfslisensieraad of die Nasionale Openbare Vervoerreguleerder en in enkelvoud óf per hand ingedien word óf per geregistreerde pos gestuur word aan die aansoeker by sy gepubliseerde adres [kyk (b) hierbo].

GOODWOOD

Address to which representations must be submitted: The Secretary, Local Road Transportation Board, Private Bag X8, Goodwood, 7460, and the respective applicant.

Adres waarheen vertoë gerig moet word: Die Sekretaris, Plaaslike Padvervoerraad, Privaat Sak X8, Goodwood, 7460, en die betrokke applikant.

Full particulars in respect of each application are open to inspection at the Local Road Transportation Board's Office, 5 Magnolia, Valencia Park, 1201.

Volle besonderhede ten opsigte van elke aansoek lê ter insae by die Plaaslike Padvervoerraad se Kantoor, Magnolia 5, Valencia Park, 1201.

FROM/VAN: 2012/09/07 FROM/VAN: N564 TO/TOT: 2012/09/07 TO/TOT: N564 OP.8229181. (2) BAILEY CLIFFORD C ID NO 6507225056082. (3) DISTRICT: WORCESTER. POSTAL ADDRESS: 03 CRADOCK STREET, SOMERSET PARK, WORCESTER, 6850. (4) NEW APPL (AOWC7460128149). (5) 1 X 60 PASSENGERS. (6) THE CONVEYANCE OF OTHER. (7) AUTHORITY: SCHOLAR SERVICE _____ CONVEYANCE OF LEARNERS OF IN TERMS OF WCED CONTRACT NR 1648/10 ROUTE T156 LEARNERS 215, OVER RETURN DISTANCE 24,4 KM FROM AVIAN PARK, (C/O) BYVANGER AND ALBATROSS STREET) AND C/O VINK AND ALBATROSS STREET TO SIYAFUNEKA, POJB CONA AND ALFRED STAMPER PRIMARY SCHOOLS AND VUSISIWE SECONDARY SCHOOL AND RETURN ALONG THE SAME ROUTE, IN TERMS OF THE CONTRACT AND OR ANY EXTENTION THEREOF, NOT EXCEED 5 YEARS. ADDITIONAL AUTHORITY ------SCHOLAR SERVICE CONTRACT NO B/WCED 1641/10:ROUTE NO T428 FROM DRIEHOEK PRIMARY SCHOOL (DELHEIM, MURATIE AND KNORHOEK), GROENHOEF, L'AVENIR AND SLALEY TO J.J RHODE PRIMARY SCHOOL. SCHOLAR SERVICE _____ CONTRACT NO B/WCED 1354/10: ROUTE NO T413 FROM WATERWESEKAMP, KELKONCAFE, VREESNIET, NAUDESIA, KLIPLAND, VENDUTIAKRAAL AND DU TOIT SUPERMARKET TO IRIS OWELA AND ORCHARD PRIMARY SCHOOLS. SCHOLAR SERVICE _____ ROUTE NO 223: VANAF JONKERSKOEK/NATUURRESERVAAT, ASSEGAAIBOS, OUDE NEKTAR, BERGSIG, ENS NA PRIMARY SKOLE ST.IDAS EN IDSASVALLEI EN SEK. SKOOL LUCKHOFF. ROUTE NO 223: VANAF JONKERSHOEK/NATUURRESERVAAT, ASSEGAAIBOS, ENS NA PRIMERE SKOLE ST.IDAS EN IDASVALLEI EN SEKONDERE SKOOL LUCKHOFF. CHARTER SERVICE _____ FROM PICK UP POINTS SITUATED WITHIN 150KM FROM PLACE OF BUSINESS SITUATED AT 3 CRADOCK STREET, WORCESTER TO POINTS WITHIN THE REPUBLIC OF SOUTH AFRICA AND RETURN. OP.8232057. (2) JOYRIDE TRADING 243 ID NO 201103379423. (3) DISTRICT: MOSSELBAAI. POSTAL ADDRESS: WEST ACRES, NELSPRUIT, NELSPRUIT, 1211. (4) NEW APPLICATION. (5) 1 X 6 PASSENGERS. (6) THE CONVEYANCE OF OTHER. (7) AUTHORITY: COURTSEY SERVICE _____ TRANSPORTING PEOPLE BETWEEN LANDMARKS A WHICH IS HARTENBOS HOTEL AND B MOSSELBAY SPUR WITH NUMEROUS OTHER ATTRACTION POINTS LIKE DIAZ COCKTAIL BAR INBETWEEN, BUT THIS ROUTE IS STILL ON A 9 KM ROUTE AND MY VEHICLE WIL JUST BE TRAVELING ON THIS ROUTE TO AND FROM. OP.8243451. (2) ZN GCLILTSHANE ZN ID NO 7006126223080. (3) DISTRICT: KNYSNA. POSTAL ADDRESS: PO BOX 1683, PLETTENBERG BAY, PLETTENBERG BAY, 6600. (4) NEW APPLICATION. (5) 1 X 9 PASSENGERS. (6) THE CONVEYANCE OF

TAXI PASSENGERS. (7) AUTHORITY:

777 KWANONKUTHULA - PLETTENBERG BAY _____ FROM TAXI RANK AT CORNER OF SKOSANA AND SISHUBU STREETS KWANONKUTHULA, TNTO SISHUBA STREET, RIGHT INTO N2, ALONG N2, RIGHT INTO MARINE DRIVE, LEFT TNTO SEAWITCH AVE TO THE TAXI RANK IN PLETTENBERG BAY AND RETURN ALONG THE SAME ROUTE. 826 PLETTENBERG BAY - KNYSNA _____ FROM TAXI RANK AT PLETTENBERG BAY INTO HIGH STREET RIGHT INTO MARINE ROAD LEFT INTO N2 LINK TO MAIN STREET KNYSNA LEFT INTO GREY STREET LEFT INTO NELSON STREET TO TAXI RANK AT KNYSNA AND RETURN ALONG THE SAME ROUTE. OP.8243875. (2) NTEMI ELIAS GINYA NE ID NO 4806105650085. (3) DISTRICT: CERES. POSTAL ADDRESS: BUCKINGHAM SINGLE 44, RIET VALLEY, RIET VALLEY, 6835. (4) NEW APPLICATION. (5) 1 X 7 PASSENGERS. (6) THE CONVEYANCE OF OTHER. (7) AUTHORITY: SEDAN TAXI SERVICE _____ POINTS ALONG: VOORTREKKER STR (CERES) TO, LYELE STR, RAND STR, OWEN AND VISA VERSA. (THE POINTS ALONG LYELE, RAND & OWEN ARE RESIDENTIAL AREA) VOORTREKKER STR (CERES) TO ESELFONTEIN ROAD AND VISA VERSA. (THE ESELFONTEIN ROAD IS IN THE RURAL AREA) OP.8244238. (2) MARAIS CAREL HENDRIK CH ID NO 6904175033080. (3) DISTRICT: CAPE TOWN. POSTAL ADDRESS: PO BOX 10414, GEORGE, GEORGE, 6530. (4) NEW APPLICATION. (5) 1 X 13 PASSENGERS. (6) THE CONVEYANCE OF TOURISTS. (7) AUTHORITY: TOURIST SERVICE FROM PICK UP POINTS WITHIN THE WESTERN CAPE PROVINCE TO POINTS WITHIN THE WESTERN AND EASTERN CAPE PROVINCE AND RETURN. CHARTER SERVICE _____ FROM PICK UP POINTS WITHIN THE WESTERN CAPE PROVINCE TO POINTS WITHIN THE WESTERN AND EASTERN CAPE PROVINCE AND RETURN. OP.8245992. (2) SELANTO XOLANI ERIC XE ID NO 6112085567086. (3) DISTRICT: KNYSNA. POSTAL ADDRESS: 7213 PHASE 3, KWANOKUTHULA, SISHUBA STREET, PLETTENBERG BAY, 6600. (4) NEW APPLICATION. (5) 1 X 15 PASSENGERS. (6) THE CONVEYANCE OF TAXI PASSENGERS. (7) AUTHORITY: 777 KWANONKUTHULA - PLETTENBERG BAY _____ FROM TAXI RANK AT CORNER OF SKOSANA AND SISHUBU STREETS KWANONKUTHULA, INTO SISHUBA STREET, RIGHT INTO N2, ALONG N2, RIGHT INTO MARINE DRIVE, LEFT TNTO SEAWITCH AVE TO THE TAXI RANK IN PLETTENBERG BAY AND RETURN ALONG THE SAME ROUTE. 826 PLETTENBERG BAY - KNYSNA _____ FROM TAXI RANK AT PLETTENBERG BAY INTO HIGH STREET RIGHT INTO MARINE ROAD LEFT INTO N2 LINK TO MAIN STREET KNYSNA LEFT INTO GREY STREET LEFT INTO

NELSON STREET TO TAXI RANK AT KNYSNA AND RETURN ALONG THE SAME ROUTE.

OP.8247061. (2) MKHONTWANA MQONDISI M ID NO 7501016242083. (3) DISTRICT: WYNBERG. POSTAL ADDRESS: 06 SITHANDATHU AVE, NYANGA TERMINUS, NYANGA, 7755. (4) ADDITIONAL AUTHORITY, PERMIT NO. 1784466/2 FROM MKHONTWANA MQONDISI M (15 X PASSENGERS, DISTRICT: WYNBERG). (5) 1 X 15 PASSENGERS. (6) THE CONVEYANCE OF TAXI PASSENGERS. (7) AUTHORITY: Permit No. 1784466/2 30 NYANGA - ELSIES RIVER - PAROW -----FROM NYANGA TERMINUS, RIGHT INTO EMMS DRIVE, RIGHT INTO TERMINUS ROAD, LEFT INTO NTLANGANO ROAD, INTO BORCHARDS QUARRY ROAD, RIGHT INTO MODDERDAM ROAD, LEFT INTO 35TH AVE, INTO VAN RIEBEECK DRIVE, LEFT INTO EPPING AVE, RIGHT INTO 16TH AVE, LEFT INTO CONSANI STREET, RIGHT INTO HALT ROAD, RIGHT INTO VOORTREKKER ROAD, RIGHT INTO STEENBRAS ROAD, LEFT INTO CLOETE STREET PAROW AND RETURN AS FOLLOWS: LEFT INTO PICTON STREET, RIGHT INTO VOORTREKKER ROAD, LEFT INTO DE LA REY ROAD, LEFT INTO MIKE PIENAAR BOULEVARD, RIGHT INTO TIENIE MEYER BOULEVARD, LEFT INTO FRANSIE VAN ZYL DRIVE, INTO HOSPITAL ROAD, INTO INDUSTRIAL RING ROAD, LEFT INTO STELLENBERG ROAD, RIGHT INTO RADNOR STREET, LEFT INTO DE LA REY ROAD. 400 NYANGA - TYGERBERG STATION _____ FROM TAXI RANK AT NYANGA TERMINUS, RIGHT INTO EMMS DRIVE, RIGHT INTO TERMINUS ROAD, LEFT INTO NTLANGANISO ROAD, INTO BORCHARDS QUARRY ROAD, RIGHT INTO MODDERDAM ROAD, LEFT INTO DE LA REY ROAD, RIGHT INTO RADNOR STREET, LEFT INTO STELLENBERG ROAD, RIGHT INTO INDUSTRIA RING ROAD TO TYGERBERG HOSPITAL , INTO FRANCIE VAN ZYL DRIVE, RIGHT INTO TIENNIE MEYER STREET, LEFT INTO MIKE PIENAAR BOULEVARD LEFT INTO VOORTREKKER ROAD, RIGHT INTO WEST STREET TO TYGERBERG RAILWAY STATION AND RETURN ALONG THE SAME ROUTE. 401 NYANGA - PAROW _____ FROM TAXI RANK AT NYANGA TERMINUS, RIGHT INTO EMMS DRIVE, RIGHT INTO TERMINUS ROAD, LEFT INTO NTLANGANISO ROAD, INTO BORCHARDS QUARRY ROAD, RIGHT INTO MODDERDAM ROAD, LEFT INTO 35TH AVE, INTO JAN VAN RIEBEECK DRIVE, RIGHT INTO VOORTREKKER ROAD, RIGHT INTO STENBRAS STREET, LEFT INTO CLOETE STREET INTO PAROW TAXI TERMINUS PAROW AND RETURN ALONG THE SAME ROUTE. 402 NYANGA - ELSIES RIVER _____ FROM TAXI RANK AT NYANGA TERMINUS, RIGHT INTO EMMS DRIVE, RIGHT INTO TERMINUS ROAD, LEFT INTO NTLANGANISO ROAD, INTO BORCHARDS QUARRY ROAD, RIGHT INTO MODDERDAM ROAD, LEFT INTO 35TH AVE, INTO JAN VAN RIEBEECK DRIVE, LEFT INTO EPPING AVE, RIGHT INTO 21ST STREET, RIGHT INTO 16TH STREET, LEFT INTO CONSANI ROAD, INTO TAXI TERMINUS AT ELSIES RIVER AND RETURN ALONG THE SAME ROUTE. ADDITIONAL AUTHORITY _____ P76 NYANGA VIA GUGULETHU VIA PAROW

NYANGA TAXI RANK INTO EMMS DRIVE LEFT INTO TERMINUS ROAD RIGHT INTO NY78 LEFT INTO NY5 RIGHT INTO NY6 LEFT INTO NY108 RIGHT INTO NY108 RIGHT INTO VALHALLA PARK DRIVE RIGHT INTO MODDERDAM LEFT INTO 35TH AVENUE INTO VAN RIEBEECK DRIVE RIGHT INTO VOORTREKKER ROAD RIGHT INTO STEENBRAS ROAD INTO CLOETE ROAD INTO PAROW TAXI RANK AND RETURN ALONG THE SAME ROUTE. P77 NYANGA VIA NY108 - TYGERBERG STATION _____ FROM NYANGA TAXI RANK INTO EMMS DRIVE LEFT INTO TERMINUS ROAD RIGHT INTO NY78 LEFT INTO NY5 RIGHT INTO NY108 RIGHT INTO NY1 INTO VALHALLA PARK DRIVE RIGHT INTO MODDERDAM LEFT INTO DE LA RAY RIGHT INTO RADNOR STREET LEFT INTO STELLENBERG RIGHT INTO INDUSTRIA RING ROAD TO TYGERBERG HOSPITAL INTO FRANSIE VAN ZYL DRIVE RIGHT INTO HENNIE MEYER STREET LEFT INTO MIKE PINAAR BOULEVARD LEFT INTO VOORTREKKER ROAD LEFT INTO WEST STREET TO TYGERBERG STATION AND RETURN ALONG THE SAME ROUTE. P78 NYANGA VIA GUGULETU - ELSIES RIVER FROM NYANGA TAXI RANK INTO EMMS DRIVE LEFT INTO TERMINUS ROAD LEFT INTO NY78 RIGHT INTO NY3A INTO NY1 INTO GUGULETU TERMINUS RIGHT INTO NY1 INTO VALHALLA PARK DRIVE, JAN VAN RIEBEECK LEFT INTO EPPING AVENUE RIGHT INTO 21ST AVENUE RIGHT INTO 16THE AVENUE INTO CONSANI ROAD RIGHT INTO ELSIES RIVER TAXI RANK AND RETURN ALONG THE SAME ROUTE. S21 NYANGA VIA LOWER CROSS ROAD - PAROW _____ FROM NYANGA LEFT INTO EMMS DRIVE, LEFT INTO LANSDOWNE ROAD RIGHT INTO STOCK ROAD, LEFT INTO SYMPHONY WAY, RIGHT INTO NOELLWANA RIGHT INTO NTLOYIYE RIGHT INTO MGQWANGI INTO MARKET ROAD, RIGHT INTO SPORT RIGHT INTO NEW EISLEBEN ROAD INTO S24 NYANGA VIA LOWER CROSS ROADS - ELSIES RIVER _____ FROM NYANGA CENTRAL MINIBUS TAXI TERMINUS SITUATED AT C/O EMMS AND SITHANDATHU STREET, LEFT INTO EMMS DRIVE, LEFT INTO LANSDOWNE ROAD, RIGHT INTO STOCK ROAD, LEFT SYMPHONY WAY, RIGHT INTO NONDLWANA ROAD, RIGHT INTO NTLOYIYA ROAD, RIGHT INTO NGOWANGI DRIVE PROCEED STRAIGHT OVER STOCK ROAD INTO MARKET ROAD, RIGHT INTO SPORTS ROAD, LEFT INTO SYMPHONY WAY, RIGHT INTO EISLEBEN ROAD PROCEED ALONG EISLEBEN ROAD STRAIGHT OVER LANSDOWNE ROAD INTO NEW EISLEBEN ROAD WHICH BECOMES KLIPFONTEIN ROAD (NY108) RIGHT INTO BORCHERDS QUARRY ROAD PROCEED ALONG BORCHERD QUARRY ROAD, RIGHT INTO MODDERDAM ROAD, LEFT INTO 35TH AVENUE, PROCEED ALONG 35TH AVENUE WHICH BECOMES VAN RIBEECK ROAD, LEFT INTO EPPING AVENUE, RIGHT INTO 21TH AVENUE, RIGHT INTO 16TH STREET, LEFT INTO CONSANI AVENUE TO ELSIES RIVER STATION INTERCHANE AND RETURN ALONG THE SAME ROUTE. S25 NYANGA VIA LOWER CROSS ROADS - TYGERBERG _____ FROM NYANGA CENTRAL MINIBUS TAXI TERMINUS SITUATED AT C/O EMMS AND SITHANDATHU STREET, LEFT INTO EMMS DRIVE, LEFT INTO LANSDOWNE ROAD, RIGHT INTO STOCK ROAD, LEFT SYMPHONY WAY, RIGHT INTO NONDLWANA ROAD, RIGHT INTO NTLOYIYA ROAD, RIGHT INTO NGQWANGI DRIVE PROCEED STRAIGHT OVER STOCK ROAD INTO MARKET ROAD, RIGHT INTO SPORTS ROAD, LEFT INTO SYMPHONY WAY, RIGHT INTO EISLEBEN ROAD PROCEED ALONG EISLEBEN ROAD STRAIGHT OVER LANSDOWNE

ROAD INTO NEW EISLEBEN ROAD WHICH BECOMES KLIPFONTEIN ROAD (NY108) RIGHT INTO BORCHERDS QUAARY ROAD PROCEED ALONG BORCHERDS QUARRY ROAD, RIGHT TNTO MODDERDAM ROAD PROCEED ALONG MODDERDAM ROAD, LEFT INTO DE LA REY STREET, RIGHT INTO RADNOR ROAD, LEFT ALONG MODDERDAM ROAD, LEFT INTO DE LA REY STREET, RIGHT INTO RADNOR ROAD, LEFT INTO STELLENBERG STREET, RIGHT INTO INDUSTRIAL RING ROAD, LEFT INTO FRANCIE VAN ZIJL DRIVE, RIGHT ITNO TIENIE MEYER ROAD, LEFT INTO MIKE PIENAAR BOULEVARD, LEFT INTO VOOTREKKER ROAD, LEFT INTO WEST STREET TO TYGERBERG STATION TRANSPORT INTERCHANGE (NORTHERN SIDE) AND RETURN ALONG THE SAME ROUTE. S22 NYANGA VIA PHILLIPI - PAROW _____ FROM NYANGA CENTRAL MINIBUS TAXI TERMINUS SITUATED AT C/O EMMS AND SITHANDATHU STREET, LEFT INTO EMMS DRIVE, LEFT INTO LANSDOWNE ROAD, RIGHT INTO SHEFFIELD ROAD, LEFT INTO INGULUFE STREET, RIGHT INTO NQWEBESA STREET, LEFT INTO SINGOLAMTHI STREET, LEFT INTO SHEFFIELD ROAD RIGHT INTO DUINEFONTEIN ROAD, WHICH BECOMES MODDERDAM ROAD LEFT INTO 35THE AVENUE WHICH BECOMES VAN RIEBEECK ROAD, RIGHT INTO VOORTREKKER ROAD, RIGHT ITNO STEENBRAS STREET, LEFT INTO CLOETE STREET TO PAROW STATION TRANSPORT INTERCHANGE NORTHERN SIDE AND RETURN ALONG THE SAME ROUTE. S23 NYANGA VIA SAMORA MACHEL - PAROW _____ FROM NYANGA CENTRAL MINIBUS TAXI TERMINUS SITUATED AT C/O EMMS AND SITHANDATHU STREET, LEFT INTO EMMS DRIVE, LEFT INTO LANSDOWNE ROAD, RIGHT INTO NEW EISLEBEN ROAD, RIGHT INTO WHITE HART LANE RIGHT INTO OLIVER TAMBO DRIVE, RIGHT INTO VANGUARD DRIVE, LEFT INTO WELTEVREDEN ROAD, RIGHT INTO WELTEVREDEN ROAD WHICH BECOMES DUINEFONTEIN ROAD PROCEED STRAIGHT OVER LANSDOWNE ROAD INTO DUINEFONTEIN ROAD, PROCEED ALONG DUINEFONTEIN ROAD, WHICH BECOMES MODDERDAM ROAD LEFT INTO 35TH AVENUE WHICH BECOMES VAN RIEBEECK ROAD, RIGHT INTO VOORTREKKER ROAD, RIGHT INTO STEENBRAS STREET, LEFT INTO CLOETE STREET TO PAROW STATION TRANSPORT INTERCHANGE NORTHERN SIDE AND RETURN ALONG THE SAME ROUTE. L7 NYANGA - GOODWOOD _____ FROM TAXI RANK AT NYANGA, RIGHT INTO EMMS DRIVE, RIGHT INTO TERMINUS ROAD, LEFT INTO NTLANGANISO ROAD INTO BORCHARDS QUARRY ROAD, RIGHT INTO MODDERDAM ROAD, LEFT INTO 35TH AVENUE, TURN RIGHT INTO JAN VAN RIEBEECK DRIVE, LEFT INTO EPPING AVENUE, TURN RIGHT INTO 21TH STREET, TURN RIGHT INTO 16TH AVENUE, TURN LEFT INTO CONSANI ROAD, TURN RIGHT INTO HALT ROAD, TURN LEFT INTO VOORTREKKER ROAD, TURN LEFT INTO GOULBURN TO GOODWOOD STATION AND BACK THE SAME ROUTE. NYANGA - PANORAMA PLATTEKLOOF FROM NYANGA TERMINUS RIGHT INTO EMMS DRIVE RIGHT INTO TERMINUS ROAD, LEFT INTO NTLANGANISO ROAD, INTO BORCHARDS QUARRY ROAD, RIGHT INTO MODDERDAM ROAD, LEFT INTO 35TH AVENUE INTO JAN VAN RIEBEECK INTO GIEL BASSON ROAD, RIGHT INTO FRANS CONRADIE ROAD, LEFT INTO MCINTYRE LEFT INTO HENDRICK VERWOED DRIVE, RIGHT INTO HENNIE WINTERBACK STREET, LEFT INTO BOTHCHILD BOULEVARD RIGHT INTO LA PROVINCE ROAD, RIGHT INTO GERT VAN ROOYEN ROAD, RIGHT INTO PLATTEKLOOF RETURN ALONG THE SAME ROUTE. NYANGA - N1 CITY _____

FROM NYANGA TERMINUS RIGHT INTO EMMS DRIVE RIGHT INTO TERMINUS ROAD, LEFT

INTO NTLANGANISO ROAD INTO BORCHARDS QUARRY ROAD, RIGHT INTO MODDERDAM ROAD, LEFT INTO 35TH AVENUE INTO JAN VAN RIEBEECK INTO GIEL BASSON ROAD, LEFT INTO NATHAN MALLACK RIGHT INTO LOUWTJIE BOTHMAN INTO N1 CITY RETURN ALONG THE SAME ROUTE. LONG DISTANCE ROUTES _____ A53 NYANGA - UMTATA _____ FROM THE TAXI RANK IN NYANGA, INTO SITHANDDATU DRIVE, LEFT INTO ZWELITSHA DRIVE, LEFT INTO MILLER ROAD, RIGHT INTO OWEN ROAD, RIGHT INTO KLIPFONTEIN ROAD, LEFT INTO QUARRY ROAD, RIGHT INTO SETTLERS WAY (N2), LEFT ONTO R300, RIGHT ONTO N1, ALONG N1 TO BEAUFORT WEST, RIGHT ONTO R61, ALONG R61 TO ABERDEEN, LEFT ONTO R57 TO GRAAF-REINET, RIGHT ONTO R61 TO TAXI RANK IN UMTATA AND RETURN ALONG THE SAME ROUTE. A54 NYANGA - TELLE BRIDGE _____ FROM THE TAXI RANK IN NYANGA, INTO SITHANDDATU DRIVE, LEFT INTO ZWELITSHA DRIVE, LEFT INTO MILLER ROAD, RIGHT INTO OWEN ROAD, RIGHT INTO KLIPFONTEIN ROAD, LEFT INTO QUARRY ROAD, RIGHT INTO SETTLERS WAY (N2), LEFT ONTO R300, RIGHT ONTO N1, ALONG N1 TO COLESBERG, RIGHT ONTO R58 TO LADY GREY, RIGHT ONTO R393 TO STERKSPRUIT ONTO PALMIET AT TELLE BRIDGE AND RETURN ALONG THE SAME ROUTE. A55 NYANGA - KING WILLIAMSTOWN _____ FROM THE TAXI RANK IN NYANGA, INTO SITHANDDATU DRIVE, LEFT INTO ZWELITSHA DRIVE, LEFT INTO MILLER ROAD, RIGHT INTO OWEN ROAD, RIGHT INTO KLIPFONTEIN ROAD, LEFT INTO QUARRY ROAD, RIGHT INTO SETTLERS WAY (N2), LEFT ONTO R300, RIGHT ONTO N1, ALONG N1 TO BEAUFORT WEST, RIGHT ONTO R61, ALONG R61 TO ABERDEEN, LEFT ONTO R57 TO GRAAF-REINET, RIGHT ONTO R63 TO KEISKAMMAHOEK, PROCEED ALONG R352 TO TANDALA, LEFT ONTO N2 TO KING WILLIAMS TOWN, RIGHT INTO WELLINGTON STREET TO TAXI RANK IN KING WILLIAMS TOWN AND RETURN ALONG THE SAME ROUTE. A56 NYANGA - EAST LONDON FROM THE TAXI RANK IN NYANGA, INTO SITHANDDATU DRIVE, LEFT INTO ZWELITSHA DRIVE, LEFT INTO MILLER ROAD, RIGHT INTO OWEN ROAD, RIGHT INTO KLIPFONTEIN ROAD, LEFT INTO QUARRY ROAD, RIGHT INTO SETTLERS WAY (N2), ALONG N2 TO EAST LONDON AND RETURN ALONG THE SAME ROUTE. OP.8247103. (2) MNCEBA ZINGISILE RICHARD ZR ID NO 6503105987082. (3) DISTRICT: KNYSNA. POSTAL ADDRESS: P.O. BOX 3252, HILLVIEW, PLETTENBERG BAY, 6600. (4) NEW APPLICATION. (5) 1 X 16 PASSENGERS. (6) THE CONVEYANCE OF TAXI PASSENGERS. (7) AUTHORITY: 777 KWANONKUTHULA - PLETTENBERG BAY FROM TAXI RANK AT CORNER OF SKOSANA AND SISHUBU STREETS KWANONKUTHULA, INTO

SISHUBA STREET, RIGHT INTO N2, ALONG N2, RIGHT INTO MARINE DRIVE, LEFT TNTO SEAWITCH AVE TO THE TAXI RANK IN PLETTENBERG BAY AND RETURN ALONG THE SAME ROUTE . 826 PLETTENBERG BAY - KNYSNA _____ FROM TAXI RANK AT PLETTENBERG BAY INTO HOOG STREET RIGHT INTO MARINE ROAD LEFT INTO N2 LINK TO MAIN STREET KNYSNA LEFT INTO GREY STREET LEFT INTO NELSON STREET TO TAXI RANK AT KNYSNA AND RETURN ALONG THE SAME ROUTE. OP.8247423. (2) MAMFENGU THEODORA PHUMLA TP ID NO 7103290595086. (3) DISTRICT: KNYSNA. POSTAL ADDRESS: 155 NKQOBELA STREET, KWANOKUTHULA, PLETTENBERG BAY, 6600. (4) NEW APPLICATION. (5) 1 X 15 PASSENGERS. (6) THE CONVEYANCE OF OTHER. (7) AUTHORITY: 724 PLETTENBERG BAY - NEW HORIZON FROM TAXI RANK AT MARINE DRIVE PLETTENBERG BAY INTO MARINE DRIVE LEFT TNTO N2 RIGHT INTO GREEN OAK DRIVE ALONG GREEN OAK DRIVE INTO SARINGA STREET NEW HORIZON AND RETURN ALONG THE SAME ROUTE. 756 PLETTENBERG BAY - BITOU _____ FROM TAXI RANK AT MARINE DRIVE PLETTENBERG BAY RIGHT INTO MARINE DRIVE TILL N7 RIGHT INTO N7 ALONG N7 TILL BITOU AND RETURN ALONG THE SAME ROUTE. 776 PLETTENBERG BAY - KWANONKUTHULA _____ FROM TAXI RANK IN MARINE DRIVE PLETTENBERG BAY, RIGHT INTO MARINE ROAD, ALONG MARINE DRIVE, LEFT ONTO N2, ALONG N2, LEFT INTO KWANONKUTHULA OFF-RAMP INTO SISHUBA STREET, RIGHT INTO SKOSANA STREET TO TAXI RANK IN KWANONKUTHULA AND RETURN ALONG THE SAME ROUTE. 825 PLETTENBERG BAY - KURLAND _____ FROM TAXI RANK AT PLETTENBERG BAY INTO HOOG STREET RIGHT INTO MARINE ROAD RIGHT INTO N2 RIGHT INTO BARJOU STREET KURLAND AND RETURN ALONG THE SAME ROUTE. CHARTER SERVICE VEROER VAN GEORGANISEERDE GESELSKAPPE VANAF PLETTENBERGBAAI NA PUNTE IN rsa EN TERUG. OP.8247838. (2) MXOTWA MICHAEL MINKIE MM ID NO 6207255902087. (3) DISTRICT: KNYSNA. POSTAL ADDRESS: P.O. BOX 3101, KNYSNA, 6570. (4) NEW APPLICATION. (5) 1 X 15 PASSENGERS. (6) THE CONVEYANCE OF TAXI PASSENGERS. (7) AUTHORITY: 777 KWANONKUTHULA - PLETTENBERG BAY _____ FROM TAXI RANK AT CORNER OF SKOSANA AND SISHUBU STREETS KWANONKUTHULA, TNTO SISHUBA STREET, RIGHT INTO N2, ALONG N2, RIGHT INTO MARINE DRIVE, LEFT INTO SEAWITCH AVE TO THE TAXI RANK IN PLETTENBERG BAY AND RETURN ALONG THE SAME ROUTE. 826 PLETTENBERG BAY - KNYSNA

-------FROM TAXI RANK AT PLETTENBERG BAY INTO HIGH STREET RIGHT INTO MARINE ROAD LEFT INTO N2 LINK TO MAIN STREET KNYSNA LEFT INTO GREY STREET LEFT INTO NELSON STREET TO TAXI RANK AT KNYSNA AND RETURN ALONG THE SAME ROUTE. N5 PLETTENBERG BAY - MARKET SQUARE ------FROM PLETTENBERG BAY TAXI RANK, LEFT INTO HIGH STREET, LEFT INTO BEACON WAY, LEFT INTO MARKET SQUARE AND RETURN ALONG THE SAME ROUTE. KWANOKUTHULA - DUNES AREA -----FROM KWANOKUTHULA TAXI RANK INTO SISHUBA STREET, RIGHT ONTO N2, LEFT INTO PIESANG ROAD, RIGHT TO ROBBERG ROAD, LONGSHIPS DRIVE AND BACK THE SAME ROUTE KWANOKUTHULA - KEURBOOMS ------FROM KWANOKUTHULA TAXI RANK INTO SISHUBA STREET, RIGHT ONTO N2, RIGHT TO KEURBOOMS STAND AND BACK THE SAME ROUTE. PLETTENBERG BAY - BOSSIESGIF AND QOLWENI _____ FROM PLETTENBERG BAY TAXI RANK INTO HIGH STREET, RIGHT INTO MARINE DRIVE THROUGH CROSS THE N2 CIRCLE INTO PLETTENBERG BAY INDUSTRIAL TO QOLWENI AND BOSSIESGIF AND BACK THE SAME ROUTE. OP.8247839. (2) MKHUSELI ALBERT NIYABO ID NO 7108075562086. (3) DISTRICT: KNYSNA. POSTAL ADDRESS: 7744 PHASE 3, KWANOKUTHULA, PLETTENBERG BAY, 6600. (4) NEW APPLICATION. (5) 1 X 14 PASSENGERS. (6) THE CONVEYANCE OF TAXI PASSENGERS. (7) AUTHORITY: 777 KWANOKUTHULA - PLETTENBERG BAY _____ FROM THE TAXI RANK AT CORNER OF SKOSANA AND SISHUBA STREET KWANOKUTHULA, INTO SISHUBA STREET, RIGHT INTO N2, ALONG N2, RIGHT INTO MARINE DRIVE, LEFT INTO SEAWICH AVENUE TO TAXI RANK IN PLETTENBERG BAY AND RETURN ALONG SAME ROUTE. 826 PLETTENBERG BAY - KNYSNA _____ FROM TAXI RANK AT PLETTENBERG BAY IN HIGH STREET, RIGHT INTO MARINE DRIVE. LEFT INTO N2 THROUGH INTO MAIN STREET IN KNYSNA, LEFT IN GREY STREET, LEFT INTO NELSON STREET TO TAXI RANK IN KNYSNA AND RETURN SAME ROUTE. KWANOKUTHULA - DUNES AREA _____ FROM KWANOKUTHULA TAXI RANK INTO SISHUBA STREET, RIGHT IN N2, LEFT IN PIESANG ROAD, RIGHT TO ROBBERG ROAD, LONGSHIPS DRIVE AND BACK SAME ROUTE. KWANOKUTHULA - KEURBOOMS ------FROM KWANOTHULA TAXI RANK INTO SISHUBA STREET, RIGHT IN N2, RIGHT TO KEURBOOMS STAND AND BACK SAME ROUTE. KWANOKUTHULA - WITTEDRIFT FROM KWANOKUTHULA TAXI RANK INTO SISHUBA STREET, RIGHT IN N2, LEFT IN WITTEDRIFT ROAD TO WITTEDRIFT AND BACK SAME ROUTE. KWANOKUTHULA - CRAGS _____ FROM KWANOKUTHULA TAXI RANK IN SISHUBA STREET, RIGHT IN N2 TOWARS PORT ELIZABETH, RIGHT INTO THE CRAGS AND RETURN BACK SAME ROUTE.

KWANOKUTHULA - KRAANSHOOK _____ FROM KWANOKUTHULA TAXI RANK IN SISHUBA STREET, RIGHT IN N2, RIGHT IN PIESANG ROAD, RIGHT IN ROBBERG ROAD, THROUGH AIRPORT ROAD, LEFT INTO KRAANSHOEK AND RETURN SAME ROUTE. N5 PLETTENBERG BAY - MARKET SQUARE _____ FROM PLETTENBERG BAY TAXI RANK LEFT INTO HIGH STREET, LEFT TO BEACON WAY THROUGH INTO MARKET SQUARE AND RETURN SAME ROUTE. PLETTENBERG BAY - BOSSIESGIF AND QOLWENI _____ FROM PLETTENBERG BAY TAXI RANK INTO HIGH STREET, RIGHT IN MARINE DRIVE THROUGH CROSS THE N2 CIRCLE INTO PLETTENBERG BAY INDUSTRIAL TO QOLWENI AND BOSSIESGIF AND BACK SAME ROUTE. LONG DISTANCE ROUTES -------088 KWANOKUTHULA - KHAYELITSHA FROM KWANOKUTHULATAXI RANK TURN LEFT INTO SKOSANA STREET THEN RIGHT INTO SISHUBA STREET, PROCEED TO THE N2 AND TURN LEFT AT THE N2, PROCEED ON THE N2 VIA KNYSNA, VIA TEMBALETHU, VIA MOSSELBAY, PASS RIVERSDALE, PASS SWELLENDAM, PASS RIVIERSONDEREND, PASS GRABOUW VIA SOMERSET WEST, PROCEED TO KHAYELITSHA RANK, DROP OFF AND PICK UP AND RETURN VIA SAME ROUTE. 089 KWANOKUTHULA - EAST LONDON ------FROM KWANOKUTHULA TAXI RANK TURN LEFT INTO SKOSANA STREET THEN RIGHT INTO SISHUBA STREET , PROCEED TOWARDS N2 AND TURN RIGHT AT THE N2, PROCEED ON N2 VIA HUMANSDORP VIA NJOLI SQUARE, THROUGH GRAHAMSTOWN, VIA PEDDIE , THROUGH KING WILLIAM'S TOWN, PROCEED PAST BERLIN AND PROCEED TO EMTHINI TAXI RANK IN EAST LONDON AND RETURN VIA SAME ROUTE. 090 KWANOKUTHULA - UMTHATHA _____ FROM KWANOKUTHULA TAXI RANK, LEFT INTO SKOSANA STREET, RIGHT INTO SISHUBA STREET, RIGHT AT N2, PROCEED VIA HUMANSDORP VIA NJOLI SQUARE, VIA GRAHAMSTOWN, VIA PEDDIE, THROUGH KING WILLIAMS TOWN, THROUGH KOMGA, VIA BUTTERWORTH TAXI RANK VIA IDUTYWA, PROCEED TO UMTHATHA TAXI RANK AND RETURN BY THE SAME ROUTE. 091 KWANOKUTHULA - QUEENSTOWN _____ FROM KWANOKUTHULA TAXI RANK, LEFT INTO SKOSANA STREET, RIGHT INTO SISHUBA STREET, RIGHT INTO N2, PROCEED VIA HUMANSDORP, VIA NJOLI SQUARE, VIA GRAHAMSTOWN, VIA FORT BEAUFORT, VIA SEYMORE, VIA WHITTLESEA AND PROCEED ТO QUEENSTOWN TAXI RANK, DROP OFF AND PICK UP AND RETURN VIA SAME ROUTE. 092 KWANOKUTHULA - MIDDLEBURG CAPE _____ FROM KWANOKUTHULA TAXI RANK, LEFT INTO SKOSANA STREET, RIGHT INTO SKOSANA STREET LEFT AT N2, PASS KNYSNA VIA GEORGE, PASS WILLOWMORE, PASS ABERDEEN, PASS GRAAFF REINET AND PROCEED TO MIDDELBURG CAPE TAXI RANK AND RETURN BY THE SAME ROUTE. 093 KWANOKUTHULA - LADY FRERE _____

FROM KWANOKUTHULA TAXI RANK, LEFT INTO SKOSANA STREET, RIGHT INTO SISHUBA

STREET, RIGHT AT N2, PASS HUMANSDORP VIA NJOLI SQUARE, VIA GRAHAMSTOWN, VTA FORT BEAUFORT, VIA SADA / WHITTLESEA VIA QUEENSTOWN PROCEED TO LADY FRERE AND RETURN VIA SAME ROUTE. 094 KWANOKUTHULA - LUSIKISIKI _____ FROM KWANOKUTHULA TAXI RANK, LEFT INTO SKOSANA STREET, RIGHT INTO SISHUBA STREET, RIGHT ON THE N2, PROCEED PAST HUMANSDORP, VIA NJOLI SQUARE, VIA GRAHAMSTOWN, VIA PEDDIE, THROUGH KING WILLIAM'S TOWN, PASS KOMGA, THROUGH BUTTERWORTH, VIA IDUTYWA, THROUGH, PASS THROUGH UMTATA, LIBODE AND PORT SΤ JOHNS, PROCEED TO LUSIKISIKI TAXI RANK AND RETURN VIA SAME ROUTE. 095 PLETTENBERG BAY - OUDTSHOORN _____ FROM PLETTENBERG BAY TAXI RANK VIA KNYSNA VIA MOSSELBAY PROCEED TO OUDTSHOORN TAXI RANK AND RETURN VIA THE SAME ROUTE. 096 KWANOKUTHULA - EAST LONDON _____ FROM KWANOKUTHULA TAXI RANK, LEFT INTO SKOSANA STREET, RIGHT INTO SISHUBA STREET, RIGHT ON N2, PROCEED VIA HUMANSDORP, VIA NJOLI SQUARE, PROCEED TO ALEXANDRIA , PASS THROUGH ALEXANDRIA PROCEED TOWARDS PORT ALFRED, PROCEED ΤO EAST LONDON, TURN LEFT AT BUFFOLO STREET AND AGAIN LEFT TO EMTHINI TAXI RANK IN EAST LONDON. 097 KWANOKUTHULA - MDANTSANE ------FROM KWANOKUTHULA TAXI RANK, LEFT INTO SKOSANA STREET, RIGHT INTO SKOSANA RIGHT ON N2, PROCEED VIA HUMANSDORP, VIA NJOLI SQUARE, VIA GRAHAMSTOWN, VTA PEDDIE, THROUGH KING WILLIAM'S TOWN, PASS BERLIN, PROEED TO MDANTSANE TAXT RANK. OP.8247842. (2) N NDONELA N ID NO 5812045997080. (3) DISTRICT: KNYSNA. POSTAL ADDRESS: 7262 PHASE 3, KWANOKUTHULA, PLETTENBERG BAY, 6600. (4) NEW APPLICATION. (5) 1 X 14 PASSENGERS. (6) THE CONVEYANCE OF TAXI PASSENGERS. (7) AUTHORITY: 777 KWANONKUTHULA - PLETTENBERG BAY _____ FROM TAXI RANK AT CORNER OF SKOSANA AND SISHUBU STREETS KWANONKUTHULA, TNTO SISHUBA STREET, RIGHT INTO N2, ALONG N2, RIGHT INTO MARINE DRIVE, LEFT TNTO SEAWITCH AVE TO THE TAXI RANK IN PLETTENBERG BAY AND RETURN ALONG THE SAME ROUTE. 826 PLETTENBERG BAY - KNYSNA ------FROM TAXI RANK AT PLETTENBERG BAY INTO HIGH STREET RIGHT INTO MARINE ROAD LEFT INTO N2 LINK TO MAIN STREET KNYSNA LEFT INTO GREY STREET LEFT INTO NELSON STREET TO TAXI RANK AT KNYSNA AND RETURN ALONG THE SAME ROUTE. N5 PLETTENBERG BAY - MARKET SQUARE FROM PLETTENBERG BAY TAXI RANK, LEFT INTO HIGH STREET, LEFT INTO BEACON WAY, LEFT INTO MARKET SQUARE AND RETURN ALONG THE SAME ROUTE. KWANOKUTHULA - DUNES AREA ------FROM KWANOKUTHULA TAXI RANK INTO SISHUBA STREET, RIGHT ONTO N2, LEFT INTO

No. 35652 23

PIESANG ROAD, RIGHT TO ROBBERG ROAD, LONGSHIPS DRIVE AND BACK THE SAME ROUTE KWANOKUTHULA - KEURBOOMS _____ FROM KWANOKUTHULA TAXI RANK INTO SISHUBA STREET, RIGHT ONTO N2, RIGHT TO KEURBOOMS STAND AND BACK THE SAME ROUTE. PLETTENBERG BAY - BOSSIESGIF AND QOLWENI _____ FROM PLETTENBERG BAY TAXI RANK INTO HIGH STREET, RIGHT INTO MARINE DRIVE THROUGH CROSS THE N2 CIRCLE INTO PLETTENBERG BAY INDUSTRIAL TO QOLWENI AND BOSSIESGIF AND BACK THE SAME ROUTE. OP.8247843. (2) MATSOKO SIPHO JOSEPH SJ ID NO 6112075750080. (3) DISTRICT: KNYSNA. POSTAL ADDRESS: P O BOX 627, PLETTENBERG BAY, 6600. (4) NEW APPLICATION. (5) 1 X 15 PASSENGERS. (6) THE CONVEYANCE OF TAXI PASSENGERS. (7) AUTHORITY: 777 KWANONKUTHULA - PLETTENBERG BAY _____ FROM TAXI RANK AT CORNER OF SKOSANA AND SISHUBU STREETS KWANONKUTHULA, INTO SISHUBA STREET, RIGHT INTO N2, ALONG N2, RIGHT INTO MARINE DRIVE, LEFT INTO SEAWITCH AVE TO THE TAXI RANK IN PLETTENBERG BAY AND RETURN ALONG THE SAME ROUTE. 826 PLETTENBERG BAY - KNYSNA _____ FROM TAXI RANK AT PLETTENBERG BAY INTO HIGH STREET RIGHT INTO MARINE ROAD LEFT INTO N2 LINK TO MAIN STREET KNYSNA LEFT INTO GREY STREET LEFT INTO NELSON STREET TO TAXI RANK AT KNYSNA AND RETURN ALONG THE SAME ROUTE. N5 PLETTENBERG BAY - MARKET SQUARE _____ FROM PLETTENBERG BAY TAXI RANK, LEFT INTO HIGH STREET, LEFT INTO BEACON WAY, LEFT INTO MARKET SQUARE AND RETURN ALONG THE SAME ROUTE. KWANOKUTHULA - DUNES AREA _____ FROM KWANOKUTHULA TAXI RANK INTO SISHUBA STREET, RIGHT ONTO N2, LEFT INTO PIESANG ROAD, RIGHT TO ROBBERG ROAD, LONGSHIPS DRIVE AND BACK THE SAME ROUTE KWANOKUTHULA - KEURBOOMS _____ FROM KWANOKUTHULA TAXI RANK INTO SISHUBA STREET, RIGHT ONTO N2, RIGHT TO KEURBOOMS STAND AND BACK THE SAME ROUTE. PLETTENBERG BAY - BOSSIESGIF AND QOLWENI _____ FROM PLETTENBERG BAY TAXI RANK INTO HIGH STREET, RIGHT INTO MARINE DRIVE THROUGH CROSS THE N2 CIRCLE INTO PLETTENBERG BAY INDUSTRIAL TO QOLWENI AND BOSSIESGIF AND BACK THE SAME ROUTE. OP.8247844. (2) ZWELINZIMA MDATYULWA ID NO 6403046191086. (3) DISTRICT: KNYSNA. POSTAL ADDRESS: 1980 WELCOME LOCATION, PLETTENBERG BAY, PLETTENBERG BAY, 6530. (4) NEW APPLICATION. (5) 1 X 15 PASSENGERS. (6) THE CONVEYANCE OF TAXI PASSENGERS. (7) AUTHORITY: 777 KWANONKUTHULA - PLETTENBERG BAY _____

FROM TAXI RANK AT CORNER OF SKOSANA AND SISHUBU STREETS KWANONKUTHULA, TNTO SISHUBA STREET, RIGHT INTO N2, ALONG N2, RIGHT INTO MARINE DRIVE, LEFT INTO SEAWITCH AVE TO THE TAXI RANK IN PLETTENBERG BAY AND RETURN ALONG THE SAME ROUTE. 826 PLETTENBERG BAY - KNYSNA _____ FROM TAXI RANK AT PLETTENBERG BAY INTO HIGH STREET RIGHT INTO MARINE ROAD LEFT INTO N2 LINK TO MAIN STREET KNYSNA LEFT INTO GREY STREET LEFT INTO NELSON STREET TO TAXI RANK AT KNYSNA AND RETURN ALONG THE SAME ROUTE. N5 PLETTENBERGBAAI - MARKET SQUARE _____. VANAF PLETTENBERGBAAI TAXI STAANPLEK, LINKS IN HIGHSTRAAT, LINKS IN BEACON WEG, LINKS IN BY MARKET SQUARE EN TERUG OOR DIESELFDE ROETE. KWANOKUTHULA - DUNES AREA FROM KWANOKUTHULA TAXI RANK INTO SISHUBA STREET, RIGHT IN N2, LEFT IN PIESANG ROAD, RIGHT TO ROBBERG ROAD, LONGSHIPS DRIVE AND BACK SAME ROUTE. KWANOKUTHULA - KEURBOOMS _____ FROM KWANOTHULA TAXI RANK INTO SISHUBA STREET, RIGHT IN N2, RIGHT TO KEURBOOMS STAND AND BACK SAME ROUTE. PLETTENBERG BAY - BOSSIESGIF AND QOLWENI _____ FROM PLETTENBERG BAY TAXI RANK INTO HIGH STREET, RIGHT IN MARINE DRIVE THROUGH CROSS THE N2 CIRCLE INTO PLETTENBERG BAY INDUSTRIAL TO QOLWENI AND BOSSIESGIF AND BACK SAME ROUTE. OP.8248812. (2) DINGISWAYO SAZISO S ID NO 6405095668088. (3) DISTRICT: WYNBERG. POSTAL ADDRESS: 43341 KWAKHO STREET, MAKHAZA, KHAYELITSHA, 7784. (4) NEW APPLICATION. (5) 1 X 14 PASSENGERS. (6) THE CONVEYANCE OF TAXI PASSENGERS. (7) AUTHORITY: D29.KHAYELITSHA - MOWBRAY _____ FROM TAXI RANK IN SITE C KHAYELITSHA, RIGHT INTO HOZA STREET, LEFT INTO LANSDOWNE EXTENSION, LEFT ONTO N2, LEFT INTO RAPENBERG/FOREST DRIVE, RIGHT INTO KLIPFONTEIN ROAD, KLIPFONTEIN ROAD BECOMES DURBAN ROAD, ALONG DURBAN ROAD INTO TAXI RANK AT MOWBRAY AND RETURN ALONG THE SAME ROUTE. 977.KHAYELITSHA - GATESVILLE _____ FROM TAXI RANK AT SITE C KHAYELITSHA, RIGHT INTO HOZA STREET, LEFT INTO LANSDOWNE EXT, LEFT INTO MEW WAY, LEFT ONTO N2, LEFT INTO VANGUARD DRIVE, RIGHT INTO KLIPFONTEIN ROAD, LEFT INTO OLD KLIPFONTEIN ROAD, LEFT INTO TAXT RANK AT GATESVILLE AND RETURN ALONG THE SAME ROUTE. 979.KHAYELITSHA - ATHLONE _____ FROM TAXI RANK AT SITE C KHAYELITSHA, RIGHT INTO HOZA STREET, LEFT INTO LANSDOWNE EXT, LEFT INTO MEW WAY, LEFT ONTO N2, LEFT INTO VANGUARD DRIVE, RIGHT INTO KLIPFONTEIN ROAD, LEFT INTO OLD KLIPFONTEIN ROAD, LEFT INTO TAXI RANK AT GATESVILLE AND RETURN ALONG THE SAME ROUTE. E81.KUWAIT - MACASSAR

_____ FROM TAXI RANK IN SITE C KUWAIT, RIGHT INTO SOLOMON TSHUKU STREET, LEFT INTO LANSDOWNE ROAD, RIGHT INTO MEW WAY, LEFT INTO PAMA ROAD, LEFT INTO BONGA DRIVE (M45), INTO SULANI DRIVE, INTO NYATHI AVE, INTO LANSDOWNE ROAD, RIGHT INTO FUKUTHA ROAD, INTO CEKECHA ROAD TO MACASSAR AND RETURN ALONG THE SAME ROUTE. E79.KUWAIT - HARARE _____ FROM TAXI RANK IN SITE C KUWAIT, LEFT INTO SOLOMON TSHUKU STREET, LEFT INTO MAPHONGWANA AVE, RIGHT INTO LANSDOWNE ROAD, INTO LUZUKO AND DRIFTSAND, INTO OLD FAURE ROAD, BACK INTO LANSDOWNE ROAD, RIGHT INTO MEW WAY, LEFT INTO PAMA ROAD, RIGHT INTO KUSANA ROAD, RIGHT INTO MAKABENI ROAD, LEFT INTO SPINE ROAD, LEFT INTO NTLAZANE ROAD, RIGHT INTO STEVE BIKO ROAD, LEFT TNTO BUKWAYO ROAD, RIGHT INTO NCUMO ROAD, RIGHT INTO FUNZA STREET, INTO KUYASA, INTO WALTER SISULU ROAD, INTO MAKAYA OSCAR MPETHA, INTO TAMBO ROAD, INTO BATANDWA NDONDO ROAD TO HARARE AND RETURN ALONG THE SAME ROUTE. E80.KUWAIT - MAKAZA _____ FROM TAXI RANK IN SITE C KUWAIT, RIGHT INTO SOLOMON TSHUKU STREET, LEFT INTO LANSDOWNE ROAD, RIGHT INTO MEW WAY, LEFT INTO PAMA ROAD, LEFT INTO BONGA DRIVE (M45), INTO SULANI DRIVE, INTO NYATHI AVE, INTO LANSDOWNE ROAD, RIGHT INTO FUKUTHA ROAD, INTO CEKECHA ROAD TO MACASSAR AND RETURN ALONG THE SAME ROUTE. 29.KHAYELITSHA - MOWBRAY _____ FROM TAXI RANK AT SITE C, LEFT INTO LANSDOWNE ROAD TOWARDS MEW WAY, LEFT AΤ TRAFFIC SIGNALS AT MEW WAY, LEFT ONTO N2, PROCEED ALONG N2, LEFT INTO BORCHARDS QUARRY ROAD, INTO KLIPFONTEIN ROAD WHICH BECOMES DURBAN ROAD TO TAXI RANK AT EASTERN SIDE OF MOWBRAY RAILWAY STATION MOWBRAY AND RETURN ALONG THE SAME ROUTE. E98.KHAYELITSHA - UMTATA _____ FROM THE TAXI RANK AT THE TREK GARAGE IN LANSDOWNE ROAD KHAYELITSHA, LEFT INTO MEW WAY, LEFT ONTO R300, ONTO N1, ALONG N1 TO BEAUFORT WEST, INTO DONKIN STREET, RIGHT INTO VOORTREKKER STREET, INTO R61, ALONG R61 TO ABERDEEN, LEFT ONTO R57 TO GRAAFF REINET, THEN ALONG THE R61 TO QUEENSTOWN, RIGHT INTO ROBERTSON ROAD, RIGHT INTO CALDERWOOD STREET TO TAXI RANK IN CALDERWOOD STREET QUEENSTOWN, INTO R61 TO TAXI RANK IN UMTATA AND RETURN ALONG THE SAME ROUTE. E97.KHAYELITSHA - MDANTSANE -------FROM TAXI RANK AT THE TREK GARAGE IN KHAYELITSHA, INTO LANSDOWNE ROAD, LEFT INTO MEW WAY, RIGHT ONTO N2, ALONG N2 TO PORT ELIZABETH, INTO R72, ALONG R72 TO TAXI RANK IN MDANTSANE AND RETURN ALONG THE SAME ROUTE SUBJECT TO THE CONDITION THAT ON THE FORWARD JOURNEY NO PASSENGERS ARE PICKED -UP AFTER LEAVING KHAYELITSHA AND ON THE RETURN JOURNEY NO PASSENGERS ARE

DROPPED-OFF BEFORE REACHING KHAYELITSHA.

E99.KHAYELITSHA - MDANTSANE _____ FROM THE TREK GARAGE IN LANSDOWNE ROAD KHAYELITSHA, LEFT INTO MEW WAY, LEFT ONTO N2, LEFT ONTO R300, ONTO N1, ALONG N1 TO BEAUFORT WEST, RIGHT INTO R61, ALONG R61 TOWARDS GRAAFF REINETTE, TURN RIGHT TO PORT ELIZABETH, THROUGH JANSENVILLE, SOMERSET EAST, ADELAIDE, FORT BEAUFORT, MADALA, ALICE, KING WILLIAMS TOWN TO MDANTSANE AND RETURN ALONG THE SAME ROUTE SUBJECT TO THE CONDITION THAT ON THE FORWARD JOURNEY NO PASSENGERS ARE PICKED -UP AFTER LEAVING KHAYELITSHA AND ON THE RETURN JOURNEY NO PASSENGERS ARE DROPPED-OFF BEFORE REACHING KHAYELITSHA. M51.KHAYELITSHA - MATATIELE ------FROM TAXI RANK AT THE TREK GARAGE IN LANSDOWNE ROAD KHAYELITSHA, LEFT TNTO MEW-WAY, LEFT ONTO R300, ONTO N1 ALONG N1 TO BEAUFORT WEST, INTO DONKIN STREET, RIGHT INTO VOORTREKKER STREET, INTO R61 TO ABERDEEN, LEFT ONTO R57 TO GRAAF REINET, LEFT ONTO N10 TO MIDDELBURG, LEFT ONTO R58 TO STEYNSBURG, MOLTENO, DORDRECHT, ELLIOT, INDWE, MACLAER, MOUNT FLETCHER STRAIGHT TO MATATIELE AND RETURN THE SAME ROUTE. E20.KHAYELITSHA - TSOLO ------FROM TAXI RANK AT THE TREK GARAGE KHAYELITSHA, INTO LANSDOWNE ROAD, LEFT INTO MEW WAY, LEFT ONTO N2, ALONG N2, LEFT ONTO R300 TOWARDS N1, ONTO N1, ALONG N1 TO RICHMOND, RIGHT ONTO R398, ALONG R398 TO MIDDELBURG, ONTO R56, ALONG R56 TO INDWE, RIGHT ONTO R396, ALONG R396 TO TAXI RANK AT TSOLO AND RETURN ALONG THE SAME ROUTE. F61.KHAYELITSHA - TELLE BRIDGE _____ FROM TAXI RANK AT TREK GARAGE IN LANSDOWNE ROAD KHAYELITSHA, LEFT INTO MEW WAY, LEFT ONTO N2, ALONG N2 TO R300, ONTO R300 TO N1, ONTO N1 TO COLESBERG, RIGHT ONTO R58 TO LADY GREY, RIGHT ONTO R393 TO STERKSPRUIT ONTO PALMIET ΑТ TELLE BRIDGE AND RETURN ALONG THE SAME ROUTE. L80.KHAYELITSHA - WILLOWVALE _____ FROM TAXI RANK AT THE TREK GARAGE IN LANSDOWNE ROAD KHAYELITSHA, LEFT TNTO MEW WAY, LEFT ONTO R300, ONTO N1 ALONG N1 TO BEAUFORT WEST, INTO DONKIN STREET, RIGHT INTO VOORTREKKER STREET, INTO R61, ALONG R61 TO ABERDEEN, LEFT ONTO R57 TO GRAAFF REINET, THEN ALONG THE R61 TO QUEENSTOWN, COFIMVABA, TSOMO, NGQAMAKHWE, BUTTERWORTH, IDUTYWA STRAIGHT TO WILLOWVALE AND RETURN. C38.KHAYELITSHA - QUEENSTOWN _____ FROM THE TAXI RANK AT THE TREK GARAGE IN LANSDOWNE ROAD KHAYELITSHA, LEFT INTO MEW WAY, LEFT ONTO R300, ONTO N1, ALONG N1 TO BEAUFORT WEST, INTO DONKIN STREET, RIGHT INTO VOORTREKKER STREET, INTO R61, ALONG R61 TO ABERDEEN, LEFT ONTO R57 TO GRAAFF REINET, THEN ALONG THE R61 TO QUEENSTOWN,

RIGHT INTO ROBERTSON ROAD, RIGHT INTO CALDERWOOD STREET TO TAXI RANK IN

CALDERWOOD STREET QUEENSTOWN AND RETURN ALONG THE SAME ROUTE. M39.KHAYELITSHA - EAST LONDON -------FROM KHAYELITSHA VIA SOMERSET WEST, SWELLENDAM, RIVERSDALE, GEORGE, KNYSNA, HUMANSDORP, PORT ELIZABETH, GRAHAMSTOWN, PEDDIE, KING WILLIAM'S TOWN TO EAST LONDON AND RETURN SUBJECT TO THE CONDITION THAT NO PERSONS MAY BE PICKED UP ON THE FORWARD JOURNEY AFTER LEAVING KHAYELITSHA AND ON THE RETURN JOURNEY NO PERSONS TO BE PICKED UP AFTER LEAVING EAST LONDON AND NOT SET DOWN BEFORE REACHING KHAYELITSHA. F55.KHAYELITSHA - KING WILLIAMSTOWN FROM TAXI RANK AT THE TREK GARAGE IN KHAYELITSHA, INTO LANSDOWNE ROAD, LEFT INTO MEW WAY, RIGHT ONTO N2, ALONG N2 TO KING WILLIAMSTOWN AND RETURN ALONG THE SAME ROUTE. L79.KHAYELITSHA - LADY FRERE _____ FROM TAXI RANK AT THE TREK GARAGE IN LANSDOWNE ROAD KHAYELITSHA, LEFT INTO MEW WAY, LEFT ONTO R300, ONTO N1 ALONG N1 TO BEAUFORT WEST INTO DONKIN STREET, RIGHT INTO VOORTREKKER STREET, INTO R61, ALONG R61 TO ABERDEEN, LEFT ONTO R57 TO GRAAF REINET, THEN ALONG THE R61 TO QUEENSTOWN, STRAIGHT TO LADY FRERE AND RETURN THE SAME ROUTE. E9.KHAYELITSHA - EAST LONDON FROM TAXI RANK AT THE TREK GARAGE IN KHAYELITSHA, INTO LANSDOWNE ROAD, LEFT INTO MEW WAY, RIGHT ONTO N2, ALONG N2 TO KING WILLIAMS TOWN, ALONG N2 TO THE AMALINDA OFF-RAMP IN EAST LONDON, PROCEED ALONG THE OFF-RAMP TO THE STOP STREET, TURN RIGHT INTO VOORTREKKER ROAD AND PROCEED ALONG VOORTREKKER ROAD WHICH BECOMES AMALINDA MAIN ROAD TO THE FRERE HOSPITAL, TURN RIGHT INTO LENNOX ROAD AND PROCEED TO THE 4 WAY STOP AT THE ORIENTAL PLAZA, PROCEED ALONG MILNER ROAD TO THE STOP STREET, TURN RIGHT INTO ST. JOHN'S ROAD TO THE ROBOT, THEN TURN LEFT INTO NORTH WEST EXPRESS WAY, PROCEED ALONG NORTH WEST EXPRESS WAY WHICH BECOMES BUFFALO STREET, TURN INTO EAST LONDON TAXI CITY RANK AND RETURN. 060.KHAYELITSHA - MDANTSANE FROM KHAYELITSHA LEFT INTO MEW WAY, LEFT ONTO R300, RIGHT ONTO N1 ALONG Ν1 TO BEAUFORT WEST RIGHT ONTO R61 TO ABERDEEN, RIGHT ONTO R63 TO KEISKAMMAHOEK, PROCEED ALONG R352 TO TANDALA, LEFT ONTO N2 TO KING WILLIAMS TOWN, RIGHT INTO WELLINGTON STREET TO TAXI RANK IN KING WILLIAMS TOWN, MDANTSANE AND RETURN THE SAME ROUTE. 061.KHAYELITSHA - MDANTSANE -------FROM KHAYELITSHA LEFT INTO MEW WAY, RIGHT ONTO N2, PAST SOMERSET WEST, GRABOUW, CALEDON, SWELLENDAM, RIVERSDALE, GEORGE, KNYSNA, HUMANSDORP, PORT ELIZABETH, GRAHAMSTOWN TO FISH RIVER NEAR PEDDIE AND RAY TO KING WILLIAMS

TOWN MDANTSANE AND RETURN THE SAME ROUTE.

OP.8248813. (2) NAKANI MANELISI DECEMBER MD ID NO 6112185673081. (3) DISTRICT: WYNBERG. POSTAL ADDRESS: X115 SITE B, BUTI AVENUE, KHAYELITSHA, 7784. (4) NEW APPLICATION. (5) 1 X 20 PASSENGERS. (6) THE CONVEYANCE OF OTHER. (7) AUTHORITY: D29.KHAYELITSHA - MOWBRAY _____ FROM TAXI RANK IN SITE C KHAYELITSHA, RIGHT INTO HOZA STREET, LEFT INTO LANSDOWNE EXTENSION, LEFT ONTO N2, LEFT INTO RAPENBERG/FOREST DRIVE, RIGHT INTO KLIPFONTEIN ROAD, KLIPFONTEIN ROAD BECOMES DURBAN ROAD, ALONG DURBAN ROAD INTO TAXI RANK AT MOWBRAY AND RETURN ALONG THE SAME ROUTE. 977.KHAYELITSHA - GATESVILLE _____ FROM TAXI RANK AT SITE C KHAYELITSHA, RIGHT INTO HOZA STREET, LEFT INTO LANSDOWNE EXT, LEFT INTO MEW WAY, LEFT ONTO N2, LEFT INTO VANGUARD DRIVE, RIGHT INTO KLIPFONTEIN ROAD, LEFT INTO OLD KLIPFONTEIN ROAD, LEFT INTO TAXT RANK AT GATESVILLE AND RETURN ALONG THE SAME ROUTE. 979.KHAYELITSHA - ATHLONE ------FROM TAXI RANK AT SITE C KHAYELITSHA, RIGHT INTO HOZA STREET, LEFT INTO LANSDOWNE EXT, LEFT INTO MEW WAY, LEFT ONTO N2, LEFT INTO VANGUARD DRIVE, RIGHT INTO KLIPFONTEIN ROAD, LEFT INTO OLD KLIPFONTEIN ROAD, RIGHT INTO DOBSON STREET TO TAXI RANK AT ATHLONE AND RETURN ALONG THE SAME ROUTE. E81.KUWAIT - MACASSAR ------FROM TAXI RANK IN SITE C KUWAIT, RIGHT INTO SOLOMON TSHUKU STREET, LEFT INTO LANSDOWNE ROAD, RIGHT INTO MEW WAY, LEFT INTO PAMA ROAD, LEFT INTO BONGA DRIVE (M45), INTO SULANI DRIVE, INTO NYATHI AVE, INTO LANSDOWNE ROAD, RIGHT INTO FUKUTHA ROAD, INTO CEKECHA ROAD TO MACASSAR AND RETURN ALONG THE SAME ROUTE. E79.KUWAIT - HARARE _____ FROM TAXI RANK IN SITE C KUWAIT, LEFT INTO SOLOMON TSHUKU STREET, LEFT INTO MAPHONGWANA AVE, RIGHT INTO LANSDOWNE ROAD, INTO LUZUKO AND DRIFTSAND, INTO OLD FAURE ROAD, BACK INTO LANSDOWNE ROAD, RIGHT INTO MEW WAY, LEFT INTO PAMA ROAD, RIGHT INTO KUSANA ROAD, RIGHT INTO MAKABENI ROAD, LEFT INTO SPINE ROAD, LEFT INTO NTLAZANE ROAD, RIGHT INTO STEVE BIKO ROAD, LEFT TNTO BUKWAYO ROAD, RIGHT INTO NCUMO ROAD, RIGHT INTO FUNZA STREET, INTO KUYASA, INTO WALTER SISULU ROAD, INTO MAKAYA OSCAR MPETHA, INTO TAMBO ROAD, INTO BATANDWA NDONDO ROAD TO HARARE AND RETURN ALONG THE SAME ROUTE. E80.KUWAIT - MAKAZA _____ FROM TAXI RANK IN SITE C KUWAIT, LEFT INTO SOLOMON TSHUKU STREET, LEFT TNTO MAPHONGWANA AVE, RIGHT INTO LANSDOWNE ROAD, INTO LUZUKO AND DRIFTSAND, TNTO OLD FAURE ROAD, BACK INTO LANSDOWNE ROAD, RIGHT INTO MEW WAY, LEFT INTO PAMA ROAD, RIGHT INTO KUSANA ROAD, RIGHT INTO MAKABENI ROAD, LEFT INTO SPINE ROAD, INTO LWANDLE DRIVE, INTO ALBERTINA SISULU, INTO MONGEZI ROAD, INTO LAWULO, RIGHT INTO LANSDOWNE ROAD, INTO TUTUAVE, RIGHT INTO LINDELA ROAD TO MAKAZA AND RETURN ALONG THE SAME ROUTE.

29.KHAYELITSHA - MOWBRAY _____ FROM TAXI RANK AT SITE C, LEFT INTO LANSDOWNE ROAD TOWARDS MEW WAY, LEFT AΤ TRAFFIC SIGNALS AT MEW WAY, LEFT ONTO N2, PROCEED ALONG N2, LEFT INTO BORCHARDS QUARRY ROAD, INTO KLIPFONTEIN ROAD WHICH BECOMES DURBAN ROAD TO TAXI RANK AT EASTERN SIDE OF MOWBRAY RAILWAY STATION MOWBRAY AND RETURN ALONG THE SAME ROUTE. E98.KHAYELITSHA - UMTATA _____ FROM THE TAXI RANK AT THE TREK GARAGE IN LANSDOWNE ROAD KHAYELITSHA, LEFT INTO MEW WAY, LEFT ONTO R300, ONTO N1, ALONG N1 TO BEAUFORT WEST, INTO DONKIN STREET, RIGHT INTO VOORTREKKER STREET, INTO R61, ALONG R61 TO ABERDEEN, LEFT ONTO R57 TO GRAAFF REINET, THEN ALONG THE R61 TO QUEENSTOWN, RIGHT INTO ROBERTSON ROAD, RIGHT INTO CALDERWOOD STREET TO TAXI RANK IN CALDERWOOD STREET QUEENSTOWN, INTO R61 TO TAXI RANK IN UMTATA AND RETURN ALONG THE SAME ROUTE. 060.KHAYELITSHA - MDANTSANE _____ FROM KHAYELITSHA LEFT INTO MEW WAY, LEFT ONTO R300, RIGHT ONTO N1 ALONG N1TO BEAUFORT WEST RIGHT ONTO R61 TO ABERDEEN, RIGHT ONTO R63 TO KEISKAMMAHOEK, PROCEED ALONG R352 TO TANDALA, LEFT ONTO N2 TO KING WILLIAMS TOWN, RIGHT INTO WELLINGTON STREET TO TAXI RANK IN KING WILLIAMS TOWN, MDANTSANE AND RETURN THE SAME ROUTE. 061.KHAYELITSHA - MDANTSANE _____ FROM KHAYELITSHA LEFT INTO MEW WAY, RIGHT ONTO N2, PAST SOMERSET WEST, GRABOUW, CALEDON, SWELLENDAM, RIVERSDALE, GEORGE, KNYSNA, HUMANSDORP, PORT ELIZABETH, GRAHAMSTOWN TO FISH RIVER NEAR PEDDIE AND RAY TO KING WILLIAMS TOWN MDANTSANE AND RETURN THE SAME ROUTE. E97.KHAYELITSHA - MDANTSANE _____ FROM TAXI RANK AT THE TREK GARAGE IN KHAYELITSHA, INTO LANSDOWNE ROAD, LEFT INTO MEW WAY, RIGHT ONTO N2, ALONG N2 TO PORT ELIZABETH, INTO R72, ALONG R72 TO TAXI RANK IN MDANTSANE AND RETURN ALONG THE SAME ROUTE SUBJECT TO THE CONDITION THAT ON THE FORWARD JOURNEY NO PASSENGERS ARE PICKED -UP AFTER LEAVING KHAYELITSHA AND ON THE RETURN JOURNEY NO PASSENGERS ARE DROPPED-OFF BEFORE REACHING KHAYELITSHA. E99.KHAYELITSHA - MDANTSANE _____ FROM THE TREK GARAGE IN LANSDOWNE ROAD KHAYELITSHA, LEFT INTO MEW WAY, LEFT ONTO N2, LEFT ONTO R300, ONTO N1, ALONG N1 TO BEAUFORT WEST, RIGHT INTO R61, ALONG R61 TOWARDS GRAAFF REINETTE, TURN RIGHT TO PORT ELIZABETH, THROUGH JANSENVILLE, SOMERSET EAST, ADELAIDE, FORT BEAUFORT, MADALA, ALICE. KING WILLIAMS TOWN TO MDANTSANE AND RETURN ALONG THE SAME ROUTE SUBJECT ΤO THE CONDITION THAT ON THE FORWARD JOURNEY NO PASSENGERS ARE PICKED -UP AFTER LEAVING KHAYELITSHA AND ON THE RETURN JOURNEY NO PASSENGERS ARE DROPPED-OFF BEFORE REACHING KHAYELITSHA. M51.KHAYELITSHA - MATATIELE _____

FROM TAXI RANK AT THE TREK GARAGE IN LANSDOWNE ROAD KHAYELITSHA, LEFT TNTO MEW-WAY, LEFT ONTO R300, ONTO N1 ALONG N1 TO BEAUFORT WEST, INTO DONKIN STREET, RIGHT INTO VOORTREKKER STREET, INTO R61 TO ABERDEEN, LEFT ONTO R57 TO GRAAF REINET, LEFT ONTO N10 TO MIDDELBURG, LEFT ONTO R58 TO STEYNSBURG, MOLTENO, DORDRECHT, ELLIOT, INDWE, MACLAER, MOUNT FLETCHER STRAIGHT TO MATATIELE AND RETURN THE SAME ROUTE. E20.KHAYELITSHA - TSOLO FROM TAXI RANK AT THE TREK GARAGE KHAYELITSHA, INTO LANSDOWNE ROAD, LEFT INTO MEW WAY, LEFT ONTO N2, ALONG N2, LEFT ONTO R300 TOWARDS N1, ONTO N1, ALONG N1 TO RICHMOND, RIGHT ONTO R398, ALONG R398 TO MIDDELBURG, ONTO R56, ALONG R56 TO INDWE, RIGHT ONTO R396, ALONG R396 TO TAXI RANK AT TSOLO AND RETURN ALONG THE SAME ROUTE. F61.KHAYELITSHA - TELLE BRIDGE FROM TAXI RANK AT TREK GARAGE IN LANSDOWNE ROAD KHAYELITSHA, LEFT INTO MEW WAY, LEFT ONTO N2, ALONG N2 TO R300, ONTO R300 TO N1, ONTO N1 TO COLESBERG, RIGHT ONTO R58 TO LADY GREY, RIGHT ONTO R393 TO STERKSPRUIT ONTO PALMIET AΤ TELLE BRIDGE AND RETURN ALONG THE SAME ROUTE. L80.KHAYELITSHA - WILLOWVALE -----FROM TAXI RANK AT THE TREK GARAGE IN LANSDOWNE ROAD KHAYELITSHA, LEFT INTO MEW WAY, LEFT ONTO R300, ONTO N1 ALONG N1 TO BEAUFORT WEST, INTO DONKIN STREET, RIGHT INTO VOORTREKKER STREET, INTO R61, ALONG R61 TO ABERDEEN, LEFT ONTO R57 TO GRAAFF REINET, THEN ALONG THE R61 TO QUEENSTOWN, COFIMVABA, TSOMO, NGQAMAKHWE, BUTTERWORTH, IDUTYWA STRAIGHT TO WILLOWVALE AND RETURN. C38.KHAYELITSHA - QUEENSTOWN ------FROM THE TAXI RANK AT THE TREK GARAGE IN LANSDOWNE ROAD KHAYELITSHA, LEFT INTO MEW WAY, LEFT ONTO R300, ONTO N1, ALONG N1 TO BEAUFORT WEST, INTO DONKIN STREET, RIGHT INTO VOORTREKKER STREET, INTO R61, ALONG R61 TO ABERDEEN, LEFT ONTO R57 TO GRAAFF REINET, THEN ALONG THE R61 TO QUEENSTOWN, RIGHT INTO ROBERTSON ROAD, RIGHT INTO CALDERWOOD STREET TO TAXI RANK IN CALDERWOOD STREET QUEENSTOWN AND RETURN ALONG THE SAME ROUTE. M39.KHAYELITSHA - EAST LONDON _____ FROM KHAYELITSHA VIA SOMERSET WEST, SWELLENDAM, RIVERSDALE, GEORGE, KNYSNA, HUMANSDORP, PORT ELIZABETH, GRAHAMSTOWN, PEDDIE, KING WILLIAM'S TOWN TO EAST LONDON AND RETURN SUBJECT TO THE CONDITION THAT NO PERSONS MAY BE PICKED UP ON THE FORWARD JOURNEY AFTER LEAVING KHAYELITSHA AND ON THE RETURN JOURNEY NO PERSONS TO BE PICKED UP AFTER LEAVING EAST LONDON AND NOT SET DOWN BEFORE REACHING KHAYELITSHA. F55.KHAYELITSHA - KING WILLIAMSTOWN FROM TAXI RANK AT THE TREK GARAGE IN KHAYELITSHA, INTO LANSDOWNE ROAD, LEFT

No. 35652 31

INTO MEW WAY, RIGHT ONTO N2, ALONG N2 TO KING WILLIAMSTOWN AND RETURN ALONG THE SAME ROUTE. L79.KHAYELITSHA - LADY FRERE ------FROM TAXI RANK AT THE TREK GARAGE IN LANSDOWNE ROAD KHAYELITSHA, LEFT TNTO MEW WAY, LEFT ONTO R300, ONTO N1 ALONG N1 TO BEAUFORT WEST INTO DONKIN STREET, RIGHT INTO VOORTREKKER STREET, INTO R61, ALONG R61 TO ABERDEEN, LEFT ONTO R57 TO GRAAF REINET, THEN ALONG THE R61 TO QUEENSTOWN, STRAIGHT TO LADY FRERE AND RETURN THE SAME ROUTE. E9.KHAYELITSHA - EAST LONDON _____ FROM TAXI RANK AT THE TREK GARAGE IN KHAYELITSHA, INTO LANSDOWNE ROAD, LEFT INTO MEW WAY, RIGHT ONTO N2, ALONG N2 TO KING WILLIAMS TOWN, ALONG N2 TO THE AMALINDA OFF-RAMP IN EAST LONDON, PROCEED ALONG THE OFF-RAMP TO THE STOP STREET, TURN RIGHT INTO VOORTREKKER ROAD AND PROCEED ALONG VOORTREKKER ROAD WHICH BECOMES AMALINDA MAIN ROAD TO THE FRERE HOSPITAL, TURN RIGHT INTO LENNOX ROAD AND PROCEED TO THE 4 WAY STOP AT THE ORIENTAL PLAZA, PROCEED ALONG MILNER ROAD TO THE STOP STREET, TURN RIGHT INTO ST. JOHN'S ROAD TO THE ROBOT, THEN TURN LEFT INTO NORTH WEST EXPRESS WAY, PROCEED ALONG NORTH WEST EXPRESS WAY WHICH BECOMES BUFFALO STREET, TURN INTO EAST LONDON TAXI CITY RANK AND RETURN. OP.8248814. (2) DINGISWAYO MLUNGISELELI M ID NO 7112275438089. (3) DISTRICT: WYNBERG. POSTAL ADDRESS: 22811 AMOS LENGIS, MAKHAYA, KHAYELITSHA, 7784. (4) NEW APPLICATION. (5) 1 X 16 PASSENGERS. (6) THE CONVEYANCE OF TAXI PASSENGERS. (7) AUTHORITY: D29.KHAYELITSHA - MOWBRAY _____ FROM TAXI RANK IN SITE C KHAYELITSHA, RIGHT INTO HOZA STREET, LEFT INTO LANSDOWNE EXTENSION, LEFT ONTO N2, LEFT INTO RAPENBERG/FOREST DRIVE, RIGHT INTO KLIPFONTEIN ROAD, KLIPFONTEIN ROAD BECOMES DURBAN ROAD, ALONG DURBAN ROAD INTO TAXI RANK AT MOWBRAY AND RETURN ALONG THE SAME ROUTE. 977.KHAYELITSHA - GATESVILLE _____ FROM TAXI RANK AT SITE C KHAYELITSHA, RIGHT INTO HOZA STREET, LEFT INTO LANSDOWNE EXT, LEFT INTO MEW WAY, LEFT ONTO N2, LEFT INTO VANGUARD DRIVE, RIGHT INTO KLIPFONTEIN ROAD, LEFT INTO OLD KLIPFONTEIN ROAD, LEFT INTO TAXT RANK AT GATESVILLE AND RETURN ALONG THE SAME ROUTE. 979.KHAYELITSHA - ATHLONE _____ FROM TAXI RANK AT SITE C KHAYELITSHA, RIGHT INTO HOZA STREET, LEFT INTO LANSDOWNE EXT, LEFT INTO MEW WAY, LEFT ONTO N2, LEFT INTO VANGUARD DRIVE, RIGHT INTO KLIPFONTEIN ROAD, LEFT INTO OLD KLIPFONTEIN ROAD, RIGHT INTO DOBSON STREET TO TAXI RANK AT ATHLONE AND RETURN ALONG THE SAME ROUTE. E81.KUWAIT - MACASSAR ------FROM TAXI RANK IN SITE C KUWAIT, RIGHT INTO SOLOMON TSHUKU STREET, LEFT INTO LANSDOWNE ROAD, RIGHT INTO MEW WAY, LEFT INTO PAMA ROAD, LEFT INTO BONGA DRIVE (M45), INTO SULANI DRIVE, INTO NYATHI AVE, INTO LANSDOWNE ROAD, RIGHT INTO FUKUTHA ROAD, INTO CEKECHA ROAD TO MACASSAR AND RETURN ALONG

THE

PORT

SAME ROUTE. E79.KUWAIT - HARARE FROM TAXI RANK IN SITE C KUWAIT, LEFT INTO SOLOMON TSHUKU STREET, LEFT INTO MAPHONGWANA AVE, RIGHT INTO LANSDOWNE ROAD, INTO LUZUKO AND DRIFTSAND, TNTO OLD FAURE ROAD, BACK INTO LANSDOWNE ROAD, RIGHT INTO MEW WAY, LEFT INTO PAMA ROAD, RIGHT INTO KUSANA ROAD, RIGHT INTO MAKABENI ROAD, LEFT INTO SPINE ROAD, LEFT INTO NTLAZANE ROAD, RIGHT INTO STEVE BIKO ROAD, LEFT TNTO BUKWAYO ROAD, RIGHT INTO NCUMO ROAD, RIGHT INTO FUNZA STREET, INTO KUYASA, INTO WALTER SISULU ROAD, INTO MAKAYA OSCAR MPETHA, INTO TAMBO ROAD, INTO BATANDWA NDONDO ROAD TO HARARE AND RETURN ALONG THE SAME ROUTE. E80.KUWAIT - MAKAZA _____ FROM TAXI RANK IN SITE C KUWAIT, LEFT INTO SOLOMON TSHUKU STREET, LEFT TNTO MAPHONGWANA AVE, RIGHT INTO LANSDOWNE ROAD, INTO LUZUKO AND DRIFTSAND, INTO OLD FAURE ROAD, BACK INTO LANSDOWNE ROAD, RIGHT INTO MEW WAY, LEFT INTO PAMA ROAD, RIGHT INTO KUSANA ROAD, RIGHT INTO MAKABENI ROAD, LEFT INTO SPINE ROAD, INTO LWANDLE DRIVE, INTO ALBERTINA SISULU, INTO MONGEZI ROAD, INTO LAWULO, RIGHT INTO LANSDOWNE ROAD, INTO TUTUAVE, RIGHT INTO LINDELA ROAD TO MAKAZA AND RETURN ALONG THE SAME ROUTE. 29.KHAYELITSHA - MOWBRAY _____ FROM TAXI RANK AT SITE C, LEFT INTO LANSDOWNE ROAD TOWARDS MEW WAY, LEFT AТ TRAFFIC SIGNALS AT MEW WAY, LEFT ONTO N2, PROCEED ALONG N2, LEFT INTO BORCHARDS QUARRY ROAD, INTO KLIPFONTEIN ROAD WHICH BECOMES DURBAN ROAD TO TAXI RANK AT EASTERN SIDE OF MOWBRAY RAILWAY STATION MOWBRAY AND RETURN ALONG THE SAME ROUTE. E98.KHAYELITSHA - UMTATA _____ FROM THE TAXI RANK AT THE TREK GARAGE IN LANSDOWNE ROAD KHAYELITSHA, LEFT INTO MEW WAY, LEFT ONTO R300, ONTO N1, ALONG N1 TO BEAUFORT WEST, INTO DONKIN STREET, RIGHT INTO VOORTREKKER STREET, INTO R61, ALONG R61 TO ABERDEEN, LEFT ONTO R57 TO GRAAFF REINET, THEN ALONG THE R61 TO QUEENSTOWN, RIGHT INTO ROBERTSON ROAD, RIGHT INTO CALDERWOOD STREET TO TAXI RANK IN CALDERWOOD STREET QUEENSTOWN, INTO R61 TO TAXI RANK IN UMTATA AND RETURN ALONG THE SAME ROUTE. 060.KHAYELITSHA - MDANTSANE _____ FROM KHAYELITSHA LEFT INTO MEW WAY, LEFT ONTO R300, RIGHT ONTO N1 ALONG Ν1 TO BEAUFORT WEST RIGHT ONTO R61 TO ABERDEEN, RIGHT ONTO R63 TO KEISKAMMAHOEK, PROCEED ALONG R352 TO TANDALA, LEFT ONTO N2 TO KING WILLIAMS TOWN, RIGHT INTO WELLINGTON STREET TO TAXI RANK IN KING WILLIAMS TOWN, MDANTSANE AND RETURN THE SAME ROUTE. 061.KHAYELITSHA - MDANTSANE _____ FROM KHAYELITSHA LEFT INTO MEW WAY, RIGHT ONTO N2, PAST SOMERSET WEST, GRABOUW, CALEDON, SWELLENDAM, RIVERSDALE, GEORGE, KNYSNA, HUMANSDORP,

ELIZABETH, GRAHAMSTOWN TO FISH RIVER NEAR PEDDIE AND RAY TO KING WILLIAMS TOWN MDANTSANE AND RETURN THE SAME ROUTE. E97.KHAYELITSHA - MDANTSANE _____ FROM TAXI RANK AT THE TREK GARAGE IN KHAYELITSHA, INTO LANSDOWNE ROAD, LEFT INTO MEW WAY, RIGHT ONTO N2, ALONG N2 TO PORT ELIZABETH, INTO R72, ALONG R72 TO TAXI RANK IN MDANTSANE AND RETURN ALONG THE SAME ROUTE SUBJECT TO THE CONDITION THAT ON THE FORWARD JOURNEY NO PASSENGERS ARE PICKED -UP AFTER LEAVING KHAYELITSHA AND ON THE RETURN JOURNEY NO PASSENGERS ARE DROPPED-OFF BEFORE REACHING KHAYELITSHA. E99.KHAYELITSHA - MDANTSANE _____ FROM THE TREK GARAGE IN LANSDOWNE ROAD KHAYELITSHA, LEFT INTO MEW WAY, LEFT ONTO N2, LEFT ONTO R300, ONTO N1, ALONG N1 TO BEAUFORT WEST, RIGHT INTO R61, ALONG R61 TOWARDS GRAAFF REINETTE, TURN RIGHT TO PORT ELIZABETH, THROUGH JANSENVILLE, SOMERSET EAST, ADELAIDE, FORT BEAUFORT, MADALA, ALICE. KING WILLIAMS TOWN TO MDANTSANE AND RETURN ALONG THE SAME ROUTE SUBJECT ΤO THE CONDITION THAT ON THE FORWARD JOURNEY NO PASSENGERS ARE PICKED -UP AFTER LEAVING KHAYELITSHA AND ON THE RETURN JOURNEY NO PASSENGERS ARE DROPPED-OFF BEFORE REACHING KHAYELITSHA. M51.KHAYELITSHA - MATATIELE ------FROM TAXI RANK AT THE TREK GARAGE IN LANSDOWNE ROAD KHAYELITSHA, LEFT TNTO MEW-WAY, LEFT ONTO R300, ONTO N1 ALONG N1 TO BEAUFORT WEST, INTO DONKIN STREET, RIGHT INTO VOORTREKKER STREET, INTO R61 TO ABERDEEN, LEFT ONTO R57 TO GRAAF REINET, LEFT ONTO N10 TO MIDDELBURG, LEFT ONTO R58 TO STEYNSBURG, MOLTENO, DORDRECHT, ELLIOT, INDWE, MACLAER, MOUNT FLETCHER STRAIGHT TO MATATIELE AND RETURN THE SAME ROUTE. E20.KHAYELITSHA - TSOLO _____ FROM TAXI RANK AT THE TREK GARAGE KHAYELITSHA, INTO LANSDOWNE ROAD, LEFT INTO MEW WAY, LEFT ONTO N2, ALONG N2, LEFT ONTO R300 TOWARDS N1, ONTO N1, ALONG N1 TO RICHMOND, RIGHT ONTO R398, ALONG R398 TO MIDDELBURG, ONTO R56, ALONG R56 TO INDWE, RIGHT ONTO R396, ALONG R396 TO TAXI RANK AT TSOLO AND RETURN ALONG THE SAME ROUTE. F61.KHAYELITSHA - TELLE BRIDGE _____ FROM TAXI RANK AT TREK GARAGE IN LANSDOWNE ROAD KHAYELITSHA, LEFT INTO MEW WAY, LEFT ONTO N2, ALONG N2 TO R300, ONTO R300 TO N1, ONTO N1 TO COLESBERG, RIGHT ONTO R58 TO LADY GREY, RIGHT ONTO R393 TO STERKSPRUIT ONTO PALMIET AТ TELLE BRIDGE AND RETURN ALONG THE SAME ROUTE. L80.KHAYELITSHA - WILLOWVALE _____ FROM TAXI RANK AT THE TREK GARAGE IN LANSDOWNE ROAD KHAYELITSHA, LEFT INTO MEW WAY, LEFT ONTO R300, ONTO N1 ALONG N1 TO BEAUFORT WEST, INTO DONKIN STREET, RIGHT INTO VOORTREKKER STREET, INTO R61, ALONG R61 TO ABERDEEN,

LEFT ONTO R57 TO GRAAFF REINET, THEN ALONG THE R61 TO QUEENSTOWN, COFIMVABA, TSOMO, NGQAMAKHWE, BUTTERWORTH, IDUTYWA STRAIGHT TO WILLOWVALE AND RETURN. C38.KHAYELITSHA - QUEENSTOWN _____ FROM THE TAXI RANK AT THE TREK GARAGE IN LANSDOWNE ROAD KHAYELITSHA, LEFT INTO MEW WAY, LEFT ONTO R300, ONTO N1, ALONG N1 TO BEAUFORT WEST, INTO DONKIN STREET, RIGHT INTO VOORTREKKER STREET, INTO R61, ALONG R61 TO ABERDEEN, LEFT ONTO R57 TO GRAAFF REINET, THEN ALONG THE R61 TO OUEENSTOWN. RIGHT INTO ROBERTSON ROAD, RIGHT INTO CALDERWOOD STREET TO TAXI RANK IN CALDERWOOD STREET QUEENSTOWN AND RETURN ALONG THE SAME ROUTE. M39.KHAYELITSHA - EAST LONDON _____ FROM KHAYELITSHA VIA SOMERSET WEST, SWELLENDAM, RIVERSDALE, GEORGE, KNYSNA, HUMANSDORP, PORT ELIZABETH, GRAHAMSTOWN, PEDDIE, KING WILLIAM'S TOWN TO EAST LONDON AND RETURN SUBJECT TO THE CONDITION THAT NO PERSONS MAY BE PICKED UP ON THE FORWARD JOURNEY AFTER LEAVING KHAYELITSHA AND ON THE RETURN JOURNEY NO PERSONS TO BE PICKED UP AFTER LEAVING EAST LONDON AND NOT SET DOWN BEFORE REACHING KHAYELITSHA. F55.KHAYELITSHA - KING WILLIAMSTOWN _____ FROM TAXI RANK AT THE TREK GARAGE IN KHAYELITSHA, INTO LANSDOWNE ROAD, LEFT INTO MEW WAY, RIGHT ONTO N2, ALONG N2 TO KING WILLIAMSTOWN AND RETURN ALONG THE SAME ROUTE. L79.KHAYELITSHA - LADY FRERE ------FROM TAXI RANK AT THE TREK GARAGE IN LANSDOWNE ROAD KHAYELITSHA, LEFT INTO MEW WAY, LEFT ONTO R300, ONTO N1 ALONG N1 TO BEAUFORT WEST INTO DONKIN STREET, RIGHT INTO VOORTREKKER STREET, INTO R61, ALONG R61 TO ABERDEEN, LEFT ONTO R57 TO GRAAF REINET, THEN ALONG THE R61 TO QUEENSTOWN, STRAIGHT TO LADY FRERE AND RETURN THE SAME ROUTE. E9.KHAYELITSHA - EAST LONDON FROM TAXI RANK AT THE TREK GARAGE IN KHAYELITSHA, INTO LANSDOWNE ROAD, LEFT INTO MEW WAY, RIGHT ONTO N2, ALONG N2 TO KING WILLIAMS TOWN, ALONG N2 TO THE AMALINDA OFF-RAMP IN EAST LONDON, PROCEED ALONG THE OFF-RAMP TO THE STOP STREET, TURN RIGHT INTO VOORTREKKER ROAD AND PROCEED ALONG VOORTREKKER ROAD WHICH BECOMES AMALINDA MAIN ROAD TO THE FRERE HOSPITAL, TURN RIGHT INTO LENNOX ROAD AND PROCEED TO THE 4 WAY STOP AT THE ORIENTAL PLAZA, PROCEED ALONG MILNER ROAD TO THE STOP STREET, TURN RIGHT INTO ST. JOHN'S ROAD TO THE ROBOT, THEN TURN LEFT INTO NORTH WEST EXPRESS WAY, PROCEED ALONG NORTH WEST EXPRESS WAY WHICH BECOMES BUFFALO STREET, TURN INTO EAST LONDON TAXI CITY RANK AND RETURN. OP.8248815. (2) DINGISWAYO SAZISO S ID NO 6405095668088. (3) DISTRICT: WYNBERG. POSTAL ADDRESS: 43341 KWAKHO STREET, MAKHAZA, KHAYELITSHA, 7784. (4) NEW APPLICATION. (5) 1 X 14 PASSENGERS. (6) THE CONVEYANCE OF TAXI PASSENGERS. (7) AUTHORITY: D29.KHAYELITSHA - MOWBRAY

FROM TAXI RANK IN SITE C KHAYELITSHA, RIGHT INTO HOZA STREET, LEFT INTO LANSDOWNE EXTENSION, LEFT ONTO N2, LEFT INTO RAPENBERG/FOREST DRIVE, RIGHT INTO KLIPFONTEIN ROAD, KLIPFONTEIN ROAD BECOMES DURBAN ROAD, ALONG DURBAN ROAD INTO TAXI RANK AT MOWBRAY AND RETURN ALONG THE SAME ROUTE. 977.KHAYELITSHA - GATESVILLE _____ FROM TAXI RANK AT SITE C KHAYELITSHA, RIGHT INTO HOZA STREET, LEFT INTO LANSDOWNE EXT, LEFT INTO MEW WAY, LEFT ONTO N2, LEFT INTO VANGUARD DRIVE, RIGHT INTO KLIPFONTEIN ROAD, LEFT INTO OLD KLIPFONTEIN ROAD, LEFT INTO TAXI RANK AT GATESVILLE AND RETURN ALONG THE SAME ROUTE. 979.KHAYELITSHA - ATHLONE _____ FROM TAXI RANK AT SITE C KHAYELITSHA, RIGHT INTO HOZA STREET, LEFT INTO LANSDOWNE EXT, LEFT INTO MEW WAY, LEFT ONTO N2, LEFT INTO VANGUARD DRIVE, RIGHT INTO KLIPFONTEIN ROAD, LEFT INTO OLD KLIPFONTEIN ROAD, RIGHT INTO DOBSON STREET TO TAXI RANK AT ATHLONE AND RETURN ALONG THE SAME ROUTE. E81.KUWAIT - MACASSAR _____ FROM TAXI RANK IN SITE C KUWAIT, RIGHT INTO SOLOMON TSHUKU STREET, LEFT INTO LANSDOWNE ROAD, RIGHT INTO MEW WAY, LEFT INTO PAMA ROAD, LEFT INTO BONGA DRIVE (M45), INTO SULANI DRIVE, INTO NYATHI AVE, INTO LANSDOWNE ROAD, RIGHT INTO FUKUTHA ROAD, INTO CEKECHA ROAD TO MACASSAR AND RETURN ALONG THE SAME ROUTE. E79.KUWAIT - HARARE _____ FROM TAXI RANK IN SITE C KUWAIT, LEFT INTO SOLOMON TSHUKU STREET, LEFT INTO MAPHONGWANA AVE, RIGHT INTO LANSDOWNE ROAD, INTO LUZUKO AND DRIFTSAND, INTO OLD FAURE ROAD, BACK INTO LANSDOWNE ROAD, RIGHT INTO MEW WAY, LEFT INTO PAMA ROAD, RIGHT INTO KUSANA ROAD, RIGHT INTO MAKABENI ROAD, LEFT INTO SPINE ROAD, LEFT INTO NTLAZANE ROAD, RIGHT INTO STEVE BIKO ROAD, LEFT INTO BUKWAYO ROAD, RIGHT INTO NCUMO ROAD, RIGHT INTO FUNZA STREET, INTO KUYASA, INTO WALTER SISULU ROAD, INTO MAKAYA OSCAR MPETHA, INTO TAMBO ROAD, INTO BATANDWA NDONDO ROAD TO HARARE AND RETURN ALONG THE SAME ROUTE. E80.KUWAIT - MAKAZA _____ FROM TAXI RANK IN SITE C KUWAIT, LEFT INTO SOLOMON TSHUKU STREET, LEFT TNTO MAPHONGWANA AVE, RIGHT INTO LANSDOWNE ROAD, INTO LUZUKO AND DRIFTSAND, INTO OLD FAURE ROAD, BACK INTO LANSDOWNE ROAD, RIGHT INTO MEW WAY, LEFT INTO PAMA ROAD, RIGHT INTO KUSANA ROAD, RIGHT INTO MAKABENI ROAD, LEFT INTO SPINE ROAD, INTO LWANDLE DRIVE, INTO ALBERTINA SISULU, INTO MONGEZI ROAD, INTO LAWULO, RIGHT INTO LANSDOWNE ROAD, INTO TUTUAVE, RIGHT INTO LINDELA ROAD TO MAKAZA AND RETURN ALONG THE SAME ROUTE. 29.KHAYELITSHA - MOWBRAY _____ FROM TAXI RANK AT SITE C, LEFT INTO LANSDOWNE ROAD TOWARDS MEW WAY, LEFT AΤ TRAFFIC SIGNALS AT MEW WAY, LEFT ONTO N2, PROCEED ALONG N2, LEFT INTO

BORCHARDS QUARRY ROAD, INTO KLIPFONTEIN ROAD WHICH BECOMES DURBAN ROAD TO

TAXI RANK AT EASTERN SIDE OF MOWBRAY RAILWAY STATION MOWBRAY AND RETURN ALONG THE SAME ROUTE. E98.KHAYELITSHA - UMTATA _____ FROM THE TAXI RANK AT THE TREK GARAGE IN LANSDOWNE ROAD KHAYELITSHA, LEFT INTO MEW WAY, LEFT ONTO R300, ONTO N1, ALONG N1 TO BEAUFORT WEST, INTO DONKIN STREET, RIGHT INTO VOORTREKKER STREET, INTO R61, ALONG R61 TO ABERDEEN, LEFT ONTO R57 TO GRAAFF REINET, THEN ALONG THE R61 TO QUEENSTOWN, RIGHT INTO ROBERTSON ROAD, RIGHT INTO CALDERWOOD STREET TO TAXI RANK IN CALDERWOOD STREET QUEENSTOWN, INTO R61 TO TAXI RANK IN UMTATA AND RETURN ALONG THE SAME ROUTE. 060.KHAYELITSHA - MDANTSANE _____ FROM KHAYELITSHA LEFT INTO MEW WAY, LEFT ONTO R300, RIGHT ONTO N1 ALONG Ν1 TO BEAUFORT WEST RIGHT ONTO R61 TO ABERDEEN, RIGHT ONTO R63 TO KEISKAMMAHOEK, PROCEED ALONG R352 TO TANDALA, LEFT ONTO N2 TO KING WILLIAMS TOWN, RIGHT INTO WELLINGTON STREET TO TAXI RANK IN KING WILLIAMS TOWN, MDANTSANE AND RETURN THE SAME ROUTE. 061.KHAYELITSHA - MDANTSANE FROM KHAYELITSHA LEFT INTO MEW WAY, RIGHT ONTO N2, PAST SOMERSET WEST, GRABOUW, CALEDON, SWELLENDAM, RIVERSDALE, GEORGE, KNYSNA, HUMANSDORP, PORT ELIZABETH, GRAHAMSTOWN TO FISH RIVER NEAR PEDDIE AND RAY TO KING WILLIAMS TOWN MDANTSANE AND RETURN THE SAME ROUTE. E97.KHAYELITSHA - MDANTSANE _____ FROM TAXI RANK AT THE TREK GARAGE IN KHAYELITSHA, INTO LANSDOWNE ROAD, LEFT INTO MEW WAY, RIGHT ONTO N2, ALONG N2 TO PORT ELIZABETH, INTO R72, ALONG R72 TO TAXI RANK IN MDANTSANE AND RETURN ALONG THE SAME ROUTE SUBJECT TO THE CONDITION THAT ON THE FORWARD JOURNEY NO PASSENGERS ARE PICKED -UP AFTER LEAVING KHAYELITSHA AND ON THE RETURN JOURNEY NO PASSENGERS ARE DROPPED-OFF BEFORE REACHING KHAYELITSHA. E99.KHAYELITSHA - MDANTSANE -----FROM THE TREK GARAGE IN LANSDOWNE ROAD KHAYELITSHA, LEFT INTO MEW WAY, LEFT ONTO N2, LEFT ONTO R300, ONTO N1, ALONG N1 TO BEAUFORT WEST, RIGHT INTO R61, ALONG R61 TOWARDS GRAAFF REINETTE, TURN RIGHT TO PORT ELIZABETH, THROUGH JANSENVILLE, SOMERSET EAST, ADELAIDE, FORT BEAUFORT, MADALA, ALICE, KING WILLIAMS TOWN TO MDANTSANE AND RETURN ALONG THE SAME ROUTE SUBJECT ΤO THE CONDITION THAT ON THE FORWARD JOURNEY NO PASSENGERS ARE PICKED -UP AFTER LEAVING KHAYELITSHA AND ON THE RETURN JOURNEY NO PASSENGERS ARE DROPPED-OFF BEFORE REACHING KHAYELITSHA. M51.KHAYELITSHA - MATATIELE _____ FROM TAXI RANK AT THE TREK GARAGE IN LANSDOWNE ROAD KHAYELITSHA, LEFT INTO MEW-WAY, LEFT ONTO R300, ONTO N1 ALONG N1 TO BEAUFORT WEST, INTO DONKIN STREET, RIGHT INTO VOORTREKKER STREET, INTO R61 TO ABERDEEN, LEFT ONTO R57

TO GRAAF REINET, LEFT ONTO N10 TO MIDDELBURG, LEFT ONTO R58 TO STEYNSBURG, MOLTENO, DORDRECHT, ELLIOT, INDWE, MACLAER, MOUNT FLETCHER STRAIGHT TO MATATIELE AND RETURN THE SAME ROUTE. E20.KHAYELITSHA - TSOLO _____ FROM TAXI RANK AT THE TREK GARAGE KHAYELITSHA, INTO LANSDOWNE ROAD, LEFT INTO MEW WAY, LEFT ONTO N2, ALONG N2, LEFT ONTO R300 TOWARDS N1, ONTO N1, ALONG N1 TO RICHMOND, RIGHT ONTO R398, ALONG R398 TO MIDDELBURG, ONTO R56. ALONG R56 TO INDWE, RIGHT ONTO R396, ALONG R396 TO TAXI RANK AT TSOLO AND RETURN ALONG THE SAME ROUTE. F61.KHAYELITSHA - TELLE BRIDGE _____ FROM TAXI RANK AT TREK GARAGE IN LANSDOWNE ROAD KHAYELITSHA, LEFT INTO MEW WAY, LEFT ONTO N2, ALONG N2 TO R300, ONTO R300 TO N1, ONTO N1 TO COLESBERG, RIGHT ONTO R58 TO LADY GREY, RIGHT ONTO R393 TO STERKSPRUIT ONTO PALMIET ΑТ TELLE BRIDGE AND RETURN ALONG THE SAME ROUTE. L80.KHAYELITSHA - WILLOWVALE _____ FROM TAXI RANK AT THE TREK GARAGE IN LANSDOWNE ROAD KHAYELITSHA, LEFT INTO MEW WAY, LEFT ONTO R300, ONTO N1 ALONG N1 TO BEAUFORT WEST, INTO DONKIN STREET, RIGHT INTO VOORTREKKER STREET, INTO R61, ALONG R61 TO ABERDEEN, LEFT ONTO R57 TO GRAAFF REINET, THEN ALONG THE R61 TO QUEENSTOWN, COFIMVABA, TSOMO, NGQAMAKHWE, BUTTERWORTH, IDUTYWA STRAIGHT TO WILLOWVALE AND RETURN. C38.KHAYELITSHA - QUEENSTOWN _____ FROM THE TAXI RANK AT THE TREK GARAGE IN LANSDOWNE ROAD KHAYELITSHA, LEFT INTO MEW WAY, LEFT ONTO R300, ONTO N1, ALONG N1 TO BEAUFORT WEST, INTO DONKIN STREET, RIGHT INTO VOORTREKKER STREET, INTO R61, ALONG R61 TO ABERDEEN, LEFT ONTO R57 TO GRAAFF REINET, THEN ALONG THE R61 TO QUEENSTOWN, RIGHT INTO ROBERTSON ROAD, RIGHT INTO CALDERWOOD STREET TO TAXI RANK IN CALDERWOOD STREET QUEENSTOWN AND RETURN ALONG THE SAME ROUTE. M39.KHAYELITSHA - EAST LONDON -------FROM KHAYELITSHA VIA SOMERSET WEST, SWELLENDAM, RIVERSDALE, GEORGE, KNYSNA. HUMANSDORP, PORT ELIZABETH, GRAHAMSTOWN, PEDDIE, KING WILLIAM'S TOWN TO EAST LONDON AND RETURN SUBJECT TO THE CONDITION THAT NO PERSONS MAY BE PICKED UP ON THE FORWARD JOURNEY AFTER LEAVING KHAYELITSHA AND ON THE RETURN JOURNEY NO PERSONS TO BE PICKED UP AFTER LEAVING EAST LONDON AND NOT SET DOWN BEFORE REACHING KHAYELITSHA. F55.KHAYELITSHA - KING WILLIAMSTOWN _____ FROM TAXI RANK AT THE TREK GARAGE IN KHAYELITSHA, INTO LANSDOWNE ROAD, LEFT INTO MEW WAY, RIGHT ONTO N2, ALONG N2 TO KING WILLIAMSTOWN AND RETURN ALONG THE SAME ROUTE. L79.KHAYELITSHA - LADY FRERE _____

FROM TAXI RANK AT THE TREK GARAGE IN LANSDOWNE ROAD KHAYELITSHA, LEFT TNTO MEW WAY, LEFT ONTO R300, ONTO N1 ALONG N1 TO BEAUFORT WEST INTO DONKIN STREET, RIGHT INTO VOORTREKKER STREET, INTO R61, ALONG R61 TO ABERDEEN, LEFT ONTO R57 TO GRAAF REINET, THEN ALONG THE R61 TO QUEENSTOWN, STRAIGHT TO LADY FRERE AND RETURN THE SAME ROUTE. E9.KHAYELITSHA - EAST LONDON _____ FROM TAXI RANK AT THE TREK GARAGE IN KHAYELITSHA, INTO LANSDOWNE ROAD, LEFT INTO MEW WAY, RIGHT ONTO N2, ALONG N2 TO KING WILLIAMS TOWN, ALONG N2 TO THE AMALINDA OFF-RAMP IN EAST LONDON, PROCEED ALONG THE OFF-RAMP TO THE STOP STREET, TURN RIGHT INTO VOORTREKKER ROAD AND PROCEED ALONG VOORTREKKER ROAD WHICH BECOMES AMALINDA MAIN ROAD TO THE FRERE HOSPITAL, TURN RIGHT INTO LENNOX ROAD AND PROCEED TO THE 4 WAY STOP AT THE ORIENTAL PLAZA, PROCEED ALONG MILNER ROAD TO THE STOP STREET, TURN RIGHT INTO ST. JOHN'S ROAD TO THE ROBOT, THEN TURN LEFT INTO NORTH WEST EXPRESS WAY, PROCEED ALONG NORTH WEST EXPRESS WAY WHICH BECOMES BUFFALO STREET, TURN INTO EAST LONDON TAXI CITY RANK AND RETURN. OP.8248816. (2) MAHLOMBE VUMILE WILLIAM VW ID NO 5902185763085. (3) DISTRICT: WYNBERG. POSTAL ADDRESS: 33127 MACASSAR, KHAYELITSHA, 7784. (4) NEW APPLICATION. (5) 1 X 12 PASSENGERS. (6) THE CONVEYANCE OF TAXI PASSENGERS. (7) AUTHORITY: D29.KHAYELITSHA - MOWBRAY _____ FROM TAXI RANK IN SITE C KHAYELITSHA, RIGHT INTO HOZA STREET, LEFT INTO LANSDOWNE EXTENSION, LEFT ONTO N2, LEFT INTO RAPENBERG/FOREST DRIVE, RIGHT INTO KLIPFONTEIN ROAD, KLIPFONTEIN ROAD BECOMES DURBAN ROAD, ALONG DURBAN ROAD INTO TAXI RANK AT MOWBRAY AND RETURN ALONG THE SAME ROUTE. 977.KHAYELITSHA - GATESVILLE _____ FROM TAXI RANK AT SITE C KHAYELITSHA, RIGHT INTO HOZA STREET, LEFT INTO LANSDOWNE EXT, LEFT INTO MEW WAY, LEFT ONTO N2, LEFT INTO VANGUARD DRIVE, RIGHT INTO KLIPFONTEIN ROAD, LEFT INTO OLD KLIPFONTEIN ROAD, LEFT INTO TAXI RANK AT GATESVILLE AND RETURN ALONG THE SAME ROUTE. 979.KHAYELITSHA - ATHLONE _____ FROM TAXI RANK AT SITE C KHAYELITSHA, RIGHT INTO HOZA STREET, LEFT INTO LANSDOWNE EXT, LEFT INTO MEW WAY, LEFT ONTO N2, LEFT INTO VANGUARD DRIVE, RIGHT INTO KLIPFONTEIN ROAD, LEFT INTO OLD KLIPFONTEIN ROAD, RIGHT INTO DOBSON STREET TO TAXI RANK AT ATHLONE AND RETURN ALONG THE SAME ROUTE. E81.KUWAIT - MACASSAR _____ FROM TAXI RANK IN SITE C KUWAIT, RIGHT INTO SOLOMON TSHUKU STREET, LEFT INTO LANSDOWNE ROAD, RIGHT INTO MEW WAY, LEFT INTO PAMA ROAD, LEFT INTO BONGA DRIVE (M45), INTO SULANI DRIVE, INTO NYATHI AVE, INTO LANSDOWNE ROAD, RIGHT INTO FUKUTHA ROAD, INTO CEKECHA ROAD TO MACASSAR AND RETURN ALONG THE SAME ROUTE. E79.KUWAIT - HARARE _____ FROM TAXI RANK IN SITE C KUWAIT, LEFT INTO SOLOMON TSHUKU STREET, LEFT INTO

MAPHONGWANA AVE, RIGHT INTO LANSDOWNE ROAD, INTO LUZUKO AND DRIFTSAND, INTO OLD FAURE ROAD, BACK INTO LANSDOWNE ROAD, RIGHT INTO MEW WAY, LEFT INTO PAMA ROAD, RIGHT INTO KUSANA ROAD, RIGHT INTO MAKABENI ROAD, LEFT INTO SPINE ROAD, LEFT INTO NTLAZANE ROAD, RIGHT INTO STEVE BIKO ROAD, LEFT TNTO BUKWAYO ROAD, RIGHT INTO NCUMO ROAD, RIGHT INTO FUNZA STREET, INTO KUYASA, INTO WALTER SISULU ROAD, INTO MAKAYA OSCAR MPETHA, INTO TAMBO ROAD, INTO BATANDWA NDONDO ROAD TO HARARE AND RETURN ALONG THE SAME ROUTE. E80.KUWAIT - MAKAZA _____ FROM TAXI RANK IN SITE C KUWAIT, LEFT INTO SOLOMON TSHUKU STREET, LEFT INTO MAPHONGWANA AVE, RIGHT INTO LANSDOWNE ROAD, INTO LUZUKO AND DRIFTSAND, TNTO OLD FAURE ROAD, BACK INTO LANSDOWNE ROAD, RIGHT INTO MEW WAY, LEFT INTO PAMA ROAD, RIGHT INTO KUSANA ROAD, RIGHT INTO MAKABENI ROAD, LEFT INTO SPINE ROAD, INTO LWANDLE DRIVE, INTO ALBERTINA SISULU, INTO MONGEZI ROAD, INTO LAWULO, RIGHT INTO LANSDOWNE ROAD, INTO TUTUAVE, RIGHT INTO LINDELA ROAD TO MAKAZA AND RETURN ALONG THE SAME ROUTE. 29.KHAYELITSHA - MOWBRAY _____ FROM TAXI RANK AT SITE C, LEFT INTO LANSDOWNE ROAD TOWARDS MEW WAY, LEFT AT TRAFFIC SIGNALS AT MEW WAY, LEFT ONTO N2, PROCEED ALONG N2, LEFT INTO BORCHARDS OUARRY ROAD, INTO KLIPFONTEIN ROAD WHICH BECOMES DURBAN ROAD TO TAXI RANK AT EASTERN SIDE OF MOWBRAY RAILWAY STATION MOWBRAY AND RETURN ALONG THE SAME ROUTE. E98.KHAYELITSHA - UMTATA ------FROM THE TAXI RANK AT THE TREK GARAGE IN LANSDOWNE ROAD KHAYELITSHA, LEFT INTO MEW WAY, LEFT ONTO R300, ONTO N1, ALONG N1 TO BEAUFORT WEST, INTO DONKIN STREET, RIGHT INTO VOORTREKKER STREET, INTO R61, ALONG R61 TO ABERDEEN, LEFT ONTO R57 TO GRAAFF REINET, THEN ALONG THE R61 TO QUEENSTOWN, RIGHT INTO ROBERTSON ROAD, RIGHT INTO CALDERWOOD STREET TO TAXI RANK IN CALDERWOOD STREET QUEENSTOWN, INTO R61 TO TAXI RANK IN UMTATA AND RETURN ALONG THE SAME ROUTE. 060.KHAYELITSHA - MDANTSANE _____ FROM KHAYELITSHA LEFT INTO MEW WAY, LEFT ONTO R300, RIGHT ONTO N1 ALONG Ν1 TO BEAUFORT WEST RIGHT ONTO R61 TO ABERDEEN, RIGHT ONTO R63 TO KEISKAMMAHOEK, PROCEED ALONG R352 TO TANDALA, LEFT ONTO N2 TO KING WILLIAMS TOWN, RIGHT INTO WELLINGTON STREET TO TAXI RANK IN KING WILLIAMS TOWN, MDANTSANE AND RETURN THE SAME ROUTE. 061.KHAYELITSHA - MDANTSANE _____ FROM KHAYELITSHA LEFT INTO MEW WAY, RIGHT ONTO N2, PAST SOMERSET WEST, GRABOUW, CALEDON, SWELLENDAM, RIVERSDALE, GEORGE, KNYSNA, HUMANSDORP, PORT ELIZABETH, GRAHAMSTOWN TO FISH RIVER NEAR PEDDIE AND RAY TO KING WILLIAMS TOWN MDANTSANE AND RETURN THE SAME ROUTE. E97.KHAYELITSHA - MDANTSANE _____

FROM TAXI RANK AT THE TREK GARAGE IN KHAYELITSHA, INTO LANSDOWNE ROAD, LEFT INTO MEW WAY, RIGHT ONTO N2, ALONG N2 TO PORT ELIZABETH, INTO R72, ALONG R72 TO TAXI RANK IN MDANTSANE AND RETURN ALONG THE SAME ROUTE SUBJECT TO THE CONDITION THAT ON THE FORWARD JOURNEY NO PASSENGERS ARE PICKED -UP AFTER LEAVING KHAYELITSHA AND ON THE RETURN JOURNEY NO PASSENGERS ARE DROPPED-OFF BEFORE REACHING KHAYELITSHA. E99.KHAYELITSHA - MDANTSANE _____ FROM THE TREK GARAGE IN LANSDOWNE ROAD KHAYELITSHA, LEFT INTO MEW WAY, LEFT ONTO N2, LEFT ONTO R300, ONTO N1, ALONG N1 TO BEAUFORT WEST, RIGHT INTO R61, ALONG R61 TOWARDS GRAAFF REINETTE, TURN RIGHT TO PORT ELIZABETH, THROUGH JANSENVILLE, SOMERSET EAST, ADELAIDE, FORT BEAUFORT, MADALA, ALICE, KING WILLIAMS TOWN TO MDANTSANE AND RETURN ALONG THE SAME ROUTE SUBJECT ΤO THE CONDITION THAT ON THE FORWARD JOURNEY NO PASSENGERS ARE PICKED -UP AFTER LEAVING KHAYELITSHA AND ON THE RETURN JOURNEY NO PASSENGERS ARE DROPPED-OFF BEFORE REACHING KHAYELITSHA. M51.KHAYELITSHA - MATATIELE _____ FROM TAXI RANK AT THE TREK GARAGE IN LANSDOWNE ROAD KHAYELITSHA, LEFT INTO MEW-WAY, LEFT ONTO R300, ONTO N1 ALONG N1 TO BEAUFORT WEST, INTO DONKIN STREET, RIGHT INTO VOORTREKKER STREET, INTO R61 TO ABERDEEN, LEFT ONTO R57 TO GRAAF REINET, LEFT ONTO N10 TO MIDDELBURG, LEFT ONTO R58 TO STEYNSBURG, MOLTENO, DORDRECHT, ELLIOT, INDWE, MACLAER, MOUNT FLETCHER STRAIGHT TO MATATIELE AND RETURN THE SAME ROUTE. E20.KHAYELITSHA - TSOLO _____ FROM TAXI RANK AT THE TREK GARAGE KHAYELITSHA, INTO LANSDOWNE ROAD, LEFT INTO MEW WAY, LEFT ONTO N2, ALONG N2, LEFT ONTO R300 TOWARDS N1, ONTO N1, ALONG N1 TO RICHMOND, RIGHT ONTO R398, ALONG R398 TO MIDDELBURG, ONTO R56, ALONG R56 TO INDWE, RIGHT ONTO R396, ALONG R396 TO TAXI RANK AT TSOLO AND RETURN ALONG THE SAME ROUTE. F61.KHAYELITSHA - TELLE BRIDGE _____ FROM TAXI RANK AT TREK GARAGE IN LANSDOWNE ROAD KHAYELITSHA, LEFT INTO MEW WAY, LEFT ONTO N2, ALONG N2 TO R300, ONTO R300 TO N1, ONTO N1 TO COLESBERG, RIGHT ONTO R58 TO LADY GREY, RIGHT ONTO R393 TO STERKSPRUIT ONTO PALMIET AΤ TELLE BRIDGE AND RETURN ALONG THE SAME ROUTE. L80.KHAYELITSHA - WILLOWVALE _____ FROM TAXI RANK AT THE TREK GARAGE IN LANSDOWNE ROAD KHAYELITSHA, LEFT TNTO MEW WAY, LEFT ONTO R300, ONTO N1 ALONG N1 TO BEAUFORT WEST, INTO DONKIN STREET, RIGHT INTO VOORTREKKER STREET, INTO R61, ALONG R61 TO ABERDEEN, LEFT ONTO R57 TO GRAAFF REINET, THEN ALONG THE R61 TO QUEENSTOWN, COFIMVABA, TSOMO, NGQAMAKHWE, BUTTERWORTH, IDUTYWA STRAIGHT TO WILLOWVALE AND RETURN. C38.KHAYELITSHA - QUEENSTOWN

_____ FROM THE TAXI RANK AT THE TREK GARAGE IN LANSDOWNE ROAD KHAYELITSHA, LEFT INTO MEW WAY, LEFT ONTO R300, ONTO N1, ALONG N1 TO BEAUFORT WEST, INTO DONKIN STREET, RIGHT INTO VOORTREKKER STREET, INTO R61, ALONG R61 TO ABERDEEN, LEFT ONTO R57 TO GRAAFF REINET, THEN ALONG THE R61 TO QUEENSTOWN, RIGHT INTO ROBERTSON ROAD, RIGHT INTO CALDERWOOD STREET TO TAXI RANK IN CALDERWOOD STREET QUEENSTOWN AND RETURN ALONG THE SAME ROUTE. M39.KHAYELITSHA - EAST LONDON _____ FROM KHAYELITSHA VIA SOMERSET WEST, SWELLENDAM, RIVERSDALE, GEORGE, KNYSNA, HUMANSDORP, PORT ELIZABETH, GRAHAMSTOWN, PEDDIE, KING WILLIAM'S TOWN TO EAST LONDON AND RETURN SUBJECT TO THE CONDITION THAT NO PERSONS MAY BE PICKED UP ON THE FORWARD JOURNEY AFTER LEAVING KHAYELITSHA AND ON THE RETURN JOURNEY NO PERSONS TO BE PICKED UP AFTER LEAVING EAST LONDON AND NOT SET DOWN BEFORE REACHING KHAYELITSHA. F55.KHAYELITSHA - KING WILLIAMSTOWN _____ FROM TAXI RANK AT THE TREK GARAGE IN KHAYELITSHA, INTO LANSDOWNE ROAD, LEFT INTO MEW WAY, RIGHT ONTO N2, ALONG N2 TO KING WILLIAMSTOWN AND RETURN ALONG THE SAME ROUTE. L79.KHAYELITSHA - LADY FRERE _____ FROM TAXI RANK AT THE TREK GARAGE IN LANSDOWNE ROAD KHAYELITSHA, LEFT INTO MEW WAY, LEFT ONTO R300, ONTO N1 ALONG N1 TO BEAUFORT WEST INTO DONKIN STREET, RIGHT INTO VOORTREKKER STREET, INTO R61, ALONG R61 TO ABERDEEN, LEFT ONTO R57 TO GRAAF REINET, THEN ALONG THE R61 TO QUEENSTOWN, STRAIGHT TO LADY FRERE AND RETURN THE SAME ROUTE. E9.KHAYELITSHA - EAST LONDON ------FROM TAXI RANK AT THE TREK GARAGE IN KHAYELITSHA, INTO LANSDOWNE ROAD, LEFT INTO MEW WAY, RIGHT ONTO N2, ALONG N2 TO KING WILLIAMS TOWN, ALONG N2 TO THE AMALINDA OFF-RAMP IN EAST LONDON, PROCEED ALONG THE OFF-RAMP TO THE STOP STREET, TURN RIGHT INTO VOORTREKKER ROAD AND PROCEED ALONG VOORTREKKER ROAD WHICH BECOMES AMALINDA MAIN ROAD TO THE FRERE HOSPITAL, TURN RIGHT INTO LENNOX ROAD AND PROCEED TO THE 4 WAY STOP AT THE ORIENTAL PLAZA, PROCEED ALONG MILNER ROAD TO THE STOP STREET, TURN RIGHT INTO ST. JOHN'S ROAD TO THE ROBOT, THEN TURN LEFT INTO NORTH WEST EXPRESS WAY, PROCEED ALONG NORTH WEST EXPRESS WAY WHICH BECOMES BUFFALO STREET, TURN INTO EAST LONDON TAXI CITY RANK AND RETURN. OP.8248817. (2) MNTUYEDWA MEHLWANA WILLIAM MW ID NO 5110025567084. (3) DISTRICT: WYNBERG. POSTAL ADDRESS: FF 141 TOWN TWO, KHAYELITSHA, 7784. (4) NEW APPLICATION. (5) 1 X 16 PASSENGERS. (6) THE CONVEYANCE OF TAXI PASSENGERS. (7) AUTHORITY: D29.KHAYELITSHA - MOWBRAY _____ FROM TAXI RANK IN SITE C KHAYELITSHA, RIGHT INTO HOZA STREET, LEFT INTO LANSDOWNE EXTENSION, LEFT ONTO N2, LEFT INTO RAPENBERG/FOREST DRIVE,

LANSDOWNE EXTENSION, LEFT ONTO NZ, LEFT INTO RAPENBERG/FOREST DRIVE, RIGHT INTO KLIPFONTEIN ROAD, KLIPFONTEIN ROAD BECOMES DURBAN ROAD, ALONG DURBAN ROAD INTO TAXI RANK AT MOWBRAY AND RETURN ALONG THE SAME ROUTE. 977.KHAYELITSHA - GATESVILLE FROM TAXI RANK AT SITE C KHAYELITSHA, RIGHT INTO HOZA STREET, LEFT INTO LANSDOWNE EXT, LEFT INTO MEW WAY, LEFT ONTO N2, LEFT INTO VANGUARD DRIVE, RIGHT INTO KLIPFONTEIN ROAD, LEFT INTO OLD KLIPFONTEIN ROAD, LEFT INTO TAXI RANK AT GATESVILLE AND RETURN ALONG THE SAME ROUTE. 979.KHAYELITSHA - ATHLONE _____ FROM TAXI RANK AT SITE C KHAYELITSHA, RIGHT INTO HOZA STREET, LEFT INTO LANSDOWNE EXT, LEFT INTO MEW WAY, LEFT ONTO N2, LEFT INTO VANGUARD DRIVE, RIGHT INTO KLIPFONTEIN ROAD, LEFT INTO OLD KLIPFONTEIN ROAD, RIGHT INTO DOBSON STREET TO TAXI RANK AT ATHLONE AND RETURN ALONG THE SAME ROUTE. E81.KUWAIT - MACASSAR _____ FROM TAXI RANK IN SITE C KUWAIT, RIGHT INTO SOLOMON TSHUKU STREET, LEFT INTO LANSDOWNE ROAD, RIGHT INTO MEW WAY, LEFT INTO PAMA ROAD, LEFT INTO BONGA DRIVE (M45), INTO SULANI DRIVE, INTO NYATHI AVE, INTO LANSDOWNE ROAD, RIGHT INTO FUKUTHA ROAD, INTO CEKECHA ROAD TO MACASSAR AND RETURN ALONG THE SAME ROUTE. E79.KUWAIT - HARARE _____ FROM TAXI RANK IN SITE C KUWAIT, LEFT INTO SOLOMON TSHUKU STREET, LEFT TNTO MAPHONGWANA AVE, RIGHT INTO LANSDOWNE ROAD, INTO LUZUKO AND DRIFTSAND, INTO OLD FAURE ROAD, BACK INTO LANSDOWNE ROAD, RIGHT INTO MEW WAY, LEFT INTO PAMA ROAD, RIGHT INTO KUSANA ROAD, RIGHT INTO MAKABENI ROAD, LEFT INTO SPINE ROAD, LEFT INTO NTLAZANE ROAD, RIGHT INTO STEVE BIKO ROAD, LEFT INTO BUKWAYO ROAD, RIGHT INTO NCUMO ROAD, RIGHT INTO FUNZA STREET, INTO KUYASA, INTO WALTER SISULU ROAD, INTO MAKAYA OSCAR MPETHA, INTO TAMBO ROAD, INTO BATANDWA NDONDO ROAD TO HARARE AND RETURN ALONG THE SAME ROUTE. E80.KUWAIT - MAKAZA _____ FROM TAXI RANK IN SITE C KUWAIT, LEFT INTO SOLOMON TSHUKU STREET, LEFT INTO MAPHONGWANA AVE, RIGHT INTO LANSDOWNE ROAD, INTO LUZUKO AND DRIFTSAND, TNTO OLD FAURE ROAD, BACK INTO LANSDOWNE ROAD, RIGHT INTO MEW WAY, LEFT INTO PAMA ROAD, RIGHT INTO KUSANA ROAD, RIGHT INTO MAKABENI ROAD, LEFT INTO SPINE ROAD, INTO LWANDLE DRIVE, INTO ALBERTINA SISULU, INTO MONGEZI ROAD, INTO LAWULO, RIGHT INTO LANSDOWNE ROAD, INTO TUTUAVE, RIGHT INTO LINDELA ROAD TO MAKAZA AND RETURN ALONG THE SAME ROUTE. 29.KHAYELITSHA - MOWBRAY _____ FROM TAXI RANK AT SITE C, LEFT INTO LANSDOWNE ROAD TOWARDS MEW WAY, LEFT AТ TRAFFIC SIGNALS AT MEW WAY, LEFT ONTO N2, PROCEED ALONG N2, LEFT INTO BORCHARDS QUARRY ROAD, INTO KLIPFONTEIN ROAD WHICH BECOMES DURBAN ROAD TO TAXI RANK AT EASTERN SIDE OF MOWBRAY RAILWAY STATION MOWBRAY AND RETURN ALONG THE SAME ROUTE. E98.KHAYELITSHA - UMTATA _____

FROM THE TAXI RANK AT THE TREK GARAGE IN LANSDOWNE ROAD KHAYELITSHA, LEFT INTO MEW WAY, LEFT ONTO R300, ONTO N1, ALONG N1 TO BEAUFORT WEST, INTO DONKIN STREET, RIGHT INTO VOORTREKKER STREET, INTO R61, ALONG R61 TO ABERDEEN, LEFT ONTO R57 TO GRAAFF REINET, THEN ALONG THE R61 TO QUEENSTOWN, RIGHT INTO ROBERTSON ROAD, RIGHT INTO CALDERWOOD STREET TO TAXI RANK IN CALDERWOOD STREET QUEENSTOWN, INTO R61 TO TAXI RANK IN UMTATA AND RETURN ALONG THE SAME ROUTE. 060.KHAYELITSHA - MDANTSANE _____ FROM KHAYELITSHA LEFT INTO MEW WAY, LEFT ONTO R300, RIGHT ONTO N1 ALONG N1 TO BEAUFORT WEST RIGHT ONTO R61 TO ABERDEEN, RIGHT ONTO R63 TO KEISKAMMAHOEK, PROCEED ALONG R352 TO TANDALA, LEFT ONTO N2 TO KING WILLIAMS TOWN, RIGHT INTO WELLINGTON STREET TO TAXI RANK IN KING WILLIAMS TOWN, MDANTSANE AND RETURN THE SAME ROUTE. 061.KHAYELITSHA - MDANTSANE FROM KHAYELITSHA LEFT INTO MEW WAY, RIGHT ONTO N2, PAST SOMERSET WEST, GRABOUW, CALEDON, SWELLENDAM, RIVERSDALE, GEORGE, KNYSNA, HUMANSDORP, PORT ELIZABETH, GRAHAMSTOWN TO FISH RIVER NEAR PEDDIE AND RAY TO KING WILLIAMS TOWN MDANTSANE AND RETURN THE SAME ROUTE. E97.KHAYELITSHA - MDANTSANE -------FROM TAXI RANK AT THE TREK GARAGE IN KHAYELITSHA, INTO LANSDOWNE ROAD, LEFT INTO MEW WAY, RIGHT ONTO N2, ALONG N2 TO PORT ELIZABETH, INTO R72, ALONG R72 TO TAXI RANK IN MDANTSANE AND RETURN ALONG THE SAME ROUTE SUBJECT TO THE CONDITION THAT ON THE FORWARD JOURNEY NO PASSENGERS ARE PICKED -UP AFTER LEAVING KHAYELITSHA AND ON THE RETURN JOURNEY NO PASSENGERS ARE DROPPED-OFF BEFORE REACHING KHAYELITSHA. E99.KHAYELITSHA - MDANTSANE _____ FROM THE TREK GARAGE IN LANSDOWNE ROAD KHAYELITSHA, LEFT INTO MEW WAY, LEFT ONTO N2, LEFT ONTO R300, ONTO N1, ALONG N1 TO BEAUFORT WEST, RIGHT INTO R61, ALONG R61 TOWARDS GRAAFF REINETTE, TURN RIGHT TO PORT ELIZABETH, THROUGH JANSENVILLE, SOMERSET EAST, ADELAIDE, FORT BEAUFORT, MADALA, ALICE, KING WILLIAMS TOWN TO MDANTSANE AND RETURN ALONG THE SAME ROUTE SUBJECT TO THE CONDITION THAT ON THE FORWARD JOURNEY NO PASSENGERS ARE PICKED -UP AFTER LEAVING KHAYELITSHA AND ON THE RETURN JOURNEY NO PASSENGERS ARE DROPPED-OFF BEFORE REACHING KHAYELITSHA. M51.KHAYELITSHA - MATATIELE FROM TAXI RANK AT THE TREK GARAGE IN LANSDOWNE ROAD KHAYELITSHA, LEFT TNTO MEW-WAY, LEFT ONTO R300, ONTO N1 ALONG N1 TO BEAUFORT WEST, INTO DONKIN STREET, RIGHT INTO VOORTREKKER STREET, INTO R61 TO ABERDEEN, LEFT ONTO R57 TO GRAAF REINET, LEFT ONTO N10 TO MIDDELBURG, LEFT ONTO R58 TO STEYNSBURG, MOLTENO, DORDRECHT, ELLIOT, INDWE, MACLAER, MOUNT FLETCHER STRAIGHT TO MATATIELE AND RETURN THE SAME ROUTE. E20.KHAYELITSHA - TSOLO

------FROM TAXI RANK AT THE TREK GARAGE KHAYELITSHA, INTO LANSDOWNE ROAD, LEFT INTO MEW WAY, LEFT ONTO N2, ALONG N2, LEFT ONTO R300 TOWARDS N1, ONTO N1, ALONG N1 TO RICHMOND, RIGHT ONTO R398, ALONG R398 TO MIDDELBURG, ONTO R56, ALONG R56 TO INDWE, RIGHT ONTO R396, ALONG R396 TO TAXI RANK AT TSOLO AND RETURN ALONG THE SAME ROUTE. F61.KHAYELITSHA - TELLE BRIDGE _____ FROM TAXI RANK AT TREK GARAGE IN LANSDOWNE ROAD KHAYELITSHA, LEFT INTO MEW WAY, LEFT ONTO N2, ALONG N2 TO R300, ONTO R300 TO N1, ONTO N1 TO COLESBERG, RIGHT ONTO R58 TO LADY GREY, RIGHT ONTO R393 TO STERKSPRUIT ONTO PALMIET AΤ TELLE BRIDGE AND RETURN ALONG THE SAME ROUTE. L80.KHAYELITSHA - WILLOWVALE _____ FROM TAXI RANK AT THE TREK GARAGE IN LANSDOWNE ROAD KHAYELITSHA, LEFT TNTO MEW WAY, LEFT ONTO R300, ONTO N1 ALONG N1 TO BEAUFORT WEST, INTO DONKIN STREET, RIGHT INTO VOORTREKKER STREET, INTO R61, ALONG R61 TO ABERDEEN, LEFT ONTO R57 TO GRAAFF REINET, THEN ALONG THE R61 TO QUEENSTOWN, COFIMVABA, TSOMO, NGQAMAKHWE, BUTTERWORTH, IDUTYWA STRAIGHT TO WILLOWVALE AND RETURN. C38.KHAYELITSHA - QUEENSTOWN _____ FROM THE TAXI RANK AT THE TREK GARAGE IN LANSDOWNE ROAD KHAYELITSHA, LEFT INTO MEW WAY, LEFT ONTO R300, ONTO N1, ALONG N1 TO BEAUFORT WEST, INTO DONKIN STREET, RIGHT INTO VOORTREKKER STREET, INTO R61, ALONG R61 TO ABERDEEN, LEFT ONTO R57 TO GRAAFF REINET, THEN ALONG THE R61 TO QUEENSTOWN, RIGHT INTO ROBERTSON ROAD, RIGHT INTO CALDERWOOD STREET TO TAXI RANK IN CALDERWOOD STREET QUEENSTOWN AND RETURN ALONG THE SAME ROUTE. M39.KHAYELITSHA - EAST LONDON _____ FROM KHAYELITSHA VIA SOMERSET WEST, SWELLENDAM, RIVERSDALE, GEORGE, KNYSNA, HUMANSDORP, PORT ELIZABETH, GRAHAMSTOWN, PEDDIE, KING WILLIAM'S TOWN TO EAST LONDON AND RETURN SUBJECT TO THE CONDITION THAT NO PERSONS MAY BE PICKED UP ON THE FORWARD JOURNEY AFTER LEAVING KHAYELITSHA AND ON THE RETURN JOURNEY NO PERSONS TO BE PICKED UP AFTER LEAVING EAST LONDON AND NOT SET DOWN BEFORE REACHING KHAYELITSHA. F55.KHAYELITSHA - KING WILLIAMSTOWN -----FROM TAXI RANK AT THE TREK GARAGE IN KHAYELITSHA, INTO LANSDOWNE ROAD, LEFT INTO MEW WAY, RIGHT ONTO N2, ALONG N2 TO KING WILLIAMSTOWN AND RETURN ALONG THE SAME ROUTE. L79.KHAYELITSHA - LADY FRERE FROM TAXI RANK AT THE TREK GARAGE IN LANSDOWNE ROAD KHAYELITSHA, LEFT INTO MEW WAY, LEFT ONTO R300, ONTO N1 ALONG N1 TO BEAUFORT WEST INTO DONKIN STREET, RIGHT INTO VOORTREKKER STREET, INTO R61, ALONG R61 TO ABERDEEN, LEFT ONTO R57 TO GRAAF REINET, THEN ALONG THE R61 TO QUEENSTOWN, STRAIGHT TO LADY FRERE AND RETURN THE SAME ROUTE. E9.KHAYELITSHA - EAST LONDON FROM TAXI RANK AT THE TREK GARAGE IN KHAYELITSHA, INTO LANSDOWNE ROAD, LEFT INTO MEW WAY, RIGHT ONTO N2, ALONG N2 TO KING WILLIAMS TOWN, ALONG N2 TO THE AMALINDA OFF-RAMP IN EAST LONDON, PROCEED ALONG THE OFF-RAMP TO THE STOP STREET, TURN RIGHT INTO VOORTREKKER ROAD AND PROCEED ALONG VOORTREKKER ROAD WHICH BECOMES AMALINDA MAIN ROAD TO THE FRERE HOSPITAL, TURN RIGHT INTO LENNOX ROAD AND PROCEED TO THE 4 WAY STOP AT THE ORIENTAL PLAZA, PROCEED ALONG MILNER ROAD TO THE STOP STREET, TURN RIGHT INTO ST. JOHN'S ROAD TO THE ROBOT, THEN TURN LEFT INTO NORTH WEST EXPRESS WAY, PROCEED ALONG NORTH WEST EXPRESS WAY WHICH BECOMES BUFFALO STREET, TURN INTO EAST LONDON TAXI CITY RANK AND RETURN. OP.8248818. (2) MAGANTSELA VELISWA CONSTANCE VC ID NO 6806161388081. (3) DISTRICT: WYNBERG. POSTAL ADDRESS: 35857 FANA CRESCENT, HARARE, KHAYELITSHA, 7784. (4) NEW APPLICATION. (5) 1 X 15 PASSENGERS. (6) THE CONVEYANCE OF TAXI PASSENGERS. (7) AUTHORITY: D29.KHAYELITSHA - MOWBRAY _____ FROM TAXI RANK IN SITE C KHAYELITSHA, RIGHT INTO HOZA STREET, LEFT INTO LANSDOWNE EXTENSION, LEFT ONTO N2, LEFT INTO RAPENBERG/FOREST DRIVE, RIGHT INTO KLIPFONTEIN ROAD, KLIPFONTEIN ROAD BECOMES DURBAN ROAD, ALONG DURBAN ROAD INTO TAXI RANK AT MOWBRAY AND RETURN ALONG THE SAME ROUTE. 977.KHAYELITSHA - GATESVILLE _____ FROM TAXI RANK AT SITE C KHAYELITSHA, RIGHT INTO HOZA STREET, LEFT INTO LANSDOWNE EXT, LEFT INTO MEW WAY, LEFT ONTO N2, LEFT INTO VANGUARD DRIVE, RIGHT INTO KLIPFONTEIN ROAD, LEFT INTO OLD KLIPFONTEIN ROAD, LEFT INTO TAXT RANK AT GATESVILLE AND RETURN ALONG THE SAME ROUTE. 979.KHAYELITSHA - ATHLONE _____ FROM TAXI RANK AT SITE C KHAYELITSHA, RIGHT INTO HOZA STREET, LEFT INTO LANSDOWNE EXT, LEFT INTO MEW WAY, LEFT ONTO N2, LEFT INTO VANGUARD DRIVE, RIGHT INTO KLIPFONTEIN ROAD, LEFT INTO OLD KLIPFONTEIN ROAD, RIGHT INTO DOBSON STREET TO TAXI RANK AT ATHLONE AND RETURN ALONG THE SAME ROUTE. E81.KUWAIT - MACASSAR ------FROM TAXI RANK IN SITE C KUWAIT, RIGHT INTO SOLOMON TSHUKU STREET, LEFT INTO LANSDOWNE ROAD, RIGHT INTO MEW WAY, LEFT INTO PAMA ROAD, LEFT INTO BONGA DRIVE (M45), INTO SULANI DRIVE, INTO NYATHI AVE, INTO LANSDOWNE ROAD, RIGHT INTO FUKUTHA ROAD, INTO CEKECHA ROAD TO MACASSAR AND RETURN ALONG THE SAME ROUTE. E79.KUWAIT - HARARE ------FROM TAXI RANK IN SITE C KUWAIT, LEFT INTO SOLOMON TSHUKU STREET, LEFT TNTO MAPHONGWANA AVE, RIGHT INTO LANSDOWNE ROAD, INTO LUZUKO AND DRIFTSAND, INTO OLD FAURE ROAD, BACK INTO LANSDOWNE ROAD, RIGHT INTO MEW WAY, LEFT INTO PAMA ROAD, RIGHT INTO KUSANA ROAD, RIGHT INTO MAKABENI ROAD, LEFT INTO

SPINE ROAD, LEFT INTO NTLAZANE ROAD, RIGHT INTO STEVE BIKO ROAD, LEFT INTO BUKWAYO ROAD, RIGHT INTO NCUMO ROAD, RIGHT INTO FUNZA STREET, INTO KUYASA, INTO WALTER SISULU ROAD, INTO MAKAYA OSCAR MPETHA, INTO TAMBO ROAD, INTO BATANDWA NDONDO ROAD TO HARARE AND RETURN ALONG THE SAME ROUTE. E80.KUWAIT - MAKAZA _____ FROM TAXI RANK IN SITE C KUWAIT, LEFT INTO SOLOMON TSHUKU STREET, LEFT TNTO MAPHONGWANA AVE, RIGHT INTO LANSDOWNE ROAD, INTO LUZUKO AND DRIFTSAND, INTO OLD FAURE ROAD, BACK INTO LANSDOWNE ROAD, RIGHT INTO MEW WAY, LEFT INTO PAMA ROAD, RIGHT INTO KUSANA ROAD, RIGHT INTO MAKABENI ROAD, LEFT INTO SPINE ROAD, INTO LWANDLE DRIVE, INTO ALBERTINA SISULU, INTO MONGEZI ROAD, INTO LAWULO, RIGHT INTO LANSDOWNE ROAD, INTO TUTUAVE, RIGHT INTO LINDELA ROAD TO MAKAZA AND RETURN ALONG THE SAME ROUTE. 29.KHAYELITSHA - MOWBRAY FROM TAXI RANK AT SITE C, LEFT INTO LANSDOWNE ROAD TOWARDS MEW WAY, LEFT AТ TRAFFIC SIGNALS AT MEW WAY, LEFT ONTO N2, PROCEED ALONG N2, LEFT INTO BORCHARDS QUARRY ROAD, INTO KLIPFONTEIN ROAD WHICH BECOMES DURBAN ROAD TO TAXI RANK AT EASTERN SIDE OF MOWBRAY RAILWAY STATION MOWBRAY AND RETURN ALONG THE SAME ROUTE. E98.KHAYELITSHA - UMTATA _____ FROM THE TAXI RANK AT THE TREK GARAGE IN LANSDOWNE ROAD KHAYELITSHA, LEFT INTO MEW WAY, LEFT ONTO R300, ONTO N1, ALONG N1 TO BEAUFORT WEST, INTO DONKIN STREET, RIGHT INTO VOORTREKKER STREET, INTO R61, ALONG R61 TO ABERDEEN, LEFT ONTO R57 TO GRAAFF REINET, THEN ALONG THE R61 TO QUEENSTOWN, RIGHT INTO ROBERTSON ROAD, RIGHT INTO CALDERWOOD STREET TO TAXI RANK IN CALDERWOOD STREET QUEENSTOWN, INTO R61 TO TAXI RANK IN UMTATA AND RETURN ALONG THE SAME ROUTE. 060.KHAYELITSHA - MDANTSANE _____ FROM KHAYELITSHA LEFT INTO MEW WAY, LEFT ONTO R300, RIGHT ONTO N1 ALONG N1 TO BEAUFORT WEST RIGHT ONTO R61 TO ABERDEEN, RIGHT ONTO R63 TO KEISKAMMAHOEK, PROCEED ALONG R352 TO TANDALA, LEFT ONTO N2 TO KING WILLIAMS TOWN, RIGHT INTO WELLINGTON STREET TO TAXI RANK IN KING WILLIAMS TOWN, MDANTSANE AND RETURN THE SAME ROUTE. 061.KHAYELITSHA - MDANTSANE _____ FROM KHAYELITSHA LEFT INTO MEW WAY, RIGHT ONTO N2, PAST SOMERSET WEST, GRABOUW, CALEDON, SWELLENDAM, RIVERSDALE, GEORGE, KNYSNA, HUMANSDORP, PORT ELIZABETH, GRAHAMSTOWN TO FISH RIVER NEAR PEDDIE AND RAY TO KING WILLIAMS TOWN MDANTSANE AND RETURN THE SAME ROUTE. E97.KHAYELITSHA - MDANTSANE FROM TAXI RANK AT THE TREK GARAGE IN KHAYELITSHA, INTO LANSDOWNE ROAD, LEFT INTO MEW WAY, RIGHT ONTO N2, ALONG N2 TO PORT ELIZABETH, INTO R72, ALONG R72 TO TAXI RANK IN MDANTSANE AND RETURN ALONG THE SAME ROUTE SUBJECT TO THE CONDITION THAT ON THE FORWARD JOURNEY NO PASSENGERS ARE PICKED -UP

AFTER LEAVING KHAYELITSHA AND ON THE RETURN JOURNEY NO PASSENGERS ARE DROPPED-OFF BEFORE REACHING KHAYELITSHA. E99.KHAYELITSHA - MDANTSANE _____ FROM THE TREK GARAGE IN LANSDOWNE ROAD KHAYELITSHA, LEFT INTO MEW WAY, LEFT ONTO N2, LEFT ONTO R300, ONTO N1, ALONG N1 TO BEAUFORT WEST, RIGHT INTO R61, ALONG R61 TOWARDS GRAAFF REINETTE, TURN RIGHT TO PORT ELIZABETH, THROUGH JANSENVILLE, SOMERSET EAST, ADELAIDE, FORT BEAUFORT, MADALA, ALICE. KING WILLIAMS TOWN TO MDANTSANE AND RETURN ALONG THE SAME ROUTE SUBJECT ТО THE CONDITION THAT ON THE FORWARD JOURNEY NO PASSENGERS ARE PICKED -UP AFTER LEAVING KHAYELITSHA AND ON THE RETURN JOURNEY NO PASSENGERS ARE DROPPED-OFF BEFORE REACHING KHAYELITSHA. M51.KHAYELITSHA - MATATIELE _____ FROM TAXI RANK AT THE TREK GARAGE IN LANSDOWNE ROAD KHAYELITSHA, LEFT TNTO MEW-WAY, LEFT ONTO R300, ONTO N1 ALONG N1 TO BEAUFORT WEST, INTO DONKIN STREET, RIGHT INTO VOORTREKKER STREET, INTO R61 TO ABERDEEN, LEFT ONTO R57 TO GRAAF REINET, LEFT ONTO N10 TO MIDDELBURG, LEFT ONTO R58 TO STEYNSBURG, MOLTENO, DORDRECHT, ELLIOT, INDWE, MACLAER, MOUNT FLETCHER STRAIGHT TO MATATIELE AND RETURN THE SAME ROUTE. E20.KHAYELITSHA - TSOLO _____ FROM TAXI RANK AT THE TREK GARAGE KHAYELITSHA, INTO LANSDOWNE ROAD, LEFT INTO MEW WAY, LEFT ONTO N2, ALONG N2, LEFT ONTO R300 TOWARDS N1, ONTO N1, ALONG N1 TO RICHMOND, RIGHT ONTO R398, ALONG R398 TO MIDDELBURG, ONTO R56, ALONG R56 TO INDWE, RIGHT ONTO R396, ALONG R396 TO TAXI RANK AT TSOLO AND RETURN ALONG THE SAME ROUTE. F61.KHAYELITSHA - TELLE BRIDGE _____ FROM TAXI RANK AT TREK GARAGE IN LANSDOWNE ROAD KHAYELITSHA, LEFT INTO MEW WAY, LEFT ONTO N2, ALONG N2 TO R300, ONTO R300 TO N1, ONTO N1 TO COLESBERG, RIGHT ONTO R58 TO LADY GREY, RIGHT ONTO R393 TO STERKSPRUIT ONTO PALMIET AТ TELLE BRIDGE AND RETURN ALONG THE SAME ROUTE. L80.KHAYELITSHA - WILLOWVALE _____ FROM TAXI RANK AT THE TREK GARAGE IN LANSDOWNE ROAD KHAYELITSHA, LEFT INTO MEW WAY, LEFT ONTO R300, ONTO N1 ALONG N1 TO BEAUFORT WEST, INTO DONKIN STREET, RIGHT INTO VOORTREKKER STREET, INTO R61, ALONG R61 TO ABERDEEN, LEFT ONTO R57 TO GRAAFF REINET, THEN ALONG THE R61 TO QUEENSTOWN, COFIMVABA, TSOMO, NGQAMAKHWE, BUTTERWORTH, IDUTYWA STRAIGHT TO WILLOWVALE AND RETURN. C38.KHAYELITSHA - QUEENSTOWN _____

FROM THE TAXI RANK AT THE TREK GARAGE IN LANSDOWNE ROAD KHAYELITSHA, LEFT INTO MEW WAY, LEFT ONTO R300, ONTO N1, ALONG N1 TO BEAUFORT WEST, INTO DONKIN STREET, RIGHT INTO VOORTREKKER STREET, INTO R61, ALONG R61 TO

ABERDEEN, LEFT ONTO R57 TO GRAAFF REINET, THEN ALONG THE R61 TO OUEENSTOWN. RIGHT INTO ROBERTSON ROAD, RIGHT INTO CALDERWOOD STREET TO TAXI RANK IN CALDERWOOD STREET QUEENSTOWN AND RETURN ALONG THE SAME ROUTE. M39.KHAYELITSHA - EAST LONDON _____ FROM KHAYELITSHA VIA SOMERSET WEST, SWELLENDAM, RIVERSDALE, GEORGE, KNYSNA. HUMANSDORP, PORT ELIZABETH, GRAHAMSTOWN, PEDDIE, KING WILLIAM'S TOWN TO EAST LONDON AND RETURN SUBJECT TO THE CONDITION THAT NO PERSONS MAY BE PICKED UP ON THE FORWARD JOURNEY AFTER LEAVING KHAYELITSHA AND ON THE RETURN JOURNEY NO PERSONS TO BE PICKED UP AFTER LEAVING EAST LONDON AND NOT SET DOWN BEFORE REACHING KHAYELITSHA. F55.KHAYELITSHA - KING WILLIAMSTOWN _____ FROM TAXI RANK AT THE TREK GARAGE IN KHAYELITSHA, INTO LANSDOWNE ROAD, LEFT INTO MEW WAY, RIGHT ONTO N2, ALONG N2 TO KING WILLIAMSTOWN AND RETURN ALONG THE SAME ROUTE. L79.KHAYELITSHA - LADY FRERE _____ FROM TAXI RANK AT THE TREK GARAGE IN LANSDOWNE ROAD KHAYELITSHA, LEFT INTO MEW WAY, LEFT ONTO R300, ONTO N1 ALONG N1 TO BEAUFORT WEST INTO DONKIN STREET, RIGHT INTO VOORTREKKER STREET, INTO R61, ALONG R61 TO ABERDEEN, LEFT ONTO R57 TO GRAAF REINET, THEN ALONG THE R61 TO QUEENSTOWN, STRAIGHT TO LADY FRERE AND RETURN THE SAME ROUTE. E9.KHAYELITSHA - EAST LONDON ------_ _ _ _ _ . FROM TAXI RANK AT THE TREK GARAGE IN KHAYELITSHA, INTO LANSDOWNE ROAD, LEFTINTO MEW WAY, RIGHT ONTO N2, ALONG N2 TO KING WILLIAMS TOWN, ALONG N2 TO THE AMALINDA OFF-RAMP IN EAST LONDON, PROCEED ALONG THE OFF-RAMP TO THE STOP STREET, TURN RIGHT INTO VOORTREKKER ROAD AND PROCEED ALONG VOORTREKKER ROAD WHICH BECOMES AMALINDA MAIN ROAD TO THE FRERE HOSPITAL, TURN RIGHT INTO LENNOX ROAD AND PROCEED TO THE 4 WAY STOP AT THE ORIENTAL PLAZA, PROCEED ALONG MILNER ROAD TO THE STOP STREET, TURN RIGHT INTO ST. JOHN'S ROAD TO THE ROBOT, THEN TURN LEFT INTO NORTH WEST EXPRESS WAY, PROCEED ALONG NORTH WEST EXPRESS WAY WHICH BECOMES BUFFALO STREET, TURN INTO EAST LONDON TAXI CITY RANK AND RETURN. OP.8248819. (2) MLONYENI SIPHO S ID NO 5212065204089. (3) DISTRICT: WYNBERG. POSTAL ADDRESS: A 251 B, SITE C, KHAYELITSHA, 7784. (4) NEW APPLICATION. (5) 1 X 15 PASSENGERS. (6) THE CONVEYANCE OF TAXI PASSENGERS. (7) AUTHORITY: D29.KHAYELITSHA - MOWBRAY _____ FROM TAXI RANK IN SITE C KHAYELITSHA, RIGHT INTO HOZA STREET, LEFT INTO LANSDOWNE EXTENSION, LEFT ONTO N2, LEFT INTO RAPENBERG/FOREST DRIVE, RIGHT INTO KLIPFONTEIN ROAD, KLIPFONTEIN ROAD BECOMES DURBAN ROAD, ALONG DURBAN ROAD INTO TAXI RANK AT MOWBRAY AND RETURN ALONG THE SAME ROUTE. 977.KHAYELITSHA - GATESVILLE -----FROM TAXI RANK AT SITE C KHAYELITSHA, RIGHT INTO HOZA STREET, LEFT INTO

LANSDOWNE EXT, LEFT INTO MEW WAY, LEFT ONTO N2, LEFT INTO VANGUARD DRIVE, RIGHT INTO KLIPFONTEIN ROAD, LEFT INTO OLD KLIPFONTEIN ROAD, LEFT INTO TAXI RANK AT GATESVILLE AND RETURN ALONG THE SAME ROUTE. 979.KHAYELITSHA - ATHLONE _____ FROM TAXI RANK AT SITE C KHAYELITSHA, RIGHT INTO HOZA STREET, LEFT INTO LANSDOWNE EXT, LEFT INTO MEW WAY, LEFT ONTO N2, LEFT INTO VANGUARD DRIVE, RIGHT INTO KLIPFONTEIN ROAD, LEFT INTO OLD KLIPFONTEIN ROAD, RIGHT INTO DOBSON STREET TO TAXI RANK AT ATHLONE AND RETURN ALONG THE SAME ROUTE. E81.KUWAIT - MACASSAR _____ FROM TAXI RANK IN SITE C KUWAIT, RIGHT INTO SOLOMON TSHUKU STREET, LEFT INTO LANSDOWNE ROAD, RIGHT INTO MEW WAY, LEFT INTO PAMA ROAD, LEFT INTO BONGA DRIVE (M45), INTO SULANI DRIVE, INTO NYATHI AVE, INTO LANSDOWNE ROAD. RIGHT INTO FUKUTHA ROAD, INTO CEKECHA ROAD TO MACASSAR AND RETURN ALONG THE SAME ROUTE. E79.KUWAIT - HARARE _____ FROM TAXI RANK IN SITE C KUWAIT, LEFT INTO SOLOMON TSHUKU STREET, LEFT INTO MAPHONGWANA AVE, RIGHT INTO LANSDOWNE ROAD, INTO LUZUKO AND DRIFTSAND, INTO OLD FAURE ROAD, BACK INTO LANSDOWNE ROAD, RIGHT INTO MEW WAY, LEFT INTO PAMA ROAD, RIGHT INTO KUSANA ROAD, RIGHT INTO MAKABENI ROAD, LEFT INTO SPINE ROAD, LEFT INTO NTLAZANE ROAD, RIGHT INTO STEVE BIKO ROAD, LEFT INTO BUKWAYO ROAD, RIGHT INTO NCUMO ROAD, RIGHT INTO FUNZA STREET, INTO KUYASA, INTO WALTER SISULU ROAD, INTO MAKAYA OSCAR MPETHA, INTO TAMBO ROAD, INTO BATANDWA NDONDO ROAD TO HARARE AND RETURN ALONG THE SAME ROUTE. E80.KUWAIT - MAKAZA _____ FROM TAXI RANK IN SITE C KUWAIT, LEFT INTO SOLOMON TSHUKU STREET, LEFT INTO MAPHONGWANA AVE, RIGHT INTO LANSDOWNE ROAD, INTO LUZUKO AND DRIFTSAND, INTO OLD FAURE ROAD, BACK INTO LANSDOWNE ROAD, RIGHT INTO MEW WAY, LEFT INTO PAMA ROAD, RIGHT INTO KUSANA ROAD, RIGHT INTO MAKABENI ROAD, LEFT INTO SPINE ROAD, INTO LWANDLE DRIVE, INTO ALBERTINA SISULU, INTO MONGEZI ROAD, INTO LAWULO, RIGHT INTO LANSDOWNE ROAD, INTO TUTUAVE, RIGHT INTO LINDELA ROAD TO MAKAZA AND RETURN ALONG THE SAME ROUTE. 29.KHAYELITSHA - MOWBRAY _____ FROM TAXI RANK AT SITE C, LEFT INTO LANSDOWNE ROAD TOWARDS MEW WAY, LEFT ΑT TRAFFIC SIGNALS AT MEW WAY, LEFT ONTO N2, PROCEED ALONG N2, LEFT INTO BORCHARDS QUARRY ROAD, INTO KLIPFONTEIN ROAD WHICH BECOMES DURBAN ROAD TO TAXI RANK AT EASTERN SIDE OF MOWBRAY RAILWAY STATION MOWBRAY AND RETURN ALONG THE SAME ROUTE. E98.KHAYELITSHA - UMTATA _____ FROM THE TAXI RANK AT THE TREK GARAGE IN LANSDOWNE ROAD KHAYELITSHA, LEFT

INTO MEW WAY, LEFT ONTO R300, ONTO N1, ALONG N1 TO BEAUFORT WEST, INTO DONKIN STREET, RIGHT INTO VOORTREKKER STREET, INTO R61, ALONG R61 TO ABERDEEN, LEFT ONTO R57 TO GRAAFF REINET, THEN ALONG THE R61 TO QUEENSTOWN, RIGHT INTO ROBERTSON ROAD, RIGHT INTO CALDERWOOD STREET TO TAXI RANK IN CALDERWOOD STREET QUEENSTOWN, INTO R61 TO TAXI RANK IN UMTATA AND RETURN ALONG THE SAME ROUTE. 060.KHAYELITSHA - MDANTSANE _____ FROM KHAYELITSHA LEFT INTO MEW WAY, LEFT ONTO R300, RIGHT ONTO N1 ALONG Ν1 TO BEAUFORT WEST RIGHT ONTO R61 TO ABERDEEN, RIGHT ONTO R63 TO KEISKAMMAHOEK, PROCEED ALONG R352 TO TANDALA, LEFT ONTO N2 TO KING WILLIAMS TOWN, RIGHT INTO WELLINGTON STREET TO TAXI RANK IN KING WILLIAMS TOWN, MDANTSANE AND RETURN THE SAME ROUTE. 061.KHAYELITSHA - MDANTSANE ------FROM KHAYELITSHA LEFT INTO MEW WAY, RIGHT ONTO N2, PAST SOMERSET WEST, GRABOUW, CALEDON, SWELLENDAM, RIVERSDALE, GEORGE, KNYSNA, HUMANSDORP, PORT ELIZABETH, GRAHAMSTOWN TO FISH RIVER NEAR PEDDIE AND RAY TO KING WILLIAMS TOWN MDANTSANE AND RETURN THE SAME ROUTE. E97.KHAYELITSHA - MDANTSANE _____ FROM TAXI RANK AT THE TREK GARAGE IN KHAYELITSHA, INTO LANSDOWNE ROAD, LEFT INTO MEW WAY, RIGHT ONTO N2, ALONG N2 TO PORT ELIZABETH, INTO R72, ALONG R72 TO TAXI RANK IN MDANTSANE AND RETURN ALONG THE SAME ROUTE SUBJECT TO THE CONDITION THAT ON THE FORWARD JOURNEY NO PASSENGERS ARE PICKED -UP AFTER LEAVING KHAYELITSHA AND ON THE RETURN JOURNEY NO PASSENGERS ARE DROPPED-OFF BEFORE REACHING KHAYELITSHA. E99.KHAYELITSHA - MDANTSANE _____ FROM THE TREK GARAGE IN LANSDOWNE ROAD KHAYELITSHA, LEFT INTO MEW WAY, LEFT ONTO N2, LEFT ONTO R300, ONTO N1, ALONG N1 TO BEAUFORT WEST, RIGHT INTO R61, ALONG R61 TOWARDS GRAAFF REINETTE, TURN RIGHT TO PORT ELIZABETH, THROUGH JANSENVILLE, SOMERSET EAST, ADELAIDE, FORT BEAUFORT, MADALA, ALICE, KING WILLIAMS TOWN TO MDANTSANE AND RETURN ALONG THE SAME ROUTE SUBJECT ТО THE CONDITION THAT ON THE FORWARD JOURNEY NO PASSENGERS ARE PICKED -UP AFTER LEAVING KHAYELITSHA AND ON THE RETURN JOURNEY NO PASSENGERS ARE DROPPED-OFF BEFORE REACHING KHAYELITSHA. M51.KHAYELITSHA - MATATIELE _____ FROM TAXI RANK AT THE TREK GARAGE IN LANSDOWNE ROAD KHAYELITSHA, LEFT INTO MEW-WAY, LEFT ONTO R300, ONTO N1 ALONG N1 TO BEAUFORT WEST, INTO DONKIN STREET, RIGHT INTO VOORTREKKER STREET, INTO R61 TO ABERDEEN, LEFT ONTO R57 TO GRAAF REINET, LEFT ONTO N10 TO MIDDELBURG, LEFT ONTO R58 TO STEYNSBURG, MOLTENO, DORDRECHT, ELLIOT, INDWE, MACLAER, MOUNT FLETCHER STRAIGHT TO MATATIELE AND RETURN THE SAME ROUTE. E20.KHAYELITSHA - TSOLO _____ FROM TAXI RANK AT THE TREK GARAGE KHAYELITSHA, INTO LANSDOWNE ROAD, LEFT INTO MEW WAY, LEFT ONTO N2, ALONG N2, LEFT ONTO R300 TOWARDS N1, ONTO N1,

ALONG N1 TO RICHMOND, RIGHT ONTO R398, ALONG R398 TO MIDDELBURG, ONTO R56, ALONG R56 TO INDWE, RIGHT ONTO R396, ALONG R396 TO TAXI RANK AT TSOLO AND RETURN ALONG THE SAME ROUTE. F61.KHAYELITSHA - TELLE BRIDGE ------FROM TAXI RANK AT TREK GARAGE IN LANSDOWNE ROAD KHAYELITSHA, LEFT INTO MEW WAY, LEFT ONTO N2, ALONG N2 TO R300, ONTO R300 TO N1, ONTO N1 TO COLESBERG. RIGHT ONTO R58 TO LADY GREY, RIGHT ONTO R393 TO STERKSPRUIT ONTO PALMIET AΤ TELLE BRIDGE AND RETURN ALONG THE SAME ROUTE. L80.KHAYELITSHA - WILLOWVALE FROM TAXI RANK AT THE TREK GARAGE IN LANSDOWNE ROAD KHAYELITSHA, LEFT TNTO MEW WAY, LEFT ONTO R300, ONTO N1 ALONG N1 TO BEAUFORT WEST, INTO DONKIN STREET, RIGHT INTO VOORTREKKER STREET, INTO R61, ALONG R61 TO ABERDEEN, LEFT ONTO R57 TO GRAAFF REINET, THEN ALONG THE R61 TO QUEENSTOWN, COFIMVABA, TSOMO, NGQAMAKHWE, BUTTERWORTH, IDUTYWA STRAIGHT TO WILLOWVALE AND RETURN. C38.KHAYELITSHA - QUEENSTOWN -------FROM THE TAXI RANK AT THE TREK GARAGE IN LANSDOWNE ROAD KHAYELITSHA, LEFT INTO MEW WAY, LEFT ONTO R300, ONTO N1, ALONG N1 TO BEAUFORT WEST, INTO DONKIN STREET, RIGHT INTO VOORTREKKER STREET, INTO R61, ALONG R61 TO ABERDEEN, LEFT ONTO R57 TO GRAAFF REINET, THEN ALONG THE R61 TO QUEENSTOWN, RIGHT INTO ROBERTSON ROAD, RIGHT INTO CALDERWOOD STREET TO TAXI RANK IN CALDERWOOD STREET QUEENSTOWN AND RETURN ALONG THE SAME ROUTE. M39.KHAYELITSHA - EAST LONDON _____ FROM KHAYELITSHA VIA SOMERSET WEST, SWELLENDAM, RIVERSDALE, GEORGE, KNYSNA, HUMANSDORP, PORT ELIZABETH, GRAHAMSTOWN, PEDDIE, KING WILLIAM'S TOWN TO EAST LONDON AND RETURN SUBJECT TO THE CONDITION THAT NO PERSONS MAY BE PICKED UP ON THE FORWARD JOURNEY AFTER LEAVING KHAYELITSHA AND ON THE RETURN JOURNEY NO PERSONS TO BE PICKED UP AFTER LEAVING EAST LONDON AND NOT SET DOWN BEFORE REACHING KHAYELITSHA. F55.KHAYELITSHA - KING WILLIAMSTOWN _____ FROM TAXI RANK AT THE TREK GARAGE IN KHAYELITSHA, INTO LANSDOWNE ROAD, LEFT INTO MEW WAY, RIGHT ONTO N2, ALONG N2 TO KING WILLIAMSTOWN AND RETURN ALONG THE SAME ROUTE. L79.KHAYELITSHA - LADY FRERE -------FROM TAXI RANK AT THE TREK GARAGE IN LANSDOWNE ROAD KHAYELITSHA, LEFT TNTO MEW WAY, LEFT ONTO R300, ONTO N1 ALONG N1 TO BEAUFORT WEST INTO DONKIN STREET, RIGHT INTO VOORTREKKER STREET, INTO R61, ALONG R61 TO ABERDEEN, LEFT ONTO R57 TO GRAAF REINET, THEN ALONG THE R61 TO QUEENSTOWN, STRAIGHT TO LADY FRERE AND RETURN THE SAME ROUTE. E9.KHAYELITSHA - EAST LONDON ------

FROM TAXI RANK AT THE TREK GARAGE IN KHAYELITSHA, INTO LANSDOWNE ROAD, LEFT INTO MEW WAY, RIGHT ONTO N2, ALONG N2 TO KING WILLIAMS TOWN, ALONG N2 TO THE AMALINDA OFF-RAMP IN EAST LONDON, PROCEED ALONG THE OFF-RAMP TO THE STOP STREET, TURN RIGHT INTO VOORTREKKER ROAD AND PROCEED ALONG VOORTREKKER ROAD WHICH BECOMES AMALINDA MAIN ROAD TO THE FRERE HOSPITAL, TURN RIGHT INTO LENNOX ROAD AND PROCEED TO THE 4 WAY STOP AT THE ORIENTAL PLAZA, PROCEED ALONG MILNER ROAD TO THE STOP STREET, TURN RIGHT INTO ST. JOHN'S ROAD TO THE ROBOT, THEN TURN LEFT INTO NORTH WEST EXPRESS WAY, PROCEED ALONG NORTH WEST EXPRESS WAY WHICH BECOMES BUFFALO STREET, TURN INTO EAST LONDON TAXI CITY RANK AND RETURN. OP.8248820. (2) MNTUYEDWA MEHLWANA WILLIAM MW ID NO 5110025567084. (3) DISTRICT: WYNBERG. POSTAL ADDRESS: FF 141 TOWN TWO, KHAYELITSHA, 7784. (4) NEW APPLICATION. (5) 1 X 23 PASSENGERS. (6) THE CONVEYANCE OF OTHER. (7) AUTHORITY: D29.KHAYELITSHA - MOWBRAY FROM TAXI RANK IN SITE C KHAYELITSHA, RIGHT INTO HOZA STREET, LEFT INTO LANSDOWNE EXTENSION, LEFT ONTO N2, LEFT INTO RAPENBERG/FOREST DRIVE, RIGHT INTO KLIPFONTEIN ROAD, KLIPFONTEIN ROAD BECOMES DURBAN ROAD, ALONG DURBAN ROAD INTO TAXI RANK AT MOWBRAY AND RETURN ALONG THE SAME ROUTE. 977.KHAYELITSHA - GATESVILLE _____ FROM TAXI RANK AT SITE C KHAYELITSHA, RIGHT INTO HOZA STREET, LEFT INTO LANSDOWNE EXT, LEFT INTO MEW WAY, LEFT ONTO N2, LEFT INTO VANGUARD DRIVE, RIGHT INTO KLIPFONTEIN ROAD, LEFT INTO OLD KLIPFONTEIN ROAD, LEFT INTO TAXI RANK AT GATESVILLE AND RETURN ALONG THE SAME ROUTE. 979.KHAYELITSHA - ATHLONE _____ FROM TAXI RANK AT SITE C KHAYELITSHA, RIGHT INTO HOZA STREET, LEFT INTO LANSDOWNE EXT, LEFT INTO MEW WAY, LEFT ONTO N2, LEFT INTO VANGUARD DRIVE, RIGHT INTO KLIPFONTEIN ROAD, LEFT INTO OLD KLIPFONTEIN ROAD, RIGHT INTO DOBSON STREET TO TAXI RANK AT ATHLONE AND RETURN ALONG THE SAME ROUTE. E81.KUWAIT - MACASSAR _____ FROM TAXI RANK IN SITE C KUWAIT, RIGHT INTO SOLOMON TSHUKU STREET, LEFT INTO LANSDOWNE ROAD, RIGHT INTO MEW WAY, LEFT INTO PAMA ROAD, LEFT INTO BONGA DRIVE (M45), INTO SULANI DRIVE, INTO NYATHI AVE, INTO LANSDOWNE ROAD. RIGHT INTO FUKUTHA ROAD, INTO CEKECHA ROAD TO MACASSAR AND RETURN ALONG THE SAME ROUTE. E79.KUWAIT - HARARE -----FROM TAXI RANK IN SITE C KUWAIT, LEFT INTO SOLOMON TSHUKU STREET, LEFT TNTO MAPHONGWANA AVE, RIGHT INTO LANSDOWNE ROAD, INTO LUZUKO AND DRIFTSAND, INTO OLD FAURE ROAD, BACK INTO LANSDOWNE ROAD, RIGHT INTO MEW WAY, LEFT INTO PAMA ROAD, RIGHT INTO KUSANA ROAD, RIGHT INTO MAKABENI ROAD, LEFT INTO SPINE ROAD, LEFT INTO NTLAZANE ROAD, RIGHT INTO STEVE BIKO ROAD, LEFT INTO BUKWAYO ROAD, RIGHT INTO NCUMO ROAD, RIGHT INTO FUNZA STREET, INTO KUYASA,

INTO WALTER SISULU ROAD, INTO MAKAYA OSCAR MPETHA, INTO TAMBO ROAD, INTO BATANDWA NDONDO ROAD TO HARARE AND RETURN ALONG THE SAME ROUTE. E80.KUWAIT - MAKAZA _____ FROM TAXI RANK IN SITE C KUWAIT, LEFT INTO SOLOMON TSHUKU STREET, LEFT TNTO MAPHONGWANA AVE, RIGHT INTO LANSDOWNE ROAD, INTO LUZUKO AND DRIFTSAND, INTO OLD FAURE ROAD, BACK INTO LANSDOWNE ROAD, RIGHT INTO MEW WAY, LEFT INTO PAMA ROAD, RIGHT INTO KUSANA ROAD, RIGHT INTO MAKABENI ROAD, LEFT INTO SPINE ROAD, INTO LWANDLE DRIVE, INTO ALBERTINA SISULU, INTO MONGEZI ROAD, INTO LAWULO, RIGHT INTO LANSDOWNE ROAD, INTO TUTUAVE, RIGHT INTO LINDELA ROAD TO MAKAZA AND RETURN ALONG THE SAME ROUTE. 29.KHAYELITSHA - MOWBRAY FROM TAXI RANK AT SITE C, LEFT INTO LANSDOWNE ROAD TOWARDS MEW WAY, LEFT ΑТ TRAFFIC SIGNALS AT MEW WAY, LEFT ONTO N2, PROCEED ALONG N2, LEFT INTO BORCHARDS OUARRY ROAD, INTO KLIPFONTEIN ROAD WHICH BECOMES DURBAN ROAD TO TAXI RANK AT EASTERN SIDE OF MOWBRAY RAILWAY STATION MOWBRAY AND RETURN ALONG THE SAME ROUTE. E98.KHAYELITSHA - UMTATA _____ FROM THE TAXI RANK AT THE TREK GARAGE IN LANSDOWNE ROAD KHAYELITSHA, LEFT INTO MEW WAY, LEFT ONTO R300, ONTO N1, ALONG N1 TO BEAUFORT WEST, INTO DONKIN STREET, RIGHT INTO VOORTREKKER STREET, INTO R61, ALONG R61 TO ABERDEEN, LEFT ONTO R57 TO GRAAFF REINET, THEN ALONG THE R61 TO QUEENSTOWN, RIGHT INTO ROBERTSON ROAD, RIGHT INTO CALDERWOOD STREET TO TAXI RANK IN CALDERWOOD STREET QUEENSTOWN, INTO R61 TO TAXI RANK IN UMTATA AND RETURN ALONG THE SAME ROUTE. 060.KHAYELITSHA - MDANTSANE _____ FROM KHAYELITSHA LEFT INTO MEW WAY, LEFT ONTO R300, RIGHT ONTO N1 ALONG Ν1 TO BEAUFORT WEST RIGHT ONTO R61 TO ABERDEEN, RIGHT ONTO R63 TO KEISKAMMAHOEK, PROCEED ALONG R352 TO TANDALA, LEFT ONTO N2 TO KING WILLIAMS TOWN, RIGHT INTO WELLINGTON STREET TO TAXI RANK IN KING WILLIAMS TOWN, MDANTSANE AND RETURN THE SAME ROUTE. 061.KHAYELITSHA - MDANTSANE -------FROM KHAYELITSHA LEFT INTO MEW WAY, RIGHT ONTO N2, PAST SOMERSET WEST, GRABOUW, CALEDON, SWELLENDAM, RIVERSDALE, GEORGE, KNYSNA, HUMANSDORP, PORT ELIZABETH, GRAHAMSTOWN TO FISH RIVER NEAR PEDDIE AND RAY TO KING WILLIAMS TOWN MDANTSANE AND RETURN THE SAME ROUTE. E97.KHAYELITSHA - MDANTSANE _____ FROM TAXI RANK AT THE TREK GARAGE IN KHAYELITSHA, INTO LANSDOWNE ROAD, LEFT INTO MEW WAY, RIGHT ONTO N2, ALONG N2 TO PORT ELIZABETH, INTO R72, ALONG R72 TO TAXI RANK IN MDANTSANE AND RETURN ALONG THE SAME ROUTE SUBJECT TO THE CONDITION THAT ON THE FORWARD JOURNEY NO PASSENGERS ARE PICKED -UP AFTER LEAVING KHAYELITSHA AND ON THE RETURN JOURNEY NO PASSENGERS ARE DROPPED-OFF BEFORE REACHING KHAYELITSHA. E99.KHAYELITSHA - MDANTSANE ------

FROM THE TREK GARAGE IN LANSDOWNE ROAD KHAYELITSHA, LEFT INTO MEW WAY, LEFT ONTO N2, LEFT ONTO R300, ONTO N1, ALONG N1 TO BEAUFORT WEST, RIGHT INTO R61, ALONG R61 TOWARDS GRAAFF REINETTE, TURN RIGHT TO PORT ELIZABETH, THROUGH JANSENVILLE, SOMERSET EAST, ADELAIDE, FORT BEAUFORT, MADALA, ALTCE. KING WILLIAMS TOWN TO MDANTSANE AND RETURN ALONG THE SAME ROUTE SUBJECT ТО THE CONDITION THAT ON THE FORWARD JOURNEY NO PASSENGERS ARE PICKED -UP AFTER LEAVING KHAYELITSHA AND ON THE RETURN JOURNEY NO PASSENGERS ARE DROPPED-OFF BEFORE REACHING KHAYELITSHA. M51.KHAYELITSHA - MATATIELE _____ FROM TAXI RANK AT THE TREK GARAGE IN LANSDOWNE ROAD KHAYELITSHA, LEFT INTO MEW-WAY, LEFT ONTO R300, ONTO N1 ALONG N1 TO BEAUFORT WEST, INTO DONKIN STREET, RIGHT INTO VOORTREKKER STREET, INTO R61 TO ABERDEEN, LEFT ONTO R57 TO GRAAF REINET, LEFT ONTO N10 TO MIDDELBURG, LEFT ONTO R58 TO STEYNSBURG, MOLTENO, DORDRECHT, ELLIOT, INDWE, MACLAER, MOUNT FLETCHER STRAIGHT TO MATATIELE AND RETURN THE SAME ROUTE. E20.KHAYELITSHA - TSOLO FROM TAXI RANK AT THE TREK GARAGE KHAYELITSHA, INTO LANSDOWNE ROAD, LEFT INTO MEW WAY, LEFT ONTO N2, ALONG N2, LEFT ONTO R300 TOWARDS N1, ONTO N1, ALONG N1 TO RICHMOND, RIGHT ONTO R398, ALONG R398 TO MIDDELBURG, ONTO R56, ALONG R56 TO INDWE, RIGHT ONTO R396, ALONG R396 TO TAXI RANK AT TSOLO AND RETURN ALONG THE SAME ROUTE. F61.KHAYELITSHA - TELLE BRIDGE _____ FROM TAXI RANK AT TREK GARAGE IN LANSDOWNE ROAD KHAYELITSHA, LEFT INTO MEW WAY, LEFT ONTO N2, ALONG N2 TO R300, ONTO R300 TO N1, ONTO N1 TO COLESBERG. RIGHT ONTO R58 TO LADY GREY, RIGHT ONTO R393 TO STERKSPRUIT ONTO PALMIET AΤ TELLE BRIDGE AND RETURN ALONG THE SAME ROUTE. L80.KHAYELITSHA - WILLOWVALE ------FROM TAXI RANK AT THE TREK GARAGE IN LANSDOWNE ROAD KHAYELITSHA, LEFT TNTO MEW WAY, LEFT ONTO R300, ONTO N1 ALONG N1 TO BEAUFORT WEST, INTO DONKIN STREET, RIGHT INTO VOORTREKKER STREET, INTO R61, ALONG R61 TO ABERDEEN, LEFT ONTO R57 TO GRAAFF REINET, THEN ALONG THE R61 TO QUEENSTOWN, COFIMVABA, TSOMO, NGQAMAKHWE, BUTTERWORTH, IDUTYWA STRAIGHT TO WILLOWVALE AND RETURN. C38.KHAYELITSHA - QUEENSTOWN _____ FROM THE TAXI RANK AT THE TREK GARAGE IN LANSDOWNE ROAD KHAYELITSHA, LEFT INTO MEW WAY, LEFT ONTO R300, ONTO N1, ALONG N1 TO BEAUFORT WEST, INTO DONKIN STREET, RIGHT INTO VOORTREKKER STREET, INTO R61, ALONG R61 TO ABERDEEN, LEFT ONTO R57 TO GRAAFF REINET, THEN ALONG THE R61 TO QUEENSTOWN, RIGHT INTO ROBERTSON ROAD, RIGHT INTO CALDERWOOD STREET TO TAXI RANK IN CALDERWOOD STREET QUEENSTOWN AND RETURN ALONG THE SAME ROUTE. M39.KHAYELITSHA - EAST LONDON

-------FROM KHAYELITSHA VIA SOMERSET WEST, SWELLENDAM, RIVERSDALE, GEORGE, KNYSNA, HUMANSDORP, PORT ELIZABETH, GRAHAMSTOWN, PEDDIE, KING WILLIAM'S TOWN TO EAST LONDON AND RETURN SUBJECT TO THE CONDITION THAT NO PERSONS MAY BE PICKED UP ON THE FORWARD JOURNEY AFTER LEAVING KHAYELITSHA AND ON THE RETURN JOURNEY NO PERSONS TO BE PICKED UP AFTER LEAVING EAST LONDON AND NOT SET DOWN BEFORE REACHING KHAYELITSHA. F55.KHAYELITSHA - KING WILLIAMSTOWN FROM TAXI RANK AT THE TREK GARAGE IN KHAYELITSHA, INTO LANSDOWNE ROAD, LEFT INTO MEW WAY, RIGHT ONTO N2, ALONG N2 TO KING WILLIAMSTOWN AND RETURN ALONG THE SAME ROUTE. L79.KHAYELITSHA - LADY FRERE _____ FROM TAXI RANK AT THE TREK GARAGE IN LANSDOWNE ROAD KHAYELITSHA, LEFT TNTO MEW WAY, LEFT ONTO R300, ONTO N1 ALONG N1 TO BEAUFORT WEST INTO DONKIN STREET, RIGHT INTO VOORTREKKER STREET, INTO R61, ALONG R61 TO ABERDEEN, LEFT ONTO R57 TO GRAAF REINET, THEN ALONG THE R61 TO QUEENSTOWN, STRAIGHT TO LADY FRERE AND RETURN THE SAME ROUTE. E9.KHAYELITSHA - EAST LONDON -----FROM TAXI RANK AT THE TREK GARAGE IN KHAYELITSHA, INTO LANSDOWNE ROAD, LEFT INTO MEW WAY, RIGHT ONTO N2, ALONG N2 TO KING WILLIAMS TOWN, ALONG N2 TO THE AMALINDA OFF-RAMP IN EAST LONDON, PROCEED ALONG THE OFF-RAMP TO THE STOP STREET, TURN RIGHT INTO VOORTREKKER ROAD AND PROCEED ALONG VOORTREKKER ROAD WHICH BECOMES AMALINDA MAIN ROAD TO THE FRERE HOSPITAL, TURN RIGHT INTO LENNOX ROAD AND PROCEED TO THE 4 WAY STOP AT THE ORIENTAL PLAZA, PROCEED ALONG MILNER ROAD TO THE STOP STREET, TURN RIGHT INTO ST. JOHN'S ROAD TO THE ROBOT, THEN TURN LEFT INTO NORTH WEST EXPRESS WAY, PROCEED ALONG NORTH WEST EXPRESS WAY WHICH BECOMES BUFFALO STREET, TURN INTO EAST LONDON TAXI CITY RANK AND RETURN. OP.8248821. (2) MTI MABHUTI MATHEWS MM ID NO 6608285720086. (3) DISTRICT: WYNBERG. POSTAL ADDRESS: 32165 MAKHULU CRESCENT, MACASSAR, KHAYELITSHA, 7784. (4) NEW APPLICATION. (5) 1 X 23 PASSENGERS. (6) THE CONVEYANCE OF OTHER. (7) AUTHORITY: D29.KHAYELITSHA - MOWBRAY _____ FROM TAXI RANK IN SITE C KHAYELITSHA, RIGHT INTO HOZA STREET, LEFT INTO LANSDOWNE EXTENSION, LEFT ONTO N2, LEFT INTO RAPENBERG/FOREST DRIVE, RIGHT INTO KLIPFONTEIN ROAD, KLIPFONTEIN ROAD BECOMES DURBAN ROAD, ALONG DURBAN ROAD INTO TAXI RANK AT MOWBRAY AND RETURN ALONG THE SAME ROUTE. 977.KHAYELITSHA - GATESVILLE FROM TAXI RANK AT SITE C KHAYELITSHA, RIGHT INTO HOZA STREET, LEFT INTO LANSDOWNE EXT, LEFT INTO MEW WAY, LEFT ONTO N2, LEFT INTO VANGUARD DRIVE, RIGHT INTO KLIPFONTEIN ROAD, LEFT INTO OLD KLIPFONTEIN ROAD, LEFT INTO TAXI RANK AT GATESVILLE AND RETURN ALONG THE SAME ROUTE. 979.KHAYELITSHA - ATHLONE

------FROM TAXI RANK AT SITE C KHAYELITSHA, RIGHT INTO HOZA STREET, LEFT INTO LANSDOWNE EXT, LEFT INTO MEW WAY, LEFT ONTO N2, LEFT INTO VANGUARD DRIVE, RIGHT INTO KLIPFONTEIN ROAD, LEFT INTO OLD KLIPFONTEIN ROAD, RIGHT INTO DOBSON STREET TO TAXI RANK AT ATHLONE AND RETURN ALONG THE SAME ROUTE. E81.KUWAIT - MACASSAR _____ FROM TAXI RANK IN SITE C KUWAIT, RIGHT INTO SOLOMON TSHUKU STREET, LEFT INTO LANSDOWNE ROAD, RIGHT INTO MEW WAY, LEFT INTO PAMA ROAD, LEFT INTO BONGA DRIVE (M45), INTO SULANI DRIVE, INTO NYATHI AVE, INTO LANSDOWNE ROAD, RIGHT INTO FUKUTHA ROAD, INTO CEKECHA ROAD TO MACASSAR AND RETURN ALONG THE SAME ROUTE. E79.KUWAIT - HARARE _____ FROM TAXI RANK IN SITE C KUWAIT, LEFT INTO SOLOMON TSHUKU STREET, LEFT TNTO MAPHONGWANA AVE, RIGHT INTO LANSDOWNE ROAD, INTO LUZUKO AND DRIFTSAND, TNTO OLD FAURE ROAD, BACK INTO LANSDOWNE ROAD, RIGHT INTO MEW WAY, LEFT INTO PAMA ROAD, RIGHT INTO KUSANA ROAD, RIGHT INTO MAKABENI ROAD, LEFT INTO SPINE ROAD, LEFT INTO NTLAZANE ROAD, RIGHT INTO STEVE BIKO ROAD, LEFT TNTO BUKWAYO ROAD, RIGHT INTO NCUMO ROAD, RIGHT INTO FUNZA STREET, INTO KUYASA, INTO WALTER SISULU ROAD, INTO MAKAYA OSCAR MPETHA, INTO TAMBO ROAD, INTO BATANDWA NDONDO ROAD TO HARARE AND RETURN ALONG THE SAME ROUTE. E80.KUWAIT - MAKAZA _____ FROM TAXI RANK IN SITE C KUWAIT, LEFT INTO SOLOMON TSHUKU STREET, LEFT TNTO MAPHONGWANA AVE, RIGHT INTO LANSDOWNE ROAD, INTO LUZUKO AND DRIFTSAND, INTO OLD FAURE ROAD, BACK INTO LANSDOWNE ROAD, RIGHT INTO MEW WAY, LEFT INTO PAMA ROAD, RIGHT INTO KUSANA ROAD, RIGHT INTO MAKABENI ROAD, LEFT INTO SPINE ROAD, INTO LWANDLE DRIVE, INTO ALBERTINA SISULU, INTO MONGEZI ROAD, INTO LAWULO, RIGHT INTO LANSDOWNE ROAD, INTO TUTUAVE, RIGHT INTO LINDELA ROAD TO MAKAZA AND RETURN ALONG THE SAME ROUTE. 29.KHAYELITSHA - MOWBRAY _____ FROM TAXI RANK AT SITE C, LEFT INTO LANSDOWNE ROAD TOWARDS MEW WAY, LEFT AТ TRAFFIC SIGNALS AT MEW WAY, LEFT ONTO N2, PROCEED ALONG N2, LEFT INTO BORCHARDS QUARRY ROAD, INTO KLIPFONTEIN ROAD WHICH BECOMES DURBAN ROAD TO TAXI RANK AT EASTERN SIDE OF MOWBRAY RAILWAY STATION MOWBRAY AND RETURN ALONG THE SAME ROUTE. E98.KHAYELITSHA - UMTATA _____ FROM THE TAXI RANK AT THE TREK GARAGE IN LANSDOWNE ROAD KHAYELITSHA, LEFT INTO MEW WAY, LEFT ONTO R300, ONTO N1, ALONG N1 TO BEAUFORT WEST, INTO DONKIN STREET, RIGHT INTO VOORTREKKER STREET, INTO R61, ALONG R61 TO ABERDEEN, LEFT ONTO R57 TO GRAAFF REINET, THEN ALONG THE R61 TO QUEENSTOWN, RIGHT INTO ROBERTSON ROAD, RIGHT INTO CALDERWOOD STREET TO TAXI RANK IN CALDERWOOD STREET QUEENSTOWN, INTO R61 TO TAXI RANK IN UMTATA AND RETURN ALONG THE SAME ROUTE. 060.KHAYELITSHA - MDANTSANE

------FROM KHAYELITSHA LEFT INTO MEW WAY, LEFT ONTO R300, RIGHT ONTO N1 ALONG N1TO BEAUFORT WEST RIGHT ONTO R61 TO ABERDEEN, RIGHT ONTO R63 TO KEISKAMMAHOEK, PROCEED ALONG R352 TO TANDALA, LEFT ONTO N2 TO KING WILLIAMS TOWN, RIGHT INTO WELLINGTON STREET TO TAXI RANK IN KING WILLIAMS TOWN, MDANTSANE AND RETURN THE SAME ROUTE. 061.KHAYELITSHA - MDANTSANE _____ FROM KHAYELITSHA LEFT INTO MEW WAY, RIGHT ONTO N2, PAST SOMERSET WEST, GRABOUW, CALEDON, SWELLENDAM, RIVERSDALE, GEORGE, KNYSNA, HUMANSDORP, PORT ELIZABETH, GRAHAMSTOWN TO FISH RIVER NEAR PEDDIE AND RAY TO KING WILLIAMS TOWN MDANTSANE AND RETURN THE SAME ROUTE. E97.KHAYELITSHA - MDANTSANE _____ FROM TAXI RANK AT THE TREK GARAGE IN KHAYELITSHA, INTO LANSDOWNE ROAD, LEFT INTO MEW WAY, RIGHT ONTO N2, ALONG N2 TO PORT ELIZABETH, INTO R72, ALONG R72 TO TAXI RANK IN MDANTSANE AND RETURN ALONG THE SAME ROUTE SUBJECT TO THE CONDITION THAT ON THE FORWARD JOURNEY NO PASSENGERS ARE PICKED -UP AFTER LEAVING KHAYELITSHA AND ON THE RETURN JOURNEY NO PASSENGERS ARE DROPPED-OFF BEFORE REACHING KHAYELITSHA. E99.KHAYELITSHA - MDANTSANE FROM THE TREK GARAGE IN LANSDOWNE ROAD KHAYELITSHA, LEFT INTO MEW WAY, LEFT ONTO N2, LEFT ONTO R300, ONTO N1, ALONG N1 TO BEAUFORT WEST, RIGHT INTO R61, ALONG R61 TOWARDS GRAAFF REINETTE, TURN RIGHT TO PORT ELIZABETH, THROUGH JANSENVILLE, SOMERSET EAST, ADELAIDE, FORT BEAUFORT, MADALA, ALICE, KING WILLIAMS TOWN TO MDANTSANE AND RETURN ALONG THE SAME ROUTE SUBJECT ТО THE CONDITION THAT ON THE FORWARD JOURNEY NO PASSENGERS ARE PICKED -UP AFTER LEAVING KHAYELITSHA AND ON THE RETURN JOURNEY NO PASSENGERS ARE DROPPED-OFF BEFORE REACHING KHAYELITSHA. M51.KHAYELITSHA - MATATIELE _____ FROM TAXI RANK AT THE TREK GARAGE IN LANSDOWNE ROAD KHAYELITSHA, LEFT TNTO MEW-WAY, LEFT ONTO R300, ONTO N1 ALONG N1 TO BEAUFORT WEST, INTO DONKIN STREET, RIGHT INTO VOORTREKKER STREET, INTO R61 TO ABERDEEN, LEFT ONTO R57 TO GRAAF REINET, LEFT ONTO N10 TO MIDDELBURG, LEFT ONTO R58 TO STEYNSBURG, MOLTENO, DORDRECHT, ELLIOT, INDWE, MACLAER, MOUNT FLETCHER STRAIGHT TO MATATIELE AND RETURN THE SAME ROUTE. E20.KHAYELITSHA - TSOLO _____. FROM TAXI RANK AT THE TREK GARAGE KHAYELITSHA, INTO LANSDOWNE ROAD, LEFT INTO MEW WAY, LEFT ONTO N2, ALONG N2, LEFT ONTO R300 TOWARDS N1, ONTO N1, ALONG N1 TO RICHMOND, RIGHT ONTO R398, ALONG R398 TO MIDDELBURG, ONTO R56, ALONG R56 TO INDWE, RIGHT ONTO R396, ALONG R396 TO TAXI RANK AT TSOLO AND RETURN ALONG THE SAME ROUTE. F61.KHAYELITSHA - TELLE BRIDGE -------

FROM TAXI RANK AT TREK GARAGE IN LANSDOWNE ROAD KHAYELITSHA, LEFT INTO MEW WAY, LEFT ONTO N2, ALONG N2 TO R300, ONTO R300 TO N1, ONTO N1 TO COLESBERG, RIGHT ONTO R58 TO LADY GREY, RIGHT ONTO R393 TO STERKSPRUIT ONTO PALMIET ΑТ TELLE BRIDGE AND RETURN ALONG THE SAME ROUTE. L80.KHAYELITSHA - WILLOWVALE _____ FROM TAXI RANK AT THE TREK GARAGE IN LANSDOWNE ROAD KHAYELITSHA, LEFT TNTO MEW WAY, LEFT ONTO R300, ONTO N1 ALONG N1 TO BEAUFORT WEST, INTO DONKIN STREET, RIGHT INTO VOORTREKKER STREET, INTO R61, ALONG R61 TO ABERDEEN, LEFT ONTO R57 TO GRAAFF REINET, THEN ALONG THE R61 TO QUEENSTOWN, COFIMVABA, TSOMO, NGQAMAKHWE, BUTTERWORTH, IDUTYWA STRAIGHT TO WILLOWVALE AND RETURN. C38.KHAYELITSHA - QUEENSTOWN _____ FROM THE TAXI RANK AT THE TREK GARAGE IN LANSDOWNE ROAD KHAYELITSHA, LEFT INTO MEW WAY, LEFT ONTO R300, ONTO N1, ALONG N1 TO BEAUFORT WEST, INTO DONKIN STREET, RIGHT INTO VOORTREKKER STREET, INTO R61, ALONG R61 TO ABERDEEN, LEFT ONTO R57 TO GRAAFF REINET, THEN ALONG THE R61 TO QUEENSTOWN, RIGHT INTO ROBERTSON ROAD, RIGHT INTO CALDERWOOD STREET TO TAXI RANK IN CALDERWOOD STREET QUEENSTOWN AND RETURN ALONG THE SAME ROUTE. M39.KHAYELITSHA - EAST LONDON _____ FROM KHAYELITSHA VIA SOMERSET WEST, SWELLENDAM, RIVERSDALE, GEORGE, KNYSNA, HUMANSDORP, PORT ELIZABETH, GRAHAMSTOWN, PEDDIE, KING WILLIAM'S TOWN TO EAST LONDON AND RETURN SUBJECT TO THE CONDITION THAT NO PERSONS MAY BE PICKED UP ON THE FORWARD JOURNEY AFTER LEAVING KHAYELITSHA AND ON THE RETURN JOURNEY NO PERSONS TO BE PICKED UP AFTER LEAVING EAST LONDON AND NOT SET DOWN BEFORE REACHING KHAYELITSHA. F55.KHAYELITSHA - KING WILLIAMSTOWN FROM TAXI RANK AT THE TREK GARAGE IN KHAYELITSHA, INTO LANSDOWNE ROAD, LEFT INTO MEW WAY, RIGHT ONTO N2, ALONG N2 TO KING WILLIAMSTOWN AND RETURN ALONG THE SAME ROUTE. L79.KHAYELITSHA - LADY FRERE FROM TAXI RANK AT THE TREK GARAGE IN LANSDOWNE ROAD KHAYELITSHA, LEFT INTO MEW WAY, LEFT ONTO R300, ONTO N1 ALONG N1 TO BEAUFORT WEST INTO DONKIN STREET, RIGHT INTO VOORTREKKER STREET, INTO R61, ALONG R61 TO ABERDEEN, LEFT ONTO R57 TO GRAAF REINET, THEN ALONG THE R61 TO QUEENSTOWN, STRAIGHT TO LADY FRERE AND RETURN THE SAME ROUTE. E9.KHAYELITSHA - EAST LONDON _____ FROM TAXI RANK AT THE TREK GARAGE IN KHAYELITSHA, INTO LANSDOWNE ROAD, LEFT INTO MEW WAY, RIGHT ONTO N2, ALONG N2 TO KING WILLIAMS TOWN, ALONG N2 TO THE AMALINDA OFF-RAMP IN EAST LONDON, PROCEED ALONG THE OFF-RAMP TO THE STOP STREET, TURN RIGHT INTO VOORTREKKER ROAD AND PROCEED ALONG VOORTREKKER

ROAD WHICH BECOMES AMALINDA MAIN ROAD TO THE FRERE HOSPITAL, TURN RIGHT INTO LENNOX ROAD AND PROCEED TO THE 4 WAY STOP AT THE ORIENTAL PLAZA, PROCEED ALONG MILNER ROAD TO THE STOP STREET, TURN RIGHT INTO ST. JOHN'S ROAD TO THE ROBOT, THEN TURN LEFT INTO NORTH WEST EXPRESS WAY, PROCEED ALONG NORTH WEST EXPRESS WAY WHICH BECOMES BUFFALO STREET, TURN INTO EAST LONDON TAXI CITY RANK AND RETURN.

OP.8248822. (2) NAKANI MANELISI DECEMBER MD ID NO 6112185673081. (3) DISTRICT: WYNBERG. POSTAL ADDRESS: X115 SITE B, BUTI AVENUE, KHAYELITSHA, 7784. (4) NEW APPLICATION. (5) 1 X 23 PASSENGERS. (6) THE CONVEYANCE OF OTHER. (7) AUTHORITY:

D29.KHAYELITSHA - MOWBRAY

FROM TAXI RANK IN SITE C KHAYELITSHA, RIGHT INTO HOZA STREET, LEFT INTO LANSDOWNE EXTENSION, LEFT ONTO N2, LEFT INTO RAPENBERG/FOREST DRIVE, RIGHT INTO KLIPFONTEIN ROAD, KLIPFONTEIN ROAD BECOMES DURBAN ROAD, ALONG DURBAN ROAD INTO TAXI RANK AT MOWBRAY AND RETURN ALONG THE SAME ROUTE. 977.KHAYELITSHA - GATESVILLE FROM TAXI RANK AT SITE C KHAYELITSHA, RIGHT INTO HOZA STREET, LEFT INTO LANSDOWNE EXT, LEFT INTO MEW WAY, LEFT ONTO N2, LEFT INTO VANGUARD DRIVE, RIGHT INTO KLIPFONTEIN ROAD, LEFT INTO OLD KLIPFONTEIN ROAD, LEFT INTO TAXT RANK AT GATESVILLE AND RETURN ALONG THE SAME ROUTE. 979.KHAYELITSHA - ATHLONE _____ FROM TAXI RANK AT SITE C KHAYELITSHA, RIGHT INTO HOZA STREET, LEFT INTO LANSDOWNE EXT, LEFT INTO MEW WAY, LEFT ONTO N2, LEFT INTO VANGUARD DRIVE, RIGHT INTO KLIPFONTEIN ROAD, LEFT INTO OLD KLIPFONTEIN ROAD, RIGHT INTO DOBSON STREET TO TAXI RANK AT ATHLONE AND RETURN ALONG THE SAME ROUTE. E81.KUWAIT - MACASSAR _____ FROM TAXI RANK IN SITE C KUWAIT, RIGHT INTO SOLOMON TSHUKU STREET, LEFT INTO LANSDOWNE ROAD, RIGHT INTO MEW WAY, LEFT INTO PAMA ROAD, LEFT INTO BONGA DRIVE (M45), INTO SULANI DRIVE, INTO NYATHI AVE, INTO LANSDOWNE ROAD, RIGHT INTO FUKUTHA ROAD, INTO CEKECHA ROAD TO MACASSAR AND RETURN ALONG THE SAME ROUTE. E79.KUWAIT - HARARE _____ FROM TAXI RANK IN SITE C KUWAIT, LEFT INTO SOLOMON TSHUKU STREET, LEFT TNTO MAPHONGWANA AVE, RIGHT INTO LANSDOWNE ROAD, INTO LUZUKO AND DRIFTSAND, INTO OLD FAURE ROAD, BACK INTO LANSDOWNE ROAD, RIGHT INTO MEW WAY, LEFT INTO PAMA ROAD, RIGHT INTO KUSANA ROAD, RIGHT INTO MAKABENI ROAD, LEFT INTO SPINE ROAD, LEFT INTO NTLAZANE ROAD, RIGHT INTO STEVE BIKO ROAD, LEFT TNTO BUKWAYO ROAD, RIGHT INTO NCUMO ROAD, RIGHT INTO FUNZA STREET, INTO KUYASA. INTO WALTER SISULU ROAD, INTO MAKAYA OSCAR MPETHA, INTO TAMBO ROAD, INTO BATANDWA NDONDO ROAD TO HARARE AND RETURN ALONG THE SAME ROUTE. E80.KUWAIT - MAKAZA _____ FROM TAXI RANK IN SITE C KUWAIT, LEFT INTO SOLOMON TSHUKU STREET, LEFT INTO

ALICE,

MAPHONGWANA AVE, RIGHT INTO LANSDOWNE ROAD, INTO LUZUKO AND DRIFTSAND, INTO OLD FAURE ROAD, BACK INTO LANSDOWNE ROAD, RIGHT INTO MEW WAY, LEFT INTO PAMA ROAD, RIGHT INTO KUSANA ROAD, RIGHT INTO MAKABENI ROAD, LEFT INTO SPINE ROAD, INTO LWANDLE DRIVE, INTO ALBERTINA SISULU, INTO MONGEZI ROAD, INTO LAWULO, RIGHT INTO LANSDOWNE ROAD, INTO TUTUAVE, RIGHT INTO LINDELA ROAD TO MAKAZA AND RETURN ALONG THE SAME ROUTE. 29.KHAYELITSHA - MOWBRAY _____ FROM TAXI RANK AT SITE C, LEFT INTO LANSDOWNE ROAD TOWARDS MEW WAY, LEFT AТ TRAFFIC SIGNALS AT MEW WAY, LEFT ONTO N2, PROCEED ALONG N2, LEFT INTO BORCHARDS QUARRY ROAD, INTO KLIPFONTEIN ROAD WHICH BECOMES DURBAN ROAD TO TAXI RANK AT EASTERN SIDE OF MOWBRAY RAILWAY STATION MOWBRAY AND RETURN ALONG THE SAME ROUTE. E98.KHAYELITSHA - UMTATA FROM THE TAXI RANK AT THE TREK GARAGE IN LANSDOWNE ROAD KHAYELITSHA, LEFT INTO MEW WAY, LEFT ONTO R300, ONTO N1, ALONG N1 TO BEAUFORT WEST, INTO DONKIN STREET, RIGHT INTO VOORTREKKER STREET, INTO R61, ALONG R61 TO ABERDEEN, LEFT ONTO R57 TO GRAAFF REINET, THEN ALONG THE R61 TO QUEENSTOWN, RIGHT INTO ROBERTSON ROAD, RIGHT INTO CALDERWOOD STREET TO TAXI RANK IN CALDERWOOD STREET QUEENSTOWN, INTO R61 TO TAXI RANK IN UMTATA AND RETURN ALONG THE SAME ROUTE. 060.KHAYELITSHA - MDANTSANE _____ FROM KHAYELITSHA LEFT INTO MEW WAY, LEFT ONTO R300, RIGHT ONTO N1 ALONG N1TO BEAUFORT WEST RIGHT ONTO R61 TO ABERDEEN, RIGHT ONTO R63 TO KEISKAMMAHOEK, PROCEED ALONG R352 TO TANDALA, LEFT ONTO N2 TO KING WILLIAMS TOWN, RIGHT INTO WELLINGTON STREET TO TAXI RANK IN KING WILLIAMS TOWN, MDANTSANE AND RETURN THE SAME ROUTE. 061.KHAYELITSHA - MDANTSANE _____ FROM KHAYELITSHA LEFT INTO MEW WAY, RIGHT ONTO N2, PAST SOMERSET WEST, GRABOUW, CALEDON, SWELLENDAM, RIVERSDALE, GEORGE, KNYSNA, HUMANSDORP, PORT ELIZABETH, GRAHAMSTOWN TO FISH RIVER NEAR PEDDIE AND RAY TO KING WILLIAMS TOWN MDANTSANE AND RETURN THE SAME ROUTE. E97.KHAYELITSHA - MDANTSANE _____ FROM TAXI RANK AT THE TREK GARAGE IN KHAYELITSHA, INTO LANSDOWNE ROAD, LEFT INTO MEW WAY, RIGHT ONTO N2, ALONG N2 TO PORT ELIZABETH, INTO R72, ALONG R72 TO TAXI RANK IN MDANTSANE AND RETURN ALONG THE SAME ROUTE SUBJECT TO THE CONDITION THAT ON THE FORWARD JOURNEY NO PASSENGERS ARE PICKED -UP AFTER LEAVING KHAYELITSHA AND ON THE RETURN JOURNEY NO PASSENGERS ARE DROPPED-OFF BEFORE REACHING KHAYELITSHA. E99.KHAYELITSHA - MDANTSANE _____ FROM THE TREK GARAGE IN LANSDOWNE ROAD KHAYELITSHA, LEFT INTO MEW WAY, LEFT ONTO N2, LEFT ONTO R300, ONTO N1, ALONG N1 TO BEAUFORT WEST, RIGHT INTO R61, ALONG R61 TOWARDS GRAAFF REINETTE, TURN RIGHT TO PORT ELIZABETH, THROUGH JANSENVILLE, SOMERSET EAST, ADELAIDE, FORT BEAUFORT, MADALA,

KING WILLIAMS TOWN TO MDANTSANE AND RETURN ALONG THE SAME ROUTE SUBJECT

No. 35652 61

ΤO THE CONDITION THAT ON THE FORWARD JOURNEY NO PASSENGERS ARE PICKED -UP AFTER LEAVING KHAYELITSHA AND ON THE RETURN JOURNEY NO PASSENGERS ARE DROPPED-OFF BEFORE REACHING KHAYELITSHA. M51.KHAYELITSHA - MATATIELE _____ FROM TAXI RANK AT THE TREK GARAGE IN LANSDOWNE ROAD KHAYELITSHA, LEFT INTO MEW-WAY, LEFT ONTO R300, ONTO N1 ALONG N1 TO BEAUFORT WEST, INTO DONKIN STREET, RIGHT INTO VOORTREKKER STREET, INTO R61 TO ABERDEEN, LEFT ONTO R57 TO GRAAF REINET, LEFT ONTO N10 TO MIDDELBURG, LEFT ONTO R58 TO STEYNSBURG, MOLTENO, DORDRECHT, ELLIOT, INDWE, MACLAER, MOUNT FLETCHER STRAIGHT TO MATATIELE AND RETURN THE SAME ROUTE. E20.KHAYELITSHA - TSOLO _____ FROM TAXI RANK AT THE TREK GARAGE KHAYELITSHA, INTO LANSDOWNE ROAD, LEFT INTO MEW WAY, LEFT ONTO N2, ALONG N2, LEFT ONTO R300 TOWARDS N1, ONTO N1, ALONG N1 TO RICHMOND, RIGHT ONTO R398, ALONG R398 TO MIDDELBURG, ONTO R56, ALONG R56 TO INDWE, RIGHT ONTO R396, ALONG R396 TO TAXI RANK AT TSOLO AND RETURN ALONG THE SAME ROUTE. F61.KHAYELITSHA - TELLE BRIDGE -------FROM TAXI RANK AT TREK GARAGE IN LANSDOWNE ROAD KHAYELITSHA, LEFT INTO MEW WAY, LEFT ONTO N2, ALONG N2 TO R300, ONTO R300 TO N1, ONTO N1 TO COLESBERG, RIGHT ONTO R58 TO LADY GREY, RIGHT ONTO R393 TO STERKSPRUIT ONTO PALMIET ΑТ TELLE BRIDGE AND RETURN ALONG THE SAME ROUTE. L80.KHAYELITSHA - WILLOWVALE _____ FROM TAXI RANK AT THE TREK GARAGE IN LANSDOWNE ROAD KHAYELITSHA, LEFT INTO MEW WAY, LEFT ONTO R300, ONTO N1 ALONG N1 TO BEAUFORT WEST, INTO DONKIN STREET, RIGHT INTO VOORTREKKER STREET, INTO R61, ALONG R61 TO ABERDEEN, LEFT ONTO R57 TO GRAAFF REINET, THEN ALONG THE R61 TO QUEENSTOWN, COFIMVABA, TSOMO, NGQAMAKHWE, BUTTERWORTH, IDUTYWA STRAIGHT TO WILLOWVALE AND RETURN. C38.KHAYELITSHA - QUEENSTOWN _____ FROM THE TAXI RANK AT THE TREK GARAGE IN LANSDOWNE ROAD KHAYELITSHA, LEFT INTO MEW WAY, LEFT ONTO R300, ONTO N1, ALONG N1 TO BEAUFORT WEST, INTO DONKIN STREET, RIGHT INTO VOORTREKKER STREET, INTO R61, ALONG R61 TO ABERDEEN, LEFT ONTO R57 TO GRAAFF REINET, THEN ALONG THE R61 TO QUEENSTOWN, RIGHT INTO ROBERTSON ROAD, RIGHT INTO CALDERWOOD STREET TO TAXI RANK IN CALDERWOOD STREET QUEENSTOWN AND RETURN ALONG THE SAME ROUTE. M39.KHAYELITSHA - EAST LONDON FROM KHAYELITSHA VIA SOMERSET WEST, SWELLENDAM, RIVERSDALE, GEORGE, KNYSNA, HUMANSDORP, PORT ELIZABETH, GRAHAMSTOWN, PEDDIE, KING WILLIAM'S TOWN TO EAST LONDON AND RETURN SUBJECT TO THE CONDITION THAT NO PERSONS MAY BE PICKED UP ON THE FORWARD JOURNEY AFTER LEAVING KHAYELITSHA AND ON THE

E81.KUWAIT - MACASSAR

RETURN JOURNEY NO PERSONS TO BE PICKED UP AFTER LEAVING EAST LONDON AND NOT SET DOWN BEFORE REACHING KHAYELITSHA. F55.KHAYELITSHA - KING WILLIAMSTOWN _____ FROM TAXI RANK AT THE TREK GARAGE IN KHAYELITSHA, INTO LANSDOWNE ROAD, LEFT INTO MEW WAY, RIGHT ONTO N2, ALONG N2 TO KING WILLIAMSTOWN AND RETURN ALONG THE SAME ROUTE. L79.KHAYELITSHA - LADY FRERE _____ FROM TAXI RANK AT THE TREK GARAGE IN LANSDOWNE ROAD KHAYELITSHA, LEFT INTO MEW WAY, LEFT ONTO R300, ONTO N1 ALONG N1 TO BEAUFORT WEST INTO DONKIN STREET, RIGHT INTO VOORTREKKER STREET, INTO R61, ALONG R61 TO ABERDEEN, LEFT ONTO R57 TO GRAAF REINET, THEN ALONG THE R61 TO QUEENSTOWN, STRAIGHT TO LADY FRERE AND RETURN THE SAME ROUTE. E9.KHAYELITSHA - EAST LONDON _____ FROM TAXI RANK AT THE TREK GARAGE IN KHAYELITSHA, INTO LANSDOWNE ROAD, LEFT INTO MEW WAY, RIGHT ONTO N2, ALONG N2 TO KING WILLIAMS TOWN, ALONG N2 TO THE AMALINDA OFF-RAMP IN EAST LONDON, PROCEED ALONG THE OFF-RAMP TO THE STOP STREET, TURN RIGHT INTO VOORTREKKER ROAD AND PROCEED ALONG VOORTREKKER ROAD WHICH BECOMES AMALINDA MAIN ROAD TO THE FRERE HOSPITAL, TURN RIGHT INTO LENNOX ROAD AND PROCEED TO THE 4 WAY STOP AT THE ORIENTAL PLAZA, PROCEED ALONG MILNER ROAD TO THE STOP STREET, TURN RIGHT INTO ST. JOHN'S ROAD TO THE ROBOT, THEN TURN LEFT INTO NORTH WEST EXPRESS WAY, PROCEED ALONG NORTH WEST EXPRESS WAY WHICH BECOMES BUFFALO STREET, TURN INTO EAST LONDON TAXI CITY RANK AND RETURN. OP.8248825. (2) NHOSE MFUNEKO M ID NO 5412095668085. (3) DISTRICT: WYNBERG. POSTAL ADDRESS: K9 MBHONGISA STREET, SITE B, KHAYELITSHA, 7784. (4) NEW APPLICATION. (5) 1 X 15 PASSENGERS. (6) THE CONVEYANCE OF TAXI PASSENGERS. (7) AUTHORITY: D29.KHAYELITSHA - MOWBRAY _____ FROM TAXI RANK IN SITE C KHAYELITSHA, RIGHT INTO HOZA STREET, LEFT INTO LANSDOWNE EXTENSION, LEFT ONTO N2, LEFT INTO RAPENBERG/FOREST DRIVE, RIGHT INTO KLIPFONTEIN ROAD, KLIPFONTEIN ROAD BECOMES DURBAN ROAD, ALONG DURBAN ROAD INTO TAXI RANK AT MOWBRAY AND RETURN ALONG THE SAME ROUTE. 977.KHAYELITSHA - GATESVILLE _____ FROM TAXI RANK AT SITE C KHAYELITSHA, RIGHT INTO HOZA STREET, LEFT INTO LANSDOWNE EXT, LEFT INTO MEW WAY, LEFT ONTO N2, LEFT INTO VANGUARD DRIVE, RIGHT INTO KLIPFONTEIN ROAD, LEFT INTO OLD KLIPFONTEIN ROAD, LEFT INTO TAXT RANK AT GATESVILLE AND RETURN ALONG THE SAME ROUTE. 979.KHAYELITSHA - ATHLONE FROM TAXI RANK AT SITE C KHAYELITSHA, RIGHT INTO HOZA STREET, LEFT INTO LANSDOWNE EXT, LEFT INTO MEW WAY, LEFT ONTO N2, LEFT INTO VANGUARD DRIVE, RIGHT INTO KLIPFONTEIN ROAD, LEFT INTO OLD KLIPFONTEIN ROAD, RIGHT INTO DOBSON STREET TO TAXI RANK AT ATHLONE AND RETURN ALONG THE SAME ROUTE.

------FROM TAXI RANK IN SITE C KUWAIT, RIGHT INTO SOLOMON TSHUKU STREET, LEFT INTO LANSDOWNE ROAD, RIGHT INTO MEW WAY, LEFT INTO PAMA ROAD, LEFT INTO BONGA DRIVE (M45), INTO SULANI DRIVE, INTO NYATHI AVE, INTO LANSDOWNE ROAD, RIGHT INTO FUKUTHA ROAD, INTO CEKECHA ROAD TO MACASSAR AND RETURN ALONG THE SAME ROUTE. E79.KUWAIT - HARARE _____ FROM TAXI RANK IN SITE C KUWAIT, LEFT INTO SOLOMON TSHUKU STREET, LEFT INTO MAPHONGWANA AVE, RIGHT INTO LANSDOWNE ROAD, INTO LUZUKO AND DRIFTSAND, INTO OLD FAURE ROAD, BACK INTO LANSDOWNE ROAD, RIGHT INTO MEW WAY, LEFT INTO PAMA ROAD, RIGHT INTO KUSANA ROAD, RIGHT INTO MAKABENI ROAD, LEFT INTO SPINE ROAD, LEFT INTO NTLAZANE ROAD, RIGHT INTO STEVE BIKO ROAD, LEFT TNTO BUKWAYO ROAD, RIGHT INTO NCUMO ROAD, RIGHT INTO FUNZA STREET, INTO KUYASA, INTO WALTER SISULU ROAD, INTO MAKAYA OSCAR MPETHA, INTO TAMBO ROAD, INTO BATANDWA NDONDO ROAD TO HARARE AND RETURN ALONG THE SAME ROUTE. E80.KUWAIT - MAKAZA _____ FROM TAXI RANK IN SITE C KUWAIT, LEFT INTO SOLOMON TSHUKU STREET, LEFT INTO MAPHONGWANA AVE, RIGHT INTO LANSDOWNE ROAD, INTO LUZUKO AND DRIFTSAND, TNTO OLD FAURE ROAD, BACK INTO LANSDOWNE ROAD, RIGHT INTO MEW WAY, LEFT INTO PAMA ROAD, RIGHT INTO KUSANA ROAD, RIGHT INTO MAKABENI ROAD, LEFT INTO SPINE ROAD, INTO LWANDLE DRIVE, INTO ALBERTINA SISULU, INTO MONGEZI ROAD, INTO LAWULO, RIGHT INTO LANSDOWNE ROAD, INTO TUTUAVE, RIGHT INTO LINDELA ROAD TO MAKAZA AND RETURN ALONG THE SAME ROUTE. 29.KHAYELITSHA - MOWBRAY _____ FROM TAXI RANK AT SITE C, LEFT INTO LANSDOWNE ROAD TOWARDS MEW WAY, LEFT ΑT TRAFFIC SIGNALS AT MEW WAY, LEFT ONTO N2, PROCEED ALONG N2, LEFT INTO BORCHARDS QUARRY ROAD, INTO KLIPFONTEIN ROAD WHICH BECOMES DURBAN ROAD TO TAXI RANK AT EASTERN SIDE OF MOWBRAY RAILWAY STATION MOWBRAY AND RETURN ALONG THE SAME ROUTE. E98.KHAYELITSHA - UMTATA _____ FROM THE TAXI RANK AT THE TREK GARAGE IN LANSDOWNE ROAD KHAYELITSHA, LEFT INTO MEW WAY, LEFT ONTO R300, ONTO N1, ALONG N1 TO BEAUFORT WEST, INTO DONKIN STREET, RIGHT INTO VOORTREKKER STREET, INTO R61, ALONG R61 TO ABERDEEN, LEFT ONTO R57 TO GRAAFF REINET, THEN ALONG THE R61 TO QUEENSTOWN, RIGHT INTO ROBERTSON ROAD, RIGHT INTO CALDERWOOD STREET TO TAXI RANK IN CALDERWOOD STREET QUEENSTOWN, INTO R61 TO TAXI RANK IN UMTATA AND RETURN ALONG THE SAME ROUTE. 060.KHAYELITSHA - MDANTSANE _____ FROM KHAYELITSHA LEFT INTO MEW WAY, LEFT ONTO R300, RIGHT ONTO N1 ALONG Ν1 TO BEAUFORT WEST RIGHT ONTO R61 TO ABERDEEN, RIGHT ONTO R63 TO KEISKAMMAHOEK, PROCEED ALONG R352 TO TANDALA, LEFT ONTO N2 TO KING

WILLIAMS

TOWN, RIGHT INTO WELLINGTON STREET TO TAXI RANK IN KING WILLIAMS TOWN, MDANTSANE AND RETURN THE SAME ROUTE. 061.KHAYELITSHA - MDANTSANE _____ FROM KHAYELITSHA LEFT INTO MEW WAY, RIGHT ONTO N2, PAST SOMERSET WEST, GRABOUW, CALEDON, SWELLENDAM, RIVERSDALE, GEORGE, KNYSNA, HUMANSDORP, PORT ELIZABETH, GRAHAMSTOWN TO FISH RIVER NEAR PEDDIE AND RAY TO KING WILLIAMS TOWN MDANTSANE AND RETURN THE SAME ROUTE. E97.KHAYELITSHA - MDANTSANE _____ FROM TAXI RANK AT THE TREK GARAGE IN KHAYELITSHA, INTO LANSDOWNE ROAD, LEFT INTO MEW WAY, RIGHT ONTO N2, ALONG N2 TO PORT ELIZABETH, INTO R72, ALONG R72 TO TAXI RANK IN MDANTSANE AND RETURN ALONG THE SAME ROUTE SUBJECT TO THE CONDITION THAT ON THE FORWARD JOURNEY NO PASSENGERS ARE PICKED -UP AFTER LEAVING KHAYELITSHA AND ON THE RETURN JOURNEY NO PASSENGERS ARE DROPPED-OFF BEFORE REACHING KHAYELITSHA. E99.KHAYELITSHA - MDANTSANE _____ FROM THE TREK GARAGE IN LANSDOWNE ROAD KHAYELITSHA, LEFT INTO MEW WAY, LEFT ONTO N2, LEFT ONTO R300, ONTO N1, ALONG N1 TO BEAUFORT WEST, RIGHT INTO R61, ALONG R61 TOWARDS GRAAFF REINETTE, TURN RIGHT TO PORT ELIZABETH, THROUGH JANSENVILLE, SOMERSET EAST, ADELAIDE, FORT BEAUFORT, MADALA, ALICE, KING WILLIAMS TOWN TO MDANTSANE AND RETURN ALONG THE SAME ROUTE SUBJECT ΤO THE CONDITION THAT ON THE FORWARD JOURNEY NO PASSENGERS ARE PICKED -UP AFTER LEAVING KHAYELITSHA AND ON THE RETURN JOURNEY NO PASSENGERS ARE DROPPED-OFF BEFORE REACHING KHAYELITSHA. M51.KHAYELITSHA - MATATIELE FROM TAXI RANK AT THE TREK GARAGE IN LANSDOWNE ROAD KHAYELITSHA, LEFT INTO MEW-WAY, LEFT ONTO R300, ONTO N1 ALONG N1 TO BEAUFORT WEST, INTO DONKIN STREET, RIGHT INTO VOORTREKKER STREET, INTO R61 TO ABERDEEN, LEFT ONTO R57 TO GRAAF REINET, LEFT ONTO N10 TO MIDDELBURG, LEFT ONTO R58 TO STEYNSBURG, MOLTENO, DORDRECHT, ELLIOT, INDWE, MACLAER, MOUNT FLETCHER STRAIGHT TO MATATIELE AND RETURN THE SAME ROUTE. E20.KHAYELITSHA - TSOLO _____ FROM TAXI RANK AT THE TREK GARAGE KHAYELITSHA, INTO LANSDOWNE ROAD, LEFT INTO MEW WAY, LEFT ONTO N2, ALONG N2, LEFT ONTO R300 TOWARDS N1, ONTO N1, ALONG N1 TO RICHMOND, RIGHT ONTO R398, ALONG R398 TO MIDDELBURG, ONTO R56, ALONG R56 TO INDWE, RIGHT ONTO R396, ALONG R396 TO TAXI RANK AT TSOLO AND RETURN ALONG THE SAME ROUTE. F61.KHAYELITSHA - TELLE BRIDGE _____ FROM TAXI RANK AT TREK GARAGE IN LANSDOWNE ROAD KHAYELITSHA, LEFT INTO MEW WAY, LEFT ONTO N2, ALONG N2 TO R300, ONTO R300 TO N1, ONTO N1 TO COLESBERG, RIGHT ONTO R58 TO LADY GREY, RIGHT ONTO R393 TO STERKSPRUIT ONTO PALMIET AΤ

TELLE BRIDGE AND RETURN ALONG THE SAME ROUTE. L80.KHAYELITSHA - WILLOWVALE FROM TAXI RANK AT THE TREK GARAGE IN LANSDOWNE ROAD KHAYELITSHA, LEFT INTO MEW WAY, LEFT ONTO R300, ONTO N1 ALONG N1 TO BEAUFORT WEST, INTO DONKIN STREET, RIGHT INTO VOORTREKKER STREET, INTO R61, ALONG R61 TO ABERDEEN, LEFT ONTO R57 TO GRAAFF REINET, THEN ALONG THE R61 TO QUEENSTOWN, COFIMVABA, TSOMO, NGQAMAKHWE, BUTTERWORTH, IDUTYWA STRAIGHT TO WILLOWVALE AND RETURN. C38.KHAYELITSHA - QUEENSTOWN _____ FROM THE TAXI RANK AT THE TREK GARAGE IN LANSDOWNE ROAD KHAYELITSHA, LEFT INTO MEW WAY, LEFT ONTO R300, ONTO N1, ALONG N1 TO BEAUFORT WEST, INTO DONKIN STREET, RIGHT INTO VOORTREKKER STREET, INTO R61, ALONG R61 TO ABERDEEN, LEFT ONTO R57 TO GRAAFF REINET, THEN ALONG THE R61 TO QUEENSTOWN, RIGHT INTO ROBERTSON ROAD, RIGHT INTO CALDERWOOD STREET TO TAXI RANK IN CALDERWOOD STREET QUEENSTOWN AND RETURN ALONG THE SAME ROUTE. M39.KHAYELITSHA - EAST LONDON _____ FROM KHAYELITSHA VIA SOMERSET WEST, SWELLENDAM, RIVERSDALE, GEORGE, KNYSNA, HUMANSDORP, PORT ELIZABETH, GRAHAMSTOWN, PEDDIE, KING WILLIAM'S TOWN TO EAST LONDON AND RETURN SUBJECT TO THE CONDITION THAT NO PERSONS MAY BE PICKED UP ON THE FORWARD JOURNEY AFTER LEAVING KHAYELITSHA AND ON THE RETURN JOURNEY NO PERSONS TO BE PICKED UP AFTER LEAVING EAST LONDON AND NOT SET DOWN BEFORE REACHING KHAYELITSHA. F55.KHAYELITSHA - KING WILLIAMSTOWN ------FROM TAXI RANK AT THE TREK GARAGE IN KHAYELITSHA, INTO LANSDOWNE ROAD, LEFT INTO MEW WAY, RIGHT ONTO N2, ALONG N2 TO KING WILLIAMSTOWN AND RETURN ALONG THE SAME ROUTE. L79.KHAYELITSHA - LADY FRERE _____ FROM TAXI RANK AT THE TREK GARAGE IN LANSDOWNE ROAD KHAYELITSHA, LEFT TNTO MEW WAY, LEFT ONTO R300, ONTO N1 ALONG N1 TO BEAUFORT WEST INTO DONKIN STREET, RIGHT INTO VOORTREKKER STREET, INTO R61, ALONG R61 TO ABERDEEN, LEFT ONTO R57 TO GRAAF REINET, THEN ALONG THE R61 TO QUEENSTOWN, STRAIGHT TO LADY FRERE AND RETURN THE SAME ROUTE. E9.KHAYELITSHA - EAST LONDON _____ FROM TAXI RANK AT THE TREK GARAGE IN KHAYELITSHA, INTO LANSDOWNE ROAD, LEFT INTO MEW WAY, RIGHT ONTO N2, ALONG N2 TO KING WILLIAMS TOWN, ALONG N2 TO THE AMALINDA OFF-RAMP IN EAST LONDON, PROCEED ALONG THE OFF-RAMP TO THE STOP STREET, TURN RIGHT INTO VOORTREKKER ROAD AND PROCEED ALONG VOORTREKKER ROAD WHICH BECOMES AMALINDA MAIN ROAD TO THE FRERE HOSPITAL, TURN RIGHT INTO LENNOX ROAD AND PROCEED TO THE 4 WAY STOP AT THE ORIENTAL PLAZA, PROCEED ALONG MILNER ROAD TO THE STOP STREET, TURN RIGHT INTO ST. JOHN'S ROAD TO THE ROBOT, THEN TURN LEFT INTO NORTH WEST EXPRESS WAY, PROCEED ALONG NORTH WEST EXPRESS WAY WHICH BECOMES BUFFALO STREET, TURN INTO EAST LONDON TAXI CITY RANK AND RETURN.

OP.8248826. (2) MPHAFA THEMBALETHU T ID NO 6006255858087. (3) DISTRICT: WYNBERG. POSTAL ADDRESS: 37287 DALA STREET, HARARE, KHAYELITSHA, 7784. (4) NEW APPLICATION. (5) 1 X 15 PASSENGERS. (6) THE CONVEYANCE OF TAXI PASSENGERS. (7) AUTHORITY: D29.KHAYELITSHA - MOWBRAY ------FROM TAXI RANK IN SITE C KHAYELITSHA, RIGHT INTO HOZA STREET, LEFT INTO LANSDOWNE EXTENSION, LEFT ONTO N2, LEFT INTO RAPENBERG/FOREST DRIVE, RIGHT INTO KLIPFONTEIN ROAD, KLIPFONTEIN ROAD BECOMES DURBAN ROAD, ALONG DURBAN ROAD INTO TAXI RANK AT MOWBRAY AND RETURN ALONG THE SAME ROUTE. 977.KHAYELITSHA - GATESVILLE _____ FROM TAXI RANK AT SITE C KHAYELITSHA, RIGHT INTO HOZA STREET, LEFT INTO LANSDOWNE EXT, LEFT INTO MEW WAY, LEFT ONTO N2, LEFT INTO VANGUARD DRIVE, RIGHT INTO KLIPFONTEIN ROAD, LEFT INTO OLD KLIPFONTEIN ROAD, LEFT INTO TAXT RANK AT GATESVILLE AND RETURN ALONG THE SAME ROUTE. 979.KHAYELITSHA - ATHLONE _____ FROM TAXI RANK AT SITE C KHAYELITSHA, RIGHT INTO HOZA STREET, LEFT INTO LANSDOWNE EXT, LEFT INTO MEW WAY, LEFT ONTO N2, LEFT INTO VANGUARD DRIVE, RIGHT INTO KLIPFONTEIN ROAD, LEFT INTO OLD KLIPFONTEIN ROAD, RIGHT INTO DOBSON STREET TO TAXI RANK AT ATHLONE AND RETURN ALONG THE SAME ROUTE. E81.KUWAIT - MACASSAR _____ FROM TAXI RANK IN SITE C KUWAIT, RIGHT INTO SOLOMON TSHUKU STREET, LEFT INTO LANSDOWNE ROAD, RIGHT INTO MEW WAY, LEFT INTO PAMA ROAD, LEFT INTO BONGA DRIVE (M45), INTO SULANI DRIVE, INTO NYATHI AVE, INTO LANSDOWNE ROAD, RIGHT INTO FUKUTHA ROAD, INTO CEKECHA ROAD TO MACASSAR AND RETURN ALONG THESAME ROUTE. E79.KUWAIT - HARARE FROM TAXI RANK IN SITE C KUWAIT, LEFT INTO SOLOMON TSHUKU STREET, LEFT INTO MAPHONGWANA AVE, RIGHT INTO LANSDOWNE ROAD, INTO LUZUKO AND DRIFTSAND, TNTO OLD FAURE ROAD, BACK INTO LANSDOWNE ROAD, RIGHT INTO MEW WAY, LEFT INTO PAMA ROAD, RIGHT INTO KUSANA ROAD, RIGHT INTO MAKABENI ROAD, LEFT INTO SPINE ROAD, LEFT INTO NTLAZANE ROAD, RIGHT INTO STEVE BIKO ROAD, LEFT TNTO BUKWAYO ROAD, RIGHT INTO NCUMO ROAD, RIGHT INTO FUNZA STREET, INTO KUYASA, INTO WALTER SISULU ROAD, INTO MAKAYA OSCAR MPETHA, INTO TAMBO ROAD, INTO BATANDWA NDONDO ROAD TO HARARE AND RETURN ALONG THE SAME ROUTE. E80.KUWAIT - MAKAZA _____ FROM TAXI RANK IN SITE C KUWAIT, LEFT INTO SOLOMON TSHUKU STREET, LEFT INTO MAPHONGWANA AVE, RIGHT INTO LANSDOWNE ROAD, INTO LUZUKO AND DRIFTSAND, INTO OLD FAURE ROAD, BACK INTO LANSDOWNE ROAD, RIGHT INTO MEW WAY, LEFT INTO PAMA ROAD, RIGHT INTO KUSANA ROAD, RIGHT INTO MAKABENI ROAD, LEFT INTO SPINE ROAD, INTO LWANDLE DRIVE, INTO ALBERTINA SISULU, INTO MONGEZI ROAD, INTO LAWULO, RIGHT INTO LANSDOWNE ROAD, INTO TUTUAVE, RIGHT INTO LINDELA

ROAD TO MAKAZA AND RETURN ALONG THE SAME ROUTE. 29.KHAYELITSHA - MOWBRAY _____ FROM TAXI RANK AT SITE C, LEFT INTO LANSDOWNE ROAD TOWARDS MEW WAY, LEFT ΑТ TRAFFIC SIGNALS AT MEW WAY, LEFT ONTO N2, PROCEED ALONG N2, LEFT INTO BORCHARDS QUARRY ROAD, INTO KLIPFONTEIN ROAD WHICH BECOMES DURBAN ROAD TO TAXI RANK AT EASTERN SIDE OF MOWBRAY RAILWAY STATION MOWBRAY AND RETURN ALONG THE SAME ROUTE. E98.KHAYELITSHA - UMTATA FROM THE TAXI RANK AT THE TREK GARAGE IN LANSDOWNE ROAD KHAYELITSHA, LEFT INTO MEW WAY, LEFT ONTO R300, ONTO N1, ALONG N1 TO BEAUFORT WEST, INTO DONKIN STREET, RIGHT INTO VOORTREKKER STREET, INTO R61, ALONG R61 TO ABERDEEN, LEFT ONTO R57 TO GRAAFF REINET, THEN ALONG THE R61 TO QUEENSTOWN, RIGHT INTO ROBERTSON ROAD, RIGHT INTO CALDERWOOD STREET TO TAXI RANK IN CALDERWOOD STREET QUEENSTOWN, INTO R61 TO TAXI RANK IN UMTATA AND RETURN ALONG THE SAME ROUTE. 060.KHAYELITSHA - MDANTSANE _____ FROM KHAYELITSHA LEFT INTO MEW WAY, LEFT ONTO R300, RIGHT ONTO N1 ALONG Ν1 TO BEAUFORT WEST RIGHT ONTO R61 TO ABERDEEN, RIGHT ONTO R63 TO KEISKAMMAHOEK, PROCEED ALONG R352 TO TANDALA, LEFT ONTO N2 TO KING WILLIAMS TOWN, RIGHT INTO WELLINGTON STREET TO TAXI RANK IN KING WILLIAMS TOWN, MDANTSANE AND RETURN THE SAME ROUTE. 061.KHAYELITSHA - MDANTSANE _____ FROM KHAYELITSHA LEFT INTO MEW WAY, RIGHT ONTO N2, PAST SOMERSET WEST, GRABOUW, CALEDON, SWELLENDAM, RIVERSDALE, GEORGE, KNYSNA, HUMANSDORP, PORT ELIZABETH, GRAHAMSTOWN TO FISH RIVER NEAR PEDDIE AND RAY TO KING WILLIAMS TOWN MDANTSANE AND RETURN THE SAME ROUTE. E97.KHAYELITSHA - MDANTSANE _____ FROM TAXI RANK AT THE TREK GARAGE IN KHAYELITSHA, INTO LANSDOWNE ROAD, LEFT INTO MEW WAY, RIGHT ONTO N2, ALONG N2 TO PORT ELIZABETH, INTO R72, ALONG R72 TO TAXI RANK IN MDANTSANE AND RETURN ALONG THE SAME ROUTE SUBJECT TO THE CONDITION THAT ON THE FORWARD JOURNEY NO PASSENGERS ARE PICKED -UP AFTER LEAVING KHAYELITSHA AND ON THE RETURN JOURNEY NO PASSENGERS ARE DROPPED-OFF BEFORE REACHING KHAYELITSHA. E99.KHAYELITSHA - MDANTSANE _____ FROM THE TREK GARAGE IN LANSDOWNE ROAD KHAYELITSHA, LEFT INTO MEW WAY, LEFTONTO N2, LEFT ONTO R300, ONTO N1, ALONG N1 TO BEAUFORT WEST, RIGHT INTO R61, ALONG R61 TOWARDS GRAAFF REINETTE, TURN RIGHT TO PORT ELIZABETH, THROUGH JANSENVILLE, SOMERSET EAST, ADELAIDE, FORT BEAUFORT, MADALA, ALICE, KING WILLIAMS TOWN TO MDANTSANE AND RETURN ALONG THE SAME ROUTE SUBJECT ΤO THE CONDITION THAT ON THE FORWARD JOURNEY NO PASSENGERS ARE PICKED -UP AFTER LEAVING KHAYELITSHA AND ON THE RETURN JOURNEY NO PASSENGERS ARE DROPPED-OFF BEFORE REACHING KHAYELITSHA. M51.KHAYELITSHA - MATATIELE

FROM TAXI RANK AT THE TREK GARAGE IN LANSDOWNE ROAD KHAYELITSHA, LEFT TNTO MEW-WAY, LEFT ONTO R300, ONTO N1 ALONG N1 TO BEAUFORT WEST, INTO DONKIN STREET, RIGHT INTO VOORTREKKER STREET, INTO R61 TO ABERDEEN, LEFT ONTO R57 TO GRAAF REINET, LEFT ONTO N10 TO MIDDELBURG, LEFT ONTO R58 TO STEYNSBURG, MOLTENO, DORDRECHT, ELLIOT, INDWE, MACLAER, MOUNT FLETCHER STRAIGHT TO MATATIELE AND RETURN THE SAME ROUTE. E20.KHAYELITSHA - TSOLO ------FROM TAXI RANK AT THE TREK GARAGE KHAYELITSHA, INTO LANSDOWNE ROAD, LEFT INTO MEW WAY, LEFT ONTO N2, ALONG N2, LEFT ONTO R300 TOWARDS N1, ONTO N1, ALONG N1 TO RICHMOND, RIGHT ONTO R398, ALONG R398 TO MIDDELBURG, ONTO R56, ALONG R56 TO INDWE, RIGHT ONTO R396, ALONG R396 TO TAXI RANK AT TSOLO AND RETURN ALONG THE SAME ROUTE. F61.KHAYELITSHA - TELLE BRIDGE FROM TAXI RANK AT TREK GARAGE IN LANSDOWNE ROAD KHAYELITSHA, LEFT INTO MEW WAY, LEFT ONTO N2, ALONG N2 TO R300, ONTO R300 TO N1, ONTO N1 TO COLESBERG, RIGHT ONTO R58 TO LADY GREY, RIGHT ONTO R393 TO STERKSPRUIT ONTO PALMIET ΑT TELLE BRIDGE AND RETURN ALONG THE SAME ROUTE. L80.KHAYELITSHA - WILLOWVALE _____ FROM TAXI RANK AT THE TREK GARAGE IN LANSDOWNE ROAD KHAYELITSHA, LEFT INTO MEW WAY, LEFT ONTO R300, ONTO N1 ALONG N1 TO BEAUFORT WEST, INTO DONKIN STREET, RIGHT INTO VOORTREKKER STREET, INTO R61, ALONG R61 TO ABERDEEN, LEFT ONTO R57 TO GRAAFF REINET, THEN ALONG THE R61 TO QUEENSTOWN, COFIMVABA, TSOMO, NGQAMAKHWE, BUTTERWORTH, IDUTYWA STRAIGHT TO WILLOWVALE AND RETURN. C38.KHAYELITSHA - QUEENSTOWN ------FROM THE TAXI RANK AT THE TREK GARAGE IN LANSDOWNE ROAD KHAYELITSHA, LEFT INTO MEW WAY, LEFT ONTO R300, ONTO N1, ALONG N1 TO BEAUFORT WEST, INTO DONKIN STREET, RIGHT INTO VOORTREKKER STREET, INTO R61, ALONG R61 TO ABERDEEN, LEFT ONTO R57 TO GRAAFF REINET, THEN ALONG THE R61 TO QUEENSTOWN, RIGHT INTO ROBERTSON ROAD, RIGHT INTO CALDERWOOD STREET TO TAXI RANK IN CALDERWOOD STREET QUEENSTOWN AND RETURN ALONG THE SAME ROUTE. M39.KHAYELITSHA - EAST LONDON FROM KHAYELITSHA VIA SOMERSET WEST, SWELLENDAM, RIVERSDALE, GEORGE, KNYSNA, HUMANSDORP, PORT ELIZABETH, GRAHAMSTOWN, PEDDIE, KING WILLIAM'S TOWN TO EAST LONDON AND RETURN SUBJECT TO THE CONDITION THAT NO PERSONS MAY BE PICKED UP ON THE FORWARD JOURNEY AFTER LEAVING KHAYELITSHA AND ON THE RETURN JOURNEY NO PERSONS TO BE PICKED UP AFTER LEAVING EAST LONDON AND NOT SET DOWN BEFORE REACHING KHAYELITSHA. F55.KHAYELITSHA - KING WILLIAMSTOWN ------

FROM TAXI RANK AT THE TREK GARAGE IN KHAYELITSHA, INTO LANSDOWNE ROAD, LEFT INTO MEW WAY, RIGHT ONTO N2, ALONG N2 TO KING WILLIAMSTOWN AND RETURN ALONG THE SAME ROUTE. L79.KHAYELITSHA - LADY FRERE _____ FROM TAXI RANK AT THE TREK GARAGE IN LANSDOWNE ROAD KHAYELITSHA, LEFT INTO MEW WAY, LEFT ONTO R300, ONTO N1 ALONG N1 TO BEAUFORT WEST INTO DONKIN STREET, RIGHT INTO VOORTREKKER STREET, INTO R61, ALONG R61 TO ABERDEEN, LEFT ONTO R57 TO GRAAF REINET, THEN ALONG THE R61 TO QUEENSTOWN, STRAIGHT TO LADY FRERE AND RETURN THE SAME ROUTE. E9.KHAYELITSHA - EAST LONDON FROM TAXI RANK AT THE TREK GARAGE IN KHAYELITSHA, INTO LANSDOWNE ROAD, LEFT INTO MEW WAY, RIGHT ONTO N2, ALONG N2 TO KING WILLIAMS TOWN, ALONG N2 TO THE AMALINDA OFF-RAMP IN EAST LONDON, PROCEED ALONG THE OFF-RAMP TO THE STOP STREET, TURN RIGHT INTO VOORTREKKER ROAD AND PROCEED ALONG VOORTREKKER ROAD WHICH BECOMES AMALINDA MAIN ROAD TO THE FRERE HOSPITAL, TURN RIGHT INTO LENNOX ROAD AND PROCEED TO THE 4 WAY STOP AT THE ORIENTAL PLAZA, PROCEED ALONG MILNER ROAD TO THE STOP STREET, TURN RIGHT INTO ST. JOHN'S ROAD TO THE ROBOT, THEN TURN LEFT INTO NORTH WEST EXPRESS WAY, PROCEED ALONG NORTH WEST EXPRESS WAY WHICH BECOMES BUFFALO STREET, TURN INTO EAST LONDON TAXI CITY RANK AND RETURN. OP.8248828. (2) NTANTA NDUMISO ZACHARIA NZ ID NO 5003025648089. (3) DISTRICT: WYNBERG. POSTAL ADDRESS: ROOM 106, MEMANI STREET KTC, NYANGA EAST, 7755. (4) NEW APPLICATION. (5) 1 X 14 PASSENGERS. (6) THE CONVEYANCE OF TAXI PASSENGERS. (7) AUTHORITY: D29.KHAYELITSHA - MOWBRAY _____ FROM TAXI RANK IN SITE C KHAYELITSHA, RIGHT INTO HOZA STREET, LEFT INTO LANSDOWNE EXTENSION, LEFT ONTO N2, LEFT INTO RAPENBERG/FOREST DRIVE, RIGHT INTO KLIPFONTEIN ROAD, KLIPFONTEIN ROAD BECOMES DURBAN ROAD, ALONG DURBAN ROAD INTO TAXI RANK AT MOWBRAY AND RETURN ALONG THE SAME ROUTE. 977.KHAYELITSHA - GATESVILLE _____ FROM TAXI RANK AT SITE C KHAYELITSHA, RIGHT INTO HOZA STREET, LEFT INTO LANSDOWNE EXT, LEFT INTO MEW WAY, LEFT ONTO N2, LEFT INTO VANGUARD DRIVE, RIGHT INTO KLIPFONTEIN ROAD, LEFT INTO OLD KLIPFONTEIN ROAD, LEFT INTO TAXI RANK AT GATESVILLE AND RETURN ALONG THE SAME ROUTE. 979.KHAYELITSHA - ATHLONE FROM TAXI RANK AT SITE C KHAYELITSHA, RIGHT INTO HOZA STREET, LEFT INTO LANSDOWNE EXT, LEFT INTO MEW WAY, LEFT ONTO N2, LEFT INTO VANGUARD DRIVE, RIGHT INTO KLIPFONTEIN ROAD, LEFT INTO OLD KLIPFONTEIN ROAD, RIGHT INTO DOBSON STREET TO TAXI RANK AT ATHLONE AND RETURN ALONG THE SAME ROUTE. E81.KUWAIT - MACASSAR _____ FROM TAXI RANK IN SITE C KUWAIT, RIGHT INTO SOLOMON TSHUKU STREET, LEFT INTO LANSDOWNE ROAD, RIGHT INTO MEW WAY, LEFT INTO PAMA ROAD, LEFT INTO BONGA DRIVE (M45), INTO SULANI DRIVE, INTO NYATHI AVE, INTO LANSDOWNE

ROAD,

RIGHT INTO FUKUTHA ROAD, INTO CEKECHA ROAD TO MACASSAR AND RETURN ALONG THE SAME ROUTE. E79.KUWAIT - HARARE _____ FROM TAXI RANK IN SITE C KUWAIT, LEFT INTO SOLOMON TSHUKU STREET, LEFT TNTO MAPHONGWANA AVE, RIGHT INTO LANSDOWNE ROAD, INTO LUZUKO AND DRIFTSAND, INTO OLD FAURE ROAD, BACK INTO LANSDOWNE ROAD, RIGHT INTO MEW WAY, LEFT INTO PAMA ROAD, RIGHT INTO KUSANA ROAD, RIGHT INTO MAKABENI ROAD, LEFT INTO SPINE ROAD, LEFT INTO NTLAZANE ROAD, RIGHT INTO STEVE BIKO ROAD, LEFT INTO BUKWAYO ROAD, RIGHT INTO NCUMO ROAD, RIGHT INTO FUNZA STREET, INTO KUYASA, INTO WALTER SISULU ROAD, INTO MAKAYA OSCAR MPETHA, INTO TAMBO ROAD, INTO BATANDWA NDONDO ROAD TO HARARE AND RETURN ALONG THE SAME ROUTE. E80.KUWAIT - MAKAZA FROM TAXI RANK IN SITE C KUWAIT, LEFT INTO SOLOMON TSHUKU STREET, LEFT INTO MAPHONGWANA AVE, RIGHT INTO LANSDOWNE ROAD, INTO LUZUKO AND DRIFTSAND, INTO OLD FAURE ROAD, BACK INTO LANSDOWNE ROAD, RIGHT INTO MEW WAY, LEFT INTO PAMA ROAD, RIGHT INTO KUSANA ROAD, RIGHT INTO MAKABENI ROAD, LEFT INTO SPINE ROAD, INTO LWANDLE DRIVE, INTO ALBERTINA SISULU, INTO MONGEZI ROAD, INTO LAWULO, RIGHT INTO LANSDOWNE ROAD, INTO TUTUAVE, RIGHT INTO LINDELA ROAD TO MAKAZA AND RETURN ALONG THE SAME ROUTE. 29.KHAYELITSHA - MOWBRAY FROM TAXI RANK AT SITE C, LEFT INTO LANSDOWNE ROAD TOWARDS MEW WAY, LEFT ΑТ TRAFFIC SIGNALS AT MEW WAY, LEFT ONTO N2, PROCEED ALONG N2, LEFT INTO BORCHARDS QUARRY ROAD, INTO KLIPFONTEIN ROAD WHICH BECOMES DURBAN ROAD TO TAXI RANK AT EASTERN SIDE OF MOWBRAY RAILWAY STATION MOWBRAY AND RETURN ALONG THE SAME ROUTE. E98.KHAYELITSHA - UMTATA ------FROM THE TAXI RANK AT THE TREK GARAGE IN LANSDOWNE ROAD KHAYELITSHA, LEFT INTO MEW WAY, LEFT ONTO R300, ONTO N1, ALONG N1 TO BEAUFORT WEST, INTO DONKIN STREET, RIGHT INTO VOORTREKKER STREET, INTO R61, ALONG R61 TO ABERDEEN, LEFT ONTO R57 TO GRAAFF REINET, THEN ALONG THE R61 TO QUEENSTOWN, RIGHT INTO ROBERTSON ROAD, RIGHT INTO CALDERWOOD STREET TO TAXI RANK IN CALDERWOOD STREET QUEENSTOWN, INTO R61 TO TAXI RANK IN UMTATA AND RETURN ALONG THE SAME ROUTE. 060.KHAYELITSHA - MDANTSANE FROM KHAYELITSHA LEFT INTO MEW WAY, LEFT ONTO R300, RIGHT ONTO N1 ALONG Ν1 TO BEAUFORT WEST RIGHT ONTO R61 TO ABERDEEN, RIGHT ONTO R63 TO KEISKAMMAHOEK, PROCEED ALONG R352 TO TANDALA, LEFT ONTO N2 TO KING WILLIAMS TOWN, RIGHT INTO WELLINGTON STREET TO TAXI RANK IN KING WILLIAMS TOWN, MDANTSANE AND RETURN THE SAME ROUTE. 061.KHAYELITSHA - MDANTSANE ------FROM KHAYELITSHA LEFT INTO MEW WAY, RIGHT ONTO N2, PAST SOMERSET WEST,

GRABOUW, CALEDON, SWELLENDAM, RIVERSDALE, GEORGE, KNYSNA, HUMANSDORP, PORT ELIZABETH, GRAHAMSTOWN TO FISH RIVER NEAR PEDDIE AND RAY TO KING WILLIAMS TOWN MDANTSANE AND RETURN THE SAME ROUTE. E97.KHAYELITSHA - MDANTSANE _____ FROM TAXI RANK AT THE TREK GARAGE IN KHAYELITSHA, INTO LANSDOWNE ROAD, LEFT INTO MEW WAY, RIGHT ONTO N2, ALONG N2 TO PORT ELIZABETH, INTO R72, ALONG R72 TO TAXI RANK IN MDANTSANE AND RETURN ALONG THE SAME ROUTE SUBJECT TO THE CONDITION THAT ON THE FORWARD JOURNEY NO PASSENGERS ARE PICKED -UP AFTER LEAVING KHAYELITSHA AND ON THE RETURN JOURNEY NO PASSENGERS ARE DROPPED-OFF BEFORE REACHING KHAYELITSHA. E99.KHAYELITSHA - MDANTSANE ------FROM THE TREK GARAGE IN LANSDOWNE ROAD KHAYELITSHA, LEFT INTO MEW WAY, LEFT ONTO N2, LEFT ONTO R300, ONTO N1, ALONG N1 TO BEAUFORT WEST, RIGHT INTO R61, ALONG R61 TOWARDS GRAAFF REINETTE, TURN RIGHT TO PORT ELIZABETH, THROUGH JANSENVILLE, SOMERSET EAST, ADELAIDE, FORT BEAUFORT, MADALA, ALICE, KING WILLIAMS TOWN TO MDANTSANE AND RETURN ALONG THE SAME ROUTE SUBJECT ТΟ THE CONDITION THAT ON THE FORWARD JOURNEY NO PASSENGERS ARE PICKED -UP AFTER LEAVING KHAYELITSHA AND ON THE RETURN JOURNEY NO PASSENGERS ARE DROPPED-OFF BEFORE REACHING KHAYELITSHA. M51.KHAYELITSHA - MATATIELE -------FROM TAXI RANK AT THE TREK GARAGE IN LANSDOWNE ROAD KHAYELITSHA, LEFT INTO MEW-WAY, LEFT ONTO R300, ONTO N1 ALONG N1 TO BEAUFORT WEST, INTO DONKIN STREET, RIGHT INTO VOORTREKKER STREET, INTO R61 TO ABERDEEN, LEFT ONTO R57 TO GRAAF REINET, LEFT ONTO N10 TO MIDDELBURG, LEFT ONTO R58 TO STEYNSBURG, MOLTENO, DORDRECHT, ELLIOT, INDWE, MACLAER, MOUNT FLETCHER STRAIGHT TO MATATIELE AND RETURN THE SAME ROUTE. E20.KHAYELITSHA - TSOLO _____ FROM TAXI RANK AT THE TREK GARAGE KHAYELITSHA, INTO LANSDOWNE ROAD, LEFT INTO MEW WAY, LEFT ONTO N2, ALONG N2, LEFT ONTO R300 TOWARDS N1, ONTO N1, ALONG N1 TO RICHMOND, RIGHT ONTO R398, ALONG R398 TO MIDDELBURG, ONTO R56. ALONG R56 TO INDWE, RIGHT ONTO R396, ALONG R396 TO TAXI RANK AT TSOLO AND RETURN ALONG THE SAME ROUTE. F61.KHAYELITSHA - TELLE BRIDGE _____ FROM TAXI RANK AT TREK GARAGE IN LANSDOWNE ROAD KHAYELITSHA, LEFT INTO MEW WAY, LEFT ONTO N2, ALONG N2 TO R300, ONTO R300 TO N1, ONTO N1 TO COLESBERG, RIGHT ONTO R58 TO LADY GREY, RIGHT ONTO R393 TO STERKSPRUIT ONTO PALMIET AТ TELLE BRIDGE AND RETURN ALONG THE SAME ROUTE. L80.KHAYELITSHA - WILLOWVALE _____ FROM TAXI RANK AT THE TREK GARAGE IN LANSDOWNE ROAD KHAYELITSHA, LEFT INTO

MEW WAY, LEFT ONTO R300, ONTO N1 ALONG N1 TO BEAUFORT WEST, INTO DONKIN STREET, RIGHT INTO VOORTREKKER STREET, INTO R61, ALONG R61 TO ABERDEEN, LEFT ONTO R57 TO GRAAFF REINET, THEN ALONG THE R61 TO QUEENSTOWN, COFIMVABA, TSOMO, NGQAMAKHWE, BUTTERWORTH, IDUTYWA STRAIGHT TO WILLOWVALE AND RETURN. C38.KHAYELITSHA - QUEENSTOWN _____ FROM THE TAXI RANK AT THE TREK GARAGE IN LANSDOWNE ROAD KHAYELITSHA, LEFT INTO MEW WAY, LEFT ONTO R300, ONTO N1, ALONG N1 TO BEAUFORT WEST, INTO DONKIN STREET, RIGHT INTO VOORTREKKER STREET, INTO R61, ALONG R61 TO ABERDEEN, LEFT ONTO R57 TO GRAAFF REINET, THEN ALONG THE R61 TO QUEENSTOWN, RIGHT INTO ROBERTSON ROAD, RIGHT INTO CALDERWOOD STREET TO TAXI RANK IN CALDERWOOD STREET QUEENSTOWN AND RETURN ALONG THE SAME ROUTE. M39.KHAYELITSHA - EAST LONDON _____ FROM KHAYELITSHA VIA SOMERSET WEST, SWELLENDAM, RIVERSDALE, GEORGE, KNYSNA. HUMANSDORP, PORT ELIZABETH, GRAHAMSTOWN, PEDDIE, KING WILLIAM'S TOWN TO EAST LONDON AND RETURN SUBJECT TO THE CONDITION THAT NO PERSONS MAY BE PICKED UP ON THE FORWARD JOURNEY AFTER LEAVING KHAYELITSHA AND ON THE RETURN JOURNEY NO PERSONS TO BE PICKED UP AFTER LEAVING EAST LONDON AND NOT SET DOWN BEFORE REACHING KHAYELITSHA. F55.KHAYELITSHA - KING WILLIAMSTOWN ------FROM TAXI RANK AT THE TREK GARAGE IN KHAYELITSHA, INTO LANSDOWNE ROAD, LEFT INTO MEW WAY, RIGHT ONTO N2, ALONG N2 TO KING WILLIAMSTOWN AND RETURN ALONG THE SAME ROUTE. L79.KHAYELITSHA - LADY FRERE _____ FROM TAXI RANK AT THE TREK GARAGE IN LANSDOWNE ROAD KHAYELITSHA, LEFT INTO MEW WAY, LEFT ONTO R300, ONTO N1 ALONG N1 TO BEAUFORT WEST INTO DONKIN STREET, RIGHT INTO VOORTREKKER STREET, INTO R61, ALONG R61 TO ABERDEEN, LEFT ONTO R57 TO GRAAF REINET, THEN ALONG THE R61 TO QUEENSTOWN, STRAIGHT TO LADY FRERE AND RETURN THE SAME ROUTE. E9.KHAYELITSHA - EAST LONDON _____ FROM TAXI RANK AT THE TREK GARAGE IN KHAYELITSHA, INTO LANSDOWNE ROAD, LEFT INTO MEW WAY, RIGHT ONTO N2, ALONG N2 TO KING WILLIAMS TOWN, ALONG N2 TO THE AMALINDA OFF-RAMP IN EAST LONDON, PROCEED ALONG THE OFF-RAMP TO THE STOP STREET, TURN RIGHT INTO VOORTREKKER ROAD AND PROCEED ALONG VOORTREKKER ROAD WHICH BECOMES AMALINDA MAIN ROAD TO THE FRERE HOSPITAL, TURN RIGHT INTO LENNOX ROAD AND PROCEED TO THE 4 WAY STOP AT THE ORIENTAL PLAZA, PROCEED ALONG MILNER ROAD TO THE STOP STREET, TURN RIGHT INTO ST. JOHN'S ROAD TO THE ROBOT, THEN TURN LEFT INTO NORTH WEST EXPRESS WAY, PROCEED ALONG NORTH WEST EXPRESS WAY WHICH BECOMES BUFFALO STREET, TURN INTO EAST LONDON TAXI CITY RANK AND RETURN. OP.8248829. (2) NTENGENTO LEONARD SIYA LS ID NO 6012115739087. (3)

DISTRICT: WYNBERG. POSTAL ADDRESS: 20773 REV MARWU CRESCENT, MAKHAZA, KHAYELITSHA, 7784. (4) NEW APPLICATION. (5) 1 X 16 PASSENGERS. (6) THE CONVEYANCE OF TAXI PASSENGERS. (7) AUTHORITY: D29.KHAYELITSHA - MOWBRAY _____ FROM TAXI RANK IN SITE C KHAYELITSHA, RIGHT INTO HOZA STREET, LEFT INTO LANSDOWNE EXTENSION, LEFT ONTO N2, LEFT INTO RAPENBERG/FOREST DRIVE, RIGHT INTO KLIPFONTEIN ROAD, KLIPFONTEIN ROAD BECOMES DURBAN ROAD, ALONG DURBAN ROAD INTO TAXI RANK AT MOWBRAY AND RETURN ALONG THE SAME ROUTE. 977.KHAYELITSHA - GATESVILLE _____ FROM TAXI RANK AT SITE C KHAYELITSHA, RIGHT INTO HOZA STREET, LEFT INTO LANSDOWNE EXT, LEFT INTO MEW WAY, LEFT ONTO N2, LEFT INTO VANGUARD DRIVE, RIGHT INTO KLIPFONTEIN ROAD, LEFT INTO OLD KLIPFONTEIN ROAD, LEFT INTO TAXI RANK AT GATESVILLE AND RETURN ALONG THE SAME ROUTE. 979.KHAYELITSHA - ATHLONE _____ FROM TAXI RANK AT SITE C KHAYELITSHA, RIGHT INTO HOZA STREET, LEFT INTO LANSDOWNE EXT, LEFT INTO MEW WAY, LEFT ONTO N2, LEFT INTO VANGUARD DRIVE, RIGHT INTO KLIPFONTEIN ROAD, LEFT INTO OLD KLIPFONTEIN ROAD, RIGHT INTO DOBSON STREET TO TAXI RANK AT ATHLONE AND RETURN ALONG THE SAME ROUTE. E81.KUWAIT - MACASSAR _____ FROM TAXI RANK IN SITE C KUWAIT, RIGHT INTO SOLOMON TSHUKU STREET, LEFT INTO LANSDOWNE ROAD, RIGHT INTO MEW WAY, LEFT INTO PAMA ROAD, LEFT INTO BONGA DRIVE (M45), INTO SULANI DRIVE, INTO NYATHI AVE, INTO LANSDOWNE ROAD, RIGHT INTO FUKUTHA ROAD, INTO CEKECHA ROAD TO MACASSAR AND RETURN ALONG THE SAME ROUTE. E79.KUWAIT - HARARE ------FROM TAXI RANK IN SITE C KUWAIT, LEFT INTO SOLOMON TSHUKU STREET, LEFT INTO MAPHONGWANA AVE, RIGHT INTO LANSDOWNE ROAD, INTO LUZUKO AND DRIFTSAND, INTO OLD FAURE ROAD, BACK INTO LANSDOWNE ROAD, RIGHT INTO MEW WAY, LEFT INTO PAMA ROAD, RIGHT INTO KUSANA ROAD, RIGHT INTO MAKABENI ROAD, LEFT INTO SPINE ROAD, LEFT INTO NTLAZANE ROAD, RIGHT INTO STEVE BIKO ROAD, LEFT INTO BUKWAYO ROAD, RIGHT INTO NCUMO ROAD, RIGHT INTO FUNZA STREET, INTO KUYASA, INTO WALTER SISULU ROAD, INTO MAKAYA OSCAR MPETHA, INTO TAMBO ROAD, INTO BATANDWA NDONDO ROAD TO HARARE AND RETURN ALONG THE SAME ROUTE. E80.KUWAIT - MAKAZA _____ FROM TAXI RANK IN SITE C KUWAIT, LEFT INTO SOLOMON TSHUKU STREET, LEFT INTO MAPHONGWANA AVE, RIGHT INTO LANSDOWNE ROAD, INTO LUZUKO AND DRIFTSAND, INTO OLD FAURE ROAD, BACK INTO LANSDOWNE ROAD, RIGHT INTO MEW WAY, LEFT INTO PAMA ROAD, RIGHT INTO KUSANA ROAD, RIGHT INTO MAKABENI ROAD, LEFT INTO SPINE ROAD, INTO LWANDLE DRIVE, INTO ALBERTINA SISULU, INTO MONGEZI ROAD, INTO LAWULO, RIGHT INTO LANSDOWNE ROAD, INTO TUTUAVE, RIGHT INTO LINDELA ROAD TO MAKAZA AND RETURN ALONG THE SAME ROUTE. 29.KHAYELITSHA - MOWBRAY _____ FROM TAXI RANK AT SITE C, LEFT INTO LANSDOWNE ROAD TOWARDS MEW WAY, LEFT AΤ

TRAFFIC SIGNALS AT MEW WAY, LEFT ONTO N2, PROCEED ALONG N2, LEFT INTO BORCHARDS QUARRY ROAD, INTO KLIPFONTEIN ROAD WHICH BECOMES DURBAN ROAD TO TAXI RANK AT EASTERN SIDE OF MOWBRAY RAILWAY STATION MOWBRAY AND RETURN ALONG THE SAME ROUTE. E98.KHAYELITSHA - UMTATA -------FROM THE TAXI RANK AT THE TREK GARAGE IN LANSDOWNE ROAD KHAYELITSHA, LEFT INTO MEW WAY, LEFT ONTO R300, ONTO N1, ALONG N1 TO BEAUFORT WEST, INTO DONKIN STREET, RIGHT INTO VOORTREKKER STREET, INTO R61, ALONG R61 TO ABERDEEN, LEFT ONTO R57 TO GRAAFF REINET, THEN ALONG THE R61 TO QUEENSTOWN, RIGHT INTO ROBERTSON ROAD, RIGHT INTO CALDERWOOD STREET TO TAXI RANK IN CALDERWOOD STREET QUEENSTOWN, INTO R61 TO TAXI RANK IN UMTATA AND RETURN ALONG THE SAME ROUTE. 060.KHAYELITSHA - MDANTSANE _____ FROM KHAYELITSHA LEFT INTO MEW WAY, LEFT ONTO R300, RIGHT ONTO N1 ALONG N1 TO BEAUFORT WEST RIGHT ONTO R61 TO ABERDEEN, RIGHT ONTO R63 TO KEISKAMMAHOEK, PROCEED ALONG R352 TO TANDALA, LEFT ONTO N2 TO KING WILLIAMS TOWN, RIGHT INTO WELLINGTON STREET TO TAXI RANK IN KING WILLIAMS TOWN, MDANTSANE AND RETURN THE SAME ROUTE. 061.KHAYELITSHA - MDANTSANE _____ FROM KHAYELITSHA LEFT INTO MEW WAY, RIGHT ONTO N2, PAST SOMERSET WEST, GRABOUW, CALEDON, SWELLENDAM, RIVERSDALE, GEORGE, KNYSNA, HUMANSDORP, PORT ELIZABETH, GRAHAMSTOWN TO FISH RIVER NEAR PEDDIE AND RAY TO KING WILLIAMS TOWN MDANTSANE AND RETURN THE SAME ROUTE. E97.KHAYELITSHA - MDANTSANE _____ FROM TAXI RANK AT THE TREK GARAGE IN KHAYELITSHA, INTO LANSDOWNE ROAD, LEFT INTO MEW WAY, RIGHT ONTO N2, ALONG N2 TO PORT ELIZABETH, INTO R72, ALONG R72 TO TAXI RANK IN MDANTSANE AND RETURN ALONG THE SAME ROUTE SUBJECT TO THE CONDITION THAT ON THE FORWARD JOURNEY NO PASSENGERS ARE PICKED -UP AFTER LEAVING KHAYELITSHA AND ON THE RETURN JOURNEY NO PASSENGERS ARE DROPPED-OFF BEFORE REACHING KHAYELITSHA. E99.KHAYELITSHA - MDANTSANE _____ FROM THE TREK GARAGE IN LANSDOWNE ROAD KHAYELITSHA, LEFT INTO MEW WAY, LEFT ONTO N2, LEFT ONTO R300, ONTO N1, ALONG N1 TO BEAUFORT WEST, RIGHT INTO R61, ALONG R61 TOWARDS GRAAFF REINETTE, TURN RIGHT TO PORT ELIZABETH, THROUGH JANSENVILLE, SOMERSET EAST, ADELAIDE, FORT BEAUFORT, MADALA, ALICE, KING WILLIAMS TOWN TO MDANTSANE AND RETURN ALONG THE SAME ROUTE SUBJECT ТО THE CONDITION THAT ON THE FORWARD JOURNEY NO PASSENGERS ARE PICKED -UP AFTER LEAVING KHAYELITSHA AND ON THE RETURN JOURNEY NO PASSENGERS ARE DROPPED-OFF BEFORE REACHING KHAYELITSHA. M51.KHAYELITSHA - MATATIELE _____ FROM TAXI RANK AT THE TREK GARAGE IN LANSDOWNE ROAD KHAYELITSHA, LEFT INTO

MEW-WAY, LEFT ONTO R300, ONTO N1 ALONG N1 TO BEAUFORT WEST, INTO DONKIN

STREET, RIGHT INTO VOORTREKKER STREET, INTO R61 TO ABERDEEN, LEFT ONTO R57 TO GRAAF REINET, LEFT ONTO N10 TO MIDDELBURG, LEFT ONTO R58 TO STEYNSBURG, MOLTENO, DORDRECHT, ELLIOT, INDWE, MACLAER, MOUNT FLETCHER STRAIGHT TO MATATIELE AND RETURN THE SAME ROUTE. E20.KHAYELITSHA - TSOLO _____ FROM TAXI RANK AT THE TREK GARAGE KHAYELITSHA, INTO LANSDOWNE ROAD, LEFT INTO MEW WAY, LEFT ONTO N2, ALONG N2, LEFT ONTO R300 TOWARDS N1, ONTO N1, ALONG N1 TO RICHMOND, RIGHT ONTO R398, ALONG R398 TO MIDDELBURG, ONTO R56, ALONG R56 TO INDWE, RIGHT ONTO R396, ALONG R396 TO TAXI RANK AT TSOLO AND RETURN ALONG THE SAME ROUTE. F61.KHAYELITSHA - TELLE BRIDGE _____ FROM TAXI RANK AT TREK GARAGE IN LANSDOWNE ROAD KHAYELITSHA, LEFT INTO MEW WAY, LEFT ONTO N2, ALONG N2 TO R300, ONTO R300 TO N1, ONTO N1 TO COLESBERG, RIGHT ONTO R58 TO LADY GREY, RIGHT ONTO R393 TO STERKSPRUIT ONTO PALMIET AΤ TELLE BRIDGE AND RETURN ALONG THE SAME ROUTE. L80.KHAYELITSHA - WILLOWVALE ------FROM TAXI RANK AT THE TREK GARAGE IN LANSDOWNE ROAD KHAYELITSHA, LEFT TNTO MEW WAY, LEFT ONTO R300, ONTO N1 ALONG N1 TO BEAUFORT WEST, INTO DONKIN STREET, RIGHT INTO VOORTREKKER STREET, INTO R61, ALONG R61 TO ABERDEEN, LEFT ONTO R57 TO GRAAFF REINET, THEN ALONG THE R61 TO QUEENSTOWN, COFIMVABA, TSOMO, NGQAMAKHWE, BUTTERWORTH, IDUTYWA STRAIGHT TO WILLOWVALE AND RETURN. C38.KHAYELITSHA - QUEENSTOWN _____ FROM THE TAXI RANK AT THE TREK GARAGE IN LANSDOWNE ROAD KHAYELITSHA, LEFT INTO MEW WAY, LEFT ONTO R300, ONTO N1, ALONG N1 TO BEAUFORT WEST, INTO DONKIN STREET, RIGHT INTO VOORTREKKER STREET, INTO R61, ALONG R61 TO ABERDEEN, LEFT ONTO R57 TO GRAAFF REINET, THEN ALONG THE R61 TO QUEENSTOWN, RIGHT INTO ROBERTSON ROAD, RIGHT INTO CALDERWOOD STREET TO TAXI RANK IN CALDERWOOD STREET QUEENSTOWN AND RETURN ALONG THE SAME ROUTE. M39.KHAYELITSHA - EAST LONDON _____ FROM KHAYELITSHA VIA SOMERSET WEST, SWELLENDAM, RIVERSDALE, GEORGE, KNYSNA, HUMANSDORP, PORT ELIZABETH, GRAHAMSTOWN, PEDDIE, KING WILLIAM'S TOWN TO EAST LONDON AND RETURN SUBJECT TO THE CONDITION THAT NO PERSONS MAY BE PICKED UP ON THE FORWARD JOURNEY AFTER LEAVING KHAYELITSHA AND ON THE RETURN JOURNEY NO PERSONS TO BE PICKED UP AFTER LEAVING EAST LONDON AND NOT SET DOWN BEFORE REACHING KHAYELITSHA. F55.KHAYELITSHA - KING WILLIAMSTOWN FROM TAXI RANK AT THE TREK GARAGE IN KHAYELITSHA, INTO LANSDOWNE ROAD, LEFT INTO MEW WAY, RIGHT ONTO N2, ALONG N2 TO KING WILLIAMSTOWN AND RETURN ALONG THE SAME ROUTE.

L79.KHAYELITSHA - LADY FRERE FROM TAXI RANK AT THE TREK GARAGE IN LANSDOWNE ROAD KHAYELITSHA, LEFT TNTO MEW WAY, LEFT ONTO R300, ONTO N1 ALONG N1 TO BEAUFORT WEST INTO DONKIN STREET, RIGHT INTO VOORTREKKER STREET, INTO R61, ALONG R61 TO ABERDEEN, LEFT ONTO R57 TO GRAAF REINET, THEN ALONG THE R61 TO QUEENSTOWN, STRAIGHT TO LADY FRERE AND RETURN THE SAME ROUTE. E9.KHAYELITSHA - EAST LONDON ------FROM TAXI RANK AT THE TREK GARAGE IN KHAYELITSHA, INTO LANSDOWNE ROAD, LEFT INTO MEW WAY, RIGHT ONTO N2, ALONG N2 TO KING WILLIAMS TOWN, ALONG N2 TO THE AMALINDA OFF-RAMP IN EAST LONDON, PROCEED ALONG THE OFF-RAMP TO THE STOP STREET, TURN RIGHT INTO VOORTREKKER ROAD AND PROCEED ALONG VOORTREKKER ROAD WHICH BECOMES AMALINDA MAIN ROAD TO THE FRERE HOSPITAL, TURN RIGHT INTO LENNOX ROAD AND PROCEED TO THE 4 WAY STOP AT THE ORIENTAL PLAZA, PROCEED ALONG MILNER ROAD TO THE STOP STREET, TURN RIGHT INTO ST. JOHN'S ROAD TO THE ROBOT, THEN TURN LEFT INTO NORTH WEST EXPRESS WAY, PROCEED ALONG NORTH WEST EXPRESS WAY WHICH BECOMES BUFFALO STREET, TURN INTO EAST LONDON TAXI CITY RANK AND RETURN. OP.8248830. (2) SOTYINGWA MANDLAKHE M ID NO 6102175648086. (3) DISTRICT: WYNBERG. POSTAL ADDRESS: C 539 B, SITE C, KHAYELITSHA, 7784. (4) NEW APPLICATION. (5) 1 X 23 PASSENGERS. (6) THE CONVEYANCE OF OTHER. (7) AUTHORITY: D29.KHAYELITSHA - MOWBRAY _____ FROM TAXI RANK IN SITE C KHAYELITSHA, RIGHT INTO HOZA STREET, LEFT INTO LANSDOWNE EXTENSION, LEFT ONTO N2, LEFT INTO RAPENBERG/FOREST DRIVE, RIGHT INTO KLIPFONTEIN ROAD, KLIPFONTEIN ROAD BECOMES DURBAN ROAD, ALONG DURBAN ROAD INTO TAXI RANK AT MOWBRAY AND RETURN ALONG THE SAME ROUTE. 977.KHAYELITSHA - GATESVILLE ------FROM TAXI RANK AT SITE C KHAYELITSHA, RIGHT INTO HOZA STREET, LEFT INTO LANSDOWNE EXT, LEFT INTO MEW WAY, LEFT ONTO N2, LEFT INTO VANGUARD DRIVE, RIGHT INTO KLIPFONTEIN ROAD, LEFT INTO OLD KLIPFONTEIN ROAD, LEFT INTO TAXI RANK AT GATESVILLE AND RETURN ALONG THE SAME ROUTE. 979.KHAYELITSHA - ATHLONE _____ FROM TAXI RANK AT SITE C KHAYELITSHA, RIGHT INTO HOZA STREET, LEFT INTO LANSDOWNE EXT, LEFT INTO MEW WAY, LEFT ONTO N2, LEFT INTO VANGUARD DRIVE, RIGHT INTO KLIPFONTEIN ROAD, LEFT INTO OLD KLIPFONTEIN ROAD, RIGHT INTO DOBSON STREET TO TAXI RANK AT ATHLONE AND RETURN ALONG THE SAME ROUTE. E81.KUWAIT - MACASSAR _____ FROM TAXI RANK IN SITE C KUWAIT, RIGHT INTO SOLOMON TSHUKU STREET, LEFT INTO LANSDOWNE ROAD, RIGHT INTO MEW WAY, LEFT INTO PAMA ROAD, LEFT INTO BONGA DRIVE (M45), INTO SULANI DRIVE, INTO NYATHI AVE, INTO LANSDOWNE ROAD, RIGHT INTO FUKUTHA ROAD, INTO CEKECHA ROAD TO MACASSAR AND RETURN ALONG THE SAME ROUTE. E79.KUWAIT - HARARE _____

FROM TAXI RANK IN SITE C KUWAIT, LEFT INTO SOLOMON TSHUKU STREET, LEFT TNTO MAPHONGWANA AVE, RIGHT INTO LANSDOWNE ROAD, INTO LUZUKO AND DRIFTSAND, INTO OLD FAURE ROAD, BACK INTO LANSDOWNE ROAD, RIGHT INTO MEW WAY, LEFT INTO PAMA ROAD, RIGHT INTO KUSANA ROAD, RIGHT INTO MAKABENI ROAD, LEFT INTO SPINE ROAD, LEFT INTO NTLAZANE ROAD, RIGHT INTO STEVE BIKO ROAD, LEFT TNTO BUKWAYO ROAD, RIGHT INTO NCUMO ROAD, RIGHT INTO FUNZA STREET, INTO KUYASA. INTO WALTER SISULU ROAD, INTO MAKAYA OSCAR MPETHA, INTO TAMBO ROAD, INTO BATANDWA NDONDO ROAD TO HARARE AND RETURN ALONG THE SAME ROUTE. E80.KUWAIT - MAKAZA _____ FROM TAXI RANK IN SITE C KUWAIT, LEFT INTO SOLOMON TSHUKU STREET, LEFT TNTO MAPHONGWANA AVE, RIGHT INTO LANSDOWNE ROAD, INTO LUZUKO AND DRIFTSAND, TNTO OLD FAURE ROAD, BACK INTO LANSDOWNE ROAD, RIGHT INTO MEW WAY, LEFT INTO PAMA ROAD, RIGHT INTO KUSANA ROAD, RIGHT INTO MAKABENI ROAD, LEFT INTO SPINE ROAD, INTO LWANDLE DRIVE, INTO ALBERTINA SISULU, INTO MONGEZI ROAD, INTO LAWULO, RIGHT INTO LANSDOWNE ROAD, INTO TUTUAVE, RIGHT INTO LINDELA ROAD TO MAKAZA AND RETURN ALONG THE SAME ROUTE. 29.KHAYELITSHA - MOWBRAY _____ FROM TAXI RANK AT SITE C, LEFT INTO LANSDOWNE ROAD TOWARDS MEW WAY, LEFT AТ TRAFFIC SIGNALS AT MEW WAY, LEFT ONTO N2, PROCEED ALONG N2, LEFT INTO BORCHARDS QUARRY ROAD, INTO KLIPFONTEIN ROAD WHICH BECOMES DURBAN ROAD TO TAXI RANK AT EASTERN SIDE OF MOWBRAY RAILWAY STATION MOWBRAY AND RETURN ALONG THE SAME ROUTE. E98.KHAYELITSHA - UMTATA FROM THE TAXI RANK AT THE TREK GARAGE IN LANSDOWNE ROAD KHAYELITSHA, LEFT INTO MEW WAY, LEFT ONTO R300, ONTO N1, ALONG N1 TO BEAUFORT WEST, INTO DONKIN STREET, RIGHT INTO VOORTREKKER STREET, INTO R61, ALONG R61 TO ABERDEEN, LEFT ONTO R57 TO GRAAFF REINET, THEN ALONG THE R61 TO QUEENSTOWN, RIGHT INTO ROBERTSON ROAD, RIGHT INTO CALDERWOOD STREET TO TAXI RANK IN CALDERWOOD STREET QUEENSTOWN, INTO R61 TO TAXI RANK IN UMTATA AND RETURN ALONG THE SAME ROUTE. 060.KHAYELITSHA - MDANTSANE _____ FROM KHAYELITSHA LEFT INTO MEW WAY, LEFT ONTO R300, RIGHT ONTO N1 ALONG Ν1 TO BEAUFORT WEST RIGHT ONTO R61 TO ABERDEEN, RIGHT ONTO R63 TO KEISKAMMAHOEK, PROCEED ALONG R352 TO TANDALA, LEFT ONTO N2 TO KING WILLIAMS TOWN, RIGHT INTO WELLINGTON STREET TO TAXI RANK IN KING WILLIAMS TOWN, MDANTSANE AND RETURN THE SAME ROUTE. 061.KHAYELITSHA - MDANTSANE FROM KHAYELITSHA LEFT INTO MEW WAY, RIGHT ONTO N2, PAST SOMERSET WEST, GRABOUW, CALEDON, SWELLENDAM, RIVERSDALE, GEORGE, KNYSNA, HUMANSDORP, PORT ELIZABETH, GRAHAMSTOWN TO FISH RIVER NEAR PEDDIE AND RAY TO KING WILLIAMS TOWN MDANTSANE AND RETURN THE SAME ROUTE.

E97.KHAYELITSHA - MDANTSANE

_____ FROM TAXI RANK AT THE TREK GARAGE IN KHAYELITSHA, INTO LANSDOWNE ROAD, LEFT INTO MEW WAY, RIGHT ONTO N2, ALONG N2 TO PORT ELIZABETH, INTO R72, ALONG R72 TO TAXI RANK IN MDANTSANE AND RETURN ALONG THE SAME ROUTE SUBJECT TO THE CONDITION THAT ON THE FORWARD JOURNEY NO PASSENGERS ARE PICKED -UP AFTER LEAVING KHAYELITSHA AND ON THE RETURN JOURNEY NO PASSENGERS ARE DROPPED-OFF BEFORE REACHING KHAYELITSHA. E99.KHAYELITSHA - MDANTSANE _____ FROM THE TREK GARAGE IN LANSDOWNE ROAD KHAYELITSHA, LEFT INTO MEW WAY, LEFT ONTO N2, LEFT ONTO R300, ONTO N1, ALONG N1 TO BEAUFORT WEST, RIGHT INTO R61, ALONG R61 TOWARDS GRAAFF REINETTE, TURN RIGHT TO PORT ELIZABETH, THROUGH JANSENVILLE, SOMERSET EAST, ADELAIDE, FORT BEAUFORT, MADALA, ALICE, KING WILLIAMS TOWN TO MDANTSANE AND RETURN ALONG THE SAME ROUTE SUBJECT ΤO THE CONDITION THAT ON THE FORWARD JOURNEY NO PASSENGERS ARE PICKED -UP AFTER LEAVING KHAYELITSHA AND ON THE RETURN JOURNEY NO PASSENGERS ARE DROPPED-OFF BEFORE REACHING KHAYELITSHA. M51.KHAYELITSHA - MATATIELE _____ FROM TAXI RANK AT THE TREK GARAGE IN LANSDOWNE ROAD KHAYELITSHA, LEFT INTO MEW-WAY, LEFT ONTO R300, ONTO N1 ALONG N1 TO BEAUFORT WEST, INTO DONKIN STREET, RIGHT INTO VOORTREKKER STREET, INTO R61 TO ABERDEEN, LEFT ONTO R57 TO GRAAF REINET, LEFT ONTO N10 TO MIDDELBURG, LEFT ONTO R58 TO STEYNSBURG, MOLTENO, DORDRECHT, ELLIOT, INDWE, MACLAER, MOUNT FLETCHER STRAIGHT TO MATATIELE AND RETURN THE SAME ROUTE. E20.KHAYELITSHA - TSOLO _____ FROM TAXI RANK AT THE TREK GARAGE KHAYELITSHA, INTO LANSDOWNE ROAD, LEFT INTO MEW WAY, LEFT ONTO N2, ALONG N2, LEFT ONTO R300 TOWARDS N1, ONTO N1, ALONG N1 TO RICHMOND, RIGHT ONTO R398, ALONG R398 TO MIDDELBURG, ONTO R56, ALONG R56 TO INDWE, RIGHT ONTO R396, ALONG R396 TO TAXI RANK AT TSOLO AND RETURN ALONG THE SAME ROUTE. F61.KHAYELITSHA - TELLE BRIDGE _____ FROM TAXI RANK AT TREK GARAGE IN LANSDOWNE ROAD KHAYELITSHA, LEFT INTO MEW WAY, LEFT ONTO N2, ALONG N2 TO R300, ONTO R300 TO N1, ONTO N1 TO COLESBERG, RIGHT ONTO R58 TO LADY GREY, RIGHT ONTO R393 TO STERKSPRUIT ONTO PALMIET AΤ TELLE BRIDGE AND RETURN ALONG THE SAME ROUTE. L80.KHAYELITSHA - WILLOWVALE ------FROM TAXI RANK AT THE TREK GARAGE IN LANSDOWNE ROAD KHAYELITSHA, LEFT TNTO MEW WAY, LEFT ONTO R300, ONTO N1 ALONG N1 TO BEAUFORT WEST, INTO DONKIN STREET, RIGHT INTO VOORTREKKER STREET, INTO R61, ALONG R61 TO ABERDEEN, LEFT ONTO R57 TO GRAAFF REINET, THEN ALONG THE R61 TO QUEENSTOWN, COFIMVABA, TSOMO, NGQAMAKHWE, BUTTERWORTH, IDUTYWA STRAIGHT TO WILLOWVALE AND RETURN.

C38.KHAYELITSHA - QUEENSTOWN _____ FROM THE TAXI RANK AT THE TREK GARAGE IN LANSDOWNE ROAD KHAYELITSHA, LEFT INTO MEW WAY, LEFT ONTO R300, ONTO N1, ALONG N1 TO BEAUFORT WEST, INTO DONKIN STREET, RIGHT INTO VOORTREKKER STREET, INTO R61, ALONG R61 TO ABERDEEN, LEFT ONTO R57 TO GRAAFF REINET, THEN ALONG THE R61 TO OUEENSTOWN, RIGHT INTO ROBERTSON ROAD, RIGHT INTO CALDERWOOD STREET TO TAXI RANK IN CALDERWOOD STREET QUEENSTOWN AND RETURN ALONG THE SAME ROUTE. M39.KHAYELITSHA - EAST LONDON _____. FROM KHAYELITSHA VIA SOMERSET WEST, SWELLENDAM, RIVERSDALE, GEORGE, KNYSNA, HUMANSDORP, PORT ELIZABETH, GRAHAMSTOWN, PEDDIE, KING WILLIAM'S TOWN TO EAST LONDON AND RETURN SUBJECT TO THE CONDITION THAT NO PERSONS MAY BE PICKED UP ON THE FORWARD JOURNEY AFTER LEAVING KHAYELITSHA AND ON THE RETURN JOURNEY NO PERSONS TO BE PICKED UP AFTER LEAVING EAST LONDON AND NOT SET DOWN BEFORE REACHING KHAYELITSHA. F55.KHAYELITSHA - KING WILLIAMSTOWN -----FROM TAXI RANK AT THE TREK GARAGE IN KHAYELITSHA, INTO LANSDOWNE ROAD, LEFT INTO MEW WAY, RIGHT ONTO N2, ALONG N2 TO KING WILLIAMSTOWN AND RETURN ALONG THE SAME ROUTE. L79.KHAYELITSHA - LADY FRERE _____ FROM TAXI RANK AT THE TREK GARAGE IN LANSDOWNE ROAD KHAYELITSHA, LEFT INTO MEW WAY, LEFT ONTO R300, ONTO N1 ALONG N1 TO BEAUFORT WEST INTO DONKIN STREET, RIGHT INTO VOORTREKKER STREET, INTO R61, ALONG R61 TO ABERDEEN, LEFT ONTO R57 TO GRAAF REINET, THEN ALONG THE R61 TO QUEENSTOWN, STRAIGHT TO LADY FRERE AND RETURN THE SAME ROUTE. E9.KHAYELITSHA - EAST LONDON _____ FROM TAXI RANK AT THE TREK GARAGE IN KHAYELITSHA, INTO LANSDOWNE ROAD, LEFT INTO MEW WAY, RIGHT ONTO N2, ALONG N2 TO KING WILLIAMS TOWN, ALONG N2 TO THE AMALINDA OFF-RAMP IN EAST LONDON, PROCEED ALONG THE OFF-RAMP TO THE STOP STREET, TURN RIGHT INTO VOORTREKKER ROAD AND PROCEED ALONG VOORTREKKER ROAD WHICH BECOMES AMALINDA MAIN ROAD TO THE FRERE HOSPITAL, TURN RIGHT INTO LENNOX ROAD AND PROCEED TO THE 4 WAY STOP AT THE ORIENTAL PLAZA, PROCEED ALONG MILNER ROAD TO THE STOP STREET, TURN RIGHT INTO ST. JOHN'S ROAD TO THE ROBOT, THEN TURN LEFT INTO NORTH WEST EXPRESS WAY, PROCEED ALONG NORTH WEST EXPRESS WAY WHICH BECOMES BUFFALO STREET, TURN INTO EAST LONDON TAXI CITY RANK AND RETURN. OP.8248833. (2) NKUBU MZWANDILE M ID NO 7701036058085. (3) DISTRICT: KNYSNA. POSTAL ADDRESS: 89 CUBA STREET, KWANOKUTHULA, PLETTENBERG BAY, 6600. (4) NEW APPLICATION. (5) 1 X 14 PASSENGERS. (6) THE CONVEYANCE OF TAXI PASSENGERS. (7) AUTHORITY: 777 KWANOKUTHULA - PLETTENBERG BAY FROM THE TAXI RANK AT CORNER OF SKOSANA AND SISHUBA STREET KWANOKUTHULA, INTO SISHUBA STREET, RIGHT INTO N2, ALONG N2, RIGHT INTO MARINE DRIVE,

LEFT

INTO SEAWICH AVENUE TO TAXI RANK IN PLETTENBERG BAY AND RETURN ALONG SAME ROUTE. 826 PLETTENBERG BAY - KNYSNA _____ FROM TAXI RANK AT PLETTENBERG BAY IN HIGH STREET, RIGHT INTO MARINE DRIVE. LEFT INTO N2 THROUGH INTO MAIN STREET IN KNYSNA, LEFT IN GREY STREET, LEFT INTO NELSON STREET TO TAXI RANK IN KNYSNA AND RETURN SAME ROUTE. KWANOKUTHULA - DUNES AREA _____ FROM KWANOKUTHULA TAXI RANK INTO SISHUBA STREET, RIGHT IN N2, LEFT IN PIESANG ROAD, RIGHT TO ROBBERG ROAD, LONGSHIPS DRIVE AND BACK SAME ROUTE. KWANOKUTHULA - KEURBOOMS ------FROM KWANOTHULA TAXI RANK INTO SISHUBA STREET, RIGHT IN N2, RIGHT TO KEURBOOMS STAND AND BACK SAME ROUTE. N5 PLETTENBERG BAY - MARKET SQUARE _____ FROM PLETTENBERG BAY TAXI RANK LEFT INTO HIGH STREET, LEFT TO BEACON WAY THROUGH INTO MARKET SQUARE AND RETURN SAME ROUTE. PLETTENBERG BAY - BOSSIESGIF AND QOLWENI -------FROM PLETTENBERG BAY TAXI RANK INTO HIGH STREET, RIGHT IN MARINE DRIVE THROUGH CROSS THE N2 CIRCLE INTO PLETTENBERG BAY INDUSTRIAL TO QOLWENI AND BOSSIESGIF AND BACK SAME ROUTE. LONG DISTANCE ROUTES _____ 088 KWANOKUTHULA - KHAYELITSHA -------FROM KWANOKUTHULATAXI RANK TURN LEFT INTO SKOSANA STREET THEN RIGHT INTO SISHUBA STREET, PROCEED TO THE N2 AND TURN LEFT AT THE N2, PROCEED ON THE N2 VIA KNYSNA, VIA TEMBALETHU, VIA MOSSELBAY, PASS RIVERSDALE, PASS SWELLENDAM, PASS RIVIERSONDEREND, PASS GRABOUW VIA SOMERSET WEST, PROCEED TO KHAYELITSHA RANK, DROP OFF AND PICK UP AND RETURN VIA SAME ROUTE. 089 KWANOKUTHULA - EAST LONDON FROM KWANOKUTHULA TAXI RANK TURN LEFT INTO SKOSANA STREET THEN RIGHT INTO SISHUBA STREET , PROCEED TOWARDS N2 AND TURN RIGHT AT THE N2, PROCEED ON N2VIA HUMANSDORP VIA NJOLI SQUARE, THROUGH GRAHAMSTOWN, VIA PEDDIE , THROUGH KING WILLIAM'S TOWN, PROCEED PAST BERLIN AND PROCEED TO EMTHINI TAXI RANK IN EAST LONDON AND RETURN VIA SAME ROUTE. 090 KWANOKUTHULA - UMTHATHA _____ FROM KWANOKUTHULA TAXI RANK, LEFT INTO SKOSANA STREET, RIGHT INTO SISHUBA STREET, RIGHT AT N2, PROCEED VIA HUMANSDORP VIA NJOLI SQUARE, VIA GRAHAMSTOWN, VIA PEDDIE, THROUGH KING WILLIAMS TOWN, THROUGH KOMGA, VIA BUTTERWORTH TAXI RANK VIA IDUTYWA, PROCEED TO UMTHATHA TAXI RANK AND RETURN BY THE SAME ROUTE. 091 KWANOKUTHULA - QUEENSTOWN _____ FROM KWANOKUTHULA TAXI RANK, LEFT INTO SKOSANA STREET, RIGHT INTO SISHUBA STREET, RIGHT INTO N2, PROCEED VIA HUMANSDORP, VIA NJOLI SQUARE, VIA GRAHAMSTOWN, VIA FORT BEAUFORT, VIA SEYMORE, VIA WHITTLESEA AND PROCEED ΤO

QUEENSTOWN TAXI RANK, DROP OFF AND PICK UP AND RETURN VIA SAME ROUTE. 092 KWANOKUTHULA - MIDDLEBURG CAPE -----FROM KWANOKUTHULA TAXI RANK, LEFT INTO SKOSANA STREET, RIGHT INTO SKOSANA STREET LEFT AT N2, PASS KNYSNA VIA GEORGE, PASS WILLOWMORE, PASS ABERDEEN. PASS GRAAFF REINET AND PROCEED TO MIDDELBURG CAPE TAXI RANK AND RETURN BY THE SAME ROUTE. 093 KWANOKUTHULA - LADY FRERE _____ FROM KWANOKUTHULA TAXI RANK, LEFT INTO SKOSANA STREET, RIGHT INTO SISHUBA STREET, RIGHT AT N2, PASS HUMANSDORP VIA NJOLI SQUARE, VIA GRAHAMSTOWN, VIA FORT BEAUFORT, VIA SADA / WHITTLESEA VIA QUEENSTOWN PROCEED TO LADY FRERE AND RETURN VIA SAME ROUTE. 094 KWANOKUTHULA - LUSIKISIKI _____ FROM KWANOKUTHULA TAXI RANK, LEFT INTO SKOSANA STREET, RIGHT INTO SISHUBA STREET, RIGHT ON THE N2, PROCEED PAST HUMANSDORP, VIA NJOLI SQUARE, VIA GRAHAMSTOWN, VIA PEDDIE, THROUGH KING WILLIAM'S TOWN, PASS KOMGA, THROUGH BUTTERWORTH, VIA IDUTYWA, THROUGH, PASS THROUGH UMTATA, LIBODE AND PORT SΤ JOHNS, PROCEED TO LUSIKISIKI TAXI RANK AND RETURN VIA SAME ROUTE. 095 PLETTENBERG BAY - OUDTSHOORN ------FROM PLETTENBERG BAY TAXI RANK VIA KNYSNA VIA MOSSELBAY PROCEED TO OUDTSHOORN TAXI RANK AND RETURN VIA THE SAME ROUTE. 097 KWANOKUTHULA - MDANTSANE _____ FROM KWANOKUTHULA TAXI RANK, LEFT INTO SKOSANA STREET, RIGHT INTO SKOSANA RIGHT ON N2, PROCEED VIA HUMANSDORP, VIA NJOLI SQUARE, VIA GRAHAMSTOWN, VTA PEDDIE, THROUGH KING WILLIAM'S TOWN, PASS BERLIN, PROEED TO MDANTSANE TAXI RANK. OP.8248861. (2) HALA MAVETHU NELSON MN ID NO 7001065800089. (3) DISTRICT: GEORGE. POSTAL ADDRESS: 3207 TABATA STREET, ZONE 7, THEMBALETHU, GEORGE, 6529. (4) NEW APPLICATION. (5) 1 X 22 PASSENGERS. (6) THE CONVEYANCE OF OTHER. (7) AUTHORITY: CHARTER SERVICE _____ FROM PICK UP POINTS IN THEMBALETHU TO POINTS WITHIN THE RSA AND RETURN. OP.8249989. (2) GUNGU VUSUMZI V ID NO 8011245772081. (3) DISTRICT: KNYSNA. POSTAL ADDRESS: NO 3 DAHLIA STREET, FRAAISIG, KNYSNA, 6570. (4) NEW APPLICATION. (5) 1 X 15 PASSENGERS. (6) THE CONVEYANCE OF TAXI PASSENGERS. (7) AUTHORITY: 996 KNYSNA - HORNLEE _____ FROM TAXI RANK AT NELSON STREET KNYSNA RIGHT INTO GEORGE STREET LEFT INTO MARKET STREET RIGHT INTO MAIN STREET TO INTERSECTION WITH N2 RIGHT WITH TURN OFF TO HORNLEE LEFT INTO SUNRIDGE STREET LEFT INTO DAVIDSON STREET HORNLEE AND RETURN ALONG THE SAME ROUTE 997 KNYSNA - NEKKIES _____ FROM TAXI RANK AT NELSON STREET KNYSNA RIGHT INTO GEORGE STREET LEFT INTO MARKET STREET RIGHT INTO MAIN STREET TO INTERSECTION WITH N2 ALONG THE N2

LEFT WITH TURN OFF TO NEKKIES LEFT INTO UNION ROAD TILL DROP OFF POINT TNTO NEKKIES AND RETURN ALONG THE SAME ROUTE. 998 KNYSNA - CONCORDIA (KNYSNA) _____ FROM TAXI RANK AT NELSON STREET KNYSNA RIGHT INTO GEORGE STREET RIGHT TNTO GREY STREET STRAIGHT PASS WHITE INFORMAL SETTLEMENT TO CONCARDIA (KNYSNA) AND RETURN ALONG THE SAME ROUTE. 999 KNYSNA - KEURHOEK _____ FROM TAXI RANK AT NELSON STREET KNYSNA RIGHT INTO GEORGE STREET RIGHT INTO GREY STREET LEFT INTO INTERSECTION WITH N2 ALONG N2 FOR 8KM TILL TURN OFF TO KEURHOEK SUBURB AND RETURN ALONG THE SAME ROUTE. OP.8249990. (2) GUNGU VUSUMZI V ID NO 8011245772081. (3) DISTRICT: KNYSNA. POSTAL ADDRESS: NO 3 DAHLIA STREET, FRAAISIG, KNYSNA, 6570. (4) NEW APPLICATION. (5) 1 X 15 PASSENGERS. (6) THE CONVEYANCE OF TAXI PASSENGERS. (7) AUTHORITY: 996 KNYSNA - HORNLEE _____ FROM TAXI RANK AT NELSON STREET KNYSNA RIGHT INTO GEORGE STREET LEFT INTO MARKET STREET RIGHT INTO MAIN STREET TO INTERSECTION WITH N2 RIGHT WITH TURN OFF TO HORNLEE LEFT INTO SUNRIDGE STREET LEFT INTO DAVIDSON STREET HORNLEE AND RETURN ALONG THE SAME ROUTE 997 KNYSNA - NEKKIES _____ FROM TAXI RANK AT NELSON STREET KNYSNA RIGHT INTO GEORGE STREET LEFT INTO MARKET STREET RIGHT INTO MAIN STREET TO INTERSECTION WITH N2 ALONG THE N2 LEFT WITH TURN OFF TO NEKKIES LEFT INTO UNION ROAD TILL DROP OFF POINT TNTO NEKKIES AND RETURN ALONG THE SAME ROUTE. 998 KNYSNA - CONCORDIA (KNYSNA) _____ FROM TAXI RANK AT NELSON STREET KNYSNA RIGHT INTO GEORGE STREET RIGHT INTO GREY STREET STRAIGHT PASS WHITE INFORMAL SETTLEMENT TO CONCARDIA (KNYSNA) AND RETURN ALONG THE SAME ROUTE. 999 KNYSNA - KEURHOEK _____ FROM TAXI RANK AT NELSON STREET KNYSNA RIGHT INTO GEORGE STREET RIGHT TNTO GREY STREET LEFT INTO INTERSECTION WITH N2 ALONG N2 FOR 8KM TILL TURN OFF TO KEURHOEK SUBURB AND RETURN ALONG THE SAME ROUTE. OP.8250653. (2) BENJAMIN MISHQA M ID NO 9102090243085. (3) DISTRICT: WYNBERG. POSTAL ADDRESS: NO 26-5TH AVENUE, HAZENDAL, ATHLONE, 7764. (4) NEW APPLICATION. (5) 1 X 16 PASSENGERS. (6) THE CONVEYANCE OF OTHER. (7) AUTHORITY: CHARTER SERVICE FROM PLACE OF RESIDENCE 26 5TH AVENUE, HAZELDAL WITH A PICK UP RADIUS OF 35KM WITHIN THE RSA AND RETURN. SCHOLAR SERVICE _____ FROM 26 5TH AVENUE, HAZENDAL TO GARLANDALE PRIMARY SCHOOL, ST RAPHAELS RC PRIMARY SCHOOL AND ALICEDALE PRIMARY SCHOOL AND RETURN.

TIME TABLE

No. 35652 83

_____ PICK UP 06:15 DROP OFF 08:15 PICK UP 12:30 DROP OFF 16:00 OP.8250879. (2) EGGERS SONJA EDNA SE ID NO 5006220049086. (3) DISTRICT: SOMERSET WEST. POSTAL ADDRESS: PO BOX 69685, BRYANSTON, BRYANSTON, 2021. (4) NEW APPLICATION. (5) 1 X 9 PASSENGERS. (6) THE CONVEYANCE OF OTHER. (7) AUTHORITY: TOURIST SERVICE _____ FROM PICK UP POINTS WITHIN A RADIUS OF 30KM FROM PLACE OF BUSINESS SITUATED AT SOMERSET WEST TO POINTS WITHIN THE WESTERN CAPE AND RETURN. OP.8250895. (2) NORODIEN MOGAMAT RAFIEK MR ID NO 6104015245081. (3) DISTRICT: CAPE TOWN. POSTAL ADDRESS: 29 SCHOTSHE KLOOF FLATS, CAPE TOWN, 8001. (4) NEW APPLICATION. (5) 1 X 16 PASSENGERS. (6) THE CONVEYANCE OF TAXI PASSENGERS. (7) AUTHORITY: 211 CAPE TOWN - HEIDEVELD _____ FROM TAXI RANK AT TOP DECK CAPE TOWN RAILWAY STATION CAPE TOWN, RIGHT INTO OSWALD PIROW ROAD, LEFT INTO EASTERN BOULEVARD, ALONG EASTERN BOULEVARD ΤO SETTLERS WAY, ALONG SETTLERS WAY TO THE MODDERDAM ROAD OFF-RAMP, PROCEED ALONG MODDERDAM ROAD WHICH BECOMES DUINEFONTEIN ROAD, RIGHT INTO ASCENSION ROAD, RIGHT INTO HEIDEVELD ROAD HEIDEVELD AND RETURN AS FOLLOWS: LEFT TNTO VANGUARD DRIVE, RIGHT INTO KLIPFONTEIN ROAD WHICH BECOMES DURBAN ROAD, RIGHT INTO MAIN ROAD MOWBRAY, ALONG MAIN ROAD WHICH BECOMES VICTORIA ROAD, BECOMING SIR LOWRY ROAD, RIGHT INTO OSWALD PIROW ROAD, LEFT INTO TOP DECK CAPE TOWN RAILWAY STATION CAPE TOWN SUBJECT TO THE CONDITION THAT PASSENGERS MAY ONLY BE DROPPED-OFF WITHIN A 400M RADIUS OF ANY TAXI RANK ΤN HEIDEVELD. 448 CAPE TOWN STATION DECK - MANENBERG _____ FROM TOP DECK CAPE TOWN RAILWAY STATION CAPE TOWN, LEFT INTO OSWALD PIROW. RIGHT INTO EASTERN BOULEVARD, INTO SETTLERS WAY, LEFT INTO MODDERDAM ROAD, RIGHT INTO DUINEFONTEIN ROAD, RIGHT INTO JORDAAN STREET, LEFT INTO RUIMTE ROAD, RIGHT INTO MANENBERG AVENUE, INTO GEORGE STREET MANENBERG AND RETURN AS FOLLOWS: GEORGE STREET, INTO MANENBERG AVENUE, LEFT INTO RUIMTE ROAD, RIGHT INTO JORDAAN STREET, LEFT INTO DUINEFONTEIN ROAD, LEFT INTO KLIPFONTEIN ROAD WHICH BECOMES DURBAN ROAD MOWBRAY, RIGHT INTO MAIN ROAD M4, ALONG MAIN ROAD THROUGH OBSERVATORY, SALT RIVER, WOODSTOCK, INTO SIR LOWRY ROAD, RIGHT INTO OSWALD PIROW, LEFT INTO TOP DECK CAPE TOWN RAILWAY STATION CAPE TOWN SUBJECT TO THE CONDITION THAT NO PASSENGERS ARE PICKED-UΡ WITHIN A RADIUS OF 400M OF ANY TAXI RANK IN MANENBERG. 603 CAPE TOWN - BONTEHEUWEL

------FROM TAXI RANK AT TOP DECK CAPE TOWN RAILWAY STATION CAPE TOWN, LEFT INTO OSWALD PIROW ROAD, RIGHT INTO HERTZOG BOULEVARD WHICH BECOMES EASTERN BOULEVARD, INTO N2, ALONG N2, LEFT INTO VANGUARD DRIVE, RIGHT INTO BLUEGUM STREET, RIGHT INTO BONTEHEUWEL AVE, ALONG BONTEHEUWEL AVE, RIGHT INTO JAKKELSVLEI AVE, BONTEHEUWEL AND RETURN ALONG THE SAME ROUTE SUBJECT TO THE CONDITION THAT NO PASSENGERS ARE PICKED UP IN BONTEHEUWEL. A1 CAPE TOWN - BONTEHEUWEL _____. FROM TAXI RANK AT TOP DECK CAPE TOWN RAILWAY STATION CAPE TOWN, LEFT INTO OSWALD PIROW STREET, RIGHT INTO EASTERN BOULEVARD, INTO SETTLERS WAY WHICH BECOMES N2, ALONG N2, LEFT AT VANGUARD DRIVE, RIGHT INTO BLUEGUM STREET, RIGHT INTO KIAAT ROAD, LEFT INTO BONTEHEUWEL AVE, LEFT INTO JAKKALSVLEI ROAD BONTEHEUWEL AND RETURN AS FOLLOWS: RIGHT INTO HONEYSUCKLE ROAD, RIGHT INTO BLUEGUM STREET, LEFT INTO VANGUARD DRIVE, RIGHT INTO KLIPFONTEIN ROAD, ALONG KLIPFONTEIN ROAD WHICH BECOMES DURBAN ROAD, RIGHT INTO MAIN ROAD MOWBRAY, ALONG MAIN ROAD WHICH BECOMES VICTORIA ROAD, INTO SIR LOWRY ROAD, RIGHT INTO OSWALD PIROW STREET, LEFT INTO TOP DECK CAPE TOWN RAILWAY STATION CAPE TOWN SUBJECT TO THE CONDITION THAT NO PASSENGERS ARE PICKED-UΡ IN BONTEHEUWEL. A2 CAPE TOWN - BONTEHEUWEL _____ FROM TAXI RANK AT TOP DECK CAPE TOWN RAILWAY STATION CAPE TOWN, RIGHT INTO OSWALD PIROW STREET, LEFT INTO SIR LOWRY ROAD, INTO VICTORIA ROAD WHICH BECOMES MAIN ROAD, LEFT ONTO SETTLERS WAY, LEFT ONTO BLACK RIVER PARK WAY, LEFT INTO KLIPFONTEIN ROAD, ALONG KLIPFONTEIN ROAD, LEFT INTO VANGUARD DRIVE, RIGHT INTO BLUEGUM STREET, RIGHT INTO BONTEHEUWEL AVE, RIGHT INTO JAKKALSVLEI ROAD BONTEHEUWEL AND RETURN AS FOLLOWS: LEFT INTO VANGUARD DRIVE, RIGHT INTO KLIPFONTEIN, RIGHT INTO BLACK RIVER PARK WAY, ONTO M5, LEFT ONTO N2, LEFT ONTO MOWBRAY OFF-RAMP, RIGHT INTO MAIN ROAD WHICH BECOMES VICTORIA ROAD, INTO SIR LOWRY ROAD, RIGHT INTO OSWALD PIROW STREET, LEFT INTO TOP DECK CAPE TOWN RAILWAY STATION CAPE TOWN SUBJECT TO THE CONDITION THAT NO PASSENGERS ARE PICKED-UP IN BONTEHEUWEL. C63 CAPE TOWN - HEIDEVELD _____ FROM TAXI RANK AT TOP DECK CAPE TOWN RAILWAY STATION CAPE TOWN, LEFT INTO OSWALD PIROW STREET, RIGHT INTO EASTERN BOULEVARD, INTO SETTLERS WAY, LEFT AT ATHLONE POWER STATION OFF-RAMP, INTO JAN SMUTS DRIVE, LEFT INTO KLIPFONTEIN ROAD, LEFT INTO CALENDULA STREET, RIGHT INTO DR ABDURAGHMAN AVE, INTO CORNFLOWER STREET, INTO BLOSSOM STREET, LEFT INTO KLIPFONTEIN ROAD, ALONG KLIPFONTEIN ROAD, LEFT INTO 5TH AVE, RIGHT INTO HEIDEVELD ROAD, RIGHT INTO ASCENSION ROAD, ACROSS DUINEFONTEIN ROAD, INTO BAMBOES STREET, RIGHT INTO LAINGSBURG ROAD, LEFT INTO JONKERSHOEK ROAD HEIDEVELD AND RETURN ALONG THE SAME ROUTE SUBJECT TO THE CONDITION THAT NO PASSENGERS ARE PICKED

UP WITHIN A 400M RADIUS OF ANY RANK IN HEIDEVELD. C64 CAPE TOWN - BRIDGETOWN FROM TAXI RANK AT TOP DECK CAPE TOWN RAILWAY STATION CAPE TOWN, LEFT INTO OSWALD PIROW STREET, RIGHT INTO EASTERN BOULEVARD, INTO SETTLERS WAY, LEFT AT ATHLONE POWER STATION OFF-RAMP, INTO JAN SMUTS DRIVE, LEFT INTO ELAND STREET, RIGHT INTO PROTEA STREET, LEFT INTO DR ABDURAGHMAN AVE, RIGHT INTO CROSS STREET, LEFT INTO SPRINGBOK STREET, LEFT INTO HICKORY STREET, RIGHT INTO DR ABDURAGHMAN AVE, INTO CORNFLOWER STREET, INTO BLOSSOM STREET, INTO KLIPFONTEIN STREET TO BRIDGETOWN AND RETURN ALONG THE SAME ROUTE SUBJECT ΤO THE CONDITION THAT NO PASSENGERS ARE PICKED UP WITHIN A RADIUS OF 400M AT ANY TAXI RANK IN BRIDGETOWN. C65 CAPE TOWN - BRIDGETOWN _____ FROM TAXI RANK AT TOP DECK CAPE TOWN RAILWAY STATION CAPE TOWN, LEFT INTO OSWALD PIROW STREET, RIGHT INTO EASTERN BOULEVARD, INTO SETTLERS WAY, LEFT AT ATHLONE POWER STATION OFF-RAMP, INTO JAN SMUTS DRIVE, LEFT INTO ELAND STREET, RIGHT INTO PROTEA STREET, LEFT INTO DR ABDURAGHMAN AVE, RIGHT TNTO CROSS STREET, LEFT INTO SPRINGBOK STREET, LEFT INTO HICKORY STREET, RIGHT INTO DR ABDURAGHMAN AVE, INTO CORNFLOWER STREET, INTO BLOSSOM STREET, TNTO KLIFONTEIN STREET TO BRIDGETOWN AND RETURN AS FOLLOWS: LEFT INTO KLIPFONTEIN ROAD, LEFT INTO VANGUARD DRIVE, LEFT ONTO N2, INTO DE WALL DRIVE, INTO EASTERN BOULEVARD, LEFT INTO OSWALD PIROW STREET, RIGHT INTO TOP DECK CAPE TOWN RAILWAY STATION CAPE TOWN SUBJECT TO THE CONDITION THAT NO PASSENGERS ARE PICKED UP WITHIN A RADIUS OF 400M AT ANY TAXI RANK IN BRIDGETOWN. 36 CAPE TOWN - HEIDEVELD _____ FROM TAXI RANK AT TOP DECK CAPE TOWN RAILWAY STATION, LEFT INTO OSWALD PIROW ROAD, RIGHT INTO EASTERN BOULEVARD, INTO SETTLERS WAY, ALONG SETTLERS WAY TO HEIDEVELD TURN-OFF, RIGHT INTO MODDERDAM ROAD, ALONG MODDERDAM ROAD, RIGHT INTO ASCENTION ROAD, RIGHT INTO HEIDEVELD ROAD TO TAXI RANK AT HEIDEVELD AND RETURN ALONG THE SAME ROUTE SUBJECT TO THE CONDITION THAT NO PASSENGERS ARE PICKED-UP WITHIN A 400M RADIUS OF ANY TAXI RANK IN HEIDEVELD. OP.8250905. (2) BUSHWANA THAMSANQA STEPHEN TS ID NO 4002025365083. (3) DISTRICT: WORCESTER. POSTAL ADDRESS: 307 NGETU AVENUE 307, ZWELETEMBA, WORCESTER, 6850. (4) NEW APPLICATION. (5) 1 X 13 PASSENGERS. (6) THE CONVEYANCE OF TAXI PASSENGERS. (7) AUTHORITY: 629 WORCESTER - WORCESTER FROM TAXI RANK IN MUNNIKS ENGINE CENTRE AT GREY STREET WORCESTER TO POINTS WITHIN THE MUNICIPALITY OF WORCESTER AND RETURN TO MUNNIKS ENGINE CENTRE WORCESTER. A87 WORCESTER - BELLVILLE

------FROM TAXI RANK AT TULBACH STREET WORCESTER INTO TRAPPE STREET RIGHT INTO TRAPPE STREET TILL N1 INTERSECTION LEFT INTO N1 ALONG N1 THROUGH THE TUNNEL TILL BELLVILLE/DURBANVILLE TURN OFF LEFT INTO TO TURN OFF LEFT INTO DURBAN ROAD ALONG DURBAN ROAD LEFT INTO STASIE ROAD TILL TAXI RANK AT BELLVILLE AND RETURN ALONG THE SAME ROUTE. H65 RAWSONVILLE - SLANGHOEK _____ FROM RAWSONVILLE POST OFFICE INTO RIEBEECK STREET LEFT ONTO THE DR1398 ROUTE CROSS THE OLD N1 TO SLANGHOEK AND RETURN. H66 RAWSONVILLE - VOORSORG - LOUWSHOEK -----FROM RAWSONVILLE POST OFFICE CROSS INTO RIEBEECK STREET ONTO THE R43 WORCESTER ROAD, RIGHT WITH DR1389 TO VOORSORG AND LOUWSHOEK AND RETURN. H67 RAWSONVILLE - GOUDINI _____ FROM RAWSONVILLE POST OFFICE CROSS INTO RIEBEECK STREET CROSS INTO OLD N1 TILL MAIN ROAD 298 GOUDINI AND RETURN. H68 RAWSONVILLE - WORCESTER _____ FROM RAWSONVILLE POST OFFICE INTO RIEBEECK STREET TO WORCESTER WITH R43 WHICH BECOMES DURBAN STREET RIGHT INTO GREY STREET TO TAXI RANK AT MUNNIKS ENGIN CENTRE, WORCESTER AND RETURN. S10 WORCESTER - RAWSONVILLE -------FROM WORCESTER MUNNIKS ENGIN CENTRE TAXI RANK RIGHT INTO GREY STREET RIGHT INTO DURBAN STREET ONTO R43 TO TAXI RANK IN RIEBEECK STREET, RAWSONVILLE POST OFFICE AND RETURN ALONG THE SAME ROUTE. R86 WORCESTER - BRANDWACHT _____ FROM TAXI RANK AT MUNNIK ENGIN CENTRE AT GREY STREET LEFT INTO HOOG STREET RIGHT INTO TRAPPER STREET TILL N1 INTERSECTION CROSS N1 TO BRANDWACHT TILL BRANDWACHT AND RETURN. R87 WORCESTER - BREERIVIER _____ FROM TAXI RANK AT MUNNIK ENGIN CENTRE AT GREY STREET LEFT INTO RUSSEL STREET RIGHT INTO NAPIER STREET LEFT INTO HOOG STREET RIGHT INTO TRAPPER STREET TILL N1 INTERSECTION LEFT ONTO N1 RIGHT ONTO R43 TO OLIFANTSBERG GOUDINI BOTHASHAL BREERIVER AND RETURN. R88 WORCESTER - DE WET _____ FROM TAXI RANK AT MUNNIK ENGIN CENTRE AT GREY STREET WORCESTER INTO ADDERLEY STREET RIGHT INTO HOOG STREET LEFT INTO N1 TILL DE WET AND RETURN LEFT CROSS N1 TURN LEFT CROSS THE BRIDGE AND SERVICE THE SURROUNDED FARMS OVERHEK FARMS AND RETURN ALONG THE SAME ROUTE TO MUNNIK ENGIN CENTRE AT GREY STREET WORCESTER. R90 WORCESTER - BOSSIESVELD _____ FROM TAXI RANK AT MUNNIK ENGIN CENTRE AT GREY STREET WORCESTER LEFT INTO

DURBAN STREET LEFT ONTO R43 VILLIERSDORP PAN AANDEDOONS, KWAGGASKLOOF, MODDERGATE STETEIN TILL BOSSIESVELD FARMS AND RETURN WITH SAME ROUTE.

R91 WORCESTER - HAMANSHOF SHOP _____ FROM TAXI RANK AT MUNNIK ENGIN CENTRE AT GREY STREET WORCESTER LEFT INTO GREY STREET INTO AANDEDOORNS ROAD LEFT ONTO R43 TO VILLIERSDORP LEFT ONTO THE P1349 ROAD TILL HAMANSHOF SHOP AND RETURN ALONG THE SAME ROUTE RIGHT ONTO THE 01357 ROAD TO ALFALFA FARMS, HOUMOET FARMS AND RETURN ALONG THE SAME ROUTE. C39 WORCESTER - QUEENSTOWN -------FROM TAXI RANK IN TULBAGH STREET WORCESTER, RIGHT INTO TULBAGH STREET, LEFT INTO BARING STREET, LEFT INTO KERK STREET, LEFT INTO RIEBEECK STREET, RIGHT ONTO N1, ALONG N1 TO BEAUFORT WEST, IN DONKIN STREET, RIGHT INTO VOORTEKKER STREET, INTO R61, ALONG R61 TO ABERDEEN, LEFT ONTO R57 TO GRAAFF REINET, INTO KOLLEGE STREET TO CHURCH STREET GRAAFF REINET, RIGHT TO CALEDON STREET, ALONG R57, THEN ALONG THE R61 TO CRADOCK, INTO MORTIMER STREET CRADOCK, ALONG R32 TO COOKHOUSE, BACK ALONG R32 TO CRADOCK, THEN ALONG R61 TO QUEENSTOWN, RIGHT INTO ROBERTSON ROAD, RIGHT INTO CALDERWOOD STREET TO TAXI RANK IN CALDERWOOD STREET QUEENSTOWN AND RETURN ALONG THE SAME ROUTE. F5 WORCESTER - MDANTSANE ------FROM TAXI RANK IN TULBAGH STREET WORCESTER, LEFT INTO TULBAGH STREET, RIGHT INTO BARING STREET, LEFT INTO KERK STREET, LEFT INTO RIEBEECK STREET, RIGHT ONTO N1, ALONG N1 TO BEAUFORT WEST, RIGHT INTO R61, ALONG R61 TOWARDS GRAAFF REINETTE, TURN RIGHT TO PPORT ELIZABETH, THROUGH JANSENVILLE, SOMERSET EAST, ADELAIDE, FORT BEAUFORT, MADALA, ALICE, KING WILLIAMS TOWN TO MDANTSANE AND RETURN ALONG THE SAME ROUTE. C40 WORCESTER - COFFEE BAY _____ FROM TAXI RANK IN TULBAGH STREET WORCESTER, RIGHT INTO TULBAGH STREET, LEFT INTO BARING STREET, LEFT INTO KERK STREET, LEFT INTO RIEBEECK STREET, RIGHT ONTO N1, ALONG N1 TO BEAUFORT WEST, IN DONKIN STREET, RIGHT INTO VOORTEKKER STREET, INTO R61, ALONG R61 TO ABERDEEN, LEFT ONTO R57 TO GRAAFF REINET, INTO KOLLEGE STREET TO CHURCH STREET GRAAFF REINET, RIGHT TO CALEDON STREET, ALONG R57, THEN ALONG THE R61 TO CRADOCK, INTO MORTIMER STREET CRADOCK, ALONG R32 TO COOKHOUSE, BACK ALONG R32 TO CRADOCK, THEN ALONG R61 TO QUEENSTOWN, RIGHT INTO ROBERTSON ROAD, RIGHT INTO CALDERWOOD STREET TO TAXI RANK IN CALDERWOOD STREET QUEENSTOWN, RIGHT INTO CATHCART ROAD, ALONG R61 THROUGH COFIMVABA, ENCOBO, UMTATA TO COFFEE BAY AND RETURN ALONG THE SAME ROUTE. C41 WORCESTER - CALA FROM TAXI RANK IN TULBAGH STREET WORCESTER, RIGHT INTO TULBAGH STREET, LEFT INTO BARING STREET, LEFT INTO KERK STREET, LEFT INTO RIEBEECK STREET, RIGHT

ONTO N1, ALONG N1 TO BEAUFORT WEST, IN DONKIN STREET, RIGHT INTO VOORTEKKER STREET, INTO R61, ALONG R61 TO GRAAFF REINETT, ALONG R63 TO DIMBAZA, ONTO N2 TO KING WILLIAM'S TOWN, ALONG R30 TO QUEENSTOWN, ALONG R393 TO CALA AND RETURN ALONG THE SAME ROUTE. C42 WORCESTER - MOUNT FLETCHER _____ FROM TAXI RANK IN TULBAGH STREET WORCESTER, RIGHT INTO TULBAGH STREET, LEFT INTO BARING STREET, LEFT INTO KERK STREET, LEFT INTO RIEBEECK STREET, RIGHT ONTO N1, ALONG N1 TO HANOVER, RIGHT INTO R32 TO MIDDLEBURG, ALONG THE R56 TO MACLEAR, RIGHT ON R396 TO TSOLO, LEFT ONTO N2 TO HARDING, RETURN ONTO N2 TO KOKSTAD, ONTO R56 TO MOUNT FLETCHER AND RETURN ALONG THE SAME ROUTE. C43 WORCESTER - IDUTYWA _____ FROM TAXI RANK IN TULBAGH STREET WORCESTER, RIGHT INTO TULBAGH STREET, LEFT INTO BARING STREET, OVER KERK STREET, LEFT INTO HIGH STREET, RIGHT ONTO R60 THROUGH ROBERTSON AND ASHTON, RIGHT TO SWELLENDAM, LEFT ONTO N2, ALONG N2 TO COLCHESTER, RIGHT INTO R72 TO EAST LONDON, LEFT ONTO N2 TO IDUTYWA AND RETURN ALONG THE SAME ROUTE. C44 WORCESTER - DORDRECHT _____ FROM TAXI RANK IN TULBAGH STREET WORCESTER, RIGHT INTO TULBAGH STREET, LEFT INTO BARING STREET, LEFT INTO KERK STREET, LEFT INTO RIEBEECK STREET, RIGHT ONTO N1, ALONG N1 TO BEAUFORT WEST, IN DONKIN STREET, RIGHT INTO VOORTEKKER STREET, INTO R61, ALONG R61 TO ABERDEEN, LEFT ONTO R57 TO GRAAFF REINET, INTO KOLLEGE STREET TO CHURCH STREET GRAAFF REINET, RIGHT TO CALEDON STREET, ALONG R57, THEN ALONG THE R61 TO CRADOCK, INTO MORTIMER STREET CRADOCK, ALONG R32 TO COOKHOUSE, LEFT ONTO R61 THROUGH TARKASTAD, LEFT INTO CATHCART ROAD, LEFT TO DORDRECHT TO TAXI RANK AT DORDRECHT AND RETURN ALONG THE SAME ROUTE. C45 WORCESTER - INDWE _____ FROM TAXI RANK IN TULBAGH STREET WORCESTER, RIGHT INTO TULBAGH STREET, LEFT INTO BARING STREET, LEFT INTO KERK STREET, LEFT INTO RIEBEECK STREET, RIGHT ONTO N1, ALONG N1 TO HANOVER, RIGHT INTO R32 TO MIDDELBURG, INTO R56 TO LADY FRERE, INTO R396 TO TAXI RANK IN INDWE AND RETURN ALONG THE SAME ROUTE. C46 WORCESTER - KING WILLIAMSTOWN _____ FROM TAXI RANK IN TULBAGH STREET WORCESTER, RIGHT INTO TULBAGH STREET, LEFT INTO BARING STREET, OVER KERK STREET, LEFT INTO HIGH STREET, RIGHT ONTO R60 THROUGH ROBERTSON AND ASHTON, RIGHT TO SWELLENDAM, LEFT ONTO N2, ALONG N2 TO TAXI RANK IN KING WILLIAMSTOWN AND RETURN ALONG THE SAME ROUTE.

C47 WORCESTER - BUTTERWORTH _____ FROM TAXI RANK IN TULBAGH STREET WORCESTER, RIGHT INTO TULBAGH STREET, LEFT INTO BARING STREET, LEFT INTO KERK STREET, LEFT INTO RIEBEECK STREET, RIGHT ONTO N1, ALONG N1 TO BEAUFORT WEST, IN DONKIN STREET, RIGHT INTO VOORTEKKER STREET, INTO R61, ALONG R61 TO ABERDEEN, LEFT ONTO R57 TO GRAAFF-REINET, ALONG R57 TO TAXI RANK IN WELLOW VALLEY STREET BUTTERWORTH AND RETURN ALONG THE SAME ROUTE. C48 WORCESTER - STERKSPRUIT _____. FROM TAXI RANK IN TULBAGH STREET WORCESTER, RIGHT INTO TULBAGH STREET, LEFT INTO BARING STREET, LEFT INTO KERK STREET, LEFT INTO RIEBEECK STREET, RIGHT ONTO N1, ALONG N1 TO COLESBERG, RIGHT ONTO R58, ALONG R58 TO LADY GREY, INTO R605 TO TAXI RANK IN STERKSPRUIT AND RETURN ALONG THE SAME ROUTE. E82 WORCESTER - UMTATA _____ FROM TAXI RANK IN TULBAGH STREET WORCESTER, LEFT INTO TULBAGH STREET, RIGHT INTO BARING STREET, LEFT INTO KERK STREET, LEFT INTO RIEBEECK STREET, RIGHT ONTO N1, ALONG N1 TO BEAUFORT WEST, IN DONKIN STREET, RIGHT INTO VOORTEKKER STREET, INTO R61, ALONG R61 TO ABERDEEN, LEFT ONTO R57 TO GRAAFF REINET, INTO KOLLEGE STREET TO CHURCH STREET GRAAFF REINET, RIGHT TO CALEDON STREET, ALONG R57, THEN ALONG THE R61 TO CRADOCK, INTO MORTIMER STREET CRADOCK, ALONG R32 TO COOKHOUSE, BACK ALONG R32 TO CRADOCK, THEN ALONG R61 TO QUEENSTOWN, RIGHT INTO ROBERTSON ROAD, RIGHT INTO CALDERWOOD STREET TO TAXI RANK IN CALDERWOOD STREET QUEENSTOWN, RIGHT INTO CATHCART ROAD, ALONG R61 TO TAXI RANK IN UMTATA AND RETURN ALONG THE SAME ROUTE. WORCESTER-LADY FRERE _____ VANAF MUNNIK HOU AREA WORCESTER REGS IN DURBANSTRAAT, LINKS IN RIEBEECKSTRAAT, REGS IN HOOGSTRAAT TOT BY N1 VERBY DE DOORNS, TOUWSRIVIER, LAINGSBURG, BEAUFORT WES, MET N1 VIA COLESBURG, MIDDELBURG KAAP, STEYNBURG, DODREG, INDWE TOT BY LADY FRERE OP DIESELFDE ROETE WEER TERUG. WORCESTER-PORT ELIZABETH _____ VANAF TAXI RANK STAANPLEK TULBACHSTRAAT REGS IN FAIRBAINSTRAAT, LINKS IN HOOGSTRAAT, REGS IN R60 ROBERTSON, ASHTON, SWELLENDAM, LINKS IN N2, HEIDELBERG, RIVERSDAL, ALBERTINA, MOSSELBAY, GEORGE, KNYSNA, PLETTENBERG IN PORT ELIZABETH DIESELFDE ROETE TERUG. WORCESTER-CERES _____ VANAF HOU AREA TULBACHSTRAAT WORCESTER REGS IN RABIEWEG, LINKS IN N1 REGS OP R43 REGS MITCHELLSPAS NA VOORTREKKERSTRAAT, LINKS IN VOSSTRAAT TE ATAANPLEK IN CERES EN TERUG MET DEISELFDE ROETE. WORCESTER-ASHTON _____ VANAF HOU AREA TULBACHSTRAAT WORCESTER REGS IN FAIBAINSTRAAT, LINKS IN

HOOGSTRAAT REGS IN R60 ROBERTSON PAD VERBY ROBERTSON TOT BY HOOFSTRAAT IN ASHTON POSKANTOOR EN TERUG OP DIESELFDE ROETE. WORCESTER-ROBERTSON _____ VANAF HOU AREA TULBACHSTRAAT WORCESTER REGS IN FAIRBAINSTRAAT, LINKS IN HOOGSTRAAT REGS R60 ROBERTSON PAD VERBY ROBERTSON EN TERUG OP DIESELFDE ROETE. WORCESTER-VILLIERSDORP _____ VANAF TAXI STAANPLEK IN GREYSTRAAT REGOP IN DIE RIGTING VAN VILLIERSDORP TOT IN BUITENKANTSTRAAT BY DIE TAXI STAANPLEK IN VILLIERSDORP EN TERUG OP DIESELFDE ROETE. WORCESTER-HERMANUS _____ VANAF TAXI STAANPLEK IN GREYSTRAAT REGOP IN DIE RIGTING VAN VILLIERSDORP BY R43 DRAAI LINKS TOT OP DIE N2 DRAAI ONS REGS DAN WEER LINKS OP DIE R43 VERBY HAWSTON TOT BY HUURMOTOR STAANPLEK IN HERMANUS EN TERUG OP DIESELFDE ROETE. WORCESTER-GRABOUW _____ VANAF TAXI STAANPLEK IN GREYSTRAAT WORCESTER TOT IN DIE RIGTING VAN VILLIERSDORP OP DIE R43 IN VILLIERSDORP GAAN ONS DEUR DIE HOOFSTRAAT EN SLUIT AAN BY DIE R45 IN DIE RIGTING VAN GRABOUW VANAF R45 SLUIT ONS AAN BY DIE R321 TOT BY HULLE TAXI STAANPLEK IN WORCESTERSTRAAT IN GRABOUW EN TERUG OP DIESELFDE ROETE. OP.8250952. (2) DA SILVA WAYNE ANTHONY WA ID NO 8305155203081. (3) DISTRICT: GEORGE. POSTAL ADDRESS: 14 PETUNIA STREET, PACALTSDORP, GEORGE, 6529. (4) ADDITIONAL AUTHORITY, PERMIT NO. 505106/7 FROM DA SILVA WAYNE ANTHONY WA (15 X PASSENGERS, DISTRICT: GEORGE). (5) 1 X 15 PASSENGERS. (6) THE CONVEYANCE OF TAXI PASSENGERS. (7) AUTHORITY: Permit No. 505106/7 914 - GEORGE - PACALTSDORP VANAF TAXI STAANPLEK TE CRADOCKSTRAAT GEORGE, LINKS IN

CRADOCKSTRAAT, REGS IN MARKSTRAAT, LINKS IN MEADESTRAAT, REGS IN VICTORIASTRAAT, LINKS IN YORKSTRAAT, TOT BY AANSLUITING BEACHWEG, LINKS MISSIONSTRAAT, REGS FERNSTRAAT, LINKS CYDADSTRAAT, LINKS HIBUSCUSSTRAAT PACALTSDORP EN TERUG.

VANAF TAXI STAANPLEK TE CRADOCKSTRAAT GEORGE, LINKS IN CRADOCKSTRAAT, REGS IN MARKSTRAAT, LINKS IN MEADESTRAAT, REGS IN VICTORIASTRAAT, LINKS IN YORKSTRAAT, AANSLUITING BEACHWEG, LINKS IN PANTHERLAAN, LINKS IN ARTILLERYLAAN, REGS IN LYNXLAAN, LINKS IN SPRINGBOKLAAN, LINKS OLIMPICWEG, REGS BEACHWEG, LINKS HEATHERWEG, AANSLUITING ROSESTRAAT, LINKS SKOOLSTRAAT, REGS CYCADSTRAAT, LINKS HIBUSCUSSTRAAT, REGS PROTEASTRAAT, AANSLUITING HOUTKAPPERLAAN, VIA TARENTAALSTRAAT, TERUG NA PROTEASTRAAT, AANSLUITING FERNSTRAAT, OF MISSIONSTRAAT PACALTSDORP EN TERUG. ADDITIONAL AUTHORITY

P46 PACALTSDORP - GARDEN ROUTE MALL

VANAF PUNTE (INSLUITEND PUNT A SOOS AANGEDUI) BINNE DIE WONGEBIED VAN

PACALTSDORP EN NEW DAWN PARK MET VERSKEIE PUNTE EN STRATE, IN BEACH WEG ΕN REGS OP DIE N2, LINKS IN KNYSNA WEG, LINKS TOT BY DIE GARDEN ROUTE MALL TAXI STAANPLEK EN TERUG. OP.8250959. (2) MITCHELL RAEDEWAAN R ID NO 6512105212086. (3) DISTRICT: GANYESA. POSTAL ADDRESS: 26 HUXLEY ROAD, ATHLONE, 7764. (4) NEW APPLICATION. (5) 1 X 16 PASSENGERS. (6) THE CONVEYANCE OF TAXI PASSENGERS. (7) AUTHORITY: H6.RATANGA JUNCTION CENTURY CITY - MAITLAND RAILWAY STATION _____ FROM TAXI RANK AT RATANGA JUNCTION, CENTURY CITY INTO RATANGA ROAD, LEFT INTO BOSMANSDAM ROAD, LEFT INTO KOEBERG ROAD ALONG KOEBERG ROAD LEFT INTO VOORTREKKER ROAD RIGHT INTO STATION ROAD TO MAITLAND RAILWAY STATION AND RETURN FROM MAITLAND RAILWAY STATION. RIGHT INTO STATION ROAD, LEFT AT VOORTREKKER ROAD, RIGHT INTO KOEBERG ROAD, RIGHT ONTO THE N1, LEFT INTO SABLE ROAD, RIGHT INTO TAXI RANK AT RATANGA JUNCTION CENTURY CITY SUBJECT TO THE CONDITION THAT ON THE FORWARD JOURNEY NO PASSENGERS TO BE PICKED UP AFTER LEAVING RATANGA JUNCTION, CENTURY CITY AND ON THE RETURN JOURNEY NO PASSENGERS TO BE DROPPED OFF BEFORE RATANGA JUNCTION, CENTURY CITY IS REACHED. OP.8250961. (2) BAILEY RICARDO JEREMY RJ ID NO 7604135230086. (3) DISTRICT: BELLVILLE. POSTAL ADDRESS: 16 - 30TH AVENUE, ELSIES RIVER, 7490. (4) ADDITIONAL AUTHORITY, PERMIT NO. 508062/4 FROM BAILEY RICARDO JEREMY RJ (15 X PASSENGERS, DISTRICT: BELLVILLE). (5) 1 X 15 PASSENGERS. (6) THE CONVEYANCE OF TAXI PASSENGERS. (7) AUTHORITY: Permit No. 508062/4 368 NETREG - ELSIES RIVER FROM TAXI RANK AT NETREG RAILWAY STATION NETREG, INTO PLAKKIES STREET, LEFTINTO VALHALLA DRIVE, RIGHT INTO MYRTLE WAY, RIGHT INTO TAFELBERG WAY, LEFT INTO HELDERBERG WAY, RIGHT INTO LAVIS DRIVE, LEFT INTO 35TH STREET, LEFT INTO OWEN ROAD, RIGHT INTO HALT ROAD, LEFT INTO OASIS STREET TO ELSIES RIVER RAILWAY STATION ELSIES RIVER AND RETURN ALONG THE SAME ROUTE. 369 NETREG - ELSIES RIVER _____ FROM TAXI RANK AT NETREG RAILWAY STATION NETREG, INTO PLAKKIES STREET, LEFTINTO VALHALLA DRIVE, RIGHT INTO VIKING ROAD, INTO AVONWOOD ROAD, LEFT TNTO VAN RIEBEECK DRIVE, LEFT INTO EPPING AVENUE, RIGHT INTO 16TH STREET TO ELSIES RIVER RAILWAY STATION ELSIES RIVER AND RETURN ALONG THE SAME ROUTE. ADDITIONAL AUTHORITY _____ 592 NETREG STATION - SANLAM CENTRE PAROW _____ FROM TAXI RANK AT NETREG RAILWAY STATION NETREG, INTO PLAKKIES STREET, LEFT INTO VALHALLA DRIVE, RIGHT INTO MYRTLE ROAD, RIGHT INTO TAFELBERG STREET, LEFT INTO HELDERBERG STREET, RIGHT INTO LAVIS DRIVE, LEFT INTO 35TH STREET, LEFT INTO OWEN ROAD, RIGHT INTO HALT ROAD, RIGHT INTO VOORTREKKER ROAD,

RIGHT INTO WEST STREET TO HYPERAMA SANLAM CENTRE PAROW AND RETURN ALONG THE SAME ROUTE SUBJECT TO THE CONDITION THAT NO PASSENGERS ARE PICKED UP AT HYPERAMA SANLAM CENTRE PAROW. 100 ELSIES RIVER - NETREG _____ FROM TAXI RANK AT ELSIES RIVER TERMINUS, LEFT INTO HALT ROAD, LEFT INTO OWEN ROAD, RIGHT INTO 35TH STREET, RIGHT INTO LAVIS DRIVE, LEFT INTO HELDERBERG ROAD, RIGHT INTO TAFELBERG ROAD, LEFT INTO MYRTLE ROAD, LEFT INTO VALHALLA DRIVE, RIGHT INTO TAXI RANK AT PLAKKIES STREET NETREG AND RETURN AS FOLLOWS: INTO VALHALLA DRIVE, RIGHT INTO MYRTLE ROAD, RIGHT INTO TAFELBERG ROAD, LEFT INTO HELDERBERG WAY, RIGHT INTO LAVIS DRIVE, LEFT INTO 35TH STREET, STRAIGHT INTO RIEBEECK STREET, LEFT INTO EPPING AVE, RIGHT INTO 16TH STREET TO ELSIES RIVER TERMINUS. 366 ELSIES RIVER - PAROW _____ FROM TAXI RANK AT ELSIES RIVER TERMINUS ELSIES RIVER, RIGHT INTO CONSANI ROAD, RIGHT INTO HALT ROAD, RIGHT INTO VOORTREKKER ROAD, RIGHT INTO WEST ROAD TO HYPERAMA PAROW AND RETURN ALONG THE SAME ROUTE. 403 BISHOP LAVIS - ELSIES RIVER _____ FROM TAXI RANK AT CIVIC CENTRE BISHOP LAVIS, INTO LAVIS DRIVE, LEFT INTO 35TH STREET, LEFT INTO OWEN ROAD, RIGHT INTO HALT ROAD, RIGHT INTO 6TH AVE, LEFT INTO 16TH STREET, LEFT INTO 3RD AVE TO ELSIES RIVER TERMINUS AND RETURN ALONG THE SAME ROUTE. 472 ELSIES RIVER - EDGEMEAD _____ FROM TAXI RANK AT TERMINUS ELSIES RIVER, RIGHT INTO CONSANI ROAD, RIGHT INTO HALT ROAD, CROSS VOORTREKKER ROAD, INTO HUGO STREET, LEFT INTO FRANS CONRADIE ROAD, RIGHT INTO VASCO BOULEVARD, INTO MONTE VISTA BOULEVARD, LEFT INTO MONTAGUE ROAD, RIGHT INTO D'AMEIDA STREET, RIGHT INTO LETCHWOOD ROAD, LEFT INTO LOUIS THIBAULT AVE, EDGEMEAD DRIVE, INTO VRYBURGER AVE, LEFT INTO STEEN OVEN ROAD, LEFT INTO DE GRENDEL AVE, RIGHT INTO VRYBURGER AVE, INTO EDGEMEAD DRIVE, INTO LOUIS THIBAULT AVE TO TAXI RANK IN EDGEMEAD AND RETURN ALONG THE SAME ROUTE. OP.8250966. (2) QWILISO RICHARD R ID NO 7110135496081. (3) DISTRICT: BELLVILLE. POSTAL ADDRESS: 15103 NOMASI STREET, BLOEKOMBOS, KRAAIFONTEIN, 7570. (4) ADDITIONAL AUTHORITY, PERMIT NO. 1784590/5 FROM QWILISO RICHARD R (15 X PASSENGERS, DISTRICT: BELLVILLE). (5) 1 X 15 PASSENGERS. (6) THE CONVEYANCE OF TAXI PASSENGERS. (7) AUTHORITY: Permit No. 1784590/5 F15 BLOEKOMBOS - BELLVILLE FROM TAXI RANK IN OLD PAARL ROAD BLOEKOMBOS, ALONG OLD PAARL ROAD, RIGHT INTO VOORTREKKER ROAD, LEFT INTO MODDERDAM ROAD, RIGHT INTO BELLRAIL STREET TO TAXI TERMINUS BELLVILLE AND RETURN AS FOLLOWS: INTO BELLRAIL STREET, RIGHT INTO VOORTREKKER ROAD, LEFT INTO OLD PAARL ROAD, ALONG OLD PAARL ROAD

TO TAXI RANK IN BLOEKOMBOS.

468 BLOEKOMBOS - DURBANVILLE _____ FROM TAXI RANK IN OLD PAARL ROAD BLOEKOMBOS, ALONG OLD PAARL ROAD, INTO VOORTREKKER ROAD, RIGHT INTO VAN RIEBEECK ROAD, INTO BRIGHTON ROAD, INTO LANGEBERG ROAD, LEFT INTO WELLINGTON ROAD TO TAXI RANK IN NUWE STREET DURBANVILLE AND RETURN ALONG THE SAME ROUTE SUBJECT TO THE CONDITION THAT PASSENGERS ARE ONLY DROPPED-OFF IN DURBANVILLE AND NOT PICKED-UP 466 BLOEKOMBOS - WALLACEDENE _____ FROM TAXI RANK IN OLD PAARL ROAD BLOEKOMBOS, INTO VOORTREKKER ROAD, RIGHT INTO STATION ROAD KRAAIFONTEIN, BACK INTO STATION ROAD, RIGHT INTO OLD PAARL ROAD, LEFT INTO BOTFONTEIN ROAD, LEFT INTO LABOHEME ROAD TO TAXI RANK IN BOESAK STREET WALLACEDENE AND RETURN ALONG THE SAME ROUTE. G14 BLOEKOMBOS - DURBANVILLE _____ FROM TAXI RANK IN OLD PAARL ROAD BLOEKOMBOS, INTO OLD PAARL ROAD, ALONG OLD PAARL ROAD, RIGHT INTO VAN RIEBEECK ROAD, RIGHT ONTO N1 , ALONG N1, LEFT ΑТ JOOSTENBERG VLAKTE TURN-OFF, INTO KLIPHEUWEL ROAD, INTO FISANTEKRAAL FARM, LEFT INTO LICHTENBERG ROAD, LEFT INTO KLIPHEUWEL ROAD, ALONG KLIPHEUWEL ROAD WHICH BECOMES WELLINGTON ROAD, RIGHT INTO NEW STREET DURBANVILLE TO TAXI RANK AT DURBANVILLE AND RETURN ALONG THE SAME ROUTE. G13 BLOEKOMBOS - KRAAIFONTEIN STATION KRAAIFONTEIN _____ FROM TAXI RANK IN OLD PAARL ROAD BLOEKOMBOS, INTO OLD PAARL ROAD, INTO VOORTREKKER ROAD, RIGHT INTO STATION ROAD KRAAIFONTEIN , ALONG STATION ROAD TO KRAAIFONTEIN RAILWAY STATION KRAAIFONTEIN AND RETURN ALONG THE SAME ROUTE. ADDITIONAL AUTHORITY _____ N84 WALLACEDENE - CAPE GATE _____ FROM WALLACEDENE TAXI RANK IN BOESAK STREET, RIGHT INTO BOTFONTEIN STREET, JOIN VAN RIEBEECK ROAD, LEFT INTO N1 AND TURN OFF OKAVANGO ROAD, RIGHT INTO CAPE GATE SHOPPING CENTRE AND RETURN ALONG THE SAME ROUTE. N87 BLOEKOMBOS - CAPE GATE _____ FROM BLOEKOMBOS PUBLIC TRANSPORT INTERCHANGE, LEFT INTO OLD PAARL, TURN RIGHT AT THE CIRCLE (M167), LEFT INTO N1, TURN OFF AT THE OKAVANGO ROAD, RIGHT INTO CAPE GATE CENTRE AND RETURN ALONG THE SAME ROUTE, INTO SAM NTOKOZELA ALONG THIS ROAD TO TAXI RANK. OP.8250975. (2) ABDURAHMAN JAMAL A ID NO 4908275093086. (3) DISTRICT: CAPE TOWN. POSTAL ADDRESS: 14 POPE STREET, SALT RIVER, CAPE TOWN, 7925. (4) NEW APPLICATION. (5) 1 X 10 PASSENGERS. (6) THE CONVEYANCE OF OTHER. (7) AUTHORITY: SCHOLAR TRANSPORT _____ FROM SALT RIVER PLACE OF BUSINESS IN A PICK UP RADIUS OF 5KM TO MOUNTAIN ROAD PRIMARY SCHOOL IN WOODSTOCK AND RETURN. TIMETABLE

PICK UP-07H00/13H30/14H30 DROP OFF-07H50/14H15/15H15

ROAD, RIGHT INTO NY3, RIGHT INTO NY1 PROCEED STRAIGHT ALONG NY1, LEFT INTO NY3 WHICH BECOMES KOORNHOF STREET, WHICH BECOMES 3RD AVENUE, RIGHT INTO EMMS DRIVE, PROCEED STRAIGHT OVER LANSDOWNE ROAD STRAIGHT INTO AMSTERDAM STREET, PROCEED STRAIGHT ALONG AMSTERDAM STREET WHICH BECOMES INGULUBE STREET TO PHILLIPI STATION TAXI RANK AND RETURN ALONG THE SAME ROUTE. S99 NYANGA - LOWER CROSS ROADS

FROM NYANGA STATION TAXI RANK (EASTERN SIDE) SITUATED OFF STATION ROAD,RIGHT INTO NY3, RIGHT INTO NY1 PROCEED STRAIGHT ALONG NY1,LEFT INTO NY3 WHICH BECOMES KOORNHOF STREET, WHICH BECOMES 3RD AVENUE, RIGHT INTO EMMS DRIVE, PROCEED STRAIGHT OVER LANSDOWNE ROAD INTO AMSTERDAM STREET,LEFT

INTO SHEFFIELD ROAD OR FROM EMMS DRIVE, LEFT INTO LANSDOWNE ROAD, RIGHT INTO

NEW EISLEBEN ROAD, RIGHT INTO SHEFFIELD ROAD PROCEED ALONG SHEFFIELD ROAD, RIGHT INTO STOCK ROAD PROCEED ALONG SHEFFIELD ROAD, RIGHT INTO STOCK ROAD, LEFT INTO MARKET STREET, LEFT INTO NTLOYIYA STREET, RIGHT INTO NGOWANGI

STREET, WHICH BECOMES UMYEZO DRIVE, LEFT INTO LUZUKO DRIVE, LEFT INTO LANSDOWNE ROAD, LEFT INTO SHEFFIELD ROAD, RIGHT STOCK ROAD, LEFT INTO LANSDOWNE ROAD, RIGHT INTO NY72, LEFT NY75, RIGHT INTO NY1 PROCEED ALONG NY1,

LEFT NY3 PROCEED ALONG NY3 TO NYANGA STATION TAXI RANK(EASTERN SIDE). T1 NYANGA STATION VIA PHILLIPI - HEIDEVELD

FROM NYANGA STATION TAXI RANK (EASTERN SIDE) SITUATED OFF STATION ROAD,RIGHT INTO NY3, RIGHT INTO NY1 PROCEED STRAIGHT ALONG NY1,LEFT INTO NY3 WHICH BECOMES KOORNHOF STREET, WHICH BECOMES 3RD AVENUE, RIGHT INTO EMMS DRIVE, PROCEED STRAIGHT OVER LANSDOWNE ROAD INTO AMSTERDAM STREET, WHICH BECOMES INGULUBE STREET TO PHILLIPI STATION TAXI RANK,LEFT INTO NQWEBESA STREET,LEFT INTO SINGOLAMTHI STREET,LEFT SHEFFIELD STREET,LEFT LANSDOWNE STREET,RIGHT INTO NY72,LEFT NY75 RIGHT INTO NY1 PROCEED ALONG NY1,LEFT INTO NY109 TO HEIDEVELD STATION(PICK UP AND DROP OFF ONLY) LEFT INTO NY109,RIGHT INTO NY1 PROCEED ALONG NY1,RIGHT INTO NY3 TO NYANGA STATION TAXI RANK (EASTERN SIDE). T2 NYANGA - BOYSTOWN - CROSS ROADS

FROM NYANGA STATION TAXI RANK (EASTERN SIDE) SITUATED OFF STATION ROAD,RIGHT INTO NY3 PROCEED STRAIGHT ALONG NY3 WHICH BECOMES TERMINUS ROAD,WHICH BECOMES SITHANDATU AVENUE,LEFT INTO NEW EISLEBEN ROAD,RIGHT INTO

MILLER STREET, RIGHT INTO KLIPFONTEIN EXTENTION ROAD OR SITHANDATU AVENUE STRAIGHT OVER NEW EISLEBEN ROAD INTO STULO STREET, LEFT INTO JOYCE NDINISA STREET, LEFT INTO KLIPFONTEIN EXTENTION ROAD, RIGHT INTO BOYSTOWN LOCATION, LEFT INTO KLIPFONTEIN EXTENTION ROAD, RIGHT INTO GWAYI STREET PROCEED ALONG GWAYI STREET, RIGHT INTO TONY YENGENI STREET, LEFT INTO STULO STREET, PROCEED STRAIGHT OVER NEW EISLEBEN ROAD INTO SITHANDATU AVENUE, LEFT INTO EMMS DRIVE (PICK UP AND DROP OFF ONLY AT NYANGA CENTRAL MINIBUS TAXI TERMINUS) LEFT INTO 3RD AVENUE WHICH BECOMES KOORNHOF STREET, RIGHT INTO ELIJAH LOZA STREET, LEFT INTO NY3 PROCEED STRAIGHT ALONG NY3 TO NYANGA STATION TAXI RANK (EASTERN SIDE).

OP.8250977. (2) PHOMPOSI MKETO P ID NO 5411085628083. (3) DISTRICT: WYNBERG. POSTAL ADDRESS: NY64, ROOM 72, GUGULETHU, 7750. (4) NEW APPLICATION. (5) 1 X 16 PASSENGERS. (6) THE CONVEYANCE OF OTHER. (7) AUTHORITY: CHARTER SERVICE

FROM PICK UP POINTS SITUATED WITHIN A RADIUS OF 35KM FROM PLACE OF BUSINESS SITUATED AT NY64 ROOM 72 GUGULETHU 7750 TO POINTS WITHIN THE RSA AND RETURN

OP.8250978. (2) LUMKWANA XAKUNZIMA X ID NO 7006066913088. (3) DISTRICT: WYNBERG. POSTAL ADDRESS: 2342 LUXOLO STREET, OLD CROSSROADS, NYANGA, 7750. (4) NEW APPLICATION. (5) 1 X 6 PASSENGERS. (6) THE CONVEYANCE OF TAXI PASSENGERS. (7) AUTHORITY: S98 NYANGA - PHILLIPI STATION

FROM NYANGA STATION TAXI RANK (EASTERN SIDE) SITUATED OFF STATION ROAD,RIGHT INTO NY3, RIGHT INTO NY1 PROCEED STRAIGHT ALONG NY1,LEFT INTO NY3 WHICH BECOMES KOORNHOF STREET, WHICH BECOMES 3RD AVENUE, RIGHT INTO EMMS DRIVE, PROCEED STRAIGHT OVER LANSDOWNE ROAD STRAIGHT INTO AMSTERDAM STREET, PROCEED STRAIGHT ALONG AMSTERDAM STREET WHICH BECOMES INGULUBE STREET TO PHILLIPI STATION TAXI RANK AND RETURN ALONG THE SAME ROUTE. S99 NYANGA - LOWER CROSS ROADS

FROM NYANGA STATION TAXI RANK (EASTERN SIDE) SITUATED OFF STATION ROAD,RIGHT INTO NY3, RIGHT INTO NY1 PROCEED STRAIGHT ALONG NY1,LEFT INTO NY3 WHICH BECOMES KOORNHOF STREET, WHICH BECOMES 3RD AVENUE, RIGHT INTO EMMS DRIVE, PROCEED STRAIGHT OVER LANSDOWNE ROAD INTO AMSTERDAM STREET,LEFT

INTO SHEFFIELD ROAD OR FROM EMMS DRIVE, LEFT INTO LANSDOWNE ROAD, RIGHT INTO

NEW EISLEBEN ROAD, RIGHT INTO SHEFFIELD ROAD PROCEED ALONG SHEFFIELD ROAD, RIGHT INTO STOCK ROAD PROCEED ALONG SHEFFIELD ROAD, RIGHT INTO STOCK ROAD, LEFT INTO MARKET STREET, LEFT INTO NTLOYIYA STREET, RIGHT INTO NGQWANGI

STREET, WHICH BECOMES UMYEZO DRIVE, LEFT INTO LUZUKO DRIVE, LEFT INTO LANSDOWNE ROAD, LEFT INTO SHEFFIELD ROAD, RIGHT STOCK ROAD, LEFT INTO LANSDOWNE ROAD, RIGHT INTO NY72, LEFT NY75, RIGHT INTO NY1 PROCEED ALONG NY1,

LEFT NY3 PROCEED ALONG NY3 TO NYANGA STATION TAXI RANK(EASTERN SIDE). T1 NYANGA STATION VIA PHILLIPI - HEIDEVELD

FROM NYANGA STATION TAXI RANK (EASTERN SIDE) SITUATED OFF STATION ROAD, RIGHT INTO NY3, RIGHT INTO NY1 PROCEED STRAIGHT ALONG NY1, LEFT INTO NY3 WHICH BECOMES KOORNHOF STREET, WHICH BECOMES 3RD AVENUE, RIGHT INTO EMMS DRIVE, PROCEED STRAIGHT OVER LANSDOWNE ROAD INTO AMSTERDAM STREET, WHICH BECOMES INGULUBE STREET TO PHILLIPI STATION TAXI RANK, LEFT INTO NQWEBESA STREET, LEFT INTO SINGOLAMTHI STREET, LEFT SHEFFIELD STREET, LEFT LANSDOWNE STREET, RIGHT INTO NY72, LEFT NY75 RIGHT INTO NY1 PROCEED ALONG NY1, LEFT INTO NY109 TO HEIDEVELD STATION (PICK UP AND DROP OFF ONLY) LEFT INTO NY109, RIGHT INTO NY1 PROCEED ALONG NY1, RIGHT INTO NY3 TO NYANGA STATION TAXI RANK (EASTERN SIDE). T2 NYANGA - BOYSTOWN - CROSS ROADS _____ FROM NYANGA STATION TAXI RANK (EASTERN SIDE) SITUATED OFF STATION ROAD, RIGHT INTO NY3 PROCEED STRAIGHT ALONG NY3 WHICH BECOMES TERMINUS ROAD, WHICH BECOMES SITHANDATU AVENUE, LEFT INTO NEW EISLEBEN ROAD, RIGHT INTO MILLER STREET, RIGHT INTO KLIPFONTEIN EXTENTION ROAD OR SITHANDATU AVENUE STRAIGHT OVER NEW EISLEBEN ROAD INTO STULO STREET, LEFT INTO JOYCE NDINISA STREET, LEFT INTO KLIPFONTEIN EXTENTION ROAD, RIGHT INTO BOYSTOWN LOCATION, LEFT INTO KLIPFONTEIN EXTENTION ROAD, RIGHT INTO GWAYI STREET PROCEED ALONG GWAYI STREET, RIGHT INTO TONY YENGENI STREET, LEFT INTO STULO STREET, PROCEED STRAIGHT OVER NEW EISLEBEN ROAD INTO SITHANDATU AVENUE, LEFT INTO EMMS DRIVE (PICK UP AND DROP OFF ONLY AT NYANGA CENTRAL MINIBUS TAXI TERMINUS) LEFT INTO 3RD AVENUE WHICH BECOMES KOORNHOF STREET, RIGHT INTO ELIJAH LOZA STREET, LEFT INTO NY3 PROCEED STRAIGHT ALONG NY3 TO NYANGA STATION TAXI RANK (EASTERN SIDE). OP.8250983. (2) LOSE NKULULEKO N ID NO 7301018770086. (3) DISTRICT: CALEDON. POSTAL ADDRESS: PO BOX 572, BOTRIVIER, BOTRIVIER, 7185. (4) ADDITIONAL AUTHORITY, PERMIT NO. 1724079/3 FROM LOSE NKULULEKO N (13 X PASSENGERS, DISTRICT: CALEDON). (5) 1 X 13 PASSENGERS. (6) THE CONVEYANCE OF OTHER. (7) AUTHORITY: Permit No. 1724079/3 CHARTER SERVICES _____ FROM PICK UP POINTS WITHIN A RADIUS OF 35KM FROM PLACE OF BUSINESS SITUATED AT 2681 RITA STREET BOTRIVIER TO POINTS WITHIN THE RSA AND RETURN. L60 BOTRIVIER - GRABOUW FROM BOTRIVIER TAXI RANK, NEW FRANS CAMP, TURN RIGHT INTO N2, TURN LEFT INTO R43, TURN RIGHT TO VELAPHI HOSTEL, TURN LEFT TO N2, TURN RIGHT TO MAIN ROAD, TURN RIGHT TO WORCESTER RIGHT TO TAXI RANK GRABOUW AND RETURN SUBJECT TO THE CONDITION THAT NO PASSENGERS ARE PICKED UP ALONG THE ROAD. ADDITIONAL AUTHORITY _____ N57 GRABOUW - UMTATA _____ FROM GRABOUW TAXI RANK TO WORCESTER STREET, LEFT TO MAIN ROAD, LEFT TO R321 TO VILLIERSDORP TO WORCESTER AND RIGHT ON N1 TO BEAUFORT WEST TURN RIGHT ON R61 TO ABEDEEN LEFT ON N10 TO GRAAFF-REINET, THROUGH TO CRADOCK TO TARKASTAD TO QUEENSTOWN TO COFIMVABA TO NGCOBO TO UMTATA AND RETURN ON THE SAME ROUTE. H71 GRABOUW - MQANDULI ------FROM GRABOUW TAXI RANK, TURN LEFT TO MAIN ROAD AND THEN TURN LEFT TO N2 ΤO CALEDON, SWELLENDAM, RIVERSDAL, MOSSEL BAY, GEORGE, KNYSNA, PORT ELIZABETH. GRAHAMSTOWN, KING WILLIAMSTOWN TO R63 KOMGA, TURN LEFT TO N2 TO BUTTERWORTH, INDUTYWA THEN TURN RIGHT VIEDGESVILLE, ALONG UNKNOWN ROAD TO MQANDULI AT TAXI RANK AND RETURN.

J55 BOTRIVIER - HERMANUS

VERTREK VANAF ST. PETERSWEG EN DRAAI LINKS IN PLANTASIEWEG, BEWEEG MET PLANTASIEWEG TOT BY DIE STOPSTRAAT VAN BOTRIVIERWEG, DRAAI REGS IN BOTRIVIERWEG EN BEWEEG MET BOTRIVIERWEG, OOR SPOORWEGOORGANG TOT IN DIE HOOFWEG, BEWEEG MET DIE HOOFSTRAAT TOT BY DIE R43 AANSLUITING NA HERMANUS, DRAAI LINKS IN R43 EN BEWEEG TOT BY DIE VERKEERSLIGTE IN ONRUSRIVIER, DRAAI LINKS BY DIE VERKEERSLIGTE TOT BY ONRUS MANOR EN BEWEEG MET DIESELFDE ROETE NA VERKEERSLIGTE NET VOOR DIE VERKEERSLIGTE DRAAI LINKS EN BEWEEG NA KIDBROOKE BEJAARDE SORG, LAAI AF EN BEWEEG TERUG NA R43, DRAAI LINKS BY DIE VERKEERSLIGTE EN BEWEEG TOT BY SANDBAAI VERKEERSLIGTE, BEWEEG OOR DIE LIGTE TOT BY VERKEERSLIGTE BY GATEWAY SENTRUM, DRAAI REGS BY DIE VERKEERSLIGTE ΤN MIMOSAWEG EN BEWEEG TOT BY DIE AFDRAAI NA DIE HOSPITAAL, LAAI AF EN BEWEEG TOT BY BEACHWEG STOPSTRAAT, DRAAI LINKS EN BEWEEG MET BEACHWEG TOT BY DIE HOOFWEG, DRAAI LINKS IN DIE HOOFWEG EN WEER REGS TOT ΒY DIE TAXI STAANPLEK, LAAI AF EN BEWEEG TOT BY DIE HOOFWEG, DRAAI REGS IN HOOFWEG EN BEWEEG MET DIE PAD TERUG TOT IN BOTRIVIER. J56 BOTRIVIER - DASSIESFONTEIN _____ VERTREK VANAF ST. PETERSWEG EN DRAAI LINKS IN PLANTASIEWEG, BEWEEG MET PLANTASIEWEG TOT BY DIE STOPSTRAAT IN BOTRIVIERWEG, DRAAI REGS IN BOTRIVIER EN BEWEEG MET BOTRIVIERWEG OOR DIE SPOORWEGOORGANG TOT IN DIE HOOFSTRAAT, BEWEEG MET DIE HOOFSTRAAT TOT BY DIE INTERSEKSIE VAN DIE N2 NA CALEDON BEWEEG MET DIE N2 TOT BY DASSIESFONTEIN AFDRAAI EN DRAAI REGS, LAAI AF EN BEWEEG MET DIESELFDE ROETE TERUG TOT IN BOTRIVIER. J57 BOTRIVIER - CASINO CALEDON _____ VERTREK VANAF ST. PETERSWEG EN DRAAI LINKS IN PLANTASIEWEG, BEWEEG MET PLANTASIEWEG TOT BY DIE STOPSTRAAT IN BOTRIVIERWEG, DRAAI REGS IN BOTRIVIER EN BEWEEG MET BOTRIVIERWEG OOR DIE SPOORWEGOORGANG TOT IN DIE HOOFSTRAAT, BEWEEG MET DIE HOOFSTRAAT TOT BY DIE INTERSEKSIE VAN DIE N2 MET N2 TOT BY DIE AFDRAAIPAD BY DIE CALEDON PROVINSIALE HOSPITAAL EN DRAAI REGS TOT IN TUINWEG, BEWEEG ONGEVEER 50 METER EN DRAAI LINKS BY DIE CALEDON CASINO INGANG, LAAI MENSE AF EN BEWEEG MET DIESELFDE ROETE TERUG NA BOTRIVIER. J58 BOTRIVIER - CALEDON _____ VANAF ST. PETERSWEG EN DRAAI LINKS IN PLANTASIEWEG, BEWEEG MET PLANTASIEWEG TOT BY DIE STOPSTRAAT IN BOTRIVIERWEG, DRAAI REGS IN BOTRIVIER EN BEWEEG MET BOTRIVIERWEG OOR DIE SPOORWEGOORGANG TOT IN DIE HOOFSTRAAT, BEWEEG MET DIE HOOFSTRAAT TOT BY DIE INTERSEKSIE VAN DIE N2 MET N2 TOT BY DIE AFDRAAIPAD BY CALEDON BEWEEG TOT BY DIE WESTERLIKE INGANG NA CALEDON, DRAAI REGS IN PRINCE ALFREDWEG EN BEWEEG TOT BY DIE TAXI STAANPLEK, CALEDON EN BEWEEG MET DIESELFDE ROETE TERUG NA BOTRIVIER. J59 BOTRIVIER - ARABELLA HOTEL -------

VERTREK VANAF ST. PETERSWEG EN DRAAI LINKS IN PLANTASIEWEG, BEWEEG MET PLANTASIEWEG TOT BY DIE STOPSTRAAT VAN BOTRIVIERWEG, BEWEEG MET BOTRIVIERWEG OOR DIE SPOORWEGOORGANG TOT IN DIE HOOFSTRAAT, BEWEEG MET DIE HOOFSTRAAT TOT BY DIE AANSLUITING VAN DIE R43 NA HERMANUS, BEWEEG MET DIE R43 TOT BY DIE KLEINMOND AFRIT, DRAAI REGS EN BEWEEG MET DIE KLEINMOND PAD TOT BY DIE INGANG NA ARABELLA GHOLFBANE EN DRAAI LINKS EN BEWEEG MET DIE INGANG TOT BY DIE HOTEL EN LAAI AF EN TERUG OP DIESELFDE ROETE. STAFF SERVICE _____ FROM BOT RIVER TO ARABELLA HOTELS & SPA AND TO KLEINMOND AND RETURN ALONG THE SAME ROUTE. TIME TABLE -----05:30 - 14:00 - 20:00 07:00 - 23:00 08:00 - 16:0011:00 - 17:00 OP.8250984. (2) YILA MHETU M ID NO 6109135281080. (3) DISTRICT: WYNBERG. POSTAL ADDRESS: ERF 9105, 22 ROAD SIXTEEN, VIETNAM, 7750. (4) NEW APPLICATION. (5) 1 X 4 PASSENGERS. (6) THE CONVEYANCE OF TAXI PASSENGERS. (7) AUTHORITY: S98 NYANGA - PHILLIPI STATION _____ FROM NYANGA STATION TAXI RANK (EASTERN SIDE) SITUATED OFF STATION ROAD, RIGHT INTO NY3, RIGHT INTO NY1 PROCEED STRAIGHT ALONG NY1, LEFT INTO NY3 WHICH BECOMES KOORNHOF STREET, WHICH BECOMES 3RD AVENUE, RIGHT INTO EMMS DRIVE, PROCEED STRAIGHT OVER LANSDOWNE ROAD STRAIGHT INTO AMSTERDAM STREET, PROCEED STRAIGHT ALONG AMSTERDAM STREET WHICH BECOMES INGULUBE STREET TO PHILLIPI STATION TAXI RANK AND RETURN ALONG THE SAME ROUTE. S99 NYANGA - LOWER CROSS ROADS _____ FROM NYANGA STATION TAXI RANK (EASTERN SIDE) SITUATED OFF STATION ROAD, RIGHT INTO NY3, RIGHT INTO NY1 PROCEED STRAIGHT ALONG NY1, LEFT INTO NY3 WHICH BECOMES KOORNHOF STREET, WHICH BECOMES 3RD AVENUE, RIGHT INTO EMMS DRIVE, PROCEED STRAIGHT OVER LANSDOWNE ROAD INTO AMSTERDAM STREET, LEFT INTO SHEFFIELD ROAD OR FROM EMMS DRIVE, LEFT INTO LANSDOWNE ROAD, RIGHT TNTO NEW EISLEBEN ROAD, RIGHT INTO SHEFFIELD ROAD PROCEED ALONG SHEFFIELD ROAD, RIGHT INTO STOCK ROAD PROCEED ALONG SHEFFIELD ROAD, RIGHT INTO STOCK ROAD, LEFT INTO MARKET STREET, LEFT INTO NTLOYIYA STREET, RIGHT INTO NGQWANGI STREET, WHICH BECOMES UMYEZO DRIVE, LEFT INTO LUZUKO DRIVE, LEFT INTO LANSDOWNE ROAD, LEFT INTO SHEFFIELD ROAD, RIGHT STOCK ROAD , LEFT INTO LANSDOWNE ROAD, RIGHT INTO NY72, LEFT NY75, RIGHT INTO NY1 PROCEED ALONG NY1, LEFT NY3 PROCEED ALONG NY3 TO NYANGA STATION TAXI RANK(EASTERN SIDE). T1 NYANGA STATION VIA PHILLIPI - HEIDEVELD _____ FROM NYANGA STATION TAXI RANK (EASTERN SIDE) SITUATED OFF STATION ROAD, RIGHT INTO NY3, RIGHT INTO NY1 PROCEED STRAIGHT ALONG NY1, LEFT INTO NY3 WHICH BECOMES KOORNHOF STREET, WHICH BECOMES 3RD AVENUE, RIGHT INTO EMMS DRIVE, PROCEED STRAIGHT OVER LANSDOWNE ROAD INTO AMSTERDAM STREET, WHICH BECOMES INGULUBE STREET TO PHILLIPI STATION TAXI RANK, LEFT INTO

NQWEBESA STREET, LEFT INTO SINGOLAMTHI STREET, LEFT SHEFFIELD STREET, LEFT

LANSDOWNE STREET, RIGHT INTO NY72, LEFT NY75 RIGHT INTO NY1 PROCEED ALONG NY1, LEFT INTO NY109 TO HEIDEVELD STATION (PICK UP AND DROP OFF ONLY) LEFT INTO NY109, RIGHT INTO NY1 PROCEED ALONG NY1, RIGHT INTO NY3 TO NYANGA STATION TAXI RANK (EASTERN SIDE). T2 NYANGA - BOYSTOWN - CROSS ROADS _____ FROM NYANGA STATION TAXI RANK (EASTERN SIDE) SITUATED OFF STATION ROAD, RIGHT INTO NY3 PROCEED STRAIGHT ALONG NY3 WHICH BECOMES TERMINUS ROAD, WHICH BECOMES SITHANDATU AVENUE, LEFT INTO NEW EISLEBEN ROAD, RIGHT TNTO MILLER STREET, RIGHT INTO KLIPFONTEIN EXTENTION ROAD OR SITHANDATU AVENUE STRAIGHT OVER NEW EISLEBEN ROAD INTO STULO STREET, LEFT INTO JOYCE NDINISA STREET, LEFT INTO KLIPFONTEIN EXTENTION ROAD, RIGHT INTO BOYSTOWN LOCATION, LEFT INTO KLIPFONTEIN EXTENTION ROAD, RIGHT INTO GWAYI STREET PROCEED ALONG GWAYI STREET, RIGHT INTO TONY YENGENI STREET, LEFT INTO STULO STREET, PROCEED STRAIGHT OVER NEW EISLEBEN ROAD INTO SITHANDATU AVENUE, LEFT INTO EMMS DRIVE (PICK UP AND DROP OFF ONLY AT NYANGA CENTRAL MINIBUS TAXI TERMINUS) LEFT INTO 3RD AVENUE WHICH BECOMES KOORNHOF STREET, RIGHT INTO ELIJAH LOZA STREET, LEFT INTO NY3 PROCEED STRAIGHT ALONG NY3 TO NYANGA STATION TAXI RANK (EASTERN SIDE). OP.8250985. (2) MAKAKA ZUKILE Z ID NO 7908035702080. (3) DISTRICT: WYNBERG. POSTAL ADDRESS: NO 97 MANGORA STREET, LEIDEN, DELFT, 7100. (4) NEW APPLICATION. (5) 1 X 6 PASSENGERS. (6) THE CONVEYANCE OF TAXI PASSENGERS. (7) AUTHORITY: S98 NYANGA - PHILLIPI STATION _____ FROM NYANGA STATION TAXI RANK (EASTERN SIDE) SITUATED OFF STATION ROAD, RIGHT INTO NY3, RIGHT INTO NY1 PROCEED STRAIGHT ALONG NY1, LEFT INTO NY3 WHICH BECOMES KOORNHOF STREET, WHICH BECOMES 3RD AVENUE, RIGHT INTO EMMS DRIVE, PROCEED STRAIGHT OVER LANSDOWNE ROAD STRAIGHT INTO AMSTERDAM STREET, PROCEED STRAIGHT ALONG AMSTERDAM STREET WHICH BECOMES INGULUBE STREET TO PHILLIPI STATION TAXI RANK AND RETURN ALONG THE SAME ROUTE. S99 NYANGA - LOWER CROSS ROADS _____ FROM NYANGA STATION TAXI RANK (EASTERN SIDE) SITUATED OFF STATION ROAD, RIGHT INTO NY3, RIGHT INTO NY1 PROCEED STRAIGHT ALONG NY1, LEFT INTO NY3 WHICH BECOMES KOORNHOF STREET, WHICH BECOMES 3RD AVENUE, RIGHT INTO EMMS DRIVE, PROCEED STRAIGHT OVER LANSDOWNE ROAD INTO AMSTERDAM STREET, LEFT INTO SHEFFIELD ROAD OR FROM EMMS DRIVE, LEFT INTO LANSDOWNE ROAD, RIGHT TNTO NEW EISLEBEN ROAD, RIGHT INTO SHEFFIELD ROAD PROCEED ALONG SHEFFIELD ROAD, RIGHT INTO STOCK ROAD PROCEED ALONG SHEFFIELD ROAD, RIGHT INTO STOCK ROAD, LEFT INTO MARKET STREET, LEFT INTO NTLOYIYA STREET, RIGHT INTO NGQWANGI STREET, WHICH BECOMES UMYEZO DRIVE, LEFT INTO LUZUKO DRIVE, LEFT INTO LANSDOWNE ROAD, LEFT INTO SHEFFIELD ROAD, RIGHT STOCK ROAD , LEFT INTO LANSDOWNE ROAD, RIGHT INTO NY72, LEFT NY75, RIGHT INTO NY1 PROCEED ALONG NY1. LEFT NY3 PROCEED ALONG NY3 TO NYANGA STATION TAXI RANK (EASTERN SIDE). T1 NYANGA STATION VIA PHILLIPI - HEIDEVELD _____ FROM NYANGA STATION TAXI RANK (EASTERN SIDE) SITUATED OFF STATION ROAD, RIGHT INTO NY3, RIGHT INTO NY1 PROCEED STRAIGHT ALONG NY1, LEFT INTO NY3 WHICH BECOMES KOORNHOF STREET, WHICH BECOMES 3RD AVENUE, RIGHT INTO EMMS DRIVE, PROCEED STRAIGHT OVER LANSDOWNE ROAD INTO AMSTERDAM STREET,

WHICH BECOMES INGULUBE STREET TO PHILLIPI STATION TAXI RANK, LEFT INTO NQWEBESA STREET, LEFT INTO SINGOLAMTHI STREET, LEFT SHEFFIELD STREET, LEFT LANSDOWNE STREET, RIGHT INTO NY72, LEFT NY75 RIGHT INTO NY1 PROCEED ALONG NY1, LEFT INTO NY109 TO HEIDEVELD STATION (PICK UP AND DROP OFF ONLY) LEFT INTO NY109, RIGHT INTO NY1 PROCEED ALONG NY1, RIGHT INTO NY3 TO NYANGA STATION TAXI RANK (EASTERN SIDE).

T2 NYANGA - BOYSTOWN - CROSS ROADS

FROM NYANGA STATION TAXI RANK (EASTERN SIDE) SITUATED OFF STATION ROAD, RIGHT INTO NY3 PROCEED STRAIGHT ALONG NY3 WHICH BECOMES TERMINUS ROAD, WHICH BECOMES SITHANDATU AVENUE, LEFT INTO NEW EISLEBEN ROAD, RIGHT INTO MILLER STREET, RIGHT INTO KLIPFONTEIN EXTENTION ROAD OR SITHANDATU AVENUE STRAIGHT OVER NEW EISLEBEN ROAD INTO STULO STREET, LEFT INTO JOYCE NDINISA STREET, LEFT INTO KLIPFONTEIN EXTENTION ROAD, RIGHT INTO BOYSTOWN LOCATION, LEFT INTO KLIPFONTEIN EXTENTION ROAD, RIGHT INTO GWAYI STREET PROCEED ALONG GWAYI STREET, RIGHT INTO TONY YENGENI STREET, LEFT INTO STULO STREET, PROCEED STRAIGHT OVER NEW EISLEBEN ROAD INTO SITHANDATU AVENUE, LEFT INTO EMMS DRIVE (PICK UP AND DROP OFF ONLY AT NYANGA CENTRAL MINIBUS TAXI TERMINUS) LEFT INTO 3RD AVENUE WHICH BECOMES KOORNHOF STREET, RIGHT INTO ELIJAH LOZA STREET, LEFT INTO NY3 PROCEED STRAIGHT ALONG NY3 TO NYANGA STATION TAXI RANK (EASTERN SIDE). OP.8250987. (2) SINOMBO GCINA GOODMAN GG ID NO 8207285603083. (3) DISTRICT: WYNBERG. POSTAL ADDRESS: 19 BLACKBURN STREET, DU NOON, MILNERTON, 7441. (4) NEW APPLICATION. (5) 1 X 6 PASSENGERS. (6) THE CONVEYANCE OF TAXI PASSENGERS. (7) AUTHORITY: S98 NYANGA - PHILLIPI STATION _____ FROM NYANGA STATION TAXI RANK (EASTERN SIDE) SITUATED OFF STATION ROAD, RIGHT INTO NY3, RIGHT INTO NY1 PROCEED STRAIGHT ALONG NY1, LEFT INTO NY3 WHICH BECOMES KOORNHOF STREET, WHICH BECOMES 3RD AVENUE, RIGHT INTO EMMS DRIVE, PROCEED STRAIGHT OVER LANSDOWNE ROAD STRAIGHT INTO AMSTERDAM STREET, PROCEED STRAIGHT ALONG AMSTERDAM STREET WHICH BECOMES INGULUBE STREET TO PHILLIPI STATION TAXI RANK AND RETURN ALONG THE SAME ROUTE. S99 NYANGA - LOWER CROSS ROADS FROM NYANGA STATION TAXI RANK (EASTERN SIDE) SITUATED OFF STATION ROAD, RIGHT INTO NY3, RIGHT INTO NY1 PROCEED STRAIGHT ALONG NY1, LEFT INTO NY3 WHICH BECOMES KOORNHOF STREET, WHICH BECOMES 3RD AVENUE, RIGHT INTO EMMS DRIVE, PROCEED STRAIGHT OVER LANSDOWNE ROAD INTO AMSTERDAM STREET, LEFT INTO SHEFFIELD ROAD OR FROM EMMS DRIVE, LEFT INTO LANSDOWNE ROAD, RIGHT INTO NEW EISLEBEN ROAD, RIGHT INTO SHEFFIELD ROAD PROCEED ALONG SHEFFIELD ROAD, RIGHT INTO STOCK ROAD PROCEED ALONG SHEFFIELD ROAD, RIGHT INTO STOCK ROAD, LEFT INTO MARKET STREET, LEFT INTO NTLOYIYA STREET, RIGHT INTO NGOWANGI

STREET, WHICH BECOMES UMYEZO DRIVE, LEFT INTO LUZUKO DRIVE, LEFT INTO LANSDOWNE ROAD, LEFT INTO SHEFFIELD ROAD, RIGHT STOCK ROAD, LEFT INTO LANSDOWNE ROAD, RIGHT INTO NY72, LEFT NY75, RIGHT INTO NY1 PROCEED ALONG NY1,

LEFT NY3 PROCEED ALONG NY3 TO NYANGA STATION TAXI RANK(EASTERN SIDE). T1 NYANGA STATION VIA PHILLIPI - HEIDEVELD

FROM NYANGA STATION TAXI RANK (EASTERN SIDE) SITUATED OFF STATION ROAD, RIGHT INTO NY3, RIGHT INTO NY1 PROCEED STRAIGHT ALONG NY1, LEFT INTO

NY3 WHICH BECOMES KOORNHOF STREET, WHICH BECOMES 3RD AVENUE, RIGHT INTO EMMS DRIVE, PROCEED STRAIGHT OVER LANSDOWNE ROAD INTO AMSTERDAM STREET, WHICH BECOMES INGULUBE STREET TO PHILLIPI STATION TAXI RANK, LEFT INTO NQWEBESA STREET, LEFT INTO SINGOLAMTHI STREET, LEFT SHEFFIELD STREET, LEFT LANSDOWNE STREET, RIGHT INTO NY72, LEFT NY75 RIGHT INTO NY1 PROCEED ALONG NY1, LEFT INTO NY109 TO HEIDEVELD STATION (PICK UP AND DROP OFF ONLY) LEFT INTO NY109, RIGHT INTO NY1 PROCEED ALONG NY1, RIGHT INTO NY3 TO NYANGA STATION TAXI RANK (EASTERN SIDE). T2 NYANGA - BOYSTOWN - CROSS ROADS

FROM NYANGA STATION TAXI RANK (EASTERN SIDE) SITUATED OFF STATION ROAD,RIGHT INTO NY3 PROCEED STRAIGHT ALONG NY3 WHICH BECOMES TERMINUS ROAD,WHICH BECOMES SITHANDATU AVENUE,LEFT INTO NEW EISLEBEN ROAD,RIGHT INTO

MILLER STREET, RIGHT INTO KLIPFONTEIN EXTENTION ROAD OR SITHANDATU AVENUE STRAIGHT OVER NEW EISLEBEN ROAD INTO STULO STREET, LEFT INTO JOYCE NDINISA STREET, LEFT INTO KLIPFONTEIN EXTENTION ROAD, RIGHT INTO BOYSTOWN LOCATION, LEFT INTO KLIPFONTEIN EXTENTION ROAD, RIGHT INTO GWAYI STREET PROCEED ALONG GWAYI STREET, RIGHT INTO TONY YENGENI STREET, LEFT INTO STULO STREET, PROCEED STRAIGHT OVER NEW EISLEBEN ROAD INTO SITHANDATU AVENUE, LEFT

INTO EMMS DRIVE (PICK UP AND DROP OFF ONLY AT NYANGA CENTRAL MINIBUS TAXI TERMINUS) LEFT INTO 3RD AVENUE WHICH BECOMES KOORNHOF STREET, RIGHT INTO ELIJAH LOZA STREET, LEFT INTO NY3 PROCEED STRAIGHT ALONG NY3 TO NYANGA STATION TAXI RANK (EASTERN SIDE).

OP.8250988. (2) DLUNGE SANDILE S ID NO 8501036276086. (3) DISTRICT: WYNBERG. POSTAL ADDRESS: NY 119 ROOM 8, DAIRY BELLE HOSTEL, GUGULETU, 7750. (4) NEW APPLICATION. (5) 1 X 6 PASSENGERS. (6) THE CONVEYANCE OF TAXI PASSENGERS. (7) AUTHORITY: S98 NYANGA - PHILLIPI STATION

FROM NYANGA STATION TAXI RANK (EASTERN SIDE) SITUATED OFF STATION ROAD,RIGHT INTO NY3, RIGHT INTO NY1 PROCEED STRAIGHT ALONG NY1,LEFT INTO NY3 WHICH BECOMES KOORNHOF STREET, WHICH BECOMES 3RD AVENUE, RIGHT INTO EMMS DRIVE, PROCEED STRAIGHT OVER LANSDOWNE ROAD STRAIGHT INTO AMSTERDAM STREET, PROCEED STRAIGHT ALONG AMSTERDAM STREET WHICH BECOMES INGULUBE STREET TO PHILLIPI STATION TAXI RANK AND RETURN ALONG THE SAME ROUTE. S99 NYANGA - LOWER CROSS ROADS

FROM NYANGA STATION TAXI RANK (EASTERN SIDE) SITUATED OFF STATION ROAD, RIGHT INTO NY3, RIGHT INTO NY1 PROCEED STRAIGHT ALONG NY1, LEFT INTO NY3 WHICH BECOMES KOORNHOF STREET, WHICH BECOMES 3RD AVENUE, RIGHT INTO EMMS DRIVE, PROCEED STRAIGHT OVER LANSDOWNE ROAD INTO AMSTERDAM STREET, LEFT INTO SHEFFIELD ROAD OR FROM EMMS DRIVE, LEFT INTO LANSDOWNE ROAD, RIGHT INTO NEW EISLEBEN ROAD, RIGHT INTO SHEFFIELD ROAD PROCEED ALONG SHEFFIELD ROAD, RIGHT INTO STOCK ROAD PROCEED ALONG SHEFFIELD ROAD, RIGHT INTO STOCK ROAD, LEFT INTO MARKET STREET, LEFT INTO NTLOYIYA STREET, RIGHT INTO NGOWANGI STREET, WHICH BECOMES UMYEZO DRIVE, LEFT INTO LUZUKO DRIVE, LEFT INTO LANSDOWNE ROAD, LEFT INTO SHEFFIELD ROAD, RIGHT STOCK ROAD , LEFT INTO LANSDOWNE ROAD, RIGHT INTO NY72, LEFT NY75, RIGHT INTO NY1 PROCEED ALONG NY1. LEFT NY3 PROCEED ALONG NY3 TO NYANGA STATION TAXI RANK(EASTERN SIDE). T1 NYANGA STATION VIA PHILLIPI - HEIDEVELD _____

FROM NYANGA STATION TAXI RANK (EASTERN SIDE) SITUATED OFF STATION ROAD,RIGHT INTO NY3, RIGHT INTO NY1 PROCEED STRAIGHT ALONG NY1,LEFT INTO NY3 WHICH BECOMES KOORNHOF STREET, WHICH BECOMES 3RD AVENUE, RIGHT INTO EMMS DRIVE, PROCEED STRAIGHT OVER LANSDOWNE ROAD INTO AMSTERDAM STREET, WHICH BECOMES INGULUBE STREET TO PHILLIPI STATION TAXI RANK,LEFT INTO NQWEBESA STREET,LEFT INTO SINGOLAMTHI STREET,LEFT SHEFFIELD STREET,LEFT LANSDOWNE STREET,RIGHT INTO NY72,LEFT NY75 RIGHT INTO NY1 PROCEED ALONG NY1,LEFT INTO NY109 TO HEIDEVELD STATION (PICK UP AND DROP OFF ONLY) LEFT INTO NY109,RIGHT INTO NY1 PROCEED ALONG NY1,RIGHT INTO NY3 TO NYANGA STATION TAXI RANK (EASTERN SIDE).

T2 NYANGA - BOYSTOWN - CROSS ROADS

FROM NYANGA STATION TAXI RANK (EASTERN SIDE) SITUATED OFF STATION ROAD,RIGHT INTO NY3 PROCEED STRAIGHT ALONG NY3 WHICH BECOMES TERMINUS ROAD,WHICH BECOMES SITHANDATU AVENUE,LEFT INTO NEW EISLEBEN ROAD,RIGHT INTO

MILLER STREET, RIGHT INTO KLIPFONTEIN EXTENTION ROAD OR SITHANDATU AVENUE STRAIGHT OVER NEW EISLEBEN ROAD INTO STULO STREET, LEFT INTO JOYCE NDINISA STREET, LEFT INTO KLIPFONTEIN EXTENTION ROAD, RIGHT INTO BOYSTOWN LOCATION, LEFT INTO KLIPFONTEIN EXTENTION ROAD, RIGHT INTO GWAYI STREET PROCEED ALONG GWAYI STREET, RIGHT INTO TONY YENGENI STREET, LEFT INTO STULO STREET, PROCEED STRAIGHT OVER NEW EISLEBEN ROAD INTO SITHANDATU AVENUE, LEFT

INTO EMMS DRIVE (PICK UP AND DROP OFF ONLY AT NYANGA CENTRAL MINIBUS TAXI TERMINUS) LEFT INTO 3RD AVENUE WHICH BECOMES KOORNHOF STREET, RIGHT INTO ELIJAH LOZA STREET, LEFT INTO NY3 PROCEED STRAIGHT ALONG NY3 TO NYANGA STATION TAXI RANK (EASTERN SIDE).

OP.8250989. (2) VUKUBI T T ID NO 7703075727083. (3) DISTRICT: WYNBERG. POSTAL ADDRESS: 1213 VUKUTHU STREET, BROWNS FARM, PHILLIPI, 7750. (4) NEW APPLICATION. (5) 1 X 7 PASSENGERS. (6) THE CONVEYANCE OF TAXI PASSENGERS. (7) AUTHORITY: S98 NYANGA - PHILLIPI STATION

FROM NYANGA STATION TAXI RANK (EASTERN SIDE) SITUATED OFF STATION ROAD,RIGHT INTO NY3, RIGHT INTO NY1 PROCEED STRAIGHT ALONG NY1,LEFT INTO NY3 WHICH BECOMES KOORNHOF STREET, WHICH BECOMES 3RD AVENUE, RIGHT INTO EMMS DRIVE, PROCEED STRAIGHT OVER LANSDOWNE ROAD STRAIGHT INTO AMSTERDAM STREET, PROCEED STRAIGHT ALONG AMSTERDAM STREET WHICH BECOMES INGULUBE STREET TO PHILLIPI STATION TAXI RANK AND RETURN ALONG THE SAME ROUTE. S99 NYANGA - LOWER CROSS ROADS

FROM NYANGA STATION TAXI RANK (EASTERN SIDE) SITUATED OFF STATION ROAD,RIGHT INTO NY3, RIGHT INTO NY1 PROCEED STRAIGHT ALONG NY1,LEFT INTO NY3 WHICH BECOMES KOORNHOF STREET, WHICH BECOMES 3RD AVENUE, RIGHT INTO EMMS DRIVE, PROCEED STRAIGHT OVER LANSDOWNE ROAD INTO AMSTERDAM STREET,LEFT

INTO SHEFFIELD ROAD OR FROM EMMS DRIVE, LEFT INTO LANSDOWNE ROAD, RIGHT INTO

NEW EISLEBEN ROAD, RIGHT INTO SHEFFIELD ROAD PROCEED ALONG SHEFFIELD ROAD, RIGHT INTO STOCK ROAD PROCEED ALONG SHEFFIELD ROAD, RIGHT INTO STOCK ROAD, LEFT INTO MARKET STREET, LEFT INTO NTLOYIYA STREET, RIGHT INTO NGQWANGI

STREET, WHICH BECOMES UMYEZO DRIVE, LEFT INTO LUZUKO DRIVE, LEFT INTO LANSDOWNE ROAD, LEFT INTO SHEFFIELD ROAD, RIGHT STOCK ROAD, LEFT INTO LANSDOWNE ROAD, RIGHT INTO NY72, LEFT NY75, RIGHT INTO NY1 PROCEED ALONG NY1,

LEFT NY3 PROCEED ALONG NY3 TO NYANGA STATION TAXI RANK(EASTERN SIDE).

FROM NYANGA STATION TAXI RANK (EASTERN SIDE) SITUATED OFF STATION

T1 NYANGA STATION VIA PHILLIPI - HEIDEVELD

ROAD, RIGHT INTO NY3, RIGHT INTO NY1 PROCEED STRAIGHT ALONG NY1, LEFT INTO NY3 WHICH BECOMES KOORNHOF STREET, WHICH BECOMES 3RD AVENUE, RIGHT INTO EMMS DRIVE, PROCEED STRAIGHT OVER LANSDOWNE ROAD INTO AMSTERDAM STREET, WHICH BECOMES INGULUBE STREET TO PHILLIPI STATION TAXI RANK, LEFT INTO NQWEBESA STREET, LEFT INTO SINGOLAMTHI STREET, LEFT SHEFFIELD STREET, LEFT LANSDOWNE STREET, RIGHT INTO NY72, LEFT NY75 RIGHT INTO NY1 PROCEED ALONG NY1, LEFT INTO NY109 TO HEIDEVELD STATION (PICK UP AND DROP OFF ONLY) LEFT INTO NY109, RIGHT INTO NY1 PROCEED ALONG NY1, RIGHT INTO NY3 TO NYANGA STATION TAXI RANK (EASTERN SIDE). T2 NYANGA - BOYSTOWN - CROSS ROADS ------FROM NYANGA STATION TAXI RANK (EASTERN SIDE) SITUATED OFF STATION ROAD, RIGHT INTO NY3 PROCEED STRAIGHT ALONG NY3 WHICH BECOMES TERMINUS ROAD, WHICH BECOMES SITHANDATU AVENUE, LEFT INTO NEW EISLEBEN ROAD, RIGHT TNTO MILLER STREET, RIGHT INTO KLIPFONTEIN EXTENTION ROAD OR SITHANDATU AVENUE STRAIGHT OVER NEW EISLEBEN ROAD INTO STULO STREET, LEFT INTO JOYCE NDINISA STREET, LEFT INTO KLIPFONTEIN EXTENTION ROAD, RIGHT INTO BOYSTOWN LOCATION, LEFT INTO KLIPFONTEIN EXTENTION ROAD, RIGHT INTO GWAYI STREET PROCEED ALONG GWAYI STREET, RIGHT INTO TONY YENGENI STREET, LEFT INTO STULO STREET, PROCEED STRAIGHT OVER NEW EISLEBEN ROAD INTO SITHANDATU AVENUE, LEFT INTO EMMS DRIVE (PICK UP AND DROP OFF ONLY AT NYANGA CENTRAL MINIBUS TAXI TERMINUS) LEFT INTO 3RD AVENUE WHICH BECOMES KOORNHOF STREET, RIGHT INTO ELIJAH LOZA STREET, LEFT INTO NY3 PROCEED STRAIGHT ALONG NY3 TO NYANGA STATION TAXI RANK (EASTERN SIDE). OP.8250990. (2) MBEKENI PHATHUXOLO P ID NO 7710106305086. (3) DISTRICT: WYNBERG. POSTAL ADDRESS: NY 1 NO 165, GUGUELTU, 7750. (4) NEW APPLICATION. (5) 1 X 6 PASSENGERS. (6) THE CONVEYANCE OF TAXI PASSENGERS. (7) AUTHORITY: S98 NYANGA - PHILLIPI STATION _____ FROM NYANGA STATION TAXI RANK (EASTERN SIDE) SITUATED OFF STATION ROAD, RIGHT INTO NY3, RIGHT INTO NY1 PROCEED STRAIGHT ALONG NY1, LEFT INTO NY3 WHICH BECOMES KOORNHOF STREET, WHICH BECOMES 3RD AVENUE, RIGHT INTO EMMS DRIVE, PROCEED STRAIGHT OVER LANSDOWNE ROAD STRAIGHT INTO AMSTERDAM STREET, PROCEED STRAIGHT ALONG AMSTERDAM STREET WHICH BECOMES INGULUBE STREET TO PHILLIPI STATION TAXI RANK AND RETURN ALONG THE SAME ROUTE. S99 NYANGA - LOWER CROSS ROADS _____ FROM NYANGA STATION TAXI RANK (EASTERN SIDE) SITUATED OFF STATION ROAD, RIGHT INTO NY3, RIGHT INTO NY1 PROCEED STRAIGHT ALONG NY1, LEFT INTO NY3 WHICH BECOMES KOORNHOF STREET, WHICH BECOMES 3RD AVENUE, RIGHT INTO EMMS DRIVE, PROCEED STRAIGHT OVER LANSDOWNE ROAD INTO AMSTERDAM STREET, LEFT INTO SHEFFIELD ROAD OR FROM EMMS DRIVE, LEFT INTO LANSDOWNE ROAD, RIGHT TNTO NEW EISLEBEN ROAD, RIGHT INTO SHEFFIELD ROAD PROCEED ALONG SHEFFIELD ROAD, RIGHT INTO STOCK ROAD PROCEED ALONG SHEFFIELD ROAD, RIGHT INTO STOCK ROAD, LEFT INTO MARKET STREET, LEFT INTO NTLOYIYA STREET, RIGHT INTO NGQWANGI STREET, WHICH BECOMES UMYEZO DRIVE, LEFT INTO LUZUKO DRIVE, LEFT INTO LANSDOWNE ROAD, LEFT INTO SHEFFIELD ROAD, RIGHT STOCK ROAD , LEFT INTO

LANSDOWNE ROAD, RIGHT INTO NY72, LEFT NY75, RIGHT INTO NY1 PROCEED ALONG NY1,

LEFT NY3 PROCEED ALONG NY3 TO NYANGA STATION TAXI RANK(EASTERN SIDE). T1 NYANGA STATION VIA PHILLIPI - HEIDEVELD

FROM NYANGA STATION TAXI RANK (EASTERN SIDE) SITUATED OFF STATION ROAD,RIGHT INTO NY3, RIGHT INTO NY1 PROCEED STRAIGHT ALONG NY1,LEFT INTO NY3 WHICH BECOMES KOORNHOF STREET, WHICH BECOMES 3RD AVENUE, RIGHT INTO EMMS DRIVE, PROCEED STRAIGHT OVER LANSDOWNE ROAD INTO AMSTERDAM STREET, WHICH BECOMES INGULUBE STREET TO PHILLIPI STATION TAXI RANK,LEFT INTO NQWEBESA STREET,LEFT INTO SINGOLAMTHI STREET,LEFT SHEFFIELD STREET,LEFT LANSDOWNE STREET,RIGHT INTO NY72,LEFT NY75 RIGHT INTO NY1 PROCEED ALONG NY1,LEFT INTO NY109 TO HEIDEVELD STATION(PICK UP AND DROP OFF ONLY) LEFT INTO NY109,RIGHT INTO NY1 PROCEED ALONG NY1,RIGHT INTO NY3 TO NYANGA STATION TAXI RANK (EASTERN SIDE). T2 NYANGA - BOYSTOWN - CROSS ROADS

FROM NYANGA STATION TAXI RANK (EASTERN SIDE) SITUATED OFF STATION ROAD,RIGHT INTO NY3 PROCEED STRAIGHT ALONG NY3 WHICH BECOMES TERMINUS ROAD,WHICH BECOMES SITHANDATU AVENUE,LEFT INTO NEW EISLEBEN ROAD,RIGHT INTO

MILLER STREET, RIGHT INTO KLIPFONTEIN EXTENTION ROAD OR SITHANDATU AVENUE STRAIGHT OVER NEW EISLEBEN ROAD INTO STULO STREET, LEFT INTO JOYCE NDINISA STREET, LEFT INTO KLIPFONTEIN EXTENTION ROAD, RIGHT INTO BOYSTOWN LOCATION, LEFT INTO KLIPFONTEIN EXTENTION ROAD, RIGHT INTO GWAYI STREET PROCEED ALONG GWAYI STREET, RIGHT INTO TONY YENGENI STREET, LEFT INTO STULO STREET, PROCEED STRAIGHT OVER NEW EISLEBEN ROAD INTO SITHANDATU AVENUE, LEFT

INTO EMMS DRIVE (PICK UP AND DROP OFF ONLY AT NYANGA CENTRAL MINIBUS TAXI TERMINUS) LEFT INTO 3RD AVENUE WHICH BECOMES KOORNHOF STREET, RIGHT INTO ELIJAH LOZA STREET, LEFT INTO NY3 PROCEED STRAIGHT ALONG NY3 TO NYANGA STATION TAXI RANK (EASTERN SIDE).

OP.8250991. (2) NALISILE KHOLISILE K ID NO 7607235759086. (3) DISTRICT: WYNBERG. POSTAL ADDRESS: NO 6 NY 118, NOXOLO HOSTEL, GUGULETHU, 7750. (4) NEW APPLICATION. (5) 1 X 6 PASSENGERS. (6) THE CONVEYANCE OF TAXI PASSENGERS. (7) AUTHORITY:

S98 NYANGA - PHILLIPI STATION

FROM NYANGA STATION TAXI RANK (EASTERN SIDE) SITUATED OFF STATION ROAD,RIGHT INTO NY3, RIGHT INTO NY1 PROCEED STRAIGHT ALONG NY1,LEFT INTO NY3 WHICH BECOMES KOORNHOF STREET, WHICH BECOMES 3RD AVENUE, RIGHT INTO EMMS DRIVE, PROCEED STRAIGHT OVER LANSDOWNE ROAD STRAIGHT INTO AMSTERDAM STREET, PROCEED STRAIGHT ALONG AMSTERDAM STREET WHICH BECOMES INGULUBE STREET TO PHILLIPI STATION TAXI RANK AND RETURN ALONG THE SAME ROUTE. S99 NYANGA - LOWER CROSS ROADS

FROM NYANGA STATION TAXI RANK (EASTERN SIDE) SITUATED OFF STATION ROAD,RIGHT INTO NY3, RIGHT INTO NY1 PROCEED STRAIGHT ALONG NY1,LEFT INTO NY3 WHICH BECOMES KOORNHOF STREET, WHICH BECOMES 3RD AVENUE, RIGHT INTO EMMS DRIVE, PROCEED STRAIGHT OVER LANSDOWNE ROAD INTO AMSTERDAM STREET,LEFT INTO SHEFFIELD ROAD OR FROM EMMS DRIVE,LEFT INTO LANSDOWNE ROAD,RIGHT INTO

NEW EISLEBEN ROAD, RIGHT INTO SHEFFIELD ROAD PROCEED ALONG SHEFFIELD ROAD, RIGHT INTO STOCK ROAD PROCEED ALONG SHEFFIELD ROAD, RIGHT INTO STOCK ROAD, LEFT INTO MARKET STREET, LEFT INTO NTLOYIYA STREET, RIGHT INTO NGQWANGI STREET, WHICH BECOMES UMYEZO DRIVE, LEFT INTO LUZUKO DRIVE, LEFT INTO LANSDOWNE ROAD, LEFT INTO SHEFFIELD ROAD, RIGHT STOCK ROAD, LEFT INTO LANSDOWNE ROAD, RIGHT INTO NY72, LEFT NY75, RIGHT INTO NY1 PROCEED ALONG NY1,

LEFT NY3 PROCEED ALONG NY3 TO NYANGA STATION TAXI RANK(EASTERN SIDE). T1 NYANGA STATION VIA PHILLIPI - HEIDEVELD

FROM NYANGA STATION TAXI RANK (EASTERN SIDE) SITUATED OFF STATION ROAD, RIGHT INTO NY3, RIGHT INTO NY1 PROCEED STRAIGHT ALONG NY1, LEFT INTO NY3 WHICH BECOMES KOORNHOF STREET, WHICH BECOMES 3RD AVENUE, RIGHT INTO EMMS DRIVE, PROCEED STRAIGHT OVER LANSDOWNE ROAD INTO AMSTERDAM STREET, WHICH BECOMES INGULUBE STREET TO PHILLIPI STATION TAXI RANK, LEFT INTO NQWEBESA STREET, LEFT INTO SINGOLAMTHI STREET, LEFT SHEFFIELD STREET, LEFT LANSDOWNE STREET, RIGHT INTO NY72, LEFT NY75 RIGHT INTO NY1 PROCEED ALONG NY1, LEFT INTO NY109 TO HEIDEVELD STATION (PICK UP AND DROP OFF ONLY) LEFT INTO NY109, RIGHT INTO NY1 PROCEED ALONG NY1, RIGHT INTO NY3 TO NYANGA STATION TAXI RANK (EASTERN SIDE). T2 NYANGA - BOYSTOWN - CROSS ROADS

FROM NYANGA STATION TAXI RANK (EASTERN SIDE) SITUATED OFF STATION ROAD,RIGHT INTO NY3 PROCEED STRAIGHT ALONG NY3 WHICH BECOMES TERMINUS ROAD,WHICH BECOMES SITHANDATU AVENUE,LEFT INTO NEW EISLEBEN ROAD,RIGHT INTO

MILLER STREET, RIGHT INTO KLIPFONTEIN EXTENTION ROAD OR SITHANDATU AVENUE STRAIGHT OVER NEW EISLEBEN ROAD INTO STULO STREET, LEFT INTO JOYCE NDINISA STREET, LEFT INTO KLIPFONTEIN EXTENTION ROAD, RIGHT INTO BOYSTOWN LOCATION, LEFT INTO KLIPFONTEIN EXTENTION ROAD, RIGHT INTO GWAYI STREET PROCEED ALONG GWAYI STREET, RIGHT INTO TONY YENGENI STREET, LEFT INTO STULO STREET, PROCEED STRAIGHT OVER NEW EISLEBEN ROAD INTO SITHANDATU AVENUE, LEFT

INTO EMMS DRIVE (PICK UP AND DROP OFF ONLY AT NYANGA CENTRAL MINIBUS TAXI TERMINUS) LEFT INTO 3RD AVENUE WHICH BECOMES KOORNHOF STREET, RIGHT INTO ELIJAH LOZA STREET, LEFT INTO NY3 PROCEED STRAIGHT ALONG NY3 TO NYANGA STATION TAXI RANK (EASTERN SIDE).

OP.8250992. (2) SONKWALA NOLUSINDISO N ID NO 8403110584081. (3) DISTRICT: WYNBERG. POSTAL ADDRESS: NO 36 DEBEZA STREET, LUYOLOVILLE, GUGULETU, 7750. (4) NEW APPLICATION. (5) 1 X 4 PASSENGERS. (6) THE CONVEYANCE OF TAXI PASSENGERS. (7) AUTHORITY:

OP.8250993. (2) TUPANA KINGWELL BONGILE KB ID NO 6810175698089. (3) DISTRICT: WYNBERG. POSTAL ADDRESS: NY 121 CAPE FLATS, ROOM C 22, GUGULETU, 7750. (4) NEW APPLICATION. (5) 1 X 6 PASSENGERS. (6) THE CONVEYANCE OF TAXI PASSENGERS. (7) AUTHORITY: S98 NYANGA - PHILLIPI STATION

FROM NYANGA STATION TAXI RANK (EASTERN SIDE) SITUATED OFF STATION ROAD,RIGHT INTO NY3, RIGHT INTO NY1 PROCEED STRAIGHT ALONG NY1,LEFT INTO NY3 WHICH BECOMES KOORNHOF STREET, WHICH BECOMES 3RD AVENUE, RIGHT INTO EMMS DRIVE, PROCEED STRAIGHT OVER LANSDOWNE ROAD STRAIGHT INTO AMSTERDAM STREET, PROCEED STRAIGHT ALONG AMSTERDAM STREET WHICH BECOMES INGULUBE STREET TO PHILLIPI STATION TAXI RANK AND RETURN ALONG THE SAME ROUTE. S99 NYANGA - LOWER CROSS ROADS

FROM NYANGA STATION TAXI RANK (EASTERN SIDE) SITUATED OFF STATION ROAD,RIGHT INTO NY3, RIGHT INTO NY1 PROCEED STRAIGHT ALONG NY1,LEFT INTO NY3 WHICH BECOMES KOORNHOF STREET, WHICH BECOMES 3RD AVENUE, RIGHT INTO EMMS DRIVE, PROCEED STRAIGHT OVER LANSDOWNE ROAD INTO AMSTERDAM STREET, LEFT INTO SHEFFIELD ROAD OR FROM EMMS DRIVE, LEFT INTO LANSDOWNE ROAD, RIGHT TNTO NEW EISLEBEN ROAD, RIGHT INTO SHEFFIELD ROAD PROCEED ALONG SHEFFIELD ROAD, RIGHT INTO STOCK ROAD PROCEED ALONG SHEFFIELD ROAD, RIGHT INTO STOCK ROAD, LEFT INTO MARKET STREET, LEFT INTO NTLOYIYA STREET, RIGHT INTO NGQWANGI STREET, WHICH BECOMES UMYEZO DRIVE, LEFT INTO LUZUKO DRIVE, LEFT INTO LANSDOWNE ROAD, LEFT INTO SHEFFIELD ROAD, RIGHT STOCK ROAD , LEFT INTO LANSDOWNE ROAD, RIGHT INTO NY72, LEFT NY75, RIGHT INTO NY1 PROCEED ALONG NY1, LEFT NY3 PROCEED ALONG NY3 TO NYANGA STATION TAXI RANK(EASTERN SIDE). T1 NYANGA STATION VIA PHILLIPI - HEIDEVELD FROM NYANGA STATION TAXI RANK (EASTERN SIDE) SITUATED OFF STATION ROAD, RIGHT INTO NY3, RIGHT INTO NY1 PROCEED STRAIGHT ALONG NY1, LEFT INTO NY3 WHICH BECOMES KOORNHOF STREET, WHICH BECOMES 3RD AVENUE, RIGHT INTO EMMS DRIVE, PROCEED STRAIGHT OVER LANSDOWNE ROAD INTO AMSTERDAM STREET, WHICH BECOMES INGULUBE STREET TO PHILLIPI STATION TAXI RANK, LEFT INTO NQWEBESA STREET, LEFT INTO SINGOLAMTHI STREET, LEFT SHEFFIELD STREET, LEFT LANSDOWNE STREET, RIGHT INTO NY72, LEFT NY75 RIGHT INTO NY1 PROCEED ALONG NY1, LEFT INTO NY109 TO HEIDEVELD STATION (PICK UP AND DROP OFF ONLY) LEFT INTO NY109, RIGHT INTO NY1 PROCEED ALONG NY1, RIGHT INTO NY3 TO NYANGA STATION TAXI RANK (EASTERN SIDE). T2 NYANGA - BOYSTOWN - CROSS ROADS _____ FROM NYANGA STATION TAXI RANK (EASTERN SIDE) SITUATED OFF STATION ROAD, RIGHT INTO NY3 PROCEED STRAIGHT ALONG NY3 WHICH BECOMES TERMINUS ROAD, WHICH BECOMES SITHANDATU AVENUE, LEFT INTO NEW EISLEBEN ROAD, RIGHT INTO MILLER STREET, RIGHT INTO KLIPFONTEIN EXTENTION ROAD OR SITHANDATU AVENUE STRAIGHT OVER NEW EISLEBEN ROAD INTO STULO STREET, LEFT INTO JOYCE NDINISA STREET, LEFT INTO KLIPFONTEIN EXTENTION ROAD, RIGHT INTO BOYSTOWN LOCATION, LEFT INTO KLIPFONTEIN EXTENTION ROAD, RIGHT INTO GWAYI STREET PROCEED ALONG GWAYI STREET, RIGHT INTO TONY YENGENI STREET, LEFT INTO STULO STREET, PROCEED STRAIGHT OVER NEW EISLEBEN ROAD INTO SITHANDATU AVENUE, LEFT INTO EMMS DRIVE (PICK UP AND DROP OFF ONLY AT NYANGA CENTRAL MINIBUS TAXI TERMINUS) LEFT INTO 3RD AVENUE WHICH BECOMES KOORNHOF STREET, RIGHT INTO ELIJAH LOZA STREET, LEFT INTO NY3 PROCEED STRAIGHT ALONG NY3 TO NYANGA STATION TAXI RANK (EASTERN SIDE). OP.8250994. (2) JONGA SIKHUTHALI S ID NO 6606106294083. (3) DISTRICT: WYNBERG. POSTAL ADDRESS: NO 27, ROSSINI STREET, DELFT, 7100. (4) NEW APPLICATION. (5) 1 X 4 PASSENGERS. (6) THE CONVEYANCE OF TAXI PASSENGERS. (7) AUTHORITY: S98 NYANGA - PHILLIPI STATION _____ FROM NYANGA STATION TAXI RANK (EASTERN SIDE) SITUATED OFF STATION ROAD, RIGHT INTO NY3, RIGHT INTO NY1 PROCEED STRAIGHT ALONG NY1, LEFT INTO NY3 WHICH BECOMES KOORNHOF STREET, WHICH BECOMES 3RD AVENUE, RIGHT INTO EMMS DRIVE, PROCEED STRAIGHT OVER LANSDOWNE ROAD STRAIGHT INTO AMSTERDAM STREET, PROCEED STRAIGHT ALONG AMSTERDAM STREET WHICH BECOMES INGULUBE STREET TO PHILLIPI STATION TAXI RANK AND RETURN ALONG THE SAME ROUTE. S99 NYANGA - LOWER CROSS ROADS

FROM NYANGA STATION TAXI RANK (EASTERN SIDE) SITUATED OFF STATION

ROAD, RIGHT INTO NY3, RIGHT INTO NY1 PROCEED STRAIGHT ALONG NY1, LEFT INTO NY3 WHICH BECOMES KOORNHOF STREET, WHICH BECOMES 3RD AVENUE, RIGHT INTO EMMS DRIVE, PROCEED STRAIGHT OVER LANSDOWNE ROAD INTO AMSTERDAM STREET, LEFT INTO SHEFFIELD ROAD OR FROM EMMS DRIVE, LEFT INTO LANSDOWNE ROAD, RIGHT TNTO NEW EISLEBEN ROAD, RIGHT INTO SHEFFIELD ROAD PROCEED ALONG SHEFFIELD ROAD, RIGHT INTO STOCK ROAD PROCEED ALONG SHEFFIELD ROAD, RIGHT INTO STOCK ROAD, LEFT INTO MARKET STREET, LEFT INTO NTLOYIYA STREET, RIGHT INTO NGOWANGI STREET, WHICH BECOMES UMYEZO DRIVE, LEFT INTO LUZUKO DRIVE, LEFT INTO LANSDOWNE ROAD, LEFT INTO SHEFFIELD ROAD, RIGHT STOCK ROAD , LEFT INTO LANSDOWNE ROAD, RIGHT INTO NY72, LEFT NY75, RIGHT INTO NY1 PROCEED ALONG NY1, LEFT NY3 PROCEED ALONG NY3 TO NYANGA STATION TAXI RANK(EASTERN SIDE). T1 NYANGA STATION VIA PHILLIPI - HEIDEVELD _____ FROM NYANGA STATION TAXI RANK (EASTERN SIDE) SITUATED OFF STATION ROAD, RIGHT INTO NY3, RIGHT INTO NY1 PROCEED STRAIGHT ALONG NY1, LEFT INTO NY3 WHICH BECOMES KOORNHOF STREET, WHICH BECOMES 3RD AVENUE, RIGHT INTO EMMS DRIVE, PROCEED STRAIGHT OVER LANSDOWNE ROAD INTO AMSTERDAM STREET, WHICH BECOMES INGULUBE STREET TO PHILLIPI STATION TAXI RANK, LEFT INTO NQWEBESA STREET, LEFT INTO SINGOLAMTHI STREET, LEFT SHEFFIELD STREET, LEFT LANSDOWNE STREET, RIGHT INTO NY72, LEFT NY75 RIGHT INTO NY1 PROCEED ALONG NY1,LEFT INTO NY109 TO HEIDEVELD STATION(PICK UP AND DROP OFF ONLY) LEFT INTO NY109, RIGHT INTO NY1 PROCEED ALONG NY1, RIGHT INTO NY3 TO NYANGA STATION TAXI RANK (EASTERN SIDE). T2 NYANGA - BOYSTOWN - CROSS ROADS _____ FROM NYANGA STATION TAXI RANK (EASTERN SIDE) SITUATED OFF STATION ROAD, RIGHT INTO NY3 PROCEED STRAIGHT ALONG NY3 WHICH BECOMES TERMINUS ROAD, WHICH BECOMES SITHANDATU AVENUE, LEFT INTO NEW EISLEBEN ROAD, RIGHT INTO MILLER STREET, RIGHT INTO KLIPFONTEIN EXTENTION ROAD OR SITHANDATU AVENUE STRAIGHT OVER NEW EISLEBEN ROAD INTO STULO STREET, LEFT INTO JOYCE NDINISA STREET, LEFT INTO KLIPFONTEIN EXTENTION ROAD, RIGHT INTO BOYSTOWN LOCATION, LEFT INTO KLIPFONTEIN EXTENTION ROAD, RIGHT INTO GWAYI STREET PROCEED ALONG GWAYI STREET, RIGHT INTO TONY YENGENI STREET, LEFT INTO STULO STREET, PROCEED STRAIGHT OVER NEW EISLEBEN ROAD INTO SITHANDATU AVENUE, LEFT INTO EMMS DRIVE (PICK UP AND DROP OFF ONLY AT NYANGA CENTRAL MINIBUS TAXI TERMINUS) LEFT INTO 3RD AVENUE WHICH BECOMES KOORNHOF STREET, RIGHT INTO ELIJAH LOZA STREET, LEFT INTO NY3 PROCEED STRAIGHT ALONG NY3 TO NYANGA STATION TAXI RANK (EASTERN SIDE). OP.8250995. (2) MKAPA XOLISA SIDWELL XS ID NO 7703106170089. (3) DISTRICT: WYNBERG. POSTAL ADDRESS: NY 1 NO 47, SECTION 3, GUGULETU, 7750. (4) NEW APPLICATION. (5) 1 X 4 PASSENGERS. (6) THE CONVEYANCE OF TAXI PASSENGERS. (7) AUTHORITY: S98 NYANGA - PHILLIPI STATION ------FROM NYANGA STATION TAXI RANK (EASTERN SIDE) SITUATED OFF STATION ROAD, RIGHT INTO NY3, RIGHT INTO NY1 PROCEED STRAIGHT ALONG NY1, LEFT INTO NY3 WHICH BECOMES KOORNHOF STREET, WHICH BECOMES 3RD AVENUE, RIGHT INTO EMMS DRIVE, PROCEED STRAIGHT OVER LANSDOWNE ROAD STRAIGHT INTO AMSTERDAM STREET, PROCEED STRAIGHT ALONG AMSTERDAM STREET WHICH BECOMES INGULUBE

STREET TO PHILLIPI STATION TAXI RANK AND RETURN ALONG THE SAME ROUTE.

S99 NYANGA - LOWER CROSS ROADS

FROM NYANGA STATION TAXI RANK (EASTERN SIDE) SITUATED OFF STATION ROAD, RIGHT INTO NY3, RIGHT INTO NY1 PROCEED STRAIGHT ALONG NY1, LEFT INTO NY3 WHICH BECOMES KOORNHOF STREET, WHICH BECOMES 3RD AVENUE, RIGHT INTO EMMS DRIVE, PROCEED STRAIGHT OVER LANSDOWNE ROAD INTO AMSTERDAM STREET, LEFT INTO SHEFFIELD ROAD OR FROM EMMS DRIVE, LEFT INTO LANSDOWNE ROAD, RIGHT TNTO NEW EISLEBEN ROAD, RIGHT INTO SHEFFIELD ROAD PROCEED ALONG SHEFFIELD ROAD, RIGHT INTO STOCK ROAD PROCEED ALONG SHEFFIELD ROAD, RIGHT INTO STOCK ROAD, LEFT INTO MARKET STREET, LEFT INTO NTLOYIYA STREET, RIGHT INTO NGQWANGI STREET, WHICH BECOMES UMYEZO DRIVE, LEFT INTO LUZUKO DRIVE, LEFT INTO LANSDOWNE ROAD, LEFT INTO SHEFFIELD ROAD, RIGHT STOCK ROAD , LEFT INTO LANSDOWNE ROAD, RIGHT INTO NY72, LEFT NY75, RIGHT INTO NY1 PROCEED ALONG NY1. LEFT NY3 PROCEED ALONG NY3 TO NYANGA STATION TAXI RANK(EASTERN SIDE). T1 NYANGA STATION VIA PHILLIPI - HEIDEVELD FROM NYANGA STATION TAXI RANK (EASTERN SIDE) SITUATED OFF STATION ROAD, RIGHT INTO NY3, RIGHT INTO NY1 PROCEED STRAIGHT ALONG NY1, LEFT INTO NY3 WHICH BECOMES KOORNHOF STREET, WHICH BECOMES 3RD AVENUE, RIGHT INTO EMMS DRIVE, PROCEED STRAIGHT OVER LANSDOWNE ROAD INTO AMSTERDAM STREET, WHICH BECOMES INGULUBE STREET TO PHILLIPI STATION TAXI RANK, LEFT INTO NQWEBESA STREET, LEFT INTO SINGOLAMTHI STREET, LEFT SHEFFIELD STREET, LEFT LANSDOWNE STREET, RIGHT INTO NY72, LEFT NY75 RIGHT INTO NY1 PROCEED ALONG NY1, LEFT INTO NY109 TO HEIDEVELD STATION (PICK UP AND DROP OFF ONLY) LEFT INTO NY109, RIGHT INTO NY1 PROCEED ALONG NY1, RIGHT INTO NY3 TO NYANGA STATION TAXI RANK (EASTERN SIDE). T2 NYANGA - BOYSTOWN - CROSS ROADS FROM NYANGA STATION TAXI RANK (EASTERN SIDE) SITUATED OFF STATION ROAD, RIGHT INTO NY3 PROCEED STRAIGHT ALONG NY3 WHICH BECOMES TERMINUS ROAD, WHICH BECOMES SITHANDATU AVENUE, LEFT INTO NEW EISLEBEN ROAD, RIGHT INTO MILLER STREET, RIGHT INTO KLIPFONTEIN EXTENTION ROAD OR SITHANDATU AVENUE STRAIGHT OVER NEW EISLEBEN ROAD INTO STULO STREET, LEFT INTO JOYCE NDINISA STREET, LEFT INTO KLIPFONTEIN EXTENTION ROAD, RIGHT INTO BOYSTOWN LOCATION, LEFT INTO KLIPFONTEIN EXTENTION ROAD, RIGHT INTO GWAYI STREET PROCEED ALONG GWAYI STREET, RIGHT INTO TONY YENGENI STREET, LEFT INTO STULO STREET, PROCEED STRAIGHT OVER NEW EISLEBEN ROAD INTO SITHANDATU AVENUE, LEFT INTO EMMS DRIVE (PICK UP AND DROP OFF ONLY AT NYANGA CENTRAL MINIBUS TAXI TERMINUS) LEFT INTO 3RD AVENUE WHICH BECOMES KOORNHOF STREET, RIGHT INTO ELIJAH LOZA STREET, LEFT INTO NY3 PROCEED STRAIGHT ALONG NY3 TO NYANGA STATION TAXI RANK (EASTERN SIDE). OP.8250996. (2) DYASI ZAMEKILE Z ID NO 7006205659089. (3) DISTRICT: WYNBERG. POSTAL ADDRESS: NO 125 BALA STREET, LUSAKA, NYANGA EAST, 7750. (4) NEW APPLICATION. (5) 1 X 6 PASSENGERS. (6) THE CONVEYANCE OF TAXI PASSENGERS. (7) AUTHORITY: S98 NYANGA - PHILLIPI STATION

FROM NYANGA STATION TAXI RANK (EASTERN SIDE) SITUATED OFF STATION ROAD,RIGHT INTO NY3, RIGHT INTO NY1 PROCEED STRAIGHT ALONG NY1,LEFT INTO NY3 WHICH BECOMES KOORNHOF STREET, WHICH BECOMES 3RD AVENUE, RIGHT INTO EMMS DRIVE, PROCEED STRAIGHT OVER LANSDOWNE ROAD STRAIGHT INTO AMSTERDAM STREET, PROCEED STRAIGHT ALONG AMSTERDAM STREET WHICH BECOMES INGULUBE

STREET TO PHILLIPI STATION TAXI RANK AND RETURN ALONG THE SAME ROUTE. S99 NYANGA - LOWER CROSS ROADS _____ FROM NYANGA STATION TAXI RANK (EASTERN SIDE) SITUATED OFF STATION ROAD, RIGHT INTO NY3, RIGHT INTO NY1 PROCEED STRAIGHT ALONG NY1, LEFT INTO NY3 WHICH BECOMES KOORNHOF STREET, WHICH BECOMES 3RD AVENUE, RIGHT INTO EMMS DRIVE, PROCEED STRAIGHT OVER LANSDOWNE ROAD INTO AMSTERDAM STREET, LEFT INTO SHEFFIELD ROAD OR FROM EMMS DRIVE, LEFT INTO LANSDOWNE ROAD, RIGHT TNTO NEW EISLEBEN ROAD, RIGHT INTO SHEFFIELD ROAD PROCEED ALONG SHEFFIELD ROAD, RIGHT INTO STOCK ROAD PROCEED ALONG SHEFFIELD ROAD, RIGHT INTO STOCK ROAD, LEFT INTO MARKET STREET, LEFT INTO NTLOYIYA STREET, RIGHT INTO NGOWANGI STREET, WHICH BECOMES UMYEZO DRIVE, LEFT INTO LUZUKO DRIVE, LEFT INTO LANSDOWNE ROAD, LEFT INTO SHEFFIELD ROAD, RIGHT STOCK ROAD , LEFT INTO LANSDOWNE ROAD, RIGHT INTO NY72, LEFT NY75, RIGHT INTO NY1 PROCEED ALONG NY1. LEFT NY3 PROCEED ALONG NY3 TO NYANGA STATION TAXI RANK (EASTERN SIDE). T1 NYANGA STATION VIA PHILLIPI - HEIDEVELD _____ FROM NYANGA STATION TAXI RANK (EASTERN SIDE) SITUATED OFF STATION ROAD, RIGHT INTO NY3, RIGHT INTO NY1 PROCEED STRAIGHT ALONG NY1, LEFT INTO NY3 WHICH BECOMES KOORNHOF STREET, WHICH BECOMES 3RD AVENUE, RIGHT INTO EMMS DRIVE, PROCEED STRAIGHT OVER LANSDOWNE ROAD INTO AMSTERDAM STREET, WHICH BECOMES INGULUBE STREET TO PHILLIPI STATION TAXI RANK, LEFT INTO NOWEBESA STREET, LEFT INTO SINGOLAMTHI STREET, LEFT SHEFFIELD STREET, LEFT LANSDOWNE STREET, RIGHT INTO NY72, LEFT NY75 RIGHT INTO NY1 PROCEED ALONG NY1, LEFT INTO NY109 TO HEIDEVELD STATION (PICK UP AND DROP OFF ONLY) LEFT INTO NY109, RIGHT INTO NY1 PROCEED ALONG NY1, RIGHT INTO NY3 TO NYANGA STATION TAXI RANK (EASTERN SIDE). T2 NYANGA - BOYSTOWN - CROSS ROADS ______ FROM NYANGA STATION TAXI RANK (EASTERN SIDE) SITUATED OFF STATION ROAD, RIGHT INTO NY3 PROCEED STRAIGHT ALONG NY3 WHICH BECOMES TERMINUS ROAD, WHICH BECOMES SITHANDATU AVENUE, LEFT INTO NEW EISLEBEN ROAD, RIGHT INTO MILLER STREET, RIGHT INTO KLIPFONTEIN EXTENTION ROAD OR SITHANDATU AVENUE STRAIGHT OVER NEW EISLEBEN ROAD INTO STULO STREET, LEFT INTO JOYCE NDINISA STREET, LEFT INTO KLIPFONTEIN EXTENTION ROAD, RIGHT INTO BOYSTOWN LOCATION, LEFT INTO KLIPFONTEIN EXTENTION ROAD, RIGHT INTO GWAYI STREET PROCEED ALONG GWAYI STREET, RIGHT INTO TONY YENGENI STREET, LEFT INTO STULO STREET, PROCEED STRAIGHT OVER NEW EISLEBEN ROAD INTO SITHANDATU AVENUE, LEFT INTO EMMS DRIVE (PICK UP AND DROP OFF ONLY AT NYANGA CENTRAL MINIBUS TAXI TERMINUS) LEFT INTO 3RD AVENUE WHICH BECOMES KOORNHOF STREET, RIGHT INTO ELIJAH LOZA STREET, LEFT INTO NY3 PROCEED STRAIGHT ALONG NY3 TO NYANGA STATION TAXI RANK (EASTERN SIDE). OP.8250997. (2) TITI MONGI M ID NO 7904215657087. (3) DISTRICT: WYNBERG. POSTAL ADDRESS: NO 29741, SARAH BAARTMAN STREET, DELFT SOUTH, 7100. (4) NEW APPLICATION. (5) 1 X 4 PASSENGERS. (6) THE CONVEYANCE OF TAXI PASSENGERS. (7) AUTHORITY: S98 NYANGA - PHILLIPI STATION

FROM NYANGA STATION TAXI RANK (EASTERN SIDE) SITUATED OFF STATION ROAD,RIGHT INTO NY3, RIGHT INTO NY1 PROCEED STRAIGHT ALONG NY1,LEFT INTO NY3 WHICH BECOMES KOORNHOF STREET, WHICH BECOMES 3RD AVENUE, RIGHT INTO

EMMS DRIVE, PROCEED STRAIGHT OVER LANSDOWNE ROAD STRAIGHT INTO AMSTERDAM STREET, PROCEED STRAIGHT ALONG AMSTERDAM STREET WHICH BECOMES INGULUBE STREET TO PHILLIPI STATION TAXI RANK AND RETURN ALONG THE SAME ROUTE. S99 NYANGA - LOWER CROSS ROADS

FROM NYANGA STATION TAXI RANK (EASTERN SIDE) SITUATED OFF STATION ROAD,RIGHT INTO NY3, RIGHT INTO NY1 PROCEED STRAIGHT ALONG NY1,LEFT INTO NY3 WHICH BECOMES KOORNHOF STREET, WHICH BECOMES 3RD AVENUE, RIGHT INTO EMMS DRIVE, PROCEED STRAIGHT OVER LANSDOWNE ROAD INTO AMSTERDAM STREET,LEFT

INTO SHEFFIELD ROAD OR FROM EMMS DRIVE, LEFT INTO LANSDOWNE ROAD, RIGHT INTO

NEW EISLEBEN ROAD, RIGHT INTO SHEFFIELD ROAD PROCEED ALONG SHEFFIELD ROAD, RIGHT INTO STOCK ROAD PROCEED ALONG SHEFFIELD ROAD, RIGHT INTO STOCK ROAD, LEFT INTO MARKET STREET, LEFT INTO NTLOYIYA STREET, RIGHT INTO NGQWANGI

STREET, WHICH BECOMES UMYEZO DRIVE, LEFT INTO LUZUKO DRIVE, LEFT INTO LANSDOWNE ROAD, LEFT INTO SHEFFIELD ROAD, RIGHT STOCK ROAD, LEFT INTO LANSDOWNE ROAD, RIGHT INTO NY72, LEFT NY75, RIGHT INTO NY1 PROCEED ALONG NY1,

LEFT NY3 PROCEED ALONG NY3 TO NYANGA STATION TAXI RANK(EASTERN SIDE). T1 NYANGA STATION VIA PHILLIPI - HEIDEVELD

FROM NYANGA STATION TAXI RANK (EASTERN SIDE) SITUATED OFF STATION ROAD,RIGHT INTO NY3, RIGHT INTO NY1 PROCEED STRAIGHT ALONG NY1,LEFT INTO NY3 WHICH BECOMES KOORNHOF STREET, WHICH BECOMES 3RD AVENUE, RIGHT INTO EMMS DRIVE, PROCEED STRAIGHT OVER LANSDOWNE ROAD INTO AMSTERDAM STREET, WHICH BECOMES INGULUBE STREET TO PHILLIPI STATION TAXI RANK,LEFT INTO NQWEBESA STREET,LEFT INTO SINGOLAMTHI STREET,LEFT SHEFFIELD STREET,LEFT LANSDOWNE STREET,RIGHT INTO NY72,LEFT NY75 RIGHT INTO NY1 PROCEED ALONG NY1,LEFT INTO NY109 TO HEIDEVELD STATION(PICK UP AND DROP OFF ONLY) LEFT INTO NY109,RIGHT INTO NY1 PROCEED ALONG NY1,RIGHT INTO NY3 TO NYANGA STATION TAXI RANK (EASTERN SIDE).

T2 NYANGA - BOYSTOWN - CROSS ROADS

FROM NYANGA STATION TAXI RANK (EASTERN SIDE) SITUATED OFF STATION ROAD,RIGHT INTO NY3 PROCEED STRAIGHT ALONG NY3 WHICH BECOMES TERMINUS ROAD,WHICH BECOMES SITHANDATU AVENUE,LEFT INTO NEW EISLEBEN ROAD,RIGHT INTO

MILLER STREET, RIGHT INTO KLIPFONTEIN EXTENTION ROAD OR SITHANDATU AVENUE STRAIGHT OVER NEW EISLEBEN ROAD INTO STULO STREET, LEFT INTO JOYCE NDINISA STREET, LEFT INTO KLIPFONTEIN EXTENTION ROAD, RIGHT INTO BOYSTOWN LOCATION, LEFT INTO KLIPFONTEIN EXTENTION ROAD, RIGHT INTO GWAYI STREET PROCEED ALONG GWAYI STREET, RIGHT INTO TONY YENGENI STREET, LEFT INTO STULO STREET, PROCEED STRAIGHT OVER NEW EISLEBEN ROAD INTO SITHANDATU AVENUE, LEFT

INTO EMMS DRIVE (PICK UP AND DROP OFF ONLY AT NYANGA CENTRAL MINIBUS TAXI TERMINUS) LEFT INTO 3RD AVENUE WHICH BECOMES KOORNHOF STREET, RIGHT INTO ELIJAH LOZA STREET, LEFT INTO NY3 PROCEED STRAIGHT ALONG NY3 TO NYANGA STATION TAXI RANK (EASTERN SIDE).

ROAD,RIGHT INTO NY3, RIGHT INTO NY1 PROCEED STRAIGHT ALONG NY1,LEFT INTO NY3 WHICH BECOMES KOORNHOF STREET, WHICH BECOMES 3RD AVENUE, RIGHT INTO EMMS DRIVE, PROCEED STRAIGHT OVER LANSDOWNE ROAD STRAIGHT INTO AMSTERDAM STREET, PROCEED STRAIGHT ALONG AMSTERDAM STREET WHICH BECOMES INGULUBE STREET TO PHILLIPI STATION TAXI RANK AND RETURN ALONG THE SAME ROUTE. S99 NYANGA - LOWER CROSS ROADS

FROM NYANGA STATION TAXI RANK (EASTERN SIDE) SITUATED OFF STATION ROAD,RIGHT INTO NY3, RIGHT INTO NY1 PROCEED STRAIGHT ALONG NY1,LEFT INTO NY3 WHICH BECOMES KOORNHOF STREET, WHICH BECOMES 3RD AVENUE, RIGHT INTO EMMS DRIVE, PROCEED STRAIGHT OVER LANSDOWNE ROAD INTO AMSTERDAM STREET,LEFT

INTO SHEFFIELD ROAD OR FROM EMMS DRIVE, LEFT INTO LANSDOWNE ROAD, RIGHT INTO

NEW EISLEBEN ROAD, RIGHT INTO SHEFFIELD ROAD PROCEED ALONG SHEFFIELD ROAD, RIGHT INTO STOCK ROAD PROCEED ALONG SHEFFIELD ROAD, RIGHT INTO STOCK ROAD, LEFT INTO MARKET STREET, LEFT INTO NTLOYIYA STREET, RIGHT INTO NGQWANGI

STREET, WHICH BECOMES UMYEZO DRIVE, LEFT INTO LUZUKO DRIVE, LEFT INTO LANSDOWNE ROAD, LEFT INTO SHEFFIELD ROAD, RIGHT STOCK ROAD, LEFT INTO LANSDOWNE ROAD, RIGHT INTO NY72, LEFT NY75, RIGHT INTO NY1 PROCEED ALONG NY1,

LEFT NY3 PROCEED ALONG NY3 TO NYANGA STATION TAXI RANK(EASTERN SIDE). T1 NYANGA STATION VIA PHILLIPI - HEIDEVELD

FROM NYANGA STATION TAXI RANK (EASTERN SIDE) SITUATED OFF STATION ROAD,RIGHT INTO NY3, RIGHT INTO NY1 PROCEED STRAIGHT ALONG NY1,LEFT INTO NY3 WHICH BECOMES KOORNHOF STREET, WHICH BECOMES 3RD AVENUE, RIGHT INTO EMMS DRIVE, PROCEED STRAIGHT OVER LANSDOWNE ROAD INTO AMSTERDAM STREET, WHICH BECOMES INGULUBE STREET TO PHILLIPI STATION TAXI RANK,LEFT INTO NQWEBESA STREET,LEFT INTO SINGOLAMTHI STREET,LEFT SHEFFIELD STREET,LEFT LANSDOWNE STREET,RIGHT INTO NY72,LEFT NY75 RIGHT INTO NY1 PROCEED ALONG NY1,LEFT INTO NY109 TO HEIDEVELD STATION(PICK UP AND DROP OFF ONLY) LEFT INTO NY109,RIGHT INTO NY1 PROCEED ALONG NY1,RIGHT INTO NY3 TO NYANGA STATION TAXI RANK (EASTERN SIDE).

T2 NYANGA - BOYSTOWN - CROSS ROADS

FROM NYANGA STATION TAXI RANK (EASTERN SIDE) SITUATED OFF STATION ROAD,RIGHT INTO NY3 PROCEED STRAIGHT ALONG NY3 WHICH BECOMES TERMINUS ROAD,WHICH BECOMES SITHANDATU AVENUE,LEFT INTO NEW EISLEBEN ROAD,RIGHT INTO

MILLER STREET, RIGHT INTO KLIPFONTEIN EXTENTION ROAD OR SITHANDATU AVENUE STRAIGHT OVER NEW EISLEBEN ROAD INTO STULO STREET, LEFT INTO JOYCE NDINISA STREET, LEFT INTO KLIPFONTEIN EXTENTION ROAD, RIGHT INTO BOYSTOWN LOCATION, LEFT INTO KLIPFONTEIN EXTENTION ROAD, RIGHT INTO GWAYI STREET PROCEED ALONG GWAYI STREET, RIGHT INTO TONY YENGENI STREET, LEFT INTO STULO STREET, PROCEED STRAIGHT OVER NEW EISLEBEN ROAD INTO SITHANDATU AVENUE, LEFT

INTO EMMS DRIVE (PICK UP AND DROP OFF ONLY AT NYANGA CENTRAL MINIBUS TAXI TERMINUS) LEFT INTO 3RD AVENUE WHICH BECOMES KOORNHOF STREET, RIGHT INTO ELIJAH LOZA STREET, LEFT INTO NY3 PROCEED STRAIGHT ALONG NY3 TO NYANGA STATION TAXI RANK (EASTERN SIDE).

OP.8250999. (2) NGAKANANI MPATUSE M ID NO 7005106026083. (3) DISTRICT: WYNBERG. POSTAL ADDRESS: P O BOX 33052, NYANGA EAST, NYANGA EAST, 7755. (4) NEW APPLICATION. (5) 1 X 4 PASSENGERS. (6) THE CONVEYANCE OF TAXI PASSENGERS. (7) AUTHORITY: S98 NYANGA - PHILLIPI STATION FROM NYANGA STATION TAXI RANK (EASTERN SIDE) SITUATED OFF STATION

ROAD, RIGHT INTO NY3, RIGHT INTO NY1 PROCEED STRAIGHT ALONG NY1, LEFT INTO NY3 WHICH BECOMES KOORNHOF STREET, WHICH BECOMES 3RD AVENUE, RIGHT INTO EMMS DRIVE, PROCEED STRAIGHT OVER LANSDOWNE ROAD STRAIGHT INTO AMSTERDAM STREET, PROCEED STRAIGHT ALONG AMSTERDAM STREET WHICH BECOMES INGULUBE STREET TO PHILLIPI STATION TAXI RANK AND RETURN ALONG THE SAME ROUTE. S99 NYANGA - LOWER CROSS ROADS _____ FROM NYANGA STATION TAXI RANK (EASTERN SIDE) SITUATED OFF STATION ROAD, RIGHT INTO NY3, RIGHT INTO NY1 PROCEED STRAIGHT ALONG NY1, LEFT INTO NY3 WHICH BECOMES KOORNHOF STREET, WHICH BECOMES 3RD AVENUE, RIGHT INTO EMMS DRIVE, PROCEED STRAIGHT OVER LANSDOWNE ROAD INTO AMSTERDAM STREET, LEFT INTO SHEFFIELD ROAD OR FROM EMMS DRIVE, LEFT INTO LANSDOWNE ROAD, RIGHT INTO NEW EISLEBEN ROAD, RIGHT INTO SHEFFIELD ROAD PROCEED ALONG SHEFFIELD ROAD, RIGHT INTO STOCK ROAD PROCEED ALONG SHEFFIELD ROAD, RIGHT INTO STOCK ROAD, LEFT INTO MARKET STREET, LEFT INTO NTLOYIYA STREET, RIGHT INTO NGQWANGI STREET, WHICH BECOMES UMYEZO DRIVE, LEFT INTO LUZUKO DRIVE, LEFT INTO LANSDOWNE ROAD, LEFT INTO SHEFFIELD ROAD, RIGHT STOCK ROAD , LEFT INTO LANSDOWNE ROAD, RIGHT INTO NY72, LEFT NY75, RIGHT INTO NY1 PROCEED ALONG NY1, LEFT NY3 PROCEED ALONG NY3 TO NYANGA STATION TAXI RANK (EASTERN SIDE). T1 NYANGA STATION VIA PHILLIPI - HEIDEVELD _____ FROM NYANGA STATION TAXI RANK (EASTERN SIDE) SITUATED OFF STATION ROAD, RIGHT INTO NY3, RIGHT INTO NY1 PROCEED STRAIGHT ALONG NY1, LEFT INTO NY3 WHICH BECOMES KOORNHOF STREET, WHICH BECOMES 3RD AVENUE, RIGHT INTO EMMS DRIVE, PROCEED STRAIGHT OVER LANSDOWNE ROAD INTO AMSTERDAM STREET, WHICH BECOMES INGULUBE STREET TO PHILLIPI STATION TAXI RANK, LEFT INTO NQWEBESA STREET, LEFT INTO SINGOLAMTHI STREET, LEFT SHEFFIELD STREET, LEFT LANSDOWNE STREET, RIGHT INTO NY72, LEFT NY75 RIGHT INTO NY1 PROCEED ALONG NY1,LEFT INTO NY109 TO HEIDEVELD STATION(PICK UP AND DROP OFF ONLY) LEFT INTO NY109, RIGHT INTO NY1 PROCEED ALONG NY1, RIGHT INTO NY3 TO NYANGA STATION TAXI RANK (EASTERN SIDE). T2 NYANGA - BOYSTOWN - CROSS ROADS FROM NYANGA STATION TAXI RANK (EASTERN SIDE) SITUATED OFF STATION ROAD, RIGHT INTO NY3 PROCEED STRAIGHT ALONG NY3 WHICH BECOMES TERMINUS ROAD, WHICH BECOMES SITHANDATU AVENUE, LEFT INTO NEW EISLEBEN ROAD, RIGHT TNTO MILLER STREET, RIGHT INTO KLIPFONTEIN EXTENTION ROAD OR SITHANDATU AVENUE STRAIGHT OVER NEW EISLEBEN ROAD INTO STULO STREET, LEFT INTO JOYCE NDINISA STREET, LEFT INTO KLIPFONTEIN EXTENTION ROAD, RIGHT INTO BOYSTOWN LOCATION, LEFT INTO KLIPFONTEIN EXTENTION ROAD, RIGHT INTO GWAYI STREET PROCEED ALONG GWAYI STREET, RIGHT INTO TONY YENGENI STREET, LEFT INTO STULO STREET, PROCEED STRAIGHT OVER NEW EISLEBEN ROAD INTO SITHANDATU AVENUE, LEFT INTO EMMS DRIVE (PICK UP AND DROP OFF ONLY AT NYANGA CENTRAL MINIBUS TAXI TERMINUS) LEFT INTO 3RD AVENUE WHICH BECOMES KOORNHOF STREET, RIGHT INTO ELIJAH LOZA STREET, LEFT INTO NY3 PROCEED STRAIGHT ALONG NY3 TO NYANGA STATION TAXI RANK (EASTERN SIDE). OP.8251000. (2) GADLELA DAVID D ID NO 7206026163085. (3) DISTRICT:

WYNBERG. POSTAL ADDRESS: 1119 COLOSA STREET, BROWNS FARM, PHILIPPI, 7750.

(4) NEW APPLICATION. (5) 1 X 6 PASSENGERS. (6) THE CONVEYANCE OF TAXI PASSENGERS. (7) AUTHORITY: S98 NYANGA - PHILLIPI STATION _____ FROM NYANGA STATION TAXI RANK (EASTERN SIDE) SITUATED OFF STATION ROAD, RIGHT INTO NY3, RIGHT INTO NY1 PROCEED STRAIGHT ALONG NY1, LEFT INTO NY3 WHICH BECOMES KOORNHOF STREET, WHICH BECOMES 3RD AVENUE, RIGHT INTO EMMS DRIVE, PROCEED STRAIGHT OVER LANSDOWNE ROAD STRAIGHT INTO AMSTERDAM STREET, PROCEED STRAIGHT ALONG AMSTERDAM STREET WHICH BECOMES INGULUBE STREET TO PHILLIPI STATION TAXI RANK AND RETURN ALONG THE SAME ROUTE. S99 NYANGA - LOWER CROSS ROADS _____ FROM NYANGA STATION TAXI RANK (EASTERN SIDE) SITUATED OFF STATION ROAD, RIGHT INTO NY3, RIGHT INTO NY1 PROCEED STRAIGHT ALONG NY1, LEFT INTO NY3 WHICH BECOMES KOORNHOF STREET, WHICH BECOMES 3RD AVENUE, RIGHT INTO EMMS DRIVE, PROCEED STRAIGHT OVER LANSDOWNE ROAD INTO AMSTERDAM STREET, LEFT INTO SHEFFIELD ROAD OR FROM EMMS DRIVE, LEFT INTO LANSDOWNE ROAD, RIGHT INTO NEW EISLEBEN ROAD, RIGHT INTO SHEFFIELD ROAD PROCEED ALONG SHEFFIELD ROAD, RIGHT INTO STOCK ROAD PROCEED ALONG SHEFFIELD ROAD, RIGHT INTO STOCK ROAD, LEFT INTO MARKET STREET, LEFT INTO NTLOYIYA STREET, RIGHT INTO NGQWANGI STREET, WHICH BECOMES UMYEZO DRIVE, LEFT INTO LUZUKO DRIVE, LEFT INTO LANSDOWNE ROAD, LEFT INTO SHEFFIELD ROAD, RIGHT STOCK ROAD , LEFT INTO LANSDOWNE ROAD, RIGHT INTO NY72, LEFT NY75, RIGHT INTO NY1 PROCEED ALONG NY1, LEFT NY3 PROCEED ALONG NY3 TO NYANGA STATION TAXI RANK(EASTERN SIDE). T1 NYANGA STATION VIA PHILLIPI - HEIDEVELD _____ FROM NYANGA STATION TAXI RANK (EASTERN SIDE) SITUATED OFF STATION ROAD, RIGHT INTO NY3, RIGHT INTO NY1 PROCEED STRAIGHT ALONG NY1, LEFT INTO NY3 WHICH BECOMES KOORNHOF STREET, WHICH BECOMES 3RD AVENUE, RIGHT INTO EMMS DRIVE, PROCEED STRAIGHT OVER LANSDOWNE ROAD INTO AMSTERDAM STREET, WHICH BECOMES INGULUBE STREET TO PHILLIPI STATION TAXI RANK, LEFT INTO NQWEBESA STREET, LEFT INTO SINGOLAMTHI STREET, LEFT SHEFFIELD STREET, LEFT LANSDOWNE STREET, RIGHT INTO NY72, LEFT NY75 RIGHT INTO NY1 PROCEED ALONG NY1, LEFT INTO NY109 TO HEIDEVELD STATION (PICK UP AND DROP OFF ONLY) LEFT INTO NY109, RIGHT INTO NY1 PROCEED ALONG NY1, RIGHT INTO NY3 TO NYANGA STATION TAXI RANK (EASTERN SIDE). T2 NYANGA - BOYSTOWN - CROSS ROADS _____ FROM NYANGA STATION TAXI RANK (EASTERN SIDE) SITUATED OFF STATION ROAD, RIGHT INTO NY3 PROCEED STRAIGHT ALONG NY3 WHICH BECOMES TERMINUS ROAD, WHICH BECOMES SITHANDATU AVENUE, LEFT INTO NEW EISLEBEN ROAD, RIGHT INTO MILLER STREET, RIGHT INTO KLIPFONTEIN EXTENTION ROAD OR SITHANDATU AVENUE STRAIGHT OVER NEW EISLEBEN ROAD INTO STULO STREET, LEFT INTO JOYCE NDINISA STREET, LEFT INTO KLIPFONTEIN EXTENTION ROAD, RIGHT INTO BOYSTOWN LOCATION, LEFT INTO KLIPFONTEIN EXTENTION ROAD, RIGHT INTO GWAYI STREET PROCEED ALONG GWAYI STREET, RIGHT INTO TONY YENGENI STREET, LEFT INTO STULO STREET, PROCEED STRAIGHT OVER NEW EISLEBEN ROAD INTO SITHANDATU AVENUE, LEFT INTO EMMS DRIVE (PICK UP AND DROP OFF ONLY AT NYANGA CENTRAL MINIBUS TAXI TERMINUS) LEFT INTO 3RD AVENUE WHICH BECOMES KOORNHOF STREET, RIGHT INTO ELIJAH LOZA STREET, LEFT INTO NY3 PROCEED STRAIGHT ALONG NY3 TO NYANGA STATION TAXI RANK (EASTERN SIDE).

OP.8251001. (2) MTSHAWU SIYABULELA S ID NO 6903037648085. (3) DISTRICT: WYNBERG. POSTAL ADDRESS: 57 SIWA STRRET, KTC, GUGULETHU, 7750. (4) NEW APPLICATION. (5) 1 X 6 PASSENGERS. (6) THE CONVEYANCE OF TAXI PASSENGERS. (7) AUTHORITY: S98 NYANGA - PHILLIPI STATION _____ FROM NYANGA STATION TAXI RANK (EASTERN SIDE) SITUATED OFF STATION ROAD, RIGHT INTO NY3, RIGHT INTO NY1 PROCEED STRAIGHT ALONG NY1, LEFT INTO NY3 WHICH BECOMES KOORNHOF STREET, WHICH BECOMES 3RD AVENUE, RIGHT INTO EMMS DRIVE, PROCEED STRAIGHT OVER LANSDOWNE ROAD STRAIGHT INTO AMSTERDAM STREET, PROCEED STRAIGHT ALONG AMSTERDAM STREET WHICH BECOMES INGULUBE STREET TO PHILLIPI STATION TAXI RANK AND RETURN ALONG THE SAME ROUTE. S99 NYANGA - LOWER CROSS ROADS _____ FROM NYANGA STATION TAXI RANK (EASTERN SIDE) SITUATED OFF STATION ROAD, RIGHT INTO NY3, RIGHT INTO NY1 PROCEED STRAIGHT ALONG NY1, LEFT INTO NY3 WHICH BECOMES KOORNHOF STREET, WHICH BECOMES 3RD AVENUE, RIGHT INTO EMMS DRIVE, PROCEED STRAIGHT OVER LANSDOWNE ROAD INTO AMSTERDAM STREET, LEFT INTO SHEFFIELD ROAD OR FROM EMMS DRIVE, LEFT INTO LANSDOWNE ROAD, RIGHT INTO NEW EISLEBEN ROAD, RIGHT INTO SHEFFIELD ROAD PROCEED ALONG SHEFFIELD ROAD, RIGHT INTO STOCK ROAD PROCEED ALONG SHEFFIELD ROAD, RIGHT INTO STOCK ROAD, LEFT INTO MARKET STREET, LEFT INTO NTLOYIYA STREET, RIGHT INTO NGQWANGI STREET, WHICH BECOMES UMYEZO DRIVE, LEFT INTO LUZUKO DRIVE, LEFT INTO LANSDOWNE ROAD, LEFT INTO SHEFFIELD ROAD, RIGHT STOCK ROAD , LEFT INTO LANSDOWNE ROAD, RIGHT INTO NY72, LEFT NY75, RIGHT INTO NY1 PROCEED ALONG NY1, LEFT NY3 PROCEED ALONG NY3 TO NYANGA STATION TAXI RANK(EASTERN SIDE). T1 NYANGA STATION VIA PHILLIPI - HEIDEVELD _____ FROM NYANGA STATION TAXI RANK (EASTERN SIDE) SITUATED OFF STATION ROAD, RIGHT INTO NY3, RIGHT INTO NY1 PROCEED STRAIGHT ALONG NY1, LEFT INTO NY3 WHICH BECOMES KOORNHOF STREET, WHICH BECOMES 3RD AVENUE, RIGHT INTO EMMS DRIVE, PROCEED STRAIGHT OVER LANSDOWNE ROAD INTO AMSTERDAM STREET, WHICH BECOMES INGULUBE STREET TO PHILLIPI STATION TAXI RANK, LEFT INTO NQWEBESA STREET, LEFT INTO SINGOLAMTHI STREET, LEFT SHEFFIELD STREET, LEFT LANSDOWNE STREET, RIGHT INTO NY72, LEFT NY75 RIGHT INTO NY1 PROCEED ALONG NY1, LEFT INTO NY109 TO HEIDEVELD STATION (PICK UP AND DROP OFF ONLY) LEFT INTO NY109, RIGHT INTO NY1 PROCEED ALONG NY1, RIGHT INTO NY3 TO NYANGA STATION TAXI RANK (EASTERN SIDE). T2 NYANGA - BOYSTOWN - CROSS ROADS _____ FROM NYANGA STATION TAXI RANK (EASTERN SIDE) SITUATED OFF STATION ROAD, RIGHT INTO NY3 PROCEED STRAIGHT ALONG NY3 WHICH BECOMES TERMINUS ROAD, WHICH BECOMES SITHANDATU AVENUE, LEFT INTO NEW EISLEBEN ROAD, RIGHT INTO MILLER STREET, RIGHT INTO KLIPFONTEIN EXTENTION ROAD OR SITHANDATU AVENUE STRAIGHT OVER NEW EISLEBEN ROAD INTO STULO STREET, LEFT INTO JOYCE NDINISA STREET, LEFT INTO KLIPFONTEIN EXTENTION ROAD, RIGHT INTO BOYSTOWN LOCATION, LEFT INTO KLIPFONTEIN EXTENTION ROAD, RIGHT INTO GWAYI STREET PROCEED ALONG GWAYI STREET, RIGHT INTO TONY YENGENI STREET, LEFT INTO STULO STREET, PROCEED STRAIGHT OVER NEW EISLEBEN ROAD INTO SITHANDATU AVENUE, LEFT INTO EMMS DRIVE (PICK UP AND DROP OFF ONLY AT NYANGA CENTRAL MINIBUS TAXI TERMINUS) LEFT INTO 3RD AVENUE WHICH BECOMES KOORNHOF STREET, RIGHT INTO ELIJAH LOZA STREET, LEFT INTO NY3 PROCEED STRAIGHT ALONG NY3 TO NYANGA

STATION TAXI RANK (EASTERN SIDE).

NY3 WHICH BECOMES KOORNHOF STREET, WHICH BECOMES 3RD AVENUE, RIGHT INTO EMMS DRIVE, PROCEED STRAIGHT OVER LANSDOWNE ROAD STRAIGHT INTO AMSTERDAM STREET, PROCEED STRAIGHT ALONG AMSTERDAM STREET WHICH BECOMES INGULUBE STREET TO PHILLIPI STATION TAXI RANK AND RETURN ALONG THE SAME ROUTE. S99 NYANGA - LOWER CROSS ROADS

FROM NYANGA STATION TAXI RANK (EASTERN SIDE) SITUATED OFF STATION ROAD,RIGHT INTO NY3, RIGHT INTO NY1 PROCEED STRAIGHT ALONG NY1,LEFT INTO NY3 WHICH BECOMES KOORNHOF STREET, WHICH BECOMES 3RD AVENUE, RIGHT INTO EMMS DRIVE, PROCEED STRAIGHT OVER LANSDOWNE ROAD INTO AMSTERDAM STREET,LEFT

INTO SHEFFIELD ROAD OR FROM EMMS DRIVE, LEFT INTO LANSDOWNE ROAD, RIGHT INTO

NEW EISLEBEN ROAD, RIGHT INTO SHEFFIELD ROAD PROCEED ALONG SHEFFIELD ROAD, RIGHT INTO STOCK ROAD PROCEED ALONG SHEFFIELD ROAD, RIGHT INTO STOCK ROAD, LEFT INTO MARKET STREET, LEFT INTO NTLOYIYA STREET, RIGHT INTO NGQWANGI

STREET, WHICH BECOMES UMYEZO DRIVE, LEFT INTO LUZUKO DRIVE, LEFT INTO LANSDOWNE ROAD, LEFT INTO SHEFFIELD ROAD, RIGHT STOCK ROAD, LEFT INTO LANSDOWNE ROAD, RIGHT INTO NY72, LEFT NY75, RIGHT INTO NY1 PROCEED ALONG NY1,

LEFT NY3 PROCEED ALONG NY3 TO NYANGA STATION TAXI RANK(EASTERN SIDE). T1 NYANGA STATION VIA PHILLIPI - HEIDEVELD

FROM NYANGA STATION TAXI RANK (EASTERN SIDE) SITUATED OFF STATION ROAD, RIGHT INTO NY3, RIGHT INTO NY1 PROCEED STRAIGHT ALONG NY1, LEFT INTO NY3 WHICH BECOMES KOORNHOF STREET, WHICH BECOMES 3RD AVENUE, RIGHT INTO EMMS DRIVE, PROCEED STRAIGHT OVER LANSDOWNE ROAD INTO AMSTERDAM STREET, WHICH BECOMES INGULUBE STREET TO PHILLIPI STATION TAXI RANK, LEFT INTO NQWEBESA STREET, LEFT INTO SINGOLAMTHI STREET, LEFT SHEFFIELD STREET, LEFT LANSDOWNE STREET, RIGHT INTO NY72, LEFT NY75 RIGHT INTO NY1 PROCEED ALONG NY1, LEFT INTO NY109 TO HEIDEVELD STATION (PICK UP AND DROP OFF ONLY) LEFT INTO NY109, RIGHT INTO NY1 PROCEED ALONG NY1, RIGHT INTO NY3 TO NYANGA STATION TAXI RANK (EASTERN SIDE).

T2 NYANGA - BOYSTOWN - CROSS ROADS

FROM NYANGA STATION TAXI RANK (EASTERN SIDE) SITUATED OFF STATION ROAD,RIGHT INTO NY3 PROCEED STRAIGHT ALONG NY3 WHICH BECOMES TERMINUS ROAD,WHICH BECOMES SITHANDATU AVENUE,LEFT INTO NEW EISLEBEN ROAD,RIGHT INTO

MILLER STREET, RIGHT INTO KLIPFONTEIN EXTENTION ROAD OR SITHANDATU AVENUE STRAIGHT OVER NEW EISLEBEN ROAD INTO STULO STREET, LEFT INTO JOYCE NDINISA STREET, LEFT INTO KLIPFONTEIN EXTENTION ROAD, RIGHT INTO BOYSTOWN LOCATION, LEFT INTO KLIPFONTEIN EXTENTION ROAD, RIGHT INTO GWAYI STREET PROCEED ALONG GWAYI STREET, RIGHT INTO TONY YENGENI STREET, LEFT INTO STULO STREET, PROCEED STRAIGHT OVER NEW EISLEBEN ROAD INTO SITHANDATU AVENUE, LEFT

INTO EMMS DRIVE (PICK UP AND DROP OFF ONLY AT NYANGA CENTRAL MINIBUS TAXI

TERMINUS) LEFT INTO 3RD AVENUE WHICH BECOMES KOORNHOF STREET, RIGHT INTO ELIJAH LOZA STREET, LEFT INTO NY3 PROCEED STRAIGHT ALONG NY3 TO NYANGA STATION TAXI RANK (EASTERN SIDE).

OP.8251006. (2) NOBUDLUZA BONGILE B ID NO 7510175612085. (3) DISTRICT: WYNBERG. POSTAL ADDRESS: NO 13 ENNIE BETT STREET, KTC, NYANGA, 7750. (4) NEW APPLICATION. (5) 1 X 6 PASSENGERS. (6) THE CONVEYANCE OF TAXI PASSENGERS. (7) AUTHORITY: S98 NYANGA - PHILLIPI STATION

FROM NYANGA STATION TAXI RANK (EASTERN SIDE) SITUATED OFF STATION ROAD,RIGHT INTO NY3, RIGHT INTO NY1 PROCEED STRAIGHT ALONG NY1,LEFT INTO NY3 WHICH BECOMES KOORNHOF STREET, WHICH BECOMES 3RD AVENUE, RIGHT INTO EMMS DRIVE, PROCEED STRAIGHT OVER LANSDOWNE ROAD STRAIGHT INTO AMSTERDAM STREET, PROCEED STRAIGHT ALONG AMSTERDAM STREET WHICH BECOMES INGULUBE STREET TO PHILLIPI STATION TAXI RANK AND RETURN ALONG THE SAME ROUTE. S99 NYANGA - LOWER CROSS ROADS

FROM NYANGA STATION TAXI RANK (EASTERN SIDE) SITUATED OFF STATION ROAD,RIGHT INTO NY3, RIGHT INTO NY1 PROCEED STRAIGHT ALONG NY1,LEFT INTO NY3 WHICH BECOMES KOORNHOF STREET, WHICH BECOMES 3RD AVENUE, RIGHT INTO EMMS DRIVE, PROCEED STRAIGHT OVER LANSDOWNE ROAD INTO AMSTERDAM STREET,LEFT

INTO SHEFFIELD ROAD OR FROM EMMS DRIVE, LEFT INTO LANSDOWNE ROAD, RIGHT INTO

NEW EISLEBEN ROAD, RIGHT INTO SHEFFIELD ROAD PROCEED ALONG SHEFFIELD ROAD, RIGHT INTO STOCK ROAD PROCEED ALONG SHEFFIELD ROAD, RIGHT INTO STOCK ROAD, LEFT INTO MARKET STREET, LEFT INTO NTLOYIYA STREET, RIGHT INTO NGQWANGI

STREET, WHICH BECOMES UMYEZO DRIVE, LEFT INTO LUZUKO DRIVE, LEFT INTO LANSDOWNE ROAD, LEFT INTO SHEFFIELD ROAD, RIGHT STOCK ROAD, LEFT INTO LANSDOWNE ROAD, RIGHT INTO NY72, LEFT NY75, RIGHT INTO NY1 PROCEED ALONG NY1,

LEFT NY3 PROCEED ALONG NY3 TO NYANGA STATION TAXI RANK(EASTERN SIDE). T1 NYANGA STATION VIA PHILLIPI - HEIDEVELD

FROM NYANGA STATION TAXI RANK (EASTERN SIDE) SITUATED OFF STATION ROAD,RIGHT INTO NY3, RIGHT INTO NY1 PROCEED STRAIGHT ALONG NY1,LEFT INTO NY3 WHICH BECOMES KOORNHOF STREET, WHICH BECOMES 3RD AVENUE, RIGHT INTO EMMS DRIVE, PROCEED STRAIGHT OVER LANSDOWNE ROAD INTO AMSTERDAM STREET, WHICH BECOMES INGULUBE STREET TO PHILLIPI STATION TAXI RANK,LEFT INTO NQWEBESA STREET,LEFT INTO SINGOLAMTHI STREET,LEFT SHEFFIELD STREET,LEFT LANSDOWNE STREET,RIGHT INTO NY72,LEFT NY75 RIGHT INTO NY1 PROCEED ALONG NY1,LEFT INTO NY109 TO HEIDEVELD STATION(PICK UP AND DROP OFF ONLY) LEFT INTO NY109,RIGHT INTO NY1 PROCEED ALONG NY1,RIGHT INTO NY3 TO NYANGA STATION TAXI RANK (EASTERN SIDE).

T2 NYANGA - BOYSTOWN - CROSS ROADS

FROM NYANGA STATION TAXI RANK (EASTERN SIDE) SITUATED OFF STATION ROAD,RIGHT INTO NY3 PROCEED STRAIGHT ALONG NY3 WHICH BECOMES TERMINUS ROAD,WHICH BECOMES SITHANDATU AVENUE,LEFT INTO NEW EISLEBEN ROAD,RIGHT INTO

MILLER STREET, RIGHT INTO KLIPFONTEIN EXTENTION ROAD OR SITHANDATU AVENUE STRAIGHT OVER NEW EISLEBEN ROAD INTO STULO STREET, LEFT INTO JOYCE NDINISA STREET, LEFT INTO KLIPFONTEIN EXTENTION ROAD, RIGHT INTO BOYSTOWN LOCATION, LEFT INTO KLIPFONTEIN EXTENTION ROAD, RIGHT INTO GWAYI STREET PROCEED ALONG GWAYI STREET, RIGHT INTO TONY YENGENI STREET, LEFT INTO STULO

STREET, PROCEED STRAIGHT OVER NEW EISLEBEN ROAD INTO SITHANDATU AVENUE, LEFT INTO EMMS DRIVE (PICK UP AND DROP OFF ONLY AT NYANGA CENTRAL MINIBUS TAXI TERMINUS) LEFT INTO 3RD AVENUE WHICH BECOMES KOORNHOF STREET, RIGHT INTO ELIJAH LOZA STREET, LEFT INTO NY3 PROCEED STRAIGHT ALONG NY3 TO NYANGA STATION TAXI RANK (EASTERN SIDE). OP.8251007. (2) NKOMOZONKE LUVUYO L ID NO 8207115442082. (3) DISTRICT: WYNBERG. POSTAL ADDRESS: NY 61 ROOM 115, GUGULETHU, GUGULETHU, 7750. (4) NEW APPLICATION. (5) 1 X 6 PASSENGERS. (6) THE CONVEYANCE OF TAXI PASSENGERS. (7) AUTHORITY: S98 NYANGA - PHILLIPI STATION _____ FROM NYANGA STATION TAXI RANK (EASTERN SIDE) SITUATED OFF STATION ROAD, RIGHT INTO NY3, RIGHT INTO NY1 PROCEED STRAIGHT ALONG NY1, LEFT INTO NY3 WHICH BECOMES KOORNHOF STREET, WHICH BECOMES 3RD AVENUE, RIGHT INTO EMMS DRIVE, PROCEED STRAIGHT OVER LANSDOWNE ROAD STRAIGHT INTO AMSTERDAM STREET, PROCEED STRAIGHT ALONG AMSTERDAM STREET WHICH BECOMES INGULUBE STREET TO PHILLIPI STATION TAXI RANK AND RETURN ALONG THE SAME ROUTE. S99 NYANGA - LOWER CROSS ROADS _____ FROM NYANGA STATION TAXI RANK (EASTERN SIDE) SITUATED OFF STATION ROAD, RIGHT INTO NY3, RIGHT INTO NY1 PROCEED STRAIGHT ALONG NY1, LEFT INTO NY3 WHICH BECOMES KOORNHOF STREET, WHICH BECOMES 3RD AVENUE, RIGHT INTO EMMS DRIVE, PROCEED STRAIGHT OVER LANSDOWNE ROAD INTO AMSTERDAM STREET, LEFT INTO SHEFFIELD ROAD OR FROM EMMS DRIVE, LEFT INTO LANSDOWNE ROAD, RIGHT TNTO NEW EISLEBEN ROAD, RIGHT INTO SHEFFIELD ROAD PROCEED ALONG SHEFFIELD ROAD, RIGHT INTO STOCK ROAD PROCEED ALONG SHEFFIELD ROAD, RIGHT INTO STOCK ROAD, LEFT INTO MARKET STREET, LEFT INTO NTLOYIYA STREET, RIGHT INTO NGQWANGI STREET, WHICH BECOMES UMYEZO DRIVE, LEFT INTO LUZUKO DRIVE, LEFT INTO LANSDOWNE ROAD, LEFT INTO SHEFFIELD ROAD, RIGHT STOCK ROAD , LEFT INTO LANSDOWNE ROAD, RIGHT INTO NY72, LEFT NY75, RIGHT INTO NY1 PROCEED ALONG NY1, LEFT NY3 PROCEED ALONG NY3 TO NYANGA STATION TAXI RANK(EASTERN SIDE). T1 NYANGA STATION VIA PHILLIPI - HEIDEVELD _____ FROM NYANGA STATION TAXI RANK (EASTERN SIDE) SITUATED OFF STATION ROAD, RIGHT INTO NY3, RIGHT INTO NY1 PROCEED STRAIGHT ALONG NY1, LEFT INTO NY3 WHICH BECOMES KOORNHOF STREET, WHICH BECOMES 3RD AVENUE, RIGHT INTO EMMS DRIVE, PROCEED STRAIGHT OVER LANSDOWNE ROAD INTO AMSTERDAM STREET, WHICH BECOMES INGULUBE STREET TO PHILLIPI STATION TAXI RANK, LEFT INTO NQWEBESA STREET, LEFT INTO SINGOLAMTHI STREET, LEFT SHEFFIELD STREET, LEFT LANSDOWNE STREET, RIGHT INTO NY72, LEFT NY75 RIGHT INTO NY1 PROCEED ALONG NY1, LEFT INTO NY109 TO HEIDEVELD STATION (PICK UP AND DROP OFF ONLY) LEFT INTO NY109, RIGHT INTO NY1 PROCEED ALONG NY1, RIGHT INTO NY3 TO NYANGA STATION TAXI RANK (EASTERN SIDE). T2 NYANGA - BOYSTOWN - CROSS ROADS _____ FROM NYANGA STATION TAXI RANK (EASTERN SIDE) SITUATED OFF STATION ROAD, RIGHT INTO NY3 PROCEED STRAIGHT ALONG NY3 WHICH BECOMES TERMINUS ROAD, WHICH BECOMES SITHANDATU AVENUE, LEFT INTO NEW EISLEBEN ROAD, RIGHT INTO MILLER STREET, RIGHT INTO KLIPFONTEIN EXTENTION ROAD OR SITHANDATU AVENUE STRAIGHT OVER NEW EISLEBEN ROAD INTO STULO STREET, LEFT INTO JOYCE NDINISA STREET, LEFT INTO KLIPFONTEIN EXTENTION ROAD, RIGHT INTO BOYSTOWN

LOCATION, LEFT INTO KLIPFONTEIN EXTENTION ROAD, RIGHT INTO GWAYI STREET PROCEED ALONG GWAYI STREET, RIGHT INTO TONY YENGENI STREET, LEFT INTO STULO STREET, PROCEED STRAIGHT OVER NEW EISLEBEN ROAD INTO SITHANDATU AVENUE, LEFT INTO EMMS DRIVE (PICK UP AND DROP OFF ONLY AT NYANGA CENTRAL MINIBUS TAXI TERMINUS) LEFT INTO 3RD AVENUE WHICH BECOMES KOORNHOF STREET, RIGHT INTO ELIJAH LOZA STREET, LEFT INTO NY3 PROCEED STRAIGHT ALONG NY3 TO NYANGA STATION TAXI RANK (EASTERN SIDE). OP.8251008. (2) NTLUNGU LUBABALO L ID NO 8302035670084. (3) DISTRICT: WYNBERG. POSTAL ADDRESS: ROOM NO;8, DAIRYBELLE HOSTELL, GUGULETHU, 7750. (4) NEW APPLICATION. (5) 1 X 6 PASSENGERS. (6) THE CONVEYANCE OF TAXI PASSENGERS. (7) AUTHORITY: S98 NYANGA - PHILLIPI STATION FROM NYANGA STATION TAXI RANK (EASTERN SIDE) SITUATED OFF STATION ROAD, RIGHT INTO NY3, RIGHT INTO NY1 PROCEED STRAIGHT ALONG NY1, LEFT INTO NY3 WHICH BECOMES KOORNHOF STREET, WHICH BECOMES 3RD AVENUE, RIGHT INTO EMMS DRIVE, PROCEED STRAIGHT OVER LANSDOWNE ROAD STRAIGHT INTO AMSTERDAM STREET, PROCEED STRAIGHT ALONG AMSTERDAM STREET WHICH BECOMES INGULUBE STREET TO PHILLIPI STATION TAXI RANK AND RETURN ALONG THE SAME ROUTE. S99 NYANGA - LOWER CROSS ROADS _____ FROM NYANGA STATION TAXI RANK (EASTERN SIDE) SITUATED OFF STATION ROAD, RIGHT INTO NY3, RIGHT INTO NY1 PROCEED STRAIGHT ALONG NY1, LEFT INTO NY3 WHICH BECOMES KOORNHOF STREET, WHICH BECOMES 3RD AVENUE, RIGHT INTO EMMS DRIVE, PROCEED STRAIGHT OVER LANSDOWNE ROAD INTO AMSTERDAM STREET, LEFT INTO SHEFFIELD ROAD OR FROM EMMS DRIVE, LEFT INTO LANSDOWNE ROAD, RIGHT INTO NEW EISLEBEN ROAD, RIGHT INTO SHEFFIELD ROAD PROCEED ALONG SHEFFIELD ROAD, RIGHT INTO STOCK ROAD PROCEED ALONG SHEFFIELD ROAD, RIGHT INTO STOCK ROAD, LEFT INTO MARKET STREET, LEFT INTO NTLOYIYA STREET, RIGHT INTO NGQWANGI STREET, WHICH BECOMES UMYEZO DRIVE, LEFT INTO LUZUKO DRIVE, LEFT INTO LANSDOWNE ROAD, LEFT INTO SHEFFIELD ROAD, RIGHT STOCK ROAD , LEFT INTO LANSDOWNE ROAD, RIGHT INTO NY72, LEFT NY75, RIGHT INTO NY1 PROCEED ALONG NY1, LEFT NY3 PROCEED ALONG NY3 TO NYANGA STATION TAXI RANK (EASTERN SIDE). T1 NYANGA STATION VIA PHILLIPI - HEIDEVELD _____ FROM NYANGA STATION TAXI RANK (EASTERN SIDE) SITUATED OFF STATION ROAD, RIGHT INTO NY3, RIGHT INTO NY1 PROCEED STRAIGHT ALONG NY1, LEFT INTO NY3 WHICH BECOMES KOORNHOF STREET, WHICH BECOMES 3RD AVENUE, RIGHT INTO EMMS DRIVE, PROCEED STRAIGHT OVER LANSDOWNE ROAD INTO AMSTERDAM STREET, WHICH BECOMES INGULUBE STREET TO PHILLIPI STATION TAXI RANK, LEFT INTO NQWEBESA STREET, LEFT INTO SINGOLAMTHI STREET, LEFT SHEFFIELD STREET, LEFT LANSDOWNE STREET, RIGHT INTO NY72, LEFT NY75 RIGHT INTO NY1 PROCEED ALONG NY1,LEFT INTO NY109 TO HEIDEVELD STATION(PICK UP AND DROP OFF ONLY) LEFT INTO NY109, RIGHT INTO NY1 PROCEED ALONG NY1, RIGHT INTO NY3 TO NYANGA STATION TAXI RANK (EASTERN SIDE). T2 NYANGA - BOYSTOWN - CROSS ROADS FROM NYANGA STATION TAXI RANK (EASTERN SIDE) SITUATED OFF STATION ROAD, RIGHT INTO NY3 PROCEED STRAIGHT ALONG NY3 WHICH BECOMES TERMINUS ROAD, WHICH BECOMES SITHANDATU AVENUE, LEFT INTO NEW EISLEBEN ROAD, RIGHT INTO

MILLER STREET, RIGHT INTO KLIPFONTEIN EXTENTION ROAD OR SITHANDATU AVENUE

STRAIGHT OVER NEW EISLEBEN ROAD INTO STULO STREET, LEFT INTO JOYCE NDINISA STREET, LEFT INTO KLIPFONTEIN EXTENTION ROAD, RIGHT INTO BOYSTOWN LOCATION, LEFT INTO KLIPFONTEIN EXTENTION ROAD, RIGHT INTO GWAYI STREET PROCEED ALONG GWAYI STREET, RIGHT INTO TONY YENGENI STREET, LEFT INTO STULO STREET, PROCEED STRAIGHT OVER NEW EISLEBEN ROAD INTO SITHANDATU AVENUE, LEFT INTO EMMS DRIVE (PICK UP AND DROP OFF ONLY AT NYANGA CENTRAL MINIBUS TAXI TERMINUS) LEFT INTO 3RD AVENUE WHICH BECOMES KOORNHOF STREET, RIGHT INTO ELIJAH LOZA STREET, LEFT INTO NY3 PROCEED STRAIGHT ALONG NY3 TO NYANGA STATION TAXI RANK (EASTERN SIDE). OP.8251009. (2) LIZE VUYO VINCENT VV ID NO 7808275524089. (3) DISTRICT: WYNBERG. POSTAL ADDRESS: NO 7 BRUEWL WAY, SILWER SANDS, 7780. (4) NEW APPLICATION. (5) 1 X 6 PASSENGERS. (6) THE CONVEYANCE OF TAXI PASSENGERS. (7) AUTHORITY: S98 NYANGA - PHILLIPI STATION _____ FROM NYANGA STATION TAXI RANK (EASTERN SIDE) SITUATED OFF STATION ROAD, RIGHT INTO NY3, RIGHT INTO NY1 PROCEED STRAIGHT ALONG NY1, LEFT INTO NY3 WHICH BECOMES KOORNHOF STREET, WHICH BECOMES 3RD AVENUE, RIGHT INTO EMMS DRIVE, PROCEED STRAIGHT OVER LANSDOWNE ROAD STRAIGHT INTO AMSTERDAM STREET, PROCEED STRAIGHT ALONG AMSTERDAM STREET WHICH BECOMES INGULUBE STREET TO PHILLIPI STATION TAXI RANK AND RETURN ALONG THE SAME ROUTE. S99 NYANGA - LOWER CROSS ROADS _____ FROM NYANGA STATION TAXI RANK (EASTERN SIDE) SITUATED OFF STATION ROAD, RIGHT INTO NY3, RIGHT INTO NY1 PROCEED STRAIGHT ALONG NY1, LEFT INTO NY3 WHICH BECOMES KOORNHOF STREET, WHICH BECOMES 3RD AVENUE, RIGHT INTO EMMS DRIVE, PROCEED STRAIGHT OVER LANSDOWNE ROAD INTO AMSTERDAM STREET, LEFT INTO SHEFFIELD ROAD OR FROM EMMS DRIVE, LEFT INTO LANSDOWNE ROAD, RIGHT INTO NEW EISLEBEN ROAD, RIGHT INTO SHEFFIELD ROAD PROCEED ALONG SHEFFIELD ROAD, RIGHT INTO STOCK ROAD PROCEED ALONG SHEFFIELD ROAD, RIGHT INTO STOCK ROAD, LEFT INTO MARKET STREET, LEFT INTO NTLOYIYA STREET, RIGHT INTO NGOWANGI STREET, WHICH BECOMES UMYEZO DRIVE, LEFT INTO LUZUKO DRIVE, LEFT INTO LANSDOWNE ROAD, LEFT INTO SHEFFIELD ROAD, RIGHT STOCK ROAD , LEFT INTO LANSDOWNE ROAD, RIGHT INTO NY72, LEFT NY75, RIGHT INTO NY1 PROCEED ALONG NY1, LEFT NY3 PROCEED ALONG NY3 TO NYANGA STATION TAXI RANK(EASTERN SIDE). T1 NYANGA STATION VIA PHILLIPI - HEIDEVELD _____ FROM NYANGA STATION TAXI RANK (EASTERN SIDE) SITUATED OFF STATION ROAD, RIGHT INTO NY3, RIGHT INTO NY1 PROCEED STRAIGHT ALONG NY1, LEFT INTO NY3 WHICH BECOMES KOORNHOF STREET, WHICH BECOMES 3RD AVENUE, RIGHT INTO EMMS DRIVE, PROCEED STRAIGHT OVER LANSDOWNE ROAD INTO AMSTERDAM STREET, WHICH BECOMES INGULUBE STREET TO PHILLIPI STATION TAXI RANK, LEFT INTO NQWEBESA STREET, LEFT INTO SINGOLAMTHI STREET, LEFT SHEFFIELD STREET, LEFT LANSDOWNE STREET, RIGHT INTO NY72, LEFT NY75 RIGHT INTO NY1 PROCEED ALONG NY1,LEFT INTO NY109 TO HEIDEVELD STATION(PICK UP AND DROP OFF ONLY) LEFT INTO NY109, RIGHT INTO NY1 PROCEED ALONG NY1, RIGHT INTO NY3 TO NYANGA STATION TAXI RANK (EASTERN SIDE). T2 NYANGA - BOYSTOWN - CROSS ROADS _____

FROM NYANGA STATION TAXI RANK (EASTERN SIDE) SITUATED OFF STATION ROAD, RIGHT INTO NY3 PROCEED STRAIGHT ALONG NY3 WHICH BECOMES TERMINUS

ROAD, WHICH BECOMES SITHANDATU AVENUE, LEFT INTO NEW EISLEBEN ROAD, RIGHT TNTO MILLER STREET, RIGHT INTO KLIPFONTEIN EXTENTION ROAD OR SITHANDATU AVENUE STRAIGHT OVER NEW EISLEBEN ROAD INTO STULO STREET, LEFT INTO JOYCE NDINISA STREET, LEFT INTO KLIPFONTEIN EXTENTION ROAD, RIGHT INTO BOYSTOWN LOCATION, LEFT INTO KLIPFONTEIN EXTENTION ROAD, RIGHT INTO GWAYI STREET PROCEED ALONG GWAYI STREET, RIGHT INTO TONY YENGENI STREET, LEFT INTO STULO STREET, PROCEED STRAIGHT OVER NEW EISLEBEN ROAD INTO SITHANDATU AVENUE, LEFT INTO EMMS DRIVE (PICK UP AND DROP OFF ONLY AT NYANGA CENTRAL MINIBUS TAXI TERMINUS) LEFT INTO 3RD AVENUE WHICH BECOMES KOORNHOF STREET, RIGHT INTO ELIJAH LOZA STREET, LEFT INTO NY3 PROCEED STRAIGHT ALONG NY3 TO NYANGA STATION TAXI RANK (EASTERN SIDE). OP.8251010. (2) DICK MZOLISI WELLINGTON MW ID NO 5403295346085. (3) DISTRICT: WYNBERG. POSTAL ADDRESS: 6214 SITHEMBELE MATISO STREET, SAMORA MACHELL, PHILLIPI, 7785. (4) NEW APPLICATION. (5) 1 X 6 PASSENGERS. (6) THE CONVEYANCE OF TAXI PASSENGERS. (7) AUTHORITY: S98 NYANGA - PHILLIPI STATION _____ FROM NYANGA STATION TAXI RANK (EASTERN SIDE) SITUATED OFF STATION ROAD, RIGHT INTO NY3, RIGHT INTO NY1 PROCEED STRAIGHT ALONG NY1, LEFT INTO NY3 WHICH BECOMES KOORNHOF STREET, WHICH BECOMES 3RD AVENUE, RIGHT INTO EMMS DRIVE, PROCEED STRAIGHT OVER LANSDOWNE ROAD STRAIGHT INTO AMSTERDAM STREET, PROCEED STRAIGHT ALONG AMSTERDAM STREET WHICH BECOMES INGULUBE STREET TO PHILLIPI STATION TAXI RANK AND RETURN ALONG THE SAME ROUTE. S99 NYANGA - LOWER CROSS ROADS FROM NYANGA STATION TAXI RANK (EASTERN SIDE) SITUATED OFF STATION ROAD, RIGHT INTO NY3, RIGHT INTO NY1 PROCEED STRAIGHT ALONG NY1, LEFT INTO NY3 WHICH BECOMES KOORNHOF STREET, WHICH BECOMES 3RD AVENUE, RIGHT INTO EMMS DRIVE, PROCEED STRAIGHT OVER LANSDOWNE ROAD INTO AMSTERDAM STREET, LEFT INTO SHEFFIELD ROAD OR FROM EMMS DRIVE, LEFT INTO LANSDOWNE ROAD, RIGHT INTO NEW EISLEBEN ROAD, RIGHT INTO SHEFFIELD ROAD PROCEED ALONG SHEFFIELD ROAD, RIGHT INTO STOCK ROAD PROCEED ALONG SHEFFIELD ROAD, RIGHT INTO STOCK ROAD, LEFT INTO MARKET STREET, LEFT INTO NTLOYIYA STREET, RIGHT INTO NGQWANGI STREET, WHICH BECOMES UMYEZO DRIVE, LEFT INTO LUZUKO DRIVE, LEFT INTO LANSDOWNE ROAD, LEFT INTO SHEFFIELD ROAD, RIGHT STOCK ROAD , LEFT INTO LANSDOWNE ROAD, RIGHT INTO NY72, LEFT NY75, RIGHT INTO NY1 PROCEED ALONG NY1. LEFT NY3 PROCEED ALONG NY3 TO NYANGA STATION TAXI RANK (EASTERN SIDE). T1 NYANGA STATION VIA PHILLIPI - HEIDEVELD _____ FROM NYANGA STATION TAXI RANK (EASTERN SIDE) SITUATED OFF STATION ROAD, RIGHT INTO NY3, RIGHT INTO NY1 PROCEED STRAIGHT ALONG NY1, LEFT INTO NY3 WHICH BECOMES KOORNHOF STREET, WHICH BECOMES 3RD AVENUE, RIGHT INTO EMMS DRIVE, PROCEED STRAIGHT OVER LANSDOWNE ROAD INTO AMSTERDAM STREET, WHICH BECOMES INGULUBE STREET TO PHILLIPI STATION TAXI RANK, LEFT INTO NQWEBESA STREET, LEFT INTO SINGOLAMTHI STREET, LEFT SHEFFIELD STREET, LEFT LANSDOWNE STREET, RIGHT INTO NY72, LEFT NY75 RIGHT INTO NY1 PROCEED ALONG NY1, LEFT INTO NY109 TO HEIDEVELD STATION (PICK UP AND DROP OFF ONLY) LEFT INTO NY109, RIGHT INTO NY1 PROCEED ALONG NY1, RIGHT INTO NY3 TO NYANGA STATION TAXI RANK (EASTERN SIDE). T2 NYANGA - BOYSTOWN - CROSS ROADS -----

FROM NYANGA STATION TAXI RANK (EASTERN SIDE) SITUATED OFF STATION ROAD, RIGHT INTO NY3 PROCEED STRAIGHT ALONG NY3 WHICH BECOMES TERMINUS ROAD, WHICH BECOMES SITHANDATU AVENUE, LEFT INTO NEW EISLEBEN ROAD, RIGHT INTO MILLER STREET, RIGHT INTO KLIPFONTEIN EXTENTION ROAD OR SITHANDATU AVENUE STRAIGHT OVER NEW EISLEBEN ROAD INTO STULO STREET, LEFT INTO JOYCE NDINISA STREET, LEFT INTO KLIPFONTEIN EXTENTION ROAD, RIGHT INTO BOYSTOWN LOCATION, LEFT INTO KLIPFONTEIN EXTENTION ROAD, RIGHT INTO GWAYI STREET PROCEED ALONG GWAYI STREET, RIGHT INTO TONY YENGENI STREET, LEFT INTO STULO STREET, PROCEED STRAIGHT OVER NEW EISLEBEN ROAD INTO SITHANDATU AVENUE, LEFT INTO EMMS DRIVE (PICK UP AND DROP OFF ONLY AT NYANGA CENTRAL MINIBUS TAXI TERMINUS) LEFT INTO 3RD AVENUE WHICH BECOMES KOORNHOF STREET, RIGHT INTO ELIJAH LOZA STREET, LEFT INTO NY3 PROCEED STRAIGHT ALONG NY3 TO NYANGA STATION TAXI RANK (EASTERN SIDE). OP.8251011. (2) BHOKOLO KWITHI K ID NO 7002056221087. (3) DISTRICT: WYNBERG. POSTAL ADDRESS: ROOM B28 DAIRYBELLE HOSTEL, NY 119, GUGULETHU, 7750. (4) NEW APPLICATION. (5) 1 X 7 PASSENGERS. (6) THE CONVEYANCE OF TAXI PASSENGERS. (7) AUTHORITY: S98 NYANGA - PHILLIPI STATION _____ FROM NYANGA STATION TAXI RANK (EASTERN SIDE) SITUATED OFF STATION ROAD, RIGHT INTO NY3, RIGHT INTO NY1 PROCEED STRAIGHT ALONG NY1, LEFT INTO NY3 WHICH BECOMES KOORNHOF STREET, WHICH BECOMES 3RD AVENUE, RIGHT INTO EMMS DRIVE, PROCEED STRAIGHT OVER LANSDOWNE ROAD STRAIGHT INTO AMSTERDAM STREET, PROCEED STRAIGHT ALONG AMSTERDAM STREET WHICH BECOMES INGULUBE STREET TO PHILLIPI STATION TAXI RANK AND RETURN ALONG THE SAME ROUTE. S99 NYANGA - LOWER CROSS ROADS _____ FROM NYANGA STATION TAXI RANK (EASTERN SIDE) SITUATED OFF STATION ROAD, RIGHT INTO NY3, RIGHT INTO NY1 PROCEED STRAIGHT ALONG NY1, LEFT INTO NY3 WHICH BECOMES KOORNHOF STREET, WHICH BECOMES 3RD AVENUE, RIGHT INTO EMMS DRIVE, PROCEED STRAIGHT OVER LANSDOWNE ROAD INTO AMSTERDAM STREET, LEFT INTO SHEFFIELD ROAD OR FROM EMMS DRIVE, LEFT INTO LANSDOWNE ROAD, RIGHT INTO NEW EISLEBEN ROAD, RIGHT INTO SHEFFIELD ROAD PROCEED ALONG SHEFFIELD ROAD, RIGHT INTO STOCK ROAD PROCEED ALONG SHEFFIELD ROAD, RIGHT INTO STOCK ROAD, LEFT INTO MARKET STREET, LEFT INTO NTLOYIYA STREET, RIGHT INTO NGQWANGI STREET, WHICH BECOMES UMYEZO DRIVE, LEFT INTO LUZUKO DRIVE, LEFT INTO LANSDOWNE ROAD, LEFT INTO SHEFFIELD ROAD, RIGHT STOCK ROAD , LEFT INTO LANSDOWNE ROAD, RIGHT INTO NY72, LEFT NY75, RIGHT INTO NY1 PROCEED ALONG NY1, LEFT NY3 PROCEED ALONG NY3 TO NYANGA STATION TAXI RANK(EASTERN SIDE). T1 NYANGA STATION VIA PHILLIPI - HEIDEVELD _____ FROM NYANGA STATION TAXI RANK (EASTERN SIDE) SITUATED OFF STATION ROAD, RIGHT INTO NY3, RIGHT INTO NY1 PROCEED STRAIGHT ALONG NY1, LEFT INTO NY3 WHICH BECOMES KOORNHOF STREET, WHICH BECOMES 3RD AVENUE, RIGHT INTO EMMS DRIVE, PROCEED STRAIGHT OVER LANSDOWNE ROAD INTO AMSTERDAM STREET, WHICH BECOMES INGULUBE STREET TO PHILLIPI STATION TAXI RANK, LEFT INTO NQWEBESA STREET, LEFT INTO SINGOLAMTHI STREET, LEFT SHEFFIELD STREET, LEFT LANSDOWNE STREET, RIGHT INTO NY72, LEFT NY75 RIGHT INTO NY1 PROCEED ALONG NY1, LEFT INTO NY109 TO HEIDEVELD STATION (PICK UP AND DROP OFF ONLY) LEFT INTO NY109, RIGHT INTO NY1 PROCEED ALONG NY1, RIGHT INTO NY3 TO NYANGA STATION TAXI RANK (EASTERN SIDE).

T2 NYANGA - BOYSTOWN - CROSS ROADS _____ FROM NYANGA STATION TAXI RANK (EASTERN SIDE) SITUATED OFF STATION ROAD, RIGHT INTO NY3 PROCEED STRAIGHT ALONG NY3 WHICH BECOMES TERMINUS ROAD, WHICH BECOMES SITHANDATU AVENUE, LEFT INTO NEW EISLEBEN ROAD, RIGHT TNTO MILLER STREET, RIGHT INTO KLIPFONTEIN EXTENTION ROAD OR SITHANDATU AVENUE STRAIGHT OVER NEW EISLEBEN ROAD INTO STULO STREET, LEFT INTO JOYCE NDINISA STREET, LEFT INTO KLIPFONTEIN EXTENTION ROAD, RIGHT INTO BOYSTOWN LOCATION, LEFT INTO KLIPFONTEIN EXTENTION ROAD, RIGHT INTO GWAYI STREET PROCEED ALONG GWAYI STREET, RIGHT INTO TONY YENGENI STREET, LEFT INTO STULO STREET, PROCEED STRAIGHT OVER NEW EISLEBEN ROAD INTO SITHANDATU AVENUE, LEFT INTO EMMS DRIVE (PICK UP AND DROP OFF ONLY AT NYANGA CENTRAL MINIBUS TAXI TERMINUS) LEFT INTO 3RD AVENUE WHICH BECOMES KOORNHOF STREET, RIGHT INTO ELIJAH LOZA STREET, LEFT INTO NY3 PROCEED STRAIGHT ALONG NY3 TO NYANGA STATION TAXI RANK (EASTERN SIDE). OP.8251012. (2) MADONDILE NKULULEKO STEVEN NS ID NO 5710215660084. (3) DISTRICT: CAPE TOWN. POSTAL ADDRESS: 32 HARDEKOOL STREET, DELFT, 7100. (4) NEW APPLICATION. (5) 1 X 4 PASSENGERS. (6) THE CONVEYANCE OF OTHER. (7) AUTHORITY: METERED TAXI SERVICE _____ FROM POINTS WITHIN A RADIUS OF 50KM FROM PLACE OF BUSINESS SITUATED AT 11 STUCKERS STREET, DISTRICT 6, WOODSTOCK TO POINTS WITHIN A 35KM RADIUS AND RETURN. OP.8251013. (2) MADONDILE NKULULEKO STEVEN NS ID NO 5710215660084. (3) DISTRICT: CAPE TOWN. POSTAL ADDRESS: 32 HARDEKOOL STREET, DELFT, 7100. (4) NEW APPLICATION. (5) 1 X 4 PASSENGERS. (6) THE CONVEYANCE OF OTHER. (7) AUTHORITY: METERED TAXI SERVICE _____ FROM POINTS WITHIN A RADIUS OF 5 KILOMETRES FROM GRAND CENTRAL, CAPE TOWN TO POINTS WITHIN A RADIUS OF 35 KILOMETRES FROM GRAND CENTRAL, CAPE TOWN AND RETURN. (I) START (FLAG FALL)2,00 (II) FOR EACH KILOMETRE10,00 WAITING TIME FOR EVERY HOUR WAITING TIME48,00 (ONLY TO BE CHARGED WHEN THE HIRER REQUESTED THE TAXI TO WAIT) LUGGAGE _____ FOR THE FIRST 25 KILOGRAMSNO CHARGE FOR EVERY EXTRA 25 KILOGRAMS OR PART THEREOF 30C OP.8251016. (2) MAKAPELA ZANDISILE PHILLIP ZP ID NO 4006015548087. (3) DISTRICT: WYNBERG. POSTAL ADDRESS: NY 114 NO.10, GUGULETU, 7750. (4) NEW APPLICATION. (5) 1 X 6 PASSENGERS. (6) THE CONVEYANCE OF TAXI PASSENGERS. (7) AUTHORITY: S98 NYANGA - PHILLIPI STATION FROM NYANGA STATION TAXI RANK (EASTERN SIDE) SITUATED OFF STATION ROAD, RIGHT INTO NY3, RIGHT INTO NY1 PROCEED STRAIGHT ALONG NY1, LEFT INTO NY3 WHICH BECOMES KOORNHOF STREET, WHICH BECOMES 3RD AVENUE, RIGHT INTO EMMS DRIVE, PROCEED STRAIGHT OVER LANSDOWNE ROAD STRAIGHT INTO AMSTERDAM

STREET, PROCEED STRAIGHT ALONG AMSTERDAM STREET WHICH BECOMES INGULUBE

STREET TO PHILLIPI STATION TAXI RANK AND RETURN ALONG THE SAME ROUTE. S99 NYANGA - LOWER CROSS ROADS _____ FROM NYANGA STATION TAXI RANK (EASTERN SIDE) SITUATED OFF STATION ROAD, RIGHT INTO NY3, RIGHT INTO NY1 PROCEED STRAIGHT ALONG NY1, LEFT INTO NY3 WHICH BECOMES KOORNHOF STREET, WHICH BECOMES 3RD AVENUE, RIGHT INTO EMMS DRIVE, PROCEED STRAIGHT OVER LANSDOWNE ROAD INTO AMSTERDAM STREET, LEFT INTO SHEFFIELD ROAD OR FROM EMMS DRIVE, LEFT INTO LANSDOWNE ROAD, RIGHT TNTO NEW EISLEBEN ROAD, RIGHT INTO SHEFFIELD ROAD PROCEED ALONG SHEFFIELD ROAD, RIGHT INTO STOCK ROAD PROCEED ALONG SHEFFIELD ROAD, RIGHT INTO STOCK ROAD, LEFT INTO MARKET STREET, LEFT INTO NTLOYIYA STREET, RIGHT INTO NGOWANGI STREET, WHICH BECOMES UMYEZO DRIVE, LEFT INTO LUZUKO DRIVE, LEFT INTO LANSDOWNE ROAD, LEFT INTO SHEFFIELD ROAD, RIGHT STOCK ROAD , LEFT INTO LANSDOWNE ROAD, RIGHT INTO NY72, LEFT NY75, RIGHT INTO NY1 PROCEED ALONG NY1. LEFT NY3 PROCEED ALONG NY3 TO NYANGA STATION TAXI RANK (EASTERN SIDE). T1 NYANGA STATION VIA PHILLIPI - HEIDEVELD _____ FROM NYANGA STATION TAXI RANK (EASTERN SIDE) SITUATED OFF STATION ROAD, RIGHT INTO NY3, RIGHT INTO NY1 PROCEED STRAIGHT ALONG NY1, LEFT INTO NY3 WHICH BECOMES KOORNHOF STREET, WHICH BECOMES 3RD AVENUE, RIGHT INTO EMMS DRIVE, PROCEED STRAIGHT OVER LANSDOWNE ROAD INTO AMSTERDAM STREET, WHICH BECOMES INGULUBE STREET TO PHILLIPI STATION TAXI RANK, LEFT INTO NOWEBESA STREET, LEFT INTO SINGOLAMTHI STREET, LEFT SHEFFIELD STREET, LEFT LANSDOWNE STREET, RIGHT INTO NY72, LEFT NY75 RIGHT INTO NY1 PROCEED ALONG NY1, LEFT INTO NY109 TO HEIDEVELD STATION (PICK UP AND DROP OFF ONLY) LEFT INTO NY109, RIGHT INTO NY1 PROCEED ALONG NY1, RIGHT INTO NY3 TO NYANGA STATION TAXI RANK (EASTERN SIDE). T2 NYANGA - BOYSTOWN - CROSS ROADS ______ FROM NYANGA STATION TAXI RANK (EASTERN SIDE) SITUATED OFF STATION ROAD, RIGHT INTO NY3 PROCEED STRAIGHT ALONG NY3 WHICH BECOMES TERMINUS ROAD, WHICH BECOMES SITHANDATU AVENUE, LEFT INTO NEW EISLEBEN ROAD, RIGHT INTO MILLER STREET, RIGHT INTO KLIPFONTEIN EXTENTION ROAD OR SITHANDATU AVENUE STRAIGHT OVER NEW EISLEBEN ROAD INTO STULO STREET, LEFT INTO JOYCE NDINISA STREET, LEFT INTO KLIPFONTEIN EXTENTION ROAD, RIGHT INTO BOYSTOWN LOCATION, LEFT INTO KLIPFONTEIN EXTENTION ROAD, RIGHT INTO GWAYI STREET PROCEED ALONG GWAYI STREET, RIGHT INTO TONY YENGENI STREET, LEFT INTO STULO STREET, PROCEED STRAIGHT OVER NEW EISLEBEN ROAD INTO SITHANDATU AVENUE, LEFT INTO EMMS DRIVE (PICK UP AND DROP OFF ONLY AT NYANGA CENTRAL MINIBUS TAXI TERMINUS) LEFT INTO 3RD AVENUE WHICH BECOMES KOORNHOF STREET, RIGHT INTO ELIJAH LOZA STREET, LEFT INTO NY3 PROCEED STRAIGHT ALONG NY3 TO NYANGA STATION TAXI RANK (EASTERN SIDE). OP.8251017. (2) MZOLISA ERIC E ID NO 7206067231080. (3) DISTRICT: WYNBERG. POSTAL ADDRESS: 5TH AVENUE BLOCK 29, NO 4, NYANGA EAST, 7750. (4) NEW APPLICATION. (5) 1 X 4 PASSENGERS. (6) THE CONVEYANCE OF TAXI PASSENGERS. (7) AUTHORITY: S98 NYANGA - PHILLIPI STATION

FROM NYANGA STATION TAXI RANK (EASTERN SIDE) SITUATED OFF STATION ROAD,RIGHT INTO NY3, RIGHT INTO NY1 PROCEED STRAIGHT ALONG NY1,LEFT INTO NY3 WHICH BECOMES KOORNHOF STREET, WHICH BECOMES 3RD AVENUE, RIGHT INTO _____

EMMS DRIVE, PROCEED STRAIGHT OVER LANSDOWNE ROAD STRAIGHT INTO AMSTERDAM STREET, PROCEED STRAIGHT ALONG AMSTERDAM STREET WHICH BECOMES INGULUBE STREET TO PHILLIPI STATION TAXI RANK AND RETURN ALONG THE SAME ROUTE. S99 NYANGA - LOWER CROSS ROADS

FROM NYANGA STATION TAXI RANK (EASTERN SIDE) SITUATED OFF STATION ROAD,RIGHT INTO NY3, RIGHT INTO NY1 PROCEED STRAIGHT ALONG NY1,LEFT INTO NY3 WHICH BECOMES KOORNHOF STREET, WHICH BECOMES 3RD AVENUE, RIGHT INTO EMMS DRIVE, PROCEED STRAIGHT OVER LANSDOWNE ROAD INTO AMSTERDAM STREET,LEFT

INTO SHEFFIELD ROAD OR FROM EMMS DRIVE, LEFT INTO LANSDOWNE ROAD, RIGHT INTO

NEW EISLEBEN ROAD, RIGHT INTO SHEFFIELD ROAD PROCEED ALONG SHEFFIELD ROAD, RIGHT INTO STOCK ROAD PROCEED ALONG SHEFFIELD ROAD, RIGHT INTO STOCK ROAD, LEFT INTO MARKET STREET, LEFT INTO NTLOYIYA STREET, RIGHT INTO NGQWANGI

STREET, WHICH BECOMES UMYEZO DRIVE, LEFT INTO LUZUKO DRIVE, LEFT INTO LANSDOWNE ROAD, LEFT INTO SHEFFIELD ROAD, RIGHT STOCK ROAD, LEFT INTO LANSDOWNE ROAD, RIGHT INTO NY72, LEFT NY75, RIGHT INTO NY1 PROCEED ALONG NY1,

LEFT NY3 PROCEED ALONG NY3 TO NYANGA STATION TAXI RANK(EASTERN SIDE). T1 NYANGA STATION VIA PHILLIPI - HEIDEVELD

FROM NYANGA STATION TAXI RANK (EASTERN SIDE) SITUATED OFF STATION ROAD,RIGHT INTO NY3, RIGHT INTO NY1 PROCEED STRAIGHT ALONG NY1,LEFT INTO NY3 WHICH BECOMES KOORNHOF STREET, WHICH BECOMES 3RD AVENUE, RIGHT INTO EMMS DRIVE, PROCEED STRAIGHT OVER LANSDOWNE ROAD INTO AMSTERDAM STREET, WHICH BECOMES INGULUBE STREET TO PHILLIPI STATION TAXI RANK,LEFT INTO NQWEBESA STREET,LEFT INTO SINGOLAMTHI STREET,LEFT SHEFFIELD STREET,LEFT LANSDOWNE STREET,RIGHT INTO NY72,LEFT NY75 RIGHT INTO NY1 PROCEED ALONG NY1,LEFT INTO NY109 TO HEIDEVELD STATION (PICK UP AND DROP OFF ONLY) LEFT INTO NY109,RIGHT INTO NY1 PROCEED ALONG NY1,RIGHT INTO NY3 TO NYANGA STATION TAXI RANK (EASTERN SIDE).

T2 NYANGA - BOYSTOWN - CROSS ROADS

FROM NYANGA STATION TAXI RANK (EASTERN SIDE) SITUATED OFF STATION ROAD,RIGHT INTO NY3 PROCEED STRAIGHT ALONG NY3 WHICH BECOMES TERMINUS ROAD,WHICH BECOMES SITHANDATU AVENUE,LEFT INTO NEW EISLEBEN ROAD,RIGHT INTO

MILLER STREET, RIGHT INTO KLIPFONTEIN EXTENTION ROAD OR SITHANDATU AVENUE STRAIGHT OVER NEW EISLEBEN ROAD INTO STULO STREET, LEFT INTO JOYCE NDINISA STREET, LEFT INTO KLIPFONTEIN EXTENTION ROAD, RIGHT INTO BOYSTOWN LOCATION, LEFT INTO KLIPFONTEIN EXTENTION ROAD, RIGHT INTO GWAYI STREET PROCEED ALONG GWAYI STREET, RIGHT INTO TONY YENGENI STREET, LEFT INTO STULO STREET, PROCEED STRAIGHT OVER NEW EISLEBEN ROAD INTO SITHANDATU AVENUE, LEFT

INTO EMMS DRIVE (PICK UP AND DROP OFF ONLY AT NYANGA CENTRAL MINIBUS TAXI TERMINUS) LEFT INTO 3RD AVENUE WHICH BECOMES KOORNHOF STREET, RIGHT INTO ELIJAH LOZA STREET, LEFT INTO NY3 PROCEED STRAIGHT ALONG NY3 TO NYANGA STATION TAXI RANK (EASTERN SIDE).

ROAD,RIGHT INTO NY3, RIGHT INTO NY1 PROCEED STRAIGHT ALONG NY1,LEFT INTO NY3 WHICH BECOMES KOORNHOF STREET, WHICH BECOMES 3RD AVENUE, RIGHT INTO EMMS DRIVE, PROCEED STRAIGHT OVER LANSDOWNE ROAD STRAIGHT INTO AMSTERDAM STREET, PROCEED STRAIGHT ALONG AMSTERDAM STREET WHICH BECOMES INGULUBE STREET TO PHILLIPI STATION TAXI RANK AND RETURN ALONG THE SAME ROUTE. S99 NYANGA - LOWER CROSS ROADS

FROM NYANGA STATION TAXI RANK (EASTERN SIDE) SITUATED OFF STATION ROAD,RIGHT INTO NY3, RIGHT INTO NY1 PROCEED STRAIGHT ALONG NY1,LEFT INTO NY3 WHICH BECOMES KOORNHOF STREET, WHICH BECOMES 3RD AVENUE, RIGHT INTO EMMS DRIVE, PROCEED STRAIGHT OVER LANSDOWNE ROAD INTO AMSTERDAM STREET,LEFT

INTO SHEFFIELD ROAD OR FROM EMMS DRIVE, LEFT INTO LANSDOWNE ROAD, RIGHT INTO

NEW EISLEBEN ROAD, RIGHT INTO SHEFFIELD ROAD PROCEED ALONG SHEFFIELD ROAD, RIGHT INTO STOCK ROAD PROCEED ALONG SHEFFIELD ROAD, RIGHT INTO STOCK ROAD, LEFT INTO MARKET STREET, LEFT INTO NTLOYIYA STREET, RIGHT INTO NGQWANGI

STREET, WHICH BECOMES UMYEZO DRIVE, LEFT INTO LUZUKO DRIVE, LEFT INTO LANSDOWNE ROAD, LEFT INTO SHEFFIELD ROAD, RIGHT STOCK ROAD, LEFT INTO LANSDOWNE ROAD, RIGHT INTO NY72, LEFT NY75, RIGHT INTO NY1 PROCEED ALONG NY1,

LEFT NY3 PROCEED ALONG NY3 TO NYANGA STATION TAXI RANK(EASTERN SIDE). T1 NYANGA STATION VIA PHILLIPI - HEIDEVELD

FROM NYANGA STATION TAXI RANK (EASTERN SIDE) SITUATED OFF STATION ROAD,RIGHT INTO NY3, RIGHT INTO NY1 PROCEED STRAIGHT ALONG NY1,LEFT INTO NY3 WHICH BECOMES KOORNHOF STREET, WHICH BECOMES 3RD AVENUE, RIGHT INTO EMMS DRIVE, PROCEED STRAIGHT OVER LANSDOWNE ROAD INTO AMSTERDAM STREET, WHICH BECOMES INGULUBE STREET TO PHILLIPI STATION TAXI RANK,LEFT INTO NQWEBESA STREET,LEFT INTO SINGOLAMTHI STREET,LEFT SHEFFIELD STREET,LEFT LANSDOWNE STREET,RIGHT INTO NY72,LEFT NY75 RIGHT INTO NY1 PROCEED ALONG NY1,LEFT INTO NY109 TO HEIDEVELD STATION(PICK UP AND DROP OFF ONLY) LEFT INTO NY109,RIGHT INTO NY1 PROCEED ALONG NY1,RIGHT INTO NY3 TO NYANGA STATION TAXI RANK (EASTERN SIDE).

T2 NYANGA - BOYSTOWN - CROSS ROADS

FROM NYANGA STATION TAXI RANK (EASTERN SIDE) SITUATED OFF STATION ROAD,RIGHT INTO NY3 PROCEED STRAIGHT ALONG NY3 WHICH BECOMES TERMINUS ROAD,WHICH BECOMES SITHANDATU AVENUE,LEFT INTO NEW EISLEBEN ROAD,RIGHT INTO

MILLER STREET, RIGHT INTO KLIPFONTEIN EXTENTION ROAD OR SITHANDATU AVENUE STRAIGHT OVER NEW EISLEBEN ROAD INTO STULO STREET, LEFT INTO JOYCE NDINISA STREET, LEFT INTO KLIPFONTEIN EXTENTION ROAD, RIGHT INTO BOYSTOWN LOCATION, LEFT INTO KLIPFONTEIN EXTENTION ROAD, RIGHT INTO GWAYI STREET PROCEED ALONG GWAYI STREET, RIGHT INTO TONY YENGENI STREET, LEFT INTO STULO STREET, PROCEED STRAIGHT OVER NEW EISLEBEN ROAD INTO SITHANDATU AVENUE, LEFT

INTO EMMS DRIVE (PICK UP AND DROP OFF ONLY AT NYANGA CENTRAL MINIBUS TAXI TERMINUS) LEFT INTO 3RD AVENUE WHICH BECOMES KOORNHOF STREET, RIGHT INTO ELIJAH LOZA STREET, LEFT INTO NY3 PROCEED STRAIGHT ALONG NY3 TO NYANGA STATION TAXI RANK (EASTERN SIDE).

OP.8251019. (2) MDANGE ZAKHELE Z ID NO 7006116090085. (3) DISTRICT: WYNBERG. POSTAL ADDRESS: 2064 BROWNS FARM, PHILLIPI, 7785. (4) NEW APPLICATION. (5) 1 X 6 PASSENGERS. (6) THE CONVEYANCE OF TAXI PASSENGERS. (7) AUTHORITY: S98 NYANGA - PHILLIPI STATION _____

FROM NYANGA STATION TAXI RANK (EASTERN SIDE) SITUATED OFF STATION ROAD,RIGHT INTO NY3, RIGHT INTO NY1 PROCEED STRAIGHT ALONG NY1,LEFT INTO NY3 WHICH BECOMES KOORNHOF STREET, WHICH BECOMES 3RD AVENUE, RIGHT INTO EMMS DRIVE, PROCEED STRAIGHT OVER LANSDOWNE ROAD STRAIGHT INTO AMSTERDAM STREET, PROCEED STRAIGHT ALONG AMSTERDAM STREET WHICH BECOMES INGULUBE STREET TO PHILLIPI STATION TAXI RANK AND RETURN ALONG THE SAME ROUTE. S99 NYANGA - LOWER CROSS ROADS
FROM NYANGA STATION TAXI RANK (EASTERN SIDE) SITUATED OFF STATION ROAD,RIGHT INTO NY3, RIGHT INTO NY1 PROCEED STRAIGHT ALONG NY1,LEFT INTO NY3 WHICH BECOMES KOORNHOF STREET, WHICH BECOMES 3RD AVENUE, RIGHT INTO EMMS DRIVE, PROCEED STRAIGHT OVER LANSDOWNE ROAD INTO AMSTERDAM STREET,LEFT INTO SHEFFIELD ROAD OR FROM EMMS DRIVE,LEFT INTO LANSDOWNE ROAD,RIGHT INTO NEW EISLEBEN ROAD,RIGHT INTO SHEFFIELD ROAD PROCEED ALONG SHEFFIELD ROAD,RIGHT INTO STOCK ROAD PROCEED ALONG SHEFFIELD ROAD,RIGHT INTO STREET,WHICH BECOMES UMYEZO DRIVE,LEFT INTO NTLOYIYA STREET,RIGHT INTO NGQWANGI STREET,WHICH BECOMES UMYEZO DRIVE,LEFT INTO LUZUKO DRIVE,LEFT INTO LANSDOWNE ROAD,LEFT INTO SHEFFIELD ROAD,RIGHT STOCK ROAD ,LEFT INTO LANSDOWNE ROAD,RIGHT INTO NY72,LEFT NY75, RIGHT INTO NY1 PROCEED ALONG NY1, LEFT NY3 PROCEED ALONG NY3 TO NYANGA STATION TAXI RANK(EASTERN SIDE). T1 NYANGA STATION VIA PHILLIPI - HEIDEVELD
FROM NYANGA STATION TAXI RANK (EASTERN SIDE) SITUATED OFF STATION ROAD,RIGHT INTO NY3, RIGHT INTO NY1 PROCEED STRAIGHT ALONG NY1,LEFT INTO NY3 WHICH BECOMES KOORNHOF STREET, WHICH BECOMES 3RD AVENUE, RIGHT INTO EMMS DRIVE, PROCEED STRAIGHT OVER LANSDOWNE ROAD INTO AMSTERDAM STREET, WHICH BECOMES INGULUBE STREET TO PHILLIPI STATION TAXI RANK,LEFT INTO NQWEBESA STREET,LEFT INTO SINGOLAMTHI STREET,LEFT SHEFFIELD STREET,LEFT LANSDOWNE STREET,RIGHT INTO NY72,LEFT NY75 RIGHT INTO NY1 PROCEED ALONG NY1,LEFT INTO NY109 TO HEIDEVELD STATION (PICK UP AND DROP OFF ONLY) LEFT INTO NY109,RIGHT INTO NY1 PROCEED ALONG NY1,RIGHT INTO NY3 TO NYANGA STATION TAXI RANK (EASTERN SIDE). T2 NYANGA - BOYSTOWN - CROSS ROADS
FROM NYANGA STATION TAXI RANK (EASTERN SIDE) SITUATED OFF STATION ROAD, RIGHT INTO NY3 PROCEED STRAIGHT ALONG NY3 WHICH BECOMES TERMINUS ROAD, WHICH BECOMES SITHANDATU AVENUE, LEFT INTO NEW EISLEBEN ROAD, RIGHT INTO MILLER STREET, RIGHT INTO KLIPFONTEIN EXTENTION ROAD OR SITHANDATU AVENUE STRAIGHT OVER NEW EISLEBEN ROAD INTO STULO STREET, LEFT INTO JOYCE NDINISA STREET, LEFT INTO KLIPFONTEIN EXTENTION ROAD, RIGHT INTO BOYSTOWN LOCATION, LEFT INTO KLIPFONTEIN EXTENTION ROAD, RIGHT INTO GWAYI STREET PROCEED ALONG GWAYI STREET, RIGHT INTO TONY YENGENI STREET, LEFT INTO STULO STREET, PROCEED STRAIGHT OVER NEW EISLEBEN ROAD INTO SITHANDATU AVENUE, LEFT INTO EMMS DRIVE (PICK UP AND DROP OFF ONLY AT NYANGA CENTRAL MINIBUS TAXI TERMINUS) LEFT INTO 3RD AVENUE WHICH BECOMES KOORNHOF STREET, RIGHT INTO ELIJAH LOZA STREET, LEFT INTO NY3 PROCEED STRAIGHT ALONG NY3 TO NYANGA STATION TAXI RANK (EASTERN SIDE).
OP.8251020. (2) MCOYANA VIZICELO JACKSON VJ ID NO 8501135631082. (3)

OP.8251020. (2) MCOYANA VIZICELO JACKSON VJ ID NO 8501135631082. (3) DISTRICT: WYNBERG. POSTAL ADDRESS: N 227 NO 5 ZWELISHA DRIVE, NYANGA

EAST, 7755. (4) NEW APPLICATION. (5) 1 X 6 PASSENGERS. (6) THE CONVEYANCE OF TAXI PASSENGERS. (7) AUTHORITY: S98 NYANGA - PHILLIPI STATION _____ FROM NYANGA STATION TAXI RANK (EASTERN SIDE) SITUATED OFF STATION ROAD, RIGHT INTO NY3, RIGHT INTO NY1 PROCEED STRAIGHT ALONG NY1, LEFT INTO NY3 WHICH BECOMES KOORNHOF STREET, WHICH BECOMES 3RD AVENUE, RIGHT INTO EMMS DRIVE, PROCEED STRAIGHT OVER LANSDOWNE ROAD STRAIGHT INTO AMSTERDAM STREET, PROCEED STRAIGHT ALONG AMSTERDAM STREET WHICH BECOMES INGULUBE STREET TO PHILLIPI STATION TAXI RANK AND RETURN ALONG THE SAME ROUTE. S99 NYANGA - LOWER CROSS ROADS ------FROM NYANGA STATION TAXI RANK (EASTERN SIDE) SITUATED OFF STATION ROAD, RIGHT INTO NY3, RIGHT INTO NY1 PROCEED STRAIGHT ALONG NY1, LEFT INTO NY3 WHICH BECOMES KOORNHOF STREET, WHICH BECOMES 3RD AVENUE, RIGHT INTO EMMS DRIVE, PROCEED STRAIGHT OVER LANSDOWNE ROAD INTO AMSTERDAM STREET, LEFT INTO SHEFFIELD ROAD OR FROM EMMS DRIVE, LEFT INTO LANSDOWNE ROAD, RIGHT INTO NEW EISLEBEN ROAD, RIGHT INTO SHEFFIELD ROAD PROCEED ALONG SHEFFIELD ROAD, RIGHT INTO STOCK ROAD PROCEED ALONG SHEFFIELD ROAD, RIGHT INTO STOCK ROAD, LEFT INTO MARKET STREET, LEFT INTO NTLOYIYA STREET, RIGHT INTO NGQWANGI STREET, WHICH BECOMES UMYEZO DRIVE, LEFT INTO LUZUKO DRIVE, LEFT INTO LANSDOWNE ROAD, LEFT INTO SHEFFIELD ROAD, RIGHT STOCK ROAD , LEFT INTO LANSDOWNE ROAD, RIGHT INTO NY72, LEFT NY75, RIGHT INTO NY1 PROCEED ALONG NY1, LEFT NY3 PROCEED ALONG NY3 TO NYANGA STATION TAXI RANK(EASTERN SIDE). T1 NYANGA STATION VIA PHILLIPI - HEIDEVELD _____ FROM NYANGA STATION TAXI RANK (EASTERN SIDE) SITUATED OFF STATION ROAD, RIGHT INTO NY3, RIGHT INTO NY1 PROCEED STRAIGHT ALONG NY1, LEFT INTO NY3 WHICH BECOMES KOORNHOF STREET, WHICH BECOMES 3RD AVENUE, RIGHT INTO EMMS DRIVE, PROCEED STRAIGHT OVER LANSDOWNE ROAD INTO AMSTERDAM STREET, WHICH BECOMES INGULUBE STREET TO PHILLIPI STATION TAXI RANK, LEFT INTO NQWEBESA STREET, LEFT INTO SINGOLAMTHI STREET, LEFT SHEFFIELD STREET, LEFT LANSDOWNE STREET, RIGHT INTO NY72, LEFT NY75 RIGHT INTO NY1 PROCEED ALONG NY1, LEFT INTO NY109 TO HEIDEVELD STATION (PICK UP AND DROP OFF ONLY) LEFT INTO NY109, RIGHT INTO NY1 PROCEED ALONG NY1, RIGHT INTO NY3 TO NYANGA STATION TAXI RANK (EASTERN SIDE). T2 NYANGA - BOYSTOWN - CROSS ROADS _____ FROM NYANGA STATION TAXI RANK (EASTERN SIDE) SITUATED OFF STATION ROAD, RIGHT INTO NY3 PROCEED STRAIGHT ALONG NY3 WHICH BECOMES TERMINUS ROAD, WHICH BECOMES SITHANDATU AVENUE, LEFT INTO NEW EISLEBEN ROAD, RIGHT INTO MILLER STREET, RIGHT INTO KLIPFONTEIN EXTENTION ROAD OR SITHANDATU AVENUE STRAIGHT OVER NEW EISLEBEN ROAD INTO STULO STREET, LEFT INTO JOYCE NDINISA STREET, LEFT INTO KLIPFONTEIN EXTENTION ROAD, RIGHT INTO BOYSTOWN LOCATION, LEFT INTO KLIPFONTEIN EXTENTION ROAD, RIGHT INTO GWAYI STREET PROCEED ALONG GWAYI STREET, RIGHT INTO TONY YENGENI STREET, LEFT INTO STULO STREET, PROCEED STRAIGHT OVER NEW EISLEBEN ROAD INTO SITHANDATU AVENUE, LEFT INTO EMMS DRIVE (PICK UP AND DROP OFF ONLY AT NYANGA CENTRAL MINIBUS TAXI TERMINUS) LEFT INTO 3RD AVENUE WHICH BECOMES KOORNHOF STREET, RIGHT INTO ELIJAH LOZA STREET, LEFT INTO NY3 PROCEED STRAIGHT ALONG NY3 TO NYANGA STATION TAXI RANK (EASTERN SIDE).

OP.8251021. (2) MTINI SIXOLILE S ID NO 7910075854086. (3) DISTRICT: WYNBERG. POSTAL ADDRESS: 4662 ALBERT LUTHULI STREET, VILLAGE 4, PHILLIPI, 7785. (4) NEW APPLICATION. (5) 1 X 6 PASSENGERS. (6) THE CONVEYANCE OF TAXI PASSENGERS. (7) AUTHORITY: S98 NYANGA - PHILLIPI STATION FROM NYANGA STATION TAXI RANK (EASTERN SIDE) SITUATED OFF STATION ROAD, RIGHT INTO NY3, RIGHT INTO NY1 PROCEED STRAIGHT ALONG NY1, LEFT INTO NY3 WHICH BECOMES KOORNHOF STREET, WHICH BECOMES 3RD AVENUE, RIGHT INTO EMMS DRIVE, PROCEED STRAIGHT OVER LANSDOWNE ROAD STRAIGHT INTO AMSTERDAM STREET, PROCEED STRAIGHT ALONG AMSTERDAM STREET WHICH BECOMES INGULUBE STREET TO PHILLIPI STATION TAXI RANK AND RETURN ALONG THE SAME ROUTE. S99 NYANGA - LOWER CROSS ROADS _____ FROM NYANGA STATION TAXI RANK (EASTERN SIDE) SITUATED OFF STATION ROAD, RIGHT INTO NY3, RIGHT INTO NY1 PROCEED STRAIGHT ALONG NY1, LEFT INTO NY3 WHICH BECOMES KOORNHOF STREET, WHICH BECOMES 3RD AVENUE, RIGHT INTO EMMS DRIVE, PROCEED STRAIGHT OVER LANSDOWNE ROAD INTO AMSTERDAM STREET, LEFT INTO SHEFFIELD ROAD OR FROM EMMS DRIVE, LEFT INTO LANSDOWNE ROAD, RIGHT INTO NEW EISLEBEN ROAD, RIGHT INTO SHEFFIELD ROAD PROCEED ALONG SHEFFIELD ROAD, RIGHT INTO STOCK ROAD PROCEED ALONG SHEFFIELD ROAD, RIGHT INTO STOCK ROAD, LEFT INTO MARKET STREET, LEFT INTO NTLOYIYA STREET, RIGHT INTO NGQWANGI STREET, WHICH BECOMES UMYEZO DRIVE, LEFT INTO LUZUKO DRIVE, LEFT INTO LANSDOWNE ROAD, LEFT INTO SHEFFIELD ROAD, RIGHT STOCK ROAD , LEFT INTO LANSDOWNE ROAD, RIGHT INTO NY72, LEFT NY75, RIGHT INTO NY1 PROCEED ALONG NY1, LEFT NY3 PROCEED ALONG NY3 TO NYANGA STATION TAXI RANK(EASTERN SIDE). T1 NYANGA STATION VIA PHILLIPI - HEIDEVELD _____ FROM NYANGA STATION TAXI RANK (EASTERN SIDE) SITUATED OFF STATION ROAD, RIGHT INTO NY3, RIGHT INTO NY1 PROCEED STRAIGHT ALONG NY1, LEFT INTO NY3 WHICH BECOMES KOORNHOF STREET, WHICH BECOMES 3RD AVENUE, RIGHT INTO EMMS DRIVE, PROCEED STRAIGHT OVER LANSDOWNE ROAD INTO AMSTERDAM STREET, WHICH BECOMES INGULUBE STREET TO PHILLIPI STATION TAXI RANK, LEFT INTO NQWEBESA STREET, LEFT INTO SINGOLAMTHI STREET, LEFT SHEFFIELD STREET, LEFT LANSDOWNE STREET, RIGHT INTO NY72, LEFT NY75 RIGHT INTO NY1 PROCEED ALONG NY1, LEFT INTO NY109 TO HEIDEVELD STATION (PICK UP AND DROP OFF ONLY) LEFT INTO NY109, RIGHT INTO NY1 PROCEED ALONG NY1, RIGHT INTO NY3 TO NYANGA STATION TAXI RANK (EASTERN SIDE). T2 NYANGA - BOYSTOWN - CROSS ROADS _____ FROM NYANGA STATION TAXI RANK (EASTERN SIDE) SITUATED OFF STATION ROAD, RIGHT INTO NY3 PROCEED STRAIGHT ALONG NY3 WHICH BECOMES TERMINUS ROAD, WHICH BECOMES SITHANDATU AVENUE, LEFT INTO NEW EISLEBEN ROAD, RIGHT INTO MILLER STREET, RIGHT INTO KLIPFONTEIN EXTENTION ROAD OR SITHANDATU AVENUE STRAIGHT OVER NEW EISLEBEN ROAD INTO STULO STREET, LEFT INTO JOYCE NDINISA STREET, LEFT INTO KLIPFONTEIN EXTENTION ROAD, RIGHT INTO BOYSTOWN LOCATION, LEFT INTO KLIPFONTEIN EXTENTION ROAD, RIGHT INTO GWAYI STREET PROCEED ALONG GWAYI STREET, RIGHT INTO TONY YENGENI STREET, LEFT INTO STULO STREET, PROCEED STRAIGHT OVER NEW EISLEBEN ROAD INTO SITHANDATU AVENUE, LEFT INTO EMMS DRIVE (PICK UP AND DROP OFF ONLY AT NYANGA CENTRAL MINIBUS TAXI

TERMINUS) LEFT INTO 3RD AVENUE WHICH BECOMES KOORNHOF STREET, RIGHT INTO ELIJAH LOZA STREET, LEFT INTO NY3 PROCEED STRAIGHT ALONG NY3 TO NYANGA STATION TAXI RANK (EASTERN SIDE).

OP.8251022. (2) CAKASAYO A ID NO 8304255732081. (3) DISTRICT: WYNBERG. POSTAL ADDRESS: 8349 THEKWANE ROAD, LOWERCROSSROADS, PHILLIP EAST, 7785. (4) NEW APPLICATION. (5) 1 X 6 PASSENGERS. (6) THE CONVEYANCE OF TAXI PASSENGERS. (7) AUTHORITY: S98 NYANGA - PHILLIPI STATION _____ FROM NYANGA STATION TAXI RANK (EASTERN SIDE) SITUATED OFF STATION ROAD, RIGHT INTO NY3, RIGHT INTO NY1 PROCEED STRAIGHT ALONG NY1, LEFT INTO NY3 WHICH BECOMES KOORNHOF STREET, WHICH BECOMES 3RD AVENUE, RIGHT INTO EMMS DRIVE, PROCEED STRAIGHT OVER LANSDOWNE ROAD STRAIGHT INTO AMSTERDAM STREET, PROCEED STRAIGHT ALONG AMSTERDAM STREET WHICH BECOMES INGULUBE STREET TO PHILLIPI STATION TAXI RANK AND RETURN ALONG THE SAME ROUTE. S99 NYANGA - LOWER CROSS ROADS _____ FROM NYANGA STATION TAXI RANK (EASTERN SIDE) SITUATED OFF STATION ROAD, RIGHT INTO NY3, RIGHT INTO NY1 PROCEED STRAIGHT ALONG NY1, LEFT INTO NY3 WHICH BECOMES KOORNHOF STREET, WHICH BECOMES 3RD AVENUE, RIGHT INTO EMMS DRIVE, PROCEED STRAIGHT OVER LANSDOWNE ROAD INTO AMSTERDAM STREET, LEFT INTO SHEFFIELD ROAD OR FROM EMMS DRIVE, LEFT INTO LANSDOWNE ROAD, RIGHT INTO NEW EISLEBEN ROAD, RIGHT INTO SHEFFIELD ROAD PROCEED ALONG SHEFFIELD ROAD, RIGHT INTO STOCK ROAD PROCEED ALONG SHEFFIELD ROAD, RIGHT INTO STOCK ROAD, LEFT INTO MARKET STREET, LEFT INTO NTLOYIYA STREET, RIGHT INTO NGOWANGI STREET, WHICH BECOMES UMYEZO DRIVE, LEFT INTO LUZUKO DRIVE, LEFT INTO LANSDOWNE ROAD, LEFT INTO SHEFFIELD ROAD, RIGHT STOCK ROAD , LEFT INTO LANSDOWNE ROAD, RIGHT INTO NY72, LEFT NY75, RIGHT INTO NY1 PROCEED ALONG NY1, LEFT NY3 PROCEED ALONG NY3 TO NYANGA STATION TAXI RANK(EASTERN SIDE). T1 NYANGA STATION VIA PHILLIPI - HEIDEVELD _____ FROM NYANGA STATION TAXI RANK (EASTERN SIDE) SITUATED OFF STATION ROAD, RIGHT INTO NY3, RIGHT INTO NY1 PROCEED STRAIGHT ALONG NY1, LEFT INTO NY3 WHICH BECOMES KOORNHOF STREET, WHICH BECOMES 3RD AVENUE, RIGHT INTO EMMS DRIVE, PROCEED STRAIGHT OVER LANSDOWNE ROAD INTO AMSTERDAM STREET, WHICH BECOMES INGULUBE STREET TO PHILLIPI STATION TAXI RANK, LEFT INTO NQWEBESA STREET, LEFT INTO SINGOLAMTHI STREET, LEFT SHEFFIELD STREET, LEFT LANSDOWNE STREET, RIGHT INTO NY72, LEFT NY75 RIGHT INTO NY1 PROCEED ALONG NY1, LEFT INTO NY109 TO HEIDEVELD STATION (PICK UP AND DROP OFF ONLY) LEFT INTO NY109, RIGHT INTO NY1 PROCEED ALONG NY1, RIGHT INTO NY3 TO NYANGA STATION TAXI RANK (EASTERN SIDE). T2 NYANGA - BOYSTOWN - CROSS ROADS _____ FROM NYANGA STATION TAXI RANK (EASTERN SIDE) SITUATED OFF STATION ROAD, RIGHT INTO NY3 PROCEED STRAIGHT ALONG NY3 WHICH BECOMES TERMINUS ROAD, WHICH BECOMES SITHANDATU AVENUE, LEFT INTO NEW EISLEBEN ROAD, RIGHT INTO MILLER STREET, RIGHT INTO KLIPFONTEIN EXTENTION ROAD OR SITHANDATU AVENUE STRAIGHT OVER NEW EISLEBEN ROAD INTO STULO STREET, LEFT INTO JOYCE NDINISA STREET, LEFT INTO KLIPFONTEIN EXTENTION ROAD, RIGHT INTO BOYSTOWN LOCATION, LEFT INTO KLIPFONTEIN EXTENTION ROAD, RIGHT INTO GWAYI STREET PROCEED ALONG GWAYI STREET, RIGHT INTO TONY YENGENI STREET, LEFT INTO STULO STREET, PROCEED STRAIGHT OVER NEW EISLEBEN ROAD INTO SITHANDATU AVENUE, LEFT INTO EMMS DRIVE (PICK UP AND DROP OFF ONLY AT NYANGA CENTRAL MINIBUS TAXI

TERMINUS) LEFT INTO 3RD AVENUE WHICH BECOMES KOORNHOF STREET, RIGHT INTO ELIJAH LOZA STREET, LEFT INTO NY3 PROCEED STRAIGHT ALONG NY3 TO NYANGA STATION TAXI RANK (EASTERN SIDE).

OP.8251023. (2) MDONGENI NKOSIPHENDULE N ID NO 7506275593084. (3) DISTRICT: WYNBERG. POSTAL ADDRESS: ZONE 26 - NO.49, LANGA, 7455. (4) NEW APPLICATION. (5) 1 X 6 PASSENGERS. (6) THE CONVEYANCE OF TAXI PASSENGERS. (7) AUTHORITY: S98 NYANGA - PHILLIPI STATION

FROM NYANGA STATION TAXI RANK (EASTERN SIDE) SITUATED OFF STATION ROAD,RIGHT INTO NY3, RIGHT INTO NY1 PROCEED STRAIGHT ALONG NY1,LEFT INTO NY3 WHICH BECOMES KOORNHOF STREET, WHICH BECOMES 3RD AVENUE, RIGHT INTO EMMS DRIVE, PROCEED STRAIGHT OVER LANSDOWNE ROAD STRAIGHT INTO AMSTERDAM STREET, PROCEED STRAIGHT ALONG AMSTERDAM STREET WHICH BECOMES INGULUBE STREET TO PHILLIPI STATION TAXI RANK AND RETURN ALONG THE SAME ROUTE. S99 NYANGA - LOWER CROSS ROADS

FROM NYANGA STATION TAXI RANK (EASTERN SIDE) SITUATED OFF STATION ROAD,RIGHT INTO NY3, RIGHT INTO NY1 PROCEED STRAIGHT ALONG NY1,LEFT INTO NY3 WHICH BECOMES KOORNHOF STREET, WHICH BECOMES 3RD AVENUE, RIGHT INTO EMMS DRIVE, PROCEED STRAIGHT OVER LANSDOWNE ROAD INTO AMSTERDAM STREET,LEFT

INTO SHEFFIELD ROAD OR FROM EMMS DRIVE, LEFT INTO LANSDOWNE ROAD, RIGHT INTO

NEW EISLEBEN ROAD, RIGHT INTO SHEFFIELD ROAD PROCEED ALONG SHEFFIELD ROAD, RIGHT INTO STOCK ROAD PROCEED ALONG SHEFFIELD ROAD, RIGHT INTO STOCK ROAD, LEFT INTO MARKET STREET, LEFT INTO NTLOYIYA STREET, RIGHT INTO NGQWANGI

STREET, WHICH BECOMES UMYEZO DRIVE, LEFT INTO LUZUKO DRIVE, LEFT INTO LANSDOWNE ROAD, LEFT INTO SHEFFIELD ROAD, RIGHT STOCK ROAD, LEFT INTO LANSDOWNE ROAD, RIGHT INTO NY72, LEFT NY75, RIGHT INTO NY1 PROCEED ALONG NY1,

LEFT NY3 PROCEED ALONG NY3 TO NYANGA STATION TAXI RANK(EASTERN SIDE). T1 NYANGA STATION VIA PHILLIPI - HEIDEVELD

FROM NYANGA STATION TAXI RANK (EASTERN SIDE) SITUATED OFF STATION ROAD,RIGHT INTO NY3, RIGHT INTO NY1 PROCEED STRAIGHT ALONG NY1,LEFT INTO NY3 WHICH BECOMES KOORNHOF STREET, WHICH BECOMES 3RD AVENUE, RIGHT INTO EMMS DRIVE, PROCEED STRAIGHT OVER LANSDOWNE ROAD INTO AMSTERDAM STREET, WHICH BECOMES INGULUBE STREET TO PHILLIPI STATION TAXI RANK,LEFT INTO NQWEBESA STREET,LEFT INTO SINGOLAMTHI STREET,LEFT SHEFFIELD STREET,LEFT LANSDOWNE STREET,RIGHT INTO NY72,LEFT NY75 RIGHT INTO NY1 PROCEED ALONG NY1,LEFT INTO NY109 TO HEIDEVELD STATION(PICK UP AND DROP OFF ONLY) LEFT INTO NY109,RIGHT INTO NY1 PROCEED ALONG NY1,RIGHT INTO NY3 TO NYANGA STATION TAXI RANK (EASTERN SIDE).

T2 NYANGA - BOYSTOWN - CROSS ROADS

FROM NYANGA STATION TAXI RANK (EASTERN SIDE) SITUATED OFF STATION ROAD,RIGHT INTO NY3 PROCEED STRAIGHT ALONG NY3 WHICH BECOMES TERMINUS ROAD,WHICH BECOMES SITHANDATU AVENUE,LEFT INTO NEW EISLEBEN ROAD,RIGHT INTO

MILLER STREET, RIGHT INTO KLIPFONTEIN EXTENTION ROAD OR SITHANDATU AVENUE STRAIGHT OVER NEW EISLEBEN ROAD INTO STULO STREET, LEFT INTO JOYCE NDINISA STREET, LEFT INTO KLIPFONTEIN EXTENTION ROAD, RIGHT INTO BOYSTOWN LOCATION, LEFT INTO KLIPFONTEIN EXTENTION ROAD, RIGHT INTO GWAYI STREET PROCEED ALONG GWAYI STREET, RIGHT INTO TONY YENGENI STREET, LEFT INTO STULO

STREET, PROCEED STRAIGHT OVER NEW EISLEBEN ROAD INTO SITHANDATU AVENUE, LEFT INTO EMMS DRIVE (PICK UP AND DROP OFF ONLY AT NYANGA CENTRAL MINIBUS TAXI TERMINUS) LEFT INTO 3RD AVENUE WHICH BECOMES KOORNHOF STREET, RIGHT INTO ELIJAH LOZA STREET, LEFT INTO NY3 PROCEED STRAIGHT ALONG NY3 TO NYANGA STATION TAXI RANK (EASTERN SIDE). OP.8251029. (2) COPISO XOLILIZWE X ID NO 7707225680084. (3) DISTRICT: WYNBERG. POSTAL ADDRESS: NO 119 DAIRYBELLE, ROOM B28, GUGULETHU, 7750. (4) NEW APPLICATION. (5) 1 X 7 PASSENGERS. (6) THE CONVEYANCE OF TAXI PASSENGERS. (7) AUTHORITY: S98 NYANGA - PHILLIPI STATION _____ FROM NYANGA STATION TAXI RANK (EASTERN SIDE) SITUATED OFF STATION ROAD, RIGHT INTO NY3, RIGHT INTO NY1 PROCEED STRAIGHT ALONG NY1, LEFT INTO NY3 WHICH BECOMES KOORNHOF STREET, WHICH BECOMES 3RD AVENUE, RIGHT INTO EMMS DRIVE, PROCEED STRAIGHT OVER LANSDOWNE ROAD STRAIGHT INTO AMSTERDAM STREET, PROCEED STRAIGHT ALONG AMSTERDAM STREET WHICH BECOMES INGULUBE STREET TO PHILLIPI STATION TAXI RANK AND RETURN ALONG THE SAME ROUTE. S99 NYANGA - LOWER CROSS ROADS _____ FROM NYANGA STATION TAXI RANK (EASTERN SIDE) SITUATED OFF STATION ROAD, RIGHT INTO NY3, RIGHT INTO NY1 PROCEED STRAIGHT ALONG NY1, LEFT INTO NY3 WHICH BECOMES KOORNHOF STREET, WHICH BECOMES 3RD AVENUE, RIGHT INTO EMMS DRIVE, PROCEED STRAIGHT OVER LANSDOWNE ROAD INTO AMSTERDAM STREET, LEFT INTO SHEFFIELD ROAD OR FROM EMMS DRIVE, LEFT INTO LANSDOWNE ROAD, RIGHT TNTO NEW EISLEBEN ROAD, RIGHT INTO SHEFFIELD ROAD PROCEED ALONG SHEFFIELD ROAD, RIGHT INTO STOCK ROAD PROCEED ALONG SHEFFIELD ROAD, RIGHT INTO STOCK ROAD, LEFT INTO MARKET STREET, LEFT INTO NTLOYIYA STREET, RIGHT INTO NGQWANGI STREET, WHICH BECOMES UMYEZO DRIVE, LEFT INTO LUZUKO DRIVE, LEFT INTO LANSDOWNE ROAD, LEFT INTO SHEFFIELD ROAD, RIGHT STOCK ROAD , LEFT INTO LANSDOWNE ROAD, RIGHT INTO NY72, LEFT NY75, RIGHT INTO NY1 PROCEED ALONG NY1, LEFT NY3 PROCEED ALONG NY3 TO NYANGA STATION TAXI RANK(EASTERN SIDE). T1 NYANGA STATION VIA PHILLIPI - HEIDEVELD _____ FROM NYANGA STATION TAXI RANK (EASTERN SIDE) SITUATED OFF STATION ROAD, RIGHT INTO NY3, RIGHT INTO NY1 PROCEED STRAIGHT ALONG NY1, LEFT INTO NY3 WHICH BECOMES KOORNHOF STREET, WHICH BECOMES 3RD AVENUE, RIGHT INTO EMMS DRIVE, PROCEED STRAIGHT OVER LANSDOWNE ROAD INTO AMSTERDAM STREET, WHICH BECOMES INGULUBE STREET TO PHILLIPI STATION TAXI RANK, LEFT INTO NQWEBESA STREET, LEFT INTO SINGOLAMTHI STREET, LEFT SHEFFIELD STREET, LEFT LANSDOWNE STREET, RIGHT INTO NY72, LEFT NY75 RIGHT INTO NY1 PROCEED ALONG NY1, LEFT INTO NY109 TO HEIDEVELD STATION (PICK UP AND DROP OFF ONLY) LEFT INTO NY109, RIGHT INTO NY1 PROCEED ALONG NY1, RIGHT INTO NY3 TO NYANGA STATION TAXI RANK (EASTERN SIDE). T2 NYANGA - BOYSTOWN - CROSS ROADS _____ FROM NYANGA STATION TAXI RANK (EASTERN SIDE) SITUATED OFF STATION ROAD, RIGHT INTO NY3 PROCEED STRAIGHT ALONG NY3 WHICH BECOMES TERMINUS ROAD, WHICH BECOMES SITHANDATU AVENUE, LEFT INTO NEW EISLEBEN ROAD, RIGHT INTO MILLER STREET, RIGHT INTO KLIPFONTEIN EXTENTION ROAD OR SITHANDATU AVENUE STRAIGHT OVER NEW EISLEBEN ROAD INTO STULO STREET, LEFT INTO JOYCE NDINISA STREET, LEFT INTO KLIPFONTEIN EXTENTION ROAD, RIGHT INTO BOYSTOWN

LOCATION, LEFT INTO KLIPFONTEIN EXTENTION ROAD, RIGHT INTO GWAYI STREET PROCEED ALONG GWAYI STREET, RIGHT INTO TONY YENGENI STREET, LEFT INTO STULO STREET, PROCEED STRAIGHT OVER NEW EISLEBEN ROAD INTO SITHANDATU AVENUE, LEFT INTO EMMS DRIVE (PICK UP AND DROP OFF ONLY AT NYANGA CENTRAL MINIBUS TAXI TERMINUS) LEFT INTO 3RD AVENUE WHICH BECOMES KOORNHOF STREET, RIGHT INTO ELIJAH LOZA STREET, LEFT INTO NY3 PROCEED STRAIGHT ALONG NY3 TO NYANGA STATION TAXI RANK (EASTERN SIDE). OP.8251031. (2) ZUMA KWAYIYO K ID NO 8208056152086. (3) DISTRICT: WYNBERG. POSTAL ADDRESS: NO 3048, UBUHLOBO STREET, OLD CROSS ROADS, 7750. (4) NEW APPLICATION. (5) 1 X 4 PASSENGERS. (6) THE CONVEYANCE OF TAXI PASSENGERS. (7) AUTHORITY: S98 NYANGA - PHILLIPI STATION FROM NYANGA STATION TAXI RANK (EASTERN SIDE) SITUATED OFF STATION ROAD, RIGHT INTO NY3, RIGHT INTO NY1 PROCEED STRAIGHT ALONG NY1, LEFT INTO NY3 WHICH BECOMES KOORNHOF STREET, WHICH BECOMES 3RD AVENUE, RIGHT INTO EMMS DRIVE, PROCEED STRAIGHT OVER LANSDOWNE ROAD STRAIGHT INTO AMSTERDAM STREET, PROCEED STRAIGHT ALONG AMSTERDAM STREET WHICH BECOMES INGULUBE STREET TO PHILLIPI STATION TAXI RANK AND RETURN ALONG THE SAME ROUTE. S99 NYANGA - LOWER CROSS ROADS _____ FROM NYANGA STATION TAXI RANK (EASTERN SIDE) SITUATED OFF STATION ROAD, RIGHT INTO NY3, RIGHT INTO NY1 PROCEED STRAIGHT ALONG NY1, LEFT INTO NY3 WHICH BECOMES KOORNHOF STREET, WHICH BECOMES 3RD AVENUE, RIGHT INTO EMMS DRIVE, PROCEED STRAIGHT OVER LANSDOWNE ROAD INTO AMSTERDAM STREET, LEFT INTO SHEFFIELD ROAD OR FROM EMMS DRIVE, LEFT INTO LANSDOWNE ROAD, RIGHT INTO NEW EISLEBEN ROAD, RIGHT INTO SHEFFIELD ROAD PROCEED ALONG SHEFFIELD ROAD, RIGHT INTO STOCK ROAD PROCEED ALONG SHEFFIELD ROAD, RIGHT INTO STOCK ROAD, LEFT INTO MARKET STREET, LEFT INTO NTLOYIYA STREET, RIGHT INTO NGQWANGI STREET, WHICH BECOMES UMYEZO DRIVE, LEFT INTO LUZUKO DRIVE, LEFT INTO LANSDOWNE ROAD, LEFT INTO SHEFFIELD ROAD, RIGHT STOCK ROAD , LEFT INTO LANSDOWNE ROAD, RIGHT INTO NY72, LEFT NY75, RIGHT INTO NY1 PROCEED ALONG NY1, LEFT NY3 PROCEED ALONG NY3 TO NYANGA STATION TAXI RANK (EASTERN SIDE). T1 NYANGA STATION VIA PHILLIPI - HEIDEVELD _____ FROM NYANGA STATION TAXI RANK (EASTERN SIDE) SITUATED OFF STATION ROAD, RIGHT INTO NY3, RIGHT INTO NY1 PROCEED STRAIGHT ALONG NY1, LEFT INTO NY3 WHICH BECOMES KOORNHOF STREET, WHICH BECOMES 3RD AVENUE, RIGHT INTO EMMS DRIVE, PROCEED STRAIGHT OVER LANSDOWNE ROAD INTO AMSTERDAM STREET, WHICH BECOMES INGULUBE STREET TO PHILLIPI STATION TAXI RANK, LEFT INTO NQWEBESA STREET, LEFT INTO SINGOLAMTHI STREET, LEFT SHEFFIELD STREET, LEFT LANSDOWNE STREET, RIGHT INTO NY72, LEFT NY75 RIGHT INTO NY1 PROCEED ALONG NY1,LEFT INTO NY109 TO HEIDEVELD STATION(PICK UP AND DROP OFF ONLY) LEFT INTO NY109, RIGHT INTO NY1 PROCEED ALONG NY1, RIGHT INTO NY3 TO NYANGA STATION TAXI RANK (EASTERN SIDE). T2 NYANGA - BOYSTOWN - CROSS ROADS ------FROM NYANGA STATION TAXI RANK (EASTERN SIDE) SITUATED OFF STATION ROAD, RIGHT INTO NY3 PROCEED STRAIGHT ALONG NY3 WHICH BECOMES TERMINUS ROAD, WHICH BECOMES SITHANDATU AVENUE, LEFT INTO NEW EISLEBEN ROAD, RIGHT INTO

MILLER STREET, RIGHT INTO KLIPFONTEIN EXTENTION ROAD OR SITHANDATU AVENUE

STRAIGHT OVER NEW EISLEBEN ROAD INTO STULO STREET, LEFT INTO JOYCE NDINISA STREET, LEFT INTO KLIPFONTEIN EXTENTION ROAD, RIGHT INTO BOYSTOWN LOCATION, LEFT INTO KLIPFONTEIN EXTENTION ROAD, RIGHT INTO GWAYI STREET PROCEED ALONG GWAYI STREET, RIGHT INTO TONY YENGENI STREET, LEFT INTO STULO STREET, PROCEED STRAIGHT OVER NEW EISLEBEN ROAD INTO SITHANDATU AVENUE, LEFT INTO EMMS DRIVE (PICK UP AND DROP OFF ONLY AT NYANGA CENTRAL MINIBUS TAXI TERMINUS) LEFT INTO 3RD AVENUE WHICH BECOMES KOORNHOF STREET, RIGHT INTO ELIJAH LOZA STREET, LEFT INTO NY3 PROCEED STRAIGHT ALONG NY3 TO NYANGA STATION TAXI RANK (EASTERN SIDE). OP.8251035. (2) MGUZULI XOLANI X ID NO 7401017446082. (3) DISTRICT: WYNBERG. POSTAL ADDRESS: C35 THEMBENI STREET, NYANGA EAST, 7750. (4) NEW APPLICATION. (5) 1 X 6 PASSENGERS. (6) THE CONVEYANCE OF TAXI PASSENGERS. (7) AUTHORITY: S98 NYANGA - PHILLIPI STATION _____ FROM NYANGA STATION TAXI RANK (EASTERN SIDE) SITUATED OFF STATION ROAD, RIGHT INTO NY3, RIGHT INTO NY1 PROCEED STRAIGHT ALONG NY1, LEFT INTO NY3 WHICH BECOMES KOORNHOF STREET, WHICH BECOMES 3RD AVENUE, RIGHT INTO EMMS DRIVE, PROCEED STRAIGHT OVER LANSDOWNE ROAD STRAIGHT INTO AMSTERDAM STREET, PROCEED STRAIGHT ALONG AMSTERDAM STREET WHICH BECOMES INGULUBE STREET TO PHILLIPI STATION TAXI RANK AND RETURN ALONG THE SAME ROUTE. S99 NYANGA - LOWER CROSS ROADS _____ FROM NYANGA STATION TAXI RANK (EASTERN SIDE) SITUATED OFF STATION ROAD, RIGHT INTO NY3, RIGHT INTO NY1 PROCEED STRAIGHT ALONG NY1, LEFT INTO NY3 WHICH BECOMES KOORNHOF STREET, WHICH BECOMES 3RD AVENUE, RIGHT INTO EMMS DRIVE, PROCEED STRAIGHT OVER LANSDOWNE ROAD INTO AMSTERDAM STREET, LEFT INTO SHEFFIELD ROAD OR FROM EMMS DRIVE, LEFT INTO LANSDOWNE ROAD, RIGHT INTO NEW EISLEBEN ROAD, RIGHT INTO SHEFFIELD ROAD PROCEED ALONG SHEFFIELD ROAD, RIGHT INTO STOCK ROAD PROCEED ALONG SHEFFIELD ROAD, RIGHT INTO STOCK ROAD, LEFT INTO MARKET STREET, LEFT INTO NTLOYIYA STREET, RIGHT INTO NGQWANGI STREET, WHICH BECOMES UMYEZO DRIVE, LEFT INTO LUZUKO DRIVE, LEFT INTO LANSDOWNE ROAD, LEFT INTO SHEFFIELD ROAD, RIGHT STOCK ROAD , LEFT INTO LANSDOWNE ROAD, RIGHT INTO NY72, LEFT NY75, RIGHT INTO NY1 PROCEED ALONG NY1, LEFT NY3 PROCEED ALONG NY3 TO NYANGA STATION TAXI RANK(EASTERN SIDE). T1 NYANGA STATION VIA PHILLIPI - HEIDEVELD _____ FROM NYANGA STATION TAXI RANK (EASTERN SIDE) SITUATED OFF STATION ROAD, RIGHT INTO NY3, RIGHT INTO NY1 PROCEED STRAIGHT ALONG NY1, LEFT INTO NY3 WHICH BECOMES KOORNHOF STREET, WHICH BECOMES 3RD AVENUE, RIGHT INTO EMMS DRIVE, PROCEED STRAIGHT OVER LANSDOWNE ROAD INTO AMSTERDAM STREET, WHICH BECOMES INGULUBE STREET TO PHILLIPI STATION TAXI RANK, LEFT INTO NQWEBESA STREET, LEFT INTO SINGOLAMTHI STREET, LEFT SHEFFIELD STREET, LEFT LANSDOWNE STREET, RIGHT INTO NY72, LEFT NY75 RIGHT INTO NY1 PROCEED ALONG NY1, LEFT INTO NY109 TO HEIDEVELD STATION (PICK UP AND DROP OFF ONLY) LEFT INTO NY109, RIGHT INTO NY1 PROCEED ALONG NY1, RIGHT INTO NY3 TO NYANGA STATION TAXI RANK (EASTERN SIDE). T2 NYANGA - BOYSTOWN - CROSS ROADS _____

FROM NYANGA STATION TAXI RANK (EASTERN SIDE) SITUATED OFF STATION ROAD, RIGHT INTO NY3 PROCEED STRAIGHT ALONG NY3 WHICH BECOMES TERMINUS

ROAD, WHICH BECOMES SITHANDATU AVENUE, LEFT INTO NEW EISLEBEN ROAD, RIGHT TNTO MILLER STREET, RIGHT INTO KLIPFONTEIN EXTENTION ROAD OR SITHANDATU AVENUE STRAIGHT OVER NEW EISLEBEN ROAD INTO STULO STREET, LEFT INTO JOYCE NDINISA STREET, LEFT INTO KLIPFONTEIN EXTENTION ROAD, RIGHT INTO BOYSTOWN LOCATION, LEFT INTO KLIPFONTEIN EXTENTION ROAD, RIGHT INTO GWAYI STREET PROCEED ALONG GWAYI STREET, RIGHT INTO TONY YENGENI STREET, LEFT INTO STULO STREET, PROCEED STRAIGHT OVER NEW EISLEBEN ROAD INTO SITHANDATU AVENUE, LEFT INTO EMMS DRIVE (PICK UP AND DROP OFF ONLY AT NYANGA CENTRAL MINIBUS TAXI TERMINUS) LEFT INTO 3RD AVENUE WHICH BECOMES KOORNHOF STREET, RIGHT INTO ELIJAH LOZA STREET, LEFT INTO NY3 PROCEED STRAIGHT ALONG NY3 TO NYANGA STATION TAXI RANK (EASTERN SIDE). OP.8251036. (2) NDLEBE NKOSIYAKHE RICHARD NR ID NO 7606066964088. (3) DISTRICT: WYNBERG. POSTAL ADDRESS: NO 0233, NTSIKIZI STREET, OLD CROSS ROADS, 7750. (4) NEW APPLICATION. (5) 1 X 4 PASSENGERS. (6) THE CONVEYANCE OF TAXI PASSENGERS. (7) AUTHORITY: S98 NYANGA - PHILLIPI STATION _____ FROM NYANGA STATION TAXI RANK (EASTERN SIDE) SITUATED OFF STATION ROAD, RIGHT INTO NY3, RIGHT INTO NY1 PROCEED STRAIGHT ALONG NY1, LEFT INTO NY3 WHICH BECOMES KOORNHOF STREET, WHICH BECOMES 3RD AVENUE, RIGHT INTO EMMS DRIVE, PROCEED STRAIGHT OVER LANSDOWNE ROAD STRAIGHT INTO AMSTERDAM STREET, PROCEED STRAIGHT ALONG AMSTERDAM STREET WHICH BECOMES INGULUBE STREET TO PHILLIPI STATION TAXI RANK AND RETURN ALONG THE SAME ROUTE. S99 NYANGA - LOWER CROSS ROADS FROM NYANGA STATION TAXI RANK (EASTERN SIDE) SITUATED OFF STATION ROAD, RIGHT INTO NY3, RIGHT INTO NY1 PROCEED STRAIGHT ALONG NY1, LEFT INTO NY3 WHICH BECOMES KOORNHOF STREET, WHICH BECOMES 3RD AVENUE, RIGHT INTO EMMS DRIVE, PROCEED STRAIGHT OVER LANSDOWNE ROAD INTO AMSTERDAM STREET, LEFT INTO SHEFFIELD ROAD OR FROM EMMS DRIVE, LEFT INTO LANSDOWNE ROAD, RIGHT TNTO NEW EISLEBEN ROAD, RIGHT INTO SHEFFIELD ROAD PROCEED ALONG SHEFFIELD ROAD, RIGHT INTO STOCK ROAD PROCEED ALONG SHEFFIELD ROAD, RIGHT INTO STOCK ROAD, LEFT INTO MARKET STREET, LEFT INTO NTLOYIYA STREET, RIGHT INTO NGQWANGI STREET, WHICH BECOMES UMYEZO DRIVE, LEFT INTO LUZUKO DRIVE, LEFT INTO LANSDOWNE ROAD, LEFT INTO SHEFFIELD ROAD, RIGHT STOCK ROAD , LEFT INTO LANSDOWNE ROAD, RIGHT INTO NY72, LEFT NY75, RIGHT INTO NY1 PROCEED ALONG NY1. LEFT NY3 PROCEED ALONG NY3 TO NYANGA STATION TAXI RANK (EASTERN SIDE). T1 NYANGA STATION VIA PHILLIPI - HEIDEVELD _____ FROM NYANGA STATION TAXI RANK (EASTERN SIDE) SITUATED OFF STATION ROAD, RIGHT INTO NY3, RIGHT INTO NY1 PROCEED STRAIGHT ALONG NY1, LEFT INTO NY3 WHICH BECOMES KOORNHOF STREET, WHICH BECOMES 3RD AVENUE, RIGHT INTO EMMS DRIVE, PROCEED STRAIGHT OVER LANSDOWNE ROAD INTO AMSTERDAM STREET, WHICH BECOMES INGULUBE STREET TO PHILLIPI STATION TAXI RANK, LEFT INTO NQWEBESA STREET, LEFT INTO SINGOLAMTHI STREET, LEFT SHEFFIELD STREET, LEFT LANSDOWNE STREET, RIGHT INTO NY72, LEFT NY75 RIGHT INTO NY1 PROCEED ALONG NY1, LEFT INTO NY109 TO HEIDEVELD STATION (PICK UP AND DROP OFF ONLY) LEFT INTO NY109, RIGHT INTO NY1 PROCEED ALONG NY1, RIGHT INTO NY3 TO NYANGA STATION TAXI RANK (EASTERN SIDE). T2 NYANGA - BOYSTOWN - CROSS ROADS -----

FROM NYANGA STATION TAXI RANK (EASTERN SIDE) SITUATED OFF STATION ROAD, RIGHT INTO NY3 PROCEED STRAIGHT ALONG NY3 WHICH BECOMES TERMINUS ROAD, WHICH BECOMES SITHANDATU AVENUE, LEFT INTO NEW EISLEBEN ROAD, RIGHT INTO MILLER STREET, RIGHT INTO KLIPFONTEIN EXTENTION ROAD OR SITHANDATU AVENUE STRAIGHT OVER NEW EISLEBEN ROAD INTO STULO STREET, LEFT INTO JOYCE NDINISA STREET, LEFT INTO KLIPFONTEIN EXTENTION ROAD, RIGHT INTO BOYSTOWN LOCATION, LEFT INTO KLIPFONTEIN EXTENTION ROAD, RIGHT INTO GWAYI STREET PROCEED ALONG GWAYI STREET, RIGHT INTO TONY YENGENI STREET, LEFT INTO STULO STREET, PROCEED STRAIGHT OVER NEW EISLEBEN ROAD INTO SITHANDATU AVENUE, LEFT INTO EMMS DRIVE (PICK UP AND DROP OFF ONLY AT NYANGA CENTRAL MINIBUS TAXI TERMINUS) LEFT INTO 3RD AVENUE WHICH BECOMES KOORNHOF STREET, RIGHT INTO ELIJAH LOZA STREET, LEFT INTO NY3 PROCEED STRAIGHT ALONG NY3 TO NYANGA STATION TAXI RANK (EASTERN SIDE). OP.8251038. (2) KHUNDAYI MADODA ERIC ME ID NO 7411295601084. (3) DISTRICT: WYNBERG. POSTAL ADDRESS: NO 276 MAKHOLWA STREET, NEW CROSS ROADS, 7750. (4) NEW APPLICATION. (5) 1 X 6 PASSENGERS. (6) THE CONVEYANCE OF TAXI PASSENGERS. (7) AUTHORITY: S98 NYANGA - PHILLIPI STATION _____ FROM NYANGA STATION TAXI RANK (EASTERN SIDE) SITUATED OFF STATION ROAD, RIGHT INTO NY3, RIGHT INTO NY1 PROCEED STRAIGHT ALONG NY1, LEFT INTO NY3 WHICH BECOMES KOORNHOF STREET, WHICH BECOMES 3RD AVENUE, RIGHT INTO EMMS DRIVE, PROCEED STRAIGHT OVER LANSDOWNE ROAD STRAIGHT INTO AMSTERDAM STREET, PROCEED STRAIGHT ALONG AMSTERDAM STREET WHICH BECOMES INGULUBE STREET TO PHILLIPI STATION TAXI RANK AND RETURN ALONG THE SAME ROUTE. S99 NYANGA - LOWER CROSS ROADS _____ FROM NYANGA STATION TAXI RANK (EASTERN SIDE) SITUATED OFF STATION ROAD, RIGHT INTO NY3, RIGHT INTO NY1 PROCEED STRAIGHT ALONG NY1, LEFT INTO NY3 WHICH BECOMES KOORNHOF STREET, WHICH BECOMES 3RD AVENUE, RIGHT INTO EMMS DRIVE, PROCEED STRAIGHT OVER LANSDOWNE ROAD INTO AMSTERDAM STREET, LEFT INTO SHEFFIELD ROAD OR FROM EMMS DRIVE, LEFT INTO LANSDOWNE ROAD, RIGHT INTO NEW EISLEBEN ROAD, RIGHT INTO SHEFFIELD ROAD PROCEED ALONG SHEFFIELD ROAD, RIGHT INTO STOCK ROAD PROCEED ALONG SHEFFIELD ROAD, RIGHT INTO STOCK ROAD, LEFT INTO MARKET STREET, LEFT INTO NTLOYIYA STREET, RIGHT INTO NGQWANGI STREET, WHICH BECOMES UMYEZO DRIVE, LEFT INTO LUZUKO DRIVE, LEFT INTO LANSDOWNE ROAD, LEFT INTO SHEFFIELD ROAD, RIGHT STOCK ROAD , LEFT INTO LANSDOWNE ROAD, RIGHT INTO NY72, LEFT NY75, RIGHT INTO NY1 PROCEED ALONG NY1, LEFT NY3 PROCEED ALONG NY3 TO NYANGA STATION TAXI RANK (EASTERN SIDE). T1 NYANGA STATION VIA PHILLIPI - HEIDEVELD _____ FROM NYANGA STATION TAXI RANK (EASTERN SIDE) SITUATED OFF STATION ROAD, RIGHT INTO NY3, RIGHT INTO NY1 PROCEED STRAIGHT ALONG NY1, LEFT INTO NY3 WHICH BECOMES KOORNHOF STREET, WHICH BECOMES 3RD AVENUE, RIGHT INTO EMMS DRIVE, PROCEED STRAIGHT OVER LANSDOWNE ROAD INTO AMSTERDAM STREET, WHICH BECOMES INGULUBE STREET TO PHILLIPI STATION TAXI RANK, LEFT INTO NQWEBESA STREET, LEFT INTO SINGOLAMTHI STREET, LEFT SHEFFIELD STREET, LEFT LANSDOWNE STREET, RIGHT INTO NY72, LEFT NY75 RIGHT INTO NY1 PROCEED ALONG NY1, LEFT INTO NY109 TO HEIDEVELD STATION (PICK UP AND DROP OFF ONLY) LEFT INTO NY109, RIGHT INTO NY1 PROCEED ALONG NY1, RIGHT INTO NY3 TO NYANGA STATION TAXI RANK (EASTERN SIDE).

136 No. 35652 **GOVERNMENT GAZETTE, 7 SEPTEMBER 2012** T2 NYANGA - BOYSTOWN - CROSS ROADS _____ FROM NYANGA STATION TAXI RANK (EASTERN SIDE) SITUATED OFF STATION ROAD, RIGHT INTO NY3 PROCEED STRAIGHT ALONG NY3 WHICH BECOMES TERMINUS ROAD, WHICH BECOMES SITHANDATU AVENUE, LEFT INTO NEW EISLEBEN ROAD, RIGHT TNTO MILLER STREET, RIGHT INTO KLIPFONTEIN EXTENTION ROAD OR SITHANDATU AVENUE STRAIGHT OVER NEW EISLEBEN ROAD INTO STULO STREET, LEFT INTO JOYCE NDINISA STREET, LEFT INTO KLIPFONTEIN EXTENTION ROAD, RIGHT INTO BOYSTOWN LOCATION, LEFT INTO KLIPFONTEIN EXTENTION ROAD, RIGHT INTO GWAYI STREET PROCEED ALONG GWAYI STREET, RIGHT INTO TONY YENGENI STREET, LEFT INTO STULO STREET, PROCEED STRAIGHT OVER NEW EISLEBEN ROAD INTO SITHANDATU AVENUE, LEFT INTO EMMS DRIVE (PICK UP AND DROP OFF ONLY AT NYANGA CENTRAL MINIBUS TAXI TERMINUS) LEFT INTO 3RD AVENUE WHICH BECOMES KOORNHOF STREET, RIGHT INTO ELIJAH LOZA STREET, LEFT INTO NY3 PROCEED STRAIGHT ALONG NY3 TO NYANGA STATION TAXI RANK (EASTERN SIDE). OP.8251039. (2) SILWANA D ID NO 6212115922085. (3) DISTRICT: WYNBERG. POSTAL ADDRESS: 42 USUTHU CRESCENT, DELFT, DELFT, 7100. (4) NEW APPLICATION. (5) 1 X 6 PASSENGERS. (6) THE CONVEYANCE OF TAXI PASSENGERS. (7) AUTHORITY: S98 NYANGA - PHILLIPI STATION _____ FROM NYANGA STATION TAXI RANK (EASTERN SIDE) SITUATED OFF STATION ROAD, RIGHT INTO NY3, RIGHT INTO NY1 PROCEED STRAIGHT ALONG NY1, LEFT INTO NY3 WHICH BECOMES KOORNHOF STREET, WHICH BECOMES 3RD AVENUE, RIGHT INTO EMMS DRIVE, PROCEED STRAIGHT OVER LANSDOWNE ROAD STRAIGHT INTO AMSTERDAM STREET, PROCEED STRAIGHT ALONG AMSTERDAM STREET WHICH BECOMES INGULUBE STREET TO PHILLIPI STATION TAXI RANK AND RETURN ALONG THE SAME ROUTE. S99 NYANGA - LOWER CROSS ROADS ------FROM NYANGA STATION TAXI RANK (EASTERN SIDE) SITUATED OFF STATION ROAD, RIGHT INTO NY3, RIGHT INTO NY1 PROCEED STRAIGHT ALONG NY1, LEFT INTO NY3 WHICH BECOMES KOORNHOF STREET, WHICH BECOMES 3RD AVENUE, RIGHT INTO EMMS DRIVE, PROCEED STRAIGHT OVER LANSDOWNE ROAD INTO AMSTERDAM STREET, LEFT INTO SHEFFIELD ROAD OR FROM EMMS DRIVE, LEFT INTO LANSDOWNE ROAD, RIGHT TNTO NEW EISLEBEN ROAD, RIGHT INTO SHEFFIELD ROAD PROCEED ALONG SHEFFIELD ROAD, RIGHT INTO STOCK ROAD PROCEED ALONG SHEFFIELD ROAD, RIGHT INTO STOCK ROAD, LEFT INTO MARKET STREET, LEFT INTO NTLOYIYA STREET, RIGHT INTO NGQWANGI STREET, WHICH BECOMES UMYEZO DRIVE, LEFT INTO LUZUKO DRIVE, LEFT INTO LANSDOWNE ROAD, LEFT INTO SHEFFIELD ROAD, RIGHT STOCK ROAD , LEFT INTO LANSDOWNE ROAD, RIGHT INTO NY72, LEFT NY75, RIGHT INTO NY1 PROCEED ALONG NY1, LEFT NY3 PROCEED ALONG NY3 TO NYANGA STATION TAXI RANK(EASTERN SIDE). T1 NYANGA STATION VIA PHILLIPI - HEIDEVELD _____ FROM NYANGA STATION TAXI RANK (EASTERN SIDE) SITUATED OFF STATION ROAD, RIGHT INTO NY3, RIGHT INTO NY1 PROCEED STRAIGHT ALONG NY1, LEFT INTO NY3 WHICH BECOMES KOORNHOF STREET, WHICH BECOMES 3RD AVENUE, RIGHT INTO EMMS DRIVE, PROCEED STRAIGHT OVER LANSDOWNE ROAD INTO AMSTERDAM STREET, WHICH BECOMES INGULUBE STREET TO PHILLIPI STATION TAXI RANK, LEFT INTO NQWEBESA STREET, LEFT INTO SINGOLAMTHI STREET, LEFT SHEFFIELD STREET, LEFT LANSDOWNE STREET, RIGHT INTO NY72, LEFT NY75 RIGHT INTO NY1 PROCEED ALONG

NY1, LEFT INTO NY109 TO HEIDEVELD STATION (PICK UP AND DROP OFF ONLY) LEFT

INTO NY109,RIGHT INTO NY1 PROCEED ALONG NY1,RIGHT INTO NY3 TO NYANGA STATION TAXI RANK (EASTERN SIDE). T2 NYANGA - BOYSTOWN - CROSS ROADS

FROM NYANGA STATION TAXI RANK (EASTERN SIDE) SITUATED OFF STATION ROAD, RIGHT INTO NY3 PROCEED STRAIGHT ALONG NY3 WHICH BECOMES TERMINUS ROAD, WHICH BECOMES SITHANDATU AVENUE, LEFT INTO NEW EISLEBEN ROAD, RIGHT TNTO MILLER STREET, RIGHT INTO KLIPFONTEIN EXTENTION ROAD OR SITHANDATU AVENUE STRAIGHT OVER NEW EISLEBEN ROAD INTO STULO STREET, LEFT INTO JOYCE NDINISA STREET, LEFT INTO KLIPFONTEIN EXTENTION ROAD, RIGHT INTO BOYSTOWN LOCATION, LEFT INTO KLIPFONTEIN EXTENTION ROAD, RIGHT INTO GWAYI STREET PROCEED ALONG GWAYI STREET, RIGHT INTO TONY YENGENI STREET, LEFT INTO STULO STREET, PROCEED STRAIGHT OVER NEW EISLEBEN ROAD INTO SITHANDATU AVENUE, LEFT INTO EMMS DRIVE (PICK UP AND DROP OFF ONLY AT NYANGA CENTRAL MINIBUS TAXI TERMINUS) LEFT INTO 3RD AVENUE WHICH BECOMES KOORNHOF STREET, RIGHT INTO ELIJAH LOZA STREET, LEFT INTO NY3 PROCEED STRAIGHT ALONG NY3 TO NYANGA STATION TAXI RANK (EASTERN SIDE). OP.8251041. (2) GATYA PHAKAMA PETRONELLA PP ID NO 6709030861082. (3) DISTRICT: WYNBERG. POSTAL ADDRESS: NY 119 NO D33, DAIRYBELLE HOSTEL, GUGULETHU, 7750. (4) NEW APPLICATION. (5) 1 X 6 PASSENGERS. (6) THE CONVEYANCE OF TAXI PASSENGERS. (7) AUTHORITY: S98 NYANGA - PHILLIPI STATION _____ FROM NYANGA STATION TAXI RANK (EASTERN SIDE) SITUATED OFF STATION ROAD, RIGHT INTO NY3, RIGHT INTO NY1 PROCEED STRAIGHT ALONG NY1, LEFT INTO NY3 WHICH BECOMES KOORNHOF STREET, WHICH BECOMES 3RD AVENUE, RIGHT INTO EMMS DRIVE, PROCEED STRAIGHT OVER LANSDOWNE ROAD STRAIGHT INTO AMSTERDAM STREET, PROCEED STRAIGHT ALONG AMSTERDAM STREET WHICH BECOMES INGULUBE STREET TO PHILLIPI STATION TAXI RANK AND RETURN ALONG THE SAME ROUTE. S99 NYANGA - LOWER CROSS ROADS _____ FROM NYANGA STATION TAXI RANK (EASTERN SIDE) SITUATED OFF STATION ROAD, RIGHT INTO NY3, RIGHT INTO NY1 PROCEED STRAIGHT ALONG NY1, LEFT INTO NY3 WHICH BECOMES KOORNHOF STREET, WHICH BECOMES 3RD AVENUE, RIGHT INTO EMMS DRIVE, PROCEED STRAIGHT OVER LANSDOWNE ROAD INTO AMSTERDAM STREET, LEFT INTO SHEFFIELD ROAD OR FROM EMMS DRIVE, LEFT INTO LANSDOWNE ROAD, RIGHT TNTO NEW EISLEBEN ROAD, RIGHT INTO SHEFFIELD ROAD PROCEED ALONG SHEFFIELD ROAD, RIGHT INTO STOCK ROAD PROCEED ALONG SHEFFIELD ROAD, RIGHT INTO STOCK ROAD, LEFT INTO MARKET STREET, LEFT INTO NTLOYIYA STREET, RIGHT INTO NGQWANGI STREET, WHICH BECOMES UMYEZO DRIVE, LEFT INTO LUZUKO DRIVE, LEFT INTO LANSDOWNE ROAD, LEFT INTO SHEFFIELD ROAD, RIGHT STOCK ROAD , LEFT INTO LANSDOWNE ROAD, RIGHT INTO NY72, LEFT NY75, RIGHT INTO NY1 PROCEED ALONG NY1,

LEFT NY3 PROCEED ALONG NY3 TO NYANGA STATION TAXI RANK(EASTERN SIDE). T1 NYANGA STATION VIA PHILLIPI - HEIDEVELD

FROM NYANGA STATION TAXI RANK (EASTERN SIDE) SITUATED OFF STATION ROAD,RIGHT INTO NY3, RIGHT INTO NY1 PROCEED STRAIGHT ALONG NY1,LEFT INTO NY3 WHICH BECOMES KOORNHOF STREET, WHICH BECOMES 3RD AVENUE, RIGHT INTO EMMS DRIVE, PROCEED STRAIGHT OVER LANSDOWNE ROAD INTO AMSTERDAM STREET, WHICH BECOMES INGULUBE STREET TO PHILLIPI STATION TAXI RANK,LEFT INTO NQWEBESA STREET,LEFT INTO SINGOLAMTHI STREET,LEFT SHEFFIELD STREET,LEFT LANSDOWNE STREET, RIGHT INTO NY72, LEFT NY75 RIGHT INTO NY1 PROCEED ALONG NY1, LEFT INTO NY109 TO HEIDEVELD STATION (PICK UP AND DROP OFF ONLY) LEFT INTO NY109, RIGHT INTO NY1 PROCEED ALONG NY1, RIGHT INTO NY3 TO NYANGA STATION TAXI RANK (EASTERN SIDE). T2 NYANGA - BOYSTOWN - CROSS ROADS FROM NYANGA STATION TAXI RANK (EASTERN SIDE) SITUATED OFF STATION ROAD, RIGHT INTO NY3 PROCEED STRAIGHT ALONG NY3 WHICH BECOMES TERMINUS ROAD, WHICH BECOMES SITHANDATU AVENUE, LEFT INTO NEW EISLEBEN ROAD, RIGHT TNTO MILLER STREET, RIGHT INTO KLIPFONTEIN EXTENTION ROAD OR SITHANDATU AVENUE STRAIGHT OVER NEW EISLEBEN ROAD INTO STULO STREET, LEFT INTO JOYCE NDINISA STREET, LEFT INTO KLIPFONTEIN EXTENTION ROAD, RIGHT INTO BOYSTOWN LOCATION, LEFT INTO KLIPFONTEIN EXTENTION ROAD, RIGHT INTO GWAYI STREET PROCEED ALONG GWAYI STREET, RIGHT INTO TONY YENGENI STREET, LEFT INTO STULO STREET, PROCEED STRAIGHT OVER NEW EISLEBEN ROAD INTO SITHANDATU AVENUE, LEFT INTO EMMS DRIVE (PICK UP AND DROP OFF ONLY AT NYANGA CENTRAL MINIBUS TAXI TERMINUS) LEFT INTO 3RD AVENUE WHICH BECOMES KOORNHOF STREET, RIGHT INTO ELIJAH LOZA STREET, LEFT INTO NY3 PROCEED STRAIGHT ALONG NY3 TO NYANGA STATION TAXI RANK (EASTERN SIDE). OP.8251042. (2) KIVA SIVIWE ERIC SE ID NO 8404235690084. (3) DISTRICT: WYNBERG. POSTAL ADDRESS: 2121 MNYAMANZI STREET, PHILLIPI, 7750. (4) NEW APPLICATION. (5) 1 X 6 PASSENGERS. (6) THE CONVEYANCE OF TAXI PASSENGERS. (7) AUTHORITY: S98 NYANGA - PHILLIPI STATION _____ FROM NYANGA STATION TAXI RANK (EASTERN SIDE) SITUATED OFF STATION ROAD, RIGHT INTO NY3, RIGHT INTO NY1 PROCEED STRAIGHT ALONG NY1, LEFT INTO NY3 WHICH BECOMES KOORNHOF STREET, WHICH BECOMES 3RD AVENUE, RIGHT INTO EMMS DRIVE, PROCEED STRAIGHT OVER LANSDOWNE ROAD STRAIGHT INTO AMSTERDAM STREET, PROCEED STRAIGHT ALONG AMSTERDAM STREET WHICH BECOMES INGULUBE STREET TO PHILLIPI STATION TAXI RANK AND RETURN ALONG THE SAME ROUTE. S99 NYANGA - LOWER CROSS ROADS _____ FROM NYANGA STATION TAXI RANK (EASTERN SIDE) SITUATED OFF STATION ROAD, RIGHT INTO NY3, RIGHT INTO NY1 PROCEED STRAIGHT ALONG NY1, LEFT INTO NY3 WHICH BECOMES KOORNHOF STREET, WHICH BECOMES 3RD AVENUE, RIGHT INTO EMMS DRIVE, PROCEED STRAIGHT OVER LANSDOWNE ROAD INTO AMSTERDAM STREET, LEFT INTO SHEFFIELD ROAD OR FROM EMMS DRIVE, LEFT INTO LANSDOWNE ROAD, RIGHT TNTO NEW EISLEBEN ROAD, RIGHT INTO SHEFFIELD ROAD PROCEED ALONG SHEFFIELD ROAD, RIGHT INTO STOCK ROAD PROCEED ALONG SHEFFIELD ROAD, RIGHT INTO STOCK ROAD, LEFT INTO MARKET STREET, LEFT INTO NTLOYIYA STREET, RIGHT INTO NGQWANGI STREET, WHICH BECOMES UMYEZO DRIVE, LEFT INTO LUZUKO DRIVE, LEFT INTO LANSDOWNE ROAD, LEFT INTO SHEFFIELD ROAD, RIGHT STOCK ROAD , LEFT INTO LANSDOWNE ROAD, RIGHT INTO NY72, LEFT NY75, RIGHT INTO NY1 PROCEED ALONG NY1. LEFT NY3 PROCEED ALONG NY3 TO NYANGA STATION TAXI RANK (EASTERN SIDE). T1 NYANGA STATION VIA PHILLIPI - HEIDEVELD _____ FROM NYANGA STATION TAXI RANK (EASTERN SIDE) SITUATED OFF STATION ROAD, RIGHT INTO NY3, RIGHT INTO NY1 PROCEED STRAIGHT ALONG NY1, LEFT INTO

NY3 WHICH BECOMES KOORNHOF STREET, WHICH BECOMES 3RD AVENUE, RIGHT INTO EMMS DRIVE, PROCEED STRAIGHT OVER LANSDOWNE ROAD INTO AMSTERDAM STREET,

WHICH BECOMES INGULUBE STREET TO PHILLIPI STATION TAXI RANK, LEFT INTO NQWEBESA STREET, LEFT INTO SINGOLAMTHI STREET, LEFT SHEFFIELD STREET, LEFT LANSDOWNE STREET, RIGHT INTO NY72, LEFT NY75 RIGHT INTO NY1 PROCEED ALONG NY1, LEFT INTO NY109 TO HEIDEVELD STATION (PICK UP AND DROP OFF ONLY) LEFT INTO NY109, RIGHT INTO NY1 PROCEED ALONG NY1, RIGHT INTO NY3 TO NYANGA STATION TAXI RANK (EASTERN SIDE).

T2 NYANGA - BOYSTOWN - CROSS ROADS

FROM NYANGA STATION TAXI RANK (EASTERN SIDE) SITUATED OFF STATION ROAD,RIGHT INTO NY3 PROCEED STRAIGHT ALONG NY3 WHICH BECOMES TERMINUS ROAD,WHICH BECOMES SITHANDATU AVENUE,LEFT INTO NEW EISLEBEN ROAD,RIGHT INTO

MILLER STREET, RIGHT INTO KLIPFONTEIN EXTENTION ROAD OR SITHANDATU AVENUE STRAIGHT OVER NEW EISLEBEN ROAD INTO STULO STREET, LEFT INTO JOYCE NDINISA STREET, LEFT INTO KLIPFONTEIN EXTENTION ROAD, RIGHT INTO BOYSTOWN LOCATION, LEFT INTO KLIPFONTEIN EXTENTION ROAD, RIGHT INTO GWAYI STREET PROCEED ALONG GWAYI STREET, RIGHT INTO TONY YENGENI STREET, LEFT INTO STULO STREET, PROCEED STRAIGHT OVER NEW EISLEBEN ROAD INTO SITHANDATU AVENUE, LEFT

INTO EMMS DRIVE (PICK UP AND DROP OFF ONLY AT NYANGA CENTRAL MINIBUS TAXI TERMINUS) LEFT INTO 3RD AVENUE WHICH BECOMES KOORNHOF STREET, RIGHT INTO ELIJAH LOZA STREET, LEFT INTO NY3 PROCEED STRAIGHT ALONG NY3 TO NYANGA STATION TAXI RANK (EASTERN SIDE).

OP.8251043. (2) CISHE MASONWABE M ID NO 8202106293081. (3) DISTRICT: WYNBERG. POSTAL ADDRESS: NO 1293 CHUMISA ROAD, OLD CROSS ROAD, 7550. (4) NEW APPLICATION. (5) 1 X 4 PASSENGERS. (6) THE CONVEYANCE OF TAXI PASSENGERS. (7) AUTHORITY: S98 NYANGA - PHILLIPI STATION

FROM NYANGA STATION TAXI RANK (EASTERN SIDE) SITUATED OFF STATION ROAD,RIGHT INTO NY3, RIGHT INTO NY1 PROCEED STRAIGHT ALONG NY1,LEFT INTO NY3 WHICH BECOMES KOORNHOF STREET, WHICH BECOMES 3RD AVENUE, RIGHT INTO EMMS DRIVE, PROCEED STRAIGHT OVER LANSDOWNE ROAD STRAIGHT INTO AMSTERDAM STREET, PROCEED STRAIGHT ALONG AMSTERDAM STREET WHICH BECOMES INGULUBE STREET TO PHILLIPI STATION TAXI RANK AND RETURN ALONG THE SAME ROUTE. S99 NYANGA - LOWER CROSS ROADS

FROM NYANGA STATION TAXI RANK (EASTERN SIDE) SITUATED OFF STATION ROAD, RIGHT INTO NY3, RIGHT INTO NY1 PROCEED STRAIGHT ALONG NY1, LEFT INTO NY3 WHICH BECOMES KOORNHOF STREET, WHICH BECOMES 3RD AVENUE, RIGHT INTO EMMS DRIVE, PROCEED STRAIGHT OVER LANSDOWNE ROAD INTO AMSTERDAM STREET, LEFT INTO SHEFFIELD ROAD OR FROM EMMS DRIVE, LEFT INTO LANSDOWNE ROAD, RIGHT INTO NEW EISLEBEN ROAD, RIGHT INTO SHEFFIELD ROAD PROCEED ALONG SHEFFIELD ROAD, RIGHT INTO STOCK ROAD PROCEED ALONG SHEFFIELD ROAD, RIGHT INTO STOCK ROAD, LEFT INTO MARKET STREET, LEFT INTO NTLOYIYA STREET, RIGHT INTO NGOWANGI STREET, WHICH BECOMES UMYEZO DRIVE, LEFT INTO LUZUKO DRIVE, LEFT INTO LANSDOWNE ROAD, LEFT INTO SHEFFIELD ROAD, RIGHT STOCK ROAD , LEFT INTO LANSDOWNE ROAD, RIGHT INTO NY72, LEFT NY75, RIGHT INTO NY1 PROCEED ALONG NY1, LEFT NY3 PROCEED ALONG NY3 TO NYANGA STATION TAXI RANK(EASTERN SIDE). T1 NYANGA STATION VIA PHILLIPI - HEIDEVELD _____ FROM NYANGA STATION TAXI RANK (EASTERN SIDE) SITUATED OFF STATION

ROAD, RIGHT INTO NY3, RIGHT INTO NY1 PROCEED STRAIGHT ALONG NY1, LEFT INTO

NY3 WHICH BECOMES KOORNHOF STREET, WHICH BECOMES 3RD AVENUE, RIGHT INTO EMMS DRIVE, PROCEED STRAIGHT OVER LANSDOWNE ROAD INTO AMSTERDAM STREET, WHICH BECOMES INGULUBE STREET TO PHILLIPI STATION TAXI RANK, LEFT INTO NQWEBESA STREET, LEFT INTO SINGOLAMTHI STREET, LEFT SHEFFIELD STREET, LEFT LANSDOWNE STREET, RIGHT INTO NY72, LEFT NY75 RIGHT INTO NY1 PROCEED ALONG NY1, LEFT INTO NY109 TO HEIDEVELD STATION (PICK UP AND DROP OFF ONLY) LEFT INTO NY109, RIGHT INTO NY1 PROCEED ALONG NY1, RIGHT INTO NY3 TO NYANGA STATION TAXI RANK (EASTERN SIDE). T2 NYANGA - BOYSTOWN - CROSS ROADS

FROM NYANGA STATION TAXI RANK (EASTERN SIDE) SITUATED OFF STATION ROAD,RIGHT INTO NY3 PROCEED STRAIGHT ALONG NY3 WHICH BECOMES TERMINUS ROAD,WHICH BECOMES SITHANDATU AVENUE,LEFT INTO NEW EISLEBEN ROAD,RIGHT INTO

MILLER STREET, RIGHT INTO KLIPFONTEIN EXTENTION ROAD OR SITHANDATU AVENUE STRAIGHT OVER NEW EISLEBEN ROAD INTO STULO STREET, LEFT INTO JOYCE NDINISA STREET, LEFT INTO KLIPFONTEIN EXTENTION ROAD, RIGHT INTO BOYSTOWN LOCATION, LEFT INTO KLIPFONTEIN EXTENTION ROAD, RIGHT INTO GWAYI STREET PROCEED ALONG GWAYI STREET, RIGHT INTO TONY YENGENI STREET, LEFT INTO STULO STREET, PROCEED STRAIGHT OVER NEW EISLEBEN ROAD INTO SITHANDATU AVENUE, LEFT

INTO EMMS DRIVE (PICK UP AND DROP OFF ONLY AT NYANGA CENTRAL MINIBUS TAXI TERMINUS) LEFT INTO 3RD AVENUE WHICH BECOMES KOORNHOF STREET, RIGHT INTO ELIJAH LOZA STREET, LEFT INTO NY3 PROCEED STRAIGHT ALONG NY3 TO NYANGA STATION TAXI RANK (EASTERN SIDE).

OP.8251046. (2) NTWEMBI MALIBONGWE M ID NO 760412555088. (3) DISTRICT: WYNBERG. POSTAL ADDRESS: 4662 ALBERT LUTHULI STREET, VILLAGE 4, PHILLIPI, 7784. (4) NEW APPLICATION. (5) 1 X 6 PASSENGERS. (6) THE CONVEYANCE OF TAXI PASSENGERS. (7) AUTHORITY: S98 NYANGA - PHILLIPI STATION

FROM NYANGA STATION TAXI RANK (EASTERN SIDE) SITUATED OFF STATION ROAD,RIGHT INTO NY3, RIGHT INTO NY1 PROCEED STRAIGHT ALONG NY1,LEFT INTO NY3 WHICH BECOMES KOORNHOF STREET, WHICH BECOMES 3RD AVENUE, RIGHT INTO EMMS DRIVE, PROCEED STRAIGHT OVER LANSDOWNE ROAD STRAIGHT INTO AMSTERDAM STREET, PROCEED STRAIGHT ALONG AMSTERDAM STREET WHICH BECOMES INGULUBE STREET TO PHILLIPI STATION TAXI RANK AND RETURN ALONG THE SAME ROUTE. S99 NYANGA - LOWER CROSS ROADS

FROM NYANGA STATION TAXI RANK (EASTERN SIDE) SITUATED OFF STATION ROAD, RIGHT INTO NY3, RIGHT INTO NY1 PROCEED STRAIGHT ALONG NY1, LEFT INTO NY3 WHICH BECOMES KOORNHOF STREET, WHICH BECOMES 3RD AVENUE, RIGHT INTO EMMS DRIVE, PROCEED STRAIGHT OVER LANSDOWNE ROAD INTO AMSTERDAM STREET, LEFT INTO SHEFFIELD ROAD OR FROM EMMS DRIVE, LEFT INTO LANSDOWNE ROAD, RIGHT INTO NEW EISLEBEN ROAD, RIGHT INTO SHEFFIELD ROAD PROCEED ALONG SHEFFIELD ROAD, RIGHT INTO STOCK ROAD PROCEED ALONG SHEFFIELD ROAD, RIGHT INTO STOCK ROAD, LEFT INTO MARKET STREET, LEFT INTO NTLOYIYA STREET, RIGHT INTO NGOWANGI STREET, WHICH BECOMES UMYEZO DRIVE, LEFT INTO LUZUKO DRIVE, LEFT INTO LANSDOWNE ROAD, LEFT INTO SHEFFIELD ROAD, RIGHT STOCK ROAD , LEFT INTO LANSDOWNE ROAD, RIGHT INTO NY72, LEFT NY75, RIGHT INTO NY1 PROCEED ALONG NY1, LEFT NY3 PROCEED ALONG NY3 TO NYANGA STATION TAXI RANK(EASTERN SIDE). T1 NYANGA STATION VIA PHILLIPI - HEIDEVELD _____

FROM NYANGA STATION TAXI RANK (EASTERN SIDE) SITUATED OFF STATION ROAD,RIGHT INTO NY3, RIGHT INTO NY1 PROCEED STRAIGHT ALONG NY1,LEFT INTO NY3 WHICH BECOMES KOORNHOF STREET, WHICH BECOMES 3RD AVENUE, RIGHT INTO EMMS DRIVE, PROCEED STRAIGHT OVER LANSDOWNE ROAD INTO AMSTERDAM STREET, WHICH BECOMES INGULUBE STREET TO PHILLIPI STATION TAXI RANK,LEFT INTO NQWEBESA STREET,LEFT INTO SINGOLAMTHI STREET,LEFT SHEFFIELD STREET,LEFT LANSDOWNE STREET,RIGHT INTO NY72,LEFT NY75 RIGHT INTO NY1 PROCEED ALONG NY1,LEFT INTO NY109 TO HEIDEVELD STATION(PICK UP AND DROP OFF ONLY) LEFT INTO NY109,RIGHT INTO NY1 PROCEED ALONG NY1,RIGHT INTO NY3 TO NYANGA STATION TAXI RANK (EASTERN SIDE).

T2 NYANGA - BOYSTOWN - CROSS ROADS

FROM NYANGA STATION TAXI RANK (EASTERN SIDE) SITUATED OFF STATION ROAD,RIGHT INTO NY3 PROCEED STRAIGHT ALONG NY3 WHICH BECOMES TERMINUS ROAD,WHICH BECOMES SITHANDATU AVENUE,LEFT INTO NEW EISLEBEN ROAD,RIGHT INTO

MILLER STREET, RIGHT INTO KLIPFONTEIN EXTENTION ROAD OR SITHANDATU AVENUE STRAIGHT OVER NEW EISLEBEN ROAD INTO STULO STREET, LEFT INTO JOYCE NDINISA STREET, LEFT INTO KLIPFONTEIN EXTENTION ROAD, RIGHT INTO BOYSTOWN LOCATION, LEFT INTO KLIPFONTEIN EXTENTION ROAD, RIGHT INTO GWAYI STREET PROCEED ALONG GWAYI STREET, RIGHT INTO TONY YENGENI STREET, LEFT INTO STULO STREET, PROCEED STRAIGHT OVER NEW EISLEBEN ROAD INTO SITHANDATU AVENUE, LEFT

INTO EMMS DRIVE (PICK UP AND DROP OFF ONLY AT NYANGA CENTRAL MINIBUS TAXI TERMINUS) LEFT INTO 3RD AVENUE WHICH BECOMES KOORNHOF STREET, RIGHT INTO ELIJAH LOZA STREET, LEFT INTO NY3 PROCEED STRAIGHT ALONG NY3 TO NYANGA STATION TAXI RANK (EASTERN SIDE).

OP.8251049. (2) PRINS JONATHAN ANWIL JA ID NO 7305175865084. (3) DISTRICT: SWELLENDAM. POSTAL ADDRESS: POSBUS 125, BUFFELSJAGSRIVIER, 6742. (4) NEW APPLICATION. (5) 1 X 17 PASSENGERS. (6) THE CONVEYANCE OF TAXI PASSENGERS. (7) AUTHORITY:

F62 SWELLENDAM - SWELLENDAM

VANAF TAXI STAANPLEK TE VOORTREKKERSTRAAT SWELLENDAM NA WOONGEBIEDE TE SWELLENDAM EN TERUG. 862 RAILTON SWELLENDAM - SWELLENDAM

FROM DISA STREET RAILTON SWELLENDAM INTO BONTEBOK STREET LEFT INTO RESIEBAAN STREET RIGHT INTO STADIE STREET RIGHT INTO MAIN ROAD INTO VOORTREKKER STREET TILL RANK BEHIND SPAR SWELLENDAM AND RETURN AS FOLLOW INTO VOORTREKKER STREET LEFT INTO STASIE STREET LEFT INTO THEUNISSEN STREET RIGHT INTO MAY STREET RIGHT INTO TREUR STREET LEFT INTO RESIEBAAN STREET LEFT INTO SIEGELAAR STREET RIGHT INTO MAY STREET LEFT INTO WILLIAM STREET RIGHT INTO RESIEBAAN STREET LEFT INTO BONTEBOK STREET RIGHT INTO AKASIA STREET LEFT INTO PARK STREET LEFT INTO PROTEA STREET RIGHT INTO NERINA AVE RIGHT INTO RING STREET RIGHT INTO BONTEBOK STREET LEFT INTO DELPHINIUM STREET LEFT INTO TULIP STREET RIGHT INTO VYGIE AVE RIGHT INTO QUEEN STREET RIGHT INTO ERIKA AVE LEFT INTO DHALIA STREET RIGHT INTO DHALIA STREET RIGHT INTO BONTEBOK STREET LEFT INTO RESIEBAAN STREET LEFT INTO STASIE STREET RIGHT INTO VOORTREKKER STREET TILL TAXI RANK BEHIND SPAR SWELLENDAM. H80 SWELLENDAM - SWELLENDAM ------

FROM HIGH STREET 3 SWELLENDAM INTO LEEUBEKKIE STREET INTO PRONKERTJIES

STREET TILL AANDBLOM STREET IN THE SAME DIRECTION TILL SONNEBLOM STREET TURN RIGHT INTO ANGELIER STREET TURN RIGHT TILL VIJOOLTJIE STREET DOWN VIJOOLTJIE STREET TILL GOUSBLOM STREET INTO LEEUBEKKIE STREET TILL ARONSKEL STREET DOWN INTO ARONSKEL STREET RIGHT INTO ANGELIER STREET LEFT INTO VIJOOLTJIE STREET AND RIGHT INTO PLAKKERTJIES STREET TILL COSMOS STREET RIGHT INTO KAPPERTJIE STREET TILL PETUNIA STREET LEFT INTO VYGIE AVE TURN RIGHT INTO GAZNIA STREET RIGHT INTO EIRESIENKELS STREET LEFT INTO LELIE STREET RIGHT INTO GAZANIA STREET RETURN RIGHT INTO PETUNIA STREET RIGHT INTO SONNEBLOM STREET LEFT INTO QUEEN STREET INTO HIGH STREET TILL DELPHIUM STREET RIGHT INTO ERIK STREET RIGHT INTO FREEZIA STREET INTO GAZIANA INTO ANNEMOON STREET INTO BONTEBOK STREET LEFT INTO DELPHINIUM STREET RIGHT INTO DALIA STREET INTO DAFEDOL STREET INTO DELPHINIUM STREET RIGHT INTO BONTEBOK STREET LEFT INTO RING STREET INTO HOPPELIES STREET INTO PALM STREET INTOR RING STREET RIGHT INTO NERINA STREET INTO ALWYN STREET INTO ROOS STREET INTO PROTEA AVE INTO BOXE AVE INTO AKASIA AVE INTO DAISA INTO BONTEBOK STREET LEFT INTO REISIEBAAN STREET LEFT INTO MAY STREET RIGHT TNTO SEPTEMBER STREET INTO WILLIAM STREET INTO MAY STREET RIGHT INTO SEPTEMBER STREET RIGHT INTO MAYER STREET INTO REISEBAAN STREET RIGHT THAN LEFT INTO SOUFOUTJIES STREET LEFT INTO SIEGELAAR STREET RIGHT INTO TREUR STREET TNTO MAY STREET RIGHT INTO SEPTEMBER STREET INTO PEKEUR STREET INTO REISIEBAAN STREET LEFT INTO THEUNNISEN INTO STASIE STREET LEFT INTO COOPER STREET TNTO VOORTREKKER STREET TILL TOMLINSON, SPAR SWELLENDAM AND RETURN ALONG THE SAME ROUTE. L55 BUFFELSJAGRIVIER - SWELLENDAM VANAF DU TOITSRUS 174 ALAN THOMPSON STR. BUFFELSJAGRIVERRY STOUTSTRAAT OP EN KOM WEER IN SMITH STRAAT AF RY OP IN YOUNG STRAAT KOM WEER IN ALAN THOMPSON STRAAT RY IN UREN STRAAT KOM AF IN JANSEN STRAAT RY IN CECILE DU TOIT STRAAT KOM AF IN JONKERS STRAAT EN RY OP IN LUCKS STRAAT EN IN BUSCH STRAAT. DRAAI OM IN BUSH STRAAT EN RY WEER OP IN DU TOIT STRAAT, DRAAI AF IN PIETERSEN STRAAT EN RY WEER OP IN JONKER STRAAT, DRAAI OP IN JACOBS STRAAT RY IN DU TOIT STRAAT OP TOT IN TITUS STRAAT, DRAAI OM IN TITUS STRAAT EN RY DU TOITS STRAAT OP IN CECILE STRAAT DRAAI IN OLEDALE PAD EN RY TOT IN REV. C. MARRETT EN RY REV. RL. ARENDSE STRAAT AF EN WEER OP BISHOP D. DAMAND STRAAT EN DRAAI IN REV. AC. LLOYD STRAAT AF DRAAI OM IN REV.AC. LLOYD STRAAT EN RY OP IN REV. RL. ARENDSE STRAAT DRAAI IN REV. C. MARRET STRAAT AF, DRAAI OP IN REV. JORDAAN STRAAT, DRAAI OM IN REV JORDAAN STRAAT EN RY TOT IN REV.C. MARRETT STRAAT DRAAI IN OLIVEDALE PAD IN. RY TOT IN N2 NA SWELLENDAM VOORTREKKERSTRAAT AF TOT BY SPAR SWELLENDAM EN WEER OP DIESELFDE ROETE TERUG. CHARTER SERVICE _____ VANAF BUFFELSJAGRIVIER NA PUNTE BINNE DIE WES-EN NOORD KAAPPROVINSIES EN TERUG.

OP.8251050. (2) NXOTO MANDELENKOSI M ID NO 7106245696081. (3) DISTRICT: WYNBERG. POSTAL ADDRESS: 103 GREAT DUTCH STREET, KTC, NYANGA EAST, 7755. (4) NEW APPLICATION. (5) 1 X 6 PASSENGERS. (6) THE CONVEYANCE OF TAXI PASSENGERS. (7) AUTHORITY: S98 NYANGA - PHILLIPI STATION

FROM NYANGA STATION TAXI RANK (EASTERN SIDE) SITUATED OFF STATION ROAD, RIGHT INTO NY3, RIGHT INTO NY1 PROCEED STRAIGHT ALONG NY1, LEFT INTO NY3 WHICH BECOMES KOORNHOF STREET, WHICH BECOMES 3RD AVENUE, RIGHT INTO EMMS DRIVE, PROCEED STRAIGHT OVER LANSDOWNE ROAD STRAIGHT INTO AMSTERDAM STREET, PROCEED STRAIGHT ALONG AMSTERDAM STREET WHICH BECOMES INGULUBE STREET TO PHILLIPI STATION TAXI RANK AND RETURN ALONG THE SAME ROUTE. S99 NYANGA - LOWER CROSS ROADS _____ FROM NYANGA STATION TAXI RANK (EASTERN SIDE) SITUATED OFF STATION ROAD, RIGHT INTO NY3, RIGHT INTO NY1 PROCEED STRAIGHT ALONG NY1, LEFT INTO NY3 WHICH BECOMES KOORNHOF STREET, WHICH BECOMES 3RD AVENUE, RIGHT INTO EMMS DRIVE, PROCEED STRAIGHT OVER LANSDOWNE ROAD INTO AMSTERDAM STREET, LEFT INTO SHEFFIELD ROAD OR FROM EMMS DRIVE, LEFT INTO LANSDOWNE ROAD, RIGHT INTO NEW EISLEBEN ROAD, RIGHT INTO SHEFFIELD ROAD PROCEED ALONG SHEFFIELD ROAD, RIGHT INTO STOCK ROAD PROCEED ALONG SHEFFIELD ROAD, RIGHT INTO STOCK ROAD, LEFT INTO MARKET STREET, LEFT INTO NTLOYIYA STREET, RIGHT INTO NGQWANGI STREET, WHICH BECOMES UMYEZO DRIVE, LEFT INTO LUZUKO DRIVE, LEFT INTO LANSDOWNE ROAD, LEFT INTO SHEFFIELD ROAD, RIGHT STOCK ROAD , LEFT INTO LANSDOWNE ROAD, RIGHT INTO NY72, LEFT NY75, RIGHT INTO NY1 PROCEED ALONG NY1, LEFT NY3 PROCEED ALONG NY3 TO NYANGA STATION TAXI RANK (EASTERN SIDE). T01 NYANGA STATION VIA PHILLIPI - HEIDEVELD _____ FROM NYANGA STATION TAXI RANK (EASTERN SIDE) SITUATED OFF STATION ROAD, RIGHT INTO NY3, RIGHT INTO NY1 PROCEED STRAIGHT ALONG NY1, LEFT INTO NY3 WHICH BECOMES KOORNHOF STREET, WHICH BECOMES 3RD AVENUE, RIGHT INTO EMMS DRIVE, PROCEED STRAIGHT OVER LANSDOWNE ROAD INTO AMSTERDAM STREET, WHICH BECOMES INGULUBE STREET TO PHILLIPI STATION TAXI RANK, LEFT INTO NQWEBESA STREET, LEFT INTO SINGOLAMTHI STREET, LEFT SHEFFIELD STREET, LEFT LANSDOWNE STREET, RIGHT INTO NY72, LEFT NY75 RIGHT INTO NY1 PROCEED ALONG NY1, LEFT INTO NY109 TO HEIDEVELD STATION (PICK UP AND DROP OFF ONLY) LEFT INTO NY109, RIGHT INTO NY1 PROCEED ALONG NY1, RIGHT INTO NY3 TO NYANGA STATION TAXI RANK (EASTERN SIDE). T02 NYANGA - BOYSTOWN - CROSS ROADS _____ FROM NYANGA STATION TAXI RANK (EASTERN SIDE) SITUATED OFF STATION ROAD, RIGHT INTO NY3 PROCEED STRAIGHT ALONG NY3 WHICH BECOMES TERMINUS ROAD, WHICH BECOMES SITHANDATU AVENUE, LEFT INTO NEW EISLEBEN ROAD, RIGHT TNTO MILLER STREET, RIGHT INTO KLIPFONTEIN EXTENTION ROAD OR SITHANDATU AVENUE STRAIGHT OVER NEW EISLEBEN ROAD INTO STULO STREET, LEFT INTO JOYCE NDINISA STREET, LEFT INTO KLIPFONTEIN EXTENTION ROAD, RIGHT INTO BOYSTOWN LOCATION, LEFT INTO KLIPFONTEIN EXTENTION ROAD, RIGHT INTO GWAYI STREET PROCEED ALONG GWAYI STREET, RIGHT INTO TONY YENGENI STREET, LEFT INTO STULO STREET, PROCEED STRAIGHT OVER NEW EISLEBEN ROAD INTO SITHANDATU AVENUE, LEFT INTO EMMS DRIVE (PICK UP AND DROP OFF ONLY AT NYANGA CENTRAL MINIBUS TAXI TERMINUS) LEFT INTO 3RD AVENUE WHICH BECOMES KOORNHOF STREET, RIGHT INTO ELIJAH LOZA STREET, LEFT INTO NY3 PROCEED STRAIGHT ALONG NY3 TO NYANGA STATION TAXI RANK (EASTERN SIDE).

OP.8251053. (2) MTOKO MZUNJANI JASON MJ ID NO 7303046285087. (3) DISTRICT: CALEDON. POSTAL ADDRESS: P.O. BOX 1134, GRABOUW, 7160. (4) ADDITIONAL AUTHORITY, PERMIT NO. 1790983/0 FROM MTOKO MZUNJANI JASON MJ (15 X PASSENGERS, DISTRICT: CALEDON). (5) 1 X 15 PASSENGERS. (6) THE CONVEYANCE OF TAXI PASSENGERS. (7) AUTHORITY: Permit No. 1790983/0 847 ROOIDAKKEKAMP GRABOUW - GRABOUW _____ VANAF PARKSTRAAT ROOIDAKKEKAMP GRABOUW, IN OU KAAPSEWEG, IN HOOFSTRAAT, ΤN WORCESTER STRAAT NA DIE PLEIN, GRABOUW EN TERUG OOR DIESELFDE ROETE. 848 ROOIDAKKEKAMP GRABOUW - GRABOUW -----VANAF INDUSTRIE%LESTRAAT, ROOIDAKKEKAMP, GRABOUW, IN OU KAAPSEWEG, IN HOOFSTRAAT, IN WORCESTERSTRAAT NA DIE PLEIN, GRABOUW EN TERUG OOR DIESELFDE ROETE. 949 GRABOUW - VILLIERSDORP FROM TAXI RANK AT SHOPRITE, GRABOUW, LEFT INTO MAIN ROAD, LEFT AT ELGIN STATION, INTO VYEBOOM ROAD, ALONG VYEBOOM ROAD TO TAXI RANK IN VILLIERSDORP AND RETURN ALONG THE SAME ROUTE. D92 GRABOUW - CALEDON _____ FROM TAXI RANK ON THE PLAIN, GRABOUW, LEFT INTO WORCESTER STREET, LEFT TNTO MAIN ROAD, ALONG MAIN ROAD, LEFT ONTO N2, ALONG N2 TO CALEDON, RIGHT INTO HOOP STREET TURN OFF, ALONG HOOP STREET TO POST OFFICE IN HOOP STREET, CALEDON 964 GRABOUW - KHAYELITSHA ******************* FROM TAXI RANK AT PLEIN GRABOUW, INTO MAIN ROAD, GRABOUW, ALONG MAIN ROAD, UNTIL N2, RIGHT INTO N2, TO THE KHAYELITSHA OFF-RAMP, LEFT AT KHAYELITSHA OFF-RAMP TO TAXI RANK AT RANK KHAYELITSHA AND RETURN ALONG THE SAME ROUTE. N57 GRABOUW -UMTATA ***** FROM GRABOUW TAXI RANK TO WORCESTER STREET, LEFT TO MAIN ROAD, LEFT TO R321 TO VILLIERSDORP TO WORCESTER AND RIGHT ON N1 TO BEAUFORT WEST TURN RIGHT ON R61 TO ABERDEEN LEFT ON N10 TO GRAAFF-REINET, THROUGH TO CRADOCK TO TARKASTAD TO QUEENSTOWN TO COFIMVABA TO NGCOBO TO UMTATA AND RETURN ON THE SAME ROUTE, ADDITIONAL AUTHORITY _____ H71 GRABOUW - MQANDULI _____ FROM GRABOUW TAXI RANK, TURN LEFT TO MAIN ROAD AND THEN TURN LEFT TO N2 TΟ CALEDON, SWELLENDAM, RIVERSDAL, MOSSEL BAY, GEORGE, KNYSNA, PORT ELIZABETH, GRAHAMSTOWN, KING WILLIAMSTOWN TO R63 KOMGA, TURN LEFT TO N2 TO BUTTERWORTH, INDUTYWA THEN TURN RIGHT VIEDGESVILLE, ALONG UNKNOWN ROAD TO

MQANDULI AT TAXI RANK AND RETURN. 981 GRABOUW - KLEINMOND _____ FROM TAXI RANK IN GRABOUW, LEFT INTO WORCESTER STREET, LEFT INTO MAIN ROAD, ONTO N2, LEFT AT GRAVEL ROAD AT BOTRIVER (R43), RIGHT INTO R44, ALONG R44 TO MAIN ROAD KLEINMOND, RIGHT INTO FYNBOS STREET TO SQUATTER CAMP AT KLEINMOND AND RETURN ALONG THE SAME ROUTE. 850 GRABOUW - MATATIELE ------FROM TAXI RANK IN GRABOUW, INTO MAIN ROAD, LEFT INTO R321, ALONG R321 THROUGH VILLIERSDORP, ALONG R43, RIGHT INTO N1, ALONG N1 TO BEAUFORT WEST, RIGHT INTO R61 THROUGH GRAAFF REINETTE, ALONG N9 TO MIDDLEBURG, ALONG R56 THROUGH STEYNSBURG, MOLTENO, DORDRECHT, INDWE, ELLIOT, UGIE, MACLEAR, MOUNT FLETCHER TO MATATIELE AND RETURN ALONG THE SAME ROUTE. 698 GRABOUW - HERMANUS _____ FROM TAXI RANK AT SHOPRITE GRABOUW LEFT INTO MAIN ROAD RIGHT ONTO N2 RIGHT TO HELDERFONTEIN RIGHT TO GLEM FRUIN FARM LEFT TO KROMCO FACTORY AND DE RUST FARM RETURN TO N2 LEFT INTO LEBANON RETURN TO N2 LEFT TO HOUWHOEK RETRUN TO N2 LEFT TO BOTRIVER RETURN TO N2 LEFT TO HERMANUS ROAD ALONG HERMANUS ROAD TILL HERMANUS AND RETURN ALONG THE SAME ROUTE. LEARNER TRANSPORT _____ CONVEYANCE OF LEARNERS OF BOLAND COLLEGE CAMPUS FROM THEIR PLACES OF RESIDENCE SITUATED IN MUNICIPAL AREA OF OVERBERG TO CAMPUS OF BOLAND COLLEGE IN TERMS OF THE CONTRACT TIMETABLE. TIMETABLE _____ PICK UP 6:30-16:00 DROP OFF 7:45-17:30 CHARTER SERVICE -----FROM PICK UP POINTS SITUATED WITHIN A RADIUS OF 100KM FROM PLACE OF BUSINESS SITUATED AT GRABOUW TO REPUBLIC OF SOUTH AFRICA AND RETURN. OP.8251056. (2) GLADILE LINDA L ID NO 7807225583088. (3) DISTRICT: STELLENBOSCH. POSTAL ADDRESS: KAYAMANDI, STELLENBOSCH, STELLENBOSCH, 7600. (4) NEW APPLICATION. (5) 1 X 16 PASSENGERS. (6) THE CONVEYANCE OF OTHER. (7) AUTHORITY: CHARTER SERVICE _____ FROM PICK UP POINTS SITUATED WITHIN A RADIUS OF 35KM FROM PLACE OF BUSINESS SITUATED AT 3 ESESHUMI STREET KAYAMANDI STELLENBOSCH 7600 TO POINTS WITHIN THE RSA AND RETURN. OP.8251072. (2) NDZUTA ZWELOMTETO WILSON ZW ID NO 6303125966087. (3) DISTRICT: WYNBERG. POSTAL ADDRESS: 188 BUITEKANT STREET, PROTEA HEIGHTS, BRACKENFELL, 7560. (4) NEW APPLICATION. (5) 1 X 7 PASSENGERS. (6) THE CONVEYANCE OF TAXI PASSENGERS. (7) AUTHORITY: S98 NYANGA - PHILLIPI STATION ------FROM NYANGA STATION TAXI RANK (EASTERN SIDE) SITUATED OFF STATION

ROAD,RIGHT INTO NY3, RIGHT INTO NY1 PROCEED STRAIGHT ALONG NY1,LEFT INTO NY3 WHICH BECOMES KOORNHOF STREET, WHICH BECOMES 3RD AVENUE, RIGHT INTO EMMS DRIVE, PROCEED STRAIGHT OVER LANSDOWNE ROAD STRAIGHT INTO AMSTERDAM STREET, PROCEED STRAIGHT ALONG AMSTERDAM STREET WHICH BECOMES INGULUBE STREET TO PHILLIPI STATION TAXI RANK AND RETURN ALONG THE SAME ROUTE. S99 NYANGA - LOWER CROSS ROADS

FROM NYANGA STATION TAXI RANK (EASTERN SIDE) SITUATED OFF STATION ROAD,RIGHT INTO NY3, RIGHT INTO NY1 PROCEED STRAIGHT ALONG NY1,LEFT INTO NY3 WHICH BECOMES KOORNHOF STREET, WHICH BECOMES 3RD AVENUE, RIGHT INTO EMMS DRIVE, PROCEED STRAIGHT OVER LANSDOWNE ROAD INTO AMSTERDAM STREET,LEFT

INTO SHEFFIELD ROAD OR FROM EMMS DRIVE, LEFT INTO LANSDOWNE ROAD, RIGHT INTO

NEW EISLEBEN ROAD, RIGHT INTO SHEFFIELD ROAD PROCEED ALONG SHEFFIELD ROAD, RIGHT INTO STOCK ROAD PROCEED ALONG SHEFFIELD ROAD, RIGHT INTO STOCK ROAD, LEFT INTO MARKET STREET, LEFT INTO NTLOYIYA STREET, RIGHT INTO NGQWANGI

STREET, WHICH BECOMES UMYEZO DRIVE, LEFT INTO LUZUKO DRIVE, LEFT INTO LANSDOWNE ROAD, LEFT INTO SHEFFIELD ROAD, RIGHT STOCK ROAD, LEFT INTO LANSDOWNE ROAD, RIGHT INTO NY72, LEFT NY75, RIGHT INTO NY1 PROCEED ALONG NY1,

LEFT NY3 PROCEED ALONG NY3 TO NYANGA STATION TAXI RANK(EASTERN SIDE). T1 NYANGA STATION VIA PHILLIPI - HEIDEVELD

FROM NYANGA STATION TAXI RANK (EASTERN SIDE) SITUATED OFF STATION ROAD, RIGHT INTO NY3, RIGHT INTO NY1 PROCEED STRAIGHT ALONG NY1, LEFT INTO NY3 WHICH BECOMES KOORNHOF STREET, WHICH BECOMES 3RD AVENUE, RIGHT INTO EMMS DRIVE, PROCEED STRAIGHT OVER LANSDOWNE ROAD INTO AMSTERDAM STREET, WHICH BECOMES INGULUBE STREET TO PHILLIPI STATION TAXI RANK, LEFT INTO NQWEBESA STREET, LEFT INTO SINGOLAMTHI STREET, LEFT SHEFFIELD STREET, LEFT LANSDOWNE STREET, RIGHT INTO NY72, LEFT NY75 RIGHT INTO NY1 PROCEED ALONG NY1, LEFT INTO NY109 TO HEIDEVELD STATION (PICK UP AND DROP OFF ONLY) LEFT INTO NY109, RIGHT INTO NY1 PROCEED ALONG NY1, RIGHT INTO NY3 TO NYANGA STATION TAXI RANK (EASTERN SIDE).

T2 NYANGA - BOYSTOWN - CROSS ROADS

FROM NYANGA STATION TAXI RANK (EASTERN SIDE) SITUATED OFF STATION ROAD,RIGHT INTO NY3 PROCEED STRAIGHT ALONG NY3 WHICH BECOMES TERMINUS ROAD,WHICH BECOMES SITHANDATU AVENUE,LEFT INTO NEW EISLEBEN ROAD,RIGHT INTO

MILLER STREET, RIGHT INTO KLIPFONTEIN EXTENTION ROAD OR SITHANDATU AVENUE STRAIGHT OVER NEW EISLEBEN ROAD INTO STULO STREET, LEFT INTO JOYCE NDINISA STREET, LEFT INTO KLIPFONTEIN EXTENTION ROAD, RIGHT INTO BOYSTOWN LOCATION, LEFT INTO KLIPFONTEIN EXTENTION ROAD, RIGHT INTO GWAYI STREET PROCEED ALONG GWAYI STREET, RIGHT INTO TONY YENGENI STREET, LEFT INTO STULO STREET, PROCEED STRAIGHT OVER NEW EISLEBEN ROAD INTO SITHANDATU AVENUE, LEFT

INTO EMMS DRIVE (PICK UP AND DROP OFF ONLY AT NYANGA CENTRAL MINIBUS TAXI TERMINUS) LEFT INTO 3RD AVENUE WHICH BECOMES KOORNHOF STREET, RIGHT INTO ELIJAH LOZA STREET, LEFT INTO NY3 PROCEED STRAIGHT ALONG NY3 TO NYANGA STATION TAXI RANK (EASTERN SIDE).

OP.8251074. (2) NDZUTA ZWELOMTETO WILSON ZW ID NO 6303125966087. (3) DISTRICT: WYNBERG. POSTAL ADDRESS: 188 BUITEKANT STREET, PROTEA HEIGHTS, BRACKENFELL, 7560. (4) NEW APPLICATION. (5) 1 X 7 PASSENGERS. (6) THE CONVEYANCE OF TAXI PASSENGERS. (7) AUTHORITY: S98 NYANGA - PHILLIPI STATION FROM NYANGA STATION TAXI RANK (FASTERN SIDE) SITUATED OFF STATION

FROM NYANGA STATION TAXI RANK (EASTERN SIDE) SITUATED OFF STATION ROAD,RIGHT INTO NY3, RIGHT INTO NY1 PROCEED STRAIGHT ALONG NY1,LEFT INTO NY3 WHICH BECOMES KOORNHOF STREET, WHICH BECOMES 3RD AVENUE, RIGHT INTO EMMS DRIVE, PROCEED STRAIGHT OVER LANSDOWNE ROAD STRAIGHT INTO AMSTERDAM STREET, PROCEED STRAIGHT ALONG AMSTERDAM STREET WHICH BECOMES INGULUBE STREET TO PHILLIPI STATION TAXI RANK AND RETURN ALONG THE SAME ROUTE. S99 NYANGA - LOWER CROSS ROADS
FROM NYANGA STATION TAXI RANK (EASTERN SIDE) SITUATED OFF STATION ROAD,RIGHT INTO NY3, RIGHT INTO NY1 PROCEED STRAIGHT ALONG NY1,LEFT INTO NY3 WHICH BECOMES KOORNHOF STREET, WHICH BECOMES 3RD AVENUE, RIGHT INTO EMMS DRIVE, PROCEED STRAIGHT OVER LANSDOWNE ROAD INTO AMSTERDAM STREET,LEFT INTO SHEFFIELD ROAD OR FROM EMMS DRIVE,LEFT INTO LANSDOWNE ROAD,RIGHT
INTO NEW EISLEBEN ROAD,RIGHT INTO SHEFFIELD ROAD PROCEED ALONG SHEFFIELD ROAD,RIGHT INTO STOCK ROAD PROCEED ALONG SHEFFIELD ROAD,RIGHT INTO STOCK ROAD,LEFT INTO MARKET STREET,LEFT INTO NTLOYIYA STREET,RIGHT INTO NGQWANGI
STREET, WHICH BECOMES UMYEZO DRIVE, LEFT INTO LUZUKO DRIVE, LEFT INTO LANSDOWNE ROAD, LEFT INTO SHEFFIELD ROAD, RIGHT STOCK ROAD, LEFT INTO LANSDOWNE ROAD, RIGHT INTO NY72, LEFT NY75, RIGHT INTO NY1 PROCEED ALONG NY1, LEFT NY3 PROCEED ALONG NY3 TO NYANGA STATION TAXI RANK (EASTERN SIDE).
T1 NYANGA STATION VIA PHILLIPI - HEIDEVELD FROM NYANGA STATION TAXI RANK (EASTERN SIDE) SITUATED OFF STATION ROAD,RIGHT INTO NY3, RIGHT INTO NY1 PROCEED STRAIGHT ALONG NY1,LEFT INTO NY3 WHICH BECOMES KOORNHOF STREET, WHICH BECOMES 3RD AVENUE, RIGHT INTO EMMS DRIVE, PROCEED STRAIGHT OVER LANSDOWNE ROAD INTO AMSTERDAM STREET, WHICH BECOMES INGULUBE STREET TO PHILLIPI STATION TAXI RANK,LEFT INTO NQWEBESA STREET,LEFT INTO SINGOLAMTHI STREET,LEFT SHEFFIELD STREET,LEFT LANSDOWNE STREET,RIGHT INTO NY72,LEFT NY75 RIGHT INTO NY1 PROCEED ALONG NY1,LEFT INTO NY109 TO HEIDEVELD STATION (PICK UP AND DROP OFF ONLY) LEFT INTO NY109,RIGHT INTO NY1 PROCEED ALONG NY1,RIGHT INTO NY3 TO NYANGA STATION TAXI RANK (EASTERN SIDE). T2 NYANGA - BOYSTOWN - CROSS ROADS
FROM NYANGA STATION TAXI RANK (EASTERN SIDE) SITUATED OFF STATION ROAD,RIGHT INTO NY3 PROCEED STRAIGHT ALONG NY3 WHICH BECOMES TERMINUS ROAD,WHICH BECOMES SITHANDATU AVENUE,LEFT INTO NEW EISLEBEN ROAD,RIGHT INTO
MILLER STREET, RIGHT INTO KLIPFONTEIN EXTENTION ROAD OR SITHANDATU AVENUE STRAIGHT OVER NEW EISLEBEN ROAD INTO STULO STREET, LEFT INTO JOYCE NDINISA STREET, LEFT INTO KLIPFONTEIN EXTENTION ROAD, RIGHT INTO BOYSTOWN LOCATION, LEFT INTO KLIPFONTEIN EXTENTION ROAD, RIGHT INTO GWAYI STREET PROCEED ALONG GWAYI STREET, RIGHT INTO TONY YENGENI STREET, LEFT INTO STULO STREET, PROCEED STRAIGHT OVER NEW EISLEBEN ROAD INTO SITHANDATU AVENUE, LEFT
INTO EMMS DRIVE (PICK UP AND DROP OFF ONLY AT NYANGA CENTRAL MINIBUS TAXI TERMINUS) LEFT INTO 3RD AVENUE WHICH BECOMES KOORNHOF STREET,RIGHT INTO ELIJAH LOZA STREET,LEFT INTO NY3 PROCEED STRAIGHT ALONG NY3 TO NYANGA STATION TAXI RANK (EASTERN SIDE).
OP.8251077. (2) NDZUTA ZWELOMTETO WILSON ZW ID NO 6303125966087. (3)

OP.8251077. (2) NDZUTA ZWELOMTETO WILSON ZW ID NO 6303125966087. (3) DISTRICT: WYNBERG. POSTAL ADDRESS: 188 BUITEKANT STREET, PROTEA HEIGHTS, EMMS DRIVE, PROCEED STRAIGHT OVER LANSDOWNE ROAD STRAIGHT INTO AMSTERDAM STREET, PROCEED STRAIGHT ALONG AMSTERDAM STREET WHICH BECOMES INGULUBE STREET TO PHILLIPI STATION TAXI RANK AND RETURN ALONG THE SAME ROUTE. S99 NYANGA - LOWER CROSS ROADS

FROM NYANGA STATION TAXI RANK (EASTERN SIDE) SITUATED OFF STATION ROAD, RIGHT INTO NY3, RIGHT INTO NY1 PROCEED STRAIGHT ALONG NY1, LEFT INTO NY3 WHICH BECOMES KOORNHOF STREET, WHICH BECOMES 3RD AVENUE, RIGHT INTO EMMS DRIVE, PROCEED STRAIGHT OVER LANSDOWNE ROAD INTO AMSTERDAM STREET, LEFT INTO SHEFFIELD ROAD OR FROM EMMS DRIVE, LEFT INTO LANSDOWNE ROAD, RIGHT INTO NEW EISLEBEN ROAD, RIGHT INTO SHEFFIELD ROAD PROCEED ALONG SHEFFIELD ROAD, RIGHT INTO STOCK ROAD PROCEED ALONG SHEFFIELD ROAD, RIGHT INTO STOCK ROAD, LEFT INTO MARKET STREET, LEFT INTO NTLOYIYA STREET, RIGHT INTO NGQWANGI STREET, WHICH BECOMES UMYEZO DRIVE, LEFT INTO LUZUKO DRIVE, LEFT INTO LANSDOWNE ROAD, LEFT INTO SHEFFIELD ROAD, RIGHT STOCK ROAD , LEFT INTO LANSDOWNE ROAD, RIGHT INTO NY72, LEFT NY75, RIGHT INTO NY1 PROCEED ALONG NY1, LEFT NY3 PROCEED ALONG NY3 TO NYANGA STATION TAXI RANK(EASTERN SIDE). T1 NYANGA STATION VIA PHILLIPI - HEIDEVELD _____ FROM NYANGA STATION TAXI RANK (EASTERN SIDE) SITUATED OFF STATION ROAD, RIGHT INTO NY3, RIGHT INTO NY1 PROCEED STRAIGHT ALONG NY1, LEFT INTO NY3 WHICH BECOMES KOORNHOF STREET, WHICH BECOMES 3RD AVENUE, RIGHT INTO EMMS DRIVE, PROCEED STRAIGHT OVER LANSDOWNE ROAD INTO AMSTERDAM STREET, WHICH BECOMES INGULUBE STREET TO PHILLIPI STATION TAXI RANK, LEFT INTO NQWEBESA STREET, LEFT INTO SINGOLAMTHI STREET, LEFT SHEFFIELD STREET, LEFT LANSDOWNE STREET, RIGHT INTO NY72, LEFT NY75 RIGHT INTO NY1 PROCEED ALONG NY1, LEFT INTO NY109 TO HEIDEVELD STATION (PICK UP AND DROP OFF ONLY) LEFT INTO NY109, RIGHT INTO NY1 PROCEED ALONG NY1, RIGHT INTO NY3 TO NYANGA STATION TAXI RANK (EASTERN SIDE).

T2 NYANGA - BOYSTOWN - CROSS ROADS

FROM NYANGA STATION TAXI RANK (EASTERN SIDE) SITUATED OFF STATION ROAD,RIGHT INTO NY3 PROCEED STRAIGHT ALONG NY3 WHICH BECOMES TERMINUS ROAD,WHICH BECOMES SITHANDATU AVENUE,LEFT INTO NEW EISLEBEN ROAD,RIGHT INTO MILLER STREET,RIGHT INTO KLIPFONTEIN EXTENTION ROAD OR SITHANDATU AVENUE

STRAIGHT OVER NEW EISLEBEN ROAD INTO STULO STREET,LEFT INTO JOYCE NDINISA STREET,LEFT INTO KLIPFONTEIN EXTENTION ROAD,RIGHT INTO BOYSTOWN LOCATION,LEFT INTO KLIPFONTEIN EXTENTION ROAD,RIGHT INTO GWAYI STREET PROCEED ALONG GWAYI STREET,RIGHT INTO TONY YENGENI STREET,LEFT INTO STULO STREET,PROCEED STRAIGHT OVER NEW EISLEBEN ROAD INTO SITHANDATU AVENUE,LEFT

INTO EMMS DRIVE (PICK UP AND DROP OFF ONLY AT NYANGA CENTRAL MINIBUS TAXI TERMINUS) LEFT INTO 3RD AVENUE WHICH BECOMES KOORNHOF STREET, RIGHT INTO ELIJAH LOZA STREET, LEFT INTO NY3 PROCEED STRAIGHT ALONG NY3 TO NYANGA STATION TAXI RANK (EASTERN SIDE). OP.8251079. (2) NDZUTA ZWELOMTETO WILSON ZW ID NO 6303125966087. (3) DISTRICT: WYNBERG. POSTAL ADDRESS: 188 BUITEKANT STREET, PROTEA HEIGHTS, BRACKENFELL, 7560. (4) NEW APPLICATION. (5) 1 X 7 PASSENGERS. (6) THE CONVEYANCE OF TAXI PASSENGERS. (7) AUTHORITY: S98 NYANGA - PHILLIPI STATION ------FROM NYANGA STATION TAXI RANK (EASTERN SIDE) SITUATED OFF STATION ROAD, RIGHT INTO NY3, RIGHT INTO NY1 PROCEED STRAIGHT ALONG NY1, LEFT INTO NY3 WHICH BECOMES KOORNHOF STREET, WHICH BECOMES 3RD AVENUE, RIGHT INTO EMMS DRIVE, PROCEED STRAIGHT OVER LANSDOWNE ROAD STRAIGHT INTO AMSTERDAM STREET, PROCEED STRAIGHT ALONG AMSTERDAM STREET WHICH BECOMES INGULUBE STREET TO PHILLIPI STATION TAXI RANK AND RETURN ALONG THE SAME ROUTE. S99 NYANGA - LOWER CROSS ROADS _____ FROM NYANGA STATION TAXI RANK (EASTERN SIDE) SITUATED OFF STATION ROAD, RIGHT INTO NY3, RIGHT INTO NY1 PROCEED STRAIGHT ALONG NY1, LEFT INTO NY3 WHICH BECOMES KOORNHOF STREET, WHICH BECOMES 3RD AVENUE, RIGHT INTO EMMS DRIVE, PROCEED STRAIGHT OVER LANSDOWNE ROAD INTO AMSTERDAM STREET, LEFT INTO SHEFFIELD ROAD OR FROM EMMS DRIVE, LEFT INTO LANSDOWNE ROAD, RIGHT INTO NEW EISLEBEN ROAD, RIGHT INTO SHEFFIELD ROAD PROCEED ALONG SHEFFIELD ROAD, RIGHT INTO STOCK ROAD PROCEED ALONG SHEFFIELD ROAD, RIGHT INTO STOCK ROAD, LEFT INTO MARKET STREET, LEFT INTO NTLOYIYA STREET, RIGHT INTO NGQWANGI STREET, WHICH BECOMES UMYEZO DRIVE, LEFT INTO LUZUKO DRIVE, LEFT INTO LANSDOWNE ROAD, LEFT INTO SHEFFIELD ROAD, RIGHT STOCK ROAD , LEFT INTO LANSDOWNE ROAD, RIGHT INTO NY72, LEFT NY75, RIGHT INTO NY1 PROCEED ALONG NY1, LEFT NY3 PROCEED ALONG NY3 TO NYANGA STATION TAXI RANK(EASTERN SIDE). T1 NYANGA STATION VIA PHILLIPI - HEIDEVELD _____ FROM NYANGA STATION TAXI RANK (EASTERN SIDE) SITUATED OFF STATION ROAD, RIGHT INTO NY3, RIGHT INTO NY1 PROCEED STRAIGHT ALONG NY1, LEFT INTO NY3 WHICH BECOMES KOORNHOF STREET, WHICH BECOMES 3RD AVENUE, RIGHT INTO EMMS DRIVE, PROCEED STRAIGHT OVER LANSDOWNE ROAD INTO AMSTERDAM STREET, WHICH BECOMES INGULUBE STREET TO PHILLIPI STATION TAXI RANK, LEFT INTO NQWEBESA STREET, LEFT INTO SINGOLAMTHI STREET, LEFT SHEFFIELD STREET, LEFT LANSDOWNE STREET, RIGHT INTO NY72, LEFT NY75 RIGHT INTO NY1 PROCEED ALONG NY1, LEFT INTO NY109 TO HEIDEVELD STATION (PICK UP AND DROP OFF ONLY) LEFT INTO NY109, RIGHT INTO NY1 PROCEED ALONG NY1, RIGHT INTO NY3 TO NYANGA STATION TAXI RANK (EASTERN SIDE). T2 NYANGA - BOYSTOWN - CROSS ROADS ------FROM NYANGA STATION TAXI RANK (EASTERN SIDE) SITUATED OFF STATION ROAD, RIGHT INTO NY3 PROCEED STRAIGHT ALONG NY3 WHICH BECOMES TERMINUS ROAD, WHICH BECOMES SITHANDATU AVENUE, LEFT INTO NEW EISLEBEN ROAD, RIGHT INTO MILLER STREET, RIGHT INTO KLIPFONTEIN EXTENTION ROAD OR SITHANDATU AVENUE STRAIGHT OVER NEW EISLEBEN ROAD INTO STULO STREET, LEFT INTO JOYCE NDINISA STREET, LEFT INTO KLIPFONTEIN EXTENTION ROAD, RIGHT INTO BOYSTOWN LOCATION, LEFT INTO KLIPFONTEIN EXTENTION ROAD, RIGHT INTO GWAYI STREET PROCEED ALONG GWAYI STREET, RIGHT INTO TONY YENGENI STREET, LEFT INTO STULO STREET, PROCEED STRAIGHT OVER NEW EISLEBEN ROAD INTO SITHANDATU AVENUE, LEFT INTO EMMS DRIVE (PICK UP AND DROP OFF ONLY AT NYANGA CENTRAL MINIBUS TAXI TERMINUS) LEFT INTO 3RD AVENUE WHICH BECOMES KOORNHOF STREET, RIGHT INTO ELIJAH LOZA STREET, LEFT INTO NY3 PROCEED STRAIGHT ALONG NY3 TO NYANGA

STATION TAXI RANK (EASTERN SIDE).

OP.8251081. (2) LUDZIYA MN ID NO 7709040665084. (3) DISTRICT: HERMANUS. POSTAL ADDRESS: NO 9652 MANDELA STREET, ZWELIHLE, HERMANUS, 7200. (4) ADDITIONAL AUTHORITY, PERMIT NO. 1783331/1 FROM LUDZIYA MN (14 X PASSENGERS, DISTRICT: HERMANUS). (5) 1 X 14 PASSENGERS. (6) THE CONVEYANCE OF TAXI PASSENGERS. (7) AUTHORITY: Permit No. 1783331/1 I10 STANFORD - BELLVILLE ------VANAF QUEEN VICTORIASTRAAT, STANFORD, LINKS OP R43 HOOFPAD RIGTING BELLVILLE REGS OP R300 HOOFPAD LINKS IN VOORTREKKERWEG (BELLVILLE) NA BELLVILLE STASIE EN TERUG OP DIESELFDE ROETE NA STANFORD. CHARTER SERVICE ****** FROM PICK-UP POINTS IN STANFORD, HERMANUS TO POINTS WITHIN THE RSA AND RETURN. ADDITIONAL AUTHORITY D44 STANFORD - HERMANUS _____ VANAF DREYERSTRAAT STANFORD, LINKS IN GIBSONSTRAAT, LINKS IN KANNEMEYERSTRAAT, REGS IN SKOOLSTRAAT, LINKS IN REGUITSTRAAT, LINKS IN POOLESTRAAT, REGS IN KANNEMEYERSTRAAT, LINKS IN DEMPERSTRAAT, REGS IN DREYERSTRAAT, LINKS IN TOLBOSSTRAAT, LINKS IN MELKHOUTSTRAAT, LINKS IN MUNDUSTRAAT, REGS IN DREYERSTRAAT, REGS IN METILDA MAYSTRAAT, LINKS IN R43, IN HOOFWEG HERMANUS, IN LORD ROBERTSTRAAT, IN MITCHELLSTRAAT NA TAXI STAANPLEK TE HERMANUS EN TERUG OOR DIESELFDE ROETE. OP.8251082. (2) MTOKO MZUNJANI JASON MJ ID NO 7303046285087. (3) DISTRICT: CALEDON. POSTAL ADDRESS: P.O. BOX 1134, GRABOUW, 7160. (4) ADDITIONAL AUTHORITY, PERMIT NO. 1806741/0 FROM MTOKO MZUNJANI JASON MJ (13 X PASSENGERS, DISTRICT: CALEDON). (5) 1 X 13 PASSENGERS. (6) THE CONVEYANCE OF TAXI PASSENGERS. (7) AUTHORITY: Permit No. 1806741/0 847.ROOIDAKKEKAMP GRABOUW - GRABOUW ------VANAF PARKSTRAAT ROOIDAKKEKAMP GRABOUW, IN OU KAAPSEWEG, IN HOOFSTRAAT, ΤN WORCESTERSTRAAT NA DIE PLEIN GRABOUW EN TERUG OOR DIESELFDE ROETE. 848.ROOIDAKKEKAMP GRABOUW - GRABOUW _____ VANAF INDUSTRIEELESTRAAT ROOIDAKKEKAMP GRABOUW, IN OU KAAPSEWEG, IN HOOFSTRAAT, IN WORCESTERSTRAAT NA DIE PLEIN GRABOUW EN TERUG OOR DIESELFDE ROETE. 964.GRABOUW - KHAYELITSHA _____ FROM TAXI RANK AT THE PLAIN GRABOUW, INTO MAIN ROAD GRABOUW, ALONG MAIN ROAD UNTIL THE N2, RIGHT INTO THE N2 TO THE KHAYELITSHA OFF-RAMP, LEFT AΤ THE KHAYELITSHA OFF-RAMP TO TAXI RANK AT KHAYELITSHA AND RETURN ALONG THE SAME ROUTE. H71.GRABOUW - MQANDULI _____ FROM GRABOUW TAXI RANK, TURN LEFT TO MAIN ROAD AND THEN TURN LEFT TO N2 TO

CALEDON, SWELLENDAM, RIVERSDAL, MOSSEL BAY, GEORGE, KNYSNA, PORT ELIZABETH, GRAHAMSTOWN, KING WILLIAMSTOWN TO R63 KOMGA, TURN LEFT TO N2 ΤO BUTTERWORTH, INDUTYWA THEN TURN RIGHT VIEDGESVILLE, ALONG UNKOWN ROAD TO MQANDULI AT TAXI RANK AND RETURN. 627.GRABOUW - MOUNT FLETCHER _____ FROM TAXI RANK IN GRABOUW, INTO MAIN ROAD, LEFT INTO R321, ALONG R321 THROUGH VILLIERSDORP, ALONG R43, RIGHT INTO N1, ALONG N1 TO BEAUFORT WEST. RIGHT INTO R61 THROUGH GRAAFF REINETTE, ALONG N9 TO MIDDLEBURG, ALONG R56 THROUGH STEYNSBURG, MOLTENO, DORDRECHT, INDWE, ELLIOT, UGIE, MACLEAR ΤO MOUNT FLETCHER AND RETURN ALONG THE SAME ROUTE. 700.GRABOUW - VILJOENSHOOPPAD ------VANAF TAXI STAANPLEK TE SHOPRITE GRABOUW, LINKS IN HOOFSTRAAT, REGS IN PALMIETRIVIER PLAAS, LINKS IN N2, REGS IN VILJOENSHOOP PAD, REGS IN LORRAINE PLAAS, LINKS IN SHERWOOD PLAAS, REGS IN MARDALE PLAAS, LINKS IN WENKEM, LINKS IN FRUIT DESPATCH, LINKS IN NORHAM PLAAS, LINKS IN VALLEY GREEN PLAAS, REGS IN MORESON PLAAS, LINKS IN MERRYELS PLAAS, LINKS IN ERICA PLAAS, REGS IN SONOP PLAAS, LINKS IN HELPMEKAAR PLAAS, LINKS IN FINE PLAAS, LINKS IN REST-ON-WOLD PLAAS, REGS IN BEA BURN PLAAS, AULDEARN PLAAS, LINKS IN WATERBLOM PLAAS, LINKS IN ROSENHOF PLAAS, CULEMBORG EN BERG EN DAL PLASE, TERUG NA ROSENHOF, LINKS IN SPIOENKOP PLAAS, LINKS IN CANNINGCROFT PLAAS, LINKS IN SUNRIDGE PLAAS, LINKS IN WITERSET PLAAS, REGS IN BREËVLEI PLAAS, REGS IN TEXEL PLAAS, TERUG NA BREËVLEI PLAAS, REGS IN BOEMERANG, TERUG NA SPIOENKOP PLAAS, LINKS IN LORRAINE PLAAS EN WAPADSKLOOF PLAAS, TERUG NA SPIOENKOP PLAAS, LINKS NA NIEMANDSRIVIER PLAAS EN PROTEA PLAAS, TERUG NA SPIOENKOP PLAAS, LINKS NA MATSI MAJURI PLAAS, LINKS NA KRABBEFONTEIN PLAAS, LINKS NA MONTEITH PLAAS, REGS NA GEELBEKSVLEI PLAAS ΕN TERUG NA MORESON PLAAS, LINKS NA PENTLANDS EN ARIESKRAAL PLASE, REGS NA JUTLAND PLAAS, LINKS NA ARUMDALE PLAAS, LINKS NA KENTUCKY PLAAS EN TERUG NA LORRAINE PLAAS (HUXTER), LINKS NA DENNEGEUR PLAAS, LINKS NA FLIGHT FARM. LINKS NA DENNEGEURSKOOL, REGS NA APPLETHWAITE PLAAS, LINKS NA REMHOOGTE PLAAS, LINKS NA EBENAESER PLAAS, REGS NA ELDORADO PLAAS, REGS NA ONDER MISPAH PLAAS, LINKS NA MON DESIR PLAAS, LINKS NA OCEANIC PLAAS EN PANORAMA, LINKS NA BO-MISPAH, LINKS NA GELUKWAARTS PLAAS VILJOENSHOOP PAD EN TERUG OOR DIESELFDE ROETE. N57.GRABOUW - UMTATA ------FROM GRABOUW TAXI RANK TO WORCESTER STREET, LEFT TO MAIN ROAD, LEFT TO R321 TO VILLIERSDORP TO WORCESTER AND RIGHT ON N1 TO BEAUFORT WEST TURN RIGHT TO ABEDEEN LEFT ON N10 TO GRAAFF-REINET, THROUGH TO CRADOCK TO ON R61 TARKASTAD TO QUEENSTOWN TO COFIMVABA TO NGCOBO TO UMTATA AND RETURN ON THE SAME ROUTE. F8.GRABOUW - SOMERSET WEST _____

FROM TAXI RANK IN GRABOUW, LEFT INTO WORCESTER STREET, INTO MAIN ROAD, RIGHT INTO OLD CAPE ROAD, LEFT INTO GAFFLEY ROAD, RIGHT INTO BOS STREET, LEFT INTO OLD CAPE ROAD, RIGHT ONTO N2, ALONG N2 TOWARDS SOMERSET WEST, RIGHT INTO VICTORIA STREET, LEFT INTO SARGEANT STREET, RIGHT INTO OAK STREET, LEFT INTO SPYKER STREET, RIGHT INTO DE BEERS LANE TO SOMERSET WEST RAILWAY STATION, INTO VICTORIA STREET, RIGHT INTO MAIN ROAD TO SHOPRITE SOMERSET WEST AND RETURN ALONG THE SAME ROUTE SUBJECT TO THE CONDITION THAT PASSENGERS ARE ONLY DROPPED-OFF IN SOMERSET WEST AND NOT PICKED-UP. 698.GRABOUW - HERMANUS _____ VANAF TAXI STAANPLEK TE SHOPRITE GRABOUW, LINKS IN HOOFWEG, REGS IN N2, REGS NA HELDERFONTEIN, REGS NA GLEN FRUIN PLAAS, LINKS NA KROMCO FABRIEK ΕN DE RUST PLAAS, TERUG NA N2, LINKS NA LEBANON, TERUG NA N2, LINKS NA HOUWHOEK, TERUG NA N2, LINKS NA BOTRIVIER, TERUG NA N2, LINKS NA HERMANUS PAD, LANGS HERMANUS PAD TOT BY HERMANUS EN TERUG OOR DIESELFDE ROETE. 949.GRABOUW - VILLIERSDORP ------FROM TAXI RANK AT SHOPRITE GRABOUW, LEFT INTO MAIN ROAD, LEFT AT ELGIN STATION, INTO VYEBOOM ROAD, ALONG VYEBOOM ROAD TO TAXI RANK IN VILLIERSDORP AND RETURN ALONG THE SAME ROUTE. 981.GRABOUW - KLEIENMOND -----FROM TAXI RANK IN GRABOUW, LEFT INTO WORCESTER STREET, LEFT INTO MAIN ROAD. ONTO N2, LEFT AT GRAVEL ROAD AT BOTRIVER (R43), RIGHT INTO R44, ALONG R44 TO MAIN ROAD KLEINMOND, RIGHT INTO FYNBOS STREET TO SQUATTER CAMP AT KLEINMOND AND RETURN ALONG THE SAME ROUTE. R20.GRABOUW - ROOIDAKKE _____ FROM GRAVEL ROAD ROOIDAKKE SQUATTER CAMP GRABOUW, INTO STEENBRAS ROAD, RIGHT INTO OLD CAPE ROAD, INTO HILLSIDE MAIN ROAD, INTO MELROSE PLACE, RIGHT INTO BOS STREET, LEFT GAFLEY STREET, RIGHT INTO OLD CAPE ROAD, LEFT INTO WORCESTER STREET TO TAXI RANK IN THE PLAIN GRABOUW AND RETURN ALONG THE SAME ROUTE. D92.GRABOUW - CALEDON _____ FROM TAXI RANK ON THE PLAIN GRABOUW, LEFT INTO WORCESTER STREET, LEFT TNTO MAIN ROAD, ALONG MAIN ROAD, LEFT ONTO N2, ALONG N2 TO CALEDON, RIGHT INTO HOOP STREET TURN-OFF, ALONG HOOP STREET TO POST OFFICE IN HOOP STREET CALEDON AND RETURN ALONG THE SAME ROUTE. CHARTER SERVICE _____ FROM GRABOUW TO POINTS WITHIN THE R.S.A AND RETURN ALONG THE SAME ROUTE. THE FOLLOWING CONDITIONS WILL BE IMPOSED ON THIS MINIBUS-TAXI OPERATING LICENCE IN TERMS OF SECTION 57(5) OF THE NLTA: ** A) THAT THE SERVICE AUTHORIZED BY THE OPERATING LICENCE IS PROVIDED ON A DAILY BASIS. WHERE THE VEHICLE IS INOPERATIVE FOR A PERIOD OF MORE THAN Α WEEK, THE ONUS IS ON THE OPERATOR TO INFORM THE REGULATORY ENTITY AND THE OFFICE OF THE PROVINCIAL TRANSPORT REGISTRAR OF SUCH INACTIVITY. B) THAT THE OPERATOR ONLY PROVIDES MINIBUS-TAXI TYPE SERVICES ON THE

ROUTE (S) AUTHORIZED BY THE OPERATING LICENCE. THE FOLLOWING CONDITIONS WILL BE IMPOSED ON THIS LONG DISTANCE OPERATING LICENCES IN TERMS OF SECTION 57(5) OF THE NLTA: ** A) THAT NO ADDITIONAL FUEL TANK TO BE AFFIXED TO THE VEHICLE AND NO ADDITIONAL FUEL BE KEPT IN THE VEHICLE IN EXCESS OF THE CAPACITY OF THE NORMAL TANK. B) THE OPERATING LICENCE WILL BE SUMMARILY CANCELLED IN THE EVENT OF THE OPERATOR RESIGNING FROM THE ASSOCIATION WHO PROVIDED THE SUPPORT LETTER FOR THE GRANTING OF THE APPLICATION, BAR CASES WHERE THE OPERATOR IS CURRENTLY REGISTERED AS A NON-MEMBER. C) THAT ON THE FORWARD JOURNEY, NO PASSENGERS ARE PICKED UP AFTER THE VEHICLE LEAVES THE LOADING POINT (RANK AT ORIGIN POINT OF JOURNEY) BAR CASES WHERE OTHER PICK UP POINTS ARE SPECIFIED IN THE OPERATING LICENCE D) THAT ON THE RETURN JOURNEY, NO PASSENGERS ARE LOADED ONCE THE VEHICLE LEAVES THE LOADING POINT SPECIFIED IN THE OPERATING LICENCE (B-POINT), BAR CASES WHERE OTHER PICK UP POINTS ARE SPECIFIED IN THE OPERATING LICENCE. THE FOLLOWING CONDITIONS WILL BE IMPOSED ON THIS CHARTER OPERATING LICENCES IN TERMS OF SECTION 57(5) OF THE NLTA: ** A) WHERE A CHARTER AUTHORITY IS ISSUED, THE HOLDER MUST ENSURE THAT THE PASSENGER LIST AND A COPY OF THE IDENTIFY DOCUMENT OF EACH PASSENGERS IS KEPT IN THE VEHICLE, BAR WEDDINGS, FUNERALS AND SPORTING TRIPS WHERE IT IS IMPOSSIBLE TO DETERMINE WHO WILL MAKE USE OF THE SERVICE . B) NO MUNICIPAL RANKS OR BUS TERMINALS TO BE VISITED. C) THE HOLDER OF THIS LICENCE IS PROHIBITED FROM ENTERING INTO ANY AGREEMENT WHEREBY ANOTHER PARTY IS PERMITTED TO UNDERTAKE ROAD TRANSPORTATION FOR OWN GAIN UNDER AUTHORITY OF THIS LICENCE. D) THE AUTHORITY IS REVIEWABLE AT ANY TIME. E) THE AUTHORITY DOES NOT ENTITLE THE OPERATOR TO RENDER ANY FORM OF MINIBUS TAXI-TYPE SERVICE: BUS SERVICE, SCHOLAR SERVICE AND STAFF SERVICE. F) IF THE OPERATING LICENCE SPECIFIES AN AREA FOR PICKING UP PASSENGERS SUCH A VEHICLE MAY: 1) LEAVE THE AREA OR ZONE DESCRIBED IN THE OPERATING LICENCE IF, ON THE RETURN JOURNEY, IT IS TO CARRY THE SAME PASSENGERS THAT IT CARRIES ON THE OUTWARD JOURNEY OR IF THE VEHICLE IS TO RETURN TO THAT AREA EMPTY; 2) PICK UP PASSENGERS OUTSIDE THAT AREA OR ZONE IF THE FARE IS PRE-BOOKED AND THE PASSENGERS WILL RETURN TO SUCH AREA. G) THAT THE SERVICE AUTHORIZED BY THE OPERATING LICENCE IS PROVIDED ON A DAILY BASIS. WHERE THE VEHICLE IS INOPERATIVE FOR A PERIOD OF MORE THAN Α WEEK, THE ONUS IS ON THE OPERATOR TO INFORM THE REGULATORY ENTITY AND THE OFFICE OF THE PROVINCIAL TRANSPORT REGISTRAR OF SUCH INACTIVITY. GENERIC CONDITIONS. * * * * * * * * * * * * * * * * * * A) A DUPLICATE ORIGINAL OPERATING LICENCE MARKED "FOR THE FILE" HAS BEEN ISSUED FOR THE SAME VEHICLE. THE SERIAL NUMBER OF THIS FACE VALUE DOCUMENT IS 8495838. THIS DUPLICATE DOCUMENT MUST BE KEPT IN A SAFE PLACE BY THE

OPERATOR (NOT IN THE VEHICLE) AND CANNOT BE USED TO PROVIDE ANY FORM OF PUBLIC TRANSPORT SERVICE. B) WHERE THE ORIGINAL OPERATING LICENCE "MARKED FOR THE VEHICLE" IS LOST OR DAMAGED, THE HOLDER MUST IMMEDIATELY APPLY FOR A DUPLICATE OPERATING LICENCE. THE DUPLICATE ORIGINAL OPERATING LICENCE MARKED "FOR THE FILE" MAY HOWEVER BE USED BY THE OPERATOR DURING COURT CASES TO SHOW THAT THE VEHICLE IS LINKED TO A VALID OPERATING LICENCE. C) WHERE THE DUPLICATE ORIGINAL OPERATING LICENCE MARKED "FOR THE FILE" IS USED TO PROVIDE A PUBLIC TRANSPORT SERVICE WITH A VEHICLE NOT SPECIFIED THEREIN (DIFFERENT REGISTRATION, CHASSIS OR ENGINE NUMBER), THE OPERATING LICENCE WILL BE SUMMARILY WITHDRAWN USING THE PROVISIONS OF SECTION 79 OF THE NATIONAL LAND TRANSPORT ACT (ACT NO.5 OF 2009). IN SUCH CASES, THE OPERATOR WILL HAVE TO SURRENDER BOTH ORIGINAL OPERATING LICENCES AS WELL AS DISTINGUISHING MARKS RELATING TO THE SERVICE. D) THAT PASSENGERS ARE NOT PICKED UP AT ANY OTHER MINIBUS-TAXI FACILITY OTHER THAN THOSE SPECIFIED IN THE OPERATING LICENCE. E) THE OPERATOR MUST ENSURE THAT THE DRIVER OF THE VEHICLE SPECIFIED IN THE OPERATING LICENCE IS PROPERLY LICENCED AND HOLD THE REQUIRED PROFESSIONAL DRIVING PERMIT (PRDP). F) THE OPERATOR OR HIS OR HER AUTHORISED EMPLOYEES MAY NOT THREATEN OR INTIMIDATE ANY PERSON OR FELLOW OPERATORS. G) WHERE THE OPERATOR OR HIS OR HER AUTHORISED EMPLOYEES IS INVOLVED IN VIOLENT CONFRONTATIONS, THE OPERATING LICENCE WILL BE SUMMARILY CANCELLED USING THE PROVISIONS OF SECTION 79 OF THE NLTA. H) THE OPERATOR AND HIS OR HER AUTHORISED EMPLOYEES MAY NOT DISRUPT ANY GOVERNMENT MEETINGS. I) THAT THE OPERATOR AND HIS OR HER AUTHORISED EMPLOYEES ALWAYS MAINTAIN GOOD RELATIONS WITH THE GOVERNMENT DEPARTMENTS. J) THAT THE SERVICE AUTHORIZED BY THE OPERATING LICENCES IS AT ALL TIMES PROVIDED IN A MANNER THAT IS SAFE FOR PASSENGERS AND THAT PASSENGERS ARE AΤ ALL TIMES TREATED WITH RESPECT AND DIGNITY. K) THAT THE OPERATING LICENCE ONLY BE USED IN RESPECT OF THE VEHICLE SPECIFIED THEREIN. L) THAT THE OPERATOR AT ALL TIMES ADHERES TO THE CODE OF CONDUCT AND MINIMUM STANDARD CONSTITUTION FOR MINIBUS TAXIS AS SPECIFIED BY THE OFFICE OF THE PROVINCIAL TRANSPORT REGISTRAR. M) THAT THE SERVICE AUTHORIZED BY THE OPERATING LICENCE IS PROVIDED WITH Α VEHICLE THAT IS AT ALL TIMES COMPLIANT WITH THE CONDITIONS OF THE NATIONAL ROAD TRAFFIC ACT (93 OF 1996) AND THE NATIONAL LAND TRANSPORT ACT (ACT 5 OF 2009). N) THAT THE OPERATOR ONLY DISPLAYS THE LOGO OF THE ASSOCIATION HE OR SHE IS REGISTERED WITH. O) THE OPERATING LICENCE WILL BE SUMMARILY CANCELLED IN THE EVENT OF THE OPERATOR RESIGNING FROM THE ASSOCIATION WHO PROVIDED THE SUPPORT LETTER FOR THE GRANTING OF THE APPLICATION. P) THAT THE OPERATOR ONLY PROVIDES PUBLIC TRANSPORT SERVICES ON THE ROUTE(S) AUTHORIZED BY THE OPERATING LICENCE.

Q) IN THE EVENT OF THE OPERATOR BEING DEREGISTERED BY THE OFFICE OF THE PROVINCIAL TRANSPORT REGISTRAR, THE OPERATING LICENCE WILL BE CANCELLED IMMEDIATELY. R) THAT THE VEHICLE LINKED TO THE OPERATING LICENCE, WHILST IN A PUBLIC TRANSPORT FACILITY IS OPERATED IN ACCORDANCE WITH THE MANAGEMENT PRACTICES AND OR REGULATIONS THAT THE MUNICIPALITY HAS PUT IN PLACE AT THE FACILITY. S) THE VEHICLE IDENTIFIED IN THIS OPERATING LICENCE IS REGISTERED IN THE NAME OF THE OPERATING LICENCE HOLDER T) THE VEHICLE SPECIFIED IN THIS OPERATING LICENCE MUST EITHER BE REGISTERED IN THE NAME OF THE OPERATING LICENCE HOLDER OR THE HOLDER MUST BE REGISTERED AS THE OPERATOR OF THAT VEHICLE IN TERMS OF A VEHICLE LEASE AGREEMENT. WHERE SUCH A LEASE AGREEMENT IS TERMINATED PREMATURELY THE OPERATING LICENCE WILL BE SUSPENDED UNTIL A NEW VEHICLE IS PROCURED OR UNTIL A NEW LEASE AGREEMENT IS ENTERED INTO. ADDITIONAL AUTHORITY _____ SCHOLAR TRANSPORT - GRABOUW - BOLAND COLLEGE CALEDON _____ FROM PLACE OF BUSINESS 3798 CHRIS PETRE STREET, MELROSE PLACE, GRABOUW PICKING UP STUDENTS IN GRABOUW AREA AND TAKING THEM TO BOLAND COLLEGE, CALEDON AND RETURN. TIME-TABLE _____ MORNING; 06:30 - 07:30 AFTERNOON: 16:00 - 17:30 OP.8251091. (2) MAKALENI ATHE-ANATHI AA ID NO 9310185621087. (3) DISTRICT: WYNBERG. POSTAL ADDRESS: 25 BLOCK F, LANGA, LANGA, 7455. (4) NEW APPLICATION. (5) 1 X 16 PASSENGERS. (6) THE CONVEYANCE OF OTHER. (7) AUTHORITY: CHARTER SERVICE _____ FROM PLACE OF BUSINESS SITUATED AT 10 SIQALO COURT, 25 BOLCK F, LANGA WITHIN A RADIUS OF 35KM TO POINTS WITHIN THE RSA AND RETURN. OP.8251092. (2) NTSHAYI ZOLA Z ID NO 7111215760081. (3) DISTRICT: WYNBERG. POSTAL ADDRESS: EUROPE, GUGULETU, GUGULETU, 7750. (4) NEW APPLICATION. (5) 1 X 16 PASSENGERS. (6) THE CONVEYANCE OF OTHER. (7) AUTHORITY: CHARTER SERVICE _____ FROM PLACE OF BUSINESS SITUATED AT E1047A EUROPE, GUGULETHU WITHIN A RADIUS OF 35KM TO POINTS WITHIN THE RSA AND RETURN. OP.8251093. (2) NGQONO NOCAWE SYLVIA NS ID NO 4902280703086. (3) DISTRICT: KUILSRIVIER. POSTAL ADDRESS: 767 PRIR RODGER CLOSE, NEW CROSS ROADS, GUGULETU, 7700. (4) NEW APPLICATION. (5) 1 X 15 PASSENGERS. (6) THE CONVEYANCE OF TAXI PASSENGERS. (7) AUTHORITY: L68 SUBURBAN BLISS - ATHLONE _____

FROM TAXI RANK SITUATED AT SUBURBAN BLISS, LEFT INTO SYMPHONY ROAD, RIGHT INTO HINDLE ROAD, RIGHT ONTO R300, RIGHT ONTO N2 ALONG N2, LEFT INTO BORCHARDS QUARRY ROAD, RIGHT INTO NY108, INTO KLIPFONTEIN ROAD, LEFT INTO OLD KLIPFONTEIN ROAD TO INTERCHANGE ALONG THE RAILWAY STATION ATHLONE AND RETURN ALONG THE ROUTE SUBJECT TO THE CONDITION THAT NO PASSENGERS ARE LOADED IN DELFT & MAIN ROAD AFTER THE VEHICLE LEAVES SUBURBAN BLISS RANK. L69 SUBURBAN BLISS - MOWBRAY _____ FROM TAXI RANK SITUATED AT SUBURBAN BLISS, LEFT INTO SYMPHONY ROAD, RIGHT INTO HINDLE ROAD, RIGHT ONTO R300, RIGHT ONTO N2, ALONG N2, LEFT INTO BORCHARDS QUARRY ROAD, RIGHT INTO NY108, INTO KLIPFONTEIN ROAD ALONG KLIPFONTEIN ROAD WHICH BECOMES DURBAN ROAD, INTO PETERS ROAD, MOWBRAY AND RETURN ALONG THE SAME ROUTE SUBJECT TO THE CONDITION THAT NO PASSENGERS ARE LOADED IN DELFT & MAIN ROAD AFTER THE VEHICLE LEAVES SUBURBAN BLISS RANK. L71 SUBURBAN BLISS - CAPE TOWN -------FROM TAXI RANK SITUATED AT SUBURBAN BLISS, LEFT INTO SYMPHONY ROAD, RIGHT INTO HINDLE ROAD, RIGHT INTO R300, RIGHT ONTO N2 WHICH BECOMES SETTLERS WAY, EASTERN BOULEVARD, LEFT INTO OSWALD PIROW ROAD, RIGHT ONTO THE CAPE TOWN STATION DECK AND RETURN ALONG THE SAME ROUTE SUBJECT TO THE CONDITION THAT NO PASSENGERS ARE LOADED IN DELFT AND MAIN ROAD AFTER THE VECHICLE LEAVES SURBURBAN BLISS RANK. K76 SUBURBAN BLISS - KILLARNEY _____ FROM TAXI RANK AT SUBURBAN BLISS, LEFT INTO SYMPHONY ROAD, RIGHT INTO HINDLE ROAD, RIGHT INTO R300, RIGHT INTO N2, RIGHT INTO VANGUARD DRIVE, LEFT AT OFF RAMP INTO BOSMANSDAM ROAD, PROCEED ALONG BOSMANSDAM ROAD, RIGHT INTO MARINE TO BLUE PETER HOTEL, BLAAUWBERG, PROCEED ALONG MARINE DRIVE ΤO MELKBOSSTRAND, PROCEED OVER THE R27, WEST COAST ROAD TO N7, RIGHT INTO N7 TO POTSDAM ROAD TO TAXI RANK AT KILLARNEY AND RETURN ALONG THE SAME ROUTE. OP.8251095. (2) KHUMALO MPUMELELO DANIEL MD ID NO 5605075840083. (3) DISTRICT: CAPE TOWN. POSTAL ADDRESS: 11 MENDELSON WAY, MANDALAY, 7785. (4) CHANGE OF PARTICULARS, PERMIT NO. 502199/3 FROM KHUMALO MPUMELELO DANIEL MD (15 X PASSENGERS, DISTRICT: CAPE TOWN). (5) 1 X 15 PASSENGERS. (6) THE CONVEYANCE OF TAXI PASSENGERS. (7) AUTHORITY: Permit No. 502199/3 I16 MOWBRAY - NYANGA FROM TAXI RANK MOWBRAY EASTERN SIDE, LEFT INTO DURBAN ROAD. LEFT INTO LIESBEECK PARKWAY, RIGHT INTO SETTLERS WAY, TAKE OFF-RAMP LEFT ONTO DUINEFONTEIN ROAD WHICH BECOMES MODDERDAM ROAD, RIGHT INTO VALHALLA DRIVE WHICH BECOMES NY1, LEFT INTO NY108, RIGHT INTO NY 6, LEFT INTO NY 5 TO TAXI RANK AT NYANGA AND RETURN ALONG THE SAME ROUTE. AMENDMENT OF ROUTE _____ L71 SUBURBAN BLISS - CAPE TOWN _____ FROM TAXI RANK SITUATED AT SUBURBAN BLISS, LEFT INTO SYMPHONY ROAD, RIGHT INTO HINDLE ROAD, RIGHT INTO R300, RIGHT ONTO N2 WHICH BECOMES SETTLERS WAY, EASTERN BOULEVARD, LEFT INTO OSWALD PIROW ROAD, RIGHT ONTO THE CAPE TOWN STATION DECK AND RETURN ALONG THE SAME ROUTE SUBJECT TO THE

CONDITION

THAT NO PASSENGERS ARE LOADED IN DELFT AND MAIN ROAD AFTER THE VECHICLE

LEAVES SURBURBAN BLISS RANK. L69 SUBURBAN BLISS - MOWBRAY

FROM TAXI RANK SITUATED AT SUBURBAN BLISS, LEFT INTO SYMPHONY ROAD, RIGHT INTO HINDLE ROAD, RIGHT ONTO R300, RIGHT ONTO N2, ALONG N2, LEFT INTO BORCHARDS QUARRY ROAD, RIGHT INTO NY108, INTO KLIPFONTEIN ROAD ALONG KLIPFONTEIN ROAD WHICH BECOMES DURBAN ROAD, INTO PETERS ROAD, MOWBRAY AND RETURN ALONG THE SAME ROUTE SUBJECT TO THE CONDITION THAT NO PASSENGERS ARE LOADED IN DELFT & MAIN ROAD AFTER THE VEHICLE LEAVES SUBURBAN BLISS RANK. L68 SUBURBAN BLISS - ATHLONE _____ FROM TAXI RANK SITUATED AT SUBURBAN BLISS, LEFT INTO SYMPHONY ROAD, RIGHT INTO HINDLE ROAD, RIGHT ONTO R300, RIGHT ONTO N2 ALONG N2, LEFT INTO BORCHARDS QUARRY ROAD, RIGHT INTO NY108, INTO KLIPFONTEIN ROAD, LEFT INTO OLD KLIPFONTEIN ROAD TO INTERCHANGE ALONG THE RAILWAY STATION ATHLONE AND RETURN ALONG THE ROUTE SUBJECT TO THE CONDITION THAT NO PASSENGERS ARE LOADED IN DELFT & MAIN ROAD AFTER THE VEHICLE LEAVES SUBURBAN BLISS RANK. K76 SUBURBAN BLISS - KILLARNEY _____ FROM TAXI RANK AT SUBURBAN BLISS, LEFT INTO SYMPHONY ROAD, RIGHT INTO HINDLE ROAD, RIGHT INTO R300, RIGHT INTO N2, RIGHT INTO VANGUARD DRIVE, LEFT AT OFF RAMP INTO BOSMANSDAM ROAD, PROCEED ALONG BOSMANSDAM ROAD, RIGHT INTO MARINE TO BLUE PETER HOTEL, BLAAUWBERG, PROCEED ALONG MARINE DRIVE ΤO

MELKBOSSTRAND, PROCEED OVER THE R27, WEST COAST ROAD TO N7, RIGHT INTO N7 TO POTSDAM ROAD TO TAXI RANK AT KILLARNEY AND RETURN ALONG THE SAME ROUTE.

197 NYANGA - GAUTENG

FROM NYANGA TAXI RANK, TURN RIGHT INTO EMM'S DRIVE, TURN RIGHT INTO TERMINUS ROAD, TURN LEFT INTO NTLANGANISO ROAD, PROCEED STRAIGHT INTO M22, TURN RIGHT INTO R300, TURN RIGHT INTO N1 PAARL, INTO HUGUENOT TUNNEL, INTO WORCESTER INTO TOUWS RIVER INTO N1 LAINGSBURG, INTO N1 BEAUFORT WEST, TNTO N1 THEE SISTERS, INTO N1 RICHMOND, INTO HANOVER INTO COLESBURG, TURN LEFT INTO N1 INTO BLOEMFONTEIN, TURN RIGHT INTO CHURCH STREET, PROCEED STRAIGHT INTO TAXI RANK IN BLOEMFONTEIN DROP-OFF BACK INTO CHURCH STREET, TURN RIGHT INTO N1 INTO N5 INTO WINBURG, TURN LEFT INTO N1 INTO VENTERSBURG, INTO KROONSTAD N1, INTO THE TOLLGATE INTO SMITH STREET AND RETURN RIGHT INTO WANDERES STREET TO TAXI RANK IN GAUTENG AND RETURN. A53 NYANGA - UMTATA _____ FROM THE TAXI RANK IN NYANGA, INTO SITHANDDATU DRIVE, LEFT INTO ZWELITSHA DRIVE, LEFT INTO MILLER ROAD, RIGHT INTO OWEN ROAD, RIGHT INTO KLIPFONTEIN ROAD, LEFT INTO QUARRY ROAD, RIGHT INTO SETTLERS WAY (N2), LEFT ONTO R300, RIGHT ONTO N1, ALONG N1 TO BEAUFORT WEST, RIGHT ONTO R61, ALONG R61 TO ABERDEEN, LEFT ONTO R57 TO GRAAF-REINET, RIGHT ONTO R61 TO TAXI RANK IN UMTATA AND RETURN ALONG THE SAME ROUTE.


L70 SUBURBAN BLISS - CAPE TOWN

------FROM TAXI RANK SITUATED AT SUBURBAN BLISS LEFT INTO SYMPHONY ROAD, RIGHT INTO HINDLE ROAD, RIGHT ONTO R300, RIGHT ONTO N2 ALL ALONG N2, LEFT INTO BORCHARDS QUARRY ROAD, RIGHT INTO NY108, INTO KLIPFONTEIN ROAD ALONG KLIPFONTEIN ROAD WHICH BECOMES DURBAN ROAD, MOWBRAY, RIGHT INTO MAIN ROAD WHICH BECOMES VICTORIA ROAD, ALONG VICTORIA ROAD, WHICH BECOMES SIR LOWRY ROAD, RIGHT INTO OSWALD PIROW ROAD, LEFT ONTO THE CAPE TOWN STATION DECK DROP OFF AND RETURN ALONG THE SAME ROUTE SUBJECT TO THE CONDITION THAT NO PASSENGERS ARE LOADED IN DELFT & MAIN ROAD AFTER THE VEHICLE LEAVES SUBURBAN BLISS RANK. OP.8251097. (2) NGCOKO MFUNDISI M ID NO 7101075559087. (3) DISTRICT: WYNBERG. POSTAL ADDRESS: 11 MENDELSON WAY, MANDALAY, 7785. (4) NEW APPLICATION. (5) 1 X 15 PASSENGERS. (6) THE CONVEYANCE OF TAXI PASSENGERS. (7) AUTHORITY: N65 PHILIPPI - ATHLONE STATION _____ PHILLIPI STATION TAXI RANK: LEFT INTO INGULUBE STREET, LEFT INTO LANSDOWNE ROAD, RIGHT INTO DUINEFONTEIN ROAD, LEFT INTO KLIPFONTEIN ROAD, ALONG KLIPFONTEIN ROAD, UNTIL LEFT INTO OLD KLIPFONTEIN ROAD TO THE TAXI RANK ΤN ATHLONE AND RETURN ALONG THE SAME ROUTE. N66 PHILIPPI - MOWBRAY ------PHILLIPI STATION TAXI RANK: LEFT INTO INGULUBE STREET, LEFT INTO LANSDOWNE ROAD, RIGHT INTO DUINEFONTEIN ROAD, LEFT INTO KLIPFONTEIN ROAD, ALONG KLIPFONTEIN ROAD UNTIL IT BECOMES DURBAN ROAD TO TAXI RANK AT THE EASTERN SIDE OF MOWBRAY RAILWAY STATION MOWBRAY AND RETURN ALONG THE SAME ROUTE. N67 PHILIPPI - CAPE TOWN _____ PHILLIPI STATION TAXI RANK: LEFT INTO INGULUBE STREET, LEFT INTO LANSDOWNE ROAD, RIGHT INTO DUINEFONTEIN ROAD, LEFT N2 ALONG N2 SETTLERS WAY LEFT INTO OSWALD PIROW ROAD, RIGHT INTO TOP DECK CAPE TOWN RAILWAY STATION AND RETURN ALONG THE SAME ROUTE. OP.8251098. (2) KOTI MK MK ID NO 7602026890083. (3) DISTRICT: BELLVILLE. POSTAL ADDRESS: DAMBANANI STREET, LWR CROSSROADS, PHILLIPI, 5644. (4) ADDITIONAL AUTHORITY, PERMIT NO. 1795884/1 FROM KOTI MK MK (14 X PASSENGERS, DISTRICT: BELLVILLE). (5) 1 X 14 PASSENGERS. (6) THE CONVEYANCE OF TAXI PASSENGERS. (7) AUTHORITY: Permit No. 1795884/1 1 BELLVILLE - DURBANVILLE _____ FROM TAXI RANK AT BELLVILLE, LEFT INTO STATION ROAD, RIGHT INTO DURBAN ROAD WHICH BECOMES WILLIE VAN SCHOOR ROAD, LEFT INTO BILL BEZUIDENHOUT ROAD, RIGHT INTO TYGER VALLEY CENTRE, RIGHT INTO OLD OAK ROAD, LEFT INTO DURBANVILLE ROAD, RIGHT INTO WELLINGTON ROAD, LEFT INTO NEW STREET, RIGHT INTO DURBANVILLE TAXI RANK AND RETURN ALONG THE SAME ROUTE. 4 BELLVILLE - MOWBRAY _____

FROM THE TAXI RANK AT BELLVILLE, RIGHT INTO CHARL MALAN STREET, RIGHT TNTO BELRAIL ROAD, RIGHT INTO MODDERDAM ROAD WHICH BECOMES DUINEFONTEIN ROAD, RIGHT INTO KLIPFONTEIN ROAD, ALONG KLIPFONTEIN ROAD WHICH BECOMES DURBAN ROAD TO TAXI RANK AT MOWBRAY RAILWAY STATION AND RETURN ALONG THE SAME ROUTE. 40 BELLVILLE - WALLACEDENE _____ FROM TAXI RANK AT BELLVILLE RAILWAY STATION, RIGHT INTO CHARL MALAN STREET. RIGHT INTO VOORTREKKER ROAD, LEFT INTO OLD PAARL ROAD PAST BRACKENFELL, NORTHPINE, SCOTTSDENE TO WALLACEDENE TURN-OFF TO TAXI RANK WALLACEDENE AND RETURN ALONG THE SAME ROUTE. 175 BELLVILLE - EVERSDAL VANAF TAXI STAANPLEK TE BELLVILLE, IN CHARL MALANSTRAAT, REGS IN VOORTREKKERWEG, LINKS MET OU PAARLWEG, LINKS IN BILL BEZUIDENHOUT RYLAAN, REGS IN SUIKERBOSSIESTRAAT, LINKS IN OLD OAKWEG, REGS IN PANORAMAWEG, LINKS IN MOUNTAINVIEW, REGS IN EDELWEISSTRAAT, REGS IN KENDALWEG, REGS IN SONDAL OOR EVERSDALWEG IN MOPANIESTRAAT, LINKS IN BETHANIESTRAAT, REGS IN VYEBOOMSTRAAT EVERSDAL EN TERUG SOOS VOLG: REGS IN HEBRONSTRAAT, OOR EVERSDALWEG, IN CHANTELEUR OOR MOUNTAINVIEW IN PANORAMAWEG, OOR OLD OAKWEG, IN SONNEBLOMSTRAAT, LINKS IN BILL BEZUIDENHOUT RYLAAN, REGS IN OU PAARLWEG, REGS IN VOORTREKKERWEG, LINKS IN CHARL MALANSTRAAT NA STAANPLEK TE BELLVILLE SPOORWEGSTASIE. 601 BELLVILLE - WELGEMOED _____ FROM TAXI RANK AT BELLVILLE, INTO STATION ROAD, RIGHT INTO DURBAN ROAD, LEFT INTO A J WEST ROAD, LEFT INTO MARKET STREET, RIGHT INTO LANDROS STREET, LEFT INTO VOORTREKKER ROAD, RIGHT INTO LINCOLN AVE, LEFT INTO FRANS CONRADIE DRIVE, RIGHT INTO MIKE PIENAAR DRIVE, LEFT AT KARL BREMER TO DROP-OFF AND PICK-UP, LEFT INTO MIKE PIENAAR, INTO JIP DE JAGER DRIVE, RIGHT INTO VAN RIEBEECKHOF ROAD TO WELGEDACHT WELGEMOED TO DROP-OFF AND PICK-UP ONLY AND RETURN ALONG THE SAME ROUTE. 602 BELLVILLE - WELGEMOED FROM TAXI RANK AT BELLVILLE, INTO STATION ROAD, RIGHT INTO DURBAN ROAD, LEFT INTO A J WEST ROAD, LEFT INTO MARKET STREET, RIGHT INTO LANDROS STREET, LEFT INTO VOORTREKKER ROAD, RIGHT INTO LINCOLN AVE, LEFT INTO HENDRIK VERVOED ROAD, RIGHT INTO JIP DE JAGER DRIVE, RIGHT INTO VAN RIEBEECKHOF ROAD TO WELGEDACHT WELGEMOED TO DROP-OFF AND PICK-UP ONLY AND RETURN ALONG THE SAME ROUTE. 404 BELLVILLE - BLOEKOMBOS _____ FROM BELLVILLE TAXI RANK BELLVILLE, INTO CHARL MALAN STREET, RIGHT INTO VOORTREKKER ROAD, LEFT INTO OLD PAARL ROAD, RIGHT INTO NORTHPINE DRIVE, INTO BUITENSINGEL, INTO PARK AVE, INTO BOESAK STREET, RIGHT INTO FIRST GATE TO WALLACEDENE, INTO SECOND GATE INTO BLOEKOMBOS AND RETURN ALONG THE SAME ROUTE. 405 BELLVILLE - BLOEKOMBOS

-------FROM BELLVILLE TAXI RANK BELLVILLE, INTO CHARL MALAN STREET, RIGHT INTO VOORTREKKER ROAD, LEFT INTO OLD PAARL ROAD, RIGHT INTO BOTFONTEIN ROAD, LEFT INTO BOESAK STREET, RIGHT INTO FIRST GATE AT WALLACEDENE, INTO SECOND GATE AT BLOEKOMBOS AND RETURN ALONG THE SAME ROUTE. F77 BELLVILLE - MITCHELLS PLAIN _____ FROM TAXI RANK IN BELLVILLE, INTO CHARL MALAN STREET, RIGHT INTO VOORTREKKER ROAD, RIGHT INTO R300, ALONG R300, LEFT INTO AZ BERMAN ROAD, RIGHT INTO IMPERIAL ROAD, RIGHT INTO FIRST AVENUE TO MITCHELLS PLAIN TAXI RANK MITCHELLS PLAIN AND RETURN ALONG THE SAME ROUTE. P56 BELLVILLE - VREDEKLOOF FROM BELLVILLE PUBLIC TRANSPORT INTERCHANGE, BELLRAIL ROAD, LEFT MODDERDAM ROAD, RIGHT VOORTREKKER ROAD, LEFT INTO OLD PAARL, LEFT INTO BILL BEZUIDENHOUT, RIGHT INTO SUIKERBOSSIE ROAD, LEFT INTO OLD OAK, RIGHT INTO EVERSDAL/STELLENRYK, RIGHT INTO DE BRON, RIGHT INTO VREDEKLOOF, LEFT INTO BOULEVARD ROAD, RIGHT INTO DE BRON ROAD AND RETURN ALONG THE SAME ROUTE. H56 BELLVILLE - HERMANUS _____ VANAF HUURMOTORSTAANPLEK TE BELLVILLE, CHARL MALANSTRAAT REGS IN VOORTREKKERSTRAAT, REGS IN R300 LINKS N2, GAAN VOORT OP N2 NA SOMERSET WES, GRABOUW, BOTRIVIER LINKS IN HAWSTON, ZWELIHLE NA HERMANUS HUURMOTORSTAANPLEK EN TERUG OOR DIESELFDE ROETE. H57 BELLVILLE - WORCESTER VANAF HUURMOTORSTAANPLEK TE BELLVILLE, LINKS IN CHARL MALANSTRAAT REGS IN VOORTREKKERSTRAAT, LINKS IN R300, KUILSRIVIER SNELWEG REGS N1 VERBY PAARL TOT BY EERSTE ROBOT BY WORCESTER WAAR REGS GEDRAAI WORD IN BRANDWAGHTWEG, LANGS RABIELAAN, LINKS IN TULBAGHSTRAAT TOT BY HUURMOTORSTAANPLEK TE HOEK VAN BARING & TULBAGHSTRATE TE WORCESTER EN TERUG OOR DIESELFDE ROETE. 2 BELLVILLE - NYANGA -----FROM TAXI RANK AT BELLVILLE, RIGHT INTO CHARL MALAN STREET, RIGHT INTO BELRAIL ROAD, RIGHT INTO MODDERDAM ROAD, LEFT INTO BORCHARDS QUARRY ROAD, RIGHT INTO NY 108, LEFT INTO OWEN ROAD, LEFT INTO MILLERS ROAD, RIGHT INTO ZWELITSHA DRIVE, RIGHT INTO SITHANDATHU ROAD TO NYANGA TAXI RANK AND RETURN ALONG THE SAME ROUTE. ADDITIONAL AUTHORITY ------M42 BELLVILLE - EAST LONDON _____ FROM BELLVILLE VIA PAARL, WORCESTER, TOUWSRIVER, LAINGSBURG, LEEU GAMKA, BEAUFORT WEST, ABERDEEN, PEARSTON, SOMERSET EAST, COOKHOUSE, ADELAIDE, FORT BEAUFORT, ALICE, MIDDELDRIFT, KEISKAMMAHOEK, KING WILLIAM'S TOWN, BISHO ΤO EAST LONDON AND RETURN ALONG THE SAME ROUTE. J23 BELLVILLE - EAST LONDON _____ FROM BELLVILLE TAXI RANK INTO CHARL MALAN, RIGHT VOORTREKKER ROAD, RIGHT R300, LEFT N2, PROCEED ON N2 PAST SOMERST WEST, GRABOUW, CALEDON, RIVIERSONDEREND, RIVERSDAL, MOSSEL BAY, GEORGE, KNYSNA, PLETTENBERG BAY,

CONTINUES ON PAGE 162—PART 2



HUMANSDORP, PORT ELIZABETH, GRAHAMSTOWN INTO R72, ALONG R72 TO TAXI RANK IN EAST LONDON AND RETURN ALONG THE SAME ROUTE. G30 BELLVILLE - UMTATA _____ VANAF TAXI STAANPLEK TE BELLVILLE, IN CHARL MALANSTRAAT, REGS IN VOORTREKKERSTRAAT, LINKS IN R300, REGS IN N1, LANGS N1 TOT BY BEAUFORT-WES, REGS IN R61, LANGS R61 TOT BY ABERDEEN, LINKS IN R57 TOT BY GRAAFF-REINET. REGS IN R62, IN R61 TOT BY TAXI STAANPLEK TE UMTATA EN TERUG OOR DIESELFDE ROETE. R94 BELLVILLE - ROBERTSON FROM BELLVILLE STATION TRANSPORT INTERCHANGE OFF BELLRAIL ROAD, LEFT INTO BELLRAIL ROAD, RIGHT INTO CHARL MALAN STREET, LEFT INTO VOORTREKKER ROAD, RIGHT INTO DURBAN ROAD (NO PICK UP & DROP OFFS) RIGHT ONTO N1 OFF-RAMP ONTO THE N1 VIA HOOG STREET, LEFT INTO HOOG STREET VIA WORCESTER VIA R60 RIGHT INTO ROBERTSON TAXI RANK AND RETURN ALONG THE SAME ROUTE. N73 BELLVILLE - DU NOON _____ FROM BELLVILLE TAXI RANK INTO CHARL MALAN LEFT INTO VOORTREKKER RIGHT INTO DURBAN ROAD INTO FRANS CONRADIE INTO MCINTYRE, INTO PLATTEKLOOF ROAD INTO POTSDAM INTO DU NOON TAXI RANK AND RETURN ALONG THE SAME ROUTE. N88 BELLVILLE - WORCESTER _____ FROM BELLVILLE INTERCHANGE, VOORTREKKER, RIGHT DURBAN ROAD VIA N1, PAARL, WORCESTER, ROBERTSON, MONTAGUE TO ASHTON TAXI RANK AND RETURN ALONG THE SAME ROUTE. K57 BELLVILLE - LOWER CROSS ROADS ______ FROM TAXI RANK AT BELLVILLE RIGHT INTO CHARL MALAN STREET RIGHT INTO BELRAIL ROAD RIGHT INTO MODDERDAM ROAD LEFT INTO BORCHARDS QUARRY ROAD RIGHT INTO NY108 LEFT INTO OWEN ROAD LEFT INTO M5 DRIVE PROCEED TO PHILLIPI NGULUBE ROAD LEFT SYMPHONY ROAD PROCEED RIGHT STOCK ROAD LEFT NGWEBEBA ROAD AND RETURN THE SAME ROUTE. P72 BELLVILLE - SAMORA MACHEL _____ FROM BELLVILLE INTERCHANGE RIGHT INTO BELLRAIL ROAD, MODDERDAM ROAD, LEFT INTO BORCHARDS QUARRY, RIGHT MILLER N5, RIGHT NY 6, LEFT NY 108, LET NY 1, RIGHT LANSDOWNE LEFT IN DUINEFONTEIN EXT, LEFT INTO VANGUARD DRIVE, LEFT INTO OLIVER TAMBO DRIVE TO RANK AND RETURN ALONG THE SAME ROUTE. Q74 BELLVILLE - CERES ------FROM BELLVILLE TAXI RANK CHARL MALAN ROAD, VOORTREKKER ROAD, R300, N1, KLAPMUTS ROAD TO WELLINGTON ROAD, R303 PAST HERMON, TULBAGH, WOLSELY TO CERES AND RETURN ALONG THE SAME ROUTE. DROP OFF ONLY, K91 BELLVILLE - GEORGE _____ FROM BELLVILLE INTERCHANGE, RIGHT INTO VOORTREKKER ROAD, R300, N2, SOMERSET WEST, GRABOUW, CALEDON, HEIDELBERG, MOSSELBAY TO GEORGE TAXI RANK AND

RETURN ALONG THE SAME ROUTE. K92 BELLVILLE - STELLENBOSCH FROM BELLVILLE INTERCHANGE LEFT INTO MODDERDAM ROAD, RIGHT INTO VOORTREKKER ROAD, THAT BECOMES STRAND STREET, LEFT INTO LABELLA ROAD, RIGHT INTO BOTTELARY ROAD, RIGHT INTO R304, JOINS BIRD ROAD, TO TAXI RANK AND RETURN ALONG THE SAME ROUTE. OP.8251099. (2) KOTI MK MK ID NO 7602026890083. (3) DISTRICT: BELLVILLE. POSTAL ADDRESS: DAMBANANI STREET, LWR CROSSROADS, PHILLIPI, 5644. (4) ADDITIONAL AUTHORITY, PERMIT NO. 1771002/2 FROM KOTI MK MK (14 X PASSENGERS, DISTRICT: BELLVILLE). (5) 1 X 14 PASSENGERS. (6) THE CONVEYANCE OF TAXI PASSENGERS. (7) AUTHORITY: Permit No. 1771002/2 BELLVILLE - CAPE GATE _____ FROM BELLVILLE INTERCHARGE, CHARL MALAN, LEFT VOORTREKKER ROAD RIGHT DURBANVILLE, RIGHT EVERSDAL, FROM EVERSDAL ROAD TO VREDEKLOOF WITH EVERSDAL ROAD WHICH BECOMES THE BRON ROAD TO THE BRON CENTRE DROP OFF CONTINUE WITH THE BRON ROAD LEFT INTO OKAVANGO ROAD INTO TRADE CENTRE AND DROP OFF RETURN ALONG THE SAME ROUTE TO BELLVILLE INTERCHANGE. 2 BELLVILLE - NYANGA -----FROM TAXI RANK AT BELLVILLE, RIGHT INTO CHARL MALAN STREET, RIGHT INTO BELRAIL ROAD, RIGHT INTO MODDERDAM ROAD, LEFT INTO BORCHARDS QUARRY ROAD, RIGHT INTO NY 108, LEFT INTO OWEN ROAD, LEFT INTO MILLERS ROAD, RIGHT INTO ZWELITSHA DRIVE, RIGHT INTO SITHANDATHU ROAD TO NYANGA TAXI RANK AND RETURN ALONG THE SAME ROUTE. 4 BELLVILLE - MOWBRAY _____ FROM THE TAXI RANK AT BELLVILLE, RIGHT INTO CHARL MALAN STREET, RIGHT INTO BELRAIL ROAD, RIGHT INTO MODDERDAM ROAD WHICH BECOMES DUINEFONTEIN ROAD, RIGHT INTO KLIPFONTEIN ROAD, ALONG KLIPFONTEIN ROAD WHICH BECOMES DURBAN ROAD TO TAXI RANK AT MOWBRAY RAILWAY STATION AND RETURN ALONG THE SAME ROUTE. 175 BELLVILLE - EVERSDAL _____ VANAF TAXI STAANPLEK TE BELLVILLE, IN CHARL MALANSTRAAT, REGS IN VOORTREKKERWEG, LINKS MET OU PAARLWEG, LINKS IN BILL BEZUIDENHOUT RYLAAN, REGS IN SUIKERBOSSIESTRAAT, LINKS IN OLD OAKWEG, REGS IN PANORAMAWEG, LINKS IN MOUNTAINVIEW, REGS IN EDELWEISSTRAAT, REGS IN KENDALWEG, REGS IN SONDAL OOR EVERSDALWEG IN MOPANIESTRAAT, LINKS IN BETHANIESTRAAT, REGS IN VYEBOOMSTRAAT EVERSDAL EN TERUG SOOS VOLG: REGS IN HEBRONSTRAAT, OOR EVERSDALWEG, IN CHANTELEUR OOR MOUNTAINVIEW IN PANORAMAWEG, OOR OLD OAKWEG, IN SONNEBLOMSTRAAT, LINKS IN BILL BEZUIDENHOUT RYLAAN, REGS IN OU PAARLWEG. REGS IN VOORTREKKERWEG, LINKS IN CHARL MALANSTRAAT NA STAANPLEK TE BELLVILLE SPOORWEGSTASIE.

ADDITIONAL AUTHORITY _____ M42 BELLVILLE - EAST LONDON _____ FROM BELLVILLE VIA PAARL, WORCESTER, TOUWSRIVER, LAINGSBURG, LEEU GAMKA, BEAUFORT WEST, ABERDEEN, PEARSTON, SOMERSET EAST, COOKHOUSE, ADELAIDE, FORT BEAUFORT, ALICE, MIDDELDRIFT, KEISKAMMAHOEK, KING WILLIAM'S TOWN, BISHO ТΟ EAST LONDON AND RETURN ALONG THE SAME ROUTE. J23 BELLVILLE - EAST LONDON _____ FROM BELLVILLE TAXI RANK INTO CHARL MALAN, RIGHT VOORTREKKER ROAD, RIGHT R300, LEFT N2, PROCEED ON N2 PAST SOMERST WEST, GRABOUW, CALEDON, RIVIERSONDEREND, RIVERSDAL, MOSSEL BAY, GEORGE, KNYSNA, PLETTENBERG BAY, HUMANSDORP, PORT ELIZABETH, GRAHAMSTOWN INTO R72, ALONG R72 TO TAXI RANK ΤN EAST LONDON AND RETURN ALONG THE SAME ROUTE. G30 BELLVILLE - UMTATA _____ VANAF TAXI STAANPLEK TE BELLVILLE, IN CHARL MALANSTRAAT, REGS IN VOORTREKKERSTRAAT, LINKS IN R300, REGS IN N1, LANGS N1 TOT BY BEAUFORT-WES, REGS IN R61, LANGS R61 TOT BY ABERDEEN, LINKS IN R57 TOT BY GRAAFF-REINET. REGS IN R62, IN R61 TOT BY TAXI STAANPLEK TE UMTATA EN TERUG OOR DIESELFDE ROETE. R94 BELLVILLE - ROBERTSON FROM BELLVILLE STATION TRANSPORT INTERCHANGE OFF BELLRAIL ROAD, LEFT INTO BELLRAIL ROAD, RIGHT INTO CHARL MALAN STREET, LEFT INTO VOORTREKKER ROAD, RIGHT INTO DURBAN ROAD (NO PICK UP & DROP OFFS) RIGHT ONTO N1 OFF-RAMP ONTO THE N1 VIA HOOG STREET, LEFT INTO HOOG STREET VIA WORCESTER VIA R60 RIGHT INTO ROBERTSON TAXI RANK AND RETURN ALONG THE SAME ROUTE. Q74 BELLVILLE - CERES _____ FROM BELLVILLE TAXI RANK CHARL MALAN ROAD, VOORTREKKER ROAD, R300, N1, KLAPMUTS ROAD TO WELLINGTON ROAD, R303 PAST HERMON, TULBAGH, WOLSELY TO CERES AND RETURN ALONG THE SAME ROUTE. DROP OFF ONLY. K91 BELLVILLE - GEORGE _____ FROM BELLVILLE INTERCHANGE, RIGHT INTO VOORTREKKER ROAD, R300, N2, SOMERSET WEST, GRABOUW, CALEDON, HEIDELBERG, MOSSELBAY TO GEORGE TAXI RANK AND RETURN ALONG THE SAME ROUTE. K92 BELLVILLE - STELLENBOSCH _____ FROM BELLVILLE INTERCHANGE LEFT INTO MODDERDAM ROAD, RIGHT INTO VOORTREKKER ROAD, THAT BECOMES STRAND STREET, LEFT INTO LABELLA ROAD, RIGHT INTO BOTTELARY ROAD, RIGHT INTO R304, JOINS BIRD ROAD, TO TAXI RANK AND RETURN ALONG THE SAME ROUTE. K57 BELLVILLE - LOWER CROSS ROADS FROM TAXI RANK AT BELLVILLE RIGHT INTO CHARL MALAN STREET RIGHT INTO BELRAIL ROAD RIGHT INTO MODDERDAM ROAD LEFT INTO BORCHARDS QUARRY ROAD

RIGHT INTO NY108 LEFT INTO OWEN ROAD LEFT INTO M5 DRIVE PROCEED TO PHILLIPI NGULUBE ROAD LEFT SYMPHONY ROAD PROCEED RIGHT STOCK ROAD LEFT NGWEBEBA ROAD AND RETURN THE SAME ROUTE. P72 BELLVILLE - SAMORA MACHEL _____ FROM BELLVILLE INTERCHANGE RIGHT INTO BELLRAIL ROAD, MODDERDAM ROAD, LEFT INTO BORCHARDS QUARRY, RIGHT MILLER N5, RIGHT NY 6, LEFT NY 108, LET NY 1, RIGHT LANSDOWNE LEFT IN DUINEFONTEIN EXT, LEFT INTO VANGUARD DRIVE, LEFT INTO OLIVER TAMBO DRIVE TO RANK AND RETURN ALONG THE SAME ROUTE. N88 BELLVILLE - WORCESTER _____ FROM BELLVILLE INTERCHANGE, VOORTREKKER, RIGHT DURBAN ROAD VIA N1, PAARL, WORCESTER, ROBERTSON, MONTAGUE TO ASHTON TAXI RANK AND RETURN ALONG THE SAME ROUTE. N73 BELLVILLE - DU NOON FROM BELLVILLE TAXI RANK INTO CHARL MALAN LEFT INTO VOORTREKKER RIGHT INTO DURBAN ROAD INTO FRANS CONRADIE INTO MCINTYRE, INTO PLATTEKLOOF ROAD INTO POTSDAM INTO DU NOON TAXI RANK AND RETURN ALONG THE SAME ROUTE. F77 BELLVILLE - MITCHELLS PLAIN ------FROM TAXI RANK IN BELLVILLE, INTO CHARL MALAN STREET, RIGHT INTO VOORTREKKER ROAD, RIGHT INTO R300, ALONG R300, LEFT INTO AZ BERMAN ROAD, RIGHT INTO IMPERIAL ROAD, RIGHT INTO FIRST AVENUE TO MITCHELLS PLAIN TAXI RANK MITCHELLS PLAIN AND RETURN ALONG THE SAME ROUTE. OP.8251106. (2) MCOSANA N N ID NO 6405095848086. (3) DISTRICT: WYNBERG. POSTAL ADDRESS: 7912 MLUMSULU STREET, PHILLIPI EAST, 7785. (4) NEW APPLICATION. (5) 1 X 16 PASSENGERS. (6) THE CONVEYANCE OF OTHER. (7) AUTHORITY: CHARTER SERVICE FROM PICK UP POINTS WITHIN A RADIUS OF 35KM FROM PLACE OF BUSINESS SITUATED AT 7912 HLUNGULU STREET, PHILIPPI EAST TO POINTS WITHIN THE RSA AND RETURN ALONG THE SAME ROUTE. OP.8251116. (2) RYK RD RD ID NO 5706020163082. (3) DISTRICT: GEORGE. POSTAL ADDRESS: 24 DALHIA STREET, PACALTSDORP, GEORGE, 6529. (4) NEW APPLICATION. (5) 1 X 15 PASSENGERS. (6) THE CONVEYANCE OF OTHER. (7) AUTHORITY: SCHOLAR SERVICE PICK UP IN RESIDENTIAL AREAS OF PACALTSDORP TO PACALTSDORP CRECHE AND RETURN. TIMETABLE _____ MORNING 06H00 AM - 06H45 AM AFTERNOON 14H00 PM - 16H00 PM CHARTER SERVICE ------FROM PLACE OF BUSINESS SITUATED AT 24 DAHLIA STREET PACALTSDORP WITH PICK UP POINT IN GEORGE TO PLACES IN THE RSA AND RETURN.

OP.8251124. (2) VISAGIE AUBREY AVERAL AA ID NO 6612145070088. (3) DISTRICT: ROBERTSON. POSTAL ADDRESS: KLAPPERBOSSTRAAT 8, DROEHEUWE, ROBERTSON, 6705 C/O ROBERTSON TAXI ASSOCIATION P/A 58 VAN ZYL STREET, ROBERTSON, 6705. (4) NEW APPLICATION. (5) 1 X 10 PASSENGERS. (6) THE CONVEYANCE OF TAXI PASSENGERS. (7) AUTHORITY: 686 ROBERTSON - ROBERTSON -------WITHIN THE MUNICIPAL AREA OF ROBERTSON. N35 ROBERTSON - ASHTON _____ VANAF TAXI STAANPLEK TE HOOPSTRAAT ROBERTSON REGS IN REITZSTRAAT, LINKS OP DIE R60 NA ASHTON EN TERUG OOR DIESELFDE ROETE. N36 ROBERTSON - MONTAGU _____ VANAF TAXISTAANPLEK TE HOOPSTRAAT, ROBERTSON, REGS IN REITZSTRAAT LINKS OP DIE R60 DEUR ASHTON OP R60 NA MONTAGU EN TERUG OOR DIESELFDE ROETE. N52 ROBERTSON - BELLVILLE _____ VANAF HUURMOTORSTAANPLEK TE VOORTREKKERSTRAAT ROBERTSON, OORKANT POLISIESTASIE, LINKS OP R60 TOT IN WORCESTER, HOOGSTRAAT, REGS LANGS HOOGSTRAAT TOT OP DIE N1, MET N1, LINKS MET DURBANWEG NA VOORTREKKERSTRAAT, LINKS IN VOORTEKKERSTRAAT, REGS IN CHARL MALAN TOT BY BELLVILLE HUURMOTORSTAANPLEK EN TERUG OOR DIESELFDE ROETE. Q30 MC GREGOR - MC GREGOR _____ FROM THE TAXI RANK IN HOOP STREET, LEFT IN PAUL KRUGER STREET, LEFT IN VOORTREKKER STREET AND RIGHT ON THE MAIN ROAD 290 TO MC GREGOR AND BACK. CHARTER SERVICE _____ VANAF PUNTE BINNE DIE LANDDROSDRISTRIK ROBERTSON NA PLEKKE GELEE BINNE DIE REPUBLIEK VAN SUID-AFRIKA EN TERUG NA DIE PLEK WAAR DIE GROEP IN DIE EERSTE INSTANSIE OPGELAAI IS. SCHOLAR SERVICE _____ CONVEYANCE OF LEARNERS OF DE VILLIERS PRIMARY SCHOOL, VERGESIG PRIMARY SCHOOL, DAGBREEK PRIMARY SCHOOL, LANGEBERG SECONDARY SCHOOL, ROBERTSON PRIMARY SCHOOL FROM THEIR RESIDENCES TO THEIR RESPECTIVE SCHOOLS AND RETURN. TIMETABLE _____ MORNING 06H30 - 08H15 AFTERNOON 12H00 - 15H20 STAFF SERVICE _____ CONVEYANCE OF STAFF IN THE EMPLOYMENT OF LANGEBERG AT ASHTON FOODS PTY (LTD) FROM THEIR RESIDENCES TO THE PREMISES OF LANGEBERG ASHTON FOOD PTY (LTD) AND RETURN. AS PER TIME TABLE. TIMETABLE SUMMER TIMES MORNING SHIFT 06H00 - 14H00 AFTERNOON SHIFT 14H00 - 22H00 NIGHT SHIFT 22H00 - 06H00AM

WINTER TIMES _____ DAY SHIFT 06H00 - 16H00 NIGHT SHIFT 17H00 - 03H00AM OP.8251128. (2) CONRADIE ANDRE JAKOBUS AJ ID NO 7302095121086. (3) DISTRICT: STELLENBOSCH. POSTAL ADDRESS: STELLENBOSCH STELLENBOSCH, 7600. (4) NEW APPLICATION. (5) 1 X 7 PASSENGERS. (6) THE CONVEYANCE OF OTHER. (7) AUTHORITY: TOURIST SERVICE _____ FROM PICK UP POINTS WITHIN A RADIUS OF 50 KILOMETERS FROM PLACE OF BUSINESS SITUATED AT 11 PAUL SAWER STREET, STELLENBOSCH, 7600 TO POINTS WITHIN THE RSA AND RETURN. OP.8251130. (2) MASAWE DANILE TORIETJIE DT ID NO 4611115556086. (3) DISTRICT: WYNBERG. POSTAL ADDRESS: U 261 SITE B, KHAYELITSHA, 7785. (4) NEW APPLICATION. (5) 1 X 15 PASSENGERS. (6) THE CONVEYANCE OF TAXI PASSENGERS. (7) AUTHORITY: 7 KHAYELITSHA - WYNBERG _____ FROM SITE C KHAYELITSHA VIA LANSDOWNE ROAD, INTO WETTON ROAD, LEFT INTO MORON ROAD TO TAXI RANK AT WYNBERG RAILWAY STATION AND RETURN AS FOLLOWS: INTO CHURCH STREET, RIGHT INTO EGHAM ROAD, RIGHT INTO WETTON ROAD, INTO LANSDOWNE ROAD TO SITE C KHAYELITSHA. 131 KHAYELITSHA - CLAREMONT FROM TAXI RANK AT KHAYELITSHA, LEFT INTO LANSDOWNE ROAD, ALONG LANSDOWNE ROAD, RIGHT INTO JAN SMUTS DRIVE, LEFT INTO TURFHALL ROAD, RIGHT INTO PRINCE ARTHUR ROAD, LEFT INTO LANSDOWNE ROAD WHICH BECOMES STANHOPE ROAD, RIGHT INTO STATION ROAD TO TAXI RANK AT CLAREMONT RAILWAY STATION AND RETURN ALONG THE SAME ROUTE. J06 KHAYELITSHA - FISH HOEK FROM SITE C TAXI RANK, TURN LEFT INTO LANSDOWNE ROAD, RIGHT INTO STEVE BIKO ROAD, LEFT TO SWARTKLIP ROAD, RIGHT TO BADEN POWELL DRIVE AROUND TRAFFIC CIRCLE AT PRINCE GEORGE DRIVE, INTO ROYAL ROAD, INTO BEACH ROAD INTO ATLANTIC ROAD MUIZENBERG, LEFT INTO MAIN ROAD TO FISH HOEK MAIN ROAD, LEFT INTO SURRAY, INTO BEACH ROAD, LEFT INTO TAXI RANK AT FISH HOEK STATION AND RETURN FROM TAXI RANK FISH HOEK STATION, RIGHT INTO STATION ROAD AND RIGHT INTO MAIN ROAD TO KHAYELITSHA TRANSVERSING THE SAME ROUTE ON THE RETURN JOURNEY SUBJECT TO THE FOLLOWING CONDITION: NO PICKING UP OF PASSENGERS AFTER LEAVING THE TAXI RANK ON THE FORWARD AND RETURN JOURNEY AND NO RANKING. E79 KUWAIT - HARARE _____ FROM TAXI RANK IN SITE C KUWAIT, LEFT INTO SOLOMON TSHUKU STREET, LEFT TNTO MAPHONGWANA AVE, RIGHT INTO LANSDOWNE ROAD, INTO LUZUKO AND DRIFTSAND, INTO OLD FAURE ROAD, BACK INTO LANSDOWNE ROAD, RIGHT INTO MEW WAY, LEFT INTO PAMA ROAD, RIGHT INTO KUSANA ROAD, RIGHT INTO MAKABENI ROAD, LEFT INTO

SPINE ROAD, LEFT INTO NTLAZANE ROAD, RIGHT INTO STEVE BIKO ROAD, LEFT INTO BUKWAYO ROAD, RIGHT INTO NCUMO ROAD, RIGHT INTO FUNZA STREET, INTO KUYASA, INTO WALTER SISULU ROAD, INTO MAKAYA OSCAR MPETHA, INTO TAMBO ROAD, INTO BATANDWA NDONDO ROAD TO HARARE AND RETURN ALONG THE SAME ROUTE. E80 KUWAIT - MAKAZA _____ FROM TAXI RANK IN SITE C KUWAIT, LEFT INTO SOLOMON TSHUKU STREET, LEFT TNTO MAPHONGWANA AVE, RIGHT INTO LANSDOWNE ROAD, INTO LUZUKO AND DRIFTSAND, INTO OLD FAURE ROAD, BACK INTO LANSDOWNE ROAD, RIGHT INTO MEW WAY, LEFT INTO PAMA ROAD, RIGHT INTO KUSANA ROAD, RIGHT INTO MAKABENI ROAD, LEFT INTO SPINE ROAD, INTO LWANDLE DRIVE, INTO ALBERTINA SISULU, INTO MONGEZI ROAD, INTO LAWULO, RIGHT INTO LANSDOWNE ROAD, INTO TUTUAVE, RIGHT INTO LINDELA ROAD TO MAKAZA AND RETURN ALONG THE SAME ROUTE. E81 KUWAIT - MACASSAR _____ FROM TAXI RANK IN SITE C KUWAIT, RIGHT INTO SOLOMON TSHUKU STREET, LEFT INTO LANSDOWNE ROAD, RIGHT INTO MEW WAY, LEFT INTO PAMA ROAD, LEFT INTO BONGA DRIVE (M45), INTO SULANI DRIVE, INTO NYATHI AVE, INTO LANSDOWNE ROAD, RIGHT INTO FUKUTHA ROAD, INTO CEKECHA ROAD TO MACASSAR AND RETURN ALONG THE SAME ROUTE. OP.8251132. (2) NDLEBE BONGANI B ID NO 7703036017087. (3) DISTRICT: KUILSRIVIER. POSTAL ADDRESS: 18 KUNENE CRESCENT, DELFT, 7100. (4) NEW APPLICATION. (5) 1 X 16 PASSENGERS. (6) THE CONVEYANCE OF OTHER. (7) AUTHORITY: CHARTER SERVICE FROM PICK UP POINTS SITUATED WITHIN A RADIUS OF 35KM FROM PLACE OF BUSINESS SITUATED AT NO. 18 KUNENE CRESCENT, DELFT TO POINTS WITHIN THE RSA AND RETURN. OP.8251134. (2) MAKUPULA CLIVE PUMEZO CP ID NO 8010245472080. (3) DISTRICT: WYNBERG. POSTAL ADDRESS: 881B15 STREET, WESTLAKE, WESTLAKE, 7945. (4) NEW APPLICATION. (5) 1 X 16 PASSENGERS. (6) THE CONVEYANCE OF OTHER. (7) AUTHORITY: CHARTER SERVICE _____ FROM PICK UP POINTS SITUATED WITHIN A RADIUS OF 35KM FROM PLACE OF BUSINESS SITUATED AT NO. 88 IBISI STREET, WEST LAKE TO POINTS WITHIN THE RSA AND RETURN. OP.8251137. (2) GELDENHUYS GERHARD ADRIAN GA ID NO 8006175064087. (3) DISTRICT: CAPE TOWN. POSTAL ADDRESS: 33 HIGHSTREET, HEIDELBERG, 6665. (4) ADDITIONAL AUTHORITY, PERMIT NO. 1806851/0 FROM GELDENHUYS GERHARD ADRIAN GA (60 X PASSENGERS, DISTRICT: CAPE TOWN). (5) 1 X 60 PASSENGERS. (6) THE CONVEYANCE OF OTHER. (7) AUTHORITY: Permit No. 1806851/0 LEARNER / SCHOLAR SERVICE ------

CONTRACT NO. B/WCED 1372/10: ROUTE NO. T489: TRANSPORTATION OF 71 LEARNERS OVER A RETURN DISTANCE OF 22.4 KM FROM KRUIS (IN SLANGRIVIER) TO KAIROS SECONDARY SCHOOL. SPECIFIC CONDITIONS FOR COMMERCIAL SERVICE CONTRACTS (CONTRACTS WITH THE WESTERN CAPE EDUCATION DEPARTMENT). -----A) THE OPERATING LICENCE WILL BE REVIEWED BY THE PROVINCIAL REGULATORY ENTITY AFTER A PERIOD OF 30 DAYS AND THIS COULD RESULT IN FURTHER CONDITIONS BEING IMPOSED ON THE OPERATING LICENCE TO ADDRESS SPECIFIC CONCERNS FROM INTERESTED AND AFFECTED PARTIES. B) THE HOLDER MUST AT ALL TIMES ADHERE TO THE CONDITIONS OF THE CONTRACT ISSUED BY THE WESTERN CAPE EDUCATION DEPARTMENT IN RESPECT OF WHICH THE OPERATING LICENCE HAS BEEN ISSUED. C) WHERE THE CONTRACT BETWEEN THE WESTERN CAPE EDUCATION DEPARTMENT AND THE OPERATING LICENCE HOLDER IS NOT RENEWED, THE AUTHORITY TO PROVIDE LEARNER TRANSPORT SERVICES WILL BE REMOVED FROM THE OPERATING LICENCE AND THE HOLDER MAY ONLY APPLY FOR THE RENEWAL OF THE OPERATING LICENCE IN RESPECT OF CHARTER SERVICES. D) WHERE THE CONTRACT BETWEEN THE WESTERN CAPE EDUCATION DEPARTMENT AND THE OPERATING LICENCE HOLDER IS TERMINATED PREMATURELY, THE ROUTES MENTIONED ΙN THE CONTRACT WILL BE REMOVED FROM THE OPERATING LICENCE. IN SUCH CASES, THE OPERATING LICENCE MUST BE HANDED IN TO THE PROVINCIAL REGULATORY ENTITY WITHIN 5 WORKING DAYS OF THE CONTRACT BEING CANCELLED ΒY THE WESTERN CAPE EDUCATION DEPARTMENT. E) WHERE THE CONTRACT WITH THE WESTERN CAPE EDUCATION DEPARTMENT IS AMENDED SO AS TO CHANGE THE AUTHORITY CONVEYED BY THE OPERATING LICENCE, OR TO EXTEND THE DURATION OF THE CONTRACT, THE CONTRACT MUST BE PRESENTED TO THE PROVINCIAL REGULATORY ENTITY WITHIN 5 WORKING DAYS FOR AMENDMENT. F) THAT A DEBRIEFING SESSION IS HELD EVERY SIX MONTHS WITH THE SCHOOL, AFFECTED LEARNERS AND PARENTS TO DISCUSS ISSUES RELATING TO THE QUALITY/SAFETY OF THE SERVICE PROVIDED IN TERMS OF THIS OPERATING LICENCE AND THAT CORRECTIVE ACTION IS TAKEN BY THE HOLDER OF THE OPERATING LICENCE WHERE REQUESTED BY THE SCHOOL OR WESTERN CAPE EDUCATION DEPARTMENT. MINUTES OF SUCH MEETINGS MUST BE KEPT BY THE PRINCIPAL OF THE SCHOOL AND CRITICAL ISSUES RELATING TO THE SERVICE, OR CASES WHERE CORRECTIVE ACTION HAS NOT BEEN TAKEN MUST BE BROUGHT TO THE ATTENTION OF THE PROVINCIAL REGULATORY ENTITY. G) WHERE THE SERVICE OR PART THEREOF IS SUB-CONTRACTED TO A THIRD PARTY, THE PROVINCIAL REGULATORY ENTITY MUST BE INFORMED OF THE DETAILS OF THE OWNER / OPERATOR AND VEHICLES TO BE USED FOR SUCH SPECIFIC OPERATIONS OR ROUTES. THE FOLLOWING CONDITION MUST BE IMPOSED ON THIS SCHOLAR OPERATING LICENCE IN TERMS OF SECTION 57(5) OF THE NLTA: _____ _____ A) THE HOLDER OF THE OPERATING LICENCE MAY TRANSPORT LEARNERS (AND PARENTS WHERE ALLOWED BY THE SCHOOL), AND TEACHERS TO DESTINATIONS ANYWHERE IN THE

WESTERN CAPE FOR PURPOSES OF EXCURSIONS, SPORTING TRIPS,

EDUCATIONAL TRIPS, SIGHTSEEING TRIPS AND OTHER RECREATIONAL TRIPS ARRANGED BY THE SCHOOL. IN SUCH CASES A LETTER FROM THE SCHOOL MUST BE KEPT IN THE VEHICLE AUTHORISING SUCH TRIPS. THE LETTER MUST ALSO CONTAIN THE NAMES OF ALL PASSENGERS AND THE PURPOSE OF THE TRIP. NOTE THAT OPERATORS PROVIDING SCHOLAR SERVICES ARE EXEMPTED FROM THE REQUIREMENT OF AN OPERATING LICENCE FOR ANY NON-DAILY (INTERMITTENT) TRIPS INVOLVING SCHOLARS (SECTION 53 OF THE NATIONAL LAND TRANSPORT ACT (ACT 5 OF 2009). B) A COPY OF THE IDENTIFICATION DOCUMENT/BIRTH CERTIFICATE OF EACH LEARNER AND A PASSENGER LIST SHOWING THE RESIDENTIAL ADDRESSES OF THE LEARNERS BE KEPT IN THE VEHICLE AT ALL TIMES; C) THAT THE SERVICE AUTHORIZED BY THE OPERATING LICENCE IS PROVIDED ON A DAILY BASIS. WHERE THE VEHICLE IS INOPERATIVE FOR A PERIOD OF MORE THAN Α WEEK, THE ONUS IS ON THE OPERATOR TO INFORM THE REGULATORY ENTITY. D) THAT THE SERVICE AUTHORIZED BY THE OPERATING LICENCE IS PROVIDED WITH Α VEHICLE THAT IS AT ALL TIMES COMPLIANT WITH THE CONDITIONS OF THE NATIONAL ROAD TRAFFIC ACT AND THE NATIONAL LAND TRANSPORT ACT (ACT 5 OF 2009). E) THAT THE SERVICE AUTHORIZED BY THE OPERATING LICENCE IS AT ALL TIMES PROVIDED IN A MANNER THAT IS SAFE FOR PASSENGERS AND THAT PASSENGERS ARE AT ALL TIMES TREATED WITH RESPECT AND DIGNITY. F) THAT THE OPERATING LICENCE ONLY BE USED IN RESPECT OF THE VEHICLE SPECIFIED THEREIN. G) THE OPERATOR MUST ENSURE THAT THE DRIVER OF THE VEHICLE SPECIFIED IN THE OPERATING LICENCE IS PROPERLY LICENCED AND HOLD THE REQUIRED PROFESSIONAL DRIVING PERMIT. H) THAT THERE IS AT ALL TIMES A FULLY STOCKED FIRST AID KIT IN THE VEHICLE AS WELL AS A FIRE EXTINGUISHER. I) THE VEHICLE MENTIONED IN THIS OPERATING LICENCE MUST BE TAKEN TO A MUNICIPAL TESTING STATION WITHIN 21 DAYS AFTER THE DATE OF ISSUE TO UNDERGO A ROADWORTHY TEST AND THIS MUST BE REFLECTED ON ENATIS. THEREAFTER, THE VEHICLE MUST BE TAKEN TO A MUNICIPAL TESTING STATION EVERY SIX MONTHS FOR Α ROADWORTHY TEST. J) IN THE CASE OF PRE-PRIMARY AND PRIMARY SCHOOL LEARNERS AND LEARNERS WITH PHYSICAL, MENTAL OR VISUAL DISABILITIES, A RESPONSIBLE ADULT (OTHER THAN THE DRIVER) MUST BE ON THE VEHICLE TO MANAGE LEARNERS. K) THE VEHICLE MUST BE MARKED FOR THE CONVEYANCE OF SCHOLARS. L) LEARNERS MAY NOT BE LOADED OR SET DOWN AT STOP STREETS, TRAFFIC INTERSECTIONS, LOADING ZONES OR ANY OTHER AREA PROHIBITED FOR THE LOADING OR OFF-LOADING OF PASSENGERS IN TERMS OF THE ROAD TRAFFIC ACT (ACT 93 OF 1996). M) DESPITE CONTRARY PROVISIONS IN THE NATIONAL ROAD TRAFFIC ACT, THE OPERATOR MAY NOT LOAD MORE THAN THE NUMBER OF LEARNERS SPECIFIED IN THIS OPERATING LICENCE. N) THE PRE MAY REVIEW OR AMEND THESE OPERATING LICENCE CONDITIONS AT ANY TIME. O) WHERE THE VEHICLE LINKED TO THE OPERATING LICENCE WAS REGISTERED IN ANOTHER PROVINCE, SUCH A VEHICLE MUST BE REGISTERED IN THE WESTERN CAPE

PROVINCE FOR AS LONG AS THE OPERATING LICENCE IS VALID. THIS MUST BE DONE WITHIN 3 MONTHS OF THE DATE OF ISSUE OF THE OPERATING LICENCE P) WHERE INFORMATION IS BROUGHT TO THE ATTENTION OF THE PRE THAT THE APPLICANT HAS SUBMITTED FALSE OR MISLEADING INFORMATION, THE OPERATING LICENCE WILL BE SUMMARILY WITHDRAWN USING THE PROVISIONS OF SECTION 79 OF THE NATIONAL LAND TRANSPORT ACT (ACT 5 OF 2009). GENERIC CONDITIONS. _____ A) A DUPLICATE ORIGINAL OPERATING LICENCE MARKED FOR THE FILE HAS BEEN ISSUED FOR THE SAME VEHICLE. THE SERIAL NUMBER OF THIS FACE VALUE DOCUMENT IS 1165486. THIS DUPLICATE DOCUMENT MUST BE KEPT IN A SAFE PLACE BY THE OPERATOR (NOT IN THE VEHICLE) AND CANNOT BE USED TO PROVIDE ANY FORM OF PUBLIC TRANSPORT SERVICE. B) WHERE THE ORIGINAL OPERATING LICENCE MARKED FOR THE VEHICLE IS LOST OR DAMAGED, THE HOLDER MUST IMMEDIATELY APPLY FOR A DUPLICATE OPERATING LICENCE. THE DUPLICATE ORIGINAL OPERATING LICENCE MARKED FOR THE FILE MAY HOWEVER BE USED BY THE OPERATOR DURING COURT CASES TO SHOW THAT THE VEHICLE IS LINKED TO A VALID OPERATING LICENCE. C) WHERE THE DUPLICATE ORIGINAL OPERATING LICENCE MARKED FOR THE FILE IS USED TO PROVIDE A PUBLIC TRANSPORT SERVICE WITH A VEHICLE NOT SPECIFIED THEREIN (DIFFERENT REGISTRATION, CHASSIS OR ENGINE NUMBER), THE OPERATING LICENCE WILL BE SUMMARILY WITHDRAWN USING THE PROVISIONS OF SECTION 79 OF THE NATIONAL LAND TRANSPORT ACT (ACT NO.5 OF 2009). IN SUCH CASES, THE OPERATOR WILL HAVE TO SURRENDER BOTH ORIGINAL OPERATING LICENCES AS WELL AS DISTINGUISHING MARKS RELATING TO THE SERVICE. D) THE OPERATOR MUST ENSURE THAT THE DRIVER OF THE VEHICLE SPECIFIED IN THE OPERATING LICENCE IS PROPERLY LICENCED AND HOLD THE REQUIRED PROFESSIONAL DRIVING PERMIT (PRDP). E) THAT THE OPERATOR AND HIS OR HER AUTHORISED EMPLOYEES ALWAYS MAINTAIN GOOD RELATIONS WITH THE GOVERNMENT DEPARTMENTS. F) THE VEHICLE SPECIFIED IN THIS OPERATING LICENCE MUST EITHER BE REGISTERED IN THE NAME OF THE OPERATING LICENCE HOLDER OR THE HOLDER MUST BE REGISTERED AS THE OPERATOR OF THAT VEHICLE IN TERMS OF A VEHICLE LEASE AGREEMENT. WHERE SUCH A LEASE AGREEMENT IS TERMINATED PREMATURELY THE OPERATING LICENCE WILL BE SUSPENDED UNTIL A NEW VEHICLE IS PROCURED OR UNTIL A NEW LEASE AGREEMENT IS ENTERED INTO. ADDITIONAL AUTHORITY CHARTER SERVICE _____ FROM PLACE OF BUSINESS 35 HIGH STREET, HEIDELBERG WITHIN A 80KM PICK UP RADIUS TO POINTS WITHIN THE RSA AND RETURN. OP.8251138. (2) APLENI ZAMIKHAYA GLADSTONE ZG ID NO 7106185598081. (3) DISTRICT: KUILSRIVIER. POSTAL ADDRESS: J7 NALEDI CRESCENT, NEW FLATS, MFULENI, 7100. (4) NEW APPLICATION. (5) 1 X 24 PASSENGERS. (6) THE CONVEYANCE OF OTHER. (7) AUTHORITY: CHARTER SERVICE _____ FROM PICK UP POINTS WITHIN A RADIUS OF 35 KILOMETERS FROM PLACE OF BUSINESS SITUATED AT J7 NALEDI CRESENT, MFULENI TO POINTS WITHIN THE RSA AND RETURN.

OP.8251140. (2) MGCOYI THEMBISA MILDRED TM ID NO 5210300529088. (3) DISTRICT: WYNBERG. POSTAL ADDRESS: 20 182 CHRIS HANI CRESCENT, MAKHAYA, KHAYELITSHA, 7784. (4) NEW APPLICATION. (5) 1 X 16 PASSENGERS. (6) THE CONVEYANCE OF OTHER. (7) AUTHORITY: CHARTER SERVICE _____ FROM PICK UP POINTS WITHIN A RADIUS OF 35 KILOMETERS FROM PLACE OF BUSINESS SITUATED AT 20-182 CHRIS HANI CRESENT MAKHAYA KHAYELITSHA 7748 TO POINTS WITHIN THE RSA AND RETURN. OP.8251147. (2) LANGA DANIEL D ID NO 3903035348087. (3) DISTRICT: WYNBERG. POSTAL ADDRESS: 69 NEW FLATS, HARBOUR ROAD, HOUT BAY, 7800. (4) ADDITIONAL AUTHORITY, PERMIT NO. 1751970/1 FROM LANGA DANIEL D (15 X PASSENGERS, DISTRICT: WYNBERG). (5) 1 X 15 PASSENGERS. (6) THE CONVEYANCE OF TAXI PASSENGERS. (7) AUTHORITY: Permit No. 1751970/1 19 WYNBERG - CONSTANTIA _____ FROM TAXI RANK IN STATION ROAD, WYNBERG INTO MAYNARD ROAD, LEFT INTO MAIN ROAD, RIGHT INTO CONSTANTIA ROAD, RIGHT INTO ALPHEN ROAD, LEFT INTO BROMMERSVLEI ROAD, LEFT INTO MAIN ROAD INTO CONSTANTIA AND RETURN. 563 WYNBERG - CONSTANTIA _____ FROM TAXI RANK AT WYNBERG RAILWAY STATION, WYNBERG INTO STATION ROAD, INTO MAYNARD ROAD, LEFT INTO MAIN ROAD, RIGHT INTO DESSIE ROAD, INTO GABRIEL ROAD, RIGHT INTO DOORDRIFT ROAD, INTO SPAANSCHEMAT RIVER ROAD, LEFT INTO KENDAL ROAD, RIGHT INTO EDISON ROAD, INTO HUXLEY ROAD, RIGHT INTO LADIES MILE ROAD, LEFT INTO SPAANSCHEMAT RIVER ROAD, CONSTANTIA AND RETURN AS FOLLOWS: RIGHT INTO NOVA CONTANTIA ROAD, INTO NOVA KLEIN, INTO CRAFT ROAD, INTO PAGGELSVLEI ROAD, INTO CONSTANTIA MAIN ROAD TO CONSTANTIA NECK, INTO CONSTANTIA MAIN ROAD TO WYNBERG RAILWAY STATION, WYNBERG SUBJECT TO THE CONDITION THAT NO PASSENGERS ARE PICKED UP AT CONSTANTIA NECK AND THAT VEHICLES MAY NOT ENTER CONSTANTIA VILLAGE CENTRE. 295 WYNBERG - RETREAT _____ FROM TAXI RANK AT WYNBERG RAILWAY STATION, INTO MAYNARD ROAD, LEFT INTO MAIN ROAD, STRAIGHT DOWN MAIN ROAD, LEFT INTO ZWAANS ROAD, LEFT INTO RETREAT RAILWAY STATION AND RETURN ALONG THE SAME ROUTE SUBJECT TO THE CONDITION THAT ON THE FORWARD JOURNEY NO PASSENGERS WILL BE PICKED UP AFTER LEAVING WYNBERG AND FURTHER THAT THE PASSENGERS ARE ONLY DROPPED OFF AT RETREAT RAILWAY STATION. H70 WYNBERG - CONSTANTIA - SWEETVALLEY _____ FROM STATION ROAD, WYNBERG TAXI RANK, LEFT INTO MAYNARD ROAD, RIGHT INTO DESSIE ROAD, LEFT INTO GABRIEL ROAD, RIGHT INTO DOORDRIFT ROAD, LEFT INTO VAN RHYN ROAD, LEFT INTO WALLOON ROAD, LEFT INTO KENDAL ROAD, RIGHT INTO EDISON DRIVE, RIGHT INTO HUXLEY DRIVE, LEFT INTO LADIES MILE AND AT TRAFFIC CIRCLE PROCEED LEFT INTO FIRGROVE ROAD AND DROP OFF, THEN PROCEED ON FIRGROVE STRAIGHT INTO HEERENGRACHT ROAD, RIGHT INTO LADIES MILE AND DROP

OFF ONLY, THEN PROCEED LEFT INTO FIRGROVE ROAD AT TRAFFIC CIRCLE, LEFT INTO SPAANSCHEMAT RIVER ROAD, WHICH BECOMES OPEN ROAD, DROP OFF ONLY BEFORE TOKAI ROAD, CONTINUE AROUND TRAFFIC CIRCLE AND RETURN VIA THE SAME ROUTE ΤO WYNBERG TAXI RANK. ADDITIONAL AUTHORITY _____ EASTERN CAPE - LONG DISTANCE _____ WYNBERG - UMTATA _____ FROM WYNBERG TAXI RANK ONTO BROADROAD, LEFT TO ROSEMEAD AVENUE RIGHT ONTO WETTON ROAD, STRAIGHT TO LANSDOWNE ROAD, RIGHT TO DUINEFONTEIN ROAD, LEFT ONTO VANGAURD ROAD, RIGHT ONTO R300 ONTO N1 ALONG N1 TO BEAUFORT WEST, TNTO DONKIN STREET, RIGHT INTO VOORTREKKER STREET, INTO R61 ALONG R61 TO ABERDEEN LEFT ONTO R57 TO GRAAF REINET THEN ALONG THE R61, QUEENSTOWN, COFIMVABA, ENGCOBO, STRAIGHT TO UMTATA AND RETURN ALONG THE SAME ROUTE. WYNBERG - MDANTSANE ------FROM WYNBERG TAXI RANK ONTO BROADROAD, LEFT TO ROSEMEAD AVENUE RIGHT ONTO WETTON ROAD, STRAIGHT TO LANSDOWNE ROAD, RIGHT TO DUINEFONTEIN ROAD, LEFT ONTO VANGUARD ROAD, RIGHT ONTO R300 ONTO N1 ALONG N1 TO BEAUFORT WEST , RIGHT ONTO R61, TO ABERDEEN, RIGHT ONTO R63, TO KIESKAMMAHOEK, PROCEED ALONG R352 TO TANDALA, LEFT ONTO N2 TO KING WILLIAMSTOWN, RIGHT INTO WELLINGTON STREET TO TAXI RANK IN KING WILLIAM'S TOWN, MDANTSANE AND RETURN ALONG THE SAME ROUTE. WYNBERG - MDANTSANE FROM WYNBERG TAXI RANK ONTO BROADROAD, LEFT TO ROSEMEAD AVENUE RIGHT ONTO WETTON ROAD, STRAIGHT TO LANSDOWNE ROAD , RIGHT TO DUINEFONTEIN ROAD, LEFT ONTO VANGUARD ROAD, RIGHT ONTO R300 RIGHT ONTO N2 PAST SOMERSET WEST, GRABOUW, CALEDON, SWELLENDAM, RIVERSDALE, GEORGE, KNYSNA, HUMANSDORP, PORT ELIZABETH, GRAHAMSTOWN, TO FISH RIVER NEAR PEDDIE AND RAY, TO KING WILLIAM'S TOWN, MDANTSANE AND RETURN ALONG THE SAME ROUTE. WYNBERG - MDANTSANE _____ FROM WYNBERG TAXI RANK ONTO BROADROAD, LEFT TO ROSEMEAD AVENUE , RIGHT ONTO WETTON ROAD, STRAIGHT TO LANSDOWNE ROAD, RIGHT TO DUINEFONTEIN ROAD, LEFT ONTO VANGUARD ROAD, RIGHT ONTO R300 ONTO N1 ALONG GRAAF REINET, TURN LEFT TO PORT ELIZABETH THROUGH JANSENVILLE , SOMERSET EAST, ADELAIDE , FORT BEAUFORT, MADALA, ALICE, KING WILLIAM'S TOWN TO MDANTSANE AND RETURN ALONG THE SAME ROUTE. WYNBERG - MATATIELE ------FROM WYNBERG TAXI RANK ONTO BROADROAD, LEFT TO ROSEMEAD AVENUE RIGHT ONTO

WETTON ROAD, STRAIGHT TO LANSDOWNE ROAD, RIGHT TO ROSEMEAD AVENUE RIGHT ONTO WETTON ROAD, STRAIGHT TO LANSDOWNE ROAD, RIGHT TO DUINEFONTEIN ROAD LEFT ONTO VANGUARD ROAD, RIGHT ONTO R300 ONTO N1 ALONG N1 TO BEAUFORT WEST, DONKIN STREET, RIGHT INTO VOORTREKKER ROAD INTO R61 ALONG R61 TO ABERDEEN LEFT ONTO R57 TO GRAAF REINET, LEFT INTO N10 TO MIDDELBURG, LEFT ONTO R58 TO STEYNSBURG, MOLTENO, DORDRECHT, ELLIOT, INDWE, MACLEAR, MOUNT FLETCHER STRAIGHT TO MATATIELE AND RETURN ALONG THE SAME ROUTE. WYNBERG - TSOLO FROM WYNBERG TAXI RANK ONTO BROADROAD, LEFT TO ROSEMEAD AVENUE RIGHT ONTO WETTON ROAD, STRAIGHT TO LANSDOWNE ROAD, RIGHT TO DUINEFONTEIN ROAD, LEFT ONTO VANGUARD ROAD, RIGHT ONTO R300 ONTO N1 ALONG N1 TO BEAUFORT WEST, DONKIN STREET, RIGHT INTO VOORTREKKER ROAD INTO R61 ALONG R61 TO ABERDEEN LEFT ONTO R57 TO GRAAF REINET, LEFT INTO N10 TO MIDDELBURG, LEFT ONTO R58 TO STEYNSBURG, MOLTENO, DORDRECHT, ELLIOT. INDWE, MACLEAR, TSOLO AND RETURN ALONG THE SAME ROUTE. WYNBERG - MOUNT FRERE FROM WYNBERG TAXI RANK ONTO BROADROAD, LEFT TO ROSEMEAD AVENUE RIGHT ONTO WETTON ROAD, STRAIGHT TO LANSDOWNE ROAD, RIGHT TO DUINEFONTEIN ROAD, LEFT ONTO VNAGUARD ROAD, RIGHT ONTO R300 ONTO N1 ALONG N1 TO BEAUFORT WEST, DONKIN STREET, RIGHT INTO VOORTREKKER ROAD INTO R61 ALONG R61 TO ABERDEEN , LEFT ONTO R57 TO GRAAF REINET, LEFT INTO N10 TO MIDDELBURG , LEFT ONTO R58 TO STEYNSBURG, MOLTENO, DORDRECHT , ELLIOT, INDWE, MACLEAR, TSOLO, LEFT TO N2 STRAIGHT TO QUMBU, STRAIGHT TO MOUNT FRERE AND RETURN ALONG THE SAME ROUTE. WYNBERG - TELLE BRIDGE _____ FROM WYNBERG TAXI RANK ONTO BROADROAD, LEFT TO ROSEMEAD AVENUE RIGHT ONTO WETTON ROAD, STRAIGHT TO LANDSDOWNE ROAD, RIGHT TO DUINEFONTEIN ROAD, LEFT ONTO VANGUARD ROAD, RIGHT ONTO R300 ONTO N1 ALONG N1 TO BEAUFORT WEST, THREE SISTERS, RICHMOND, HANOVER, COLESBERG, VENERSTAD, BURGESDORP, ALIWAL NORTH, LADY GREY, RIGHT ONTO R393 TO STERKSPRUIT, PALMIET AT TELLE BRIDGE AND RETURN ALONG THE SAME ROUTE. WYNBERG - WILLOWVALE _____ FROM WYNBERG TAXI RANK ONTO BROADROAD, LEFT TO ROSEMEAD AVENUE RIGHT ONTO WETTON ROAD, STRAIGHT TO LANDSDOWNE ROAD RIGHT TO DUINEFONTEIN ROAD, LEFT ONTO VANGUARD ROAD, RIGHT ONTO R300 ONTO N1 ALONG N1 TO BEAUFORT WEST, DONKIN STREET, RIGHT INTO VOORTREKKER ROAD INTO R61 ALONG R61 TO ABERDEEN LEFT ONTO R57 TO GRAAF REINET, THEN ALONG TO R61 TO QUEENSTOWN, COFIMVABA, TSOMO, NGQAMAKHWE, BUTTERWORTH, IDUTYWA, STRAIGHT TO WILLOWVALE AND RETURN ALONG THE SAME ROUTE. WYNBERG - EAST LONDON ------FROM WYNBERG TAXI RANK ONTO VANGUARD ROAD, RIGHT ONTO R300 ONTO N1 ALONG N1TO BEAUFORT WEST, RIGHT ONTO R61 TOWARDS GRAAF REINET, PEASTON, JANSENVILLE, SOMERSET EAST, ADELAIDE, ALICE, FORT BEAUFORT, MADALA, ALICE. KING WILLIAM'S TOWN, BISHO, MDANTSANE, EAST LONDON, AND RETURN ALONG THE SAME ROUTE.

WYNBERG - QUEENSTOWN

_____ FROM WYNBERG TAXI RANK ONTO BROADROAD, LEFT TO ROSEMEAD AVENUE RIGHT ONTO WETTON ROAD, STRAIGHT TO LANDSDOWN ROAD, RIGHT TO DUINEFONTEIN ROAD, LEFT ONTO VANGUARD ROAD, RIGHT ONTO R300 ONTO N1 ALONG N1 TO BEAUFORT WEST, DONKIN STREET, RIGHT INTO VOORTREKKER ROAD INTO R61, RIGHT ROBERBSON ROAD, RIGHT ONTO CALDERWOOD STREET TO TAXI RANK IN CALDERWOOD STREET QUEENSTWON AND RETURN ALONG THE SAME ROUTE. WYNBERG - EAST LONDON _____ FROM WYNBERG TAXI RANK ONTO BROADROAD, LEFT TO ROSEMEAD AVENUE RIGHT ONTO WETTON ROAD, STRAIGHT TO LANSDOWNE ROAD, RIGHT TO DUINEFONTEIN ROAD, LEFT ONTO VANGUARD ROAD, RIGHT ONTO R300 RIGHT ONTO N2 PAST SOMERSET WEST, GRABOW, CALEDON, SWELLENDAM, RIVERSDALE, GEORGE, KNYSNA, HUMANSDORP, PORT ELIZABETH, GRAHAMSTOWN, FORT BEAUFORT, ALICE, KING WILLIAM'S TOWN, MDANTSANE, EAST LONDON, AND RETURN ALONG THE SAME ROUTE. WYNBERG - KING WILLIAM'S TOWN _____ FROM WYNBERG TAXI RANK ONTO BROADROAD, LEFT TO ROSEMEAD AVENUE RIGHT ONTO WETTON ROAD, STRAIGHT TO LANDSDOWNE ROAD, RIGHT TO DUINEFONTEIN ROAD, LEFT ONTO VANGUARD ROAD, RIGHT ONTO R300 RIGHT ONTO N2, ALONG N2 KING WILLIAM'S TOWN AND RETURN ALONG THE SAME ROUTE. WYNBERG - LADY FRERE _____ FROM WYNBERG TAXI RAND ONTO BROADROAD, LEFT TO ROSEMEAD AVENUE RIGHT ONTO WETTON ROAD, STRAIGHT TO LANSDOWNE ROAD, RIGHT TO DUINEFONTEIN ROAD, LEFT ONTO VANGUARD ROAD, RIHT ONTO R300 ONTO N1 ALONG LANSDOWNE ROAD, RIGHT TO DUINEFONTEIN ROAD, LEFT ONTO VANGUARD ROAD, RIGHT ONTO R300 ONTO N1 ALONG N1 TO BEAUFORT WEST, DONKIN STREET, RIGHT INTO VOORTREKKER ROAD INTO R61 ALONG R61 TO ABERDEEN LEFT ONTO R57 TO GRAAF REINET, THEN ALONG TO R61 TO QUEENSTOWN, STRAIGHT TO LADY FRERE AND RETURN ALONG THE SAME ROUTE. WYNBERG - EAST LONDON _____

FROM WYNBERG TAXI RAND TONTO BROADROAD, LEFT TO ROSEMEAD AVENUE RIGHT ONTO WETTON ROD, STARIGHT TO LANSDOWNE ROAD, RIGHT TO DUINEFONTEIN ROAD, LEFT ONTO VANGUARD ROAD, RIGHT ONTO R300 RIGHT ONTO N2 ALONG N2 TO KING WILLIAMS TOWN ALONG N2 TO THE AMALINDA OFF-RAMP IN EAST LONDON, PROCEED ALONG TO STOP STREET, TURN RIGHT INTO VOORTREKKER ROAD AND PROCEED ALONG VOORTREKKER ROAD WHICH BECOMES AMALINDA MAIN ROAD, TO THE FRERE HOSPITAL, TURN RIGHT INTO LENNOX ROAD AND PROCEED TO THE FOUR WAY STOP AT THE ORIENTAL PLAZA, PROCEED ALONG MILNER ROAD TO THE STOP STREET, TURN RIGHT INTO ST JOHN'S ROAD TO THE ROBOTS THEN TURN LEFT INTO NORTH WEST EPRESS WAY, PROCEED ALONG NORTH WEST EXPRESS WAY WHICH COMES BUFFALO STREET, TURN INTO EAST LONDON TAXI RANK AND RETURN ALONG THE SAME ROUTE. WYNBERG - PRETORIA _ _ _ _ _ _ _ _ _ _ _ _ _ _ _ _ _ _ _ FROM WYNBERG TAXI RANK ONTO BROADROAD, LEFT TO ROSEMEAD AVENUE RIGHT ONTO WETTON ROAD, STRAIGHT TO LANDSDOWNE ROAD, RIGHT TO DUINEFONTEIN ROAD, LEFT

ONTO VANGUARD ROAD, RIGHT ONTO R300 ONTO N1 ALONG N1 TO BEAUFORT WEST, STRAIGHT INTO THREE SISTERS, TURN LEFT N12 VICTORIA WEST BRISTOWN, HOPE TOWN, BLOEMHOF, KIMBERLEY, WARENTON, HOPSTAD, VENTERSDORP, POTCHEFSTROOM, JOHANNESBURG STRAIGHT TO PRETORIA AND RETURN ALONG THE ALONG THE SAME ROUTE. WYNBERG - JOHANNESBURG _____ FROM WYNBERG TAXI RANK ONTO BROADROAD, LEFT TO ROSEMEAD AVENUE RIGHT ONTO WETTON ROAD, STRAIGHT TO LANDSDOWNE ROAD, RIGHT TO DUINEFONTEIN ROAD, LEFT ONT VANGUARD ROAD, RIGHT ONTO R300 ON TO N1 ALONG N1 TO BEAUFORT WEST, RICHMOND, HANOVER, COLESBERG, FREE STATE, STRAIGHT TO SPRINGFONTEIN, TO TROMPSBURG, TO BLOEMFONTEIN TO WINBERG, TO VENTERSBURG, TO WELKOM, TO KROONSTAD TO EVATON, TO JOHANNESBURG, TO SANDTON TO PRETORIA TO POLOKWANE AND RETURN ALONG THE SAME ROUTE. OP.8251148. (2) MAKHUNI MICHAEL M ID NO 7002026841089. (3) DISTRICT: WYNBERG. POSTAL ADDRESS: 1461 POKELA RD, MASIPHUMELELE, FISH HOEK, 7975. (4) ADDITIONAL AUTHORITY, PERMIT NO. 1805222/0 FROM MAKHUNI MICHAEL M (15 X PASSENGERS, DISTRICT: WYNBERG). (5) 1 X 15 PASSENGERS. (6) THE CONVEYANCE OF TAXI PASSENGERS. (7) AUTHORITY: Permit No. 1805222/0 19 WYNBERG - CONSTANTIA ------FROM TAXI RANK IN STATION ROAD WYNBERG, INTO MAYNARD ROAD, LEFT INTO MAIN ROAD, RIGHT INTO CONSTANTIA ROAD, RIGHT INTO ALPHEN ROAD, LEFT INTO BROMMERSVLEI ROAD, LEFT INTO MAIN ROAD INTO CONSTANTIA AND RETURN ALONG THESAME ROUTE. 563 WYNBERG - CONSTANTIA _____ FROM TAXI RANK AT WYNBERG RAILWAY STATION WYNBERG, INTO STATION ROAD, INTO MAYNARD ROAD, LEFT INTO MAIN ROAD, RIGHT INTO DESSIE ROAD, INTO GABRIEL ROAD, RIGHT INTO DOORDRIFT ROAD, INTO SPAANSCHEMAT RIVER ROAD, LEFT INTO KENDAL ROAD, RIGHT INTO EDISON ROAD, INTO HUXLEY ROAD, RIGHT INTO LADIES MILE ROAD, LEFT INTO SPAANSCHEMAT RIVER ROAD CONSTANTIA AND RETURN AS FOLLOWS: RIGHT INTO NOVA CONSTANTIA ROAD, INTO NOVA KLEIN, INTO CRAFT ROAD, INTO PAGGELSVLEI ROAD, INTO CONSTANTIA MAIN ROAD TO CONSTANTIA NECK, INTO CONSTANTIA MAIN ROAD TO WYNBERG RAILWAY STATION WYNBERG SUBJECT TO THE CONDITION THAT NO PASSENGERS ARE PICKED UP AT CONSTANTIA NECK AND THAT VEHICLES MAY NOT ENTER CONSTANTIA VILLAGE 295 WYNBERG - RETREAT _____ FROM TAXI RANK AT WYNBERG RAILWAY STATION, INTO MAYNARD ROAD, LEFT INTO MAIN ROAD, STRAIGHT DOWN MAIN ROAD, LEFT INTO ZWAANS ROAD, LEFT INTO RETREAT RAILWAY STATION AND RETURN ALONG THE SAME ROUTE SUBJECT TO THE CONDITION THAT ON THE FORWARD JOURNEY NO PASSENGERS WILL BE PICKED UP AFTER LEAVING WYNBERG AND FURTHER THAT THE PASSENGERS ARE ONLY DROPPED OFF AT RETREAT RAILWAY STATION. H70 WYNBERG - CONSTANTIA: SWEETVALLEY _____ FROM STATION ROAD WYNBERG TAXI RANK, LEFT INTO MAYNARD ROAD, RIGHT INTO DESSIE ROAD, LEFT INTO GABRIEL ROAD, RIGHT INTO DOORDRIFT ROAD, LEFT INTO VAN RHYN ROAD, LEFT INTO WALLOON ROAD, LEFT INTO KENDAL ROAD, RIGHT INTO EDISON DRIVE, RIGHT INTO HUXLEY DRIVE, LEFT INTO LADIES MILE AND AT TRAFFIC CIRCLE PROCEED LEFT INTO FIRGROVE ROAD AND DROP-OFF, THEN PROCEED ON

FIRGROVE STRAIGHT INTO HEERENGRACHT ROAD, RIGHT INTO LADIES MILE AND

DROP-OFF ONLY, THEN PROCEED LEFT INTO FIRGROVE ROAD AT TRAFFIC CIRCLE, LEFT INTO SPAANSCHEMAT RIVER ROAD, WHICH BECOMES ORPEN ROAD, DROP-OFF ONLY BEFORE TOKAI ROAD, CONTINUE AROUND TRAFFIC CIRCLE AND RETURN VIA THE SAME ROUTE TO WYNBERG TAXI RANK. ADDITIONAL AUTHORITY EASTERN CAPE - LONG DISTANCE _____ WYNBERG - UMTATA _____ FROM WYNBERG TAXI RANK ONTO BROADROAD, LEFT TO ROSEMEAD AVENUE RIGHT ONTO WETTON ROAD, STRAIGHT TO LANSDOWNE ROAD, RIGHT TO DUINEFONTEIN ROAD, LEFT ONTO VANGAURD ROAD, RIGHT ONTO R300 ONTO N1 ALONG N1 TO BEAUFORT WEST, INTO DONKIN STREET, RIGHT INTO VOORTREKKER STREET, INTO R61 ALONG R61 TO ABERDEEN LEFT ONTO R57 TO GRAAF REINET THEN ALONG THE R61, QUEENSTOWN, COFIMVABA, ENGCOBO, STRAIGHT TO UMTATA AND RETURN ALONG THE SAME ROUTE. WYNBERG - MDANTSANE FROM WYNBERG TAXI RANK ONTO BROADROAD, LEFT TO ROSEMEAD AVENUE RIGHT ONTO WETTON ROAD, STRAIGHT TO LANSDOWNE ROAD, RIGHT TO DUINEFONTEIN ROAD, LEFT ONTO VANGUARD ROAD, RIGHT ONTO R300 ONTO N1 ALONG N1 TO BEAUFORT WEST , RIGHT ONTO R61, TO ABERDEEN, RIGHT ONTO R63, TO KIESKAMMAHOEK, PROCEED ALONG R352 TO TANDALA, LEFT ONTO N2 TO KING WILLIAMSTOWN, RIGHT INTO WELLINGTON STREET TO TAXI RANK IN KING WILLIAM'S TOWN, MDANTSANE AND RETURN ALONG THE SAME ROUTE. WYNBERG - MDANTSANE _____ FROM WYNBERG TAXI RANK ONTO BROADROAD, LEFT TO ROSEMEAD AVENUE RIGHT ONTO WETTON ROAD, STRAIGHT TO LANSDOWNE ROAD , RIGHT TO DUINEFONTEIN ROAD, LEFT ONTO VANGUARD ROAD, RIGHT ONTO R300 RIGHT ONTO N2 PAST SOMERSET WEST, GRABOUW, CALEDON, SWELLENDAM, RIVERSDALE, GEORGE, KNYSNA, HUMANSDORP, PORT ELIZABETH, GRAHAMSTOWN, TO FISH RIVER NEAR PEDDIE AND RAY, TO KING WILLIAM'S TOWN, MDANTSANE AND RETURN ALONG THE SAME ROUTE. WYNBERG - MDANTSANE ------FROM WYNBERG TAXI RANK ONTO BROADROAD, LEFT TO ROSEMEAD AVENUE , RIGHT ONTO WETTON ROAD, STRAIGHT TO LANSDOWNE ROAD, RIGHT TO DUINEFONTEIN ROAD, LEFT ONTO VANGUARD ROAD, RIGHT ONTO R300 ONTO N1 ALONG GRAAF REINET, TURN LEFT TO PORT ELIZABETH THROUGH JANSENVILLE , SOMERSET EAST, ADELAIDE , FORT BEAUFORT, MADALA, ALICE, KING WILLIAM'S TOWN TO MDANTSANE AND RETURN ALONG THE SAME ROUTE. WYNBERG - MATATIELE _____ FROM WYNBERG TAXI RANK ONTO BROADROAD, LEFT TO ROSEMEAD AVENUE RIGHT ONTO

WETTON ROAD, STRAIGHT TO LANSDOWNE ROAD, RIGHT TO ROSEMEAD AVENUE RIGHT UNTO WETTON ROAD, STRAIGHT TO LANSDOWNE ROAD, RIGHT TO DUINEFONTEIN ROAD LEFT ONTO VANGUARD ROAD, RIGHT ONTO R300 ONTO N1 ALONG N1 TO BEAUFORT WEST, DONKIN STREET, RIGHT INTO VOORTREKKER ROAD INTO R61 ALONG R61 TO ABERDEEN LEFT ONTO R57 TO GRAAF REINET, LEFT INTO N10 TO MIDDELBURG, LEFT ONTO R58 TO STEYNSBURG, MOLTENO, DORDRECHT, ELLIOT, INDWE, MACLEAR, MOUNT FLETCHER STRAIGHT TO MATATIELE AND RETURN ALONG THE SAME ROUTE. WYNBERG - TSOLO FROM WYNBERG TAXI RANK ONTO BROADROAD, LEFT TO ROSEMEAD AVENUE RIGHT ONTO WETTON ROAD, STRAIGHT TO LANSDOWNE ROAD, RIGHT TO DUINEFONTEIN ROAD, LEFT ONTO VANGUARD ROAD, RIGHT ONTO R300 ONTO N1 ALONG N1 TO BEAUFORT WEST, DONKIN STREET, RIGHT INTO VOORTREKKER ROAD INTO R61 ALONG R61 TO ABERDEEN LEFT ONTO R57 TO GRAAF REINET, LEFT INTO N10 TO MIDDELBURG, LEFT ONTO R58 TO STEYNSBURG, MOLTENO, DORDRECHT, ELLIOT. INDWE, MACLEAR, TSOLO AND RETURN ALONG THE SAME ROUTE. WYNBERG - MOUNT FRERE _____ FROM WYNBERG TAXI RANK ONTO BROADROAD, LEFT TO ROSEMEAD AVENUE RIGHT ONTO WETTON ROAD, STRAIGHT TO LANSDOWNE ROAD, RIGHT TO DUINEFONTEIN ROAD, LEFT ONTO VNAGUARD ROAD, RIGHT ONTO R300 ONTO N1 ALONG N1 TO BEAUFORT WEST, DONKIN STREET, RIGHT INTO VOORTREKKER ROAD INTO R61 ALONG R61 TO ABERDEEN , LEFT ONTO R57 TO GRAAF REINET, LEFT INTO N10 TO MIDDELBURG , LEFT ONTO R58 TO STEYNSBURG, MOLTENO, DORDRECHT, ELLIOT, INDWE, MACLEAR, TSOLO, LEFT TO N2 STRAIGHT TO QUMBU, STRAIGHT TO MOUNT FRERE AND RETURN ALONG THE SAME ROUTE. WYNBERG - TELLE BRIDGE _____ FROM WYNBERG TAXI RANK ONTO BROADROAD, LEFT TO ROSEMEAD AVENUE RIGHT ONTO WETTON ROAD, STRAIGHT TO LANDSDOWNE ROAD, RIGHT TO DUINEFONTEIN ROAD, LEFT ONTO VANGUARD ROAD, RIGHT ONTO R300 ONTO N1 ALONG N1 TO BEAUFORT WEST, THREE SISTERS, RICHMOND, HANOVER, COLESBERG, VENERSTAD, BURGESDORP, ALIWAL NORTH, LADY GREY, RIGHT ONTO R393 TO STERKSPRUIT, PALMIET AT TELLE BRIDGE AND RETURN ALONG THE SAME ROUTE. WYNBERG - WILLOWVALE _____ FROM WYNBERG TAXI RANK ONTO BROADROAD, LEFT TO ROSEMEAD AVENUE RIGHT ONTO WETTON ROAD, STRAIGHT TO LANDSDOWNE ROAD RIGHT TO DUINEFONTEIN ROAD, LEFT ONTO VANGUARD ROAD, RIGHT ONTO R300 ONTO N1 ALONG N1 TO BEAUFORT WEST, DONKIN STREET, RIGHT INTO VOORTREKKER ROAD INTO R61 ALONG R61 TO ABERDEEN LEFT ONTO R57 TO GRAAF REINET, THEN ALONG TO R61 TO QUEENSTOWN, COFIMVABA, TSOMO, NGQAMAKHWE, BUTTERWORTH, IDUTYWA, STRAIGHT TO WILLOWVALE AND RETURN ALONG THE SAME ROUTE. WYNBERG - EAST LONDON _____ FROM WYNBERG TAXI RANK ONTO VANGUARD ROAD, RIGHT ONTO R300 ONTO N1 ALONG Ν1 TO BEAUFORT WEST, RIGHT ONTO R61 TOWARDS GRAAF REINET, PEASTON, JANSENVILLE, SOMERSET EAST, ADELAIDE, ALICE, FORT BEAUFORT, MADALA, ALICE. KING WILLIAM'S TOWN, BISHO, MDANTSANE, EAST LONDON, AND RETURN ALONG THE SAME ROUTE. WYNBERG - QUEENSTOWN

FROM WYNBERG TAXI RANK ONTO BROADROAD, LEFT TO ROSEMEAD AVENUE RIGHT ONTO WETTON ROAD, STRAIGHT TO LANDSDOWN ROAD, RIGHT TO DUINEFONTEIN ROAD, LEFT ONTO VANGUARD ROAD, RIGHT ONTO R300 ONTO N1 ALONG N1 TO BEAUFORT WEST, DONKIN STREET, RIGHT INTO VOORTREKKER ROAD INTO R61, RIGHT ROBERBSON ROAD. RIGHT ONTO CALDERWOOD STREET TO TAXI RANK IN CALDERWOOD STREET QUEENSTWON AND RETURN ALONG THE SAME ROUTE. WYNBERG - EAST LONDON _____ FROM WYNBERG TAXI RANK ONTO BROADROAD, LEFT TO ROSEMEAD AVENUE RIGHT ONTO WETTON ROAD, STRAIGHT TO LANSDOWNE ROAD, RIGHT TO DUINEFONTEIN ROAD, LEFT ONTO VANGUARD ROAD, RIGHT ONTO R300 RIGHT ONTO N2 PAST SOMERSET WEST, GRABOW, CALEDON, SWELLENDAM, RIVERSDALE, GEORGE, KNYSNA, HUMANSDORP, PORT ELIZABETH, GRAHAMSTOWN, FORT BEAUFORT, ALICE, KING WILLIAM'S TOWN, MDANTSANE, EAST LONDON, AND RETURN ALONG THE SAME ROUTE. WYNBERG - KING WILLIAM'S TOWN _____ FROM WYNBERG TAXI RANK ONTO BROADROAD, LEFT TO ROSEMEAD AVENUE RIGHT ONTO WETTON ROAD, STRAIGHT TO LANDSDOWNE ROAD, RIGHT TO DUINEFONTEIN ROAD, LEFT ONTO VANGUARD ROAD, RIGHT ONTO R300 RIGHT ONTO N2, ALONG N2 KING WILLIAM'S TOWN AND RETURN ALONG THE SAME ROUTE. WYNBERG - LADY FRERE FROM WYNBERG TAXI RAND ONTO BROADROAD, LEFT TO ROSEMEAD AVENUE RIGHT ONTO WETTON ROAD, STRAIGHT TO LANSDOWNE ROAD, RIGHT TO DUINEFONTEIN ROAD, LEFT ONTO VANGUARD ROAD, RIHT ONTO R300 ONTO N1 ALONG LANSDOWNE ROAD, RIGHT TO DUINEFONTEIN ROAD, LEFT ONTO VANGUARD ROAD, RIGHT ONTO R300 ONTO N1 ALONG N1 TO BEAUFORT WEST, DONKIN STREET, RIGHT INTO VOORTREKKER ROAD INTO R61 ALONG R61 TO ABERDEEN LEFT ONTO R57 TO GRAAF REINET, THEN ALONG TO R61 TO QUEENSTOWN, STRAIGHT TO LADY FRERE AND RETURN ALONG THE SAME ROUTE. WYNBERG - EAST LONDON _____ FROM WYNBERG TAXI RAND TONTO BROADROAD, LEFT TO ROSEMEAD AVENUE RIGHT ONTO WETTON ROD, STARIGHT TO LANSDOWNE ROAD, RIGHT TO DUINEFONTEIN ROAD, LEFT ONTO VANGUARD ROAD, RIGHT ONTO R300 RIGHT ONTO N2 ALONG N2 TO KING WILLIAMS TOWN ALONG N2 TO THE AMALINDA OFF-RAMP IN EAST LONDON, PROCEED ALONG TO STOP STREET, TURN RIGHT INTO VOORTREKKER ROAD AND PROCEED ALONG VOORTREKKER ROAD WHICH BECOMES AMALINDA MAIN ROAD, TO THE FRERE HOSPITAL, TURN RIGHT INTO LENNOX ROAD AND PROCEED TO THE FOUR WAY STOP AT THE ORIENTAL PLAZA, PROCEED ALONG MILNER ROAD TO THE STOP STREET, TURN RIGHT INTO ST JOHN'S ROAD TO THE ROBOTS THEN TURN LEFT INTO NORTH WEST EPRESS WAY, PROCEED ALONG NORTH WEST EXPRESS WAY WHICH COMES BUFFALO STREET, TURN INTO EAST LONDON TAXI RANK AND RETURN ALONG THE SAME ROUTE. WYNBERG - PRETORIA FROM WYNBERG TAXI RANK ONTO BROADROAD, LEFT TO ROSEMEAD AVENUE RIGHT ONTO WETTON ROAD, STRAIGHT TO LANDSDOWNE ROAD, RIGHT TO DUINEFONTEIN ROAD, LEFT ONTO VANGUARD ROAD, RIGHT ONTO R300 ONTO N1 ALONG N1 TO BEAUFORT WEST, STRAIGHT INTO THREE SISTERS, TURN LEFT N12 VICTORIA WEST BRISTOWN, HOPE TOWN, BLOEMHOF, KIMBERLEY, WARENTON, HOPSTAD, VENTERSDORP, POTCHEFSTROOM,

JOHANNESBURG STRAIGHT TO PRETORIA AND RETURN ALONG THE ALONG THE SAME

180 No. 35652

ROUTE. WYNBERG - JOHANNESBURG FROM WYNBERG TAXI RANK ONTO BROADROAD, LEFT TO ROSEMEAD AVENUE RIGHT ONTO WETTON ROAD, STRAIGHT TO LANDSDOWNE ROAD, RIGHT TO DUINEFONTEIN ROAD, LEFT ONT VANGUARD ROAD, RIGHT ONTO R300 ON TO N1 ALONG N1 TO BEAUFORT WEST, RICHMOND, HANOVER, COLESBERG, FREE STATE, STRAIGHT TO SPRINGFONTEIN, TO TROMPSBURG, TO BLOEMFONTEIN TO WINBERG, TO VENTERSBURG, TO WELKOM, TO KROONSTAD TO EVATON, TO JOHANNESBURG, TO SANDTON TO PRETORIA TO POLOKWANE AND RETURN ALONG THE SAME ROUTE. OP.8251150. (2) NDAYI MZIKABAWO M ID NO 7803295575088. (3) DISTRICT: WYNBERG. POSTAL ADDRESS: 32 APPLE ROAD, CAPRICORN, MUIZENBERG, 7945. (4) ADDITIONAL AUTHORITY, PERMIT NO. 1760793/2 FROM NDAYI MZIKABAWO M (15 X PASSENGERS, DISTRICT: WYNBERG). (5) 1 X 15 PASSENGERS. (6) THE CONVEYANCE OF TAXI PASSENGERS. (7) AUTHORITY: Permit No. 1760793/2 563 WYNBERG - CONSTANTIA FROM TAXI RANK AT WYNBERG RAILWAY STATION WYNBERG, INTO STATION ROAD, INTO MAYNARD ROAD, LEFT INTO MAIN ROAD, RIGHT INTO DESSIE ROAD, INTO GABRIEL ROAD, RIGHT INTO DOORDRIFT ROAD, INTO SPAANSCHEMAT RIVER ROAD, LEFT INTO KENDAL ROAD, RIGHT INTO EDISON ROAD, INTO HUXLEY ROAD, RIGHT INTO LADIES MILE ROAD, LEFT INTO SPAANSCHEMAT RIVER ROAD CONSTANTIA AND RETURN AS FOLLOWS: RIGHT INTO NOVA CONSTANTIA ROAD, INTO NOVA KLEIN, INTO CRAFT ROAD, INTO PAGGELSVLEI ROAD, INTO CONSTANTIA MAIN ROAD TO CONSTANTIA NECK, INTO CONSTANTIA MAIN ROAD TO WYNBERG RAILWAY STATION WYNBERG SUBJECT TO THE CONDITION THAT NO PASSENGERS ARE PICKED UP AT CONSTANTIA NECK AND THAT VEHICLES MAY NOT ENTER CONSTANTIA VILLAGE CENTRE. 19 WYNBERG - CONSTANTIA _____ FROM TAXI RANK IN STATION ROAD WYNBERG , INTO MAYNARD ROAD, LEFT INTO MAIN ROAD, RIGHT INTO CONSTANTIA ROAD, RIGHT INTO ALPHEN ROAD, LEFT INTO BROMMERSVLEI ROAD, LEFT INTO MAIN ROAD INTO CONSTANTIA AND RETURN ALONG THE SAME ROUTE. 295 WYNBERG - RETREAT _____ FROM TAXI RANK AT WYNBERG RAILWAY STATION, INTO MAYNARD ROAD, LEFT INTO MAIN ROAD, STRAIGHT DOWN MAIN ROAD, LEFT INTO ZWAANS ROAD, LEFT INTO RETREAT RAILWAY STATION AND RETURN ALONG THE SAME ROUTE SUBJECT TO THE CONDITION THAT ON THE FORWARD JOURNEY NO PASSENGERS WILL BE PICKED UP AFTER LEAVING WYNBERG AND FURTHER THAT THE PASSENGERS ARE ONLY DROPPED OFF AT RETREAT RAILWAY STATION. H70 WYNBERG - CONSTANTIA: SWEETVALLEY FROM STATION ROAD WYNBERG TAXI RANK, LEFT INTO MAYNARD ROAD, RIGHT INTO

DESSIE ROAD, LEFT INTO GABRIEL ROAD, RIGHT INTO MAINARD ROAD, RIGHT INTO VAN RHYN ROAD, LEFT INTO WALLOON ROAD, LEFT INTO KENDAL ROAD, RIGHT INTO EDISON DRIVE, RIGHT INTO HUXLEY DRIVE, LEFT INTO LADIES MILE AND AT TRAFFIC CIRCLE PROCEED LEFT INTO FIRGROVE ROAD AND DROP-OFF, THEN PROCEED ON FIRGROVE STRAIGHT INTO HEERENGRACHT ROAD, RIGHT INTO LADIES MILE AND DROP-OFF ONLY, THEN PROCEED LEFT INTO FIRGROVE ROAD AT TRAFFIC CIRCLE, LEFT INTO SPAANSCHEMAT RIVER ROAD, WHICH BECOMES ORPEN ROAD, DROP-OFF ONLY BEFORE TOKAI ROAD, CONTINUE AROUND TRAFFIC CIRCLE AND RETURN VIA THE SAME ROUTE TO WYNBERG TAXI RANK. ADDITIONAL AUTHORITY _____ EASTERN CAPE - LONG DISTANCE WYNBERG - UMTATA _____ FROM WYNBERG TAXI RANK ONTO BROADROAD, LEFT TO ROSEMEAD AVENUE RIGHT ONTO WETTON ROAD, STRAIGHT TO LANSDOWNE ROAD, RIGHT TO DUINEFONTEIN ROAD, LEFT ONTO VANGAURD ROAD, RIGHT ONTO R300 ONTO N1 ALONG N1 TO BEAUFORT WEST, INTO DONKIN STREET, RIGHT INTO VOORTREKKER STREET, INTO R61 ALONG R61 TO ABERDEEN LEFT ONTO R57 TO GRAAF REINET THEN ALONG THE R61, QUEENSTOWN, COFIMVABA, ENGCOBO, STRAIGHT TO UMTATA AND RETURN ALONG THE SAME ROUTE. WYNBERG - MDANTSANE FROM WYNBERG TAXI RANK ONTO BROADROAD, LEFT TO ROSEMEAD AVENUE RIGHT ONTO WETTON ROAD, STRAIGHT TO LANSDOWNE ROAD, RIGHT TO DUINEFONTEIN ROAD, LEFT ONTO VANGUARD ROAD, RIGHT ONTO R300 ONTO N1 ALONG N1 TO BEAUFORT WEST , RIGHT ONTO R61, TO ABERDEEN, RIGHT ONTO R63, TO KIESKAMMAHOEK, PROCEED ALONG R352 TO TANDALA, LEFT ONTO N2 TO KING WILLIAMSTOWN, RIGHT INTO WELLINGTON STREET TO TAXI RANK IN KING WILLIAM'S TOWN, MDANTSANE AND RETURN ALONG THE SAME ROUTE. WYNBERG - MDANTSANE _____ FROM WYNBERG TAXI RANK ONTO BROADROAD, LEFT TO ROSEMEAD AVENUE RIGHT ONTO WETTON ROAD, STRAIGHT TO LANSDOWNE ROAD , RIGHT TO DUINEFONTEIN ROAD, LEFT ONTO VANGUARD ROAD, RIGHT ONTO R300 RIGHT ONTO N2 PAST SOMERSET WEST, GRABOUW, CALEDON, SWELLENDAM, RIVERSDALE, GEORGE, KNYSNA, HUMANSDORP, PORT ELIZABETH, GRAHAMSTOWN, TO FISH RIVER NEAR PEDDIE AND RAY, TO KING WILLIAM'S TOWN, MDANTSANE AND RETURN ALONG THE SAME ROUTE. WYNBERG - MDANTSANE ------FROM WYNBERG TAXI RANK ONTO BROADROAD, LEFT TO ROSEMEAD AVENUE , RIGHT ONTO WETTON ROAD, STRAIGHT TO LANSDOWNE ROAD, RIGHT TO DUINEFONTEIN ROAD, LEFT ONTO VANGUARD ROAD, RIGHT ONTO R300 ONTO N1 ALONG GRAAF REINET, TURN LEFT TO PORT ELIZABETH THROUGH JANSENVILLE , SOMERSET EAST, ADELAIDE , FORT BEAUFORT, MADALA, ALICE, KING WILLIAM'S TOWN TO MDANTSANE AND RETURN ALONG THE SAME ROUTE. WYNBERG - MATATIELE _____ FROM WYNBERG TAXI RANK ONTO BROADROAD, LEFT TO ROSEMEAD AVENUE RIGHT ONTO

WETTON ROAD, STRAIGHT TO LANSDOWNE ROAD, LEFT TO ROSEMEAD AVENUE RIGHT UNTO WETTON ROAD, STRAIGHT TO LANSDOWNE ROAD, RIGHT TO DUINEFONTEIN ROAD LEFT ONTO VANGUARD ROAD, RIGHT ONTO R300 ONTO N1 ALONG N1 TO BEAUFORT WEST, DONKIN STREET, RIGHT INTO VOORTREKKER ROAD INTO R61 ALONG R61 TO ABERDEEN LEFT ONTO R57 TO GRAAF REINET, LEFT INTO N10 TO MIDDELBURG, LEFT ONTO R58 TO STEYNSBURG, MOLTENO, DORDRECHT, ELLIOT, INDWE, MACLEAR, MOUNT FLETCHER STRAIGHT TO MATATIELE AND RETURN ALONG THE SAME ROUTE. WYNBERG - TSOLO FROM WYNBERG TAXI RANK ONTO BROADROAD, LEFT TO ROSEMEAD AVENUE RIGHT ONTO WETTON ROAD, STRAIGHT TO LANSDOWNE ROAD, RIGHT TO DUINEFONTEIN ROAD, LEFT ONTO VANGUARD ROAD, RIGHT ONTO R300 ONTO N1 ALONG N1 TO BEAUFORT WEST, DONKIN STREET, RIGHT INTO VOORTREKKER ROAD INTO R61 ALONG R61 TO ABERDEEN LEFT ONTO R57 TO GRAAF REINET, LEFT INTO N10 TO MIDDELBURG, LEFT ONTO R58 TO STEYNSBURG, MOLTENO, DORDRECHT, ELLIOT. INDWE, MACLEAR, TSOLO AND RETURN ALONG THE SAME ROUTE. WYNBERG - MOUNT FRERE _____ FROM WYNBERG TAXI RANK ONTO BROADROAD, LEFT TO ROSEMEAD AVENUE RIGHT ONTO WETTON ROAD, STRAIGHT TO LANSDOWNE ROAD, RIGHT TO DUINEFONTEIN ROAD, LEFT ONTO VNAGUARD ROAD, RIGHT ONTO R300 ONTO N1 ALONG N1 TO BEAUFORT WEST, DONKIN STREET, RIGHT INTO VOORTREKKER ROAD INTO R61 ALONG R61 TO ABERDEEN , LEFT ONTO R57 TO GRAAF REINET, LEFT INTO N10 TO MIDDELBURG , LEFT ONTO R58 TO STEYNSBURG, MOLTENO, DORDRECHT, ELLIOT, INDWE, MACLEAR, TSOLO, LEFT TO N2 STRAIGHT TO QUMBU, STRAIGHT TO MOUNT FRERE AND RETURN ALONG THE SAME ROUTE. WYNBERG - TELLE BRIDGE _____ FROM WYNBERG TAXI RANK ONTO BROADROAD, LEFT TO ROSEMEAD AVENUE RIGHT ONTO WETTON ROAD, STRAIGHT TO LANDSDOWNE ROAD, RIGHT TO DUINEFONTEIN ROAD, LEFT ONTO VANGUARD ROAD, RIGHT ONTO R300 ONTO N1 ALONG N1 TO BEAUFORT WEST, THREE SISTERS, RICHMOND, HANOVER, COLESBERG, VENERSTAD, BURGESDORP, ALIWAL NORTH, LADY GREY, RIGHT ONTO R393 TO STERKSPRUIT, PALMIET AT TELLE BRIDGE AND RETURN ALONG THE SAME ROUTE. WYNBERG - WILLOWVALE _____ FROM WYNBERG TAXI RANK ONTO BROADROAD, LEFT TO ROSEMEAD AVENUE RIGHT ONTO WETTON ROAD, STRAIGHT TO LANDSDOWNE ROAD RIGHT TO DUINEFONTEIN ROAD, LEFT ONTO VANGUARD ROAD, RIGHT ONTO R300 ONTO N1 ALONG N1 TO BEAUFORT WEST, DONKIN STREET, RIGHT INTO VOORTREKKER ROAD INTO R61 ALONG R61 TO ABERDEEN LEFT ONTO R57 TO GRAAF REINET, THEN ALONG TO R61 TO QUEENSTOWN, COFIMVABA, TSOMO, NGQAMAKHWE, BUTTERWORTH, IDUTYWA, STRAIGHT TO WILLOWVALE AND RETURN ALONG THE SAME ROUTE. WYNBERG - EAST LONDON _____ FROM WYNBERG TAXI RANK ONTO VANGUARD ROAD, RIGHT ONTO R300 ONTO N1 ALONG Ν1 TO BEAUFORT WEST, RIGHT ONTO R61 TOWARDS GRAAF REINET, PEASTON, JANSENVILLE, SOMERSET EAST, ADELAIDE, ALICE, FORT BEAUFORT, MADALA, ALICE. KING WILLIAM'S TOWN, BISHO, MDANTSANE, EAST LONDON, AND RETURN ALONG THE SAME ROUTE. WYNBERG - QUEENSTOWN

FROM WYNBERG TAXI RANK ONTO BROADROAD, LEFT TO ROSEMEAD AVENUE RIGHT ONTO WETTON ROAD, STRAIGHT TO LANDSDOWN ROAD, RIGHT TO DUINEFONTEIN ROAD, LEFT ONTO VANGUARD ROAD, RIGHT ONTO R300 ONTO N1 ALONG N1 TO BEAUFORT WEST, DONKIN STREET, RIGHT INTO VOORTREKKER ROAD INTO R61, RIGHT ROBERBSON ROAD. RIGHT ONTO CALDERWOOD STREET TO TAXI RANK IN CALDERWOOD STREET QUEENSTWON AND RETURN ALONG THE SAME ROUTE. WYNBERG - EAST LONDON _____ FROM WYNBERG TAXI RANK ONTO BROADROAD, LEFT TO ROSEMEAD AVENUE RIGHT ONTO WETTON ROAD, STRAIGHT TO LANSDOWNE ROAD, RIGHT TO DUINEFONTEIN ROAD, LEFT ONTO VANGUARD ROAD, RIGHT ONTO R300 RIGHT ONTO N2 PAST SOMERSET WEST, GRABOW, CALEDON, SWELLENDAM, RIVERSDALE, GEORGE, KNYSNA, HUMANSDORP, PORT ELIZABETH, GRAHAMSTOWN, FORT BEAUFORT, ALICE, KING WILLIAM'S TOWN, MDANTSANE, EAST LONDON, AND RETURN ALONG THE SAME ROUTE. WYNBERG - KING WILLIAM'S TOWN _____ FROM WYNBERG TAXI RANK ONTO BROADROAD, LEFT TO ROSEMEAD AVENUE RIGHT ONTO WETTON ROAD, STRAIGHT TO LANDSDOWNE ROAD, RIGHT TO DUINEFONTEIN ROAD, LEFT ONTO VANGUARD ROAD, RIGHT ONTO R300 RIGHT ONTO N2, ALONG N2 KING WILLIAM'S TOWN AND RETURN ALONG THE SAME ROUTE. WYNBERG - LADY FRERE FROM WYNBERG TAXI RAND ONTO BROADROAD, LEFT TO ROSEMEAD AVENUE RIGHT ONTO WETTON ROAD, STRAIGHT TO LANSDOWNE ROAD, RIGHT TO DUINEFONTEIN ROAD, LEFT ONTO VANGUARD ROAD, RIHT ONTO R300 ONTO N1 ALONG LANSDOWNE ROAD, RIGHT TO DUINEFONTEIN ROAD, LEFT ONTO VANGUARD ROAD, RIGHT ONTO R300 ONTO N1 ALONG N1 TO BEAUFORT WEST, DONKIN STREET, RIGHT INTO VOORTREKKER ROAD INTO R61 ALONG R61 TO ABERDEEN LEFT ONTO R57 TO GRAAF REINET, THEN ALONG TO R61 TO QUEENSTOWN, STRAIGHT TO LADY FRERE AND RETURN ALONG THE SAME ROUTE. WYNBERG - EAST LONDON _____ FROM WYNBERG TAXI RAND TONTO BROADROAD, LEFT TO ROSEMEAD AVENUE RIGHT ONTO WETTON ROD, STRAIGHT TO LANSDOWNE ROAD, RIGHT TO DUINEFONTEIN ROAD, LEFT ONTO VANGUARD ROAD, RIGHT ONTO R300 RIGHT ONTO N2 ALONG N2 TO KING WILLIAMS TOWN ALONG N2 TO THE AMALINDA OFF-RAMP IN EAST LONDON, PROCEED ALONG TO STOP STREET, TURN RIGHT INTO VOORTREKKER ROAD AND PROCEED ALONG VOORTREKKER ROAD WHICH BECOMES AMALINDA MAIN ROAD, TO THE FRERE HOSPITAL, TURN RIGHT INTO LENNOX ROAD AND PROCEED TO THE FOUR WAY STOP AT THE ORIENTAL PLAZA, PROCEED ALONG MILNER ROAD TO THE STOP STREET, TURN RIGHT INTO ST JOHN'S ROAD TO THE ROBOTS THEN TURN LEFT INTO NORTH WEST EXPRESS WAY, PROCEED ALONG NORTH WEST EXPRESS WAY WHICH COMES BUFFALO STREET, TURN INTO EAST LONDON TAXI RANK AND RETURN ALONG THE SAME ROUTE. WYNBERG - PRETORIA FROM WYNBERG TAXI RANK ONTO BROADROAD, LEFT TO ROSEMEAD AVENUE RIGHT ONTO WETTON ROAD, STRAIGHT TO LANDSDOWNE ROAD, RIGHT TO DUINEFONTEIN ROAD, LEFT ONTO VANGUARD ROAD, RIGHT ONTO R300 ONTO N1 ALONG N1 TO BEAUFORT WEST, STRAIGHT INTO THREE SISTERS, TURN LEFT N12 VICTORIA WEST BRISTOWN, HOPE TOWN, BLOEMHOF, KIMBERLEY, WARENTON, HOPSTAD, VENTERSDORP, POTCHEFSTROOM,

JOHANNESBURG STRAIGHT TO PRETORIA AND RETURN ALONG THE ALONG THE SAME

ROUTE. WYNBERG - JOHANNESBURG FROM WYNBERG TAXI RANK ONTO BROADROAD, LEFT TO ROSEMEAD AVENUE RIGHT ONTO WETTON ROAD, STRAIGHT TO LANDSDOWNE ROAD, RIGHT TO DUINEFONTEIN ROAD, LEFT ONT VANGUARD ROAD, RIGHT ONTO R300 ON TO N1 ALONG N1 TO BEAUFORT WEST, RICHMOND, HANOVER, COLESBERG, FREE STATE, STRAIGHT TO SPRINGFONTEIN, TO TROMPSBURG, TO BLOEMFONTEIN TO WINBERG, TO VENTERSBURG, TO WELKOM, TO KROONSTAD TO EVATON, TO JOHANNESBURG, TO SANDTON TO PRETORIA TO POLOKWANE AND RETURN ALONG THE SAME ROUTE. OP.8251151. (2) KWELEMTINI MXOLISI M ID NO 7310105660084. (3) DISTRICT: WYNBERG. POSTAL ADDRESS: 107 LINKS WAY, WESTLAKE, TOKAI, 7945. (4) ADDITIONAL AUTHORITY, PERMIT NO. 1749496/2 FROM KWELEMTINI MXOLISI M (13 X PASSENGERS, DISTRICT: WYNBERG). (5) 1 X 13 PASSENGERS. (6) THE CONVEYANCE OF TAXI PASSENGERS. (7) AUTHORITY: Permit No. 1749496/2 563 WYNBERG - CONSTANTIA _____ FROM TAXI RANK AT WYNBERG RAILWAY STATION WYNBERG, INTO STATION ROAD, INTO MAYNARD ROAD, LEFT INTO MAIN ROAD, RIGHT INTO DESSIE ROAD, INTO GABRIEL ROAD, RIGHT INTO DOORDRIFT ROAD, INTO SPAANSCHEMAT RIVER ROAD, LEFT INTO KENDAL ROAD, RIGHT INTO EDISON ROAD, INTO HUXLEY ROAD, RIGHT INTO LADIES MILE ROAD, LEFT INTO SPAANSCHEMAT RIVER ROAD CONSTANTIA AND RETURN AS FOLLOWS: RIGHT INTO NOVA CONSTANTIA ROAD, INTO NOVA KLEIN, INTO CRAFT ROAD, INTO PAGGELSVLEI ROAD, INTO CONSTANTIA MAIN ROAD TO CONSTANTIA NECK, INTO CONSTANTIA MAIN ROAD TO WYNBERG RAILWAY STATION WYNBERG SUBJECT TO THE CONDITION THAT NO PASSENGERS ARE PICKED UP AT CONSTANTIA NECK AND THAT VEHICLES MAY NOT ENTER CONSTANTIA VILLAGE CENTRE. 19 WYNBERG - CONSTANTIA _____ FROM TAXI RANK IN STATION ROAD WYNBERG, INTO MAYNARD ROAD, LEFT INTO MAIN ROAD, RIGHT INTO CONSTANTIA ROAD, RIGHT INTO ALPHEN ROAD, LEFT INTO BROMMERSVLEI ROAD, LEFT INTO MAIN ROAD INTO CONSTANTIA AND RETURN ALONG THE SAME ROUTE. 295 WYNBERG - RETREAT _____ FROM TAXI RANK AT WYNBERG RAILWAY STATION, INTO MAYNARD ROAD, LEFT INTO MAIN ROAD, STRAIGHT DOWN MAIN ROAD, LEFT INTO ZWAANS ROAD, LEFT INTO RETREAT RAILWAY STATION AND RETURN ALONG THE SAME ROUTE SUBJECT TO THE CONDITION THAT ON THE FORWARD JOURNEY NO PASSENGERS WILL BE PICKED UP AFTER LEAVING WYNBERG AND FURTHER THAT THE PASSENGERS ARE ONLY DROPPED OFF AT RETREAT RAILWAY STATION. H70 WYNBERG - CONSTANTIA - SWEETVALLEY _____ FROM STATION ROAD WYNBERG TAXI RANK, LEFT INTO MAYNARD ROAD, RIGHT INTO DESSIE ROAD, LEFT INTO GABRIEL ROAD, RIGHT INTO DOORDRIFT ROAD, LEFT INTO VAN RHYN ROAD, LEFT INTO WALLOON ROAD, LEFT INTO KENDAL ROAD, RIGHT INTO EDISON DRIVE, RIGHT INTO HUXLEY DRIVE, LEFT INTO LADIES MILE AND AT TRAFFIC CIRCLE PROCEED LEFT INTO FIRGROVE ROAD AND DROP-OFF, THEN PROCEED ON

FIRGROVE STRAIGHT INTO HEERENGRACHT ROAD, RIGHT INTO LADIES MILE AND DROP-OFF ONLY, THEN PROCEED LEFT 0INTO FIRGROVE ROAD AT TRAFFIC CIRCLE, LEFT INTO SPAANSCHEMAT RIVER ROAD, WHICH BECOMES ORPEN ROAD, DROP-OFF ONLY BEFORE TOKAI ROAD, CONTINUE AROUND TRAFFIC CIRCLE AND RETURN VIA THE SAME ROUTE TO WYNBERG TAXI RANK. ADDITIONAL AUTHORITY EASTERN CAPE - LONG DISTANCE WYNBERG - UMTATA _____ FROM WYNBERG TAXI RANK ONTO BROADROAD, LEFT TO ROSEMEAD AVENUE RIGHT ONTO WETTON ROAD, STRAIGHT TO LANSDOWNE ROAD, RIGHT TO DUINEFONTEIN ROAD, LEFT ONTO VANGAURD ROAD, RIGHT ONTO R300 ONTO N1 ALONG N1 TO BEAUFORT WEST, INTO DONKIN STREET, RIGHT INTO VOORTREKKER STREET, INTO R61 ALONG R61 TO ABERDEEN LEFT ONTO R57 TO GRAAF REINET THEN ALONG THE R61, QUEENSTOWN, COFIMVABA, ENGCOBO, STRAIGHT TO UMTATA AND RETURN ALONG THE SAME ROUTE. WYNBERG - MDANTSANE _____ FROM WYNBERG TAXI RANK ONTO BROADROAD, LEFT TO ROSEMEAD AVENUE RIGHT ONTO WETTON ROAD, STRAIGHT TO LANSDOWNE ROAD, RIGHT TO DUINEFONTEIN ROAD, LEFT ONTO VANGUARD ROAD, RIGHT ONTO R300 ONTO N1 ALONG N1 TO BEAUFORT WEST , RIGHT ONTO R61, TO ABERDEEN, RIGHT ONTO R63, TO KIESKAMMAHOEK, PROCEED ALONG R352 TO TANDALA, LEFT ONTO N2 TO KING WILLIAMSTOWN, RIGHT INTO WELLINGTON STREET TO TAXI RANK IN KING WILLIAM'S TOWN, MDANTSANE AND RETURN ALONG THE SAME ROUTE. WYNBERG - MDANTSANE _____ FROM WYNBERG TAXI RANK ONTO BROADROAD, LEFT TO ROSEMEAD AVENUE RIGHT ONTO WETTON ROAD, STRAIGHT TO LANSDOWNE ROAD , RIGHT TO DUINEFONTEIN ROAD, LEFT ONTO VANGUARD ROAD, RIGHT ONTO R300 RIGHT ONTO N2 PAST SOMERSET WEST, GRABOUW, CALEDON, SWELLENDAM, RIVERSDALE, GEORGE, KNYSNA, HUMANSDORP, PORT ELIZABETH, GRAHAMSTOWN, TO FISH RIVER NEAR PEDDIE AND RAY, TO KING WILLIAM'S TOWN, MDANTSANE AND RETURN ALONG THE SAME ROUTE. WYNBERG - MDANTSANE ------FROM WYNBERG TAXI RANK ONTO BROADROAD, LEFT TO ROSEMEAD AVENUE , RIGHT ONTO WETTON ROAD, STRAIGHT TO LANSDOWNE ROAD, RIGHT TO DUINEFONTEIN ROAD, LEFT ONTO VANGUARD ROAD, RIGHT ONTO R300 ONTO N1 ALONG GRAAF REINET, TURN LEFT TO PORT ELIZABETH THROUGH JANSENVILLE , SOMERSET EAST, ADELAIDE , FORT BEAUFORT, MADALA, ALICE, KING WILLIAM'S TOWN TO MDANTSANE AND RETURN ALONG THE SAME ROUTE. WYNBERG - MATATIELE _____. FROM WYNBERG TAXI RANK ONTO BROADROAD, LEFT TO ROSEMEAD AVENUE RIGHT ONTO WETTON ROAD, STRAIGHT TO LANSDOWNE ROAD, RIGHT TO DUINEFONTEIN ROAD LEFT ONTO VANGUARD ROAD, RIGHT ONTO R300 ONTO N1 ALONG N1 TO BEAUFORT WEST, DONKIN STREET, RIGHT INTO VOORTREKKER ROAD INTO R61 ALONG R61 TO ABERDEEN LEFT ONTO R57 TO GRAAF REINET, LEFT INTO N10 TO MIDDELBURG, LEFT ONTO R58 TO STEYNSBURG, MOLTENO, DORDRECHT, ELLIOT, INDWE, MACLEAR, MOUNT FLETCHER

STRAIGHT TO MATATIELE AND RETURN ALONG THE SAME ROUTE.

WYNBERG - TSOLO

FROM WYNBERG TAXI RANK ONTO BROADROAD, LEFT TO ROSEMEAD AVENUE RIGHT ONTO WETTON ROAD, STRAIGHT TO LANSDOWNE ROAD, RIGHT TO DUINEFONTEIN ROAD, LEFT ONTO VANGUARD ROAD, RIGHT ONTO R300 ONTO N1 ALONG N1 TO BEAUFORT WEST, DONKIN STREET, RIGHT INTO VOORTREKKER ROAD INTO R61 ALONG R61 TO ABERDEEN LEFT ONTO R57 TO GRAAF REINET, LEFT INTO N10 TO MIDDELBURG, LEFT ONTO R58 TO STEYNSBURG, MOLTENO, DORDRECHT, ELLIOT. INDWE, MACLEAR, TSOLO AND RETURN ALONG THE SAME ROUTE. WYNBERG - MOUNT FRERE _____ FROM WYNBERG TAXI RANK ONTO BROADROAD, LEFT TO ROSEMEAD AVENUE RIGHT ONTO WETTON ROAD, STRAIGHT TO LANSDOWNE ROAD, RIGHT TO DUINEFONTEIN ROAD, LEFT ONTO VNAGUARD ROAD, RIGHT ONTO R300 ONTO N1 ALONG N1 TO BEAUFORT WEST, DONKIN STREET, RIGHT INTO VOORTREKKER ROAD INTO R61 ALONG R61 TO ABERDEEN , LEFT ONTO R57 TO GRAAF REINET, LEFT INTO N10 TO MIDDELBURG , LEFT ONTO R58 TO STEYNSBURG, MOLTENO, DORDRECHT, ELLIOT, INDWE, MACLEAR, TSOLO, LEFT TO N2 STRAIGHT TO QUMBU, STRAIGHT TO MOUNT FRERE AND RETURN ALONG THE SAME ROUTE. WYNBERG - TELLE BRIDGE FROM WYNBERG TAXI RANK ONTO BROADROAD, LEFT TO ROSEMEAD AVENUE RIGHT ONTO WETTON ROAD, STRAIGHT TO LANDSDOWNE ROAD, RIGHT TO DUINEFONTEIN ROAD, LEFT ONTO VANGUARD ROAD, RIGHT ONTO R300 ONTO N1 ALONG N1 TO BEAUFORT WEST, THREE SISTERS, RICHMOND, HANOVER, COLESBERG, VENERSTAD, BURGESDORP, ALIWAL NORTH, LADY GREY, RIGHT ONTO R393 TO STERKSPRUIT, PALMIET AT TELLE BRIDGE AND RETURN ALONG THE SAME ROUTE. WYNBERG - WILLOWVALE _____ FROM WYNBERG TAXI RANK ONTO BROADROAD, LEFT TO ROSEMEAD AVENUE RIGHT ONTO WETTON ROAD, STRAIGHT TO LANDSDOWNE ROAD RIGHT TO DUINEFONTEIN ROAD, LEFT ONTO VANGUARD ROAD, RIGHT ONTO R300 ONTO N1 ALONG N1 TO BEAUFORT WEST, DONKIN STREET, RIGHT INTO VOORTREKKER ROAD INTO R61 ALONG R61 TO ABERDEEN LEFT ONTO R57 TO GRAAF REINET, THEN ALONG TO R61 TO QUEENSTOWN, COFIMVABA, TSOMO, NGQAMAKHWE, BUTTERWORTH, IDUTYWA, STRAIGHT TO WILLOWVALE AND RETURN ALONG THE SAME ROUTE. WYNBERG - EAST LONDON _____ FROM WYNBERG TAXI RANK ONTO VANGUARD ROAD, RIGHT ONTO R300 ONTO N1 ALONG Ν1 TO BEAUFORT WEST, RIGHT ONTO R61 TOWARDS GRAAF REINET, PEASTON, JANSENVILLE, SOMERSET EAST, ADELAIDE, ALICE, FORT BEAUFORT, MADALA, ALICE. KING WILLIAM'S TOWN, BISHO, MDANTSANE, EAST LONDON, AND RETURN ALONG THE SAME ROUTE. WYNBERG - QUEENSTOWN ------

FROM WYNBERG TAXI RANK ONTO BROADROAD, LEFT TO ROSEMEAD AVENUE RIGHT ONTO WETTON ROAD, STRAIGHT TO LANDSDOWN ROAD, RIGHT TO DUINEFONTEIN ROAD, LEFT ONTO VANGUARD ROAD, RIGHT ONTO R300 ONTO N1 ALONG N1 TO BEAUFORT WEST, DONKIN STREET, RIGHT INTO VOORTREKKER ROAD INTO R61, RIGHT ROBERBSON ROAD, RIGHT ONTO CALDERWOOD STREET TO TAXI RANK IN CALDERWOOD STREET QUEENSTWON AND RETURN ALONG THE SAME ROUTE. WYNBERG - EAST LONDON _____ FROM WYNBERG TAXI RANK ONTO BROADROAD, LEFT TO ROSEMEAD AVENUE RIGHT ONTO WETTON ROAD, STRAIGHT TO LANSDOWNE ROAD, RIGHT TO DUINEFONTEIN ROAD, LEFT ONTO VANGUARD ROAD, RIGHT ONTO R300 RIGHT ONTO N2 PAST SOMERSET WEST, GRABOW, CALEDON, SWELLENDAM, RIVERSDALE, GEORGE, KNYSNA, HUMANSDORP, PORT ELIZABETH, GRAHAMSTOWN, FORT BEAUFORT, ALICE, KING WILLIAM'S TOWN, MDANTSANE, EAST LONDON, AND RETURN ALONG THE SAME ROUTE. WYNBERG - KING WILLIAM'S TOWN _____ FROM WYNBERG TAXI RANK ONTO BROADROAD, LEFT TO ROSEMEAD AVENUE RIGHT ONTO WETTON ROAD, STRAIGHT TO LANDSDOWNE ROAD, RIGHT TO DUINEFONTEIN ROAD, LEFT ONTO VANGUARD ROAD, RIGHT ONTO R300 RIGHT ONTO N2, ALONG N2 KING WILLIAM'S TOWN AND RETURN ALONG THE SAME ROUTE. WYNBERG - LADY FRERE _____ FROM WYNBERG TAXI RAND ONTO BROADROAD, LEFT TO ROSEMEAD AVENUE RIGHT ONTO WETTON ROAD, STRAIGHT TO LANSDOWNE ROAD, RIGHT TO DUINEFONTEIN ROAD, LEFT ONTO VANGUARD ROAD, RIHT ONTO R300 ONTO N1 ALONG LANSDOWNE ROAD, RIGHT TO DUINEFONTEIN ROAD, LEFT ONTO VANGUARD ROAD, RIGHT ONTO R300 ONTO N1 ALONG N1 TO BEAUFORT WEST, DONKIN STREET, RIGHT INTO VOORTREKKER ROAD INTO R61 ALONG R61 TO ABERDEEN LEFT ONTO R57 TO GRAAF REINET, THEN ALONG TO R61 TO QUEENSTOWN, STRAIGHT TO LADY FRERE AND RETURN ALONG THE SAME ROUTE. WYNBERG - EAST LONDON _____ FROM WYNBERG TAXI RAND TONTO BROADROAD, LEFT TO ROSEMEAD AVENUE RIGHT ONTO WETTON ROD, STRAIGHT TO LANSDOWNE ROAD, RIGHT TO DUINEFONTEIN ROAD, LEFT ONTO VANGUARD ROAD, RIGHT ONTO R300 RIGHT ONTO N2 ALONG N2 TO KING WILLIAMS TOWN ALONG N2 TO THE AMALINDA OFF-RAMP IN EAST LONDON, PROCEED ALONG TO STOP STREET, TURN RIGHT INTO VOORTREKKER ROAD AND PROCEED ALONG VOORTREKKER ROAD WHICH BECOMES AMALINDA MAIN ROAD, TO THE FRERE HOSPITAL, TURN RIGHT INTO LENNOX ROAD AND PROCEED TO THE FOUR WAY STOP AT THE ORIENTAL PLAZA, PROCEED ALONG MILNER ROAD TO THE STOP STREET, TURN RIGHT INTO ST JOHN'S ROAD TO THE ROBOTS THEN TURN LEFT INTO NORTH WEST EXPRESS WAY, PROCEED ALONG NORTH WEST EXPRESS WAY WHICH COMES BUFFALO STREET, TURN INTO EAST LONDON TAXI RANK AND RETURN ALONG THE SAME ROUTE. WYNBERG - PRETORIA _____ FROM WYNBERG TAXI RANK ONTO BROADROAD, LEFT TO ROSEMEAD AVENUE RIGHT ONTO WETTON ROAD, STRAIGHT TO LANDSDOWNE ROAD, RIGHT TO DUINEFONTEIN ROAD, LEFT ONTO VANGUARD ROAD, RIGHT ONTO R300 ONTO N1 ALONG N1 TO BEAUFORT WEST, STRAIGHT INTO THREE SISTERS, TURN LEFT N12 VICTORIA WEST BRISTOWN, HOPE TOWN, BLOEMHOF, KIMBERLEY, WARENTON, HOPSTAD, VENTERSDORP, POTCHEFSTROOM, JOHANNESBURG STRAIGHT TO PRETORIA AND RETURN ALONG THE ALONG THE SAME ROUTE.

WYNBERG - JOHANNESBURG _____ FROM WYNBERG TAXI RANK ONTO BROADROAD, LEFT TO ROSEMEAD AVENUE RIGHT ONTO WETTON ROAD, STRAIGHT TO LANDSDOWNE ROAD, RIGHT TO DUINEFONTEIN ROAD, LEFT ONT VANGUARD ROAD, RIGHT ONTO R300 ON TO N1 ALONG N1 TO BEAUFORT WEST, RICHMOND, HANOVER, COLESBERG, FREE STATE, STRAIGHT TO SPRINGFONTEIN, TO TROMPSBURG, TO BLOEMFONTEIN TO WINBERG, TO VENTERSBURG, TO WELKOM, TO KROONSTAD TO EVATON, TO JOHANNESBURG, TO SANDTON TO PRETORIA TO POLOKWANE AND RETURN ALONG THE SAME ROUTE. OP.8251153. (2) NDLUMBINI MBULELO M ID NO 7203115441084. (3) DISTRICT: WYNBERG. POSTAL ADDRESS: NO 7 PINE AVENUE, WESTLAKE, TOKAI, 7784. (4) ADDITIONAL AUTHORITY, PERMIT NO. 505964/6 FROM NDLUMBINI MBULELO M (15 X PASSENGERS, DISTRICT: WYNBERG). (5) 1 X 15 PASSENGERS. (6) THE CONVEYANCE OF TAXI PASSENGERS. (7) AUTHORITY: Permit No. 505964/6 19 WYNBERG - CONSTANTIA _____ FROM TAXI RANK IN STATION ROAD WYNBERG, INTO MAYNARD ROAD, LEFT INTO MAIN ROAD, RIGHT INTO CONSTANTIA ROAD, RIGHT INTO ALPHEN ROAD, LEFT INTO BROMMERSVLEI ROAD, LEFT INTO MAIN ROAD INTO CONSTANTIA AND RETURN ALONG THE SAME ROUTE. 295 WYNBERG - RETREAT _____ FROM TAXI RANK AT WYNBERG RAILWAY STATION, INTO MAYNARD ROAD, LEFT INTO MAIN ROAD, STRAIGHT DOWN MAIN ROAD, LEFT INTO SWAANZ ROAD, LEFT INTO RETREAT RAILWAY STATION AND RETURN ALONG THE SAME ROUTE SUBJECT TO THE CONDITION THAT THE FORWARD JOURNEY NO PASSENGERS WILL BE PICKED UP AFTER LEAVING WYNBERG AND FURTHER THAT THE PASSENGERS ARE ONLY DROPPED OFF AT RETREAT RAILWAY STATION. H70 WYNBERG - CONSTANTIA: SWEETVALLEY _____ FROM STATION ROAD WYNBERG TAXI RANK, LEFT INTO MAYNARD ROAD, RIGHT INTO DESSIE ROAD, LEFT INTO GABRIEL ROAD, RIGHT INTO DROODRIFT ROAD, LEFT INTO VAN RHYN ROAD, LEFT INTO WALLOON ROAD, LEFT INTO KENDAL ROAD, RIGHT INTO EDISON DRIVE, RIGHT INTO HUXLEY DRIVE, LEFT INTO LADIES MILE AND AT TRAFFIC CIRCLE PROCEED LEFT INTO FIRGROVE ROAD AND DROP OFF, THEN PROCEED ON FIRGROVE STRAIGHT INTO HEERENGRACHT ROAD, RIGHT INTO LADIES MILE AND DROP OFF ONLY, THEN PROCEED LEFT INTO FIRGROVE ROAD AT TRAFFIC CIRCLE, LEFT INTO SPAANSCHEMAT RIVER ROAD, WHICH BECOMES ORPEN ROAD, DROP OFF ONLY BEFORE TOKAI ROAD, CONTINUE AROUND TRAFFIC CIRCLE AND RETURN VIA THE SAME ROUTE ТΟ WYNBERG TAXI RANK. 563 WYNBERG - CONSTANTIA FROM TAXI RANK AT WYNBERG RAILWAY STATION WYNBERG, INTO STATION ROAD, TNTO MAYNARD ROAD, LEFT INTO MAIN ROAD, RIGHT INTO DESSIE ROAD, INTO GABRIEL ROAD, RIGHT INTO DOORDRIFT ROAD, INTO SPAANSCHEMAT RIVER ROAD, LEFT INTO KENDAL ROAD, RIGHT INTO EDISON ROAD, INTO HUXLEY ROAD, RIGHT INTO LADIES MILE ROAD, LEFT INTO SPAANSCHEMAT RIVER ROAD CONSTANTIA AND RETURN AS FOLLOWS: RIGHT INTO NOVA CONSTANTIA ROAD, INTO NOVA KLEIN, INTO CRAFT ROAD, INTO PAGGELSVLEI ROAD, INTO CONSTANTIA MAIN ROAD TO CONSTANTIA NECK, INTO CONSTANTIA MAIN ROAD TO WYNBERG RAILWAY STATION WYNBERG SUBJECT TO THE

CONDITION THAT NO PASSENGERS ARE PICKED UP AT CONSTANTIA NECK AND THAT VEHICLES MAY NOT ENTER CONSTANTIA VILLAGE CENTRE. ADDITIONAL AUTHORITY _____ EASTERN CAPE - LONG DISTANCE WYNBERG - UMTATA _____ FROM WYNBERG TAXI RANK ONTO BROADROAD, LEFT TO ROSEMEAD AVENUE RIGHT ONTO WETTON ROAD, STRAIGHT TO LANSDOWNE ROAD, RIGHT TO DUINEFONTEIN ROAD, LEFT ONTO VANGAURD ROAD, RIGHT ONTO R300 ONTO N1 ALONG N1 TO BEAUFORT WEST, INTO DONKIN STREET, RIGHT INTO VOORTREKKER STREET, INTO R61 ALONG R61 TO ABERDEEN LEFT ONTO R57 TO GRAAF REINET THEN ALONG THE R61, QUEENSTOWN, COFIMVABA, ENGCOBO, STRAIGHT TO UMTATA AND RETURN ALONG THE SAME ROUTE. WYNBERG - MDANTSANE _____ FROM WYNBERG TAXI RANK ONTO BROADROAD, LEFT TO ROSEMEAD AVENUE RIGHT ONTO WETTON ROAD, STRAIGHT TO LANSDOWNE ROAD, RIGHT TO DUINEFONTEIN ROAD, LEFT ONTO VANGUARD ROAD, RIGHT ONTO R300 ONTO N1 ALONG N1 TO BEAUFORT WEST , RIGHT ONTO R61, TO ABERDEEN, RIGHT ONTO R63, TO KIESKAMMAHOEK, PROCEED ALONG R352 TO TANDALA, LEFT ONTO N2 TO KING WILLIAMSTOWN, RIGHT INTO WELLINGTON STREET TO TAXI RANK IN KING WILLIAM'S TOWN, MDANTSANE AND RETURN ALONG THE SAME ROUTE. WYNBERG - MDANTSANE FROM WYNBERG TAXI RANK ONTO BROADROAD, LEFT TO ROSEMEAD AVENUE RIGHT ONTO WETTON ROAD, STRAIGHT TO LANSDOWNE ROAD , RIGHT TO DUINEFONTEIN ROAD, LEFT ONTO VANGUARD ROAD, RIGHT ONTO R300 RIGHT ONTO N2 PAST SOMERSET WEST, GRABOUW, CALEDON, SWELLENDAM, RIVERSDALE, GEORGE, KNYSNA, HUMANSDORP, PORT ELIZABETH, GRAHAMSTOWN, TO FISH RIVER NEAR PEDDIE AND RAY, TO KING WILLIAM'S TOWN, MDANTSANE AND RETURN ALONG THE SAME ROUTE. WYNBERG - MDANTSANE _____ FROM WYNBERG TAXI RANK ONTO BROADROAD, LEFT TO ROSEMEAD AVENUE , RIGHT ONTO WETTON ROAD, STRAIGHT TO LANSDOWNE ROAD, RIGHT TO DUINEFONTEIN ROAD, LEFT ONTO VANGUARD ROAD, RIGHT ONTO R300 ONTO N1 ALONG GRAAF REINET, TURN LEFT TO PORT ELIZABETH THROUGH JANSENVILLE , SOMERSET EAST, ADELAIDE , FORT BEAUFORT, MADALA, ALICE, KING WILLIAM'S TOWN TO MDANTSANE AND RETURN ALONG THE SAME ROUTE. WYNBERG - MATATIELE _____ FROM WYNBERG TAXI RANK ONTO BROADROAD, LEFT TO ROSEMEAD AVENUE RIGHT ONTO WETTON ROAD, STRAIGHT TO LANSDOWNE ROAD, RIGHT TO DUINEFONTEIN ROAD LEFT ONTO VANGUARD ROAD, RIGHT ONTO R300 ONTO N1 ALONG N1 TO BEAUFORT WEST, DONKIN STREET, RIGHT INTO VOORTREKKER ROAD INTO R61 ALONG R61 TO ABERDEEN LEFT ONTO R57 TO GRAAF REINET, LEFT INTO N10 TO MIDDELBURG, LEFT ONTO R58 TO STEYNSBURG, MOLTENO, DORDRECHT, ELLIOT, INDWE, MACLEAR, MOUNT FLETCHER STRAIGHT TO MATATIELE AND RETURN ALONG THE SAME ROUTE. WYNBERG - TSOLO _____ FROM WYNBERG TAXI RANK ONTO BROADROAD, LEFT TO ROSEMEAD AVENUE RIGHT ONTO

WETTON ROAD, STRAIGHT TO LANSDOWNE ROAD, RIGHT TO DUINEFONTEIN ROAD, LEFT ONTO VANGUARD ROAD, RIGHT ONTO R300 ONTO N1 ALONG N1 TO BEAUFORT WEST, DONKIN STREET, RIGHT INTO VOORTREKKER ROAD INTO R61 ALONG R61 TO ABERDEEN LEFT ONTO R57 TO GRAAF REINET, LEFT INTO N10 TO MIDDELBURG, LEFT ONTO R58 TO STEYNSBURG, MOLTENO, DORDRECHT, ELLIOT. INDWE, MACLEAR, TSOLO AND RETURN ALONG THE SAME ROUTE. WYNBERG - MOUNT FRERE -----------FROM WYNBERG TAXI RANK ONTO BROADROAD, LEFT TO ROSEMEAD AVENUE RIGHT ONTO ROAD, STRAIGHT TO LANSDOWNE ROAD, RIGHT TO DUINEFONTEIN ROAD, WETTON LEFT ONTO VNAGUARD ROAD, RIGHT ONTO R300 ONTO N1 ALONG N1 TO BEAUFORT WEST, DONKIN STREET, RIGHT INTO VOORTREKKER ROAD INTO R61 ALONG R61 TO ABERDEEN , LEFT ONTO R57 TO GRAAF REINET, LEFT INTO N10 TO MIDDELBURG , LEFT ONTO R58 TO STEYNSBURG, MOLTENO, DORDRECHT, ELLIOT, INDWE, MACLEAR, TSOLO, TEET TO N2 STRAIGHT TO QUMBU, STRAIGHT TO MOUNT FRERE AND RETURN ALONG THE SAME ROUTE. WYNBERG - TELLE BRIDGE ------FROM WYNBERG TAXI RANK ONTO BROADROAD, LEFT TO ROSEMEAD AVENUE RIGHT ONTO WETTON ROAD, STRAIGHT TO LANDSDOWNE ROAD, RIGHT TO DUINEFONTEIN ROAD, LEFT ONTO VANGUARD ROAD, RIGHT ONTO R300 ONTO N1 ALONG N1 TO BEAUFORT WEST, THREE SISTERS, RICHMOND, HANOVER, COLESBERG, VENERSTAD, BURGESDORP, ALIWAL NORTH, LADY GREY, RIGHT ONTO R393 TO STERKSPRUIT, PALMIET AT TELLE BRIDGE AND RETURN ALONG THE SAME ROUTE. WYNBERG - WILLOWVALE FROM WYNBERG TAXI RANK ONTO BROADROAD, LEFT TO ROSEMEAD AVENUE RIGHT ONTO WETTON ROAD, STRAIGHT TO LANDSDOWNE ROAD RIGHT TO DUINEFONTEIN ROAD, LEFT ONTO VANGUARD ROAD, RIGHT ONTO R300 ONTO N1 ALONG N1 TO BEAUFORT WEST, DONKIN STREET, RIGHT INTO VOORTREKKER ROAD INTO R61 ALONG R61 TO ABERDEEN LEFT ONTO R57 TO GRAAF REINET, THEN ALONG TO R61 TO QUEENSTOWN, COFIMVABA, TSOMO, NGQAMAKHWE, BUTTERWORTH, IDUTYWA, STRAIGHT TO WILLOWVALE AND RETURN ALONG THE SAME ROUTE. WYNBERG - EAST LONDON _____ FROM WYNBERG TAXI RANK ONTO VANGUARD ROAD, RIGHT ONTO R300 ONTO N1 ALONG Ν1 TO BEAUFORT WEST, RIGHT ONTO R61 TOWARDS GRAAF REINET, PEASTON, JANSENVILLE, SOMERSET EAST, ADELAIDE, ALICE, FORT BEAUFORT, MADALA, ALTCE. KING WILLIAM'S TOWN, BISHO, MDANTSANE, EAST LONDON, AND RETURN ALONG THE SAME ROUTE. WYNBERG - QUEENSTOWN _____ FROM WYNBERG TAXI RANK ONTO BROADROAD, LEFT TO ROSEMEAD AVENUE RIGHT ONTO WETTON ROAD, STRAIGHT TO LANDSDOWN ROAD, RIGHT TO DUINEFONTEIN ROAD, LEFT

ONTO VANGUARD ROAD, RIGHT ONTO R300 ONTO N1 ALONG N1 TO BEAUFORT WEST,

DONKIN STREET, RIGHT INTO VOORTREKKER ROAD INTO R61, RIGHT ROBERBSON ROAD, RIGHT ONTO CALDERWOOD STREET TO TAXI RANK IN CALDERWOOD STREET QUEENSTWON AND RETURN ALONG THE SAME ROUTE. WYNBERG - EAST LONDON ------FROM WYNBERG TAXI RANK ONTO BROADROAD, LEFT TO ROSEMEAD AVENUE RIGHT ONTO WETTON ROAD, STRAIGHT TO LANSDOWNE ROAD, RIGHT TO DUINEFONTEIN ROAD, LEFT ONTO VANGUARD ROAD, RIGHT ONTO R300 RIGHT ONTO N2 PAST SOMERSET WEST, GRABOW, CALEDON, SWELLENDAM, RIVERSDALE, GEORGE, KNYSNA, HUMANSDORP, PORT ELIZABETH, GRAHAMSTOWN, FORT BEAUFORT, ALICE, KING WILLIAM'S TOWN, MDANTSANE, EAST LONDON, AND RETURN ALONG THE SAME ROUTE. WYNBERG - KING WILLIAM'S TOWN _____ FROM WYNBERG TAXI RANK ONTO BROADROAD, LEFT TO ROSEMEAD AVENUE RIGHT ONTO WETTON ROAD, STRAIGHT TO LANDSDOWNE ROAD, RIGHT TO DUINEFONTEIN ROAD, LEFT ONTO VANGUARD ROAD, RIGHT ONTO R300 RIGHT ONTO N2, ALONG N2 KING WILLIAM'S TOWN AND RETURN ALONG THE SAME ROUTE. WYNBERG - LADY FRERE _____ FROM WYNBERG TAXI RAND ONTO BROADROAD, LEFT TO ROSEMEAD AVENUE RIGHT ONTO WETTON ROAD, STRAIGHT TO LANSDOWNE ROAD, RIGHT TO DUINEFONTEIN ROAD, LEFT ONTO VANGUARD ROAD, RIHT ONTO R300 ONTO N1 ALONG LANSDOWNE ROAD, RIGHT TO DUINEFONTEIN ROAD, LEFT ONTO VANGUARD ROAD, RIGHT ONTO R300 ONTO N1 ALONG N1 TO BEAUFORT WEST, DONKIN STREET, RIGHT INTO VOORTREKKER ROAD INTO R61 ALONG R61 TO ABERDEEN LEFT ONTO R57 TO GRAAF REINET, THEN ALONG TO R61 TO QUEENSTOWN, STRAIGHT TO LADY FRERE AND RETURN ALONG THE SAME ROUTE. WYNBERG - EAST LONDON FROM WYNBERG TAXI RAND TONTO BROADROAD, LEFT TO ROSEMEAD AVENUE RIGHT ONTO WETTON ROD, STRAIGHT TO LANSDOWNE ROAD, RIGHT TO DUINEFONTEIN ROAD, LEFT ONTO VANGUARD ROAD, RIGHT ONTO R300 RIGHT ONTO N2 ALONG N2 TO KING WILLIAMS TOWN ALONG N2 TO THE AMALINDA OFF-RAMP IN EAST LONDON, PROCEED ALONG TO STOP STREET, TURN RIGHT INTO VOORTREKKER ROAD AND PROCEED ALONG VOORTREKKER ROAD WHICH BECOMES AMALINDA MAIN ROAD, TO THE FRERE HOSPITAL, TURN RIGHT INTO LENNOX ROAD AND PROCEED TO THE FOUR WAY STOP AT THE ORIENTAL PLAZA, PROCEED ALONG MILNER ROAD TO THE STOP STREET, TURN RIGHT INTO ST JOHN'S ROAD TO THE ROBOTS THEN TURN LEFT INTO NORTH WEST EXPRESS WAY, PROCEED ALONG NORTH WEST EXPRESS WAY WHICH COMES BUFFALO STREET, TURN INTO EAST LONDON TAXI RANK AND RETURN ALONG THE SAME ROUTE. WYNBERG - PRETORIA _____ FROM WYNBERG TAXI RANK ONTO BROADROAD, LEFT TO ROSEMEAD AVENUE RIGHT ONTO WETTON ROAD, STRAIGHT TO LANDSDOWNE ROAD, RIGHT TO DUINEFONTEIN ROAD, LEFT ONTO VANGUARD ROAD, RIGHT ONTO R300 ONTO N1 ALONG N1 TO BEAUFORT WEST, STRAIGHT INTO THREE SISTERS, TURN LEFT N12 VICTORIA WEST BRISTOWN, HOPE TOWN, BLOEMHOF, KIMBERLEY, WARENTON, HOPSTAD, VENTERSDORP, POTCHEFSTROOM, JOHANNESBURG STRAIGHT TO PRETORIA AND RETURN ALONG THE ALONG THE SAME ROUTE. WYNBERG - JOHANNESBURG ------FROM WYNBERG TAXI RANK ONTO BROADROAD, LEFT TO ROSEMEAD AVENUE RIGHT ONTO WETTON ROAD, STRAIGHT TO LANDSDOWNE ROAD, RIGHT TO DUINEFONTEIN ROAD, LEFT ONT VANGUARD ROAD, RIGHT ONTO R300 ON TO N1 ALONG N1 TO BEAUFORT WEST, RICHMOND, HANOVER, COLESBERG, FREE STATE, STRAIGHT TO SPRINGFONTEIN, TO TROMPSBURG, TO BLOEMFONTEIN TO WINBERG, TO VENTERSBURG, TO WELKOM, TO KROONSTAD TO EVATON, TO JOHANNESBURG, TO SANDTON TO PRETORIA TO POLOKWANE AND RETURN ALONG THE SAME ROUTE. OP.8251154. (2) NDLUMBINI MBULELO M ID NO 7203115441084. (3) DISTRICT: WYNBERG. POSTAL ADDRESS: NO 7 PINE AVENUE, WESTLAKE, TOKAI, 7784. (4) ADDITIONAL AUTHORITY, PERMIT NO. 1800430/0 FROM NDLUMBINI MBULELO M (15 X PASSENGERS, DISTRICT: WYNBERG). (5) 1 X 15 PASSENGERS. (6) THE CONVEYANCE OF TAXI PASSENGERS. (7) AUTHORITY: Permit No. 1800430/0 563 WYNBERG - CONSTANTIA FROM TAXI RANK AT WYNBERG RAILWAY STATION WYNBERG, INTO STATION ROAD, INTO MAYNARD ROAD, LEFT INTO MAIN ROAD, RIGHT INTO DESSIE ROAD, INTO GABRIEL ROAD, RIGHT INTO DOORDRIFT ROAD, INTO SPAANSCHEMAT RIVER ROAD, LEFT INTO KENDAL ROAD, RIGHT INTO EDISON ROAD, INTO HUXLEY ROAD, RIGHT INTO LADIES MILE ROAD, LEFT INTO SPAANSCHEMAT RIVER ROAD CONSTANTIA AND RETURN AS FOLLWS: RIGHT INTO NOVA CONSTANTIA ROAD, INTO NOVA KLEIN ROAD, INTO CRAFT ROAD, INTO PAGGELSVLEI ROAD, INTO CONSTANTIA MAIN ROAD TO CONSTANTIA NECK, INTO CONSTANTIA MAIN ROAD TO WYNBERG RAILWAY STATION WYNBERG SUBJECT TO THE CONDITION THAT NO PASSENGERS ARE PICKED UP AT CONSTANTIA NECK AND THAT VEHICLES MAY NOT ENTER CONSTANTIA VILLAGE CENTRE. 19 - WYNBERG - CONSTANTIA FROM TAXI RANK IN STATION ROAD WYNBERG, INTO MAYNARD ROAD, LEFT INTO MAIN ROAD, RIGHT INTO CONSTANTIA ROAD, RIGHT INTO ALPHEN ROAD, LEFT INTO BROMMERSVLEI ROAD, LEFT INTO MAIN ROAD INTO CONSTANTIA AND RETURN ALONG THE SAME ROUTE. H70 WYNBERG - CONSTANTIA: SWEETVALLEY FROM STATION ROAD WYNBERG TAXI RANK, LEFT INTO MAYNARD ROAD, RIGHT INTO DESSIE ROAD, LEFT INTO GABRIEL ROAD, RIGHT INTO DOORDRIFT ROAD, LEFT INTO VAN RHYN ROAD, LEFT INTO WALLOON ROAD, LEFT INTO KENDAL ROAD, RIGHT INTO EDISON DRIVE, RIGHT INTO HUXLEY DRIVE, LEFT INTO LADIES MILE AND AT TRAFFIC CIRCLE PROCEED LEFT INTO FIRGROVE ROAD AND DROP-OFF, THEN PROCEED ON FIRGROVE STRAIGHT INTO HEERENGRACHT ROAD, RIGHT INTO LADIES MILE AND DROP-OFF ONLY, THEN PROCEED LEFT INTO FIRGROVE ROAD AT TRAFFIC CIRCLE, LEFT INTO SPAANSCHEMAT RIVER ROAD, WHICH BECOMES ORPEN ROAD, DROP-OFF ONLY BEFORE TOKAI ROAD, CONTINUE AROUND TRAFFIC CIRCLE AND RETURN VIA THE SAME ROUTE TO WYNBERG TAXI RANK. 295 WYNBERG - RETREAT ***** FROM TAXI RANK AT WYNBERG RAILWAY STATION, INTO MAYNARD ROAD, LEFT INTO MAIN ROAD, STRAIGHT DOWN MAIN ROAD, LEFT INTO SWAANZ ROAD, LEFT INTO RETREAT RAILWAY STATION AND RETURN ALONG THE SAME ROUTE SUBJECT TO THE CONDITION THAT ON THE FORWARD JOURNEY NO PASSENGERS WILL BE PICKED UP AFTER

LEAVING WYNBERG AND FURTHER THAT THE PASSENGERS ARE ONLY DROPPED OFF AT RETREAT RAILWAY STATION.

ADDITIONAL AUTHORITY _____ EASTERN CAPE - LONG DISTANCE WYNBERG - UMTATA _____ FROM WYNBERG TAXI RANK ONTO BROADROAD, LEFT TO ROSEMEAD AVENUE RIGHT ONTO WETTON ROAD, STRAIGHT TO LANSDOWNE ROAD, RIGHT TO DUINEFONTEIN ROAD, LEFT ONTO VANGAURD ROAD, RIGHT ONTO R300 ONTO N1 ALONG N1 TO BEAUFORT WEST, INTO DONKIN STREET, RIGHT INTO VOORTREKKER STREET, INTO R61 ALONG R61 TO ABERDEEN LEFT ONTO R57 TO GRAAF REINET THEN ALONG THE R61, QUEENSTOWN, COFIMVABA, ENGCOBO, STRAIGHT TO UMTATA AND RETURN ALONG THE SAME ROUTE. WYNBERG - MDANTSANE FROM WYNBERG TAXI RANK ONTO BROADROAD, LEFT TO ROSEMEAD AVENUE RIGHT ONTO WETTON ROAD, STRAIGHT TO LANSDOWNE ROAD, RIGHT TO DUINEFONTEIN ROAD, LEFT ONTO VANGUARD ROAD, RIGHT ONTO R300 ONTO N1 ALONG N1 TO BEAUFORT WEST , RIGHT ONTO R61, TO ABERDEEN, RIGHT ONTO R63, TO KIESKAMMAHOEK, PROCEED ALONG R352 TO TANDALA, LEFT ONTO N2 TO KING WILLIAMSTOWN, RIGHT INTO WELLINGTON STREET TO TAXI RANK IN KING WILLIAM'S TOWN, MDANTSANE AND RETURN ALONG THE SAME ROUTE. WYNBERG - MDANTSANE ------FROM WYNBERG TAXI RANK ONTO BROADROAD, LEFT TO ROSEMEAD AVENUE RIGHT ONTO WETTON ROAD, STRAIGHT TO LANSDOWNE ROAD , RIGHT TO DUINEFONTEIN ROAD, LEFT ONTO VANGUARD ROAD, RIGHT ONTO R300 RIGHT ONTO N2 PAST SOMERSET WEST, GRABOUW, CALEDON, SWELLENDAM, RIVERSDALE, GEORGE, KNYSNA, HUMANSDORP, PORT ELIZABETH, GRAHAMSTOWN, TO FISH RIVER NEAR PEDDIE AND RAY, TO KING WILLIAM'S TOWN, MDANTSANE AND RETURN ALONG THE SAME ROUTE. WYNBERG - MDANTSANE _____ FROM WYNBERG TAXI RANK ONTO BROADROAD, LEFT TO ROSEMEAD AVENUE , RIGHT ONTO WETTON ROAD, STRAIGHT TO LANSDOWNE ROAD, RIGHT TO DUINEFONTEIN ROAD, LEFT ONTO VANGUARD ROAD, RIGHT ONTO R300 ONTO N1 ALONG GRAAF REINET, TURN LEFT TO PORT ELIZABETH THROUGH JANSENVILLE , SOMERSET EAST, ADELAIDE , FORT BEAUFORT, MADALA, ALICE, KING WILLIAM'S TOWN TO MDANTSANE AND RETURN ALONG THE SAME ROUTE. WYNBERG - MATATIELE FROM WYNBERG TAXI RANK ONTO BROADROAD, LEFT TO ROSEMEAD AVENUE RIGHT ONTO WETTON ROAD, STRAIGHT TO LANSDOWNE ROAD, RIGHT TO DUINEFONTEIN ROAD LEFT ONTO VANGUARD ROAD, RIGHT ONTO R300 ONTO N1 ALONG N1 TO BEAUFORT WEST, DONKIN STREET, RIGHT INTO VOORTREKKER ROAD INTO R61 ALONG R61 TO ABERDEEN LEFT ONTO R57 TO GRAAF REINET, LEFT INTO N10 TO MIDDELBURG, LEFT ONTO R58 TO STEYNSBURG, MOLTENO, DORDRECHT, ELLIOT, INDWE, MACLEAR, MOUNT FLETCHER STRAIGHT TO MATATIELE AND RETURN ALONG THE SAME ROUTE. WYNBERG - TSOLO ______ FROM WYNBERG TAXI RANK ONTO BROADROAD, LEFT TO ROSEMEAD AVENUE RIGHT ONTO WETTON ROAD, STRAIGHT TO LANSDOWNE ROAD, RIGHT TO DUINEFONTEIN ROAD, LEFT ONTO VANGUARD ROAD, RIGHT ONTO R300 ONTO N1 ALONG N1 TO BEAUFORT WEST,

DONKIN STREET, RIGHT INTO VOORTREKKER ROAD INTO R61 ALONG R61 TO ABERDEEN LEFT ONTO R57 TO GRAAF REINET, LEFT INTO N10 TO MIDDELBURG, LEFT ONTO R58 TO STEYNSBURG, MOLTENO, DORDRECHT, ELLIOT. INDWE, MACLEAR, TSOLO AND RETURN ALONG THE SAME ROUTE. WYNBERG - MOUNT FRERE _____ FROM WYNBERG TAXI RANK ONTO BROADROAD, LEFT TO ROSEMEAD AVENUE RIGHT ONTO WETTON ROAD, STRAIGHT TO LANSDOWNE ROAD, RIGHT TO DUINEFONTEIN ROAD, LEFT ONTO VNAGUARD ROAD, RIGHT ONTO R300 ONTO N1 ALONG N1 TO BEAUFORT WEST, DONKIN STREET, RIGHT INTO VOORTREKKER ROAD INTO R61 ALONG R61 TO ABERDEEN , LEFT ONTO R57 TO GRAAF REINET, LEFT INTO N10 TO MIDDELBURG , LEFT ONTO R58 TO STEYNSBURG, MOLTENO, DORDRECHT, ELLIOT, INDWE, MACLEAR, TSOLO, LEFT TO N2 STRAIGHT TO OUMBU, STRAIGHT TO MOUNT FRERE AND RETURN ALONG THE SAME ROUTE. WYNBERG - TELLE BRIDGE _____ FROM WYNBERG TAXI RANK ONTO BROADROAD, LEFT TO ROSEMEAD AVENUE RIGHT ONTO WETTON ROAD, STRAIGHT TO LANDSDOWNE ROAD, RIGHT TO DUINEFONTEIN ROAD, LEFT ONTO VANGUARD ROAD, RIGHT ONTO R300 ONTO N1 ALONG N1 TO BEAUFORT WEST, THREE SISTERS, RICHMOND, HANOVER, COLESBERG, VENERSTAD, BURGESDORP, ALIWAL NORTH, LADY GREY, RIGHT ONTO R393 TO STERKSPRUIT, PALMIET AT TELLE BRIDGE AND RETURN ALONG THE SAME ROUTE. WYNBERG - WILLOWVALE FROM WYNBERG TAXI RANK ONTO BROADROAD, LEFT TO ROSEMEAD AVENUE RIGHT ONTO WETTON ROAD, STRAIGHT TO LANDSDOWNE ROAD RIGHT TO DUINEFONTEIN ROAD, LEFT ONTO VANGUARD ROAD, RIGHT ONTO R300 ONTO N1 ALONG N1 TO BEAUFORT WEST, DONKIN STREET, RIGHT INTO VOORTREKKER ROAD INTO R61 ALONG R61 TO ABERDEEN LEFT ONTO R57 TO GRAAF REINET, THEN ALONG TO R61 TO QUEENSTOWN, COFIMVABA, TSOMO, NGQAMAKHWE, BUTTERWORTH, IDUTYWA, STRAIGHT TO WILLOWVALE AND RETURN ALONG THE SAME ROUTE. WYNBERG - EAST LONDON _____ FROM WYNBERG TAXI RANK ONTO VANGUARD ROAD, RIGHT ONTO R300 ONTO N1 ALONG Ν1 TO BEAUFORT WEST, RIGHT ONTO R61 TOWARDS GRAAF REINET, PEASTON, JANSENVILLE, SOMERSET EAST, ADELAIDE, ALICE, FORT BEAUFORT, MADALA, ALICE. KING WILLIAM'S TOWN, BISHO, MDANTSANE, EAST LONDON, AND RETURN ALONG THE SAME ROUTE. WYNBERG - QUEENSTOWN FROM WYNBERG TAXI RANK ONTO BROADROAD, LEFT TO ROSEMEAD AVENUE RIGHT ONTO

WETTON ROAD, STRAIGHT TO LANDSDOWN ROAD, LEFT TO ROSEMEAD AVENUE RIGHT UNIO WETTON ROAD, STRAIGHT TO LANDSDOWN ROAD, RIGHT TO DUINEFONTEIN ROAD, LEFT ONTO VANGUARD ROAD, RIGHT ONTO R300 ONTO N1 ALONG N1 TO BEAUFORT WEST, DONKIN STREET, RIGHT INTO VOORTREKKER ROAD INTO R61, RIGHT ROBERBSON ROAD, RIGHT ONTO CALDERWOOD STREET TO TAXI RANK IN CALDERWOOD STREET QUEENSTWON AND RETURN ALONG THE SAME ROUTE. WYNBERG - EAST LONDON

FROM WYNBERG TAXI RANK ONTO BROADROAD, LEFT TO ROSEMEAD AVENUE RIGHT ONTO WETTON ROAD, STRAIGHT TO LANSDOWNE ROAD, RIGHT TO DUINEFONTEIN ROAD, LEFT ONTO VANGUARD ROAD, RIGHT ONTO R300 RIGHT ONTO N2 PAST SOMERSET WEST, GRABOW, CALEDON, SWELLENDAM, RIVERSDALE, GEORGE, KNYSNA, HUMANSDORP, PORT ELIZABETH, GRAHAMSTOWN, FORT BEAUFORT, ALICE, KING WILLIAM'S TOWN, MDANTSANE, EAST LONDON, AND RETURN ALONG THE SAME ROUTE. WYNBERG - KING WILLIAM'S TOWN _____ FROM WYNBERG TAXI RANK ONTO BROADROAD, LEFT TO ROSEMEAD AVENUE RIGHT ONTO WETTON ROAD, STRAIGHT TO LANDSDOWNE ROAD, RIGHT TO DUINEFONTEIN ROAD, LEFT ONTO VANGUARD ROAD, RIGHT ONTO R300 RIGHT ONTO N2, ALONG N2 KING WILLIAM'S TOWN AND RETURN ALONG THE SAME ROUTE. WYNBERG - LADY FRERE ------FROM WYNBERG TAXI RAND ONTO BROADROAD, LEFT TO ROSEMEAD AVENUE RIGHT ONTO WETTON ROAD, STRAIGHT TO LANSDOWNE ROAD, RIGHT TO DUINEFONTEIN ROAD, LEFT ONTO VANGUARD ROAD, RIHT ONTO R300 ONTO N1 ALONG LANSDOWNE ROAD, RIGHT TO DUINEFONTEIN ROAD, LEFT ONTO VANGUARD ROAD, RIGHT ONTO R300 ONTO N1 ALONG N1 TO BEAUFORT WEST, DONKIN STREET, RIGHT INTO VOORTREKKER ROAD INTO R61 ALONG R61 TO ABERDEEN LEFT ONTO R57 TO GRAAF REINET, THEN ALONG TO R61 TO OUEENSTOWN, STRAIGHT TO LADY FRERE AND RETURN ALONG THE SAME ROUTE. WYNBERG - EAST LONDON _____ FROM WYNBERG TAXI RAND TONTO BROADROAD, LEFT TO ROSEMEAD AVENUE RIGHT ONTO WETTON ROD, STRAIGHT TO LANSDOWNE ROAD, RIGHT TO DUINEFONTEIN ROAD, LEFT ONTO VANGUARD ROAD, RIGHT ONTO R300 RIGHT ONTO N2 ALONG N2 TO KING WILLIAMS TOWN ALONG N2 TO THE AMALINDA OFF-RAMP IN EAST LONDON, PROCEED ALONG TO STOP STREET, TURN RIGHT INTO VOORTREKKER ROAD AND PROCEED ALONG VOORTREKKER ROAD WHICH BECOMES AMALINDA MAIN ROAD, TO THE FRERE HOSPITAL, TURN RIGHT INTO LENNOX ROAD AND PROCEED TO THE FOUR WAY STOP AT THE ORIENTAL PLAZA, PROCEED ALONG MILNER ROAD TO THE STOP STREET, TURN RIGHT INTO ST JOHN'S ROAD TO THE ROBOTS THEN TURN LEFT INTO NORTH WEST EXPRESS WAY, PROCEED ALONG NORTH WEST EXPRESS WAY WHICH COMES BUFFALO STREET, TURN INTO EAST LONDON TAXI RANK AND RETURN ALONG THE SAME ROUTE. WYNBERG - PRETORIA _____ FROM WYNBERG TAXI RANK ONTO BROADROAD, LEFT TO ROSEMEAD AVENUE RIGHT ONTO WETTON ROAD, STRAIGHT TO LANDSDOWNE ROAD, RIGHT TO DUINEFONTEIN ROAD, LEFT ONTO VANGUARD ROAD, RIGHT ONTO R300 ONTO N1 ALONG N1 TO BEAUFORT WEST, STRAIGHT INTO THREE SISTERS, TURN LEFT N12 VICTORIA WEST BRISTOWN, HOPE TOWN, BLOEMHOF, KIMBERLEY, WARENTON, HOPSTAD, VENTERSDORP, POTCHEFSTROOM, JOHANNESBURG STRAIGHT TO PRETORIA AND RETURN ALONG THE ALONG THE SAME ROUTE . WYNBERG - JOHANNESBURG _____ FROM WYNBERG TAXI RANK ONTO BROADROAD, LEFT TO ROSEMEAD AVENUE RIGHT ONTO

WETTON ROAD, STRAIGHT TO LANDSDOWNE ROAD, RIGHT TO DUINEFONTEIN ROAD,

LEFT

ONT VANGUARD ROAD, RIGHT ONTO R300 ON TO N1 ALONG N1 TO BEAUFORT WEST, RICHMOND, HANOVER, COLESBERG, FREE STATE, STRAIGHT TO SPRINGFONTEIN, TO TROMPSBURG, TO BLOEMFONTEIN TO WINBERG, TO VENTERSBURG, TO WELKOM, TO KROONSTAD TO EVATON, TO JOHANNESBURG, TO SANDTON TO PRETORIA TO POLOKWANE AND RETURN ALONG THE SAME ROUTE.

MAYNARD ROAD, LEFT INTO MAIN ROAD, RIGHT INTO DESSIE ROAD, INTO GABRIEL ROAD, RIGHT INTO DOORDRIFT ROAD, INTO SPAANSCHEMAT RIVER ROAD, LEFT INTO KENDAL ROAD, RIGHT INTO EDISON ROAD, INTO HUXLEY ROAD, RIGHT INTO LADIES MILE ROAD, LEFT INTO SPAANSCHEMAT RIVER ROAD CONSTANTIA AND RETURN AS FOLLOWS: RIGHT INTO NOVA CONSTANTIA ROAD, INTO NOVA KLEIN, INTO CRAFT ROAD,

INTO PAGGELSVLEI ROAD, INTO CONSTANTIA MAIN ROAD TO CONSTANTIA NECK, INTO CONSTANTIA MAIN ROAD TO WYNBERG RAILWAY STATION WYNBERG SUBJECT TO THE CONDITION THAT NO PASSENGERS ARE PICKED UP AT CONSTANTIA NECK AND THAT VEHICLES MAY NOT ENTER CONSTANTIA VILLAGE CENTRE.

19 WYNBERG - CONSTANTIA

FROM TAXI RANK AT STATION ROAD, WYNBERG INTO MAYNARD ROAD, LEFT INTO MAIN ROAD, RIGHT INTO CONSTANTIA ROAD, RIGHT INTO ALPHEN ROAD, LEFT INTO BROMMERSVLEI ROAD, LEFT INTO MAIN ROAD INTO CONSTANTIA AND RETURN. 295 WYNBERG - RETREAT *****

FROM TAXI RANK AT WYNBERG RAILWAY STATION, INTO MAYNARD ROAD, LEFT INTO MAIN ROAD, STRAIGHT DOWN MAIN ROAD, LEFT INTO SWAANZ ROAD, LEFT INTO RETREAT RAILWAY STATION AND RETURN ALONG THE SAME ROUTE SUBJECT TO THE CONDITION THAT THE FORWARD JOURNEY NO PASSENGERS WILL BE PICKED UP AFTER LEAVING WYNBERG AND FURTHER THAT THE PASSENGERS ARE ONLY DROPPED OFF AT RETREAT RAILWAY STATION.

H70 WYNBERG - CONSTANTIA: SWEETVALLEY

FROM STATION ROAD WYNBERG TAXI RANK, LEFT INTO MAYNARD ROAD, RIGHT INTO DESSIE ROAD, LEFT INTO GABRIEL ROAD, RIGHT INTO DROODRIFT ROAD, LEFT INTO VAN RHYN ROAD, LEFT INTO WALLOON ROAD, LEFT INTO KENDAL ROAD, RIGHT INTO EDISON DRIVE, RIGHT INTO HUXLEY DRIVE, LEFT INTO LADIES MILE AND AT TRAFFIC CIRCLE PROCEED LEFT INTO FIRGROVE ROAD AND DROP OFF, THEN PROCEED ON FIRGROVE STRAIGHT INTO HEERENGRACHT ROAD, RIGHT INTO LADIES MILE AND DROP OFF ONLY, THEN PROCEED LEFT INTO FIRGROVE ROAD AT TRAFFIC CIRCLE, LEFT TNTO SPAANSCHEMAT RIVER ROAD, WHICH BECOMES ORPEN ROAD, DROP OFF ONLY BEFORE TOKAI ROAD, CONTINUE AROUND TRAFFIC CIRCLE AND RETURN VIA THE SAME ROUTE ΤO WYNBERG TAXI RANK. ADDITIONAL AUTHORITY _____ EASTERN CAPE - LONG DISTANCE

WYNBERG - UMTATA

------FROM WYNBERG TAXI RANK ONTO BROADROAD, LEFT TO ROSEMEAD AVENUE RIGHT ONTO WETTON ROAD, STRAIGHT TO LANSDOWNE ROAD, RIGHT TO DUINEFONTEIN ROAD, LEFT ONTO VANGAURD ROAD, RIGHT ONTO R300 ONTO N1 ALONG N1 TO BEAUFORT WEST, INTO DONKIN STREET, RIGHT INTO VOORTREKKER STREET, INTO R61 ALONG R61 TO ABERDEEN LEFT ONTO R57 TO GRAAF REINET THEN ALONG THE R61, QUEENSTOWN, COFIMVABA, ENGCOBO, STRAIGHT TO UMTATA AND RETURN ALONG THE SAME ROUTE. WYNBERG - MDANTSANE _____ FROM WYNBERG TAXI RANK ONTO BROADROAD, LEFT TO ROSEMEAD AVENUE RIGHT ONTO WETTON ROAD, STRAIGHT TO LANSDOWNE ROAD, RIGHT TO DUINEFONTEIN ROAD, LEFT ONTO VANGUARD ROAD, RIGHT ONTO R300 ONTO N1 ALONG N1 TO BEAUFORT WEST , RIGHT ONTO R61, TO ABERDEEN, RIGHT ONTO R63, TO KIESKAMMAHOEK, PROCEED ALONG R352 TO TANDALA, LEFT ONTO N2 TO KING WILLIAMSTOWN, RIGHT INTO WELLINGTON STREET TO TAXI RANK IN KING WILLIAM'S TOWN, MDANTSANE AND RETURN ALONG THE SAME ROUTE. WYNBERG - MDANTSANE _____ FROM WYNBERG TAXI RANK ONTO BROADROAD, LEFT TO ROSEMEAD AVENUE RIGHT ONTO WETTON ROAD, STRAIGHT TO LANSDOWNE ROAD , RIGHT TO DUINEFONTEIN ROAD, LEFT ONTO VANGUARD ROAD, RIGHT ONTO R300 RIGHT ONTO N2 PAST SOMERSET WEST, GRABOUW, CALEDON, SWELLENDAM, RIVERSDALE, GEORGE, KNYSNA, HUMANSDORP, PORT ELIZABETH, GRAHAMSTOWN, TO FISH RIVER NEAR PEDDIE AND RAY, TO KING WILLIAM'S TOWN, MDANTSANE AND RETURN ALONG THE SAME ROUTE. WYNBERG - MDANTSANE _____ FROM WYNBERG TAXI RANK ONTO BROADROAD, LEFT TO ROSEMEAD AVENUE , RIGHT ONTO WETTON ROAD, STRAIGHT TO LANSDOWNE ROAD, RIGHT TO DUINEFONTEIN ROAD, LEFT ONTO VANGUARD ROAD, RIGHT ONTO R300 ONTO N1 ALONG GRAAF REINET, TURN LEFT TO PORT ELIZABETH THROUGH JANSENVILLE , SOMERSET EAST, ADELAIDE , FORT BEAUFORT, MADALA, ALICE, KING WILLIAM'S TOWN TO MDANTSANE AND RETURN ALONG THE SAME ROUTE. WYNBERG - MATATIELE _____ FROM WYNBERG TAXI RANK ONTO BROADROAD, LEFT TO ROSEMEAD AVENUE RIGHT ONTO WETTON ROAD, STRAIGHT TO LANSDOWNE ROAD, RIGHT TO DUINEFONTEIN ROAD LEFT ONTO VANGUARD ROAD, RIGHT ONTO R300 ONTO N1 ALONG N1 TO BEAUFORT WEST, DONKIN STREET, RIGHT INTO VOORTREKKER ROAD INTO R61 ALONG R61 TO ABERDEEN LEFT ONTO R57 TO GRAAF REINET, LEFT INTO N10 TO MIDDELBURG, LEFT ONTO R58 TO STEYNSBURG, MOLTENO, DORDRECHT, ELLIOT, INDWE, MACLEAR, MOUNT FLETCHER STRAIGHT TO MATATIELE AND RETURN ALONG THE SAME ROUTE. WYNBERG - TSOLO _____ FROM WYNBERG TAXI RANK ONTO BROADROAD, LEFT TO ROSEMEAD AVENUE RIGHT ONTO WETTON ROAD, STRAIGHT TO LANSDOWNE ROAD, RIGHT TO DUINEFONTEIN ROAD, LEFT ONTO VANGUARD ROAD, RIGHT ONTO R300 ONTO N1 ALONG N1 TO BEAUFORT WEST, DONKIN STREET, RIGHT INTO VOORTREKKER ROAD INTO R61 ALONG R61 TO ABERDEEN LEFT ONTO R57 TO GRAAF REINET, LEFT INTO N10 TO MIDDELBURG, LEFT ONTO R58 TO STEYNSBURG, MOLTENO, DORDRECHT, ELLIOT. INDWE, MACLEAR, TSOLO AND RETURN ALONG THE SAME ROUTE. WYNBERG - MOUNT FRERE _____ _____ FROM WYNBERG TAXI RANK ONTO BROADROAD, LEFT TO ROSEMEAD AVENUE RIGHT ONTO WETTON ROAD, STRAIGHT TO LANSDOWNE ROAD, RIGHT TO DUINEFONTEIN ROAD, LEFT ONTO VNAGUARD ROAD, RIGHT ONTO R300 ONTO N1 ALONG N1 TO BEAUFORT WEST, DONKIN STREET, RIGHT INTO VOORTREKKER ROAD INTO R61 ALONG R61 TO ABERDEEN , LEFT ONTO R57 TO GRAAF REINET, LEFT INTO N10 TO MIDDELBURG , LEFT ONTO R58 TO STEYNSBURG, MOLTENO, DORDRECHT, ELLIOT, INDWE, MACLEAR, TSOLO, LEFT TO N2 STRAIGHT TO QUMBU, STRAIGHT TO MOUNT FRERE AND RETURN ALONG THE SAME ROUTE. WYNBERG - TELLE BRIDGE FROM WYNBERG TAXI RANK ONTO BROADROAD, LEFT TO ROSEMEAD AVENUE RIGHT ONTO WETTON ROAD, STRAIGHT TO LANDSDOWNE ROAD, RIGHT TO DUINEFONTEIN ROAD, LEFT ONTO VANGUARD ROAD, RIGHT ONTO R300 ONTO N1 ALONG N1 TO BEAUFORT WEST, THREE SISTERS, RICHMOND, HANOVER, COLESBERG, VENERSTAD, BURGESDORP, ALIWAL NORTH, LADY GREY, RIGHT ONTO R393 TO STERKSPRUIT, PALMIET AT TELLE BRIDGE AND RETURN ALONG THE SAME ROUTE. WYNBERG - WILLOWVALE FROM WYNBERG TAXI RANK ONTO BROADROAD, LEFT TO ROSEMEAD AVENUE RIGHT ONTO WETTON ROAD, STRAIGHT TO LANDSDOWNE ROAD RIGHT TO DUINEFONTEIN ROAD, LEFT ONTO VANGUARD ROAD, RIGHT ONTO R300 ONTO N1 ALONG N1 TO BEAUFORT WEST, DONKIN STREET, RIGHT INTO VOORTREKKER ROAD INTO R61 ALONG R61 TO ABERDEEN LEFT ONTO R57 TO GRAAF REINET, THEN ALONG TO R61 TO QUEENSTOWN, COFIMVABA. TSOMO, NGQAMAKHWE, BUTTERWORTH, IDUTYWA, STRAIGHT TO WILLOWVALE AND RETURN ALONG THE SAME ROUTE. WYNBERG - EAST LONDON _____ FROM WYNBERG TAXI RANK ONTO VANGUARD ROAD, RIGHT ONTO R300 ONTO N1 ALONG Ν1 TO BEAUFORT WEST, RIGHT ONTO R61 TOWARDS GRAAF REINET, PEASTON, JANSENVILLE, SOMERSET EAST, ADELAIDE, ALICE, FORT BEAUFORT, MADALA, ALICE. KING WILLIAM'S TOWN, BISHO, MDANTSANE, EAST LONDON, AND RETURN ALONG THE SAME ROUTE. WYNBERG - QUEENSTOWN _____ FROM WYNBERG TAXI RANK ONTO BROADROAD, LEFT TO ROSEMEAD AVENUE RIGHT ONTO WETTON ROAD, STRAIGHT TO LANDSDOWN ROAD, RIGHT TO DUINEFONTEIN ROAD, LEFT ONTO VANGUARD ROAD, RIGHT ONTO R300 ONTO N1 ALONG N1 TO BEAUFORT WEST, DONKIN STREET, RIGHT INTO VOORTREKKER ROAD INTO R61, RIGHT ROBERBSON ROAD, RIGHT ONTO CALDERWOOD STREET TO TAXI RANK IN CALDERWOOD STREET QUEENSTWON AND RETURN ALONG THE SAME ROUTE. WYNBERG - EAST LONDON

------FROM WYNBERG TAXI RANK ONTO BROADROAD, LEFT TO ROSEMEAD AVENUE RIGHT ONTO WETTON ROAD, STRAIGHT TO LANSDOWNE ROAD, RIGHT TO DUINEFONTEIN ROAD, LEFT ONTO VANGUARD ROAD, RIGHT ONTO R300 RIGHT ONTO N2 PAST SOMERSET WEST, GRABOW, CALEDON, SWELLENDAM, RIVERSDALE, GEORGE, KNYSNA, HUMANSDORP, PORT ELIZABETH, GRAHAMSTOWN, FORT BEAUFORT, ALICE, KING WILLIAM'S TOWN, MDANTSANE, EAST LONDON, AND RETURN ALONG THE SAME ROUTE. WYNBERG - KING WILLIAM'S TOWN ______ FROM WYNBERG TAXI RANK ONTO BROADROAD, LEFT TO ROSEMEAD AVENUE RIGHT ONTO WETTON ROAD, STRAIGHT TO LANDSDOWNE ROAD, RIGHT TO DUINEFONTEIN ROAD, LEFT ONTO VANGUARD ROAD, RIGHT ONTO R300 RIGHT ONTO N2, ALONG N2 KING WILLIAM'S TOWN AND RETURN ALONG THE SAME ROUTE. WYNBERG - LADY FRERE _____ FROM WYNBERG TAXI RAND ONTO BROADROAD, LEFT TO ROSEMEAD AVENUE RIGHT ONTO WETTON ROAD, STRAIGHT TO LANSDOWNE ROAD, RIGHT TO DUINEFONTEIN ROAD, LEFT ONTO VANGUARD ROAD, RIHT ONTO R300 ONTO N1 ALONG LANSDOWNE ROAD, RIGHT TO DUINEFONTEIN ROAD, LEFT ONTO VANGUARD ROAD, RIGHT ONTO R300 ONTO N1 ALONG N1 TO BEAUFORT WEST, DONKIN STREET, RIGHT INTO VOORTREKKER ROAD INTO R61 ALONG R61 TO ABERDEEN LEFT ONTO R57 TO GRAAF REINET, THEN ALONG TO R61 TO QUEENSTOWN, STRAIGHT TO LADY FRERE AND RETURN ALONG THE SAME ROUTE. WYNBERG - EAST LONDON _____ FROM WYNBERG TAXI RAND TONTO BROADROAD, LEFT TO ROSEMEAD AVENUE RIGHT ONTO WETTON ROD, STRAIGHT TO LANSDOWNE ROAD, RIGHT TO DUINEFONTEIN ROAD, LEFT ONTO VANGUARD ROAD, RIGHT ONTO R300 RIGHT ONTO N2 ALONG N2 TO KING WILLIAMS TOWN ALONG N2 TO THE AMALINDA OFF-RAMP IN EAST LONDON, PROCEED ALONG TO STOP STREET, TURN RIGHT INTO VOORTREKKER ROAD AND PROCEED ALONG VOORTREKKER ROAD WHICH BECOMES AMALINDA MAIN ROAD, TO THE FRERE HOSPITAL, TURN RIGHT INTO LENNOX ROAD AND PROCEED TO THE FOUR WAY STOP AT THE ORIENTAL PLAZA, PROCEED ALONG MILNER ROAD TO THE STOP STREET, TURN RIGHT INTO ST JOHN'S ROAD TO THE ROBOTS THEN TURN LEFT INTO NORTH WEST EXPRESS WAY, PROCEED ALONG NORTH WEST EXPRESS WAY WHICH COMES BUFFALO STREET, TURN INTO EAST LONDON TAXI RANK AND RETURN ALONG THE SAME ROUTE. WYNBERG - PRETORIA FROM WYNBERG TAXI RANK ONTO BROADROAD, LEFT TO ROSEMEAD AVENUE RIGHT ONTO WETTON ROAD, STRAIGHT TO LANDSDOWNE ROAD, RIGHT TO DUINEFONTEIN ROAD, LEFT ONTO VANGUARD ROAD, RIGHT ONTO R300 ONTO N1 ALONG N1 TO BEAUFORT WEST, STRAIGHT INTO THREE SISTERS, TURN LEFT N12 VICTORIA WEST BRISTOWN, HOPE TOWN, BLOEMHOF, KIMBERLEY, WARENTON, HOPSTAD, VENTERSDORP, POTCHEFSTROOM, JOHANNESBURG STRAIGHT TO PRETORIA AND RETURN ALONG THE ALONG THE SAME ROUTE. WYNBERG - JOHANNESBURG FROM WYNBERG TAXI RANK ONTO BROADROAD, LEFT TO ROSEMEAD AVENUE RIGHT ONTO WETTON ROAD, STRAIGHT TO LANDSDOWNE ROAD, RIGHT TO DUINEFONTEIN ROAD, LEFT ONT VANGUARD ROAD, RIGHT ONTO R300 ON TO N1 ALONG N1 TO BEAUFORT WEST,

RICHMOND, HANOVER, COLESBERG, FREE STATE, STRAIGHT TO SPRINGFONTEIN, TO TROMPSBURG, TO BLOEMFONTEIN TO WINBERG, TO VENTERSBURG, TO WELKOM, TO

KROONSTAD TO EVATON, TO JOHANNESBURG, TO SANDTON TO PRETORIA TO POLOKWANE AND RETURN ALONG THE SAME ROUTE. OP.8251161. (2) JUAN LOUIS VAN RHYN JL ID NO 7006305276081. (3) DISTRICT: PIKETBERG. POSTAL ADDRESS: PO BOX 92, PORT OWEN, VELDRIF, 7635. (4) NEW APPLICATION. (5) 1 X 5 PASSENGERS. (6) THE CONVEYANCE OF OTHER. (7) AUTHORITY: CHARTER SERVICE _____ PICK UP POINTS SITUATED WITHIN A RADIUS OF 100KM FROM PLACE OF BUSINESS SITUATED IN 5 HELENA AVENUE, VELDDIFT TO POINTS WITHIN THE REPUBLIC OF SOUTH AFRICA AND RETURN. OP.8251162. (2) SEFOOR PETER ABRAHAM PA ID NO 4305095014089. (3) DISTRICT: RIVERSDALE. POSTAL ADDRESS: VOLSCHENKSTRAAT 1, RIVERSDAL, 6670. (4) NEW APPLICATION. (5) 1 X 62 PASSENGERS. (6) THE CONVEYANCE OF OTHER. (7) AUTHORITY: CHARTER SERVICE FROM PLACE OF BUSINESS WITH PICK-UP POINTS WITHIN RIVERSDALE TO PLACES IN THE RSA AND RETURN. OP.8251163. (2) SEFOOR PETER ABRAHAM PA ID NO 4305095014089. (3) DISTRICT: RIVERSDALE. POSTAL ADDRESS: VOLSCHENKSTRAAT 1, RIVERSDAL, 6670. (4) NEW APPLICATION. (5) 1 X 27 PASSENGERS. (6) THE CONVEYANCE OF OTHER. (7) AUTHORITY: CHARTER SERVICE _____ FROM PLACE OF BUSINESS WITH PICK-UP POINTS WITHIN RIVERSDALE TO PLACES IN THE RSA AND RETURN. OP.8251165. (2) GAMA N.C. ID NO 7803031003080. (3) DISTRICT: WYNBERG. POSTAL ADDRESS: C 630 B NYEBELELA STREET, SITE C, KHAYELITSHA, 7784. (4) NEW APPLICATION. (5) 1 X 15 PASSENGERS. (6) THE CONVEYANCE OF OTHER. (7) AUTHORITY: CHARTER SERVICE _____ FROM THE PICK UP PONTS WITHIN A RADIUS OF 50KM FROM THE PLACE OF BUSINESS WHICH IS SITUATED AT NO. C630 B NYEBELELA STREET, SITE C, KHAYELITSHA TO POINTS WITHIN THE REPUBLIC OF SOUTH AFRICA AND RETURN. OP.8251168. (2) BABI PHAKAMILE BRIAN P ID NO 6705075680080. (3) DISTRICT: WYNBERG. POSTAL ADDRESS: A102 ZODIAC STREET, KHULANI PARK, KHAYELITSHA, 7784. (4) NEW APP(LATE RENEWAL). (5) 1 X 10 PASSENGERS. (6) THE CONVEYANCE OF OTHER. (7) AUTHORITY: TOURIST SERVICE FROM PICK UP POINTS SITUATED WITHIN A RADIUS OF 50 KILOMETRES FROM PLACE OF BUSINESS SITUATED AT A102 ZODIAC STREET, KHAYELITSHA TO POINTS SITUATED WITHIN THE WESTERN CAPE PROVINCE AND RETURN. OP.8251170. (2) PHOOKO SIYABULELA FORTUNE SF ID NO 7305015560085. (3) DISTRICT: SOMERSET WEST. POSTAL ADDRESS: 23 SOMERSET SERENO, SOMERSET WEST, 7130. (4) NEW APPLICATION. (5) 1 X 23 PASSENGERS. (6) THE CONVEYANCE OF OTHER. (7) AUTHORITY: CHARTER SERVICE

PICK UP POINTS WITHIN A RADIUS OF 20 KILOMETERS FROM PLACE OF BUSINESS SITUATED AT SOMERSET SARENO UNIT 23 SOMERSET WEST TO POINTS WITHIN THE RSA AND RETURN. OP.8251174. (2) NGXINGOLO PATIENCE NOMONDE PN ID NO 6008180608082. (3) DISTRICT: WYNBERG. POSTAL ADDRESS: 58 NYARHILE STREET, ILITHA PARK, KHAYELITSHA, 7784. (4) NEW APPLICATION. (5) 1 X 16 PASSENGERS. (6) THE CONVEYANCE OF OTHER. (7) AUTHORITY: OP.8251182. (2) MAGXIDOLO MTHUTHUZELI JAMAICA MJ ID NO 6501085783083. (3) DISTRICT: WYNBERG. POSTAL ADDRESS: 38860, HARARE, KHAYELITSHA, 7784. (4) NEW APPLICATION. (5) 1 X 16 PASSENGERS. (6) THE CONVEYANCE OF TAXI PASSENGERS. (7) AUTHORITY: F21 KHAYELITSHA - NYANGA _____ FROM TAXI RANK AT SITE C KHAYELITSHA, RIGHT INTO SOLOMON TSHUKU AVENUE, RIGHT INTO LANSDOWNE ROAD, INTO LUZUKO LOCATION, ACROSS SYMPHONY WAY, CROSS EISLEBEN ROAD, RIGHT INTO EMMS DRIVE, RIGHT INTO TAXI RANK IN NYANGA AND RETURN ALONG THE SAME ROUTE SUBJECT TO THE CONDITION THAT PASSENGERS ARE ONLY DROPPED-OFF IN NYANGA AND NOT PICKED-UP. E79 KUWAIT - HARARE _____ FROM TAXI RANK IN SITE C KUWAIT, LEFT INTO SOLOMON TSHUKU STREET, LEFT TNTO MAPHONGWANA AVENUE, RIGHT INTO LANSDOWNE ROAD, INTO LUZUKO AND DRIFTSAND, INTO OLD FAURE ROAD, BACK INTO LANSDOWNE ROAD, RIGHT INTO MEW WAY, LEFT INTO PAMA ROAD, RIGHT INTO KUSANA ROAD, RIGHT INTO MAKABENI ROAD, LEFT INTO SPINE ROAD, LEFT INTO NTLAZANE ROAD, RIGHT INTO STEVE BIKO ROAD, LEFT INTO BUKWAYO ROAD, RIGHT INTO NCUMO ROAD, RIGHT INTO FUNZA STREET, INTO KUYASA, INTO WALTER SISULU ROAD, INTO MAKAYA OSCAR MPETHA, INTO TAMBO ROAD, INTO BATANDWA NDONDO ROAD TO HARARE AND RETURN ALONG THE SAME ROUTE. E80 KUWAIT - MAKAZA _____ FROM TAXI RANK IN SITE C KUWAIT, LEFT INTO SOLOMON TSHUKU STREET, LEFT INTO MAPHONGWANA AVE, RIGHT INTO LANSDOWNE ROAD, INTO LUZUKO AND DRIFTSAND, TNTO OLD FAURE ROAD, BACK INTO LANSDOWNE ROAD, RIGHT INTO MEW WAY, LEFT INTO PAMA ROAD, RIGHT INTO KUSANA ROAD, RIGHT INTO MAKABENI ROAD, LEFT INTO SPINE ROAD, INTO LWANDLE DRIVE, INTO ALBERTINA SISULU, INTO MONGEZI ROAD, INTO LAWULO, RIGHT INTO LANSDOWNE ROAD, INTO TUTUAVE, RIGHT INTO LINDELA ROAD TO MAKAZA AND RETURN ALONG THE SAME ROUTE. E81 KUWAIT - MACASSAR _____ FROM TAXI RANK IN SITE C KUWAIT, RIGHT INTO SOLOMON TSHUKU STREET, LEFT INTO LANSDOWNE ROAD, RIGHT INTO MEW WAY, LEFT INTO PAMA ROAD, LEFT INTO BONGA DRIVE (M45), INTO SULANI DRIVE, INTO NYATHI AVE, INTO LANSDOWNE ROAD, RIGHT INTO FUKUTHA ROAD, INTO CEKECHA ROAD TO MACASSAR AND RETURN ALONG THE SAME ROUTE. 409 KHAYELITSHA - MFULENI

------FROM SITE C KHAYELITSHA, LEFT INTO LANSDOWNE ROAD TOWARDS ROBOT AT MEW WAY AND LANSDOWNE ROAD, LEFT INTO MEW WAY, RIGHT INTO OU KAAPSE VLAKTE ROAD, LEFT INTO EERSTE RIVER WAY, LEFT INTO MAIN ROAD TO MFULENI TAXI RANK MFULENI AND RETURN ALONG THE SAME ROUTE. LONG DISTANCE ROUTES _____ L80 KHAYELITSHA - WILLOWVALE _____ FROM TAXI RANK AT THE TREK GARAGE IN LANSDOWNE ROAD KHAYELITSHA, LEFT INTO MEW WAY, LEFT ONTO R300, ONTO N1 ALONG N1 TO BEAUFORT WEST, INTO DONKIN STREET, RIGHT INTO VOORTREKKER STREET, INTO R61, ALONG R61 TO ABERDEEN, LEFT ONTO R57 TO GRAAFF REINET, THEN ALONG THE R61 TO QUEENSTOWN, COFIMVABA, TSOMO, NGQAMAKHWE, BUTTERWORTH, IDUTYWA STRAIGHT TO WILLOWVALE AND RETURN. 537 KHAYELITSHA - EAST LONDON FROM THE TREK GARAGE IN LANSDOWNE ROAD KHAYELITSHA, LEFT INTO MEW WAY, LEFT ONTO N2, LEFT ONTO R300, ONTO N1, ALONG N1 UNTIL BEAUFORT WEST, RIGHT INTO R61, ALONG R61 TOWARDS GRAAFF REINETTE, TURN RIGHT TO PORT ELIZABETH, THROUGH JANSENVILLE, SOMERSET EAST, ADELAIDE, FORT BEAUFORT, MADALA, ALICE, KING WILLIAMS TOWN TO EAST LONDON AND RETURN ALONG THE SAME ROUTE. C38 KHAYELITSHA - QUEENSTOWN _____ FROM THE TAXI RANK AT THE TREK GARAGE IN LANSDOWNE ROAD KHAYELITSHA, LEFT INTO MEW WAY, LEFT ONTO R300, ONTO N1, ALONG N1 TO BEAUFORT WEST, INTO DONKIN STREET, RIGHT INTO VOORTREKKER STREET, INTO R61, ALONG R61 TO ABERDEEN, LEFT ONTO R57 TO GRAAFF REINET, THEN ALONG THE R61 TO QUEENSTOWN, RIGHT INTO ROBERTSON ROAD, RIGHT INTO CALDERWOOD STREET TO TAXI RANK IN CALDERWOOD STREET QUEENSTOWN AND RETURN ALONG THE SAME ROUTE. F55 KHAYELITSHA - KING WILLIAMSTOWN ------FROM TAXI RANK AT THE TREK GARAGE IN KHAYELITSHA, INTO LANSDOWNE ROAD, LEFT INTO MEW WAY, RIGHT ONTO N2, ALONG N2 TO KING WILLIAMSTOWN AND RETURN ALONG THE SAME ROUTE. L79 KHAYELITSHA - LADY FRERE _____ FROM TAXI RANK AT THE TREK GARAGE IN LANSDOWNE ROAD KHAYELITSHA, LEFT INTO MEW WAY, LEFT ONTO R300, ONTO N1 ALONG N1 TO BEAUFORT WEST INTO DONKIN STREET, RIGHT INTO VOORTREKKER STREET, INTO R61, ALONG R61 TO ABERDEEN, LEFT ONTO R57 TO GRAAF REINET, THEN ALONG THE R61 TO QUEENSTOWN, STRAIGHT TO LADY FRERE AND RETURN THE SAME ROUTE. E9 KHAYELITSHA - EAST LONDON _____ FROM TAXI RANK AT THE TREK GARAGE IN KHAYELITSHA, INTO LANSDOWNE ROAD, LEFT INTO MEW WAY, RIGHT ONTO N2, ALONG N2 TO KING WILLIAMSTOWN, ALONG N2 TO THE

AMALINDA OFF-RAMP IN EAST LONDON, PROCEED ALONG THE OFF-RAMP TO THE STOP STREET, TURN RIGHT INTO VOORTREKKER ROAD AND PROCEED ALONG VOORTREKKER ROAD WHICH BECOMES AMALINDA MAIN ROAD TO THE FRERE HOSPITAL, TURN RIGHT INTO LENNOX ROAD AND PROCEED TO THE 4 WAY STOP AT THE ORIENTAL PLAZA, PROCEED ALONG MILNER ROAD TO THE STOP STREET, TURN RIGHT INTO ST. JOHN'S ROAD TO THE ROBOT, THEN TURN LEFT INTO NORTH WEST EXPRESS WAY, PROCEED ALONG NORTH WEST EXPRESS WAY WHICH BECOMES BUFFALO STREET, TURN INTO EAST LONDON TAXI CITY RANK AND RETURN. E98 KHAYELITSHA - UMTATA _____ FROM THE TAXI RANK AT THE TREK GARAGE IN LANSDOWNE ROAD KHAYELITSHA, LEFT INTO MEW WAY, LEFT ONTO R300, ONTO N1, ALONG N1 TO BEAUFORT WEST, INTO DONKIN STREET, RIGHT INTO VOORTREKKER STREET, INTO R61, ALONG R61 TO ABERDEEN, LEFT ONTO R57 TO GRAAFF REINET, THEN ALONG THE R61 TO QUEENSTOWN, RIGHT INTO ROBERTSON ROAD, RIGHT INTO CALDERWOOD STREET TO TAXI RANK IN CALDERWOOD STREET QUEENSTOWN, INTO R61 TO TAXI RANK IN UMTATA AND RETURN ALONG THE SAME ROUTE. 060 KHAYELITSHA - MDANTSANE _____ FROM KHAYELITSHA LEFT INTO MEW WAY, LEFT ONTO R300, RIGHT ONTO N1 ALONG Ν1 TO BEAUFORT WEST RIGHT ONTO R61 TO ABERDEEN, RIGHT ONTO R63 TO KEISKAMMAHOEK, PROCEED ALONG R352 TO TANDALA, LEFT ONTO N2 TO KING WILLIAMS TOWN, RIGHT INTO WELLINGTON STREET TO TAXI RANK IN KING WILLIAMS TOWN, MDANTSANE AND RETURN THE SAME ROUTE. 061 KHAYELITSHA - MDANTSANE ------FROM KHAYELITSHA LEFT INTO MEW WAY, RIGHT ONTO N2, PAST SOMERSET WEST, GRABOUW, CALEDON, SWELLENDAM, RIVERSDALE, GEORGE, KNYSNA, HUMANSDORP, PORT ELIZABETH, GRAHAMSTOWN TO FISH RIVER NEAR PEDDIE AND RAY TO KING WILLIAMS TOWN MDANTSANE AND RETURN THE SAME ROUTE. E97 KHAYELITSHA - MDANTSANE -------FROM TAXI RANK AT THE TREK GARAGE IN KHAYELITSHA, INTO LANSDOWNE ROAD, LEFT INTO MEW WAY, RIGHT ONTO N2, ALONG N2 TO PORT ELIZABETH, INTO R72, ALONG R72 TO TAXI RANK IN MDANTSANE AND RETURN ALONG THE SAME ROUTE SUBJECT TO THE CONDITION THAT ON THE FORWARD JOURNEY NO PASSENGERS ARE PICKED -UP AFTER LEAVING KHAYELITSHA AND ON THE RETURN JOURNEY NO PASSENGERS ARE DROPPED-OFF BEFORE REACHING KHAYELITSHA. M51 KHAYELITSHA - MATATIELE FROM TAXI RANK AT THE TREK GARAGE IN LANSDOWNE ROAD KHAYELITSHA, LEFT TNTO MEW-WAY, LEFT ONTO R300, ONTO N1 ALONG N1 TO BEAUFORT WEST, INTO DONKIN STREET, RIGHT INTO VOORTREKKER STREET, INTO R61 TO ABERDEEN, LEFT ONTO R57 TO GRAAF REINET, LEFT ONTO N10 TO MIDDELBURG, LEFT ONTO R58 TO STEYNSBURG, MOLTENO, DORDRECHT, ELLIOT, INDWE, MACLAER, MOUNT FLETCHER STRAIGHT TO MATATIELE AND RETURN THE SAME ROUTE. E20 KHAYELITSHA - TSOLO ------

FROM TAXI RANK AT THE TREK GARAGE KHAYELITSHA, INTO LANSDOWNE ROAD, LEFT INTO MEW WAY, LEFT ONTO N2, ALONG N2, LEFT ONTO R300 TOWARDS N1, ONTO N1, ALONG N1 TO RICHMOND, RIGHT ONTO R398, ALONG R398 TO MIDDELBURG, ONTO R56, ALONG R56 TO INDWE, RIGHT ONTO R396, ALONG R396 TO TAXI RANK AT TSOLO AND RETURN ALONG THE SAME ROUTE. F61 KHAYELITSHA - TELLE BRIDGE _____ FROM TAXI RANK AT TREK GARAGE IN LANSDOWNE ROAD KHAYELITSHA, LEFT INTO MEW WAY, LEFT ONTO N2, ALONG N2 TO R300, ONTO R300 TO N1, ONTO N1 TO COLESBERG, RIGHT ONTO R58 TO LADY GREY, RIGHT ONTO R393 TO STERKSPRUIT ONTO PALMIET AΤ TELLE BRIDGE AND RETURN ALONG THE SAME ROUTE. S37 KHAYELITSHA - EAST LONDON FROM KHAYELITSHA , LEFT INTO LANSDOWNE ROAD, LEFT INTO MEW WAY, LEFT ONTO N2 OFF-RAMP TO THE R300, ONTO THE N1 PROCEED ALONG THE N1 TO BEAUFORT WEST. RIGHT INTO R61 TOWARDS GRAAF REINET, PEARSON THROUGH JANSENVILLE, SOMERSET EAST, ADELAIDE, ALICE, FORT BEAUFORT, MADALA, KING WILLIAMS TOWN, BISHO, MDANTSANE, EAST LONDON AND RETURN ALONG THE SAME ROUTE. OP.8251184. (2) BRUINTJIES ANDRIES A ID NO 5311085205082. (3) DISTRICT: GEORGE. POSTAL ADDRESS: 02 MAIN ROAD, LOUTERWATER, LOUTERWATER, 6435. (4) NEW APPLICATION. (5) 1 X 14 PASSENGERS. (6) THE CONVEYANCE OF TAXI PASSENGERS. (7) AUTHORITY: CHARTER SERVICE -----FROM PICK UP POINTS IN A RADIUS OF 50KM FROM PLACE OF BUSINESS SITUATED ΑТ 2 MAIN ROAD, LOUTEWATER TO POINTS WITHIN THE RSA AND RETURN. OP.8251186. (2) SIBACA SIZIWE S ID NO 7710110736086. (3) DISTRICT: KUILSRIVIER. POSTAL ADDRESS: 26 SEBRAHOUT STREET, DELFT SOUTH, 7100. (4) NEW APPLICATION. (5) 1 X 14 PASSENGERS. (6) THE CONVEYANCE OF OTHER. (7) AUTHORITY: CHARTER SERVICE _____ FROM PICK UP POINTS WITHIN A RADIUS OF 35KM , FROM PLACE OF BUSINESS SITUATED AT 26 SEBRAHOUT STREET, DELFT TO POINTS WITHIN THE R.S.A AND RETURN. OP.8251187. (2) SONDLO RICHARD BONISILE RB ID NO 6410045648081. (3) DISTRICT: CAPE TOWN. POSTAL ADDRESS: P.O. BOX 1076, MILNERTON, 7455. (4) NEW APPLICATION. (5) 1 X 15 PASSENGERS. (6) THE CONVEYANCE OF OTHER. (7) AUTHORITY: STAFF SERVICE _____ STAFF OF UPN FROM THEIR PLACE OF EMPLOYMENT AT WOOLWORTHS DISTRIBUTION CENTRE SITUATED AT MONTAGUE GARDENS TO THEIR PLACE OF RESIDENCES. TIMETABLE _____ 17H00 - 07H00

No. 35652 205

OP.8251189. (2) NEILS TRANSFER SERVICES ID NO 200517601823. (3) DISTRICT: CAPE TOWN. POSTAL ADDRESS: 2 CONCORDE CRESCENT, AIRPORT CITY, 7525. (4) NEW APPLICATION. (5) 1 X 18 PASSENGERS. (6) THE CONVEYANCE OF OTHER. (7) AUTHORITY: TOURIST SERVICE _____ FROM PICK UP POINTS WITHIN A RADIUS OF 50KM, FROM PLACE OF BUSINESS SITUATED AT 2 CONCORDE CRESCENT, CAPE TOWN AIRPORT AND RETURN. OP.8251190. (2) NEILS TRANSFER SERVICES ID NO 200517601823. (3) DISTRICT: CAPE TOWN. POSTAL ADDRESS: 2 CONCORDE CRESCENT, AIRPORT CITY, 7525. (4) NEW APPLICATION. (5) 1 X 18 PASSENGERS. (6) THE CONVEYANCE OF OTHER. (7) AUTHORITY: TOURIST SERVICE _____ FROM PICK UP POINTS WITHIN A RADIUS OF 50KM, FROM PLACE OF BUSINESS SITUATED AT 2 CONCORDE CRESCENT, CAPE TOWN AIRPORT AND RETURN. OP.8251191. (2) KOBO THOBILE MICHAEL TM ID NO 6006105796081. (3) DISTRICT: WYNBERG. POSTAL ADDRESS: 48 RUSTHOFF STREET, STRAND, 7140. (4) NEW APPLICATION. (5) 1 X 22 PASSENGERS. (6) THE CONVEYANCE OF PERSONS ON A PARTICULAR BUS ROUTE. (7) AUTHORITY: ROUTE 1 CISKEI ROUTE FROM STOCK ROAD BUS RANK, PHILIPPI EAST VIA STOCK ROAD AND TURN LEFT INTO R300, TURN RIGHT INTO N1, PAARL, WORCESTER, LAINGSBURG, LEEU GAMKA, BEAUFORT WEST, ABERDEEN, GRAAFF REINET, PEARSTON, COOKHOUSE, SOMERSET WEST, BEDFORD, ADELAIDE, FORT BEAUFORT, ALICE, KING WILLIAM'S TOWN, MARKET SQUARE, TO EAST LONDON AND RETURN SAME ROUTE. ROUTE 2 SOUTH ROUTE FROM STOCK ROAD BUS RANK PHILIPPI EAST, VIA STOCK ROAD AND TURN LEFT INTO R300, TURN RIGHT INTO N1, PAARL, WORCESTER, LAINGSBURG, BEAUFORT WEST, ABERDEEN, GRAAFF REINET, CRADOCK, TARKASTAD, QUEENSTOWN, COFIMVABA, TSOMO. NGQAMAKHWE, IDUTYWA, TO WILLOWVALE AND RETURN SAME ROUTE. ROUTE 3 MAIN ROAD FROM STOCK ROAD BUS RANK, PHILIPPI EAST, VIA STOCK ROAD, AND TURN LEFT TNTO R300, TURN RIGHT INTO N1, PAARL, WORCESTER, LAINGSBURG, LEEU GAMKA, BEAUFORT WEST, ABERDEEN, GRAAFF REINET, CRADOCK, TARKASTAD, QUEENSTOWN, COFIMVABA, ENGCOBO, UMTATA, TSOLO, QUMBU, MOUNT FRERE AND RETURN. ROUTE 4 TOP ROUTE 1 FROM STOCK ROAD BUS RANK, PHILIPPI EAST, VIA STOCK ROAD, AND TURN LEFT INTO R300, TURN RIGHT INTO N1, PAARL, WORCESTER, LAINGSBURG, LEEU GAMKA, BEAUFORT WEST, ABERDEEN, GRAAFF REINET, MIDDELBURG, STEYNSBURG, MOLTENO, DORDRECHT, INDWE, ELLIOT, UGIE, MACLEAR, MOUNT FLETCHER TO MATATIEL AND RETURN. ROUTE 5 TOP ROUTE 2 FROM STOCK ROAD BUS RANK, PHILIPPI EAST VIA STOCK ROAD, AND TURN LEFT TNTO R300, TURN RIGHT INTO N1, PAARL, WORCESTER, LAINGSBURG, LEEU GAMKA, BEAUFORT WEST, ABERDEEN, GRAAFF REINET, MIDDELBURG, STEYNSBURG, MOLTENO, DORDRECHT, INDWE, ELLIOT, UGIE, MACLEAR, TSOLO, QUMBU, MOUNT FRERE, LIBODE. LUSIKISIKI AND RETURN.

ROUTE 6 NORTH ROUTE FROM STOCK ROAD BUS RANK, PHILIPPI EAST VIA STOCK ROAD, TURN LEFT INTO R300, TURN RIGHT INTO N1, PAARL, WORCESTER, RICHMOND, HANOVER, VENTERSTAD, BURGERSDORP, ALIWAL NORTH, HERSCHEL TO STERKSPRUIT AND RETURN. ROUTE 7 CALA ROUTE FROM STOCK ROAD BUS RANK PHILIPPI EAST VIA STOCK ROAD, AND TURN LEFT INTO R300, TURN RIGHT INTO N1, PAARL, WORCESTER, LAINGSBURG, LEEU GAMKA, BEAUFORT WEST, ABERDEEN, GRAAFF REINET CRADOCK, TARKASTAD, QUEENSTOWN, LADY FRERE TO CALA AND RETURN. TIMETABLE: FORWARD JOURNEY JOE GQABI SUNDAY DEPART 11H00; MONDAY DEPART 19H00; TUESDAY DEPART -19H00; WEDNESDAY DEPART 19H00; THURSDAY DEPART 19H00; FRIDAY DEPART 19H00; SATURDAY DEPART 19H00. EASTERN CAPE ARRIVAL SUNDAY 06H00; MONDAY 10H00; TUESDAY 10H00; WEDNESDAY 10H00; THURSDAY 10H00; FRIDAY 10H00; SATURDAY 10H00. RETURN JOURNEY EASTERN CAPE DEPART SUNDAY 10H00; MONDAY 10H00; TUESDAY 10H00; WEDNESDAY 10H00; THURSDAY 10H00; FRIDAY 10H00; SATURDAY 10H00. JOE GQABI ARRIVAL SUNDAY 06H00; MONDAY 06H00; TUESDAY 06H00; WEDNESDAY 06H00; THURSDAY 06H00; FRIDAY 06H00; SATURDAY 06H00. OP.8251196. (2) LANDSMAN C ID NO 8007265152089. (3) DISTRICT: PAARL. POSTAL ADDRESS: 27 MAASDORP STREET, LANGVLEI, PAARL-EAST, 7646. (4) NEW APPLICATION. (5) 1 X 9 PASSENGERS. (6) THE CONVEYANCE OF OTHER. (7) AUTHORITY: SCHOLAR SERVICE _____ FROM POINTS OF BUSINESS SITUATED AT 27 MAASDORP STREET, PAARL-EAST WITHIN А PICK UP RADIUS OF 20KM FROM POINTS WITHIN PAARL-EAST, KLEIN PARYS, DENNEBURG, AMSTELHOF, LANTANA, NEDERBURG, NEW ORLEANS, GROENHEUWEL, SMARTIE TOWN. FROM PICK UP AT 06:00 IN THE MORNING AND DROP OFF TILL 08:00 IN THE MORNING TO SCHOOLS WITHIN PAARL FROM 12:00 FOR PICK UPS FROM SCHOOL TILL 16:00 FOR DROP OFF, NOORDER PAARL HIGH SCHOOL, NEW ORLEANS SECONDARY SCHOOL, KLEIN NEDERBURG SECONDARY SCHOOL. CHARTER SERVICE _____ FROM PLACE OF BUSINESS SITUATED AT 27 MAASDORP STREET, PAARL-EAST WITHIN A 50KM PICK UP RADIUS TO POINTS WITHIN WESTERN CAPE BOUNDARIES AND RETURN. OP.8251197. (2) LANDSMAN C ID NO 8007265152089. (3) DISTRICT: PAARL. POSTAL ADDRESS: 27 MAASDORP STREET, LANGVLEI, PAARL-EAST, 7646. (4) NEW APPLICATION. (5) 1 X 9 PASSENGERS. (6) THE CONVEYANCE OF OTHER. (7) AUTHORITY: SCHOLAR SERVICE _____ FROM POINTS OF BUSINESS SITUATED AT 27 MAASDORP STREET, PAARL-EAST WITHIN А PICK UP RADIUS OF 20KM FROM POINTS WITHIN PAARL-EAST, KLEIN PARYS, DENNEBURG,

AMSTELHOF, LANTANA, NEDERBURG, NEW ORLEANS, GROENHEUWEL, SMARTIE TOWN. FROM PICK UP AT 06:00 IN THE MORNING AND DROP OFF TILL 08:00 IN THE MORNING TO SCHOOLS WITHIN PAARL FROM 12:00 FOR PICK UPS FROM SCHOOL TILL 16:00 FOR DROP OFF, NOORDER PAARL HIGH SCHOOL, NEW ORLEANS SECONDARY SCHOOL, KLEIN NEDERBURG SECONDARY SCHOOL. CHARTER SERVICE _____ FROM PLACE OF BUSINESS SITUATED AT 27 MAASDORP STREET, PAARL-EAST WITHIN A 50KM PICK UP RADIUS TO POINTS WITHIN WESTERN CAPE BOUNDARIES AND RETURN. OP.8251205. (2) MKHIZWANA P. P ID NO 7411116042088. (3) DISTRICT: WYNBERG. POSTAL ADDRESS: MADWALENI STORE, ELLIOTDALE, 5070. (4) NEW APPLICATION. (5) 1 X 15 PASSENGERS. (6) THE CONVEYANCE OF OTHER. (7) AUTHORITY: CHARTER SERVICE _____ FROM PICK UP POINT WITH A RADIUS OF 50KM FROM PLACE OF BUSINESS SITUATED ΑТ NO 1101 NOMYAYI STREET, PHILIPPI TO POINTS WITHIN THE REPUBLIC OF SOUTH AFRICA AND RETURN. OP.8251206. (2) PETI DYELEZA D ID NO 6005155995080. (3) DISTRICT: WYNBERG. POSTAL ADDRESS: P O BOX 27, MACLEAR, MACLEAR, 5480. (4) NEW APPLICATION. (5) 1 X 15 PASSENGERS. (6) THE CONVEYANCE OF OTHER. (7) AUTHORITY: CHARTER SERVICE ------FROM PICK UP POINTS WITH A RADIUS OF 50KM FROM PLACE OF BUSINESS OF BUSINESS WHICH IS SITUATED AT NO 51 KEWUTI CRESCENT, SITE B, KHAYELITSHA TO POINTS WITHIN THE REPUBLIC OF SOUTH AFRICA AND RETURN. OP.8251208. (2) AU PAIR WE SHARE ID NO 201207433507. (3) DISTRICT: BELLVILLE. POSTAL ADDRESS: 13 MOUNTAIN ROSE, PROTEA VALLEY, BELLVILLE, 7530. (4) NEW APPLICATION. (5) 1 X 9 PASSENGERS. (6) THE CONVEYANCE OF OTHER. (7) AUTHORITY: SCHOLAR SERVICE _____ THE CONVEYANCE OF LEARNERS FROM THEIR RESIDENCES SITUATED IN A 15KM RADIUS OF TYGERVALLEY CENTRE, BELLVILLE, DURBANVILLE, WELGEMOED, PROTEA VALLEY, KENRIDGE, BOSTON, SONSTRAAL AND PINEHURST AREAS TO THEIR RESPECTIVE SCHOOLS BEING FAIRMONT HIGH AND KIDS CREATIONS AGENCY AND RETURN. TIMETABLE _____ MORNING 06:00-08:30 AFTERNOON 12:00-16:30 CHARTER SERVICE _____ WITH A PICK UP POINT FROM A 15KM RADIUS OF 13 MOUNTAIN ROSE, PROTEA VALLEY. BELLVILLE TO POINTS IN THE WESTERN CAPE AND RETURN THEREOF. OP.8251209. (2) MAFU MZOXOLO ANDERSON MA ID NO 5910205895084. (3) DISTRICT: KUILSRIVIER. POSTAL ADDRESS: DELFT SOUTH DELFT SOUTH, 7100. (4) NEW APPLICATION. (5) 1 X 15 PASSENGERS. (6) THE CONVEYANCE OF OTHER. (7)

AUTHORITY:

CHARTER SERVICE _____ FROM PICK UP POINTS WITHIN A RADIUS OF 50KM FROM PLACE OF BUSINESS SITUATED AT NO 12 LAVENTER BOOM, DELFT SOUTH, DELFT TO POINTS WITHIN THE REPUBLIC OF SOUTH AFRICA AND RETURN. OP.8251210. (2) MGULI ABONGILE A ID NO 8709156562082. (3) DISTRICT: SIMONSTAD. POSTAL ADDRESS: 2568 MASEMULA STREET, MASIPHUMELELE, FISHHOEK, 7975. (4) NEW APPLICATION. (5) 1 X 15 PASSENGERS. (6) THE CONVEYANCE OF OTHER. (7) AUTHORITY: CHARTER SERVICE -----FROM PICK UP POINTS WITH A RADIUS OF 50KM FROM PLACE OF BUSINESS WHICH IS SITUATED AT NO 2568 MASEMULA STREET, MASIPHUMELELE, FISH HOEK TO POINTS WITHIN THE REPUBLIC OF SOUTH AFRICA AND RETURN. OP.8251212. (2) MGULI CHIEF MPUMZI CM ID NO 6407035796086. (3) DISTRICT: WYNBERG. POSTAL ADDRESS: WJM HOSTEL, NY 119 ROOM 40, GUGULETU, 7750. (4) ADDITIONAL AUTHORITY, PERMIT NO. 1692735/1 FROM MGULI CHIEF MPUMZI CM (15 X PASSENGERS, DISTRICT: WYNBERG). (5) 1 X 15 PASSENGERS. (6) THE CONVEYANCE OF TAXI PASSENGERS. (7) AUTHORITY: Permit No. 1692735/1 14 - NYANGA - KILLARNEY ------FROM TAXI RANK AT NYANGA, RIGHT INTO EMMS DRIVE, RIGHT INTO SITHANDATU STREET, LEFT INTO NTLANGANO STREET, INTO BORCHARDS QUARRY ROAD, LEFT ONTO N2, RIGHT INTO VANGUARD DRIVE, LEFT AT OFF-RAMP TO BOSMANSDAM ROAD, PROCEED ALONG BOSMANSDAM ROAD, RIGHT INTO MONTAGU DRIVE, RIGHT AT KOEBERG ROAD, LEFT INTO BLAAUWBERG ROAD, RIGHT INTO MARINE DRIVE TO BLUE PETER HOTEL BLAAUWBERG, PROCEED ALONG MARINE DRIVE TO MELKBOSSTRAND, PROCEED OVER THE R27, WEST COAST ROAD TO N7, RIGHT INTO N7, ALONG N7 TO POTSDAM ROAD, RIGHT INTO POTSDAM ROAD, ALONG POTSDAM ROAD TO TAXI RANK AT KILLARNEY AND RETURN ALONG THE SAME ROUTE. 15 - NYANGA - ATHLONE _____ FROM TAXI RANK AT NYANGA, RIGHT INTO EMMS DRIVE, LEFT INTO TERMINUS ROAD, RIGHT INTO NY78, LEFT INTO NY5, RIGHT INTO NY6, LEFT INTO NY108, INTO KLIPFONTEIN ROAD, LEFT INTO OLD KLIPFONTEIN ROAD TO TAXI AT ATHLONE RAILWAY STATION ATHLONE AND RETURN ALONG THE SAME ROUTE. 16 - NYANGA - MOWBRAY _____ FROM TAXI RANK AT NYANGA, RIGHT INTO EMMS DRIVE, LEFT INTO TERMINUS ROAD, RIGHT INTO NY6, LEFT INTO NY108, INTO KLIPFONTEIN ROAD WHICH BECOMES DURBAN ROAD TO TAXI RANK AT THE EASTERN SIDE OF MOWBRAY RAILWAY STATION MOWBRAY AND RETURN ALONG THE SAME ROUTE. 17 - NYANGA - CAPE TOWN _____ FROM TAXI RANK AT NYANGA, RIGHT INTO EMMS DRIVE, RIGHT INTO SITHANDATU STREET, LEFT INTO NTLANGANO STREET, INTO BORCHARDS QUARRY ROAD, LEFT ONTO N2, WHICH BECOMES SETTLERS WAY, EASTERN BOULEVARD, LEFT INTO OSWALD PIROW

ROAD, RIGHT INTO TOP DECK CAPE TOWN RAILWAY STATION AND RETURN ALONG THE

SAME ROUTE. 608 NYANGA - MOWBRAY ------FROM TAXI RANK AT NYANGA, RIGHT INTO EMMS DRIVE, RIGHT INTO TERMINUS ROAD, LEFT INTO NTLANGAMISO STREET, LEFT INTO NY5, RIGHT INTO NY6, LEFT INTO NY108, INTO KLIPFONTEIN ROAD, ALONG KLIPFONTEIN ROAD WHICH BECOMES DURBAN ROAD, INTO PETERS ROAD, RIGHT INTO MAIN ROAD, ALONG MAIN ROAD WHICH BECOMES VICTORIA ROAD ALONG VICTORIA ROAD WHICH BECOMES SIR LOWRY ROAD TO DROP OFF OPPOSITE GOOD HOPE CENTRE, CAPE TOWN AND RETURN ALONG THE SAME ROUTE. ADDITIONAL AUTHORITY -----A53 NYANGA - UMTATA _____ FROM THE TAXI RANK IN NYANGA, INTO SITHANDDATU DRIVE, LEFT INTO ZWELITSHA DRIVE, LEFT INTO MILLER ROAD, RIGHT INTO OWEN ROAD, RIGHT INTO KLIPFONTEIN ROAD, LEFT INTO QUARRY ROAD, RIGHT INTO SETTLERS WAY (N2), LEFT ONTO R300, RIGHT ONTO N1, ALONG N1 TO BEAUFORT WEST, RIGHT ONTO R61, ALONG R61 TO ABERDEEN, LEFT ONTO R57 TO GRAAF-REINET, RIGHT ONTO R61 TO TAXI RANK IN UMTATA AND RETURN ALONG THE SAME ROUTE. A54 NYANGA - TELLE BRIDGE ------FROM THE TAXI RANK IN NYANGA, INTO SITHANDDATU DRIVE, LEFT INTO ZWELITSHA DRIVE, LEFT INTO MILLER ROAD, RIGHT INTO OWEN ROAD, RIGHT INTO KLIPFONTEIN ROAD, LEFT INTO QUARRY ROAD, RIGHT INTO SETTLERS WAY (N2), LEFT ONTO R300, RIGHT ONTO N1, ALONG N1 TO COLESBERG, RIGHT ONTO R58 TO LADY GREY, RIGHT ONTO R393 TO STERKSPRUIT ONTO PALMIET AT TELLE BRIDGE AND RETURN ALONG THE SAME ROUTE. A55 NYANGA - KING WILLIAMSTOWN FROM THE TAXI RANK IN NYANGA, INTO SITHANDDATU DRIVE, LEFT INTO ZWELITSHA DRIVE, LEFT INTO MILLER ROAD, RIGHT INTO OWEN ROAD, RIGHT INTO KLIPFONTEIN ROAD, LEFT INTO QUARRY ROAD, RIGHT INTO SETTLERS WAY (N2), LEFT ONTO R300, RIGHT ONTO N1, ALONG N1 TO BEAUFORT WEST, RIGHT ONTO R61, ALONG R61 TO ABERDEEN, LEFT ONTO R57 TO GRAAF-REINET, RIGHT ONTO R63 TO KEISKAMMAHOEK, PROCEED ALONG R352 TO TANDALA, LEFT ONTO N2 TO KING WILLIAMS TOWN, RIGHT INTO WELLINGTON STREET TO TAXI RANK IN KING WILLIAMS TOWN AND RETURN ALONG THE SAME ROUTE. A56 NYANGA - EAST LONDON _____ FROM THE TAXI RANK IN NYANGA, INTO SITHANDDATU DRIVE, LEFT INTO ZWELITSHA DRIVE, LEFT INTO MILLER ROAD, RIGHT INTO OWEN ROAD, RIGHT INTO KLIPFONTEIN ROAD, LEFT INTO QUARRY ROAD, RIGHT INTO SETTLERS WAY (N2), ALONG N2 TO EAST LONDON AND RETURN ALONG THE SAME ROUTE.

OP.8251238. (2) WILLIAMS SAMUEL TREVOR ST ID NO 7012165287085. (3) DISTRICT: CLANWILLIAM. POSTAL ADDRESS: CITRUSDAL CITRUSDAL, 7340. (4) NEW APPLICATION. (5) 1 X 16 PASSENGERS. (6) THE CONVEYANCE OF OTHER. (7) AUTHORITY: CHARTER SERVICE _____ FROM PICK UP POINTS SITUATED WITHIN A RADIUS OF 35KM FROM PLACE OF BUSINESS SITUATED AT NO 11 LANGSTRAAT CITRUSDAL 7340 TO POINTS WITHIN THE RSA AND RETURN. OP.8251239. (2) SSSM SHUTTLE SERVICES CC ID NO 201007202223. (3) DISTRICT: BELLVILLE. POSTAL ADDRESS: 29 MATARO RD, NORTH PINE, CAPE TOWN, 7569. (4) NEW APPLICATION. (5) 1 X 7 PASSENGERS. (6) THE CONVEYANCE OF OTHER. (7) AUTHORITY: CHARTER SERVICE _____ FROM PICK UP POINTS WITHIN A RADIUS OF 60KM FROM PLACE OF BUSINESS SITUATED AT 29 MATARO WAY, NORTHPINE TO POINTS WITHIN THE WESTERN CAPE AND RETURN. OP.8251241. (2) CLOETE STEPHEN WAYNE SW ID NO 7407205057086. (3) DISTRICT: VREDENDAL. POSTAL ADDRESS: 08 WESTLY STREET, VREDENDAL, 8160. (4) NEW APPLICATION. (5) 1 X 56 PASSENGERS. (6) THE CONVEYANCE OF OTHER. (7) AUTHORITY: SCHEDULED BUS SERVICE _____ PERSONE OOR 'N BEPAALDE BUSROETE EN HUL PERSOONLIKE BESITTINGS: 1.VANAF VREDENDAL NOORD NA VREDENDAL DORP EN TERUG DAAGLIKS. TYDTAFEL: VANAF 06H00 TOT 19H00 ELKE HALFUUR. 2.VAN DIE VOLGENDE PLASE NET OP SATERDAE: VANAF DELFT, KLEINRIVIER, NAASDRIFT, LIEBENDAL EN SPRUITDRIFT NA VREDENDAL DORP EN TERUG. TYDTAFEL: VANAF PLASE OM 07H30 EN VANAF VREDENDAL 10H30 CHARTER SERVICE -----FROM VREDENDAL TO PLACES WITH A RADIUS OF 480KM AND RETURN. OP.8251249. (2) KYTIDES GREGORY G ID NO 4308145048081. (3) DISTRICT: CAPE TOWN. POSTAL ADDRESS: 9 ST CLAIRE CRT., 263 HIGH LEVEL RD, SEA POINT, 8005. (4) AMEND.OF TIMETABLE/TARIFFS, PERMIT NO. 505160/5 FROM KYTIDES GREGORY G (4 X PASSENGERS, DISTRICT: CAPE TOWN). (5) 1 X 4 PASSENGERS. (6) THE CONVEYANCE OF OTHER. (7) AUTHORITY: Permit No. 505160/5 WITHIN AN AREA WITH A RADIUS OF 5KM OF CENTRAL AREA MUNICIPAL TAXI RANK. FROM CENTRAL AREA TO POINTS WITHIN THE RSA AND RETURN. ROUTES (I) AND (II) SUBJECT TO THE FOLLOWING CONDITIONS: (A) THAT NO PASSENGERS ARE PICKED UP AT ANY OTHER TAXI RANK. (B) THE VEHICLE MUST BE REGISTERED IN THE NAME OF THE PERMIT HOLDER. (C) THE HOLDER OF THIS PERMIT IS PROHIBITED FROM ENTERING INTO ANY AGREEMENT WHEREBY ANOTHER PARTY IS PERMITTED TO UNDERTAKE ROAD TRANSPORTATION OF OWN GAIN UNDER AUTHORITY OF THIS PERMIT. ANNEXURE TAXI TARIFF THE FOLLOWING PRESCRIBED TAXI TARIFFS AS APPROVED BY THE LOCAL ROAD TRANSPORTATION BOARD, CAPE TOWN MUST BE STRICTLY

ADHERED TO BY THE HOLDER OF THIS PERMIT OR HIS SERVANT: FOR OPERATIONS WITHIN THE AREA AS SPECIFIED IN THE ABOVE PERMIT: _____ _____ (I) START (FLAG FALL) 2,00 (II) FOR EACH KILOMETRE OR PART THEREOF..... 8,00 WAITING TIME: _____ FOR EVERY HOUR WAITING TIME48,00 ONLY TO BE CHARGED WHEN THE HIRER REQUESTS THE TAXI TO WAIT LUGGAGE: _____ FOR THE FIRST 25 (TWENTY FIVE) KILOGRAMS NO CHARGE FOR EVERY EXTRA 25 (TWENTY FIVE) KILOGRAMS OR PART THEREOF 30C SPECIAL CONDITIONS: _____ 1. THE FARE SHALL BE CALCULATED FROM THE TIME THE PASSENGER ENTERS THE TAXI. NO CHARGE SHALL BE MADE FROM THE PASSENGER'S DESTINATION BACK TO THE RANK OR DEPOT. 2. THE SCALE OF CHARGES SHALL BE DISPLAYED ON BOTH BACK DOORS OF THE VEHICLE. AMENDMENT OF TARIFFS _____ PER KILOMETER.....R12.00 OP.8251251. (2) FIGUEIRA FERNANDO MANUEL FERNANDES FMF ID NO 4604235110181. (3) DISTRICT: CAPE TOWN. POSTAL ADDRESS: NO.5 CHESTER COURT, HIGH LEVEL ROAD, SEA POINT, 8001. (4) AMEND.OF TIMETABLE/TARIFFS, PERMIT NO. 507807/7 FROM FIGUEIRA FERNANDO MANUEL FERNANDES FMF (4 X PASSENGERS, DISTRICT: CAPE TOWN). (5) 1 X 4 PASSENGERS. (6) THE CONVEYANCE OF METER TAXI PASSENGERS. (7) AUTHORITY: Permit No. 507807/7 WITHIN AN AREA WITH A RADIUS OF 35 KM OF CENTRAL AREA, CAPE TOWN SUBJECT TO THE FOLLOWING CONDITIONS: (A) THAT NO PASSENGERS ARE PICKED UP AT ANY OTHER TAXI RANK. (B) THE VEHICLE MUST BE REGISTERED IN THE NAME OF THE PERMIT HOLDER. L(C) THE HOLDER OF THIS LICENCE IS PROHIBITED FROM ENTERING INTO ANY AGREEMENT WHEREBY ANOTHER PARTY IS PERMITTED TO UNDERTAKE ROAD TRANSPORTATION FOR OWN GAIN UNDER AUTHORITY OF THIS LICENCE. (D) THE VEHICLE MAY NOT RANK IN THE V&A WATERFRONT. (E) THE LICENCE HOLDER IS REQUIRED TO SUBMIT THE VEHICLE'S LOGBOOK ON A 3 MONTHLY BASIS AS PROOF OF CONTINUOUS OPERATION. (F) THE PASSENGERS MUST BE PROTECTED BY A VALID PASSENGER LIABILITY INSURANCE COVER.THE FOLLOWING PRESCRIBED TAXI TARIFFS AS APPROVED BY THE POLB, CAPE TOWN MUST BE STRICTLY ADHERED ТΟ LBY THE HOLDER OF THIS LICENCE OR HIS SERVANT: FOR OPERATIONS WITHIN THE AREA AS SPECIFIED IN THE ABOVE LICENCE: (I) START (FLAG FALL) 2,00 (II) FOR EACH KILOMETRE R8,00 WAITING TIME: _____ PER HOUR R 48,00 ONLY TO BE CHARGED WHEN THE HIRER REQUESTED THE TAXI TO WAIT LUGGAGE:

_____ FOR THE FIRS 25 (TWENTY FIVE) KILOGRAMS NO CHARGE FOR EVERY EXTRA 25 (TWENTY FIVE) KILOGRAMS OR PART THEREOF 30C SPECIAL CONDITIONS 1. THE FARE SHALL BE CALCULATED FROM THE TIME THE PASSENGER ENTERS THE TAXI. NO SCHARGE SHALL BE MADE FROM THE PASSENGER'S DESTINATION BACK TO THE RANK OR DEPOT. 2. THE SCALE OF CHARGES SHALL BE DISPLAYED ON BOTH BACK DOOR'S OF THE VEHICLE. AMENDMENT OF TARIFFS _____ PER KILOMETER.....R12.00 OP.8251252. (2) GROENEWALD ELBIN RICHARD ER ID NO 7009035243082. (3) DISTRICT: PAARL. POSTAL ADDRESS: SKOOLSTRAAT 40, NEWTON, WELLINGTON, 7655. (4) NEW APPLICATION. (5) 1 X 10 PASSENGERS. (6) THE CONVEYANCE OF OTHER. (7) AUTHORITY: SCHOLAR SERVICE _____ FROM RESIDENCES IN NEWTON, GROENHEUWEL, NEW ORLEANS, AMSTELHOF, KLEIN PARYS, NOORDER PAARL TO SCHOOLS; EBENEZER PRIMARY, NEW ORLEANS SECONDARY SCHOOL AND KLEIN NEDERBURG SCHOOL AND RETURN. TIMETABLE _____ DROP OFF 8H000 MORNING-PICK UP 6H15 AFTERNOON-PICK UP 13H15 DROP OFF 16H00 OP.8251253. (2) NKOMOZONKE LUVUYO L ID NO 8207115442082. (3) DISTRICT: WYNBERG. POSTAL ADDRESS: NY 61 ROOM 115, GUGULETHU, GUGULETHU, 7750. (4) NEW APPLICATION. (5) 1 X 15 PASSENGERS. (6) THE CONVEYANCE OF OTHER. (7) AUTHORITY: CHARTER SERVICE _____ FROM THE PICK UP POINT WITHIN THE RADIUS OF 50KM FROM PLACE OF BUSINESS SITUATED AT NY 61 NO 115 GUGULETHU TO POINTS WITHIN THE REPUBLIC OF SOUTH AFRICA AND RETURN. OP.8251255. (2) COETZEE PIETER ANDREAS PA ID NO 5908165088088. (3) DISTRICT: CLANWILLIAM. POSTAL ADDRESS: POSBUS 82, GRAAFWATER, 8120. (4) ADDITIONAL AUTHORITY, PERMIT NO. 1530659/5 FROM COETZEE PIETER ANDREAS PA (9 X PASSENGERS, DISTRICT: CLANWILLIAM). (5) 1 X 9 PASSENGERS. (6) THE CONVEYANCE OF OTHER. (7) AUTHORITY: Permit No. 1530659/5 HUURMOTORPASSASIERS: H18 GRAAFWATER - PLASE GRAAFWATER ***** VANAF STAANPLEK HOOFSTRAAT, GRAAFWATER, DRAAI LINKS IN VAN DER STELSTRAAT. SLUIT AAN OP R364, DRAAI REGS TOT LAASTE PLAAS KOMPAFNIESDRIF, GRAAFWATER EN TERUG. H19 GRAAFWATER - PLASE GRAAFWATER VANAF STAANPLEK HOOFSTRAAT, GRAAFWATER, DRAAI LINKS IN VAN DER STELSTRAAT,

SLUIT AAN BY R364, DRAAI LINKS IN R364, DRAAI REGS IN SANDBERGPAD, SLUIT AAN BY R366, DRAAI REGS TOT LAASTE PLAAS AAN-HET-BERG, GRAAFWATER EN TERUG. H20 GRAAFWATER - PLASE GRAAFWATER ***** VANAF STAANPLEK HOOFSTRAAT, DRAAI LINKS IN VAN DER STELSTRAAT, SLUIT AAN ΒY R364 DRAAI LINKS IN R364 DRAAI REGS IN SANDBERGPAD, SLUIT AAN BY R366 DRAAI LINKS TOT LAASTE PLAAS SWARTBOSKRAAL, KLEIN ALEXANDERSHOEK, GRAAFWATER INGESLUIT EN TERUG. H21 GRAAFWATER - PLASE GRAAFWATER ****************************** VANAF STAANPLEK HOOFSTRAAT, GRAAFWATER, DRAAI LINKS IN VAN DER STELWATER, SLUIT AAN BY R364, DRAAI LINKS IN R364 TOT PLAAS LAINGSHOOGTE, TERUG OP R365 TOT JAKKALSVLEI AFDRAAI, LINKS TOT LAASTE PLAAS MIDDELTUIN, GRAAFWATER EN TERUG. L21 GRAAFWATER - CLANWILLIAM ------FROM THE TAXI RANK IN HOOF STREET, GRAAFWATER, LEFT IN VAN DER STEL STREET LEFT INTO R364 TO CLANWILLAIM AND RETURN ALONG THE SAME ROUTE L22 GRAAFWATER - CLANWILLIAM _____ FROM THE TAXI RANK IN HOOF STREET, GRAAFWATER, LEFT IN VAN DER STEL STREET RIGHT INTO R364 TO LAMBERTS BAY AND RETURN ALONG THE SAME ROUTE ADDITIONAL AUTHORITY GRAAFWATER-PLASE GRAAFWATER VANAF STAANPLEK, DRAAI REGS IN OLD STELSTRAAT IN DIE RIGTING VAN KLAWER, TEL OP BY PLASE KARNMELKVLEI EN RATELFONTEIN.DRAAI LINKS AF OP KLIPFONTEIN, TEL OP BY KLIPFONTEIN EN MAASRUST EN DAGBREEK PLAAS EN TERUG NA GRAAFWATER. OP.8251256. (2) HINDLEY WAYNE CHRISTO WC ID NO 7108185313081. (3) DISTRICT: STRAND. POSTAL ADDRESS: 7 JEFTHA STREET, RUSTHOF, STRAND, 7140. (4) NEW APPLICATION(L/RENEWAL). (5) 1 X 4 PASSENGERS. (6) THE CONVEYANCE OF OTHER. (7) AUTHORITY: METERED TAXI _____ FROM POINTS WITHIN A RADIUS OF 5KM FROM HOLDERS PLACE OF BUSINESS SITUATED AT 7 JEPTA STREET, STRAND TO POINTS WITHIN A RADIUS OF 35KM AND RETURN. TARIFF; _____ START (FLAGFALL) R2.00 FOR EACH KILOMETRE... R10.00 WAITING TIME: FOR EVERY HOUR WAITING TIME....R48.00 (ONLY TO BE CHARGED WHEN THE HIRER REQUEST THE TAXI TO WAIT) LUGGAGE: FOR THE FIRST 25 KILOGRAMS.... NO CHARGE EVERY EXTRA 25 KILOGRAMS OR PART THEREOF.... R1.00

OP.8251258. (2) MBOBI MZIKAYISE WILLIAM MW ID NO 6501026316084. (3) DISTRICT: HERMANUS. POSTAL ADDRESS: POSBUS 683, STANFORD, 7210. (4) NEW APPLICATION. (5) 1 X 16 PASSENGERS. (6) THE CONVEYANCE OF TAXI PASSENGERS. (7) AUTHORITY: C11 STANFORD - HERMANUS _____ FROM TAXI RANK AT QUEEN VICTORIA STREET STANFORD LEFT INTO KERK STREET LEFT INTO SKOOL STREET RIGHT INTO KANNEMEYER STREET RIGHT INTO DREYER STREET LEFT INTO MATILDA MAY STREET LEFT ONTO R43 CROSS 7TH STREET VOELKLIP CROSS MAIN ROA DHERMANUS RIGHT INTO LORD ROBERTS STREET LEFT INTO MITCHELL STREET TO TAXI RANK AT HERMANUS AND RETURN ALONG THE SAME ROUTE. I10 STANFORD - BELLVILLE ------VANAF QUEEN VICTORIASTRAAT, STANFORD, LINKS OP R43 HOOFPAD RIGTING BELLVILLE REGS OP R300 HOOFPAD LINKS IN VOORTREKKERWEG (BELLVILLE) NA BELLVILLE STASIE EN TERUG OP DIESELFDE ROETE NA STANFORD. Q29 STANFORD - MQANDULI _____ VANAF STANFORD TAXI STAANPLEK LINKS NA DREYER STREET REGS SKOOL STRAAT NA R43 OP PAD HERMANUS OP HERMANUS HOOFWEG REGS N R43 VANAF R43 REGS NA N3 LINKS NA R43 OP PAD NA WORCESTER REGS NA N1 BEAUFORT WES, REGS NA R61 ABERDEEN DRAAI LINKS NA R57 GRAAFF REIENT REGS NA CRADOCK NA R61 TARKASTAD TOT OP OUEENSTOWN NA N6 REGS NA R61 TOT BY MOANDULI TAXI STAANPLEK EN TERUG. OP.8251261. (2) OCTOBER BW ID NO 8201285155087. (3) DISTRICT: HERMANUS. POSTAL ADDRESS: E33 EBENEZER WAY, HAWSTON, HAWSTON, 7202. (4) ADDITIONAL AUTHORITY, PERMIT NO. 518075/5 FROM OCTOBER BW (15 X PASSENGERS, DISTRICT: HERMANUS). (5) 1 X 15 PASSENGERS. (6) THE CONVEYANCE OF ORGANISED PARTIES. (7) AUTHORITY: Permit No. 518075/5 CHARTER SERVICE ************ WITH PICK UP POINTS IN HAWTON TO POINTS WITHIN HERMUNUS AND RETURN. ADDITIONAL AUTHORITY _____ M15 HERMANUS - BELLVILLE STASIE _____ VANAF HERMANUS TAXI RANK, LINKS NA SPENCE STRAAT OP HOOFWEG, REGS NA R43, VANAF R43 LINKS NA N2, VANAF N2 REGS NA R300, LINKS VOORTREKKERWEG, LINKS NA CHARL MALAN STRAAT TOT BY DIE STOP STRAAT BY DIE MINIBUS TAXI STAANPLEK NO 12 EN TERUG OOR DIESELFDE ROETE. SCHOLAR SERVICE _____ FROM HAWSTON ON THE R43 TO HERMANUS OFF R43 ON PATTERSON STREET SCHOOL AND RETURN. TIME TABLE _____ MORNING 06H30 - 08H00 AFTERNOON 13H00 - 16H00 CHARTER SERVICE _____

FROM POINTS WITHIN A RADIUS OF 20KM FROM PLACE OF BUSINESS NO E33 EBENEZER STREET, HAWSTON TO POINTS WITHIN THE RSA AND RETURN. OP.8251262. (2) WILDSCHUT DAVID JOSEPH DJ ID NO 5610095117082. (3) DISTRICT: HERMANUS. POSTAL ADDRESS: 48 HEIDE STREET, MOUNT PLEASANT, HERMANUS, 7200. (4) NEW APPLICATION. (5) 1 X 16 PASSENGERS. (6) THE CONVEYANCE OF OTHER. (7) AUTHORITY: CHARTER SERCIVE _____ FROM POINTS WITHIN A RADIUS OF 20KM FROM PLACE OF BUSINESS NO 48 HEIDE STREET, MOUNT PLEASANT TO POINTS WITHIN THE REPUBLIC OF SOUTH AFRICA AND RETURN. OP.8251270. (2) NOGWANYA X ID NO 7601045682083. (3) DISTRICT: SIMONSTAD. POSTAL ADDRESS: 137 DRURY CLOSE, CAPRICORN, MUIZENBERG, 7946. (4) NEW APPLICATION. (5) 1 X 15 PASSENGERS. (6) THE CONVEYANCE OF OTHER. (7) AUTHORITY: CHARTER SERVICE -----FROM PICK UP POINTS WITHIN THE RADIUS OF 50KM FROM PLACE OF BUSINESS SITUATED AT NO. 137 DRURY CLOSE, CAPRICON, MUIZENBURG TO POINTS WITHIN THE R.S.A AND RETURN. OP.8251271. (2) MAQWANE B ID NO 6808230882086. (3) DISTRICT: WYNBERG. POSTAL ADDRESS: X542 ALIAM DRIVE, SITE B, KHAYELITSHA, 7784. (4) NEW APPLICATION. (5) 1 X 15 PASSENGERS. (6) THE CONVEYANCE OF OTHER. (7) AUTHORITY: CHARTER SERVICE _____ FROM THE PICK UP POINTS WITH THE RADIUS OF 50KM FROM THE PLACE OF BUSINESS WHICH IS SITUATED AT NO. X542 ALIAM DRIVE, SITE B, KHAYELITSHA TO POINTS WITHIN THE R.S.A AND RETURN. OP.8251272. (2) PIETERSEN WINSTON WESLEY WW ID NO 5805245075087. (3) DISTRICT: EERSTE RIVER. POSTAL ADDRESS: 34 HAROLD STREET, DEVON PARK, EERSTE RIVER, 7100. (4) ADDITIONAL AUTHORITY, PERMIT NO. 1805306/0 FROM PIETERSEN WINSTON WESLEY WW (15 X PASSENGERS, DISTRICT: EERSTE RIVER). (5) 1 X 15 PASSENGERS. (6) THE CONVEYANCE OF TAXI PASSENGERS. (7) AUTHORITY: Permit No. 1805306/0 S11 EERSTE RIVER STATION - SOMERSET WEST _____ VANAF TAXI STAANPLEK TE EERSTE RIVIER SPOORWEG STASIE, REGS IN BOSMANSSTRAAT, LINKS IN STRANDSTRAAT, REGS IN BOBS WAY OOR BEVELYSTRAAT LINKS IN SPURWINGSTRAAT LINKS IN STRADFORDLAAN REGS IN BEVERLYSTRAAT TOT AAN DIE EINDE VAN BEVELYSTRAAT EN DRAAI OM TERUG MET BEVERLYSTRAAT REGS ΤN STRAFORDLAAN TOT BY STRANDWEG EN DRAAI OM TERUG MET STRADFORDLAAN TOT BY BEVERLYSTRAAT REGS IN BEVERLYSTRAAT OOR BOBS WAY REGS IN PLEINSTRAAT OOR STRANDWEG IN BOSMANSSTRAAT TOT BY EERSTERIVIER SPOORWEG STASIE STAAN PLEK EN DRAAI TERUG MET BOSMANSSTRAAT LINKS IN R102 NA STRAND REGS IN AFRIT NA R44 MET DIE R44 LINKS IN SOMERSET MALL DEUR SOMERSET MALL OOR DE BEERSLAAN IN LINKLAAN, LINKS IN VICTORIASTRAAT REGS IN RUITZ STRAAT LINKS IN KERKSTRAAT IN SOMERSET WES TAXI STAANPLEK EN TERUG. S12 EERSTERIVIER - ZEWENWAGHT MALL

VANAF TAXI STAANPLEK TE EERSTERIVIER SPOORWEG STASIE REGS IN BOSMANS STRAAT LINKS IN STRAND STRAAT REGS IN BOBS WAY OOR BEVERLY STRAAT LINKS IN SPURWING STRAAT LINKS IN STRADFORDLAAN REGS IN BEVERLY STRAAT LINKS TOT AAN DIE EINDE VAN BEVERLYSTRAAT EN DRAAI TERUG MET BEVERLYSTRAAT REGS IN STRAFORDLAAN TOT BY STRANDWEG EN DRAAI OM TERUG MET STRAFORDLAAN TOT BY BEVERLYSTRAAT REGS IN BEVERLYSTRAAT BOBS WAY REGS IN PLEINSTRAAT OOR STRANDWEG IN BOSMANSSTRAAT TOTBY EERSTERIVIER SPOORWEG STASIE STAANPLEK ΕN DRAAI TERUG OM MET BOSMANSSTRAAT REGS IN STRANDWEG, MET STRANDWEG REGUIT OOR STELLENBOSCH ARTERIAL, REGS IN BY ZEVENWACHT TAXI STAANPLEK EN TERUG MET DIESELFDE ROETE NA EERSTERIVIER STASIE STAANPLEK. ADDITIONAL AUTHORITY 353 EERSTERIVER - DEVON PARK _____ FROM TAXI RANK IN EERSTERIVER RAILWAY STATION RIGHT INTO RYNEVELD STREET, LEFT INTO STRAND ROAD, RIGHT INTO BOBS WAY RIGHT INTO SPURWING AVE DEVON PARK AND RETURN AS FOLLOWS LEFT INTO STRATFORD AVE RIGHT INTO BEVERLEY STREET TILL HIMALAYA STREET RETURN TO BEVERLEY STREET RIGHT INTO STRATFORD AVE LEFT INTO STRAND ROAD TILL EERSTERIVER RAILWAY STATION. 354 EERSTERIVER - DEVON PARK _____ FROM TAXI RANK IN GRAND CENTRAL CENTRE ON THE CORNER OF STRAND ROAD AND WUPPERTAL STREET, EERSTERIVER, RIGHT INTO WUPPERTAL STREET, LEFT INTO BEVERLEY STREET, LEFT INTO STRATFORD AVE TILL CALTEX GARAGE DEVON PARK AND RETURN AS FOLLOWS TURN AT GARAGE LEFT INTO BEVERLEY STREET TILL LAST STOP AND TURN AROUND INTO BEVERLEY STREET AND RETURN TO STRATFORD AVE LEFT TNTO STRATFORD AVE RIGHT INTO BOBS WAY LEFT INTO STRAND STREET TILL GRAND CENTRAL CENTRE EERSTERIVER. 374 EERSTE RIVER - EERSTE RIVER _____. FROM EERSTE RIVER STATION, INTO VAN RHYNEVELD STREET, LEFT INTO STRAND STREET, RIGHT INTO PLEIN STREET TO GRAND CENTRAL SHOPPING CENTRE, BACK INTO PLEIN STREET, LEFT INTO STRAND STREET, LEFT INTO SERVICE ROAD, LEFT INTO CITY CENTRE SHOPPING CENTRE, LEFT INTO FOREST DRIVE, ALONG FOREST DRIVE, TURN LEFT INTO MERRY GOLD ROAD, HILLCREST, TURN RIGHT INTO BLUE DOWNS AVE. RIGHT INTO DELPHINIUM STREET, LEFT INTO GOLDSTEIN STREET, RIGHT INTO BLOEKOM STREET FOREST HEIGHTS AND RETURN AS FOLLOWS: LEFT INTO ADERNAUDRA STREET, RIGHT INTO GEELHOUT STREET, RIGHT INTO VAN STER STREET, RIGHT INTO BLOEKOM STREET, LEFT INTO PRUNIS STREET, LEFT INTO FOREST DRIVE, RIGHT TNTO STRAND STREET, LEFT INTO VAN RHYNEVELD STREET TO EERSTE RIVER STATION. 395 EERSTE RIVER - BELLVILLE FROM TAXI RANK IN EERSTE RIVER RAILWAY STATION EERSTE RIVER INTO VAN RYNEVELD STREET RIGHT INTO STRAND STREET INTO VAN RIEBEECK ROAD KUILSRIVER INTO VOORTREKKER ROAD BELLVILLE LEFT INTO BELLRAIL STREET TILL BELLVILLE RAILWAY STATION BELLVILLE AND RETURN AS FOLLOW INTO VOORTREKKER ROAD INTO STRAND ROAD INTO VAN RIEBEECK ROAD RIGHT INTO BUTTSKOP ROAD LEFT INTO

FREDERICKA STREET RIGHT INTO ROGER ROAD LEFT INTO ALBERT PHILANDER STREET LEFT INTO MELTON ROSE ROAD LEFT INTO HINDLE ROAD LEFT INTO FOREST AVE RIGHT INTO STRAND ROAD LEFT INTO RHYNEVELD STREET TILL EERSTE RIVER TAXI RANK SUBJECT TO THE CONDITION THAT NO PASSENGERS ARE PICK UP AFTER LEAVING EERSTER RIVER AND THAT NO PASSENGERS ARE PICK UP AT BELLRAIL STREET. EESTER RIVER - STELLENBOSCH _____ FROM EERSTE RIVER ONTO THE BADEN DRIVE, RIGHT ONTO THE R310, ALONG ADAM TAS ROAD, RIGHT INTO DORP STREET, LEFT INTO R44, LEFT INTO ADAM TAS ROAD, LEFT INTO PARKING AREA (EAST) AT STELLENBOSCH RAILWAY STATION. RETURN JOURNEY: FROM PARKING AREA (EAST) AT STELLENBOSCH RAILWAY STATION, LEFT INTO ADAM TAS ROAD ONTO THE R310, LEFT INTO BADEN POWELL DRIVE, LEFT INTO STRAND ROAD TO EERSTE RIVER. OP.8251276. (2) MALGASI ZONISELE PRICHARD ZP ID NO 5402105765088. (3) DISTRICT: WYNBERG. POSTAL ADDRESS: S179 SITE B, KHAYELITSHA, 7784. (4) NEW APPLICATION. (5) 1 X 15 PASSENGERS. (6) THE CONVEYANCE OF TAXI PASSENGERS. (7) AUTHORITY: F38 WESBANK - BELLVILLE _____ FROM TAXI RANK IN WESBANK, IN WESBANK MAIN ROAD, LEFT IN FERNKLOOF CIRCLE, LEFT IN WESBANK MAIN ROAD, RIGHT INTO VOGENVLEI MAIN ROAD TO SILVERSANDS ROAD, LEFT IN WESBANK MAIN ROAD, LEFT INTO OU PLAAS CIRCLE, IN WESBANK MATN ROAD, IN ROWALLIAN CIRCLE, IN WESBANK MAIN ROAD, RIGHT INTO HUMERIAL STREET, IN WESBANK MAIN ROAD, LEFT INTO DIEPWATER CIRCLE, OVER WESBANK MATN ROAD, IN CANDO STREET, LEFT INRTO WESBANK MAIN ROAD, LEFT IN BEAULLAH CIRCLE, LEFT INTO WESBANK MAIN ROAD, LEFT INTO UNNAMED STREETS IN WESBANK, LEFT INTO WESBANK MAIN ROAD, LEFT INTO STELLENBOSCH ARTERIAL ROAD, RIGHT ONTO R300, LEFT ONTO OFF-RAMP TO VOORTREKKER ROAD, LEFT INTO VOORTREKKER ROAD, LEFT INTO CHARL MALAN STREET TO TAXI RANK IN BELLVILLE AND RETURN ALONG THE SAME ROUTE. OP.8251278. (2) MALGASI ZONISELE PRICHARD ZP ID NO 5402105765088. (3) DISTRICT: WYNBERG. POSTAL ADDRESS: S179 SITE B, KHAYELITSHA, 7784. (4) NEW APPLICATION. (5) 1 X 15 PASSENGERS. (6) THE CONVEYANCE OF TAXI PASSENGERS. (7) AUTHORITY: 132 KHAYELITSHA - BELLVILLE _____ FROM TAXI RANK AT KHAYELITSHA, LEFT AT TRAFFIC SIGNAL, LEFT ONTO N2, PROCEED ALONG N2, LEFT AT R300 OFF-RAMP, ALONG R300 TOWARDS BELLVILLE, LEFT AT KUILSRIVER / BELLVILLE OFF-RAMP, LEFT INTO STRAND STREET, WHICH BECOMES VOORTREKKER ROAD BELLVILLE, LEFT INTO MODDERDAM ROAD, RIGHT INTO BELRAIL ROAD TO BELLVILLE TAXI RANK BELLVILLE AND RETURN ALONG THE SAME ROUTE. OP.8251282. (2) NOMBILA MBONO M ID NO 8001055801088. (3) DISTRICT: WYNBERG. POSTAL ADDRESS: NO 16 ERNIE BATT, KTC, NYANGA EAST, 7750. (4) ADDITIONAL AUTHORITY, PERMIT NO. 1784449/3 FROM NOMBILA MBONO M (14 $\rm X$ PASSENGERS, DISTRICT: WYNBERG). (5) 1 X 14 PASSENGERS. (6) THE CONVEYANCE OF TAXI PASSENGERS. (7) AUTHORITY:

Permit No. 1784449/3 Q37 NYANGA - VIA SAMORA MACHEL - MITCHELLS PLAIN ------FROM NYANGA RANK, TURN INTO EMMS DRIVE, TURN RIGHT INTO LANSDOWNE ROAD, TURN LEFT INTO VANGUARD DRIVE, LEFT INTO OR TAMBO DRIVE, LEFT INTO HIGHLANDS DRIVE, RIGHT INTO EISLEBEN ROAD LEFT INTO WESPOORT ROAD, RIGHT INTO 3RD AVENUE, STRAIGHT INTO NOTHERN TERMINAL RANK AND RETURN. Q59 NYANGA - VIA LOWERCROSS ROADS - MITCHELL'S PLAIN _____ FROM NYANGA RANK, TURN RIGHT INTO EMMS DRIVE, TURN LEFT INTO LANDSDOWNE RD,TURN RIGHT INTO NGQWQNGI DRIVE,TURN INTO AZ BERMAN DRIVE,TURN RIGHT INTO WESPOORT, TURN LEFT INTO 2ND AVENUE, STRAIGHT INTO NORTHERN TERMINAL TAXI SRANK DESTINATION AND RETURN ON THE SAME ROUTE. ADDITIONAL AUTHORITY _____ A53 NYANGA - UMTATA _____ FROM THE TAXI RANK IN NYANGA, INTO SITHANDDATU DRIVE, LEFT INTO ZWELITSHA DRIVE, LEFT INTO MILLER ROAD, RIGHT INTO OWEN ROAD, RIGHT INTO KLIPFONTEIN ROAD, LEFT INTO QUARRY ROAD, RIGHT INTO SETTLERS WAY (N2), LEFT ONTO R300, RIGHT ONTO N1, ALONG N1 TO BEAUFORT WEST, RIGHT ONTO R61, ALONG R61 TO ABERDEEN, LEFT ONTO R57 TO GRAAF-REINET, RIGHT ONTO R61 TO TAXI RANK IN UMTATA AND RETURN ALONG THE SAME ROUTE. A54 NYANGA - TELLE BRIDGE _____ FROM THE TAXI RANK IN NYANGA, INTO SITHANDDATU DRIVE, LEFT INTO ZWELITSHA DRIVE, LEFT INTO MILLER ROAD, RIGHT INTO OWEN ROAD, RIGHT INTO KLIPFONTEIN ROAD, LEFT INTO QUARRY ROAD, RIGHT INTO SETTLERS WAY (N2), LEFT ONTO R300, RIGHT ONTO N1, ALONG N1 TO COLESBERG, RIGHT ONTO R58 TO LADY GREY, RIGHT ONTO R393 TO STERKSPRUIT ONTO PALMIET AT TELLE BRIDGE AND RETURN ALONG THE SAME ROUTE. A55 NYANGA - KING WILLIAMSTOWN _____ FROM THE TAXI RANK IN NYANGA, INTO SITHANDDATU DRIVE, LEFT INTO ZWELITSHA DRIVE, LEFT INTO MILLER ROAD, RIGHT INTO OWEN ROAD, RIGHT INTO KLIPFONTEIN ROAD, LEFT INTO QUARRY ROAD, RIGHT INTO SETTLERS WAY (N2), LEFT ONTO R300, RIGHT ONTO N1, ALONG N1 TO BEAUFORT WEST, RIGHT ONTO R61, ALONG R61 TO ABERDEEN, LEFT ONTO R57 TO GRAAF-REINET, RIGHT ONTO R63 TO KEISKAMMAHOEK, PROCEED ALONG R352 TO TANDALA, LEFT ONTO N2 TO KING WILLIAMS TOWN, RIGHT INTO WELLINGTON STREET TO TAXI RANK IN KING WILLIAMS TOWN AND RETURN ALONG THE SAME ROUTE. A56 NYANGA - EAST LONDON _____ FROM THE TAXI RANK IN NYANGA, INTO SITHANDDATU DRIVE, LEFT INTO ZWELITSHA DRIVE, LEFT INTO MILLER ROAD, RIGHT INTO OWEN ROAD, RIGHT INTO KLIPFONTEIN ROAD, LEFT INTO QUARRY ROAD, RIGHT INTO SETTLERS WAY (N2), ALONG N2 TO EAST

LONDON AND RETURN ALONG THE SAME ROUTE.

H10 NYANGA - LADY FRERE

FROM TAXI RANK AT NYANGA, RIGHT INTO EMMS DRIVE, RIGHT INTO SITHANDATHU STREET, LEFT INTO NTLANGANO STREET, INTO BORCHARDS QUARRY ROAD, LEFT ONTO N2 ONTO R300 ONTO N1, ALONG N1 TO BEAUFORT WEST, IN DONKIN STREET, RIGHT INTO VOORTREKKER STREET, INTO R61, ALONG R61 TO ABERDEEN, LEFT ONTO R57 ТO GRAAFF- REINET, INTO KOLLEGE STREET TO CHURCH STREET GRAAFF- REINET, RIGHT TO CALEDON STREET, ALONG R57 THEN ALONG THE R61 TO CRADOCK, INTO MORTIMER STREET, CRADOCK, ALONG R32 TO COOKHOUSE BACK ALONG R32 TO CRADOCK, THEN ALONG R61 TO QUEENSTOWN, RIGHT INTO ROBERTSON ROAD, RIGHT INTO CALDERWOOD STREET TO TAXI RANK IN CALDERWOOD STREET, QUEENSTOWN RIGHT INTO CATHCART ROAD, ALONG R61 TO TAXI RANK IN LADY FRERE AND RETURN ALONG THE SAME ROUTE. J25 NYANGA - MOUNT FLETCHER _____ FROM NYANGA RANK ONTO VANGUARD DRIVE ONTO N1, PAARL ROUTE VIA MBEKWENI PAARL VIA WORCESTER, LAINGSBURG, BEAUFORT WEST TO GRAAFF-REINET ONTO R61 ТΟ CRADOCK, TARKASTAD, QUEENSTOWN, LADY FRERE ONTO R56 TO ELLIOT, MACLEAR TO MOUNT FLETCHER AND RETURN. 197 NYANGA - GAUTENG _____ FROM NYANGA TAXI RANK, TURN RIGHT INTO EMM'S DRIVE, TURN RIGHT INTO TERMINUS ROAD, TURN LEFT INTO NTLANGANISO ROAD, PROCEED STRAIGHT INTO M22, TURN RIGHT INTO R300, TURN RIGHT INTO N1 PAARL, INTO HUGUENOT TUNNEL, INTO WORCESTER INTO TOUWS RIVER INTO N1 LAINGSBURG, INTO N1 BEAUFORT WEST, INTO N1 THEE SISTERS, INTO N1 RICHMOND, INTO HANOVER INTO COLESBURG, TURN LEFT INTO N1 INTO BLOEMFONTEIN, TURN RIGHT INTO CHURCH STREET, PROCEED STRAIGHT INTO TAXI RANK IN BLOEMFONTEIN DROP-OFF BACK INTO CHURCH STREET, TURN RIGHT INTO N1 INTO N5 INTO WINBURG, TURN LEFT INTO N1 INTO VENTERSBURG, INTO KROONSTAD N1, INTO THE TOLLGATE INTO SMITH STREET AND RETURN RIGHT INTO WANDERES STREET TO TAXI RANK IN GAUTENG AND RETURN. OP.8251286. (2) ARENDSE ABRAHAM WILLIAM AW ID NO 5501175159088. (3) DISTRICT: WYNBERG. POSTAL ADDRESS: 22 PAARL WEG CIRCLE, BISHOP LAVIS, 7490. (4) NEW APPLICATION. (5) 1 X 14 PASSENGERS. (6) THE CONVEYANCE OF OTHER. (7) AUTHORITY: CHARTER SERVICE _____ FROM PICK UP POINTS WITHIN A RADIUS OF 25KM FROM PLACE OF BUSINESS SITUATED AT 7 KROM ROAD, GRASSY PARK TO POINTS WITHIN A RADIUS OF 200KM AND RETURN. OP.8251287. (2) BARENDS CYRIL ADAM CA ID NO 6311055102086. (3) DISTRICT: GANYESA. POSTAL ADDRESS: 3 SHER STREET, BALVENIE ESTATE, ELSIES RIVER, 7490. (4) NEW APPLICATION. (5) 1 X 15 PASSENGERS. (6) THE CONVEYANCE OF OTHER. (7) AUTHORITY: CHARTER SERVICE _____

FROM PICK UP POINTS WITHIN A RADIUS OF 20KM FROM PLACE OF BUSINESS SITUATED AT 3 SHER ROAD, BALVENIE ESTATE, ELSIES RIVER TO POINTS WITHIN THE R.S.A AND RETURN. OP.8251289. (2) GEORGE KEVIN K ID NO 6304115840084. (3) DISTRICT: BELLVILLE. POSTAL ADDRESS: 6 LEIBRO STREET, PAROW, 7490. (4) NEW APPLICATION. (5) 1 X 9 PASSENGERS. (6) THE CONVEYANCE OF OTHER. (7) AUTHORITY: CHARTER SERVICE _____ FROM PICK UP POINTS WITHIN A RADIUS OF 30KM FROM PLACE OF BUSINESS SITUATED AT 6 LEIBRO STREET, PAROW TO POINTS WITHIN THE R.S.A AND RETURN. SCHOLAR SERVICE -----CONVEYANCE OF LEARNERS OF LAVIS DRIVE PRIMARY SCHOOL, GREENLAND PRIMARY SCHOOL AND NOOITGEDACHT PRIMARY SCHOOL TO THEIR RESPECTIVE SCHOOLS AND RETURN. TIME TABLE _____ MORNING: 06H00 - 08H00 AFTERNOON: 14H00 - 16H00 OP.8251292. (2) FATYELA ALICIA LIZIWE AL ID NO 6005150681081. (3) DISTRICT: WYNBERG. POSTAL ADDRESS: SITE C, KHAYELITSHA, KHAYELITSHA, 7784. (4) NEW APPLICATION. (5) 1 X 16 PASSENGERS. (6) THE CONVEYANCE OF OTHER. (7) AUTHORITY: CHARTER SERVICE FROM PICK UP POINTS SITUATED WITHIN A RADIUS OF 35KM FROM PLACE OF BUSINESS SITUATED AT NO B493B SITE C, KHAYELITSHA TO POINTS WITHIN THE REPUBLIC OF SOUTH AFRICA AND RETURN. OP.8251293. (2) DZAKWA MANEPO MARIA M.M ID NO 6005130903084. (3) DISTRICT: BELLVILLE. POSTAL ADDRESS: 13 PETERSEN STREET, WALLACEDENE, KRAAIFOINTEIN, 7570. (4) NEW APPLICATION(L/RENEWAL). (5) 1 X 16 PASSENGERS. (6) THE CONVEYANCE OF TAXI PASSENGERS. (7) AUTHORITY: E89 WALLACEDENE - DURBANVILLE _____ FROM TAXI RANK IN BOESAK STREET WALLACEDENE, RIGHT INTO LA BOHEME STREET, RIGHT INTO BOTFONTEIN ROAD, INTO VAN RIEBEECK ROAD, INTO BRIGHTON ROAD, INTO LANGEBERG ROAD, LEFT INTO WELLINGTON ROAD TO TAXI RANK IN NUWE STREET DURBANVILLE AND RETURN ALONG THE SAME ROUTE. N84 WALLACEDENE - CAPE GATE _____ FROM WALLACEDENE TAXI RANK IN BOESAK STREET, RIGHT INTO BOTFONTEIN STREET. JOIN VAN RIEBEECK ROAD, LEFT INTO N1 AND TURN OFF OKAVANGO ROAD, RIGHT TNTO CAPE GATE SHOPPING CENTRE AND RETURN ALONG THE SAME ROUTE. OP.8251305. (2) BARNES KEVIN SHAUN KS ID NO 6609125266082. (3) DISTRICT: CAPE TOWN. POSTAL ADDRESS: 57-25 TH AVENUE, ELSIES RIVER, ELSIES RIVER,

7490. (4) AMENDMENT OF TARIFFS. (5) 1 X 4 PASSENGERS. (6) THE CONVEYANCE OF OTHER. (7) AUTHORITY: METERED TAXI SERVICE _____ WITHIN AN AREA WITH A RADIUS OF 20KM OF CENTRAL AREA, CAPE TOWN. START (FLAG FALL)2,00 FOR EACH 28.55 METRES OF PART THEREOF20C WAITING TIME _____ FOR EVERY MINUTE WAITING TIME10C ONLY TO BE CHARGED WHEN THE HIRER REQUESTS THE TAXI TO WAIT LUGGAGE FOR THE FIRST 25 (TWENTY FIVE) KILOGRAMSNO CHARGE AMENDMENT OF TARRIFS _____ FLAG FALL - R2,00 EVERY HOUR WAITING TIME - R48,00 FOR EACH KILOMETRE - R10,00 OP.8251308. (2) NDAMANE XOLILE X ID NO 6806115823084. (3) DISTRICT: WYNBERG. POSTAL ADDRESS: 38162 BUKWAYO STREET, HARARE, KHAYELITSHA, 7784. (4) NEW APPLICATION. (5) 1 X 15 PASSENGERS. (6) THE CONVEYANCE OF TAXI PASSENGERS. (7) AUTHORITY: E10.KHAYELITSHA - ELSIES RIVER _____ FROM TAXI RANK IN KHAYELITSHA, INTO HOZA AVE, INTO LANSDOWNE ROAD, LEFT INTO TUNGWANE ROAD, LEFT ONTO N2, ALONG N2, ONTO BORCHARDS QUARRY OFF-RAMP, RIGHT INTO MODDERDAM ROAD, LEFT INTO 35TH STREET WHICH BECOMES VAN RIEBEECK ROAD, LEFT INTO EPPING AVE, OVER 21ST AVE, INTO CONSANI ROAD TO TAXI RANK AT ELSIES RIVER TERMINUS AND RETURN ALONG THE SAME ROUTE. E11.KHAYELITSHA - PAROW RAILWAY STATION PAROW _____ FROM TAXI RANK IN KHAYELITSHA, INTO HOZA AVE, INTO LANSDOWNE ROAD, LEFT INTO TUNGWANE ROAD, LEFT ONTO N2, ALONG N2, ONTO BORCHARDS QUARRY OFF-RAMP, RIGHT INTO MODDERDAM ROAD, LEFT INTO 35TH STREET WHICH BECOMES VAN RIEBEECK ROAD, LEFT INTO EPPING AVE, OVER 21ST AVE, INTO CONSANI ROAD TO TAXI RANK AT ELSIES RIVER TERMINUS, RIGHT INTO HALT ROAD, RIGHT INTO VOORTREKKER ROAD, RIGHT INTO JAN VAN RIEBEECK ROAD, LEFT INTO ALEXANDER ROAD, RIGHT INTO STEENBRAS STREET, LEFT INTO CLOETE STREET TO PAROW RAILWAY STATION PAROW AND RETURN AS FOLLOWS: INTO CLOETE STREET, RIGHT INTO STEENBRAS STREET, LEFT INTO ALEXANDER ROAD, LEFT INTO JAN VAN RIEBEECK ROAD WHICH BECOMES 35TH STREET, RIGHT INTO MODDERDAM ROAD, LEFT INTO BORCHARDS QUARRY ROAD, LEFT ONTO N2, ALONG N2, LEFT AT MEW WAY OFF-RAMP, RIGHT INTO MEW WAY, RIGHT INTO LANSDOWNE ROAD, RIGHT INTO HOZA AVE TO TAXI RANK IN KHAYELITSHA. E12.KHAYELITSHA - TYGERBERG RAILWAY STATION PAROW ______ FROM TAXI RANK IN KHAYELITSHA, INTO HOZA AVE, INTO LANSDOWNE ROAD, LEFT INTO TUNGWANE ROAD, LEFT ONTO N2, ALONG N2, ONTO BORCHARDS QUARRY OFF-

RAMP,

RIGHT INTO MODDERDAM ROAD, LEFT INTO 35TH STREET WHICH BECOMES VAN RIEBEECK ROAD, LEFT INTO EPPING AVE, OVER 21ST AVE, INTO CONSANI ROAD TO TAXI RANK AT ELSIES RIVER TERMINUS, RIGHT INTO HALT ROAD, RIGHT INTO VOORTREKKER ROAD, RIGHT INTO JAN VAN RIEBEECK ROAD, LEFT INTO ALEXANDER ROAD, RIGHT INTO STEENBRAS STREET, LEFT INTO CLOETE STREET TO PAROW RAILWAY STATION PAROW, LEFT INTO PICTON STREET, INTO PAROW STREET, RIGHT INTO JEAN SIMONS STREET TOWARDS SANLAM CENTRE, LINK UP WITH RAILWAY STREET TO DROP-OFF ONLY, THROUGH SANLAMCENTRE PARKING AREA, LEFT INTO DE LA REY STREET, LEFT INTO FRANSIE VAN ZYL DRIVE, LEFT INTO TYGERBERG HOSPITAL TO DROP-OFF ONLY, LEFT INTO FRANSIE VAN ZYL DRIVE, LEFT INTO INDUSTRIAL RING ROAD, LEFT INTO STELLENBERG ROAD, RIGHT INTO RADNOR STREET TO PEP STORES HEAD OFFICE, LEFT INTO DE LA REY ROAD, RIGHT INTO MODDERDAM ROAD, LEFT INTO BORCHARDS QUARRY ROAD, LEFT ONTO N2, ALONG N2, LEFT AT MEW WAY OFF-RAMP, RIGHT INTO MEW WAY, RIGHT INTO LANSDOWNE ROAD, RIGHT INTO HOZA AVE TO TAXI RANK IN KHAYELITSHA. E13.TYGERBERG RAILWAY STATION PAROW - KHAYELITSHA FROM TYGERBERG RAILWAY STATION PAROW, ALONG RAILWAY STREET TO, THROUGH SANLAMCENTRE PARKING AREA, LEFT INTO DE LA REY ROAD, RIGHT INTO MODDERDAM ROAD, LEFT INTO BORCHARDS QUARRY ROAD, LEFT ONTO N2, ALONG N2, LEFT AT MEW WAY OFF-RAMP, RIGHT INTO MEW WAY, RIGHT INTO LANSDOWNE ROAD, RIGHT INTO HOZA AVE TO TAXI RANK IN KHAYELITSHA. E79.KUWAIT - HARARE _____ FROM TAXI RANK IN SITE C KUWAIT, LEFT INTO SOLOMON TSHUKU STREET, LEFT INTO MAPHONGWANA AVE, RIGHT INTO LANSDOWNE ROAD, INTO LUZUKO AND DRIFTSAND, INTO OLD FAURE ROAD, BACK INTO LANSDOWNE ROAD, RIGHT INTO MEW WAY, LEFT INTO PAMA ROAD, RIGHT INTO KUSANA ROAD, RIGHT INTO MAKABENI ROAD, LEFT INTO SPINE ROAD, LEFT INTO NTLAZANE ROAD, RIGHT INTO STEVE BIKO ROAD, LEFT INTO BUKWAYO ROAD, RIGHT INTO NCUMO ROAD, RIGHT INTO FUNZA STREET, INTO KUYASA, INTO WALTER SISULU ROAD, INTO MAKAYA OSCAR MPETHA, INTO TAMBO ROAD, INTO BATANDWA NDONDO ROAD TO HARARE AND RETURN ALONG THE SAME ROUTE. E80.KUWAIT - MAKAZA _____ FROM TAXI RANK IN SITE C KUWAIT, LEFT INTO SOLOMON TSHUKU STREET, LEFT TNTO MAPHONGWANA AVE, RIGHT INTO LANSDOWNE ROAD, INTO LUZUKO AND DRIFTSAND, INTO OLD FAURE ROAD, BACK INTO LANSDOWNE ROAD, RIGHT INTO MEW WAY, LEFT INTO PAMA ROAD, RIGHT INTO KUSANA ROAD, RIGHT INTO MAKABENI ROAD, LEFT INTO SPINE ROAD, INTO LWANDLE DRIVE, INTO ALBERTINA SISULU, INTO MONGEZI ROAD, INTO LAWULO, RIGHT INTO LANSDOWNE ROAD, INTO TUTUAVE, RIGHT INTO LINDELA ROAD TO MAKAZA AND RETURN ALONG THE SAME ROUTE. E81.KUWAIT - MACASSAR _____ FROM TAXI RANK IN SITE C KUWAIT, RIGHT INTO SOLOMON TSHUKU STREET, LEFT INTO LANSDOWNE ROAD, RIGHT INTO MEW WAY, LEFT INTO PAMA ROAD, LEFT INTO BONGA DRIVE (M45), INTO SULANI DRIVE, INTO NYATHI AVE, INTO LANSDOWNE ROAD,

RIGHT INTO FUKUTHA ROAD, INTO CEKECHA ROAD TO MACASSAR AND RETURN ALONG THE

SAME ROUTE.

OP.8251310. (2) MEMKE XOLOTI X ID NO 6201205761081. (3) DISTRICT: WYNBERG. POSTAL ADDRESS: U 192, SITE B, KHAYELITSHA, 7784. (4) NEW APPLICATION. (5) 1 X 16 PASSENGERS. (6) THE CONVEYANCE OF OTHER. (7) AUTHORITY: CHARTER SERVICE _____ FROM U 192 SITE B, KHAYELITSHA AND SURROUNDING POINTS AROUND THE PROVINCE OF THE WESTERN CAPE TO THE POINT WHERE THE VEHICLE WILL BE DEPARTED AND RETURN THE SAME ROUTE. OP.8251311. (2) NTUNTA SITINISE HENRY SH ID NO 7306265458087. (3) DISTRICT: KUILSRIVIER. POSTAL ADDRESS: 13647 LA HAYE STREET, WALLACEDENE, KRAAIFONTEIN, 7570. (4) NEW APPLICATION. (5) 1 X 16 PASSENGERS. (6) THE CONVEYANCE OF OTHER. (7) AUTHORITY: CHARTER SERVICE FROM 29 BIZETT STREET, DELFT SOUTH WITH A PICK UP RADIUS OF 60KM TO POINTS WITHIN THE REPUBLIC OF SOUTH AFRICA AND RETURN. OP.8251314. (2) NONTSHINGA VUYISILE STANLEY VS ID NO 6308145409083. (3) DISTRICT: CALEDON. POSTAL ADDRESS: P.O. BOX 638, GRABOUW, 7160. (4) ADDITIONAL AUTHORITY, PERMIT NO. 510343/10 FROM NONTSHINGA VUYISILE STANLEY VS (13 X PASSENGERS, DISTRICT: CALEDON). (5) 1 X 13 PASSENGERS. (6) THE CONVEYANCE OF TAXI PASSENGERS. (7) AUTHORITY: Permit No. 510343/10 H71 - GRABOUW - MOANDULI FROM GRABOUW TAXI RANK, TURN LEFT TO MAIN ROAD AND THEN TURN LEFT TO N2 TO CALEDON, SWELLENDAM, RIVERSSAL, MOSSEL BAY, GEORGE, KNYSNA, PORT ELIZABETH, GRAHAMSTOWN, KING WILLIAMSTOWN TO R63 KOMGA, TURN LEFT TO N2 TO BUTTERWORTH, INDUTYWA THEN TURN RIGHT VIEDGESVILLE, ALONG UNKOWN ROAD TO MQANDULI AT TAXI RANK AND RETURN. 964 GRABOUW - KHAYELITSHA ------FROM TAXI RANK AT THE PLAIN GRABOUW, INTO MAIN ROAD GRABOUW, ALONG MAIN ROAD UNTIL THE N2, RIGHT INTO THE N2 TO THE KHAYELITSHA OFF-RAMP, LEFT AT THE KHAYELITSHA OFF-RAMP TO TAXI RANK AT KHAYELITSHA AND RETURN ALONG THE SAME ROUTE. 627 GRABOUW - MOUNT FLETCHER _____ FROM TAXI RANK IN GRABOUW, INTO MAIN ROAD, LEFT INTO R321, ALONG R321 THROUGH VILLIERSDORP, ALONG R43, RIGHT INTO N1, ALONG N1 TO BEAUFORT WEST, RIGHT INTO R61 THROUGH GRAAFF REINETT, ALONG N9 TO MIDDLEBURG, ALONG R56 THROUGH STEYNSBURG, MOLTENO, DORDRECHT, INDWE, ELLIOT, UGIE, MACLEAR TO MOUNT FLETCHER AND RETURN ALONG THE SAME ROUTE. 800 GRABOUW - HOUW HOEKY _____ FROM TAXI RANK ON THE LEFT SIDE OF MAIN STREET GRABOUW, ALONG MAIN ROAD, LEFT AT THE ROBOT TO THE N2, LEFT ONTO N2, ALONG N2 TO THE TURN-OFF TO GLEN FRUIN, RIGHT TO GLEN FRUIN, TURN AROUND AT GLEN FRUIN AND RETURN TO N2,

RIGHT ONTO N2, ALONG N2 TO PATRYSLAAGTE TURN-OFF, LEFT AT PATRYSLAAGTE, ΤO PATRYSLAAGTE AND RETURN TO N2, LEFT ONTO N2, ALONG N2 TO TURN-OFF TO THE VALLEY, RIGHT TO THE VALLEY AND RETURN TO N2, RIGHT INTO N2 TO HOUW HOEK FARM STALL HOUW HOEK AND RETURN OOR DIESELFDE ROETE. 697 GRABOUW - PINEVIEW _____ VANAF TAXI STAANPLEK TE SHOPRITE GRABOUW, REGS IN HOOFWEG, LINKS IN OU KAAPSEWEG, LINKS IN GAFFLEYSTRAAT, REGS IN BOSSTRAAT, LINKS IN OU KAAPSEWEG, REGS IN STEENBRASWEG, REGS IN GRANNY SMITHSTRAAT, REGS IN PARKSTRAAT, LINKS IN OU KAAPSEWEG PINEVIEW EN TERUG OOR DIESELFDE ROETE. 699 GRABOUW - VILLIERSDORP _____ VANAF TAXI STAANPLEK TE SHOPRITE GRABOUW, LINKS IN HOOFWEG, LINKS IN NA ELGIN STASIE EN OAK VALLEY PLAAS, TERUG IN VILLIERSDORP PAD, REGS IN NA GLEN ELGIN PLAAS, REGS NA MARA PLAAS, LINKS NA EIKENHOF PLAAS, WEER IN VILLIERSDORP PAD NA VILLIERSDORP EN TERUG OOR DIESELFDE ROETE. D92 GRABOUW - CALEDON _____ FROM TAXI RANK ON THE PLAIN GRABOUW, LEFT INTO WORCESTER STREET, LEFT INTO MAIN ROAD, ALONG MAIN ROAD, LEFT ONTO N2, ALONG N2 TO CALEDON, RIGHT INTO HOOP STREET TURN-OFF, ALONG HOOP STREET TO POST OFFICE IN HOOP STREET CALEDON AND RETURN ALONG THE SAME ROUTE. ADDITIONAL AUTHORITY _____ 698 GRABOUW - HERMANUS _____ FROM TAXI RANK AT SHOPRITE GRABOUW LEFT INTO MAIN ROAD RIGHT ONTO N2 RIGHT TO HELDERFONTEIN RIGHT TO GLEM FRUIN FARM LEFT TO KROMCO FACTORY AND DE RUST FARM RETURN TO N2 LEFT INTO LEBANON RETURN TO N2 LEFT TO HOUWHOEK RETRUN TO N2 LEFT TO BOTRIVER RETURN TO N2 LEFT TO HERMANUS ROAD ALONG HERMANUS ROAD TILL HERMANUS AND RETURN ALONG THE SAME ROUTE. 981 GRABOUW - KLEINMOND _____ FROM TAXI RANK IN GRABOUW, LEFT INTO WORCESTER STREET, LEFT INTO MAIN ROAD. ONTO N2, LEFT AT GRAVEL ROAD AT BOTRIVER (R43), RIGHT INTO R44, ALONG R44 TO MAIN ROAD KLEINMOND, RIGHT INTO FYNBOS STREET TO SQUATTER CAMP AT KLEINMOND AND RETURN ALONG THE SAME ROUTE. F8 GRABOUW - SOMERSET WEST _____ FROM TAXI RANK IN GRABOUW, LEFT INTO WORCESTER STREET, INTO MAIN ROAD, RIGHT INTO OLD CAPE ROAD, LEFT INTO GAFFLEY ROAD, RIGHT INTO BOS STREET, LEFT INTO OLD CAPE ROAD, RIGHT ONTO N2, ALONG N2 TOWARDS SOMERSET WEST, RIGHT INTO VICTORIA STREET, LEFT INTO SARGEANT STREET, RIGHT INTO OAK STREET, LEFT INTO SPYKER STREET, RIGHT INTO DE BEERS LANE TO SOMERSET WEST RAILWAY STATION, INTO VICTORIA STREET, RIGHT INTO MAIN ROAD TO SHOPRITE SOMERSET WEST AND RETURN ALONG THE SAME ROUTE SUBJECT TO THE CONDITION THAT PASSENGERS ARE ONLY DROPPED-OFF IN SOMERSET WEST AND NOT PICKED-UP. F46 GRABOUW - BOTRIVER _____. FROM TAXI TANK ON THE PLAIN GRABOUW, LEFT INTO WORCESTER STREET, LEFT INTO

MAIN ROAD, ALONG MAIN ROAD, LEFT ONTO N2, ALONG N2, LEFT AT TURN-OFF TO BOTRIVER INTO GRAVEL ROAD (R43), INTO PLANTATION ROAD, INTO RANKING FACILITY AT BOTRIVER AND RETURN ALONG THE SAME ROUTE. 700 GRABOUW - VILJOENSHOOP ROAD ______ FROM TAXI RANK AT SHOPRITE GRABOUW LEFT INTO MAIN STREET RIGHT INTO PALMIETRIVIER FARM LEFT INTO N2 RIGHT INTO VILJOENSHOOP ROAD RIGHT INTO LORRAINE FARM LEFT INTO SHERWOOD FARM RIGHT INTO MARDALE FARM LEFT INTO WENKEM FARM LEFT INTO FRUIT DESPATCH LEFT INTO NORHAM FARM LEFT INTO VALLEY GREEN FARM RIGHT INTO MORESON FARM LEFT INTO MERRYELS FARM LEFT INTO ERICA FARM RIGHT INTO SONOP FARM LEFT INTO HELPMEKAAR FARM LEFT INTO FINE FARM LEFT INTO REST-ON-WOLD FARM RIGHT INTO BEA BURN FARM AUKDEARN FARM LEFT INTO WATERBLOM FARM LEFT INTO ROSENHOF FARM, CULEMBORG AND BERG EN DAL FARMS RETURN TO ROSENHOF LEFT INTO SPIOENKOP FARM LEFT INTO CANNINGCROFT FARM LEFT INTO SUNRIDGE FARM LEFT INTO WITERSET FARM RIGHT INTO BREEVLEI FARRIGHT INTO TEXEL FARM RETURN TO BREEVLEI FARM RIGHT INTO BOERANG FARM RETURN TO SPICENKOP FARM LEFT INTO LORRAINE FARM AND WAPADSKLOOF FARM RETURN TO SPIOENKOP FARM LEFT TO NIEMANSDRIVIER FARM AND PROTEA FARM RETURN TO SPIOENKOP FARM LEFT TO MATSI MAJURI FARM LEFT TO KRABBEFONTEIN FARM LEFT TO MONTEITH FARM RIGHT TO GEELBEKSVLEI FARM AND RETURN TO MORESON FARM LEFT TO PENTLANDS AND ARIESKRAAL FARMS RIGHT TO JUTLAND FARM LEFT TO ARUMDALE FARM LEFT TO KENTUCKY FARM RETURN TO LORRAINE FARM (HUXTER) LEFT TO DENNEGEUR FARM LEFT TO FLIGHT FARM LEFT TO DENNEGEURSKOOL RIGHT TO APPLEHWAITE FARM LEFT TO REMHOOGTE FARM LEFT TO EBENNAESER FARM RIGHT TO ELDORADO FARM RIGHT TO ONDER MISPAH FARM LEFT TO MON DESIR FARM LEFT TO OCEANIC FARM AND PANORAMA LEFT TO BO-MISPAH FARM LEFT TO GELUKSWAARTS FARM VILJOENSHOOP ROAD AND RETURN ALONG THE SAME ROUTE. 949 GRABOUW - VILLIERSDORP _____ FROM TAXI RANK AT SHOPRITE GRABOUW, LEFT INTO MAIN ROAD, LEFT AT ELGIN STATION, INTO VYEBOOM ROAD, ALONG VYEBOOM ROAD TO TAXI RANK IN VILLIERSDORP AND RETURN ALONG THE SAME ROUTE. N57 GRABOUW - UMTATA _____ FROM GRABOUW TAXI RANK TO WORCESTER STREET, LEFT TO MAIN ROAD, LEFT TO R321 TO VILLIERSDORP TO WORCESTER AND RIGHT ON N1 TO BEAUFORT WEST TURN RIGHT ON R61 TO ABEDEEN LEFT ON N10 TO GRAAFF-REINET, THROUGH TO CRADOCK TO TARKASTAD TO QUEENSTOWN TO COFIMVABA TO NGCOBO TO UMTATA AND RETURN ON THE SAME ROUTE. 850 GRABOUW - MATATIELE FROM TAXI RANK IN GRABOUW, INTO MAIN ROAD, LEFT INTO R321, ALONG R321 THROUGH VILLIERSDORP, ALONG R43, RIGHT INTO N1, ALONG N1 TO BEAUFORT WEST, RIGHT INTO R61 THROUGH GRAAFF REINETTE, ALONG N9 TO MIDDLEBURG, ALONG R56 THROUGH STEYNSBURG, MOLTENO, DORDRECHT, INDWE, ELLIOT, UGIE, MACLEAR, MOUNT

FLETCHER TO MATATIELE AND RETURN ALONG THE SAME ROUTE.

GRABOUW - EASTERN CAPE VIA N1 FROM GRABOUW TAXI RANK INTO MAIN ROAD, LEFT INTO R321 ALONG R321 THROUGH VILLIERSDORP, ONTO N1 BEAUFORT WEST, MIDDELBURG, STEYNSBURG, GRAAF REINET, TSMOMO, ENGCOBO, DORDRECHT, INDWE, ELLIOT, UGIE, MACLEAR, TSOLO QUMBU, MOUNT FRERE. MOUNT FLETCHER, MATATIEL, KOKSTAD, PEARSTON, ADELAIDE, FORT BEAUFORT, ALICE, PEDDIE, KING WILLIAMS TOWN, TURN LEFT TO KEISKAMMAHOEK, EAST LONDON KOMGA BUTTERWORTH, CENTANE, IDUTYWA, WILLOWVALE TO UMTATA AND RETURN. OP.8251322. (2) NDLAZILWANA XOLISWA BEAUTY XB ID NO 6310280744084. (3) DISTRICT: WYNBERG. POSTAL ADDRESS: 1828 UNATHI TOWNSHIP, OLD CROSS ROADS, NYANGA, 7750. (4) NEW APPLICATION. (5) 1 X 14 PASSENGERS. (6) THE CONVEYANCE OF OTHER. (7) AUTHORITY: CHARTER SERIVE _____ FROM PICK UP POINTS SITUATED WITHIN 25KM RADIUS FROM PLACE OF BUSINESS SITUATED AT 1828 UNATHI CROSS ROADS TO POINTS WITHIN THE RSA AND RETURN. OP.8251324. (2) SINTSILI ZAKUTHINI Z ID NO 5903035735083. (3) DISTRICT: WYNBERG. POSTAL ADDRESS: T227 SITE B, COSA STREET, KHAYELITSHA, 7784. (4) ADDITIONAL AUTHORITY, PERMIT NO. 1806745/0 FROM SINTSILI ZAKUTHINI Z (22 X PASSENGERS, DISTRICT: WYNBERG). (5) 1 X 22 PASSENGERS. (6) THE CONVEYANCE OF TAXI PASSENGERS. (7) AUTHORITY: Permit No. 1806745/0 132.KHAYELITSHA - BELLVILLE _____ FROM TAXI RANK AT KHAYELITSHA, LEFT AT TRAFFIC SIGNAL, LEFT ONTO N2, PROCEED ALONG N2, LEFT AT R300 OFF- RAMP, ALONG R300 TOWARDS BELLVILLE, LEFT AT KUILSRIVER / BELLVILLE OFF-RAMP, LEFT INTO STRAND STREET, WHICH BECOMES VOORTREKKER ROAD BELLVILLE, LEFT INTO MODDERDAM ROAD, RIGHT INTO BELRAIL ROAD TO BELLVILLE TAXI RANK BELLVILLE AND RETURN ALONG THE SAME ROUTE. H87.KHAYELITSHA - MBEKWENI VIA KAYAMANDI _____ FROM KHAYELITSHA TAXI RANK TURN RIGHT INTO HOZA ROAD, LEFT INTO LANSDOWNE ROAD, LEFT INTO MEW WAY, RIGHT INTO N2, LEFT INTO R310 BADEN POWELL DRIVE, RIGHT INTO M12, LEFT INTO ADAM TAS ROAD, LEFT INTO BIRD ROAD R304, LEFT INTO MATSITHANDANE ROAD TO KAYAMANDI TAXI RANK PROCEED TO PAARL, , THROUGH TO KAYAMANDI TURN BACK LEFT INTO BIRD ROAD, R304, LEFT INTO N1, LEF TINTO JAN VAN RIEBEECK DRIVE, R301, LEFT INTO OOSBOSCH STREET, RIGHT INTO DROMMEDARIS STREET JOINING MADIKANE STREET, LEFT INTO SUN STREET TO MBEKWENI TAXI RANK AND RETURN VIA THE SAME ROUTE SUBJECT TO THE CONDITIONS: (A) THAT NO PASSENGERS TO EMBARK IN THE STELLENBOSCH AREAS. (B) NOT MORE THAN FIVE (5) VEHICLES PER DAY ON THIS ROUTE. (C) THIS AUTHORITY IS ONLY VALID ON SATURDAYS AND SUNDAYS. E79.KUWAIT - HARARE _____ FROM TAXI RANK IN SITE C KUWAIT, LEFT INTO SOLOMON TSHUKU STREET, LEFT INTO MAPHONGWANA AVE, RIGHT INTO LANSDOWNE ROAD, INTO LUZUKO AND DRIFTSAND, INTO OLD FAURE ROAD, BACK INTO LANSDOWNE ROAD, RIGHT INTO MEW WAY, LEFT INTO PAMA ROAD, RIGHT INTO KUSANA ROAD, RIGHT INTO MAKABENI ROAD, LEFT INTO

SPINE ROAD, LEFT INTO NTLAZANE ROAD, RIGHT INTO STEVE BIKO ROAD, LEFT INTO BUKWAYO ROAD, RIGHT INTO NCUMO ROAD, RIGHT INTO FUNZA STREET, INTO KUYASA, INTO WALTER SISULU ROAD, INTO MAKAYA OSCAR MPETHA, INTO TAMBO ROAD, INTO BATANDWA NDONDO ROAD TO HARARE AND RETURN ALONG THE SAME ROUTE. E80.KUWAIT - MAKAYA _____ FROM TAXI RANK IN SITE C KUWAIT, LEFT INTO SOLOMON TSHUKU STREET, LEFT TNTO MAPHONGWANA AVE, RIGHT INTO LANSDOWNE ROAD, INTO LUZUKO AND DRIFTSAND, INTO OLD FAURE ROAD, BACK INTO LANSDOWNE ROAD, RIGHT INTO MEW WAY, LEFT INTO PAMA ROAD, RIGHT INTO KUSANA ROAD, RIGHT INTO MAKABENI ROAD, LEFT INTO SPINE ROAD, INTO LWANDLE DRIVE, INTO ALBERTINA SISULU, INTO MONGEZI ROAD, INTO LAWULO, RIGHT INTO LANSDOWNE ROAD, INTO TUTUAVE, RIGHT INTO LINDELA ROAD TO MAKAZA AND RETURN ALONG THE SAME ROUTE. E81.KUWAIT - MACASSAR FROM TAXI RANK IN SITE C KUWAIT, RIGHT INTO SOLOMON TSHUKU STREET, LEFT INTO LANSDOWNE ROAD, RIGHT INTO MEW WAY, LEFT INTO PAMA ROAD, LEFT INTO BONGA DRIVE (M45), INTO SULANI DRIVE, INTO NYATHI AVE, INTO LANSDOWNE ROAD, RIGHT INTO FUKUTHA ROAD, INTO CEKECHA ROAD TO MACASSAR AND RETURN ALONG THE SAME ROUTE. ADDITIONAL AUTHORITY LONG DISTANCE ROUTES _____ L80 KHAYELITSHA - WILLOWVALE _____ FROM TAXI RANK AT THE TREK GARAGE IN LANSDOWNE ROAD KHAYELITSHA, LEFT INTO MEW WAY, LEFT ONTO R300, ONTO N1 ALONG N1 TO BEAUFORT WEST, INTO DONKIN STREET, RIGHT INTO VOORTREKKER STREET, INTO R61, ALONG R61 TO ABERDEEN, LEFT ONTO R57 TO GRAAFF REINET, THEN ALONG THE R61 TO QUEENSTOWN, COFIMVABA, TSOMO, NGQAMAKHWE, BUTTERWORTH, IDUTYWA STRAIGHT TO WILLOWVALE AND RETURN. 537 KHAYELITSHA - EAST LONDON _____ FROM THE TREK GARAGE IN LANSDOWNE ROAD KHAYELITSHA, LEFT INTO MEW WAY, LEFT ONTO N2, LEFT ONTO R300, ONTO N1, ALONG N1 UNTIL BEAUFORT WEST, RIGHT INTO R61, ALONG R61 TOWARDS GRAAFF REINETTE, TURN RIGHT TO PORT ELIZABETH, THROUGH JANSENVILLE, SOMERSET EAST, ADELAIDE, FORT BEAUFORT, MADALA, ALICE, KING WILLIAMS TOWN TO EAST LONDON AND RETURN ALONG THE SAME ROUTE. C38 KHAYELITSHA - QUEENSTOWN _____ FROM THE TAXI RANK AT THE TREK GARAGE IN LANSDOWNE ROAD KHAYELITSHA, LEFT INTO MEW WAY, LEFT ONTO R300, ONTO N1, ALONG N1 TO BEAUFORT WEST, INTO DONKIN STREET, RIGHT INTO VOORTREKKER STREET, INTO R61, ALONG R61 TO ABERDEEN, LEFT ONTO R57 TO GRAAFF REINET, THEN ALONG THE R61 TO QUEENSTOWN,

RIGHT INTO ROBERTSON ROAD, RIGHT INTO CALDERWOOD STREET TO TAXI RANK IN

CALDERWOOD STREET QUEENSTOWN AND RETURN ALONG THE SAME ROUTE. F55 KHAYELITSHA - KING WILLIAMSTOWN FROM TAXI RANK AT THE TREK GARAGE IN KHAYELITSHA, INTO LANSDOWNE ROAD, LEFT INTO MEW WAY, RIGHT ONTO N2, ALONG N2 TO KING WILLIAMSTOWN AND RETURN ALONG THE SAME ROUTE. L79 KHAYELITSHA - LADY FRERE _____ FROM TAXI RANK AT THE TREK GARAGE IN LANSDOWNE ROAD KHAYELITSHA, LEFT INTO MEW WAY, LEFT ONTO R300, ONTO N1 ALONG N1 TO BEAUFORT WEST INTO DONKIN STREET, RIGHT INTO VOORTREKKER STREET, INTO R61, ALONG R61 TO ABERDEEN, LEFT ONTO R57 TO GRAAF REINET, THEN ALONG THE R61 TO QUEENSTOWN, STRAIGHT TO LADY FRERE AND RETURN THE SAME ROUTE. E9 KHAYELITSHA - EAST LONDON _____ FROM TAXI RANK AT THE TREK GARAGE IN KHAYELITSHA, INTO LANSDOWNE ROAD, LEFT INTO MEW WAY, RIGHT ONTO N2, ALONG N2 TO KING WILLIAMSTOWN, ALONG N2 TO THE AMALINDA OFF-RAMP IN EAST LONDON, PROCEED ALONG THE OFF-RAMP TO THE STOP STREET, TURN RIGHT INTO VOORTREKKER ROAD AND PROCEED ALONG VOORTREKKER ROAD WHICH BECOMES AMALINDA MAIN ROAD TO THE FRERE HOSPITAL, TURN RIGHT INTO LENNOX ROAD AND PROCEED TO THE 4 WAY STOP AT THE ORIENTAL PLAZA, PROCEED ALONG MILNER ROAD TO THE STOP STREET, TURN RIGHT INTO ST. JOHN'S ROAD TO THE ROBOT, THEN TURN LEFT INTO NORTH WEST EXPRESS WAY, PROCEED ALONG NORTH WEST EXPRESS WAY WHICH BECOMES BUFFALO STREET, TURN INTO EAST LONDON TAXI CITY RANK AND RETURN. E98 KHAYELITSHA - UMTATA _____ FROM THE TAXI RANK AT THE TREK GARAGE IN LANSDOWNE ROAD KHAYELITSHA, LEFT INTO MEW WAY, LEFT ONTO R300, ONTO N1, ALONG N1 TO BEAUFORT WEST, INTO DONKIN STREET, RIGHT INTO VOORTREKKER STREET, INTO R61, ALONG R61 TO ABERDEEN, LEFT ONTO R57 TO GRAAFF REINET, THEN ALONG THE R61 TO QUEENSTOWN, RIGHT INTO ROBERTSON ROAD, RIGHT INTO CALDERWOOD STREET TO TAXI RANK IN CALDERWOOD STREET QUEENSTOWN, INTO R61 TO TAXI RANK IN UMTATA AND RETURN ALONG THE SAME ROUTE. 060 KHAYELITSHA - MDANTSANE _____ FROM KHAYELITSHA LEFT INTO MEW WAY, LEFT ONTO R300, RIGHT ONTO N1 ALONG Ν1 TO BEAUFORT WEST RIGHT ONTO R61 TO ABERDEEN, RIGHT ONTO R63 TO KEISKAMMAHOEK, PROCEED ALONG R352 TO TANDALA, LEFT ONTO N2 TO KING WILLIAMS TOWN, RIGHT INTO WELLINGTON STREET TO TAXI RANK IN KING WILLIAMS TOWN, MDANTSANE AND RETURN THE SAME ROUTE. 061 KHAYELITSHA - MDANTSANE FROM KHAYELITSHA LEFT INTO MEW WAY, RIGHT ONTO N2, PAST SOMERSET WEST, GRABOUW, CALEDON, SWELLENDAM, RIVERSDALE, GEORGE, KNYSNA, HUMANSDORP, PORT ELIZABETH, GRAHAMSTOWN TO FISH RIVER NEAR PEDDIE AND RAY TO KING WILLIAMS TOWN MDANTSANE AND RETURN THE SAME ROUTE.

E97 KHAYELITSHA - MDANTSANE _____ FROM TAXI RANK AT THE TREK GARAGE IN KHAYELITSHA, INTO LANSDOWNE ROAD, LEFT INTO MEW WAY, RIGHT ONTO N2, ALONG N2 TO PORT ELIZABETH, INTO R72, ALONG R72 TO TAXI RANK IN MDANTSANE AND RETURN ALONG THE SAME ROUTE SUBJECT TO THE CONDITION THAT ON THE FORWARD JOURNEY NO PASSENGERS ARE PICKED -UP AFTER LEAVING KHAYELITSHA AND ON THE RETURN JOURNEY NO PASSENGERS ARE DROPPED-OFF BEFORE REACHING KHAYELITSHA. M51 KHAYELITSHA - MATATIELE _____ FROM TAXI RANK AT THE TREK GARAGE IN LANSDOWNE ROAD KHAYELITSHA, LEFT INTO MEW-WAY, LEFT ONTO R300, ONTO N1 ALONG N1 TO BEAUFORT WEST, INTO DONKIN STREET, RIGHT INTO VOORTREKKER STREET, INTO R61 TO ABERDEEN, LEFT ONTO R57 TO GRAAF REINET, LEFT ONTO N10 TO MIDDELBURG, LEFT ONTO R58 TO STEYNSBURG, MOLTENO, DORDRECHT, ELLIOT, INDWE, MACLAER, MOUNT FLETCHER STRAIGHT TO MATATIELE AND RETURN THE SAME ROUTE. E20 KHAYELITSHA - TSOLO _____ FROM TAXI RANK AT THE TREK GARAGE KHAYELITSHA, INTO LANSDOWNE ROAD, LEFT INTO MEW WAY, LEFT ONTO N2, ALONG N2, LEFT ONTO R300 TOWARDS N1, ONTO N1, ALONG N1 TO RICHMOND, RIGHT ONTO R398, ALONG R398 TO MIDDELBURG, ONTO R56, ALONG R56 TO INDWE, RIGHT ONTO R396, ALONG R396 TO TAXI RANK AT TSOLO AND RETURN ALONG THE SAME ROUTE. F61 KHAYELITSHA - TELLE BRIDGE _____ FROM TAXI RANK AT TREK GARAGE IN LANSDOWNE ROAD KHAYELITSHA, LEFT INTO MEW WAY, LEFT ONTO N2, ALONG N2 TO R300, ONTO R300 TO N1, ONTO N1 TO COLESBERG, RIGHT ONTO R58 TO LADY GREY, RIGHT ONTO R393 TO STERKSPRUIT ONTO PALMIET AΤ TELLE BRIDGE AND RETURN ALONG THE SAME ROUTE. KHAYELITSHA - JOHNANNESBURG FROM KHAYELITSHA INTO MEW WAY, RIGHT INTO N2 LEFT TO R300 ONTO N1 ALONG Ν1 TO LAINGSBURG, BEAUFORT WEST STRAIGHT INTO N1, THREE SISTER, TURN LEFT N12 VICTORIA WEST BRITSTOWN, HOPE TOWN, BLOEMHOF, KIMBERLEY, WARRENTON, HOPSTAD, VENTERSDORP, POTCHEFSTROOM, JOHANNESBURG AND RETURN. KHAYELITSHA - EAST LONDON _____ FROM KHAYELITSHA, LEFT ONTO R300, ONTO N1, ALONG N1, TO BEAUFORT WEST, RIGHT INTO R61 TOWARDS GRAAF REINET, PEASTON, THROUGH JANSENVILLE, SOMERSET, BISHO, MDANTSANE, EAST LONDON AND RETURN THE SAME ROUTE. OP.8251325. (2) NOGCAZI SIPHIWO CALVIN SC ID NO 6405055774082. (3) DISTRICT: WYNBERG. POSTAL ADDRESS: ZONE 1 ROOM 3, LANGA, 7455. (4) ADDITIONAL AUTHORITY, PERMIT NO. 1785528/1 FROM NOGCAZI SIPHIWO CALVIN SC (15 X PASSENGERS, DISTRICT: WYNBERG). (5) 1 X 15 PASSENGERS. (6) THE CONVEYANCE OF TAXI PASSENGERS. (7) AUTHORITY: Permit No. 1785528/1 977 KHAYELITSHA - GATESVILLE

FROM TAXI RANK AT SITE C, KHAYELITSHA, RIGHT INTO HOZA STREET, LEFT INTO LANSDOWNE EXT, LEFT INTO MEW WAY, LEFT ONTO N2, LEFT INTO VANGUARD DRIVE, RIGHT INTO KLIPFONTEIN ROAD, LEFT INTO OLD KLIPFONTEIN ROAD, LEFT INTO TAXT RANK AT GATESVILLE AND RETURN ALONG THE SAME ROUTE. 979 KHAYELITSHA - ATHLONE _____ FROM TAXI RANK AT SITE C, KHAYELITSHA, RIGHT INTO HOZA STREET, LEFT INTO LANSDOWNE EXT, LEFT INTO MEW WAY, LEFT ONTO N2, LEFT INTO VANGUARD DRIVE, RIGHT INTO KLIPFONTEIN ROAD, LEFT INTO OLD KLIPFONTEIN ROAD, RIGHT INTO DOBSON STREET TO TAXI RANK AT ATHLONE AND RETURN ALONG THE SAME ROUTE. D29 KHAYELITSHA - MOWBRAY _____ FROM TAXI RANK IN SITE C, KHAYELITSHA, RIGHT INTO HOZA STREET, LEFT INTO LANSDOWNE EXTENSION, LEFT ONTO N2, LEFT INTO RAPENBERG/FOREST DRIVE, RIGHT INTO KLIPFONTEIN ROAD BECOMES DURBAN ROAD, ALONG DURBAN ROAD INTO TAXI RANK AT MOWBRAY AND RETURN ALONG THE SAME ROUTE. D30 KHAYELITSHA - WOODSTOCK _____ FROM TAXI RANK IN SITE C, KHAYELITSHA RIGHT INTO HOZA STREET, LEFT INTO LANSDOWNE EXTENSION, LEFT ONTO N2, LEFT INTO RAPENBERG/FOREST DRIVE, RIGHT INTO KLIPFONTEIN ROAD, KLIPFONTEIN ROAD BECOMES DURBAN ROAD, ALONG DURBAN ROAD, INTO ST PETERS ROAD RIGHT INTO MAIN ROAD, MOWBRAY, ALONG MAIN ROAD WHICH BECOMES VICTORIA ROAD TO SEARLE STREET, WOODSTOCK SUBJECT TO THE CONDITION THAT NO PASSENGERS ARE PICKED UP BETWEEN MAIN ROAD, MOWBRAY AND SEARLE STREET, WOODSTOCK. E 79 KUWAIT - HARARE _____ FROM SITE C, KUWAIT RANK LEFT INTO SOLOMON TSHUKU LEFT INTO MAPHONGWANA AVENUE RIGHT INTO LANSDOWNE ROAD VIA LUZUKO AND DRIFTSAND OLD FAURE ROAD BACK INTO LANSDOWNE ROAD RIGHT INTO MEW WAY LEFT INTO PAMA ROAD RIGHT TNTO KUSASA ROAD RIGHT INTO MAKABENI ROAD LEFT INTO SPINE ROAD LEFT INTO NTLAZANE ROAD RIGHT INTO STEVE BIKO ROAD LEFT INTO BUKWAYO ROAD RIGHT TNTO NCUMO ROAD RIGHT INTO FUNZA STREET VIA KUYASA INTO WALTER SISULU ROAD VIA MAKAYA OSCAR MPETHA INTO TAMBO ROAD INTO BATANDWA NDONDO ROAD TO HARARE AND RETURN VIA THE SAME ROUTE. E80 KUWAIT - MAKAYA _____ FROM SITE C, KUWAIT RANK LEFT INTO MAPHONGWANA AVENUE RIGHT INTO LANSDOWNE ROAD VIA LUZUKO AND DRIFTSAND OLD FAURE ROAD BACK INTO LANSDOWNE ROAD RIGHT INTO MEW WAY LEFT INTO PAMA ROAD RIGHT INTO KUSASA ROAD RIGHT INTO MAKABENI ROAD LEFT INTO LANSDOWNE INTO TUTU AVENUE RIGHT INTO LANSDOWNE ROAD INTO INTO LINDELA ROAD TO MACASSAR AND RETURN VIA THE SAME ROUTE. E81 KUWAIT - MACASSAR _____ FROM SITE C, KUWAIT RANK RIGHT INTO SOLOMON TSHUKU LEFT INTO LANSDOWNE ROAD RIGHT INTO MEW WAY LEFT INTO PAMA ROAD LEFT INTO BONGA DRIVE (M45) INTO

SULANI DRIVE INTO NYATHI AVENUE INTO LANSDOWNE ROAD RIGHT INTO FUKUTHA ROAD INTO CEKETHA ROAD TO MACASSAR AND RETURN VIA THE SAME ROUTE. 29 KHAYELITSHA - MOWBRAY _____ FROM TAXI RANK AT SITE C, LEFT INTO LANSDOWNE ROAD TOWARDS MEW WAY, LEFT ΑТ TRAFFIC SIGNALS AT MEW WAY, LEFT ONTO N2, PROCEED ALONG N2, LEFT INTO BORCHARDS QUARRY ROAD, INTO KLIPFONTEIN ROAD WHICH BECOMES DURBAN ROAD TO TAXI RANK AT EASTERN SIDE OF MOWBRAY RAILWAY STATION MOWBRAY AND RETURN ALONG THE SAME ROUTE. ADDITIONAL AUTHORITY -------LONG DISTANCE ROUTES ------L80 KHAYELITSHA - WILLOWVALE _____ FROM TAXI RANK AT THE TREK GARAGE IN LANSDOWNE ROAD KHAYELITSHA, LEFT TNTO MEW WAY, LEFT ONTO R300, ONTO N1 ALONG N1 TO BEAUFORT WEST, INTO DONKIN STREET, RIGHT INTO VOORTREKKER STREET, INTO R61, ALONG R61 TO ABERDEEN, LEFT ONTO R57 TO GRAAFF REINET, THEN ALONG THE R61 TO QUEENSTOWN, COFIMVABA, TSOMO, NGQAMAKHWE, BUTTERWORTH, IDUTYWA STRAIGHT TO WILLOWVALE AND RETURN. 537 KHAYELITSHA - EAST LONDON _____ FROM THE TREK GARAGE IN LANSDOWNE ROAD KHAYELITSHA, LEFT INTO MEW WAY, LEFT ONTO N2, LEFT ONTO R300, ONTO N1, ALONG N1 UNTIL BEAUFORT WEST, RIGHT INTO R61, ALONG R61 TOWARDS GRAAFF REINETTE, TURN RIGHT TO PORT ELIZABETH, THROUGH JANSENVILLE, SOMERSET EAST, ADELAIDE, FORT BEAUFORT, MADALA, ALICE, KING WILLIAMS TOWN TO EAST LONDON AND RETURN ALONG THE SAME ROUTE. C38 KHAYELITSHA - QUEENSTOWN _____ FROM THE TAXI RANK AT THE TREK GARAGE IN LANSDOWNE ROAD KHAYELITSHA, LEFT INTO MEW WAY, LEFT ONTO R300, ONTO N1, ALONG N1 TO BEAUFORT WEST, INTO DONKIN STREET, RIGHT INTO VOORTREKKER STREET, INTO R61, ALONG R61 TO ABERDEEN, LEFT ONTO R57 TO GRAAFF REINET, THEN ALONG THE R61 TO QUEENSTOWN, RIGHT INTO ROBERTSON ROAD, RIGHT INTO CALDERWOOD STREET TO TAXI RANK IN CALDERWOOD STREET QUEENSTOWN AND RETURN ALONG THE SAME ROUTE. F55 KHAYELITSHA - KING WILLIAMSTOWN _____ FROM TAXI RANK AT THE TREK GARAGE IN KHAYELITSHA, INTO LANSDOWNE ROAD, LEFT INTO MEW WAY, RIGHT ONTO N2, ALONG N2 TO KING WILLIAMSTOWN AND RETURN ALONG THE SAME ROUTE. L79 KHAYELITSHA - LADY FRERE FROM TAXI RANK AT THE TREK GARAGE IN LANSDOWNE ROAD KHAYELITSHA, LEFT INTO MEW WAY, LEFT ONTO R300, ONTO N1 ALONG N1 TO BEAUFORT WEST INTO DONKIN STREET, RIGHT INTO VOORTREKKER STREET, INTO R61, ALONG R61 TO ABERDEEN, LEFT ONTO R57 TO GRAAF REINET, THEN ALONG THE R61 TO QUEENSTOWN, STRAIGHT

TO LADY FRERE AND RETURN THE SAME ROUTE. E9 KHAYELITSHA - EAST LONDON FROM TAXI RANK AT THE TREK GARAGE IN KHAYELITSHA, INTO LANSDOWNE ROAD, LEFT INTO MEW WAY, RIGHT ONTO N2, ALONG N2 TO KING WILLIAMSTOWN, ALONG N2 TO THE AMALINDA OFF-RAMP IN EAST LONDON, PROCEED ALONG THE OFF-RAMP TO THE STOP STREET, TURN RIGHT INTO VOORTREKKER ROAD AND PROCEED ALONG VOORTREKKER ROAD WHICH BECOMES AMALINDA MAIN ROAD TO THE FRERE HOSPITAL, TURN RIGHT INTO LENNOX ROAD AND PROCEED TO THE 4 WAY STOP AT THE ORIENTAL PLAZA, PROCEED ALONG MILNER ROAD TO THE STOP STREET, TURN RIGHT INTO ST. JOHN'S ROAD TO THE ROBOT, THEN TURN LEFT INTO NORTH WEST EXPRESS WAY, PROCEED ALONG NORTH WEST EXPRESS WAY WHICH BECOMES BUFFALO STREET, TURN INTO EAST LONDON TAXI CITY RANK AND RETURN. E97 KHAYELITSHA - MDANTSANE _____ FROM TAXI RANK AT THE TREK GARAGE IN KHAYELITSHA, INTO LANSDOWNE ROAD, LEFT INTO MEW WAY, RIGHT ONTO N2, ALONG N2 TO PORT ELIZABETH, INTO R72, ALONG R72 TO TAXI RANK IN MDANTSANE AND RETURN ALONG THE SAME ROUTE SUBJECT TO THE CONDITION THAT ON THE FORWARD JOURNEY NO PASSENGERS ARE PICKED -UP AFTER LEAVING KHAYELITSHA AND ON THE RETURN JOURNEY NO PASSENGERS ARE DROPPED-OFF BEFORE REACHING KHAYELITSHA. E98 KHAYELITSHA - UMTATA _____ FROM THE TAXI RANK AT THE TREK GARAGE IN LANSDOWNE ROAD KHAYELITSHA, LEFT INTO MEW WAY, LEFT ONTO R300, ONTO N1, ALONG N1 TO BEAUFORT WEST, INTO DONKIN STREET, RIGHT INTO VOORTREKKER STREET, INTO R61, ALONG R61 TO ABERDEEN, LEFT ONTO R57 TO GRAAFF REINET, THEN ALONG THE R61 TO QUEENSTOWN, RIGHT INTO ROBERTSON ROAD, RIGHT INTO CALDERWOOD STREET TO TAXI RANK IN CALDERWOOD STREET QUEENSTOWN, INTO R61 TO TAXI RANK IN UMTATA AND RETURN ALONG THE SAME ROUTE. 060 KHAYELITSHA - MDANTSANE -------FROM KHAYELITSHA LEFT INTO MEW WAY, LEFT ONTO R300, RIGHT ONTO N1 ALONG Ν1 TO BEAUFORT WEST RIGHT ONTO R61 TO ABERDEEN, RIGHT ONTO R63 TO KEISKAMMAHOEK, PROCEED ALONG R352 TO TANDALA, LEFT ONTO N2 TO KING WILLIAMS TOWN, RIGHT INTO WELLINGTON STREET TO TAXI RANK IN KING WILLIAMS TOWN, MDANTSANE AND RETURN THE SAME ROUTE. 061 KHAYELITSHA - MDANTSANE _____ FROM KHAYELITSHA LEFT INTO MEW WAY, RIGHT ONTO N2, PAST SOMERSET WEST, GRABOUW, CALEDON, SWELLENDAM, RIVERSDALE, GEORGE, KNYSNA, HUMANSDORP, PORT ELIZABETH, GRAHAMSTOWN TO FISH RIVER NEAR PEDDIE AND RAY TO KING WILLIAMS TOWN MDANTSANE AND RETURN THE SAME ROUTE. M51 KHAYELITSHA - MATATIELE _____ FROM TAXI RANK AT THE TREK GARAGE IN LANSDOWNE ROAD KHAYELITSHA, LEFT INTO MEW-WAY, LEFT ONTO R300, ONTO N1 ALONG N1 TO BEAUFORT WEST, INTO DONKIN

STREET, RIGHT INTO VOORTREKKER STREET, INTO R61 TO ABERDEEN, LEFT ONTO R57 TO GRAAF REINET, LEFT ONTO N10 TO MIDDELBURG, LEFT ONTO R58 TO STEYNSBURG, MOLTENO, DORDRECHT, ELLIOT, INDWE, MACLAER, MOUNT FLETCHER STRAIGHT TO MATATIELE AND RETURN THE SAME ROUTE. E20 KHAYELITSHA - TSOLO _____ FROM TAXI RANK AT THE TREK GARAGE KHAYELITSHA, INTO LANSDOWNE ROAD, LEFT INTO MEW WAY, LEFT ONTO N2, ALONG N2, LEFT ONTO R300 TOWARDS N1, ONTO N1, ALONG N1 TO RICHMOND, RIGHT ONTO R398, ALONG R398 TO MIDDELBURG, ONTO R56, ALONG R56 TO INDWE, RIGHT ONTO R396, ALONG R396 TO TAXI RANK AT TSOLO AND RETURN ALONG THE SAME ROUTE. F61 KHAYELITSHA - TELLE BRIDGE _____ FROM TAXI RANK AT TREK GARAGE IN LANSDOWNE ROAD KHAYELITSHA, LEFT INTO MEW WAY, LEFT ONTO N2, ALONG N2 TO R300, ONTO R300 TO N1, ONTO N1 TO COLESBERG, RIGHT ONTO R58 TO LADY GREY, RIGHT ONTO R393 TO STERKSPRUIT ONTO PALMIET AΤ TELLE BRIDGE AND RETURN ALONG THE SAME ROUTE. S37 KHAYELITSHA - EAST LONDON -----FROM KHAYELITSHA , LEFT INTO LANSDOWNE ROAD, LEFT INTO MEW WAY, LEFT ONTO N2 OFF-RAMP TO THE R300, ONTO THE N1 PROCEED ALONG THE N1 TO BEAUFORT WEST, RIGHT INTO R61 TOWARDS GRAAF REINET, PEARSON THROUGH JANSENVILLE, SOMERSET EAST, ADELAIDE, ALICE, FORT BEAUFORT, MADALA, KING WILLIAMS TOWN, BISHO, MDANTSANE, EAST LONDON AND RETURN ALONG THE SAME ROUTE. OP.8251326. (2) SINTSILI ZAKUTHINI Z ID NO 5903035735083. (3) DISTRICT: WYNBERG. POSTAL ADDRESS: T227 SITE B, COSA STREET, KHAYELITSHA, 7784. (4) ADDITIONAL AUTHORITY, PERMIT NO. 1806744/0 FROM SINTSILI ZAKUTHINI Z (22 X PASSENGERS, DISTRICT: WYNBERG). (5) 1 X 22 PASSENGERS. (6) THE CONVEYANCE OF TAXI PASSENGERS. (7) AUTHORITY: Permit No. 1806744/0 132.KHAYELITSHA - BELLVILLE _____ FROM TAXI RANK AT KHAYELITSHA, LEFT AT TRAFFIC SIGNAL, LEFT ONTO N2, PROCEED ALONG N2, LEFT AT R300 OFF- RAMP, ALONG R300 TOWARDS BELLVILLE, LEFT AT KUILSRIVER / BELLVILLE OFF-RAMP, LEFT INTO STRAND STREET, WHICH BECOMES VOORTREKKER ROAD BELLVILLE, LEFT INTO MODDERDAM ROAD, RIGHT INTO BELRAIL ROAD TO BELLVILLE TAXI RANK BELLVILLE AND RETURN ALONG THE SAME ROUTE. H87.KHAYELITSHA - MBEKWENI VIA KAYAMANDI _____ FROM KHAYELITSHA TAXI RANK TURN RIGHT INTO HOZA ROAD, LEFT INTO LANSDOWNE ROAD, LEFT INTO MEW WAY, RIGHT INTO N2, LEFT INTO R310 BADEN POWELL DRIVE, RIGHT INTO M12, LEFT INTO ADAM TAS ROAD, LEFT INTO BIRD ROAD R304, LEFT INTO MATSITHANDANE ROAD TO KAYAMANDI TAXI RANK PROCEED TO PAARL, , THROUGH TO KAYAMANDI TURN BACK LEFT INTO BIRD ROAD, R304, LEFT INTO N1, LEF TINTO JAN VAN RIEBEECK DRIVE, R301, LEFT INTO OOSBOSCH STREET, RIGHT INTO

DROMMEDARIS STREET JOINING MADIKANE STREET, LEFT INTO SUN STREET TO MBEKWENI TAXI RANK AND RETURN VIA THE SAME ROUTE SUBJECT TO THE CONDITIONS: (A) THAT NO PASSENGERS TO EMBARK IN THE STELLENBOSCH AREAS. (B) NOT MORE THAN FIVE (5) VEHICLES PER DAY ON THIS ROUTE. (C) THIS AUTHORITY IS ONLY VALID ON SATURDAYS AND SUNDAYS. E79.KUWAIT - HARARE _____ FROM TAXI RANK IN SITE C KUWAIT, LEFT INTO SOLOMON TSHUKU STREET, LEFT TNTO MAPHONGWANA AVE, RIGHT INTO LANSDOWNE ROAD, INTO LUZUKO AND DRIFTSAND, INTO OLD FAURE ROAD, BACK INTO LANSDOWNE ROAD, RIGHT INTO MEW WAY, LEFT INTO PAMA ROAD, RIGHT INTO KUSANA ROAD, RIGHT INTO MAKABENI ROAD, LEFT INTO SPINE ROAD, LEFT INTO NTLAZANE ROAD, RIGHT INTO STEVE BIKO ROAD, LEFT TNTO BUKWAYO ROAD, RIGHT INTO NCUMO ROAD, RIGHT INTO FUNZA STREET, INTO KUYASA. INTO WALTER SISULU ROAD, INTO MAKAYA OSCAR MPETHA, INTO TAMBO ROAD, INTO BATANDWA NDONDO ROAD TO HARARE AND RETURN ALONG THE SAME ROUTE. E80.KUWAIT - MAKAYA _____ FROM TAXI RANK IN SITE C KUWAIT, LEFT INTO SOLOMON TSHUKU STREET, LEFT INTO MAPHONGWANA AVE, RIGHT INTO LANSDOWNE ROAD, INTO LUZUKO AND DRIFTSAND, INTO OLD FAURE ROAD, BACK INTO LANSDOWNE ROAD, RIGHT INTO MEW WAY, LEFT INTO PAMA ROAD, RIGHT INTO KUSANA ROAD, RIGHT INTO MAKABENI ROAD, LEFT INTO SPINE ROAD, INTO LWANDLE DRIVE, INTO ALBERTINA SISULU, INTO MONGEZI ROAD, INTO LAWULO, RIGHT INTO LANSDOWNE ROAD, INTO TUTUAVE, RIGHT INTO LINDELA ROAD TO MAKAZA AND RETURN ALONG THE SAME ROUTE. E81.KUWAIT - MACASSAR _____ FROM TAXI RANK IN SITE C KUWAIT, RIGHT INTO SOLOMON TSHUKU STREET, LEFT INTO LANSDOWNE ROAD, RIGHT INTO MEW WAY, LEFT INTO PAMA ROAD, LEFT INTO BONGA DRIVE (M45), INTO SULANI DRIVE, INTO NYATHI AVE, INTO LANSDOWNE ROAD, RIGHT INTO FUKUTHA ROAD, INTO CEKECHA ROAD TO MACASSAR AND RETURN ALONG THE SAME ROUTE. ADDITIONAL AUTHORITY _____ LONG DISTANCE ROUTES _____ L80 KHAYELITSHA - WILLOWVALE _____ FROM TAXI RANK AT THE TREK GARAGE IN LANSDOWNE ROAD KHAYELITSHA, LEFT INTO MEW WAY, LEFT ONTO R300, ONTO N1 ALONG N1 TO BEAUFORT WEST, INTO DONKIN STREET, RIGHT INTO VOORTREKKER STREET, INTO R61, ALONG R61 TO ABERDEEN, LEFT ONTO R57 TO GRAAFF REINET, THEN ALONG THE R61 TO QUEENSTOWN, COFIMVABA, TSOMO, NGQAMAKHWE, BUTTERWORTH, IDUTYWA STRAIGHT TO WILLOWVALE AND RETURN. 537 KHAYELITSHA - EAST LONDON -------FROM THE TREK GARAGE IN LANSDOWNE ROAD KHAYELITSHA, LEFT INTO MEW WAY, LEFT

ONTO N2, LEFT ONTO R300, ONTO N1, ALONG N1 UNTIL BEAUFORT WEST, RIGHT INTO R61, ALONG R61 TOWARDS GRAAFF REINETTE, TURN RIGHT TO PORT ELIZABETH, THROUGH JANSENVILLE, SOMERSET EAST, ADELAIDE, FORT BEAUFORT, MADALA, ALICE, KING WILLIAMS TOWN TO EAST LONDON AND RETURN ALONG THE SAME ROUTE. C38 KHAYELITSHA - QUEENSTOWN _____ FROM THE TAXI RANK AT THE TREK GARAGE IN LANSDOWNE ROAD KHAYELITSHA, LEFT INTO MEW WAY, LEFT ONTO R300, ONTO N1, ALONG N1 TO BEAUFORT WEST, INTO DONKIN STREET, RIGHT INTO VOORTREKKER STREET, INTO R61, ALONG R61 TO ABERDEEN, LEFT ONTO R57 TO GRAAFF REINET, THEN ALONG THE R61 TO QUEENSTOWN, RIGHT INTO ROBERTSON ROAD, RIGHT INTO CALDERWOOD STREET TO TAXI RANK IN CALDERWOOD STREET QUEENSTOWN AND RETURN ALONG THE SAME ROUTE. F55 KHAYELITSHA - KING WILLIAMSTOWN _____ FROM TAXI RANK AT THE TREK GARAGE IN KHAYELITSHA, INTO LANSDOWNE ROAD, LEFT INTO MEW WAY, RIGHT ONTO N2, ALONG N2 TO KING WILLIAMSTOWN AND RETURN ALONG THE SAME ROUTE. L79 KHAYELITSHA - LADY FRERE ------FROM TAXI RANK AT THE TREK GARAGE IN LANSDOWNE ROAD KHAYELITSHA, LEFT INTO MEW WAY, LEFT ONTO R300, ONTO N1 ALONG N1 TO BEAUFORT WEST INTO DONKIN STREET, RIGHT INTO VOORTREKKER STREET, INTO R61, ALONG R61 TO ABERDEEN, LEFT ONTO R57 TO GRAAF REINET, THEN ALONG THE R61 TO QUEENSTOWN, STRAIGHT TO LADY FRERE AND RETURN THE SAME ROUTE. E9 KHAYELITSHA - EAST LONDON _____ FROM TAXI RANK AT THE TREK GARAGE IN KHAYELITSHA, INTO LANSDOWNE ROAD, LEFT INTO MEW WAY, RIGHT ONTO N2, ALONG N2 TO KING WILLIAMSTOWN, ALONG N2 TO THE AMALINDA OFF-RAMP IN EAST LONDON, PROCEED ALONG THE OFF-RAMP TO THE STOP STREET, TURN RIGHT INTO VOORTREKKER ROAD AND PROCEED ALONG VOORTREKKER ROAD WHICH BECOMES AMALINDA MAIN ROAD TO THE FRERE HOSPITAL, TURN RIGHT INTO LENNOX ROAD AND PROCEED TO THE 4 WAY STOP AT THE ORIENTAL PLAZA, PROCEED ALONG MILNER ROAD TO THE STOP STREET, TURN RIGHT INTO ST. JOHN'S ROAD TO THE ROBOT, THEN TURN LEFT INTO NORTH WEST EXPRESS WAY, PROCEED ALONG NORTH WEST EXPRESS WAY WHICH BECOMES BUFFALO STREET, TURN INTO EAST LONDON TAXI CITY RANK AND RETURN. E98 KHAYELITSHA - UMTATA FROM THE TAXI RANK AT THE TREK GARAGE IN LANSDOWNE ROAD KHAYELITSHA, LEFT INTO MEW WAY, LEFT ONTO R300, ONTO N1, ALONG N1 TO BEAUFORT WEST, INTO DONKIN STREET, RIGHT INTO VOORTREKKER STREET, INTO R61, ALONG R61 TO ABERDEEN, LEFT ONTO R57 TO GRAAFF REINET, THEN ALONG THE R61 TO QUEENSTOWN, RIGHT INTO ROBERTSON ROAD, RIGHT INTO CALDERWOOD STREET TO TAXI RANK IN CALDERWOOD STREET QUEENSTOWN, INTO R61 TO TAXI RANK IN UMTATA AND RETURN ALONG THE SAME ROUTE. E97 KHAYELITSHA - MDANTSANE _____

FROM TAXI RANK AT THE TREK GARAGE IN KHAYELITSHA, INTO LANSDOWNE ROAD, LEFT INTO MEW WAY, RIGHT ONTO N2, ALONG N2 TO PORT ELIZABETH, INTO R72, ALONG R72 TO TAXI RANK IN MDANTSANE AND RETURN ALONG THE SAME ROUTE SUBJECT TO THE CONDITION THAT ON THE FORWARD JOURNEY NO PASSENGERS ARE PICKED -UP AFTER LEAVING KHAYELITSHA AND ON THE RETURN JOURNEY NO PASSENGERS ARE DROPPED-OFF BEFORE REACHING KHAYELITSHA. 060 KHAYELITSHA - MDANTSANE _____ FROM KHAYELITSHA LEFT INTO MEW WAY, LEFT ONTO R300, RIGHT ONTO N1 ALONG Ν1 TO BEAUFORT WEST RIGHT ONTO R61 TO ABERDEEN, RIGHT ONTO R63 TO KEISKAMMAHOEK, PROCEED ALONG R352 TO TANDALA, LEFT ONTO N2 TO KING WILLIAMS TOWN, RIGHT INTO WELLINGTON STREET TO TAXI RANK IN KING WILLIAMS TOWN, MDANTSANE AND RETURN THE SAME ROUTE. 061 KHAYELITSHA - MDANTSANE _____ FROM KHAYELITSHA LEFT INTO MEW WAY, RIGHT ONTO N2, PAST SOMERSET WEST, GRABOUW, CALEDON, SWELLENDAM, RIVERSDALE, GEORGE, KNYSNA, HUMANSDORP, PORT ELIZABETH, GRAHAMSTOWN TO FISH RIVER NEAR PEDDIE AND RAY TO KING WILLIAMS TOWN MDANTSANE AND RETURN THE SAME ROUTE. M51 KHAYELITSHA - MATATIELE ------FROM TAXI RANK AT THE TREK GARAGE IN LANSDOWNE ROAD KHAYELITSHA, LEFT TNTO MEW-WAY, LEFT ONTO R300, ONTO N1 ALONG N1 TO BEAUFORT WEST, INTO DONKIN STREET, RIGHT INTO VOORTREKKER STREET, INTO R61 TO ABERDEEN, LEFT ONTO R57 TO GRAAF REINET, LEFT ONTO N10 TO MIDDELBURG, LEFT ONTO R58 TO STEYNSBURG, MOLTENO, DORDRECHT, ELLIOT, INDWE, MACLAER, MOUNT FLETCHER STRAIGHT TO MATATIELE AND RETURN THE SAME ROUTE. E20 KHAYELITSHA - TSOLO _____ FROM TAXI RANK AT THE TREK GARAGE KHAYELITSHA, INTO LANSDOWNE ROAD, LEFT INTO MEW WAY, LEFT ONTO N2, ALONG N2, LEFT ONTO R300 TOWARDS N1, ONTO N1, ALONG N1 TO RICHMOND, RIGHT ONTO R398, ALONG R398 TO MIDDELBURG, ONTO R56. ALONG R56 TO INDWE, RIGHT ONTO R396, ALONG R396 TO TAXI RANK AT TSOLO AND RETURN ALONG THE SAME ROUTE. F61 KHAYELITSHA - TELLE BRIDGE _____ FROM TAXI RANK AT TREK GARAGE IN LANSDOWNE ROAD KHAYELITSHA, LEFT INTO MEW WAY, LEFT ONTO N2, ALONG N2 TO R300, ONTO R300 TO N1, ONTO N1 TO COLESBERG, RIGHT ONTO R58 TO LADY GREY, RIGHT ONTO R393 TO STERKSPRUIT ONTO PALMIET ΑТ TELLE BRIDGE AND RETURN ALONG THE SAME ROUTE. KHAYELITSHA - EAST LONDON _____ FROM KHAYELITSHA, LEFT ONTO R300, ONTO N1, ALONG N1, TO BEAUFORT WEST, RIGHT INTO R61 TOWARDS GRAAF REINET, PEASTON, THROUGH JANSENVILLE, SOMERSET, BISHO, MDANTSANE, EAST LONDON AND RETURN THE SAME ROUTE. KHAYELITSHA - JOHNANNESBURG ------

FROM KHAYELITSHA INTO MEW WAY, RIGHT INTO N2 LEFT TO R300 ONTO N1 ALONG Ν1 TO LAINGSBURG, BEAUFORT WEST STRAIGHT INTO N1, THREE SISTER, TURN LEFT N12 VICTORIA WEST BRITSTOWN, HOPE TOWN, BLOEMHOF, KIMBERLEY, WARRENTON, HOPSTAD, VENTERSDORP, POTCHEFSTROOM, JOHANNESBURG AND RETURN. OP.8251333. (2) MKATSHWA VALITHUBA V ID NO 8602066298089. (3) DISTRICT: BELLVILLE. POSTAL ADDRESS: 15949 JIKIZINTO STREET, BLOEKOMBOS, KRAAIFONTEIN, 7570. (4) NEW APPLICATION. (5) 1 X 16 PASSENGERS. (6) THE CONVEYANCE OF OTHER. (7) AUTHORITY: CHARTER SERVICE _____ FROM PICK UP POINTS SITUATED WITHIN THE RADIUS OF 30KM FROM PLACE OF BUSINESS SITUATED AT 15949 JUKIZINTO STREET, BLOEKOMBOS, KRAAIFONTEIN TO POINTS WITHIN THE RSA AND RETURN. OP.8251338. (2) RUHAC TRADING ID NO 201215385907. (3) DISTRICT: BELLVILLE. POSTAL ADDRESS: 4 NITA CLOSE, DE TIJGER, PAROW, 7500. (4) NEW APPLICATION. (5) 1 X 13 PASSENGERS. (6) THE CONVEYANCE OF OTHER. (7) AUTHORITY: CHARTER SERVICE _____ FROM PICK UP POINTS WITHIN A RADIUS OF 50KM FROM PLACE OF BUSINESS AT 4 NITA CLOSE DE TIJGER, PAROW TO POINTS WITHIN THE RSA AND RETURN. SCHOLAR SERVICE _____ FROM MALMESBURG ROAD WELGELEGEN/PAROW TO JIP DE JAGER DRIVE, WELGEMOED TO VAN RIEBEECK AVENUE, DURBANVILLE TO CAMPGROUND ROAD, RONDEBOSCH TO DUKE ROAD, RONDEBOSCH TO LOVERSWALK, WYNBERG TO HERSCHEL GIRLS SCHOOL, CLAREMONT AND RETURN. TIME TABLE _____ MORNING PICK UP 06H00 DROP OFF 7H30 AFTERNOON PICK UP 15H00 DROP OFF 16H30 OP.8251374. (2) ENSALADA INVESTMENTS 130 ID NO 200202407623. (3) DISTRICT: GANYESA. POSTAL ADDRESS: 169 VASCO BLVD, GOODWOOD, 7460. (4) NEW APP(AOWC7460129383). (5) 1 X 13 PASSENGERS. (6) THE CONVEYANCE OF OTHER. (7) AUTHORITY: CHARTER SERVICE _____ FROM PLACE OF BUSINESS SITUATED IN GOODWOOD IN A PICK UP RADIUS OF 20 KILOMETERS TO POINTS WITHIN THE WESTERN CAPE AND RETURN.

KOKSTAD

Address to which representations must be submitted: The Secretary, Local Road Transportation Board, Private Bag X3561, Kokstad, 4700, and the respective applicant.

Adres waarheen vertoë gerig moet word: Die Sekretaris, Plaaslike Padvervoerraad, Privaat Sak X3561, Kokstad, 4700, en die betrokke applikant.

i.

The detailed route description is available at the Transportation Board Offices in Kokstad.

1)	AOECANLB77867 2)	Lebohang Criswell Parkies
		7003236158082

4) not available New OL 3) P.O. BOX 1129, MATATIELE, MATATIELE, 4730

5) 1 x 50 (Seating) Gazette Number: GGAND05-12 (07 Sep 2012)

6)

7.1.) Proposed List of Routes

7.1.1.) Scheduled service

- 7.1.1.1. Matatiele Rural (Origin), Matatiele (Destination) ecbrcandbus264(3100D63100D500190273)Persons on a particular bus route and their personal effects from (Matatiele) Kutoana proceed straight to Makolokong turn left to Nkasele, pass Matima via Nchodu proceed straight to Jabavu, pass Hatsele to Motsekuoa, proceed straight to Maluti via Garage to Lempeng, Golden pass Khoapa to Matatiele and return on the same route in rerverse.
- 7.1.1.2. Matatiele (Origin), Matatiele Rural (Destination) ecbrcandbus265(3100D53100D600190275)Persons on a particular bus route and their personal effects from Matatiele proceed straight to Khoapa, Maluti, Motsekuoa, Jabavu, Nchodu, Kutoana U- turn to Matima, Nkasele, Phuthalichaba to Makolokong and return on the same route in reverse.

1) AOECANLB80839 2) CDM Makha 6811035837081	 P.O Box 276, Mount Ayliff, Mount Ayliff, 4735 Mount Ayliff Uncedo Service Taxi Association 	
4) not available New OL	5) 1 x 15 (Seating)	
6)	Gazette Number: GGAND05-12 (07 Sep 2012)	

7.1.) Proposed List of Routes

- 7.1.1.) Minibus taxi-type service
- 7.1.1.1. Mount Ayliff (Origin), Kokstad Taxi Rank (Destination) ecbrcand501(3100O620018910131319)From Mount Ayliff taxi rank turn left to join N2 to Kokstad and return the same route (dropping and picking up until borders of the Eastern Cape and drop-off only enroute to Kokstad)
- 7.1.1.2. Mount Ayliff (Origin), Tabankulu (Destination) ecbrcand038(3100O63100Kl00047073)From Mount Ayliff taxi rank join N2 turn left join T19 to Tabankulu taxi rank and return on the same route.
- 7.1.1.3. Mount Ayliff (Origin), Port St Johns (Destination) ecbrcand040(3100O63100HF10047075)From Mount Ayliff taxi rank join N2 turn right join R61 pass Flagstaff, Lusikisiki to Port St Johns taxi rank and return on the same route.
- 7.1.1.4. Mount Ayliff (Origin), Matatiele (Destination) ecbrcand041(3100O62100D510047076)From Mount Ayliff taxi rank join N2 turn right via Kokstad join R56 pass Cedarville to Matatiele taxi rank and ruturn on the same route.
- 7.1.1.5. Mount Ayliff (Origin), Umtata (Destination) ecbrcand042(3100O63100L110047077)From Mount Ayliff taxi rank join N2 turn left to Mount Frere taxi rank via Qumbu taxi rank to Umtata taxi rank and return on the same route.
- Mount Ayliff (Origin), Standerton (Destination) ecbrcand043(3100O68100JS10047078)From Mount Ayliff taxi rank join 7.1.1.6 N2 turn right via Kokstad join R56 pass Umzimkulu, Ixopo, Richmond via Pietermaritzburg join N3 pass Howick, Harrismith, Warden, Vrede, Standerton to Secunda taxi rank and return on the same route.
- 7.1.1.7. Mount Ayliff (Origin), Johannesburg Other (Johannesburg South) (Destination) ecbrcand044(3100O612059J10047079)From Mount Ayliff taxi rank join N2 turn right via Kokstad join R56 pass Umzimkulu, Ixopo, Richmond via Pietermaritzburg join N3 pass Howick, Harrismith, Warden, Villiers, Hiddelburg to rank No.7 Johannesburg and return on the same route.
- 7.1.1.8. Mount Ayliff (Origin), Durban CBD (Durban Metro) (Destination) ecbrcand045(3100O62206LS10047080)From Mount Ayliff taxi rank join N2 turn right pass Harding via Port Shepstone join N2 to Durban Wemmer taxi rank and return on the same route.
- 1) AOECANLB80978 2) ABEDNIGO MOFOKENG 61090958180807 P.O.BOX 1518, MATATIELE, EASTERN CAPE, 4730 4) not available New OL 5) 1 x 21 (Seating) Gazette Number: GGAND05-12 (07 Sep 2012)
- 6)

7.1.) Proposed List of Routes

7.1.1.) Scheduled service

7.1.1.1. Matatiele (Origin), Libanon Mine (Westonaria) (Destination) - ecbrcandbus122(3100D51204UW10135542)Persons on a particular bus route and their personal effects from Matatiele bus rank, join R56 Cerdaville, Kokstad, Bulwer, Howick, join N3 Harrismith, Warden, Villiers, Vereeniging, Benkersdal, Carltonville, Kloof (East Fontain, West 3, West Dip, Group 2) to Libanon Mine.

1) AOECANLB81013 2) Ntsane Patrick Nakin 6402295756086	Fletcher Taxi Association		
4) not available New OL6)	5) 1 x 15 (Seating) Gazette Number: GGAND05-12 (07 Sep 2012)		
7.1.) Proposed List of Routes 7.1.1.) Minibus taxi-type service			
 7.1.1.7 Minibus tax-type service 7.1.1.1. Mount Fletcher (Origin), Johannesburg South (Destination) - ecbrcand055(3100EH3100EH00047090)From Mount Fletcher taxi rank join R56 to Mataiele. Kokstad, Bulwer, Underburg join N3 to Harrismith, Triumph to Johannesburg 			
7.1.1.2. Mount Fletcher (Origin), Durban Metro (Destination) - ecbrcand053(3100EH21004R10047088)From Mount Fletcher taxi rank join R56 to Matatiele, Kokstad, Port Shepstone to Durban and return on the same route.			
7.1.1.3. Mount Fletcher (Origin), Durban Metro (Destination) - ecbrcand054(3100EH21004R10047089)From Mount Fletcher taxi rank join R56 to Matatiele, Kokstad, Ixopo, Richmond, Pietermaritzburg to Durban and return on the same route.			
7.1.1.4. Mount Fletcher (Origin), Umtata (Destination) - ecbrcand050(3100EH3100LI10047085)From Mount Fletcher taxi rani join R56 to Maclear, Tsolo join N2 to Umtata and return on the same route.			
	nd051(3100EH3100LI10047086)From Mount Fletcher taxi rank join nt Frere ,Qumbu to Umtata and return on the same route.		
7.1.1.6. Mount Fletcher (Origin), Cape Town CBD (City of Cape ecbrcand052(3100EH4209SS10047087)From Mount F West, Laingsburg to Cape Town and return on the sam	Fletcher taxi rank join R56 to Maclear, Graaf Reinet, Beaufort		
1) AOECANLB81014 2) V Ntanjana 6302026513089	 P O Box 1908, Mount Fletcher, Mount Fletcher, 4770 Mount Fletcher Taxi Association 		
4) not available New OL 6)	5) 1 x 13 (Seating) Gazette Number: GGAND05-12 (07 Sep 2012)		
7.1.) Proposed List of Routes 7.1.1.) Minibus taxi-type service			
	nd051(3100EH3100LI10047086)From Mount Fletcher taxi rank join nt Frere ,Qumbu to Umtata and return on the same route.		
7.1.1.2. Mount Fletcher (Origin), Cape Town CBD (City of Cape ecbrcand052(3100EH4209SS10047087)From Mount F West, Laingsburg to Cape Town and return on the sam	Fletcher taxi rank join R56 to Maclear, Graaf Reinet, Beaufort		
7.1.1.3. Mount Fletcher (Origin), Umtata (Destination) - ecbrcar R56 to Maclear, Tsolo join N2 to Umtata and return on	nd050(3100EH3100LI10047085)From Mount Fletcher taxi rani join the same route.		
7.1.1.4. Mount Fletcher (Origin), Durban Metro (Destination) - e rank join R56 to Matatiele, Kokstad, Port Shepstone to	ecbrcand053(3100EH21004R10047088)From Mount Fletcher taxi Durban and return on the same route.		
	ecbrcand054(3100EH21004R10047089)From Mount Fletcher taxi Pietermaritzburg to Durban and return on the same route.		
7.1.1.6. Mount Fletcher (Origin), Johannesburg South (Destina Fletcher taxi rank join R56 to Mataiele. Kokstad, Bulwe	tion) - ecbrcand055(3100EH3100EH00047090)From Mount er, Underburg join N3 to Harrismith,Triumph to Johannesburg		
1) AOECANLB81043 2) MNTAMBO ALICE DLANGWANA 4912150748087	3) P.O. Box 11, MOUNT FRERE, MOUNT FRERE, 5090 MOUNT FRERE TAXI OWNERS ASSOCIATION		
4) not available New OL 6)	5) 1 x 15 (Seating) Gazette Number: GGAND05-12 (07 Sep 2012)		
7.1.) Proposed List of Routes 7.1.1.) Minibus taxi-type service			
	estination) - ecbrcand030(3100O32206LS10047065)From Mount larding, Port Shepstone to Durban Berea Park rank and return on		

the same route.

- 7.1.1.2. Mount Frere (Origin), Kokstad (Destination) ecbrcand031(3100O321009Z10047066)From Mount Frere taxi rank join N2 via Mount Ayliff to Kokstad and back on the same route.
- 7.1.1.3. Mount Frere (Origin), Umtata (Destination) ecbrcand032(3100O33100Ll10047067)From Mount Frere taxi rank join N2 via Qumbu to Umtata and return on the same route.
- 7.1.1.4. Mount Frere (Origin), Johannesburg Other (Johannesburg South) (Destination) ecbrcand037(31000312059J10047072)From Mount Frere taxi rank join N2 to R56 via Ixopo, Richmond, Pietermaritzburg join N3 via Howick, Estcourt, Harrismith, Secunda to Johannesburg Park City and return on the same route.
- 7.1.1.5. Mount Frere (Origin), Qumbu (Destination) ecbrcand034(3100O33100NG10047069)From Mount Frere taxi rank, join N2 to Qumbu and return on the same route.
- 7.1.1.6. Mount Frere (Origin), Tabankulu (Destination) ecbrcand033(3100O33100Kl00047068)From Mount Frere taxi rank join N2 then turn right join T119 to Tabankulu taxi rank and return on the same route.
- 7.1.1.7. Mount Frere (Origin), Port Elizabeth (Blue Horizon Bay) (Destination) ecbrcand036(3100O332001H10047071)From Mount Frere taxi rank, join N2 via Qumbu, Umtata, Idutywa, Butterworth then turn right join R61 via Komga, King William's Town, Peddie, Grahamstown to Port Elizabeth and return on the same route.

1) AOECANLB81115 2) IJ Kalpens 5604305507083 3) P.O. Box 26, Maclear, Maclear, 5480 Mount Fletcher Taxi Association 4) not available New OL 5) 1 x 15 (Seating) Gazette Number: GGAND05-12 (07 Sep 2012) 6) 7.1.) Proposed List of Routes 7.1.1.) Minibus taxi-type service 7.1.1.1. Mount Fletcher (Origin). Durban Metro (Destination) - ecbrcand054(3100EH21004R10047089)From Mount Fletcher taxi rank join R56 to Matatiele, Kokstad, Ixopo, Richmond, Pietermaritzburg to Durban and return on the same route. 7.1.1.2. Mount Fletcher (Origin), Johannesburg South (Destination) - ecbrcand055(3100EH3100EH00047090)From Mount Fletcher taxi rank join R56 to Mataiele. Kokstad, Bulwer, Underburg join N3 to Harrismith, Triumph to Johannesburg 7.1.1.3. Mount Fletcher (Origin), Umtata (Destination) - ecbrcand050(3100EH3100Ll10047085)From Mount Fletcher taxi rani join R56 to Maclear, Tsolo join N2 to Umtata and return on the same route. 7.1.1.4. Mount Fletcher (Origin), Umtata (Destination) - ecbrcand051(3100EH3100LI10047086)From Mount Fletcher taxi rank join R56 to Matatiele, Kokstad join N2 to Mount Ayliff, Mount Frere, Qumbu to Umtata and return on the same route. 7.1.1.5. Mount Fletcher (Origin), Cape Town CBD (City of Cape Town) (Destination) ecbrcand052(3100EH4209SS10047087)From Mount Fletcher taxi rank join R56 to Maclear, Graaf Reinet , Beaufort West, Laingsburg to Cape Town and return on the same route. 7.1.1.6. Mount Fletcher (Origin), Durban Metro (Destination) - ecbrcand053(3100EH21004R10047088)From Mount Fletcher taxi rank join R56 to Matatiele, Kokstad, Port Shepstone to Durban and return on the same route. 1) AOECANLB81116 2) ZAMOKWAKE DIKO 6505057140081 3) P.O. Box 411, Mt Frere, Mt. Frere, 5090 MOUNT FRERE TAXI OWNERS ASSOCIATION 4) not available New OL 5) 1 x 14 (Seating) Gazette Number: GGAND05-12 (07 Sep 2012) 6) 7.1.) Proposed List of Routes 7.1.1.) Minibus taxi-type service 7.1.1.1. Mount Frere (Origin), Durban CBD (Durban Metro) (Destination) - ecbrcand030(3100O32206LS10047065)From Mount Frere taxi rank join N2 via Kokstad R56 turn right via Harding, Port Shepstone to Durban Berea Park rank and return on the same route. 7.1.1.2. Mount Frere (Origin), Umtata (Destination) - ecbrcand032(3100O33100Ll10047067)From Mount Frere taxi rank join N2

- via Qumbu to Umtata and return on the same route.
- 7.1.1.3. Mount Frere (Origin), Kokstad (Destination) ecbrcand031(3100O321009Z10047066)From Mount Frere taxi rank join N2

via Mount Ayliff to Kokstad and back on the same route.

- 7.1.1.4. Mount Frere (Origin), Port Elizabeth (Blue Horizon Bay) (Destination) ecbrcand036(3100O332001H10047071)From Mount Frere taxi rank, join N2 via Qumbu, Umtata, Idutywa, Butterworth then turn right join R61 via Komga, King William's Town, Peddie, Grahamstown to Port Elizabeth and return on the same route.
- 7.1.1.5. Mount Frere (Origin), Tabankulu (Destination) ecbrcand033(3100O33100Kl00047068)From Mount Frere taxi rank join N2 then turn right join T119 to Tabankulu taxi rank and return on the same route.
- 7.1.1.6. Mount Frere (Origin), Qumbu (Destination) ecbrcand034(3100O33100NG10047069)From Mount Frere taxi rank, join N2 to Qumbu and return on the same route.
- 7.1.1.7. Mount Frere (Origin), Johannesburg Other (Johannesburg South) (Destination) ecbrcand037(31000312059J10047072)From Mount Frere taxi rank join N2 to R56 via Ixopo, Richmond, Pietermaritzburg join N3 via Howick, Estcourt, Harrismith, Secunda to Johannesburg Park City and return on the same route.

1) AOECANLB81117 2) Nomangesi Landule 5603260893082		 P.O. Box 916, KOKSTAD, KOKSTAD, 4700 Mount Ayliff Uncedo Service Taxi Association 	
4) not available 6)	New OL	5) 1 x 15 (Seating) Gazette Number: GGAND05-12 (07 Sep 2012)

7.1.) Proposed List of Routes

- 7.1.1.) Minibus taxi-type service
- 7.1.1.1. Mount Ayliff (Origin), Tabankulu (Destination) ecbrcand038(3100O63100Kl00047073)From Mount Ayliff taxi rank join N2 turn left join T19 to Tabankulu taxi rank and return on the same route.
- 7.1.1.2. Mount Ayliff (Origin), Bizana (Destination) ecbrcand039(3100O631001F10047074)From Mount Ayliff taxi rank join N2 to R61 to Bizana taxi rank and return on the same route.
- 7.1.1.3. Mount Ayliff (Origin), Port St Johns (Destination) ecbrcand040(3100O63100HF10047075)From Mount Ayliff taxi rank join N2 turn right join R61 pass Flagstaff, Lusikisiki to Port St Johns taxi rank and return on the same route.
- 7.1.1.4. Mount Ayliff (Origin), Durban CBD (Durban Metro) (Destination) ecbrcand045(3100062206LS10047080)From Mount Ayliff taxi rank join N2 turn right pass Harding via Port Shepstone join N2 to Durban Wemmer taxi rank and return on the same route.
- 7.1.1.5. Mount Ayliff (Origin), Standerton (Destination) ecbrcand043(3100O68100JS10047078)From Mount Ayliff taxi rank join N2 turn right via Kokstad join R56 pass Umzimkulu, Ixopo, Richmond via Pietermaritzburg join N3 pass Howick, Harrismith, Warden, Vrede, Standerton to Secunda taxi rank and return on the same route.
- 7.1.1.6. Mount Ayliff (Origin), Johannesburg Other (Johannesburg South) (Destination) ecbrcand044(3100O612059J10047079)From Mount Ayliff taxi rank join N2 turn right via Kokstad join R56 pass Umzimkulu, Ixopo, Richmond via Pietermaritzburg join N3 pass Howick, Harrismith, Warden, Villiers, Hiddelburg to rank No.7 Johannesburg and return on the same route.
- 7.1.1.7. Mount Ayliff (Origin), Matatiele (Destination) ecbrcand041(3100O62100D510047076)From Mount Ayliff taxi rank join N2 turn right via Kokstad join R56 pass Cedarville to Matatiele taxi rank and ruturn on the same route.
- 7.1.1.8. Mount Ayliff (Origin), Umtata (Destination) ecbrcand042(3100O63100L110047077)From Mount Ayliff taxi rank join N2 turn left to Mount Frere taxi rank via Qumbu taxi rank to Umtata taxi rank and return on the same route.
- 7.1.1.9. Mount Ayliff (Origin), Kokstad Taxi Rank (Destination) ecbrcand501(3100O620018910131319)From Mount Ayliff taxi rank turn left to join N2 to Kokstad and return the same route (dropping and picking up until borders of the Eastern Cape and drop-off only enroute to Kokstad)

1) AOECANLB81119 2) S Poswa 8005185376085

4) not available New OL

6)

7.1.) Proposed List of Routes

7.1.1.) Minibus taxi-type service

3) P O Box 163, Mount Fletcher, Mount Fletcher, 4770 Mount Fletcher Taxi Association
5) 1 x 14 (Seating)
Gazette Number: GGAND05-12 (07 Sep 2012)

7.1.1.1. Mount Fletcher (Origin), Durban Metro (Destination) - ecbrcand053(3100EH21004R10047088)From Mount Fletcher taxi rank join R56 to Matatiele, Kokstad, Port Shepstone to Durban and return on the same route.

- 7.1.1.2. Mount Fletcher (Origin), Durban Metro (Destination) ecbrcand054(3100EH21004R10047089)From Mount Fletcher taxi rank join R56 to Matatiele, Kokstad, Ixopo, Richmond, Pietermaritzburg to Durban and return on the same route.
- 7.1.1.3. Mount Fletcher (Origin), Johannesburg South (Destination) ecbrcand055(3100EH3100EH00047090)From Mount Fletcher taxi rank join R56 to Mataiele. Kokstad, Bulwer, Underburg join N3 to Harrismith, Triumph to Johannesburg
- 7.1.1.4. Mount Fletcher (Origin), Umtata (Destination) ecbrcand050(3100EH3100LI10047085)From Mount Fletcher taxi rani join R56 to Maclear, Tsolo join N2 to Umtata and return on the same route.
- 7.1.1.5. Mount Fletcher (Origin), Umtata (Destination) ecbrcand051(3100EH3100L110047086)From Mount Fletcher taxi rank join R56 to Matatiele, Kokstad join N2 to Mount Ayliff, Mount Frere ,Qumbu to Umtata and return on the same route.
- 7.1.1.6. Mount Fletcher (Origin), Cape Town CBD (City of Cape Town) (Destination) ecbrcand052(3100EH4209SS10047087)From Mount Fletcher taxi rank join R56 to Maclear, Graaf Reinet, Beaufort West, Laingsburg to Cape Town and return on the same route.

1) AOECANLB81127 2) INNOSARA TRADING PROJECTS 200621462323	3) P.O. Box 113, Mt Ayliff, Mt Ayliff, 4735
4) not available New OL 6)	5) 1 x 21 (Seating) Gazette Number: GGAND05-12 (07 Sep 2012)
7.1.) Proposed List of Routes	

- 7.1.1.) Scheduled service
- 7.1.1.1. Mount Ayliff (Origin), Lusikisiki (Destination) ecbrcandbus246(3100O63100C910179954)Persons on a particular bus route and their personal effects from Mount Ayliff join N2 to Phakade, turn right join R61 Phepheni, Fort-Donald, Bovukeni, Ntlenzi, Marashu, Flagstaff, Bhukazi, Mfinizweni, Magusheni to Lusikisiki and return on the same route,

1) AOECANLB81130 2) MP Molefe 6309250908083		 Box 277, Maclear, Maclear, 5480 Mount Fletcher T Association 	axi
 4) not available 6) 	New OL	5) 1 x 14 (Seating) Gazette Number: GGAND05-12 (07 Sep 2012)	
6)		Gazette Number: GGAND05-12 (07 Sep 2012)	

7.1.) Proposed List of Routes

- 7.1.1.) Minibus taxi-type service
- 7.1.1.1. Mount Fletcher (Origin), Johannesburg South (Destination) ecbrcand055(3100EH3100EH00047090)From Mount Fletcher taxi rank join R56 to Mataiele. Kokstad, Bulwer, Underburg join N3 to Harrismith,Triumph to Johannesburg
- 7.1.1.2. Mount Fletcher (Origin), Durban Metro (Destination) ecbrcand054(3100EH21004R10047089)From Mount Fletcher taxi rank join R56 to Matatiele, Kokstad, Ixopo, Richmond, Pietermaritzburg to Durban and return on the same route.
- 7.1.1.3. Mount Fletcher (Origin), Umtata (Destination) ecbrcand050(3100EH3100LI10047085)From Mount Fletcher taxi rani join R56 to Maclear, Tsolo join N2 to Umtata and return on the same route.
- 7.1.1.4. Mount Fletcher (Origin), Cape Town CBD (City of Cape Town) (Destination) ecbrcand052(3100EH4209SS10047087)From Mount Fletcher taxi rank join R56 to Maclear, Graaf Reinet, Beaufort West, Laingsburg to Cape Town and return on the same route.
- 7.1.1.5. Mount Fletcher (Origin), Umtata (Destination) ecbrcand051(3100EH3100L110047086)From Mount Fletcher taxi rank join R56 to Matatiele, Kokstad join N2 to Mount Ayliff, Mount Frere ,Qumbu to Umtata and return on the same route.
- 7.1.1.6. Mount Fletcher (Origin), Durban Metro (Destination) ecbrcand053(3100EH21004R10047088)From Mount Fletcher taxi rank join R56 to Matatiele, Kokstad, Port Shepstone to Durban and return on the same route.

1) AOECANLB81132	2 2) NKOSIKHONA LANGA 720613591508	, ,	Mount Frere, Mount Frere, 5090 E TAXI OWNERS ASSOCIATION	
4) not available	New OL	5) 1 x 15 (Seating)		
6)		Gazette Number:	GGAND05-12 (07 Sep 2012)	
7.1.) Proposed List c	of Routes			
7.1.1.) Minibus taxi-	type service			
				5

- 7.1.1.1. Mount Frere (Origin), Tabankulu (Destination) ecbrcand033(3100O33100Kl00047068)From Mount Frere taxi rank join N2 then turn right join T119 to Tabankulu taxi rank and return on the same route.
- 7.1.1.2. Mount Frere (Origin), Qumbu (Destination) ecbrcand034(3100O33100NG10047069)From Mount Frere taxi rank, join N2 to Qumbu and return on the same route.
- 7.1.1.3. Mount Frere (Origin), Port Elizabeth (Blue Horizon Bay) (Destination) ecbrcand036(3100O332001H10047071)From Mount Frere taxi rank, join N2 via Qumbu, Umtata, Idutywa, Butterworth then turn right join R61 via Komga, King William's Town, Peddie, Grahamstown to Port Elizabeth and return on the same route.
- 7.1.1.4. Mount Frere (Origin), Johannesburg Other (Johannesburg South) (Destination) ecbrcand037(3100O312059J10047072)From Mount Frere taxi rank join N2 to R56 via Ixopo, Richmond, Pietermaritzburg join N3 via Howick, Estcourt, Harrismith, Secunda to Johannesburg Park City and return on the same route.
- 7.1.1.5. Mount Frere (Origin), Durban CBD (Durban Metro) (Destination) ecbrcand030(3100O32206LS10047065)From Mount Frere taxi rank join N2 via Kokstad R56 turn right via Harding, Port Shepstone to Durban Berea Park rank and return on the same route.
- 7.1.1.6. Mount Frere (Origin), Kokstad (Destination) ecbrcand031(3100O321009Z10047066)From Mount Frere taxi rank join N2 via Mount Ayliff to Kokstad and back on the same route.
- 7.1.1.7. Mount Frere (Origin), Umtata (Destination) ecbrcand032(3100O33100LI10047067)From Mount Frere taxi rank join N2 via Qumbu to Umtata and return on the same route.

1) AOECANLB81140 2) Thabisa Mtetandaba 8102021204082	3) P.O. Box 425, Mount Frere, Mount Frere, 5090 MOUNT FRERE TAXI OWNERS ASSOCIATION
4) LECANLB17506 Transfer of OL6)	5) 1 x 13 (Seating) Gazette Number: GGAND05-12 (07 Sep 2012)

7.1.) Proposed List of Routes

- 7.1.1.) Minibus taxi-type service
- 7.1.1.1. Mount Frere (Origin), Umtata (Destination) ecbrcand032(3100O33100Ll10047067)From Mount Frere taxi rank join N2 via Qumbu to Umtata and return on the same route.
- 7.1.1.2. Mount Frere (Origin), Tabankulu (Destination) ecbrcand033(3100O33100Kl00047068)From Mount Frere taxi rank join N2 then turn right join T119 to Tabankulu taxi rank and return on the same route.
- 7.1.1.3. Mount Frere (Origin), Durban CBD (Durban Metro) (Destination) ecbrcand030(3100O32206LS10047065)From Mount Frere taxi rank join N2 via Kokstad R56 turn right via Harding, Port Shepstone to Durban Berea Park rank and return on the same route.
- 7.1.1.4. Mount Frere (Origin), Kokstad (Destination) ecbrcand031(3100O321009Z10047066)From Mount Frere taxi rank join N2 via Mount Ayliff to Kokstad and back on the same route.
- 7.1.1.5. Mount Frere (Origin), Mount Ayliff (Destination) ecbrcand035(3100O33100O600047070)From Mount Frere taxi rank join N2 to Mount Ayliff taxi rank and return on the same route.
- 7.1.1.6. Mount Frere (Origin), Port Elizabeth (Blue Horizon Bay) (Destination) ecbrcand036(3100O332001H10047071)From Mount Frere taxi rank, join N2 via Qumbu, Umtata, Idutywa, Butterworth then turn right join R61 via Komga, King William's Town, Peddie, Grahamstown to Port Elizabeth and return on the same route.
- 7.1.1.7. Mount Frere (Origin), Johannesburg Other (Johannesburg South) (Destination) ecbrcand037(3100O312059J10047072)From Mount Frere taxi rank join N2 to R56 via Ixopo, Richmond, Pietermaritzburg join N3 via Howick, Estcourt, Harrismith, Secunda to Johannesburg Park City and return on the same route.

1) AOECANLB81144 2) H.V. EMAXESIBENI PRIMARY CO-OPERATIVE LIMITED 2006/000247/24	3) NO 201 NTSIZWA STREET, MOUNT AYLIFF, EASTERN CAPE, 4735
4) not available New OL 6)	5) 1 x 13 (Seating) Gazette Number: GGAND05-12 (07 Sep 2012)
7.1.) Proposed List of Routes	

7.1.1.) Minibus taxi-type service

7.1.1.1. Mount Ayliff (Origin), Kokstad Taxi Rank (Destination) - ecbrand0038(3100O620018910190055)From Lovu via Pepeni,

6

Suluberha, Kwavala, Kwantuli, join R61 or From Ngcwayi Administrative Area via Upper Brooksneck, join N2 or from Sipolweni Administrative Area via Ngwegweni Administrative Area, Msukeni, join N2,or from Mvubini via Ntsizwa, Ndzongiseni to Kokstad and return back the same route

7.1.1.2. Mount Ayliff Rural (Ntabankulu Rural) (Origin), Mount Ayliff (Destination) - ecbrand0039(320B1H3100O600190056)From Lower Brooksneck, Mabovu or from Sidakeni Administrative Area towards Pakade and join N2 or from Ntlavini join N2 turn right at Mvalweni HALT or from Xhama Administrative Area proceed with Xhama access road and pass Mnqwane Administrative Area and join road on the left or from Mbhongweni Administrative Area and pass Sigidini Administrative Area and Singeni Location or from Nkanji pass Lubaleko and Marhwaqa or from Ngonyameni, Mombeni Administrative Areaor or from Gegela towards Majojweni, Mwaca, Mqokweni, Dambeni, from Mowa or from Mvubini via Ntsizwa, Ndzongiseni or from Gubhuzi via Ngwekazana or from Saphukanduku, Mhluzini, Luxwesa or from Ndakeni via Majojweni to Mount Ayliff and return the same route.

1) AOECANLB81169 2) TSHUBUHLA DOUGLAS MOLETSANE 3) P.O.BOX 1123, MATATIELE, MATATIELE, 4730 7404246174087

not available
 New OL

5) 1 x 22 (Seating) Gazette Number: GGAND05-12 (07 Sep 2012)

7.1.) Proposed List of Routes

7.1.1.) Scheduled service

- 7.1.1.1. Matatiele (Origin), Philippi (City of Cape Town) (Destination) ecbrcandbus240(3100D54209J210170023) Persons on a particular bus route and their personal effects from Matatiele, Join R56, Mt Fletcher, Maclear, Ugie, Elliot, Indwe, Dodrecht, Molteno, Steynburg, Middleburg, Join R19, Graaf-Reinet, Aberdeen, Beaufort West, Join N1, Leeu Gamka, Prince Albert, Laingsburg, Touwsriver, Worcester, Villersdorp, Join R 43, Caledon Join N2, Hermanus, Botriver, Grabouw, Strand, Via R300, To Philipi and return on the same route.
- 7.1.1.2. Matatiele (Origin), Rustenburg (Destination) ecbrcandbus241(3100D56100IN10170028) Persons on a particular bus route and their personal effects from Matatiele Bus Rank, Join R56, ,Kokstad, Turn Left, Swartburg, Underburg, Bulwer, Howick, N3, Johannesburg Turn Left to Main Reef Road, Krugersdorp, R24, Magalisburg, to Rusternburg and return on the same route.
- 7.1.2.) Charter service
- 7.1.2.1. Matatiele (Origin), Matatiele (Destination) ecbrcanchar0008(3100O33100O300130938)The conveyence of persons and their personal effects on pre-arranged trips from Matatiele to any point situated within the Republic of South Africa and return

JOHANNESBURG

Address to which representations must be submitted: The Secretary, Local Road Transportation Board, Private Bag X12, Johannesburg, 2000, and the respective applicant.

Adres waarheen vertoë gerig moet word: Die Sekretaris, Plaaslike Padvervoerraad, Privaat Sak X12, Johannesburg, 2000, en die betrokke applikant.

Full particulars in respect of each application are open to inspection at the Local Road Transportation Board's office.

Volle besonderhede ten opsigte van elke aansoek lê ter insae by die Plaaslike Padvervoerraad se kantoor.

- 1) AOGPGP0111540 2) MJ MASINA 6810065543080
- 3) 95 BLOCK SS, SOSHANGUVE, TSHWANE, 0152 Belle Ombre Taxi Association
 5) 1 x 15 (Seating)

Gazette Number: GPGTSHW 606 (14 Aug 2012)

4) LGPGP0113249 Replacement of Vehicle

6)

4

- 7.1.) Proposed List of Routes
- 7.1.1.) Minibus taxi-type service
- 7.1.1.1. MABOPANE STATION TAXI RANK (Origin), PRETORIA BLOED STREET RETAIL PARK MAIN TAXI RANK (Destination) - GPTSHBOTA0401(1000N11001MX00052251)FROM MABOPANE STATION TAXI RANK, LOAD, TURN LEFT INTO BUITEKANT STREET, INTO MASHAMAITE, PROCEED INTO SOUPAN TURN RIGHT INTO KUDUBE ROAD, TURN LEFT INTO MANDELA ROAD, PROCEED TO SOSHANGUVE SECTION V,TURN RIGHT INTO KUDUBE , TURN LEFT INT MANDELA ROAD ,PROCEED TO BLOCK W,OFF LOAD AND LOAD,PROCEED TO BLOCK X, OFF LOAD AND LOAD, PROCEED TO BLOCK Y, OFF LOAD AND LOAD , PROCEED TO BLOCK KK, OFF LOAD AND LOAD, PROCEED BLOCK P,OFF LOAD AND LOAD, TURN LEFT INTO SOUTPAN ROAD, PROCEED TO BLOCK MM, OFF LOAD AND LOAD, PROCEED TO ONDERSTEPOORT, PICK UP AND DROP OFF,TURN LEFT INTO R566 ROAD, TURN RIGHT INTO PAUL KRUGER STREET, PROCEED TO WONDERBOOM STATION DROP OFF AND LOAD , PROCEED STRAIGHT TO PRETORIA TOWN, TURN LEFT INTO VERMEULEN STREET ,PROCEED AND TURN LEFT INTO DU TOIT STREET PROCEED AND ENTER PRETORIA BLOED STREET RETAIL PARK MAIN TAXI RANK.LOAD

RETURN USING THE SAME ROUTES.

7.1.1.2. MABOPANE STATION TAXI RANK (Origin), PRETORIA BLOED STREET RETAIL PARK MAIN TAXI RANK (Destination) - GPTSHBOTA0401A1(1000N11001MX00052252)ALTERNATIVE ROUTE:

FROM MABOPANE STATION TAXI RANK, LOAD, TURN LEFT INTO BUITEKANT STREET, INTO MASHAMAITE, PROCEED INTO SOUPAN TURN RIGHT INTO KUDUBE ROAD, TURN LEFT INTO MANDELA ROAD, PROCEED TO SOSHANGUVE SECTION V,TURN RIGHT INTO KUDUBE, TURN LEFT INT MANDELA ROAD, PROCEED TO BLOCK W,OFF LOAD AND LOAD,PROCEED TO BLOCK X, OFF LOAD AND LOAD, PROCEED TO BLOCK Y, OFF LOAD AND LOAD, PROCEED TO BLOCK KK, OFF LOAD AND LOAD, PROCEED BLOCK P,OFF LOAD AND LOAD, TURN LEFT INTO SOUTPAN ROAD, PROCEED TO BLOCK MM, OFF LOAD AND LOAD, PROCEED TO ONDERSTEPOORT, PICK UP AND DROP OFF,TURN LEFT INTO R566 ROAD, TURN RIGHT INTO PAUL KRUGER STREET, PROCEED TO WONDERBOOM STATION DROP OFF AND LOAD, TURN RIGHT INTO DF MALAN ROAD TURN LEFT INTO BOOM STREET TURN RIGHT INTO SHUBART STREET, TURN LEFT INTO VERMEULEN STREET PROCEED STRAIGHT TO VANDER-WALT STREET PROCEED INTO DU TOIT STREET TURN LEFT INTO BETRIX STREET AND PROCEED TO SOUTPAN ROAD TURN LEFT INTO DR SAVAGE ROAD ENTER BLOED STREET RETAIL PARK TAXI RANK DROP OFF AND LOAD.RUTURN THE SAME ROUTE.

RETURN

FROM MABOPANE STATION TURN LEFT INTO BUITERKANT ROAD TURN RIGHT INTO MASHAMAITE STREET TURN RIGHT INTO TLHANTLHAHANE ROAD BETWEEN BLOCK BB AND DD ,PROCEED STRAIGHT TO PROCEED TO STATION ROAD JOIN BUITEKANT ROAD PROCEED STRAIGHT TO COMMISIONER ROAD TURN LEFT INTO TLHANTLHAHANE ROAD , TURN RIGHT INTO VILAKAZI ROAD TURN RIGHT INTO COLLEGE ROAD , PROCEED STRAIGHT TO COMMISIONER ROAD JOIN HIGH WAY(R80) TURN RIGHT INTO DF MALAN ROAD ,TURN LEFT INTO BOOM STREET, TURN RIGHT INTO SCHUBART STREET, TURN LEFT INTO VERMEULEN STREET ,PROCEED AND TURN LEFT INTO BETRIX STREETY STREET PROCEED INTO SOUTPAN ROAD TURN LEFT DR SAVAGE ROAD AND ENTER PRETORIA BLOED STREET RETAIL PARK MAIN TAXI RANK LOAD

7.1.1.3. MABOPANE STATION TAXI RANK (Origin), PRETORIA BLOED STREET RETAIL PARK MAIN TAXI RANK (Destination) - GPTSHBOTA0401A2(1000N21001MX00052253)ALTERNATIVE B: FROM MABOPANE STATION TAXI RANK, LOAD, TURN LEFT INTO BUITEKANT STREET, INTO MASHAMAITE, PROCEED INTO SOUPAN TURN RIGHT INTO KUDUBE ROAD, TURN LEFT INTO MANDELA ROAD, PROCEED TO SOSHANGUVE SECTION V,TURN RIGHT INTO KUDUBE, TURN LEFT INT MANDELA ROAD, PROCEED TO BLOCK W,OFF LOAD AND LOAD,PROCEED TO BLOCK X, OFF LOAD AND LOAD, PROCEED TO BLOCK Y, OFF LOAD AND LOAD, PROCEED TO BLOCK KK, OFF LOAD AND LOAD, PROCEED TO BLOCK Y, OFF LOAD AND LOAD, PROCEED TO BLOCK KK, OFF LOAD AND LOAD, PROCEED TO ONDERSTEPOORT, PICK UP AND DROP OFF,TURN LEFT INTO R566 ROAD, TURN RIGHT INTO PAUL KRUGER STREET, PROCEED TO WONDERBOOM STATION DROP OFF AND LOAD, TURN RIGHT INTO DF MALAN ROAD TURN LEFT INTO BOOM STREET TURN RIGHT INTO SHUBART STREET,TURN LEFT INTO VERMEULEN STREET TURN LEFT INTO DU TOIT STREET , ENTER BLOOD STREET RETAIL MAIN TAXI RANK.DROP OFF AND LOAD.

RETURN

FROM BLOED STREET RETAIL PARK MAIN TAXI RANK TURN RIGHT INTO DF MALAN ROAD TURN LEFT INTO R80 AND PROCEED STRAIGHT INTO RUTH FIRST PROCEED STRAIGHT TO COLLEGE ROAD AND TURN RIGHT, PASS BLOCK L\$M AND TURN LEFT COMMISINER STREET PROCEED STRAIGHT TO BUITERKANT STREET TURN LEFT ENTER MABOPANE STATION. DROP OFF AND LOAD. 7.1.1.4. MABOPANE STATION TAXI RANK (Origin), PRETORIA BLOED STREET RETAIL PARK MAIN TAXI RANK (Destination) - GPTSHBOTA0401A3(1001QI1001MX00052290)ALTENATIVE C: FROM MABOPANE STATION TURN RIGHT PROCEED STRAIGHT TO BUITEKANT STREET TURN LEFT INTO COMMISIONER STREET TURN RIGHT INTO COLLEGE STREET PASS BLOCK M AND L TURN RIGHT INTO RUTH FIRST PROCEED TO M17 TURN LEFT INTO M20 PROCEED STRAIGHT TO PIT PRETORIUS TURN LEFT INTO PIET REITENBACH, TURN RIGHT INTO DORIN ROAD PROCEED STRAIGHT AND TURN LEFT INTO DANAN DE WET NEL PROCEED TO PRETORIA NORTH, TURN RIGHT AT THE ROBOT (R513) TURN RIGHT INTO HENDRICH STREET, TURN LEFT ON R13 ROAD PROCEED STRIGHT TO GERIT MARITZ ROAD INTO PAUL KRUGER STREET, PROCEED TO WONDERBOOM STATION DROP OFF AND LOAD, PROCEED STRAIGHT TO PRETORIA TOWN, TURN LEFT INTO VERMEULEN STREET, PROCEED AND TURN LEFT INTO DU TOIT STREET PROCEED AND ENTER PRETORIA BLOED STREET RETAIL PARK MAIN TAXI RANK.LOAD

RETURN USING THE SAME ROUTES

- 1) AOGPGP0112001 2) S RAMPHISA 4806035738083 0
- 4) not available New OL
- 6)

- 3) BOX 7232, LYNNWOOD RIDGE, TSHWANE, 0040 Menlyn Taxi Association
- 5) 1 x 15 (Seating)
- Gazette Number: GPGTSHW 606 (14 Aug 2012)

- 7.1.) Proposed List of Routes
- 7.1.1.) Minibus taxi-type service
- 7.1.1.1. LYNWOODRIDGE SHOPPING CENTRE TAXI RANK (TEMPORARY ALLOCATED RANK) (Origin), BELLE OMBRE MAIN TAXI RANK (Destination) - GPTSHBOTA0601(1000MH1001KK00052437)FROM LYNWOODRIDGE SHOPPING CENTRE MAIN TAXI RANK, LOAD, TURN LEFT INTO KERKNESS STREET, PROCEED AND TURN LEFT INTO FRESIA STREET, TURN LEFT INTO JACOSON DRIVE, TURN RIGHT INTO LYNWOOD ROAD, PROCEED STRAIGHT, OFFLOAD AND LOAD UNTIL EASTWOOD STREET, TURN RIGHT AND LEFT INTO PARK STREET, OFFLOAD AND LOAD, PROCEED AND TURN LEFT INTO NELSON MANDELA DRIVE, PROCEED UNTIL WALKER STREET, TURN RIGHT INTO VANDER WALT STREET,(EXCHANGE PASSENGERS), PROCEED STRAIGHT UNTIL BLOED STREET, OFFLOAD AND LOAD, OTHER PROCEED LEFT WITH VISAGIE STREET, AND TURN RIGHT INTO POTGIETER STREET, TURN LEFT INTO BLOED STREET, TUR NRIGHT INTO JERUSALEM STREET, OFFLOAD AND LOAD, TURN RIGHT INTO BOOM STREET, PROCEED STRAIGHT AND TURN LEFT INTO POTGIETER STREET, PROCEED AND ENTER BELLE OMBRE TAXI RANK,OFFLOAD AND LOAD.

RETURN ROUTE:

FROM BELLE OMBRE MAIN TAXI RANK, LOAD, TURN LEFT INTO BOOM STREET, PROCEED INTO SCHUBAART STREET, LEFT INTO STREUBEN STREET, LOAD, TURN RIGHT INTO DU TOIT STREET, TURN RIGHT INTO NELSON MANDELA DRIVE, PROCEED AND TURN LEFT INTO SCHOEMAN STREET, TURN RIGHT INTO PARK STREET, OFFLOAD AND LOAD, TURN RIGHT INTO BENNET STREET, OFFLOAD AND LOAD, PROCEED AND TURN RIGHT INTO DUNKELD STREET, OFFLOAD AND LOAD, TURN RIGHT INTO DUXBERRY STREET, OFFLOAD AND LOAD, PROCEED AND TURN LEFT INTO LYNWOOD ROAD, OFFLOAD AND LOAD, PROCEED AND TURN RTIGHT INTO M11, TURN LEFT INTO M10, TURN LEFT INTO M6 LYNWOOD ROAD, OFFLOAD AND LOAD, TURN RIGHT INTO JACOBSON DRIVE, TURN RIGHT INTO FRESSIA AND ENTER LYNWOOD SHOPPING CENTRE MAIN TAXI RANK. DROP OFF AND LOAD.

7.1.1.2. LYNWOODRIDGE SHOPPING CENTRE TAXI RANK (TEMPORARY ALLOCATED RANK) (Origin), BOSCHKOP TEMPORARY ALLOCATED TAXI RANK (Destination) - GPTSHBOTA0602(1000MH1000MI00052438)FROM LYNWOOD TEMPORARY ALLOCATED TAXI RANK, LOAD, TURN LEFT TO FREESIE STREET, TURN LEFT INTO JACKOBSON DRIVE, TURN LEFT INTO M6 (LYNNWOOD ROAD), PROCEED STRAIGHT TO ZWAVESPORT, OFFLOAD AND LOAD ALONG THE WAY, PROCEED STRAIGHT TO TIEGERPOORT PLOTS, OFFLOAD AND LOAD, PROCEED AND TURN RIGHT INTO R25, TURN LEFT INTO GTA SHOPPING CENTRE, OFFLOAD AND LOAD,

RETURN ROUTE.

FROM BOSCHKOP TEMPORARY ALLOCATED TAXI RANK, LOAD, PROCEED INTO R25, TURN LEFT TO R515, PROCEED AND TURN LEFT INTO R631, OFFLOAD AND LOAD, PROCEED TO TIERGERPOORT PLOTS, OFFLOAD AND LOAD, PROCEED STRAIGHT TO ZWAVESPORT, OFFLOAD AND LOAD, PROCEED STRAIGHT TO BOSCHKOP POLICE STATION, OFFLOAD AND LOAD, PROCEED STRAIGHT TO MOOIPLAAS, OFFLOAD AND LOAD, PROCEED STRAIGHT TO M6 WAPADRAND, OFFLOAD AND LOAD, PROCEED STRAIGHT TO LYNNWOOD SHOPPING CENTRE, OFFLOAD AND LOAD.

- 7.1.1.3. LYNNWOOD TEMPORARY ALLOCATED RANK (Origin), MOOIKLOOF TEMPORARY ALLOCATED TAXI RANK (Destination) - GPTSHBOTA0603(1000MH1001MC00052439)FROM LYNNWOOD TEMPORARY ALLOCATED TAXI RANK, LOAD, TURN LEFT INTO FRASIEER STREET, TURN LEFT INTO JACKOBSON DRIVE, TURN LEFT INTO M6 LYNNWOOD ROAD, OFFLOAD AND LOAD, TURN RIGHT INTO M10 (HANS STRYDOM ROAD), OFFLOAD AND LOAD, PROCEED AND TURN LEFT INTO M11, OFFLOAD AND LOAD, PROCEED TO MOOIKLOOF, OFFLOAD AND LOAD.
 - **RETURN ROUTE**

FROM MOOIKLOOF JOIN M11, PRECEDE STRAIGHT INTO M6 (LYNNWOOD ROAD), OFFLOAD AND ROAD, PROCEED AND TURN RIGHT INTO LYNNWOOD SHOPPING CENTRE.

7.1.1.4. LYNWOODRIDGE SHOPPING CENTRE TAXI RANK (TEMPORARY ALLOCATED RANK) (Origin), SILVERLAKE TEMPORARY ALLOCATED TAXI RANK (Destination) - GPTSHBOTA0604(1000MH1001PS00052440)FROM LYNNWOOD SHOPPING CENTER TEMPORARY ALLOCATED TAXI RANK, LOAD, TURN LEFT INTO FRASIEER STREET, TURN LEFT INTO JACOBSON DRIVE, TURN LEFT INTO M6, OFFLOAD ONLY, TURN LEFT INTO SIMON VERMOOTEN, OFFLOAD AND LOAD, PROCEED AND TURN RIGHT INTO FURROW WEG, OFFLOAD AND LOAD, TURN LEFT VERGELEGEN, TURN RIGHT INTO STELLBURG WEG, OFFLOAD AND LAOD, TURN LEFT INTO HANS STRIJDOM, TURN RIGHT INTO VON BACKSTROM PROCEED AND ENTER SILVER LAKES SHOPPING CENTRE, OFFLOAD AND LOAD. FROM SILVERLAKES TURN LEFT INTO M10 (HANS STRYDOM), TURN RIGHT INTO STELLEBURG WEG, TURN LEFT INTO VERGELEGEN, TURN RIGHT INTO FURROW WEG, TURN LEFT INTO SIMON VERMOTEN, TURN RIGHT INTO M6 LYNNWOOD ROAD, OFF-LOAD AND LOAD, PROCEED AND TURN RIGHT INTO JACOBSON ROAD, TURN RIGHT INTO FRASIEER STREET, PROCEED INTO LYNNWOOD SHOPPING CENTRE TEMPORARY ALLOCATED TAXI RANK, OFFLOAD AND LOAD.

7.1.1.5. BELLE OMBRE STATION MAIN TAXI RANK (Origin), GASFONTEIN MAIN TAXI RANK (Destination) -GPTSHMEPTA2302(1001RA1001UI00055451)FROM BELLE-OMBRE STATION MAIN TAXI RANK, LOAD, PROCEED INTO SCHUBART STREET, TURN LEFT INTO STRUBEN STREET, PROCEED AND TURN RIGHT INTO PRINSLOO STREET SUB-RANK, PROCEED WITH PRINSLOO STREET AND TURN LEFT INTO SCHOEMAN STREET, JOIN PARK STREET, LOAD AND OFF-LOAD, TURN RIGHT INTO KIRKNNESS STREET, LOAD AND OFF-LOAD, TURN LEFT INTO LYNWOOD ROAD, LOAD AND OFF-LOAD, PROCEED WITH LYNWOOD ROAD AND TURN RIGHT INTO GLENWOOD, ROAD LOAD AND OFF-LOAD, JOIN JACQUELINE ROAD AND PROCEED TO GARSFONTEIN EXTENSION 10 TAXI RANK, DROP OFF AND LOAD.

RETURN USING SAME ROUTE.

- 7.1.1.6. BELLE OMBRE STATION MAIN TAXI RANK (Origin), FARIE GLEN MAIN TAXI RANK (Destination) -GPTSHMEPTA2303(1001RA1001UJ00055453)FROM BELLE-OMBRE STATION MAIN TAXI RANK, LOAD, PROCEED INTO SCHUBART STREET, TURN LEFT INTO STRUBEN STREET, PROCEED AND TURN RIGHT INTO PRINSLOO STREET SUB-RANK, PROCEED WITH PRINSLOO STREET AND TURN LEFT INTO SCHOEMAN STREET, JOIN PARK STREET, LOAD AND OFF-LOAD, TURN RIGHT INTO KIRKNNESS STREET, LOAD AND OFF-LOAD, TURN LEFT INTO LYNWOOD ROAD, LOAD AND OFF-LOAD, PROCEED WITH LYNWOOD ROAD AND TURN RIGHT INTO ATTERBURY ROAD, OFFLOAD AND LOAD, TURN LEFT INTO CLIFFENDALE ROAD, PROCEED TO OLD FARM ROAD, TURN RIGHT INTO OBERON STREET, LOAD AND OFF-LOAD, TURN LEFT INTO ATTERBURY ROAD, LOAD AND OFF-LOAD, TURN RIGHT INTO HANS STRYDOM DRIVE. PROCEED AND TURN RIGHT INTO ATTEBURY ROAD. SAME ROUTE OPPOSITE TO BELLE-OMBRE USING THE SAME ROUTE UP TO SKINNER STREET. PROCEED WITH SKINNER STREET AND TURN RIGHT INTO VAN DER WALT STREET. PROCEED AND TURN LEFT INTO BLOED STREET. PROCEED AND TURN LEFT INTO JERUSALEM STREET. PROCEED AND TURN RIGHT INTO BELLE-OMBRE STATION MAIN TAXI RANK.
- 7.1.1.7. BELLE OMBRE STATION MAIN TAXI RANK (Origin), CONSTANTIA PARK TAXI RANK (Destination) -GPTSHMEPTA2304(1001RA1001UK00055454)FROM BELLE-OMBRE STATION MAIN TAXI RANK, LOAD, PROCEED INTO SCHUBART STREET, TURN LEFT INTO STRUBEN STREET, PROCEED AND TURN RIGHT INTO TO PRINSLOO STREET SUB-RANK, PROCEED WITH PRINSLOO STREET, TURN LEFT INTO RISSIK STREET, LOAD AND OFF-LOAD, PROCEED WITH RISSIK STREET INTO WALKER STREET, LOAD AND OFF-LOAD, PROCEED TO CHARLES STREET, TURN RIGHT INTO FERHESEN STREET, LOAD AND OFF-LOAD AT BROOKLYN SQUARE, JOIN WATERKLOOF ROAD AND TURN LEFT INTO ALBERT STREET, TURN RIGHT INTO DELY ROAD, LOAD AND OFF-LOAD, PROCEED TO LOIS STREET AND TURN LEFT INTO ROSSLYN STREET, LOAD AND OFF-LOAD, TURN RIGHT AT GEN-LOUIS BOTHA DRIVE, TURN LEFT INTO ISSISMUTS STREET, LOAD AND OFF-LOAD, TURN LEFT INTO GARSFONTEIN ROAD, PROCEED TO DELY ROAD, ENTER CONSTANTIA PARK TAXI RANK, OFFLOAD AND LOAD,

FOLLOW THE SAME ROUTE BACK TO BELLE-OMBRE VIA VAN DER WALT STREET, TURN LEFT INTO BLOED STREET, PROCEED AND JOIN JERUSALEM STREET. PROCEED AND TURN RIGHT INTO BOOM STREET. TURN LEFT INTO POTGIETER STREET, PROCEED INTO BELLE OMBRE STATION MAIN TAXI RANK.

7.1.1.8. BELLE OMBRE STATION MAIN TAXI RANK (Origin), MORELETA PARK TAXI RANK (Destination) -GPTSHMEPTA2305(1001RA1001UL00055456)FROM BELLE-OMBRE STATION MAIN TAXI RANK, LOAD, JOIN SCHUBART STREET, TURN LEFT INTO STRUBEN STREET, PROCEED AND TURN RIGHT INTO TO PRINSLOO STREET SUB-RANK, PROCEED AND TURN LEFT INTO RISSIK STREET, LOAD AND OFF-LOAD PROCEED TO WALKER STREET, LOAD AND OFF-LOAD, PROCEED TO CHARLES STREET, LOAD AND OFF-LOAD, TURN RIGHT INTO ATTERBURY ROAD, LOAD AND OFF-LOAD AT MENLYN CENTRE, TURN RIGHT INTO LOIS STREET, TURN LEFT INTO GARSFONTEIN ROAD, LOAD AND OFF-LOAD, TURN RIGHT INTO RUBENSTEIN ROAD, LOAD AND OFF-LOAD, TURN LEFT INTO WEKKER STREET, LOAD AND OFF-LOAD, TURN RIGHT INTO JACQUES STREET, TURN LEFT INTO RUBENSTEIN ROAD, LOAD AND OFF-LOAD, TURN LEFT INTO HANS STRYDOM STREET, TURN LEFT INTO GEN. LOUIS BOTHA AVENUE, LOAD AND OFF-LOAD, TURN LEFT INTO GARSFONTEIN ROAD, LOAD AND OFF-LOAD, TURN LEFT INTO GARSFONTEIN ROAD, LOAD AND OFF-LOAD, TURN RIGHT INTO HANS STRYDOM STREET, TURN LEFT INTO GEN. LOUIS BOTHA AVENUE, LOAD AND OFF-LOAD, TURN LEFT INTO GARSFONTEIN ROAD, TURN RIGHT INTO LOIS STREET, PROCEED INTO GARSFONTEIN ROAD TO MOOIKLOOF RIDGE, LOAD AND OFF-LOAD. 7.1.1.9. BELLE OMBRE MAIN TAXI RANK (Origin), WILLOWS SHOPPING COMPLEX INFORMAL TAXI RANK (Destination) -GPTSH(MEPTA)2301(1001R91001R300058565)FROM BELLE OMBRE STATION MAINTAXI RANK, LOAD; PROCEED INTO PRINSLOO STREET SUB-RANK, PROCEED WITH PRINSLOO STREET, TURN LEFT INTO SCHOEMAN STREET, JOIN PARK STREET, LOAD AND OFF-LOAD, PROCEED WITH PARK STREET INTO BURNETT STREET OR TURN RIGHT INTO KIRKNESS STREET, LOAD AND OFF-LOAD, TURN LEFT INTO LYNWOOD STREET, LOAD AND OFF-LOAD, PROCEED WITH LYNWOOD ROAD, TURN RIGHT INTO SIMON VERMOOTEN STREET, TURN RIGHT INTO ROSSOUW STREET OR PROCEED STRAIGHT WITH LYNWOOD ROAD TO WAPADRAND.

THE SAME ROUTE BACK TO BELLE-OMBRE. USING SKINNER STREET, TURN RIGHT INTO VAN DER WALT STREET. PROCEED AND TURN LEFT INTO BLOED STREET. PROCEED INTO JERUSALEM STREET. TURN RIGHT INTO BOOM STREET AND TURN LEFT INTO POTGIETER STREET; PROCEED INTO BELLE-OMBRE STATION MAIN TAXI RANK.

- 1) AOGPGP0112003 2) LP TJIANE 8312166327081 8
- 3) 645 VOORTREKKER ROAD, GEZINA, TSHWANE, 0084 MAMELODI AMALGAMATED TAXI ASSOCIATION

Gazette Number: GPGTSHW 606 (14 Aug 2012)

- 4) LGPGP0139396 Amendment of Route
- 6)
- 7.1.) Proposed List of Routes
- 7.1.1.) Minibus taxi-type service
- 7.1.1.1. DENNEBOOM STATION MAIN TAXI RANK (Origin), PRETORIA BLOED STREET MAIN TAXI RANK (Destination) -GPTSHMATA1901(1001MY1001OL00052037)FROM DENNEBOOM/MAMELODI EAST TAXI RANK, LOAD, TURN LEFT INTO TSAMAYA ROAD,PROCEED TO WATLOO ROAD, TURN RIGHT INTO OLD PRETORIA ROAD, PROCEED INTO CHURCH STREET, PROCEED AND TURN LEFT INTO PRINSLOO STREET,TURN RIGHT INTO PRETORIUS STREET, TURN RIGHT INTO VANDER WALT STREET, PROCEED AND TURN RIGHT INTO BLOED STREET TAXI RANK, OFFLOAD AND LOAD. OFFLOAD AND LOAD ALL THE WAY.

RETURN ROUTE:

FROM BLOED STREET MAIN TAXI RANK, LOAD, TURN RIGHT INTO PRINSLOO STREET, PROCEED AND TURN LEFT INTO VERMELEUN STREET, PROCEED INTO CHURCH STREET, PROCEED TO OLD PRETORIA ROAD, PROCEED AND TURN LEFT INTO WATLOO ROAD, TURN INTO ZASM STREET, TURN INTO MASAKHANE ROAD, PROCEED AND ENTER DENNEBOOM/ MAMELODI EAST TAXI RANK, OFFLOAD AND LOAD ALL THE WAY.

5) 1 x 14 (Seating)

7.1.1.2. DENNEBOOM/MAMELODI EAST TAXI RANK (Origin), SILVERLAKE TEMORARY ALLOCATED TAXI RANK (Destination) - GPTSHMATA1920A1(1001MY1000MM00052113)FROM DENNEBOOM/MAMELODI EAST TAXI RANK LOAD, PROCEED INTO MASAKHANE ROAD, PROCEED AND JOIN SIMON VER MOOTEN ROAD DROP OFF AND LOAD, PROCEED AND TURN LEFT INTO OLD PRETORIA ROAD DROP OFF AND LOAD, PROCEED AND TURN RIGHT INTO LIBERTAS ROAD DROP OFF AND LOAD, PROCEED AND TURN LEFT INTO STELLENBERG ROAD DROP OFF AND LOAD, PROCEED AND PASS HANSDRIJDOM ROAD, PROCEED INTO TRADE CENTRE DROP OFF AND LOAD.

RETURN BACK THE SAME ROUTE, DROP OFF AND LOAD.

7.1.1.3. DENNEBOOM/MAMELODI EAST TAXI RANK (Origin), CONSTANTIA PARK TEMPORARY ALLOCATED TAXI RANK (Destination) - GPTSHMATA1921(1001MY1205OE00052114)FROM DENNEBOOM/MAMELODI EAST TAXI RANK LOAD, PROCEED AND JOIN MASAKHANE ROAD, PROCEED AND JOIN SIMON VER MOOTEN ROAD DROP OFF AND LOAD, PROCEED AND TURN RIGHT INTO LYNWOOD ROAD DROP OFF AND LOAD, PROCEED AND TURN LEFT INTO GENERAL LOUIS BOTHA AVENUE DROP OFF AND LOAD, PROCEED STRAIGHT AND TURN LEFT INTO ATTER BURY ROAD DROP OFF AND LOAD, PROCEED TURN RIGHT INTO JAQUELINE STREET DROP OFF AND LOAD, PROCEED TURN LEFT INTO SERENE STREET DROP OFF AND LOAD, PROCEED AND TURN LEFT INTO SERENE STREET DROP OFF AND LOAD, PROCEED AND TURN LEFT INTO SERENE STREET DROP OFF AND LOAD, PROCEED AND TURN LEFT INTO SERENE STREET DROP OFF AND LOAD, PROCEED AND TURN LEFT INTO SERENE STREET DROP OFF AND LOAD, PROCEED AND TURN LEFT INTO SERENE STREET DROP OFF AND LOAD, PROCEED AND TURN LEFT INTO SERENE STREET DROP OFF AND LOAD, PROCEED AND TURN LEFT INTO SERENE STREET DROP OFF AND LOAD, PROCEED AND TURN LEFT INTO SERENE STREET DROP OFF AND LOAD, PROCEED AND TURN LEFT INTO SERENE STREET DROP OFF AND LOAD, PROCEED AND TURN LEFT INTO DUVERNOY STREET DROP OFF AND LOAD, PROCEED AND TURN LEFT INTO CONSTANTIA PARK TEMPORARY ALLOCATED TAXI RANK DROP OFF AND LOAD.

RETURN BACK THE SAME ROUTE, DROP OFF AND LOAD.

7.1.1.4. DENNEBOOM/MAMELODI EAST TAXI RANK (Origin), ELARDUSPARK VIA MORELETA PARK TEMPORARY ALLOCATED TAXI RANK (Destination) - GPTSHMATA1922(1001MY1205MT00052115)FROM DENNEBOOM/MAMELODI EAST TAXI RANK LOAD, PROCEED AND JOIN MASAKHANE ROAD, PROCEED AND JOIN WATLOO ROAD, PROCEED AND JOIN WATER MEYER STREET DROP OFF AND LOAD, PROCEED AND TURN RIGHT INTO CUSSONIA STREET DROP OFF AND LOAD, PROCEED AND TURN LEFT INTO MEIRING NAUDE STREET DROP OFF AND LOAD, PROCEED AND CROSS LYNWOOD ROAD, PROCEED STRAIGHT INTO N1 SOUTH, PROCEED STRIAGHT AND TURN LEFT INTO DELMAS OFF RAMP, TURN RIGHT INTO ELARDUS PARK SHOPPING CENTRE DROP OFF AND LOAD.

RETURN BACK THE SAME ROUTE, DROP OFF AND LOAD.

7.1.1.5. DENNEBOOM/MAMELODI EAST TAXI RANK (Origin), WOODLOANDS/MORELETA EAST TEMPORARY ALLOCATED TAXI RANK (Destination) - GPTSHMATA1923(1001MY1205MW00052116)FROM DENNEBOOM/MAMELODI EAST TAXI RANK LOAD, PROCEED AND JOIN MASAKHANE ROAD, TURN LEFT INTO SIMON VER MOOTEN ROAD DROP OFF AND LOAD, PROCEED AND TURN LEFT INTO OLD PRETORIA ROAD DROP OFF AND LOAD, PROCEED TURN RIGHT INTO LIBERTAS ROAD DROP OFF AND LOAD, PROCEED TURN LEFT INTO STELLENBERG AVENUE DROP OFF AND LOAD, PROCEED AND TURN RIGHT INTO HANS STRYDOM ROAD DROP OFF AND LOAD, PROCEED AND TURN LEFT INTO OLYMPUS DRIVE DROP OFF AND LOAD, PROCEED AND JOIN DEVILLE BOIS MARVIL DRIVE DROP OFF AND LOAD, PROCEED AND PASS WOOD LANDS BOULEVARD AND GOLF COURT DROP OFF AND LOAD, PROCEED STRAIGHT UPTO OLIVEWOOD CENTRE DROP OFF AND LOAD, PROCEED STRAIGHT UPTO ELARDUS PARK SHOPPING CENTRE DROP OFF AND LOAD.

RETURN BACK THE SAME ROUTE, DROP OFF AND LOAD.

7.1.1.6. DENNEBOOM/MAMELODI EAST TAXI RANK (Origin), ONBEKEND/WELBEKEND TEMPORARY ALLOCATED TAXI RANK (Destination) - GPTSHMATA1924(1001MY1205UD00052118)FROM DENNEBOOM/MAMELODI EAST TAXI RANK LOAD, PROCEED AND JOIN MASAKHANE ROAD, PROCEED AND JOIN SIMON VER MOOTEN ROAD DROP OFF AND LOAD, PROCEED AND TURN LEFT INTO LYWOOD ROAD DROP OFF AND LOAD, PROCEED AND TURN RIGHT INTO HANS STRYDOM ROAD DROP OFF AND LOAD, PROCEED AND TURN LEFT INTO GARSFONTEIN ROAD DROP OFF AND LOAD, PROCEED AND PASS PRETORIA EAST HOSPITAL DROP OFF AND LOAD, PASS WOODLANDS BOULEVARD, MOOIKLOOF, RIETFONTIEN, GROOTFONTEIN, TIERPOORT, PROCEED AND TURN LEFT INTO R25 TO BRONKHORSPRUIT, PROCEED AND TURN LEFT INTO M6(LYNWOOD ROAD) DROP OFF AND LOAD.

RETURN BACK THE SAME ROUTE, DROP OFF AND LOAD.

7.1.1.7. DENNEBOOM/MAMELODI EAST TAXI RANK (Origin), BROOKLYN TAXI RANK (Destination) -

GPTSHMATA1925(1001MY1000L300052119) FROM DENNEBOOM/MAMELODI EAST TAXI RANK LOAD, PROCEED AND JOIN MASAKHANE ROAD, PROCEED AND JOIN SIMON VER MOOTEN ROAD DROP OFF AND LOAD, PROCEED AND TURN RIGHT INTO N4, TO PRETORIA, PROCEED AND TURN LEFT INTO GORDON ROAD DROP OFF AND LOAD, PROCEED AND JOIN DUNCAN ROAD DROP OFF AND LOAD, PROCEED UPTO BROOKLYN SHOPPING CENTRE TAXI RANK DROP OFF AND LOAD.

RETURN ROUTE:

FROM BROOKLYN SHOPPING CENTRE TAXI RANK LOAD, PROCEED INTO DUNCAN STREET, PROCEED AND TURN RIGHT INTO LYNWOOD ROAD DROP OFF AND LOAD, PROCEED AND TURN LEFT INTO LYNBURN ROAD DROP OFF AND LOAD, PROCEED TURN RIGHT INTO WATER MEYER STREET DROP OFF AND LOAD, PROCEED AND JOIN WATLOO ROAD, TURN LEFT INTO ZASM ROAD, PROCEED STRAIGHT INTO DENNEBOOM/MAMELODI EAST TAXI RANK.

7.1.1.8. DENNEBOOM/MAMELODI EAST TAXI RANK (Origin), CENTURION TAXI RANK (Destination) -GPTSHMATA1926(1001MY1001KT00052120)FROM DENNEBOOM/MAMELODI EAST MAIN TAXI RANK, LOAD, PROCEED INTO MASAKHANE ROAD, PROCEED INTO WATLOO ROAD, PROCEED INTO WATERMEYER ROAD, PROCEED AND TURN RIGHT INTO N4 WEST, PROCEED ANDD TURN LEFT INTO N1 SOUTH, PROCEED AND OFFRAMP LEFT INTO JOHN VOSTER DRIVE, PROCEED AND TURN RIGHT INTO LENCHEN AVENUE, TURN LEFT INTO SOUTH STREET, TURN LEFT INTO CENTURION MAIN TAXI RANK, OFFLOAD AND LOAD.

RETURN TRIP.

FROM CENTURION MAIN TAXI RANK, LOAD, TURN RIGHT INTO SOUTH STREET, PROCEED AND TURN RIGHT INTO HEUEEL STREET, PROCEED AND TURN LEFT INTO JOHN VOSTER DRIVE, PROCEED AND TURN LEFT INTO N1 NORTH, PROCEED AND TURN LEFT INTO N4 EAST, PROCEED AND TURN LEFT INTO WATERMEYER ROAD, PROCEED AINTO WATLOO ROAD, TURN LEFT INTO ZASM STREET, PROCEED AND TURN RIGHT INTO MASAKHANE ROAD, PROCEED AND ENTER DENNEBOOM STATION MAIN TAXI RANK, OFFLOAD AND LOAD,

7.1.1.9. DENNEBOOM/MAMELODI EAST TAXI RANK (Origin), HAMMANSKRAAL/KOPANONG MAIN TAXI RANK (Destination) - GPTSHMATA1928(1001MY1001N100052122)FROM DENNEBOOM STATION MAIN TAXI RANK, LOAD, TURN LEFT INTO TSAMAYA ROAD, PROCEED STRAIGHT INTO STORMVOEL STREET, PROCEED AND TURN RIGHT INTO N1 NORTH, PROCEED TURN LEFT AT WALLMANSTHAL OFF RAMP, TURN RIGHT INTO R101 NORTH, PROCEED AND CROSS DOUGLAS ROAD, PROCEED AND TURN LEFT INTO HAMMANSKRAAL/KOPANONG MAIN TAXI RANK.

FROM HAMMANSKRAAL KOPANONG MAIN TAXI RANK, LOAD, TURN RIGHT INTO HERMAN STREET, TURN RIGHT INTO R101, TURN LEFT TOWARDS WALLMANSTHAL ROAD, PROCEED AND TURN RIGHT INTO N1 SOUTH, PROCEED AND TURN LEFT INTO STORMVOEL/MAMELODI OFF RAMP, PROCEED AND TURN LEFT STORMVOEL ROAD, PROCEED AND TURN RIGHT INTO MASAKHANE ROAD, TURN RIGHT INTO ZASM STREET, PROCEE INTO DENNEBOOM MAIN TAXI RANK. OFFLOAD AND LOAD

7.1.1.1 DENNEBOOM STATION MAIN TAXI RANK (Origin), EKANGALA TEMPORARY ALLOCATED TAXI RANK (Destination) - GPTSHMATA1929(1001MY1201D410052123)FROM DENNEBOOM STATION LOAD, TURN RIGHT INTO TSAMAYA ROAD, PROCEED AND TURN LEFT INTO BAVIAAN ROAD,PROCEED AND RIGHT INTO CULLINAN ROAD, PROCEED AND PASS CULLINAN SHOPPING CENTRE, PROCEED AND TURN LEFT INTO BRONKORSPRUIT ROAD, PROCEED AND TURN RIGHT INTO EKANGALA TAXI RANK, OFFLOAD AND LOAD.

RETURN SAME ROUTE

7.1.1.1 DENNEBOOM/MAMELODI EAST TAXI RANK (Origin), WONDERBOOM STATION/WONDERPARK/ROSSLYN (Destination) - GPTSHMATA1931(1001MY1000N800052124)FROM DENNEBOOM/MAMELODI EAST TAXI RANK LOAD, INTO TSAMAYA ROAD PROCEED AND JOIN STORMVOEL PROCEED TURN RIGHT INTO N1 TO PIETERSBURG PROCEED TURN LEFT INTO ZAMBESI DRIVE PROCEED PASS KOLONADE, SINOVILLE PROCEED AND TURN RIGHT INTO LAVENDER ROAD, TURN LEFT INTO ONDERSTEPOORT ROAD TURN LEFT INTO M1 TO PRETORIA PROCEED UPTO WONDERBOOM STATION DROP OFF AND LOAD, TURN RIGHT INTO RACHEL DE BEER STREET PROCEED PASS THERESA PARK DROP OFF, PROCEED ON RACHEL DE BEER, PROCEED AND JOIN BRITS ROAD, CROSS OVER (R80) MABOPANE HIGHWAY TURN RIGHT INTO HEINRICH AVENUE TURN RIGHT INTO WONDERPARK SHOPPING CENTRE DROP OFF AND LOAD, FROM WONDERPARK SHOPPING CENTRE TURN LEFT INTO HEINRICH AVENUE TURN LEFT INTO BRITS ROAD PROCEED AND TURN LEFT INTO R80 MABOPANE HIGHWAY PROCEED UNTIL AT ROSSLYN OFF RAMP TURN LEFT INTO BRITS ROAD PROCEED AND JOIN ROSSLYN ROAD INTO ROSSLYN SHOPPING CENTRE DROP OFF AND LOAD,

RETURN BACK SAME ROUTE TO WONDERBOOM STATION, TURN RIGHT INTO ONDERSTEPOORT ROAD PROCEED AND TURN RIGHT INTO LAVENDER ROAD PROCEED AND TURN LEFT INTO ZAMBESI ROAD PROCEED, PASS SINOVILLE, PASS KOLONADE PROCEED AND TURN RIGHT INTO N1 SOUTH PROCEED AND TURN LEFT INTO STORNVOEL / MAMELODI OFF RAMP PROCEED AND TURN LEFT STORMVOEL ROAD TURN RIGHT INTO MASAKHANE ROAD TURN RIGHT INTO ZASM STREET, TURN RIGHT INTO DENNEBOOM STATION DROP OFF.

7.1.1.1 DENNEBOOM/MAMELODI EAST TAXI RANK (Origin), WONDERBOOM STATION/WONDERPARK/ROSSLYN (Destination) - GPTSHMATA1931A1(1001MY1000N900052125)FROM DENNEBOOM/MAMELODI EAST TAXI RANK LOAD, INTO TSAMAYA ROAD PROCEED AND JOIN STORMVOEL PROCEED TURN RIGHT INTO N1 TO PIETERSBURG PROCEED TURN LEFT INTO ZAMBESI DRIVE PROCEED PASS KOLONADE, SINOVILLE PROCEED AND TURN RIGHT INTO LAVENDER ROAD, TURN LEFT INTO ONDERSTEPOORT, PROCEED AND PASS AKASIA, PROCEED AND JOIN BRITS ROAD PROCEED AND JOIN ROSSELYN ROAD, PROCEED STRAIGHT INTO ROSSLYN TAXI RANK DROP OFF AND LOAD.

RETURN BACK THE SAME ROUTE. DROP OFF AND LOAD.

7.1.1.1 DENNEBOOM/MAMELODI EAST TAXI RANK (Origin), TEMBISA OAKMOOR TAXI RANK (Destination) -GPTSHMATA1932(1001MY1001MK10052126)FROM DENNEBOOM/MAMELODI EAST TAXI RANK LOAD, PROCEED AND JOIN MASAKHANE ROAD, PROCEED AND JOIN WATLOO ROAD, PROCEED AND JOIN WATER MEYER ROAD, TURN RIGHT INTO N4 WEST, PROCEED AND TURN LEFT INTO N1 SOUTH, PROCEED TURN LEFT INTO JAN SMUTS OFF RAMP (R21) PROCEED AND TURN LEFT INTO OLIFANTSFONTEIN OFF RAMP, TURN RIGHT OLD KEMPTON PARK ROAD DROP OFF, PROCEED STRAIGHT AND TURN LEFT INTO OLD KEMPTON PARK DROP OFF ROAD, TURN RIGHT INTO TEMBISA SOUTH ROAD DROP OFF, PROCEED AND TURN LEFT INTO BRIAN MAZIBUKO STREET DROP OFF, PROCEED STRAIGHT INTO TEMBISA OAKMOOR TAXI RANK DROP OFF AND LOAD.

RETURN BACK THE SAME ROUTE.

- 7.1.1.1 DENNEBOOM/MAMELODI EAST TAXI RANK (Origin), Cullinan (Oak Ave & R513) (Destination) -GPTSH(MATA)1930(1001QA1000Q210120460)FROM DENNEBOOM/ MAMELODI EAST TAXI RANK LOAD, TURN RIGHT INTO TSAMAYA ROAD, PROCEED AND TURN LEFT INTO BAVIAAN ROAD, PROCEED AND RIGHT INTO CULLINAN ROAD, PROCEED STRAIGHT INTO CULLINAN SHOPPING CENTRE DROP OFF AND LOAD, AND RETURN BACK SAME ROUTE TO DENNEBOOM /MAMELODI EAST TAXI RANK.
- 7.1.1.1 DENNEBOOM STATION MAIN TAXI RANK (Origin), DENNILTON MAIN TAXI RANK* (Destination) -GPSTH(MATA)1933 (1001MY10020G00170533)FROM DENNEBOOM/ MAMELODI EAST TAXI RANK LOAD, TURN RIGHT INTO TSAMAYA ROAD, PROCEED AND TURN LEFT INTO BAVIAAN ROAD, PROCEED STRAIGHT AND JOIN MOLOTO, PROCEED AND PASS MOLOTO VILLAGE, PROCEED AND TURN LEFT INTO KWAMHLANGA TAXI RANK, OFF LOAD AND RETURN BACK TO MOLOTO ROAD, PROCEED AND TURN RIGHT INTO DENNILTON ROAD, PROCEED AND OFFF LOAD AT MOTHETSI SHOPPING CENTER, PHILADELPHIA HOSPITAL, TURN RIGHT INTO VERINA ROAD, TURN LEFT INTO DENNILTON TAXI RANK, OFFLOAD AND LOAD.

RETURN BACK SAME ROUTE TO DENNEBOOM /MAMELODI EAST TAXI RANK.

7.1.1.1 DENNEBOOM STATION MAIN TAXI RANK (Origin), Gapamadi (Greater Groblersdal Rural) (Destination) -GPSTH(MATA)1934 (1001MY52096L10170534)DENNEBOOM /MAMELODI EAST TAXI RANK. GA-GAPANE MAIN TAXI RANK FROM DENNEBOOM/MAMELODI EAST TAXI RANK, LOAD, TURN LEFT INTO TSAMAYA ROAD, PROCEED STRAIGHT AND JOIN STORMVOEL ROAD, TURN RIGHT INTO N1 NORTH, OFFRAMP INTO TZANEEN ROAD, PROCEED AND PASS PIETERSBURG, TURN RIGHT INTO SOLOMON DALE ROAD, PROCEED AND PASS MOEKETSI RAILWAY STATION, JOIN DUIWELKLOOF ROAD, TURN LEFT INTO MODJADJI DRIVE, TURN LEFT INTO GA-KGAPANE MAIN TAXI RANK. OFF-LOAD AND LOAD. RETURN BACK SAME ROUTE TO DENNEBOOM /MAMELODI EAST TAXI RANK.

7.1.1.1 DENNEBOOM\MAMELODI MAIN TAXI RANK (Origin), CENTURION TAXI RANK (Destination) -GPTSH(MATA)1935(1001P91001KT00170561)ALTERNATIVE: From N1 turn left into Rigel Avenue, turn right into Rigel Avenue proceed straight and turn left into Nepture street proceed and turn left into Orion street and turn right into Muskejaad street proceed turn right into Cliff street proceed into Skilpal street proceed and turn left into Elephant street proceed and turn left into Cliff street.

Proceed and off rand into Delmas Road turn right into Hans strydom proceed and join M10 Sunderland Ridge turn left into Kruger Avenue turn right into Hofmeyer turn left into Botha Avenue proceed and turn right into M19 Cantonment Road

Proceed and join Rabie proceed and turn left into Jean Avenue proceed and turn right into Hendrick Verwoed Avenue. Proceed and turn left into Embarkment road proceed and turn right into Gordon Hood and turn left into Heuwel Avenue proceed and turn right into Mike Crawford street proceed into Centurion taxi rank. RETURN ROUTE FROM CENTURION TO MAMELODI

Nellmapius to John Voster.

From Centurion main taxi rank proceed and turn right into South street proceed and turn right into Heuwel street proceed and turn left into John Voster proceed and turn left into Nellmapius road proceed straight pass R21 proceed and turn left into Delmas Road proceed and turn right into N1 north proceed and join N4 proceed and turn left into Water Meyer proceed and join Watloo Road proceed and turn right into Tsamaya Road, proceed and turn right into Denneboom main taxi rank.

7.1.1.1 Silverton (Old Pretoria Rd) (Origin), EASTLYN PLAZA MAIN TAXI RANK (Destination) -

GPTSH(MATA)1936(1000PH1001TZ00170565)From Silverton station on Moreleta street proceed straight towards west turn right into Dykor street proceed straight, turn left into Stormvoel street proceed straight turn right into Malgas road and turn left into East Lynn taxi rank. Drop off and load all the way.

B. From Silverton station on Moreleta street towards west proceed straight turn right into Cresswell street proceed turn left into koedoespoort street proceed straight into Baviaanspoort road and turn left into Malgas street and turn left into East Lynn taxi tank. Drop off and load all the way.

7.1.1.1 Silverton (Old Pretoria Rd) (Origin), Silverton (Old Pretoria Rd) (Destination) -

GPTSH(MATA)1937(1000PH1000PH00170570)FROM SILVERTON RAILWAY STATION TO AROUND SILVERTON AREA

From Silverton station on Moreleta street towards west proceed straight turn left into Cresswell street proceed turn right into Pretoria Road proceed straight turn left into Cussonia street proceed straight turn left into Onida street proceed join Fakkel street proceed straight turn left into Moreleta street to Silverton station load and off load. Drop off and load all the way.

B. From Silverton station on Moreleta street toward west into Dykor street proceed straight turn left into Pretoria street proceed and turn right into Fakkel street proceed and turn left into President street proceed straight turn left into Van wyk street proceed straight turn left into Jansmyn street proceed and turn right into Fountain street proceed turn left into Moreleta street. Proceed up to Silverton station informal taxi rank, drop off and load all the way.

7.1.1.2 DENNEBOOM\MAMELODI MAIN TAXI RANK (Origin), DE LA REY (Lyttleton Manor) (Destination) -

GPTSH(MATA)1938(1001P91372YD00170574)ALTERNATIVE

From Denneboom - Simon Ver Mooten turn left proceed - drop and load on corner Hans Strydom (M10) and R104 (Bronkhorstpruit) proceed straight drop and load into Mooiplaas A.H. proceed into Pienaarspoort A.H. area drop and load proceed and turn right on R515 (R25) Kempton park.

Proceed into Bapsfontein A.H. Road. Proceed drop & load in Donkerhoek A.H. area proceed drop/load in Boschkop A.H. area proceed drop/load in Kanana informal settlement area.

Proceed and turn left into R25 drop/load on Rietfontein A.H. area proceed drop/load in Dorstfontein A.H. area proceed drop/load in Vaalbank A.H. area. Proceed and turn left into Dela Ray street proceed turn right into Lamhan street informal taxi rank.

Return the same route drop off and load all the way.

RETURN ROUTE

From Onbekend informal taxi rank proceed straight on R25 Bronkhorstpruit Road proceed and pass corner M6 and R25 informal taxi rank proceed on R25 north and turn left into R515 (R25) proceed and turn left into R104 proceed and turn right into Hans Strydom proceed into Mamelodi East taxi rank drop off and load all the way.

7.1.1.2 DENNEBOOM/MAMELODI EAST TAXI RANK (Origin), SOSHANGUVE (SOSHANGUVE) (Destination) -

GPTSH(MATA)1936A(1001QA1000MW00170899)From Denneboom Taxi Rank in Mamelodi via Stormvoel Road into N1 High way join to Bakwena Platinum Road- join Mabopane High Way (R80) - join Commissioner Street- proceed and turn right into Buitekant Street - proceed and turn left into Rietgat Taxi Rank and back to Mamelodi using the same route off loading only

From Rietgat Taxi rank in Soshanguve- turn right into Buitekant Street- proceed into Commissioner Street - join Mabopane High Way (R80) join Bakwena Platinum Road join N1 High Way into Stormvoel Road turn right into Denneboom Taxi rank off loading only and return back to Soshanguve using the same route. ALTERNATIVE ROUTE

From Denneboom Taxi Rank in Mamelodi turn left into Stormvoel road, proceed with Stormvoel road, turn right into N1 Pietersburg High Way proceed and turn left into Walmanstal R163 road proceed and turn right into Hammanskraal R101 road, turn right into Rooival R101 road proceed and turn right into Soutpans M35 road, proceed and turn left into

Soshanguve road and turn right into Commissioner road proceed and turn right into Buitekant Street proceed and turn left into Rietgat Taxi Rank in Soshanguve and return using the same route(back to denneboom taxi rank) in Mamelodi.

7.1.1.2 MAMELODI EAST TEMPORARY ALLOCATED TAXI RANK (Origin), ROSSLYN MAIN TAXI RANK (Destination) -GPTSH(MATA)1931A1(10024D1001Q600170903)From Mamelodi East informal Taxi Rank join Baviaan Road proceed and turn left into Zambezi/ cullinan Road proceed, drop and load at Baviaanspoort, kameeldrift, Zambezi Shopping mall, kolonade, Sinoville proceed and turn right into Lavender road, turn left into Onderstepoort, proceed and pass Akasia proceed and join Brits Road proceed and join Rosslyn road proceed and turn left into Rosslyn Shopping Centre proceed and turn left into Rosslyn Taxi Rank drop and load all the way.

7.1.1.2 DENNEBOOM/MAMELODI MAIN TAXI RANK (Origin), PRETORIA CBD (Destination) -GPTSHMATA1901A1(1001MY1001OL00052038)ALTERNATIVE 1. FROM DENNEBOOM STATION MAIN TAXI RANK, PROCEED AND JOIN PRETORIUS STREET, COLBAYN, PROCEED AND TURN LEFT INTO HEMILTON ROAD, TURN RIGHT IN EASLYN STREET, PROCEED TO SUNNYSIDE, JOIN SKINNER STREET, TURN RIGHT VAN DER WALT STRET, PROCEED INTO BLOED STREET, PROCEED TO BLOED STREET MAIN TAXI RANK, OFFLOAD ONLY,

RETURN ROUTE:

FROM BLOED STREET MAIN TAXI RANK, TURN RIGHT INTO BOOM STREET, TURN RIGHT INTO PRINSLOO STREET, LOAD, PROCEED AND TURN LEFT INTO SCHOEMAN STREET, PROCEED STRAIGHT INTO N4 EAST, TURN LEFT INTO WATERMEYER STREET, PROCEED STRAIGHT INTO WATLOO ROAD, PROCEED AND TURN LEFT INTO ZASM STREET, PROCEED AND TURN RIGHT INTO MASAKHANE STREET, PROCEED AND ENTER DENNEBOOM STATION MAIN TAXI RANK. OFFLOAD AND LOAD.

7.1.1.2 DENNEBOOM/MAMELODI EAST TAXI RANK (Origin), TEMBISA OAKMOOR TAXI RANK (Destination) -GPTSHMATA1932A1(1001MY1001MK10052127)FROM DENNEBOOM/MAMELODI EAST TAXI RANK LOAD, PROCEED AND JOIN MASAKHANE ROAD, PROCEED AND JOIN WATLOO ROAD, PROCEED AND JOIN WATER MEYER ROAD, TURN RIGHT INTO N4 WEST, PROCEED AND TURN LEFT INTO N1 SOUTH, PROCEED TURN LEFT INTO BOTHA AVENUE, DROP OFF AT IRENE STATION, PROCEED AND JOIN IRENE ROAD, PROCEED STRAIGHT UNTIL AT OLIFANTS FONTEIN ROAD DROP OFF, PROCEED AND PASS TEMBISA HOSPITAL DROP OFF, PROCEED AND JOIN BRIAN MAZIBUKO STREET, PROCEED STRAIGHT INTO TEMBISA OAKMOOR TAXI RANK DROP OFF AND LOAD.

RETURN BACK THE SAME ROUTE.

7.1.1.2 DENNEBOOM STATION MAIN TAXI RANK (Origin), NELLMAPIUS\EXT1,2,3,4 (Destination) -GPTSHMATA1916(1001MY1001PO00052312)FROM DENNEBOOM STATION MAIN TAXI RANK .TURN LEFT INTO MASAKHANE ROAD,JOIN SIMON VERMOOTEN ROAD,DROP OFF AND LOAD,TURN LEFT INTO PRETORIA ROAD,TURN LEFT INTO LOV DRIVE AVENUE INTO NELLMAPIUS. DROP OFF AND LOAD.

RETURN BACK THE SAME ROUTES.

7.1.1.2 DENNEBOOM STATION MAIN TAXI RANK (Origin), BOSMAN STATION TAXI RANK (Destination) -GPTSHMATA1902(1001MY1001K100052041)FROM DENNEBOOM STATION MAIN TAXI RANK, LOAD, PROCEED STRAIGHT INTO MASAKHANE ROAD, PROCEED STRAIGHT INTO WATLOO ROAD, PROCEED STRAIGHT INTO WATERMEYER ROAD, PROCEED AND TURN RIGHT INTO N4 WEST, PROCEED STRAIGHT INTO PRETORIUS STREET, PROCEED AND TURN LEFT INTO GORDON ROAD, LOAD AND OFFLOAD, PROCEED AND TURN RIGHT INTO DUNCAN STREET, OFFLOAD ONLY, PROCEED AND TURN RIGHT INTO LYNWOOD ROAD, LOAD AND OFFLOAD, PROCEED AND TURN RIGHT INTO PARK STREET, OFFLOAD, PROCEED AND PASS LOFTUS STADIUM, PROCEED AND TURN LEFT INTO ANDRIES STREET OFFLOAD PROCEED AND TURN RIGHT INTO BOSMAN STATION MAIN TAXI RANK, LOAD AND OFFLOAD.

RETURN USING SAME ROUTE:

7.1.1.2 DENNEBOOM/MAMELODI EAST TAXI RANK (Origin), MARABASTAD VIA GEZINA/SOUTPAN/CHAMBELIN (Destination) - GPTSHMATA1903(1001MY1001IF00052042)(A) FROM DENNEBOOM TAXI RANK, LOAD, TURN LEFT INTO TSAMAYA ROAD, PROCEED TO STORMVEOL ROAD, PROCEED TO MICHAEL BRINK STREET, TURN LEFT INTO D.F. MALAN, TURN RIGHT INTO H.F VERWOED DRIVE, PROCEED AND TURN RIGHT INTO DR SALVAGE ROAD, PROCEED TURN LEFT INTO BLOED STREET, PROCEED TURN RIGHT INTO JERUSALEM STREET, PROCEED AND ENTER JERUSALEM TAXI RANK, OFFLOAD AND LOAD ALL THE WAY.

RETURN ROUTE:

FROM JERUSALEM TAXI RANK, LOAD, PROCEED TO BOOM STREET, PROCEED AND TURN LEFT INTO DR SALVAGE STREET, PROCEED AND TURN LEFT INTO VOORTREKKER ROAD, PROCEED TURN RIGHT INTO FREDERIKA STREET, PROCEED AND STURN RIGHT INTO FRATES STREET, PROCED AND TURN LEFT INTO MICHAEL BRIK, PROCEED TO STORMVOEL ROAD, PROCEED AND TURN RIGHT INTO MASAKHANE ROAD, PROCEED AND TURN RIGHT INTO ZASM STREET, TURN RIGHT INTO MASAKHANE STREET, PROCEED AND ENTER DENNEBOOM TAXI RANK, OFFLOAD AND LOAD ALL THE WAY.

7.1.1.2 DENNEBOOM/MAMELODI EAST TAXI RANK (Origin), MARABASTAD VIA GEZINA/SOUTPAN/CHAMBELIN (Destination) - GPTSHMATA1903A1(1001MY1001IF00052044)FROM DENNEBOOM TAXI RANK, LOAD, TURN LEFT INTO TSAMAYA ROAD, PROCEED TO STORMVOEL, PROCEED AND TURN LEFT INTO SOUTPAN ROAD, PROCEED TO BLOED STREET, OFFLOAD ONLY, TURN RIGHT INTO JERUSALEM STREET, PROCEED AND ENTER JERUSALEM TAXI RANK, OFFLOAD AND LOAD ALL THE WAY.

RETURN ROUTE: FROM JERUSALEM TAXI RANK, LOAD, TURN RIGHT INTO BOOM STREET, PROCEED TO DR SALVAGE, PROCEED TO SOUTPAN ROAD, PROCEED AND TURN LEFT INTO SOUTPAN, PROCEED INTO MICHAEL BRINK, PROCEED TO STORMVOEL, PROCEED TO MASAKHANE ROAD, PROCEED AND TURN RIGHT INTO ZASM STREET, TURN RIGHT INTO MASAKHANE STREET, PROCEED AND ENTER DENNEBOOM TAXI RANK, OFFLOAD AND LOAD ALL THE WAY.

7.1.1.2 DENNEBOOM/MAMELODI EAST TAXI RANK (Origin), MARABASTAD VIA GEZINA/SOUTPAN/CHAMBELIN (Destination) - GPTSHMATA1903A2(1001MY1001IF00052045)FROM DENNEBOOM TAXI RANK, TURN RIGHT INTO TSAMAYA ROAD, PROCEED TO STORMVOEL ROAD,PROCEED TO MICHAEL BRINK, TURN LEFT INTO CHAMBERLIAN ROAD, PROCEED TURN RIGHT INTO SOUTPAN ROAD,PROCEED TO BLOED STREET, OFFLOAD ONLY, TURN RIGHT INTO JERUSALEM STREET, PROCEED AND ENTER JERUSALEM TAXI RANK, OFFLOAD AND LOAD ALL THE WAY.

RETURN ROUTE:

FROM JERUSALEM TAXI RANK, LOAD, TURN RIGHT INTO BOOM STREET, PROCEED TO DR SALVAGE, PROCEED TO SOUTPAN ROAD, PROCEED AND TURN LEFT INTO SOUTPAN, PROCEED TO STORMVOEL, PROCEED TO MASAKHANE ROAD, PROCEED AND TURN RIGHT INTO ZASM STREET, TURN RIGHT INTO MASAKHANE STREET, PROCEED AND ENTER DENNEBOOM TAXI RANK, OFFLOAD AND LOAD ALL THE WAY

7.1.1.3 DENNEBOOM/MAMELODI EAST TAXI RANK (Origin), MARABASTAD VIA GEZINA/SOUTPAN/CHAMBELIN (Destination) - GPTSHMATA1903A3(1001MY1001IF00052051)FROM MAMELODI EAST TAXI RANK, LOAD, TURN LEFT INTO TSAMAYA ROAD, TURN RIGHT INTO CROSS ROAD, PROCEED INTO LEDWABA STREET, PROCEED INTO SIBANDA STREET, TURN RIGHT INTO TSAMAYA ROAD, PASS DENNEBOOM TAXI RANK, PROCEED TO STORMVEOL ROAD, PROCEED TO MICHAEL BRINK STREET, TURN LEFT INTO D.F. MALAN, TURN RIGHT INTO H.F VERWOED DRIVE, PROCEED AND TURN RIGHT INTO DR SALVAGE ROAD, PROCEED TURN LEFT INTO BLOED STREET, PROCEED TURN RIGHT INTO JERUSALEM STREET, PROCEED AND ENTER JERUSALEM TAXI RANK, OFFLOAD AND LOAD ALL THE WAY.

RETURN ROUTE:

FROM JERUSALEM TAXI RANK, LOAD, PROCEED TO BOOM STREET, PROCEED AND TURN LEFT INTO DR SALVAGE STREET, PROCEED AND TURN LEFT INTO VOORTREKKER ROAD, PROCEED TURN RIGHT INTO FREDERIKA STREET, PROCEED AND TURN RIGHT INTO FRATES STREET, PROCEED AND TURN LEFT INTO MICHAEL BRINK, PROCEED TO STORMVOEL ROAD, PROCEED AND TURN RIGHT INTO MASAKHANE ROAD, PROCEED INTO TSAMAYA ROAD, TURN LEFT INTO SIBANDA STREET, TURN RIGHT INTO LEDWABA STREET, PROCEED INTO CROSS ROAD, PROCEED AND TURN LEFT INTO TSAMAYA ROAD, PROCEED AND ENTER MAMELODI EAST TAXI RANK, OFFLOAD AND ALL THE WAY.

7.1.1.3 DENNEBOOM/MAMELODI EAST TAXI RANK (Origin), MARABASTAD VIA GEZINA/SOUTPAN/CHAMBELIN (Destination) - GPTSHMATA1903A4(1001MY1001IF00052052)FROM MAMELODI EAST TAXI RANK, LOAD, TURN LEFT INTO TSAMAYA ROAD, TURN RIGHT INTO CROSS ROAD, PROCEED INTO LEDWABA STREET, PROCEED INTO SIBANDA STREET, TURN RIGHT INTO TSAMAYA ROAD, PASS DENNEBOOM TAXI RANK, PROCEED TO STORMVEOL ROAD, TURN LEFT INTO SOUTPAN ROAD, PROCEED TO DR SALVAGE ROAD, PROCEED STRAIGHT INTO BLOED STREET, OFFLOAD AND LOAD, PROCEED AND TURN RIGHT INTO JERUSALEM STREET, PROCEED AND ENTER MARABASTAD MAIN TAXI RANK, OFFLOAD AND LOAD.

RETURN USING SAME ROUTE

7.1.1.3 NELLMAPIUS TAXI RANK (Origin), MARABASTAD\JERUSELEM TAXI RANK (Destination) -GPTSHMATA1904(1000PO1001IF00052069)FROM NELLMAPIUS TOWNSHIP MAIN TAXI RANK, LOAD, PROCEED TO ALWYN STREET, TURN RIGHT INTO OLD PRETORIA STREET,TURN RIGHT INTO HANS STRYDOM, TURN RIGHT INTO N4 WEST,PROCEED TO PRETORIUS STREET, PROCEED AND TURN RIGHT INTO BOSMAN STREET,PROCEED TURN LEFT INTO BLOEDSTREET, PROCEED TURN RIGHT INTO JERUSALEM STREET, PROCEED AND ENTER JERUSALEM TAXI RANK, OFFLOAD AND LOAD.

RETURN ROUTE:

FROM JERUSALEM TAXI RANK, LOAD, PROCEED TO BOOM STREET, PROCEED AND TURN RIGHTY INTO ANDRIES STREET, PROCEED AND TUR NLEFT INTO SCHOEMAN STREET, PROCEED TO N2 EAST, PROCEED, TURN HANS STRYDOM STREET, PROCEED AND TURN LEFT INTO OLD PRETORIA ROAD, PROCEED AND TURN ALWYN STREET, PROCEED AND ENTER NELLMAPIUS TOWN, OFFLAOD AND LOAD ALL THE WAY.

7.1.1.3 NELLMAPIUS MAIN TAXI RANK (Origin), PRINSLOO TEMPORARY ALLOCATED TAXI RANK (Destination) -GPTSHMATA1905(1000PN1000LT00052070)FROM NELLMAPIUS MAIN TAXI RANK, LOAD, PROCEED TO ALWYN STREET, TURN RIGHT INTO OLD PRETORIA ROAD, PROCEED TO CHURCH STREET, PROCEED AND TUR NLEFT IJNTO PRINSLOO STREET, TURN RIGHT INTO PRETORIA STREET, PROCEED AND TURN RIGHT INTO VANDERWALT STREET, PROCEED TO BLOED TAXI RANK, OFFLOAD, PROCEED AND TURN RIGHT INTO BOOM STREET, PROCEED INTO PRINSLOO STREET, AND ENTER PRINSLOO STREET TEMPORARY RANK, OFFLOAD AND LOAD ALL THE WAY.

RETURN ROUTE:

FROM PRINSLOO STREET TEMPORARY TAXI RANK, LOAD, PROCEED AND TURN LEFT INTO CHURCH STREET, PROCEED TO OLD PRETORIA ROAD, PROCEED AND TURN LEFT INTO ALWYN STREET, AND ENTER NELLMAPIUS TAXI RANK, OFFLOAD AND LOAD ALL THE WAY.

7.1.1.3 NELLMAPIUS MAIN TAXI RANK (Origin), BOSMAN STATION TAXI RANK (Destination) -GPTSHMATA1906(1000PN10012J00052071)FROM NELLMAPIUS TAXI RANK, LOAD, PROCEED TO ALWYN STREET, TURN LEFT INTO LESEDI STREET, PROCEED TO OLD PRETORIA ROAD, TURN LEFT INTO SIMON VERMOTEN, PROCEED AND TURN RIGHT INTO N4, PROCEED TO PRETORIUS STREET, TURN LEFT INTO PAUL KRUGER STREET,TURN RIGHT INTO SCHIDING STREET,PROCEED TO BOSMAN STATION, OFFLOAD,

RETURN BY TURNING RIGHT INTO JACOB MAREE STREET, TURN RIGHT INTO SCHOEMAN STREET, BACK INTO N4 EAST, PROCEED TURN LEFT INTO SIMON VERMOTEN, PROCEED AND TURN RIGHT INTO OLD PRETORIA ROAD, PROCEED AND ENTER NELLMAPIUS TAXI RANK, OFFLOAD AND LOAD ALL THE WAY.

7.1.1.3 NELLMAPIUS MAIN TAXI RANK (Origin), PRETORIA BLOED STREET MAIN TAXI RANK (Destination) -GPTSHMATA1907(1000PN10010L00052072)FROM NELLMIPIUS TAXI RANK, LOAD, PROCEED INTO ALWYN STREET, TURN RIGHT INTO OLD PRETORIA ROAD, PROCEED AND TURN LEFT INTO WATERMEYER ROAD, PROCEED AND TURN RIGHT INTO N4 WEST, PROCEED TO PRETORIA STREET, PROCEED AND TURN RIGHT INTO BEATRICE STREET, PROCEEDAND TURN LEFT INTO DR SALVAGE ROAD, PROCEED TO BLOED STREET, OFFLOAD AND LOAD ALL THE WAY.

RETURN ROUTE:

FROM BLOED STREET, LOAD, TURN RIGHT INTO BOOM STREET, PROCEED AND TURN RIGHT INTO PRINSLOO STREET, PROCEED AND TURN RIGHT INOT PRINSLOO STREET, PROCEED AND TURN LEFT INTO WATERMEYER ROAD, PROCEED AND TURN RIGHT INTO PRETORIA ROAD, PROCEED AND TURN LEFT INTO ALWYN STREET, PROCEED AND ENTER NELLMAPIUS TAXI RANK, OFFLOAD AND LOAD ALL THE WAY.

7.1.1.3 NELLMAPIUS MAIN TAXI RANK (Origin), PRETORIA BLOED STREET MAIN TAXI RANK (Destination) -GPTSHMATA1907A1(1000PN10010L00052073)FROM NELLMIPIUS TAXI RANK, LOAD, PROCEED ALWYN STREET, TURN RIGHT INTO OLD PRETORIA ROAD, PROCEED TRURN RIGHT INTO SILVERTON OAKLAND ROAD, PROCEED TO STORMVOEL ROAD, PROCEED TO MICHAEL BRINK ROAD, PROCEED AND TURN LEFT INTO H.F. VERWOED DRIVE, PROCEED AND TURN RIGHT INTO DOCTOR SAVAGE ROAD, PROCEDD TO BLOED STREET RANK OFFLOAD AND LOAD ALL THE WAY.

RETURN ROUTE:

FROM BLOED STREET TAXI RANK, TURN RIGHT INTO BOOM STREET, PROCEED TO DR SALVAGE ROAD, TURN LEFT INOT VOORTREKKER ROAD, PROCEED TURN RIGHT INTO FREDERIKA STREET, PROCEED AND TURN RIGHT INTO FRATES DRIVE, TURN LEFT INTO MICHAEL BRINK STREET, PROCEED TO STORMVOEL ROAD, PROCEED AND TURN RIGHT INTO SILVERTON AUCKLAND ROAD, PROCEED AND TURN RIGHT INTO PRETORIA ROAD, PROCEED AND TURN LEFT INTO ALWYN ROAD, PROCEED AND ENTER NELLMAPIUS TAXI RANK, OFFLOAD AND LOAD ALL THE WAY.

7.1.1.3 DENNEBOOM STATION MAIN TAXI RANK (Origin), BUFFERZONE/IKAGENG/PHOMOLONG/MAMELODI EXTENSION 6 TEMPORARY ALLOCATED TAXI RANK (Destination) -

GPTSHMATA1908(1001MY1000GX00052074)FROM DENNEBOOM STATION MAIN TAXI RANK, LOAD, TURN RIGHT INTO TSAMAYA ROAD PROCEED INTO SERAPENG STREET, PASS MAMELODI DAY HOSPITAL PROCEED, TURN LEFT INTO MOTIMALENYORA STREET, DROP OFF AND LOAD, PROCEED AND TURN RIGHT INTO POLOMETSI STREET, DROP OFF AND LOAD, TURN RIGHT INTO MOLOKOLOKO STREET DROP OFF AND LOAD, PROCEED TURN RIGHT INTO HINTER LAND DRIVE, PROCEED AND PASS HANS STRYDOM ROAD, DROP OFF AND LOAD, PROCEED AND CHANGE INTO MOHWELERENG STREET PROCEED UP TO HANS STRYDOM ROAD DROP OFF AND LOAD.

RETURN BACK USING THE SAME ROUTES LOAD.

7.1.1.3 DENNEBOOM STATION MAIN TAXI RANK (Origin), SHELL GARAGE\PHOMOLONG\EXT 6 TEMPORARY ALLOCATED TAXI RANK (Destination) - GPTSHMATA1909(1001MY1000GX00052075)FROM DENNEBOOM STATION MAIN TAXI RANK, LOAD, TURN RIGHT INTO TSAMAYA ROAD PROCEED AND TURN RIGHT INTO HINTER LAND DRIVE PROCEED AND PASS HANS STRYDOM ROAD, DROP OFF AND LOAD,PROCEED AND CHANGE INTO MOHWELERENG STREET PROCEED UP TO HANS STRYDOM ROAD DROP OFF AND LOAD.

RETURN1:

FROM MAHWELERENG TURN LEFT INTO HANS STRYDOM ROAD, PROCEED TURN RIGHT INTO HINTER LAND DRIVE, PROCEED TURN LEFT INTO TSAMAYA ROAD PROCEED TURN LEFT INTO DENNEBOOM MAIN TAXI RANK, DROP OFF AND LOAD.

- 7.1.1.3 DENNEBOOM STATION MAIN TAXI RANK (Origin), LION BRIDGE\MOTIMALENYORA\EXT 4 TEMPORARY ALLOCATED TAXI RANK (Destination) - GPTSHMATA1910(1001MY1001MY00052076)FROM DENNEBOOM STATION MAIN TAXI RANK .TURN RIGHT INTO TSAMAYA ROAD PROCEED AND TURN RIGHT INTO PHIRI STREET PROCEED TURN LEFT INTO HINTER LAND DRIVE PROCEED AND TURN LEFT INTO BROADWAY DRIVE ,PROCEED AND JOIN PHATUDI STREET,PROCEED TURN LEFT INTO TSAMAYA ROAD ,PROCEED NAD TURN LEFT INTO THE DENNEBOOM MAIN TAXI RANK.DROP OFF AND LOAD.
- 7.1.1.4 DENNEBOOM STATION MAIN TAXI RANK (Origin), PHASE 5\RDP\LUSAKA\EXT11\EXT 5 TEMPORARY ALLOACTED TAXI RANK (Destination) - GPTSHMATA1911(1001MY1205RN00052079)FROM DENNEBOOM STATION MAIN TAXI RANK .TURN RIGHT INTO TSAMAYA ROAD PROCEED AND TURN RIGHT INTO SHILOBANE STREET DROP OFF AND LOAD,PROCEED TURN LEFT INTO HANS STRYDOM ROAD,PROCEED AND TURN RIGHT INTO HECTOR PIETERSON DRIVE DROP OFF AND LOAD.

RETURN BACK USING THE SAME ROUTES.

- 7.1.1.4 DENNEBOOM STATION MAIN TAXI RANK (Origin), MAHUBE\EXT10\EXT17 TEMPORARY ALLOCATED TAXI RANK (Destination) - GPTSHMATA1912(1001MY1000NP00052081)FROM DENNEBOOM STATION MAIN TAXI RANK .TURN RIGHT INTO TSAMAYA ROAD PROCEED AND TURN RIGHT INTO MALULEKE STREET, JOIN HANS STRYDOM,TURN LEFT IN TSAMAYA ROAD PROCEED AND TURN LEFT INTO DENNEBOOM STATION MAIN TAXI RANK.
- 7.1.1.4 DENNEBOOM STATION MAIN TAXI RANK (Origin), SANDS\MASEKO TEMPORARY ALLOCATED TAXI RANK (Destination) - GPTSHMATA1913(1001MY138EEQ00052086)FROM DENNEBOOM STATION MAIN TAXI RANK .TURN RIGHT INTO TSAMAYA ROAD PROCEED AND TURN LEFT INTO DR REBEIRO DRIVE, TURN RIGHT INTO SHABANGU STREET, AND PROCEED PASS MASEKO SHOPPING CENTRE, PROCEED AND JOIN TSOMO STREET, TURN LEFT INTO SIBANDA STREET, DROP OFF AND LOAD PROCEED TO WATERKLOOF STREET.THEN JOIN TSAMAYA ROAD, DROP OFF AND LOAD, THE PROCEED TO DENNEBOOM STATION MAIN TAXI RANK,

RETURN BACK USING THE SAME ROUTES.

7.1.1.4 DENNEBOOM STATION MAIN TAXI RANK (Origin), SANDS\KUBONE TEMPORARY ALLOCATED TAXI RANK (Destination) - GPTSHMATA1914(1001MY138AP600052094)FROM DENNEBOOM STATION MAIN TAXI RANK .TURN LEFT INTO TSAMAYA ROAD ,TURN RIGHT INTO MAKHUBELA STREET,DROP OFF AND LOAD ,JOIN KUBONE STREET,PROCEED INTO H.M PITJE STREET,TURN LEFT INTO TSOMO STREET DROP OFF AND LOAD,PROCEED TO BALEBOGENG CENTRE,DROP OFF AND LOAD.

RETURN BACK USING THE SAME ROUTES.

7.1.1.4 DENNEBOOM STATION MAIN TAXI RANK (Origin), NEW ROAD\B3 TEMPORARY ALLOCATED TAXI RANK (Destination) - GPTSHMATA1915(1001MY13743Y00052095)FROM DENNEBOOM STATION MAIN TAXI RANK LOAD, TURN LEFT INTO TSAMAYA ROAD, TURN RIGHT INTO MAKHUBELA STREET, DROP OFF AND LOAD,TURN LEFT INTO SHABANGU STREET, DROP OFF AND LOAD, TURN RIGHT INTO SIBANDA STREET, DROP OFF AND LOAD, PROCEED AND TURN RIGHT INTO MASEHLE STREET, DROP OFF AND LOAD, TURN RIGHT INTO KUBONE STREET, DROP OFF AND LOAD,

RETURN

FROM KUBONE STREET, PROCEED INTO MAKHUBELA STREET, DROP OFF AND LOAD, PROCEED AND TURN LEFT INTO TSAMAYA ROAD, DROP OFF AND LOAD, TURN RIGHT INTO DENNEBOOM STATION MAIN TAXI RANK.DROP OFF AND LOAD.

7.1.1.4 DENNEBOOM/MAMELODI EAST TAXI RANK (Origin), WATERKLOOF VIA HYPERAMA (INFORMALTAXI RANK) (Destination) - GPTSHMATA1917(1001MY1205O400052097)FROM DENNEBOOM/MAMELODI EAST TAXI RANK LOAD, PROCEED INTO MASAKHANE ROAD, DROP OFF AND LOAD PROCEED AND JOIN WATLOO ROAD, DROP OFF AND LOAD, PROCEED AND JOIN WATER MEYER STREET, DROP OFF AND LOAD, TURN LEFT INTO GLENWOOD ROAD, DROP OFF AND LOAD PROCEED AND TURN RIGHT INTO INGERSOL ROAD DROP OFF AND LOAD, PROCEED AND JOIN LOIS AVENUE DROP OFF AND LOAD, PROCEED STRAIGHT AND TURN RIGHT INTO HYPERAMA SHOPPING CENTRE DROP OFF AND LOAD.

RETURN BACK THE SAME ROUTE TO DENNEBOOM/ MAMELODI EAST TAXI RANK DROP OFF AND LOAD.

7.1.1.4 DENNEBOOM/MAMELODI EAST TAXI RANK (Origin), WATERKLOOF VIA LYNWOOD ROAD (BROOKLYN SHOPPING CENTRE) (Destination) - GPTSHMATA1918(1001MY1205O400052098)FROM DENNEBOOM/MAMELODI EAST TAXI RANK LOAD, PROCEED INTO MASAKHANE ROAD, PROCEED AND JOIN WATLOO ROAD, PROCEED AND JOIN WATER MEYER ROAD DROP OFF AND LOAD, PROCEED AND JOIN LYNBURG STREET DROP OFF AND LOAD, PROCEED AND TURN LEFT INTO GLENWOOD ROAD DROP OFF AND LOAD, TURN RIGHT INTO LYNWOOD ROAD DROP OFF AND LOAD, PROCEED STRAIGHT AND TURN LEFT INTO DUNCAN ROAD DROP OFF AND LOAD, TURN LEFT INTO CROWN STREET DROP OFF AND LOAD, PROCEED AND TURN RIGHT INTO BROOKLYN SHOPPING CENTRE DROP OFF AND LOAD.

RETURN BACK THE SAME ROUTE, DROP OFF AND LOAD.

7.1.1.4 DENNEBOOM/MAMELODI EAST TAXI RANK (Origin), ERASMUS KLOOF TAXI RANK (Destination) -GPTSHMATA1919(1001MY10011Q00052099)FROM DENNEBOOM/MAMELODI EAST TAXI RANK LOAD, PROCEED INTO MASAKHANE ROAD, TURN LEFT INTO SIMON VER MOOTEN ROAD DROP OFF AND LOAD, PROCEED STRAIGHT AND TURN LEFT INTO LYNWOOD ROAD DROP OFF AND LOAD, TURN RIGHT INTO HANS STRYDOM ROAD DROP OFF AND LOAD, PROCEED AND TURN LEFT INTO DELFY STREET DROP OFF AND LOAD, PROCEED AND TURN RIGHT INTO RUBEN STEIN ROAD DROP OFF AND LOAD, PROCEED STRAIGHT INTO ERASMUS KLOOF TAXI RANK DROP OFF AND LOAD.

RETURN BACK THE SAME ROUTE, AND DROPPING OFF AND LOAD.

7.1.1.4 DENNEBOOM/MAMELODI EAST TAXI RANK (Origin), MIDRAND/ALEXANDRA/SANDTON CITY (Destination) GPTSHMATA1927(1001MY1001KO10052121)FROM DENNEBOOM/MAMELODI EAST MAIN TAXI RANK, LOAD, PROCEED INTO MASAKHANE ROAD. PROCEED INTO WATLOO ROAD. PROCEED STRAIGHT INTO WATERMEYER ROAD, PROCEED AND TURN RIGHT INTO N4 WEST, PROCEED AND TURN LEFT N1 SOUTH, PROCEED AND PASS CENTURION, PROCEED TURN LEFT INTO OLD JOHANNESBURG ROAD, PROCEED AND TURN RIGHT INTO BRAKFONTEIN ROAD, PROCEED AND TURN LEFT INTO OLD JOHANNESBURG ROAD, PROCEED AND TURN RIGHT INTO R562 WEST, TURN LEFT INTO NOORDWYK LEYER ROAD, PLROCEED AND TURN LEFT INTO VODACOM BOULEVARD, OFFLOAD ONLY, TURN BACK INTO BOULEVARD ROAD, PROCEED AND TURN LEFT INTO NOORDWYK LEYER ROAD, PROCEED AND TURN LEFT INTO NEW ROAD AVENUE, PROCEED AND TURN RIGHT INTO OLD PRETORIA MAIN ROAD, PROCEED AND TURN LEFT INTO SUID STREET, PROCEED INTO MIDRAND TAXI RANK, OFFLOAD ONLY, TURN RIGHT INTO SUID STREET, TURN LEFT INTO OLD PRETORIA MAIN ROAD, PROCEED AND TURN RIGHT INTO ALLENDALE ROAD, TURN LEFT MI SOUTH, PROCEED AND OFFRAMP LEFT INTO WOODMEAD ROAD, PROCEED AND TURN LEFT INTO WOODMEAD DRIVE, PROCEED AND TURN RIGHT INTO PRETORIA MAIN ROAD, PROCEED AND TURN LEFT INTO WATT AVENUE, PROCEED AND TURN LEFT INTO THIRD AVENUE, PROCEED INTO ALEXANDER MAIN TAXI RANK, OFFLOAD ONLY, PROCEED AND TURN RIGHT INTO THIRD AVENUE, PROCEED AND TURN LEFT INTO OLD PRETORIA MAIN ROAD, PROCEED AND TURN RIGHT INTO M85 (ARTRIGHT DRIVE), PROCEED AND TURN LEFT INTO KATHERINE AVENUE, TURN RIGHT SANDTON CITY MAIN TAXI RANK, OFFLOAD AND LOAD.

RETURN BACK USING SAME ROUTE.

7.1.1.4 DENNEBOOM/MAMELODI EAST TAXI RANK (Origin), SILVERLAKE TEMORARY ALLOCATED TAXI RANK (Destination) - GPTSHMATA1920(1001MY1000MM00052112)FROM DENNEBOOM/MAMELODI EAST TAXI RANK LOAD, PROCEED AND JOIN MASAKHANE ROAD, PROCEED AND JOIN SIMON VER MOOTEN ROAD DROP OFF AND LOAD, PROCEED AND TURN LEFT INTO LYNWOOD ROAD DROP OFF AND LOAD, PROCEED AND PASS HANSDRIJDOM ROAD, PROCEED STRAIGHT INTO SILVERLAKE TEMPORARY ALLOCATED TAXI RANK DROP OFF AND LOAD.

RETURN

FROM SILVERLAKE TEMPORARY ALLOCATED TAXI RANK LOAD, PROCEED AND JOIN LYNWOOD ROAD, PROCEED STRAIGHT AND TURN RIGHT INTO SIMON VER MOOTEN ROAD DROP OFF AND LOAD, PROCEED

AND JOIN ZASAM STREET DROP OFF AND LOAD, PROCEED AND TURN RIGHT INTO MASAKHANE ROAD, PROCEED INTO DENNEBOOM/MAMELODI EAST TAXI RANK.

- 7.2.) Current List of Routes
- 7.2.1.) Minibus taxi-type service
- 7.2.1.1. DENNEBOOM STATION MAIN TAXI RANK (Origin), PRETORIA BLOED STREET MAIN TAXI RANK (Destination) -GPTSHMATA1901(1001MY1001OL00052037)FROM DENNEBOOM/MAMELODI EAST TAXI RANK, LOAD, TURN LEFT INTO TSAMAYA ROAD,PROCEED TO WATLOO ROAD, TURN RIGHT INTO OLD PRETORIA ROAD, PROCEED INTO CHURCH STREET, PROCEED AND TURN LEFT INTO PRINSLOO STREET,TURN RIGHT INTO PRETORIUS STREET, TURN RIGHT INTO VANDER WALT STREET, PROCEED AND TURN RIGHT INTO BLOED STREET TAXI RANK, OFFLOAD AND LOAD. OFFLOAD AND LOAD ALL THE WAY.

RETURN ROUTE:

FROM BLOED STREET MAIN TAXI RANK, LOAD, TURN RIGHT INTO PRINSLOO STREET, PROCEED AND TURN LEFT INTO VERMELEUN STREET, PROCEED INTO CHURCH STREET, PROCEED TO OLD PRETORIA ROAD, PROCEED AND TURN LEFT INTO WATLOO ROAD, TURN INTO ZASM STREET, TURN INTO MASAKHANE ROAD, PROCEED AND ENTER DENNEBOOM/ MAMELODI EAST TAXI RANK, OFFLOAD AND LOAD ALL THE WAY.

7.2.1.2. DENNEBOOM/MAMELODI EAST TAXI RANK (Origin), HAMMANSKRAAL/KOPANONG MAIN TAXI RANK (Destination) - GPTSHMATA1928(1001MY1001N100052122)FROM DENNEBOOM STATION MAIN TAXI RANK, LOAD, TURN LEFT INTO TSAMAYA ROAD, PROCEED STRAIGHT INTO STORMVOEL STREET, PROCEED AND TURN RIGHT INTO N1 NORTH, PROCEED TURN LEFT AT WALLMANSTHAL OFF RAMP, TURN RIGHT INTO R101 NORTH, PROCEED AND CROSS DOUGLAS ROAD, PROCEED AND TURN LEFT INTO HAMMANSKRAAL/KOPANONG MAIN TAXI RANK.

FROM HAMMANSKRAAL KOPANONG MAIN TAXI RANK, LOAD, TURN RIGHT INTO HERMAN STREET, TURN RIGHT INTO R101, TURN LEFT TOWARDS WALLMANSTHAL ROAD, PROCEED AND TURN RIGHT INTO N1 SOUTH, PROCEED AND TURN LEFT INTO STORMVOEL/MAMELODI OFF RAMP, PROCEED AND TURN LEFT STORMVOEL ROAD, PROCEED AND TURN RIGHT INTO MASAKHANE ROAD, TURN RIGHT INTO ZASM STREET, PROCEE INTO DENNEBOOM MAIN TAXI RANK. OFFLOAD AND LOAD

7.2.1.3. DENNEBOOM/MAMELODI EAST TAXI RANK (Origin), ERASMUS KLOOF TAXI RANK (Destination) -GPTSHMATA1919(1001MY10011Q00052099)FROM DENNEBOOM/MAMELODI EAST TAXI RANK LOAD, PROCEED INTO MASAKHANE ROAD, TURN LEFT INTO SIMON VER MOOTEN ROAD DROP OFF AND LOAD, PROCEED STRAIGHT AND TURN LEFT INTO LYNWOOD ROAD DROP OFF AND LOAD, TURN RIGHT INTO HANS STRYDOM ROAD DROP OFF AND LOAD, PROCEED AND TURN LEFT INTO DELFY STREET DROP OFF AND LOAD, PROCEED AND TURN RIGHT INTO RUBEN STEIN ROAD DROP OFF AND LOAD, PROCEED STRAIGHT INTO ERASMUS KLOOF TAXI RANK DROP OFF AND LOAD.

RETURN BACK THE SAME ROUTE, AND DROPPING OFF AND LOAD.

7.2.1.4. DENNEBOOM/MAMELODI EAST TAXI RANK (Origin), SILVERLAKE TEMORARY ALLOCATED TAXI RANK (Destination) - GPTSHMATA1920(1001MY1000MM00052112)FROM DENNEBOOM/MAMELODI EAST TAXI RANK LOAD, PROCEED AND JOIN MASAKHANE ROAD, PROCEED AND JOIN SIMON VER MOOTEN ROAD DROP OFF AND LOAD, PROCEED AND TURN LEFT INTO LYNWOOD ROAD DROP OFF AND LOAD, PROCEED AND PASS HANSDRIJDOM ROAD, PROCEED STRAIGHT INTO SILVERLAKE TEMPORARY ALLOCATED TAXI RANK DROP OFF AND LOAD.

RETURN

FROM SILVERLAKE TEMPORARY ALLOCATED TAXI RANK LOAD, PROCEED AND JOIN LYNWOOD ROAD, PROCEED STRAIGHT AND TURN RIGHT INTO SIMON VER MOOTEN ROAD DROP OFF AND LOAD, PROCEED AND JOIN ZASAM STREET DROP OFF AND LOAD, PROCEED AND TURN RIGHT INTO MASAKHANE ROAD, PROCEED INTO DENNEBOOM/MAMELODI EAST TAXI RANK.

7.2.1.5. DENNEBOOM/MAMELODI EAST TAXI RANK (Origin), WATERKLOOF VIA HYPERAMA (INFORMALTAXI RANK) (Destination) - GPTSHMATA1917(1001MY1205O400052097)FROM DENNEBOOM/MAMELODI EAST TAXI RANK LOAD, PROCEED INTO MASAKHANE ROAD, DROP OFF AND LOAD PROCEED AND JOIN WATLOO ROAD, DROP OFF AND LOAD, PROCEED AND JOIN WATER MEYER STREET, DROP OFF AND LOAD, TURN LEFT INTO GLENWOOD ROAD, DROP OFF AND LOAD PROCEED AND TURN RIGHT INTO INGERSOL ROAD DROP OFF AND LOAD, PROCEED AND JOIN LOIS AVENUE DROP OFF AND LOAD, PROCEED STRAIGHT AND TURN RIGHT INTO HYPERAMA SHOPPING CENTRE DROP OFF AND LOAD. RETURN BACK THE SAME ROUTE TO DENNEBOOM/ MAMELODI EAST TAXI RANK DROP OFF AND LOAD.

7.2.1.6. DENNEBOOM/MAMELODI EAST TAXI RANK (Origin), WATERKLOOF VIA LYNWOOD ROAD (BROOKLYN SHOPPING CENTRE) (Destination) - GPTSHMATA1918(1001MY1205O400052098)FROM DENNEBOOM/MAMELODI EAST TAXI RANK LOAD, PROCEED INTO MASAKHANE ROAD, PROCEED AND JOIN WATLOO ROAD, PROCEED AND JOIN WATER MEYER ROAD DROP OFF AND LOAD, PROCEED AND JOIN LYNBURG STREET DROP OFF AND LOAD, PROCEED AND TURN LEFT INTO GLENWOOD ROAD DROP OFF AND LOAD, TURN RIGHT INTO LYNWOOD ROAD DROP OFF AND LOAD, PROCEED STRAIGHT AND TURN LEFT INTO DUNCAN ROAD DROP OFF AND LOAD, TURN LEFT INTO CROWN STREET DROP OFF AND LOAD, PROCEED AND TURN RIGHT INTO BROOKLYN SHOPPING CENTRE DROP OFF AND LOAD.

RETURN BACK THE SAME ROUTE, DROP OFF AND LOAD.

7.2.1.7. DENNEBOOM STATION MAIN TAXI RANK (Origin), SANDS\KUBONE TEMPORARY ALLOCATED TAXI RANK (Destination) - GPTSHMATA1914(1001MY138AP600052094)FROM DENNEBOOM STATION MAIN TAXI RANK .TURN LEFT INTO TSAMAYA ROAD ,TURN RIGHT INTO MAKHUBELA STREET,DROP OFF AND LOAD ,JOIN KUBONE STREET,PROCEED INTO H.M PITJE STREET,TURN LEFT INTO TSOMO STREET DROP OFF AND LOAD,PROCEED TO BALEBOGENG CENTRE,DROP OFF AND LOAD.

RETURN BACK USING THE SAME ROUTES.

7.2.1.8. DENNEBOOM STATION MAIN TAXI RANK (Origin), NEW ROAD\B3 TEMPORARY ALLOCATED TAXI RANK (Destination) - GPTSHMATA1915(1001MY13743Y00052095)FROM DENNEBOOM STATION MAIN TAXI RANK LOAD, TURN LEFT INTO TSAMAYA ROAD ,TURN RIGHT INTO MAKHUBELA STREET, DROP OFF AND LOAD,TURN LEFT INTO SHABANGU STREET, DROP OFF AND LOAD, TURN RIGHT INTO SIBANDA STREET, DROP OFF AND LOAD, PROCEED AND TURN RIGHT INTO MASEHLE STREET, DROP OFF AND LOAD, TURN RIGHT INTO KUBONE STREET, DROP OFF AND LOAD,

RETURN

FROM KUBONE STREET, PROCEED INTO MAKHUBELA STREET, DROP OFF AND LOAD, PROCEED AND TURN LEFT INTO TSAMAYA ROAD, DROP OFF AND LOAD, TURN RIGHT INTO DENNEBOOM STATION MAIN TAXI RANK.DROP OFF AND LOAD.

- 7.2.1.9. DENNEBOOM STATION MAIN TAXI RANK (Origin), MAHUBE\EXT10\EXT17 TEMPORARY ALLOCATED TAXI RANK (Destination) - GPTSHMATA1912(1001MY1000NP00052081)FROM DENNEBOOM STATION MAIN TAXI RANK .TURN RIGHT INTO TSAMAYA ROAD PROCEED AND TURN RIGHT INTO MALULEKE STREET, JOIN HANS STRYDOM,TURN LEFT IN TSAMAYA ROAD PROCEED AND TURN LEFT INTO DENNEBOOM STATION MAIN TAXI RANK.
- 7.2.1.1 DENNEBOOM STATION MAIN TAXI RANK (Origin), SANDS\MASEKO TEMPORARY ALLOCATED TAXI RANK (Destination) - GPTSHMATA1913(1001MY138EEQ00052086)FROM DENNEBOOM STATION MAIN TAXI RANK .TURN RIGHT INTO TSAMAYA ROAD PROCEED AND TURN LEFT INTO DR REBEIRO DRIVE, TURN RIGHT INTO SHABANGU STREET, AND PROCEED PASS MASEKO SHOPPING CENTRE, PROCEED AND JOIN TSOMO STREET, TURN LEFT INTO SIBANDA STREET, DROP OFF AND LOAD PROCEED TO WATERKLOOF STREET.THEN JOIN TSAMAYA ROAD, DROP OFF AND LOAD, THE PROCEED TO DENNEBOOM STATION MAIN TAXI RANK,

RETURN BACK USING THE SAME ROUTES.

- 7.2.1.1 DENNEBOOM STATION MAIN TAXI RANK (Origin), LION BRIDGE\MOTIMALENYORA\EXT 4 TEMPORARY ALLOCATED TAXI RANK (Destination) - GPTSHMATA1910(1001MY1001MY00052076)FROM DENNEBOOM STATION MAIN TAXI RANK .TURN RIGHT INTO TSAMAYA ROAD PROCEED AND TURN RIGHT INTO PHIRI STREET PROCEED TURN LEFT INTO HINTER LAND DRIVE PROCEED AND TURN LEFT INTO BROADWAY DRIVE ,PROCEED AND JOIN PHATUDI STREET,PROCEED TURN LEFT INTO TSAMAYA ROAD ,PROCEED NAD TURN LEFT INTO THE DENNEBOOM MAIN TAXI RANK.DROP OFF AND LOAD.
- 7.2.1.1 DENNEBOOM STATION MAIN TAXI RANK (Origin), PHASE 5\RDP\LUSAKA\EXT11\EXT 5 TEMPORARY ALLOACTED TAXI RANK (Destination) - GPTSHMATA1911(1001MY1205RN00052079)FROM DENNEBOOM STATION MAIN TAXI RANK .TURN RIGHT INTO TSAMAYA ROAD PROCEED AND TURN RIGHT INTO SHILOBANE STREET DROP OFF AND LOAD,PROCEED TURN LEFT INTO HANS STRYDOM ROAD,PROCEED AND TURN RIGHT INTO HECTOR PIETERSON DRIVE DROP OFF AND LOAD.

RETURN BACK USING THE SAME ROUTES.

7.2.1.1 DENNEBOOM STATION MAIN TAXI RANK (Origin), BUFFERZONE/IKAGENG/PHOMOLONG/MAMELODI EXTENSION 6 TEMPORARY ALLOCATED TAXI RANK (Destination) -GPTSHMATA1908(1001MY1000GX00052074)FROM DENNEBOOM STATION MAIN TAXI RANK, LOAD, TURN RIGHT INTO TSAMAYA ROAD PROCEED INTO SERAPENG STREET, PASS MAMELODI DAY HOSPITAL PROCEED ,TURN LEFT INTO MOTIMALENYORA STREET, DROP OFF AND LOAD,PROCEED AND TURN RIGHT INTO POLOMETSI STREET, DROP OFF AND LOAD,TURN RIGHT INTO MOLOKOLOKO STREET DROP OFF AND LOAD ,PROCEED TURN RIGHT INTO HINTER LAND DRIVE,PROCEED AND PASS HANS STRYDOM ROAD, DROP OFF AND LOAD,PROCEED AND CHANGE INTO MOHWELERENG STREET PROCEED UP TO HANS STRYDOM ROAD DROP OFF AND LOAD.

RETURN BACK USING THE SAME ROUTES LOAD.

7.2.1.1 DENNEBOOM STATION MAIN TAXI RANK (Origin), SHELL GARAGE\PHOMOLONG\EXT 6 TEMPORARY ALLOCATED TAXI RANK (Destination) - GPTSHMATA1909(1001MY1000GX00052075)FROM DENNEBOOM STATION MAIN TAXI RANK, LOAD, TURN RIGHT INTO TSAMAYA ROAD PROCEED AND TURN RIGHT INTO HINTER LAND DRIVE PROCEED AND PASS HANS STRYDOM ROAD, DROP OFF AND LOAD,PROCEED AND CHANGE INTO MOHWELERENG STREET PROCEED UP TO HANS STRYDOM ROAD DROP OFF AND LOAD.

RETURN1:

FROM MAHWELERENG TURN LEFT INTO HANS STRYDOM ROAD, PROCEED TURN RIGHT INTO HINTER LAND DRIVE, PROCEED TURN LEFT INTO TSAMAYA ROAD PROCEED TURN LEFT INTO DENNEBOOM MAIN TAXI RANK, DROP OFF AND LOAD.

7.2.1.1 NELLMAPIUS MAIN TAXI RANK (Origin), PRETORIA BLOED STREET MAIN TAXI RANK (Destination) -GPTSHMATA1907(1000PN10010L00052072)FROM NELLMIPIUS TAXI RANK, LOAD, PROCEED INTO ALWYN STREET, TURN RIGHT INTO OLD PRETORIA ROAD, PROCEED AND TURN LEFT INTO WATERMEYER ROAD, PROCEED AND TURN RIGHT INTO N4 WEST, PROCEED TO PRETORIA STREET, PROCEED AND TURN RIGHT INTO BEATRICE STREET, PROCEEDAND TURN LEFT INTO DR SALVAGE ROAD, PROCEED TO BLOED STREET, OFFLOAD AND LOAD ALL THE WAY.

RETURN ROUTE:

FROM BLOED STREET, LOAD, TURN RIGHT INTO BOOM STREET, PROCEED AND TURN RIGHT INTO PRINSLOO STREET, PROCEED AND TURN RIGHT INOT PRINSLOO STREET, PROCEED AND TURN LEFT INTO WATERMEYER ROAD, PROCEED AND TURN RIGHT INTO PRETORIA ROAD, PROCEED AND TURN LEFT INTO ALWYN STREET, PROCEED AND ENTER NELLMAPIUS TAXI RANK, OFFLOAD AND LOAD ALL THE WAY.

7.2.1.1 NELLMAPIUS MAIN TAXI RANK (Origin), PRETORIA BLOED STREET MAIN TAXI RANK (Destination) -GPTSHMATA1907A1(1000PN10010L00052073)FROM NELLMIPIUS TAXI RANK, LOAD, PROCEED ALWYN STREET, TURN RIGHT INTO OLD PRETORIA ROAD, PROCEED TRURN RIGHT INTO SILVERTON OAKLAND ROAD, PROCEED TO STORMVOEL ROAD, PROCEED TO MICHAEL BRINK ROAD, PROCEED AND TURN LEFT INTO H.F. VERWOED DRIVE, PROCEED AND TURN RIGHT INTO DOCTOR SAVAGE ROAD, PROCEDD TO BLOED STREET RANK OFFLOAD AND LOAD ALL THE WAY.

RETURN ROUTE:

FROM BLOED STREET TAXI RANK, TURN RIGHT INTO BOOM STREET, PROCEED TO DR SALVAGE ROAD, TURN LEFT INOT VOORTREKKER ROAD, PROCEED TURN RIGHT INTO FREDERIKA STREET, PROCEED AND TURN RIGHT INTO FRATES DRIVE, TURN LEFT INTO MICHAEL BRINK STREET, PROCEED TO STORMVOEL ROAD, PROCEED AND TURN RIGHT INTO SILVERTON AUCKLAND ROAD, PROCEED AND TURN RIGHT INTO PRETORIA ROAD, PROCEED AND TURN LEFT INTO ALWYN ROAD, PROCEED AND ENTER NELLMAPIUS TAXI RANK, OFFLOAD AND LOAD ALL THE WAY.

7.2.1.1 NELLMAPIUS MAIN TAXI RANK (Origin), PRINSLOO TEMPORARY ALLOCATED TAXI RANK (Destination) -GPTSHMATA1905(1000PN1000LT00052070)FROM NELLMAPIUS MAIN TAXI RANK, LOAD, PROCEED TO ALWYN STREET, TURN RIGHT INTO OLD PRETORIA ROAD, PROCEED TO CHURCH STREET, PROCEED AND TUR NLEFT IJNTO PRINSLOO STREET, TURN RIGHT INTO PRETORIA STREET, PROCEED AND TURN RIGHT INTO VANDERWALT STREET, PROCEED TO BLOED TAXI RANK, OFFLOAD, PROCEED AND TURN RIGHT INTO BOOM STREET, PROCEED INTO PRINSLOO STREET, AND ENTER PRINSLOO STREET TEMPORARY RANK, OFFLOAD AND LOAD ALL THE WAY.

RETURN ROUTE:

FROM PRINSLOO STREET TEMPORARY TAXI RANK, LOAD, PROCEED AND TURN LEFT INTO CHURCH STREET,PROCEED TO OLD PRETORIA ROAD, PROCEED AND TURN LEFT INTO ALWYN STREET, AND ENTER NELLMAPIUS TAXI RANK, OFFLOAD AND LOAD ALL THE WAY.

7.2.1.1 NELLMAPIUS MAIN TAXI RANK (Origin), BOSMAN STATION TAXI RANK (Destination) -GPTSHMATA1906(1000PN10012J00052071)FROM NELLMAPIUS TAXI RANK, LOAD, PROCEED TO ALWYN STREET, TURN LEFT INTO LESEDI STREET, PROCEED TO OLD PRETORIA ROAD, TURN LEFT INTO SIMON VERMOTEN, PROCEED AND TURN RIGHT INTO N4, PROCEED TO PRETORIUS STREET, TURN LEFT INTO PAUL KRUGER STREET,TURN RIGHT INTO SCHIDING STREET,PROCEED TO BOSMAN STATION, OFFLOAD,

RETURN BY TURNING RIGHT INTO JACOB MAREE STREET, TURN RIGHT INTO SCHOEMAN STREET, BACK INTO N4 EAST, PROCEED TURN LEFT INTO SIMON VERMOTEN, PROCEED AND TURN RIGHT INTO OLD PRETORIA ROAD, PROCEED AND ENTER NELLMAPIUS TAXI RANK, OFFLOAD AND LOAD ALL THE WAY.

7.2.1.1 DENNEBOOM/MAMELODI EAST TAXI RANK (Origin), MARABASTAD VIA GEZINA/SOUTPAN/CHAMBELIN (Destination) - GPTSHMATA1903A4(1001MY1001IF00052052)FROM MAMELODI EAST TAXI RANK, LOAD, TURN LEFT INTO TSAMAYA ROAD, TURN RIGHT INTO CROSS ROAD, PROCEED INTO LEDWABA STREET, PROCEED INTO SIBANDA STREET, TURN RIGHT INTO TSAMAYA ROAD, PASS DENNEBOOM TAXI RANK, PROCEED TO STORMVEOL ROAD, TURN LEFT INTO SOUTPAN ROAD, PROCEED TO DR SALVAGE ROAD, PROCEED STRAIGHT INTO BLOED STREET, OFFLOAD AND LOAD, PROCEED AND TURN RIGHT INTO JERUSALEM STREET, PROCEED AND ENTER MARABASTAD MAIN TAXI RANK, OFFLOAD AND LOAD.

RETURN USING SAME ROUTE

7.2.1.2 NELLMAPIUS TAXI RANK (Origin), MARABASTAD\JERUSELEM TAXI RANK (Destination) -GPTSHMATA1904(1000PO1001IF00052069)FROM NELLMAPIUS TOWNSHIP MAIN TAXI RANK, LOAD, PROCEED TO ALWYN STREET, TURN RIGHT INTO OLD PRETORIA STREET, TURN RIGHT INTO HANS STRYDOM, TURN RIGHT INTO N4 WEST, PROCEED TO PRETORIUS STREET, PROCEED AND TURN RIGHT INTO BOSMAN STREET, PROCEED TURN LEFT INTO BLOEDSTREET, PROCEED TURN RIGHT INTO JERUSALEM STREET, PROCEED AND ENTER JERUSALEM TAXI RANK, OFFLOAD AND LOAD.

RETURN ROUTE:

FROM JERUSALEM TAXI RANK, LOAD, PROCEED TO BOOM STREET, PROCEED AND TURN RIGHTY INTO ANDRIES STREET, PROCEED AND TUR NLEFT INTO SCHOEMAN STREET, PROCEED TO N2 EAST, PROCEED, TURN HANS STRYDOM STREET, PROCEED AND TURN LEFT INTO OLD PRETORIA ROAD, PROCEED AND TURN ALWYN STREET, PROCEED AND ENTER NELLMAPIUS TOWN, OFFLAOD AND LOAD ALL THE WAY.

7.2.1.2 DENNEBOOM/MAMELODI EAST TAXI RANK (Origin), MARABASTAD VIA GEZINA/SOUTPAN/CHAMBELIN (Destination) - GPTSHMATA1903A2(1001MY1001IF00052045)FROM DENNEBOOM TAXI RANK, TURN RIGHT INTO TSAMAYA ROAD, PROCEED TO STORMVOEL ROAD,PROCEED TO MICHAEL BRINK, TURN LEFT INTO CHAMBERLIAN ROAD, PROCEED TURN RIGHT INTO SOUTPAN ROAD,PROCEED TO BLOED STREET, OFFLOAD ONLY, TURN RIGHT INTO JERUSALEM STREET, PROCEED AND ENTER JERUSALEM TAXI RANK, OFFLOAD AND LOAD ALL THE WAY.

RETURN ROUTE:

FROM JERUSALEM TAXI RANK, LOAD, TURN RIGHT INTO BOOM STREET, PROCEED TO DR SALVAGE, PROCEED TO SOUTPAN ROAD, PROCEED AND TURN LEFT INTO SOUTPAN, PROCEED TO STORMVOEL, PROCEED TO MASAKHANE ROAD, PROCEED AND TURN RIGHT INTO ZASM STREET, TURN RIGHT INTO MASAKHANE STREET, PROCEED AND ENTER DENNEBOOM TAXI RANK, OFFLOAD AND LOAD ALL THE WAY

7.2.1.2 DENNEBOOM/MAMELODI EAST TAXI RANK (Origin), MARABASTAD VIA GEZINA/SOUTPAN/CHAMBELIN (Destination) - GPTSHMATA1903A3(1001MY1001IF00052051)FROM MAMELODI EAST TAXI RANK, LOAD, TURN LEFT INTO TSAMAYA ROAD, TURN RIGHT INTO CROSS ROAD, PROCEED INTO LEDWABA STREET, PROCEED INTO SIBANDA STREET, TURN RIGHT INTO TSAMAYA ROAD, PASS DENNEBOOM TAXI RANK, PROCEED TO STORMVEOL ROAD, PROCEED TO MICHAEL BRINK STREET, TURN LEFT INTO D.F. MALAN, TURN RIGHT INTO H.F VERWOED DRIVE, PROCEED AND TURN RIGHT INTO DR SALVAGE ROAD, PROCEED TURN LEFT INTO BLOED STREET, PROCEED TURN RIGHT INTO JERUSALEM STREET, PROCEED AND ENTER JERUSALEM TAXI RANK, OFFLOAD AND LOAD ALL THE WAY.

RETURN ROUTE:

FROM JERUSALEM TAXI RANK, LOAD, PROCEED TO BOOM STREET, PROCEED AND TURN LEFT INTO DR SALVAGE STREET, PROCEED AND TURN LEFT INTO VOORTREKKER ROAD, PROCEED TURN RIGHT INTO FREDERIKA STREET, PROCEED AND TURN RIGHT INTO FRATES STREET, PROCEED AND TURN LEFT INTO MICHAEL BRINK, PROCEED TO STORMVOEL ROAD, PROCEED AND TURN RIGHT INTO MASAKHANE ROAD, PROCEED INTO TSAMAYA ROAD, TURN LEFT INTO SIBANDA STREET, TURN RIGHT INTO LEDWABA STREET, PROCEED INTO CROSS ROAD, PROCEED AND TURN LEFT INTO TSAMAYA ROAD, PROCEED AND ENTER MAMELODI EAST TAXI RANK, OFFLOAD AND ALL THE WAY. 7.2.1.2 DENNEBOOM/MAMELODI EAST TAXI RANK (Origin), MARABASTAD VIA GEZINA/SOUTPAN/CHAMBELIN (Destination) - GPTSHMATA1903(1001MY1001IF00052042)(A) FROM DENNEBOOM TAXI RANK, LOAD, TURN LEFT INTO TSAMAYA ROAD, PROCEED TO STORMVEOL ROAD, PROCEED TO MICHAEL BRINK STREET, TURN LEFT INTO D.F. MALAN, TURN RIGHT INTO H.F VERWOED DRIVE, PROCEED AND TURN RIGHT INTO DR SALVAGE ROAD, PROCEED TURN LEFT INTO BLOED STREET, PROCEED TURN RIGHT INTO JERUSALEM STREET, PROCEED AND ENTER JERUSALEM TAXI RANK, OFFLOAD AND LOAD ALL THE WAY.

RETURN ROUTE:

FROM JERUSALEM TAXI RANK, LOAD, PROCEED TO BOOM STREET, PROCEED AND TURN LEFT INTO DR SALVAGE STREET, PROCEED AND TURN LEFT INTO VOORTREKKER ROAD, PROCEED TURN RIGHT INTO FREDERIKA STREET, PROCEED AND STURN RIGHT INTO FRATES STREET, PROCED AND TURN LEFT INTO MICHAEL BRIK, PROCEED TO STORMVOEL ROAD, PROCEED AND TURN RIGHT INTO MASAKHANE ROAD, PROCEED AND TURN RIGHT INTO ZASM STREET, TURN RIGHT INTO MASAKHANE STREET, PROCEED AND ENTER DENNEBOOM TAXI RANK, OFFLOAD AND LOAD ALL THE WAY.

7.2.1.2 DENNEBOOM/MAMELODI EAST TAXI RANK (Origin), MARABASTAD VIA GEZINA/SOUTPAN/CHAMBELIN (Destination) - GPTSHMATA1903A1(1001MY1001IF00052044)FROM DENNEBOOM TAXI RANK, LOAD, TURN LEFT INTO TSAMAYA ROAD, PROCEED TO STORMVOEL, PROCEED AND TURN LEFT INTO SOUTPAN ROAD, PROCEED TO BLOED STREET, OFFLOAD ONLY, TURN RIGHT INTO JERUSALEM STREET, PROCEED AND ENTER JERUSALEM TAXI RANK, OFFLOAD AND LOAD ALL THE WAY.

RETURN ROUTE:

FROM JERUSALEM TAXI RANK, LOAD, TURN RIGHT INTO BOOM STREET, PROCEED TO DR SALVAGE, PROCEED TO SOUTPAN ROAD, PROCEED AND TURN LEFT INTO SOUTPAN, PROCEED INTO MICHAEL BRINK, PROCEED TO STORMVOEL, PROCEED TO MASAKHANE ROAD, PROCEED AND TURN RIGHT INTO ZASM STREET, TURN RIGHT INTO MASAKHANE STREET, PROCEED AND ENTER DENNEBOOM TAXI RANK, OFFLOAD AND LOAD ALL THE WAY.

7.2.1.2 DENNEBOOM STATION MAIN TAXI RANK (Origin), NELLMAPIUS\EXT1,2,3,4 (Destination) -GPTSHMATA1916(1001MY1001PO00052312)FROM DENNEBOOM STATION MAIN TAXI RANK .TURN LEFT INTO MASAKHANE ROAD,JOIN SIMON VERMOOTEN ROAD,DROP OFF AND LOAD,TURN LEFT INTO PRETORIA ROAD,TURN LEFT INTO LOV DRIVE AVENUE INTO NELLMAPIUS. DROP OFF AND LOAD.

RETURN BACK THE SAME ROUTES.

- 7.2.1.2 DENNEBOOM/MAMELODI EAST TAXI RANK (Origin), Cullinan (Oak Ave & R513) (Destination) -GPTSH(MATA)1930(1001QA1000Q210120460)FROM DENNEBOOM/ MAMELODI EAST TAXI RANK LOAD, TURN RIGHT INTO TSAMAYA ROAD, PROCEED AND TURN LEFT INTO BAVIAAN ROAD, PROCEED AND RIGHT INTO CULLINAN ROAD, PROCEED STRAIGHT INTO CULLINAN SHOPPING CENTRE DROP OFF AND LOAD,AND RETURN BACK SAME ROUTE TO DENNEBOOM /MAMELODI EAST TAXI RANK.
- 7.2.1.2 DENNEBOOM\MAMELODI MAIN TAXI RANK (Origin), PRETORIA CBD (Destination) -GPTSHMATA1901A1(1001MY1001OL00052038)ALTERNATIVE 1. FROM DENNEBOOM STATION MAIN TAXI RANK, PROCEED AND JOIN PRETORIUS STREET, COLBAYN, PROCEED AND TURN LEFT INTO HEMILTON ROAD, TURN RIGHT IN EASLYN STREET, PROCEED TO SUNNYSIDE, JOIN SKINNER STREET, TURN RIGHT VAN DER WALT STRET, PROCEED INTO BLOED STREET, PROCEED TO BLOED STREET MAIN TAXI RANK, OFFLOAD ONLY,

RETURN ROUTE:

FROM BLOED STREET MAIN TAXI RANK, TURN RIGHT INTO BOOM STREET, TURN RIGHT INTO PRINSLOO STREET, LOAD, PROCEED AND TURN LEFT INTO SCHOEMAN STREET, PROCEED STRAIGHT INTO N4 EAST, TURN LEFT INTO WATERMEYER STREET, PROCEED STRAIGHT INTO WATLOO ROAD, PROCEED AND TURN LEFT INTO ZASM STREET, PROCEED AND TURN RIGHT INTO MASAKHANE STREET, PROCEED AND ENTER DENNEBOOM STATION MAIN TAXI RANK. OFFLOAD AND LOAD.

7.2.1.2 DENNEBOOM STATION MAIN TAXI RANK (Origin), BOSMAN STATION TAXI RANK (Destination) -GPTSHMATA1902(1001MY1001K100052041)FROM DENNEBOOM STATION MAIN TAXI RANK, LOAD, PROCEED STRAIGHT INTO MASAKHANE ROAD, PROCEED STRAIGHT INTO WATLOO ROAD, PROCEED STRAIGHT INTO WATERMEYER ROAD, PROCEED AND TURN RIGHT INTO N4 WEST, PROCEED STRAIGHT INTO PRETORIUS STREET, PROCEED AND TURN LEFT INTO GORDON ROAD, LOAD AND OFFLOAD, PROCEED AND TURN RIGHT INTO DUNCAN STREET, OFFLOAD ONLY, PROCEED AND TURN RIGHT INTO LYNWOOD ROAD, LOAD AND OFFLOAD, PROCEED AND TURN RIGHT INTO PARK STREET, OFFLOAD, PROCEED AND PASS LOFTUS STADIUM, PROCEED AND TURN LEFT INTO ANDRIES STREET OFFLOAD PROCEED AND TURN RIGHT INTO BOSMAN STATION MAIN TAXI RANK, LOAD AND OFFLOAD.

RETURN USING SAME ROUTE:

7.2.1.2 DENNEBOOM/MAMELODI EAST TAXI RANK (Origin), TEMBISA OAKMOOR TAXI RANK (Destination) -GPTSHMATA1932(1001MY1001MK10052126)FROM DENNEBOOM/MAMELODI EAST TAXI RANK LOAD, PROCEED AND JOIN MASAKHANE ROAD, PROCEED AND JOIN WATLOO ROAD, PROCEED AND JOIN WATER MEYER ROAD, TURN RIGHT INTO N4 WEST, PROCEED AND TURN LEFT INTO N1 SOUTH, PROCEED TURN LEFT INTO JAN SMUTS OFF RAMP (R21) PROCEED AND TURN LEFT INTO OLIFANTSFONTEIN OFF RAMP, TURN RIGHT OLD KEMPTON PARK ROAD DROP OFF, PROCEED STRAIGHT AND TURN LEFT INTO OLD KEMPTON PARK DROP OFF ROAD, TURN RIGHT INTO TEMBISA SOUTH ROAD DROP OFF, PROCEED AND TURN LEFT INTO BRIAN MAZIBUKO STREET DROP OFF, PROCEED STRAIGHT INTO TEMBISA OAKMOOR TAXI RANK DROP OFF AND LOAD.

RETURN BACK THE SAME ROUTE.

7.2.1.3 DENNEBOOM/MAMELODI EAST TAXI RANK (Origin), TEMBISA OAKMOOR TAXI RANK (Destination) -GPTSHMATA1932A1(1001MY1001MK10052127)FROM DENNEBOOM/MAMELODI EAST TAXI RANK LOAD, PROCEED AND JOIN MASAKHANE ROAD, PROCEED AND JOIN WATLOO ROAD, PROCEED AND JOIN WATER MEYER ROAD, TURN RIGHT INTO N4 WEST, PROCEED AND TURN LEFT INTO N1 SOUTH, PROCEED TURN LEFT INTO BOTHA AVENUE, DROP OFF AT IRENE STATION, PROCEED AND JOIN IRENE ROAD, PROCEED STRAIGHT UNTIL AT OLIFANTS FONTEIN ROAD DROP OFF, PROCEED AND PASS TEMBISA HOSPITAL DROP OFF, PROCEED AND JOIN BRIAN MAZIBUKO STREET, PROCEED STRAIGHT INTO TEMBISA OAKMOOR TAXI RANK DROP OFF AND LOAD.

RETURN BACK THE SAME ROUTE.

7.2.1.3 DENNEBOOM/MAMELODI EAST TAXI RANK (Origin), WONDERBOOM STATION/WONDERPARK/ROSSLYN (Destination) - GPTSHMATA1931(1001MY1000N800052124)FROM DENNEBOOM/MAMELODI EAST TAXI RANK LOAD, INTO TSAMAYA ROAD PROCEED AND JOIN STORMVOEL PROCEED TURN RIGHT INTO N1 TO PIETERSBURG PROCEED TURN LEFT INTO ZAMBESI DRIVE PROCEED PASS KOLONADE, SINOVILLE PROCEED AND TURN RIGHT INTO LAVENDER ROAD, TURN LEFT INTO ONDERSTEPOORT ROAD TURN LEFT INTO M1 TO PRETORIA PROCEED UPTO WONDERBOOM STATION DROP OFF AND LOAD, TURN RIGHT INTO RACHEL DE BEER STREET PROCEED PASS THERESA PARK DROP OFF, PROCEED ON RACHEL DE BEER, PROCEED AND JOIN BRITS ROAD, CROSS OVER (R80) MABOPANE HIGHWAY TURN RIGHT INTO HEINRICH AVENUE TURN RIGHT INTO WONDERPARK SHOPPING CENTRE DROP OFF AND LOAD, FROM WONDERPARK SHOPPING CENTRE TURN LEFT INTO HEINRICH AVENUE TURN LEFT INTO BRITS ROAD PROCEED AND TURN LEFT INTO R80 MABOPANE HIGHWAY PROCEED UNTIL AT ROSSLYN OFF RAMP TURN LEFT INTO BRITS ROAD PROCEED AND JOIN ROSSLYN ROAD INTO ROSSLYN SHOPPING CENTRE DROP OFF AND LOAD,

RETURN BACK SAME ROUTE TO WONDERBOOM STATION, TURN RIGHT INTO ONDERSTEPOORT ROAD PROCEED AND TURN RIGHT INTO LAVENDER ROAD PROCEED AND TURN LEFT INTO ZAMBESI ROAD PROCEED, PASS SINOVILLE, PASS KOLONADE PROCEED AND TURN RIGHT INTO N1 SOUTH PROCEED AND TURN LEFT INTO STORNVOEL / MAMELODI OFF RAMP PROCEED AND TURN LEFT STORMVOEL ROAD TURN RIGHT INTO MASAKHANE ROAD TURN RIGHT INTO ZASM STREET, TURN RIGHT INTO DENNEBOOM STATION DROP OFF.

7.2.1.3 DENNEBOOM/MAMELODI EAST TAXI RANK (Origin), WONDERBOOM STATION/WONDERPARK/ROSSLYN (Destination) - GPTSHMATA1931A1(1001MY1000N900052125)FROM DENNEBOOM/MAMELODI EAST TAXI RANK LOAD, INTO TSAMAYA ROAD PROCEED AND JOIN STORMVOEL PROCEED TURN RIGHT INTO N1 TO PIETERSBURG PROCEED TURN LEFT INTO ZAMBESI DRIVE PROCEED PASS KOLONADE, SINOVILLE PROCEED AND TURN RIGHT INTO LAVENDER ROAD, TURN LEFT INTO ONDERSTEPOORT, PROCEED AND PASS AKASIA, PROCEED AND JOIN BRITS ROAD PROCEED AND JOIN ROSSELYN ROAD, PROCEED STRAIGHT INTO ROSSLYN TAXI RANK DROP OFF AND LOAD.

RETURN BACK THE SAME ROUTE. DROP OFF AND LOAD.

7.2.1.3 DENNEBOOM/MAMELODI EAST TAXI RANK (Origin), CENTURION TAXI RANK (Destination) -GPTSHMATA1926(1001MY1001KT00052120)FROM DENNEBOOM/MAMELODI EAST MAIN TAXI RANK, LOAD, PROCEED INTO MASAKHANE ROAD, PROCEED INTO WATLOO ROAD, PROCEED INTO WATERMEYER ROAD, PROCEED AND TURN RIGHT INTO N4 WEST, PROCEED ANDD TURN LEFT INTO N1 SOUTH, PROCEED AND OFFRAMP LEFT INTO JOHN VOSTER DRIVE, PROCEED AND TURN RIGHT INTO LENCHEN AVENUE, TURN LEFT INTO SOUTH STREET, TURN LEFT INTO CENTURION MAIN TAXI RANK, OFFLOAD AND LOAD.

RETURN TRIP.

FROM CENTURION MAIN TAXI RANK, LOAD, TURN RIGHT INTO SOUTH STREET, PROCEED AND TURN RIGHT INTO HEUEEL STREET, PROCEED AND TURN LEFT INTO JOHN VOSTER DRIVE, PROCEED AND TURN LEFT INTO N1 NORTH, PROCEED AND TURN LEFT INTO N4 EAST, PROCEED AND TURN LEFT INTO WATERMEYER ROAD, PROCEED AINTO WATLOO ROAD, TURN LEFT INTO ZASM STREET, PROCEED AND TURN RIGHT INTO MASAKHANE ROAD, PROCEED AND ENTER DENNEBOOM STATION MAIN TAXI RANK, OFFLOAD AND LOAD,

7.2.1.3 DENNEBOOM/MAMELODI EAST TAXI RANK (Origin), MIDRAND/ALEXANDRA/SANDTON CITY (Destination) -GPTSHMATA1927(1001MY1001KO10052121)FROM DENNEBOOM/MAMELODI EAST MAIN TAXI RANK, LOAD, PROCEED INTO MASAKHANE ROAD, PROCEED INTO WATLOO ROAD, PROCEED STRAIGHT INTO WATERMEYER ROAD, PROCEED AND TURN RIGHT INTO N4 WEST, PROCEED AND TURN LEFT N1 SOUTH, PROCEED AND PASS CENTURION, PROCEED TURN LEFT INTO OLD JOHANNESBURG ROAD, PROCEED AND TURN RIGHT INTO BRAKFONTEIN ROAD, PROCEED AND TURN LEFT INTO OLD JOHANNESBURG ROAD, PROCEED AND TURN RIGHT INTO R562 WEST, TURN LEFT INTO NOORDWYK LEYER ROAD, PLROCEED AND TURN LEFT INTO VODACOM BOULEVARD, OFFLOAD ONLY, TURN BACK INTO BOULEVARD ROAD, PROCEED AND TURN LEFT INTO NOORDWYK LEYER ROAD, PROCEED AND TURN LEFT INTO NEW ROAD AVENUE, PROCEED AND TURN RIGHT INTO OLD PRETORIA MAIN ROAD, PROCEED AND TURN LEFT INTO SUID STREET, PROCEED INTO MIDRAND TAXI RANK, OFFLOAD ONLY, TURN RIGHT INTO SUID STREET, TURN LEFT INTO OLD PRETORIA MAIN ROAD, PROCEED AND TURN RIGHT INTO ALLENDALE ROAD, TURN LEFT MI SOUTH, PROCEED AND OFFRAMP LEFT INTO WOODMEAD ROAD, PROCEED AND TURN LEFT INTO WOODMEAD DRIVE, PROCEED AND TURN RIGHT INTO PRETORIA MAIN ROAD, PROCEED AND TURN LEFT INTO WATT AVENUE, PROCEED AND TURN LEFT INTO THIRD AVENUE, PROCEED INTO ALEXANDER MAIN TAXI RANK, OFFLOAD ONLY, PROCEED AND TURN RIGHT INTO THIRD AVENUE, PROCEED AND TURN LEFT INTO OLD PRETORIA MAIN ROAD, PROCEED AND TURN RIGHT INTO M85 (ARTRIGHT DRIVE), PROCEED AND TURN LEFT INTO KATHERINE AVENUE, TURN RIGHT SANDTON CITY MAIN TAXI RANK, OFFLOAD AND LOAD.

RETURN BACK USING SAME ROUTE.

7.2.1.3 DENNEBOOM/MAMELODI EAST TAXI RANK (Origin), ONBEKEND/WELBEKEND TEMPORARY ALLOCATED TAXI RANK (Destination) - GPTSHMATA1924(1001MY1205UD00052118)FROM DENNEBOOM/MAMELODI EAST TAXI RANK LOAD, PROCEED AND JOIN MASAKHANE ROAD, PROCEED AND JOIN SIMON VER MOOTEN ROAD DROP OFF AND LOAD, PROCEED AND TURN LEFT INTO LYWOOD ROAD DROP OFF AND LOAD, PROCEED AND TURN RIGHT INTO HANS STRYDOM ROAD DROP OFF AND LOAD, PROCEED AND TURN LEFT INTO GARSFONTEIN ROAD DROP OFF AND LOAD, PROCEED AND PASS PRETORIA EAST HOSPITAL DROP OFF AND LOAD, PASS WOODLANDS BOULEVARD, MOOIKLOOF, RIETFONTIEN, GROOTFONTEIN, TIERPOORT, PROCEED AND TURN LEFT INTO R25 TO BRONKHORSPRUIT, PROCEED AND TURN LEFT INTO M6(LYNWOOD ROAD) DROP OFF AND LOAD.

RETURN BACK THE SAME ROUTE, DROP OFF AND LOAD.

7.2.1.3 DENNEBOOM/MAMELODI EAST TAXI RANK (Origin), BROOKLYN TAXI RANK (Destination) -GPTSHMATA1925(1001MY1000L300052119)FROM DENNEBOOM/MAMELODI EAST TAXI RANK LOAD, PROCEED AND JOIN MASAKHANE ROAD, PROCEED AND JOIN SIMON VER MOOTEN ROAD DROP OFF AND LOAD, PROCEED AND TURN RIGHT INTO N4, TO PRETORIA, PROCEED AND TURN LEFT INTO GORDON ROAD DROP OFF AND LOAD, PROCEED AND JOIN DUNCAN ROAD DROP OFF AND LOAD, PROCEED UPTO BROOKLYN SHOPPING CENTRE TAXI RANK DROP OFF AND LOAD.

RETURN ROUTE:

FROM BROOKLYN SHOPPING CENTRE TAXI RANK LOAD, PROCEED INTO DUNCAN STREET, PROCEED AND TURN RIGHT INTO LYNWOOD ROAD DROP OFF AND LOAD, PROCEED AND TURN LEFT INTO LYNBURN ROAD DROP OFF AND LOAD, PROCEED TURN RIGHT INTO WATER MEYER STREET DROP OFF AND LOAD, PROCEED AND JOIN WATLOO ROAD, TURN LEFT INTO ZASM ROAD, PROCEED STRAIGHT INTO DENNEBOOM/MAMELODI EAST TAXI RANK.

7.2.1.3 DENNEBOOM/MAMELODI EAST TAXI RANK (Origin), ELARDUSPARK VIA MORELETA PARK TEMPORARY ALLOCATED TAXI RANK (Destination) - GPTSHMATA1922(1001MY1205MT00052115)FROM DENNEBOOM/MAMELODI EAST TAXI RANK LOAD, PROCEED AND JOIN MASAKHANE ROAD, PROCEED AND JOIN WATLOO ROAD, PROCEED AND JOIN WATER MEYER STREET DROP OFF AND LOAD, PROCEED AND TURN RIGHT INTO CUSSONIA STREET DROP OFF AND LOAD, PROCEED AND TURN LEFT INTO MEIRING NAUDE STREET DROP OFF AND LOAD, PROCEED AND CROSS LYNWOOD ROAD, PROCEED STRAIGHT INTO N1 SOUTH, PROCEED STRIAGHT AND TURN LEFT INTO DELMAS OFF RAMP, TURN RIGHT INTO ELARDUS PARK SHOPPING CENTRE DROP OFF AND LOAD.

RETURN BACK THE SAME ROUTE, DROP OFF AND LOAD.

7.2.1.3 DENNEBOOM/MAMELODI EAST TAXI RANK (Origin), WOODLOANDS/MORELETA EAST TEMPORARY ALLOCATED TAXI RANK (Destination) - GPTSHMATA1923(1001MY1205MW00052116)FROM DENNEBOOM/MAMELODI EAST TAXI RANK LOAD, PROCEED AND JOIN MASAKHANE ROAD, TURN LEFT INTO SIMON VER MOOTEN ROAD DROP OFF AND LOAD, PROCEED AND TURN LEFT INTO OLD PRETORIA ROAD DROP OFF AND LOAD, PROCEED TURN RIGHT INTO LIBERTAS ROAD DROP OFF AND LOAD, PROCEED TURN LEFT INTO STELLENBERG AVENUE DROP OFF AND LOAD, PROCEED AND TURN RIGHT INTO HANS STRYDOM ROAD DROP OFF AND LOAD, PROCEED AND TURN LEFT INTO OLYMPUS DRIVE DROP OFF AND LOAD, PROCEED AND JOIN DEVILLE BOIS MARVIL DRIVE DROP OFF AND LOAD, PROCEED AND PASS WOOD LANDS BOULEVARD AND GOLF COURT DROP OFF AND LOAD, PROCEED STRAIGHT UPTO OLIVEWOOD CENTRE DROP OFF AND LOAD, PROCEED STRAIGHT UPTO ELARDUS PARK SHOPPING CENTRE DROP OFF AND LOAD.

RETURN BACK THE SAME ROUTE, DROP OFF AND LOAD.

7.2.1.3 DENNEBOOM/MAMELODI EAST TAXI RANK (Origin), SILVERLAKE TEMORARY ALLOCATED TAXI RANK (Destination) - GPTSHMATA1920A1(1001MY1000MM00052113)FROM DENNEBOOM/MAMELODI EAST TAXI RANK LOAD, PROCEED INTO MASAKHANE ROAD, PROCEED AND JOIN SIMON VER MOOTEN ROAD DROP OFF AND LOAD, PROCEED AND TURN LEFT INTO OLD PRETORIA ROAD DROP OFF AND LOAD, PROCEED AND TURN RIGHT INTO LIBERTAS ROAD DROP OFF AND LOAD, PROCEED AND TURN LEFT INTO STELLENBERG ROAD DROP OFF AND LOAD, PROCEED AND PASS HANSDRIJDOM ROAD, PROCEED INTO TRADE CENTRE DROP OFF AND LOAD.

RETURN BACK THE SAME ROUTE, DROP OFF AND LOAD.

7.2.1.4 DENNEBOOM/MAMELODI EAST TAXI RANK (Origin), CONSTANTIA PARK TEMPORARY ALLOCATED TAXI RANK (Destination) - GPTSHMATA1921(1001MY1205OE00052114)FROM DENNEBOOM/MAMELODI EAST TAXI RANK LOAD, PROCEED AND JOIN MASAKHANE ROAD, PROCEED AND JOIN SIMON VER MOOTEN ROAD DROP OFF AND LOAD, PROCEED AND TURN RIGHT INTO LYNWOOD ROAD DROP OFF AND LOAD, PROCEED AND TURN LEFT INTO GENERAL LOUIS BOTHA AVENUE DROP OFF AND LOAD, PROCEED STRAIGHT AND TURN LEFT INTO ATTER BURY ROAD DROP OFF AND LOAD, PROCEED TURN RIGHT INTO JAQUELINE STREET DROP OFF AND LOAD, PROCEED TURN LEFT INTO SERENE STREET DROP OFF AND LOAD, PROCEED AND TURN LEFT INTO SERENE STREET DROP OFF AND LOAD, PROCEED AND TURN LEFT INTO SERENE STREET DROP OFF AND LOAD, PROCEED AND TURN LEFT INTO SERENE STREET DROP OFF AND LOAD, PROCEED AND TURN LEFT INTO SERENE STREET DROP OFF AND LOAD, PROCEED AND TURN LEFT INTO SERENE STREET DROP OFF AND LOAD, PROCEED AND TURN LEFT INTO SERENE STREET DROP OFF AND LOAD, PROCEED AND TURN LEFT INTO SERENE STREET DROP OFF AND LOAD, PROCEED AND TURN LEFT INTO SERENE STREET DROP OFF AND LOAD, PROCEED AND TURN LEFT INTO SERENE STREET DROP OFF AND LOAD, PROCEED AND TURN LEFT INTO DUVERNOY STREET DROP OFF AND LOAD, PROCEED STRAIGHT INTO CONSTANTIA PARK TEMPORARY ALLOCATED TAXI RANK DROP OFF AND LOAD.

RETURN BACK THE SAME ROUTE, DROP OFF AND LOAD.

- 1) AOGPGP0112001 2) S RAMPHISA 4806035738083
- 4) not available New OL
- 6)

- 3) BOX 7232, LYNNWOOD RIDGE, TSHWANE, 0040 Menlyn Taxi Association
- 5) 1 x 15 (Seating)
- Gazette Number: GPGTSHW 606 (14 Aug 2012)

- 7.1.) Proposed List of Routes
- 7.1.1.) Minibus taxi-type service
- 7.1.1.1. LYNWOODRIDGE SHOPPING CENTRE TAXI RANK (TEMPORARY ALLOCATED RANK) (Origin), BELLE OMBRE MAIN TAXI RANK (Destination) - GPTSHBOTA0601(1000MH1001KK00052437)FROM LYNWOODRIDGE SHOPPING CENTRE MAIN TAXI RANK, LOAD, TURN LEFT INTO KERKNESS STREET, PROCEED AND TURN LEFT INTO FRESIA STREET, TURN LEFT INTO JACOSON DRIVE, TURN RIGHT INTO LYNWOOD ROAD, PROCEED STRAIGHT, OFFLOAD AND LOAD UNTIL EASTWOOD STREET, TURN RIGHT AND LEFT INTO PARK STREET, OFFLOAD AND LOAD, PROCEED AND TURN LEFT INTO NELSON MANDELA DRIVE, PROCEED UNTIL WALKER STREET, TURN RIGHT INTO VANDER WALT STREET, (EXCHANGE PASSENGERS), PROCEED STRAIGHT UNTIL BLOED STREET, OFFLOAD AND LOAD, OTHER PROCEED LEFT WITH VISAGIE STREET, AND TURN RIGHT INTO POTGIETER STREET, TURN LEFT INTO BLOED STREET, TUR NRIGHT INTO JERUSALEM STREET, OFFLOAD AND LOAD, TURN RIGHT INTO BOOM STREET, PROCEED STRAIGHT AND TURN LEFT INTO POTGIETER STREET, PROCEED AND ENTER BELLE OMBRE TAXI RANK,OFFLOAD AND LOAD.

RETURN ROUTE:

FROM BELLE OMBRE MAIN TAXI RANK, LOAD, TURN LEFT INTO BOOM STREET, PROCEED INTO SCHUBAART STREET, LEFT INTO STREUBEN STREET, LOAD, TURN RIGHT INTO DU TOIT STREET, TURN RIGHT INTO NELSON MANDELA DRIVE, PROCEED AND TURN LEFT INTO SCHOEMAN STREET, TURN RIGHT INTO PARK STREET, OFFLOAD AND LOAD, TURN RIGHT INTO BENNET STREET, OFFLOAD AND LOAD, PROCEED AND TURN RIGHT INTO DUNKELD STREET, OFFLOAD AND LOAD, TURN RIGHT INTO DUXBERRY STREET, OFFLOAD AND LOAD, PROCEED AND TURN LEFT INTO LYNWOOD ROAD, OFFLOAD AND LOAD, PROCEED AND TURN RTIGHT INTO M11, TURN LEFT INTO M10, TURN LEFT INTO M6 LYNWOOD ROAD, OFFLOAD AND LOAD, TURN RIGHT INTO JACOBSON DRIVE, TURN RIGHT INTO FRESSIA AND ENTER LYNWOOD SHOPPING CENTRE MAIN TAXI RANK. DROP OFF AND LOAD.

7.1.1.2. LYNWOODRIDGE SHOPPING CENTRE TAXI RANK (TEMPORARY ALLOCATED RANK) (Origin), BOSCHKOP TEMPORARY ALLOCATED TAXI RANK (Destination) - GPTSHBOTA0602(1000MH1000MI00052438)FROM LYNWOOD TEMPORARY ALLOCATED TAXI RANK, LOAD, TURN LEFT TO FREESIE STREET, TURN LEFT INTO JACKOBSON DRIVE, TURN LEFT INTO M6 (LYNNWOOD ROAD), PROCEED STRAIGHT TO ZWAVESPORT, OFFLOAD AND LOAD ALONG THE WAY, PROCEED STRAIGHT TO TIEGERPOORT PLOTS, OFFLOAD AND LOAD, PROCEED AND TURN RIGHT INTO R25, TURN LEFT INTO GTA SHOPPING CENTRE, OFFLOAD AND LOAD,

RETURN ROUTE.

FROM BOSCHKOP TEMPORARY ALLOCATED TAXI RANK, LOAD, PROCEED INTO R25, TURN LEFT TO R515, PROCEED AND TURN LEFT INTO R631, OFFLOAD AND LOAD, PROCEED TO TIERGERPOORT PLOTS, OFFLOAD AND LOAD, PROCEED STRAIGHT TO ZWAVESPORT, OFFLOAD AND LOAD, PROCEED STRAIGHT TO BOSCHKOP POLICE STATION, OFFLOAD AND LOAD, PROCEED STRAIGHT TO MOOIPLAAS, OFFLOAD AND LOAD, PROCEED STRAIGHT TO M6 WAPADRAND, OFFLOAD AND LOAD, PROCEED STRAIGHT TO LYNNWOOD SHOPPING CENTRE, OFFLOAD AND LOAD.

7.1.1.3. LYNNWOOD TEMPORARY ALLOCATED RANK (Origin), MOOIKLOOF TEMPORARY ALLOCATED TAXI RANK (Destination) - GPTSHBOTA0603(1000MH1001MC00052439)FROM LYNNWOOD TEMPORARY ALLOCATED TAXI RANK, LOAD, TURN LEFT INTO FRASIEER STREET, TURN LEFT INTO JACKOBSON DRIVE, TURN LEFT INTO M6 LYNNWOOD ROAD, OFFLOAD AND LOAD, TURN RIGHT INTO M10 (HANS STRYDOM ROAD), OFFLOAD AND LOAD, PROCEED AND TURN LEFT INTO M11, OFFLOAD AND LOAD, PROCEED TO MOOIKLOOF, OFFLOAD AND LOAD.

RETURN ROUTE

FROM MOOIKLOOF JOIN M11, PRECEDE STRAIGHT INTO M6 (LYNNWOOD ROAD), OFFLOAD AND ROAD, PROCEED AND TURN RIGHT INTO LYNNWOOD SHOPPING CENTRE.

7.1.1.4. LYNWOODRIDGE SHOPPING CENTRE TAXI RANK (TEMPORARY ALLOCATED RANK) (Origin), SILVERLAKE TEMPORARY ALLOCATED TAXI RANK (Destination) - GPTSHBOTA0604(1000MH1001PS00052440)FROM LYNNWOOD SHOPPING CENTER TEMPORARY ALLOCATED TAXI RANK, LOAD, TURN LEFT INTO FRASIEER STREET, TURN LEFT INTO JACOBSON DRIVE, TURN LEFT INTO M6, OFFLOAD ONLY, TURN LEFT INTO SIMON VERMOOTEN, OFFLOAD AND LOAD, PROCEED AND TURN RIGHT INTO FURROW WEG, OFFLOAD AND LOAD, TURN LEFT VERGELEGEN, TURN RIGHT INTO STELLBURG WEG, OFFLOAD AND LAOD, TURN LEFT INTO HANS STRIJDOM, TURN RIGHT INTO VON BACKSTROM PROCEED AND ENTER SILVER LAKES SHOPPING CENTRE, OFFLOAD AND LOAD. FROM SILVERLAKES TURN LEFT INTO M10 (HANS STRYDOM), TURN RIGHT INTO STELLEBURG WEG, TURN LEFT INTO VERGELEGEN, TURN RIGHT INTO FURROW WEG, TURN LEFT INTO SIMON VERMOTEN, TURN RIGHT INTO M6 LYNNWOOD ROAD, OFF-LOAD AND LOAD, PROCEED AND TURN RIGHT INTO JACOBSON ROAD, TURN RIGHT INTO FRASIEER STREET, PROCEED INTO LYNNWOOD SHOPPING CENTRE TEMPORARY ALLOCATED TAXI RANK, OFFLOAD AND LOAD.

7.1.1.5. BELLE OMBRE STATION MAIN TAXI RANK (Origin), GASFONTEIN MAIN TAXI RANK (Destination) -GPTSHMEPTA2302(1001RA1001UI00055451)FROM BELLE-OMBRE STATION MAIN TAXI RANK, LOAD, PROCEED INTO SCHUBART STREET, TURN LEFT INTO STRUBEN STREET, PROCEED AND TURN RIGHT INTO PRINSLOO STREET SUB-RANK, PROCEED WITH PRINSLOO STREET AND TURN LEFT INTO SCHOEMAN STREET, JOIN PARK STREET, LOAD AND OFF-LOAD, TURN RIGHT INTO KIRKNNESS STREET, LOAD AND OFF-LOAD, TURN LEFT INTO LYNWOOD ROAD, LOAD AND OFF-LOAD, PROCEED WITH LYNWOOD ROAD AND TURN RIGHT INTO GLENWOOD, ROAD LOAD AND OFF-LOAD, JOIN JACQUELINE ROAD AND PROCEED TO GARSFONTEIN EXTENSION 10 TAXI RANK, DROP OFF AND LOAD.

RETURN USING SAME ROUTE.

- 7.1.1.6. BELLE OMBRE STATION MAIN TAXI RANK (Origin), FARIE GLEN MAIN TAXI RANK (Destination) -GPTSHMEPTA2303(1001RA1001UJ00055453)FROM BELLE-OMBRE STATION MAIN TAXI RANK, LOAD, PROCEED INTO SCHUBART STREET, TURN LEFT INTO STRUBEN STREET, PROCEED AND TURN RIGHT INTO PRINSLOO STREET SUB-RANK, PROCEED WITH PRINSLOO STREET AND TURN LEFT INTO SCHOEMAN STREET, JOIN PARK STREET, LOAD AND OFF-LOAD, TURN RIGHT INTO KIRKNNESS STREET, LOAD AND OFF-LOAD, TURN LEFT INTO LYNWOOD ROAD, LOAD AND OFF-LOAD, PROCEED WITH LYNWOOD ROAD AND TURN RIGHT INTO ATTERBURY ROAD, OFFLOAD AND LOAD, TURN LEFT INTO CLIFFENDALE ROAD, PROCEED TO OLD FARM ROAD, TURN RIGHT INTO OBERON STREET, LOAD AND OFF-LOAD, TURN LEFT INTO ATTERBURY ROAD, LOAD AND OFF-LOAD, TURN RIGHT INTO HANS STRYDOM DRIVE. PROCEED AND TURN RIGHT INTO ATTEBURY ROAD. SAME ROUTE OPPOSITE TO BELLE-OMBRE USING THE SAME ROUTE UP TO SKINNER STREET. PROCEED WITH SKINNER STREET AND TURN RIGHT INTO VAN DER WALT STREET. PROCEED AND TURN LEFT INTO BLOED STREET. PROCEED AND TURN LEFT INTO JERUSALEM STREET. PROCEED AND TURN RIGHT INTO BELLE-OMBRE STATION MAIN TAXI RANK.
- 7.1.1.7. BELLE OMBRE STATION MAIN TAXI RANK (Origin), CONSTANTIA PARK TAXI RANK (Destination) -GPTSHMEPTA2304(1001RA1001UK00055454)FROM BELLE-OMBRE STATION MAIN TAXI RANK, LOAD, PROCEED INTO SCHUBART STREET, TURN LEFT INTO STRUBEN STREET, PROCEED AND TURN RIGHT INTO TO PRINSLOO STREET SUB-RANK, PROCEED WITH PRINSLOO STREET, TURN LEFT INTO RISSIK STREET, LOAD AND OFF-LOAD, PROCEED WITH RISSIK STREET INTO WALKER STREET, LOAD AND OFF-LOAD, PROCEED TO CHARLES STREET, TURN RIGHT INTO FERHESEN STREET, LOAD AND OFF-LOAD AT BROOKLYN SQUARE, JOIN WATERKLOOF ROAD AND TURN LEFT INTO ALBERT STREET, TURN RIGHT INTO DELY ROAD, LOAD AND OFF-LOAD, PROCEED TO LOIS STREET AND TURN LEFT INTO ROSSLYN STREET, LOAD AND OFF-LOAD, TURN RIGHT AT GEN-LOUIS BOTHA DRIVE, TURN LEFT INTO ISSISMUTS STREET, LOAD AND OFF-LOAD, TURN LEFT INTO GARSFONTEIN ROAD, PROCEED TO DELY ROAD, ENTER CONSTANTIA PARK TAXI RANK, OFFLOAD AND LOAD,

FOLLOW THE SAME ROUTE BACK TO BELLE-OMBRE VIA VAN DER WALT STREET, TURN LEFT INTO BLOED STREET, PROCEED AND JOIN JERUSALEM STREET. PROCEED AND TURN RIGHT INTO BOOM STREET. TURN LEFT INTO POTGIETER STREET, PROCEED INTO BELLE OMBRE STATION MAIN TAXI RANK.

7.1.1.8. BELLE OMBRE STATION MAIN TAXI RANK (Origin), MORELETA PARK TAXI RANK (Destination) -GPTSHMEPTA2305(1001RA1001UL00055456)FROM BELLE-OMBRE STATION MAIN TAXI RANK, LOAD, JOIN SCHUBART STREET, TURN LEFT INTO STRUBEN STREET, PROCEED AND TURN RIGHT INTO TO PRINSLOO STREET SUB-RANK, PROCEED AND TURN LEFT INTO RISSIK STREET, LOAD AND OFF-LOAD PROCEED TO WALKER STREET, LOAD AND OFF-LOAD, PROCEED TO CHARLES STREET, LOAD AND OFF-LOAD, TURN RIGHT INTO ATTERBURY ROAD, LOAD AND OFF-LOAD AT MENLYN CENTRE, TURN RIGHT INTO LOIS STREET, TURN LEFT INTO GARSFONTEIN ROAD, LOAD AND OFF-LOAD, TURN RIGHT INTO RUBENSTEIN ROAD, LOAD AND OFF-LOAD, TURN LEFT INTO WEKKER STREET, LOAD AND OFF-LOAD, TURN RIGHT INTO JACQUES STREET, TURN LEFT INTO RUBENSTEIN ROAD, LOAD AND OFF-LOAD, TURN LEFT INTO HANS STRYDOM STREET, TURN LEFT INTO GEN. LOUIS BOTHA AVENUE, LOAD AND OFF-LOAD, TURN LEFT INTO GARSFONTEIN ROAD, LOAD AND OFF-LOAD, TURN LEFT INTO GRASFONTEIN ROAD, LOAD AND OFF-LOAD, TURN LEFT INTO BANS STRYDOM STREET, TURN LEFT INTO CON LOUIS BOTHA AVENUE, LOAD AND OFF-LOAD, TURN LEFT INTO GARSFONTEIN ROAD, LOAD AND OFF-LOAD, TURN LEFT INTO GARSFONTEIN ROAD AND OFF-LOAD, TURN LEFT INTO GARSFONTEIN ROAD, LOAD AND OFF-LOAD, TURN LEFT INTO GARSFONTEIN ROAD AND OFF-LOAD, TURN LEFT INTO GARSFONTEIN ROAD, UN RIGHT INTO LOIS STREET, PROCEED INTO GARSFONTEIN ROAD TO MOOIKLOOF RIDGE, LOAD AND OFF-LOAD. 7.1.1.9. BELLE OMBRE MAIN TAXI RANK (Origin), WILLOWS SHOPPING COMPLEX INFORMAL TAXI RANK (Destination) -GPTSH(MEPTA)2301(1001R91001R300058565)FROM BELLE OMBRE STATION MAINTAXI RANK, LOAD; PROCEED INTO PRINSLOO STREET SUB-RANK, PROCEED WITH PRINSLOO STREET, TURN LEFT INTO SCHOEMAN STREET, JOIN PARK STREET, LOAD AND OFF-LOAD, PROCEED WITH PARK STREET INTO BURNETT STREET OR TURN RIGHT INTO KIRKNESS STREET, LOAD AND OFF-LOAD, TURN LEFT INTO LYNWOOD STREET, LOAD AND OFF-LOAD, PROCEED WITH LYNWOOD ROAD, TURN RIGHT INTO SIMON VERMOOTEN STREET, TURN RIGHT INTO ROSSOUW STREET OR PROCEED STRAIGHT WITH LYNWOOD ROAD TO WAPADRAND.

THE SAME ROUTE BACK TO BELLE-OMBRE. USING SKINNER STREET, TURN RIGHT INTO VAN DER WALT STREET. PROCEED AND TURN LEFT INTO BLOED STREET. PROCEED INTO JERUSALEM STREET. TURN RIGHT INTO BOOM STREET AND TURN LEFT INTO POTGIETER STREET; PROCEED INTO BELLE-OMBRE STATION MAIN TAXI RANK.

- 1) AOGPGP0112007 2) BM KGOETEGO 8208105544085 6
- not available New OL
- 6)

- 3) PO BOX 46367, BELLE OMBRE, TSHWANE, 0142 PADNATO LOCAL TAXI ASSOCIATION
- 5) 1 x 15 (Seating) Gazette Number: GPGTSHW 606 (14 Aug 2012)

- 7.1.) Proposed List of Routes
- 7.1.1.) Minibus taxi-type service
- 7.1.1.1. MARABASTAD MAIN TAXI RANK (Origin), DIE BEINES TEMPORARY ALLOCATED RANK (Destination) -GPTSH(PLTA)2401(1001IF1001UH00055103)FROM MARABASTAD TAXI RANK,LOAD, PROCEED AND TURN RIGHT INTO BLOED STREET, TURN RIGHT INTO DF MALAN ROAD, TURN LEFT INTO VAN DER HOF STREET, TURN RIGHT INTO BANADES STREET, DROP OFF AND LOAD, TURN RIGHT INTO VAN DER HOF ROAD, TURN RIGHT INTO HENDRECKS STREET, PROCEED TO SAREL STREET, PROCEED STRAIGHT TO BEVERLY STREET, OFLOAD AND LOAD, PROCEED AND TURN RIGHT INTO ALFRED BOEYES AND HALTMANN AVENUE, PROCEED AND TURN RIGHT INTO KENNETH STREET, PROCEED STRAIGHT INTO RIETFONTEIN ROAD,OFFLOAD AND LAOD, TURN LEFT INTO SWARTSPRUIT STREET, OFFLOAD AND LOAD, PROCEED TO VAN DER HOFF ROAD, PROCEED AND TURN RIGHT INTO DE BEINES , OFFLOAD AND LOAD.

RETURN BACK TO MARABASTAD MAIN TAXI RANK WITH THE SAME ROUTE.

- 7.1.1.2. PRETORIA BLOED STREET RETAIL PARK MAIN TAXI RANK (Origin), DIE BEINES TEMPORARY ALLOCATED RANK (Destination) - GPTSH(PLTA)2402(1001MX1001UH00055104)FROM PRETORIA BLOED MAIN TAXI RANK, TURN RIGHT INTO POTGITER STREET, DROP OFF AND LOAD, JOIN MOGUL STREET, TURN LEFT INTO JERUSALEM STREET, TURN RIGHT INTO BLOED STREET, PROCEED STRAIGHT INTO DF MALAN ROAD, TURN LEFT INTO STAATSARTILLIERE STREET, TURN RIGHT INTO TECHNIKON STREET, DROP OFF AND LOAD, TURN LEFT INTO STYTZE WIERDER STREET, TURN RIGHT INTO MOKEL STREET, JOIN JAN HEUIKELMANN ROAD, DROP OFF AND LOAD, TURN RIGHT INTO BREMER STREET,TURN LEFT INTO VANDERHOFF STREET,TURN RIGHT INTO HORSNEK ROAD,TURN LEFT INTO RIEDFONTEIN ROAD,TURN LEFT INTO SWARTSPRIUT ROAD,TURN LEFT INTO VANDERHOFF ROAD,ENTER DIE BEINES TEMPORARY ALLOCATED RANK ,DROP OFF AND LOAD, RETURN BACK USING THE SAME ROUTE.
- 7.1.1.3. PRETORIA BLOED STREET RETAIL PARK MAIN TAXI RANK (Origin), PRETORIA STATION MAIN TAXI RANK (Destination) - GPTSH(PLTA)2403(1001MX1001RO00055105)FROM PRETORIA BLOED MAIN TAXI RANK, TURN LEFT INTO ANDRIES STREET, TURN RIGHT INTO SCHEIDEN STREET, DROP OFF, TURN RIGHT INTO BOSMAN STREET, PROCEED AND ENTER PRETORIA STATION MAIN TAXI RANK, DROP OFF ONLY,

RETURN

FROM PRETORIA STATION MAIN TAXI RANK, PROCEED INTO BOSMAN STREETJOIN BOOM STREET, TURN RIGHT INTO BLOED STREET AND ENTER BLOED STREET, RETURN BACK TO THE PRETORIA BLOED RETAIL PARK MAIN TAXI RANK.

- 1) AOGPGP0112004 2) EN NKOSI 5705240252089
- 3) 401 ZIERVOGEL FLAT, PRETORIA, TSHWANE, 0002 Pretoria Mabopane Pietersburg Taxi Association
 5) 1 x 15 (Seating)
- Gazette Number: GPGTSHW 606 (14 Aug 2012)

- 4) LGPGP0138832 Transfer of OL6)
- 0)

1

- 7.1.) Proposed List of Routes
- 7.1.1.) Minibus taxi-type service
- 7.1.1.1. Dairy Mall (Bosmam Str) (Origin), Pietersburg Industrial (Pietersburg) (Destination) -GPTSH(PMPTA)2701(1000L052083S10138202)FROM DAIRY MALL CENTRE TURN INTO BOSMAN STREET & RIGHT INTO SCHOEMAN STREET, TURN LEFT INTO N1 NORTH FREEWAY & PRCEED STRAIGHT, TURN LEFT INTO NABOOMSPRUIT, DRIVE THROUGH N1 TO MOKOPANE (POTGIETERSRUS). PASS MOKOPANE TOWN TO POLOKWANE ON N1 STILL. INTO GROBELAAR STREET, TURN LEFT INTO DAHL ST & RIGHT INTO EXCELSIOR ST, OFFLOAD & PROCEED ON THE SAME STREET, TURN RIGHT INTO PRESIDENT KRUGER ST TO THE RANK TO OFFLOAD. BACK ON THE SAME ROUTE TO PRETORIA & RIGHT INTO STORMVOEL RD (M8). LEFT INTO C.R. SWART HIGHWAY & TURN RIGHT INTO M5 SOUTPANBURG RD, PROCEED STRAIGHT INTO BLOED ST, TURN LEFT INTO ANDRIES ST & RJGHT INTO SCHEIDING ST, TURN RIGHT INTO BOSMAN ST & LEFT INTO THE DAIRY MALL CENTRE TAXI RANK. THE PURPOSE FOR DRIVING THROUGH THE STREETS IS TO OFFLOAD.
- 7.1.1.2. BOSMAN STREET/ DAIRY MALL TAXI RANK (Origin), DAVEYTON MAIN TAXI RANK (Destination) -GPTSH(PMPTA)2909(1001XR1001K010141489)BOSMAN (DAIRY MALL TAXI RANK)DAVEYTON START AT DAIRY MALL CENTRE SITUATED ON C/O BOSMAN STREET AND JACOB MARE STREET. DRIVE INTO BOSMAN STREET TURN RIGHT INTO JACOB MARE STREET THEN TURN RIGHT AGAIN INTO ANDRIES STREET. TURN RIGHT INTO VAN BOESHOTEN AVENUE, PROCEED INTO R21 (JAN SMUTS HIGHWAY). OFF-RAMP INTO R23 (OLIFANTSFORNTEIN ROAD), TURN INTO ELMA STREET, BIRCH ROAD, M32 ZESFONTEIN ROAD, PRETORIA ROAD, GERDENHUIS ROAD, KERK STREET, LURIE ROAD, TUNTON ROAD, EISLEN STREET INTO DAVEYTON TAXI RANK. BACK TO PRETORIA ON THE SAME ROUTE INTO V/D WALT ST INTO BLOED ST TURN LEFT INTO ANDRIES ST. TURN RIGHT INTO SCHEIDING ST THEN RIGHT INTO BOSMAN ST & LEFT INTO DAIRY MALL TAXI RANK.
- 7.1.1.3. MABOPANE STATION MAIN TAXI RANK (Origin), Rustenburg Taxi Rank(Rustenburg) (Destination) -GPTSH(PMPTA)2722(1001T96000YJ10141490)FROM MABOPANE STATION INTO M17 TURN LEFT INTO HOSPITAL ROAD THEN RIGHT INTO R566. TURN LEFT INTO R512 THEN RIGHT INTO N4 FREEWAY TO THE WEST, OFFRAMP ON R24 TO THE RIGHT THEN TURNS LEFT INTO NELSON MANDELA DRIVE. DRIVE THROUGH THE TOWN ON THAT STREET TURN RIGHT INTO BETHLEHEM DRIVE THEN TURN LEFT INTO THE RANK AND OFFLOAD.

RETURN TO MABOPANE: - TURN LEFT INTO BETHLEHEM DRIVE THEN RIGHT INTO OLIVER TAMBO DRIVE. TURN RIGHT INTO BOSCH STREET, TURN LEFT INTO FATIMA BAYAT DRIVE AND TURN RIGHT INTO R24 TO KRUGERSDORP. TURN LEFT INTO N4 TO THE EASTERN DIRECTION. OFFRAMP TO R512 THEN TURN RIGHT INTO 566. TURN LEFT INTO HOSPITAL ROAD THEN RIGHT INTO M17 TO MABOPANE STATION TAXI RANK.

7.1.1.4. MABOPANE STATION MAIN TAXI RANK (Origin), polokwane pick `n pay taxi rank (Pietersburg) (Destination) -GPTSH(PMPTA)2721(1001T9520AJX10141809)MABOPANE PIETERSBURG FROM MABOPANE TO HAMMANSKRAAL TURN LEFT INTO R101 TO PIENAARSRIVIER TO JOIN N1 TO THE NORTH & PRCEED STRAIGHT, TURN LEFT INTO NABOOMSPRUIT, DRIVE THROUGH N1 TO MOKOPANE (POTGIETERSRUS). PASS MOKOPANE TOWN TO POLOKWANE [VEHICLE MAY USE N1 FREEWAY PENDING ON PASENGERS OFFLOADING]. INTO GROBELAAR STREET, TURN LEFT INTO DAHL ST & RIGHT INTO EXCELSIOR ST, OFFLOAD & PROCEED ON THE SAME STREET, TURN RIGHT INTO PRESIDENT KRUGER ST TO THE RANK TO OFFLOAD. BACK ON THE SAME ROUTE TO MABOPANE STATION.

7.1.1.5. BOSMAN STATION TAXI RANK (Origin), Makhado (Louis Trichardt Rural) (Destination) -GPTSH(PMPTA)2719(1001PF5209EZ10141813)FROM DAIRYMALL CENTRE TURN LEFT INTO BOSMAN STREETAND RIGHT INTO SCHOEMAN STREET, TURN LEFT INTO N1 NORTH FREE WAY AND PROCEED STRAIGHT, TURN LEFT INTO NABOOMSPRUIT, DRIVE THROUGH N1 TO MOKOPANE PREVIOUSLY CALLED POTGIETERSRUS. PASS MOKOPANE TOWN INTO POLOKWANE THROUGH N1 AND INTO GROBELAAR STREET, TURN LEFT INTO LANDROS MAREE STREET AND REJOINT N1 TO THE NORTH, PASS MATOKS INTO MAKHADO.

TURN RIGHT INTO KINGFISHER STREET ANED LEFT INTO BONGENI TAXI RANK OFFLOADAND LOAD BACK THE SAME ROUTE TO TSHEWANE AND RIGHT INTO M8 STORMVOEL ROAD, LEFT INTO C.R SWART HIGHWAY AND TURN RIGHT INTO M5 SOUTPANSBURG, PROCEED STRAIGHT INTO DR SAVAGE STREET AND RIGHT INTO BLOED STREET, TURN LEFT INTO ANDREIES STREET AND RIGHT INTO SCHEIDING STREET, TURN RIGHT INTO BOSMAN STREET ANS LEFT INTO BOSMAN TAXI RANK.

7.1.1.6. Dairy Mall (Bosmam Str) (Origin), RANDFONTEIN MAIN TAXI RANK (Destination) -GPTSH(PMPTA)2702(1000L01001G510141960)FROM DAIRY MALL CENTRE INTO BOSMAN ST TURN LEFT INTO JACOB MARE ST LEFT AGAIN INTO SCHUBART (R101). IT WILL AUTOMATICALLY TURN INTO BEN SCHOEMAN HIGHWAY (R28), OFF RAMP INTO N14 TO THE WEST. INTO R28 PAARDEKRAAL DR. TURN LEFT INTO VOORTREKKER RD THEN RIGHT INTO FREDERICK COOPER DR, PROCEED INTO CHAMDOR RD THEN RIGHT INTO ERASMUS ST & INTO LEOPARDVLEI TAXI RANK TO OFFLOAD. BACK ON THE SAME ROUTE INTO R28 PAARDEKRAAL DR. PROCEED INTO MARKET ST & TURN RIGHT INTO KRUGERSDORP TAXI RANK TO OFFLOAD. BACK ON MARKET ST TURN RIGHT INTOMAIN REEF RD. TURN RIGHT INTO CEMETERY ROAD THEN TURN LEFT INTO RAILWAY ST RIGHT INTO 6TH ST THEN RIGHT INTO STATION ST AND TURN RIGHT INTO SUTHERLAND AVE INTO THE RANDFONTEIN TAXI RANK. RETURN BACK TO PRETORIA ON THE SAME ROUTE, ENTER THE TOWN WITH R101 POTGIETER ST. TURN RIGHT INTO BOOM ST INTO BLOED ST TURN LEFT INTO ANDRIES ST. TURN RIGHT INTO SCHEIDING ST THEN RIGHT INTO BOSMAN ST & LEFT INTO DAIRY MALL TAXI RANK.

- 7.1.1.7. Dairy Mall (Bosmam Str) (Origin), BENONI STATION TAXI RANK (Destination) -GPTSH(PMPTA)2704(1000L01000P110141961)FROM DAIRY MALL CENTRE INTO BOSMAN ST TURN RIGHT INTO JACOB MARE ST RIGHT INTO ANDRIES ST TURN RIGHT INTO VAN BOESHOTENST AVE, PROCEED INTO R21 JAN SMUTS HIGHWAY. OFF RAMP INTO R25 THEN HIGH RD, GREAT NORTH RD BUNYANE ST, ST HARPUR AVE, LIVERPOOL ST LUTTON RD, INTO BENONI TAXI RANK. BACK TO PTA ON THE SAME ROUTE INTO V/D WALT ST INTO BLOED ST TURN LEFT INTO ANDRIES ST. TURN RIGHT INTO SCHEIDING ST THEN RIGHT INTO BOSMAN ST & LEFT INTO DAIRY MALL TAXI RANK.
- 7.1.1.8. Dairy Mall (Bosmam Str) (Origin), Ellisras (Ellisras) (Destination) -GPTSH(PMPTA)2706(1000L05201KK10141968)FROM DAIRY MALL CENTRE INTO BOSMAN ST & RIGHT INTO SCHOEMAN ST, TURN LEFT TO N1 NORTH TURN LEFT INTO R33 INTO MODIMOLLE ON POTGIETER ST & PROCEED R33 TO VAALWATER PROCEED AGAIN ON R33 TO ELLISRUS TURN RIGHT INTO R517 LEFT INTO ELLISRUS LONG DIST TAXI RANK. BACK ON THE SAME ROUTE TO PRETORIA & RIGHT INTO STORMVOEL RD (M8). LEFT INTO C.R. SWART HIGHWAY & TURN RIGHT INTO M5 SOUTPANBURG RD, PROCEED STRAIGHT INTO BLOED ST, TURN LEFT INTO ANDRIES ST & RJGHT INTO SCHEIDING ST, TURN RIGHT INTO BOSMAN ST & LEFT INTO THE DAIRY MALL CENTRE TAXI RANK. THE PURPOSE FOR DRIVING THROUGH THE STREETS IS TO OFFLOAD.
- 7.1.1.9. Dairy Mall (Bosmam Str) (Origin), Vryburg (Vryburg) (Destination) -GPTSH(PMPTA)2708(1000L062015Y10141969)START AT DAIRY MALL CENTRE SITUATED ON C/O BOSMAN STREET AND JACOB MARE STREET. DRIVE INTO BOSMAN STREET TURN LEFT INTO JACOB MARE STREET THEN TURN LEFT AGAIN INTO R101 SCHUBART STREET. IT WILL AUTOMATICALLY TURN INTO R28 – BEN SCHOEMAN HIGHWAY OFFRAMP TO JOIN N14 TO THE EASTERN DIRECTION TILL YOU TURN RIGHT ON N14 TO VENTERSDORPL PASS THE FOLLOWING TOWNS ON THE SAME ROUTE: COLIGNY, BESIESVLEI, SANNIESHOF, AND DELAREYVILLE. STILL ON THE SAME ROUTE UNTIL YOU REACH A T-JUNCTION TURN RIGHT INTO R34 INTO VRYBURG. TURN LEFT INTO MOLOPE ROAD THEN RIGHT INTO THE TAXI RANK. PASSENGERS MAY BE OFFLOADED ONT ROUTE AND NO PASSENGERS MAY BE LOADED ON THE ROUTE. LOAD AND RETURN ON THE SAME ROUTE BACK TO PRETORIA, ENTER THE TOWN WITH R101- POTGIETER STREET. TURN RIGHT ON BOOM STREET TO THE EAST, TURN RIGHT INTO BLOED STREET. DRIVE INTO THE RANK TO OFF-LOAD AND BACK INTO BLOED STREET TURN LEFT INTO ANDRIES STREET. TURN RIGHT INTO SCHEIDING STREET THEN

TURN RIGHT INTO JACOB MARE STREET. BOSMAN STREET AND LEFT INTO THE RANK.

ALTERNATIVE ROUTE TO VRYBURG

START AT DAIRY MALL CENTRE SITUATED ON THE C/O BOSMAN STREET AND JACOB MARE STREET. DRIVE INTO BOSMAN STREET TURN LEFT ON R104-CHURCH STREET TO THE EAST. PROCEED STRAIGHT ON THE SAME ROUTE INTO R27. TURN LEFT INTO R560. TURN LEFT ON R24 INTO MAGALIES TURN RIGHT INTO P47-2 TO DERBY AND PROCEED STRAIGHT THROUGH P47-2 TO KOSTER. TURN LEFT INTO R52 TO LITCHENBURG. TURN LEFT INTO R505 AND RIGHT BACK TO R52 PROCEED TO BESIESVLEI. TURN RIGHT INTO N14 PASSING THE SANNIESHOF & DELAREYVILLE ON THAT ROUTE. STILL ON THE SAME ROUTE UNTIL YOU REACH A T-JUNCTION TURN RIGHT INTO R34 INTO VRYBURG. TURN LEFT INTO MOLOPE ROAD THEN RIGHT INTO THE TAXI RANK. LOAD AND RETURN ON THE SAME ROUTE BACK TO PRETORIA, ENTER THE TOWN WITH R104 – CHURCH STREET TURN LEFT INTO DF MALAN DRIVE. TURN RIGHT ON BOOM STREET TO THE EAST, TURN RIGHT INTO BLOED STREET. DRIVE INTO THE RANK TO OFF-LOAD AND BACK INTO BLOED STREET TURN LEFT INTO ANDRIES STREET. TURN RIGHT INTO SCHEIDING STREET THEN TURN RIGHT BOSMAN STREET AND LEFT INTO THE RANK.

7.1.1.1 Dairy Mall (Bosmam Str) (Origin), Fetakgomo Rural (Destination) -

GPTSH(PMPTA)2709(1000L051005L10141971)BOSMAN (DAIRY MALL TAXI RANK) APPEL/GA-NKOANA FROM DAIRY MALL CENTRE INTO BOSMAN ST & RIGHT INTO SCHOEMAN ST, TURN LEFT TO N1 NORTH RIGHT TO ZAMBEZI DR LEFT TO MOLOTO RD (R573) PASS MOLOTO ,KWA-MHLANGA, KWAGGAFONTEIN,SIYABUSWA. PROCEED STRAIGHT THROUGH MARBLE HALL PROCEED INTO 1ST ST TURN RIGHT FICUSS ST PROCEED STRAIGHT ON THE GRAVEL ROAD TO APEL (GA-NKOANA) VILLAGE TAXI RANK. BACK ON THE SAME ROUTE TO PRETORIA & RIGHT INTO STORMVOEL RD (M8). LEFT INTO C.R. SWART HIGHWAY & TURN RIGHT INTO M5 SOUTPANBURG RD, PROCEED STRAIGHT INTO BLOED ST, TURN LEFT INTO ANDRIES ST & RJGHT INTO SCHEIDING ST, TURN RIGHT INTO BOSMAN ST & LEFT INTO THE DAIRY MALL CENTRE TAXI RANK. THE PURPOSE FOR DRIVING THROUGH THE STREETS IS TO OFFLOAD. 7.1.1.1 Dairy Mall (Bosmam Str) (Origin), Kimberley Taxi Rank (Destination) -

GPTSH(PMPTA)2710(1000L090011V10141972)FROM DAIRY MALL CENTRE INTO BOSMAN ST TURN LEFT INTO JACOB MARE ST LEFT AGAIN INTO SCHUBART (R101). IT WILL AUTOMATICALLY TURN INTO BEN SCHOEMAN HIGHWAY (R28), OFF RAMP INTO N14 TO THE WEST. INTO R28 PAARDEKRAAL DR. THEN TURN RIGHT INTO MAIN REEF ROAD TTHROUGH RANDFONTEIN TURN RIGHT INTO N12 PASSING THROUGH POTCHESTROOM, KLERKSDORP, WOI MARANSSTAD BLOEMHOF CHRISTIANA, WARRENTON INTO KIMBERLY USING THE FASIEST STREETS

WOLMARANSSTAD, BLOEMHOF, CHRISTIANA, WARRENTON INTO KIMBERLY USING THE EASIEST STREETS TO THE LONG DISTANCE TAXI RANK. BACK ON THE SAME ROUTE TO PRETORIA.

7.1.1.1 Dairy Mall (Bosmam Str) (Origin), Tzaneen (Tzaneen) (Destination) -

GPTSH(PMPTA)2711(1000L05208Q010141973)FROM DAIRY MALL CENTRE TURN LEFT INTO BOSMAN STREET AND RIGHT INTO SCHOEMAN STREET, TURN LEFT INTO N1 TO MOKOPANE (POTGIETERSRUS), PASS MAKOPANE TOWN INTO POLOKWANE THROUHG N1, PROCEED INTO GROBLER STREET, PROCEED INTO R71, PROCEED INTO BOYNE, OFF LOAD AND PROCEED TO HANNEBURG OFFLOAD AND PROCEED INTO MAKGOBASKLOOF, PROCEEED STRAIGHT THROUGH R71 TO TZANEEN AND TURN LEFT INTO AGATTA STREET, TURN RIHGT INTO CLAUDE WEATLEY STREET, TURN RIHGT INTO PICK N' PAY PUSELA TAXI RANK, OFF LOAD AND RETURN BACK THE SAME UNTIL TURN RIHGT INTO M8 STORMVOEL ROAD PRETORIA, TURN LEFT INTO CR SWART HIGH WAY AND TURN RIHGT INTO M5 SOUTPANSBURG, PROCEED STRAIHGT INTO DR. SAVAGE STREET AND RIGHT INTO BLOED STREET, TURN LEFT INTO ANDRIES STREET AND TURN RIGHT INTO SCHEIDING STREET, TURN RIGHT INTO BOSMAN AND LEFT INTO BOSMAN TAXI RANK

ALTERNATIVE ROUTE

FROM DAIRY MALL CENTER TURN LEFT INTO BOSMAN STREET AND RIGHT INTO SCHOEMAN STREET, TURN LEFT INTO N1 NORTH FREE WAY AND PROCEED STRAIGHT, TURN LEFT INTO NABOOMSPRUIT, DRIVE THROUGH N1 TO MOKOPANE PREVIOUSLY CALLED POTGIETERSRUS. PASS MOKOPANE TOWN INTO POLOKWANE THROUGH N1 AND INTO GLOBERLAAR STREET, PROCEED STRAIGHT INTO R56, PROCEED STRAIGHT AND DROP OFF AT GA-SEKGOPO VILLAGE, PROCEED STRAIGHT INTO MOEKETSI VILLAGE, PROCEED STRAIGHT AND TURN LEFT INTO MODJADJI'S KRILL ROUTE, PROCEED AND TURN LEFT INTO GAKGAPANE VILLAGE, DROP OFF, RETURN TO MODJADJI'S KRILL ROUTE, PROCEED AND TURN LEFT INTO GAKGAPANE VILLAGE, DROP OFF, RETURN TO MODJADJI'S KRIAL ROUTE AND PROCEED TO TURN LEFT INTO R526, PROCEED SOUTH WARDS INTO MODJADJI'S KLOOF, PROCEED STRAIGHT AND TURN LEFT INTO DANNIE JOUBERT STREET IN TZANEEN, TURN LEFT INTO AGATHA STREET PROCEED NORTHWARDS, AND TURN RIGHT INTO CLAUDE WHEATLEY STREET, AND TURN NITO PICK N PAY PUSELA TAXI RANK, OFF LOAD AND RETURN BACK THE SAME ROUTE TO PRETORIA AND TURN RIGHT INTO M8 STORMVOEL ROAD, LEFT INTO C.R SWART HIGH WAY AND TURN RIGHT INTO MS SOUTPANSBURG, PROCEED STRAIGHT INTO DR. SAVAGE STREET AND RIGHT INTO BOSMAN STREET, TURN LEFT INTO ADDRIES STREET AND RIGHT INTO SCHEIDING STREET, TURN RIGHT INTO BOSMAN STREET AND TURN LEFT INTO BOSMAN TAXI RANK. THE PURPOSE OF DRIVING THROUGH THE ABOVE

7.1.1.1 Dairy Mall (Bosmam Str) (Origin), Bushbuckridge (Bushbuckridge Rural) (Destination) -

GPTSH(PMPTA)2712(1000L0820AMP10141974)FROM DAIRY MALL CENTRE TURN LEFT INTO BOSMAN STREET AND RIGHT INTO SCHOEMAN STREET, PROCEED STRAIGHT AND PASS THE FOLLOWING TOWNS BROKONSPRUIT, WITBANK, MIDDLEBURG, BELFAST, WATERVAL BOVEN, INTO NELSPRUIT THROUGH N4 AND TURN LEFT INTO GENERAL DAN PIENAAR(R40) AND TURN RIGHT INTO ANDREW STREET AND INTO HERSHAL STREET AND PROCEED INTO ANDREW STREET AND RIGHT INTO GENERAL DAN PIENAAR (R40) INTO WHITE RIVER PROCEED INTO KRUGER PARK STREET AND TURN RIGHT INTO THEO KLEINHANS STREET AND RIGHT INTO THE TAXI RANK. OFFLOAD AND BACK TO THEO KLEINHANS STREET (R538) PROCEED STRAIGHT INTO HAZYVIEW AND THE ROAD TURNS TO R40 AND PROCEED STRAIGHT WITH R40 PASS MARITI ON THE SAME ROUTE INTO BUSHBUCKRIDGE ON THAT ROUTE AND TURN LEFT INTO MAHIA TAXI RANK. PROCEED THROUGH R40 TO ACKON HOEK OFFLOAD AND LOAD BACK.

FROM BUSHBUCKRIDGE

INTO R40 VIA THE SAME ROUTE INTO WHITE RIVER TIL MIDDLEBURG TURN RIGHT TO FONTEIN ROAD. TURN LEFT INTO R555 AND OFFLOAD. TURN LEFT INTO KERK STREET AND PROCEED ON MIDDLEBURG ROAD R555 THEN INTO VOORTREKKER ROAD TURN RIGHT INTO MAIN STREET TURN RIGHT INTO EADIE STREET INTO THE TAXI RANK. BACK ON EADIE STREET AND PROCEED ON R555 INTO N4 TO THE WEST OF PRETORIA. OFFRAM ON R25 TO THE RIGHT. TURN LEFT INTO R104 –CHRUCH STREET AND OFFLOAD INSIDE THE TAXI RANK. PROCEED WITH R104 (CHURCH STREET) THEN TURN LEFT TO N4 INTO PRETORIUS STREET. TURN RIGHT INTO VAN DER WALT STREET OFFLOAD ON THE CORNER OF BLOED STREET AND TURN LEFT INTO BLOED STREET. TURN LEFT INTO SCHUBART STREET AND LEFT INTO JACOB MARE, RIGHT INTO DAIRY MALL TAXI RANK.

ALTERNATIVE ROUTE

FROM BUSHBUCKRIDGE ON R533 AND INTO GRASKOP AND ROCKY RAPID STREET OUT ON R533. TURN LEFT INTO R36 LYDENBURG WITH VILJOEN STREET BACK INTO R36 LYDENBURG WITH VILJOEN STREET BACKINTO R36 LYDENBURG WITH VILJOEN STREET BACK INTO R36 TURN RIGHT R540 TO DULLSTROOM AND ON THE SAME ROUTE TO BELFAST IN VOORTREKKER STREET AND TURN LEFT INTO VERMOOTER STREET (R33) AND **RIGHT INTO N4.**

- 7.1.1.1 Dairy Mall (Bosmam Str) (Origin), Lebowakgomo (Lepelle-Nkumpi Rural) (Destination) -GPTSH(PMPTA)2713(1000L052097V10141976)FROM DAIRY MALL CENTRE INTO BOSMAN ST TURN RIGHT INTO SCHOEMAN ST, TURN LEFT INTO N1 NORTH & PROCEED STRAIGHT TURN RIGHT R55 TO CONDRINGTON PASSING SETTLERS, TUINPLAAS, ROEDTAN, OFFLOAD ZEBIDIELA TAXI RANK. PROCEED TO LEBOWAKGOMO[ZONE F] TAXI RANK OFFLOAD & PROCEED TO[ZONEO A] TAXI RANK. BACK ON THE SAME ROUTE TO PRETORIA & RIGHT INTO STORMVOEL RD (M8). LEFT INTO C.R. SWART HIGHWAY & TURN RIGHT INTO M5 SOUTPANBURG RD, PROCEED STRAIGHTINTO BLOED ST, TURN LEFT INTO ANDRIES ST & RJGHT INTO SCHEIDING ST, TURN RIGHT INTO BOSMAN ST & LEFT INTO THE DAIRY MALL CENTRE TAXI RANK. THE PURPOSE FOR DRIVING THROUGH THE STREETS IS TO OFFLOAD.
- 7.1.1.1 Dairy Mall (Bosmam Str) (Origin), Giyani Taxi Rank (Destination) -GPTSH(PMPTA)2715(1000L05001EP10141977)FROM DAIRY MALL CENTRE TURN INTO BOSMAN STREET & RIGHT INTO SCHOEMAN STREET, TURN LEFT INTO N1 NORTH FREEWAY & PRCEED STRAIGHT, TURN LEFT INTO NABOOMSPRUIT, DRIVE THROUGH N1 TO MOKOPANE (POTGIETERSRUS). PASS MOKOPANE TOWN TO POLOKWANE ON N1 STILL. INTO GROBELAAR STREET, TURN LEFT INTO R81 PROCEED STRAIGHT INTO THABAMOOPO, TURN RIGHT TO R36 & LEFT TO R81. STRAIGHT TO GIYANI TOWN TURN RIGHT INTO MAIN STREET RIGHT INTO THE GIYANI TAXI RANK. BACK ON THE SAME ROUTE TO PRETORIA & RIGHT INTO STORMVOEL RD (M8). LEFT INTO C.R. SWART HIGHWAY & TURN RIGHT INTO M5 SOUTPANBURG RD, PROCEED STRAIGHTINTO BLOED ST, TURN LEFT INTO ANDRIES ST & RJGHT INTO SCHEIDING ST, TURN RIGHT INTO BOSMAN ST & LEFT INTO THE DAIRY MALL CENTRE TAXI RANK. THE PURPOSE FOR DRIVING THROUGH THE STREETS IS TO OFFLOAD.
- 7.1.1.1 Dairy Mall (Bosmam Str) (Origin), Ladybrand (Ladybrand) (Destination) -
 - GPTSH(PMPTA)2716(1000L072012T10141978)BOSMAN (DAIRY MALL TAXI RANK)- FICKSBURG START AT DAIRY MALL CENTRE SITUATED ON C/O BOSMAN STREET AND JACOB MARE STREET. DRIVE INTO BOSMAN STREET TURN LEFT INTO JACOB MARE STREET THEN TURN LEFT AGAIN INTO R101 0 SCHUBART STREET. IT WILL AUTOMATICALLY TURN INTO R28 – BEN SCHOEMAN HIGHWAY TURN LEFT INTO N3 AND TURN RIGHT INTO N12 AND TURN LEFT INTO R59 PROCEED STRAIGHT PASS VEREENIGING AND TURN LEFT INTO R716, TURN RIGHT INTO R82, THEN LEFT INTO R57 PASS HEILBRON TO PIETERSTEIN AND RIGHT INTO R707 PASS LENDLEY AND ARLINGTON INTO N5 AND RIGHT INTO R70 TO ROSENDAAL TAOWN RIGHT INTO R26 AND TURN LEFT INTO EINDE STREET AND LEFT INTO FICKSBURG TAXI RANK. OFFLOAD AND LOADBACK ON THE SAME ROUTE BACK TO PRETORIA, ENTER THE TOWN WITH R101 – POTGIETER STREET. TURN RIGHT INTO BOOM STREET TO THE EAST, TURN RIGHT INTO BLOED STREET. DRIVE INTO THE RANK TO OFFLOAD AND BACK INTO BLOED STREET TURN LEFT INTO ANDRIES STREET. TURN RIGHT INTO SCHEDING STREET THEN TURN RIGHT INTO BOSMAN STREET AND LEFT INTO THE TAXI RANK.

ALTERNATIVE ROUTE

FROM PETURS STEYN PROCEED ON R57 REITZ AND TURN RIGHT INTO R26 TO BETHLEHAEM THEN PROCEED THROUGH KLOOF ROAD TO R26 INTO FOURIESBURG. PASS FOURISBURG THROUGH R26 TO FICKSBURG. ALTERNATIVE:

START AT DAIRY MALL CENTER SITUATED ON BOSMAN STREET AND JACOB MARE STREET. DRIVE INTO BOSMAN STREET TURN LEFT INTO JACOB MARE STREET AND TURN LEFT AGAIN INTO R101 SCHUBART STREET.

IT WILL AUTOMATICALLY TURN INTO R28-BEN SCHOEMAN HIGH WAY THEN TURN LEFT INTO N3 AND TURN RIGHT INTO N12 AND TURN LEFT INTO R59 PROCEED STRAIGHT AND PASS VEREENIGING AND TURN LEFT INTO R716, TURN RIGHT INTO R82, THEN LEFT INTO R57 PASS HEILBRON TO PIETER STEIN AND RIGHT INTO R707 PASS LENDLEY AND ARLINGTON INTO N5 AND RIGHT INTO R70 TO ROSENDAAL TOWN AND TURN RIGHT INTO R26 AND TURN LEFT INTO EINDE STREET AND LEFT INTO FICKSBURG TAXI RANK. OFF LOAD AND LOAD BACK ON THE SAME ROUTE BACK TO PRETORIA, ENTER THE TOWN WITH THE R101 POTGIETER STREET. TURN RIGHT ON BOOM STREET TO THE EAST, TURN RIGHT INTO BLOED STREET. DRIVE INTO THE RANK TO OFF LOAD AND BACK TO BLOED STREET TURN LEFT INTO ANDRIES STREET. TURN RIGHT INTO SCHEINDING STREET THEN TURN RIGHT INTO BOSMAN STREET AND LEFT INTO THE RANK.

ALTERNATIVE:

FROM PETRUS STEYN PROCEED ONR57 REITZ AND TURN RIGHT INTO R26 TO BETHLEHEM THEN PROCEED THROUGH KLOOF ROAD TO R26 INTO FOURIESBURG. PASS FOURIESBURG THROUGH R26 TO FICKSBURG.

7.1.1.1 Dairy Mall (Bosmam Str) (Origin), GERMISTON STATION MAIN TAXI RANK (Destination) -GPTSH(PMPTA)2703(1000L01001N310141980)FROM DAIRY MALL CENTRE INTO BOSMAN ST TURN LEFT INTO JACOB MARE ST LEFT AGAIN INTO SCHUBART (R101). IT WILL AUTOMATICALLY TURN INTO BEN SCHOEMAN HIGHWAY (R28), OFF RAMP INTO N3 & OFFRAMP TO M2. TURN RIGHT INTO REFINERY RD TURN LEFT INTO JACK ST & WILL PROCEED INTO PARK AVE & TURN RIGHT INTO RAILWAY ST & LEFT INTO GERMISTON TAXI RANK. RETURN BACK TO PRETORIA. INTO 1ST AVE TURN RIGHT INTO LELLPOIDT ST TURN LEFT INTO PARK

PROCEED INTO JACK ST INTO M2 THEN INTO N3 NORTH. JOIN N1 NORHT INTO R28(BEN SCHOEMAN HIGHWAY) INTO R101 POTGIETER ST, TURN RIGHT INTO BOOM ST INTO BLOED ST TURN LEFT INTO ANDRIES ST. TURN RIGHT INTO SCHEIDING ST THEN RIGHT INTO BOSMAN ST & LEFT INTO DAIRY MALL TAXI RANK.

- 1) AOGPGP0111998 2) AB MOKOENA 8409146114082 0
- 4) LGPGP0119035 Renewal of OL
- 6)
- 7.1.) Proposed List of Routes
- 7.1.1.) Minibus taxi-type service
- 7.1.1.1. MARABASTAD MAIN TAXI RANK (Origin), HAMMANSKRAAL/(TEMBA CITY) MAIN TAXI RANK (Destination) -GPTSHGSHTA1201(1001IF1001MW00052375)FROM MARABASTAD TAXI RANK, LOAD, PROCEED TO SEVENTH STREET. TURN RIGHT INTO BLOED STREET, TURN RIGHTI INTO D.F. MALAN STREET, PROCEED AND TURN LEFT INTO PAULKRUGER STREET TURN RIGHT INTO (ROSSLYN ROAD) R101, PROCEED AND TURN LEFT TO HAMMANSKRAAL ROAD, OFFLOAD, , , PROCEED AND TURN LEFT INTO KUDUBE ROAD, PROCEED AND TURN RIGHT INTO JUBILEE ROAD, OFFLOAD, PROCEED TO TEMBA CITY SHOPPING CENTRE TEMPORARY ALLOCATED RANK, OFFLOAD, RETURN BACK TO JUBILEE ROAD AND TURN LEFT INTO KUDUBE ROAD. PROCEED AND TURN RIGHT INTO R101, PASS HAMMANSKRAAL TAXI RANK, PROCEED WITH R101 UNTIL ROSSLYN ROAD, OFFLOAD AND LOAD, PROCEED AND TURN LEFT INTO PAUL KRUGER STREET, OFFLOAD AND LOAD, PROCEED TO WONDERBOOM OFFLOAD AND LOAD, PROCEED AND TURN RIGHT INTO D.F MALAN STREET, OFFLOAD AND LAOD, TURN LEFT INTO BOOM STREET, OFFLOAD, PROCEED AND TURN RIGHT INTO SCHURBART STREET, OFFLAOD, PROCEED AND TURN LEFT INTO VERMULEN STREET, OFFLOAD, PROCEED AND TURN LEFT INTO BEATRIX STREET, OFFLOAD, TURN LEFT INTO PROES STREET, PROCEED AND TURN RIGHT INTO DU TOIT STREET, PROCEED AND TURN LEFT INTO BLOED STREET, PROCEED AND TURN RIGHT INTO VADERWALDT STREET, PROCEED AND ENTER BLOED STREET TAXI RANK, OFFLOAD AND LOAD NO LOADING OF PASSENGERS ON RETURN TRIP AT HAMMANSKRAAL TAXI RANK AND ON THE ROUTE IN HAMMANSKRAAL.
- 7.1.1.2. BAZAAR MAIN TAXI RANK (Origin), MAKAPANSTAD MAIN TAXI RANK (Destination) -GPTSHGSHTA1202(1000KN1000K700052377)FROM BAZAAR TAXI RANK,LOAD, PROCEED TO SEVENTH STREET,PROCEED AND TURN LEFT INTO BOOM STREET,PROCEED AND TURN LEFT INTO PAUL KRUGER STREET, PROCEED TO WONDERBOOM, OFFLOAD AND LOAD, PROCEED AND TURN LEFT INTO ROSSLYN ROAD, TURN RIGHT INTO SOUTPAN ROAD,OFFLOAD AND LOAD, PROCEED TO BLOCK R,OFFLOAD AND LOAD,PROCEED TO BLOCK V,OFFLOAD AND LOAD, PROCEED TO MOTLE, OFF LOAD AND LOAD, PROCEED TO SWARTDAM, OFF LOAD AND LOAD, PROCEED TO MAKAPANSTAD TAXI RANK, OFF LOAD AND LOAD.

RETURN BACK THE SAME ROUTE TO BAZAAR.

- 7.1.1.3. MARABASTAD MAIN TAXI RANK (Origin), HAMMANSKRAAL/(TEMBA CITY) MAIN TAXI RANK (Destination) -GPTSH(GSHTA)1201(1001IF1001MW00054321)FROM MARABASTAD TAXI RANK, LOAD, PROCEED TO SEVENTH STREET, TURN RIGHT INTO BLOED STREET, TURN RIGHTI INTO D.F. MALAN STREET, PROCEED AND TURN LEFT INTO PAULKRUGER STREET TURN RIGHT INTO (ROSSLYN ROAD) R101, PROCEED AND TURN LEFT TO HAMMANSKRAAL ROAD, OFFLOAD, , , PROCEED AND TURN LEFT INTO KUDUBE ROAD, PROCEED AND TURN RIGHT INTO JUBILEE ROAD, OFFLOAD, PROCEED TO TEMBA CITY SHOPPING CENTRE TEMPORARY ALLOCATED RANK, OFFLOAD, RETURN BACK TO JUBILEE ROAD AND TURN LEFT INTO KUDUBE ROAD, PROCEED AND TURN RIGHT INTO R101, PASS HAMMANSKRAAL TAXI RANK, PROCEED WITH R101 UNTIL ROSSLYN ROAD, OFFLOAD AND LOAD, PROCEED AND TURN LEFT INTO PAUL KRUGER STREET, OFFLOAD AND LOAD, PROCEED TO WONDERBOOM OFFLOAD AND LOAD, PROCEED AND TURN RIGHT INTO D.F MALAN STREET, OFFLOAD AND LAOD, TURN LEFT INTO BOOM STREET, OFFLOAD, PROCEED AND TURN RIGHT INTO SCHURBART STREET, OFFLAOD, PROCEED AND TURN LEFT INTO VERMULEN STREET, OFFLOAD, PROCEED AND TURN LEFT INTO BEATRIX STREET, OFFLOAD, TURN LEFT INTO PROES STREET, PROCEED AND TURN RIGHT INTO DU TOIT STREET, PROCEED AND TURN LEFT INTO BLOED STREET, PROCEED AND TURN RIGHT INTO VADERWALDT STREET, PROCEED AND ENTER BLOED STREET TAXI RANK, OFFLOAD AND LOAD. NO LOADING OF PASSENGERS ON RETURN TRIP AT HAMMANSKRAAL TAXI RANK AND ON THE ROUTE IN HAMMANSKRAAL.
- 7.1.1.4. BAZAAR MAIN TAXI RANK (Origin), MAKAPANSTAD MAIN TAXI RANK (Destination) -GPTSH(GSHTA)1202(1001TA1001T400054323)FROM BAZAAR TAXI RANK,LOAD, PROCEED TO SEVENTH STREET,PROCEED AND TURN LEFT INTO BOOM STREET,PROCEED AND TURN LEFT INTO PAUL KRUGER STREET, PROCEED TO WONDERBOOM, OFFLOAD AND LOAD, PROCEED AND TURN LEFT INTO ROSSLYN ROAD, TURN RIGHT INTO SOUTPAN ROAD,OFFLOAD AND LOAD, PROCEED TO BLOCK R,OFFLOAD AND LOAD,PROCEED TO BLOCK V,OFFLOAD AND LOAD, PROCEED TO MOTLE, OFFLOAD AND LOAD, PROCEED TO SWARTDAM, OFFLOAD AND LOAD, PROCEED TO MAKAPANSTAD TAXI RANK, OFFLOAD AND LOAD.

RETURN BACK THE SAME ROUTE TO BAZAAR.

 24 MATHABE BLOCK, BOSPLAAS, MORETELE, 0402 GAMOKONE STINKWATER HAMMANSKRAAL TAXI ASSOCIATION.

Gazette Number: GPGTSHW 606 (14 Aug 2012)

^{5) 1} x 14 (Seating)

7.1.1.5. BLOED STREET TAXI RANK (Origin), STINKWATER (Destination) -

GPTSHGSHTA1203(10010510017500054683)FROM BLOED STREET MAIN TAXI RANK,LOAD, PROCEED AND TURN RIGHT INTO PAUL KRUGER STREET, OFFLOAD AND LOAD, PROCEED TO WONDERBOOM, OFFLOAD AND LOAD, PROCEED INTO ONDERSTEPOORT, INTO LEFT INTO ROSSLYN ROAD, TURN RIGHT INTO ROSSLYN ROAD, OFFLOAD AND LOAD, TURN RIGHT INTO SOUTPAN ROAD,PROCEED TO BLOCK R, OFFLOAD AND LOAD, TURN RIGHT INTO KUDUBE ROAD, OFFLOAD AND LOAD, PROCEED TO BLOCK T, OFFLOAD AND LOAD, PROCEED TO F4, PROCEED TO EERSTERUS, OFFLOAD AND LOAD, PROCEED TO MOGOGELO, OFFLOAD AND LOAD, PROCEED TO STINKWATER, OFFLOAD AND LOAD, PROCEED TO REFENTSE RDP SETLEMENT, OFFLOAD AND LOAD, PROCEED TO DILOPYE SUURMAN SKAMPANENG, OFF LOAD AND LOAD, PROCEED TO KANANA OFFLAOD AND LAOD.

RETURN BACK THE SAME WAY TO BLOED STREET MAIN TAXI I RANK.

- 1) AOGPGP0112010 2) MJ NAPO 7605295317084
- 4) LGPGP0160026 Replacement of Vehicle
- 6)
- GPGP0160026 Replacement of Ve

MAMELODI ÁMALGAMATED TÁXI ASSOCIÁTION 5) 1 x 15 (Seating)

3) 21327 EXT 3, MAMELODI EAST, TSHWANE, 0122

Gazette Number: GPGTSHW 606 (14 Aug 2012)

- 7.1.) Proposed List of Routes
- 7.1.1.) Minibus taxi-type service
- 7.1.1.1. DENNEBOOM STATION MAIN TAXI RANK (Origin), PRETORIA BLOED STREET MAIN TAXI RANK (Destination) -GPTSHMATA1901(1001MY10010L00052037)FROM DENNEBOOM/MAMELODI EAST TAXI RANK, LOAD, TURN LEFT INTO TSAMAYA ROAD,PROCEED TO WATLOO ROAD, TURN RIGHT INTO OLD PRETORIA ROAD, PROCEED INTO CHURCH STREET, PROCEED AND TURN LEFT INTO PRINSLOO STREET,TURN RIGHT INTO PRETORIUS STREET, TURN RIGHT INTO VANDER WALT STREET, PROCEED AND TURN RIGHT INTO BLOED STREET TAXI RANK, OFFLOAD AND LOAD. OFFLOAD AND LOAD ALL THE WAY.

RETURN ROUTE:

FROM BLOED STREET MAIN TAXI RANK, LOAD, TURN RIGHT INTO PRINSLOO STREET, PROCEED AND TURN LEFT INTO VERMELEUN STREET, PROCEED INTO CHURCH STREET, PROCEED TO OLD PRETORIA ROAD, PROCEED AND TURN LEFT INTO WATLOO ROAD, TURN INTO ZASM STREET, TURN INTO MASAKHANE ROAD, PROCEED AND ENTER DENNEBOOM/ MAMELODI EAST TAXI RANK, OFFLOAD AND LOAD ALL THE WAY.

7.1.1.2. DENNEBOOM\MAMELODI MAIN TAXI RANK (Origin), PRETORIA CBD (Destination) -

GPTSHMATA1901A1(1001MY1001OL00052038)ALTERNATIVE 1. FROM DENNEBOOM STATION MAIN TAXI RANK, PROCEED AND JOIN PRETORIUS STREET, COLBAYN, PROCEED AND TURN LEFT INTO HEMILTON ROAD, TURN RIGHT IN EASLYN STREET, PROCEED TO SUNNYSIDE, JOIN SKINNER STREET, TURN RIGHT VAN DER WALT STRET, PROCEED INTO BLOED STREET, PROCEED TO BLOED STREET MAIN TAXI RANK, OFFLOAD ONLY,

RETURN ROUTE:

FROM BLOED STREET MAIN TAXI RANK, TURN RIGHT INTO BOOM STREET, TURN RIGHT INTO PRINSLOO STREET, LOAD, PROCEED AND TURN LEFT INTO SCHOEMAN STREET, PROCEED STRAIGHT INTO N4 EAST, TURN LEFT INTO WATERMEYER STREET, PROCEED STRAIGHT INTO WATLOO ROAD, PROCEED AND TURN LEFT INTO ZASM STREET, PROCEED AND TURN RIGHT INTO MASAKHANE STREET, PROCEED AND ENTER DENNEBOOM STATION MAIN TAXI RANK. OFFLOAD AND LOAD.

7.1.1.3. DENNEBOOM STATION MAIN TAXI RANK (Origin), BOSMAN STATION TAXI RANK (Destination) -GPTSHMATA1902(1001MY1001K100052041)FROM DENNEBOOM STATION MAIN TAXI RANK, LOAD, PROCEED STRAIGHT INTO MASAKHANE ROAD, PROCEED STRAIGHT INTO WATLOO ROAD, PROCEED STRAIGHT INTO WATERMEYER ROAD, PROCEED AND TURN RIGHT INTO N4 WEST, PROCEED STRAIGHT INTO PRETORIUS STREET, PROCEED AND TURN LEFT INTO GORDON ROAD, LOAD AND OFFLOAD, PROCEED AND TURN RIGHT INTO DUNCAN STREET, OFFLOAD ONLY, PROCEED AND TURN RIGHT INTO LYNWOOD ROAD, LOAD AND OFFLOAD, PROCEED AND TURN RIGHT INTO PARK STREET, OFFLOAD, PROCEED AND PASS LOFTUS STADIUM, PROCEED AND TURN LEFT INTO ANDRIES STREET OFFLOAD PROCEED AND TURN RIGHT INTO BOSMAN STATION MAIN TAXI RANK, LOAD AND OFFLOAD.

RETURN USING SAME ROUTE:

7.1.1.4. DENNEBOOM/MAMELODI EAST TAXI RANK (Origin), MARABASTAD VIA GEZINA/SOUTPAN/CHAMBELIN (Destination) - GPTSHMATA1903(1001MY1001IF00052042)(A) FROM DENNEBOOM TAXI RANK, LOAD, TURN LEFT INTO TSAMAYA ROAD, PROCEED TO STORMVEOL ROAD, PROCEED TO MICHAEL BRINK STREET, TURN LEFT INTO D.F. MALAN, TURN RIGHT INTO H.F VERWOED DRIVE, PROCEED AND TURN RIGHT INTO DR SALVAGE ROAD, PROCEED TURN LEFT INTO BLOED STREET, PROCEED TURN RIGHT INTO JERUSALEM STREET, PROCEED AND ENTER JERUSALEM TAXI RANK, OFFLOAD AND LOAD ALL THE WAY.

RETURN ROUTE:

FROM JERUSALEM TAXI RANK, LOAD, PROCEED TO BOOM STREET, PROCEED AND TURN LEFT INTO DR SALVAGE STREET, PROCEED AND TURN LEFT INTO VOORTREKKER ROAD, PROCEED TURN RIGHT INTO FREDERIKA STREET, PROCEED AND STURN RIGHT INTO FRATES STREET, PROCED AND TURN LEFT INTO MICHAEL BRIK, PROCEED TO STORMVOEL ROAD, PROCEED AND TURN RIGHT INTO MASAKHANE ROAD, PROCEED AND TURN RIGHT INTO ZASM STREET, TURN RIGHT INTO MASAKHANE STREET, PROCEED AND ENTER DENNEBOOM TAXI RANK, OFFLOAD AND LOAD ALL THE WAY.

7.1.1.5. DENNEBOOM/MAMELODI EAST TAXI RANK (Origin), MARABASTAD VIA GEZINA/SOUTPAN/CHAMBELIN (Destination) - GPTSHMATA1903A1(1001MY1001IF00052044)FROM DENNEBOOM TAXI RANK, LOAD, TURN LEFT INTO TSAMAYA ROAD, PROCEED TO STORMVOEL, PROCEED AND TURN LEFT INTO SOUTPAN ROAD, PROCEED TO BLOED STREET, OFFLOAD ONLY, TURN RIGHT INTO JERUSALEM STREET, PROCEED AND ENTER JERUSALEM TAXI RANK, OFFLOAD AND LOAD ALL THE WAY. RETURN ROUTE:

FROM JERUSALEM TAXI RANK, LOAD, TURN RIGHT INTO BOOM STREET, PROCEED TO DR SALVAGE, PROCEED TO SOUTPAN ROAD, PROCEED AND TURN LEFT INTO SOUTPAN, PROCEED INTO MICHAEL BRINK, PROCEED TO STORMVOEL, PROCEED TO MASAKHANE ROAD, PROCEED AND TURN RIGHT INTO ZASM STREET, TURN RIGHT INTO MASAKHANE STREET, PROCEED AND ENTER DENNEBOOM TAXI RANK, OFFLOAD AND LOAD ALL THE WAY.

7.1.1.6. DENNEBOOM/MAMELODI EAST TAXI RANK (Origin), MARABASTAD VIA GEZINA/SOUTPAN/CHAMBELIN (Destination) - GPTSHMATA1903A2(1001MY1001IF00052045)FROM DENNEBOOM TAXI RANK, TURN RIGHT INTO TSAMAYA ROAD, PROCEED TO STORMVOEL ROAD,PROCEED TO MICHAEL BRINK, TURN LEFT INTO CHAMBERLIAN ROAD, PROCEED TURN RIGHT INTO SOUTPAN ROAD,PROCEED TO BLOED STREET, OFFLOAD ONLY, TURN RIGHT INTO JERUSALEM STREET, PROCEED AND ENTER JERUSALEM TAXI RANK, OFFLOAD AND LOAD ALL THE WAY.

RETURN ROUTE:

FROM JERUSALEM TAXI RANK, LOAD, TURN RIGHT INTO BOOM STREET, PROCEED TO DR SALVAGE, PROCEED TO SOUTPAN ROAD, PROCEED AND TURN LEFT INTO SOUTPAN, PROCEED TO STORMVOEL, PROCEED TO MASAKHANE ROAD, PROCEED AND TURN RIGHT INTO ZASM STREET, TURN RIGHT INTO MASAKHANE STREET, PROCEED AND ENTER DENNEBOOM TAXI RANK, OFFLOAD AND LOAD ALL THE WAY

7.1.1.7. DENNEBOOM/MAMELODI EAST TAXI RANK (Origin), MARABASTAD VIA GEZINA/SOUTPAN/CHAMBELIN (Destination) - GPTSHMATA1903A3(1001MY1001IF00052051)FROM MAMELODI EAST TAXI RANK, LOAD, TURN LEFT INTO TSAMAYA ROAD, TURN RIGHT INTO CROSS ROAD, PROCEED INTO LEDWABA STREET, PROCEED INTO SIBANDA STREET, TURN RIGHT INTO TSAMAYA ROAD, PASS DENNEBOOM TAXI RANK, PROCEED TO STORMVEOL ROAD, PROCEED TO MICHAEL BRINK STREET, TURN LEFT INTO D.F. MALAN, TURN RIGHT INTO H.F VERWOED DRIVE, PROCEED AND TURN RIGHT INTO DR SALVAGE ROAD, PROCEED TURN LEFT INTO BLOED STREET, PROCEED TURN RIGHT INTO JERUSALEM STREET, PROCEED AND ENTER JERUSALEM TAXI RANK, OFFLOAD AND LOAD ALL THE WAY.

RETURN ROUTE:

FROM JERUSALEM TAXI RANK, LOAD, PROCEED TO BOOM STREET, PROCEED AND TURN LEFT INTO DR SALVAGE STREET, PROCEED AND TURN LEFT INTO VOORTREKKER ROAD, PROCEED TURN RIGHT INTO FREDERIKA STREET, PROCEED AND TURN RIGHT INTO FRATES STREET, PROCEED AND TURN LEFT INTO MICHAEL BRINK, PROCEED TO STORMVOEL ROAD, PROCEED AND TURN RIGHT INTO MASAKHANE ROAD, PROCEED INTO TSAMAYA ROAD, TURN LEFT INTO SIBANDA STREET, TURN RIGHT INTO LEDWABA STREET, PROCEED INTO CROSS ROAD, PROCEED AND TURN LEFT INTO TSAMAYA ROAD, PROCEED AND ENTER MAMELODI EAST TAXI RANK, OFFLOAD AND ALL THE WAY.

7.1.1.8. DENNEBOOM/MAMELODI EAST TAXI RANK (Origin), MARABASTAD VIA GEZINA/SOUTPAN/CHAMBELIN (Destination) - GPTSHMATA1903A4(1001MY1001IF00052052)FROM MAMELODI EAST TAXI RANK, LOAD, TURN LEFT INTO TSAMAYA ROAD, TURN RIGHT INTO CROSS ROAD, PROCEED INTO LEDWABA STREET, PROCEED INTO SIBANDA STREET, TURN RIGHT INTO TSAMAYA ROAD, PASS DENNEBOOM TAXI RANK, PROCEED TO STORMVEOL ROAD, TURN LEFT INTO SOUTPAN ROAD, PROCEED TO DR SALVAGE ROAD, PROCEED STRAIGHT INTO BLOED STREET, OFFLOAD AND LOAD, PROCEED AND TURN RIGHT INTO JERUSALEM STREET, PROCEED AND ENTER MARABASTAD MAIN TAXI RANK, OFFLOAD AND LOAD.

RETURN USING SAME ROUTE

7.1.1.9. NELLMAPIUS TAXI RANK (Origin), MARABASTAD\JERUSELEM TAXI RANK (Destination) -GPTSHMATA1904(1000PO1001IF00052069)FROM NELLMAPIUS TOWNSHIP MAIN TAXI RANK, LOAD, PROCEED TO ALWYN STREET, TURN RIGHT INTO OLD PRETORIA STREET, TURN RIGHT INTO HANS STRYDOM, TURN RIGHT INTO N4 WEST, PROCEED TO PRETORIUS STREET, PROCEED AND TURN RIGHT INTO BOSMAN STREET,PROCEED TURN LEFT INTO BLOEDSTREET, PROCEED TURN RIGHT INTO JERUSALEM STREET, PROCEED AND ENTER JERUSALEM TAXI RANK, OFFLOAD AND LOAD.

RETURN ROUTE:

FROM JERUSALEM TAXI RANK, LOAD, PROCEED TO BOOM STREET, PROCEED AND TURN RIGHTY INTO ANDRIES STREET, PROCEED AND TUR NLEFT INTO SCHOEMAN STREET, PROCEED TO N2 EAST, PROCEED, TURN HANS STRYDOM STREET, PROCEED AN D TURN LEFT INTO OLD PRETORIA ROAD, PROCEED AND TURN ALWYN STREET, PROCEED AND ENTER NELLMAPIUS TOWN, OFFLAOD AND LOAD ALL THE WAY.

7.1.1.1 NELLMAPIUS MAIN TAXI RANK (Origin), PRINSLOO TEMPORARY ALLOCATED TAXI RANK (Destination) -GPTSHMATA1905(1000PN1000LT00052070)FROM NELLMAPIUS MAIN TAXI RANK, LOAD, PROCEED TO ALWYN STREET, TURN RIGHT INTO OLD PRETORIA ROAD, PROCEED TO CHURCH STREET, PROCEED AND TUR NLEFT IJNTO PRINSLOO STREET, TURN RIGHT INTO PRETORIA STREET, PROCEED AND TURN RIGHT INTO VANDERWALT STREET, PROCEED TO BLOED TAXI RANK, OFFLOAD, PROCEED AND TURN RIGHT INTO BOOM STREET, PROCEED INTO PRINSLOO STREET, AND ENTER PRINSLOO STREET TEMPORARY RANK, OFFLOAD AND LOAD ALL THE WAY.

RETURN ROUTE:

FROM PRINSLOO STREET TEMPORARY TAXI RANK, LOAD, PROCEED AND TURN LEFT INTO CHURCH STREET, PROCEED TO OLD PRETORIA ROAD, PROCEED AND TURN LEFT INTO ALWYN STREET, AND ENTER NELLMAPIUS TAXI RANK, OFFLOAD AND LOAD ALL THE WAY.

7.1.1.1 NELLMAPIUS MAIN TAXI RANK (Origin), BOSMAN STATION TAXI RANK (Destination) -GPTSHMATA1906(1000PN10012J00052071)FROM NELLMAPIUS TAXI RANK, LOAD, PROCEED TO ALWYN STREET, TURN LEFT INTO LESEDI STREET, PROCEED TO OLD PRETORIA ROAD, TURN LEFT INTO SIMON VERMOTEN, PROCEED AND TURN RIGHT INTO N4, PROCEED TO PRETORIUS STREET, TURN LEFT INTO PAUL KRUGER STREET,TURN RIGHT INTO SCHIDING STREET,PROCEED TO BOSMAN STATION, OFFLOAD,

RETURN BY TURNING RIGHT INTO JACOB MAREE STREET, TURN RIGHT INTO SCHOEMAN STREET, BACK INTO N4 EAST, PROCEED TURN LEFT INTO SIMON VERMOTEN, PROCEED AND TURN RIGHT INTO OLD PRETORIA ROAD, PROCEED AND ENTER NELLMAPIUS TAXI RANK, OFFLOAD AND LOAD ALL THE WAY.

7.1.1.1 NELLMAPIUS MAIN TAXI RANK (Origin), PRETORIA BLOED STREET MAIN TAXI RANK (Destination) -GPTSHMATA1907(1000PN10010L00052072)FROM NELLMIPIUS TAXI RANK, LOAD, PROCEED INTO ALWYN STREET, TURN RIGHT INTO OLD PRETORIA ROAD, PROCEED AND TURN LEFT INTO WATERMEYER ROAD, PROCEED AND TURN RIGHT INTO N4 WEST, PROCEED TO PRETORIA STREET, PROCEED AND TURN RIGHT INTO BEATRICE STREET, PROCEEDAND TURN LEFT INTO DR SALVAGE ROAD, PROCEED TO BLOED STREET, OFFLOAD AND LOAD ALL THE WAY.

RETURN ROUTE:

FROM BLOED STREET, LOAD, TURN RIGHT INTO BOOM STREET, PROCEED AND TURN RIGHT INTO PRINSLOO STREET, PROCEED AND TURN RIGHT INOT PRINSLOO STREET, PROCEED AND TURN LEFT INTO WATERMEYER ROAD, PROCEED AND TURN RIGHT INTO PRETORIA ROAD, PROCEED AND TURN LEFT INTO ALWYN STREET, PROCEED AND ENTER NELLMAPIUS TAXI RANK, OFFLOAD AND LOAD ALL THE WAY.

7.1.1.1 NELLMAPIUS MAIN TAXI RANK (Origin), PRETORIA BLOED STREET MAIN TAXI RANK (Destination) -GPTSHMATA1907A1(1000PN10010L00052073)FROM NELLMIPIUS TAXI RANK, LOAD, PROCEED ALWYN STREET, TURN RIGHT INTO OLD PRETORIA ROAD, PROCEED TRURN RIGHT INTO SILVERTON OAKLAND ROAD, PROCEED TO STORMVOEL ROAD, PROCEED TO MICHAEL BRINK ROAD, PROCEED AND TURN LEFT INTO H.F. VERWOED DRIVE, PROCEED AND TURN RIGHT INTO DOCTOR SAVAGE ROAD, PROCEDD TO BLOED STREET RANK OFFLOAD AND LOAD ALL THE WAY.

RETURN ROUTE:

FROM BLOED STREET TAXI RANK, TURN RIGHT INTO BOOM STREET, PROCEED TO DR SALVAGE ROAD, TURN LEFT INOT VOORTREKKER ROAD, PROCEED TURN RIGHT INTO FREDERIKA STREET, PROCEED AND TURN RIGHT INTO FRATES DRIVE, TURN LEFT INTO MICHAEL BRINK STREET, PROCEED TO STORMVOEL ROAD, PROCEED AND TURN RIGHT INTO SILVERTON AUCKLAND ROAD, PROCEED AND TURN RIGHT INTO PRETORIA ROAD, PROCEED AND TURN LEFT INTO ALWYN ROAD, PROCEED AND ENTER NELLMAPIUS TAXI RANK, OFFLOAD AND LOAD ALL THE WAY.

7.1.1.1 DENNEBOOM STATION MAIN TAXI RANK (Origin), BUFFERZONE/IKAGENG/PHOMOLONG/MAMELODI EXTENSION 6 TEMPORARY ALLOCATED TAXI RANK (Destination) -GPTSHMATA1908(1001MY1000GX00052074)FROM DENNEBOOM STATION MAIN TAXI RANK, LOAD, TURN RIGHT INTO TSAMAYA ROAD PROCEED INTO SERAPENG STREET, PASS MAMELODI DAY HOSPITAL PROCEED ,TURN LEFT INTO MOTIMALENYORA STREET, DROP OFF AND LOAD,PROCEED AND TURN RIGHT INTO POLOMETSI STREET, DROP OFF AND LOAD,TURN RIGHT INTO MOLOKOLOKO STREET DROP OFF AND LOAD ,PROCEED TURN RIGHT INTO HINTER LAND DRIVE,PROCEED AND PASS HANS STRYDOM ROAD, DROP OFF AND LOAD,PROCEED AND CHANGE INTO MOHWELERENG STREET PROCEED UP TO HANS STRYDOM ROAD DROP OFF AND LOAD.

RETURN BACK USING THE SAME ROUTES LOAD.

7.1.1.1 DENNEBOOM STATION MAIN TAXI RANK (Origin), SHELL GARAGE\PHOMOLONG\EXT 6 TEMPORARY ALLOCATED TAXI RANK (Destination) - GPTSHMATA1909(1001MY1000GX00052075)FROM DENNEBOOM STATION MAIN TAXI RANK, LOAD, TURN RIGHT INTO TSAMAYA ROAD PROCEED AND TURN RIGHT INTO HINTER LAND DRIVE PROCEED AND PASS HANS STRYDOM ROAD, DROP OFF AND LOAD,PROCEED AND CHANGE INTO MOHWELERENG STREET PROCEED UP TO HANS STRYDOM ROAD DROP OFF AND LOAD.

RETURN1:

FROM MAHWELERENG TURN LEFT INTO HANS STRYDOM ROAD, PROCEED TURN RIGHT INTO HINTER LAND DRIVE, PROCEED TURN LEFT INTO TSAMAYA ROAD PROCEED TURN LEFT INTO DENNEBOOM MAIN TAXI RANK, DROP OFF AND LOAD.

- 7.1.1.1 DENNEBOOM STATION MAIN TAXI RANK (Origin), LION BRIDGE\MOTIMALENYORA\EXT 4 TEMPORARY ALLOCATED TAXI RANK (Destination) - GPTSHMATA1910(1001MY1001MY00052076)FROM DENNEBOOM STATION MAIN TAXI RANK .TURN RIGHT INTO TSAMAYA ROAD PROCEED AND TURN RIGHT INTO PHIRI STREET PROCEED TURN LEFT INTO HINTER LAND DRIVE PROCEED AND TURN LEFT INTO BROADWAY DRIVE ,PROCEED AND JOIN PHATUDI STREET,PROCEED TURN LEFT INTO TSAMAYA ROAD ,PROCEED NAD TURN LEFT INTO THE DENNEBOOM MAIN TAXI RANK.DROP OFF AND LOAD.
- 7.1.1.1 DENNEBOOM STATION MAIN TAXI RANK (Origin), PHASE 5\RDP\LUSAKA\EXT11\EXT 5 TEMPORARY ALLOACTED TAXI RANK (Destination) - GPTSHMATA1911(1001MY1205RN00052079)FROM DENNEBOOM STATION MAIN TAXI RANK .TURN RIGHT INTO TSAMAYA ROAD PROCEED AND TURN RIGHT INTO SHILOBANE STREET DROP OFF AND LOAD,PROCEED TURN LEFT INTO HANS STRYDOM ROAD,PROCEED AND TURN RIGHT INTO HECTOR PIETERSON DRIVE DROP OFF AND LOAD.

RETURN BACK USING THE SAME ROUTES.

- 7.1.1.1 DENNEBOOM STATION MAIN TAXI RANK (Origin), MAHUBE\EXT10\EXT17 TEMPORARY ALLOCATED TAXI RANK (Destination) - GPTSHMATA1912(1001MY1000NP00052081)FROM DENNEBOOM STATION MAIN TAXI RANK .TURN RIGHT INTO TSAMAYA ROAD PROCEED AND TURN RIGHT INTO MALULEKE STREET, JOIN HANS STRYDOM,TURN LEFT IN TSAMAYA ROAD PROCEED AND TURN LEFT INTO DENNEBOOM STATION MAIN TAXI RANK.
- 7.1.1.1 DENNEBOOM STATION MAIN TAXI RANK (Origin), SANDS\MASEKO TEMPORARY ALLOCATED TAXI RANK (Destination) - GPTSHMATA1913(1001MY138EEQ00052086)FROM DENNEBOOM STATION MAIN TAXI RANK .TURN RIGHT INTO TSAMAYA ROAD PROCEED AND TURN LEFT INTO DR REBEIRO DRIVE, TURN RIGHT INTO SHABANGU STREET, AND PROCEED PASS MASEKO SHOPPING CENTRE, PROCEED AND JOIN TSOMO STREET, TURN LEFT INTO SIBANDA STREET, DROP OFF AND LOAD PROCEED TO WATERKLOOF STREET.THEN JOIN TSAMAYA ROAD, DROP OFF AND LOAD, THE PROCEED TO DENNEBOOM STATION MAIN TAXI RANK,

RETURN BACK USING THE SAME ROUTES.

7.1.1.2 DENNEBOOM STATION MAIN TAXI RANK (Origin), SANDS\KUBONE TEMPORARY ALLOCATED TAXI RANK (Destination) - GPTSHMATA1914(1001MY138AP600052094)FROM DENNEBOOM STATION MAIN TAXI RANK .TURN LEFT INTO TSAMAYA ROAD ,TURN RIGHT INTO MAKHUBELA STREET,DROP OFF AND LOAD ,JOIN KUBONE STREET,PROCEED INTO H.M PITJE STREET,TURN LEFT INTO TSOMO STREET DROP OFF AND LOAD,PROCEED TO BALEBOGENG CENTRE,DROP OFF AND LOAD.

RETURN BACK USING THE SAME ROUTES.

7.1.1.2 DENNEBOOM STATION MAIN TAXI RANK (Origin), NEW ROAD\B3 TEMPORARY ALLOCATED TAXI RANK (Destination) - GPTSHMATA1915(1001MY13743Y00052095)FROM DENNEBOOM STATION MAIN TAXI RANK LOAD, TURN LEFT INTO TSAMAYA ROAD, TURN RIGHT INTO MAKHUBELA STREET, DROP OFF AND LOAD, TURN LEFT INTO SHABANGU STREET, DROP OFF AND LOAD, TURN RIGHT INTO SIBANDA STREET, DROP OFF AND LOAD, PROCEED AND TURN RIGHT INTO MASEHLE STREET, DROP OFF AND LOAD, TURN RIGHT INTO KUBONE STREET, DROP OFF AND LOAD,

RETURN

FROM KUBONE STREET, PROCEED INTO MAKHUBELA STREET, DROP OFF AND LOAD, PROCEED AND TURN LEFT INTO TSAMAYA ROAD, DROP OFF AND LOAD, TURN RIGHT INTO DENNEBOOM STATION MAIN TAXI RANK.DROP OFF AND LOAD.

7.1.1.2 DENNEBOOM/MAMELODI EAST TAXI RANK (Origin), WATERKLOOF VIA HYPERAMA (INFORMALTAXI RANK) (Destination) - GPTSHMATA1917(1001MY1205O400052097)FROM DENNEBOOM/MAMELODI EAST TAXI RANK LOAD, PROCEED INTO MASAKHANE ROAD, DROP OFF AND LOAD PROCEED AND JOIN WATLOO ROAD, DROP OFF AND LOAD, PROCEED AND JOIN WATER MEYER STREET, DROP OFF AND LOAD, TURN LEFT INTO GLENWOOD ROAD, DROP OFF AND LOAD PROCEED AND TURN RIGHT INTO INGERSOL ROAD DROP OFF AND LOAD, PROCEED AND JOIN LOIS AVENUE DROP OFF AND LOAD, PROCEED STRAIGHT AND TURN RIGHT INTO HYPERAMA SHOPPING CENTRE DROP OFF AND LOAD.

RETURN BACK THE SAME ROUTE TO DENNEBOOM/ MAMELODI EAST TAXI RANK DROP OFF AND LOAD.

7.1.1.2 DENNEBOOM/MAMELODI EAST TAXI RANK (Origin), WATERKLOOF VIA LYNWOOD ROAD (BROOKLYN SHOPPING CENTRE) (Destination) - GPTSHMATA1918(1001MY1205O400052098)FROM DENNEBOOM/MAMELODI EAST TAXI RANK LOAD, PROCEED INTO MASAKHANE ROAD, PROCEED AND JOIN WATLOO ROAD, PROCEED AND JOIN WATER MEYER ROAD DROP OFF AND LOAD, PROCEED AND JOIN LYNBURG STREET DROP OFF AND LOAD, PROCEED AND TURN LEFT INTO GLENWOOD ROAD DROP OFF AND LOAD, TURN RIGHT INTO LYNWOOD ROAD DROP OFF AND LOAD, PROCEED STRAIGHT AND TURN LEFT INTO DUNCAN ROAD DROP OFF AND LOAD, TURN LEFT INTO CROWN STREET DROP OFF AND LOAD, PROCEED AND TURN RIGHT INTO BROOKLYN SHOPPING CENTRE DROP OFF AND LOAD.

RETURN BACK THE SAME ROUTE, DROP OFF AND LOAD.

7.1.1.2 DENNEBOOM/MAMELODI EAST TAXI RANK (Origin), ERASMUS KLOOF TAXI RANK (Destination) -GPTSHMATA1919(1001MY10011Q00052099)FROM DENNEBOOM/MAMELODI EAST TAXI RANK LOAD, PROCEED INTO MASAKHANE ROAD, TURN LEFT INTO SIMON VER MOOTEN ROAD DROP OFF AND LOAD, PROCEED STRAIGHT AND TURN LEFT INTO LYNWOOD ROAD DROP OFF AND LOAD, TURN RIGHT INTO HANS STRYDOM ROAD DROP OFF AND LOAD, PROCEED AND TURN LEFT INTO DELFY STREET DROP OFF AND LOAD, PROCEED AND TURN RIGHT INTO RUBEN STEIN ROAD DROP OFF AND LOAD, PROCEED STRAIGHT INTO ERASMUS KLOOF TAXI RANK DROP OFF AND LOAD.

RETURN BACK THE SAME ROUTE, AND DROPPING OFF AND LOAD.

7.1.1.2 DENNEBOOM/MAMELODI EAST TAXI RANK (Origin), SILVERLAKE TEMORARY ALLOCATED TAXI RANK (Destination) - GPTSHMATA1920(1001MY1000MM00052112)FROM DENNEBOOM/MAMELODI EAST TAXI RANK LOAD, PROCEED AND JOIN MASAKHANE ROAD, PROCEED AND JOIN SIMON VER MOOTEN ROAD DROP OFF AND LOAD, PROCEED AND TURN LEFT INTO LYNWOOD ROAD DROP OFF AND LOAD, PROCEED AND PASS HANSDRIJDOM ROAD, PROCEED STRAIGHT INTO SILVERLAKE TEMPORARY ALLOCATED TAXI RANK DROP OFF AND LOAD.

RETURN

FROM SILVERLAKE TEMPORARY ALLOCATED TAXI RANK LOAD, PROCEED AND JOIN LYNWOOD ROAD, PROCEED STRAIGHT AND TURN RIGHT INTO SIMON VER MOOTEN ROAD DROP OFF AND LOAD, PROCEED AND JOIN ZASAM STREET DROP OFF AND LOAD, PROCEED AND TURN RIGHT INTO MASAKHANE ROAD, PROCEED INTO DENNEBOOM/MAMELODI EAST TAXI RANK.

7.1.1.2 DENNEBOOM/MAMELODI EAST TAXI RANK (Origin), SILVERLAKE TEMORARY ALLOCATED TAXI RANK (Destination) - GPTSHMATA1920A1(1001MY1000MM00052113)FROM DENNEBOOM/MAMELODI EAST TAXI RANK LOAD, PROCEED INTO MASAKHANE ROAD, PROCEED AND JOIN SIMON VER MOOTEN ROAD DROP OFF AND LOAD, PROCEED AND TURN LEFT INTO OLD PRETORIA ROAD DROP OFF AND LOAD, PROCEED AND TURN RIGHT INTO LIBERTAS ROAD DROP OFF AND LOAD, PROCEED AND TURN LEFT INTO STELLENBERG ROAD DROP OFF AND LOAD, PROCEED AND PASS HANSDRIJDOM ROAD, PROCEED INTO TRADE CENTRE DROP OFF AND LOAD.

RETURN BACK THE SAME ROUTE, DROP OFF AND LOAD.

7.1.1.2 DENNEBOOM/MAMELODI EAST TAXI RANK (Origin), CONSTANTIA PARK TEMPORARY ALLOCATED TAXI RANK (Destination) - GPTSHMATA1921(1001MY1205OE00052114)FROM DENNEBOOM/MAMELODI EAST TAXI RANK LOAD, PROCEED AND JOIN MASAKHANE ROAD, PROCEED AND JOIN SIMON VER MOOTEN ROAD DROP OFF AND LOAD, PROCEED AND TURN RIGHT INTO LYNWOOD ROAD DROP OFF AND LOAD, PROCEED AND TURN LEFT INTO GENERAL LOUIS BOTHA AVENUE DROP OFF AND LOAD, PROCEED STRAIGHT AND TURN LEFT INTO ATTER BURY ROAD DROP OFF AND LOAD, PROCEED TURN RIGHT INTO WINDSOR DRIVE DROP OFF AND LOAD, PROCEED AND TURN RIGHT INTO JAQUELINE STREET DROP OFF AND LOAD, PROCEED TURN LEFT INTO SERENE STREET DROP OFF AND LOAD, PROCEED AND TURN LEFT INTO ISIE SMUTS STREET DROP OFF AND LOAD, PROCEED AND TURN LEFT INTO DUVERNOY STREET DROP OFF AND LOAD, PROCEED STRAIGHT INTO CONSTANTIA PARK TEMPORARY ALLOCATED TAXI RANK DROP OFF AND LOAD.

RETURN BACK THE SAME ROUTE, DROP OFF AND LOAD.

7.1.1.2 DENNEBOOM/MAMELODI EAST TAXI RANK (Origin), ELARDUSPARK VIA MORELETA PARK TEMPORARY

ALLOCATED TAXI RANK (Destination) - GPTSHMATA1922(1001MY1205MT00052115)FROM DENNEBOOM/MAMELODI EAST TAXI RANK LOAD, PROCEED AND JOIN MASAKHANE ROAD, PROCEED AND JOIN WATLOO ROAD, PROCEED AND JOIN WATER MEYER STREET DROP OFF AND LOAD, PROCEED AND TURN RIGHT INTO CUSSONIA STREET DROP OFF AND LOAD, PROCEED AND TURN LEFT INTO MEIRING NAUDE STREET DROP OFF AND LOAD, PROCEED AND CROSS LYNWOOD ROAD, PROCEED STRAIGHT INTO N1 SOUTH, PROCEED STRIAGHT AND TURN LEFT INTO DELMAS OFF RAMP, TURN RIGHT INTO ELARDUS PARK SHOPPING CENTRE DROP OFF AND LOAD.

RETURN BACK THE SAME ROUTE, DROP OFF AND LOAD.

7.1.1.2 DENNEBOOM/MAMELODI EAST TAXI RANK (Origin), WOODLOANDS/MORELETA EAST TEMPORARY ALLOCATED TAXI RANK (Destination) - GPTSHMATA1923(1001MY1205MW00052116)FROM DENNEBOOM/MAMELODI EAST TAXI RANK LOAD, PROCEED AND JOIN MASAKHANE ROAD, TURN LEFT INTO SIMON VER MOOTEN ROAD DROP OFF AND LOAD, PROCEED AND TURN LEFT INTO OLD PRETORIA ROAD DROP OFF AND LOAD, PROCEED TURN RIGHT INTO LIBERTAS ROAD DROP OFF AND LOAD, PROCEED TURN LEFT INTO STELLENBERG AVENUE DROP OFF AND LOAD, PROCEED AND TURN RIGHT INTO HANS STRYDOM ROAD DROP OFF AND LOAD, PROCEED AND TURN LEFT INTO OLYMPUS DRIVE DROP OFF AND LOAD, PROCEED AND JOIN DEVILLE BOIS MARVIL DRIVE DROP OFF AND LOAD, PROCEED AND PASS WOOD LANDS BOULEVARD AND GOLF COURT DROP OFF AND LOAD, PROCEED STRAIGHT UPTO OLIVEWOOD CENTRE DROP OFF AND LOAD, PROCEED STRAIGHT UPTO ELARDUS PARK SHOPPING CENTRE DROP OFF AND LOAD.

RETURN BACK THE SAME ROUTE, DROP OFF AND LOAD.

7.1.1.3 DENNEBOOM/MAMELODI EAST TAXI RANK (Origin), ONBEKEND/WELBEKEND TEMPORARY ALLOCATED TAXI RANK (Destination) - GPTSHMATA1924(1001MY1205UD00052118)FROM DENNEBOOM/MAMELODI EAST TAXI RANK LOAD, PROCEED AND JOIN MASAKHANE ROAD, PROCEED AND JOIN SIMON VER MOOTEN ROAD DROP OFF AND LOAD, PROCEED AND TURN LEFT INTO LYWOOD ROAD DROP OFF AND LOAD, PROCEED AND TURN RIGHT INTO HANS STRYDOM ROAD DROP OFF AND LOAD, PROCEED AND TURN LEFT INTO GARSFONTEIN ROAD DROP OFF AND LOAD, PROCEED AND PASS PRETORIA EAST HOSPITAL DROP OFF AND LOAD, PASS WOODLANDS BOULEVARD, MOOIKLOOF, RIETFONTIEN, GROOTFONTEIN, TIERPOORT, PROCEED AND TURN LEFT INTO R25 TO BRONKHORSPRUIT, PROCEED AND TURN LEFT INTO M6(LYNWOOD ROAD) DROP OFF AND LOAD.

RETURN BACK THE SAME ROUTE, DROP OFF AND LOAD.

7.1.1.3 DENNEBOOM/MAMELODI EAST TAXI RANK (Origin), BROOKLYN TAXI RANK (Destination) -GPTSHMATA1925(1001MY1000L300052119)FROM DENNEBOOM/MAMELODI EAST TAXI RANK LOAD, PROCEED AND JOIN MASAKHANE ROAD, PROCEED AND JOIN SIMON VER MOOTEN ROAD DROP OFF AND LOAD, PROCEED AND TURN RIGHT INTO N4, TO PRETORIA, PROCEED AND TURN LEFT INTO GORDON ROAD DROP OFF AND LOAD, PROCEED AND JOIN DUNCAN ROAD DROP OFF AND LOAD, PROCEED UPTO BROOKLYN SHOPPING CENTRE TAXI RANK DROP OFF AND LOAD.

RETURN ROUTE:

FROM BROOKLYN SHOPPING CENTRE TAXI RANK LOAD, PROCEED INTO DUNCAN STREET, PROCEED AND TURN RIGHT INTO LYNWOOD ROAD DROP OFF AND LOAD, PROCEED AND TURN LEFT INTO LYNBURN ROAD DROP OFF AND LOAD, PROCEED TURN RIGHT INTO WATER MEYER STREET DROP OFF AND LOAD, PROCEED AND JOIN WATLOO ROAD, TURN LEFT INTO ZASM ROAD, PROCEED STRAIGHT INTO DENNEBOOM/MAMELODI EAST TAXI RANK.

7.1.1.3 DENNEBOOM/MAMELODI EAST TAXI RANK (Origin), CENTURION TAXI RANK (Destination) -GPTSHMATA1926(1001MY1001KT00052120)FROM DENNEBOOM/MAMELODI EAST MAIN TAXI RANK, LOAD, PROCEED INTO MASAKHANE ROAD, PROCEED INTO WATLOO ROAD, PROCEED INTO WATERMEYER ROAD, PROCEED AND TURN RIGHT INTO N4 WEST, PROCEED ANDD TURN LEFT INTO N1 SOUTH, PROCEED AND OFFRAMP LEFT INTO JOHN VOSTER DRIVE, PROCEED AND TURN RIGHT INTO LENCHEN AVENUE, TURN LEFT INTO SOUTH STREET, TURN LEFT INTO CENTURION MAIN TAXI RANK, OFFLOAD AND LOAD.

RETURN TRIP.

FROM CENTURION MAIN TAXI RANK, LOAD, TURN RIGHT INTO SOUTH STREET, PROCEED AND TURN RIGHT INTO HEUEEL STREET, PROCEED AND TURN LEFT INTO JOHN VOSTER DRIVE, PROCEED AND TURN LEFT INTO N1 NORTH, PROCEED AND TURN LEFT INTO N4 EAST, PROCEED AND TURN LEFT INTO WATERMEYER ROAD, PROCEED AINTO WATLOO ROAD, TURN LEFT INTO ZASM STREET, PROCEED AND TURN RIGHT INTO MASAKHANE ROAD, PROCEED AND ENTER DENNEBOOM STATION MAIN TAXI RANK, OFFLOAD AND LOAD,

7.1.1.3 DENNEBOOM/MAMELODI EAST TAXI RANK (Origin), MIDRAND/ALEXANDRA/SANDTON CITY (Destination) -

GPTSHMATA1927(1001MY1001KO10052121)FROM DENNEBOOM/MAMELODI EAST MAIN TAXI RANK, LOAD, PROCEED INTO MASAKHANE ROAD, PROCEED INTO WATLOO ROAD, PROCEED STRAIGHT INTO WATERMEYER ROAD, PROCEED AND TURN RIGHT INTO N4 WEST, PROCEED AND TURN LEFT N1 SOUTH, PROCEED AND PASS CENTURION, PROCEED TURN LEFT INTO OLD JOHANNESBURG ROAD, PROCEED AND TURN RIGHT INTO BRAKFONTEIN ROAD, PROCEED AND TURN LEFT INTO OLD JOHANNESBURG ROAD, PROCEED AND TURN RIGHT INTO R562 WEST, TURN LEFT INTO NOORDWYK LEYER ROAD, PLROCEED AND TURN LEFT INTO VODACOM BOULEVARD, OFFLOAD ONLY, TURN BACK INTO BOULEVARD ROAD, PROCEED AND TURN LEFT INTO NOORDWYK LEYER ROAD, PROCEED AND TURN LEFT INTO NEW ROAD AVENUE, PROCEED AND TURN RIGHT INTO OLD PRETORIA MAIN ROAD, PROCEED AND TURN LEFT INTO SUID STREET, PROCEED INTO MIDRAND TAXI RANK, OFFLOAD ONLY, TURN RIGHT INTO SUID STREET, TURN LEFT INTO OLD PRETORIA MAIN ROAD, PROCEED AND TURN RIGHT INTO ALLENDALE ROAD, TURN LEFT MI SOUTH PROCEED AND OFFRAMP LEFT INTO WOODMEAD ROAD, PROCEED AND TURN LEFT INTO WOODMEAD DRIVE, PROCEED AND TURN RIGHT INTO PRETORIA MAIN ROAD, PROCEED AND TURN LEFT INTO WATT AVENUE, PROCEED AND TURN LEFT INTO THIRD AVENUE, PROCEED INTO ALEXANDER MAIN TAXI RANK, OFFLOAD ONLY, PROCEED AND TURN RIGHT INTO THIRD AVENUE, PROCEED AND TURN LEFT INTO OLD PRETORIA MAIN ROAD, PROCEED AND TURN RIGHT INTO M85 (ARTRIGHT DRIVE), PROCEED AND TURN LEFT INTO KATHERINE AVENUE, TURN RIGHT SANDTON CITY MAIN TAXI RANK, OFFLOAD AND LOAD.

RETURN BACK USING SAME ROUTE.

7.1.1.3 DENNEBOOM/MAMELODI EAST TAXI RANK (Origin), HAMMANSKRAAL/KOPANONG MAIN TAXI RANK (Destination) - GPTSHMATA1928(1001MY1001N100052122)FROM DENNEBOOM STATION MAIN TAXI RANK, LOAD, TURN LEFT INTO TSAMAYA ROAD, PROCEED STRAIGHT INTO STORMVOEL STREET, PROCEED AND TURN RIGHT INTO N1 NORTH, PROCEED TURN LEFT AT WALLMANSTHAL OFF RAMP, TURN RIGHT INTO R101 NORTH, PROCEED AND CROSS DOUGLAS ROAD, PROCEED AND TURN LEFT INTO HAMMANSKRAAL/KOPANONG MAIN TAXI RANK.

FROM HAMMANSKRAAL KOPANONG MAIN TAXI RANK, LOAD, TURN RIGHT INTO HERMAN STREET, TURN RIGHT INTO R101, TURN LEFT TOWARDS WALLMANSTHAL ROAD, PROCEED AND TURN RIGHT INTO N1 SOUTH, PROCEED AND TURN LEFT INTO STORMVOEL/MAMELODI OFF RAMP, PROCEED AND TURN LEFT STORMVOEL ROAD, PROCEED AND TURN RIGHT INTO MASAKHANE ROAD, TURN RIGHT INTO ZASM STREET, PROCEE INTO DENNEBOOM MAIN TAXI RANK. OFFLOAD AND LOAD

7.1.1.3 DENNEBOOM STATION MAIN TAXI RANK (Origin), EKANGALA TEMPORARY ALLOCATED TAXI RANK (Destination) - GPTSHMATA1929(1001MY1201D410052123)FROM DENNEBOOM STATION LOAD, TURN RIGHT INTO TSAMAYA ROAD, PROCEED AND TURN LEFT INTO BAVIAAN ROAD,PROCEED AND RIGHT INTO CULLINAN ROAD, PROCEED AND PASS CULLINAN SHOPPING CENTRE, PROCEED AND TURN LEFT INTO BRONKORSPRUIT ROAD, PROCEED AND TURN RIGHT INTO EKANGALA TAXI RANK, OFFLOAD AND LOAD.

RETURN SAME ROUTE

7.1.1.3 DENNEBOOM/MAMELODI EAST TAXI RANK (Origin), WONDERBOOM STATION/WONDERPARK/ROSSLYN (Destination) - GPTSHMATA1931(1001MY1000N800052124)FROM DENNEBOOM/MAMELODI EAST TAXI RANK LOAD, INTO TSAMAYA ROAD PROCEED AND JOIN STORMVOEL PROCEED TURN RIGHT INTO N1 TO PIETERSBURG PROCEED TURN LEFT INTO ZAMBESI DRIVE PROCEED PASS KOLONADE, SINOVILLE PROCEED AND TURN RIGHT INTO LAVENDER ROAD, TURN LEFT INTO ONDERSTEPOORT ROAD TURN LEFT INTO M1 TO PRETORIA PROCEED UPTO WONDERBOOM STATION DROP OFF AND LOAD, TURN RIGHT INTO RACHEL DE BEER STREET PROCEED PASS THERESA PARK DROP OFF, PROCEED ON RACHEL DE BEER, PROCEED AND JOIN BRITS ROAD, CROSS OVER (R80) MABOPANE HIGHWAY TURN RIGHT INTO HEINRICH AVENUE TURN RIGHT INTO WONDERPARK SHOPPING CENTRE DROP OFF AND LOAD, FROM WONDERPARK SHOPPING CENTRE TURN LEFT INTO HEINRICH AVENUE TURN LEFT INTO BRITS ROAD PROCEED AND TURN LEFT INTO R80 MABOPANE HIGHWAY PROCEED UNTIL AT ROSSLYN OFF RAMP TURN LEFT INTO BRITS ROAD PROCEED AND JOIN ROSSLYN ROAD INTO ROSSLYN SHOPPING CENTRE DROP OFF AND LOAD,

RETURN BACK SAME ROUTE TO WONDERBOOM STATION, TURN RIGHT INTO ONDERSTEPOORT ROAD PROCEED AND TURN RIGHT INTO LAVENDER ROAD PROCEED AND TURN LEFT INTO ZAMBESI ROAD PROCEED, PASS SINOVILLE, PASS KOLONADE PROCEED AND TURN RIGHT INTO N1 SOUTH PROCEED AND TURN LEFT INTO STORNVOEL / MAMELODI OFF RAMP PROCEED AND TURN LEFT STORMVOEL ROAD TURN RIGHT INTO MASAKHANE ROAD TURN RIGHT INTO ZASM STREET, TURN RIGHT INTO DENNEBOOM STATION DROP OFF.

7.1.1.3 DENNEBOOM/MAMELODI EAST TAXI RANK (Origin), WONDERBOOM STATION/WONDERPARK/ROSSLYN (Destination) - GPTSHMATA1931A1(1001MY1000N900052125)FROM DENNEBOOM/MAMELODI EAST TAXI RANK LOAD, INTO TSAMAYA ROAD PROCEED AND JOIN STORMVOEL PROCEED TURN RIGHT INTO N1 TO PIETERSBURG PROCEED TURN LEFT INTO ZAMBESI DRIVE PROCEED PASS KOLONADE, SINOVILLE PROCEED AND TURN RIGHT INTO LAVENDER ROAD, TURN LEFT INTO ONDERSTEPOORT, PROCEED AND PASS AKASIA, PROCEED AND JOIN BRITS ROAD PROCEED AND JOIN ROSSELYN ROAD, PROCEED STRAIGHT INTO ROSSLYN TAXI RANK DROP OFF AND LOAD.

RETURN BACK THE SAME ROUTE. DROP OFF AND LOAD.

7.1.1.3 DENNEBOOM/MAMELODI EAST TAXI RANK (Origin), TEMBISA OAKMOOR TAXI RANK (Destination) -GPTSHMATA1932(1001MY1001MK10052126)FROM DENNEBOOM/MAMELODI EAST TAXI RANK LOAD, PROCEED AND JOIN MASAKHANE ROAD, PROCEED AND JOIN WATLOO ROAD, PROCEED AND JOIN WATER MEYER ROAD, TURN RIGHT INTO N4 WEST, PROCEED AND TURN LEFT INTO N1 SOUTH, PROCEED TURN LEFT INTO JAN SMUTS OFF RAMP (R21) PROCEED AND TURN LEFT INTO OLIFANTSFONTEIN OFF RAMP, TURN RIGHT OLD KEMPTON PARK ROAD DROP OFF, PROCEED STRAIGHT AND TURN LEFT INTO OLD KEMPTON PARK DROP OFF ROAD, TURN RIGHT INTO TEMBISA SOUTH ROAD DROP OFF, PROCEED AND TURN LEFT INTO BRIAN MAZIBUKO STREET DROP OFF, PROCEED STRAIGHT INTO TEMBISA OAKMOOR TAXI RANK DROP OFF AND LOAD.

RETURN BACK THE SAME ROUTE.

7.1.1.3 DENNEBOOM/MAMELODI EAST TAXI RANK (Origin), TEMBISA OAKMOOR TAXI RANK (Destination) -GPTSHMATA1932A1(1001MY1001MK10052127)FROM DENNEBOOM/MAMELODI EAST TAXI RANK LOAD, PROCEED AND JOIN MASAKHANE ROAD, PROCEED AND JOIN WATLOO ROAD, PROCEED AND JOIN WATER MEYER ROAD, TURN RIGHT INTO N4 WEST, PROCEED AND TURN LEFT INTO N1 SOUTH, PROCEED TURN LEFT INTO BOTHA AVENUE, DROP OFF AT IRENE STATION, PROCEED AND JOIN IRENE ROAD, PROCEED STRAIGHT UNTIL AT OLIFANTS FONTEIN ROAD DROP OFF, PROCEED AND PASS TEMBISA HOSPITAL DROP OFF, PROCEED AND JOIN BRIAN MAZIBUKO STREET, PROCEED STRAIGHT INTO TEMBISA OAKMOOR TAXI RANK DROP OFF AND LOAD.

RETURN BACK THE SAME ROUTE.

7.1.1.4 DENNEBOOM STATION MAIN TAXI RANK (Origin), NELLMAPIUS\EXT1,2,3,4 (Destination) -GPTSHMATA1916(1001MY1001PO00052312)FROM DENNEBOOM STATION MAIN TAXI RANK .TURN LEFT INTO MASAKHANE ROAD,JOIN SIMON VERMOOTEN ROAD,DROP OFF AND LOAD,TURN LEFT INTO PRETORIA ROAD,TURN LEFT INTO LOV DRIVE AVENUE INTO NELLMAPIUS. DROP OFF AND LOAD.

RETURN BACK THE SAME ROUTES.

- 7.1.1.4 DENNEBOOM/MAMELODI EAST TAXI RANK (Origin), Cullinan (Oak Ave & R513) (Destination) -GPTSH(MATA)1930(1001QA1000Q210120460)FROM DENNEBOOM/ MAMELODI EAST TAXI RANK LOAD, TURN RIGHT INTO TSAMAYA ROAD, PROCEED AND TURN LEFT INTO BAVIAAN ROAD, PROCEED AND RIGHT INTO CULLINAN ROAD, PROCEED STRAIGHT INTO CULLINAN SHOPPING CENTRE DROP OFF AND LOAD, AND RETURN BACK SAME ROUTE TO DENNEBOOM /MAMELODI EAST TAXI RANK.
- 7.1.1.4 DENNEBOOM STATION MAIN TAXI RANK (Origin), DENNILTON MAIN TAXI RANK* (Destination) -GPSTH(MATA)1933 (1001MY10020G00170533)FROM DENNEBOOM/ MAMELODI EAST TAXI RANK LOAD, TURN RIGHT INTO TSAMAYA ROAD, PROCEED AND TURN LEFT INTO BAVIAAN ROAD, PROCEED STRAIGHT AND JOIN MOLOTO, PROCEED AND PASS MOLOTO VILLAGE, PROCEED AND TURN LEFT INTO KWAMHLANGA TAXI RANK, OFF LOAD AND RETURN BACK TO MOLOTO ROAD, PROCEED AND TURN RIGHT INTO DENNILTON ROAD, PROCEED AND OFFF LOAD AT MOTHETSI SHOPPING CENTER, PHILADELPHIA HOSPITAL, TURN RIGHT INTO VERINA ROAD, TURN LEFT INTO DENNILTON TAXI RANK, OFFLOAD AND LOAD.

RETURN BACK SAME ROUTE TO DENNEBOOM /MAMELODI EAST TAXI RANK.

- 7.1.1.4 DENNEBOOM STATION MAIN TAXI RANK (Origin), Gapamadi (Greater Groblersdal Rural) (Destination) -GPSTH(MATA)1934 (1001MY52096L10170534)DENNEBOOM /MAMELODI EAST TAXI RANK. GA-GAPANE MAIN TAXI RANK FROM DENNEBOOM/MAMELODI EAST TAXI RANK, LOAD, TURN LEFT INTO TSAMAYA ROAD, PROCEED STRAIGHT AND JOIN STORMVOEL ROAD, TURN RIGHT INTO N1 NORTH, OFFRAMP INTO TZANEEN ROAD, PROCEED AND PASS PIETERSBURG, TURN RIGHT INTO SOLOMON DALE ROAD, PROCEED AND PASS MOEKETSI RAILWAY STATION, JOIN DUIWELKLOOF ROAD, TURN LEFT INTO MODJADJI DRIVE, TURN LEFT INTO GA-KGAPANE MAIN TAXI RANK. OFF-LOAD AND LOAD. RETURN BACK SAME ROUTE TO DENNEBOOM /MAMELODI EAST TAXI RANK.
- 7.1.1.4 DENNEBOOM\MAMELODI MAIN TAXI RANK (Origin), CENTURION TAXI RANK (Destination) -GPTSH(MATA)1935(1001P91001KT00170561)ALTERNATIVE: From N1 turn left into Rigel Avenue, turn right into Rigel Avenue proceed straight and turn left into Nepture street proceed and turn left into Orion street and turn right into Muskejaad street proceed turn right into Cliff street proceed into Skilpal street proceed and turn left into Elephant street

8

proceed and turn left into Cliff street.

. Proceed and off rand into Delmas Road turn right into Hans strydom proceed and join M10 Sunderland Ridge turn left into Kruger Avenue turn right into Hofmeyer turn left into Botha Avenue proceed and turn right into M19 Cantonment Road.

Proceed and join Rabie proceed and turn left into Jean Avenue proceed and turn right into Hendrick Verwoed Avenue. Proceed and turn left into Embarkment road proceed and turn right into Gordon Hood and turn left into Heuwel Avenue proceed and turn right into Mike Crawford street proceed into Centurion taxi rank.

RETURN ROUTE FROM CENTURION TO MAMELODI

Nellmapius to John Voster.

From Centurion main taxi rank proceed and turn right into South street proceed and turn right into Heuwel street proceed and turn left into John Voster proceed and turn left into Nellmapius road proceed straight pass R21 proceed and turn left into Delmas Road proceed and turn right into N1 north proceed and join N4 proceed and turn left into Water Meyer proceed and join Watloo Road proceed and turn right into Tsamaya Road, proceed and turn right into Denneboom main taxi rank.

7.1.1.4 Silverton (Old Pretoria Rd) (Origin), EASTLYN PLAZA MAIN TAXI RANK (Destination) -

GPTSH(MATA)1936(1000PH1001TZ00170565)From Silverton station on Moreleta street proceed straight towards west turn right into Dykor street proceed straight, turn left into Stormvoel street proceed straight turn right into Malgas road and turn left into East Lynn taxi rank. Drop off and load all the way.

B. From Silverton station on Moreleta street towards west proceed straight turn right into Cresswell street proceed turn left into koedoespoort street proceed straight into Baviaanspoort road and turn left into Malgas street and turn left into East Lynn taxi tank. Drop off and load all the way.

7.1.1.4 Silverton (Old Pretoria Rd) (Origin), Silverton (Old Pretoria Rd) (Destination) -

GPTSH(MATA)1937(1000PH1000PH00170570)FROM SILVERTON RAILWAY STATION TO AROUND SILVERTON AREA

From Silverton station on Moreleta street towards west proceed straight turn left into Cresswell street proceed turn right into Pretoria Road proceed straight turn left into Cussonia street proceed straight turn left into Onida street proceed join Fakkel street proceed straight turn left into Moreleta street to Silverton station load and off load. Drop off and load all the way.

B. From Silverton station on Moreleta street toward west into Dykor street proceed straight turn left into Pretoria street proceed and turn right into Fakkel street proceed and turn left into President street proceed straight turn left into Van wyk street proceed straight turn left into Jansmyn street proceed and turn right into Fountain street proceed turn left into Moreleta street. Proceed up to Silverton station informal taxi rank, drop off and load all the way.

7.1.1.4 DENNEBOOM\MAMELODI MAIN TAXI RANK (Origin), DE LA REY (Lyttleton Manor) (Destination) -

GPTSH(MATA)1938(1001P91372YD00170574)ALTERNATIVE

From Denneboom – Simon Ver Mooten turn left proceed – drop and load on corner Hans Strydom (M10) and R104 (Bronkhorstpruit) proceed straight drop and load into Mooiplaas A.H. proceed into Pienaarspoort A.H. area drop and load proceed and turn right on R515 (R25) Kempton park.

Proceed into Bapsfontein A.H. Road. Proceed drop & load in Donkerhoek A.H. area proceed drop/load in Boschkop A.H. area proceed drop/load in Kanana informal settlement area.

Proceed and turn left into R25 drop/load on Rietfontein A.H. area proceed drop/load in Dorstfontein A.H. area proceed drop/load in Vaalbank A.H. area. Proceed and turn left into Dela Ray street proceed turn right into Lamhan street informal taxi rank.

Return the same route drop off and load all the way.

RETURN ROUTE

From Onbekend informal taxi rank proceed straight on R25 Bronkhorstpruit Road proceed and pass corner M6 and R25 informal taxi rank proceed on R25 north and turn left into R515 (R25) proceed and turn left into R104 proceed and turn right into Hans Strydom proceed into Mamelodi East taxi rank drop off and load all the way.

7.1.1.4 DENNEBOOM/MAMELODI EAST TAXI RANK (Origin), SOSHANGUVE (SOSHANGUVE) (Destination) -

GPTSH(MATA)1936A(1001QA1000MW00170899)From Denneboom Taxi Rank in Mamelodi via Stormvoel Road into N1 High way join to Bakwena Platinum Road- join Mabopane High Way (R80) – join Commissioner Street- proceed and turn right into Buitekant Street – proceed and turn left into Rietgat Taxi Rank and back to Mamelodi using the same route off loading only.

From Rietgat Taxi rank in Soshanguve- turn right into Buitekant Street- proceed into Commissioner Street – join Mabopane High Way (R80) join Bakwena Platinum Road join N1 High Way into Stormvoel Road turn right into Denneboom Taxi rank off loading only and return back to Soshanguve using the same route. ALTERNATIVE ROUTE

From Denneboom Taxi Rank in Mamelodi turn left into Stormvoel road, proceed with Stormvoel road, turn right into N1 Pietersburg High Way proceed and turn left into Walmanstal R163 road proceed and turn right into Hammanskraal R101 road, turn right into Rooival R101 road proceed and turn right into Soutpans M35 road, proceed and turn left into Soshanguve road and turn right into Commissioner road proceed and turn right into Buitekant Street proceed and turn left into Rietgat Taxi Rank in Soshanguve and return using the same route(back to denneboom taxi rank) in Mamelodi.

7.1.1.4 MAMELODI EAST TEMPORARY ALLOCATED TAXI RANK (Origin), ROSSLYN MAIN TAXI RANK (Destination) -GPTSH(MATA)1931A1(10024D1001Q600170903)From Mamelodi East informal Taxi Rank join Baviaan Road proceed and turn left into Zambezi/ cullinan Road proceed, drop and load at Baviaanspoort, kameeldrift, Zambezi Shopping mall, kolonade, Sinoville proceed and turn right into Lavender road, turn left into Onderstepoort, proceed and pass Akasia proceed and join Brits Road proceed and join Rosslyn road proceed and turn left into Rosslyn Shopping Centre proceed and turn left into Rosslyn Taxi Rank drop and load all the way.

- 1) AOGPGP0111995 2) MM Msiza 5006255563084 5
- 4) LGPGP0138275 Transfer of OL
- 6)
- 7.1.) Proposed List of Routes
- 7.1.1.) Minibus taxi-type service
- 7.1.1.1. DENNEBOOM STATION MAIN TAXI RANK (Origin), BELLE OMBRE MAIN TAXI RANK (Destination) -GPTSH(MALLDTA)2001(1001MY1001R900056743)FROM DENNEBOOM STATION MAIN TAXI RANK, LOAD, TURN LEFT INTO TSAMAYA ROAD, PROCEED INTO STORMVOEL ROAD, PROCEED TO WATLOO STATION, OFFLOAD AND LOAD, PROCEED TO EERSTERUS STATION, OFFLOAD AND LOAD, PROCEED TO EASTLY SHOPPING CENTER, OFFLOAD AND LOAD, PROCEED AND TURN LEFT INTO C.R SWART AVENUE, PROCEED TO KILNER PARK SHOPPING CENTER, OFFLOAD AND LOAD, PROCEED AND TURN RIGHT INTO SOUTPANSBERG ROAD, OFFLOAD AND LOAD, PROCEED TO QUEENSWOOD SHOPPING CENTER, OFFLOAD AND LOAD, PROCEED TO RIETEN DALE OLD AGE HOSPITAL, OFFLOAD AND LOAD, PROCEED STRAIGHT INTO DOCTOR SAVAGE ROAD, TURN RIGHT INTO BLOED STREET, PROCEED TO BLOED STREET TAXI RANK, OFFLOAD, PROCEED AND TURN RIGHT INTO JERUSALEM STREET, OFFLOAD, TURN RIGHT INTO BOOM STREET, OFFLOAD, PROCEED TO MARABASTAD/BELLE OMBRE MAIN TAXI RANK, OFFLOAD AND LOAD, RETURN BACK USING THE SAME ROUTE.
- 7.1.1.2. DENNEBOOM STATION MAIN TAXI RANK (Origin), BELLE OMBRE MAIN TAXI RANK (Destination) -GPTSH(MALLDTA)2001.A1(1001MY1001R900056746)FROM DENNEBOOM STATION MAIN TAXI RANK, LOAD, TURN LEFT INTO TSAMAYA ROAD, PROCEED INTO STORMVOEL ROAD, PROCEED TO WATLOO STATION, OFFLOAD AND LOAD, PROCEED TO EERSTERUS STATION, OFFLOAD AND LOAD, PROCEED TO EASTLY SHOPPING CENTER, OFFLOAD AND LOAD, PROCEED AND TURN LEFT INTO C.R SWART AVENUE, PROCEED INTO MICHEAL BRINK STREET, PROCEED TO VILLERIA, DROP OFF AN DLOAD, PROCEED TO GEZINA, DROP OFF AND LOAD, PROCEED AND TURN LEFT INTO HF VERWOERD 9TH AVENUE, DROP OFF AND LOAD, TURN RIGHT INTO DOCTOR SAVAGE ROAD, PROCEED TO HF VERWOERD HOSPITAL, DROP OFF AND LOAD, PROCEED AND TURN RIGHT INTO BLOED STREET, PROCEED TO PRINSLOO TAXI RANK, OFFLOA, PROCEED AND TURN RIGHT INTO JERUSALEM STREET, PROCEED AND TURN RIGHT INTO BOOM STREET, OFFLOAD, PROCEED TO MARABASTAD/BELLE OMBRE MAIN TAXI RANK, OFFLOAD AND LOAD,

RETURN ROUTE:

FROM MARABASTAD/BELLE OMBRE MAIN TAXI RANK, LOAD, TURN LEFT INTO BOOM STREET, TURN LEFT INTO VOORTEKKER ROAD, PROCEED AND TURN RIGHT INTO FREDERIKA STREET, OFFLOAD AND LOAD, TURN RIGHT INTO FRATES STRET, PROCEED AND TURN LEFT INTO MICHAEL BRINK STREET, OFFLOAD AND LOAD,...CONTINUE USING SAME ROUTE AS TAKEN WHEN COMING TO BELLE OMBRE, ALL THE WAY BACK TO DENNEBOOM STATIO MAIN TAXI RANK.

7.1.1.3. DENNEBOOM STATION MAIN TAXI RANK (Origin), Pretorius & Van Der Waldt (Pretorius & Van Der Waldt) (Destination) - GPTSH(MALLDTA)2002(1001MY1000L800056748)FROM DENNEBOOM STATION MAIN TAXI RANK, LOAD, TURN LEFT INTO MASAKHANE ROAD, PROCEED STRAIGHT INTO WATLOO ROAD, TURN RIGHT INTO PRETORIA STREET, PROCEED TO SILVERTON, OFFLOAD AND LOAD, PROCEED STRAIGHT INTO CHURCH STREET, OFFLOAD AND LOAD, PROCEED AND TURN RIGHT INTO VAN DER WALT STREET, OFFLOAD AND LOAD.

RETURN ROUTE: FROM PRETORIA VAN DER WALT STREET INFORMAL TAXI, LOAD, TURN RIGHT INTO BOOM STREET, TURN RIGHT INTO PRINSLOO STREET, PROCEED AND TURN LEFT INTO CHURCH STREET,... PROCEED USING THE SAME ROUTE BACK TO DENNEBOOM STATION MAIN TAXI RANK.

7.1.1.4. DENNEBOOM STATION MAIN TAXI RANK (Origin), MAMELODI DENNEBOOM TAXI RANK (Destination) -GPTSH(MALLDTA)2003(1001MY1001KB00056749)FROM DENNEBOOM TAXI RANK LOAD AND PROCEED AND TURN RIGHT INTO TSAMAYA, PROCEED AND TURN RIGHT INTO BUFFERZONE SECTION, OFFLOAD AND LOAD, PROCEED TO IKAGENG SECTION, OFFLOAD AND LOAD, PROCEED TO EXTENTION 6, OFFLOAD AND LOAD ALL THE WAY, PROCEED TO EXTENTION 5, OFFLOAD AND LOAD.

RETURN ROUTE, FROM EXTENTION 5 TO DENNEBOOOM, FROM EXTENTION FIVE LOAD, RETURN USING THE SAME ROUTE, LOADING AND OFFLOADNG ALL THE WAY.

7.1.1.5. DENNEBOOM STATION MAIN TAXI RANK (Origin), MAMELODI DENNEBOOM TAXI RANK (Destination) -GPTSH(MALLDTA)2004(1001MY1001KB00056750)FROM DENNEBOOM TAXI RANK , LOAD AND TURN RIGHT INTO TSAMAYA ROAD , OFFLOAD AND LOAD , PROCEED TO MAHUBE VALLEY , TURN RIGHT INTO BOKAMOSO ROAD , OFFLOAD AND LOAD , PROCEED AND TURN RIGHT INTO HECTOR PETERSON STREET , OFFLOAD AND LOAD , PROCEED AND TURN LEFT INTO TSAMAYA ROAD , OFFLOADN AND LOAD ALONG THE WAY ,AND

3) P O BOX 23, WITBANK, WITBANK, 1035 Mamelodi Local Long Distance Taxi Association

Gazette Number: GPGTSHW 606 (14 Aug 2012)

^{5) 1} x 15 (Seating)

TURN LEFT INTO DENNEBOOM TAXI RANK, OFFLOAD AND LOAD.

RETURN USING SAME ROUTE

7.1.1.6. DENNEBOOM STATION MAIN TAXI RANK (Origin), MAMELODI DENNEBOOM TAXI RANK (Destination) -GPTSH(MALLDTA)2005(1001MY1001KB00056751)FROM DENNEBOOM TAXI RANK TURN RIGHT INTO TSAMAYA ROAD, PROCEED AND TURN RIGHT INTO SHILOVANE STREET, PROCEED AND TURN LEFT INTO HANS STRYDOM STREET, PROCEED AND TURN RIGHT INTO HECTOR PETERSON, PROCEED AND PASS PHASE 5 SECTION, PROCEED TO SECTION 11, OFFLOAD AND LOAD, PROCEED TO SECTION EXTENTION 22, OFFLOAD AND LOAD AFTER TRAFFIC CIRCLE MAKE A U-TURN INTO HECTOR PETERSON AND RETURN USING THE SAME ROUTE.

- 1) AOGPGP0111983 2) J MASHABA 4403085266080
- 3) 14397, MAMELODI EAST, RETHABILE, 0122 MAMELODI AMALGAMATED TAXI ASSOCIATION
 5) 1 x 14 (Seating)

Gazette Number: GPGTSHW 606 (14 Aug 2012)

- 4) LGPGP0111121 Transfer of OL
- 6)

1

- 7.1.) Proposed List of Routes
- 7.1.1.) Minibus taxi-type service
- 7.1.1.1. DENNEBOOM STATION MAIN TAXI RANK (Origin), PRETORIA BLOED STREET MAIN TAXI RANK (Destination) -GPTSHMATA1901(1001MY1001OL00052037)FROM DENNEBOOM/MAMELODI EAST TAXI RANK, LOAD, TURN LEFT INTO TSAMAYA ROAD,PROCEED TO WATLOO ROAD, TURN RIGHT INTO OLD PRETORIA ROAD, PROCEED INTO CHURCH STREET, PROCEED AND TURN LEFT INTO PRINSLOO STREET,TURN RIGHT INTO PRETORIUS STREET, TURN RIGHT INTO VANDER WALT STREET, PROCEED AND TURN RIGHT INTO BLOED STREET TAXI RANK, OFFLOAD AND LOAD. OFFLOAD AND LOAD ALL THE WAY.

RETURN ROUTE:

FROM BLOED STREET MAIN TAXI RANK, LOAD, TURN RIGHT INTO PRINSLOO STREET, PROCEED AND TURN LEFT INTO VERMELEUN STREET, PROCEED INTO CHURCH STREET, PROCEED TO OLD PRETORIA ROAD, PROCEED AND TURN LEFT INTO WATLOO ROAD, TURN INTO ZASM STREET, TURN INTO MASAKHANE ROAD, PROCEED AND ENTER DENNEBOOM/ MAMELODI EAST TAXI RANK, OFFLOAD AND LOAD ALL THE WAY.

7.1.1.2. DENNEBOOM\MAMELODI MAIN TAXI RANK (Origin), PRETORIA CBD (Destination) -GPTSHMATA1901A1(1001MY1001OL00052038)ALTERNATIVE 1. FROM DENNEBOOM STATION MAIN TAXI RANK, PROCEED AND JOIN PRETORIUS STREET, COLBAYN, PROCEED AND TURN LEFT INTO HEMILTON ROAD, TURN RIGHT IN EASLYN STREET, PROCEED TO SUNNYSIDE, JOIN SKINNER STREET, TURN RIGHT VAN DER WALT STRET, PROCEED INTO BLOED STREET, PROCEED TO BLOED STREET MAIN TAXI RANK, OFFLOAD ONLY,

RETURN ROUTE: FROM BLOED STREET MAIN TAXI RANK, TURN RIGHT INTO BOOM STREET, TURN RIGHT INTO PRINSLOO STREET, LOAD, PROCEED AND TURN LEFT INTO SCHOEMAN STREET, PROCEED STRAIGHT INTO N4 EAST, TURN LEFT INTO WATERMEYER STREET, PROCEED STRAIGHT INTO WATLOO ROAD, PROCEED AND TURN LEFT INTO ZASM STREET, PROCEED AND TURN RIGHT INTO MASAKHANE STREET, PROCEED AND ENTER DENNEBOOM STATION MAIN TAXI RANK. OFFLOAD AND LOAD.

7.1.1.3. DENNEBOOM STATION MAIN TAXI RANK (Origin), BOSMAN STATION TAXI RANK (Destination) -GPTSHMATA1902(1001MY1001K100052041)FROM DENNEBOOM STATION MAIN TAXI RANK, LOAD, PROCEED STRAIGHT INTO MASAKHANE ROAD, PROCEED STRAIGHT INTO WATLOO ROAD, PROCEED STRAIGHT INTO WATERMEYER ROAD, PROCEED AND TURN RIGHT INTO N4 WEST, PROCEED STRAIGHT INTO PRETORIUS STREET, PROCEED AND TURN LEFT INTO GORDON ROAD, LOAD AND OFFLOAD, PROCEED AND TURN RIGHT INTO DUNCAN STREET, OFFLOAD ONLY, PROCEED AND TURN RIGHT INTO LYNWOOD ROAD, LOAD AND OFFLOAD, PROCEED AND TURN RIGHT INTO PARK STREET, OFFLOAD, PROCEED AND PASS LOFTUS STADIUM, PROCEED AND TURN LEFT INTO ANDRIES STREET OFFLOAD PROCEED AND TURN RIGHT INTO BOSMAN STATION MAIN TAXI RANK, LOAD AND OFFLOAD.

RETURN USING SAME ROUTE:

 7.1.1.4. DENNEBOOM/MAMELODI EAST TAXI RANK (Origin), MARABASTAD VIA GEZINA/SOUTPAN/CHAMBELIN (Destination) - GPTSHMATA1903(1001MY1001IF00052042)(A)
 FROM DENNEBOOM TAXI RANK, LOAD, TURN LEFT INTO TSAMAYA ROAD, PROCEED TO STORMVEOL ROAD, PROCEED TO MICHAEL BRINK STREET, TURN LEFT INTO D.F. MALAN, TURN RIGHT INTO H.F VERWOED DRIVE, PROCEED AND TURN RIGHT INTO DR SALVAGE ROAD, PROCEED TURN LEFT INTO BLOED STREET, PROCEED TURN RIGHT INTO JERUSALEM STREET, PROCEED AND ENTER JERUSALEM TAXI RANK, OFFLOAD AND LOAD ALL THE WAY.

RETURN ROUTE:

FROM JERUSALEM TAXI RANK, LOAD, PROCEED TO BOOM STREET, PROCEED AND TURN LEFT INTO DR SALVAGE STREET, PROCEED AND TURN LEFT INTO VOORTREKKER ROAD, PROCEED TURN RIGHT INTO FREDERIKA STREET, PROCEED AND STURN RIGHT INTO FRATES STREET, PROCED AND TURN LEFT INTO MICHAEL BRIK, PROCEED TO STORMVOEL ROAD, PROCEED AND TURN RIGHT INTO MASAKHANE ROAD, PROCEED AND TURN RIGHT INTO ZASM STREET, TURN RIGHT INTO MASAKHANE STREET, PROCEED AND ENTER DENNEBOOM TAXI RANK, OFFLOAD AND LOAD ALL THE WAY.

7.1.1.5. DENNEBOOM/MAMELODI EAST TAXI RANK (Origin), MARABASTAD VIA GEZINA/SOUTPAN/CHAMBELIN (Destination) - GPTSHMATA1903A1(1001MY1001IF00052044)FROM DENNEBOOM TAXI RANK, LOAD, TURN LEFT INTO TSAMAYA ROAD, PROCEED TO STORMVOEL, PROCEED AND TURN LEFT INTO SOUTPAN ROAD, PROCEED TO BLOED STREET, OFFLOAD ONLY, TURN RIGHT INTO JERUSALEM STREET, PROCEED AND ENTER JERUSALEM TAXI RANK, OFFLOAD AND LOAD ALL THE WAY. **RETURN ROUTE:**

FROM JERUSALEM TAXI RANK, LOAD, TURN RIGHT INTO BOOM STREET, PROCEED TO DR SALVAGE, PROCEED TO SOUTPAN ROAD, PROCEED AND TURN LEFT INTO SOUTPAN, PROCEED INTO MICHAEL BRINK, PROCEED TO STORMVOEL, PROCEED TO MASAKHANE ROAD, PROCEED AND TURN RIGHT INTO ZASM STREET, TURN RIGHT INTO MASAKHANE STREET, PROCEED AND ENTER DENNEBOOM TAXI RANK, OFFLOAD AND LOAD ALL THE WAY.

7.1.1.6. DENNEBOOM/MAMELODI EAST TAXI RANK (Origin), MARABASTAD VIA GEZINA/SOUTPAN/CHAMBELIN (Destination) - GPTSHMATA1903A2(1001MY1001IF00052045)FROM DENNEBOOM TAXI RANK, TURN RIGHT INTO TSAMAYA ROAD, PROCEED TO STORMVOEL ROAD,PROCEED TO MICHAEL BRINK, TURN LEFT INTO CHAMBERLIAN ROAD, PROCEED TURN RIGHT INTO SOUTPAN ROAD,PROCEED TO BLOED STREET, OFFLOAD ONLY, TURN RIGHT INTO JERUSALEM STREET, PROCEED AND ENTER JERUSALEM TAXI RANK, OFFLOAD AND LOAD ALL THE WAY.

RETURN ROUTE:

FROM JERUSALEM TAXI RANK, LOAD, TURN RIGHT INTO BOOM STREET, PROCEED TO DR SALVAGE, PROCEED TO SOUTPAN ROAD, PROCEED AND TURN LEFT INTO SOUTPAN, PROCEED TO STORMVOEL, PROCEED TO MASAKHANE ROAD, PROCEED AND TURN RIGHT INTO ZASM STREET, TURN RIGHT INTO MASAKHANE STREET, PROCEED AND ENTER DENNEBOOM TAXI RANK, OFFLOAD AND LOAD ALL THE WAY

7.1.1.7. DENNEBOOM/MAMELODI EAST TAXI RANK (Origin), MARABASTAD VIA GEZINA/SOUTPAN/CHAMBELIN (Destination) - GPTSHMATA1903A3(1001MY1001IF00052051)FROM MAMELODI EAST TAXI RANK, LOAD, TURN LEFT INTO TSAMAYA ROAD, TURN RIGHT INTO CROSS ROAD, PROCEED INTO LEDWABA STREET, PROCEED INTO SIBANDA STREET, TURN RIGHT INTO TSAMAYA ROAD, PASS DENNEBOOM TAXI RANK, PROCEED TO STORMVEOL ROAD, PROCEED TO MICHAEL BRINK STREET, TURN LEFT INTO D.F. MALAN, TURN RIGHT INTO H.F VERWOED DRIVE, PROCEED AND TURN RIGHT INTO DR SALVAGE ROAD, PROCEED TURN LEFT INTO BLOED STREET, PROCEED TURN RIGHT INTO JERUSALEM STREET, PROCEED AND ENTER JERUSALEM TAXI RANK, OFFLOAD AND LOAD ALL THE WAY.

RETURN ROUTE:

FROM JERUSALEM TAXI RANK, LOAD, PROCEED TO BOOM STREET, PROCEED AND TURN LEFT INTO DR SALVAGE STREET, PROCEED AND TURN LEFT INTO VOORTREKKER ROAD, PROCEED TURN RIGHT INTO FREDERIKA STREET, PROCEED AND TURN RIGHT INTO FRATES STREET, PROCEED AND TURN LEFT INTO MICHAEL BRINK, PROCEED TO STORMVOEL ROAD, PROCEED AND TURN RIGHT INTO MASAKHANE ROAD, PROCEED INTO TSAMAYA ROAD, TURN LEFT INTO SIBANDA STREET, TURN RIGHT INTO LEDWABA STREET, PROCEED INTO CROSS ROAD, PROCEED AND TURN LEFT INTO TSAMAYA ROAD, PROCEED AND ENTER MAMELODI EAST TAXI RANK, OFFLOAD AND ALL THE WAY.

7.1.1.8. DENNEBOOM/MAMELODI EAST TAXI RANK (Origin), MARABASTAD VIA GEZINA/SOUTPAN/CHAMBELIN (Destination) - GPTSHMATA1903A4(1001MY1001IF00052052)FROM MAMELODI EAST TAXI RANK, LOAD, TURN LEFT INTO TSAMAYA ROAD, TURN RIGHT INTO CROSS ROAD, PROCEED INTO LEDWABA STREET, PROCEED INTO SIBANDA STREET, TURN RIGHT INTO TSAMAYA ROAD, PASS DENNEBOOM TAXI RANK, PROCEED TO STORMVEOL ROAD, TURN LEFT INTO SOUTPAN ROAD, PROCEED TO DR SALVAGE ROAD, PROCEED STRAIGHT INTO BLOED STREET, OFFLOAD AND LOAD, PROCEED AND TURN RIGHT INTO JERUSALEM STREET, PROCEED AND ENTER MARABASTAD MAIN TAXI RANK, OFFLOAD AND LOAD.

RETURN USING SAME ROUTE

7.1.1.9. NELLMAPIUS TAXI RANK (Origin), MARABASTAD\JERUSELEM TAXI RANK (Destination) -GPTSHMATA1904(1000PO1001IF00052069)FROM NELLMAPIUS TOWNSHIP MAIN TAXI RANK, LOAD, PROCEED TO ALWYN STREET, TURN RIGHT INTO OLD PRETORIA STREET, TURN RIGHT INTO HANS STRYDOM, TURN RIGHT INTO N4 WEST, PROCEED TO PRETORIUS STREET, PROCEED AND TURN RIGHT INTO BOSMAN STREET, PROCEED TURN LEFT INTO BLOEDSTREET, PROCEED TURN RIGHT INTO JERUSALEM STREET, PROCEED AND ENTER JERUSALEM TAXI RANK, OFFLOAD AND LOAD.

RETURN ROUTE:

FROM JERUSALEM TAXI RANK, LOAD, PROCEED TO BOOM STREET, PROCEED AND TURN RIGHTY INTO ANDRIES STREET, PROCEED AND TUR NLEFT INTO SCHOEMAN STREET, PROCEED TO N2 EAST, PROCEED, TURN HANS STRYDOM STREET, PROCEED AN D TURN LEFT INTO OLD PRETORIA ROAD, PROCEED AND TURN ALWYN STREET, PROCEED AND ENTER NELLMAPIUS TOWN, OFFLAOD AND LOAD ALL THE WAY.

7.1.1.1 NELLMAPIUS MAIN TAXI RANK (Origin), PRINSLOO TEMPORARY ALLOCATED TAXI RANK (Destination) -GPTSHMATA1905(1000PN1000LT00052070)FROM NELLMAPIUS MAIN TAXI RANK, LOAD, PROCEED TO ALWYN STREET, TURN RIGHT INTO OLD PRETORIA ROAD, PROCEED TO CHURCH STREET, PROCEED AND TUR NLEFT IJNTO PRINSLOO STREET, TURN RIGHT INTO PRETORIA STREET, PROCEED AND TURN RIGHT INTO VANDERWALT STREET, PROCEED TO BLOED TAXI RANK, OFFLOAD, PROCEED AND TURN RIGHT INTO BOOM STREET, PROCEED INTO PRINSLOO STREET, AND ENTER PRINSLOO STREET TEMPORARY RANK, OFFLOAD AND LOAD ALL THE WAY.

RETURN ROUTE:

FROM PRINSLOO STREET TEMPORARY TAXI RANK, LOAD, PROCEED AND TURN LEFT INTO CHURCH STREET, PROCEED TO OLD PRETORIA ROAD, PROCEED AND TURN LEFT INTO ALWYN STREET, AND ENTER NELLMAPIUS TAXI RANK, OFFLOAD AND LOAD ALL THE WAY.

7.1.1.1 NELLMAPIUS MAIN TAXI RANK (Origin), BOSMAN STATION TAXI RANK (Destination) -GPTSHMATA1906(1000PN10012J00052071)FROM NELLMAPIUS TAXI RANK, LOAD, PROCEED TO ALWYN STREET, TURN LEFT INTO LESEDI STREET, PROCEED TO OLD PRETORIA ROAD, TURN LEFT INTO SIMON VERMOTEN, PROCEED AND TURN RIGHT INTO N4, PROCEED TO PRETORIUS STREET, TURN LEFT INTO PAUL KRUGER STREET,TURN RIGHT INTO SCHIDING STREET,PROCEED TO BOSMAN STATION, OFFLOAD,

RETURN BY TURNING RIGHT INTO JACOB MAREE STREET, TURN RIGHT INTO SCHOEMAN STREET, BACK INTO N4 EAST, PROCEED TURN LEFT INTO SIMON VERMOTEN, PROCEED AND TURN RIGHT INTO OLD PRETORIA ROAD, PROCEED AND ENTER NELLMAPIUS TAXI RANK, OFFLOAD AND LOAD ALL THE WAY.

7.1.1.1 NELLMAPIUS MAIN TAXI RANK (Origin), PRETORIA BLOED STREET MAIN TAXI RANK (Destination) -GPTSHMATA1907(1000PN10010L00052072)FROM NELLMIPIUS TAXI RANK, LOAD, PROCEED INTO ALWYN STREET, TURN RIGHT INTO OLD PRETORIA ROAD, PROCEED AND TURN LEFT INTO WATERMEYER ROAD, PROCEED AND TURN RIGHT INTO N4 WEST, PROCEED TO PRETORIA STREET, PROCEED AND TURN RIGHT INTO BEATRICE STREET, PROCEEDAND TURN LEFT INTO DR SALVAGE ROAD, PROCEED TO BLOED STREET, OFFLOAD AND LOAD ALL THE WAY.

RETURN ROUTE:

FROM BLOED STREET, LOAD, TURN RIGHT INTO BOOM STREET, PROCEED AND TURN RIGHT INTO PRINSLOO STREET, PROCEED AND TURN RIGHT INOT PRINSLOO STREET, PROCEED AND TURN LEFT INTO WATERMEYER ROAD, PROCEED AND TURN RIGHT INTO PRETORIA ROAD, PROCEED AND TURN LEFT INTO ALWYN STREET, PROCEED AND ENTER NELLMAPIUS TAXI RANK, OFFLOAD AND LOAD ALL THE WAY.

7.1.1.1 NELLMAPIUS MAIN TAXI RANK (Origin), PRETORIA BLOED STREET MAIN TAXI RANK (Destination) -GPTSHMATA1907A1(1000PN10010L00052073)FROM NELLMIPIUS TAXI RANK, LOAD, PROCEED ALWYN STREET, TURN RIGHT INTO OLD PRETORIA ROAD, PROCEED TRURN RIGHT INTO SILVERTON OAKLAND ROAD, PROCEED TO STORMVOEL ROAD, PROCEED TO MICHAEL BRINK ROAD, PROCEED AND TURN LEFT INTO H.F. VERWOED DRIVE, PROCEED AND TURN RIGHT INTO DOCTOR SAVAGE ROAD, PROCEDD TO BLOED STREET RANK OFFLOAD AND LOAD ALL THE WAY.

RETURN ROUTE:

FROM BLOED STREET TAXI RANK, TURN RIGHT INTO BOOM STREET, PROCEED TO DR SALVAGE ROAD, TURN LEFT INOT VOORTREKKER ROAD, PROCEED TURN RIGHT INTO FREDERIKA STREET, PROCEED AND TURN RIGHT INTO FRATES DRIVE, TURN LEFT INTO MICHAEL BRINK STREET, PROCEED TO STORMVOEL ROAD, PROCEED AND TURN RIGHT INTO SILVERTON AUCKLAND ROAD, PROCEED AND TURN RIGHT INTO PRETORIA ROAD, PROCEED AND TURN LEFT INTO ALWYN ROAD, PROCEED AND ENTER NELLMAPIUS TAXI RANK, OFFLOAD AND LOAD ALL THE WAY.

7.1.1.1 DENNEBOOM STATION MAIN TAXI RANK (Origin), BUFFERZONE/IKAGENG/PHOMOLONG/MAMELODI EXTENSION 6 TEMPORARY ALLOCATED TAXI RANK (Destination) -GPTSHMATA1908(1001MY1000GX00052074)FROM DENNEBOOM STATION MAIN TAXI RANK, LOAD, TURN RIGHT INTO TSAMAYA ROAD PROCEED INTO SERAPENG STREET, PASS MAMELODI DAY HOSPITAL PROCEED ,TURN LEFT INTO MOTIMALENYORA STREET, DROP OFF AND LOAD,PROCEED AND TURN RIGHT INTO POLOMETSI STREET, DROP OFF AND LOAD,TURN RIGHT INTO MOLOKOLOKO STREET DROP OFF AND LOAD ,PROCEED TURN RIGHT INTO HINTER LAND DRIVE,PROCEED AND PASS HANS STRYDOM ROAD, DROP OFF AND LOAD,PROCEED AND CHANGE INTO MOHWELERENG STREET PROCEED UP TO HANS STRYDOM ROAD DROP OFF AND LOAD.

RETURN BACK USING THE SAME ROUTES LOAD.

7.1.1.1 DENNEBOOM STATION MAIN TAXI RANK (Origin), SHELL GARAGE\PHOMOLONG\EXT 6 TEMPORARY ALLOCATED TAXI RANK (Destination) - GPTSHMATA1909(1001MY1000GX00052075)FROM DENNEBOOM STATION MAIN TAXI RANK, LOAD, TURN RIGHT INTO TSAMAYA ROAD PROCEED AND TURN RIGHT INTO HINTER LAND DRIVE PROCEED AND PASS HANS STRYDOM ROAD, DROP OFF AND LOAD,PROCEED AND CHANGE INTO MOHWELERENG STREET PROCEED UP TO HANS STRYDOM ROAD DROP OFF AND LOAD.

RETURN1:

FROM MAHWELERENG TURN LEFT INTO HANS STRYDOM ROAD, PROCEED TURN RIGHT INTO HINTER LAND DRIVE, PROCEED TURN LEFT INTO TSAMAYA ROAD PROCEED TURN LEFT INTO DENNEBOOM MAIN TAXI RANK, DROP OFF AND LOAD.

- 7.1.1.1 DENNEBOOM STATION MAIN TAXI RANK (Origin), LION BRIDGE\MOTIMALENYORA\EXT 4 TEMPORARY ALLOCATED TAXI RANK (Destination) - GPTSHMATA1910(1001MY1001MY00052076)FROM DENNEBOOM STATION MAIN TAXI RANK .TURN RIGHT INTO TSAMAYA ROAD PROCEED AND TURN RIGHT INTO PHIRI STREET PROCEED TURN LEFT INTO HINTER LAND DRIVE PROCEED AND TURN LEFT INTO BROADWAY DRIVE ,PROCEED AND JOIN PHATUDI STREET,PROCEED TURN LEFT INTO TSAMAYA ROAD ,PROCEED NAD TURN LEFT INTO THE DENNEBOOM MAIN TAXI RANK.DROP OFF AND LOAD.
- 7.1.1.1 DENNEBOOM STATION MAIN TAXI RANK (Origin), PHASE 5\RDP\LUSAKA\EXT11\EXT 5 TEMPORARY ALLOACTED TAXI RANK (Destination) - GPTSHMATA1911(1001MY1205RN00052079)FROM DENNEBOOM STATION MAIN TAXI RANK .TURN RIGHT INTO TSAMAYA ROAD PROCEED AND TURN RIGHT INTO SHILOBANE STREET DROP OFF AND LOAD,PROCEED TURN LEFT INTO HANS STRYDOM ROAD,PROCEED AND TURN RIGHT INTO HECTOR PIETERSON DRIVE DROP OFF AND LOAD.

RETURN BACK USING THE SAME ROUTES.

- 7.1.1.1 DENNEBOOM STATION MAIN TAXI RANK (Origin), MAHUBE\EXT10\EXT17 TEMPORARY ALLOCATED TAXI RANK (Destination) - GPTSHMATA1912(1001MY1000NP00052081)FROM DENNEBOOM STATION MAIN TAXI RANK .TURN RIGHT INTO TSAMAYA ROAD PROCEED AND TURN RIGHT INTO MALULEKE STREET, JOIN HANS STRYDOM,TURN LEFT IN TSAMAYA ROAD PROCEED AND TURN LEFT INTO DENNEBOOM STATION MAIN TAXI RANK.
- 7.1.1.1 DENNEBOOM STATION MAIN TAXI RANK (Origin), SANDS\MASEKO TEMPORARY ALLOCATED TAXI RANK (Destination) - GPTSHMATA1913(1001MY138EEQ00052086)FROM DENNEBOOM STATION MAIN TAXI RANK .TURN RIGHT INTO TSAMAYA ROAD PROCEED AND TURN LEFT INTO DR REBEIRO DRIVE, TURN RIGHT INTO SHABANGU STREET, AND PROCEED PASS MASEKO SHOPPING CENTRE, PROCEED AND JOIN TSOMO STREET, TURN LEFT INTO SIBANDA STREET, DROP OFF AND LOAD PROCEED TO WATERKLOOF STREET.THEN JOIN TSAMAYA ROAD, DROP OFF AND LOAD, THE PROCEED TO DENNEBOOM STATION MAIN TAXI RANK,

RETURN BACK USING THE SAME ROUTES.

7.1.1.2 DENNEBOOM STATION MAIN TAXI RANK (Origin), SANDS\KUBONE TEMPORARY ALLOCATED TAXI RANK (Destination) - GPTSHMATA1914(1001MY138AP600052094)FROM DENNEBOOM STATION MAIN TAXI RANK .TURN LEFT INTO TSAMAYA ROAD ,TURN RIGHT INTO MAKHUBELA STREET,DROP OFF AND LOAD ,JOIN KUBONE STREET,PROCEED INTO H.M PITJE STREET,TURN LEFT INTO TSOMO STREET DROP OFF AND LOAD,PROCEED TO BALEBOGENG CENTRE,DROP OFF AND LOAD.

RETURN BACK USING THE SAME ROUTES.

7.1.1.2 DENNEBOOM STATION MAIN TAXI RANK (Origin), NEW ROAD\B3 TEMPORARY ALLOCATED TAXI RANK (Destination) - GPTSHMATA1915(1001MY13743Y00052095)FROM DENNEBOOM STATION MAIN TAXI RANK LOAD, TURN LEFT INTO TSAMAYA ROAD ,TURN RIGHT INTO MAKHUBELA STREET, DROP OFF AND LOAD,TURN LEFT INTO SHABANGU STREET, DROP OFF AND LOAD, TURN RIGHT INTO SIBANDA STREET, DROP OFF AND LOAD, PROCEED AND TURN RIGHT INTO MASEHLE STREET, DROP OFF AND LOAD, TURN RIGHT INTO KUBONE STREET, DROP OFF AND LOAD,

RETURN

FROM KUBONE STREET, PROCEED INTO MAKHUBELA STREET, DROP OFF AND LOAD, PROCEED AND TURN LEFT INTO TSAMAYA ROAD, DROP OFF AND LOAD, TURN RIGHT INTO DENNEBOOM STATION MAIN TAXI RANK.DROP OFF AND LOAD.

7.1.1.2 DENNEBOOM/MAMELODI EAST TAXI RANK (Origin), WATERKLOOF VIA HYPERAMA (INFORMALTAXI RANK) (Destination) - GPTSHMATA1917(1001MY1205O400052097)FROM DENNEBOOM/MAMELODI EAST TAXI RANK LOAD, PROCEED INTO MASAKHANE ROAD, DROP OFF AND LOAD PROCEED AND JOIN WATLOO ROAD, DROP OFF AND LOAD, PROCEED AND JOIN WATER MEYER STREET, DROP OFF AND LOAD, TURN LEFT INTO GLENWOOD ROAD, DROP OFF AND LOAD PROCEED AND TURN RIGHT INTO INGERSOL ROAD DROP OFF AND LOAD, PROCEED AND JOIN LOIS AVENUE DROP OFF AND LOAD, PROCEED STRAIGHT AND TURN RIGHT INTO HYPERAMA SHOPPING CENTRE DROP OFF AND LOAD.

RETURN BACK THE SAME ROUTE TO DENNEBOOM/ MAMELODI EAST TAXI RANK DROP OFF AND LOAD.

7.1.1.2 DENNEBOOM/MAMELODI EAST TAXI RANK (Origin), WATERKLOOF VIA LYNWOOD ROAD (BROOKLYN SHOPPING CENTRE) (Destination) - GPTSHMATA1918(1001MY1205O400052098)FROM DENNEBOOM/MAMELODI EAST TAXI RANK LOAD, PROCEED INTO MASAKHANE ROAD, PROCEED AND JOIN WATLOO ROAD, PROCEED AND JOIN WATER MEYER ROAD DROP OFF AND LOAD, PROCEED AND JOIN LYNBURG STREET DROP OFF AND LOAD, PROCEED AND TURN LEFT INTO GLENWOOD ROAD DROP OFF AND LOAD, TURN RIGHT INTO LYNWOOD ROAD DROP OFF AND LOAD, PROCEED STRAIGHT AND TURN LEFT INTO DUNCAN ROAD DROP OFF AND LOAD, TURN LEFT INTO CROWN STREET DROP OFF AND LOAD, PROCEED AND TURN RIGHT INTO BROOKLYN SHOPPING CENTRE DROP OFF AND LOAD.

RETURN BACK THE SAME ROUTE, DROP OFF AND LOAD.

7.1.1.2 DENNEBOOM/MAMELODI EAST TAXI RANK (Origin), ERASMUS KLOOF TAXI RANK (Destination) -GPTSHMATA1919(1001MY10011Q00052099)FROM DENNEBOOM/MAMELODI EAST TAXI RANK LOAD, PROCEED INTO MASAKHANE ROAD, TURN LEFT INTO SIMON VER MOOTEN ROAD DROP OFF AND LOAD, PROCEED STRAIGHT AND TURN LEFT INTO LYNWOOD ROAD DROP OFF AND LOAD, TURN RIGHT INTO HANS STRYDOM ROAD DROP OFF AND LOAD, PROCEED AND TURN LEFT INTO DELFY STREET DROP OFF AND LOAD, PROCEED AND TURN RIGHT INTO RUBEN STEIN ROAD DROP OFF AND LOAD, PROCEED STRAIGHT INTO ERASMUS KLOOF TAXI RANK DROP OFF AND LOAD.

RETURN BACK THE SAME ROUTE, AND DROPPING OFF AND LOAD.

7.1.1.2 DENNEBOOM/MAMELODI EAST TAXI RANK (Origin), SILVERLAKE TEMORARY ALLOCATED TAXI RANK (Destination) - GPTSHMATA1920(1001MY1000MM00052112)FROM DENNEBOOM/MAMELODI EAST TAXI RANK LOAD, PROCEED AND JOIN MASAKHANE ROAD, PROCEED AND JOIN SIMON VER MOOTEN ROAD DROP OFF AND LOAD, PROCEED AND TURN LEFT INTO LYNWOOD ROAD DROP OFF AND LOAD, PROCEED AND PASS HANSDRIJDOM ROAD, PROCEED STRAIGHT INTO SILVERLAKE TEMPORARY ALLOCATED TAXI RANK DROP OFF AND LOAD.

RETURN

FROM SILVERLAKE TEMPORARY ALLOCATED TAXI RANK LOAD, PROCEED AND JOIN LYNWOOD ROAD, PROCEED STRAIGHT AND TURN RIGHT INTO SIMON VER MOOTEN ROAD DROP OFF AND LOAD, PROCEED AND JOIN ZASAM STREET DROP OFF AND LOAD, PROCEED AND TURN RIGHT INTO MASAKHANE ROAD, PROCEED INTO DENNEBOOM/MAMELODI EAST TAXI RANK.

7.1.1.2 DENNEBOOM/MAMELODI EAST TAXI RANK (Origin), SILVERLAKE TEMORARY ALLOCATED TAXI RANK (Destination) - GPTSHMATA1920A1(1001MY1000MM00052113)FROM DENNEBOOM/MAMELODI EAST TAXI RANK LOAD, PROCEED INTO MASAKHANE ROAD, PROCEED AND JOIN SIMON VER MOOTEN ROAD DROP OFF AND LOAD, PROCEED AND TURN LEFT INTO OLD PRETORIA ROAD DROP OFF AND LOAD, PROCEED AND TURN RIGHT INTO LIBERTAS ROAD DROP OFF AND LOAD, PROCEED AND TURN LEFT INTO STELLENBERG ROAD DROP OFF AND LOAD, PROCEED AND PASS HANSDRIJDOM ROAD, PROCEED INTO TRADE CENTRE DROP OFF AND LOAD.

RETURN BACK THE SAME ROUTE, DROP OFF AND LOAD.

7.1.1.2 DENNEBOOM/MAMELODI EAST TAXI RANK (Origin), CONSTANTIA PARK TEMPORARY ALLOCATED TAXI RANK (Destination) - GPTSHMATA1921(1001MY1205OE00052114)FROM DENNEBOOM/MAMELODI EAST TAXI RANK LOAD, PROCEED AND JOIN MASAKHANE ROAD, PROCEED AND JOIN SIMON VER MOOTEN ROAD DROP OFF AND LOAD, PROCEED AND TURN RIGHT INTO LYNWOOD ROAD DROP OFF AND LOAD, PROCEED AND TURN LEFT INTO GENERAL LOUIS BOTHA AVENUE DROP OFF AND LOAD, PROCEED STRAIGHT AND TURN LEFT INTO ATTER BURY ROAD DROP OFF AND LOAD, PROCEED TURN RIGHT INTO JAQUELINE STREET DROP OFF AND LOAD, PROCEED TURN LEFT INTO SERENE STREET DROP OFF AND LOAD, PROCEED AND TURN LEFT INTO SERENE STREET DROP OFF AND LOAD, PROCEED AND TURN LEFT INTO SERENE STREET DROP OFF AND LOAD, PROCEED AND TURN LEFT INTO SERENE STREET DROP OFF AND LOAD, PROCEED AND TURN LEFT INTO SERENE STREET DROP OFF AND LOAD, PROCEED AND TURN LEFT INTO SERENE STREET DROP OFF AND LOAD, PROCEED AND TURN LEFT INTO SERENE STREET DROP OFF AND LOAD, PROCEED AND TURN LEFT INTO SERENE STREET DROP OFF AND LOAD, PROCEED AND TURN LEFT INTO SERENE STREET DROP OFF AND LOAD, PROCEED AND TURN LEFT INTO DUVERNOY STREET DROP OFF AND LOAD, PROCEED AND TURN LEFT INTO CONSTANTIA PARK TEMPORARY ALLOCATED TAXI RANK DROP OFF AND LOAD.

RETURN BACK THE SAME ROUTE, DROP OFF AND LOAD.

7.1.1.2 DENNEBOOM/MAMELODI EAST TAXI RANK (Origin), ELARDUSPARK VIA MORELETA PARK TEMPORARY

ALLOCATED TAXI RANK (Destination) - GPTSHMATA1922(1001MY1205MT00052115)FROM DENNEBOOM/MAMELODI EAST TAXI RANK LOAD, PROCEED AND JOIN MASAKHANE ROAD, PROCEED AND JOIN WATLOO ROAD, PROCEED AND JOIN WATER MEYER STREET DROP OFF AND LOAD, PROCEED AND TURN RIGHT INTO CUSSONIA STREET DROP OFF AND LOAD, PROCEED AND TURN LEFT INTO MEIRING NAUDE STREET DROP OFF AND LOAD, PROCEED AND CROSS LYNWOOD ROAD, PROCEED STRAIGHT INTO N1 SOUTH, PROCEED STRIAGHT AND TURN LEFT INTO DELMAS OFF RAMP, TURN RIGHT INTO ELARDUS PARK SHOPPING CENTRE DROP OFF AND LOAD.

RETURN BACK THE SAME ROUTE, DROP OFF AND LOAD.

7.1.1.2 DENNEBOOM/MAMELODI EAST TAXI RANK (Origin), WOODLOANDS/MORELETA EAST TEMPORARY ALLOCATED TAXI RANK (Destination) - GPTSHMATA1923(1001MY1205MW00052116)FROM DENNEBOOM/MAMELODI EAST TAXI RANK LOAD, PROCEED AND JOIN MASAKHANE ROAD, TURN LEFT INTO SIMON VER MOOTEN ROAD DROP OFF AND LOAD, PROCEED AND TURN LEFT INTO OLD PRETORIA ROAD DROP OFF AND LOAD, PROCEED TURN RIGHT INTO LIBERTAS ROAD DROP OFF AND LOAD, PROCEED TURN LEFT INTO STELLENBERG AVENUE DROP OFF AND LOAD, PROCEED AND TURN RIGHT INTO HANS STRYDOM ROAD DROP OFF AND LOAD, PROCEED AND TURN LEFT INTO OLYMPUS DRIVE DROP OFF AND LOAD, PROCEED AND JOIN DEVILLE BOIS MARVIL DRIVE DROP OFF AND LOAD, PROCEED AND PASS WOOD LANDS BOULEVARD AND GOLF COURT DROP OFF AND LOAD, PROCEED STRAIGHT UPTO OLIVEWOOD CENTRE DROP OFF AND LOAD, PROCEED STRAIGHT UPTO ELARDUS PARK SHOPPING CENTRE DROP OFF AND LOAD.

RETURN BACK THE SAME ROUTE, DROP OFF AND LOAD.

7.1.1.3 DENNEBOOM/MAMELODI EAST TAXI RANK (Origin), ONBEKEND/WELBEKEND TEMPORARY ALLOCATED TAXI RANK (Destination) - GPTSHMATA1924(1001MY1205UD00052118)FROM DENNEBOOM/MAMELODI EAST TAXI RANK LOAD, PROCEED AND JOIN MASAKHANE ROAD, PROCEED AND JOIN SIMON VER MOOTEN ROAD DROP OFF AND LOAD, PROCEED AND TURN LEFT INTO LYWOOD ROAD DROP OFF AND LOAD, PROCEED AND TURN RIGHT INTO HANS STRYDOM ROAD DROP OFF AND LOAD, PROCEED AND TURN LEFT INTO GARSFONTEIN ROAD DROP OFF AND LOAD, PROCEED AND PASS PRETORIA EAST HOSPITAL DROP OFF AND LOAD, PASS WOODLANDS BOULEVARD, MOOIKLOOF, RIETFONTIEN, GROOTFONTEIN, TIERPOORT, PROCEED AND TURN LEFT INTO R25 TO BRONKHORSPRUIT, PROCEED AND TURN LEFT INTO M6(LYNWOOD ROAD) DROP OFF AND LOAD.

RETURN BACK THE SAME ROUTE, DROP OFF AND LOAD.

7.1.1.3 DENNEBOOM/MAMELODI EAST TAXI RANK (Origin), BROOKLYN TAXI RANK (Destination) -GPTSHMATA1925(1001MY1000L300052119)FROM DENNEBOOM/MAMELODI EAST TAXI RANK LOAD, PROCEED AND JOIN MASAKHANE ROAD, PROCEED AND JOIN SIMON VER MOOTEN ROAD DROP OFF AND LOAD, PROCEED AND TURN RIGHT INTO N4, TO PRETORIA, PROCEED AND TURN LEFT INTO GORDON ROAD DROP OFF AND LOAD, PROCEED AND JOIN DUNCAN ROAD DROP OFF AND LOAD, PROCEED UPTO BROOKLYN SHOPPING CENTRE TAXI RANK DROP OFF AND LOAD.

RETURN ROUTE:

FROM BROOKLYN SHOPPING CENTRE TAXI RANK LOAD, PROCEED INTO DUNCAN STREET, PROCEED AND TURN RIGHT INTO LYNWOOD ROAD DROP OFF AND LOAD, PROCEED AND TURN LEFT INTO LYNBURN ROAD DROP OFF AND LOAD, PROCEED TURN RIGHT INTO WATER MEYER STREET DROP OFF AND LOAD, PROCEED AND JOIN WATLOO ROAD, TURN LEFT INTO ZASM ROAD, PROCEED STRAIGHT INTO DENNEBOOM/MAMELODI EAST TAXI RANK.

7.1.1.3 DENNEBOOM/MAMELODI EAST TAXI RANK (Origin), CENTURION TAXI RANK (Destination) -GPTSHMATA1926(1001MY1001KT00052120)FROM DENNEBOOM/MAMELODI EAST MAIN TAXI RANK, LOAD, PROCEED INTO MASAKHANE ROAD, PROCEED INTO WATLOO ROAD, PROCEED INTO WATERMEYER ROAD, PROCEED AND TURN RIGHT INTO N4 WEST, PROCEED ANDD TURN LEFT INTO N1 SOUTH, PROCEED AND OFFRAMP LEFT INTO JOHN VOSTER DRIVE, PROCEED AND TURN RIGHT INTO LENCHEN AVENUE, TURN LEFT INTO SOUTH STREET, TURN LEFT INTO CENTURION MAIN TAXI RANK, OFFLOAD AND LOAD.

RETURN TRIP.

FROM CENTURION MAIN TAXI RANK, LOAD, TURN RIGHT INTO SOUTH STREET, PROCEED AND TURN RIGHT INTO HEUEEL STREET, PROCEED AND TURN LEFT INTO JOHN VOSTER DRIVE, PROCEED AND TURN LEFT INTO N1 NORTH, PROCEED AND TURN LEFT INTO N4 EAST, PROCEED AND TURN LEFT INTO WATERMEYER ROAD, PROCEED AINTO WATLOO ROAD, TURN LEFT INTO ZASM STREET, PROCEED AND TURN RIGHT INTO MASAKHANE ROAD, PROCEED AND ENTER DENNEBOOM STATION MAIN TAXI RANK, OFFLOAD AND LOAD,

7.1.1.3 DENNEBOOM/MAMELODI EAST TAXI RANK (Origin), MIDRAND/ALEXANDRA/SANDTON CITY (Destination) -

GPTSHMATA1927(1001MY1001KO10052121)FROM DENNEBOOM/MAMELODI EAST MAIN TAXI RANK, LOAD, PROCEED INTO MASAKHANE ROAD, PROCEED INTO WATLOO ROAD, PROCEED STRAIGHT INTO WATERMEYER ROAD, PROCEED AND TURN RIGHT INTO N4 WEST, PROCEED AND TURN LEFT N1 SOUTH, PROCEED AND PASS CENTURION, PROCEED TURN LEFT INTO OLD JOHANNESBURG ROAD, PROCEED AND TURN RIGHT INTO BRAKFONTEIN ROAD, PROCEED AND TURN LEFT INTO OLD JOHANNESBURG ROAD, PROCEED AND TURN RIGHT INTO R562 WEST, TURN LEFT INTO NOORDWYK LEYER ROAD, PLROCEED AND TURN LEFT INTO VODACOM BOULEVARD, OFFLOAD ONLY, TURN BACK INTO BOULEVARD ROAD, PROCEED AND TURN LEFT INTO NOORDWYK LEYER ROAD, OFFLOAD ONLY, TURN BACK INTO BOULEVARD ROAD, PROCEED AND TURN LEFT INTO NOORDWYK LEYER ROAD, OFFLOAD ONLY, TURN BACK INTO BOULEVARD ROAD, PROCEED AND TURN LEFT INTO NOORDWYK LEYER ROAD, OFFLOAD ONLY, TURN BACK INTO BOULEVARD ROAD AVENUE, PROCEED AND TURN RIGHT INTO OLD PRETORIA MAIN ROAD, PROCEED AND TURN LEFT INTO SUID STREET, PROCEED INTO MIDRAND TAXI RANK, OFFLOAD ONLY, TURN RIGHT INTO SUID STREET, TURN LEFT INTO OLD PRETORIA MAIN ROAD, PROCEED AND TURN RIGHT INTO ALLENDALE ROAD, TURN LEFT INTO WOODMEAD DRIVE, PROCEED AND TURN RIGHT INTO PRETORIA MAIN ROAD, PROCEED AND TURN LEFT INTO WOODMEAD DRIVE, PROCEED AND TURN RIGHT INTO PRETORIA MAIN ROAD, PROCEED AND TURN LEFT INTO WOODMEAD DRIVE, PROCEED AND TURN RIGHT INTO PRETORIA MAIN ROAD, PROCEED AND TURN LEFT INTO WOODMEAD DRIVE, PROCEED AND TURN RIGHT INTO THIRD AVENUE, PROCEED AND TURN LEFT INTO WATT AVENUE, PROCEED AND TURN LEFT INTO THIRD AVENUE, PROCEED AND TURN LEFT INTO OLD PRETORIA MAIN ROAD, PROCEED AND TURN RIGHT INTO THIRD AVENUE, PROCEED AND TURN LEFT INTO OLD PRETORIA MAIN ROAD, PROCEED AND TURN RIGHT INTO M85 (ARTRIGHT DRIVE), PROCEED AND TURN LEFT INTO KATHERINE AVENUE, TURN RIGHT SANDTON CITY MAIN TAXI RANK, OFFLOAD AND LOAD.

RETURN BACK USING SAME ROUTE.

7.1.1.3 DENNEBOOM/MAMELODI EAST TAXI RANK (Origin), HAMMANSKRAAL/KOPANONG MAIN TAXI RANK (Destination) - GPTSHMATA1928(1001MY1001N100052122)FROM DENNEBOOM STATION MAIN TAXI RANK, LOAD, TURN LEFT INTO TSAMAYA ROAD, PROCEED STRAIGHT INTO STORMVOEL STREET, PROCEED AND TURN RIGHT INTO N1 NORTH, PROCEED TURN LEFT AT WALLMANSTHAL OFF RAMP, TURN RIGHT INTO R101 NORTH, PROCEED AND CROSS DOUGLAS ROAD, PROCEED AND TURN LEFT INTO HAMMANSKRAAL/KOPANONG MAIN TAXI RANK.

FROM HAMMANSKRAAL KOPANONG MAIN TAXI RANK, LOAD, TURN RIGHT INTO HERMAN STREET, TURN RIGHT INTO R101, TURN LEFT TOWARDS WALLMANSTHAL ROAD, PROCEED AND TURN RIGHT INTO N1 SOUTH, PROCEED AND TURN LEFT INTO STORMVOEL/MAMELODI OFF RAMP, PROCEED AND TURN LEFT STORMVOEL ROAD, PROCEED AND TURN RIGHT INTO MASAKHANE ROAD, TURN RIGHT INTO ZASM STREET, PROCEE INTO DENNEBOOM MAIN TAXI RANK. OFFLOAD AND LOAD

7.1.1.3 DENNEBOOM STATION MAIN TAXI RANK (Origin), EKANGALA TEMPORARY ALLOCATED TAXI RANK (Destination) - GPTSHMATA1929(1001MY1201D410052123)FROM DENNEBOOM STATION LOAD, TURN RIGHT INTO TSAMAYA ROAD, PROCEED AND TURN LEFT INTO BAVIAAN ROAD,PROCEED AND RIGHT INTO CULLINAN ROAD, PROCEED AND PASS CULLINAN SHOPPING CENTRE, PROCEED AND TURN LEFT INTO BRONKORSPRUIT ROAD, PROCEED AND TURN RIGHT INTO EKANGALA TAXI RANK, OFFLOAD AND LOAD.

RETURN SAME ROUTE

7.1.1.3 DENNEBOOM/MAMELODI EAST TAXI RANK (Origin), WONDERBOOM STATION/WONDERPARK/ROSSLYN (Destination) - GPTSHMATA1931(1001MY1000N800052124)FROM DENNEBOOM/MAMELODI EAST TAXI RANK LOAD, INTO TSAMAYA ROAD PROCEED AND JOIN STORMVOEL PROCEED TURN RIGHT INTO N1 TO PIETERSBURG PROCEED TURN LEFT INTO ZAMBESI DRIVE PROCEED PASS KOLONADE, SINOVILLE PROCEED AND TURN RIGHT INTO LAVENDER ROAD, TURN LEFT INTO ONDERSTEPOORT ROAD TURN LEFT INTO M1 TO PRETORIA PROCEED UPTO WONDERBOOM STATION DROP OFF AND LOAD, TURN RIGHT INTO RACHEL DE BEER STREET PROCEED PASS THERESA PARK DROP OFF, PROCEED ON RACHEL DE BEER, PROCEED AND JOIN BRITS ROAD, CROSS OVER (R80) MABOPANE HIGHWAY TURN RIGHT INTO HEINRICH AVENUE TURN RIGHT INTO WONDERPARK SHOPPING CENTRE DROP OFF AND LOAD, FROM WONDERPARK SHOPPING CENTRE TURN LEFT INTO HEINRICH AVENUE TURN LEFT INTO BRITS ROAD PROCEED AND TURN LEFT INTO R80 MABOPANE HIGHWAY PROCEED UNTIL AT ROSSLYN OFF RAMP TURN LEFT INTO BRITS ROAD PROCEED AND JOIN ROSSLYN ROAD INTO ROSSLYN SHOPPING CENTRE DROP OFF AND LOAD,

RETURN BACK SAME ROUTE TO WONDERBOOM STATION, TURN RIGHT INTO ONDERSTEPOORT ROAD PROCEED AND TURN RIGHT INTO LAVENDER ROAD PROCEED AND TURN LEFT INTO ZAMBESI ROAD PROCEED, PASS SINOVILLE, PASS KOLONADE PROCEED AND TURN RIGHT INTO N1 SOUTH PROCEED AND TURN LEFT INTO STORNVOEL / MAMELODI OFF RAMP PROCEED AND TURN LEFT STORMVOEL ROAD TURN RIGHT INTO MASAKHANE ROAD TURN RIGHT INTO ZASM STREET, TURN RIGHT INTO DENNEBOOM STATION DROP OFF.

7.1.1.3 DENNEBOOM/MAMELODI EAST TAXI RANK (Origin), WONDERBOOM STATION/WONDERPARK/ROSSLYN (Destination) - GPTSHMATA1931A1(1001MY1000N900052125)FROM DENNEBOOM/MAMELODI EAST TAXI RANK LOAD, INTO TSAMAYA ROAD PROCEED AND JOIN STORMVOEL PROCEED TURN RIGHT INTO N1 TO PIETERSBURG PROCEED TURN LEFT INTO ZAMBESI DRIVE PROCEED PASS KOLONADE, SINOVILLE PROCEED AND TURN RIGHT INTO LAVENDER ROAD, TURN LEFT INTO ONDERSTEPOORT, PROCEED AND PASS AKASIA, PROCEED AND JOIN BRITS ROAD PROCEED AND JOIN ROSSELYN ROAD, PROCEED STRAIGHT INTO ROSSLYN TAXI RANK DROP OFF AND LOAD.

RETURN BACK THE SAME ROUTE. DROP OFF AND LOAD.

7.1.1.3 DENNEBOOM/MAMELODI EAST TAXI RANK (Origin), TEMBISA OAKMOOR TAXI RANK (Destination) -GPTSHMATA1932(1001MY1001MK10052126)FROM DENNEBOOM/MAMELODI EAST TAXI RANK LOAD, PROCEED AND JOIN MASAKHANE ROAD, PROCEED AND JOIN WATLOO ROAD, PROCEED AND JOIN WATER MEYER ROAD, TURN RIGHT INTO N4 WEST, PROCEED AND TURN LEFT INTO N1 SOUTH, PROCEED TURN LEFT INTO JAN SMUTS OFF RAMP (R21) PROCEED AND TURN LEFT INTO OLIFANTSFONTEIN OFF RAMP, TURN RIGHT OLD KEMPTON PARK ROAD DROP OFF, PROCEED STRAIGHT AND TURN LEFT INTO OLD KEMPTON PARK DROP OFF ROAD, TURN RIGHT INTO TEMBISA SOUTH ROAD DROP OFF, PROCEED AND TURN LEFT INTO BRIAN MAZIBUKO STREET DROP OFF, PROCEED STRAIGHT INTO TEMBISA OAKMOOR TAXI RANK DROP OFF AND LOAD.

RETURN BACK THE SAME ROUTE.

7.1.1.3 DENNEBOOM/MAMELODI EAST TAXI RANK (Origin), TEMBISA OAKMOOR TAXI RANK (Destination) -GPTSHMATA1932A1(1001MY1001MK10052127)FROM DENNEBOOM/MAMELODI EAST TAXI RANK LOAD, PROCEED AND JOIN MASAKHANE ROAD, PROCEED AND JOIN WATLOO ROAD, PROCEED AND JOIN WATER MEYER ROAD, TURN RIGHT INTO N4 WEST, PROCEED AND TURN LEFT INTO N1 SOUTH, PROCEED TURN LEFT INTO BOTHA AVENUE, DROP OFF AT IRENE STATION, PROCEED AND JOIN IRENE ROAD, PROCEED STRAIGHT UNTIL AT OLIFANTS FONTEIN ROAD DROP OFF, PROCEED AND PASS TEMBISA HOSPITAL DROP OFF, PROCEED AND JOIN BRIAN MAZIBUKO STREET, PROCEED STRAIGHT INTO TEMBISA OAKMOOR TAXI RANK DROP OFF AND LOAD.

RETURN BACK THE SAME ROUTE.

7.1.1.4 DENNEBOOM STATION MAIN TAXI RANK (Origin), NELLMAPIUS\EXT1,2,3,4 (Destination) -GPTSHMATA1916(1001MY1001PO00052312)FROM DENNEBOOM STATION MAIN TAXI RANK .TURN LEFT INTO MASAKHANE ROAD,JOIN SIMON VERMOOTEN ROAD,DROP OFF AND LOAD,TURN LEFT INTO PRETORIA ROAD,TURN LEFT INTO LOV DRIVE AVENUE INTO NELLMAPIUS. DROP OFF AND LOAD.

RETURN BACK THE SAME ROUTES.

- 1) AOGPGP0111983 2) FH SIKOSANA 6302025740089 8
- 4) LGPGP0116377 Renewal of OL

- 3) 524 SAREL STREET, MOUNTAIN VIEW HERCULES, TSHWANE, 0008 Laudium Local Taxi Association
- 5) 1 x 15 (Seating)

Gazette Number: GPGTSHW 606 (14 Aug 2012)

- 6)
- 7.1.) Proposed List of Routes
- 7.1.1.) Minibus taxi-type service
- 7.1.1.1. LAUDIUM/ERASMIA MAIN TAXI RANK (Origin), PRETORIA MARABASTAD STATION MAIN TAXI RANK (Destination) -GPTSHLLTA1701(1000K51001N400052254)FROM ERASMIA/LAUDIUM MAIN TAXI RANK, LOAD, TURN LEFT INTO R55 (KWAGA ROAD), TURN RIGHT INTO SOUTER STREET, PROCEED INTO SCHOEMAN STREET, TURN LEFT INTO VAN DER WALT STREET, PROCEED AND TURN RIGHT INTO BOOM STREET, TURN RIGHT INTO PRINSLOO STREET, TURN LEFT INTO VERMOELEN STREET, TURN RIGHT INTO DU TOIT STREET, TURN RIGHT INTO CHURCH STREET, PROCEED AND ENTER CHURCH AND PRINSLOO STREET INFORMAL TAXI RANK. DROP OFF, TURN RIGHT INTO PRETORIUS STREET, TURN RIGHT INTO POTGITER STREET, TURN RIGHT INTO MARABASTAD STATION MAIN TAXI RANK.

RETURN ROUTE:

FROM MARABASTAD STATION MAIN TAXI RANK, LOAD, TURN LEFT INTO COWIE STREET, TURN LEFT INTO BOOM STREET, TURN RIGHT INTO PRINSLOO STREET, TURN LEFT INTO VERMOELEN STREET, TUJRN RIGHT INTO DU TOIT STREET, TURN RIGHT INTO CHURCH STREET, TURN LEFT INTO PRINSLOO STREET, LOAD AT CORNER CHURCH AND PRINSLOO, TURN RIGHT INTO VISAGIE STREET, TURN LEFT INTO ANDRIES STREET, TURN RIGHT INTO SCHIDING STREET, TURN RIGHT INTO BOSMAM STREET, TURN LEFT INTO SKINNER STREET, TURN LEFT INTO MICHEL STREET, TURN LEFT INTO BUITEKANT STREET, TURN RIGHT INTO R55 (KWAGA ROAD), PROCEED AND TURN RIGHT INTO LAUDIUM/ERASMIA MAIN TAXI RANK.

7.1.1.2. LAUDIUM CBD TAXI RANK (Origin), LOTUS GARDEN MAIN TAXI RANK (Destination) -

GPTSHLLTA1702(1000K51205TX00052257)FROM LAUDIUM CBD TAXI RANK, LOAD, TURN LEFT INTO R55, TURN RIGHT INTO SOUTER STREET, PROCEED INTO SCHOEMAN STREET, TURN LEFT INTO VAN DER WALT, TURN RIGHT INTO BOOM, TURN RIGHT INTO PRINSLOO, DROP OFF AND LOAD, PROCEED AND TURN RIGHT INTO PRETORIUS STREET, TURN RIGHT INTO POTGITER STREET, TURN LEFT INTO CHURCH STREET, TURN RIGHT INTO DF MALAN, TURN LEFT INTO STAATSARTILERIE STREET, TURN RIGHT INTO T.U.T COLLEGE, DROP OFF AND LOAD, TURN RIGHT INTO STAAD STREET, TURN LEFT INTO STRACHAN STREET, TURN RIGHT INTO MARTIN HENDRIK STREET, TURN LEFT INTO VAN DEN BERG, TURN LEFT INTO DU PLESSIS STREET, TURN RIGHT INTO STRACHAN STREET, TURN RIGHT INTO CHURCH, TURN RIGHT INTO ACRIDIAN STREET, TURN LEFT INTO ANTHESIS STREET, PROCEED AND ENTER LOTUS GARDENS TAXI RANK.

RETURN ROUTE:

FROM LOTUS GARDENS MAIN TAXI RANK, LOAD, TURN LEFT INTO CHURCH STREET, TURN LEFT INTO STRACHAN STREET, TURN RIGHT INTO DU PLESSIS STREET, TURN RIGHT INTO MORKEL STREET, TURN RIGHT INTO SARTILERIE STREET, TURN RIGHT INTO DF MALAN STREET, TURN LEFT INTO BOOM STREET, TURN RIGHT INTO PRINSLOO STREET, DROP OFF AND LOAD. TURN RIGHT INTO SKINNER STREET, TURN LEFT INTO MICHEL STREET, AND TURN LEFT INTO R55, TURN RIGHT INTO LAUDIUM MAIN TAXI RANK DROP OFF AND LOAD.

7.1.1.3. LAUDIUM MAIN TAXI RANK (Origin), SUNDERLLAND RIDGE ELMAND STREET TAXI RANK (Destination) -GPTSHLLTA1703(1000K51000JV00052258)FROM ERASMIA/LAUDIUM MAIN TAXI RANK, LOAD, TURN LEFT INTO R55 (KWAGA ROAD), TURN RIGHT INTO ELMAND STREET RANK, DROP OFF AND LOAD

RETURN ROUTE:

FORM SUNDERLLAND RIDGE ELMAND STREET TAXI RANK, LOAD, TURN LEFT INTO R55, PROCEED AND TURN LEFT INTO LAUDIUM MAIN TAXI RANK. DROP OFF AND LOAD.

7.1.1.4. LAUDIUM MAIN TAXI RANK (Origin), SUNDERLLAND RIDGE ELMAND STREET TAXI RANK (Destination) -GPTSHLLTA1703A1(1000K51000JV00052259)ALTERNATIVE A1: FROM ERASMIA/LAUDIUM MAIN TAXI RANK, LOAD, TURN RIGHT INTO R55 (KWAGA ROAD), TURN RIGHT INTO R101 (OLD JOHANNESBURG ROAD), TURN LEFT INTO M34 (LITTLETON ROAD), PROCEED STRAIGHT TO JEAN AVENUE, TURN RIGHT INTO LINCON STREET, TURN RIGHT INTO SUID STRAAT, PROCEED AND ENTER CENTURION TAXI RANK, DROP OFF AND LOAD, ELMAND STREET RANK, DROP OFF AND LOAD, TURN LEFT INTO R55, TURN RIGHT INTO M10 (GARSFONTEIN), TURN RIGHT INTO R101, TURN LEFT INTO M34 (LITTLETON ROAD), PROCEED TO JEAN AVENUE, TURN RIGHT INTO LINCON STREET, TURN RIGHT INTO SUID STREET, TURN RIGHT INTO HENDRIK VERWOERD, PROCEED INTO GERHAART STREET, TURN LEFT JEAN AVENUE, TURN RIGHT INTO R101, TURN INTO WIERDE ROAD, TURN LEFT INTO R55, TURN RIGHT INTO ELMAND STREET, DROP OFF AND LOAD. RETURN ROUTE FROM SUNDERLLAND RIDGE ELMAND STREET TAXI RANK, LOAD, TURN LEFT INTO R55, PROCEED AND TURN LEFT INTO LAUDIUM MAIN TAXI RANK. DROP OFF AND LOAD

- 1) AOGPGP0111985 2) VD MARAIS 4110165066088
- 4) LGPGP0115884 Renewal of OL

- 3) 251 HANS COVERDALE AVE, EERSTERUST, PRTORIA, 0022 EERSTERUST TAXI ASSOCIATION
 5) 1 x 14 (Seating)
- Gazette Number: GPGTSHW 606 (14 Aug 2012)

- 6)
- 7.1.) Proposed List of Routes

7.1.1.) Minibus taxi-type service

7.1.1.1. EERSTERUST MAIN TAXI RANK (Origin), BLOED STREET RETAIL PARK MAIN TAXI RANK (Destination) -GPTSHEETA0901(1000PP10010L00052147)FROM EERSTERUST MAIN TAXI RANK, LOAD, TURN RIGHT INTO STORMVOEL ROAD, TURN LEFT INTO MOSAIC STREET, TURN LEFT INTO DYKOR STREET, TURN RIGHT INTO PRETORIA STREET, PROCEED INTO CHURCH STREET, TURN LEFT INTO PRINSLOO STREET, TURN RIGHT INTO PRETORIUS STREET, TURN RIGHT INTO VAN DE WALT STREET, PROCEED TO THE BLOED STREET RETAIL PARK MAIN TAXI RANK. DROP OFF AND LOAD PICK UP AND DROP OFF ALL THE WAY

RETURN ROUTE:

FROM BLOED STREET TAXI RANK, LOAD, TURN LEFT INTO ANDRIES STREET, LEFT INTO SCHOEMAN STREET, TURN LEFT INTO VAN DER WALT STREET, PICK UP AT CORNER VAN DE WALT AND CHURCH STREET, PROCEED AND TURN RIGHT INTO VERMEULEN STREET, PROCEED TO CHURCH STREET AND CONTINUE ON THE SAME ROUTE BACK TO EERSTERUST. (PICK UP AND DROP OFF ALL THE WAY)

7.1.1.2. EERSTERUST MAIN TAXI RANK (Origin), BLOED STREET RETAIL PARK MAIN TAXI RANK (Destination) -GPTSHEETA0901A1(1000PP1001MX00052148)ALTERNATIVE A1: FROM EERSTERUST MAIN TAXI RANK, LOAD, PROCEED OVER BRIDGE TO PETROLEUM STREET, TURN RIGHT INTO WATLOO ROAD, TURN RIGHT INTO PRETORIA STREET, PROCEED INTO CHURCH STREET, TURN LEFT INTO PRINSLOO STREET, TURN RIGHT INTO PRETORIUS STREET, TURN RIGHT INTO VAN DE WALT STREET, PROCEED TO THE BLOED STREET RETAIL PARK MAIN TAXI RANK. DROP OFF AND LOAD PICK UP AND DROP OFF ALL THE WAY.

RETURN ROUTE:

FROM BLOED STREET TAXI RANK, LOAD, TURN LEFT INTO ANDRIES STREET, LEFT INTO SCHOEMAN STREET, TURN LEFT INTO VAN DER WALT STREET, PICK UP AT CORNER VAN DE WALT AND CHURCH STREET, PROCEED AND TURN RIGHT INTO VERMEULEN STREET, PROCEED TO CHURCH STREET AND CONTINUE ON THE SAME ROUTE BACK TO EERSTERUST. (PICK UP AND DROP OFF ALL THE WAY)

7.1.1.3. EERSTERUST MAIN TAXI RANK (Origin), BLOED STREET RETAIL PARK MAIN TAXI RANK (Destination) -GPTSHEETA0901A2(1000PP1001MX00052149)ALTERNATIVE A2: FROM EERSTERUST MAIN TAXI RANK, LOAD, PROCEED OVER BRIDGE TO PETROLEUM STREET, TURN RIGHT INTO WATLOO ROAD, TURN RIGHT PRETORIA STREET, PROCEED INTO CHURCH STREET, TURN LEFT INTO END STREET, PROCEED INTO PRETORIUS STREET, TURN RIGHT INTO VAN DE WALT STREET, PROCEED TO THE BLOED STREET MAIN TAXI RANK. PICK UP AND DROP OFF ALONG THE ROUTE ALL THE WAY.

RETURN ROUTE:

FROM BLOED STREET TAXI RANK, LOAD, TURN LEFT INTO ANDRIES STREET, LEFT INTO SCHOEMAN STREET, TURN LEFT INTO VAN DER WALT STREET, PICK UP AT CORNER VAN DE WALT AND CHURCH STREET, TURN LEFT INTO VERMUELEN STREET, PROCEED TO CHURCH STREET, PROCEED TO PRETORIA ROAD, TURN LEFT INTO WATLOO ROAD, TURN LEFT INTO PETROLEUM STREET, PROCEED OVER THE BRIDGE, ENTER THE EERSTERUST TAXI RANK. DROP OFF AND LOAD. PICK UP AND DROP OFF ALL THE WAY.

7.1.1.4. EERSTERUST MAIN TAXI RANK (Origin), BLOED STREET RETAIL PARK MAIN TAXI RANK (Destination) -GPTSHEETA0901A3(1000PP1001MX00052150)ALTERNATIVE: A3 FROM EESTERUST MAIN TAXI RANK, PROCEED OVER BRIDGE INTO PETROLEUM ROAD TURN RIGHT INTO WATLOO ROAD, PROCEED TO WATERMEYER STREET, TURN RIGHT INTO CASSONIA ROAD, PROCEED TO PRETORIA ROAD, TURN RIGHT INTO VAN DER WALT STREET PROCEED TO THE BLOED STREET RETAIL PARK MAIN TAXI RANK. DROP OFF AND LOAD. PICK UP AND DROP OFF ALL THE WAY

RETURN ROUTE:

FROM BLOED STREET RETAIL PARK MAIN TAXI RANK, LOAD, TURN LEFT INTO ANDRIES STREET, TURN LEFT INTO SCHOEMAN STREET, TURN LEFT INTO DUNCAN STREET, TURN RIGHT INTO CHURCH STREET, TURN RIGHT INTO CASSONIA ROAD, TURN LEFT INTO WATERMEYER STREET, PROCEED TO WATLOO STREET, TURN LEFT INTO PETROLEUM STREET, PROCEED OVER THE BRIDGE TO EESTERUS TAXI RANK. DROP OFF AND LOAD PICK UP AND DROP OFF ALL THE WAY.

7.1.1.5. EERSTERUST MAIN TAXI RANK (Origin), BLOED STREET RETAIL PARK MAIN TAXI RANK (Destination) -GPTSHEETA0901A4(1000PP1001MX00052151)ALTERNATIVE A4: FROM EERSTERUST MAIN TAXI RANK, LOAD, PROCEED OVER BRIDGE INTO PETROLEUM STREET, TURN RIGHT INTO WATLOO ROAD, TURN RIGHT INTO PRETORIA STREET, PROCEED INTO CHURCH STREET, TURN LEFT INTO END STREET, PROCEED INTO PRETORIUS STREET, TURN RIGHT INTO VAN DE WALT STREET, PROCEED TO THE BLOED STREET RETAIL PARK MAIN TAXI RANK PICK UP AND DROP OFF ALONG THE ROUTE ALL THE WAY.

RETURN ROUTE:

FROM BLOED STREET RETAIL PARK MAIN TAXI RANK, LOAD, TURN LEFT INTO ANDRIES STREET, TURN LEFT INTO SCHOEMAN STREET, TURN LEFT INTO VEN DER WALT STREET, PICK UP AT CORNER VAN DER WALT AND CHURCH STREET, TURN RIGHT INTO VERMUELEN STREET, TURN RIGHT INTO DU TOIT STREET, TURN LEFT INTO SCHOEMAN STREET, TURN LEFT INTO DUNCAN STREET, TURN RIGHT INTO CHURCH STREET, PROCEED INTO PRETORIA ROAD, TURN LEFT INTO DYKOR ROAD, TURN RIGHT INTO MOSAIC STREET, TURN RIGHT INTO STORMVOEL STREET, PROCEED AND TURN LEFT INTO EERSTERUST MAIN TAXI RANK. DROP OFF AND LOAD

PICK UP AND DROP OFF ALL THE WAY.

7.1.1.6. EERSTERUST MAIN TAXI RANK (Origin), BLOED STREET RETAIL PARK MAIN TAXI RANK (Destination) -GPTSHEETA0901A5(1000PP1001MX00052152)ALTERNATIVE A5: FROM EERSTERUST MAIN TAXI RANK, LOAD, PROCEED OVER BRIDGE TO PETROLEUM STREET, TURN RIGHT INTO WATLOO ROAD, TURN RIGHT PRETORIA STREET, PROCEED TO CHURCH STREET, TURN LEFT INTO DU TOIT STREET, TURN RIGHT INTO PRETORIUS STREET, TURN RIGHT INTO VAN DER WALT STREET, PROCEED TO THE BLOED STREET MAIN TAXI RANK. DROP OFF AND LOAD. PICK UP AND DROP OFF ALL THE WAY

RETURN ROUTE:

FROM BLOED STREET MAIN TAXI RANK, LOAD, TURN LEFT INTO ANDRIES STREET, TURN RIGHT INTO SCHOEMAN STREET, TURN LEFT INTO VAN DER WALT STREET, PICK UP AT CORNER VAN DER WALT AND CHURCH STREET, TURN LEFT INTO DYKOR STREET TURN RIGHT INTO MOSAIC STREET, TURN RIGHT INTO STORMVOEL ROAD, PROCEED AND TURN LEFT INTO EERSTERUST MAIN TAXI RANK. DROP OFF AND LOAD. PICK UP AND DROP OFF ALL THE WAY.

7.1.1.7. EERSTERUST MAIN TAXI RANK (Origin), BLOED STREET RETAIL PARK MAIN TAXI RANK (Destination) -GPTSHEETA0901A6(1000PP1001MX00052153)ALTERNATIVE A6: FROM EERSTERUST MAIN TAXI RANK, LOAD, TURN RIGHT INTO STORMVOEL ROAD, PROCEED INTO MICHAEL BRINK STREET, TURN LEFT INTO DF MALAN DRIVE, TURN RIGHT INTO DOCTOR SAVAGE DRIVE, TURN LEFT INTO PRINSLOO STREET, TURN LEFT INTO VERMEULEN STREET, TURN RIGHT INTO DU TOIT STREET, TURN RIGHT INTO PRETORIUS STREET, TURN RIGHT INTO CHURCH STREET, PROCEED AND ENTER BLOED STREET TAXI RANK. DROP OFF AND LOAD. PICK UP AND DROP OFF ALL THE WAY.

RETURN ROUTE:

FROM BLOED STREET TAXI RANK, TURN LEFT INTO ANDRIES, TURN LEFT INTO SCHOEMAN STREET, TURN LEFT INTO VAN DE WALT STREET, PICK UP AT CORNER VAN DE WALT AND CHURCH STREET, PROCEED STRAIGHT INTO BOOM STREET, TURN LEFT INTO DOCTOR SAVAGE, TURN LEFT INTO VOORTREKER STREET, TURN RIGHT INTO FREDERIKA STREET, TURN RIGHT INTO FRATAS STREET, TURN LEFT INTO MICHAEL BRINK STREET, PROCEED TO STORMVOEL ROAD, TURN LEFT INTO EERSTERUST MAIN TAXI RANK. DROP OFF AND LOAD.

7.1.1.8. EERSTERUST MAIN TAXI RANK (Origin), BLOED STREET RETAIL PARK MAIN TAXI RANK (Destination) -GPTSHEETA0901A7(1000PP1001MX00052154)ALTERNATIVE A7: FROM EERSTERUST MAIN TAXI RANK, LOAD, TURN RIGHT INTO STORMVOEL ROAD, PROCEED TO MICHAEL BRINK ROAD, TURN LEFT INTO DF MALAN DRIVE, TURN LEFT INTO SOUTSPANSBERG ROAD, TURN LEFT INTO PRINSLOO STREET, TURN LEFT INTO VERMEULEN STREET, TURN RIGHT INTO DU TOIT STREET, TURN RIGHT INTO PRETORIUS STREET, TURN RIGHT INTO VAN DER WALT STREET, PROCEED AND ENTER BLOED STREET MAIN TAXI RANK. DROP OFF AND LOAD. PICK UP AND DROP OFF ALL ALONG THE WAY.

RETURN ROUTE:

FROM BLOED STREET TAXI RANK, TURN LEFT INTO ANDRIES , TURN LEFT INTO SCHOEMAN STREET, TURN LEFT INTO VAN DE WALT STREET, PICK AT CNR VAN DE WALT AND CHURCH STREET, PROCEED STRAIGHT INTO BOOM STREET, PROCEED INTO SOUTPANSBERG ROAD, TURN LEFT AT CORNER SWART STREET, TURN RIGHT INTO STROMVOEL WEG, TURN LEFT INTO EERSTERUST MAIN TAXI RANK.

7.1.1.9. EERSTERUST MAIN TAXI RANK (Origin), BLOED STREET RETAIL PARK MAIN TAXI RANK (Destination) -GPTSHEETA0901A8(1000PP1001MX00052155)ALTERNATIVE A8: FROM EERSTERUST MAIN TAXI RANK, LOAD, TURN RIGHT INTO STORMVOEL ROAD, TURN LEFT INTO C.R. SWART STREET, TURN RIGHT INTO SOUTPANSBERG ROAD, TURN LEFT INTO GORDON ROAD, TURN RIGHT INTO CHURCH STREET, TURN LEFT INTO DU TOIT STREET, TURN RIGHT INTO PRETORIUS STREET, TURN RIGHT INTO VAN DE WALT STREET, PROCEED TO THE BLOED STREET RETAIL PARK MAIN TAXI RANK. DROP OFF AND LOAD PICK UP AND DROP OF ALL THE WAY

RETURN ROUTE:

FROM BLOED STREET MAIN TAXI RANK, TURN LEFT INTO ANDRIES STREET, TURN LEFT INTO SCHOEMAN STREET, TURN LEFT INTO VAN DER WALT STREET, PICK UP AT CORNER VAN DE WALT AND CHURCH STREET, TURN RIGHT INTO VERMEULEN STREET, PROCEED INTO CHURCH STREET, TURN LEFT INTO KILNERTON STREET, PROCEED INTO C.R SWART STREET, TURN RIGHT INTO STRORMVOEL ROAD, TURN LEFT INTO EERSTERUST MAIN TAXI RANK, DROP OFF AND LOAD. PICK UP AND DROP OFF ALL THE WAY.

7.1.1.1 EERSTERUST MAIN TAXI RANK (Origin), BLOED STREET RETAIL PARK MAIN TAXI RANK (Destination) -GPTSHEETA0901A9(1000PP1001MX00052156)ALTERNATIVE A9: FROM EERSTERUST MAIN TAXI RANK, LOAD, TURN RIGHT INTO STORMVOEL ROAD, TURN LEFT INTO C.R. SWART STREET, TURN RIGHT INTO SOUTPANSBERG ROAD, TURN LEFT INTO HAMILTON STREET, TURN RIGHT INTO CHURCH STREET, TURN LEFT INTO DU TOIT STREET, TURN RIGHT INTO PRETORIUS, TURN RIGHT INTO VAN DER WALT STREET, PROCEED TO THE BLOED STREET RETAIL PARK MAIN TAXI RANK. DROP OFF AND LOAD PICK UP AND DROP OF ALL THE WAY

RETURN ROUTE:

FROM BLOED STREET MAIN TAXI RANK, TURN LEFT INTO ANDRIES STREET, TURN LEFT INTO SCHOEMAN STREET, TURN LEFT INTO VAN DER WALT STREET, PICK UP AT CORNER VAN DER WALT AND CHURCH STREET, TURN RIGHT INTO VERMEULEN STREET, TURN LEFT INTO BEATRIX STREET, TURN RIGHT INTO SOUTPANSBERG ROAD, TURN LEFT INTO C.R SWART STREET, TURN RIGHT INTO STROMVOEL ROAD, PROCEED AND TURN LEFT INTO EERSTERUST MANI TAXI RANK. DROP OFF AND LOAD. PICK UP AND DROP OFF ALL ALONG THE WAY.

7.1.1.1 EERSTERUST MAIN TAXI RANK (Origin), ROSSLYN MAIN TAXI RANK (Destination) -GPTSHEETA0902(1000PP1000MV00052157)FROM EERSTERUST MAIN TAXI RANK, LOAD, TURN RIGHT INTO STORMVOEL ROAD, TURN RIGHT ONTO N1 HIGHWAY, OFFRAMP INTO ZAMBEZI DRIVE, TURN RIGHT INTO OLD WARMBATHS ROAD, TURN LEFT INTO ONDERSTEPOORT ROAD, PROCEED INTO ROSSLYN MAIN TAXI RANK. DROP OFF AND LOAD PICK UP AND DROP OFF ALL ALONG THE ROUTE

RETURN USING THE SAME ROUTE.

7.1.1.1 EERSTERUST MAIN TAXI RANK (Origin), PRETORIA NORTH SHOPPING CENTRE MAIN TAXI RANK (Destination) -GPTSHEETA0903(1000PP1000MY00052158)FROM EERSTERUST MAIN TAXI RANK, LOAD, TURN RIGHT INTO STORMVOEL ROAD, TURN RIGHT INTO BAVIANSPOORT ROAD, TURN RIGHT INTO DERDEPOORT ROAD, TURN LEFT INTO ZAMBEZI ROAD, TURN RIGHT INTO WARMBATHS ROAD, TURN LEFT INTO ONDERSTEPOORT, TURN LEFT INTO WONDERBOOM ROAD, PROCEED AND TURN RIGHT INTO RACHEL DE BEER ROAD, PROCEED TO SHOPPING CENTER. DROP OFF AND LOAD PICK UP AND DROP OFF ALONG THE ROUTE.

RETURN USING THE SAME ROUTE

7.1.1.1 EERSTERUST MAIN TAXI RANK (Origin), NELMAPIUS STREET MAIN TAXI RANK (Destination) -GPTSHEETA0904(1000PP1001PC00052159)FROM EERSTERUST MAIN TAXI RANK, LOAD, PROCEED OVER BRIDGE INTO PETROLEUM STREET, TURN RIGHT INTO WATLOO ROAD, TURN LEFT INTO PRETORIA STREET. PROCEED STRAIGHT INTO NELMAPIUS STREET MAIN TAXI RANK. DROP OFF AND LOAD. PICK AND DROP OFF ALONG THE ROUTE.

RETURN USING THE SAME ROUTE

- 1) AOGPGP0112023 2) S MASANGO 7910145612084 0
- 4) not available New OL

6)

- 3) 51 CARNETION STREET, LINDO PARK, PRETORIA, 0186 Pretoria Plaza Taxi Association
- 5) 1 x 15 (Seating)
- Gazette Number: GPGTSHW 606 (14 Aug 2012)

- 7.1.) Proposed List of Routes7.1.1.) Minibus taxi-type service
- 7.1.1.1. EASTLYN PLAZA MAIN TAXI RANK (Origin), WONDERBOOM STATION MAIN TAXI RANK (Destination) -GPTSH(PPTA)2801(1001TZ1001U300054792)FROM EASTLYN PLAZA MAIN TAXI RANK, LOAD, TURN RIGHT INTO MALGAS STREET, TURN LEFT INTO BABIANSPOORT ROAD, PROCEED AND TURN LEFT INTO MOLOTO ROAD,PROCEED AND JOIN ZAMBEZI ROAD, TURN LEFT INTO LAVENDER ROAD, PROCEED AND TURN RIGHT INTO PAUL KRUGER, PROCEED TO WONDERBOOM MAIN TAXI RANK. DROP OFF AND LOAD.

DROP OFF AND LOAD ALL ALONG THE ROUTE: RETURN BACK USING SAME ROUTE.

- 7.1.1.2. EASTLYN PLAZA MAIN TAXI RANK (Origin), EASTLYN PLAZA MAIN TAXI RANK (Destination) -GPTSH(PPTA)2801.A1(1001TZ1001TZ00054793)FROM EASTLYN PLAZA MAIN TAXI RANK, LOAD, TURN RIGHT INTO DARLING STREET, TURN LEFT INTO BABIANSPOORT ROAD, PROCEED AND TURN RIGHT INTO ZAMBEZI ROAD, PROCEED TO BABIANSPOORT PRISON, DROP OFF AND LOAD, TURN RIGHT INTO KAMEELFONTEIN ROAD, PROCEED AND TURN LEFT INTO MOLOTO ROAD, PROCEED AND PASS ZAMBEZI, PROCEED INTO BABIANSPOORT ROAD, PROCEED STRAIGHT AND ENTER EASTLYN PLAZA MAIN TAXI RANK. DROP OFF AND LOAD (*ROUND ROUTE)
- 7.1.1.3. EASTLYN PLAZA MAIN TAXI RANK (Origin), KAMEELDRIFT WALMAN CROSS TEMPORARY ALLOCATED TAXI RANK (Destination) - GPTSH(PPTA)2802(1001TZ1001U000054794)FROM EASTLYN PLAZA MAIN TAXI RANK, LOAD, TURN RIGHT INTO DARLING STREET, TURN LEFT INTO BABIANSPOORT ROAD, PROCEED PASS ZAMBEZI ROAD, PROCEED INTO MOLOTO ROAD, PROCEED TO ROODE PLAT DAM, PROCEED TO WALMAN CROSS TEMPORARY ALLOCATED TAXI RANK (INFORMAL), DROP OFF AND LOAD. RETURN USING SAME ROUTE
- 7.1.1.4. WONDERBOOM STATION MAIN TAXI RANK (Origin), WAVERLY 18 AVENUE INFORMAL TAXI RANK (Destination) -GPTSH(PPTA)2803(1001U31001U100054795)FROM WONDERBOOM STATION TAXI RANK, LOAD, TURN RIGHT INTO PAUL KRUGER STREET, OFFLOAD, TURN LEFT INTO LOUS TRIDCHARD STREET,OFFLOAD, PROCEED AND TURN LEFT INTO VOORTREKKER ROAD, OFFLOAD, TURN RIGHT INTO MEYER STREET, OFFLOAD, PROCEED AND TURN RIGHT INTO 18 AVENUE, OFFLOAD, DROP OFF AND LOAD.

RETURN BACK USING SAME ROUTE

7.1.1.5. EASTLYN PLAZA MAIN TAXI RANK (Origin), DOORMPORT MAIN TAXI RANK (Destination) -GPTSH(PPTA)2804(1001TZ1001U200054796)FROM EASTLYN PLAZA MAIN TAXI RANK, LOAD, TURN RIGHT INTO DARLING STREET, TURN LEFT INTO BABIANSPOORT ROAD, PROCEED AND TURN LEFT INTO ZAMBEZI ROAD, TURN LEFT INTO LAVENDER ROAD, TURN RIGHT INTO R101 ROAD, TURN RIGHT INTO AIRPORT ROAD, PROCEED AND TURN RIGHT INTO DORMPOORT MAIN TAXI RANK, DROP OFF AND LOAD,

RETURN ROUTE:

FROM DOORMPORT MAIN TAXI RANK, LOAD, TURN RIGHT INTO AIRPORT ROAD, TURN RIGHT INTO DOCTOR SWANNEPOEL, TURN LEFT INTO AMANDER STREET, PROCEED AND TURN LEFT INTO TSAMA STREET, TURN RIGHT INTO VISVANGER STREET, TURN LEFT INTO AMBEZI STREET, TURN RIGHT INTO BABIANSPOORT ROAD, TURN RIGHT INTO DARLING STREET, PROCEED AND TURN RIGHT INTO EASTLYN PLAZA MAIN TAXI RANK. DROP OFF AND LOAD.

- 7.1.1.6. EASTLYN PLAZA MAIN TAXI RANK (Origin), WONDERBOOM STATION MAIN TAXI RANK (Destination) -GPTSH(PPTA)2805(1001TZ1001U300054797)FROM EASTLYN PLAZA MAIN TAXI RANK, LOAD, TURN RIGHT INTO DARLING STREET, TURN LEFT INTO BABIANSPOORT ROAD, TURN LEFT INTO ZAMBEZI STREET, TURN LEFT INTO VIS VANGER STREET, TURN RIGHT INTO BESEM BESIE STREET, TURN RIGHT INTO BRAAM PRETORIUS STREET, TURN LEFT INTO LAVENDER STREET, TURN RIGHT INTO PAUL KRUGER STREET, PROCEED AND TURN RIGHT INTO WONDERBOOM STATION MAIN TAXI RANK, DROP OFF AND LOAD.RETURN USING THE SAME ROUTE.
- 7.1.1.7. EASTLYN PLAZA MAIN TAXI RANK (Origin), Koedoespoort (Cresswell & Moreleta) (Destination) -GPTSH(PPTA)2806(1001TZ1000MJ00054798)FROM EASTLYN PLAZA MAIN TAXI RANK, LOAD, TURN RIGHT INTO

DARLING STREET, PROCEED PASS STORMVOEL ROAD AND ENTER KOEDUSPOORT ROAD, PROCEED STRAIGHT INTO KOEDUSPOORT STATION TAXI RANK. DROP OFF AND LOAD.

RETURN USING SAME ROUTE

ASSOCIATION

5) 1 x 15 (Seating)

Gazette Number:

3) 4942/3 EXT 2, ORANGE FARM, ORANGE FARM, 1841 PRETORIA RANDBURG SOSHANGUVE TAXI

GPGTSHW 606 (14 Aug 2012)

- 1) AOGPGP0111990 2) TA MASEMOLA 5408095484085 8
- 4) LGPGP0117154 Renewal of OL
- 6)
- 7.1.) Proposed List of Routes
- 7.1.1.) Minibus taxi-type service
- 7.1.1.1. PRETORIA BELLE OMBRE MAIN TAXI RANK (Origin), RANDBURG MAIN TAXI RANK (Destination) -GPTSHPRSTA2901(1001N41001NU10052704)FROM PRETORIA BELLE OMBRE MAINTAXI RANK ,LOAD TURN LEFT INTO COWIE STREET,PROCEED STRAIGHT INTO CHURCH STREET TURN RIGHT INTO CHURCH STREET,TURN LEFT INTO QUAGGA ROAD, PROCEED STRAIGHT INTO JOIN R55, LOAD ONLY, PROCEED STRAIGHT TURN RIGHT INTO R511,DROP OF AND LOAD, PROCEED TO ERASMIA, OFFLOAD AND LOAD, PROCEED TO GEHARDSVILLE, OFFLOAD AND LOAD, PROCEED TO LAEZONIA, DROP OFF AND LOAD, PROCEED AND TURN INTO DIEPSLOOT MAIN TAXI RANK, OFFLOAD ONLY, RETURN AND TURN RIGHT INTO R511, PROCEED TO DIEPSLLOT EXTENTIONS 1, 2, 4, 5, 7, DROP OFF ONLY, PROCEED STRAIGHT TO FOURWAYS CROSSING, DROP OFF ONLY, PROCEED STRAIGHT INTO WILLIAM NICOL, DROP OFF ONLY, TURN RIGHT INTO HENDRIEK VERWOERD STREET, OFFLOAD ONLY, TURN RIGHT INTO BIG BEN MAIN TAXI RANK DROP OFF ONLY, PROCEED AND TURN LEFT INTO JAN SMUTS AVENUE, PROCEED AND TURN RIGHT INTO (HILL TOP TAXI RANK)RANDBURG MAIN TAXI RANK . DROP OFF AND LOAD.

RETURN:

FROM RANDBURG MAIN TAXI RANK, LOAD, TURN LEFT INTO JAN SMUTS AVENUE, TURN RIGHT INTO HENDRIEK VERWOERD STREET, PROCEED AND TURN LEFT INTO BIG BEN MAIN TAXI RANK, LOAD ONLY, PROCEED AND TURN LEFT INTO HENDRIEK VERWOERD STREET, PROCEED AND TURN LEFT INTO, WILLIAM NICOL STREET, PROCEED AND STRAIGHT AND JOIN R511, LOAD AT FOURWAYS CROSSING, TURN LEFT INTO DIEPSLOOT MAIN TAXI RANK, LOAD, PROCEED STRAIGHT INTO R511, PROCEED TO LAEZONIA, DROP OFF AND LOAD, PROCEED TO GEHARDSVILLE, DROP OFF AND LOAD, PROCEED STRAIGHT INTO M26, PROCEED TO ERASMIA, DROP OFF AND LOAD, TURN LEFT INTO R55, DROP OFF ONLY, PROCEED INTO LAUDIUM, DROP OFF ONLY, PROCEED TO ISCOR, DROP OFF ONLY, PROCEED STRAIGHT INTO, QUAGGA ROAD, TURN RIGHT INTO CHURCH STREET, DROP OFF ONLY, PROCEED AND TURN LEFT INTO POTGITER STREET, DROP OFF ONLY, TURN RIGHT INTO VERMEULEN, DROP OFF ONLY, TURN LEFT INTO DUTOIT STREET, DROP OFF, PROCEED STRAIGHT BLOED STREET, PROCEED TO BLOED STREET MAIN TAXI RANK, OFFLOAD AND LOAD, PROCEED AND TURN RIGHT INTO POTGITER STREET, OFFLOAD, PROCEED AND ENTER INTO BELLE OMBRE MAIN TAXI RANK, OFFLOAD AND LOAD.

7.1.1.2. BELLE OMBRE MAIN TAXI RANK (Origin), RANDBURG MAIN TAXI RANK (Destination) -GPTSHPRSTA2901A1(1001R91001RB10052706)ALTERNATIVE:A1 FROM PRETORIA BELLE OMBRE MAIN TAXI RANK, LOAD, TURN LEFT INTO COWIE STREET, PROCEED AND TURN RIGHT INTO CHURCH STREET, TURN LEFT INTO QUAGGA ROAD, PROCEED STRAIGHT INTO R55, LOAD AT ISCOR, PROCEED TO LAUDIUM, LOAD, PROCEED AND TURN RIGHT INTO SUNDERLAND RIDGE ELIMAN STREET INFORMAL TAXI RANK, DROP AND LOAD, PROCEED WITH R55, TURN RIGHT INTO MIMOSA ROAD, PROCEED INTO MOOI PLAS INFORMAL SETTLEMENT, DROP OFF AND LOAD, MAKE A U-TURN ON MIMOSSA ROAD, PROCEED AND TURN RIGHT INTO R55, PROCEED TO HEUWELOORD, DROP OFF AND LOAD, PROCEED INTO BLUEHILLS INFORMAL TAXI RANK, DROP ONLY, PROCEED AND TURN RIGHT INTO MAIN STREET, DROP OFF ONLY, PROCEED LEEUKOP CORRECTIONAL SERVICES, DROP ONLY, PROCEED STRAIGHT INTO HENDRIEK VERWOERD DRIVE, TURN RIGHT BIG BEN MAIN TAXI RANK, DROP OFF, PROCEED AND TURN RIGHT INTO HENDRIEK VERWOERD DRIVE, TURN LEFT INTO JOIN JAN SMUTS AVENUE, PROCEED AND TURN RIGHT INTO RANDBURG MALL MAIN TAXI RANK, DROP OFF AND LOAD,

RETURN ROUTE:

FROM RANDBURG MAIN TAXI RANK, LOAD, TURN LEFT INTO JAN SMUTS AVENUE, TURN RIGHT INTO HENDRIEK VERWOERD STREET, PROCEED AND TURN LEFT INTO BIG BEN MAIN TAXI RANK, LOAD ONLY, PROCEED AND TURN LEFT INTO HENDRIEK VERWOERD STREET, PROCEED AND TURN LEFT INTO, WILLIAM NICOL STREET, PROCEED AND STRAIGHT AND JOIN R511, LOAD AT FOURWAYS CROSSING, TURN LEFT INTO DIEPSLOOT MAIN TAXI RANK, LOAD, PROCEED STRAIGHT INTO R511, PROCEED TO LAEZONIA, DROP OFF AND LOAD, PROCEED TO GEHARDSVILLE, DROP OFF AND LOAD, PROCEED STRAIGHT INTO M26, PROCEED TO ERASMIA, DROP OFF AND LOAD, TURN LEFT INTO R55, DROP OFF ONLY, PROCEED INTO LAUDIUM, DROP OFF ONLY, PROCEED TO ISCOR, DROP OFF ONLY, PROCEED STRAIGHT INTO, QUAGGA ROAD, TURN RIGHT INTO CHURCH STREET, DROP OFF ONLY, PROCEED AND TURN LEFT INTO POTGITER STREET, DROP OFF ONLY, TURN RIGHT INTO VERMEULEN, DROP OFF ONLY, TURN LEFT INTO DUTOIT STREET, DROP OFF, PROCEED STRAIGHT BLOED STREET, PROCEED TO BLOED STREET MAIN TAXI RANK, OFFLOAD AND LOAD, PROCEED AND TURN RIGHT INTO POTGITER STREET, OFFLOAD, PROCEED AND ENTER INTO BELLE OMBRE MAIN TAXI RANK, OFFLOAD AND LOAD. 7.1.1.3. BELLE OMBRE STATION MAIN TAXI RANK (Origin), MIDRAND BLUEHILLS TEMPORARY ALLOCATED TAXI RANK (Destination) - GPTSHPRSTA2902(1001RA1001RC10052707)FROM PRETORIA BELLE OMBRE MAIN TAXI RANK, LOAD, TURN LEFT INTO COWIE STREET, PROCEED AND TURN RIGHT INTO CHURCH STREET, TURN LEFT INTO QUAGGA ROAD, PROCEED STRAIGHT INTO R55, PROCEED TO ISCOR, LOAD, PROCEED TO LAUDIUM, LOAD, PROCEED AND TURN LEFT INTO WIERDER ROAD, LOAD AND OFFLOAD, PROCEED INTO ELDO GLEN DROP OFF AND LOAD, TURN RIGHT INTO WILLEM BOTHA STREET, DROP OFF AND LOAD, MAKE A U-TURN ON WILLEM BOTHA, PROCEED AND TURN LEFT INTO R55, OFFLOAD AND LOAD, PROCEED AND TURN RIGHT INTO SUNDERLAND RIDGE ELIMAN STREET INFORMAL TAXI RANK, DROP OFF AND LOAD, MAKE A U-TURN ON ELIMAN STREET, PROCEED AND TURN RIGHT INTO R55, PROCEED AND TURN RIGHT INTO MIMOSA STREET. PROCEED TO MOOI PLASS INFORMAL SETTLEMENT, DROP OFF AND LOAD, MAKE A U-TURN ON MIMOSA STREET, PROCEED AND TURN RIGHT INTO JOHAN STREET, DROP OFF AND LOAD, TURN LEFT INTO LOCHER ROAD, DROP OFF AND LOAD, TURN RIGHT INTO R55, DROP OFF AND LOAD, PROCEED TURN RIGHT INTO OLIVENHOUTBOSCH ROAD. PROCEED INTO OLIVENHOUTBOSCH EXTENSION 1 UP TO 26. DROP OFF AND LOAD, MAKE A U-TURN ON OLVENHOUTBOSCH ROAD, TURN RIGHT INTO R55, DROP OFF AND LOAD, PROCEED AND TURN RIGHT INTO BLUE HILLS INFORMAL TAXI RANK, LOAD AN OFFLOAD, PROCEED AND TURN LEFT INTO R55, PROCEED AND TURN LEFT INTO OLIVENHOUTBOSCH TEMPORARY ALLOCATED RANK. LOAD AND OFFLOAD, TURN RIGHT INTO R55, PROCEED AND TURN RIGHT INTO R114, OFFLOAD AND LOAD, TURN RIGHT INTO ALETA AVENUE, DROP OFF, TURN LEFT INTO LOUISE ROAD, DROP OFF AND LOAD, TURN RIGHT INTO ROOIHUISKRAAL ROAD, TURN LEFT INTO HENDRIEK VERWOERD ROAD, OFFLOAD AND LOAD, TURN LEFT INTO ESCOURT AVENUE, OFFLOAD AND LOAD, TURN RIGHT INTO R101 (OLD JOHANNESBURG ROAD) TURN LEFT INTO GATEWAY INFORMAL TAXI RANK, PROCEED WITH R101 AND TURN RIGHT INTO M31, TURN LEFT INTO ROOIHUISKRAAL ROAD, PROCEED AND ENTER THE REEDS PICK N PAY, OFFLOAD AND LOAD, TURN RIGHT INTO ROOIHUISKRAAL ROAD, TURN RIGHT INTO SAMRAND ROAD, PROCEED AND ENTER OLIVENHOUTBOSCH MAIN TAXI RANK, DROP OFF AND LOAD.

PROCEED BACK TO PRETORIA BELLE OMBRE MAIN TAXI RANK USING SAME ROUTE

7.1.1.4. BELLE OMBRE MAIN TAXI RANK (Origin), MIDRAND BLUEHILLS TEMPORARY ALLOCATED TAXI RANK (Destination) - GPTSHPRSTA2902A1(1001R91001RC10052708)ALTERNATIVE ROUTE: FROM BELLE OMBRE MAIN TAXI RANK, LOAD, TURN LEFT INTO COWIE STREET, TURN LEFT INTO BOOM STREET, TURN RIGHT INTO SCHUBART STREET, PROCEED STRAIGHT INTO R28, PROCEED AND TURN LEFT INTO N14, TURN LEFT INTO R55, PROCEED AND TURN LEFT INTO OLIVENHOUTBOSCH INFORMAL TAXI RANK, OFFLOAD AND LOAD,

PROCEED BACK TO PRETORIA BELLE OMBRE MAIN TAXI RANK USING SAME ROUTE

RETURN ROUTE: (....TOUT....)

FROM OLIVENHOUTBOSCH INFORMAL TAXI RANK, TURN RIGHT INTO R55, TURN LEFT INTO N14, PROCEED AND TURN LEFT INTO N1 SOUTH, OFFRAMP AND TURN LEFT INTO OLD JOHANNESBURG ROAD, TURN LEFT INTO MIDSTREAM ROAD, PROCEED AND MAKE A U-TURN ON MIDSTREAM ROAD, OFFLOAD AND LOAD AT MIDTREAM INFORMAL TAXI RANK, PROCEED AND TURN RIGHT INTO OLD JOHANNESBURG ROAD, TURN RIGHT INTO N1 NORTH, PROCEED AND TURN LEFT INTO N14 WEST, PROCEED AND TURN LEFT INTO R55, TURN RIGHT INTO OLIVENHOUTBOSCH ROAD, LOAD AND OFFLOAD, PROCEED TO OLIVENHOUTBOSCH EXTENSION 1 – 26, MAKE A U-TURN ON OLIVENHOUTBOSCH ROAD, PROCEED AND ENTER OLIVEHOUTBOSCH INFORMAL TAXI RANK, OFFLOAD.

PROCEED AND RETURN BACK TO PRETORIA USING SAME ROUTE:

7.1.1.5. SOSHANGUVE RIETGAT MAIN TAXI RANK (Origin), RANDBURG MAIN TAXI RANK (Destination) -GPTSHPRSTA2903(10010K1001RB10052709)FROM SOSHANGUVE RIETGAT MAIN TAXI RANK, LOAD, TURN RIGHT INTO BUITEKANT STREET, TURN LEFT INTO COMMISIONER STREET, PROCEED INTO MABOPANE HIGH WAY (R80), TURN LEFT INTO DASPOORT TUNNEL ROAD, TURN LEFT INTO TRANSORANGE ROAD, TURN RIGHT INTO QUAGGA ROAD, PROCEED STRAIGHT INTO JOIN R55, LOAD ONLY, PROCEED STRAIGHT TURN RIGHT INTO R511,DROP OF AND LOAD, PROCEED TO ERASMIA, OFFLOAD AND LOAD, PROCEED TO GEHARDSVILLE, OFFLOAD AND LOAD, PROCEED TO LAEZONIA, DROP OFF AND LOAD, PROCEED AND TURN INTO DIEPSLOOT MAIN TAXI RANK, OFFLOAD ONLY, RETURN AND TURN RIGHT INTO R511, PROCEED TO DIEPSLLOT EXTENTIONS 1, 2, 4, 5, 7, DROP OFF ONLY, PROCEED STRAIGHT TO FOURWAYS CROSSING, DROP OFF ONLY, PROCEED STRAIGHT INTO WILLIAM NICOL, DROP OFF ONLY, TURN RIGHT INTO HENDRIEK VERWOERD STREET, OFFLOAD ONLY, TURN RIGHT INTO BIG BEN MAIN TAXI RANK DROP OFF ONLY, PROCEED AND TURN LEFT INTO JAN SMUTS AVENUE, PROCEED AND TURN RIGHT INTO (HILL TOP TAXI RANK)RANDBURG MAIN TAXI RANK . DROP OFF AND LOAD.

RETURN:

FROM RANDBURG MAIN TAXI RANK , LOAD, TURN LEFT INTO JAN SMUTS AVENUE, TURN RIGHT INTO HENDRIEK VERWOERD STREET, PROCEED AND TURN LEFT INTO BIG BEN MAIN TAXI RANK, LOAD ONLY, PROCEED AND TURN LEFT INTO HENDRIEK VERWOERD STREET, PROCEED AND TURN LEFT INTO, WILLIAM NICOL STREET, PROCEED AND STRAIGHT AND JOIN R511, LOAD AT FOURWAYS CROSSING, TURN LEFT INTO DIEPSLOOT MAIN TAXI RANK, LOAD, PROCEED STRAIGHT INTO R511, PROCEED TO LAEZONIA, DROP OFF AND LOAD, PROCEED TO GEHARDSVILLE, DROP OFF AND LOAD, PROCEED STRAIGHT INTO M26, PROCEED TO ERASMIA, DROP OFF AND LOAD, TURN LEFT INTO R55, DROP OFF ONLY, PROCEED INTO LAUDIUM, DROP OFF ONLY, PROCEED TO ISCOR, DROP OFF ONLY, PROCEED STRAIGHT INTO QUAGGA ROAD, TURN LEFT INTO TRANSORANGE ROAD, PROCEED STRAIGHT INTO DASPOORT TUNNEL ROAD, TURN RIGHT INTO R80 (MABOPANE HIGHWAY), PROCEED STRAIGHT INTO COMMISSIONER STREET, OFFLOAD, TURN RIGHT INTO BUITEKANT STREET, OFFLOAD, TURN LEFT INTO RIETGAT TAXI RANK, OFFLOAD AND LOAD,

7.1.1.6. BELLE OMBRE MAIN TAXI RANK (Origin), KOEDOE KAFFE INFORMAL TAXI RANK (Destination) -GPTSHPRSTA2904(1001R91001RD10052710)FROM BELLE OMBRE MARABASTAD MAIN TAXI RANK, LOAD TURN LEFT INTO COWIE STREET,PROCEED STRAIGHT INTO CHURCH STREET TURN RIGHTN INTO CHURCH STREET,TURN LEFT INTO QUAGGA ROAD, PROCEED STRAIGHT INTO JOIN R55, LOAD ONLY, PROCEED STRAIGHT TURN RIGHT INTO R511,DROP OF AND LOAD, PROCEED TO ERASMIA, OFFLOAD AND LOAD, PROCEED TO GEHARDSVILLE, OFFLOAD AND LOAD, PROCEED TO LAEZONIA, DROP OFF AND LOAD, TURN RIGHT INTO R114, PROCEED AND OFFLOAD ONLY, PROCEED AND TURN LEFT INTO BEYERS NAUDE ROAD, PROCEED AND TURN LEFT INTO KOEDOE KAFFE (HONEYDEW)INFORMAL TAXI RANK, OFFLOAD AND LOAD,

RETURN BACK USING SAME ROUTE:

- 7.1.1.7. BELLE OMBRE MAIN TAXI RANK (Origin), DIEPSLOOT MAIN TAXI RANK (Destination) -GPTSHPRSTA2905(1001RE1001RF00052711)FROM BELLE OMBRE MAIN TAXI RANK, LOAD, TURN LEFT INTO COWIE STREET, TURN LEFT INTO BOOM STREET, TURN RIGHT INTO SCHUBART STREET, PROCEED STRAIGHT INTO R28, PROCEED AND TURN LEFT INTO N14, TURN LEFT INTO R55, PROCEED AND TURN RIGHT INTO MIDRAND BLUE HILLS TAXI RANK, OFFLOAD AND LOAD, PROCEED AND TURN LEFT INTO OLD PRETORIA ROAD, PROCEED AND STRAIGHT INTO NEW ROAD, PROCEED AND PASS THORNTON SHOPPING CENTER, TURN LEFT INTO ARTHUR AVENUE, TURN RIGHT INTO R562, TURN LEFT INTO R55, TURN RIGHT INTO DIEPSLOOT EXTENTIONS, OFFLOAD, PROCEED TO DIEPSLOOT MAIN TAXI RANK, OFFLOAD AND LOAD.
- 7.1.1.8. DIEPSLOOT MAIN TAXI RANK (Origin), WIERDAPARK\CENTURION MAIN TAXI RANK (Destination) -GPTSHPRSTA2906(1001RE1001RG10052712)FROM DIEPSLOOT MAIN TAXI RANK ,LOAD,TURN LEFT INTO R511,TURN RIGHT INTO R114,TURN LEFT INTO GARDNER ROSS WEST STREET DROP OFF AND LOAD, PROCEED STRAIGHT AND JOIN R114 DROP OFF AND LOAD, PROCEED STRAIGHT INTO KNOPPIESLAAGTE SECTION, ENTER WIERDEPARK MAIN TAXI RANK. DROP OFF AND LOAD,

RETURN BACK USING THE SAME ROUTE.

3) PO BOX 92724, BOORDFONTEIN, PRETORIA, 0201 SOSHANGUVE LOCAL & LONG DISTANCE TAXI

Gazette Number: GPGTSHW 606 (14 Aug 2012)

- 1) AOGPGP0111990 2) RJ TLEANE 6605270378086 5
- 4) LGPGP0116485 Renewal of OL
- 6)
- 7.1.) Proposed List of Routes
- 7.1.1.) Minibus taxi-type service
- 7.1.1.1. SOSHANGUVE RIETGAT MAIN TAXI RANK (Origin), SOSHANGUVE BLOCK F, G AND H. (TRANSFER) (Destination) -GPTSH(SOLLDTA)3501(10010K10020W00056661)FROM RIETGAT MAIN TAXI RANK, LOAD, TURN RIGHT INTO BUITEKANT STREET, TURN LEFT INTO F WEST ROUTE, PROCEED STRAIGHT, TURN LEFT INTO OLD OFFICE ROAD, AT 3 WAY STOP TURN LEFT INTO TOTAL GARAGE ROAD BLOCK F, PROCEED STRAIGHT BETWEEN BLOCK F AND H, PROCEED STRAIGHT PASS FALALA UNTIL ENGEN GARAGE, BLOCK CC. RETURN BACK LOADING AND OFFLOADING, TURN LEFT INTO VILAKAZI ROAD, PROCEED STRAIGHT AND TURN RIGHT INTO COLLEGE ROAD PROCEED STRAIGHT UNTIL TRANSFER, DROP OFF AND LOAD ALONG THE ROUTE.

ASSOCIATION 5) 1 x 10 (Seating)

RETURN BACK THE SAME ROUTE TO RIETGAT MAIN TAXI RANK.

7.1.1.2. SOSHANGUVE RIETGAT MAIN TAXI RANK (Origin), SOSHANGUVE BLOCK F, G AND H. (TRANSFER) (Destination) -GPTSH(SOLLDTA)3501.A1(1001OK10020W00056663)ALTERNATIVE :A1

FROM RIETGAT MAIN TAXI RANK, LOAD, PROCEED STRAIGHT INTO CARAVAN ROAD, TURN RIGHT INTO BLOCK AA, DROP OFF AND LOAD, PROCEED INTO NYATHIKAZI ROAD. DROP OFF AND LOAD, PROCEED AND TURN LEFT INTO BUITEKANT STREET, DROP OFF AND LOAD, TURN LEFT INTO F WEST ROAD, DROP OFF AND LOAD, PROCEED STRAIGHT AND TURN LEFT INTO OLD OFFICE ROAD, AT 3 WAY STOP TURN LEFT INTO TOTAL GARAGE ROAD BLOCK F, PROCEED STRAIGHT BETWEEN BLOCK F AND H, PROCEED STRAIGHT PASS FALALA UNTIL ENGEN GARAGE, BLOCK CC. RETURN BACK LOADING AND OFFLOADING, TURN LEFT INTO VILAKAZI ROAD. PROCEED STRAIGHT AND TURN RIGHT INTO COLLEGE ROAD PROCEED STRAIGHT UNTIL TRANSFER, DROP OFF AND LOAD ALONG THE ROUTE.

7.1.1.3. RIET-GAT TAXI RANK (MABOPANE) (Origin), SOSHANGUVE BLOCK K, L AND M ENDING AT CIRCUIT OFFICE (Destination) - GPTSH(SOLLDTA)3501.A3(1001KJ10020X00056672)ALTERNATIVE:3 FROM RIETGAT MAIN TAXI RANK, LOAD, TURN RIGHT INTO BUITERKANT STREET, PROCEED AND TURN RIGHT INTO BLOCK K, DROP OFF AND LOAD, PROCEED STRAIGHT INTO BLOCK M, DROP OFF AND LOAD, PROCEED UNTIL SOSHANGUVE TSHWANE UNIVERSITY OF TECHNOLOGY, DROP OFF AND LOAD, TURN RIGHT INTO T.U.T ROAD, PROCEED UNTIL CIRCUIT OFFICE, DROP OFF AND LOAD.

RETURN:

FROM CIRUIT OFFICE, LOAD, PROCEED STRAIGHT UNTIL T.U.T MAIN GATE, DROP OFF AND LOAD, PROCEED AND TURN RIGHT INTO PHILLIP ROAD, TURN RIGHT INTO BLOCK V V, PROCEED WITHIN BLOCK V V, TURN RIGHT INTO PHILLIP ROAD, PROCEED UNTIL TRANSFER ROAD, DROP OFF AND LOAD, PROCEED STRAIGHT AND RETURN BACK TO RIERGAT MAIN TAXI RANK.

7.1.1.4. RIET-GAT TAXI RANK (MABOPANE) (Origin), SOSHANGUVE BLOCK K, L AND M ENDING AT CIRCUIT OFFICE (Destination) - GPTSH(SOLLDTA)3501.A4(1001KJ10020X00056674)ALTERNATIVE:A4 FROM RIETGAT MAIN TAXI RANK, LOAD, TURN RIGHT INTO BUITERKANT STREET, PROCEED AND TURN RIGHT UNTIL BLOCK K (POWER STATION) PROCEED WITHIN BLOCK K, PROCEED AND PASS MASHIGO FUNERAL UNDERTAKER, PROCEED TURN RIGHT AT KALALA SHOPPING CENTRE (HILTOP), PROCEED STRAIGHT UNTIL T.JUNCTION AND TURN LEFT INTO T.U.T ROAD, TURN RIGHT AND PROCEED TOWARDS T.U.T MAIN GATE, PROCEED AND TURN LEFT INTO PHILLIP ROAD, DROP OFF AND LOAD, TURN RIGHT INTO BLOCK V V, PROCEED WITHIN BLOCK V V, TURN RIGHT INTO PHILLIP ROAD, PROCEED UNTIL TRANSFER ROAD, DROP OFF AND LOAD

PROCEED STRAIGHT AND RETURN BACK TO RIERGAT MAIN TAXI RANK.

7.1.1.5. RIET-GAT TAXI RANK (MABOPANE) (Origin), ROSSLYN MAIN TAXI RANK (Destination) -GPTSH(SOLLDTA)3502(1001KJ1001Q600056680)NO INFORMATION ON ARTA FORM FROM REITGAT MAIN TAXI RANK, LOAD, TURN RIGHT INTO BUITERKANT STREET, PROCEED AND PASS COMMISIONER STREET, TURN RIGHT INTO RUTH FIRST STREET, TURN LEFT INTO M17, TURN LEFT INTO M20 (HEBRON ROAD), PROCEED AND TURN RIGHT INTO M20 (ROSSLYN ROAD), TURN RIGHT INTO KITSHOFF STREET, DROP OFF ONLY, TURN LEFT INTO PIET RAUTERNBACH STREET, DROP OFF ONLY, TURN LEFT INTO R566, DROP OFF, TURN RIGHT INTO HARDIE MULLER STREET, DROP OFF, PROCEED AND TURN RIGHT INTO FRANCE DU TOIT STREET, DROP OFF, PROCEED UNTIL BMW FACTORY, DROP OFF, TURN RIGHT INTO COR DELFOS STREET, DROP OFF, TURN RIGHT INTO HENDRIC VAN ECK STREET, DROP OFF, PROCEED AND TURN RIGHT INTO ERNEST OPPENHEIMER STREET, DROP OFF, PROCEED AND TURN LEFT INTO HILIUM STREET, DROP OFF, PROCEED AND TURN RIGHT INTO M20 (ROSSLYN ROAD), PROCEED AND TURN RIGHT INTO PIET

PRETORIUS STREET, PROCEED AND TURN RIGHT INTO ROSSLYN MAIN TAXI RANK, DROP OFF AND LOAD. RETURN

FROM ROSSLYN MAIN TAXI RANK, TURN LEFT INTO PIET PRETORIUS STREET, TURN LEFT INTO M20 ROSSLYN ROAD, PROCEED AND TURN LEFT M20 (HEBRON ROAD), TURN RIGHT INTO M17, PROCEED AND TURN RIGHT INTO RUTH FIRST ROAD, TURN LEFT INTO BUITEKANT STREET, PROCEED STRAIGHT TO RIETGAT MAIN TAXI RANK DROP OFF AND LOAD.

7.1.1.6. RIET-GAT TAXI RANK (MABOPANE) (Origin), AKASIA STATION MAIN TAXI RANK (Destination) -GPTSH(SOLLDTA)3503(1001KJ10020Y00056685)FROM RIETGAT MAIN TAXI RANK, LOAD, TURN RIGHT INTO BUITEKANT STREET, PROCEED AND PASS COMMISIONER STREET, TURN RIGHT INTO RUTH FIRST STREET, TURN LEFT INTO M17, TURN LEFT INTO M20 (HEBRON ROAD), PROCEED AND TURN RIGHT INTO M20 (ROSSLYN ROAD), TURN RIGHT INTO PIET PRETORIUS STREET, PROCEED AND TURN LEFT INTO DE-WAAL STREET, TURN RIGHT INTO DOREEN LAAN STREEET, PROCEED AND TURN LEFT INTO FRED OTTO STREET, PROCEED AND ENTER AKASIA STATION MAIN TAXI RANK, DROP OFF AND LOAD.

RETURN USING SAME ROUTE

7.1.1.7. RIET-GAT TAXI RANK (MABOPANE) (Origin), WONDERPARK SHOPPING COMPLEX TAXI RANK (Destination) -GPTSH(SOLLDTA)3504(1001KJ1001UM00056697)FROM RIETGAT MAIN TAXI RANK, LOAD, TURN RIGHT INTO BUITEKANT STREET, PROCEED AND PASS COMMISIONER STREET, TURN RIGHT INTO RUTH FIRST STREET, TURN LEFT INTO M17, TURN LEFT INTO M20 (HEBRON ROAD), PROCEED AND TURN RIGHT INTO M20 (ROSSLYN ROAD), TURN RIGHT INTO PIET PRETORIUS STREET, PROCEED AND TURN LEFT INTO DE-WAAL STREET, TURN RIGHT INTO DOREEN LAAN STREEET, TURN LEFT INTO FIRST AVENUE, TURN RIGHT INTO REGINALD LAAN STREET, TURN LEFT INTO DALE LAAN, DROP OFF AND LOAD, PROCEED TO AKASIA MUNICIPALITY OFFICES, OFFLOAD AND LOAD, TURN RIGHT INTO HENDRICK STREET, TURN LEFT INTO WONDERPARK SHOPPING COMPLEX, OFFLOAD AND LOAD.

RETURN BACK USING THE SAME ROUTE.

7.1.1.8. RIET-GAT TAXI RANK (MABOPANE) (Origin), SOSHANGUVE BLOCK HH (Destination) -GPTSH(SOLLDTA)3510(1001KJ10021100056710)FROM RIETGAT MAIN TAXI RANK, LOAD, TURN LEFT INTO BUITEKANT STREET, PROCEED TO BLOCK IA TO FF, DROP OFF AND LOAD, PROCEED TO BLOCK LL AND GG, OFFLOAD AND LOAD, PROCEED TO BLOCK JJ AND HH, DROP OFF AND LOAD, TURN RIGHT INTO BLOCK HH, DROP OFF AND LOAD,

RETURN:

FROM SOSHANGUVE BLOCK HH, LOAD, PROCEED AND TURN LEFT INTO LERATO BOTTLE STORE ROAD, OFFLOAD AND LOAD, TURN LEFT INTO BUITEKANT STREET, LOAD AND OFFLOAD, PROCEED AND TURN RIGHT INTO RIETGAT MAIN TAXI RANK.

7.1.1.9. SOSHANGUVE RIETGAT MAIN TAXI RANK (Origin), SOSHANGUVE BLOCK F, G AND H. (TRANSFER) (Destination) -GPTSH(SOLLDTA)3501.A2(1001OK10020W00056711)ALTERNATIVE : FROM REITGAT MAIN TAXI RANK, LOAD, TURN RIGHT INTO BUITEKANT STREET, TURN LEFT AT GARDEN CENTRE, PROCEED STRAIGHT AND TURN LEFT INTO TOTAL GARAGE ROAD, PROCEED AND TURN RIGHT INTO HALALA ROAD, TURN RIGHT INTO COLLEGE ROAD. PROCEED STRAIGHT UNTIL TRANSFER, DROP OFF AND LOAD ALONG THE ROUTE.

RETURN BACK THE SAME ROUTE TO RIETGAT MAIN TAXI RANK.

7.1.1.1 SOSHANGUVE RIETGAT MAIN TAXI RANK (Origin), SOSHANGUVE BLOCK NN (Destination) -GPTSH(SOLLDTA)3508(1001OK10020Z00056720)FROM SOSHANGUVE RIETGAT MAIN TAXI RANK, LOAD, TURN LEFT INTO BUITEKANT STREET, PROCEED AND TURN LEFT INTO MASHAMAITE ROAD, TURN RIGHT INTO BUS DEPOT ROAD, TURN LEFT INTO BLOCK NN, DROP OFF AND LOAD,

RETURN

FROM SOSHANGUVE BLOCK NN, LOAD, TURN RIGHT INTO LUCAS MANGOPE HIGH-WAY, DROP OFF AND LOAD, TURN RIGHT INTO BUITEKANT STREET, TURN RIGHT INTO SOSHANGUVE RIETGAT MAIN TAXI RANK.

7.1.1.1 SOSHANGUVE RIETGAT MAIN TAXI RANK (Origin), SOSHANGUVE APLA SECTION (Destination) -GPTSH(SOLLDTA)3509(10010K10021000056721)FROM RIETGAT MAIN TAXI RANK, LOAD, TURN LEFT INTO BUITEKANT STREET, PROCEED STRAIGHT TO BLOCK IA AND FF, DROP OFF AND LOAD, PROCEED TO BLOCK LL AND GG, DROP OFF AND LOAD, PROCEED TO BLOCK JJ AND HH, DROP OFF AND LOAD, TURN LEFT INTO BLOCK JJ, PROCEED STRAIGHT UNTIL SOSHANGUVE APLA SECTION, DROP OFF AND LOAD,

RETURN BACK USING THE SAME ROUTE

7.1.1.1 RIET-GAT TAXI RANK (MABOPANE) (Origin), SOSHANGUVE BLOCK F, G AND H. (TRANSFER) (Destination) -GPTSH(SOLLDTA)3511(1001KJ10020W00056722)3511 FROM REITGAT MAIN TAXI RANK, LOAD, TURN RIGHT INTO BUITERKANT STREET, DROP OFF AND LOAD, TURN LEFT INTO GARDEN CENTER ROAD, OFFLOAD AND LOAD, PROCEED BETWEEN BLOCK AA AND F, OFFLOAD AND LOAD, TURN LEFT INTO TOTAL GARAGE ROAD, OFFLOAD AND LOAD, TURN RIGHT INTO HALALA ROAD, DROP OFF AND LOAD, PROCEED AND TURN RIGHT INTO COLLEGE ROAD, PROCEED UNTIL TRANSFER, OFFLOAD AND LOAD.

RETURN BACK THE SAME ROUTE

7.1.1.1 RIET-GAT TAXI RANK (MABOPANE) (Origin), SOSHANGUVE BLOCK F, G AND H. (TRANSFER) (Destination) -GPTSH(SOLLDTA)3512(1001KJ10020W00056726)FROM SOSHANGUVE REITGAT MAIN TAXI RANK, LOAD, PROCEED STRAIGHT INTO CARAVAN ROAD, TURN LEFT INTO SOSHANGUVE BLOCK BB, PROCEED ACROSS FOURWAY STOP, PROCEED INTO BLOCK DD, OFFLOAD AND OFFLOAD, PROCEED AND MAKE A U-TURN AT CIRCLE, OFFLOAD AND LOAD.

RETURN USING SAME ROUTE:

3512.A1 ALTERNATIVE:A1

FROM SOSHANGUVE RIETGAT MAIN TAXI RANK, LOAD, PROCEED STRAIGHT INTO CARAVAN ROAD, OFFLOAD AND LOAD, TURN LEFT BETWEEN BLOCK BB AND DD, OFFLOAD AND LOAD, TURN RIGHT INTO BLOCK DD, OFFLOAD AND LOAD, PROCEED AND MAKE AU-TURN AT END OF ROAD CIRCLE, DROP OFF AND LOAD,

RETURN

FROM BLOCK DD END OF ROAD CIRCLE, PROCEED AND TURN RIGHT BETWEEN BLOCK DD AND BB, OFFLOAD AND LOAD, PROCEED AND TURN LEFT INTO MASHAMAITE GARAGE ROAD, OFFLOAD AND LOAD, PROCEED AND TURN LEFT INTO BUITERKANT STREET, PROCEED AND TURN RIGHT INTO RIETGAT MAIN TAXI RANK, OFFLOAD AND LOAD.

7.1.1.1 RIET-GAT TAXI RANK (MABOPANE) (Origin), SOSHANGUVE BLOCK P AND Y (Destination) -GPTSH(SOLLDTA)3513(1001KJ10021200056728)FROM SOSHANGUVE RETGAT MAIN TAXI RANK, LOAD, TURN LEFT INTO BUITEKANT STREET, PROCEED AND TURN RIGHT IN TO MASHAMAITE GARAGE ROAD, OFFLOAD AND LOAD, PROCEED AND TURN RIGHT INTO BLOCK SS, OFFLOAD AND LOAD, PROCEED STRAIGHT AND TURN LEFT INTO BLOCK P, OFFLOAD AND LOAD, PROCEED STRAIGHT INTO BLOCK Y, DROP OFF AND LOAD, TURN LEFT WITHIN BLOCK Y, OFFLOAD AND LOAD,

RETURN

FROM SOSHANGUVE BLOCK Y, LOAD, PROCEED INTO BLOCK P, TURN LEFT INTO MASHAMAITE ROAD, OFFLOAD AND LOAD, TURN LEFT INTO BUITERKANT STREET, OFFLOAD AND LOAD, PROCEED AND TURN RIGHT INTO RIETGAT MAIN TAXI RANK, DROP OFF AND LOAD.

7.1.1.1 RIET-GAT TAXI RANK (MABOPANE) (Origin), SOSHANGUVE BLOCK MM (Destination) -GPTSH(SOLLDTA)3514(1001KJ10021300056729)FROM SOSHANGUVE RETGAT MAIN TAXI RANK, LOAD, TURN LEFT INTO BUITEKANT STREET, PROCEED AND TURN RIGHT IN TO MASHAMAITE GARAGE ROAD, OFFLOAD AND LOAD, PROCEED AND TURN RIGHT INTO BLOCK SS, OFFLOAD AND LOAD, PROCEED STRAIGHT AND TURN LEFT INTO BLOCK P, OFFLOAD AND LOAD, PROCEED STRAIGHT INTO BLOCK Y, DROP OFF AND LOAD, TURN LEFT WITHIN BLOCK Y, OFFLOAD AND LOAD, PROCEED STRAIGHT AND TURN LEFT AT INTERSECTION, TURN LEFT INTO BLOCK MM, DROP OFF AND LOAD WITHIN BLOCK MM.

RETURN USING SAME ROUTE (OFFLOAD AND LOAD ALL THE WAY)

- 7.1.1.1 RIET-GAT TAXI RANK (MABOPANE) (Origin), SOSHANGUVE BLOCK KK, R, S, X AND P (Destination) -GPTSH(SOLLDTA)3515(1001KJ10021400056731)FROM RIETGAT MAIN TAXI RANK, LOAD, PROCEED AND TURN LEFT INTO BUITEKANT STREET, TURN RIGHT INTO MASHAMAITE ROAD, PROCEED TO BLOCK KK, OFFLOAD AND LOAD, TURN LEFT INTO BLOCK KK, TURN LEFT INTO SOUTPAN ROAD, PROCEED AND TURN RIGHT BETWEEEN BLOCK S AND R, OFFLOAD AND LOAD, PROCEED AND TURN RIGHT BETWEEN BLOCK R AND X, OFFLOAD AND LOAD, PROCEED AND TURN RIGHT BETWEEEN BLOCK R AND P, OFFLOAD AND LOAD, PROCEED AND CROSS SOUTPAN ROAD, PROCEED STRAIGHT INTO MASHAMAITE ROAD, TURN LEFT INTO BUITEKANT STREET, OFFLOAD AND LOAD, PROCEED AND TURN RIGHT MAIN TAXI RANK.
- 7.1.1.1 RIET-GAT TAXI RANK (MABOPANE) (Origin), SOSHANGUVE BLOCK X (Destination) -GPTSH(SOLLDTA)3516(1001KJ10021500056733)FROM RIETGAT MAIN TAXI RANK, LOAD, TURN LEFT INTO BUITEKANT STREET, TURN RIGHT INTO MASHAMAITE ROAD, OFFLOAD AND LOAD, PROCEED TO BLOCK KK, OFFLAOD AND LOAD, PROCEED AND TURN LEFT INTO M35, PROCEED AND TURN RIGHT BETWEEN BLOCK S AND R, PROCEED STRAIGHT AND ENTER SOSHANGUVE BLOLCK X, PROCEED AND CIRCULATE WITHIN

BLOCK X, OFFLOAD AND LOAD,

RETURN WITH THE SAME ROUTE BACK TO RIETGAT TAXI RANK, OFFLOADING AND LOAD ALL THE WAY.

7.1.1.1 RIET-GAT TAXI RANK (MABOPANE) (Origin), SOSHANGUVE BLOCK S AND W (Destination) -GPTSH(SOLLDTA)3517(1001KJ10021600056734)FROM RIETGAT MAIN TAXI RANK, LOAD, PROCEED AND TURN LEFT INTO BUITEKANT STREET, TURN RIGHT INTO MASHAMAITE ROAD, PROCEED TO KK, OFFLOAD AND LOAD, PROCEED AND TURN LEFT INTO SOUTPAN ROAD (M35), OFFLOAD AND LOAD, TURN RIGHT AND PROCEED BETWEEN BLOCK S AND R, OFFLOAD AND LOAD, TURN LEFT BETWEEN BLOCK S AND W, PROCEED AND TURN RIGHT INTO BLOCK W, OFFLOAD AND LOAD,

RETURN

FROM SOSHANGUVE BLOCK S AND W, LOAD, PROCEED AND TURN RIGHT BETWEEN S AND R, OFFLOAD AND LOAD, PROCEED AND TURN LEFT INTO SOUTPAN ROAD, OFFLOAD AND LOAD, TURN RIGHT INTO MASHAMAITE ROAD, OFFLOAD AND LOAD, TURN RIGHT INTO BUITEKANT ROAD, OFFLOAD AND LOAD, PROCEED AND TURN RIGHT INTO RIETGAT MAIN TAXI RANK, OFFLOAD AND LOAD

7.1.1.1 RIET-GAT TAXI RANK (MABOPANE) (Origin), SOSHANGUVE BLOCK FF, GG AND PP (Destination) -GPTSH(SOLLDTA)3518(1001KJ10021700056735)FROM RIETGAT MAIN TAXI RANK, LOAD, PROCEED AND TURN LEFT INTO BUITEKANT STREET, PROCEED AND TURN RIGHT INTO MASHAMAITE STREET, OFFLOAD AND LOAD, TURN LEFT INTO BLOCK FF, OFFLOAD AND LOAD, PROCEED AND TURN LEFT BETWEEN BLOCK FF AND GG, OFFLOAD AND LAOD, TURN RIGHT INTO BLOCK GG, OFFLOAD AND LOAD, PROCEED AND TURN RIGHT MANGOPE HIGHWAY, PROCEED AND TURN LEFT BETWEEN BLOCK HH AND CHRIS- HANI, OFFLOAD AND LOAD, PROCEED AND TURN RIGHT INTO BLOCK PP, OFFLOAD AND LOAD,

RETURN

FROM SOSHANGUVE CHRIS HANI (BLOCK PP), LOAD, PROCEED TO BLOCK HH, OFFLOAD AND LOAD, TURN LEFT BETWEEN BLOCK HH AND JJ, OFFLOAD AND LOAD, PROCEED STRAIGHT INTO BUITEKANT STREET, OFFLOAD AND LOAD, PROCEED AND TURN RIGHT INTO RIETGAT MAIN TAXI RANK, OFFLOAD AND LOAD.

7.1.1.2 RIET-GAT TAXI RANK (MABOPANE) (Origin), SOSHANGUVE BLOCK T AND V (Destination) -GPTSH(SOLLDTA)3519(1001KJ10021800056736)FROM RIETGAT MAIN TAXI RANK, LOAD, PROCEED AND TURN LEFT INTO BUITEKANT STREET, PROCEED AND TURN RIGHT INTO MASHAMAITE STREET, PROCEED AND TURN LEFT INTO SOUTPAN ROAD, PROCEED STRAIGHT UNTIL STOOTSKOOL, OFFLOAD AND LOAD, TURN RIGHT INTO HAMMANSKRAAL ROAD, TURN LEFT INTO BLOCK T, OFFLOAD AND LOAD, PROCEED AND TURN RIGHT INTO BLOCK V, OFFLOAD AND LOAD,

RETURN

FROM SOSHANGUVE BLOCK V, PROCEED AND TURN RIGHT INTO HAMMANSKRAAL ROAD, PROCEED AND TURN LEFT INTO BLOCKS W, R, X, Y, P, S, MM, OFFLOAD AND LOD, TURN RIGHT INTO SOUTPAN ROAD, TURN LEFT INTO MASHAMAITE ROAD, PROCEED STRAIGHT AND TURN RIGHT INTO RIETGAT MAIN TAXI RANK, OFFLOAD AND LOAD, ALL THE WAY.

7.1.1.2 RIET-GAT TAXI RANK (MABOPANE) (Origin), SOSHANGUVE BLOCK T AND V (Destination) -GPTSH(SOLLDTA)3520(1001KJ10021800056737)FROM RIETGAT MAIN TAXI RANK, LOAD, TURN LEFT INTO BUITEKANT STREET, PROCEED AND TURN RIGHT INTO MASHAMAITE ROAD, PROCEED STRAIGHT UNTIL BLOCK DD CROSSROAD, TURN LEFT INTO BLOCK FF OUTLINE, PROCEED AND TURN RIGHT INTO HAMMANSKRAL ROAD, PROCEED AND TURN LEFT INTO BLOCK T, OFFLOAD AND LOAD, PROCEED AND TURN RIGHT INTO BLOCK V, PROCEED AND TURN RIGHT INTO HAMMANSKRAAL ROAD,

RETURN

ROM SOSHANGUVE BLOCK V, PROCEED AND TURN RIGHT INTO HAMMANSKRAAL ROAD, PROCEED AND TURN LEFT INTO BLOCKS W, R, X, Y, P, S, MM, OFFLOAD AND LOD, TURN RIGHT INTO SOUTPAN ROAD, TURN LEFT INTO MASHAMAITE ROAD, PROCEED STRAIGHT AND TURN RIGHT INTO RIETGAT MAIN TAXI RANK, OFFLOAD AND LOAD, ALL THE WAY.

7.1.1.2 RIET-GAT TAXI RANK (MABOPANE) (Origin), SOUTPAN TEMPORARY ALLOCATED TAXI RANK (Destination) -GPTSH(SOLLDTA)3521(1001KJ10021900056738)FROM RIETGAT MAIN TAXI RANK, LOAD, PROCEED AND TURN LEFT INTO BUITEKANT STREET, PROCEED AND TURN RIGHT INTO MASHAMAITE ROAD, PROCEED STRAIGHT UNTIL BLOCK DD CROSSROAD, TURN LEFT INTO BLOCK FF OUTLINE, PROCEED AND TURN RIGHT INTO HAMMANSKRAL ROAD, TURN LEFT INTO M35, PROCEED STRAIGHT UNTIL SOUTPAN TRADING STORE, OFFLOAD AND LOAD, TURN RIGHT INTO SOSHANGUVE SOUTPAN SECTION, PROCEED TO SOUTPAN TEMPORARY ALLOCATED TAXI RANK, DROP OFF AND LOAD. RETURN USING SAME ROUTE: 7.1.1.2 RIET-GAT TAXI RANK (MABOPANE) (Origin), GA-RANKUWA MAIN TAXI RANK (Destination) -GPTSH(SOLLDTA)3522(1001KJ10021A00056739)FROM RIETGAT MAIN TAXI RANK, LOAD, TURN RIGHT INTO BUITERKANT STREET, PROCEED AND TURN RIGHT INTO COMMISIONER STREET, PROCEED UNTIL WALTER GARAGE, TURN LEFT BETWEEN BLOCK A AND B, DROP OFF ONLY, PROCEED INTO GARANKUWA ZONE 16, PROCEED TO RAMOGODU SECTION, OFFLOAD, TURN LEFT INTO TAILUS STATION, OFFLOAD, PROCEED AND TURN RIGHT INTO HOSPITAL ROAD, OFFLOAD, PROCEED AND TURN LEFT INTO GEORGE MOKHARI HOSPITAL MAIN TAXI RANK, DROP OFF AND LOAD.

RETURN BACK THE SAME ROUTE.

- 7.1.1.2 RIET-GAT TAXI RANK (MABOPANE) (Origin), GA-RANKUWA GEORGE MUKHARI HOSPITAL TAXI RANK (Destination) - GPTSH(SOLLDTA)3522.A1(1001KJ1001ON00056740)ALTERNATIVE: FROM RIETGAT MAIN TAXI RANK, LOAD, TURN RIGHT INTO BUITERKANT STREET, PROCEED AND TURN RIGHT INTO COMMISIONER STREET, PROCEED UNTIL WALTER GARAGE, TURN LEFT BETWEEN BLOCK A AND B, PROCEED UNTIL OLD BUS TERMINUS, TURN LEFT AND PROCEED AND PROCEED AND TURN RIGHT INTO LOVEDAY STREET AT TRAFFIC CIRCLE, TURN LEFT INTO MORULA SUN ROAD, PROCEED TO HEBRON ROAD, DROP OFF ONLY, PROCEED AND TURN LEFT INTO OK SHOPPING CENTRE, DROP OFF ONLY, PROCEED STRAIGHT AND JOIN GEORGE MOKHARI ROAD, PROCEED STRAIGHT AND TURN LEFT INTO GEORGE MOKHARI HOSPITAL MAIN TAXI RANK. DROP OFF AND LOAD, RETURN BACK USING SAME ROUTE.
- 7.1.1.2 RIET-GAT TAXI RANK (MABOPANE) (Origin), Ga-Rankuwa Hospital (Ga-Rankuwa) (Destination) -GPTSH(SOLLDTA)3522.A2(1001KJ1000MP00056741)ALTERNATIVE: FROM REITGAT MAIN TAXI RANK, LOAD, TURN RIGHT INTO BUITERKANT STREET, TURN RIGHT INTO RUTH FIRST ROAD, TURN LEFT INTO M17, PROCEED STRAIGHT AND TURN RIGHT INTO GEORGE MOKHARI ROAD, PROCEED AND TURN RIGHT INTO GEORGE MOKHARI MAIN TAXI RANK ENTER MAIN TAXI RANK, DROP OFF AND LOAD,

RETURN BACK USING THE SAME ROUTE.

7.1.1.2 RIET-GAT TAXI RANK (MABOPANE) (Origin), SOSHANGUVE EXTENSION 10 (Destination) -GPTSH(SOLLDTA)3523(1001KJ10021B00056742)FROM REITGAT MAIN TAXI RANK, LOAD, TURN RIGHT INTO BUITEKANT STREET, TURN RIGHT INTO RUTH FIRST ROAD, TURN LEFT INTO M17, TURN LEFT INTO BLOCK TT SHOPPING COMPLEX, PROCEED TO REFITLHILEPELE PRIMARY SCHOOL, OFFLOAD AND LOAD, TURN RIGHT INTO COLLEN TAVERN, OFFLOAD AND LOAD, TURN LEFT INTO MADIBA PRIMARY SCHOOL, OFFLOAD AND LOAD, PROCEED AND PASS DITAUNG SECTION NEXT TO ZCC CHURCH, TURN RIGHT INTO EXTENTION 3, OFFLOAD AND LOAD, PROCEED STRAIGHT UNTIL M20 CROSS ROAD, TURN RIGHT INTO KOPANONG RAILWAY STATION, DROP OFF AND LOAD, TURN RIGHT INTO SOSHANGUVE EXTENTION 4, DROP OFF AND LOAD, PROCEED TO PHOMOLONG STATION, OFFLOAD AND LOAD, TURN LEFT INTO M20, PROCEED UNTIL SOSHANGUVE EXTENTION 5, DROP OFF AND LOAD, TURN LEFT INTO SOSHANGUVE EXTENTION 9, DROP OFF AND LOAD, TURN RIGHT INTO EXTENTION 10, DROP OFF AND LOAD, PROCEED STRAIGHT AND PASS TUMISANG DAY CARE CENTRE, PROCEED TO BOIPELO DAY CARE CENTRE, DROP OFF AND LOAD, PROCEED TO KGETHEGO DAY CARE CENTRE, DROP OFF AND LOAD, PROCEED TO AYANDA PRIMARY SCHOOL OFFLOAD AND LOAD, PROCEED TO NEW SOUTH AFRICA HARDWARE, OFFLOAD AND LOAD, TURN LEFT INTO SOSHANGUVE EXTENTION 2, OFFLOAD AND LOAD, PROCEED AND TURN RIGHT INTO ITUMELENG PRIMARY SCHOOL ROAD, DROP OFF AND LOAD, TURN LEFT INTO SEKHIKHUNI STREET, PROCEED STRAIGHT AND JOIN M17, DROP OFF AND LOAD.

RETURN BACK THE SAME ROUTE

- 7.1.1.2 RIET-GAT TAXI RANK (MABOPANE) (Origin), SOSHANGUVE EXTENTION 10, 12 AND 13 (Destination) -GPTSH(SOLLDTA)3523.A1(1001KJ10021C00056744)ALTERNATIVE: FROM RIETGAT MAIN TAXI RANK, LOAD, TURN RIGHT INTO BUITERKANT STREET, TURN RIGHT INTO RUTH FIRST STREET, OFFLOAD AND LOAD, TURN LEFT INTO M17, OFFLOAD AND LOAD, PROCEED STRAIGHT BETWEEN BLOCK TT AND EXTENTION 1, OFFLOAD AND LOAD, PROCEED AND TURN LEFT IKNTO HEBRON ROAD, OFFLOAD AND LOAD, TURN LEFT INTO EXTENTION 13 AND 12, DROP OFF AND LOAD, PROCEED AND TURN LEFT INTO EXTENTION 10, DROP OFF AND LOAD, PROCEED AND TURN RIGHT INTO KGETHEGO DAY CARE CENTRE ROAD, OFFLOAD AND LOAD, PROCEED TO AYANDA DAY CARE CENTRE, OFFLOAD AND LOAD, RETURN BACK USING THE SAME ROUTE.
- 7.1.1.2 RIET-GAT TAXI RANK (MABOPANE) (Origin), SOSHANGUVE EXTENTION 1 (Destination) -GPTSH(SOLLDTA)3523.A2(1001KJ10021D00056745)ALTERNATIVE: FROM RIETGAT MAIN TAXI RANK, LOAD, TURN RIGHT INTO BUITERKANT STREET, TURN RIGHT INTO RUTH FIRST ROAD, TURN LEFT INTO M17, TURN RIGHT AT FOURWAY STOP, PROCEED AND ENTER EXTENTION 1, DROP OFF AND LOAD, RETURN:

FROM SOSHANGUVE EXTENSION 1, LOAD, PROCEED STRAIGHT INTO HEBRON ROAD, OFFLOAD AND LOAD, PROCEED AND TURN LEFT INTO M17, PROCEED AND TURN RIGHT INTO RUTH FIRST ROAD, PROCEED AND TURN LEFT INTO BUITEKANT STREET, PROCEED AND TURN LEFT INTO RIETGAT MAIN TAXI RANK,

7.1.1.2 RIET-GAT TAXI RANK (MABOPANE) (Origin), WONDERBOOM STATION MAIN TAXI RANK (Destination) -GPTSH(SOLLDTA)3524(1001KJ1001U300056747)FROM RIETGAT MAIN TAXI RANK, LOAD, TURN RIGHT INTO BUITERKANT STREET, TURN LEFT INTO COMMISIONER STREET, OFF- RAMP INTO R566 (ROSSLYN ROAD), TURN RIGHT INTO WILLEM KRUYWAGEL ROAD, DROP OFF AND LOAD, PROCEED AND TURN LEFT INTO DAAN DEWAT NEL ROAD, OFFLOAD AND LOAD, PROCEED AND TURN LEFT INTO GERRIET MARITZ STREET, OFFLOAD AND LOAD, PROCEED AND TO OK SHOPPING COMPLEX, OFFLOAD AND LOAD, PROCEED INTO GERITZ MARITZ STREET, OFFLOAD AND LOAD, TURN RIGHT INTO KOOS DELAREY STREET, OFFLAOD AND LOAD, TURN LEFT INTO RACHEL- DE BEER STREET, DROP OFF AND LOAD, PROCEED UNTIL WONDERBOOOM STATION MAIN TAXI RANK, DROP OFF AND LOAD.

RETURN:

FROM WONERBOOM MAIN TAXI RANK, LOAD, TURN RIGHT INTO RACHEL DE-BEER STREET, TURN LEFT INTO KOOS DELAREY ROAD, PROCEED AND TURN RIGHT INTO DAAN DE-WET NEL SREET, TURN LEFT INTO WILLEM KRYWAGEL ROAD, TURN RIGHT AND JOIN R566, PROCEED AND ON RAMP LEFT ONTO R80, PROCED INTO COMMISSIONER STREET, OFFLOAD, TURN RIGHT INTO BUITERKANT STREET, OFFLOAD, PROCEED AND TURN LEFT INTO RIETGAT MAIN TAXI RANK, OFFLOAD AND LAOD,

7.1.1.3 RIET-GAT TAXI RANK (MABOPANE) (Origin), SOSHANGUVE BLOCK NN (Destination) -GPTSH(SOLLDTA)3512.A1(1001KJ10020200057152)ALTERNATIVE:A1 FROM SOSHANGUVE RIETGAT MAIN TAXI RANK, LOAD, PROCEED STRAIGHT INTO CARAVAN ROAD, OFFLOAD AND LOAD, TURN LEFT BETWEEN BLOCK BB AND DD, OFFLOAD AND LOAD, TURN RIGHT INTO BLOCK DD, OFFLOAD AND LOAD, PROCEED AND MAKE A U-TURN AT END OF ROAD CIRCLE, DROP OFF AND LOAD,

RETURN

FROM BLOCK DD END OF ROAD CIRCLE, PROCEED AND TURN RIGHT BETWEEN BLOCK DD AND BB, OFFLOAD AND LOAD, PROCEED AND TURN LEFT INTO MASHAMAITE GARAGE ROAD, OFFLOAD AND LOAD, PROCEED AND TURN LEFT INTO BUITERKANT STREET, PROCEED AND TURN RIGHT INTO RIETGAT MAIN TAXI RANK, OFFLOAD AND LOAD.

- 1) AOGPGP0110019 2) S.E LANGA 5211225669082 3
- 4) not available New OL
- 6)
- 7.1.) Proposed List of Routes
- 7.1.1.) Minibus taxi-type service
- 7.1.1.1. BEKKERSDAL MAIN TAXI RANK KHOMO-EA-HLABA (Origin), LIBANON MINE TAXI RANK (Destination) -GPWRDMGWTS0513(1001H51001GZ00050376)FROM BEKEKRSDAL MAIN RANK, LOAD, TURN LEFT INTO KHOMO-EA-HLABA STREET, PROCEED TO R28 ROAD,TURN LEFT INTO R28, TURN RIGHT INTO VANDERBIJL STREET, TURN LEFT AND PROCEED OVER THE RAIL-WAY CROSSING,THEN TURN RIGHT AND LEFT THEN PROCEED STRAIGHT AND TURN RIGHT INTO BRIDGES STREET, PROCEED STRAIGHT TO LIBANON MINE TAXI RANK, DROP OFF AND LOAD RETURN USING SAME ROUTE BACK TO BEKKERSDAL
- 7.1.1.2. BEKKERSDAL MAIN TAXI RANK KHOMO-EA-HLABA (Origin), POORTJIE MAIN TAXI RANK (Destination) -GWRDMGWTS0539(1001H51001H000050377)FROM BEKKERSDAL KHOMO-EA-HLABA TAXI RANK, LOAD, TURN LEFT INTO KHOMO-EA-HLABA STREET, PROCEED AND TURN LEFT INTO R28, PROCEED PASS FOURWAY STOP (JHB-POTCH), PROCEED ON R28 AND ENTER POORTJIE MAIN TAXI RANK, DROP OFF AND LOAD AND BACK USING SAME ROUTE TO BEKKERSDAL VIA WESTONARIA
- 7.1.1.3. BEKKERSDAL MAIN TAXI RANK KHOMO-EA-HLABA (Origin), KLOOF MINE TAXI RANK (Destination) -GPWRDMGWTS0519(1001H51001GX00050378)FROM BEKKERSDAL MAIN RANK INTO KHOMO-EA-HLABA STREET, LOAD, TURN LEFT INTO R28, PROCEED PAST SIMUNYE SETTLEMENT INTO FOURWAY STOP, THEN TURN RIGHT INTO N12, PROCEED TILL PROTEA, DROP OFF AND LOAD ALONG THE ROAD, PROCEED TILL LIBANON PRIVATE ROAD, DROP OFF AND PICK UP ALONG THE ROAD, PROCEED AND TURN LEFT INTO GLENHARVIE PRIVATE ROAD, PROCEED AND TURN LEFT INTO BARNSKLOOF DRIVE, DROP OFF AND PICK UP NEXT TO TOTAL GARAGE, PROCEED AND DROP OFF ALONG THE ROAD TILL STOP SIGN, THEN TURN LEFT INTO WATERSKLOOF STREET, PROCEED PASSING FOUR-WAY STOP, TURN RIGHT INTO BLOMSKLOOF STREET, DROP OFF AND PICK UP AT SPAR, PROCEED AND TURN RIGHT INTO DEVILLIERS KLOOF STREET, DROP OFF AND PICK UP AT SPAR, PROCEED AND TURN RIGHT INTO DEVILLIERS KLOOF STREET, DROP OFF AND PICK UP TILL T-JUNCTION, TURN LEFT INTO PROTEA STREET, PROCEED AND DROP OFF/PICK UP TILL PINE STREET AND RETURN THE SAME ROUTE, TURN LEFT INTO GLENHARVIE/KLOOF PRIVATE ROAD, PROCEED PASS KLOOF MINE OFFICES, DROP OFF AND PICK UP ALONG THE ROAD, PROCEED TO THREE WAY STOP AND TURN LEFT INTO KLOOF MINE TAXI RANK, DROP OFF AND LOAD AND BACK THE SAME ROUTE.
- 7.1.1.4. BEKKERSDAL MAIN TAXI RANK KHOMO-EA-HLABA (Origin), ELISBURG MINE TAXI RANK (Destination) -GPWRDMGWTS0518(1000141001GW00050379)FROM BEKKERSDAL MAIN RANK INTO KHOMO-EA-HLABA STREET, LOAD; PROCEED TO R28 ROAD, TURN LEFT INTO R28, THEN PROCEED STRAIGHT AND CROSS THE FOUR WAY STOP, DROP OFF AND PICK UP, THEN TURN RIGHT INTO A ROAD WHICH PASSES HILLSHAVEN, THEN TURN LEFT INTO A ROAD LEADING TOWARD THE MINE AND TURN LEFT INTO A PRIVATE MINE ROAD LEADING TO ELISBURG MINE RANK AND RETURN THE SAME ROUTE
- 7.1.1.5. BEKKERSDAL MAIN TAXI RANK KHOMO-EA-HLABA (Origin), POORTJIE MAIN TAXI RANK (Destination) -GPWRDMGWTS0516(1000141001H000050380)FROM BEKKERSDAL MAIN RANK KHOMO-EA-HLABA STREET, LOAD, TURN LEFT INTO R28, PROCEED PAST SIMUNYE SETTLEMENT, PROCEED PASS FOUR WAY STOP, PROCEED ALONG R28 TO ENGEN GARAGE, DROP OFF AND PICK UP, THEN PROCEED STRAIGHT ALONG A ROAD LEADING TO VEREENIGING THEN TURN LEFT INTO A ROAD LEADING TO POORTJIE TAXI RANK, DROP OFF AND LOAD AND RETURN THE SAME ROUTE.
- 7.1.1.6. WESTONARIA MAIN TAXI RANK (DAVIES STREET) (Origin), WESTERN AREAS MINE MAIN TAXI RANK (Destination) - GPWRDMGWTS0508(1000141001GV00050381)FROM WESTONARIA DAVIES STREET RANK, LOAD, PROCEED INTO PRESIDENT STREET, PROCEED INTO VAN RIEBECK STREET, PROCEED INTO NEPTUNUS STREET, THEN TURN RIGHT INTO R28, PROCEED AND TURN LEFT INTO N12, THEN TURN RIGHT INTO A PRIVATE ROAD LEADING STRAIGHT TO WESTERN AREAS MINE TAXI RANK, DROP OFF AND LOAD AND RETURN THE SAME ROUTE.
- 7.1.1.7. BEKKERSDAL MAIN TAXI RANK KHOMO-EA-HLABA (Origin), LEEUDOORN MINE TAXI RANK (Destination) -GPWRDMGWTS0533(1000141001GY00050382)FROM BEKKERSDAL MAIN RANK, LOAD, TURN LEFT INTO KHOMO-EA-HLABA STREET, PROCEED AND TURN LEFT INTO R28, THEN TURN RIGHT INTO N12, TURN LEFT INTO PRIVATE ROAD PASSING GLENHARVIE, THEN TURN RIGHT INTO LEEUDORN MINE TAXI RANK, DROP OFF AND LOAD.

- 3) 1221 SIMUNYE EXT 5, WESTONARIA, WESTONARIA, 1779 GREATER WESTONARIA TRANSPORT SERVICES
- 5) 1 x 15 (Seating)
- Gazette Number: WR30 (18 Apr 2012)

AND RETURN SAME ROUTE

- 7.1.1.8. BEKKERSDAL MAIN TAXI RANK KHOMO-EA-HLABA (Origin), LIBANON MINE TAXI RANK (Destination) -GPWRDMGWTS0534(1000141001GZ00050383)FROM BEKEKRSDAL MAIN RANK, LOAD, TURN LEFT INTO KHOMO-EA-HLABA STREET, PROCEED AND TURN LEFT INTO R28, TURN RIGHT INTO VANDERBIJL STREET, TURN LEFT AND PROCEED OVER RAILWAY LINE, TURN RIGHT INTO BRIDGES STREET, THEN PROCEED STRAIGHT TO LIBANON MINE TAXI RANK, DROP OFF AND LOAD RETURN USING SAME ROUTE BACK TO BEKKERSDAL
- 7.1.1.9. BEKKERSDAL MAIN TAXI RANK KHOMO-EA-HLABA (Origin), KLOOF MINE TAXI RANK (Destination) -GWRDMGWTS0536(1000141001GX00050384)FROM BEKKERSDAL MAIN RANK, LOAD, TURN LEFT INTO KHOMO-EA-HLABA STREET, PROCEED AND TURN LEFT INTO R28, TURN RIGHT INTO N12, THEN TURN LEFT INTO ROAD PASSING GLENHARVIE, THEN TURN LEFT INTO PRIVATE ROAD LEADING STRAIGHT TO KLOOF MINE TAXI RANK, DROP OFF AND LOAD AND RETURN BACK SAME ROUTE
- 7.1.1.1 BEKKERSDAL MAIN TAXI RANK KHOMO-EA-HLABA (Origin), CARLETONVILLE MAIN TAXI RANK (Destination) -GPWRDMGWTS0535(10001410000M10050385)FROM BEKKERSDAL MAIN RANK, LOAD, TURN LEFT INTO KHOMO-EA-HLABA STREET, PROCEED AND TURN LEFT INTO R28, PROCEED TILL FOUR-WAY STOP (JHB-POTCH), TURN RIGHT INTO N12 WEST, PROCEED AND TURN RIGHT INTO R501, PROCEED UNTIL FOUR-WAY STOP, TURN RIGHT INTO ADNEW STREET, PROCEED OVER RAILWAY LINE INTO AGATE STREET, PROCEED ACROSS ANNAN ROAD, PROCEED INTO ONXY AVENUE, THEN TURN LEFT INTO CARLETONVILLE TAXI RANK, DROP OFF AND LOAD AND BACK THE SAME ROUTE
- 7.1.1.1 BEKKERSDAL MAIN TAXI RANK KHOMO-EA-HLABA (Origin), ELISBURG MINE TAXI RANK (Destination) -GPWRDMGWTS0537(1000141001GW00050386)FROM BEKKERSDAL MAIN RANK, LOAD, TURN LEFT INTO KHOMO-EA-HLABA STREET, PROCEED AND TURN LEFT INTO R28,TURN RIGHT INTO N12, PROCEED STRAIGHT UNTIL TURNING RIGHT INTO ROAD PASSING HILLSHAVEN, TURN LEFT INTO ROAD LEADING TO ELISBURG MINE TAXI RANK, DROP OFF AND LOAD AND RETURN BACK TO BEKKERSDAL PASS WESTONARIA
- 7.1.1.1 BEKKERSDAL MAIN TAXI RANK KHOMO-EA-HLABA (Origin), VENTERSPOST AND TOWNSHIP PICK UP POINT NEXT TO POST OFFICE (Destination) - GPWRDMGWTS0532(1000141001H100050387)FROM BEKKERSDAL MAIN RANK, LOAD, TURN LEFT INTO KHOMO-EA-HLABA STREET, PROCEED STRAIGHT AND PASS THE R28, TURN RIGHT INTO A ROAD LEADING TO VENTERSPOST, PROCEED AND DROP OFF AT STOP SIGN, TURN RIGHT INTO VENTERSPOST PRIVATE ROAD, PROCEED AND ENTER VENTERSPOST TOWNSHIP TEMPORARY TAXI RANK NEXT TO POST OFFICE, DROP OFF AND LOAD. RETURN BACK THE SAME ROUTE
- 7.1.1.1 BEKKERSDAL MAIN TAXI RANK KHOMO-EA-HLABA (Origin), LERATON HOSPITAL TAXI RANK (Destination) -GPWRDMGWTS0531(1000141001H910050388)FROM BEKKERSDAL MAIN RANK, LOAD, TURN LEFT INTO KHOMO-EA-HLABA STREET, TURN LEFT INTO PANYA-PANYA STREET, PROCEED TO THE NORTH WEST EXIT, TURN RIGHT INTO THE ROAD BETWEEN R28 & R558, THEN STRAIGHT AND TURN LEFT INTO R559. THEN STRAIGHT AND PASS A FOURWAY STOP, AND LEFT INTO LERATONG HOSPITAL MAIN TAXI RANK, DROP OFF AND LOAD. AND RETURN SAME ROUTE
- 7.1.1.1 BEKKERSDAL MAIN TAXI RANK KHOMO-EA-HLABA (Origin), COOKE 1, 2,3 & DOORNKOP MINE TAXI RANK (Destination) - GPWRDMGWTS0530(1000141001HA10050389)FROM BEKKERSDAL MAIN RANK, LOAD, TURN LEFT INTO KHOMO-EA-HLABA STREET, TURN LEFT INTO PANYA-PANYA STREET, THEN PROCEED TOWARDS THE NORTH-WEST, EXIT INTO THE ROAD BETWEEN R28 & R559, THEN TURN RIGHT INTO COOKE 2 MINE RANK, DROP OFF AND LOAD, PROCEED TO COOKE 3 MINE RANK, DROP OFF AND LOAD,PROCEED TO COOKE 1 MINE RANK, DROP OFF AND LOAD,RETURN BACK TO R559, PROCEED AND TURN LEFT INTO R558, PROCEED AND RETURN THE SAME ROUTE TO BEKKERSDAL
- 7.1.1.1 BEKKERSDAL MAIN TAXI RANK KHOMO-EA-HLABA (Origin), LENASIA & BARA MAIN TAXI RANK (STATRADE ROUTE MALL) (Destination) - GPWRDMGWTS0521(1000141001H200050390)FROM BEKKERSDAL MAIN RANK, RIGHT INTO KHOMO-EA-HLABA STREET, LOAD, THEN TURN LEFT INTO R28, THEN TURN LEFT INTO N12 LEADING TO JOHANNESBURG, THEN TURN RIGHT INTO R558 LEADING TO LENASIA, THEN TURN LEFT AND PROCEED OVER THE RAILWAY CROSSING, PROCEED TO MAIN RANK TRADE ROUTE MALL, DROP OFF, THEN BACK TO N12 LEADING TO JOHANNESBURG, THEN TURN LEFT INTO OLD POTCHEFSTROOM ROAD, STRAIGHT, PASS PROTEA GARDENS MALL, DROP OFF, PROCEED TO MOROKA POLICE STATION, DROP OFF ALONG THE ROAD, PROCEED TO PIMVILLE, DROP OFF, PROCEED TO BARAGWANATH TAXI RANK, DROP OFF AND LOAD AND RETURN THE SAME ROUTE.

- BEKKERSDAL MAIN TAXI RANK KHOMO-EA-HLABA (Origin), WESTERN AREAS MINE MAIN TAXI RANK (Destination) GPWRDMGWTS0517(1000141001GV00050391)FROM BEKKERSDAL MAIN RANK KHOMO-EA-HLABA 7.1.1.1 STREET, LOAD, TURN LEFT INTO R28 PROCEED, PROCEED PAST SIMUNYE SETTLEMENT, PROCEED TO FOUR WAY STOP, DROP OFF AND LOAD THEN TURN LEFT INTO N12, THEN TURN RIGHT INTO A PRIVATE ROAD LEADING STRAIGHT TO WESTERN AREAS MINE TAXI RANK. DROP OFF AND LOAD AND RETURN THE SAME ROUTE
- 7.1.1.1 BEKKERSDAL MAIN TAXI RANK KHOMO-EA-HLABA (Origin), WESTONARIA MAIN TAXI RANK (EDWARD STREET) (Destination) - GPWRDMGWTS0505(1000141001GU00050392)FROM BEKKERSDAL MAIN TAXI RANK, LOAD, TURN RIGHT INTO KHOMO-EA-HLABA STREET, PROCEED AND TURN LEFT INTO R28, PROCEED AND TURN RIGHT INTO VAN DER BEIJL STREET. DROP OFF AND PICK UP, PROCEED TO GRINAKER, DROP OFF AND PICK UP, THEN TURN LEFT TO RAILWAY CROSSING. THEN TURN RIGHT INTO INDUSTRIAL AREA INTO DARFCALL STREET, PROCEED AND TURN LEFT INTO EDWARD AVENUE, PROCEED AND TURN RIGHT INTO THE WESTONARIA EDWARD STREET TAXI RANK. DROP OFF AND LOAD.

RETURN THE SAM EROUTE

ALTERNATIVELY: FROM R28, DROP OFF AT REAKAGA ROAD, PROCEED AND TURN BACK INTO EDWARD STREET, PROCEED ON EDWARD AND DROP OFF ALONG THE ROAD, PROCEED UNTIL YOU EBTER THE WESTONARION EDWARD STREET TAXI RANK

RETURN: TURN RIGHT INTO FORBES STREET, TURN LEFT INTO BOTHA STREET, TURN RIGHT INTO EDWARD STREET, AND PROCEED THROUGH THE SAME ROUTE TO BEKKERSDAL MAIN TAXI RANK.

- 7.1.1.1 BEKKERSDAL MAIN TAXI RANK KHOMO-EA-HLABA (Origin), CARLETONVILLE MAIN TAXI RANK (Destination) -GPWRDMGWTS0529(10001410000M10050393)FROM BEKKERSDAL TAXI RANK ON KHOMO-EA-HLABA STREET. LOAD, TURN LEFT INTO R28, PROCEED PAST SIMUNYE SETTLEMENT UNTIL FOURWAY STOP (JOHANNESBURG-POTCHEFSTROOM). TURN RIGHT INTO N12 WEST, PROCEED AND TURN RIGHT INTO R501, PROCEED TO COROBRICK, DROP OFF, PROCEED TO EAST-DRIEFONTEIN ROAD, DROP OFF, PROCEED TO WEST-DRIEFONTEIN ROAD, DROP OFF, PROCEED TO FOURWAY STOP, TURN RIGHT INTO AGNEW ROAD. PROCEED OVER RAILWAY LINE INTO AGATE STREET, PROCEED PASS ANNAN ROAD, THEN TURN INTO ONXY AVENUE, AND THEN TURN LEFT INTO CARLETONVILLE TAXI RANK, DROP OFF AND LOAD AND BACK THE SAME ROUTE
- 7.1.1.1 BEKKERSDAL MAIN TAXI RANK KHOMO-EA-HLABA (Origin), JOHANNESBURG WANDERES MAIN RANK (Destination) - GPWRDMGWTS0524(1000141001H600050394)FROM BEKKERSDAL TAXI RANK, LOAD, PROCEED INTO KHOMO-EA-HLABA STREET, PROCEED PASS BEKKERSDAL WEST CLINIC UNTIL STOP SIGN, TURN RIGHT INTO R28. AT THE FOUR-WAY STOP, TURN LEFT INTO N12, PROCEED PASS ZUURBEKOM GARAGE, DROP OFF AND PICK UP, PROCEED TO LENZ N12 ROBOT, DROP OFF ALONG THE ROAD, PROCEED PASS THE SOWETO TURN-OFF, PROCEED ON N12, TURN LEFT INTO M2 EAST AND THEN TURN INTO RISSIK STREET. TURN RIGHT INTO BREE STREET AND THEN TURN LEFT INTO WANDERERS STREET, PROCEED AND ENTER WANDERES TAXI RANK. DROP OFF AND LOAD AND BACK THE SAME ROUTE.
- 7.1.1.2 BEKKERSDAL MAIN TAXI RANK KHOMO-EA-HLABA (Origin), MACHAENENG TAXI RANK (Destination) -GPWRDMGWTS0547(1000141001H800050395)FROM BEKKERSDAL TAXI RANK, LOAD, TURN LEFT INTO KHOMO-EA-HLABA STREET, PROCEED AND TURN LEFT INTO R28 TO VEREENIGING, PROCEED AND PASS THE JHB-POTCH FOUR-WAY STOP. PROCEED ON R28 AND TURN LEFT INTO GOLDEN HIGHWAY, AND TURN RIGHT INTO EVATON. COLLECT HAWKERS FROM THE FOLLOWING ADDRESS - 293 AVENDAL RD, 276 BATES ROAD, 293 WEST ROAD, 380 AVONDAL ROAD, 277 AVONDAL RD BACK THE SAME ROUTE
- 7.1.1.2 WESTONARIA MAIN TAXI RANK (FORGES STREET) (Origin), RANDFONTEIN STATION MAIN TAXI RANK (Destination) - GPWRDMGWTS0501(1001GT1001G110050397)FROM WESTONARIA FORBES STREET MAIN TAXI RANK, LOAD, PROCEED INTO FORBES STREET, PROCEED INTO BOTHA STREET, PROCEED TO EDWARD STREET, PROCEED INTO R28, DROP-OFF AND LOAD NEXT TO SEGAETSHO ROAD, PROCEED TO NGOONYELA STREET, DROP -OFF AND PICK UP, PROCEED TO FOUR WAYS STOP, DROP OFF, PROCEED TO RANDFONTEIN MAIN REEF ROAD AND THEN TURN LEFT INTO TWEEDE STREET, TURN RIGHT INTO VILLAGE STREET, DROP OFF, PROCEED TO SUTHERLAND STREET, TURN RIGHT INTO RANDFONTEIN STATION MAIN TAXI RANK, DROP OFF AND LOAD. **RETURN THE SAME ROUTE**
- 7.1.1.2 BEKKERSDAL MAIN TAXI RANK KHOMO-EA-HLABA (Origin), RANDFONTEIN STATION MAIN TAXI RANK (Destination) - GPWRDMGWTS0525(1000141001G110050398)FROM KHOMO-EA-HLABA STREET, LOAD, TURN RIGHT INTO R28 TO RANDFONTEIN, PROCEED TO PELZVALLEY ROAD, DROP OFF AND PICK UP ALONG THE ROAD, PROCEED TO SEGAETSHO ROAD, DROP OFF AND PICK UP, PROCEED TO NGQONYELA STREET, DROP 3

OFF AND PICK UP, PROCEED TO FOUR WAY STOP, DROP OFF, PROCEED TO RANDFONTEIN MAIN REEF ROAD, TURN LEFT INTO TWEEDE STREET, AND TURN RIGHT INTO VILLAGE STREET, DROP OFF, PROCEED TO SUTHERLAND STREET, TURN LEFT AND ENTER RANDFONTEIN STATION MAIN TAXI RANK, DROP OFF AND LOAD AND RETURN SAME ROUTE.

- 7.1.1.2 WESTONARIA MAIN TAXI RANK (DAVIES STREET) (Origin), LEEUDOORN MINE TAXI RANK (Destination) -GPWRDMGWTS0512(1000VO1001GY00050399)FROM WESTONARIA DAVIES STREET MAIN RANK, LOAD, TURN LEFT INTO PRESIDENT STEIN STREET, PROCEED AND TURN RIGHT INTO VAN BIEBEEK STREET, TURN RIGHT INTO JAN BLIGNAUT ROAD, PROCEED AND JOIN N12 LEADING TO POTCEFSTROOM, THEN TURN LEFT INTO A PRIVATE ROAD, DROP OFF AND LOAD, PROCEED PASS GLENHARVIE, THEN TURN RIGHT INTO A PRIVATE ROAD LEADING TO LEEUDORN MINE TAXI RANK, DROP OFF AND LOAD AND RETURN THE SAME ROUTE
- 7.1.1.2 WESTONARIA MAIN TAXI RANK (DAVIES STREET) (Origin), POORTJIE MAIN TAXI RANK (Destination) -GPWRDMGWTS0515(1000VO1001H000050400)FROM WESTONARIA DAVIES STREET RANK, LOAD, PROCEED INTO PRESIDENT STREET, PROCEED INTO NEPTUNUS STREET, THEN TURN RIGHT INTO R28, PROCEED PASS FOUR WAY STOP, ALONG R28 DROP OFF, PROCEED TO ENGEN GARAGE DROP OFF AND PICK UP, PROCEED TO JACHFONTEIN, DROP OFF AND PICK UP, PROCEED AND TURN LEFT INTO A ROAD LEADING TO POORTJIE MAIN RANK, DROP OFF AND LOAD AND RETURN THE SAME ROUTE
- 7.1.1.2 BEKKERSDAL MAIN TAXI RANK KHOMO-EA-HLABA (Origin), WESTERN AREAS MINE MAIN TAXI RANK (Destination) - GPWRDMGWTS0538(1000VO1001GV00050401)FROM BEKKERSDAL MAIN TAXI RANK, LOAD, TURN LEFT INTO KHOMO-EA-HLABA STREET, TURN LEFT INTO R28, PROCEED PAST SIMUNYE SETTLEMENT, TURN LEFT INTO N12, THEN TURN RIGHT INTO PRIVATE ROAD LEADING TO WESTERN AREAS MINE TAXI RANK, DROP OFF AND LOAD. AND RETURN THE SAME ROUTE
- 7.1.1.2 WESTONARIA MAIN TAXI RANK (DAVIES STREET) (Origin), ELISBURG MINE TAXI RANK (Destination) -GPWRDMGWTS0509(1000VO1001GW00050402)FROM WESTONARIA DAVIES STREET RANK, LOAD, PROCEED INTO PRESIDENT STREET, PROCEED INTO VAN RIEBEECK STREET, PROCEED INTO NEPTUNUS STREET, THEN TURN RIGHT INTO R28, PROCEED PASS FOUR WAY STOP, DROP OFF AND PICK UP ALONG R28, PROCEED INTO R28 ROAD LEADING TO VEREENIGING, THEN TURN RIGHT INTO A PRIVATE ROAD PASSING HILLSHAVEN, DROP OFF AND PICK UP, THEN PROCEED INTO D1520 ROAD, TURN LEFT INTO A PRIVATE ROAD LEADING TO ELISBURG MINE TAXI RANK. DROP OFF AND LOAD AND RETURN THE SAME ROUTE.
- 7.1.1.2 WESTONARIA MAIN TAXI RANK (DAVIES STREET) (Origin), LENASIA & BARA STATION MAIN TAXI RANK (TRADE ROUTE MALL) (Destination) - GPWRDMGWTS0522(1000VO1001H300050403)FROM WESTONARIA DAVIES STREET RANK, LOAD, PROCEED INTO PRESIDENT STREET, PROCEED INTO VAN RIEBEECK STREET, PROCEED INTO NEPUTUNUS STREET, TURN RIGHT INTO R28, THEN LEFT INTO N12, PROCEED TO ZUURBEKOM GARAGE, DROP OFF AND LOAD, PROCEED INTO R558, LEADING TO LENASIA, PROCEED OVER THE RAILWAY CROSSING, PROCEED TO TRADE ROUTE MALL MAIN RANK, DROP OFF BACK, RETURN BACK TO N12 LEADING TO JOHANNESBURG, THEN TURN LEFT INTO OLD POTCHEFSTROOM ROAD, PROCEED TO PROTEA GARDEN MALL, DROP OFF, PROCEED TO MOROKA POLICE STATION, DROP OFF ALONG THE ROAD, PROCEED TO PIMVILLE, DROP OFF ALONG THE ROAD , PROCEED TO BARAGWANATH TAXI RANK, DROP OFF AND LOAD. AND RETURN THE SAME ROUTE


7.1.1.2 WESTONARIA MAIN TAXI RANK (DAVIES STREET) (Origin), KLOOF MINE TAXI RANK (Destination) -GPWRDMGWTS0510(1000VO1001GX00050404)FROM WESTONARIA DAVIES STREET TAXI RANK, LOAD, TURN LEFT INTO PRESIDENT STYN STREET, TURN RIGHT INTO VAN RIEBEECK STREET, TURN RIGHT INTO JAN BLIGNAUT STREET, THEN TURN RIGHT INTO N12 LEADING TO POTCHEFSTROOM, THEN TURN LEFT INTO A PRIVATE ROAD, DROP OFF AND PICK UP, TURN LEFT INTO BURNSKLOOF DRIVE, DROP OFF NEXT TO TOTAL GARAGE, PROCEED AND TURN LEFT INTO WATERKLOOF STREET, PROCEED PASS FOURWAY STOP, TURN RIGHT INTO BLOMSKLOOF DRIVE, PROCEED AND DROP OFF AND PICK UP AT SPAR, PROCEED AND TURN RIGHT INTO DE VILLIERSKLOOF STREET, DROP OFF, PROCEED AND TURN LEFT INTO PROTEA AVENUE, DROP OFF, TURN BACK AT PINE STREET AND RETURN ALONG PROTEA AVENUE, TURN LEFT INTO GLENHARVIE ROAD, PROCEED PASS KLOOF MINE MAIN OFFICES, PROCEED AND TURN LEFT INTO HE KLOOF OLD POST OFFICES, PROCEED AND TURN RIGHT INTO THE MINE MAIN GATE, PROCEED INTO THE MINE TAXI RANK, DROP OFF AND LOAD.RETURN THE SAME ROUTE

7.1.1.2 WESTONARIA MAIN TAXI RANK (EDWARD STREET) (Origin), COOKE 3 MINE TAXI RANK (Destination) -GPWRDMGWTS0527(1001GU1001HB10050405)FROM WESTONARIA EDWARD STREET MAIN TAXI RANK, LOAD, TURN RIGHT FORBES STREET, PROCEED AND TURN LEFT INTO VAN REEBIEK STREET, TURN LEFT INTO NEPTUNUS STREET, TURN RIGHT INTO R28, TURN LEFT INTO N12, PROCEED PASS SIMUNYE EXT 4, TURN LEFT INTO COOK SECTION PRIVATE RD, PROCEED ACROSS RAILWAY LINE, PROCEED AND ENTER COOK 3 MINE TAXI RANK, DROP OFF AND LOAD. RETURN THE SAME ROUTE

- 7.1.1.3 WESTONARIA MAIN TAXI RANK (DAVIES STREET) (Origin), VENTERSPOST AND TOWNSHIP PICK UP POINT NEXT TO POST OFFICE (Destination) - GPWRDMGWTS0520(1001GU1001H100050406)FROM WESTONARIA FORBES RANK, LOAD, TURN LEFT INTO FORBES STREET, THEN LEFT INTO CONDRINGTON STREET, THEN RIGHT OVER THE RAILWAY CROSSING, PROCEED AND TURN LEFT INTO VANDERBIJL STREET, PROCEED STRAIGHT TO VENTERPOST MINE, DROP OFF AND LOAD, THEN PROCEED TO VENTERPOST TOWNSHIP, DROP OFF AND LOAD. AND RETURN THE SAME ROUTE.
- 7.1.1.3 WESTONARIA MAIN TAXI RANK (DAVIES STREET) (Origin), RANDFONTEIN STATION MAIN TAXI RANK (Destination) - GPWRDMGWTS0526(1001GT1001G110050407)FROM FORBES STREET TAXI RANK, LOAD, PROCEED INTO FORBES STREET, PROCEED INTO BOTHA STREET, PROCEED UP TO EDWARDS STREET, TURN RIGHT INTO R28, PROCEED TO PEZVALLEY ROAD, DROP OFF, PROCEED TO SEGAETSHO ROAD DROP OFF, PROCEED TO NGQONYELA STREET, DROP OFF, PROCEED TO FOUR-WAY STOP, DROP OFF, PROCEED TO MAIN REEF ROAD IN RANDFONTEIN, TURN LEFT INTO TWEEDE STREET, TURN RIGHT INTO VILLAGE STREET, DROP OFF, PROCEED TO SUTHERLAND STREET, TURN LEFT INTO RANDFONTEIN STATION TAXI RANK, DROP OFF AND LOAD AND RETURN THE SAME ROUTE.
- 7.1.1.3 BEKKERSDAL MAIN TAXI RANK KHOMO-EA-HLABA (Origin), LEEUDOORN MINE TAXI RANK (Destination) -GPWRDMGWTS0511(1001H51001GY00051613)FROM BEKKERSDAL MAIN TAXI RANK, LOAD, TURN RIGHT INTO KHOMO-EA-HLABA STREET, PROCEED TO R28 ROAD, TURN LEFT INTO R28, THEN TURN RIGHT INTO N12, LEADING TO POTCHEFSTROOM, THEN TURN LEFT INTO A PRIVATE ROAD, DROP OFF AND LOAD, PROCEED PASS GLENHARVIE, THEN TURN RIGHT INTO A PRIVATE ROAD LEADING TO LEEUDORN MINE TAXI RANK DROP OFF AND LOAD AND RETURN THE SAME ROUTE.
- 7.1.1.3 WESTONARIA MAIN TAXI RANK (DAVIES STREET) (Origin), LIBANON MINE TAXI RANK (Destination) -GPWRDMGWTS0514(1000VO1001GZ00051614)FROM WESTONARIA DAVIES STREET TAXI RANK, LOAD, TURN LEFT INTO PRESIDENT STYN STREET, TURN RIGHT INTO BOTHA STREET WHICH JOINS BRIDGES STREET, THEN PROCEED STRAIGHT TO LIBANON MINE TAXI RANK. DROP OFF AND LOAD. AND RETURN THE SAME ROUTE
- 7.1.1.3 WESTONARIA MAIN TAXI RANK (DAVIES STREET) (Origin), CARLETONVILLE MAIN TAXI RANK (Destination) -GPWRDMGWTS0528(1000VO10000M10051617)FROM DAVIES STREET TAXI RANK, LOAD, PROCEED INTO ALLEN STREET, TURN RIGHT INTO BOTHA STREET, TURN LEFT INTO LIBANON GOLD MINE PRIVATE ROAD, THEN TURN RIGHT INTO N12 (JOHANNESBURG-POTCHEFSTROOM ROAD), THEN TURN RIGHT INTO R501, PROCEED PASS COROBRICK, DROP OFF, PROCEED TO EAST-DRIEFONTEIN ROAD, DROP OFF, PROCEED TO WEST-DRIEFONTEIN ROAD, DROP OFF, PROCEED TO FOUR WAY STOP, TURN INTO AGNEW STREET, PROCEED OVER RAILWAY LINE INTO AGATE STREET,PROCEED PASS ANNAN ROAD, THEN TURN INTO ONYX AVENUE, THEN TURN LEFT INTO CARLETONVILLE TAXI RANK, DROP OFF AND LOAD. AND BACK SAME ROUTE.
- 1) AOGPGP0110019 2) D MATOLWENI 6005056368080
83) 1314 KGOMO YA HLABA STREET, BEKKERSDAL,
WESTONARIA, 1779 GREATER WESTONARIA
TRANSPORT SERVICES4) not availableNew OL5) 1 x 13 (Seating)6)Gazette Number:WR30 (18 Apr 2012)
- 7.1.) Proposed List of Routes
- 7.1.1.) Minibus taxi-type service
- 7.1.1.1. WESTONARIA MAIN TAXI RANK (DAVIES STREET) (Origin), CARLETONVILLE MAIN TAXI RANK (Destination) -GPWRDMGWTS0528(1000VO10000M10051617)FROM DAVIES STREET TAXI RANK, LOAD, PROCEED INTO ALLEN STREET, TURN RIGHT INTO BOTHA STREET, TURN LEFT INTO LIBANON GOLD MINE PRIVATE ROAD, THEN TURN RIGHT INTO N12 (JOHANNESBURG-POTCHEFSTROOM ROAD), THEN TURN RIGHT INTO R501, PROCEED PASS COROBRICK, DROP OFF, PROCEED TO EAST-DRIEFONTEIN ROAD, DROP OFF, PROCEED TO WEST-DRIEFONTEIN ROAD, DROP OFF, PROCEED TO FOUR WAY STOP, TURN INTO AGNEW STREET, PROCEED OVER RAILWAY LINE INTO AGATE STREET,PROCEED PASS ANNAN ROAD, THEN TURN INTO ONYX AVENUE, THEN TURN LEFT INTO CARLETONVILLE TAXI RANK, DROP OFF AND LOAD. AND BACK SAME ROUTE.
- 7.1.1.2. WESTONARIA MAIN TAXI RANK (DAVIES STREET) (Origin), LIBANON MINE TAXI RANK (Destination) -

5

CONTINUES ON PAGE 322-PART 3



GPWRDMGWTS0514(1000VO1001GZ00051614)FROM WESTONARIA DAVIES STREET TAXI RANK, LOAD, TURN LEFT INTO PRESIDENT STYN STREET, TURN RIGHT INTO BOTHA STREET WHICH JOINS BRIDGES STREET, THEN PROCEED STRAIGHT TO LIBANON MINE TAXI RANK. DROP OFF AND LOAD. AND RETURN THE SAME ROUTE

- 7.1.1.3. BEKKERSDAL MAIN TAXI RANK KHOMO-EA-HLABA (Origin), LEEUDOORN MINE TAXI RANK (Destination) -GPWRDMGWTS0511(1001H51001GY00051613)FROM BEKKERSDAL MAIN TAXI RANK, LOAD, TURN RIGHT INTO KHOMO-EA-HLABA STREET, PROCEED TO R28 ROAD, TURN LEFT INTO R28, THEN TURN RIGHT INTO N12, LEADING TO POTCHEFSTROOM, THEN TURN LEFT INTO A PRIVATE ROAD, DROP OFF AND LOAD, PROCEED PASS GLENHARVIE, THEN TURN RIGHT INTO A PRIVATE ROAD LEADING TO LEEUDORN MINE TAXI RANK DROP OFF AND LOAD AND RETURN THE SAME ROUTE.
- 7.1.1.4. WESTONARIA MAIN TAXI RANK (DAVIES STREET) (Origin), RANDFONTEIN STATION MAIN TAXI RANK (Destination) - GPWRDMGWTS0526(1001GT1001G110050407)FROM FORBES STREET TAXI RANK, LOAD, PROCEED INTO FORBES STREET, PROCEED INTO BOTHA STREET, PROCEED UP TO EDWARDS STREET, TURN RIGHT INTO R28, PROCEED TO PEZVALLEY ROAD, DROP OFF, PROCEED TO SEGAETSHO ROAD DROP OFF, PROCEED TO NGQONYELA STREET, DROP OFF, PROCEED TO FOUR-WAY STOP, DROP OFF, PROCEED TO MAIN REEF ROAD IN RANDFONTEIN, TURN LEFT INTO TWEEDE STREET, TURN RIGHT INTO VILLAGE STREET, DROP OFF, PROCEED TO SUTHERLAND STREET, TURN LEFT INTO RANDFONTEIN STATION TAXI RANK, DROP OFF AND LOAD AND RETURN THE SAME ROUTE.
- 7.1.1.5. WESTONARIA MAIN TAXI RANK (DAVIES STREET) (Origin), VENTERSPOST AND TOWNSHIP PICK UP POINT NEXT TO POST OFFICE (Destination) - GPWRDMGWTS0520(1001GU1001H100050406)FROM WESTONARIA FORBES RANK, LOAD, TURN LEFT INTO FORBES STREET, THEN LEFT INTO CONDRINGTON STREET, THEN RIGHT OVER THE RAILWAY CROSSING, PROCEED AND TURN LEFT INTO VANDERBIJL STREET, PROCEED STRAIGHT TO VENTERPOST MINE, DROP OFF AND LOAD, THEN PROCEED TO VENTERPOST TOWNSHIP, DROP OFF AND LOAD. AND RETURN THE SAME ROUTE.
- 7.1.1.6. WESTONARIA MAIN TAXI RANK (EDWARD STREET) (Origin), COOKE 3 MINE TAXI RANK (Destination) -GPWRDMGWTS0527(1001GU1001HB10050405)FROM WESTONARIA EDWARD STREET MAIN TAXI RANK, LOAD, TURN RIGHT FORBES STREET, PROCEED AND TURN LEFT INTO VAN REEBIEK STREET, TURN LEFT INTO NEPTUNUS STREET, TURN RIGHT INTO R28, TURN LEFT INTO N12, PROCEED PASS SIMUNYE EXT 4, TURN LEFT INTO COOK SECTION PRIVATE RD, PROCEED ACROSS RAILWAY LINE, PROCEED AND ENTER COOK 3 MINE TAXI RANK, DROP OFF AND LOAD. RETURN THE SAME ROUTE
- 7.1.1.7. WESTONARIA MAIN TAXI RANK (DAVIES STREET) (Origin), KLOOF MINE TAXI RANK (Destination) -GPWRDMGWTS0510(1000VO1001GX00050404)FROM WESTONARIA DAVIES STREET TAXI RANK, LOAD, TURN LEFT INTO PRESIDENT STYN STREET, TURN RIGHT INTO VAN RIEBEECK STREET, TURN RIGHT INTO JAN BLIGNAUT STREET, THEN TURN RIGHT INTO N12 LEADING TO POTCHEFSTROOM, THEN TURN LEFT INTO A PRIVATE ROAD, DROP OFF AND PICK UP, TURN LEFT INTO BURNSKLOOF DRIVE, DROP OFF NEXT TO TOTAL GARAGE, PROCEED AND TURN LEFT INTO WATERKLOOF STREET, PROCEED PASS FOURWAY STOP, TURN RIGHT INTO BLOMSKLOOF DRIVE, PROCEED AND DROP OFF AND PICK UP AT SPAR, PROCEED AND TURN RIGHT INTO DE VILLIERSKLOOF STREET, DROP OFF, PROCEED AND TURN LEFT INTO PROTEA AVENUE, DROP OFF, TURN BACK AT PINE STREET AND RETURN ALONG PROTEA AVENUE, TURN LEFT INTO GLENHARVIE ROAD, PROCEED PASS KLOOF MINE MAIN OFFICES, PROCEED AND TURN LEFT NEXT TO THE KLOOF OLD POST OFFICES, PROCEED AND TURN RIGHT INTO THE MINE MAIN GATE, PROCEED INTO THE MINE TAXI RANK, DROP OFF AND LOAD.RETURN THE SAME ROUTE
- 7.1.1.8. WESTONARIA MAIN TAXI RANK (DAVIES STREET) (Origin), LENASIA & BARA STATION MAIN TAXI RANK (TRADE ROUTE MALL) (Destination) GPWRDMGWTS0522(1000VO1001H300050403)FROM WESTONARIA DAVIES STREET RANK, LOAD, PROCEED INTO PRESIDENT STREET, PROCEED INTO VAN RIEBEECK STREET, PROCEED INTO NEPUTUNUS STREET, TURN RIGHT INTO R28, THEN LEFT INTO N12, PROCEED TO ZUURBEKOM GARAGE, DROP OFF AND LOAD, PROCEED INTO R558, LEADING TO LENASIA, PROCEED OVER THE RAILWAY CROSSING, PROCEED TO TRADE ROUTE MALL MAIN RANK, DROP OFF BACK, RETURN BACK TO N12 LEADING TO JOHANNESBURG, THEN TURN LEFT INTO OLD POTCHEFSTROOM ROAD, PROCEED TO PROTEA GARDEN MALL, DROP OFF, PROCEED TO MOROKA POLICE STATION, DROP OFF ALONG THE ROAD, PROCEED TO PIMVILLE, DROP OFF ALONG THE ROAD, PROCEED TO BARAGWANATH TAXI RANK, DROP OFF AND LOAD.

AND RETURN THE SAME ROUTE

7.1.1.9. WESTONARIA MAIN TAXI RANK (DAVIES STREET) (Origin), ELISBURG MINE TAXI RANK (Destination) -GPWRDMGWTS0509(1000VO1001GW00050402)FROM WESTONARIA DAVIES STREET RANK, LOAD, PROCEED INTO PRESIDENT STREET, PROCEED INTO VAN RIEBEECK STREET, PROCEED INTO NEPTUNUS STREET, THEN TURN RIGHT INTO R28, PROCEED PASS FOUR WAY STOP, DROP OFF AND PICK UP ALONG R28, PROCEED INTO R28 ROAD LEADING TO VEREENIGING, THEN TURN RIGHT INTO A PRIVATE ROAD PASSING HILLSHAVEN, DROP OFF AND PICK UP, THEN PROCEED INTO D1520 ROAD, TURN LEFT INTO A PRIVATE ROAD LEADING TO ELISBURG MINE TAXI RANK. DROP OFF AND LOAD AND RETURN THE SAME ROUTE.

- 7.1.1.1 BEKKERSDAL MAIN TAXI RANK KHOMO-EA-HLABA (Origin), WESTERN AREAS MINE MAIN TAXI RANK (Destination) - GPWRDMGWTS0538(1000VO1001GV00050401)FROM BEKKERSDAL MAIN TAXI RANK, LOAD, TURN LEFT INTO KHOMO-EA-HLABA STREET, TURN LEFT INTO R28, PROCEED PAST SIMUNYE SETTLEMENT, TURN LEFT INTO N12, THEN TURN RIGHT INTO PRIVATE ROAD LEADING TO WESTERN AREAS MINE TAXI RANK, DROP OFF AND LOAD. AND RETURN THE SAME ROUTE
- 7.1.1.1 WESTONARIA MAIN TAXI RANK (DAVIES STREET) (Origin), POORTJIE MAIN TAXI RANK (Destination) -GPWRDMGWTS0515(1000VO1001H000050400)FROM WESTONARIA DAVIES STREET RANK, LOAD, PROCEED INTO PRESIDENT STREET, PROCEED INTO NEPTUNUS STREET, THEN TURN RIGHT INTO R28, PROCEED PASS FOUR WAY STOP, ALONG R28 DROP OFF, PROCEED TO ENGEN GARAGE DROP OFF AND PICK UP, PROCEED TO JACHFONTEIN, DROP OFF AND PICK UP, PROCEED AND TURN LEFT INTO A ROAD LEADING TO POORTJIE MAIN RANK, DROP OFF AND LOAD AND RETURN THE SAME ROUTE
- 7.1.1.1 WESTONARIA MAIN TAXI RANK (DAVIES STREET) (Origin), LEEUDOORN MINE TAXI RANK (Destination) -GPWRDMGWTS0512(1000VO1001GY00050399)FROM WESTONARIA DAVIES STREET MAIN RANK, LOAD, TURN LEFT INTO PRESIDENT STEIN STREET, PROCEED AND TURN RIGHT INTO VAN BIEBEEK STREET, TURN RIGHT INTO JAN BLIGNAUT ROAD, PROCEED AND JOIN N12 LEADING TO POTCEFSTROOM, THEN TURN LEFT INTO A PRIVATE ROAD, DROP OFF AND LOAD, PROCEED PASS GLENHARVIE, THEN TURN RIGHT INTO A PRIVATE ROAD LEADING TO LEEUDORN MINE TAXI RANK, DROP OFF AND LOAD AND RETURN THE SAME ROUTE
- 7.1.1.1 BEKKERSDAL MAIN TAXI RANK KHOMO-EA-HLABA (Origin), RANDFONTEIN STATION MAIN TAXI RANK (Destination) - GPWRDMGWTS0525(1000141001G110050398)FROM KHOMO-EA-HLABA STREET, LOAD, TURN RIGHT INTO R28 TO RANDFONTEIN, PROCEED TO PELZVALLEY ROAD, DROP OFF AND PICK UP ALONG THE ROAD, PROCEED TO SEGAETSHO ROAD, DROP OFF AND PICK UP, PROCEED TO NGQONYELA STREET, DROP OFF AND PICK UP, PROCEED TO FOUR WAY STOP, DROP OFF, PROCEED TO RANDFONTEIN MAIN REEF ROAD, TURN LEFT INTO TWEEDE STREET, AND TURN RIGHT INTO VILLAGE STREET, DROP OFF, PROCEED TO SUTHERLAND STREET, TURN LEFT AND ENTER RANDFONTEIN STATION MAIN TAXI RANK, DROP OFF AND LOAD AND RETURN SAME ROUTE.
- 7.1.1.1 WESTONARIA MAIN TAXI RANK (FORGES STREET) (Origin), RANDFONTEIN STATION MAIN TAXI RANK (Destination) - GPWRDMGWTS0501(1001GT1001G110050397)FROM WESTONARIA FORBES STREET MAIN TAXI RANK, LOAD, PROCEED INTO FORBES STREET, PROCEED INTO BOTHA STREET, PROCEED TO EDWARD STREET, PROCEED INTO R28, DROP-OFF AND LOAD NEXT TO SEGAETSHO ROAD, PROCEED TO NGQONYELA STREET, DROP -OFF AND PICK UP, PROCEED TO FOUR WAYS STOP, DROP OFF, PROCEED TO RANDFONTEIN MAIN REEF ROAD AND THEN TURN LEFT INTO TWEEDE STREET, TURN RIGHT INTO VILLAGE STREET, DROP OFF, PROCEED TO SUTHERLAND STREET, TURN RIGHT INTO RANDFONTEIN STATION MAIN TAXI RANK, DROP OFF AND LOAD. RETURN THE SAME ROUTE
- 7.1.1.1 BEKKERSDAL MAIN TAXI RANK KHOMO-EA-HLABA (Origin), MACHAENENG TAXI RANK (Destination) -GPWRDMGWTS0547(1000141001H800050395)FROM BEKKERSDAL TAXI RANK, LOAD, TURN LEFT INTO KHOMO-EA-HLABA STREET, PROCEED AND TURN LEFT INTO R28 TO VEREENIGING, PROCEED AND PASS THE JHB-POTCH FOUR-WAY STOP. PROCEED ON R28 AND TURN LEFT INTO GOLDEN HIGHWAY, AND TURN RIGHT INTO EVATON. COLLECT HAWKERS FROM THE FOLLOWING ADDRESS – 293 AVENDAL RD, 276 BATES ROAD, 293 WEST ROAD, 380 AVONDAL ROAD, 277 AVONDAL RD BACK THE SAME ROUTE
- 7.1.1.1 BEKKERSDAL MAIN TAXI RANK KHOMO-EA-HLABA (Origin), JOHANNESBURG WANDERES MAIN RANK (Destination) - GPWRDMGWTS0524(1000141001H600050394)FROM BEKKERSDAL TAXI RANK, LOAD, PROCEED INTO KHOMO-EA-HLABA STREET, PROCEED PASS BEKKERSDAL WEST CLINIC UNTIL STOP SIGN, TURN RIGHT INTO R28. AT THE FOUR-WAY STOP, TURN LEFT INTO N12, PROCEED PASS ZUURBEKOM GARAGE, DROP OFF AND PICK UP, PROCEED TO LENZ N12 ROBOT, DROP OFF ALONG THE ROAD, PROCEED PASS THE SOWETO TURN-OFF, PROCEED ON N12, TURN LEFT INTO M2 EAST AND THEN TURN INTO RISSIK STREET. TURN RIGHT INTO BREE STREET AND THEN TURN LEFT INTO WANDERERS STREET, PROCEED AND ENTER WANDERES TAXI RANK. DROP OFF AND LOAD AND BACK THE SAME ROUTE.
- 7.1.1.1 BEKKERSDAL MAIN TAXI RANK KHOMO-EA-HLABA (Origin), CARLETONVILLE MAIN TAXI RANK (Destination) -GPWRDMGWTS0529(10001410000M10050393)FROM BEKKERSDAL TAXI RANK ON KHOMO-EA-HLABA STREET, LOAD, TURN LEFT INTO R28, PROCEED PAST SIMUNYE SETTLEMENT UNTIL FOURWAY STOP

(JOHANNESBURG-POTCHEFSTROOM). TURN RIGHT INTO N12 WEST, PROCEED AND TURN RIGHT INTO R501, PROCEED TO COROBRICK, DROP OFF, PROCEED TO EAST-DRIEFONTEIN ROAD, DROP OFF, PROCEED TO WEST-DRIEFONTEIN ROAD, DROP OFF, PROCEED TO FOURWAY STOP, TURN RIGHT INTO AGNEW ROAD, PROCEED OVER RAILWAY LINE INTO AGATE STREET, PROCEED PASS ANNAN ROAD, THEN TURN INTO ONXY AVENUE, AND THEN TURN LEFT INTO CARLETONVILLE TAXI RANK, DROP OFF AND LOAD AND BACK THE SAME ROUTE

7.1.1.1 BEKKERSDAL MAIN TAXI RANK KHOMO-EA-HLABA (Origin), WESTONARIA MAIN TAXI RANK (EDWARD STREET) (Destination) - GPWRDMGWTS0505(1000141001GU00050392)FROM BEKKERSDAL MAIN TAXI RANK, LOAD, TURN RIGHT INTO KHOMO-EA-HLABA STREET, PROCEED AND TURN LEFT INTO R28, PROCEED AND TURN RIGHT INTO VAN DER BEIJL STREET. DROP OFF AND PICK UP, PROCEED TO GRINAKER, DROP OFF AND PICK UP, THEN TURN LEFT TO RAILWAY CROSSING, THEN TURN RIGHT INTO INDUSTRIAL AREA INTO DARFCALL STREET, PROCEED AND TURN LEFT INTO EDWARD AVENUE, PROCEED AND TURN RIGHT INTO THE WESTONARIA EDWARD STREET TAXI RANK. DROP OFF AND LOAD.

RETURN THE SAM EROUTE

ALTERNATIVELY: FROM R28, DROP OFF AT REAKAGA ROAD, PROCEED AND TURN BACK INTO EDWARD STREET, PROCEED ON EDWARD AND DROP OFF ALONG THE ROAD, PROCEED UNTIL YOU EBTER THE WESTONARION EDWARD STREET TAXI RANK

RETURN: TURN RIGHT INTO FORBES STREET, TURN LEFT INTO BOTHA STREET, TURN RIGHT INTO EDWARD STREET, AND PROCEED THROUGH THE SAME ROUTE TO BEKKERSDAL MAIN TAXI RANK.

- 7.1.1.1 BEKKERSDAL MAIN TAXI RANK KHOMO-EA-HLABA (Origin), WESTERN AREAS MINE MAIN TAXI RANK (Destination) - GPWRDMGWTS0517(1000141001GV00050391)FROM BEKKERSDAL MAIN RANK KHOMO-EA-HLABA STREET, LOAD, TURN LEFT INTO R28 PROCEED, PROCEED PAST SIMUNYE SETTLEMENT, PROCEED TO FOUR WAY STOP, DROP OFF AND LOAD THEN TURN LEFT INTO N12, THEN TURN RIGHT INTO A PRIVATE ROAD LEADING STRAIGHT TO WESTERN AREAS MINE TAXI RANK, DROP OFF AND LOAD AND RETURN THE SAME ROUTE
- 7.1.1.2 BEKKERSDAL MAIN TAXI RANK KHOMO-EA-HLABA (Origin), LENASIA & BARA MAIN TAXI RANK (STATRADE ROUTE MALL) (Destination) - GPWRDMGWTS0521(1000141001H200050390)FROM BEKKERSDAL MAIN RANK, RIGHT INTO KHOMO-EA-HLABA STREET, LOAD, THEN TURN LEFT INTO R28, THEN TURN LEFT INTO N12 LEADING TO JOHANNESBURG, THEN TURN RIGHT INTO R558 LEADING TO LENASIA, THEN TURN LEFT AND PROCEED OVER THE RAILWAY CROSSING, PROCEED TO MAIN RANK TRADE ROUTE MALL, DROP OFF, THEN BACK TO N12 LEADING TO JOHANNESBURG, THEN TURN LEFT INTO OLD POTCHEFSTROOM ROAD, STRAIGHT, PASS PROTEA GARDENS MALL, DROP OFF, PROCEED TO MOROKA POLICE STATION, DROP OFF ALONG THE ROAD, PROCEED TO PIMVILLE, DROP OFF, PROCEED TO BARAGWANATH TAXI RANK, DROP OFF AND LOAD AND RETURN THE SAME ROUTE.
- 7.1.1.2 BEKKERSDAL MAIN TAXI RANK KHOMO-EA-HLABA (Origin), COOKE 1, 2,3 & DOORNKOP MINE TAXI RANK (Destination) - GPWRDMGWTS0530(1000141001HA10050389)FROM BEKKERSDAL MAIN RANK, LOAD, TURN LEFT INTO KHOMO-EA-HLABA STREET, TURN LEFT INTO PANYA-PANYA STREET, THEN PROCEED TOWARDS THE NORTH-WEST, EXIT INTO THE ROAD BETWEEN R28 & R559, THEN TURN RIGHT INTO COOKE 2 MINE RANK, DROP OFF AND LOAD, PROCEED TO COOKE 3 MINE RANK, DROP OFF AND LOAD,PROCEED TO COOKE 1 MINE RANK, DROP OFF AND LOAD,RETURN BACK TO R559, PROCEED AND TURN LEFT INTO R558, PROCEED AND RETURN THE SAME ROUTE TO BEKKERSDAL
- 7.1.1.2 BEKKERSDAL MAIN TAXI RANK KHOMO-EA-HLABA (Origin), LERATON HOSPITAL TAXI RANK (Destination) -GPWRDMGWTS0531(1000141001H910050388)FROM BEKKERSDAL MAIN RANK, LOAD, TURN LEFT INTO KHOMO-EA-HLABA STREET, TURN LEFT INTO PANYA-PANYA STREET, PROCEED TO THE NORTH WEST EXIT, TURN RIGHT INTO THE ROAD BETWEEN R28 & R558, THEN STRAIGHT AND TURN LEFT INTO R559. THEN STRAIGHT AND PASS A FOURWAY STOP, AND LEFT INTO LERATONG HOSPITAL MAIN TAXI RANK, DROP OFF AND LOAD. AND RETURN SAME ROUTE
- 7.1.1.2 BEKKERSDAL MAIN TAXI RANK KHOMO-EA-HLABA (Origin), VENTERSPOST AND TOWNSHIP PICK UP POINT NEXT TO POST OFFICE (Destination) - GPWRDMGWTS0532(1000141001H100050387)FROM BEKKERSDAL MAIN RANK, LOAD, TURN LEFT INTO KHOMO-EA-HLABA STREET, PROCEED STRAIGHT AND PASS THE R28, TURN RIGHT INTO A ROAD LEADING TO VENTERSPOST, PROCEED AND DROP OFF AT STOP SIGN, TURN RIGHT INTO VENTERSPOST PRIVATE ROAD, PROCEED AND ENTER VENTERSPOST TOWNSHIP TEMPORARY TAXI RANK NEXT TO POST OFFICE, DROP OFF AND LOAD. RETURN BACK THE SAME ROUTE

- 7.1.1.2 BEKKERSDAL MAIN TAXI RANK KHOMO-EA-HLABA (Origin), ELISBURG MINE TAXI RANK (Destination) -GPWRDMGWTS0537(1000141001GW00050386)FROM BEKKERSDAL MAIN RANK, LOAD, TURN LEFT INTO KHOMO-EA-HLABA STREET, PROCEED AND TURN LEFT INTO R28,TURN RIGHT INTO N12, PROCEED STRAIGHT UNTIL TURNING RIGHT INTO ROAD PASSING HILLSHAVEN, TURN LEFT INTO ROAD LEADING TO ELISBURG MINE TAXI RANK, DROP OFF AND LOAD AND RETURN BACK TO BEKKERSDAL PASS WESTONARIA
- 7.1.1.2 BEKKERSDAL MAIN TAXI RANK KHOMO-EA-HLABA (Origin), KLOOF MINE TAXI RANK (Destination) -GWRDMGWTS0536(1000141001GX00050384)FROM BEKKERSDAL MAIN RANK, LOAD, TURN LEFT INTO KHOMO-EA-HLABA STREET, PROCEED AND TURN LEFT INTO R28, TURN RIGHT INTO N12, THEN TURN LEFT INTO ROAD PASSING GLENHARVIE, THEN TURN LEFT INTO PRIVATE ROAD LEADING STRAIGHT TO KLOOF MINE TAXI RANK, DROP OFF AND LOAD AND RETURN BACK SAME ROUTE
- 7.1.1.2 BEKKERSDAL MAIN TAXI RANK KHOMO-EA-HLABA (Origin), CARLETONVILLE MAIN TAXI RANK (Destination) -GPWRDMGWTS0535(10001410000M10050385)FROM BEKKERSDAL MAIN RANK, LOAD, TURN LEFT INTO KHOMO-EA-HLABA STREET, PROCEED AND TURN LEFT INTO R28, PROCEED TILL FOUR-WAY STOP (JHB-POTCH), TURN RIGHT INTO N12 WEST, PROCEED AND TURN RIGHT INTO R501, PROCEED UNTIL FOUR-WAY STOP, TURN RIGHT INTO ADNEW STREET, PROCEED OVER RAILWAY LINE INTO AGATE STREET, PROCEED ACROSS ANNAN ROAD, PROCEED INTO ONXY AVENUE, THEN TURN LEFT INTO CARLETONVILLE TAXI RANK, DROP OFF AND LOAD AND BACK THE SAME ROUTE
- 7.1.1.2 BEKKERSDAL MAIN TAXI RANK KHOMO-EA-HLABA (Origin), LIBANON MINE TAXI RANK (Destination) -GPWRDMGWTS0534(1000141001GZ00050383)FROM BEKEKRSDAL MAIN RANK, LOAD, TURN LEFT INTO KHOMO-EA-HLABA STREET, PROCEED AND TURN LEFT INTO R28, TURN RIGHT INTO VANDERBIJL STREET, TURN LEFT AND PROCEED OVER RAILWAY LINE, TURN RIGHT INTO BRIDGES STREET, THEN PROCEED STRAIGHT TO LIBANON MINE TAXI RANK, DROP OFF AND LOAD RETURN USING SAME ROUTE BACK TO BEKKERSDAL
- 7.1.1.2 BEKKERSDAL MAIN TAXI RANK KHOMO-EA-HLABA (Origin), LEEUDOORN MINE TAXI RANK (Destination) -GPWRDMGWTS0533(1000141001GY00050382)FROM BEKKERSDAL MAIN RANK, LOAD, TURN LEFT INTO KHOMO-EA-HLABA STREET, PROCEED AND TURN LEFT INTO R28, THEN TURN RIGHT INTO N12, TURN LEFT INTO PRIVATE ROAD PASSING GLENHARVIE, THEN TURN RIGHT INTO LEEUDORN MINE TAXI RANK, DROP OFF AND LOAD. AND RETURN SAME ROUTE
- 7.1.1.2 WESTONARIA MAIN TAXI RANK (DAVIES STREET) (Origin), WESTERN AREAS MINE MAIN TAXI RANK (Destination) - GPWRDMGWTS0508(1000141001GV00050381)FROM WESTONARIA DAVIES STREET RANK, LOAD, PROCEED INTO PRESIDENT STREET, PROCEED INTO VAN RIEBECK STREET, PROCEED INTO NEPTUNUS STREET, THEN TURN RIGHT INTO R28, PROCEED AND TURN LEFT INTO N12, THEN TURN RIGHT INTO A PRIVATE ROAD LEADING STRAIGHT TO WESTERN AREAS MINE TAXI RANK, DROP OFF AND LOAD AND RETURN THE SAME ROUTE.
- 7.1.1.3 BEKKERSDAL MAIN TAXI RANK KHOMO-EA-HLABA (Origin), POORTJIE MAIN TAXI RANK (Destination) -GPWRDMGWTS0516(1000141001H000050380)FROM BEKKERSDAL MAIN RANK KHOMO-EA-HLABA STREET, LOAD, TURN LEFT INTO R28, PROCEED PAST SIMUNYE SETTLEMENT, PROCEED PASS FOUR WAY STOP, PROCEED ALONG R28 TO ENGEN GARAGE, DROP OFF AND PICK UP, THEN PROCEED STRAIGHT ALONG A ROAD LEADING TO VEREENIGING THEN TURN LEFT INTO A ROAD LEADING TO POORTJIE TAXI RANK, DROP OFF AND LOAD AND RETURN THE SAME ROUTE.
- 7.1.1.3 BEKKERSDAL MAIN TAXI RANK KHOMO-EA-HLABA (Origin), ELISBURG MINE TAXI RANK (Destination) -GPWRDMGWTS0518(1000141001GW00050379)FROM BEKKERSDAL MAIN RANK INTO KHOMO-EA-HLABA STREET, LOAD; PROCEED TO R28 ROAD, TURN LEFT INTO R28, THEN PROCEED STRAIGHT AND CROSS THE FOUR WAY STOP, DROP OFF AND PICK UP, THEN TURN RIGHT INTO A ROAD WHICH PASSES HILLSHAVEN, THEN TURN LEFT INTO A ROAD LEADING TOWARD THE MINE AND TURN LEFT INTO A PRIVATE MINE ROAD LEADING TO ELISBURG MINE RANK AND RETURN THE SAME ROUTE
- 7.1.1.3 BEKKERSDAL MAIN TAXI RANK KHOMO-EA-HLABA (Origin), KLOOF MINE TAXI RANK (Destination) -GPWRDMGWTS0519(1001H51001GX00050378)FROM BEKKERSDAL MAIN RANK INTO KHOMO-EA-HLABA STREET, LOAD, TURN LEFT INTO R28, PROCEED PAST SIMUNYE SETTLEMENT INTO FOURWAY STOP, THEN TURN RIGHT INTO N12, PROCEED TILL PROTEA, DROP OFF AND LOAD ALONG THE ROAD, PROCEED TILL LIBANON PRIVATE ROAD, DROP OFF AND PICK UP ALONG THE ROAD, PROCEED AND TURN LEFT INTO GLENHARVIE PRIVATE ROAD, PROCEED AND TURN LEFT INTO BARNSKLOOF DRIVE, DROP OFF AND PICK UP

NEXT TO TOTAL GARAGE, PROCEED AND DROP OFF ALONG THE ROAD TILL STOP SIGN, THEN TURN LEFT INTO WATERSKLOOF STREET, PROCEED PASSING FOUR-WAY STOP, TURN RIGHT INTO BLOMSKLOOF STREET, DROP OFF AND PICK UP AT SPAR, PROCEED AND TURN RIGHT INTO DEVILLIERS KLOOF STREET, DROP OFF AND PICK UP TILL T-JUNCTION, TURN LEFT INTO PROTEA STREET, PROCEED AND DROP OFF/PICK UP TILL PINE STREET AND RETURN THE SAME ROUTE, TURN LEFT INTO GLENHARVIE/KLOOF PRIVATE ROAD, PROCEED PASS KLOOF MINE OFFICES, DROP OFF AND PICK UP ALONG THE ROAD, PROCEED TO THREE WAY STOP AND TURN LEFT INTO KLOOF MINE TAXI RANK, DROP OFF AND LOAD AND BACK THE SAME ROUTE.

7.1.1.3 BEKKERSDAL MAIN TAXI RANK KHOMO-EA-HLABA (Origin), POORTJIE MAIN TAXI RANK (Destination) -GWRDMGWTS0539(1001H51001H000050377)FROM BEKKERSDAL KHOMO-EA-HLABA TAXI RANK, LOAD, TURN LEFT INTO KHOMO-EA-HLABA STREET, PROCEED AND TURN LEFT INTO R28, PROCEED PASS FOURWAY STOP (JHB-POTCH), PROCEED ON R28 AND ENTER POORTJIE MAIN TAXI RANK, DROP OFF AND LOAD AND BACK USING SAME ROUTE TO BEKKERSDAL VIA WESTONARIA

7.1.1.3 BEKKERSDAL MAIN TAXI RANK KHOMO-EA-HLABA (Origin), LIBANON MINE TAXI RANK (Destination) -GPWRDMGWTS0513(1001H51001GZ00050376)FROM BEKEKRSDAL MAIN RANK, LOAD, TURN LEFT INTO KHOMO-EA-HLABA STREET, PROCEED TO R28 ROAD,TURN LEFT INTO R28, TURN RIGHT INTO VANDERBIJL STREET, TURN LEFT AND PROCEED OVER THE RAIL-WAY CROSSING,THEN TURN RIGHT AND LEFT THEN PROCEED STRAIGHT AND TURN RIGHT INTO BRIDGES STREET, PROCEED STRAIGHT TO LIBANON MINE TAXI RANK, DROP OFF AND LOAD RETURN USING SAME ROUTE BACK TO BEKKERSDAL

1) AOGPGP0110019 2) BS MBUZWENI 6907285335089 9	3) 3499 MEHLOMAKHULU STREET, BEKKERSDAL, WESTONARIA, 1779 GREATER WESTONARIA TRANSPORT SERVICES
4) not available New OL	5) 1 x 13 (Seating)
6)	Gazette Number: WR30 (18 Apr 2012)

7.1.) Proposed List of Routes

- 7.1.1.) Minibus taxi-type service
- 7.1.1.1. BEKKERSDAL MAIN TAXI RANK KHOMO-EA-HLABA (Origin), LIBANON MINE TAXI RANK (Destination) -GPWRDMGWTS0513(1001H51001GZ00050376)FROM BEKEKRSDAL MAIN RANK, LOAD, TURN LEFT INTO KHOMO-EA-HLABA STREET, PROCEED TO R28 ROAD,TURN LEFT INTO R28, TURN RIGHT INTO VANDERBIJL STREET, TURN LEFT AND PROCEED OVER THE RAIL-WAY CROSSING,THEN TURN RIGHT AND LEFT THEN PROCEED STRAIGHT AND TURN RIGHT INTO BRIDGES STREET, PROCEED STRAIGHT TO LIBANON MINE TAXI RANK, DROP OFF AND LOAD RETURN USING SAME ROUTE BACK TO BEKKERSDAL
- 7.1.1.2. BEKKERSDAL MAIN TAXI RANK KHOMO-EA-HLABA (Origin), POORTJIE MAIN TAXI RANK (Destination) -GWRDMGWTS0539(1001H51001H000050377)FROM BEKKERSDAL KHOMO-EA-HLABA TAXI RANK, LOAD, TURN LEFT INTO KHOMO-EA-HLABA STREET, PROCEED AND TURN LEFT INTO R28, PROCEED PASS FOURWAY STOP (JHB-POTCH), PROCEED ON R28 AND ENTER POORTJIE MAIN TAXI RANK, DROP OFF AND LOAD AND BACK USING SAME ROUTE TO BEKKERSDAL VIA WESTONARIA
- 7.1.1.3. BEKKERSDAL MAIN TAXI RANK KHOMO-EA-HLABA (Origin), KLOOF MINE TAXI RANK (Destination) -GPWRDMGWTS0519(1001H51001GX00050378)FROM BEKKERSDAL MAIN RANK INTO KHOMO-EA-HLABA STREET, LOAD, TURN LEFT INTO R28, PROCEED PAST SIMUNYE SETTLEMENT INTO FOURWAY STOP, THEN TURN RIGHT INTO N12, PROCEED TILL PROTEA, DROP OFF AND LOAD ALONG THE ROAD, PROCEED TILL LIBANON PRIVATE ROAD, DROP OFF AND PICK UP ALONG THE ROAD, PROCEED AND TURN LEFT INTO GLENHARVIE PRIVATE ROAD, PROCEED AND TURN LEFT INTO BARNSKLOOF DRIVE, DROP OFF AND PICK UP NEXT TO TOTAL GARAGE, PROCEED AND DROP OFF ALONG THE ROAD TILL STOP SIGN, THEN TURN LEFT INTO WATERSKLOOF STREET, PROCEED PASSING FOUR-WAY STOP, TURN RIGHT INTO BLOMSKLOOF STREET, DROP OFF AND PICK UP AT SPAR, PROCEED AND TURN RIGHT INTO DEVILLIERS KLOOF STREET, DROP OFF AND PICK UP AT SPAR, PROCEED AND TURN RIGHT INTO DEVILLIERS KLOOF STREET, DROP OFF AND PICK UP TILL T-JUNCTION, TURN LEFT INTO PROTEA STREET, PROCEED AND DROP OFF/PICK UP TILL PINE STREET AND RETURN THE SAME ROUTE, TURN LEFT INTO GLENHARVIE/KLOOF PRIVATE ROAD, PROCEED PASS KLOOF MINE OFFICES, DROP OFF AND PICK UP ALONG THE ROAD, PROCEED TO THREE WAY STOP AND TURN LEFT INTO KLOOF MINE TAXI RANK, DROP OFF AND LOAD AND BACK THE SAME ROUTE.
- 7.1.1.4. BEKKERSDAL MAIN TAXI RANK KHOMO-EA-HLABA (Origin), ELISBURG MINE TAXI RANK (Destination) -

GPWRDMGWTS0518(1000141001GW00050379)FROM BEKKERSDAL MAIN RANK INTO KHOMO-EA-HLABA STREET, LOAD; PROCEED TO R28 ROAD, TURN LEFT INTO R28, THEN PROCEED STRAIGHT AND CROSS THE FOUR WAY STOP, DROP OFF AND PICK UP, THEN TURN RIGHT INTO A ROAD WHICH PASSES HILLSHAVEN, THEN TURN LEFT INTO A ROAD LEADING TOWARD THE MINE AND TURN LEFT INTO A PRIVATE MINE ROAD LEADING TO ELISBURG MINE RANK AND RETURN THE SAME ROUTE

- 7.1.1.5. BEKKERSDAL MAIN TAXI RANK KHOMO-EA-HLABA (Origin), POORTJIE MAIN TAXI RANK (Destination) -GPWRDMGWTS0516(1000141001H000050380)FROM BEKKERSDAL MAIN RANK KHOMO-EA-HLABA STREET, LOAD, TURN LEFT INTO R28, PROCEED PAST SIMUNYE SETTLEMENT, PROCEED PASS FOUR WAY STOP, PROCEED ALONG R28 TO ENGEN GARAGE, DROP OFF AND PICK UP, THEN PROCEED STRAIGHT ALONG A ROAD LEADING TO VEREENIGING THEN TURN LEFT INTO A ROAD LEADING TO POORTJIE TAXI RANK, DROP OFF AND LOAD AND RETURN THE SAME ROUTE.
- 7.1.1.6. WESTONARIA MAIN TAXI RANK (DAVIES STREET) (Origin), WESTERN AREAS MINE MAIN TAXI RANK (Destination) - GPWRDMGWTS0508(1000141001GV00050381)FROM WESTONARIA DAVIES STREET RANK, LOAD, PROCEED INTO PRESIDENT STREET, PROCEED INTO VAN RIEBECK STREET, PROCEED INTO NEPTUNUS STREET, THEN TURN RIGHT INTO R28, PROCEED AND TURN LEFT INTO N12, THEN TURN RIGHT INTO A PRIVATE ROAD LEADING STRAIGHT TO WESTERN AREAS MINE TAXI RANK, DROP OFF AND LOAD AND RETURN THE SAME ROUTE.
- 7.1.1.7. BEKKERSDAL MAIN TAXI RANK KHOMO-EA-HLABA (Origin), LEEUDOORN MINE TAXI RANK (Destination) -GPWRDMGWTS0533(1000141001GY00050382)FROM BEKKERSDAL MAIN RANK, LOAD, TURN LEFT INTO KHOMO-EA-HLABA STREET, PROCEED AND TURN LEFT INTO R28, THEN TURN RIGHT INTO N12, TURN LEFT INTO PRIVATE ROAD PASSING GLENHARVIE, THEN TURN RIGHT INTO LEEUDORN MINE TAXI RANK, DROP OFF AND LOAD. AND RETURN SAME ROUTE
- 7.1.1.8. BEKKERSDAL MAIN TAXI RANK KHOMO-EA-HLABA (Origin), LIBANON MINE TAXI RANK (Destination) -GPWRDMGWTS0534(1000141001GZ00050383)FROM BEKEKRSDAL MAIN RANK, LOAD, TURN LEFT INTO KHOMO-EA-HLABA STREET, PROCEED AND TURN LEFT INTO R28, TURN RIGHT INTO VANDERBIJL STREET, TURN LEFT AND PROCEED OVER RAILWAY LINE, TURN RIGHT INTO BRIDGES STREET, THEN PROCEED STRAIGHT TO LIBANON MINE TAXI RANK, DROP OFF AND LOAD RETURN USING SAME ROUTE BACK TO BEKKERSDAL
- 7.1.1.9. BEKKERSDAL MAIN TAXI RANK KHOMO-EA-HLABA (Origin), CARLETONVILLE MAIN TAXI RANK (Destination) -GPWRDMGWTS0535(10001410000M10050385)FROM BEKKERSDAL MAIN RANK, LOAD, TURN LEFT INTO KHOMO-EA-HLABA STREET, PROCEED AND TURN LEFT INTO R28, PROCEED TILL FOUR-WAY STOP (JHB-POTCH), TURN RIGHT INTO N12 WEST, PROCEED AND TURN RIGHT INTO R501, PROCEED UNTIL FOUR-WAY STOP, TURN RIGHT INTO ADNEW STREET, PROCEED OVER RAILWAY LINE INTO AGATE STREET, PROCEED ACROSS ANNAN ROAD, PROCEED INTO ONXY AVENUE, THEN TURN LEFT INTO CARLETONVILLE TAXI RANK, DROP OFF AND LOAD AND BACK THE SAME ROUTE
- 7.1.1.1 BEKKERSDAL MAIN TAXI RANK KHOMO-EA-HLABA (Origin), KLOOF MINE TAXI RANK (Destination) -GWRDMGWTS0536(1000141001GX00050384)FROM BEKKERSDAL MAIN RANK, LOAD, TURN LEFT INTO KHOMO-EA-HLABA STREET, PROCEED AND TURN LEFT INTO R28, TURN RIGHT INTO N12, THEN TURN LEFT INTO ROAD PASSING GLENHARVIE, THEN TURN LEFT INTO PRIVATE ROAD LEADING STRAIGHT TO KLOOF MINE TAXI RANK, DROP OFF AND LOAD AND RETURN BACK SAME ROUTE
- 7.1.1.1 BEKKERSDAL MAIN TAXI RANK KHOMO-EA-HLABA (Origin), ELISBURG MINE TAXI RANK (Destination) -GPWRDMGWTS0537(1000141001GW00050386)FROM BEKKERSDAL MAIN RANK, LOAD, TURN LEFT INTO KHOMO-EA-HLABA STREET, PROCEED AND TURN LEFT INTO R28,TURN RIGHT INTO N12, PROCEED STRAIGHT UNTIL TURNING RIGHT INTO ROAD PASSING HILLSHAVEN, TURN LEFT INTO ROAD LEADING TO ELISBURG MINE TAXI RANK, DROP OFF AND LOAD AND RETURN BACK TO BEKKERSDAL PASS WESTONARIA
- 7.1.1.1 BEKKERSDAL MAIN TAXI RANK KHOMO-EA-HLABA (Origin), VENTERSPOST AND TOWNSHIP PICK UP POINT NEXT TO POST OFFICE (Destination) - GPWRDMGWTS0532(1000141001H100050387)FROM BEKKERSDAL MAIN RANK, LOAD, TURN LEFT INTO KHOMO-EA-HLABA STREET, PROCEED STRAIGHT AND PASS THE R28, TURN RIGHT INTO A ROAD LEADING TO VENTERSPOST, PROCEED AND DROP OFF AT STOP SIGN, TURN RIGHT INTO VENTERSPOST PRIVATE ROAD, PROCEED AND ENTER VENTERSPOST TOWNSHIP TEMPORARY TAXI RANK NEXT TO POST OFFICE, DROP OFF AND LOAD. RETURN BACK THE SAME ROUTE

- 7.1.1.1 BEKKERSDAL MAIN TAXI RANK KHOMO-EA-HLABA (Origin), LERATON HOSPITAL TAXI RANK (Destination) -GPWRDMGWTS0531(1000141001H910050388)FROM BEKKERSDAL MAIN RANK, LOAD, TURN LEFT INTO KHOMO-EA-HLABA STREET, TURN LEFT INTO PANYA-PANYA STREET, PROCEED TO THE NORTH WEST EXIT, TURN RIGHT INTO THE ROAD BETWEEN R28 & R558, THEN STRAIGHT AND TURN LEFT INTO R559. THEN STRAIGHT AND PASS A FOURWAY STOP, AND LEFT INTO LERATONG HOSPITAL MAIN TAXI RANK, DROP OFF AND LOAD. AND RETURN SAME ROUTE
- 7.1.1.1 BEKKERSDAL MAIN TAXI RANK KHOMO-EA-HLABA (Origin), COOKE 1, 2,3 & DOORNKOP MINE TAXI RANK (Destination) - GPWRDMGWTS0530(1000141001HA10050389)FROM BEKKERSDAL MAIN RANK, LOAD, TURN LEFT INTO KHOMO-EA-HLABA STREET, TURN LEFT INTO PANYA-PANYA STREET, THEN PROCEED TOWARDS THE NORTH-WEST, EXIT INTO THE ROAD BETWEEN R28 & R559, THEN TURN RIGHT INTO COOKE 2 MINE RANK, DROP OFF AND LOAD, PROCEED TO COOKE 3 MINE RANK, DROP OFF AND LOAD,PROCEED TO COOKE 1 MINE RANK, DROP OFF AND LOAD,RETURN BACK TO R559, PROCEED AND TURN LEFT INTO R558, PROCEED AND RETURN THE SAME ROUTE TO BEKKERSDAL
- 7.1.1.1 BEKKERSDAL MAIN TAXI RANK KHOMO-EA-HLABA (Origin), LENASIA & BARA MAIN TAXI RANK (STATRADE ROUTE MALL) (Destination) GPWRDMGWTS0521(1000141001H200050390)FROM BEKKERSDAL MAIN RANK, RIGHT INTO KHOMO-EA-HLABA STREET, LOAD, THEN TURN LEFT INTO R28, THEN TURN LEFT INTO N12 LEADING TO JOHANNESBURG, THEN TURN RIGHT INTO R558 LEADING TO LENASIA, THEN TURN LEFT AND PROCEED OVER THE RAILWAY CROSSING, PROCEED TO MAIN RANK TRADE ROUTE MALL, DROP OFF, THEN BACK TO N12 LEADING TO JOHANNESBURG, THEN TURN LEFT INTO OLD POTCHEFSTROOM ROAD, STRAIGHT, PASS PROTEA GARDENS MALL, DROP OFF, PROCEED TO MOROKA POLICE STATION, DROP OFF ALONG THE ROAD, PROCEED TO PIMVILLE, DROP OFF, PROCEED TO BARAGWANATH TAXI RANK, DROP OFF AND LOAD AND RETURN THE SAME ROUTE.
- 7.1.1.1 BEKKERSDAL MAIN TAXI RANK KHOMO-EA-HLABA (Origin), WESTERN AREAS MINE MAIN TAXI RANK (Destination) - GPWRDMGWTS0517(1000141001GV00050391)FROM BEKKERSDAL MAIN RANK KHOMO-EA-HLABA STREET, LOAD, TURN LEFT INTO R28 PROCEED, PROCEED PAST SIMUNYE SETTLEMENT, PROCEED TO FOUR WAY STOP, DROP OFF AND LOAD THEN TURN LEFT INTO N12, THEN TURN RIGHT INTO A PRIVATE ROAD LEADING STRAIGHT TO WESTERN AREAS MINE TAXI RANK, DROP OFF AND LOAD AND RETURN THE SAME ROUTE
- 7.1.1.1 BEKKERSDAL MAIN TAXI RANK KHOMO-EA-HLABA (Origin), WESTONARIA MAIN TAXI RANK (EDWARD STREET) (Destination) - GPWRDMGWTS0505(1000141001GU00050392)FROM BEKKERSDAL MAIN TAXI RANK, LOAD, TURN RIGHT INTO KHOMO-EA-HLABA STREET, PROCEED AND TURN LEFT INTO R28, PROCEED AND TURN RIGHT INTO VAN DER BEIJL STREET. DROP OFF AND PICK UP, PROCEED TO GRINAKER, DROP OFF AND PICK UP, THEN TURN LEFT TO RAILWAY CROSSING, THEN TURN RIGHT INTO INDUSTRIAL AREA INTO DARFCALL STREET, PROCEED AND TURN LEFT INTO EDWARD AVENUE, PROCEED AND TURN RIGHT INTO THE WESTONARIA EDWARD STREET TAXI RANK. DROP OFF AND LOAD.

RETURN THE SAM EROUTE

ALTERNATIVELY: FROM R28, DROP OFF AT REAKAGA ROAD, PROCEED AND TURN BACK INTO EDWARD STREET, PROCEED ON EDWARD AND DROP OFF ALONG THE ROAD, PROCEED UNTIL YOU EBTER THE WESTONARION EDWARD STREET TAXI RANK

RETURN: TURN RIGHT INTO FORBES STREET, TURN LEFT INTO BOTHA STREET, TURN RIGHT INTO EDWARD STREET, AND PROCEED THROUGH THE SAME ROUTE TO BEKKERSDAL MAIN TAXI RANK.

- 7.1.1.1 BEKKERSDAL MAIN TAXI RANK KHOMO-EA-HLABA (Origin), CARLETONVILLE MAIN TAXI RANK (Destination) -GPWRDMGWTS0529(10001410000M10050393)FROM BEKKERSDAL TAXI RANK ON KHOMO-EA-HLABA STREET, LOAD, TURN LEFT INTO R28, PROCEED PAST SIMUNYE SETTLEMENT UNTIL FOURWAY STOP (JOHANNESBURG-POTCHEFSTROOM). TURN RIGHT INTO N12 WEST, PROCEED AND TURN RIGHT INTO R501, PROCEED TO COROBRICK, DROP OFF, PROCEED TO EAST-DRIEFONTEIN ROAD, DROP OFF, PROCEED TO WEST-DRIEFONTEIN ROAD, DROP OFF, PROCEED TO FOURWAY STOP, TURN RIGHT INTO AGNEW ROAD, PROCEED OVER RAILWAY LINE INTO AGATE STREET, PROCEED PASS ANNAN ROAD, THEN TURN INTO ONXY AVENUE, AND THEN TURN LEFT INTO CARLETONVILLE TAXI RANK, DROP OFF AND LOAD AND BACK THE SAME ROUTE
- 7.1.1.1 BEKKERSDAL MAIN TAXI RANK KHOMO-EA-HLABA (Origin), JOHANNESBURG WANDERES MAIN RANK (Destination) - GPWRDMGWTS0524(1000141001H600050394)FROM BEKKERSDAL TAXI RANK, LOAD, PROCEED INTO KHOMO-EA-HLABA STREET, PROCEED PASS BEKKERSDAL WEST CLINIC UNTIL STOP SIGN, TURN RIGHT INTO R28. AT THE FOUR-WAY STOP, TURN LEFT INTO N12, PROCEED PASS ZUURBEKOM GARAGE, DROP OFF

AND PICK UP, PROCEED TO LENZ N12 ROBOT, DROP OFF ALONG THE ROAD, PROCEED PASS THE SOWETO TURN-OFF, PROCEED ON N12, TURN LEFT INTO M2 EAST AND THEN TURN INTO RISSIK STREET. TURN RIGHT INTO BREE STREET AND THEN TURN LEFT INTO WANDERERS STREET, PROCEED AND ENTER WANDERES TAXI RANK. DROP OFF AND LOAD AND BACK THE SAME ROUTE.

- 7.1.1.2 BEKKERSDAL MAIN TAXI RANK KHOMO-EA-HLABA (Origin), MACHAENENG TAXI RANK (Destination) -GPWRDMGWTS0547(1000141001H800050395)FROM BEKKERSDAL TAXI RANK, LOAD, TURN LEFT INTO KHOMO-EA-HLABA STREET, PROCEED AND TURN LEFT INTO R28 TO VEREENIGING, PROCEED AND PASS THE JHB-POTCH FOUR-WAY STOP. PROCEED ON R28 AND TURN LEFT INTO GOLDEN HIGHWAY, AND TURN RIGHT INTO EVATON. COLLECT HAWKERS FROM THE FOLLOWING ADDRESS – 293 AVENDAL RD, 276 BATES ROAD, 293 WEST ROAD, 380 AVONDAL ROAD, 277 AVONDAL RD BACK THE SAME ROUTE
- 7.1.1.2 WESTONARIA MAIN TAXI RANK (FORGES STREET) (Origin), RANDFONTEIN STATION MAIN TAXI RANK (Destination) - GPWRDMGWTS0501(1001GT1001G110050397)FROM WESTONARIA FORBES STREET MAIN TAXI RANK, LOAD, PROCEED INTO FORBES STREET, PROCEED INTO BOTHA STREET, PROCEED TO EDWARD STREET, PROCEED INTO R28, DROP-OFF AND LOAD NEXT TO SEGAETSHO ROAD, PROCEED TO NGQONYELA STREET, DROP -OFF AND PICK UP, PROCEED TO FOUR WAYS STOP, DROP OFF, PROCEED TO RANDFONTEIN MAIN REEF ROAD AND THEN TURN LEFT INTO TWEEDE STREET, TURN RIGHT INTO VILLAGE STREET, DROP OFF, PROCEED TO SUTHERLAND STREET, TURN RIGHT INTO RANDFONTEIN STATION MAIN TAXI RANK, DROP OFF AND LOAD. RETURN THE SAME ROUTE
- 7.1.1.2 BEKKERSDAL MAIN TAXI RANK KHOMO-EA-HLABA (Origin), RANDFONTEIN STATION MAIN TAXI RANK (Destination) - GPWRDMGWTS0525(1000141001G110050398)FROM KHOMO-EA-HLABA STREET, LOAD, TURN RIGHT INTO R28 TO RANDFONTEIN, PROCEED TO PELZVALLEY ROAD, DROP OFF AND PICK UP ALONG THE ROAD, PROCEED TO SEGAETSHO ROAD, DROP OFF AND PICK UP, PROCEED TO NGQONYELA STREET, DROP OFF AND PICK UP, PROCEED TO FOUR WAY STOP, DROP OFF, PROCEED TO RANDFONTEIN MAIN REEF ROAD, TURN LEFT INTO TWEEDE STREET, AND TURN RIGHT INTO VILLAGE STREET, DROP OFF, PROCEED TO SUTHERLAND STREET, TURN LEFT AND ENTER RANDFONTEIN STATION MAIN TAXI RANK, DROP OFF AND LOAD AND RETURN SAME ROUTE.
- 7.1.1.2 WESTONARIA MAIN TAXI RANK (DAVIES STREET) (Origin), LEEUDOORN MINE TAXI RANK (Destination) -GPWRDMGWTS0512(1000VO1001GY00050399)FROM WESTONARIA DAVIES STREET MAIN RANK, LOAD, TURN LEFT INTO PRESIDENT STEIN STREET, PROCEED AND TURN RIGHT INTO VAN BIEBEEK STREET, TURN RIGHT INTO JAN BLIGNAUT ROAD, PROCEED AND JOIN N12 LEADING TO POTCEFSTROOM, THEN TURN LEFT INTO A PRIVATE ROAD, DROP OFF AND LOAD, PROCEED PASS GLENHARVIE, THEN TURN RIGHT INTO A PRIVATE ROAD LEADING TO LEEUDORN MINE TAXI RANK, DROP OFF AND LOAD AND RETURN THE SAME ROUTE
- 7.1.1.2 WESTONARIA MAIN TAXI RANK (DAVIES STREET) (Origin), POORTJIE MAIN TAXI RANK (Destination) -GPWRDMGWTS0515(1000VO1001H000050400)FROM WESTONARIA DAVIES STREET RANK, LOAD, PROCEED INTO PRESIDENT STREET, PROCEED INTO NEPTUNUS STREET, THEN TURN RIGHT INTO R28, PROCEED PASS FOUR WAY STOP, ALONG R28 DROP OFF, PROCEED TO ENGEN GARAGE DROP OFF AND PICK UP, PROCEED TO JACHFONTEIN, DROP OFF AND PICK UP, PROCEED AND TURN LEFT INTO A ROAD LEADING TO POORTJIE MAIN RANK, DROP OFF AND LOAD AND RETURN THE SAME ROUTE
- 7.1.1.2 BEKKERSDAL MAIN TAXI RANK KHOMO-EA-HLABA (Origin), WESTERN AREAS MINE MAIN TAXI RANK (Destination) - GPWRDMGWTS0538(1000VO1001GV00050401)FROM BEKKERSDAL MAIN TAXI RANK, LOAD, TURN LEFT INTO KHOMO-EA-HLABA STREET, TURN LEFT INTO R28, PROCEED PAST SIMUNYE SETTLEMENT, TURN LEFT INTO N12, THEN TURN RIGHT INTO PRIVATE ROAD LEADING TO WESTERN AREAS MINE TAXI RANK, DROP OFF AND LOAD. AND RETURN THE SAME ROUTE
- 7.1.1.2 WESTONARIA MAIN TAXI RANK (DAVIES STREET) (Origin), ELISBURG MINE TAXI RANK (Destination) -GPWRDMGWTS0509(1000VO1001GW00050402)FROM WESTONARIA DAVIES STREET RANK, LOAD, PROCEED INTO PRESIDENT STREET, PROCEED INTO VAN RIEBEECK STREET, PROCEED INTO NEPTUNUS STREET, THEN TURN RIGHT INTO R28, PROCEED PASS FOUR WAY STOP, DROP OFF AND PICK UP ALONG R28, PROCEED INTO R28 ROAD LEADING TO VEREENIGING, THEN TURN RIGHT INTO A PRIVATE ROAD PASSING HILLSHAVEN, DROP OFF AND PICK UP, THEN PROCEED INTO D1520 ROAD, TURN LEFT INTO A PRIVATE ROAD LEADING TO ELISBURG MINE TAXI RANK. DROP OFF AND LOAD AND RETURN THE SAME ROUTE.
- 7.1.1.2 WESTONARIA MAIN TAXI RANK (DAVIES STREET) (Origin), LENASIA & BARA STATION MAIN TAXI RANK (TRADE ROUTE MALL) (Destination) GPWRDMGWTS0522(1000VO1001H300050403)FROM WESTONARIA DAVIES STREET RANK, LOAD, PROCEED INTO PRESIDENT STREET, PROCEED INTO VAN RIEBEECK STREET,

PROCEED INTO NEPUTUNUS STREET, TURN RIGHT INTO R28, THEN LEFT INTO N12, PROCEED TO ZUURBEKOM GARAGE, DROP OFF AND LOAD, PROCEED INTO R558, LEADING TO LENASIA, PROCEED OVER THE RAILWAY CROSSING, PROCEED TO TRADE ROUTE MALL MAIN RANK, DROP OFF BACK, RETURN BACK TO N12 LEADING TO JOHANNESBURG, THEN TURN LEFT INTO OLD POTCHEFSTROOM ROAD, PROCEED TO PROTEA GARDEN MALL, DROP OFF, PROCEED TO MOROKA POLICE STATION, DROP OFF ALONG THE ROAD, PROCEED TO PIMVILLE, DROP OFF ALONG THE ROAD, PROCEED TO BARAGWANATH TAXI RANK, DROP OFF AND LOAD.

AND RETURN THE SAME ROUTE

- 7.1.1.2 WESTONARIA MAIN TAXI RANK (DAVIES STREET) (Origin), KLOOF MINE TAXI RANK (Destination) -GPWRDMGWTS0510(1000VO1001GX00050404)FROM WESTONARIA DAVIES STREET TAXI RANK, LOAD, TURN LEFT INTO PRESIDENT STYN STREET, TURN RIGHT INTO VAN RIEBEECK STREET, TURN RIGHT INTO JAN BLIGNAUT STREET, THEN TURN RIGHT INTO N12 LEADING TO POTCHEFSTROOM, THEN TURN LEFT INTO A PRIVATE ROAD, DROP OFF AND PICK UP, TURN LEFT INTO BURNSKLOOF DRIVE, DROP OFF NEXT TO TOTAL GARAGE, PROCEED AND TURN LEFT INTO WATERKLOOF STREET, PROCEED PASS FOURWAY STOP, TURN RIGHT INTO BLOMSKLOOF DRIVE, PROCEED AND DROP OFF AND PICK UP AT SPAR, PROCEED AND TURN RIGHT INTO DE VILLIERSKLOOF STREET, DROP OFF, PROCEED AND TURN LEFT INTO PROTEA AVENUE, DROP OFF, TURN BACK AT PINE STREET AND RETURN ALONG PROTEA AVENUE, TURN LEFT INTO GLENHARVIE ROAD, PROCEED PASS KLOOF MINE MAIN OFFICES, PROCEED AND TURN LEFT NEXT TO THE KLOOF OLD POST OFFICES, PROCEED AND TURN RIGHT INTO THE MINE MAIN GATE, PROCEED INTO THE MINE TAXI RANK, DROP OFF AND LOAD.RETURN THE SAME ROUTE
- 7.1.1.2 WESTONARIA MAIN TAXI RANK (EDWARD STREET) (Origin), COOKE 3 MINE TAXI RANK (Destination) -GPWRDMGWTS0527(1001GU1001HB10050405)FROM WESTONARIA EDWARD STREET MAIN TAXI RANK, LOAD, TURN RIGHT FORBES STREET, PROCEED AND TURN LEFT INTO VAN REEBIEK STREET, TURN LEFT INTO NEPTUNUS STREET, TURN RIGHT INTO R28, TURN LEFT INTO N12, PROCEED PASS SIMUNYE EXT 4, TURN LEFT INTO COOK SECTION PRIVATE RD, PROCEED ACROSS RAILWAY LINE, PROCEED AND ENTER COOK 3 MINE TAXI RANK, DROP OFF AND LOAD. RETURN THE SAME ROUTE
- 7.1.1.3 WESTONARIA MAIN TAXI RANK (DAVIES STREET) (Origin), VENTERSPOST AND TOWNSHIP PICK UP POINT NEXT TO POST OFFICE (Destination) - GPWRDMGWTS0520(1001GU1001H100050406)FROM WESTONARIA FORBES RANK, LOAD, TURN LEFT INTO FORBES STREET, THEN LEFT INTO CONDRINGTON STREET, THEN RIGHT OVER THE RAILWAY CROSSING, PROCEED AND TURN LEFT INTO VANDERBIJL STREET, PROCEED STRAIGHT TO VENTERPOST MINE, DROP OFF AND LOAD, THEN PROCEED TO VENTERPOST TOWNSHIP, DROP OFF AND LOAD. AND RETURN THE SAME ROUTE.
- 7.1.1.3 WESTONARIA MAIN TAXI RANK (DAVIES STREET) (Origin), RANDFONTEIN STATION MAIN TAXI RANK (Destination) - GPWRDMGWTS0526(1001GT1001G110050407)FROM FORBES STREET TAXI RANK, LOAD, PROCEED INTO FORBES STREET, PROCEED INTO BOTHA STREET, PROCEED UP TO EDWARDS STREET, TURN RIGHT INTO R28, PROCEED TO PEZVALLEY ROAD, DROP OFF, PROCEED TO SEGAETSHO ROAD DROP OFF, PROCEED TO NGQONYELA STREET, DROP OFF, PROCEED TO FOUR-WAY STOP, DROP OFF, PROCEED TO MAIN REEF ROAD IN RANDFONTEIN, TURN LEFT INTO TWEEDE STREET, TURN RIGHT INTO VILLAGE STREET, DROP OFF, PROCEED TO SUTHERLAND STREET, TURN LEFT INTO RANDFONTEIN STATION TAXI RANK, DROP OFF AND LOAD AND RETURN THE SAME ROUTE.
- 7.1.1.3 BEKKERSDAL MAIN TAXI RANK KHOMO-EA-HLABA (Origin), LEEUDOORN MINE TAXI RANK (Destination) -GPWRDMGWTS0511(1001H51001GY00051613)FROM BEKKERSDAL MAIN TAXI RANK, LOAD, TURN RIGHT INTO KHOMO-EA-HLABA STREET, PROCEED TO R28 ROAD, TURN LEFT INTO R28, THEN TURN RIGHT INTO N12, LEADING TO POTCHEFSTROOM, THEN TURN LEFT INTO A PRIVATE ROAD, DROP OFF AND LOAD, PROCEED PASS GLENHARVIE, THEN TURN RIGHT INTO A PRIVATE ROAD LEADING TO LEEUDORN MINE TAXI RANK DROP OFF AND LOAD AND RETURN THE SAME ROUTE.
- 7.1.1.3 WESTONARIA MAIN TAXI RANK (DAVIES STREET) (Origin), LIBANON MINE TAXI RANK (Destination) -GPWRDMGWTS0514(1000VO1001GZ00051614)FROM WESTONARIA DAVIES STREET TAXI RANK, LOAD, TURN LEFT INTO PRESIDENT STYN STREET, TURN RIGHT INTO BOTHA STREET WHICH JOINS BRIDGES STREET, THEN PROCEED STRAIGHT TO LIBANON MINE TAXI RANK. DROP OFF AND LOAD. AND RETURN THE SAME ROUTE
- 7.1.1.3 WESTONARIA MAIN TAXI RANK (DAVIES STREET) (Origin), CARLETONVILLE MAIN TAXI RANK (Destination) -GPWRDMGWTS0528(1000VO10000M10051617)FROM DAVIES STREET TAXI RANK, LOAD, PROCEED INTO ALLEN STREET, TURN RIGHT INTO BOTHA STREET, TURN LEFT INTO LIBANON GOLD MINE PRIVATE ROAD, THEN TURN RIGHT INTO N12 (JOHANNESBURG-POTCHEFSTROOM ROAD), THEN TURN RIGHT INTO R501, PROCEED PASS COROBRICK, DROP OFF, PROCEED TO EAST-DRIEFONTEIN ROAD, DROP OFF, PROCEED TO WEST-DRIEFONTEIN ROAD, DROP OFF, PROCEED TO FOUR WAY STOP, TURN INTO AGNEW STREET,

14

PROCEED OVER RAILWAY LINE INTO AGATE STREET, PROCEED PASS ANNAN ROAD, THEN TURN INTO ONYX AVENUE, THEN TURN LEFT INTO CARLETONVILLE TAXI RANK, DROP OFF AND LOAD. AND BACK SAME ROUTE.

1) AOGPGP0110020 2	2) BS MBUZWENI 6907285335089	 3) 3499 MEHLOMAKHULU STREET, BEKKERSDAL, WESTONARIA, 1779 GREATER WESTONARIA TRANSPORT SERVICES
4) not available 6)	New OL	5) 1 x 11 (Seating) Gazette Number: WR30 (18 Apr 2012)

7.1.) Proposed List of Routes

7.1.1.) Minibus taxi-type service

- 7.1.1.1. WESTONARIA MAIN TAXI RANK (DAVIES STREET) (Origin), LIBANON MINE TAXI RANK (Destination) -GPWRDMGWTS0514(1000VO1001GZ00051614)FROM WESTONARIA DAVIES STREET TAXI RANK, LOAD, TURN LEFT INTO PRESIDENT STYN STREET, TURN RIGHT INTO BOTHA STREET WHICH JOINS BRIDGES STREET, THEN PROCEED STRAIGHT TO LIBANON MINE TAXI RANK. DROP OFF AND LOAD. AND RETURN THE SAME ROUTE
- 7.1.1.2. BEKKERSDAL MAIN TAXI RANK KHOMO-EA-HLABA (Origin), LEEUDOORN MINE TAXI RANK (Destination) -GPWRDMGWTS0511(1001H51001GY00051613)FROM BEKKERSDAL MAIN TAXI RANK, LOAD, TURN RIGHT INTO KHOMO-EA-HLABA STREET, PROCEED TO R28 ROAD, TURN LEFT INTO R28, THEN TURN RIGHT INTO N12, LEADING TO POTCHEFSTROOM, THEN TURN LEFT INTO A PRIVATE ROAD, DROP OFF AND LOAD, PROCEED PASS GLENHARVIE, THEN TURN RIGHT INTO A PRIVATE ROAD LEADING TO LEEUDORN MINE TAXI RANK DROP OFF AND LOAD AND RETURN THE SAME ROUTE.
- 7.1.1.3. WESTONARIA MAIN TAXI RANK (DAVIES STREET) (Origin), RANDFONTEIN STATION MAIN TAXI RANK (Destination) - GPWRDMGWTS0526(1001GT1001G110050407)FROM FORBES STREET TAXI RANK, LOAD, PROCEED INTO FORBES STREET, PROCEED INTO BOTHA STREET, PROCEED UP TO EDWARDS STREET, TURN RIGHT INTO R28, PROCEED TO PEZVALLEY ROAD, DROP OFF, PROCEED TO SEGAETSHO ROAD DROP OFF, PROCEED TO NGQONYELA STREET, DROP OFF, PROCEED TO FOUR-WAY STOP, DROP OFF, PROCEED TO MAIN REEF ROAD IN RANDFONTEIN, TURN LEFT INTO TWEEDE STREET, TURN RIGHT INTO VILLAGE STREET, DROP OFF, PROCEED TO SUTHERLAND STREET, TURN LEFT INTO RANDFONTEIN STATION TAXI RANK, DROP OFF AND LOAD AND RETURN THE SAME ROUTE.
- 7.1.1.4. WESTONARIA MAIN TAXI RANK (DAVIES STREET) (Origin), CARLETONVILLE MAIN TAXI RANK (Destination) -GPWRDMGWTS0528(1000VO10000M10051617)FROM DAVIES STREET TAXI RANK, LOAD, PROCEED INTO ALLEN STREET, TURN RIGHT INTO BOTHA STREET, TURN LEFT INTO LIBANON GOLD MINE PRIVATE ROAD, THEN TURN RIGHT INTO N12 (JOHANNESBURG-POTCHEFSTROOM ROAD), THEN TURN RIGHT INTO R501, PROCEED PASS COROBRICK, DROP OFF, PROCEED TO EAST-DRIEFONTEIN ROAD, DROP OFF, PROCEED TO WEST-DRIEFONTEIN ROAD, DROP OFF, PROCEED TO FOUR WAY STOP, TURN INTO AGNEW STREET, PROCEED OVER RAILWAY LINE INTO AGATE STREET,PROCEED PASS ANNAN ROAD, THEN TURN INTO ONYX AVENUE, THEN TURN LEFT INTO CARLETONVILLE TAXI RANK, DROP OFF AND LOAD. AND BACK SAME ROUTE.
- 7.1.1.5. WESTONARIA MAIN TAXI RANK (EDWARD STREET) (Origin), COOKE 3 MINE TAXI RANK (Destination) -GPWRDMGWTS0527(1001GU1001HB10050405)FROM WESTONARIA EDWARD STREET MAIN TAXI RANK, LOAD, TURN RIGHT FORBES STREET, PROCEED AND TURN LEFT INTO VAN REEBIEK STREET, TURN LEFT INTO NEPTUNUS STREET, TURN RIGHT INTO R28, TURN LEFT INTO N12, PROCEED PASS SIMUNYE EXT 4, TURN LEFT INTO COOK SECTION PRIVATE RD, PROCEED ACROSS RAILWAY LINE, PROCEED AND ENTER COOK 3 MINE TAXI RANK, DROP OFF AND LOAD. RETURN THE SAME ROUTE
- 7.1.1.6. WESTONARIA MAIN TAXI RANK (DAVIES STREET) (Origin), VENTERSPOST AND TOWNSHIP PICK UP POINT NEXT TO POST OFFICE (Destination) - GPWRDMGWTS0520(1001GU1001H100050406)FROM WESTONARIA FORBES RANK, LOAD, TURN LEFT INTO FORBES STREET, THEN LEFT INTO CONDRINGTON STREET, THEN RIGHT OVER THE RAILWAY CROSSING, PROCEED AND TURN LEFT INTO VANDERBIJL STREET, PROCEED STRAIGHT TO VENTERPOST MINE, DROP OFF AND LOAD, THEN PROCEED TO VENTERPOST TOWNSHIP, DROP OFF AND LOAD. AND RETURN THE SAME ROUTE.
- 7.1.1.7. WESTONARIA MAIN TAXI RANK (DAVIES STREET) (Origin), LENASIA & BARA STATION MAIN TAXI RANK (TRADE ROUTE MALL) (Destination) GPWRDMGWTS0522(1000VO1001H300050403)FROM WESTONARIA DAVIES STREET RANK, LOAD, PROCEED INTO PRESIDENT STREET, PROCEED INTO VAN RIEBEECK STREET,

PROCEED INTO NEPUTUNUS STREET, TURN RIGHT INTO R28, THEN LEFT INTO N12, PROCEED TO ZUURBEKOM GARAGE, DROP OFF AND LOAD, PROCEED INTO R558, LEADING TO LENASIA, PROCEED OVER THE RAILWAY CROSSING, PROCEED TO TRADE ROUTE MALL MAIN RANK, DROP OFF BACK, RETURN BACK TO N12 LEADING TO JOHANNESBURG, THEN TURN LEFT INTO OLD POTCHEFSTROOM ROAD, PROCEED TO PROTEA GARDEN MALL, DROP OFF, PROCEED TO MOROKA POLICE STATION, DROP OFF ALONG THE ROAD, PROCEED TO PIMVILLE, DROP OFF ALONG THE ROAD, PROCEED TO BARAGWANATH TAXI RANK, DROP OFF AND LOAD

AND RETURN THE SAME ROUTE

- 7.1.1.8. WESTONARIA MAIN TAXI RANK (DAVIES STREET) (Origin), KLOOF MINE TAXI RANK (Destination) -GPWRDMGWTS0510(1000VO1001GX00050404)FROM WESTONARIA DAVIES STREET TAXI RANK, LOAD, TURN LEFT INTO PRESIDENT STYN STREET, TURN RIGHT INTO VAN RIEBEECK STREET, TURN RIGHT INTO JAN BLIGNAUT STREET, THEN TURN RIGHT INTO N12 LEADING TO POTCHEFSTROOM, THEN TURN LEFT INTO A PRIVATE ROAD, DROP OFF AND PICK UP, TURN LEFT INTO BURNSKLOOF DRIVE, DROP OFF NEXT TO TOTAL GARAGE, PROCEED AND TURN LEFT INTO WATERKLOOF STREET, PROCEED PASS FOURWAY STOP, TURN RIGHT INTO BLOMSKLOOF DRIVE, PROCEED AND DROP OFF AND PICK UP AT SPAR, PROCEED AND TURN RIGHT INTO DE VILLIERSKLOOF STREET, DROP OFF, PROCEED AND TURN LEFT INTO PROTEA AVENUE, DROP OFF, TURN BACK AT PINE STREET AND RETURN ALONG PROTEA AVENUE, TURN LEFT INTO GLENHARVIE ROAD, PROCEED PASS KLOOF MINE MAIN OFFICES, PROCEED AND TURN LEFT NEXT TO THE KLOOF OLD POST OFFICES, PROCEED AND TURN RIGHT INTO THE MINE MAIN GATE, PROCEED INTO THE MINE TAXI RANK, DROP OFF AND LOAD.RETURN THE SAME ROUTE
- 7.1.1.9. BEKKERSDAL MAIN TAXI RANK KHOMO-EA-HLABA (Origin), WESTERN AREAS MINE MAIN TAXI RANK (Destination) - GPWRDMGWTS0538(1000VO1001GV00050401)FROM BEKKERSDAL MAIN TAXI RANK, LOAD, TURN LEFT INTO KHOMO-EA-HLABA STREET, TURN LEFT INTO R28, PROCEED PAST SIMUNYE SETTLEMENT, TURN LEFT INTO N12, THEN TURN RIGHT INTO PRIVATE ROAD LEADING TO WESTERN AREAS MINE TAXI RANK, DROP OFF AND LOAD AND RETURN THE SAME ROUTE
- 7.1.1.1 WESTONARIA MAIN TAXI RANK (DAVIES STREET) (Origin), ELISBURG MINE TAXI RANK (Destination) -GPWRDMGWTS0509(1000VO1001GW00050402)FROM WESTONARIA DAVIES STREET RANK, LOAD, PROCEED INTO PRESIDENT STREET, PROCEED INTO VAN RIEBEECK STREET, PROCEED INTO NEPTUNUS STREET, THEN TURN RIGHT INTO R28, PROCEED PASS FOUR WAY STOP, DROP OFF AND PICK UP ALONG R28, PROCEED INTO R28 ROAD LEADING TO VEREENIGING, THEN TURN RIGHT INTO A PRIVATE ROAD PASSING HILLSHAVEN, DROP OFF AND PICK UP, THEN PROCEED INTO D1520 ROAD, TURN LEFT INTO A PRIVATE ROAD LEADING TO ELISBURG MINE TAXI RANK, DROP OFF AND LOAD AND RETURN THE SAME ROUTE.
- 7.1.1.1 WESTONARIA MAIN TAXI RANK (DAVIES STREET) (Origin), POORTJIE MAIN TAXI RANK (Destination) -GPWRDMGWTS0515(1000VO1001H000050400)FROM WESTONARIA DAVIES STREET RANK, LOAD, PROCEED INTO PRESIDENT STREET, PROCEED INTO NEPTUNUS STREET, THEN TURN RIGHT INTO R28, PROCEED PASS FOUR WAY STOP, ALONG R28 DROP OFF, PROCEED TO ENGEN GARAGE DROP OFF AND PICK UP, PROCEED TO JACHFONTEIN, DROP OFF AND PICK UP, PROCEED AND TURN LEFT INTO A ROAD LEADING TO POORTJIE MAIN RANK, DROP OFF AND LOAD AND RETURN THE SAME ROUTE
- 7.1.1.1 WESTONARIA MAIN TAXI RANK (DAVIES STREET) (Origin), LEEUDOORN MINE TAXI RANK (Destination) -GPWRDMGWTS0512(1000VO1001GY00050399)FROM WESTONARIA DAVIES STREET MAIN RANK, LOAD, TURN LEFT INTO PRESIDENT STEIN STREET, PROCEED AND TURN RIGHT INTO VAN BIEBEEK STREET, TURN RIGHT INTO JAN BLIGNAUT ROAD, PROCEED AND JOIN N12 LEADING TO POTCEFSTROOM, THEN TURN LEFT INTO A PRIVATE ROAD, DROP OFF AND LOAD, PROCEED PASS GLENHARVIE, THEN TURN RIGHT INTO A PRIVATE ROAD LEADING TO LEEUDORN MINE TAXI RANK, DROP OFF AND LOAD AND RETURN THE SAME ROUTE
- 7.1.1.1 BEKKERSDAL MAIN TAXI RANK KHOMO-EA-HLABA (Origin), RANDFONTEIN STATION MAIN TAXI RANK (Destination) - GPWRDMGWTS0525(1000141001G110050398)FROM KHOMO-EA-HLABA STREET, LOAD, TURN RIGHT INTO R28 TO RANDFONTEIN, PROCEED TO PELZVALLEY ROAD, DROP OFF AND PICK UP ALONG THE ROAD, PROCEED TO SEGAETSHO ROAD, DROP OFF AND PICK UP, PROCEED TO NGQONYELA STREET, DROP OFF AND PICK UP, PROCEED TO FOUR WAY STOP, DROP OFF, PROCEED TO RANDFONTEIN MAIN REEF ROAD, TURN LEFT INTO TWEEDE STREET, AND TURN RIGHT INTO VILLAGE STREET, DROP OFF, PROCEED TO SUTHERLAND STREET, TURN LEFT AND ENTER RANDFONTEIN STATION MAIN TAXI RANK, DROP OFF AND LOAD AND RETURN SAME ROUTE.
- 7.1.1.1 WESTONARIA MAIN TAXI RANK (FORGES STREET) (Origin), RANDFONTEIN STATION MAIN TAXI RANK (Destination) - GPWRDMGWTS0501(1001GT1001G110050397)FROM WESTONARIA FORBES STREET MAIN TAXI RANK, LOAD, PROCEED INTO FORBES STREET, PROCEED INTO BOTHA STREET, PROCEED TO EDWARD

STREET, PROCEED INTO R28, DROP-OFF AND LOAD NEXT TO SEGAETSHO ROAD, PROCEED TO NGQONYELA STREET, DROP -OFF AND PICK UP, PROCEED TO FOUR WAYS STOP, DROP OFF, PROCEED TO RANDFONTEIN MAIN REEF ROAD AND THEN TURN LEFT INTO TWEEDE STREET, TURN RIGHT INTO VILLAGE STREET, DROP OFF, PROCEED TO SUTHERLAND STREET, TURN RIGHT INTO RANDFONTEIN STATION MAIN TAXI RANK, DROP OFF AND LOAD. RETURN THE SAME ROUTE

7.1.1.1 BEKKERSDAL MAIN TAXI RANK KHOMO-EA-HLABA (Origin), MACHAENENG TAXI RANK (Destination) -GPWRDMGWTS0547(1000141001H800050395)FROM BEKKERSDAL TAXI RANK, LOAD, TURN LEFT INTO KHOMO-EA-HLABA STREET, PROCEED AND TURN LEFT INTO R28 TO VEREENIGING, PROCEED AND PASS THE JHB-POTCH FOUR-WAY STOP. PROCEED ON R28 AND TURN LEFT INTO GOLDEN HIGHWAY, AND TURN RIGHT INTO EVATON. COLLECT HAWKERS FROM THE FOLLOWING ADDRESS – 293 AVENDAL RD, 276 BATES ROAD, 293 WEST ROAD, 380 AVONDAL ROAD, 277 AVONDAL RD BACK THE SAME ROUTE

- 7.1.1.1 BEKKERSDAL MAIN TAXI RANK KHOMO-EA-HLABA (Origin), JOHANNESBURG WANDERES MAIN RANK (Destination) - GPWRDMGWTS0524(1000141001H600050394)FROM BEKKERSDAL TAXI RANK, LOAD, PROCEED INTO KHOMO-EA-HLABA STREET, PROCEED PASS BEKKERSDAL WEST CLINIC UNTIL STOP SIGN, TURN RIGHT INTO R28. AT THE FOUR-WAY STOP, TURN LEFT INTO N12, PROCEED PASS ZUURBEKOM GARAGE, DROP OFF AND PICK UP, PROCEED TO LENZ N12 ROBOT, DROP OFF ALONG THE ROAD, PROCEED PASS THE SOWETO TURN-OFF, PROCEED ON N12, TURN LEFT INTO M2 EAST AND THEN TURN INTO RISSIK STREET. TURN RIGHT INTO BREE STREET AND THEN TURN LEFT INTO WANDERERS STREET, PROCEED AND ENTER WANDERES TAXI RANK. DROP OFF AND LOAD AND BACK THE SAME ROUTE.
- 7.1.1.1 BEKKERSDAL MAIN TAXI RANK KHOMO-EA-HLABA (Origin), CARLETONVILLE MAIN TAXI RANK (Destination) -GPWRDMGWTS0529(10001410000M10050393)FROM BEKKERSDAL TAXI RANK ON KHOMO-EA-HLABA STREET, LOAD, TURN LEFT INTO R28, PROCEED PAST SIMUNYE SETTLEMENT UNTIL FOURWAY STOP (JOHANNESBURG-POTCHEFSTROOM). TURN RIGHT INTO N12 WEST, PROCEED AND TURN RIGHT INTO R501, PROCEED TO COROBRICK, DROP OFF, PROCEED TO EAST-DRIEFONTEIN ROAD, DROP OFF, PROCEED TO WEST-DRIEFONTEIN ROAD, DROP OFF, PROCEED TO FOURWAY STOP, TURN RIGHT INTO AGNEW ROAD, PROCEED OVER RAILWAY LINE INTO AGATE STREET, PROCEED PASS ANNAN ROAD, THEN TURN INTO ONXY AVENUE, AND THEN TURN LEFT INTO CARLETONVILLE TAXI RANK, DROP OFF AND LOAD AND BACK THE SAME ROUTE
- 7.1.1.1 BEKKERSDAL MAIN TAXI RANK KHOMO-EA-HLABA (Origin), WESTONARIA MAIN TAXI RANK (EDWARD STREET) (Destination) - GPWRDMGWTS0505(1000141001GU00050392)FROM BEKKERSDAL MAIN TAXI RANK, LOAD, TURN RIGHT INTO KHOMO-EA-HLABA STREET, PROCEED AND TURN LEFT INTO R28, PROCEED AND TURN RIGHT INTO VAN DER BEIJL STREET. DROP OFF AND PICK UP, PROCEED TO GRINAKER, DROP OFF AND PICK UP, THEN TURN LEFT TO RAILWAY CROSSING, THEN TURN RIGHT INTO INDUSTRIAL AREA INTO DARFCALL STREET, PROCEED AND TURN LEFT INTO EDWARD AVENUE, PROCEED AND TURN RIGHT INTO THE WESTONARIA EDWARD STREET TAXI RANK. DROP OFF AND LOAD.

RETURN THE SAM EROUTE

ALTERNATIVELY: FROM R28, DROP OFF AT REAKAGA ROAD, PROCEED AND TURN BACK INTO EDWARD STREET, PROCEED ON EDWARD AND DROP OFF ALONG THE ROAD, PROCEED UNTIL YOU EBTER THE WESTONARION EDWARD STREET TAXI RANK

RETURN: TURN RIGHT INTO FORBES STREET, TURN LEFT INTO BOTHA STREET, TURN RIGHT INTO EDWARD STREET, AND PROCEED THROUGH THE SAME ROUTE TO BEKKERSDAL MAIN TAXI RANK.

- 7.1.1.1 BEKKERSDAL MAIN TAXI RANK KHOMO-EA-HLABA (Origin), WESTERN AREAS MINE MAIN TAXI RANK (Destination) - GPWRDMGWTS0517(1000141001GV00050391)FROM BEKKERSDAL MAIN RANK KHOMO-EA-HLABA STREET, LOAD, TURN LEFT INTO R28 PROCEED, PROCEED PAST SIMUNYE SETTLEMENT, PROCEED TO FOUR WAY STOP, DROP OFF AND LOAD THEN TURN LEFT INTO N12, THEN TURN RIGHT INTO A PRIVATE ROAD LEADING STRAIGHT TO WESTERN AREAS MINE TAXI RANK, DROP OFF AND LOAD AND RETURN THE SAME ROUTE
- 7.1.1.2 BEKKERSDAL MAIN TAXI RANK KHOMO-EA-HLABA (Origin), LENASIA & BARA MAIN TAXI RANK (STATRADE ROUTE MALL) (Destination) - GPWRDMGWTS0521(1000141001H200050390)FROM BEKKERSDAL MAIN RANK, RIGHT INTO KHOMO-EA-HLABA STREET, LOAD, THEN TURN LEFT INTO R28, THEN TURN LEFT INTO N12 LEADING TO JOHANNESBURG, THEN TURN RIGHT INTO R558 LEADING TO LENASIA, THEN TURN LEFT AND PROCEED OVER THE RAILWAY CROSSING, PROCEED TO MAIN RANK TRADE ROUTE MALL, DROP OFF, THEN BACK TO N12 LEADING TO JOHANNESBURG, THEN TURN LEFT INTO OLD POTCHEFSTROOM ROAD, STRAIGHT, PASS PROTEA GARDENS MALL, DROP OFF, PROCEED TO MOROKA POLICE STATION, DROP OFF ALONG THE ROAD, PROCEED TO PIMVILLE, DROP OFF, PROCEED TO BARAGWANATH TAXI RANK, DROP OFF AND LOAD AND RETURN THE SAME ROUTE.

- 7.1.1.2 BEKKERSDAL MAIN TAXI RANK KHOMO-EA-HLABA (Origin), COOKE 1, 2,3 & DOORNKOP MINE TAXI RANK (Destination) - GPWRDMGWTS0530(1000141001HA10050389)FROM BEKKERSDAL MAIN RANK, LOAD, TURN LEFT INTO KHOMO-EA-HLABA STREET, TURN LEFT INTO PANYA-PANYA STREET, THEN PROCEED TOWARDS THE NORTH-WEST, EXIT INTO THE ROAD BETWEEN R28 & R559, THEN TURN RIGHT INTO COOKE 2 MINE RANK, DROP OFF AND LOAD, PROCEED TO COOKE 3 MINE RANK, DROP OFF AND LOAD,PROCEED TO COOKE 1 MINE RANK, DROP OFF AND LOAD,RETURN BACK TO R559, PROCEED AND TURN LEFT INTO R558, PROCEED AND RETURN THE SAME ROUTE TO BEKKERSDAL
- 7.1.1.2 BEKKERSDAL MAIN TAXI RANK KHOMO-EA-HLABA (Origin), LERATON HOSPITAL TAXI RANK (Destination) -GPWRDMGWTS0531(1000141001H910050388)FROM BEKKERSDAL MAIN RANK, LOAD, TURN LEFT INTO KHOMO-EA-HLABA STREET, TURN LEFT INTO PANYA-PANYA STREET, PROCEED TO THE NORTH WEST EXIT, TURN RIGHT INTO THE ROAD BETWEEN R28 & R558, THEN STRAIGHT AND TURN LEFT INTO R559. THEN STRAIGHT AND PASS A FOURWAY STOP, AND LEFT INTO LERATONG HOSPITAL MAIN TAXI RANK, DROP OFF AND LOAD. AND RETURN SAME ROUTE
- 7.1.1.2 BEKKERSDAL MAIN TAXI RANK KHOMO-EA-HLABA (Origin), VENTERSPOST AND TOWNSHIP PICK UP POINT NEXT TO POST OFFICE (Destination) - GPWRDMGWTS0532(1000141001H100050387)FROM BEKKERSDAL MAIN RANK, LOAD, TURN LEFT INTO KHOMO-EA-HLABA STREET, PROCEED STRAIGHT AND PASS THE R28, TURN RIGHT INTO A ROAD LEADING TO VENTERSPOST, PROCEED AND DROP OFF AT STOP SIGN, TURN RIGHT INTO VENTERSPOST PRIVATE ROAD, PROCEED AND ENTER VENTERSPOST TOWNSHIP TEMPORARY TAXI RANK NEXT TO POST OFFICE, DROP OFF AND LOAD. RETURN BACK THE SAME ROUTE
- 7.1.1.2 BEKKERSDAL MAIN TAXI RANK KHOMO-EA-HLABA (Origin), ELISBURG MINE TAXI RANK (Destination) -GPWRDMGWTS0537(1000141001GW00050386)FROM BEKKERSDAL MAIN RANK, LOAD, TURN LEFT INTO KHOMO-EA-HLABA STREET, PROCEED AND TURN LEFT INTO R28,TURN RIGHT INTO N12, PROCEED STRAIGHT UNTIL TURNING RIGHT INTO ROAD PASSING HILLSHAVEN, TURN LEFT INTO ROAD LEADING TO ELISBURG MINE TAXI RANK, DROP OFF AND LOAD AND RETURN BACK TO BEKKERSDAL PASS WESTONARIA
- 7.1.1.2 BEKKERSDAL MAIN TAXI RANK KHOMO-EA-HLABA (Origin), CARLETONVILLE MAIN TAXI RANK (Destination) -GPWRDMGWTS0535(10001410000M10050385)FROM BEKKERSDAL MAIN RANK, LOAD, TURN LEFT INTO KHOMO-EA-HLABA STREET, PROCEED AND TURN LEFT INTO R28, PROCEED TILL FOUR-WAY STOP (JHB-POTCH), TURN RIGHT INTO N12 WEST, PROCEED AND TURN RIGHT INTO R501, PROCEED UNTIL FOUR-WAY STOP, TURN RIGHT INTO ADNEW STREET, PROCEED OVER RAILWAY LINE INTO AGATE STREET, PROCEED ACROSS ANNAN ROAD, PROCEED INTO ONXY AVENUE, THEN TURN LEFT INTO CARLETONVILLE TAXI RANK, DROP OFF AND LOAD AND BACK THE SAME ROUTE
- 7.1.1.2 BEKKERSDAL MAIN TAXI RANK KHOMO-EA-HLABA (Origin), KLOOF MINE TAXI RANK (Destination) -GWRDMGWTS0536(1000141001GX00050384)FROM BEKKERSDAL MAIN RANK, LOAD, TURN LEFT INTO KHOMO-EA-HLABA STREET, PROCEED AND TURN LEFT INTO R28, TURN RIGHT INTO N12, THEN TURN LEFT INTO ROAD PASSING GLENHARVIE, THEN TURN LEFT INTO PRIVATE ROAD LEADING STRAIGHT TO KLOOF MINE TAXI RANK, DROP OFF AND LOAD AND RETURN BACK SAME ROUTE
- 7.1.1.2 BEKKERSDAL MAIN TAXI RANK KHOMO-EA-HLABA (Origin), LIBANON MINE TAXI RANK (Destination) -GPWRDMGWTS0534(1000141001GZ00050383)FROM BEKEKRSDAL MAIN RANK, LOAD, TURN LEFT INTO KHOMO-EA-HLABA STREET, PROCEED AND TURN LEFT INTO R28, TURN RIGHT INTO VANDERBIJL STREET, TURN LEFT AND PROCEED OVER RAILWAY LINE, TURN RIGHT INTO BRIDGES STREET, THEN PROCEED STRAIGHT TO LIBANON MINE TAXI RANK, DROP OFF AND LOAD RETURN USING SAME ROUTE BACK TO BEKKERSDAL
- 7.1.1.2 BEKKERSDAL MAIN TAXI RANK KHOMO-EA-HLABA (Origin), LEEUDOORN MINE TAXI RANK (Destination) -GPWRDMGWTS0533(1000141001GY00050382)FROM BEKKERSDAL MAIN RANK, LOAD, TURN LEFT INTO KHOMO-EA-HLABA STREET, PROCEED AND TURN LEFT INTO R28, THEN TURN RIGHT INTO N12, TURN LEFT INTO PRIVATE ROAD PASSING GLENHARVIE, THEN TURN RIGHT INTO LEEUDORN MINE TAXI RANK, DROP OFF AND LOAD. AND RETURN SAME ROUTE
- 7.1.1.2 BEKKERSDAL MAIN TAXI RANK KHOMO-EA-HLABA (Origin), POORTJIE MAIN TAXI RANK (Destination) -GPWRDMGWTS0516(1000141001H000050380)FROM BEKKERSDAL MAIN RANK KHOMO-EA-HLABA STREET,

LOAD, TURN LEFT INTO R28, PROCEED PAST SIMUNYE SETTLEMENT, PROCEED PASS FOUR WAY STOP, PROCEED ALONG R28 TO ENGEN GARAGE, DROP OFF AND PICK UP, THEN PROCEED STRAIGHT ALONG A ROAD LEADING TO VEREENIGING THEN TURN LEFT INTO A ROAD LEADING TO POORTJIE TAXI RANK, DROP OFF AND LOAD AND RETURN THE SAME ROUTE.

- 7.1.1.3 WESTONARIA MAIN TAXI RANK (DAVIES STREET) (Origin), WESTERN AREAS MINE MAIN TAXI RANK (Destination) - GPWRDMGWTS0508(1000141001GV00050381)FROM WESTONARIA DAVIES STREET RANK, LOAD, PROCEED INTO PRESIDENT STREET, PROCEED INTO VAN RIEBECK STREET, PROCEED INTO NEPTUNUS STREET, THEN TURN RIGHT INTO R28, PROCEED AND TURN LEFT INTO N12, THEN TURN RIGHT INTO A PRIVATE ROAD LEADING STRAIGHT TO WESTERN AREAS MINE TAXI RANK, DROP OFF AND LOAD AND RETURN THE SAME ROUTE.
- 7.1.1.3 BEKKERSDAL MAIN TAXI RANK KHOMO-EA-HLABA (Origin), ELISBURG MINE TAXI RANK (Destination) -GPWRDMGWTS0518(1000141001GW00050379)FROM BEKKERSDAL MAIN RANK INTO KHOMO-EA-HLABA STREET, LOAD; PROCEED TO R28 ROAD, TURN LEFT INTO R28, THEN PROCEED STRAIGHT AND CROSS THE FOUR WAY STOP, DROP OFF AND PICK UP, THEN TURN RIGHT INTO A ROAD WHICH PASSES HILLSHAVEN, THEN TURN LEFT INTO A ROAD LEADING TOWARD THE MINE AND TURN LEFT INTO A PRIVATE MINE ROAD LEADING TO ELISBURG MINE RANK AND RETURN THE SAME ROUTE
- 7.1.1.3 BEKKERSDAL MAIN TAXI RANK KHOMO-EA-HLABA (Origin), KLOOF MINE TAXI RANK (Destination) -GPWRDMGWTS0519(1001H51001GX00050378)FROM BEKKERSDAL MAIN RANK INTO KHOMO-EA-HLABA STREET, LOAD, TURN LEFT INTO R28, PROCEED PAST SIMUNYE SETTLEMENT INTO FOURWAY STOP, THEN TURN RIGHT INTO N12, PROCEED TILL PROTEA, DROP OFF AND LOAD ALONG THE ROAD, PROCEED TILL LIBANON PRIVATE ROAD, DROP OFF AND PICK UP ALONG THE ROAD, PROCEED AND TURN LEFT INTO GLENHARVIE PRIVATE ROAD, PROCEED AND TURN LEFT INTO BARNSKLOOF DRIVE, DROP OFF AND PICK UP NEXT TO TOTAL GARAGE, PROCEED AND DROP OFF ALONG THE ROAD TILL STOP SIGN, THEN TURN LEFT INTO WATERSKLOOF STREET, PROCEED PASSING FOUR-WAY STOP, TURN RIGHT INTO BLOMSKLOOF STREET, DROP OFF AND PICK UP AT SPAR, PROCEED AND TURN RIGHT INTO DEVILLIERS KLOOF STREET, DROP OFF AND PICK UP TILL T-JUNCTION, TURN LEFT INTO PROTEA STREET, PROCEED AND DROP OFF/ICK UP TILL PINE STREET AND RETURN THE SAME ROUTE, TURN LEFT INTO GLENHARVIE/KLOOF PRIVATE ROAD, PROCEED PASS KLOOF MINE OFFICES, DROP OFF AND PICK UP ALONG THE ROAD, PROCEED TO THREE WAY STOP AND TURN LEFT INTO KLOOF MINE TAXI RANK, DROP OFF AND LOAD AND BACK THE SAME ROUTE.
- 7.1.1.3 BEKKERSDAL MAIN TAXI RANK KHOMO-EA-HLABA (Origin), POORTJIE MAIN TAXI RANK (Destination) -GWRDMGWTS0539(1001H51001H000050377)FROM BEKKERSDAL KHOMO-EA-HLABA TAXI RANK, LOAD, TURN LEFT INTO KHOMO-EA-HLABA STREET, PROCEED AND TURN LEFT INTO R28, PROCEED PASS FOURWAY STOP (JHB-POTCH), PROCEED ON R28 AND ENTER POORTJIE MAIN TAXI RANK, DROP OFF AND LOAD AND BACK USING SAME ROUTE TO BEKKERSDAL VIA WESTONARIA
- 7.1.1.3 BEKKERSDAL MAIN TAXI RANK KHOMO-EA-HLABA (Origin), LIBANON MINE TAXI RANK (Destination) -GPWRDMGWTS0513(1001H51001GZ00050376)FROM BEKEKRSDAL MAIN RANK, LOAD, TURN LEFT INTO KHOMO-EA-HLABA STREET, PROCEED TO R28 ROAD,TURN LEFT INTO R28, TURN RIGHT INTO VANDERBIJL STREET, TURN LEFT AND PROCEED OVER THE RAIL-WAY CROSSING,THEN TURN RIGHT AND LEFT THEN PROCEED STRAIGHT AND TURN RIGHT INTO BRIDGES STREET, PROCEED STRAIGHT TO LIBANON MINE TAXI RANK, DROP OFF AND LOAD RETURN USING SAME ROUTE BACK TO BEKKERSDAL

1) AOGPGP0110021 2) Z MZONYANA 6809135749081 2	3) 3024 DLAMINI STREET, BEKKERSDAL, BEKKERSDAL, 1779 GREATER WESTONARIA TRANSPORT SERVICES
4) not available New OL	5) 1 x 14 (Seating)
6)	Gazette Number: WR30 (18 Apr 2012)

- 7.1.) Proposed List of Routes
- 7.1.1.) Minibus taxi-type service
- 7.1.1.1. BEKKERSDAL MAIN TAXI RANK KHOMO-EA-HLABA (Origin), LIBANON MINE TAXI RANK (Destination) -GPWRDMGWTS0513(1001H51001GZ00050376)FROM BEKEKRSDAL MAIN RANK, LOAD, TURN LEFT INTO KHOMO-EA-HLABA STREET, PROCEED TO R28 ROAD, TURN LEFT INTO R28, TURN RIGHT INTO VANDERBIJL STREET, TURN LEFT AND PROCEED OVER THE RAIL-WAY CROSSING, THEN TURN RIGHT AND LEFT THEN PROCEED STRAIGHT AND TURN RIGHT INTO BRIDGES STREET, PROCEED STRAIGHT TO LIBANON MINE TAXI

RANK, DROP OFF AND LOAD RETURN USING SAME ROUTE BACK TO BEKKERSDAL

- 7.1.1.2. BEKKERSDAL MAIN TAXI RANK KHOMO-EA-HLABA (Origin), POORTJIE MAIN TAXI RANK (Destination) -GWRDMGWTS0539(1001H51001H000050377)FROM BEKKERSDAL KHOMO-EA-HLABA TAXI RANK, LOAD, TURN LEFT INTO KHOMO-EA-HLABA STREET, PROCEED AND TURN LEFT INTO R28, PROCEED PASS FOURWAY STOP (JHB-POTCH), PROCEED ON R28 AND ENTER POORTJIE MAIN TAXI RANK, DROP OFF AND LOAD AND BACK USING SAME ROUTE TO BEKKERSDAL VIA WESTONARIA
- 7.1.1.3. BEKKERSDAL MAIN TAXI RANK KHOMO-EA-HLABA (Origin), KLOOF MINE TAXI RANK (Destination) -GPWRDMGWTS0519(1001H51001GX00050378)FROM BEKKERSDAL MAIN RANK INTO KHOMO-EA-HLABA STREET, LOAD, TURN LEFT INTO R28, PROCEED PAST SIMUNYE SETTLEMENT INTO FOURWAY STOP, THEN TURN RIGHT INTO N12, PROCEED TILL PROTEA, DROP OFF AND LOAD ALONG THE ROAD, PROCEED TILL LIBANON PRIVATE ROAD, DROP OFF AND PICK UP ALONG THE ROAD, PROCEED AND TURN LEFT INTO GLENHARVIE PRIVATE ROAD, PROCEED AND TURN LEFT INTO BARNSKLOOF DRIVE, DROP OFF AND PICK UP NEXT TO TOTAL GARAGE, PROCEED AND DROP OFF ALONG THE ROAD TILL STOP SIGN, THEN TURN LEFT INTO WATERSKLOOF STREET, PROCEED PASSING FOUR-WAY STOP, TURN RIGHT INTO BLOMSKLOOF STREET, DROP OFF AND PICK UP AT SPAR, PROCEED AND TURN RIGHT INTO DEVILLIERS KLOOF STREET, DROP OFF AND PICK UP AT SPAR, PROCEED AND TURN RIGHT INTO DEVILLIERS KLOOF STREET, DROP OFF AND PICK UP TILL T-JUNCTION, TURN LEFT INTO PROTEA STREET, PROCEED AND DROP OFF/PICK UP TILL PINE STREET AND RETURN THE SAME ROUTE, TURN LEFT INTO GLENHARVIE/KLOOF PRIVATE ROAD, PROCEED PASS KLOOF MINE OFFICES, DROP OFF AND PICK UP ALONG THE ROAD, PROCEED TO THREE WAY STOP AND TURN LEFT INTO KLOOF MINE TAXI RANK, DROP OFF AND LOAD AND BACK THE SAME ROUTE.
- 7.1.1.4. BEKKERSDAL MAIN TAXI RANK KHOMO-EA-HLABA (Origin), ELISBURG MINE TAXI RANK (Destination) -GPWRDMGWTS0518(1000141001GW00050379)FROM BEKKERSDAL MAIN RANK INTO KHOMO-EA-HLABA STREET, LOAD; PROCEED TO R28 ROAD, TURN LEFT INTO R28, THEN PROCEED STRAIGHT AND CROSS THE FOUR WAY STOP, DROP OFF AND PICK UP, THEN TURN RIGHT INTO A ROAD WHICH PASSES HILLSHAVEN, THEN TURN LEFT INTO A ROAD LEADING TOWARD THE MINE AND TURN LEFT INTO A PRIVATE MINE ROAD LEADING TO ELISBURG MINE RANK AND RETURN THE SAME ROUTE
- 7.1.1.5. WESTONARIA MAIN TAXI RANK (DAVIES STREET) (Origin), WESTERN AREAS MINE MAIN TAXI RANK (Destination) - GPWRDMGWTS0508(1000141001GV00050381)FROM WESTONARIA DAVIES STREET RANK, LOAD, PROCEED INTO PRESIDENT STREET, PROCEED INTO VAN RIEBECK STREET, PROCEED INTO NEPTUNUS STREET, THEN TURN RIGHT INTO R28, PROCEED AND TURN LEFT INTO N12, THEN TURN RIGHT INTO A PRIVATE ROAD LEADING STRAIGHT TO WESTERN AREAS MINE TAXI RANK, DROP OFF AND LOAD AND RETURN THE SAME ROUTE.
- 7.1.1.6. BEKKERSDAL MAIN TAXI RANK KHOMO-EA-HLABA (Origin), POORTJIE MAIN TAXI RANK (Destination) -GPWRDMGWTS0516(1000141001H000050380)FROM BEKKERSDAL MAIN RANK KHOMO-EA-HLABA STREET, LOAD, TURN LEFT INTO R28, PROCEED PAST SIMUNYE SETTLEMENT, PROCEED PASS FOUR WAY STOP, PROCEED ALONG R28 TO ENGEN GARAGE, DROP OFF AND PICK UP, THEN PROCEED STRAIGHT ALONG A ROAD LEADING TO VEREENIGING THEN TURN LEFT INTO A ROAD LEADING TO POORTJIE TAXI RANK, DROP OFF AND LOAD AND RETURN THE SAME ROUTE.
- 7.1.1.7. BEKKERSDAL MAIN TAXI RANK KHOMO-EA-HLABA (Origin), LEEUDOORN MINE TAXI RANK (Destination) -GPWRDMGWTS0533(1000141001GY00050382)FROM BEKKERSDAL MAIN RANK, LOAD, TURN LEFT INTO KHOMO-EA-HLABA STREET, PROCEED AND TURN LEFT INTO R28, THEN TURN RIGHT INTO N12, TURN LEFT INTO PRIVATE ROAD PASSING GLENHARVIE, THEN TURN RIGHT INTO LEEUDORN MINE TAXI RANK, DROP OFF AND LOAD. AND RETURN SAME ROUTE
- 7.1.1.8. BEKKERSDAL MAIN TAXI RANK KHOMO-EA-HLABA (Origin), LIBANON MINE TAXI RANK (Destination) -GPWRDMGWTS0534(1000141001GZ00050383)FROM BEKEKRSDAL MAIN RANK, LOAD, TURN LEFT INTO KHOMO-EA-HLABA STREET, PROCEED AND TURN LEFT INTO R28, TURN RIGHT INTO VANDERBIJL STREET, TURN LEFT AND PROCEED OVER RAILWAY LINE, TURN RIGHT INTO BRIDGES STREET, THEN PROCEED STRAIGHT TO LIBANON MINE TAXI RANK, DROP OFF AND LOAD RETURN USING SAME ROUTE BACK TO BEKKERSDAL
- 7.1.1.9. BEKKERSDAL MAIN TAXI RANK KHOMO-EA-HLABA (Origin), KLOOF MINE TAXI RANK (Destination) -GWRDMGWTS0536(1000141001GX00050384)FROM BEKKERSDAL MAIN RANK, LOAD, TURN LEFT INTO KHOMO-EA-HLABA STREET, PROCEED AND TURN LEFT INTO R28, TURN RIGHT INTO N12, THEN TURN LEFT

INTO ROAD PASSING GLENHARVIE, THEN TURN LEFT INTO PRIVATE ROAD LEADING STRAIGHT TO KLOOF MINE TAXI RANK, DROP OFF AND LOAD AND RETURN BACK SAME ROUTE

- 7.1.1.1 BEKKERSDAL MAIN TAXI RANK KHOMO-EA-HLABA (Origin), CARLETONVILLE MAIN TAXI RANK (Destination) -GPWRDMGWTS0535(10001410000M10050385)FROM BEKKERSDAL MAIN RANK, LOAD, TURN LEFT INTO KHOMO-EA-HLABA STREET, PROCEED AND TURN LEFT INTO R28, PROCEED TILL FOUR-WAY STOP (JHB-POTCH), TURN RIGHT INTO N12 WEST, PROCEED AND TURN RIGHT INTO R501, PROCEED UNTIL FOUR-WAY STOP, TURN RIGHT INTO ADNEW STREET, PROCEED OVER RAILWAY LINE INTO AGATE STREET, PROCEED ACROSS ANNAN ROAD, PROCEED INTO ONXY AVENUE, THEN TURN LEFT INTO CARLETONVILLE TAXI RANK, DROP OFF AND LOAD AND BACK THE SAME ROUTE
- 7.1.1.1 BEKKERSDAL MAIN TAXI RANK KHOMO-EA-HLABA (Origin), ELISBURG MINE TAXI RANK (Destination) -GPWRDMGWTS0537(1000141001GW00050386)FROM BEKKERSDAL MAIN RANK, LOAD, TURN LEFT INTO KHOMO-EA-HLABA STREET, PROCEED AND TURN LEFT INTO R28, TURN RIGHT INTO N12, PROCEED STRAIGHT UNTIL TURNING RIGHT INTO ROAD PASSING HILLSHAVEN, TURN LEFT INTO ROAD LEADING TO ELISBURG MINE TAXI RANK, DROP OFF AND LOAD AND RETURN BACK TO BEKKERSDAL PASS WESTONARIA
- 7.1.1.1 BEKKERSDAL MAIN TAXI RANK KHOMO-EA-HLABA (Origin), VENTERSPOST AND TOWNSHIP PICK UP POINT NEXT TO POST OFFICE (Destination) - GPWRDMGWTS0532(1000141001H100050387)FROM BEKKERSDAL MAIN RANK, LOAD, TURN LEFT INTO KHOMO-EA-HLABA STREET, PROCEED STRAIGHT AND PASS THE R28, TURN RIGHT INTO A ROAD LEADING TO VENTERSPOST, PROCEED AND DROP OFF AT STOP SIGN, TURN RIGHT INTO VENTERSPOST PRIVATE ROAD, PROCEED AND ENTER VENTERSPOST TOWNSHIP TEMPORARY TAXI RANK NEXT TO POST OFFICE, DROP OFF AND LOAD. RETURN BACK THE SAME ROUTE
- 7.1.1.1 BEKKERSDAL MAIN TAXI RANK KHOMO-EA-HLABA (Origin), LERATON HOSPITAL TAXI RANK (Destination) -GPWRDMGWTS0531(1000141001H910050388)FROM BEKKERSDAL MAIN RANK, LOAD, TURN LEFT INTO KHOMO-EA-HLABA STREET, TURN LEFT INTO PANYA-PANYA STREET, PROCEED TO THE NORTH WEST EXIT, TURN RIGHT INTO THE ROAD BETWEEN R28 & R558, THEN STRAIGHT AND TURN LEFT INTO R559. THEN STRAIGHT AND PASS A FOURWAY STOP, AND LEFT INTO LERATONG HOSPITAL MAIN TAXI RANK, DROP OFF AND LOAD.

AND RETURN SAME ROUTE

- 7.1.1.1 BEKKERSDAL MAIN TAXI RANK KHOMO-EA-HLABA (Origin), COOKE 1, 2,3 & DOORNKOP MINE TAXI RANK (Destination) - GPWRDMGWTS0530(1000141001HA10050389)FROM BEKKERSDAL MAIN RANK, LOAD, TURN LEFT INTO KHOMO-EA-HLABA STREET, TURN LEFT INTO PANYA-PANYA STREET, THEN PROCEED TOWARDS THE NORTH-WEST, EXIT INTO THE ROAD BETWEEN R28 & R559, THEN TURN RIGHT INTO COOKE 2 MINE RANK, DROP OFF AND LOAD, PROCEED TO COOKE 3 MINE RANK, DROP OFF AND LOAD,PROCEED TO COOKE 1 MINE RANK, DROP OFF AND LOAD,RETURN BACK TO R559, PROCEED AND TURN LEFT INTO R558, PROCEED AND RETURN THE SAME ROUTE TO BEKKERSDAL
- 7.1.1.1 BEKKERSDAL MAIN TAXI RANK KHOMO-EA-HLABA (Origin), LENASIA & BARA MAIN TAXI RANK (STATRADE ROUTE MALL) (Destination) - GPWRDMGWTS0521(1000141001H200050390)FROM BEKKERSDAL MAIN RANK, RIGHT INTO KHOMO-EA-HLABA STREET, LOAD, THEN TURN LEFT INTO R28, THEN TURN LEFT INTO N12 LEADING TO JOHANNESBURG, THEN TURN RIGHT INTO R558 LEADING TO LENASIA, THEN TURN LEFT AND PROCEED OVER THE RAILWAY CROSSING, PROCEED TO MAIN RANK TRADE ROUTE MALL, DROP OFF, THEN BACK TO N12 LEADING TO JOHANNESBURG, THEN TURN LEFT INTO OLD POTCHEFSTROOM ROAD, STRAIGHT, PASS PROTEA GARDENS MALL, DROP OFF, PROCEED TO MOROKA POLICE STATION, DROP OFF ALONG THE ROAD, PROCEED TO PIMVILLE, DROP OFF, PROCEED TO BARAGWANATH TAXI RANK, DROP OFF AND LOAD AND RETURN THE SAME ROUTE.
- 7.1.1.1 BEKKERSDAL MAIN TAXI RANK KHOMO-EA-HLABA (Origin), WESTERN AREAS MINE MAIN TAXI RANK (Destination) - GPWRDMGWTS0517(1000141001GV00050391)FROM BEKKERSDAL MAIN RANK KHOMO-EA-HLABA STREET, LOAD, TURN LEFT INTO R28 PROCEED, PROCEED PAST SIMUNYE SETTLEMENT, PROCEED TO FOUR WAY STOP, DROP OFF AND LOAD THEN TURN LEFT INTO N12, THEN TURN RIGHT INTO A PRIVATE ROAD LEADING STRAIGHT TO WESTERN AREAS MINE TAXI RANK, DROP OFF AND LOAD AND RETURN THE SAME ROUTE
- 7.1.1.1 BEKKERSDAL MAIN TAXI RANK KHOMO-EA-HLABA (Origin), WESTONARIA MAIN TAXI RANK (EDWARD STREET) (Destination) - GPWRDMGWTS0505(1000141001GU00050392)FROM BEKKERSDAL MAIN TAXI RANK, LOAD, TURN RIGHT INTO KHOMO-EA-HLABA STREET, PROCEED AND TURN LEFT INTO R28, PROCEED AND TURN RIGHT INTO VAN DER BEIJL STREET. DROP OFF AND PICK UP, PROCEED TO GRINAKER, DROP OFF AND PICK UP, 21

THEN TURN LEFT TO RAILWAY CROSSING, THEN TURN RIGHT INTO INDUSTRIAL AREA INTO DARFCALL STREET, PROCEED AND TURN LEFT INTO EDWARD AVENUE, PROCEED AND TURN RIGHT INTO THE WESTONARIA EDWARD STREET TAXI RANK. DROP OFF AND LOAD.

RETURN THE SAM EROUTE

ALTERNATIVELY: FROM R28, DROP OFF AT REAKAGA ROAD, PROCEED AND TURN BACK INTO EDWARD STREET, PROCEED ON EDWARD AND DROP OFF ALONG THE ROAD, PROCEED UNTIL YOU EBTER THE WESTONARION EDWARD STREET TAXI RANK

RETURN: TURN RIGHT INTO FORBES STREET, TURN LEFT INTO BOTHA STREET, TURN RIGHT INTO EDWARD STREET, AND PROCEED THROUGH THE SAME ROUTE TO BEKKERSDAL MAIN TAXI RANK.

- 7.1.1.1 BEKKERSDAL MAIN TAXI RANK KHOMO-EA-HLABA (Origin), CARLETONVILLE MAIN TAXI RANK (Destination) -GPWRDMGWTS0529(10001410000M10050393)FROM BEKKERSDAL TAXI RANK ON KHOMO-EA-HLABA STREET, LOAD, TURN LEFT INTO R28, PROCEED PAST SIMUNYE SETTLEMENT UNTIL FOURWAY STOP (JOHANNESBURG-POTCHEFSTROOM). TURN RIGHT INTO N12 WEST, PROCEED AND TURN RIGHT INTO R501, PROCEED TO COROBRICK, DROP OFF, PROCEED TO EAST-DRIEFONTEIN ROAD, DROP OFF, PROCEED TO WEST-DRIEFONTEIN ROAD, DROP OFF, PROCEED TO FOURWAY STOP, TURN RIGHT INTO AGNEW ROAD, PROCEED OVER RAILWAY LINE INTO AGATE STREET, PROCEED PASS ANNAN ROAD, THEN TURN INTO ONXY AVENUE, AND THEN TURN LEFT INTO CARLETONVILLE TAXI RANK, DROP OFF AND LOAD AND BACK THE SAME ROUTE
- 7.1.1.1 BEKKERSDAL MAIN TAXI RANK KHOMO-EA-HLABA (Origin), JOHANNESBURG WANDERES MAIN RANK (Destination) - GPWRDMGWTS0524(1000141001H600050394)FROM BEKKERSDAL TAXI RANK, LOAD, PROCEED INTO KHOMO-EA-HLABA STREET, PROCEED PASS BEKKERSDAL WEST CLINIC UNTIL STOP SIGN, TURN RIGHT INTO R28. AT THE FOUR-WAY STOP, TURN LEFT INTO N12, PROCEED PASS ZUURBEKOM GARAGE, DROP OFF AND PICK UP, PROCEED TO LENZ N12 ROBOT, DROP OFF ALONG THE ROAD, PROCEED PASS THE SOWETO TURN-OFF, PROCEED ON N12, TURN LEFT INTO M2 EAST AND THEN TURN INTO RISSIK STREET. TURN RIGHT INTO BREE STREET AND THEN TURN LEFT INTO WANDERERS STREET, PROCEED AND ENTER WANDERES TAXI RANK. DROP OFF AND LOAD AND BACK THE SAME ROUTE.
- 7.1.1.2 BEKKERSDAL MAIN TAXI RANK KHOMO-EA-HLABA (Origin), MACHAENENG TAXI RANK (Destination) -GPWRDMGWTS0547(1000141001H800050395)FROM BEKKERSDAL TAXI RANK, LOAD, TURN LEFT INTO KHOMO-EA-HLABA STREET, PROCEED AND TURN LEFT INTO R28 TO VEREENIGING, PROCEED AND PASS THE JHB-POTCH FOUR-WAY STOP. PROCEED ON R28 AND TURN LEFT INTO GOLDEN HIGHWAY, AND TURN RIGHT INTO EVATON. COLLECT HAWKERS FROM THE FOLLOWING ADDRESS – 293 AVENDAL RD, 276 BATES ROAD, 293 WEST ROAD, 380 AVONDAL ROAD, 277 AVONDAL RD BACK THE SAME ROUTE
- 7.1.1.2 BEKKERSDAL MAIN TAXI RANK KHOMO-EA-HLABA (Origin), RANDFONTEIN STATION MAIN TAXI RANK (Destination) - GPWRDMGWTS0525(1000141001G110050398)FROM KHOMO-EA-HLABA STREET, LOAD, TURN RIGHT INTO R28 TO RANDFONTEIN, PROCEED TO PELZVALLEY ROAD, DROP OFF AND PICK UP ALONG THE ROAD, PROCEED TO SEGAETSHO ROAD, DROP OFF AND PICK UP, PROCEED TO NGQONYELA STREET, DROP OFF AND PICK UP, PROCEED TO FOUR WAY STOP, DROP OFF, PROCEED TO RANDFONTEIN MAIN REEF ROAD, TURN LEFT INTO TWEEDE STREET, AND TURN RIGHT INTO VILLAGE STREET, DROP OFF, PROCEED TO SUTHERLAND STREET, TURN LEFT AND ENTER RANDFONTEIN STATION MAIN TAXI RANK, DROP OFF AND LOAD AND RETURN SAME ROUTE.
- 7.1.1.2 WESTONARIA MAIN TAXI RANK (FORGES STREET) (Origin), RANDFONTEIN STATION MAIN TAXI RANK (Destination) - GPWRDMGWTS0501(1001GT1001G110050397)FROM WESTONARIA FORBES STREET MAIN TAXI RANK, LOAD, PROCEED INTO FORBES STREET, PROCEED INTO BOTHA STREET, PROCEED TO EDWARD STREET, PROCEED INTO R28, DROP-OFF AND LOAD NEXT TO SEGAETSHO ROAD, PROCEED TO NGQONYELA STREET, DROP -OFF AND PICK UP, PROCEED TO FOUR WAYS STOP, DROP OFF, PROCEED TO RANDFONTEIN MAIN REEF ROAD AND THEN TURN LEFT INTO TWEEDE STREET, TURN RIGHT INTO VILLAGE STREET, DROP OFF, PROCEED TO SUTHERLAND STREET, TURN RIGHT INTO RANDFONTEIN STATION MAIN TAXI RANK, DROP OFF AND LOAD. RETURN THE SAME ROUTE
- 7.1.1.2 WESTONARIA MAIN TAXI RANK (DAVIES STREET) (Origin), LEEUDOORN MINE TAXI RANK (Destination) -GPWRDMGWTS0512(1000VO1001GY00050399)FROM WESTONARIA DAVIES STREET MAIN RANK, LOAD, TURN LEFT INTO PRESIDENT STEIN STREET, PROCEED AND TURN RIGHT INTO VAN BIEBEEK STREET, TURN RIGHT INTO JAN BLIGNAUT ROAD, PROCEED AND JOIN N12 LEADING TO POTCEFSTROOM, THEN TURN LEFT INTO A PRIVATE ROAD, DROP OFF AND LOAD, PROCEED PASS GLENHARVIE, THEN TURN RIGHT INTO A PRIVATE ROAD LEADING TO LEEUDORN MINE TAXI RANK, DROP OFF AND LOAD AND RETURN THE SAME ROUTE

- 7.1.1.2 WESTONARIA MAIN TAXI RANK (DAVIES STREET) (Origin), POORTJIE MAIN TAXI RANK (Destination) -GPWRDMGWTS0515(1000VO1001H000050400)FROM WESTONARIA DAVIES STREET RANK, LOAD, PROCEED INTO PRESIDENT STREET, PROCEED INTO NEPTUNUS STREET, THEN TURN RIGHT INTO R28, PROCEED PASS FOUR WAY STOP, ALONG R28 DROP OFF, PROCEED TO ENGEN GARAGE DROP OFF AND PICK UP, PROCEED TO JACHFONTEIN, DROP OFF AND PICK UP, PROCEED AND TURN LEFT INTO A ROAD LEADING TO POORTJIE MAIN RANK, DROP OFF AND LOAD AND RETURN THE SAME ROUTE
- 7.1.1.2 WESTONARIA MAIN TAXI RANK (DAVIES STREET) (Origin), ELISBURG MINE TAXI RANK (Destination) -GPWRDMGWTS0509(1000VO1001GW00050402)FROM WESTONARIA DAVIES STREET RANK, LOAD, PROCEED INTO PRESIDENT STREET, PROCEED INTO VAN RIEBEECK STREET, PROCEED INTO NEPTUNUS STREET, THEN TURN RIGHT INTO R28, PROCEED PASS FOUR WAY STOP, DROP OFF AND PICK UP ALONG R28, PROCEED INTO R28 ROAD LEADING TO VEREENIGING, THEN TURN RIGHT INTO A PRIVATE ROAD PASSING HILLSHAVEN, DROP OFF AND PICK UP, THEN PROCEED INTO D1520 ROAD, TURN LEFT INTO A PRIVATE ROAD LEADING TO ELISBURG MINE TAXI RANK. DROP OFF AND LOAD AND RETURN THE SAME ROUTE.
- 7.1.1.2 BEKKERSDAL MAIN TAXI RANK KHOMO-EA-HLABA (Origin), WESTERN AREAS MINE MAIN TAXI RANK (Destination) - GPWRDMGWTS0538(1000VO1001GV00050401)FROM BEKKERSDAL MAIN TAXI RANK, LOAD, TURN LEFT INTO KHOMO-EA-HLABA STREET, TURN LEFT INTO R28, PROCEED PAST SIMUNYE SETTLEMENT, TURN LEFT INTO N12, THEN TURN RIGHT INTO PRIVATE ROAD LEADING TO WESTERN AREAS MINE TAXI RANK, DROP OFF AND LOAD. AND RETURN THE SAME ROUTE
- 7.1.1.2 WESTONARIA MAIN TAXI RANK (DAVIES STREET) (Origin), KLOOF MINE TAXI RANK (Destination) -GPWRDMGWTS0510(1000VO1001GX00050404)FROM WESTONARIA DAVIES STREET TAXI RANK, LOAD, TURN LEFT INTO PRESIDENT STYN STREET, TURN RIGHT INTO VAN RIEBEECK STREET, TURN RIGHT INTO JAN BLIGNAUT STREET, THEN TURN RIGHT INTO N12 LEADING TO POTCHEFSTROOM, THEN TURN LEFT INTO A PRIVATE ROAD, DROP OFF AND PICK UP, TURN LEFT INTO BURNSKLOOF DRIVE, DROP OFF NEXT TO TOTAL GARAGE, PROCEED AND TURN LEFT INTO WATERKLOOF STREET, PROCEED PASS FOURWAY STOP, TURN RIGHT INTO BLOMSKLOOF DRIVE, PROCEED AND DROP OFF AND PICK UP AT SPAR, PROCEED AND TURN RIGHT INTO DE VILLIERSKLOOF STREET, DROP OFF, PROCEED AND TURN LEFT INTO PROTEA AVENUE, DROP OFF, TURN BACK AT PINE STREET AND RETURN ALONG PROTEA AVENUE, TURN LEFT INTO GLENHARVIE ROAD, PROCEED PASS KLOOF MINE MAIN OFFICES, PROCEED AND TURN LEFT NEXT TO THE KLOOF OLD POST OFFICES, PROCEED AND TURN RIGHT INTO THE MINE MAIN GATE, PROCEED INTO THE MINE TAXI RANK, DROP OFF AND LOAD.RETURN THE SAME ROUTE
- 7.1.1.2 WESTONARIA MAIN TAXI RANK (DAVIES STREET) (Origin), LENASIA & BARA STATION MAIN TAXI RANK (TRADE ROUTE MALL) (Destination) - GPWRDMGWTS0522(1000VO1001H300050403)FROM WESTONARIA DAVIES STREET RANK, LOAD, PROCEED INTO PRESIDENT STREET, PROCEED INTO VAN RIEBEECK STREET, PROCEED INTO NEPUTUNUS STREET, TURN RIGHT INTO R28, THEN LEFT INTO N12, PROCEED TO ZUURBEKOM GARAGE, DROP OFF AND LOAD, PROCEED INTO R558, LEADING TO LENASIA, PROCEED OVER THE RAILWAY CROSSING, PROCEED TO TRADE ROUTE MALL MAIN RANK, DROP OFF BACK, RETURN BACK TO N12 LEADING TO JOHANNESBURG, THEN TURN LEFT INTO OLD POTCHEFSTROOM ROAD, PROCEED TO PROTEA GARDEN MALL, DROP OFF, PROCEED TO MOROKA POLICE STATION, DROP OFF ALONG THE ROAD, PROCEED TO PIMVILLE, DROP OFF ALONG THE ROAD, PROCEED TO BARAGWANATH TAXI RANK, DROP OFF AND LOAD. AND RETURN THE SAME ROUTE
- 7.1.1.2 WESTONARIA MAIN TAXI RANK (DAVIES STREET) (Origin), VENTERSPOST AND TOWNSHIP PICK UP POINT NEXT TO POST OFFICE (Destination) - GPWRDMGWTS0520(1001GU1001H100050406)FROM WESTONARIA FORBES RANK, LOAD, TURN LEFT INTO FORBES STREET, THEN LEFT INTO CONDRINGTON STREET, THEN RIGHT OVER THE RAILWAY CROSSING, PROCEED AND TURN LEFT INTO VANDERBIJL STREET, PROCEED STRAIGHT TO VENTERPOST MINE, DROP OFF AND LOAD, THEN PROCEED TO VENTERPOST TOWNSHIP, DROP OFF AND LOAD.

AND RETURN THE SAME ROUTE.

7.1.1.3 WESTONARIA MAIN TAXI RANK (EDWARD STREET) (Origin), COOKE 3 MINE TAXI RANK (Destination) -GPWRDMGWTS0527(1001GU1001HB10050405)FROM WESTONARIA EDWARD STREET MAIN TAXI RANK, LOAD, TURN RIGHT FORBES STREET, PROCEED AND TURN LEFT INTO VAN REEBIEK STREET, TURN LEFT INTO NEPTUNUS STREET, TURN RIGHT INTO R28, TURN LEFT INTO N12, PROCEED PASS SIMUNYE EXT 4, TURN LEFT INTO COOK SECTION PRIVATE RD, PROCEED ACROSS RAILWAY LINE, PROCEED AND ENTER COOK 3 MINE TAXI RANK, DROP OFF AND LOAD. RETURN THE SAME ROUTE

- 7.1.1.3 WESTONARIA MAIN TAXI RANK (DAVIES STREET) (Origin), CARLETONVILLE MAIN TAXI RANK (Destination) -GPWRDMGWTS0528(1000VO10000M10051617)FROM DAVIES STREET TAXI RANK, LOAD, PROCEED INTO ALLEN STREET, TURN RIGHT INTO BOTHA STREET, TURN LEFT INTO LIBANON GOLD MINE PRIVATE ROAD, THEN TURN RIGHT INTO N12 (JOHANNESBURG-POTCHEFSTROOM ROAD), THEN TURN RIGHT INTO R501, PROCEED PASS COROBRICK, DROP OFF, PROCEED TO EAST-DRIEFONTEIN ROAD, DROP OFF, PROCEED TO WEST-DRIEFONTEIN ROAD, DROP OFF, PROCEED TO FOUR WAY STOP, TURN INTO AGNEW STREET, PROCEED OVER RAILWAY LINE INTO AGATE STREET,PROCEED PASS ANNAN ROAD, THEN TURN INTO ONYX AVENUE, THEN TURN LEFT INTO CARLETONVILLE TAXI RANK, DROP OFF AND LOAD. AND BACK SAME ROUTE.
- 7.1.1.3 WESTONARIA MAIN TAXI RANK (DAVIES STREET) (Origin), RANDFONTEIN STATION MAIN TAXI RANK (Destination) - GPWRDMGWTS0526(1001GT1001G110050407)FROM FORBES STREET TAXI RANK, LOAD, PROCEED INTO FORBES STREET, PROCEED INTO BOTHA STREET, PROCEED UP TO EDWARDS STREET, TURN RIGHT INTO R28, PROCEED TO PEZVALLEY ROAD, DROP OFF, PROCEED TO SEGAETSHO ROAD DROP OFF, PROCEED TO NGQONYELA STREET, DROP OFF, PROCEED TO FOUR-WAY STOP, DROP OFF, PROCEED TO MAIN REEF ROAD IN RANDFONTEIN, TURN LEFT INTO TWEEDE STREET, TURN RIGHT INTO VILLAGE STREET, DROP OFF, PROCEED TO SUTHERLAND STREET, TURN LEFT INTO RANDFONTEIN STATION TAXI RANK, DROP OFF AND LOAD AND RETURN THE SAME ROUTE.
- 7.1.1.3 BEKKERSDAL MAIN TAXI RANK KHOMO-EA-HLABA (Origin), LEEUDOORN MINE TAXI RANK (Destination) -GPWRDMGWTS0511(1001H51001GY00051613)FROM BEKKERSDAL MAIN TAXI RANK, LOAD, TURN RIGHT INTO KHOMO-EA-HLABA STREET, PROCEED TO R28 ROAD, TURN LEFT INTO R28, THEN TURN RIGHT INTO N12, LEADING TO POTCHEFSTROOM, THEN TURN LEFT INTO A PRIVATE ROAD, DROP OFF AND LOAD, PROCEED PASS GLENHARVIE, THEN TURN RIGHT INTO A PRIVATE ROAD LEADING TO LEEUDORN MINE TAXI RANK DROP OFF AND LOAD AND RETURN THE SAME ROUTE.
- 7.1.1.3 WESTONARIA MAIN TAXI RANK (DAVIES STREET) (Origin), LIBANON MINE TAXI RANK (Destination) -GPWRDMGWTS0514(1000VO1001GZ00051614)FROM WESTONARIA DAVIES STREET TAXI RANK, LOAD, TURN LEFT INTO PRESIDENT STYN STREET, TURN RIGHT INTO BOTHA STREET WHICH JOINS BRIDGES STREET, THEN PROCEED STRAIGHT TO LIBANON MINE TAXI RANK. DROP OFF AND LOAD. AND RETURN THE SAME ROUTE

1) AOGPGP0110033 2) L E KALI 6412235838084 1	3) 17 THORP STREET, WESTONAREA, JOHANNESBURG, 1779 GREATER WESTONARIA TRANSPORT SERVICES
4) not available New OL	5) 1 x 14 (Seating)
6)	Gazette Number: WR30 (18 Apr 2012)

7.1.) Proposed List of Routes

7.1.1.) Minibus taxi-type service

- 7.1.1.1. WESTONARIA MAIN TAXI RANK (DAVIES STREET) (Origin), LIBANON MINE TAXI RANK (Destination) -GPWRDMGWTS0514(1000VO1001GZ00051614)FROM WESTONARIA DAVIES STREET TAXI RANK, LOAD, TURN LEFT INTO PRESIDENT STYN STREET, TURN RIGHT INTO BOTHA STREET WHICH JOINS BRIDGES STREET, THEN PROCEED STRAIGHT TO LIBANON MINE TAXI RANK. DROP OFF AND LOAD. AND RETURN THE SAME ROUTE
- 7.1.1.2. BEKKERSDAL MAIN TAXI RANK KHOMO-EA-HLABA (Origin), LEEUDOORN MINE TAXI RANK (Destination) -GPWRDMGWTS0511(1001H51001GY00051613)FROM BEKKERSDAL MAIN TAXI RANK, LOAD, TURN RIGHT INTO KHOMO-EA-HLABA STREET, PROCEED TO R28 ROAD, TURN LEFT INTO R28, THEN TURN RIGHT INTO N12, LEADING TO POTCHEFSTROOM, THEN TURN LEFT INTO A PRIVATE ROAD, DROP OFF AND LOAD, PROCEED PASS GLENHARVIE, THEN TURN RIGHT INTO A PRIVATE ROAD LEADING TO LEEUDORN MINE TAXI RANK DROP OFF AND LOAD AND RETURN THE SAME ROUTE.
- 7.1.1.3. WESTONARIA MAIN TAXI RANK (DAVIES STREET) (Origin), RANDFONTEIN STATION MAIN TAXI RANK (Destination) - GPWRDMGWTS0526(1001GT1001G110050407)FROM FORBES STREET TAXI RANK, LOAD, PROCEED INTO FORBES STREET, PROCEED INTO BOTHA STREET, PROCEED UP TO EDWARDS STREET, TURN RIGHT INTO R28, PROCEED TO PEZVALLEY ROAD, DROP OFF, PROCEED TO SEGAETSHO ROAD DROP OFF, PROCEED TO NGQONYELA STREET, DROP OFF, PROCEED TO FOUR-WAY STOP, DROP OFF, PROCEED TO MAIN REEF ROAD IN RANDFONTEIN, TURN LEFT INTO TWEEDE STREET, TURN RIGHT INTO VILLAGE STREET, DROP OFF, PROCEED TO SUTHERLAND STREET, TURN LEFT INTO RANDFONTEIN STATION TAXI RANK, DROP OFF AND LOAD AND RETURN THE SAME ROUTE.
- 7.1.1.4. WESTONARIA MAIN TAXI RANK (DAVIES STREET) (Origin), CARLETONVILLE MAIN TAXI RANK (Destination) -GPWRDMGWTS0528(1000VO10000M10051617)FROM DAVIES STREET TAXI RANK, LOAD, PROCEED INTO ALLEN STREET, TURN RIGHT INTO BOTHA STREET, TURN LEFT INTO LIBANON GOLD MINE PRIVATE ROAD, THEN TURN RIGHT INTO N12 (JOHANNESBURG-POTCHEFSTROOM ROAD), THEN TURN RIGHT INTO R501,

PROCEED PASS COROBRICK, DROP OFF, PROCEED TO EAST-DRIEFONTEIN ROAD, DROP OFF, PROCEED TO WEST-DRIEFONTEIN ROAD, DROP OFF, PROCEED TO FOUR WAY STOP, TURN INTO AGNEW STREET, PROCEED OVER RAILWAY LINE INTO AGATE STREET, PROCEED PASS ANNAN ROAD, THEN TURN INTO ONYX AVENUE, THEN TURN LEFT INTO CARLETONVILLE TAXI RANK, DROP OFF AND LOAD. AND BACK SAME ROUTE.

- 7.1.1.5. WESTONARIA MAIN TAXI RANK (DAVIES STREET) (Origin), VENTERSPOST AND TOWNSHIP PICK UP POINT NEXT TO POST OFFICE (Destination) - GPWRDMGWTS0520(1001GU1001H100050406)FROM WESTONARIA FORBES RANK, LOAD, TURN LEFT INTO FORBES STREET, THEN LEFT INTO CONDRINGTON STREET, THEN RIGHT OVER THE RAILWAY CROSSING, PROCEED AND TURN LEFT INTO VANDERBIJL STREET, PROCEED STRAIGHT TO VENTERPOST MINE, DROP OFF AND LOAD, THEN PROCEED TO VENTERPOST TOWNSHIP, DROP OFF AND LOAD. AND RETURN THE SAME ROUTE.
- 7.1.1.6. WESTONARIA MAIN TAXI RANK (DAVIES STREET) (Origin), KLOOF MINE TAXI RANK (Destination) -GPWRDMGWTS0510(1000VO1001GX00050404)FROM WESTONARIA DAVIES STREET TAXI RANK, LOAD, TURN LEFT INTO PRESIDENT STYN STREET, TURN RIGHT INTO VAN RIEBEECK STREET, TURN RIGHT INTO JAN BLIGNAUT STREET, THEN TURN RIGHT INTO N12 LEADING TO POTCHEFSTROOM, THEN TURN LEFT INTO A PRIVATE ROAD, DROP OFF AND PICK UP, TURN LEFT INTO BURNSKLOOF DRIVE, DROP OFF NEXT TO TOTAL GARAGE, PROCEED AND TURN LEFT INTO WATERKLOOF STREET, PROCEED PASS FOURWAY STOP, TURN RIGHT INTO BLOMSKLOOF DRIVE, PROCEED AND DROP OFF AND PICK UP AT SPAR, PROCEED AND TURN RIGHT INTO DE VILLIERSKLOOF STREET, DROP OFF, PROCEED AND TURN LEFT INTO PROTEA AVENUE, DROP OFF, TURN BACK AT PINE STREET AND RETURN ALONG PROTEA AVENUE, TURN LEFT INTO GLENHARVIE ROAD, PROCEED PASS KLOOF MINE MAIN OFFICES, PROCEED AND TURN LEFT NEXT TO THE KLOOF OLD POST OFFICES, PROCEED AND TURN RIGHT INTO THE MINE MAIN GATE, PROCEED INTO THE MINE TAXI RANK, DROP OFF AND LOAD.RETURN THE SAME ROUTE
- 7.1.1.7. WESTONARIA MAIN TAXI RANK (EDWARD STREET) (Origin), COOKE 3 MINE TAXI RANK (Destination) -GPWRDMGWTS0527(1001GU1001HB10050405)FROM WESTONARIA EDWARD STREET MAIN TAXI RANK, LOAD, TURN RIGHT FORBES STREET, PROCEED AND TURN LEFT INTO VAN REEBIEK STREET, TURN LEFT INTO NEPTUNUS STREET, TURN RIGHT INTO R28, TURN LEFT INTO N12, PROCEED PASS SIMUNYE EXT 4, TURN LEFT INTO COOK SECTION PRIVATE RD, PROCEED ACROSS RAILWAY LINE, PROCEED AND ENTER COOK 3 MINE TAXI RANK, DROP OFF AND LOAD. RETURN THE SAME ROUTE
- 7.1.1.8. WESTONARIA MAIN TAXI RANK (DAVIES STREET) (Origin), LENASIA & BARA STATION MAIN TAXI RANK (TRADE ROUTE MALL) (Destination) GPWRDMGWTS0522(1000VO1001H300050403)FROM WESTONARIA DAVIES STREET RANK, LOAD, PROCEED INTO PRESIDENT STREET, PROCEED INTO VAN RIEBEECK STREET, PROCEED INTO NEPUTUNUS STREET, TURN RIGHT INTO R28, THEN LEFT INTO N12, PROCEED TO ZUURBEKOM GARAGE, DROP OFF AND LOAD, PROCEED INTO R558, LEADING TO LENASIA, PROCEED OVER THE RAILWAY CROSSING, PROCEED TO TRADE ROUTE MALL MAIN RANK, DROP OFF BACK, RETURN BACK TO N12 LEADING TO JOHANNESBURG, THEN TURN LEFT INTO OLD POTCHEFSTROOM ROAD, PROCEED TO PROTEA GARDEN MALL, DROP OFF, PROCEED TO MOROKA POLICE STATION, DROP OFF ALONG THE ROAD, PROCEED TO PROTED TO PIMVILLE, DROP OFF ALONG THE ROAD, PROCEED TO BARAGWANATH TAXI RANK, DROP OFF AND LOAD. AND RETURN THE SAME ROUTE
- 7.1.1.9. WESTONARIA MAIN TAXI RANK (DAVIES STREET) (Origin), ELISBURG MINE TAXI RANK (Destination) -GPWRDMGWTS0509(1000VO1001GW00050402)FROM WESTONARIA DAVIES STREET RANK, LOAD, PROCEED INTO PRESIDENT STREET, PROCEED INTO VAN RIEBEECK STREET, PROCEED INTO NEPTUNUS STREET, THEN TURN RIGHT INTO R28, PROCEED PASS FOUR WAY STOP, DROP OFF AND PICK UP ALONG R28, PROCEED INTO R28 ROAD LEADING TO VEREENIGING, THEN TURN RIGHT INTO A PRIVATE ROAD PASSING HILLSHAVEN, DROP OFF AND PICK UP, THEN PROCEED INTO D1520 ROAD, TURN LEFT INTO A PRIVATE ROAD LEADING TO ELISBURG MINE TAXI RANK. DROP OFF AND LOAD AND RETURN THE SAME ROUTE.
- 7.1.1.1 WESTONARIA MAIN TAXI RANK (DAVIES STREET) (Origin), LEEUDOORN MINE TAXI RANK (Destination) -GPWRDMGWTS0512(1000VO1001GY00050399)FROM WESTONARIA DAVIES STREET MAIN RANK, LOAD, TURN LEFT INTO PRESIDENT STEIN STREET, PROCEED AND TURN RIGHT INTO VAN BIEBEEK STREET, TURN RIGHT INTO JAN BLIGNAUT ROAD, PROCEED AND JOIN N12 LEADING TO POTCEFSTROOM, THEN TURN LEFT INTO A PRIVATE ROAD, DROP OFF AND LOAD, PROCEED PASS GLENHARVIE, THEN TURN RIGHT INTO A PRIVATE ROAD LEADING TO LEEUDORN MINE TAXI RANK, DROP OFF AND LOAD AND RETURN THE SAME ROUTE
- 7.1.1.1 WESTONARIA MAIN TAXI RANK (DAVIES STREET) (Origin), POORTJIE MAIN TAXI RANK (Destination) -

GPWRDMGWTS0515(1000VO1001H000050400)FROM WESTONARIA DAVIES STREET RANK, LOAD, PROCEED INTO PRESIDENT STREET, PROCEED INTO NEPTUNUS STREET, THEN TURN RIGHT INTO R28, PROCEED PASS FOUR WAY STOP, ALONG R28 DROP OFF, PROCEED TO ENGEN GARAGE DROP OFF AND PICK UP, PROCEED TO JACHFONTEIN, DROP OFF AND PICK UP, PROCEED AND TURN LEFT INTO A ROAD LEADING TO POORTJIE MAIN RANK, DROP OFF AND LOAD AND RETURN THE SAME ROUTE

- 7.1.1.1 BEKKERSDAL MAIN TAXI RANK KHOMO-EA-HLABA (Origin), WESTERN AREAS MINE MAIN TAXI RANK (Destination) - GPWRDMGWTS0538(1000VO1001GV00050401)FROM BEKKERSDAL MAIN TAXI RANK, LOAD, TURN LEFT INTO KHOMO-EA-HLABA STREET, TURN LEFT INTO R28, PROCEED PAST SIMUNYE SETTLEMENT, TURN LEFT INTO N12, THEN TURN RIGHT INTO PRIVATE ROAD LEADING TO WESTERN AREAS MINE TAXI RANK, DROP OFF AND LOAD. AND RETURN THE SAME ROUTE
- 7.1.1.1 WESTONARIA MAIN TAXI RANK (FORGES STREET) (Origin), RANDFONTEIN STATION MAIN TAXI RANK (Destination) - GPWRDMGWTS0501(1001GT1001G110050397)FROM WESTONARIA FORBES STREET MAIN TAXI RANK, LOAD, PROCEED INTO FORBES STREET, PROCEED INTO BOTHA STREET, PROCEED TO EDWARD STREET, PROCEED INTO R28, DROP-OFF AND LOAD NEXT TO SEGAETSHO ROAD, PROCEED TO NGQONYELA STREET, DROP -OFF AND PICK UP, PROCEED TO FOUR WAYS STOP, DROP OFF, PROCEED TO RANDFONTEIN MAIN REEF ROAD AND THEN TURN LEFT INTO TWEEDE STREET, TURN RIGHT INTO VILLAGE STREET, DROP OFF, PROCEED TO SUTHERLAND STREET, TURN RIGHT INTO RANDFONTEIN STATION MAIN TAXI RANK, DROP OFF AND LOAD. RETURN THE SAME ROUTE
- 7.1.1.1 BEKKERSDAL MAIN TAXI RANK KHOMO-EA-HLABA (Origin), RANDFONTEIN STATION MAIN TAXI RANK (Destination) - GPWRDMGWTS0525(1000141001G110050398)FROM KHOMO-EA-HLABA STREET, LOAD, TURN RIGHT INTO R28 TO RANDFONTEIN, PROCEED TO PELZVALLEY ROAD, DROP OFF AND PICK UP ALONG THE ROAD, PROCEED TO SEGAETSHO ROAD, DROP OFF AND PICK UP, PROCEED TO NGQONYELA STREET, DROP OFF AND PICK UP, PROCEED TO FOUR WAY STOP, DROP OFF, PROCEED TO RANDFONTEIN MAIN REEF ROAD, TURN LEFT INTO TWEEDE STREET, AND TURN RIGHT INTO VILLAGE STREET, DROP OFF, PROCEED TO SUTHERLAND STREET, TURN LEFT AND ENTER RANDFONTEIN STATION MAIN TAXI RANK, DROP OFF AND LOAD AND RETURN SAME ROUTE.
- 7.1.1.1 BEKKERSDAL MAIN TAXI RANK KHOMO-EA-HLABA (Origin), MACHAENENG TAXI RANK (Destination) -GPWRDMGWTS0547(1000141001H800050395)FROM BEKKERSDAL TAXI RANK, LOAD, TURN LEFT INTO KHOMO-EA-HLABA STREET, PROCEED AND TURN LEFT INTO R28 TO VEREENIGING, PROCEED AND PASS THE JHB-POTCH FOUR-WAY STOP. PROCEED ON R28 AND TURN LEFT INTO GOLDEN HIGHWAY, AND TURN RIGHT INTO EVATON. COLLECT HAWKERS FROM THE FOLLOWING ADDRESS – 293 AVENDAL RD, 276 BATES ROAD, 293 WEST ROAD, 380 AVONDAL ROAD, 277 AVONDAL RD BACK THE SAME ROUTE
- 7.1.1.1 BEKKERSDAL MAIN TAXI RANK KHOMO-EA-HLABA (Origin), JOHANNESBURG WANDERES MAIN RANK (Destination) - GPWRDMGWTS0524(1000141001H600050394)FROM BEKKERSDAL TAXI RANK, LOAD, PROCEED INTO KHOMO-EA-HLABA STREET, PROCEED PASS BEKKERSDAL WEST CLINIC UNTIL STOP SIGN, TURN RIGHT INTO R28. AT THE FOUR-WAY STOP, TURN LEFT INTO N12, PROCEED PASS ZUURBEKOM GARAGE, DROP OFF AND PICK UP, PROCEED TO LENZ N12 ROBOT, DROP OFF ALONG THE ROAD, PROCEED PASS THE SOWETO TURN-OFF, PROCEED ON N12, TURN LEFT INTO M2 EAST AND THEN TURN INTO RISSIK STREET. TURN RIGHT INTO BREE STREET AND THEN TURN LEFT INTO WANDERERS STREET, PROCEED AND ENTER WANDERES TAXI RANK. DROP OFF AND LOAD AND BACK THE SAME ROUTE.
- 7.1.1.1 BEKKERSDAL MAIN TAXI RANK KHOMO-EA-HLABA (Origin), CARLETONVILLE MAIN TAXI RANK (Destination) -GPWRDMGWTS0529(10001410000M10050393)FROM BEKKERSDAL TAXI RANK ON KHOMO-EA-HLABA STREET, LOAD, TURN LEFT INTO R28, PROCEED PAST SIMUNYE SETTLEMENT UNTIL FOURWAY STOP (JOHANNESBURG-POTCHEFSTROOM). TURN RIGHT INTO N12 WEST, PROCEED AND TURN RIGHT INTO R501, PROCEED TO COROBRICK, DROP OFF, PROCEED TO EAST-DRIEFONTEIN ROAD, DROP OFF, PROCEED TO WEST-DRIEFONTEIN ROAD, DROP OFF, PROCEED TO FOURWAY STOP, TURN RIGHT INTO AGNEW ROAD, PROCEED OVER RAILWAY LINE INTO AGATE STREET, PROCEED PASS ANNAN ROAD, THEN TURN INTO ONXY AVENUE, AND THEN TURN LEFT INTO CARLETONVILLE TAXI RANK, DROP OFF AND LOAD AND BACK THE SAME ROUTE
- 7.1.1.1 BEKKERSDAL MAIN TAXI RANK KHOMO-EA-HLABA (Origin), WESTONARIA MAIN TAXI RANK (EDWARD STREET) (Destination) - GPWRDMGWTS0505(1000141001GU00050392)FROM BEKKERSDAL MAIN TAXI RANK, LOAD, TURN RIGHT INTO KHOMO-EA-HLABA STREET, PROCEED AND TURN LEFT INTO R28, PROCEED AND TURN RIGHT INTO VAN DER BEIJL STREET. DROP OFF AND PICK UP, PROCEED TO GRINAKER, DROP OFF AND PICK UP, THEN TURN LEFT TO RAILWAY CROSSING, THEN TURN RIGHT INTO INDUSTRIAL AREA INTO DARFCALL STREET, PROCEED AND TURN LEFT INTO EDWARD AVENUE, PROCEED AND TURN RIGHT INTO THE

WESTONARIA EDWARD STREET TAXI RANK. DROP OFF AND LOAD.

RETURN THE SAM EROUTE

ALTERNATIVELY: FROM R28, DROP OFF AT REAKAGA ROAD, PROCEED AND TURN BACK INTO EDWARD STREET, PROCEED ON EDWARD AND DROP OFF ALONG THE ROAD, PROCEED UNTIL YOU EBTER THE WESTONARION EDWARD STREET TAXI RANK

RETURN: TURN RIGHT INTO FORBES STREET, TURN LEFT INTO BOTHA STREET, TURN RIGHT INTO EDWARD STREET, AND PROCEED THROUGH THE SAME ROUTE TO BEKKERSDAL MAIN TAXI RANK.

- 7.1.1.1 BEKKERSDAL MAIN TAXI RANK KHOMO-EA-HLABA (Origin), WESTERN AREAS MINE MAIN TAXI RANK (Destination) - GPWRDMGWTS0517(1000141001GV00050391)FROM BEKKERSDAL MAIN RANK KHOMO-EA-HLABA STREET, LOAD, TURN LEFT INTO R28 PROCEED, PROCEED PAST SIMUNYE SETTLEMENT, PROCEED TO FOUR WAY STOP, DROP OFF AND LOAD THEN TURN LEFT INTO N12, THEN TURN RIGHT INTO A PRIVATE ROAD LEADING STRAIGHT TO WESTERN AREAS MINE TAXI RANK, DROP OFF AND LOAD AND RETURN THE SAME ROUTE
- 7.1.1.2 BEKKERSDAL MAIN TAXI RANK KHOMO-EA-HLABA (Origin), LERATON HOSPITAL TAXI RANK (Destination) -GPWRDMGWTS0531(1000141001H910050388)FROM BEKKERSDAL MAIN RANK, LOAD, TURN LEFT INTO KHOMO-EA-HLABA STREET, TURN LEFT INTO PANYA-PANYA STREET, PROCEED TO THE NORTH WEST EXIT, TURN RIGHT INTO THE ROAD BETWEEN R28 & R558, THEN STRAIGHT AND TURN LEFT INTO R559. THEN STRAIGHT AND PASS A FOURWAY STOP, AND LEFT INTO LERATONG HOSPITAL MAIN TAXI RANK, DROP OFF AND LOAD. AND RETURN SAME ROUTE
- 7.1.1.2 BEKKERSDAL MAIN TAXI RANK KHOMO-EA-HLABA (Origin), COOKE 1, 2,3 & DOORNKOP MINE TAXI RANK (Destination) - GPWRDMGWTS0530(1000141001HA10050389)FROM BEKKERSDAL MAIN RANK, LOAD, TURN LEFT INTO KHOMO-EA-HLABA STREET, TURN LEFT INTO PANYA-PANYA STREET, THEN PROCEED TOWARDS THE NORTH-WEST, EXIT INTO THE ROAD BETWEEN R28 & R559, THEN TURN RIGHT INTO COOKE 2 MINE RANK, DROP OFF AND LOAD, PROCEED TO COOKE 3 MINE RANK, DROP OFF AND LOAD,PROCEED TO COOKE 1 MINE RANK, DROP OFF AND LOAD,RETURN BACK TO R559, PROCEED AND TURN LEFT INTO R558, PROCEED AND RETURN THE SAME ROUTE TO BEKKERSDAL
- 7.1.1.2 BEKKERSDAL MAIN TAXI RANK KHOMO-EA-HLABA (Origin), LENASIA & BARA MAIN TAXI RANK (STATRADE ROUTE MALL) (Destination) - GPWRDMGWTS0521(1000141001H200050390)FROM BEKKERSDAL MAIN RANK, RIGHT INTO KHOMO-EA-HLABA STREET, LOAD, THEN TURN LEFT INTO R28, THEN TURN LEFT INTO N12 LEADING TO JOHANNESBURG, THEN TURN RIGHT INTO R558 LEADING TO LENASIA, THEN TURN LEFT AND PROCEED OVER THE RAILWAY CROSSING, PROCEED TO MAIN RANK TRADE ROUTE MALL, DROP OFF, THEN BACK TO N12 LEADING TO JOHANNESBURG, THEN TURN LEFT INTO OLD POTCHEFSTROOM ROAD, STRAIGHT, PASS PROTEA GARDENS MALL, DROP OFF, PROCEED TO MOROKA POLICE STATION, DROP OFF ALONG THE ROAD, PROCEED TO PIMVILLE, DROP OFF, PROCEED TO BARAGWANATH TAXI RANK, DROP OFF AND LOAD AND RETURN THE SAME ROUTE.
- 7.1.1.2 BEKKERSDAL MAIN TAXI RANK KHOMO-EA-HLABA (Origin), VENTERSPOST AND TOWNSHIP PICK UP POINT NEXT TO POST OFFICE (Destination) - GPWRDMGWTS0532(1000141001H100050387)FROM BEKKERSDAL MAIN RANK, LOAD, TURN LEFT INTO KHOMO-EA-HLABA STREET, PROCEED STRAIGHT AND PASS THE R28, TURN RIGHT INTO A ROAD LEADING TO VENTERSPOST, PROCEED AND DROP OFF AT STOP SIGN, TURN RIGHT INTO VENTERSPOST PRIVATE ROAD, PROCEED AND ENTER VENTERSPOST TOWNSHIP TEMPORARY TAXI RANK NEXT TO POST OFFICE, DROP OFF AND LOAD. RETURN BACK THE SAME ROUTE
- 7.1.1.2 BEKKERSDAL MAIN TAXI RANK KHOMO-EA-HLABA (Origin), ELISBURG MINE TAXI RANK (Destination) -GPWRDMGWTS0537(1000141001GW00050386)FROM BEKKERSDAL MAIN RANK, LOAD, TURN LEFT INTO KHOMO-EA-HLABA STREET, PROCEED AND TURN LEFT INTO R28,TURN RIGHT INTO N12, PROCEED STRAIGHT UNTIL TURNING RIGHT INTO ROAD PASSING HILLSHAVEN, TURN LEFT INTO ROAD LEADING TO ELISBURG MINE TAXI RANK, DROP OFF AND LOAD AND RETURN BACK TO BEKKERSDAL PASS WESTONARIA
- 7.1.1.2 BEKKERSDAL MAIN TAXI RANK KHOMO-EA-HLABA (Origin), CARLETONVILLE MAIN TAXI RANK (Destination) -GPWRDMGWTS0535(10001410000M10050385)FROM BEKKERSDAL MAIN RANK, LOAD, TURN LEFT INTO KHOMO-EA-HLABA STREET, PROCEED AND TURN LEFT INTO R28, PROCEED TILL FOUR-WAY STOP (JHB-POTCH), TURN RIGHT INTO N12 WEST, PROCEED AND TURN RIGHT INTO R501, PROCEED UNTIL FOUR-WAY STOP, TURN RIGHT INTO ADNEW STREET, PROCEED OVER RAILWAY LINE INTO AGATE STREET, PROCEED ACROSS ANNAN ROAD, PROCEED INTO ONXY AVENUE, THEN TURN LEFT INTO CARLETONVILLE TAXI RANK, DROP OFF AND LOAD

AND BACK THE SAME ROUTE

- 7.1.1.2 BEKKERSDAL MAIN TAXI RANK KHOMO-EA-HLABA (Origin), KLOOF MINE TAXI RANK (Destination) -GWRDMGWTS0536(1000141001GX00050384)FROM BEKKERSDAL MAIN RANK, LOAD, TURN LEFT INTO KHOMO-EA-HLABA STREET, PROCEED AND TURN LEFT INTO R28, TURN RIGHT INTO N12, THEN TURN LEFT INTO ROAD PASSING GLENHARVIE, THEN TURN LEFT INTO PRIVATE ROAD LEADING STRAIGHT TO KLOOF MINE TAXI RANK, DROP OFF AND LOAD AND RETURN BACK SAME ROUTE
- 7.1.1.2 BEKKERSDAL MAIN TAXI RANK KHOMO-EA-HLABA (Origin), LIBANON MINE TAXI RANK (Destination) -GPWRDMGWTS0534(1000141001GZ00050383)FROM BEKEKRSDAL MAIN RANK, LOAD, TURN LEFT INTO KHOMO-EA-HLABA STREET, PROCEED AND TURN LEFT INTO R28, TURN RIGHT INTO VANDERBIJL STREET, TURN LEFT AND PROCEED OVER RAILWAY LINE, TURN RIGHT INTO BRIDGES STREET, THEN PROCEED STRAIGHT TO LIBANON MINE TAXI RANK, DROP OFF AND LOAD RETURN USING SAME ROUTE BACK TO BEKKERSDAL
- 7.1.1.2 BEKKERSDAL MAIN TAXI RANK KHOMO-EA-HLABA (Origin), LEEUDOORN MINE TAXI RANK (Destination) -GPWRDMGWTS0533(1000141001GY00050382)FROM BEKKERSDAL MAIN RANK, LOAD, TURN LEFT INTO KHOMO-EA-HLABA STREET, PROCEED AND TURN LEFT INTO R28, THEN TURN RIGHT INTO N12, TURN LEFT INTO PRIVATE ROAD PASSING GLENHARVIE, THEN TURN RIGHT INTO LEEUDORN MINE TAXI RANK, DROP OFF AND LOAD. AND RETURN SAME ROUTE
- 7.1.1.2 WESTONARIA MAIN TAXI RANK (DAVIES STREET) (Origin), WESTERN AREAS MINE MAIN TAXI RANK (Destination) - GPWRDMGWTS0508(1000141001GV00050381)FROM WESTONARIA DAVIES STREET RANK, LOAD, PROCEED INTO PRESIDENT STREET, PROCEED INTO VAN RIEBECK STREET, PROCEED INTO NEPTUNUS STREET, THEN TURN RIGHT INTO R28, PROCEED AND TURN LEFT INTO N12, THEN TURN RIGHT INTO A PRIVATE ROAD LEADING STRAIGHT TO WESTERN AREAS MINE TAXI RANK, DROP OFF AND LOAD AND RETURN THE SAME ROUTE.
- 7.1.1.3 BEKKERSDAL MAIN TAXI RANK KHOMO-EA-HLABA (Origin), POORTJIE MAIN TAXI RANK (Destination) -GPWRDMGWTS0516(1000141001H000050380)FROM BEKKERSDAL MAIN RANK KHOMO-EA-HLABA STREET, LOAD, TURN LEFT INTO R28, PROCEED PAST SIMUNYE SETTLEMENT, PROCEED PASS FOUR WAY STOP, PROCEED ALONG R28 TO ENGEN GARAGE, DROP OFF AND PICK UP, THEN PROCEED STRAIGHT ALONG A ROAD LEADING TO VEREENIGING THEN TURN LEFT INTO A ROAD LEADING TO POORTJIE TAXI RANK, DROP OFF AND LOAD AND RETURN THE SAME ROUTE.
- 7.1.1.3 BEKKERSDAL MAIN TAXI RANK KHOMO-EA-HLABA (Origin), ELISBURG MINE TAXI RANK (Destination) -GPWRDMGWTS0518(1000141001GW00050379)FROM BEKKERSDAL MAIN RANK INTO KHOMO-EA-HLABA STREET, LOAD; PROCEED TO R28 ROAD, TURN LEFT INTO R28, THEN PROCEED STRAIGHT AND CROSS THE FOUR WAY STOP, DROP OFF AND PICK UP, THEN TURN RIGHT INTO A ROAD WHICH PASSES HILLSHAVEN, THEN TURN LEFT INTO A ROAD LEADING TOWARD THE MINE AND TURN LEFT INTO A PRIVATE MINE ROAD LEADING TO ELISBURG MINE RANK AND RETURN THE SAME ROUTE
- 7.1.1.3 BEKKERSDAL MAIN TAXI RANK KHOMO-EA-HLABA (Origin), KLOOF MINE TAXI RANK (Destination) -GPWRDMGWTS0519(1001H51001GX00050378)FROM BEKKERSDAL MAIN RANK INTO KHOMO-EA-HLABA STREET, LOAD, TURN LEFT INTO R28, PROCEED PAST SIMUNYE SETTLEMENT INTO FOURWAY STOP, THEN TURN RIGHT INTO N12, PROCEED TILL PROTEA, DROP OFF AND LOAD ALONG THE ROAD, PROCEED TILL LIBANON PRIVATE ROAD, DROP OFF AND PICK UP ALONG THE ROAD, PROCEED AND TURN LEFT INTO GLENHARVIE PRIVATE ROAD, PROCEED AND TURN LEFT INTO BARNSKLOOF DRIVE, DROP OFF AND PICK UP NEXT TO TOTAL GARAGE, PROCEED AND DROP OFF ALONG THE ROAD TILL STOP SIGN, THEN TURN LEFT INTO WATERSKLOOF STREET, PROCEED PASSING FOUR-WAY STOP, TURN RIGHT INTO BLOMSKLOOF STREET, DROP OFF AND PICK UP AT SPAR, PROCEED AND TURN RIGHT INTO DEVILLIERS KLOOF STREET, DROP OFF AND PICK UP AT SPAR, PROCEED AND TURN RIGHT INTO DEVILLIERS KLOOF STREET, DROP OFF AND PICK UP TILL T-JUNCTION, TURN LEFT INTO PROTEA STREET, PROCEED AND DROP OFF/PICK UP TILL PINE STREET AND RETURN THE SAME ROUTE, TURN LEFT INTO GLENHARVIE/KLOOF PRIVATE ROAD, PROCEED PASS KLOOF MINE OFFICES, DROP OFF AND PICK UP ALONG THE ROAD, PROCEED TO THREE WAY STOP AND TURN LEFT INTO KLOOF MINE TAXI RANK, DROP OFF AND LOAD AND BACK THE SAME ROUTE.
- 7.1.1.3 BEKKERSDAL MAIN TAXI RANK KHOMO-EA-HLABA (Origin), POORTJIE MAIN TAXI RANK (Destination) -GWRDMGWTS0539(1001H51001H000050377)FROM BEKKERSDAL KHOMO-EA-HLABA TAXI RANK, LOAD, TURN LEFT INTO KHOMO-EA-HLABA STREET, PROCEED AND TURN LEFT INTO R28, PROCEED PASS FOURWAY STOP (JHB-POTCH), PROCEED ON R28 AND ENTER POORTJIE MAIN TAXI RANK, DROP OFF AND LOAD AND 28

BACK USING SAME ROUTE TO BEKKERSDAL VIA WESTONARIA

7.1.1.3 BEKKERSDAL MAIN TAXI RANK KHOMO-EA-HLABA (Origin), LIBANON MINE TAXI RANK (Destination) -GPWRDMGWTS0513(1001H51001GZ00050376)FROM BEKEKRSDAL MAIN RANK, LOAD, TURN LEFT INTO KHOMO-EA-HLABA STREET, PROCEED TO R28 ROAD, TURN LEFT INTO R28, TURN RIGHT INTO VANDERBIJL STREET, TURN LEFT AND PROCEED OVER THE RAIL-WAY CROSSING THEN TURN RIGHT AND LEFT THEN PROCEED STRAIGHT AND TURN RIGHT INTO BRIDGES STREET, PROCEED STRAIGHT TO LIBANON MINE TAXI RANK, DROP OFF AND LOAD

RETURN USING SAME ROUTE BACK TO BEKKERSDAL

1) AOGPGP0110033 2) T MENZIWA 7203255403084	3) P O BOX 1238, WESTONARIA, WESTONARIA, 1780
2	GREATER WESTONARIA TRANSPORT SERVICES
4) not available New OL	5) 1 x 14 (Seating)
6)	Gazette Number: WR30 (18 Apr 2012)

- 7.1.) Proposed List of Routes
- 7.1.1.) Minibus taxi-type service
- 7.1.1.1. BEKKERSDAL MAIN TAXI RANK KHOMO-EA-HLABA (Origin), LIBANON MINE TAXI RANK (Destination) -GPWRDMGWTS0513(1001H51001GZ00050376)FROM BEKEKRSDAL MAIN RANK, LOAD, TURN LEFT INTO KHOMO-EA-HLABA STREET, PROCEED TO R28 ROAD, TURN LEFT INTO R28, TURN RIGHT INTO VANDERBIJL STREET, TURN LEFT AND PROCEED OVER THE RAIL-WAY CROSSING, THEN TURN RIGHT AND LEFT THEN PROCEED STRAIGHT AND TURN RIGHT INTO BRIDGES STREET, PROCEED STRAIGHT TO LIBANON MINE TAXI RANK, DROP OFF AND LOAD RETURN USING SAME ROUTE BACK TO BEKKERSDAL
- 7.1.1.2. BEKKERSDAL MAIN TAXI RANK KHOMO-EA-HLABA (Origin), POORTJIE MAIN TAXI RANK (Destination) -GWRDMGWTS0539(1001H51001H000050377)FROM BEKKERSDAL KHOMO-EA-HLABA TAXI RANK, LOAD, TURN LEFT INTO KHOMO-EA-HLABA STREET, PROCEED AND TURN LEFT INTO R28, PROCEED PASS FOURWAY STOP (JHB-POTCH), PROCEED ON R28 AND ENTER POORTJIE MAIN TAXI RANK, DROP OFF AND LOAD AND BACK USING SAME ROUTE TO BEKKERSDAL VIA WESTONARIA
- 7.1.1.3. BEKKERSDAL MAIN TAXI RANK KHOMO-EA-HLABA (Origin), KLOOF MINE TAXI RANK (Destination) -GPWRDMGWTS0519(1001H51001GX00050378)FROM BEKKERSDAL MAIN RANK INTO KHOMO-EA-HLABA STREET, LOAD, TURN LEFT INTO R28, PROCEED PAST SIMUNYE SETTLEMENT INTO FOURWAY STOP, THEN TURN RIGHT INTO N12, PROCEED TILL PROTEA, DROP OFF AND LOAD ALONG THE ROAD, PROCEED TILL LIBANON PRIVATE ROAD, DROP OFF AND PICK UP ALONG THE ROAD, PROCEED AND TURN LEFT INTO GLENHARVIE PRIVATE ROAD, PROCEED AND TURN LEFT INTO BARNSKLOOF DRIVE, DROP OFF AND PICK UP NEXT TO TOTAL GARAGE, PROCEED AND DROP OFF ALONG THE ROAD TILL STOP SIGN, THEN TURN LEFT INTO WATERSKLOOF STREET, PROCEED PASSING FOUR-WAY STOP, TURN RIGHT INTO BLOMSKLOOF STREET, DROP OFF AND PICK UP AT SPAR, PROCEED AND TURN RIGHT INTO DEVILLIERS KLOOF STREET, DROP OFF AND PICK UP TILL T-JUNCTION, TURN LEFT INTO PROTEA STREET, PROCEED AND DROP OFF/PICK UP TILL PINE STREET AND RETURN THE SAME ROUTE, TURN LEFT INTO GLENHARVIE/KLOOF PRIVATE ROAD, PROCEED PASS KLOOF MINE OFFICES, DROP OFF AND PICK UP ALONG THE ROAD, PROCEED TO THREE WAY STOP AND TURN LEFT INTO KLOOF MINE TAXI RANK, DROP OFF AND LOAD AND BACK THE SAME ROUTE.
- 7.1.1.4. BEKKERSDAL MAIN TAXI RANK KHOMO-EA-HLABA (Origin), ELISBURG MINE TAXI RANK (Destination) GPWRDMGWTS0518(1000141001GW00050379)FROM BEKKERSDAL MAIN RANK INTO KHOMO-EA-HLABA STREET, LOAD; PROCEED TO R28 ROAD, TURN LEFT INTO R28, THEN PROCEED STRAIGHT AND CROSS THE FOUR WAY STOP, DROP OFF AND PICK UP, THEN TURN RIGHT INTO A ROAD WHICH PASSES HILLSHAVEN, THEN TURN LEFT INTO A ROAD LEADING TOWARD THE MINE AND TURN LEFT INTO A PRIVATE MINE ROAD LEADING TO ELISBURG MINE RANK AND RETURN THE SAME ROUTE
- 7,1,1,5. BEKKERSDAL MAIN TAXI RANK KHOMO-EA-HLABA (Origin), POORTJIE MAIN TAXI RANK (Destination) -GPWRDMGWTS0516(1000141001H000050380)FROM BEKKERSDAL MAIN RANK KHOMO-EA-HLABA STREET, LOAD, TURN LEFT INTO R28, PROCEED PAST SIMUNYE SETTLEMENT, PROCEED PASS FOUR WAY STOP, PROCEED ALONG R28 TO ENGEN GARAGE, DROP OFF AND PICK UP, THEN PROCEED STRAIGHT ALONG A ROAD LEADING TO VEREENIGING THEN TURN LEFT INTO A ROAD LEADING TO POORTJIE TAXI RANK, DROP OFF AND LOAD AND RETURN THE SAME ROUTE.

- 7.1.1.6. WESTONARIA MAIN TAXI RANK (DAVIES STREET) (Origin), WESTERN AREAS MINE MAIN TAXI RANK (Destination) - GPWRDMGWTS0508(1000141001GV00050381)FROM WESTONARIA DAVIES STREET RANK, LOAD, PROCEED INTO PRESIDENT STREET, PROCEED INTO VAN RIEBECK STREET, PROCEED INTO NEPTUNUS STREET, THEN TURN RIGHT INTO R28, PROCEED AND TURN LEFT INTO N12, THEN TURN RIGHT INTO A PRIVATE ROAD LEADING STRAIGHT TO WESTERN AREAS MINE TAXI RANK, DROP OFF AND LOAD AND RETURN THE SAME ROUTE.
- 7.1.1.7. BEKKERSDAL MAIN TAXI RANK KHOMO-EA-HLABA (Origin), LEEUDOORN MINE TAXI RANK (Destination) -GPWRDMGWTS0533(1000141001GY00050382)FROM BEKKERSDAL MAIN RANK, LOAD, TURN LEFT INTO KHOMO-EA-HLABA STREET, PROCEED AND TURN LEFT INTO R28, THEN TURN RIGHT INTO N12, TURN LEFT INTO PRIVATE ROAD PASSING GLENHARVIE, THEN TURN RIGHT INTO LEEUDORN MINE TAXI RANK, DROP OFF AND LOAD. AND RETURN SAME ROUTE
- 7.1.1.8. BEKKERSDAL MAIN TAXI RANK KHOMO-EA-HLABA (Origin), LIBANON MINE TAXI RANK (Destination) -GPWRDMGWTS0534(1000141001GZ00050383)FROM BEKEKRSDAL MAIN RANK, LOAD, TURN LEFT INTO KHOMO-EA-HLABA STREET, PROCEED AND TURN LEFT INTO R28, TURN RIGHT INTO VANDERBIJL STREET, TURN LEFT AND PROCEED OVER RAILWAY LINE, TURN RIGHT INTO BRIDGES STREET, THEN PROCEED STRAIGHT TO LIBANON MINE TAXI RANK, DROP OFF AND LOAD RETURN USING SAME ROUTE BACK TO BEKKERSDAL
- 7.1.1.9. BEKKERSDAL MAIN TAXI RANK KHOMO-EA-HLABA (Origin), KLOOF MINE TAXI RANK (Destination) -GWRDMGWTS0536(1000141001GX00050384)FROM BEKKERSDAL MAIN RANK, LOAD, TURN LEFT INTO KHOMO-EA-HLABA STREET, PROCEED AND TURN LEFT INTO R28, TURN RIGHT INTO N12, THEN TURN LEFT INTO ROAD PASSING GLENHARVIE, THEN TURN LEFT INTO PRIVATE ROAD LEADING STRAIGHT TO KLOOF MINE TAXI RANK, DROP OFF AND LOAD AND RETURN BACK SAME ROUTE
- 7.1.1.1 BEKKERSDAL MAIN TAXI RANK KHOMO-EA-HLABA (Origin), CARLETONVILLE MAIN TAXI RANK (Destination) -GPWRDMGWTS0535(10001410000M10050385)FROM BEKKERSDAL MAIN RANK, LOAD, TURN LEFT INTO KHOMO-EA-HLABA STREET, PROCEED AND TURN LEFT INTO R28, PROCEED TILL FOUR-WAY STOP (JHB-POTCH), TURN RIGHT INTO N12 WEST, PROCEED AND TURN RIGHT INTO R501, PROCEED UNTIL FOUR-WAY STOP, TURN RIGHT INTO ADNEW STREET, PROCEED OVER RAILWAY LINE INTO AGATE STREET, PROCEED ACROSS ANNAN ROAD, PROCEED INTO ONXY AVENUE, THEN TURN LEFT INTO CARLETONVILLE TAXI RANK, DROP OFF AND LOAD AND BACK THE SAME ROUTE
- 7.1.1.1 BEKKERSDAL MAIN TAXI RANK KHOMO-EA-HLABA (Origin), ELISBURG MINE TAXI RANK (Destination) -GPWRDMGWTS0537(1000141001GW00050386)FROM BEKKERSDAL MAIN RANK, LOAD, TURN LEFT INTO KHOMO-EA-HLABA STREET, PROCEED AND TURN LEFT INTO R28,TURN RIGHT INTO N12, PROCEED STRAIGHT UNTIL TURNING RIGHT INTO ROAD PASSING HILLSHAVEN, TURN LEFT INTO ROAD LEADING TO ELISBURG MINE TAXI RANK, DROP OFF AND LOAD AND RETURN BACK TO BEKKERSDAL PASS WESTONARIA
- 7.1.1.1 BEKKERSDAL MAIN TAXI RANK KHOMO-EA-HLABA (Origin), VENTERSPOST AND TOWNSHIP PICK UP POINT NEXT TO POST OFFICE (Destination) - GPWRDMGWTS0532(1000141001H100050387)FROM BEKKERSDAL MAIN RANK, LOAD, TURN LEFT INTO KHOMO-EA-HLABA STREET, PROCEED STRAIGHT AND PASS THE R28, TURN RIGHT INTO A ROAD LEADING TO VENTERSPOST, PROCEED AND DROP OFF AT STOP SIGN, TURN RIGHT INTO VENTERSPOST PRIVATE ROAD, PROCEED AND ENTER VENTERSPOST TOWNSHIP TEMPORARY TAXI RANK NEXT TO POST OFFICE, DROP OFF AND LOAD. RETURN BACK THE SAME ROUTE
- 7.1.1.1 BEKKERSDAL MAIN TAXI RANK KHOMO-EA-HLABA (Origin), LENASIA & BARA MAIN TAXI RANK (STATRADE ROUTE MALL) (Destination) - GPWRDMGWTS0521(1000141001H200050390)FROM BEKKERSDAL MAIN RANK, RIGHT INTO KHOMO-EA-HLABA STREET, LOAD, THEN TURN LEFT INTO R28, THEN TURN LEFT INTO N12 LEADING TO JOHANNESBURG, THEN TURN RIGHT INTO R558 LEADING TO LENASIA, THEN TURN LEFT AND PROCEED OVER THE RAILWAY CROSSING, PROCEED TO MAIN RANK TRADE ROUTE MALL, DROP OFF, THEN BACK TO N12 LEADING TO JOHANNESBURG, THEN TURN LEFT INTO OLD POTCHEFSTROOM ROAD, STRAIGHT, PASS PROTEA GARDENS MALL, DROP OFF, PROCEED TO MOROKA POLICE STATION, DROP OFF ALONG THE ROAD, PROCEED TO PIMVILLE, DROP OFF, PROCEED TO BARAGWANATH TAXI RANK, DROP OFF AND LOAD AND RETURN THE SAME ROUTE.
- 7.1.1.1 BEKKERSDAL MAIN TAXI RANK KHOMO-EA-HLABA (Origin), COOKE 1, 2,3 & DOORNKOP MINE TAXI RANK (Destination) - GPWRDMGWTS0530(1000141001HA10050389)FROM BEKKERSDAL MAIN RANK, LOAD, TURN LEFT INTO KHOMO-EA-HLABA STREET, TURN LEFT INTO PANYA-PANYA STREET, THEN PROCEED TOWARDS THE

NORTH-WEST, EXIT INTO THE ROAD BETWEEN R28 & R559, THEN TURN RIGHT INTO COOKE 2 MINE RANK, DROP OFF AND LOAD, PROCEED TO COOKE 3 MINE RANK, DROP OFF AND LOAD, PROCEED TO COOKE 1 MINE RANK, DROP OFF AND LOAD, RETURN BACK TO R559, PROCEED AND TURN LEFT INTO R558, PROCEED AND RETURN THE SAME ROUTE TO BEKKERSDAL

- 7.1.1.1 BEKKERSDAL MAIN TAXI RANK KHOMO-EA-HLABA (Origin), LERATON HOSPITAL TAXI RANK (Destination) -GPWRDMGWTS0531(1000141001H910050388)FROM BEKKERSDAL MAIN RANK, LOAD, TURN LEFT INTO KHOMO-EA-HLABA STREET, TURN LEFT INTO PANYA-PANYA STREET, PROCEED TO THE NORTH WEST EXIT, TURN RIGHT INTO THE ROAD BETWEEN R28 & R558, THEN STRAIGHT AND TURN LEFT INTO R559. THEN STRAIGHT AND PASS A FOURWAY STOP, AND LEFT INTO LERATONG HOSPITAL MAIN TAXI RANK, DROP OFF AND LOAD. AND RETURN SAME ROUTE
- 7.1.1.1 BEKKERSDAL MAIN TAXI RANK KHOMO-EA-HLABA (Origin), WESTERN AREAS MINE MAIN TAXI RANK (Destination) - GPWRDMGWTS0517(1000141001GV00050391)FROM BEKKERSDAL MAIN RANK KHOMO-EA-HLABA STREET, LOAD, TURN LEFT INTO R28 PROCEED, PROCEED PAST SIMUNYE SETTLEMENT, PROCEED TO FOUR WAY STOP, DROP OFF AND LOAD THEN TURN LEFT INTO N12, THEN TURN RIGHT INTO A PRIVATE ROAD LEADING STRAIGHT TO WESTERN AREAS MINE TAXI RANK, DROP OFF AND LOAD AND RETURN THE SAME ROUTE
- 7.1.1.1 BEKKERSDAL MAIN TAXI RANK KHOMO-EA-HLABA (Origin), WESTONARIA MAIN TAXI RANK (EDWARD STREET) (Destination) - GPWRDMGWTS0505(1000141001GU00050392)FROM BEKKERSDAL MAIN TAXI RANK, LOAD, TURN RIGHT INTO KHOMO-EA-HLABA STREET, PROCEED AND TURN LEFT INTO R28, PROCEED AND TURN RIGHT INTO VAN DER BEIJL STREET. DROP OFF AND PICK UP, PROCEED TO GRINAKER, DROP OFF AND PICK UP, THEN TURN LEFT TO RAILWAY CROSSING, THEN TURN RIGHT INTO INDUSTRIAL AREA INTO DARFCALL STREET, PROCEED AND TURN LEFT INTO EDWARD AVENUE, PROCEED AND TURN RIGHT INTO THE WESTONARIA EDWARD STREET TAXI RANK. DROP OFF AND LOAD.

RETURN THE SAM EROUTE

ALTERNATIVELY: FROM R28, DROP OFF AT REAKAGA ROAD, PROCEED AND TURN BACK INTO EDWARD STREET, PROCEED ON EDWARD AND DROP OFF ALONG THE ROAD, PROCEED UNTIL YOU EBTER THE WESTONARION EDWARD STREET TAXI RANK

RETURN: TURN RIGHT INTO FORBES STREET, TURN LEFT INTO BOTHA STREET, TURN RIGHT INTO EDWARD STREET, AND PROCEED THROUGH THE SAME ROUTE TO BEKKERSDAL MAIN TAXI RANK.

- 7.1.1.1 BEKKERSDAL MAIN TAXI RANK KHOMO-EA-HLABA (Origin), CARLETONVILLE MAIN TAXI RANK (Destination) -GPWRDMGWTS0529(10001410000M10050393)FROM BEKKERSDAL TAXI RANK ON KHOMO-EA-HLABA STREET, LOAD, TURN LEFT INTO R28, PROCEED PAST SIMUNYE SETTLEMENT UNTIL FOURWAY STOP (JOHANNESBURG-POTCHEFSTROOM). TURN RIGHT INTO N12 WEST, PROCEED AND TURN RIGHT INTO R501, PROCEED TO COROBRICK, DROP OFF, PROCEED TO EAST-DRIEFONTEIN ROAD, DROP OFF, PROCEED TO WEST-DRIEFONTEIN ROAD, DROP OFF, PROCEED TO FOURWAY STOP, TURN RIGHT INTO AGNEW ROAD, PROCEED OVER RAILWAY LINE INTO AGATE STREET, PROCEED PASS ANNAN ROAD, THEN TURN INTO ONXY AVENUE, AND THEN TURN LEFT INTO CARLETONVILLE TAXI RANK, DROP OFF AND LOAD AND BACK THE SAME ROUTE
- 7.1.1.1 BEKKERSDAL MAIN TAXI RANK KHOMO-EA-HLABA (Origin), JOHANNESBURG WANDERES MAIN RANK (Destination) - GPWRDMGWTS0524(1000141001H600050394)FROM BEKKERSDAL TAXI RANK, LOAD, PROCEED INTO KHOMO-EA-HLABA STREET, PROCEED PASS BEKKERSDAL WEST CLINIC UNTIL STOP SIGN, TURN RIGHT INTO R28. AT THE FOUR-WAY STOP, TURN LEFT INTO N12, PROCEED PASS ZUURBEKOM GARAGE, DROP OFF AND PICK UP, PROCEED TO LENZ N12 ROBOT, DROP OFF ALONG THE ROAD, PROCEED PASS THE SOWETO TURN-OFF, PROCEED ON N12, TURN LEFT INTO M2 EAST AND THEN TURN INTO RISSIK STREET. TURN RIGHT INTO BREE STREET AND THEN TURN LEFT INTO WANDERERS STREET, PROCEED AND ENTER WANDERES TAXI RANK. DROP OFF AND LOAD AND BACK THE SAME ROUTE.
- 7.1.1.2 BEKKERSDAL MAIN TAXI RANK KHOMO-EA-HLABA (Origin), MACHAENENG TAXI RANK (Destination) -GPWRDMGWTS0547(1000141001H800050395)FROM BEKKERSDAL TAXI RANK, LOAD, TURN LEFT INTO KHOMO-EA-HLABA STREET, PROCEED AND TURN LEFT INTO R28 TO VEREENIGING, PROCEED AND PASS THE JHB-POTCH FOUR-WAY STOP. PROCEED ON R28 AND TURN LEFT INTO GOLDEN HIGHWAY, AND TURN RIGHT INTO EVATON. COLLECT HAWKERS FROM THE FOLLOWING ADDRESS – 293 AVENDAL RD, 276 BATES ROAD, 293 WEST ROAD, 380 AVONDAL ROAD, 277 AVONDAL RD BACK THE SAME ROUTE

7.1.1.2 BEKKERSDAL MAIN TAXI RANK KHOMO-EA-HLABA (Origin), RANDFONTEIN STATION MAIN TAXI RANK

(Destination) - GPWRDMGWTS0525(1000141001G110050398)FROM KHOMO-EA-HLABA STREET, LOAD, TURN RIGHT INTO R28 TO RANDFONTEIN, PROCEED TO PELZVALLEY ROAD, DROP OFF AND PICK UP ALONG THE ROAD, PROCEED TO SEGAETSHO ROAD, DROP OFF AND PICK UP, PROCEED TO NGQONYELA STREET, DROP OFF AND PICK UP, PROCEED TO FOUR WAY STOP, DROP OFF, PROCEED TO RANDFONTEIN MAIN REEF ROAD, TURN LEFT INTO TWEEDE STREET, AND TURN RIGHT INTO VILLAGE STREET, DROP OFF, PROCEED TO SUTHERLAND STREET, TURN LEFT AND ENTER RANDFONTEIN STATION MAIN TAXI RANK, DROP OFF AND LOAD AND RETURN SAME ROUTE.

- 7.1.1.2 WESTONARIA MAIN TAXI RANK (FORGES STREET) (Origin), RANDFONTEIN STATION MAIN TAXI RANK (Destination) - GPWRDMGWTS0501(1001GT1001G110050397)FROM WESTONARIA FORBES STREET MAIN TAXI RANK, LOAD, PROCEED INTO FORBES STREET, PROCEED INTO BOTHA STREET, PROCEED TO EDWARD STREET, PROCEED INTO R28, DROP-OFF AND LOAD NEXT TO SEGAETSHO ROAD, PROCEED TO NGQONYELA STREET, DROP -OFF AND PICK UP, PROCEED TO FOUR WAYS STOP, DROP OFF, PROCEED TO RANDFONTEIN MAIN REEF ROAD AND THEN TURN LEFT INTO TWEEDE STREET, TURN RIGHT INTO VILLAGE STREET, DROP OFF, PROCEED TO SUTHERLAND STREET, TURN RIGHT INTO RANDFONTEIN STATION MAIN TAXI RANK, DROP OFF AND LOAD. RETURN THE SAME ROUTE
- 7.1.1.2 WESTONARIA MAIN TAXI RANK (DAVIES STREET) (Origin), POORTJIE MAIN TAXI RANK (Destination) -GPWRDMGWTS0515(1000VO1001H000050400)FROM WESTONARIA DAVIES STREET RANK, LOAD, PROCEED INTO PRESIDENT STREET, PROCEED INTO NEPTUNUS STREET, THEN TURN RIGHT INTO R28, PROCEED PASS FOUR WAY STOP, ALONG R28 DROP OFF, PROCEED TO ENGEN GARAGE DROP OFF AND PICK UP, PROCEED TO JACHFONTEIN, DROP OFF AND PICK UP, PROCEED AND TURN LEFT INTO A ROAD LEADING TO POORTJIE MAIN RANK, DROP OFF AND LOAD AND RETURN THE SAME ROUTE
- 7.1.1.2 WESTONARIA MAIN TAXI RANK (DAVIES STREET) (Origin), LEEUDOORN MINE TAXI RANK (Destination) -GPWRDMGWTS0512(1000VO1001GY00050399)FROM WESTONARIA DAVIES STREET MAIN RANK, LOAD, TURN LEFT INTO PRESIDENT STEIN STREET, PROCEED AND TURN RIGHT INTO VAN BIEBEEK STREET, TURN RIGHT INTO JAN BLIGNAUT ROAD, PROCEED AND JOIN N12 LEADING TO POTCEFSTROOM, THEN TURN LEFT INTO A PRIVATE ROAD, DROP OFF AND LOAD, PROCEED PASS GLENHARVIE, THEN TURN RIGHT INTO A PRIVATE ROAD LEADING TO LEEUDORN MINE TAXI RANK, DROP OFF AND LOAD AND RETURN THE SAME ROUTE
- 7.1.1.2 WESTONARIA MAIN TAXI RANK (DAVIES STREET) (Origin), ELISBURG MINE TAXI RANK (Destination) -GPWRDMGWTS0509(1000VO1001GW00050402)FROM WESTONARIA DAVIES STREET RANK, LOAD, PROCEED INTO PRESIDENT STREET, PROCEED INTO VAN RIEBEECK STREET, PROCEED INTO NEPTUNUS STREET, THEN TURN RIGHT INTO R28, PROCEED PASS FOUR WAY STOP, DROP OFF AND PICK UP ALONG R28, PROCEED INTO R28 ROAD LEADING TO VEREENIGING, THEN TURN RIGHT INTO A PRIVATE ROAD PASSING HILLSHAVEN, DROP OFF AND PICK UP, THEN PROCEED INTO D1520 ROAD, TURN LEFT INTO A PRIVATE ROAD LEADING TO ELISBURG MINE TAXI RANK. DROP OFF AND LOAD AND RETURN THE SAME ROUTE.
- 7.1.1.2 BEKKERSDAL MAIN TAXI RANK KHOMO-EA-HLABA (Origin), WESTERN AREAS MINE MAIN TAXI RANK (Destination) - GPWRDMGWTS0538(1000VO1001GV00050401)FROM BEKKERSDAL MAIN TAXI RANK, LOAD, TURN LEFT INTO KHOMO-EA-HLABA STREET, TURN LEFT INTO R28, PROCEED PAST SIMUNYE SETTLEMENT, TURN LEFT INTO N12, THEN TURN RIGHT INTO PRIVATE ROAD LEADING TO WESTERN AREAS MINE TAXI RANK, DROP OFF AND LOAD. AND RETURN THE SAME ROUTE
- 7.1.1.2 WESTONARIA MAIN TAXI RANK (DAVIES STREET) (Origin), LENASIA & BARA STATION MAIN TAXI RANK (TRADE ROUTE MALL) (Destination) GPWRDMGWTS0522(1000VO1001H300050403)FROM WESTONARIA DAVIES STREET RANK, LOAD, PROCEED INTO PRESIDENT STREET, PROCEED INTO VAN RIEBEECK STREET, PROCEED INTO NEPUTUNUS STREET, TURN RIGHT INTO R28, THEN LEFT INTO N12, PROCEED TO ZUURBEKOM GARAGE, DROP OFF AND LOAD, PROCEED INTO R558, LEADING TO LENASIA, PROCEED OVER THE RAILWAY CROSSING, PROCEED TO TRADE ROUTE MALL MAIN RANK, DROP OFF BACK, RETURN BACK TO N12 LEADING TO JOHANNESBURG, THEN TURN LEFT INTO OLD POTCHEFSTROOM ROAD, PROCEED TO PROTEA GARDEN MALL, DROP OFF, PROCEED TO MOROKA POLICE STATION, DROP OFF ALONG THE ROAD, PROCEED TO PIMVILLE, DROP OFF ALONG THE ROAD, PROCEED TO BARAGWANATH TAXI RANK, DROP OFF AND LOAD.

AND RETURN THE SAME ROUTE

7.1.1.2 WESTONARIA MAIN TAXI RANK (DAVIES STREET) (Origin), KLOOF MINE TAXI RANK (Destination) -GPWRDMGWTS0510(1000VO1001GX00050404)FROM WESTONARIA DAVIES STREET TAXI RANK, LOAD, TURN LEFT INTO PRESIDENT STYN STREET, TURN RIGHT INTO VAN RIEBEECK STREET, TURN RIGHT INTO JAN BLIGNAUT STREET, THEN TURN RIGHT INTO N12 LEADING TO POTCHEFSTROOM, THEN TURN LEFT INTO A PRIVATE ROAD, DROP OFF AND PICK UP, TURN LEFT INTO BURNSKLOOF DRIVE, DROP OFF NEXT TO TOTAL GARAGE, PROCEED AND TURN LEFT INTO WATERKLOOF STREET, PROCEED PASS FOURWAY STOP, TURN RIGHT INTO BLOMSKLOOF DRIVE, PROCEED AND DROP OFF AND PICK UP AT SPAR, PROCEED AND TURN RIGHT INTO DE VILLIERSKLOOF STREET, DROP OFF, PROCEED AND TURN LEFT INTO PROTEA AVENUE, DROP OFF, TURN BACK AT PINE STREET AND RETURN ALONG PROTEA AVENUE, TURN LEFT INTO GLENHARVIE ROAD, PROCEED PASS KLOOF MINE MAIN OFFICES, PROCEED AND TURN LEFT NEXT TO THE KLOOF OLD POST OFFICES, PROCEED AND TURN RIGHT INTO THE MINE MAIN GATE, PROCEED INTO THE MINE TAXI RANK, DROP OFF AND LOAD.RETURN THE SAME ROUTE

- 7.1.1.2 WESTONARIA MAIN TAXI RANK (DAVIES STREET) (Origin), VENTERSPOST AND TOWNSHIP PICK UP POINT NEXT TO POST OFFICE (Destination) - GPWRDMGWTS0520(1001GU1001H100050406)FROM WESTONARIA FORBES RANK, LOAD, TURN LEFT INTO FORBES STREET, THEN LEFT INTO CONDRINGTON STREET, THEN RIGHT OVER THE RAILWAY CROSSING, PROCEED AND TURN LEFT INTO VANDERBIJL STREET, PROCEED STRAIGHT TO VENTERPOST MINE, DROP OFF AND LOAD, THEN PROCEED TO VENTERPOST TOWNSHIP, DROP OFF AND LOAD. AND RETURN THE SAME ROUTE.
- 7.1.1.3 WESTONARIA MAIN TAXI RANK (EDWARD STREET) (Origin), COOKE 3 MINE TAXI RANK (Destination) -GPWRDMGWTS0527(1001GU1001HB10050405)FROM WESTONARIA EDWARD STREET MAIN TAXI RANK, LOAD, TURN RIGHT FORBES STREET, PROCEED AND TURN LEFT INTO VAN REEBIEK STREET, TURN LEFT INTO NEPTUNUS STREET, TURN RIGHT INTO R28, TURN LEFT INTO N12, PROCEED PASS SIMUNYE EXT 4, TURN LEFT INTO COOK SECTION PRIVATE RD, PROCEED ACROSS RAILWAY LINE, PROCEED AND ENTER COOK 3 MINE TAXI RANK, DROP OFF AND LOAD. RETURN THE SAME ROUTE
- 7.1.1.3 WESTONARIA MAIN TAXI RANK (DAVIES STREET) (Origin), CARLETONVILLE MAIN TAXI RANK (Destination) -GPWRDMGWTS0528(1000VO10000M10051617)FROM DAVIES STREET TAXI RANK, LOAD, PROCEED INTO ALLEN STREET, TURN RIGHT INTO BOTHA STREET, TURN LEFT INTO LIBANON GOLD MINE PRIVATE ROAD, THEN TURN RIGHT INTO N12 (JOHANNESBURG-POTCHEFSTROOM ROAD), THEN TURN RIGHT INTO R501, PROCEED PASS COROBRICK, DROP OFF, PROCEED TO EAST-DRIEFONTEIN ROAD, DROP OFF, PROCEED TO WEST-DRIEFONTEIN ROAD, DROP OFF, PROCEED TO FOUR WAY STOP, TURN INTO AGNEW STREET, PROCEED OVER RAILWAY LINE INTO AGATE STREET,PROCEED PASS ANNAN ROAD, THEN TURN INTO ONYX AVENUE, THEN TURN LEFT INTO CARLETONVILLE TAXI RANK, DROP OFF AND LOAD. AND BACK SAME ROUTE.
- 7.1.1.3 WESTONARIA MAIN TAXI RANK (DAVIES STREET) (Origin), RANDFONTEIN STATION MAIN TAXI RANK (Destination) - GPWRDMGWTS0526(1001GT1001G110050407)FROM FORBES STREET TAXI RANK, LOAD, PROCEED INTO FORBES STREET, PROCEED INTO BOTHA STREET, PROCEED UP TO EDWARDS STREET, TURN RIGHT INTO R28, PROCEED TO PEZVALLEY ROAD, DROP OFF, PROCEED TO SEGAETSHO ROAD DROP OFF, PROCEED TO NGQONYELA STREET, DROP OFF, PROCEED TO FOUR-WAY STOP, DROP OFF, PROCEED TO MAIN REEF ROAD IN RANDFONTEIN, TURN LEFT INTO TWEEDE STREET, TURN RIGHT INTO VILLAGE STREET, DROP OFF, PROCEED TO SUTHERLAND STREET, TURN LEFT INTO RANDFONTEIN STATION TAXI RANK, DROP OFF AND LOAD AND RETURN THE SAME ROUTE.
- 7.1.1.3 BEKKERSDAL MAIN TAXI RANK KHOMO-EA-HLABA (Origin), LEEUDOORN MINE TAXI RANK (Destination) -GPWRDMGWTS0511(1001H51001GY00051613)FROM BEKKERSDAL MAIN TAXI RANK, LOAD, TURN RIGHT INTO KHOMO-EA-HLABA STREET, PROCEED TO R28 ROAD, TURN LEFT INTO R28, THEN TURN RIGHT INTO N12, LEADING TO POTCHEFSTROOM, THEN TURN LEFT INTO A PRIVATE ROAD, DROP OFF AND LOAD, PROCEED PASS GLENHARVIE, THEN TURN RIGHT INTO A PRIVATE ROAD LEADING TO LEEUDORN MINE TAXI RANK DROP OFF AND LOAD AND RETURN THE SAME ROUTE.
- 7.1.1.3 WESTONARIA MAIN TAXI RANK (DAVIES STREET) (Origin), LIBANON MINE TAXI RANK (Destination) -GPWRDMGWTS0514(1000VO1001GZ00051614)FROM WESTONARIA DAVIES STREET TAXI RANK, LOAD, TURN LEFT INTO PRESIDENT STYN STREET, TURN RIGHT INTO BOTHA STREET WHICH JOINS BRIDGES STREET, THEN PROCEED STRAIGHT TO LIBANON MINE TAXI RANK. DROP OFF AND LOAD. AND RETURN THE SAME ROUTE

1) AOGPGP0110033 3	3 2) N GCALANGOBUTHI 6706105979088	3) 3 BEGONIA STREET, WESTONARIA, WESTONARIA, 1780 GREATER WESTONARIA TRANSPORT SERVICES	
4) not available 6)	New OL	5) 1 x 14 (Seating) Gazette Number: WR30 (18 Apr 2012)	

7.1.) Proposed List of Routes

- 7.1.1.) Minibus taxi-type service
- 7.1.1.1. WESTONARIA MAIN TAXI RANK (DAVIES STREET) (Origin), LIBANON MINE TAXI RANK (Destination) -GPWRDMGWTS0514(1000VO1001GZ00051614)FROM WESTONARIA DAVIES STREET TAXI RANK, LOAD, TURN LEFT INTO PRESIDENT STYN STREET, TURN RIGHT INTO BOTHA STREET WHICH JOINS BRIDGES STREET, THEN PROCEED STRAIGHT TO LIBANON MINE TAXI RANK. DROP OFF AND LOAD. AND RETURN THE SAME ROUTE
- 7.1.1.2. BEKKERSDAL MAIN TAXI RANK KHOMO-EA-HLABA (Origin), LEEUDOORN MINE TAXI RANK (Destination) -GPWRDMGWTS0511(1001H51001GY00051613)FROM BEKKERSDAL MAIN TAXI RANK, LOAD, TURN RIGHT INTO KHOMO-EA-HLABA STREET, PROCEED TO R28 ROAD, TURN LEFT INTO R28, THEN TURN RIGHT INTO N12, LEADING TO POTCHEFSTROOM, THEN TURN LEFT INTO A PRIVATE ROAD, DROP OFF AND LOAD, PROCEED PASS GLENHARVIE, THEN TURN RIGHT INTO A PRIVATE ROAD LEADING TO LEEUDORN MINE TAXI RANK DROP OFF AND LOAD AND RETURN THE SAME ROUTE.
- 7.1.1.3. WESTONARIA MAIN TAXI RANK (DAVIES STREET) (Origin), RANDFONTEIN STATION MAIN TAXI RANK (Destination) - GPWRDMGWTS0526(1001GT1001G110050407)FROM FORBES STREET TAXI RANK, LOAD, PROCEED INTO FORBES STREET, PROCEED INTO BOTHA STREET, PROCEED UP TO EDWARDS STREET, TURN RIGHT INTO R28, PROCEED TO PEZVALLEY ROAD, DROP OFF, PROCEED TO SEGAETSHO ROAD DROP OFF, PROCEED TO NGQONYELA STREET, DROP OFF, PROCEED TO FOUR-WAY STOP, DROP OFF, PROCEED TO MAIN REEF ROAD IN RANDFONTEIN, TURN LEFT INTO TWEEDE STREET, TURN RIGHT INTO VILLAGE STREET, DROP OFF, PROCEED TO SUTHERLAND STREET, TURN LEFT INTO RANDFONTEIN STATION TAXI RANK, DROP OFF AND LOAD AND RETURN THE SAME ROUTE.
- 7.1.1.4. WESTONARIA MAIN TAXI RANK (DAVIES STREET) (Origin), CARLETONVILLE MAIN TAXI RANK (Destination) -GPWRDMGWTS0528(1000VO10000M10051617)FROM DAVIES STREET TAXI RANK, LOAD, PROCEED INTO ALLEN STREET, TURN RIGHT INTO BOTHA STREET, TURN LEFT INTO LIBANON GOLD MINE PRIVATE ROAD, THEN TURN RIGHT INTO N12 (JOHANNESBURG-POTCHEFSTROOM ROAD), THEN TURN RIGHT INTO R501, PROCEED PASS COROBRICK, DROP OFF, PROCEED TO EAST-DRIEFONTEIN ROAD, DROP OFF, PROCEED TO WEST-DRIEFONTEIN ROAD, DROP OFF, PROCEED TO FOUR WAY STOP, TURN INTO AGNEW STREET, PROCEED OVER RAILWAY LINE INTO AGATE STREET,PROCEED PASS ANNAN ROAD, THEN TURN INTO ONYX AVENUE, THEN TURN LEFT INTO CARLETONVILLE TAXI RANK, DROP OFF AND LOAD. AND BACK SAME ROUTE.
- 7.1.1.5. WESTONARIA MAIN TAXI RANK (EDWARD STREET) (Origin), COOKE 3 MINE TAXI RANK (Destination) -GPWRDMGWTS0527(1001GU1001HB10050405)FROM WESTONARIA EDWARD STREET MAIN TAXI RANK, LOAD, TURN RIGHT FORBES STREET, PROCEED AND TURN LEFT INTO VAN REEBIEK STREET, TURN LEFT INTO NEPTUNUS STREET, TURN RIGHT INTO R28, TURN LEFT INTO N12, PROCEED PASS SIMUNYE EXT 4, TURN LEFT INTO COOK SECTION PRIVATE RD, PROCEED ACROSS RAILWAY LINE, PROCEED AND ENTER COOK 3 MINE TAXI RANK, DROP OFF AND LOAD. RETURN THE SAME ROUTE
- 7.1.1.6. WESTONARIA MAIN TAXI RANK (DAVIES STREET) (Origin), VENTERSPOST AND TOWNSHIP PICK UP POINT NEXT TO POST OFFICE (Destination) - GPWRDMGWTS0520(1001GU1001H100050406)FROM WESTONARIA FORBES RANK, LOAD, TURN LEFT INTO FORBES STREET, THEN LEFT INTO CONDRINGTON STREET, THEN RIGHT OVER THE RAILWAY CROSSING, PROCEED AND TURN LEFT INTO VANDERBIJL STREET, PROCEED STRAIGHT TO VENTERPOST MINE, DROP OFF AND LOAD, THEN PROCEED TO VENTERPOST TOWNSHIP, DROP OFF AND LOAD. AND RETURN THE SAME ROUTE.
- 7.1.1.7. WESTONARIA MAIN TAXI RANK (DAVIES STREET) (Origin), KLOOF MINE TAXI RANK (Destination) -GPWRDMGWTS0510(1000VO1001GX00050404)FROM WESTONARIA DAVIES STREET TAXI RANK, LOAD, TURN LEFT INTO PRESIDENT STYN STREET, TURN RIGHT INTO VAN RIEBEECK STREET, TURN RIGHT INTO JAN BLIGNAUT STREET, THEN TURN RIGHT INTO N12 LEADING TO POTCHEFSTROOM, THEN TURN LEFT INTO A PRIVATE ROAD, DROP OFF AND PICK UP, TURN LEFT INTO BURNSKLOOF DRIVE, DROP OFF NEXT TO TOTAL GARAGE, PROCEED AND TURN LEFT INTO WATERKLOOF STREET, PROCEED PASS FOURWAY STOP, TURN RIGHT INTO BLOMSKLOOF DRIVE, PROCEED AND DROP OFF AND PICK UP AT SPAR, PROCEED AND TURN RIGHT INTO DE VILLIERSKLOOF STREET, DROP OFF, PROCEED AND TURN LEFT INTO PROTEA AVENUE, DROP OFF, TURN BACK AT PINE STREET AND RETURN ALONG PROTEA AVENUE, TURN LEFT INTO GLENHARVIE ROAD, PROCEED PASS KLOOF MINE MAIN OFFICES, PROCEED AND TURN LEFT NEXT TO THE KLOOF OLD POST OFFICES, PROCEED AND TURN RIGHT INTO THE MINE MAIN GATE, PROCEED INTO THE MINE TAXI RANK, DROP OFF AND LOAD.RETURN THE SAME ROUTE
- 7.1.1.8. WESTONARIA MAIN TAXI RANK (DAVIES STREET) (Origin), LENASIA & BARA STATION MAIN TAXI RANK (TRADE ROUTE MALL) (Destination) GPWRDMGWTS0522(1000VO1001H300050403)FROM WESTONARIA DAVIES STREET RANK, LOAD, PROCEED INTO PRESIDENT STREET, PROCEED INTO VAN RIEBEECK STREET,

PROCEED INTO NEPUTUNUS STREET, TURN RIGHT INTO R28, THEN LEFT INTO N12, PROCEED TO ZUURBEKOM GARAGE, DROP OFF AND LOAD, PROCEED INTO R558, LEADING TO LENASIA, PROCEED OVER THE RAILWAY CROSSING, PROCEED TO TRADE ROUTE MALL MAIN RANK, DROP OFF BACK, RETURN BACK TO N12 LEADING TO JOHANNESBURG, THEN TURN LEFT INTO OLD POTCHEFSTROOM ROAD, PROCEED TO PROTEA GARDEN MALL, DROP OFF, PROCEED TO MOROKA POLICE STATION, DROP OFF ALONG THE ROAD, PROCEED TO PIMVILLE, DROP OFF ALONG THE ROAD, PROCEED TO BARAGWANATH TAXI RANK, DROP OFF AND LOAD.

AND RETURN THE SAME ROUTE

- 7.1.1.9. BEKKERSDAL MAIN TAXI RANK KHOMO-EA-HLABA (Origin), WESTERN AREAS MINE MAIN TAXI RANK (Destination) - GPWRDMGWTS0538(1000VO1001GV00050401)FROM BEKKERSDAL MAIN TAXI RANK, LOAD, TURN LEFT INTO KHOMO-EA-HLABA STREET, TURN LEFT INTO R28, PROCEED PAST SIMUNYE SETTLEMENT, TURN LEFT INTO N12, THEN TURN RIGHT INTO PRIVATE ROAD LEADING TO WESTERN AREAS MINE TAXI RANK, DROP OFF AND LOAD. AND RETURN THE SAME ROUTE
- 7.1.1.1 WESTONARIA MAIN TAXI RANK (DAVIES STREET) (Origin), ELISBURG MINE TAXI RANK (Destination) -GPWRDMGWTS0509(1000VO1001GW00050402)FROM WESTONARIA DAVIES STREET RANK, LOAD, PROCEED INTO PRESIDENT STREET, PROCEED INTO VAN RIEBEECK STREET, PROCEED INTO NEPTUNUS STREET, THEN TURN RIGHT INTO R28, PROCEED PASS FOUR WAY STOP, DROP OFF AND PICK UP ALONG R28, PROCEED INTO R28 ROAD LEADING TO VEREENIGING, THEN TURN RIGHT INTO A PRIVATE ROAD PASSING HILLSHAVEN, DROP OFF AND PICK UP, THEN PROCEED INTO D1520 ROAD, TURN LEFT INTO A PRIVATE ROAD LEADING TO ELISBURG MINE TAXI RANK. DROP OFF AND LOAD AND RETURN THE SAME ROUTE.
- 7.1.1.1 WESTONARIA MAIN TAXI RANK (DAVIES STREET) (Origin), LEEUDOORN MINE TAXI RANK (Destination) -GPWRDMGWTS0512(1000VO1001GY00050399)FROM WESTONARIA DAVIES STREET MAIN RANK, LOAD, TURN LEFT INTO PRESIDENT STEIN STREET, PROCEED AND TURN RIGHT INTO VAN BIEBEEK STREET, TURN RIGHT INTO JAN BLIGNAUT ROAD, PROCEED AND JOIN N12 LEADING TO POTCEFSTROOM, THEN TURN LEFT INTO A PRIVATE ROAD, DROP OFF AND LOAD, PROCEED PASS GLENHARVIE, THEN TURN RIGHT INTO A PRIVATE ROAD LEADING TO LEEUDORN MINE TAXI RANK, DROP OFF AND LOAD AND RETURN THE SAME ROUTE
- 7.1.1.1 WESTONARIA MAIN TAXI RANK (DAVIES STREET) (Origin), POORTJIE MAIN TAXI RANK (Destination) -GPWRDMGWTS0515(1000VO1001H000050400)FROM WESTONARIA DAVIES STREET RANK, LOAD, PROCEED INTO PRESIDENT STREET, PROCEED INTO NEPTUNUS STREET, THEN TURN RIGHT INTO R28, PROCEED PASS FOUR WAY STOP, ALONG R28 DROP OFF, PROCEED TO ENGEN GARAGE DROP OFF AND PICK UP, PROCEED TO JACHFONTEIN, DROP OFF AND PICK UP, PROCEED AND TURN LEFT INTO A ROAD LEADING TO POORTJIE MAIN RANK, DROP OFF AND LOAD AND RETURN THE SAME ROUTE
- 7.1.1.1 WESTONARIA MAIN TAXI RANK (FORGES STREET) (Origin), RANDFONTEIN STATION MAIN TAXI RANK (Destination) - GPWRDMGWTS0501(1001GT1001G110050397)FROM WESTONARIA FORBES STREET MAIN TAXI RANK, LOAD, PROCEED INTO FORBES STREET, PROCEED INTO BOTHA STREET, PROCEED TO EDWARD STREET, PROCEED INTO R28, DROP-OFF AND LOAD NEXT TO SEGAETSHO ROAD, PROCEED TO NGQONYELA STREET, DROP -OFF AND PICK UP, PROCEED TO FOUR WAYS STOP, DROP OFF, PROCEED TO RANDFONTEIN MAIN REEF ROAD AND THEN TURN LEFT INTO TWEEDE STREET, TURN RIGHT INTO VILLAGE STREET, DROP OFF, PROCEED TO SUTHERLAND STREET, TURN RIGHT INTO RANDFONTEIN STATION MAIN TAXI RANK, DROP OFF AND LOAD. RETURN THE SAME ROUTE
- 7.1.1.1 BEKKERSDAL MAIN TAXI RANK KHOMO-EA-HLABA (Origin), RANDFONTEIN STATION MAIN TAXI RANK (Destination) - GPWRDMGWTS0525(1000141001G110050398)FROM KHOMO-EA-HLABA STREET, LOAD, TURN RIGHT INTO R28 TO RANDFONTEIN, PROCEED TO PELZVALLEY ROAD, DROP OFF AND PICK UP ALONG THE ROAD, PROCEED TO SEGAETSHO ROAD, DROP OFF AND PICK UP, PROCEED TO NGQONYELA STREET, DROP OFF AND PICK UP, PROCEED TO FOUR WAY STOP, DROP OFF, PROCEED TO RANDFONTEIN MAIN REEF ROAD, TURN LEFT INTO TWEEDE STREET, AND TURN RIGHT INTO VILLAGE STREET, DROP OFF, PROCEED TO SUTHERLAND STREET, TURN LEFT AND ENTER RANDFONTEIN STATION MAIN TAXI RANK, DROP OFF AND LOAD AND RETURN SAME ROUTE.
- 7.1.1.1 BEKKERSDAL MAIN TAXI RANK KHOMO-EA-HLABA (Origin), MACHAENENG TAXI RANK (Destination) -GPWRDMGWTS0547(1000141001H800050395)FROM BEKKERSDAL TAXI RANK, LOAD, TURN LEFT INTO KHOMO-EA-HLABA STREET, PROCEED AND TURN LEFT INTO R28 TO VEREENIGING, PROCEED AND PASS THE JHB-POTCH FOUR-WAY STOP. PROCEED ON R28 AND TURN LEFT INTO GOLDEN HIGHWAY, AND TURN RIGHT INTO EVATON. COLLECT HAWKERS FROM THE FOLLOWING ADDRESS – 293 AVENDAL RD, 276 BATES ROAD, 293 WEST ROAD, 380 AVONDAL ROAD, 277 AVONDAL RD BACK THE SAME ROUTE

- 7.1.1.1 BEKKERSDAL MAIN TAXI RANK KHOMO-EA-HLABA (Origin), JOHANNESBURG WANDERES MAIN RANK (Destination) - GPWRDMGWTS0524(1000141001H600050394)FROM BEKKERSDAL TAXI RANK, LOAD, PROCEED INTO KHOMO-EA-HLABA STREET, PROCEED PASS BEKKERSDAL WEST CLINIC UNTIL STOP SIGN, TURN RIGHT INTO R28. AT THE FOUR-WAY STOP, TURN LEFT INTO N12, PROCEED PASS ZUURBEKOM GARAGE, DROP OFF AND PICK UP, PROCEED TO LENZ N12 ROBOT, DROP OFF ALONG THE ROAD, PROCEED PASS THE SOWETO TURN-OFF, PROCEED ON N12, TURN LEFT INTO M2 EAST AND THEN TURN INTO RISSIK STREET. TURN RIGHT INTO BREE STREET AND THEN TURN LEFT INTO WANDERERS STREET, PROCEED AND ENTER WANDERES TAXI RANK. DROP OFF AND LOAD AND BACK THE SAME ROUTE.
- 7.1.1.1 BEKKERSDAL MAIN TAXI RANK KHOMO-EA-HLABA (Origin), CARLETONVILLE MAIN TAXI RANK (Destination) -GPWRDMGWTS0529(10001410000M10050393)FROM BEKKERSDAL TAXI RANK ON KHOMO-EA-HLABA STREET, LOAD, TURN LEFT INTO R28, PROCEED PAST SIMUNYE SETTLEMENT UNTIL FOURWAY STOP (JOHANNESBURG-POTCHEFSTROOM). TURN RIGHT INTO N12 WEST, PROCEED AND TURN RIGHT INTO R501, PROCEED TO COROBRICK, DROP OFF, PROCEED TO EAST-DRIEFONTEIN ROAD, DROP OFF, PROCEED TO WEST-DRIEFONTEIN ROAD, DROP OFF, PROCEED TO FOURWAY STOP, TURN RIGHT INTO AGNEW ROAD, PROCEED OVER RAILWAY LINE INTO AGATE STREET, PROCEED PASS ANNAN ROAD, THEN TURN INTO ONXY AVENUE, AND THEN TURN LEFT INTO CARLETONVILLE TAXI RANK, DROP OFF AND LOAD AND BACK THE SAME ROUTE
- 7.1.1.1 BEKKERSDAL MAIN TAXI RANK KHOMO-EA-HLABA (Origin), WESTONARIA MAIN TAXI RANK (EDWARD STREET) (Destination) - GPWRDMGWTS0505(1000141001GU00050392)FROM BEKKERSDAL MAIN TAXI RANK, LOAD, TURN RIGHT INTO KHOMO-EA-HLABA STREET, PROCEED AND TURN LEFT INTO R28, PROCEED AND TURN RIGHT INTO VAN DER BEIJL STREET. DROP OFF AND PICK UP, PROCEED TO GRINAKER, DROP OFF AND PICK UP, THEN TURN LEFT TO RAILWAY CROSSING, THEN TURN RIGHT INTO INDUSTRIAL AREA INTO DARFCALL STREET, PROCEED AND TURN LEFT INTO EDWARD AVENUE, PROCEED AND TURN RIGHT INTO THE WESTONARIA EDWARD STREET TAXI RANK. DROP OFF AND LOAD.

RETURN THE SAM EROUTE

ALTERNATIVELY: FROM R28, DROP OFF AT REAKAGA ROAD, PROCEED AND TURN BACK INTO EDWARD STREET, PROCEED ON EDWARD AND DROP OFF ALONG THE ROAD, PROCEED UNTIL YOU EBTER THE WESTONARION EDWARD STREET TAXI RANK

RETURN: TURN RIGHT INTO FORBES STREET, TURN LEFT INTO BOTHA STREET, TURN RIGHT INTO EDWARD STREET, AND PROCEED THROUGH THE SAME ROUTE TO BEKKERSDAL MAIN TAXI RANK.

- 7.1.1.1 BEKKERSDAL MAIN TAXI RANK KHOMO-EA-HLABA (Origin), WESTERN AREAS MINE MAIN TAXI RANK (Destination) - GPWRDMGWTS0517(1000141001GV00050391)FROM BEKKERSDAL MAIN RANK KHOMO-EA-HLABA STREET, LOAD, TURN LEFT INTO R28 PROCEED, PROCEED PAST SIMUNYE SETTLEMENT, PROCEED TO FOUR WAY STOP, DROP OFF AND LOAD THEN TURN LEFT INTO N12, THEN TURN RIGHT INTO A PRIVATE ROAD LEADING STRAIGHT TO WESTERN AREAS MINE TAXI RANK, DROP OFF AND LOAD AND RETURN THE SAME ROUTE
- 7.1.1.2 BEKKERSDAL MAIN TAXI RANK KHOMO-EA-HLABA (Origin), LENASIA & BARA MAIN TAXI RANK (STATRADE ROUTE MALL) (Destination) - GPWRDMGWTS0521(1000141001H200050390)FROM BEKKERSDAL MAIN RANK, RIGHT INTO KHOMO-EA-HLABA STREET, LOAD, THEN TURN LEFT INTO R28, THEN TURN LEFT INTO N12 LEADING TO JOHANNESBURG, THEN TURN RIGHT INTO R558 LEADING TO LENASIA, THEN TURN LEFT AND PROCEED OVER THE RAILWAY CROSSING, PROCEED TO MAIN RANK TRADE ROUTE MALL, DROP OFF, THEN BACK TO N12 LEADING TO JOHANNESBURG, THEN TURN LEFT INTO OLD POTCHEFSTROOM ROAD, STRAIGHT, PASS PROTEA GARDENS MALL, DROP OFF, PROCEED TO MOROKA POLICE STATION, DROP OFF ALONG THE ROAD, PROCEED TO PIMVILLE, DROP OFF, PROCEED TO BARAGWANATH TAXI RANK, DROP OFF AND LOAD AND RETURN THE SAME ROUTE.
- 7.1.1.2 BEKKERSDAL MAIN TAXI RANK KHOMO-EA-HLABA (Origin), LERATON HOSPITAL TAXI RANK (Destination) -GPWRDMGWTS0531(1000141001H910050388)FROM BEKKERSDAL MAIN RANK, LOAD, TURN LEFT INTO KHOMO-EA-HLABA STREET, TURN LEFT INTO PANYA-PANYA STREET, PROCEED TO THE NORTH WEST EXIT, TURN RIGHT INTO THE ROAD BETWEEN R28 & R558, THEN STRAIGHT AND TURN LEFT INTO R559. THEN STRAIGHT AND PASS A FOURWAY STOP, AND LEFT INTO LERATONG HOSPITAL MAIN TAXI RANK, DROP OFF AND LOAD. AND RETURN SAME ROUTE
- 7.1.1.2 BEKKERSDAL MAIN TAXI RANK KHOMO-EA-HLABA (Origin), COOKE 1, 2,3 & DOORNKOP MINE TAXI RANK (Destination) - GPWRDMGWTS0530(1000141001HA10050389)FROM BEKKERSDAL MAIN RANK, LOAD, TURN LEFT INTO KHOMO-EA-HLABA STREET, TURN LEFT INTO PANYA-PANYA STREET, THEN PROCEED TOWARDS THE

NORTH-WEST, EXIT INTO THE ROAD BETWEEN R28 & R559, THEN TURN RIGHT INTO COOKE 2 MINE RANK, DROP OFF AND LOAD, PROCEED TO COOKE 3 MINE RANK, DROP OFF AND LOAD, PROCEED TO COOKE 1 MINE RANK, DROP OFF AND LOAD, RETURN BACK TO R559, PROCEED AND TURN LEFT INTO R558, PROCEED AND RETURN THE SAME ROUTE TO BEKKERSDAL

- 7.1.1.2 BEKKERSDAL MAIN TAXI RANK KHOMO-EA-HLABA (Origin), VENTERSPOST AND TOWNSHIP PICK UP POINT NEXT TO POST OFFICE (Destination) - GPWRDMGWTS0532(1000141001H100050387)FROM BEKKERSDAL MAIN RANK, LOAD, TURN LEFT INTO KHOMO-EA-HLABA STREET, PROCEED STRAIGHT AND PASS THE R28, TURN RIGHT INTO A ROAD LEADING TO VENTERSPOST, PROCEED AND DROP OFF AT STOP SIGN, TURN RIGHT INTO VENTERSPOST PRIVATE ROAD, PROCEED AND ENTER VENTERSPOST TOWNSHIP TEMPORARY TAXI RANK NEXT TO POST OFFICE, DROP OFF AND LOAD. RETURN BACK THE SAME ROUTE
- 7.1.1.2 BEKKERSDAL MAIN TAXI RANK KHOMO-EA-HLABA (Origin), ELISBURG MINE TAXI RANK (Destination) -GPWRDMGWTS0537(1000141001GW00050386)FROM BEKKERSDAL MAIN RANK, LOAD, TURN LEFT INTO KHOMO-EA-HLABA STREET, PROCEED AND TURN LEFT INTO R28, TURN RIGHT INTO N12, PROCEED STRAIGHT UNTIL TURNING RIGHT INTO ROAD PASSING HILLSHAVEN, TURN LEFT INTO ROAD LEADING TO ELISBURG MINE TAXI RANK, DROP OFF AND LOAD AND RETURN BACK TO BEKKERSDAL PASS WESTONARIA
- 7.1.1.2 BEKKERSDAL MAIN TAXI RANK KHOMO-EA-HLABA (Origin), CARLETONVILLE MAIN TAXI RANK (Destination) -GPWRDMGWTS0535(10001410000M10050385)FROM BEKKERSDAL MAIN RANK, LOAD, TURN LEFT INTO KHOMO-EA-HLABA STREET, PROCEED AND TURN LEFT INTO R28, PROCEED TILL FOUR-WAY STOP (JHB-POTCH), TURN RIGHT INTO N12 WEST, PROCEED AND TURN RIGHT INTO R501, PROCEED UNTIL FOUR-WAY STOP, TURN RIGHT INTO ADNEW STREET, PROCEED OVER RAILWAY LINE INTO AGATE STREET, PROCEED ACROSS ANNAN ROAD, PROCEED INTO ONXY AVENUE, THEN TURN LEFT INTO CARLETONVILLE TAXI RANK, DROP OFF AND LOAD AND BACK THE SAME ROUTE
- 7.1.1.2 BEKKERSDAL MAIN TAXI RANK KHOMO-EA-HLABA (Origin), KLOOF MINE TAXI RANK (Destination) -GWRDMGWTS0536(1000141001GX00050384)FROM BEKKERSDAL MAIN RANK, LOAD, TURN LEFT INTO KHOMO-EA-HLABA STREET, PROCEED AND TURN LEFT INTO R28, TURN RIGHT INTO N12, THEN TURN LEFT INTO ROAD PASSING GLENHARVIE, THEN TURN LEFT INTO PRIVATE ROAD LEADING STRAIGHT TO KLOOF MINE TAXI RANK, DROP OFF AND LOAD AND RETURN BACK SAME ROUTE
- 7.1.1.2 BEKKERSDAL MAIN TAXI RANK KHOMO-EA-HLABA (Origin), LIBANON MINE TAXI RANK (Destination) -GPWRDMGWTS0534(1000141001GZ00050383)FROM BEKEKRSDAL MAIN RANK, LOAD, TURN LEFT INTO KHOMO-EA-HLABA STREET, PROCEED AND TURN LEFT INTO R28, TURN RIGHT INTO VANDERBIJL STREET, TURN LEFT AND PROCEED OVER RAILWAY LINE, TURN RIGHT INTO BRIDGES STREET, THEN PROCEED STRAIGHT TO LIBANON MINE TAXI RANK, DROP OFF AND LOAD RETURN USING SAME ROUTE BACK TO BEKKERSDAL
- 7.1.1.2 BEKKERSDAL MAIN TAXI RANK KHOMO-EA-HLABA (Origin), LEEUDOORN MINE TAXI RANK (Destination) -GPWRDMGWTS0533(1000141001GY00050382)FROM BEKKERSDAL MAIN RANK, LOAD, TURN LEFT INTO KHOMO-EA-HLABA STREET, PROCEED AND TURN LEFT INTO R28, THEN TURN RIGHT INTO N12, TURN LEFT INTO PRIVATE ROAD PASSING GLENHARVIE, THEN TURN RIGHT INTO LEEUDORN MINE TAXI RANK, DROP OFF AND LOAD. AND RETURN SAME ROUTE
- 7.1.1.2 WESTONARIA MAIN TAXI RANK (DAVIES STREET) (Origin), WESTERN AREAS MINE MAIN TAXI RANK (Destination) - GPWRDMGWTS0508(1000141001GV00050381)FROM WESTONARIA DAVIES STREET RANK, LOAD, PROCEED INTO PRESIDENT STREET, PROCEED INTO VAN RIEBECK STREET, PROCEED INTO NEPTUNUS STREET, THEN TURN RIGHT INTO R28, PROCEED AND TURN LEFT INTO N12, THEN TURN RIGHT INTO A PRIVATE ROAD LEADING STRAIGHT TO WESTERN AREAS MINE TAXI RANK, DROP OFF AND LOAD AND RETURN THE SAME ROUTE.
- 7.1.1.3 BEKKERSDAL MAIN TAXI RANK KHOMO-EA-HLABA (Origin), POORTJIE MAIN TAXI RANK (Destination) -GPWRDMGWTS0516(1000141001H000050380)FROM BEKKERSDAL MAIN RANK KHOMO-EA-HLABA STREET, LOAD, TURN LEFT INTO R28, PROCEED PAST SIMUNYE SETTLEMENT, PROCEED PASS FOUR WAY STOP, PROCEED ALONG R28 TO ENGEN GARAGE, DROP OFF AND PICK UP, THEN PROCEED STRAIGHT ALONG A ROAD LEADING TO VEREENIGING THEN TURN LEFT INTO A ROAD LEADING TO POORTJIE TAXI RANK, DROP OFF AND LOAD AND RETURN THE SAME ROUTE.
- 7.1.1.3 BEKKERSDAL MAIN TAXI RANK KHOMO-EA-HLABA (Origin), ELISBURG MINE TAXI RANK (Destination) -

GPWRDMGWTS0518(1000141001GW00050379)FROM BEKKERSDAL MAIN RANK INTO KHOMO-EA-HLABA STREET, LOAD; PROCEED TO R28 ROAD, TURN LEFT INTO R28, THEN PROCEED STRAIGHT AND CROSS THE FOUR WAY STOP, DROP OFF AND PICK UP, THEN TURN RIGHT INTO A ROAD WHICH PASSES HILLSHAVEN, THEN TURN LEFT INTO A ROAD LEADING TOWARD THE MINE AND TURN LEFT INTO A PRIVATE MINE ROAD LEADING TO ELISBURG MINE RANK AND RETURN THE SAME ROUTE

- 7.1.1.3 BEKKERSDAL MAIN TAXI RANK KHOMO-EA-HLABA (Origin), KLOOF MINE TAXI RANK (Destination) -GPWRDMGWTS0519(1001H51001GX00050378)FROM BEKKERSDAL MAIN RANK INTO KHOMO-EA-HLABA STREET, LOAD, TURN LEFT INTO R28, PROCEED PAST SIMUNYE SETTLEMENT INTO FOURWAY STOP, THEN TURN RIGHT INTO N12, PROCEED TILL PROTEA, DROP OFF AND LOAD ALONG THE ROAD, PROCEED TILL LIBANON PRIVATE ROAD, DROP OFF AND PICK UP ALONG THE ROAD, PROCEED AND TURN LEFT INTO GLENHARVIE PRIVATE ROAD, PROCEED AND TURN LEFT INTO BARNSKLOOF DRIVE, DROP OFF AND PICK UP NEXT TO TOTAL GARAGE, PROCEED AND DROP OFF ALONG THE ROAD TILL STOP SIGN, THEN TURN LEFT INTO WATERSKLOOF STREET, PROCEED PASSING FOUR-WAY STOP, TURN RIGHT INTO BLOMSKLOOF STREET, DROP OFF AND PICK UP AT SPAR, PROCEED AND TURN RIGHT INTO BVILLIERS KLOOF STREET, DROP OFF AND PICK UP TILL T-JUNCTION, TURN LEFT INTO PROTEA STREET, PROCEED AND DROP OFF/PICK UP TILL PINE STREET AND RETURN THE SAME ROUTE, TURN LEFT INTO GLENHARVIE/KLOOF PRIVATE ROAD, PROCEED PASS KLOOF MINE OFFICES, DROP OFF AND PICK UP ALONG THE ROAD, PROCEED TO THREE WAY STOP AND TURN LEFT INTO KLOOF MINE TAXI RANK, DROP OFF AND LOAD AND BACK THE SAME ROUTE.
- 7.1.1.3 BEKKERSDAL MAIN TAXI RANK KHOMO-EA-HLABA (Origin), LIBANON MINE TAXI RANK (Destination) -GPWRDMGWTS0513(1001H51001GZ00050376)FROM BEKEKRSDAL MAIN RANK, LOAD, TURN LEFT INTO KHOMO-EA-HLABA STREET, PROCEED TO R28 ROAD,TURN LEFT INTO R28, TURN RIGHT INTO VANDERBIJL STREET, TURN LEFT AND PROCEED OVER THE RAIL-WAY CROSSING,THEN TURN RIGHT AND LEFT THEN PROCEED STRAIGHT AND TURN RIGHT INTO BRIDGES STREET, PROCEED STRAIGHT TO LIBANON MINE TAXI RANK, DROP OFF AND LOAD RETURN USING SAME ROUTE BACK TO BEKKERSDAL

1) AOGPGP0110036 2) S.S SEHOSHE 4904185541082 4	3) 3137 MODISAOTSILE STREET, BEKKERSDAL, WESTONARIA, 1779 GREATER WESTONARIA TRANSPORT SERVICES
4) not available New OL	5) 1 x 13 (Seating)
6)	Gazette Number: WR30 (18 Apr 2012)

7.1.) Proposed List of Routes

7.1.1.) Minibus taxi-type service

- 7.1.1.1. BEKKERSDAL MAIN TAXI RANK KHOMO-EA-HLABA (Origin), POORTJIE MAIN TAXI RANK (Destination) -GWRDMGWTS0539(1001H51001H000050377)FROM BEKKERSDAL KHOMO-EA-HLABA TAXI RANK, LOAD, TURN LEFT INTO KHOMO-EA-HLABA STREET, PROCEED AND TURN LEFT INTO R28, PROCEED PASS FOURWAY STOP (JHB-POTCH), PROCEED ON R28 AND ENTER POORTJIE MAIN TAXI RANK, DROP OFF AND LOAD AND BACK USING SAME ROUTE TO BEKKERSDAL VIA WESTONARIA
- 7.1.1.2. BEKKERSDAL MAIN TAXI RANK KHOMO-EA-HLABA (Origin), KLOOF MINE TAXI RANK (Destination) -GPWRDMGWTS0519(1001H51001GX00050378)FROM BEKKERSDAL MAIN RANK INTO KHOMO-EA-HLABA STREET, LOAD, TURN LEFT INTO R28, PROCEED PAST SIMUNYE SETTLEMENT INTO FOURWAY STOP, THEN TURN RIGHT INTO N12, PROCEED TILL PROTEA, DROP OFF AND LOAD ALONG THE ROAD, PROCEED TILL LIBANON PRIVATE ROAD, DROP OFF AND PICK UP ALONG THE ROAD, PROCEED AND TURN LEFT INTO GLENHARVIE PRIVATE ROAD, PROCEED AND TURN LEFT INTO BARNSKLOOF DRIVE, DROP OFF AND PICK UP NEXT TO TOTAL GARAGE, PROCEED AND DROP OFF ALONG THE ROAD TILL STOP SIGN, THEN TURN LEFT INTO WATERSKLOOF STREET, PROCEED PASSING FOUR-WAY STOP, TURN RIGHT INTO BLOMSKLOOF STREET, DROP OFF AND PICK UP AT SPAR, PROCEED AND TURN RIGHT INTO BVILLIERS KLOOF STREET, DROP OFF AND PICK UP TILL T-JUNCTION, TURN LEFT INTO PROTEA STREET, PROCEED AND DROP OFF/PICK UP TILL PINE STREET AND RETURN THE SAME ROUTE, TURN LEFT INTO GLENHARVIE/KLOOF PRIVATE ROAD, PROCEED PASS KLOOF MINE OFFICES, DROP OFF AND PICK UP ALONG THE ROAD, PROCEED TO THREE WAY STOP AND TURN LEFT INTO KLOOF MINE TAXI RANK, DROP OFF AND LOAD AND BACK THE SAME ROUTE.
- 7.1.1.3. BEKKERSDAL MAIN TAXI RANK KHOMO-EA-HLABA (Origin), ELISBURG MINE TAXI RANK (Destination) -GPWRDMGWTS0518(1000141001GW00050379)FROM BEKKERSDAL MAIN RANK INTO KHOMO-EA-HLABA STREET, LOAD; PROCEED TO R28 ROAD, TURN LEFT INTO R28, THEN PROCEED STRAIGHT AND CROSS THE

FOUR WAY STOP, DROP OFF AND PICK UP, THEN TURN RIGHT INTO A ROAD WHICH PASSES HILLSHAVEN, THEN TURN LEFT INTO A ROAD LEADING TOWARD THE MINE AND TURN LEFT INTO A PRIVATE MINE ROAD LEADING TO ELISBURG MINE RANK AND RETURN THE SAME ROUTE

- 7.1.1.4. BEKKERSDAL MAIN TAXI RANK KHOMO-EA-HLABA (Origin), POORTJIE MAIN TAXI RANK (Destination) -GPWRDMGWTS0516(1000141001H000050380)FROM BEKKERSDAL MAIN RANK KHOMO-EA-HLABA STREET, LOAD, TURN LEFT INTO R28, PROCEED PAST SIMUNYE SETTLEMENT, PROCEED PASS FOUR WAY STOP, PROCEED ALONG R28 TO ENGEN GARAGE, DROP OFF AND PICK UP, THEN PROCEED STRAIGHT ALONG A ROAD LEADING TO VEREENIGING THEN TURN LEFT INTO A ROAD LEADING TO POORTJIE TAXI RANK, DROP OFF AND LOAD AND RETURN THE SAME ROUTE.
- 7.1.1.5. WESTONARIA MAIN TAXI RANK (DAVIES STREET) (Origin), WESTERN AREAS MINE MAIN TAXI RANK (Destination) - GPWRDMGWTS0508(1000141001GV00050381)FROM WESTONARIA DAVIES STREET RANK, LOAD, PROCEED INTO PRESIDENT STREET, PROCEED INTO VAN RIEBECK STREET, PROCEED INTO NEPTUNUS STREET, THEN TURN RIGHT INTO R28, PROCEED AND TURN LEFT INTO N12, THEN TURN RIGHT INTO A PRIVATE ROAD LEADING STRAIGHT TO WESTERN AREAS MINE TAXI RANK, DROP OFF AND LOAD AND RETURN THE SAME ROUTE.
- 7.1.1.6. BEKKERSDAL MAIN TAXI RANK KHOMO-EA-HLABA (Origin), LEEUDOORN MINE TAXI RANK (Destination) -GPWRDMGWTS0533(1000141001GY00050382)FROM BEKKERSDAL MAIN RANK, LOAD, TURN LEFT INTO KHOMO-EA-HLABA STREET, PROCEED AND TURN LEFT INTO R28, THEN TURN RIGHT INTO N12, TURN LEFT INTO PRIVATE ROAD PASSING GLENHARVIE, THEN TURN RIGHT INTO LEEUDORN MINE TAXI RANK, DROP OFF AND LOAD. AND RETURN SAME ROUTE
- 7.1.1.7. BEKKERSDAL MAIN TAXI RANK KHOMO-EA-HLABA (Origin), LIBANON MINE TAXI RANK (Destination) -GPWRDMGWTS0534(1000141001GZ00050383)FROM BEKEKRSDAL MAIN RANK, LOAD, TURN LEFT INTO KHOMO-EA-HLABA STREET, PROCEED AND TURN LEFT INTO R28, TURN RIGHT INTO VANDERBIJL STREET, TURN LEFT AND PROCEED OVER RAILWAY LINE, TURN RIGHT INTO BRIDGES STREET, THEN PROCEED STRAIGHT TO LIBANON MINE TAXI RANK, DROP OFF AND LOAD RETURN USING SAME ROUTE BACK TO BEKKERSDAL
- 7.1.1.8. BEKKERSDAL MAIN TAXI RANK KHOMO-EA-HLABA (Origin), KLOOF MINE TAXI RANK (Destination) -GWRDMGWTS0536(1000141001GX00050384)FROM BEKKERSDAL MAIN RANK, LOAD, TURN LEFT INTO KHOMO-EA-HLABA STREET, PROCEED AND TURN LEFT INTO R28, TURN RIGHT INTO N12, THEN TURN LEFT INTO ROAD PASSING GLENHARVIE, THEN TURN LEFT INTO PRIVATE ROAD LEADING STRAIGHT TO KLOOF MINE TAXI RANK, DROP OFF AND LOAD AND RETURN BACK SAME ROUTE
- 7.1.1.9. BEKKERSDAL MAIN TAXI RANK KHOMO-EA-HLABA (Origin), CARLETONVILLE MAIN TAXI RANK (Destination) -GPWRDMGWTS0535(10001410000M10050385)FROM BEKKERSDAL MAIN RANK, LOAD, TURN LEFT INTO KHOMO-EA-HLABA STREET, PROCEED AND TURN LEFT INTO R28, PROCEED TILL FOUR-WAY STOP (JHB-POTCH), TURN RIGHT INTO N12 WEST, PROCEED AND TURN RIGHT INTO R501, PROCEED UNTIL FOUR-WAY STOP, TURN RIGHT INTO ADNEW STREET, PROCEED OVER RAILWAY LINE INTO AGATE STREET, PROCEED ACROSS ANNAN ROAD, PROCEED INTO ONXY AVENUE, THEN TURN LEFT INTO CARLETONVILLE TAXI RANK, DROP OFF AND LOAD AND BACK THE SAME ROUTE
- 7.1.1.1 BEKKERSDAL MAIN TAXI RANK KHOMO-EA-HLABA (Origin), ELISBURG MINE TAXI RANK (Destination) -GPWRDMGWTS0537(1000141001GW00050386)FROM BEKKERSDAL MAIN RANK, LOAD, TURN LEFT INTO KHOMO-EA-HLABA STREET, PROCEED AND TURN LEFT INTO R28,TURN RIGHT INTO N12, PROCEED STRAIGHT UNTIL TURNING RIGHT INTO ROAD PASSING HILLSHAVEN, TURN LEFT INTO ROAD LEADING TO ELISBURG MINE TAXI RANK, DROP OFF AND LOAD AND RETURN BACK TO BEKKERSDAL PASS WESTONARIA
- 7.1.1.1 BEKKERSDAL MAIN TAXI RANK KHOMO-EA-HLABA (Origin), VENTERSPOST AND TOWNSHIP PICK UP POINT NEXT TO POST OFFICE (Destination) - GPWRDMGWTS0532(1000141001H100050387)FROM BEKKERSDAL MAIN RANK, LOAD, TURN LEFT INTO KHOMO-EA-HLABA STREET, PROCEED STRAIGHT AND PASS THE R28, TURN RIGHT INTO A ROAD LEADING TO VENTERSPOST, PROCEED AND DROP OFF AT STOP SIGN, TURN RIGHT INTO VENTERSPOST PRIVATE ROAD, PROCEED AND ENTER VENTERSPOST TOWNSHIP TEMPORARY TAXI RANK NEXT TO POST OFFICE, DROP OFF AND LOAD. RETURN BACK THE SAME ROUTE
- 7.1.1.1 BEKKERSDAL MAIN TAXI RANK KHOMO-EA-HLABA (Origin), LERATON HOSPITAL TAXI RANK (Destination) 39

GPWRDMGWTS0531(1000141001H910050388)FROM BEKKERSDAL MAIN RANK, LOAD, TURN LEFT INTO KHOMO-EA-HLABA STREET, TURN LEFT INTO PANYA-PANYA STREET, PROCEED TO THE NORTH WEST EXIT, TURN RIGHT INTO THE ROAD BETWEEN R28 & R558, THEN STRAIGHT AND TURN LEFT INTO R559. THEN STRAIGHT AND PASS A FOURWAY STOP, AND LEFT INTO LERATONG HOSPITAL MAIN TAXI RANK, DROP OFF AND LOAD. AND RETURN SAME ROUTE

7.1.1.1 BEKKERSDAL MAIN TAXI RANK KHOMO-EA-HLABA (Origin), COOKE 1, 2,3 & DOORNKOP MINE TAXI RANK (Destination) - GPWRDMGWTS0530(1000141001HA10050389)FROM BEKKERSDAL MAIN RANK, LOAD, TURN LEFT INTO KHOMO-EA-HLABA STREET, TURN LEFT INTO PANYA-PANYA STREET, THEN PROCEED TOWARDS THE NORTH-WEST, EXIT INTO THE ROAD BETWEEN R28 & R559, THEN TURN RIGHT INTO COOKE 2 MINE RANK, DROP OFF AND LOAD, PROCEED TO COOKE 3 MINE RANK, DROP OFF AND LOAD,PROCEED TO COOKE 1 MINE RANK, DROP OFF AND LOAD, RETURN BACK TO R559, PROCEED AND TURN LEFT INTO R558, PROCEED AND

RETURN THE SAME ROUTE TO BEKKERSDAL

- 7.1.1.1 BEKKERSDAL MAIN TAXI RANK KHOMO-EA-HLABA (Origin), LENASIA & BARA MAIN TAXI RANK (STATRADE ROUTE MALL) (Destination) - GPWRDMGWTS0521(1000141001H200050390)FROM BEKKERSDAL MAIN RANK, RIGHT INTO KHOMO-EA-HLABA STREET, LOAD, THEN TURN LEFT INTO R28, THEN TURN LEFT INTO N12 LEADING TO JOHANNESBURG, THEN TURN RIGHT INTO R558 LEADING TO LENASIA, THEN TURN LEFT AND PROCEED OVER THE RAILWAY CROSSING, PROCEED TO MAIN RANK TRADE ROUTE MALL, DROP OFF, THEN BACK TO N12 LEADING TO JOHANNESBURG, THEN TURN LEFT INTO OLD POTCHEFSTROOM ROAD, STRAIGHT, PASS PROTEA GARDENS MALL, DROP OFF, PROCEED TO MOROKA POLICE STATION, DROP OFF ALONG THE ROAD, PROCEED TO PIMVILLE, DROP OFF, PROCEED TO BARAGWANATH TAXI RANK, DROP OFF AND LOAD AND RETURN THE SAME ROUTE.
- 7.1.1.1 BEKKERSDAL MAIN TAXI RANK KHOMO-EA-HLABA (Origin), WESTERN AREAS MINE MAIN TAXI RANK (Destination) - GPWRDMGWTS0517(1000141001GV00050391)FROM BEKKERSDAL MAIN RANK KHOMO-EA-HLABA STREET, LOAD, TURN LEFT INTO R28 PROCEED, PROCEED PAST SIMUNYE SETTLEMENT, PROCEED TO FOUR WAY STOP, DROP OFF AND LOAD THEN TURN LEFT INTO N12, THEN TURN RIGHT INTO A PRIVATE ROAD LEADING STRAIGHT TO WESTERN AREAS MINE TAXI RANK, DROP OFF AND LOAD AND RETURN THE SAME ROUTE
- 7.1.1.1 BEKKERSDAL MAIN TAXI RANK KHOMO-EA-HLABA (Origin), WESTONARIA MAIN TAXI RANK (EDWARD STREET) (Destination) - GPWRDMGWTS0505(1000141001GU00050392)FROM BEKKERSDAL MAIN TAXI RANK, LOAD, TURN RIGHT INTO KHOMO-EA-HLABA STREET, PROCEED AND TURN LEFT INTO R28, PROCEED AND TURN RIGHT INTO VAN DER BEIJL STREET. DROP OFF AND PICK UP, PROCEED TO GRINAKER, DROP OFF AND PICK UP, THEN TURN LEFT TO RAILWAY CROSSING, THEN TURN RIGHT INTO INDUSTRIAL AREA INTO DARFCALL STREET, PROCEED AND TURN LEFT INTO EDWARD AVENUE, PROCEED AND TURN RIGHT INTO THE WESTONARIA EDWARD STREET TAXI RANK. DROP OFF AND LOAD.

RETURN THE SAM EROUTE

ALTERNATIVELY: FROM R28, DROP OFF AT REAKAGA ROAD, PROCEED AND TURN BACK INTO EDWARD STREET, PROCEED ON EDWARD AND DROP OFF ALONG THE ROAD, PROCEED UNTIL YOU EBTER THE WESTONARION EDWARD STREET TAXI RANK

RETURN: TURN RIGHT INTO FORBES STREET, TURN LEFT INTO BOTHA STREET, TURN RIGHT INTO EDWARD STREET, AND PROCEED THROUGH THE SAME ROUTE TO BEKKERSDAL MAIN TAXI RANK.

- 7.1.1.1 BEKKERSDAL MAIN TAXI RANK KHOMO-EA-HLABA (Origin), CARLETONVILLE MAIN TAXI RANK (Destination) -GPWRDMGWTS0529(10001410000M10050393)FROM BEKKERSDAL TAXI RANK ON KHOMO-EA-HLABA STREET, LOAD, TURN LEFT INTO R28, PROCEED PAST SIMUNYE SETTLEMENT UNTIL FOURWAY STOP (JOHANNESBURG-POTCHEFSTROOM). TURN RIGHT INTO N12 WEST, PROCEED AND TURN RIGHT INTO R501, PROCEED TO COROBRICK, DROP OFF, PROCEED TO EAST-DRIEFONTEIN ROAD, DROP OFF, PROCEED TO WEST-DRIEFONTEIN ROAD, DROP OFF, PROCEED TO FOURWAY STOP, TURN RIGHT INTO AGNEW ROAD, PROCEED OVER RAILWAY LINE INTO AGATE STREET, PROCEED PASS ANNAN ROAD, THEN TURN INTO ONXY AVENUE, AND THEN TURN LEFT INTO CARLETONVILLE TAXI RANK, DROP OFF AND LOAD AND BACK THE SAME ROUTE
- 7.1.1.1 BEKKERSDAL MAIN TAXI RANK KHOMO-EA-HLABA (Origin), JOHANNESBURG WANDERES MAIN RANK (Destination) - GPWRDMGWTS0524(1000141001H600050394)FROM BEKKERSDAL TAXI RANK, LOAD, PROCEED INTO KHOMO-EA-HLABA STREET, PROCEED PASS BEKKERSDAL WEST CLINIC UNTIL STOP SIGN, TURN RIGHT INTO R28. AT THE FOUR-WAY STOP, TURN LEFT INTO N12, PROCEED PASS ZUURBEKOM GARAGE, DROP OFF AND PICK UP, PROCEED TO LENZ N12 ROBOT, DROP OFF ALONG THE ROAD, PROCEED PASS THE SOWETO TURN-OFF, PROCEED ON N12, TURN LEFT INTO M2 EAST AND THEN TURN INTO RISSIK STREET. TURN RIGHT

INTO BREE STREET AND THEN TURN LEFT INTO WANDERERS STREET, PROCEED AND ENTER WANDERES TAXI RANK. DROP OFF AND LOAD AND BACK THE SAME ROUTE.

- 7.1.1.1 BEKKERSDAL MAIN TAXI RANK KHOMO-EA-HLABA (Origin), RANDFONTEIN STATION MAIN TAXI RANK (Destination) - GPWRDMGWTS0525(1000141001G110050398)FROM KHOMO-EA-HLABA STREET, LOAD, TURN RIGHT INTO R28 TO RANDFONTEIN, PROCEED TO PELZVALLEY ROAD, DROP OFF AND PICK UP ALONG THE ROAD, PROCEED TO SEGAETSHO ROAD, DROP OFF AND PICK UP, PROCEED TO NGQONYELA STREET, DROP OFF AND PICK UP, PROCEED TO FOUR WAY STOP, DROP OFF, PROCEED TO RANDFONTEIN MAIN REEF ROAD, TURN LEFT INTO TWEEDE STREET, AND TURN RIGHT INTO VILLAGE STREET, DROP OFF, PROCEED TO SUTHERLAND STREET, TURN LEFT AND ENTER RANDFONTEIN STATION MAIN TAXI RANK, DROP OFF AND LOAD AND RETURN SAME ROUTE.
- 7.1.1.2 WESTONARIA MAIN TAXI RANK (FORGES STREET) (Origin), RANDFONTEIN STATION MAIN TAXI RANK (Destination) - GPWRDMGWTS0501(1001GT1001G110050397)FROM WESTONARIA FORBES STREET MAIN TAXI RANK, LOAD, PROCEED INTO FORBES STREET, PROCEED INTO BOTHA STREET, PROCEED TO EDWARD STREET, PROCEED INTO R28, DROP-OFF AND LOAD NEXT TO SEGAETSHO ROAD, PROCEED TO NGQONYELA STREET, DROP -OFF AND PICK UP, PROCEED TO FOUR WAYS STOP, DROP OFF, PROCEED TO RANDFONTEIN MAIN REEF ROAD AND THEN TURN LEFT INTO TWEEDE STREET, TURN RIGHT INTO VILLAGE STREET, DROP OFF, PROCEED TO SUTHERLAND STREET, TURN RIGHT INTO RANDFONTEIN STATION MAIN TAXI RANK, DROP OFF AND LOAD. RETURN THE SAME ROUTE
- 7.1.1.2 BEKKERSDAL MAIN TAXI RANK KHOMO-EA-HLABA (Origin), MACHAENENG TAXI RANK (Destination) -GPWRDMGWTS0547(1000141001H800050395)FROM BEKKERSDAL TAXI RANK, LOAD, TURN LEFT INTO KHOMO-EA-HLABA STREET, PROCEED AND TURN LEFT INTO R28 TO VEREENIGING, PROCEED AND PASS THE JHB-POTCH FOUR-WAY STOP. PROCEED ON R28 AND TURN LEFT INTO GOLDEN HIGHWAY, AND TURN RIGHT INTO EVATON. COLLECT HAWKERS FROM THE FOLLOWING ADDRESS – 293 AVENDAL RD, 276 BATES ROAD, 293 WEST ROAD, 380 AVONDAL ROAD, 277 AVONDAL RD BACK THE SAME ROUTE
- 7.1.1.2 WESTONARIA MAIN TAXI RANK (DAVIES STREET) (Origin), LEEUDOORN MINE TAXI RANK (Destination) -GPWRDMGWTS0512(1000VO1001GY00050399)FROM WESTONARIA DAVIES STREET MAIN RANK, LOAD, TURN LEFT INTO PRESIDENT STEIN STREET, PROCEED AND TURN RIGHT INTO VAN BIEBEEK STREET, TURN RIGHT INTO JAN BLIGNAUT ROAD, PROCEED AND JOIN N12 LEADING TO POTCEFSTROOM, THEN TURN LEFT INTO A PRIVATE ROAD, DROP OFF AND LOAD, PROCEED PASS GLENHARVIE, THEN TURN RIGHT INTO A PRIVATE ROAD LEADING TO LEEUDORN MINE TAXI RANK, DROP OFF AND LOAD AND RETURN THE SAME ROUTE
- 7.1.1.2 WESTONARIA MAIN TAXI RANK (DAVIES STREET) (Origin), POORTJIE MAIN TAXI RANK (Destination) -GPWRDMGWTS0515(1000VO1001H000050400)FROM WESTONARIA DAVIES STREET RANK, LOAD, PROCEED INTO PRESIDENT STREET, PROCEED INTO NEPTUNUS STREET, THEN TURN RIGHT INTO R28, PROCEED PASS FOUR WAY STOP, ALONG R28 DROP OFF, PROCEED TO ENGEN GARAGE DROP OFF AND PICK UP, PROCEED TO JACHFONTEIN, DROP OFF AND PICK UP, PROCEED AND TURN LEFT INTO A ROAD LEADING TO POORTJIE MAIN RANK, DROP OFF AND LOAD AND RETURN THE SAME ROUTE
- 7.1.1.2 BEKKERSDAL MAIN TAXI RANK KHOMO-EA-HLABA (Origin), WESTERN AREAS MINE MAIN TAXI RANK (Destination) - GPWRDMGWTS0538(1000VO1001GV00050401)FROM BEKKERSDAL MAIN TAXI RANK, LOAD, TURN LEFT INTO KHOMO-EA-HLABA STREET, TURN LEFT INTO R28, PROCEED PAST SIMUNYE SETTLEMENT, TURN LEFT INTO N12, THEN TURN RIGHT INTO PRIVATE ROAD LEADING TO WESTERN AREAS MINE TAXI RANK, DROP OFF AND LOAD. AND RETURN THE SAME ROUTE
- 7.1.1.2 WESTONARIA MAIN TAXI RANK (DAVIES STREET) (Origin), ELISBURG MINE TAXI RANK (Destination) -GPWRDMGWTS0509(1000VO1001GW00050402)FROM WESTONARIA DAVIES STREET RANK, LOAD, PROCEED INTO PRESIDENT STREET, PROCEED INTO VAN RIEBEECK STREET, PROCEED INTO NEPTUNUS STREET, THEN TURN RIGHT INTO R28, PROCEED PASS FOUR WAY STOP, DROP OFF AND PICK UP ALONG R28, PROCEED INTO R28 ROAD LEADING TO VEREENIGING, THEN TURN RIGHT INTO A PRIVATE ROAD PASSING HILLSHAVEN, DROP OFF AND PICK UP, THEN PROCEED INTO D1520 ROAD, TURN LEFT INTO A PRIVATE ROAD LEADING TO ELISBURG MINE TAXI RANK. DROP OFF AND LOAD AND RETURN THE SAME ROUTE.
- 7.1.1.2 WESTONARIA MAIN TAXI RANK (DAVIES STREET) (Origin), LENASIA & BARA STATION MAIN TAXI RANK (TRADE ROUTE MALL) (Destination) - GPWRDMGWTS0522(1000VO1001H300050403)FROM WESTONARIA DAVIES STREET RANK, LOAD, PROCEED INTO PRESIDENT STREET, PROCEED INTO VAN RIEBEECK STREET, PROCEED INTO NEPUTUNUS STREET, TURN RIGHT INTO R28, THEN LEFT INTO N12, PROCEED TO ZUURBEKOM GARAGE, DROP OFF AND LOAD, PROCEED INTO R558, LEADING TO LENASIA, PROCEED OVER

THE RAILWAY CROSSING, PROCEED TO TRADE ROUTE MALL MAIN RANK, DROP OFF BACK, RETURN BACK TO N12 LEADING TO JOHANNESBURG, THEN TURN LEFT INTO OLD POTCHEFSTROOM ROAD, PROCEED TO PROTEA GARDEN MALL, DROP OFF, PROCEED TO MOROKA POLICE STATION, DROP OFF ALONG THE ROAD, PROCEED TO PIMVILLE, DROP OFF ALONG THE ROAD, PROCEED TO BARAGWANATH TAXI RANK, DROP OFF AND LOAD.

AND RETURN THE SAME ROUTE

- 7.1.1.2 WESTONARIA MAIN TAXI RANK (DAVIES STREET) (Origin), KLOOF MINE TAXI RANK (Destination) -GPWRDMGWTS0510(1000VO1001GX00050404)FROM WESTONARIA DAVIES STREET TAXI RANK, LOAD, TURN LEFT INTO PRESIDENT STYN STREET, TURN RIGHT INTO VAN RIEBEECK STREET, TURN RIGHT INTO JAN BLIGNAUT STREET, THEN TURN RIGHT INTO N12 LEADING TO POTCHEFSTROOM, THEN TURN LEFT INTO A PRIVATE ROAD, DROP OFF AND PICK UP, TURN LEFT INTO BURNSKLOOF DRIVE, DROP OFF NEXT TO TOTAL GARAGE, PROCEED AND TURN LEFT INTO WATERKLOOF STREET, PROCEED PASS FOURWAY STOP, TURN RIGHT INTO BLOMSKLOOF DRIVE, PROCEED AND DROP OFF AND PICK UP AT SPAR, PROCEED AND TURN RIGHT INTO DE VILLIERSKLOOF STREET, DROP OFF, PROCEED AND TURN LEFT INTO PROTEA AVENUE, DROP OFF, TURN BACK AT PINE STREET AND RETURN ALONG PROTEA AVENUE, TURN LEFT INTO GLENHARVIE ROAD, PROCEED PASS KLOOF MINE MAIN OFFICES, PROCEED AND TURN LEFT INTO HE KLOOF OLD POST OFFICES, PROCEED AND TURN RIGHT INTO THE MINE MAIN GATE, PROCEED INTO THE MINE TAXI RANK, DROP OFF AND LOAD.RETURN THE SAME ROUTE
- 7.1.1.2 WESTONARIA MAIN TAXI RANK (EDWARD STREET) (Origin), COOKE 3 MINE TAXI RANK (Destination) -GPWRDMGWTS0527(1001GU1001HB10050405)FROM WESTONARIA EDWARD STREET MAIN TAXI RANK, LOAD, TURN RIGHT FORBES STREET, PROCEED AND TURN LEFT INTO VAN REEBIEK STREET, TURN LEFT INTO NEPTUNUS STREET, TURN RIGHT INTO R28, TURN LEFT INTO N12, PROCEED PASS SIMUNYE EXT 4, TURN LEFT INTO COOK SECTION PRIVATE RD, PROCEED ACROSS RAILWAY LINE, PROCEED AND ENTER COOK 3 MINE TAXI RANK, DROP OFF AND LOAD. RETURN THE SAME ROUTE
- 7.1.1.2 WESTONARIA MAIN TAXI RANK (DAVIES STREET) (Origin), VENTERSPOST AND TOWNSHIP PICK UP POINT NEXT TO POST OFFICE (Destination) - GPWRDMGWTS0520(1001GU1001H100050406)FROM WESTONARIA FORBES RANK, LOAD, TURN LEFT INTO FORBES STREET, THEN LEFT INTO CONDRINGTON STREET, THEN RIGHT OVER THE RAILWAY CROSSING, PROCEED AND TURN LEFT INTO VANDERBIJL STREET, PROCEED STRAIGHT TO VENTERPOST MINE, DROP OFF AND LOAD, THEN PROCEED TO VENTERPOST TOWNSHIP, DROP OFF AND LOAD. AND RETURN THE SAME ROUTE.
- 7.1.1.3 WESTONARIA MAIN TAXI RANK (DAVIES STREET) (Origin), CARLETONVILLE MAIN TAXI RANK (Destination) -GPWRDMGWTS0528(1000VO10000M10051617)FROM DAVIES STREET TAXI RANK, LOAD, PROCEED INTO ALLEN STREET, TURN RIGHT INTO BOTHA STREET, TURN LEFT INTO LIBANON GOLD MINE PRIVATE ROAD, THEN TURN RIGHT INTO N12 (JOHANNESBURG-POTCHEFSTROOM ROAD), THEN TURN RIGHT INTO R501, PROCEED PASS COROBRICK, DROP OFF, PROCEED TO EAST-DRIEFONTEIN ROAD, DROP OFF, PROCEED TO WEST-DRIEFONTEIN ROAD, DROP OFF, PROCEED TO FOUR WAY STOP, TURN INTO AGNEW STREET, PROCEED OVER RAILWAY LINE INTO AGATE STREET,PROCEED PASS ANNAN ROAD, THEN TURN INTO ONYX AVENUE, THEN TURN LEFT INTO CARLETONVILLE TAXI RANK, DROP OFF AND LOAD. AND BACK SAME ROUTE.
- 7.1.1.3 WESTONARIA MAIN TAXI RANK (DAVIES STREET) (Origin), RANDFONTEIN STATION MAIN TAXI RANK (Destination) - GPWRDMGWTS0526(1001GT1001G110050407)FROM FORBES STREET TAXI RANK, LOAD, PROCEED INTO FORBES STREET, PROCEED INTO BOTHA STREET, PROCEED UP TO EDWARDS STREET, TURN RIGHT INTO R28, PROCEED TO PEZVALLEY ROAD, DROP OFF, PROCEED TO SEGAETSHO ROAD DROP OFF, PROCEED TO NGQONYELA STREET, DROP OFF, PROCEED TO FOUR-WAY STOP, DROP OFF, PROCEED TO MAIN REEF ROAD IN RANDFONTEIN, TURN LEFT INTO TWEEDE STREET, TURN RIGHT INTO VILLAGE STREET, DROP OFF, PROCEED TO SUTHERLAND STREET, TURN LEFT INTO RANDFONTEIN STATION TAXI RANK, DROP OFF AND LOAD AND RETURN THE SAME ROUTE.
- 7.1.1.3 BEKKERSDAL MAIN TAXI RANK KHOMO-EA-HLABA (Origin), LEEUDOORN MINE TAXI RANK (Destination) -GPWRDMGWTS0511(1001H51001GY00051613)FROM BEKKERSDAL MAIN TAXI RANK, LOAD, TURN RIGHT INTO KHOMO-EA-HLABA STREET, PROCEED TO R28 ROAD, TURN LEFT INTO R28, THEN TURN RIGHT INTO N12, LEADING TO POTCHEFSTROOM, THEN TURN LEFT INTO A PRIVATE ROAD, DROP OFF AND LOAD, PROCEED PASS GLENHARVIE, THEN TURN RIGHT INTO A PRIVATE ROAD LEADING TO LEEUDORN MINE TAXI RANK DROP OFF AND LOAD AND RETURN THE SAME ROUTE.
- 7.1.1.3 WESTONARIA MAIN TAXI RANK (DAVIES STREET) (Origin), LIBANON MINE TAXI RANK (Destination) -GPWRDMGWTS0514(1000VO1001GZ00051614)FROM WESTONARIA DAVIES STREET TAXI RANK, LOAD, TURN LEFT INTO PRESIDENT STYN STREET, TURN RIGHT INTO BOTHA STREET WHICH JOINS BRIDGES STREET,

THEN PROCEED STRAIGHT TO LIBANON MINE TAXI RANK. DROP OFF AND LOAD. AND RETURN THE SAME ROUTE

7.1.1.3 BEKKERSDAL MAIN TAXI RANK KHOMO-EA-HLABA (Origin), LIBANON MINE TAXI RANK (Destination) -GPWRDMGWTS0513(1001H51001GZ00050376)FROM BEKEKRSDAL MAIN RANK, LOAD, TURN LEFT INTO KHOMO-EA-HLABA STREET, PROCEED TO R28 ROAD,TURN LEFT INTO R28, TURN RIGHT INTO VANDERBIJL STREET, TURN LEFT AND PROCEED OVER THE RAIL-WAY CROSSING,THEN TURN RIGHT AND LEFT THEN PROCEED STRAIGHT AND TURN RIGHT INTO BRIDGES STREET, PROCEED STRAIGHT TO LIBANON MINE TAXI RANK, DROP OFF AND LOAD RETURN USING SAME ROUTE BACK TO BEKKERSDAL

1) AOGPGP0110045 2) P.M RATSHEFOLA 5302195675082 1	3) 794 MODIMOENG STREET, BEKKERSDAL LOCATION, WESTONARIA, 1779 GREATER	
	WESTONARIA TRANSPORT SERVICES	
4) not available New OL	5) 1 x 13 (Seating)	
6)	Gazette Number: WR30 (18 Apr 2012)	
,		

- 7.1.) Proposed List of Routes
- 7.1.1.) Minibus taxi-type service
- 7.1.1.1 BEKKERSDAL MAIN TAXI RANK KHOMO-EA-HLABA (Origin), LIBANON MINE TAXI RANK (Destination) -GPWRDMGWTS0513(1001H51001GZ00050376)FROM BEKEKRSDAL MAIN RANK, LOAD, TURN LEFT INTO KHOMO-EA-HLABA STREET, PROCEED TO R28 ROAD, TURN LEFT INTO R28, TURN RIGHT INTO VANDERBIJL STREET, TURN LEFT AND PROCEED OVER THE RAIL-WAY CROSSING, THEN TURN RIGHT AND LEFT THEN PROCEED STRAIGHT AND TURN RIGHT INTO BRIDGES STREET, PROCEED STRAIGHT TO LIBANON MINE TAXI RANK, DROP OFF AND LOAD RETURN USING SAME ROUTE BACK TO BEKKERSDAL
- 7.1.1.2. WESTONARIA MAIN TAXI RANK (DAVIES STREET) (Origin), LIBANON MINE TAXI RANK (Destination) -GPWRDMGWTS0514(1000VO1001GZ00051614)FROM WESTONARIA DAVIES STREET TAXI RANK, LOAD, TURN LEFT INTO PRESIDENT STYN STREET, TURN RIGHT INTO BOTHA STREET WHICH JOINS BRIDGES STREET, THEN PROCEED STRAIGHT TO LIBANON MINE TAXI RANK. DROP OFF AND LOAD. AND RETURN THE SAME ROUTE
- 7.1.1.3. BEKKERSDAL MAIN TAXI RANK KHOMO-EA-HLABA (Origin), LEEUDOORN MINE TAXI RANK (Destination) -GPWRDMGWTS0511(1001H51001GY00051613)FROM BEKKERSDAL MAIN TAXI RANK, LOAD, TURN RIGHT INTO KHOMO-EA-HLABA STREET, PROCEED TO R28 ROAD, TURN LEFT INTO R28, THEN TURN RIGHT INTO N12, LEADING TO POTCHEFSTROOM, THEN TURN LEFT INTO A PRIVATE ROAD, DROP OFF AND LOAD, PROCEED PASS GLENHARVIE, THEN TURN RIGHT INTO A PRIVATE ROAD LEADING TO LEEUDORN MINE TAXI RANK DROP OFF AND LOAD AND RETURN THE SAME ROUTE.
- 7.1.1.4. WESTONARIA MAIN TAXI RANK (DAVIES STREET) (Origin), RANDFONTEIN STATION MAIN TAXI RANK (Destination) - GPWRDMGWTS0526(1001GT1001G110050407)FROM FORBES STREET TAXI RANK, LOAD, PROCEED INTO FORBES STREET, PROCEED INTO BOTHA STREET, PROCEED UP TO EDWARDS STREET, TURN RIGHT INTO R28, PROCEED TO PEZVALLEY ROAD, DROP OFF, PROCEED TO SEGAETSHO ROAD DROP OFF, PROCEED TO NGQONYELA STREET, DROP OFF, PROCEED TO FOUR-WAY STOP, DROP OFF, PROCEED TO MAIN REEF ROAD IN RANDFONTEIN, TURN LEFT INTO TWEEDE STREET, TURN RIGHT INTO VILLAGE STREET, DROP OFF, PROCEED TO SUTHERLAND STREET, TURN LEFT INTO RANDFONTEIN STATION TAXI RANK, DROP OFF AND LOAD AND RETURN THE SAME ROUTE.
- 7.1.1.5. WESTONARIA MAIN TAXI RANK (DAVIES STREET) (Origin), CARLETONVILLE MAIN TAXI RANK (Destination) -GPWRDMGWTS0528(1000VO10000M10051617)FROM DAVIES STREET TAXI RANK, LOAD, PROCEED INTO ALLEN STREET, TURN RIGHT INTO BOTHA STREET, TURN LEFT INTO LIBANON GOLD MINE PRIVATE ROAD, THEN TURN RIGHT INTO N12 (JOHANNESBURG-POTCHEFSTROOM ROAD), THEN TURN RIGHT INTO R501, PROCEED PASS COROBRICK, DROP OFF, PROCEED TO EAST-DRIEFONTEIN ROAD, DROP OFF, PROCEED TO WEST-DRIEFONTEIN ROAD, DROP OFF, PROCEED TO FOUR WAY STOP, TURN INTO AGNEW STREET, PROCEED OVER RAILWAY LINE INTO AGATE STREET,PROCEED PASS ANNAN ROAD, THEN TURN INTO ONYX AVENUE, THEN TURN LEFT INTO CARLETONVILLE TAXI RANK, DROP OFF AND LOAD. AND BACK SAME ROUTE.
- 7.1.1.6. WESTONARIA MAIN TAXI RANK (DAVIES STREET) (Origin), VENTERSPOST AND TOWNSHIP PICK UP POINT NEXT TO POST OFFICE (Destination) - GPWRDMGWTS0520(1001GU1001H100050406)FROM WESTONARIA FORBES RANK, LOAD, TURN LEFT INTO FORBES STREET, THEN LEFT INTO CONDRINGTON STREET, THEN RIGHT OVER THE RAILWAY CROSSING, PROCEED AND TURN LEFT INTO VANDERBIJL STREET, PROCEED STRAIGHT TO VENTERPOST MINE, DROP OFF AND LOAD, THEN PROCEED TO VENTERPOST TOWNSHIP,

DROP OFF AND LOAD. AND RETURN THE SAME ROUTE.

- 7.1.1.7. WESTONARIA MAIN TAXI RANK (EDWARD STREET) (Origin), COOKE 3 MINE TAXI RANK (Destination) -GPWRDMGWTS0527(1001GU1001HB10050405)FROM WESTONARIA EDWARD STREET MAIN TAXI RANK, LOAD, TURN RIGHT FORBES STREET, PROCEED AND TURN LEFT INTO VAN REEBIEK STREET, TURN LEFT INTO NEPTUNUS STREET, TURN RIGHT INTO R28, TURN LEFT INTO N12, PROCEED PASS SIMUNYE EXT 4, TURN LEFT INTO COOK SECTION PRIVATE RD, PROCEED ACROSS RAILWAY LINE, PROCEED AND ENTER COOK 3 MINE TAXI RANK, DROP OFF AND LOAD. RETURN THE SAME ROUTE
- 7.1.1.8. WESTONARIA MAIN TAXI RANK (DAVIES STREET) (Origin), KLOOF MINE TAXI RANK (Destination) -GPWRDMGWTS0510(1000VO1001GX00050404)FROM WESTONARIA DAVIES STREET TAXI RANK, LOAD, TURN LEFT INTO PRESIDENT STYN STREET, TURN RIGHT INTO VAN RIEBEECK STREET, TURN RIGHT INTO JAN BLIGNAUT STREET, THEN TURN RIGHT INTO N12 LEADING TO POTCHEFSTROOM, THEN TURN LEFT INTO A PRIVATE ROAD, DROP OFF AND PICK UP, TURN LEFT INTO BURNSKLOOF DRIVE, DROP OFF NEXT TO TOTAL GARAGE, PROCEED AND TURN LEFT INTO WATERKLOOF STREET, PROCEED PASS FOURWAY STOP, TURN RIGHT INTO BLOMSKLOOF DRIVE, PROCEED AND DROP OFF AND PICK UP AT SPAR, PROCEED AND TURN RIGHT INTO DE VILLIERSKLOOF STREET, DROP OFF, PROCEED AND TURN LEFT INTO PROTEA AVENUE, DROP OFF, TURN BACK AT PINE STREET AND RETURN ALONG PROTEA AVENUE, TURN LEFT INTO GLENHARVIE ROAD, PROCEED PASS KLOOF MINE MAIN OFFICES, PROCEED AND TURN LEFT NEXT TO THE KLOOF OLD POST OFFICES, PROCEED AND TURN RIGHT INTO THE MINE MAIN GATE, PROCEED INTO THE MINE TAXI RANK, DROP OFF AND LOAD.RETURN THE SAME ROUTE
- 7.1.1.9. WESTONARIA MAIN TAXI RANK (DAVIES STREET) (Origin), LENASIA & BARA STATION MAIN TAXI RANK (TRADE ROUTE MALL) (Destination) - GPWRDMGWTS0522(1000VO1001H300050403)FROM WESTONARIA DAVIES STREET RANK, LOAD, PROCEED INTO PRESIDENT STREET, PROCEED INTO VAN RIEBEECK STREET, PROCEED INTO NEPUTUNUS STREET, TURN RIGHT INTO R28, THEN LEFT INTO N12, PROCEED TO ZUURBEKOM GARAGE, DROP OFF AND LOAD, PROCEED INTO R558, LEADING TO LENASIA, PROCEED OVER THE RAILWAY CROSSING, PROCEED TO TRADE ROUTE MALL MAIN RANK, DROP OFF BACK, RETURN BACK TO N12 LEADING TO JOHANNESBURG, THEN TURN LEFT INTO OLD POTCHEFSTROOM ROAD, PROCEED TO PROTEA GARDEN MALL, DROP OFF, PROCEED TO MOROKA POLICE STATION, DROP OFF ALONG THE ROAD, PROCEED TO PIMVILLE, DROP OFF ALONG THE ROAD, PROCEED TO BARAGWANATH TAXI RANK, DROP OFF AND LOAD.

AND RETURN THE SAME ROUTE

- 7.1.1.1 WESTONARIA MAIN TAXI RANK (DAVIES STREET) (Origin), ELISBURG MINE TAXI RANK (Destination) -GPWRDMGWTS0509(1000VO1001GW00050402)FROM WESTONARIA DAVIES STREET RANK, LOAD, PROCEED INTO PRESIDENT STREET, PROCEED INTO VAN RIEBEECK STREET, PROCEED INTO NEPTUNUS STREET, THEN TURN RIGHT INTO R28, PROCEED PASS FOUR WAY STOP, DROP OFF AND PICK UP ALONG R28, PROCEED INTO R28 ROAD LEADING TO VEREENIGING, THEN TURN RIGHT INTO A PRIVATE ROAD PASSING HILLSHAVEN, DROP OFF AND PICK UP, THEN PROCEED INTO D1520 ROAD, TURN LEFT INTO A PRIVATE ROAD LEADING TO ELISBURG MINE TAXI RANK. DROP OFF AND LOAD AND RETURN THE SAME ROUTE.
- 7.1.1.1 BEKKERSDAL MAIN TAXI RANK KHOMO-EA-HLABA (Origin), WESTERN AREAS MINE MAIN TAXI RANK (Destination) - GPWRDMGWTS0538(1000VO1001GV00050401)FROM BEKKERSDAL MAIN TAXI RANK, LOAD, TURN LEFT INTO KHOMO-EA-HLABA STREET. TURN LEFT INTO R28. PROCEED PAST SIMUNYE SETTLEMENT. TURN LEFT INTO N12, THEN TURN RIGHT INTO PRIVATE ROAD LEADING TO WESTERN AREAS MINE TAXI RANK, DROP OFF AND LOAD AND RETURN THE SAME ROUTE
- 7.1.1.1 WESTONARIA MAIN TAXI RANK (DAVIES STREET) (Origin), POORTJIE MAIN TAXI RANK (Destination) -GPWRDMGWTS0515(1000VO1001H000050400)FROM WESTONARIA DAVIES STREET RANK, LOAD, PROCEED INTO PRESIDENT STREET, PROCEED INTO NEPTUNUS STREET, THEN TURN RIGHT INTO R28, PROCEED PASS FOUR WAY STOP, ALONG R28 DROP OFF, PROCEED TO ENGEN GARAGE DROP OFF AND PICK UP, PROCEED TO JACHFONTEIN, DROP OFF AND PICK UP, PROCEED AND TURN LEFT INTO A ROAD LEADING TO POORTJIE MAIN RANK, DROP OFF AND LOAD AND RETURN THE SAME ROUTE
- 7.1.1.1 WESTONARIA MAIN TAXI RANK (DAVIES STREET) (Origin), LEEUDOORN MINE TAXI RANK (Destination) -GPWRDMGWTS0512(1000VO1001GY00050399)FROM WESTONARIA DAVIES STREET MAIN RANK, LOAD, TURN LEFT INTO PRESIDENT STEIN STREET, PROCEED AND TURN RIGHT INTO VAN BIEBEEK STREET, TURN RIGHT INTO JAN BLIGNAUT ROAD, PROCEED AND JOIN N12 LEADING TO POTCEFSTROOM, THEN TURN LEFT INTO A PRIVATE ROAD, DROP OFF AND LOAD, PROCEED PASS GLENHARVIE, THEN TURN RIGHT INTO A PRIVATE

ROAD LEADING TO LEEUDORN MINE TAXI RANK, DROP OFF AND LOAD AND RETURN THE SAME ROUTE

- 7.1.1.1 BEKKERSDAL MAIN TAXI RANK KHOMO-EA-HLABA (Origin), MACHAENENG TAXI RANK (Destination) -GPWRDMGWTS0547(1000141001H800050395)FROM BEKKERSDAL TAXI RANK, LOAD, TURN LEFT INTO KHOMO-EA-HLABA STREET, PROCEED AND TURN LEFT INTO R28 TO VEREENIGING, PROCEED AND PASS THE JHB-POTCH FOUR-WAY STOP. PROCEED ON R28 AND TURN LEFT INTO GOLDEN HIGHWAY, AND TURN RIGHT INTO EVATON. COLLECT HAWKERS FROM THE FOLLOWING ADDRESS – 293 AVENDAL RD, 276 BATES ROAD, 293 WEST ROAD, 380 AVONDAL ROAD, 277 AVONDAL RD BACK THE SAME ROUTE
- 7.1.1.1 WESTONARIA MAIN TAXI RANK (FORGES STREET) (Origin), RANDFONTEIN STATION MAIN TAXI RANK (Destination) - GPWRDMGWTS0501(1001GT1001G110050397)FROM WESTONARIA FORBES STREET MAIN TAXI RANK, LOAD, PROCEED INTO FORBES STREET, PROCEED INTO BOTHA STREET, PROCEED TO EDWARD STREET, PROCEED INTO R28, DROP-OFF AND LOAD NEXT TO SEGAETSHO ROAD, PROCEED TO NGQONYELA STREET, DROP -OFF AND PICK UP, PROCEED TO FOUR WAYS STOP, DROP OFF, PROCEED TO RANDFONTEIN MAIN REEF ROAD AND THEN TURN LEFT INTO TWEEDE STREET, TURN RIGHT INTO VILLAGE STREET, DROP OFF, PROCEED TO SUTHERLAND STREET, TURN RIGHT INTO RANDFONTEIN STATION MAIN TAXI RANK, DROP OFF AND LOAD. RETURN THE SAME ROUTE
- 7.1.1.1 BEKKERSDAL MAIN TAXI RANK KHOMO-EA-HLABA (Origin), RANDFONTEIN STATION MAIN TAXI RANK (Destination) - GPWRDMGWTS0525(1000141001G110050398)FROM KHOMO-EA-HLABA STREET, LOAD, TURN RIGHT INTO R28 TO RANDFONTEIN, PROCEED TO PELZVALLEY ROAD, DROP OFF AND PICK UP ALONG THE ROAD, PROCEED TO SEGAETSHO ROAD, DROP OFF AND PICK UP, PROCEED TO NGQONYELA STREET, DROP OFF AND PICK UP, PROCEED TO FOUR WAY STOP, DROP OFF, PROCEED TO RANDFONTEIN MAIN REEF ROAD, TURN LEFT INTO TWEEDE STREET, AND TURN RIGHT INTO VILLAGE STREET, DROP OFF, PROCEED TO SUTHERLAND STREET, TURN LEFT AND ENTER RANDFONTEIN STATION MAIN TAXI RANK, DROP OFF AND LOAD AND RETURN SAME ROUTE.
- 7.1.1.1 BEKKERSDAL MAIN TAXI RANK KHOMO-EA-HLABA (Origin), JOHANNESBURG WANDERES MAIN RANK (Destination) - GPWRDMGWTS0524(1000141001H600050394)FROM BEKKERSDAL TAXI RANK, LOAD, PROCEED INTO KHOMO-EA-HLABA STREET, PROCEED PASS BEKKERSDAL WEST CLINIC UNTIL STOP SIGN, TURN RIGHT INTO R28. AT THE FOUR-WAY STOP, TURN LEFT INTO N12, PROCEED PASS ZUURBEKOM GARAGE, DROP OFF AND PICK UP, PROCEED TO LENZ N12 ROBOT, DROP OFF ALONG THE ROAD, PROCEED PASS THE SOWETO TURN-OFF, PROCEED ON N12, TURN LEFT INTO M2 EAST AND THEN TURN INTO RISSIK STREET. TURN RIGHT INTO BREE STREET AND THEN TURN LEFT INTO WANDERERS STREET, PROCEED AND ENTER WANDERES TAXI RANK. DROP OFF AND LOAD AND BACK THE SAME ROUTE.
- 7.1.1.1 BEKKERSDAL MAIN TAXI RANK KHOMO-EA-HLABA (Origin), CARLETONVILLE MAIN TAXI RANK (Destination) -GPWRDMGWTS0529(10001410000M10050393)FROM BEKKERSDAL TAXI RANK ON KHOMO-EA-HLABA STREET, LOAD, TURN LEFT INTO R28, PROCEED PAST SIMUNYE SETTLEMENT UNTIL FOURWAY STOP (JOHANNESBURG-POTCHEFSTROOM). TURN RIGHT INTO N12 WEST, PROCEED AND TURN RIGHT INTO R501, PROCEED TO COROBRICK, DROP OFF, PROCEED TO EAST-DRIEFONTEIN ROAD, DROP OFF, PROCEED TO WEST-DRIEFONTEIN ROAD, DROP OFF, PROCEED TO FOURWAY STOP, TURN RIGHT INTO AGNEW ROAD, PROCEED OVER RAILWAY LINE INTO AGATE STREET, PROCEED PASS ANNAN ROAD, THEN TURN INTO ONXY AVENUE, AND THEN TURN LEFT INTO CARLETONVILLE TAXI RANK, DROP OFF AND LOAD AND BACK THE SAME ROUTE
- 7.1.1.1 BEKKERSDAL MAIN TAXI RANK KHOMO-EA-HLABA (Origin), WESTONARIA MAIN TAXI RANK (EDWARD STREET) (Destination) - GPWRDMGWTS0505(1000141001GU00050392)FROM BEKKERSDAL MAIN TAXI RANK, LOAD, TURN RIGHT INTO KHOMO-EA-HLABA STREET, PROCEED AND TURN LEFT INTO R28, PROCEED AND TURN RIGHT INTO VAN DER BEIJL STREET. DROP OFF AND PICK UP, PROCEED TO GRINAKER, DROP OFF AND PICK UP, THEN TURN LEFT TO RAILWAY CROSSING, THEN TURN RIGHT INTO INDUSTRIAL AREA INTO DARFCALL STREET, PROCEED AND TURN LEFT INTO EDWARD AVENUE, PROCEED AND TURN RIGHT INTO THE WESTONARIA EDWARD STREET TAXI RANK. DROP OFF AND LOAD.

RETURN THE SAM EROUTE

ALTERNATIVELY: FROM R28, DROP OFF AT REAKAGA ROAD, PROCEED AND TURN BACK INTO EDWARD STREET, PROCEED ON EDWARD AND DROP OFF ALONG THE ROAD, PROCEED UNTIL YOU EBTER THE WESTONARION EDWARD STREET TAXI RANK

RETURN: TURN RIGHT INTO FORBES STREET, TURN LEFT INTO BOTHA STREET, TURN RIGHT INTO EDWARD STREET, AND PROCEED THROUGH THE SAME ROUTE TO BEKKERSDAL MAIN TAXI RANK.

7.1.1.2 BEKKERSDAL MAIN TAXI RANK KHOMO-EA-HLABA (Origin), WESTERN AREAS MINE MAIN TAXI RANK

(Destination) - GPWRDMGWTS0517(1000141001GV00050391)FROM BEKKERSDAL MAIN RANK KHOMO-EA-HLABA STREET, LOAD, TURN LEFT INTO R28 PROCEED, PROCEED PAST SIMUNYE SETTLEMENT, PROCEED TO FOUR WAY STOP, DROP OFF AND LOAD THEN TURN LEFT INTO N12, THEN TURN RIGHT INTO A PRIVATE ROAD LEADING STRAIGHT TO WESTERN AREAS MINE TAXI RANK, DROP OFF AND LOAD AND RETURN THE SAME ROUTE

- 7.1.1.2 BEKKERSDAL MAIN TAXI RANK KHOMO-EA-HLABA (Origin), LENASIA & BARA MAIN TAXI RANK (STATRADE ROUTE MALL) (Destination) - GPWRDMGWTS0521(1000141001H200050390)FROM BEKKERSDAL MAIN RANK, RIGHT INTO KHOMO-EA-HLABA STREET, LOAD, THEN TURN LEFT INTO R28, THEN TURN LEFT INTO N12 LEADING TO JOHANNESBURG, THEN TURN RIGHT INTO R558 LEADING TO LENASIA, THEN TURN LEFT AND PROCEED OVER THE RAILWAY CROSSING, PROCEED TO MAIN RANK TRADE ROUTE MALL, DROP OFF, THEN BACK TO N12 LEADING TO JOHANNESBURG, THEN TURN LEFT INTO OLD POTCHEFSTROOM ROAD, STRAIGHT, PASS PROTEA GARDENS MALL, DROP OFF, PROCEED TO MOROKA POLICE STATION, DROP OFF ALONG THE ROAD, PROCEED TO PIMVILLE, DROP OFF, PROCEED TO BARAGWANATH TAXI RANK, DROP OFF AND LOAD AND RETURN THE SAME ROUTE.
- 7.1.1.2 BEKKERSDAL MAIN TAXI RANK KHOMO-EA-HLABA (Origin), COOKE 1, 2,3 & DOORNKOP MINE TAXI RANK (Destination) - GPWRDMGWTS0530(1000141001HA10050389)FROM BEKKERSDAL MAIN RANK, LOAD, TURN LEFT INTO KHOMO-EA-HLABA STREET, TURN LEFT INTO PANYA-PANYA STREET, THEN PROCEED TOWARDS THE NORTH-WEST, EXIT INTO THE ROAD BETWEEN R28 & R559, THEN TURN RIGHT INTO COOKE 2 MINE RANK, DROP OFF AND LOAD, PROCEED TO COOKE 3 MINE RANK, DROP OFF AND LOAD,PROCEED TO COOKE 1 MINE RANK, DROP OFF AND LOAD,RETURN BACK TO R559, PROCEED AND TURN LEFT INTO R558, PROCEED AND RETURN THE SAME ROUTE TO BEKKERSDAL
- 7.1.1.2 BEKKERSDAL MAIN TAXI RANK KHOMO-EA-HLABA (Origin), LERATON HOSPITAL TAXI RANK (Destination) -GPWRDMGWTS0531(1000141001H910050388)FROM BEKKERSDAL MAIN RANK, LOAD, TURN LEFT INTO KHOMO-EA-HLABA STREET, TURN LEFT INTO PANYA-PANYA STREET, PROCEED TO THE NORTH WEST EXIT, TURN RIGHT INTO THE ROAD BETWEEN R28 & R558, THEN STRAIGHT AND TURN LEFT INTO R559. THEN STRAIGHT AND PASS A FOURWAY STOP, AND LEFT INTO LERATONG HOSPITAL MAIN TAXI RANK, DROP OFF AND LOAD. AND RETURN SAME ROUTE
- 7.1.1.2 BEKKERSDAL MAIN TAXI RANK KHOMO-EA-HLABA (Origin), VENTERSPOST AND TOWNSHIP PICK UP POINT NEXT TO POST OFFICE (Destination) - GPWRDMGWTS0532(1000141001H100050387)FROM BEKKERSDAL MAIN RANK, LOAD, TURN LEFT INTO KHOMO-EA-HLABA STREET, PROCEED STRAIGHT AND PASS THE R28, TURN RIGHT INTO A ROAD LEADING TO VENTERSPOST, PROCEED AND DROP OFF AT STOP SIGN, TURN RIGHT INTO VENTERSPOST PRIVATE ROAD, PROCEED AND ENTER VENTERSPOST TOWNSHIP TEMPORARY TAXI RANK NEXT TO POST OFFICE, DROP OFF AND LOAD. RETURN BACK THE SAME ROUTE
- 7.1.1.2 BEKKERSDAL MAIN TAXI RANK KHOMO-EA-HLABA (Origin), ELISBURG MINE TAXI RANK (Destination) -GPWRDMGWTS0537(1000141001GW00050386)FROM BEKKERSDAL MAIN RANK, LOAD, TURN LEFT INTO KHOMO-EA-HLABA STREET, PROCEED AND TURN LEFT INTO R28,TURN RIGHT INTO N12, PROCEED STRAIGHT UNTIL TURNING RIGHT INTO ROAD PASSING HILLSHAVEN, TURN LEFT INTO ROAD LEADING TO ELISBURG MINE TAXI RANK, DROP OFF AND LOAD AND RETURN BACK TO BEKKERSDAL PASS WESTONARIA
- 7.1.1.2 BEKKERSDAL MAIN TAXI RANK KHOMO-EA-HLABA (Origin), CARLETONVILLE MAIN TAXI RANK (Destination) -GPWRDMGWTS0535(10001410000M10050385)FROM BEKKERSDAL MAIN RANK, LOAD, TURN LEFT INTO KHOMO-EA-HLABA STREET, PROCEED AND TURN LEFT INTO R28, PROCEED TILL FOUR-WAY STOP (JHB-POTCH), TURN RIGHT INTO N12 WEST, PROCEED AND TURN RIGHT INTO R501, PROCEED UNTIL FOUR-WAY STOP, TURN RIGHT INTO ADNEW STREET, PROCEED OVER RAILWAY LINE INTO AGATE STREET, PROCEED ACROSS ANNAN ROAD, PROCEED INTO ONXY AVENUE, THEN TURN LEFT INTO CARLETONVILLE TAXI RANK, DROP OFF AND LOAD AND BACK THE SAME ROUTE
- 7.1.1.2 BEKKERSDAL MAIN TAXI RANK KHOMO-EA-HLABA (Origin), KLOOF MINE TAXI RANK (Destination) -GWRDMGWTS0536(1000141001GX00050384)FROM BEKKERSDAL MAIN RANK, LOAD, TURN LEFT INTO KHOMO-EA-HLABA STREET, PROCEED AND TURN LEFT INTO R28, TURN RIGHT INTO N12, THEN TURN LEFT INTO ROAD PASSING GLENHARVIE, THEN TURN LEFT INTO PRIVATE ROAD LEADING STRAIGHT TO KLOOF MINE TAXI RANK, DROP OFF AND LOAD AND RETURN BACK SAME ROUTE
- 7.1.1.2 BEKKERSDAL MAIN TAXI RANK KHOMO-EA-HLABA (Origin), LIBANON MINE TAXI RANK (Destination) -GPWRDMGWTS0534(1000141001GZ00050383)FROM BEKEKRSDAL MAIN RANK, LOAD, TURN LEFT INTO

KHOMO-EA-HLABA STREET, PROCEED AND TURN LEFT INTO R28, TURN RIGHT INTO VANDERBIJL STREET, TURN LEFT AND PROCEED OVER RAILWAY LINE, TURN RIGHT INTO BRIDGES STREET, THEN PROCEED STRAIGHT TO LIBANON MINE TAXI RANK, DROP OFF AND LOAD RETURN USING SAME ROUTE BACK TO BEKKERSDAL

- 7.1.1.2 BEKKERSDAL MAIN TAXI RANK KHOMO-EA-HLABA (Origin), LEEUDOORN MINE TAXI RANK (Destination) -GPWRDMGWTS0533(1000141001GY00050382)FROM BEKKERSDAL MAIN RANK, LOAD, TURN LEFT INTO KHOMO-EA-HLABA STREET, PROCEED AND TURN LEFT INTO R28, THEN TURN RIGHT INTO N12, TURN LEFT INTO PRIVATE ROAD PASSING GLENHARVIE, THEN TURN RIGHT INTO LEEUDORN MINE TAXI RANK, DROP OFF AND LOAD. AND RETURN SAME ROUTE
- 7.1.1.3 WESTONARIA MAIN TAXI RANK (DAVIES STREET) (Origin), WESTERN AREAS MINE MAIN TAXI RANK (Destination) - GPWRDMGWTS0508(1000141001GV00050381)FROM WESTONARIA DAVIES STREET RANK, LOAD, PROCEED INTO PRESIDENT STREET, PROCEED INTO VAN RIEBECK STREET, PROCEED INTO NEPTUNUS STREET, THEN TURN RIGHT INTO R28, PROCEED AND TURN LEFT INTO N12, THEN TURN RIGHT INTO A PRIVATE ROAD LEADING STRAIGHT TO WESTERN AREAS MINE TAXI RANK, DROP OFF AND LOAD AND RETURN THE SAME ROUTE.
- 7.1.1.3 BEKKERSDAL MAIN TAXI RANK KHOMO-EA-HLABA (Origin), POORTJIE MAIN TAXI RANK (Destination) -GPWRDMGWTS0516(1000141001H000050380)FROM BEKKERSDAL MAIN RANK KHOMO-EA-HLABA STREET, LOAD, TURN LEFT INTO R28, PROCEED PAST SIMUNYE SETTLEMENT, PROCEED PASS FOUR WAY STOP, PROCEED ALONG R28 TO ENGEN GARAGE, DROP OFF AND PICK UP, THEN PROCEED STRAIGHT ALONG A ROAD LEADING TO VEREENIGING THEN TURN LEFT INTO A ROAD LEADING TO POORTJIE TAXI RANK, DROP OFF AND LOAD AND RETURN THE SAME ROUTE.
- 7.1.1.3 BEKKERSDAL MAIN TAXI RANK KHOMO-EA-HLABA (Origin), ELISBURG MINE TAXI RANK (Destination) -GPWRDMGWTS0518(1000141001GW00050379)FROM BEKKERSDAL MAIN RANK INTO KHOMO-EA-HLABA STREET, LOAD; PROCEED TO R28 ROAD, TURN LEFT INTO R28, THEN PROCEED STRAIGHT AND CROSS THE FOUR WAY STOP, DROP OFF AND PICK UP, THEN TURN RIGHT INTO A ROAD WHICH PASSES HILLSHAVEN, THEN TURN LEFT INTO A ROAD LEADING TOWARD THE MINE AND TURN LEFT INTO A PRIVATE MINE ROAD LEADING TO ELISBURG MINE RANK AND RETURN THE SAME ROUTE
- 7.1.1.3 BEKKERSDAL MAIN TAXI RANK KHOMO-EA-HLABA (Origin), KLOOF MINE TAXI RANK (Destination) -GPWRDMGWTS0519(1001H51001GX00050378)FROM BEKKERSDAL MAIN RANK INTO KHOMO-EA-HLABA STREET, LOAD, TURN LEFT INTO R28, PROCEED PAST SIMUNYE SETTLEMENT INTO FOURWAY STOP, THEN TURN RIGHT INTO N12, PROCEED TILL PROTEA, DROP OFF AND LOAD ALONG THE ROAD, PROCEED TILL LIBANON PRIVATE ROAD, DROP OFF AND PICK UP ALONG THE ROAD, PROCEED AND TURN LEFT INTO GLENHARVIE PRIVATE ROAD, PROCEED AND TURN LEFT INTO BARNSKLOOF DRIVE, DROP OFF AND PICK UP NEXT TO TOTAL GARAGE, PROCEED AND DROP OFF ALONG THE ROAD TILL STOP SIGN, THEN TURN LEFT INTO WATERSKLOOF STREET, PROCEED PASSING FOUR-WAY STOP, TURN RIGHT INTO BLOMSKLOOF STREET, DROP OFF AND PICK UP AT SPAR, PROCEED AND TURN RIGHT INTO DEVILLIERS KLOOF STREET, DROP OFF AND PICK UP TILL T-JUNCTION, TURN LEFT INTO PROTEA STREET, PROCEED AND DROP OFF/PICK UP TILL PINE STREET AND RETURN THE SAME ROUTE, TURN LEFT INTO GLENHARVIE/KLOOF PRIVATE ROAD, PROCEED PASS KLOOF MINE OFFICES, DROP OFF AND PICK UP ALONG THE ROAD, PROCEED TO THREE WAY STOP AND TURN LEFT INTO KLOOF MINE TAXI RANK, DROP OFF AND LOAD AND BACK THE SAME ROUTE.
- 7.1.1.3 BEKKERSDAL MAIN TAXI RANK KHOMO-EA-HLABA (Origin), POORTJIE MAIN TAXI RANK (Destination) -GWRDMGWTS0539(1001H51001H000050377)FROM BEKKERSDAL KHOMO-EA-HLABA TAXI RANK, LOAD, TURN LEFT INTO KHOMO-EA-HLABA STREET, PROCEED AND TURN LEFT INTO R28, PROCEED PASS FOURWAY STOP (JHB-POTCH), PROCEED ON R28 AND ENTER POORTJIE MAIN TAXI RANK, DROP OFF AND LOAD AND BACK USING SAME ROUTE TO BEKKERSDAL VIA WESTONARIA

1) AOGPGP0110073 2) S QAYI 5003305621087 9

4) not available New OL

6)

3) 1057 SIMUNYE STR, EXT 5, WESTONARIA, 1779 GREATER WESTONARIA TRANSPORT SERVICES
5) 1 x 14 (Seating)
Gazette Number: WR30 (18 Apr 2012)

^{7.1.)} Proposed List of Routes

7.1.1.) Minibus taxi-type service

- 7.1.1.1. BEKKERSDAL MAIN TAXI RANK KHOMO-EA-HLABA (Origin), KLOOF MINE TAXI RANK (Destination) -GPWRDMGWTS0519(1001H51001GX00050378)FROM BEKKERSDAL MAIN RANK INTO KHOMO-EA-HLABA STREET, LOAD, TURN LEFT INTO R28, PROCEED PAST SIMUNYE SETTLEMENT INTO FOURWAY STOP, THEN TURN RIGHT INTO N12, PROCEED TILL PROTEA, DROP OFF AND LOAD ALONG THE ROAD, PROCEED TILL LIBANON PRIVATE ROAD, DROP OFF AND PICK UP ALONG THE ROAD, PROCEED AND TURN LEFT INTO GLENHARVIE PRIVATE ROAD, PROCEED AND TURN LEFT INTO BARNSKLOOF DRIVE, DROP OFF AND PICK UP NEXT TO TOTAL GARAGE, PROCEED AND DROP OFF ALONG THE ROAD TILL STOP SIGN, THEN TURN LEFT INTO WATERSKLOOF STREET, PROCEED PASSING FOUR-WAY STOP, TURN RIGHT INTO BLOMSKLOOF STREET, DROP OFF AND PICK UP AT SPAR, PROCEED AND TURN RIGHT INTO DEVILLIERS KLOOF STREET, DROP OFF AND PICK UP TILL T-JUNCTION, TURN LEFT INTO PROTEA STREET, PROCEED AND DROP OFF/PICK UP TILL PINE STREET AND RETURN THE SAME ROUTE, TURN LEFT INTO GLENHARVIE/KLOOF PRIVATE ROAD, PROCEED PASS KLOOF MINE OFFICES, DROP OFF AND PICK UP ALONG THE ROAD, PROCEED TO THREE WAY STOP AND TURN LEFT INTO KLOOF MINE TAXI RANK, DROP OFF AND LOAD AND BACK THE SAME ROUTE.
- 7.1.1.2. BEKKERSDAL MAIN TAXI RANK KHOMO-EA-HLABA (Origin), POORTJIE MAIN TAXI RANK (Destination) -GWRDMGWTS0539(1001H51001H000050377)FROM BEKKERSDAL KHOMO-EA-HLABA TAXI RANK, LOAD, TURN LEFT INTO KHOMO-EA-HLABA STREET, PROCEED AND TURN LEFT INTO R28, PROCEED PASS FOURWAY STOP (JHB-POTCH), PROCEED ON R28 AND ENTER POORTJIE MAIN TAXI RANK, DROP OFF AND LOAD AND BACK USING SAME ROUTE TO BEKKERSDAL VIA WESTONARIA
- 7.1.1.3. BEKKERSDAL MAIN TAXI RANK KHOMO-EA-HLABA (Origin), ELISBURG MINE TAXI RANK (Destination) -GPWRDMGWTS0518(1000141001GW00050379)FROM BEKKERSDAL MAIN RANK INTO KHOMO-EA-HLABA STREET, LOAD; PROCEED TO R28 ROAD, TURN LEFT INTO R28, THEN PROCEED STRAIGHT AND CROSS THE FOUR WAY STOP, DROP OFF AND PICK UP, THEN TURN RIGHT INTO A ROAD WHICH PASSES HILLSHAVEN, THEN TURN LEFT INTO A ROAD LEADING TOWARD THE MINE AND TURN LEFT INTO A PRIVATE MINE ROAD LEADING TO ELISBURG MINE RANK AND RETURN THE SAME ROUTE
- 7.1.1.4. BEKKERSDAL MAIN TAXI RANK KHOMO-EA-HLABA (Origin), POORTJIE MAIN TAXI RANK (Destination) -GPWRDMGWTS0516(1000141001H000050380)FROM BEKKERSDAL MAIN RANK KHOMO-EA-HLABA STREET, LOAD, TURN LEFT INTO R28, PROCEED PAST SIMUNYE SETTLEMENT, PROCEED PASS FOUR WAY STOP, PROCEED ALONG R28 TO ENGEN GARAGE, DROP OFF AND PICK UP, THEN PROCEED STRAIGHT ALONG A ROAD LEADING TO VEREENIGING THEN TURN LEFT INTO A ROAD LEADING TO POORTJIE TAXI RANK, DROP OFF AND LOAD AND RETURN THE SAME ROUTE.
- 7.1.1.5. WESTONARIA MAIN TAXI RANK (DAVIES STREET) (Origin), WESTERN AREAS MINE MAIN TAXI RANK (Destination) - GPWRDMGWTS0508(1000141001GV00050381)FROM WESTONARIA DAVIES STREET RANK, LOAD, PROCEED INTO PRESIDENT STREET, PROCEED INTO VAN RIEBECK STREET, PROCEED INTO NEPTUNUS STREET, THEN TURN RIGHT INTO R28, PROCEED AND TURN LEFT INTO N12, THEN TURN RIGHT INTO A PRIVATE ROAD LEADING STRAIGHT TO WESTERN AREAS MINE TAXI RANK, DROP OFF AND LOAD AND RETURN THE SAME ROUTE.
- 7.1.1.6. BEKKERSDAL MAIN TAXI RANK KHOMO-EA-HLABA (Origin), LEEUDOORN MINE TAXI RANK (Destination) -GPWRDMGWTS0533(1000141001GY00050382)FROM BEKKERSDAL MAIN RANK, LOAD, TURN LEFT INTO KHOMO-EA-HLABA STREET, PROCEED AND TURN LEFT INTO R28, THEN TURN RIGHT INTO N12, TURN LEFT INTO PRIVATE ROAD PASSING GLENHARVIE, THEN TURN RIGHT INTO LEEUDORN MINE TAXI RANK, DROP OFF AND LOAD. AND RETURN SAME ROUTE
- 7.1.1.7. BEKKERSDAL MAIN TAXI RANK KHOMO-EA-HLABA (Origin), KLOOF MINE TAXI RANK (Destination) -GWRDMGWTS0536(1000141001GX00050384)FROM BEKKERSDAL MAIN RANK, LOAD, TURN LEFT INTO KHOMO-EA-HLABA STREET, PROCEED AND TURN LEFT INTO R28, TURN RIGHT INTO N12, THEN TURN LEFT INTO ROAD PASSING GLENHARVIE, THEN TURN LEFT INTO PRIVATE ROAD LEADING STRAIGHT TO KLOOF MINE TAXI RANK, DROP OFF AND LOAD AND RETURN BACK SAME ROUTE
- 7.1.1.8. BEKKERSDAL MAIN TAXI RANK KHOMO-EA-HLABA (Origin), LIBANON MINE TAXI RANK (Destination) -GPWRDMGWTS0534(1000141001GZ00050383)FROM BEKEKRSDAL MAIN RANK, LOAD, TURN LEFT INTO KHOMO-EA-HLABA STREET, PROCEED AND TURN LEFT INTO R28, TURN RIGHT INTO VANDERBIJL STREET, TURN LEFT AND PROCEED OVER RAILWAY LINE, TURN RIGHT INTO BRIDGES STREET, THEN PROCEED STRAIGHT TO LIBANON MINE TAXI RANK, DROP OFF AND LOAD RETURN USING SAME ROUTE BACK TO BEKKERSDAL

- 7.1.1.9. BEKKERSDAL MAIN TAXI RANK KHOMO-EA-HLABA (Origin), CARLETONVILLE MAIN TAXI RANK (Destination) -GPWRDMGWTS0535(10001410000M10050385)FROM BEKKERSDAL MAIN RANK, LOAD, TURN LEFT INTO KHOMO-EA-HLABA STREET, PROCEED AND TURN LEFT INTO R28, PROCEED TILL FOUR-WAY STOP (JHB-POTCH), TURN RIGHT INTO N12 WEST, PROCEED AND TURN RIGHT INTO R501, PROCEED UNTIL FOUR-WAY STOP, TURN RIGHT INTO ADNEW STREET, PROCEED OVER RAILWAY LINE INTO AGATE STREET, PROCEED ACROSS ANNAN ROAD, PROCEED INTO ONXY AVENUE, THEN TURN LEFT INTO CARLETONVILLE TAXI RANK, DROP OFF AND LOAD AND BACK THE SAME ROUTE
- 7.1.1.1 BEKKERSDAL MAIN TAXI RANK KHOMO-EA-HLABA (Origin), ELISBURG MINE TAXI RANK (Destination) -GPWRDMGWTS0537(1000141001GW00050386)FROM BEKKERSDAL MAIN RANK, LOAD, TURN LEFT INTO KHOMO-EA-HLABA STREET, PROCEED AND TURN LEFT INTO R28 TURN RIGHT INTO N12, PROCEED STRAIGHT UNTIL TURNING RIGHT INTO ROAD PASSING HILLSHAVEN, TURN LEFT INTO ROAD LEADING TO ELISBURG MINE TAXI RANK, DROP OFF AND LOAD AND RETURN BACK TO BEKKERSDAL PASS WESTONARIA
- 7.1.1.1 BEKKERSDAL MAIN TAXI RANK KHOMO-EA-HLABA (Origin), VENTERSPOST AND TOWNSHIP PICK UP POINT NEXT TO POST OFFICE (Destination) - GPWRDMGWTS0532(1000141001H100050387)FROM BEKKERSDAL MAIN RANK, LOAD, TURN LEFT INTO KHOMO-EA-HLABA STREET, PROCEED STRAIGHT AND PASS THE R28, TURN RIGHT INTO A ROAD LEADING TO VENTERSPOST, PROCEED AND DROP OFF AT STOP SIGN, TURN RIGHT INTO VENTERSPOST PRIVATE ROAD, PROCEED AND ENTER VENTERSPOST TOWNSHIP TEMPORARY TAXI RANK NEXT TO POST OFFICE, DROP OFF AND LOAD, RETURN BACK THE SAME ROUTE
- 7.1.1.1 BEKKERSDAL MAIN TAXI RANK KHOMO-EA-HLABA (Origin), LERATON HOSPITAL TAXI RANK (Destination) -GPWRDMGWTS0531(1000141001H910050388)FROM BEKKERSDAL MAIN RANK, LOAD, TURN LEFT INTO KHOMO-EA-HLABA STREET, TURN LEFT INTO PANYA-PANYA STREET, PROCEED TO THE NORTH WEST EXIT, TURN RIGHT INTO THE ROAD BETWEEN R28 & R558, THEN STRAIGHT AND TURN LEFT INTO R559. THEN STRAIGHT AND PASS A FOURWAY STOP, AND LEFT INTO LERATONG HOSPITAL MAIN TAXI RANK, DROP OFF AND LOAD.

AND RETURN SAME ROUTE

- 7.1.1.1 BEKKERSDAL MAIN TAXI RANK KHOMO-EA-HLABA (Origin), COOKE 1, 2,3 & DOORNKOP MINE TAXI RANK (Destination) - GPWRDMGWTS0530(1000141001HA10050389)FROM BEKKERSDAL MAIN RANK, LOAD, TURN LEFT INTO KHOMO-EA-HLABA STREET, TURN LEFT INTO PANYA-PANYA STREET, THEN PROCEED TOWARDS THE NORTH-WEST, EXIT INTO THE ROAD BETWEEN R28 & R559, THEN TURN RIGHT INTO COOKE 2 MINE RANK, DROP OFF AND LOAD. PROCEED TO COOKE 3 MINE RANK, DROP OFF AND LOAD PROCEED TO COOKE 1 MINE RANK, DROP OFF AND LOAD, RETURN BACK TO R559, PROCEED AND TURN LEFT INTO R558, PROCEED AND RETURN THE SAME ROUTE TO BEKKERSDAL
- 7.1.1.1 BEKKERSDAL MAIN TAXI RANK KHOMO-EA-HLABA (Origin), LENASIA & BARA MAIN TAXI RANK (STATRADE ROUTE MALL) (Destination) - GPWRDMGWTS0521(1000141001H200050390)FROM BEKKERSDAL MAIN RANK, RIGHT INTO KHOMO-EA-HLABA STREET, LOAD, THEN TURN LEFT INTO R28, THEN TURN LEFT INTO N12 LEADING TO JOHANNESBURG, THEN TURN RIGHT INTO R558 LEADING TO LENASIA, THEN TURN LEFT AND PROCEED OVER THE RAILWAY CROSSING, PROCEED TO MAIN RANK TRADE ROUTE MALL, DROP OFF, THEN BACK TO N12 LEADING TO JOHANNESBURG, THEN TURN LEFT INTO OLD POTCHEFSTROOM ROAD, STRAIGHT, PASS PROTEA GARDENS MALL, DROP OFF, PROCEED TO MOROKA POLICE STATION, DROP OFF ALONG THE ROAD, PROCEED TO PIMVILLE, DROP OFF, PROCEED TO BARAGWANATH TAXI RANK, DROP OFF AND LOAD AND RETURN THE SAME ROUTE.
- 7.1.1.1 BEKKERSDAL MAIN TAXI RANK KHOMO-EA-HLABA (Origin), WESTERN AREAS MINE MAIN TAXI RANK (Destination) - GPWRDMGWTS0517(1000141001GV00050391)FROM BEKKERSDAL MAIN RANK KHOMO-EA-HLABA STREET, LOAD, TURN LEFT INTO R28 PROCEED, PROCEED PAST SIMUNYE SETTLEMENT, PROCEED TO FOUR WAY STOP, DROP OFF AND LOAD THEN TURN LEFT INTO N12, THEN TURN RIGHT INTO A PRIVATE ROAD LEADING STRAIGHT TO WESTERN AREAS MINE TAXI RANK, DROP OFF AND LOAD AND RETURN THE SAME ROUTE
- 7.1.1.1 BEKKERSDAL MAIN TAXI RANK KHOMO-EA-HLABA (Origin), WESTONARIA MAIN TAXI RANK (EDWARD STREET) (Destination) - GPWRDMGWTS0505(1000141001GU00050392)FROM BEKKERSDAL MAIN TAXI RANK, LOAD, TURN RIGHT INTO KHOMO-EA-HLABA STREET, PROCEED AND TURN LEFT INTO R28, PROCEED AND TURN RIGHT INTO VAN DER BEIJL STREET. DROP OFF AND PICK UP, PROCEED TO GRINAKER, DROP OFF AND PICK UP, THEN TURN LEFT TO RAILWAY CROSSING, THEN TURN RIGHT INTO INDUSTRIAL AREA INTO DARFCALL STREET, PROCEED AND TURN LEFT INTO EDWARD AVENUE, PROCEED AND TURN RIGHT INTO THE

WESTONARIA EDWARD STREET TAXI RANK. DROP OFF AND LOAD.

RETURN THE SAM EROUTE

ALTERNATIVELY: FROM R28, DROP OFF AT REAKAGA ROAD, PROCEED AND TURN BACK INTO EDWARD STREET, PROCEED ON EDWARD AND DROP OFF ALONG THE ROAD, PROCEED UNTIL YOU EBTER THE WESTONARION EDWARD STREET TAXI RANK

- 7.1.1.1 BEKKERSDAL MAIN TAXI RANK KHOMO-EA-HLABA (Origin), CARLETONVILLE MAIN TAXI RANK (Destination) -GPWRDMGWTS0529(10001410000M10050393)FROM BEKKERSDAL TAXI RANK ON KHOMO-EA-HLABA STREET, LOAD, TURN LEFT INTO R28, PROCEED PAST SIMUNYE SETTLEMENT UNTIL FOURWAY STOP (JOHANNESBURG-POTCHEFSTROOM). TURN RIGHT INTO N12 WEST, PROCEED AND TURN RIGHT INTO R501, PROCEED TO COROBRICK, DROP OFF, PROCEED TO EAST-DRIEFONTEIN ROAD, DROP OFF, PROCEED TO WEST-DRIEFONTEIN ROAD, DROP OFF, PROCEED TO FOURWAY STOP, TURN RIGHT INTO AGNEW ROAD, PROCEED OVER RAILWAY LINE INTO AGATE STREET, PROCEED PASS ANNAN ROAD, THEN TURN INTO ONXY AVENUE, AND THEN TURN LEFT INTO CARLETONVILLE TAXI RANK, DROP OFF AND LOAD AND BACK THE SAME ROUTE
- 7.1.1.1 BEKKERSDAL MAIN TAXI RANK KHOMO-EA-HLABA (Origin), JOHANNESBURG WANDERES MAIN RANK (Destination) - GPWRDMGWTS0524(1000141001H600050394)FROM BEKKERSDAL TAXI RANK, LOAD, PROCEED INTO KHOMO-EA-HLABA STREET, PROCEED PASS BEKKERSDAL WEST CLINIC UNTIL STOP SIGN, TURN RIGHT INTO R28. AT THE FOUR-WAY STOP, TURN LEFT INTO N12, PROCEED PASS ZUURBEKOM GARAGE, DROP OFF AND PICK UP, PROCEED TO LENZ N12 ROBOT, DROP OFF ALONG THE ROAD, PROCEED PASS THE SOWETO TURN-OFF, PROCEED ON N12, TURN LEFT INTO M2 EAST AND THEN TURN INTO RISSIK STREET. TURN RIGHT INTO BREE STREET AND THEN TURN LEFT INTO WANDERERS STREET, PROCEED AND ENTER WANDERES TAXI RANK. DROP OFF AND LOAD AND BACK THE SAME ROUTE.
- 7.1.1.1 BEKKERSDAL MAIN TAXI RANK KHOMO-EA-HLABA (Origin), RANDFONTEIN STATION MAIN TAXI RANK (Destination) - GPWRDMGWTS0525(1000141001G110050398)FROM KHOMO-EA-HLABA STREET, LOAD, TURN RIGHT INTO R28 TO RANDFONTEIN, PROCEED TO PELZVALLEY ROAD, DROP OFF AND PICK UP ALONG THE ROAD, PROCEED TO SEGAETSHO ROAD, DROP OFF AND PICK UP, PROCEED TO NGQONYELA STREET, DROP OFF AND PICK UP, PROCEED TO FOUR WAY STOP, DROP OFF, PROCEED TO RANDFONTEIN MAIN REEF ROAD, TURN LEFT INTO TWEEDE STREET, AND TURN RIGHT INTO VILLAGE STREET, DROP OFF, PROCEED TO SUTHERLAND STREET, TURN LEFT AND ENTER RANDFONTEIN STATION MAIN TAXI RANK, DROP OFF AND LOAD AND RETURN SAME ROUTE.
- 7.1.1.2 WESTONARIA MAIN TAXI RANK (FORGES STREET) (Origin), RANDFONTEIN STATION MAIN TAXI RANK (Destination) - GPWRDMGWTS0501(1001GT1001G110050397)FROM WESTONARIA FORBES STREET MAIN TAXI RANK, LOAD, PROCEED INTO FORBES STREET, PROCEED INTO BOTHA STREET, PROCEED TO EDWARD STREET, PROCEED INTO R28, DROP-OFF AND LOAD NEXT TO SEGAETSHO ROAD, PROCEED TO NGQONYELA STREET, DROP -OFF AND PICK UP, PROCEED TO FOUR WAYS STOP, DROP OFF, PROCEED TO RANDFONTEIN MAIN REEF ROAD AND THEN TURN LEFT INTO TWEEDE STREET, TURN RIGHT INTO VILLAGE STREET, DROP OFF, PROCEED TO SUTHERLAND STREET, TURN RIGHT INTO RANDFONTEIN STATION MAIN TAXI RANK, DROP OFF AND LOAD. RETURN THE SAME ROUTE
- 7.1.1.2 BEKKERSDAL MAIN TAXI RANK KHOMO-EA-HLABA (Origin), MACHAENENG TAXI RANK (Destination) -GPWRDMGWTS0547(1000141001H800050395)FROM BEKKERSDAL TAXI RANK, LOAD, TURN LEFT INTO KHOMO-EA-HLABA STREET, PROCEED AND TURN LEFT INTO R28 TO VEREENIGING, PROCEED AND PASS THE JHB-POTCH FOUR-WAY STOP. PROCEED ON R28 AND TURN LEFT INTO GOLDEN HIGHWAY, AND TURN RIGHT INTO EVATON. COLLECT HAWKERS FROM THE FOLLOWING ADDRESS – 293 AVENDAL RD, 276 BATES ROAD, 293 WEST ROAD, 380 AVONDAL ROAD, 277 AVONDAL RD BACK THE SAME ROUTE
- 7.1.1.2 WESTONARIA MAIN TAXI RANK (DAVIES STREET) (Origin), LEEUDOORN MINE TAXI RANK (Destination) -GPWRDMGWTS0512(1000VO1001GY00050399)FROM WESTONARIA DAVIES STREET MAIN RANK, LOAD, TURN LEFT INTO PRESIDENT STEIN STREET, PROCEED AND TURN RIGHT INTO VAN BIEBEEK STREET, TURN RIGHT INTO JAN BLIGNAUT ROAD, PROCEED AND JOIN N12 LEADING TO POTCEFSTROOM, THEN TURN LEFT INTO A PRIVATE ROAD, DROP OFF AND LOAD, PROCEED PASS GLENHARVIE, THEN TURN RIGHT INTO A PRIVATE ROAD LEADING TO LEEUDORN MINE TAXI RANK, DROP OFF AND LOAD AND RETURN THE SAME ROUTE
- 7.1.1.2 WESTONARIA MAIN TAXI RANK (DAVIES STREET) (Origin), POORTJIE MAIN TAXI RANK (Destination) -GPWRDMGWTS0515(1000VO1001H000050400)FROM WESTONARIA DAVIES STREET RANK, LOAD, PROCEED

INTO PRESIDENT STREET, PROCEED INTO NEPTUNUS STREET, THEN TURN RIGHT INTO R28, PROCEED PASS FOUR WAY STOP, ALONG R28 DROP OFF, PROCEED TO ENGEN GARAGE DROP OFF AND PICK UP, PROCEED TO JACHFONTEIN, DROP OFF AND PICK UP, PROCEED AND TURN LEFT INTO A ROAD LEADING TO POORTJIE MAIN RANK, DROP OFF AND LOAD AND RETURN THE SAME ROUTE

- 7.1.1.2 BEKKERSDAL MAIN TAXI RANK KHOMO-EA-HLABA (Origin), WESTERN AREAS MINE MAIN TAXI RANK (Destination) - GPWRDMGWTS0538(1000VO1001GV00050401)FROM BEKKERSDAL MAIN TAXI RANK, LOAD, TURN LEFT INTO KHOMO-EA-HLABA STREET, TURN LEFT INTO R28, PROCEED PAST SIMUNYE SETTLEMENT, TURN LEFT INTO N12, THEN TURN RIGHT INTO PRIVATE ROAD LEADING TO WESTERN AREAS MINE TAXI RANK, DROP OFF AND LOAD. AND RETURN THE SAME ROUTE
- 7.1.1.2 WESTONARIA MAIN TAXI RANK (DAVIES STREET) (Origin), ELISBURG MINE TAXI RANK (Destination) -GPWRDMGWTS0509(1000VO1001GW00050402)FROM WESTONARIA DAVIES STREET RANK, LOAD, PROCEED INTO PRESIDENT STREET, PROCEED INTO VAN RIEBEECK STREET, PROCEED INTO NEPTUNUS STREET, THEN TURN RIGHT INTO R28, PROCEED PASS FOUR WAY STOP, DROP OFF AND PICK UP ALONG R28, PROCEED INTO R28 ROAD LEADING TO VEREENIGING, THEN TURN RIGHT INTO A PRIVATE ROAD PASSING HILLSHAVEN, DROP OFF AND PICK UP, THEN PROCEED INTO D1520 ROAD, TURN LEFT INTO A PRIVATE ROAD LEADING TO ELISBURG MINE TAXI RANK. DROP OFF AND LOAD AND RETURN THE SAME ROUTE.
- 7.1.1.2 WESTONARIA MAIN TAXI RANK (DAVIES STREET) (Origin), LENASIA & BARA STATION MAIN TAXI RANK (TRADE ROUTE MALL) (Destination) - GPWRDMGWTS0522(1000VO1001H300050403)FROM WESTONARIA DAVIES STREET RANK, LOAD, PROCEED INTO PRESIDENT STREET, PROCEED INTO VAN RIEBEECK STREET, PROCEED INTO NEPUTUNUS STREET, TURN RIGHT INTO R28, THEN LEFT INTO N12, PROCEED TO ZUURBEKOM GARAGE, DROP OFF AND LOAD, PROCEED INTO R558, LEADING TO LENASIA, PROCEED OVER THE RAILWAY CROSSING, PROCEED TO TRADE ROUTE MALL MAIN RANK, DROP OFF BACK, RETURN BACK TO N12 LEADING TO JOHANNESBURG, THEN TURN LEFT INTO OLD POTCHEFSTROOM ROAD, PROCEED TO PROTEA GARDEN MALL, DROP OFF, PROCEED TO MOROKA POLICE STATION, DROP OFF ALONG THE ROAD, PROCEED TO PIMVILLE, DROP OFF ALONG THE ROAD , PROCEED TO BARAGWANATH TAXI RANK, DROP OFF AND LOAD. AND RETURN THE SAME ROUTE
- 7.1.1.2 WESTONARIA MAIN TAXI RANK (DAVIES STREET) (Origin), KLOOF MINE TAXI RANK (Destination) -GPWRDMGWTS0510(1000VO1001GX00050404)FROM WESTONARIA DAVIES STREET TAXI RANK, LOAD, TURN LEFT INTO PRESIDENT STYN STREET, TURN RIGHT INTO VAN RIEBEECK STREET, TURN RIGHT INTO JAN BLIGNAUT STREET, THEN TURN RIGHT INTO N12 LEADING TO POTCHEFSTROOM, THEN TURN LEFT INTO A PRIVATE ROAD, DROP OFF AND PICK UP, TURN LEFT INTO BURNSKLOOF DRIVE, DROP OFF NEXT TO TOTAL GARAGE, PROCEED AND TURN LEFT INTO WATERKLOOF STREET, PROCEED PASS FOURWAY STOP, TURN RIGHT INTO BLOMSKLOOF DRIVE, PROCEED AND DROP OFF AND PICK UP AT SPAR, PROCEED AND TURN RIGHT INTO DE VILLIERSKLOOF STREET, DROP OFF, PROCEED AND TURN LEFT INTO PROTEA AVENUE, DROP OFF, TURN BACK AT PINE STREET AND RETURN ALONG PROTEA AVENUE, TURN LEFT INTO GLENHARVIE ROAD, PROCEED PASS KLOOF MINE MAIN OFFICES, PROCEED AND TURN LEFT NEXT TO THE KLOOF OLD POST OFFICES, PROCEED AND TURN RIGHT INTO THE MINE MAIN GATE, PROCEED INTO THE MINE TAXI RANK, DROP OFF AND LOAD.RETURN THE SAME ROUTE
- 7.1.1.2 WESTONARIA MAIN TAXI RANK (EDWARD STREET) (Origin), COOKE 3 MINE TAXI RANK (Destination) -GPWRDMGWTS0527(1001GU1001HB10050405)FROM WESTONARIA EDWARD STREET MAIN TAXI RANK, LOAD, TURN RIGHT FORBES STREET, PROCEED AND TURN LEFT INTO VAN REEBIEK STREET, TURN LEFT INTO NEPTUNUS STREET, TURN RIGHT INTO R28, TURN LEFT INTO N12, PROCEED PASS SIMUNYE EXT 4, TURN LEFT INTO COOK SECTION PRIVATE RD, PROCEED ACROSS RAILWAY LINE, PROCEED AND ENTER COOK 3 MINE TAXI RANK, DROP OFF AND LOAD. RETURN THE SAME ROUTE
- 7.1.1.2 WESTONARIA MAIN TAXI RANK (DAVIES STREET) (Origin), VENTERSPOST AND TOWNSHIP PICK UP POINT NEXT TO POST OFFICE (Destination) - GPWRDMGWTS0520(1001GU1001H100050406)FROM WESTONARIA FORBES RANK, LOAD, TURN LEFT INTO FORBES STREET, THEN LEFT INTO CONDRINGTON STREET, THEN RIGHT OVER THE RAILWAY CROSSING, PROCEED AND TURN LEFT INTO VANDERBIJL STREET, PROCEED STRAIGHT TO VENTERPOST MINE, DROP OFF AND LOAD, THEN PROCEED TO VENTERPOST TOWNSHIP, DROP OFF AND LOAD. AND RETURN THE SAME ROUTE.
- 7.1.1.3 WESTONARIA MAIN TAXI RANK (DAVIES STREET) (Origin), CARLETONVILLE MAIN TAXI RANK (Destination) -GPWRDMGWTS0528(1000VO10000M10051617)FROM DAVIES STREET TAXI RANK, LOAD, PROCEED INTO

ALLEN STREET, TURN RIGHT INTO BOTHA STREET, TURN LEFT INTO LIBANON GOLD MINE PRIVATE ROAD, THEN TURN RIGHT INTO N12 (JOHANNESBURG-POTCHEFSTROOM ROAD), THEN TURN RIGHT INTO R501, PROCEED PASS COROBRICK, DROP OFF, PROCEED TO EAST-DRIEFONTEIN ROAD, DROP OFF, PROCEED TO WEST-DRIEFONTEIN ROAD, DROP OFF, PROCEED TO FOUR WAY STOP, TURN INTO AGNEW STREET PROCEED OVER RAILWAY LINE INTO AGATE STREET, PROCEED PASS ANNAN ROAD, THEN TURN INTO ONYX AVENUE, THEN TURN LEFT INTO CARLETONVILLE TAXI RANK, DROP OFF AND LOAD. AND BACK SAME ROUTE.

- 7.1.1.3 WESTONARIA MAIN TAXI RANK (DAVIES STREET) (Origin), RANDFONTEIN STATION MAIN TAXI RANK (Destination) - GPWRDMGWTS0526(1001GT1001G110050407)FROM FORBES STREET TAXI RANK, LOAD, PROCEED INTO FORBES STREET, PROCEED INTO BOTHA STREET, PROCEED UP TO EDWARDS STREET, TURN RIGHT INTO R28, PROCEED TO PEZVALLEY ROAD, DROP OFF, PROCEED TO SEGAETSHO ROAD DROP OFF, PROCEED TO NGQONYELA STREET, DROP OFF, PROCEED TO FOUR-WAY STOP, DROP OFF, PROCEED TO MAIN REEF ROAD IN RANDFONTEIN, TURN LEFT INTO TWEEDE STREET, TURN RIGHT INTO VILLAGE STREET, DROP OFF, PROCEED TO SUTHERLAND STREET, TURN LEFT INTO RANDFONTEIN STATION TAXI RANK, DROP OFF AND LOAD AND RETURN THE SAME ROUTE.
- 7.1.1.3 BEKKERSDAL MAIN TAXI RANK KHOMO-EA-HLABA (Origin), LEEUDOORN MINE TAXI RANK (Destination) -GPWRDMGWTS0511(1001H51001GY00051613)FROM BEKKERSDAL MAIN TAXI RANK, LOAD, TURN RIGHT INTO KHOMO-EA-HLABA STREET, PROCEED TO R28 ROAD, TURN LEFT INTO R28, THEN TURN RIGHT INTO N12, LEADING TO POTCHEFSTROOM, THEN TURN LEFT INTO A PRIVATE ROAD, DROP OFF AND LOAD, PROCEED PASS GLENHARVIE, THEN TURN RIGHT INTO A PRIVATE ROAD LEADING TO LEEUDORN MINE TAXI RANK DROP OFF AND LOAD AND RETURN THE SAME ROUTE.
- 7.1.1.3 WESTONARIA MAIN TAXI RANK (DAVIES STREET) (Origin), LIBANON MINE TAXI RANK (Destination) -GPWRDMGWTS0514(1000VO1001GZ00051614)FROM WESTONARIA DAVIES STREET TAXI RANK, LOAD, TURN LEFT INTO PRESIDENT STYN STREET, TURN RIGHT INTO BOTHA STREET WHICH JOINS BRIDGES STREET, THEN PROCEED STRAIGHT TO LIBANON MINE TAXI RANK. DROP OFF AND LOAD. AND RETURN THE SAME ROUTE
- 7.1.1.3 BEKKERSDAL MAIN TAXI RANK KHOMO-EA-HLABA (Origin), LIBANON MINE TAXI RANK (Destination) -GPWRDMGWTS0513(1001H51001GZ00050376)FROM BEKEKRSDAL MAIN RANK, LOAD, TURN LEFT INTO KHOMO-EA-HLABA STREET, PROCEED TO R28 ROAD, TURN LEFT INTO R28, TURN RIGHT INTO VANDERBIJL STREET, TURN LEFT AND PROCEED OVER THE RAIL-WAY CROSSING, THEN TURN RIGHT AND LEFT THEN PROCEED STRAIGHT AND TURN RIGHT INTO BRIDGES STREET, PROCEED STRAIGHT TO LIBANON MINE TAXI RANK, DROP OFF AND LOAD RETURN USING SAME ROUTE BACK TO BEKKERSDAL

1) AOGPGP0110075 2) NJ MUNWANA 6801026924089 2	 1643 MZAMOMUHLE STREET, SIMUNYE, WESTONARIA, 1779 GREATER WESTONA
	TRANSPORT SERVICES
4) not available New OL	5) 1 x 14 (Seating)

6)

7.1.) Proposed List of Routes

7.1.1.) Minibus taxi-type service

- 7.1.1.1. BEKKERSDAL MAIN TAXI RANK KHOMO-EA-HLABA (Origin), LIBANON MINE TAXI RANK (Destination) -GPWRDMGWTS0513(1001H51001GZ00050376)FROM BEKEKRSDAL MAIN RANK, LOAD, TURN LEFT INTO KHOMO-EA-HLABA STREET, PROCEED TO R28 ROAD, TURN LEFT INTO R28, TURN RIGHT INTO VANDERBIJL STREET, TURN LEFT AND PROCEED OVER THE RAIL-WAY CROSSING, THEN TURN RIGHT AND LEFT THEN PROCEED STRAIGHT AND TURN RIGHT INTO BRIDGES STREET, PROCEED STRAIGHT TO LIBANON MINE TAXI RANK, DROP OFF AND LOAD RETURN USING SAME ROUTE BACK TO BEKKERSDAL
- 7.1.1.2. BEKKERSDAL MAIN TAXI RANK KHOMO-EA-HLABA (Origin), LEEUDOORN MINE TAXI RANK (Destination) -GPWRDMGWTS0511(1001H51001GY00051613)FROM BEKKERSDAL MAIN TAXI RANK, LOAD, TURN RIGHT INTO KHOMO-EA-HLABA STREET, PROCEED TO R28 ROAD, TURN LEFT INTO R28, THEN TURN RIGHT INTO N12, LEADING TO POTCHEFSTROOM, THEN TURN LEFT INTO A PRIVATE ROAD, DROP OFF AND LOAD, PROCEED PASS GLENHARVIE, THEN TURN RIGHT INTO A PRIVATE ROAD LEADING TO LEEUDORN MINE TAXI RANK DROP OFF AND LOAD AND RETURN THE SAME ROUTE.
- 7.1.1.3. WESTONARIA MAIN TAXI RANK (DAVIES STREET) (Origin), LIBANON MINE TAXI RANK (Destination) -GPWRDMGWTS0514(1000VO1001GZ00051614)FROM WESTONARIA DAVIES STREET TAXI RANK, LOAD, TURN LEFT INTO PRESIDENT STYN STREET, TURN RIGHT INTO BOTHA STREET WHICH JOINS BRIDGES STREET,

52

GREATER WESTONARIA

Gazette Number: WR30 (18 Apr 2012)

THEN PROCEED STRAIGHT TO LIBANON MINE TAXI RANK. DROP OFF AND LOAD. AND RETURN THE SAME ROUTE

- 7.1.1.4. WESTONARIA MAIN TAXI RANK (DAVIES STREET) (Origin), RANDFONTEIN STATION MAIN TAXI RANK (Destination) - GPWRDMGWTS0526(1001GT1001G110050407)FROM FORBES STREET TAXI RANK, LOAD, PROCEED INTO FORBES STREET, PROCEED INTO BOTHA STREET, PROCEED UP TO EDWARDS STREET, TURN RIGHT INTO R28, PROCEED TO PEZVALLEY ROAD, DROP OFF, PROCEED TO SEGAETSHO ROAD DROP OFF, PROCEED TO NGQONYELA STREET, DROP OFF, PROCEED TO FOUR-WAY STOP, DROP OFF, PROCEED TO MAIN REEF ROAD IN RANDFONTEIN, TURN LEFT INTO TWEEDE STREET, TURN RIGHT INTO VILLAGE STREET, DROP OFF, PROCEED TO SUTHERLAND STREET, TURN LEFT INTO RANDFONTEIN STATION TAXI RANK, DROP OFF AND LOAD AND RETURN THE SAME ROUTE.
- 7.1.1.5. WESTONARIA MAIN TAXI RANK (DAVIES STREET) (Origin), CARLETONVILLE MAIN TAXI RANK (Destination) -GPWRDMGWTS0528(1000VO10000M10051617)FROM DAVIES STREET TAXI RANK, LOAD, PROCEED INTO ALLEN STREET, TURN RIGHT INTO BOTHA STREET, TURN LEFT INTO LIBANON GOLD MINE PRIVATE ROAD, THEN TURN RIGHT INTO N12 (JOHANNESBURG-POTCHEFSTROOM ROAD), THEN TURN RIGHT INTO R501, PROCEED PASS COROBRICK, DROP OFF, PROCEED TO EAST-DRIEFONTEIN ROAD, DROP OFF, PROCEED TO WEST-DRIEFONTEIN ROAD, DROP OFF, PROCEED TO FOUR WAY STOP, TURN INTO AGNEW STREET, PROCEED OVER RAILWAY LINE INTO AGATE STREET,PROCEED PASS ANNAN ROAD, THEN TURN INTO ONYX AVENUE, THEN TURN LEFT INTO CARLETONVILLE TAXI RANK, DROP OFF AND LOAD. AND BACK SAME ROUTE.
- 7.1.1.6. WESTONARIA MAIN TAXI RANK (DAVIES STREET) (Origin), VENTERSPOST AND TOWNSHIP PICK UP POINT NEXT TO POST OFFICE (Destination) - GPWRDMGWTS0520(1001GU1001H100050406)FROM WESTONARIA FORBES RANK, LOAD, TURN LEFT INTO FORBES STREET, THEN LEFT INTO CONDRINGTON STREET, THEN RIGHT OVER THE RAILWAY CROSSING, PROCEED AND TURN LEFT INTO VANDERBIJL STREET, PROCEED STRAIGHT TO VENTERPOST MINE, DROP OFF AND LOAD, THEN PROCEED TO VENTERPOST TOWNSHIP, DROP OFF AND LOAD. AND RETURN THE SAME ROUTE.
- 7.1.1.7. WESTONARIA MAIN TAXI RANK (EDWARD STREET) (Origin), COOKE 3 MINE TAXI RANK (Destination) -GPWRDMGWTS0527(1001GU1001HB10050405)FROM WESTONARIA EDWARD STREET MAIN TAXI RANK, LOAD, TURN RIGHT FORBES STREET, PROCEED AND TURN LEFT INTO VAN REEBIEK STREET, TURN LEFT INTO NEPTUNUS STREET, TURN RIGHT INTO R28, TURN LEFT INTO N12, PROCEED PASS SIMUNYE EXT 4, TURN LEFT INTO COOK SECTION PRIVATE RD, PROCEED ACROSS RAILWAY LINE, PROCEED AND ENTER COOK 3 MINE TAXI RANK, DROP OFF AND LOAD. RETURN THE SAME ROUTE
- 7.1.1.8. WESTONARIA MAIN TAXI RANK (DAVIES STREET) (Origin), KLOOF MINE TAXI RANK (Destination) -GPWRDMGWTS0510(1000VO1001GX00050404)FROM WESTONARIA DAVIES STREET TAXI RANK, LOAD, TURN LEFT INTO PRESIDENT STYN STREET, TURN RIGHT INTO VAN RIEBEECK STREET, TURN RIGHT INTO JAN BLIGNAUT STREET, THEN TURN RIGHT INTO N12 LEADING TO POTCHEFSTROOM, THEN TURN LEFT INTO A PRIVATE ROAD, DROP OFF AND PICK UP, TURN LEFT INTO BURNSKLOOF DRIVE, DROP OFF NEXT TO TOTAL GARAGE, PROCEED AND TURN LEFT INTO WATERKLOOF STREET, PROCEED PASS FOURWAY STOP, TURN RIGHT INTO BLOMSKLOOF DRIVE, PROCEED AND DROP OFF AND PICK UP AT SPAR, PROCEED AND TURN RIGHT INTO DE VILLIERSKLOOF STREET, DROP OFF, PROCEED AND TURN LEFT INTO PROTEA AVENUE, DROP OFF, TURN BACK AT PINE STREET AND RETURN ALONG PROTEA AVENUE, TURN LEFT INTO GLENHARVIE ROAD, PROCEED PASS KLOOF MINE MAIN OFFICES, PROCEED AND TURN LEFT INTO KLOOF OLD POST OFFICES, PROCEED AND TURN RIGHT INTO THE MINE MAIN GATE, PROCEED INTO THE MINE TAXI RANK, DROP OFF AND LOAD.RETURN THE SAME ROUTE
- 7.1.1.9. WESTONARIA MAIN TAXI RANK (DAVIES STREET) (Origin), LENASIA & BARA STATION MAIN TAXI RANK (TRADE ROUTE MALL) (Destination) - GPWRDMGWTS0522(1000VO1001H300050403)FROM WESTONARIA DAVIES STREET RANK, LOAD, PROCEED INTO PRESIDENT STREET, PROCEED INTO VAN RIEBEECK STREET, PROCEED INTO NEPUTUNUS STREET, TURN RIGHT INTO R28, THEN LEFT INTO N12, PROCEED TO ZUURBEKOM GARAGE, DROP OFF AND LOAD, PROCEED INTO R558, LEADING TO LENASIA, PROCEED OVER THE RAILWAY CROSSING, PROCEED TO TRADE ROUTE MALL MAIN RANK, DROP OFF BACK, RETURN BACK TO N12 LEADING TO JOHANNESBURG, THEN TURN LEFT INTO OLD POTCHEFSTROOM ROAD, PROCEED TO PROTEA GARDEN MALL, DROP OFF, PROCEED TO MOROKA POLICE STATION, DROP OFF ALONG THE ROAD, PROCEED TO PIMVILLE, DROP OFF ALONG THE ROAD, PROCEED TO BARAGWANATH TAXI RANK, DROP OFF AND LOAD. AND RETURN THE SAME ROUTE
- 7.1.1.1 WESTONARIA MAIN TAXI RANK (DAVIES STREET) (Origin), ELISBURG MINE TAXI RANK (Destination) -GPWRDMGWTS0509(1000VO1001GW00050402)FROM WESTONARIA DAVIES STREET RANK, LOAD, PROCEED 53

INTO PRESIDENT STREET, PROCEED INTO VAN RIEBEECK STREET, PROCEED INTO NEPTUNUS STREET, THEN TURN RIGHT INTO R28, PROCEED PASS FOUR WAY STOP, DROP OFF AND PICK UP ALONG R28, PROCEED INTO R28 ROAD LEADING TO VEREENIGING, THEN TURN RIGHT INTO A PRIVATE ROAD PASSING HILLSHAVEN, DROP OFF AND PICK UP, THEN PROCEED INTO D1520 ROAD, TURN LEFT INTO A PRIVATE ROAD LEADING TO ELISBURG MINE TAXI RANK. DROP OFF AND LOAD AND RETURN THE SAME ROUTE.

- 7.1.1.1 BEKKERSDAL MAIN TAXI RANK KHOMO-EA-HLABA (Origin), WESTERN AREAS MINE MAIN TAXI RANK (Destination) - GPWRDMGWTS0538(1000VO1001GV00050401)FROM BEKKERSDAL MAIN TAXI RANK, LOAD, TURN LEFT INTO KHOMO-EA-HLABA STREET, TURN LEFT INTO R28, PROCEED PAST SIMUNYE SETTLEMENT, TURN LEFT INTO N12, THEN TURN RIGHT INTO PRIVATE ROAD LEADING TO WESTERN AREAS MINE TAXI RANK, DROP OFF AND LOAD. AND RETURN THE SAME ROUTE
- 7.1.1.1 WESTONARIA MAIN TAXI RANK (DAVIES STREET) (Origin), POORTJIE MAIN TAXI RANK (Destination) -GPWRDMGWTS0515(1000VO1001H000050400)FROM WESTONARIA DAVIES STREET RANK, LOAD, PROCEED INTO PRESIDENT STREET, PROCEED INTO NEPTUNUS STREET, THEN TURN RIGHT INTO R28, PROCEED PASS FOUR WAY STOP, ALONG R28 DROP OFF, PROCEED TO ENGEN GARAGE DROP OFF AND PICK UP, PROCEED TO JACHFONTEIN, DROP OFF AND PICK UP, PROCEED AND TURN LEFT INTO A ROAD LEADING TO POORTJIE MAIN RANK, DROP OFF AND LOAD AND RETURN THE SAME ROUTE
- 7.1.1.1 WESTONARIA MAIN TAXI RANK (DAVIES STREET) (Origin), LEEUDOORN MINE TAXI RANK (Destination) -GPWRDMGWTS0512(1000VO1001GY00050399)FROM WESTONARIA DAVIES STREET MAIN RANK, LOAD, TURN LEFT INTO PRESIDENT STEIN STREET, PROCEED AND TURN RIGHT INTO VAN BIEBEEK STREET, TURN RIGHT INTO JAN BLIGNAUT ROAD, PROCEED AND JOIN N12 LEADING TO POTCEFSTROOM, THEN TURN LEFT INTO A PRIVATE ROAD, DROP OFF AND LOAD, PROCEED PASS GLENHARVIE, THEN TURN RIGHT INTO A PRIVATE ROAD LEADING TO LEEUDORN MINE TAXI RANK, DROP OFF AND LOAD AND RETURN THE SAME ROUTE
- 7.1.1.1 WESTONARIA MAIN TAXI RANK (FORGES STREET) (Origin), RANDFONTEIN STATION MAIN TAXI RANK (Destination) - GPWRDMGWTS0501(1001GT1001G110050397)FROM WESTONARIA FORBES STREET MAIN TAXI RANK, LOAD, PROCEED INTO FORBES STREET, PROCEED INTO BOTHA STREET, PROCEED TO EDWARD STREET, PROCEED INTO R28, DROP-OFF AND LOAD NEXT TO SEGAETSHO ROAD, PROCEED TO NGQONYELA STREET, DROP -OFF AND PICK UP, PROCEED TO FOUR WAYS STOP, DROP OFF, PROCEED TO RANDFONTEIN MAIN REEF ROAD AND THEN TURN LEFT INTO TWEEDE STREET, TURN RIGHT INTO VILLAGE STREET, DROP OFF, PROCEED TO SUTHERLAND STREET, TURN RIGHT INTO RANDFONTEIN STATION MAIN TAXI RANK, DROP OFF AND LOAD. RETURN THE SAME ROUTE
- 7.1.1.1 BEKKERSDAL MAIN TAXI RANK KHOMO-EA-HLABA (Origin), RANDFONTEIN STATION MAIN TAXI RANK (Destination) - GPWRDMGWTS0525(1000141001G110050398)FROM KHOMO-EA-HLABA STREET, LOAD, TURN RIGHT INTO R28 TO RANDFONTEIN, PROCEED TO PELZVALLEY ROAD, DROP OFF AND PICK UP ALONG THE ROAD, PROCEED TO SEGAETSHO ROAD, DROP OFF AND PICK UP, PROCEED TO NGQONYELA STREET, DROP OFF AND PICK UP, PROCEED TO FOUR WAY STOP, DROP OFF, PROCEED TO RANDFONTEIN MAIN REEF ROAD, TURN LEFT INTO TWEEDE STREET, AND TURN RIGHT INTO VILLAGE STREET, DROP OFF, PROCEED TO SUTHERLAND STREET, TURN LEFT AND ENTER RANDFONTEIN STATION MAIN TAXI RANK, DROP OFF AND LOAD AND RETURN SAME ROUTE.
- 7.1.1.1 BEKKERSDAL MAIN TAXI RANK KHOMO-EA-HLABA (Origin), JOHANNESBURG WANDERES MAIN RANK (Destination) - GPWRDMGWTS0524(1000141001H600050394)FROM BEKKERSDAL TAXI RANK, LOAD, PROCEED INTO KHOMO-EA-HLABA STREET, PROCEED PASS BEKKERSDAL WEST CLINIC UNTIL STOP SIGN, TURN RIGHT INTO R28. AT THE FOUR-WAY STOP, TURN LEFT INTO N12, PROCEED PASS ZUURBEKOM GARAGE, DROP OFF AND PICK UP, PROCEED TO LENZ N12 ROBOT, DROP OFF ALONG THE ROAD, PROCEED PASS THE SOWETO TURN-OFF, PROCEED ON N12, TURN LEFT INTO M2 EAST AND THEN TURN INTO RISSIK STREET. TURN RIGHT INTO BREE STREET AND THEN TURN LEFT INTO WANDERERS STREET, PROCEED AND ENTER WANDERES TAXI RANK. DROP OFF AND LOAD AND BACK THE SAME ROUTE.
- 7.1.1.1 BEKKERSDAL MAIN TAXI RANK KHOMO-EA-HLABA (Origin), MACHAENENG TAXI RANK (Destination) -GPWRDMGWTS0547(1000141001H800050395)FROM BEKKERSDAL TAXI RANK, LOAD, TURN LEFT INTO KHOMO-EA-HLABA STREET, PROCEED AND TURN LEFT INTO R28 TO VEREENIGING, PROCEED AND PASS THE JHB-POTCH FOUR-WAY STOP. PROCEED ON R28 AND TURN LEFT INTO GOLDEN HIGHWAY, AND TURN RIGHT INTO EVATON. COLLECT HAWKERS FROM THE FOLLOWING ADDRESS – 293 AVENDAL RD, 276 BATES ROAD, 293 WEST ROAD, 380 AVONDAL ROAD, 277 AVONDAL RD BACK THE SAME ROUTE
- 7.1.1.1 BEKKERSDAL MAIN TAXI RANK KHOMO-EA-HLABA (Origin), CARLETONVILLE MAIN TAXI RANK (Destination) 54

GPWRDMGWTS0529(10001410000M10050393)FROM BEKKERSDAL TAXI RANK ON KHOMO-EA-HLABA STREET, LOAD, TURN LEFT INTO R28, PROCEED PAST SIMUNYE SETTLEMENT UNTIL FOURWAY STOP (JOHANNESBURG-POTCHEFSTROOM). TURN RIGHT INTO N12 WEST, PROCEED AND TURN RIGHT INTO R501, PROCEED TO COROBRICK, DROP OFF, PROCEED TO EAST-DRIEFONTEIN ROAD, DROP OFF, PROCEED TO WEST-DRIEFONTEIN ROAD, DROP OFF, PROCEED TO FOURWAY STOP, TURN RIGHT INTO AGNEW ROAD, PROCEED OVER RAILWAY LINE INTO AGATE STREET, PROCEED PASS ANNAN ROAD, THEN TURN INTO ONXY AVENUE, AND THEN TURN LEFT INTO CARLETONVILLE TAXI RANK, DROP OFF AND LOAD AND BACK THE SAME ROUTE

7.1.1.1 BEKKERSDAL MAIN TAXI RANK KHOMO-EA-HLABA (Origin), WESTONARIA MAIN TAXI RANK (EDWARD STREET) (Destination) - GPWRDMGWTS0505(1000141001GU00050392)FROM BEKKERSDAL MAIN TAXI RANK, LOAD, TURN RIGHT INTO KHOMO-EA-HLABA STREET, PROCEED AND TURN LEFT INTO R28, PROCEED AND TURN RIGHT INTO VAN DER BEIJL STREET. DROP OFF AND PICK UP, PROCEED TO GRINAKER, DROP OFF AND PICK UP, THEN TURN LEFT TO RAILWAY CROSSING, THEN TURN RIGHT INTO INDUSTRIAL AREA INTO DARFCALL STREET, PROCEED AND TURN LEFT INTO EDWARD AVENUE, PROCEED AND TURN RIGHT INTO THE WESTONARIA EDWARD STREET TAXI RANK. DROP OFF AND LOAD.

RETURN THE SAM EROUTE

ALTERNATIVELY: FROM R28, DROP OFF AT REAKAGA ROAD, PROCEED AND TURN BACK INTO EDWARD STREET, PROCEED ON EDWARD AND DROP OFF ALONG THE ROAD, PROCEED UNTIL YOU EBTER THE WESTONARION EDWARD STREET TAXI RANK

- 7.1.1.2 BEKKERSDAL MAIN TAXI RANK KHOMO-EA-HLABA (Origin), WESTERN AREAS MINE MAIN TAXI RANK (Destination) - GPWRDMGWTS0517(1000141001GV00050391)FROM BEKKERSDAL MAIN RANK KHOMO-EA-HLABA STREET, LOAD, TURN LEFT INTO R28 PROCEED, PROCEED PAST SIMUNYE SETTLEMENT, PROCEED TO FOUR WAY STOP, DROP OFF AND LOAD THEN TURN LEFT INTO N12, THEN TURN RIGHT INTO A PRIVATE ROAD LEADING STRAIGHT TO WESTERN AREAS MINE TAXI RANK, DROP OFF AND LOAD AND RETURN THE SAME ROUTE
- 7.1.1.2 BEKKERSDAL MAIN TAXI RANK KHOMO-EA-HLABA (Origin), LENASIA & BARA MAIN TAXI RANK (STATRADE ROUTE MALL) (Destination) - GPWRDMGWTS0521(1000141001H200050390)FROM BEKKERSDAL MAIN RANK, RIGHT INTO KHOMO-EA-HLABA STREET, LOAD, THEN TURN LEFT INTO R28, THEN TURN LEFT INTO N12 LEADING TO JOHANNESBURG, THEN TURN RIGHT INTO R558 LEADING TO LENASIA, THEN TURN LEFT AND PROCEED OVER THE RAILWAY CROSSING, PROCEED TO MAIN RANK TRADE ROUTE MALL, DROP OFF, THEN BACK TO N12 LEADING TO JOHANNESBURG, THEN TURN LEFT INTO OLD POTCHEFSTROOM ROAD, STRAIGHT, PASS PROTEA GARDENS MALL, DROP OFF, PROCEED TO MOROKA POLICE STATION, DROP OFF ALONG THE ROAD, PROCEED TO PIMVILLE, DROP OFF, PROCEED TO BARAGWANATH TAXI RANK, DROP OFF AND LOAD AND RETURN THE SAME ROUTE.
- 7.1.1.2 BEKKERSDAL MAIN TAXI RANK KHOMO-EA-HLABA (Origin), COOKE 1, 2,3 & DOORNKOP MINE TAXI RANK (Destination) - GPWRDMGWTS0530(1000141001HA10050389)FROM BEKKERSDAL MAIN RANK, LOAD, TURN LEFT INTO KHOMO-EA-HLABA STREET, TURN LEFT INTO PANYA-PANYA STREET, THEN PROCEED TOWARDS THE NORTH-WEST, EXIT INTO THE ROAD BETWEEN R28 & R559, THEN TURN RIGHT INTO COOKE 2 MINE RANK, DROP OFF AND LOAD, PROCEED TO COOKE 3 MINE RANK, DROP OFF AND LOAD, PROCEED TO COOKE 1 MINE RANK, DROP OFF AND LOAD, RETURN BACK TO R559, PROCEED AND TURN LEFT INTO R558, PROCEED AND RETURN THE SAME ROUTE TO BEKKERSDAL
- 7.1.1.2 BEKKERSDAL MAIN TAXI RANK KHOMO-EA-HLABA (Origin), LERATON HOSPITAL TAXI RANK (Destination) -GPWRDMGWTS0531(1000141001H910050388)FROM BEKKERSDAL MAIN RANK, LOAD, TURN LEFT INTO KHOMO-EA-HLABA STREET, TURN LEFT INTO PANYA-PANYA STREET, PROCEED TO THE NORTH WEST EXIT, TURN RIGHT INTO THE ROAD BETWEEN R28 & R558, THEN STRAIGHT AND TURN LEFT INTO R559. THEN STRAIGHT AND PASS A FOURWAY STOP, AND LEFT INTO LERATONG HOSPITAL MAIN TAXI RANK, DROP OFF AND LOAD. AND RETURN SAME ROUTE
- 7.1.1.2 BEKKERSDAL MAIN TAXI RANK KHOMO-EA-HLABA (Origin), VENTERSPOST AND TOWNSHIP PICK UP POINT NEXT TO POST OFFICE (Destination) - GPWRDMGWTS0532(1000141001H100050387)FROM BEKKERSDAL MAIN RANK, LOAD, TURN LEFT INTO KHOMO-EA-HLABA STREET, PROCEED STRAIGHT AND PASS THE R28, TURN RIGHT INTO A ROAD LEADING TO VENTERSPOST, PROCEED AND DROP OFF AT STOP SIGN, TURN RIGHT INTO VENTERSPOST PRIVATE ROAD, PROCEED AND ENTER VENTERSPOST TOWNSHIP TEMPORARY TAXI RANK NEXT TO POST OFFICE, DROP OFF AND LOAD. RETURN BACK THE SAME ROUTE

- 7.1.1.2 BEKKERSDAL MAIN TAXI RANK KHOMO-EA-HLABA (Origin), ELISBURG MINE TAXI RANK (Destination) -GPWRDMGWTS0537(1000141001GW00050386)FROM BEKKERSDAL MAIN RANK, LOAD, TURN LEFT INTO KHOMO-EA-HLABA STREET, PROCEED AND TURN LEFT INTO R28,TURN RIGHT INTO N12, PROCEED STRAIGHT UNTIL TURNING RIGHT INTO ROAD PASSING HILLSHAVEN, TURN LEFT INTO ROAD LEADING TO ELISBURG MINE TAXI RANK, DROP OFF AND LOAD AND RETURN BACK TO BEKKERSDAL PASS WESTONARIA
- 7.1.1.2 BEKKERSDAL MAIN TAXI RANK KHOMO-EA-HLABA (Origin), CARLETONVILLE MAIN TAXI RANK (Destination) -GPWRDMGWTS0535(10001410000M10050385)FROM BEKKERSDAL MAIN RANK, LOAD, TURN LEFT INTO KHOMO-EA-HLABA STREET, PROCEED AND TURN LEFT INTO R28, PROCEED TILL FOUR-WAY STOP (JHB-POTCH), TURN RIGHT INTO N12 WEST, PROCEED AND TURN RIGHT INTO R501, PROCEED UNTIL FOUR-WAY STOP, TURN RIGHT INTO ADNEW STREET, PROCEED OVER RAILWAY LINE INTO AGATE STREET, PROCEED ACROSS ANNAN ROAD, PROCEED INTO ONXY AVENUE, THEN TURN LEFT INTO CARLETONVILLE TAXI RANK, DROP OFF AND LOAD AND BACK THE SAME ROUTE
- 7.1.1.2 BEKKERSDAL MAIN TAXI RANK KHOMO-EA-HLABA (Origin), LIBANON MINE TAXI RANK (Destination) -GPWRDMGWTS0534(1000141001GZ00050383)FROM BEKEKRSDAL MAIN RANK, LOAD, TURN LEFT INTO KHOMO-EA-HLABA STREET, PROCEED AND TURN LEFT INTO R28, TURN RIGHT INTO VANDERBIJL STREET, TURN LEFT AND PROCEED OVER RAILWAY LINE, TURN RIGHT INTO BRIDGES STREET, THEN PROCEED STRAIGHT TO LIBANON MINE TAXI RANK, DROP OFF AND LOAD RETURN USING SAME ROUTE BACK TO BEKKERSDAL
- 7.1.1.2 BEKKERSDAL MAIN TAXI RANK KHOMO-EA-HLABA (Origin), KLOOF MINE TAXI RANK (Destination) -GWRDMGWTS0536(1000141001GX00050384)FROM BEKKERSDAL MAIN RANK, LOAD, TURN LEFT INTO KHOMO-EA-HLABA STREET, PROCEED AND TURN LEFT INTO R28, TURN RIGHT INTO N12, THEN TURN LEFT INTO ROAD PASSING GLENHARVIE, THEN TURN LEFT INTO PRIVATE ROAD LEADING STRAIGHT TO KLOOF MINE TAXI RANK, DROP OFF AND LOAD AND RETURN BACK SAME ROUTE
- 7.1.1.2 WESTONARIA MAIN TAXI RANK (DAVIES STREET) (Origin), WESTERN AREAS MINE MAIN TAXI RANK (Destination) - GPWRDMGWTS0508(1000141001GV00050381)FROM WESTONARIA DAVIES STREET RANK, LOAD, PROCEED INTO PRESIDENT STREET, PROCEED INTO VAN RIEBECK STREET, PROCEED INTO NEPTUNUS STREET, THEN TURN RIGHT INTO R28, PROCEED AND TURN LEFT INTO N12, THEN TURN RIGHT INTO A PRIVATE ROAD LEADING STRAIGHT TO WESTERN AREAS MINE TAXI RANK, DROP OFF AND LOAD AND RETURN THE SAME ROUTE.
- 7.1.1.3 BEKKERSDAL MAIN TAXI RANK KHOMO-EA-HLABA (Origin), LEEUDOORN MINE TAXI RANK (Destination) -GPWRDMGWTS0533(1000141001GY00050382)FROM BEKKERSDAL MAIN RANK, LOAD, TURN LEFT INTO KHOMO-EA-HLABA STREET, PROCEED AND TURN LEFT INTO R28, THEN TURN RIGHT INTO N12, TURN LEFT INTO PRIVATE ROAD PASSING GLENHARVIE, THEN TURN RIGHT INTO LEEUDORN MINE TAXI RANK, DROP OFF AND LOAD. AND RETURN SAME ROUTE
- 7.1.1.3 BEKKERSDAL MAIN TAXI RANK KHOMO-EA-HLABA (Origin), POORTJIE MAIN TAXI RANK (Destination) -GPWRDMGWTS0516(1000141001H000050380)FROM BEKKERSDAL MAIN RANK KHOMO-EA-HLABA STREET, LOAD, TURN LEFT INTO R28, PROCEED PAST SIMUNYE SETTLEMENT, PROCEED PASS FOUR WAY STOP, PROCEED ALONG R28 TO ENGEN GARAGE, DROP OFF AND PICK UP, THEN PROCEED STRAIGHT ALONG A ROAD LEADING TO VEREENIGING THEN TURN LEFT INTO A ROAD LEADING TO POORTJIE TAXI RANK, DROP OFF AND LOAD AND RETURN THE SAME ROUTE.
- 7.1.1.3 BEKKERSDAL MAIN TAXI RANK KHOMO-EA-HLABA (Origin), ELISBURG MINE TAXI RANK (Destination) -GPWRDMGWTS0518(1000141001GW00050379)FROM BEKKERSDAL MAIN RANK INTO KHOMO-EA-HLABA STREET, LOAD; PROCEED TO R28 ROAD, TURN LEFT INTO R28, THEN PROCEED STRAIGHT AND CROSS THE FOUR WAY STOP, DROP OFF AND PICK UP, THEN TURN RIGHT INTO A ROAD WHICH PASSES HILLSHAVEN, THEN TURN LEFT INTO A ROAD LEADING TOWARD THE MINE AND TURN LEFT INTO A PRIVATE MINE ROAD LEADING TO ELISBURG MINE RANK AND RETURN THE SAME ROUTE
- 7.1.1.3 BEKKERSDAL MAIN TAXI RANK KHOMO-EA-HLABA (Origin), KLOOF MINE TAXI RANK (Destination) -GPWRDMGWTS0519(1001H51001GX00050378)FROM BEKKERSDAL MAIN RANK INTO KHOMO-EA-HLABA STREET, LOAD, TURN LEFT INTO R28, PROCEED PAST SIMUNYE SETTLEMENT INTO FOURWAY STOP, THEN TURN RIGHT INTO N12, PROCEED TILL PROTEA, DROP OFF AND LOAD ALONG THE ROAD, PROCEED TILL

LIBANON PRIVATE ROAD, DROP OFF AND PICK UP ALONG THE ROAD, PROCEED AND TURN LEFT INTO GLENHARVIE PRIVATE ROAD, PROCEED AND TURN LEFT INTO BARNSKLOOF DRIVE, DROP OFF AND PICK UP NEXT TO TOTAL GARAGE, PROCEED AND DROP OFF ALONG THE ROAD TILL STOP SIGN, THEN TURN LEFT INTO WATERSKLOOF STREET, PROCEED PASSING FOUR-WAY STOP, TURN RIGHT INTO BLOMSKLOOF STREET, DROP OFF AND PICK UP AT SPAR, PROCEED AND TURN RIGHT INTO DEVILLIERS KLOOF STREET, DROP OFF AND PICK UP TILL T-JUNCTION, TURN LEFT INTO PROTEA STREET, PROCEED AND DROP OFF/PICK UP TILL PINE STREET AND RETURN THE SAME ROUTE, TURN LEFT INTO GLENHARVIE/KLOOF PRIVATE ROAD, PROCEED PASS KLOOF MINE OFFICES, DROP OFF AND PICK UP ALONG THE ROAD, PROCEED TO THREE WAY STOP AND TURN LEFT INTO KLOOF MINE TAXI RANK, DROP OFF AND LOAD AND BACK THE SAME ROUTE.

7.1.1.3 BEKKERSDAL MAIN TAXI RANK KHOMO-EA-HLABA (Origin), POORTJIE MAIN TAXI RANK (Destination) -GWRDMGWTS0539(1001H51001H000050377)FROM BEKKERSDAL KHOMO-EA-HLABA TAXI RANK, LOAD, TURN LEFT INTO KHOMO-EA-HLABA STREET, PROCEED AND TURN LEFT INTO R28, PROCEED PASS FOURWAY STOP (JHB-POTCH), PROCEED ON R28 AND ENTER POORTJIE MAIN TAXI RANK, DROP OFF AND LOAD AND BACK USING SAME ROUTE TO BEKKERSDAL VIA WESTONARIA

1) AOGPGP0110075 2) NJ MUNWANA 6801026924089 7	3) 1643 MZAMOMUHLE STREET, SIMUNYE, WESTONARIA, 1779 GREATER WESTONARIA TRANSPORT SERVICES
4) not available New OL	5) 1 x 14 (Seating)
6)	Gazette Number: WR30 (18 Apr 2012)

7.1.) Proposed List of Routes

7.1.1.) Minibus taxi-type service

- 7.1.1.1. BEKKERSDAL MAIN TAXI RANK KHOMO-EA-HLABA (Origin), POORTJIE MAIN TAXI RANK (Destination) -GWRDMGWTS0539(1001H51001H000050377)FROM BEKKERSDAL KHOMO-EA-HLABA TAXI RANK, LOAD, TURN LEFT INTO KHOMO-EA-HLABA STREET, PROCEED AND TURN LEFT INTO R28, PROCEED PASS FOURWAY STOP (JHB-POTCH), PROCEED ON R28 AND ENTER POORTJIE MAIN TAXI RANK, DROP OFF AND LOAD AND BACK USING SAME ROUTE TO BEKKERSDAL VIA WESTONARIA
- 7.1.1.2. BEKKERSDAL MAIN TAXI RANK KHOMO-EA-HLABA (Origin), KLOOF MINE TAXI RANK (Destination) -GPWRDMGWTS0519(1001H51001GX00050378)FROM BEKKERSDAL MAIN RANK INTO KHOMO-EA-HLABA STREET, LOAD, TURN LEFT INTO R28, PROCEED PAST SIMUNYE SETTLEMENT INTO FOURWAY STOP, THEN TURN RIGHT INTO N12, PROCEED TILL PROTEA, DROP OFF AND LOAD ALONG THE ROAD, PROCEED TILL LIBANON PRIVATE ROAD, DROP OFF AND PICK UP ALONG THE ROAD, PROCEED AND TURN LEFT INTO GLENHARVIE PRIVATE ROAD, PROCEED AND TURN LEFT INTO BARNSKLOOF DRIVE, DROP OFF AND PICK UP NEXT TO TOTAL GARAGE, PROCEED AND DROP OFF ALONG THE ROAD TILL STOP SIGN, THEN TURN LEFT INTO WATERSKLOOF STREET, PROCEED PASSING FOUR-WAY STOP, TURN RIGHT INTO BLOMSKLOOF STREET, DROP OFF AND PICK UP AT SPAR, PROCEED AND TURN RIGHT INTO DEVILLIERS KLOOF STREET, DROP OFF AND PICK UP AT SPAR, PROCEED AND TURN RIGHT INTO DEVILLIERS KLOOF STREET, DROP OFF AND PICK UP AT SPAR, PROCEED AND TURN RIGHT INTO DEVILLIERS KLOOF STREET, DROP OFF AND PICK UP TILL T-JUNCTION, TURN LEFT INTO PROTEA STREET, PROCEED AND DROP OFF/PICK UP TILL PINE STREET AND RETURN THE SAME ROUTE, TURN LEFT INTO GLENHARVIE/KLOOF PRIVATE ROAD, PROCEED PASS KLOOF MINE OFFICES, DROP OFF AND PICK UP ALONG THE ROAD, PROCEED TO THREE WAY STOP AND TURN LEFT INTO KLOOF MINE TAXI RANK, DROP OFF AND LOAD AND BACK THE SAME ROUTE.
- 7.1.1.3. BEKKERSDAL MAIN TAXI RANK KHOMO-EA-HLABA (Origin), ELISBURG MINE TAXI RANK (Destination) -GPWRDMGWTS0518(1000141001GW00050379)FROM BEKKERSDAL MAIN RANK INTO KHOMO-EA-HLABA STREET, LOAD; PROCEED TO R28 ROAD, TURN LEFT INTO R28, THEN PROCEED STRAIGHT AND CROSS THE FOUR WAY STOP, DROP OFF AND PICK UP, THEN TURN RIGHT INTO A ROAD WHICH PASSES HILLSHAVEN, THEN TURN LEFT INTO A ROAD LEADING TOWARD THE MINE AND TURN LEFT INTO A PRIVATE MINE ROAD LEADING TO ELISBURG MINE RANK AND RETURN THE SAME ROUTE
- 7.1.1.4. BEKKERSDAL MAIN TAXI RANK KHOMO-EA-HLABA (Origin), POORTJIE MAIN TAXI RANK (Destination) -GPWRDMGWTS0516(1000141001H000050380)FROM BEKKERSDAL MAIN RANK KHOMO-EA-HLABA STREET, LOAD, TURN LEFT INTO R28, PROCEED PAST SIMUNYE SETTLEMENT, PROCEED PASS FOUR WAY STOP, PROCEED ALONG R28 TO ENGEN GARAGE, DROP OFF AND PICK UP, THEN PROCEED STRAIGHT ALONG A ROAD LEADING TO VEREENIGING THEN TURN LEFT INTO A ROAD LEADING TO POORTJIE TAXI RANK, DROP OFF AND LOAD AND RETURN THE SAME ROUTE.

- 7.1.1.5. BEKKERSDAL MAIN TAXI RANK KHOMO-EA-HLABA (Origin), LIBANON MINE TAXI RANK (Destination) -GPWRDMGWTS0534(1000141001GZ00050383)FROM BEKEKRSDAL MAIN RANK, LOAD, TURN LEFT INTO KHOMO-EA-HLABA STREET, PROCEED AND TURN LEFT INTO R28, TURN RIGHT INTO VANDERBIJL STREET, TURN LEFT AND PROCEED OVER RAILWAY LINE, TURN RIGHT INTO BRIDGES STREET, THEN PROCEED STRAIGHT TO LIBANON MINE TAXI RANK, DROP OFF AND LOAD RETURN USING SAME ROUTE BACK TO BEKKERSDAL
- 7.1.1.6. WESTONARIA MAIN TAXI RANK (DAVIES STREET) (Origin), WESTERN AREAS MINE MAIN TAXI RANK (Destination) GPWRDMGWTS0508(1000141001GV00050381)FROM WESTONARIA DAVIES STREET RANK, LOAD, PROCEED INTO PRESIDENT STREET, PROCEED INTO VAN RIEBECK STREET, PROCEED INTO NEPTUNUS STREET, THEN TURN RIGHT INTO R28, PROCEED AND TURN LEFT INTO N12, THEN TURN RIGHT INTO A PRIVATE ROAD LEADING STRAIGHT TO WESTERN AREAS MINE TAXI RANK, DROP OFF AND LOAD AND RETURN THE SAME ROUTE.
- 7.1.1.7. BEKKERSDAL MAIN TAXI RANK KHOMO-EA-HLABA (Origin), LEEUDOORN MINE TAXI RANK (Destination) -GPWRDMGWTS0533(1000141001GY00050382)FROM BEKKERSDAL MAIN RANK, LOAD, TURN LEFT INTO KHOMO-EA-HLABA STREET, PROCEED AND TURN LEFT INTO R28, THEN TURN RIGHT INTO N12, TURN LEFT INTO PRIVATE ROAD PASSING GLENHARVIE, THEN TURN RIGHT INTO LEEUDORN MINE TAXI RANK, DROP OFF AND LOAD. AND RETURN SAME ROUTE
- 7.1.1.8. BEKKERSDAL MAIN TAXI RANK KHOMO-EA-HLABA (Origin), KLOOF MINE TAXI RANK (Destination) -GWRDMGWTS0536(1000141001GX00050384)FROM BEKKERSDAL MAIN RANK, LOAD, TURN LEFT INTO KHOMO-EA-HLABA STREET, PROCEED AND TURN LEFT INTO R28, TURN RIGHT INTO N12, THEN TURN LEFT INTO ROAD PASSING GLENHARVIE, THEN TURN LEFT INTO PRIVATE ROAD LEADING STRAIGHT TO KLOOF MINE TAXI RANK, DROP OFF AND LOAD AND RETURN BACK SAME ROUTE
- 7.1.1.9. BEKKERSDAL MAIN TAXI RANK KHOMO-EA-HLABA (Origin), CARLETONVILLE MAIN TAXI RANK (Destination) -GPWRDMGWTS0535(10001410000M10050385)FROM BEKKERSDAL MAIN RANK, LOAD, TURN LEFT INTO KHOMO-EA-HLABA STREET, PROCEED AND TURN LEFT INTO R28, PROCEED TILL FOUR-WAY STOP (JHB-POTCH), TURN RIGHT INTO N12 WEST, PROCEED AND TURN RIGHT INTO R501, PROCEED UNTIL FOUR-WAY STOP, TURN RIGHT INTO ADNEW STREET, PROCEED OVER RAILWAY LINE INTO AGATE STREET, PROCEED ACROSS ANNAN ROAD, PROCEED INTO ONXY AVENUE, THEN TURN LEFT INTO CARLETONVILLE TAXI RANK, DROP OFF AND LOAD AND BACK THE SAME ROUTE
- 7.1.1.1 BEKKERSDAL MAIN TAXI RANK KHOMO-EA-HLABA (Origin), ELISBURG MINE TAXI RANK (Destination) -GPWRDMGWTS0537(1000141001GW00050386)FROM BEKKERSDAL MAIN RANK, LOAD, TURN LEFT INTO KHOMO-EA-HLABA STREET, PROCEED AND TURN LEFT INTO R28, TURN RIGHT INTO N12, PROCEED STRAIGHT UNTIL TURNING RIGHT INTO ROAD PASSING HILLSHAVEN, TURN LEFT INTO ROAD LEADING TO ELISBURG MINE TAXI RANK. DROP OFF AND LOAD AND RETURN BACK TO BEKKERSDAL PASS WESTONARIA
- 7.1.1.1 BEKKERSDAL MAIN TAXI RANK KHOMO-EA-HLABA (Origin), VENTERSPOST AND TOWNSHIP PICK UP POINT NEXT TO POST OFFICE (Destination) - GPWRDMGWTS0532(1000141001H100050387)FROM BEKKERSDAL MAIN RANK, LOAD, TURN LEFT INTO KHOMO-EA-HLABA STREET, PROCEED STRAIGHT AND PASS THE R28, TURN RIGHT INTO A ROAD LEADING TO VENTERSPOST, PROCEED AND DROP OFF AT STOP SIGN, TURN RIGHT INTO VENTERSPOST PRIVATE ROAD, PROCEED AND ENTER VENTERSPOST TOWNSHIP TEMPORARY TAXI RANK NEXT TO POST OFFICE, DROP OFF AND LOAD. RETURN BACK THE SAME ROUTE
- 7.1.1.1 BEKKERSDAL MAIN TAXI RANK KHOMO-EA-HLABA (Origin), LERATON HOSPITAL TAXI RANK (Destination) -GPWRDMGWTS0531(1000141001H910050388)FROM BEKKERSDAL MAIN RANK, LOAD, TURN LEFT INTO KHOMO-EA-HLABA STREET, TURN LEFT INTO PANYA-PANYA STREET, PROCEED TO THE NORTH WEST EXIT, TURN RIGHT INTO THE ROAD BETWEEN R28 & R558, THEN STRAIGHT AND TURN LEFT INTO R559. THEN STRAIGHT AND PASS A FOURWAY STOP, AND LEFT INTO LERATONG HOSPITAL MAIN TAXI RANK, DROP OFF AND LOAD AND RETURN SAME ROUTE
- 7.1.1.1 BEKKERSDAL MAIN TAXI RANK KHOMO-EA-HLABA (Origin). COOKE 1. 2.3 & DOORNKOP MINE TAXI RANK (Destination) - GPWRDMGWTS0530(1000141001HA10050389)FROM BEKKERSDAL MAIN RANK, LOAD, TURN LEFT INTO KHOMO-EA-HLABA STREET, TURN LEFT INTO PANYA-PANYA STREET, THEN PROCEED TOWARDS THE NORTH-WEST, EXIT INTO THE ROAD BETWEEN R28 & R559, THEN TURN RIGHT INTO COOKE 2 MINE RANK, DROP OFF AND LOAD, PROCEED TO COOKE 3 MINE RANK, DROP OFF AND LOAD, PROCEED TO COOKE 1 MINE RANK, DROP OFF AND LOAD RETURN BACK TO R559, PROCEED AND TURN LEFT INTO R558, PROCEED AND

RETURN THE SAME ROUTE TO BEKKERSDAL

- 7.1.1.1 BEKKERSDAL MAIN TAXI RANK KHOMO-EA-HLABA (Origin), LENASIA & BARA MAIN TAXI RANK (STATRADE ROUTE MALL) (Destination) - GPWRDMGWTS0521(1000141001H200050390)FROM BEKKERSDAL MAIN RANK, RIGHT INTO KHOMO-EA-HLABA STREET, LOAD, THEN TURN LEFT INTO R28, THEN TURN LEFT INTO N12 LEADING TO JOHANNESBURG, THEN TURN RIGHT INTO R558 LEADING TO LENASIA, THEN TURN LEFT AND PROCEED OVER THE RAILWAY CROSSING, PROCEED TO MAIN RANK TRADE ROUTE MALL, DROP OFF, THEN BACK TO N12 LEADING TO JOHANNESBURG, THEN TURN LEFT INTO OLD POTCHEFSTROOM ROAD, STRAIGHT, PASS PROTEA GARDENS MALL, DROP OFF, PROCEED TO MOROKA POLICE STATION, DROP OFF ALONG THE ROAD, PROCEED TO PIMVILLE, DROP OFF, PROCEED TO BARAGWANATH TAXI RANK, DROP OFF AND LOAD AND RETURN THE SAME ROUTE.
- 7.1.1.1 BEKKERSDAL MAIN TAXI RANK KHOMO-EA-HLABA (Origin), WESTERN AREAS MINE MAIN TAXI RANK (Destination) - GPWRDMGWTS0517(1000141001GV00050391)FROM BEKKERSDAL MAIN RANK KHOMO-EA-HLABA STREET, LOAD, TURN LEFT INTO R28 PROCEED, PROCEED PAST SIMUNYE SETTLEMENT, PROCEED TO FOUR WAY STOP, DROP OFF AND LOAD THEN TURN LEFT INTO N12, THEN TURN RIGHT INTO A PRIVATE ROAD LEADING STRAIGHT TO WESTERN AREAS MINE TAXI RANK, DROP OFF AND LOAD AND RETURN THE SAME ROUTE
- 7.1.1.1 BEKKERSDAL MAIN TAXI RANK KHOMO-EA-HLABA (Origin), WESTONARIA MAIN TAXI RANK (EDWARD STREET) (Destination) - GPWRDMGWTS0505(1000141001GU00050392)FROM BEKKERSDAL MAIN TAXI RANK, LOAD, TURN RIGHT INTO KHOMO-EA-HLABA STREET, PROCEED AND TURN LEFT INTO R28, PROCEED AND TURN RIGHT INTO VAN DER BEIJL STREET. DROP OFF AND PICK UP, PROCEED TO GRINAKER, DROP OFF AND PICK UP, THEN TURN LEFT TO RAILWAY CROSSING, THEN TURN RIGHT INTO INDUSTRIAL AREA INTO DARFCALL STREET, PROCEED AND TURN LEFT INTO EDWARD AVENUE, PROCEED AND TURN RIGHT INTO THE WESTONARIA EDWARD STREET TAXI RANK. DROP OFF AND LOAD.

RETURN THE SAM EROUTE

ALTERNATIVELY: FROM R28, DROP OFF AT REAKAGA ROAD, PROCEED AND TURN BACK INTO EDWARD STREET, PROCEED ON EDWARD AND DROP OFF ALONG THE ROAD, PROCEED UNTIL YOU EBTER THE WESTONARION EDWARD STREET TAXI RANK

- 7.1.1.1 BEKKERSDAL MAIN TAXI RANK KHOMO-EA-HLABA (Origin), CARLETONVILLE MAIN TAXI RANK (Destination) -GPWRDMGWTS0529(10001410000M10050393)FROM BEKKERSDAL TAXI RANK ON KHOMO-EA-HLABA STREET, LOAD, TURN LEFT INTO R28, PROCEED PAST SIMUNYE SETTLEMENT UNTIL FOURWAY STOP (JOHANNESBURG-POTCHEFSTROOM). TURN RIGHT INTO N12 WEST, PROCEED AND TURN RIGHT INTO R501, PROCEED TO COROBRICK, DROP OFF, PROCEED TO EAST-DRIEFONTEIN ROAD, DROP OFF, PROCEED TO WEST-DRIEFONTEIN ROAD, DROP OFF, PROCEED TO FOURWAY STOP, TURN RIGHT INTO AGNEW ROAD, PROCEED OVER RAILWAY LINE INTO AGATE STREET, PROCEED PASS ANNAN ROAD, THEN TURN INTO ONXY AVENUE, AND THEN TURN LEFT INTO CARLETONVILLE TAXI RANK, DROP OFF AND LOAD AND BACK THE SAME ROUTE
- 7.1.1.1 BEKKERSDAL MAIN TAXI RANK KHOMO-EA-HLABA (Origin), JOHANNESBURG WANDERES MAIN RANK (Destination) - GPWRDMGWTS0524(1000141001H600050394)FROM BEKKERSDAL TAXI RANK, LOAD, PROCEED INTO KHOMO-EA-HLABA STREET, PROCEED PASS BEKKERSDAL WEST CLINIC UNTIL STOP SIGN, TURN RIGHT INTO R28. AT THE FOUR-WAY STOP, TURN LEFT INTO N12, PROCEED PASS ZUURBEKOM GARAGE, DROP OFF AND PICK UP, PROCEED TO LENZ N12 ROBOT, DROP OFF ALONG THE ROAD, PROCEED PASS THE SOWETO TURN-OFF, PROCEED ON N12, TURN LEFT INTO M2 EAST AND THEN TURN INTO RISSIK STREET. TURN RIGHT INTO BREE STREET AND THEN TURN LEFT INTO WANDERERS STREET, PROCEED AND ENTER WANDERES TAXI RANK. DROP OFF AND LOAD AND BACK THE SAME ROUTE.
- 7.1.1.1 BEKKERSDAL MAIN TAXI RANK KHOMO-EA-HLABA (Origin), RANDFONTEIN STATION MAIN TAXI RANK (Destination) - GPWRDMGWTS0525(1000141001G110050398)FROM KHOMO-EA-HLABA STREET, LOAD, TURN RIGHT INTO R28 TO RANDFONTEIN, PROCEED TO PELZVALLEY ROAD, DROP OFF AND PICK UP ALONG THE ROAD, PROCEED TO SEGAETSHO ROAD, DROP OFF AND PICK UP, PROCEED TO NGQONYELA STREET, DROP OFF AND PICK UP, PROCEED TO FOUR WAY STOP, DROP OFF, PROCEED TO RANDFONTEIN MAIN REEF ROAD, TURN LEFT INTO TWEEDE STREET, AND TURN RIGHT INTO VILLAGE STREET, DROP OFF, PROCEED TO SUTHERLAND STREET, TURN LEFT AND ENTER RANDFONTEIN STATION MAIN TAXI RANK, DROP OFF AND LOAD AND RETURN SAME ROUTE.

- 7.1.1.2 WESTONARIA MAIN TAXI RANK (FORGES STREET) (Origin), RANDFONTEIN STATION MAIN TAXI RANK (Destination) - GPWRDMGWTS0501(1001GT1001G110050397)FROM WESTONARIA FORBES STREET MAIN TAXI RANK, LOAD, PROCEED INTO FORBES STREET, PROCEED INTO BOTHA STREET, PROCEED TO EDWARD STREET, PROCEED INTO R28, DROP-OFF AND LOAD NEXT TO SEGAETSHO ROAD, PROCEED TO NGQONYELA STREET, DROP -OFF AND PICK UP, PROCEED TO FOUR WAYS STOP, DROP OFF, PROCEED TO RANDFONTEIN MAIN REEF ROAD AND THEN TURN LEFT INTO TWEEDE STREET, TURN RIGHT INTO VILLAGE STREET, DROP OFF, PROCEED TO SUTHERLAND STREET, TURN RIGHT INTO RANDFONTEIN STATION MAIN TAXI RANK, DROP OFF AND LOAD. RETURN THE SAME ROUTE
- 7.1.1.2 BEKKERSDAL MAIN TAXI RANK KHOMO-EA-HLABA (Origin), MACHAENENG TAXI RANK (Destination) -GPWRDMGWTS0547(1000141001H800050395)FROM BEKKERSDAL TAXI RANK, LOAD, TURN LEFT INTO KHOMO-EA-HLABA STREET, PROCEED AND TURN LEFT INTO R28 TO VEREENIGING, PROCEED AND PASS THE JHB-POTCH FOUR-WAY STOP. PROCEED ON R28 AND TURN LEFT INTO GOLDEN HIGHWAY, AND TURN RIGHT INTO EVATON. COLLECT HAWKERS FROM THE FOLLOWING ADDRESS – 293 AVENDAL RD, 276 BATES ROAD, 293 WEST ROAD, 380 AVONDAL ROAD, 277 AVONDAL RD BACK THE SAME ROUTE
- 7.1.1.2 WESTONARIA MAIN TAXI RANK (DAVIES STREET) (Origin), LEEUDOORN MINE TAXI RANK (Destination) -GPWRDMGWTS0512(1000VO1001GY00050399)FROM WESTONARIA DAVIES STREET MAIN RANK, LOAD, TURN LEFT INTO PRESIDENT STEIN STREET, PROCEED AND TURN RIGHT INTO VAN BIEBEEK STREET, TURN RIGHT INTO JAN BLIGNAUT ROAD, PROCEED AND JOIN N12 LEADING TO POTCEFSTROOM, THEN TURN LEFT INTO A PRIVATE ROAD, DROP OFF AND LOAD, PROCEED PASS GLENHARVIE, THEN TURN RIGHT INTO A PRIVATE ROAD LEADING TO LEEUDORN MINE TAXI RANK, DROP OFF AND LOAD AND RETURN THE SAME ROUTE
- 7.1.1.2 WESTONARIA MAIN TAXI RANK (DAVIES STREET) (Origin), POORTJIE MAIN TAXI RANK (Destination) -GPWRDMGWTS0515(1000VO1001H000050400)FROM WESTONARIA DAVIES STREET RANK, LOAD, PROCEED INTO PRESIDENT STREET, PROCEED INTO NEPTUNUS STREET, THEN TURN RIGHT INTO R28, PROCEED PASS FOUR WAY STOP, ALONG R28 DROP OFF, PROCEED TO ENGEN GARAGE DROP OFF AND PICK UP, PROCEED TO JACHFONTEIN, DROP OFF AND PICK UP, PROCEED AND TURN LEFT INTO A ROAD LEADING TO POORTJIE MAIN RANK, DROP OFF AND LOAD AND RETURN THE SAME ROUTE
- 7.1.1.2 BEKKERSDAL MAIN TAXI RANK KHOMO-EA-HLABA (Origin), WESTERN AREAS MINE MAIN TAXI RANK (Destination) - GPWRDMGWTS0538(1000VO1001GV00050401)FROM BEKKERSDAL MAIN TAXI RANK, LOAD, TURN LEFT INTO KHOMO-EA-HLABA STREET, TURN LEFT INTO R28, PROCEED PAST SIMUNYE SETTLEMENT, TURN LEFT INTO N12, THEN TURN RIGHT INTO PRIVATE ROAD LEADING TO WESTERN AREAS MINE TAXI RANK, DROP OFF AND LOAD. AND RETURN THE SAME ROUTE
- 7.1.1.2 WESTONARIA MAIN TAXI RANK (DAVIES STREET) (Origin), ELISBURG MINE TAXI RANK (Destination) -GPWRDMGWTS0509(1000VO1001GW00050402)FROM WESTONARIA DAVIES STREET RANK, LOAD, PROCEED INTO PRESIDENT STREET, PROCEED INTO VAN RIEBEECK STREET, PROCEED INTO NEPTUNUS STREET, THEN TURN RIGHT INTO R28, PROCEED PASS FOUR WAY STOP, DROP OFF AND PICK UP ALONG R28, PROCEED INTO R28 ROAD LEADING TO VEREENIGING, THEN TURN RIGHT INTO A PRIVATE ROAD PASSING HILLSHAVEN, DROP OFF AND PICK UP, THEN PROCEED INTO D1520 ROAD, TURN LEFT INTO A PRIVATE ROAD LEADING TO ELISBURG MINE TAXI RANK. DROP OFF AND LOAD AND RETURN THE SAME ROUTE.
- 7.1.1.2 WESTONARIA MAIN TAXI RANK (DAVIES STREET) (Origin), LENASIA & BARA STATION MAIN TAXI RANK (TRADE ROUTE MALL) (Destination) - GPWRDMGWTS0522(1000VO1001H300050403)FROM WESTONARIA DAVIES STREET RANK, LOAD, PROCEED INTO PRESIDENT STREET, PROCEED INTO VAN RIEBEECK STREET, PROCEED INTO NEPUTUNUS STREET, TURN RIGHT INTO R28, THEN LEFT INTO N12, PROCEED TO ZUURBEKOM GARAGE, DROP OFF AND LOAD, PROCEED INTO R558, LEADING TO LENASIA, PROCEED OVER THE RAILWAY CROSSING, PROCEED TO TRADE ROUTE MALL MAIN RANK, DROP OFF BACK, RETURN BACK TO N12 LEADING TO JOHANNESBURG, THEN TURN LEFT INTO OLD POTCHEFSTROOM ROAD, PROCEED TO PROTEA GARDEN MALL, DROP OFF, PROCEED TO MOROKA POLICE STATION, DROP OFF ALONG THE ROAD, PROCEED TO PIMVILLE, DROP OFF ALONG THE ROAD, PROCEED TO BARAGWANATH TAXI RANK, DROP OFF AND LOAD. AND RETURN THE SAME ROUTE
- 7.1.1.2 WESTONARIA MAIN TAXI RANK (DAVIES STREET) (Origin), KLOOF MINE TAXI RANK (Destination) -GPWRDMGWTS0510(1000VO1001GX00050404)FROM WESTONARIA DAVIES STREET TAXI RANK, LOAD, TURN LEFT INTO PRESIDENT STYN STREET, TURN RIGHT INTO VAN RIEBEECK STREET, TURN RIGHT INTO JAN BLIGNAUT STREET, THEN TURN RIGHT INTO N12 LEADING TO POTCHEFSTROOM, THEN TURN LEFT INTO A PRIVATE ROAD, DROP OFF AND PICK UP, TURN LEFT INTO BURNSKLOOF DRIVE, DROP OFF NEXT TO TOTAL GARAGE, PROCEED AND TURN LEFT INTO WATERKLOOF STREET, PROCEED PASS FOURWAY STOP, TURN

RIGHT INTO BLOMSKLOOF DRIVE, PROCEED AND DROP OFF AND PICK UP AT SPAR, PROCEED AND TURN RIGHT INTO DE VILLIERSKLOOF STREET, DROP OFF, PROCEED AND TURN LEFT INTO PROTEA AVENUE, DROP OFF, TURN BACK AT PINE STREET AND RETURN ALONG PROTEA AVENUE, TURN LEFT INTO GLENHARVIE ROAD, PROCEED PASS KLOOF MINE MAIN OFFICES, PROCEED AND TURN LEFT NEXT TO THE KLOOF OLD POST OFFICES, PROCEED AND TURN RIGHT INTO THE MINE MAIN GATE, PROCEED INTO THE MINE TAXI RANK, DROP OFF AND LOAD RETURN THE SAME ROUTE

- 7.1.1.2 WESTONARIA MAIN TAXI RANK (EDWARD STREET) (Origin), COOKE 3 MINE TAXI RANK (Destination) -GPWRDMGWTS0527(1001GU1001HB10050405)FROM WESTONARIA EDWARD STREET MAIN TAXI RANK, LOAD, TURN RIGHT FORBES STREET, PROCEED AND TURN LEFT INTO VAN REEBIEK STREET, TURN LEFT INTO NEPTUNUS STREET, TURN RIGHT INTO R28, TURN LEFT INTO N12, PROCEED PASS SIMUNYE EXT 4, TURN LEFT INTO COOK SECTION PRIVATE RD, PROCEED ACROSS RAILWAY LINE, PROCEED AND ENTER COOK 3 MINE TAXI RANK, DROP OFF AND LOAD. RETURN THE SAME ROUTE
- 7.1.1.2 WESTONARIA MAIN TAXI RANK (DAVIES STREET) (Origin), VENTERSPOST AND TOWNSHIP PICK UP POINT NEXT TO POST OFFICE (Destination) - GPWRDMGWTS0520(1001GU1001H100050406)FROM WESTONARIA FORBES RANK, LOAD, TURN LEFT INTO FORBES STREET, THEN LEFT INTO CONDRINGTON STREET, THEN RIGHT OVER THE RAILWAY CROSSING, PROCEED AND TURN LEFT INTO VANDERBIJL STREET, PROCEED STRAIGHT TO VENTERPOST MINE, DROP OFF AND LOAD, THEN PROCEED TO VENTERPOST TOWNSHIP, DROP OFF AND LOAD. AND RETURN THE SAME ROUTE.
- 7.1.1.3 WESTONARIA MAIN TAXI RANK (DAVIES STREET) (Origin), CARLETONVILLE MAIN TAXI RANK (Destination) -GPWRDMGWTS0528(1000VO10000M10051617)FROM DAVIES STREET TAXI RANK, LOAD, PROCEED INTO ALLEN STREET, TURN RIGHT INTO BOTHA STREET, TURN LEFT INTO LIBANON GOLD MINE PRIVATE ROAD, THEN TURN RIGHT INTO N12 (JOHANNESBURG-POTCHEFSTROOM ROAD), THEN TURN RIGHT INTO R501, PROCEED PASS COROBRICK, DROP OFF, PROCEED TO EAST-DRIEFONTEIN ROAD, DROP OFF, PROCEED TO WEST-DRIEFONTEIN ROAD, DROP OFF, PROCEED TO FOUR WAY STOP, TURN INTO AGNEW STREET, PROCEED OVER RAILWAY LINE INTO AGATE STREET PROCEED PASS ANNAN ROAD, THEN TURN INTO ONYX AVENUE, THEN TURN LEFT INTO CARLETONVILLE TAXI RANK, DROP OFF AND LOAD. AND BACK SAME ROUTE.
- 7.1.1.3 WESTONARIA MAIN TAXI RANK (DAVIES STREET) (Origin), RANDFONTEIN STATION MAIN TAXI RANK (Destination) - GPWRDMGWTS0526(1001GT1001G110050407)FROM FORBES STREET TAXI RANK, LOAD, PROCEED INTO FORBES STREET, PROCEED INTO BOTHA STREET, PROCEED UP TO EDWARDS STREET, TURN RIGHT INTO R28, PROCEED TO PEZVALLEY ROAD, DROP OFF, PROCEED TO SEGAETSHO ROAD DROP OFF, PROCEED TO NGQONYELA STREET, DROP OFF, PROCEED TO FOUR-WAY STOP, DROP OFF, PROCEED TO MAIN REEF ROAD IN RANDFONTEIN, TURN LEFT INTO TWEEDE STREET, TURN RIGHT INTO VILLAGE STREET, DROP OFF, PROCEED TO SUTHERLAND STREET, TURN LEFT INTO RANDFONTEIN STATION TAXI RANK, DROP OFF AND LOAD AND RETURN THE SAME ROUTE.
- 7.1.1.3 WESTONARIA MAIN TAXI RANK (DAVIES STREET) (Origin), LIBANON MINE TAXI RANK (Destination) -GPWRDMGWTS0514(1000VO1001GZ00051614)FROM WESTONARIA DAVIES STREET TAXI RANK, LOAD, TURN LEFT INTO PRESIDENT STYN STREET, TURN RIGHT INTO BOTHA STREET WHICH JOINS BRIDGES STREET, THEN PROCEED STRAIGHT TO LIBANON MINE TAXI RANK. DROP OFF AND LOAD. AND RETURN THE SAME ROUTE
- 7.1.1.3 BEKKERSDAL MAIN TAXI RANK KHOMO-EA-HLABA (Origin), LEEUDOORN MINE TAXI RANK (Destination) GPWRDMGWTS0511(1001H51001GY00051613)FROM BEKKERSDAL MAIN TAXI RANK, LOAD, TURN RIGHT INTO KHOMO-EA-HLABA STREET, PROCEED TO R28 ROAD, TURN LEFT INTO R28, THEN TURN RIGHT INTO N12, LEADING TO POTCHEFSTROOM, THEN TURN LEFT INTO A PRIVATE ROAD, DROP OFF AND LOAD, PROCEED PASS GLENHARVIE, THEN TURN RIGHT INTO A PRIVATE ROAD LEADING TO LEEUDORN MINE TAXI RANK DROP OFF AND LOAD AND RETURN THE SAME ROUTE.
- 7.1.1.3 BEKKERSDAL MAIN TAXI RANK KHOMO-EA-HLABA (Origin), LIBANON MINE TAXI RANK (Destination) -GPWRDMGWTS0513(1001H51001GZ00050376)FROM BEKEKRSDAL MAIN RANK, LOAD, TURN LEFT INTO KHOMO-EA-HLABA STREET, PROCEED TO R28 ROAD, TURN LEFT INTO R28, TURN RIGHT INTO VANDERBIJL STREET, TURN LEFT AND PROCEED OVER THE RAIL-WAY CROSSING, THEN TURN RIGHT AND LEFT THEN PROCEED STRAIGHT AND TURN RIGHT INTO BRIDGES STREET, PROCEED STRAIGHT TO LIBANON MINE TAXI RANK, DROP OFF AND LOAD

SERVICES 5) 1 x 13 (Seating)

3) 3174 Modisaotsile Street, Bekkersdaal, Westonaria, 1780 GREATER WESTONARIA TRANSPORT

Gazette Number: WR30 (18 Apr 2012)

- 1) AOGPGP0110094 2) MM MAKABA 5612275206180 4
- 4) not available New OL
- 6)
- 7.1.) Proposed List of Routes
- 7.1.1.) Minibus taxi-type service
- 7.1.1.1. BEKKERSDAL MAIN TAXI RANK KHOMO-EA-HLABA (Origin), LIBANON MINE TAXI RANK (Destination) -GPWRDMGWTS0513(1001H51001GZ00050376)FROM BEKEKRSDAL MAIN RANK, LOAD, TURN LEFT INTO KHOMO-EA-HLABA STREET, PROCEED TO R28 ROAD,TURN LEFT INTO R28, TURN RIGHT INTO VANDERBIJL STREET, TURN LEFT AND PROCEED OVER THE RAIL-WAY CROSSING,THEN TURN RIGHT AND LEFT THEN PROCEED STRAIGHT AND TURN RIGHT INTO BRIDGES STREET, PROCEED STRAIGHT TO LIBANON MINE TAXI RANK, DROP OFF AND LOAD RETURN USING SAME ROUTE BACK TO BEKKERSDAL
- 7.1.1.2. BEKKERSDAL MAIN TAXI RANK KHOMO-EA-HLABA (Origin), LEEUDOORN MINE TAXI RANK (Destination) -GPWRDMGWTS0511(1001H51001GY00051613)FROM BEKKERSDAL MAIN TAXI RANK, LOAD, TURN RIGHT INTO KHOMO-EA-HLABA STREET, PROCEED TO R28 ROAD, TURN LEFT INTO R28, THEN TURN RIGHT INTO N12, LEADING TO POTCHEFSTROOM, THEN TURN LEFT INTO A PRIVATE ROAD, DROP OFF AND LOAD, PROCEED PASS GLENHARVIE, THEN TURN RIGHT INTO A PRIVATE ROAD LEADING TO LEEUDORN MINE TAXI RANK DROP OFF AND LOAD AND RETURN THE SAME ROUTE.
- 7.1.1.3. WESTONARIA MAIN TAXI RANK (DAVIES STREET) (Origin), LIBANON MINE TAXI RANK (Destination) -GPWRDMGWTS0514(1000VO1001GZ00051614)FROM WESTONARIA DAVIES STREET TAXI RANK, LOAD, TURN LEFT INTO PRESIDENT STYN STREET, TURN RIGHT INTO BOTHA STREET WHICH JOINS BRIDGES STREET, THEN PROCEED STRAIGHT TO LIBANON MINE TAXI RANK. DROP OFF AND LOAD. AND RETURN THE SAME ROUTE
- 7.1.1.4. WESTONARIA MAIN TAXI RANK (DAVIES STREET) (Origin), RANDFONTEIN STATION MAIN TAXI RANK (Destination) - GPWRDMGWTS0526(1001GT1001G110050407)FROM FORBES STREET TAXI RANK, LOAD, PROCEED INTO FORBES STREET, PROCEED INTO BOTHA STREET, PROCEED UP TO EDWARDS STREET, TURN RIGHT INTO R28, PROCEED TO PEZVALLEY ROAD, DROP OFF, PROCEED TO SEGAETSHO ROAD DROP OFF, PROCEED TO NGQONYELA STREET, DROP OFF, PROCEED TO FOUR-WAY STOP, DROP OFF, PROCEED TO MAIN REEF ROAD IN RANDFONTEIN, TURN LEFT INTO TWEEDE STREET, TURN RIGHT INTO VILLAGE STREET, DROP OFF, PROCEED TO SUTHERLAND STREET, TURN LEFT INTO RANDFONTEIN STATION TAXI RANK, DROP OFF AND LOAD AND RETURN THE SAME ROUTE.
- 7.1.1.5. WESTONARIA MAIN TAXI RANK (DAVIES STREET) (Origin), CARLETONVILLE MAIN TAXI RANK (Destination) -GPWRDMGWTS0528(1000VO10000M10051617)FROM DAVIES STREET TAXI RANK, LOAD, PROCEED INTO ALLEN STREET, TURN RIGHT INTO BOTHA STREET, TURN LEFT INTO LIBANON GOLD MINE PRIVATE ROAD, THEN TURN RIGHT INTO N12 (JOHANNESBURG-POTCHEFSTROOM ROAD), THEN TURN RIGHT INTO R501, PROCEED PASS COROBRICK, DROP OFF, PROCEED TO EAST-DRIEFONTEIN ROAD, DROP OFF, PROCEED TO WEST-DRIEFONTEIN ROAD, DROP OFF, PROCEED TO FOUR WAY STOP, TURN INTO AGNEW STREET, PROCEED OVER RAILWAY LINE INTO AGATE STREET,PROCEED PASS ANNAN ROAD, THEN TURN INTO ONYX AVENUE, THEN TURN LEFT INTO CARLETONVILLE TAXI RANK, DROP OFF AND LOAD. AND BACK SAME ROUTE.
- 7.1.1.6. WESTONARIA MAIN TAXI RANK (DAVIES STREET) (Origin), VENTERSPOST AND TOWNSHIP PICK UP POINT NEXT TO POST OFFICE (Destination) - GPWRDMGWTS0520(1001GU1001H100050406)FROM WESTONARIA FORBES RANK, LOAD, TURN LEFT INTO FORBES STREET, THEN LEFT INTO CONDRINGTON STREET, THEN RIGHT OVER THE RAILWAY CROSSING, PROCEED AND TURN LEFT INTO VANDERBIJL STREET, PROCEED STRAIGHT TO VENTERPOST MINE, DROP OFF AND LOAD, THEN PROCEED TO VENTERPOST TOWNSHIP, DROP OFF AND LOAD. AND RETURN THE SAME ROUTE.
- 7.1.1.7. WESTONARIA MAIN TAXI RANK (EDWARD STREET) (Origin), COOKE 3 MINE TAXI RANK (Destination) -GPWRDMGWTS0527(1001GU1001HB10050405)FROM WESTONARIA EDWARD STREET MAIN TAXI RANK, LOAD, TURN RIGHT FORBES STREET, PROCEED AND TURN LEFT INTO VAN REEBIEK STREET, TURN LEFT INTO NEPTUNUS STREET, TURN RIGHT INTO R28, TURN LEFT INTO N12, PROCEED PASS SIMUNYE EXT 4, TURN LEFT INTO COOK SECTION PRIVATE RD, PROCEED ACROSS RAILWAY LINE, PROCEED AND ENTER COOK 3 MINE TAXI RANK, DROP OFF AND LOAD. RETURN THE SAME ROUTE

7.1.1.8. WESTONARIA MAIN TAXI RANK (DAVIES STREET) (Origin), KLOOF MINE TAXI RANK (Destination) -

GPWRDMGWTS0510(1000VO1001GX00050404)FROM WESTONARIA DAVIES STREET TAXI RANK, LOAD, TURN LEFT INTO PRESIDENT STYN STREET, TURN RIGHT INTO VAN RIEBEECK STREET, TURN RIGHT INTO JAN BLIGNAUT STREET, THEN TURN RIGHT INTO N12 LEADING TO POTCHEFSTROOM, THEN TURN LEFT INTO A PRIVATE ROAD, DROP OFF AND PICK UP, TURN LEFT INTO BURNSKLOOF DRIVE, DROP OFF NEXT TO TOTAL GARAGE, PROCEED AND TURN LEFT INTO WATERKLOOF STREET, PROCEED PASS FOURWAY STOP, TURN RIGHT INTO BLOMSKLOOF DRIVE, PROCEED AND DROP OFF AND PICK UP AT SPAR, PROCEED AND TURN RIGHT INTO DE VILLIERSKLOOF STREET, DROP OFF, PROCEED AND TURN LEFT INTO PROTEA AVENUE, DROP OFF, TURN BACK AT PINE STREET AND RETURN ALONG PROTEA AVENUE, TURN LEFT INTO GLENHARVIE ROAD, PROCEED PASS KLOOF MINE MAIN OFFICES, PROCEED AND TURN LEFT NEXT TO THE KLOOF OLD POST OFFICES, PROCEED AND TURN RIGHT INTO THE MINE MAIN GATE, PROCEED INTO THE MINE TAXI RANK, DROP OFF AND LOAD.RETURN THE SAME ROUTE

- 7.1.1.9. WESTONARIA MAIN TAXI RANK (DAVIES STREET) (Origin), LENASIA & BARA STATION MAIN TAXI RANK (TRADE ROUTE MALL) (Destination) - GPWRDMGWTS0522(1000VO1001H300050403)FROM WESTONARIA DAVIES STREET RANK, LOAD, PROCEED INTO PRESIDENT STREET, PROCEED INTO VAN RIEBEECK STREET, PROCEED INTO NEPUTUNUS STREET, TURN RIGHT INTO R28, THEN LEFT INTO N12, PROCEED TO ZUURBEKOM GARAGE, DROP OFF AND LOAD, PROCEED INTO R558, LEADING TO LENASIA, PROCEED OVER THE RAILWAY CROSSING, PROCEED TO TRADE ROUTE MALL MAIN RANK, DROP OFF BACK, RETURN BACK TO N12 LEADING TO JOHANNESBURG, THEN TURN LEFT INTO OLD POTCHEFSTROOM ROAD, PROCEED TO PROTEA GARDEN MALL, DROP OFF, PROCEED TO MOROKA POLICE STATION, DROP OFF ALONG THE ROAD, PROCEED TO PIMVILLE, DROP OFF ALONG THE ROAD, PROCEED TO BARAGWANATH TAXI RANK, DROP OFF AND LOAD.
 - AND RETURN THE SAME ROUTE
- 7.1.1.1 WESTONARIA MAIN TAXI RANK (DAVIES STREET) (Origin), ELISBURG MINE TAXI RANK (Destination) -GPWRDMGWTS0509(1000VO1001GW00050402)FROM WESTONARIA DAVIES STREET RANK, LOAD, PROCEED INTO PRESIDENT STREET, PROCEED INTO VAN RIEBEECK STREET, PROCEED INTO NEPTUNUS STREET, THEN TURN RIGHT INTO R28, PROCEED PASS FOUR WAY STOP, DROP OFF AND PICK UP ALONG R28, PROCEED INTO R28 ROAD LEADING TO VEREENIGING, THEN TURN RIGHT INTO A PRIVATE ROAD PASSING HILLSHAVEN, DROP OFF AND PICK UP, THEN PROCEED INTO D1520 ROAD, TURN LEFT INTO A PRIVATE ROAD LEADING TO ELISBURG MINE TAXI RANK. DROP OFF AND LOAD AND RETURN THE SAME ROUTE.
- 7.1.1.1 BEKKERSDAL MAIN TAXI RANK KHOMO-EA-HLABA (Origin), WESTERN AREAS MINE MAIN TAXI RANK (Destination) - GPWRDMGWTS0538(1000VO1001GV00050401)FROM BEKKERSDAL MAIN TAXI RANK, LOAD, TURN LEFT INTO KHOMO-EA-HLABA STREET, TURN LEFT INTO R28, PROCEED PAST SIMUNYE SETTLEMENT, TURN LEFT INTO N12, THEN TURN RIGHT INTO PRIVATE ROAD LEADING TO WESTERN AREAS MINE TAXI RANK, DROP OFF AND LOAD. AND RETURN THE SAME ROUTE
- 7.1.1.1 WESTONARIA MAIN TAXI RANK (DAVIES STREET) (Origin), POORTJIE MAIN TAXI RANK (Destination) -GPWRDMGWTS0515(1000VO1001H000050400)FROM WESTONARIA DAVIES STREET RANK, LOAD, PROCEED INTO PRESIDENT STREET, PROCEED INTO NEPTUNUS STREET, THEN TURN RIGHT INTO R28, PROCEED PASS FOUR WAY STOP, ALONG R28 DROP OFF, PROCEED TO ENGEN GARAGE DROP OFF AND PICK UP, PROCEED TO JACHFONTEIN, DROP OFF AND PICK UP, PROCEED AND TURN LEFT INTO A ROAD LEADING TO POORTJIE MAIN RANK, DROP OFF AND LOAD AND RETURN THE SAME ROUTE
- 7.1.1.1 WESTONARIA MAIN TAXI RANK (DAVIES STREET) (Origin), LEEUDOORN MINE TAXI RANK (Destination) -GPWRDMGWTS0512(1000VO1001GY00050399)FROM WESTONARIA DAVIES STREET MAIN RANK, LOAD, TURN LEFT INTO PRESIDENT STEIN STREET, PROCEED AND TURN RIGHT INTO VAN BIEBEEK STREET, TURN RIGHT INTO JAN BLIGNAUT ROAD, PROCEED AND JOIN N12 LEADING TO POTCEFSTROOM, THEN TURN LEFT INTO A PRIVATE ROAD, DROP OFF AND LOAD, PROCEED PASS GLENHARVIE, THEN TURN RIGHT INTO A PRIVATE ROAD LEADING TO LEEUDORN MINE TAXI RANK, DROP OFF AND LOAD AND RETURN THE SAME ROUTE
- 7.1.1.1 BEKKERSDAL MAIN TAXI RANK KHOMO-EA-HLABA (Origin), MACHAENENG TAXI RANK (Destination) -GPWRDMGWTS0547(1000141001H800050395)FROM BEKKERSDAL TAXI RANK, LOAD, TURN LEFT INTO KHOMO-EA-HLABA STREET, PROCEED AND TURN LEFT INTO R28 TO VEREENIGING, PROCEED AND PASS THE JHB-POTCH FOUR-WAY STOP. PROCEED ON R28 AND TURN LEFT INTO GOLDEN HIGHWAY, AND TURN RIGHT INTO EVATON. COLLECT HAWKERS FROM THE FOLLOWING ADDRESS – 293 AVENDAL RD, 276 BATES ROAD, 293 WEST ROAD, 380 AVONDAL ROAD, 277 AVONDAL RD BACK THE SAME ROUTE
- 7.1.1.1 WESTONARIA MAIN TAXI RANK (FORGES STREET) (Origin), RANDFONTEIN STATION MAIN TAXI RANK (Destination) - GPWRDMGWTS0501(1001GT1001G110050397)FROM WESTONARIA FORBES STREET MAIN TAXI RANK, LOAD, PROCEED INTO FORBES STREET, PROCEED INTO BOTHA STREET, PROCEED TO EDWARD

STREET, PROCEED INTO R28, DROP-OFF AND LOAD NEXT TO SEGAETSHO ROAD, PROCEED TO NGQONYELA STREET, DROP -OFF AND PICK UP, PROCEED TO FOUR WAYS STOP, DROP OFF, PROCEED TO RANDFONTEIN MAIN REEF ROAD AND THEN TURN LEFT INTO TWEEDE STREET, TURN RIGHT INTO VILLAGE STREET, DROP OFF, PROCEED TO SUTHERLAND STREET, TURN RIGHT INTO RANDFONTEIN STATION MAIN TAXI RANK, DROP OFF AND LOAD.

RETURN THE SAME ROUTE

- 7.1.1.1 BEKKERSDAL MAIN TAXI RANK KHOMO-EA-HLABA (Origin), RANDFONTEIN STATION MAIN TAXI RANK (Destination) - GPWRDMGWTS0525(1000141001G110050398)FROM KHOMO-EA-HLABA STREET, LOAD, TURN RIGHT INTO R28 TO RANDFONTEIN, PROCEED TO PELZVALLEY ROAD, DROP OFF AND PICK UP ALONG THE ROAD, PROCEED TO SEGAETSHO ROAD, DROP OFF AND PICK UP, PROCEED TO NGQONYELA STREET, DROP OFF AND PICK UP, PROCEED TO FOUR WAY STOP, DROP OFF, PROCEED TO RANDFONTEIN MAIN REEF ROAD, TURN LEFT INTO TWEEDE STREET, AND TURN RIGHT INTO VILLAGE STREET, DROP OFF, PROCEED TO SUTHERLAND STREET, TURN LEFT AND ENTER RANDFONTEIN STATION MAIN TAXI RANK, DROP OFF AND LOAD AND RETURN SAME ROUTE.
- 7.1.1.1 BEKKERSDAL MAIN TAXI RANK KHOMO-EA-HLABA (Origin), JOHANNESBURG WANDERES MAIN RANK (Destination) - GPWRDMGWTS0524(1000141001H600050394)FROM BEKKERSDAL TAXI RANK, LOAD, PROCEED INTO KHOMO-EA-HLABA STREET, PROCEED PASS BEKKERSDAL WEST CLINIC UNTIL STOP SIGN, TURN RIGHT INTO R28. AT THE FOUR-WAY STOP, TURN LEFT INTO N12, PROCEED PASS ZUURBEKOM GARAGE, DROP OFF AND PICK UP, PROCEED TO LENZ N12 ROBOT, DROP OFF ALONG THE ROAD, PROCEED PASS THE SOWETO TURN-OFF, PROCEED ON N12, TURN LEFT INTO M2 EAST AND THEN TURN INTO RISSIK STREET. TURN RIGHT INTO BREE STREET AND THEN TURN LEFT INTO WANDERERS STREET, PROCEED AND ENTER WANDERES TAXI RANK. DROP OFF AND LOAD AND BACK THE SAME ROUTE.
- 7.1.1.1 BEKKERSDAL MAIN TAXI RANK KHOMO-EA-HLABA (Origin), CARLETONVILLE MAIN TAXI RANK (Destination) -GPWRDMGWTS0529(10001410000M10050393)FROM BEKKERSDAL TAXI RANK ON KHOMO-EA-HLABA STREET, LOAD, TURN LEFT INTO R28, PROCEED PAST SIMUNYE SETTLEMENT UNTIL FOURWAY STOP (JOHANNESBURG-POTCHEFSTROOM). TURN RIGHT INTO N12 WEST, PROCEED AND TURN RIGHT INTO R501, PROCEED TO COROBRICK, DROP OFF, PROCEED TO EAST-DRIEFONTEIN ROAD, DROP OFF, PROCEED TO WEST-DRIEFONTEIN ROAD, DROP OFF, PROCEED TO FOURWAY STOP, TURN RIGHT INTO AGNEW ROAD, PROCEED OVER RAILWAY LINE INTO AGATE STREET, PROCEED PASS ANNAN ROAD, THEN TURN INTO ONXY AVENUE, AND THEN TURN LEFT INTO CARLETONVILLE TAXI RANK, DROP OFF AND LOAD AND BACK THE SAME ROUTE
- 7.1.1.1 BEKKERSDAL MAIN TAXI RANK KHOMO-EA-HLABA (Origin), WESTONARIA MAIN TAXI RANK (EDWARD STREET) (Destination) - GPWRDMGWTS0505(1000141001GU00050392)FROM BEKKERSDAL MAIN TAXI RANK, LOAD, TURN RIGHT INTO KHOMO-EA-HLABA STREET, PROCEED AND TURN LEFT INTO R28, PROCEED AND TURN RIGHT INTO VAN DER BEIJL STREET. DROP OFF AND PICK UP, PROCEED TO GRINAKER, DROP OFF AND PICK UP, THEN TURN LEFT TO RAILWAY CROSSING, THEN TURN RIGHT INTO INDUSTRIAL AREA INTO DARFCALL STREET, PROCEED AND TURN LEFT INTO EDWARD AVENUE, PROCEED AND TURN RIGHT INTO THE WESTONARIA EDWARD STREET TAXI RANK. DROP OFF AND LOAD.

RETURN THE SAM EROUTE

ALTERNATIVELY: FROM R28, DROP OFF AT REAKAGA ROAD, PROCEED AND TURN BACK INTO EDWARD STREET, PROCEED ON EDWARD AND DROP OFF ALONG THE ROAD, PROCEED UNTIL YOU EBTER THE WESTONARION EDWARD STREET TAXI RANK

- 7.1.1.2 BEKKERSDAL MAIN TAXI RANK KHOMO-EA-HLABA (Origin), WESTERN AREAS MINE MAIN TAXI RANK (Destination) - GPWRDMGWTS0517(1000141001GV00050391)FROM BEKKERSDAL MAIN RANK KHOMO-EA-HLABA STREET, LOAD, TURN LEFT INTO R28 PROCEED, PROCEED PAST SIMUNYE SETTLEMENT, PROCEED TO FOUR WAY STOP, DROP OFF AND LOAD THEN TURN LEFT INTO N12, THEN TURN RIGHT INTO A PRIVATE ROAD LEADING STRAIGHT TO WESTERN AREAS MINE TAXI RANK, DROP OFF AND LOAD AND RETURN THE SAME ROUTE
- 7.1.1.2 BEKKERSDAL MAIN TAXI RANK KHOMO-EA-HLABA (Origin), LENASIA & BARA MAIN TAXI RANK (STATRADE ROUTE MALL) (Destination) - GPWRDMGWTS0521(1000141001H200050390)FROM BEKKERSDAL MAIN RANK, RIGHT INTO KHOMO-EA-HLABA STREET, LOAD, THEN TURN LEFT INTO R28, THEN TURN LEFT INTO N12 LEADING TO JOHANNESBURG, THEN TURN RIGHT INTO R558 LEADING TO LENASIA, THEN TURN LEFT AND PROCEED OVER THE RAILWAY CROSSING, PROCEED TO MAIN RANK TRADE ROUTE MALL, DROP OFF, THEN BACK TO N12 LEADING TO JOHANNESBURG, THEN TURN LEFT INTO OLD POTCHEFSTROOM ROAD, STRAIGHT, PASS PROTEA GARDENS MALL, DROP OFF, PROCEED TO MOROKA POLICE STATION, DROP OFF 64

ALONG THE ROAD, PROCEED TO PIMVILLE, DROP OFF, PROCEED TO BARAGWANATH TAXI RANK, DROP OFF AND LOAD AND RETURN THE SAME ROUTE.

- 7.1.1.2 BEKKERSDAL MAIN TAXI RANK KHOMO-EA-HLABA (Origin), COOKE 1, 2,3 & DOORNKOP MINE TAXI RANK (Destination) - GPWRDMGWTS0530(1000141001HA10050389)FROM BEKKERSDAL MAIN RANK, LOAD, TURN LEFT INTO KHOMO-EA-HLABA STREET, TURN LEFT INTO PANYA-PANYA STREET, THEN PROCEED TOWARDS THE NORTH-WEST, EXIT INTO THE ROAD BETWEEN R28 & R559, THEN TURN RIGHT INTO COOKE 2 MINE RANK, DROP OFF AND LOAD, PROCEED TO COOKE 3 MINE RANK, DROP OFF AND LOAD,PROCEED TO COOKE 1 MINE RANK, DROP OFF AND LOAD,RETURN BACK TO R559, PROCEED AND TURN LEFT INTO R558, PROCEED AND RETURN THE SAME ROUTE TO BEKKERSDAL
- 7.1.1.2 BEKKERSDAL MAIN TAXI RANK KHOMO-EA-HLABA (Origin), LERATON HOSPITAL TAXI RANK (Destination) -GPWRDMGWTS0531(1000141001H910050388)FROM BEKKERSDAL MAIN RANK, LOAD, TURN LEFT INTO KHOMO-EA-HLABA STREET, TURN LEFT INTO PANYA-PANYA STREET, PROCEED TO THE NORTH WEST EXIT, TURN RIGHT INTO THE ROAD BETWEEN R28 & R558, THEN STRAIGHT AND TURN LEFT INTO R559. THEN STRAIGHT AND PASS A FOURWAY STOP, AND LEFT INTO LERATONG HOSPITAL MAIN TAXI RANK, DROP OFF AND LOAD. AND RETURN SAME ROUTE
- 7.1.1.2 BEKKERSDAL MAIN TAXI RANK KHOMO-EA-HLABA (Origin), VENTERSPOST AND TOWNSHIP PICK UP POINT NEXT TO POST OFFICE (Destination) - GPWRDMGWTS0532(1000141001H100050387)FROM BEKKERSDAL MAIN RANK, LOAD, TURN LEFT INTO KHOMO-EA-HLABA STREET, PROCEED STRAIGHT AND PASS THE R28, TURN RIGHT INTO A ROAD LEADING TO VENTERSPOST, PROCEED AND DROP OFF AT STOP SIGN, TURN RIGHT INTO VENTERSPOST PRIVATE ROAD, PROCEED AND ENTER VENTERSPOST TOWNSHIP TEMPORARY TAXI RANK NEXT TO POST OFFICE, DROP OFF AND LOAD. RETURN BACK THE SAME ROUTE
- 7.1.1.2 BEKKERSDAL MAIN TAXI RANK KHOMO-EA-HLABA (Origin), ELISBURG MINE TAXI RANK (Destination) -GPWRDMGWTS0537(1000141001GW00050386)FROM BEKKERSDAL MAIN RANK, LOAD, TURN LEFT INTO KHOMO-EA-HLABA STREET, PROCEED AND TURN LEFT INTO R28,TURN RIGHT INTO N12, PROCEED STRAIGHT UNTIL TURNING RIGHT INTO ROAD PASSING HILLSHAVEN, TURN LEFT INTO ROAD LEADING TO ELISBURG MINE TAXI RANK, DROP OFF AND LOAD AND RETURN BACK TO BEKKERSDAL PASS WESTONARIA
- 7.1.1.2 BEKKERSDAL MAIN TAXI RANK KHOMO-EA-HLABA (Origin), CARLETONVILLE MAIN TAXI RANK (Destination) -GPWRDMGWTS0535(10001410000M10050385)FROM BEKKERSDAL MAIN RANK, LOAD, TURN LEFT INTO KHOMO-EA-HLABA STREET, PROCEED AND TURN LEFT INTO R28, PROCEED TILL FOUR-WAY STOP (JHB-POTCH), TURN RIGHT INTO N12 WEST, PROCEED AND TURN RIGHT INTO R501, PROCEED UNTIL FOUR-WAY STOP, TURN RIGHT INTO ADNEW STREET, PROCEED OVER RAILWAY LINE INTO AGATE STREET, PROCEED ACROSS ANNAN ROAD, PROCEED INTO ONXY AVENUE, THEN TURN LEFT INTO CARLETONVILLE TAXI RANK, DROP OFF AND LOAD AND BACK THE SAME ROUTE
- 7.1.1.2 BEKKERSDAL MAIN TAXI RANK KHOMO-EA-HLABA (Origin), KLOOF MINE TAXI RANK (Destination) -GWRDMGWTS0536(1000141001GX00050384)FROM BEKKERSDAL MAIN RANK, LOAD, TURN LEFT INTO KHOMO-EA-HLABA STREET, PROCEED AND TURN LEFT INTO R28, TURN RIGHT INTO N12, THEN TURN LEFT INTO ROAD PASSING GLENHARVIE, THEN TURN LEFT INTO PRIVATE ROAD LEADING STRAIGHT TO KLOOF MINE TAXI RANK, DROP OFF AND LOAD AND RETURN BACK SAME ROUTE
- 7.1.1.2 BEKKERSDAL MAIN TAXI RANK KHOMO-EA-HLABA (Origin), LIBANON MINE TAXI RANK (Destination) -GPWRDMGWTS0534(1000141001GZ00050383)FROM BEKEKRSDAL MAIN RANK, LOAD, TURN LEFT INTO KHOMO-EA-HLABA STREET, PROCEED AND TURN LEFT INTO R28, TURN RIGHT INTO VANDERBIJL STREET, TURN LEFT AND PROCEED OVER RAILWAY LINE, TURN RIGHT INTO BRIDGES STREET, THEN PROCEED STRAIGHT TO LIBANON MINE TAXI RANK, DROP OFF AND LOAD RETURN USING SAME ROUTE BACK TO BEKKERSDAL
- 7.1.1.2 BEKKERSDAL MAIN TAXI RANK KHOMO-EA-HLABA (Origin), LEEUDOORN MINE TAXI RANK (Destination) -GPWRDMGWTS0533(1000141001GY00050382)FROM BEKKERSDAL MAIN RANK, LOAD, TURN LEFT INTO KHOMO-EA-HLABA STREET, PROCEED AND TURN LEFT INTO R28, THEN TURN RIGHT INTO N12, TURN LEFT INTO PRIVATE ROAD PASSING GLENHARVIE, THEN TURN RIGHT INTO LEEUDORN MINE TAXI RANK, DROP OFF AND LOAD. AND RETURN SAME ROUTE

- 7.1.1.3 WESTONARIA MAIN TAXI RANK (DAVIES STREET) (Origin), WESTERN AREAS MINE MAIN TAXI RANK (Destination) - GPWRDMGWTS0508(1000141001GV00050381)FROM WESTONARIA DAVIES STREET RANK, LOAD, PROCEED INTO PRESIDENT STREET, PROCEED INTO VAN RIEBECK STREET, PROCEED INTO NEPTUNUS STREET, THEN TURN RIGHT INTO R28, PROCEED AND TURN LEFT INTO N12, THEN TURN RIGHT INTO A PRIVATE ROAD LEADING STRAIGHT TO WESTERN AREAS MINE TAXI RANK, DROP OFF AND LOAD AND RETURN THE SAME ROUTE.
- 7.1.1.3 BEKKERSDAL MAIN TAXI RANK KHOMO-EA-HLABA (Origin), POORTJIE MAIN TAXI RANK (Destination) -GPWRDMGWTS0516(1000141001H000050380)FROM BEKKERSDAL MAIN RANK KHOMO-EA-HLABA STREET, LOAD, TURN LEFT INTO R28, PROCEED PAST SIMUNYE SETTLEMENT, PROCEED PASS FOUR WAY STOP, PROCEED ALONG R28 TO ENGEN GARAGE, DROP OFF AND PICK UP, THEN PROCEED STRAIGHT ALONG A ROAD LEADING TO VEREENIGING THEN TURN LEFT INTO A ROAD LEADING TO POORTJIE TAXI RANK, DROP OFF AND LOAD AND RETURN THE SAME ROUTE.
- 7.1.1.3 BEKKERSDAL MAIN TAXI RANK KHOMO-EA-HLABA (Origin), ELISBURG MINE TAXI RANK (Destination) -GPWRDMGWTS0518(1000141001GW00050379)FROM BEKKERSDAL MAIN RANK INTO KHOMO-EA-HLABA STREET, LOAD; PROCEED TO R28 ROAD, TURN LEFT INTO R28, THEN PROCEED STRAIGHT AND CROSS THE FOUR WAY STOP, DROP OFF AND PICK UP, THEN TURN RIGHT INTO A ROAD WHICH PASSES HILLSHAVEN, THEN TURN LEFT INTO A ROAD LEADING TOWARD THE MINE AND TURN LEFT INTO A PRIVATE MINE ROAD LEADING TO ELISBURG MINE RANK AND RETURN THE SAME ROUTE
- 7.1.1.3 BEKKERSDAL MAIN TAXI RANK KHOMO-EA-HLABA (Origin), KLOOF MINE TAXI RANK (Destination) -GPWRDMGWTS0519(1001H51001GX00050378)FROM BEKKERSDAL MAIN RANK INTO KHOMO-EA-HLABA STREET, LOAD, TURN LEFT INTO R28, PROCEED PAST SIMUNYE SETTLEMENT INTO FOURWAY STOP, THEN TURN RIGHT INTO N12, PROCEED TILL PROTEA, DROP OFF AND LOAD ALONG THE ROAD, PROCEED TILL LIBANON PRIVATE ROAD, DROP OFF AND PICK UP ALONG THE ROAD, PROCEED AND TURN LEFT INTO GLENHARVIE PRIVATE ROAD, PROCEED AND TURN LEFT INTO BARNSKLOOF DRIVE, DROP OFF AND PICK UP NEXT TO TOTAL GARAGE, PROCEED AND DROP OFF ALONG THE ROAD TILL STOP SIGN, THEN TURN LEFT INTO WATERSKLOOF STREET, PROCEED PASSING FOUR-WAY STOP, TURN RIGHT INTO BLOMSKLOOF STREET, DROP OFF AND PICK UP AT SPAR, PROCEED AND TURN RIGHT INTO DEVILLIERS KLOOF STREET, DROP OFF AND PICK UP TILL T-JUNCTION, TURN LEFT INTO PROTEA STREET, PROCEED AND DROP OFF/PICK UP TILL PINE STREET AND RETURN THE SAME ROUTE, TURN LEFT INTO GLENHARVIE/KLOOF PRIVATE ROAD, PROCEED PASS KLOOF MINE OFFICES, DROP OFF AND PICK UP ALONG THE ROAD, PROCEED TO THREE WAY STOP AND TURN LEFT INTO KLOOF MINE TAXI RANK, DROP OFF AND LOAD AND BACK THE SAME ROUTE.
- 7.1.1.3 BEKKERSDAL MAIN TAXI RANK KHOMO-EA-HLABA (Origin), POORTJIE MAIN TAXI RANK (Destination) -GWRDMGWTS0539(1001H51001H000050377)FROM BEKKERSDAL KHOMO-EA-HLABA TAXI RANK, LOAD, TURN LEFT INTO KHOMO-EA-HLABA STREET, PROCEED AND TURN LEFT INTO R28, PROCEED PASS FOURWAY STOP (JHB-POTCH), PROCEED ON R28 AND ENTER POORTJIE MAIN TAXI RANK, DROP OFF AND LOAD AND BACK USING SAME ROUTE TO BEKKERSDAL VIA WESTONARIA

1) AOGPGP0110094 2) MM MAKABA 5612275206180 5	3) 3174 Modisaotsile Street, Bekkersdaal, Westonaria, 1780 GREATER WESTONARIA TRANSPORT SERVICES
4) not available New OL	5) 1 x 13 (Seating)
6)	Gazette Number: WR30 (18 Apr 2012)
7.1.) Proposed List of Routes	

7.1.1.) Minibus taxi-type service

- 7.1.1.1. BEKKERSDAL MAIN TAXI RANK KHOMO-EA-HLABA (Origin), POORTJIE MAIN TAXI RANK (Destination) -GWRDMGWTS0539(1001H51001H000050377)FROM BEKKERSDAL KHOMO-EA-HLABA TAXI RANK, LOAD, TURN LEFT INTO KHOMO-EA-HLABA STREET, PROCEED AND TURN LEFT INTO R28, PROCEED PASS FOURWAY STOP (JHB-POTCH), PROCEED ON R28 AND ENTER POORTJIE MAIN TAXI RANK, DROP OFF AND LOAD AND BACK USING SAME ROUTE TO BEKKERSDAL VIA WESTONARIA
- 7.1.1.2. BEKKERSDAL MAIN TAXI RANK KHOMO-EA-HLABA (Origin), KLOOF MINE TAXI RANK (Destination) -GPWRDMGWTS0519(1001H51001GX00050378)FROM BEKKERSDAL MAIN RANK INTO KHOMO-EA-HLABA STREET, LOAD, TURN LEFT INTO R28, PROCEED PAST SIMUNYE SETTLEMENT INTO FOURWAY STOP, THEN TURN RIGHT INTO N12, PROCEED TILL PROTEA, DROP OFF AND LOAD ALONG THE ROAD, PROCEED TILL LIBANON PRIVATE ROAD, DROP OFF AND PICK UP ALONG THE ROAD, PROCEED AND TURN LEFT INTO

GLENHARVIE PRIVATE ROAD, PROCEED AND TURN LEFT INTO BARNSKLOOF DRIVE, DROP OFF AND PICK UP NEXT TO TOTAL GARAGE, PROCEED AND DROP OFF ALONG THE ROAD TILL STOP SIGN, THEN TURN LEFT INTO WATERSKLOOF STREET, PROCEED PASSING FOUR-WAY STOP, TURN RIGHT INTO BLOMSKLOOF STREET, DROP OFF AND PICK UP AT SPAR, PROCEED AND TURN RIGHT INTO DEVILLIERS KLOOF STREET, DROP OFF AND PICK UP TILL T-JUNCTION, TURN LEFT INTO PROTEA STREET, PROCEED AND DROP OFF/PICK UP TILL PINE STREET AND RETURN THE SAME ROUTE, TURN LEFT INTO GLENHARVIE/KLOOF PRIVATE ROAD, PROCEED PASS KLOOF MINE OFFICES, DROP OFF AND PICK UP ALONG THE ROAD, PROCEED TO THREE WAY STOP AND TURN LEFT INTO KLOOF MINE TAXI RANK, DROP OFF AND LOAD AND BACK THE SAME ROUTE.

- 7.1.1.3. BEKKERSDAL MAIN TAXI RANK KHOMO-EA-HLABA (Origin), ELISBURG MINE TAXI RANK (Destination) -GPWRDMGWTS0518(1000141001GW00050379)FROM BEKKERSDAL MAIN RANK INTO KHOMO-EA-HLABA STREET, LOAD; PROCEED TO R28 ROAD, TURN LEFT INTO R28, THEN PROCEED STRAIGHT AND CROSS THE FOUR WAY STOP, DROP OFF AND PICK UP, THEN TURN RIGHT INTO A ROAD WHICH PASSES HILLSHAVEN, THEN TURN LEFT INTO A ROAD LEADING TOWARD THE MINE AND TURN LEFT INTO A PRIVATE MINE ROAD LEADING TO ELISBURG MINE RANK AND RETURN THE SAME ROUTE
- 7.1.1.4. BEKKERSDAL MAIN TAXI RANK KHOMO-EA-HLABA (Origin), POORTJIE MAIN TAXI RANK (Destination) -GPWRDMGWTS0516(1000141001H000050380)FROM BEKKERSDAL MAIN RANK KHOMO-EA-HLABA STREET, LOAD, TURN LEFT INTO R28, PROCEED PAST SIMUNYE SETTLEMENT, PROCEED PASS FOUR WAY STOP, PROCEED ALONG R28 TO ENGEN GARAGE, DROP OFF AND PICK UP, THEN PROCEED STRAIGHT ALONG A ROAD LEADING TO VEREENIGING THEN TURN LEFT INTO A ROAD LEADING TO POORTJIE TAXI RANK, DROP OFF AND LOAD AND RETURN THE SAME ROUTE.
- 7.1.1.5. WESTONARIA MAIN TAXI RANK (DAVIES STREET) (Origin), WESTERN AREAS MINE MAIN TAXI RANK (Destination) - GPWRDMGWTS0508(1000141001GV00050381)FROM WESTONARIA DAVIES STREET RANK, LOAD, PROCEED INTO PRESIDENT STREET, PROCEED INTO VAN RIEBECK STREET, PROCEED INTO NEPTUNUS STREET, THEN TURN RIGHT INTO R28, PROCEED AND TURN LEFT INTO N12, THEN TURN RIGHT INTO A PRIVATE ROAD LEADING STRAIGHT TO WESTERN AREAS MINE TAXI RANK, DROP OFF AND LOAD AND RETURN THE SAME ROUTE.
- 7.1.1.6. BEKKERSDAL MAIN TAXI RANK KHOMO-EA-HLABA (Origin), LEEUDOORN MINE TAXI RANK (Destination) -GPWRDMGWTS0533(1000141001GY00050382)FROM BEKKERSDAL MAIN RANK, LOAD, TURN LEFT INTO KHOMO-EA-HLABA STREET, PROCEED AND TURN LEFT INTO R28, THEN TURN RIGHT INTO N12, TURN LEFT INTO PRIVATE ROAD PASSING GLENHARVIE, THEN TURN RIGHT INTO LEEUDORN MINE TAXI RANK, DROP OFF AND LOAD. AND RETURN SAME ROUTE
- 7.1.1.7. BEKKERSDAL MAIN TAXI RANK KHOMO-EA-HLABA (Origin), LIBANON MINE TAXI RANK (Destination) -GPWRDMGWTS0534(1000141001GZ00050383)FROM BEKEKRSDAL MAIN RANK, LOAD, TURN LEFT INTO KHOMO-EA-HLABA STREET, PROCEED AND TURN LEFT INTO R28, TURN RIGHT INTO VANDERBIJL STREET, TURN LEFT AND PROCEED OVER RAILWAY LINE, TURN RIGHT INTO BRIDGES STREET, THEN PROCEED STRAIGHT TO LIBANON MINE TAXI RANK, DROP OFF AND LOAD RETURN USING SAME ROUTE BACK TO BEKKERSDAL
- 7.1.1.8. BEKKERSDAL MAIN TAXI RANK KHOMO-EA-HLABA (Origin), KLOOF MINE TAXI RANK (Destination) -GWRDMGWTS0536(1000141001GX00050384)FROM BEKKERSDAL MAIN RANK, LOAD, TURN LEFT INTO KHOMO-EA-HLABA STREET, PROCEED AND TURN LEFT INTO R28, TURN RIGHT INTO N12, THEN TURN LEFT INTO ROAD PASSING GLENHARVIE, THEN TURN LEFT INTO PRIVATE ROAD LEADING STRAIGHT TO KLOOF MINE TAXI RANK, DROP OFF AND LOAD AND RETURN BACK SAME ROUTE
- 7.1.1.9. BEKKERSDAL MAIN TAXI RANK KHOMO-EA-HLABA (Origin), CARLETONVILLE MAIN TAXI RANK (Destination) -GPWRDMGWTS0535(10001410000M10050385)FROM BEKKERSDAL MAIN RANK, LOAD, TURN LEFT INTO KHOMO-EA-HLABA STREET, PROCEED AND TURN LEFT INTO R28, PROCEED TILL FOUR-WAY STOP (JHB-POTCH), TURN RIGHT INTO N12 WEST, PROCEED AND TURN RIGHT INTO R501, PROCEED UNTIL FOUR-WAY STOP, TURN RIGHT INTO ADNEW STREET, PROCEED OVER RAILWAY LINE INTO AGATE STREET, PROCEED ACROSS ANNAN ROAD, PROCEED INTO ONXY AVENUE, THEN TURN LEFT INTO CARLETONVILLE TAXI RANK, DROP OFF AND LOAD AND BACK THE SAME ROUTE
- 7.1.1.1 BEKKERSDAL MAIN TAXI RANK KHOMO-EA-HLABA (Origin), ELISBURG MINE TAXI RANK (Destination) -GPWRDMGWTS0537(1000141001GW00050386)FROM BEKKERSDAL MAIN RANK, LOAD, TURN LEFT INTO

KHOMO-EA-HLABA STREET, PROCEED AND TURN LEFT INTO R28, TURN RIGHT INTO N12, PROCEED STRAIGHT UNTIL TURNING RIGHT INTO ROAD PASSING HILLSHAVEN, TURN LEFT INTO ROAD LEADING TO ELISBURG MINE TAXI RANK, DROP OFF AND LOAD AND RETURN BACK TO BEKKERSDAL PASS WESTONARIA

- 7.1.1.1 BEKKERSDAL MAIN TAXI RANK KHOMO-EA-HLABA (Origin), VENTERSPOST AND TOWNSHIP PICK UP POINT NEXT TO POST OFFICE (Destination) - GPWRDMGWTS0532(1000141001H100050387)FROM BEKKERSDAL MAIN RANK, LOAD, TURN LEFT INTO KHOMO-EA-HLABA STREET, PROCEED STRAIGHT AND PASS THE R28, TURN RIGHT INTO A ROAD LEADING TO VENTERSPOST, PROCEED AND DROP OFF AT STOP SIGN, TURN RIGHT INTO VENTERSPOST PRIVATE ROAD, PROCEED AND ENTER VENTERSPOST TOWNSHIP TEMPORARY TAXI RANK NEXT TO POST OFFICE, DROP OFF AND LOAD. RETURN BACK THE SAME ROUTE
- 7.1.1.1 BEKKERSDAL MAIN TAXI RANK KHOMO-EA-HLABA (Origin), LERATON HOSPITAL TAXI RANK (Destination) -GPWRDMGWTS0531(1000141001H910050388)FROM BEKKERSDAL MAIN RANK, LOAD, TURN LEFT INTO KHOMO-EA-HLABA STREET, TURN LEFT INTO PANYA-PANYA STREET, PROCEED TO THE NORTH WEST EXIT, TURN RIGHT INTO THE ROAD BETWEEN R28 & R558, THEN STRAIGHT AND TURN LEFT INTO R559. THEN STRAIGHT AND PASS A FOURWAY STOP, AND LEFT INTO LERATONG HOSPITAL MAIN TAXI RANK, DROP OFF AND LOAD. AND RETURN SAME ROUTE
- 7.1.1.1 BEKKERSDAL MAIN TAXI RANK KHOMO-EA-HLABA (Origin), COOKE 1, 2,3 & DOORNKOP MINE TAXI RANK (Destination) - GPWRDMGWTS0530(1000141001HA10050389)FROM BEKKERSDAL MAIN RANK, LOAD, TURN LEFT INTO KHOMO-EA-HLABA STREET, TURN LEFT INTO PANYA-PANYA STREET, THEN PROCEED TOWARDS THE NORTH-WEST, EXIT INTO THE ROAD BETWEEN R28 & R559, THEN TURN RIGHT INTO COOKE 2 MINE RANK, DROP OFF AND LOAD, PROCEED TO COOKE 3 MINE RANK, DROP OFF AND LOAD,PROCEED TO COOKE 1 MINE RANK, DROP OFF AND LOAD,RETURN BACK TO R559, PROCEED AND TURN LEFT INTO R558, PROCEED AND RETURN THE SAME ROUTE TO BEKKERSDAL
- 7.1.1.1 BEKKERSDAL MAIN TAXI RANK KHOMO-EA-HLABA (Origin), LENASIA & BARA MAIN TAXI RANK (STATRADE ROUTE MALL) (Destination) - GPWRDMGWTS0521(1000141001H200050390)FROM BEKKERSDAL MAIN RANK, RIGHT INTO KHOMO-EA-HLABA STREET, LOAD, THEN TURN LEFT INTO R28, THEN TURN LEFT INTO N12 LEADING TO JOHANNESBURG, THEN TURN RIGHT INTO R558 LEADING TO LENASIA, THEN TURN LEFT AND PROCEED OVER THE RAILWAY CROSSING, PROCEED TO MAIN RANK TRADE ROUTE MALL, DROP OFF, THEN BACK TO N12 LEADING TO JOHANNESBURG, THEN TURN LEFT INTO OLD POTCHEFSTROOM ROAD, STRAIGHT, PASS PROTEA GARDENS MALL, DROP OFF, PROCEED TO MOROKA POLICE STATION, DROP OFF ALONG THE ROAD, PROCEED TO PIMVILLE, DROP OFF, PROCEED TO BARAGWANATH TAXI RANK, DROP OFF AND LOAD AND RETURN THE SAME ROUTE.
- 7.1.1.1 BEKKERSDAL MAIN TAXI RANK KHOMO-EA-HLABA (Origin), WESTERN AREAS MINE MAIN TAXI RANK (Destination) - GPWRDMGWTS0517(1000141001GV00050391)FROM BEKKERSDAL MAIN RANK KHOMO-EA-HLABA STREET, LOAD, TURN LEFT INTO R28 PROCEED, PROCEED PAST SIMUNYE SETTLEMENT, PROCEED TO FOUR WAY STOP, DROP OFF AND LOAD THEN TURN LEFT INTO N12, THEN TURN RIGHT INTO A PRIVATE ROAD LEADING STRAIGHT TO WESTERN AREAS MINE TAXI RANK, DROP OFF AND LOAD AND RETURN THE SAME ROUTE
- 7.1.1.1 BEKKERSDAL MAIN TAXI RANK KHOMO-EA-HLABA (Origin), WESTONARIA MAIN TAXI RANK (EDWARD STREET) (Destination) - GPWRDMGWTS0505(1000141001GU0050392)FROM BEKKERSDAL MAIN TAXI RANK, LOAD, TURN RIGHT INTO KHOMO-EA-HLABA STREET, PROCEED AND TURN LEFT INTO R28, PROCEED AND TURN RIGHT INTO VAN DER BEIJL STREET. DROP OFF AND PICK UP, PROCEED TO GRINAKER, DROP OFF AND PICK UP, THEN TURN LEFT TO RAILWAY CROSSING, THEN TURN RIGHT INTO INDUSTRIAL AREA INTO DARFCALL STREET, PROCEED AND TURN LEFT INTO EDWARD AVENUE, PROCEED AND TURN RIGHT INTO THE WESTONARIA EDWARD STREET TAXI RANK. DROP OFF AND LOAD.

RETURN THE SAM EROUTE

ALTERNATIVELY: FROM R28, DROP OFF AT REAKAGA ROAD, PROCEED AND TURN BACK INTO EDWARD STREET, PROCEED ON EDWARD AND DROP OFF ALONG THE ROAD, PROCEED UNTIL YOU EBTER THE WESTONARION EDWARD STREET TAXI RANK

RETURN: TURN RIGHT INTO FORBES STREET, TURN LEFT INTO BOTHA STREET, TURN RIGHT INTO EDWARD STREET, AND PROCEED THROUGH THE SAME ROUTE TO BEKKERSDAL MAIN TAXI RANK.

7.1.1.1 BEKKERSDAL MAIN TAXI RANK KHOMO-EA-HLABA (Origin), CARLETONVILLE MAIN TAXI RANK (Destination) -GPWRDMGWTS0529(10001410000M10050393)FROM BEKKERSDAL TAXI RANK ON KHOMO-EA-HLABA STREET, LOAD, TURN LEFT INTO R28, PROCEED PAST SIMUNYE SETTLEMENT UNTIL FOURWAY STOP (JOHANNESBURG-POTCHEFSTROOM). TURN RIGHT INTO N12 WEST, PROCEED AND TURN RIGHT INTO R501, PROCEED TO COROBRICK, DROP OFF, PROCEED TO EAST-DRIEFONTEIN ROAD, DROP OFF, PROCEED TO WEST-DRIEFONTEIN ROAD, DROP OFF, PROCEED TO FOURWAY STOP, TURN RIGHT INTO AGNEW ROAD, PROCEED OVER RAILWAY LINE INTO AGATE STREET, PROCEED PASS ANNAN ROAD, THEN TURN INTO ONXY AVENUE, AND THEN TURN LEFT INTO CARLETONVILLE TAXI RANK, DROP OFF AND LOAD AND BACK THE SAME ROUTE

- 7.1.1.1 BEKKERSDAL MAIN TAXI RANK KHOMO-EA-HLABA (Origin), JOHANNESBURG WANDERES MAIN RANK (Destination) - GPWRDMGWTS0524(1000141001H600050394)FROM BEKKERSDAL TAXI RANK, LOAD, PROCEED INTO KHOMO-EA-HLABA STREET, PROCEED PASS BEKKERSDAL WEST CLINIC UNTIL STOP SIGN, TURN RIGHT INTO R28. AT THE FOUR-WAY STOP, TURN LEFT INTO N12, PROCEED PASS ZUURBEKOM GARAGE, DROP OFF AND PICK UP, PROCEED TO LENZ N12 ROBOT, DROP OFF ALONG THE ROAD, PROCEED PASS THE SOWETO TURN-OFF, PROCEED ON N12, TURN LEFT INTO M2 EAST AND THEN TURN INTO RISSIK STREET. TURN RIGHT INTO BREE STREET AND THEN TURN LEFT INTO WANDERERS STREET, PROCEED AND ENTER WANDERES TAXI RANK. DROP OFF AND LOAD AND BACK THE SAME ROUTE.
- 7.1.1.1 BEKKERSDAL MAIN TAXI RANK KHOMO-EA-HLABA (Origin), RANDFONTEIN STATION MAIN TAXI RANK (Destination) - GPWRDMGWTS0525(1000141001G110050398)FROM KHOMO-EA-HLABA STREET, LOAD, TURN RIGHT INTO R28 TO RANDFONTEIN, PROCEED TO PELZVALLEY ROAD, DROP OFF AND PICK UP ALONG THE ROAD, PROCEED TO SEGAETSHO ROAD, DROP OFF AND PICK UP, PROCEED TO NGQONYELA STREET, DROP OFF AND PICK UP, PROCEED TO FOUR WAY STOP, DROP OFF, PROCEED TO RANDFONTEIN MAIN REEF ROAD, TURN LEFT INTO TWEEDE STREET, AND TURN RIGHT INTO VILLAGE STREET, DROP OFF, PROCEED TO SUTHERLAND STREET, TURN LEFT AND ENTER RANDFONTEIN STATION MAIN TAXI RANK, DROP OFF AND LOAD AND RETURN SAME ROUTE.
- 7.1.1.2 WESTONARIA MAIN TAXI RANK (FORGES STREET) (Origin), RANDFONTEIN STATION MAIN TAXI RANK (Destination) - GPWRDMGWTS0501(1001GT1001G110050397)FROM WESTONARIA FORBES STREET MAIN TAXI RANK, LOAD, PROCEED INTO FORBES STREET, PROCEED INTO BOTHA STREET, PROCEED TO EDWARD STREET, PROCEED INTO R28, DROP-OFF AND LOAD NEXT TO SEGAETSHO ROAD, PROCEED TO NGQONYELA STREET, DROP -OFF AND PICK UP, PROCEED TO FOUR WAYS STOP, DROP OFF, PROCEED TO RANDFONTEIN MAIN REEF ROAD AND THEN TURN LEFT INTO TWEEDE STREET, TURN RIGHT INTO VILLAGE STREET, DROP OFF, PROCEED TO SUTHERLAND STREET, TURN RIGHT INTO RANDFONTEIN STATION MAIN TAXI RANK, DROP OFF AND LOAD. RETURN THE SAME ROUTE
- 7.1.1.2 BEKKERSDAL MAIN TAXI RANK KHOMO-EA-HLABA (Origin), MACHAENENG TAXI RANK (Destination) -GPWRDMGWTS0547(1000141001H800050395)FROM BEKKERSDAL TAXI RANK, LOAD, TURN LEFT INTO KHOMO-EA-HLABA STREET, PROCEED AND TURN LEFT INTO R28 TO VEREENIGING, PROCEED AND PASS THE JHB-POTCH FOUR-WAY STOP. PROCEED ON R28 AND TURN LEFT INTO GOLDEN HIGHWAY, AND TURN RIGHT INTO EVATON. COLLECT HAWKERS FROM THE FOLLOWING ADDRESS – 293 AVENDAL RD, 276 BATES ROAD, 293 WEST ROAD, 380 AVONDAL ROAD, 277 AVONDAL RD BACK THE SAME ROUTE
- 7.1.1.2 WESTONARIA MAIN TAXI RANK (DAVIES STREET) (Origin), LEEUDOORN MINE TAXI RANK (Destination) -GPWRDMGWTS0512(1000VO1001GY00050399)FROM WESTONARIA DAVIES STREET MAIN RANK, LOAD, TURN LEFT INTO PRESIDENT STEIN STREET, PROCEED AND TURN RIGHT INTO VAN BIEBEEK STREET, TURN RIGHT INTO JAN BLIGNAUT ROAD, PROCEED AND JOIN N12 LEADING TO POTCEFSTROOM, THEN TURN LEFT INTO A PRIVATE ROAD, DROP OFF AND LOAD, PROCEED PASS GLENHARVIE, THEN TURN RIGHT INTO A PRIVATE ROAD LEADING TO LEEUDORN MINE TAXI RANK, DROP OFF AND LOAD AND RETURN THE SAME ROUTE
- 7.1.1.2 WESTONARIA MAIN TAXI RANK (DAVIES STREET) (Origin), POORTJIE MAIN TAXI RANK (Destination) -GPWRDMGWTS0515(1000VO1001H000050400)FROM WESTONARIA DAVIES STREET RANK, LOAD, PROCEED INTO PRESIDENT STREET, PROCEED INTO NEPTUNUS STREET, THEN TURN RIGHT INTO R28, PROCEED PASS FOUR WAY STOP, ALONG R28 DROP OFF, PROCEED TO ENGEN GARAGE DROP OFF AND PICK UP, PROCEED TO JACHFONTEIN, DROP OFF AND PICK UP, PROCEED AND TURN LEFT INTO A ROAD LEADING TO POORTJIE MAIN RANK, DROP OFF AND LOAD AND RETURN THE SAME ROUTE
- 7.1.1.2 BEKKERSDAL MAIN TAXI RANK KHOMO-EA-HLABA (Origin), WESTERN AREAS MINE MAIN TAXI RANK (Destination) - GPWRDMGWTS0538(1000VO1001GV00050401)FROM BEKKERSDAL MAIN TAXI RANK, LOAD, TURN LEFT INTO KHOMO-EA-HLABA STREET, TURN LEFT INTO R28, PROCEED PAST SIMUNYE SETTLEMENT, TURN LEFT INTO N12, THEN TURN RIGHT INTO PRIVATE ROAD LEADING TO WESTERN AREAS MINE TAXI RANK, DROP OFF AND LOAD. AND RETURN THE SAME ROUTE

- 7.1.1.2 WESTONARIA MAIN TAXI RANK (DAVIES STREET) (Origin), ELISBURG MINE TAXI RANK (Destination) -GPWRDMGWTS0509(1000VO1001GW00050402)FROM WESTONARIA DAVIES STREET RANK, LOAD, PROCEED INTO PRESIDENT STREET, PROCEED INTO VAN RIEBEECK STREET, PROCEED INTO NEPTUNUS STREET, THEN TURN RIGHT INTO R28, PROCEED PASS FOUR WAY STOP, DROP OFF AND PICK UP ALONG R28, PROCEED INTO R28 ROAD LEADING TO VEREENIGING, THEN TURN RIGHT INTO A PRIVATE ROAD PASSING HILLSHAVEN, DROP OFF AND PICK UP, THEN PROCEED INTO D1520 ROAD, TURN LEFT INTO A PRIVATE ROAD LEADING TO ELISBURG MINE TAXI RANK. DROP OFF AND LOAD AND RETURN THE SAME ROUTE.
- 7.1.1.2 WESTONARIA MAIN TAXI RANK (DAVIES STREET) (Origin), LENASIA & BARA STATION MAIN TAXI RANK (TRADE ROUTE MALL) (Destination) GPWRDMGWTS0522(1000VO1001H300050403)FROM WESTONARIA DAVIES STREET RANK, LOAD, PROCEED INTO PRESIDENT STREET, PROCEED INTO VAN RIEBEECK STREET, PROCEED INTO NEPUTUNUS STREET, TURN RIGHT INTO R28, THEN LEFT INTO N12, PROCEED TO ZUURBEKOM GARAGE, DROP OFF AND LOAD, PROCEED INTO R558, LEADING TO LENASIA, PROCEED OVER THE RAILWAY CROSSING, PROCEED TO TRADE ROUTE MALL MAIN RANK, DROP OFF BACK, RETURN BACK TO N12 LEADING TO JOHANNESBURG, THEN TURN LEFT INTO OLD POTCHEFSTROOM ROAD, PROCEED TO PROTEA GARDEN MALL, DROP OFF, PROCEED TO MOROKA POLICE STATION, DROP OFF ALONG THE ROAD, PROCEED TO PROCEED TO PIMVILLE, DROP OFF ALONG THE ROAD, PROCEED TO BARAGWANATH TAXI RANK, DROP OFF AND LOAD. AND RETURN THE SAME ROUTE
- 7.1.1.2 WESTONARIA MAIN TAXI RANK (DAVIES STREET) (Origin), KLOOF MINE TAXI RANK (Destination) -GPWRDMGWTS0510(1000VO1001GX00050404)FROM WESTONARIA DAVIES STREET TAXI RANK, LOAD, TURN LEFT INTO PRESIDENT STYN STREET, TURN RIGHT INTO VAN RIEBEECK STREET, TURN RIGHT INTO JAN BLIGNAUT STREET, THEN TURN RIGHT INTO N12 LEADING TO POTCHEFSTROOM, THEN TURN LEFT INTO A PRIVATE ROAD, DROP OFF AND PICK UP, TURN LEFT INTO BURNSKLOOF DRIVE, DROP OFF NEXT TO TOTAL GARAGE, PROCEED AND TURN LEFT INTO WATERKLOOF STREET, PROCEED PASS FOURWAY STOP, TURN RIGHT INTO BLOMSKLOOF DRIVE, PROCEED AND DROP OFF AND PICK UP AT SPAR, PROCEED AND TURN RIGHT INTO DE VILLIERSKLOOF STREET, DROP OFF, PROCEED AND TURN LEFT INTO PROTEA AVENUE, DROP OFF, TURN BACK AT PINE STREET AND RETURN ALONG PROTEA AVENUE, TURN LEFT INTO GLENHARVIE ROAD, PROCEED PASS KLOOF MINE MAIN OFFICES, PROCEED AND TURN LEFT NEXT TO THE KLOOF OLD POST OFFICES, PROCEED AND TURN RIGHT INTO THE MINE MAIN GATE, PROCEED INTO THE MINE TAXI RANK, DROP OFF AND LOAD.RETURN THE SAME ROUTE
- 7.1.1.2 WESTONARIA MAIN TAXI RANK (EDWARD STREET) (Origin), COOKE 3 MINE TAXI RANK (Destination) -GPWRDMGWTS0527(1001GU1001HB10050405)FROM WESTONARIA EDWARD STREET MAIN TAXI RANK, LOAD, TURN RIGHT FORBES STREET, PROCEED AND TURN LEFT INTO VAN REEBIEK STREET, TURN LEFT INTO NEPTUNUS STREET, TURN RIGHT INTO R28, TURN LEFT INTO N12, PROCEED PASS SIMUNYE EXT 4, TURN LEFT INTO COOK SECTION PRIVATE RD, PROCEED ACROSS RAILWAY LINE, PROCEED AND ENTER COOK 3 MINE TAXI RANK, DROP OFF AND LOAD. RETURN THE SAME ROUTE
- 7.1.1.2 WESTONARIA MAIN TAXI RANK (DAVIES STREET) (Origin), VENTERSPOST AND TOWNSHIP PICK UP POINT NEXT TO POST OFFICE (Destination) - GPWRDMGWTS0520(1001GU1001H100050406)FROM WESTONARIA FORBES RANK, LOAD, TURN LEFT INTO FORBES STREET, THEN LEFT INTO CONDRINGTON STREET, THEN RIGHT OVER THE RAILWAY CROSSING, PROCEED AND TURN LEFT INTO VANDERBIJL STREET, PROCEED STRAIGHT TO VENTERPOST MINE, DROP OFF AND LOAD, THEN PROCEED TO VENTERPOST TOWNSHIP, DROP OFF AND LOAD. AND RETURN THE SAME ROUTE.
- 7.1.1.3 WESTONARIA MAIN TAXI RANK (DAVIES STREET) (Origin), CARLETONVILLE MAIN TAXI RANK (Destination) -GPWRDMGWTS0528(1000VO10000M10051617)FROM DAVIES STREET TAXI RANK, LOAD, PROCEED INTO ALLEN STREET, TURN RIGHT INTO BOTHA STREET, TURN LEFT INTO LIBANON GOLD MINE PRIVATE ROAD, THEN TURN RIGHT INTO N12 (JOHANNESBURG-POTCHEFSTROOM ROAD), THEN TURN RIGHT INTO R501, PROCEED PASS COROBRICK, DROP OFF, PROCEED TO EAST-DRIEFONTEIN ROAD, DROP OFF, PROCEED TO WEST-DRIEFONTEIN ROAD, DROP OFF, PROCEED TO FOUR WAY STOP, TURN INTO AGNEW STREET, PROCEED OVER RAILWAY LINE INTO AGATE STREET,PROCEED PASS ANNAN ROAD, THEN TURN INTO ONYX AVENUE, THEN TURN LEFT INTO CARLETONVILLE TAXI RANK, DROP OFF AND LOAD. AND BACK SAME ROUTE.
- 7.1.1.3 WESTONARIA MAIN TAXI RANK (DAVIES STREET) (Origin), RANDFONTEIN STATION MAIN TAXI RANK (Destination) - GPWRDMGWTS0526(1001GT1001G110050407)FROM FORBES STREET TAXI RANK, LOAD, PROCEED INTO FORBES STREET, PROCEED INTO BOTHA STREET, PROCEED UP TO EDWARDS STREET, TURN RIGHT INTO R28, PROCEED TO PEZVALLEY ROAD, DROP OFF, PROCEED TO SEGAETSHO ROAD DROP OFF, PROCEED TO NGQONYELA STREET, DROP OFF, PROCEED TO FOUR-WAY STOP, DROP OFF, PROCEED

TO MAIN REEF ROAD IN RANDFONTEIN, TURN LEFT INTO TWEEDE STREET, TURN RIGHT INTO VILLAGE STREET, DROP OFF, PROCEED TO SUTHERLAND STREET, TURN LEFT INTO RANDFONTEIN STATION TAXI RANK, DROP OFF AND LOAD AND RETURN THE SAME ROUTE.

- 7.1.1.3 BEKKERSDAL MAIN TAXI RANK KHOMO-EA-HLABA (Origin), LEEUDOORN MINE TAXI RANK (Destination) -GPWRDMGWTS0511(1001H51001GY00051613)FROM BEKKERSDAL MAIN TAXI RANK, LOAD, TURN RIGHT INTO KHOMO-EA-HLABA STREET, PROCEED TO R28 ROAD, TURN LEFT INTO R28, THEN TURN RIGHT INTO N12, LEADING TO POTCHEFSTROOM, THEN TURN LEFT INTO A PRIVATE ROAD, DROP OFF AND LOAD, PROCEED PASS GLENHARVIE, THEN TURN RIGHT INTO A PRIVATE ROAD LEADING TO LEEUDORN MINE TAXI RANK DROP OFF AND LOAD AND RETURN THE SAME ROUTE.
- 7.1.1.3 WESTONARIA MAIN TAXI RANK (DAVIES STREET) (Origin), LIBANON MINE TAXI RANK (Destination) -GPWRDMGWTS0514(1000VO1001GZ00051614)FROM WESTONARIA DAVIES STREET TAXI RANK, LOAD, TURN LEFT INTO PRESIDENT STYN STREET, TURN RIGHT INTO BOTHA STREET WHICH JOINS BRIDGES STREET, THEN PROCEED STRAIGHT TO LIBANON MINE TAXI RANK. DROP OFF AND LOAD. AND RETURN THE SAME ROUTE

7.1.1.3 BEKKERSDAL MAIN TAXI RANK KHOMO-EA-HLABA (Origin), LIBANON MINE TAXI RANK (Destination) -GPWRDMGWTS0513(1001H51001GZ00050376)FROM BEKEKRSDAL MAIN RANK, LOAD, TURN LEFT INTO KHOMO-EA-HLABA STREET, PROCEED TO R28 ROAD,TURN LEFT INTO R28, TURN RIGHT INTO VANDERBIJL STREET, TURN LEFT AND PROCEED OVER THE RAIL-WAY CROSSING,THEN TURN RIGHT AND LEFT THEN PROCEED STRAIGHT AND TURN RIGHT INTO BRIDGES STREET, PROCEED STRAIGHT TO LIBANON MINE TAXI RANK, DROP OFF AND LOAD RETURN USING SAME ROUTE BACK TO BEKKERSDAL

> 3) 932 SPOOKTOWN, BEKKERSDAL, WESTONARIA, 1780 GREATER WESTONARIA TRANSPORT

Gazette Number: WR30 (18 Apr 2012)

- 1) AOGPGP0110095 2) H HAUSIKU 5702025982089 4
- 4) not available New OL
- 6)
- 7.1.) Proposed List of Routes
- 7.1.1.) Minibus taxi-type service
- 7.1.1.1. BEKKERSDAL MAIN TAXI RANK KHOMO-EA-HLABA (Origin), LIBANON MINE TAXI RANK (Destination) -GPWRDMGWTS0513(1001H51001GZ00050376)FROM BEKEKRSDAL MAIN RANK, LOAD, TURN LEFT INTO KHOMO-EA-HLABA STREET, PROCEED TO R28 ROAD, TURN LEFT INTO R28, TURN RIGHT INTO VANDERBIJL STREET, TURN LEFT AND PROCEED OVER THE RAIL-WAY CROSSING, THEN TURN RIGHT AND LEFT THEN PROCEED STRAIGHT AND TURN RIGHT INTO BRIDGES STREET, PROCEED STRAIGHT TO LIBANON MINE TAXI RANK, DROP OFF AND LOAD RETURN USING SAME ROUTE BACK TO BEKKERSDAL

SERVICES

5) 1 x 13 (Seating)

- RETURN USING SAME ROUTE BACK TO BEKKERSDAL
- 7.1.1.2. WESTONARIA MAIN TAXI RANK (DAVIES STREET) (Origin), LIBANON MINE TAXI RANK (Destination) -GPWRDMGWTS0514(1000VO1001GZ00051614)FROM WESTONARIA DAVIES STREET TAXI RANK, LOAD, TURN LEFT INTO PRESIDENT STYN STREET, TURN RIGHT INTO BOTHA STREET WHICH JOINS BRIDGES STREET, THEN PROCEED STRAIGHT TO LIBANON MINE TAXI RANK. DROP OFF AND LOAD. AND RETURN THE SAME ROUTE
- 7.1.1.3. BEKKERSDAL MAIN TAXI RANK KHOMO-EA-HLABA (Origin), LEEUDOORN MINE TAXI RANK (Destination) -GPWRDMGWTS0511(1001H51001GY00051613)FROM BEKKERSDAL MAIN TAXI RANK, LOAD, TURN RIGHT INTO KHOMO-EA-HLABA STREET, PROCEED TO R28 ROAD, TURN LEFT INTO R28, THEN TURN RIGHT INTO N12, LEADING TO POTCHEFSTROOM, THEN TURN LEFT INTO A PRIVATE ROAD, DROP OFF AND LOAD, PROCEED PASS GLENHARVIE, THEN TURN RIGHT INTO A PRIVATE ROAD LEADING TO LEEUDORN MINE TAXI RANK DROP OFF AND LOAD AND RETURN THE SAME ROUTE.
- 7.1.1.4. WESTONARIA MAIN TAXI RANK (DAVIES STREET) (Origin), RANDFONTEIN STATION MAIN TAXI RANK (Destination) - GPWRDMGWTS0526(1001GT1001G110050407)FROM FORBES STREET TAXI RANK, LOAD, PROCEED INTO FORBES STREET, PROCEED INTO BOTHA STREET, PROCEED UP TO EDWARDS STREET, TURN RIGHT INTO R28, PROCEED TO PEZVALLEY ROAD, DROP OFF, PROCEED TO SEGAETSHO ROAD DROP OFF, PROCEED TO NGQONYELA STREET, DROP OFF, PROCEED TO FOUR-WAY STOP, DROP OFF, PROCEED TO MAIN REEF ROAD IN RANDFONTEIN, TURN LEFT INTO TWEEDE STREET, TURN RIGHT INTO VILLAGE STREET, DROP OFF, PROCEED TO SUTHERLAND STREET, TURN LEFT INTO RANDFONTEIN STATION TAXI RANK, DROP OFF AND LOAD AND RETURN THE SAME ROUTE.
- 7.1.1.5. WESTONARIA MAIN TAXI RANK (DAVIES STREET) (Origin), CARLETONVILLE MAIN TAXI RANK (Destination) -GPWRDMGWTS0528(1000VO10000M10051617)FROM DAVIES STREET TAXI RANK, LOAD, PROCEED INTO

ALLEN STREET, TURN RIGHT INTO BOTHA STREET, TURN LEFT INTO LIBANON GOLD MINE PRIVATE ROAD, THEN TURN RIGHT INTO N12 (JOHANNESBURG-POTCHEFSTROOM ROAD), THEN TURN RIGHT INTO R501, PROCEED PASS COROBRICK, DROP OFF, PROCEED TO EAST-DRIEFONTEIN ROAD, DROP OFF, PROCEED TO WEST-DRIEFONTEIN ROAD, DROP OFF, PROCEED TO FOUR WAY STOP, TURN INTO AGNEW STREET, PROCEED OVER RAILWAY LINE INTO AGATE STREET,PROCEED PASS ANNAN ROAD, THEN TURN INTO ONYX AVENUE, THEN TURN LEFT INTO CARLETONVILLE TAXI RANK, DROP OFF AND LOAD. AND BACK SAME ROUTE.

- 7.1.1.6. WESTONARIA MAIN TAXI RANK (DAVIES STREET) (Origin), VENTERSPOST AND TOWNSHIP PICK UP POINT NEXT TO POST OFFICE (Destination) - GPWRDMGWTS0520(1001GU1001H100050406)FROM WESTONARIA FORBES RANK, LOAD, TURN LEFT INTO FORBES STREET, THEN LEFT INTO CONDRINGTON STREET, THEN RIGHT OVER THE RAILWAY CROSSING, PROCEED AND TURN LEFT INTO VANDERBIJL STREET, PROCEED STRAIGHT TO VENTERPOST MINE, DROP OFF AND LOAD, THEN PROCEED TO VENTERPOST TOWNSHIP, DROP OFF AND LOAD. AND RETURN THE SAME ROUTE.
- 7.1.1.7. WESTONARIA MAIN TAXI RANK (EDWARD STREET) (Origin), COOKE 3 MINE TAXI RANK (Destination) -GPWRDMGWTS0527(1001GU1001HB10050405)FROM WESTONARIA EDWARD STREET MAIN TAXI RANK, LOAD, TURN RIGHT FORBES STREET, PROCEED AND TURN LEFT INTO VAN REEBIEK STREET, TURN LEFT INTO NEPTUNUS STREET, TURN RIGHT INTO R28, TURN LEFT INTO N12, PROCEED PASS SIMUNYE EXT 4, TURN LEFT INTO COOK SECTION PRIVATE RD, PROCEED ACROSS RAILWAY LINE, PROCEED AND ENTER COOK 3 MINE TAXI RANK, DROP OFF AND LOAD. RETURN THE SAME ROUTE
- 7.1.1.8. WESTONARIA MAIN TAXI RANK (DAVIES STREET) (Origin), KLOOF MINE TAXI RANK (Destination) -GPWRDMGWTS0510(1000VO1001GX00050404)FROM WESTONARIA DAVIES STREET TAXI RANK, LOAD, TURN LEFT INTO PRESIDENT STYN STREET, TURN RIGHT INTO VAN RIEBEECK STREET, TURN RIGHT INTO JAN BLIGNAUT STREET, THEN TURN RIGHT INTO N12 LEADING TO POTCHEFSTROOM, THEN TURN LEFT INTO A PRIVATE ROAD, DROP OFF AND PICK UP, TURN LEFT INTO BURNSKLOOF DRIVE, DROP OFF NEXT TO TOTAL GARAGE, PROCEED AND TURN LEFT INTO WATERKLOOF STREET, PROCEED PASS FOURWAY STOP, TURN RIGHT INTO BLOMSKLOOF DRIVE, PROCEED AND DROP OFF AND PICK UP AT SPAR, PROCEED AND TURN RIGHT INTO DE VILLIERSKLOOF STREET, DROP OFF, PROCEED AND TURN LEFT INTO PROTEA AVENUE, DROP OFF, TURN BACK AT PINE STREET AND RETURN ALONG PROTEA AVENUE, TURN LEFT INTO GLENHARVIE ROAD, PROCEED PASS KLOOF MINE MAIN OFFICES, PROCEED AND TURN LEFT NEXT TO THE KLOOF OLD POST OFFICES, PROCEED AND TURN RIGHT INTO THE MINE MAIN GATE, PROCEED INTO THE MINE TAXI RANK, DROP OFF AND LOAD.RETURN THE SAME ROUTE
- 7.1.1.9. WESTONARIA MAIN TAXI RANK (DAVIES STREET) (Origin), LENASIA & BARA STATION MAIN TAXI RANK (TRADE ROUTE MALL) (Destination) GPWRDMGWTS0522(1000VO1001H300050403)FROM WESTONARIA DAVIES STREET RANK, LOAD, PROCEED INTO PRESIDENT STREET, PROCEED INTO VAN RIEBEECK STREET, PROCEED INTO NEPUTUNUS STREET, TURN RIGHT INTO R28, THEN LEFT INTO N12, PROCEED TO ZUURBEKOM GARAGE, DROP OFF AND LOAD, PROCEED INTO R558, LEADING TO LENASIA, PROCEED OVER THE RAILWAY CROSSING, PROCEED TO TRADE ROUTE MALL MAIN RANK, DROP OFF BACK, RETURN BACK TO N12 LEADING TO JOHANNESBURG, THEN TURN LEFT INTO OLD POTCHEFSTROOM ROAD, PROCEED TO PROTEA GARDEN MALL, DROP OFF, PROCEED TO MOROKA POLICE STATION, DROP OFF ALONG THE ROAD, PROCEED TO PIMVILLE, DROP OFF ALONG THE ROAD, PROCEED TO BARAGWANATH TAXI RANK, DROP OFF AND LOAD.

AND RETURN THE SAME ROUTE

- 7.1.1.1 WESTONARIA MAIN TAXI RANK (DAVIES STREET) (Origin), ELISBURG MINE TAXI RANK (Destination) -GPWRDMGWTS0509(1000VO1001GW00050402)FROM WESTONARIA DAVIES STREET RANK, LOAD, PROCEED INTO PRESIDENT STREET, PROCEED INTO VAN RIEBEECK STREET, PROCEED INTO NEPTUNUS STREET, THEN TURN RIGHT INTO R28, PROCEED PASS FOUR WAY STOP, DROP OFF AND PICK UP ALONG R28, PROCEED INTO R28 ROAD LEADING TO VEREENIGING, THEN TURN RIGHT INTO A PRIVATE ROAD PASSING HILLSHAVEN, DROP OFF AND PICK UP, THEN PROCEED INTO D1520 ROAD, TURN LEFT INTO A PRIVATE ROAD LEADING TO ELISBURG MINE TAXI RANK. DROP OFF AND LOAD AND RETURN THE SAME ROUTE.
- 7.1.1.1 BEKKERSDAL MAIN TAXI RANK KHOMO-EA-HLABA (Origin), WESTERN AREAS MINE MAIN TAXI RANK (Destination) - GPWRDMGWTS0538(1000VO1001GV00050401)FROM BEKKERSDAL MAIN TAXI RANK, LOAD, TURN LEFT INTO KHOMO-EA-HLABA STREET, TURN LEFT INTO R28, PROCEED PAST SIMUNYE SETTLEMENT, TURN LEFT INTO N12, THEN TURN RIGHT INTO PRIVATE ROAD LEADING TO WESTERN AREAS MINE TAXI RANK, DROP OFF AND LOAD. AND RETURN THE SAME ROUTE

- 7.1.1.1 WESTONARIA MAIN TAXI RANK (DAVIES STREET) (Origin), POORTJIE MAIN TAXI RANK (Destination) -GPWRDMGWTS0515(1000VO1001H000050400)FROM WESTONARIA DAVIES STREET RANK, LOAD, PROCEED INTO PRESIDENT STREET, PROCEED INTO NEPTUNUS STREET, THEN TURN RIGHT INTO R28, PROCEED PASS FOUR WAY STOP, ALONG R28 DROP OFF, PROCEED TO ENGEN GARAGE DROP OFF AND PICK UP, PROCEED TO JACHFONTEIN, DROP OFF AND PICK UP, PROCEED AND TURN LEFT INTO A ROAD LEADING TO POORTJIE MAIN RANK, DROP OFF AND LOAD AND RETURN THE SAME ROUTE
- 7.1.1.1 WESTONARIA MAIN TAXI RANK (DAVIES STREET) (Origin), LEEUDOORN MINE TAXI RANK (Destination) -GPWRDMGWTS0512(1000VO1001GY00050399)FROM WESTONARIA DAVIES STREET MAIN RANK, LOAD, TURN LEFT INTO PRESIDENT STEIN STREET, PROCEED AND TURN RIGHT INTO VAN BIEBEEK STREET, TURN RIGHT INTO JAN BLIGNAUT ROAD, PROCEED AND JOIN N12 LEADING TO POTCEFSTROOM, THEN TURN LEFT INTO A PRIVATE ROAD, DROP OFF AND LOAD, PROCEED PASS GLENHARVIE, THEN TURN RIGHT INTO A PRIVATE ROAD LEADING TO LEEUDORN MINE TAXI RANK, DROP OFF AND LOAD AND RETURN THE SAME ROUTE
- 7.1.1.1 BEKKERSDAL MAIN TAXI RANK KHOMO-EA-HLABA (Origin), MACHAENENG TAXI RANK (Destination) -GPWRDMGWTS0547(1000141001H800050395)FROM BEKKERSDAL TAXI RANK, LOAD, TURN LEFT INTO KHOMO-EA-HLABA STREET, PROCEED AND TURN LEFT INTO R28 TO VEREENIGING, PROCEED AND PASS THE JHB-POTCH FOUR-WAY STOP. PROCEED ON R28 AND TURN LEFT INTO GOLDEN HIGHWAY, AND TURN RIGHT INTO EVATON. COLLECT HAWKERS FROM THE FOLLOWING ADDRESS – 293 AVENDAL RD, 276 BATES ROAD, 293 WEST ROAD, 380 AVONDAL ROAD, 277 AVONDAL RD BACK THE SAME ROUTE
- 7.1.1.1 WESTONARIA MAIN TAXI RANK (FORGES STREET) (Origin), RANDFONTEIN STATION MAIN TAXI RANK (Destination) - GPWRDMGWTS0501(1001GT1001G110050397)FROM WESTONARIA FORBES STREET MAIN TAXI RANK, LOAD, PROCEED INTO FORBES STREET, PROCEED INTO BOTHA STREET, PROCEED TO EDWARD STREET, PROCEED INTO R28, DROP-OFF AND LOAD NEXT TO SEGAETSHO ROAD, PROCEED TO NGQONYELA STREET, DROP -OFF AND PICK UP, PROCEED TO FOUR WAYS STOP, DROP OFF, PROCEED TO RANDFONTEIN MAIN REEF ROAD AND THEN TURN LEFT INTO TWEEDE STREET, TURN RIGHT INTO VILLAGE STREET, DROP OFF, PROCEED TO SUTHERLAND STREET, TURN RIGHT INTO RANDFONTEIN STATION MAIN TAXI RANK, DROP OFF AND LOAD. RETURN THE SAME ROUTE
- 7.1.1.1 BEKKERSDAL MAIN TAXI RANK KHOMO-EA-HLABA (Origin), RANDFONTEIN STATION MAIN TAXI RANK (Destination) - GPWRDMGWTS0525(1000141001G110050398)FROM KHOMO-EA-HLABA STREET, LOAD, TURN RIGHT INTO R28 TO RANDFONTEIN, PROCEED TO PELZVALLEY ROAD, DROP OFF AND PICK UP ALONG THE ROAD, PROCEED TO SEGAETSHO ROAD, DROP OFF AND PICK UP, PROCEED TO NGQONYELA STREET, DROP OFF AND PICK UP, PROCEED TO FOUR WAY STOP, DROP OFF, PROCEED TO RANDFONTEIN MAIN REEF ROAD, TURN LEFT INTO TWEEDE STREET, AND TURN RIGHT INTO VILLAGE STREET, DROP OFF, PROCEED TO SUTHERLAND STREET, TURN LEFT AND ENTER RANDFONTEIN STATION MAIN TAXI RANK, DROP OFF AND LOAD AND RETURN SAME ROUTE.
- 7.1.1.1 BEKKERSDAL MAIN TAXI RANK KHOMO-EA-HLABA (Origin), CARLETONVILLE MAIN TAXI RANK (Destination) -GPWRDMGWTS0529(10001410000M10050393)FROM BEKKERSDAL TAXI RANK ON KHOMO-EA-HLABA STREET, LOAD, TURN LEFT INTO R28, PROCEED PAST SIMUNYE SETTLEMENT UNTIL FOURWAY STOP (JOHANNESBURG-POTCHEFSTROOM). TURN RIGHT INTO N12 WEST, PROCEED AND TURN RIGHT INTO R501, PROCEED TO COROBRICK, DROP OFF, PROCEED TO EAST-DRIEFONTEIN ROAD, DROP OFF, PROCEED TO WEST-DRIEFONTEIN ROAD, DROP OFF, PROCEED TO FOURWAY STOP, TURN RIGHT INTO AGNEW ROAD, PROCEED OVER RAILWAY LINE INTO AGATE STREET, PROCEED PASS ANNAN ROAD, THEN TURN INTO ONXY AVENUE, AND THEN TURN LEFT INTO CARLETONVILLE TAXI RANK, DROP OFF AND LOAD AND BACK THE SAME ROUTE
- 7.1.1.1 BEKKERSDAL MAIN TAXI RANK KHOMO-EA-HLABA (Origin), JOHANNESBURG WANDERES MAIN RANK (Destination) - GPWRDMGWTS0524(1000141001H600050394)FROM BEKKERSDAL TAXI RANK, LOAD, PROCEED INTO KHOMO-EA-HLABA STREET, PROCEED PASS BEKKERSDAL WEST CLINIC UNTIL STOP SIGN, TURN RIGHT INTO R28. AT THE FOUR-WAY STOP, TURN LEFT INTO N12, PROCEED PASS ZUURBEKOM GARAGE, DROP OFF AND PICK UP, PROCEED TO LENZ N12 ROBOT, DROP OFF ALONG THE ROAD, PROCEED PASS THE SOWETO TURN-OFF, PROCEED ON N12, TURN LEFT INTO M2 EAST AND THEN TURN INTO RISSIK STREET. TURN RIGHT INTO BREE STREET AND THEN TURN LEFT INTO WANDERERS STREET, PROCEED AND ENTER WANDERES TAXI RANK. DROP OFF AND LOAD AND BACK THE SAME ROUTE.
- 7.1.1.1 BEKKERSDAL MAIN TAXI RANK KHOMO-EA-HLABA (Origin), WESTONARIA MAIN TAXI RANK (EDWARD STREET) (Destination) - GPWRDMGWTS0505(1000141001GU00050392)FROM BEKKERSDAL MAIN TAXI RANK, LOAD, TURN RIGHT INTO KHOMO-EA-HLABA STREET, PROCEED AND TURN LEFT INTO R28, PROCEED AND TURN RIGHT INTO VAN DER BEIJL STREET. DROP OFF AND PICK UP, PROCEED TO GRINAKER, DROP OFF AND PICK UP,

THEN TURN LEFT TO RAILWAY CROSSING, THEN TURN RIGHT INTO INDUSTRIAL AREA INTO DARFCALL STREET, PROCEED AND TURN LEFT INTO EDWARD AVENUE, PROCEED AND TURN RIGHT INTO THE WESTONARIA EDWARD STREET TAXI RANK. DROP OFF AND LOAD.

RETURN THE SAM EROUTE

ALTERNATIVELY: FROM R28, DROP OFF AT REAKAGA ROAD, PROCEED AND TURN BACK INTO EDWARD STREET, PROCEED ON EDWARD AND DROP OFF ALONG THE ROAD, PROCEED UNTIL YOU EBTER THE WESTONARION EDWARD STREET TAXI RANK

- 7.1.1.2 BEKKERSDAL MAIN TAXI RANK KHOMO-EA-HLABA (Origin), WESTERN AREAS MINE MAIN TAXI RANK (Destination) - GPWRDMGWTS0517(1000141001GV00050391)FROM BEKKERSDAL MAIN RANK KHOMO-EA-HLABA STREET, LOAD, TURN LEFT INTO R28 PROCEED, PROCEED PAST SIMUNYE SETTLEMENT, PROCEED TO FOUR WAY STOP, DROP OFF AND LOAD THEN TURN LEFT INTO N12, THEN TURN RIGHT INTO A PRIVATE ROAD LEADING STRAIGHT TO WESTERN AREAS MINE TAXI RANK, DROP OFF AND LOAD AND RETURN THE SAME ROUTE
- 7.1.1.2 BEKKERSDAL MAIN TAXI RANK KHOMO-EA-HLABA (Origin), LENASIA & BARA MAIN TAXI RANK (STATRADE ROUTE MALL) (Destination) - GPWRDMGWTS0521(1000141001H200050390)FROM BEKKERSDAL MAIN RANK, RIGHT INTO KHOMO-EA-HLABA STREET, LOAD, THEN TURN LEFT INTO R28, THEN TURN LEFT INTO N12 LEADING TO JOHANNESBURG, THEN TURN RIGHT INTO R558 LEADING TO LENASIA, THEN TURN LEFT AND PROCEED OVER THE RAILWAY CROSSING, PROCEED TO MAIN RANK TRADE ROUTE MALL, DROP OFF, THEN BACK TO N12 LEADING TO JOHANNESBURG, THEN TURN LEFT INTO OLD POTCHEFSTROOM ROAD, STRAIGHT, PASS PROTEA GARDENS MALL, DROP OFF, PROCEED TO MOROKA POLICE STATION, DROP OFF ALONG THE ROAD, PROCEED TO PIMVILLE, DROP OFF, PROCEED TO BARAGWANATH TAXI RANK, DROP OFF AND LOAD AND RETURN THE SAME ROUTE.
- 7.1.1.2 BEKKERSDAL MAIN TAXI RANK KHOMO-EA-HLABA (Origin), COOKE 1, 2,3 & DOORNKOP MINE TAXI RANK (Destination) - GPWRDMGWTS0530(1000141001HA10050389)FROM BEKKERSDAL MAIN RANK, LOAD, TURN LEFT INTO KHOMO-EA-HLABA STREET, TURN LEFT INTO PANYA-PANYA STREET, THEN PROCEED TOWARDS THE NORTH-WEST, EXIT INTO THE ROAD BETWEEN R28 & R559, THEN_TURN RIGHT INTO COOKE 2 MINE RANK, DROP OFF AND LOAD, PROCEED TO COOKE 3 MINE RANK, DROP OFF AND LOAD,PROCEED TO COOKE 1 MINE RANK, DROP OFF AND LOAD,RETURN BACK TO R559, PROCEED AND TURN LEFT INTO R558, PROCEED AND RETURN THE SAME ROUTE TO BEKKERSDAL
- 7.1.1.2 BEKKERSDAL MAIN TAXI RANK KHOMO-EA-HLABA (Origin), LERATON HOSPITAL TAXI RANK (Destination) -GPWRDMGWTS0531(1000141001H910050388)FROM BEKKERSDAL MAIN RANK, LOAD, TURN LEFT INTO KHOMO-EA-HLABA STREET, TURN LEFT INTO PANYA-PANYA STREET, PROCEED TO THE NORTH WEST EXIT, TURN RIGHT INTO THE ROAD BETWEEN R28 & R558, THEN STRAIGHT AND TURN LEFT INTO R559. THEN STRAIGHT AND PASS A FOURWAY STOP, AND LEFT INTO LERATONG HOSPITAL MAIN TAXI RANK, DROP OFF AND LOAD. AND RETURN SAME ROUTE
- 7.1.1.2 BEKKERSDAL MAIN TAXI RANK KHOMO-EA-HLABA (Origin), VENTERSPOST AND TOWNSHIP PICK UP POINT NEXT TO POST OFFICE (Destination) - GPWRDMGWTS0532(1000141001H100050387)FROM BEKKERSDAL MAIN RANK, LOAD, TURN LEFT INTO KHOMO-EA-HLABA STREET, PROCEED STRAIGHT AND PASS THE R28, TURN RIGHT INTO A ROAD LEADING TO VENTERSPOST, PROCEED AND DROP OFF AT STOP SIGN, TURN RIGHT INTO VENTERSPOST PRIVATE ROAD, PROCEED AND ENTER VENTERSPOST TOWNSHIP TEMPORARY TAXI RANK NEXT TO POST OFFICE, DROP OFF AND LOAD. RETURN BACK THE SAME ROUTE
- 7.1.1.2 BEKKERSDAL MAIN TAXI RANK KHOMO-EA-HLABA (Origin), ELISBURG MINE TAXI RANK (Destination) -GPWRDMGWTS0537(1000141001GW00050386)FROM BEKKERSDAL MAIN RANK, LOAD, TURN LEFT INTO KHOMO-EA-HLABA STREET, PROCEED AND TURN LEFT INTO R28,TURN RIGHT INTO N12, PROCEED STRAIGHT UNTIL TURNING RIGHT INTO ROAD PASSING HILLSHAVEN, TURN LEFT INTO ROAD LEADING TO ELISBURG MINE TAXI RANK, DROP OFF AND LOAD AND RETURN BACK TO BEKKERSDAL PASS WESTONARIA
- 7.1.1.2 BEKKERSDAL MAIN TAXI RANK KHOMO-EA-HLABA (Origin), CARLETONVILLE MAIN TAXI RANK (Destination) -GPWRDMGWTS0535(10001410000M10050385)FROM BEKKERSDAL MAIN RANK, LOAD, TURN LEFT INTO KHOMO-EA-HLABA STREET, PROCEED AND TURN LEFT INTO R28, PROCEED TILL FOUR-WAY STOP (JHB-POTCH), TURN RIGHT INTO N12 WEST, PROCEED AND TURN RIGHT INTO R501, PROCEED UNTIL FOUR-WAY STOP, TURN RIGHT INTO ADNEW STREET, PROCEED OVER RAILWAY LINE INTO AGATE STREET,

PROCEED ACROSS ANNAN ROAD, PROCEED INTO ONXY AVENUE, THEN TURN LEFT INTO CARLETONVILLE TAXI RANK, DROP OFF AND LOAD AND BACK THE SAME ROUTE

- 7.1.1.2 BEKKERSDAL MAIN TAXI RANK KHOMO-EA-HLABA (Origin), KLOOF MINE TAXI RANK (Destination) -GWRDMGWTS0536(1000141001GX00050384)FROM BEKKERSDAL MAIN RANK, LOAD, TURN LEFT INTO KHOMO-EA-HLABA STREET, PROCEED AND TURN LEFT INTO R28, TURN RIGHT INTO N12, THEN TURN LEFT INTO ROAD PASSING GLENHARVIE, THEN TURN LEFT INTO PRIVATE ROAD LEADING STRAIGHT TO KLOOF MINE TAXI RANK, DROP OFF AND LOAD AND RETURN BACK SAME ROUTE
- 7.1.1.2 BEKKERSDAL MAIN TAXI RANK KHOMO-EA-HLABA (Origin), LIBANON MINE TAXI RANK (Destination) -GPWRDMGWTS0534(1000141001GZ00050383)FROM BEKEKRSDAL MAIN RANK, LOAD, TURN LEFT INTO KHOMO-EA-HLABA STREET, PROCEED AND TURN LEFT INTO R28, TURN RIGHT INTO VANDERBIJL STREET, TURN LEFT AND PROCEED OVER RAILWAY LINE, TURN RIGHT INTO BRIDGES STREET, THEN PROCEED STRAIGHT TO LIBANON MINE TAXI RANK, DROP OFF AND LOAD RETURN USING SAME ROUTE BACK TO BEKKERSDAL
- 7.1.1.2 BEKKERSDAL MAIN TAXI RANK KHOMO-EA-HLABA (Origin), LEEUDOORN MINE TAXI RANK (Destination) -GPWRDMGWTS0533(1000141001GY00050382)FROM BEKKERSDAL MAIN RANK, LOAD, TURN LEFT INTO KHOMO-EA-HLABA STREET, PROCEED AND TURN LEFT INTO R28, THEN TURN RIGHT INTO N12, TURN LEFT INTO PRIVATE ROAD PASSING GLENHARVIE, THEN TURN RIGHT INTO LEEUDORN MINE TAXI RANK, DROP OFF AND LOAD. AND RETURN SAME ROUTE
- 7.1.1.3 WESTONARIA MAIN TAXI RANK (DAVIES STREET) (Origin), WESTERN AREAS MINE MAIN TAXI RANK (Destination) - GPWRDMGWTS0508(1000141001GV00050381)FROM WESTONARIA DAVIES STREET RANK, LOAD, PROCEED INTO PRESIDENT STREET, PROCEED INTO VAN RIEBECK STREET, PROCEED INTO NEPTUNUS STREET, THEN TURN RIGHT INTO R28, PROCEED AND TURN LEFT INTO N12, THEN TURN RIGHT INTO A PRIVATE ROAD LEADING STRAIGHT TO WESTERN AREAS MINE TAXI RANK, DROP OFF AND LOAD AND RETURN THE SAME ROUTE.
- 7.1.1.3 BEKKERSDAL MAIN TAXI RANK KHOMO-EA-HLABA (Origin), POORTJIE MAIN TAXI RANK (Destination) -GPWRDMGWTS0516(1000141001H000050380)FROM BEKKERSDAL MAIN RANK KHOMO-EA-HLABA STREET. LOAD, TURN LEFT INTO R28, PROCEED PAST SIMUNYE SETTLEMENT, PROCEED PASS FOUR WAY STOP, PROCEED ALONG R28 TO ENGEN GARAGE, DROP OFF AND PICK UP, THEN PROCEED STRAIGHT ALONG A ROAD LEADING TO VEREENIGING THEN TURN LEFT INTO A ROAD LEADING TO POORTJIE TAXI RANK, DROP OFF AND LOAD AND RETURN THE SAME ROUTE.
- 7.1.1.3 BEKKERSDAL MAIN TAXI RANK KHOMO-EA-HLABA (Origin), ELISBURG MINE TAXI RANK (Destination) -GPWRDMGWTS0518(1000141001GW00050379)FROM BEKKERSDAL MAIN RANK INTO KHOMO-EA-HLABA STREET, LOAD: PROCEED TO R28 ROAD, TURN LEFT INTO R28, THEN PROCEED STRAIGHT AND CROSS THE FOUR WAY STOP, DROP OFF AND PICK UP, THEN TURN RIGHT INTO A ROAD WHICH PASSES HILLSHAVEN, THEN TURN LEFT INTO A ROAD LEADING TOWARD THE MINE AND TURN LEFT INTO A PRIVATE MINE ROAD LEADING TO ELISBURG MINE RANK AND RETURN THE SAME ROUTE
- 7.1.1.3 BEKKERSDAL MAIN TAXI RANK KHOMO-EA-HLABA (Origin), KLOOF MINE TAXI RANK (Destination) -GPWRDMGWTS0519(1001H51001GX00050378)FROM BEKKERSDAL MAIN RANK INTO KHOMO-EA-HLABA STREET, LOAD, TURN LEFT INTO R28, PROCEED PAST SIMUNYE SETTLEMENT INTO FOURWAY STOP, THEN TURN RIGHT INTO N12, PROCEED TILL PROTEA, DROP OFF AND LOAD ALONG THE ROAD, PROCEED TILL LIBANON PRIVATE ROAD, DROP OFF AND PICK UP ALONG THE ROAD, PROCEED AND TURN LEFT INTO GLENHARVIE PRIVATE ROAD, PROCEED AND TURN LEFT INTO BARNSKLOOF DRIVE, DROP OFF AND PICK UP NEXT TO TOTAL GARAGE, PROCEED AND DROP OFF ALONG THE ROAD TILL STOP SIGN, THEN TURN LEFT INTO WATERSKLOOF STREET, PROCEED PASSING FOUR-WAY STOP, TURN RIGHT INTO BLOMSKLOOF STREET, DROP OFF AND PICK UP AT SPAR, PROCEED AND TURN RIGHT INTO DEVILLIERS KLOOF STREET, DROP OFF AND PICK UP TILL T-JUNCTION, TURN LEFT INTO PROTEA STREET, PROCEED AND DROP OFF/PICK UP TILL PINE STREET AND RETURN THE SAME ROUTE, TURN LEFT INTO GLENHARVIE/KLOOF PRIVATE ROAD, PROCEED PASS KLOOF MINE OFFICES, DROP OFF AND PICK UP ALONG THE ROAD, PROCEED TO THREE WAY STOP AND TURN LEFT INTO KLOOF MINE TAXI RANK, DROP OFF AND LOAD AND BACK THE SAME ROUTE.
- 7.1.1.3 BEKKERSDAL MAIN TAXI RANK KHOMO-EA-HLABA (Origin), POORTJIE MAIN TAXI RANK (Destination) -GWRDMGWTS0539(1001H51001H000050377)FROM BEKKERSDAL KHOMO-EA-HLABA TAXI RANK, LOAD, TURN

LEFT INTO KHOMO-EA-HLABA STREET, PROCEED AND TURN LEFT INTO R28, PROCEED PASS FOURWAY STOP (JHB-POTCH), PROCEED ON R28 AND ENTER POORTJIE MAIN TAXI RANK, DROP OFF AND LOAD AND BACK USING SAME ROUTE TO BEKKERSDAL VIA WESTONARIA

1) AOGPGP0110103 2) M LOQO 6006066206088 9	3) 2994 DLAMINI STR, BEKKERSDAL, WESTONARIA, 1779 GREATER WESTONARIA TRANSPORT SERVICES
4) not available New OL	5) 1 x 13 (Seating)
6)	Gazette Number: WR30 (18 Apr 2012)

7.1.) Proposed List of Routes

7.1.1.) Minibus taxi-type service

- 7.1.1.1. BEKKERSDAL MAIN TAXI RANK KHOMO-EA-HLABA (Origin), POORTJIE MAIN TAXI RANK (Destination) -GWRDMGWTS0539(1001H51001H000050377)FROM BEKKERSDAL KHOMO-EA-HLABA TAXI RANK, LOAD, TURN LEFT INTO KHOMO-EA-HLABA STREET, PROCEED AND TURN LEFT INTO R28, PROCEED PASS FOURWAY STOP (JHB-POTCH), PROCEED ON R28 AND ENTER POORTJIE MAIN TAXI RANK, DROP OFF AND LOAD AND BACK USING SAME ROUTE TO BEKKERSDAL VIA WESTONARIA
- 7.1.1.2. BEKKERSDAL MAIN TAXI RANK KHOMO-EA-HLABA (Origin), KLOOF MINE TAXI RANK (Destination) -GPWRDMGWTS0519(1001H51001GX00050378)FROM BEKKERSDAL MAIN RANK INTO KHOMO-EA-HLABA STREET, LOAD, TURN LEFT INTO R28, PROCEED PAST SIMUNYE SETTLEMENT INTO FOURWAY STOP, THEN TURN RIGHT INTO N12, PROCEED TILL PROTEA, DROP OFF AND LOAD ALONG THE ROAD, PROCEED TILL LIBANON PRIVATE ROAD, DROP OFF AND PICK UP ALONG THE ROAD, PROCEED AND TURN LEFT INTO GLENHARVIE PRIVATE ROAD, PROCEED AND TURN LEFT INTO BARNSKLOOF DRIVE, DROP OFF AND PICK UP NEXT TO TOTAL GARAGE, PROCEED AND DROP OFF ALONG THE ROAD TILL STOP SIGN, THEN TURN LEFT INTO WATERSKLOOF STREET, PROCEED PASSING FOUR-WAY STOP, TURN RIGHT INTO BLOMSKLOOF STREET, DROP OFF AND PICK UP AT SPAR, PROCEED AND TURN RIGHT INTO DEVILLIERS KLOOF STREET, DROP OFF AND PICK UP AT SPAR, PROCEED AND TURN RIGHT INTO DEVILLIERS KLOOF OFF/PICK UP TILL PINE STREET AND RETURN THE SAME ROUTE, TURN LEFT INTO GLENHARVIE/KLOOF PRIVATE ROAD, PROCEED PASS KLOOF MINE OFFICES, DROP OFF AND PICK UP ALONG THE ROAD, PROCEED TO THREE WAY STOP AND TURN LEFT INTO KLOOF MINE TAXI RANK, DROP OFF AND LOAD AND BACK THE SAME ROUTE.
- 7.1.1.3. BEKKERSDAL MAIN TAXI RANK KHOMO-EA-HLABA (Origin), ELISBURG MINE TAXI RANK (Destination) -GPWRDMGWTS0518(1000141001GW00050379)FROM BEKKERSDAL MAIN RANK INTO KHOMO-EA-HLABA STREET, LOAD; PROCEED TO R28 ROAD, TURN LEFT INTO R28, THEN PROCEED STRAIGHT AND CROSS THE FOUR WAY STOP, DROP OFF AND PICK UP, THEN TURN RIGHT INTO A ROAD WHICH PASSES HILLSHAVEN, THEN TURN LEFT INTO A ROAD LEADING TOWARD THE MINE AND TURN LEFT INTO A PRIVATE MINE ROAD LEADING TO ELISBURG MINE RANK AND RETURN THE SAME ROUTE
- 7.1.1.4. BEKKERSDAL MAIN TAXI RANK KHOMO-EA-HLABA (Origin), POORTJIE MAIN TAXI RANK (Destination) -GPWRDMGWTS0516(1000141001H000050380)FROM BEKKERSDAL MAIN RANK KHOMO-EA-HLABA STREET, LOAD, TURN LEFT INTO R28, PROCEED PAST SIMUNYE SETTLEMENT, PROCEED PASS FOUR WAY STOP, PROCEED ALONG R28 TO ENGEN GARAGE, DROP OFF AND PICK UP, THEN PROCEED STRAIGHT ALONG A ROAD LEADING TO VEREENIGING THEN TURN LEFT INTO A ROAD LEADING TO POORTJIE TAXI RANK, DROP OFF AND LOAD AND RETURN THE SAME ROUTE.
- 7.1.1.5. BEKKERSDAL MAIN TAXI RANK KHOMO-EA-HLABA (Origin), LEEUDOORN MINE TAXI RANK (Destination) -GPWRDMGWTS0533(1000141001GY00050382)FROM BEKKERSDAL MAIN RANK, LOAD, TURN LEFT INTO KHOMO-EA-HLABA STREET, PROCEED AND TURN LEFT INTO R28, THEN TURN RIGHT INTO N12, TURN LEFT INTO PRIVATE ROAD PASSING GLENHARVIE, THEN TURN RIGHT INTO LEEUDORN MINE TAXI RANK, DROP OFF AND LOAD. AND RETURN SAME ROUTE
- 7.1.1.6. WESTONARIA MAIN TAXI RANK (DAVIES STREET) (Origin), WESTERN AREAS MINE MAIN TAXI RANK (Destination) - GPWRDMGWTS0508(1000141001GV00050381)FROM WESTONARIA DAVIES STREET RANK, LOAD, PROCEED INTO PRESIDENT STREET, PROCEED INTO VAN RIEBECK STREET, PROCEED INTO NEPTUNUS STREET, THEN TURN RIGHT INTO R28, PROCEED AND TURN LEFT INTO N12, THEN TURN RIGHT INTO A PRIVATE ROAD LEADING STRAIGHT TO WESTERN AREAS MINE TAXI RANK, DROP OFF AND LOAD AND RETURN THE SAME ROUTE.

- 7.1.1.7. BEKKERSDAL MAIN TAXI RANK KHOMO-EA-HLABA (Origin), LIBANON MINE TAXI RANK (Destination) -GPWRDMGWTS0534(1000141001GZ00050383)FROM BEKEKRSDAL MAIN RANK, LOAD, TURN LEFT INTO KHOMO-EA-HLABA STREET, PROCEED AND TURN LEFT INTO R28, TURN RIGHT INTO VANDERBIJL STREET, TURN LEFT AND PROCEED OVER RAILWAY LINE, TURN RIGHT INTO BRIDGES STREET, THEN PROCEED STRAIGHT TO LIBANON MINE TAXI RANK, DROP OFF AND LOAD RETURN USING SAME ROUTE BACK TO BEKKERSDAL
- 7.1.1.8. BEKKERSDAL MAIN TAXI RANK KHOMO-EA-HLABA (Origin), KLOOF MINE TAXI RANK (Destination) -GWRDMGWTS0536(1000141001GX00050384)FROM BEKKERSDAL MAIN RANK, LOAD, TURN LEFT INTO KHOMO-EA-HLABA STREET, PROCEED AND TURN LEFT INTO R28, TURN RIGHT INTO N12, THEN TURN LEFT INTO ROAD PASSING GLENHARVIE, THEN TURN LEFT INTO PRIVATE ROAD LEADING STRAIGHT TO KLOOF MINE TAXI RANK, DROP OFF AND LOAD AND RETURN BACK SAME ROUTE
- 7.1.1.9. BEKKERSDAL MAIN TAXI RANK KHOMO-EA-HLABA (Origin), CARLETONVILLE MAIN TAXI RANK (Destination) -GPWRDMGWTS0535(10001410000M10050385)FROM BEKKERSDAL MAIN RANK, LOAD, TURN LEFT INTO KHOMO-EA-HLABA STREET, PROCEED AND TURN LEFT INTO R28, PROCEED TILL FOUR-WAY STOP (JHB-POTCH), TURN RIGHT INTO N12 WEST, PROCEED AND TURN RIGHT INTO R501, PROCEED UNTIL FOUR-WAY STOP, TURN RIGHT INTO ADNEW STREET, PROCEED OVER RAILWAY LINE INTO AGATE STREET, PROCEED ACROSS ANNAN ROAD, PROCEED INTO ONXY AVENUE, THEN TURN LEFT INTO CARLETONVILLE TAXI RANK, DROP OFF AND LOAD AND BACK THE SAME ROUTE
- 7.1.1.1 BEKKERSDAL MAIN TAXI RANK KHOMO-EA-HLABA (Origin), ELISBURG MINE TAXI RANK (Destination) -GPWRDMGWTS0537(1000141001GW00050386)FROM BEKKERSDAL MAIN RANK, LOAD, TURN LEFT INTO KHOMO-EA-HLABA STREET, PROCEED AND TURN LEFT INTO R28,TURN RIGHT INTO N12, PROCEED STRAIGHT UNTIL TURNING RIGHT INTO ROAD PASSING HILLSHAVEN, TURN LEFT INTO ROAD LEADING TO ELISBURG MINE TAXI RANK, DROP OFF AND LOAD AND RETURN BACK TO BEKKERSDAL PASS WESTONARIA
- 7.1.1.1 BEKKERSDAL MAIN TAXI RANK KHOMO-EA-HLABA (Origin), LERATON HOSPITAL TAXI RANK (Destination) -GPWRDMGWTS0531(1000141001H910050388)FROM BEKKERSDAL MAIN RANK, LOAD, TURN LEFT INTO KHOMO-EA-HLABA STREET, TURN LEFT INTO PANYA-PANYA STREET, PROCEED TO THE NORTH WEST EXIT, TURN RIGHT INTO THE ROAD BETWEEN R28 & R558, THEN STRAIGHT AND TURN LEFT INTO R559. THEN STRAIGHT AND PASS A FOURWAY STOP, AND LEFT INTO LERATONG HOSPITAL MAIN TAXI RANK, DROP OFF AND LOAD. AND RETURN SAME ROUTE
- 7.1.1.1 BEKKERSDAL MAIN TAXI RANK KHOMO-EA-HLABA (Origin), VENTERSPOST AND TOWNSHIP PICK UP POINT NEXT TO POST OFFICE (Destination) - GPWRDMGWTS0532(1000141001H100050387)FROM BEKKERSDAL MAIN RANK, LOAD, TURN LEFT INTO KHOMO-EA-HLABA STREET, PROCEED STRAIGHT AND PASS THE R28, TURN RIGHT INTO A ROAD LEADING TO VENTERSPOST, PROCEED AND DROP OFF AT STOP SIGN, TURN RIGHT INTO VENTERSPOST PRIVATE ROAD, PROCEED AND ENTER VENTERSPOST TOWNSHIP TEMPORARY TAXI RANK NEXT TO POST OFFICE, DROP OFF AND LOAD. RETURN BACK THE SAME ROUTE
- 7.1.1.1 BEKKERSDAL MAIN TAXI RANK KHOMO-EA-HLABA (Origin), COOKE 1, 2,3 & DOORNKOP MINE TAXI RANK (Destination) - GPWRDMGWTS0530(1000141001HA10050389)FROM BEKKERSDAL MAIN RANK, LOAD, TURN LEFT INTO KHOMO-EA-HLABA STREET, TURN LEFT INTO PANYA-PANYA STREET, THEN PROCEED TOWARDS THE NORTH-WEST, EXIT INTO THE ROAD BETWEEN R28 & R559, THEN TURN RIGHT INTO COOKE 2 MINE RANK, DROP OFF AND LOAD, PROCEED TO COOKE 3 MINE RANK, DROP OFF AND LOAD,PROCEED TO COOKE 1 MINE RANK, DROP OFF AND LOAD,RETURN BACK TO R559, PROCEED AND TURN LEFT INTO R558, PROCEED AND RETURN THE SAME ROUTE TO BEKKERSDAL
- 7.1.1.1 BEKKERSDAL MAIN TAXI RANK KHOMO-EA-HLABA (Origin), LENASIA & BARA MAIN TAXI RANK (STATRADE ROUTE MALL) (Destination) - GPWRDMGWTS0521(1000141001H200050390)FROM BEKKERSDAL MAIN RANK, RIGHT INTO KHOMO-EA-HLABA STREET, LOAD, THEN TURN LEFT INTO R28, THEN TURN LEFT INTO N12 LEADING TO JOHANNESBURG, THEN TURN RIGHT INTO R558 LEADING TO LENASIA, THEN TURN LEFT AND PROCEED OVER THE RAILWAY CROSSING, PROCEED TO MAIN RANK TRADE ROUTE MALL, DROP OFF, THEN BACK TO N12 LEADING TO JOHANNESBURG, THEN TURN LEFT INTO OLD POTCHEFSTROOM ROAD, STRAIGHT, PASS PROTEA GARDENS MALL, DROP OFF, PROCEED TO MOROKA POLICE STATION, DROP OFF ALONG THE ROAD, PROCEED TO PIMVILLE, DROP OFF, PROCEED TO BARAGWANATH TAXI RANK, DROP OFF AND LOAD AND RETURN THE SAME ROUTE.

- 7.1.1.1 BEKKERSDAL MAIN TAXI RANK KHOMO-EA-HLABA (Origin), WESTERN AREAS MINE MAIN TAXI RANK (Destination) - GPWRDMGWTS0517(1000141001GV00050391)FROM BEKKERSDAL MAIN RANK KHOMO-EA-HLABA STREET, LOAD, TURN LEFT INTO R28 PROCEED, PROCEED PAST SIMUNYE SETTLEMENT, PROCEED TO FOUR WAY STOP, DROP OFF AND LOAD THEN TURN LEFT INTO N12, THEN TURN RIGHT INTO A PRIVATE ROAD LEADING STRAIGHT TO WESTERN AREAS MINE TAXI RANK, DROP OFF AND LOAD AND RETURN THE SAME ROUTE
- 7.1.1.1 BEKKERSDAL MAIN TAXI RANK KHOMO-EA-HLABA (Origin), WESTONARIA MAIN TAXI RANK (EDWARD STREET) (Destination) - GPWRDMGWTS0505(1000141001GU00050392)FROM BEKKERSDAL MAIN TAXI RANK, LOAD, TURN RIGHT INTO KHOMO-EA-HLABA STREET, PROCEED AND TURN LEFT INTO R28, PROCEED AND TURN RIGHT INTO VAN DER BEIJL STREET. DROP OFF AND PICK UP, PROCEED TO GRINAKER, DROP OFF AND PICK UP, THEN TURN LEFT TO RAILWAY CROSSING, THEN TURN RIGHT INTO INDUSTRIAL AREA INTO DARFCALL STREET, PROCEED AND TURN LEFT INTO EDWARD AVENUE, PROCEED AND TURN RIGHT INTO THE WESTONARIA EDWARD STREET TAXI RANK. DROP OFF AND LOAD.

RETURN THE SAM EROUTE

ALTERNATIVELY: FROM R28, DROP OFF AT REAKAGA ROAD, PROCEED AND TURN BACK INTO EDWARD STREET, PROCEED ON EDWARD AND DROP OFF ALONG THE ROAD, PROCEED UNTIL YOU EBTER THE WESTONARION EDWARD STREET TAXI RANK

- 7.1.1.1 BEKKERSDAL MAIN TAXI RANK KHOMO-EA-HLABA (Origin), JOHANNESBURG WANDERES MAIN RANK (Destination) - GPWRDMGWTS0524(1000141001H600050394)FROM BEKKERSDAL TAXI RANK, LOAD, PROCEED INTO KHOMO-EA-HLABA STREET, PROCEED PASS BEKKERSDAL WEST CLINIC UNTIL STOP SIGN, TURN RIGHT INTO R28. AT THE FOUR-WAY STOP, TURN LEFT INTO N12, PROCEED PASS ZUURBEKOM GARAGE, DROP OFF AND PICK UP, PROCEED TO LENZ N12 ROBOT, DROP OFF ALONG THE ROAD, PROCEED PASS THE SOWETO TURN-OFF, PROCEED ON N12, TURN LEFT INTO M2 EAST AND THEN TURN INTO RISSIK STREET. TURN RIGHT INTO BREE STREET AND THEN TURN LEFT INTO WANDERERS STREET, PROCEED AND ENTER WANDERES TAXI RANK. DROP OFF AND LOAD AND BACK THE SAME ROUTE.
- 7.1.1.1 BEKKERSDAL MAIN TAXI RANK KHOMO-EA-HLABA (Origin), CARLETONVILLE MAIN TAXI RANK (Destination) -GPWRDMGWTS0529(10001410000M10050393)FROM BEKKERSDAL TAXI RANK ON KHOMO-EA-HLABA STREET, LOAD, TURN LEFT INTO R28, PROCEED PAST SIMUNYE SETTLEMENT UNTIL FOURWAY STOP (JOHANNESBURG-POTCHEFSTROOM). TURN RIGHT INTO N12 WEST, PROCEED AND TURN RIGHT INTO R501, PROCEED TO COROBRICK, DROP OFF, PROCEED TO EAST-DRIEFONTEIN ROAD, DROP OFF, PROCEED TO WEST-DRIEFONTEIN ROAD, DROP OFF, PROCEED TO FOURWAY STOP, TURN RIGHT INTO AGNEW ROAD, PROCEED OVER RAILWAY LINE INTO AGATE STREET, PROCEED PASS ANNAN ROAD, THEN TURN INTO ONXY AVENUE, AND THEN TURN LEFT INTO CARLETONVILLE TAXI RANK, DROP OFF AND LOAD AND BACK THE SAME ROUTE
- 7.1.1.1 BEKKERSDAL MAIN TAXI RANK KHOMO-EA-HLABA (Origin), RANDFONTEIN STATION MAIN TAXI RANK (Destination) - GPWRDMGWTS0525(1000141001G110050398)FROM KHOMO-EA-HLABA STREET, LOAD, TURN RIGHT INTO R28 TO RANDFONTEIN, PROCEED TO PELZVALLEY ROAD, DROP OFF AND PICK UP ALONG THE ROAD, PROCEED TO SEGAETSHO ROAD, DROP OFF AND PICK UP, PROCEED TO NGQONYELA STREET, DROP OFF AND PICK UP, PROCEED TO FOUR WAY STOP, DROP OFF, PROCEED TO RANDFONTEIN MAIN REEF ROAD, TURN LEFT INTO TWEEDE STREET, AND TURN RIGHT INTO VILLAGE STREET, DROP OFF, PROCEED TO SUTHERLAND STREET, TURN LEFT AND ENTER RANDFONTEIN STATION MAIN TAXI RANK, DROP OFF AND LOAD AND RETURN SAME ROUTE.
- 7.1.1.2 WESTONARIA MAIN TAXI RANK (DAVIES STREET) (Origin), LEEUDOORN MINE TAXI RANK (Destination) -GPWRDMGWTS0512(1000VO1001GY00050399)FROM WESTONARIA DAVIES STREET MAIN RANK, LOAD, TURN LEFT INTO PRESIDENT STEIN STREET, PROCEED AND TURN RIGHT INTO VAN BIEBEEK STREET, TURN RIGHT INTO JAN BLIGNAUT ROAD, PROCEED AND JOIN N12 LEADING TO POTCEFSTROOM, THEN TURN LEFT INTO A PRIVATE ROAD, DROP OFF AND LOAD, PROCEED PASS GLENHARVIE, THEN TURN RIGHT INTO A PRIVATE ROAD LEADING TO LEEUDORN MINE TAXI RANK, DROP OFF AND LOAD AND RETURN THE SAME ROUTE
- 7.1.1.2 BEKKERSDAL MAIN TAXI RANK KHOMO-EA-HLABA (Origin), MACHAENENG TAXI RANK (Destination) -GPWRDMGWTS0547(1000141001H800050395)FROM BEKKERSDAL TAXI RANK, LOAD, TURN LEFT INTO KHOMO-EA-HLABA STREET, PROCEED AND TURN LEFT INTO R28 TO VEREENIGING, PROCEED AND PASS THE JHB-POTCH FOUR-WAY STOP. PROCEED ON R28 AND TURN LEFT INTO GOLDEN HIGHWAY, AND TURN RIGHT INTO EVATON. COLLECT HAWKERS FROM THE FOLLOWING ADDRESS – 293 AVENDAL RD, 276 BATES ROAD, 293 WEST ROAD, 380 AVONDAL ROAD, 277 AVONDAL RD BACK THE SAME ROUTE

- 7.1.1.2 WESTONARIA MAIN TAXI RANK (FORGES STREET) (Origin), RANDFONTEIN STATION MAIN TAXI RANK (Destination) - GPWRDMGWTS0501(1001GT1001G110050397)FROM WESTONARIA FORBES STREET MAIN TAXI RANK, LOAD, PROCEED INTO FORBES STREET, PROCEED INTO BOTHA STREET, PROCEED TO EDWARD STREET, PROCEED INTO R28, DROP-OFF AND LOAD NEXT TO SEGAETSHO ROAD, PROCEED TO NGQONYELA STREET, DROP -OFF AND PICK UP, PROCEED TO FOUR WAYS STOP, DROP OFF, PROCEED TO RANDFONTEIN MAIN REEF ROAD AND THEN TURN LEFT INTO TWEEDE STREET, TURN RIGHT INTO VILLAGE STREET, DROP OFF, PROCEED TO SUTHERLAND STREET, TURN RIGHT INTO RANDFONTEIN STATION MAIN TAXI RANK, DROP OFF AND LOAD. RETURN THE SAME ROUTE
- 7.1.1.2 WESTONARIA MAIN TAXI RANK (DAVIES STREET) (Origin), POORTJIE MAIN TAXI RANK (Destination) -GPWRDMGWTS0515(1000VO1001H000050400)FROM WESTONARIA DAVIES STREET RANK, LOAD, PROCEED INTO PRESIDENT STREET, PROCEED INTO NEPTUNUS STREET, THEN TURN RIGHT INTO R28, PROCEED PASS FOUR WAY STOP, ALONG R28 DROP OFF, PROCEED TO ENGEN GARAGE DROP OFF AND PICK UP, PROCEED TO JACHFONTEIN, DROP OFF AND PICK UP, PROCEED AND TURN LEFT INTO A ROAD LEADING TO POORTJIE MAIN RANK, DROP OFF AND LOAD AND RETURN THE SAME ROUTE
- 7.1.1.2 BEKKERSDAL MAIN TAXI RANK KHOMO-EA-HLABA (Origin), WESTERN AREAS MINE MAIN TAXI RANK (Destination) - GPWRDMGWTS0538(1000VO1001GV00050401)FROM BEKKERSDAL MAIN TAXI RANK, LOAD, TURN LEFT INTO KHOMO-EA-HLABA STREET, TURN LEFT INTO R28, PROCEED PAST SIMUNYE SETTLEMENT, TURN LEFT INTO N12, THEN TURN RIGHT INTO PRIVATE ROAD LEADING TO WESTERN AREAS MINE TAXI RANK, DROP OFF AND LOAD. AND RETURN THE SAME ROUTE
- 7.1.1.2 WESTONARIA MAIN TAXI RANK (DAVIES STREET) (Origin), ELISBURG MINE TAXI RANK (Destination) -GPWRDMGWTS0509(1000VO1001GW00050402)FROM WESTONARIA DAVIES STREET RANK, LOAD, PROCEED INTO PRESIDENT STREET, PROCEED INTO VAN RIEBEECK STREET, PROCEED INTO NEPTUNUS STREET, THEN TURN RIGHT INTO R28, PROCEED PASS FOUR WAY STOP, DROP OFF AND PICK UP ALONG R28, PROCEED INTO R28 ROAD LEADING TO VEREENIGING, THEN TURN RIGHT INTO A PRIVATE ROAD PASSING HILLSHAVEN, DROP OFF AND PICK UP, THEN PROCEED INTO D1520 ROAD, TURN LEFT INTO A PRIVATE ROAD LEADING TO ELISBURG MINE TAXI RANK. DROP OFF AND LOAD AND RETURN THE SAME ROUTE.
- 7.1.1.2 WESTONARIA MAIN TAXI RANK (DAVIES STREET) (Origin), LENASIA & BARA STATION MAIN TAXI RANK (TRADE ROUTE MALL) (Destination) GPWRDMGWTS0522(1000VO1001H300050403)FROM WESTONARIA DAVIES STREET RANK, LOAD, PROCEED INTO PRESIDENT STREET, PROCEED INTO VAN RIEBEECK STREET, PROCEED INTO NEPUTUNUS STREET, TURN RIGHT INTO R28, THEN LEFT INTO N12, PROCEED TO ZUURBEKOM GARAGE, DROP OFF AND LOAD, PROCEED INTO R558, LEADING TO LENASIA, PROCEED OVER THE RAILWAY CROSSING, PROCEED TO TRADE ROUTE MALL MAIN RANK, DROP OFF BACK, RETURN BACK TO N12 LEADING TO JOHANNESBURG, THEN TURN LEFT INTO OLD POTCHEFSTROOM ROAD, PROCEED TO PROTEA GARDEN MALL, DROP OFF, PROCEED TO MOROKA POLICE STATION, DROP OFF ALONG THE ROAD, PROCEED TO PIMVILLE, DROP OFF ALONG THE ROAD, PROCEED TO BARAGWANATH TAXI RANK, DROP OFF AND LOAD.
 - AND RETURN THE SAME ROUTE
- 7.1.1.2 WESTONARIA MAIN TAXI RANK (DAVIES STREET) (Origin), KLOOF MINE TAXI RANK (Destination) -GPWRDMGWTS0510(1000VO1001GX00050404)FROM WESTONARIA DAVIES STREET TAXI RANK, LOAD, TURN LEFT INTO PRESIDENT STYN STREET, TURN RIGHT INTO VAN RIEBEECK STREET, TURN RIGHT INTO JAN BLIGNAUT STREET, THEN TURN RIGHT INTO N12 LEADING TO POTCHEFSTROOM, THEN TURN LEFT INTO A PRIVATE ROAD, DROP OFF AND PICK UP, TURN LEFT INTO BURNSKLOOF DRIVE, DROP OFF NEXT TO TOTAL GARAGE, PROCEED AND TURN LEFT INTO WATERKLOOF STREET, PROCEED PASS FOURWAY STOP, TURN RIGHT INTO BLOMSKLOOF DRIVE, PROCEED AND DROP OFF AND PICK UP AT SPAR, PROCEED AND TURN RIGHT INTO DE VILLIERSKLOOF STREET, DROP OFF, PROCEED AND TURN LEFT INTO PROTEA AVENUE, DROP OFF, TURN BACK AT PINE STREET AND RETURN ALONG PROTEA AVENUE, TURN LEFT INTO GLENHARVIE ROAD, PROCEED PASS KLOOF MINE MAIN OFFICES, PROCEED AND TURN LEFT INTO KLOOF OLD POST OFFICES, PROCEED AND TURN RIGHT INTO THE MINE MAIN GATE, PROCEED INTO THE MINE TAXI RANK, DROP OFF AND LOAD.RETURN THE SAME ROUTE
- 7.1.1.2 WESTONARIA MAIN TAXI RANK (EDWARD STREET) (Origin), COOKE 3 MINE TAXI RANK (Destination) -GPWRDMGWTS0527(1001GU1001HB10050405)FROM WESTONARIA EDWARD STREET MAIN TAXI RANK, LOAD, TURN RIGHT FORBES STREET, PROCEED AND TURN LEFT INTO VAN REEBIEK STREET, TURN LEFT INTO NEPTUNUS STREET, TURN RIGHT INTO R28, TURN LEFT INTO N12, PROCEED PASS SIMUNYE EXT 4, TURN LEFT INTO COOK SECTION PRIVATE RD, PROCEED ACROSS RAILWAY LINE, PROCEED AND ENTER COOK 3 MINE TAXI RANK, DROP OFF AND LOAD.

RETURN THE SAME ROUTE

- 7.1.1.2 WESTONARIA MAIN TAXI RANK (DAVIES STREET) (Origin), CARLETONVILLE MAIN TAXI RANK (Destination) -GPWRDMGWTS0528(1000VO10000M10051617)FROM DAVIES STREET TAXI RANK, LOAD, PROCEED INTO ALLEN STREET, TURN RIGHT INTO BOTHA STREET, TURN LEFT INTO LIBANON GOLD MINE PRIVATE ROAD, THEN TURN RIGHT INTO N12 (JOHANNESBURG-POTCHEFSTROOM ROAD), THEN TURN RIGHT INTO R501, PROCEED PASS COROBRICK, DROP OFF, PROCEED TO EAST-DRIEFONTEIN ROAD, DROP OFF, PROCEED TO WEST-DRIEFONTEIN ROAD, DROP OFF, PROCEED TO FOUR WAY STOP, TURN INTO AGNEW STREET, PROCEED OVER RAILWAY LINE INTO AGATE STREET,PROCEED PASS ANNAN ROAD, THEN TURN INTO ONYX AVENUE, THEN TURN LEFT INTO CARLETONVILLE TAXI RANK, DROP OFF AND LOAD. AND BACK SAME ROUTE.
- 7.1.1.3 WESTONARIA MAIN TAXI RANK (DAVIES STREET) (Origin), RANDFONTEIN STATION MAIN TAXI RANK (Destination) - GPWRDMGWTS0526(1001GT1001G110050407)FROM FORBES STREET TAXI RANK, LOAD, PROCEED INTO FORBES STREET, PROCEED INTO BOTHA STREET, PROCEED UP TO EDWARDS STREET, TURN RIGHT INTO R28, PROCEED TO PEZVALLEY ROAD, DROP OFF, PROCEED TO SEGAETSHO ROAD DROP OFF, PROCEED TO NGQONYELA STREET, DROP OFF, PROCEED TO FOUR-WAY STOP, DROP OFF, PROCEED TO MAIN REEF ROAD IN RANDFONTEIN, TURN LEFT INTO TWEEDE STREET, TURN RIGHT INTO VILLAGE STREET, DROP OFF, PROCEED TO SUTHERLAND STREET, TURN LEFT INTO RANDFONTEIN STATION TAXI RANK, DROP OFF AND LOAD AND RETURN THE SAME ROUTE.
- 7.1.1.3 WESTONARIA MAIN TAXI RANK (DAVIES STREET) (Origin), VENTERSPOST AND TOWNSHIP PICK UP POINT NEXT TO POST OFFICE (Destination) - GPWRDMGWTS0520(1001GU1001H100050406)FROM WESTONARIA FORBES RANK, LOAD, TURN LEFT INTO FORBES STREET, THEN LEFT INTO CONDRINGTON STREET, THEN RIGHT OVER THE RAILWAY CROSSING, PROCEED AND TURN LEFT INTO VANDERBIJL STREET, PROCEED STRAIGHT TO VENTERPOST MINE, DROP OFF AND LOAD, THEN PROCEED TO VENTERPOST TOWNSHIP, DROP OFF AND LOAD. AND RETURN THE SAME ROUTE.
- 7.1.1.3 BEKKERSDAL MAIN TAXI RANK KHOMO-EA-HLABA (Origin), LEEUDOORN MINE TAXI RANK (Destination) -GPWRDMGWTS0511(1001H51001GY00051613)FROM BEKKERSDAL MAIN TAXI RANK, LOAD, TURN RIGHT INTO KHOMO-EA-HLABA STREET, PROCEED TO R28 ROAD, TURN LEFT INTO R28, THEN TURN RIGHT INTO N12, LEADING TO POTCHEFSTROOM, THEN TURN LEFT INTO A PRIVATE ROAD, DROP OFF AND LOAD, PROCEED PASS GLENHARVIE, THEN TURN RIGHT INTO A PRIVATE ROAD LEADING TO LEEUDORN MINE TAXI RANK DROP OFF AND LOAD AND RETURN THE SAME ROUTE.
- 7.1.1.3 WESTONARIA MAIN TAXI RANK (DAVIES STREET) (Origin), LIBANON MINE TAXI RANK (Destination) -GPWRDMGWTS0514(1000VO1001GZ00051614)FROM WESTONARIA DAVIES STREET TAXI RANK, LOAD, TURN LEFT INTO PRESIDENT STYN STREET, TURN RIGHT INTO BOTHA STREET WHICH JOINS BRIDGES STREET, THEN PROCEED STRAIGHT TO LIBANON MINE TAXI RANK. DROP OFF AND LOAD. AND RETURN THE SAME ROUTE
- 7.1.1.3 BEKKERSDAL MAIN TAXI RANK KHOMO-EA-HLABA (Origin), LIBANON MINE TAXI RANK (Destination) -GPWRDMGWTS0513(1001H51001GZ00050376)FROM BEKEKRSDAL MAIN RANK, LOAD, TURN LEFT INTO KHOMO-EA-HLABA STREET, PROCEED TO R28 ROAD,TURN LEFT INTO R28, TURN RIGHT INTO VANDERBIJL STREET, TURN LEFT AND PROCEED OVER THE RAIL-WAY CROSSING,THEN TURN RIGHT AND LEFT THEN PROCEED STRAIGHT AND TURN RIGHT INTO BRIDGES STREET, PROCEED STRAIGHT TO LIBANON MINE TAXI RANK, DROP OFF AND LOAD RETURN USING SAME ROUTE BACK TO BEKKERSDAL

1) AOGPGP0110104 2) M LOQO 6006066206088 2

4) not available New OL

6)

1779 GREATER WESTONARIA TRANSPORT SERVICES 5) 1 x 12 (Seating) Gazette Number: WR30 (18 Apr 2012)

3) 2994 DLAMINI STR, BEKKERSDAL, WESTONARIA,

7.1.) Proposed List of Routes

7.1.1.) Minibus taxi-type service

7.1.1.1. BEKKERSDAL MAIN TAXI RANK KHOMO-EA-HLABA (Origin), LIBANON MINE TAXI RANK (Destination) -GPWRDMGWTS0513(1001H51001GZ00050376)FROM BEKEKRSDAL MAIN RANK, LOAD, TURN LEFT INTO KHOMO-EA-HLABA STREET, PROCEED TO R28 ROAD,TURN LEFT INTO R28, TURN RIGHT INTO VANDERBIJL STREET, TURN LEFT AND PROCEED OVER THE RAIL-WAY CROSSING,THEN TURN RIGHT AND LEFT THEN PROCEED STRAIGHT AND TURN RIGHT INTO BRIDGES STREET, PROCEED STRAIGHT TO LIBANON MINE TAXI

80

RANK, DROP OFF AND LOAD RETURN USING SAME ROUTE BACK TO BEKKERSDAL

- 7.1.1.2. WESTONARIA MAIN TAXI RANK (DAVIES STREET) (Origin), LIBANON MINE TAXI RANK (Destination) -GPWRDMGWTS0514(1000VO1001GZ00051614)FROM WESTONARIA DAVIES STREET TAXI RANK, LOAD, TURN LEFT INTO PRESIDENT STYN STREET, TURN RIGHT INTO BOTHA STREET WHICH JOINS BRIDGES STREET, THEN PROCEED STRAIGHT TO LIBANON MINE TAXI RANK. DROP OFF AND LOAD. AND RETURN THE SAME ROUTE
- 7.1.1.3. BEKKERSDAL MAIN TAXI RANK KHOMO-EA-HLABA (Origin), LEEUDOORN MINE TAXI RANK (Destination) -GPWRDMGWTS0511(1001H51001GY00051613)FROM BEKKERSDAL MAIN TAXI RANK, LOAD, TURN RIGHT INTO KHOMO-EA-HLABA STREET, PROCEED TO R28 ROAD, TURN LEFT INTO R28, THEN TURN RIGHT INTO N12, LEADING TO POTCHEFSTROOM, THEN TURN LEFT INTO A PRIVATE ROAD, DROP OFF AND LOAD, PROCEED PASS GLENHARVIE, THEN TURN RIGHT INTO A PRIVATE ROAD LEADING TO LEEUDORN MINE TAXI RANK DROP OFF AND LOAD AND RETURN THE SAME ROUTE.
- 7.1.1.4. WESTONARIA MAIN TAXI RANK (DAVIES STREET) (Origin), VENTERSPOST AND TOWNSHIP PICK UP POINT NEXT TO POST OFFICE (Destination) - GPWRDMGWTS0520(1001GU1001H100050406)FROM WESTONARIA FORBES RANK, LOAD, TURN LEFT INTO FORBES STREET, THEN LEFT INTO CONDRINGTON STREET, THEN RIGHT OVER THE RAILWAY CROSSING, PROCEED AND TURN LEFT INTO VANDERBIJL STREET, PROCEED STRAIGHT TO VENTERPOST MINE, DROP OFF AND LOAD, THEN PROCEED TO VENTERPOST TOWNSHIP, DROP OFF AND LOAD. AND RETURN THE SAME ROUTE.
- 7.1.1.5. WESTONARIA MAIN TAXI RANK (DAVIES STREET) (Origin), RANDFONTEIN STATION MAIN TAXI RANK (Destination) - GPWRDMGWTS0526(1001GT1001G110050407)FROM FORBES STREET TAXI RANK, LOAD, PROCEED INTO FORBES STREET, PROCEED INTO BOTHA STREET, PROCEED UP TO EDWARDS STREET, TURN RIGHT INTO R28, PROCEED TO PEZVALLEY ROAD, DROP OFF, PROCEED TO SEGAETSHO ROAD DROP OFF, PROCEED TO NGQONYELA STREET, DROP OFF, PROCEED TO FOUR-WAY STOP, DROP OFF, PROCEED TO MAIN REEF ROAD IN RANDFONTEIN, TURN LEFT INTO TWEEDE STREET, TURN RIGHT INTO VILLAGE STREET, DROP OFF, PROCEED TO SUTHERLAND STREET, TURN LEFT INTO RANDFONTEIN STATION TAXI RANK, DROP OFF AND LOAD AND RETURN THE SAME ROUTE.
- 7.1.1.6. WESTONARIA MAIN TAXI RANK (DAVIES STREET) (Origin), CARLETONVILLE MAIN TAXI RANK (Destination) -GPWRDMGWTS0528(1000VO10000M10051617)FROM DAVIES STREET TAXI RANK, LOAD, PROCEED INTO ALLEN STREET, TURN RIGHT INTO BOTHA STREET, TURN LEFT INTO LIBANON GOLD MINE PRIVATE ROAD, THEN TURN RIGHT INTO N12 (JOHANNESBURG-POTCHEFSTROOM ROAD), THEN TURN RIGHT INTO R501, PROCEED PASS COROBRICK, DROP OFF, PROCEED TO EAST-DRIEFONTEIN ROAD, DROP OFF, PROCEED TO WEST-DRIEFONTEIN ROAD, DROP OFF, PROCEED TO FOUR WAY STOP, TURN INTO AGNEW STREET, PROCEED OVER RAILWAY LINE INTO AGATE STREET,PROCEED PASS ANNAN ROAD, THEN TURN INTO ONYX AVENUE, THEN TURN LEFT INTO CARLETONVILLE TAXI RANK, DROP OFF AND LOAD. AND BACK SAME ROUTE.
- 7.1.1.7. WESTONARIA MAIN TAXI RANK (EDWARD STREET) (Origin), COOKE 3 MINE TAXI RANK (Destination) -GPWRDMGWTS0527(1001GU1001HB10050405)FROM WESTONARIA EDWARD STREET MAIN TAXI RANK, LOAD, TURN RIGHT FORBES STREET, PROCEED AND TURN LEFT INTO VAN REEBIEK STREET, TURN LEFT INTO NEPTUNUS STREET, TURN RIGHT INTO R28, TURN LEFT INTO N12, PROCEED PASS SIMUNYE EXT 4, TURN LEFT INTO COOK SECTION PRIVATE RD, PROCEED ACROSS RAILWAY LINE, PROCEED AND ENTER COOK 3 MINE TAXI RANK, DROP OFF AND LOAD. RETURN THE SAME ROUTE
- 7.1.1.8. WESTONARIA MAIN TAXI RANK (DAVIES STREET) (Origin), KLOOF MINE TAXI RANK (Destination) -GPWRDMGWTS0510(1000VO1001GX00050404)FROM WESTONARIA DAVIES STREET TAXI RANK, LOAD, TURN LEFT INTO PRESIDENT STYN STREET, TURN RIGHT INTO VAN RIEBEECK STREET, TURN RIGHT INTO JAN BLIGNAUT STREET, THEN TURN RIGHT INTO N12 LEADING TO POTCHEFSTROOM, THEN TURN LEFT INTO A PRIVATE ROAD, DROP OFF AND PICK UP, TURN LEFT INTO BURNSKLOOF DRIVE, DROP OFF NEXT TO TOTAL GARAGE, PROCEED AND TURN LEFT INTO WATERKLOOF STREET, PROCEED PASS FOURWAY STOP, TURN RIGHT INTO BLOMSKLOOF DRIVE, PROCEED AND DROP OFF AND PICK UP AT SPAR, PROCEED AND TURN RIGHT INTO DE VILLIERSKLOOF STREET, DROP OFF, PROCEED AND TURN LEFT INTO PROTEA AVENUE, DROP OFF, TURN BACK AT PINE STREET AND RETURN ALONG PROTEA AVENUE, TURN LEFT INTO GLENHARVIE ROAD, PROCEED PASS KLOOF MINE MAIN OFFICES, PROCEED AND TURN LEFT INTO THE KLOOF OLD POST OFFICES, PROCEED AND TURN RIGHT INTO THE MINE MAIN GATE, PROCEED INTO THE MINE TAXI RANK, DROP OFF AND LOAD.RETURN THE SAME ROUTE

7.1.1.9. WESTONARIA MAIN TAXI RANK (DAVIES STREET) (Origin), LENASIA & BARA STATION MAIN TAXI RANK (TRADE 81

ROUTE MALL) (Destination) - GPWRDMGWTS0522(1000VO1001H300050403)FROM WESTONARIA DAVIES STREET RANK, LOAD, PROCEED INTO PRESIDENT STREET, PROCEED INTO VAN RIEBEECK STREET, PROCEED INTO NEPUTUNUS STREET, TURN RIGHT INTO R28, THEN LEFT INTO N12, PROCEED TO ZUURBEKOM GARAGE, DROP OFF AND LOAD, PROCEED INTO R558, LEADING TO LENASIA, PROCEED OVER THE RAILWAY CROSSING, PROCEED TO TRADE ROUTE MALL MAIN RANK, DROP OFF BACK, RETURN BACK TO N12 LEADING TO JOHANNESBURG, THEN TURN LEFT INTO OLD POTCHEFSTROOM ROAD, PROCEED TO PROTEA GARDEN MALL, DROP OFF, PROCEED TO MOROKA POLICE STATION, DROP OFF ALONG THE ROAD, PROCEED TO PIMVILLE, DROP OFF ALONG THE ROAD, PROCEED TO BARAGWANATH TAXI RANK, DROP OFF AND LOAD.

AND RETURN THE SAME ROUTE

- 7.1.1.1 WESTONARIA MAIN TAXI RANK (DAVIES STREET) (Origin), ELISBURG MINE TAXI RANK (Destination) -GPWRDMGWTS0509(1000VO1001GW00050402)FROM WESTONARIA DAVIES STREET RANK, LOAD, PROCEED INTO PRESIDENT STREET, PROCEED INTO VAN RIEBEECK STREET, PROCEED INTO NEPTUNUS STREET, THEN TURN RIGHT INTO R28, PROCEED PASS FOUR WAY STOP, DROP OFF AND PICK UP ALONG R28, PROCEED INTO R28 ROAD LEADING TO VEREENIGING, THEN TURN RIGHT INTO A PRIVATE ROAD PASSING HILLSHAVEN, DROP OFF AND PICK UP, THEN PROCEED INTO D1520 ROAD, TURN LEFT INTO A PRIVATE ROAD LEADING TO ELISBURG MINE TAXI RANK. DROP OFF AND LOAD AND RETURN THE SAME ROUTE.
- 7.1.1.1 BEKKERSDAL MAIN TAXI RANK KHOMO-EA-HLABA (Origin), WESTERN AREAS MINE MAIN TAXI RANK (Destination) - GPWRDMGWTS0538(1000VO1001GV00050401)FROM BEKKERSDAL MAIN TAXI RANK, LOAD, TURN LEFT INTO KHOMO-EA-HLABA STREET, TURN LEFT INTO R28, PROCEED PAST SIMUNYE SETTLEMENT, TURN LEFT INTO N12, THEN TURN RIGHT INTO PRIVATE ROAD LEADING TO WESTERN AREAS MINE TAXI RANK, DROP OFF AND LOAD. AND RETURN THE SAME ROUTE
- 7.1.1.1 WESTONARIA MAIN TAXI RANK (DAVIES STREET) (Origin), POORTJIE MAIN TAXI RANK (Destination) -GPWRDMGWTS0515(1000VO1001H000050400)FROM WESTONARIA DAVIES STREET RANK, LOAD, PROCEED INTO PRESIDENT STREET, PROCEED INTO NEPTUNUS STREET, THEN TURN RIGHT INTO R28, PROCEED PASS FOUR WAY STOP, ALONG R28 DROP OFF, PROCEED TO ENGEN GARAGE DROP OFF AND PICK UP, PROCEED TO JACHFONTEIN, DROP OFF AND PICK UP, PROCEED AND TURN LEFT INTO A ROAD LEADING TO POORTJIE MAIN RANK, DROP OFF AND LOAD AND RETURN THE SAME ROUTE
- 7.1.1.1 WESTONARIA MAIN TAXI RANK (FORGES STREET) (Origin), RANDFONTEIN STATION MAIN TAXI RANK (Destination) - GPWRDMGWTS0501(1001GT1001G110050397)FROM WESTONARIA FORBES STREET MAIN TAXI RANK, LOAD, PROCEED INTO FORBES STREET, PROCEED INTO BOTHA STREET, PROCEED TO EDWARD STREET, PROCEED INTO R28, DROP-OFF AND LOAD NEXT TO SEGAETSHO ROAD, PROCEED TO NGQONYELA STREET, DROP -OFF AND PICK UP, PROCEED TO FOUR WAYS STOP, DROP OFF, PROCEED TO RANDFONTEIN MAIN REEF ROAD AND THEN TURN LEFT INTO TWEEDE STREET, TURN RIGHT INTO VILLAGE STREET, DROP OFF, PROCEED TO SUTHERLAND STREET, TURN RIGHT INTO RANDFONTEIN STATION MAIN TAXI RANK, DROP OFF AND LOAD. RETURN THE SAME ROUTE
- 7.1.1.1 BEKKERSDAL MAIN TAXI RANK KHOMO-EA-HLABA (Origin), MACHAENENG TAXI RANK (Destination) -GPWRDMGWTS0547(1000141001H800050395)FROM BEKKERSDAL TAXI RANK, LOAD, TURN LEFT INTO KHOMO-EA-HLABA STREET, PROCEED AND TURN LEFT INTO R28 TO VEREENIGING, PROCEED AND PASS THE JHB-POTCH FOUR-WAY STOP. PROCEED ON R28 AND TURN LEFT INTO GOLDEN HIGHWAY, AND TURN RIGHT INTO EVATON. COLLECT HAWKERS FROM THE FOLLOWING ADDRESS – 293 AVENDAL RD, 276 BATES ROAD, 293 WEST ROAD, 380 AVONDAL ROAD, 277 AVONDAL RD BACK THE SAME ROUTE
- 7.1.1.1 WESTONARIA MAIN TAXI RANK (DAVIES STREET) (Origin), LEEUDOORN MINE TAXI RANK (Destination) -GPWRDMGWTS0512(1000VO1001GY00050399)FROM WESTONARIA DAVIES STREET MAIN RANK, LOAD, TURN LEFT INTO PRESIDENT STEIN STREET, PROCEED AND TURN RIGHT INTO VAN BIEBEEK STREET, TURN RIGHT INTO JAN BLIGNAUT ROAD, PROCEED AND JOIN N12 LEADING TO POTCEFSTROOM, THEN TURN LEFT INTO A PRIVATE ROAD, DROP OFF AND LOAD, PROCEED PASS GLENHARVIE, THEN TURN RIGHT INTO A PRIVATE ROAD LEADING TO LEEUDORN MINE TAXI RANK, DROP OFF AND LOAD AND RETURN THE SAME ROUTE
- 7.1.1.1 BEKKERSDAL MAIN TAXI RANK KHOMO-EA-HLABA (Origin), RANDFONTEIN STATION MAIN TAXI RANK (Destination) - GPWRDMGWTS0525(1000141001G110050398)FROM KHOMO-EA-HLABA STREET, LOAD, TURN RIGHT INTO R28 TO RANDFONTEIN, PROCEED TO PELZVALLEY ROAD, DROP OFF AND PICK UP ALONG THE ROAD, PROCEED TO SEGAETSHO ROAD, DROP OFF AND PICK UP, PROCEED TO NGQONYELA STREET, DROP OFF AND PICK UP, PROCEED TO FOUR WAY STOP, DROP OFF, PROCEED TO RANDFONTEIN MAIN REEF ROAD, TURN LEFT INTO TWEEDE STREET, AND TURN RIGHT INTO VILLAGE STREET, DROP OFF, PROCEED TO SUTHERLAND STREET, TURN LEFT AND ENTER RANDFONTEIN STATION MAIN TAXI RANK, DROP OFF 82

AND LOAD AND RETURN SAME ROUTE.

- 7.1.1.1 BEKKERSDAL MAIN TAXI RANK KHOMO-EA-HLABA (Origin), CARLETONVILLE MAIN TAXI RANK (Destination) -GPWRDMGWTS0529(10001410000M10050393)FROM BEKKERSDAL TAXI RANK ON KHOMO-EA-HLABA STREET, LOAD, TURN LEFT INTO R28, PROCEED PAST SIMUNYE SETTLEMENT UNTIL FOURWAY STOP (JOHANNESBURG-POTCHEFSTROOM). TURN RIGHT INTO N12 WEST, PROCEED AND TURN RIGHT INTO R501, PROCEED TO COROBRICK, DROP OFF, PROCEED TO EAST-DRIEFONTEIN ROAD, DROP OFF, PROCEED TO WEST-DRIEFONTEIN ROAD, DROP OFF, PROCEED TO FOURWAY STOP, TURN RIGHT INTO AGNEW ROAD, PROCEED OVER RAILWAY LINE INTO AGATE STREET, PROCEED PASS ANNAN ROAD, THEN TURN INTO ONXY AVENUE, AND THEN TURN LEFT INTO CARLETONVILLE TAXI RANK, DROP OFF AND LOAD AND BACK THE SAME ROUTE
- 7.1.1.1 BEKKERSDAL MAIN TAXI RANK KHOMO-EA-HLABA (Origin), JOHANNESBURG WANDERES MAIN RANK (Destination) - GPWRDMGWTS0524(1000141001H600050394)FROM BEKKERSDAL TAXI RANK, LOAD, PROCEED INTO KHOMO-EA-HLABA STREET, PROCEED PASS BEKKERSDAL WEST CLINIC UNTIL STOP SIGN, TURN RIGHT INTO R28. AT THE FOUR-WAY STOP, TURN LEFT INTO N12, PROCEED PASS ZUURBEKOM GARAGE, DROP OFF AND PICK UP, PROCEED TO LENZ N12 ROBOT, DROP OFF ALONG THE ROAD, PROCEED PASS THE SOWETO TURN-OFF, PROCEED ON N12, TURN LEFT INTO M2 EAST AND THEN TURN INTO RISSIK STREET. TURN RIGHT INTO BREE STREET AND THEN TURN LEFT INTO WANDERERS STREET, PROCEED AND ENTER WANDERES TAXI RANK. DROP OFF AND LOAD AND BACK THE SAME ROUTE.
- 7.1.1.1 BEKKERSDAL MAIN TAXI RANK KHOMO-EA-HLABA (Origin), WESTONARIA MAIN TAXI RANK (EDWARD STREET) (Destination) - GPWRDMGWTS0505(1000141001GU00050392)FROM BEKKERSDAL MAIN TAXI RANK, LOAD, TURN RIGHT INTO KHOMO-EA-HLABA STREET, PROCEED AND TURN LEFT INTO R28, PROCEED AND TURN RIGHT INTO VAN DER BEIJL STREET. DROP OFF AND PICK UP, PROCEED TO GRINAKER, DROP OFF AND PICK UP, THEN TURN LEFT TO RAILWAY CROSSING, THEN TURN RIGHT INTO INDUSTRIAL AREA INTO DARFCALL STREET, PROCEED AND TURN LEFT INTO EDWARD AVENUE, PROCEED AND TURN RIGHT INTO THE WESTONARIA EDWARD STREET TAXI RANK. DROP OFF AND LOAD.

RETURN THE SAM EROUTE

ALTERNATIVELY: FROM R28, DROP OFF AT REAKAGA ROAD, PROCEED AND TURN BACK INTO EDWARD STREET, PROCEED ON EDWARD AND DROP OFF ALONG THE ROAD, PROCEED UNTIL YOU EBTER THE WESTONARION EDWARD STREET TAXI RANK

RETURN: TURN RIGHT INTO FORBES STREET, TURN LEFT INTO BOTHA STREET, TURN RIGHT INTO EDWARD STREET, AND PROCEED THROUGH THE SAME ROUTE TO BEKKERSDAL MAIN TAXI RANK.

- 7.1.1.2 BEKKERSDAL MAIN TAXI RANK KHOMO-EA-HLABA (Origin), WESTERN AREAS MINE MAIN TAXI RANK (Destination) - GPWRDMGWTS0517(1000141001GV00050391)FROM BEKKERSDAL MAIN RANK KHOMO-EA-HLABA STREET, LOAD, TURN LEFT INTO R28 PROCEED, PROCEED PAST SIMUNYE SETTLEMENT, PROCEED TO FOUR WAY STOP, DROP OFF AND LOAD THEN TURN LEFT INTO N12, THEN TURN RIGHT INTO A PRIVATE ROAD LEADING STRAIGHT TO WESTERN AREAS MINE TAXI RANK, DROP OFF AND LOAD AND RETURN THE SAME ROUTE
- 7.1.1.2 BEKKERSDAL MAIN TAXI RANK KHOMO-EA-HLABA (Origin), LENASIA & BARA MAIN TAXI RANK (STATRADE ROUTE MALL) (Destination) - GPWRDMGWTS0521(1000141001H200050390)FROM BEKKERSDAL MAIN RANK, RIGHT INTO KHOMO-EA-HLABA STREET, LOAD, THEN TURN LEFT INTO R28, THEN TURN LEFT INTO N12 LEADING TO JOHANNESBURG, THEN TURN RIGHT INTO R558 LEADING TO LENASIA, THEN TURN LEFT AND PROCEED OVER THE RAILWAY CROSSING, PROCEED TO MAIN RANK TRADE ROUTE MALL, DROP OFF, THEN BACK TO N12 LEADING TO JOHANNESBURG, THEN TURN LEFT INTO OLD POTCHEFSTROOM ROAD, STRAIGHT, PASS PROTEA GARDENS MALL, DROP OFF, PROCEED TO MOROKA POLICE STATION, DROP OFF ALONG THE ROAD, PROCEED TO PIMVILLE, DROP OFF, PROCEED TO BARAGWANATH TAXI RANK, DROP OFF AND LOAD AND RETURN THE SAME ROUTE.
- 7.1.1.2 BEKKERSDAL MAIN TAXI RANK KHOMO-EA-HLABA (Origin), COOKE 1, 2,3 & DOORNKOP MINE TAXI RANK (Destination) - GPWRDMGWTS0530(1000141001HA10050389)FROM BEKKERSDAL MAIN RANK, LOAD, TURN LEFT INTO KHOMO-EA-HLABA STREET, TURN LEFT INTO PANYA-PANYA STREET, THEN PROCEED TOWARDS THE NORTH-WEST, EXIT INTO THE ROAD BETWEEN R28 & R559, THEN TURN RIGHT INTO COOKE 2 MINE RANK, DROP OFF AND LOAD, PROCEED TO COOKE 3 MINE RANK, DROP OFF AND LOAD,PROCEED TO COOKE 1 MINE RANK, DROP OFF AND LOAD,RETURN BACK TO R559, PROCEED AND TURN LEFT INTO R558, PROCEED AND RETURN THE SAME ROUTE TO BEKKERSDAL

7.1.1.2 BEKKERSDAL MAIN TAXI RANK KHOMO-EA-HLABA (Origin), VENTERSPOST AND TOWNSHIP PICK UP POINT 83 NEXT TO POST OFFICE (Destination) - GPWRDMGWTS0532(1000141001H100050387)FROM BEKKERSDAL MAIN RANK, LOAD, TURN LEFT INTO KHOMO-EA-HLABA STREET, PROCEED STRAIGHT AND PASS THE R28, TURN RIGHT INTO A ROAD LEADING TO VENTERSPOST, PROCEED AND DROP OFF AT STOP SIGN, TURN RIGHT INTO VENTERSPOST PRIVATE ROAD, PROCEED AND ENTER VENTERSPOST TOWNSHIP TEMPORARY TAXI RANK NEXT TO POST OFFICE, DROP OFF AND LOAD. RETURN BACK THE SAME ROUTE

- 7.1.1.2 BEKKERSDAL MAIN TAXI RANK KHOMO-EA-HLABA (Origin), LERATON HOSPITAL TAXI RANK (Destination) -GPWRDMGWTS0531(1000141001H910050388)FROM BEKKERSDAL MAIN RANK, LOAD, TURN LEFT INTO KHOMO-EA-HLABA STREET, TURN LEFT INTO PANYA-PANYA STREET, PROCEED TO THE NORTH WEST EXIT, TURN RIGHT INTO THE ROAD BETWEEN R28 & R558, THEN STRAIGHT AND TURN LEFT INTO R559. THEN STRAIGHT AND PASS A FOURWAY STOP, AND LEFT INTO LERATONG HOSPITAL MAIN TAXI RANK, DROP OFF AND LOAD. AND RETURN SAME ROUTE
- 7.1.1.2 BEKKERSDAL MAIN TAXI RANK KHOMO-EA-HLABA (Origin), ELISBURG MINE TAXI RANK (Destination) -GPWRDMGWTS0537(1000141001GW00050386)FROM BEKKERSDAL MAIN RANK, LOAD, TURN LEFT INTO KHOMO-EA-HLABA STREET, PROCEED AND TURN LEFT INTO R28,TURN RIGHT INTO N12, PROCEED STRAIGHT UNTIL TURNING RIGHT INTO ROAD PASSING HILLSHAVEN, TURN LEFT INTO ROAD LEADING TO ELISBURG MINE TAXI RANK, DROP OFF AND LOAD AND RETURN BACK TO BEKKERSDAL PASS WESTONARIA
- 7.1.1.2 BEKKERSDAL MAIN TAXI RANK KHOMO-EA-HLABA (Origin), CARLETONVILLE MAIN TAXI RANK (Destination) -GPWRDMGWTS0535(10001410000M10050385)FROM BEKKERSDAL MAIN RANK, LOAD, TURN LEFT INTO KHOMO-EA-HLABA STREET, PROCEED AND TURN LEFT INTO R28, PROCEED TILL FOUR-WAY STOP (JHB-POTCH), TURN RIGHT INTO N12 WEST, PROCEED AND TURN RIGHT INTO R501, PROCEED UNTIL FOUR-WAY STOP, TURN RIGHT INTO ADNEW STREET, PROCEED OVER RAILWAY LINE INTO AGATE STREET, PROCEED ACROSS ANNAN ROAD, PROCEED INTO ONXY AVENUE, THEN TURN LEFT INTO CARLETONVILLE TAXI RANK, DROP OFF AND LOAD AND BACK THE SAME ROUTE
- 7.1.1.2 BEKKERSDAL MAIN TAXI RANK KHOMO-EA-HLABA (Origin), KLOOF MINE TAXI RANK (Destination) -GWRDMGWTS0536(1000141001GX00050384)FROM BEKKERSDAL MAIN RANK, LOAD, TURN LEFT INTO KHOMO-EA-HLABA STREET, PROCEED AND TURN LEFT INTO R28, TURN RIGHT INTO N12, THEN TURN LEFT INTO ROAD PASSING GLENHARVIE, THEN TURN LEFT INTO PRIVATE ROAD LEADING STRAIGHT TO KLOOF MINE TAXI RANK, DROP OFF AND LOAD AND RETURN BACK SAME ROUTE
- 7.1.1.2 BEKKERSDAL MAIN TAXI RANK KHOMO-EA-HLABA (Origin), LIBANON MINE TAXI RANK (Destination) -GPWRDMGWTS0534(1000141001GZ00050383)FROM BEKEKRSDAL MAIN RANK, LOAD, TURN LEFT INTO KHOMO-EA-HLABA STREET, PROCEED AND TURN LEFT INTO R28, TURN RIGHT INTO VANDERBIJL STREET, TURN LEFT AND PROCEED OVER RAILWAY LINE, TURN RIGHT INTO BRIDGES STREET, THEN PROCEED STRAIGHT TO LIBANON MINE TAXI RANK, DROP OFF AND LOAD RETURN USING SAME ROUTE BACK TO BEKKERSDAL
- 7.1.1.2 WESTONARIA MAIN TAXI RANK (DAVIES STREET) (Origin), WESTERN AREAS MINE MAIN TAXI RANK (Destination) - GPWRDMGWTS0508(1000141001GV00050381)FROM WESTONARIA DAVIES STREET RANK, LOAD, PROCEED INTO PRESIDENT STREET, PROCEED INTO VAN RIEBECK STREET, PROCEED INTO NEPTUNUS STREET, THEN TURN RIGHT INTO R28, PROCEED AND TURN LEFT INTO N12, THEN TURN RIGHT INTO A PRIVATE ROAD LEADING STRAIGHT TO WESTERN AREAS MINE TAXI RANK, DROP OFF AND LOAD AND RETURN THE SAME ROUTE.
- 7.1.1.3 BEKKERSDAL MAIN TAXI RANK KHOMO-EA-HLABA (Origin), LEEUDOORN MINE TAXI RANK (Destination) -GPWRDMGWTS0533(1000141001GY00050382)FROM BEKKERSDAL MAIN RANK, LOAD, TURN LEFT INTO KHOMO-EA-HLABA STREET, PROCEED AND TURN LEFT INTO R28, THEN TURN RIGHT INTO N12, TURN LEFT INTO PRIVATE ROAD PASSING GLENHARVIE, THEN TURN RIGHT INTO LEEUDORN MINE TAXI RANK, DROP OFF AND LOAD. AND RETURN SAME ROUTE
- 7.1.1.3 BEKKERSDAL MAIN TAXI RANK KHOMO-EA-HLABA (Origin), POORTJIE MAIN TAXI RANK (Destination) -GPWRDMGWTS0516(1000141001H000050380)FROM BEKKERSDAL MAIN RANK KHOMO-EA-HLABA STREET, LOAD, TURN LEFT INTO R28, PROCEED PAST SIMUNYE SETTLEMENT, PROCEED PASS FOUR WAY STOP, PROCEED ALONG R28 TO ENGEN GARAGE, DROP OFF AND PICK UP, THEN PROCEED STRAIGHT ALONG A ROAD LEADING TO VEREENIGING THEN TURN LEFT INTO A ROAD LEADING TO POORTJIE TAXI RANK, DROP OFF AND LOAD AND RETURN THE SAME ROUTE.

- 7.1.1.3 BEKKERSDAL MAIN TAXI RANK KHOMO-EA-HLABA (Origin), ELISBURG MINE TAXI RANK (Destination) -GPWRDMGWTS0518(1000141001GW00050379)FROM BEKKERSDAL MAIN RANK INTO KHOMO-EA-HLABA STREET, LOAD; PROCEED TO R28 ROAD, TURN LEFT INTO R28, THEN PROCEED STRAIGHT AND CROSS THE FOUR WAY STOP, DROP OFF AND PICK UP, THEN TURN RIGHT INTO A ROAD WHICH PASSES HILLSHAVEN, THEN TURN LEFT INTO A ROAD LEADING TOWARD THE MINE AND TURN LEFT INTO A PRIVATE MINE ROAD LEADING TO ELISBURG MINE RANK AND RETURN THE SAME ROUTE
- 7.1.1.3 BEKKERSDAL MAIN TAXI RANK KHOMO-EA-HLABA (Origin), KLOOF MINE TAXI RANK (Destination) -GPWRDMGWTS0519(1001H51001GX00050378)FROM BEKKERSDAL MAIN RANK INTO KHOMO-EA-HLABA STREET, LOAD, TURN LEFT INTO R28, PROCEED PAST SIMUNYE SETTLEMENT INTO FOURWAY STOP, THEN TURN RIGHT INTO N12, PROCEED TILL PROTEA, DROP OFF AND LOAD ALONG THE ROAD, PROCEED TILL LIBANON PRIVATE ROAD, DROP OFF AND PICK UP ALONG THE ROAD, PROCEED AND TURN LEFT INTO GLENHARVIE PRIVATE ROAD, PROCEED AND TURN LEFT INTO BARNSKLOOF DRIVE, DROP OFF AND PICK UP NEXT TO TOTAL GARAGE, PROCEED AND DROP OFF ALONG THE ROAD TILL STOP SIGN, THEN TURN LEFT INTO WATERSKLOOF STREET, PROCEED PASSING FOUR-WAY STOP, TURN RIGHT INTO BLOMSKLOOF STREET, DROP OFF AND PICK UP AT SPAR, PROCEED AND TURN RIGHT INTO BVILLIERS KLOOF STREET, DROP OFF AND PICK UP TILL T-JUNCTION, TURN LEFT INTO PROTEA STREET, PROCEED AND DROP OFF/PICK UP TILL PINE STREET AND RETURN THE SAME ROUTE, TURN LEFT INTO GLENHARVIE/KLOOF PRIVATE ROAD, PROCEED PASS KLOOF MINE OFFICES, DROP OFF AND PICK UP ALONG THE ROAD, PROCEED TO THREE WAY STOP AND TURN LEFT INTO KLOOF MINE TAXI RANK, DROP OFF AND LOAD AND BACK THE SAME ROUTE.
- 7.1.1.3 BEKKERSDAL MAIN TAXI RANK KHOMO-EA-HLABA (Origin), POORTJIE MAIN TAXI RANK (Destination) -GWRDMGWTS0539(1001H51001H000050377)FROM BEKKERSDAL KHOMO-EA-HLABA TAXI RANK, LOAD, TURN LEFT INTO KHOMO-EA-HLABA STREET, PROCEED AND TURN LEFT INTO R28, PROCEED PASS FOURWAY STOP (JHB-POTCH), PROCEED ON R28 AND ENTER POORTJIE MAIN TAXI RANK, DROP OFF AND LOAD AND BACK USING SAME ROUTE TO BEKKERSDAL VIA WESTONARIA

1) AOGPGP0110105 2) ZINAKILE EDWIN MATATI 6 6404125415081	3) 4417 KHAYALETHU SECTION, KUTSONG, CARLETONVILLE, 2499 CARLETONVILLE UNITED TAXI ASSOCIATION
4) not available New OL 6)	5) 1 x 13 (Seating) Gazette Number: WR30 (18 Apr 2012)
· · · · · · · · · · · · · · · · · · ·	

7.1.) Proposed List of Routes

7.1.1.) Minibus taxi-type service

7.1.1.1. CARLETONVILLE MAIN TAXI RANK (Origin), JOHANNESBURG PARK CITY MAIN TAXI RANK (Destination) -GPWRDM(CUTA)0313(10000M1001S010119737)FROM CARLETONVILLE MAIN TAXI RANK)TURN RIGHT INTO ONYX DRIVE, PROCEED INTO AGATE STR, TURN RIGHT INTO AGNEW ROAD, TURN LEFT INTO N12 TO JOHANNESBURG, TURN RIGHT INTO R558, TURN LEFT AND PROCEED ACROSS RAILWAY LINE INTO LENASIA DRIVE, ENTER LENASIA MAIN TAXI RANK DROP OFF AND PROCEED INTO NERVANE DRIVE, TURN RIGHT INTO N12, TURN LEFT INTO SOUTH GATE SHOPPING MALL MAIN TAXI RANK, DROP OFF ONLY, RETURN TO N12, PROCEED AND TURN LEFT INTO RISSIK STREET, PROCEED AND TURN RIGHT INTO DE VILLIERS STR.. PROCEED AND TURN LEFT INTO WANDERES STREET, PROCEED AND TURN LEFT INTO PARK CITY MAIN TAXI RANK DROP OFF LOAD

AND BACK SAME ROUTE.

7.1.1.2. CARLETONVILLE MAIN TAXI RANK (Origin), KHUTSONG EXTENSION 3 MAIN TAXI RANK (NXUMALO STREET) (Destination) - GPWRDMCUTA0303(10000M10000E00049932)FROM CARLETONVILLE MAIN TAXI RANK)TURN RIGHT INTO ONYX DRIVE, PROCEED INTO AGATE STR, TURN RIGHT INTO AGNEW ROAD, TURN LEFT INTO N12 TO JOHANNESBURG, TURN RIGHT INTO R558, TURN LEFT AND PROCEED ACROSS RAILWAY LINE INTO LENASIA DRIVE, ENTER LENASIA MAIN TAXI RANK DROP OFF AND PROCEED INTO NERVANE DRIVE, TURN RIGHT INTO N12, TURN LEFT INTO SOUTH GATE SHOPPING MALL MAIN TAXI RANK, DROP OFF ONLY, RETURN TO N12, PROCEED AND TURN LEFT INTO RISSIK STREET, PROCEED AND TURN RIGHT INTO DE VILLIERS STR... PROCEED AND TURN LEFT INTO WANDERES STREET, PROCEED AND TURN LEFT INTO PARK CITY MAIN TAXI RANK DROP OFF LOAD

AND BACK SAME ROUTE.

7.1.1.3. CARLETONVILLE MAIN TAXI RANK (Origin), Deelkraal Mine Taxi Rank (Deelkraal) (Destination) -GPWRDMCUTA0319(10000M10000700049935)FROM CARLETONVILLE MAIN TAXI RANK, TURN LEFT INTO ONYX DRIVE. PROCEED AND TURN RIGHT INTO N12/ R29, TURN LEFT INTO WELVERDIEND / EANDSRAND DRIVE, PROCEED AND TURN RIGHT INTO DEELKRAAL DRIVE, PROCEED AND TURN LEFT INTO DEELKRAAL VILLAGE, DROP OFF AND PICK UP AND PROCEED INTO DEELKRAAL MINE MAIN TAXI RANK DROP PICKUP

AND BACK SAME ROUTE.

7.1.1.4. CARLETONVILLE MAIN TAXI RANK (Origin), Blyvoor Mine Taxi Rank (Blyvoor Rank) (Destination) -GPWRDMCUTA0305(10000M10000C00049937)FROM CARLETONVILLE MAIN TAXI RANK, TURN LEFT, INTO ONYX DRIVE, PROCEED, TURN LEFT INTO DOLOMITE DRIVE, PROCEED AND TURN RIGHT INTO N12 / R 29, TURN LEFT INTO BLYVOOR DRIVE, TURN LEFT INTO BLYVOOR VILLAGE MAIN TAXI RANK, DROP OFF AND PICKUP, PROCEED TO NEW VILLAGE SETTLEMENT, TURN RIGHT INTO VALHALLA STREET DROP OFF AND PICK UP, PROCEED INTO 40TH AVE, PROCEED AND CURVE INTO 35TH AVENUE, PROCEED INTO NO. 2 AND NO. 3 MINE TAXI RANK DROP OFF PICKUP

AND BACK SAME ROUTE.

7.1.1.5. CARLETONVILLE MAIN TAXI RANK (Origin), Tshwane Main Taxi Rank (Bloed Street) (Destination) -GPWRDMCUTA0345(10000M1001EV10049938)FROM CARLETONVILLE MAIN TAXI RANK, TURN RIGHT INTO ONYX DRIVE, TURN LEFT INTO ANNAN ROAD, TURN LEFT INTO STATION STREET, TURN LEFT INTO TARLTON, PROCEED INTO R500 PASS TRAFFIC DEPARTMENT, PASS DE PAN SETTLEMENT, TURN RIGHT INTO N14, TURN RIGHT AT THE T-JUNCTION INTO HEKPOORT/KRUGERSDORP ROAD, TURN LEFT TO REJOIN N14, TURN LEFT AT 4 WAY- STOP AT MULDERSDRIFT GARAGE, DROP OFF ONLY PROCEED AND TURN LEFT INTO CENTURION MAIN TAXI RANK, DROP OFF ONLY, PROCEED INTO R28 AND ENTER BOSMAN STREET TURN RIGHT INTO SOUTHPANSBERG STREET AND ENTER BLOED STREET MAIN TAXI RANK DROP OFF,

RETURN: TURN LEFT INTO SCHUBBAT STREET, PROCEED TO R28, PROCEED AND RETURN BACK THE SAME ROUTE

7.1.1.6. CARLETONVILLE MAIN TAXI RANK (Origin), Baragwanath Hospital Main Taxi Rank (old Potchefstroom Road) (Destination) - GPWRDMCUTA0312(10000M10008210049939)FROM CARLETONVILLE MAIN TAXI RANK, TURN RIGHT INTO ONYX DRIVE, PROCEED INTO AGATE STREET, TURN RIGHT INTO AGNEW ROAD, TURN LEFT INTO N12 TO JOHANNESBURG, TURN LEFT INTO R68, TURN RIGHT INTO OLD POTCH RD (SOWETO), PROCEED PASS MOROKA POLICE STATION INTO BARAGWANATH HOSPITAL MAIN TAXI RANK, DROP OFF AND LOAD

AND BACK SAME ROUTE.

7.1.1.7. CARLETONVILLE MAIN TAXI RANK (Origin), Leratong Hospital Main Taxi Rank (Destination) -GPWRDMCUTA0315(10000M1000CO10049941)FROM CARLETONVILLE MAIN TAXI RANK, TURN RIGHT INTO ONYX DRIVE. PROCEED INTO AGATE STREET. TURN RIGHT INTO AGNEW ROAD, TURN LEFT INTO N12 TO JOHANNESBURG, TURN LEFT INTO R28, PROCEED PASS RANDFONTEIN INTO MAIN REEF ROAD TO KRUGERSDORP, TURN LEFT INTO MONUMENT ROAD, PROCEED INTO KRUGER STREET, TURN LEFT INTO LUIPAARD MAIN TAXI RANK DROP OFF ONLY AND PROCEED LEFT INTO PRETORIA STREET, PROCEED INTO KRUGERSDORP MAIN TAXI RANK, DROP OFF ONLY, PROCEED AND TURN RIGHT INTO R558, PROCEED INTO ADCOCK ROAD, PROCEED INTO LERATONG HOSPITAL MAIN TAXI RANK DROP AND LOAD,

BACK THE SAME ROUTE

7.1.1.8. CARLETONVILLE MAIN TAXI RANK (Origin), WESTONARIA MAIN TAXI RANK (DAVIES STREET) (Destination) -GPWRDMCUTA0338(10000M1000VO10049942)FROM CARLETONVILLE MAIN TAXI RANK, TURN RIGHT INTO ONYX DRIVE, PROCEED INTO AGATE STREET. TURN RIGHT INTO AGNEW ROAD, TURN LEFT INTO N12, PROCEED AND TURN RIGHT INTO BLIGNAUT LAAN, PROCEED INTO VAN REEBECK STREET, TURN LEFT INTO DAVIE STREET, PROCEED AND ENTER THE WESTONARIA MAIN TAXI RANK,

RETURN THE SAME ROUTE

7.1.1.9. CARLETONVILLE MAIN TAXI RANK (Origin), COROBRICKOR MAIN TAXI RANK (Destination) -GPWRDMCUTA0328(10000M1001F000049944)FROM CARLETONVILLE MAIN TAXI RANK, TURN RIGHT INTO ONYX DRIVE, PROCEED INTO AGATE STREET. TURN RIGHT INTO AGNEW ROAD, TURN LEFT INTO N12, PROCEED TO CEMENTATION, DROP OFF ONLY, PROCEED AND TURN RIGHT INTO LEEUWPOORT DRIVE, PROCEED TO LEEUWPOORT SQUATERS CAMP, PROCEED TO LEEUWPOORT MAIN TAXI RANK, DROP-PICKUP, AND REJOIN LEEUWPOORT DR. TURN RIGHT INTO N12, TURN LEFT INTO COROBRICKOR MAIN TAXI RANK

AND BACK THE SAME ROUTE

7.1.1.1 CARLETONVILLE MAIN TAXI RANK (Origin), WELVERDIEND MAIN TAXI RANK (on 10th Avenue) (Destination) -GPWRDMCUTA0304(10000M10000100049945)FROM CARLETONVILLE MAIN TAXI RANK, TURN RIGHT INTO ONYX DRIVE, TURN LEFT INTO ANNAN ROAD, AND TURN LEFT INTO STATION STREET. PROCEED INTO OBERHOLZER MAIN TAXI RANK PICKUP ONLY, AND PROCEED PASS FRIENDLY SUPERMARKET, PROCEED INTO R501, PROCEED PASS WELVERDIEND POLICE STATION, OFFLOAD AND PICK UP, MAKE A U-TURN AT POLICE STATION AND REJOIN R501, TURN LEFT AND CROSS RAIL-LINE INTO 17TH AVENUE, TURN LEFT INTO 10TH AVENUE, TURN RIGHT INTO WELVERDIEND MAIN TAXI RANK AND

RETURN USING SAME ROUTE

7.1.1.1 CARLETONVILLE MAIN TAXI RANK (Origin), EAST DRIEFONTEIN MINE TAXI RANK (Driefontein) (Destination) -GPWRDMCUTA0321(10000M10000P00049946)FROM CARLETONVILLE MAIN TAXI RANK, TURN RIGHT INTO ONYX DRIVE, PROCEED INTO AGATE STREET, TURN RIGHT INTO AGNEW ROAD, TURN LEFT INTO N12, PROCEED TO CEMENTATION, DROP OFF, PROCEED AND TURN RIGHT INTO LEEUWPOORT DRIVE, TURN RIGHT INTO EAST DRIEFONTEIN MINE TAXI RANK AND

BACK THE SAME ROUTE.

- 7.1.1.1 CARLETONVILLE MAIN TAXI RANK (Origin), WESTDRIEFONTEIN MINE TAXI RANK (Westdriefontein) (Destination) -GPWRDMCUTA0322(10000M10000Q00049947)FROM CARLETONVILLE MAIN TAXI RANK, TURN RIGHT INTO ONYX DRIVE, PROCEED INTO AGATE STREET, TURN RIGHT INTO AGNEW ROAD, TURN LEFT INTO N12, TURN RIGHT INTO PRIVATE ROAD, DROP OFF AT MARRIED COUTERS, PROCEED TO NO. 4 MINE TAXI RANK, DROP OFF AND PICK UP, RETURN THE SAME ROUTE
- 7.1.1.1 CARLETONVILLE MAIN TAXI RANK (Origin), KHUTSONG EXTENSION 3 MAIN TAXI RANK (NXUMALO STREET) (Destination) - GPWRDMCUTA0331(10000M10000E00049948)FROM CARLTONVILLE MAIN TAXI RANK, LOAD, TURN RIGHT INTO ONYX DRIVE, TURN LEFT ANNAN ROAD,TURN LEFT INTO SOUTH STREET, TURN RIGHT INTO ADA STREET, PROCEED AND TURN LEFT INTO WELVERDIEND ROAD, TURN LEFT INTO KHUTSONG SOUTH MAIN TAXI RANK. DROP AND PICK UP, TURN RIGHT INTO SOMPANO STREET, PROCEED AND TURN LEFT INTO MOFOBE STREET, TURN LEFT INTO NXUMALO DRIVE, PROCEED AND TURN RIGHT INTO NZWANZWA DRIVE, TURN LEFT INTO NXUMALO DRIVE, PROCEED INTO KHUTSONG MAIN TAXI RANK ON NXUMALO STREET, DROP OFF AND LOAD,

RETURN THE SAME ROUTE

- 7.1.1.1 CARLETONVILLE MAIN TAXI RANK (Origin), Khutsong South Taxi Rank (Khutsong South) (Destination) -GPWRDMCUTA0303A(10000M10000800049949)FROM CARLTONVILLE MAIN TAXI RANK, LOAD, TURN RIGHT INTO ONYX DRIVE, TURN LEFT INTO ANNAN ROAD, PROCEED AND TURN LEFT INTO SOUTH STREET, TURN RIGHT INTO ADA STREET, PROCEED AND TURN RIGHT INTO OBERHOLZER MAIN TAXI RANK, LOAD AND PROCEED PASS TRAFFIC DEPARTMENT AND JOIN R500, TURN LEFT INTO WELVERDIEND ROAD AND PROCEED TO WATERSEDGE GARAGE, DROP OFF, PROCEED TO LIVING GOLD, DROP OFF AND LOAD, PROCEED AND TURN LEFT INTO KHUTSONG SOUTH MAIN TAXI RANK,DROP OFF AND LOAD ALTERNATE TO ROUTE GPWRDMCUTA0303
- 7.1.1.1 CARLETONVILLE MAIN TAXI RANK (Origin), MPONENG MINE TAXI RANK (Western Deep levels South) (Destination) -GPWRDMCUTA0324(10000M1001EZ00049950)FROM CARLTONVILLE MAIN TAXI RANK, TURN RIGHT INTO ONYX DRIVE, TURN RIGHT INTO ANNAN ROAD, PROCEED INTO R500, PROCEED TO WALMASERU SETTLEMENT, DROP OFF AND PICK UP, TURN RIGHT INTO PRIVATE ROAD AND PROCEED TO MPONENG MINE TAXI RANK AND

RETURN THE SAME ROUTE

- 7.1.1.1 CARLETONVILLE MAIN TAXI RANK (Origin), DEPAN FARMS AND BRANDVLEI FARMS (Destination) -GPWRDMCUTA0329(10000M1001F100049951)FROM CARLTONVILLE MAIN TAXI RANK, TURN RIGHT ONXY DRIVE, TURN RIGHT INTO ANNAN ROAD, PROCEED INTO STATION STREET, TURN LEFT INTO VAN ZYL STREET, LOAD, TURN LEFT INTO ADA ROAD, PROCEED INTO R500, PROCEED TO DEPAN FARMS, DROP OFF AND LOAD, PROCEED PASS FOURWAY STOP, TURN RIGHT INTO KRUGERSDORP ROAD, PROCEED TO BRANDTVLEI, DROP OFF AND PICK UP AT BRANDTVLEI GARAGE, MAKE A U-TURN AND RETURN BACK THE SAME ROUTE
- 7.1.1.1 CARLETONVILLE MAIN TAXI RANK (Origin), NEW INDUSTRIAL (HAWLAGE STREET TAXI RANK) (Destination) -GPWRDMCUTA0333(10000M1001EX00049952)FROM CARLTONVILLE MAIN TAXI RANK,TURN RIGHT INTO ONYX DRIVE, PROCEED INTO ARGATE STREET, TURN RIGHT INTO AGNEW ROAD, PROCEED ACROSS RAILWAY LINE, TURN LEFT INTO HAWLAGE STREET, PROCEED AND ENTER INTO INDUSTRIA AREA HAWLAGE STREET TAXI RANK,

RETURN THE SAME ROUTE

7.1.1.1 KHUTSONG EXTENSION 3 MAIN TAXI RANK (NXUMALO STREET) (Origin), WELVERDIEND MAIN TAXI RANK (on 10th Avenue) (Destination) - GPWRDMCUTA0336(10000E10000100049953)FROM KHUTSONG MAIN TAXI RANK ON

NXUMALO STREET, TURN LEFT INTO NZWANZWA DRIVE, PROCEED AND TURN RIGHT INTO SOMPANE DRIVE, PROCEED AND TURN RIGHT INTO WEVERDIEND ROAD, DROP OFF AND LOAD, PROCEED AND TURN LEFT INTO SEVENTEETH AVENUE, TURN RIGHT INTO TENTH AVENUE, PROCEED AND ENTER THE WELVERDIEND MAIN TAXI RANK ON 10TH AVENUE,

RETURN BACK THE SAME ROUTE

7.1.1.1 KHUTSONG EXTENSION 3 MAIN TAXI RANK (NXUMALO STREET) (Origin), Carletonville Taxi Rank (EXT 7& 9) (Destination) - GPWRDMCUTA0334(10000E1001EW00049954)FROM KHUTSONG MAIN TAXI RANK ON NXUMALO STREET, TURN LEFT INTO NZWANZWA DRIVE, PROCEED AND TURN RIGHT INTO SOMPANE DRIVE, TURN LEFT INTO WELVERDIEND ROAD, PROCEED AND TURN RIGHT INTO R500, PROCEED AND TURN LEFT AFTER THE BRIDGE INTO STATION STREET, PROCEED AND TURN LEFT INTO PAUL KRUGER STREET, TURN RIGHT INTO ONYX DRIVE, TURN RIGHT INTO CORRONATION STREET, TURN LEFT INTO BLOUBERG STREET, DROP OFF AND PICK UP ALL THE WAY

AND RETURN ALONG THE SAME ROUTE

7.1.1.2 KHUTSONG EXTENSION 3 MAIN TAXI RANK (NXUMALO STREET) (Origin), Carletonville Taxi Rank (EXT 7& 9) (Destination) - GPWRDMCUTA0335(10000E1001EW00049955)FROM KHUTSONG MAIN TAXI RANK ON NXUMALO STREET, TURN LEFT INTO NZWANZWA DRIVE, PROCEED AND TURN RIGHT INTO SOMPANE DRIVE, TURN LEFT INTO WELVERDIEND ROAD, PROCEED AND TURN RIGHT INTO R500, PROCEED AND TURN LEFT AFTER THE BRIDGE INTO STATION STREET, PROCEED AND TURN LEFT INTO PAUL KRUGER STREET, TURN RIGHT INTO ONYX DRIVE, TURN RIGHT INTO CORRONATION STREET, TURN LEFT INTO BLOUBERG STREET, DROP OFF, PICK UP ALL THE WAY ON RETURN DROP OFF AND PICK UP AT CHECKER'S STORE

AND RETURN ALONG THE SAME ROUTE

7.1.1.2 CARLETONVILLE MAIN TAXI RANK (Origin), HARMONY GOLD MINE TAXI RANK (Destination) -GPWRDMCUTA0337(10000M1001EY00049956)FROM THE CARLETONVILLE MAIN TAXI RANK, TURN LEFT INTO ONYX DRIVE. PROCEED TO CHECKERS, DROP OFF AND LOAD, PROCEED AND TURN RIGHT INTO N12 / R29, PROCEED AND TURN LEFT INTO HARMONEY DRIVE, PROCEED INTO HARMONY MINE NO.1 TAXI RANK, DROP OFF AND PICK UP, RETURN TO HARMONY DRIVE AND PROCEED TO HARMONY MINE NO. 3 TAXI RANK DROP AND PICK UP,

3) 13 PANYAPANYA STR, BEKKERSDAL

Gazette Number: WR30 (18 Apr 2012)

TRANSPORT SERVICES

5) 1 x 13 (Seating)

BEKKERSDAL, 1779 GREATER WESTONARIA

RETURN THE SAME ROUTE

1) AOGPGP0110106 2) CA NDAVA 5809125239086 4

4) not available New OL

6)

7.1.) Proposed List of Routes

7.1.1.) Minibus taxi-type service

- 7.1.1.1. WESTONARIA MAIN TAXI RANK (DAVIES STREET) (Origin), RANDFONTEIN STATION MAIN TAXI RANK (Destination) - GPWRDMGWTS0526(1001GT1001G110050407)FROM FORBES STREET TAXI RANK, LOAD, PROCEED INTO FORBES STREET, PROCEED INTO BOTHA STREET, PROCEED UP TO EDWARDS STREET, TURN RIGHT INTO R28, PROCEED TO PEZVALLEY ROAD, DROP OFF, PROCEED TO SEGAETSHO ROAD DROP OFF, PROCEED TO NGQONYELA STREET, DROP OFF, PROCEED TO FOUR-WAY STOP, DROP OFF, PROCEED TO MAIN REEF ROAD IN RANDFONTEIN, TURN LEFT INTO TWEEDE STREET, TURN RIGHT INTO VILLAGE STREET, DROP OFF, PROCEED TO SUTHERLAND STREET, TURN LEFT INTO RANDFONTEIN STATION TAXI RANK, DROP OFF AND LOAD AND RETURN THE SAME ROUTE.
- 7.1.1.2. BEKKERSDAL MAIN TAXI RANK KHOMO-EA-HLABA (Origin), LEEUDOORN MINE TAXI RANK (Destination) -GPWRDMGWTS0511(1001H51001GY00051613)FROM BEKKERSDAL MAIN TAXI RANK, LOAD, TURN RIGHT INTO KHOMO-EA-HLABA STREET, PROCEED TO R28 ROAD, TURN LEFT INTO R28, THEN TURN RIGHT INTO N12, LEADING TO POTCHEFSTROOM, THEN TURN LEFT INTO A PRIVATE ROAD, DROP OFF AND LOAD, PROCEED PASS GLENHARVIE, THEN TURN RIGHT INTO A PRIVATE ROAD LEADING TO LEEUDORN MINE TAXI RANK DROP OFF AND LOAD AND RETURN THE SAME ROUTE.
- 7.1.1.3. WESTONARIA MAIN TAXI RANK (DAVIES STREET) (Origin), CARLETONVILLE MAIN TAXI RANK (Destination) -GPWRDMGWTS0528(1000VO10000M10051617)FROM DAVIES STREET TAXI RANK, LOAD, PROCEED INTO ALLEN STREET, TURN RIGHT INTO BOTHA STREET, TURN LEFT INTO LIBANON GOLD MINE PRIVATE ROAD, THEN TURN RIGHT INTO N12 (JOHANNESBURG-POTCHEFSTROOM ROAD), THEN TURN RIGHT INTO R501, PROCEED PASS COROBRICK, DROP OFF, PROCEED TO EAST-DRIEFONTEIN ROAD, DROP OFF, PROCEED TO

WEST-DRIEFONTEIN ROAD, DROP OFF, PROCEED TO FOUR WAY STOP, TURN INTO AGNEW STREET, PROCEED OVER RAILWAY LINE INTO AGATE STREET, PROCEED PASS ANNAN ROAD, THEN TURN INTO ONYX AVENUE, THEN TURN LEFT INTO CARLETONVILLE TAXI RANK, DROP OFF AND LOAD. AND BACK SAME ROUTE.

- 7.1.1.4. WESTONARIA MAIN TAXI RANK (DAVIES STREET) (Origin), LIBANON MINE TAXI RANK (Destination) -GPWRDMGWTS0514(1000VO1001GZ00051614)FROM WESTONARIA DAVIES STREET TAXI RANK, LOAD, TURN LEFT INTO PRESIDENT STYN STREET, TURN RIGHT INTO BOTHA STREET WHICH JOINS BRIDGES STREET, THEN PROCEED STRAIGHT TO LIBANON MINE TAXI RANK. DROP OFF AND LOAD. AND RETURN THE SAME ROUTE
- 7.1.1.5. BEKKERSDAL MAIN TAXI RANK KHOMO-EA-HLABA (Origin), RANDFONTEIN STATION MAIN TAXI RANK (Destination) - GPWRDMGWTS0525(1000141001G110050398)FROM KHOMO-EA-HLABA STREET, LOAD, TURN RIGHT INTO R28 TO RANDFONTEIN, PROCEED TO PELZVALLEY ROAD, DROP OFF AND PICK UP ALONG THE ROAD, PROCEED TO SEGAETSHO ROAD, DROP OFF AND PICK UP, PROCEED TO NGQONYELA STREET, DROP OFF AND PICK UP, PROCEED TO FOUR WAY STOP, DROP OFF, PROCEED TO RANDFONTEIN MAIN REEF ROAD, TURN LEFT INTO TWEEDE STREET, AND TURN RIGHT INTO VILLAGE STREET, DROP OFF, PROCEED TO SUTHERLAND STREET, TURN LEFT AND ENTER RANDFONTEIN STATION MAIN TAXI RANK, DROP OFF AND LOAD AND RETURN SAME ROUTE.
- 7.1.1.6. WESTONARIA MAIN TAXI RANK (FORGES STREET) (Origin), RANDFONTEIN STATION MAIN TAXI RANK (Destination) - GPWRDMGWTS0501(1001GT1001G110050397)FROM WESTONARIA FORBES STREET MAIN TAXI RANK, LOAD, PROCEED INTO FORBES STREET, PROCEED INTO BOTHA STREET, PROCEED TO EDWARD STREET, PROCEED INTO R28, DROP-OFF AND LOAD NEXT TO SEGAETSHO ROAD, PROCEED TO NGQONYELA STREET, DROP -OFF AND PICK UP, PROCEED TO FOUR WAYS STOP, DROP OFF, PROCEED TO RANDFONTEIN MAIN REEF ROAD AND THEN TURN LEFT INTO TWEEDE STREET, TURN RIGHT INTO VILLAGE STREET, DROP OFF, PROCEED TO SUTHERLAND STREET, TURN RIGHT INTO RANDFONTEIN STATION MAIN TAXI RANK, DROP OFF AND LOAD. RETURN THE SAME ROUTE
- 7.1.1.7. WESTONARIA MAIN TAXI RANK (DAVIES STREET) (Origin), LEEUDOORN MINE TAXI RANK (Destination) -GPWRDMGWTS0512(1000VO1001GY00050399)FROM WESTONARIA DAVIES STREET MAIN RANK, LOAD, TURN LEFT INTO PRESIDENT STEIN STREET, PROCEED AND TURN RIGHT INTO VAN BIEBEEK STREET, TURN RIGHT INTO JAN BLIGNAUT ROAD, PROCEED AND JOIN N12 LEADING TO POTCEFSTROOM, THEN TURN LEFT INTO A PRIVATE ROAD, DROP OFF AND LOAD, PROCEED PASS GLENHARVIE, THEN TURN RIGHT INTO A PRIVATE ROAD LEADING TO LEEUDORN MINE TAXI RANK, DROP OFF AND LOAD AND RETURN THE SAME ROUTE
- 7.1.1.8. WESTONARIA MAIN TAXI RANK (DAVIES STREET) (Origin), POORTJIE MAIN TAXI RANK (Destination) -GPWRDMGWTS0515(1000VO1001H000050400)FROM WESTONARIA DAVIES STREET RANK, LOAD, PROCEED INTO PRESIDENT STREET, PROCEED INTO NEPTUNUS STREET, THEN TURN RIGHT INTO R28, PROCEED PASS FOUR WAY STOP, ALONG R28 DROP OFF, PROCEED TO ENGEN GARAGE DROP OFF AND PICK UP, PROCEED TO JACHFONTEIN, DROP OFF AND PICK UP, PROCEED AND TURN LEFT INTO A ROAD LEADING TO POORTJIE MAIN RANK, DROP OFF AND LOAD AND RETURN THE SAME ROUTE
- 7.1.1.9. WESTONARIA MAIN TAXI RANK (DAVIES STREET) (Origin), LENASIA & BARA STATION MAIN TAXI RANK (TRADE ROUTE MALL) (Destination) GPWRDMGWTS0522(1000VO1001H300050403)FROM WESTONARIA DAVIES STREET RANK, LOAD, PROCEED INTO PRESIDENT STREET, PROCEED INTO VAN RIEBEECK STREET, PROCEED INTO NEPUTUNUS STREET, TURN RIGHT INTO R28, THEN LEFT INTO N12, PROCEED TO ZUURBEKOM GARAGE, DROP OFF AND LOAD, PROCEED INTO R558, LEADING TO LENASIA, PROCEED OVER THE RAILWAY CROSSING, PROCEED TO TRADE ROUTE MALL MAIN RANK, DROP OFF BACK, RETURN BACK TO N12 LEADING TO JOHANNESBURG, THEN TURN LEFT INTO OLD POTCHEFSTROOM ROAD, PROCEED TO PROTEA GARDEN MALL, DROP OFF, PROCEED TO MOROKA POLICE STATION, DROP OFF ALONG THE ROAD, PROCEED TO PIMVILLE, DROP OFF ALONG THE ROAD, PROCEED TO BARAGWANATH TAXI RANK, DROP OFF AND LOAD.

AND RETURN THE SAME ROUTE

7.1.1.1 WESTONARIA MAIN TAXI RANK (DAVIES STREET) (Origin), ELISBURG MINE TAXI RANK (Destination) -GPWRDMGWTS0509(1000VO1001GW00050402)FROM WESTONARIA DAVIES STREET RANK, LOAD, PROCEED INTO PRESIDENT STREET, PROCEED INTO VAN RIEBEECK STREET, PROCEED INTO NEPTUNUS STREET, THEN TURN RIGHT INTO R28, PROCEED PASS FOUR WAY STOP, DROP OFF AND PICK UP ALONG R28, PROCEED INTO R28 ROAD LEADING TO VEREENIGING, THEN TURN RIGHT INTO A PRIVATE ROAD PASSING HILLSHAVEN, DROP OFF AND PICK UP, THEN PROCEED INTO D1520 ROAD, TURN LEFT INTO A PRIVATE ROAD LEADING TO ELISBURG MINE TAXI RANK. DROP OFF AND LOAD AND RETURN THE SAME ROUTE.

- 7.1.1.1 BEKKERSDAL MAIN TAXI RANK KHOMO-EA-HLABA (Origin), WESTERN AREAS MINE MAIN TAXI RANK (Destination) - GPWRDMGWTS0538(1000VO1001GV00050401)FROM BEKKERSDAL MAIN TAXI RANK, LOAD, TURN LEFT INTO KHOMO-EA-HLABA STREET, TURN LEFT INTO R28, PROCEED PAST SIMUNYE SETTLEMENT, TURN LEFT INTO N12, THEN TURN RIGHT INTO PRIVATE ROAD LEADING TO WESTERN AREAS MINE TAXI RANK, DROP OFF AND LOAD AND RETURN THE SAME ROUTE
- 7.1.1.1 WESTONARIA MAIN TAXI RANK (DAVIES STREET) (Origin), KLOOF MINE TAXI RANK (Destination) -GPWRDMGWTS0510(1000VO1001GX00050404)FROM WESTONARIA DAVIES STREET TAXI RANK, LOAD, TURN LEFT INTO PRESIDENT STYN STREET, TURN RIGHT INTO VAN RIEBEECK STREET, TURN RIGHT INTO JAN BLIGNAUT STREET, THEN TURN RIGHT INTO N12 LEADING TO POTCHEFSTROOM, THEN TURN LEFT INTO A PRIVATE ROAD, DROP OFF AND PICK UP, TURN LEFT INTO BURNSKLOOF DRIVE, DROP OFF NEXT TO TOTAL GARAGE, PROCEED AND TURN LEFT INTO WATERKLOOF STREET, PROCEED PASS FOURWAY STOP, TURN RIGHT INTO BLOMSKLOOF DRIVE, PROCEED AND DROP OFF AND PICK UP AT SPAR, PROCEED AND TURN RIGHT INTO DE VILLIERSKLOOF STREET, DROP OFF, PROCEED AND TURN LEFT INTO PROTEA AVENUE, DROP OFF, TURN BACK AT PINE STREET AND RETURN ALONG PROTEA AVENUE, TURN LEFT INTO GLENHARVIE ROAD, PROCEED PASS KLOOF MINE MAIN OFFICES, PROCEED AND TURN LEFT NEXT TO THE KLOOF OLD POST OFFICES, PROCEED AND TURN RIGHT INTO THE MINE MAIN GATE, PROCEED INTO THE MINE TAXI RANK, DROP OFF AND LOAD.RETURN THE SAME ROUTE
- 7.1.1.1 WESTONARIA MAIN TAXI RANK (DAVIES STREET) (Origin), VENTERSPOST AND TOWNSHIP PICK UP POINT NEXT TO POST OFFICE (Destination) - GPWRDMGWTS0520(1001GU1001H100050406)FROM WESTONARIA FORBES RANK, LOAD, TURN LEFT INTO FORBES STREET, THEN LEFT INTO CONDRINGTON STREET, THEN RIGHT OVER THE RAILWAY CROSSING, PROCEED AND TURN LEFT INTO VANDERBIJL STREET, PROCEED STRAIGHT TO VENTERPOST MINE, DROP OFF AND LOAD, THEN PROCEED TO VENTERPOST TOWNSHIP, DROP OFF AND LOAD. AND RETURN THE SAME ROUTE.
- 7.1.1.1 WESTONARIA MAIN TAXI RANK (EDWARD STREET) (Origin), COOKE 3 MINE TAXI RANK (Destination) -GPWRDMGWTS0527(1001GU1001HB10050405)FROM WESTONARIA EDWARD STREET MAIN TAXI RANK, LOAD, TURN RIGHT FORBES STREET, PROCEED AND TURN LEFT INTO VAN REEBIEK STREET, TURN LEFT INTO NEPTUNUS STREET, TURN RIGHT INTO R28, TURN LEFT INTO N12, PROCEED PASS SIMUNYE EXT 4, TURN LEFT INTO COOK SECTION PRIVATE RD, PROCEED ACROSS RAILWAY LINE, PROCEED AND ENTER COOK 3 MINE TAXI RANK, DROP OFF AND LOAD. RETURN THE SAME ROUTE
- 7.1.1.1 BEKKERSDAL MAIN TAXI RANK KHOMO-EA-HLABA (Origin), KLOOF MINE TAXI RANK (Destination) -GPWRDMGWTS0519(1001H51001GX00050378)FROM BEKKERSDAL MAIN RANK INTO KHOMO-EA-HLABA STREET, LOAD, TURN LEFT INTO R28, PROCEED PAST SIMUNYE SETTLEMENT INTO FOURWAY STOP, THEN TURN RIGHT INTO N12, PROCEED TILL PROTEA, DROP OFF AND LOAD ALONG THE ROAD, PROCEED TILL LIBANON PRIVATE ROAD, DROP OFF AND PICK UP ALONG THE ROAD, PROCEED AND TURN LEFT INTO GLENHARVIE PRIVATE ROAD, PROCEED AND TURN LEFT INTO BARNSKLOOF DRIVE, DROP OFF AND PICK UP NEXT TO TOTAL GARAGE, PROCEED AND DROP OFF ALONG THE ROAD TILL STOP SIGN, THEN TURN LEFT INTO WATERSKLOOF STREET, PROCEED PASSING FOUR-WAY STOP, TURN RIGHT INTO BLOMSKLOOF STREET, DROP OFF AND PICK UP AT SPAR, PROCEED AND TURN RIGHT INTO DEVILLIERS KLOOF STREET, DROP OFF AND PICK UP TILL T-JUNCTION, TURN LEFT INTO PROTEA STREET, PROCEED AND DROP OFF/PICK UP TILL PINE STREET AND RETURN THE SAME ROUTE, TURN LEFT INTO GLENHARVIE/KLOOF PRIVATE ROAD, PROCEED PASS KLOOF MINE OFFICES, DROP OFF AND PICK UP ALONG THE ROAD, PROCEED TO THREE WAY STOP AND TURN LEFT INTO KLOOF MINE TAXI RANK, DROP OFF AND LOAD AND BACK THE SAME ROUTE.
- 7.1.1.1 BEKKERSDAL MAIN TAXI RANK KHOMO-EA-HLABA (Origin), POORTJIE MAIN TAXI RANK (Destination) -GWRDMGWTS0539(1001H51001H000050377)FROM BEKKERSDAL KHOMO-EA-HLABA TAXI RANK, LOAD, TURN LEFT INTO KHOMO-EA-HLABA STREET, PROCEED AND TURN LEFT INTO R28, PROCEED PASS FOURWAY STOP (JHB-POTCH), PROCEED ON R28 AND ENTER POORTJIE MAIN TAXI RANK, DROP OFF AND LOAD AND BACK USING SAME ROUTE TO BEKKERSDAL VIA WESTONARIA
- 7.1.1.1 BEKKERSDAL MAIN TAXI RANK KHOMO-EA-HLABA (Origin), LIBANON MINE TAXI RANK (Destination) -GPWRDMGWTS0513(1001H51001GZ00050376)FROM BEKEKRSDAL MAIN RANK, LOAD, TURN LEFT INTO KHOMO-EA-HLABA STREET, PROCEED TO R28 ROAD, TURN LEFT INTO R28, TURN RIGHT INTO VANDERBIJL STREET, TURN LEFT AND PROCEED OVER THE RAIL-WAY CROSSING, THEN TURN RIGHT AND LEFT THEN PROCEED STRAIGHT AND TURN RIGHT INTO BRIDGES STREET, PROCEED STRAIGHT TO LIBANON MINE TAXI RANK, DROP OFF AND LOAD

RETURN USING SAME ROUTE BACK TO BEKKERSDAL

- 7.1.1.1 BEKKERSDAL MAIN TAXI RANK KHOMO-EA-HLABA (Origin), ELISBURG MINE TAXI RANK (Destination) -GPWRDMGWTS0518(1000141001GW00050379)FROM BEKKERSDAL MAIN RANK INTO KHOMO-EA-HLABA STREET, LOAD; PROCEED TO R28 ROAD, TURN LEFT INTO R28, THEN PROCEED STRAIGHT AND CROSS THE FOUR WAY STOP, DROP OFF AND PICK UP, THEN TURN RIGHT INTO A ROAD WHICH PASSES HILLSHAVEN, THEN TURN LEFT INTO A ROAD LEADING TOWARD THE MINE AND TURN LEFT INTO A PRIVATE MINE ROAD LEADING TO ELISBURG MINE RANK AND RETURN THE SAME ROUTE
- 7.1.1.1 BEKKERSDAL MAIN TAXI RANK KHOMO-EA-HLABA (Origin), POORTJIE MAIN TAXI RANK (Destination) -GPWRDMGWTS0516(1000141001H000050380)FROM BEKKERSDAL MAIN RANK KHOMO-EA-HLABA STREET, LOAD, TURN LEFT INTO R28, PROCEED PAST SIMUNYE SETTLEMENT, PROCEED PASS FOUR WAY STOP, PROCEED ALONG R28 TO ENGEN GARAGE, DROP OFF AND PICK UP, THEN PROCEED STRAIGHT ALONG A ROAD LEADING TO VEREENIGING THEN TURN LEFT INTO A ROAD LEADING TO POORTJIE TAXI RANK, DROP OFF AND LOAD AND RETURN THE SAME ROUTE.
- 7.1.1.2 WESTONARIA MAIN TAXI RANK (DAVIES STREET) (Origin), WESTERN AREAS MINE MAIN TAXI RANK (Destination) - GPWRDMGWTS0508(1000141001GV00050381)FROM WESTONARIA DAVIES STREET RANK, LOAD, PROCEED INTO PRESIDENT STREET, PROCEED INTO VAN RIEBECK STREET, PROCEED INTO NEPTUNUS STREET, THEN TURN RIGHT INTO R28, PROCEED AND TURN LEFT INTO N12, THEN TURN RIGHT INTO A PRIVATE ROAD LEADING STRAIGHT TO WESTERN AREAS MINE TAXI RANK, DROP OFF AND LOAD AND RETURN THE SAME ROUTE.
- 7.1.1.2 BEKKERSDAL MAIN TAXI RANK KHOMO-EA-HLABA (Origin), LIBANON MINE TAXI RANK (Destination) -GPWRDMGWTS0534(1000141001GZ00050383)FROM BEKEKRSDAL MAIN RANK, LOAD, TURN LEFT INTO KHOMO-EA-HLABA STREET, PROCEED AND TURN LEFT INTO R28, TURN RIGHT INTO VANDERBIJL STREET, TURN LEFT AND PROCEED OVER RAILWAY LINE, TURN RIGHT INTO BRIDGES STREET, THEN PROCEED STRAIGHT TO LIBANON MINE TAXI RANK, DROP OFF AND LOAD RETURN USING SAME ROUTE BACK TO BEKKERSDAL
- 7.1.1.2 BEKKERSDAL MAIN TAXI RANK KHOMO-EA-HLABA (Origin), LEEUDOORN MINE TAXI RANK (Destination) -GPWRDMGWTS0533(1000141001GY00050382)FROM BEKKERSDAL MAIN RANK, LOAD, TURN LEFT INTO KHOMO-EA-HLABA STREET, PROCEED AND TURN LEFT INTO R28, THEN TURN RIGHT INTO N12, TURN LEFT INTO PRIVATE ROAD PASSING GLENHARVIE, THEN TURN RIGHT INTO LEEUDORN MINE TAXI RANK, DROP OFF AND LOAD. AND RETURN SAME ROUTE
- 7.1.1.2 BEKKERSDAL MAIN TAXI RANK KHOMO-EA-HLABA (Origin), KLOOF MINE TAXI RANK (Destination) -GWRDMGWTS0536(1000141001GX00050384)FROM BEKKERSDAL MAIN RANK, LOAD, TURN LEFT INTO KHOMO-EA-HLABA STREET, PROCEED AND TURN LEFT INTO R28, TURN RIGHT INTO N12, THEN TURN LEFT INTO ROAD PASSING GLENHARVIE, THEN TURN LEFT INTO PRIVATE ROAD LEADING STRAIGHT TO KLOOF MINE TAXI RANK, DROP OFF AND LOAD AND RETURN BACK SAME ROUTE
- 7.1.1.2 BEKKERSDAL MAIN TAXI RANK KHOMO-EA-HLABA (Origin), CARLETONVILLE MAIN TAXI RANK (Destination) -GPWRDMGWTS0535(10001410000M10050385)FROM BEKKERSDAL MAIN RANK, LOAD, TURN LEFT INTO KHOMO-EA-HLABA STREET, PROCEED AND TURN LEFT INTO R28, PROCEED TILL FOUR-WAY STOP (JHB-POTCH), TURN RIGHT INTO N12 WEST, PROCEED AND TURN RIGHT INTO R501, PROCEED UNTIL FOUR-WAY STOP, TURN RIGHT INTO ADNEW STREET, PROCEED OVER RAILWAY LINE INTO AGATE STREET, PROCEED ACROSS ANNAN ROAD, PROCEED INTO ONXY AVENUE, THEN TURN LEFT INTO CARLETONVILLE TAXI RANK, DROP OFF AND LOAD AND BACK THE SAME ROUTE
- 7.1.1.2 BEKKERSDAL MAIN TAXI RANK KHOMO-EA-HLABA (Origin), ELISBURG MINE TAXI RANK (Destination) -GPWRDMGWTS0537(1000141001GW00050386)FROM BEKKERSDAL MAIN RANK, LOAD, TURN LEFT INTO KHOMO-EA-HLABA STREET, PROCEED AND TURN LEFT INTO R28,TURN RIGHT INTO N12, PROCEED STRAIGHT UNTIL TURNING RIGHT INTO ROAD PASSING HILLSHAVEN, TURN LEFT INTO ROAD LEADING TO ELISBURG MINE TAXI RANK, DROP OFF AND LOAD AND RETURN BACK TO BEKKERSDAL PASS WESTONARIA
- 7.1.1.2 BEKKERSDAL MAIN TAXI RANK KHOMO-EA-HLABA (Origin), VENTERSPOST AND TOWNSHIP PICK UP POINT NEXT TO POST OFFICE (Destination) - GPWRDMGWTS0532(1000141001H100050387)FROM BEKKERSDAL MAIN RANK, LOAD, TURN LEFT INTO KHOMO-EA-HLABA STREET, PROCEED STRAIGHT AND PASS THE R28, TURN RIGHT INTO A ROAD LEADING TO VENTERSPOST, PROCEED AND DROP OFF AT STOP SIGN, TURN RIGHT 91

INTO VENTERSPOST PRIVATE ROAD, PROCEED AND ENTER VENTERSPOST TOWNSHIP TEMPORARY TAXI RANK NEXT TO POST OFFICE, DROP OFF AND LOAD. RETURN BACK THE SAME ROUTE

- 7.1.1.2 BEKKERSDAL MAIN TAXI RANK KHOMO-EA-HLABA (Origin), LENASIA & BARA MAIN TAXI RANK (STATRADE ROUTE MALL) (Destination) - GPWRDMGWTS0521(1000141001H200050390)FROM BEKKERSDAL MAIN RANK, RIGHT INTO KHOMO-EA-HLABA STREET, LOAD, THEN TURN LEFT INTO R28, THEN TURN LEFT INTO N12 LEADING TO JOHANNESBURG, THEN TURN RIGHT INTO R558 LEADING TO LENASIA, THEN TURN LEFT AND PROCEED OVER THE RAILWAY CROSSING, PROCEED TO MAIN RANK TRADE ROUTE MALL, DROP OFF, THEN BACK TO N12 LEADING TO JOHANNESBURG, THEN TURN LEFT INTO OLD POTCHEFSTROOM ROAD, STRAIGHT, PASS PROTEA GARDENS MALL, DROP OFF, PROCEED TO MOROKA POLICE STATION, DROP OFF ALONG THE ROAD, PROCEED TO PIMVILLE, DROP OFF, PROCEED TO BARAGWANATH TAXI RANK, DROP OFF AND LOAD AND RETURN THE SAME ROUTE.
- 7.1.1.2 BEKKERSDAL MAIN TAXI RANK KHOMO-EA-HLABA (Origin), LERATON HOSPITAL TAXI RANK (Destination) -GPWRDMGWTS0531(1000141001H910050388)FROM BEKKERSDAL MAIN RANK, LOAD, TURN LEFT INTO KHOMO-EA-HLABA STREET, TURN LEFT INTO PANYA-PANYA STREET, PROCEED TO THE NORTH WEST EXIT, TURN RIGHT INTO THE ROAD BETWEEN R28 & R558, THEN STRAIGHT AND TURN LEFT INTO R559. THEN STRAIGHT AND PASS A FOURWAY STOP, AND LEFT INTO LERATONG HOSPITAL MAIN TAXI RANK, DROP OFF AND LOAD. AND RETURN SAME ROUTE
- 7.1.1.2 BEKKERSDAL MAIN TAXI RANK KHOMO-EA-HLABA (Origin), COOKE 1, 2,3 & DOORNKOP MINE TAXI RANK (Destination) - GPWRDMGWTS0530(1000141001HA10050389)FROM BEKKERSDAL MAIN RANK, LOAD, TURN LEFT INTO KHOMO-EA-HLABA STREET, TURN LEFT INTO PANYA-PANYA STREET, THEN PROCEED TOWARDS THE NORTH-WEST, EXIT INTO THE ROAD BETWEEN R28 & R559, THEN TURN RIGHT INTO COOKE 2 MINE RANK, DROP OFF AND LOAD, PROCEED TO COOKE 3 MINE RANK, DROP OFF AND LOAD, PROCEED TO COOKE 1 MINE RANK, DROP OFF AND LOAD, RETURN BACK TO R559, PROCEED AND TURN LEFT INTO R558, PROCEED AND RETURN THE SAME ROUTE TO BEKKERSDAL
- 7.1.1.3 BEKKERSDAL MAIN TAXI RANK KHOMO-EA-HLABA (Origin), WESTONARIA MAIN TAXI RANK (EDWARD STREET) (Destination) - GPWRDMGWTS0505(1000141001GU00050392)FROM BEKKERSDAL MAIN TAXI RANK, LOAD, TURN RIGHT INTO KHOMO-EA-HLABA STREET, PROCEED AND TURN LEFT INTO R28, PROCEED AND TURN RIGHT INTO VAN DER BEIJL STREET. DROP OFF AND PICK UP, PROCEED TO GRINAKER, DROP OFF AND PICK UP, THEN TURN LEFT TO RAILWAY CROSSING, THEN TURN RIGHT INTO INDUSTRIAL AREA INTO DARFCALL STREET, PROCEED AND TURN LEFT INTO EDWARD AVENUE, PROCEED AND TURN RIGHT INTO THE WESTONARIA EDWARD STREET TAXI RANK. DROP OFF AND LOAD.

RETURN THE SAM EROUTE

ALTERNATIVELY: FROM R28, DROP OFF AT REAKAGA ROAD, PROCEED AND TURN BACK INTO EDWARD STREET, PROCEED ON EDWARD AND DROP OFF ALONG THE ROAD, PROCEED UNTIL YOU EBTER THE WESTONARION EDWARD STREET TAXI RANK

RETURN: TURN RIGHT INTO FORBES STREET, TURN LEFT INTO BOTHA STREET, TURN RIGHT INTO EDWARD STREET, AND PROCEED THROUGH THE SAME ROUTE TO BEKKERSDAL MAIN TAXI RANK.

- 7.1.1.3 BEKKERSDAL MAIN TAXI RANK KHOMO-EA-HLABA (Origin), WESTERN AREAS MINE MAIN TAXI RANK (Destination) - GPWRDMGWTS0517(1000141001GV00050391)FROM BEKKERSDAL MAIN RANK KHOMO-EA-HLABA STREET, LOAD, TURN LEFT INTO R28 PROCEED, PROCEED PAST SIMUNYE SETTLEMENT, PROCEED TO FOUR WAY STOP, DROP OFF AND LOAD THEN TURN LEFT INTO N12, THEN TURN RIGHT INTO A PRIVATE ROAD LEADING STRAIGHT TO WESTERN AREAS MINE TAXI RANK, DROP OFF AND LOAD AND RETURN THE SAME ROUTE
- 7.1.1.3 BEKKERSDAL MAIN TAXI RANK KHOMO-EA-HLABA (Origin), CARLETONVILLE MAIN TAXI RANK (Destination) -GPWRDMGWTS0529(10001410000M10050393)FROM BEKKERSDAL TAXI RANK ON KHOMO-EA-HLABA STREET, LOAD, TURN LEFT INTO R28, PROCEED PAST SIMUNYE SETTLEMENT UNTIL FOURWAY STOP (JOHANNESBURG-POTCHEFSTROOM). TURN RIGHT INTO N12 WEST, PROCEED AND TURN RIGHT INTO R501, PROCEED TO COROBRICK, DROP OFF, PROCEED TO EAST-DRIEFONTEIN ROAD, DROP OFF, PROCEED TO WEST-DRIEFONTEIN ROAD, DROP OFF, PROCEED TO FOURWAY STOP, TURN RIGHT INTO AGNEW ROAD, PROCEED OVER RAILWAY LINE INTO AGATE STREET, PROCEED PASS ANNAN ROAD, THEN TURN INTO ONXY AVENUE, AND THEN TURN LEFT INTO CARLETONVILLE TAXI RANK, DROP OFF AND LOAD AND BACK THE SAME ROUTE
- 7.1.1.3 BEKKERSDAL MAIN TAXI RANK KHOMO-EA-HLABA (Origin), JOHANNESBURG WANDERES MAIN RANK

(Destination) - GPWRDMGWTS0524(1000141001H600050394)FROM BEKKERSDAL TAXI RANK, LOAD, PROCEED INTO KHOMO-EA-HLABA STREET, PROCEED PASS BEKKERSDAL WEST CLINIC UNTIL STOP SIGN, TURN RIGHT INTO R28. AT THE FOUR-WAY STOP, TURN LEFT INTO N12, PROCEED PASS ZUURBEKOM GARAGE, DROP OFF AND PICK UP, PROCEED TO LENZ N12 ROBOT, DROP OFF ALONG THE ROAD, PROCEED PASS THE SOWETO TURN-OFF, PROCEED ON N12, TURN LEFT INTO M2 EAST AND THEN TURN INTO RISSIK STREET. TURN RIGHT INTO BREE STREET AND THEN TURN LEFT INTO WANDERERS STREET, PROCEED AND ENTER WANDERES TAXI RANK. DROP OFF AND LOAD AND BACK THE SAME ROUTE.

7.1.1.3 BEKKERSDAL MAIN TAXI RANK KHOMO-EA-HLABA (Origin), MACHAENENG TAXI RANK (Destination) -GPWRDMGWTS0547(1000141001H800050395)FROM BEKKERSDAL TAXI RANK, LOAD, TURN LEFT INTO KHOMO-EA-HLABA STREET, PROCEED AND TURN LEFT INTO R28 TO VEREENIGING, PROCEED AND PASS THE JHB-POTCH FOUR-WAY STOP. PROCEED ON R28 AND TURN LEFT INTO GOLDEN HIGHWAY, AND TURN RIGHT INTO EVATON. COLLECT HAWKERS FROM THE FOLLOWING ADDRESS – 293 AVENDAL RD, 276 BATES ROAD, 293 WEST ROAD, 380 AVONDAL ROAD, 277 AVONDAL RD BACK THE SAME ROUTE

1) AOGPGP0110106 2) JF TEIXEIRA DIAS 6612145085086 7	3) 710 KGOMOYAHLABA STREET, BEKKERSDAL, WESTONARIA, 1779 GREATER WESTONARIA TRANSPORT SERVICES
4) not available New OL	5) 1 x 13 (Seating)
6)	Gazette Number: WR30 (18 Apr 2012)

- 7.1.) Proposed List of Routes
- 7.1.1.) Minibus taxi-type service
- 7.1.1.1. BEKKERSDAL MAIN TAXI RANK KHOMO-EA-HLABA (Origin), JOHANNESBURG WANDERES MAIN RANK (Destination) - GPWRDMGWTS0524(1000141001H600050394)FROM BEKKERSDAL TAXI RANK, LOAD, PROCEED INTO KHOMO-EA-HLABA STREET, PROCEED PASS BEKKERSDAL WEST CLINIC UNTIL STOP SIGN, TURN RIGHT INTO R28. AT THE FOUR-WAY STOP, TURN LEFT INTO N12, PROCEED PASS ZUURBEKOM GARAGE, DROP OFF AND PICK UP, PROCEED TO LENZ N12 ROBOT, DROP OFF ALONG THE ROAD, PROCEED PASS THE SOWETO TURN-OFF, PROCEED ON N12, TURN LEFT INTO M2 EAST AND THEN TURN INTO RISSIK STREET. TURN RIGHT INTO BREE STREET AND THEN TURN LEFT INTO WANDERERS STREET, PROCEED AND ENTER WANDERES TAXI RANK. DROP OFF AND LOAD AND BACK THE SAME ROUTE.
- 7.1.1.2. BEKKERSDAL MAIN TAXI RANK KHOMO-EA-HLABA (Origin), MACHAENENG TAXI RANK (Destination) -GPWRDMGWTS0547(1000141001H800050395)FROM BEKKERSDAL TAXI RANK, LOAD, TURN LEFT INTO KHOMO-EA-HLABA STREET, PROCEED AND TURN LEFT INTO R28 TO VEREENIGING, PROCEED AND PASS THE JHB-POTCH FOUR-WAY STOP. PROCEED ON R28 AND TURN LEFT INTO GOLDEN HIGHWAY, AND TURN RIGHT INTO EVATON. COLLECT HAWKERS FROM THE FOLLOWING ADDRESS – 293 AVENDAL RD, 276 BATES ROAD, 293 WEST ROAD, 380 AVONDAL ROAD, 277 AVONDAL RD BACK THE SAME ROUTE
- 7.1.1.3. BEKKERSDAL MAIN TAXI RANK KHOMO-EA-HLABA (Origin), LENASIA & BARA MAIN TAXI RANK (STATRADE ROUTE MALL) (Destination) - GPWRDMGWTS0521(1000141001H200050390)FROM BEKKERSDAL MAIN RANK, RIGHT INTO KHOMO-EA-HLABA STREET, LOAD, THEN TURN LEFT INTO R28, THEN TURN LEFT INTO N12 LEADING TO JOHANNESBURG, THEN TURN RIGHT INTO R558 LEADING TO LENASIA, THEN TURN LEFT AND PROCEED OVER THE RAILWAY CROSSING, PROCEED TO MAIN RANK TRADE ROUTE MALL, DROP OFF, THEN BACK TO N12 LEADING TO JOHANNESBURG, THEN TURN LEFT INTO OLD POTCHEFSTROOM ROAD, STRAIGHT, PASS PROTEA GARDENS MALL, DROP OFF, PROCEED TO MOROKA POLICE STATION, DROP OFF ALONG THE ROAD, PROCEED TO PIMVILLE, DROP OFF, PROCEED TO BARAGWANATH TAXI RANK, DROP OFF AND LOAD AND RETURN THE SAME ROUTE.
- 7.1.1.4. BEKKERSDAL MAIN TAXI RANK KHOMO-EA-HLABA (Origin), WESTERN AREAS MINE MAIN TAXI RANK (Destination) - GPWRDMGWTS0517(1000141001GV00050391)FROM BEKKERSDAL MAIN RANK KHOMO-EA-HLABA STREET, LOAD, TURN LEFT INTO R28 PROCEED, PROCEED PAST SIMUNYE SETTLEMENT, PROCEED TO FOUR WAY STOP, DROP OFF AND LOAD THEN TURN LEFT INTO N12, THEN TURN RIGHT INTO A PRIVATE ROAD LEADING STRAIGHT TO WESTERN AREAS MINE TAXI RANK, DROP OFF AND LOAD AND RETURN THE SAME ROUTE
- 7.1.1.5. BEKKERSDAL MAIN TAXI RANK KHOMO-EA-HLABA (Origin), WESTONARIA MAIN TAXI RANK (EDWARD STREET) (Destination) - GPWRDMGWTS0505(1000141001GU00050392)FROM BEKKERSDAL MAIN TAXI RANK, LOAD, TURN RIGHT INTO KHOMO-EA-HLABA STREET, PROCEED AND TURN LEFT INTO R28, PROCEED AND TURN RIGHT INTO VAN DER BEIJL STREET. DROP OFF AND PICK UP, PROCEED TO GRINAKER, DROP OFF AND PICK UP, THEN TURN LEFT TO RAILWAY CROSSING, THEN TURN RIGHT INTO INDUSTRIAL AREA INTO DARFCALL

STREET, PROCEED AND TURN LEFT INTO EDWARD AVENUE, PROCEED AND TURN RIGHT INTO THE WESTONARIA EDWARD STREET TAXI RANK. DROP OFF AND LOAD.

RETURN THE SAM EROUTE

ALTERNATIVELY: FROM R28, DROP OFF AT REAKAGA ROAD, PROCEED AND TURN BACK INTO EDWARD STREET, PROCEED ON EDWARD AND DROP OFF ALONG THE ROAD, PROCEED UNTIL YOU EBTER THE WESTONARION EDWARD STREET TAXI RANK

RETURN: TURN RIGHT INTO FORBES STREET, TURN LEFT INTO BOTHA STREET, TURN RIGHT INTO EDWARD STREET, AND PROCEED THROUGH THE SAME ROUTE TO BEKKERSDAL MAIN TAXI RANK.

- 7.1.1.6. BEKKERSDAL MAIN TAXI RANK KHOMO-EA-HLABA (Origin), CARLETONVILLE MAIN TAXI RANK (Destination) -GPWRDMGWTS0529(10001410000M10050393)FROM BEKKERSDAL TAXI RANK ON KHOMO-EA-HLABA STREET, LOAD, TURN LEFT INTO R28, PROCEED PAST SIMUNYE SETTLEMENT UNTIL FOURWAY STOP (JOHANNESBURG-POTCHEFSTROOM). TURN RIGHT INTO N12 WEST, PROCEED AND TURN RIGHT INTO R501, PROCEED TO COROBRICK, DROP OFF, PROCEED TO EAST-DRIEFONTEIN ROAD, DROP OFF, PROCEED TO WEST-DRIEFONTEIN ROAD, DROP OFF, PROCEED TO FOURWAY STOP, TURN RIGHT INTO AGNEW ROAD, PROCEED OVER RAILWAY LINE INTO AGATE STREET, PROCEED PASS ANNAN ROAD, THEN TURN INTO ONXY AVENUE, AND THEN TURN LEFT INTO CARLETONVILLE TAXI RANK, DROP OFF AND LOAD AND BACK THE SAME ROUTE
- 7.1.1.7. BEKKERSDAL MAIN TAXI RANK KHOMO-EA-HLABA (Origin), COOKE 1, 2,3 & DOORNKOP MINE TAXI RANK (Destination) - GPWRDMGWTS0530(1000141001HA10050389)FROM BEKKERSDAL MAIN RANK, LOAD, TURN LEFT INTO KHOMO-EA-HLABA STREET, TURN LEFT INTO PANYA-PANYA STREET, THEN PROCEED TOWARDS THE NORTH-WEST, EXIT INTO THE ROAD BETWEEN R28 & R559, THEN TURN RIGHT INTO COOKE 2 MINE RANK, DROP OFF AND LOAD, PROCEED TO COOKE 3 MINE RANK, DROP OFF AND LOAD,PROCEED TO COOKE 1 MINE RANK, DROP OFF AND LOAD,RETURN BACK TO R559, PROCEED AND TURN LEFT INTO R558, PROCEED AND RETURN THE SAME ROUTE TO BEKKERSDAL
- 7.1.1.8. BEKKERSDAL MAIN TAXI RANK KHOMO-EA-HLABA (Origin), LERATON HOSPITAL TAXI RANK (Destination) -GPWRDMGWTS0531(1000141001H910050388)FROM BEKKERSDAL MAIN RANK, LOAD, TURN LEFT INTO KHOMO-EA-HLABA STREET, TURN LEFT INTO PANYA-PANYA STREET, PROCEED TO THE NORTH WEST EXIT, TURN RIGHT INTO THE ROAD BETWEEN R28 & R558, THEN STRAIGHT AND TURN LEFT INTO R559. THEN STRAIGHT AND PASS A FOURWAY STOP, AND LEFT INTO LERATONG HOSPITAL MAIN TAXI RANK, DROP OFF AND LOAD. AND RETURN SAME ROUTE

7.1.1.9. BEKKERSDAL MAIN TAXI RANK KHOMO-EA-HLABA (Origin), ELISBURG MINE TAXI RANK (Destination) -GPWRDMGWTS0537(1000141001GW00050386)FROM BEKKERSDAL MAIN RANK, LOAD, TURN LEFT INTO KHOMO-EA-HLABA STREET, PROCEED AND TURN LEFT INTO R28,TURN RIGHT INTO N12, PROCEED STRAIGHT UNTIL TURNING RIGHT INTO ROAD PASSING HILLSHAVEN, TURN LEFT INTO ROAD LEADING TO ELISBURG

7.1.1.1 BEKKERSDAL MAIN TAXI RANK KHOMO-EA-HLABA (Origin), VENTERSPOST AND TOWNSHIP PICK UP POINT NEXT TO POST OFFICE (Destination) - GPWRDMGWTS0532(1000141001H100050387)FROM BEKKERSDAL MAIN RANK, LOAD, TURN LEFT INTO KHOMO-EA-HLABA STREET, PROCEED STRAIGHT AND PASS THE R28, TURN RIGHT INTO A ROAD LEADING TO VENTERSPOST, PROCEED AND DROP OFF AT STOP SIGN, TURN RIGHT INTO VENTERSPOST PRIVATE ROAD, PROCEED AND ENTER VENTERSPOST TOWNSHIP TEMPORARY TAXI RANK NEXT TO POST OFFICE, DROP OFF AND LOAD. RETURN BACK THE SAME ROUTE

MINE TAXI RANK, DROP OFF AND LOAD AND RETURN BACK TO BEKKERSDAL PASS WESTONARIA

- 7.1.1.1 BEKKERSDAL MAIN TAXI RANK KHOMO-EA-HLABA (Origin), CARLETONVILLE MAIN TAXI RANK (Destination) -GPWRDMGWTS0535(10001410000M10050385)FROM BEKKERSDAL MAIN RANK, LOAD, TURN LEFT INTO KHOMO-EA-HLABA STREET, PROCEED AND TURN LEFT INTO R28, PROCEED TILL FOUR-WAY STOP (JHB-POTCH), TURN RIGHT INTO N12 WEST, PROCEED AND TURN RIGHT INTO R501, PROCEED UNTIL FOUR-WAY STOP, TURN RIGHT INTO ADNEW STREET, PROCEED OVER RAILWAY LINE INTO AGATE STREET, PROCEED ACROSS ANNAN ROAD, PROCEED INTO ONXY AVENUE, THEN TURN LEFT INTO CARLETONVILLE TAXI RANK, DROP OFF AND LOAD AND BACK THE SAME ROUTE
- 7.1.1.1 BEKKERSDAL MAIN TAXI RANK KHOMO-EA-HLABA (Origin), KLOOF MINE TAXI RANK (Destination) -GWRDMGWTS0536(1000141001GX00050384)FROM BEKKERSDAL MAIN RANK, LOAD, TURN LEFT INTO KHOMO-EA-HLABA STREET, PROCEED AND TURN LEFT INTO R28, TURN RIGHT INTO N12, THEN TURN LEFT INTO ROAD PASSING GLENHARVIE, THEN TURN LEFT INTO PRIVATE ROAD LEADING STRAIGHT TO KLOOF

MINE TAXI RANK, DROP OFF AND LOAD AND RETURN BACK SAME ROUTE

- 7.1.1.1 BEKKERSDAL MAIN TAXI RANK KHOMO-EA-HLABA (Origin), LEEUDOORN MINE TAXI RANK (Destination) -GPWRDMGWTS0533(1000141001GY00050382)FROM BEKKERSDAL MAIN RANK, LOAD, TURN LEFT INTO KHOMO-EA-HLABA STREET, PROCEED AND TURN LEFT INTO R28, THEN TURN RIGHT INTO N12, TURN LEFT INTO PRIVATE ROAD PASSING GLENHARVIE, THEN TURN RIGHT INTO LEEUDORN MINE TAXI RANK, DROP OFF AND LOAD. AND RETURN SAME ROUTE
- 7.1.1.1 BEKKERSDAL MAIN TAXI RANK KHOMO-EA-HLABA (Origin), LIBANON MINE TAXI RANK (Destination) -GPWRDMGWTS0534(1000141001GZ00050383)FROM BEKEKRSDAL MAIN RANK, LOAD, TURN LEFT INTO KHOMO-EA-HLABA STREET, PROCEED AND TURN LEFT INTO R28, TURN RIGHT INTO VANDERBIJL STREET, TURN LEFT AND PROCEED OVER RAILWAY LINE, TURN RIGHT INTO BRIDGES STREET, THEN PROCEED STRAIGHT TO LIBANON MINE TAXI RANK, DROP OFF AND LOAD RETURN USING SAME ROUTE BACK TO BEKKERSDAL
- 7.1.1.1 WESTONARIA MAIN TAXI RANK (DAVIES STREET) (Origin), WESTERN AREAS MINE MAIN TAXI RANK (Destination) - GPWRDMGWTS0508(1000141001GV00050381)FROM WESTONARIA DAVIES STREET RANK, LOAD, PROCEED INTO PRESIDENT STREET, PROCEED INTO VAN RIEBECK STREET, PROCEED INTO NEPTUNUS STREET, THEN TURN RIGHT INTO R28, PROCEED AND TURN LEFT INTO N12, THEN TURN RIGHT INTO A PRIVATE ROAD LEADING STRAIGHT TO WESTERN AREAS MINE TAXI RANK, DROP OFF AND LOAD AND RETURN THE SAME ROUTE.
- 7.1.1.1 BEKKERSDAL MAIN TAXI RANK KHOMO-EA-HLABA (Origin), POORTJIE MAIN TAXI RANK (Destination) -GPWRDMGWTS0516(1000141001H000050380)FROM BEKKERSDAL MAIN RANK KHOMO-EA-HLABA STREET, LOAD, TURN LEFT INTO R28, PROCEED PAST SIMUNYE SETTLEMENT, PROCEED PASS FOUR WAY STOP, PROCEED ALONG R28 TO ENGEN GARAGE, DROP OFF AND PICK UP, THEN PROCEED STRAIGHT ALONG A ROAD LEADING TO VEREENIGING THEN TURN LEFT INTO A ROAD LEADING TO POORTJIE TAXI RANK, DROP OFF AND LOAD AND RETURN THE SAME ROUTE.
- 7.1.1.1 BEKKERSDAL MAIN TAXI RANK KHOMO-EA-HLABA (Origin), KLOOF MINE TAXI RANK (Destination) -GPWRDMGWTS0519(1001H51001GX00050378)FROM BEKKERSDAL MAIN RANK INTO KHOMO-EA-HLABA STREET, LOAD, TURN LEFT INTO R28, PROCEED PAST SIMUNYE SETTLEMENT INTO FOURWAY STOP, THEN TURN RIGHT INTO N12, PROCEED TILL PROTEA, DROP OFF AND LOAD ALONG THE ROAD, PROCEED TILL LIBANON PRIVATE ROAD, DROP OFF AND PICK UP ALONG THE ROAD, PROCEED AND TURN LEFT INTO GLENHARVIE PRIVATE ROAD, PROCEED AND TURN LEFT INTO BARNSKLOOF DRIVE, DROP OFF AND PICK UP NEXT TO TOTAL GARAGE, PROCEED AND DROP OFF ALONG THE ROAD TILL STOP SIGN, THEN TURN LEFT INTO WATERSKLOOF STREET, PROCEED PASSING FOUR-WAY STOP, TURN RIGHT INTO BLOMSKLOOF STREET, DROP OFF AND PICK UP AT SPAR, PROCEED AND TURN RIGHT INTO DEVILLIERS KLOOF STREET, DROP OFF AND PICK UP TILL T-JUNCTION, TURN LEFT INTO PROTEA STREET, PROCEED AND DROP OFF/PICK UP TILL PINE STREET AND RETURN THE SAME ROUTE, TURN LEFT INTO GLENHARVIE/KLOOF PRIVATE ROAD, PROCEED PASS KLOOF MINE OFFICES, DROP OFF AND PICK UP ALONG THE ROAD, PROCEED TO THREE WAY STOP AND TURN LEFT INTO KLOOF MINE TAXI RANK, DROP OFF AND LOAD AND BACK THE SAME ROUTE.
- 7.1.1.1 BEKKERSDAL MAIN TAXI RANK KHOMO-EA-HLABA (Origin), ELISBURG MINE TAXI RANK (Destination) -GPWRDMGWTS0518(1000141001GW00050379)FROM BEKKERSDAL MAIN RANK INTO KHOMO-EA-HLABA STREET, LOAD; PROCEED TO R28 ROAD, TURN LEFT INTO R28, THEN PROCEED STRAIGHT AND CROSS THE FOUR WAY STOP, DROP OFF AND PICK UP, THEN TURN RIGHT INTO A ROAD WHICH PASSES HILLSHAVEN, THEN TURN LEFT INTO A ROAD LEADING TOWARD THE MINE AND TURN LEFT INTO A PRIVATE MINE ROAD LEADING TO ELISBURG MINE RANK AND RETURN THE SAME ROUTE
- 7.1.1.1 BEKKERSDAL MAIN TAXI RANK KHOMO-EA-HLABA (Origin), LIBANON MINE TAXI RANK (Destination) -GPWRDMGWTS0513(1001H51001GZ00050376)FROM BEKEKRSDAL MAIN RANK, LOAD, TURN LEFT INTO KHOMO-EA-HLABA STREET, PROCEED TO R28 ROAD, TURN LEFT INTO R28, TURN RIGHT INTO VANDERBIJL STREET, TURN LEFT AND PROCEED OVER THE RAIL-WAY CROSSING, THEN TURN RIGHT AND LEFT THEN PROCEED STRAIGHT AND TURN RIGHT INTO BRIDGES STREET, PROCEED STRAIGHT TO LIBANON MINE TAXI RANK, DROP OFF AND LOAD RETURN USING SAME ROUTE BACK TO BEKKERSDAL
- 7.1.1.2 BEKKERSDAL MAIN TAXI RANK KHOMO-EA-HLABA (Origin), POORTJIE MAIN TAXI RANK (Destination) -GWRDMGWTS0539(1001H51001H000050377)FROM BEKKERSDAL KHOMO-EA-HLABA TAXI RANK, LOAD, TURN

LEFT INTO KHOMO-EA-HLABA STREET, PROCEED AND TURN LEFT INTO R28, PROCEED PASS FOURWAY STOP (JHB-POTCH), PROCEED ON R28 AND ENTER POORTJIE MAIN TAXI RANK, DROP OFF AND LOAD AND BACK USING SAME ROUTE TO BEKKERSDAL VIA WESTONARIA

- 7.1.1.2 WESTONARIA MAIN TAXI RANK (EDWARD STREET) (Origin), COOKE 3 MINE TAXI RANK (Destination) -GPWRDMGWTS0527(1001GU1001HB10050405)FROM WESTONARIA EDWARD STREET MAIN TAXI RANK, LOAD, TURN RIGHT FORBES STREET, PROCEED AND TURN LEFT INTO VAN REEBIEK STREET, TURN LEFT INTO NEPTUNUS STREET, TURN RIGHT INTO R28, TURN LEFT INTO N12, PROCEED PASS SIMUNYE EXT 4, TURN LEFT INTO COOK SECTION PRIVATE RD, PROCEED ACROSS RAILWAY LINE, PROCEED AND ENTER COOK 3 MINE TAXI RANK, DROP OFF AND LOAD. RETURN THE SAME ROUTE
- 7.1.1.2 WESTONARIA MAIN TAXI RANK (DAVIES STREET) (Origin), VENTERSPOST AND TOWNSHIP PICK UP POINT NEXT TO POST OFFICE (Destination) - GPWRDMGWTS0520(1001GU1001H100050406)FROM WESTONARIA FORBES RANK, LOAD, TURN LEFT INTO FORBES STREET, THEN LEFT INTO CONDRINGTON STREET, THEN RIGHT OVER THE RAILWAY CROSSING, PROCEED AND TURN LEFT INTO VANDERBIJL STREET, PROCEED STRAIGHT TO VENTERPOST MINE, DROP OFF AND LOAD, THEN PROCEED TO VENTERPOST TOWNSHIP, DROP OFF AND LOAD. AND RETURN THE SAME ROUTE.
- 7.1.1.2 BEKKERSDAL MAIN TAXI RANK KHOMO-EA-HLABA (Origin), WESTERN AREAS MINE MAIN TAXI RANK (Destination) - GPWRDMGWTS0538(1000VO1001GV00050401)FROM BEKKERSDAL MAIN TAXI RANK, LOAD, TURN LEFT INTO KHOMO-EA-HLABA STREET, TURN LEFT INTO R28, PROCEED PAST SIMUNYE SETTLEMENT, TURN LEFT INTO N12, THEN TURN RIGHT INTO PRIVATE ROAD LEADING TO WESTERN AREAS MINE TAXI RANK, DROP OFF AND LOAD. AND RETURN THE SAME ROUTE
- 7.1.1.2 WESTONARIA MAIN TAXI RANK (DAVIES STREET) (Origin), ELISBURG MINE TAXI RANK (Destination) -GPWRDMGWTS0509(1000VO1001GW00050402)FROM WESTONARIA DAVIES STREET RANK, LOAD, PROCEED INTO PRESIDENT STREET, PROCEED INTO VAN RIEBEECK STREET, PROCEED INTO NEPTUNUS STREET, THEN TURN RIGHT INTO R28, PROCEED PASS FOUR WAY STOP, DROP OFF AND PICK UP ALONG R28, PROCEED INTO R28 ROAD LEADING TO VEREENIGING, THEN TURN RIGHT INTO A PRIVATE ROAD PASSING HILLSHAVEN, DROP OFF AND PICK UP, THEN PROCEED INTO D1520 ROAD, TURN LEFT INTO A PRIVATE ROAD LEADING TO ELISBURG MINE TAXI RANK. DROP OFF AND LOAD AND RETURN THE SAME ROUTE.
- 7.1.1.2 WESTONARIA MAIN TAXI RANK (DAVIES STREET) (Origin), KLOOF MINE TAXI RANK (Destination) -GPWRDMGWTS0510(1000VO1001GX00050404)FROM WESTONARIA DAVIES STREET TAXI RANK, LOAD, TURN LEFT INTO PRESIDENT STYN STREET, TURN RIGHT INTO VAN RIEBEECK STREET, TURN RIGHT INTO JAN BLIGNAUT STREET, THEN TURN RIGHT INTO N12 LEADING TO POTCHEFSTROOM, THEN TURN LEFT INTO A PRIVATE ROAD, DROP OFF AND PICK UP, TURN LEFT INTO BURNSKLOOF DRIVE, DROP OFF NEXT TO TOTAL GARAGE, PROCEED AND TURN LEFT INTO WATERKLOOF STREET, PROCEED PASS FOURWAY STOP, TURN RIGHT INTO BLOMSKLOOF DRIVE, PROCEED AND DROP OFF AND PICK UP AT SPAR, PROCEED AND TURN RIGHT INTO DE VILLIERSKLOOF STREET, DROP OFF, PROCEED AND TURN LEFT INTO PROTEA AVENUE, DROP OFF, TURN BACK AT PINE STREET AND RETURN ALONG PROTEA AVENUE, TURN LEFT INTO GLENHARVIE ROAD, PROCEED PASS KLOOF MINE MAIN OFFICES, PROCEED AND TURN LEFT NEXT TO THE KLOOF OLD POST OFFICES, PROCEED AND TURN RIGHT INTO THE MINE MAIN GATE, PROCEED INTO THE MINE TAXI RANK, DROP OFF AND LOAD.RETURN THE SAME ROUTE
- 7.1.1.2 WESTONARIA MAIN TAXI RANK (DAVIES STREET) (Origin), LENASIA & BARA STATION MAIN TAXI RANK (TRADE ROUTE MALL) (Destination) GPWRDMGWTS0522(1000VO1001H300050403)FROM WESTONARIA DAVIES STREET RANK, LOAD, PROCEED INTO PRESIDENT STREET, PROCEED INTO VAN RIEBEECK STREET, PROCEED INTO NEPUTUNUS STREET, TURN RIGHT INTO R28, THEN LEFT INTO N12, PROCEED TO ZUURBEKOM GARAGE, DROP OFF AND LOAD, PROCEED INTO R558, LEADING TO LENASIA, PROCEED OVER THE RAILWAY CROSSING, PROCEED TO TRADE ROUTE MALL MAIN RANK, DROP OFF BACK, RETURN BACK TO N12 LEADING TO JOHANNESBURG, THEN TURN LEFT INTO OLD POTCHEFSTROOM ROAD, PROCEED TO PROTEA GARDEN MALL, DROP OFF, PROCEED TO MOROKA POLICE STATION, DROP OFF ALONG THE ROAD, PROCEED TO PIMVILLE, DROP OFF ALONG THE ROAD, PROCEED TO BARAGWANATH TAXI RANK, DROP OFF AND LOAD.

AND RETURN THE SAME ROUTE

7.1.1.2 WESTONARIA MAIN TAXI RANK (DAVIES STREET) (Origin), POORTJIE MAIN TAXI RANK (Destination) -GPWRDMGWTS0515(1000VO1001H000050400)FROM WESTONARIA DAVIES STREET RANK, LOAD, PROCEED INTO PRESIDENT STREET, PROCEED INTO NEPTUNUS STREET, THEN TURN RIGHT INTO R28, PROCEED PASS FOUR WAY STOP, ALONG R28 DROP OFF, PROCEED TO ENGEN GARAGE DROP OFF AND PICK UP, PROCEED TO JACHFONTEIN, DROP OFF AND PICK UP, PROCEED AND TURN LEFT INTO A ROAD LEADING TO POORTJIE MAIN RANK, DROP OFF AND LOAD AND RETURN THE SAME ROUTE

- 7.1.1.2 WESTONARIA MAIN TAXI RANK (DAVIES STREET) (Origin), LEEUDOORN MINE TAXI RANK (Destination) -GPWRDMGWTS0512(1000VO1001GY00050399)FROM WESTONARIA DAVIES STREET MAIN RANK, LOAD, TURN LEFT INTO PRESIDENT STEIN STREET, PROCEED AND TURN RIGHT INTO VAN BIEBEEK STREET, TURN RIGHT INTO JAN BLIGNAUT ROAD, PROCEED AND JOIN N12 LEADING TO POTCEFSTROOM, THEN TURN LEFT INTO A PRIVATE ROAD, DROP OFF AND LOAD, PROCEED PASS GLENHARVIE, THEN TURN RIGHT INTO A PRIVATE ROAD LEADING TO LEEUDORN MINE TAXI RANK, DROP OFF AND LOAD AND RETURN THE SAME ROUTE
- 7.1.1.2 WESTONARIA MAIN TAXI RANK (FORGES STREET) (Origin), RANDFONTEIN STATION MAIN TAXI RANK (Destination) - GPWRDMGWTS0501(1001GT1001G110050397)FROM WESTONARIA FORBES STREET MAIN TAXI RANK, LOAD, PROCEED INTO FORBES STREET, PROCEED INTO BOTHA STREET, PROCEED TO EDWARD STREET, PROCEED INTO R28, DROP-OFF AND LOAD NEXT TO SEGAETSHO ROAD, PROCEED TO NGQONYELA STREET, DROP -OFF AND PICK UP, PROCEED TO FOUR WAYS STOP, DROP OFF, PROCEED TO RANDFONTEIN MAIN REEF ROAD AND THEN TURN LEFT INTO TWEEDE STREET, TURN RIGHT INTO VILLAGE STREET, DROP OFF, PROCEED TO SUTHERLAND STREET, TURN RIGHT INTO RANDFONTEIN STATION MAIN TAXI RANK, DROP OFF AND LOAD. RETURN THE SAME ROUTE
- 7.1.1.3 BEKKERSDAL MAIN TAXI RANK KHOMO-EA-HLABA (Origin), RANDFONTEIN STATION MAIN TAXI RANK (Destination) - GPWRDMGWTS0525(1000141001G110050398)FROM KHOMO-EA-HLABA STREET, LOAD, TURN RIGHT INTO R28 TO RANDFONTEIN, PROCEED TO PELZVALLEY ROAD, DROP OFF AND PICK UP ALONG THE ROAD, PROCEED TO SEGAETSHO ROAD, DROP OFF AND PICK UP, PROCEED TO NGQONYELA STREET, DROP OFF AND PICK UP, PROCEED TO FOUR WAY STOP, DROP OFF, PROCEED TO RANDFONTEIN MAIN REEF ROAD, TURN LEFT INTO TWEEDE STREET, AND TURN RIGHT INTO VILLAGE STREET, DROP OFF, PROCEED TO SUTHERLAND STREET, TURN LEFT AND ENTER RANDFONTEIN STATION MAIN TAXI RANK, DROP OFF AND LOAD AND RETURN SAME ROUTE.
- 7.1.1.3 WESTONARIA MAIN TAXI RANK (DAVIES STREET) (Origin), CARLETONVILLE MAIN TAXI RANK (Destination) -GPWRDMGWTS0528(1000VO10000M10051617)FROM DAVIES STREET TAXI RANK, LOAD, PROCEED INTO ALLEN STREET, TURN RIGHT INTO BOTHA STREET, TURN LEFT INTO LIBANON GOLD MINE PRIVATE ROAD, THEN TURN RIGHT INTO N12 (JOHANNESBURG-POTCHEFSTROOM ROAD), THEN TURN RIGHT INTO R501, PROCEED PASS COROBRICK, DROP OFF, PROCEED TO EAST-DRIEFONTEIN ROAD, DROP OFF, PROCEED TO WEST-DRIEFONTEIN ROAD, DROP OFF, PROCEED TO FOUR WAY STOP, TURN INTO AGNEW STREET, PROCEED OVER RAILWAY LINE INTO AGATE STREET,PROCEED PASS ANNAN ROAD, THEN TURN INTO ONYX AVENUE, THEN TURN LEFT INTO CARLETONVILLE TAXI RANK, DROP OFF AND LOAD. AND BACK SAME ROUTE.
- 7.1.1.3 WESTONARIA MAIN TAXI RANK (DAVIES STREET) (Origin), LIBANON MINE TAXI RANK (Destination) -GPWRDMGWTS0514(1000VO1001GZ00051614)FROM WESTONARIA DAVIES STREET TAXI RANK, LOAD, TURN LEFT INTO PRESIDENT STYN STREET, TURN RIGHT INTO BOTHA STREET WHICH JOINS BRIDGES STREET, THEN PROCEED STRAIGHT TO LIBANON MINE TAXI RANK. DROP OFF AND LOAD. AND RETURN THE SAME ROUTE
- 7.1.1.3 BEKKERSDAL MAIN TAXI RANK KHOMO-EA-HLABA (Origin), LEEUDOORN MINE TAXI RANK (Destination) -GPWRDMGWTS0511(1001H51001GY00051613)FROM BEKKERSDAL MAIN TAXI RANK, LOAD, TURN RIGHT INTO KHOMO-EA-HLABA STREET, PROCEED TO R28 ROAD, TURN LEFT INTO R28, THEN TURN RIGHT INTO N12, LEADING TO POTCHEFSTROOM, THEN TURN LEFT INTO A PRIVATE ROAD, DROP OFF AND LOAD, PROCEED PASS GLENHARVIE, THEN TURN RIGHT INTO A PRIVATE ROAD LEADING TO LEEUDORN MINE TAXI RANK DROP OFF AND LOAD AND RETURN THE SAME ROUTE.
- 7.1.1.3 WESTONARIA MAIN TAXI RANK (DAVIES STREET) (Origin), RANDFONTEIN STATION MAIN TAXI RANK (Destination) - GPWRDMGWTS0526(1001GT1001G110050407)FROM FORBES STREET TAXI RANK, LOAD, PROCEED INTO FORBES STREET, PROCEED INTO BOTHA STREET, PROCEED UP TO EDWARDS STREET, TURN RIGHT INTO R28, PROCEED TO PEZVALLEY ROAD, DROP OFF, PROCEED TO SEGAETSHO ROAD DROP OFF, PROCEED TO NGQONYELA STREET, DROP OFF, PROCEED TO FOUR-WAY STOP, DROP OFF, PROCEED TO MAIN REEF ROAD IN RANDFONTEIN, TURN LEFT INTO TWEEDE STREET, TURN RIGHT INTO VILLAGE STREET, DROP OFF, PROCEED TO SUTHERLAND STREET, TURN LEFT INTO RANDFONTEIN STATION TAXI RANK, DROP OFF AND LOAD AND RETURN THE SAME ROUTE.

1) AOGPGP0110108 2) SJ MASHALA 4810060257084 5

TRANSPORT SERVICES

Gazette Number: WR30 (18 Apr 2012)

5) 1 x 13 (Seating)

4) not available New OL

6)

7.1.) Proposed List of Routes

7.1.1.) Minibus taxi-type service

- 7.1.1.1. WESTONARIA MAIN TAXI RANK (DAVIES STREET) (Origin), RANDFONTEIN STATION MAIN TAXI RANK (Destination) - GPWRDMGWTS0526(1001GT1001G110050407)FROM FORBES STREET TAXI RANK, LOAD, PROCEED INTO FORBES STREET, PROCEED INTO BOTHA STREET, PROCEED UP TO EDWARDS STREET, TURN RIGHT INTO R28, PROCEED TO PEZVALLEY ROAD, DROP OFF, PROCEED TO SEGAETSHO ROAD DROP OFF, PROCEED TO NGQONYELA STREET, DROP OFF, PROCEED TO FOUR-WAY STOP, DROP OFF, PROCEED TO MAIN REEF ROAD IN RANDFONTEIN, TURN LEFT INTO TWEEDE STREET, TURN RIGHT INTO VILLAGE STREET, DROP OFF, PROCEED TO SUTHERLAND STREET, TURN LEFT INTO RANDFONTEIN STATION TAXI RANK, DROP OFF AND LOAD AND RETURN THE SAME ROUTE.
- 7.1.1.2. BEKKERSDAL MAIN TAXI RANK KHOMO-EA-HLABA (Origin), LEEUDOORN MINE TAXI RANK (Destination) -GPWRDMGWTS0511(1001H51001GY00051613)FROM BEKKERSDAL MAIN TAXI RANK, LOAD, TURN RIGHT INTO KHOMO-EA-HLABA STREET, PROCEED TO R28 ROAD, TURN LEFT INTO R28, THEN TURN RIGHT INTO N12, LEADING TO POTCHEFSTROOM, THEN TURN LEFT INTO A PRIVATE ROAD, DROP OFF AND LOAD, PROCEED PASS GLENHARVIE, THEN TURN RIGHT INTO A PRIVATE ROAD LEADING TO LEEUDORN MINE TAXI RANK DROP OFF AND LOAD AND RETURN THE SAME ROUTE.
- 7.1.1.3. WESTONARIA MAIN TAXI RANK (DAVIES STREET) (Origin), LIBANON MINE TAXI RANK (Destination) -GPWRDMGWTS0514(1000VO1001GZ00051614)FROM WESTONARIA DAVIES STREET TAXI RANK, LOAD, TURN LEFT INTO PRESIDENT STYN STREET, TURN RIGHT INTO BOTHA STREET WHICH JOINS BRIDGES STREET, THEN PROCEED STRAIGHT TO LIBANON MINE TAXI RANK. DROP OFF AND LOAD. AND RETURN THE SAME ROUTE
- 7.1.1.4. WESTONARIA MAIN TAXI RANK (DAVIES STREET) (Origin), CARLETONVILLE MAIN TAXI RANK (Destination) -GPWRDMGWTS0528(1000VO10000M10051617)FROM DAVIES STREET TAXI RANK, LOAD, PROCEED INTO ALLEN STREET, TURN RIGHT INTO BOTHA STREET, TURN LEFT INTO LIBANON GOLD MINE PRIVATE ROAD, THEN TURN RIGHT INTO N12 (JOHANNESBURG-POTCHEFSTROOM ROAD), THEN TURN RIGHT INTO R501, PROCEED PASS COROBRICK, DROP OFF, PROCEED TO EAST-DRIEFONTEIN ROAD, DROP OFF, PROCEED TO WEST-DRIEFONTEIN ROAD, DROP OFF, PROCEED TO FOUR WAY STOP, TURN INTO AGNEW STREET, PROCEED OVER RAILWAY LINE INTO AGATE STREET,PROCEED PASS ANNAN ROAD, THEN TURN INTO ONYX AVENUE, THEN TURN LEFT INTO CARLETONVILLE TAXI RANK, DROP OFF AND LOAD. AND BACK SAME ROUTE.
- 7.1.1.5. BEKKERSDAL MAIN TAXI RANK KHOMO-EA-HLABA (Origin), RANDFONTEIN STATION MAIN TAXI RANK (Destination) - GPWRDMGWTS0525(1000141001G110050398)FROM KHOMO-EA-HLABA STREET, LOAD, TURN RIGHT INTO R28 TO RANDFONTEIN, PROCEED TO PELZVALLEY ROAD, DROP OFF AND PICK UP ALONG THE ROAD, PROCEED TO SEGAETSHO ROAD, DROP OFF AND PICK UP, PROCEED TO NGQONYELA STREET, DROP OFF AND PICK UP, PROCEED TO FOUR WAY STOP, DROP OFF, PROCEED TO RANDFONTEIN MAIN REEF ROAD, TURN LEFT INTO TWEEDE STREET, AND TURN RIGHT INTO VILLAGE STREET, DROP OFF, PROCEED TO SUTHERLAND STREET, TURN LEFT AND ENTER RANDFONTEIN STATION MAIN TAXI RANK, DROP OFF AND LOAD AND RETURN SAME ROUTE.
- 7.1.1.6. WESTONARIA MAIN TAXI RANK (FORGES STREET) (Origin), RANDFONTEIN STATION MAIN TAXI RANK (Destination) - GPWRDMGWTS0501(1001GT1001G110050397)FROM WESTONARIA FORBES STREET MAIN TAXI RANK, LOAD, PROCEED INTO FORBES STREET, PROCEED INTO BOTHA STREET, PROCEED TO EDWARD STREET, PROCEED INTO R28, DROP-OFF AND LOAD NEXT TO SEGAETSHO ROAD, PROCEED TO NGQONYELA STREET, DROP -OFF AND PICK UP, PROCEED TO FOUR WAYS STOP, DROP OFF, PROCEED TO RANDFONTEIN MAIN REEF ROAD AND THEN TURN LEFT INTO TWEEDE STREET, TURN RIGHT INTO VILLAGE STREET, DROP OFF, PROCEED TO SUTHERLAND STREET, TURN RIGHT INTO RANDFONTEIN STATION MAIN TAXI RANK, DROP OFF AND LOAD. RETURN THE SAME ROUTE
- 7.1.1.7. WESTONARIA MAIN TAXI RANK (DAVIES STREET) (Origin), LEEUDOORN MINE TAXI RANK (Destination) -GPWRDMGWTS0512(1000VO1001GY00050399)FROM WESTONARIA DAVIES STREET MAIN RANK, LOAD, TURN LEFT INTO PRESIDENT STEIN STREET, PROCEED AND TURN RIGHT INTO VAN BIEBEEK STREET, TURN RIGHT INTO JAN BLIGNAUT ROAD, PROCEED AND JOIN N12 LEADING TO POTCEFSTROOM, THEN TURN LEFT INTO A PRIVATE ROAD, DROP OFF AND LOAD, PROCEED PASS GLENHARVIE, THEN TURN RIGHT INTO A PRIVATE ROAD LEADING TO LEEUDORN MINE TAXI RANK, DROP OFF AND LOAD AND RETURN THE SAME ROUTE
- 7.1.1.8. WESTONARIA MAIN TAXI RANK (DAVIES STREET) (Origin), POORTJIE MAIN TAXI RANK (Destination) -GPWRDMGWTS0515(1000VO1001H000050400)FROM WESTONARIA DAVIES STREET RANK, LOAD, PROCEED

98

INTO PRESIDENT STREET, PROCEED INTO NEPTUNUS STREET, THEN TURN RIGHT INTO R28, PROCEED PASS FOUR WAY STOP, ALONG R28 DROP OFF, PROCEED TO ENGEN GARAGE DROP OFF AND PICK UP, PROCEED TO JACHFONTEIN, DROP OFF AND PICK UP, PROCEED AND TURN LEFT INTO A ROAD LEADING TO POORTJIE MAIN RANK, DROP OFF AND LOAD AND RETURN THE SAME ROUTE

7.1.1.9. WESTONARIA MAIN TAXI RANK (DAVIES STREET) (Origin), LENASIA & BARA STATION MAIN TAXI RANK (TRADE ROUTE MALL) (Destination) - GPWRDMGWTS0522(1000VO1001H300050403)FROM WESTONARIA DAVIES STREET RANK, LOAD, PROCEED INTO PRESIDENT STREET, PROCEED INTO VAN RIEBEECK STREET, PROCEED INTO NEPUTUNUS STREET, TURN RIGHT INTO R28, THEN LEFT INTO N12, PROCEED TO ZUURBEKOM GARAGE, DROP OFF AND LOAD, PROCEED INTO R558, LEADING TO LENASIA, PROCEED OVER THE RAILWAY CROSSING, PROCEED TO TRADE ROUTE MALL MAIN RANK, DROP OFF BACK, RETURN BACK TO N12 LEADING TO JOHANNESBURG, THEN TURN LEFT INTO OLD POTCHEFSTROOM ROAD, PROCEED TO PROTEA GARDEN MALL, DROP OFF, PROCEED TO MOROKA POLICE STATION, DROP OFF ALONG THE ROAD, PROCEED TO PIMVILLE, DROP OFF ALONG THE ROAD, PROCEED TO BARAGWANATH TAXI RANK, DROP OFF AND LOAD.

AND RETURN THE SAME ROUTE

- 7.1.1.1 WESTONARIA MAIN TAXI RANK (DAVIES STREET) (Origin), KLOOF MINE TAXI RANK (Destination) -GPWRDMGWTS0510(1000VO1001GX00050404)FROM WESTONARIA DAVIES STREET TAXI RANK, LOAD, TURN LEFT INTO PRESIDENT STYN STREET, TURN RIGHT INTO VAN RIEBEECK STREET, TURN RIGHT INTO JAN BLIGNAUT STREET, THEN TURN RIGHT INTO N12 LEADING TO POTCHEFSTROOM, THEN TURN LEFT INTO A PRIVATE ROAD, DROP OFF AND PICK UP, TURN LEFT INTO BURNSKLOOF DRIVE, DROP OFF NEXT TO TOTAL GARAGE, PROCEED AND TURN LEFT INTO WATERKLOOF STREET, PROCEED PASS FOURWAY STOP, TURN RIGHT INTO BLOMSKLOOF DRIVE, PROCEED AND DROP OFF AND PICK UP AT SPAR, PROCEED AND TURN RIGHT INTO DE VILLIERSKLOOF STREET, DROP OFF, PROCEED AND TURN LEFT INTO PROTEA AVENUE, DROP OFF, TURN BACK AT PINE STREET AND RETURN ALONG PROTEA AVENUE, TURN LEFT INTO GLENHARVIE ROAD, PROCEED PASS KLOOF MINE MAIN OFFICES, PROCEED AND TURN LEFT NEXT TO THE KLOOF OLD POST OFFICES, PROCEED AND TURN RIGHT INTO THE MINE MAIN GATE, PROCEED INTO THE MINE TAXI RANK, DROP OFF AND LOAD.RETURN THE SAME ROUTE
- 7.1.1.1 WESTONARIA MAIN TAXI RANK (DAVIES STREET) (Origin), ELISBURG MINE TAXI RANK (Destination) -GPWRDMGWTS0509(1000VO1001GW00050402)FROM WESTONARIA DAVIES STREET RANK, LOAD, PROCEED INTO PRESIDENT STREET, PROCEED INTO VAN RIEBEECK STREET, PROCEED INTO NEPTUNUS STREET, THEN TURN RIGHT INTO R28, PROCEED PASS FOUR WAY STOP, DROP OFF AND PICK UP ALONG R28, PROCEED INTO R28 ROAD LEADING TO VEREENIGING, THEN TURN RIGHT INTO A PRIVATE ROAD PASSING HILLSHAVEN, DROP OFF AND PICK UP, THEN PROCEED INTO D1520 ROAD, TURN LEFT INTO A PRIVATE ROAD LEADING TO ELISBURG MINE TAXI RANK. DROP OFF AND LOAD AND RETURN THE SAME ROUTE.
- 7.1.1.1 BEKKERSDAL MAIN TAXI RANK KHOMO-EA-HLABA (Origin), WESTERN AREAS MINE MAIN TAXI RANK (Destination) - GPWRDMGWTS0538(1000VO1001GV00050401)FROM BEKKERSDAL MAIN TAXI RANK, LOAD, TURN LEFT INTO KHOMO-EA-HLABA STREET, TURN LEFT INTO R28, PROCEED PAST SIMUNYE SETTLEMENT, TURN LEFT INTO N12, THEN TURN RIGHT INTO PRIVATE ROAD LEADING TO WESTERN AREAS MINE TAXI RANK, DROP OFF AND LOAD. AND RETURN THE SAME ROUTE
- 7.1.1.1 WESTONARIA MAIN TAXI RANK (DAVIES STREET) (Origin), VENTERSPOST AND TOWNSHIP PICK UP POINT NEXT TO POST OFFICE (Destination) - GPWRDMGWTS0520(1001GU1001H100050406)FROM WESTONARIA FORBES RANK, LOAD, TURN LEFT INTO FORBES STREET, THEN LEFT INTO CONDRINGTON STREET, THEN RIGHT OVER THE RAILWAY CROSSING, PROCEED AND TURN LEFT INTO VANDERBIJL STREET, PROCEED STRAIGHT TO VENTERPOST MINE, DROP OFF AND LOAD, THEN PROCEED TO VENTERPOST TOWNSHIP, DROP OFF AND LOAD. AND RETURN THE SAME ROUTE.
- 7.1.1.1 WESTONARIA MAIN TAXI RANK (EDWARD STREET) (Origin), COOKE 3 MINE TAXI RANK (Destination) -GPWRDMGWTS0527(1001GU1001HB10050405)FROM WESTONARIA EDWARD STREET MAIN TAXI RANK, LOAD, TURN RIGHT FORBES STREET, PROCEED AND TURN LEFT INTO VAN REEBIEK STREET, TURN LEFT INTO NEPTUNUS STREET, TURN RIGHT INTO R28, TURN LEFT INTO N12, PROCEED PASS SIMUNYE EXT 4, TURN LEFT INTO COOK SECTION PRIVATE RD, PROCEED ACROSS RAILWAY LINE, PROCEED AND ENTER COOK 3 MINE TAXI RANK, DROP OFF AND LOAD. RETURN THE SAME ROUTE
- 7.1.1.1 BEKKERSDAL MAIN TAXI RANK KHOMO-EA-HLABA (Origin), LIBANON MINE TAXI RANK (Destination) -GPWRDMGWTS0513(1001H51001GZ00050376)FROM BEKEKRSDAL MAIN RANK, LOAD, TURN LEFT INTO

KHOMO-EA-HLABA STREET, PROCEED TO R28 ROAD, TURN LEFT INTO R28, TURN RIGHT INTO VANDERBIJL STREET, TURN LEFT AND PROCEED OVER THE RAIL-WAY CROSSING, THEN TURN RIGHT AND LEFT THEN PROCEED STRAIGHT AND TURN RIGHT INTO BRIDGES STREET, PROCEED STRAIGHT TO LIBANON MINE TAXI RANK, DROP OFF AND LOAD

RETURN USING SAME ROUTE BACK TO BEKKERSDAL

- 7.1.1.1 BEKKERSDAL MAIN TAXI RANK KHOMO-EA-HLABA (Origin), POORTJIE MAIN TAXI RANK (Destination) -GWRDMGWTS0539(1001H51001H000050377)FROM BEKKERSDAL KHOMO-EA-HLABA TAXI RANK, LOAD, TURN LEFT INTO KHOMO-EA-HLABA STREET, PROCEED AND TURN LEFT INTO R28, PROCEED PASS FOURWAY STOP (JHB-POTCH), PROCEED ON R28 AND ENTER POORTJIE MAIN TAXI RANK, DROP OFF AND LOAD AND BACK USING SAME ROUTE TO BEKKERSDAL VIA WESTONARIA
- 7.1.1.1 BEKKERSDAL MAIN TAXI RANK KHOMO-EA-HLABA (Origin), ELISBURG MINE TAXI RANK (Destination) -GPWRDMGWTS0518(1000141001GW00050379)FROM BEKKERSDAL MAIN RANK INTO KHOMO-EA-HLABA STREET, LOAD; PROCEED TO R28 ROAD, TURN LEFT INTO R28, THEN PROCEED STRAIGHT AND CROSS THE FOUR WAY STOP, DROP OFF AND PICK UP, THEN TURN RIGHT INTO A ROAD WHICH PASSES HILLSHAVEN, THEN TURN LEFT INTO A ROAD LEADING TOWARD THE MINE AND TURN LEFT INTO A PRIVATE MINE ROAD LEADING TO ELISBURG MINE RANK AND RETURN THE SAME ROUTE
- 7.1.1.1 BEKKERSDAL MAIN TAXI RANK KHOMO-EA-HLABA (Origin), KLOOF MINE TAXI RANK (Destination) -GPWRDMGWTS0519(1001H51001GX00050378)FROM BEKKERSDAL MAIN RANK INTO KHOMO-EA-HLABA STREET, LOAD, TURN LEFT INTO R28, PROCEED PAST SIMUNYE SETTLEMENT INTO FOURWAY STOP, THEN TURN RIGHT INTO N12, PROCEED TILL PROTEA, DROP OFF AND LOAD ALONG THE ROAD, PROCEED TILL LIBANON PRIVATE ROAD, DROP OFF AND PICK UP ALONG THE ROAD, PROCEED AND TURN LEFT INTO GLENHARVIE PRIVATE ROAD, PROCEED AND TURN LEFT INTO BARNSKLOOF DRIVE, DROP OFF AND PICK UP NEXT TO TOTAL GARAGE, PROCEED AND DROP OFF ALONG THE ROAD TILL STOP SIGN, THEN TURN LEFT INTO WATERSKLOOF STREET, PROCEED PASSING FOUR-WAY STOP, TURN RIGHT INTO BLOMSKLOOF STREET, DROP OFF AND PICK UP AT SPAR, PROCEED AND TURN RIGHT INTO DEVILLIERS KLOOF STREET, DROP OFF AND PICK UP AT SPAR, PROCEED AND TURN RIGHT INTO DEVILLIERS KLOOF STREET, DROP OFF AND PICK UP TILL T-JUNCTION, TURN LEFT INTO PROTEA STREET, PROCEED AND DROP OFF/PICK UP TILL PINE STREET AND RETURN THE SAME ROUTE, TURN LEFT INTO GLENHARVIE/KLOOF PRIVATE ROAD, PROCEED PASS KLOOF MINE OFFICES, DROP OFF AND PICK UP ALONG THE ROAD, PROCEED TO THREE WAY STOP AND TURN LEFT INTO KLOOF MINE TAXI RANK, DROP OFF AND LOAD AND BACK THE SAME ROUTE.
- 7.1.1.1 BEKKERSDAL MAIN TAXI RANK KHOMO-EA-HLABA (Origin), POORTJIE MAIN TAXI RANK (Destination) -GPWRDMGWTS0516(1000141001H000050380)FROM BEKKERSDAL MAIN RANK KHOMO-EA-HLABA STREET, LOAD, TURN LEFT INTO R28, PROCEED PAST SIMUNYE SETTLEMENT, PROCEED PASS FOUR WAY STOP, PROCEED ALONG R28 TO ENGEN GARAGE, DROP OFF AND PICK UP, THEN PROCEED STRAIGHT ALONG A ROAD LEADING TO VEREENIGING THEN TURN LEFT INTO A ROAD LEADING TO POORTJIE TAXI RANK, DROP OFF AND LOAD AND RETURN THE SAME ROUTE.
- 7.1.1.2 WESTONARIA MAIN TAXI RANK (DAVIES STREET) (Origin), WESTERN AREAS MINE MAIN TAXI RANK (Destination) - GPWRDMGWTS0508(1000141001GV00050381)FROM WESTONARIA DAVIES STREET RANK, LOAD, PROCEED INTO PRESIDENT STREET, PROCEED INTO VAN RIEBECK STREET, PROCEED INTO NEPTUNUS STREET, THEN TURN RIGHT INTO R28, PROCEED AND TURN LEFT INTO N12, THEN TURN RIGHT INTO A PRIVATE ROAD LEADING STRAIGHT TO WESTERN AREAS MINE TAXI RANK, DROP OFF AND LOAD AND RETURN THE SAME ROUTE.
- 7.1.1.2 BEKKERSDAL MAIN TAXI RANK KHOMO-EA-HLABA (Origin), LIBANON MINE TAXI RANK (Destination) -GPWRDMGWTS0534(1000141001GZ00050383)FROM BEKEKRSDAL MAIN RANK, LOAD, TURN LEFT INTO KHOMO-EA-HLABA STREET, PROCEED AND TURN LEFT INTO R28, TURN RIGHT INTO VANDERBIJL STREET, TURN LEFT AND PROCEED OVER RAILWAY LINE, TURN RIGHT INTO BRIDGES STREET, THEN PROCEED STRAIGHT TO LIBANON MINE TAXI RANK, DROP OFF AND LOAD RETURN USING SAME ROUTE BACK TO BEKKERSDAL
- 7.1.1.2 BEKKERSDAL MAIN TAXI RANK KHOMO-EA-HLABA (Origin), LEEUDOORN MINE TAXI RANK (Destination) -GPWRDMGWTS0533(1000141001GY00050382)FROM BEKKERSDAL MAIN RANK, LOAD, TURN LEFT INTO KHOMO-EA-HLABA STREET, PROCEED AND TURN LEFT INTO R28, THEN TURN RIGHT INTO N12, TURN LEFT INTO PRIVATE ROAD PASSING GLENHARVIE, THEN TURN RIGHT INTO LEEUDORN MINE TAXI RANK, DROP OFF AND LOAD. AND RETURN SAME ROUTE

- 7.1.1.2 BEKKERSDAL MAIN TAXI RANK KHOMO-EA-HLABA (Origin), KLOOF MINE TAXI RANK (Destination) -GWRDMGWTS0536(1000141001GX00050384)FROM BEKKERSDAL MAIN RANK, LOAD, TURN LEFT INTO KHOMO-EA-HLABA STREET, PROCEED AND TURN LEFT INTO R28, TURN RIGHT INTO N12, THEN TURN LEFT INTO ROAD PASSING GLENHARVIE, THEN TURN LEFT INTO PRIVATE ROAD LEADING STRAIGHT TO KLOOF MINE TAXI RANK, DROP OFF AND LOAD AND RETURN BACK SAME ROUTE
- 7.1.1.2 BEKKERSDAL MAIN TAXI RANK KHOMO-EA-HLABA (Origin), CARLETONVILLE MAIN TAXI RANK (Destination) -GPWRDMGWTS0535(10001410000M10050385)FROM BEKKERSDAL MAIN RANK, LOAD, TURN LEFT INTO KHOMO-EA-HLABA STREET, PROCEED AND TURN LEFT INTO R28, PROCEED TILL FOUR-WAY STOP (JHB-POTCH), TURN RIGHT INTO N12 WEST, PROCEED AND TURN RIGHT INTO R501, PROCEED UNTIL FOUR-WAY STOP, TURN RIGHT INTO ADNEW STREET, PROCEED OVER RAILWAY LINE INTO AGATE STREET, PROCEED ACROSS ANNAN ROAD, PROCEED INTO ONXY AVENUE, THEN TURN LEFT INTO CARLETONVILLE TAXI RANK, DROP OFF AND LOAD AND BACK THE SAME ROUTE
- 7.1.1.2 BEKKERSDAL MAIN TAXI RANK KHOMO-EA-HLABA (Origin), ELISBURG MINE TAXI RANK (Destination) -GPWRDMGWTS0537(1000141001GW00050386)FROM BEKKERSDAL MAIN RANK, LOAD, TURN LEFT INTO KHOMO-EA-HLABA STREET, PROCEED AND TURN LEFT INTO R28,TURN RIGHT INTO N12, PROCEED STRAIGHT UNTIL TURNING RIGHT INTO ROAD PASSING HILLSHAVEN, TURN LEFT INTO ROAD LEADING TO ELISBURG MINE TAXI RANK, DROP OFF AND LOAD AND RETURN BACK TO BEKKERSDAL PASS WESTONARIA
- 7.1.1.2 BEKKERSDAL MAIN TAXI RANK KHOMO-EA-HLABA (Origin), VENTERSPOST AND TOWNSHIP PICK UP POINT NEXT TO POST OFFICE (Destination) - GPWRDMGWTS0532(1000141001H100050387)FROM BEKKERSDAL MAIN RANK, LOAD, TURN LEFT INTO KHOMO-EA-HLABA STREET, PROCEED STRAIGHT AND PASS THE R28, TURN RIGHT INTO A ROAD LEADING TO VENTERSPOST, PROCEED AND DROP OFF AT STOP SIGN, TURN RIGHT INTO VENTERSPOST PRIVATE ROAD, PROCEED AND ENTER VENTERSPOST TOWNSHIP TEMPORARY TAXI RANK NEXT TO POST OFFICE, DROP OFF AND LOAD. RETURN BACK THE SAME ROUTE
- 7.1.1.2 BEKKERSDAL MAIN TAXI RANK KHOMO-EA-HLABA (Origin), LERATON HOSPITAL TAXI RANK (Destination) -GPWRDMGWTS0531(1000141001H910050388)FROM BEKKERSDAL MAIN RANK, LOAD, TURN LEFT INTO KHOMO-EA-HLABA STREET, TURN LEFT INTO PANYA-PANYA STREET, PROCEED TO THE NORTH WEST EXIT, TURN RIGHT INTO THE ROAD BETWEEN R28 & R558, THEN STRAIGHT AND TURN LEFT INTO R559. THEN STRAIGHT AND PASS A FOURWAY STOP, AND LEFT INTO LERATONG HOSPITAL MAIN TAXI RANK, DROP OFF AND LOAD. AND RETURN SAME ROUTE
- 7.1.1.2 BEKKERSDAL MAIN TAXI RANK KHOMO-EA-HLABA (Origin), COOKE 1, 2,3 & DOORNKOP MINE TAXI RANK (Destination) - GPWRDMGWTS0530(1000141001HA10050389)FROM BEKKERSDAL MAIN RANK, LOAD, TURN LEFT INTO KHOMO-EA-HLABA STREET, TURN LEFT INTO PANYA-PANYA STREET, THEN PROCEED TOWARDS THE NORTH-WEST, EXIT INTO THE ROAD BETWEEN R28 & R559, THEN TURN RIGHT INTO COOKE 2 MINE RANK, DROP OFF AND LOAD, PROCEED TO COOKE 3 MINE RANK, DROP OFF AND LOAD,PROCEED TO COOKE 1 MINE RANK, DROP OFF AND LOAD,RETURN BACK TO R559, PROCEED AND TURN LEFT INTO R558, PROCEED AND RETURN THE SAME ROUTE TO BEKKERSDAL
- 7.1.1.2 BEKKERSDAL MAIN TAXI RANK KHOMO-EA-HLABA (Origin), CARLETONVILLE MAIN TAXI RANK (Destination) -GPWRDMGWTS0529(10001410000M10050393)FROM BEKKERSDAL TAXI RANK ON KHOMO-EA-HLABA STREET, LOAD, TURN LEFT INTO R28, PROCEED PAST SIMUNYE SETTLEMENT UNTIL FOURWAY STOP (JOHANNESBURG-POTCHEFSTROOM). TURN RIGHT INTO N12 WEST, PROCEED AND TURN RIGHT INTO R501, PROCEED TO COROBRICK, DROP OFF, PROCEED TO EAST-DRIEFONTEIN ROAD, DROP OFF, PROCEED TO WEST-DRIEFONTEIN ROAD, DROP OFF, PROCEED TO FOURWAY STOP, TURN RIGHT INTO AGNEW ROAD, PROCEED OVER RAILWAY LINE INTO AGATE STREET, PROCEED PASS ANNAN ROAD, THEN TURN INTO ONXY AVENUE, AND THEN TURN LEFT INTO CARLETONVILLE TAXI RANK, DROP OFF AND LOAD AND BACK THE SAME ROUTE
- 7.1.1.3 BEKKERSDAL MAIN TAXI RANK KHOMO-EA-HLABA (Origin), WESTONARIA MAIN TAXI RANK (EDWARD STREET) (Destination) - GPWRDMGWTS0505(1000141001GU00050392)FROM BEKKERSDAL MAIN TAXI RANK, LOAD, TURN RIGHT INTO KHOMO-EA-HLABA STREET, PROCEED AND TURN LEFT INTO R28, PROCEED AND TURN RIGHT INTO VAN DER BEIJL STREET. DROP OFF AND PICK UP, PROCEED TO GRINAKER, DROP OFF AND PICK UP, THEN TURN LEFT TO RAILWAY CROSSING, THEN TURN RIGHT INTO INDUSTRIAL AREA INTO DARFCALL STREET, PROCEED AND TURN LEFT INTO EDWARD AVENUE, PROCEED AND TURN RIGHT INTO THE WESTONARIA EDWARD STREET TAXI RANK. DROP OFF AND LOAD.

RETURN THE SAM EROUTE

ALTERNATIVELY: FROM R28, DROP OFF AT REAKAGA ROAD, PROCEED AND TURN BACK INTO EDWARD STREET, PROCEED ON EDWARD AND DROP OFF ALONG THE ROAD, PROCEED UNTIL YOU EBTER THE WESTONARION EDWARD STREET TAXI RANK

RETURN: TURN RIGHT INTO FORBES STREET, TURN LEFT INTO BOTHA STREET, TURN RIGHT INTO EDWARD STREET, AND PROCEED THROUGH THE SAME ROUTE TO BEKKERSDAL MAIN TAXI RANK.

- 7.1.1.3 BEKKERSDAL MAIN TAXI RANK KHOMO-EA-HLABA (Origin), WESTERN AREAS MINE MAIN TAXI RANK (Destination) - GPWRDMGWTS0517(1000141001GV00050391)FROM BEKKERSDAL MAIN RANK KHOMO-EA-HLABA STREET, LOAD, TURN LEFT INTO R28 PROCEED, PROCEED PAST SIMUNYE SETTLEMENT, PROCEED TO FOUR WAY STOP, DROP OFF AND LOAD THEN TURN LEFT INTO N12, THEN TURN RIGHT INTO A PRIVATE ROAD LEADING STRAIGHT TO WESTERN AREAS MINE TAXI RANK, DROP OFF AND LOAD AND RETURN THE SAME ROUTE
- 7.1.1.3 BEKKERSDAL MAIN TAXI RANK KHOMO-EA-HLABA (Origin), LENASIA & BARA MAIN TAXI RANK (STATRADE ROUTE MALL) (Destination) - GPWRDMGWTS0521(1000141001H200050390)FROM BEKKERSDAL MAIN RANK, RIGHT INTO KHOMO-EA-HLABA STREET, LOAD, THEN TURN LEFT INTO R28, THEN TURN LEFT INTO N12 LEADING TO JOHANNESBURG, THEN TURN RIGHT INTO R558 LEADING TO LENASIA, THEN TURN LEFT AND PROCEED OVER THE RAILWAY CROSSING, PROCEED TO MAIN RANK TRADE ROUTE MALL, DROP OFF, THEN BACK TO N12 LEADING TO JOHANNESBURG, THEN TURN LEFT INTO OLD POTCHEFSTROOM ROAD, STRAIGHT, PASS PROTEA GARDENS MALL, DROP OFF, PROCEED TO MOROKA POLICE STATION, DROP OFF ALONG THE ROAD, PROCEED TO PIMVILLE, DROP OFF, PROCEED TO BARAGWANATH TAXI RANK, DROP OFF AND LOAD AND RETURN THE SAME ROUTE.
- 7.1.1.3 BEKKERSDAL MAIN TAXI RANK KHOMO-EA-HLABA (Origin), JOHANNESBURG WANDERES MAIN RANK (Destination) - GPWRDMGWTS0524(1000141001H600050394)FROM BEKKERSDAL TAXI RANK, LOAD, PROCEED INTO KHOMO-EA-HLABA STREET, PROCEED PASS BEKKERSDAL WEST CLINIC UNTIL STOP SIGN, TURN RIGHT INTO R28. AT THE FOUR-WAY STOP, TURN LEFT INTO N12, PROCEED PASS ZUURBEKOM GARAGE, DROP OFF AND PICK UP, PROCEED TO LENZ N12 ROBOT, DROP OFF ALONG THE ROAD, PROCEED PASS THE SOWETO TURN-OFF, PROCEED ON N12, TURN LEFT INTO M2 EAST AND THEN TURN INTO RISSIK STREET. TURN RIGHT INTO BREE STREET AND THEN TURN LEFT INTO WANDERERS STREET, PROCEED AND ENTER WANDERES TAXI RANK. DROP OFF AND LOAD AND BACK THE SAME ROUTE.
- 7.1.1.3 BEKKERSDAL MAIN TAXI RANK KHOMO-EA-HLABA (Origin), MACHAENENG TAXI RANK (Destination) -GPWRDMGWTS0547(1000141001H800050395)FROM BEKKERSDAL TAXI RANK, LOAD, TURN LEFT INTO KHOMO-EA-HLABA STREET, PROCEED AND TURN LEFT INTO R28 TO VEREENIGING, PROCEED AND PASS THE JHB-POTCH FOUR-WAY STOP. PROCEED ON R28 AND TURN LEFT INTO GOLDEN HIGHWAY, AND TURN RIGHT INTO EVATON. COLLECT HAWKERS FROM THE FOLLOWING ADDRESS – 293 AVENDAL RD, 276 BATES ROAD, 293 WEST ROAD, 380 AVONDAL ROAD, 277 AVONDAL RD BACK THE SAME ROUTE

	······································
1) AOGPGP0110117 2) ZINAKILE EDWIN MATATI 3 6404125415081	3) 4417 KHAYALETHU SECTION, KUTSONG, CARLETONVILLE, 2499 CARLETONVILLE UNITED TAXI ASSOCIATION
4) not available New OL	5) 1 x 13 (Seating)
6)	Gazette Number: WR30 (18 Apr 2012)
7.1.) Proposed List of Routes	

- 7.1.1.) Minibus taxi-type service
- 7.1.1.1. KHUTSONG EXTENSION 3 MAIN TAXI RANK (NXUMALO STREET) (Origin), Carletonville Taxi Rank (EXT 7& 9) (Destination) - GPWRDMCUTA0334(10000E1001EW00049954)FROM KHUTSONG MAIN TAXI RANK ON NXUMALO STREET, TURN LEFT INTO NZWANZWA DRIVE, PROCEED AND TURN RIGHT INTO SOMPANE DRIVE, TURN LEFT INTO WELVERDIEND ROAD, PROCEED AND TURN RIGHT INTO R500, PROCEED AND TURN LEFT AFTER THE BRIDGE INTO STATION STREET, PROCEED AND TURN LEFT INTO PAUL KRUGER STREET, TURN RIGHT INTO ONYX DRIVE, TURN RIGHT INTO CORRONATION STREET, TURN LEFT INTO BLOUBERG STREET, DROP OFF AND PICK UP ALL THE WAY

AND RETURN ALONG THE SAME ROUTE

7.1.1.2. KHUTSONG EXTENSION 3 MAIN TAXI RANK (NXUMALO STREET) (Origin), Carletonville Taxi Rank (EXT 7& 9) (Destination) - GPWRDMCUTA0335(10000E1001EW00049955)FROM KHUTSONG MAIN TAXI RANK ON NXUMALO STREET, TURN LEFT INTO NZWANZWA DRIVE, PROCEED AND TURN RIGHT INTO SOMPANE DRIVE, TURN LEFT INTO WELVERDIEND ROAD, PROCEED AND TURN RIGHT INTO R500, PROCEED AND TURN LEFT AFTER THE BRIDGE INTO STATION STREET, PROCEED AND TURN LEFT INTO PAUL KRUGER STREET, TURN RIGHT INTO ONYX DRIVE, TURN RIGHT INTO CORRONATION STREET, TURN LEFT INTO BLOUBERG STREET, DROP OFF, PICK UP ALL THE WAY

ON RETURN DROP OFF AND PICK UP AT CHECKER'S STORE

AND RETURN ALONG THE SAME ROUTE

7.1.1.3. KHUTSONG EXTENSION 3 MAIN TAXI RANK (NXUMALO STREET) (Origin), WELVERDIEND MAIN TAXI RANK (on 10th Avenue) (Destination) - GPWRDMCUTA0336(10000E10000100049953)FROM KHUTSONG MAIN TAXI RANK ON NXUMALO STREET, TURN LEFT INTO NZWANZWA DRIVE, PROCEED AND TURN RIGHT INTO SOMPANE DRIVE, PROCEED AND TURN RIGHT INTO WEVERDIEND ROAD, DROP OFF AND LOAD, PROCEED AND TURN LEFT INTO SEVENTEETH AVENUE, TURN RIGHT INTO TENTH AVENUE, PROCEED AND ENTER THE WELVERDIEND MAIN TAXI RANK ON 10TH AVENUE,

RETURN BACK THE SAME ROUTE

7.1.1.4. CARLETONVILLE MAIN TAXI RANK (Origin), NEW INDUSTRIAL (HAWLAGE STREET TAXI RANK) (Destination) -GPWRDMCUTA0333(10000M1001EX00049952)FROM CARLTONVILLE MAIN TAXI RANK, TURN RIGHT INTO ONYX DRIVE, PROCEED INTO ARGATE STREET, TURN RIGHT INTO AGNEW ROAD, PROCEED ACROSS RAILWAY LINE, TURN LEFT INTO HAWLAGE STREET, PROCEED AND ENTER INTO INDUSTRIA AREA HAWLAGE STREET TAXI RANK.

RETURN THE SAME ROUTE

- 7.1.1.5. CARLETONVILLE MAIN TAXI RANK (Origin), DEPAN FARMS AND BRANDVLEI FARMS (Destination) -GPWRDMCUTA0329(10000M1001F100049951)FROM CARLTONVILLE MAIN TAXI RANK, TURN RIGHT ONXY DRIVE, TURN RIGHT INTO ANNAN ROAD, PROCEED INTO STATION STREET, TURN LEFT INTO VAN ZYL STREET, LOAD, TURN LEFT INTO ADA ROAD, PROCEED INTO R500, PROCEED TO DEPAN FARMS, DROP OFF AND LOAD, PROCEED PASS FOURWAY STOP, TURN RIGHT INTO KRUGERSDORP ROAD, PROCEED TO BRANDTVLEI, DROP OFF AND PICK UP AT BRANDTVLEI GARAGE, MAKE A U-TURN AND RETURN BACK THE SAME ROUTE
- 7.1.1.6. CARLETONVILLE MAIN TAXI RANK (Origin), MPONENG MINE TAXI RANK (Western Deep levels South) (Destination) -GPWRDMCUTA0324(10000M1001EZ00049950)FROM CARLTONVILLE MAIN TAXI RANK, TURN RIGHT INTO ONYX DRIVE, TURN RIGHT INTO ANNAN ROAD, PROCEED INTO R500, PROCEED TO WALMASERU SETTLEMENT, DROP OFF AND PICK UP, TURN RIGHT INTO PRIVATE ROAD AND PROCEED TO MPONENG MINE TAXI RANK AND

RETURN THE SAME ROUTE

7.1.1.7. CARLETONVILLE MAIN TAXI RANK (Origin), KHUTSONG EXTENSION 3 MAIN TAXI RANK (NXUMALO STREET) (Destination) - GPWRDMCUTA0331(10000M10000E00049948)FROM CARLTONVILLE MAIN TAXI RANK, LOAD, TURN RIGHT INTO ONYX DRIVE, TURN LEFT ANNAN ROAD, TURN LEFT INTO SOUTH STREET, TURN RIGHT INTO ADA STREET. PROCEED AND TURN LEFT INTO WELVERDIEND ROAD. TURN LEFT INTO KHUTSONG SOUTH MAIN TAXI RANK. DROP AND PICK UP, TURN RIGHT INTO SOMPANO STREET, PROCEED AND TURN LEFT INTO MOFOBE STREET. TURN LEFT INTO NXUMALO DRIVE. PROCEED AND TURN RIGHT INTO NZWANZWA DRIVE, TURN LEFT INTO NXUMALO DRIVE, PROCEED INTO KHUTSONG MAIN TAXI RANK ON NXUMALO STREET, DROP OFF AND LOAD,

RETURN THE SAME ROUTE

- 7.1.1.8. CARLETONVILLE MAIN TAXI RANK (Origin), Khutsong South Taxi Rank (Khutsong South) (Destination) -GPWRDMCUTA0303A(10000M10000800049949)FROM CARLTONVILLE MAIN TAXI RANK, LOAD, TURN RIGHT INTO ONYX DRIVE, TURN LEFT INTO ANNAN ROAD, PROCEED AND TURN LEFT INTO SOUTH STREET, TURN RIGHT INTO ADA STREET, PROCEED AND TURN RIGHT INTO OBERHOLZER MAIN TAXI RANK, LOAD AND PROCEED PASS TRAFFIC DEPARTMENT AND JOIN R500, TURN LEFT INTO WELVERDIEND ROAD AND PROCEED TO WATERSEDGE GARAGE, DROP OFF, PROCEED TO LIVING GOLD, DROP OFF AND LOAD, PROCEED AND TURN LEFT INTO KHUTSONG SOUTH MAIN TAXI RANK, DROP OFF AND LOAD ALTERNATE TO ROUTE GPWRDMCUTA0303
- 7.1.1.9. CARLETONVILLE MAIN TAXI RANK (Origin), WESTDRIEFONTEIN MINE TAXI RANK (Westdriefontein) (Destination) -GPWRDMCUTA0322(10000M10000Q00049947)FROM CARLETONVILLE MAIN TAXI RANK, TURN RIGHT INTO ONYX DRIVE, PROCEED INTO AGATE STREET, TURN RIGHT INTO AGNEW ROAD, TURN LEFT INTO N12, TURN RIGHT INTO PRIVATE ROAD, DROP OFF AT MARRIED COUTERS, PROCEED TO NO. 4 MINE TAXI RANK, DROP OFF AND PICK UP, RETURN THE SAME ROUTE
- 7.1.1.1 CARLETONVILLE MAIN TAXI RANK (Origin), EAST DRIEFONTEIN MINE TAXI RANK (Driefontein) (Destination) -103

GPWRDMCUTA0321(10000M10000P00049946)FROM CARLETONVILLE MAIN TAXI RANK, TURN RIGHT INTO ONYX DRIVE, PROCEED INTO AGATE STREET, TURN RIGHT INTO AGNEW ROAD, TURN LEFT INTO N12, PROCEED TO CEMENTATION, DROP OFF, PROCEED AND TURN RIGHT INTO LEEUWPOORT DRIVE, TURN RIGHT INTO EAST DRIEFONTEIN MINE TAXI RANK AND

BACK THE SAME ROUTE.

7.1.1.1 CARLETONVILLE MAIN TAXI RANK (Origin), WELVERDIEND MAIN TAXI RANK (on 10th Avenue) (Destination) -GPWRDMCUTA0304(10000M10000100049945)FROM CARLETONVILLE MAIN TAXI RANK, TURN RIGHT INTO ONYX DRIVE, TURN LEFT INTO ANNAN ROAD, AND TURN LEFT INTO STATION STREET. PROCEED INTO OBERHOLZER MAIN TAXI RANK PICKUP ONLY, AND PROCEED PASS FRIENDLY SUPERMARKET, PROCEED INTO R501, PROCEED PASS WELVERDIEND POLICE STATION, OFFLOAD AND PICK UP, MAKE A U-TURN AT POLICE STATION AND REJOIN R501, TURN LEFT AND CROSS RAIL-LINE INTO 17TH AVENUE, TURN LEFT INTO 10TH AVENUE, TURN RIGHT INTO WELVERDIEND MAIN TAXI RANK AND

RETURN USING SAME ROUTE

7.1.1.1 CARLETONVILLE MAIN TAXI RANK (Origin), COROBRICKOR MAIN TAXI RANK (Destination) -GPWRDMCUTA0328(10000M1001F000049944)FROM CARLETONVILLE MAIN TAXI RANK, TURN RIGHT INTO ONYX DRIVE, PROCEED INTO AGATE STREET. TURN RIGHT INTO AGNEW ROAD, TURN LEFT INTO N12, PROCEED TO CEMENTATION, DROP OFF ONLY, PROCEED AND TURN RIGHT INTO LEEUWPOORT DRIVE, PROCEED TO LEEUWPOORT SQUATERS CAMP, PROCEED TO LEEUWPOORT MAIN TAXI RANK, DROP-PICKUP, AND REJOIN LEEUWPOORT DR. TURN RIGHT INTO N12, TURN LEFT INTO COROBRICKOR MAIN TAXI RANK

AND BACK THE SAME ROUTE

7.1.1.1 CARLETONVILLE MAIN TAXI RANK (Origin), Baragwanath Hospital Main Taxi Rank (old Potchefstroom Road) (Destination) - GPWRDMCUTA0312(10000M10008210049939)FROM CARLETONVILLE MAIN TAXI RANK, TURN RIGHT INTO ONYX DRIVE, PROCEED INTO AGATE STREET, TURN RIGHT INTO AGNEW ROAD, TURN LEFT INTO N12 TO JOHANNESBURG, TURN LEFT INTO R68, TURN RIGHT INTO OLD POTCH RD (SOWETO), PROCEED PASS MOROKA POLICE STATION INTO BARAGWANATH HOSPITAL MAIN TAXI RANK, DROP OFF AND LOAD

AND BACK SAME ROUTE.

7.1.1.1 CARLETONVILLE MAIN TAXI RANK (Origin), Leratong Hospital Main Taxi Rank (Destination) -GPWRDMCUTA0315(10000M1000CO10049941)FROM CARLETONVILLE MAIN TAXI RANK, TURN RIGHT INTO ONYX DRIVE. PROCEED INTO AGATE STREET. TURN RIGHT INTO AGNEW ROAD, TURN LEFT INTO N12 TO JOHANNESBURG, TURN LEFT INTO R28, PROCEED PASS RANDFONTEIN INTO MAIN REEF ROAD TO KRUGERSDORP, TURN LEFT INTO MONUMENT ROAD, PROCEED INTO KRUGER STREET, TURN LEFT INTO LUIPAARD MAIN TAXI RANK DROP OFF ONLY AND PROCEED LEFT INTO PRETORIA STREET, PROCEED INTO KRUGERSDORP MAIN TAXI RANK, DROP OFF ONLY, PROCEED AND TURN RIGHT INTO R558, PROCEED INTO ADCOCK ROAD, PROCEED INTO LERATONG HOSPITAL MAIN TAXI RANK DROP AND LOAD,

BACK THE SAME ROUTE

7.1.1.1 CARLETONVILLE MAIN TAXI RANK (Origin), WESTONARIA MAIN TAXI RANK (DAVIES STREET) (Destination) -GPWRDMCUTA0338(10000M1000VO10049942)FROM CARLETONVILLE MAIN TAXI RANK, TURN RIGHT INTO ONYX DRIVE, PROCEED INTO AGATE STREET. TURN RIGHT INTO AGNEW ROAD, TURN LEFT INTO N12, PROCEED AND TURN RIGHT INTO BLIGNAUT LAAN, PROCEED INTO VAN REEBECK STREET, TURN LEFT INTO DAVIE STREET, PROCEED AND ENTER THE WESTONARIA MAIN TAXI RANK,

RETURN THE SAME ROUTE

7.1.1.1 CARLETONVILLE MAIN TAXI RANK (Origin), Blyvoor Mine Taxi Rank (Blyvoor Rank) (Destination) -GPWRDMCUTA0305(10000M10000C00049937)FROM CARLETONVILLE MAIN TAXI RANK, TURN LEFT, INTO ONYX DRIVE, PROCEED, TURN LEFT INTO DOLOMITE DRIVE, PROCEED AND TURN RIGHT INTO N12 / R 29, TURN LEFT INTO BLYVOOR DRIVE, TURN LEFT INTO BLYVOOR VILLAGE MAIN TAXI RANK, DROP OFF AND PICKUP, PROCEED TO NEW VILLAGE SETTLEMENT, TURN RIGHT INTO VALHALLA STREET DROP OFF AND PICK UP, PROCEED INTO 40TH AVE, PROCEED AND CURVE INTO 35TH AVENUE, PROCEED INTO NO. 2 AND NO. 3 MINE TAXI RANK DROP OFF PICKUP

AND BACK SAME ROUTE.

7.1.1.1 CARLETONVILLE MAIN TAXI RANK (Origin), Tshwane Main Taxi Rank (Bloed Street) (Destination) -GPWRDMCUTA0345(10000M1001EV10049938)FROM CARLETONVILLE MAIN TAXI RANK, TURN RIGHT INTO ONYX DRIVE, TURN LEFT INTO ANNAN ROAD, TURN LEFT INTO STATION STREET, TURN LEFT INTO TARLTON, PROCEED INTO R500 PASS TRAFFIC DEPARTMENT, PASS DE PAN SETTLEMENT, TURN RIGHT INTO N14, TURN RIGHT AT THE T-JUNCTION INTO HEKPOORT/KRUGERSDORP ROAD, TURN LEFT TO REJOIN N14, TURN LEFT AT 4 WAY- STOP AT MULDERSDRIFT GARAGE, DROP OFF ONLY PROCEED AND TURN LEFT INTO CENTURION MAIN TAXI RANK, DROP OFF ONLY, PROCEED INTO R28 AND ENTER BOSMAN STREET TURN RIGHT INTO SOUTHPANSBERG STREET AND ENTER BLOED STREET MAIN TAXI RANK DROP OFF,

RETURN: TURN LEFT INTO SCHUBBAT STREET, PROCEED TO R28, PROCEED AND RETURN BACK THE SAME ROUTE

7.1.1.1 CARLETONVILLE MAIN TAXI RANK (Origin), KHUTSONG EXTENSION 3 MAIN TAXI RANK (NXUMALO STREET) (Destination) - GPWRDMCUTA0303(10000M10000E00049932)FROM CARLETONVILLE MAIN TAXI RANK)TURN RIGHT INTO ONYX DRIVE, PROCEED INTO AGATE STR, TURN RIGHT INTO AGNEW ROAD, TURN LEFT INTO N12 TO JOHANNESBURG, TURN RIGHT INTO R558, TURN LEFT AND PROCEED ACROSS RAILWAY LINE INTO LENASIA DRIVE, ENTER LENASIA MAIN TAXI RANK DROP OFF AND PROCEED INTO NERVANE DRIVE, TURN RIGHT INTO N12, TURN LEFT INTO SOUTH GATE SHOPPING MALL MAIN TAXI RANK, DROP OFF ONLY, RETURN TO N12, PROCEED AND TURN LEFT INTO RISSIK STREET, PROCEED AND TURN RIGHT INTO DE VILLIERS STR.. PROCEED AND TURN LEFT INTO WANDERES STREET, PROCEED AND TURN LEFT INTO PARK CITY MAIN TAXI RANK DROP OFF LOAD

AND BACK SAME ROUTE.

7.1.1.1 CARLETONVILLE MAIN TAXI RANK (Origin), Deelkraal Mine Taxi Rank (Deelkraal) (Destination) -GPWRDMCUTA0319(10000M10000700049935)FROM CARLETONVILLE MAIN TAXI RANK, TURN LEFT INTO ONYX DRIVE. PROCEED AND TURN RIGHT INTO N12/ R29, TURN LEFT INTO WELVERDIEND / EANDSRAND DRIVE, PROCEED AND TURN RIGHT INTO DEELKRAAL DRIVE, PROCEED AND TURN LEFT INTO DEELKRAAL VILLAGE, DROP OFF AND PICK UP AND PROCEED INTO DEELKRAAL MINE MAIN TAXI RANK DROP PICKUP

AND BACK SAME ROUTE.

7.1.1.2 CARLETONVILLE MAIN TAXI RANK (Origin), JOHANNESBURG PARK CITY MAIN TAXI RANK (Destination) -GPWRDM(CUTA)0313(10000M1001S010119737)FROM CARLETONVILLE MAIN TAXI RANK)TURN RIGHT INTO ONYX DRIVE, PROCEED INTO AGATE STR, TURN RIGHT INTO AGNEW ROAD, TURN LEFT INTO N12 TO JOHANNESBURG, TURN RIGHT INTO R558, TURN LEFT AND PROCEED ACROSS RAILWAY LINE INTO LENASIA DRIVE, ENTER LENASIA MAIN TAXI RANK DROP OFF AND PROCEED INTO NERVANE DRIVE, TURN RIGHT INTO N12, TURN LEFT INTO SOUTH GATE SHOPPING MALL MAIN TAXI RANK, DROP OFF ONLY, RETURN TO N12, PROCEED AND TURN LEFT INTO RISSIK STREET, PROCEED AND TURN RIGHT INTO DE VILLIERS STR... PROCEED AND TURN LEFT INTO WANDERES STREET, PROCEED AND TURN LEFT INTO PARK CITY MAIN TAXI RANK DROP OFF LOAD

AND BACK SAME ROUTE.

7.1.1.2 CARLETONVILLE MAIN TAXI RANK (Origin), HARMONY GOLD MINE TAXI RANK (Destination) -GPWRDMCUTA0337(10000M1001EY00049956)FROM THE CARLETONVILLE MAIN TAXI RANK, TURN LEFT INTO ONYX DRIVE. PROCEED TO CHECKERS, DROP OFF AND LOAD, PROCEED AND TURN RIGHT INTO N12 / R29, PROCEED AND TURN LEFT INTO HARMONEY DRIVE, PROCEED INTO HARMONY MINE NO.1 TAXI RANK, DROP OFF AND PICK UP, RETURN TO HARMONY DRIVE AND PROCEED TO HARMONY MINE NO. 3 TAXI RANK DROP AND PICK UP,

RETURN THE SAME ROUTE

1) AOGPGP0110117 2) ZINAKILE EDWIN MA	TATI 3) 4417 KHAYALETHU SECTION, KUTSONG,
6 6404125415081	CARLETONVILLE, 2499 CARLETONVILLE UNITED
4) not available New OL 6)	TAXI ASSOCIATIÓN 5) 1 x 14 (Seating) Gazette Number: WR30 (18 Apr 2012)

7.1.) Proposed List of Routes

7.1.1.) Minibus taxi-type service

7.1.1.1. CARLETONVILLE MAIN TAXI RANK (Origin), HARMONY GOLD MINE TAXI RANK (Destination) -GPWRDMCUTA0337(10000M1001EY00049956)FROM THE CARLETONVILLE MAIN TAXI RANK, TURN LEFT INTO ONYX DRIVE. PROCEED TO CHECKERS, DROP OFF AND LOAD, PROCEED AND TURN RIGHT INTO N12 / R29, PROCEED AND TURN LEFT INTO HARMONEY DRIVE, PROCEED INTO HARMONY MINE NO.1 TAXI RANK, DROP OFF AND PICK UP, RETURN TO HARMONY DRIVE AND PROCEED TO HARMONY MINE NO. 3 TAXI RANK DROP AND PICK UP,

RETURN THE SAME ROUTE

7.1.1.2. CARLETONVILLE MAIN TAXI RANK (Origin), JOHANNESBURG PARK CITY MAIN TAXI RANK (Destination) -GPWRDM(CUTA)0313(10000M1001S010119737)FROM CARLETONVILLE MAIN TAXI RANK)TURN RIGHT INTO ONYX DRIVE, PROCEED INTO AGATE STR, TURN RIGHT INTO AGNEW ROAD, TURN LEFT INTO N12 TO JOHANNESBURG, TURN RIGHT INTO R558, TURN LEFT AND PROCEED ACROSS RAILWAY LINE INTO LENASIA DRIVE, ENTER LENASIA MAIN TAXI RANK DROP OFF AND PROCEED INTO NERVANE DRIVE, TURN RIGHT INTO N12, TURN LEFT INTO SOUTH GATE SHOPPING MALL MAIN TAXI RANK, DROP OFF ONLY, RETURN TO N12, PROCEED AND TURN LEFT INTO RISSIK STREET, PROCEED AND TURN RIGHT INTO DE VILLIERS STR.. PROCEED AND TURN LEFT INTO WANDERES STREET, PROCEED AND TURN LEFT INTO PARK CITY MAIN TAXI RANK DROP OFF LOAD

AND BACK SAME ROUTE.

7.1.1.3. CARLETONVILLE MAIN TAXI RANK (Origin), Deelkraal Mine Taxi Rank (Deelkraal) (Destination) -GPWRDMCUTA0319(10000M10000700049935)FROM CARLETONVILLE MAIN TAXI RANK, TURN LEFT INTO ONYX DRIVE. PROCEED AND TURN RIGHT INTO N12/ R29, TURN LEFT INTO WELVERDIEND / EANDSRAND DRIVE, PROCEED AND TURN RIGHT INTO DEELKRAAL DRIVE, PROCEED AND TURN LEFT INTO DEELKRAAL VILLAGE, DROP OFF AND PICK UP AND PROCEED INTO DEELKRAAL MINE MAIN TAXI RANK DROP PICKUP

AND BACK SAME ROUTE.

7.1.1.4. CARLETONVILLE MAIN TAXI RANK (Origin), Tshwane Main Taxi Rank (Bloed Street) (Destination) -GPWRDMCUTA0345(10000M1001EV10049938)FROM CARLETONVILLE MAIN TAXI RANK, TURN RIGHT INTO ONYX DRIVE, TURN LEFT INTO ANNAN ROAD, TURN LEFT INTO STATION STREET, TURN LEFT INTO TARLTON, PROCEED INTO R500 PASS TRAFFIC DEPARTMENT, PASS DE PAN SETTLEMENT, TURN RIGHT INTO N14, TURN RIGHT AT THE T-JUNCTION INTO HEKPOORT/KRUGERSDORP ROAD, TURN LEFT TO REJOIN N14, TURN LEFT AT 4 WAY- STOP AT MULDERSDRIFT GARAGE, DROP OFF ONLY PROCEED AND TURN LEFT INTO CENTURION MAIN TAXI RANK, DROP OFF ONLY, PROCEED INTO R28 AND ENTER BOSMAN STREET TURN RIGHT INTO SOUTHPANSBERG STREET AND ENTER BLOED STREET MAIN TAXI RANK DROP OFF,

RETURN: TURN LEFT INTO SCHUBBAT STREET, PROCEED TO R28, PROCEED AND RETURN BACK THE SAME ROUTE

7.1.1.5. CARLETONVILLE MAIN TAXI RANK (Origin), Baragwanath Hospital Main Taxi Rank (old Potchefstroom Road) (Destination) - GPWRDMCUTA0312(10000M10008210049939)FROM CARLETONVILLE MAIN TAXI RANK, TURN RIGHT INTO ONYX DRIVE, PROCEED INTO AGATE STREET, TURN RIGHT INTO AGNEW ROAD, TURN LEFT INTO N12 TO JOHANNESBURG, TURN LEFT INTO R68, TURN RIGHT INTO OLD POTCH RD (SOWETO), PROCEED PASS MOROKA POLICE STATION INTO BARAGWANATH HOSPITAL MAIN TAXI RANK, DROP OFF AND LOAD

AND BACK SAME ROUTE.

7.1.1.6. CARLETONVILLE MAIN TAXI RANK (Origin), Blyvoor Mine Taxi Rank (Blyvoor Rank) (Destination) -GPWRDMCUTA0305(10000M10000C00049937)FROM CARLETONVILLE MAIN TAXI RANK, TURN LEFT, INTO ONYX DRIVE, PROCEED, TURN LEFT INTO DOLOMITE DRIVE, PROCEED AND TURN RIGHT INTO N12 / R 29, TURN LEFT INTO BLYVOOR DRIVE, TURN LEFT INTO BLYVOOR VILLAGE MAIN TAXI RANK, DROP OFF AND PICKUP, PROCEED TO NEW VILLAGE SETTLEMENT, TURN RIGHT INTO VALHALLA STREET DROP OFF AND PICK UP, PROCEED INTO 40TH AVE, PROCEED AND CURVE INTO 35TH AVENUE, PROCEED INTO NO. 2 AND NO. 3 MINE TAXI RANK DROP OFF PICKUP

AND BACK SAME ROUTE.

7.1.1.7. CARLETONVILLE MAIN TAXI RANK (Origin), Leratong Hospital Main Taxi Rank (Destination) -GPWRDMCUTA0315(10000M1000CO10049941)FROM CARLETONVILLE MAIN TAXI RANK, TURN RIGHT INTO ONYX DRIVE. PROCEED INTO AGATE STREET. TURN RIGHT INTO AGNEW ROAD, TURN LEFT INTO N12 TO JOHANNESBURG, TURN LEFT INTO R28, PROCEED PASS RANDFONTEIN INTO MAIN REEF ROAD TO KRUGERSDORP, TURN LEFT INTO MONUMENT ROAD, PROCEED INTO KRUGER STREET, TURN LEFT INTO LUIPAARD MAIN TAXI RANK DROP OFF ONLY AND PROCEED LEFT INTO PRETORIA STREET, PROCEED INTO KRUGERSDORP MAIN TAXI RANK, DROP OFF ONLY, PROCEED AND TURN RIGHT INTO R558, PROCEED INTO ADCOCK ROAD, PROCEED INTO LERATONG HOSPITAL MAIN TAXI RANK DROP AND LOAD,

BACK THE SAME ROUTE

7.1.1.8. CARLETONVILLE MAIN TAXI RANK (Origin), WESTONARIA MAIN TAXI RANK (DAVIES STREET) (Destination) -GPWRDMCUTA0338(10000M1000VO10049942)FROM CARLETONVILLE MAIN TAXI RANK, TURN RIGHT INTO ONYX DRIVE, PROCEED INTO AGATE STREET. TURN RIGHT INTO AGNEW ROAD, TURN LEFT INTO N12, PROCEED AND TURN RIGHT INTO BLIGNAUT LAAN, PROCEED INTO VAN REEBECK STREET, TURN LEFT INTO DAVIE STREET, PROCEED AND ENTER THE WESTONARIA MAIN TAXI RANK,

RETURN THE SAME ROUTE

7.1.1.9. CARLETONVILLE MAIN TAXI RANK (Origin), COROBRICKOR MAIN TAXI RANK (Destination) -GPWRDMCUTA0328(10000M1001F000049944)FROM CARLETONVILLE MAIN TAXI RANK, TURN RIGHT INTO ONYX DRIVE, PROCEED INTO AGATE STREET. TURN RIGHT INTO AGNEW ROAD, TURN LEFT INTO N12, PROCEED TO CEMENTATION, DROP OFF ONLY, PROCEED AND TURN RIGHT INTO LEEUWPOORT DRIVE, PROCEED TO LEEUWPOORT SQUATERS CAMP, PROCEED TO LEEUWPOORT MAIN TAXI RANK, DROP-PICKUP, AND REJOIN LEEUWPOORT DR. TURN RIGHT INTO N12, TURN LEFT INTO COROBRICKOR MAIN TAXI RANK

AND BACK THE SAME ROUTE

7.1.1.1 CARLETONVILLE MAIN TAXI RANK (Origin), WELVERDIEND MAIN TAXI RANK (on 10th Avenue) (Destination) -GPWRDMCUTA0304(10000M10000100049945)FROM CARLETONVILLE MAIN TAXI RANK, TURN RIGHT INTO ONYX DRIVE, TURN LEFT INTO ANNAN ROAD, AND TURN LEFT INTO STATION STREET. PROCEED INTO OBERHOLZER MAIN TAXI RANK PICKUP ONLY, AND PROCEED PASS FRIENDLY SUPERMARKET, PROCEED INTO R501, PROCEED PASS WELVERDIEND POLICE STATION, OFFLOAD AND PICK UP, MAKE A U-TURN AT POLICE STATION AND REJOIN R501, TURN LEFT AND CROSS RAIL-LINE INTO 17TH AVENUE, TURN LEFT INTO 10TH AVENUE, TURN RIGHT INTO WELVERDIEND MAIN TAXI RANK AND

RETURN USING SAME ROUTE

7.1.1.1 CARLETONVILLE MAIN TAXI RANK (Origin), EAST DRIEFONTEIN MINE TAXI RANK (Driefontein) (Destination) -GPWRDMCUTA0321(10000M10000P00049946)FROM CARLETONVILLE MAIN TAXI RANK,TURN RIGHT INTO ONYX DRIVE, PROCEED INTO AGATE STREET, TURN RIGHT INTO AGNEW ROAD, TURN LEFT INTO N12, PROCEED TO CEMENTATION, DROP OFF, PROCEED AND TURN RIGHT INTO LEEUWPOORT DRIVE, TURN RIGHT INTO EAST DRIEFONTEIN MINE TAXI RANK AND

BACK THE SAME ROUTE.

- 7.1.1.1 CARLETONVILLE MAIN TAXI RANK (Origin), WESTDRIEFONTEIN MINE TAXI RANK (Westdriefontein) (Destination) -GPWRDMCUTA0322(10000M10000Q00049947)FROM CARLETONVILLE MAIN TAXI RANK, TURN RIGHT INTO ONYX DRIVE, PROCEED INTO AGATE STREET, TURN RIGHT INTO AGNEW ROAD, TURN LEFT INTO N12, TURN RIGHT INTO PRIVATE ROAD, DROP OFF AT MARRIED COUTERS, PROCEED TO NO. 4 MINE TAXI RANK, DROP OFF AND PICK UP, RETURN THE SAME ROUTE
- 7.1.1.1 CARLETONVILLE MAIN TAXI RANK (Origin), KHUTSONG EXTENSION 3 MAIN TAXI RANK (NXUMALO STREET) (Destination) - GPWRDMCUTA0331(10000M10000E00049948)FROM CARLTONVILLE MAIN TAXI RANK, LOAD, TURN RIGHT INTO ONYX DRIVE, TURN LEFT ANNAN ROAD, TURN LEFT INTO SOUTH STREET, TURN RIGHT INTO ADA STREET, PROCEED AND TURN LEFT INTO WELVERDIEND ROAD, TURN LEFT INTO KHUTSONG SOUTH MAIN TAXI RANK. DROP AND PICK UP, TURN RIGHT INTO SOMPANO STREET, PROCEED AND TURN LEFT INTO MOFOBE STREET, TURN LEFT INTO NXUMALO DRIVE, PROCEED AND TURN RIGHT INTO NZWANZWA DRIVE, TURN LEFT INTO NXUMALO DRIVE, PROCEED INTO KHUTSONG MAIN TAXI RANK ON NXUMALO STREET, DROP OFF AND LOAD,

RETURN THE SAME ROUTE

- 7.1.1.1 CARLETONVILLE MAIN TAXI RANK (Origin), Khutsong South Taxi Rank (Khutsong South) (Destination) -GPWRDMCUTA0303A(10000M10000800049949)FROM CARLTONVILLE MAIN TAXI RANK, LOAD, TURN RIGHT INTO ONYX DRIVE, TURN LEFT INTO ANNAN ROAD, PROCEED AND TURN LEFT INTO SOUTH STREET, TURN RIGHT INTO ADA STREET, PROCEED AND TURN RIGHT INTO OBERHOLZER MAIN TAXI RANK, LOAD AND PROCEED PASS TRAFFIC DEPARTMENT AND JOIN R500, TURN LEFT INTO WELVERDIEND ROAD AND PROCEED TO WATERSEDGE GARAGE, DROP OFF, PROCEED TO LIVING GOLD, DROP OFF AND LOAD, PROCEED AND TURN LEFT INTO KHUTSONG SOUTH MAIN TAXI RANK,DROP OFF AND LOAD ALTERNATE TO ROUTE GPWRDMCUTA0303
- 7.1.1.1 CARLETONVILLE MAIN TAXI RANK (Origin), MPONENG MINE TAXI RANK (Western Deep levels South) (Destination) -GPWRDMCUTA0324(10000M1001EZ00049950)FROM CARLTONVILLE MAIN TAXI RANK, TURN RIGHT INTO ONYX DRIVE, TURN RIGHT INTO ANNAN ROAD, PROCEED INTO R500, PROCEED TO WALMASERU SETTLEMENT, DROP OFF AND PICK UP, TURN RIGHT INTO PRIVATE ROAD AND PROCEED TO MPONENG MINE TAXI RANK AND

RETURN THE SAME ROUTE

7.1.1.1 CARLETONVILLE MAIN TAXI RANK (Origin), DEPAN FARMS AND BRANDVLEI FARMS (Destination) -GPWRDMCUTA0329(10000M1001F100049951)FROM CARLTONVILLE MAIN TAXI RANK, TURN RIGHT ONXY DRIVE, TURN RIGHT INTO ANNAN ROAD, PROCEED INTO STATION STREET, TURN LEFT INTO VAN ZYL STREET, LOAD, TURN LEFT INTO ADA ROAD, PROCEED INTO R500, PROCEED TO DEPAN FARMS, DROP OFF AND LOAD, PROCEED PASS FOURWAY STOP, TURN RIGHT INTO KRUGERSDORP ROAD, PROCEED TO BRANDTVLEI, DROP OFF AND PICK UP AT BRANDTVLEI GARAGE, MAKE A U-TURN AND RETURN BACK THE 107 SAME ROUTE

7.1.1.1 CARLETONVILLE MAIN TAXI RANK (Origin), NEW INDUSTRIAL (HAWLAGE STREET TAXI RANK) (Destination) -GPWRDMCUTA0333(10000M1001EX00049952)FROM CARLTONVILLE MAIN TAXI RANK,TURN RIGHT INTO ONYX DRIVE, PROCEED INTO ARGATE STREET, TURN RIGHT INTO AGNEW ROAD, PROCEED ACROSS RAILWAY LINE, TURN LEFT INTO HAWLAGE STREET, PROCEED AND ENTER INTO INDUSTRIA AREA HAWLAGE STREET TAXI RANK,

RETURN THE SAME ROUTE

7.1.1.1 KHUTSONG EXTENSION 3 MAIN TAXI RANK (NXUMALO STREET) (Origin), Carletonville Taxi Rank (EXT 7& 9) (Destination) - GPWRDMCUTA0335(10000E1001EW00049955)FROM KHUTSONG MAIN TAXI RANK ON NXUMALO STREET, TURN LEFT INTO NZWANZWA DRIVE, PROCEED AND TURN RIGHT INTO SOMPANE DRIVE, TURN LEFT INTO WELVERDIEND ROAD, PROCEED AND TURN RIGHT INTO R500, PROCEED AND TURN LEFT AFTER THE BRIDGE INTO STATION STREET, PROCEED AND TURN LEFT INTO PAUL KRUGER STREET, TURN RIGHT INTO ONYX DRIVE, TURN RIGHT INTO CORRONATION STREET, TURN LEFT INTO BLOUBERG STREET, DROP OFF, PICK UP ALL THE WAY

ON RETURN DROP OFF AND PICK UP AT CHECKER'S STORE

AND RETURN ALONG THE SAME ROUTE

7.1.1.1 KHUTSONG EXTENSION 3 MAIN TAXI RANK (NXUMALO STREET) (Origin), Carletonville Taxi Rank (EXT 7& 9) (Destination) - GPWRDMCUTA0334(10000E1001EW00049954)FROM KHUTSONG MAIN TAXI RANK ON NXUMALO STREET, TURN LEFT INTO NZWANZWA DRIVE, PROCEED AND TURN RIGHT INTO SOMPANE DRIVE, TURN LEFT INTO WELVERDIEND ROAD, PROCEED AND TURN RIGHT INTO R500, PROCEED AND TURN LEFT AFTER THE BRIDGE INTO STATION STREET, PROCEED AND TURN LEFT INTO PAUL KRUGER STREET, TURN RIGHT INTO ONYX DRIVE, TURN RIGHT INTO CORRONATION STREET, TURN LEFT INTO BLOUBERG STREET, DROP OFF AND PICK UP ALL THE WAY

AND RETURN ALONG THE SAME ROUTE

7.1.1.2 KHUTSONG EXTENSION 3 MAIN TAXI RANK (NXUMALO STREET) (Origin), WELVERDIEND MAIN TAXI RANK (on 10th Avenue) (Destination) - GPWRDMCUTA0336(10000E10000100049953)FROM KHUTSONG MAIN TAXI RANK ON NXUMALO STREET, TURN LEFT INTO NZWANZWA DRIVE, PROCEED AND TURN RIGHT INTO SOMPANE DRIVE, PROCEED AND TURN RIGHT INTO WEVERDIEND ROAD, DROP OFF AND LOAD, PROCEED AND TURN LEFT INTO SEVENTEETH AVENUE, TURN RIGHT INTO TENTH AVENUE, PROCEED AND ENTER THE WELVERDIEND MAIN TAXI RANK ON 10TH AVENUE,

RETURN BACK THE SAME ROUTE

7.1.1.2 CARLETONVILLE MAIN TAXI RANK (Origin), KHUTSONG EXTENSION 3 MAIN TAXI RANK (NXUMALO STREET) (Destination) - GPWRDMCUTA0303(10000M10000E00049932)FROM CARLETONVILLE MAIN TAXI RANK)TURN RIGHT INTO ONYX DRIVE, PROCEED INTO AGATE STR, TURN RIGHT INTO AGNEW ROAD, TURN LEFT INTO N12 TO JOHANNESBURG, TURN RIGHT INTO R558, TURN LEFT AND PROCEED ACROSS RAILWAY LINE INTO LENASIA DRIVE, ENTER LENASIA MAIN TAXI RANK DROP OFF AND PROCEED INTO NERVANE DRIVE, TURN RIGHT INTO N12, TURN LEFT INTO SOUTH GATE SHOPPING MALL MAIN TAXI RANK, DROP OFF ONLY, RETURN TO N12, PROCEED AND TURN LEFT INTO RISSIK STREET, PROCEED AND TURN RIGHT INTO DE VILLIERS STR.. PROCEED AND TURN LEFT INTO WANDERES STREET, PROCEED AND TURN LEFT INTO PARK CITY MAIN TAXI RANK DROP OFF LOAD

3) 1131 KHUTSONG SOUTH, KHUTSONG.

TAXI ASSOCIATION

5) 1 x 14 (Seating) Gazette Number:

CARLETONVILLE, 2499 CARLETONVILLE UNITED

WR30 (18 Apr 2012)

AND BACK SAME ROUTE.

1) AOGPGP0110118 2) RJ MATSOSO 6805085554083

New OL

- 4) not available
- 6)

.

7.1.) Proposed List of Routes

7.1.1.) Minibus taxi-type service

7.1.1.1. KHUTSONG EXTENSION 3 MAIN TAXI RANK (NXUMALO STREET) (Origin), Carletonville Taxi Rank (EXT 7& 9) (Destination) - GPWRDMCUTA0334(10000E1001EW00049954)FROM KHUTSONG MAIN TAXI RANK ON NXUMALO STREET, TURN LEFT INTO NZWANZWA DRIVE, PROCEED AND TURN RIGHT INTO SOMPANE DRIVE, TURN LEFT INTO WELVERDIEND ROAD, PROCEED AND TURN RIGHT INTO R500, PROCEED AND TURN LEFT AFTER

108

THE BRIDGE INTO STATION STREET, PROCEED AND TURN LEFT INTO PAUL KRUGER STREET, TURN RIGHT INTO ONYX DRIVE, TURN RIGHT INTO CORRONATION STREET, TURN LEFT INTO BLOUBERG STREET, DROP OFF AND PICK UP ALL THE WAY

AND RETURN ALONG THE SAME ROUTE

7.1.1.2. KHUTSONG EXTENSION 3 MAIN TAXI RANK (NXUMALO STREET) (Origin), Carletonville Taxi Rank (EXT 7& 9) (Destination) - GPWRDMCUTA0335(10000E1001EW00049955)FROM KHUTSONG MAIN TAXI RANK ON NXUMALO STREET, TURN LEFT INTO NZWANZWA DRIVE, PROCEED AND TURN RIGHT INTO SOMPANE DRIVE, TURN LEFT INTO WELVERDIEND ROAD, PROCEED AND TURN RIGHT INTO R500, PROCEED AND TURN LEFT AFTER THE BRIDGE INTO STATION STREET, PROCEED AND TURN LEFT INTO PAUL KRUGER STREET, TURN RIGHT INTO ONYX DRIVE, TURN RIGHT INTO CORRONATION STREET, TURN LEFT INTO BLOUBERG STREET, DROP OFF, PICK UP ALL THE WAY

ON RETURN DROP OFF AND PICK UP AT CHECKER'S STORE

AND RETURN ALONG THE SAME ROUTE

7.1.1.3. CARLETONVILLE MAIN TAXI RANK (Origin), NEW INDUSTRIAL (HAWLAGE STREET TAXI RANK) (Destination) -GPWRDMCUTA0333(10000M1001EX00049952)FROM CARLTONVILLE MAIN TAXI RANK,TURN RIGHT INTO ONYX DRIVE, PROCEED INTO ARGATE STREET, TURN RIGHT INTO AGNEW ROAD, PROCEED ACROSS RAILWAY LINE, TURN LEFT INTO HAWLAGE STREET, PROCEED AND ENTER INTO INDUSTRIA AREA HAWLAGE STREET TAXI RANK,

RETURN THE SAME ROUTE

7.1.1.4. KHUTSONG EXTENSION 3 MAIN TAXI RANK (NXUMALO STREET) (Origin), WELVERDIEND MAIN TAXI RANK (on 10th Avenue) (Destination) - GPWRDMCUTA0336(10000E10000100049953)FROM KHUTSONG MAIN TAXI RANK ON NXUMALO STREET, TURN LEFT INTO NZWANZWA DRIVE, PROCEED AND TURN RIGHT INTO SOMPANE DRIVE, PROCEED AND TURN RIGHT INTO WEVERDIEND ROAD, DROP OFF AND LOAD, PROCEED AND TURN LEFT INTO SEVENTEETH AVENUE, TURN RIGHT INTO TENTH AVENUE, PROCEED AND ENTER THE WELVERDIEND MAIN TAXI RANK ON 10TH AVENUE,

RETURN BACK THE SAME ROUTE

7.1.1.5. CARLETONVILLE MAIN TAXI RANK (Origin), MPONENG MINE TAXI RANK (Western Deep levels South) (Destination) -GPWRDMCUTA0324(10000M1001EZ00049950)FROM CARLTONVILLE MAIN TAXI RANK, TURN RIGHT INTO ONYX DRIVE, TURN RIGHT INTO ANNAN ROAD, PROCEED INTO R500, PROCEED TO WALMASERU SETTLEMENT, DROP OFF AND PICK UP, TURN RIGHT INTO PRIVATE ROAD AND PROCEED TO MPONENG MINE TAXI RANK AND

RETURN THE SAME ROUTE

- 7.1.1.6. CARLETONVILLE MAIN TAXI RANK (Origin), DEPAN FARMS AND BRANDVLEI FARMS (Destination) -GPWRDMCUTA0329(10000M1001F100049951)FROM CARLTONVILLE MAIN TAXI RANK, TURN RIGHT ONXY DRIVE, TURN RIGHT INTO ANNAN ROAD, PROCEED INTO STATION STREET, TURN LEFT INTO VAN ZYL STREET, LOAD, TURN LEFT INTO ADA ROAD, PROCEED INTO R500, PROCEED TO DEPAN FARMS, DROP OFF AND LOAD, PROCEED PASS FOURWAY STOP, TURN RIGHT INTO KRUGERSDORP ROAD, PROCEED TO BRANDTVLEI, DROP OFF AND PICK UP AT BRANDTVLEI GARAGE, MAKE A U-TURN AND RETURN BACK THE SAME ROUTE
- 7.1.1.7. CARLETONVILLE MAIN TAXI RANK (Origin), KHUTSONG EXTENSION 3 MAIN TAXI RANK (NXUMALO STREET) (Destination) - GPWRDMCUTA0331(10000M10000E00049948)FROM CARLTONVILLE MAIN TAXI RANK, LOAD, TURN RIGHT INTO ONYX DRIVE, TURN LEFT ANNAN ROAD,TURN LEFT INTO SOUTH STREET, TURN RIGHT INTO ADA STREET, PROCEED AND TURN LEFT INTO WELVERDIEND ROAD, TURN LEFT INTO KHUTSONG SOUTH MAIN TAXI RANK. DROP AND PICK UP, TURN RIGHT INTO SOMPANO STREET, PROCEED AND TURN LEFT INTO MOFOBE STREET, TURN LEFT INTO NXUMALO DRIVE, PROCEED AND TURN RIGHT INTO NZWANZWA DRIVE, TURN LEFT INTO NXUMALO DRIVE, PROCEED INTO KHUTSONG MAIN TAXI RANK ON NXUMALO STREET, DROP OFF AND LOAD,

RETURN THE SAME ROUTE

7.1.1.8. CARLETONVILLE MAIN TAXI RANK (Origin), Khutsong South Taxi Rank (Khutsong South) (Destination) -GPWRDMCUTA0303A(10000M10000800049949)FROM CARLTONVILLE MAIN TAXI RANK, LOAD, TURN RIGHT INTO ONYX DRIVE, TURN LEFT INTO ANNAN ROAD, PROCEED AND TURN LEFT INTO SOUTH STREET, TURN RIGHT INTO ADA STREET, PROCEED AND TURN RIGHT INTO OBERHOLZER MAIN TAXI RANK, LOAD AND PROCEED PASS TRAFFIC DEPARTMENT AND JOIN R500, TURN LEFT INTO WELVERDIEND ROAD AND PROCEED TO WATERSEDGE GARAGE, DROP OFF, PROCEED TO LIVING GOLD, DROP OFF AND LOAD, PROCEED AND TURN LEFT INTO KHUTSONG SOUTH MAIN TAXI RANK, DROP OFF AND LOAD ALTERNATE TO ROUTE GPWRDMCUTA0303

7.1.1.9. CARLETONVILLE MAIN TAXI RANK (Origin), EAST DRIEFONTEIN MINE TAXI RANK (Driefontein) (Destination) -GPWRDMCUTA0321(10000M10000P00049946)FROM CARLETONVILLE MAIN TAXI RANK,TURN RIGHT INTO ONYX DRIVE, PROCEED INTO AGATE STREET, TURN RIGHT INTO AGNEW ROAD, TURN LEFT INTO N12, PROCEED TO CEMENTATION, DROP OFF, PROCEED AND TURN RIGHT INTO LEEUWPOORT DRIVE, TURN RIGHT INTO EAST DRIEFONTEIN MINE TAXI RANK AND

BACK THE SAME ROUTE.

- 7.1.1.1 CARLETONVILLE MAIN TAXI RANK (Origin), WESTDRIEFONTEIN MINE TAXI RANK (Westdriefontein) (Destination) -GPWRDMCUTA0322(10000M10000Q00049947)FROM CARLETONVILLE MAIN TAXI RANK, TURN RIGHT INTO ONYX DRIVE, PROCEED INTO AGATE STREET, TURN RIGHT INTO AGNEW ROAD, TURN LEFT INTO N12, TURN RIGHT INTO PRIVATE ROAD, DROP OFF AT MARRIED COUTERS, PROCEED TO NO. 4 MINE TAXI RANK, DROP OFF AND PICK UP, RETURN THE SAME ROUTE
- 7.1.1.1 CARLETONVILLE MAIN TAXI RANK (Origin), WELVERDIEND MAIN TAXI RANK (on 10th Avenue) (Destination) -GPWRDMCUTA0304(10000M10000100049945)FROM CARLETONVILLE MAIN TAXI RANK, TURN RIGHT INTO ONYX DRIVE, TURN LEFT INTO ANNAN ROAD, AND TURN LEFT INTO STATION STREET. PROCEED INTO OBERHOLZER MAIN TAXI RANK PICKUP ONLY, AND PROCEED PASS FRIENDLY SUPERMARKET, PROCEED INTO R501, PROCEED PASS WELVERDIEND POLICE STATION, OFFLOAD AND PICK UP, MAKE A U-TURN AT POLICE STATION AND REJOIN R501, TURN LEFT AND CROSS RAIL-LINE INTO 17TH AVENUE, TURN LEFT INTO 10TH AVENUE, TURN RIGHT INTO WELVERDIEND MAIN TAXI RANK AND

RETURN USING SAME ROUTE

7.1.1.1 CARLETONVILLE MAIN TAXI RANK (Origin), COROBRICKOR MAIN TAXI RANK (Destination) -GPWRDMCUTA0328(10000M1001F000049944)FROM CARLETONVILLE MAIN TAXI RANK, TURN RIGHT INTO ONYX DRIVE, PROCEED INTO AGATE STREET. TURN RIGHT INTO AGNEW ROAD, TURN LEFT INTO N12, PROCEED TO CEMENTATION, DROP OFF ONLY, PROCEED AND TURN RIGHT INTO LEEUWPOORT DRIVE, PROCEED TO LEEUWPOORT SQUATERS CAMP, PROCEED TO LEEUWPOORT MAIN TAXI RANK, DROP-PICKUP, AND REJOIN LEEUWPOORT DR. TURN RIGHT INTO N12, TURN LEFT INTO COROBRICKOR MAIN TAXI RANK

AND BACK THE SAME ROUTE

7.1.1.1 CARLETONVILLE MAIN TAXI RANK (Origin), Leratong Hospital Main Taxi Rank (Destination) -GPWRDMCUTA0315(10000M1000CO10049941)FROM CARLETONVILLE MAIN TAXI RANK, TURN RIGHT INTO ONYX DRIVE. PROCEED INTO AGATE STREET. TURN RIGHT INTO AGNEW ROAD, TURN LEFT INTO N12 TO JOHANNESBURG, TURN LEFT INTO R28, PROCEED PASS RANDFONTEIN INTO MAIN REEF ROAD TO KRUGERSDORP, TURN LEFT INTO MONUMENT ROAD, PROCEED INTO KRUGER STREET, TURN LEFT INTO LUIPAARD MAIN TAXI RANK DROP OFF ONLY AND PROCEED LEFT INTO PRETORIA STREET, PROCEED INTO KRUGERSDORP MAIN TAXI RANK, DROP OFF ONLY, PROCEED AND TURN RIGHT INTO R558, PROCEED INTO ADCOCK ROAD, PROCEED INTO LERATONG HOSPITAL MAIN TAXI RANK DROP AND LOAD,

BACK THE SAME ROUTE

7.1.1.1 CARLETONVILLE MAIN TAXI RANK (Origin), WESTONARIA MAIN TAXI RANK (DAVIES STREET) (Destination) -GPWRDMCUTA0338(10000M1000VO10049942)FROM CARLETONVILLE MAIN TAXI RANK, TURN RIGHT INTO ONYX DRIVE, PROCEED INTO AGATE STREET. TURN RIGHT INTO AGNEW ROAD, TURN LEFT INTO N12, PROCEED AND TURN RIGHT INTO BLIGNAUT LAAN, PROCEED INTO VAN REEBECK STREET, TURN LEFT INTO DAVIE STREET, PROCEED AND ENTER THE WESTONARIA MAIN TAXI RANK,

RETURN THE SAME ROUTE

7.1.1.1 CARLETONVILLE MAIN TAXI RANK (Origin), Baragwanath Hospital Main Taxi Rank (old Potchefstroom Road) (Destination) - GPWRDMCUTA0312(10000M10008210049939)FROM CARLETONVILLE MAIN TAXI RANK, TURN RIGHT INTO ONYX DRIVE, PROCEED INTO AGATE STREET, TURN RIGHT INTO AGNEW ROAD, TURN LEFT INTO N12 TO JOHANNESBURG, TURN LEFT INTO R68, TURN RIGHT INTO OLD POTCH RD (SOWETO), PROCEED PASS MOROKA POLICE STATION INTO BARAGWANATH HOSPITAL MAIN TAXI RANK, DROP OFF AND LOAD

AND BACK SAME ROUTE.

7.1.1.1 CARLETONVILLE MAIN TAXI RANK (Origin), Blyvoor Mine Taxi Rank (Blyvoor Rank) (Destination) -GPWRDMCUTA0305(10000M10000C00049937)FROM CARLETONVILLE MAIN TAXI RANK, TURN LEFT, INTO ONYX DRIVE, PROCEED, TURN LEFT INTO DOLOMITE DRIVE, PROCEED AND TURN RIGHT INTO N12 / R 29, TURN LEFT INTO BLYVOOR DRIVE, TURN LEFT INTO BLYVOOR VILLAGE MAIN TAXI RANK, DROP OFF AND PICKUP, PROCEED TO NEW VILLAGE SETTLEMENT, TURN RIGHT INTO VALHALLA STREET DROP OFF AND PICK UP, PROCEED INTO 40TH AVE, PROCEED AND CURVE INTO 35TH AVENUE, PROCEED INTO NO. 2 AND NO. 3 MINE 110 TAXI RANK DROP OFF PICKUP

AND BACK SAME ROUTE.

7.1.1.1 CARLETONVILLE MAIN TAXI RANK (Origin), Deelkraal Mine Taxi Rank (Deelkraal) (Destination) -GPWRDMCUTA0319(10000M10000700049935)FROM CARLETONVILLE MAIN TAXI RANK, TURN LEFT INTO ONYX DRIVE. PROCEED AND TURN RIGHT INTO N12/ R29, TURN LEFT INTO WELVERDIEND / EANDSRAND DRIVE, PROCEED AND TURN RIGHT INTO DEELKRAAL DRIVE, PROCEED AND TURN LEFT INTO DEELKRAAL VILLAGE, DROP OFF AND PICK UP AND PROCEED INTO DEELKRAAL MINE MAIN TAXI RANK DROP PICKUP

AND BACK SAME ROUTE.

7.1.1.1 CARLETONVILLE MAIN TAXI RANK (Origin), Tshwane Main Taxi Rank (Bloed Street) (Destination) -GPWRDMCUTA0345(10000M1001EV10049938)FROM CARLETONVILLE MAIN TAXI RANK, TURN RIGHT INTO ONYX DRIVE, TURN LEFT INTO ANNAN ROAD, TURN LEFT INTO STATION STREET, TURN LEFT INTO TARLTON, PROCEED INTO R500 PASS TRAFFIC DEPARTMENT, PASS DE PAN SETTLEMENT, TURN RIGHT INTO N14, TURN RIGHT AT THE T-JUNCTION INTO HEKPOORT/KRUGERSDORP ROAD, TURN LEFT TO REJOIN N14, TURN LEFT AT 4 WAY- STOP AT MULDERSDRIFT GARAGE, DROP OFF ONLY PROCEED AND TURN LEFT INTO CENTURION MAIN TAXI RANK, DROP OFF ONLY, PROCEED INTO R28 AND ENTER BOSMAN STREET TURN RIGHT INTO SOUTHPANSBERG STREET AND ENTER BLOED STREET MAIN TAXI RANK DROP OFF,

RETURN: TURN LEFT INTO SCHUBBAT STREET, PROCEED TO R28, PROCEED AND RETURN BACK THE SAME ROUTE

7.1.1.1 CARLETONVILLE MAIN TAXI RANK (Origin), KHUTSONG EXTENSION 3 MAIN TAXI RANK (NXUMALO STREET) (Destination) - GPWRDMCUTA0303(10000M10000E00049932)FROM CARLETONVILLE MAIN TAXI RANK)TURN RIGHT INTO ONYX DRIVE, PROCEED INTO AGATE STR, TURN RIGHT INTO AGNEW ROAD, TURN LEFT INTO N12 TO JOHANNESBURG, TURN RIGHT INTO R558, TURN LEFT AND PROCEED ACROSS RAILWAY LINE INTO LENASIA DRIVE, ENTER LENASIA MAIN TAXI RANK DROP OFF AND PROCEED INTO NERVANE DRIVE, TURN RIGHT INTO N12, TURN LEFT INTO SOUTH GATE SHOPPING MALL MAIN TAXI RANK, DROP OFF ONLY, RETURN TO N12, PROCEED AND TURN LEFT INTO RISSIK STREET, PROCEED AND TURN RIGHT INTO DE VILLIERS STR... PROCEED AND TURN LEFT INTO WANDERES STREET, PROCEED AND TURN LEFT INTO PARK CITY MAIN TAXI RANK DROP OFF LOAD

AND BACK SAME ROUTE.

7.1.1.2 CARLETONVILLE MAIN TAXI RANK (Origin), JOHANNESBURG PARK CITY MAIN TAXI RANK (Destination) -GPWRDM(CUTA)0313(10000M1001S010119737)FROM CARLETONVILLE MAIN TAXI RANK)TURN RIGHT INTO ONYX DRIVE, PROCEED INTO AGATE STR, TURN RIGHT INTO AGNEW ROAD, TURN LEFT INTO N12 TO JOHANNESBURG, TURN RIGHT INTO R558, TURN LEFT AND PROCEED ACROSS RAILWAY LINE INTO LENASIA DRIVE, ENTER LENASIA MAIN TAXI RANK DROP OFF AND PROCEED INTO NERVANE DRIVE, TURN RIGHT INTO N12, TURN LEFT INTO SOUTH GATE SHOPPING MALL MAIN TAXI RANK, DROP OFF ONLY, RETURN TO N12, PROCEED AND TURN LEFT INTO RISSIK STREET, PROCEED AND TURN RIGHT INTO DE VILLIERS STR.. PROCEED AND TURN LEFT INTO WANDERES STREET, PROCEED AND TURN LEFT INTO PARK CITY MAIN TAXI RANK DROP OFF LOAD

AND BACK SAME ROUTE.

7.1.1.2 CARLETONVILLE MAIN TAXI RANK (Origin), HARMONY GOLD MINE TAXI RANK (Destination) -GPWRDMCUTA0337(10000M1001EY00049956)FROM THE CARLETONVILLE MAIN TAXI RANK, TURN LEFT INTO ONYX DRIVE. PROCEED TO CHECKERS, DROP OFF AND LOAD, PROCEED AND TURN RIGHT INTO N12 / R29, PROCEED AND TURN LEFT INTO HARMONEY DRIVE, PROCEED INTO HARMONY MINE NO.1 TAXI RANK, DROP OFF AND PICK UP, RETURN TO HARMONY DRIVE AND PROCEED TO HARMONY MINE NO. 3 TAXI RANK DROP AND PICK UP,

RETURN THE SAME ROUTE

1) AOGPGP0110118 2) L E KALI 6412235838084 3	3) 17 THORP STREET, WESTONAREA, JOHANNESBURG, 1779 GREATER WESTONARIA TRANSPORT SERVICES
4) not available New OL	5) 1 x 14 (Seating)
6)	Gazette Number: WR30 (18 Apr 2012)

7.1.) Proposed List of Routes

7.1.1.) Minibus taxi-type service

- 7.1.1.1. WESTONARIA MAIN TAXI RANK (DAVIES STREET) (Origin), CARLETONVILLE MAIN TAXI RANK (Destination) -GPWRDMGWTS0528(1000VO10000M10051617)FROM DAVIES STREET TAXI RANK, LOAD, PROCEED INTO ALLEN STREET, TURN RIGHT INTO BOTHA STREET, TURN LEFT INTO LIBANON GOLD MINE PRIVATE ROAD, THEN TURN RIGHT INTO N12 (JOHANNESBURG-POTCHEFSTROOM ROAD), THEN TURN RIGHT INTO R501, PROCEED PASS COROBRICK, DROP OFF, PROCEED TO EAST-DRIEFONTEIN ROAD, DROP OFF, PROCEED TO WEST-DRIEFONTEIN ROAD, DROP OFF, PROCEED TO FOUR WAY STOP, TURN INTO AGNEW STREET, PROCEED OVER RAILWAY LINE INTO AGATE STREET,PROCEED PASS ANNAN ROAD, THEN TURN INTO ONYX AVENUE, THEN TURN LEFT INTO CARLETONVILLE TAXI RANK, DROP OFF AND LOAD. AND BACK SAME ROUTE.
- 7.1.1.2. WESTONARIA MAIN TAXI RANK (DAVIES STREET) (Origin), LIBANON MINE TAXI RANK (Destination) -GPWRDMGWTS0514(1000VO1001GZ00051614)FROM WESTONARIA DAVIES STREET TAXI RANK, LOAD, TURN LEFT INTO PRESIDENT STYN STREET, TURN RIGHT INTO BOTHA STREET WHICH JOINS BRIDGES STREET, THEN PROCEED STRAIGHT TO LIBANON MINE TAXI RANK. DROP OFF AND LOAD. AND RETURN THE SAME ROUTE
- 7.1.1.3. BEKKERSDAL MAIN TAXI RANK KHOMO-EA-HLABA (Origin), LEEUDOORN MINE TAXI RANK (Destination) -GPWRDMGWTS0511(1001H51001GY00051613)FROM BEKKERSDAL MAIN TAXI RANK, LOAD, TURN RIGHT INTO KHOMO-EA-HLABA STREET, PROCEED TO R28 ROAD, TURN LEFT INTO R28, THEN TURN RIGHT INTO N12, LEADING TO POTCHEFSTROOM, THEN TURN LEFT INTO A PRIVATE ROAD, DROP OFF AND LOAD, PROCEED PASS GLENHARVIE, THEN TURN RIGHT INTO A PRIVATE ROAD LEADING TO LEEUDORN MINE TAXI RANK DROP OFF AND LOAD AND RETURN THE SAME ROUTE.
- 7.1.1.4. WESTONARIA MAIN TAXI RANK (DAVIES STREET) (Origin), RANDFONTEIN STATION MAIN TAXI RANK (Destination) - GPWRDMGWTS0526(1001GT1001G110050407)FROM FORBES STREET TAXI RANK, LOAD, PROCEED INTO FORBES STREET, PROCEED INTO BOTHA STREET, PROCEED UP TO EDWARDS STREET, TURN RIGHT INTO R28, PROCEED TO PEZVALLEY ROAD, DROP OFF, PROCEED TO SEGAETSHO ROAD DROP OFF, PROCEED TO NGQONYELA STREET, DROP OFF, PROCEED TO FOUR-WAY STOP, DROP OFF, PROCEED TO MAIN REEF ROAD IN RANDFONTEIN, TURN LEFT INTO TWEEDE STREET, TURN RIGHT INTO VILLAGE STREET, DROP OFF, PROCEED TO SUTHERLAND STREET, TURN LEFT INTO RANDFONTEIN STATION TAXI RANK, DROP OFF AND LOAD AND RETURN THE SAME ROUTE.
- 7.1.1.5. WESTONARIA MAIN TAXI RANK (EDWARD STREET) (Origin), COOKE 3 MINE TAXI RANK (Destination) -GPWRDMGWTS0527(1001GU1001HB10050405)FROM WESTONARIA EDWARD STREET MAIN TAXI RANK, LOAD, TURN RIGHT FORBES STREET, PROCEED AND TURN LEFT INTO VAN REEBIEK STREET, TURN LEFT INTO NEPTUNUS STREET, TURN RIGHT INTO R28, TURN LEFT INTO N12, PROCEED PASS SIMUNYE EXT 4, TURN LEFT INTO COOK SECTION PRIVATE RD, PROCEED ACROSS RAILWAY LINE, PROCEED AND ENTER COOK 3 MINE TAXI RANK, DROP OFF AND LOAD. RETURN THE SAME ROUTE
- 7.1.1.6. WESTONARIA MAIN TAXI RANK (DAVIES STREET) (Origin), VENTERSPOST AND TOWNSHIP PICK UP POINT NEXT TO POST OFFICE (Destination) - GPWRDMGWTS0520(1001GU1001H100050406)FROM WESTONARIA FORBES RANK, LOAD, TURN LEFT INTO FORBES STREET, THEN LEFT INTO CONDRINGTON STREET, THEN RIGHT OVER THE RAILWAY CROSSING, PROCEED AND TURN LEFT INTO VANDERBIJL STREET, PROCEED STRAIGHT TO VENTERPOST MINE, DROP OFF AND LOAD, THEN PROCEED TO VENTERPOST TOWNSHIP, DROP OFF AND LOAD. AND RETURN THE SAME ROUTE.
- 7.1.1.7. WESTONARIA MAIN TAXI RANK (DAVIES STREET) (Origin), KLOOF MINE TAXI RANK (Destination) -GPWRDMGWTS0510(1000VO1001GX00050404)FROM WESTONARIA DAVIES STREET TAXI RANK, LOAD, TURN LEFT INTO PRESIDENT STYN STREET, TURN RIGHT INTO VAN RIEBEECK STREET, TURN RIGHT INTO JAN BLIGNAUT STREET, THEN TURN RIGHT INTO N12 LEADING TO POTCHEFSTROOM, THEN TURN LEFT INTO A PRIVATE ROAD, DROP OFF AND PICK UP, TURN LEFT INTO BURNSKLOOF DRIVE, DROP OFF NEXT TO TOTAL GARAGE, PROCEED AND TURN LEFT INTO WATERKLOOF STREET, PROCEED PASS FOURWAY STOP, TURN RIGHT INTO BLOMSKLOOF DRIVE, PROCEED AND DROP OFF AND PICK UP AT SPAR, PROCEED AND TURN RIGHT INTO DE VILLIERSKLOOF STREET, DROP OFF, PROCEED AND TURN LEFT INTO PROTEA AVENUE, DROP OFF, TURN BACK AT PINE STREET AND RETURN ALONG PROTEA AVENUE, TURN LEFT INTO GLENHARVIE ROAD, PROCEED PASS KLOOF MINE MAIN OFFICES, PROCEED AND TURN LEFT NEXT TO THE KLOOF OLD POST OFFICES, PROCEED AND TURN RIGHT INTO THE MINE MAIN GATE, PROCEED INTO THE MINE TAXI RANK, DROP OFF AND LOAD.RETURN THE SAME ROUTE
- 7.1.1.8. WESTONARIA MAIN TAXI RANK (DAVIES STREET) (Origin), ELISBURG MINE TAXI RANK (Destination) -GPWRDMGWTS0509(1000VO1001GW00050402)FROM WESTONARIA DAVIES STREET RANK, LOAD, PROCEED INTO PRESIDENT STREET, PROCEED INTO VAN RIEBEECK STREET, PROCEED INTO NEPTUNUS STREET,

THEN TURN RIGHT INTO R28, PROCEED PASS FOUR WAY STOP, DROP OFF AND PICK UP ALONG R28, PROCEED INTO R28 ROAD LEADING TO VEREENIGING, THEN TURN RIGHT INTO A PRIVATE ROAD PASSING HILLSHAVEN, DROP OFF AND PICK UP, THEN PROCEED INTO D1520 ROAD, TURN LEFT INTO A PRIVATE ROAD LEADING TO ELISBURG MINE TAXI RANK. DROP OFF AND LOAD AND RETURN THE SAME ROUTE.

7.1.1.9. WESTONARIA MAIN TAXI RANK (DAVIES STREET) (Origin), LENASIA & BARA STATION MAIN TAXI RANK (TRADE ROUTE MALL) (Destination) - GPWRDMGWTS0522(1000VO1001H300050403)FROM WESTONARIA DAVIES STREET RANK, LOAD, PROCEED INTO PRESIDENT STREET, PROCEED INTO VAN RIEBEECK STREET, PROCEED INTO NEPUTUNUS STREET, TURN RIGHT INTO R28, THEN LEFT INTO N12, PROCEED TO ZUURBEKOM GARAGE, DROP OFF AND LOAD, PROCEED INTO R558, LEADING TO LENASIA, PROCEED OVER THE RAILWAY CROSSING, PROCEED TO TRADE ROUTE MALL MAIN RANK, DROP OFF BACK, RETURN BACK TO N12 LEADING TO JOHANNESBURG, THEN TURN LEFT INTO OLD POTCHEFSTROOM ROAD, PROCEED TO PROTEA GARDEN MALL, DROP OFF, PROCEED TO MOROKA POLICE STATION, DROP OFF ALONG THE ROAD, PROCEED TO PIMVILLE, DROP OFF ALONG THE ROAD, PROCEED TO BARAGWANATH TAXI RANK, DROP OFF AND LOAD.

AND RETURN THE SAME ROUTE

- 7.1.1.1 WESTONARIA MAIN TAXI RANK (DAVIES STREET) (Origin), LEEUDOORN MINE TAXI RANK (Destination) -GPWRDMGWTS0512(1000VO1001GY00050399)FROM WESTONARIA DAVIES STREET MAIN RANK, LOAD, TURN LEFT INTO PRESIDENT STEIN STREET, PROCEED AND TURN RIGHT INTO VAN BIEBEEK STREET, TURN RIGHT INTO JAN BLIGNAUT ROAD, PROCEED AND JOIN N12 LEADING TO POTCEFSTROOM, THEN TURN LEFT INTO A PRIVATE ROAD, DROP OFF AND LOAD, PROCEED PASS GLENHARVIE, THEN TURN RIGHT INTO A PRIVATE ROAD LEADING TO LEEUDORN MINE TAXI RANK, DROP OFF AND LOAD AND RETURN THE SAME ROUTE
- 7.1.1.1 WESTONARIA MAIN TAXI RANK (DAVIES STREET) (Origin), POORTJIE MAIN TAXI RANK (Destination) -GPWRDMGWTS0515(1000VO1001H000050400)FROM WESTONARIA DAVIES STREET RANK, LOAD, PROCEED INTO PRESIDENT STREET, PROCEED INTO NEPTUNUS STREET, THEN TURN RIGHT INTO R28, PROCEED PASS FOUR WAY STOP, ALONG R28 DROP OFF, PROCEED TO ENGEN GARAGE DROP OFF AND PICK UP, PROCEED TO JACHFONTEIN, DROP OFF AND PICK UP, PROCEED AND TURN LEFT INTO A ROAD LEADING TO POORTJIE MAIN RANK, DROP OFF AND LOAD AND RETURN THE SAME ROUTE
- 7.1.1.1 BEKKERSDAL MAIN TAXI RANK KHOMO-EA-HLABA (Origin), WESTERN AREAS MINE MAIN TAXI RANK (Destination) - GPWRDMGWTS0538(1000VO1001GV00050401)FROM BEKKERSDAL MAIN TAXI RANK, LOAD, TURN LEFT INTO KHOMO-EA-HLABA STREET, TURN LEFT INTO R28, PROCEED PAST SIMUNYE SETTLEMENT, TURN LEFT INTO N12, THEN TURN RIGHT INTO PRIVATE ROAD LEADING TO WESTERN AREAS MINE TAXI RANK, DROP OFF AND LOAD. AND RETURN THE SAME ROUTE
- 7.1.1.1 BEKKERSDAL MAIN TAXI RANK KHOMO-EA-HLABA (Origin), RANDFONTEIN STATION MAIN TAXI RANK (Destination) - GPWRDMGWTS0525(1000141001G110050398)FROM KHOMO-EA-HLABA STREET, LOAD, TURN RIGHT INTO R28 TO RANDFONTEIN, PROCEED TO PELZVALLEY ROAD, DROP OFF AND PICK UP ALONG THE ROAD, PROCEED TO SEGAETSHO ROAD, DROP OFF AND PICK UP, PROCEED TO NGQONYELA STREET, DROP OFF AND PICK UP, PROCEED TO FOUR WAY STOP, DROP OFF, PROCEED TO RANDFONTEIN MAIN REEF ROAD, TURN LEFT INTO TWEEDE STREET, AND TURN RIGHT INTO VILLAGE STREET, DROP OFF, PROCEED TO SUTHERLAND STREET, TURN LEFT AND ENTER RANDFONTEIN STATION MAIN TAXI RANK, DROP OFF AND LOAD AND RETURN SAME ROUTE.
- 7.1.1.1 WESTONARIA MAIN TAXI RANK (FORGES STREET) (Origin), RANDFONTEIN STATION MAIN TAXI RANK (Destination) - GPWRDMGWTS0501(1001GT1001G110050397)FROM WESTONARIA FORBES STREET MAIN TAXI RANK, LOAD, PROCEED INTO FORBES STREET, PROCEED INTO BOTHA STREET, PROCEED TO EDWARD STREET, PROCEED INTO R28, DROP-OFF AND LOAD NEXT TO SEGAETSHO ROAD, PROCEED TO NGQONYELA STREET, DROP -OFF AND PICK UP, PROCEED TO FOUR WAYS STOP, DROP OFF, PROCEED TO RANDFONTEIN MAIN REEF ROAD AND THEN TURN LEFT INTO TWEEDE STREET, TURN RIGHT INTO VILLAGE STREET, DROP OFF, PROCEED TO SUTHERLAND STREET, TURN RIGHT INTO RANDFONTEIN STATION MAIN TAXI RANK, DROP OFF AND LOAD. RETURN THE SAME ROUTE
- 7.1.1.1 BEKKERSDAL MAIN TAXI RANK KHOMO-EA-HLABA (Origin), LIBANON MINE TAXI RANK (Destination) -GPWRDMGWTS0513(1001H51001GZ00050376)FROM BEKEKRSDAL MAIN RANK, LOAD, TURN LEFT INTO KHOMO-EA-HLABA STREET, PROCEED TO R28 ROAD,TURN LEFT INTO R28, TURN RIGHT INTO VANDERBIJL STREET, TURN LEFT AND PROCEED OVER THE RAIL-WAY CROSSING,THEN TURN RIGHT AND LEFT THEN PROCEED STRAIGHT AND TURN RIGHT INTO BRIDGES STREET, PROCEED STRAIGHT TO LIBANON MINE TAXI RANK, DROP OFF AND LOAD RETURN USING SAME ROUTE BACK TO BEKKERSDAL

113

- 7.1.1.1 BEKKERSDAL MAIN TAXI RANK KHOMO-EA-HLABA (Origin), POORTJIE MAIN TAXI RANK (Destination) -GWRDMGWTS0539(1001H51001H000050377)FROM BEKKERSDAL KHOMO-EA-HLABA TAXI RANK, LOAD, TURN LEFT INTO KHOMO-EA-HLABA STREET, PROCEED AND TURN LEFT INTO R28, PROCEED PASS FOURWAY STOP (JHB-POTCH), PROCEED ON R28 AND ENTER POORTJIE MAIN TAXI RANK, DROP OFF AND LOAD AND BACK USING SAME ROUTE TO BEKKERSDAL VIA WESTONARIA
- 7.1.1.1 BEKKERSDAL MAIN TAXI RANK KHOMO-EA-HLABA (Origin), KLOOF MINE TAXI RANK (Destination) -GPWRDMGWTS0519(1001H51001GX00050378)FROM BEKKERSDAL MAIN RANK INTO KHOMO-EA-HLABA STREET, LOAD, TURN LEFT INTO R28, PROCEED PAST SIMUNYE SETTLEMENT INTO FOURWAY STOP, THEN TURN RIGHT INTO N12, PROCEED TILL PROTEA, DROP OFF AND LOAD ALONG THE ROAD, PROCEED TILL LIBANON PRIVATE ROAD, DROP OFF AND PICK UP ALONG THE ROAD, PROCEED AND TURN LEFT INTO GLENHARVIE PRIVATE ROAD, PROCEED AND TURN LEFT INTO BARNSKLOOF DRIVE, DROP OFF AND PICK UP NEXT TO TOTAL GARAGE, PROCEED AND DROP OFF ALONG THE ROAD TILL STOP SIGN, THEN TURN LEFT INTO WATERSKLOOF STREET, PROCEED PASSING FOUR-WAY STOP, TURN RIGHT INTO BLOMSKLOOF STREET, DROP OFF AND PICK UP AT SPAR, PROCEED AND TURN RIGHT INTO DEVILLIERS KLOOF STREET, DROP OFF AND PICK UP TILL T-JUNCTION, TURN LEFT INTO PROTEA STREET, PROCEED AND DROP OFF/PICK UP TILL PINE STREET AND RETURN THE SAME ROUTE, TURN LEFT INTO GLENHARVIE/KLOOF PRIVATE ROAD, PROCEED PASS KLOOF MINE OFFICES, DROP OFF AND PICK UP ALONG THE ROAD, PROCEED TO THREE WAY STOP AND TURN LEFT INTO KLOOF MINE TAXI RANK, DROP OFF AND LOAD AND BACK THE SAME ROUTE.
- 7.1.1.1 BEKKERSDAL MAIN TAXI RANK KHOMO-EA-HLABA (Origin), POORTJIE MAIN TAXI RANK (Destination) -GPWRDMGWTS0516(1000141001H000050380)FROM BEKKERSDAL MAIN RANK KHOMO-EA-HLABA STREET, LOAD, TURN LEFT INTO R28, PROCEED PAST SIMUNYE SETTLEMENT, PROCEED PASS FOUR WAY STOP, PROCEED ALONG R28 TO ENGEN GARAGE, DROP OFF AND PICK UP, THEN PROCEED STRAIGHT ALONG A ROAD LEADING TO VEREENIGING THEN TURN LEFT INTO A ROAD LEADING TO POORTJIE TAXI RANK, DROP OFF AND LOAD AND RETURN THE SAME ROUTE.
- 7.1.1.1 BEKKERSDAL MAIN TAXI RANK KHOMO-EA-HLABA (Origin), ELISBURG MINE TAXI RANK (Destination) -GPWRDMGWTS0518(1000141001GW00050379)FROM BEKKERSDAL MAIN RANK INTO KHOMO-EA-HLABA STREET, LOAD; PROCEED TO R28 ROAD, TURN LEFT INTO R28, THEN PROCEED STRAIGHT AND CROSS THE FOUR WAY STOP, DROP OFF AND PICK UP, THEN TURN RIGHT INTO A ROAD WHICH PASSES HILLSHAVEN, THEN TURN LEFT INTO A ROAD LEADING TOWARD THE MINE AND TURN LEFT INTO A PRIVATE MINE ROAD LEADING TO ELISBURG MINE RANK AND RETURN THE SAME ROUTE
- 7.1.1.2 BEKKERSDAL MAIN TAXI RANK KHOMO-EA-HLABA (Origin), CARLETONVILLE MAIN TAXI RANK (Destination) -GPWRDMGWTS0535(10001410000M10050385)FROM BEKKERSDAL MAIN RANK, LOAD, TURN LEFT INTO KHOMO-EA-HLABA STREET, PROCEED AND TURN LEFT INTO R28, PROCEED TILL FOUR-WAY STOP (JHB-POTCH), TURN RIGHT INTO N12 WEST, PROCEED AND TURN RIGHT INTO R501, PROCEED UNTIL FOUR-WAY STOP, TURN RIGHT INTO ADNEW STREET, PROCEED OVER RAILWAY LINE INTO AGATE STREET, PROCEED ACROSS ANNAN ROAD, PROCEED INTO ONXY AVENUE, THEN TURN LEFT INTO CARLETONVILLE TAXI RANK, DROP OFF AND LOAD AND BACK THE SAME ROUTE
- 7.1.1.2 BEKKERSDAL MAIN TAXI RANK KHOMO-EA-HLABA (Origin), KLOOF MINE TAXI RANK (Destination) -GWRDMGWTS0536(1000141001GX00050384)FROM BEKKERSDAL MAIN RANK, LOAD, TURN LEFT INTO KHOMO-EA-HLABA STREET, PROCEED AND TURN LEFT INTO R28, TURN RIGHT INTO N12, THEN TURN LEFT INTO ROAD PASSING GLENHARVIE, THEN TURN LEFT INTO PRIVATE ROAD LEADING STRAIGHT TO KLOOF MINE TAXI RANK, DROP OFF AND LOAD AND RETURN BACK SAME ROUTE
- 7.1.1.2 BEKKERSDAL MAIN TAXI RANK KHOMO-EA-HLABA (Origin), LEEUDOORN MINE TAXI RANK (Destination) -GPWRDMGWTS0533(1000141001GY00050382)FROM BEKKERSDAL MAIN RANK, LOAD, TURN LEFT INTO KHOMO-EA-HLABA STREET, PROCEED AND TURN LEFT INTO R28, THEN TURN RIGHT INTO N12, TURN LEFT INTO PRIVATE ROAD PASSING GLENHARVIE, THEN TURN RIGHT INTO LEEUDORN MINE TAXI RANK, DROP OFF AND LOAD. AND RETURN SAME ROUTE
- 7.1.1.2 BEKKERSDAL MAIN TAXI RANK KHOMO-EA-HLABA (Origin), LIBANON MINE TAXI RANK (Destination) -GPWRDMGWTS0534(1000141001GZ00050383)FROM BEKEKRSDAL MAIN RANK, LOAD, TURN LEFT INTO KHOMO-EA-HLABA STREET, PROCEED AND TURN LEFT INTO R28, TURN RIGHT INTO VANDERBIJL STREET, 114

TURN LEFT AND PROCEED OVER RAILWAY LINE, TURN RIGHT INTO BRIDGES STREET, THEN PROCEED STRAIGHT TO LIBANON MINE TAXI RANK, DROP OFF AND LOAD RETURN USING SAME ROUTE BACK TO BEKKERSDAL

- 7.1.1.2 WESTONARIA MAIN TAXI RANK (DAVIES STREET) (Origin), WESTERN AREAS MINE MAIN TAXI RANK (Destination) - GPWRDMGWTS0508(1000141001GV00050381)FROM WESTONARIA DAVIES STREET RANK, LOAD, PROCEED INTO PRESIDENT STREET, PROCEED INTO VAN RIEBECK STREET, PROCEED INTO NEPTUNUS STREET, THEN TURN RIGHT INTO R28, PROCEED AND TURN LEFT INTO N12, THEN TURN RIGHT INTO A PRIVATE ROAD LEADING STRAIGHT TO WESTERN AREAS MINE TAXI RANK, DROP OFF AND LOAD AND RETURN THE SAME ROUTE.
- 7.1.1.2 BEKKERSDAL MAIN TAXI RANK KHOMO-EA-HLABA (Origin), MACHAENENG TAXI RANK (Destination) -GPWRDMGWTS0547(1000141001H800050395)FROM BEKKERSDAL TAXI RANK, LOAD, TURN LEFT INTO KHOMO-EA-HLABA STREET, PROCEED AND TURN LEFT INTO R28 TO VEREENIGING, PROCEED AND PASS THE JHB-POTCH FOUR-WAY STOP. PROCEED ON R28 AND TURN LEFT INTO GOLDEN HIGHWAY, AND TURN RIGHT INTO EVATON. COLLECT HAWKERS FROM THE FOLLOWING ADDRESS – 293 AVENDAL RD, 276 BATES ROAD, 293 WEST ROAD, 380 AVONDAL ROAD, 277 AVONDAL RD BACK THE SAME ROUTE
- 7.1.1.2 BEKKERSDAL MAIN TAXI RANK KHOMO-EA-HLABA (Origin), JOHANNESBURG WANDERES MAIN RANK (Destination) - GPWRDMGWTS0524(1000141001H600050394)FROM BEKKERSDAL TAXI RANK, LOAD, PROCEED INTO KHOMO-EA-HLABA STREET, PROCEED PASS BEKKERSDAL WEST CLINIC UNTIL STOP SIGN, TURN RIGHT INTO R28. AT THE FOUR-WAY STOP, TURN LEFT INTO N12, PROCEED PASS ZUURBEKOM GARAGE, DROP OFF AND PICK UP, PROCEED TO LENZ N12 ROBOT, DROP OFF ALONG THE ROAD, PROCEED PASS THE SOWETO TURN-OFF, PROCEED ON N12, TURN LEFT INTO M2 EAST AND THEN TURN INTO RISSIK STREET. TURN RIGHT INTO BREE STREET AND THEN TURN LEFT INTO WANDERERS STREET, PROCEED AND ENTER WANDERES TAXI RANK. DROP OFF AND LOAD AND BACK THE SAME ROUTE.
- 7.1.1.2 BEKKERSDAL MAIN TAXI RANK KHOMO-EA-HLABA (Origin), CARLETONVILLE MAIN TAXI RANK (Destination) -GPWRDMGWTS0529(10001410000M10050393)FROM BEKKERSDAL TAXI RANK ON KHOMO-EA-HLABA STREET, LOAD, TURN LEFT INTO R28, PROCEED PAST SIMUNYE SETTLEMENT UNTIL FOURWAY STOP (JOHANNESBURG-POTCHEFSTROOM). TURN RIGHT INTO N12 WEST, PROCEED AND TURN RIGHT INTO R501, PROCEED TO COROBRICK, DROP OFF, PROCEED TO EAST-DRIEFONTEIN ROAD, DROP OFF, PROCEED TO WEST-DRIEFONTEIN ROAD, DROP OFF, PROCEED TO FOURWAY STOP, TURN RIGHT INTO AGNEW ROAD, PROCEED OVER RAILWAY LINE INTO AGATE STREET, PROCEED PASS ANNAN ROAD, THEN TURN INTO ONXY AVENUE, AND THEN TURN LEFT INTO CARLETONVILLE TAXI RANK, DROP OFF AND LOAD AND BACK THE SAME ROUTE
- 7.1.1.2 BEKKERSDAL MAIN TAXI RANK KHOMO-EA-HLABA (Origin), WESTERN AREAS MINE MAIN TAXI RANK (Destination) - GPWRDMGWTS0517(1000141001GV00050391)FROM BEKKERSDAL MAIN RANK KHOMO-EA-HLABA STREET, LOAD, TURN LEFT INTO R28 PROCEED, PROCEED PAST SIMUNYE SETTLEMENT, PROCEED TO FOUR WAY STOP, DROP OFF AND LOAD THEN TURN LEFT INTO N12, THEN TURN RIGHT INTO A PRIVATE ROAD LEADING STRAIGHT TO WESTERN AREAS MINE TAXI RANK, DROP OFF AND LOAD AND RETURN THE SAME ROUTE
- 7.1.1.2 BEKKERSDAL MAIN TAXI RANK KHOMO-EA-HLABA (Origin), WESTONARIA MAIN TAXI RANK (EDWARD STREET) (Destination) - GPWRDMGWTS0505(1000141001GU00050392)FROM BEKKERSDAL MAIN TAXI RANK, LOAD, TURN RIGHT INTO KHOMO-EA-HLABA STREET, PROCEED AND TURN LEFT INTO R28, PROCEED AND TURN RIGHT INTO VAN DER BEIJL STREET. DROP OFF AND PICK UP, PROCEED TO GRINAKER, DROP OFF AND PICK UP, THEN TURN LEFT TO RAILWAY CROSSING, THEN TURN RIGHT INTO INDUSTRIAL AREA INTO DARFCALL STREET, PROCEED AND TURN LEFT INTO EDWARD AVENUE, PROCEED AND TURN RIGHT INTO THE WESTONARIA EDWARD STREET TAXI RANK. DROP OFF AND LOAD.

RETURN THE SAM EROUTE

ALTERNATIVELY: FROM R28, DROP OFF AT REAKAGA ROAD, PROCEED AND TURN BACK INTO EDWARD STREET, PROCEED ON EDWARD AND DROP OFF ALONG THE ROAD, PROCEED UNTIL YOU EBTER THE WESTONARION EDWARD STREET TAXI RANK

RETURN: TURN RIGHT INTO FORBES STREET, TURN LEFT INTO BOTHA STREET, TURN RIGHT INTO EDWARD STREET, AND PROCEED THROUGH THE SAME ROUTE TO BEKKERSDAL MAIN TAXI RANK.

7.1.1.3 BEKKERSDAL MAIN TAXI RANK KHOMO-EA-HLABA (Origin), COOKE 1, 2,3 & DOORNKOP MINE TAXI RANK (Destination) - GPWRDMGWTS0530(1000141001HA10050389)FROM BEKKERSDAL MAIN RANK, LOAD, TURN LEFT INTO KHOMO-EA-HLABA STREET, TURN LEFT INTO PANYA-PANYA STREET, THEN PROCEED TOWARDS THE NORTH-WEST, EXIT INTO THE ROAD BETWEEN R28 & R559, THEN TURN RIGHT INTO COOKE 2 MINE RANK, DROP OFF AND LOAD, PROCEED TO COOKE 3 MINE RANK, DROP OFF AND LOAD, PROCEED TO COOKE 1 MINE RANK, DROP OFF AND LOAD, RETURN BACK TO R559, PROCEED AND TURN LEFT INTO R558, PROCEED AND RETURN THE SAME ROUTE TO BEKKERSDAL

- 7.1.1.3 BEKKERSDAL MAIN TAXI RANK KHOMO-EA-HLABA (Origin), LERATON HOSPITAL TAXI RANK (Destination) -GPWRDMGWTS0531(1000141001H910050388)FROM BEKKERSDAL MAIN RANK, LOAD, TURN LEFT INTO KHOMO-EA-HLABA STREET, TURN LEFT INTO PANYA-PANYA STREET, PROCEED TO THE NORTH WEST EXIT, TURN RIGHT INTO THE ROAD BETWEEN R28 & R558, THEN STRAIGHT AND TURN LEFT INTO R559. THEN STRAIGHT AND PASS A FOURWAY STOP, AND LEFT INTO LERATONG HOSPITAL MAIN TAXI RANK, DROP OFF AND LOAD. AND RETURN SAME ROUTE
- 7.1.1.3 BEKKERSDAL MAIN TAXI RANK KHOMO-EA-HLABA (Origin), LENASIA & BARA MAIN TAXI RANK (STATRADE ROUTE MALL) (Destination) - GPWRDMGWTS0521(1000141001H200050390)FROM BEKKERSDAL MAIN RANK, RIGHT INTO KHOMO-EA-HLABA STREET, LOAD, THEN TURN LEFT INTO R28, THEN TURN LEFT INTO N12 LEADING TO JOHANNESBURG, THEN TURN RIGHT INTO R558 LEADING TO LENASIA, THEN TURN LEFT AND PROCEED OVER THE RAILWAY CROSSING, PROCEED TO MAIN RANK TRADE ROUTE MALL, DROP OFF, THEN BACK TO N12 LEADING TO JOHANNESBURG, THEN TURN LEFT INTO OLD POTCHEFSTROOM ROAD, STRAIGHT, PASS PROTEA GARDENS MALL, DROP OFF, PROCEED TO MOROKA POLICE STATION, DROP OFF ALONG THE ROAD, PROCEED TO PIMVILLE, DROP OFF, PROCEED TO BARAGWANATH TAXI RANK, DROP OFF AND LOAD AND RETURN THE SAME ROUTE.
- 7.1.1.3 BEKKERSDAL MAIN TAXI RANK KHOMO-EA-HLABA (Origin), ELISBURG MINE TAXI RANK (Destination) -GPWRDMGWTS0537(1000141001GW00050386)FROM BEKKERSDAL MAIN RANK, LOAD, TURN LEFT INTO KHOMO-EA-HLABA STREET, PROCEED AND TURN LEFT INTO R28,TURN RIGHT INTO N12, PROCEED STRAIGHT UNTIL TURNING RIGHT INTO ROAD PASSING HILLSHAVEN, TURN LEFT INTO ROAD LEADING TO ELISBURG MINE TAXI RANK, DROP OFF AND LOAD AND RETURN BACK TO BEKKERSDAL PASS WESTONARIA
- 7.1.1.3 BEKKERSDAL MAIN TAXI RANK KHOMO-EA-HLABA (Origin), VENTERSPOST AND TOWNSHIP PICK UP POINT NEXT TO POST OFFICE (Destination) - GPWRDMGWTS0532(1000141001H100050387)FROM BEKKERSDAL MAIN RANK, LOAD, TURN LEFT INTO KHOMO-EA-HLABA STREET, PROCEED STRAIGHT AND PASS THE R28, TURN RIGHT INTO A ROAD LEADING TO VENTERSPOST, PROCEED AND DROP OFF AT STOP SIGN, TURN RIGHT INTO VENTERSPOST PRIVATE ROAD, PROCEED AND ENTER VENTERSPOST TOWNSHIP TEMPORARY TAXI RANK NEXT TO POST OFFICE, DROP OFF AND LOAD. RETURN BACK THE SAME ROUTE

1) AOGPGP0110119 2) S D GAREGAE 5409215328087 5	3) 2433 MOSIDI STREET, BEKKERSAL, BEKKERSDAL, 1779 GREATER WESTONARIA TRANSPORT SERVICES
4) not available New OL	5) 1 x 13 (Seating)
6)	Gazette Number: WR30 (18 Apr 2012)

7.1.) Proposed List of Routes

7.1.1.) Minibus taxi-type service

- 7.1.1.1. BEKKERSDAL MAIN TAXI RANK KHOMO-EA-HLABA (Origin), VENTERSPOST AND TOWNSHIP PICK UP POINT NEXT TO POST OFFICE (Destination) - GPWRDMGWTS0532(1000141001H100050387)FROM BEKKERSDAL MAIN RANK, LOAD, TURN LEFT INTO KHOMO-EA-HLABA STREET, PROCEED STRAIGHT AND PASS THE R28, TURN RIGHT INTO A ROAD LEADING TO VENTERSPOST, PROCEED AND DROP OFF AT STOP SIGN, TURN RIGHT INTO VENTERSPOST PRIVATE ROAD, PROCEED AND ENTER VENTERSPOST TOWNSHIP TEMPORARY TAXI RANK NEXT TO POST OFFICE, DROP OFF AND LOAD. RETURN BACK THE SAME ROUTE
- 7.1.1.2. BEKKERSDAL MAIN TAXI RANK KHOMO-EA-HLABA (Origin), ELISBURG MINE TAXI RANK (Destination) -GPWRDMGWTS0537(1000141001GW00050386)FROM BEKKERSDAL MAIN RANK, LOAD, TURN LEFT INTO KHOMO-EA-HLABA STREET, PROCEED AND TURN LEFT INTO R28,TURN RIGHT INTO N12, PROCEED STRAIGHT UNTIL TURNING RIGHT INTO ROAD PASSING HILLSHAVEN, TURN LEFT INTO ROAD LEADING TO ELISBURG MINE TAXI RANK, DROP OFF AND LOAD AND RETURN BACK TO BEKKERSDAL PASS WESTONARIA
- 7.1.1.3. BEKKERSDAL MAIN TAXI RANK KHOMO-EA-HLABA (Origin), LENASIA & BARA MAIN TAXI RANK (STATRADE ROUTE MALL) (Destination) - GPWRDMGWTS0521(1000141001H200050390)FROM BEKKERSDAL MAIN RANK, RIGHT INTO KHOMO-EA-HLABA STREET, LOAD, THEN TURN LEFT INTO R28, THEN TURN LEFT INTO N12 LEADING TO JOHANNESBURG, THEN TURN RIGHT INTO R558 LEADING TO LENASIA, THEN TURN LEFT AND

PROCEED OVER THE RAILWAY CROSSING, PROCEED TO MAIN RANK TRADE ROUTE MALL, DROP OFF, THEN BACK TO N12 LEADING TO JOHANNESBURG, THEN TURN LEFT INTO OLD POTCHEFSTROOM ROAD, STRAIGHT, PASS PROTEA GARDENS MALL, DROP OFF, PROCEED TO MOROKA POLICE STATION, DROP OFF ALONG THE ROAD, PROCEED TO PIMVILLE, DROP OFF, PROCEED TO BARAGWANATH TAXI RANK, DROP OFF AND LOAD AND RETURN THE SAME ROUTE.

- 7.1.1.4. BEKKERSDAL MAIN TAXI RANK KHOMO-EA-HLABA (Origin), LERATON HOSPITAL TAXI RANK (Destination) -GPWRDMGWTS0531(1000141001H910050388)FROM BEKKERSDAL MAIN RANK, LOAD, TURN LEFT INTO KHOMO-EA-HLABA STREET, TURN LEFT INTO PANYA-PANYA STREET, PROCEED TO THE NORTH WEST EXIT, TURN RIGHT INTO THE ROAD BETWEEN R28 & R558, THEN STRAIGHT AND TURN LEFT INTO R559. THEN STRAIGHT AND PASS A FOURWAY STOP, AND LEFT INTO LERATONG HOSPITAL MAIN TAXI RANK, DROP OFF AND LOAD. AND RETURN SAME ROUTE
- 7.1.1.5. BEKKERSDAL MAIN TAXI RANK KHOMO-EA-HLABA (Origin), COOKE 1, 2,3 & DOORNKOP MINE TAXI RANK (Destination) - GPWRDMGWTS0530(1000141001HA10050389)FROM BEKKERSDAL MAIN RANK, LOAD, TURN LEFT INTO KHOMO-EA-HLABA STREET, TURN LEFT INTO PANYA-PANYA STREET, THEN PROCEED TOWARDS THE NORTH-WEST, EXIT INTO THE ROAD BETWEEN R28 & R559, THEN TURN RIGHT INTO COOKE 2 MINE RANK, DROP OFF AND LOAD, PROCEED TO COOKE 3 MINE RANK, DROP OFF AND LOAD,PROCEED TO COOKE 1 MINE RANK, DROP OFF AND LOAD,RETURN BACK TO R559, PROCEED AND TURN LEFT INTO R558, PROCEED AND RETURN THE SAME ROUTE TO BEKKERSDAL
- 7.1.1.6. BEKKERSDAL MAIN TAXI RANK KHOMO-EA-HLABA (Origin), WESTONARIA MAIN TAXI RANK (EDWARD STREET) (Destination) - GPWRDMGWTS0505(1000141001GU00050392)FROM BEKKERSDAL MAIN TAXI RANK, LOAD, TURN RIGHT INTO KHOMO-EA-HLABA STREET, PROCEED AND TURN LEFT INTO R28, PROCEED AND TURN RIGHT INTO VAN DER BEIJL STREET. DROP OFF AND PICK UP, PROCEED TO GRINAKER, DROP OFF AND PICK UP, THEN TURN LEFT TO RAILWAY CROSSING, THEN TURN RIGHT INTO INDUSTRIAL AREA INTO DARFCALL STREET, PROCEED AND TURN LEFT INTO EDWARD AVENUE, PROCEED AND TURN RIGHT INTO THE WESTONARIA EDWARD STREET TAXI RANK. DROP OFF AND LOAD.

RETURN THE SAM EROUTE

ALTERNATIVELY: FROM R28, DROP OFF AT REAKAGA ROAD, PROCEED AND TURN BACK INTO EDWARD STREET, PROCEED ON EDWARD AND DROP OFF ALONG THE ROAD, PROCEED UNTIL YOU EBTER THE WESTONARION EDWARD STREET TAXI RANK

RETURN: TURN RIGHT INTO FORBES STREET, TURN LEFT INTO BOTHA STREET, TURN RIGHT INTO EDWARD STREET, AND PROCEED THROUGH THE SAME ROUTE TO BEKKERSDAL MAIN TAXI RANK.

- 7.1.1.7. BEKKERSDAL MAIN TAXI RANK KHOMO-EA-HLABA (Origin), WESTERN AREAS MINE MAIN TAXI RANK (Destination) - GPWRDMGWTS0517(1000141001GV00050391)FROM BEKKERSDAL MAIN RANK KHOMO-EA-HLABA STREET, LOAD, TURN LEFT INTO R28 PROCEED, PROCEED PAST SIMUNYE SETTLEMENT, PROCEED TO FOUR WAY STOP, DROP OFF AND LOAD THEN TURN LEFT INTO N12, THEN TURN RIGHT INTO A PRIVATE ROAD LEADING STRAIGHT TO WESTERN AREAS MINE TAXI RANK, DROP OFF AND LOAD AND RETURN THE SAME ROUTE
- 7.1.1.8. BEKKERSDAL MAIN TAXI RANK KHOMO-EA-HLABA (Origin), CARLETONVILLE MAIN TAXI RANK (Destination) -GPWRDMGWTS0529(10001410000M10050393)FROM BEKKERSDAL TAXI RANK ON KHOMO-EA-HLABA STREET, LOAD, TURN LEFT INTO R28, PROCEED PAST SIMUNYE SETTLEMENT UNTIL FOURWAY STOP (JOHANNESBURG-POTCHEFSTROOM). TURN RIGHT INTO N12 WEST, PROCEED AND TURN RIGHT INTO R501, PROCEED TO COROBRICK, DROP OFF, PROCEED TO EAST-DRIEFONTEIN ROAD, DROP OFF, PROCEED TO WEST-DRIEFONTEIN ROAD, DROP OFF, PROCEED TO FOURWAY STOP, TURN RIGHT INTO AGNEW ROAD, PROCEED OVER RAILWAY LINE INTO AGATE STREET, PROCEED PASS ANNAN ROAD, THEN TURN INTO ONXY AVENUE, AND THEN TURN LEFT INTO CARLETONVILLE TAXI RANK, DROP OFF AND LOAD AND BACK THE SAME ROUTE
- 7.1.1.9. BEKKERSDAL MAIN TAXI RANK KHOMO-EA-HLABA (Origin), JOHANNESBURG WANDERES MAIN RANK (Destination) - GPWRDMGWTS0524(1000141001H600050394)FROM BEKKERSDAL TAXI RANK, LOAD, PROCEED INTO KHOMO-EA-HLABA STREET, PROCEED PASS BEKKERSDAL WEST CLINIC UNTIL STOP SIGN, TURN RIGHT INTO R28. AT THE FOUR-WAY STOP, TURN LEFT INTO N12, PROCEED PASS ZUURBEKOM GARAGE, DROP OFF AND PICK UP, PROCEED TO LENZ N12 ROBOT, DROP OFF ALONG THE ROAD, PROCEED PASS THE SOWETO TURN-OFF, PROCEED ON N12, TURN LEFT INTO M2 EAST AND THEN TURN INTO RISSIK STREET. TURN RIGHT INTO BREE STREET AND THEN TURN LEFT INTO WANDERERS STREET, PROCEED AND ENTER WANDERES TAXI RANK. DROP OFF AND LOAD AND BACK THE SAME ROUTE.

- 7.1.1.1 WESTONARIA MAIN TAXI RANK (DAVIES STREET) (Origin), WESTERN AREAS MINE MAIN TAXI RANK (Destination) - GPWRDMGWTS0508(1000141001GV00050381)FROM WESTONARIA DAVIES STREET RANK, LOAD, PROCEED INTO PRESIDENT STREET, PROCEED INTO VAN RIEBECK STREET, PROCEED INTO NEPTUNUS STREET, THEN TURN RIGHT INTO R28, PROCEED AND TURN LEFT INTO N12, THEN TURN RIGHT INTO A PRIVATE ROAD LEADING STRAIGHT TO WESTERN AREAS MINE TAXI RANK, DROP OFF AND LOAD AND RETURN THE SAME ROUTE.
- 7.1.1.1 BEKKERSDAL MAIN TAXI RANK KHOMO-EA-HLABA (Origin), LEEUDOORN MINE TAXI RANK (Destination) -GPWRDMGWTS0533(1000141001GY00050382)FROM BEKKERSDAL MAIN RANK, LOAD, TURN LEFT INTO KHOMO-EA-HLABA STREET, PROCEED AND TURN LEFT INTO R28, THEN TURN RIGHT INTO N12, TURN LEFT INTO PRIVATE ROAD PASSING GLENHARVIE, THEN TURN RIGHT INTO LEEUDORN MINE TAXI RANK, DROP OFF AND LOAD. AND RETURN SAME ROUTE
- 7.1.1.1 BEKKERSDAL MAIN TAXI RANK KHOMO-EA-HLABA (Origin), KLOOF MINE TAXI RANK (Destination) -GWRDMGWTS0536(1000141001GX00050384)FROM BEKKERSDAL MAIN RANK, LOAD, TURN LEFT INTO KHOMO-EA-HLABA STREET, PROCEED AND TURN LEFT INTO R28, TURN RIGHT INTO N12, THEN TURN LEFT INTO ROAD PASSING GLENHARVIE, THEN TURN LEFT INTO PRIVATE ROAD LEADING STRAIGHT TO KLOOF MINE TAXI RANK, DROP OFF AND LOAD AND RETURN BACK SAME ROUTE
- 7.1.1.1 BEKKERSDAL MAIN TAXI RANK KHOMO-EA-HLABA (Origin), LIBANON MINE TAXI RANK (Destination) -GPWRDMGWTS0534(1000141001GZ00050383)FROM BEKEKRSDAL MAIN RANK, LOAD, TURN LEFT INTO KHOMO-EA-HLABA STREET, PROCEED AND TURN LEFT INTO R28, TURN RIGHT INTO VANDERBIJL STREET, TURN LEFT AND PROCEED OVER RAILWAY LINE, TURN RIGHT INTO BRIDGES STREET, THEN PROCEED STRAIGHT TO LIBANON MINE TAXI RANK, DROP OFF AND LOAD RETURN USING SAME ROUTE BACK TO BEKKERSDAL
- 7.1.1.1 BEKKERSDAL MAIN TAXI RANK KHOMO-EA-HLABA (Origin), CARLETONVILLE MAIN TAXI RANK (Destination) -GPWRDMGWTS0535(10001410000M10050385)FROM BEKKERSDAL MAIN RANK, LOAD, TURN LEFT INTO KHOMO-EA-HLABA STREET, PROCEED AND TURN LEFT INTO R28, PROCEED TILL FOUR-WAY STOP (JHB-POTCH), TURN RIGHT INTO N12 WEST, PROCEED AND TURN RIGHT INTO R501, PROCEED UNTIL FOUR-WAY STOP, TURN RIGHT INTO ADNEW STREET, PROCEED OVER RAILWAY LINE INTO AGATE STREET, PROCEED ACROSS ANNAN ROAD, PROCEED INTO ONXY AVENUE, THEN TURN LEFT INTO CARLETONVILLE TAXI RANK, DROP OFF AND LOAD AND BACK THE SAME ROUTE
- 7.1.1.1 BEKKERSDAL MAIN TAXI RANK KHOMO-EA-HLABA (Origin), ELISBURG MINE TAXI RANK (Destination) -GPWRDMGWTS0518(1000141001GW00050379)FROM BEKKERSDAL MAIN RANK INTO KHOMO-EA-HLABA STREET, LOAD; PROCEED TO R28 ROAD, TURN LEFT INTO R28, THEN PROCEED STRAIGHT AND CROSS THE FOUR WAY STOP, DROP OFF AND PICK UP, THEN TURN RIGHT INTO A ROAD WHICH PASSES HILLSHAVEN, THEN TURN LEFT INTO A ROAD LEADING TOWARD THE MINE AND TURN LEFT INTO A PRIVATE MINE ROAD LEADING TO ELISBURG MINE RANK AND RETURN THE SAME ROUTE
- 7.1.1.1 BEKKERSDAL MAIN TAXI RANK KHOMO-EA-HLABA (Origin), POORTJIE MAIN TAXI RANK (Destination) -GPWRDMGWTS0516(1000141001H000050380)FROM BEKKERSDAL MAIN RANK KHOMO-EA-HLABA STREET, LOAD, TURN LEFT INTO R28, PROCEED PAST SIMUNYE SETTLEMENT, PROCEED PASS FOUR WAY STOP, PROCEED ALONG R28 TO ENGEN GARAGE, DROP OFF AND PICK UP, THEN PROCEED STRAIGHT ALONG A ROAD LEADING TO VEREENIGING THEN TURN LEFT INTO A ROAD LEADING TO POORTJIE TAXI RANK, DROP OFF AND LOAD AND RETURN THE SAME ROUTE.
- 7.1.1.1 BEKKERSDAL MAIN TAXI RANK KHOMO-EA-HLABA (Origin), KLOOF MINE TAXI RANK (Destination) -GPWRDMGWTS0519(1001H51001GX00050378)FROM BEKKERSDAL MAIN RANK INTO KHOMO-EA-HLABA STREET, LOAD, TURN LEFT INTO R28, PROCEED PAST SIMUNYE SETTLEMENT INTO FOURWAY STOP, THEN TURN RIGHT INTO N12, PROCEED TILL PROTEA, DROP OFF AND LOAD ALONG THE ROAD, PROCEED TILL LIBANON PRIVATE ROAD, DROP OFF AND PICK UP ALONG THE ROAD, PROCEED AND TURN LEFT INTO GLENHARVIE PRIVATE ROAD, PROCEED AND TURN LEFT INTO BARNSKLOOF DRIVE, DROP OFF AND PICK UP NEXT TO TOTAL GARAGE, PROCEED AND DROP OFF ALONG THE ROAD TILL STOP SIGN, THEN TURN LEFT INTO WATERSKLOOF STREET, PROCEED PASSING FOUR-WAY STOP, TURN RIGHT INTO BLOMSKLOOF STREET, DROP OFF AND PICK UP AT SPAR, PROCEED AND TURN RIGHT INTO DEVILLIERS KLOOF STREET, DROP OFF AND PICK UP TILL T-JUNCTION, TURN LEFT INTO PROTEA STREET, PROCEED AND DROP OFF/PICK UP TILL PINE STREET AND RETURN THE SAME ROUTE, TURN LEFT INTO GLENHARVIE/KLOOF PRIVATE ROAD, PROCEED PASS KLOOF MINE OFFICES, DROP OFF AND PICK UP ALONG THE ROAD, PROCEED TO THREE

WAY STOP AND TURN LEFT INTO KLOOF MINE TAXI RANK, DROP OFF AND LOAD AND BACK THE SAME ROUTE.

- 7.1.1.1 BEKKERSDAL MAIN TAXI RANK KHOMO-EA-HLABA (Origin), POORTJIE MAIN TAXI RANK (Destination) -GWRDMGWTS0539(1001H51001H000050377)FROM BEKKERSDAL KHOMO-EA-HLABA TAXI RANK, LOAD, TURN LEFT INTO KHOMO-EA-HLABA STREET, PROCEED AND TURN LEFT INTO R28, PROCEED PASS FOURWAY STOP (JHB-POTCH), PROCEED ON R28 AND ENTER POORTJIE MAIN TAXI RANK, DROP OFF AND LOAD AND BACK USING SAME ROUTE TO BEKKERSDAL VIA WESTONARIA
- 7.1.1.1 BEKKERSDAL MAIN TAXI RANK KHOMO-EA-HLABA (Origin), LIBANON MINE TAXI RANK (Destination) -GPWRDMGWTS0513(1001H51001GZ00050376)FROM BEKEKRSDAL MAIN RANK, LOAD, TURN LEFT INTO KHOMO-EA-HLABA STREET, PROCEED TO R28 ROAD, TURN LEFT INTO R28, TURN RIGHT INTO VANDERBIJL STREET, TURN LEFT AND PROCEED OVER THE RAIL-WAY CROSSING, THEN TURN RIGHT AND LEFT THEN PROCEED STRAIGHT AND TURN RIGHT INTO BRIDGES STREET, PROCEED STRAIGHT TO LIBANON MINE TAXI RANK, DROP OFF AND LOAD RETURN USING SAME ROUTE BACK TO BEKKERSDAL

7.1.1.2 WESTONARIA MAIN TAXI RANK (FORGES STREET) (Origin), RANDFONTEIN STATION MAIN TAXI RANK (Destination) - GPWRDMGWTS0501(1001GT1001G110050397)FROM WESTONARIA FORBES STREET MAIN TAXI

- (Destination) GPWRDMGWTS0501(1001GT1001G110050397)FROM WESTONARIA FORBES STREET MAIN TAXI RANK, LOAD, PROCEED INTO FORBES STREET, PROCEED INTO BOTHA STREET, PROCEED TO EDWARD STREET, PROCEED INTO R28, DROP-OFF AND LOAD NEXT TO SEGAETSHO ROAD, PROCEED TO NGQONYELA STREET, DROP -OFF AND PICK UP, PROCEED TO FOUR WAYS STOP, DROP OFF, PROCEED TO RANDFONTEIN MAIN REEF ROAD AND THEN TURN LEFT INTO TWEEDE STREET, TURN RIGHT INTO VILLAGE STREET, DROP OFF, PROCEED TO SUTHERLAND STREET, TURN RIGHT INTO RANDFONTEIN STATION MAIN TAXI RANK, DROP OFF AND LOAD. RETURN THE SAME ROUTE
- 7.1.1.2 BEKKERSDAL MAIN TAXI RANK KHOMO-EA-HLABA (Origin), MACHAENENG TAXI RANK (Destination) -GPWRDMGWTS0547(1000141001H800050395)FROM BEKKERSDAL TAXI RANK, LOAD, TURN LEFT INTO KHOMO-EA-HLABA STREET, PROCEED AND TURN LEFT INTO R28 TO VEREENIGING, PROCEED AND PASS THE JHB-POTCH FOUR-WAY STOP. PROCEED ON R28 AND TURN LEFT INTO GOLDEN HIGHWAY, AND TURN RIGHT INTO EVATON. COLLECT HAWKERS FROM THE FOLLOWING ADDRESS – 293 AVENDAL RD, 276 BATES ROAD, 293 WEST ROAD, 380 AVONDAL ROAD, 277 AVONDAL RD BACK THE SAME ROUTE
- 7.1.1.2 BEKKERSDAL MAIN TAXI RANK KHOMO-EA-HLABA (Origin), RANDFONTEIN STATION MAIN TAXI RANK (Destination) - GPWRDMGWTS0525(1000141001G110050398)FROM KHOMO-EA-HLABA STREET, LOAD, TURN RIGHT INTO R28 TO RANDFONTEIN, PROCEED TO PELZVALLEY ROAD, DROP OFF AND PICK UP ALONG THE ROAD, PROCEED TO SEGAETSHO ROAD, DROP OFF AND PICK UP, PROCEED TO NGQONYELA STREET, DROP OFF AND PICK UP, PROCEED TO FOUR WAY STOP, DROP OFF, PROCEED TO RANDFONTEIN MAIN REEF ROAD, TURN LEFT INTO TWEEDE STREET, AND TURN RIGHT INTO VILLAGE STREET, DROP OFF, PROCEED TO SUTHERLAND STREET, TURN LEFT AND ENTER RANDFONTEIN STATION MAIN TAXI RANK, DROP OFF AND LOAD AND RETURN SAME ROUTE.
- 7.1.1.2 BEKKERSDAL MAIN TAXI RANK KHOMO-EA-HLABA (Origin), WESTERN AREAS MINE MAIN TAXI RANK (Destination) - GPWRDMGWTS0538(1000VO1001GV00050401)FROM BEKKERSDAL MAIN TAXI RANK, LOAD, TURN LEFT INTO KHOMO-EA-HLABA STREET, TURN LEFT INTO R28, PROCEED PAST SIMUNYE SETTLEMENT, TURN LEFT INTO N12, THEN TURN RIGHT INTO PRIVATE ROAD LEADING TO WESTERN AREAS MINE TAXI RANK, DROP OFF AND LOAD. AND RETURN THE SAME ROUTE
- 7.1.1.2 WESTONARIA MAIN TAXI RANK (DAVIES STREET) (Origin), POORTJIE MAIN TAXI RANK (Destination) -GPWRDMGWTS0515(1000VO1001H000050400)FROM WESTONARIA DAVIES STREET RANK, LOAD, PROCEED INTO PRESIDENT STREET, PROCEED INTO NEPTUNUS STREET, THEN TURN RIGHT INTO R28, PROCEED PASS FOUR WAY STOP, ALONG R28 DROP OFF, PROCEED TO ENGEN GARAGE DROP OFF AND PICK UP, PROCEED TO JACHFONTEIN, DROP OFF AND PICK UP, PROCEED AND TURN LEFT INTO A ROAD LEADING TO POORTJIE MAIN RANK, DROP OFF AND LOAD AND RETURN THE SAME ROUTE
- 7.1.1.2 WESTONARIA MAIN TAXI RANK (DAVIES STREET) (Origin), LEEUDOORN MINE TAXI RANK (Destination) -GPWRDMGWTS0512(1000VO1001GY00050399)FROM WESTONARIA DAVIES STREET MAIN RANK, LOAD, TURN LEFT INTO PRESIDENT STEIN STREET, PROCEED AND TURN RIGHT INTO VAN BIEBEEK STREET, TURN RIGHT INTO JAN BLIGNAUT ROAD, PROCEED AND JOIN N12 LEADING TO POTCEFSTROOM, THEN TURN LEFT INTO A PRIVATE ROAD, DROP OFF AND LOAD, PROCEED PASS GLENHARVIE, THEN TURN RIGHT INTO A PRIVATE ROAD LEADING TO LEEUDORN MINE TAXI RANK, DROP OFF AND LOAD AND RETURN THE SAME ROUTE

WESTONARIA MAIN TAXI RANK (DAVIES STREET) (Origin), LENASIA & BARA STATION MAIN TAXI RANK (TRADE 7.1.1.2 ROUTE MALL) (Destination) - GPWRDMGWTS0522(1000VO1001H300050403)FROM WESTONARIA DAVIES STREET RANK, LOAD, PROCEED INTO PRESIDENT STREET, PROCEED INTO VAN RIEBEECK STREET, PROCEED INTO NEPUTUNUS STREET, TURN RIGHT INTO R28, THEN LEFT INTO N12, PROCEED TO ZUURBEKOM GARAGE, DROP OFF AND LOAD, PROCEED INTO R558, LEADING TO LENASIA, PROCEED OVER THE RAILWAY CROSSING, PROCEED TO TRADE ROUTE MALL MAIN RANK, DROP OFF BACK, RETURN BACK TO N12 LEADING TO JOHANNESBURG, THEN TURN LEFT INTO OLD POTCHEFSTROOM ROAD, PROCEED TO PROTEA GARDEN MALL, DROP OFF, PROCEED TO MOROKA POLICE STATION, DROP OFF ALONG THE ROAD, PROCEED TO PIMVILLE, DROP OFF ALONG THE ROAD, PROCEED TO BARAGWANATH TAXI RANK, DROP OFF AND LOAD.

AND RETURN THE SAME ROUTE

- 7.1.1.2 WESTONARIA MAIN TAXI RANK (DAVIES STREET) (Origin), ELISBURG MINE TAXI RANK (Destination) -GPWRDMGWTS0509(1000VO1001GW00050402)FROM WESTONARIA DAVIES STREET RANK, LOAD, PROCEED INTO PRESIDENT STREET, PROCEED INTO VAN RIEBEECK STREET, PROCEED INTO NEPTUNUS STREET, THEN TURN RIGHT INTO R28, PROCEED PASS FOUR WAY STOP, DROP OFF AND PICK UP ALONG R28, PROCEED INTO R28 ROAD LEADING TO VEREENIGING, THEN TURN RIGHT INTO A PRIVATE ROAD PASSING HILLSHAVEN, DROP OFF AND PICK UP, THEN PROCEED INTO D1520 ROAD, TURN LEFT INTO A PRIVATE ROAD LEADING TO ELISBURG MINE TAXI RANK, DROP OFF AND LOAD AND RETURN THE SAME ROUTE.
- 7.1.1.2 WESTONARIA MAIN TAXI RANK (DAVIES STREET) (Origin), KLOOF MINE TAXI RANK (Destination) -GPWRDMGWTS0510(1000VO1001GX00050404)FROM WESTONARIA DAVIES STREET TAXI RANK, LOAD, TURN LEFT INTO PRESIDENT STYN STREET, TURN RIGHT INTO VAN RIEBEECK STREET, TURN RIGHT INTO JAN BLIGNAUT STREET, THEN TURN RIGHT INTO N12 LEADING TO POTCHEFSTROOM, THEN TURN LEFT INTO A PRIVATE ROAD, DROP OFF AND PICK UP, TURN LEFT INTO BURNSKLOOF DRIVE, DROP OFF NEXT TO TOTAL GARAGE, PROCEED AND TURN LEFT INTO WATERKLOOF STREET, PROCEED PASS FOURWAY STOP, TURN RIGHT INTO BLOMSKLOOF DRIVE, PROCEED AND DROP OFF AND PICK UP AT SPAR, PROCEED AND TURN RIGHT INTO DE VILLIERSKLOOF STREET, DROP OFF, PROCEED AND TURN LEFT INTO PROTEA AVENUE. DROP OFF, TURN BACK AT PINE STREET AND RETURN ALONG PROTEA AVENUE, TURN LEFT INTO GLENHARVIE ROAD, PROCEED PASS KLOOF MINE MAIN OFFICES, PROCEED AND TURN LEFT NEXT TO THE KLOOF OLD POST OFFICES, PROCEED AND TURN RIGHT INTO THE MINE MAIN GATE, PROCEED INTO THE MINE TAXI RANK, DROP OFF AND LOAD RETURN THE SAME ROUTE
- 7.1.1.2 WESTONARIA MAIN TAXI RANK (EDWARD STREET) (Origin), COOKE 3 MINE TAXI RANK (Destination) -GPWRDMGWTS0527(1001GU1001HB10050405)FROM WESTONARIA EDWARD STREET MAIN TAXI RANK, LOAD, TURN RIGHT FORBES STREET, PROCEED AND TURN LEFT INTO VAN REEBIEK STREET, TURN LEFT INTO NEPTUNUS STREET, TURN RIGHT INTO R28, TURN LEFT INTO N12, PROCEED PASS SIMUNYE EXT 4, TURN LEFT INTO COOK SECTION PRIVATE RD, PROCEED ACROSS RAILWAY LINE, PROCEED AND ENTER COOK 3 MINE TAXI RANK, DROP OFF AND LOAD. RETURN THE SAME ROUTE
- 7.1.1.3 WESTONARIA MAIN TAXI RANK (DAVIES STREET) (Origin), VENTERSPOST AND TOWNSHIP PICK UP POINT NEXT TO POST OFFICE (Destination) - GPWRDMGWTS0520(1001GU1001H100050406)FROM WESTONARIA FORBES RANK, LOAD, TURN LEFT INTO FORBES STREET, THEN LEFT INTO CONDRINGTON STREET, THEN RIGHT OVER THE RAILWAY CROSSING, PROCEED AND TURN LEFT INTO VANDERBIJL STREET, PROCEED STRAIGHT TO VENTERPOST MINE, DROP OFF AND LOAD, THEN PROCEED TO VENTERPOST TOWNSHIP, DROP OFF AND LOAD. AND RETURN THE SAME ROUTE.
- 7.1.1.3 WESTONARIA MAIN TAXI RANK (DAVIES STREET) (Origin), RANDFONTEIN STATION MAIN TAXI RANK (Destination) - GPWRDMGWTS0526(1001GT1001G110050407)FROM FORBES STREET TAXI RANK, LOAD, PROCEED INTO FORBES STREET, PROCEED INTO BOTHA STREET, PROCEED UP TO EDWARDS STREET, TURN RIGHT INTO R28, PROCEED TO PEZVALLEY ROAD, DROP OFF, PROCEED TO SEGAETSHO ROAD DROP OFF, PROCEED TO NGQONYELA STREET, DROP OFF, PROCEED TO FOUR-WAY STOP, DROP OFF, PROCEED TO MAIN REEF ROAD IN RANDFONTEIN, TURN LEFT INTO TWEEDE STREET, TURN RIGHT INTO VILLAGE STREET, DROP OFF, PROCEED TO SUTHERLAND STREET, TURN LEFT INTO RANDFONTEIN STATION TAXI RANK, DROP OFF AND LOAD AND RETURN THE SAME ROUTE.
- 7.1.1.3 BEKKERSDAL MAIN TAXI RANK KHOMO-EA-HLABA (Origin), LEEUDOORN MINE TAXI RANK (Destination) -GPWRDMGWTS0511(1001H51001GY00051613)FROM BĚKKERSDAL MAIN TAXI RANK, LOAD, TURN RIGHT INTO KHOMO-EA-HLABA STREET, PROCEED TO R28 ROAD, TURN LEFT INTO R28, THEN TURN RIGHT INTO N12, LEADING TO POTCHEFSTROOM, THEN TURN LEFT INTO A PRIVATE ROAD, DROP OFF AND LOAD, PROCEED PASS GLENHARVIE, THEN TURN RIGHT INTO A PRIVATE ROAD LEADING TO LEEUDORN MINE TAXI RANK 120

DROP OFF AND LOAD AND RETURN THE SAME ROUTE.

- 7.1.1.3 WESTONARIA MAIN TAXI RANK (DAVIES STREET) (Origin), LIBANON MINE TAXI RANK (Destination) -GPWRDMGWTS0514(1000VO1001GZ00051614)FROM WESTONARIA DAVIES STREET TAXI RANK, LOAD, TURN LEFT INTO PRESIDENT STYN STREET, TURN RIGHT INTO BOTHA STREET WHICH JOINS BRIDGES STREET, THEN PROCEED STRAIGHT TO LIBANON MINE TAXI RANK. DROP OFF AND LOAD. AND RETURN THE SAME ROUTE
- 7.1.1.3 WESTONARIA MAIN TAXI RANK (DAVIES STREET) (Origin), CARLETONVILLE MAIN TAXI RANK (Destination) -GPWRDMGWTS0528(1000VO10000M10051617)FROM DAVIES STREET TAXI RANK, LOAD, PROCEED INTO ALLEN STREET, TURN RIGHT INTO BOTHA STREET, TURN LEFT INTO LIBANON GOLD MINE PRIVATE ROAD, THEN TURN RIGHT INTO N12 (JOHANNESBURG-POTCHEFSTROOM ROAD), THEN TURN RIGHT INTO R501, PROCEED PASS COROBRICK, DROP OFF, PROCEED TO EAST-DRIEFONTEIN ROAD, DROP OFF, PROCEED TO WEST-DRIEFONTEIN ROAD, DROP OFF, PROCEED TO FOUR WAY STOP, TURN INTO AGNEW STREET, PROCEED OVER RAILWAY LINE INTO AGATE STREET,PROCEED PASS ANNAN ROAD, THEN TURN INTO ONYX AVENUE, THEN TURN LEFT INTO CARLETONVILLE TAXI RANK, DROP OFF AND LOAD. AND BACK SAME ROUTE.

1) AOGPGP0110119 2) S D GAREGAE 5409215328087 6	3) 2433 MOSIDI STREET, BEKKERSAL, BEKKERSDAL, 1779 GREATER WESTONARIA TRANSPORT SERVICES
4) not available New OL	5) 1 x 13 (Seating)
6)	Gazette Number: WR30 (18 Apr 2012)

7.1.) Proposed List of Routes

7.1.1.) Minibus taxi-type service

- 7.1.1.1. WESTONARIA MAIN TAXI RANK (DAVIES STREET) (Origin), CARLETONVILLE MAIN TAXI RANK (Destination) -GPWRDMGWTS0528(1000VO10000M10051617)FROM DAVIES STREET TAXI RANK, LOAD, PROCEED INTO ALLEN STREET, TURN RIGHT INTO BOTHA STREET, TURN LEFT INTO LIBANON GOLD MINE PRIVATE ROAD, THEN TURN RIGHT INTO N12 (JOHANNESBURG-POTCHEFSTROOM ROAD), THEN TURN RIGHT INTO R501, PROCEED PASS COROBRICK, DROP OFF, PROCEED TO EAST-DRIEFONTEIN ROAD, DROP OFF, PROCEED TO WEST-DRIEFONTEIN ROAD, DROP OFF, PROCEED TO FOUR WAY STOP, TURN INTO AGNEW STREET, PROCEED OVER RAILWAY LINE INTO AGATE STREET,PROCEED PASS ANNAN ROAD, THEN TURN INTO ONYX AVENUE, THEN TURN LEFT INTO CARLETONVILLE TAXI RANK, DROP OFF AND LOAD. AND BACK SAME ROUTE.
- 7.1.1.2. WESTONARIA MAIN TAXI RANK (DAVIES STREET) (Origin), LIBANON MINE TAXI RANK (Destination) -GPWRDMGWTS0514(1000VO1001GZ00051614)FROM WESTONARIA DAVIES STREET TAXI RANK, LOAD, TURN LEFT INTO PRESIDENT STYN STREET, TURN RIGHT INTO BOTHA STREET WHICH JOINS BRIDGES STREET, THEN PROCEED STRAIGHT TO LIBANON MINE TAXI RANK. DROP OFF AND LOAD. AND RETURN THE SAME ROUTE
- 7.1.1.3. BEKKERSDAL MAIN TAXI RANK KHOMO-EA-HLABA (Origin), LEEUDOORN MINE TAXI RANK (Destination) -GPWRDMGWTS0511(1001H51001GY00051613)FROM BEKKERSDAL MAIN TAXI RANK, LOAD, TURN RIGHT INTO KHOMO-EA-HLABA STREET, PROCEED TO R28 ROAD, TURN LEFT INTO R28, THEN TURN RIGHT INTO N12, LEADING TO POTCHEFSTROOM, THEN TURN LEFT INTO A PRIVATE ROAD, DROP OFF AND LOAD, PROCEED PASS GLENHARVIE, THEN TURN RIGHT INTO A PRIVATE ROAD LEADING TO LEEUDORN MINE TAXI RANK DROP OFF AND LOAD AND RETURN THE SAME ROUTE.
- 7.1.1.4. WESTONARIA MAIN TAXI RANK (DAVIES STREET) (Origin), RANDFONTEIN STATION MAIN TAXI RANK (Destination) - GPWRDMGWTS0526(1001GT1001G110050407)FROM FORBES STREET TAXI RANK, LOAD, PROCEED INTO FORBES STREET, PROCEED INTO BOTHA STREET, PROCEED UP TO EDWARDS STREET, TURN RIGHT INTO R28, PROCEED TO PEZVALLEY ROAD, DROP OFF, PROCEED TO SEGAETSHO ROAD DROP OFF, PROCEED TO NGQONYELA STREET, DROP OFF, PROCEED TO FOUR-WAY STOP, DROP OFF, PROCEED TO MAIN REEF ROAD IN RANDFONTEIN, TURN LEFT INTO TWEEDE STREET, TURN RIGHT INTO VILLAGE STREET, DROP OFF, PROCEED TO SUTHERLAND STREET, TURN LEFT INTO RANDFONTEIN STATION TAXI RANK, DROP OFF AND LOAD AND RETURN THE SAME ROUTE.
- 7.1.1.5. WESTONARIA MAIN TAXI RANK (DAVIES STREET) (Origin), VENTERSPOST AND TOWNSHIP PICK UP POINT NEXT TO POST OFFICE (Destination) - GPWRDMGWTS0520(1001GU1001H100050406)FROM WESTONARIA FORBES RANK, LOAD, TURN LEFT INTO FORBES STREET, THEN LEFT INTO CONDRINGTON STREET, THEN RIGHT OVER THE RAILWAY CROSSING, PROCEED AND TURN LEFT INTO VANDERBIJL STREET, PROCEED STRAIGHT TO VENTERPOST MINE, DROP OFF AND LOAD, THEN PROCEED TO VENTERPOST TOWNSHIP, DROP OFF AND LOAD. AND RETURN THE SAME ROUTE.

- 7.1.1.6. WESTONARIA MAIN TAXI RANK (EDWARD STREET) (Origin), COOKE 3 MINE TAXI RANK (Destination) -GPWRDMGWTS0527(1001GU1001HB10050405)FROM WESTONARIA EDWARD STREET MAIN TAXI RANK, LOAD, TURN RIGHT FORBES STREET, PROCEED AND TURN LEFT INTO VAN REEBIEK STREET, TURN LEFT INTO NEPTUNUS STREET, TURN RIGHT INTO R28, TURN LEFT INTO N12, PROCEED PASS SIMUNYE EXT 4, TURN LEFT INTO COOK SECTION PRIVATE RD, PROCEED ACROSS RAILWAY LINE, PROCEED AND ENTER COOK 3 MINE TAXI RANK, DROP OFF AND LOAD. RETURN THE SAME ROUTE
- 7.1.1.7. WESTONARIA MAIN TAXI RANK (DAVIES STREET) (Origin), KLOOF MINE TAXI RANK (Destination) -GPWRDMGWTS0510(1000VO1001GX00050404)FROM WESTONARIA DAVIES STREET TAXI RANK, LOAD, TURN LEFT INTO PRESIDENT STYN STREET, TURN RIGHT INTO VAN RIEBEECK STREET, TURN RIGHT INTO JAN BLIGNAUT STREET, THEN TURN RIGHT INTO N12 LEADING TO POTCHEFSTROOM, THEN TURN LEFT INTO A PRIVATE ROAD, DROP OFF AND PICK UP, TURN LEFT INTO BURNSKLOOF DRIVE, DROP OFF NEXT TO TOTAL GARAGE, PROCEED AND TURN LEFT INTO WATERKLOOF STREET, PROCEED PASS FOURWAY STOP, TURN RIGHT INTO BLOMSKLOOF DRIVE, PROCEED AND DROP OFF AND PICK UP AT SPAR, PROCEED AND TURN RIGHT INTO DE VILLIERSKLOOF STREET, DROP OFF, PROCEED AND TURN LEFT INTO PROTEA AVENUE, DROP OFF, TURN BACK AT PINE STREET AND RETURN ALONG PROTEA AVENUE, TURN LEFT INTO GLENHARVIE ROAD, PROCEED PASS KLOOF MINE MAIN OFFICES, PROCEED AND TURN LEFT NEXT TO THE KLOOF OLD POST OFFICES, PROCEED AND TURN RIGHT INTO THE MINE MAIN GATE, PROCEED INTO THE MINE TAXI RANK, DROP OFF AND LOAD.RETURN THE SAME ROUTE
- 7.1.1.8. WESTONARIA MAIN TAXI RANK (DAVIES STREET) (Origin), ELISBURG MINE TAXI RANK (Destination) -GPWRDMGWTS0509(1000VO1001GW00050402)FROM WESTONARIA DAVIES STREET RANK, LOAD, PROCEED INTO PRESIDENT STREET, PROCEED INTO VAN RIEBEECK STREET, PROCEED INTO NEPTUNUS STREET, THEN TURN RIGHT INTO R28, PROCEED PASS FOUR WAY STOP, DROP OFF AND PICK UP ALONG R28, PROCEED INTO R28 ROAD LEADING TO VEREENIGING, THEN TURN RIGHT INTO A PRIVATE ROAD PASSING HILLSHAVEN, DROP OFF AND PICK UP, THEN PROCEED INTO D1520 ROAD, TURN LEFT INTO A PRIVATE ROAD LEADING TO ELISBURG MINE TAXI RANK. DROP OFF AND LOAD AND RETURN THE SAME ROUTE.
- 7.1.19. WESTONARIA MAIN TAXI RANK (DAVIES STREET) (Origin), LENASIA & BARA STATION MAIN TAXI RANK (TRADE ROUTE MALL) (Destination) GPWRDMGWTS0522(1000VO1001H300050403)FROM WESTONARIA DAVIES STREET RANK, LOAD, PROCEED INTO PRESIDENT STREET, PROCEED INTO VAN RIEBEECK STREET, PROCEED INTO NEPUTUNUS STREET, TURN RIGHT INTO R28, THEN LEFT INTO N12, PROCEED TO ZUURBEKOM GARAGE, DROP OFF AND LOAD, PROCEED INTO R558, LEADING TO LENASIA, PROCEED OVER THE RAILWAY CROSSING, PROCEED TO TRADE ROUTE MALL MAIN RANK, DROP OFF BACK, RETURN BACK TO N12 LEADING TO JOHANNESBURG, THEN TURN LEFT INTO OLD POTCHEFSTROOM ROAD, PROCEED TO PROTEA GARDEN MALL, DROP OFF, PROCEED TO MOROKA POLICE STATION, DROP OFF ALONG THE ROAD, PROCEED TO BARAGWANATH TAXI RANK, DROP OFF AND LOAD. AND RETURN THE SAME ROUTE
- 7.1.1.1 WESTONARIA MAIN TAXI RANK (DAVIES STREET) (Origin), LEEUDOORN MINE TAXI RANK (Destination) -GPWRDMGWTS0512(1000VO1001GY00050399)FROM WESTONARIA DAVIES STREET MAIN RANK, LOAD, TURN LEFT INTO PRESIDENT STEIN STREET, PROCEED AND TURN RIGHT INTO VAN BIEBEEK STREET, TURN RIGHT INTO JAN BLIGNAUT ROAD, PROCEED AND JOIN N12 LEADING TO POTCEFSTROOM, THEN TURN LEFT INTO A PRIVATE ROAD, DROP OFF AND LOAD, PROCEED PASS GLENHARVIE, THEN TURN RIGHT INTO A PRIVATE ROAD LEADING TO LEEUDORN MINE TAXI RANK, DROP OFF AND LOAD AND RETURN THE SAME ROUTE
- 7.1.1.1 WESTONARIA MAIN TAXI RANK (DAVIES STREET) (Origin), POORTJIE MAIN TAXI RANK (Destination) -GPWRDMGWTS0515(1000VO1001H000050400)FROM WESTONARIA DAVIES STREET RANK, LOAD, PROCEED INTO PRESIDENT STREET, PROCEED INTO NEPTUNUS STREET, THEN TURN RIGHT INTO R28, PROCEED PASS FOUR WAY STOP, ALONG R28 DROP OFF, PROCEED TO ENGEN GARAGE DROP OFF AND PICK UP, PROCEED TO JACHFONTEIN, DROP OFF AND PICK UP, PROCEED AND TURN LEFT INTO A ROAD LEADING TO POORTJIE MAIN RANK, DROP OFF AND LOAD AND RETURN THE SAME ROUTE
- 7.1.1.1 BEKKERSDAL MAIN TAXI RANK KHOMO-EA-HLABA (Origin), WESTERN AREAS MINE MAIN TAXI RANK (Destination) - GPWRDMGWTS0538(1000VO1001GV00050401)FROM BEKKERSDAL MAIN TAXI RANK, LOAD, TURN LEFT INTO KHOMO-EA-HLABA STREET, TURN LEFT INTO R28, PROCEED PAST SIMUNYE SETTLEMENT, TURN LEFT INTO N12, THEN TURN RIGHT INTO PRIVATE ROAD LEADING TO WESTERN AREAS MINE TAXI RANK, DROP OFF AND LOAD. AND RETURN THE SAME ROUTE

- 7.1.1.1 BEKKERSDAL MAIN TAXI RANK KHOMO-EA-HLABA (Origin), RANDFONTEIN STATION MAIN TAXI RANK (Destination) - GPWRDMGWTS0525(1000141001G110050398)FROM KHOMO-EA-HLABA STREET, LOAD, TURN RIGHT INTO R28 TO RANDFONTEIN, PROCEED TO PELZVALLEY ROAD, DROP OFF AND PICK UP ALONG THE ROAD, PROCEED TO SEGAETSHO ROAD, DROP OFF AND PICK UP, PROCEED TO NGQONYELA STREET, DROP OFF AND PICK UP, PROCEED TO FOUR WAY STOP, DROP OFF, PROCEED TO RANDFONTEIN MAIN REEF ROAD, TURN LEFT INTO TWEEDE STREET, AND TURN RIGHT INTO VILLAGE STREET, DROP OFF, PROCEED TO SUTHERLAND STREET, TURN LEFT AND ENTER RANDFONTEIN STATION MAIN TAXI RANK, DROP OFF AND LOAD AND RETURN SAME ROUTE.
- 7.1.1.1 WESTONARIA MAIN TAXI RANK (FORGES STREET) (Origin), RANDFONTEIN STATION MAIN TAXI RANK (Destination) - GPWRDMGWTS0501(1001GT1001G110050397)FROM WESTONARIA FORBES STREET MAIN TAXI RANK, LOAD, PROCEED INTO FORBES STREET, PROCEED INTO BOTHA STREET, PROCEED TO EDWARD STREET, PROCEED INTO R28, DROP-OFF AND LOAD NEXT TO SEGAETSHO ROAD, PROCEED TO NGQONYELA STREET, DROP -OFF AND PICK UP, PROCEED TO FOUR WAYS STOP, DROP OFF, PROCEED TO RANDFONTEIN MAIN REEF ROAD AND THEN TURN LEFT INTO TWEEDE STREET, TURN RIGHT INTO VILLAGE STREET, DROP OFF, PROCEED TO SUTHERLAND STREET, TURN RIGHT INTO RANDFONTEIN STATION MAIN TAXI RANK, DROP OFF AND LOAD. RETURN THE SAME ROUTE
- 7.1.1.1 BEKKERSDAL MAIN TAXI RANK KHOMO-EA-HLABA (Origin), LIBANON MINE TAXI RANK (Destination) -GPWRDMGWTS0513(1001H51001GZ00050376)FROM BEKEKRSDAL MAIN RANK, LOAD, TURN LEFT INTO KHOMO-EA-HLABA STREET, PROCEED TO R28 ROAD,TURN LEFT INTO R28, TURN RIGHT INTO VANDERBIJL STREET, TURN LEFT AND PROCEED OVER THE RAIL-WAY CROSSING,THEN TURN RIGHT AND LEFT THEN PROCEED STRAIGHT AND TURN RIGHT INTO BRIDGES STREET, PROCEED STRAIGHT TO LIBANON MINE TAXI RANK, DROP OFF AND LOAD RETURN USING SAME ROUTE BACK TO BEKKERSDAL
- 7.1.1.1 BEKKERSDAL MAIN TAXI RANK KHOMO-EA-HLABA (Origin), POORTJIE MAIN TAXI RANK (Destination) -GWRDMGWTS0539(1001H51001H000050377)FROM BEKKERSDAL KHOMO-EA-HLABA TAXI RANK, LOAD, TURN LEFT INTO KHOMO-EA-HLABA STREET, PROCEED AND TURN LEFT INTO R28, PROCEED PASS FOURWAY STOP (JHB-POTCH), PROCEED ON R28 AND ENTER POORTJIE MAIN TAXI RANK, DROP OFF AND LOAD AND BACK USING SAME ROUTE TO BEKKERSDAL VIA WESTONARIA
- 7.1.1.1 BEKKERSDAL MAIN TAXI RANK KHOMO-EA-HLABA (Origin), KLOOF MINE TAXI RANK (Destination) -GPWRDMGWTS0519(1001H51001GX00050378)FROM BEKKERSDAL MAIN RANK INTO KHOMO-EA-HLABA STREET, LOAD, TURN LEFT INTO R28, PROCEED PAST SIMUNYE SETTLEMENT INTO FOURWAY STOP, THEN TURN RIGHT INTO N12, PROCEED TILL PROTEA, DROP OFF AND LOAD ALONG THE ROAD, PROCEED TILL LIBANON PRIVATE ROAD, DROP OFF AND PICK UP ALONG THE ROAD, PROCEED AND TURN LEFT INTO GLENHARVIE PRIVATE ROAD, PROCEED AND TURN LEFT INTO BARNSKLOOF DRIVE, DROP OFF AND PICK UP NEXT TO TOTAL GARAGE, PROCEED AND DROP OFF ALONG THE ROAD TILL STOP SIGN, THEN TURN LEFT INTO WATERSKLOOF STREET, PROCEED PASSING FOUR-WAY STOP, TURN RIGHT INTO BLOMSKLOOF STREET, DROP OFF AND PICK UP AT SPAR, PROCEED AND TURN RIGHT INTO DEVILLIERS KLOOF STREET, DROP OFF AND PICK UP TILL T-JUNCTION, TURN LEFT INTO PROTEA STREET, PROCEED AND DROP OFF/PICK UP TILL PINE STREET AND RETURN THE SAME ROUTE, TURN LEFT INTO GLENHARVIE/KLOOF PRIVATE ROAD, PROCEED PASS KLOOF MINE OFFICES, DROP OFF AND PICK UP ALONG THE ROAD, PROCEED TO THREE WAY STOP AND TURN LEFT INTO KLOOF MINE TAXI RANK, DROP OFF AND LOAD AND BACK THE SAME ROUTE.
- 7.1.1.1 BEKKERSDAL MAIN TAXI RANK KHOMO-EA-HLABA (Origin), POORTJIE MAIN TAXI RANK (Destination) -GPWRDMGWTS0516(1000141001H000050380)FROM BEKKERSDAL MAIN RANK KHOMO-EA-HLABA STREET, LOAD, TURN LEFT INTO R28, PROCEED PAST SIMUNYE SETTLEMENT, PROCEED PASS FOUR WAY STOP, PROCEED ALONG R28 TO ENGEN GARAGE, DROP OFF AND PICK UP, THEN PROCEED STRAIGHT ALONG A ROAD LEADING TO VEREENIGING THEN TURN LEFT INTO A ROAD LEADING TO POORTJIE TAXI RANK, DROP OFF AND LOAD AND RETURN THE SAME ROUTE.
- 7.1.1.1 BEKKERSDAL MAIN TAXI RANK KHOMO-EA-HLABA (Origin), ELISBURG MINE TAXI RANK (Destination) -GPWRDMGWTS0518(1000141001GW00050379)FROM BEKKERSDAL MAIN RANK INTO KHOMO-EA-HLABA STREET, LOAD; PROCEED TO R28 ROAD, TURN LEFT INTO R28, THEN PROCEED STRAIGHT AND CROSS THE FOUR WAY STOP, DROP OFF AND PICK UP, THEN TURN RIGHT INTO A ROAD WHICH PASSES HILLSHAVEN, THEN TURN LEFT INTO A ROAD LEADING TOWARD THE MINE AND TURN LEFT INTO A PRIVATE MINE ROAD LEADING TO ELISBURG MINE RANK AND RETURN THE SAME ROUTE

- 7.1.1.2 BEKKERSDAL MAIN TAXI RANK KHOMO-EA-HLABA (Origin), CARLETONVILLE MAIN TAXI RANK (Destination) -GPWRDMGWTS0535(10001410000M10050385)FROM BEKKERSDAL MAIN RANK, LOAD, TURN LEFT INTO KHOMO-EA-HLABA STREET, PROCEED AND TURN LEFT INTO R28, PROCEED TILL FOUR-WAY STOP (JHB-POTCH), TURN RIGHT INTO N12 WEST, PROCEED AND TURN RIGHT INTO R501, PROCEED UNTIL FOUR-WAY STOP, TURN RIGHT INTO ADNEW STREET, PROCEED OVER RAILWAY LINE INTO AGATE STREET, PROCEED ACROSS ANNAN ROAD, PROCEED INTO ONXY AVENUE, THEN TURN LEFT INTO CARLETONVILLE TAXI RANK, DROP OFF AND LOAD AND BACK THE SAME ROUTE
- 7.1.1.2 BEKKERSDAL MAIN TAXI RANK KHOMO-EA-HLABA (Origin), KLOOF MINE TAXI RANK (Destination) -GWRDMGWTS0536(1000141001GX00050384)FROM BEKKERSDAL MAIN RANK, LOAD, TURN LEFT INTO KHOMO-EA-HLABA STREET, PROCEED AND TURN LEFT INTO R28, TURN RIGHT INTO N12, THEN TURN LEFT INTO ROAD PASSING GLENHARVIE, THEN TURN LEFT INTO PRIVATE ROAD LEADING STRAIGHT TO KLOOF MINE TAXI RANK, DROP OFF AND LOAD AND RETURN BACK SAME ROUTE
- 7.1.1.2 BEKKERSDAL MAIN TAXI RANK KHOMO-EA-HLABA (Origin), LEEUDOORN MINE TAXI RANK (Destination) -GPWRDMGWTS0533(1000141001GY00050382)FROM BEKKERSDAL MAIN RANK, LOAD, TURN LEFT INTO KHOMO-EA-HLABA STREET, PROCEED AND TURN LEFT INTO R28, THEN TURN RIGHT INTO N12, TURN LEFT INTO PRIVATE ROAD PASSING GLENHARVIE, THEN TURN RIGHT INTO LEEUDORN MINE TAXI RANK, DROP OFF AND LOAD. AND RETURN SAME ROUTE
- 7.1.1.2 BEKKERSDAL MAIN TAXI RANK KHOMO-EA-HLABA (Origin), LIBANON MINE TAXI RANK (Destination) -GPWRDMGWTS0534(1000141001GZ00050383)FROM BEKEKRSDAL MAIN RANK, LOAD, TURN LEFT INTO KHOMO-EA-HLABA STREET, PROCEED AND TURN LEFT INTO R28, TURN RIGHT INTO VANDERBIJL STREET, TURN LEFT AND PROCEED OVER RAILWAY LINE, TURN RIGHT INTO BRIDGES STREET, THEN PROCEED STRAIGHT TO LIBANON MINE TAXI RANK, DROP OFF AND LOAD RETURN USING SAME ROUTE BACK TO BEKKERSDAL
- 7.1.1.2 WESTONARIA MAIN TAXI RANK (DAVIES STREET) (Origin), WESTERN AREAS MINE MAIN TAXI RANK (Destination) - GPWRDMGWTS0508(1000141001GV00050381)FROM WESTONARIA DAVIES STREET RANK, LOAD, PROCEED INTO PRESIDENT STREET, PROCEED INTO VAN RIEBECK STREET, PROCEED INTO NEPTUNUS STREET, THEN TURN RIGHT INTO R28, PROCEED AND TURN LEFT INTO N12, THEN TURN RIGHT INTO A PRIVATE ROAD LEADING STRAIGHT TO WESTERN AREAS MINE TAXI RANK, DROP OFF AND LOAD AND RETURN THE SAME ROUTE.
- 7.1.1.2 BEKKERSDAL MAIN TAXI RANK KHOMO-EA-HLABA (Origin), JOHANNESBURG WANDERES MAIN RANK (Destination) - GPWRDMGWTS0524(1000141001H600050394)FROM BEKKERSDAL TAXI RANK, LOAD, PROCEED INTO KHOMO-EA-HLABA STREET, PROCEED PASS BEKKERSDAL WEST CLINIC UNTIL STOP SIGN, TURN RIGHT INTO R28. AT THE FOUR-WAY STOP, TURN LEFT INTO N12, PROCEED PASS ZUURBEKOM GARAGE, DROP OFF AND PICK UP, PROCEED TO LENZ N12 ROBOT, DROP OFF ALONG THE ROAD, PROCEED PASS THE SOWETO TURN-OFF, PROCEED ON N12, TURN LEFT INTO M2 EAST AND THEN TURN INTO RISSIK STREET. TURN RIGHT INTO BREE STREET AND THEN TURN LEFT INTO WANDERERS STREET, PROCEED AND ENTER WANDERES TAXI RANK. DROP OFF AND LOAD AND BACK THE SAME ROUTE.
- 7.1.1.2 BEKKERSDAL MAIN TAXI RANK KHOMO-EA-HLABA (Origin), MACHAENENG TAXI RANK (Destination) -GPWRDMGWTS0547(1000141001H800050395)FROM BEKKERSDAL TAXI RANK, LOAD, TURN LEFT INTO KHOMO-EA-HLABA STREET, PROCEED AND TURN LEFT INTO R28 TO VEREENIGING, PROCEED AND PASS THE JHB-POTCH FOUR-WAY STOP. PROCEED ON R28 AND TURN LEFT INTO GOLDEN HIGHWAY, AND TURN RIGHT INTO EVATON. COLLECT HAWKERS FROM THE FOLLOWING ADDRESS – 293 AVENDAL RD, 276 BATES ROAD, 293 WEST ROAD, 380 AVONDAL ROAD, 277 AVONDAL RD BACK THE SAME ROUTE
- 7.1.1.2 BEKKERSDAL MAIN TAXI RANK KHOMO-EA-HLABA (Origin), CARLETONVILLE MAIN TAXI RANK (Destination) -GPWRDMGWTS0529(10001410000M10050393)FROM BEKKERSDAL TAXI RANK ON KHOMO-EA-HLABA STREET, LOAD, TURN LEFT INTO R28, PROCEED PAST SIMUNYE SETTLEMENT UNTIL FOURWAY STOP (JOHANNESBURG-POTCHEFSTROOM). TURN RIGHT INTO N12 WEST, PROCEED AND TURN RIGHT INTO R501, PROCEED TO COROBRICK, DROP OFF, PROCEED TO EAST-DRIEFONTEIN ROAD, DROP OFF, PROCEED TO WEST-DRIEFONTEIN ROAD, DROP OFF, PROCEED TO FOURWAY STOP, TURN RIGHT INTO AGNEW ROAD, PROCEED OVER RAILWAY LINE INTO AGATE STREET, PROCEED PASS ANNAN ROAD, THEN TURN INTO ONXY AVENUE, AND THEN TURN LEFT INTO CARLETONVILLE TAXI RANK, DROP OFF AND LOAD AND BACK THE SAME ROUTE
- 7.1.1.2 BEKKERSDAL MAIN TAXI RANK KHOMO-EA-HLABA (Origin), WESTERN AREAS MINE MAIN TAXI RANK

(Destination) - GPWRDMGWTS0517(1000141001GV00050391)FROM BEKKERSDAL MAIN RANK KHOMO-EA-HLABA STREET, LOAD, TURN LEFT INTO R28 PROCEED, PROCEED PAST SIMUNYE SETTLEMENT, PROCEED TO FOUR WAY STOP, DROP OFF AND LOAD THEN TURN LEFT INTO N12, THEN TURN RIGHT INTO A PRIVATE ROAD LEADING STRAIGHT TO WESTERN AREAS MINE TAXI RANK, DROP OFF AND LOAD AND RETURN THE SAME ROUTE

7.1.1.2 BEKKERSDAL MAIN TAXI RANK KHOMO-EA-HLABA (Origin), WESTONARIA MAIN TAXI RANK (EDWARD STREET) (Destination) - GPWRDMGWTS0505(1000141001GU00050392)FROM BEKKERSDAL MAIN TAXI RANK, LOAD, TURN RIGHT INTO KHOMO-EA-HLABA STREET, PROCEED AND TURN LEFT INTO R28, PROCEED AND TURN RIGHT INTO VAN DER BEIJL STREET. DROP OFF AND PICK UP, PROCEED TO GRINAKER, DROP OFF AND PICK UP, THEN TURN LEFT TO RAILWAY CROSSING, THEN TURN RIGHT INTO INDUSTRIAL AREA INTO DARFCALL STREET, PROCEED AND TURN LEFT INTO EDWARD AVENUE, PROCEED AND TURN RIGHT INTO THE WESTONARIA EDWARD STREET TAXI RANK. DROP OFF AND LOAD.

RETURN THE SAM EROUTE

ALTERNATIVELY: FROM R28, DROP OFF AT REAKAGA ROAD, PROCEED AND TURN BACK INTO EDWARD STREET, PROCEED ON EDWARD AND DROP OFF ALONG THE ROAD, PROCEED UNTIL YOU EBTER THE WESTONARION EDWARD STREET TAXI RANK

RETURN: TURN RIGHT INTO FORBES STREET, TURN LEFT INTO BOTHA STREET, TURN RIGHT INTO EDWARD STREET, AND PROCEED THROUGH THE SAME ROUTE TO BEKKERSDAL MAIN TAXI RANK.

- 7.1.1.3 BEKKERSDAL MAIN TAXI RANK KHOMO-EA-HLABA (Origin), COOKE 1, 2,3 & DOORNKOP MINE TAXI RANK (Destination) - GPWRDMGWTS0530(1000141001HA10050389)FROM BEKKERSDAL MAIN RANK, LOAD, TURN LEFT INTO KHOMO-EA-HLABA STREET, TURN LEFT INTO PANYA-PANYA STREET, THEN PROCEED TOWARDS THE NORTH-WEST, EXIT INTO THE ROAD BETWEEN R28 & R559, THEN TURN RIGHT INTO COOKE 2 MINE RANK, DROP OFF AND LOAD, PROCEED TO COOKE 3 MINE RANK, DROP OFF AND LOAD,PROCEED TO COOKE 1 MINE RANK, DROP OFF AND LOAD,RETURN BACK TO R559, PROCEED AND TURN LEFT INTO R558, PROCEED AND RETURN THE SAME ROUTE TO BEKKERSDAL
- 7.1.1.3 BEKKERSDAL MAIN TAXI RANK KHOMO-EA-HLABA (Origin), LERATON HOSPITAL TAXI RANK (Destination) -GPWRDMGWTS0531(1000141001H910050388)FROM BEKKERSDAL MAIN RANK, LOAD, TURN LEFT INTO KHOMO-EA-HLABA STREET, TURN LEFT INTO PANYA-PANYA STREET, PROCEED TO THE NORTH WEST EXIT, TURN RIGHT INTO THE ROAD BETWEEN R28 & R558, THEN STRAIGHT AND TURN LEFT INTO R559. THEN STRAIGHT AND PASS A FOURWAY STOP, AND LEFT INTO LERATONG HOSPITAL MAIN TAXI RANK, DROP OFF AND LOAD. AND RETURN SAME ROUTE
- 7.1.1.3 BEKKERSDAL MAIN TAXI RANK KHOMO-EA-HLABA (Origin), LENASIA & BARA MAIN TAXI RANK (STATRADE ROUTE MALL) (Destination) - GPWRDMGWTS0521(1000141001H200050390)FROM BEKKERSDAL MAIN RANK, RIGHT INTO KHOMO-EA-HLABA STREET, LOAD, THEN TURN LEFT INTO R28, THEN TURN LEFT INTO N12 LEADING TO JOHANNESBURG, THEN TURN RIGHT INTO R558 LEADING TO LENASIA, THEN TURN LEFT AND PROCEED OVER THE RAILWAY CROSSING, PROCEED TO MAIN RANK TRADE ROUTE MALL, DROP OFF, THEN BACK TO N12 LEADING TO JOHANNESBURG, THEN TURN LEFT INTO OLD POTCHEFSTROOM ROAD, STRAIGHT, PASS PROTEA GARDENS MALL, DROP OFF, PROCEED TO MOROKA POLICE STATION, DROP OFF ALONG THE ROAD, PROCEED TO PIMVILLE, DROP OFF, PROCEED TO BARAGWANATH TAXI RANK, DROP OFF AND LOAD AND RETURN THE SAME ROUTE.
- 7.1.1.3 BEKKERSDAL MAIN TAXI RANK KHOMO-EA-HLABA (Origin), ELISBURG MINE TAXI RANK (Destination) -GPWRDMGWTS0537(1000141001GW00050386)FROM BEKKERSDAL MAIN RANK, LOAD, TURN LEFT INTO KHOMO-EA-HLABA STREET, PROCEED AND TURN LEFT INTO R28,TURN RIGHT INTO N12, PROCEED STRAIGHT UNTIL TURNING RIGHT INTO ROAD PASSING HILLSHAVEN, TURN LEFT INTO ROAD LEADING TO ELISBURG MINE TAXI RANK, DROP OFF AND LOAD AND RETURN BACK TO BEKKERSDAL PASS WESTONARIA
- 7.1.1.3 BEKKERSDAL MAIN TAXI RANK KHOMO-EA-HLABA (Origin), VENTERSPOST AND TOWNSHIP PICK UP POINT NEXT TO POST OFFICE (Destination) - GPWRDMGWTS0532(1000141001H100050387)FROM BEKKERSDAL MAIN RANK, LOAD, TURN LEFT INTO KHOMO-EA-HLABA STREET, PROCEED STRAIGHT AND PASS THE R28, TURN RIGHT INTO A ROAD LEADING TO VENTERSPOST, PROCEED AND DROP OFF AT STOP SIGN, TURN RIGHT INTO VENTERSPOST PRIVATE ROAD, PROCEED AND ENTER VENTERSPOST TOWNSHIP TEMPORARY TAXI RANK NEXT TO POST OFFICE, DROP OFF AND LOAD. RETURN BACK THE SAME ROUTE

- 1) AOGPGP0110126 2) BS MPANZA 6809065085084
- 4) not available New OL

 3) P.O.BOX 1174, WESTONARIA, WESTONARIA, 1780 GREATER WESTONARIA TRANSPORT SERVICES
 5) 1 x 21 (Seating)

Gazette Number: WR30 (18 Apr 2012)

6)

4

7.1.) Proposed List of Routes

- 7.1.1.) Minibus taxi-type service
- 7.1.1.1. BEKKERSDAL MAIN TAXI RANK KHOMO-EA-HLABA (Origin), VENTERSPOST AND TOWNSHIP PICK UP POINT NEXT TO POST OFFICE (Destination) - GPWRDMGWTS0532(1000141001H100050387)FROM BEKKERSDAL MAIN RANK, LOAD, TURN LEFT INTO KHOMO-EA-HLABA STREET, PROCEED STRAIGHT AND PASS THE R28, TURN RIGHT INTO A ROAD LEADING TO VENTERSPOST, PROCEED AND DROP OFF AT STOP SIGN, TURN RIGHT INTO VENTERSPOST PRIVATE ROAD, PROCEED AND ENTER VENTERSPOST TOWNSHIP TEMPORARY TAXI RANK NEXT TO POST OFFICE, DROP OFF AND LOAD. RETURN BACK THE SAME ROUTE
- 7.1.1.2. BEKKERSDAL MAIN TAXI RANK KHOMO-EA-HLABA (Origin), ELISBURG MINE TAXI RANK (Destination) -GPWRDMGWTS0537(1000141001GW00050386)FROM BEKKERSDAL MAIN RANK, LOAD, TURN LEFT INTO KHOMO-EA-HLABA STREET, PROCEED AND TURN LEFT INTO R28,TURN RIGHT INTO N12, PROCEED STRAIGHT UNTIL TURNING RIGHT INTO ROAD PASSING HILLSHAVEN, TURN LEFT INTO ROAD LEADING TO ELISBURG MINE TAXI RANK, DROP OFF AND LOAD AND RETURN BACK TO BEKKERSDAL PASS WESTONARIA
- 7.1.1.3. BEKKERSDAL MAIN TAXI RANK KHOMO-EA-HLABA (Origin), LERATON HOSPITAL TAXI RANK (Destination) -GPWRDMGWTS0531(1000141001H910050388)FROM BEKKERSDAL MAIN RANK, LOAD, TURN LEFT INTO KHOMO-EA-HLABA STREET, TURN LEFT INTO PANYA-PANYA STREET, PROCEED TO THE NORTH WEST EXIT, TURN RIGHT INTO THE ROAD BETWEEN R28 & R558, THEN STRAIGHT AND TURN LEFT INTO R559. THEN STRAIGHT AND PASS A FOURWAY STOP, AND LEFT INTO LERATONG HOSPITAL MAIN TAXI RANK, DROP OFF AND LOAD. AND RETURN SAME ROUTE
- 7.1.1.4. BEKKERSDAL MAIN TAXI RANK KHOMO-EA-HLABA (Origin), COOKE 1, 2,3 & DOORNKOP MINE TAXI RANK (Destination) - GPWRDMGWTS0530(1000141001HA10050389)FROM BEKKERSDAL MAIN RANK, LOAD, TURN LEFT INTO KHOMO-EA-HLABA STREET, TURN LEFT INTO PANYA-PANYA STREET, THEN PROCEED TOWARDS THE NORTH-WEST, EXIT INTO THE ROAD BETWEEN R28 & R559, THEN TURN RIGHT INTO COOKE 2 MINE RANK, DROP OFF AND LOAD, PROCEED TO COOKE 3 MINE RANK, DROP OFF AND LOAD,PROCEED TO COOKE 1 MINE RANK, DROP OFF AND LOAD,RETURN BACK TO R559, PROCEED AND TURN LEFT INTO R558, PROCEED AND RETURN THE SAME ROUTE TO BEKKERSDAL
- 7.1.1.5. BEKKERSDAL MAIN TAXI RANK KHOMO-EA-HLABA (Origin), WESTONARIA MAIN TAXI RANK (EDWARD STREET) (Destination) - GPWRDMGWTS0505(1000141001GU00050392)FROM BEKKERSDAL MAIN TAXI RANK, LOAD, TURN RIGHT INTO KHOMO-EA-HLABA STREET, PROCEED AND TURN LEFT INTO R28, PROCEED AND TURN RIGHT INTO VAN DER BEIJL STREET. DROP OFF AND PICK UP, PROCEED TO GRINAKER, DROP OFF AND PICK UP, THEN TURN LEFT TO RAILWAY CROSSING, THEN TURN RIGHT INTO INDUSTRIAL AREA INTO DARFCALL STREET, PROCEED AND TURN LEFT INTO EDWARD AVENUE, PROCEED AND TURN RIGHT INTO THE WESTONARIA EDWARD STREET TAXI RANK. DROP OFF AND LOAD.

RETURN THE SAM EROUTE

ALTERNATIVELY: FROM R28, DROP OFF AT REAKAGA ROAD, PROCEED AND TURN BACK INTO EDWARD STREET, PROCEED ON EDWARD AND DROP OFF ALONG THE ROAD, PROCEED UNTIL YOU EBTER THE WESTONARION EDWARD STREET TAXI RANK

RETURN: TURN RIGHT INTO FORBES STREET, TURN LEFT INTO BOTHA STREET, TURN RIGHT INTO EDWARD STREET, AND PROCEED THROUGH THE SAME ROUTE TO BEKKERSDAL MAIN TAXI RANK.

- 7.1.1.6. BEKKERSDAL MAIN TAXI RANK KHOMO-EA-HLABA (Origin), LENASIA & BARA MAIN TAXI RANK (STATRADE ROUTE MALL) (Destination) - GPWRDMGWTS0521(1000141001H200050390)FROM BEKKERSDAL MAIN RANK, RIGHT INTO KHOMO-EA-HLABA STREET, LOAD, THEN TURN LEFT INTO R28, THEN TURN LEFT INTO N12 LEADING TO JOHANNESBURG, THEN TURN RIGHT INTO R558 LEADING TO LENASIA, THEN TURN LEFT AND PROCEED OVER THE RAILWAY CROSSING, PROCEED TO MAIN RANK TRADE ROUTE MALL, DROP OFF, THEN BACK TO N12 LEADING TO JOHANNESBURG, THEN TURN LEFT INTO OLD POTCHEFSTROOM ROAD, STRAIGHT, PASS PROTEA GARDENS MALL, DROP OFF, PROCEED TO MOROKA POLICE STATION, DROP OFF ALONG THE ROAD, PROCEED TO PIMVILLE, DROP OFF, PROCEED TO BARAGWANATH TAXI RANK, DROP OFF AND LOAD AND RETURN THE SAME ROUTE.
- 7.1.1.7. BEKKERSDAL MAIN TAXI RANK KHOMO-EA-HLABA (Origin), WESTERN AREAS MINE MAIN TAXI RANK

(Destination) - GPWRDMGWTS0517(1000141001GV00050391)FROM BEKKERSDAL MAIN RANK KHOMO-EA-HLABA STREET, LOAD, TURN LEFT INTO R28 PROCEED, PROCEED PAST SIMUNYE SETTLEMENT, PROCEED TO FOUR WAY STOP, DROP OFF AND LOAD THEN TURN LEFT INTO N12, THEN TURN RIGHT INTO A PRIVATE ROAD LEADING STRAIGHT TO WESTERN AREAS MINE TAXI RANK, DROP OFF AND LOAD AND RETURN THE SAME ROUTE

- 7.1.1.8. BEKKERSDAL MAIN TAXI RANK KHOMO-EA-HLABA (Origin), CARLETONVILLE MAIN TAXI RANK (Destination) -GPWRDMGWTS0529(10001410000M10050393)FROM BEKKERSDAL TAXI RANK ON KHOMO-EA-HLABA STREET, LOAD, TURN LEFT INTO R28, PROCEED PAST SIMUNYE SETTLEMENT UNTIL FOURWAY STOP (JOHANNESBURG-POTCHEFSTROOM). TURN RIGHT INTO N12 WEST, PROCEED AND TURN RIGHT INTO R501, PROCEED TO COROBRICK, DROP OFF, PROCEED TO EAST-DRIEFONTEIN ROAD, DROP OFF, PROCEED TO WEST-DRIEFONTEIN ROAD, DROP OFF, PROCEED TO FOURWAY STOP, TURN RIGHT INTO AGNEW ROAD, PROCEED OVER RAILWAY LINE INTO AGATE STREET, PROCEED PASS ANNAN ROAD, THEN TURN INTO ONXY AVENUE, AND THEN TURN LEFT INTO CARLETONVILLE TAXI RANK, DROP OFF AND LOAD AND BACK THE SAME ROUTE
- 7.1.1.9. BEKKERSDAL MAIN TAXI RANK KHOMO-EA-HLABA (Origin), MACHAENENG TAXI RANK (Destination) -GPWRDMGWTS0547(1000141001H800050395)FROM BEKKERSDAL TAXI RANK, LOAD, TURN LEFT INTO KHOMO-EA-HLABA STREET, PROCEED AND TURN LEFT INTO R28 TO VEREENIGING, PROCEED AND PASS THE JHB-POTCH FOUR-WAY STOP. PROCEED ON R28 AND TURN LEFT INTO GOLDEN HIGHWAY, AND TURN RIGHT INTO EVATON. COLLECT HAWKERS FROM THE FOLLOWING ADDRESS – 293 AVENDAL RD, 276 BATES ROAD, 293 WEST ROAD, 380 AVONDAL ROAD, 277 AVONDAL RD BACK THE SAME ROUTE
- 7.1.1.1 BEKKERSDAL MAIN TAXI RANK KHOMO-EA-HLABA (Origin), JOHANNESBURG WANDERES MAIN RANK (Destination) - GPWRDMGWTS0524(1000141001H600050394)FROM BEKKERSDAL TAXI RANK, LOAD, PROCEED INTO KHOMO-EA-HLABA STREET, PROCEED PASS BEKKERSDAL WEST CLINIC UNTIL STOP SIGN, TURN RIGHT INTO R28. AT THE FOUR-WAY STOP, TURN LEFT INTO N12, PROCEED PASS ZUURBEKOM GARAGE, DROP OFF AND PICK UP, PROCEED TO LENZ N12 ROBOT, DROP OFF ALONG THE ROAD, PROCEED PASS THE SOWETO TURN-OFF, PROCEED ON N12, TURN LEFT INTO M2 EAST AND THEN TURN INTO RISSIK STREET. TURN RIGHT INTO BREE STREET AND THEN TURN LEFT INTO WANDERERS STREET, PROCEED AND ENTER WANDERES TAXI RANK. DROP OFF AND LOAD AND BACK THE SAME ROUTE.
- 7.1.1.1 BEKKERSDAL MAIN TAXI RANK KHOMO-EA-HLABA (Origin), LIBANON MINE TAXI RANK (Destination) -GPWRDMGWTS0534(1000141001GZ00050383)FROM BEKEKRSDAL MAIN RANK, LOAD, TURN LEFT INTO KHOMO-EA-HLABA STREET, PROCEED AND TURN LEFT INTO R28, TURN RIGHT INTO VANDERBIJL STREET, TURN LEFT AND PROCEED OVER RAILWAY LINE, TURN RIGHT INTO BRIDGES STREET, THEN PROCEED STRAIGHT TO LIBANON MINE TAXI RANK, DROP OFF AND LOAD RETURN USING SAME ROUTE BACK TO BEKKERSDAL
- 7.1.1.1 BEKKERSDAL MAIN TAXI RANK KHOMO-EA-HLABA (Origin), LEEUDOORN MINE TAXI RANK (Destination) -GPWRDMGWTS0533(1000141001GY00050382)FROM BEKKERSDAL MAIN RANK, LOAD, TURN LEFT INTO KHOMO-EA-HLABA STREET, PROCEED AND TURN LEFT INTO R28, THEN TURN RIGHT INTO N12, TURN LEFT INTO PRIVATE ROAD PASSING GLENHARVIE, THEN TURN RIGHT INTO LEEUDORN MINE TAXI RANK, DROP OFF AND LOAD. AND RETURN SAME ROUTE
- 7.1.1.1 BEKKERSDAL MAIN TAXI RANK KHOMO-EA-HLABA (Origin), KLOOF MINE TAXI RANK (Destination) -GWRDMGWTS0536(1000141001GX00050384)FROM BEKKERSDAL MAIN RANK, LOAD, TURN LEFT INTO KHOMO-EA-HLABA STREET, PROCEED AND TURN LEFT INTO R28, TURN RIGHT INTO N12, THEN TURN LEFT INTO ROAD PASSING GLENHARVIE, THEN TURN LEFT INTO PRIVATE ROAD LEADING STRAIGHT TO KLOOF MINE TAXI RANK, DROP OFF AND LOAD AND RETURN BACK SAME ROUTE
- 7.1.1.1 BEKKERSDAL MAIN TAXI RANK KHOMO-EA-HLABA (Origin), KLOOF MINE TAXI RANK (Destination) -GPWRDMGWTS0519(1001H51001GX00050378)FROM BEKKERSDAL MAIN RANK INTO KHOMO-EA-HLABA STREET, LOAD, TURN LEFT INTO R28, PROCEED PAST SIMUNYE SETTLEMENT INTO FOURWAY STOP, THEN TURN RIGHT INTO N12, PROCEED TILL PROTEA, DROP OFF AND LOAD ALONG THE ROAD, PROCEED TILL LIBANON PRIVATE ROAD, DROP OFF AND PICK UP ALONG THE ROAD, PROCEED AND TURN LEFT INTO GLENHARVIE PRIVATE ROAD, PROCEED AND TURN LEFT INTO BARNSKLOOF DRIVE, DROP OFF AND PICK UP NEXT TO TOTAL GARAGE, PROCEED AND DROP OFF ALONG THE ROAD TILL STOP SIGN, THEN TURN LEFT INTO WATERSKLOOF STREET, PROCEED PASSING FOUR-WAY STOP, TURN RIGHT INTO BLOMSKLOOF STREET, DROP OFF AND PICK UP AT SPAR, PROCEED AND TURN RIGHT INTO DEVILLIERS KLOOF STREET, DROP OFF AND PICK UP TILL T-JUNCTION, TURN LEFT INTO PROTEA STREET, PROCEED AND DROP OFF/PICK UP TILL PINE STREET AND RETURN THE SAME ROUTE, TURN LEFT INTO GLENHARVIE/KLOOF PRIVATE ROAD,

PROCEED PASS KLOOF MINE OFFICES, DROP OFF AND PICK UP ALONG THE ROAD, PROCEED TO THREE WAY STOP AND TURN LEFT INTO KLOOF MINE TAXI RANK, DROP OFF AND LOAD AND BACK THE SAME ROUTE.

- 7.1.1.1 BEKKERSDAL MAIN TAXI RANK KHOMO-EA-HLABA (Origin), ELISBURG MINE TAXI RANK (Destination) -GPWRDMGWTS0518(1000141001GW00050379)FROM BEKKERSDAL MAIN RANK INTO KHOMO-EA-HLABA STREET, LOAD; PROCEED TO R28 ROAD, TURN LEFT INTO R28, THEN PROCEED STRAIGHT AND CROSS THE FOUR WAY STOP, DROP OFF AND PICK UP, THEN TURN RIGHT INTO A ROAD WHICH PASSES HILLSHAVEN, THEN TURN LEFT INTO A ROAD LEADING TOWARD THE MINE AND TURN LEFT INTO A PRIVATE MINE ROAD LEADING TO ELISBURG MINE RANK AND RETURN THE SAME ROUTE
- 7.1.1.1 WESTONARIA MAIN TAXI RANK (DAVIES STREET) (Origin), WESTERN AREAS MINE MAIN TAXI RANK (Destination) - GPWRDMGWTS0508(1000141001GV00050381)FROM WESTONARIA DAVIES STREET RANK, LOAD, PROCEED INTO PRESIDENT STREET, PROCEED INTO VAN RIEBECK STREET, PROCEED INTO NEPTUNUS STREET, THEN TURN RIGHT INTO R28, PROCEED AND TURN LEFT INTO N12, THEN TURN RIGHT INTO A PRIVATE ROAD LEADING STRAIGHT TO WESTERN AREAS MINE TAXI RANK, DROP OFF AND LOAD AND RETURN THE SAME ROUTE.
- 7.1.1.1 BEKKERSDAL MAIN TAXI RANK KHOMO-EA-HLABA (Origin), POORTJIE MAIN TAXI RANK (Destination) -GPWRDMGWTS0516(1000141001H000050380)FROM BEKKERSDAL MAIN RANK KHOMO-EA-HLABA STREET, LOAD, TURN LEFT INTO R28, PROCEED PAST SIMUNYE SETTLEMENT, PROCEED PASS FOUR WAY STOP, PROCEED ALONG R28 TO ENGEN GARAGE, DROP OFF AND PICK UP, THEN PROCEED STRAIGHT ALONG A ROAD LEADING TO VEREENIGING THEN TURN LEFT INTO A ROAD LEADING TO POORTJIE TAXI RANK, DROP OFF AND LOAD AND RETURN THE SAME ROUTE.
- 7.1.1.1 BEKKERSDAL MAIN TAXI RANK KHOMO-EA-HLABA (Origin), POORTJIE MAIN TAXI RANK (Destination) -GWRDMGWTS0539(1001H51001H000050377)FROM BEKKERSDAL KHOMO-EA-HLABA TAXI RANK, LOAD, TURN LEFT INTO KHOMO-EA-HLABA STREET, PROCEED AND TURN LEFT INTO R28, PROCEED PASS FOURWAY STOP (JHB-POTCH), PROCEED ON R28 AND ENTER POORTJIE MAIN TAXI RANK, DROP OFF AND LOAD AND BACK USING SAME ROUTE TO BEKKERSDAL VIA WESTONARIA
- 7.1.1.1 BEKKERSDAL MAIN TAXI RANK KHOMO-EA-HLABA (Origin), LIBANON MINE TAXI RANK (Destination) -GPWRDMGWTS0513(1001H51001GZ00050376)FROM BEKEKRSDAL MAIN RANK, LOAD, TURN LEFT INTO KHOMO-EA-HLABA STREET, PROCEED TO R28 ROAD, TURN LEFT INTO R28, TURN RIGHT INTO VANDERBIJL STREET, TURN LEFT AND PROCEED OVER THE RAIL-WAY CROSSING, THEN TURN RIGHT AND LEFT THEN PROCEED STRAIGHT AND TURN RIGHT INTO BRIDGES STREET, PROCEED STRAIGHT TO LIBANON MINE TAXI RANK, DROP OFF AND LOAD RETURN USING SAME ROUTE BACK TO BEKKERSDAL
- 7.1.1.2 BEKKERSDAL MAIN TAXI RANK KHOMO-EA-HLABA (Origin), RANDFONTEIN STATION MAIN TAXI RANK (Destination) - GPWRDMGWTS0525(1000141001G110050398)FROM KHOMO-EA-HLABA STREET, LOAD, TURN RIGHT INTO R28 TO RANDFONTEIN, PROCEED TO PELZVALLEY ROAD, DROP OFF AND PICK UP ALONG THE ROAD, PROCEED TO SEGAETSHO ROAD, DROP OFF AND PICK UP, PROCEED TO NGQONYELA STREET, DROP OFF AND PICK UP, PROCEED TO FOUR WAY STOP, DROP OFF, PROCEED TO RANDFONTEIN MAIN REEF ROAD, TURN LEFT INTO TWEEDE STREET, AND TURN RIGHT INTO VILLAGE STREET, DROP OFF, PROCEED TO SUTHERLAND STREET, TURN LEFT AND ENTER RANDFONTEIN STATION MAIN TAXI RANK, DROP OFF AND LOAD AND RETURN SAME ROUTE.
- 7.1.1.2 WESTONARIA MAIN TAXI RANK (FORGES STREET) (Origin), RANDFONTEIN STATION MAIN TAXI RANK (Destination) - GPWRDMGWTS0501(1001GT1001G110050397)FROM WESTONARIA FORBES STREET MAIN TAXI RANK, LOAD, PROCEED INTO FORBES STREET, PROCEED INTO BOTHA STREET, PROCEED TO EDWARD STREET, PROCEED INTO R28, DROP-OFF AND LOAD NEXT TO SEGAETSHO ROAD, PROCEED TO NGQONYELA STREET, DROP -OFF AND PICK UP, PROCEED TO FOUR WAYS STOP, DROP OFF, PROCEED TO RANDFONTEIN MAIN REEF ROAD AND THEN TURN LEFT INTO TWEEDE STREET, TURN RIGHT INTO VILLAGE STREET, DROP OFF, PROCEED TO SUTHERLAND STREET, TURN RIGHT INTO RANDFONTEIN STATION MAIN TAXI RANK, DROP OFF AND LOAD. RETURN THE SAME ROUTE
- 7.1.1.2 WESTONARIA MAIN TAXI RANK (DAVIES STREET) (Origin), LEEUDOORN MINE TAXI RANK (Destination) -GPWRDMGWTS0512(1000VO1001GY00050399)FROM WESTONARIA DAVIES STREET MAIN RANK, LOAD, TURN LEFT INTO PRESIDENT STEIN STREET, PROCEED AND TURN RIGHT INTO VAN BIEBEEK STREET, TURN RIGHT INTO JAN BLIGNAUT ROAD, PROCEED AND JOIN N12 LEADING TO POTCEFSTROOM, THEN TURN LEFT INTO A PRIVATE ROAD, DROP OFF AND LOAD, PROCEED PASS GLENHARVIE, THEN TURN RIGHT INTO A PRIVATE

ROAD LEADING TO LEEUDORN MINE TAXI RANK, DROP OFF AND LOAD AND RETURN THE SAME ROUTE

- 7.1.1.2 WESTONARIA MAIN TAXI RANK (DAVIES STREET) (Origin), POORTJIE MAIN TAXI RANK (Destination) -GPWRDMGWTS0515(1000VO1001H000050400)FROM WESTONARIA DAVIES STREET RANK, LOAD, PROCEED INTO PRESIDENT STREET, PROCEED INTO NEPTUNUS STREET, THEN TURN RIGHT INTO R28, PROCEED PASS FOUR WAY STOP, ALONG R28 DROP OFF, PROCEED TO ENGEN GARAGE DROP OFF AND PICK UP, PROCEED TO JACHFONTEIN, DROP OFF AND PICK UP, PROCEED AND TURN LEFT INTO A ROAD LEADING TO POORTJIE MAIN RANK, DROP OFF AND LOAD AND RETURN THE SAME ROUTE
- 7.1.1.2 WESTONARIA MAIN TAXI RANK (DAVIES STREET) (Origin), LENASIA & BARA STATION MAIN TAXI RANK (TRADE ROUTE MALL) (Destination) GPWRDMGWTS0522(1000VO1001H300050403)FROM WESTONARIA DAVIES STREET RANK, LOAD, PROCEED INTO PRESIDENT STREET, PROCEED INTO VAN RIEBEECK STREET, PROCEED INTO NEPUTUNUS STREET, TURN RIGHT INTO R28, THEN LEFT INTO N12, PROCEED TO ZUURBEKOM GARAGE, DROP OFF AND LOAD, PROCEED INTO R558, LEADING TO LENASIA, PROCEED OVER THE RAILWAY CROSSING, PROCEED TO TRADE ROUTE MALL MAIN RANK, DROP OFF BACK, RETURN BACK TO N12 LEADING TO JOHANNESBURG, THEN TURN LEFT INTO OLD POTCHEFSTROOM ROAD, PROCEED TO PROTEA GARDEN MALL, DROP OFF, PROCEED TO MOROKA POLICE STATION, DROP OFF ALONG THE ROAD, PROCEED TO PIMVILLE, DROP OFF ALONG THE ROAD, PROCEED TO BARAGWANATH TAXI RANK, DROP OFF AND LOAD.

AND RETURN THE SAME ROUTE

- 7.1.1.2 WESTONARIA MAIN TAXI RANK (DAVIES STREET) (Origin), KLOOF MINE TAXI RANK (Destination) -GPWRDMGWTS0510(1000VO1001GX00050404)FROM WESTONARIA DAVIES STREET TAXI RANK, LOAD, TURN LEFT INTO PRESIDENT STYN STREET, TURN RIGHT INTO VAN RIEBEECK STREET, TURN RIGHT INTO JAN BLIGNAUT STREET, THEN TURN RIGHT INTO N12 LEADING TO POTCHEFSTROOM, THEN TURN LEFT INTO A PRIVATE ROAD, DROP OFF AND PICK UP, TURN LEFT INTO BURNSKLOOF DRIVE, DROP OFF NEXT TO TOTAL GARAGE, PROCEED AND TURN LEFT INTO WATERKLOOF STREET, PROCEED PASS FOURWAY STOP, TURN RIGHT INTO BLOMSKLOOF DRIVE, PROCEED AND DROP OFF AND PICK UP AT SPAR, PROCEED AND TURN RIGHT INTO DE VILLIERSKLOOF STREET, DROP OFF, PROCEED AND TURN LEFT INTO PROTEA AVENUE, DROP OFF, TURN BACK AT PINE STREET AND RETURN ALONG PROTEA AVENUE, TURN LEFT INTO GLENHARVIE ROAD, PROCEED PASS KLOOF MINE MAIN OFFICES, PROCEED AND TURN LEFT NEXT TO THE KLOOF OLD POST OFFICES, PROCEED AND TURN RIGHT INTO THE MINE MAIN GATE, PROCEED INTO THE MINE TAXI RANK, DROP OFF AND LOAD.RETURN THE SAME ROUTE
- 7.1.1.2 BEKKERSDAL MAIN TAXI RANK KHOMO-EA-HLABA (Origin), WESTERN AREAS MINE MAIN TAXI RANK (Destination) - GPWRDMGWTS0538(1000VO1001GV00050401)FROM BEKKERSDAL MAIN TAXI RANK, LOAD, TURN LEFT INTO KHOMO-EA-HLABA STREET, TURN LEFT INTO R28, PROCEED PAST SIMUNYE SETTLEMENT, TURN LEFT INTO N12, THEN TURN RIGHT INTO PRIVATE ROAD LEADING TO WESTERN AREAS MINE TAXI RANK, DROP OFF AND LOAD. AND RETURN THE SAME ROUTE
- 7.1.1.2 WESTONARIA MAIN TAXI RANK (DAVIES STREET) (Origin), ELISBURG MINE TAXI RANK (Destination) -GPWRDMGWTS0509(1000VO1001GW00050402)FROM WESTONARIA DAVIES STREET RANK, LOAD, PROCEED INTO PRESIDENT STREET, PROCEED INTO VAN RIEBEECK STREET, PROCEED INTO NEPTUNUS STREET, THEN TURN RIGHT INTO R28, PROCEED PASS FOUR WAY STOP, DROP OFF AND PICK UP ALONG R28, PROCEED INTO R28 ROAD LEADING TO VEREENIGING, THEN TURN RIGHT INTO A PRIVATE ROAD PASSING HILLSHAVEN, DROP OFF AND PICK UP, THEN PROCEED INTO D1520 ROAD, TURN LEFT INTO A PRIVATE ROAD LEADING TO ELISBURG MINE TAXI RANK. DROP OFF AND LOAD AND RETURN THE SAME ROUTE.
- 7.1.1.2 WESTONARIA MAIN TAXI RANK (EDWARD STREET) (Origin), COOKE 3 MINE TAXI RANK (Destination) -GPWRDMGWTS0527(1001GU1001HB10050405)FROM WESTONARIA EDWARD STREET MAIN TAXI RANK, LOAD, TURN RIGHT FORBES STREET, PROCEED AND TURN LEFT INTO VAN REEBIEK STREET, TURN LEFT INTO NEPTUNUS STREET, TURN RIGHT INTO R28, TURN LEFT INTO N12, PROCEED PASS SIMUNYE EXT 4, TURN LEFT INTO COOK SECTION PRIVATE RD, PROCEED ACROSS RAILWAY LINE, PROCEED AND ENTER COOK 3 MINE TAXI RANK, DROP OFF AND LOAD. RETURN THE SAME ROUTE
- 7.1.1.2 WESTONARIA MAIN TAXI RANK (DAVIES STREET) (Origin), VENTERSPOST AND TOWNSHIP PICK UP POINT NEXT TO POST OFFICE (Destination) - GPWRDMGWTS0520(1001GU1001H100050406)FROM WESTONARIA FORBES RANK, LOAD, TURN LEFT INTO FORBES STREET, THEN LEFT INTO CONDRINGTON STREET, THEN RIGHT OVER THE RAILWAY CROSSING, PROCEED AND TURN LEFT INTO VANDERBIJL STREET, PROCEED STRAIGHT TO VENTERPOST MINE, DROP OFF AND LOAD, THEN PROCEED TO VENTERPOST TOWNSHIP, DROP OFF AND LOAD.

AND RETURN THE SAME ROUTE.

- 7.1.1.3 WESTONARIA MAIN TAXI RANK (DAVIES STREET) (Origin), RANDFONTEIN STATION MAIN TAXI RANK (Destination) - GPWRDMGWTS0526(1001GT1001G110050407)FROM FORBES STREET TAXI RANK, LOAD, PROCEED INTO FORBES STREET, PROCEED INTO BOTHA STREET, PROCEED UP TO EDWARDS STREET, TURN RIGHT INTO R28, PROCEED TO PEZVALLEY ROAD, DROP OFF, PROCEED TO SEGAETSHO ROAD DROP OFF, PROCEED TO NGQONYELA STREET, DROP OFF, PROCEED TO FOUR-WAY STOP, DROP OFF, PROCEED TO MAIN REEF ROAD IN RANDFONTEIN, TURN LEFT INTO TWEEDE STREET, TURN RIGHT INTO VILLAGE STREET, DROP OFF, PROCEED TO SUTHERLAND STREET, TURN LEFT INTO RANDFONTEIN STATION TAXI RANK, DROP OFF AND LOAD AND RETURN THE SAME ROUTE.
- 7.1.1.3 BEKKERSDAL MAIN TAXI RANK KHOMO-EA-HLABA (Origin), LEEUDOORN MINE TAXI RANK (Destination) -GPWRDMGWTS0511(1001H51001GY00051613)FROM BEKKERSDAL MAIN TAXI RANK, LOAD, TURN RIGHT INTO KHOMO-EA-HLABA STREET, PROCEED TO R28 ROAD, TURN LEFT INTO R28, THEN TURN RIGHT INTO N12, LEADING TO POTCHEFSTROOM, THEN TURN LEFT INTO A PRIVATE ROAD, DROP OFF AND LOAD, PROCEED PASS GLENHARVIE, THEN TURN RIGHT INTO A PRIVATE ROAD LEADING TO LEEUDORN MINE TAXI RANK DROP OFF AND LOAD AND RETURN THE SAME ROUTE.
- 7.1.1.3 WESTONARIA MAIN TAXI RANK (DAVIES STREET) (Origin), CARLETONVILLE MAIN TAXI RANK (Destination) -GPWRDMGWTS0528(1000VO10000M10051617)FROM DAVIES STREET TAXI RANK, LOAD, PROCEED INTO ALLEN STREET, TURN RIGHT INTO BOTHA STREET, TURN LEFT INTO LIBANON GOLD MINE PRIVATE ROAD, THEN TURN RIGHT INTO N12 (JOHANNESBURG-POTCHEFSTROOM ROAD), THEN TURN RIGHT INTO R501, PROCEED PASS COROBRICK, DROP OFF, PROCEED TO EAST-DRIEFONTEIN ROAD, DROP OFF, PROCEED TO WEST-DRIEFONTEIN ROAD, DROP OFF, PROCEED TO FOUR WAY STOP, TURN INTO AGNEW STREET, PROCEED OVER RAILWAY LINE INTO AGATE STREET,PROCEED PASS ANNAN ROAD, THEN TURN INTO ONYX AVENUE, THEN TURN LEFT INTO CARLETONVILLE TAXI RANK, DROP OFF AND LOAD. AND BACK SAME ROUTE.
- 7.1.1.3 WESTONARIA MAIN TAXI RANK (DAVIES STREET) (Origin), LIBANON MINE TAXI RANK (Destination) -GPWRDMGWTS0514(1000VO1001GZ00051614)FROM WESTONARIA DAVIES STREET TAXI RANK, LOAD, TURN LEFT INTO PRESIDENT STYN STREET, TURN RIGHT INTO BOTHA STREET WHICH JOINS BRIDGES STREET, THEN PROCEED STRAIGHT TO LIBANON MINE TAXI RANK. DROP OFF AND LOAD. AND RETURN THE SAME ROUTE

1) AOGPGP0110126 2) BS MPANZA 6809065085084 83) P.O.BOX 1174, WESTONARIA, WESTONARIA, 1780 GREATER WESTONARIA TRANSPORT SERVICES4) not availableNew OL5) 1 x 14 (Seating)6)Gazette Number:WR30 (18 Apr 2012)		****		
·, ···································	1) AOGPGP0110126 2) BS 8	S MPANZA 6809065085084	, ,	
	.,	OL	, , ,	

7.1.) Proposed List of Routes

7.1.1.) Minibus taxi-type service

- 7.1.1.1. WESTONARIA MAIN TAXI RANK (DAVIES STREET) (Origin), LIBANON MINE TAXI RANK (Destination) -GPWRDMGWTS0514(1000VO1001GZ00051614)FROM WESTONARIA DAVIES STREET TAXI RANK, LOAD, TURN LEFT INTO PRESIDENT STYN STREET, TURN RIGHT INTO BOTHA STREET WHICH JOINS BRIDGES STREET, THEN PROCEED STRAIGHT TO LIBANON MINE TAXI RANK. DROP OFF AND LOAD. AND RETURN THE SAME ROUTE
- 7.1.1.2. WESTONARIA MAIN TAXI RANK (DAVIES STREET) (Origin), CARLETONVILLE MAIN TAXI RANK (Destination) -GPWRDMGWTS0528(1000VO10000M10051617)FROM DAVIES STREET TAXI RANK, LOAD, PROCEED INTO ALLEN STREET, TURN RIGHT INTO BOTHA STREET, TURN LEFT INTO LIBANON GOLD MINE PRIVATE ROAD, THEN TURN RIGHT INTO N12 (JOHANNESBURG-POTCHEFSTROOM ROAD), THEN TURN RIGHT INTO R501, PROCEED PASS COROBRICK, DROP OFF, PROCEED TO EAST-DRIEFONTEIN ROAD, DROP OFF, PROCEED TO WEST-DRIEFONTEIN ROAD, DROP OFF, PROCEED TO FOUR WAY STOP, TURN INTO AGNEW STREET, PROCEED OVER RAILWAY LINE INTO AGATE STREET,PROCEED PASS ANNAN ROAD, THEN TURN INTO ONYX AVENUE, THEN TURN LEFT INTO CARLETONVILLE TAXI RANK, DROP OFF AND LOAD. AND BACK SAME ROUTE.
- 7.1.1.3. BEKKERSDAL MAIN TAXI RANK KHOMO-EA-HLABA (Origin), LEEUDOORN MINE TAXI RANK (Destination) -GPWRDMGWTS0511(1001H51001GY00051613)FROM BEKKERSDAL MAIN TAXI RANK, LOAD, TURN RIGHT INTO KHOMO-EA-HLABA STREET, PROCEED TO R28 ROAD, TURN LEFT INTO R28, THEN TURN RIGHT INTO N12, LEADING TO POTCHEFSTROOM, THEN TURN LEFT INTO A PRIVATE ROAD, DROP OFF AND LOAD, PROCEED PASS GLENHARVIE, THEN TURN RIGHT INTO A PRIVATE ROAD LEADING TO LEEUDORN MINE TAXI RANK DROP OFF AND LOAD AND RETURN THE SAME ROUTE.

- 7.1.1.4. WESTONARIA MAIN TAXI RANK (DAVIES STREET) (Origin), RANDFONTEIN STATION MAIN TAXI RANK (Destination) - GPWRDMGWTS0526(1001GT1001G110050407)FROM FORBES STREET TAXI RANK, LOAD, PROCEED INTO FORBES STREET, PROCEED INTO BOTHA STREET, PROCEED UP TO EDWARDS STREET, TURN RIGHT INTO R28, PROCEED TO PEZVALLEY ROAD, DROP OFF, PROCEED TO SEGAETSHO ROAD DROP OFF, PROCEED TO NGQONYELA STREET, DROP OFF, PROCEED TO FOUR-WAY STOP, DROP OFF, PROCEED TO MAIN REEF ROAD IN RANDFONTEIN, TURN LEFT INTO TWEEDE STREET, TURN RIGHT INTO VILLAGE STREET, DROP OFF, PROCEED TO SUTHERLAND STREET, TURN LEFT INTO RANDFONTEIN STATION TAXI RANK, DROP OFF AND LOAD AND RETURN THE SAME ROUTE.
- 7.1.1.5. WESTONARIA MAIN TAXI RANK (DAVIES STREET) (Origin), VENTERSPOST AND TOWNSHIP PICK UP POINT NEXT TO POST OFFICE (Destination) - GPWRDMGWTS0520(1001GU1001H100050406)FROM WESTONARIA FORBES RANK, LOAD, TURN LEFT INTO FORBES STREET, THEN LEFT INTO CONDRINGTON STREET, THEN RIGHT OVER THE RAILWAY CROSSING, PROCEED AND TURN LEFT INTO VANDERBIJL STREET, PROCEED STRAIGHT TO VENTERPOST MINE, DROP OFF AND LOAD, THEN PROCEED TO VENTERPOST TOWNSHIP, DROP OFF AND LOAD. AND RETURN THE SAME ROUTE.
- 7.1.1.6. WESTONARIA MAIN TAXI RANK (EDWARD STREET) (Origin), COOKE 3 MINE TAXI RANK (Destination) -GPWRDMGWTS0527(1001GU1001HB10050405)FROM WESTONARIA EDWARD STREET MAIN TAXI RANK, LOAD, TURN RIGHT FORBES STREET, PROCEED AND TURN LEFT INTO VAN REEBIEK STREET, TURN LEFT INTO NEPTUNUS STREET, TURN RIGHT INTO R28, TURN LEFT INTO N12, PROCEED PASS SIMUNYE EXT 4, TURN LEFT INTO COOK SECTION PRIVATE RD, PROCEED ACROSS RAILWAY LINE, PROCEED AND ENTER COOK 3 MINE TAXI RANK, DROP OFF AND LOAD. RETURN THE SAME ROUTE
- 7.1.1.7. WESTONARIA MAIN TAXI RANK (DAVIES STREET) (Origin), KLOOF MINE TAXI RANK (Destination) -GPWRDMGWTS0510(1000VO1001GX00050404)FROM WESTONARIA DAVIES STREET TAXI RANK, LOAD, TURN LEFT INTO PRESIDENT STYN STREET, TURN RIGHT INTO VAN RIEBEECK STREET, TURN RIGHT INTO JAN BLIGNAUT STREET, THEN TURN RIGHT INTO N12 LEADING TO POTCHEFSTROOM, THEN TURN LEFT INTO A PRIVATE ROAD, DROP OFF AND PICK UP, TURN LEFT INTO BURNSKLOOF DRIVE, DROP OFF NEXT TO TOTAL GARAGE, PROCEED AND TURN LEFT INTO WATERKLOOF STREET, PROCEED PASS FOURWAY STOP, TURN RIGHT INTO BLOMSKLOOF DRIVE, PROCEED AND DROP OFF AND PICK UP AT SPAR, PROCEED AND TURN RIGHT INTO DE VILLIERSKLOOF STREET, DROP OFF, PROCEED AND TURN LEFT INTO PROTEA AVENUE, DROP OFF, TURN BACK AT PINE STREET AND RETURN ALONG PROTEA AVENUE, TURN LEFT INTO GLENHARVIE ROAD, PROCEED PASS KLOOF MINE MAIN OFFICES, PROCEED AND TURN LEFT NEXT TO THE KLOOF OLD POST OFFICES, PROCEED AND TURN RIGHT INTO THE MINE MAIN GATE, PROCEED INTO THE MINE TAXI RANK, DROP OFF AND LOAD.RETURN THE SAME ROUTE
- 7.1.1.8. WESTONARIA MAIN TAXI RANK (DAVIES STREET) (Origin), ELISBURG MINE TAXI RANK (Destination) -GPWRDMGWTS0509(1000VO1001GW00050402)FROM WESTONARIA DAVIES STREET RANK, LOAD, PROCEED INTO PRESIDENT STREET, PROCEED INTO VAN RIEBEECK STREET, PROCEED INTO NEPTUNUS STREET, THEN TURN RIGHT INTO R28, PROCEED PASS FOUR WAY STOP, DROP OFF AND PICK UP ALONG R28, PROCEED INTO R28 ROAD LEADING TO VEREENIGING, THEN TURN RIGHT INTO A PRIVATE ROAD PASSING HILLSHAVEN, DROP OFF AND PICK UP, THEN PROCEED INTO D1520 ROAD, TURN LEFT INTO A PRIVATE ROAD LEADING TO ELISBURG MINE TAXI RANK. DROP OFF AND LOAD AND RETURN THE SAME ROUTE.
- 7.1.1.9. WESTONARIA MAIN TAXI RANK (DAVIES STREET) (Origin), LENASIA & BARA STATION MAIN TAXI RANK (TRADE ROUTE MALL) (Destination) - GPWRDMGWTS0522(1000VO1001H300050403)FROM WESTONARIA DAVIES STREET RANK, LOAD, PROCEED INTO PRESIDENT STREET, PROCEED INTO VAN RIEBEECK STREET, PROCEED INTO NEPUTUNUS STREET, TURN RIGHT INTO R28, THEN LEFT INTO N12, PROCEED TO ZUURBEKOM GARAGE, DROP OFF AND LOAD, PROCEED INTO R558, LEADING TO LENASIA, PROCEED OVER THE RAILWAY CROSSING, PROCEED TO TRADE ROUTE MALL MAIN RANK, DROP OFF BACK, RETURN BACK TO N12 LEADING TO JOHANNESBURG, THEN TURN LEFT INTO OLD POTCHEFSTROOM ROAD, PROCEED TO PROTEA GARDEN MALL, DROP OFF, PROCEED TO MOROKA POLICE STATION, DROP OFF ALONG THE ROAD, PROCEED TO PIMVILLE, DROP OFF ALONG THE ROAD, PROCEED TO BARAGWANATH TAXI RANK, DROP OFF AND LOAD.

AND RETURN THE SAME ROUTE

7.1.1.1 WESTONARIA MAIN TAXI RANK (DAVIES STREET) (Origin), LEEUDOORN MINE TAXI RANK (Destination) -GPWRDMGWTS0512(1000VO1001GY00050399)FROM WESTONARIA DAVIES STREET MAIN RANK, LOAD, TURN LEFT INTO PRESIDENT STEIN STREET, PROCEED AND TURN RIGHT INTO VAN BIEBEEK STREET, TURN RIGHT INTO JAN BLIGNAUT ROAD, PROCEED AND JOIN N12 LEADING TO POTCEFSTROOM, THEN TURN LEFT INTO A PRIVATE ROAD, DROP OFF AND LOAD, PROCEED PASS GLENHARVIE, THEN TURN RIGHT INTO A PRIVATE ROAD LEADING TO LEEUDORN MINE TAXI RANK, DROP OFF AND LOAD AND RETURN THE SAME ROUTE

- 7.1.1.1 BEKKERSDAL MAIN TAXI RANK KHOMO-EA-HLABA (Origin), WESTERN AREAS MINE MAIN TAXI RANK (Destination) - GPWRDMGWTS0538(1000VO1001GV00050401)FROM BEKKERSDAL MAIN TAXI RANK, LOAD, TURN LEFT INTO KHOMO-EA-HLABA STREET, TURN LEFT INTO R28, PROCEED PAST SIMUNYE SETTLEMENT, TURN LEFT INTO N12, THEN TURN RIGHT INTO PRIVATE ROAD LEADING TO WESTERN AREAS MINE TAXI RANK, DROP OFF AND LOAD. AND RETURN THE SAME ROUTE
- 7.1.1.1 WESTONARIA MAIN TAXI RANK (DAVIES STREET) (Origin), POORTJIE MAIN TAXI RANK (Destination) -GPWRDMGWTS0515(1000VO1001H000050400)FROM WESTONARIA DAVIES STREET RANK, LOAD, PROCEED INTO PRESIDENT STREET, PROCEED INTO NEPTUNUS STREET, THEN TURN RIGHT INTO R28, PROCEED PASS FOUR WAY STOP, ALONG R28 DROP OFF, PROCEED TO ENGEN GARAGE DROP OFF AND PICK UP, PROCEED TO JACHFONTEIN, DROP OFF AND PICK UP, PROCEED AND TURN LEFT INTO A ROAD LEADING TO POORTJIE MAIN RANK, DROP OFF AND LOAD AND RETURN THE SAME ROUTE
- 7.1.1.1 BEKKERSDAL MAIN TAXI RANK KHOMO-EA-HLABA (Origin), RANDFONTEIN STATION MAIN TAXI RANK (Destination) - GPWRDMGWTS0525(1000141001G110050398)FROM KHOMO-EA-HLABA STREET, LOAD, TURN RIGHT INTO R28 TO RANDFONTEIN, PROCEED TO PELZVALLEY ROAD, DROP OFF AND PICK UP ALONG THE ROAD, PROCEED TO SEGAETSHO ROAD, DROP OFF AND PICK UP, PROCEED TO NGQONYELA STREET, DROP OFF AND PICK UP, PROCEED TO FOUR WAY STOP, DROP OFF, PROCEED TO RANDFONTEIN MAIN REEF ROAD, TURN LEFT INTO TWEEDE STREET, AND TURN RIGHT INTO VILLAGE STREET, DROP OFF, PROCEED TO SUTHERLAND STREET, TURN LEFT AND ENTER RANDFONTEIN STATION MAIN TAXI RANK, DROP OFF AND LOAD AND RETURN SAME ROUTE.
- 7.1.1.1 WESTONARIA MAIN TAXI RANK (FORGES STREET) (Origin), RANDFONTEIN STATION MAIN TAXI RANK (Destination) - GPWRDMGWTS0501(1001GT1001G110050397)FROM WESTONARIA FORBES STREET MAIN TAXI RANK, LOAD, PROCEED INTO FORBES STREET, PROCEED INTO BOTHA STREET, PROCEED TO EDWARD STREET, PROCEED INTO R28, DROP-OFF AND LOAD NEXT TO SEGAETSHO ROAD, PROCEED TO NGQONYELA STREET, DROP -OFF AND PICK UP, PROCEED TO FOUR WAYS STOP, DROP OFF, PROCEED TO RANDFONTEIN MAIN REEF ROAD AND THEN TURN LEFT INTO TWEEDE STREET, TURN RIGHT INTO VILLAGE STREET, DROP OFF, PROCEED TO SUTHERLAND STREET, TURN RIGHT INTO RANDFONTEIN STATION MAIN TAXI RANK, DROP OFF AND LOAD. RETURN THE SAME ROUTE
- 7.1.1.1 BEKKERSDAL MAIN TAXI RANK KHOMO-EA-HLABA (Origin), LIBANON MINE TAXI RANK (Destination) -GPWRDMGWTS0513(1001H51001GZ00050376)FROM BEKEKRSDAL MAIN RANK, LOAD, TURN LEFT INTO KHOMO-EA-HLABA STREET, PROCEED TO R28 ROAD,TURN LEFT INTO R28, TURN RIGHT INTO VANDERBIJL STREET, TURN LEFT AND PROCEED OVER THE RAIL-WAY CROSSING,THEN TURN RIGHT AND LEFT THEN PROCEED STRAIGHT AND TURN RIGHT INTO BRIDGES STREET, PROCEED STRAIGHT TO LIBANON MINE TAXI RANK, DROP OFF AND LOAD RETURN USING SAME ROUTE BACK TO BEKKERSDAL
- 7.1.1.1 BEKKERSDAL MAIN TAXI RANK KHOMO-EA-HLABA (Origin), POORTJIE MAIN TAXI RANK (Destination) -GWRDMGWTS0539(1001H51001H000050377)FROM BEKKERSDAL KHOMO-EA-HLABA TAXI RANK, LOAD, TURN LEFT INTO KHOMO-EA-HLABA STREET, PROCEED AND TURN LEFT INTO R28, PROCEED PASS FOURWAY STOP (JHB-POTCH), PROCEED ON R28 AND ENTER POORTJIE MAIN TAXI RANK, DROP OFF AND LOAD AND BACK USING SAME ROUTE TO BEKKERSDAL VIA WESTONARIA
- 7.1.1.1 BEKKERSDAL MAIN TAXI RANK KHOMO-EA-HLABA (Origin), KLOOF MINE TAXI RANK (Destination) -GPWRDMGWTS0519(1001H51001GX00050378)FROM BEKKERSDAL MAIN RANK INTO KHOMO-EA-HLABA STREET, LOAD, TURN LEFT INTO R28, PROCEED PAST SIMUNYE SETTLEMENT INTO FOURWAY STOP, THEN TURN RIGHT INTO N12, PROCEED TILL PROTEA, DROP OFF AND LOAD ALONG THE ROAD, PROCEED TILL LIBANON PRIVATE ROAD, DROP OFF AND PICK UP ALONG THE ROAD, PROCEED AND TURN LEFT INTO GLENHARVIE PRIVATE ROAD, PROCEED AND TURN LEFT INTO BARNSKLOOF DRIVE, DROP OFF AND PICK UP NEXT TO TOTAL GARAGE, PROCEED AND DROP OFF ALONG THE ROAD TILL STOP SIGN, THEN TURN LEFT INTO WATERSKLOOF STREET, PROCEED PASSING FOUR-WAY STOP, TURN RIGHT INTO BLOMSKLOOF STREET, DROP OFF AND PICK UP AT SPAR, PROCEED AND TURN RIGHT INTO DEVILLIERS KLOOF STREET, DROP OFF AND PICK UP AT SPAR, PROCEED AND TURN RIGHT INTO DEVILLIERS KLOOF STREET, DROP OFF AND PICK UP TILL T-JUNCTION, TURN LEFT INTO PROTEA STREET, PROCEED AND DROP OFF/PICK UP TILL PINE STREET AND RETURN THE SAME ROUTE, TURN LEFT INTO GLENHARVIE/KLOOF PRIVATE ROAD, PROCEED PASS KLOOF MINE OFFICES, DROP OFF AND PICK UP ALONG THE ROAD, PROCEED TO THREE WAY STOP AND TURN LEFT INTO KLOOF MINE TAXI RANK, DROP OFF AND LOAD AND BACK THE SAME ROUTE.
- 7.1.1.1 BEKKERSDAL MAIN TAXI RANK KHOMO-EA-HLABA (Origin), POORTJIE MAIN TAXI RANK (Destination) -

GPWRDMGWTS0516(1000141001H000050380)FROM BEKKERSDAL MAIN RANK KHOMO-EA-HLABA STREET, LOAD, TURN LEFT INTO R28, PROCEED PAST SIMUNYE SETTLEMENT, PROCEED PASS FOUR WAY STOP, PROCEED ALONG R28 TO ENGEN GARAGE, DROP OFF AND PICK UP, THEN PROCEED STRAIGHT ALONG A ROAD LEADING TO VEREENIGING THEN TURN LEFT INTO A ROAD LEADING TO POORTJIE TAXI RANK, DROP OFF AND LOAD AND RETURN THE SAME ROUTE.

- 7.1.1.1 BEKKERSDAL MAIN TAXI RANK KHOMO-EA-HLABA (Origin), ELISBURG MINE TAXI RANK (Destination) -GPWRDMGWTS0518(1000141001GW00050379)FROM BEKKERSDAL MAIN RANK INTO KHOMO-EA-HLABA STREET, LOAD; PROCEED TO R28 ROAD, TURN LEFT INTO R28, THEN PROCEED STRAIGHT AND CROSS THE FOUR WAY STOP, DROP OFF AND PICK UP, THEN TURN RIGHT INTO A ROAD WHICH PASSES HILLSHAVEN, THEN TURN LEFT INTO A ROAD LEADING TOWARD THE MINE AND TURN LEFT INTO A PRIVATE MINE ROAD LEADING TO ELISBURG MINE RANK AND RETURN THE SAME ROUTE
- 7.1.1.2 BEKKERSDAL MAIN TAXI RANK KHOMO-EA-HLABA (Origin), CARLETONVILLE MAIN TAXI RANK (Destination) -GPWRDMGWTS0535(10001410000M10050385)FROM BEKKERSDAL MAIN RANK, LOAD, TURN LEFT INTO KHOMO-EA-HLABA STREET, PROCEED AND TURN LEFT INTO R28, PROCEED TILL FOUR-WAY STOP (JHB-POTCH), TURN RIGHT INTO N12 WEST, PROCEED AND TURN RIGHT INTO R501, PROCEED UNTIL FOUR-WAY STOP, TURN RIGHT INTO ADNEW STREET, PROCEED OVER RAILWAY LINE INTO AGATE STREET, PROCEED ACROSS ANNAN ROAD, PROCEED INTO ONXY AVENUE, THEN TURN LEFT INTO CARLETONVILLE TAXI RANK, DROP OFF AND LOAD AND BACK THE SAME ROUTE
- 7.1.1.2 BEKKERSDAL MAIN TAXI RANK KHOMO-EA-HLABA (Origin), KLOOF MINE TAXI RANK (Destination) -GWRDMGWTS0536(1000141001GX00050384)FROM BEKKERSDAL MAIN RANK, LOAD, TURN LEFT INTO KHOMO-EA-HLABA STREET, PROCEED AND TURN LEFT INTO R28, TURN RIGHT INTO N12, THEN TURN LEFT INTO ROAD PASSING GLENHARVIE, THEN TURN LEFT INTO PRIVATE ROAD LEADING STRAIGHT TO KLOOF MINE TAXI RANK, DROP OFF AND LOAD AND RETURN BACK SAME ROUTE
- 7.1.1.2 BEKKERSDAL MAIN TAXI RANK KHOMO-EA-HLABA (Origin), LEEUDOORN MINE TAXI RANK (Destination) -GPWRDMGWTS0533(1000141001GY00050382)FROM BEKKERSDAL MAIN RANK, LOAD, TURN LEFT INTO KHOMO-EA-HLABA STREET, PROCEED AND TURN LEFT INTO R28, THEN TURN RIGHT INTO N12, TURN LEFT INTO PRIVATE ROAD PASSING GLENHARVIE, THEN TURN RIGHT INTO LEEUDORN MINE TAXI RANK, DROP OFF AND LOAD. AND RETURN SAME ROUTE
- 7.1.1.2 BEKKERSDAL MAIN TAXI RANK KHOMO-EA-HLABA (Origin), LIBANON MINE TAXI RANK (Destination) -GPWRDMGWTS0534(1000141001GZ00050383)FROM BEKEKRSDAL MAIN RANK, LOAD, TURN LEFT INTO KHOMO-EA-HLABA STREET, PROCEED AND TURN LEFT INTO R28, TURN RIGHT INTO VANDERBIJL STREET, TURN LEFT AND PROCEED OVER RAILWAY LINE, TURN RIGHT INTO BRIDGES STREET, THEN PROCEED STRAIGHT TO LIBANON MINE TAXI RANK, DROP OFF AND LOAD RETURN USING SAME ROUTE BACK TO BEKKERSDAL
- 7.1.1.2 WESTONARIA MAIN TAXI RANK (DAVIES STREET) (Origin), WESTERN AREAS MINE MAIN TAXI RANK (Destination) - GPWRDMGWTS0508(1000141001GV00050381)FROM WESTONARIA DAVIES STREET RANK, LOAD, PROCEED INTO PRESIDENT STREET, PROCEED INTO VAN RIEBECK STREET, PROCEED INTO NEPTUNUS STREET, THEN TURN RIGHT INTO R28, PROCEED AND TURN LEFT INTO N12, THEN TURN RIGHT INTO A PRIVATE ROAD LEADING STRAIGHT TO WESTERN AREAS MINE TAXI RANK, DROP OFF AND LOAD AND RETURN THE SAME ROUTE.
- 7.1.1.2 BEKKERSDAL MAIN TAXI RANK KHOMO-EA-HLABA (Origin), JOHANNESBURG WANDERES MAIN RANK (Destination) - GPWRDMGWTS0524(1000141001H600050394)FROM BEKKERSDAL TAXI RANK, LOAD, PROCEED INTO KHOMO-EA-HLABA STREET, PROCEED PASS BEKKERSDAL WEST CLINIC UNTIL STOP SIGN, TURN RIGHT INTO R28. AT THE FOUR-WAY STOP, TURN LEFT INTO N12, PROCEED PASS ZUURBEKOM GARAGE, DROP OFF AND PICK UP, PROCEED TO LENZ N12 ROBOT, DROP OFF ALONG THE ROAD, PROCEED PASS THE SOWETO TURN-OFF, PROCEED ON N12, TURN LEFT INTO M2 EAST AND THEN TURN INTO RISSIK STREET. TURN RIGHT INTO BREE STREET AND THEN TURN LEFT INTO WANDERERS STREET, PROCEED AND ENTER WANDERES TAXI RANK. DROP OFF AND LOAD AND BACK THE SAME ROUTE.
- 7.1.1.2 BEKKERSDAL MAIN TAXI RANK KHOMO-EA-HLABA (Origin), MACHAENENG TAXI RANK (Destination) -GPWRDMGWTS0547(1000141001H800050395)FROM BEKKERSDAL TAXI RANK, LOAD, TURN LEFT INTO KHOMO-EA-HLABA STREET, PROCEED AND TURN LEFT INTO R28 TO VEREENIGING, PROCEED AND PASS THE JHB-POTCH FOUR-WAY STOP. PROCEED ON R28 AND TURN LEFT INTO GOLDEN HIGHWAY, AND TURN RIGHT

INTO EVATON. COLLECT HAWKERS FROM THE FOLLOWING ADDRESS – 293 AVENDAL RD, 276 BATES ROAD, 293 WEST ROAD, 380 AVONDAL ROAD, 277 AVONDAL RD BACK THE SAME ROUTE

- 7.1.1.2 BEKKERSDAL MAIN TAXI RANK KHOMO-EA-HLABA (Origin), CARLETONVILLE MAIN TAXI RANK (Destination) -GPWRDMGWTS0529(10001410000M10050393)FROM BEKKERSDAL TAXI RANK ON KHOMO-EA-HLABA STREET, LOAD, TURN LEFT INTO R28, PROCEED PAST SIMUNYE SETTLEMENT UNTIL FOURWAY STOP (JOHANNESBURG-POTCHEFSTROOM). TURN RIGHT INTO N12 WEST, PROCEED AND TURN RIGHT INTO R501, PROCEED TO COROBRICK, DROP OFF, PROCEED TO EAST-DRIEFONTEIN ROAD, DROP OFF, PROCEED TO WEST-DRIEFONTEIN ROAD, DROP OFF, PROCEED TO FOURWAY STOP, TURN RIGHT INTO AGNEW ROAD, PROCEED OVER RAILWAY LINE INTO AGATE STREET, PROCEED PASS ANNAN ROAD, THEN TURN INTO ONXY AVENUE, AND THEN TURN LEFT INTO CARLETONVILLE TAXI RANK, DROP OFF AND LOAD AND BACK THE SAME ROUTE
- 7.1.1.2 BEKKERSDAL MAIN TAXI RANK KHOMO-EA-HLABA (Origin), WESTERN AREAS MINE MAIN TAXI RANK (Destination) - GPWRDMGWTS0517(1000141001GV00050391)FROM BEKKERSDAL MAIN RANK KHOMO-EA-HLABA STREET, LOAD, TURN LEFT INTO R28 PROCEED, PROCEED PAST SIMUNYE SETTLEMENT, PROCEED TO FOUR WAY STOP, DROP OFF AND LOAD THEN TURN LEFT INTO N12, THEN TURN RIGHT INTO A PRIVATE ROAD LEADING STRAIGHT TO WESTERN AREAS MINE TAXI RANK, DROP OFF AND LOAD AND RETURN THE SAME ROUTE
- 7.1.1.2 BEKKERSDAL MAIN TAXI RANK KHOMO-EA-HLABA (Origin), WESTONARIA MAIN TAXI RANK (EDWARD STREET) (Destination) - GPWRDMGWTS0505(1000141001GU00050392)FROM BEKKERSDAL MAIN TAXI RANK, LOAD, TURN RIGHT INTO KHOMO-EA-HLABA STREET, PROCEED AND TURN LEFT INTO R28, PROCEED AND TURN RIGHT INTO VAN DER BEIJL STREET. DROP OFF AND PICK UP, PROCEED TO GRINAKER, DROP OFF AND PICK UP, THEN TURN LEFT TO RAILWAY CROSSING, THEN TURN RIGHT INTO INDUSTRIAL AREA INTO DARFCALL STREET, PROCEED AND TURN LEFT INTO EDWARD AVENUE, PROCEED AND TURN RIGHT INTO THE WESTONARIA EDWARD STREET TAXI RANK. DROP OFF AND LOAD.

RETURN THE SAM EROUTE

ALTERNATIVELY: FROM R28, DROP OFF AT REAKAGA ROAD, PROCEED AND TURN BACK INTO EDWARD STREET, PROCEED ON EDWARD AND DROP OFF ALONG THE ROAD, PROCEED UNTIL YOU EBTER THE WESTONARION EDWARD STREET TAXI RANK

RETURN: TURN RIGHT INTO FORBES STREET, TURN LEFT INTO BOTHA STREET, TURN RIGHT INTO EDWARD STREET, AND PROCEED THROUGH THE SAME ROUTE TO BEKKERSDAL MAIN TAXI RANK.

- 7.1.1.3 BEKKERSDAL MAIN TAXI RANK KHOMO-EA-HLABA (Origin), COOKE 1, 2,3 & DOORNKOP MINE TAXI RANK (Destination) - GPWRDMGWTS0530(1000141001HA10050389)FROM BEKKERSDAL MAIN RANK, LOAD, TURN LEFT INTO KHOMO-EA-HLABA STREET, TURN LEFT INTO PANYA-PANYA STREET, THEN PROCEED TOWARDS THE NORTH-WEST, EXIT INTO THE ROAD BETWEEN R28 & R559, THEN TURN RIGHT INTO COOKE 2 MINE RANK, DROP OFF AND LOAD, PROCEED TO COOKE 3 MINE RANK, DROP OFF AND LOAD,PROCEED TO COOKE 1 MINE RANK, DROP OFF AND LOAD,RETURN BACK TO R559, PROCEED AND TURN LEFT INTO R558, PROCEED AND RETURN THE SAME ROUTE TO BEKKERSDAL
- 7.1.1.3 BEKKERSDAL MAIN TAXI RANK KHOMO-EA-HLABA (Origin), LERATON HOSPITAL TAXI RANK (Destination) -GPWRDMGWTS0531(1000141001H910050388)FROM BEKKERSDAL MAIN RANK, LOAD, TURN LEFT INTO KHOMO-EA-HLABA STREET, TURN LEFT INTO PANYA-PANYA STREET, PROCEED TO THE NORTH WEST EXIT, TURN RIGHT INTO THE ROAD BETWEEN R28 & R558, THEN STRAIGHT AND TURN LEFT INTO R559. THEN STRAIGHT AND PASS A FOURWAY STOP, AND LEFT INTO LERATONG HOSPITAL MAIN TAXI RANK, DROP OFF AND LOAD. AND RETURN SAME ROUTE
- 7.1.1.3 BEKKERSDAL MAIN TAXI RANK KHOMO-EA-HLABA (Origin), LENASIA & BARA MAIN TAXI RANK (STATRADE ROUTE MALL) (Destination) - GPWRDMGWTS0521(1000141001H200050390)FROM BEKKERSDAL MAIN RANK, RIGHT INTO KHOMO-EA-HLABA STREET, LOAD, THEN TURN LEFT INTO R28, THEN TURN LEFT INTO N12 LEADING TO JOHANNESBURG, THEN TURN RIGHT INTO R558 LEADING TO LENASIA, THEN TURN LEFT AND PROCEED OVER THE RAILWAY CROSSING, PROCEED TO MAIN RANK TRADE ROUTE MALL, DROP OFF, THEN BACK TO N12 LEADING TO JOHANNESBURG, THEN TURN LEFT INTO OLD POTCHEFSTROOM ROAD, STRAIGHT, PASS PROTEA GARDENS MALL, DROP OFF, PROCEED TO MOROKA POLICE STATION, DROP OFF ALONG THE ROAD, PROCEED TO PIMVILLE, DROP OFF, PROCEED TO BARAGWANATH TAXI RANK, DROP OFF AND LOAD AND RETURN THE SAME ROUTE.
- 7.1.1.3 BEKKERSDAL MAIN TAXI RANK KHOMO-EA-HLABA (Origin), ELISBURG MINE TAXI RANK (Destination) -

GPWRDMGWTS0537(1000141001GW00050386)FROM BEKKERSDAL MAIN RANK, LOAD, TURN LEFT INTO KHOMO-EA-HLABA STREET, PROCEED AND TURN LEFT INTO R28, TURN RIGHT INTO N12, PROCEED STRAIGHT UNTIL TURNING RIGHT INTO ROAD PASSING HILLSHAVEN, TURN LEFT INTO ROAD LEADING TO ELISBURG MINE TAXI RANK, DROP OFF AND LOAD AND RETURN BACK TO BEKKERSDAL PASS WESTONARIA

5) 1 x 13 (Seating)

3) 3 REID STREET, BEKKERSDAL, WESTONARIA, 1779

Gazette Number: WR30 (18 Apr 2012)

GREATER WESTONARIA TRANSPORT SERVICES

7.1.1.3 BEKKERSDAL MAIN TAXI RANK KHOMO-EA-HLABA (Origin), VENTERSPOST AND TOWNSHIP PICK UP POINT NEXT TO POST OFFICE (Destination) - GPWRDMGWTS0532(1000141001H100050387)FROM BEKKERSDAL MAIN RANK, LOAD, TURN LEFT INTO KHOMO-EA-HLABA STREET, PROCEED STRAIGHT AND PASS THE R28, TURN RIGHT INTO A ROAD LEADING TO VENTERSPOST, PROCEED AND DROP OFF AT STOP SIGN, TURN RIGHT INTO VENTERSPOST PRIVATE ROAD, PROCEED AND ENTER VENTERSPOST TOWNSHIP TEMPORARY TAXI RANK NEXT TO POST OFFICE, DROP OFF AND LOAD. RETURN BACK THE SAME ROUTE

1) AOGPGP0110127 2)	E.M SEHOSHE 5501270743083
6	

4) not available New OL

6)

7.1.) Proposed List of Routes

- 7.1.1.) Minibus taxi-type service
- 7.1.1.1. BEKKERSDAL MAIN TAXI RANK KHOMO-EA-HLABA (Origin), ELISBURG MINE TAXI RANK (Destination) -GPWRDMGWTS0537(1000141001GW00050386)FROM BEKKERSDAL MAIN RANK, LOAD, TURN LEFT INTO KHOMO-EA-HLABA STREET, PROCEED AND TURN LEFT INTO R28,TURN RIGHT INTO N12, PROCEED STRAIGHT UNTIL TURNING RIGHT INTO ROAD PASSING HILLSHAVEN, TURN LEFT INTO ROAD LEADING TO ELISBURG MINE TAXI RANK, DROP OFF AND LOAD AND RETURN BACK TO BEKKERSDAL PASS WESTONARIA
- 7.1.1.2. BEKKERSDAL MAIN TAXI RANK KHOMO-EA-HLABA (Origin), VENTERSPOST AND TOWNSHIP PICK UP POINT NEXT TO POST OFFICE (Destination) - GPWRDMGWTS0532(1000141001H100050387)FROM BEKKERSDAL MAIN RANK, LOAD, TURN LEFT INTO KHOMO-EA-HLABA STREET, PROCEED STRAIGHT AND PASS THE R28, TURN RIGHT INTO A ROAD LEADING TO VENTERSPOST, PROCEED AND DROP OFF AT STOP SIGN, TURN RIGHT INTO VENTERSPOST PRIVATE ROAD, PROCEED AND ENTER VENTERSPOST TOWNSHIP TEMPORARY TAXI RANK NEXT TO POST OFFICE, DROP OFF AND LOAD. RETURN BACK THE SAME ROUTE
- 7.1.1.3. BEKKERSDAL MAIN TAXI RANK KHOMO-EA-HLABA (Origin), LERATON HOSPITAL TAXI RANK (Destination) -GPWRDMGWTS0531(1000141001H910050388)FROM BEKKERSDAL MAIN RANK, LOAD, TURN LEFT INTO KHOMO-EA-HLABA STREET, TURN LEFT INTO PANYA-PANYA STREET, PROCEED TO THE NORTH WEST EXIT, TURN RIGHT INTO THE ROAD BETWEEN R28 & R558, THEN STRAIGHT AND TURN LEFT INTO R559. THEN STRAIGHT AND PASS A FOURWAY STOP, AND LEFT INTO LERATONG HOSPITAL MAIN TAXI RANK, DROP OFF AND LOAD. AND RETURN SAME ROUTE
- 7.1.1.4. BEKKERSDAL MAIN TAXI RANK KHOMO-EA-HLABA (Origin), COOKE 1, 2,3 & DOORNKOP MINE TAXI RANK (Destination) - GPWRDMGWTS0530(1000141001HA10050389)FROM BEKKERSDAL MAIN RANK, LOAD, TURN LEFT INTO KHOMO-EA-HLABA STREET, TURN LEFT INTO PANYA-PANYA STREET, THEN PROCEED TOWARDS THE NORTH-WEST, EXIT INTO THE ROAD BETWEEN R28 & R559, THEN TURN RIGHT INTO COOKE 2 MINE RANK, DROP OFF AND LOAD, PROCEED TO COOKE 3 MINE RANK, DROP OFF AND LOAD,PROCEED TO COOKE 1 MINE RANK, DROP OFF AND LOAD,RETURN BACK TO R559, PROCEED AND TURN LEFT INTO R558, PROCEED AND RETURN THE SAME ROUTE TO BEKKERSDAL
- 7.1.1.5. BEKKERSDAL MAIN TAXI RANK KHOMO-EA-HLABA (Origin), WESTONARIA MAIN TAXI RANK (EDWARD STREET) (Destination) - GPWRDMGWTS0505(1000141001GU00050392)FROM BEKKERSDAL MAIN TAXI RANK, LOAD, TURN RIGHT INTO KHOMO-EA-HLABA STREET, PROCEED AND TURN LEFT INTO R28, PROCEED AND TURN RIGHT INTO VAN DER BEIJL STREET. DROP OFF AND PICK UP, PROCEED TO GRINAKER, DROP OFF AND PICK UP, THEN TURN LEFT TO RAILWAY CROSSING, THEN TURN RIGHT INTO INDUSTRIAL AREA INTO DARFCALL STREET, PROCEED AND TURN LEFT INTO EDWARD AVENUE, PROCEED AND TURN RIGHT INTO THE WESTONARIA EDWARD STREET TAXI RANK. DROP OFF AND LOAD.

RETURN THE SAM EROUTE

ALTERNATIVELY: FROM R28, DROP OFF AT REAKAGA ROAD, PROCEED AND TURN BACK INTO EDWARD STREET, PROCEED ON EDWARD AND DROP OFF ALONG THE ROAD, PROCEED UNTIL YOU EBTER THE WESTONARION EDWARD STREET TAXI RANK

RETURN: TURN RIGHT INTO FORBES STREET, TURN LEFT INTO BOTHA STREET, TURN RIGHT INTO EDWARD STREET, AND PROCEED THROUGH THE SAME ROUTE TO BEKKERSDAL MAIN TAXI RANK.

- 7.1.1.6. BEKKERSDAL MAIN TAXI RANK KHOMO-EA-HLABA (Origin), CARLETONVILLE MAIN TAXI RANK (Destination) -GPWRDMGWTS0529(10001410000M10050393)FROM BEKKERSDAL TAXI RANK ON KHOMO-EA-HLABA STREET, LOAD, TURN LEFT INTO R28, PROCEED PAST SIMUNYE SETTLEMENT UNTIL FOURWAY STOP (JOHANNESBURG-POTCHEFSTROOM). TURN RIGHT INTO N12 WEST, PROCEED AND TURN RIGHT INTO R501, PROCEED TO COROBRICK, DROP OFF, PROCEED TO EAST-DRIEFONTEIN ROAD, DROP OFF, PROCEED TO WEST-DRIEFONTEIN ROAD, DROP OFF, PROCEED TO FOURWAY STOP, TURN RIGHT INTO AGNEW ROAD, PROCEED OVER RAILWAY LINE INTO AGATE STREET, PROCEED PASS ANNAN ROAD, THEN TURN INTO ONXY AVENUE, AND THEN TURN LEFT INTO CARLETONVILLE TAXI RANK, DROP OFF AND LOAD AND BACK THE SAME ROUTE
- 7.1.1.7. BEKKERSDAL MAIN TAXI RANK KHOMO-EA-HLABA (Origin), LENASIA & BARA MAIN TAXI RANK (STATRADE ROUTE MALL) (Destination) - GPWRDMGWTS0521(1000141001H200050390)FROM BEKKERSDAL MAIN RANK, RIGHT INTO KHOMO-EA-HLABA STREET, LOAD, THEN TURN LEFT INTO R28, THEN TURN LEFT INTO N12 LEADING TO JOHANNESBURG, THEN TURN RIGHT INTO R558 LEADING TO LENASIA, THEN TURN LEFT AND PROCEED OVER THE RAILWAY CROSSING, PROCEED TO MAIN RANK TRADE ROUTE MALL, DROP OFF, THEN BACK TO N12 LEADING TO JOHANNESBURG, THEN TURN LEFT INTO OLD POTCHEFSTROOM ROAD, STRAIGHT, PASS PROTEA GARDENS MALL, DROP OFF, PROCEED TO MOROKA POLICE STATION, DROP OFF ALONG THE ROAD, PROCEED TO PIMVILLE, DROP OFF, PROCEED TO BARAGWANATH TAXI RANK, DROP OFF AND LOAD AND RETURN THE SAME ROUTE.
- 7.1.1.8. BEKKERSDAL MAIN TAXI RANK KHOMO-EA-HLABA (Origin), WESTERN AREAS MINE MAIN TAXI RANK (Destination) - GPWRDMGWTS0517(1000141001GV00050391)FROM BEKKERSDAL MAIN RANK KHOMO-EA-HLABA STREET, LOAD, TURN LEFT INTO R28 PROCEED, PROCEED PAST SIMUNYE SETTLEMENT, PROCEED TO FOUR WAY STOP, DROP OFF AND LOAD THEN TURN LEFT INTO N12, THEN TURN RIGHT INTO A PRIVATE ROAD LEADING STRAIGHT TO WESTERN AREAS MINE TAXI RANK, DROP OFF AND LOAD AND RETURN THE SAME ROUTE
- 7.1.1.9. BEKKERSDAL MAIN TAXI RANK KHOMO-EA-HLABA (Origin), JOHANNESBURG WANDERES MAIN RANK (Destination) - GPWRDMGWTS0524(1000141001H600050394)FROM BEKKERSDAL TAXI RANK, LOAD, PROCEED INTO KHOMO-EA-HLABA STREET, PROCEED PASS BEKKERSDAL WEST CLINIC UNTIL STOP SIGN, TURN RIGHT INTO R28. AT THE FOUR-WAY STOP, TURN LEFT INTO N12, PROCEED PASS ZUURBEKOM GARAGE, DROP OFF AND PICK UP, PROCEED TO LENZ N12 ROBOT, DROP OFF ALONG THE ROAD, PROCEED PASS THE SOWETO TURN-OFF, PROCEED ON N12, TURN LEFT INTO M2 EAST AND THEN TURN INTO RISSIK STREET. TURN RIGHT INTO BREE STREET AND THEN TURN LEFT INTO WANDERERS STREET, PROCEED AND ENTER WANDERES TAXI RANK. DROP OFF AND LOAD AND BACK THE SAME ROUTE.
- 7.1.1.1 BEKKERSDAL MAIN TAXI RANK KHOMO-EA-HLABA (Origin), MACHAENENG TAXI RANK (Destination) -GPWRDMGWTS0547(1000141001H800050395)FROM BEKKERSDAL TAXI RANK, LOAD, TURN LEFT INTO KHOMO-EA-HLABA STREET, PROCEED AND TURN LEFT INTO R28 TO VEREENIGING, PROCEED AND PASS THE JHB-POTCH FOUR-WAY STOP. PROCEED ON R28 AND TURN LEFT INTO GOLDEN HIGHWAY, AND TURN RIGHT INTO EVATON. COLLECT HAWKERS FROM THE FOLLOWING ADDRESS – 293 AVENDAL RD, 276 BATES ROAD, 293 WEST ROAD, 380 AVONDAL ROAD, 277 AVONDAL RD BACK THE SAME ROUTE
- 7.1.1.1 BEKKERSDAL MAIN TAXI RANK KHOMO-EA-HLABA (Origin), LEEUDOORN MINE TAXI RANK (Destination) -GPWRDMGWTS0533(1000141001GY00050382)FROM BEKKERSDAL MAIN RANK, LOAD, TURN LEFT INTO KHOMO-EA-HLABA STREET, PROCEED AND TURN LEFT INTO R28, THEN TURN RIGHT INTO N12, TURN LEFT INTO PRIVATE ROAD PASSING GLENHARVIE, THEN TURN RIGHT INTO LEEUDORN MINE TAXI RANK, DROP OFF AND LOAD. AND RETURN SAME ROUTE
- 7.1.1.1 BEKKERSDAL MAIN TAXI RANK KHOMO-EA-HLABA (Origin), LIBANON MINE TAXI RANK (Destination) -GPWRDMGWTS0534(1000141001GZ00050383)FROM BEKEKRSDAL MAIN RANK, LOAD, TURN LEFT INTO KHOMO-EA-HLABA STREET, PROCEED AND TURN LEFT INTO R28, TURN RIGHT INTO VANDERBIJL STREET, TURN LEFT AND PROCEED OVER RAILWAY LINE, TURN RIGHT INTO BRIDGES STREET, THEN PROCEED STRAIGHT TO LIBANON MINE TAXI RANK, DROP OFF AND LOAD RETURN USING SAME ROUTE BACK TO BEKKERSDAL
- 7.1.1.1 BEKKERSDAL MAIN TAXI RANK KHOMO-EA-HLABA (Origin), KLOOF MINE TAXI RANK (Destination) -GWRDMGWTS0536(1000141001GX00050384)FROM BEKKERSDAL MAIN RANK, LOAD, TURN LEFT INTO

KHOMO-EA-HLABA STREET, PROCEED AND TURN LEFT INTO R28, TURN RIGHT INTO N12, THEN TURN LEFT INTO ROAD PASSING GLENHARVIE, THEN TURN LEFT INTO PRIVATE ROAD LEADING STRAIGHT TO KLOOF MINE TAXI RANK, DROP OFF AND LOAD AND RETURN BACK SAME ROUTE

- 7.1.1.1 BEKKERSDAL MAIN TAXI RANK KHOMO-EA-HLABA (Origin), CARLETONVILLE MAIN TAXI RANK (Destination) -GPWRDMGWTS0535(10001410000M10050385)FROM BEKKERSDAL MAIN RANK, LOAD, TURN LEFT INTO KHOMO-EA-HLABA STREET, PROCEED AND TURN LEFT INTO R28, PROCEED TILL FOUR-WAY STOP (JHB-POTCH), TURN RIGHT INTO N12 WEST, PROCEED AND TURN RIGHT INTO R501, PROCEED UNTIL FOUR-WAY STOP, TURN RIGHT INTO ADNEW STREET, PROCEED OVER RAILWAY LINE INTO AGATE STREET, PROCEED ACROSS ANNAN ROAD, PROCEED INTO ONXY AVENUE, THEN TURN LEFT INTO CARLETONVILLE TAXI RANK, DROP OFF AND LOAD AND BACK THE SAME ROUTE
- 7.1.1.1 BEKKERSDAL MAIN TAXI RANK KHOMO-EA-HLABA (Origin), KLOOF MINE TAXI RANK (Destination) -GPWRDMGWTS0519(1001H51001GX00050378)FROM BEKKERSDAL MAIN RANK INTO KHOMO-EA-HLABA STREET, LOAD, TURN LEFT INTO R28, PROCEED PAST SIMUNYE SETTLEMENT INTO FOURWAY STOP, THEN TURN RIGHT INTO N12, PROCEED TILL PROTEA, DROP OFF AND LOAD ALONG THE ROAD, PROCEED TILL LIBANON PRIVATE ROAD, DROP OFF AND PICK UP ALONG THE ROAD, PROCEED AND TURN LEFT INTO GLENHARVIE PRIVATE ROAD, PROCEED AND TURN LEFT INTO BARNSKLOOF DRIVE, DROP OFF AND PICK UP NEXT TO TOTAL GARAGE, PROCEED AND DROP OFF ALONG THE ROAD TILL STOP SIGN, THEN TURN LEFT INTO WATERSKLOOF STREET, PROCEED PASSING FOUR-WAY STOP, TURN RIGHT INTO BLOMSKLOOF STREET, DROP OFF AND PICK UP AT SPAR, PROCEED AND TURN RIGHT INTO DEVILLIERS KLOOF STREET, DROP OFF AND PICK UP TILL T-JUNCTION, TURN LEFT INTO PROTEA STREET, PROCEED AND DROP OFF/AND PICK UP NEXT TO TILL FILL TO RETURN THE SAME ROUTE, TURN LEFT INTO GLENHARVIE/KLOOF PRIVATE ROAD, PROCEED PASS KLOOF MINE OFFICES, DROP OFF AND PICK UP ALONG THE ROAD, PROCEED TO THREE WAY STOP AND TURN LEFT INTO KLOOF MINE TAXI RANK, DROP OFF AND LOAD AND BACK THE SAME ROUTE.
- 7.1.1.1 BEKKERSDAL MAIN TAXI RANK KHOMO-EA-HLABA (Origin), ELISBURG MINE TAXI RANK (Destination) -GPWRDMGWTS0518(1000141001GW00050379)FROM BEKKERSDAL MAIN RANK INTO KHOMO-EA-HLABA STREET, LOAD; PROCEED TO R28 ROAD, TURN LEFT INTO R28, THEN PROCEED STRAIGHT AND CROSS THE FOUR WAY STOP, DROP OFF AND PICK UP, THEN TURN RIGHT INTO A ROAD WHICH PASSES HILLSHAVEN, THEN TURN LEFT INTO A ROAD LEADING TOWARD THE MINE AND TURN LEFT INTO A PRIVATE MINE ROAD LEADING TO ELISBURG MINE RANK AND RETURN THE SAME ROUTE
- 7.1.1.1 BEKKERSDAL MAIN TAXI RANK KHOMO-EA-HLABA (Origin), POORTJIE MAIN TAXI RANK (Destination) -GPWRDMGWTS0516(1000141001H000050380)FROM BEKKERSDAL MAIN RANK KHOMO-EA-HLABA STREET, LOAD, TURN LEFT INTO R28, PROCEED PAST SIMUNYE SETTLEMENT, PROCEED PASS FOUR WAY STOP, PROCEED ALONG R28 TO ENGEN GARAGE, DROP OFF AND PICK UP, THEN PROCEED STRAIGHT ALONG A ROAD LEADING TO VEREENIGING THEN TURN LEFT INTO A ROAD LEADING TO POORTJIE TAXI RANK, DROP OFF AND LOAD AND RETURN THE SAME ROUTE.
- 7.1.1.1 WESTONARIA MAIN TAXI RANK (DAVIES STREET) (Origin), WESTERN AREAS MINE MAIN TAXI RANK (Destination) - GPWRDMGWTS0508(1000141001GV00050381)FROM WESTONARIA DAVIES STREET RANK, LOAD, PROCEED INTO PRESIDENT STREET, PROCEED INTO VAN RIEBECK STREET, PROCEED INTO NEPTUNUS STREET, THEN TURN RIGHT INTO R28, PROCEED AND TURN LEFT INTO N12, THEN TURN RIGHT INTO A PRIVATE ROAD LEADING STRAIGHT TO WESTERN AREAS MINE TAXI RANK, DROP OFF AND LOAD AND RETURN THE SAME ROUTE.
- 7.1.1.1 BEKKERSDAL MAIN TAXI RANK KHOMO-EA-HLABA (Origin), LIBANON MINE TAXI RANK (Destination) -GPWRDMGWTS0513(1001H51001GZ00050376)FROM BEKEKRSDAL MAIN RANK, LOAD, TURN LEFT INTO KHOMO-EA-HLABA STREET, PROCEED TO R28 ROAD, TURN LEFT INTO R28, TURN RIGHT INTO VANDERBIJL STREET, TURN LEFT AND PROCEED OVER THE RAIL-WAY CROSSING, THEN TURN RIGHT AND LEFT THEN PROCEED STRAIGHT AND TURN RIGHT INTO BRIDGES STREET, PROCEED STRAIGHT TO LIBANON MINE TAXI RANK, DROP OFF AND LOAD RETURN USING SAME ROUTE BACK TO BEKKERSDAL
- 7.1.1.2 BEKKERSDAL MAIN TAXI RANK KHOMO-EA-HLABA (Origin), POORTJIE MAIN TAXI RANK (Destination) -GWRDMGWTS0539(1001H51001H000050377)FROM BEKKERSDAL KHOMO-EA-HLABA TAXI RANK, LOAD, TURN LEFT INTO KHOMO-EA-HLABA STREET, PROCEED AND TURN LEFT INTO R28, PROCEED PASS FOURWAY STOP (JHB-POTCH), PROCEED ON R28 AND ENTER POORTJIE MAIN TAXI RANK, DROP OFF AND LOAD AND BACK USING SAME ROUTE TO BEKKERSDAL VIA WESTONARIA

- 7.1.1.2 WESTONARIA MAIN TAXI RANK (FORGES STREET) (Origin), RANDFONTEIN STATION MAIN TAXI RANK (Destination) - GPWRDMGWTS0501(1001GT1001G110050397)FROM WESTONARIA FORBES STREET MAIN TAXI RANK, LOAD, PROCEED INTO FORBES STREET, PROCEED INTO BOTHA STREET, PROCEED TO EDWARD STREET, PROCEED INTO R28, DROP-OFF AND LOAD NEXT TO SEGAETSHO ROAD, PROCEED TO NGQONYELA STREET, DROP -OFF AND PICK UP, PROCEED TO FOUR WAYS STOP, DROP OFF, PROCEED TO RANDFONTEIN MAIN REEF ROAD AND THEN TURN LEFT INTO TWEEDE STREET, TURN RIGHT INTO VILLAGE STREET, DROP OFF, PROCEED TO SUTHERLAND STREET, TURN RIGHT INTO RANDFONTEIN STATION MAIN TAXI RANK, DROP OFF AND LOAD. RETURN THE SAME ROUTE
- 7.1.1.2 BEKKERSDAL MAIN TAXI RANK KHOMO-EA-HLABA (Origin), RANDFONTEIN STATION MAIN TAXI RANK (Destination) - GPWRDMGWTS0525(1000141001G110050398)FROM KHOMO-EA-HLABA STREET, LOAD, TURN RIGHT INTO R28 TO RANDFONTEIN, PROCEED TO PELZVALLEY ROAD, DROP OFF AND PICK UP ALONG THE ROAD, PROCEED TO SEGAETSHO ROAD, DROP OFF AND PICK UP, PROCEED TO NGQONYELA STREET, DROP OFF AND PICK UP, PROCEED TO FOUR WAY STOP, DROP OFF, PROCEED TO RANDFONTEIN MAIN REEF ROAD, TURN LEFT INTO TWEEDE STREET, AND TURN RIGHT INTO VILLAGE STREET, DROP OFF, PROCEED TO SUTHERLAND STREET, TURN LEFT AND ENTER RANDFONTEIN STATION MAIN TAXI RANK, DROP OFF AND LOAD AND RETURN SAME ROUTE.
- 7.1.1.2 WESTONARIA MAIN TAXI RANK (DAVIES STREET) (Origin), LEEUDOORN MINE TAXI RANK (Destination) -GPWRDMGWTS0512(1000VO1001GY00050399)FROM WESTONARIA DAVIES STREET MAIN RANK, LOAD, TURN LEFT INTO PRESIDENT STEIN STREET, PROCEED AND TURN RIGHT INTO VAN BIEBEEK STREET, TURN RIGHT INTO JAN BLIGNAUT ROAD, PROCEED AND JOIN N12 LEADING TO POTCEFSTROOM, THEN TURN LEFT INTO A PRIVATE ROAD, DROP OFF AND LOAD, PROCEED PASS GLENHARVIE, THEN TURN RIGHT INTO A PRIVATE ROAD LEADING TO LEEUDORN MINE TAXI RANK, DROP OFF AND LOAD AND RETURN THE SAME ROUTE
- 7.1.1.2 WESTONARIA MAIN TAXI RANK (DAVIES STREET) (Origin), POORTJIE MAIN TAXI RANK (Destination) -GPWRDMGWTS0515(1000VO1001H000050400)FROM WESTONARIA DAVIES STREET RANK, LOAD, PROCEED INTO PRESIDENT STREET, PROCEED INTO NEPTUNUS STREET, THEN TURN RIGHT INTO R28, PROCEED PASS FOUR WAY STOP, ALONG R28 DROP OFF, PROCEED TO ENGEN GARAGE DROP OFF AND PICK UP, PROCEED TO JACHFONTEIN, DROP OFF AND PICK UP, PROCEED AND TURN LEFT INTO A ROAD LEADING TO POORTJIE MAIN RANK, DROP OFF AND LOAD AND RETURN THE SAME ROUTE
- 7.1.1.2 WESTONARIA MAIN TAXI RANK (DAVIES STREET) (Origin), LENASIA & BARA STATION MAIN TAXI RANK (TRADE ROUTE MALL) (Destination) - GPWRDMGWTS0522(1000VO1001H300050403)FROM WESTONARIA DAVIES STREET RANK, LOAD, PROCEED INTO PRESIDENT STREET, PROCEED INTO VAN RIEBEECK STREET, PROCEED INTO NEPUTUNUS STREET, TURN RIGHT INTO R28, THEN LEFT INTO N12, PROCEED TO ZUURBEKOM GARAGE, DROP OFF AND LOAD, PROCEED INTO R558, LEADING TO LENASIA, PROCEED OVER THE RAILWAY CROSSING, PROCEED TO TRADE ROUTE MALL MAIN RANK, DROP OFF BACK, RETURN BACK TO N12 LEADING TO JOHANNESBURG, THEN TURN LEFT INTO OLD POTCHEFSTROOM ROAD, PROCEED TO PROTEA GARDEN MALL, DROP OFF, PROCEED TO MOROKA POLICE STATION, DROP OFF ALONG THE ROAD, PROCEED TO PIMVILLE, DROP OFF ALONG THE ROAD , PROCEED TO BARAGWANATH TAXI RANK, DROP OFF AND LOAD. AND RETURN THE SAME ROUTE
- 7.1.1.2 WESTONARIA MAIN TAXI RANK (DAVIES STREET) (Origin), KLOOF MINE TAXI RANK (Destination) -GPWRDMGWTS0510(1000VO1001GX00050404)FROM WESTONARIA DAVIES STREET TAXI RANK, LOAD, TURN LEFT INTO PRESIDENT STYN STREET, TURN RIGHT INTO VAN RIEBEECK STREET, TURN RIGHT INTO JAN BLIGNAUT STREET, THEN TURN RIGHT INTO N12 LEADING TO POTCHEFSTROOM, THEN TURN LEFT INTO A PRIVATE ROAD, DROP OFF AND PICK UP, TURN LEFT INTO BURNSKLOOF DRIVE, DROP OFF NEXT TO TOTAL GARAGE, PROCEED AND TURN LEFT INTO WATERKLOOF STREET, PROCEED PASS FOURWAY STOP, TURN RIGHT INTO BLOMSKLOOF DRIVE, PROCEED AND DROP OFF AND PICK UP AT SPAR, PROCEED AND TURN RIGHT INTO DE VILLIERSKLOOF STREET, DROP OFF, PROCEED AND TURN LEFT INTO PROTEA AVENUE, DROP OFF, TURN BACK AT PINE STREET AND RETURN ALONG PROTEA AVENUE, TURN LEFT INTO GLENHARVIE ROAD, PROCEED PASS KLOOF MINE MAIN OFFICES, PROCEED AND TURN LEFT NEXT TO THE KLOOF OLD POST OFFICES, PROCEED AND LOAD.RETURN THE SAME ROUTE
- 7.1.1.2 BEKKERSDAL MAIN TAXI RANK KHOMO-EA-HLABA (Origin), WESTERN AREAS MINE MAIN TAXI RANK (Destination) - GPWRDMGWTS0538(1000VO1001GV00050401)FROM BEKKERSDAL MAIN TAXI RANK, LOAD, TURN LEFT INTO KHOMO-EA-HLABA STREET, TURN LEFT INTO R28, PROCEED PAST SIMUNYE SETTLEMENT, TURN LEFT INTO N12, THEN TURN RIGHT INTO PRIVATE ROAD LEADING TO WESTERN AREAS MINE TAXI RANK, DROP OFF AND LOAD. AND RETURN THE SAME ROUTE

- 7.1.1.2 WESTONARIA MAIN TAXI RANK (DAVIES STREET) (Origin), ELISBURG MINE TAXI RANK (Destination) -GPWRDMGWTS0509(1000VO1001GW00050402)FROM WESTONARIA DAVIES STREET RANK, LOAD, PROCEED INTO PRESIDENT STREET, PROCEED INTO VAN RIEBEECK STREET, PROCEED INTO NEPTUNUS STREET, THEN TURN RIGHT INTO R28, PROCEED PASS FOUR WAY STOP, DROP OFF AND PICK UP ALONG R28, PROCEED INTO R28 ROAD LEADING TO VEREENIGING, THEN TURN RIGHT INTO A PRIVATE ROAD PASSING HILLSHAVEN, DROP OFF AND PICK UP, THEN PROCEED INTO D1520 ROAD, TURN LEFT INTO A PRIVATE ROAD LEADING TO ELISBURG MINE TAXI RANK. DROP OFF AND LOAD AND RETURN THE SAME ROUTE.
- 7.1.1.2 WESTONARIA MAIN TAXI RANK (EDWARD STREET) (Origin), COOKE 3 MINE TAXI RANK (Destination) -GPWRDMGWTS0527(1001GU1001HB10050405)FROM WESTONARIA EDWARD STREET MAIN TAXI RANK, LOAD, TURN RIGHT FORBES STREET, PROCEED AND TURN LEFT INTO VAN REEBIEK STREET, TURN LEFT INTO NEPTUNUS STREET, TURN RIGHT INTO R28, TURN LEFT INTO N12, PROCEED PASS SIMUNYE EXT 4, TURN LEFT INTO COOK SECTION PRIVATE RD, PROCEED ACROSS RAILWAY LINE, PROCEED AND ENTER COOK 3 MINE TAXI RANK, DROP OFF AND LOAD. RETURN THE SAME ROUTE
- 7.1.1.3 WESTONARIA MAIN TAXI RANK (DAVIES STREET) (Origin), VENTERSPOST AND TOWNSHIP PICK UP POINT NEXT TO POST OFFICE (Destination) - GPWRDMGWTS0520(1001GU1001H100050406)FROM WESTONARIA FORBES RANK, LOAD, TURN LEFT INTO FORBES STREET, THEN LEFT INTO CONDRINGTON STREET, THEN RIGHT OVER THE RAILWAY CROSSING, PROCEED AND TURN LEFT INTO VANDERBIJL STREET, PROCEED STRAIGHT TO VENTERPOST MINE, DROP OFF AND LOAD, THEN PROCEED TO VENTERPOST TOWNSHIP, DROP OFF AND LOAD. AND RETURN THE SAME ROUTE.
- 7.1.1.3 WESTONARIA MAIN TAXI RANK (DAVIES STREET) (Origin), RANDFONTEIN STATION MAIN TAXI RANK (Destination) - GPWRDMGWTS0526(1001GT1001G110050407)FROM FORBES STREET TAXI RANK, LOAD, PROCEED INTO FORBES STREET, PROCEED INTO BOTHA STREET, PROCEED UP TO EDWARDS STREET, TURN RIGHT INTO R28, PROCEED TO PEZVALLEY ROAD, DROP OFF, PROCEED TO SEGAETSHO ROAD DROP OFF, PROCEED TO NGQONYELA STREET, DROP OFF, PROCEED TO FOUR-WAY STOP, DROP OFF, PROCEED TO MAIN REEF ROAD IN RANDFONTEIN, TURN LEFT INTO TWEEDE STREET, TURN RIGHT INTO VILLAGE STREET, DROP OFF, PROCEED TO SUTHERLAND STREET, TURN LEFT INTO RANDFONTEIN STATION TAXI RANK, DROP OFF AND LOAD AND RETURN THE SAME ROUTE.
- 7.1.1.3 BEKKERSDAL MAIN TAXI RANK KHOMO-EA-HLABA (Origin), LEEUDOORN MINE TAXI RANK (Destination) -GPWRDMGWTS0511(1001H51001GY00051613)FROM BEKKERSDAL MAIN TAXI RANK, LOAD, TURN RIGHT INTO KHOMO-EA-HLABA STREET, PROCEED TO R28 ROAD, TURN LEFT INTO R28, THEN TURN RIGHT INTO N12, LEADING TO POTCHEFSTROOM, THEN TURN LEFT INTO A PRIVATE ROAD, DROP OFF AND LOAD, PROCEED PASS GLENHARVIE, THEN TURN RIGHT INTO A PRIVATE ROAD LEADING TO LEEUDORN MINE TAXI RANK DROP OFF AND LOAD AND RETURN THE SAME ROUTE.
- 7.1.1.3 WESTONARIA MAIN TAXI RANK (DAVIES STREET) (Origin), CARLETONVILLE MAIN TAXI RANK (Destination) -GPWRDMGWTS0528(1000VO10000M10051617)FROM DAVIES STREET TAXI RANK, LOAD, PROCEED INTO ALLEN STREET, TURN RIGHT INTO BOTHA STREET, TURN LEFT INTO LIBANON GOLD MINE PRIVATE ROAD, THEN TURN RIGHT INTO N12 (JOHANNESBURG-POTCHEFSTROOM ROAD), THEN TURN RIGHT INTO R501, PROCEED PASS COROBRICK, DROP OFF, PROCEED TO EAST-DRIEFONTEIN ROAD, DROP OFF, PROCEED TO WEST-DRIEFONTEIN ROAD, DROP OFF, PROCEED TO FOUR WAY STOP, TURN INTO AGNEW STREET, PROCEED OVER RAILWAY LINE INTO AGATE STREET,PROCEED PASS ANNAN ROAD, THEN TURN INTO ONYX AVENUE, THEN TURN LEFT INTO CARLETONVILLE TAXI RANK, DROP OFF AND LOAD. AND BACK SAME ROUTE.
- 7.1.1.3 WESTONARIA MAIN TAXI RANK (DAVIES STREET) (Origin), LIBANON MINE TAXI RANK (Destination) -GPWRDMGWTS0514(1000VO1001GZ00051614)FROM WESTONARIA DAVIES STREET TAXI RANK, LOAD, TURN LEFT INTO PRESIDENT STYN STREET, TURN RIGHT INTO BOTHA STREET WHICH JOINS BRIDGES STREET, THEN PROCEED STRAIGHT TO LIBANON MINE TAXI RANK. DROP OFF AND LOAD. AND RETURN THE SAME ROUTE

1) AOGPGP0110128 2) MI MAIMELA 5909095787088 1	3) 5329 BEKKERSDAL, BEKKERSDAL, WESTONARIA, 1779 GREATER WESTONARIA TRANSPORT SERVICES
4) not available New OL	5) 1 x 13 (Seating)
6)	Gazette Number: WR30 (18 Apr 2012)

- 7.1.) Proposed List of Routes
- 7.1.1.) Minibus taxi-type service
- 7.1.1.1. WESTONARIA MAIN TAXI RANK (DAVIES STREET) (Origin), LIBANON MINE TAXI RANK (Destination) -GPWRDMGWTS0514(1000VO1001GZ00051614)FROM WESTONARIA DAVIES STREET TAXI RANK, LOAD, TURN LEFT INTO PRESIDENT STYN STREET, TURN RIGHT INTO BOTHA STREET WHICH JOINS BRIDGES STREET, THEN PROCEED STRAIGHT TO LIBANON MINE TAXI RANK. DROP OFF AND LOAD. AND RETURN THE SAME ROUTE
- 7.1.1.2. WESTONARIA MAIN TAXI RANK (DAVIES STREET) (Origin), CARLETONVILLE MAIN TAXI RANK (Destination) -GPWRDMGWTS0528(1000VO10000M10051617)FROM DAVIES STREET TAXI RANK, LOAD, PROCEED INTO ALLEN STREET, TURN RIGHT INTO BOTHA STREET, TURN LEFT INTO LIBANON GOLD MINE PRIVATE ROAD, THEN TURN RIGHT INTO N12 (JOHANNESBURG-POTCHEFSTROOM ROAD), THEN TURN RIGHT INTO R501, PROCEED PASS COROBRICK, DROP OFF, PROCEED TO EAST-DRIEFONTEIN ROAD, DROP OFF, PROCEED TO WEST-DRIEFONTEIN ROAD, DROP OFF, PROCEED TO FOUR WAY STOP, TURN INTO AGNEW STREET, PROCEED OVER RAILWAY LINE INTO AGATE STREET,PROCEED PASS ANNAN ROAD, THEN TURN INTO ONYX AVENUE, THEN TURN LEFT INTO CARLETONVILLE TAXI RANK, DROP OFF AND LOAD. AND BACK SAME ROUTE.
- 7.1.1.3. BEKKERSDAL MAIN TAXI RANK KHOMO-EA-HLABA (Origin), LEEUDOORN MINE TAXI RANK (Destination) -GPWRDMGWTS0511(1001H51001GY00051613)FROM BEKKERSDAL MAIN TAXI RANK, LOAD, TURN RIGHT INTO KHOMO-EA-HLABA STREET, PROCEED TO R28 ROAD, TURN LEFT INTO R28, THEN TURN RIGHT INTO N12, LEADING TO POTCHEFSTROOM, THEN TURN LEFT INTO A PRIVATE ROAD, DROP OFF AND LOAD, PROCEED PASS GLENHARVIE, THEN TURN RIGHT INTO A PRIVATE ROAD LEADING TO LEEUDORN MINE TAXI RANK DROP OFF AND LOAD AND RETURN THE SAME ROUTE.
- 7.1.1.4. WESTONARIA MAIN TAXI RANK (DAVIES STREET) (Origin), RANDFONTEIN STATION MAIN TAXI RANK (Destination) - GPWRDMGWTS0526(1001GT1001G110050407)FROM FORBES STREET TAXI RANK, LOAD, PROCEED INTO FORBES STREET, PROCEED INTO BOTHA STREET, PROCEED UP TO EDWARDS STREET, TURN RIGHT INTO R28, PROCEED TO PEZVALLEY ROAD, DROP OFF, PROCEED TO SEGAETSHO ROAD DROP OFF, PROCEED TO NGQONYELA STREET, DROP OFF, PROCEED TO FOUR-WAY STOP, DROP OFF, PROCEED TO MAIN REEF ROAD IN RANDFONTEIN, TURN LEFT INTO TWEEDE STREET, TURN RIGHT INTO VILLAGE STREET, DROP OFF, PROCEED TO SUTHERLAND STREET, TURN LEFT INTO RANDFONTEIN STATION TAXI RANK, DROP OFF AND LOAD AND RETURN THE SAME ROUTE.
- 7.1.1.5. WESTONARIA MAIN TAXI RANK (DAVIES STREET) (Origin), VENTERSPOST AND TOWNSHIP PICK UP POINT NEXT TO POST OFFICE (Destination) - GPWRDMGWTS0520(1001GU1001H100050406)FROM WESTONARIA FORBES RANK, LOAD, TURN LEFT INTO FORBES STREET, THEN LEFT INTO CONDRINGTON STREET, THEN RIGHT OVER THE RAILWAY CROSSING, PROCEED AND TURN LEFT INTO VANDERBIJL STREET, PROCEED STRAIGHT TO VENTERPOST MINE, DROP OFF AND LOAD, THEN PROCEED TO VENTERPOST TOWNSHIP, DROP OFF AND LOAD. AND RETURN THE SAME ROUTE.
- 7.1.1.6. WESTONARIA MAIN TAXI RANK (EDWARD STREET) (Origin), COOKE 3 MINE TAXI RANK (Destination) -GPWRDMGWTS0527(1001GU1001HB10050405)FROM WESTONARIA EDWARD STREET MAIN TAXI RANK, LOAD, TURN RIGHT FORBES STREET, PROCEED AND TURN LEFT INTO VAN REEBIEK STREET, TURN LEFT INTO NEPTUNUS STREET, TURN RIGHT INTO R28, TURN LEFT INTO N12, PROCEED PASS SIMUNYE EXT 4, TURN LEFT INTO COOK SECTION PRIVATE RD, PROCEED ACROSS RAILWAY LINE, PROCEED AND ENTER COOK 3 MINE TAXI RANK, DROP OFF AND LOAD. RETURN THE SAME ROUTE
- 7.1.1.7. WESTONARIA MAIN TAXI RANK (DAVIES STREET) (Origin), ELISBURG MINE TAXI RANK (Destination) -GPWRDMGWTS0509(1000VO1001GW00050402)FROM WESTONARIA DAVIES STREET RANK, LOAD, PROCEED INTO PRESIDENT STREET, PROCEED INTO VAN RIEBEECK STREET, PROCEED INTO NEPTUNUS STREET, THEN TURN RIGHT INTO R28, PROCEED PASS FOUR WAY STOP, DROP OFF AND PICK UP ALONG R28, PROCEED INTO R28 ROAD LEADING TO VEREENIGING, THEN TURN RIGHT INTO A PRIVATE ROAD PASSING HILLSHAVEN, DROP OFF AND PICK UP, THEN PROCEED INTO D1520 ROAD, TURN LEFT INTO A PRIVATE ROAD LEADING TO ELISBURG MINE TAXI RANK. DROP OFF AND LOAD AND RETURN THE SAME ROUTE.
- 7.1.1.8. BEKKERSDAL MAIN TAXI RANK KHOMO-EA-HLABA (Origin), WESTERN AREAS MINE MAIN TAXI RANK (Destination) - GPWRDMGWTS0538(1000VO1001GV00050401)FROM BEKKERSDAL MAIN TAXI RANK, LOAD, TURN LEFT INTO KHOMO-EA-HLABA STREET, TURN LEFT INTO R28, PROCEED PAST SIMUNYE SETTLEMENT, TURN LEFT INTO N12, THEN TURN RIGHT INTO PRIVATE ROAD LEADING TO WESTERN AREAS MINE TAXI RANK, DROP OFF AND LOAD. AND RETURN THE SAME ROUTE

- 7.1.19. WESTONARIA MAIN TAXI RANK (DAVIES STREET) (Origin), KLOOF MINE TAXI RANK (Destination) -GPWRDMGWTS0510(1000VO1001GX00050404)FROM WESTONARIA DAVIES STREET TAXI RANK, LOAD, TURN LEFT INTO PRESIDENT STYN STREET, TURN RIGHT INTO VAN RIEBEECK STREET, TURN RIGHT INTO JAN BLIGNAUT STREET, THEN TURN RIGHT INTO N12 LEADING TO POTCHEFSTROOM, THEN TURN LEFT INTO A PRIVATE ROAD, DROP OFF AND PICK UP, TURN LEFT INTO BURNSKLOOF DRIVE, DROP OFF NEXT TO TOTAL GARAGE, PROCEED AND TURN LEFT INTO WATERKLOOF STREET, PROCEED PASS FOURWAY STOP, TURN RIGHT INTO BLOMSKLOOF DRIVE, PROCEED AND DROP OFF AND PICK UP AT SPAR, PROCEED AND TURN RIGHT INTO DE VILLIERSKLOOF STREET, DROP OFF, PROCEED AND TURN LEFT INTO PROTEA AVENUE, DROP OFF, TURN BACK AT PINE STREET AND RETURN ALONG PROTEA AVENUE, TURN LEFT INTO GLENHARVIE ROAD, PROCEED PASS KLOOF MINE MAIN OFFICES, PROCEED AND TURN LEFT NEXT TO THE KLOOF OLD POST OFFICES, PROCEED AND TURN RIGHT INTO THE MINE MAIN GATE, PROCEED INTO THE MINE TAXI RANK, DROP OFF AND LOAD.RETURN THE SAME ROUTE
- 7.1.1.1 WESTONARIA MAIN TAXI RANK (DAVIES STREET) (Origin), LENASIA & BARA STATION MAIN TAXI RANK (TRADE ROUTE MALL) (Destination) GPWRDMGWTS0522(1000VO1001H300050403)FROM WESTONARIA DAVIES STREET RANK, LOAD, PROCEED INTO PRESIDENT STREET, PROCEED INTO VAN RIEBEECK STREET, PROCEED INTO NEPUTUNUS STREET, TURN RIGHT INTO R28, THEN LEFT INTO N12, PROCEED TO ZUURBEKOM GARAGE, DROP OFF AND LOAD, PROCEED INTO R558, LEADING TO LENASIA, PROCEED OVER THE RAILWAY CROSSING, PROCEED TO TRADE ROUTE MALL MAIN RANK, DROP OFF BACK, RETURN BACK TO N12 LEADING TO JOHANNESBURG, THEN TURN LEFT INTO OLD POTCHEFSTROOM ROAD, PROCEED TO PROTEA GARDEN MALL, DROP OFF, PROCEED TO MOROKA POLICE STATION, DROP OFF ALONG THE ROAD, PROCEED TO BARAGWANATH TAXI RANK, DROP OFF AND LOAD. AND RETURN THE SAME ROUTE
- 7.1.1.1 WESTONARIA MAIN TAXI RANK (DAVIES STREET) (Origin), POORTJIE MAIN TAXI RANK (Destination) -GPWRDMGWTS0515(1000VO1001H000050400)FROM WESTONARIA DAVIES STREET RANK, LOAD, PROCEED INTO PRESIDENT STREET, PROCEED INTO NEPTUNUS STREET, THEN TURN RIGHT INTO R28, PROCEED PASS FOUR WAY STOP, ALONG R28 DROP OFF, PROCEED TO ENGEN GARAGE DROP OFF AND PICK UP, PROCEED TO JACHFONTEIN, DROP OFF AND PICK UP, PROCEED AND TURN LEFT INTO A ROAD LEADING TO POORTJIE MAIN RANK, DROP OFF AND LOAD AND RETURN THE SAME ROUTE
- 7.1.1.1 WESTONARIA MAIN TAXI RANK (DAVIES STREET) (Origin), LEEUDOORN MINE TAXI RANK (Destination) -GPWRDMGWTS0512(1000VO1001GY00050399)FROM WESTONARIA DAVIES STREET MAIN RANK, LOAD, TURN LEFT INTO PRESIDENT STEIN STREET, PROCEED AND TURN RIGHT INTO VAN BIEBEEK STREET, TURN RIGHT INTO JAN BLIGNAUT ROAD, PROCEED AND JOIN N12 LEADING TO POTCEFSTROOM, THEN TURN LEFT INTO A PRIVATE ROAD, DROP OFF AND LOAD, PROCEED PASS GLENHARVIE, THEN TURN RIGHT INTO A PRIVATE ROAD LEADING TO LEEUDORN MINE TAXI RANK, DROP OFF AND LOAD AND RETURN THE SAME ROUTE
- 7.1.1.1 BEKKERSDAL MAIN TAXI RANK KHOMO-EA-HLABA (Origin), RANDFONTEIN STATION MAIN TAXI RANK (Destination) - GPWRDMGWTS0525(1000141001G110050398)FROM KHOMO-EA-HLABA STREET, LOAD, TURN RIGHT INTO R28 TO RANDFONTEIN, PROCEED TO PELZVALLEY ROAD, DROP OFF AND PICK UP ALONG THE ROAD, PROCEED TO SEGAETSHO ROAD, DROP OFF AND PICK UP, PROCEED TO NGQONYELA STREET, DROP OFF AND PICK UP, PROCEED TO FOUR WAY STOP, DROP OFF, PROCEED TO RANDFONTEIN MAIN REEF ROAD, TURN LEFT INTO TWEEDE STREET, AND TURN RIGHT INTO VILLAGE STREET, DROP OFF, PROCEED TO SUTHERLAND STREET, TURN LEFT AND ENTER RANDFONTEIN STATION MAIN TAXI RANK, DROP OFF AND LOAD AND RETURN SAME ROUTE.
- 7.1.1.1 WESTONARIA MAIN TAXI RANK (FORGES STREET) (Origin), RANDFONTEIN STATION MAIN TAXI RANK (Destination) - GPWRDMGWTS0501(1001GT1001G110050397)FROM WESTONARIA FORBES STREET MAIN TAXI RANK, LOAD, PROCEED INTO FORBES STREET, PROCEED INTO BOTHA STREET, PROCEED TO EDWARD STREET, PROCEED INTO R28, DROP-OFF AND LOAD NEXT TO SEGAETSHO ROAD, PROCEED TO NGQONYELA STREET, DROP -OFF AND PICK UP, PROCEED TO FOUR WAYS STOP, DROP OFF, PROCEED TO RANDFONTEIN MAIN REEF ROAD AND THEN TURN LEFT INTO TWEEDE STREET, TURN RIGHT INTO VILLAGE STREET, DROP OFF, PROCEED TO SUTHERLAND STREET, TURN RIGHT INTO RANDFONTEIN STATION MAIN TAXI RANK, DROP OFF AND LOAD. RETURN THE SAME ROUTE
- 7.1.1.1 BEKKERSDAL MAIN TAXI RANK KHOMO-EA-HLABA (Origin), POORTJIE MAIN TAXI RANK (Destination) -GWRDMGWTS0539(1001H51001H000050377)FROM BEKKERSDAL KHOMO-EA-HLABA TAXI RANK, LOAD, TURN LEFT INTO KHOMO-EA-HLABA STREET, PROCEED AND TURN LEFT INTO R28, PROCEED PASS FOURWAY STOP (JHB-POTCH), PROCEED ON R28 AND ENTER POORTJIE MAIN TAXI RANK, DROP OFF AND LOAD AND BACK USING SAME ROUTE TO BEKKERSDAL VIA WESTONARIA

- 7.1.1.1 BEKKERSDAL MAIN TAXI RANK KHOMO-EA-HLABA (Origin), LIBANON MINE TAXI RANK (Destination) -GPWRDMGWTS0513(1001H51001GZ00050376)FROM BEKEKRSDAL MAIN RANK, LOAD, TURN LEFT INTO KHOMO-EA-HLABA STREET, PROCEED TO R28 ROAD,TURN LEFT INTO R28, TURN RIGHT INTO VANDERBIJL STREET, TURN LEFT AND PROCEED OVER THE RAIL-WAY CROSSING,THEN TURN RIGHT AND LEFT THEN PROCEED STRAIGHT AND TURN RIGHT INTO BRIDGES STREET, PROCEED STRAIGHT TO LIBANON MINE TAXI RANK, DROP OFF AND LOAD RETURN USING SAME ROUTE BACK TO BEKKERSDAL
- 7.1.1.1 WESTONARIA MAIN TAXI RANK (DAVIES STREET) (Origin), WESTERN AREAS MINE MAIN TAXI RANK (Destination) - GPWRDMGWTS0508(1000141001GV00050381)FROM WESTONARIA DAVIES STREET RANK, LOAD, PROCEED INTO PRESIDENT STREET, PROCEED INTO VAN RIEBECK STREET, PROCEED INTO NEPTUNUS STREET, THEN TURN RIGHT INTO R28, PROCEED AND TURN LEFT INTO N12, THEN TURN RIGHT INTO A PRIVATE ROAD LEADING STRAIGHT TO WESTERN AREAS MINE TAXI RANK, DROP OFF AND LOAD AND RETURN THE SAME ROUTE.
- 7.1.1.1 BEKKERSDAL MAIN TAXI RANK KHOMO-EA-HLABA (Origin), POORTJIE MAIN TAXI RANK (Destination) -GPWRDMGWTS0516(1000141001H000050380)FROM BEKKERSDAL MAIN RANK KHOMO-EA-HLABA STREET, LOAD, TURN LEFT INTO R28, PROCEED PAST SIMUNYE SETTLEMENT, PROCEED PASS FOUR WAY STOP, PROCEED ALONG R28 TO ENGEN GARAGE, DROP OFF AND PICK UP, THEN PROCEED STRAIGHT ALONG A ROAD LEADING TO VEREENIGING THEN TURN LEFT INTO A ROAD LEADING TO POORTJIE TAXI RANK, DROP OFF AND LOAD AND RETURN THE SAME ROUTE.
- 7.1.1.1 BEKKERSDAL MAIN TAXI RANK KHOMO-EA-HLABA (Origin), ELISBURG MINE TAXI RANK (Destination) -GPWRDMGWTS0518(1000141001GW00050379)FROM BEKKERSDAL MAIN RANK INTO KHOMO-EA-HLABA STREET, LOAD; PROCEED TO R28 ROAD, TURN LEFT INTO R28, THEN PROCEED STRAIGHT AND CROSS THE FOUR WAY STOP, DROP OFF AND PICK UP, THEN TURN RIGHT INTO A ROAD WHICH PASSES HILLSHAVEN, THEN TURN LEFT INTO A ROAD LEADING TOWARD THE MINE AND TURN LEFT INTO A PRIVATE MINE ROAD LEADING TO ELISBURG MINE RANK AND RETURN THE SAME ROUTE
- 7.1.1.2 BEKKERSDAL MAIN TAXI RANK KHOMO-EA-HLABA (Origin), KLOOF MINE TAXI RANK (Destination) -GPWRDMGWTS0519(1001H51001GX00050378)FROM BEKKERSDAL MAIN RANK INTO KHOMO-EA-HLABA STREET, LOAD, TURN LEFT INTO R28, PROCEED PAST SIMUNYE SETTLEMENT INTO FOURWAY STOP, THEN TURN RIGHT INTO N12, PROCEED TILL PROTEA, DROP OFF AND LOAD ALONG THE ROAD, PROCEED TILL LIBANON PRIVATE ROAD, DROP OFF AND PICK UP ALONG THE ROAD, PROCEED AND TURN LEFT INTO GLENHARVIE PRIVATE ROAD, PROCEED AND TURN LEFT INTO BARNSKLOOF DRIVE, DROP OFF AND PICK UP NEXT TO TOTAL GARAGE, PROCEED AND DROP OFF ALONG THE ROAD TILL STOP SIGN, THEN TURN LEFT INTO WATERSKLOOF STREET, PROCEED PASSING FOUR-WAY STOP, TURN RIGHT INTO BLOMSKLOOF STREET, DROP OFF AND PICK UP AT SPAR, PROCEED AND TURN RIGHT INTO DEVILLIERS KLOOF STREET, DROP OFF AND PICK UP TILL T-JUNCTION, TURN LEFT INTO PROTEA STREET, PROCEED AND DROP OFF/PICK UP TILL PINE STREET AND RETURN THE SAME ROUTE, TURN LEFT INTO GLENHARVIE/KLOOF PRIVATE ROAD, PROCEED PASS KLOOF MINE OFFICES, DROP OFF AND PICK UP ALONG THE ROAD, PROCEED TO THREE WAY STOP AND TURN LEFT INTO KLOOF MINE TAXI RANK, DROP OFF AND LOAD AND BACK THE SAME ROUTE.
- 7.1.1.2 BEKKERSDAL MAIN TAXI RANK KHOMO-EA-HLABA (Origin), CARLETONVILLE MAIN TAXI RANK (Destination) -GPWRDMGWTS0535(10001410000M10050385)FROM BEKKERSDAL MAIN RANK, LOAD, TURN LEFT INTO KHOMO-EA-HLABA STREET, PROCEED AND TURN LEFT INTO R28, PROCEED TILL FOUR-WAY STOP (JHB-POTCH), TURN RIGHT INTO N12 WEST, PROCEED AND TURN RIGHT INTO R501, PROCEED UNTIL FOUR-WAY STOP, TURN RIGHT INTO ADNEW STREET, PROCEED OVER RAILWAY LINE INTO AGATE STREET, PROCEED ACROSS ANNAN ROAD, PROCEED INTO ONXY AVENUE, THEN TURN LEFT INTO CARLETONVILLE TAXI RANK, DROP OFF AND LOAD AND BACK THE SAME ROUTE
- 7.1.1.2 BEKKERSDAL MAIN TAXI RANK KHOMO-EA-HLABA (Origin), KLOOF MINE TAXI RANK (Destination) -GWRDMGWTS0536(1000141001GX00050384)FROM BEKKERSDAL MAIN RANK, LOAD, TURN LEFT INTO KHOMO-EA-HLABA STREET, PROCEED AND TURN LEFT INTO R28, TURN RIGHT INTO N12, THEN TURN LEFT INTO ROAD PASSING GLENHARVIE, THEN TURN LEFT INTO PRIVATE ROAD LEADING STRAIGHT TO KLOOF MINE TAXI RANK, DROP OFF AND LOAD AND RETURN BACK SAME ROUTE
- 7.1.1.2 BEKKERSDAL MAIN TAXI RANK KHOMO-EA-HLABA (Origin), LIBANON MINE TAXI RANK (Destination) -GPWRDMGWTS0534(1000141001GZ00050383)FROM BEKEKRSDAL MAIN RANK, LOAD, TURN LEFT INTO KHOMO-EA-HLABA STREET, PROCEED AND TURN LEFT INTO R28, TURN RIGHT INTO VANDERBIJL STREET,

TURN LEFT AND PROCEED OVER RAILWAY LINE, TURN RIGHT INTO BRIDGES STREET, THEN PROCEED STRAIGHT TO LIBANON MINE TAXI RANK, DROP OFF AND LOAD RETURN USING SAME ROUTE BACK TO BEKKERSDAL

- 7.1.1.2 BEKKERSDAL MAIN TAXI RANK KHOMO-EA-HLABA (Origin), LEEUDOORN MINE TAXI RANK (Destination) -GPWRDMGWTS0533(1000141001GY00050382)FROM BEKKERSDAL MAIN RANK, LOAD, TURN LEFT INTO KHOMO-EA-HLABA STREET, PROCEED AND TURN LEFT INTO R28, THEN TURN RIGHT INTO N12, TURN LEFT INTO PRIVATE ROAD PASSING GLENHARVIE, THEN TURN RIGHT INTO LEEUDORN MINE TAXI RANK, DROP OFF AND LOAD. AND RETURN SAME ROUTE
- 7.1.1.2 BEKKERSDAL MAIN TAXI RANK KHOMO-EA-HLABA (Origin), MACHAENENG TAXI RANK (Destination) -GPWRDMGWTS0547(1000141001H800050395)FROM BEKKERSDAL TAXI RANK, LOAD, TURN LEFT INTO KHOMO-EA-HLABA STREET, PROCEED AND TURN LEFT INTO R28 TO VEREENIGING, PROCEED AND PASS THE JHB-POTCH FOUR-WAY STOP. PROCEED ON R28 AND TURN LEFT INTO GOLDEN HIGHWAY, AND TURN RIGHT INTO EVATON. COLLECT HAWKERS FROM THE FOLLOWING ADDRESS – 293 AVENDAL RD, 276 BATES ROAD, 293 WEST ROAD, 380 AVONDAL ROAD, 277 AVONDAL RD BACK THE SAME ROUTE
- 7.1.1.2 BEKKERSDAL MAIN TAXI RANK KHOMO-EA-HLABA (Origin), JOHANNESBURG WANDERES MAIN RANK (Destination) - GPWRDMGWTS0524(1000141001H600050394)FROM BEKKERSDAL TAXI RANK, LOAD, PROCEED INTO KHOMO-EA-HLABA STREET, PROCEED PASS BEKKERSDAL WEST CLINIC UNTIL STOP SIGN, TURN RIGHT INTO R28. AT THE FOUR-WAY STOP, TURN LEFT INTO N12, PROCEED PASS ZUURBEKOM GARAGE, DROP OFF AND PICK UP, PROCEED TO LENZ N12 ROBOT, DROP OFF ALONG THE ROAD, PROCEED PASS THE SOWETO TURN-OFF, PROCEED ON N12, TURN LEFT INTO M2 EAST AND THEN TURN INTO RISSIK STREET. TURN RIGHT INTO BREE STREET AND THEN TURN LEFT INTO WANDERERS STREET, PROCEED AND ENTER WANDERES TAXI RANK. DROP OFF AND LOAD AND BACK THE SAME ROUTE.
- 7.1.1.2 BEKKERSDAL MAIN TAXI RANK KHOMO-EA-HLABA (Origin), WESTERN AREAS MINE MAIN TAXI RANK (Destination) - GPWRDMGWTS0517(1000141001GV00050391)FROM BEKKERSDAL MAIN RANK KHOMO-EA-HLABA STREET, LOAD, TURN LEFT INTO R28 PROCEED, PROCEED PAST SIMUNYE SETTLEMENT, PROCEED TO FOUR WAY STOP, DROP OFF AND LOAD THEN TURN LEFT INTO N12, THEN TURN RIGHT INTO A PRIVATE ROAD LEADING STRAIGHT TO WESTERN AREAS MINE TAXI RANK, DROP OFF AND LOAD AND RETURN THE SAME ROUTE
- 7.1.1.2 BEKKERSDAL MAIN TAXI RANK KHOMO-EA-HLABA (Origin), LENASIA & BARA MAIN TAXI RANK (STATRADE ROUTE MALL) (Destination) - GPWRDMGWTS0521(1000141001H200050390)FROM BEKKERSDAL MAIN RANK, RIGHT INTO KHOMO-EA-HLABA STREET, LOAD, THEN TURN LEFT INTO R28, THEN TURN LEFT INTO N12 LEADING TO JOHANNESBURG, THEN TURN RIGHT INTO R558 LEADING TO LENASIA, THEN TURN LEFT AND PROCEED OVER THE RAILWAY CROSSING, PROCEED TO MAIN RANK TRADE ROUTE MALL, DROP OFF, THEN BACK TO N12 LEADING TO JOHANNESBURG, THEN TURN LEFT INTO OLD POTCHEFSTROOM ROAD, STRAIGHT, PASS PROTEA GARDENS MALL, DROP OFF, PROCEED TO MOROKA POLICE STATION, DROP OFF ALONG THE ROAD, PROCEED TO PIMVILLE, DROP OFF, PROCEED TO BARAGWANATH TAXI RANK, DROP OFF AND LOAD AND RETURN THE SAME ROUTE.
- 7.1.1.2 BEKKERSDAL MAIN TAXI RANK KHOMO-EA-HLABA (Origin), CARLETONVILLE MAIN TAXI RANK (Destination) -GPWRDMGWTS0529(10001410000M10050393)FROM BEKKERSDAL TAXI RANK ON KHOMO-EA-HLABA STREET, LOAD, TURN LEFT INTO R28, PROCEED PAST SIMUNYE SETTLEMENT UNTIL FOURWAY STOP (JOHANNESBURG-POTCHEFSTROOM). TURN RIGHT INTO N12 WEST, PROCEED AND TURN RIGHT INTO R501, PROCEED TO COROBRICK, DROP OFF, PROCEED TO EAST-DRIEFONTEIN ROAD, DROP OFF, PROCEED TO WEST-DRIEFONTEIN ROAD, DROP OFF, PROCEED TO FOURWAY STOP, TURN RIGHT INTO AGNEW ROAD, PROCEED OVER RAILWAY LINE INTO AGATE STREET, PROCEED PASS ANNAN ROAD, THEN TURN INTO ONXY AVENUE, AND THEN TURN LEFT INTO CARLETONVILLE TAXI RANK, DROP OFF AND LOAD AND BACK THE SAME ROUTE
- 7.1.1.3 BEKKERSDAL MAIN TAXI RANK KHOMO-EA-HLABA (Origin), WESTONARIA MAIN TAXI RANK (EDWARD STREET) (Destination) - GPWRDMGWTS0505(1000141001GU00050392)FROM BEKKERSDAL MAIN TAXI RANK, LOAD, TURN RIGHT INTO KHOMO-EA-HLABA STREET, PROCEED AND TURN LEFT INTO R28, PROCEED AND TURN RIGHT INTO VAN DER BEIJL STREET. DROP OFF AND PICK UP, PROCEED TO GRINAKER, DROP OFF AND PICK UP, THEN TURN LEFT TO RAILWAY CROSSING, THEN TURN RIGHT INTO INDUSTRIAL AREA INTO DARFCALL STREET, PROCEED AND TURN LEFT INTO EDWARD AVENUE, PROCEED AND TURN RIGHT INTO THE WESTONARIA EDWARD STREET TAXI RANK. DROP OFF AND LOAD.

RETURN THE SAM EROUTE

ALTERNATIVELY: FROM R28, DROP OFF AT REAKAGA ROAD, PROCEED AND TURN BACK INTO EDWARD STREET, PROCEED ON EDWARD AND DROP OFF ALONG THE ROAD, PROCEED UNTIL YOU EBTER THE WESTONARION EDWARD STREET TAXI RANK

RETURN: TURN RIGHT INTO FORBES STREET, TURN LEFT INTO BOTHA STREET, TURN RIGHT INTO EDWARD STREET, AND PROCEED THROUGH THE SAME ROUTE TO BEKKERSDAL MAIN TAXI RANK.

- 7.1.1.3 BEKKERSDAL MAIN TAXI RANK KHOMO-EA-HLABA (Origin), COOKE 1, 2,3 & DOORNKOP MINE TAXI RANK (Destination) - GPWRDMGWTS0530(1000141001HA10050389)FROM BEKKERSDAL MAIN RANK, LOAD, TURN LEFT INTO KHOMO-EA-HLABA STREET, TURN LEFT INTO PANYA-PANYA STREET, THEN PROCEED TOWARDS THE NORTH-WEST, EXIT INTO THE ROAD BETWEEN R28 & R559, THEN TURN RIGHT INTO COOKE 2 MINE RANK, DROP OFF AND LOAD, PROCEED TO COOKE 3 MINE RANK, DROP OFF AND LOAD,PROCEED TO COOKE 1 MINE RANK, DROP OFF AND LOAD,RETURN BACK TO R559, PROCEED AND TURN LEFT INTO R558, PROCEED AND RETURN THE SAME ROUTE TO BEKKERSDAL
- 7.1.1.3 BEKKERSDAL MAIN TAXI RANK KHOMO-EA-HLABA (Origin), LERATON HOSPITAL TAXI RANK (Destination) -GPWRDMGWTS0531(1000141001H910050388)FROM BEKKERSDAL MAIN RANK, LOAD, TURN LEFT INTO KHOMO-EA-HLABA STREET, TURN LEFT INTO PANYA-PANYA STREET, PROCEED TO THE NORTH WEST EXIT, TURN RIGHT INTO THE ROAD BETWEEN R28 & R558, THEN STRAIGHT AND TURN LEFT INTO R559. THEN STRAIGHT AND PASS A FOURWAY STOP, AND LEFT INTO LERATONG HOSPITAL MAIN TAXI RANK, DROP OFF AND LOAD. AND RETURN SAME ROUTE
- 7.1.1.3 BEKKERSDAL MAIN TAXI RANK KHOMO-EA-HLABA (Origin), VENTERSPOST AND TOWNSHIP PICK UP POINT NEXT TO POST OFFICE (Destination) - GPWRDMGWTS0532(1000141001H100050387)FROM BEKKERSDAL MAIN RANK, LOAD, TURN LEFT INTO KHOMO-EA-HLABA STREET, PROCEED STRAIGHT AND PASS THE R28, TURN RIGHT INTO A ROAD LEADING TO VENTERSPOST, PROCEED AND DROP OFF AT STOP SIGN, TURN RIGHT INTO VENTERSPOST PRIVATE ROAD, PROCEED AND ENTER VENTERSPOST TOWNSHIP TEMPORARY TAXI RANK NEXT TO POST OFFICE, DROP OFF AND LOAD. RETURN BACK THE SAME ROUTE
- 7.1.1.3 BEKKERSDAL MAIN TAXI RANK KHOMO-EA-HLABA (Origin), ELISBURG MINE TAXI RANK (Destination) -GPWRDMGWTS0537(1000141001GW00050386)FROM BEKKERSDAL MAIN RANK, LOAD, TURN LEFT INTO KHOMO-EA-HLABA STREET, PROCEED AND TURN LEFT INTO R28,TURN RIGHT INTO N12, PROCEED STRAIGHT UNTIL TURNING RIGHT INTO ROAD PASSING HILLSHAVEN, TURN LEFT INTO ROAD LEADING TO ELISBURG MINE TAXI RANK, DROP OFF AND LOAD AND RETURN BACK TO BEKKERSDAL PASS WESTONARIA

1) AOGPGP0110131 2) RJ MATSOSO 6805085554083 6	3) 1131 KHUTSONG SOUTH, KHUTSONG, CARLETONVILLE, 2499 CARLETONVILLE UNITED TAXI ASSOCIATION
4) not available New OL	5) 1 x 14 (Seating)
6)	Gazette Number: WR30 (18 Apr 2012)

7.1.) Proposed List of Routes

7.1.1.) Minibus taxi-type service

7.1.1.1. CARLETONVILLE MAIN TAXI RANK (Origin), JOHANNESBURG PARK CITY MAIN TAXI RANK (Destination) -GPWRDM(CUTA)0313(10000M1001S010119737)FROM CARLETONVILLE MAIN TAXI RANK)TURN RIGHT INTO ONYX DRIVE, PROCEED INTO AGATE STR, TURN RIGHT INTO AGNEW ROAD, TURN LEFT INTO N12 TO JOHANNESBURG, TURN RIGHT INTO R558, TURN LEFT AND PROCEED ACROSS RAILWAY LINE INTO LENASIA DRIVE, ENTER LENASIA MAIN TAXI RANK DROP OFF AND PROCEED INTO NERVANE DRIVE, TURN RIGHT INTO N12, TURN LEFT INTO SOUTH GATE SHOPPING MALL MAIN TAXI RANK, DROP OFF ONLY, RETURN TO N12, PROCEED AND TURN LEFT INTO RISSIK STREET, PROCEED AND TURN RIGHT INTO DE VILLIERS STR.. PROCEED AND TURN LEFT INTO WANDERES STREET, PROCEED AND TURN LEFT INTO PARK CITY MAIN TAXI RANK DROP OFF LOAD

AND BACK SAME ROUTE.

7.1.1.2. CARLETONVILLE MAIN TAXI RANK (Origin), KHUTSONG EXTENSION 3 MAIN TAXI RANK (NXUMALO STREET) (Destination) - GPWRDMCUTA0303(10000M10000E00049932)FROM CARLETONVILLE MAIN TAXI RANK)TURN RIGHT INTO ONYX DRIVE, PROCEED INTO AGATE STR, TURN RIGHT INTO AGNEW ROAD, TURN LEFT INTO N12 TO JOHANNESBURG, TURN RIGHT INTO R558, TURN LEFT AND PROCEED ACROSS RAILWAY LINE INTO LENASIA DRIVE, ENTER LENASIA MAIN TAXI RANK DROP OFF AND PROCEED INTO NERVANE DRIVE, TURN RIGHT INTO N12, TURN LEFT INTO SOUTH GATE SHOPPING MALL MAIN TAXI RANK, DROP OFF ONLY, RETURN TO N12, PROCEED AND TURN LEFT INTO RISSIK STREET, PROCEED AND TURN RIGHT INTO DE VILLIERS STR.. PROCEED AND TURN LEFT INTO WANDERES STREET, PROCEED AND TURN LEFT INTO PARK CITY MAIN TAXI RANK DROP OFF LOAD

AND BACK SAME ROUTE.

7.1.1.3. CARLETONVILLE MAIN TAXI RANK (Origin), Deelkraal Mine Taxi Rank (Deelkraal) (Destination) -GPWRDMCUTA0319(10000M10000700049935)FROM CARLETONVILLE MAIN TAXI RANK, TURN LEFT INTO ONYX DRIVE. PROCEED AND TURN RIGHT INTO N12/ R29, TURN LEFT INTO WELVERDIEND / EANDSRAND DRIVE, PROCEED AND TURN RIGHT INTO DEELKRAAL DRIVE, PROCEED AND TURN LEFT INTO DEELKRAAL VILLAGE, DROP OFF AND PICK UP AND PROCEED INTO DEELKRAAL MINE MAIN TAXI RANK DROP PICKUP

AND BACK SAME ROUTE.

7.1.1.4. CARLETONVILLE MAIN TAXI RANK (Origin), Tshwane Main Taxi Rank (Bloed Street) (Destination) -GPWRDMCUTA0345(10000M1001EV10049938)FROM CARLETONVILLE MAIN TAXI RANK, TURN RIGHT INTO ONYX DRIVE, TURN LEFT INTO ANNAN ROAD, TURN LEFT INTO STATION STREET, TURN LEFT INTO TARLTON, PROCEED INTO R500 PASS TRAFFIC DEPARTMENT, PASS DE PAN SETTLEMENT, TURN RIGHT INTO N14, TURN RIGHT AT THE T-JUNCTION INTO HEKPOORT/KRUGERSDORP ROAD, TURN LEFT TO REJOIN N14, TURN LEFT AT 4 WAY- STOP AT MULDERSDRIFT GARAGE, DROP OFF ONLY PROCEED AND TURN LEFT INTO CENTURION MAIN TAXI RANK, DROP OFF ONLY, PROCEED INTO R28 AND ENTER BOSMAN STREET TURN RIGHT INTO SOUTHPANSBERG STREET AND ENTER BLOED STREET MAIN TAXI RANK DROP OFF,

RETURN: TURN LEFT INTO SCHUBBAT STREET, PROCEED TO R28, PROCEED AND RETURN BACK THE SAME ROUTE

7.1.1.5. CARLETONVILLE MAIN TAXI RANK (Origin), Blyvoor Mine Taxi Rank (Blyvoor Rank) (Destination) -GPWRDMCUTA0305(10000M10000C00049937)FROM CARLETONVILLE MAIN TAXI RANK, TURN LEFT, INTO ONYX DRIVE, PROCEED, TURN LEFT INTO DOLOMITE DRIVE, PROCEED AND TURN RIGHT INTO N12 / R 29, TURN LEFT INTO BLYVOOR DRIVE, TURN LEFT INTO BLYVOOR VILLAGE MAIN TAXI RANK, DROP OFF AND PICKUP, PROCEED TO NEW VILLAGE SETTLEMENT, TURN RIGHT INTO VALHALLA STREET DROP OFF AND PICK UP, PROCEED INTO 40TH AVE, PROCEED AND CURVE INTO 35TH AVENUE, PROCEED INTO NO. 2 AND NO. 3 MINE TAXI RANK DROP OFF PICKUP

AND BACK SAME ROUTE.

7.1.1.6. CARLETONVILLE MAIN TAXI RANK (Origin), Leratong Hospital Main Taxi Rank (Destination) -GPWRDMCUTA0315(10000M1000CO10049941)FROM CARLETONVILLE MAIN TAXI RANK, TURN RIGHT INTO ONYX DRIVE. PROCEED INTO AGATE STREET. TURN RIGHT INTO AGNEW ROAD, TURN LEFT INTO N12 TO JOHANNESBURG, TURN LEFT INTO R28, PROCEED PASS RANDFONTEIN INTO MAIN REEF ROAD TO KRUGERSDORP, TURN LEFT INTO MONUMENT ROAD, PROCEED INTO KRUGER STREET, TURN LEFT INTO LUIPAARD MAIN TAXI RANK DROP OFF ONLY AND PROCEED LEFT INTO PRETORIA STREET, PROCEED INTO KRUGERSDORP MAIN TAXI RANK, DROP OFF ONLY, PROCEED AND TURN RIGHT INTO R558, PROCEED INTO ADCOCK ROAD, PROCEED INTO LERATONG HOSPITAL MAIN TAXI RANK DROP AND LOAD,

BACK THE SAME ROUTE

7.1.1.7. CARLETONVILLE MAIN TAXI RANK (Origin), Baragwanath Hospital Main Taxi Rank (old Potchefstroom Road) (Destination) - GPWRDMCUTA0312(10000M10008210049939)FROM CARLETONVILLE MAIN TAXI RANK, TURN RIGHT INTO ONYX DRIVE, PROCEED INTO AGATE STREET, TURN RIGHT INTO AGNEW ROAD, TURN LEFT INTO N12 TO JOHANNESBURG, TURN LEFT INTO R68, TURN RIGHT INTO OLD POTCH RD (SOWETO), PROCEED PASS MOROKA POLICE STATION INTO BARAGWANATH HOSPITAL MAIN TAXI RANK, DROP OFF AND LOAD

AND BACK SAME ROUTE.

7.1.1.8. CARLETONVILLE MAIN TAXI RANK (Origin), WESTONARIA MAIN TAXI RANK (DAVIES STREET) (Destination) -GPWRDMCUTA0338(10000M1000VO10049942)FROM CARLETONVILLE MAIN TAXI RANK, TURN RIGHT INTO ONYX DRIVE, PROCEED INTO AGATE STREET. TURN RIGHT INTO AGNEW ROAD, TURN LEFT INTO N12, PROCEED AND TURN RIGHT INTO BLIGNAUT LAAN, PROCEED INTO VAN REEBECK STREET, TURN LEFT INTO DAVIE STREET, PROCEED AND ENTER THE WESTONARIA MAIN TAXI RANK,

RETURN THE SAME ROUTE

7.1.1.9. CARLETONVILLE MAIN TAXI RANK (Origin), COROBRICKOR MAIN TAXI RANK (Destination) -GPWRDMCUTA0328(10000M1001F000049944)FROM CARLETONVILLE MAIN TAXI RANK, TURN RIGHT INTO ONYX DRIVE, PROCEED INTO AGATE STREET. TURN RIGHT INTO AGNEW ROAD, TURN LEFT INTO N12, PROCEED TO CEMENTATION, DROP OFF ONLY, PROCEED AND TURN RIGHT INTO LEEUWPOORT DRIVE, PROCEED TO LEEUWPOORT SQUATERS CAMP, PROCEED TO LEEUWPOORT MAIN TAXI RANK, DROP-PICKUP, AND REJOIN LEEUWPOORT DR. TURN RIGHT INTO N12, TURN LEFT INTO COROBRICKOR MAIN TAXI RANK

AND BACK THE SAME ROUTE

7.1.1.1 CARLETONVILLE MAIN TAXI RANK (Origin), WELVERDIEND MAIN TAXI RANK (on 10th Avenue) (Destination) -GPWRDMCUTA0304(10000M10000100049945)FROM CARLETONVILLE MAIN TAXI RANK, TURN RIGHT INTO ONYX DRIVE, TURN LEFT INTO ANNAN ROAD, AND TURN LEFT INTO STATION STREET. PROCEED INTO OBERHOLZER MAIN TAXI RANK PICKUP ONLY, AND PROCEED PASS FRIENDLY SUPERMARKET, PROCEED INTO R501, PROCEED PASS WELVERDIEND POLICE STATION, OFFLOAD AND PICK UP, MAKE A U-TURN AT POLICE STATION AND REJOIN R501, TURN LEFT AND CROSS RAIL-LINE INTO 17TH AVENUE, TURN LEFT INTO 10TH AVENUE, TURN RIGHT INTO WELVERDIEND MAIN TAXI RANK AND

RETURN USING SAME ROUTE

7.1.1.1 CARLETONVILLE MAIN TAXI RANK (Origin), KHUTSONG EXTENSION 3 MAIN TAXI RANK (NXUMALO STREET) (Destination) - GPWRDMCUTA0331(10000M10000E00049948)FROM CARLTONVILLE MAIN TAXI RANK, LOAD, TURN RIGHT INTO ONYX DRIVE, TURN LEFT ANNAN ROAD,TURN LEFT INTO SOUTH STREET, TURN RIGHT INTO ADA STREET, PROCEED AND TURN LEFT INTO WELVERDIEND ROAD, TURN LEFT INTO KHUTSONG SOUTH MAIN TAXI RANK. DROP AND PICK UP, TURN RIGHT INTO SOMPANO STREET, PROCEED AND TURN LEFT INTO MOFOBE STREET, TURN LEFT INTO NXUMALO DRIVE, PROCEED AND TURN RIGHT INTO NZWANZWA DRIVE, TURN LEFT INTO NXUMALO DRIVE, PROCEED INTO KHUTSONG MAIN TAXI RANK ON NXUMALO STREET, DROP OFF AND LOAD,

RETURN THE SAME ROUTE

7.1.1.1 CARLETONVILLE MAIN TAXI RANK (Origin), EAST DRIEFONTEIN MINE TAXI RANK (Driefontein) (Destination) -GPWRDMCUTA0321(10000M10000P00049946)FROM CARLETONVILLE MAIN TAXI RANK,TURN RIGHT INTO ONYX DRIVE, PROCEED INTO AGATE STREET, TURN RIGHT INTO AGNEW ROAD, TURN LEFT INTO N12, PROCEED TO CEMENTATION, DROP OFF, PROCEED AND TURN RIGHT INTO LEEUWPOORT DRIVE, TURN RIGHT INTO EAST DRIEFONTEIN MINE TAXI RANK AND

BACK THE SAME ROUTE.

- 7.1.1.1 CARLETONVILLE MAIN TAXI RANK (Origin), Khutsong South Taxi Rank (Khutsong South) (Destination) -GPWRDMCUTA0303A(10000M10000800049949)FROM CARLTONVILLE MAIN TAXI RANK, LOAD, TURN RIGHT INTO ONYX DRIVE, TURN LEFT INTO ANNAN ROAD, PROCEED AND TURN LEFT INTO SOUTH STREET, TURN RIGHT INTO ADA STREET, PROCEED AND TURN RIGHT INTO OBERHOLZER MAIN TAXI RANK, LOAD AND PROCEED PASS TRAFFIC DEPARTMENT AND JOIN R500, TURN LEFT INTO WELVERDIEND ROAD AND PROCEED TO WATERSEDGE GARAGE, DROP OFF, PROCEED TO LIVING GOLD, DROP OFF AND LOAD, PROCEED AND TURN LEFT INTO KHUTSONG SOUTH MAIN TAXI RANK,DROP OFF AND LOAD ALTERNATE TO ROUTE GPWRDMCUTA0303
- 7.1.1.1 CARLETONVILLE MAIN TAXI RANK (Origin), WESTDRIEFONTEIN MINE TAXI RANK (Westdriefontein) (Destination) -GPWRDMCUTA0322(10000M10000Q00049947)FROM CARLETONVILLE MAIN TAXI RANK, TURN RIGHT INTO ONYX DRIVE, PROCEED INTO AGATE STREET, TURN RIGHT INTO AGNEW ROAD, TURN LEFT INTO N12, TURN RIGHT INTO PRIVATE ROAD, DROP OFF AT MARRIED COUTERS, PROCEED TO NO. 4 MINE TAXI RANK, DROP OFF AND PICK UP, RETURN THE SAME ROUTE
- 7.1.1.1 CARLETONVILLE MAIN TAXI RANK (Origin), MPONENG MINE TAXI RANK (Western Deep levels South) (Destination) -GPWRDMCUTA0324(10000M1001EZ00049950)FROM CARLTONVILLE MAIN TAXI RANK, TURN RIGHT INTO ONYX DRIVE, TURN RIGHT INTO ANNAN ROAD, PROCEED INTO R500, PROCEED TO WALMASERU SETTLEMENT, DROP OFF AND PICK UP, TURN RIGHT INTO PRIVATE ROAD AND PROCEED TO MPONENG MINE TAXI RANK AND

RETURN THE SAME ROUTE

7.1.1.1 KHUTSONG EXTENSION 3 MAIN TAXI RANK (NXUMALO STREET) (Origin), WELVERDIEND MAIN TAXI RANK (on 10th Avenue) (Destination) - GPWRDMCUTA0336(10000E10000100049953)FROM KHUTSONG MAIN TAXI RANK ON NXUMALO STREET, TURN LEFT INTO NZWANZWA DRIVE, PROCEED AND TURN RIGHT INTO SOMPANE DRIVE, PROCEED AND TURN RIGHT INTO WEVERDIEND ROAD, DROP OFF AND LOAD, PROCEED AND TURN LEFT INTO SEVENTEETH AVENUE, TURN RIGHT INTO TENTH AVENUE, PROCEED AND ENTER THE WELVERDIEND MAIN TAXI RANK ON 10TH AVENUE,

RETURN BACK THE SAME ROUTE

7.1.1.1 CARLETONVILLE MAIN TAXI RANK (Origin), DEPAN FARMS AND BRANDVLEI FARMS (Destination) -GPWRDMCUTA0329(10000M1001F100049951)FROM CARLTONVILLE MAIN TAXI RANK, TURN RIGHT ONXY DRIVE, TURN RIGHT INTO ANNAN ROAD, PROCEED INTO STATION STREET, TURN LEFT INTO VAN ZYL STREET, LOAD, TURN LEFT INTO ADA ROAD, PROCEED INTO R500, PROCEED TO DEPAN FARMS, DROP OFF AND LOAD, PROCEED PASS FOURWAY STOP, TURN RIGHT INTO KRUGERSDORP ROAD, PROCEED TO BRANDTVLEI, DROP OFF AND PICK UP AT BRANDTVLEI GARAGE, MAKE A U-TURN AND RETURN BACK THE SAME ROUTE

7.1.1.1 CARLETONVILLE MAIN TAXI RANK (Origin), NEW INDUSTRIAL (HAWLAGE STREET TAXI RANK) (Destination) -GPWRDMCUTA0333(10000M1001EX00049952)FROM CARLTONVILLE MAIN TAXI RANK,TURN RIGHT INTO ONYX DRIVE, PROCEED INTO ARGATE STREET, TURN RIGHT INTO AGNEW ROAD, PROCEED ACROSS RAILWAY LINE, TURN LEFT INTO HAWLAGE STREET, PROCEED AND ENTER INTO INDUSTRIA AREA HAWLAGE STREET TAXI RANK,

RETURN THE SAME ROUTE

7.1.1.1 KHUTSONG EXTENSION 3 MAIN TAXI RANK (NXUMALO STREET) (Origin), Carletonville Taxi Rank (EXT 7& 9) (Destination) - GPWRDMCUTA0335(10000E1001EW00049955)FROM KHUTSONG MAIN TAXI RANK ON NXUMALO STREET, TURN LEFT INTO NZWANZWA DRIVE, PROCEED AND TURN RIGHT INTO SOMPANE DRIVE, TURN LEFT INTO WELVERDIEND ROAD, PROCEED AND TURN RIGHT INTO R500, PROCEED AND TURN LEFT AFTER THE BRIDGE INTO STATION STREET, PROCEED AND TURN LEFT INTO PAUL KRUGER STREET, TURN RIGHT INTO ONYX DRIVE, TURN RIGHT INTO CORRONATION STREET, TURN LEFT INTO BLOUBERG STREET, DROP OFF, PICK UP ALL THE WAY ON RETURN DROP OFF AND PICK UP AT CHECKER'S STORE

AND RETURN ALONG THE SAME ROUTE

7.1.1.2 KHUTSONG EXTENSION 3 MAIN TAXI RANK (NXUMALO STREET) (Origin), Carletonville Taxi Rank (EXT 7& 9) (Destination) - GPWRDMCUTA0334(10000E1001EW00049954)FROM KHUTSONG MAIN TAXI RANK ON NXUMALO STREET, TURN LEFT INTO NZWANZWA DRIVE, PROCEED AND TURN RIGHT INTO SOMPANE DRIVE, TURN LEFT INTO WELVERDIEND ROAD, PROCEED AND TURN RIGHT INTO R500, PROCEED AND TURN LEFT AFTER THE BRIDGE INTO STATION STREET, PROCEED AND TURN LEFT INTO PAUL KRUGER STREET, TURN RIGHT INTO ONYX DRIVE, TURN RIGHT INTO CORRONATION STREET, TURN LEFT INTO BLOUBERG STREET, DROP OFF AND PICK UP ALL THE WAY

AND RETURN ALONG THE SAME ROUTE

7.1.1.2 CARLETONVILLE MAIN TAXI RANK (Origin), HARMONY GOLD MINE TAXI RANK (Destination) -GPWRDMCUTA0337(10000M1001EY00049956)FROM THE CARLETONVILLE MAIN TAXI RANK, TURN LEFT INTO ONYX DRIVE. PROCEED TO CHECKERS, DROP OFF AND LOAD, PROCEED AND TURN RIGHT INTO N12 / R29, PROCEED AND TURN LEFT INTO HARMONEY DRIVE, PROCEED INTO HARMONY MINE NO.1 TAXI RANK, DROP OFF AND PICK UP, RETURN TO HARMONY DRIVE AND PROCEED TO HARMONY MINE NO. 3 TAXI RANK DROP AND PICK UP,

RETURN THE SAME ROUTE

1) AOGPGP0110131 2) RJ MATSOSO 6805085554083 7	3) 1131 KHUTSONG SOUTH, KHUTSONG, CARLETONVILLE, 2499 CARLETONVILLE UNITED TAXI ASSOCIATION
4) not available New OL 6)	5) 1 x 14 (Seating) Gazette Number: WR30 (18 Apr 2012)
6)	

7.1.) Proposed List of Routes

7.1.1.) Minibus taxi-type service

7.1.1.1. CARLETONVILLE MAIN TAXI RANK (Origin), HARMONY GOLD MINE TAXI RANK (Destination) -GPWRDMCUTA0337(10000M1001EY00049956)FROM THE CARLETONVILLE MAIN TAXI RANK, TURN LEFT INTO ONYX DRIVE. PROCEED TO CHECKERS, DROP OFF AND LOAD, PROCEED AND TURN RIGHT INTO N12 / R29, PROCEED AND TURN LEFT INTO HARMONEY DRIVE, PROCEED INTO HARMONY MINE NO.1 TAXI RANK, DROP OFF AND PICK UP, RETURN TO HARMONY DRIVE AND PROCEED TO HARMONY MINE NO. 3 TAXI RANK DROP AND PICK UP,

RETURN THE SAME ROUTE

7.1.1.2. KHUTSONG EXTENSION 3 MAIN TAXI RANK (NXUMALO STREET) (Origin), Carletonville Taxi Rank (EXT 7& 9) (Destination) - GPWRDMCUTA0334(10000E1001EW00049954)FROM KHUTSONG MAIN TAXI RANK ON NXUMALO STREET, TURN LEFT INTO NZWANZWA DRIVE, PROCEED AND TURN RIGHT INTO SOMPANE DRIVE, TURN LEFT INTO WELVERDIEND ROAD, PROCEED AND TURN RIGHT INTO R500, PROCEED AND TURN LEFT AFTER THE BRIDGE INTO STATION STREET, PROCEED AND TURN LEFT INTO PAUL KRUGER STREET, TURN RIGHT INTO ONYX DRIVE, TURN RIGHT INTO CORRONATION STREET, TURN LEFT INTO BLOUBERG STREET, DROP OFF AND PICK UP ALL THE WAY

AND RETURN ALONG THE SAME ROUTE

7.1.1.3. KHUTSONG EXTENSION 3 MAIN TAXI RANK (NXUMALO STREET) (Origin), Carletonville Taxi Rank (EXT 7& 9) (Destination) - GPWRDMCUTA0335(10000E1001EW00049955)FROM KHUTSONG MAIN TAXI RANK ON NXUMALO STREET, TURN LEFT INTO NZWANZWA DRIVE, PROCEED AND TURN RIGHT INTO SOMPANE DRIVE, TURN LEFT INTO WELVERDIEND ROAD, PROCEED AND TURN RIGHT INTO R500, PROCEED AND TURN LEFT AFTER THE BRIDGE INTO STATION STREET, PROCEED AND TURN LEFT INTO PAUL KRUGER STREET, TURN RIGHT INTO ONYX DRIVE, TURN RIGHT INTO CORRONATION STREET, TURN LEFT INTO BLOUBERG STREET, DROP OFF, PICK UP ALL THE WAY

ON RETURN DROP OFF AND PICK UP AT CHECKER'S STORE

AND RETURN ALONG THE SAME ROUTE

7.1.1.4. CARLETONVILLE MAIN TAXI RANK (Origin), NEW INDUSTRIAL (HAWLAGE STREET TAXI RANK) (Destination) -GPWRDMCUTA0333(10000M1001EX00049952)FROM CARLTONVILLE MAIN TAXI RANK,TURN RIGHT INTO ONYX DRIVE, PROCEED INTO ARGATE STREET, TURN RIGHT INTO AGNEW ROAD, PROCEED ACROSS RAILWAY LINE, TURN LEFT INTO HAWLAGE STREET, PROCEED AND ENTER INTO INDUSTRIA AREA HAWLAGE STREET TAXI RANK,

RETURN THE SAME ROUTE

7.1.1.5. KHUTSONG EXTENSION 3 MAIN TAXI RANK (NXUMALO STREET) (Origin), WELVERDIEND MAIN TAXI RANK (on 10th Avenue) (Destination) - GPWRDMCUTA0336(10000E10000100049953)FROM KHUTSONG MAIN TAXI RANK ON NXUMALO STREET, TURN LEFT INTO NZWANZWA DRIVE, PROCEED AND TURN RIGHT INTO SOMPANE DRIVE, PROCEED AND TURN RIGHT INTO WEVERDIEND ROAD, DROP OFF AND LOAD, PROCEED AND TURN LEFT INTO SEVENTEETH AVENUE, TURN RIGHT INTO TENTH AVENUE, PROCEED AND ENTER THE WELVERDIEND MAIN TAXI RANK ON 10TH AVENUE,

RETURN BACK THE SAME ROUTE

7.1.1.6. CARLETONVILLE MAIN TAXI RANK (Origin), MPONENG MINE TAXI RANK (Western Deep levels South) (Destination) -GPWRDMCUTA0324(10000M1001EZ00049950)FROM CARLTONVILLE MAIN TAXI RANK, TURN RIGHT INTO ONYX DRIVE, TURN RIGHT INTO ANNAN ROAD, PROCEED INTO R500, PROCEED TO WALMASERU SETTLEMENT, DROP OFF AND PICK UP, TURN RIGHT INTO PRIVATE ROAD AND PROCEED TO MPONENG MINE TAXI RANK AND

RETURN THE SAME ROUTE

- 7.1.1.7. CARLETONVILLE MAIN TAXI RANK (Origin), DEPAN FARMS AND BRANDVLEI FARMS (Destination) -GPWRDMCUTA0329(10000M1001F100049951)FROM CARLTONVILLE MAIN TAXI RANK, TURN RIGHT ONXY DRIVE, TURN RIGHT INTO ANNAN ROAD, PROCEED INTO STATION STREET, TURN LEFT INTO VAN ZYL STREET, LOAD, TURN LEFT INTO ADA ROAD, PROCEED INTO R500, PROCEED TO DEPAN FARMS, DROP OFF AND LOAD, PROCEED PASS FOURWAY STOP, TURN RIGHT INTO KRUGERSDORP ROAD, PROCEED TO BRANDTVLEI, DROP OFF AND PICK UP AT BRANDTVLEI GARAGE, MAKE A U-TURN AND RETURN BACK THE SAME ROUTE
- 7.1.1.8. CARLETONVILLE MAIN TAXI RANK (Origin), KHUTSONG EXTENSION 3 MAIN TAXI RANK (NXUMALO STREET) (Destination) - GPWRDMCUTA0331(10000M10000E00049948)FROM CARLTONVILLE MAIN TAXI RANK, LOAD, TURN RIGHT INTO ONYX DRIVE, TURN LEFT ANNAN ROAD,TURN LEFT INTO SOUTH STREET, TURN RIGHT INTO ADA STREET, PROCEED AND TURN LEFT INTO WELVERDIEND ROAD, TURN LEFT INTO KHUTSONG SOUTH MAIN TAXI RANK. DROP AND PICK UP, TURN RIGHT INTO SOMPANO STREET, PROCEED AND TURN LEFT INTO MOFOBE STREET, TURN LEFT INTO NXUMALO DRIVE, PROCEED AND TURN RIGHT INTO NZWANZWA DRIVE, TURN LEFT INTO NXUMALO DRIVE, PROCEED INTO KHUTSONG MAIN TAXI RANK ON NXUMALO STREET, DROP OFF AND LOAD,

RETURN THE SAME ROUTE

7.1.1.9. CARLETONVILLE MAIN TAXI RANK (Origin), Khutsong South Taxi Rank (Khutsong South) (Destination) -GPWRDMCUTA0303A(10000M10000800049949)FROM CARLTONVILLE MAIN TAXI RANK, LOAD, TURN RIGHT INTO ONYX DRIVE, TURN LEFT INTO ANNAN ROAD, PROCEED AND TURN LEFT INTO SOUTH STREET, TURN RIGHT INTO ADA STREET, PROCEED AND TURN RIGHT INTO OBERHOLZER MAIN TAXI RANK, LOAD AND PROCEED PASS TRAFFIC DEPARTMENT AND JOIN R500, TURN LEFT INTO WELVERDIEND ROAD AND PROCEED TO WATERSEDGE GARAGE, DROP OFF, PROCEED TO LIVING GOLD, DROP OFF AND LOAD, PROCEED AND TURN LEFT INTO KHUTSONG SOUTH MAIN TAXI RANK, DROP OFF AND LOAD ALTERNATE TO ROUTE GPWRDMCUTA0303

7.1.1.1 CARLETONVILLE MAIN TAXI RANK (Origin), EAST DRIEFONTEIN MINE TAXI RANK (Driefontein) (Destination) -GPWRDMCUTA0321(10000M10000P00049946)FROM CARLETONVILLE MAIN TAXI RANK, TURN RIGHT INTO ONYX DRIVE, PROCEED INTO AGATE STREET, TURN RIGHT INTO AGNEW ROAD, TURN LEFT INTO N12, PROCEED TO CEMENTATION, DROP OFF, PROCEED AND TURN RIGHT INTO LEEUWPOORT DRIVE, TURN RIGHT INTO EAST DRIEFONTEIN MINE TAXI RANK AND

BACK THE SAME ROUTE.

- 7.1.1.1 CARLETONVILLE MAIN TAXI RANK (Origin), WESTDRIEFONTEIN MINE TAXI RANK (Westdriefontein) (Destination) -GPWRDMCUTA0322(10000M10000Q00049947)FROM CARLETONVILLE MAIN TAXI RANK, TURN RIGHT INTO ONYX DRIVE, PROCEED INTO AGATE STREET, TURN RIGHT INTO AGNEW ROAD, TURN LEFT INTO N12, TURN RIGHT INTO PRIVATE ROAD, DROP OFF AT MARRIED COUTERS, PROCEED TO NO. 4 MINE TAXI RANK, DROP OFF AND PICK UP, RETURN THE SAME ROUTE
- 7.1.1.1 CARLETONVILLE MAIN TAXI RANK (Origin), WELVERDIEND MAIN TAXI RANK (on 10th Avenue) (Destination) -GPWRDMCUTA0304(10000M10000100049945)FROM CARLETONVILLE MAIN TAXI RANK, TURN RIGHT INTO ONYX DRIVE, TURN LEFT INTO ANNAN ROAD, AND TURN LEFT INTO STATION STREET. PROCEED INTO OBERHOLZER MAIN TAXI RANK PICKUP ONLY, AND PROCEED PASS FRIENDLY SUPERMARKET, PROCEED INTO R501, PROCEED PASS WELVERDIEND POLICE STATION, OFFLOAD AND PICK UP, MAKE A U-TURN AT POLICE STATION AND REJOIN R501, TURN LEFT AND CROSS RAIL-LINE INTO 17TH AVENUE, TURN LEFT INTO 10TH AVENUE, TURN RIGHT INTO WELVERDIEND MAIN TAXI RANK AND

RETURN USING SAME ROUTE

7.1.1.1 CARLETONVILLE MAIN TAXI RANK (Origin), COROBRICKOR MAIN TAXI RANK (Destination) -GPWRDMCUTA0328(10000M1001F000049944)FROM CARLETONVILLE MAIN TAXI RANK, TURN RIGHT INTO ONYX DRIVE, PROCEED INTO AGATE STREET. TURN RIGHT INTO AGNEW ROAD, TURN LEFT INTO N12, PROCEED TO CEMENTATION, DROP OFF ONLY, PROCEED AND TURN RIGHT INTO LEEUWPOORT DRIVE, PROCEED TO LEEUWPOORT SQUATERS CAMP, PROCEED TO LEEUWPOORT MAIN TAXI RANK, DROP-PICKUP, AND REJOIN LEEUWPOORT DR. TURN RIGHT INTO N12, TURN LEFT INTO COROBRICKOR MAIN TAXI RANK

AND BACK THE SAME ROUTE

7.1.1.1 CARLETONVILLE MAIN TAXI RANK (Origin), Leratong Hospital Main Taxi Rank (Destination) -GPWRDMCUTA0315(10000M1000CO10049941)FROM CARLETONVILLE MAIN TAXI RANK, TURN RIGHT INTO ONYX DRIVE. PROCEED INTO AGATE STREET. TURN RIGHT INTO AGNEW ROAD, TURN LEFT INTO N12 TO JOHANNESBURG, TURN LEFT INTO R28, PROCEED PASS RANDFONTEIN INTO MAIN REEF ROAD TO KRUGERSDORP, TURN LEFT INTO MONUMENT ROAD, PROCEED INTO KRUGER STREET, TURN LEFT INTO LUIPAARD MAIN TAXI RANK DROP OFF ONLY AND PROCEED LEFT INTO PRETORIA STREET, PROCEED INTO KRUGERSDORP MAIN TAXI RANK, DROP OFF ONLY, PROCEED AND TURN RIGHT INTO R558, PROCEED INTO ADCOCK ROAD, PROCEED INTO LERATONG HOSPITAL MAIN TAXI RANK DROP AND LOAD,

BACK THE SAME ROUTE

7.1.1.1 CARLETONVILLE MAIN TAXI RANK (Origin), WESTONARIA MAIN TAXI RANK (DAVIES STREET) (Destination) -GPWRDMCUTA0338(10000M1000VO10049942)FROM CARLETONVILLE MAIN TAXI RANK, TURN RIGHT INTO ONYX DRIVE, PROCEED INTO AGATE STREET. TURN RIGHT INTO AGNEW ROAD, TURN LEFT INTO N12, PROCEED AND TURN RIGHT INTO BLIGNAUT LAAN, PROCEED INTO VAN REEBECK STREET, TURN LEFT INTO DAVIE STREET, PROCEED AND ENTER THE WESTONARIA MAIN TAXI RANK,

RETURN THE SAME ROUTE

7.1.1.1 CARLETONVILLE MAIN TAXI RANK (Origin), Baragwanath Hospital Main Taxi Rank (old Potchefstroom Road) (Destination) - GPWRDMCUTA0312(10000M10008210049939)FROM CARLETONVILLE MAIN TAXI RANK, TURN RIGHT INTO ONYX DRIVE, PROCEED INTO AGATE STREET, TURN RIGHT INTO AGNEW ROAD, TURN LEFT INTO N12 TO JOHANNESBURG, TURN LEFT INTO R68, TURN RIGHT INTO OLD POTCH RD (SOWETO), PROCEED PASS MOROKA POLICE STATION INTO BARAGWANATH HOSPITAL MAIN TAXI RANK, DROP OFF AND LOAD

AND BACK SAME ROUTE.

7.1.1.1 CARLETONVILLE MAIN TAXI RANK (Origin), Blyvoor Mine Taxi Rank (Blyvoor Rank) (Destination) -GPWRDMCUTA0305(10000M10000C00049937)FROM CARLETONVILLE MAIN TAXI RANK, TURN LEFT, INTO ONYX DRIVE, PROCEED, TURN LEFT INTO DOLOMITE DRIVE, PROCEED AND TURN RIGHT INTO N12 / R 29, TURN LEFT INTO BLYVOOR DRIVE, TURN LEFT INTO BLYVOOR VILLAGE MAIN TAXI RANK, DROP OFF AND PICKUP, PROCEED TO NEW VILLAGE SETTLEMENT, TURN RIGHT INTO VALHALLA STREET DROP OFF AND PICK UP, PROCEED INTO 40TH AVE, PROCEED AND CURVE INTO 35TH AVENUE, PROCEED INTO NO. 2 AND NO. 3 MINE TAXI RANK DROP OFF PICKUP

AND BACK SAME ROUTE.

7.1.1.1 CARLETONVILLE MAIN TAXI RANK (Origin), Tshwane Main Taxi Rank (Bloed Street) (Destination) -GPWRDMCUTA0345(10000M1001EV10049938)FROM CARLETONVILLE MAIN TAXI RANK, TURN RIGHT INTO ONYX DRIVE, TURN LEFT INTO ANNAN ROAD, TURN LEFT INTO STATION STREET, TURN LEFT INTO TARLTON, PROCEED INTO R500 PASS TRAFFIC DEPARTMENT, PASS DE PAN SETTLEMENT, TURN RIGHT INTO N14, TURN RIGHT AT THE T-JUNCTION INTO HEKPOORT/KRUGERSDORP ROAD, TURN LEFT TO REJOIN N14, TURN LEFT AT 4 WAY- STOP AT MULDERSDRIFT GARAGE, DROP OFF ONLY PROCEED AND TURN LEFT INTO CENTURION MAIN TAXI RANK, DROP OFF ONLY, PROCEED INTO R28 AND ENTER BOSMAN STREET TURN RIGHT INTO SOUTHPANSBERG STREET AND ENTER BLOED STREET MAIN TAXI RANK DROP OFF,

RETURN: TURN LEFT INTO SCHUBBAT STREET, PROCEED TO R28, PROCEED AND RETURN BACK THE SAME ROUTE

7.1.1.1 CARLETONVILLE MAIN TAXI RANK (Origin), Deelkraal Mine Taxi Rank (Deelkraal) (Destination) -GPWRDMCUTA0319(10000M10000700049935)FROM CARLETONVILLE MAIN TAXI RANK, TURN LEFT INTO ONYX DRIVE. PROCEED AND TURN RIGHT INTO N12/ R29, TURN LEFT INTO WELVERDIEND / EANDSRAND DRIVE, PROCEED AND TURN RIGHT INTO DEELKRAAL DRIVE, PROCEED AND TURN LEFT INTO DEELKRAAL VILLAGE, DROP OFF AND PICK UP AND PROCEED INTO DEELKRAAL MINE MAIN TAXI RANK DROP PICKUP

AND BACK SAME ROUTE.

7.1.1.2 CARLETONVILLE MAIN TAXI RANK (Origin), KHUTSONG EXTENSION 3 MAIN TAXI RANK (NXUMALO STREET) (Destination) - GPWRDMCUTA0303(10000M10000E00049932)FROM CARLETONVILLE MAIN TAXI RANK)TURN RIGHT INTO ONYX DRIVE, PROCEED INTO AGATE STR, TURN RIGHT INTO AGNEW ROAD, TURN LEFT INTO N12 TO JOHANNESBURG, TURN RIGHT INTO R558, TURN LEFT AND PROCEED ACROSS RAILWAY LINE INTO LENASIA DRIVE, ENTER LENASIA MAIN TAXI RANK DROP OFF AND PROCEED INTO NERVANE DRIVE, TURN RIGHT INTO N12, TURN LEFT INTO SOUTH GATE SHOPPING MALL MAIN TAXI RANK, DROP OFF ONLY, RETURN TO N12, PROCEED AND TURN LEFT INTO RISSIK STREET, PROCEED AND TURN RIGHT INTO DE VILLIERS STR.. PROCEED AND TURN LEFT INTO WANDERES STREET, PROCEED AND TURN LEFT INTO PARK CITY MAIN TAXI RANK DROP OFF LOAD

AND BACK SAME ROUTE.

7.1.1.2 CARLETONVILLE MAIN TAXI RANK (Origin), JOHANNESBURG PARK CITY MAIN TAXI RANK (Destination) -GPWRDM(CUTA)0313(10000M1001S010119737)FROM CARLETONVILLE MAIN TAXI RANK)TURN RIGHT INTO ONYX DRIVE, PROCEED INTO AGATE STR, TURN RIGHT INTO AGNEW ROAD, TURN LEFT INTO N12 TO JOHANNESBURG, TURN RIGHT INTO R558, TURN LEFT AND PROCEED ACROSS RAILWAY LINE INTO LENASIA DRIVE, ENTER LENASIA MAIN TAXI RANK DROP OFF AND PROCEED INTO NERVANE DRIVE, TURN RIGHT INTO N12, TURN LEFT INTO SOUTH GATE SHOPPING MALL MAIN TAXI RANK, DROP OFF ONLY, RETURN TO N12, PROCEED AND TURN LEFT INTO RISSIK STREET, PROCEED AND TURN RIGHT INTO DE VILLIERS STR.. PROCEED AND TURN LEFT INTO WANDERES STREET, PROCEED AND TURN LEFT INTO PARK CITY MAIN TAXI RANK DROP OFF LOAD

AND BACK SAME ROUTE.

1) AOGPGP0110131 2) RJ MATSOSO 6805085554083	3) 1131 KHUTSONG SOUTH, KHUTSONG,
8	CARLETONVILLE, 2499 CARLETONVILLE UNITED
4) not available New OL 6)	TAXI ASSOCIATION 5) 1 x 14 (Seating) Gazette Number: WR30 (18 Apr 2012)

- 7.1.) Proposed List of Routes
- 7.1.1.) Minibus taxi-type service
- 7.1.1.1. CARLETONVILLE MAIN TAXI RANK (Origin), JOHANNESBURG PARK CITY MAIN TAXI RANK (Destination) -GPWRDM(CUTA)0313(10000M1001S010119737)FROM CARLETONVILLE MAIN TAXI RANK)TURN RIGHT INTO ONYX DRIVE, PROCEED INTO AGATE STR, TURN RIGHT INTO AGNEW ROAD, TURN LEFT INTO N12 TO JOHANNESBURG, TURN RIGHT INTO R558, TURN LEFT AND PROCEED ACROSS RAILWAY LINE INTO LENASIA DRIVE, ENTER LENASIA MAIN TAXI RANK DROP OFF AND PROCEED INTO NERVANE DRIVE, TURN RIGHT INTO N12, TURN LEFT INTO SOUTH GATE SHOPPING MALL MAIN TAXI RANK, DROP OFF ONLY, RETURN TO N12, PROCEED AND TURN LEFT INTO RISSIK STREET, PROCEED AND TURN RIGHT INTO DE VILLIERS STR.. PROCEED AND TURN LEFT INTO WANDERES STREET, PROCEED AND TURN LEFT INTO PARK CITY MAIN TAXI

RANK DROP OFF LOAD

AND BACK SAME ROUTE.

7.1.1.2. CARLETONVILLE MAIN TAXI RANK (Origin), KHUTSONG EXTENSION 3 MAIN TAXI RANK (NXUMALO STREET) (Destination) - GPWRDMCUTA0303(10000M10000E00049932)FROM CARLETONVILLE MAIN TAXI RANK)TURN RIGHT INTO ONYX DRIVE, PROCEED INTO AGATE STR, TURN RIGHT INTO AGNEW ROAD, TURN LEFT INTO N12 TO JOHANNESBURG, TURN RIGHT INTO R558, TURN LEFT AND PROCEED ACROSS RAILWAY LINE INTO LENASIA DRIVE, ENTER LENASIA MAIN TAXI RANK DROP OFF AND PROCEED INTO NERVANE DRIVE, TURN RIGHT INTO N12, TURN LEFT INTO SOUTH GATE SHOPPING MALL MAIN TAXI RANK, DROP OFF ONLY, RETURN TO N12, PROCEED AND TURN LEFT INTO RISSIK STREET, PROCEED AND TURN RIGHT INTO DE VILLIERS STR... PROCEED AND TURN LEFT INTO WANDERES STREET, PROCEED AND TURN LEFT INTO PARK CITY MAIN TAXI RANK DROP OFF LOAD

AND BACK SAME ROUTE.

7.1.1.3. CARLETONVILLE MAIN TAXI RANK (Origin), Deelkraal Mine Taxi Rank (Deelkraal) (Destination) -GPWRDMCUTA0319(10000M10000700049935)FROM CARLETONVILLE MAIN TAXI RANK. TURN LEFT INTO ONYX DRIVE. PROCEED AND TURN RIGHT INTO N12/ R29, TURN LEFT INTO WELVERDIEND / EANDSRAND DRIVE, PROCEED AND TURN RIGHT INTO DEELKRAAL DRIVE, PROCEED AND TURN LEFT INTO DEELKRAAL VILLAGE, DROP OFF AND PICK UP AND PROCEED INTO DEELKRAAL MINE MAIN TAXI RANK DROP PICKUP

AND BACK SAME ROUTE.

7.1.1.4. CARLETONVILLE MAIN TAXI RANK (Origin), Tshwane Main Taxi Rank (Bloed Street) (Destination) -GPWRDMCUTA0345(10000M1001EV10049938)FROM CARLETONVILLE MAIN TAXI RANK, TURN RIGHT INTO ONYX DRIVE, TURN LEFT INTO ANNAN ROAD, TURN LEFT INTO STATION STREET, TURN LEFT INTO TARLTON, PROCEED INTO R500 PASS TRAFFIC DEPARTMENT, PASS DE PAN SETTLEMENT, TURN RIGHT INTO N14, TURN RIGHT AT THE T-JUNCTION INTO HEKPOORT/KRUGERSDORP ROAD, TURN LEFT TO REJOIN N14, TURN LEFT AT 4 WAY- STOP AT MULDERSDRIFT GARAGE, DROP OFF ONLY PROCEED AND TURN LEFT INTO CENTURION MAIN TAXI RANK, DROP OFF ONLY, PROCEED INTO R28 AND ENTER BOSMAN STREET TURN RIGHT INTO SOUTHPANSBERG STREET AND ENTER BLOED STREET MAIN TAXI RANK DROP OFF.

RETURN: TURN LEFT INTO SCHUBBAT STREET, PROCEED TO R28, PROCEED AND RETURN BACK THE SAME ROUTE

7.1.1.5. CARLETONVILLE MAIN TAXI RANK (Origin), Blyvoor Mine Taxi Rank (Blyvoor Rank) (Destination) -GPWRDMCUTA0305(10000M10000C00049937)FROM CARLETONVILLE MAIN TAXI RANK, TURN LEFT, INTO ONYX DRIVE, PROCEED, TURN LEFT INTO DOLOMITE DRIVE, PROCEED AND TURN RIGHT INTO N12 / R 29, TURN LEFT INTO BLYVOOR DRIVE, TURN LEFT INTO BLYVOOR VILLAGE MAIN TAXI RANK, DROP OFF AND PICKUP, PROCEED TO NEW VILLAGE SETTLEMENT, TURN RIGHT INTO VALHALLA STREET DROP OFF AND PICK UP, PROCEED INTO 40TH AVE, PROCEED AND CURVE INTO 35TH AVENUE, PROCEED INTO NO. 2 AND NO. 3 MINE TAXI RANK DROP OFF PICKUP

AND BACK SAME ROUTE.

7.1.1.6. CARLETONVILLE MAIN TAXI RANK (Origin), Baragwanath Hospital Main Taxi Rank (old Potchefstroom Road) (Destination) - GPWRDMCUTA0312(10000M10008210049939)FROM CARLETONVILLE MAIN TAXI RANK, TURN RIGHT INTO ONYX DRIVE, PROCEED INTO AGATE STREET, TURN RIGHT INTO AGNEW ROAD, TURN LEFT INTO N12 TO JOHANNESBURG, TURN LEFT INTO R68, TURN RIGHT INTO OLD POTCH RD (SOWETO), PROCEED PASS MOROKA POLICE STATION INTO BARAGWANATH HOSPITAL MAIN TAXI RANK, DROP OFF AND LOAD

AND BACK SAME ROUTE.

7.1.1.7. CARLETONVILLE MAIN TAXI RANK (Origin), Leratong Hospital Main Taxi Rank (Destination) -GPWRDMCUTA0315(10000M1000CO10049941)FROM CARLETONVILLE MAIN TAXI RANK, TURN RIGHT INTO ONYX DRIVE. PROCEED INTO AGATE STREET. TURN RIGHT INTO AGNEW ROAD, TURN LEFT INTO N12 TO JOHANNESBURG, TURN LEFT INTO R28, PROCEED PASS RANDFONTEIN INTO MAIN REEF ROAD TO KRUGERSDORP, TURN LEFT INTO MONUMENT ROAD, PROCEED INTO KRUGER STREET, TURN LEFT INTO LUIPAARD MAIN TAXI RANK DROP OFF ONLY AND PROCEED LEFT INTO PRETORIA STREET, PROCEED INTO KRUGERSDORP MAIN TAXI RANK, DROP OFF ONLY, PROCEED AND TURN RIGHT INTO R558, PROCEED INTO ADCOCK ROAD, PROCEED INTO LERATONG HOSPITAL MAIN TAXI RANK DROP AND LOAD,

BACK THE SAME ROUTE

7.1.1.8. CARLETONVILLE MAIN TAXI RANK (Origin), WESTONARIA MAIN TAXI RANK (DAVIES STREET) (Destination) -GPWRDMCUTA0338(10000M1000VO10049942)FROM CARLETONVILLE MAIN TAXI RANK, TURN RIGHT INTO

ONYX DRIVE, PROCEED INTO AGATE STREET. TURN RIGHT INTO AGNEW ROAD, TURN LEFT INTO N12, PROCEED AND TURN RIGHT INTO BLIGNAUT LAAN, PROCEED INTO VAN REEBECK STREET, TURN LEFT INTO DAVIE STREET, PROCEED AND ENTER THE WESTONARIA MAIN TAXI RANK,

RETURN THE SAME ROUTE

7.1.1.9. CARLETONVILLE MAIN TAXI RANK (Origin), COROBRICKOR MAIN TAXI RANK (Destination) -GPWRDMCUTA0328(10000M1001F000049944)FROM CARLETONVILLE MAIN TAXI RANK, TURN RIGHT INTO ONYX DRIVE, PROCEED INTO AGATE STREET. TURN RIGHT INTO AGNEW ROAD, TURN LEFT INTO N12, PROCEED TO CEMENTATION, DROP OFF ONLY, PROCEED AND TURN RIGHT INTO LEEUWPOORT DRIVE, PROCEED TO LEEUWPOORT SQUATERS CAMP, PROCEED TO LEEUWPOORT MAIN TAXI RANK, DROP-PICKUP, AND REJOIN LEEUWPOORT DR. TURN RIGHT INTO N12, TURN LEFT INTO COROBRICKOR MAIN TAXI RANK

AND BACK THE SAME ROUTE

7.1.1.1 CARLETONVILLE MAIN TAXI RANK (Origin), WELVERDIEND MAIN TAXI RANK (on 10th Avenue) (Destination) -GPWRDMCUTA0304(10000M10000100049945)FROM CARLETONVILLE MAIN TAXI RANK, TURN RIGHT INTO ONYX DRIVE, TURN LEFT INTO ANNAN ROAD, AND TURN LEFT INTO STATION STREET. PROCEED INTO OBERHOLZER MAIN TAXI RANK PICKUP ONLY, AND PROCEED PASS FRIENDLY SUPERMARKET, PROCEED INTO R501, PROCEED PASS WELVERDIEND POLICE STATION, OFFLOAD AND PICK UP, MAKE A U-TURN AT POLICE STATION AND REJOIN R501, TURN LEFT AND CROSS RAIL-LINE INTO 17TH AVENUE, TURN LEFT INTO 10TH AVENUE, TURN RIGHT INTO WELVERDIEND MAIN TAXI RANK AND

RETURN USING SAME ROUTE

- 7.1.1.1 CARLETONVILLE MAIN TAXI RANK (Origin), WESTDRIEFONTEIN MINE TAXI RANK (Westdriefontein) (Destination) -GPWRDMCUTA0322(10000M10000Q00049947)FROM CARLETONVILLE MAIN TAXI RANK, TURN RIGHT INTO ONYX DRIVE, PROCEED INTO AGATE STREET, TURN RIGHT INTO AGNEW ROAD, TURN LEFT INTO N12, TURN RIGHT INTO PRIVATE ROAD, DROP OFF AT MARRIED COUTERS, PROCEED TO NO. 4 MINE TAXI RANK, DROP OFF AND PICK UP, RETURN THE SAME ROUTE
- 7.1.1.1 CARLETONVILLE MAIN TAXI RANK (Origin), KHUTSONG EXTENSION 3 MAIN TAXI RANK (NXUMALO STREET) (Destination) - GPWRDMCUTA0331(10000M10000E00049948)FROM CARLTONVILLE MAIN TAXI RANK, LOAD, TURN RIGHT INTO ONYX DRIVE, TURN LEFT ANNAN ROAD, TURN LEFT INTO SOUTH STREET, TURN RIGHT INTO ADA STREET, PROCEED AND TURN LEFT INTO WELVERDIEND ROAD, TURN LEFT INTO KHUTSONG SOUTH MAIN TAXI RANK. DROP AND PICK UP, TURN RIGHT INTO SOMPANO STREET, PROCEED AND TURN LEFT INTO MOFOBE STREET, TURN LEFT INTO NXUMALO DRIVE, PROCEED AND TURN RIGHT INTO NZWANZWA DRIVE, TURN LEFT INTO NXUMALO DRIVE, PROCEED INTO KHUTSONG MAIN TAXI RANK ON NXUMALO STREET, DROP OFF AND LOAD,

RETURN THE SAME ROUTE

7.1.1.1 CARLETONVILLE MAIN TAXI RANK (Origin), EAST DRIEFONTEIN MINE TAXI RANK (Driefontein) (Destination) -GPWRDMCUTA0321(10000M10000P00049946)FROM CARLETONVILLE MAIN TAXI RANK, TURN RIGHT INTO ONYX DRIVE, PROCEED INTO AGATE STREET, TURN RIGHT INTO AGNEW ROAD, TURN LEFT INTO N12, PROCEED TO CEMENTATION, DROP OFF, PROCEED AND TURN RIGHT INTO LEEUWPOORT DRIVE, TURN RIGHT INTO EAST DRIEFONTEIN MINE TAXI RANK AND

BACK THE SAME ROUTE.

- CARLETONVILLE MAIN TAXI RANK (Origin), Khutsong South Taxi Rank (Khutsong South) (Destination) -7.1.1.1 GPWRDMCUTA0303A(10000M10000800049949)FROM CARLTONVILLE MAIN TAXI RANK, LOAD, TURN RIGHT INTO ONYX DRIVE, TURN LEFT INTO ANNAN ROAD, PROCEED AND TURN LEFT INTO SOUTH STREET, TURN RIGHT INTO ADA STREET, PROCEED AND TURN RIGHT INTO OBERHOLZER MAIN TAXI RANK, LOAD AND PROCEED PASS TRAFFIC DEPARTMENT AND JOIN R500, TURN LEFT INTO WELVERDIEND ROAD AND PROCEED TO WATERSEDGE GARAGE, DROP OFF, PROCEED TO LIVING GOLD, DROP OFF AND LOAD, PROCEED AND TURN LEFT INTO KHUTSONG SOUTH MAIN TAXI RANK DROP OFF AND LOAD ALTERNATE TO ROUTE GPWRDMCUTA0303
- 7.1.1.1 CARLETONVILLE MAIN TAXI RANK (Origin), DEPAN FARMS AND BRANDVLEI FARMS (Destination) -GPWRDMCUTA0329(10000M1001F100049951)FROM CARLTONVILLE MAIN TAXI RANK, TURN RIGHT ONXY DRIVE, TURN RIGHT INTO ANNAN ROAD, PROCEED INTO STATION STREET, TURN LEFT INTO VAN ZYL STREET, LOAD, TURN LEFT INTO ADA ROAD, PROCEED INTO R500, PROCEED TO DEPAN FARMS, DROP OFF AND LOAD, PROCEED PASS FOURWAY STOP, TURN RIGHT INTO KRUGERSDORP ROAD, PROCEED TO BRANDTVLEI, DROP OFF AND PICK UP AT BRANDTVLEI GARAGE, MAKE A U-TURN AND RETURN BACK THE SAME ROUTE
- 7.1.1.1 CARLETONVILLE MAIN TAXI RANK (Origin), MPONENG MINE TAXI RANK (Western Deep levels South) (Destination) -152

GPWRDMCUTA0324(10000M1001EZ00049950)FROM CARLTONVILLE MAIN TAXI RANK, TURN RIGHT INTO ONYX DRIVE, TURN RIGHT INTO ANNAN ROAD, PROCEED INTO R500, PROCEED TO WALMASERU SETTLEMENT, DROP OFF AND PICK UP, TURN RIGHT INTO PRIVATE ROAD AND PROCEED TO MPONENG MINE TAXI RANK AND

RETURN THE SAME ROUTE

7.1.1.1 KHUTSONG EXTENSION 3 MAIN TAXI RANK (NXUMALO STREET) (Origin), WELVERDIEND MAIN TAXI RANK (on 10th Avenue) (Destination) - GPWRDMCUTA0336(10000E10000100049953)FROM KHUTSONG MAIN TAXI RANK ON NXUMALO STREET, TURN LEFT INTO NZWANZWA DRIVE, PROCEED AND TURN RIGHT INTO SOMPANE DRIVE, PROCEED AND TURN RIGHT INTO WEVERDIEND ROAD, DROP OFF AND LOAD, PROCEED AND TURN LEFT INTO SEVENTEETH AVENUE, TURN RIGHT INTO TENTH AVENUE, PROCEED AND ENTER THE WELVERDIEND MAIN TAXI RANK ON 10TH AVENUE,

RETURN BACK THE SAME ROUTE

7.1.1.1 CARLETONVILLE MAIN TAXI RANK (Origin), NEW INDUSTRIAL (HAWLAGE STREET TAXI RANK) (Destination) -GPWRDMCUTA0333(10000M1001EX00049952)FROM CARLTONVILLE MAIN TAXI RANK,TURN RIGHT INTO ONYX DRIVE, PROCEED INTO ARGATE STREET, TURN RIGHT INTO AGNEW ROAD, PROCEED ACROSS RAILWAY LINE, TURN LEFT INTO HAWLAGE STREET, PROCEED AND ENTER INTO INDUSTRIA AREA HAWLAGE STREET TAXI RANK,

RETURN THE SAME ROUTE

7.1.1.1 KHUTSONG EXTENSION 3 MAIN TAXI RANK (NXUMALO STREET) (Origin), Carletonville Taxi Rank (EXT 7& 9) (Destination) - GPWRDMCUTA0335(10000E1001EW00049955)FROM KHUTSONG MAIN TAXI RANK ON NXUMALO STREET, TURN LEFT INTO NZWANZWA DRIVE, PROCEED AND TURN RIGHT INTO SOMPANE DRIVE, TURN LEFT INTO WELVERDIEND ROAD, PROCEED AND TURN RIGHT INTO R500, PROCEED AND TURN LEFT AFTER THE BRIDGE INTO STATION STREET, PROCEED AND TURN LEFT INTO PAUL KRUGER STREET, TURN RIGHT INTO ONYX DRIVE, TURN RIGHT INTO CORRONATION STREET, TURN LEFT INTO BLOUBERG STREET, DROP OFF, PICK UP ALL THE WAY

ON RETURN DROP OFF AND PICK UP AT CHECKER'S STORE

AND RETURN ALONG THE SAME ROUTE

7.1.1.2 KHUTSONG EXTENSION 3 MAIN TAXI RANK (NXUMALO STREET) (Origin), Carletonville Taxi Rank (EXT 7& 9) (Destination) - GPWRDMCUTA0334(10000E1001EW00049954)FROM KHUTSONG MAIN TAXI RANK ON NXUMALO STREET, TURN LEFT INTO NZWANZWA DRIVE, PROCEED AND TURN RIGHT INTO SOMPANE DRIVE, TURN LEFT INTO WELVERDIEND ROAD, PROCEED AND TURN RIGHT INTO R500, PROCEED AND TURN LEFT AFTER THE BRIDGE INTO STATION STREET, PROCEED AND TURN LEFT INTO PAUL KRUGER STREET, TURN RIGHT INTO ONYX DRIVE, TURN RIGHT INTO CORRONATION STREET, TURN LEFT INTO BLOUBERG STREET, DROP OFF AND PICK UP ALL THE WAY

AND RETURN ALONG THE SAME ROUTE

7.1.1.2 CARLETONVILLE MAIN TAXI RANK (Origin), HARMONY GOLD MINE TAXI RANK (Destination) -GPWRDMCUTA0337(10000M1001EY00049956)FROM THE CARLETONVILLE MAIN TAXI RANK, TURN LEFT INTO ONYX DRIVE. PROCEED TO CHECKERS, DROP OFF AND LOAD, PROCEED AND TURN RIGHT INTO N12 / R29, PROCEED AND TURN LEFT INTO HARMONEY DRIVE, PROCEED INTO HARMONY MINE NO.1 TAXI RANK, DROP OFF AND PICK UP, RETURN TO HARMONY DRIVE AND PROCEED TO HARMONY MINE NO. 3 TAXI RANK DROP AND PICK UP,

SERVICES

5) 1 x 14 (Seating)

RETURN THE SAME ROUTE

1) AOGPGP0110132 2) A SIBEKO 6604105356086

4) not available New OL

6)

7.1.) Proposed List of Routes

7.1.1.) Minibus taxi-type service

7.1.1.1. WESTONARIA MAIN TAXI RANK (DAVIES STREET) (Origin), RANDFONTEIN STATION MAIN TAXI RANK (Destination) - GPWRDMGWTS0526(1001GT1001G110050407)FROM FORBES STREET TAXI RANK, LOAD, PROCEED INTO FORBES STREET, PROCEED INTO BOTHA STREET, PROCEED UP TO EDWARDS STREET,

3) 1376 MOKOME STR, BEKKERSDAL, WESTONARIA,

1780 GREATER WESTONARIA TRANSPORT

Gazette Number: WR30 (18 Apr 2012)

TURN RIGHT INTO R28, PROCEED TO PEZVALLEY ROAD, DROP OFF, PROCEED TO SEGAETSHO ROAD DROP OFF, PROCEED TO NGQONYELA STREET, DROP OFF, PROCEED TO FOUR-WAY STOP, DROP OFF, PROCEED TO MAIN REEF ROAD IN RANDFONTEIN, TURN LEFT INTO TWEEDE STREET, TURN RIGHT INTO VILLAGE STREET, DROP OFF, PROCEED TO SUTHERLAND STREET, TURN LEFT INTO RANDFONTEIN STATION TAXI RANK, DROP OFF AND LOAD AND RETURN THE SAME ROUTE.

- 7.1.1.2. BEKKERSDAL MAIN TAXI RANK KHOMO-EA-HLABA (Origin), LEEUDOORN MINE TAXI RANK (Destination) -GPWRDMGWTS0511(1001H51001GY00051613)FROM BEKKERSDAL MAIN TAXI RANK, LOAD, TURN RIGHT INTO KHOMO-EA-HLABA STREET, PROCEED TO R28 ROAD, TURN LEFT INTO R28, THEN TURN RIGHT INTO N12, LEADING TO POTCHEFSTROOM, THEN TURN LEFT INTO A PRIVATE ROAD, DROP OFF AND LOAD, PROCEED PASS GLENHARVIE, THEN TURN RIGHT INTO A PRIVATE ROAD LEADING TO LEEUDORN MINE TAXI RANK DROP OFF AND LOAD AND RETURN THE SAME ROUTE.
- 7.1.1.3. WESTONARIA MAIN TAXI RANK (DAVIES STREET) (Origin), CARLETONVILLE MAIN TAXI RANK (Destination) -GPWRDMGWTS0528(1000VO10000M10051617)FROM DAVIES STREET TAXI RANK, LOAD, PROCEED INTO ALLEN STREET, TURN RIGHT INTO BOTHA STREET, TURN LEFT INTO LIBANON GOLD MINE PRIVATE ROAD, THEN TURN RIGHT INTO N12 (JOHANNESBURG-POTCHEFSTROOM ROAD), THEN TURN RIGHT INTO R501, PROCEED PASS COROBRICK, DROP OFF, PROCEED TO EAST-DRIEFONTEIN ROAD, DROP OFF, PROCEED TO WEST-DRIEFONTEIN ROAD, DROP OFF, PROCEED TO FOUR WAY STOP, TURN INTO AGNEW STREET, PROCEED OVER RAILWAY LINE INTO AGATE STREET,PROCEED PASS ANNAN ROAD, THEN TURN INTO ONYX AVENUE, THEN TURN LEFT INTO CARLETONVILLE TAXI RANK, DROP OFF AND LOAD. AND BACK SAME ROUTE.
- 7.1.1.4. WESTONARIA MAIN TAXI RANK (DAVIES STREET) (Origin), LIBANON MINE TAXI RANK (Destination) -GPWRDMGWTS0514(1000VO1001GZ00051614)FROM WESTONARIA DAVIES STREET TAXI RANK, LOAD, TURN LEFT INTO PRESIDENT STYN STREET, TURN RIGHT INTO BOTHA STREET WHICH JOINS BRIDGES STREET, THEN PROCEED STRAIGHT TO LIBANON MINE TAXI RANK. DROP OFF AND LOAD. AND RETURN THE SAME ROUTE
- 7.1.1.5. BEKKERSDAL MAIN TAXI RANK KHOMO-EA-HLABA (Origin), RANDFONTEIN STATION MAIN TAXI RANK (Destination) - GPWRDMGWTS0525(1000141001G110050398)FROM KHOMO-EA-HLABA STREET, LOAD, TURN RIGHT INTO R28 TO RANDFONTEIN, PROCEED TO PELZVALLEY ROAD, DROP OFF AND PICK UP ALONG THE ROAD, PROCEED TO SEGAETSHO ROAD, DROP OFF AND PICK UP, PROCEED TO NGQONYELA STREET, DROP OFF AND PICK UP, PROCEED TO FOUR WAY STOP, DROP OFF, PROCEED TO RANDFONTEIN MAIN REEF ROAD, TURN LEFT INTO TWEEDE STREET, AND TURN RIGHT INTO VILLAGE STREET, DROP OFF, PROCEED TO SUTHERLAND STREET, TURN LEFT AND ENTER RANDFONTEIN STATION MAIN TAXI RANK, DROP OFF AND LOAD AND RETURN SAME ROUTE.
- 7.1.1.6. WESTONARIA MAIN TAXI RANK (FORGES STREET) (Origin), RANDFONTEIN STATION MAIN TAXI RANK (Destination) - GPWRDMGWTS0501(1001GT1001G110050397)FROM WESTONARIA FORBES STREET MAIN TAXI RANK, LOAD, PROCEED INTO FORBES STREET, PROCEED INTO BOTHA STREET, PROCEED TO EDWARD STREET, PROCEED INTO R28, DROP-OFF AND LOAD NEXT TO SEGAETSHO ROAD, PROCEED TO NGQONYELA STREET, DROP -OFF AND PICK UP, PROCEED TO FOUR WAYS STOP, DROP OFF, PROCEED TO RANDFONTEIN MAIN REEF ROAD AND THEN TURN LEFT INTO TWEEDE STREET, TURN RIGHT INTO VILLAGE STREET, DROP OFF, PROCEED TO SUTHERLAND STREET, TURN RIGHT INTO RANDFONTEIN STATION MAIN TAXI RANK, DROP OFF AND LOAD. RETURN THE SAME ROUTE
- 7.1.1.7. WESTONARIA MAIN TAXI RANK (DAVIES STREET) (Origin), LEEUDOORN MINE TAXI RANK (Destination) -GPWRDMGWTS0512(1000VO1001GY00050399)FROM WESTONARIA DAVIES STREET MAIN RANK, LOAD, TURN LEFT INTO PRESIDENT STEIN STREET, PROCEED AND TURN RIGHT INTO VAN BIEBEEK STREET, TURN RIGHT INTO JAN BLIGNAUT ROAD, PROCEED AND JOIN N12 LEADING TO POTCEFSTROOM, THEN TURN LEFT INTO A PRIVATE ROAD, DROP OFF AND LOAD, PROCEED PASS GLENHARVIE, THEN TURN RIGHT INTO A PRIVATE ROAD LEADING TO LEEUDORN MINE TAXI RANK, DROP OFF AND LOAD AND RETURN THE SAME ROUTE
- 7.1.1.8. WESTONARIA MAIN TAXI RANK (DAVIES STREET) (Origin), POORTJIE MAIN TAXI RANK (Destination) -GPWRDMGWTS0515(1000VO1001H000050400)FROM WESTONARIA DAVIES STREET RANK, LOAD, PROCEED INTO PRESIDENT STREET, PROCEED INTO NEPTUNUS STREET, THEN TURN RIGHT INTO R28, PROCEED PASS FOUR WAY STOP, ALONG R28 DROP OFF, PROCEED TO ENGEN GARAGE DROP OFF AND PICK UP, PROCEED TO JACHFONTEIN, DROP OFF AND PICK UP, PROCEED AND TURN LEFT INTO A ROAD LEADING TO POORTJIE MAIN RANK, DROP OFF AND LOAD AND RETURN THE SAME ROUTE
- 7.1.1.9. BEKKERSDAL MAIN TAXI RANK KHOMO-EA-HLABA (Origin), WESTERN AREAS MINE MAIN TAXI RANK (Destination) - GPWRDMGWTS0538(1000VO1001GV00050401)FROM BEKKERSDAL MAIN TAXI RANK, LOAD, TURN LEFT INTO KHOMO-EA-HLABA STREET, TURN LEFT INTO R28, PROCEED PAST SIMUNYE SETTLEMENT, TURN LEFT INTO N12, THEN TURN RIGHT INTO PRIVATE ROAD LEADING TO WESTERN AREAS MINE TAXI RANK,

154

DROP OFF AND LOAD. AND RETURN THE SAME ROUTE

7.1.1.1 WESTONARIA MAIN TAXI RANK (DAVIES STREET) (Origin), LENASIA & BARA STATION MAIN TAXI RANK (TRADE ROUTE MALL) (Destination) - GPWRDMGWTS0522(1000VO1001H300050403)FROM WESTONARIA DAVIES STREET RANK, LOAD, PROCEED INTO PRESIDENT STREET, PROCEED INTO VAN RIEBEECK STREET, PROCEED INTO NEPUTUNUS STREET, TURN RIGHT INTO R28, THEN LEFT INTO N12, PROCEED TO ZUURBEKOM GARAGE, DROP OFF AND LOAD, PROCEED INTO R558, LEADING TO LENASIA, PROCEED OVER THE RAILWAY CROSSING, PROCEED TO TRADE ROUTE MALL MAIN RANK, DROP OFF BACK, RETURN BACK TO N12 LEADING TO JOHANNESBURG, THEN TURN LEFT INTO OLD POTCHEFSTROOM ROAD, PROCEED TO PROTEA GARDEN MALL, DROP OFF, PROCEED TO MOROKA POLICE STATION, DROP OFF ALONG THE ROAD, PROCEED TO PIMVILLE, DROP OFF ALONG THE ROAD, PROCEED TO BARAGWANATH TAXI RANK, DROP OFF AND LOAD.

AND RETURN THE SAME ROUTE

- 7.1.1.1 WESTONARIA MAIN TAXI RANK (DAVIES STREET) (Origin), ELISBURG MINE TAXI RANK (Destination) -GPWRDMGWTS0509(1000VO1001GW00050402)FROM WESTONARIA DAVIES STREET RANK, LOAD, PROCEED INTO PRESIDENT STREET, PROCEED INTO VAN RIEBEECK STREET, PROCEED INTO NEPTUNUS STREET, THEN TURN RIGHT INTO R28, PROCEED PASS FOUR WAY STOP, DROP OFF AND PICK UP ALONG R28, PROCEED INTO R28 ROAD LEADING TO VEREENIGING, THEN TURN RIGHT INTO A PRIVATE ROAD PASSING HILLSHAVEN, DROP OFF AND PICK UP, THEN PROCEED INTO D1520 ROAD, TURN LEFT INTO A PRIVATE ROAD LEADING TO ELISBURG MINE TAXI RANK. DROP OFF AND LOAD AND RETURN THE SAME ROUTE.
- 7.1.1.1 WESTONARIA MAIN TAXI RANK (EDWARD STREET) (Origin), COOKE 3 MINE TAXI RANK (Destination) -GPWRDMGWTS0527(1001GU1001HB10050405)FROM WESTONARIA EDWARD STREET MAIN TAXI RANK, LOAD, TURN RIGHT FORBES STREET, PROCEED AND TURN LEFT INTO VAN REEBIEK STREET, TURN LEFT INTO NEPTUNUS STREET, TURN RIGHT INTO R28, TURN LEFT INTO N12, PROCEED PASS SIMUNYE EXT 4, TURN LEFT INTO COOK SECTION PRIVATE RD, PROCEED ACROSS RAILWAY LINE, PROCEED AND ENTER COOK 3 MINE TAXI RANK, DROP OFF AND LOAD. RETURN THE SAME ROUTE
- 7.1.1.1 WESTONARIA MAIN TAXI RANK (DAVIES STREET) (Origin), VENTERSPOST AND TOWNSHIP PICK UP POINT NEXT TO POST OFFICE (Destination) - GPWRDMGWTS0520(1001GU1001H100050406)FROM WESTONARIA FORBES RANK, LOAD, TURN LEFT INTO FORBES STREET, THEN LEFT INTO CONDRINGTON STREET, THEN RIGHT OVER THE RAILWAY CROSSING, PROCEED AND TURN LEFT INTO VANDERBIJL STREET, PROCEED STRAIGHT TO VENTERPOST MINE, DROP OFF AND LOAD, THEN PROCEED TO VENTERPOST TOWNSHIP, DROP OFF AND LOAD. AND RETURN THE SAME ROUTE.
- 7.1.1.1 WESTONARIA MAIN TAXI RANK (DAVIES STREET) (Origin), KLOOF MINE TAXI RANK (Destination) -GPWRDMGWTS0510(1000VO1001GX00050404)FROM WESTONARIA DAVIES STREET TAXI RANK, LOAD, TURN LEFT INTO PRESIDENT STYN STREET, TURN RIGHT INTO VAN RIEBEECK STREET, TURN RIGHT INTO JAN BLIGNAUT STREET, THEN TURN RIGHT INTO N12 LEADING TO POTCHEFSTROOM, THEN TURN LEFT INTO A PRIVATE ROAD, DROP OFF AND PICK UP, TURN LEFT INTO BURNSKLOOF DRIVE, DROP OFF NEXT TO TOTAL GARAGE, PROCEED AND TURN LEFT INTO WATERKLOOF STREET, PROCEED PASS FOURWAY STOP, TURN RIGHT INTO BLOMSKLOOF DRIVE, PROCEED AND DROP OFF AND PICK UP AT SPAR, PROCEED AND TURN RIGHT INTO DE VILLIERSKLOOF STREET, DROP OFF, PROCEED AND TURN LEFT INTO PROTEA AVENUE, DROP OFF, TURN BACK AT PINE STREET AND RETURN ALONG PROTEA AVENUE, TURN LEFT INTO GLENHARVIE ROAD, PROCEED PASS KLOOF MINE MAIN OFFICES, PROCEED AND TURN LEFT NEXT TO THE KLOOF OLD POST OFFICES, PROCEED AND TURN RIGHT INTO THE MINE MAIN GATE, PROCEED INTO THE MINE TAXI RANK, DROP OFF AND LOAD.RETURN THE SAME ROUTE
- 7.1.1.1 BEKKERSDAL MAIN TAXI RANK KHOMO-EA-HLABA (Origin), ELISBURG MINE TAXI RANK (Destination) -GPWRDMGWTS0537(1000141001GW00050386)FROM BEKKERSDAL MAIN RANK, LOAD, TURN LEFT INTO KHOMO-EA-HLABA STREET, PROCEED AND TURN LEFT INTO R28,TURN RIGHT INTO N12, PROCEED STRAIGHT UNTIL TURNING RIGHT INTO ROAD PASSING HILLSHAVEN, TURN LEFT INTO ROAD LEADING TO ELISBURG MINE TAXI RANK, DROP OFF AND LOAD AND RETURN BACK TO BEKKERSDAL PASS WESTONARIA
- 7.1.1.1 BEKKERSDAL MAIN TAXI RANK KHOMO-EA-HLABA (Origin), VENTERSPOST AND TOWNSHIP PICK UP POINT NEXT TO POST OFFICE (Destination) - GPWRDMGWTS0532(1000141001H100050387)FROM BEKKERSDAL MAIN RANK, LOAD, TURN LEFT INTO KHOMO-EA-HLABA STREET, PROCEED STRAIGHT AND PASS THE R28, TURN RIGHT INTO A ROAD LEADING TO VENTERSPOST, PROCEED AND DROP OFF AT STOP SIGN, TURN RIGHT INTO VENTERSPOST PRIVATE ROAD, PROCEED AND ENTER VENTERSPOST TOWNSHIP TEMPORARY TAXI 155

RANK NEXT TO POST OFFICE, DROP OFF AND LOAD. RETURN BACK THE SAME ROUTE

- 7.1.1.1 BEKKERSDAL MAIN TAXI RANK KHOMO-EA-HLABA (Origin), COOKE 1, 2,3 & DOORNKOP MINE TAXI RANK (Destination) - GPWRDMGWTS0530(1000141001HA10050389)FROM BEKKERSDAL MAIN RANK, LOAD, TURN LEFT INTO KHOMO-EA-HLABA STREET, TURN LEFT INTO PANYA-PANYA STREET, THEN PROCEED TOWARDS THE NORTH-WEST, EXIT INTO THE ROAD BETWEEN R28 & R559, THEN TURN RIGHT INTO COOKE 2 MINE RANK, DROP OFF AND LOAD, PROCEED TO COOKE 3 MINE RANK, DROP OFF AND LOAD,PROCEED TO COOKE 1 MINE RANK, DROP OFF AND LOAD,RETURN BACK TO R559, PROCEED AND TURN LEFT INTO R558, PROCEED AND RETURN THE SAME ROUTE TO BEKKERSDAL
- 7.1.1.1 BEKKERSDAL MAIN TAXI RANK KHOMO-EA-HLABA (Origin), LERATON HOSPITAL TAXI RANK (Destination) -GPWRDMGWTS0531(1000141001H910050388)FROM BEKKERSDAL MAIN RANK, LOAD, TURN LEFT INTO KHOMO-EA-HLABA STREET, TURN LEFT INTO PANYA-PANYA STREET, PROCEED TO THE NORTH WEST EXIT, TURN RIGHT INTO THE ROAD BETWEEN R28 & R558, THEN STRAIGHT AND TURN LEFT INTO R559. THEN STRAIGHT AND PASS A FOURWAY STOP, AND LEFT INTO LERATONG HOSPITAL MAIN TAXI RANK, DROP OFF AND LOAD. AND RETURN SAME ROUTE

7.1.1.1 BEKKERSDAL MAIN TAXI RANK KHOMO-EA-HLABA (Origin), LENASIA & BARA MAIN TAXI RANK (STATRADE ROUTE MALL) (Destination) - GPWRDMGWTS0521(1000141001H200050390)FROM BEKKERSDAL MAIN RANK, RIGHT INTO KHOMO-EA-HLABA STREET, LOAD, THEN TURN LEFT INTO R28, THEN TURN LEFT INTO N12 LEADING TO JOHANNESBURG, THEN TURN RIGHT INTO R558 LEADING TO LENASIA, THEN TURN LEFT AND PROCEED OVER THE RAILWAY CROSSING, PROCEED TO MAIN RANK TRADE ROUTE MALL, DROP OFF, THEN BACK TO N12 LEADING TO JOHANNESBURG, THEN TURN LEFT INTO OLD POTCHEFSTROOM ROAD, STRAIGHT, PASS PROTEA GARDENS MALL, DROP OFF, PROCEED TO MOROKA POLICE STATION, DROP OFF ALONG THE ROAD, PROCEED TO PIMVILLE, DROP OFF, PROCEED TO BARAGWANATH TAXI RANK, DROP OFF AND LOAD AND RETURN THE SAME ROUTE.

7.1.1.2 BEKKERSDAL MAIN TAXI RANK KHOMO-EA-HLABA (Origin), WESTONARIA MAIN TAXI RANK (EDWARD STREET) (Destination) - GPWRDMGWTS0505(1000141001GU00050392)FROM BEKKERSDAL MAIN TAXI RANK, LOAD, TURN RIGHT INTO KHOMO-EA-HLABA STREET, PROCEED AND TURN LEFT INTO R28, PROCEED AND TURN RIGHT INTO VAN DER BEIJL STREET. DROP OFF AND PICK UP, PROCEED TO GRINAKER, DROP OFF AND PICK UP, THEN TURN LEFT TO RAILWAY CROSSING, THEN TURN RIGHT INTO INDUSTRIAL AREA INTO DARFCALL STREET, PROCEED AND TURN LEFT INTO EDWARD AVENUE, PROCEED AND TURN RIGHT INTO THE WESTONARIA EDWARD STREET TAXI RANK. DROP OFF AND LOAD.

RETURN THE SAM EROUTE

ALTERNATIVELY: FROM R28, DROP OFF AT REAKAGA ROAD, PROCEED AND TURN BACK INTO EDWARD STREET, PROCEED ON EDWARD AND DROP OFF ALONG THE ROAD, PROCEED UNTIL YOU EBTER THE WESTONARION EDWARD STREET TAXI RANK

- 7.1.1.2 BEKKERSDAL MAIN TAXI RANK KHOMO-EA-HLABA (Origin), WESTERN AREAS MINE MAIN TAXI RANK (Destination) - GPWRDMGWTS0517(1000141001GV00050391)FROM BEKKERSDAL MAIN RANK KHOMO-EA-HLABA STREET, LOAD, TURN LEFT INTO R28 PROCEED, PROCEED PAST SIMUNYE SETTLEMENT, PROCEED TO FOUR WAY STOP, DROP OFF AND LOAD THEN TURN LEFT INTO N12, THEN TURN RIGHT INTO A PRIVATE ROAD LEADING STRAIGHT TO WESTERN AREAS MINE TAXI RANK, DROP OFF AND LOAD AND RETURN THE SAME ROUTE
- 7.1.1.2 BEKKERSDAL MAIN TAXI RANK KHOMO-EA-HLABA (Origin), MACHAENENG TAXI RANK (Destination) -GPWRDMGWTS0547(1000141001H800050395)FROM BEKKERSDAL TAXI RANK, LOAD, TURN LEFT INTO KHOMO-EA-HLABA STREET, PROCEED AND TURN LEFT INTO R28 TO VEREENIGING, PROCEED AND PASS THE JHB-POTCH FOUR-WAY STOP. PROCEED ON R28 AND TURN LEFT INTO GOLDEN HIGHWAY, AND TURN RIGHT INTO EVATON. COLLECT HAWKERS FROM THE FOLLOWING ADDRESS – 293 AVENDAL RD, 276 BATES ROAD, 293 WEST ROAD, 380 AVONDAL ROAD, 277 AVONDAL RD BACK THE SAME ROUTE
- 7.1.1.2 BEKKERSDAL MAIN TAXI RANK KHOMO-EA-HLABA (Origin), JOHANNESBURG WANDERES MAIN RANK (Destination) - GPWRDMGWTS0524(1000141001H600050394)FROM BEKKERSDAL TAXI RANK, LOAD, PROCEED INTO KHOMO-EA-HLABA STREET, PROCEED PASS BEKKERSDAL WEST CLINIC UNTIL STOP SIGN, TURN RIGHT INTO R28. AT THE FOUR-WAY STOP, TURN LEFT INTO N12, PROCEED PASS ZUURBEKOM GARAGE, DROP OFF AND PICK UP, PROCEED TO LENZ N12 ROBOT, DROP OFF ALONG THE ROAD, PROCEED PASS THE SOWETO

TURN-OFF, PROCEED ON N12, TURN LEFT INTO M2 EAST AND THEN TURN INTO RISSIK STREET. TURN RIGHT INTO BREE STREET AND THEN TURN LEFT INTO WANDERERS STREET, PROCEED AND ENTER WANDERES TAXI RANK. DROP OFF AND LOAD AND BACK THE SAME ROUTE.

- 7.1.1.2 BEKKERSDAL MAIN TAXI RANK KHOMO-EA-HLABA (Origin), CARLETONVILLE MAIN TAXI RANK (Destination) GPWRDMGWTS0529(10001410000M10050393)FROM BEKKERSDAL TAXI RANK ON KHOMO-EA-HLABA STREET, LOAD, TURN LEFT INTO R28, PROCEED PAST SIMUNYE SETTLEMENT UNTIL FOURWAY STOP (JOHANNESBURG-POTCHEFSTROOM). TURN RIGHT INTO N12 WEST, PROCEED AND TURN RIGHT INTO R501, PROCEED TO COROBRICK, DROP OFF, PROCEED TO EAST-DRIEFONTEIN ROAD, DROP OFF, PROCEED TO WEST-DRIEFONTEIN ROAD, DROP OFF, PROCEED TO FOURWAY STOP, TURN RIGHT INTO AGNEW ROAD, PROCEED OVER RAILWAY LINE INTO AGATE STREET, PROCEED PASS ANNAN ROAD, THEN TURN INTO ONXY AVENUE, AND THEN TURN LEFT INTO CARLETONVILLE TAXI RANK, DROP OFF AND LOAD AND BACK THE SAME ROUTE
- 7.1.1.2 BEKKERSDAL MAIN TAXI RANK KHOMO-EA-HLABA (Origin), LEEUDOORN MINE TAXI RANK (Destination) -GPWRDMGWTS0533(1000141001GY00050382)FROM BEKKERSDAL MAIN RANK, LOAD, TURN LEFT INTO KHOMO-EA-HLABA STREET, PROCEED AND TURN LEFT INTO R28, THEN TURN RIGHT INTO N12, TURN LEFT INTO PRIVATE ROAD PASSING GLENHARVIE, THEN TURN RIGHT INTO LEEUDORN MINE TAXI RANK, DROP OFF AND LOAD AND RETURN SAME ROUTE
- 7.1.1.2 BEKKERSDAL MAIN TAXI RANK KHOMO-EA-HLABA (Origin), LIBANON MINE TAXI RANK (Destination) -GPWRDMGWTS0534(1000141001GZ00050383)FROM BEKEKRSDAL MAIN RANK, LOAD, TURN LEFT INTO KHOMO-EA-HLABA STREET, PROCEED AND TURN LEFT INTO R28, TURN RIGHT INTO VANDERBIJL STREET, TURN LEFT AND PROCEED OVER RAILWAY LINE, TURN RIGHT INTO BRIDGES STREET, THEN PROCEED STRAIGHT TO LIBANON MINE TAXI RANK, DROP OFF AND LOAD RETURN USING SAME ROUTE BACK TO BEKKERSDAL
- 7.1.1.2 WESTONARIA MAIN TAXI RANK (DAVIES STREET) (Origin), WESTERN AREAS MINE MAIN TAXI RANK (Destination) - GPWRDMGWTS0508(1000141001GV00050381)FROM WESTONARIA DAVIES STREET RANK, LOAD, PROCEED INTO PRESIDENT STREET, PROCEED INTO VAN RIEBECK STREET, PROCEED INTO NEPTUNUS STREET, THEN TURN RIGHT INTO R28, PROCEED AND TURN LEFT INTO N12, THEN TURN RIGHT INTO A PRIVATE ROAD LEADING STRAIGHT TO WESTERN AREAS MINE TAXI RANK, DROP OFF AND LOAD AND RETURN THE SAME ROUTE.
- 7.1.1.2 BEKKERSDAL MAIN TAXI RANK KHOMO-EA-HLABA (Origin), CARLETONVILLE MAIN TAXI RANK (Destination) -GPWRDMGWTS0535(10001410000M10050385)FROM BEKKERSDAL MAIN RANK, LOAD, TURN LEFT INTO KHOMO-EA-HLABA STREET, PROCEED AND TURN LEFT INTO R28, PROCEED TILL FOUR-WAY STOP (JHB-POTCH), TURN RIGHT INTO N12 WEST, PROCEED AND TURN RIGHT INTO R501, PROCEED UNTIL FOUR-WAY STOP, TURN RIGHT INTO ADNEW STREET, PROCEED OVER RAILWAY LINE INTO AGATE STREET. PROCEED ACROSS ANNAN ROAD, PROCEED INTO ONXY AVENUE, THEN TURN LEFT INTO CARLETONVILLE TAXI RANK, DROP OFF AND LOAD AND BACK THE SAME ROUTE
- 7.1.1.2 BEKKERSDAL MAIN TAXI RANK KHOMO-EA-HLABA (Origin), KLOOF MINE TAXI RANK (Destination) -GWRDMGWTS0536(1000141001GX00050384)FROM BEKKERSDAL MAIN RANK, LOAD, TURN LEFT INTO KHOMO-EA-HLABA STREET, PROCEED AND TURN LEFT INTO R28, TURN RIGHT INTO N12, THEN TURN LEFT INTO ROAD PASSING GLENHARVIE, THEN TURN LEFT INTO PRIVATE ROAD LEADING STRAIGHT TO KLOOF MINE TAXI RANK, DROP OFF AND LOAD AND RETURN BACK SAME ROUTE
- 7.1.1.3 BEKKERSDAL MAIN TAXI RANK KHOMO-EA-HLABA (Origin), ELISBURG MINE TAXI RANK (Destination) -GPWRDMGWTS0518(1000141001GW00050379)FROM BEKKERSDAL MAIN RANK INTO KHOMO-EA-HLABA STREET, LOAD; PROCEED TO R28 ROAD, TURN LEFT INTO R28, THEN PROCEED STRAIGHT AND CROSS THE FOUR WAY STOP, DROP OFF AND PICK UP, THEN TURN RIGHT INTO A ROAD WHICH PASSES HILLSHAVEN. THEN TURN LEFT INTO A ROAD LEADING TOWARD THE MINE AND TURN LEFT INTO A PRIVATE MINE ROAD LEADING TO ELISBURG MINE RANK AND RETURN THE SAME ROUTE
- 7.1.1.3 BEKKERSDAL MAIN TAXI RANK KHOMO-EA-HLABA (Origin), POORTJIE MAIN TAXI RANK (Destination) -GPWRDMGWTS0516(1000141001H000050380)FROM BEKKERSDAL MAIN RANK KHOMO-ÈA-HLABA ŚTREET, LOAD, TURN LEFT INTO R28, PROCEED PAST SIMUNYE SETTLEMENT, PROCEED PASS FOUR WAY STOP, PROCEED ALONG R28 TO ENGEN GARAGE, DROP OFF AND PICK UP, THEN PROCEED STRAIGHT ALONG A ROAD LEADING TO VEREENIGING THEN TURN LEFT INTO A ROAD LEADING TO POORTJIE TAXI RANK, DROP 157

OFF AND LOAD AND RETURN THE SAME ROUTE.

- 7.1.1.3 BEKKERSDAL MAIN TAXI RANK KHOMO-EA-HLABA (Origin), POORTJIE MAIN TAXI RANK (Destination) -GWRDMGWTS0539(1001H51001H000050377)FROM BEKKERSDAL KHOMO-EA-HLABA TAXI RANK, LOAD, TURN LEFT INTO KHOMO-EA-HLABA STREET, PROCEED AND TURN LEFT INTO R28, PROCEED PASS FOURWAY STOP (JHB-POTCH), PROCEED ON R28 AND ENTER POORTJIE MAIN TAXI RANK, DROP OFF AND LOAD AND BACK USING SAME ROUTE TO BEKKERSDAL VIA WESTONARIA
- 7.1.1.3 BEKKERSDAL MAIN TAXI RANK KHOMO-EA-HLABA (Origin), LIBANON MINE TAXI RANK (Destination) -GPWRDMGWTS0513(1001H51001GZ00050376)FROM BEKEKRSDAL MAIN RANK, LOAD, TURN LEFT INTO KHOMO-EA-HLABA STREET, PROCEED TO R28 ROAD,TURN LEFT INTO R28, TURN RIGHT INTO VANDERBIJL STREET, TURN LEFT AND PROCEED OVER THE RAIL-WAY CROSSING,THEN TURN RIGHT AND LEFT THEN PROCEED STRAIGHT AND TURN RIGHT INTO BRIDGES STREET, PROCEED STRAIGHT TO LIBANON MINE TAXI RANK, DROP OFF AND LOAD RETURN USING SAME ROUTE BACK TO BEKKERSDAL
- 7.1.1.3 BEKKERSDAL MAIN TAXI RANK KHOMO-EA-HLABA (Origin), KLOOF MINE TAXI RANK (Destination) -GPWRDMGWTS0519(1001H51001GX00050378)FROM BEKKERSDAL MAIN RANK INTO KHOMO-EA-HLABA STREET, LOAD, TURN LEFT INTO R28, PROCEED PAST SIMUNYE SETTLEMENT INTO FOURWAY STOP, THEN TURN RIGHT INTO N12, PROCEED TILL PROTEA, DROP OFF AND LOAD ALONG THE ROAD, PROCEED TILL LIBANON PRIVATE ROAD, DROP OFF AND PICK UP ALONG THE ROAD, PROCEED AND TURN LEFT INTO GLENHARVIE PRIVATE ROAD, PROCEED AND TURN LEFT INTO BARNSKLOOF DRIVE, DROP OFF AND PICK UP NEXT TO TOTAL GARAGE, PROCEED AND DROP OFF ALONG THE ROAD TILL STOP SIGN, THEN TURN LEFT INTO WATERSKLOOF STREET, PROCEED PASSING FOUR-WAY STOP, TURN RIGHT INTO BLOMSKLOOF STREET, DROP OFF AND PICK UP AT SPAR, PROCEED AND TURN RIGHT INTO DEVILLIERS KLOOF STREET, DROP OFF AND PICK UP TILL T-JUNCTION, TURN LEFT INTO PROTEA STREET, PROCEED AND DROP OFF/PICK UP TILL PINE STREET AND RETURN THE SAME ROUTE, TURN LEFT INTO GLENHARVIE/KLOOF PRIVATE ROAD, PROCEED PASS KLOOF MINE OFFICES, DROP OFF AND PICK UP ALONG THE ROAD, PROCEED TO THREE WAY STOP AND TURN LEFT INTO KLOOF MINE TAXI RANK, DROP OFF AND LOAD AND BACK THE SAME ROUTE.

1) AOGPGP0110132 2) T.B SITHOLE 3502040184089 5	3) 401 SELOPE THAMA STREET, BEKKERSDAL LOCAION, WESTONARIA, 1779 GREATER WESTONARIA TRANSPORT SERVICES
4) not available New OL6)	5) 1 x 14 (Seating) Gazette Number: WR30 (18 Apr 2012)

- 7.1.) Proposed List of Routes
- 7.1.1.) Minibus taxi-type service
- 7.1.1.1. BEKKERSDAL MAIN TAXI RANK KHOMO-EA-HLABA (Origin), KLOOF MINE TAXI RANK (Destination) -GPWRDMGWTS0519(1001H51001GX00050378)FROM BEKKERSDAL MAIN RANK INTO KHOMO-EA-HLABA STREET, LOAD, TURN LEFT INTO R28, PROCEED PAST SIMUNYE SETTLEMENT INTO FOURWAY STOP, THEN TURN RIGHT INTO N12, PROCEED TILL PROTEA, DROP OFF AND LOAD ALONG THE ROAD, PROCEED TILL LIBANON PRIVATE ROAD, DROP OFF AND PICK UP ALONG THE ROAD, PROCEED AND TURN LEFT INTO GLENHARVIE PRIVATE ROAD, PROCEED AND TURN LEFT INTO BARNSKLOOF DRIVE, DROP OFF AND PICK UP NEXT TO TOTAL GARAGE, PROCEED AND DROP OFF ALONG THE ROAD TILL STOP SIGN, THEN TURN LEFT INTO WATERSKLOOF STREET, PROCEED PASSING FOUR-WAY STOP, TURN RIGHT INTO BLOMSKLOOF STREET, DROP OFF AND PICK UP AT SPAR, PROCEED AND TURN RIGHT INTO DEVILLIERS KLOOF STREET, DROP OFF AND PICK UP TILL T-JUNCTION, TURN LEFT INTO GLENHARVIE/KLOOF PRIVATE ROAD, PROCEED PASS KLOOF MINE OFFICES, DROP OFF AND PICK UP ALONG THE ROAD, PROCEED TO THREE WAY STOP AND TURN LEFT INTO KLOOF MINE TAXI RANK, DROP OFF AND LOAD AND BACK THE SAME ROUTE.
- 7.1.1.2. BEKKERSDAL MAIN TAXI RANK KHOMO-EA-HLABA (Origin), POORTJIE MAIN TAXI RANK (Destination) -GWRDMGWTS0539(1001H51001H000050377)FROM BEKKERSDAL KHOMO-EA-HLABA TAXI RANK, LOAD, TURN LEFT INTO KHOMO-EA-HLABA STREET, PROCEED AND TURN LEFT INTO R28, PROCEED PASS FOURWAY STOP (JHB-POTCH), PROCEED ON R28 AND ENTER POORTJIE MAIN TAXI RANK, DROP OFF AND LOAD AND BACK USING SAME ROUTE TO BEKKERSDAL VIA WESTONARIA
- 7.1.1.3. BEKKERSDAL MAIN TAXI RANK KHOMO-EA-HLABA (Origin), POORTJIE MAIN TAXI RANK (Destination) -

GPWRDMGWTS0516(1000141001H000050380)FROM BEKKERSDAL MAIN RANK KHOMO-EA-HLABA STREET, LOAD, TURN LEFT INTO R28, PROCEED PAST SIMUNYE SETTLEMENT, PROCEED PASS FOUR WAY STOP, PROCEED ALONG R28 TO ENGEN GARAGE, DROP OFF AND PICK UP, THEN PROCEED STRAIGHT ALONG A ROAD LEADING TO VEREENIGING THEN TURN LEFT INTO A ROAD LEADING TO POORTJIE TAXI RANK, DROP OFF AND LOAD AND RETURN THE SAME ROUTE.

- 7.1.1.4. BEKKERSDAL MAIN TAXI RANK KHOMO-EA-HLABA (Origin), ELISBURG MINE TAXI RANK (Destination) -GPWRDMGWTS0518(1000141001GW00050379)FROM BEKKERSDAL MAIN RANK INTO KHOMO-EA-HLABA STREET, LOAD; PROCEED TO R28 ROAD, TURN LEFT INTO R28, THEN PROCEED STRAIGHT AND CROSS THE FOUR WAY STOP, DROP OFF AND PICK UP, THEN TURN RIGHT INTO A ROAD WHICH PASSES HILLSHAVEN, THEN TURN LEFT INTO A ROAD LEADING TOWARD THE MINE AND TURN LEFT INTO A PRIVATE MINE ROAD LEADING TO ELISBURG MINE RANK AND RETURN THE SAME ROUTE
- 7.1.1.5. BEKKERSDAL MAIN TAXI RANK KHOMO-EA-HLABA (Origin), LIBANON MINE TAXI RANK (Destination) -GPWRDMGWTS0534(1000141001GZ00050383)FROM BEKEKRSDAL MAIN RANK, LOAD, TURN LEFT INTO KHOMO-EA-HLABA STREET, PROCEED AND TURN LEFT INTO R28, TURN RIGHT INTO VANDERBIJL STREET, TURN LEFT AND PROCEED OVER RAILWAY LINE, TURN RIGHT INTO BRIDGES STREET, THEN PROCEED STRAIGHT TO LIBANON MINE TAXI RANK, DROP OFF AND LOAD RETURN USING SAME ROUTE BACK TO BEKKERSDAL
- 7.1.1.6. BEKKERSDAL MAIN TAXI RANK KHOMO-EA-HLABA (Origin), KLOOF MINE TAXI RANK (Destination) -GWRDMGWTS0536(1000141001GX00050384)FROM BEKKERSDAL MAIN RANK, LOAD, TURN LEFT INTO KHOMO-EA-HLABA STREET, PROCEED AND TURN LEFT INTO R28, TURN RIGHT INTO N12, THEN TURN LEFT INTO ROAD PASSING GLENHARVIE, THEN TURN LEFT INTO PRIVATE ROAD LEADING STRAIGHT TO KLOOF MINE TAXI RANK, DROP OFF AND LOAD AND RETURN BACK SAME ROUTE
- 7.1.1.7. BEKKERSDAL MAIN TAXI RANK KHOMO-EA-HLABA (Origin), CARLETONVILLE MAIN TAXI RANK (Destination) -GPWRDMGWTS0535(10001410000M10050385)FROM BEKKERSDAL MAIN RANK, LOAD, TURN LEFT INTO KHOMO-EA-HLABA STREET, PROCEED AND TURN LEFT INTO R28, PROCEED TILL FOUR-WAY STOP (JHB-POTCH), TURN RIGHT INTO N12 WEST, PROCEED AND TURN RIGHT INTO R501, PROCEED UNTIL FOUR-WAY STOP, TURN RIGHT INTO ADNEW STREET, PROCEED OVER RAILWAY LINE INTO AGATE STREET, PROCEED ACROSS ANNAN ROAD, PROCEED INTO ONXY AVENUE, THEN TURN LEFT INTO CARLETONVILLE TAXI RANK, DROP OFF AND LOAD AND BACK THE SAME ROUTE
- 7.1.1.8. BEKKERSDAL MAIN TAXI RANK KHOMO-EA-HLABA (Origin), LEEUDOORN MINE TAXI RANK (Destination) -GPWRDMGWTS0533(1000141001GY00050382)FROM BEKKERSDAL MAIN RANK, LOAD, TURN LEFT INTO KHOMO-EA-HLABA STREET, PROCEED AND TURN LEFT INTO R28, THEN TURN RIGHT INTO N12, TURN LEFT INTO PRIVATE ROAD PASSING GLENHARVIE, THEN TURN RIGHT INTO LEEUDORN MINE TAXI RANK, DROP OFF AND LOAD. AND RETURN SAME ROUTE
- 7.1.1.9. WESTONARIA MAIN TAXI RANK (DAVIES STREET) (Origin), WESTERN AREAS MINE MAIN TAXI RANK (Destination) - GPWRDMGWTS0508(1000141001GV00050381)FROM WESTONARIA DAVIES STREET RANK, LOAD, PROCEED INTO PRESIDENT STREET, PROCEED INTO VAN RIEBECK STREET, PROCEED INTO NEPTUNUS STREET, THEN TURN RIGHT INTO R28, PROCEED AND TURN LEFT INTO N12, THEN TURN RIGHT INTO A PRIVATE ROAD LEADING STRAIGHT TO WESTERN AREAS MINE TAXI RANK, DROP OFF AND LOAD AND RETURN THE SAME ROUTE.
- 7.1.1.1 BEKKERSDAL MAIN TAXI RANK KHOMO-EA-HLABA (Origin), JOHANNESBURG WANDERES MAIN RANK (Destination) - GPWRDMGWTS0524(1000141001H600050394)FROM BEKKERSDAL TAXI RANK, LOAD, PROCEED INTO KHOMO-EA-HLABA STREET, PROCEED PASS BEKKERSDAL WEST CLINIC UNTIL STOP SIGN, TURN RIGHT INTO R28. AT THE FOUR-WAY STOP, TURN LEFT INTO N12, PROCEED PASS ZUURBEKOM GARAGE, DROP OFF AND PICK UP, PROCEED TO LENZ N12 ROBOT, DROP OFF ALONG THE ROAD, PROCEED PASS THE SOWETO TURN-OFF, PROCEED ON N12, TURN LEFT INTO M2 EAST AND THEN TURN INTO RISSIK STREET. TURN RIGHT INTO BREE STREET AND THEN TURN LEFT INTO WANDERERS STREET, PROCEED AND ENTER WANDERES TAXI RANK. DROP OFF AND LOAD AND BACK THE SAME ROUTE.
- 7.1.1.1 BEKKERSDAL MAIN TAXI RANK KHOMO-EA-HLABA (Origin), CARLETONVILLE MAIN TAXI RANK (Destination) -GPWRDMGWTS0529(10001410000M10050393)FROM BEKKERSDAL TAXI RANK ON KHOMO-EA-HLABA STREET, LOAD, TURN LEFT INTO R28, PROCEED PAST SIMUNYE SETTLEMENT UNTIL FOURWAY STOP (JOHANNESBURG-POTCHEFSTROOM). TURN RIGHT INTO N12 WEST, PROCEED AND TURN RIGHT INTO R501,

PROCEED TO COROBRICK, DROP OFF, PROCEED TO EAST-DRIEFONTEIN ROAD, DROP OFF, PROCEED TO WEST-DRIEFONTEIN ROAD, DROP OFF, PROCEED TO FOURWAY STOP, TURN RIGHT INTO AGNEW ROAD, PROCEED OVER RAILWAY LINE INTO AGATE STREET, PROCEED PASS ANNAN ROAD, THEN TURN INTO ONXY AVENUE, AND THEN TURN LEFT INTO CARLETONVILLE TAXI RANK, DROP OFF AND LOAD AND BACK THE SAME ROUTE

- 7.1.1.1 BEKKERSDAL MAIN TAXI RANK KHOMO-EA-HLABA (Origin), WESTERN AREAS MINE MAIN TAXI RANK (Destination) - GPWRDMGWTS0517(1000141001GV00050391)FROM BEKKERSDAL MAIN RANK KHOMO-EA-HLABA STREET, LOAD,TURN LEFT INTO R28 PROCEED, PROCEED PAST SIMUNYE SETTLEMENT, PROCEED TO FOUR WAY STOP, DROP OFF AND LOAD THEN TURN LEFT INTO N12, THEN TURN RIGHT INTO A PRIVATE ROAD LEADING STRAIGHT TO WESTERN AREAS MINE TAXI RANK, DROP OFF AND LOAD AND RETURN THE SAME ROUTE
- 7.1.1.1 BEKKERSDAL MAIN TAXI RANK KHOMO-EA-HLABA (Origin), WESTONARIA MAIN TAXI RANK (EDWARD STREET) (Destination) - GPWRDMGWTS0505(1000141001GU00050392)FROM BEKKERSDAL MAIN TAXI RANK, LOAD, TURN RIGHT INTO KHOMO-EA-HLABA STREET, PROCEED AND TURN LEFT INTO R28, PROCEED AND TURN RIGHT INTO VAN DER BEIJL STREET. DROP OFF AND PICK UP, PROCEED TO GRINAKER, DROP OFF AND PICK UP, THEN TURN LEFT TO RAILWAY CROSSING, THEN TURN RIGHT INTO INDUSTRIAL AREA INTO DARFCALL STREET, PROCEED AND TURN LEFT INTO EDWARD AVENUE, PROCEED AND TURN RIGHT INTO THE WESTONARIA EDWARD STREET TAXI RANK. DROP OFF AND LOAD.

RETURN THE SAM EROUTE

ALTERNATIVELY: FROM R28, DROP OFF AT REAKAGA ROAD, PROCEED AND TURN BACK INTO EDWARD STREET, PROCEED ON EDWARD AND DROP OFF ALONG THE ROAD, PROCEED UNTIL YOU EBTER THE WESTONARION EDWARD STREET TAXI RANK

- 7.1.1.1 BEKKERSDAL MAIN TAXI RANK KHOMO-EA-HLABA (Origin), LENASIA & BARA MAIN TAXI RANK (STATRADE ROUTE MALL) (Destination) - GPWRDMGWTS0521(1000141001H200050390)FROM BEKKERSDAL MAIN RANK, RIGHT INTO KHOMO-EA-HLABA STREET, LOAD, THEN TURN LEFT INTO R28, THEN TURN LEFT INTO N12 LEADING TO JOHANNESBURG, THEN TURN RIGHT INTO R558 LEADING TO LENASIA, THEN TURN LEFT AND PROCEED OVER THE RAILWAY CROSSING, PROCEED TO MAIN RANK TRADE ROUTE MALL, DROP OFF, THEN BACK TO N12 LEADING TO JOHANNESBURG, THEN TURN LEFT INTO OLD POTCHEFSTROOM ROAD, STRAIGHT, PASS PROTEA GARDENS MALL, DROP OFF, PROCEED TO MOROKA POLICE STATION, DROP OFF ALONG THE ROAD, PROCEED TO PIMVILLE, DROP OFF, PROCEED TO BARAGWANATH TAXI RANK, DROP OFF AND LOAD AND RETURN THE SAME ROUTE.
- 7.1.1.1 BEKKERSDAL MAIN TAXI RANK KHOMO-EA-HLABA (Origin), COOKE 1, 2,3 & DOORNKOP MINE TAXI RANK (Destination) - GPWRDMGWTS0530(1000141001HA10050389)FROM BEKKERSDAL MAIN RANK, LOAD, TURN LEFT INTO KHOMO-EA-HLABA STREET, TURN LEFT INTO PANYA-PANYA STREET, THEN PROCEED TOWARDS THE NORTH-WEST, EXIT INTO THE ROAD BETWEEN R28 & R559, THEN TURN RIGHT INTO COOKE 2 MINE RANK, DROP OFF AND LOAD, PROCEED TO COOKE 3 MINE RANK, DROP OFF AND LOAD,PROCEED TO COOKE 1 MINE RANK, DROP OFF AND LOAD,RETURN BACK TO R559, PROCEED AND TURN LEFT INTO R558, PROCEED AND RETURN THE SAME ROUTE TO BEKKERSDAL
- 7.1.1.1 BEKKERSDAL MAIN TAXI RANK KHOMO-EA-HLABA (Origin), LERATON HOSPITAL TAXI RANK (Destination) -GPWRDMGWTS0531(1000141001H910050388)FROM BEKKERSDAL MAIN RANK, LOAD, TURN LEFT INTO KHOMO-EA-HLABA STREET, TURN LEFT INTO PANYA-PANYA STREET, PROCEED TO THE NORTH WEST EXIT, TURN RIGHT INTO THE ROAD BETWEEN R28 & R558, THEN STRAIGHT AND TURN LEFT INTO R559. THEN STRAIGHT AND PASS A FOURWAY STOP, AND LEFT INTO LERATONG HOSPITAL MAIN TAXI RANK, DROP OFF AND LOAD. AND RETURN SAME ROUTE
- 7.1.1.1 BEKKERSDAL MAIN TAXI RANK KHOMO-EA-HLABA (Origin), VENTERSPOST AND TOWNSHIP PICK UP POINT NEXT TO POST OFFICE (Destination) - GPWRDMGWTS0532(1000141001H100050387)FROM BEKKERSDAL MAIN RANK, LOAD, TURN LEFT INTO KHOMO-EA-HLABA STREET, PROCEED STRAIGHT AND PASS THE R28, TURN RIGHT INTO A ROAD LEADING TO VENTERSPOST, PROCEED AND DROP OFF AT STOP SIGN, TURN RIGHT INTO VENTERSPOST PRIVATE ROAD, PROCEED AND ENTER VENTERSPOST TOWNSHIP TEMPORARY TAXI RANK NEXT TO POST OFFICE, DROP OFF AND LOAD. RETURN BACK THE SAME ROUTE
- 7.1.1.1 BEKKERSDAL MAIN TAXI RANK KHOMO-EA-HLABA (Origin), ELISBURG MINE TAXI RANK (Destination) -

GPWRDMGWTS0537(1000141001GW00050386)FROM BEKKERSDAL MAIN RANK, LOAD, TURN LEFT INTO KHOMO-EA-HLABA STREET, PROCEED AND TURN LEFT INTO R28, TURN RIGHT INTO N12, PROCEED STRAIGHT UNTIL TURNING RIGHT INTO ROAD PASSING HILLSHAVEN, TURN LEFT INTO ROAD LEADING TO ELISBURG MINE TAXI RANK, DROP OFF AND LOAD AND RETURN BACK TO BEKKERSDAL PASS WESTONARIA

- 7.1.1.1 WESTONARIA MAIN TAXI RANK (DAVIES STREET) (Origin), KLOOF MINE TAXI RANK (Destination) -GPWRDMGWTS0510(1000VO1001GX00050404)FROM WESTONARIA DAVIES STREET TAXI RANK, LOAD, TURN LEFT INTO PRESIDENT STYN STREET, TURN RIGHT INTO VAN RIEBEECK STREET, TURN RIGHT INTO JAN BLIGNAUT STREET, THEN TURN RIGHT INTO N12 LEADING TO POTCHEFSTROOM, THEN TURN LEFT INTO A PRIVATE ROAD, DROP OFF AND PICK UP, TURN LEFT INTO BURNSKLOOF DRIVE, DROP OFF NEXT TO TOTAL GARAGE, PROCEED AND TURN LEFT INTO WATERKLOOF STREET, PROCEED PASS FOURWAY STOP, TURN RIGHT INTO BLOMSKLOOF DRIVE, PROCEED AND DROP OFF AND PICK UP AT SPAR, PROCEED AND TURN RIGHT INTO DE VILLIERSKLOOF STREET, DROP OFF, PROCEED AND TURN LEFT INTO PROTEA AVENUE, DROP OFF, TURN BACK AT PINE STREET AND RETURN ALONG PROTEA AVENUE, TURN LEFT INTO GLENHARVIE ROAD, PROCEED PASS KLOOF MINE MAIN OFFICES, PROCEED AND TURN LEFT NEXT TO THE KLOOF OLD POST OFFICES, PROCEED AND TURN RIGHT INTO THE MINE MAIN GATE, PROCEED INTO THE MINE TAXI RANK, DROP OFF AND LOAD.RETURN THE SAME ROUTE
- 7.1.1.2 WESTONARIA MAIN TAXI RANK (EDWARD STREET) (Origin), COOKE 3 MINE TAXI RANK (Destination) -GPWRDMGWTS0527(1001GU1001HB10050405)FROM WESTONARIA EDWARD STREET MAIN TAXI RANK, LOAD, TURN RIGHT FORBES STREET, PROCEED AND TURN LEFT INTO VAN REEBIEK STREET, TURN LEFT INTO NEPTUNUS STREET, TURN RIGHT INTO R28, TURN LEFT INTO N12, PROCEED PASS SIMUNYE EXT 4, TURN LEFT INTO COOK SECTION PRIVATE RD, PROCEED ACROSS RAILWAY LINE, PROCEED AND ENTER COOK 3 MINE TAXI RANK, DROP OFF AND LOAD. RETURN THE SAME ROUTE
- 7.1.1.2 WESTONARIA MAIN TAXI RANK (DAVIES STREET) (Origin), ELISBURG MINE TAXI RANK (Destination) -GPWRDMGWTS0509(1000VO1001GW00050402)FROM WESTONARIA DAVIES STREET RANK, LOAD, PROCEED INTO PRESIDENT STREET, PROCEED INTO VAN RIEBEECK STREET, PROCEED INTO NEPTUNUS STREET, THEN TURN RIGHT INTO R28, PROCEED PASS FOUR WAY STOP, DROP OFF AND PICK UP ALONG R28, PROCEED INTO R28 ROAD LEADING TO VEREENIGING, THEN TURN RIGHT INTO A PRIVATE ROAD PASSING HILLSHAVEN, DROP OFF AND PICK UP, THEN PROCEED INTO D1520 ROAD, TURN LEFT INTO A PRIVATE ROAD LEADING TO ELISBURG MINE TAXI RANK. DROP OFF AND LOAD AND RETURN THE SAME ROUTE.
- 7.1.1.2 WESTONARIA MAIN TAXI RANK (DAVIES STREET) (Origin), LENASIA & BARA STATION MAIN TAXI RANK (TRADE ROUTE MALL) (Destination) GPWRDMGWTS0522(1000VO1001H300050403)FROM WESTONARIA DAVIES STREET RANK, LOAD, PROCEED INTO PRESIDENT STREET, PROCEED INTO VAN RIEBEECK STREET, PROCEED INTO NEPUTUNUS STREET, TURN RIGHT INTO R28, THEN LEFT INTO N12, PROCEED TO ZUURBEKOM GARAGE, DROP OFF AND LOAD, PROCEED INTO R558, LEADING TO LENASIA, PROCEED OVER THE RAILWAY CROSSING, PROCEED TO TRADE ROUTE MALL MAIN RANK, DROP OFF BACK, RETURN BACK TO N12 LEADING TO JOHANNESBURG, THEN TURN LEFT INTO OLD POTCHEFSTROOM ROAD, PROCEED TO PROTEA GARDEN MALL, DROP OFF, PROCEED TO MOROKA POLICE STATION, DROP OFF ALONG THE ROAD, PROCEED TO PROTEA TO PIMVILLE, DROP OFF ALONG THE ROAD, PROCEED TO BARAGWANATH TAXI RANK, DROP OFF AND LOAD. AND RETURN THE SAME ROUTE
- 7.1.1.2 BEKKERSDAL MAIN TAXI RANK KHOMO-EA-HLABA (Origin), WESTERN AREAS MINE MAIN TAXI RANK (Destination) - GPWRDMGWTS0538(1000VO1001GV00050401)FROM BEKKERSDAL MAIN TAXI RANK, LOAD, TURN LEFT INTO KHOMO-EA-HLABA STREET, TURN LEFT INTO R28, PROCEED PAST SIMUNYE SETTLEMENT, TURN LEFT INTO N12, THEN TURN RIGHT INTO PRIVATE ROAD LEADING TO WESTERN AREAS MINE TAXI RANK, DROP OFF AND LOAD. AND RETURN THE SAME ROUTE
- 7.1.1.2 WESTONARIA MAIN TAXI RANK (DAVIES STREET) (Origin), POORTJIE MAIN TAXI RANK (Destination) -GPWRDMGWTS0515(1000VO1001H000050400)FROM WESTONARIA DAVIES STREET RANK, LOAD, PROCEED INTO PRESIDENT STREET, PROCEED INTO NEPTUNUS STREET, THEN TURN RIGHT INTO R28, PROCEED PASS FOUR WAY STOP, ALONG R28 DROP OFF, PROCEED TO ENGEN GARAGE DROP OFF AND PICK UP, PROCEED TO JACHFONTEIN, DROP OFF AND PICK UP, PROCEED AND TURN LEFT INTO A ROAD LEADING TO POORTJIE MAIN RANK, DROP OFF AND LOAD AND RETURN THE SAME ROUTE
- 7.1.1.2 WESTONARIA MAIN TAXI RANK (DAVIES STREET) (Origin), LEEUDOORN MINE TAXI RANK (Destination) -GPWRDMGWTS0512(1000VO1001GY00050399)FROM WESTONARIA DAVIES STREET MAIN RANK, LOAD, TURN LEFT INTO PRESIDENT STEIN STREET, PROCEED AND TURN RIGHT INTO VAN BIEBEEK STREET, TURN RIGHT

INTO JAN BLIGNAUT ROAD, PROCEED AND JOIN N12 LEADING TO POTCEFSTROOM, THEN TURN LEFT INTO A PRIVATE ROAD, DROP OFF AND LOAD, PROCEED PASS GLENHARVIE, THEN TURN RIGHT INTO A PRIVATE ROAD LEADING TO LEEUDORN MINE TAXI RANK, DROP OFF AND LOAD AND RETURN THE SAME ROUTE

- 7.1.1.2 BEKKERSDAL MAIN TAXI RANK KHOMO-EA-HLABA (Origin), MACHAENENG TAXI RANK (Destination) -GPWRDMGWTS0547(1000141001H800050395)FROM BEKKERSDAL TAXI RANK, LOAD, TURN LEFT INTO KHOMO-EA-HLABA STREET, PROCEED AND TURN LEFT INTO R28 TO VEREENIGING, PROCEED AND PASS THE JHB-POTCH FOUR-WAY STOP. PROCEED ON R28 AND TURN LEFT INTO GOLDEN HIGHWAY, AND TURN RIGHT INTO EVATON. COLLECT HAWKERS FROM THE FOLLOWING ADDRESS – 293 AVENDAL RD, 276 BATES ROAD, 293 WEST ROAD, 380 AVONDAL ROAD, 277 AVONDAL RD BACK THE SAME ROUTE
- 7.1.1.2 WESTONARIA MAIN TAXI RANK (FORGES STREET) (Origin), RANDFONTEIN STATION MAIN TAXI RANK (Destination) - GPWRDMGWTS0501(1001GT1001G110050397)FROM WESTONARIA FORBES STREET MAIN TAXI RANK, LOAD, PROCEED INTO FORBES STREET, PROCEED INTO BOTHA STREET, PROCEED TO EDWARD STREET, PROCEED INTO R28, DROP-OFF AND LOAD NEXT TO SEGAETSHO ROAD, PROCEED TO NGQONYELA STREET, DROP -OFF AND PICK UP, PROCEED TO FOUR WAYS STOP, DROP OFF, PROCEED TO RANDFONTEIN MAIN REEF ROAD AND THEN TURN LEFT INTO TWEEDE STREET, TURN RIGHT INTO VILLAGE STREET, DROP OFF, PROCEED TO SUTHERLAND STREET, TURN RIGHT INTO RANDFONTEIN STATION MAIN TAXI RANK, DROP OFF AND LOAD. RETURN THE SAME ROUTE
- 7.1.1.2 BEKKERSDAL MAIN TAXI RANK KHOMO-EA-HLABA (Origin), RANDFONTEIN STATION MAIN TAXI RANK (Destination) - GPWRDMGWTS0525(1000141001G110050398)FROM KHOMO-EA-HLABA STREET, LOAD, TURN RIGHT INTO R28 TO RANDFONTEIN, PROCEED TO PELZVALLEY ROAD, DROP OFF AND PICK UP ALONG THE ROAD, PROCEED TO SEGAETSHO ROAD, DROP OFF AND PICK UP, PROCEED TO NGQONYELA STREET, DROP OFF AND PICK UP, PROCEED TO FOUR WAY STOP, DROP OFF, PROCEED TO RANDFONTEIN MAIN REEF ROAD, TURN LEFT INTO TWEEDE STREET, AND TURN RIGHT INTO VILLAGE STREET, DROP OFF, PROCEED TO SUTHERLAND STREET, TURN LEFT AND ENTER RANDFONTEIN STATION MAIN TAXI RANK, DROP OFF AND LOAD AND RETURN SAME ROUTE.
- 7.1.1.2 WESTONARIA MAIN TAXI RANK (DAVIES STREET) (Origin), LIBANON MINE TAXI RANK (Destination) -GPWRDMGWTS0514(1000VO1001GZ00051614)FROM WESTONARIA DAVIES STREET TAXI RANK, LOAD, TURN LEFT INTO PRESIDENT STYN STREET, TURN RIGHT INTO BOTHA STREET WHICH JOINS BRIDGES STREET, THEN PROCEED STRAIGHT TO LIBANON MINE TAXI RANK. DROP OFF AND LOAD. AND RETURN THE SAME ROUTE
- 7.1.1.3 BEKKERSDAL MAIN TAXI RANK KHOMO-EA-HLABA (Origin), LEEUDOORN MINE TAXI RANK (Destination) -GPWRDMGWTS0511(1001H51001GY00051613)FROM BEKKERSDAL MAIN TAXI RANK, LOAD, TURN RIGHT INTO KHOMO-EA-HLABA STREET, PROCEED TO R28 ROAD, TURN LEFT INTO R28, THEN TURN RIGHT INTO N12, LEADING TO POTCHEFSTROOM, THEN TURN LEFT INTO A PRIVATE ROAD, DROP OFF AND LOAD, PROCEED PASS GLENHARVIE, THEN TURN RIGHT INTO A PRIVATE ROAD LEADING TO LEEUDORN MINE TAXI RANK DROP OFF AND LOAD AND RETURN THE SAME ROUTE.
- 7.1.1.3 WESTONARIA MAIN TAXI RANK (DAVIES STREET) (Origin), VENTERSPOST AND TOWNSHIP PICK UP POINT NEXT TO POST OFFICE (Destination) - GPWRDMGWTS0520(1001GU1001H100050406)FROM WESTONARIA FORBES RANK, LOAD, TURN LEFT INTO FORBES STREET, THEN LEFT INTO CONDRINGTON STREET, THEN RIGHT OVER THE RAILWAY CROSSING, PROCEED AND TURN LEFT INTO VANDERBIJL STREET, PROCEED STRAIGHT TO VENTERPOST MINE, DROP OFF AND LOAD, THEN PROCEED TO VENTERPOST TOWNSHIP, DROP OFF AND LOAD. AND RETURN THE SAME ROUTE.
- 7.1.1.3 WESTONARIA MAIN TAXI RANK (DAVIES STREET) (Origin), RANDFONTEIN STATION MAIN TAXI RANK (Destination) GPWRDMGWTS0526(1001GT1001G110050407)FROM FORBES STREET TAXI RANK, LOAD, PROCEED INTO FORBES STREET, PROCEED INTO BOTHA STREET, PROCEED UP TO EDWARDS STREET, TURN RIGHT INTO R28, PROCEED TO PEZVALLEY ROAD, DROP OFF, PROCEED TO SEGAETSHO ROAD DROP OFF, PROCEED TO NGQONYELA STREET, DROP OFF, PROCEED TO FOUR-WAY STOP, DROP OFF, PROCEED TO MAIN REEF ROAD IN RANDFONTEIN, TURN LEFT INTO TWEEDE STREET, TURN RIGHT INTO VILLAGE STREET, DROP OFF, PROCEED TO SUTHERLAND STREET, TURN LEFT INTO RANDFONTEIN STATION TAXI RANK, DROP OFF AND LOAD AND RETURN THE SAME ROUTE.
- 7.1.1.3 WESTONARIA MAIN TAXI RANK (DAVIES STREET) (Origin), CARLETONVILLE MAIN TAXI RANK (Destination) -GPWRDMGWTS0528(1000VO10000M10051617)FROM DAVIES STREET TAXI RANK, LOAD, PROCEED INTO ALLEN STREET, TURN RIGHT INTO BOTHA STREET, TURN LEFT INTO LIBANON GOLD MINE PRIVATE ROAD, THEN TURN RIGHT INTO N12 (JOHANNESBURG-POTCHEFSTROOM ROAD), THEN TURN RIGHT INTO R501, PROCEED PASS COROBRICK, DROP OFF, PROCEED TO EAST-DRIEFONTEIN ROAD, DROP OFF, PROCEED TO WEST-DRIEFONTEIN ROAD, DROP OFF, PROCEED TO FOUR WAY STOP, TURN INTO AGNEW STREET,

PROCEED OVER RAILWAY LINE INTO AGATE STREET, PROCEED PASS ANNAN ROAD, THEN TURN INTO ONYX AVENUE, THEN TURN LEFT INTO CARLETONVILLE TAXI RANK, DROP OFF AND LOAD. AND BACK SAME ROUTE.

7.1.1.3 BEKKERSDAL MAIN TAXI RANK KHOMO-EA-HLABA (Origin), LIBANON MINE TAXI RANK (Destination) -GPWRDMGWTS0513(1001H51001GZ00050376)FROM BEKEKRSDAL MAIN RANK, LOAD, TURN LEFT INTO KHOMO-EA-HLABA STREET, PROCEED TO R28 ROAD,TURN LEFT INTO R28, TURN RIGHT INTO VANDERBIJL STREET, TURN LEFT AND PROCEED OVER THE RAIL-WAY CROSSING,THEN TURN RIGHT AND LEFT THEN PROCEED STRAIGHT AND TURN RIGHT INTO BRIDGES STREET, PROCEED STRAIGHT TO LIBANON MINE TAXI RANK, DROP OFF AND LOAD RETURN USING SAME ROUTE BACK TO BEKKERSDAL

1) AOGPGP0110132 2) T.B SITHOLE 3502040184089 7	3) 401 SELOPE THAMA STREET, BEKKERSDAL LOCAION, WESTONARIA, 1779 GREATER WESTONARIA TRANSPORT SERVICES
4) not available New OL	5) 1 x 13 (Seating)
6)	Gazette Number: WR30 (18 Apr 2012)

- 7.1.) Proposed List of Routes
- 7.1.1.) Minibus taxi-type service
- 7.1.1.1. WESTONARIA MAIN TAXI RANK (DAVIES STREET) (Origin), RANDFONTEIN STATION MAIN TAXI RANK (Destination) - GPWRDMGWTS0526(1001GT1001G110050407)FROM FORBES STREET TAXI RANK, LOAD, PROCEED INTO FORBES STREET, PROCEED INTO BOTHA STREET, PROCEED UP TO EDWARDS STREET, TURN RIGHT INTO R28, PROCEED TO PEZVALLEY ROAD, DROP OFF, PROCEED TO SEGAETSHO ROAD DROP OFF, PROCEED TO NGQONYELA STREET, DROP OFF, PROCEED TO FOUR-WAY STOP, DROP OFF, PROCEED TO MAIN REEF ROAD IN RANDFONTEIN, TURN LEFT INTO TWEEDE STREET, TURN RIGHT INTO VILLAGE STREET, DROP OFF, PROCEED TO SUTHERLAND STREET, TURN LEFT INTO RANDFONTEIN STATION TAXI RANK, DROP OFF AND LOAD AND RETURN THE SAME ROUTE.
- 7.1.1.2. BEKKERSDAL MAIN TAXI RANK KHOMO-EA-HLABA (Origin), LEEUDOORN MINE TAXI RANK (Destination) -GPWRDMGWTS0511(1001H51001GY00051613)FROM BEKKERSDAL MAIN TAXI RANK, LOAD, TURN RIGHT INTO KHOMO-EA-HLABA STREET, PROCEED TO R28 ROAD, TURN LEFT INTO R28, THEN TURN RIGHT INTO N12, LEADING TO POTCHEFSTROOM, THEN TURN LEFT INTO A PRIVATE ROAD, DROP OFF AND LOAD, PROCEED PASS GLENHARVIE, THEN TURN RIGHT INTO A PRIVATE ROAD LEADING TO LEEUDORN MINE TAXI RANK DROP OFF AND LOAD AND RETURN THE SAME ROUTE.
- 7.1.1.3. WESTONARIA MAIN TAXI RANK (DAVIES STREET) (Origin), LIBANON MINE TAXI RANK (Destination) -GPWRDMGWTS0514(1000VO1001GZ00051614)FROM WESTONARIA DAVIES STREET TAXI RANK, LOAD, TURN LEFT INTO PRESIDENT STYN STREET, TURN RIGHT INTO BOTHA STREET WHICH JOINS BRIDGES STREET, THEN PROCEED STRAIGHT TO LIBANON MINE TAXI RANK. DROP OFF AND LOAD. AND RETURN THE SAME ROUTE
- 7.1.1.4. WESTONARIA MAIN TAXI RANK (DAVIES STREET) (Origin), CARLETONVILLE MAIN TAXI RANK (Destination) -GPWRDMGWTS0528(1000VO10000M10051617)FROM DAVIES STREET TAXI RANK, LOAD, PROCEED INTO ALLEN STREET, TURN RIGHT INTO BOTHA STREET, TURN LEFT INTO LIBANON GOLD MINE PRIVATE ROAD, THEN TURN RIGHT INTO N12 (JOHANNESBURG-POTCHEFSTROOM ROAD), THEN TURN RIGHT INTO R501, PROCEED PASS COROBRICK, DROP OFF, PROCEED TO EAST-DRIEFONTEIN ROAD, DROP OFF, PROCEED TO WEST-DRIEFONTEIN ROAD, DROP OFF, PROCEED TO FOUR WAY STOP, TURN INTO AGNEW STREET, PROCEED OVER RAILWAY LINE INTO AGATE STREET,PROCEED PASS ANNAN ROAD, THEN TURN INTO ONYX AVENUE, THEN TURN LEFT INTO CARLETONVILLE TAXI RANK, DROP OFF AND LOAD. AND BACK SAME ROUTE.
- 7.1.1.5. BEKKERSDAL MAIN TAXI RANK KHOMO-EA-HLABA (Origin), RANDFONTEIN STATION MAIN TAXI RANK (Destination) - GPWRDMGWTS0525(1000141001G110050398)FROM KHOMO-EA-HLABA STREET, LOAD, TURN RIGHT INTO R28 TO RANDFONTEIN, PROCEED TO PELZVALLEY ROAD, DROP OFF AND PICK UP ALONG THE ROAD, PROCEED TO SEGAETSHO ROAD, DROP OFF AND PICK UP, PROCEED TO NGQONYELA STREET, DROP OFF AND PICK UP, PROCEED TO FOUR WAY STOP, DROP OFF, PROCEED TO RANDFONTEIN MAIN REEF ROAD, TURN LEFT INTO TWEEDE STREET, AND TURN RIGHT INTO VILLAGE STREET, DROP OFF, PROCEED TO SUTHERLAND STREET, TURN LEFT AND ENTER RANDFONTEIN STATION MAIN TAXI RANK, DROP OFF AND LOAD AND RETURN SAME ROUTE.
- 7.1.1.6. WESTONARIA MAIN TAXI RANK (FORGES STREET) (Origin), RANDFONTEIN STATION MAIN TAXI RANK (Destination) - GPWRDMGWTS0501(1001GT1001G110050397)FROM WESTONARIA FORBES STREET MAIN TAXI


RANK, LOAD, PROCEED INTO FORBES STREET, PROCEED INTO BOTHA STREET, PROCEED TO EDWARD STREET, PROCEED INTO R28, DROP-OFF AND LOAD NEXT TO SEGAETSHO ROAD, PROCEED TO NGQONYELA STREET, DROP -OFF AND PICK UP, PROCEED TO FOUR WAYS STOP, DROP OFF, PROCEED TO RANDFONTEIN MAIN REEF ROAD AND THEN TURN LEFT INTO TWEEDE STREET, TURN RIGHT INTO VILLAGE STREET, DROP OFF, PROCEED TO SUTHERLAND STREET, TURN RIGHT INTO RANDFONTEIN STATION MAIN TAXI RANK, DROP OFF AND LOAD.

RETURN THE SAME ROUTE

- 7.1.1.7. WESTONARIA MAIN TAXI RANK (DAVIES STREET) (Origin), LEEUDOORN MINE TAXI RANK (Destination) -GPWRDMGWTS0512(1000VO1001GY00050399)FROM WESTONARIA DAVIES STREET MAIN RANK, LOAD, TURN LEFT INTO PRESIDENT STEIN STREET, PROCEED AND TURN RIGHT INTO VAN BIEBEEK STREET, TURN RIGHT INTO JAN BLIGNAUT ROAD, PROCEED AND JOIN N12 LEADING TO POTCEFSTROOM, THEN TURN LEFT INTO A PRIVATE ROAD, DROP OFF AND LOAD, PROCEED PASS GLENHARVIE, THEN TURN RIGHT INTO A PRIVATE ROAD LEADING TO LEEUDORN MINE TAXI RANK, DROP OFF AND LOAD AND RETURN THE SAME ROUTE
- 7.1.1.8. WESTONARIA MAIN TAXI RANK (DAVIES STREET) (Origin), POORTJIE MAIN TAXI RANK (Destination) -GPWRDMGWTS0515(1000VO1001H000050400)FROM WESTONARIA DAVIES STREET RANK, LOAD, PROCEED INTO PRESIDENT STREET, PROCEED INTO NEPTUNUS STREET, THEN TURN RIGHT INTO R28, PROCEED PASS FOUR WAY STOP, ALONG R28 DROP OFF, PROCEED TO ENGEN GARAGE DROP OFF AND PICK UP, PROCEED TO JACHFONTEIN, DROP OFF AND PICK UP, PROCEED AND TURN LEFT INTO A ROAD LEADING TO POORTJIE MAIN RANK, DROP OFF AND LOAD AND RETURN THE SAME ROUTE
- 7.1.1.9. BEKKERSDAL MAIN TAXI RANK KHOMO-EA-HLABA (Origin), WESTERN AREAS MINE MAIN TAXI RANK (Destination) - GPWRDMGWTS0538(1000VO1001GV00050401)FROM BEKKERSDAL MAIN TAXI RANK, LOAD, TURN LEFT INTO KHOMO-EA-HLABA STREET, TURN LEFT INTO R28, PROCEED PAST SIMUNYE SETTLEMENT, TURN LEFT INTO N12, THEN TURN RIGHT INTO PRIVATE ROAD LEADING TO WESTERN AREAS MINE TAXI RANK, DROP OFF AND LOAD. AND RETURN THE SAME ROUTE
- 7.1.1.1 WESTONARIA MAIN TAXI RANK (DAVIES STREET) (Origin), LENASIA & BARA STATION MAIN TAXI RANK (TRADE ROUTE MALL) (Destination) GPWRDMGWTS0522(1000VO1001H300050403)FROM WESTONARIA DAVIES STREET RANK, LOAD, PROCEED INTO PRESIDENT STREET, PROCEED INTO VAN RIEBEECK STREET, PROCEED INTO NEPUTUNUS STREET, TURN RIGHT INTO R28, THEN LEFT INTO N12, PROCEED TO ZUURBEKOM GARAGE, DROP OFF AND LOAD, PROCEED INTO R558, LEADING TO LENASIA, PROCEED OVER THE RAILWAY CROSSING, PROCEED TO TRADE ROUTE MALL MAIN RANK, DROP OFF BACK, RETURN BACK TO N12 LEADING TO JOHANNESBURG, THEN TURN LEFT INTO OLD POTCHEFSTROOM ROAD, PROCEED TO PROTEA GARDEN MALL, DROP OFF, PROCEED TO MOROKA POLICE STATION, DROP OFF ALONG THE ROAD, PROCEED TO BARAGWANATH TAXI RANK, DROP OFF AND LOAD.
- 7.1.1.1 WESTONARIA MAIN TAXI RANK (DAVIES STREET) (Origin), ELISBURG MINE TAXI RANK (Destination) -GPWRDMGWTS0509(1000VO1001GW00050402)FROM WESTONARIA DAVIES STREET RANK, LOAD, PROCEED INTO PRESIDENT STREET, PROCEED INTO VAN RIEBEECK STREET, PROCEED INTO NEPTUNUS STREET, THEN TURN RIGHT INTO R28, PROCEED PASS FOUR WAY STOP, DROP OFF AND PICK UP ALONG R28, PROCEED INTO R28 ROAD LEADING TO VEREENIGING, THEN TURN RIGHT INTO A PRIVATE ROAD PASSING HILLSHAVEN, DROP OFF AND PICK UP, THEN PROCEED INTO D1520 ROAD, TURN LEFT INTO A PRIVATE ROAD LEADING TO ELISBURG MINE TAXI RANK. DROP OFF AND LOAD AND RETURN THE SAME ROUTE.
- 7.1.1.1 WESTONARIA MAIN TAXI RANK (DAVIES STREET) (Origin), KLOOF MINE TAXI RANK (Destination) -GPWRDMGWTS0510(1000VO1001GX00050404)FROM WESTONARIA DAVIES STREET TAXI RANK, LOAD, TURN LEFT INTO PRESIDENT STYN STREET, TURN RIGHT INTO VAN RIEBEECK STREET, TURN RIGHT INTO JAN BLIGNAUT STREET, THEN TURN RIGHT INTO N12 LEADING TO POTCHEFSTROOM, THEN TURN LEFT INTO A PRIVATE ROAD, DROP OFF AND PICK UP, TURN LEFT INTO BURNSKLOOF DRIVE, DROP OFF NEXT TO TOTAL GARAGE, PROCEED AND TURN LEFT INTO WATERKLOOF STREET, PROCEED PASS FOURWAY STOP, TURN RIGHT INTO BLOMSKLOOF DRIVE, PROCEED AND DROP OFF AND PICK UP AT SPAR, PROCEED AND TURN RIGHT INTO DE VILLIERSKLOOF STREET, DROP OFF, PROCEED AND TURN LEFT INTO PROTEA AVENUE, DROP OFF, TURN BACK AT PINE STREET AND RETURN ALONG PROTEA AVENUE, TURN LEFT INTO GLENHARVIE ROAD, PROCEED PASS KLOOF MINE MAIN OFFICES, PROCEED AND TURN LEFT INTO KLOOF OLD POST OFFICES, PROCEED AND TURN RIGHT INTO THE MINE MAIN GATE, PROCEED INTO THE MINE TAXI RANK, DROP OFF AND LOAD.RETURN THE SAME ROUTE
- 7.1.1.1 WESTONARIA MAIN TAXI RANK (DAVIES STREET) (Origin), VENTERSPOST AND TOWNSHIP PICK UP POINT NEXT TO POST OFFICE (Destination) GPWRDMGWTS0520(1001GU1001H100050406)FROM WESTONARIA

164

CONTINUES ON PAGE 4-PART 482



FORBES RANK, LOAD, TURN LEFT INTO FORBES STREET, THEN LEFT INTO CONDRINGTON STREET, THEN RIGHT OVER THE RAILWAY CROSSING, PROCEED AND TURN LEFT INTO VANDERBIJL STREET, PROCEED STRAIGHT TO VENTERPOST MINE, DROP OFF AND LOAD, THEN PROCEED TO VENTERPOST TOWNSHIP, DROP OFF AND LOAD. AND RETURN THE SAME ROUTE.

- 7.1.1.1 WESTONARIA MAIN TAXI RANK (EDWARD STREET) (Origin), COOKE 3 MINE TAXI RANK (Destination) -GPWRDMGWTS0527(1001GU1001HB10050405)FROM WESTONARIA EDWARD STREET MAIN TAXI RANK, LOAD, TURN RIGHT FORBES STREET, PROCEED AND TURN LEFT INTO VAN REEBIEK STREET, TURN LEFT INTO NEPTUNUS STREET, TURN RIGHT INTO R28, TURN LEFT INTO N12, PROCEED PASS SIMUNYE EXT 4, TURN LEFT INTO COOK SECTION PRIVATE RD, PROCEED ACROSS RAILWAY LINE, PROCEED AND ENTER COOK 3 MINE TAXI RANK, DROP OFF AND LOAD. RETURN THE SAME ROUTE
- 7.1.1.1 BEKKERSDAL MAIN TAXI RANK KHOMO-EA-HLABA (Origin), ELISBURG MINE TAXI RANK (Destination) -GPWRDMGWTS0537(1000141001GW00050386)FROM BEKKERSDAL MAIN RANK, LOAD, TURN LEFT INTO KHOMO-EA-HLABA STREET, PROCEED AND TURN LEFT INTO R28, TURN RIGHT INTO N12, PROCEED STRAIGHT UNTIL TURNING RIGHT INTO ROAD PASSING HILLSHAVEN, TURN LEFT INTO ROAD LEADING TO ELISBURG MINE TAXI RANK, DROP OFF AND LOAD AND RETURN BACK TO BEKKERSDAL PASS WESTONARIA
- 7.1.1.1 BEKKERSDAL MAIN TAXI RANK KHOMO-EA-HLABA (Origin), VENTERSPOST AND TOWNSHIP PICK UP POINT NEXT TO POST OFFICE (Destination) - GPWRDMGWTS0532(1000141001H100050387)FROM BEKKERSDAL MAIN RANK, LOAD, TURN LEFT INTO KHOMO-EA-HLABA STREET, PROCEED STRAIGHT AND PASS THE R28, TURN RIGHT INTO A ROAD LEADING TO VENTERSPOST, PROCEED AND DROP OFF AT STOP SIGN, TURN RIGHT INTO VENTERSPOST PRIVATE ROAD, PROCEED AND ENTER VENTERSPOST TOWNSHIP TEMPORARY TAXI RANK NEXT TO POST OFFICE, DROP OFF AND LOAD. RETURN BACK THE SAME ROUTE
- 7.1.1.1 BEKKERSDAL MAIN TAXI RANK KHOMO-EA-HLABA (Origin), LENASIA & BARA MAIN TAXI RANK (STATRADE ROUTE MALL) (Destination) - GPWRDMGWTS0521(1000141001H200050390)FROM BEKKERSDAL MAIN RANK, RIGHT INTO KHOMO-EA-HLABA STREET, LOAD, THEN TURN LEFT INTO R28, THEN TURN LEFT INTO N12 LEADING TO JOHANNESBURG, THEN TURN RIGHT INTO R558 LEADING TO LENASIA, THEN TURN LEFT AND PROCEED OVER THE RAILWAY CROSSING, PROCEED TO MAIN RANK TRADE ROUTE MALL, DROP OFF, THEN BACK TO N12 LEADING TO JOHANNESBURG, THEN TURN LEFT INTO OLD POTCHEFSTROOM ROAD, STRAIGHT, PASS PROTEA GARDENS MALL, DROP OFF, PROCEED TO MOROKA POLICE STATION, DROP OFF ALONG THE ROAD, PROCEED TO PIMVILLE, DROP OFF, PROCEED TO BARAGWANATH TAXI RANK, DROP OFF AND LOAD AND RETURN THE SAME ROUTE.
- 7.1.1.1 BEKKERSDAL MAIN TAXI RANK KHOMO-EA-HLABA (Origin), LERATON HOSPITAL TAXI RANK (Destination) -GPWRDMGWTS0531(1000141001H910050388)FROM BEKKERSDAL MAIN RANK, LOAD, TURN LEFT INTO KHOMO-EA-HLABA STREET, TURN LEFT INTO PANYA-PANYA STREET, PROCEED TO THE NORTH WEST EXIT, TURN RIGHT INTO THE ROAD BETWEEN R28 & R558, THEN STRAIGHT AND TURN LEFT INTO R559. THEN STRAIGHT AND PASS A FOURWAY STOP, AND LEFT INTO LERATONG HOSPITAL MAIN TAXI RANK, DROP OFF AND LOAD. AND RETURN SAME ROUTE
- 7.1.1.1 BEKKERSDAL MAIN TAXI RANK KHOMO-EA-HLABA (Origin), COOKE 1, 2,3 & DOORNKOP MINE TAXI RANK (Destination) - GPWRDMGWTS0530(1000141001HA10050389)FROM BEKKERSDAL MAIN RANK, LOAD, TURN LEFT INTO KHOMO-EA-HLABA STREET, TURN LEFT INTO PANYA-PANYA STREET, THEN PROCEED TOWARDS THE NORTH-WEST, EXIT INTO THE ROAD BETWEEN R28 & R559, THEN TURN RIGHT INTO COOKE 2 MINE RANK, DROP OFF AND LOAD, PROCEED TO COOKE 3 MINE RANK, DROP OFF AND LOAD,PROCEED TO COOKE 1 MINE RANK, DROP OFF AND LOAD,RETURN BACK TO R559, PROCEED AND TURN LEFT INTO R558, PROCEED AND RETURN THE SAME ROUTE TO BEKKERSDAL
- 7.1.1.2 BEKKERSDAL MAIN TAXI RANK KHOMO-EA-HLABA (Origin), WESTONARIA MAIN TAXI RANK (EDWARD STREET) (Destination) - GPWRDMGWTS0505(1000141001GU00050392)FROM BEKKERSDAL MAIN TAXI RANK, LOAD, TURN RIGHT INTO KHOMO-EA-HLABA STREET, PROCEED AND TURN LEFT INTO R28, PROCEED AND TURN RIGHT INTO VAN DER BEIJL STREET. DROP OFF AND PICK UP, PROCEED TO GRINAKER, DROP OFF AND PICK UP, THEN TURN LEFT TO RAILWAY CROSSING, THEN TURN RIGHT INTO INDUSTRIAL AREA INTO DARFCALL STREET, PROCEED AND TURN LEFT INTO EDWARD AVENUE, PROCEED AND TURN RIGHT INTO THE WESTONARIA EDWARD STREET TAXI RANK. DROP OFF AND LOAD.

RETURN THE SAM EROUTE

ALTERNATIVELY: FROM R28, DROP OFF AT REAKAGA ROAD, PROCEED AND TURN BACK INTO EDWARD STREET, PROCEED ON EDWARD AND DROP OFF ALONG THE ROAD, PROCEED UNTIL YOU EBTER THE WESTONARION EDWARD STREET TAXI RANK

- 7.1.1.2 BEKKERSDAL MAIN TAXI RANK KHOMO-EA-HLABA (Origin), WESTERN AREAS MINE MAIN TAXI RANK (Destination) - GPWRDMGWTS0517(1000141001GV00050391)FROM BEKKERSDAL MAIN RANK KHOMO-EA-HLABA STREET, LOAD, TURN LEFT INTO R28 PROCEED, PROCEED PAST SIMUNYE SETTLEMENT, PROCEED TO FOUR WAY STOP, DROP OFF AND LOAD THEN TURN LEFT INTO N12, THEN TURN RIGHT INTO A PRIVATE ROAD LEADING STRAIGHT TO WESTERN AREAS MINE TAXI RANK, DROP OFF AND LOAD AND RETURN THE SAME ROUTE
- 7.1.1.2 BEKKERSDAL MAIN TAXI RANK KHOMO-EA-HLABA (Origin), CARLETONVILLE MAIN TAXI RANK (Destination) -GPWRDMGWTS0529(10001410000M10050393)FROM BEKKERSDAL TAXI RANK ON KHOMO-EA-HLABA STREET, LOAD, TURN LEFT INTO R28, PROCEED PAST SIMUNYE SETTLEMENT UNTIL FOURWAY STOP (JOHANNESBURG-POTCHEFSTROOM). TURN RIGHT INTO N12 WEST, PROCEED AND TURN RIGHT INTO R501, PROCEED TO COROBRICK, DROP OFF, PROCEED TO EAST-DRIEFONTEIN ROAD, DROP OFF, PROCEED TO WEST-DRIEFONTEIN ROAD, DROP OFF, PROCEED TO FOURWAY STOP, TURN RIGHT INTO AGNEW ROAD, PROCEED OVER RAILWAY LINE INTO AGATE STREET, PROCEED PASS ANNAN ROAD, THEN TURN INTO ONXY AVENUE, AND THEN TURN LEFT INTO CARLETONVILLE TAXI RANK, DROP OFF AND LOAD AND BACK THE SAME ROUTE
- 7.1.1.2 BEKKERSDAL MAIN TAXI RANK KHOMO-EA-HLABA (Origin), JOHANNESBURG WANDERES MAIN RANK (Destination) - GPWRDMGWTS0524(1000141001H600050394)FROM BEKKERSDAL TAXI RANK, LOAD, PROCEED INTO KHOMO-EA-HLABA STREET, PROCEED PASS BEKKERSDAL WEST CLINIC UNTIL STOP SIGN, TURN RIGHT INTO R28. AT THE FOUR-WAY STOP, TURN LEFT INTO N12, PROCEED PASS ZUURBEKOM GARAGE, DROP OFF AND PICK UP, PROCEED TO LENZ N12 ROBOT, DROP OFF ALONG THE ROAD, PROCEED PASS THE SOWETO TURN-OFF, PROCEED ON N12, TURN LEFT INTO M2 EAST AND THEN TURN INTO RISSIK STREET. TURN RIGHT INTO BREE STREET AND THEN TURN LEFT INTO WANDERERS STREET, PROCEED AND ENTER WANDERES TAXI RANK. DROP OFF AND LOAD AND BACK THE SAME ROUTE.
- 7.1.1.2 BEKKERSDAL MAIN TAXI RANK KHOMO-EA-HLABA (Origin), MACHAENENG TAXI RANK (Destination) -GPWRDMGWTS0547(1000141001H800050395)FROM BEKKERSDAL TAXI RANK, LOAD, TURN LEFT INTO KHOMO-EA-HLABA STREET, PROCEED AND TURN LEFT INTO R28 TO VEREENIGING, PROCEED AND PASS THE JHB-POTCH FOUR-WAY STOP. PROCEED ON R28 AND TURN LEFT INTO GOLDEN HIGHWAY, AND TURN RIGHT INTO EVATON. COLLECT HAWKERS FROM THE FOLLOWING ADDRESS – 293 AVENDAL RD, 276 BATES ROAD, 293 WEST ROAD, 380 AVONDAL ROAD, 277 AVONDAL RD BACK THE SAME ROUTE
- 7.1.1.2 WESTONARIA MAIN TAXI RANK (DAVIES STREET) (Origin), WESTERN AREAS MINE MAIN TAXI RANK (Destination) - GPWRDMGWTS0508(1000141001GV00050381)FROM WESTONARIA DAVIES STREET RANK, LOAD, PROCEED INTO PRESIDENT STREET, PROCEED INTO VAN RIEBECK STREET, PROCEED INTO NEPTUNUS STREET, THEN TURN RIGHT INTO R28, PROCEED AND TURN LEFT INTO N12, THEN TURN RIGHT INTO A PRIVATE ROAD LEADING STRAIGHT TO WESTERN AREAS MINE TAXI RANK, DROP OFF AND LOAD AND RETURN THE SAME ROUTE.
- 7.1.1.2 BEKKERSDAL MAIN TAXI RANK KHOMO-EA-HLABA (Origin), LIBANON MINE TAXI RANK (Destination) -GPWRDMGWTS0534(1000141001GZ00050383)FROM BEKEKRSDAL MAIN RANK, LOAD, TURN LEFT INTO KHOMO-EA-HLABA STREET, PROCEED AND TURN LEFT INTO R28, TURN RIGHT INTO VANDERBIJL STREET, TURN LEFT AND PROCEED OVER RAILWAY LINE, TURN RIGHT INTO BRIDGES STREET, THEN PROCEED STRAIGHT TO LIBANON MINE TAXI RANK, DROP OFF AND LOAD RETURN USING SAME ROUTE BACK TO BEKKERSDAL
- 7.1.1.2 BEKKERSDAL MAIN TAXI RANK KHOMO-EA-HLABA (Origin), LEEUDOORN MINE TAXI RANK (Destination) -GPWRDMGWTS0533(1000141001GY00050382)FROM BEKKERSDAL MAIN RANK, LOAD, TURN LEFT INTO KHOMO-EA-HLABA STREET, PROCEED AND TURN LEFT INTO R28, THEN TURN RIGHT INTO N12, TURN LEFT INTO PRIVATE ROAD PASSING GLENHARVIE, THEN TURN RIGHT INTO LEEUDORN MINE TAXI RANK, DROP OFF AND LOAD. AND RETURN SAME ROUTE
- 7.1.1.2 BEKKERSDAL MAIN TAXI RANK KHOMO-EA-HLABA (Origin), CARLETONVILLE MAIN TAXI RANK (Destination) -GPWRDMGWTS0535(10001410000M10050385)FROM BEKKERSDAL MAIN RANK, LOAD, TURN LEFT INTO KHOMO-EA-HLABA STREET, PROCEED AND TURN LEFT INTO R28, PROCEED TILL FOUR-WAY STOP

(JHB-POTCH), TURN RIGHT INTO N12 WEST, PROCEED AND TURN RIGHT INTO R501, PROCEED UNTIL FOUR-WAY STOP, TURN RIGHT INTO ADNEW STREET, PROCEED OVER RAILWAY LINE INTO AGATE STREET, PROCEED ACROSS ANNAN ROAD, PROCEED INTO ONXY AVENUE, THEN TURN LEFT INTO CARLETONVILLE TAXI RANK, DROP OFF AND LOAD AND BACK THE SAME ROUTE

- 7.1.1.2 BEKKERSDAL MAIN TAXI RANK KHOMO-EA-HLABA (Origin), KLOOF MINE TAXI RANK (Destination) -GWRDMGWTS0536(1000141001GX00050384)FROM BEKKERSDAL MAIN RANK, LOAD, TURN LEFT INTO KHOMO-EA-HLABA STREET, PROCEED AND TURN LEFT INTO R28, TURN RIGHT INTO N12, THEN TURN LEFT INTO ROAD PASSING GLENHARVIE, THEN TURN LEFT INTO PRIVATE ROAD LEADING STRAIGHT TO KLOOF MINE TAXI RANK, DROP OFF AND LOAD AND RETURN BACK SAME ROUTE
- 7.1.1.3 BEKKERSDAL MAIN TAXI RANK KHOMO-EA-HLABA (Origin), ELISBURG MINE TAXI RANK (Destination) -GPWRDMGWTS0518(1000141001GW00050379)FROM BEKKERSDAL MAIN RANK INTO KHOMO-EA-HLABA STREET, LOAD; PROCEED TO R28 ROAD, TURN LEFT INTO R28, THEN PROCEED STRAIGHT AND CROSS THE FOUR WAY STOP, DROP OFF AND PICK UP, THEN TURN RIGHT INTO A ROAD WHICH PASSES HILLSHAVEN, THEN TURN LEFT INTO A ROAD LEADING TOWARD THE MINE AND TURN LEFT INTO A PRIVATE MINE ROAD LEADING TO ELISBURG MINE RANK AND RETURN THE SAME ROUTE
- 7.1.1.3 BEKKERSDAL MAIN TAXI RANK KHOMO-EA-HLABA (Origin), POORTJIE MAIN TAXI RANK (Destination) -GPWRDMGWTS0516(1000141001H000050380)FROM BEKKERSDAL MAIN RANK KHOMO-EA-HLABA STREET, LOAD, TURN LEFT INTO R28, PROCEED PAST SIMUNYE SETTLEMENT, PROCEED PASS FOUR WAY STOP, PROCEED ALONG R28 TO ENGEN GARAGE, DROP OFF AND PICK UP, THEN PROCEED STRAIGHT ALONG A ROAD LEADING TO VEREENIGING THEN TURN LEFT INTO A ROAD LEADING TO POORTJIE TAXI RANK, DROP OFF AND LOAD AND RETURN THE SAME ROUTE.
- 7.1.1.3 BEKKERSDAL MAIN TAXI RANK KHOMO-EA-HLABA (Origin), KLOOF MINE TAXI RANK (Destination) -GPWRDMGWTS0519(1001H51001GX00050378)FROM BEKKERSDAL MAIN RANK INTO KHOMO-EA-HLABA STREET, LOAD, TURN LEFT INTO R28, PROCEED PAST SIMUNYE SETTLEMENT INTO FOURWAY STOP, THEN TURN RIGHT INTO N12, PROCEED TILL PROTEA, DROP OFF AND LOAD ALONG THE ROAD, PROCEED TILL LIBANON PRIVATE ROAD, DROP OFF AND PICK UP ALONG THE ROAD, PROCEED AND TURN LEFT INTO GLENHARVIE PRIVATE ROAD, PROCEED AND TURN LEFT INTO BARNSKLOOF DRIVE, DROP OFF AND PICK UP NEXT TO TOTAL GARAGE, PROCEED AND DROP OFF ALONG THE ROAD TILL STOP SIGN, THEN TURN LEFT INTO WATERSKLOOF STREET, PROCEED PASSING FOUR-WAY STOP, TURN RIGHT INTO BLOMSKLOOF STREET, DROP OFF AND PICK UP AT SPAR, PROCEED AND TURN RIGHT INTO DEVILLIERS KLOOF STREET, DROP OFF AND PICK UP AT SPAR, PROCEED AND TURN RIGHT INTO DEVILLIERS KLOOF STREET, DROP OFF AND PICK UP TILL T-JUNCTION, TURN LEFT INTO PROTEA STREET, PROCEED AND DROP OFF/PICK UP TILL PINE STREET AND RETURN THE SAME ROUTE, TURN LEFT INTO GLENHARVIE/KLOOF PRIVATE ROAD, PROCEED PASS KLOOF MINE OFFICES, DROP OFF AND PICK UP ALONG THE ROAD, PROCEED TO THREE WAY STOP AND TURN LEFT INTO KLOOF MINE TAXI RANK, DROP OFF AND LOAD AND BACK THE SAME ROUTE.
- 7.1.1.3 BEKKERSDAL MAIN TAXI RANK KHOMO-EA-HLABA (Origin), LIBANON MINE TAXI RANK (Destination) -GPWRDMGWTS0513(1001H51001GZ00050376)FROM BEKEKRSDAL MAIN RANK, LOAD, TURN LEFT INTO KHOMO-EA-HLABA STREET, PROCEED TO R28 ROAD, TURN LEFT INTO R28, TURN RIGHT INTO VANDERBIJL STREET, TURN LEFT AND PROCEED OVER THE RAIL-WAY CROSSING, THEN TURN RIGHT AND LEFT THEN PROCEED STRAIGHT AND TURN RIGHT INTO BRIDGES STREET, PROCEED STRAIGHT TO LIBANON MINE TAXI RANK, DROP OFF AND LOAD RETURN USING SAME ROUTE BACK TO BEKKERSDAL
- 7.1.1.3 BEKKERSDAL MAIN TAXI RANK KHOMO-EA-HLABA (Origin), POORTJIE MAIN TAXI RANK (Destination) -GWRDMGWTS0539(1001H51001H000050377)FROM BEKKERSDAL KHOMO-EA-HLABA TAXI RANK, LOAD, TURN LEFT INTO KHOMO-EA-HLABA STREET, PROCEED AND TURN LEFT INTO R28, PROCEED PASS FOURWAY STOP (JHB-POTCH), PROCEED ON R28 AND ENTER POORTJIE MAIN TAXI RANK, DROP OFF AND LOAD AND BACK USING SAME ROUTE TO BEKKERSDAL VIA WESTONARIA

1) AOGPGP0110134 2) MW NKADIMENG 6403225554088 0	3) 703 ITUMELENG STREET EXT 5, SIMUNYE, WESTONARIA, 1780 GREATER WESTONARIA TRANSPORT SERVICES
4) not available New OL 6)	5) 1 x 13 (Seating) Gazette Number: WR30 (18 Apr 2012) 16

- 7.1.) Proposed List of Routes
- 7.1.1.) Minibus taxi-type service
- 7.1.1.1. BEKKERSDAL MAIN TAXI RANK KHOMO-EA-HLABA (Origin), POORTJIE MAIN TAXI RANK (Destination) -GWRDMGWTS0539(1001H51001H000050377)FROM BEKKERSDAL KHOMO-EA-HLABA TAXI RANK, LOAD, TURN LEFT INTO KHOMO-EA-HLABA STREET, PROCEED AND TURN LEFT INTO R28, PROCEED PASS FOURWAY STOP (JHB-POTCH), PROCEED ON R28 AND ENTER POORTJIE MAIN TAXI RANK, DROP OFF AND LOAD AND BACK USING SAME ROUTE TO BEKKERSDAL VIA WESTONARIA
- 7.1.1.2. BEKKERSDAL MAIN TAXI RANK KHOMO-EA-HLABA (Origin), LIBANON MINE TAXI RANK (Destination) -GPWRDMGWTS0513(1001H51001GZ00050376)FROM BEKEKRSDAL MAIN RANK, LOAD, TURN LEFT INTO KHOMO-EA-HLABA STREET, PROCEED TO R28 ROAD,TURN LEFT INTO R28, TURN RIGHT INTO VANDERBIJL STREET, TURN LEFT AND PROCEED OVER THE RAIL-WAY CROSSING,THEN TURN RIGHT AND LEFT THEN PROCEED STRAIGHT AND TURN RIGHT INTO BRIDGES STREET, PROCEED STRAIGHT TO LIBANON MINE TAXI RANK, DROP OFF AND LOAD RETURN USING SAME ROUTE BACK TO BEKKERSDAL
- 7.1.1.3. BEKKERSDAL MAIN TAXI RANK KHOMO-EA-HLABA (Origin), POORTJIE MAIN TAXI RANK (Destination) -GPWRDMGWTS0516(1000141001H000050380)FROM BEKKERSDAL MAIN RANK KHOMO-EA-HLABA STREET, LOAD, TURN LEFT INTO R28, PROCEED PAST SIMUNYE SETTLEMENT, PROCEED PASS FOUR WAY STOP, PROCEED ALONG R28 TO ENGEN GARAGE, DROP OFF AND PICK UP, THEN PROCEED STRAIGHT ALONG A ROAD LEADING TO VEREENIGING THEN TURN LEFT INTO A ROAD LEADING TO POORTJIE TAXI RANK, DROP OFF AND LOAD AND RETURN THE SAME ROUTE.
- 7.1.1.4. WESTONARIA MAIN TAXI RANK (DAVIES STREET) (Origin), WESTERN AREAS MINE MAIN TAXI RANK (Destination) - GPWRDMGWTS0508(1000141001GV00050381)FROM WESTONARIA DAVIES STREET RANK, LOAD, PROCEED INTO PRESIDENT STREET, PROCEED INTO VAN RIEBECK STREET, PROCEED INTO NEPTUNUS STREET, THEN TURN RIGHT INTO R28, PROCEED AND TURN LEFT INTO N12, THEN TURN RIGHT INTO A PRIVATE ROAD LEADING STRAIGHT TO WESTERN AREAS MINE TAXI RANK, DROP OFF AND LOAD AND RETURN THE SAME ROUTE.
- 7.1.1.5. BEKKERSDAL MAIN TAXI RANK KHOMO-EA-HLABA (Origin), ELISBURG MINE TAXI RANK (Destination) -GPWRDMGWTS0518(1000141001GW00050379)FROM BEKKERSDAL MAIN RANK INTO KHOMO-EA-HLABA STREET, LOAD; PROCEED TO R28 ROAD, TURN LEFT INTO R28, THEN PROCEED STRAIGHT AND CROSS THE FOUR WAY STOP, DROP OFF AND PICK UP, THEN TURN RIGHT INTO A ROAD WHICH PASSES HILLSHAVEN, THEN TURN LEFT INTO A ROAD LEADING TOWARD THE MINE AND TURN LEFT INTO A PRIVATE MINE ROAD LEADING TO ELISBURG MINE RANK AND RETURN THE SAME ROUTE
- 7.1.1.6. BEKKERSDAL MAIN TAXI RANK KHOMO-EA-HLABA (Origin), KLOOF MINE TAXI RANK (Destination) -GPWRDMGWTS0519(1001H51001GX00050378)FROM BEKKERSDAL MAIN RANK INTO KHOMO-EA-HLABA STREET, LOAD, TURN LEFT INTO R28, PROCEED PAST SIMUNYE SETTLEMENT INTO FOURWAY STOP, THEN TURN RIGHT INTO N12, PROCEED TILL PROTEA, DROP OFF AND LOAD ALONG THE ROAD, PROCEED TILL LIBANON PRIVATE ROAD, DROP OFF AND PICK UP ALONG THE ROAD, PROCEED AND TURN LEFT INTO GLENHARVIE PRIVATE ROAD, PROCEED AND TURN LEFT INTO BARNSKLOOF DRIVE, DROP OFF AND PICK UP NEXT TO TOTAL GARAGE, PROCEED AND DROP OFF ALONG THE ROAD TILL STOP SIGN, THEN TURN LEFT INTO WATERSKLOOF STREET, PROCEED PASSING FOUR-WAY STOP, TURN RIGHT INTO BLOMSKLOOF STREET, DROP OFF AND PICK UP AT SPAR, PROCEED AND TURN RIGHT INTO DEVILLIERS KLOOF STREET, DROP OFF AND PICK UP AT SPAR, PROCEED AND TURN RIGHT INTO DEVILLIERS KLOOF STREET, DROP OFF AND PICK UP AT SPAR, PROCEED AND TURN RIGHT INTO DEVILLIERS KLOOF STREET, DROP OFF AND PICK UP TILL T-JUNCTION, TURN LEFT INTO PROTEA STREET, PROCEED AND DROP OFF/PICK UP TILL PINE STREET AND RETURN THE SAME ROUTE, TURN LEFT INTO GLENHARVIE/KLOOF PRIVATE ROAD, PROCEED PASS KLOOF MINE OFFICES, DROP OFF AND PICK UP ALONG THE ROAD, PROCEED TO THREE WAY STOP AND TURN LEFT INTO KLOOF MINE TAXI RANK, DROP OFF AND LOAD AND BACK THE SAME ROUTE.
- 7.1.1.7. BEKKERSDAL MAIN TAXI RANK KHOMO-EA-HLABA (Origin), CARLETONVILLE MAIN TAXI RANK (Destination) -GPWRDMGWTS0535(10001410000M10050385)FROM BEKKERSDAL MAIN RANK, LOAD, TURN LEFT INTO KHOMO-EA-HLABA STREET, PROCEED AND TURN LEFT INTO R28, PROCEED TILL FOUR-WAY STOP (JHB-POTCH), TURN RIGHT INTO N12 WEST, PROCEED AND TURN RIGHT INTO R501, PROCEED UNTIL FOUR-WAY STOP, TURN RIGHT INTO ADNEW STREET, PROCEED OVER RAILWAY LINE INTO AGATE STREET, PROCEED ACROSS ANNAN ROAD, PROCEED INTO ONXY AVENUE, THEN TURN LEFT INTO CARLETONVILLE TAXI RANK, DROP OFF AND LOAD AND BACK THE SAME ROUTE

- 7.1.1.8. BEKKERSDAL MAIN TAXI RANK KHOMO-EA-HLABA (Origin), KLOOF MINE TAXI RANK (Destination) -GWRDMGWTS0536(1000141001GX00050384)FROM BEKKERSDAL MAIN RANK, LOAD, TURN LEFT INTO KHOMO-EA-HLABA STREET, PROCEED AND TURN LEFT INTO R28, TURN RIGHT INTO N12, THEN TURN LEFT INTO ROAD PASSING GLENHARVIE, THEN TURN LEFT INTO PRIVATE ROAD LEADING STRAIGHT TO KLOOF MINE TAXI RANK, DROP OFF AND LOAD AND RETURN BACK SAME ROUTE
- 7.1.1.9. BEKKERSDAL MAIN TAXI RANK KHOMO-EA-HLABA (Origin), LEEUDOORN MINE TAXI RANK (Destination) -GPWRDMGWTS0533(1000141001GY00050382)FROM BEKKERSDAL MAIN RANK, LOAD, TURN LEFT INTO KHOMO-EA-HLABA STREET, PROCEED AND TURN LEFT INTO R28, THEN TURN RIGHT INTO N12, TURN LEFT INTO PRIVATE ROAD PASSING GLENHARVIE, THEN TURN RIGHT INTO LEEUDORN MINE TAXI RANK, DROP OFF AND LOAD. AND RETURN SAME ROUTE
- 7.1.1.1 BEKKERSDAL MAIN TAXI RANK KHOMO-EA-HLABA (Origin), LIBANON MINE TAXI RANK (Destination) -GPWRDMGWTS0534(1000141001GZ00050383)FROM BEKEKRSDAL MAIN RANK, LOAD, TURN LEFT INTO KHOMO-EA-HLABA STREET, PROCEED AND TURN LEFT INTO R28, TURN RIGHT INTO VANDERBIJL STREET, TURN LEFT AND PROCEED OVER RAILWAY LINE, TURN RIGHT INTO BRIDGES STREET, THEN PROCEED STRAIGHT TO LIBANON MINE TAXI RANK, DROP OFF AND LOAD RETURN USING SAME ROUTE BACK TO BEKKERSDAL
- 7.1.1.1 BEKKERSDAL MAIN TAXI RANK KHOMO-EA-HLABA (Origin), MACHAENENG TAXI RANK (Destination) -GPWRDMGWTS0547(1000141001H800050395)FROM BEKKERSDAL TAXI RANK, LOAD, TURN LEFT INTO KHOMO-EA-HLABA STREET, PROCEED AND TURN LEFT INTO R28 TO VEREENIGING, PROCEED AND PASS THE JHB-POTCH FOUR-WAY STOP. PROCEED ON R28 AND TURN LEFT INTO GOLDEN HIGHWAY, AND TURN RIGHT INTO EVATON. COLLECT HAWKERS FROM THE FOLLOWING ADDRESS – 293 AVENDAL RD, 276 BATES ROAD, 293 WEST ROAD, 380 AVONDAL ROAD, 277 AVONDAL RD BACK THE SAME ROUTE
- 7.1.1.1 BEKKERSDAL MAIN TAXI RANK KHOMO-EA-HLABA (Origin), JOHANNESBURG WANDERES MAIN RANK (Destination) - GPWRDMGWTS0524(1000141001H600050394)FROM BEKKERSDAL TAXI RANK, LOAD, PROCEED INTO KHOMO-EA-HLABA STREET, PROCEED PASS BEKKERSDAL WEST CLINIC UNTIL STOP SIGN, TURN RIGHT INTO R28. AT THE FOUR-WAY STOP, TURN LEFT INTO N12, PROCEED PASS ZUURBEKOM GARAGE, DROP OFF AND PICK UP, PROCEED TO LENZ N12 ROBOT, DROP OFF ALONG THE ROAD, PROCEED PASS THE SOWETO TURN-OFF, PROCEED ON N12, TURN LEFT INTO M2 EAST AND THEN TURN INTO RISSIK STREET. TURN RIGHT INTO BREE STREET AND THEN TURN LEFT INTO WANDERERS STREET, PROCEED AND ENTER WANDERES TAXI RANK. DROP OFF AND LOAD AND BACK THE SAME ROUTE.
- 7.1.1.1 BEKKERSDAL MAIN TAXI RANK KHOMO-EA-HLABA (Origin), WESTERN AREAS MINE MAIN TAXI RANK (Destination) - GPWRDMGWTS0517(1000141001GV00050391)FROM BEKKERSDAL MAIN RANK KHOMO-EA-HLABA STREET, LOAD, TURN LEFT INTO R28 PROCEED, PROCEED PAST SIMUNYE SETTLEMENT, PROCEED TO FOUR WAY STOP, DROP OFF AND LOAD THEN TURN LEFT INTO N12, THEN TURN RIGHT INTO A PRIVATE ROAD LEADING STRAIGHT TO WESTERN AREAS MINE TAXI RANK, DROP OFF AND LOAD AND RETURN THE SAME ROUTE
- 7.1.1.1 BEKKERSDAL MAIN TAXI RANK KHOMO-EA-HLABA (Origin), LENASIA & BARA MAIN TAXI RANK (STATRADE ROUTE MALL) (Destination) - GPWRDMGWTS0521(1000141001H200050390)FROM BEKKERSDAL MAIN RANK, RIGHT INTO KHOMO-EA-HLABA STREET, LOAD, THEN TURN LEFT INTO R28, THEN TURN LEFT INTO N12 LEADING TO JOHANNESBURG, THEN TURN RIGHT INTO R558 LEADING TO LENASIA, THEN TURN LEFT AND PROCEED OVER THE RAILWAY CROSSING, PROCEED TO MAIN RANK TRADE ROUTE MALL, DROP OFF, THEN BACK TO N12 LEADING TO JOHANNESBURG, THEN TURN LEFT INTO OLD POTCHEFSTROOM ROAD, STRAIGHT, PASS PROTEA GARDENS MALL, DROP OFF, PROCEED TO MOROKA POLICE STATION, DROP OFF ALONG THE ROAD, PROCEED TO PIMVILLE, DROP OFF, PROCEED TO BARAGWANATH TAXI RANK, DROP OFF AND LOAD AND RETURN THE SAME ROUTE.
- 7.1.1.1 BEKKERSDAL MAIN TAXI RANK KHOMO-EA-HLABA (Origin), WESTONARIA MAIN TAXI RANK (EDWARD STREET) (Destination) - GPWRDMGWTS0505(1000141001GU00050392)FROM BEKKERSDAL MAIN TAXI RANK, LOAD, TURN RIGHT INTO KHOMO-EA-HLABA STREET, PROCEED AND TURN LEFT INTO R28, PROCEED AND TURN RIGHT INTO VAN DER BEIJL STREET. DROP OFF AND PICK UP, PROCEED TO GRINAKER, DROP OFF AND PICK UP, THEN TURN LEFT TO RAILWAY CROSSING, THEN TURN RIGHT INTO INDUSTRIAL AREA INTO DARFCALL STREET, PROCEED AND TURN LEFT INTO EDWARD AVENUE, PROCEED AND TURN RIGHT INTO THE WESTONARIA EDWARD STREET TAXI RANK. DROP OFF AND LOAD.

RETURN THE SAM EROUTE

ALTERNATIVELY: FROM R28, DROP OFF AT REAKAGA ROAD, PROCEED AND TURN BACK INTO EDWARD STREET, PROCEED ON EDWARD AND DROP OFF ALONG THE ROAD, PROCEED UNTIL YOU EBTER THE WESTONARION EDWARD STREET TAXI RANK

- 7.1.1.1 BEKKERSDAL MAIN TAXI RANK KHOMO-EA-HLABA (Origin), CARLETONVILLE MAIN TAXI RANK (Destination) -GPWRDMGWTS0529(10001410000M10050393)FROM BEKKERSDAL TAXI RANK ON KHOMO-EA-HLABA STREET, LOAD, TURN LEFT INTO R28, PROCEED PAST SIMUNYE SETTLEMENT UNTIL FOURWAY STOP (JOHANNESBURG-POTCHEFSTROOM). TURN RIGHT INTO N12 WEST, PROCEED AND TURN RIGHT INTO R501, PROCEED TO COROBRICK, DROP OFF, PROCEED TO EAST-DRIEFONTEIN ROAD, DROP OFF, PROCEED TO WEST-DRIEFONTEIN ROAD, DROP OFF, PROCEED TO FOURWAY STOP, TURN RIGHT INTO AGNEW ROAD, PROCEED OVER RAILWAY LINE INTO AGATE STREET, PROCEED PASS ANNAN ROAD, THEN TURN INTO ONXY AVENUE, AND THEN TURN LEFT INTO CARLETONVILLE TAXI RANK, DROP OFF AND LOAD AND BACK THE SAME ROUTE
- 7.1.1.1 BEKKERSDAL MAIN TAXI RANK KHOMO-EA-HLABA (Origin), COOKE 1, 2,3 & DOORNKOP MINE TAXI RANK (Destination) - GPWRDMGWTS0530(1000141001HA10050389)FROM BEKKERSDAL MAIN RANK, LOAD, TURN LEFT INTO KHOMO-EA-HLABA STREET, TURN LEFT INTO PANYA-PANYA STREET, THEN PROCEED TOWARDS THE NORTH-WEST, EXIT INTO THE ROAD BETWEEN R28 & R559, THEN TURN RIGHT INTO COOKE 2 MINE RANK, DROP OFF AND LOAD, PROCEED TO COOKE 3 MINE RANK, DROP OFF AND LOAD,PROCEED TO COOKE 1 MINE RANK, DROP OFF AND LOAD,RETURN BACK TO R559, PROCEED AND TURN LEFT INTO R558, PROCEED AND RETURN THE SAME ROUTE TO BEKKERSDAL
- 7.1.1.1 BEKKERSDAL MAIN TAXI RANK KHOMO-EA-HLABA (Origin), LERATON HOSPITAL TAXI RANK (Destination) -GPWRDMGWTS0531(1000141001H910050388)FROM BEKKERSDAL MAIN RANK, LOAD, TURN LEFT INTO KHOMO-EA-HLABA STREET, TURN LEFT INTO PANYA-PANYA STREET, PROCEED TO THE NORTH WEST EXIT, TURN RIGHT INTO THE ROAD BETWEEN R28 & R558, THEN STRAIGHT AND TURN LEFT INTO R559. THEN STRAIGHT AND PASS A FOURWAY STOP, AND LEFT INTO LERATONG HOSPITAL MAIN TAXI RANK, DROP OFF AND LOAD. AND RETURN SAME ROUTE
- 7.1.1.1 BEKKERSDAL MAIN TAXI RANK KHOMO-EA-HLABA (Origin), VENTERSPOST AND TOWNSHIP PICK UP POINT NEXT TO POST OFFICE (Destination) - GPWRDMGWTS0532(1000141001H100050387)FROM BEKKERSDAL MAIN RANK, LOAD, TURN LEFT INTO KHOMO-EA-HLABA STREET, PROCEED STRAIGHT AND PASS THE R28, TURN RIGHT INTO A ROAD LEADING TO VENTERSPOST, PROCEED AND DROP OFF AT STOP SIGN, TURN RIGHT INTO VENTERSPOST PRIVATE ROAD, PROCEED AND ENTER VENTERSPOST TOWNSHIP TEMPORARY TAXI RANK NEXT TO POST OFFICE, DROP OFF AND LOAD. RETURN BACK THE SAME ROUTE
- 7.1.1.2 BEKKERSDAL MAIN TAXI RANK KHOMO-EA-HLABA (Origin), ELISBURG MINE TAXI RANK (Destination) -GPWRDMGWTS0537(1000141001GW00050386)FROM BEKKERSDAL MAIN RANK, LOAD, TURN LEFT INTO KHOMO-EA-HLABA STREET, PROCEED AND TURN LEFT INTO R28,TURN RIGHT INTO N12, PROCEED STRAIGHT UNTIL TURNING RIGHT INTO ROAD PASSING HILLSHAVEN, TURN LEFT INTO ROAD LEADING TO ELISBURG MINE TAXI RANK, DROP OFF AND LOAD AND RETURN BACK TO BEKKERSDAL PASS WESTONARIA
- 7.1.1.2 WESTONARIA MAIN TAXI RANK (EDWARD STREET) (Origin), COOKE 3 MINE TAXI RANK (Destination) -GPWRDMGWTS0527(1001GU1001HB10050405)FROM WESTONARIA EDWARD STREET MAIN TAXI RANK, LOAD, TURN RIGHT FORBES STREET, PROCEED AND TURN LEFT INTO VAN REEBIEK STREET, TURN LEFT INTO NEPTUNUS STREET, TURN RIGHT INTO R28, TURN LEFT INTO N12, PROCEED PASS SIMUNYE EXT 4, TURN LEFT INTO COOK SECTION PRIVATE RD, PROCEED ACROSS RAILWAY LINE, PROCEED AND ENTER COOK 3 MINE TAXI RANK, DROP OFF AND LOAD. RETURN THE SAME ROUTE
- 7.1.1.2 WESTONARIA MAIN TAXI RANK (DAVIES STREET) (Origin), VENTERSPOST AND TOWNSHIP PICK UP POINT NEXT TO POST OFFICE (Destination) - GPWRDMGWTS0520(1001GU1001H100050406)FROM WESTONARIA FORBES RANK, LOAD, TURN LEFT INTO FORBES STREET, THEN LEFT INTO CONDRINGTON STREET, THEN RIGHT OVER THE RAILWAY CROSSING, PROCEED AND TURN LEFT INTO VANDERBIJL STREET, PROCEED STRAIGHT TO VENTERPOST MINE, DROP OFF AND LOAD, THEN PROCEED TO VENTERPOST TOWNSHIP, DROP OFF AND LOAD. AND RETURN THE SAME ROUTE.
- 7.1.1.2 BEKKERSDAL MAIN TAXI RANK KHOMO-EA-HLABA (Origin), WESTERN AREAS MINE MAIN TAXI RANK

(Destination) - GPWRDMGWTS0538(1000VO1001GV00050401)FROM BEKKERSDAL MAIN TAXI RANK, LOAD, TURN LEFT INTO KHOMO-EA-HLABA STREET, TURN LEFT INTO R28, PROCEED PAST SIMUNYE SETTLEMENT, TURN LEFT INTO N12, THEN TURN RIGHT INTO PRIVATE ROAD LEADING TO WESTERN AREAS MINE TAXI RANK, DROP OFF AND LOAD. AND RETURN THE SAME ROUTE

- 7.1.1.2 WESTONARIA MAIN TAXI RANK (DAVIES STREET) (Origin), ELISBURG MINE TAXI RANK (Destination) -GPWRDMGWTS0509(1000VO1001GW00050402)FROM WESTONARIA DAVIES STREET RANK, LOAD, PROCEED INTO PRESIDENT STREET, PROCEED INTO VAN RIEBEECK STREET, PROCEED INTO NEPTUNUS STREET, THEN TURN RIGHT INTO R28, PROCEED PASS FOUR WAY STOP, DROP OFF AND PICK UP ALONG R28, PROCEED INTO R28 ROAD LEADING TO VEREENIGING, THEN TURN RIGHT INTO A PRIVATE ROAD PASSING HILLSHAVEN, DROP OFF AND PICK UP, THEN PROCEED INTO D1520 ROAD, TURN LEFT INTO A PRIVATE ROAD LEADING TO ELISBURG MINE TAXI RANK. DROP OFF AND LOAD AND RETURN THE SAME ROUTE.
- 7.1.1.2 WESTONARIA MAIN TAXI RANK (DAVIES STREET) (Origin), LENASIA & BARA STATION MAIN TAXI RANK (TRADE ROUTE MALL) (Destination) GPWRDMGWTS0522(1000VO1001H300050403)FROM WESTONARIA DAVIES STREET RANK, LOAD, PROCEED INTO PRESIDENT STREET, PROCEED INTO VAN RIEBEECK STREET, PROCEED INTO NEPUTUNUS STREET, TURN RIGHT INTO R28, THEN LEFT INTO N12, PROCEED TO ZUURBEKOM GARAGE, DROP OFF AND LOAD, PROCEED INTO R558, LEADING TO LENASIA, PROCEED OVER THE RAILWAY CROSSING, PROCEED TO TRADE ROUTE MALL MAIN RANK, DROP OFF BACK, RETURN BACK TO N12 LEADING TO JOHANNESBURG, THEN TURN LEFT INTO OLD POTCHEFSTROOM ROAD, PROCEED TO PROTEA GARDEN MALL, DROP OFF, PROCEED TO MOROKA POLICE STATION, DROP OFF ALONG THE ROAD, PROCEED TO BARAGWANATH TAXI RANK, DROP OFF AND LOAD.

- 7.1.1.2 WESTONARIA MAIN TAXI RANK (DAVIES STREET) (Origin), KLOOF MINE TAXI RANK (Destination) -GPWRDMGWTS0510(1000VO1001GX00050404)FROM WESTONARIA DAVIES STREET TAXI RANK, LOAD, TURN LEFT INTO PRESIDENT STYN STREET, TURN RIGHT INTO VAN RIEBEECK STREET, TURN RIGHT INTO JAN BLIGNAUT STREET, THEN TURN RIGHT INTO N12 LEADING TO POTCHEFSTROOM, THEN TURN LEFT INTO A PRIVATE ROAD, DROP OFF AND PICK UP, TURN LEFT INTO BURNSKLOOF DRIVE, DROP OFF NEXT TO TOTAL GARAGE, PROCEED AND TURN LEFT INTO WATERKLOOF STREET, PROCEED PASS FOURWAY STOP, TURN RIGHT INTO BLOMSKLOOF DRIVE, PROCEED AND DROP OFF AND PICK UP AT SPAR, PROCEED AND TURN RIGHT INTO DE VILLIERSKLOOF STREET, DROP OFF, PROCEED AND TURN LEFT INTO PROTEA AVENUE, DROP OFF, TURN BACK AT PINE STREET AND RETURN ALONG PROTEA AVENUE, TURN LEFT INTO GLENHARVIE ROAD, PROCEED PASS KLOOF MINE MAIN OFFICES, PROCEED AND TURN LEFT NEXT TO THE KLOOF OLD POST OFFICES, PROCEED AND TURN RIGHT INTO THE MINE MAIN GATE, PROCEED INTO THE MINE TAXI RANK, DROP OFF AND LOAD.RETURN THE SAME ROUTE
- 7.1.1.2 WESTONARIA MAIN TAXI RANK (DAVIES STREET) (Origin), LEEUDOORN MINE TAXI RANK (Destination) -GPWRDMGWTS0512(1000VO1001GY00050399)FROM WESTONARIA DAVIES STREET MAIN RANK, LOAD, TURN LEFT INTO PRESIDENT STEIN STREET, PROCEED AND TURN RIGHT INTO VAN BIEBEEK STREET, TURN RIGHT INTO JAN BLIGNAUT ROAD, PROCEED AND JOIN N12 LEADING TO POTCEFSTROOM, THEN TURN LEFT INTO A PRIVATE ROAD, DROP OFF AND LOAD, PROCEED PASS GLENHARVIE, THEN TURN RIGHT INTO A PRIVATE ROAD LEADING TO LEEUDORN MINE TAXI RANK, DROP OFF AND LOAD AND RETURN THE SAME ROUTE
- 7.1.1.2 WESTONARIA MAIN TAXI RANK (DAVIES STREET) (Origin), POORTJIE MAIN TAXI RANK (Destination) -GPWRDMGWTS0515(1000VO1001H000050400)FROM WESTONARIA DAVIES STREET RANK, LOAD, PROCEED INTO PRESIDENT STREET, PROCEED INTO NEPTUNUS STREET, THEN TURN RIGHT INTO R28, PROCEED PASS FOUR WAY STOP, ALONG R28 DROP OFF, PROCEED TO ENGEN GARAGE DROP OFF AND PICK UP, PROCEED TO JACHFONTEIN, DROP OFF AND PICK UP, PROCEED AND TURN LEFT INTO A ROAD LEADING TO POORTJIE MAIN RANK, DROP OFF AND LOAD AND RETURN THE SAME ROUTE
- 7.1.1.2 WESTONARIA MAIN TAXI RANK (FORGES STREET) (Origin), RANDFONTEIN STATION MAIN TAXI RANK (Destination) - GPWRDMGWTS0501(1001GT1001G110050397)FROM WESTONARIA FORBES STREET MAIN TAXI RANK, LOAD, PROCEED INTO FORBES STREET, PROCEED INTO BOTHA STREET, PROCEED TO EDWARD STREET, PROCEED INTO R28, DROP-OFF AND LOAD NEXT TO SEGAETSHO ROAD, PROCEED TO NGQONYELA STREET, DROP -OFF AND PICK UP, PROCEED TO FOUR WAYS STOP, DROP OFF, PROCEED TO RANDFONTEIN MAIN REEF ROAD AND THEN TURN LEFT INTO TWEEDE STREET, TURN RIGHT INTO VILLAGE STREET, DROP OFF, PROCEED TO SUTHERLAND STREET, TURN RIGHT INTO RANDFONTEIN STATION MAIN TAXI RANK, DROP OFF AND LOAD. RETURN THE SAME ROUTE
- 7.1.1.3 BEKKERSDAL MAIN TAXI RANK KHOMO-EA-HLABA (Origin), RANDFONTEIN STATION MAIN TAXI RANK

(Destination) - GPWRDMGWTS0525(1000141001G110050398)FROM KHOMO-EA-HLABA STREET, LOAD, TURN RIGHT INTO R28 TO RANDFONTEIN, PROCEED TO PELZVALLEY ROAD, DROP OFF AND PICK UP ALONG THE ROAD, PROCEED TO SEGAETSHO ROAD, DROP OFF AND PICK UP, PROCEED TO NGQONYELA STREET, DROP OFF AND PICK UP, PROCEED TO FOUR WAY STOP, DROP OFF, PROCEED TO RANDFONTEIN MAIN REEF ROAD, TURN LEFT INTO TWEEDE STREET, AND TURN RIGHT INTO VILLAGE STREET, DROP OFF, PROCEED TO SUTHERLAND STREET, TURN LEFT AND ENTER RANDFONTEIN STATION MAIN TAXI RANK, DROP OFF AND LOAD AND RETURN SAME ROUTE.

- 7.1.1.3 WESTONARIA MAIN TAXI RANK (DAVIES STREET) (Origin), CARLETONVILLE MAIN TAXI RANK (Destination) -GPWRDMGWTS0528(1000VO10000M10051617)FROM DAVIES STREET TAXI RANK, LOAD, PROCEED INTO ALLEN STREET, TURN RIGHT INTO BOTHA STREET, TURN LEFT INTO LIBANON GOLD MINE PRIVATE ROAD, THEN TURN RIGHT INTO N12 (JOHANNESBURG-POTCHEFSTROOM ROAD), THEN TURN RIGHT INTO R501, PROCEED PASS COROBRICK, DROP OFF, PROCEED TO EAST-DRIEFONTEIN ROAD, DROP OFF, PROCEED TO WEST-DRIEFONTEIN ROAD, DROP OFF, PROCEED TO FOUR WAY STOP, TURN INTO AGNEW STREET, PROCEED OVER RAILWAY LINE INTO AGATE STREET,PROCEED PASS ANNAN ROAD, THEN TURN INTO ONYX AVENUE, THEN TURN LEFT INTO CARLETONVILLE TAXI RANK, DROP OFF AND LOAD. AND BACK SAME ROUTE.
- 7.1.1.3 WESTONARIA MAIN TAXI RANK (DAVIES STREET) (Origin), LIBANON MINE TAXI RANK (Destination) -GPWRDMGWTS0514(1000VO1001GZ00051614)FROM WESTONARIA DAVIES STREET TAXI RANK, LOAD, TURN LEFT INTO PRESIDENT STYN STREET, TURN RIGHT INTO BOTHA STREET WHICH JOINS BRIDGES STREET, THEN PROCEED STRAIGHT TO LIBANON MINE TAXI RANK. DROP OFF AND LOAD. AND RETURN THE SAME ROUTE
- 7.1.1.3 BEKKERSDAL MAIN TAXI RANK KHOMO-EA-HLABA (Origin), LEEUDOORN MINE TAXI RANK (Destination) -GPWRDMGWTS0511(1001H51001GY00051613)FROM BEKKERSDAL MAIN TAXI RANK, LOAD, TURN RIGHT INTO KHOMO-EA-HLABA STREET, PROCEED TO R28 ROAD, TURN LEFT INTO R28, THEN TURN RIGHT INTO N12, LEADING TO POTCHEFSTROOM, THEN TURN LEFT INTO A PRIVATE ROAD, DROP OFF AND LOAD, PROCEED PASS GLENHARVIE, THEN TURN RIGHT INTO A PRIVATE ROAD LEADING TO LEEUDORN MINE TAXI RANK DROP OFF AND LOAD AND RETURN THE SAME ROUTE.
- 7.1.1.3 WESTONARIA MAIN TAXI RANK (DAVIES STREET) (Origin), RANDFONTEIN STATION MAIN TAXI RANK (Destination) - GPWRDMGWTS0526(1001GT1001G110050407)FROM FORBES STREET TAXI RANK, LOAD, PROCEED INTO FORBES STREET, PROCEED INTO BOTHA STREET, PROCEED UP TO EDWARDS STREET, TURN RIGHT INTO R28, PROCEED TO PEZVALLEY ROAD, DROP OFF, PROCEED TO SEGAETSHO ROAD DROP OFF, PROCEED TO NGQONYELA STREET, DROP OFF, PROCEED TO FOUR-WAY STOP, DROP OFF, PROCEED TO MAIN REEF ROAD IN RANDFONTEIN, TURN LEFT INTO TWEEDE STREET, TURN RIGHT INTO VILLAGE STREET, DROP OFF, PROCEED TO SUTHERLAND STREET, TURN LEFT INTO RANDFONTEIN STATION TAXI RANK, DROP OFF AND LOAD AND RETURN THE SAME ROUTE.

1) AOGPGP0110137 2) SC NXUMALO 6204245348083 1	3) 20 DAVIES STREET, WESTONARIA, WESTOARIA, 1779 GREATER WESTONARIA TRANSPORT SERVICES
4) not available New OL	5) 1 x 13 (Seating)
6)	Gazette Number: WR30 (18 Apr 2012)

- 7.1.) Proposed List of Routes
- 7.1.1.) Minibus taxi-type service
- 7.1.1.1. WESTONARIA MAIN TAXI RANK (DAVIES STREET) (Origin), RANDFONTEIN STATION MAIN TAXI RANK (Destination) - GPWRDMGWTS0526(1001GT1001G110050407)FROM FORBES STREET TAXI RANK, LOAD, PROCEED INTO FORBES STREET, PROCEED INTO BOTHA STREET, PROCEED UP TO EDWARDS STREET, TURN RIGHT INTO R28, PROCEED TO PEZVALLEY ROAD, DROP OFF, PROCEED TO SEGAETSHO ROAD DROP OFF, PROCEED TO NGQONYELA STREET, DROP OFF, PROCEED TO FOUR-WAY STOP, DROP OFF, PROCEED TO MAIN REEF ROAD IN RANDFONTEIN, TURN LEFT INTO TWEEDE STREET, TURN RIGHT INTO VILLAGE STREET, DROP OFF, PROCEED TO SUTHERLAND STREET, TURN LEFT INTO RANDFONTEIN STATION TAXI RANK, DROP OFF AND LOAD AND RETURN THE SAME ROUTE.
- 7.1.1.2. BEKKERSDAL MAIN TAXI RANK KHOMO-EA-HLABA (Origin), LEEUDOORN MINE TAXI RANK (Destination) -GPWRDMGWTS0511(1001H51001GY00051613)FROM BEKKERSDAL MAIN TAXI RANK, LOAD, TURN RIGHT INTO KHOMO-EA-HLABA STREET, PROCEED TO R28 ROAD, TURN LEFT INTO R28, THEN TURN RIGHT INTO N12, LEADING TO POTCHEFSTROOM, THEN TURN LEFT INTO A PRIVATE ROAD, DROP OFF AND LOAD, PROCEED PASS GLENHARVIE, THEN TURN RIGHT INTO A PRIVATE ROAD LEADING TO LEEUDORN MINE TAXI RANK DROP OFF AND LOAD AND RETURN THE SAME ROUTE.
- 7.1.1.3. WESTONARIA MAIN TAXI RANK (DAVIES STREET) (Origin), LIBANON MINE TAXI RANK (Destination) -

GPWRDMGWTS0514(1000VO1001GZ00051614)FROM WESTONARIA DAVIES STREET TAXI RANK, LOAD, TURN LEFT INTO PRESIDENT STYN STREET, TURN RIGHT INTO BOTHA STREET WHICH JOINS BRIDGES STREET, THEN PROCEED STRAIGHT TO LIBANON MINE TAXI RANK. DROP OFF AND LOAD. AND RETURN THE SAME ROUTE

- 7.1.1.4. WESTONARIA MAIN TAXI RANK (DAVIES STREET) (Origin), CARLETONVILLE MAIN TAXI RANK (Destination) -GPWRDMGWTS0528(1000VO10000M10051617)FROM DAVIES STREET TAXI RANK, LOAD, PROCEED INTO ALLEN STREET, TURN RIGHT INTO BOTHA STREET, TURN LEFT INTO LIBANON GOLD MINE PRIVATE ROAD, THEN TURN RIGHT INTO N12 (JOHANNESBURG-POTCHEFSTROOM ROAD), THEN TURN RIGHT INTO R501, PROCEED PASS COROBRICK, DROP OFF, PROCEED TO EAST-DRIEFONTEIN ROAD, DROP OFF, PROCEED TO WEST-DRIEFONTEIN ROAD, DROP OFF, PROCEED TO FOUR WAY STOP, TURN INTO AGNEW STREET, PROCEED OVER RAILWAY LINE INTO AGATE STREET,PROCEED PASS ANNAN ROAD, THEN TURN INTO ONYX AVENUE, THEN TURN LEFT INTO CARLETONVILLE TAXI RANK, DROP OFF AND LOAD. AND BACK SAME ROUTE.
- 7.1.1.5. BEKKERSDAL MAIN TAXI RANK KHOMO-EA-HLABA (Origin), RANDFONTEIN STATION MAIN TAXI RANK (Destination) - GPWRDMGWTS0525(1000141001G110050398)FROM KHOMO-EA-HLABA STREET, LOAD, TURN RIGHT INTO R28 TO RANDFONTEIN, PROCEED TO PELZVALLEY ROAD, DROP OFF AND PICK UP ALONG THE ROAD, PROCEED TO SEGAETSHO ROAD, DROP OFF AND PICK UP, PROCEED TO NGQONYELA STREET, DROP OFF AND PICK UP, PROCEED TO FOUR WAY STOP, DROP OFF, PROCEED TO RANDFONTEIN MAIN REEF ROAD, TURN LEFT INTO TWEEDE STREET, AND TURN RIGHT INTO VILLAGE STREET, DROP OFF, PROCEED TO SUTHERLAND STREET, TURN LEFT AND ENTER RANDFONTEIN STATION MAIN TAXI RANK, DROP OFF AND LOAD AND RETURN SAME ROUTE.
- 7.1.1.6. WESTONARIA MAIN TAXI RANK (FORGES STREET) (Origin), RANDFONTEIN STATION MAIN TAXI RANK (Destination) - GPWRDMGWTS0501(1001GT1001G110050397)FROM WESTONARIA FORBES STREET MAIN TAXI RANK, LOAD, PROCEED INTO FORBES STREET, PROCEED INTO BOTHA STREET, PROCEED TO EDWARD STREET, PROCEED INTO R28, DROP-OFF AND LOAD NEXT TO SEGAETSHO ROAD, PROCEED TO NGQONYELA STREET, DROP -OFF AND PICK UP, PROCEED TO FOUR WAYS STOP, DROP OFF, PROCEED TO RANDFONTEIN MAIN REEF ROAD AND THEN TURN LEFT INTO TWEEDE STREET, TURN RIGHT INTO VILLAGE STREET, DROP OFF, PROCEED TO SUTHERLAND STREET, TURN RIGHT INTO RANDFONTEIN STATION MAIN TAXI RANK, DROP OFF AND LOAD. RETURN THE SAME ROUTE
- 7.1.1.7. WESTONARIA MAIN TAXI RANK (DAVIES STREET) (Origin), POORTJIE MAIN TAXI RANK (Destination) -GPWRDMGWTS0515(1000VO1001H000050400)FROM WESTONARIA DAVIES STREET RANK, LOAD, PROCEED INTO PRESIDENT STREET, PROCEED INTO NEPTUNUS STREET, THEN TURN RIGHT INTO R28, PROCEED PASS FOUR WAY STOP, ALONG R28 DROP OFF, PROCEED TO ENGEN GARAGE DROP OFF AND PICK UP, PROCEED TO JACHFONTEIN, DROP OFF AND PICK UP, PROCEED AND TURN LEFT INTO A ROAD LEADING TO POORTJIE MAIN RANK, DROP OFF AND LOAD AND RETURN THE SAME ROUTE
- 7.1.1.8. WESTONARIA MAIN TAXI RANK (DAVIES STREET) (Origin), LEEUDOORN MINE TAXI RANK (Destination) -GPWRDMGWTS0512(1000VO1001GY00050399)FROM WESTONARIA DAVIES STREET MAIN RANK, LOAD, TURN LEFT INTO PRESIDENT STEIN STREET, PROCEED AND TURN RIGHT INTO VAN BIEBEEK STREET, TURN RIGHT INTO JAN BLIGNAUT ROAD, PROCEED AND JOIN N12 LEADING TO POTCEFSTROOM, THEN TURN LEFT INTO A PRIVATE ROAD, DROP OFF AND LOAD, PROCEED PASS GLENHARVIE, THEN TURN RIGHT INTO A PRIVATE ROAD LEADING TO LEEUDORN MINE TAXI RANK, DROP OFF AND LOAD AND RETURN THE SAME ROUTE
- 7.1.1.9. WESTONARIA MAIN TAXI RANK (DAVIES STREET) (Origin), KLOOF MINE TAXI RANK (Destination) -GPWRDMGWTS0510(1000VO1001GX00050404)FROM WESTONARIA DAVIES STREET TAXI RANK, LOAD, TURN LEFT INTO PRESIDENT STYN STREET, TURN RIGHT INTO VAN RIEBEECK STREET, TURN RIGHT INTO JAN BLIGNAUT STREET, THEN TURN RIGHT INTO N12 LEADING TO POTCHEFSTROOM, THEN TURN LEFT INTO A PRIVATE ROAD, DROP OFF AND PICK UP, TURN LEFT INTO BURNSKLOOF DRIVE, DROP OFF NEXT TO TOTAL GARAGE, PROCEED AND TURN LEFT INTO WATERKLOOF STREET, PROCEED PASS FOURWAY STOP, TURN RIGHT INTO BLOMSKLOOF DRIVE, PROCEED AND DROP OFF AND PICK UP AT SPAR, PROCEED AND TURN RIGHT INTO DE VILLIERSKLOOF STREET, DROP OFF, PROCEED AND TURN LEFT INTO PROTEA AVENUE, DROP OFF, TURN BACK AT PINE STREET AND RETURN ALONG PROTEA AVENUE, TURN LEFT INTO GLENHARVIE ROAD, PROCEED PASS KLOOF MINE MAIN OFFICES, PROCEED AND TURN LEFT NEXT TO THE KLOOF OLD POST OFFICES, PROCEED AND TURN RIGHT INTO THE MINE MAIN GATE, PROCEED INTO THE MINE TAXI RANK, DROP OFF AND LOAD.RETURN THE SAME ROUTE
- 7.1.1.1 WESTONARIA MAIN TAXI RANK (DAVIES STREET) (Origin), LENASIA & BARA STATION MAIN TAXI RANK (TRADE ROUTE MALL) (Destination) GPWRDMGWTS0522(1000VO1001H300050403)FROM WESTONARIA DAVIES STREET RANK, LOAD, PROCEED INTO PRESIDENT STREET, PROCEED INTO VAN RIEBEECK STREET, PROCEED INTO NEPUTUNUS STREET, TURN RIGHT INTO R28, THEN LEFT INTO N12, PROCEED TO

ZUURBEKOM GARAGE, DROP OFF AND LOAD, PROCEED INTO R558, LEADING TO LENASIA, PROCEED OVER THE RAILWAY CROSSING, PROCEED TO TRADE ROUTE MALL MAIN RANK, DROP OFF BACK, RETURN BACK TO N12 LEADING TO JOHANNESBURG, THEN TURN LEFT INTO OLD POTCHEFSTROOM ROAD, PROCEED TO PROTEA GARDEN MALL, DROP OFF, PROCEED TO MOROKA POLICE STATION, DROP OFF ALONG THE ROAD, PROCEED TO PIMVILLE, DROP OFF ALONG THE ROAD, PROCEED TO BARAGWANATH TAXI RANK, DROP OFF AND LOAD.

AND RETURN THE SAME ROUTE

- 7.1.1.1 WESTONARIA MAIN TAXI RANK (DAVIES STREET) (Origin), ELISBURG MINE TAXI RANK (Destination) -GPWRDMGWTS0509(1000VO1001GW00050402)FROM WESTONARIA DAVIES STREET RANK, LOAD, PROCEED INTO PRESIDENT STREET, PROCEED INTO VAN RIEBEECK STREET, PROCEED INTO NEPTUNUS STREET, THEN TURN RIGHT INTO R28, PROCEED PASS FOUR WAY STOP, DROP OFF AND PICK UP ALONG R28, PROCEED INTO R28 ROAD LEADING TO VEREENIGING, THEN TURN RIGHT INTO A PRIVATE ROAD PASSING HILLSHAVEN, DROP OFF AND PICK UP, THEN PROCEED INTO D1520 ROAD, TURN LEFT INTO A PRIVATE ROAD LEADING TO ELISBURG MINE TAXI RANK. DROP OFF AND LOAD AND RETURN THE SAME ROUTE.
- 7.1.1.1 BEKKERSDAL MAIN TAXI RANK KHOMO-EA-HLABA (Origin), WESTERN AREAS MINE MAIN TAXI RANK (Destination) - GPWRDMGWTS0538(1000VO1001GV00050401)FROM BEKKERSDAL MAIN TAXI RANK, LOAD, TURN LEFT INTO KHOMO-EA-HLABA STREET, TURN LEFT INTO R28, PROCEED PAST SIMUNYE SETTLEMENT, TURN LEFT INTO N12, THEN TURN RIGHT INTO PRIVATE ROAD LEADING TO WESTERN AREAS MINE TAXI RANK, DROP OFF AND LOAD. AND RETURN THE SAME ROUTE
- 7.1.1.1 WESTONARIA MAIN TAXI RANK (DAVIES STREET) (Origin), VENTERSPOST AND TOWNSHIP PICK UP POINT NEXT TO POST OFFICE (Destination) - GPWRDMGWTS0520(1001GU1001H100050406)FROM WESTONARIA FORBES RANK, LOAD, TURN LEFT INTO FORBES STREET, THEN LEFT INTO CONDRINGTON STREET, THEN RIGHT OVER THE RAILWAY CROSSING, PROCEED AND TURN LEFT INTO VANDERBIJL STREET, PROCEED STRAIGHT TO VENTERPOST MINE, DROP OFF AND LOAD, THEN PROCEED TO VENTERPOST TOWNSHIP, DROP OFF AND LOAD. AND RETURN THE SAME ROUTE.
- 7.1.1.1 WESTONARIA MAIN TAXI RANK (EDWARD STREET) (Origin), COOKE 3 MINE TAXI RANK (Destination) -GPWRDMGWTS0527(1001GU1001HB10050405)FROM WESTONARIA EDWARD STREET MAIN TAXI RANK, LOAD, TURN RIGHT FORBES STREET, PROCEED AND TURN LEFT INTO VAN REEBIEK STREET, TURN LEFT INTO NEPTUNUS STREET, TURN RIGHT INTO R28, TURN LEFT INTO N12, PROCEED PASS SIMUNYE EXT 4, TURN LEFT INTO COOK SECTION PRIVATE RD, PROCEED ACROSS RAILWAY LINE, PROCEED AND ENTER COOK 3 MINE TAXI RANK, DROP OFF AND LOAD. RETURN THE SAME ROUTE
- 7.1.1.1 BEKKERSDAL MAIN TAXI RANK KHOMO-EA-HLABA (Origin), ELISBURG MINE TAXI RANK (Destination) -GPWRDMGWTS0537(1000141001GW00050386)FROM BEKKERSDAL MAIN RANK, LOAD, TURN LEFT INTO KHOMO-EA-HLABA STREET, PROCEED AND TURN LEFT INTO R28,TURN RIGHT INTO N12, PROCEED STRAIGHT UNTIL TURNING RIGHT INTO ROAD PASSING HILLSHAVEN, TURN LEFT INTO ROAD LEADING TO ELISBURG MINE TAXI RANK, DROP OFF AND LOAD AND RETURN BACK TO BEKKERSDAL PASS WESTONARIA
- 7.1.1.1 BEKKERSDAL MAIN TAXI RANK KHOMO-EA-HLABA (Origin), VENTERSPOST AND TOWNSHIP PICK UP POINT NEXT TO POST OFFICE (Destination) - GPWRDMGWTS0532(1000141001H100050387)FROM BEKKERSDAL MAIN RANK, LOAD, TURN LEFT INTO KHOMO-EA-HLABA STREET, PROCEED STRAIGHT AND PASS THE R28, TURN RIGHT INTO A ROAD LEADING TO VENTERSPOST, PROCEED AND DROP OFF AT STOP SIGN, TURN RIGHT INTO VENTERSPOST PRIVATE ROAD, PROCEED AND ENTER VENTERSPOST TOWNSHIP TEMPORARY TAXI RANK NEXT TO POST OFFICE, DROP OFF AND LOAD. RETURN BACK THE SAME ROUTE
- 7.1.1.1 BEKKERSDAL MAIN TAXI RANK KHOMO-EA-HLABA (Origin), LERATON HOSPITAL TAXI RANK (Destination) -GPWRDMGWTS0531(1000141001H910050388)FROM BEKKERSDAL MAIN RANK, LOAD, TURN LEFT INTO KHOMO-EA-HLABA STREET, TURN LEFT INTO PANYA-PANYA STREET, PROCEED TO THE NORTH WEST EXIT, TURN RIGHT INTO THE ROAD BETWEEN R28 & R558, THEN STRAIGHT AND TURN LEFT INTO R559. THEN STRAIGHT AND PASS A FOURWAY STOP, AND LEFT INTO LERATONG HOSPITAL MAIN TAXI RANK, DROP OFF AND LOAD. AND RETURN SAME ROUTE
- 7.1.1.1 BEKKERSDAL MAIN TAXI RANK KHOMO-EA-HLABA (Origin), COOKE 1, 2,3 & DOORNKOP MINE TAXI RANK (Destination) - GPWRDMGWTS0530(1000141001HA10050389)FROM BEKKERSDAL MAIN RANK, LOAD, TURN LEFT 174

INTO KHOMO-EA-HLABA STREET, TURN LEFT INTO PANYA-PANYA STREET, THEN PROCEED TOWARDS THE NORTH-WEST, EXIT INTO THE ROAD BETWEEN R28 & R559, THEN TURN RIGHT INTO COOKE 2 MINE RANK, DROP OFF AND LOAD, PROCEED TO COOKE 3 MINE RANK, DROP OFF AND LOAD, PROCEED TO COOKE 3 MINE RANK, DROP OFF AND LOAD, RETURN BACK TO R559, PROCEED AND TURN LEFT INTO R558, PROCEED AND RETURN THE SAME ROUTE TO BEKKERSDAL

- 7.1.1.1 BEKKERSDAL MAIN TAXI RANK KHOMO-EA-HLABA (Origin), CARLETONVILLE MAIN TAXI RANK (Destination) -GPWRDMGWTS0529(10001410000M10050393)FROM BEKKERSDAL TAXI RANK ON KHOMO-EA-HLABA STREET, LOAD, TURN LEFT INTO R28, PROCEED PAST SIMUNYE SETTLEMENT UNTIL FOURWAY STOP (JOHANNESBURG-POTCHEFSTROOM). TURN RIGHT INTO N12 WEST, PROCEED AND TURN RIGHT INTO R501, PROCEED TO COROBRICK, DROP OFF, PROCEED TO EAST-DRIEFONTEIN ROAD, DROP OFF, PROCEED TO WEST-DRIEFONTEIN ROAD, DROP OFF, PROCEED TO FOURWAY STOP, TURN RIGHT INTO AGNEW ROAD, PROCEED OVER RAILWAY LINE INTO AGATE STREET, PROCEED PASS ANNAN ROAD, THEN TURN INTO ONXY AVENUE, AND THEN TURN LEFT INTO CARLETONVILLE TAXI RANK, DROP OFF AND LOAD AND BACK THE SAME ROUTE
- 7.1.1.2 BEKKERSDAL MAIN TAXI RANK KHOMO-EA-HLABA (Origin), WESTONARIA MAIN TAXI RANK (EDWARD STREET) (Destination) - GPWRDMGWTS0505(1000141001GU00050392)FROM BEKKERSDAL MAIN TAXI RANK, LOAD, TURN RIGHT INTO KHOMO-EA-HLABA STREET, PROCEED AND TURN LEFT INTO R28, PROCEED AND TURN RIGHT INTO VAN DER BEIJL STREET. DROP OFF AND PICK UP, PROCEED TO GRINAKER, DROP OFF AND PICK UP, THEN TURN LEFT TO RAILWAY CROSSING, THEN TURN RIGHT INTO INDUSTRIAL AREA INTO DARFCALL STREET, PROCEED AND TURN LEFT INTO EDWARD AVENUE, PROCEED AND TURN RIGHT INTO THE WESTONARIA EDWARD STREET TAXI RANK. DROP OFF AND LOAD.

RETURN THE SAM EROUTE

ALTERNATIVELY: FROM R28, DROP OFF AT REAKAGA ROAD, PROCEED AND TURN BACK INTO EDWARD STREET, PROCEED ON EDWARD AND DROP OFF ALONG THE ROAD, PROCEED UNTIL YOU EBTER THE WESTONARION EDWARD STREET TAXI RANK

- 7.1.1.2 BEKKERSDAL MAIN TAXI RANK KHOMO-EA-HLABA (Origin), LENASIA & BARA MAIN TAXI RANK (STATRADE ROUTE MALL) (Destination) - GPWRDMGWTS0521(1000141001H200050390)FROM BEKKERSDAL MAIN RANK, RIGHT INTO KHOMO-EA-HLABA STREET, LOAD, THEN TURN LEFT INTO R28, THEN TURN LEFT INTO N12 LEADING TO JOHANNESBURG, THEN TURN RIGHT INTO R558 LEADING TO LENASIA, THEN TURN LEFT AND PROCEED OVER THE RAILWAY CROSSING, PROCEED TO MAIN RANK TRADE ROUTE MALL, DROP OFF, THEN BACK TO N12 LEADING TO JOHANNESBURG, THEN TURN LEFT INTO OLD POTCHEFSTROOM ROAD, STRAIGHT, PASS PROTEA GARDENS MALL, DROP OFF, PROCEED TO MOROKA POLICE STATION, DROP OFF ALONG THE ROAD, PROCEED TO PIMVILLE, DROP OFF, PROCEED TO BARAGWANATH TAXI RANK, DROP OFF AND LOAD AND RETURN THE SAME ROUTE.
- 7.1.1.2 BEKKERSDAL MAIN TAXI RANK KHOMO-EA-HLABA (Origin), WESTERN AREAS MINE MAIN TAXI RANK (Destination) - GPWRDMGWTS0517(1000141001GV00050391)FROM BEKKERSDAL MAIN RANK KHOMO-EA-HLABA STREET, LOAD,TURN LEFT INTO R28 PROCEED, PROCEED PAST SIMUNYE SETTLEMENT, PROCEED TO FOUR WAY STOP, DROP OFF AND LOAD THEN TURN LEFT INTO N12, THEN TURN RIGHT INTO A PRIVATE ROAD LEADING STRAIGHT TO WESTERN AREAS MINE TAXI RANK, DROP OFF AND LOAD AND RETURN THE SAME ROUTE
- 7.1.1.2 BEKKERSDAL MAIN TAXI RANK KHOMO-EA-HLABA (Origin), JOHANNESBURG WANDERES MAIN RANK (Destination) - GPWRDMGWTS0524(1000141001H600050394)FROM BEKKERSDAL TAXI RANK, LOAD, PROCEED INTO KHOMO-EA-HLABA STREET, PROCEED PASS BEKKERSDAL WEST CLINIC UNTIL STOP SIGN, TURN RIGHT INTO R28. AT THE FOUR-WAY STOP, TURN LEFT INTO N12, PROCEED PASS ZUURBEKOM GARAGE, DROP OFF AND PICK UP, PROCEED TO LENZ N12 ROBOT, DROP OFF ALONG THE ROAD, PROCEED PASS THE SOWETO TURN-OFF, PROCEED ON N12, TURN LEFT INTO M2 EAST AND THEN TURN INTO RISSIK STREET. TURN RIGHT INTO BREE STREET AND THEN TURN LEFT INTO WANDERERS STREET, PROCEED AND ENTER WANDERES TAXI RANK. DROP OFF AND LOAD AND BACK THE SAME ROUTE.
- 7.1.1.2 BEKKERSDAL MAIN TAXI RANK KHOMO-EA-HLABA (Origin), MACHAENENG TAXI RANK (Destination) -GPWRDMGWTS0547(1000141001H800050395)FROM BEKKERSDAL TAXI RANK, LOAD, TURN LEFT INTO KHOMO-EA-HLABA STREET, PROCEED AND TURN LEFT INTO R28 TO VEREENIGING, PROCEED AND PASS THE JHB-POTCH FOUR-WAY STOP. PROCEED ON R28 AND TURN LEFT INTO GOLDEN HIGHWAY, AND TURN RIGHT INTO EVATON. COLLECT HAWKERS FROM THE FOLLOWING ADDRESS – 293 AVENDAL RD, 276 BATES ROAD, 293 WEST ROAD, 380 AVONDAL ROAD, 277 AVONDAL RD BACK THE SAME ROUTE

- 7.1.1.2 BEKKERSDAL MAIN TAXI RANK KHOMO-EA-HLABA (Origin), LIBANON MINE TAXI RANK (Destination) -GPWRDMGWTS0534(1000141001GZ00050383)FROM BEKEKRSDAL MAIN RANK, LOAD, TURN LEFT INTO KHOMO-EA-HLABA STREET, PROCEED AND TURN LEFT INTO R28, TURN RIGHT INTO VANDERBIJL STREET, TURN LEFT AND PROCEED OVER RAILWAY LINE, TURN RIGHT INTO BRIDGES STREET, THEN PROCEED STRAIGHT TO LIBANON MINE TAXI RANK, DROP OFF AND LOAD RETURN USING SAME ROUTE BACK TO BEKKERSDAL
- 7.1.1.2 BEKKERSDAL MAIN TAXI RANK KHOMO-EA-HLABA (Origin), LEEUDOORN MINE TAXI RANK (Destination) -GPWRDMGWTS0533(1000141001GY00050382)FROM BEKKERSDAL MAIN RANK, LOAD, TURN LEFT INTO KHOMO-EA-HLABA STREET, PROCEED AND TURN LEFT INTO R28, THEN TURN RIGHT INTO N12, TURN LEFT INTO PRIVATE ROAD PASSING GLENHARVIE, THEN TURN RIGHT INTO LEEUDORN MINE TAXI RANK, DROP OFF AND LOAD. AND RETURN SAME ROUTE
- 7.1.1.2 BEKKERSDAL MAIN TAXI RANK KHOMO-EA-HLABA (Origin), KLOOF MINE TAXI RANK (Destination) -GWRDMGWTS0536(1000141001GX00050384)FROM BEKKERSDAL MAIN RANK, LOAD, TURN LEFT INTO KHOMO-EA-HLABA STREET, PROCEED AND TURN LEFT INTO R28, TURN RIGHT INTO N12, THEN TURN LEFT INTO ROAD PASSING GLENHARVIE, THEN TURN LEFT INTO PRIVATE ROAD LEADING STRAIGHT TO KLOOF MINE TAXI RANK, DROP OFF AND LOAD AND RETURN BACK SAME ROUTE
- 7.1.1.2 BEKKERSDAL MAIN TAXI RANK KHOMO-EA-HLABA (Origin), CARLETONVILLE MAIN TAXI RANK (Destination) -GPWRDMGWTS0535(10001410000M10050385)FROM BEKKERSDAL MAIN RANK, LOAD, TURN LEFT INTO KHOMO-EA-HLABA STREET, PROCEED AND TURN LEFT INTO R28, PROCEED TILL FOUR-WAY STOP (JHB-POTCH), TURN RIGHT INTO N12 WEST, PROCEED AND TURN RIGHT INTO R501, PROCEED UNTIL FOUR-WAY STOP, TURN RIGHT INTO ADNEW STREET, PROCEED OVER RAILWAY LINE INTO AGATE STREET, PROCEED ACROSS ANNAN ROAD, PROCEED INTO ONXY AVENUE, THEN TURN LEFT INTO CARLETONVILLE TAXI RANK, DROP OFF AND LOAD AND BACK THE SAME ROUTE
- 7.1.1.2 BEKKERSDAL MAIN TAXI RANK KHOMO-EA-HLABA (Origin), KLOOF MINE TAXI RANK (Destination) -GPWRDMGWTS0519(1001H51001GX00050378)FROM BEKKERSDAL MAIN RANK INTO KHOMO-EA-HLABA STREET, LOAD, TURN LEFT INTO R28, PROCEED PAST SIMUNYE SETTLEMENT INTO FOURWAY STOP, THEN TURN RIGHT INTO N12, PROCEED TILL PROTEA, DROP OFF AND LOAD ALONG THE ROAD, PROCEED TILL LIBANON PRIVATE ROAD, DROP OFF AND PICK UP ALONG THE ROAD, PROCEED AND TURN LEFT INTO GLENHARVIE PRIVATE ROAD, PROCEED AND TURN LEFT INTO BARNSKLOOF DRIVE, DROP OFF AND PICK UP NEXT TO TOTAL GARAGE, PROCEED AND DROP OFF ALONG THE ROAD TILL STOP SIGN, THEN TURN LEFT INTO WATERSKLOOF STREET, PROCEED PASSING FOUR-WAY STOP, TURN RIGHT INTO BLOMSKLOOF STREET, DROP OFF AND PICK UP AT SPAR, PROCEED AND TURN RIGHT INTO DEVILLIERS KLOOF STREET, DROP OFF AND PICK UP AT SPAR, PROCEED AND TURN RIGHT INTO DEVILLIERS KLOOF STREET, DROP OFF AND PICK UP TILL T-JUNCTION, TURN LEFT INTO PROTEA STREET, PROCEED AND DROP OFF/PICK UP TILL PINE STREET AND RETURN THE SAME ROUTE, TURN LEFT INTO GLENHARVIE/KLOOF PRIVATE ROAD, PROCEED PASS KLOOF MINE OFFICES, DROP OFF AND PICK UP ALONG THE ROAD, PROCEED TO THREE WAY STOP AND TURN LEFT INTO KLOOF MINE TAXI RANK, DROP OFF AND LOAD AND BACK THE SAME ROUTE.
- 7.1.1.3 BEKKERSDAL MAIN TAXI RANK KHOMO-EA-HLABA (Origin), ELISBURG MINE TAXI RANK (Destination) -GPWRDMGWTS0518(1000141001GW00050379)FROM BEKKERSDAL MAIN RANK INTO KHOMO-EA-HLABA STREET, LOAD; PROCEED TO R28 ROAD, TURN LEFT INTO R28, THEN PROCEED STRAIGHT AND CROSS THE FOUR WAY STOP, DROP OFF AND PICK UP, THEN TURN RIGHT INTO A ROAD WHICH PASSES HILLSHAVEN, THEN TURN LEFT INTO A ROAD LEADING TOWARD THE MINE AND TURN LEFT INTO A PRIVATE MINE ROAD LEADING TO ELISBURG MINE RANK AND RETURN THE SAME ROUTE
- 7.1.1.3 WESTONARIA MAIN TAXI RANK (DAVIES STREET) (Origin), WESTERN AREAS MINE MAIN TAXI RANK (Destination) - GPWRDMGWTS0508(1000141001GV00050381)FROM WESTONARIA DAVIES STREET RANK, LOAD, PROCEED INTO PRESIDENT STREET, PROCEED INTO VAN RIEBECK STREET, PROCEED INTO NEPTUNUS STREET, THEN TURN RIGHT INTO R28, PROCEED AND TURN LEFT INTO N12, THEN TURN RIGHT INTO A PRIVATE ROAD LEADING STRAIGHT TO WESTERN AREAS MINE TAXI RANK, DROP OFF AND LOAD AND RETURN THE SAME ROUTE.
- 7.1.1.3 BEKKERSDAL MAIN TAXI RANK KHOMO-EA-HLABA (Origin), POORTJIE MAIN TAXI RANK (Destination) -GPWRDMGWTS0516(1000141001H000050380)FROM BEKKERSDAL MAIN RANK KHOMO-EA-HLABA STREET, LOAD, TURN LEFT INTO R28, PROCEED PAST SIMUNYE SETTLEMENT, PROCEED PASS FOUR WAY STOP,

PROCEED ALONG R28 TO ENGEN GARAGE, DROP OFF AND PICK UP, THEN PROCEED STRAIGHT ALONG A ROAD LEADING TO VEREENIGING THEN TURN LEFT INTO A ROAD LEADING TO POORTJIE TAXI RANK, DROP OFF AND LOAD AND RETURN THE SAME ROUTE.

- 7.1.1.3 BEKKERSDAL MAIN TAXI RANK KHOMO-EA-HLABA (Origin), LIBANON MINE TAXI RANK (Destination) -GPWRDMGWTS0513(1001H51001GZ00050376)FROM BEKEKRSDAL MAIN RANK, LOAD, TURN LEFT INTO KHOMO-EA-HLABA STREET, PROCEED TO R28 ROAD,TURN LEFT INTO R28, TURN RIGHT INTO VANDERBIJL STREET, TURN LEFT AND PROCEED OVER THE RAIL-WAY CROSSING,THEN TURN RIGHT AND LEFT THEN PROCEED STRAIGHT AND TURN RIGHT INTO BRIDGES STREET, PROCEED STRAIGHT TO LIBANON MINE TAXI RANK, DROP OFF AND LOAD RETURN USING SAME ROUTE BACK TO BEKKERSDAL
- 7.1.1.3 BEKKERSDAL MAIN TAXI RANK KHOMO-EA-HLABA (Origin), POORTJIE MAIN TAXI RANK (Destination) -GWRDMGWTS0539(1001H51001H000050377)FROM BEKKERSDAL KHOMO-EA-HLABA TAXI RANK, LOAD, TURN LEFT INTO KHOMO-EA-HLABA STREET, PROCEED AND TURN LEFT INTO R28, PROCEED PASS FOURWAY STOP (JHB-POTCH), PROCEED ON R28 AND ENTER POORTJIE MAIN TAXI RANK, DROP OFF AND LOAD AND BACK USING SAME ROUTE TO BEKKERSDAL VIA WESTONARIA

1) AOGPGP0110138 2) G D LUMBELA 6208055055183 3	3) 168 KHOMOEAHLABA STREET, BEKKERSDAL, WESTONARIA, 1780 GREATER WESTONARIA TRANSPORT SERVICES
4) not available New OL	5) 1 x 14 (Seating)
6)	Gazette Number: WR30 (18 Apr 2012)

7.1.) Proposed List of Routes7.1.1.) Minibus taxi-type service

- 7.1.1.1. BEKKERSDAL MAIN TAXI RANK KHOMO-EA-HLABA (Origin), POORTJIE MAIN TAXI RANK (Destination) -GWRDMGWTS0539(1001H51001H000050377)FROM BEKKERSDAL KHOMO-EA-HLABA TAXI RANK, LOAD, TURN LEFT INTO KHOMO-EA-HLABA STREET, PROCEED AND TURN LEFT INTO R28, PROCEED PASS FOURWAY STOP (JHB-POTCH), PROCEED ON R28 AND ENTER POORTJIE MAIN TAXI RANK, DROP OFF AND LOAD AND BACK USING SAME ROUTE TO BEKKERSDAL VIA WESTONARIA
- 7.1.1.2. BEKKERSDAL MAIN TAXI RANK KHOMO-EA-HLABA (Origin), LIBANON MINE TAXI RANK (Destination) -GPWRDMGWTS0513(1001H51001GZ00050376)FROM BEKEKRSDAL MAIN RANK, LOAD, TURN LEFT INTO KHOMO-EA-HLABA STREET, PROCEED TO R28 ROAD,TURN LEFT INTO R28, TURN RIGHT INTO VANDERBIJL STREET, TURN LEFT AND PROCEED OVER THE RAIL-WAY CROSSING,THEN TURN RIGHT AND LEFT THEN PROCEED STRAIGHT AND TURN RIGHT INTO BRIDGES STREET, PROCEED STRAIGHT TO LIBANON MINE TAXI RANK, DROP OFF AND LOAD RETURN USING SAME ROUTE BACK TO BEKKERSDAL
- 7.1.1.3. BEKKERSDAL MAIN TAXI RANK KHOMO-EA-HLABA (Origin), POORTJIE MAIN TAXI RANK (Destination) -GPWRDMGWTS0516(1000141001H000050380)FROM BEKKERSDAL MAIN RANK KHOMO-EA-HLABA STREET, LOAD, TURN LEFT INTO R28, PROCEED PAST SIMUNYE SETTLEMENT, PROCEED PASS FOUR WAY STOP, PROCEED ALONG R28 TO ENGEN GARAGE, DROP OFF AND PICK UP, THEN PROCEED STRAIGHT ALONG A ROAD LEADING TO VEREENIGING THEN TURN LEFT INTO A ROAD LEADING TO POORTJIE TAXI RANK, DROP OFF AND LOAD AND RETURN THE SAME ROUTE.
- 7.1.1.4. WESTONARIA MAIN TAXI RANK (DAVIES STREET) (Origin), WESTERN AREAS MINE MAIN TAXI RANK (Destination) - GPWRDMGWTS0508(1000141001GV00050381)FROM WESTONARIA DAVIES STREET RANK, LOAD, PROCEED INTO PRESIDENT STREET, PROCEED INTO VAN RIEBECK STREET, PROCEED INTO NEPTUNUS STREET, THEN TURN RIGHT INTO R28, PROCEED AND TURN LEFT INTO N12, THEN TURN RIGHT INTO A PRIVATE ROAD LEADING STRAIGHT TO WESTERN AREAS MINE TAXI RANK, DROP OFF AND LOAD AND RETURN THE SAME ROUTE.
- 7.1.1.5. BEKKERSDAL MAIN TAXI RANK KHOMO-EA-HLABA (Origin), ELISBURG MINE TAXI RANK (Destination) -GPWRDMGWTS0518(1000141001GW00050379)FROM BEKKERSDAL MAIN RANK INTO KHOMO-EA-HLABA STREET, LOAD; PROCEED TO R28 ROAD, TURN LEFT INTO R28, THEN PROCEED STRAIGHT AND CROSS THE FOUR WAY STOP, DROP OFF AND PICK UP, THEN TURN RIGHT INTO A ROAD WHICH PASSES HILLSHAVEN, THEN TURN LEFT INTO A ROAD LEADING TOWARD THE MINE AND TURN LEFT INTO A PRIVATE MINE ROAD LEADING TO ELISBURG MINE RANK AND RETURN THE SAME ROUTE

- 7.1.1.6. BEKKERSDAL MAIN TAXI RANK KHOMO-EA-HLABA (Origin), KLOOF MINE TAXI RANK (Destination) -GPWRDMGWTS0519(1001H51001GX00050378)FROM BEKKERSDAL MAIN RANK INTO KHOMO-EA-HLABA STREET, LOAD, TURN LEFT INTO R28, PROCEED PAST SIMUNYE SETTLEMENT INTO FOURWAY STOP, THEN TURN RIGHT INTO N12, PROCEED TILL PROTEA, DROP OFF AND LOAD ALONG THE ROAD, PROCEED TILL LIBANON PRIVATE ROAD, DROP OFF AND PICK UP ALONG THE ROAD, PROCEED AND TURN LEFT INTO GLENHARVIE PRIVATE ROAD, PROCEED AND TURN LEFT INTO BARNSKLOOF DRIVE, DROP OFF AND PICK UP NEXT TO TOTAL GARAGE, PROCEED AND DROP OFF ALONG THE ROAD TILL STOP SIGN, THEN TURN LEFT INTO WATERSKLOOF STREET, PROCEED PASSING FOUR-WAY STOP, TURN RIGHT INTO BLOMSKLOOF STREET, DROP OFF AND PICK UP AT SPAR, PROCEED AND TURN RIGHT INTO DEVILLIERS KLOOF STREET, DROP OFF AND PICK UP TILL T-JUNCTION, TURN LEFT INTO PROTEA STREET, PROCEED AND DROP OFF/PICK UP TILL PINE STREET AND RETURN THE SAME ROUTE, TURN LEFT INTO GLENHARVIE/KLOOF PRIVATE ROAD, PROCEED PASS KLOOF MINE OFFICES, DROP OFF AND PICK UP ALONG THE ROAD, PROCEED TO THREE WAY STOP AND TURN LEFT INTO KLOOF MINE TAXI RANK, DROP OFF AND LOAD AND BACK THE SAME ROUTE.
- 7.1.1.7. BEKKERSDAL MAIN TAXI RANK KHOMO-EA-HLABA (Origin), CARLETONVILLE MAIN TAXI RANK (Destination) -GPWRDMGWTS0535(10001410000M10050385)FROM BEKKERSDAL MAIN RANK, LOAD, TURN LEFT INTO KHOMO-EA-HLABA STREET, PROCEED AND TURN LEFT INTO R28, PROCEED TILL FOUR-WAY STOP (JHB-POTCH), TURN RIGHT INTO N12 WEST, PROCEED AND TURN RIGHT INTO R501, PROCEED UNTIL FOUR-WAY STOP, TURN RIGHT INTO ADNEW STREET, PROCEED OVER RAILWAY LINE INTO AGATE STREET, PROCEED ACROSS ANNAN ROAD, PROCEED INTO ONXY AVENUE, THEN TURN LEFT INTO CARLETONVILLE TAXI RANK, DROP OFF AND LOAD AND BACK THE SAME ROUTE
- 7.1.1.8. BEKKERSDAL MAIN TAXI RANK KHOMO-EA-HLABA (Origin), KLOOF MINE TAXI RANK (Destination) -GWRDMGWTS0536(1000141001GX00050384)FROM BEKKERSDAL MAIN RANK, LOAD, TURN LEFT INTO KHOMO-EA-HLABA STREET, PROCEED AND TURN LEFT INTO R28, TURN RIGHT INTO N12, THEN TURN LEFT INTO ROAD PASSING GLENHARVIE, THEN TURN LEFT INTO PRIVATE ROAD LEADING STRAIGHT TO KLOOF MINE TAXI RANK, DROP OFF AND LOAD AND RETURN BACK SAME ROUTE
- 7.1.1.9. BEKKERSDAL MAIN TAXI RANK KHOMO-EA-HLABA (Origin), LEEUDOORN MINE TAXI RANK (Destination) -GPWRDMGWTS0533(1000141001GY00050382)FROM BEKKERSDAL MAIN RANK, LOAD, TURN LEFT INTO KHOMO-EA-HLABA STREET, PROCEED AND TURN LEFT INTO R28, THEN TURN RIGHT INTO N12, TURN LEFT INTO PRIVATE ROAD PASSING GLENHARVIE, THEN TURN RIGHT INTO LEEUDORN MINE TAXI RANK, DROP OFF AND LOAD. AND RETURN SAME ROUTE
- 7.1.1.1 BEKKERSDAL MAIN TAXI RANK KHOMO-EA-HLABA (Origin), LIBANON MINE TAXI RANK (Destination) -GPWRDMGWTS0534(1000141001GZ00050383)FROM BEKEKRSDAL MAIN RANK, LOAD, TURN LEFT INTO KHOMO-EA-HLABA STREET, PROCEED AND TURN LEFT INTO R28, TURN RIGHT INTO VANDERBIJL STREET, TURN LEFT AND PROCEED OVER RAILWAY LINE, TURN RIGHT INTO BRIDGES STREET, THEN PROCEED STRAIGHT TO LIBANON MINE TAXI RANK, DROP OFF AND LOAD RETURN USING SAME ROUTE BACK TO BEKKERSDAL
- 7.1.1.1 BEKKERSDAL MAIN TAXI RANK KHOMO-EA-HLABA (Origin), MACHAENENG TAXI RANK (Destination) -GPWRDMGWTS0547(1000141001H800050395)FROM BEKKERSDAL TAXI RANK, LOAD, TURN LEFT INTO KHOMO-EA-HLABA STREET, PROCEED AND TURN LEFT INTO R28 TO VEREENIGING, PROCEED AND PASS THE JHB-POTCH FOUR-WAY STOP. PROCEED ON R28 AND TURN LEFT INTO GOLDEN HIGHWAY, AND TURN RIGHT INTO EVATON. COLLECT HAWKERS FROM THE FOLLOWING ADDRESS – 293 AVENDAL RD, 276 BATES ROAD, 293 WEST ROAD, 380 AVONDAL ROAD, 277 AVONDAL RD BACK THE SAME ROUTE
- 7.1.1.1 BEKKERSDAL MAIN TAXI RANK KHOMO-EA-HLABA (Origin), JOHANNESBURG WANDERES MAIN RANK (Destination) - GPWRDMGWTS0524(1000141001H600050394)FROM BEKKERSDAL TAXI RANK, LOAD, PROCEED INTO KHOMO-EA-HLABA STREET, PROCEED PASS BEKKERSDAL WEST CLINIC UNTIL STOP SIGN, TURN RIGHT INTO R28. AT THE FOUR-WAY STOP, TURN LEFT INTO N12, PROCEED PASS ZUURBEKOM GARAGE, DROP OFF AND PICK UP, PROCEED TO LENZ N12 ROBOT, DROP OFF ALONG THE ROAD, PROCEED PASS THE SOWETO TURN-OFF, PROCEED ON N12, TURN LEFT INTO M2 EAST AND THEN TURN INTO RISSIK STREET. TURN RIGHT INTO BREE STREET AND THEN TURN LEFT INTO WANDERERS STREET, PROCEED AND ENTER WANDERES TAXI RANK. DROP OFF AND LOAD AND BACK THE SAME ROUTE.
- 7.1.1.1 BEKKERSDAL MAIN TAXI RANK KHOMO-EA-HLABA (Origin), CARLETONVILLE MAIN TAXI RANK (Destination) -178

GPWRDMGWTS0529(10001410000M10050393)FROM BEKKERSDAL TAXI RANK ON KHOMO-EA-HLABA STREET, LOAD, TURN LEFT INTO R28, PROCEED PAST SIMUNYE SETTLEMENT UNTIL FOURWAY STOP (JOHANNESBURG-POTCHEFSTROOM). TURN RIGHT INTO N12 WEST, PROCEED AND TURN RIGHT INTO R501, PROCEED TO COROBRICK, DROP OFF, PROCEED TO EAST-DRIEFONTEIN ROAD, DROP OFF, PROCEED TO WEST-DRIEFONTEIN ROAD, DROP OFF, PROCEED TO FOURWAY STOP, TURN RIGHT INTO AGNEW ROAD, PROCEED OVER RAILWAY LINE INTO AGATE STREET, PROCEED PASS ANNAN ROAD, THEN TURN INTO ONXY AVENUE, AND THEN TURN LEFT INTO CARLETONVILLE TAXI RANK, DROP OFF AND LOAD AND BACK THE SAME ROUTE

- 7.1.1.1 BEKKERSDAL MAIN TAXI RANK KHOMO-EA-HLABA (Origin), WESTERN AREAS MINE MAIN TAXI RANK (Destination) - GPWRDMGWTS0517(1000141001GV00050391)FROM BEKKERSDAL MAIN RANK KHOMO-EA-HLABA STREET, LOAD,TURN LEFT INTO R28 PROCEED, PROCEED PAST SIMUNYE SETTLEMENT, PROCEED TO FOUR WAY STOP, DROP OFF AND LOAD THEN TURN LEFT INTO N12, THEN TURN RIGHT INTO A PRIVATE ROAD LEADING STRAIGHT TO WESTERN AREAS MINE TAXI RANK, DROP OFF AND LOAD AND RETURN THE SAME ROUTE
- 7.1.1.1 BEKKERSDAL MAIN TAXI RANK KHOMO-EA-HLABA (Origin), LENASIA & BARA MAIN TAXI RANK (STATRADE ROUTE MALL) (Destination) - GPWRDMGWTS0521(1000141001H200050390)FROM BEKKERSDAL MAIN RANK, RIGHT INTO KHOMO-EA-HLABA STREET, LOAD, THEN TURN LEFT INTO R28, THEN TURN LEFT INTO N12 LEADING TO JOHANNESBURG, THEN TURN RIGHT INTO R558 LEADING TO LENASIA, THEN TURN LEFT AND PROCEED OVER THE RAILWAY CROSSING, PROCEED TO MAIN RANK TRADE ROUTE MALL, DROP OFF, THEN BACK TO N12 LEADING TO JOHANNESBURG, THEN TURN LEFT INTO OLD POTCHEFSTROOM ROAD, STRAIGHT, PASS PROTEA GARDENS MALL, DROP OFF, PROCEED TO MOROKA POLICE STATION, DROP OFF ALONG THE ROAD, PROCEED TO PIMVILLE, DROP OFF, PROCEED TO BARAGWANATH TAXI RANK, DROP OFF AND LOAD AND RETURN THE SAME ROUTE.
- 7.1.1.1 BEKKERSDAL MAIN TAXI RANK KHOMO-EA-HLABA (Origin), WESTONARIA MAIN TAXI RANK (EDWARD STREET) (Destination) - GPWRDMGWTS0505(1000141001GU00050392)FROM BEKKERSDAL MAIN TAXI RANK, LOAD, TURN RIGHT INTO KHOMO-EA-HLABA STREET, PROCEED AND TURN LEFT INTO R28, PROCEED AND TURN RIGHT INTO VAN DER BEIJL STREET. DROP OFF AND PICK UP, PROCEED TO GRINAKER, DROP OFF AND PICK UP, THEN TURN LEFT TO RAILWAY CROSSING, THEN TURN RIGHT INTO INDUSTRIAL AREA INTO DARFCALL STREET, PROCEED AND TURN LEFT INTO EDWARD AVENUE, PROCEED AND TURN RIGHT INTO THE WESTONARIA EDWARD STREET TAXI RANK. DROP OFF AND LOAD.

RETURN THE SAM EROUTE

ALTERNATIVELY: FROM R28, DROP OFF AT REAKAGA ROAD, PROCEED AND TURN BACK INTO EDWARD STREET, PROCEED ON EDWARD AND DROP OFF ALONG THE ROAD, PROCEED UNTIL YOU EBTER THE WESTONARION EDWARD STREET TAXI RANK

- 7.1.1.1 BEKKERSDAL MAIN TAXI RANK KHOMO-EA-HLABA (Origin), COOKE 1, 2,3 & DOORNKOP MINE TAXI RANK (Destination) - GPWRDMGWTS0530(1000141001HA10050389)FROM BEKKERSDAL MAIN RANK, LOAD, TURN LEFT INTO KHOMO-EA-HLABA STREET, TURN LEFT INTO PANYA-PANYA STREET, THEN PROCEED TOWARDS THE NORTH-WEST, EXIT INTO THE ROAD BETWEEN R28 & R559, THEN TURN RIGHT INTO COOKE 2 MINE RANK, DROP OFF AND LOAD, PROCEED TO COOKE 3 MINE RANK, DROP OFF AND LOAD,PROCEED TO COOKE 1 MINE RANK, DROP OFF AND LOAD,RETURN BACK TO R559, PROCEED AND TURN LEFT INTO R558, PROCEED AND RETURN THE SAME ROUTE TO BEKKERSDAL
- 7.1.1.1 BEKKERSDAL MAIN TAXI RANK KHOMO-EA-HLABA (Origin), LERATON HOSPITAL TAXI RANK (Destination) -GPWRDMGWTS0531(1000141001H910050388)FROM BEKKERSDAL MAIN RANK, LOAD, TURN LEFT INTO KHOMO-EA-HLABA STREET, TURN LEFT INTO PANYA-PANYA STREET, PROCEED TO THE NORTH WEST EXIT, TURN RIGHT INTO THE ROAD BETWEEN R28 & R558, THEN STRAIGHT AND TURN LEFT INTO R559. THEN STRAIGHT AND PASS A FOURWAY STOP, AND LEFT INTO LERATONG HOSPITAL MAIN TAXI RANK, DROP OFF AND LOAD. AND RETURN SAME ROUTE
- 7.1.1.1 BEKKERSDAL MAIN TAXI RANK KHOMO-EA-HLABA (Origin), ELISBURG MINE TAXI RANK (Destination) -GPWRDMGWTS0537(1000141001GW00050386)FROM BEKKERSDAL MAIN RANK, LOAD, TURN LEFT INTO KHOMO-EA-HLABA STREET, PROCEED AND TURN LEFT INTO R28,TURN RIGHT INTO N12, PROCEED STRAIGHT UNTIL TURNING RIGHT INTO ROAD PASSING HILLSHAVEN, TURN LEFT INTO ROAD LEADING TO ELISBURG MINE TAXI RANK, DROP OFF AND LOAD AND RETURN BACK TO BEKKERSDAL PASS WESTONARIA

- 7.1.1.2 BEKKERSDAL MAIN TAXI RANK KHOMO-EA-HLABA (Origin), VENTERSPOST AND TOWNSHIP PICK UP POINT NEXT TO POST OFFICE (Destination) - GPWRDMGWTS0532(1000141001H100050387)FROM BEKKERSDAL MAIN RANK, LOAD, TURN LEFT INTO KHOMO-EA-HLABA STREET, PROCEED STRAIGHT AND PASS THE R28, TURN RIGHT INTO A ROAD LEADING TO VENTERSPOST, PROCEED AND DROP OFF AT STOP SIGN, TURN RIGHT INTO VENTERSPOST PRIVATE ROAD, PROCEED AND ENTER VENTERSPOST TOWNSHIP TEMPORARY TAXI RANK NEXT TO POST OFFICE, DROP OFF AND LOAD. RETURN BACK THE SAME ROUTE
- 7.1.1.2 WESTONARIA MAIN TAXI RANK (EDWARD STREET) (Origin), COOKE 3 MINE TAXI RANK (Destination) -GPWRDMGWTS0527(1001GU1001HB10050405)FROM WESTONARIA EDWARD STREET MAIN TAXI RANK, LOAD, TURN RIGHT FORBES STREET, PROCEED AND TURN LEFT INTO VAN REEBIEK STREET, TURN LEFT INTO NEPTUNUS STREET, TURN RIGHT INTO R28, TURN LEFT INTO N12, PROCEED PASS SIMUNYE EXT 4, TURN LEFT INTO COOK SECTION PRIVATE RD, PROCEED ACROSS RAILWAY LINE, PROCEED AND ENTER COOK 3 MINE TAXI RANK, DROP OFF AND LOAD. RETURN THE SAME ROUTE
- 7.1.1.2 WESTONARIA MAIN TAXI RANK (DAVIES STREET) (Origin), VENTERSPOST AND TOWNSHIP PICK UP POINT NEXT TO POST OFFICE (Destination) - GPWRDMGWTS0520(1001GU1001H100050406)FROM WESTONARIA FORBES RANK, LOAD, TURN LEFT INTO FORBES STREET, THEN LEFT INTO CONDRINGTON STREET, THEN RIGHT OVER THE RAILWAY CROSSING, PROCEED AND TURN LEFT INTO VANDERBIJL STREET, PROCEED STRAIGHT TO VENTERPOST MINE, DROP OFF AND LOAD, THEN PROCEED TO VENTERPOST TOWNSHIP, DROP OFF AND LOAD. AND RETURN THE SAME ROUTE.
- 7.1.1.2 WESTONARIA MAIN TAXI RANK (DAVIES STREET) (Origin), ELISBURG MINE TAXI RANK (Destination) -GPWRDMGWTS0509(1000VO1001GW00050402)FROM WESTONARIA DAVIES STREET RANK, LOAD, PROCEED INTO PRESIDENT STREET, PROCEED INTO VAN RIEBEECK STREET, PROCEED INTO NEPTUNUS STREET, THEN TURN RIGHT INTO R28, PROCEED PASS FOUR WAY STOP, DROP OFF AND PICK UP ALONG R28, PROCEED INTO R28 ROAD LEADING TO VEREENIGING, THEN TURN RIGHT INTO A PRIVATE ROAD PASSING HILLSHAVEN, DROP OFF AND PICK UP, THEN PROCEED INTO D1520 ROAD, TURN LEFT INTO A PRIVATE ROAD LEADING TO ELISBURG MINE TAXI RANK. DROP OFF AND LOAD AND RETURN THE SAME ROUTE.
- 7.1.1.2 BEKKERSDAL MAIN TAXI RANK KHOMO-EA-HLABA (Origin), WESTERN AREAS MINE MAIN TAXI RANK (Destination) - GPWRDMGWTS0538(1000VO1001GV00050401)FROM BEKKERSDAL MAIN TAXI RANK, LOAD, TURN LEFT INTO KHOMO-EA-HLABA STREET, TURN LEFT INTO R28, PROCEED PAST SIMUNYE SETTLEMENT, TURN LEFT INTO N12, THEN TURN RIGHT INTO PRIVATE ROAD LEADING TO WESTERN AREAS MINE TAXI RANK, DROP OFF AND LOAD. AND RETURN THE SAME ROUTE
- 7.1.1.2 WESTONARIA MAIN TAXI RANK (DAVIES STREET) (Origin), KLOOF MINE TAXI RANK (Destination) -GPWRDMGWTS0510(1000VO1001GX00050404)FROM WESTONARIA DAVIES STREET TAXI RANK, LOAD, TURN LEFT INTO PRESIDENT STYN STREET, TURN RIGHT INTO VAN RIEBEECK STREET, TURN RIGHT INTO JAN BLIGNAUT STREET, THEN TURN RIGHT INTO N12 LEADING TO POTCHEFSTROOM, THEN TURN LEFT INTO A PRIVATE ROAD, DROP OFF AND PICK UP, TURN LEFT INTO BURNSKLOOF DRIVE, DROP OFF NEXT TO TOTAL GARAGE, PROCEED AND TURN LEFT INTO WATERKLOOF STREET, PROCEED PASS FOURWAY STOP, TURN RIGHT INTO BLOMSKLOOF DRIVE, PROCEED AND DROP OFF AND PICK UP AT SPAR, PROCEED AND TURN RIGHT INTO DE VILLIERSKLOOF STREET, DROP OFF, PROCEED AND TURN LEFT INTO PROTEA AVENUE, DROP OFF, TURN BACK AT PINE STREET AND RETURN ALONG PROTEA AVENUE, TURN LEFT INTO GLENHARVIE ROAD, PROCEED PASS KLOOF MINE MAIN OFFICES, PROCEED AND TURN LEFT NEXT TO THE KLOOF OLD POST OFFICES, PROCEED AND TURN RIGHT INTO THE MINE MAIN GATE, PROCEED INTO THE MINE TAXI RANK, DROP OFF AND LOAD.RETURN THE SAME ROUTE
- 7.1.1.2 WESTONARIA MAIN TAXI RANK (DAVIES STREET) (Origin), LENASIA & BARA STATION MAIN TAXI RANK (TRADE ROUTE MALL) (Destination) GPWRDMGWTS0522(1000VO1001H300050403)FROM WESTONARIA DAVIES STREET RANK, LOAD, PROCEED INTO PRESIDENT STREET, PROCEED INTO VAN RIEBEECK STREET, PROCEED INTO NEPUTUNUS STREET, TURN RIGHT INTO R28, THEN LEFT INTO N12, PROCEED TO ZUURBEKOM GARAGE, DROP OFF AND LOAD, PROCEED INTO R558, LEADING TO LENASIA, PROCEED OVER THE RAILWAY CROSSING, PROCEED TO TRADE ROUTE MALL MAIN RANK, DROP OFF BACK, RETURN BACK TO N12 LEADING TO JOHANNESBURG, THEN TURN LEFT INTO OLD POTCHEFSTROOM ROAD, PROCEED TO PROTEA GARDEN MALL, DROP OFF, PROCEED TO MOROKA POLICE STATION, DROP OFF ALONG THE ROAD, PROCEED TO PIMVILLE, DROP OFF ALONG THE ROAD , PROCEED TO BARAGWANATH TAXI RANK, DROP OFF AND LOAD.

AND RETURN THE SAME ROUTE

- 7.1.1.2 WESTONARIA MAIN TAXI RANK (DAVIES STREET) (Origin), LEEUDOORN MINE TAXI RANK (Destination) -GPWRDMGWTS0512(1000VO1001GY00050399)FROM WESTONARIA DAVIES STREET MAIN RANK, LOAD, TURN LEFT INTO PRESIDENT STEIN STREET, PROCEED AND TURN RIGHT INTO VAN BIEBEEK STREET, TURN RIGHT INTO JAN BLIGNAUT ROAD, PROCEED AND JOIN N12 LEADING TO POTCEFSTROOM, THEN TURN LEFT INTO A PRIVATE ROAD, DROP OFF AND LOAD, PROCEED PASS GLENHARVIE, THEN TURN RIGHT INTO A PRIVATE ROAD LEADING TO LEEUDORN MINE TAXI RANK, DROP OFF AND LOAD AND RETURN THE SAME ROUTE
- 7.1.1.2 WESTONARIA MAIN TAXI RANK (DAVIES STREET) (Origin), POORTJIE MAIN TAXI RANK (Destination) -GPWRDMGWTS0515(1000VO1001H000050400)FROM WESTONARIA DAVIES STREET RANK, LOAD, PROCEED INTO PRESIDENT STREET, PROCEED INTO NEPTUNUS STREET, THEN TURN RIGHT INTO R28, PROCEED PASS FOUR WAY STOP, ALONG R28 DROP OFF, PROCEED TO ENGEN GARAGE DROP OFF AND PICK UP, PROCEED TO JACHFONTEIN, DROP OFF AND PICK UP, PROCEED AND TURN LEFT INTO A ROAD LEADING TO POORTJIE MAIN RANK, DROP OFF AND LOAD AND RETURN THE SAME ROUTE
- 7.1.1.2 WESTONARIA MAIN TAXI RANK (FORGES STREET) (Origin), RANDFONTEIN STATION MAIN TAXI RANK (Destination) - GPWRDMGWTS0501(1001GT1001G110050397)FROM WESTONARIA FORBES STREET MAIN TAXI RANK, LOAD, PROCEED INTO FORBES STREET, PROCEED INTO BOTHA STREET, PROCEED TO EDWARD STREET, PROCEED INTO R28, DROP-OFF AND LOAD NEXT TO SEGAETSHO ROAD, PROCEED TO NGQONYELA STREET, DROP -OFF AND PICK UP, PROCEED TO FOUR WAYS STOP, DROP OFF, PROCEED TO RANDFONTEIN MAIN REEF ROAD AND THEN TURN LEFT INTO TWEEDE STREET, TURN RIGHT INTO VILLAGE STREET, DROP OFF, PROCEED TO SUTHERLAND STREET, TURN RIGHT INTO RANDFONTEIN STATION MAIN TAXI RANK, DROP OFF AND LOAD. RETURN THE SAME ROUTE
- 7.1.1.3 BEKKERSDAL MAIN TAXI RANK KHOMO-EA-HLABA (Origin), RANDFONTEIN STATION MAIN TAXI RANK (Destination) - GPWRDMGWTS0525(1000141001G110050398)FROM KHOMO-EA-HLABA STREET, LOAD, TURN RIGHT INTO R28 TO RANDFONTEIN, PROCEED TO PELZVALLEY ROAD, DROP OFF AND PICK UP ALONG THE ROAD, PROCEED TO SEGAETSHO ROAD, DROP OFF AND PICK UP, PROCEED TO NGQONYELA STREET, DROP OFF AND PICK UP, PROCEED TO FOUR WAY STOP, DROP OFF, PROCEED TO RANDFONTEIN MAIN REEF ROAD, TURN LEFT INTO TWEEDE STREET, AND TURN RIGHT INTO VILLAGE STREET, DROP OFF, PROCEED TO SUTHERLAND STREET, TURN LEFT AND ENTER RANDFONTEIN STATION MAIN TAXI RANK, DROP OFF AND LOAD AND RETURN SAME ROUTE.
- 7.1.1.3 WESTONARIA MAIN TAXI RANK (DAVIES STREET) (Origin), CARLETONVILLE MAIN TAXI RANK (Destination) -GPWRDMGWTS0528(1000VO10000M10051617)FROM DAVIES STREET TAXI RANK, LOAD, PROCEED INTO ALLEN STREET, TURN RIGHT INTO BOTHA STREET, TURN LEFT INTO LIBANON GOLD MINE PRIVATE ROAD, THEN TURN RIGHT INTO N12 (JOHANNESBURG-POTCHEFSTROOM ROAD), THEN TURN RIGHT INTO R501, PROCEED PASS COROBRICK, DROP OFF, PROCEED TO EAST-DRIEFONTEIN ROAD, DROP OFF, PROCEED TO WEST-DRIEFONTEIN ROAD, DROP OFF, PROCEED TO FOUR WAY STOP, TURN INTO AGNEW STREET, PROCEED OVER RAILWAY LINE INTO AGATE STREET,PROCEED PASS ANNAN ROAD, THEN TURN INTO ONYX AVENUE, THEN TURN LEFT INTO CARLETONVILLE TAXI RANK, DROP OFF AND LOAD. AND BACK SAME ROUTE.
- 7.1.1.3 WESTONARIA MAIN TAXI RANK (DAVIES STREET) (Origin), LIBANON MINE TAXI RANK (Destination) -GPWRDMGWTS0514(1000VO1001GZ00051614)FROM WESTONARIA DAVIES STREET TAXI RANK, LOAD, TURN LEFT INTO PRESIDENT STYN STREET, TURN RIGHT INTO BOTHA STREET WHICH JOINS BRIDGES STREET, THEN PROCEED STRAIGHT TO LIBANON MINE TAXI RANK. DROP OFF AND LOAD. AND RETURN THE SAME ROUTE
- 7.1.1.3 BEKKERSDAL MAIN TAXI RANK KHOMO-EA-HLABA (Origin), LEEUDOORN MINE TAXI RANK (Destination) -GPWRDMGWTS0511(1001H51001GY00051613)FROM BEKKERSDAL MAIN TAXI RANK, LOAD, TURN RIGHT INTO KHOMO-EA-HLABA STREET, PROCEED TO R28 ROAD, TURN LEFT INTO R28, THEN TURN RIGHT INTO N12, LEADING TO POTCHEFSTROOM, THEN TURN LEFT INTO A PRIVATE ROAD, DROP OFF AND LOAD, PROCEED PASS GLENHARVIE, THEN TURN RIGHT INTO A PRIVATE ROAD LEADING TO LEEUDORN MINE TAXI RANK DROP OFF AND LOAD AND RETURN THE SAME ROUTE.
- 7.1.1.3 WESTONARIA MAIN TAXI RANK (DAVIES STREET) (Origin), RANDFONTEIN STATION MAIN TAXI RANK (Destination) - GPWRDMGWTS0526(1001GT1001G110050407)FROM FORBES STREET TAXI RANK, LOAD, PROCEED INTO FORBES STREET, PROCEED INTO BOTHA STREET, PROCEED UP TO EDWARDS STREET, TURN RIGHT INTO R28, PROCEED TO PEZVALLEY ROAD, DROP OFF, PROCEED TO SEGAETSHO ROAD DROP OFF, PROCEED TO NGQONYELA STREET, DROP OFF, PROCEED TO FOUR-WAY STOP, DROP OFF, PROCEED TO MAIN REEF ROAD IN RANDFONTEIN, TURN LEFT INTO TWEEDE STREET, TURN RIGHT INTO VILLAGE STREET, DROP OFF, PROCEED TO SUTHERLAND STREET, TURN LEFT INTO RANDFONTEIN STATION TAXI RANK, DROP OFF AND LOAD AND RETURN THE SAME ROUTE.

- 1) AOGPGP0110138 2) G D LUMBELA 6208055055183 7
- 168 KHOMOEAHLABA STREET, BEKKERSDAL, WESTONARIA, 1780 GREATER WESTONARIA TRANSPORT SERVICES
 1 x 14 (Seating) Gazette Number: WR30 (18 Apr 2012)

- 4) not available New OL
- 6)

7.1.) Proposed List of Routes

- 7.1.1.) Minibus taxi-type service
- 7.1.1.1. WESTONARIA MAIN TAXI RANK (DAVIES STREET) (Origin), RANDFONTEIN STATION MAIN TAXI RANK (Destination) - GPWRDMGWTS0526(1001GT1001G110050407)FROM FORBES STREET TAXI RANK, LOAD, PROCEED INTO FORBES STREET, PROCEED INTO BOTHA STREET, PROCEED UP TO EDWARDS STREET, TURN RIGHT INTO R28, PROCEED TO PEZVALLEY ROAD, DROP OFF, PROCEED TO SEGAETSHO ROAD DROP OFF, PROCEED TO NGQONYELA STREET, DROP OFF, PROCEED TO FOUR-WAY STOP, DROP OFF, PROCEED TO MAIN REEF ROAD IN RANDFONTEIN, TURN LEFT INTO TWEEDE STREET, TURN RIGHT INTO VILLAGE STREET, DROP OFF, PROCEED TO SUTHERLAND STREET, TURN LEFT INTO RANDFONTEIN STATION TAXI RANK, DROP OFF AND LOAD AND RETURN THE SAME ROUTE.
- 7.1.1.2. BEKKERSDAL MAIN TAXI RANK KHOMO-EA-HLABA (Origin), LEEUDOORN MINE TAXI RANK (Destination) -GPWRDMGWTS0511(1001H51001GY00051613)FROM BEKKERSDAL MAIN TAXI RANK, LOAD, TURN RIGHT INTO KHOMO-EA-HLABA STREET, PROCEED TO R28 ROAD, TURN LEFT INTO R28, THEN TURN RIGHT INTO N12, LEADING TO POTCHEFSTROOM, THEN TURN LEFT INTO A PRIVATE ROAD, DROP OFF AND LOAD, PROCEED PASS GLENHARVIE, THEN TURN RIGHT INTO A PRIVATE ROAD LEADING TO LEEUDORN MINE TAXI RANK DROP OFF AND LOAD AND RETURN THE SAME ROUTE.
- 7.1.1.3. WESTONARIA MAIN TAXI RANK (DAVIES STREET) (Origin), LIBANON MINE TAXI RANK (Destination) -GPWRDMGWTS0514(1000VO1001GZ00051614)FROM WESTONARIA DAVIES STREET TAXI RANK, LOAD, TURN LEFT INTO PRESIDENT STYN STREET, TURN RIGHT INTO BOTHA STREET WHICH JOINS BRIDGES STREET, THEN PROCEED STRAIGHT TO LIBANON MINE TAXI RANK. DROP OFF AND LOAD. AND RETURN THE SAME ROUTE
- 7.1.1.4. WESTONARIA MAIN TAXI RANK (DAVIES STREET) (Origin), CARLETONVILLE MAIN TAXI RANK (Destination) -GPWRDMGWTS0528(1000VO10000M10051617)FROM DAVIES STREET TAXI RANK, LOAD, PROCEED INTO ALLEN STREET, TURN RIGHT INTO BOTHA STREET, TURN LEFT INTO LIBANON GOLD MINE PRIVATE ROAD, THEN TURN RIGHT INTO N12 (JOHANNESBURG-POTCHEFSTROOM ROAD), THEN TURN RIGHT INTO R501, PROCEED PASS COROBRICK, DROP OFF, PROCEED TO EAST-DRIEFONTEIN ROAD, DROP OFF, PROCEED TO WEST-DRIEFONTEIN ROAD, DROP OFF, PROCEED TO FOUR WAY STOP, TURN INTO AGNEW STREET, PROCEED OVER RAILWAY LINE INTO AGATE STREET,PROCEED PASS ANNAN ROAD, THEN TURN INTO ONYX AVENUE, THEN TURN LEFT INTO CARLETONVILLE TAXI RANK, DROP OFF AND LOAD. AND BACK SAME ROUTE.
- 7.1.1.5. BEKKERSDAL MAIN TAXI RANK KHOMO-EA-HLABA (Origin), RANDFONTEIN STATION MAIN TAXI RANK (Destination) - GPWRDMGWTS0525(1000141001G110050398)FROM KHOMO-EA-HLABA STREET, LOAD, TURN RIGHT INTO R28 TO RANDFONTEIN, PROCEED TO PELZVALLEY ROAD, DROP OFF AND PICK UP ALONG THE ROAD, PROCEED TO SEGAETSHO ROAD, DROP OFF AND PICK UP, PROCEED TO NGQONYELA STREET, DROP OFF AND PICK UP, PROCEED TO FOUR WAY STOP, DROP OFF, PROCEED TO RANDFONTEIN MAIN REEF ROAD, TURN LEFT INTO TWEEDE STREET, AND TURN RIGHT INTO VILLAGE STREET, DROP OFF, PROCEED TO SUTHERLAND STREET, TURN LEFT AND ENTER RANDFONTEIN STATION MAIN TAXI RANK, DROP OFF AND LOAD AND RETURN SAME ROUTE.
- 7.1.1.6. WESTONARIA MAIN TAXI RANK (FORGES STREET) (Origin), RANDFONTEIN STATION MAIN TAXI RANK (Destination) - GPWRDMGWTS0501(1001GT1001G110050397)FROM WESTONARIA FORBES STREET MAIN TAXI RANK, LOAD, PROCEED INTO FORBES STREET, PROCEED INTO BOTHA STREET, PROCEED TO EDWARD STREET, PROCEED INTO R28, DROP-OFF AND LOAD NEXT TO SEGAETSHO ROAD, PROCEED TO NGQONYELA STREET, DROP -OFF AND PICK UP, PROCEED TO FOUR WAYS STOP, DROP OFF, PROCEED TO RANDFONTEIN MAIN REEF ROAD AND THEN TURN LEFT INTO TWEEDE STREET, TURN RIGHT INTO VILLAGE STREET, DROP OFF, PROCEED TO SUTHERLAND STREET, TURN RIGHT INTO RANDFONTEIN STATION MAIN TAXI RANK, DROP OFF AND LOAD. RETURN THE SAME ROUTE
- 7.1.1.7. WESTONARIA MAIN TAXI RANK (DAVIES STREET) (Origin), POORTJIE MAIN TAXI RANK (Destination) -GPWRDMGWTS0515(1000VO1001H000050400)FROM WESTONARIA DAVIES STREET RANK, LOAD, PROCEED INTO PRESIDENT STREET, PROCEED INTO NEPTUNUS STREET, THEN TURN RIGHT INTO R28, PROCEED PASS FOUR WAY STOP, ALONG R28 DROP OFF, PROCEED TO ENGEN GARAGE DROP OFF AND PICK UP, PROCEED TO JACHFONTEIN, DROP OFF AND PICK UP, PROCEED AND TURN LEFT INTO A ROAD LEADING TO POORTJIE MAIN RANK, DROP OFF AND LOAD AND RETURN THE SAME ROUTE

- 7.1.1.8. WESTONARIA MAIN TAXI RANK (DAVIES STREET) (Origin), LEEUDOORN MINE TAXI RANK (Destination) -GPWRDMGWTS0512(1000VO1001GY00050399)FROM WESTONARIA DAVIES STREET MAIN RANK, LOAD, TURN LEFT INTO PRESIDENT STEIN STREET, PROCEED AND TURN RIGHT INTO VAN BIEBEEK STREET, TURN RIGHT INTO JAN BLIGNAUT ROAD, PROCEED AND JOIN N12 LEADING TO POTCEFSTROOM, THEN TURN LEFT INTO A PRIVATE ROAD, DROP OFF AND LOAD, PROCEED PASS GLENHARVIE, THEN TURN RIGHT INTO A PRIVATE ROAD LEADING TO LEEUDORN MINE TAXI RANK, DROP OFF AND LOAD AND RETURN THE SAME ROUTE
- 7.1.1.9. WESTONARIA MAIN TAXI RANK (DAVIES STREET) (Origin), LENASIA & BARA STATION MAIN TAXI RANK (TRADE ROUTE MALL) (Destination) GPWRDMGWTS0522(1000VO1001H300050403)FROM WESTONARIA DAVIES STREET RANK, LOAD, PROCEED INTO PRESIDENT STREET, PROCEED INTO VAN RIEBEECK STREET, PROCEED INTO NEPUTUNUS STREET, TURN RIGHT INTO R28, THEN LEFT INTO N12, PROCEED TO ZUURBEKOM GARAGE, DROP OFF AND LOAD, PROCEED INTO R558, LEADING TO LENASIA, PROCEED OVER THE RAILWAY CROSSING, PROCEED TO TRADE ROUTE MALL MAIN RANK, DROP OFF BACK, RETURN BACK TO N12 LEADING TO JOHANNESBURG, THEN TURN LEFT INTO OLD POTCHEFSTROOM ROAD, PROCEED TO PROTEA GARDEN MALL, DROP OFF, PROCEED TO MOROKA POLICE STATION, DROP OFF ALONG THE ROAD, PROCEED TO PIMVILLE, DROP OFF ALONG THE ROAD, PROCEED TO BARAGWANATH TAXI RANK, DROP OFF AND LOAD.

AND RETURN THE SAME ROUTE

- 7.1.1.1 BEKKERSDAL MAIN TAXI RANK KHOMO-EA-HLABA (Origin), WESTERN AREAS MINE MAIN TAXI RANK (Destination) - GPWRDMGWTS0538(1000VO1001GV00050401)FROM BEKKERSDAL MAIN TAXI RANK, LOAD, TURN LEFT INTO KHOMO-EA-HLABA STREET, TURN LEFT INTO R28, PROCEED PAST SIMUNYE SETTLEMENT, TURN LEFT INTO N12, THEN TURN RIGHT INTO PRIVATE ROAD LEADING TO WESTERN AREAS MINE TAXI RANK, DROP OFF AND LOAD. AND RETURN THE SAME ROUTE
- 7.1.1.1 WESTONARIA MAIN TAXI RANK (DAVIES STREET) (Origin), ELISBURG MINE TAXI RANK (Destination) -GPWRDMGWTS0509(1000VO1001GW00050402)FROM WESTONARIA DAVIES STREET RANK, LOAD, PROCEED INTO PRESIDENT STREET, PROCEED INTO VAN RIEBEECK STREET, PROCEED INTO NEPTUNUS STREET, THEN TURN RIGHT INTO R28, PROCEED PASS FOUR WAY STOP, DROP OFF AND PICK UP ALONG R28, PROCEED INTO R28 ROAD LEADING TO VEREENIGING, THEN TURN RIGHT INTO A PRIVATE ROAD PASSING HILLSHAVEN, DROP OFF AND PICK UP, THEN PROCEED INTO D1520 ROAD, TURN LEFT INTO A PRIVATE ROAD LEADING TO ELISBURG MINE TAXI RANK. DROP OFF AND LOAD AND RETURN THE SAME ROUTE.
- 7.1.1.1 WESTONARIA MAIN TAXI RANK (DAVIES STREET) (Origin), VENTERSPOST AND TOWNSHIP PICK UP POINT NEXT TO POST OFFICE (Destination) - GPWRDMGWTS0520(1001GU1001H100050406)FROM WESTONARIA FORBES RANK, LOAD, TURN LEFT INTO FORBES STREET, THEN LEFT INTO CONDRINGTON STREET, THEN RIGHT OVER THE RAILWAY CROSSING, PROCEED AND TURN LEFT INTO VANDERBIJL STREET, PROCEED STRAIGHT TO VENTERPOST MINE, DROP OFF AND LOAD, THEN PROCEED TO VENTERPOST TOWNSHIP, DROP OFF AND LOAD. AND RETURN THE SAME ROUTE.
- 7.1.1.1 WESTONARIA MAIN TAXI RANK (EDWARD STREET) (Origin), COOKE 3 MINE TAXI RANK (Destination) -GPWRDMGWTS0527(1001GU1001HB10050405)FROM WESTONARIA EDWARD STREET MAIN TAXI RANK, LOAD, TURN RIGHT FORBES STREET, PROCEED AND TURN LEFT INTO VAN REEBIEK STREET, TURN LEFT INTO NEPTUNUS STREET, TURN RIGHT INTO R28, TURN LEFT INTO N12, PROCEED PASS SIMUNYE EXT 4, TURN LEFT INTO COOK SECTION PRIVATE RD, PROCEED ACROSS RAILWAY LINE, PROCEED AND ENTER COOK 3 MINE TAXI RANK, DROP OFF AND LOAD. RETURN THE SAME ROUTE
- 7.1.1.1 WESTONARIA MAIN TAXI RANK (DAVIES STREET) (Origin), KLOOF MINE TAXI RANK (Destination) -GPWRDMGWTS0510(1000VO1001GX00050404)FROM WESTONARIA DAVIES STREET TAXI RANK, LOAD, TURN LEFT INTO PRESIDENT STYN STREET, TURN RIGHT INTO VAN RIEBEECK STREET, TURN RIGHT INTO JAN BLIGNAUT STREET, THEN TURN RIGHT INTO N12 LEADING TO POTCHEFSTROOM, THEN TURN LEFT INTO A PRIVATE ROAD, DROP OFF AND PICK UP, TURN LEFT INTO BURNSKLOOF DRIVE, DROP OFF NEXT TO TOTAL GARAGE, PROCEED AND TURN LEFT INTO WATERKLOOF STREET, PROCEED PASS FOURWAY STOP, TURN RIGHT INTO BLOMSKLOOF DRIVE, PROCEED AND DROP OFF AND PICK UP AT SPAR, PROCEED AND TURN RIGHT INTO DE VILLIERSKLOOF STREET, DROP OFF, PROCEED AND TURN LEFT INTO PROTEA AVENUE, DROP OFF, TURN BACK AT PINE STREET AND RETURN ALONG PROTEA AVENUE, TURN LEFT INTO GLENHARVIE ROAD, PROCEED PASS KLOOF MINE MAIN OFFICES, PROCEED AND TURN LEFT NEXT TO THE KLOOF OLD POST OFFICES, PROCEED AND TURN RIGHT INTO THE MINE MAIN GATE, PROCEED INTO THE MINE TAXI RANK, DROP OFF AND LOAD.RETURN THE SAME ROUTE

- 7.1.1.1 BEKKERSDAL MAIN TAXI RANK KHOMO-EA-HLABA (Origin), ELISBURG MINE TAXI RANK (Destination) -GPWRDMGWTS0537(1000141001GW00050386)FROM BEKKERSDAL MAIN RANK, LOAD, TURN LEFT INTO KHOMO-EA-HLABA STREET, PROCEED AND TURN LEFT INTO R28,TURN RIGHT INTO N12, PROCEED STRAIGHT UNTIL TURNING RIGHT INTO ROAD PASSING HILLSHAVEN, TURN LEFT INTO ROAD LEADING TO ELISBURG MINE TAXI RANK, DROP OFF AND LOAD AND RETURN BACK TO BEKKERSDAL PASS WESTONARIA
- 7.1.1.1 BEKKERSDAL MAIN TAXI RANK KHOMO-EA-HLABA (Origin), VENTERSPOST AND TOWNSHIP PICK UP POINT NEXT TO POST OFFICE (Destination) - GPWRDMGWTS0532(1000141001H100050387)FROM BEKKERSDAL MAIN RANK, LOAD, TURN LEFT INTO KHOMO-EA-HLABA STREET, PROCEED STRAIGHT AND PASS THE R28, TURN RIGHT INTO A ROAD LEADING TO VENTERSPOST, PROCEED AND DROP OFF AT STOP SIGN, TURN RIGHT INTO VENTERSPOST PRIVATE ROAD, PROCEED AND ENTER VENTERSPOST TOWNSHIP TEMPORARY TAXI RANK NEXT TO POST OFFICE, DROP OFF AND LOAD. RETURN BACK THE SAME ROUTE
- 7.1.1.1 BEKKERSDAL MAIN TAXI RANK KHOMO-EA-HLABA (Origin), LERATON HOSPITAL TAXI RANK (Destination) -GPWRDMGWTS0531(1000141001H910050388)FROM BEKKERSDAL MAIN RANK, LOAD, TURN LEFT INTO KHOMO-EA-HLABA STREET, TURN LEFT INTO PANYA-PANYA STREET, PROCEED TO THE NORTH WEST EXIT, TURN RIGHT INTO THE ROAD BETWEEN R28 & R558, THEN STRAIGHT AND TURN LEFT INTO R559. THEN STRAIGHT AND PASS A FOURWAY STOP, AND LEFT INTO LERATONG HOSPITAL MAIN TAXI RANK, DROP OFF AND LOAD. AND RETURN SAME ROUTE
- 7.1.1.1 BEKKERSDAL MAIN TAXI RANK KHOMO-EA-HLABA (Origin), COOKE 1, 2,3 & DOORNKOP MINE TAXI RANK (Destination) - GPWRDMGWTS0530(1000141001HA10050389)FROM BEKKERSDAL MAIN RANK, LOAD, TURN LEFT INTO KHOMO-EA-HLABA STREET, TURN LEFT INTO PANYA-PANYA STREET, THEN PROCEED TOWARDS THE NORTH-WEST, EXIT INTO THE ROAD BETWEEN R28 & R559, THEN TURN RIGHT INTO COOKE 2 MINE RANK, DROP OFF AND LOAD, PROCEED TO COOKE 3 MINE RANK, DROP OFF AND LOAD,PROCEED TO COOKE 1 MINE RANK, DROP OFF AND LOAD,RETURN BACK TO R559, PROCEED AND TURN LEFT INTO R558, PROCEED AND RETURN THE SAME ROUTE TO BEKKERSDAL
- 7.1.1.1 BEKKERSDAL MAIN TAXI RANK KHOMO-EA-HLABA (Origin), WESTONARIA MAIN TAXI RANK (EDWARD STREET) (Destination) - GPWRDMGWTS0505(1000141001GU00050392)FROM BEKKERSDAL MAIN TAXI RANK, LOAD, TURN RIGHT INTO KHOMO-EA-HLABA STREET, PROCEED AND TURN LEFT INTO R28, PROCEED AND TURN RIGHT INTO VAN DER BEIJL STREET. DROP OFF AND PICK UP, PROCEED TO GRINAKER, DROP OFF AND PICK UP, THEN TURN LEFT TO RAILWAY CROSSING, THEN TURN RIGHT INTO INDUSTRIAL AREA INTO DARFCALL STREET, PROCEED AND TURN LEFT INTO EDWARD AVENUE, PROCEED AND TURN RIGHT INTO THE WESTONARIA EDWARD STREET TAXI RANK. DROP OFF AND LOAD.

RETURN THE SAM EROUTE

ALTERNATIVELY: FROM R28, DROP OFF AT REAKAGA ROAD, PROCEED AND TURN BACK INTO EDWARD STREET, PROCEED ON EDWARD AND DROP OFF ALONG THE ROAD, PROCEED UNTIL YOU EBTER THE WESTONARION EDWARD STREET TAXI RANK

- 7.1.1.2 BEKKERSDAL MAIN TAXI RANK KHOMO-EA-HLABA (Origin), LENASIA & BARA MAIN TAXI RANK (STATRADE ROUTE MALL) (Destination) - GPWRDMGWTS0521(1000141001H200050390)FROM BEKKERSDAL MAIN RANK, RIGHT INTO KHOMO-EA-HLABA STREET, LOAD, THEN TURN LEFT INTO R28, THEN TURN LEFT INTO N12 LEADING TO JOHANNESBURG, THEN TURN RIGHT INTO R558 LEADING TO LENASIA, THEN TURN LEFT AND PROCEED OVER THE RAILWAY CROSSING, PROCEED TO MAIN RANK TRADE ROUTE MALL, DROP OFF, THEN BACK TO N12 LEADING TO JOHANNESBURG, THEN TURN LEFT INTO OLD POTCHEFSTROOM ROAD, STRAIGHT, PASS PROTEA GARDENS MALL, DROP OFF, PROCEED TO MOROKA POLICE STATION, DROP OFF ALONG THE ROAD, PROCEED TO PIMVILLE, DROP OFF, PROCEED TO BARAGWANATH TAXI RANK, DROP OFF AND LOAD AND RETURN THE SAME ROUTE.
- 7.1.1.2 BEKKERSDAL MAIN TAXI RANK KHOMO-EA-HLABA (Origin), WESTERN AREAS MINE MAIN TAXI RANK (Destination) - GPWRDMGWTS0517(1000141001GV00050391)FROM BEKKERSDAL MAIN RANK KHOMO-EA-HLABA STREET, LOAD,TURN LEFT INTO R28 PROCEED, PROCEED PAST SIMUNYE SETTLEMENT, PROCEED TO FOUR WAY STOP, DROP OFF AND LOAD THEN TURN LEFT INTO N12, THEN TURN RIGHT INTO A PRIVATE ROAD LEADING STRAIGHT TO WESTERN AREAS MINE TAXI RANK, DROP OFF AND LOAD AND RETURN THE SAME ROUTE

- 7.1.1.2 BEKKERSDAL MAIN TAXI RANK KHOMO-EA-HLABA (Origin), CARLETONVILLE MAIN TAXI RANK (Destination) -GPWRDMGWTS0529(10001410000M10050393)FROM BEKKERSDAL TAXI RANK ON KHOMO-EA-HLABA STREET, LOAD, TURN LEFT INTO R28, PROCEED PAST SIMUNYE SETTLEMENT UNTIL FOURWAY STOP (JOHANNESBURG-POTCHEFSTROOM). TURN RIGHT INTO N12 WEST, PROCEED AND TURN RIGHT INTO R501, PROCEED TO COROBRICK, DROP OFF, PROCEED TO EAST-DRIEFONTEIN ROAD, DROP OFF, PROCEED TO WEST-DRIEFONTEIN ROAD, DROP OFF, PROCEED TO FOURWAY STOP, TURN RIGHT INTO AGNEW ROAD, PROCEED OVER RAILWAY LINE INTO AGATE STREET, PROCEED PASS ANNAN ROAD, THEN TURN INTO ONXY AVENUE, AND THEN TURN LEFT INTO CARLETONVILLE TAXI RANK, DROP OFF AND LOAD AND BACK THE SAME ROUTE
- 7.1.1.2 BEKKERSDAL MAIN TAXI RANK KHOMO-EA-HLABA (Origin), JOHANNESBURG WANDERES MAIN RANK (Destination) - GPWRDMGWTS0524(1000141001H600050394)FROM BEKKERSDAL TAXI RANK, LOAD, PROCEED INTO KHOMO-EA-HLABA STREET, PROCEED PASS BEKKERSDAL WEST CLINIC UNTIL STOP SIGN, TURN RIGHT INTO R28. AT THE FOUR-WAY STOP, TURN LEFT INTO N12, PROCEED PASS ZUURBEKOM GARAGE, DROP OFF AND PICK UP, PROCEED TO LENZ N12 ROBOT, DROP OFF ALONG THE ROAD, PROCEED PASS THE SOWETO TURN-OFF, PROCEED ON N12, TURN LEFT INTO M2 EAST AND THEN TURN INTO RISSIK STREET. TURN RIGHT INTO BREE STREET AND THEN TURN LEFT INTO WANDERERS STREET, PROCEED AND ENTER WANDERES TAXI RANK. DROP OFF AND LOAD AND BACK THE SAME ROUTE.
- 7.1.1.2 BEKKERSDAL MAIN TAXI RANK KHOMO-EA-HLABA (Origin), MACHAENENG TAXI RANK (Destination) -GPWRDMGWTS0547(1000141001H800050395)FROM BEKKERSDAL TAXI RANK, LOAD, TURN LEFT INTO KHOMO-EA-HLABA STREET, PROCEED AND TURN LEFT INTO R28 TO VEREENIGING, PROCEED AND PASS THE JHB-POTCH FOUR-WAY STOP. PROCEED ON R28 AND TURN LEFT INTO GOLDEN HIGHWAY, AND TURN RIGHT INTO EVATON. COLLECT HAWKERS FROM THE FOLLOWING ADDRESS – 293 AVENDAL RD, 276 BATES ROAD, 293 WEST ROAD, 380 AVONDAL ROAD, 277 AVONDAL RD BACK THE SAME ROUTE
- 7.1.1.2 BEKKERSDAL MAIN TAXI RANK KHOMO-EA-HLABA (Origin), LIBANON MINE TAXI RANK (Destination) -GPWRDMGWTS0534(1000141001GZ00050383)FROM BEKEKRSDAL MAIN RANK, LOAD, TURN LEFT INTO KHOMO-EA-HLABA STREET, PROCEED AND TURN LEFT INTO R28, TURN RIGHT INTO VANDERBIJL STREET, TURN LEFT AND PROCEED OVER RAILWAY LINE, TURN RIGHT INTO BRIDGES STREET, THEN PROCEED STRAIGHT TO LIBANON MINE TAXI RANK, DROP OFF AND LOAD RETURN USING SAME ROUTE BACK TO BEKKERSDAL
- 7.1.1.2 BEKKERSDAL MAIN TAXI RANK KHOMO-EA-HLABA (Origin), LEEUDOORN MINE TAXI RANK (Destination) -GPWRDMGWTS0533(1000141001GY00050382)FROM BEKKERSDAL MAIN RANK, LOAD, TURN LEFT INTO KHOMO-EA-HLABA STREET, PROCEED AND TURN LEFT INTO R28, THEN TURN RIGHT INTO N12, TURN LEFT INTO PRIVATE ROAD PASSING GLENHARVIE, THEN TURN RIGHT INTO LEEUDORN MINE TAXI RANK, DROP OFF AND LOAD. AND RETURN SAME ROUTE
- 7.1.1.2 BEKKERSDAL MAIN TAXI RANK KHOMO-EA-HLABA (Origin), KLOOF MINE TAXI RANK (Destination) -GWRDMGWTS0536(1000141001GX00050384)FROM BEKKERSDAL MAIN RANK, LOAD, TURN LEFT INTO KHOMO-EA-HLABA STREET, PROCEED AND TURN LEFT INTO R28, TURN RIGHT INTO N12, THEN TURN LEFT INTO ROAD PASSING GLENHARVIE, THEN TURN LEFT INTO PRIVATE ROAD LEADING STRAIGHT TO KLOOF MINE TAXI RANK, DROP OFF AND LOAD AND RETURN BACK SAME ROUTE
- 7.1.1.2 BEKKERSDAL MAIN TAXI RANK KHOMO-EA-HLABA (Origin), CARLETONVILLE MAIN TAXI RANK (Destination) -GPWRDMGWTS0535(10001410000M10050385)FROM BEKKERSDAL MAIN RANK, LOAD, TURN LEFT INTO KHOMO-EA-HLABA STREET, PROCEED AND TURN LEFT INTO R28, PROCEED TILL FOUR-WAY STOP (JHB-POTCH), TURN RIGHT INTO N12 WEST, PROCEED AND TURN RIGHT INTO R501, PROCEED UNTIL FOUR-WAY STOP, TURN RIGHT INTO ADNEW STREET, PROCEED OVER RAILWAY LINE INTO AGATE STREET, PROCEED ACROSS ANNAN ROAD, PROCEED INTO ONXY AVENUE, THEN TURN LEFT INTO CARLETONVILLE TAXI RANK, DROP OFF AND LOAD AND BACK THE SAME ROUTE
- 7.1.1.2 BEKKERSDAL MAIN TAXI RANK KHOMO-EA-HLABA (Origin), KLOOF MINE TAXI RANK (Destination) -GPWRDMGWTS0519(1001H51001GX00050378)FROM BEKKERSDAL MAIN RANK INTO KHOMO-EA-HLABA STREET, LOAD, TURN LEFT INTO R28, PROCEED PAST SIMUNYE SETTLEMENT INTO FOURWAY STOP, THEN TURN RIGHT INTO N12, PROCEED TILL PROTEA, DROP OFF AND LOAD ALONG THE ROAD, PROCEED TILL LIBANON PRIVATE ROAD, DROP OFF AND PICK UP ALONG THE ROAD, PROCEED AND TURN LEFT INTO GLENHARVIE PRIVATE ROAD, PROCEED AND TURN LEFT INTO BARNSKLOOF DRIVE, DROP OFF AND PICK UP NEXT TO TOTAL GARAGE, PROCEED AND DROP OFF ALONG THE ROAD TILL STOP SIGN, THEN TURN LEFT

INTO WATERSKLOOF STREET, PROCEED PASSING FOUR-WAY STOP, TURN RIGHT INTO BLOMSKLOOF STREET, DROP OFF AND PICK UP AT SPAR, PROCEED AND TURN RIGHT INTO DEVILLIERS KLOOF STREET, DROP OFF AND PICK UP TILL T-JUNCTION, TURN LEFT INTO PROTEA STREET, PROCEED AND DROP OFF/PICK UP TILL PINE STREET AND RETURN THE SAME ROUTE, TURN LEFT INTO GLENHARVIE/KLOOF PRIVATE ROAD, PROCEED PASS KLOOF MINE OFFICES, DROP OFF AND PICK UP ALONG THE ROAD, PROCEED TO THREE WAY STOP AND TURN LEFT INTO KLOOF MINE TAXI RANK, DROP OFF AND LOAD AND BACK THE SAME ROUTE.

- 7.1.1.3 BEKKERSDAL MAIN TAXI RANK KHOMO-EA-HLABA (Origin), ELISBURG MINE TAXI RANK (Destination) -GPWRDMGWTS0518(1000141001GW00050379)FROM BEKKERSDAL MAIN RANK INTO KHOMO-EA-HLABA STREET, LOAD; PROCEED TO R28 ROAD, TURN LEFT INTO R28, THEN PROCEED STRAIGHT AND CROSS THE FOUR WAY STOP, DROP OFF AND PICK UP, THEN TURN RIGHT INTO A ROAD WHICH PASSES HILLSHAVEN, THEN TURN LEFT INTO A ROAD LEADING TOWARD THE MINE AND TURN LEFT INTO A PRIVATE MINE ROAD LEADING TO ELISBURG MINE RANK AND RETURN THE SAME ROUTE
- 7.1.1.3 BEKKERSDAL MAIN TAXI RANK KHOMO-EA-HLABA (Origin), POORTJIE MAIN TAXI RANK (Destination) -GPWRDMGWTS0516(1000141001H000050380)FROM BEKKERSDAL MAIN RANK KHOMO-EA-HLABA STREET, LOAD, TURN LEFT INTO R28, PROCEED PAST SIMUNYE SETTLEMENT, PROCEED PASS FOUR WAY STOP, PROCEED ALONG R28 TO ENGEN GARAGE, DROP OFF AND PICK UP, THEN PROCEED STRAIGHT ALONG A ROAD LEADING TO VEREENIGING THEN TURN LEFT INTO A ROAD LEADING TO POORTJIE TAXI RANK, DROP OFF AND LOAD AND RETURN THE SAME ROUTE.
- 7.1.1.3 WESTONARIA MAIN TAXI RANK (DAVIES STREET) (Origin), WESTERN AREAS MINE MAIN TAXI RANK (Destination) - GPWRDMGWTS0508(1000141001GV00050381)FROM WESTONARIA DAVIES STREET RANK, LOAD, PROCEED INTO PRESIDENT STREET, PROCEED INTO VAN RIEBECK STREET, PROCEED INTO NEPTUNUS STREET, THEN TURN RIGHT INTO R28, PROCEED AND TURN LEFT INTO N12, THEN TURN RIGHT INTO A PRIVATE ROAD LEADING STRAIGHT TO WESTERN AREAS MINE TAXI RANK, DROP OFF AND LOAD AND RETURN THE SAME ROUTE.
- 7.1.1.3 BEKKERSDAL MAIN TAXI RANK KHOMO-EA-HLABA (Origin), POORTJIE MAIN TAXI RANK (Destination) -GWRDMGWTS0539(1001H51001H000050377)FROM BEKKERSDAL KHOMO-EA-HLABA TAXI RANK, LOAD, TURN LEFT INTO KHOMO-EA-HLABA STREET, PROCEED AND TURN LEFT INTO R28, PROCEED PASS FOURWAY STOP (JHB-POTCH), PROCEED ON R28 AND ENTER POORTJIE MAIN TAXI RANK, DROP OFF AND LOAD AND BACK USING SAME ROUTE TO BEKKERSDAL VIA WESTONARIA
- 7.1.1.3 BEKKERSDAL MAIN TAXI RANK KHOMO-EA-HLABA (Origin), LIBANON MINE TAXI RANK (Destination) -GPWRDMGWTS0513(1001H51001GZ00050376)FROM BEKEKRSDAL MAIN RANK, LOAD, TURN LEFT INTO KHOMO-EA-HLABA STREET, PROCEED TO R28 ROAD,TURN LEFT INTO R28, TURN RIGHT INTO VANDERBIJL STREET, TURN LEFT AND PROCEED OVER THE RAIL-WAY CROSSING,THEN TURN RIGHT AND LEFT THEN PROCEED STRAIGHT AND TURN RIGHT INTO BRIDGES STREET, PROCEED STRAIGHT TO LIBANON MINE TAXI RANK, DROP OFF AND LOAD RETURN USING SAME ROUTE BACK TO BEKKERSDAL

1) AOGPGP0110145 2) R.K MUFAMADI 6312205159083 9	3) 754 SISULU STREET, ZENZELE, RANDFONTEIN, 1759 GREATER WESTONARIA TRANSPORT SERVICES
4) not available New OL 6)	5) 1 x 13 (Seating) Gazette Number: WR30 (18 Apr 2012)

7.1.) Proposed List of Routes

7.1.1.) Minibus taxi-type service

- 7.1.1.1. BEKKERSDAL MAIN TAXI RANK KHOMO-EA-HLABA (Origin), POORTJIE MAIN TAXI RANK (Destination) -GWRDMGWTS0539(1001H51001H000050377)FROM BEKKERSDAL KHOMO-EA-HLABA TAXI RANK, LOAD, TURN LEFT INTO KHOMO-EA-HLABA STREET, PROCEED AND TURN LEFT INTO R28, PROCEED PASS FOURWAY STOP (JHB-POTCH), PROCEED ON R28 AND ENTER POORTJIE MAIN TAXI RANK, DROP OFF AND LOAD AND BACK USING SAME ROUTE TO BEKKERSDAL VIA WESTONARIA
- 7.1.1.2. BEKKERSDAL MAIN TAXI RANK KHOMO-EA-HLABA (Origin), LIBANON MINE TAXI RANK (Destination) -GPWRDMGWTS0513(1001H51001GZ00050376)FROM BEKEKRSDAL MAIN RANK, LOAD, TURN LEFT INTO KHOMO-EA-HLABA STREET, PROCEED TO R28 ROAD,TURN LEFT INTO R28, TURN RIGHT INTO VANDERBIJL

STREET, TURN LEFT AND PROCEED OVER THE RAIL-WAY CROSSING, THEN TURN RIGHT AND LEFT THEN PROCEED STRAIGHT AND TURN RIGHT INTO BRIDGES STREET, PROCEED STRAIGHT TO LIBANON MINE TAXI RANK, DROP OFF AND LOAD RETURN USING SAME ROUTE BACK TO BEKKERSDAL

- 7.1.1.3. BEKKERSDAL MAIN TAXI RANK KHOMO-EA-HLABA (Origin), KLOOF MINE TAXI RANK (Destination) -GPWRDMGWTS0519(1001H51001GX00050378)FROM BEKKERSDAL MAIN RANK INTO KHOMO-EA-HLABA STREET, LOAD, TURN LEFT INTO R28, PROCEED PAST SIMUNYE SETTLEMENT INTO FOURWAY STOP, THEN TURN RIGHT INTO N12, PROCEED TILL PROTEA, DROP OFF AND LOAD ALONG THE ROAD, PROCEED TILL LIBANON PRIVATE ROAD, DROP OFF AND PICK UP ALONG THE ROAD, PROCEED AND TURN LEFT INTO GLENHARVIE PRIVATE ROAD, PROCEED AND TURN LEFT INTO BARNSKLOOF DRIVE, DROP OFF AND PICK UP NEXT TO TOTAL GARAGE, PROCEED AND DROP OFF ALONG THE ROAD TILL STOP SIGN, THEN TURN LEFT INTO WATERSKLOOF STREET, PROCEED PASSING FOUR-WAY STOP, TURN RIGHT INTO BLOMSKLOOF STREET, DROP OFF AND PICK UP AT SPAR, PROCEED AND TURN RIGHT INTO DEVILLIERS KLOOF STREET, DROP OFF AND PICK UP AT SPAR, PROCEED AND TURN RIGHT INTO DEVILLIERS KLOOF STREET, DROP OFF AND PICK UP TILL T-JUNCTION, TURN LEFT INTO PROTEA STREET, PROCEED AND DROP OFF/PICK UP TILL PINE STREET AND RETURN THE SAME ROUTE, TURN LEFT INTO GLENHARVIE/KLOOF PRIVATE ROAD, PROCEED PASS KLOOF MINE OFFICES, DROP OFF AND PICK UP ALONG THE ROAD, PROCEED TO THREE WAY STOP AND TURN LEFT INTO KLOOF MINE TAXI RANK, DROP OFF AND LOAD AND BACK THE SAME ROUTE.
- 7.1.1.4. WESTONARIA MAIN TAXI RANK (DAVIES STREET) (Origin), WESTERN AREAS MINE MAIN TAXI RANK (Destination) - GPWRDMGWTS0508(1000141001GV00050381)FROM WESTONARIA DAVIES STREET RANK, LOAD, PROCEED INTO PRESIDENT STREET, PROCEED INTO VAN RIEBECK STREET, PROCEED INTO NEPTUNUS STREET, THEN TURN RIGHT INTO R28, PROCEED AND TURN LEFT INTO N12, THEN TURN RIGHT INTO A PRIVATE ROAD LEADING STRAIGHT TO WESTERN AREAS MINE TAXI RANK, DROP OFF AND LOAD AND RETURN THE SAME ROUTE.
- 7.1.1.5. BEKKERSDAL MAIN TAXI RANK KHOMO-EA-HLABA (Origin), POORTJIE MAIN TAXI RANK (Destination) -GPWRDMGWTS0516(1000141001H000050380)FROM BEKKERSDAL MAIN RANK KHOMO-EA-HLABA STREET, LOAD, TURN LEFT INTO R28, PROCEED PAST SIMUNYE SETTLEMENT, PROCEED PASS FOUR WAY STOP, PROCEED ALONG R28 TO ENGEN GARAGE, DROP OFF AND PICK UP, THEN PROCEED STRAIGHT ALONG A ROAD LEADING TO VEREENIGING THEN TURN LEFT INTO A ROAD LEADING TO POORTJIE TAXI RANK, DROP OFF AND LOAD AND RETURN THE SAME ROUTE.
- 7.1.1.6. BEKKERSDAL MAIN TAXI RANK KHOMO-EA-HLABA (Origin), ELISBURG MINE TAXI RANK (Destination) -GPWRDMGWTS0518(1000141001GW00050379)FROM BEKKERSDAL MAIN RANK INTO KHOMO-EA-HLABA STREET, LOAD; PROCEED TO R28 ROAD, TURN LEFT INTO R28, THEN PROCEED STRAIGHT AND CROSS THE FOUR WAY STOP, DROP OFF AND PICK UP, THEN TURN RIGHT INTO A ROAD WHICH PASSES HILLSHAVEN, THEN TURN LEFT INTO A ROAD LEADING TOWARD THE MINE AND TURN LEFT INTO A PRIVATE MINE ROAD LEADING TO ELISBURG MINE RANK AND RETURN THE SAME ROUTE
- 7.1.1.7. BEKKERSDAL MAIN TAXI RANK KHOMO-EA-HLABA (Origin), KLOOF MINE TAXI RANK (Destination) -GWRDMGWTS0536(1000141001GX00050384)FROM BEKKERSDAL MAIN RANK, LOAD, TURN LEFT INTO KHOMO-EA-HLABA STREET, PROCEED AND TURN LEFT INTO R28, TURN RIGHT INTO N12, THEN TURN LEFT INTO ROAD PASSING GLENHARVIE, THEN TURN LEFT INTO PRIVATE ROAD LEADING STRAIGHT TO KLOOF MINE TAXI RANK, DROP OFF AND LOAD AND RETURN BACK SAME ROUTE
- 7.1.1.8. BEKKERSDAL MAIN TAXI RANK KHOMO-EA-HLABA (Origin), CARLETONVILLE MAIN TAXI RANK (Destination) -GPWRDMGWTS0535(10001410000M10050385)FROM BEKKERSDAL MAIN RANK, LOAD, TURN LEFT INTO KHOMO-EA-HLABA STREET, PROCEED AND TURN LEFT INTO R28, PROCEED TILL FOUR-WAY STOP (JHB-POTCH), TURN RIGHT INTO N12 WEST, PROCEED AND TURN RIGHT INTO R501, PROCEED UNTIL FOUR-WAY STOP, TURN RIGHT INTO ADNEW STREET, PROCEED OVER RAILWAY LINE INTO AGATE STREET, PROCEED ACROSS ANNAN ROAD, PROCEED INTO ONXY AVENUE, THEN TURN LEFT INTO CARLETONVILLE TAXI RANK, DROP OFF AND LOAD AND BACK THE SAME ROUTE
- 7.1.1.9. BEKKERSDAL MAIN TAXI RANK KHOMO-EA-HLABA (Origin), LEEUDOORN MINE TAXI RANK (Destination) -GPWRDMGWTS0533(1000141001GY00050382)FROM BEKKERSDAL MAIN RANK, LOAD, TURN LEFT INTO KHOMO-EA-HLABA STREET, PROCEED AND TURN LEFT INTO R28, THEN TURN RIGHT INTO N12, TURN LEFT INTO PRIVATE ROAD PASSING GLENHARVIE, THEN TURN RIGHT INTO LEEUDORN MINE TAXI RANK, DROP OFF AND LOAD. AND RETURN SAME ROUTE

- 7.1.1.1 BEKKERSDAL MAIN TAXI RANK KHOMO-EA-HLABA (Origin), LIBANON MINE TAXI RANK (Destination) -GPWRDMGWTS0534(1000141001GZ00050383)FROM BEKEKRSDAL MAIN RANK, LOAD, TURN LEFT INTO KHOMO-EA-HLABA STREET, PROCEED AND TURN LEFT INTO R28, TURN RIGHT INTO VANDERBIJL STREET, TURN LEFT AND PROCEED OVER RAILWAY LINE, TURN RIGHT INTO BRIDGES STREET, THEN PROCEED STRAIGHT TO LIBANON MINE TAXI RANK, DROP OFF AND LOAD RETURN USING SAME ROUTE BACK TO BEKKERSDAL
- 7.1.1.1 BEKKERSDAL MAIN TAXI RANK KHOMO-EA-HLABA (Origin), MACHAENENG TAXI RANK (Destination) -GPWRDMGWTS0547(1000141001H800050395)FROM BEKKERSDAL TAXI RANK, LOAD, TURN LEFT INTO KHOMO-EA-HLABA STREET, PROCEED AND TURN LEFT INTO R28 TO VEREENIGING, PROCEED AND PASS THE JHB-POTCH FOUR-WAY STOP. PROCEED ON R28 AND TURN LEFT INTO GOLDEN HIGHWAY, AND TURN RIGHT INTO EVATON. COLLECT HAWKERS FROM THE FOLLOWING ADDRESS – 293 AVENDAL RD, 276 BATES ROAD, 293 WEST ROAD, 380 AVONDAL ROAD, 277 AVONDAL RD BACK THE SAME ROUTE
- 7.1.1.1 BEKKERSDAL MAIN TAXI RANK KHOMO-EA-HLABA (Origin), JOHANNESBURG WANDERES MAIN RANK (Destination) - GPWRDMGWTS0524(1000141001H600050394)FROM BEKKERSDAL TAXI RANK, LOAD, PROCEED INTO KHOMO-EA-HLABA STREET, PROCEED PASS BEKKERSDAL WEST CLINIC UNTIL STOP SIGN, TURN RIGHT INTO R28. AT THE FOUR-WAY STOP, TURN LEFT INTO N12, PROCEED PASS ZUURBEKOM GARAGE, DROP OFF AND PICK UP, PROCEED TO LENZ N12 ROBOT, DROP OFF ALONG THE ROAD, PROCEED PASS THE SOWETO TURN-OFF, PROCEED ON N12, TURN LEFT INTO M2 EAST AND THEN TURN INTO RISSIK STREET. TURN RIGHT INTO BREE STREET AND THEN TURN LEFT INTO WANDERERS STREET, PROCEED AND ENTER WANDERES TAXI RANK. DROP OFF AND LOAD AND BACK THE SAME ROUTE.
- 7.1.1.1 BEKKERSDAL MAIN TAXI RANK KHOMO-EA-HLABA (Origin), WESTERN AREAS MINE MAIN TAXI RANK (Destination) - GPWRDMGWTS0517(1000141001GV00050391)FROM BEKKERSDAL MAIN RANK KHOMO-EA-HLABA STREET, LOAD, TURN LEFT INTO R28 PROCEED, PROCEED PAST SIMUNYE SETTLEMENT, PROCEED TO FOUR WAY STOP, DROP OFF AND LOAD THEN TURN LEFT INTO N12, THEN TURN RIGHT INTO A PRIVATE ROAD LEADING STRAIGHT TO WESTERN AREAS MINE TAXI RANK, DROP OFF AND LOAD AND RETURN THE SAME ROUTE
- 7.1.1.1 BEKKERSDAL MAIN TAXI RANK KHOMO-EA-HLABA (Origin), LENASIA & BARA MAIN TAXI RANK (STATRADE ROUTE MALL) (Destination) - GPWRDMGWTS0521(1000141001H200050390)FROM BEKKERSDAL MAIN RANK, RIGHT INTO KHOMO-EA-HLABA STREET, LOAD, THEN TURN LEFT INTO R28, THEN TURN LEFT INTO N12 LEADING TO JOHANNESBURG, THEN TURN RIGHT INTO R558 LEADING TO LENASIA, THEN TURN LEFT AND PROCEED OVER THE RAILWAY CROSSING, PROCEED TO MAIN RANK TRADE ROUTE MALL, DROP OFF, THEN BACK TO N12 LEADING TO JOHANNESBURG, THEN TURN LEFT INTO OLD POTCHEFSTROOM ROAD, STRAIGHT, PASS PROTEA GARDENS MALL, DROP OFF, PROCEED TO MOROKA POLICE STATION, DROP OFF ALONG THE ROAD, PROCEED TO PIMVILLE, DROP OFF, PROCEED TO BARAGWANATH TAXI RANK, DROP OFF AND LOAD AND RETURN THE SAME ROUTE.
- 7.1.1.1 BEKKERSDAL MAIN TAXI RANK KHOMO-EA-HLABA (Origin), WESTONARIA MAIN TAXI RANK (EDWARD STREET) (Destination) - GPWRDMGWTS0505(1000141001GU00050392)FROM BEKKERSDAL MAIN TAXI RANK, LOAD, TURN RIGHT INTO KHOMO-EA-HLABA STREET, PROCEED AND TURN LEFT INTO R28, PROCEED AND TURN RIGHT INTO VAN DER BEIJL STREET. DROP OFF AND PICK UP, PROCEED TO GRINAKER, DROP OFF AND PICK UP, THEN TURN LEFT TO RAILWAY CROSSING, THEN TURN RIGHT INTO INDUSTRIAL AREA INTO DARFCALL STREET, PROCEED AND TURN LEFT INTO EDWARD AVENUE, PROCEED AND TURN RIGHT INTO THE WESTONARIA EDWARD STREET TAXI RANK. DROP OFF AND LOAD.

RETURN THE SAM EROUTE

ALTERNATIVELY: FROM R28, DROP OFF AT REAKAGA ROAD, PROCEED AND TURN BACK INTO EDWARD STREET, PROCEED ON EDWARD AND DROP OFF ALONG THE ROAD, PROCEED UNTIL YOU EBTER THE WESTONARION EDWARD STREET TAXI RANK

RETURN: TURN RIGHT INTO FORBES STREET, TURN LEFT INTO BOTHA STREET, TURN RIGHT INTO EDWARD STREET, AND PROCEED THROUGH THE SAME ROUTE TO BEKKERSDAL MAIN TAXI RANK.

7.1.1.1 BEKKERSDAL MAIN TAXI RANK KHOMO-EA-HLABA (Origin), CARLETONVILLE MAIN TAXI RANK (Destination) -GPWRDMGWTS0529(10001410000M10050393)FROM BEKKERSDAL TAXI RANK ON KHOMO-EA-HLABA STREET, LOAD, TURN LEFT INTO R28, PROCEED PAST SIMUNYE SETTLEMENT UNTIL FOURWAY STOP (JOHANNESBURG-POTCHEFSTROOM). TURN RIGHT INTO N12 WEST, PROCEED AND TURN RIGHT INTO R501, PROCEED TO COROBRICK, DROP OFF, PROCEED TO EAST-DRIEFONTEIN ROAD, DROP OFF, PROCEED TO WEST-DRIEFONTEIN ROAD, DROP OFF, PROCEED TO FOURWAY STOP, TURN RIGHT INTO AGNEW ROAD, PROCEED OVER RAILWAY LINE INTO AGATE STREET, PROCEED PASS ANNAN ROAD, THEN TURN INTO ONXY AVENUE, AND THEN TURN LEFT INTO CARLETONVILLE TAXI RANK, DROP OFF AND LOAD AND BACK THE SAME ROUTE

- 7.1.1.1 BEKKERSDAL MAIN TAXI RANK KHOMO-EA-HLABA (Origin), COOKE 1, 2,3 & DOORNKOP MINE TAXI RANK (Destination) - GPWRDMGWTS0530(1000141001HA10050389)FROM BEKKERSDAL MAIN RANK, LOAD, TURN LEFT INTO KHOMO-EA-HLABA STREET, TURN LEFT INTO PANYA-PANYA STREET, THEN PROCEED TOWARDS THE NORTH-WEST, EXIT INTO THE ROAD BETWEEN R28 & R559, THEN TURN RIGHT INTO COOKE 2 MINE RANK, DROP OFF AND LOAD, PROCEED TO COOKE 3 MINE RANK, DROP OFF AND LOAD,PROCEED TO COOKE 1 MINE RANK, DROP OFF AND LOAD,RETURN BACK TO R559, PROCEED AND TURN LEFT INTO R558, PROCEED AND RETURN THE SAME ROUTE TO BEKKERSDAL
- 7.1.1.1 BEKKERSDAL MAIN TAXI RANK KHOMO-EA-HLABA (Origin), LERATON HOSPITAL TAXI RANK (Destination) -GPWRDMGWTS0531(1000141001H910050388)FROM BEKKERSDAL MAIN RANK, LOAD, TURN LEFT INTO KHOMO-EA-HLABA STREET, TURN LEFT INTO PANYA-PANYA STREET, PROCEED TO THE NORTH WEST EXIT, TURN RIGHT INTO THE ROAD BETWEEN R28 & R558, THEN STRAIGHT AND TURN LEFT INTO R559. THEN STRAIGHT AND PASS A FOURWAY STOP, AND LEFT INTO LERATONG HOSPITAL MAIN TAXI RANK, DROP OFF AND LOAD. AND RETURN SAME ROUTE
- 7.1.1.1 BEKKERSDAL MAIN TAXI RANK KHOMO-EA-HLABA (Origin), VENTERSPOST AND TOWNSHIP PICK UP POINT NEXT TO POST OFFICE (Destination) - GPWRDMGWTS0532(1000141001H100050387)FROM BEKKERSDAL MAIN RANK, LOAD, TURN LEFT INTO KHOMO-EA-HLABA STREET, PROCEED STRAIGHT AND PASS THE R28, TURN RIGHT INTO A ROAD LEADING TO VENTERSPOST, PROCEED AND DROP OFF AT STOP SIGN, TURN RIGHT INTO VENTERSPOST PRIVATE ROAD, PROCEED AND ENTER VENTERSPOST TOWNSHIP TEMPORARY TAXI RANK NEXT TO POST OFFICE, DROP OFF AND LOAD. RETURN BACK THE SAME ROUTE
- 7.1.1.2 BEKKERSDAL MAIN TAXI RANK KHOMO-EA-HLABA (Origin), ELISBURG MINE TAXI RANK (Destination) -GPWRDMGWTS0537(1000141001GW00050386)FROM BEKKERSDAL MAIN RANK, LOAD, TURN LEFT INTO KHOMO-EA-HLABA STREET, PROCEED AND TURN LEFT INTO R28,TURN RIGHT INTO N12, PROCEED STRAIGHT UNTIL TURNING RIGHT INTO ROAD PASSING HILLSHAVEN, TURN LEFT INTO ROAD LEADING TO ELISBURG MINE TAXI RANK, DROP OFF AND LOAD AND RETURN BACK TO BEKKERSDAL PASS WESTONARIA
- 7.1.1.2 WESTONARIA MAIN TAXI RANK (EDWARD STREET) (Origin), COOKE 3 MINE TAXI RANK (Destination) -GPWRDMGWTS0527(1001GU1001HB10050405)FROM WESTONARIA EDWARD STREET MAIN TAXI RANK, LOAD, TURN RIGHT FORBES STREET, PROCEED AND TURN LEFT INTO VAN REEBIEK STREET, TURN LEFT INTO NEPTUNUS STREET, TURN RIGHT INTO R28, TURN LEFT INTO N12, PROCEED PASS SIMUNYE EXT 4, TURN LEFT INTO COOK SECTION PRIVATE RD, PROCEED ACROSS RAILWAY LINE, PROCEED AND ENTER COOK 3 MINE TAXI RANK, DROP OFF AND LOAD. RETURN THE SAME ROUTE
- 7.1.1.2 WESTONARIA MAIN TAXI RANK (DAVIES STREET) (Origin), VENTERSPOST AND TOWNSHIP PICK UP POINT NEXT TO POST OFFICE (Destination) - GPWRDMGWTS0520(1001GU1001H100050406)FROM WESTONARIA FORBES RANK, LOAD, TURN LEFT INTO FORBES STREET, THEN LEFT INTO CONDRINGTON STREET, THEN RIGHT OVER THE RAILWAY CROSSING, PROCEED AND TURN LEFT INTO VANDERBIJL STREET, PROCEED STRAIGHT TO VENTERPOST MINE, DROP OFF AND LOAD, THEN PROCEED TO VENTERPOST TOWNSHIP, DROP OFF AND LOAD. AND RETURN THE SAME ROUTE.
- 7.1.1.2 WESTONARIA MAIN TAXI RANK (DAVIES STREET) (Origin), ELISBURG MINE TAXI RANK (Destination) -GPWRDMGWTS0509(1000VO1001GW00050402)FROM WESTONARIA DAVIES STREET RANK, LOAD, PROCEED INTO PRESIDENT STREET, PROCEED INTO VAN RIEBEECK STREET, PROCEED INTO NEPTUNUS STREET, THEN TURN RIGHT INTO R28, PROCEED PASS FOUR WAY STOP, DROP OFF AND PICK UP ALONG R28, PROCEED INTO R28 ROAD LEADING TO VEREENIGING, THEN TURN RIGHT INTO A PRIVATE ROAD PASSING HILLSHAVEN, DROP OFF AND PICK UP, THEN PROCEED INTO D1520 ROAD, TURN LEFT INTO A PRIVATE ROAD LEADING TO ELISBURG MINE TAXI RANK. DROP OFF AND LOAD AND RETURN THE SAME ROUTE.
- 7.1.1.2 BEKKERSDAL MAIN TAXI RANK KHOMO-EA-HLABA (Origin), WESTERN AREAS MINE MAIN TAXI RANK (Destination) - GPWRDMGWTS0538(1000VO1001GV00050401)FROM BEKKERSDAL MAIN TAXI RANK, LOAD, TURN LEFT INTO KHOMO-EA-HLABA STREET, TURN LEFT INTO R28, PROCEED PAST SIMUNYE SETTLEMENT, TURN LEFT INTO N12, THEN TURN RIGHT INTO PRIVATE ROAD LEADING TO WESTERN AREAS MINE TAXI RANK, DROP OFF AND LOAD. AND RETURN THE SAME ROUTE

7.1.1.2 WESTONARIA MAIN TAXI RANK (DAVIES STREET) (Origin), LENASIA & BARA STATION MAIN TAXI RANK (TRADE ROUTE MALL) (Destination) - GPWRDMGWTS0522(1000VO1001H300050403)FROM WESTONARIA DAVIES STREET RANK, LOAD, PROCEED INTO PRESIDENT STREET, PROCEED INTO VAN RIEBEECK STREET, PROCEED INTO NEPUTUNUS STREET, TURN RIGHT INTO R28, THEN LEFT INTO N12, PROCEED TO ZUURBEKOM GARAGE, DROP OFF AND LOAD, PROCEED INTO R558, LEADING TO LENASIA, PROCEED OVER THE RAILWAY CROSSING, PROCEED TO TRADE ROUTE MALL MAIN RANK, DROP OFF BACK, RETURN BACK TO N12 LEADING TO JOHANNESBURG, THEN TURN LEFT INTO OLD POTCHEFSTROOM ROAD, PROCEED TO PROTEA GARDEN MALL, DROP OFF, PROCEED TO MOROKA POLICE STATION, DROP OFF ALONG THE ROAD, PROCEED TO PIMVILLE, DROP OFF ALONG THE ROAD , PROCEED TO BARAGWANATH TAXI RANK, DROP OFF AND LOAD.

AND RETURN THE SAME ROUTE

- 7.1.1.2 WESTONARIA MAIN TAXI RANK (DAVIES STREET) (Origin), KLOOF MINE TAXI RANK (Destination) -GPWRDMGWTS0510(1000VO1001GX00050404)FROM WESTONARIA DAVIES STREET TAXI RANK, LOAD, TURN LEFT INTO PRESIDENT STYN STREET, TURN RIGHT INTO VAN RIEBEECK STREET, TURN RIGHT INTO JAN BLIGNAUT STREET, THEN TURN RIGHT INTO N12 LEADING TO POTCHEFSTROOM, THEN TURN LEFT INTO A PRIVATE ROAD, DROP OFF AND PICK UP, TURN LEFT INTO BURNSKLOOF DRIVE, DROP OFF NEXT TO TOTAL GARAGE, PROCEED AND TURN LEFT INTO WATERKLOOF STREET, PROCEED PASS FOURWAY STOP, TURN RIGHT INTO BLOMSKLOOF DRIVE, PROCEED AND DROP OFF AND PICK UP AT SPAR, PROCEED AND TURN RIGHT INTO DE VILLIERSKLOOF STREET, DROP OFF, PROCEED AND TURN LEFT INTO PROTEA AVENUE, DROP OFF, TURN BACK AT PINE STREET AND RETURN ALONG PROTEA AVENUE, TURN LEFT INTO GLENHARVIE ROAD, PROCEED PASS KLOOF MINE MAIN OFFICES, PROCEED AND TURN LEFT NEXT TO THE KLOOF OLD POST OFFICES, PROCEED AND TURN RIGHT INTO THE MINE MAIN GATE, PROCEED INTO THE MINE TAXI RANK, DROP OFF AND LOAD.RETURN THE SAME ROUTE
- 7.1.1.2 WESTONARIA MAIN TAXI RANK (DAVIES STREET) (Origin), LEEUDOORN MINE TAXI RANK (Destination) -GPWRDMGWTS0512(1000VO1001GY00050399)FROM WESTONARIA DAVIES STREET MAIN RANK, LOAD, TURN LEFT INTO PRESIDENT STEIN STREET, PROCEED AND TURN RIGHT INTO VAN BIEBEEK STREET, TURN RIGHT INTO JAN BLIGNAUT ROAD, PROCEED AND JOIN N12 LEADING TO POTCEFSTROOM, THEN TURN LEFT INTO A PRIVATE ROAD, DROP OFF AND LOAD, PROCEED PASS GLENHARVIE, THEN TURN RIGHT INTO A PRIVATE ROAD LEADING TO LEEUDORN MINE TAXI RANK, DROP OFF AND LOAD AND RETURN THE SAME ROUTE
- 7.1.1.2 WESTONARIA MAIN TAXI RANK (DAVIES STREET) (Origin), POORTJIE MAIN TAXI RANK (Destination) -GPWRDMGWTS0515(1000VO1001H000050400)FROM WESTONARIA DAVIES STREET RANK, LOAD, PROCEED INTO PRESIDENT STREET, PROCEED INTO NEPTUNUS STREET, THEN TURN RIGHT INTO R28, PROCEED PASS FOUR WAY STOP, ALONG R28 DROP OFF, PROCEED TO ENGEN GARAGE DROP OFF AND PICK UP, PROCEED TO JACHFONTEIN, DROP OFF AND PICK UP, PROCEED AND TURN LEFT INTO A ROAD LEADING TO POORTJIE MAIN RANK, DROP OFF AND LOAD AND RETURN THE SAME ROUTE
- 7.1.1.2 WESTONARIA MAIN TAXI RANK (FORGES STREET) (Origin), RANDFONTEIN STATION MAIN TAXI RANK (Destination) - GPWRDMGWTS0501(1001GT1001G110050397)FROM WESTONARIA FORBES STREET MAIN TAXI RANK, LOAD, PROCEED INTO FORBES STREET, PROCEED INTO BOTHA STREET, PROCEED TO EDWARD STREET, PROCEED INTO R28, DROP-OFF AND LOAD NEXT TO SEGAETSHO ROAD, PROCEED TO NGQONYELA STREET, DROP -OFF AND PICK UP, PROCEED TO FOUR WAYS STOP, DROP OFF, PROCEED TO RANDFONTEIN MAIN REEF ROAD AND THEN TURN LEFT INTO TWEEDE STREET, TURN RIGHT INTO VILLAGE STREET, DROP OFF, PROCEED TO SUTHERLAND STREET, TURN RIGHT INTO RANDFONTEIN STATION MAIN TAXI RANK, DROP OFF AND LOAD. RETURN THE SAME ROUTE

7.1.1.3 BEKKERSDAL MAIN TAXI RANK KHOMO-EA-HLABA (Origin), RANDFONTEIN STATION MAIN TAXI RANK (Destination) - GPWRDMGWTS0525(1000141001G110050398)FROM KHOMO-EA-HLABA STREET, LOAD, TURN RIGHT INTO R28 TO RANDFONTEIN, PROCEED TO PELZVALLEY ROAD, DROP OFF AND PICK UP ALONG THE ROAD, PROCEED TO SEGAETSHO ROAD, DROP OFF AND PICK UP, PROCEED TO NGQONYELA STREET, DROP OFF AND PICK UP, PROCEED TO FOUR WAY STOP, DROP OFF, PROCEED TO RANDFONTEIN MAIN REEF ROAD, TURN LEFT INTO TWEEDE STREET, AND TURN RIGHT INTO VILLAGE STREET, DROP OFF, PROCEED TO SUTHERLAND STREET, TURN LEFT AND ENTER RANDFONTEIN STATION MAIN TAXI RANK, DROP OFF AND LOAD AND RETURN SAME ROUTE.

7.1.1.3 WESTONARIA MAIN TAXI RANK (DAVIES STREET) (Origin), CARLETONVILLE MAIN TAXI RANK (Destination) -GPWRDMGWTS0528(1000VO10000M10051617)FROM DAVIES STREET TAXI RANK, LOAD, PROCEED INTO ALLEN STREET, TURN RIGHT INTO BOTHA STREET, TURN LEFT INTO LIBANON GOLD MINE PRIVATE ROAD, THEN TURN RIGHT INTO N12 (JOHANNESBURG-POTCHEFSTROOM ROAD), THEN TURN RIGHT INTO R501, PROCEED PASS COROBRICK, DROP OFF, PROCEED TO EAST-DRIEFONTEIN ROAD, DROP OFF, PROCEED TO 190 WEST-DRIEFONTEIN ROAD, DROP OFF, PROCEED TO FOUR WAY STOP, TURN INTO AGNEW STREET, PROCEED OVER RAILWAY LINE INTO AGATE STREET, PROCEED PASS ANNAN ROAD, THEN TURN INTO ONYX AVENUE, THEN TURN LEFT INTO CARLETONVILLE TAXI RANK, DROP OFF AND LOAD. AND BACK SAME ROUTE.

- 7.1.1.3 WESTONARIA MAIN TAXI RANK (DAVIES STREET) (Origin), LIBANON MINE TAXI RANK (Destination) -GPWRDMGWTS0514(1000VO1001GZ00051614)FROM WESTONARIA DAVIES STREET TAXI RANK, LOAD, TURN LEFT INTO PRESIDENT STYN STREET, TURN RIGHT INTO BOTHA STREET WHICH JOINS BRIDGES STREET, THEN PROCEED STRAIGHT TO LIBANON MINE TAXI RANK. DROP OFF AND LOAD. AND RETURN THE SAME ROUTE
- 7.1.1.3 BEKKERSDAL MAIN TAXI RANK KHOMO-EA-HLABA (Origin), LEEUDOORN MINE TAXI RANK (Destination) -GPWRDMGWTS0511(1001H51001GY00051613)FROM BEKKERSDAL MAIN TAXI RANK, LOAD, TURN RIGHT INTO KHOMO-EA-HLABA STREET, PROCEED TO R28 ROAD, TURN LEFT INTO R28, THEN TURN RIGHT INTO N12, LEADING TO POTCHEFSTROOM, THEN TURN LEFT INTO A PRIVATE ROAD, DROP OFF AND LOAD, PROCEED PASS GLENHARVIE, THEN TURN RIGHT INTO A PRIVATE ROAD LEADING TO LEEUDORN MINE TAXI RANK DROP OFF AND LOAD AND RETURN THE SAME ROUTE.
- 7.1.1.3 WESTONARIA MAIN TAXI RANK (DAVIES STREET) (Origin), RANDFONTEIN STATION MAIN TAXI RANK (Destination) - GPWRDMGWTS0526(1001GT1001G110050407)FROM FORBES STREET TAXI RANK, LOAD, PROCEED INTO FORBES STREET, PROCEED INTO BOTHA STREET, PROCEED UP TO EDWARDS STREET, TURN RIGHT INTO R28, PROCEED TO PEZVALLEY ROAD, DROP OFF, PROCEED TO SEGAETSHO ROAD DROP OFF, PROCEED TO NGQONYELA STREET, DROP OFF, PROCEED TO FOUR-WAY STOP, DROP OFF, PROCEED TO MAIN REEF ROAD IN RANDFONTEIN, TURN LEFT INTO TWEEDE STREET, TURN RIGHT INTO VILLAGE STREET, DROP OFF, PROCEED TO SUTHERLAND STREET, TURN LEFT INTO RANDFONTEIN STATION TAXI RANK, DROP OFF AND LOAD AND RETURN THE SAME ROUTE.

1) AOGPGP0110146 2) SE MACAMO 6301019329081 5	3) 209 THEMBELIHLE STREET, WESTONARIA, WESTONARIA, 1779 GREATER WESTONARIA TRANSPORT SERVICES
4) not available New OL	5) 1 x 14 (Seating)
6)	Gazette Number: WR30 (18 Apr 2012)

- 7.1.) Proposed List of Routes
- 7.1.1.) Minibus taxi-type service
- 7.1.1.1. WESTONARIA MAIN TAXI RANK (DAVIES STREET) (Origin), VENTERSPOST AND TOWNSHIP PICK UP POINT NEXT TO POST OFFICE (Destination) - GPWRDMGWTS0520(1001GU1001H100050406)FROM WESTONARIA FORBES RANK, LOAD, TURN LEFT INTO FORBES STREET, THEN LEFT INTO CONDRINGTON STREET, THEN RIGHT OVER THE RAILWAY CROSSING, PROCEED AND TURN LEFT INTO VANDERBIJL STREET, PROCEED STRAIGHT TO VENTERPOST MINE, DROP OFF AND LOAD, THEN PROCEED TO VENTERPOST TOWNSHIP, DROP OFF AND LOAD. AND RETURN THE SAME ROUTE.
- 7.1.1.2. WESTONARIA MAIN TAXI RANK (DAVIES STREET) (Origin), RANDFONTEIN STATION MAIN TAXI RANK (Destination) - GPWRDMGWTS0526(1001GT1001G110050407)FROM FORBES STREET TAXI RANK, LOAD, PROCEED INTO FORBES STREET, PROCEED INTO BOTHA STREET, PROCEED UP TO EDWARDS STREET, TURN RIGHT INTO R28, PROCEED TO PEZVALLEY ROAD, DROP OFF, PROCEED TO SEGAETSHO ROAD DROP OFF, PROCEED TO NGQONYELA STREET, DROP OFF, PROCEED TO FOUR-WAY STOP, DROP OFF, PROCEED TO MAIN REEF ROAD IN RANDFONTEIN, TURN LEFT INTO TWEEDE STREET, TURN RIGHT INTO VILLAGE STREET, DROP OFF, PROCEED TO SUTHERLAND STREET, TURN LEFT INTO RANDFONTEIN STATION TAXI RANK, DROP OFF AND LOAD AND RETURN THE SAME ROUTE.
- 7.1.1.3. BEKKERSDAL MAIN TAXI RANK KHOMO-EA-HLABA (Origin), LEEUDOORN MINE TAXI RANK (Destination) -GPWRDMGWTS0511(1001H51001GY00051613)FROM BEKKERSDAL MAIN TAXI RANK, LOAD, TURN RIGHT INTO KHOMO-EA-HLABA STREET, PROCEED TO R28 ROAD, TURN LEFT INTO R28, THEN TURN RIGHT INTO N12, LEADING TO POTCHEFSTROOM, THEN TURN LEFT INTO A PRIVATE ROAD, DROP OFF AND LOAD, PROCEED PASS GLENHARVIE, THEN TURN RIGHT INTO A PRIVATE ROAD LEADING TO LEEUDORN MINE TAXI RANK DROP OFF AND LOAD AND RETURN THE SAME ROUTE.
- 7.1.1.4. WESTONARIA MAIN TAXI RANK (DAVIES STREET) (Origin), LIBANON MINE TAXI RANK (Destination) -GPWRDMGWTS0514(1000VO1001GZ00051614)FROM WESTONARIA DAVIES STREET TAXI RANK, LOAD, TURN LEFT INTO PRESIDENT STYN STREET, TURN RIGHT INTO BOTHA STREET WHICH JOINS BRIDGES STREET, THEN PROCEED STRAIGHT TO LIBANON MINE TAXI RANK. DROP OFF AND LOAD. AND RETURN THE SAME ROUTE

- 7.1.1.5. WESTONARIA MAIN TAXI RANK (DAVIES STREET) (Origin), CARLETONVILLE MAIN TAXI RANK (Destination) -GPWRDMGWTS0528(1000VO10000M10051617)FROM DAVIES STREET TAXI RANK, LOAD, PROCEED INTO ALLEN STREET, TURN RIGHT INTO BOTHA STREET, TURN LEFT INTO LIBANON GOLD MINE PRIVATE ROAD, THEN TURN RIGHT INTO N12 (JOHANNESBURG-POTCHEFSTROOM ROAD), THEN TURN RIGHT INTO R501, PROCEED PASS COROBRICK, DROP OFF, PROCEED TO EAST-DRIEFONTEIN ROAD, DROP OFF, PROCEED TO WEST-DRIEFONTEIN ROAD, DROP OFF, PROCEED TO FOUR WAY STOP, TURN INTO AGNEW STREET, PROCEED OVER RAILWAY LINE INTO AGATE STREET,PROCEED PASS ANNAN ROAD, THEN TURN INTO ONYX AVENUE, THEN TURN LEFT INTO CARLETONVILLE TAXI RANK, DROP OFF AND LOAD. AND BACK SAME ROUTE.
- 7.1.1.6. BEKKERSDAL MAIN TAXI RANK KHOMO-EA-HLABA (Origin), RANDFONTEIN STATION MAIN TAXI RANK (Destination) - GPWRDMGWTS0525(1000141001G110050398)FROM KHOMO-EA-HLABA STREET, LOAD, TURN RIGHT INTO R28 TO RANDFONTEIN, PROCEED TO PELZVALLEY ROAD, DROP OFF AND PICK UP ALONG THE ROAD, PROCEED TO SEGAETSHO ROAD, DROP OFF AND PICK UP, PROCEED TO NGQONYELA STREET, DROP OFF AND PICK UP, PROCEED TO FOUR WAY STOP, DROP OFF, PROCEED TO RANDFONTEIN MAIN REEF ROAD, TURN LEFT INTO TWEEDE STREET, AND TURN RIGHT INTO VILLAGE STREET, DROP OFF, PROCEED TO SUTHERLAND STREET, TURN LEFT AND ENTER RANDFONTEIN STATION MAIN TAXI RANK, DROP OFF AND LOAD AND RETURN SAME ROUTE.
- 7.1.1.7. WESTONARIA MAIN TAXI RANK (FORGES STREET) (Origin), RANDFONTEIN STATION MAIN TAXI RANK (Destination) - GPWRDMGWTS0501(1001GT1001G110050397)FROM WESTONARIA FORBES STREET MAIN TAXI RANK, LOAD, PROCEED INTO FORBES STREET, PROCEED INTO BOTHA STREET, PROCEED TO EDWARD STREET, PROCEED INTO R28, DROP-OFF AND LOAD NEXT TO SEGAETSHO ROAD, PROCEED TO NGQONYELA STREET, DROP -OFF AND PICK UP, PROCEED TO FOUR WAYS STOP, DROP OFF, PROCEED TO RANDFONTEIN MAIN REEF ROAD AND THEN TURN LEFT INTO TWEEDE STREET, TURN RIGHT INTO VILLAGE STREET, DROP OFF, PROCEED TO SUTHERLAND STREET, TURN RIGHT INTO RANDFONTEIN STATION MAIN TAXI RANK, DROP OFF AND LOAD. RETURN THE SAME ROUTE
- 7.1.1.8. BEKKERSDAL MAIN TAXI RANK KHOMO-EA-HLABA (Origin), MACHAENENG TAXI RANK (Destination) -GPWRDMGWTS0547(1000141001H800050395)FROM BEKKERSDAL TAXI RANK, LOAD, TURN LEFT INTO KHOMO-EA-HLABA STREET, PROCEED AND TURN LEFT INTO R28 TO VEREENIGING, PROCEED AND PASS THE JHB-POTCH FOUR-WAY STOP. PROCEED ON R28 AND TURN LEFT INTO GOLDEN HIGHWAY, AND TURN RIGHT INTO EVATON. COLLECT HAWKERS FROM THE FOLLOWING ADDRESS – 293 AVENDAL RD, 276 BATES ROAD, 293 WEST ROAD, 380 AVONDAL ROAD, 277 AVONDAL RD BACK THE SAME ROUTE
- 7.1.1.9. WESTONARIA MAIN TAXI RANK (DAVIES STREET) (Origin), LEEUDOORN MINE TAXI RANK (Destination) -GPWRDMGWTS0512(1000VO1001GY00050399)FROM WESTONARIA DAVIES STREET MAIN RANK, LOAD, TURN LEFT INTO PRESIDENT STEIN STREET, PROCEED AND TURN RIGHT INTO VAN BIEBEEK STREET, TURN RIGHT INTO JAN BLIGNAUT ROAD, PROCEED AND JOIN N12 LEADING TO POTCEFSTROOM, THEN TURN LEFT INTO A PRIVATE ROAD, DROP OFF AND LOAD, PROCEED PASS GLENHARVIE, THEN TURN RIGHT INTO A PRIVATE ROAD LEADING TO LEEUDORN MINE TAXI RANK, DROP OFF AND LOAD AND RETURN THE SAME ROUTE
- 7.1.1.1 BEKKERSDAL MAIN TAXI RANK KHOMO-EA-HLABA (Origin), WESTERN AREAS MINE MAIN TAXI RANK (Destination) - GPWRDMGWTS0538(1000VO1001GV00050401)FROM BEKKERSDAL MAIN TAXI RANK, LOAD, TURN LEFT INTO KHOMO-EA-HLABA STREET, TURN LEFT INTO R28, PROCEED PAST SIMUNYE SETTLEMENT, TURN LEFT INTO N12, THEN TURN RIGHT INTO PRIVATE ROAD LEADING TO WESTERN AREAS MINE TAXI RANK, DROP OFF AND LOAD. AND RETURN THE SAME ROUTE
- 7.1.1.1 WESTONARIA MAIN TAXI RANK (DAVIES STREET) (Origin), POORTJIE MAIN TAXI RANK (Destination) -GPWRDMGWTS0515(1000VO1001H000050400)FROM WESTONARIA DAVIES STREET RANK, LOAD, PROCEED INTO PRESIDENT STREET, PROCEED INTO NEPTUNUS STREET, THEN TURN RIGHT INTO R28, PROCEED PASS FOUR WAY STOP, ALONG R28 DROP OFF, PROCEED TO ENGEN GARAGE DROP OFF AND PICK UP, PROCEED TO JACHFONTEIN, DROP OFF AND PICK UP, PROCEED AND TURN LEFT INTO A ROAD LEADING TO POORTJIE MAIN RANK, DROP OFF AND LOAD AND RETURN THE SAME ROUTE
- 7.1.1.1 WESTONARIA MAIN TAXI RANK (DAVIES STREET) (Origin), LENASIA & BARA STATION MAIN TAXI RANK (TRADE ROUTE MALL) (Destination) - GPWRDMGWTS0522(1000VO1001H300050403)FROM WESTONARIA DAVIES STREET RANK, LOAD, PROCEED INTO PRESIDENT STREET, PROCEED INTO VAN RIEBEECK STREET, PROCEED INTO NEPUTUNUS STREET, TURN RIGHT INTO R28, THEN LEFT INTO N12, PROCEED TO ZUURBEKOM GARAGE, DROP OFF AND LOAD, PROCEED INTO R558, LEADING TO LENASIA, PROCEED OVER THE RAILWAY CROSSING, PROCEED TO TRADE ROUTE MALL MAIN RANK, DROP OFF BACK, RETURN BACK TO N12 LEADING TO JOHANNESBURG, THEN TURN LEFT INTO OLD POTCHEFSTROOM ROAD, PROCEED TO 192

PROTEA GARDEN MALL, DROP OFF, PROCEED TO MOROKA POLICE STATION, DROP OFF ALONG THE ROAD, PROCEED TO PIMVILLE, DROP OFF ALONG THE ROAD, PROCEED TO BARAGWANATH TAXI RANK, DROP OFF ANDIOAD

AND RETURN THE SAME ROUTE

- 7.1.1.1 WESTONARIA MAIN TAXI RANK (DAVIES STREET) (Origin), ELISBURG MINE TAXI RANK (Destination) -GPWRDMGWTS0509(1000VO1001GW00050402)FROM WESTONARIA DAVIES STREET RANK, LOAD, PROCEED INTO PRESIDENT STREET, PROCEED INTO VAN RIEBEECK STREET, PROCEED INTO NEPTUNUS STREET, THEN TURN RIGHT INTO R28, PROCEED PASS FOUR WAY STOP, DROP OFF AND PICK UP ALONG R28, PROCEED INTO R28 ROAD LEADING TO VEREENIGING, THEN TURN RIGHT INTO A PRIVATE ROAD PASSING HILLSHAVEN, DROP OFF AND PICK UP, THEN PROCEED INTO D1520 ROAD, TURN LEFT INTO A PRIVATE ROAD LEADING TO ELISBURG MINE TAXI RANK. DROP OFF AND LOAD AND RETURN THE SAME ROUTE.
- 7.1.1.1 WESTONARIA MAIN TAXI RANK (DAVIES STREET) (Origin), KLOOF MINE TAXI RANK (Destination) -GPWRDMGWTS0510(1000VO1001GX00050404)FROM WESTONARIA DAVIES STREET TAXI RANK, LOAD, TURN LEFT INTO PRESIDENT STYN STREET, TURN RIGHT INTO VAN RIEBEECK STREET, TURN RIGHT INTO JAN BLIGNAUT STREET. THEN TURN RIGHT INTO N12 LEADING TO POTCHEFSTROOM, THEN TURN LEFT INTO A PRIVATE ROAD, DROP OFF AND PICK UP, TURN LEFT INTO BURNSKLOOF DRIVE, DROP OFF NEXT TO TOTAL GARAGE, PROCEED AND TURN LEFT INTO WATERKLOOF STREET, PROCEED PASS FOURWAY STOP, TURN RIGHT INTO BLOMSKLOOF DRIVE, PROCEED AND DROP OFF AND PICK UP AT SPAR, PROCEED AND TURN RIGHT INTO DE VILLIERSKLOOF STREET, DROP OFF, PROCEED AND TURN LEFT INTO PROTEA AVENUE, DROP OFF, TURN BACK AT PINE STREET AND RETURN ALONG PROTEA AVENUE, TURN LEFT INTO GLENHARVIE ROAD, PROCEED PASS KLOOF MINE MAIN OFFICES, PROCEED AND TURN LEFT NEXT TO THE KLOOF OLD POST OFFICES, PROCEED AND TURN RIGHT INTO THE MINE MAIN GATE, PROCEED INTO THE MINE TAXI RANK, DROP OFF AND LOAD.RETURN THE SAME ROUTE
- 7.1.1.1 WESTONARIA MAIN TAXI RANK (EDWARD STREET) (Origin), COOKE 3 MINE TAXI RANK (Destination) -GPWRDMGWTS0527(1001GU1001HB10050405)FROM WESTONARIA EDWARD STREET MAIN TAXI RANK. LOAD. TURN RIGHT FORBES STREET, PROCEED AND TURN LEFT INTO VAN REEBIEK STREET, TURN LEFT INTO NEPTUNUS STREET, TURN RIGHT INTO R28, TURN LEFT INTO N12, PROCEED PASS SIMUNYE EXT 4, TURN LEFT INTO COOK SECTION PRIVATE RD, PROCEED ACROSS RAILWAY LINE, PROCEED AND ENTER COOK 3 MINE TAXI RANK, DROP OFF AND LOAD. RETURN THE SAME ROUTE
- 7.1.1.1 BEKKERSDAL MAIN TAXI RANK KHOMO-EA-HLABA (Origin), ELISBURG MINE TAXI RANK (Destination) -GPWRDMGWTS0537(1000141001GW00050386)FROM BĚKKERSDAL MAIN RANK, LOAD, TÙRN LEFT ÍNTO KHOMO-EA-HLABA STREET, PROCEED AND TURN LEFT INTO R28, TURN RIGHT INTO N12, PROCEED STRAIGHT UNTIL TURNING RIGHT INTO ROAD PASSING HILLSHAVEN, TURN LEFT INTO ROAD LEADING TO ELISBURG MINE TAXI RANK, DROP OFF AND LOAD AND RETURN BACK TO BEKKERSDAL PASS WESTONARIA
- 7.1.1.1 BEKKERSDAL MAIN TAXI RANK KHOMO-EA-HLABA (Origin), VENTERSPOST AND TOWNSHIP PICK UP POINT NEXT TO POST OFFICE (Destination) - GPWRDMGWTS0532(1000141001H100050387)FROM BEKKERSDAL MAIN RANK, LOAD, TURN LEFT INTO KHOMO-EA-HLABA STREET, PROCEED STRAIGHT AND PASS THE R28, TURN RIGHT INTO A ROAD LEADING TO VENTERSPOST, PROCEED AND DROP OFF AT STOP SIGN, TURN RIGHT INTO VENTERSPOST PRIVATE ROAD, PROCEED AND ENTER VENTERSPOST TOWNSHIP TEMPORARY TAXI RANK NEXT TO POST OFFICE, DROP OFF AND LOAD. RETURN BACK THE SAME ROUTE
- 7.1.1.1 BEKKERSDAL MAIN TAXI RANK KHOMO-EA-HLABA (Origin), LERATON HOSPITAL TAXI RANK (Destination) -GPWRDMGWTS0531(1000141001H910050388)FROM BEKKERSDAL MAIN RANK, LOAD, TURN LEFT INTO KHOMO-EA-HLABA STREET. TURN LEFT INTO PANYA-PANYA STREET. PROCEED TO THE NORTH WEST EXIT. TURN RIGHT INTO THE ROAD BETWEEN R28 & R558, THEN STRAIGHT AND TURN LEFT INTO R559. THEN STRAIGHT AND PASS A FOURWAY STOP, AND LEFT INTO LERATONG HOSPITAL MAIN TAXI RANK, DROP OFF AND LOAD. AND RETURN SAME ROUTE
- 7.1.1.1 BEKKERSDAL MAIN TAXI RANK KHOMO-EA-HLABA (Origin), LENASIA & BARA MAIN TAXI RANK (STATRADE ROUTE MALL) (Destination) - GPWRDMGWTS0521(1000141001H200050390)FROM BEKKERSDAL MAIN RANK, RIGHT INTO KHOMO-EA-HLABA STREET, LOAD, THEN TURN LEFT INTO R28, THEN TURN LEFT INTO N12 LEADING TO JOHANNESBURG, THEN TURN RIGHT INTO R558 LEADING TO LENASIA, THEN TURN LEFT AND PROCEED OVER THE RAILWAY CROSSING, PROCEED TO MAIN RANK TRADE ROUTE MALL, DROP OFF, THEN BACK TO N12 LEADING TO JOHANNESBURG, THEN TURN LEFT INTO OLD POTCHEFSTROOM ROAD, STRAIGHT, PASS PROTEA GARDENS MALL, DROP OFF, PROCEED TO MOROKA POLICE STATION, DROP OFF ALONG THE ROAD, PROCEED TO PIMVILLE, DROP OFF, PROCEED TO BARAGWANATH TAXI RANK, DROP OFF 193

AND LOAD AND RETURN THE SAME ROUTE.

- 7.1.1.2 BEKKERSDAL MAIN TAXI RANK KHOMO-EA-HLABA (Origin), COOKE 1, 2,3 & DOORNKOP MINE TAXI RANK (Destination) - GPWRDMGWTS0530(1000141001HA10050389)FROM BEKKERSDAL MAIN RANK, LOAD, TURN LEFT INTO KHOMO-EA-HLABA STREET, TURN LEFT INTO PANYA-PANYA STREET, THEN PROCEED TOWARDS THE NORTH-WEST, EXIT INTO THE ROAD BETWEEN R28 & R559, THEN TURN RIGHT INTO COOKE 2 MINE RANK, DROP OFF AND LOAD, PROCEED TO COOKE 3 MINE RANK, DROP OFF AND LOAD,PROCEED TO COOKE 1 MINE RANK, DROP OFF AND LOAD,RETURN BACK TO R559, PROCEED AND TURN LEFT INTO R558, PROCEED AND RETURN THE SAME ROUTE TO BEKKERSDAL
- 7.1.1.2 BEKKERSDAL MAIN TAXI RANK KHOMO-EA-HLABA (Origin), WESTONARIA MAIN TAXI RANK (EDWARD STREET) (Destination) - GPWRDMGWTS0505(1000141001GU00050392)FROM BEKKERSDAL MAIN TAXI RANK, LOAD, TURN RIGHT INTO KHOMO-EA-HLABA STREET, PROCEED AND TURN LEFT INTO R28, PROCEED AND TURN RIGHT INTO VAN DER BEIJL STREET. DROP OFF AND PICK UP, PROCEED TO GRINAKER, DROP OFF AND PICK UP, THEN TURN LEFT TO RAILWAY CROSSING, THEN TURN RIGHT INTO INDUSTRIAL AREA INTO DARFCALL STREET, PROCEED AND TURN LEFT INTO EDWARD AVENUE, PROCEED AND TURN RIGHT INTO THE WESTONARIA EDWARD STREET TAXI RANK. DROP OFF AND LOAD.

RETURN THE SAM EROUTE

ALTERNATIVELY: FROM R28, DROP OFF AT REAKAGA ROAD, PROCEED AND TURN BACK INTO EDWARD STREET, PROCEED ON EDWARD AND DROP OFF ALONG THE ROAD, PROCEED UNTIL YOU EBTER THE WESTONARION EDWARD STREET TAXI RANK

RETURN: TURN RIGHT INTO FORBES STREET, TURN LEFT INTO BOTHA STREET, TURN RIGHT INTO EDWARD STREET, AND PROCEED THROUGH THE SAME ROUTE TO BEKKERSDAL MAIN TAXI RANK.

- 7.1.1.2 BEKKERSDAL MAIN TAXI RANK KHOMO-EA-HLABA (Origin), WESTERN AREAS MINE MAIN TAXI RANK (Destination) - GPWRDMGWTS0517(1000141001GV00050391)FROM BEKKERSDAL MAIN RANK KHOMO-EA-HLABA STREET, LOAD,TURN LEFT INTO R28 PROCEED, PROCEED PAST SIMUNYE SETTLEMENT, PROCEED TO FOUR WAY STOP, DROP OFF AND LOAD THEN TURN LEFT INTO N12, THEN TURN RIGHT INTO A PRIVATE ROAD LEADING STRAIGHT TO WESTERN AREAS MINE TAXI RANK, DROP OFF AND LOAD AND RETURN THE SAME ROUTE
- 7.1.1.2 BEKKERSDAL MAIN TAXI RANK KHOMO-EA-HLABA (Origin), CARLETONVILLE MAIN TAXI RANK (Destination) -GPWRDMGWTS0529(10001410000M10050393)FROM BEKKERSDAL TAXI RANK ON KHOMO-EA-HLABA STREET, LOAD, TURN LEFT INTO R28, PROCEED PAST SIMUNYE SETTLEMENT UNTIL FOURWAY STOP (JOHANNESBURG-POTCHEFSTROOM). TURN RIGHT INTO N12 WEST, PROCEED AND TURN RIGHT INTO R501, PROCEED TO COROBRICK, DROP OFF, PROCEED TO EAST-DRIEFONTEIN ROAD, DROP OFF, PROCEED TO WEST-DRIEFONTEIN ROAD, DROP OFF, PROCEED TO FOURWAY STOP, TURN RIGHT INTO AGNEW ROAD, PROCEED OVER RAILWAY LINE INTO AGATE STREET, PROCEED PASS ANNAN ROAD, THEN TURN INTO ONXY AVENUE, AND THEN TURN LEFT INTO CARLETONVILLE TAXI RANK, DROP OFF AND LOAD AND BACK THE SAME ROUTE
- 7.1.1.2 BEKKERSDAL MAIN TAXI RANK KHOMO-EA-HLABA (Origin), JOHANNESBURG WANDERES MAIN RANK (Destination) - GPWRDMGWTS0524(1000141001H600050394)FROM BEKKERSDAL TAXI RANK, LOAD, PROCEED INTO KHOMO-EA-HLABA STREET, PROCEED PASS BEKKERSDAL WEST CLINIC UNTIL STOP SIGN, TURN RIGHT INTO R28. AT THE FOUR-WAY STOP, TURN LEFT INTO N12, PROCEED PASS ZUURBEKOM GARAGE, DROP OFF AND PICK UP, PROCEED TO LENZ N12 ROBOT, DROP OFF ALONG THE ROAD, PROCEED PASS THE SOWETO TURN-OFF, PROCEED ON N12, TURN LEFT INTO M2 EAST AND THEN TURN INTO RISSIK STREET. TURN RIGHT INTO BREE STREET AND THEN TURN LEFT INTO WANDERERS STREET, PROCEED AND ENTER WANDERES TAXI RANK. DROP OFF AND LOAD AND BACK THE SAME ROUTE.
- 7.1.1.2 WESTONARIA MAIN TAXI RANK (DAVIES STREET) (Origin), WESTERN AREAS MINE MAIN TAXI RANK (Destination) - GPWRDMGWTS0508(1000141001GV00050381)FROM WESTONARIA DAVIES STREET RANK, LOAD, PROCEED INTO PRESIDENT STREET, PROCEED INTO VAN RIEBECK STREET, PROCEED INTO NEPTUNUS STREET, THEN TURN RIGHT INTO R28, PROCEED AND TURN LEFT INTO N12, THEN TURN RIGHT INTO A PRIVATE ROAD LEADING STRAIGHT TO WESTERN AREAS MINE TAXI RANK, DROP OFF AND LOAD AND RETURN THE SAME ROUTE.
- 7.1.1.2 BEKKERSDAL MAIN TAXI RANK KHOMO-EA-HLABA (Origin), LEEUDOORN MINE TAXI RANK (Destination) -GPWRDMGWTS0533(1000141001GY00050382)FROM BEKKERSDAL MAIN RANK, LOAD, TURN LEFT INTO KHOMO-EA-HLABA STREET, PROCEED AND TURN LEFT INTO R28, THEN TURN RIGHT INTO N12, TURN LEFT INTO PRIVATE ROAD PASSING GLENHARVIE, THEN TURN RIGHT INTO LEEUDORN MINE TAXI RANK, DROP OFF AND LOAD.

AND RETURN SAME ROUTE

- 7.1.1.2 BEKKERSDAL MAIN TAXI RANK KHOMO-EA-HLABA (Origin), CARLETONVILLE MAIN TAXI RANK (Destination) -GPWRDMGWTS0535(10001410000M10050385)FROM BEKKERSDAL MAIN RANK, LOAD, TURN LEFT INTO KHOMO-EA-HLABA STREET, PROCEED AND TURN LEFT INTO R28, PROCEED TILL FOUR-WAY STOP (JHB-POTCH), TURN RIGHT INTO N12 WEST, PROCEED AND TURN RIGHT INTO R501, PROCEED UNTIL FOUR-WAY STOP, TURN RIGHT INTO ADNEW STREET, PROCEED OVER RAILWAY LINE INTO AGATE STREET, PROCEED ACROSS ANNAN ROAD, PROCEED INTO ONXY AVENUE, THEN TURN LEFT INTO CARLETONVILLE TAXI RANK, DROP OFF AND LOAD AND BACK THE SAME ROUTE
- 7.1.1.2 BEKKERSDAL MAIN TAXI RANK KHOMO-EA-HLABA (Origin), KLOOF MINE TAXI RANK (Destination) -GWRDMGWTS0536(1000141001GX00050384)FROM BEKKERSDAL MAIN RANK, LOAD, TURN LEFT INTO KHOMO-EA-HLABA STREET, PROCEED AND TURN LEFT INTO R28, TURN RIGHT INTO N12, THEN TURN LEFT INTO ROAD PASSING GLENHARVIE, THEN TURN LEFT INTO PRIVATE ROAD LEADING STRAIGHT TO KLOOF MINE TAXI RANK, DROP OFF AND LOAD AND RETURN BACK SAME ROUTE
- 7.1.1.2 BEKKERSDAL MAIN TAXI RANK KHOMO-EA-HLABA (Origin), LIBANON MINE TAXI RANK (Destination) -GPWRDMGWTS0534(1000141001GZ00050383)FROM BEKEKRSDAL MAIN RANK, LOAD, TURN LEFT INTO KHOMO-EA-HLABA STREET, PROCEED AND TURN LEFT INTO R28, TURN RIGHT INTO VANDERBIJL STREET, TURN LEFT AND PROCEED OVER RAILWAY LINE, TURN RIGHT INTO BRIDGES STREET, THEN PROCEED STRAIGHT TO LIBANON MINE TAXI RANK, DROP OFF AND LOAD RETURN USING SAME ROUTE BACK TO BEKKERSDAL
- 7.1.1.3 BEKKERSDAL MAIN TAXI RANK KHOMO-EA-HLABA (Origin), ELISBURG MINE TAXI RANK (Destination) -GPWRDMGWTS0518(1000141001GW00050379)FROM BEKKERSDAL MAIN RANK INTO KHOMO-EA-HLABA STREET, LOAD; PROCEED TO R28 ROAD, TURN LEFT INTO R28, THEN PROCEED STRAIGHT AND CROSS THE FOUR WAY STOP, DROP OFF AND PICK UP, THEN TURN RIGHT INTO A ROAD WHICH PASSES HILLSHAVEN, THEN TURN LEFT INTO A ROAD LEADING TOWARD THE MINE AND TURN LEFT INTO A PRIVATE MINE ROAD LEADING TO ELISBURG MINE RANK AND RETURN THE SAME ROUTE
- 7.1.1.3 BEKKERSDAL MAIN TAXI RANK KHOMO-EA-HLABA (Origin), POORTJIE MAIN TAXI RANK (Destination) -GPWRDMGWTS0516(1000141001H000050380)FROM BEKKERSDAL MAIN RANK KHOMO-EA-HLABA STREET, LOAD, TURN LEFT INTO R28, PROCEED PAST SIMUNYE SETTLEMENT, PROCEED PASS FOUR WAY STOP, PROCEED ALONG R28 TO ENGEN GARAGE, DROP OFF AND PICK UP, THEN PROCEED STRAIGHT ALONG A ROAD LEADING TO VEREENIGING THEN TURN LEFT INTO A ROAD LEADING TO POORTJIE TAXI RANK, DROP OFF AND LOAD AND RETURN THE SAME ROUTE.
- 7.1.1.3 BEKKERSDAL MAIN TAXI RANK KHOMO-EA-HLABA (Origin), KLOOF MINE TAXI RANK (Destination) -GPWRDMGWTS0519(1001H51001GX00050378)FROM BEKKERSDAL MAIN RANK INTO KHOMO-EA-HLABA STREET, LOAD, TURN LEFT INTO R28, PROCEED PAST SIMUNYE SETTLEMENT INTO FOURWAY STOP, THEN TURN RIGHT INTO N12, PROCEED TILL PROTEA, DROP OFF AND LOAD ALONG THE ROAD, PROCEED TILL LIBANON PRIVATE ROAD, DROP OFF AND PICK UP ALONG THE ROAD, PROCEED AND TURN LEFT INTO GLENHARVIE PRIVATE ROAD, PROCEED AND TURN LEFT INTO BARNSKLOOF DRIVE, DROP OFF AND PICK UP NEXT TO TOTAL GARAGE, PROCEED AND DROP OFF ALONG THE ROAD TILL STOP SIGN, THEN TURN LEFT INTO WATERSKLOOF STREET, PROCEED PASSING FOUR-WAY STOP, TURN RIGHT INTO BLOMSKLOOF STREET, DROP OFF AND PICK UP AT SPAR, PROCEED AND TURN RIGHT INTO DEVILLIERS KLOOF STREET, DROP OFF AND PICK UP AT SPAR, PROCEED AND TURN RIGHT INTO DEVILLIERS KLOOF STREET, DROP OFF AND PICK UP TILL T-JUNCTION, TURN LEFT INTO PROTEA STREET, PROCEED AND DROP OFF/PICK UP TILL PINE STREET AND RETURN THE SAME ROUTE, TURN LEFT INTO GLENHARVIE/KLOOF PRIVATE ROAD, PROCEED PASS KLOOF MINE OFFICES, DROP OFF AND PICK UP ALONG THE ROAD, PROCEED TO THREE WAY STOP AND TURN LEFT INTO KLOOF MINE TAXI RANK, DROP OFF AND LOAD AND BACK THE SAME ROUTE.
- 7.1.1.3 BEKKERSDAL MAIN TAXI RANK KHOMO-EA-HLABA (Origin), POORTJIE MAIN TAXI RANK (Destination) -GWRDMGWTS0539(1001H51001H000050377)FROM BEKKERSDAL KHOMO-EA-HLABA TAXI RANK, LOAD, TURN LEFT INTO KHOMO-EA-HLABA STREET, PROCEED AND TURN LEFT INTO R28, PROCEED PASS FOURWAY STOP (JHB-POTCH), PROCEED ON R28 AND ENTER POORTJIE MAIN TAXI RANK, DROP OFF AND LOAD AND BACK USING SAME ROUTE TO BEKKERSDAL VIA WESTONARIA
- 7.1.1.3 BEKKERSDAL MAIN TAXI RANK KHOMO-EA-HLABA (Origin), LIBANON MINE TAXI RANK (Destination) -GPWRDMGWTS0513(1001H51001GZ00050376)FROM BEKEKRSDAL MAIN RANK, LOAD, TURN LEFT INTO

KHOMO-EA-HLABA STREET, PROCEED TO R28 ROAD, TURN LEFT INTO R28, TURN RIGHT INTO VANDERBIJL STREET, TURN LEFT AND PROCEED OVER THE RAIL-WAY CROSSING, THEN TURN RIGHT AND LEFT THEN PROCEED STRAIGHT AND TURN RIGHT INTO BRIDGES STREET, PROCEED STRAIGHT TO LIBANON MINE TAXI RANK, DROP OFF AND LOAD RETURN USING SAME ROUTE BACK TO BEKKERSDAL

1) AOGPGP0110147 2) BK LEPHOTO 6307045638080

4) not available New OL

6)

3) PO BOX 5301, ZUURBEKOM, WESTONARIA, 1780 GREATER WESTONARIA TRANSPORT SERVICES
5) 1 x 14 (Seating)
Gazette Number: WR30 (18 Apr 2012)

7.1.) Proposed List of Routes

7.1.1.) Minibus taxi-type service

- 7.1.1.1. BEKKERSDAL MAIN TAXI RANK KHOMO-EA-HLABA (Origin), LIBANON MINE TAXI RANK (Destination) -GPWRDMGWTS0513(1001H51001GZ00050376)FROM BEKEKRSDAL MAIN RANK, LOAD, TURN LEFT INTO KHOMO-EA-HLABA STREET, PROCEED TO R28 ROAD,TURN LEFT INTO R28, TURN RIGHT INTO VANDERBIJL STREET, TURN LEFT AND PROCEED OVER THE RAIL-WAY CROSSING,THEN TURN RIGHT AND LEFT THEN PROCEED STRAIGHT AND TURN RIGHT INTO BRIDGES STREET, PROCEED STRAIGHT TO LIBANON MINE TAXI RANK, DROP OFF AND LOAD RETURN USING SAME ROUTE BACK TO BEKKERSDAL
- 7.1.1.2. BEKKERSDAL MAIN TAXI RANK KHOMO-EA-HLABA (Origin), POORTJIE MAIN TAXI RANK (Destination) -GWRDMGWTS0539(1001H51001H000050377)FROM BEKKERSDAL KHOMO-EA-HLABA TAXI RANK, LOAD, TURN LEFT INTO KHOMO-EA-HLABA STREET, PROCEED AND TURN LEFT INTO R28, PROCEED PASS FOURWAY STOP (JHB-POTCH), PROCEED ON R28 AND ENTER POORTJIE MAIN TAXI RANK, DROP OFF AND LOAD AND BACK USING SAME ROUTE TO BEKKERSDAL VIA WESTONARIA
- 7.1.1.3. BEKKERSDAL MAIN TAXI RANK KHOMO-EA-HLABA (Origin), KLOOF MINE TAXI RANK (Destination) -GPWRDMGWTS0519(1001H51001GX00050378)FROM BEKKERSDAL MAIN RANK INTO KHOMO-EA-HLABA STREET, LOAD, TURN LEFT INTO R28, PROCEED PAST SIMUNYE SETTLEMENT INTO FOURWAY STOP, THEN TURN RIGHT INTO N12, PROCEED TILL PROTEA, DROP OFF AND LOAD ALONG THE ROAD, PROCEED TILL LIBANON PRIVATE ROAD, DROP OFF AND PICK UP ALONG THE ROAD, PROCEED AND TURN LEFT INTO GLENHARVIE PRIVATE ROAD, PROCEED AND TURN LEFT INTO BARNSKLOOF DRIVE, DROP OFF AND PICK UP NEXT TO TOTAL GARAGE, PROCEED AND DROP OFF ALONG THE ROAD TILL STOP SIGN, THEN TURN LEFT INTO WATERSKLOOF STREET, PROCEED PASSING FOUR-WAY STOP, TURN RIGHT INTO BLOMSKLOOF STREET, DROP OFF AND PICK UP AT SPAR, PROCEED AND TURN RIGHT INTO DEVILLIERS KLOOF STREET, DROP OFF AND PICK UP AT SPAR, PROCEED AND TURN RIGHT INTO DEVILLIERS KLOOF STREET, DROP OFF AND PICK UP TILL T-JUNCTION, TURN LEFT INTO PROTEA STREET, PROCEED AND DROP OFF/PICK UP TILL PINE STREET AND RETURN THE SAME ROUTE, TURN LEFT INTO GLENHARVIE/KLOOF PRIVATE ROAD, PROCEED PASS KLOOF MINE OFFICES, DROP OFF AND PICK UP ALONG THE ROAD, PROCEED TO THREE WAY STOP AND TURN LEFT INTO KLOOF MINE TAXI RANK, DROP OFF AND LOAD AND BACK THE SAME ROUTE.
- 7.1.1.4. BEKKERSDAL MAIN TAXI RANK KHOMO-EA-HLABA (Origin), POORTJIE MAIN TAXI RANK (Destination) -GPWRDMGWTS0516(1000141001H000050380)FROM BEKKERSDAL MAIN RANK KHOMO-EA-HLABA STREET, LOAD, TURN LEFT INTO R28, PROCEED PAST SIMUNYE SETTLEMENT, PROCEED PASS FOUR WAY STOP, PROCEED ALONG R28 TO ENGEN GARAGE, DROP OFF AND PICK UP, THEN PROCEED STRAIGHT ALONG A ROAD LEADING TO VEREENIGING THEN TURN LEFT INTO A ROAD LEADING TO POORTJIE TAXI RANK, DROP OFF AND LOAD AND RETURN THE SAME ROUTE.
- 7.1.1.5. BEKKERSDAL MAIN TAXI RANK KHOMO-EA-HLABA (Origin), ELISBURG MINE TAXI RANK (Destination) -GPWRDMGWTS0518(1000141001GW00050379)FROM BEKKERSDAL MAIN RANK INTO KHOMO-EA-HLABA STREET, LOAD; PROCEED TO R28 ROAD, TURN LEFT INTO R28, THEN PROCEED STRAIGHT AND CROSS THE FOUR WAY STOP, DROP OFF AND PICK UP, THEN TURN RIGHT INTO A ROAD WHICH PASSES HILLSHAVEN, THEN TURN LEFT INTO A ROAD LEADING TOWARD THE MINE AND TURN LEFT INTO A PRIVATE MINE ROAD LEADING TO ELISBURG MINE RANK AND RETURN THE SAME ROUTE
- 7.1.1.6. BEKKERSDAL MAIN TAXI RANK KHOMO-EA-HLABA (Origin), LIBANON MINE TAXI RANK (Destination) -GPWRDMGWTS0534(1000141001GZ00050383)FROM BEKEKRSDAL MAIN RANK, LOAD, TURN LEFT INTO KHOMO-EA-HLABA STREET, PROCEED AND TURN LEFT INTO R28, TURN RIGHT INTO VANDERBIJL STREET, TURN LEFT AND PROCEED OVER RAILWAY LINE, TURN RIGHT INTO BRIDGES STREET, THEN PROCEED

STRAIGHT TO LIBANON MINE TAXI RANK, DROP OFF AND LOAD RETURN USING SAME ROUTE BACK TO BEKKERSDAL

- 7.1.1.7. BEKKERSDAL MAIN TAXI RANK KHOMO-EA-HLABA (Origin), KLOOF MINE TAXI RANK (Destination) -GWRDMGWTS0536(1000141001GX00050384)FROM BEKKERSDAL MAIN RANK, LOAD, TURN LEFT INTO KHOMO-EA-HLABA STREET, PROCEED AND TURN LEFT INTO R28, TURN RIGHT INTO N12, THEN TURN LEFT INTO ROAD PASSING GLENHARVIE. THEN TURN LEFT INTO PRIVATE ROAD LEADING STRAIGHT TO KLOOF MINE TAXI RANK, DROP OFF AND LOAD AND RETURN BACK SAME ROUTE
- 7.1.1.8. BEKKERSDAL MAIN TAXI RANK KHOMO-EA-HLABA (Origin), LEEUDOORN MINE TAXI RANK (Destination) -GPWRDMGWTS0533(1000141001GY00050382)FROM BEKKERSDAL MAIN RANK, LOAD, TURN LEFT INTO KHOMO-EA-HLABA STREET, PROCEED AND TURN LEFT INTO R28, THEN TURN RIGHT INTO N12, TURN LEFT INTO PRIVATE ROAD PASSING GLENHARVIE. THEN TURN RIGHT INTO LEEUDORN MINE TAXI RANK. DROP OFF AND LOAD. AND RETURN SAME ROUTE
- 7.1.1.9. WESTONARIA MAIN TAXI RANK (DAVIES STREET) (Origin), WESTERN AREAS MINE MAIN TAXI RANK (Destination) GPWRDMGWTS0508(1000141001GV00050381)FROM WESTONARIA DAVIES STREET RANK, LOAD, PROCEED INTO PRESIDENT STREET, PROCEED INTO VAN RIEBECK STREET, PROCEED INTO NEPTUNUS STREET, THEN TURN RIGHT INTO R28, PROCEED AND TURN LEFT INTO N12, THEN TURN RIGHT INTO A PRIVATE ROAD LEADING STRAIGHT TO WESTERN AREAS MINE TAXI RANK, DROP OFF AND LOAD AND RETURN THE SAME ROUTE.
- 7.1.1.1 BEKKERSDAL MAIN TAXI RANK KHOMO-EA-HLABA (Origin), JOHANNESBURG WANDERES MAIN RANK (Destination) - GPWRDMGWTS0524(1000141001H600050394)FROM BEKKERSDAL TAXI RANK, LOAD, PROCEED INTO KHOMO-EA-HLABA STREET, PROCEED PASS BEKKERSDAL WEST CLINIC UNTIL STOP SIGN, TURN RIGHT INTO R28. AT THE FOUR-WAY STOP, TURN LEFT INTO N12, PROCEED PASS ZUURBEKOM GARAGE, DROP OFF AND PICK UP, PROCEED TO LENZ N12 ROBOT, DROP OFF ALONG THE ROAD, PROCEED PASS THE SOWETO TURN-OFF, PROCEED ON N12, TURN LEFT INTO M2 EAST AND THEN TURN INTO RISSIK STREET. TURN RIGHT INTO BREE STREET AND THEN TURN LEFT INTO WANDERERS STREET, PROCEED AND ENTER WANDERES TAXI RANK. DROP OFF AND LOAD AND BACK THE SAME ROUTE.
- 7.1.1.1 BEKKERSDAL MAIN TAXI RANK KHOMO-EA-HLABA (Origin), CARLETONVILLE MAIN TAXI RANK (Destination) -GPWRDMGWTS0529(10001410000M10050393)FROM BEKKERSDAL TAXI RANK ON KHOMO-EA-HLABA STREET, LOAD, TURN LEFT INTO R28, PROCEED PAST SIMUNYE SETTLEMENT UNTIL FOURWAY STOP (JOHANNESBURG-POTCHEFSTROOM). TURN RIGHT INTO N12 WEST, PROCEED AND TURN RIGHT INTO R501, PROCEED TO COROBRICK, DROP OFF, PROCEED TO EAST-DRIEFONTEIN ROAD, DROP OFF, PROCEED TO WEST-DRIEFONTEIN ROAD, DROP OFF, PROCEED TO FOURWAY STOP, TURN RIGHT INTO AGNEW ROAD, PROCEED OVER RAILWAY LINE INTO AGATE STREET, PROCEED PASS ANNAN ROAD, THEN TURN INTO ONXY AVENUE, AND THEN TURN LEFT INTO CARLETONVILLE TAXI RANK, DROP OFF AND LOAD AND BACK THE SAME ROUTE
- 7.1.1.1 BEKKERSDAL MAIN TAXI RANK KHOMO-EA-HLABA (Origin), WESTERN AREAS MINE MAIN TAXI RANK (Destination) GPWRDMGWTS0517(1000141001GV00050391)FROM BEKKERSDAL MAIN RANK KHOMO-EA-HLABA STREET, LOAD, TURN LEFT INTO R28 PROCEED, PROCEED PAST SIMUNYE SETTLEMENT, PROCEED TO FOUR WAY STOP, DROP OFF AND LOAD THEN TURN LEFT INTO N12, THEN TURN RIGHT INTO A PRIVATE ROAD LEADING STRAIGHT TO WESTERN AREAS MINE TAXI RANK, DROP OFF AND LOAD AND RETURN THE SAME ROUTE
- 7.1.1.1 BEKKERSDAL MAIN TAXI RANK KHOMO-EA-HLABA (Origin), WESTONARIA MAIN TAXI RANK (EDWARD STREET) (Destination) - GPWRDMGWTS0505(1000141001GU00050392)FROM BEKKERSDAL MAIN TAXI RANK. LOAD. TURN RIGHT INTÓ KHOMO-EA-HLABA STREET, PROCEED AND TÚRN LEFT INTO R28, PROCEED AND TURN RIGHT INTO VAN DER BEIJL STREET. DROP OFF AND PICK UP, PROCEED TO GRINAKER, DROP OFF AND PICK UP, THEN TURN LEFT TO RAILWAY CROSSING, THEN TURN RIGHT INTO INDUSTRIAL AREA INTO DARFCALL STREET, PROCEED AND TURN LEFT INTO EDWARD AVENUE, PROCEED AND TURN RIGHT INTO THE WESTONARIA EDWARD STREET TAXI RANK. DROP OFF AND LOAD.

RETURN THE SAM EROUTE

ALTERNATIVELY: FROM R28, DROP OFF AT REAKAGA ROAD, PROCEED AND TURN BACK INTO EDWARD STREET, PROCEED ON EDWARD AND DROP OFF ALONG THE ROAD, PROCEED UNTIL YOU EBTER THE WESTONARION EDWARD STREET TAXI RANK

RETURN: TURN RIGHT INTO FORBES STREET, TURN LEFT INTO BOTHA STREET, TURN RIGHT INTO EDWARD 197

STREET, AND PROCEED THROUGH THE SAME ROUTE TO BEKKERSDAL MAIN TAXI RANK.

- 7.1.1.1 BEKKERSDAL MAIN TAXI RANK KHOMO-EA-HLABA (Origin), COOKE 1, 2,3 & DOORNKOP MINE TAXI RANK (Destination) - GPWRDMGWTS0530(1000141001HA10050389)FROM BEKKERSDAL MAIN RANK, LOAD, TURN LEFT INTO KHOMO-EA-HLABA STREET, TURN LEFT INTO PANYA-PANYA STREET, THEN PROCEED TOWARDS THE NORTH-WEST, EXIT INTO THE ROAD BETWEEN R28 & R559, THEN TURN RIGHT INTO COOKE 2 MINE RANK, DROP OFF AND LOAD, PROCEED TO COOKE 3 MINE RANK, DROP OFF AND LOAD,PROCEED TO COOKE 1 MINE RANK, DROP OFF AND LOAD,RETURN BACK TO R559, PROCEED AND TURN LEFT INTO R558, PROCEED AND RETURN THE SAME ROUTE TO BEKKERSDAL
- 7.1.1.1 BEKKERSDAL MAIN TAXI RANK KHOMO-EA-HLABA (Origin), LENASIA & BARA MAIN TAXI RANK (STATRADE ROUTE MALL) (Destination) - GPWRDMGWTS0521(1000141001H200050390)FROM BEKKERSDAL MAIN RANK, RIGHT INTO KHOMO-EA-HLABA STREET, LOAD, THEN TURN LEFT INTO R28, THEN TURN LEFT INTO N12 LEADING TO JOHANNESBURG, THEN TURN RIGHT INTO R558 LEADING TO LENASIA, THEN TURN LEFT AND PROCEED OVER THE RAILWAY CROSSING, PROCEED TO MAIN RANK TRADE ROUTE MALL, DROP OFF, THEN BACK TO N12 LEADING TO JOHANNESBURG, THEN TURN LEFT INTO OLD POTCHEFSTROOM ROAD, STRAIGHT, PASS PROTEA GARDENS MALL, DROP OFF, PROCEED TO MOROKA POLICE STATION, DROP OFF ALONG THE ROAD, PROCEED TO PIMVILLE, DROP OFF, PROCEED TO BARAGWANATH TAXI RANK, DROP OFF AND LOAD AND RETURN THE SAME ROUTE.
- 7.1.1.1 BEKKERSDAL MAIN TAXI RANK KHOMO-EA-HLABA (Origin), LERATON HOSPITAL TAXI RANK (Destination) -GPWRDMGWTS0531(1000141001H910050388)FROM BEKKERSDAL MAIN RANK, LOAD, TURN LEFT INTO KHOMO-EA-HLABA STREET, TURN LEFT INTO PANYA-PANYA STREET, PROCEED TO THE NORTH WEST EXIT, TURN RIGHT INTO THE ROAD BETWEEN R28 & R558, THEN STRAIGHT AND TURN LEFT INTO R559. THEN STRAIGHT AND PASS A FOURWAY STOP, AND LEFT INTO LERATONG HOSPITAL MAIN TAXI RANK, DROP OFF AND LOAD. AND RETURN SAME ROUTE
- 7.1.1.1 BEKKERSDAL MAIN TAXI RANK KHOMO-EA-HLABA (Origin), VENTERSPOST AND TOWNSHIP PICK UP POINT NEXT TO POST OFFICE (Destination) - GPWRDMGWTS0532(1000141001H100050387)FROM BEKKERSDAL MAIN RANK, LOAD, TURN LEFT INTO KHOMO-EA-HLABA STREET, PROCEED STRAIGHT AND PASS THE R28, TURN RIGHT INTO A ROAD LEADING TO VENTERSPOST, PROCEED AND DROP OFF AT STOP SIGN, TURN RIGHT INTO VENTERSPOST PRIVATE ROAD, PROCEED AND ENTER VENTERSPOST TOWNSHIP TEMPORARY TAXI RANK NEXT TO POST OFFICE, DROP OFF AND LOAD. RETURN BACK THE SAME ROUTE
- 7.1.1.1 BEKKERSDAL MAIN TAXI RANK KHOMO-EA-HLABA (Origin), ELISBURG MINE TAXI RANK (Destination) -GPWRDMGWTS0537(1000141001GW00050386)FROM BEKKERSDAL MAIN RANK, LOAD, TURN LEFT INTO KHOMO-EA-HLABA STREET, PROCEED AND TURN LEFT INTO R28,TURN RIGHT INTO N12, PROCEED STRAIGHT UNTIL TURNING RIGHT INTO ROAD PASSING HILLSHAVEN, TURN LEFT INTO ROAD LEADING TO ELISBURG MINE TAXI RANK, DROP OFF AND LOAD AND RETURN BACK TO BEKKERSDAL PASS WESTONARIA
- 7.1.1.1 BEKKERSDAL MAIN TAXI RANK KHOMO-EA-HLABA (Origin), CARLETONVILLE MAIN TAXI RANK (Destination) -GPWRDMGWTS0535(10001410000M10050385)FROM BEKKERSDAL MAIN RANK, LOAD, TURN LEFT INTO KHOMO-EA-HLABA STREET, PROCEED AND TURN LEFT INTO R28, PROCEED TILL FOUR-WAY STOP (JHB-POTCH), TURN RIGHT INTO N12 WEST, PROCEED AND TURN RIGHT INTO R501, PROCEED UNTIL FOUR-WAY STOP, TURN RIGHT INTO ADNEW STREET, PROCEED OVER RAILWAY LINE INTO AGATE STREET, PROCEED ACROSS ANNAN ROAD, PROCEED INTO ONXY AVENUE, THEN TURN LEFT INTO CARLETONVILLE TAXI RANK, DROP OFF AND LOAD AND BACK THE SAME ROUTE
- 7.1.1.2 WESTONARIA MAIN TAXI RANK (EDWARD STREET) (Origin), COOKE 3 MINE TAXI RANK (Destination) -GPWRDMGWTS0527(1001GU1001HB10050405)FROM WESTONARIA EDWARD STREET MAIN TAXI RANK, LOAD, TURN RIGHT FORBES STREET, PROCEED AND TURN LEFT INTO VAN REEBIEK STREET, TURN LEFT INTO NEPTUNUS STREET, TURN RIGHT INTO R28, TURN LEFT INTO N12, PROCEED PASS SIMUNYE EXT 4, TURN LEFT INTO COOK SECTION PRIVATE RD, PROCEED ACROSS RAILWAY LINE, PROCEED AND ENTER COOK 3 MINE TAXI RANK, DROP OFF AND LOAD. RETURN THE SAME ROUTE
- 7.1.1.2 WESTONARIA MAIN TAXI RANK (DAVIES STREET) (Origin), KLOOF MINE TAXI RANK (Destination) -GPWRDMGWTS0510(1000VO1001GX00050404)FROM WESTONARIA DAVIES STREET TAXI RANK, LOAD, TURN LEFT INTO PRESIDENT STYN STREET, TURN RIGHT INTO VAN RIEBEECK STREET, TURN RIGHT INTO JAN BLIGNAUT STREET, THEN TURN RIGHT INTO N12 LEADING TO POTCHEFSTROOM, THEN TURN LEFT INTO A PRIVATE ROAD, DROP OFF AND PICK UP, TURN LEFT INTO BURNSKLOOF DRIVE, DROP OFF NEXT TO TOTAL

GARAGE, PROCEED AND TURN LEFT INTO WATERKLOOF STREET, PROCEED PASS FOURWAY STOP, TURN RIGHT INTO BLOMSKLOOF DRIVE, PROCEED AND DROP OFF AND PICK UP AT SPAR, PROCEED AND TURN RIGHT INTO DE VILLIERSKLOOF STREET, DROP OFF, PROCEED AND TURN LEFT INTO PROTEA AVENUE, DROP OFF, TURN BACK AT PINE STREET AND RETURN ALONG PROTEA AVENUE, TURN LEFT INTO GLENHARVIE ROAD, PROCEED PASS KLOOF MINE MAIN OFFICES, PROCEED AND TURN LEFT NEXT TO THE KLOOF OLD POST OFFICES, PROCEED AND TURN RIGHT INTO THE MINE MAIN GATE, PROCEED INTO THE MINE TAXI RANK, DROP OFF AND LOAD.RETURN THE SAME ROUTE

- 7.1.1.2 WESTONARIA MAIN TAXI RANK (DAVIES STREET) (Origin), ELISBURG MINE TAXI RANK (Destination) -GPWRDMGWTS0509(1000VO1001GW00050402)FROM WESTONARIA DAVIES STREET RANK, LOAD, PROCEED INTO PRESIDENT STREET, PROCEED INTO VAN RIEBEECK STREET, PROCEED INTO NEPTUNUS STREET, THEN TURN RIGHT INTO R28, PROCEED PASS FOUR WAY STOP, DROP OFF AND PICK UP ALONG R28, PROCEED INTO R28 ROAD LEADING TO VEREENIGING, THEN TURN RIGHT INTO A PRIVATE ROAD PASSING HILLSHAVEN, DROP OFF AND PICK UP, THEN PROCEED INTO D1520 ROAD, TURN LEFT INTO A PRIVATE ROAD LEADING TO ELISBURG MINE TAXI RANK. DROP OFF AND LOAD AND RETURN THE SAME ROUTE.
- 7.1.1.2 WESTONARIA MAIN TAXI RANK (DAVIES STREET) (Origin), LENASIA & BARA STATION MAIN TAXI RANK (TRADE ROUTE MALL) (Destination) GPWRDMGWTS0522(1000VO1001H300050403)FROM WESTONARIA DAVIES STREET RANK, LOAD, PROCEED INTO PRESIDENT STREET, PROCEED INTO VAN RIEBEECK STREET, PROCEED INTO NEPUTUNUS STREET, TURN RIGHT INTO R28, THEN LEFT INTO N12, PROCEED TO ZUURBEKOM GARAGE, DROP OFF AND LOAD, PROCEED INTO R558, LEADING TO LENASIA, PROCEED OVER THE RAILWAY CROSSING, PROCEED TO TRADE ROUTE MALL MAIN RANK, DROP OFF BACK, RETURN BACK TO N12 LEADING TO JOHANNESBURG, THEN TURN LEFT INTO OLD POTCHEFSTROOM ROAD, PROCEED TO PROTEA GARDEN MALL, DROP OFF, PROCEED TO MOROKA POLICE STATION, DROP OFF ALONG THE ROAD, PROCEED TO PIMVILLE, DROP OFF ALONG THE ROAD , PROCEED TO BARAGWANATH TAXI RANK, DROP OFF AND LOAD.
- 7.1.1.2 WESTONARIA MAIN TAXI RANK (DAVIES STREET) (Origin), POORTJIE MAIN TAXI RANK (Destination) -GPWRDMGWTS0515(1000VO1001H000050400)FROM WESTONARIA DAVIES STREET RANK, LOAD, PROCEED INTO PRESIDENT STREET, PROCEED INTO NEPTUNUS STREET, THEN TURN RIGHT INTO R28, PROCEED PASS FOUR WAY STOP, ALONG R28 DROP OFF, PROCEED TO ENGEN GARAGE DROP OFF AND PICK UP, PROCEED TO JACHFONTEIN, DROP OFF AND PICK UP, PROCEED AND TURN LEFT INTO A ROAD LEADING TO POORTJIE MAIN RANK, DROP OFF AND LOAD AND RETURN THE SAME ROUTE
- 7.1.1.2 BEKKERSDAL MAIN TAXI RANK KHOMO-EA-HLABA (Origin), WESTERN AREAS MINE MAIN TAXI RANK (Destination) - GPWRDMGWTS0538(1000VO1001GV00050401)FROM BEKKERSDAL MAIN TAXI RANK, LOAD, TURN LEFT INTO KHOMO-EA-HLABA STREET, TURN LEFT INTO R28, PROCEED PAST SIMUNYE SETTLEMENT, TURN LEFT INTO N12, THEN TURN RIGHT INTO PRIVATE ROAD LEADING TO WESTERN AREAS MINE TAXI RANK, DROP OFF AND LOAD. AND RETURN THE SAME ROUTE
- 7.1.1.2 WESTONARIA MAIN TAXI RANK (DAVIES STREET) (Origin), LEEUDOORN MINE TAXI RANK (Destination) -GPWRDMGWTS0512(1000VO1001GY00050399)FROM WESTONARIA DAVIES STREET MAIN RANK, LOAD, TURN LEFT INTO PRESIDENT STEIN STREET, PROCEED AND TURN RIGHT INTO VAN BIEBEEK STREET, TURN RIGHT INTO JAN BLIGNAUT ROAD, PROCEED AND JOIN N12 LEADING TO POTCEFSTROOM, THEN TURN LEFT INTO A PRIVATE ROAD, DROP OFF AND LOAD, PROCEED PASS GLENHARVIE, THEN TURN RIGHT INTO A PRIVATE ROAD LEADING TO LEEUDORN MINE TAXI RANK, DROP OFF AND LOAD AND RETURN THE SAME ROUTE
- 7.1.1.2 BEKKERSDAL MAIN TAXI RANK KHOMO-EA-HLABA (Origin), MACHAENENG TAXI RANK (Destination) -GPWRDMGWTS0547(1000141001H800050395)FROM BEKKERSDAL TAXI RANK, LOAD, TURN LEFT INTO KHOMO-EA-HLABA STREET, PROCEED AND TURN LEFT INTO R28 TO VEREENIGING, PROCEED AND PASS THE JHB-POTCH FOUR-WAY STOP. PROCEED ON R28 AND TURN LEFT INTO GOLDEN HIGHWAY, AND TURN RIGHT INTO EVATON. COLLECT HAWKERS FROM THE FOLLOWING ADDRESS – 293 AVENDAL RD, 276 BATES ROAD, 293 WEST ROAD, 380 AVONDAL ROAD, 277 AVONDAL RD BACK THE SAME ROUTE
- 7.1.1.2 WESTONARIA MAIN TAXI RANK (FORGES STREET) (Origin), RANDFONTEIN STATION MAIN TAXI RANK (Destination) - GPWRDMGWTS0501(1001GT1001G110050397)FROM WESTONARIA FORBES STREET MAIN TAXI RANK, LOAD, PROCEED INTO FORBES STREET, PROCEED INTO BOTHA STREET, PROCEED TO EDWARD STREET, PROCEED INTO R28, DROP-OFF AND LOAD NEXT TO SEGAETSHO ROAD, PROCEED TO NGQONYELA STREET, DROP -OFF AND PICK UP, PROCEED TO FOUR WAYS STOP, DROP OFF, PROCEED TO RANDFONTEIN MAIN REEF ROAD AND THEN TURN LEFT INTO TWEEDE STREET, TURN RIGHT INTO VILLAGE STREET, DROP OFF, PROCEED TO SUTHERLAND STREET, TURN RIGHT INTO RANDFONTEIN STATION MAIN TAXI RANK, DROP 199

OFF AND LOAD. **RETURN THE SAME ROUTE**

- 7.1.1.2 BEKKERSDAL MAIN TAXI RANK KHOMO-EA-HLABA (Origin), RANDFONTEIN STATION MAIN TAXI RANK (Destination) - GPWRDMGWTS0525(1000141001G110050398)FROM KHOMO-EA-HLABA STREET, LOAD, TURN RIGHT INTO R28 TO RANDFONTEIN, PROCEED TO PELZVALLEY ROAD, DROP OFF AND PICK UP ALONG THE ROAD, PROCEED TO SEGAETSHO ROAD, DROP OFF AND PICK UP, PROCEED TO NGQONYELA STREET, DROP OFF AND PICK UP, PROCEED TO FOUR WAY STOP, DROP OFF, PROCEED TO RANDFONTEIN MAIN REEF ROAD, TURN LEFT INTO TWEEDE STREET, AND TURN RIGHT INTO VILLAGE STREET, DROP OFF, PROCEED TO SUTHERLAND STREET, TURN LEFT AND ENTER RANDFONTEIN STATION MAIN TAXI RANK, DROP OFF AND LOAD AND RETURN SAME ROUTE.
- 7.1.1.3 WESTONARIA MAIN TAXI RANK (DAVIES STREET) (Origin), CARLETONVILLE MAIN TAXI RANK (Destination) -GPWRDMGWTS0528(1000VO10000M10051617)FROM DAVIES STREET TAXI RANK, LOAD, PROCEED INTO ALLEN STREET, TURN RIGHT INTO BOTHA STREET, TURN LEFT INTO LIBANON GOLD MINE PRIVATE ROAD, THEN TURN RIGHT INTO N12 (JOHANNESBURG-POTCHEFSTROOM ROAD), THEN TURN RIGHT INTO R501 PROCEED PASS COROBRICK, DROP OFF, PROCEED TO EAST-DRIEFONTEIN ROAD, DROP OFF, PROCEED TO WEST-DRIEFONTEIN ROAD, DROP OFF, PROCEED TO FOUR WAY STOP, TURN INTO AGNEW STREET, PROCEED OVER RAILWAY LINE INTO AGATE STREET.PROCEED PASS ANNAN ROAD, THEN TURN INTO ONYX AVENUE, THEN TURN LEFT INTO CARLETONVILLE TAXI RANK, DROP OFF AND LOAD. AND BACK SAME ROUTE.
- 7.1.1.3 WESTONARIA MAIN TAXI RANK (DAVIES STREET) (Origin), LIBANON MINE TAXI RANK (Destination) -GPWRDMGWTS0514(1000VO1001GZ00051614)FROM WESTONARIA DAVIES STREET TAXI RANK, LOAD, TURN LEFT INTO PRESIDENT STYN STREET, TURN RIGHT INTO BOTHA STREET WHICH JOINS BRIDGES STREET, THEN PROCEED STRAIGHT TO LIBANON MINE TAXI RANK. DROP OFF AND LOAD. AND RETURN THE SAME ROUTE
- 7.1.1.3 BEKKERSDAL MAIN TAXI RANK KHOMO-EA-HLABA (Origin), LEEUDOORN MINE TAXI RANK (Destination) -GPWRDMGWTS0511(1001H51001GY00051613)FROM BEKKERSDAL MAIN TAXI RANK, LOAD, TURN RIGHT INTO KHOMO-EA-HLABA STREET, PROCEED TO R28 ROAD, TURN LEFT INTO R28, THEN TURN RIGHT INTO N12, LEADING TO POTCHEFSTROOM, THEN TURN LEFT INTO A PRIVATE ROAD, DROP OFF AND LOAD, PROCEED PASS GLENHARVIE, THEN TURN RIGHT INTO A PRIVATE ROAD LEADING TO LEEUDORN MINE TAXI RANK DROP OFF AND LOAD AND RETURN THE SAME ROUTE.
- 7.1.1.3 WESTONARIA MAIN TAXI RANK (DAVIES STREET) (Origin), RANDFONTEIN STATION MAIN TAXI RANK (Destination) - GPWRDMGWTS0526(1001GT1001G110050407)FROM FORBES STREET TAXI RANK, LOAD PROCEED INTO FORBES STREET, PROCEED INTO BOTHA STREET, PROCEED UP TO EDWARDS STREET, TURN RIGHT INTO R28, PROCEED TO PEZVALLEY ROAD, DROP OFF, PROCEED TO SEGAETSHO ROAD DROP OFF, PROCEED TO NGQONYELA STREET, DROP OFF, PROCEED TO FOUR-WAY STOP, DROP OFF, PROCEED TO MAIN REEF ROAD IN RANDFONTEIN, TURN LEFT INTO TWEEDE STREET, TURN RIGHT INTO VILLAGE STREET. DROP OFF, PROCEED TO SUTHERLAND STREET, TURN LEFT INTO RANDFONTEIN STATION TAXI RANK, DROP OFF AND LOAD AND RETURN THE SAME ROUTE.
- 7.1.1.3 WESTONARIA MAIN TAXI RANK (DAVIES STREET) (Origin), VENTERSPOST AND TOWNSHIP PICK UP POINT NEXT TO POST OFFICE (Destination) - GPWRDMGWTS0520(1001GU1001H100050406)FROM WESTONARIA FORBES RANK, LOAD, TURN LEFT INTO FORBES STREET, THEN LEFT INTO CONDRINGTON STREET, THEN RIGHT OVER THE RAILWAY CROSSING, PROCEED AND TURN LEFT INTO VANDERBIJL STREET, PROCEED STRAIGHT TO VENTERPOST MINE, DROP OFF AND LOAD, THEN PROCEED TO VENTERPOST TOWNSHIP, DROP OFF AND LOAD AND RETURN THE SAME ROUTE.

1) AOGPGP0110147 2) AZ MRAJI 6410085629082

4) not available New OL

6)

WESTONARIA, 1779 GREATER WESTONARIA TRANSPORT SERVICES 5) 1 x 14 (Seating) Gazette Number: WR30 (18 Apr 2012)

3) 1629 RAMELA STREET, BEKKERSDAL,

7.1.) Proposed List of Routes

7.1.1.) Minibus taxi-type service

7.1.1.1. WESTONARIA MAIN TAXI RANK (DAVIES STREET) (Origin), RANDFONTEIN STATION MAIN TAXI RANK (Destination) - GPWRDMGWTS0526(1001GT1001G110050407)FROM FORBES STREET TAXI RANK, LOAD, PROCEED INTO FORBES STREET, PROCEED INTO BOTHA STREET, PROCEED UP TO EDWARDS STREET TURN RIGHT INTO R28, PROCEED TO PEZVALLEY ROAD, DROP OFF, PROCEED TO SEGAETSHO ROAD DROP OFF, PROCEED TO NGQONYELA STREET, DROP OFF, PROCEED TO FOUR-WAY STOP, DROP OFF, PROCEED TO MAIN REEF ROAD IN RANDFONTEIN, TURN LEFT INTO TWEEDE STREET, TURN RIGHT INTO VILLAGE STREET, DROP OFF, PROCEED TO SUTHERLAND STREET, TURN LEFT INTO RANDFONTEIN STATION TAXI RANK, DROP OFF AND LOAD AND RETURN THE SAME ROUTE.

- 7.1.1.2. WESTONARIA MAIN TAXI RANK (DAVIES STREET) (Origin), LIBANON MINE TAXI RANK (Destination) -GPWRDMGWTS0514(1000VO1001GZ00051614)FROM WESTONARIA DAVIES STREET TAXI RANK, LOAD, TURN LEFT INTO PRESIDENT STYN STREET, TURN RIGHT INTO BOTHA STREET WHICH JOINS BRIDGES STREET, THEN PROCEED STRAIGHT TO LIBANON MINE TAXI RANK. DROP OFF AND LOAD. AND RETURN THE SAME ROUTE
- 7.1.1.3. BEKKERSDAL MAIN TAXI RANK KHOMO-EA-HLABA (Origin), LEEUDOORN MINE TAXI RANK (Destination) -GPWRDMGWTS0511(1001H51001GY00051613)FROM BEKKERSDAL MAIN TAXI RANK, LOAD, TURN RIGHT INTO KHOMO-EA-HLABA STREET, PROCEED TO R28 ROAD, TURN LEFT INTO R28, THEN TURN RIGHT INTO N12, LEADING TO POTCHEFSTROOM, THEN TURN LEFT INTO A PRIVATE ROAD, DROP OFF AND LOAD, PROCEED PASS GLENHARVIE, THEN TURN RIGHT INTO A PRIVATE ROAD LEADING TO LEEUDORN MINE TAXI RANK DROP OFF AND LOAD AND RETURN THE SAME ROUTE.
- 7.1.1.4. WESTONARIA MAIN TAXI RANK (DAVIES STREET) (Origin), CARLETONVILLE MAIN TAXI RANK (Destination) -GPWRDMGWTS0528(1000VO10000M10051617)FROM DAVIES STREET TAXI RANK, LOAD, PROCEED INTO ALLEN STREET, TURN RIGHT INTO BOTHA STREET, TURN LEFT INTO LIBANON GOLD MINE PRIVATE ROAD, THEN TURN RIGHT INTO N12 (JOHANNESBURG-POTCHEFSTROOM ROAD), THEN TURN RIGHT INTO R501, PROCEED PASS COROBRICK, DROP OFF, PROCEED TO EAST-DRIEFONTEIN ROAD, DROP OFF, PROCEED TO WEST-DRIEFONTEIN ROAD, DROP OFF, PROCEED TO FOUR WAY STOP, TURN INTO AGNEW STREET, PROCEED OVER RAILWAY LINE INTO AGATE STREET,PROCEED PASS ANNAN ROAD, THEN TURN INTO ONYX AVENUE, THEN TURN LEFT INTO CARLETONVILLE TAXI RANK, DROP OFF AND LOAD. AND BACK SAME ROUTE.
- 7.1.1.5. BEKKERSDAL MAIN TAXI RANK KHOMO-EA-HLABA (Origin), RANDFONTEIN STATION MAIN TAXI RANK (Destination) - GPWRDMGWTS0525(1000141001G110050398)FROM KHOMO-EA-HLABA STREET, LOAD, TURN RIGHT INTO R28 TO RANDFONTEIN, PROCEED TO PELZVALLEY ROAD, DROP OFF AND PICK UP ALONG THE ROAD, PROCEED TO SEGAETSHO ROAD, DROP OFF AND PICK UP, PROCEED TO NGQONYELA STREET, DROP OFF AND PICK UP, PROCEED TO FOUR WAY STOP, DROP OFF, PROCEED TO RANDFONTEIN MAIN REEF ROAD, TURN LEFT INTO TWEEDE STREET, AND TURN RIGHT INTO VILLAGE STREET, DROP OFF, PROCEED TO SUTHERLAND STREET, TURN LEFT AND ENTER RANDFONTEIN STATION MAIN TAXI RANK, DROP OFF AND LOAD AND RETURN SAME ROUTE.
- 7.1.1.6. WESTONARIA MAIN TAXI RANK (FORGES STREET) (Origin), RANDFONTEIN STATION MAIN TAXI RANK (Destination) - GPWRDMGWTS0501(1001GT1001G110050397)FROM WESTONARIA FORBES STREET MAIN TAXI RANK, LOAD, PROCEED INTO FORBES STREET, PROCEED INTO BOTHA STREET, PROCEED TO EDWARD STREET, PROCEED INTO R28, DROP-OFF AND LOAD NEXT TO SEGAETSHO ROAD, PROCEED TO NGQONYELA STREET, DROP -OFF AND PICK UP, PROCEED TO FOUR WAYS STOP, DROP OFF, PROCEED TO RANDFONTEIN MAIN REEF ROAD AND THEN TURN LEFT INTO TWEEDE STREET, TURN RIGHT INTO VILLAGE STREET, DROP OFF, PROCEED TO SUTHERLAND STREET, TURN RIGHT INTO RANDFONTEIN STATION MAIN TAXI RANK, DROP OFF AND LOAD. RETURN THE SAME ROUTE
- 7.1.1.7. BEKKERSDAL MAIN TAXI RANK KHOMO-EA-HLABA (Origin), MACHAENENG TAXI RANK (Destination) -GPWRDMGWTS0547(1000141001H800050395)FROM BEKKERSDAL TAXI RANK, LOAD, TURN LEFT INTO KHOMO-EA-HLABA STREET, PROCEED AND TURN LEFT INTO R28 TO VEREENIGING, PROCEED AND PASS THE JHB-POTCH FOUR-WAY STOP. PROCEED ON R28 AND TURN LEFT INTO GOLDEN HIGHWAY, AND TURN RIGHT INTO EVATON. COLLECT HAWKERS FROM THE FOLLOWING ADDRESS – 293 AVENDAL RD, 276 BATES ROAD, 293 WEST ROAD, 380 AVONDAL ROAD, 277 AVONDAL RD BACK THE SAME ROUTE
- 7.1.1.8. WESTONARIA MAIN TAXI RANK (DAVIES STREET) (Origin), LEEUDOORN MINE TAXI RANK (Destination) -GPWRDMGWTS0512(1000VO1001GY00050399)FROM WESTONARIA DAVIES STREET MAIN RANK, LOAD, TURN LEFT INTO PRESIDENT STEIN STREET, PROCEED AND TURN RIGHT INTO VAN BIEBEEK STREET, TURN RIGHT INTO JAN BLIGNAUT ROAD, PROCEED AND JOIN N12 LEADING TO POTCEFSTROOM, THEN TURN LEFT INTO A PRIVATE ROAD, DROP OFF AND LOAD, PROCEED PASS GLENHARVIE, THEN TURN RIGHT INTO A PRIVATE ROAD LEADING TO LEEUDORN MINE TAXI RANK, DROP OFF AND LOAD AND RETURN THE SAME ROUTE
- 7.1.1.9. BEKKERSDAL MAIN TAXI RANK KHOMO-EA-HLABA (Origin), WESTERN AREAS MINE MAIN TAXI RANK (Destination) - GPWRDMGWTS0538(1000VO1001GV00050401)FROM BEKKERSDAL MAIN TAXI RANK, LOAD, TURN LEFT INTO KHOMO-EA-HLABA STREET, TURN LEFT INTO R28, PROCEED PAST SIMUNYE SETTLEMENT, TURN LEFT INTO N12, THEN TURN RIGHT INTO PRIVATE ROAD LEADING TO WESTERN AREAS MINE TAXI RANK, DROP OFF AND LOAD.

AND RETURN THE SAME ROUTE

- 7.1.1.1 WESTONARIA MAIN TAXI RANK (DAVIES STREET) (Origin), POORTJIE MAIN TAXI RANK (Destination) -GPWRDMGWTS0515(1000VO1001H000050400)FROM WESTONARIA DAVIES STREET RANK, LOAD, PROCEED INTO PRESIDENT STREET, PROCEED INTO NEPTUNUS STREET, THEN TURN RIGHT INTO R28, PROCEED PASS FOUR WAY STOP, ALONG R28 DROP OFF, PROCEED TO ENGEN GARAGE DROP OFF AND PICK UP, PROCEED TO JACHFONTEIN, DROP OFF AND PICK UP, PROCEED AND TURN LEFT INTO A ROAD LEADING TO POORTJIE MAIN RANK, DROP OFF AND LOAD AND RETURN THE SAME ROUTE
- 7.1.1.1 WESTONARIA MAIN TAXI RANK (DAVIES STREET) (Origin), LENASIA & BARA STATION MAIN TAXI RANK (TRADE ROUTE MALL) (Destination) - GPWRDMGWTS0522(1000VO1001H300050403)FROM WESTONARIA DAVIES STREET RANK, LOAD, PROCEED INTO PRESIDENT STREET, PROCEED INTO VAN RIEBEECK STREET, PROCEED INTO NEPUTUNUS STREET, TURN RIGHT INTO R28, THEN LEFT INTO N12, PROCEED TO ZUURBEKOM GARAGE, DROP OFF AND LOAD, PROCEED INTO R558, LEADING TO LENASIA, PROCEED OVER THE RAILWAY CROSSING, PROCEED TO TRADE ROUTE MALL MAIN RANK, DROP OFF BACK, RETURN BACK TO N12 LEADING TO JOHANNESBURG, THEN TURN LEFT INTO OLD POTCHEFSTROOM ROAD, PROCEED TO PROTEA GARDEN MALL, DROP OFF, PROCEED TO MOROKA POLICE STATION, DROP OFF ALONG THE ROAD, PROCEED TO PIMVILLE, DROP OFF ALONG THE ROAD , PROCEED TO BARAGWANATH TAXI RANK, DROP OFF AND LOAD.

AND RETURN THE SAME ROUTE

- 7.1.1.1 WESTONARIA MAIN TAXI RANK (DAVIES STREET) (Origin), ELISBURG MINE TAXI RANK (Destination) -GPWRDMGWTS0509(1000VO1001GW00050402)FROM WESTONARIA DAVIES STREET RANK, LOAD, PROCEED INTO PRESIDENT STREET, PROCEED INTO VAN RIEBEECK STREET, PROCEED INTO NEPTUNUS STREET, THEN TURN RIGHT INTO R28, PROCEED PASS FOUR WAY STOP, DROP OFF AND PICK UP ALONG R28, PROCEED INTO R28 ROAD LEADING TO VEREENIGING, THEN TURN RIGHT INTO A PRIVATE ROAD PASSING HILLSHAVEN, DROP OFF AND PICK UP, THEN PROCEED INTO D1520 ROAD, TURN LEFT INTO A PRIVATE ROAD LEADING TO ELISBURG MINE TAXI RANK. DROP OFF AND LOAD AND RETURN THE SAME ROUTE.
- 7.1.1.1 WESTONARIA MAIN TAXI RANK (DAVIES STREET) (Origin), KLOOF MINE TAXI RANK (Destination) -GPWRDMGWTS0510(1000VO1001GX00050404)FROM WESTONARIA DAVIES STREET TAXI RANK, LOAD, TURN LEFT INTO PRESIDENT STYN STREET, TURN RIGHT INTO VAN RIEBEECK STREET, TURN RIGHT INTO JAN BLIGNAUT STREET, THEN TURN RIGHT INTO N12 LEADING TO POTCHEFSTROOM, THEN TURN LEFT INTO A PRIVATE ROAD, DROP OFF AND PICK UP, TURN LEFT INTO BURNSKLOOF DRIVE, DROP OFF NEXT TO TOTAL GARAGE, PROCEED AND TURN LEFT INTO WATERKLOOF STREET, PROCEED PASS FOURWAY STOP, TURN RIGHT INTO BLOMSKLOOF DRIVE, PROCEED AND DROP OFF AND PICK UP AT SPAR, PROCEED AND TURN RIGHT INTO DE VILLIERSKLOOF STREET, DROP OFF, PROCEED AND TURN LEFT INTO PROTEA AVENUE, DROP OFF, TURN BACK AT PINE STREET AND RETURN ALONG PROTEA AVENUE, TURN LEFT INTO GLENHARVIE ROAD, PROCEED PASS KLOOF MINE MAIN OFFICES, PROCEED AND TURN LEFT NEXT TO THE KLOOF OLD POST OFFICES, PROCEED AND TURN RIGHT INTO THE MINE MAIN GATE, PROCEED INTO THE MINE TAXI RANK, DROP OFF AND LOAD.RETURN THE SAME ROUTE
- 7.1.1.1 WESTONARIA MAIN TAXI RANK (EDWARD STREET) (Origin), COOKE 3 MINE TAXI RANK (Destination) -GPWRDMGWTS0527(1001GU1001HB10050405)FROM WESTONARIA EDWARD STREET MAIN TAXI RANK, LOAD, TURN RIGHT FORBES STREET, PROCEED AND TURN LEFT INTO VAN REEBIEK STREET, TURN LEFT INTO NEPTUNUS STREET, TURN RIGHT INTO R28, TURN LEFT INTO N12, PROCEED PASS SIMUNYE EXT 4, TURN LEFT INTO COOK SECTION PRIVATE RD, PROCEED ACROSS RAILWAY LINE, PROCEED AND ENTER COOK 3 MINE TAXI RANK, DROP OFF AND LOAD. RETURN THE SAME ROUTE
- 7.1.1.1 WESTONARIA MAIN TAXI RANK (DAVIES STREET) (Origin), VENTERSPOST AND TOWNSHIP PICK UP POINT NEXT TO POST OFFICE (Destination) - GPWRDMGWTS0520(1001GU1001H100050406)FROM WESTONARIA FORBES RANK, LOAD, TURN LEFT INTO FORBES STREET, THEN LEFT INTO CONDRINGTON STREET, THEN RIGHT OVER THE RAILWAY CROSSING, PROCEED AND TURN LEFT INTO VANDERBIJL STREET, PROCEED STRAIGHT TO VENTERPOST MINE, DROP OFF AND LOAD, THEN PROCEED TO VENTERPOST TOWNSHIP, DROP OFF AND LOAD. AND RETURN THE SAME ROUTE.
- 7.1.1.1 BEKKERSDAL MAIN TAXI RANK KHOMO-EA-HLABA (Origin), ELISBURG MINE TAXI RANK (Destination) -GPWRDMGWTS0537(1000141001GW00050386)FROM BEKKERSDAL MAIN RANK, LOAD, TURN LEFT INTO KHOMO-EA-HLABA STREET, PROCEED AND TURN LEFT INTO R28,TURN RIGHT INTO N12, PROCEED STRAIGHT UNTIL TURNING RIGHT INTO ROAD PASSING HILLSHAVEN, TURN LEFT INTO ROAD LEADING TO ELISBURG MINE TAXI RANK, DROP OFF AND LOAD AND RETURN BACK TO BEKKERSDAL PASS WESTONARIA

- 7.1.1.1 BEKKERSDAL MAIN TAXI RANK KHOMO-EA-HLABA (Origin), LERATON HOSPITAL TAXI RANK (Destination) -GPWRDMGWTS0531(1000141001H910050388)FROM BEKKERSDAL MAIN RANK, LOAD, TURN LEFT INTO KHOMO-EA-HLABA STREET, TURN LEFT INTO PANYA-PANYA STREET, PROCEED TO THE NORTH WEST EXIT, TURN RIGHT INTO THE ROAD BETWEEN R28 & R558, THEN STRAIGHT AND TURN LEFT INTO R559. THEN STRAIGHT AND PASS A FOURWAY STOP, AND LEFT INTO LERATONG HOSPITAL MAIN TAXI RANK, DROP OFF AND LOAD. AND RETURN SAME ROUTE
- 7.1.1.1 BEKKERSDAL MAIN TAXI RANK KHOMO-EA-HLABA (Origin), VENTERSPOST AND TOWNSHIP PICK UP POINT NEXT TO POST OFFICE (Destination) - GPWRDMGWTS0532(1000141001H100050387)FROM BEKKERSDAL MAIN RANK, LOAD, TURN LEFT INTO KHOMO-EA-HLABA STREET, PROCEED STRAIGHT AND PASS THE R28, TURN RIGHT INTO A ROAD LEADING TO VENTERSPOST, PROCEED AND DROP OFF AT STOP SIGN, TURN RIGHT INTO VENTERSPOST PRIVATE ROAD, PROCEED AND ENTER VENTERSPOST TOWNSHIP TEMPORARY TAXI RANK NEXT TO POST OFFICE, DROP OFF AND LOAD. RETURN BACK THE SAME ROUTE
- 7.1.1.1 BEKKERSDAL MAIN TAXI RANK KHOMO-EA-HLABA (Origin), LENASIA & BARA MAIN TAXI RANK (STATRADE ROUTE MALL) (Destination) - GPWRDMGWTS0521(1000141001H200050390)FROM BEKKERSDAL MAIN RANK, RIGHT INTO KHOMO-EA-HLABA STREET, LOAD, THEN TURN LEFT INTO R28, THEN TURN LEFT INTO N12 LEADING TO JOHANNESBURG, THEN TURN RIGHT INTO R558 LEADING TO LENASIA, THEN TURN LEFT AND PROCEED OVER THE RAILWAY CROSSING, PROCEED TO MAIN RANK TRADE ROUTE MALL, DROP OFF, THEN BACK TO N12 LEADING TO JOHANNESBURG, THEN TURN LEFT INTO OLD POTCHEFSTROOM ROAD, STRAIGHT, PASS PROTEA GARDENS MALL, DROP OFF, PROCEED TO MOROKA POLICE STATION, DROP OFF ALONG THE ROAD, PROCEED TO PIMVILLE, DROP OFF, PROCEED TO BARAGWANATH TAXI RANK, DROP OFF AND LOAD AND RETURN THE SAME ROUTE.
- 7.1.1.2 BEKKERSDAL MAIN TAXI RANK KHOMO-EA-HLABA (Origin), COOKE 1, 2,3 & DOORNKOP MINE TAXI RANK (Destination) - GPWRDMGWTS0530(1000141001HA10050389)FROM BEKKERSDAL MAIN RANK, LOAD, TURN LEFT INTO KHOMO-EA-HLABA STREET, TURN LEFT INTO PANYA-PANYA STREET, THEN PROCEED TOWARDS THE NORTH-WEST, EXIT INTO THE ROAD BETWEEN R28 & R559, THEN TURN RIGHT INTO COOKE 2 MINE RANK, DROP OFF AND LOAD, PROCEED TO COOKE 3 MINE RANK, DROP OFF AND LOAD,PROCEED TO COOKE 1 MINE RANK, DROP OFF AND LOAD,RETURN BACK TO R559, PROCEED AND TURN LEFT INTO R558, PROCEED AND RETURN THE SAME ROUTE TO BEKKERSDAL
- 7.1.1.2 BEKKERSDAL MAIN TAXI RANK KHOMO-EA-HLABA (Origin), WESTONARIA MAIN TAXI RANK (EDWARD STREET) (Destination) - GPWRDMGWTS0505(1000141001GU00050392)FROM BEKKERSDAL MAIN TAXI RANK, LOAD, TURN RIGHT INTO KHOMO-EA-HLABA STREET, PROCEED AND TURN LEFT INTO R28, PROCEED AND TURN RIGHT INTO VAN DER BEIJL STREET. DROP OFF AND PICK UP, PROCEED TO GRINAKER, DROP OFF AND PICK UP, THEN TURN LEFT TO RAILWAY CROSSING, THEN TURN RIGHT INTO INDUSTRIAL AREA INTO DARFCALL STREET, PROCEED AND TURN LEFT INTO EDWARD AVENUE, PROCEED AND TURN RIGHT INTO THE WESTONARIA EDWARD STREET TAXI RANK. DROP OFF AND LOAD.

RETURN THE SAM EROUTE

ALTERNATIVELY: FROM R28, DROP OFF AT REAKAGA ROAD, PROCEED AND TURN BACK INTO EDWARD STREET, PROCEED ON EDWARD AND DROP OFF ALONG THE ROAD, PROCEED UNTIL YOU EBTER THE WESTONARION EDWARD STREET TAXI RANK

RETURN: TURN RIGHT INTO FORBES STREET, TURN LEFT INTO BOTHA STREET, TURN RIGHT INTO EDWARD STREET, AND PROCEED THROUGH THE SAME ROUTE TO BEKKERSDAL MAIN TAXI RANK.

- 7.1.1.2 BEKKERSDAL MAIN TAXI RANK KHOMO-EA-HLABA (Origin), WESTERN AREAS MINE MAIN TAXI RANK (Destination) - GPWRDMGWTS0517(1000141001GV00050391)FROM BEKKERSDAL MAIN RANK KHOMO-EA-HLABA STREET, LOAD, TURN LEFT INTO R28 PROCEED, PROCEED PAST SIMUNYE SETTLEMENT, PROCEED TO FOUR WAY STOP, DROP OFF AND LOAD THEN TURN LEFT INTO N12, THEN TURN RIGHT INTO A PRIVATE ROAD LEADING STRAIGHT TO WESTERN AREAS MINE TAXI RANK, DROP OFF AND LOAD AND RETURN THE SAME ROUTE
- 7.1.1.2 BEKKERSDAL MAIN TAXI RANK KHOMO-EA-HLABA (Origin), CARLETONVILLE MAIN TAXI RANK (Destination) -GPWRDMGWTS0529(10001410000M10050393)FROM BEKKERSDAL TAXI RANK ON KHOMO-EA-HLABA STREET, LOAD, TURN LEFT INTO R28, PROCEED PAST SIMUNYE SETTLEMENT UNTIL FOURWAY STOP (JOHANNESBURG-POTCHEFSTROOM). TURN RIGHT INTO N12 WEST, PROCEED AND TURN RIGHT INTO R501, PROCEED TO COROBRICK, DROP OFF, PROCEED TO EAST-DRIEFONTEIN ROAD, DROP OFF, PROCEED TO WEST-DRIEFONTEIN ROAD, DROP OFF, PROCEED TO FOURWAY STOP, TURN RIGHT INTO AGNEW ROAD, 203

PROCEED OVER RAILWAY LINE INTO AGATE STREET, PROCEED PASS ANNAN ROAD, THEN TURN INTO ONXY AVENUE, AND THEN TURN LEFT INTO CARLETONVILLE TAXI RANK, DROP OFF AND LOAD AND BACK THE SAME ROUTE

- 7.1.1.2 BEKKERSDAL MAIN TAXI RANK KHOMO-EA-HLABA (Origin), JOHANNESBURG WANDERES MAIN RANK (Destination) - GPWRDMGWTS0524(1000141001H600050394)FROM BEKKERSDAL TAXI RANK, LOAD, PROCEED INTO KHOMO-EA-HLABA STREET, PROCEED PASS BEKKERSDAL WEST CLINIC UNTIL STOP SIGN, TURN RIGHT INTO R28. AT THE FOUR-WAY STOP, TURN LEFT INTO N12, PROCEED PASS ZUURBEKOM GARAGE, DROP OFF AND PICK UP, PROCEED TO LENZ N12 ROBOT, DROP OFF ALONG THE ROAD, PROCEED PASS THE SOWETO TURN-OFF, PROCEED ON N12, TURN LEFT INTO M2 EAST AND THEN TURN INTO RISSIK STREET. TURN RIGHT INTO BREE STREET AND THEN TURN LEFT INTO WANDERERS STREET, PROCEED AND ENTER WANDERES TAXI RANK. DROP OFF AND LOAD AND BACK THE SAME ROUTE.
- 7.1.1.2 WESTONARIA MAIN TAXI RANK (DAVIES STREET) (Origin), WESTERN AREAS MINE MAIN TAXI RANK (Destination) - GPWRDMGWTS0508(1000141001GV00050381)FROM WESTONARIA DAVIES STREET RANK, LOAD, PROCEED INTO PRESIDENT STREET, PROCEED INTO VAN RIEBECK STREET, PROCEED INTO NEPTUNUS STREET, THEN TURN RIGHT INTO R28, PROCEED AND TURN LEFT INTO N12, THEN TURN RIGHT INTO A PRIVATE ROAD LEADING STRAIGHT TO WESTERN AREAS MINE TAXI RANK, DROP OFF AND LOAD AND RETURN THE SAME ROUTE.
- 7.1.1.2 BEKKERSDAL MAIN TAXI RANK KHOMO-EA-HLABA (Origin), LEEUDOORN MINE TAXI RANK (Destination) -GPWRDMGWTS0533(1000141001GY00050382)FROM BEKKERSDAL MAIN RANK, LOAD, TURN LEFT INTO KHOMO-EA-HLABA STREET, PROCEED AND TURN LEFT INTO R28, THEN TURN RIGHT INTO N12, TURN LEFT INTO PRIVATE ROAD PASSING GLENHARVIE, THEN TURN RIGHT INTO LEEUDORN MINE TAXI RANK, DROP OFF AND LOAD. AND RETURN SAME ROUTE
- 7.1.1.2 BEKKERSDAL MAIN TAXI RANK KHOMO-EA-HLABA (Origin), KLOOF MINE TAXI RANK (Destination) -GWRDMGWTS0536(1000141001GX00050384)FROM BEKKERSDAL MAIN RANK, LOAD, TURN LEFT INTO KHOMO-EA-HLABA STREET, PROCEED AND TURN LEFT INTO R28, TURN RIGHT INTO N12, THEN TURN LEFT INTO ROAD PASSING GLENHARVIE, THEN TURN LEFT INTO PRIVATE ROAD LEADING STRAIGHT TO KLOOF MINE TAXI RANK, DROP OFF AND LOAD AND RETURN BACK SAME ROUTE
- 7.1.1.2 BEKKERSDAL MAIN TAXI RANK KHOMO-EA-HLABA (Origin), LIBANON MINE TAXI RANK (Destination) -GPWRDMGWTS0534(1000141001GZ00050383)FROM BEKEKRSDAL MAIN RANK, LOAD, TURN LEFT INTO KHOMO-EA-HLABA STREET, PROCEED AND TURN LEFT INTO R28, TURN RIGHT INTO VANDERBIJL STREET, TURN LEFT AND PROCEED OVER RAILWAY LINE, TURN RIGHT INTO BRIDGES STREET, THEN PROCEED STRAIGHT TO LIBANON MINE TAXI RANK, DROP OFF AND LOAD RETURN USING SAME ROUTE BACK TO BEKKERSDAL
- 7.1.1.2 BEKKERSDAL MAIN TAXI RANK KHOMO-EA-HLABA (Origin), CARLETONVILLE MAIN TAXI RANK (Destination) -GPWRDMGWTS0535(10001410000M10050385)FROM BEKKERSDAL MAIN RANK, LOAD, TURN LEFT INTO KHOMO-EA-HLABA STREET, PROCEED AND TURN LEFT INTO R28, PROCEED TILL FOUR-WAY STOP (JHB-POTCH), TURN RIGHT INTO N12 WEST, PROCEED AND TURN RIGHT INTO R501, PROCEED UNTIL FOUR-WAY STOP, TURN RIGHT INTO ADNEW STREET, PROCEED OVER RAILWAY LINE INTO AGATE STREET, PROCEED ACROSS ANNAN ROAD, PROCEED INTO ONXY AVENUE, THEN TURN LEFT INTO CARLETONVILLE TAXI RANK, DROP OFF AND LOAD AND BACK THE SAME ROUTE
- 7.1.1.3 BEKKERSDAL MAIN TAXI RANK KHOMO-EA-HLABA (Origin), ELISBURG MINE TAXI RANK (Destination) -GPWRDMGWTS0518(1000141001GW00050379)FROM BEKKERSDAL MAIN RANK INTO KHOMO-EA-HLABA STREET, LOAD; PROCEED TO R28 ROAD, TURN LEFT INTO R28, THEN PROCEED STRAIGHT AND CROSS THE FOUR WAY STOP, DROP OFF AND PICK UP, THEN TURN RIGHT INTO A ROAD WHICH PASSES HILLSHAVEN, THEN TURN LEFT INTO A ROAD LEADING TOWARD THE MINE AND TURN LEFT INTO A PRIVATE MINE ROAD LEADING TO ELISBURG MINE RANK AND RETURN THE SAME ROUTE
- 7.1.1.3 BEKKERSDAL MAIN TAXI RANK KHOMO-EA-HLABA (Origin), POORTJIE MAIN TAXI RANK (Destination) -GPWRDMGWTS0516(1000141001H000050380)FROM BEKKERSDAL MAIN RANK KHOMO-EA-HLABA STREET, LOAD, TURN LEFT INTO R28, PROCEED PAST SIMUNYE SETTLEMENT, PROCEED PASS FOUR WAY STOP, PROCEED ALONG R28 TO ENGEN GARAGE, DROP OFF AND PICK UP, THEN PROCEED STRAIGHT ALONG A ROAD LEADING TO VEREENIGING THEN TURN LEFT INTO A ROAD LEADING TO POORTJIE TAXI RANK, DROP OFF AND LOAD AND RETURN THE SAME ROUTE.

- BEKKERSDAL MAIN TAXI RANK KHOMO-EA-HLABA (Origin), KLOOF MINE TAXI RANK (Destination) -7.1.1.3 GPWRDMGWTS0519(1001H51001GX00050378)FROM BEKKERSDAL MAIN RANK INTO KHOMO-EA-HLABA STREET, LOAD, TURN LEFT INTO R28, PROCEED PAST SIMUNYE SETTLEMENT INTO FOURWAY STOP, THEN TURN RIGHT INTO N12, PROCEED TILL PROTEA, DROP OFF AND LOAD ALONG THE ROAD, PROCEED TILL LIBANON PRIVATE ROAD, DROP OFF AND PICK UP ALONG THE ROAD, PROCEED AND TURN LEFT INTO GLENHARVIE PRIVATE ROAD, PROCEED AND TURN LEFT INTO BARNSKLOOF DRIVE, DROP OFF AND PICK UP NEXT TO TOTAL GARAGE, PROCEED AND DROP OFF ALONG THE ROAD TILL STOP SIGN, THEN TURN LEFT INTO WATERSKLOOF STREET, PROCEED PASSING FOUR-WAY STOP, TURN RIGHT INTO BLOMSKLOOF STREET, DROP OFF AND PICK UP AT SPAR, PROCEED AND TURN RIGHT INTO DEVILLIERS KLOOF STREET DROP OFF AND PICK UP TILL T-JUNCTION. TURN LEFT INTO PROTEA STREET, PROCEED AND DROP OFF/PICK. UP TILL PINE STREET AND RETURN THE SAME ROUTE, TURN LEFT INTO GLENHARVIE/KLOOF PRIVATE ROAD, PROCEED PASS KLOOF MINE OFFICES, DROP OFF AND PICK UP ALONG THE ROAD, PROCEED TO THREE WAY STOP AND TURN LEFT INTO KLOOF MINE TAXI RANK, DROP OFF AND LOAD AND BACK THE SAME ROUTE.
- 7.1.1.3 BEKKERSDAL MAIN TAXI RANK KHOMO-EA-HLABA (Origin), POORTJIE MAIN TAXI RANK (Destination) -GWRDMGWTS0539(1001H51001H000050377)FROM BEKKERSDAL KHOMO-EA-HLABA TAXI RANK, LÓAD, TURN LEFT INTO KHOMO-EA-HLABA STREET, PROCEED AND TURN LEFT INTO R28, PROCEED PASS FOURWAY STOP (JHB-POTCH), PROCEED ON R28 AND ENTER POORTJIE MAIN TAXI RANK, DROP OFF AND LOAD AND BACK USING SAME ROUTE TO BEKKERSDAL VIA WESTONARIA
- 7.1.1.3 BEKKERSDAL MAIN TAXI RANK KHOMO-EA-HLABA (Origin), LIBANON MINE TAXI RANK (Destination) -GPWRDMGWTS0513(1001H51001GZ00050376)FROM BEKEKRSDAL MAIN RANK, LOAD, TURN LEFT INTO KHOMO-EA-HLABA STREET, PROCEED TO R28 ROAD, TURN LEFT INTO R28, TURN RIGHT INTO VANDERBIJL STREET, TURN LEFT AND PROCEED OVER THE RAIL-WAY CROSSING THEN TURN RIGHT AND LEFT THEN PROCEED STRAIGHT AND TURN RIGHT INTO BRIDGES STREET, PROCEED STRAIGHT TO LIBANON MINE TAXI RANK. DROP OFF AND LOAD RETURN USING SAME ROUTE BACK TO BEKKERSDAL

1) AOGPGP0110154 2) RM PHALATSE 5410235301088 4	3) 678 KGOMO YA HLABA STREET, BEKKERSDAL LOCATION, WESTONARIA, 1779 GREATER WESTONARIA TRANSPORT SERVICES	
4) not available New OL	5) 1 x 14 (Seating)	
6)	Gazette Number: WR30 (18 Apr 2012)	

7.1.) Proposed List of Routes

7.1.1.) Minibus taxi-type service

- 7.1.1.1. BEKKERSDAL MAIN TAXI RANK KHOMO-EA-HLABA (Origin), LIBANON MINE TAXI RANK (Destination) -GPWRDMGWTS0513(1001H51001GZ00050376)FROM BEKEKRSDAL MAIN RANK, LOAD, TURN LEFT INTO KHOMO-EA-HLABA STREET, PROCEED TO R28 ROAD TURN LEFT INTO R28, TURN RIGHT INTO VANDERBIJL STREET, TURN LEFT AND PROCEED OVER THE RAIL-WAY CROSSING THEN TURN RIGHT AND LEFT THEN PROCEED STRAIGHT AND TURN RIGHT INTO BRIDGES STREET, PROCEED STRAIGHT TO LIBANON MINE TAXI RANK, DROP OFF AND LOAD RETURN USING SAME ROUTE BACK TO BEKKERSDAL
- 7.1.1.2. BEKKERSDAL MAIN TAXI RANK KHOMO-EA-HLABA (Origin), POORTJIE MAIN TAXI RANK (Destination) -GWRDMGWTS0539(1001H51001H000050377)FROM BEKKERSDAL KHOMO-EA-HLABA TAXI RANK, LOAD, TURN LEFT INTO KHOMO-EA-HLABA STREET, PROCEED AND TURN LEFT INTO R28, PROCEED PASS FOURWAY STOP (JHB-POTCH), PROCEED ON R28 AND ENTER POORTJIE MAIN TAXI RANK, DROP OFF AND LOAD AND BACK USING SAME ROUTE TO BEKKERSDAL VIA WESTONARIA
- 7.1.1.3. BEKKERSDAL MAIN TAXI RANK KHOMO-EA-HLABA (Origin), KLOOF MINE TAXI RANK (Destination) -GPWRDMGWTS0519(1001H51001GX00050378)FROM BĚKKERSDAL MAIN RANK INTO KHOMO-EA-HLABA STREET, LOAD, TURN LEFT INTO R28, PROCEED PAST SIMUNYE SETTLEMENT INTO FOURWAY STOP, THEN TURN RIGHT INTO N12, PROCEED TILL PROTEA, DROP OFF AND LOAD ALONG THE ROAD, PROCEED TILL LIBANON PRIVATE ROAD, DROP OFF AND PICK UP ALONG THE ROAD, PROCEED AND TURN LEFT INTO GLENHARVIE PRIVATE ROAD, PROCEED AND TURN LEFT INTO BARNSKLOOF DRIVE, DROP OFF AND PICK UP NEXT TO TOTAL GARAGE, PROCEED AND DROP OFF ALONG THE ROAD TILL STOP SIGN, THEN TURN LEFT INTO WATERSKLOOF STREET, PROCEED PASSING FOUR-WAY STOP, TURN RIGHT INTO BLOMSKLOOF STREET, DROP OFF AND PICK UP AT SPAR, PROCEED AND TURN RIGHT INTO DEVILLIERS KLOOF STREET,

DROP OFF AND PICK UP TILL T-JUNCTION, TURN LEFT INTO PROTEA STREET, PROCEED AND DROP OFF/PICK UP TILL PINE STREET AND RETURN THE SAME ROUTE, TURN LEFT INTO GLENHARVIE/KLOOF PRIVATE ROAD, PROCEED PASS KLOOF MINE OFFICES, DROP OFF AND PICK UP ALONG THE ROAD, PROCEED TO THREE WAY STOP AND TURN LEFT INTO KLOOF MINE TAXI RANK, DROP OFF AND LOAD AND BACK THE SAME ROUTE.

- 7.1.1.4. BEKKERSDAL MAIN TAXI RANK KHOMO-EA-HLABA (Origin), POORTJIE MAIN TAXI RANK (Destination) -GPWRDMGWTS0516(1000141001H000050380)FROM BEKKERSDAL MAIN RANK KHOMO-EA-HLABA STREET, LOAD, TURN LEFT INTO R28, PROCEED PAST SIMUNYE SETTLEMENT, PROCEED PASS FOUR WAY STOP, PROCEED ALONG R28 TO ENGEN GARAGE, DROP OFF AND PICK UP, THEN PROCEED STRAIGHT ALONG A ROAD LEADING TO VEREENIGING THEN TURN LEFT INTO A ROAD LEADING TO POORTJIE TAXI RANK, DROP OFF AND LOAD AND RETURN THE SAME ROUTE.
- 7.1.1.5. BEKKERSDAL MAIN TAXI RANK KHOMO-EA-HLABA (Origin), ELISBURG MINE TAXI RANK (Destination) -GPWRDMGWTS0518(1000141001GW00050379)FROM BEKKERSDAL MAIN RANK INTO KHOMO-EA-HLABA STREET, LOAD; PROCEED TO R28 ROAD, TURN LEFT INTO R28, THEN PROCEED STRAIGHT AND CROSS THE FOUR WAY STOP, DROP OFF AND PICK UP, THEN TURN RIGHT INTO A ROAD WHICH PASSES HILLSHAVEN, THEN TURN LEFT INTO A ROAD LEADING TOWARD THE MINE AND TURN LEFT INTO A PRIVATE MINE ROAD LEADING TO ELISBURG MINE RANK AND RETURN THE SAME ROUTE
- 7.1.1.6. BEKKERSDAL MAIN TAXI RANK KHOMO-EA-HLABA (Origin), CARLETONVILLE MAIN TAXI RANK (Destination) -GPWRDMGWTS0535(10001410000M10050385)FROM BEKKERSDAL MAIN RANK, LOAD, TURN LEFT INTO KHOMO-EA-HLABA STREET, PROCEED AND TURN LEFT INTO R28, PROCEED TILL FOUR-WAY STOP (JHB-POTCH), TURN RIGHT INTO N12 WEST, PROCEED AND TURN RIGHT INTO R501, PROCEED UNTIL FOUR-WAY STOP, TURN RIGHT INTO ADNEW STREET, PROCEED OVER RAILWAY LINE INTO AGATE STREET, PROCEED ACROSS ANNAN ROAD, PROCEED INTO ONXY AVENUE, THEN TURN LEFT INTO CARLETONVILLE TAXI RANK, DROP OFF AND LOAD AND BACK THE SAME ROUTE
- 7.1.1.7. BEKKERSDAL MAIN TAXI RANK KHOMO-EA-HLABA (Origin), LIBANON MINE TAXI RANK (Destination) -GPWRDMGWTS0534(1000141001GZ00050383)FROM BEKEKRSDAL MAIN RANK, LOAD, TURN LEFT INTO KHOMO-EA-HLABA STREET, PROCEED AND TURN LEFT INTO R28, TURN RIGHT INTO VANDERBIJL STREET, TURN LEFT AND PROCEED OVER RAILWAY LINE, TURN RIGHT INTO BRIDGES STREET, THEN PROCEED STRAIGHT TO LIBANON MINE TAXI RANK, DROP OFF AND LOAD RETURN USING SAME ROUTE BACK TO BEKKERSDAL
- 7.1.1.8. BEKKERSDAL MAIN TAXI RANK KHOMO-EA-HLABA (Origin), KLOOF MINE TAXI RANK (Destination) -GWRDMGWTS0536(1000141001GX00050384)FROM BEKKERSDAL MAIN RANK, LOAD, TURN LEFT INTO KHOMO-EA-HLABA STREET, PROCEED AND TURN LEFT INTO R28, TURN RIGHT INTO N12, THEN TURN LEFT INTO ROAD PASSING GLENHARVIE, THEN TURN LEFT INTO PRIVATE ROAD LEADING STRAIGHT TO KLOOF MINE TAXI RANK, DROP OFF AND LOAD AND RETURN BACK SAME ROUTE
- 7.1.1.9. BEKKERSDAL MAIN TAXI RANK KHOMO-EA-HLABA (Origin), LEEUDOORN MINE TAXI RANK (Destination) -GPWRDMGWTS0533(1000141001GY00050382)FROM BEKKERSDAL MAIN RANK, LOAD, TURN LEFT INTO KHOMO-EA-HLABA STREET, PROCEED AND TURN LEFT INTO R28, THEN TURN RIGHT INTO N12, TURN LEFT INTO PRIVATE ROAD PASSING GLENHARVIE, THEN TURN RIGHT INTO LEEUDORN MINE TAXI RANK, DROP OFF AND LOAD. AND RETURN SAME ROUTE
- 7.1.1.1 WESTONARIA MAIN TAXI RANK (DAVIES STREET) (Origin), WESTERN AREAS MINE MAIN TAXI RANK (Destination) - GPWRDMGWTS0508(1000141001GV00050381)FROM WESTONARIA DAVIES STREET RANK, LOAD, PROCEED INTO PRESIDENT STREET, PROCEED INTO VAN RIEBECK STREET, PROCEED INTO NEPTUNUS STREET, THEN TURN RIGHT INTO R28, PROCEED AND TURN LEFT INTO N12, THEN TURN RIGHT INTO A PRIVATE ROAD LEADING STRAIGHT TO WESTERN AREAS MINE TAXI RANK, DROP OFF AND LOAD AND RETURN THE SAME ROUTE.
- 7.1.1.1 BEKKERSDAL MAIN TAXI RANK KHOMO-EA-HLABA (Origin), JOHANNESBURG WANDERES MAIN RANK (Destination) - GPWRDMGWTS0524(1000141001H600050394)FROM BEKKERSDAL TAXI RANK, LOAD, PROCEED INTO KHOMO-EA-HLABA STREET, PROCEED PASS BEKKERSDAL WEST CLINIC UNTIL STOP SIGN, TURN RIGHT INTO R28. AT THE FOUR-WAY STOP, TURN LEFT INTO N12, PROCEED PASS ZUURBEKOM GARAGE, DROP OFF AND PICK UP, PROCEED TO LENZ N12 ROBOT, DROP OFF ALONG THE ROAD, PROCEED PASS THE SOWETO TURN-OFF, PROCEED ON N12, TURN LEFT INTO M2 EAST AND THEN TURN INTO RISSIK STREET. TURN RIGHT 206

INTO BREE STREET AND THEN TURN LEFT INTO WANDERERS STREET, PROCEED AND ENTER WANDERES TAXI RANK. DROP OFF AND LOAD AND BACK THE SAME ROUTE.

- 7.1.1.1 BEKKERSDAL MAIN TAXI RANK KHOMO-EA-HLABA (Origin), CARLETONVILLE MAIN TAXI RANK (Destination) -GPWRDMGWTS0529(10001410000M10050393)FROM BEKKERSDAL TAXI RANK ON KHOMO-EA-HLABA STREET, LOAD, TURN LEFT INTO R28, PROCEED PAST SIMUNYE SETTLEMENT UNTIL FOURWAY STOP (JOHANNESBURG-POTCHEFSTROOM). TURN RIGHT INTO N12 WEST, PROCEED AND TURN RIGHT INTO R501, PROCEED TO COROBRICK, DROP OFF, PROCEED TO EAST-DRIEFONTEIN ROAD, DROP OFF, PROCEED TO WEST-DRIEFONTEIN ROAD, DROP OFF, PROCEED TO FOURWAY STOP, TURN RIGHT INTO AGNEW ROAD, PROCEED OVER RAILWAY LINE INTO AGATE STREET, PROCEED PASS ANNAN ROAD, THEN TURN INTO ONXY AVENUE, AND THEN TURN LEFT INTO CARLETONVILLE TAXI RANK, DROP OFF AND LOAD AND BACK THE SAME ROUTE
- 7.1.1.1 BEKKERSDAL MAIN TAXI RANK KHOMO-EA-HLABA (Origin), WESTERN AREAS MINE MAIN TAXI RANK (Destination) - GPWRDMGWTS0517(1000141001GV00050391)FROM BEKKERSDAL MAIN RANK KHOMO-EA-HLABA STREET, LOAD, TURN LEFT INTO R28 PROCEED, PROCEED PAST SIMUNYE SETTLEMENT, PROCEED TO FOUR WAY STOP, DROP OFF AND LOAD THEN TURN LEFT INTO N12, THEN TURN RIGHT INTO A PRIVATE ROAD LEADING STRAIGHT TO WESTERN AREAS MINE TAXI RANK, DROP OFF AND LOAD AND RETURN THE SAME ROUTE
- 7.1.1.1 BEKKERSDAL MAIN TAXI RANK KHOMO-EA-HLABA (Origin), WESTONARIA MAIN TAXI RANK (EDWARD STREET) (Destination) - GPWRDMGWTS0505(1000141001GU00050392)FROM BEKKERSDAL MAIN TAXI RANK, LOAD, TURN RIGHT INTO KHOMO-EA-HLABA STREET, PROCEED AND TURN LEFT INTO R28, PROCEED AND TURN RIGHT INTO VAN DER BEIJL STREET. DROP OFF AND PICK UP, PROCEED TO GRINAKER, DROP OFF AND PICK UP, THEN TURN LEFT TO RAILWAY CROSSING, THEN TURN RIGHT INTO INDUSTRIAL AREA INTO DARFCALL STREET, PROCEED AND TURN LEFT INTO EDWARD AVENUE, PROCEED AND TURN RIGHT INTO THE WESTONARIA EDWARD STREET TAXI RANK. DROP OFF AND LOAD.

RETURN THE SAM EROUTE

ALTERNATIVELY: FROM R28, DROP OFF AT REAKAGA ROAD, PROCEED AND TURN BACK INTO EDWARD STREET, PROCEED ON EDWARD AND DROP OFF ALONG THE ROAD, PROCEED UNTIL YOU EBTER THE WESTONARION EDWARD STREET TAXI RANK

RETURN: TURN RIGHT INTO FORBES STREET, TURN LEFT INTO BOTHA STREET, TURN RIGHT INTO EDWARD STREET, AND PROCEED THROUGH THE SAME ROUTE TO BEKKERSDAL MAIN TAXI RANK.

- 7.1.1.1 BEKKERSDAL MAIN TAXI RANK KHOMO-EA-HLABA (Origin), COOKE 1, 2,3 & DOORNKOP MINE TAXI RANK (Destination) - GPWRDMGWTS0530(1000141001HA10050389)FROM BEKKERSDAL MAIN RANK, LOAD, TURN LEFT INTO KHOMO-EA-HLABA STREET, TURN LEFT INTO PANYA-PANYA STREET, THEN PROCEED TOWARDS THE NORTH-WEST, EXIT INTO THE ROAD BETWEEN R28 & R559, THEN TURN RIGHT INTO COOKE 2 MINE RANK, DROP OFF AND LOAD, PROCEED TO COOKE 3 MINE RANK, DROP OFF AND LOAD,PROCEED TO COOKE 1 MINE RANK, DROP OFF AND LOAD,RETURN BACK TO R559, PROCEED AND TURN LEFT INTO R558, PROCEED AND RETURN THE SAME ROUTE TO BEKKERSDAL
- 7.1.1.1 BEKKERSDAL MAIN TAXI RANK KHOMO-EA-HLABA (Origin), LENASIA & BARA MAIN TAXI RANK (STATRADE ROUTE MALL) (Destination) - GPWRDMGWTS0521(1000141001H200050390)FROM BEKKERSDAL MAIN RANK, RIGHT INTO KHOMO-EA-HLABA STREET, LOAD, THEN TURN LEFT INTO R28, THEN TURN LEFT INTO N12 LEADING TO JOHANNESBURG, THEN TURN RIGHT INTO R558 LEADING TO LENASIA, THEN TURN LEFT AND PROCEED OVER THE RAILWAY CROSSING, PROCEED TO MAIN RANK TRADE ROUTE MALL, DROP OFF, THEN BACK TO N12 LEADING TO JOHANNESBURG, THEN TURN LEFT INTO OLD POTCHEFSTROOM ROAD, STRAIGHT, PASS PROTEA GARDENS MALL, DROP OFF, PROCEED TO MOROKA POLICE STATION, DROP OFF ALONG THE ROAD, PROCEED TO PIMVILLE, DROP OFF, PROCEED TO BARAGWANATH TAXI RANK, DROP OFF AND LOAD AND RETURN THE SAME ROUTE.
- 7.1.1.1 BEKKERSDAL MAIN TAXI RANK KHOMO-EA-HLABA (Origin), VENTERSPOST AND TOWNSHIP PICK UP POINT NEXT TO POST OFFICE (Destination) - GPWRDMGWTS0532(1000141001H100050387)FROM BEKKERSDAL MAIN RANK, LOAD, TURN LEFT INTO KHOMO-EA-HLABA STREET, PROCEED STRAIGHT AND PASS THE R28, TURN RIGHT INTO A ROAD LEADING TO VENTERSPOST, PROCEED AND DROP OFF AT STOP SIGN, TURN RIGHT INTO VENTERSPOST PRIVATE ROAD, PROCEED AND ENTER VENTERSPOST TOWNSHIP TEMPORARY TAXI RANK NEXT TO POST OFFICE, DROP OFF AND LOAD. RETURN BACK THE SAME ROUTE
- 7.1.1.1 BEKKERSDAL MAIN TAXI RANK KHOMO-EA-HLABA (Origin), LERATON HOSPITAL TAXI RANK (Destination) -GPWRDMGWTS0531(1000141001H910050388)FROM BEKKERSDAL MAIN RANK, LOAD, TURN LEFT INTO

KHOMO-EA-HLABA STREET, TURN LEFT INTO PANYA-PANYA STREET, PROCEED TO THE NORTH WEST EXIT. TURN RIGHT INTO THE ROAD BETWEEN R28 & R558, THEN STRAIGHT AND TURN LEFT INTO R559. THEN STRAIGHT AND PASS A FOURWAY STOP, AND LEFT INTO LERATONG HOSPITAL MAIN TAXI RANK, DROP OFF AND LOAD. AND RETURN SAME ROUTE

- 7.1.1.1 BEKKERSDAL MAIN TAXI RANK KHOMO-EA-HLABA (Origin), ELISBURG MINE TAXI RANK (Destination) -GPWRDMGWTS0537(1000141001GW00050386)FROM BEKKERSDAL MAIN RANK, LOAD, TURN LEFT INTO KHOMO-EA-HLABA STREET, PROCEED AND TURN LEFT INTO R28, TURN RIGHT INTO N12, PROCEED STRAIGHT UNTIL TURNING RIGHT INTO ROAD PASSING HILLSHAVEN, TURN LEFT INTO ROAD LEADING TO ELISBURG MINE TAXI RANK, DROP OFF AND LOAD AND RETURN BACK TO BEKKERSDAL PASS WESTONARIA
- 7.1.1.2 WESTONARIA MAIN TAXI RANK (EDWARD STREET) (Origin), COOKE 3 MINE TAXI RANK (Destination) -GPWRDMGWTS0527(1001GU1001HB10050405)FROM WESTONARIA EDWARD STREET MAIN TAXI RANK, LOAD, TURN RIGHT FORBES STREET, PROCEED AND TURN LEFT INTO VAN REEBIEK STREET, TURN LEFT INTO NEPTUNUS STREET, TURN RIGHT INTO R28, TURN LEFT INTO N12, PROCEED PASS SIMUNYE EXT 4, TURN LEFT INTO COOK SECTION PRIVATE RD, PROCEED ACROSS RAILWAY LINE, PROCEED AND ENTER COOK 3 MINE TAXI RANK, DROP OFF AND LOAD. RETURN THE SAME ROUTE
- 7.1.1.2 WESTONARIA MAIN TAXI RANK (DAVIES STREET) (Origin), KLOOF MINE TAXI RANK (Destination) -GPWRDMGWTS0510(1000VO1001GX00050404)FROM WESTONARIA DAVIES STREET TAXI RANK, LOAD, TURN LEFT INTO PRESIDENT STYN STREET, TURN RIGHT INTO VAN RIEBEECK STREET, TURN RIGHT INTO JAN BLIGNAUT STREET, THEN TURN RIGHT INTO N12 LEADING TO POTCHEFSTROOM, THEN TURN LEFT INTO A PRIVATE ROAD, DROP OFF AND PICK UP, TURN LEFT INTO BURNSKLOOF DRIVE, DROP OFF NEXT TO TOTAL GARAGE, PROCEED AND TURN LEFT INTO WATERKLOOF STREET, PROCEED PASS FOURWAY STOP, TURN RIGHT INTO BLOMSKLOOF DRIVE, PROCEED AND DROP OFF AND PICK UP AT SPAR, PROCEED AND TURN RIGHT INTO DE VILLIERSKLOOF STREET, DROP OFF, PROCEED AND TURN LEFT INTO PROTEA AVENUE, DROP OFF, TURN BACK AT PINE STREET AND RETURN ALONG PROTEA AVENUE. TURN LEFT INTO GLENHARVIE ROAD, PROCEED PASS KLOOF MINE MAIN OFFICES, PROCEED AND TURN LEFT NEXT TO THE KLOOF OLD POST OFFICES, PROCEED AND TURN RIGHT INTO THE MINE MAIN GATE, PROCEED INTO THE MINE TAXI RANK, DROP OFF AND LOAD.RETURN THE SAME ROUTE
- 7.1.1.2 WESTONARIA MAIN TAXI RANK (DAVIES STREET) (Origin), ELISBURG MINE TAXI RANK (Destination) -GPWRDMGWTS0509(1000VO1001GW00050402)FROM WESTONARIA DAVIES STREET RANK, LOAD, PROCEED INTO PRESIDENT STREET, PROCEED INTO VAN RIEBEECK STREET, PROCEED INTO NEPTUNUS STREET, THEN TURN RIGHT INTO R28, PROCEED PASS FOUR WAY STOP, DROP OFF AND PICK UP ALONG R28, PROCEED INTO R28 ROAD LEADING TO VEREENIGING, THEN TURN RIGHT INTO A PRIVATE ROAD PASSING HILLSHAVEN, DROP OFF AND PICK UP, THEN PROCEED INTO D1520 ROAD, TURN LEFT INTO A PRIVATE ROAD LEADING TO ELISBURG MINE TAXI RANK. DROP OFF AND LOAD AND RETURN THE SAME ROUTE.
- 7.1.1.2 WESTONARIA MAIN TAXI RANK (DAVIES STREET) (Origin), LENASIA & BARA STATION MAIN TAXI RANK (TRADE ROUTE MALL) (Destination) - GPWRDMGWTS0522(1000VO1001H300050403)FROM WESTONARIA DAVIES STREET RANK, LOAD, PROCEED INTO PRESIDENT STREET, PROCEED INTO VAN RIEBEECK STREET, PROCEED INTO NEPUTUNUS STREET, TURN RIGHT INTO R28, THEN LEFT INTO N12, PROCEED TO ZUURBEKOM GARAGE, DROP OFF AND LOAD, PROCEED INTO R558, LEADING TO LENASIA, PROCEED OVER THE RAILWAY CROSSING, PROCEED TO TRADE ROUTE MALL MAIN RANK, DROP OFF BACK, RETURN BACK TO N12 LEADING TO JOHANNESBURG, THEN TURN LEFT INTO OLD POTCHEFSTROOM ROAD, PROCEED TO PROTEA GARDEN MALL, DROP OFF, PROCEED TO MOROKA POLICE STATION, DROP OFF ALONG THE ROAD, PROCEED TO PIMVILLE, DROP OFF ALONG THE ROAD. PROCEED TO BARAGWANATH TAXI RANK, DROP OFF AND LOAD

AND RETURN THE SAME ROUTE

- 7.1.1.2 WESTONARIA MAIN TAXI RANK (DAVIES STREET) (Origin), POORTJIE MAIN TAXI RANK (Destination) -GPWRDMGWTS0515(1000VO1001H000050400)FROM WESTONARIA DAVIES STREET RANK, LOAD, PROCEED INTO PRESIDENT STREET, PROCEED INTO NEPTUNUS STREET, THEN TURN RIGHT INTO R28, PROCEED PASS FOUR WAY STOP, ALONG R28 DROP OFF, PROCEED TO ENGEN GARAGE DROP OFF AND PICK UP, PROCEED TO JACHFONTEIN, DROP OFF AND PICK UP, PROCEED AND TURN LEFT INTO A ROAD LEADING TO POORTJIE MAIN RANK, DROP OFF AND LOAD AND RETURN THE SAME ROUTE
- 7.1.1.2 BEKKERSDAL MAIN TAXI RANK KHOMO-EA-HLABA (Origin), WESTERN AREAS MINE MAIN TAXI RANK (Destination) - GPWRDMGWTS0538(1000VO1001GV00050401)FROM BEKKERSDAL MAIN TAXI RANK, LOAD, TURN LEFT INTO KHOMO-EA-HLABA STREET, TURN LEFT INTO R28, PROCEED PAST SIMUNYE SETTLEMENT, TURN

LEFT INTO N12, THEN TURN RIGHT INTO PRIVATE ROAD LEADING TO WESTERN AREAS MINE TAXI RANK, DROP OFF AND LOAD. AND RETURN THE SAME ROUTE

- 7.1.1.2 WESTONARIA MAIN TAXI RANK (DAVIES STREET) (Origin), LEEUDOORN MINE TAXI RANK (Destination) -GPWRDMGWTS0512(1000VO1001GY00050399)FROM WESTONARIA DAVIES STREET MAIN RANK, LOAD, TURN LEFT INTO PRESIDENT STEIN STREET, PROCEED AND TURN RIGHT INTO VAN BIEBEEK STREET, TURN RIGHT INTO JAN BLIGNAUT ROAD, PROCEED AND JOIN N12 LEADING TO POTCEFSTROOM, THEN TURN LEFT INTO A PRIVATE ROAD, DROP OFF AND LOAD, PROCEED PASS GLENHARVIE, THEN TURN RIGHT INTO A PRIVATE ROAD LEADING TO LEEUDORN MINE TAXI RANK, DROP OFF AND LOAD AND RETURN THE SAME ROUTE
- 7.1.1.2 BEKKERSDAL MAIN TAXI RANK KHOMO-EA-HLABA (Origin), MACHAENENG TAXI RANK (Destination) -GPWRDMGWTS0547(1000141001H800050395)FROM BEKKERSDAL TAXI RANK, LOAD, TURN LEFT INTO KHOMO-EA-HLABA STREET, PROCEED AND TURN LEFT INTO R28 TO VEREENIGING, PROCEED AND PASS THE JHB-POTCH FOUR-WAY STOP. PROCEED ON R28 AND TURN LEFT INTO GOLDEN HIGHWAY, AND TURN RIGHT INTO EVATON. COLLECT HAWKERS FROM THE FOLLOWING ADDRESS – 293 AVENDAL RD, 276 BATES ROAD, 293 WEST ROAD, 380 AVONDAL ROAD, 277 AVONDAL RD BACK THE SAME ROUTE
- 7.1.1.2 WESTONARIA MAIN TAXI RANK (FORGES STREET) (Origin), RANDFONTEIN STATION MAIN TAXI RANK (Destination) - GPWRDMGWTS0501(1001GT1001G110050397)FROM WESTONARIA FORBES STREET MAIN TAXI RANK, LOAD, PROCEED INTO FORBES STREET, PROCEED INTO BOTHA STREET, PROCEED TO EDWARD STREET, PROCEED INTO R28, DROP-OFF AND LOAD NEXT TO SEGAETSHO ROAD, PROCEED TO NGQONYELA STREET, DROP -OFF AND PICK UP, PROCEED TO FOUR WAYS STOP, DROP OFF, PROCEED TO RANDFONTEIN MAIN REEF ROAD AND THEN TURN LEFT INTO TWEEDE STREET, TURN RIGHT INTO VILLAGE STREET, DROP OFF, PROCEED TO SUTHERLAND STREET, TURN RIGHT INTO RANDFONTEIN STATION MAIN TAXI RANK, DROP OFF AND LOAD. RETURN THE SAME ROUTE
- 7.1.1.2 BEKKERSDAL MAIN TAXI RANK KHOMO-EA-HLABA (Origin), RANDFONTEIN STATION MAIN TAXI RANK (Destination) - GPWRDMGWTS0525(1000141001G110050398)FROM KHOMO-EA-HLABA STREET, LOAD, TURN RIGHT INTO R28 TO RANDFONTEIN, PROCEED TO PELZVALLEY ROAD, DROP OFF AND PICK UP ALONG THE ROAD, PROCEED TO SEGAETSHO ROAD, DROP OFF AND PICK UP, PROCEED TO NGQONYELA STREET, DROP OFF AND PICK UP, PROCEED TO FOUR WAY STOP, DROP OFF, PROCEED TO RANDFONTEIN MAIN REEF ROAD, TURN LEFT INTO TWEEDE STREET, AND TURN RIGHT INTO VILLAGE STREET, DROP OFF, PROCEED TO SUTHERLAND STREET, TURN LEFT AND ENTER RANDFONTEIN STATION MAIN TAXI RANK, DROP OFF AND LOAD AND RETURN SAME ROUTE.
- 7.1.1.3 WESTONARIA MAIN TAXI RANK (DAVIES STREET) (Origin), CARLETONVILLE MAIN TAXI RANK (Destination) -GPWRDMGWTS0528(1000VO10000M10051617)FROM DAVIES STREET TAXI RANK, LOAD, PROCEED INTO ALLEN STREET, TURN RIGHT INTO BOTHA STREET, TURN LEFT INTO LIBANON GOLD MINE PRIVATE ROAD, THEN TURN RIGHT INTO N12 (JOHANNESBURG-POTCHEFSTROOM ROAD), THEN TURN RIGHT INTO R501, PROCEED PASS COROBRICK, DROP OFF, PROCEED TO EAST-DRIEFONTEIN ROAD, DROP OFF, PROCEED TO WEST-DRIEFONTEIN ROAD, DROP OFF, PROCEED TO FOUR WAY STOP, TURN INTO AGNEW STREET, PROCEED OVER RAILWAY LINE INTO AGATE STREET,PROCEED PASS ANNAN ROAD, THEN TURN INTO ONYX AVENUE, THEN TURN LEFT INTO CARLETONVILLE TAXI RANK, DROP OFF AND LOAD. AND BACK SAME ROUTE.
- 7.1.1.3 WESTONARIA MAIN TAXI RANK (DAVIES STREET) (Origin), LIBANON MINE TAXI RANK (Destination) -GPWRDMGWTS0514(1000VO1001GZ00051614)FROM WESTONARIA DAVIES STREET TAXI RANK, LOAD, TURN LEFT INTO PRESIDENT STYN STREET, TURN RIGHT INTO BOTHA STREET WHICH JOINS BRIDGES STREET, THEN PROCEED STRAIGHT TO LIBANON MINE TAXI RANK. DROP OFF AND LOAD. AND RETURN THE SAME ROUTE
- 7.1.1.3 BEKKERSDAL MAIN TAXI RANK KHOMO-EA-HLABA (Origin), LEEUDOORN MINE TAXI RANK (Destination) -GPWRDMGWTS0511(1001H51001GY00051613)FROM BEKKERSDAL MAIN TAXI RANK, LOAD, TURN RIGHT INTO KHOMO-EA-HLABA STREET, PROCEED TO R28 ROAD, TURN LEFT INTO R28, THEN TURN RIGHT INTO N12, LEADING TO POTCHEFSTROOM, THEN TURN LEFT INTO A PRIVATE ROAD, DROP OFF AND LOAD, PROCEED PASS GLENHARVIE, THEN TURN RIGHT INTO A PRIVATE ROAD LEADING TO LEEUDORN MINE TAXI RANK DROP OFF AND LOAD AND RETURN THE SAME ROUTE.
- 7.1.1.3 WESTONARIA MAIN TAXI RANK (DAVIES STREET) (Origin), RANDFONTEIN STATION MAIN TAXI RANK (Destination) - GPWRDMGWTS0526(1001GT1001G110050407)FROM FORBES STREET TAXI RANK, LOAD, PROCEED INTO FORBES STREET, PROCEED INTO BOTHA STREET, PROCEED UP TO EDWARDS STREET, TURN RIGHT INTO R28, PROCEED TO PEZVALLEY ROAD, DROP OFF, PROCEED TO SEGAETSHO ROAD DROP OFF, PROCEED TO NGQONYELA STREET, DROP OFF, PROCEED TO FOUR-WAY STOP, DROP OFF, PROCEED 200

TO MAIN REEF ROAD IN RANDFONTEIN, TURN LEFT INTO TWEEDE STREET, TURN RIGHT INTO VILLAGE STREET, DROP OFF, PROCEED TO SUTHERLAND STREET, TURN LEFT INTO RANDFONTEIN STATION TAXI RANK, DROP OFF AND LOAD AND RETURN THE SAME ROUTE.

7.1.1.3 WESTONARIA MAIN TAXI RANK (DAVIES STREET) (Origin), VENTERSPOST AND TOWNSHIP PICK UP POINT NEXT TO POST OFFICE (Destination) - GPWRDMGWTS0520(1001GU1001H100050406)FROM WESTONARIA FORBES RANK, LOAD, TURN LEFT INTO FORBES STREET, THEN LEFT INTO CONDRINGTON STREET, THEN RIGHT OVER THE RAILWAY CROSSING, PROCEED AND TURN LEFT INTO VANDERBIJL STREET, PROCEED STRAIGHT TO VENTERPOST MINE, DROP OFF AND LOAD, THEN PROCEED TO VENTERPOST TOWNSHIP, DROP OFF AND LOAD. AND RETURN THE SAME ROUTE.

1) AOGPGP0110154 2) MZ SONDLANA 5909035833083 7	3) 2553 DOORNKOP EXT1, SUNRISE, ROODEPOORT, 1724 GREATER WESTONARIA TRANSPORT SERVICES
4) not available New OL	5) 1 x 14 (Seating)
6)	Gazette Number: WR30 (18 Apr 2012)

- 7.1.) Proposed List of Routes
- 7.1.1.) Minibus taxi-type service
- 7.1.1.1. WESTONARIA MAIN TAXI RANK (DAVIES STREET) (Origin), VENTERSPOST AND TOWNSHIP PICK UP POINT NEXT TO POST OFFICE (Destination) - GPWRDMGWTS0520(1001GU1001H100050406)FROM WESTONARIA FORBES RANK, LOAD, TURN LEFT INTO FORBES STREET, THEN LEFT INTO CONDRINGTON STREET, THEN RIGHT OVER THE RAILWAY CROSSING, PROCEED AND TURN LEFT INTO VANDERBIJL STREET, PROCEED STRAIGHT TO VENTERPOST MINE, DROP OFF AND LOAD, THEN PROCEED TO VENTERPOST TOWNSHIP, DROP OFF AND LOAD. AND RETURN THE SAME ROUTE.
- 7.1.1.2. WESTONARIA MAIN TAXI RANK (DAVIES STREET) (Origin), RANDFONTEIN STATION MAIN TAXI RANK (Destination) - GPWRDMGWTS0526(1001GT1001G110050407)FROM FORBES STREET TAXI RANK, LOAD, PROCEED INTO FORBES STREET, PROCEED INTO BOTHA STREET, PROCEED UP TO EDWARDS STREET, TURN RIGHT INTO R28, PROCEED TO PEZVALLEY ROAD, DROP OFF, PROCEED TO SEGAETSHO ROAD DROP OFF, PROCEED TO NGQONYELA STREET, DROP OFF, PROCEED TO FOUR-WAY STOP, DROP OFF, PROCEED TO MAIN REEF ROAD IN RANDFONTEIN, TURN LEFT INTO TWEEDE STREET, TURN RIGHT INTO VILLAGE STREET, DROP OFF, PROCEED TO SUTHERLAND STREET, TURN LEFT INTO RANDFONTEIN STATION TAXI RANK, DROP OFF AND LOAD AND RETURN THE SAME ROUTE.
- 7.1.1.3. BEKKERSDAL MAIN TAXI RANK KHOMO-EA-HLABA (Origin), LEEUDOORN MINE TAXI RANK (Destination) -GPWRDMGWTS0511(1001H51001GY00051613)FROM BEKKERSDAL MAIN TAXI RANK, LOAD, TURN RIGHT INTO KHOMO-EA-HLABA STREET, PROCEED TO R28 ROAD, TURN LEFT INTO R28, THEN TURN RIGHT INTO N12, LEADING TO POTCHEFSTROOM, THEN TURN LEFT INTO A PRIVATE ROAD, DROP OFF AND LOAD, PROCEED PASS GLENHARVIE, THEN TURN RIGHT INTO A PRIVATE ROAD LEADING TO LEEUDORN MINE TAXI RANK DROP OFF AND LOAD AND RETURN THE SAME ROUTE.
- 7.1.1.4. WESTONARIA MAIN TAXI RANK (DAVIES STREET) (Origin), LIBANON MINE TAXI RANK (Destination) -GPWRDMGWTS0514(1000VO1001GZ00051614)FROM WESTONARIA DAVIES STREET TAXI RANK, LOAD, TURN LEFT INTO PRESIDENT STYN STREET, TURN RIGHT INTO BOTHA STREET WHICH JOINS BRIDGES STREET, THEN PROCEED STRAIGHT TO LIBANON MINE TAXI RANK. DROP OFF AND LOAD. AND RETURN THE SAME ROUTE
- 7.1.1.5. WESTONARIA MAIN TAXI RANK (DAVIES STREET) (Origin), CARLETONVILLE MAIN TAXI RANK (Destination) -GPWRDMGWTS0528(1000VO10000M10051617)FROM DAVIES STREET TAXI RANK, LOAD, PROCEED INTO ALLEN STREET, TURN RIGHT INTO BOTHA STREET, TURN LEFT INTO LIBANON GOLD MINE PRIVATE ROAD, THEN TURN RIGHT INTO N12 (JOHANNESBURG-POTCHEFSTROOM ROAD), THEN TURN RIGHT INTO R501, PROCEED PASS COROBRICK, DROP OFF, PROCEED TO EAST-DRIEFONTEIN ROAD, DROP OFF, PROCEED TO WEST-DRIEFONTEIN ROAD, DROP OFF, PROCEED TO FOUR WAY STOP, TURN INTO AGNEW STREET, PROCEED OVER RAILWAY LINE INTO AGATE STREET,PROCEED PASS ANNAN ROAD, THEN TURN INTO ONYX AVENUE, THEN TURN LEFT INTO CARLETONVILLE TAXI RANK, DROP OFF AND LOAD. AND BACK SAME ROUTE.
- 7.1.1.6. BEKKERSDAL MAIN TAXI RANK KHOMO-EA-HLABA (Origin), RANDFONTEIN STATION MAIN TAXI RANK (Destination) - GPWRDMGWTS0525(1000141001G110050398)FROM KHOMO-EA-HLABA STREET, LOAD, TURN RIGHT INTO R28 TO RANDFONTEIN, PROCEED TO PELZVALLEY ROAD, DROP OFF AND PICK UP ALONG THE ROAD, PROCEED TO SEGAETSHO ROAD, DROP OFF AND PICK UP, PROCEED TO NGQONYELA STREET, DROP

OFF AND PICK UP, PROCEED TO FOUR WAY STOP, DROP OFF, PROCEED TO RANDFONTEIN MAIN REEF ROAD, TURN LEFT INTO TWEEDE STREET, AND TURN RIGHT INTO VILLAGE STREET, DROP OFF, PROCEED TO SUTHERLAND STREET, TURN LEFT AND ENTER RANDFONTEIN STATION MAIN TAXI RANK, DROP OFF AND LOAD AND RETURN SAME ROUTE.

- 7.1.1.7. WESTONARIA MAIN TAXI RANK (FORGES STREET) (Origin), RANDFONTEIN STATION MAIN TAXI RANK (Destination) - GPWRDMGWTS0501(1001GT1001G110050397)FROM WESTONARIA FORBES STREET MAIN TAXI RANK, LOAD, PROCEED INTO FORBES STREET, PROCEED INTO BOTHA STREET, PROCEED TO EDWARD STREET, PROCEED INTO R28, DROP-OFF AND LOAD NEXT TO SEGAETSHO ROAD, PROCEED TO NGQONYELA STREET, DROP -OFF AND PICK UP, PROCEED TO FOUR WAYS STOP, DROP OFF, PROCEED TO RANDFONTEIN MAIN REEF ROAD AND THEN TURN LEFT INTO TWEEDE STREET, TURN RIGHT INTO VILLAGE STREET, DROP OFF, PROCEED TO SUTHERLAND STREET, TURN RIGHT INTO RANDFONTEIN STATION MAIN TAXI RANK, DROP OFF AND LOAD. RETURN THE SAME ROUTE
- 7.1.1.8. BEKKERSDAL MAIN TAXI RANK KHOMO-EA-HLABA (Origin), MACHAENENG TAXI RANK (Destination) -GPWRDMGWTS0547(1000141001H800050395)FROM BEKKERSDAL TAXI RANK, LOAD, TURN LEFT INTO KHOMO-EA-HLABA STREET, PROCEED AND TURN LEFT INTO R28 TO VEREENIGING, PROCEED AND PASS THE JHB-POTCH FOUR-WAY STOP. PROCEED ON R28 AND TURN LEFT INTO GOLDEN HIGHWAY, AND TURN RIGHT INTO EVATON. COLLECT HAWKERS FROM THE FOLLOWING ADDRESS – 293 AVENDAL RD, 276 BATES ROAD, 293 WEST ROAD, 380 AVONDAL ROAD, 277 AVONDAL RD BACK THE SAME ROUTE
- 7.1.1.9. WESTONARIA MAIN TAXI RANK (DAVIES STREET) (Origin), LEEUDOORN MINE TAXI RANK (Destination) -GPWRDMGWTS0512(1000VO1001GY00050399)FROM WESTONARIA DAVIES STREET MAIN RANK, LOAD, TURN LEFT INTO PRESIDENT STEIN STREET, PROCEED AND TURN RIGHT INTO VAN BIEBEEK STREET, TURN RIGHT INTO JAN BLIGNAUT ROAD, PROCEED AND JOIN N12 LEADING TO POTCEFSTROOM, THEN TURN LEFT INTO A PRIVATE ROAD, DROP OFF AND LOAD, PROCEED PASS GLENHARVIE, THEN TURN RIGHT INTO A PRIVATE ROAD LEADING TO LEEUDORN MINE TAXI RANK, DROP OFF AND LOAD AND RETURN THE SAME ROUTE
- 7.1.1.1 BEKKERSDAL MAIN TAXI RANK KHOMO-EA-HLABA (Origin), WESTERN AREAS MINE MAIN TAXI RANK (Destination) - GPWRDMGWTS0538(1000VO1001GV00050401)FROM BEKKERSDAL MAIN TAXI RANK, LOAD, TURN LEFT INTO KHOMO-EA-HLABA STREET, TURN LEFT INTO R28, PROCEED PAST SIMUNYE SETTLEMENT, TURN LEFT INTO N12, THEN TURN RIGHT INTO PRIVATE ROAD LEADING TO WESTERN AREAS MINE TAXI RANK, DROP OFF AND LOAD. AND RETURN THE SAME ROUTE
- 7.1.1.1 WESTONARIA MAIN TAXI RANK (DAVIES STREET) (Origin), POORTJIE MAIN TAXI RANK (Destination) -GPWRDMGWTS0515(1000VO1001H000050400)FROM WESTONARIA DAVIES STREET RANK, LOAD, PROCEED INTO PRESIDENT STREET, PROCEED INTO NEPTUNUS STREET, THEN TURN RIGHT INTO R28, PROCEED PASS FOUR WAY STOP, ALONG R28 DROP OFF, PROCEED TO ENGEN GARAGE DROP OFF AND PICK UP, PROCEED TO JACHFONTEIN, DROP OFF AND PICK UP, PROCEED AND TURN LEFT INTO A ROAD LEADING TO POORTJIE MAIN RANK, DROP OFF AND LOAD AND RETURN THE SAME ROUTE
- 7.1.1.1 WESTONARIA MAIN TAXI RANK (DAVIES STREET) (Origin), LENASIA & BARA STATION MAIN TAXI RANK (TRADE ROUTE MALL) (Destination) - GPWRDMGWTS0522(1000VO1001H300050403)FROM WESTONARIA DAVIES STREET RANK, LOAD, PROCEED INTO PRESIDENT STREET, PROCEED INTO VAN RIEBEECK STREET, PROCEED INTO NEPUTUNUS STREET, TURN RIGHT INTO R28, THEN LEFT INTO N12, PROCEED TO ZUURBEKOM GARAGE, DROP OFF AND LOAD, PROCEED INTO R558, LEADING TO LENASIA, PROCEED OVER THE RAILWAY CROSSING, PROCEED TO TRADE ROUTE MALL MAIN RANK, DROP OFF BACK, RETURN BACK TO N12 LEADING TO JOHANNESBURG, THEN TURN LEFT INTO OLD POTCHEFSTROOM ROAD, PROCEED TO PROTEA GARDEN MALL, DROP OFF, PROCEED TO MOROKA POLICE STATION, DROP OFF ALONG THE ROAD, PROCEED TO PIMVILLE, DROP OFF ALONG THE ROAD , PROCEED TO BARAGWANATH TAXI RANK, DROP OFF AND LOAD.

AND RETURN THE SAME ROUTE

7.1.1.1 WESTONARIA MAIN TAXI RANK (DAVIES STREET) (Origin), ELISBURG MINE TAXI RANK (Destination) -GPWRDMGWTS0509(1000VO1001GW00050402)FROM WESTONARIA DAVIES STREET RANK, LOAD, PROCEED INTO PRESIDENT STREET, PROCEED INTO VAN RIEBEECK STREET, PROCEED INTO NEPTUNUS STREET, THEN TURN RIGHT INTO R28, PROCEED PASS FOUR WAY STOP, DROP OFF AND PICK UP ALONG R28, PROCEED INTO R28 ROAD LEADING TO VEREENIGING, THEN TURN RIGHT INTO A PRIVATE ROAD PASSING HILLSHAVEN, DROP OFF AND PICK UP, THEN PROCEED INTO D1520 ROAD, TURN LEFT INTO A PRIVATE ROAD LEADING TO ELISBURG MINE TAXI RANK. DROP OFF AND LOAD AND RETURN THE SAME ROUTE.

- 7.1.1.1 WESTONARIA MAIN TAXI RANK (DAVIES STREET) (Origin), KLOOF MINE TAXI RANK (Destination) -GPWRDMGWTS0510(1000VO1001GX00050404)FROM WESTONARIA DAVIES STREET TAXI RANK, LOAD, TURN LEFT INTO PRESIDENT STYN STREET, TURN RIGHT INTO VAN RIEBEECK STREET, TURN RIGHT INTO JAN BLIGNAUT STREET, THEN TURN RIGHT INTO N12 LEADING TO POTCHEFSTROOM, THEN TURN LEFT INTO A PRIVATE ROAD, DROP OFF AND PICK UP, TURN LEFT INTO BURNSKLOOF DRIVE, DROP OFF NEXT TO TOTAL GARAGE, PROCEED AND TURN LEFT INTO WATERKLOOF STREET, PROCEED PASS FOURWAY STOP, TURN RIGHT INTO BLOMSKLOOF DRIVE, PROCEED AND DROP OFF AND PICK UP AT SPAR, PROCEED AND TURN RIGHT INTO DE VILLIERSKLOOF STREET, DROP OFF, PROCEED AND TURN LEFT INTO PROTEA AVENUE, DROP OFF, TURN BACK AT PINE STREET AND RETURN ALONG PROTEA AVENUE, TURN LEFT INTO GLENHARVIE ROAD, PROCEED PASS KLOOF MINE MAIN OFFICES, PROCEED AND TURN LEFT NEXT TO THE KLOOF OLD POST OFFICES, PROCEED AND TURN RIGHT INTO THE MINE MAIN GATE, PROCEED INTO THE MINE TAXI RANK, DROP OFF AND LOAD.RETURN THE SAME ROUTE
- 7.1.1.1 WESTONARIA MAIN TAXI RANK (EDWARD STREET) (Origin), COOKE 3 MINE TAXI RANK (Destination) -GPWRDMGWTS0527(1001GU1001HB10050405)FROM WESTONARIA EDWARD STREET MAIN TAXI RANK, LOAD, TURN RIGHT FORBES STREET, PROCEED AND TURN LEFT INTO VAN REEBIEK STREET, TURN LEFT INTO NEPTUNUS STREET, TURN RIGHT INTO R28, TURN LEFT INTO N12, PROCEED PASS SIMUNYE EXT 4, TURN LEFT INTO COOK SECTION PRIVATE RD, PROCEED ACROSS RAILWAY LINE, PROCEED AND ENTER COOK 3 MINE TAXI RANK, DROP OFF AND LOAD. RETURN THE SAME ROUTE
- 7.1.1.1 BEKKERSDAL MAIN TAXI RANK KHOMO-EA-HLABA (Origin), ELISBURG MINE TAXI RANK (Destination) -GPWRDMGWTS0537(1000141001GW00050386)FROM BEKKERSDAL MAIN RANK, LOAD, TURN LEFT INTO KHOMO-EA-HLABA STREET, PROCEED AND TURN LEFT INTO R28,TURN RIGHT INTO N12, PROCEED STRAIGHT UNTIL TURNING RIGHT INTO ROAD PASSING HILLSHAVEN, TURN LEFT INTO ROAD LEADING TO ELISBURG MINE TAXI RANK, DROP OFF AND LOAD AND RETURN BACK TO BEKKERSDAL PASS WESTONARIA
- 7.1.1.1 BEKKERSDAL MAIN TAXI RANK KHOMO-EA-HLABA (Origin), LERATON HOSPITAL TAXI RANK (Destination) -GPWRDMGWTS0531(1000141001H910050388)FROM BEKKERSDAL MAIN RANK, LOAD, TURN LEFT INTO KHOMO-EA-HLABA STREET, TURN LEFT INTO PANYA-PANYA STREET, PROCEED TO THE NORTH WEST EXIT, TURN RIGHT INTO THE ROAD BETWEEN R28 & R558, THEN STRAIGHT AND TURN LEFT INTO R559. THEN STRAIGHT AND PASS A FOURWAY STOP, AND LEFT INTO LERATONG HOSPITAL MAIN TAXI RANK, DROP OFF AND LOAD. AND RETURN SAME ROUTE
- 7.1.1.1 BEKKERSDAL MAIN TAXI RANK KHOMO-EA-HLABA (Origin), VENTERSPOST AND TOWNSHIP PICK UP POINT NEXT TO POST OFFICE (Destination) - GPWRDMGWTS0532(1000141001H100050387)FROM BEKKERSDAL MAIN RANK, LOAD, TURN LEFT INTO KHOMO-EA-HLABA STREET, PROCEED STRAIGHT AND PASS THE R28, TURN RIGHT INTO A ROAD LEADING TO VENTERSPOST, PROCEED AND DROP OFF AT STOP SIGN, TURN RIGHT INTO VENTERSPOST PRIVATE ROAD, PROCEED AND ENTER VENTERSPOST TOWNSHIP TEMPORARY TAXI RANK NEXT TO POST OFFICE, DROP OFF AND LOAD. RETURN BACK THE SAME ROUTE
- 7.1.1.1 BEKKERSDAL MAIN TAXI RANK KHOMO-EA-HLABA (Origin), LENASIA & BARA MAIN TAXI RANK (STATRADE ROUTE MALL) (Destination) - GPWRDMGWTS0521(1000141001H200050390)FROM BEKKERSDAL MAIN RANK, RIGHT INTO KHOMO-EA-HLABA STREET, LOAD, THEN TURN LEFT INTO R28, THEN TURN LEFT INTO N12 LEADING TO JOHANNESBURG, THEN TURN RIGHT INTO R558 LEADING TO LENASIA, THEN TURN LEFT AND PROCEED OVER THE RAILWAY CROSSING, PROCEED TO MAIN RANK TRADE ROUTE MALL, DROP OFF, THEN BACK TO N12 LEADING TO JOHANNESBURG, THEN TURN LEFT INTO OLD POTCHEFSTROOM ROAD, STRAIGHT, PASS PROTEA GARDENS MALL, DROP OFF, PROCEED TO MOROKA POLICE STATION, DROP OFF ALONG THE ROAD, PROCEED TO PIMVILLE, DROP OFF, PROCEED TO BARAGWANATH TAXI RANK, DROP OFF AND LOAD AND RETURN THE SAME ROUTE.
- 7.1.1.2 BEKKERSDAL MAIN TAXI RANK KHOMO-EA-HLABA (Origin), COOKE 1, 2,3 & DOORNKOP MINE TAXI RANK (Destination) - GPWRDMGWTS0530(1000141001HA10050389)FROM BEKKERSDAL MAIN RANK, LOAD, TURN LEFT INTO KHOMO-EA-HLABA STREET, TURN LEFT INTO PANYA-PANYA STREET, THEN PROCEED TOWARDS THE NORTH-WEST, EXIT INTO THE ROAD BETWEEN R28 & R559, THEN TURN RIGHT INTO COOKE 2 MINE RANK, DROP OFF AND LOAD, PROCEED TO COOKE 3 MINE RANK, DROP OFF AND LOAD,PROCEED TO COOKE 1 MINE RANK, DROP OFF AND LOAD,RETURN BACK TO R559, PROCEED AND TURN LEFT INTO R558, PROCEED AND RETURN THE SAME ROUTE TO BEKKERSDAL
- 7.1.1.2 BEKKERSDAL MAIN TAXI RANK KHOMO-EA-HLABA (Origin), WESTONARIA MAIN TAXI RANK (EDWARD STREET) (Destination) - GPWRDMGWTS0505(1000141001GU00050392)FROM BEKKERSDAL MAIN TAXI RANK, LOAD, TURN RIGHT INTO KHOMO-EA-HLABA STREET, PROCEED AND TURN LEFT INTO R28, PROCEED AND TURN RIGHT 212

INTO VAN DER BEIJL STREET. DROP OFF AND PICK UP, PROCEED TO GRINAKER, DROP OFF AND PICK UP, THEN TURN LEFT TO RAILWAY CROSSING, THEN TURN RIGHT INTO INDUSTRIAL AREA INTO DARFCALL STREET, PROCEED AND TURN LEFT INTO EDWARD AVENUE, PROCEED AND TURN RIGHT INTO THE WESTONARIA EDWARD STREET TAXI RANK. DROP OFF AND LOAD.

RETURN THE SAM EROUTE

ALTERNATIVELY: FROM R28, DROP OFF AT REAKAGA ROAD, PROCEED AND TURN BACK INTO EDWARD STREET, PROCEED ON EDWARD AND DROP OFF ALONG THE ROAD, PROCEED UNTIL YOU EBTER THE WESTONARION EDWARD STREET TAXI RANK

RETURN: TURN RIGHT INTO FORBES STREET, TURN LEFT INTO BOTHA STREET, TURN RIGHT INTO EDWARD STREET, AND PROCEED THROUGH THE SAME ROUTE TO BEKKERSDAL MAIN TAXI RANK.

- 7.1.1.2 BEKKERSDAL MAIN TAXI RANK KHOMO-EA-HLABA (Origin), WESTERN AREAS MINE MAIN TAXI RANK (Destination) - GPWRDMGWTS0517(1000141001GV00050391)FROM BEKKERSDAL MAIN RANK KHOMO-EA-HLABA STREET, LOAD,TURN LEFT INTO R28 PROCEED, PROCEED PAST SIMUNYE SETTLEMENT, PROCEED TO FOUR WAY STOP, DROP OFF AND LOAD THEN TURN LEFT INTO N12, THEN TURN RIGHT INTO A PRIVATE ROAD LEADING STRAIGHT TO WESTERN AREAS MINE TAXI RANK, DROP OFF AND LOAD AND RETURN THE SAME ROUTE
- 7.1.1.2 BEKKERSDAL MAIN TAXI RANK KHOMO-EA-HLABA (Origin), CARLETONVILLE MAIN TAXI RANK (Destination) -GPWRDMGWTS0529(10001410000M10050393)FROM BEKKERSDAL TAXI RANK ON KHOMO-EA-HLABA STREET, LOAD, TURN LEFT INTO R28, PROCEED PAST SIMUNYE SETTLEMENT UNTIL FOURWAY STOP (JOHANNESBURG-POTCHEFSTROOM). TURN RIGHT INTO N12 WEST, PROCEED AND TURN RIGHT INTO R501, PROCEED TO COROBRICK, DROP OFF, PROCEED TO EAST-DRIEFONTEIN ROAD, DROP OFF, PROCEED TO WEST-DRIEFONTEIN ROAD, DROP OFF, PROCEED TO FOURWAY STOP, TURN RIGHT INTO AGNEW ROAD, PROCEED OVER RAILWAY LINE INTO AGATE STREET, PROCEED PASS ANNAN ROAD, THEN TURN INTO ONXY AVENUE, AND THEN TURN LEFT INTO CARLETONVILLE TAXI RANK, DROP OFF AND LOAD AND BACK THE SAME ROUTE
- 7.1.1.2 BEKKERSDAL MAIN TAXI RANK KHOMO-EA-HLABA (Origin), JOHANNESBURG WANDERES MAIN RANK (Destination) - GPWRDMGWTS0524(1000141001H600050394)FROM BEKKERSDAL TAXI RANK, LOAD, PROCEED INTO KHOMO-EA-HLABA STREET, PROCEED PASS BEKKERSDAL WEST CLINIC UNTIL STOP SIGN, TURN RIGHT INTO R28. AT THE FOUR-WAY STOP, TURN LEFT INTO N12, PROCEED PASS ZUURBEKOM GARAGE, DROP OFF AND PICK UP, PROCEED TO LENZ N12 ROBOT, DROP OFF ALONG THE ROAD, PROCEED PASS THE SOWETO TURN-OFF, PROCEED ON N12, TURN LEFT INTO M2 EAST AND THEN TURN INTO RISSIK STREET. TURN RIGHT INTO BREE STREET AND THEN TURN LEFT INTO WANDERERS STREET, PROCEED AND ENTER WANDERES TAXI RANK. DROP OFF AND LOAD AND BACK THE SAME ROUTE.
- 7.1.1.2 WESTONARIA MAIN TAXI RANK (DAVIES STREET) (Origin), WESTERN AREAS MINE MAIN TAXI RANK (Destination) - GPWRDMGWTS0508(1000141001GV00050381)FROM WESTONARIA DAVIES STREET RANK, LOAD, PROCEED INTO PRESIDENT STREET, PROCEED INTO VAN RIEBECK STREET, PROCEED INTO NEPTUNUS STREET, THEN TURN RIGHT INTO R28, PROCEED AND TURN LEFT INTO N12, THEN TURN RIGHT INTO A PRIVATE ROAD LEADING STRAIGHT TO WESTERN AREAS MINE TAXI RANK, DROP OFF AND LOAD AND RETURN THE SAME ROUTE.
- 7.1.1.2 BEKKERSDAL MAIN TAXI RANK KHOMO-EA-HLABA (Origin), LEEUDOORN MINE TAXI RANK (Destination) -GPWRDMGWTS0533(1000141001GY00050382)FROM BEKKERSDAL MAIN RANK, LOAD, TURN LEFT INTO KHOMO-EA-HLABA STREET, PROCEED AND TURN LEFT INTO R28, THEN TURN RIGHT INTO N12, TURN LEFT INTO PRIVATE ROAD PASSING GLENHARVIE, THEN TURN RIGHT INTO LEEUDORN MINE TAXI RANK, DROP OFF AND LOAD. AND RETURN SAME ROUTE
- 7.1.1.2 BEKKERSDAL MAIN TAXI RANK KHOMO-EA-HLABA (Origin), KLOOF MINE TAXI RANK (Destination) -GWRDMGWTS0536(1000141001GX00050384)FROM BEKKERSDAL MAIN RANK, LOAD, TURN LEFT INTO KHOMO-EA-HLABA STREET, PROCEED AND TURN LEFT INTO R28, TURN RIGHT INTO N12, THEN TURN LEFT INTO ROAD PASSING GLENHARVIE, THEN TURN LEFT INTO PRIVATE ROAD LEADING STRAIGHT TO KLOOF MINE TAXI RANK, DROP OFF AND LOAD AND RETURN BACK SAME ROUTE
- 7.1.1.2 BEKKERSDAL MAIN TAXI RANK KHOMO-EA-HLABA (Origin), LIBANON MINE TAXI RANK (Destination) -GPWRDMGWTS0534(1000141001GZ00050383)FROM BEKEKRSDAL MAIN RANK, LOAD, TURN LEFT INTO KHOMO-EA-HLABA STREET, PROCEED AND TURN LEFT INTO R28, TURN RIGHT INTO VANDERBIJL STREET, TURN LEFT AND PROCEED OVER RAILWAY LINE, TURN RIGHT INTO BRIDGES STREET, THEN PROCEED STRAIGHT TO LIBANON MINE TAXI RANK, DROP OFF AND LOAD

RETURN USING SAME ROUTE BACK TO BEKKERSDAL

- 7.1.1.2 BEKKERSDAL MAIN TAXI RANK KHOMO-EA-HLABA (Origin), CARLETONVILLE MAIN TAXI RANK (Destination) -GPWRDMGWTS0535(10001410000M10050385)FROM BEKKERSDAL MAIN RANK, LOAD, TURN LEFT INTO KHOMO-EA-HLABA STREET, PROCEED AND TURN LEFT INTO R28, PROCEED TILL FOUR-WAY STOP (JHB-POTCH), TURN RIGHT INTO N12 WEST, PROCEED AND TURN RIGHT INTO R501, PROCEED UNTIL FOUR-WAY STOP, TURN RIGHT INTO ADNEW STREET, PROCEED OVER RAILWAY LINE INTO AGATE STREET, PROCEED ACROSS ANNAN ROAD, PROCEED INTO ONXY AVENUE, THEN TURN LEFT INTO CARLETONVILLE TAXI RANK, DROP OFF AND LOAD AND BACK THE SAME ROUTE
- 7.1.1.3 BEKKERSDAL MAIN TAXI RANK KHOMO-EA-HLABA (Origin), ELISBURG MINE TAXI RANK (Destination) -GPWRDMGWTS0518(1000141001GW00050379)FROM BEKKERSDAL MAIN RANK INTO KHOMO-EA-HLABA STREET, LOAD; PROCEED TO R28 ROAD, TURN LEFT INTO R28, THEN PROCEED STRAIGHT AND CROSS THE FOUR WAY STOP, DROP OFF AND PICK UP, THEN TURN RIGHT INTO A ROAD WHICH PASSES HILLSHAVEN, THEN TURN LEFT INTO A ROAD LEADING TOWARD THE MINE AND TURN LEFT INTO A PRIVATE MINE ROAD LEADING TO ELISBURG MINE RANK AND RETURN THE SAME ROUTE
- 7.1.1.3 BEKKERSDAL MAIN TAXI RANK KHOMO-EA-HLABA (Origin), POORTJIE MAIN TAXI RANK (Destination) -GPWRDMGWTS0516(1000141001H000050380)FROM BEKKERSDAL MAIN RANK KHOMO-EA-HLABA STREET, LOAD, TURN LEFT INTO R28, PROCEED PAST SIMUNYE SETTLEMENT, PROCEED PASS FOUR WAY STOP, PROCEED ALONG R28 TO ENGEN GARAGE, DROP OFF AND PICK UP, THEN PROCEED STRAIGHT ALONG A ROAD LEADING TO VEREENIGING THEN TURN LEFT INTO A ROAD LEADING TO POORTJIE TAXI RANK, DROP OFF AND LOAD AND RETURN THE SAME ROUTE.
- 7.1.1.3 BEKKERSDAL MAIN TAXI RANK KHOMO-EA-HLABA (Origin), POORTJIE MAIN TAXI RANK (Destination) -GWRDMGWTS0539(1001H51001H000050377)FROM BEKKERSDAL KHOMO-EA-HLABA TAXI RANK, LOAD, TURN LEFT INTO KHOMO-EA-HLABA STREET, PROCEED AND TURN LEFT INTO R28, PROCEED PASS FOURWAY STOP (JHB-POTCH), PROCEED ON R28 AND ENTER POORTJIE MAIN TAXI RANK, DROP OFF AND LOAD AND BACK USING SAME ROUTE TO BEKKERSDAL VIA WESTONARIA
- 7.1.1.3 BEKKERSDAL MAIN TAXI RANK KHOMO-EA-HLABA (Origin), KLOOF MINE TAXI RANK (Destination) -GPWRDMGWTS0519(1001H51001GX00050378)FROM BEKKERSDAL MAIN RANK INTO KHOMO-EA-HLABA STREET, LOAD, TURN LEFT INTO R28, PROCEED PAST SIMUNYE SETTLEMENT INTO FOURWAY STOP, THEN TURN RIGHT INTO N12, PROCEED TILL PROTEA, DROP OFF AND LOAD ALONG THE ROAD, PROCEED TILL LIBANON PRIVATE ROAD, DROP OFF AND PICK UP ALONG THE ROAD, PROCEED AND TURN LEFT INTO GLENHARVIE PRIVATE ROAD, PROCEED AND TURN LEFT INTO BARNSKLOOF DRIVE, DROP OFF AND PICK UP NEXT TO TOTAL GARAGE, PROCEED AND DROP OFF ALONG THE ROAD TILL STOP SIGN, THEN TURN LEFT INTO WATERSKLOOF STREET, PROCEED PASSING FOUR-WAY STOP, TURN RIGHT INTO BLOMSKLOOF STREET, DROP OFF AND PICK UP AT SPAR, PROCEED AND TURN RIGHT INTO DEVILLIERS KLOOF STREET, DROP OFF AND PICK UP TILL T-JUNCTION, TURN LEFT INTO PROTEA STREET, PROCEED AND DROP OFF/PICK UP TILL PINE STREET AND RETURN THE SAME ROUTE, TURN LEFT INTO GLENHARVIE/KLOOF PRIVATE ROAD, PROCEED PASS KLOOF MINE OFFICES, DROP OFF AND PICK UP ALONG THE ROAD, PROCEED TO THREE WAY STOP AND TURN LEFT INTO KLOOF MINE TAXI RANK, DROP OFF AND LOAD AND BACK THE SAME ROUTE.
- 7.1.1.3 BEKKERSDAL MAIN TAXI RANK KHOMO-EA-HLABA (Origin), LIBANON MINE TAXI RANK (Destination) -GPWRDMGWTS0513(1001H51001GZ00050376)FROM BEKEKRSDAL MAIN RANK, LOAD, TURN LEFT INTO KHOMO-EA-HLABA STREET, PROCEED TO R28 ROAD,TURN LEFT INTO R28, TURN RIGHT INTO VANDERBIJL STREET, TURN LEFT AND PROCEED OVER THE RAIL-WAY CROSSING,THEN TURN RIGHT AND LEFT THEN PROCEED STRAIGHT AND TURN RIGHT INTO BRIDGES STREET, PROCEED STRAIGHT TO LIBANON MINE TAXI RANK, DROP OFF AND LOAD RETURN USING SAME ROUTE BACK TO BEKKERSDAL

1) AOGPGP0110154 2) MZ SONDLANA 5909035833083 9	3) 2553 DOORNKOP EXT1, SUNRISE, ROODEPOORT, 1724 GREATER WESTONARIA TRANSPORT SERVICES
4) not available New OL	5) 1 x 13 (Seating)
6)	Gazette Number: WR30 (18 Apr 2012)

- 7.1.) Proposed List of Routes
- 7.1.1.) Minibus taxi-type service
- 7.1.1.1. BEKKERSDAL MAIN TAXI RANK KHOMO-EA-HLABA (Origin), LIBANON MINE TAXI RANK (Destination) -GPWRDMGWTS0513(1001H51001GZ00050376)FROM BEKEKRSDAL MAIN RANK, LOAD, TURN LEFT INTO KHOMO-EA-HLABA STREET, PROCEED TO R28 ROAD, TURN LEFT INTO R28, TURN RIGHT INTO VANDERBIJL STREET, TURN LEFT AND PROCEED OVER THE RAIL-WAY CROSSING, THEN TURN RIGHT AND LEFT THEN PROCEED STRAIGHT AND TURN RIGHT INTO BRIDGES STREET, PROCEED STRAIGHT TO LIBANON MINE TAXI RANK, DROP OFF AND LOAD

RETURN USING SAME ROUTE BACK TO BEKKERSDAL

- 7.1.1.2. BEKKERSDAL MAIN TAXI RANK KHOMO-EA-HLABA (Origin), KLOOF MINE TAXI RANK (Destination) -GPWRDMGWTS0519(1001H51001GX00050378)FROM BEKKERSDAL MAIN RANK INTO KHOMO-EA-HLABA STREET, LOAD, TURN LEFT INTO R28, PROCEED PAST SIMUNYE SETTLEMENT INTO FOURWAY STOP, THEN TURN RIGHT INTO N12, PROCEED TILL PROTEA, DROP OFF AND LOAD ALONG THE ROAD, PROCEED TILL LIBANON PRIVATE ROAD, DROP OFF AND PICK UP ALONG THE ROAD, PROCEED AND TURN LEFT INTO GLENHARVIE PRIVATE ROAD, PROCEED AND TURN LEFT INTO BARNSKLOOF DRIVE, DROP OFF AND PICK UP NEXT TO TOTAL GARAGE, PROCEED AND DROP OFF ALONG THE ROAD TILL STOP SIGN, THEN TURN LEFT INTO WATERSKLOOF STREET, PROCEED PASSING FOUR-WAY STOP, TURN RIGHT INTO BLOMSKLOOF STREET, DROP OFF AND PICK UP AT SPAR, PROCEED AND TURN RIGHT INTO DEVILLIERS KLOOF STREET, DROP OFF AND PICK UP TILL T-JUNCTION, TURN LEFT INTO PROTEA STREET, PROCEED AND DROP OFF/PICK UP TILL PINE STREET AND RETURN THE SAME ROUTE, TURN LEFT INTO GLENHARVIE/KLOOF PRIVATE ROAD, PROCEED PASS KLOOF MINE OFFICES, DROP OFF AND PICK UP ALONG THE ROAD, PROCEED TO THREE WAY STOP AND TURN LEFT INTO KLOOF MINE TAXI RANK, DROP OFF AND LOAD AND BACK THE SAME ROUTE.
- 7.1.1.3. BEKKERSDAL MAIN TAXI RANK KHOMO-EA-HLABA (Origin), POORTJIE MAIN TAXI RANK (Destination) -GWRDMGWTS0539(1001H51001H000050377)FROM BEKKERSDAL KHOMO-EA-HLABA TAXI RANK, LOAD, TURN LEFT INTO KHOMO-EA-HLABA STREET, PRÓCEED AND TURN LEFT INTO R28, PROCEED PASS FOURWAY STOP (JHB-POTCH), PROCEED ON R28 AND ENTER POORTJIE MAIN TAXI RANK, DROP OFF AND LOAD AND BACK USING SAME ROUTE TO BEKKERSDAL VIA WESTONARIA
- 7.1.1.4. BEKKERSDAL MAIN TAXI RANK KHOMO-EA-HLABA (Origin), POORTJIE MAIN TAXI RANK (Destination) -GPWRDMGWTS0516(1000141001H000050380)FROM BEKKERSDAL MAIN RANK KHOMO-ÈA-HLABA ŚTREET, LOAD, TURN LEFT INTO R28, PROCEED PAST SIMUNYE SETTLEMENT, PROCEED PASS FOUR WAY STOP, PROCEED ALONG R28 TO ENGEN GARAGE, DROP OFF AND PICK UP, THEN PROCEED STRAIGHT ALONG A ROAD LEADING TO VEREENIGING THEN TURN LEFT INTO A ROAD LEADING TO POORTJIE TAXI RANK, DROP OFF AND LOAD AND RETURN THE SAME ROUTE.
- 7.1.1.5. BEKKERSDAL MAIN TAXI RANK KHOMO-EA-HLABA (Origin), ELISBURG MINE TAXI RANK (Destination) -GPWRDMGWTS0518(1000141001GW00050379)FROM BEKKERSDAL MAIN RANK INTO KHOMO-EA-HLABA STREET, LOAD; PROCEED TO R28 ROAD, TURN LEFT INTO R28, THEN PROCEED STRAIGHT AND CROSS THE FOUR WAY STOP, DROP OFF AND PICK UP, THEN TURN RIGHT INTO A ROAD WHICH PASSES HILLSHAVEN, THEN TURN LEFT INTO A ROAD LEADING TOWARD THE MINE AND TURN LEFT INTO A PRIVATE MINE ROAD LEADING TO ELISBURG MINE RANK AND RETURN THE SAME ROUTE
- 7.1.1.6. BEKKERSDAL MAIN TAXI RANK KHOMO-EA-HLABA (Origin), CARLETONVILLE MAIN TAXI RANK (Destination) -GPWRDMGWTS0535(10001410000M10050385)FROM BEKKERSDAL MAIN RANK, LOAD, TURN LEFT INTO KHOMO-EA-HLABA STREET, PROCEED AND TURN LEFT INTO R28, PROCEED TILL FOUR-WAY STOP (JHB-POTCH), TURN RIGHT INTO N12 WEST, PROCEED AND TURN RIGHT INTO R501, PROCEED UNTIL FOUR-WAY STOP. TURN RIGHT INTO ADNEW STREET. PROCEED OVER RAILWAY LINE INTO AGATE STREET. PROCEED ACROSS ANNAN ROAD, PROCEED INTO ONXY AVENUE, THEN TURN LEFT INTO CARLETONVILLE TAXI RANK. DROP OFF AND LOAD AND BACK THE SAME ROUTE
- 7.1.1.7. BEKKERSDAL MAIN TAXI RANK KHOMO-EA-HLABA (Origin), LIBANON MINE TAXI RANK (Destination) -GPWRDMGWTS0534(1000141001GZ00050383)FROM BEKEKRSDAL MAIN RANK, LOAD, TURN LEFT INTO KHOMO-EA-HLABA STREET, PROCEED AND TURN LEFT INTO R28, TURN RIGHT INTO VANDERBIJL STREET, TURN LEFT AND PROCEED OVER RAILWAY LINE, TURN RIGHT INTO BRIDGES STREET, THEN PROCEED STRAIGHT TO LIBANON MINE TAXI RANK, DROP OFF AND LOAD RETURN USING SAME ROUTE BACK TO BEKKERSDAL

- 7.1.1.8. BEKKERSDAL MAIN TAXI RANK KHOMO-EA-HLABA (Origin), KLOOF MINE TAXI RANK (Destination) -GWRDMGWTS0536(1000141001GX00050384)FROM BEKKERSDAL MAIN RANK, LOAD, TURN LEFT INTO KHOMO-EA-HLABA STREET, PROCEED AND TURN LEFT INTO R28, TURN RIGHT INTO N12, THEN TURN LEFT INTO ROAD PASSING GLENHARVIE, THEN TURN LEFT INTO PRIVATE ROAD LEADING STRAIGHT TO KLOOF MINE TAXI RANK, DROP OFF AND LOAD AND RETURN BACK SAME ROUTE
- 7.1.1.9. BEKKERSDAL MAIN TAXI RANK KHOMO-EA-HLABA (Origin), LEEUDOORN MINE TAXI RANK (Destination) -GPWRDMGWTS0533(1000141001GY00050382)FROM BEKKERSDAL MAIN RANK, LOAD, TURN LEFT INTO KHOMO-EA-HLABA STREET, PROCEED AND TURN LEFT INTO R28, THEN TURN RIGHT INTO N12, TURN LEFT INTO PRIVATE ROAD PASSING GLENHARVIE, THEN TURN RIGHT INTO LEEUDORN MINE TAXI RANK, DROP OFF AND LOAD. AND RETURN SAME ROUTE
- 7.1.1.1 WESTONARIA MAIN TAXI RANK (DAVIES STREET) (Origin), WESTERN AREAS MINE MAIN TAXI RANK (Destination) - GPWRDMGWTS0508(1000141001GV00050381)FROM WESTONARIA DAVIES STREET RANK, LOAD, PROCEED INTO PRESIDENT STREET, PROCEED INTO VAN RIEBECK STREET, PROCEED INTO NEPTUNUS STREET, THEN TURN RIGHT INTO R28, PROCEED AND TURN LEFT INTO N12, THEN TURN RIGHT INTO A PRIVATE ROAD LEADING STRAIGHT TO WESTERN AREAS MINE TAXI RANK, DROP OFF AND LOAD AND RETURN THE SAME ROUTE.
- 7.1.1.1 BEKKERSDAL MAIN TAXI RANK KHOMO-EA-HLABA (Origin), JOHANNESBURG WANDERES MAIN RANK (Destination) - GPWRDMGWTS0524(1000141001H600050394)FROM BEKKERSDAL TAXI RANK, LOAD, PROCEED INTO KHOMO-EA-HLABA STREET, PROCEED PASS BEKKERSDAL WEST CLINIC UNTIL STOP SIGN, TURN RIGHT INTO R28. AT THE FOUR-WAY STOP, TURN LEFT INTO N12, PROCEED PASS ZUURBEKOM GARAGE, DROP OFF AND PICK UP, PROCEED TO LENZ N12 ROBOT, DROP OFF ALONG THE ROAD, PROCEED PASS THE SOWETO TURN-OFF, PROCEED ON N12, TURN LEFT INTO M2 EAST AND THEN TURN INTO RISSIK STREET. TURN RIGHT INTO BREE STREET AND THEN TURN LEFT INTO WANDERERS STREET, PROCEED AND ENTER WANDERES TAXI RANK. DROP OFF AND LOAD AND BACK THE SAME ROUTE.
- 7.1.1.1 BEKKERSDAL MAIN TAXI RANK KHOMO-EA-HLABA (Origin), CARLETONVILLE MAIN TAXI RANK (Destination) -GPWRDMGWTS0529(10001410000M10050393)FROM BEKKERSDAL TAXI RANK ON KHOMO-EA-HLABA STREET, LOAD, TURN LEFT INTO R28, PROCEED PAST SIMUNYE SETTLEMENT UNTIL FOURWAY STOP (JOHANNESBURG-POTCHEFSTROOM). TURN RIGHT INTO N12 WEST, PROCEED AND TURN RIGHT INTO R501, PROCEED TO COROBRICK, DROP OFF, PROCEED TO EAST-DRIEFONTEIN ROAD, DROP OFF, PROCEED TO WEST-DRIEFONTEIN ROAD, DROP OFF, PROCEED TO FOURWAY STOP, TURN RIGHT INTO AGNEW ROAD, PROCEED OVER RAILWAY LINE INTO AGATE STREET, PROCEED PASS ANNAN ROAD, THEN TURN INTO ONXY AVENUE, AND THEN TURN LEFT INTO CARLETONVILLE TAXI RANK, DROP OFF AND LOAD AND BACK THE SAME ROUTE
- 7.1.1.1 BEKKERSDAL MAIN TAXI RANK KHOMO-EA-HLABA (Origin), WESTONARIA MAIN TAXI RANK (EDWARD STREET) (Destination) - GPWRDMGWTS0505(1000141001GU00050392)FROM BEKKERSDAL MAIN TAXI RANK, LOAD, TURN RIGHT INTO KHOMO-EA-HLABA STREET, PROCEED AND TURN LEFT INTO R28, PROCEED AND TURN RIGHT INTO VAN DER BEIJL STREET. DROP OFF AND PICK UP, PROCEED TO GRINAKER, DROP OFF AND PICK UP, THEN TURN LEFT TO RAILWAY CROSSING, THEN TURN RIGHT INTO INDUSTRIAL AREA INTO DARFCALL STREET, PROCEED AND TURN LEFT INTO EDWARD AVENUE, PROCEED AND TURN RIGHT INTO THE WESTONARIA EDWARD STREET TAXI RANK. DROP OFF AND LOAD.

RETURN THE SAM EROUTE

ALTERNATIVELY: FROM R28, DROP OFF AT REAKAGA ROAD, PROCEED AND TURN BACK INTO EDWARD STREET, PROCEED ON EDWARD AND DROP OFF ALONG THE ROAD, PROCEED UNTIL YOU EBTER THE WESTONARION EDWARD STREET TAXI RANK

RETURN: TURN RIGHT INTO FORBES STREET, TURN LEFT INTO BOTHA STREET, TURN RIGHT INTO EDWARD STREET, AND PROCEED THROUGH THE SAME ROUTE TO BEKKERSDAL MAIN TAXI RANK.

- 7.1.1.1 BEKKERSDAL MAIN TAXI RANK KHOMO-EA-HLABA (Origin), WESTERN AREAS MINE MAIN TAXI RANK (Destination) - GPWRDMGWTS0517(1000141001GV00050391)FROM BEKKERSDAL MAIN RANK KHOMO-EA-HLABA STREET, LOAD,TURN LEFT INTO R28 PROCEED, PROCEED PAST SIMUNYE SETTLEMENT, PROCEED TO FOUR WAY STOP, DROP OFF AND LOAD THEN TURN LEFT INTO N12, THEN TURN RIGHT INTO A PRIVATE ROAD LEADING STRAIGHT TO WESTERN AREAS MINE TAXI RANK, DROP OFF AND LOAD AND RETURN THE SAME ROUTE
- 7.1.1.1 BEKKERSDAL MAIN TAXI RANK KHOMO-EA-HLABA (Origin), COOKE 1, 2,3 & DOORNKOP MINE TAXI RANK (Destination) - GPWRDMGWTS0530(1000141001HA10050389)FROM BEKKERSDAL MAIN RANK, LOAD, TURN LEFT

INTO KHOMO-EA-HLABA STREET, TURN LEFT INTO PANYA-PANYA STREET, THEN PROCEED TOWARDS THE NORTH-WEST, EXIT INTO THE ROAD BETWEEN R28 & R559, THEN TURN RIGHT INTO COOKE 2 MINE RANK, DROP OFF AND LOAD, PROCEED TO COOKE 3 MINE RANK, DROP OFF AND LOAD, PROCEED TO COOKE 3 MINE RANK, DROP OFF AND LOAD, RETURN BACK TO R559, PROCEED AND TURN LEFT INTO R558, PROCEED AND RETURN THE SAME ROUTE TO BEKKERSDAL

- 7.1.1.1 BEKKERSDAL MAIN TAXI RANK KHOMO-EA-HLABA (Origin), LENASIA & BARA MAIN TAXI RANK (STATRADE ROUTE MALL) (Destination) - GPWRDMGWTS0521(1000141001H200050390)FROM BEKKERSDAL MAIN RANK, RIGHT INTO KHOMO-EA-HLABA STREET, LOAD, THEN TURN LEFT INTO R28, THEN TURN LEFT INTO N12 LEADING TO JOHANNESBURG, THEN TURN RIGHT INTO R558 LEADING TO LENASIA, THEN TURN LEFT AND PROCEED OVER THE RAILWAY CROSSING, PROCEED TO MAIN RANK TRADE ROUTE MALL, DROP OFF, THEN BACK TO N12 LEADING TO JOHANNESBURG, THEN TURN LEFT INTO OLD POTCHEFSTROOM ROAD, STRAIGHT, PASS PROTEA GARDENS MALL, DROP OFF, PROCEED TO MOROKA POLICE STATION, DROP OFF ALONG THE ROAD, PROCEED TO PIMVILLE, DROP OFF, PROCEED TO BARAGWANATH TAXI RANK, DROP OFF AND LOAD AND RETURN THE SAME ROUTE.
- 7.1.1.1 BEKKERSDAL MAIN TAXI RANK KHOMO-EA-HLABA (Origin), LERATON HOSPITAL TAXI RANK (Destination) -GPWRDMGWTS0531(1000141001H910050388)FROM BEKKERSDAL MAIN RANK, LOAD, TURN LEFT INTO KHOMO-EA-HLABA STREET, TURN LEFT INTO PANYA-PANYA STREET, PROCEED TO THE NORTH WEST EXIT, TURN RIGHT INTO THE ROAD BETWEEN R28 & R558, THEN STRAIGHT AND TURN LEFT INTO R559. THEN STRAIGHT AND PASS A FOURWAY STOP, AND LEFT INTO LERATONG HOSPITAL MAIN TAXI RANK, DROP OFF AND LOAD. AND RETURN SAME ROUTE
- 7.1.1.1 BEKKERSDAL MAIN TAXI RANK KHOMO-EA-HLABA (Origin), VENTERSPOST AND TOWNSHIP PICK UP POINT NEXT TO POST OFFICE (Destination) - GPWRDMGWTS0532(1000141001H100050387)FROM BEKKERSDAL MAIN RANK, LOAD, TURN LEFT INTO KHOMO-EA-HLABA STREET, PROCEED STRAIGHT AND PASS THE R28, TURN RIGHT INTO A ROAD LEADING TO VENTERSPOST, PROCEED AND DROP OFF AT STOP SIGN, TURN RIGHT INTO VENTERSPOST PRIVATE ROAD, PROCEED AND ENTER VENTERSPOST TOWNSHIP TEMPORARY TAXI RANK NEXT TO POST OFFICE, DROP OFF AND LOAD. RETURN BACK THE SAME ROUTE
- 7.1.1.1 BEKKERSDAL MAIN TAXI RANK KHOMO-EA-HLABA (Origin), ELISBURG MINE TAXI RANK (Destination) -GPWRDMGWTS0537(1000141001GW00050386)FROM BEKKERSDAL MAIN RANK, LOAD, TURN LEFT INTO KHOMO-EA-HLABA STREET, PROCEED AND TURN LEFT INTO R28,TURN RIGHT INTO N12, PROCEED STRAIGHT UNTIL TURNING RIGHT INTO ROAD PASSING HILLSHAVEN, TURN LEFT INTO ROAD LEADING TO ELISBURG MINE TAXI RANK, DROP OFF AND LOAD AND RETURN BACK TO BEKKERSDAL PASS WESTONARIA
- 7.1.1.2 WESTONARIA MAIN TAXI RANK (EDWARD STREET) (Origin), COOKE 3 MINE TAXI RANK (Destination) -GPWRDMGWTS0527(1001GU1001HB10050405)FROM WESTONARIA EDWARD STREET MAIN TAXI RANK, LOAD, TURN RIGHT FORBES STREET, PROCEED AND TURN LEFT INTO VAN REEBIEK STREET, TURN LEFT INTO NEPTUNUS STREET, TURN RIGHT INTO R28, TURN LEFT INTO N12, PROCEED PASS SIMUNYE EXT 4, TURN LEFT INTO COOK SECTION PRIVATE RD, PROCEED ACROSS RAILWAY LINE, PROCEED AND ENTER COOK 3 MINE TAXI RANK, DROP OFF AND LOAD. RETURN THE SAME ROUTE
- 7.1.1.2 WESTONARIA MAIN TAXI RANK (DAVIES STREET) (Origin), KLOOF MINE TAXI RANK (Destination) -GPWRDMGWTS0510(1000VO1001GX00050404)FROM WESTONARIA DAVIES STREET TAXI RANK, LOAD, TURN LEFT INTO PRESIDENT STYN STREET, TURN RIGHT INTO VAN RIEBEECK STREET, TURN RIGHT INTO JAN BLIGNAUT STREET, THEN TURN RIGHT INTO N12 LEADING TO POTCHEFSTROOM, THEN TURN LEFT INTO A PRIVATE ROAD, DROP OFF AND PICK UP, TURN LEFT INTO BURNSKLOOF DRIVE, DROP OFF NEXT TO TOTAL GARAGE, PROCEED AND TURN LEFT INTO WATERKLOOF STREET, PROCEED PASS FOURWAY STOP, TURN RIGHT INTO BLOMSKLOOF DRIVE, PROCEED AND DROP OFF AND PICK UP AT SPAR, PROCEED AND TURN RIGHT INTO DE VILLIERSKLOOF STREET, DROP OFF, PROCEED AND TURN LEFT INTO PROTEA AVENUE, DROP OFF, TURN BACK AT PINE STREET AND RETURN ALONG PROTEA AVENUE, TURN LEFT INTO GLENHARVIE ROAD, PROCEED PASS KLOOF MINE MAIN OFFICES, PROCEED AND TURN LEFT NEXT TO THE KLOOF OLD POST OFFICES, PROCEED AND TURN RIGHT INTO THE MINE MAIN GATE, PROCEED INTO THE MINE TAXI RANK, DROP OFF AND LOAD.RETURN THE SAME ROUTE
- 7.1.1.2 WESTONARIA MAIN TAXI RANK (DAVIES STREET) (Origin), ELISBURG MINE TAXI RANK (Destination) -GPWRDMGWTS0509(1000VO1001GW00050402)FROM WESTONARIA DAVIES STREET RANK, LOAD, PROCEED INTO PRESIDENT STREET, PROCEED INTO VAN RIEBEECK STREET, PROCEED INTO NEPTUNUS STREET, THEN TURN RIGHT INTO R28, PROCEED PASS FOUR WAY STOP, DROP OFF AND PICK UP ALONG R28, PROCEED INTO R28 ROAD LEADING TO VEREENIGING, THEN TURN RIGHT INTO A PRIVATE ROAD PASSING

HILLSHAVEN, DROP OFF AND PICK UP, THEN PROCEED INTO D1520 ROAD, TURN LEFT INTO A PRIVATE ROAD LEADING TO ELISBURG MINE TAXI RANK. DROP OFF AND LOAD AND RETURN THE SAME ROUTE.

7.1.1.2 WESTONARIA MAIN TAXI RANK (DAVIES STREET) (Origin), LENASIA & BARA STATION MAIN TAXI RANK (TRADE ROUTE MALL) (Destination) - GPWRDMGWTS0522(1000VO1001H300050403)FROM WESTONARIA DAVIES STREET RANK, LOAD, PROCEED INTO PRESIDENT STREET, PROCEED INTO VAN RIEBEECK STREET, PROCEED INTO NEPUTUNUS STREET, TURN RIGHT INTO R28, THEN LEFT INTO N12, PROCEED TO ZUURBEKOM GARAGE, DROP OFF AND LOAD, PROCEED INTO R558, LEADING TO LENASIA, PROCEED OVER THE RAILWAY CROSSING, PROCEED TO TRADE ROUTE MALL MAIN RANK, DROP OFF BACK, RETURN BACK TO N12 LEADING TO JOHANNESBURG, THEN TURN LEFT INTO OLD POTCHEFSTROOM ROAD, PROCEED TO PROTEA GARDEN MALL, DROP OFF, PROCEED TO MOROKA POLICE STATION, DROP OFF ALONG THE ROAD, PROCEED TO PIMVILLE, DROP OFF ALONG THE ROAD , PROCEED TO BARAGWANATH TAXI RANK, DROP OFF AND LOAD.

AND RETURN THE SAME ROUTE

- 7.1.1.2 WESTONARIA MAIN TAXI RANK (DAVIES STREET) (Origin), POORTJIE MAIN TAXI RANK (Destination) -GPWRDMGWTS0515(1000VO1001H000050400)FROM WESTONARIA DAVIES STREET RANK, LOAD, PROCEED INTO PRESIDENT STREET, PROCEED INTO NEPTUNUS STREET, THEN TURN RIGHT INTO R28, PROCEED PASS FOUR WAY STOP, ALONG R28 DROP OFF, PROCEED TO ENGEN GARAGE DROP OFF AND PICK UP, PROCEED TO JACHFONTEIN, DROP OFF AND PICK UP, PROCEED AND TURN LEFT INTO A ROAD LEADING TO POORTJIE MAIN RANK, DROP OFF AND LOAD AND RETURN THE SAME ROUTE
- 7.1.1.2 BEKKERSDAL MAIN TAXI RANK KHOMO-EA-HLABA (Origin), WESTERN AREAS MINE MAIN TAXI RANK (Destination) - GPWRDMGWTS0538(1000VO1001GV00050401)FROM BEKKERSDAL MAIN TAXI RANK, LOAD, TURN LEFT INTO KHOMO-EA-HLABA STREET, TURN LEFT INTO R28, PROCEED PAST SIMUNYE SETTLEMENT, TURN LEFT INTO N12, THEN TURN RIGHT INTO PRIVATE ROAD LEADING TO WESTERN AREAS MINE TAXI RANK, DROP OFF AND LOAD. AND RETURN THE SAME ROUTE
- 7.1.1.2 WESTONARIA MAIN TAXI RANK (DAVIES STREET) (Origin), LEEUDOORN MINE TAXI RANK (Destination) -GPWRDMGWTS0512(1000VO1001GY00050399)FROM WESTONARIA DAVIES STREET MAIN RANK, LOAD, TURN LEFT INTO PRESIDENT STEIN STREET, PROCEED AND TURN RIGHT INTO VAN BIEBEEK STREET, TURN RIGHT INTO JAN BLIGNAUT ROAD, PROCEED AND JOIN N12 LEADING TO POTCEFSTROOM, THEN TURN LEFT INTO A PRIVATE ROAD, DROP OFF AND LOAD, PROCEED PASS GLENHARVIE, THEN TURN RIGHT INTO A PRIVATE ROAD LEADING TO LEEUDORN MINE TAXI RANK, DROP OFF AND LOAD AND RETURN THE SAME ROUTE
- 7.1.1.2 BEKKERSDAL MAIN TAXI RANK KHOMO-EA-HLABA (Origin), MACHAENENG TAXI RANK (Destination) -GPWRDMGWTS0547(1000141001H800050395)FROM BEKKERSDAL TAXI RANK, LOAD, TURN LEFT INTO KHOMO-EA-HLABA STREET, PROCEED AND TURN LEFT INTO R28 TO VEREENIGING, PROCEED AND PASS THE JHB-POTCH FOUR-WAY STOP. PROCEED ON R28 AND TURN LEFT INTO GOLDEN HIGHWAY, AND TURN RIGHT INTO EVATON. COLLECT HAWKERS FROM THE FOLLOWING ADDRESS – 293 AVENDAL RD, 276 BATES ROAD, 293 WEST ROAD, 380 AVONDAL ROAD, 277 AVONDAL RD BACK THE SAME ROUTE
- 7.1.1.2 WESTONARIA MAIN TAXI RANK (FORGES STREET) (Origin), RANDFONTEIN STATION MAIN TAXI RANK (Destination) - GPWRDMGWTS0501(1001GT1001G110050397)FROM WESTONARIA FORBES STREET MAIN TAXI RANK, LOAD, PROCEED INTO FORBES STREET, PROCEED INTO BOTHA STREET, PROCEED TO EDWARD STREET, PROCEED INTO R28, DROP-OFF AND LOAD NEXT TO SEGAETSHO ROAD, PROCEED TO NGQONYELA STREET, DROP -OFF AND PICK UP, PROCEED TO FOUR WAYS STOP, DROP OFF, PROCEED TO RANDFONTEIN MAIN REEF ROAD AND THEN TURN LEFT INTO TWEEDE STREET, TURN RIGHT INTO VILLAGE STREET, DROP OFF, PROCEED TO SUTHERLAND STREET, TURN RIGHT INTO RANDFONTEIN STATION MAIN TAXI RANK, DROP OFF AND LOAD. RETURN THE SAME ROUTE
- 7.1.1.2 BEKKERSDAL MAIN TAXI RANK KHOMO-EA-HLABA (Origin), RANDFONTEIN STATION MAIN TAXI RANK (Destination) - GPWRDMGWTS0525(1000141001G110050398)FROM KHOMO-EA-HLABA STREET, LOAD, TURN RIGHT INTO R28 TO RANDFONTEIN, PROCEED TO PELZVALLEY ROAD, DROP OFF AND PICK UP ALONG THE ROAD, PROCEED TO SEGAETSHO ROAD, DROP OFF AND PICK UP, PROCEED TO NGQONYELA STREET, DROP OFF AND PICK UP, PROCEED TO FOUR WAY STOP, DROP OFF, PROCEED TO RANDFONTEIN MAIN REEF ROAD, TURN LEFT INTO TWEEDE STREET, AND TURN RIGHT INTO VILLAGE STREET, DROP OFF, PROCEED TO SUTHERLAND STREET, TURN LEFT AND ENTER RANDFONTEIN STATION MAIN TAXI RANK, DROP OFF AND LOAD AND RETURN SAME ROUTE.
- 7.1.1.3 WESTONARIA MAIN TAXI RANK (DAVIES STREET) (Origin), CARLETONVILLE MAIN TAXI RANK (Destination) 218

GPWRDMGWTS0528(1000VO10000M10051617)FROM DAVIES STREET TAXI RANK, LOAD, PROCEED INTO ALLEN STREET, TURN RIGHT INTO BOTHA STREET, TURN LEFT INTO LIBANON GOLD MINE PRIVATE ROAD, THEN TURN RIGHT INTO N12 (JOHANNESBURG-POTCHEFSTROOM ROAD), THEN TURN RIGHT INTO R501, PROCEED PASS COROBRICK, DROP OFF, PROCEED TO EAST-DRIEFONTEIN ROAD, DROP OFF, PROCEED TO WEST-DRIEFONTEIN ROAD, DROP OFF, PROCEED TO FOUR WAY STOP, TURN INTO AGNEW STREET, PROCEED OVER RAILWAY LINE INTO AGATE STREET, PROCEED PASS ANNAN ROAD, THEN TURN INTO ONYX AVENUE, THEN TURN LEFT INTO CARLETONVILLE TAXI RANK, DROP OFF AND LOAD. AND BACK SAME ROUTE.

- 7.1.1.3 WESTONARIA MAIN TAXI RANK (DAVIES STREET) (Origin), LIBANON MINE TAXI RANK (Destination) -GPWRDMGWTS0514(1000VO1001GZ00051614)FROM WESTONARIA DAVIES STREET TAXI RANK, LOAD, TURN LEFT INTO PRESIDENT STYN STREET, TURN RIGHT INTO BOTHA STREET WHICH JOINS BRIDGES STREET, THEN PROCEED STRAIGHT TO LIBANON MINE TAXI RANK. DROP OFF AND LOAD. AND RETURN THE SAME ROUTE
- 7.1.1.3 BEKKERSDAL MAIN TAXI RANK KHOMO-EA-HLABA (Origin), LEEUDOORN MINE TAXI RANK (Destination) -GPWRDMGWTS0511(1001H51001GY00051613)FROM BEKKERSDAL MAIN TAXI RANK, LOAD, TURN RIGHT INTO KHOMO-EA-HLABA STREET, PROCEED TO R28 ROAD, TURN LEFT INTO R28, THEN TURN RIGHT INTO N12, LEADING TO POTCHEFSTROOM, THEN TURN LEFT INTO A PRIVATE ROAD, DROP OFF AND LOAD, PROCEED PASS GLENHARVIE, THEN TURN RIGHT INTO A PRIVATE ROAD LEADING TO LEEUDORN MINE TAXI RANK DROP OFF AND LOAD AND RETURN THE SAME ROUTE.
- 7.1.1.3 WESTONARIA MAIN TAXI RANK (DAVIES STREET) (Origin), RANDFONTEIN STATION MAIN TAXI RANK (Destination) - GPWRDMGWTS0526(1001GT1001G110050407)FROM FORBES STREET TAXI RANK, LOAD, PROCEED INTO FORBES STREET, PROCEED INTO BOTHA STREET, PROCEED UP TO EDWARDS STREET, TURN RIGHT INTO R28, PROCEED TO PEZVALLEY ROAD, DROP OFF, PROCEED TO SEGAETSHO ROAD DROP OFF, PROCEED TO NGQONYELA STREET, DROP OFF, PROCEED TO FOUR-WAY STOP, DROP OFF, PROCEED TO MAIN REEF ROAD IN RANDFONTEIN, TURN LEFT INTO TWEEDE STREET, TURN RIGHT INTO VILLAGE STREET, DROP OFF, PROCEED TO SUTHERLAND STREET, TURN LEFT INTO RANDFONTEIN STATION TAXI RANK, DROP OFF AND LOAD AND RETURN THE SAME ROUTE.

7.1.1.3 WESTONARIA MAIN TAXI RANK (DAVIES STREET) (Origin), VENTERSPOST AND TOWNSHIP PICK UP POINT NEXT TO POST OFFICE (Destination) - GPWRDMGWTS0520(1001GU1001H100050406)FROM WESTONARIA FORBES RANK, LOAD, TURN LEFT INTO FORBES STREET, THEN LEFT INTO CONDRINGTON STREET, THEN RIGHT OVER THE RAILWAY CROSSING, PROCEED AND TURN LEFT INTO VANDERBIJL STREET, PROCEED STRAIGHT TO VENTERPOST MINE, DROP OFF AND LOAD, THEN PROCEED TO VENTERPOST TOWNSHIP, DROP OFF AND LOAD. AND RETURN THE SAME ROUTE.

1) AOGPGP0110159 2) M.C MTETO 8	6507225742087 3)	3) 1592 THUTHUKANI STREET, SIMUNYE LOCAT EXT 5, WESTONARIA, 1779 GREATER WESTONARIA TRANSPORT SERVICES	ΓΙΟΝ
4) not available New OL6)	,	5) 1 x 13 (Seating) Gazette Number: WR30 (18 Apr 2012)	

- 7.1.) Proposed List of Routes
- 7.1.1.) Minibus taxi-type service
- 7.1.1.1. WESTONARIA MAIN TAXI RANK (DAVIES STREET) (Origin), VENTERSPOST AND TOWNSHIP PICK UP POINT NEXT TO POST OFFICE (Destination) - GPWRDMGWTS0520(1001GU1001H100050406)FROM WESTONARIA FORBES RANK, LOAD, TURN LEFT INTO FORBES STREET, THEN LEFT INTO CONDRINGTON STREET, THEN RIGHT OVER THE RAILWAY CROSSING, PROCEED AND TURN LEFT INTO VANDERBIJL STREET, PROCEED STRAIGHT TO VENTERPOST MINE, DROP OFF AND LOAD, THEN PROCEED TO VENTERPOST TOWNSHIP, DROP OFF AND LOAD. AND RETURN THE SAME ROUTE.
- 7.1.1.2. WESTONARIA MAIN TAXI RANK (DAVIES STREET) (Origin), RANDFONTEIN STATION MAIN TAXI RANK (Destination) - GPWRDMGWTS0526(1001GT1001G110050407)FROM FORBES STREET TAXI RANK, LOAD, PROCEED INTO FORBES STREET, PROCEED INTO BOTHA STREET, PROCEED UP TO EDWARDS STREET, TURN RIGHT INTO R28, PROCEED TO PEZVALLEY ROAD, DROP OFF, PROCEED TO SEGAETSHO ROAD DROP OFF, PROCEED TO NGQONYELA STREET, DROP OFF, PROCEED TO FOUR-WAY STOP, DROP OFF, PROCEED TO MAIN REEF ROAD IN RANDFONTEIN, TURN LEFT INTO TWEEDE STREET, TURN RIGHT INTO VILLAGE STREET, DROP OFF, PROCEED TO SUTHERLAND STREET, TURN LEFT INTO RANDFONTEIN STATION TAXI RANK, DROP OFF AND LOAD AND RETURN THE SAME ROUTE.

- 7.1.1.3. BEKKERSDAL MAIN TAXI RANK KHOMO-EA-HLABA (Origin), LEEUDOORN MINE TAXI RANK (Destination) -GPWRDMGWTS0511(1001H51001GY00051613)FROM BEKKERSDAL MAIN TAXI RANK, LOAD, TURN RIGHT INTO KHOMO-EA-HLABA STREET, PROCEED TO R28 ROAD, TURN LEFT INTO R28, THEN TURN RIGHT INTO N12, LEADING TO POTCHEFSTROOM, THEN TURN LEFT INTO A PRIVATE ROAD, DROP OFF AND LOAD, PROCEED PASS GLENHARVIE, THEN TURN RIGHT INTO A PRIVATE ROAD LEADING TO LEEUDORN MINE TAXI RANK DROP OFF AND LOAD AND RETURN THE SAME ROUTE.
- 7.1.1.4. WESTONARIA MAIN TAXI RANK (DAVIES STREET) (Origin), LIBANON MINE TAXI RANK (Destination) -GPWRDMGWTS0514(1000VO1001GZ00051614)FROM WESTONARIA DAVIES STREET TAXI RANK, LOAD, TURN LEFT INTO PRESIDENT STYN STREET, TURN RIGHT INTO BOTHA STREET WHICH JOINS BRIDGES STREET, THEN PROCEED STRAIGHT TO LIBANON MINE TAXI RANK. DROP OFF AND LOAD. AND RETURN THE SAME ROUTE
- 7.1.1.5. WESTONARIA MAIN TAXI RANK (DAVIES STREET) (Origin), CARLETONVILLE MAIN TAXI RANK (Destination) -GPWRDMGWTS0528(1000VO10000M10051617)FROM DAVIES STREET TAXI RANK, LOAD, PROCEED INTO ALLEN STREET, TURN RIGHT INTO BOTHA STREET, TURN LEFT INTO LIBANON GOLD MINE PRIVATE ROAD, THEN TURN RIGHT INTO N12 (JOHANNESBURG-POTCHEFSTROOM ROAD), THEN TURN RIGHT INTO R501, PROCEED PASS COROBRICK, DROP OFF, PROCEED TO EAST-DRIEFONTEIN ROAD, DROP OFF, PROCEED TO WEST-DRIEFONTEIN ROAD, DROP OFF, PROCEED TO FOUR WAY STOP, TURN INTO AGNEW STREET, PROCEED OVER RAILWAY LINE INTO AGATE STREET,PROCEED PASS ANNAN ROAD, THEN TURN INTO ONYX AVENUE, THEN TURN LEFT INTO CARLETONVILLE TAXI RANK, DROP OFF AND LOAD. AND BACK SAME ROUTE.
- 7.1.1.6. BEKKERSDAL MAIN TAXI RANK KHOMO-EA-HLABA (Origin), RANDFONTEIN STATION MAIN TAXI RANK (Destination) - GPWRDMGWTS0525(1000141001G110050398)FROM KHOMO-EA-HLABA STREET, LOAD, TURN RIGHT INTO R28 TO RANDFONTEIN, PROCEED TO PELZVALLEY ROAD, DROP OFF AND PICK UP ALONG THE ROAD, PROCEED TO SEGAETSHO ROAD, DROP OFF AND PICK UP, PROCEED TO NGQONYELA STREET, DROP OFF AND PICK UP, PROCEED TO FOUR WAY STOP, DROP OFF, PROCEED TO RANDFONTEIN MAIN REEF ROAD, TURN LEFT INTO TWEEDE STREET, AND TURN RIGHT INTO VILLAGE STREET, DROP OFF, PROCEED TO SUTHERLAND STREET, TURN LEFT AND ENTER RANDFONTEIN STATION MAIN TAXI RANK, DROP OFF AND LOAD AND RETURN SAME ROUTE.
- 7.1.1.7. WESTONARIA MAIN TAXI RANK (FORGES STREET) (Origin), RANDFONTEIN STATION MAIN TAXI RANK (Destination) - GPWRDMGWTS0501(1001GT1001G110050397)FROM WESTONARIA FORBES STREET MAIN TAXI RANK, LOAD, PROCEED INTO FORBES STREET, PROCEED INTO BOTHA STREET, PROCEED TO EDWARD STREET, PROCEED INTO R28, DROP-OFF AND LOAD NEXT TO SEGAETSHO ROAD, PROCEED TO NGQONYELA STREET, DROP -OFF AND PICK UP, PROCEED TO FOUR WAYS STOP, DROP OFF, PROCEED TO RANDFONTEIN MAIN REEF ROAD AND THEN TURN LEFT INTO TWEEDE STREET, TURN RIGHT INTO VILLAGE STREET, DROP OFF, PROCEED TO SUTHERLAND STREET, TURN RIGHT INTO RANDFONTEIN STATION MAIN TAXI RANK, DROP OFF AND LOAD. RETURN THE SAME ROUTE
- 7.1.1.8. BEKKERSDAL MAIN TAXI RANK KHOMO-EA-HLABA (Origin), MACHAENENG TAXI RANK (Destination) -GPWRDMGWTS0547(1000141001H800050395)FROM BEKKERSDAL TAXI RANK, LOAD, TURN LEFT INTO KHOMO-EA-HLABA STREET, PROCEED AND TURN LEFT INTO R28 TO VEREENIGING, PROCEED AND PASS THE JHB-POTCH FOUR-WAY STOP. PROCEED ON R28 AND TURN LEFT INTO GOLDEN HIGHWAY, AND TURN RIGHT INTO EVATON. COLLECT HAWKERS FROM THE FOLLOWING ADDRESS – 293 AVENDAL RD, 276 BATES ROAD, 293 WEST ROAD, 380 AVONDAL ROAD, 277 AVONDAL RD BACK THE SAME ROUTE
- 7.1.1.9. WESTONARIA MAIN TAXI RANK (DAVIES STREET) (Origin), LEEUDOORN MINE TAXI RANK (Destination) -GPWRDMGWTS0512(1000VO1001GY00050399)FROM WESTONARIA DAVIES STREET MAIN RANK, LOAD, TURN LEFT INTO PRESIDENT STEIN STREET, PROCEED AND TURN RIGHT INTO VAN BIEBEEK STREET, TURN RIGHT INTO JAN BLIGNAUT ROAD, PROCEED AND JOIN N12 LEADING TO POTCEFSTROOM, THEN TURN LEFT INTO A PRIVATE ROAD, DROP OFF AND LOAD, PROCEED PASS GLENHARVIE, THEN TURN RIGHT INTO A PRIVATE ROAD LEADING TO LEEUDORN MINE TAXI RANK, DROP OFF AND LOAD AND RETURN THE SAME ROUTE
- 7.1.1.1 BEKKERSDAL MAIN TAXI RANK KHOMO-EA-HLABA (Origin), WESTERN AREAS MINE MAIN TAXI RANK (Destination) - GPWRDMGWTS0538(1000VO1001GV00050401)FROM BEKKERSDAL MAIN TAXI RANK, LOAD, TURN LEFT INTO KHOMO-EA-HLABA STREET, TURN LEFT INTO R28, PROCEED PAST SIMUNYE SETTLEMENT, TURN LEFT INTO N12, THEN TURN RIGHT INTO PRIVATE ROAD LEADING TO WESTERN AREAS MINE TAXI RANK, DROP OFF AND LOAD. AND RETURN THE SAME ROUTE
- 7.1.1.1 WESTONARIA MAIN TAXI RANK (DAVIES STREET) (Origin), POORTJIE MAIN TAXI RANK (Destination) -GPWRDMGWTS0515(1000VO1001H000050400)FROM WESTONARIA DAVIES STREET RANK, LOAD, PROCEED

INTO PRESIDENT STREET, PROCEED INTO NEPTUNUS STREET, THEN TURN RIGHT INTO R28, PROCEED PASS FOUR WAY STOP, ALONG R28 DROP OFF, PROCEED TO ENGEN GARAGE DROP OFF AND PICK UP, PROCEED TO JACHFONTEIN, DROP OFF AND PICK UP, PROCEED AND TURN LEFT INTO A ROAD LEADING TO POORTJIE MAIN RANK, DROP OFF AND LOAD AND RETURN THE SAME ROUTE

7.1.1.1 WESTONARIA MAIN TAXI RANK (DAVIES STREET) (Origin), LENASIA & BARA STATION MAIN TAXI RANK (TRADE ROUTE MALL) (Destination) - GPWRDMGWTS0522(1000VO1001H300050403)FROM WESTONARIA DAVIES STREET RANK, LOAD, PROCEED INTO PRESIDENT STREET, PROCEED INTO VAN RIEBEECK STREET, PROCEED INTO NEPUTUNUS STREET, TURN RIGHT INTO R28, THEN LEFT INTO N12, PROCEED TO ZUURBEKOM GARAGE, DROP OFF AND LOAD, PROCEED INTO R558, LEADING TO LENASIA, PROCEED OVER THE RAILWAY CROSSING, PROCEED TO TRADE ROUTE MALL MAIN RANK, DROP OFF BACK, RETURN BACK TO N12 LEADING TO JOHANNESBURG, THEN TURN LEFT INTO OLD POTCHEFSTROOM ROAD, PROCEED TO PROTEA GARDEN MALL, DROP OFF, PROCEED TO MOROKA POLICE STATION, DROP OFF ALONG THE ROAD, PROCEED TO PIMVILLE, DROP OFF ALONG THE ROAD , PROCEED TO BARAGWANATH TAXI RANK, DROP OFF AND LOAD.

AND RETURN THE SAME ROUTE

- 7.1.1.1 WESTONARIA MAIN TAXI RANK (DAVIES STREET) (Origin), ELISBURG MINE TAXI RANK (Destination) -GPWRDMGWTS0509(1000VO1001GW00050402)FROM WESTONARIA DAVIES STREET RANK, LOAD, PROCEED INTO PRESIDENT STREET, PROCEED INTO VAN RIEBEECK STREET, PROCEED INTO NEPTUNUS STREET, THEN TURN RIGHT INTO R28, PROCEED PASS FOUR WAY STOP, DROP OFF AND PICK UP ALONG R28, PROCEED INTO R28 ROAD LEADING TO VEREENIGING, THEN TURN RIGHT INTO A PRIVATE ROAD PASSING HILLSHAVEN, DROP OFF AND PICK UP, THEN PROCEED INTO D1520 ROAD, TURN LEFT INTO A PRIVATE ROAD LEADING TO ELISBURG MINE TAXI RANK. DROP OFF AND LOAD AND RETURN THE SAME ROUTE.
- 7.1.1.1 WESTONARIA MAIN TAXI RANK (DAVIES STREET) (Origin), KLOOF MINE TAXI RANK (Destination) -GPWRDMGWTS0510(1000VO1001GX00050404)FROM WESTONARIA DAVIES STREET TAXI RANK, LOAD, TURN LEFT INTO PRESIDENT STYN STREET, TURN RIGHT INTO VAN RIEBEECK STREET, TURN RIGHT INTO JAN BLIGNAUT STREET, THEN TURN RIGHT INTO N12 LEADING TO POTCHEFSTROOM, THEN TURN LEFT INTO A PRIVATE ROAD, DROP OFF AND PICK UP, TURN LEFT INTO BURNSKLOOF DRIVE, DROP OFF NEXT TO TOTAL GARAGE, PROCEED AND TURN LEFT INTO WATERKLOOF STREET, PROCEED PASS FOURWAY STOP, TURN RIGHT INTO BLOMSKLOOF DRIVE, PROCEED AND DROP OFF AND PICK UP AT SPAR, PROCEED AND TURN RIGHT INTO DE VILLIERSKLOOF STREET, DROP OFF, PROCEED AND TURN LEFT INTO PROTEA AVENUE, DROP OFF, TURN BACK AT PINE STREET AND RETURN ALONG PROTEA AVENUE, TURN LEFT INTO GLENHARVIE ROAD, PROCEED PASS KLOOF MINE MAIN OFFICES, PROCEED AND TURN LEFT NEXT TO THE KLOOF OLD POST OFFICES, PROCEED AND TURN RIGHT INTO THE MINE MAIN GATE, PROCEED INTO THE MINE TAXI RANK, DROP OFF AND LOAD.RETURN THE SAME ROUTE
- 7.1.1.1 WESTONARIA MAIN TAXI RANK (EDWARD STREET) (Origin), COOKE 3 MINE TAXI RANK (Destination) -GPWRDMGWTS0527(1001GU1001HB10050405)FROM WESTONARIA EDWARD STREET MAIN TAXI RANK, LOAD, TURN RIGHT FORBES STREET, PROCEED AND TURN LEFT INTO VAN REEBIEK STREET, TURN LEFT INTO NEPTUNUS STREET, TURN RIGHT INTO R28, TURN LEFT INTO N12, PROCEED PASS SIMUNYE EXT 4, TURN LEFT INTO COOK SECTION PRIVATE RD, PROCEED ACROSS RAILWAY LINE, PROCEED AND ENTER COOK 3 MINE TAXI RANK, DROP OFF AND LOAD. RETURN THE SAME ROUTE
- 7.1.1.1 BEKKERSDAL MAIN TAXI RANK KHOMO-EA-HLABA (Origin), ELISBURG MINE TAXI RANK (Destination) -GPWRDMGWTS0537(1000141001GW00050386)FROM BEKKERSDAL MAIN RANK, LOAD, TURN LEFT INTO KHOMO-EA-HLABA STREET, PROCEED AND TURN LEFT INTO R28,TURN RIGHT INTO N12, PROCEED STRAIGHT UNTIL TURNING RIGHT INTO ROAD PASSING HILLSHAVEN, TURN LEFT INTO ROAD LEADING TO ELISBURG MINE TAXI RANK, DROP OFF AND LOAD AND RETURN BACK TO BEKKERSDAL PASS WESTONARIA
- 7.1.1.1 BEKKERSDAL MAIN TAXI RANK KHOMO-EA-HLABA (Origin), LERATON HOSPITAL TAXI RANK (Destination) -GPWRDMGWTS0531(1000141001H910050388)FROM BEKKERSDAL MAIN RANK, LOAD, TURN LEFT INTO KHOMO-EA-HLABA STREET, TURN LEFT INTO PANYA-PANYA STREET, PROCEED TO THE NORTH WEST EXIT, TURN RIGHT INTO THE ROAD BETWEEN R28 & R558, THEN STRAIGHT AND TURN LEFT INTO R559. THEN STRAIGHT AND PASS A FOURWAY STOP, AND LEFT INTO LERATONG HOSPITAL MAIN TAXI RANK, DROP OFF AND LOAD. AND RETURN SAME ROUTE
- 7.1.1.1 BEKKERSDAL MAIN TAXI RANK KHOMO-EA-HLABA (Origin), VENTERSPOST AND TOWNSHIP PICK UP POINT NEXT TO POST OFFICE (Destination) - GPWRDMGWTS0532(1000141001H100050387)FROM BEKKERSDAL MAIN RANK, LOAD, TURN LEFT INTO KHOMO-EA-HLABA STREET, PROCEED STRAIGHT AND PASS THE R28, TURN 221

RIGHT INTO A ROAD LEADING TO VENTERSPOST, PROCEED AND DROP OFF AT STOP SIGN, TURN RIGHT INTO VENTERSPOST PRIVATE ROAD, PROCEED AND ENTER VENTERSPOST TOWNSHIP TEMPORARY TAXI RANK NEXT TO POST OFFICE, DROP OFF AND LOAD. RETURN BACK THE SAME ROUTE

- 7.1.1.1 BEKKERSDAL MAIN TAXI RANK KHOMO-EA-HLABA (Origin), LENASIA & BARA MAIN TAXI RANK (STATRADE ROUTE MALL) (Destination) - GPWRDMGWTS0521(1000141001H200050390)FROM BEKKERSDAL MAIN RANK, RIGHT INTO KHOMO-EA-HLABA STREET, LOAD, THEN TURN LEFT INTO R28, THEN TURN LEFT INTO N12 LEADING TO JOHANNESBURG, THEN TURN RIGHT INTO R558 LEADING TO LENASIA, THEN TURN LEFT AND PROCEED OVER THE RAILWAY CROSSING, PROCEED TO MAIN RANK TRADE ROUTE MALL, DROP OFF, THEN BACK TO N12 LEADING TO JOHANNESBURG, THEN TURN LEFT INTO OLD POTCHEFSTROOM ROAD, STRAIGHT, PASS PROTEA GARDENS MALL, DROP OFF, PROCEED TO MOROKA POLICE STATION, DROP OFF ALONG THE ROAD, PROCEED TO PIMVILLE, DROP OFF, PROCEED TO BARAGWANATH TAXI RANK, DROP OFF AND LOAD AND RETURN THE SAME ROUTE.
- 7.1.1.2 BEKKERSDAL MAIN TAXI RANK KHOMO-EA-HLABA (Origin), COOKE 1, 2,3 & DOORNKOP MINE TAXI RANK (Destination) - GPWRDMGWTS0530(1000141001HA10050389)FROM BEKKERSDAL MAIN RANK, LOAD, TURN LEFT INTO KHOMO-EA-HLABA STREET, TURN LEFT INTO PANYA-PANYA STREET, THEN PROCEED TOWARDS THE NORTH-WEST, EXIT INTO THE ROAD BETWEEN R28 & R559, THEN TURN RIGHT INTO COOKE 2 MINE RANK, DROP OFF AND LOAD, PROCEED TO COOKE 3 MINE RANK, DROP OFF AND LOAD,PROCEED TO COOKE 1 MINE RANK, DROP OFF AND LOAD,RETURN BACK TO R559, PROCEED AND TURN LEFT INTO R558, PROCEED AND RETURN THE SAME ROUTE TO BEKKERSDAL
- 7.1.1.2 BEKKERSDAL MAIN TAXI RANK KHOMO-EA-HLABA (Origin), WESTERN AREAS MINE MAIN TAXI RANK (Destination) - GPWRDMGWTS0517(1000141001GV00050391)FROM BEKKERSDAL MAIN RANK KHOMO-EA-HLABA STREET, LOAD, TURN LEFT INTO R28 PROCEED, PROCEED PAST SIMUNYE SETTLEMENT, PROCEED TO FOUR WAY STOP, DROP OFF AND LOAD THEN TURN LEFT INTO N12, THEN TURN RIGHT INTO A PRIVATE ROAD LEADING STRAIGHT TO WESTERN AREAS MINE TAXI RANK, DROP OFF AND LOAD AND RETURN THE SAME ROUTE
- 7.1.1.2 BEKKERSDAL MAIN TAXI RANK KHOMO-EA-HLABA (Origin), WESTONARIA MAIN TAXI RANK (EDWARD STREET) (Destination) - GPWRDMGWTS0505(1000141001GU00050392)FROM BEKKERSDAL MAIN TAXI RANK, LOAD, TURN RIGHT INTO KHOMO-EA-HLABA STREET, PROCEED AND TURN LEFT INTO R28, PROCEED AND TURN RIGHT INTO VAN DER BEIJL STREET. DROP OFF AND PICK UP, PROCEED TO GRINAKER, DROP OFF AND PICK UP, THEN TURN LEFT TO RAILWAY CROSSING, THEN TURN RIGHT INTO INDUSTRIAL AREA INTO DARFCALL STREET, PROCEED AND TURN LEFT INTO EDWARD AVENUE, PROCEED AND TURN RIGHT INTO THE WESTONARIA EDWARD STREET TAXI RANK. DROP OFF AND LOAD.

RETURN THE SAM EROUTE

ALTERNATIVELY: FROM R28, DROP OFF AT REAKAGA ROAD, PROCEED AND TURN BACK INTO EDWARD STREET, PROCEED ON EDWARD AND DROP OFF ALONG THE ROAD, PROCEED UNTIL YOU EBTER THE WESTONARION EDWARD STREET TAXI RANK

RETURN: TURN RIGHT INTO FORBES STREET, TURN LEFT INTO BOTHA STREET, TURN RIGHT INTO EDWARD STREET, AND PROCEED THROUGH THE SAME ROUTE TO BEKKERSDAL MAIN TAXI RANK.

- 7.1.1.2 BEKKERSDAL MAIN TAXI RANK KHOMO-EA-HLABA (Origin), CARLETONVILLE MAIN TAXI RANK (Destination) -GPWRDMGWTS0529(10001410000M10050393)FROM BEKKERSDAL TAXI RANK ON KHOMO-EA-HLABA STREET, LOAD, TURN LEFT INTO R28, PROCEED PAST SIMUNYE SETTLEMENT UNTIL FOURWAY STOP (JOHANNESBURG-POTCHEFSTROOM). TURN RIGHT INTO N12 WEST, PROCEED AND TURN RIGHT INTO R501, PROCEED TO COROBRICK, DROP OFF, PROCEED TO EAST-DRIEFONTEIN ROAD, DROP OFF, PROCEED TO WEST-DRIEFONTEIN ROAD, DROP OFF, PROCEED TO FOURWAY STOP, TURN RIGHT INTO AGNEW ROAD, PROCEED OVER RAILWAY LINE INTO AGATE STREET, PROCEED PASS ANNAN ROAD, THEN TURN INTO ONXY AVENUE, AND THEN TURN LEFT INTO CARLETONVILLE TAXI RANK, DROP OFF AND LOAD AND BACK THE SAME ROUTE
- 7.1.1.2 BEKKERSDAL MAIN TAXI RANK KHOMO-EA-HLABA (Origin), JOHANNESBURG WANDERES MAIN RANK (Destination) - GPWRDMGWTS0524(1000141001H600050394)FROM BEKKERSDAL TAXI RANK, LOAD, PROCEED INTO KHOMO-EA-HLABA STREET, PROCEED PASS BEKKERSDAL WEST CLINIC UNTIL STOP SIGN, TURN RIGHT INTO R28. AT THE FOUR-WAY STOP, TURN LEFT INTO N12, PROCEED PASS ZUURBEKOM GARAGE, DROP OFF AND PICK UP, PROCEED TO LENZ N12 ROBOT, DROP OFF ALONG THE ROAD, PROCEED PASS THE SOWETO TURN-OFF, PROCEED ON N12, TURN LEFT INTO M2 EAST AND THEN TURN INTO RISSIK STREET. TURN RIGHT INTO BREE STREET AND THEN TURN LEFT INTO WANDERERS STREET, PROCEED AND ENTER WANDERES TAXI RANK. DROP OFF AND LOAD AND BACK THE SAME ROUTE.

- 7.1.1.2 WESTONARIA MAIN TAXI RANK (DAVIES STREET) (Origin), WESTERN AREAS MINE MAIN TAXI RANK (Destination) - GPWRDMGWTS0508(1000141001GV00050381)FROM WESTONARIA DAVIES STREET RANK, LOAD, PROCEED INTO PRESIDENT STREET, PROCEED INTO VAN RIEBECK STREET, PROCEED INTO NEPTUNUS STREET, THEN TURN RIGHT INTO R28, PROCEED AND TURN LEFT INTO N12, THEN TURN RIGHT INTO A PRIVATE ROAD LEADING STRAIGHT TO WESTERN AREAS MINE TAXI RANK, DROP OFF AND LOAD AND RETURN THE SAME ROUTE.
- 7.1.1.2 BEKKERSDAL MAIN TAXI RANK KHOMO-EA-HLABA (Origin), LEEUDOORN MINE TAXI RANK (Destination) -GPWRDMGWTS0533(1000141001GY00050382)FROM BEKKERSDAL MAIN RANK, LOAD, TURN LEFT INTO KHOMO-EA-HLABA STREET, PROCEED AND TURN LEFT INTO R28, THEN TURN RIGHT INTO N12, TURN LEFT INTO PRIVATE ROAD PASSING GLENHARVIE, THEN TURN RIGHT INTO LEEUDORN MINE TAXI RANK, DROP OFF AND LOAD. AND RETURN SAME ROUTE
- 7.1.1.2 BEKKERSDAL MAIN TAXI RANK KHOMO-EA-HLABA (Origin), KLOOF MINE TAXI RANK (Destination) -GWRDMGWTS0536(1000141001GX00050384)FROM BEKKERSDAL MAIN RANK, LOAD, TURN LEFT INTO KHOMO-EA-HLABA STREET, PROCEED AND TURN LEFT INTO R28, TURN RIGHT INTO N12, THEN TURN LEFT INTO ROAD PASSING GLENHARVIE, THEN TURN LEFT INTO PRIVATE ROAD LEADING STRAIGHT TO KLOOF MINE TAXI RANK, DROP OFF AND LOAD AND RETURN BACK SAME ROUTE
- 7.1.1.2 BEKKERSDAL MAIN TAXI RANK KHOMO-EA-HLABA (Origin), LIBANON MINE TAXI RANK (Destination) -GPWRDMGWTS0534(1000141001GZ00050383)FROM BEKEKRSDAL MAIN RANK, LOAD, TURN LEFT INTO KHOMO-EA-HLABA STREET, PROCEED AND TURN LEFT INTO R28, TURN RIGHT INTO VANDERBIJL STREET, TURN LEFT AND PROCEED OVER RAILWAY LINE, TURN RIGHT INTO BRIDGES STREET, THEN PROCEED STRAIGHT TO LIBANON MINE TAXI RANK, DROP OFF AND LOAD RETURN USING SAME ROUTE BACK TO BEKKERSDAL
- 7.1.1.2 BEKKERSDAL MAIN TAXI RANK KHOMO-EA-HLABA (Origin), CARLETONVILLE MAIN TAXI RANK (Destination) -GPWRDMGWTS0535(10001410000M10050385)FROM BEKKERSDAL MAIN RANK, LOAD, TURN LEFT INTO KHOMO-EA-HLABA STREET, PROCEED AND TURN LEFT INTO R28, PROCEED TILL FOUR-WAY STOP (JHB-POTCH), TURN RIGHT INTO N12 WEST, PROCEED AND TURN RIGHT INTO R501, PROCEED UNTIL FOUR-WAY STOP, TURN RIGHT INTO ADNEW STREET, PROCEED OVER RAILWAY LINE INTO AGATE STREET, PROCEED ACROSS ANNAN ROAD, PROCEED INTO ONXY AVENUE, THEN TURN LEFT INTO CARLETONVILLE TAXI RANK, DROP OFF AND LOAD AND BACK THE SAME ROUTE
- 7.1.1.3 BEKKERSDAL MAIN TAXI RANK KHOMO-EA-HLABA (Origin), ELISBURG MINE TAXI RANK (Destination) -GPWRDMGWTS0518(1000141001GW00050379)FROM BEKKERSDAL MAIN RANK INTO KHOMO-EA-HLABA STREET, LOAD; PROCEED TO R28 ROAD, TURN LEFT INTO R28, THEN PROCEED STRAIGHT AND CROSS THE FOUR WAY STOP, DROP OFF AND PICK UP, THEN TURN RIGHT INTO A ROAD WHICH PASSES HILLSHAVEN, THEN TURN LEFT INTO A ROAD LEADING TOWARD THE MINE AND TURN LEFT INTO A PRIVATE MINE ROAD LEADING TO ELISBURG MINE RANK AND RETURN THE SAME ROUTE
- 7.1.1.3 BEKKERSDAL MAIN TAXI RANK KHOMO-EA-HLABA (Origin), POORTJIE MAIN TAXI RANK (Destination) -GPWRDMGWTS0516(1000141001H000050380)FROM BEKKERSDAL MAIN RANK KHOMO-EA-HLABA STREET, LOAD, TURN LEFT INTO R28, PROCEED PAST SIMUNYE SETTLEMENT, PROCEED PASS FOUR WAY STOP, PROCEED ALONG R28 TO ENGEN GARAGE, DROP OFF AND PICK UP, THEN PROCEED STRAIGHT ALONG A ROAD LEADING TO VEREENIGING THEN TURN LEFT INTO A ROAD LEADING TO POORTJIE TAXI RANK, DROP OFF AND LOAD AND RETURN THE SAME ROUTE.
- 7.1.1.3 BEKKERSDAL MAIN TAXI RANK KHOMO-EA-HLABA (Origin), POORTJIE MAIN TAXI RANK (Destination) -GWRDMGWTS0539(1001H51001H000050377)FROM BEKKERSDAL KHOMO-EA-HLABA TAXI RANK, LOAD, TURN LEFT INTO KHOMO-EA-HLABA STREET, PROCEED AND TURN LEFT INTO R28, PROCEED PASS FOURWAY STOP (JHB-POTCH), PROCEED ON R28 AND ENTER POORTJIE MAIN TAXI RANK, DROP OFF AND LOAD AND BACK USING SAME ROUTE TO BEKKERSDAL VIA WESTONARIA
- 7.1.1.3 BEKKERSDAL MAIN TAXI RANK KHOMO-EA-HLABA (Origin), KLOOF MINE TAXI RANK (Destination) -GPWRDMGWTS0519(1001H51001GX00050378)FROM BEKKERSDAL MAIN RANK INTO KHOMO-EA-HLABA STREET, LOAD, TURN LEFT INTO R28, PROCEED PAST SIMUNYE SETTLEMENT INTO FOURWAY STOP, THEN TURN RIGHT INTO N12, PROCEED TILL PROTEA, DROP OFF AND LOAD ALONG THE ROAD, PROCEED TILL LIBANON PRIVATE ROAD, DROP OFF AND PICK UP ALONG THE ROAD, PROCEED AND TURN LEFT INTO

GLENHARVIE PRIVATE ROAD, PROCEED AND TURN LEFT INTO BARNSKLOOF DRIVE, DROP OFF AND PICK UP NEXT TO TOTAL GARAGE, PROCEED AND DROP OFF ALONG THE ROAD TILL STOP SIGN, THEN TURN LEFT INTO WATERSKLOOF STREET, PROCEED PASSING FOUR-WAY STOP, TURN RIGHT INTO BLOMSKLOOF STREET, DROP OFF AND PICK UP AT SPAR, PROCEED AND TURN RIGHT INTO DEVILLIERS KLOOF STREET, DROP OFF AND PICK UP TILL T-JUNCTION, TURN LEFT INTO PROTEA STREET, PROCEED AND DROP OFF/PICK UP TILL PINE STREET AND RETURN THE SAME ROUTE, TURN LEFT INTO GLENHARVIE/KLOOF PRIVATE ROAD, PROCEED PASS KLOOF MINE OFFICES, DROP OFF AND PICK UP ALONG THE ROAD, PROCEED TO THREE WAY STOP AND TURN LEFT INTO KLOOF MINE TAXI RANK, DROP OFF AND LOAD AND BACK THE SAME ROUTE.

7.1.1.3 BEKKERSDAL MAIN TAXI RANK KHOMO-EA-HLABA (Origin), LIBANON MINE TAXI RANK (Destination) -GPWRDMGWTS0513(1001H51001GZ00050376)FROM BEKEKRSDAL MAIN RANK, LOAD, TURN LEFT INTO KHOMO-EA-HLABA STREET, PROCEED TO R28 ROAD, TURN LEFT INTO R28, TURN RIGHT INTO VANDERBIJL STREET, TURN LEFT AND PROCEED OVER THE RAIL-WAY CROSSING, THEN TURN RIGHT AND LEFT THEN PROCEED STRAIGHT AND TURN RIGHT INTO BRIDGES STREET, PROCEED STRAIGHT TO LIBANON MINE TAXI RANK, DROP OFF AND LOAD

RETURN USING SAME ROUTE BACK TO BEKKERSDAL

1) AOGPGP0110160 2) PM MADUNA 6210115641085	3) 604 SWAZI SEC, KHUTSONG, CARLETONVILLE,
3	2499 CARLETONVILLE UNITED TAXI ASSOCIATION
4) not available New OL	5) 1 x 13 (Seating)
6)	Gazette Number: WR30 (18 Apr 2012)

7.1.) Proposed List of Routes

- 7.1.1.) Minibus taxi-type service
- 7.1.1.1. KHUTSONG EXTENSION 3 MAIN TAXI RANK (NXUMALO STREET) (Origin), Carletonville Taxi Rank (EXT 7& 9) (Destination) - GPWRDMCUTA0335(10000E1001EW00049955)FROM KHUTSONG MAIN TAXI RANK ON NXUMALO STREET, TÚRN LEFT INTO NZWANZWA DRIVE, PROCEED AND TURN RIGHT INTO SOMPANE DRIVE, TURN LEFT INTO WELVERDIEND ROAD, PROCEED AND TURN RIGHT INTO R500, PROCEED AND TURN LEFT AFTER THE BRIDGE INTO STATION STREET, PROCEED AND TURN LEFT INTO PAUL KRUGER STREET, TURN RIGHT INTO ONYX DRIVE, TURN RIGHT INTO CORRONATION STREET, TURN LEFT INTO BLOUBERG STREET, DROP OFF, PICK UP ALL THE WAY ON RETURN DROP OFF AND PICK UP AT CHECKER'S STORE

AND RETURN ALONG THE SAME ROUTE

7.1.1.2. CARLETONVILLE MAIN TAXI RANK (Origin), HARMONY GOLD MINE TAXI RANK (Destination) -GPWRDMCUTA0337(10000M1001EY00049956)FROM THE CARLETONVILLE MAIN TAXI RANK, TURN LEFT INTO ONYX DRIVE. PROCEED TO CHECKERS, DROP OFF AND LOAD, PROCEED AND TURN RIGHT INTO N12 / R29, PROCEED AND TURN LEFT INTO HARMONEY DRIVE, PROCEED INTO HARMONY MINE NO.1 TAXI RANK, DROP OFF AND PICK UP, RETURN TO HARMONY DRIVE AND PROCEED TO HARMONY MINE NO. 3 TAXI RANK DROP AND PICK UP.

RETURN THE SAME ROUTE

7.1.1.3. CARLETONVILLE MAIN TAXI RANK (Origin), JOHANNESBURG PARK CITY MAIN TAXI RANK (Destination) -GPWRDM(CUTA)0313(10000M1001S010119737)FROM CARLETONVILLE MAIN TAXI RANK)TURN RIGHT INTO ONYX DRIVE, PROCEED INTO AGATE STR, TURN RIGHT INTO AGNEW ROAD, TURN LEFT INTO N12 TO JOHANNESBURG, TURN RIGHT INTO R558, TURN LEFT AND PROCEED ACROSS RAILWAY LINE INTO LENASIA DRIVE, ENTER LENASIA MAIN TAXI RANK DROP OFF AND PROCEED INTO NERVANE DRIVE, TURN RIGHT INTO N12, TURN LEFT INTO SOUTH GATE SHOPPING MALL MAIN TAXI RANK, DROP OFF ONLY, RETURN TO N12, PROCEED AND TURN LEFT INTO RISSIK STREET, PROCEED AND TURN RIGHT INTO DE VILLIERS STR. PROCEED AND TURN LEFT INTO WANDERES STREET, PROCEED AND TURN LEFT INTO PARK CITY MAIN TAXI RANK DROP OFF LOAD

AND BACK SAME ROUTE.

7.1.1.4. CARLETONVILLE MAIN TAXI RANK (Origin), Deelkraal Mine Taxi Rank (Deelkraal) (Destination) -GPWRDMCUTA0319(10000M10000700049935)FROM CARLETONVILLE MAIN TAXI RANK, TURN LEFT INTO ONYX DRIVE. PROCEED AND TURN RIGHT INTO N12/ R29, TURN LEFT INTO WELVERDIEND / EANDSRAND DRIVE, PROCEED AND TURN RIGHT INTO DEELKRAAL DRIVE, PROCEED AND TURN LEFT INTO DEELKRAAL VILLAGE, DROP OFF AND PICK UP AND PROCEED INTO DEELKRAAL MINE MAIN TAXI RANK DROP PICKUP

AND BACK SAME ROUTE.

7.1.1.5. CARLETONVILLE MAIN TAXI RANK (Origin), KHUTSONG EXTENSION 3 MAIN TAXI RANK (NXUMALO STREET) (Destination) - GPWRDMCUTA0303(10000M10000E00049932)FROM CARLETONVILLE MAIN TAXI RANK)TURN RIGHT INTO ONYX DRIVE, PROCEED INTO AGATE STR, TURN RIGHT INTO AGNEW ROAD, TURN LEFT INTO N12 TO JOHANNESBURG, TURN RIGHT INTO R558, TURN LEFT AND PROCEED ACROSS RAILWAY LINE INTO LENASIA DRIVE, ENTER LENASIA MAIN TAXI RANK DROP OFF AND PROCEED INTO NERVANE DRIVE, TURN RIGHT INTO N12, TURN LEFT INTO SOUTH GATE SHOPPING MALL MAIN TAXI RANK, DROP OFF ONLY, RETURN TO N12, PROCEED AND TURN LEFT INTO RISSIK STREET, PROCEED AND TURN RIGHT INTO DE VILLIERS STR... PROCEED AND TURN LEFT INTO WANDERES STREET, PROCEED AND TURN LEFT INTO PARK CITY MAIN TAXI RANK DROP OFF LOAD

AND BACK SAME ROUTE.

- 7.1.1.6. CARLETONVILLE MAIN TAXI RANK (Origin), DEPAN FARMS AND BRANDVLEI FARMS (Destination) -GPWRDMCUTA0329(10000M1001F100049951)FROM CARLTONVILLE MAIN TAXI RANK, TURN RIGHT ONXY DRIVE, TURN RIGHT INTO ANNAN ROAD, PROCEED INTO STATION STREET, TURN LEFT INTO VAN ZYL STREET, LOAD, TURN LEFT INTO ADA ROAD, PROCEED INTO R500, PROCEED TO DEPAN FARMS, DROP OFF AND LOAD, PROCEED PASS FOURWAY STOP, TURN RIGHT INTO KRUGERSDORP ROAD, PROCEED TO BRANDTVLEI, DROP OFF AND PICK UP AT BRANDTVLEI GARAGE, MAKE A U-TURN AND RETURN BACK THE SAME ROUTE
- 7.1.1.7. CARLETONVILLE MAIN TAXI RANK (Origin), NEW INDUSTRIAL (HAWLAGE STREET TAXI RANK) (Destination) -GPWRDMCUTA0333(10000M1001EX00049952)FROM CARLTONVILLE MAIN TAXI RANK,TURN RIGHT INTO ONYX DRIVE, PROCEED INTO ARGATE STREET, TURN RIGHT INTO AGNEW ROAD, PROCEED ACROSS RAILWAY LINE, TURN LEFT INTO HAWLAGE STREET, PROCEED AND ENTER INTO INDUSTRIA AREA HAWLAGE STREET TAXI RANK,

RETURN THE SAME ROUTE

7.1.1.8. KHUTSONG EXTENSION 3 MAIN TAXI RANK (NXUMALO STREET) (Origin), WELVERDIEND MAIN TAXI RANK (on 10th Avenue) (Destination) - GPWRDMCUTA0336(10000E10000100049953)FROM KHUTSONG MAIN TAXI RANK ON NXUMALO STREET, TURN LEFT INTO NZWANZWA DRIVE, PROCEED AND TURN RIGHT INTO SOMPANE DRIVE, PROCEED AND TURN RIGHT INTO WEVERDIEND ROAD, DROP OFF AND LOAD, PROCEED AND TURN LEFT INTO SEVENTEETH AVENUE, TURN RIGHT INTO TENTH AVENUE, PROCEED AND ENTER THE WELVERDIEND MAIN TAXI RANK ON 10TH AVENUE,

RETURN BACK THE SAME ROUTE

7.1.1.9. KHUTSONG EXTENSION 3 MAIN TAXI RANK (NXUMALO STREET) (Origin), Carletonville Taxi Rank (EXT 7& 9) (Destination) - GPWRDMCUTA0334(10000E1001EW00049954)FROM KHUTSONG MAIN TAXI RANK ON NXUMALO STREET, TURN LEFT INTO NZWANZWA DRIVE, PROCEED AND TURN RIGHT INTO SOMPANE DRIVE, TURN LEFT INTO WELVERDIEND ROAD, PROCEED AND TURN RIGHT INTO R500, PROCEED AND TURN LEFT AFTER THE BRIDGE INTO STATION STREET, PROCEED AND TURN LEFT INTO PAUL KRUGER STREET, TURN RIGHT INTO ONYX DRIVE, TURN RIGHT INTO CORRONATION STREET, TURN LEFT INTO BLOUBERG STREET, DROP OFF AND PICK UP ALL THE WAY

AND RETURN ALONG THE SAME ROUTE

- 7.1.1.1 CARLETONVILLE MAIN TAXI RANK (Origin), Khutsong South Taxi Rank (Khutsong South) (Destination) -GPWRDMCUTA0303A(10000M10000800049949)FROM CARLTONVILLE MAIN TAXI RANK, LOAD, TURN RIGHT INTO ONYX DRIVE, TURN LEFT INTO ANNAN ROAD, PROCEED AND TURN LEFT INTO SOUTH STREET, TURN RIGHT INTO ADA STREET, PROCEED AND TURN RIGHT INTO OBERHOLZER MAIN TAXI RANK, LOAD AND PROCEED PASS TRAFFIC DEPARTMENT AND JOIN R500, TURN LEFT INTO WELVERDIEND ROAD AND PROCEED TO WATERSEDGE GARAGE, DROP OFF, PROCEED TO LIVING GOLD, DROP OFF AND LOAD, PROCEED AND TURN LEFT INTO KHUTSONG SOUTH MAIN TAXI RANK,DROP OFF AND LOAD ALTERNATE TO ROUTE GPWRDMCUTA0303
- 7.1.1.1 CARLETONVILLE MAIN TAXI RANK (Origin), MPONENG MINE TAXI RANK (Western Deep levels South) (Destination) -GPWRDMCUTA0324(10000M1001EZ00049950)FROM CARLTONVILLE MAIN TAXI RANK, TURN RIGHT INTO ONYX DRIVE, TURN RIGHT INTO ANNAN ROAD, PROCEED INTO R500, PROCEED TO WALMASERU SETTLEMENT, DROP OFF AND PICK UP, TURN RIGHT INTO PRIVATE ROAD AND PROCEED TO MPONENG MINE TAXI RANK AND

RETURN THE SAME ROUTE

7.1.1.1 CARLETONVILLE MAIN TAXI RANK (Origin), WELVERDIEND MAIN TAXI RANK (on 10th Avenue) (Destination) - 225

GPWRDMCUTA0304(10000M10000100049945)FROM CARLETONVILLE MAIN TAXI RANK, TURN RIGHT INTO ONYX DRIVE, TURN LEFT INTO ANNAN ROAD, AND TURN LEFT INTO STATION STREET. PROCEED INTO OBERHOLZER MAIN TAXI RANK PICKUP ONLY, AND PROCEED PASS FRIENDLY SUPERMARKET, PROCEED INTO R501, PROCEED PASS WELVERDIEND POLICE STATION, OFFLOAD AND PICK UP, MAKE A U-TURN AT POLICE STATION AND REJOIN R501, TURN LEFT AND CROSS RAIL-LINE INTO 17TH AVENUE, TURN LEFT INTO 10TH AVENUE, TURN RIGHT INTO WELVERDIEND MAIN TAXI RANK AND

RETURN USING SAME ROUTE

7.1.1.1 CARLETONVILLE MAIN TAXI RANK (Origin), EAST DRIEFONTEIN MINE TAXI RANK (Driefontein) (Destination) -GPWRDMCUTA0321(10000M10000P00049946)FROM CARLETONVILLE MAIN TAXI RANK, TURN RIGHT INTO ONYX DRIVE, PROCEED INTO AGATE STREET, TURN RIGHT INTO AGNEW ROAD, TURN LEFT INTO N12, PROCEED TO CEMENTATION, DROP OFF, PROCEED AND TURN RIGHT INTO LEEUWPOORT DRIVE, TURN RIGHT INTO EAST DRIEFONTEIN MINE TAXI RANK AND

BACK THE SAME ROUTE.

- 7.1.1.1 CARLETONVILLE MAIN TAXI RANK (Origin), WESTDRIEFONTEIN MINE TAXI RANK (Westdriefontein) (Destination) -GPWRDMCUTA0322(10000M10000Q00049947)FROM CARLETONVILLE MAIN TAXI RANK, TURN RIGHT INTO ONYX DRIVE, PROCEED INTO AGATE STREET, TURN RIGHT INTO AGNEW ROAD, TURN LEFT INTO N12, TURN RIGHT INTO PRIVATE ROAD, DROP OFF AT MARRIED COUTERS, PROCEED TO NO. 4 MINE TAXI RANK, DROP OFF AND PICK UP, RETURN THE SAME ROUTE
- 7.1.1.1 CARLETONVILLE MAIN TAXI RANK (Origin), KHUTSONG EXTENSION 3 MAIN TAXI RANK (NXUMALO STREET) (Destination) - GPWRDMCUTA0331(10000M10000E00049948)FROM CARLTONVILLE MAIN TAXI RANK, LOAD, TURN RIGHT INTO ONYX DRIVE, TURN LEFT ANNAN ROAD,TURN LEFT INTO SOUTH STREET, TURN RIGHT INTO ADA STREET, PROCEED AND TURN LEFT INTO WELVERDIEND ROAD, TURN LEFT INTO KHUTSONG SOUTH MAIN TAXI RANK. DROP AND PICK UP, TURN RIGHT INTO SOMPANO STREET, PROCEED AND TURN LEFT INTO MOFOBE STREET, TURN LEFT INTO NXUMALO DRIVE, PROCEED AND TURN RIGHT INTO NZWANZWA DRIVE, TURN LEFT INTO NXUMALO DRIVE, PROCEED INTO KHUTSONG MAIN TAXI RANK ON NXUMALO STREET, DROP OFF AND LOAD,

RETURN THE SAME ROUTE

7.1.1.1 CARLETONVILLE MAIN TAXI RANK (Origin), WESTONARIA MAIN TAXI RANK (DAVIES STREET) (Destination) -GPWRDMCUTA0338(10000M1000VO10049942)FROM CARLETONVILLE MAIN TAXI RANK, TURN RIGHT INTO ONYX DRIVE, PROCEED INTO AGATE STREET. TURN RIGHT INTO AGNEW ROAD, TURN LEFT INTO N12, PROCEED AND TURN RIGHT INTO BLIGNAUT LAAN, PROCEED INTO VAN REEBECK STREET, TURN LEFT INTO DAVIE STREET, PROCEED AND ENTER THE WESTONARIA MAIN TAXI RANK,

RETURN THE SAME ROUTE

7.1.1.1 CARLETONVILLE MAIN TAXI RANK (Origin), COROBRICKOR MAIN TAXI RANK (Destination) -GPWRDMCUTA0328(10000M1001F000049944)FROM CARLETONVILLE MAIN TAXI RANK, TURN RIGHT INTO ONYX DRIVE, PROCEED INTO AGATE STREET. TURN RIGHT INTO AGNEW ROAD, TURN LEFT INTO N12, PROCEED TO CEMENTATION, DROP OFF ONLY, PROCEED AND TURN RIGHT INTO LEEUWPOORT DRIVE, PROCEED TO LEEUWPOORT SQUATERS CAMP, PROCEED TO LEEUWPOORT MAIN TAXI RANK, DROP-PICKUP, AND REJOIN LEEUWPOORT DR. TURN RIGHT INTO N12, TURN LEFT INTO COROBRICKOR MAIN TAXI RANK

AND BACK THE SAME ROUTE

7.1.1.1 CARLETONVILLE MAIN TAXI RANK (Origin), Baragwanath Hospital Main Taxi Rank (old Potchefstroom Road) (Destination) - GPWRDMCUTA0312(10000M10008210049939)FROM CARLETONVILLE MAIN TAXI RANK, TURN RIGHT INTO ONYX DRIVE, PROCEED INTO AGATE STREET, TURN RIGHT INTO AGNEW ROAD, TURN LEFT INTO N12 TO JOHANNESBURG, TURN LEFT INTO R68, TURN RIGHT INTO OLD POTCH RD (SOWETO), PROCEED PASS MOROKA POLICE STATION INTO BARAGWANATH HOSPITAL MAIN TAXI RANK, DROP OFF AND LOAD

AND BACK SAME ROUTE.

7.1.1.1 CARLETONVILLE MAIN TAXI RANK (Origin), Leratong Hospital Main Taxi Rank (Destination) -GPWRDMCUTA0315(10000M1000CO10049941)FROM CARLETONVILLE MAIN TAXI RANK, TURN RIGHT INTO ONYX DRIVE. PROCEED INTO AGATE STREET. TURN RIGHT INTO AGNEW ROAD, TURN LEFT INTO N12 TO JOHANNESBURG, TURN LEFT INTO R28, PROCEED PASS RANDFONTEIN INTO MAIN REEF ROAD TO KRUGERSDORP, TURN LEFT INTO MONUMENT ROAD, PROCEED INTO KRUGER STREET, TURN LEFT INTO LUIPAARD MAIN TAXI RANK DROP OFF ONLY AND PROCEED LEFT INTO PRETORIA STREET, PROCEED INTO KRUGERSDORP MAIN TAXI RANK, DROP OFF ONLY, PROCEED AND TURN RIGHT INTO R558, PROCEED INTO ADCOCK ROAD, PROCEED INTO LERATONG HOSPITAL MAIN TAXI RANK DROP AND LOAD,

BACK THE SAME ROUTE

7.1.1.2 CARLETONVILLE MAIN TAXI RANK (Origin), Blyvoor Mine Taxi Rank (Blyvoor Rank) (Destination) -GPWRDMCUTA0305(10000M10000C00049937)FROM CARLETONVILLE MAIN TAXI RANK, TURN LEFT, INTO ONYX DRIVE, PROCEED, TURN LEFT INTO DOLOMITE DRIVE, PROCEED AND TURN RIGHT INTO N12 / R 29, TURN LEFT INTO BLYVOOR DRIVE, TURN LEFT INTO BLYVOOR VILLAGE MAIN TAXI RANK, DROP OFF AND PICKUP, PROCEED TO NEW VILLAGE SETTLEMENT, TURN RIGHT INTO VALHALLA STREET DROP OFF AND PICK UP, PROCEED INTO 40TH AVE, PROCEED AND CURVE INTO 35TH AVENUE, PROCEED INTO NO. 2 AND NO. 3 MINE TAXI RANK DROP OFF PICKUP

AND BACK SAME ROUTE.

7.1.1.2 CARLETONVILLE MAIN TAXI RANK (Origin), Tshwane Main Taxi Rank (Bloed Street) (Destination) -GPWRDMCUTA0345(10000M1001EV10049938)FROM CARLETONVILLE MAIN TAXI RANK, TURN RIGHT INTO ONYX DRIVE, TURN LEFT INTO ANNAN ROAD, TURN LEFT INTO STATION STREET, TURN LEFT INTO TARLTON, PROCEED INTO R500 PASS TRAFFIC DEPARTMENT, PASS DE PAN SETTLEMENT, TURN RIGHT INTO N14, TURN RIGHT AT THE T-JUNCTION INTO HEKPOORT/KRUGERSDORP ROAD, TURN LEFT TO REJOIN N14, TURN LEFT AT 4 WAY- STOP AT MULDERSDRIFT GARAGE, DROP OFF ONLY PROCEED AND TURN LEFT INTO CENTURION MAIN TAXI RANK, DROP OFF ONLY, PROCEED INTO R28 AND ENTER BOSMAN STREET TURN RIGHT INTO SOUTHPANSBERG STREET AND ENTER BLOED STREET MAIN TAXI RANK DROP OFF,

RETURN: TURN LEFT INTO SCHUBBAT STREET, PROCEED TO R28, PROCEED AND RETURN BACK THE SAME ROUTE

1) AOGPGP0110171 2) S M GAREGAE 5409290683083 2

4) not available New OL6)

3) 2433, MOSIDI STREET, BEKKERSDAL, 1779 GREATER WESTONARIA TRANSPORT SERVICES
5) 1 x 13 (Seating) Gazette Number: WR30 (18 Apr 2012)

- 7.1.) Proposed List of Routes
- 7.1.1.) Minibus taxi-type service
- 7.1.1.1. WESTONARIA MAIN TAXI RANK (DAVIES STREET) (Origin), CARLETONVILLE MAIN TAXI RANK (Destination) -GPWRDMGWTS0528(1000VO10000M10051617)FROM DAVIES STREET TAXI RANK, LOAD, PROCEED INTO ALLEN STREET, TURN RIGHT INTO BOTHA STREET, TURN LEFT INTO LIBANON GOLD MINE PRIVATE ROAD, THEN TURN RIGHT INTO N12 (JOHANNESBURG-POTCHEFSTROOM ROAD), THEN TURN RIGHT INTO R501, PROCEED PASS COROBRICK, DROP OFF, PROCEED TO EAST-DRIEFONTEIN ROAD, DROP OFF, PROCEED TO WEST-DRIEFONTEIN ROAD, DROP OFF, PROCEED TO FOUR WAY STOP, TURN INTO AGNEW STREET, PROCEED OVER RAILWAY LINE INTO AGATE STREET,PROCEED PASS ANNAN ROAD, THEN TURN INTO ONYX AVENUE, THEN TURN LEFT INTO CARLETONVILLE TAXI RANK, DROP OFF AND LOAD. AND BACK SAME ROUTE.
- 7.1.1.2. BEKKERSDAL MAIN TAXI RANK KHOMO-EA-HLABA (Origin), LEEUDOORN MINE TAXI RANK (Destination) -GPWRDMGWTS0511(1001H51001GY00051613)FROM BEKKERSDAL MAIN TAXI RANK, LOAD, TURN RIGHT INTO KHOMO-EA-HLABA STREET, PROCEED TO R28 ROAD, TURN LEFT INTO R28, THEN TURN RIGHT INTO N12, LEADING TO POTCHEFSTROOM, THEN TURN LEFT INTO A PRIVATE ROAD, DROP OFF AND LOAD, PROCEED PASS GLENHARVIE, THEN TURN RIGHT INTO A PRIVATE ROAD LEADING TO LEEUDORN MINE TAXI RANK DROP OFF AND LOAD AND RETURN THE SAME ROUTE.
- 7.1.1.3. WESTONARIA MAIN TAXI RANK (DAVIES STREET) (Origin), LIBANON MINE TAXI RANK (Destination) -GPWRDMGWTS0514(1000VO1001GZ00051614)FROM WESTONARIA DAVIES STREET TAXI RANK, LOAD, TURN LEFT INTO PRESIDENT STYN STREET, TURN RIGHT INTO BOTHA STREET WHICH JOINS BRIDGES STREET, THEN PROCEED STRAIGHT TO LIBANON MINE TAXI RANK. DROP OFF AND LOAD. AND RETURN THE SAME ROUTE
- 7.1.1.4. WESTONARIA MAIN TAXI RANK (DAVIES STREET) (Origin), RANDFONTEIN STATION MAIN TAXI RANK (Destination) - GPWRDMGWTS0526(1001GT1001G110050407)FROM FORBES STREET TAXI RANK, LOAD, PROCEED INTO FORBES STREET, PROCEED INTO BOTHA STREET, PROCEED UP TO EDWARDS STREET, TURN RIGHT INTO R28, PROCEED TO PEZVALLEY ROAD, DROP OFF, PROCEED TO SEGAETSHO ROAD DROP OFF, PROCEED TO NGQONYELA STREET, DROP OFF, PROCEED TO FOUR-WAY STOP, DROP OFF, PROCEED TO MAIN REEF ROAD IN RANDFONTEIN, TURN LEFT INTO TWEEDE STREET, TURN RIGHT INTO VILLAGE STREET, DROP OFF, PROCEED TO SUTHERLAND STREET, TURN LEFT INTO RANDFONTEIN STATION TAXI RANK, DROP OFF AND LOAD AND RETURN THE SAME ROUTE.
- 7.1.1.5. WESTONARIA MAIN TAXI RANK (DAVIES STREET) (Origin), VENTERSPOST AND TOWNSHIP PICK UP POINT NEXT TO POST OFFICE (Destination) - GPWRDMGWTS0520(1001GU1001H100050406)FROM WESTONARIA FORBES RANK, LOAD, TURN LEFT INTO FORBES STREET, THEN LEFT INTO CONDRINGTON STREET, THEN

RIGHT OVER THE RAILWAY CROSSING, PROCEED AND TURN LEFT INTO VANDERBIJL STREET, PROCEED STRAIGHT TO VENTERPOST MINE, DROP OFF AND LOAD, THEN PROCEED TO VENTERPOST TOWNSHIP, DROP OFF AND LOAD. AND RETURN THE SAME ROUTE.

- 7.1.1.6. WESTONARIA MAIN TAXI RANK (EDWARD STREET) (Origin), COOKE 3 MINE TAXI RANK (Destination) -GPWRDMGWTS0527(1001GU1001HB10050405)FROM WESTONARIA EDWARD STREET MAIN TAXI RANK, LOAD, TURN RIGHT FORBES STREET, PROCEED AND TURN LEFT INTO VAN REEBIEK STREET, TURN LEFT INTO NEPTUNUS STREET, TURN RIGHT INTO R28, TURN LEFT INTO N12, PROCEED PASS SIMUNYE EXT 4, TURN LEFT INTO COOK SECTION PRIVATE RD, PROCEED ACROSS RAILWAY LINE, PROCEED AND ENTER COOK 3 MINE TAXI RANK, DROP OFF AND LOAD. RETURN THE SAME ROUTE
- 7.1.1.7. WESTONARIA MAIN TAXI RANK (DAVIES STREET) (Origin), KLOOF MINE TAXI RANK (Destination) -GPWRDMGWTS0510(1000VO1001GX00050404)FROM WESTONARIA DAVIES STREET TAXI RANK, LOAD, TURN LEFT INTO PRESIDENT STYN STREET, TURN RIGHT INTO VAN RIEBEECK STREET, TURN RIGHT INTO JAN BLIGNAUT STREET, THEN TURN RIGHT INTO N12 LEADING TO POTCHEFSTROOM, THEN TURN LEFT INTO A PRIVATE ROAD, DROP OFF AND PICK UP, TURN LEFT INTO BURNSKLOOF DRIVE, DROP OFF NEXT TO TOTAL GARAGE, PROCEED AND TURN LEFT INTO WATERKLOOF STREET, PROCEED PASS FOURWAY STOP, TURN RIGHT INTO BLOMSKLOOF DRIVE, PROCEED AND DROP OFF AND PICK UP AT SPAR, PROCEED AND TURN RIGHT INTO DE VILLIERSKLOOF STREET, DROP OFF, PROCEED AND TURN LEFT INTO PROTEA AVENUE, DROP OFF, TURN BACK AT PINE STREET AND RETURN ALONG PROTEA AVENUE, TURN LEFT INTO GLENHARVIE ROAD, PROCEED PASS KLOOF MINE MAIN OFFICES, PROCEED AND TURN LEFT NEXT TO THE KLOOF OLD POST OFFICES, PROCEED AND TURN RIGHT INTO THE MINE MAIN GATE, PROCEED INTO THE MINE TAXI RANK, DROP OFF AND LOAD.RETURN THE SAME ROUTE
- 7.1.1.8. WESTONARIA MAIN TAXI RANK (DAVIES STREET) (Origin), LENASIA & BARA STATION MAIN TAXI RANK (TRADE ROUTE MALL) (Destination) - GPWRDMGWTS0522(1000VO1001H300050403)FROM WESTONARIA DAVIES STREET RANK, LOAD, PROCEED INTO PRESIDENT STREET, PROCEED INTO VAN RIEBEECK STREET, PROCEED INTO NEPUTUNUS STREET, TURN RIGHT INTO R28, THEN LEFT INTO N12, PROCEED TO ZUURBEKOM GARAGE, DROP OFF AND LOAD, PROCEED INTO R558, LEADING TO LENASIA, PROCEED OVER THE RAILWAY CROSSING, PROCEED TO TRADE ROUTE MALL MAIN RANK, DROP OFF BACK, RETURN BACK TO N12 LEADING TO JOHANNESBURG, THEN TURN LEFT INTO OLD POTCHEFSTROOM ROAD, PROCEED TO PROTEA GARDEN MALL, DROP OFF, PROCEED TO MOROKA POLICE STATION, DROP OFF ALONG THE ROAD, PROCEED TO PIMVILLE, DROP OFF ALONG THE ROAD , PROCEED TO BARAGWANATH TAXI RANK, DROP OFF AND LOAD. AND RETURN THE SAME ROUTE
- 7.1.1.9. WESTONARIA MAIN TAXI RANK (DAVIES STREET) (Origin), ELISBURG MINE TAXI RANK (Destination) -GPWRDMGWTS0509(1000VO1001GW00050402)FROM WESTONARIA DAVIES STREET RANK, LOAD, PROCEED INTO PRESIDENT STREET, PROCEED INTO VAN RIEBEECK STREET, PROCEED INTO NEPTUNUS STREET, THEN TURN RIGHT INTO R28, PROCEED PASS FOUR WAY STOP, DROP OFF AND PICK UP ALONG R28, PROCEED INTO R28 ROAD LEADING TO VEREENIGING, THEN TURN RIGHT INTO A PRIVATE ROAD PASSING HILLSHAVEN, DROP OFF AND PICK UP, THEN PROCEED INTO D1520 ROAD, TURN LEFT INTO A PRIVATE ROAD LEADING TO ELISBURG MINE TAXI RANK. DROP OFF AND LOAD AND RETURN THE SAME ROUTE.
- 7.1.1.1 WESTONARIA MAIN TAXI RANK (DAVIES STREET) (Origin), POORTJIE MAIN TAXI RANK (Destination) -GPWRDMGWTS0515(1000VO1001H000050400)FROM WESTONARIA DAVIES STREET RANK, LOAD, PROCEED INTO PRESIDENT STREET, PROCEED INTO NEPTUNUS STREET, THEN TURN RIGHT INTO R28, PROCEED PASS FOUR WAY STOP, ALONG R28 DROP OFF, PROCEED TO ENGEN GARAGE DROP OFF AND PICK UP, PROCEED TO JACHFONTEIN, DROP OFF AND PICK UP, PROCEED AND TURN LEFT INTO A ROAD LEADING TO POORTJIE MAIN RANK, DROP OFF AND LOAD AND RETURN THE SAME ROUTE
- 7.1.1.1 BEKKERSDAL MAIN TAXI RANK KHOMO-EA-HLABA (Origin), WESTERN AREAS MINE MAIN TAXI RANK (Destination) - GPWRDMGWTS0538(1000VO1001GV00050401)FROM BEKKERSDAL MAIN TAXI RANK, LOAD, TURN LEFT INTO KHOMO-EA-HLABA STREET, TURN LEFT INTO R28, PROCEED PAST SIMUNYE SETTLEMENT, TURN LEFT INTO N12, THEN TURN RIGHT INTO PRIVATE ROAD LEADING TO WESTERN AREAS MINE TAXI RANK, DROP OFF AND LOAD. AND RETURN THE SAME ROUTE
- 7.1.1.1 WESTONARIA MAIN TAXI RANK (DAVIES STREET) (Origin), LEEUDOORN MINE TAXI RANK (Destination) -GPWRDMGWTS0512(1000VO1001GY00050399)FROM WESTONARIA DAVIES STREET MAIN RANK, LOAD, TURN LEFT INTO PRESIDENT STEIN STREET, PROCEED AND TURN RIGHT INTO VAN BIEBEEK STREET, TURN RIGHT 228

INTO JAN BLIGNAUT ROAD, PROCEED AND JOIN N12 LEADING TO POTCEFSTROOM, THEN TURN LEFT INTO A PRIVATE ROAD, DROP OFF AND LOAD, PROCEED PASS GLENHARVIE, THEN TURN RIGHT INTO A PRIVATE ROAD LEADING TO LEEUDORN MINE TAXI RANK, DROP OFF AND LOAD AND RETURN THE SAME ROUTE

- 7.1.1.1 BEKKERSDAL MAIN TAXI RANK KHOMO-EA-HLABA (Origin), MACHAENENG TAXI RANK (Destination) -GPWRDMGWTS0547(1000141001H800050395)FROM BEKKERSDAL TAXI RANK, LOAD, TURN LEFT INTO KHOMO-EA-HLABA STREET, PROCEED AND TURN LEFT INTO R28 TO VEREENIGING, PROCEED AND PASS THE JHB-POTCH FOUR-WAY STOP. PROCEED ON R28 AND TURN LEFT INTO GOLDEN HIGHWAY, AND TURN RIGHT INTO EVATON. COLLECT HAWKERS FROM THE FOLLOWING ADDRESS – 293 AVENDAL RD, 276 BATES ROAD, 293 WEST ROAD, 380 AVONDAL ROAD, 277 AVONDAL RD BACK THE SAME ROUTE
- 7.1.1.1 WESTONARIA MAIN TAXI RANK (FORGES STREET) (Origin), RANDFONTEIN STATION MAIN TAXI RANK (Destination) - GPWRDMGWTS0501(1001GT1001G110050397)FROM WESTONARIA FORBES STREET MAIN TAXI RANK, LOAD, PROCEED INTO FORBES STREET, PROCEED INTO BOTHA STREET, PROCEED TO EDWARD STREET, PROCEED INTO R28, DROP-OFF AND LOAD NEXT TO SEGAETSHO ROAD, PROCEED TO NGQONYELA STREET, DROP -OFF AND PICK UP, PROCEED TO FOUR WAYS STOP, DROP OFF, PROCEED TO RANDFONTEIN MAIN REEF ROAD AND THEN TURN LEFT INTO TWEEDE STREET, TURN RIGHT INTO VILLAGE STREET, DROP OFF, PROCEED TO SUTHERLAND STREET, TURN RIGHT INTO RANDFONTEIN STATION MAIN TAXI RANK, DROP OFF AND LOAD. RETURN THE SAME ROUTE
- 7.1.1.1 BEKKERSDAL MAIN TAXI RANK KHOMO-EA-HLABA (Origin), RANDFONTEIN STATION MAIN TAXI RANK (Destination) - GPWRDMGWTS0525(1000141001G110050398)FROM KHOMO-EA-HLABA STREET, LOAD, TURN RIGHT INTO R28 TO RANDFONTEIN, PROCEED TO PELZVALLEY ROAD, DROP OFF AND PICK UP ALONG THE ROAD, PROCEED TO SEGAETSHO ROAD, DROP OFF AND PICK UP, PROCEED TO NGQONYELA STREET, DROP OFF AND PICK UP, PROCEED TO FOUR WAY STOP, DROP OFF, PROCEED TO RANDFONTEIN MAIN REEF ROAD, TURN LEFT INTO TWEEDE STREET, AND TURN RIGHT INTO VILLAGE STREET, DROP OFF, PROCEED TO SUTHERLAND STREET, TURN LEFT AND ENTER RANDFONTEIN STATION MAIN TAXI RANK, DROP OFF AND LOAD AND RETURN SAME ROUTE.
- 7.1.1.1 BEKKERSDAL MAIN TAXI RANK KHOMO-EA-HLABA (Origin), KLOOF MINE TAXI RANK (Destination) -GPWRDMGWTS0519(1001H51001GX00050378)FROM BEKKERSDAL MAIN RANK INTO KHOMO-EA-HLABA STREET, LOAD, TURN LEFT INTO R28, PROCEED PAST SIMUNYE SETTLEMENT INTO FOURWAY STOP, THEN TURN RIGHT INTO N12, PROCEED TILL PROTEA, DROP OFF AND LOAD ALONG THE ROAD, PROCEED TILL LIBANON PRIVATE ROAD, DROP OFF AND PICK UP ALONG THE ROAD, PROCEED AND TURN LEFT INTO GLENHARVIE PRIVATE ROAD, PROCEED AND TURN LEFT INTO BARNSKLOOF DRIVE, DROP OFF AND PICK UP NEXT TO TOTAL GARAGE, PROCEED AND DROP OFF ALONG THE ROAD TILL STOP SIGN, THEN TURN LEFT INTO WATERSKLOOF STREET, PROCEED PASSING FOUR-WAY STOP, TURN RIGHT INTO BLOMSKLOOF STREET, DROP OFF AND PICK UP AT SPAR, PROCEED AND TURN RIGHT INTO DEVILLIERS KLOOF STREET, DROP OFF AND PICK UP AT SPAR, PROCEED AND TURN RIGHT INTO DEVILLIERS KLOOF STREET, DROP OFF AND PICK UP TILL T-JUNCTION, TURN LEFT INTO PROTEA STREET, PROCEED AND DROP OFF/PICK UP TILL PINE STREET AND RETURN THE SAME ROUTE, TURN LEFT INTO GLENHARVIE/KLOOF PRIVATE ROAD, PROCEED PASS KLOOF MINE OFFICES, DROP OFF AND PICK UP ALONG THE ROAD, PROCEED TO THREE WAY STOP AND TURN LEFT INTO KLOOF MINE TAXI RANK, DROP OFF AND LOAD AND BACK THE SAME ROUTE.
- 7.1.1.1 BEKKERSDAL MAIN TAXI RANK KHOMO-EA-HLABA (Origin), POORTJIE MAIN TAXI RANK (Destination) -GWRDMGWTS0539(1001H51001H000050377)FROM BEKKERSDAL KHOMO-EA-HLABA TAXI RANK, LOAD, TURN LEFT INTO KHOMO-EA-HLABA STREET, PROCEED AND TURN LEFT INTO R28, PROCEED PASS FOURWAY STOP (JHB-POTCH), PROCEED ON R28 AND ENTER POORTJIE MAIN TAXI RANK, DROP OFF AND LOAD AND BACK USING SAME ROUTE TO BEKKERSDAL VIA WESTONARIA
- 7.1.1.1 BEKKERSDAL MAIN TAXI RANK KHOMO-EA-HLABA (Origin), POORTJIE MAIN TAXI RANK (Destination) -GPWRDMGWTS0516(1000141001H000050380)FROM BEKKERSDAL MAIN RANK KHOMO-EA-HLABA STREET, LOAD, TURN LEFT INTO R28, PROCEED PAST SIMUNYE SETTLEMENT, PROCEED PASS FOUR WAY STOP, PROCEED ALONG R28 TO ENGEN GARAGE, DROP OFF AND PICK UP, THEN PROCEED STRAIGHT ALONG A ROAD LEADING TO VEREENIGING THEN TURN LEFT INTO A ROAD LEADING TO POORTJIE TAXI RANK, DROP OFF AND LOAD AND RETURN THE SAME ROUTE.
- 7.1.1.1 BEKKERSDAL MAIN TAXI RANK KHOMO-EA-HLABA (Origin), ELISBURG MINE TAXI RANK (Destination) -GPWRDMGWTS0518(1000141001GW00050379)FROM BEKKERSDAL MAIN RANK INTO KHOMO-EA-HLABA STREET, LOAD; PROCEED TO R28 ROAD, TURN LEFT INTO R28, THEN PROCEED STRAIGHT AND CROSS THE FOUR WAY STOP, DROP OFF AND PICK UP, THEN TURN RIGHT INTO A ROAD WHICH PASSES HILLSHAVEN, THEN TURN LEFT INTO A ROAD LEADING TOWARD THE MINE AND TURN LEFT INTO A PRIVATE MINE ROAD LEADING TO ELISBURG MINE RANK

AND RETURN THE SAME ROUTE

- 7.1.1.2 BEKKERSDAL MAIN TAXI RANK KHOMO-EA-HLABA (Origin), CARLETONVILLE MAIN TAXI RANK (Destination) -GPWRDMGWTS0535(10001410000M10050385)FROM BEKKERSDAL MAIN RANK, LOAD, TURN LEFT INTO KHOMO-EA-HLABA STREET, PROCEED AND TURN LEFT INTO R28, PROCEED TILL FOUR-WAY STOP (JHB-POTCH), TURN RIGHT INTO N12 WEST, PROCEED AND TURN RIGHT INTO R501, PROCEED UNTIL FOUR-WAY STOP, TURN RIGHT INTO ADNEW STREET, PROCEED OVER RAILWAY LINE INTO AGATE STREET, PROCEED ACROSS ANNAN ROAD, PROCEED INTO ONXY AVENUE, THEN TURN LEFT INTO CARLETONVILLE TAXI RANK, DROP OFF AND LOAD AND BACK THE SAME ROUTE
- 7.1.1.2 BEKKERSDAL MAIN TAXI RANK KHOMO-EA-HLABA (Origin), LIBANON MINE TAXI RANK (Destination) -GPWRDMGWTS0534(1000141001GZ00050383)FROM BEKEKRSDAL MAIN RANK, LOAD, TURN LEFT INTO KHOMO-EA-HLABA STREET, PROCEED AND TURN LEFT INTO R28, TURN RIGHT INTO VANDERBIJL STREET, TURN LEFT AND PROCEED OVER RAILWAY LINE, TURN RIGHT INTO BRIDGES STREET, THEN PROCEED STRAIGHT TO LIBANON MINE TAXI RANK, DROP OFF AND LOAD RETURN USING SAME ROUTE BACK TO BEKKERSDAL
- 7.1.1.2 BEKKERSDAL MAIN TAXI RANK KHOMO-EA-HLABA (Origin), KLOOF MINE TAXI RANK (Destination) -GWRDMGWTS0536(1000141001GX00050384)FROM BEKKERSDAL MAIN RANK, LOAD, TURN LEFT INTO KHOMO-EA-HLABA STREET, PROCEED AND TURN LEFT INTO R28, TURN RIGHT INTO N12, THEN TURN LEFT INTO ROAD PASSING GLENHARVIE, THEN TURN LEFT INTO PRIVATE ROAD LEADING STRAIGHT TO KLOOF MINE TAXI RANK, DROP OFF AND LOAD AND RETURN BACK SAME ROUTE
- 7.1.1.2 BEKKERSDAL MAIN TAXI RANK KHOMO-EA-HLABA (Origin), LEEUDOORN MINE TAXI RANK (Destination) -GPWRDMGWTS0533(1000141001GY00050382)FROM BEKKERSDAL MAIN RANK, LOAD, TURN LEFT INTO KHOMO-EA-HLABA STREET, PROCEED AND TURN LEFT INTO R28, THEN TURN RIGHT INTO N12, TURN LEFT INTO PRIVATE ROAD PASSING GLENHARVIE, THEN TURN RIGHT INTO LEEUDORN MINE TAXI RANK, DROP OFF AND LOAD. AND RETURN SAME ROUTE
- 7.1.1.2 WESTONARIA MAIN TAXI RANK (DAVIES STREET) (Origin), WESTERN AREAS MINE MAIN TAXI RANK (Destination) - GPWRDMGWTS0508(1000141001GV00050381)FROM WESTONARIA DAVIES STREET RANK, LOAD, PROCEED INTO PRESIDENT STREET, PROCEED INTO VAN RIEBECK STREET, PROCEED INTO NEPTUNUS STREET, THEN TURN RIGHT INTO R28, PROCEED AND TURN LEFT INTO N12, THEN TURN RIGHT INTO A PRIVATE ROAD LEADING STRAIGHT TO WESTERN AREAS MINE TAXI RANK, DROP OFF AND LOAD AND RETURN THE SAME ROUTE.
- 7.1.1.2 BEKKERSDAL MAIN TAXI RANK KHOMO-EA-HLABA (Origin), JOHANNESBURG WANDERES MAIN RANK (Destination) - GPWRDMGWTS0524(1000141001H600050394)FROM BEKKERSDAL TAXI RANK, LOAD, PROCEED INTO KHOMO-EA-HLABA STREET, PROCEED PASS BEKKERSDAL WEST CLINIC UNTIL STOP SIGN, TURN RIGHT INTO R28. AT THE FOUR-WAY STOP, TURN LEFT INTO N12, PROCEED PASS ZUURBEKOM GARAGE, DROP OFF AND PICK UP, PROCEED TO LENZ N12 ROBOT, DROP OFF ALONG THE ROAD, PROCEED PASS THE SOWETO TURN-OFF, PROCEED ON N12, TURN LEFT INTO M2 EAST AND THEN TURN INTO RISSIK STREET. TURN RIGHT INTO BREE STREET AND THEN TURN LEFT INTO WANDERERS STREET, PROCEED AND ENTER WANDERES TAXI RANK. DROP OFF AND LOAD AND BACK THE SAME ROUTE.
- 7.1.1.2 BEKKERSDAL MAIN TAXI RANK KHOMO-EA-HLABA (Origin), CARLETONVILLE MAIN TAXI RANK (Destination) -GPWRDMGWTS0529(10001410000M10050393)FROM BEKKERSDAL TAXI RANK ON KHOMO-EA-HLABA STREET, LOAD, TURN LEFT INTO R28, PROCEED PAST SIMUNYE SETTLEMENT UNTIL FOURWAY STOP (JOHANNESBURG-POTCHEFSTROOM). TURN RIGHT INTO N12 WEST, PROCEED AND TURN RIGHT INTO R501, PROCEED TO COROBRICK, DROP OFF, PROCEED TO EAST-DRIEFONTEIN ROAD, DROP OFF, PROCEED TO WEST-DRIEFONTEIN ROAD, DROP OFF, PROCEED TO FOURWAY STOP, TURN RIGHT INTO AGNEW ROAD, PROCEED OVER RAILWAY LINE INTO AGATE STREET, PROCEED PASS ANNAN ROAD, THEN TURN INTO ONXY AVENUE, AND THEN TURN LEFT INTO CARLETONVILLE TAXI RANK, DROP OFF AND LOAD AND BACK THE SAME ROUTE
- 7.1.1.2 BEKKERSDAL MAIN TAXI RANK KHOMO-EA-HLABA (Origin), WESTONARIA MAIN TAXI RANK (EDWARD STREET) (Destination) - GPWRDMGWTS0505(1000141001GU00050392)FROM BEKKERSDAL MAIN TAXI RANK, LOAD, TURN RIGHT INTO KHOMO-EA-HLABA STREET, PROCEED AND TURN LEFT INTO R28, PROCEED AND TURN RIGHT INTO VAN DER BEIJL STREET. DROP OFF AND PICK UP, PROCEED TO GRINAKER, DROP OFF AND PICK UP, THEN TURN LEFT TO RAILWAY CROSSING, THEN TURN RIGHT INTO INDUSTRIAL AREA INTO DARFCALL STREET, PROCEED AND TURN LEFT INTO EDWARD AVENUE, PROCEED AND TURN RIGHT INTO THE

WESTONARIA EDWARD STREET TAXI RANK. DROP OFF AND LOAD.

RETURN THE SAM EROUTE

ALTERNATIVELY: FROM R28, DROP OFF AT REAKAGA ROAD, PROCEED AND TURN BACK INTO EDWARD STREET, PROCEED ON EDWARD AND DROP OFF ALONG THE ROAD, PROCEED UNTIL YOU EBTER THE WESTONARION EDWARD STREET TAXI RANK

RETURN: TURN RIGHT INTO FORBES STREET, TURN LEFT INTO BOTHA STREET, TURN RIGHT INTO EDWARD STREET, AND PROCEED THROUGH THE SAME ROUTE TO BEKKERSDAL MAIN TAXI RANK.

- 7.1.1.2 BEKKERSDAL MAIN TAXI RANK KHOMO-EA-HLABA (Origin), WESTERN AREAS MINE MAIN TAXI RANK (Destination) - GPWRDMGWTS0517(1000141001GV00050391)FROM BEKKERSDAL MAIN RANK KHOMO-EA-HLABA STREET, LOAD,TURN LEFT INTO R28 PROCEED, PROCEED PAST SIMUNYE SETTLEMENT, PROCEED TO FOUR WAY STOP, DROP OFF AND LOAD THEN TURN LEFT INTO N12, THEN TURN RIGHT INTO A PRIVATE ROAD LEADING STRAIGHT TO WESTERN AREAS MINE TAXI RANK, DROP OFF AND LOAD AND RETURN THE SAME ROUTE
- 7.1.1.2 BEKKERSDAL MAIN TAXI RANK KHOMO-EA-HLABA (Origin), COOKE 1, 2,3 & DOORNKOP MINE TAXI RANK (Destination) - GPWRDMGWTS0530(1000141001HA10050389)FROM BEKKERSDAL MAIN RANK, LOAD, TURN LEFT INTO KHOMO-EA-HLABA STREET, TURN LEFT INTO PANYA-PANYA STREET, THEN PROCEED TOWARDS THE NORTH-WEST, EXIT INTO THE ROAD BETWEEN R28 & R559, THEN TURN RIGHT INTO COOKE 2 MINE RANK, DROP OFF AND LOAD, PROCEED TO COOKE 3 MINE RANK, DROP OFF AND LOAD,PROCEED TO COOKE 1 MINE RANK, DROP OFF AND LOAD,RETURN BACK TO R559, PROCEED AND TURN LEFT INTO R558, PROCEED AND RETURN THE SAME ROUTE TO BEKKERSDAL
- 7.1.1.3 BEKKERSDAL MAIN TAXI RANK KHOMO-EA-HLABA (Origin), LENASIA & BARA MAIN TAXI RANK (STATRADE ROUTE MALL) (Destination) - GPWRDMGWTS0521(1000141001H200050390)FROM BEKKERSDAL MAIN RANK, RIGHT INTO KHOMO-EA-HLABA STREET, LOAD, THEN TURN LEFT INTO R28, THEN TURN LEFT INTO N12 LEADING TO JOHANNESBURG, THEN TURN RIGHT INTO R558 LEADING TO LENASIA, THEN TURN LEFT AND PROCEED OVER THE RAILWAY CROSSING, PROCEED TO MAIN RANK TRADE ROUTE MALL, DROP OFF, THEN BACK TO N12 LEADING TO JOHANNESBURG, THEN TURN LEFT INTO OLD POTCHEFSTROOM ROAD, STRAIGHT, PASS PROTEA GARDENS MALL, DROP OFF, PROCEED TO MOROKA POLICE STATION, DROP OFF ALONG THE ROAD, PROCEED TO PIMVILLE, DROP OFF, PROCEED TO BARAGWANATH TAXI RANK, DROP OFF AND LOAD AND RETURN THE SAME ROUTE.
- 7.1.1.3 BEKKERSDAL MAIN TAXI RANK KHOMO-EA-HLABA (Origin), VENTERSPOST AND TOWNSHIP PICK UP POINT NEXT TO POST OFFICE (Destination) - GPWRDMGWTS0532(1000141001H100050387)FROM BEKKERSDAL MAIN RANK, LOAD, TURN LEFT INTO KHOMO-EA-HLABA STREET, PROCEED STRAIGHT AND PASS THE R28, TURN RIGHT INTO A ROAD LEADING TO VENTERSPOST, PROCEED AND DROP OFF AT STOP SIGN, TURN RIGHT INTO VENTERSPOST PRIVATE ROAD, PROCEED AND ENTER VENTERSPOST TOWNSHIP TEMPORARY TAXI RANK NEXT TO POST OFFICE, DROP OFF AND LOAD. RETURN BACK THE SAME ROUTE
- 7.1.1.3 BEKKERSDAL MAIN TAXI RANK KHOMO-EA-HLABA (Origin), LERATON HOSPITAL TAXI RANK (Destination) -GPWRDMGWTS0531(1000141001H910050388)FROM BEKKERSDAL MAIN RANK, LOAD, TURN LEFT INTO KHOMO-EA-HLABA STREET, TURN LEFT INTO PANYA-PANYA STREET, PROCEED TO THE NORTH WEST EXIT, TURN RIGHT INTO THE ROAD BETWEEN R28 & R558, THEN STRAIGHT AND TURN LEFT INTO R559. THEN STRAIGHT AND PASS A FOURWAY STOP, AND LEFT INTO LERATONG HOSPITAL MAIN TAXI RANK, DROP OFF AND LOAD. AND RETURN SAME ROUTE
- 7.1.1.3 BEKKERSDAL MAIN TAXI RANK KHOMO-EA-HLABA (Origin), ELISBURG MINE TAXI RANK (Destination) -GPWRDMGWTS0537(1000141001GW00050386)FROM BEKKERSDAL MAIN RANK, LOAD, TURN LEFT INTO KHOMO-EA-HLABA STREET, PROCEED AND TURN LEFT INTO R28,TURN RIGHT INTO N12, PROCEED STRAIGHT UNTIL TURNING RIGHT INTO ROAD PASSING HILLSHAVEN, TURN LEFT INTO ROAD LEADING TO ELISBURG MINE TAXI RANK, DROP OFF AND LOAD AND RETURN BACK TO BEKKERSDAL PASS WESTONARIA
- 7.1.1.3 BEKKERSDAL MAIN TAXI RANK KHOMO-EA-HLABA (Origin), LIBANON MINE TAXI RANK (Destination) -GPWRDMGWTS0513(1001H51001GZ00050376)FROM BEKEKRSDAL MAIN RANK, LOAD, TURN LEFT INTO KHOMO-EA-HLABA STREET, PROCEED TO R28 ROAD,TURN LEFT INTO R28, TURN RIGHT INTO VANDERBIJL STREET, TURN LEFT AND PROCEED OVER THE RAIL-WAY CROSSING,THEN TURN RIGHT AND LEFT THEN PROCEED STRAIGHT AND TURN RIGHT INTO BRIDGES STREET, PROCEED STRAIGHT TO LIBANON MINE TAXI RANK, DROP OFF AND LOAD DETURING SAME POULTE PACK TO REKKERSDAL

RETURN USING SAME ROUTE BACK TO BEKKERSDAL

- 1) AOGPGP0110171 2) M.M MAJOLA 5801205575083
- 4) not available New OL

6)

3) 2434 GODLO STREET, BEKKERSDAL, WESTONARIA, 1759 GREATER WESTONARIA TRANSPORT SERVICES
5) 1 x 13 (Seating)

Gazette Number: WR30 (18 Apr 2012)

7.1.) Proposed List of Routes

7.1.1.) Minibus taxi-type service

- 7.1.1.1. BEKKERSDAL MAIN TAXI RANK KHOMO-EA-HLABA (Origin), LIBANON MINE TAXI RANK (Destination) -GPWRDMGWTS0513(1001H51001GZ00050376)FROM BEKEKRSDAL MAIN RANK, LOAD, TURN LEFT INTO KHOMO-EA-HLABA STREET, PROCEED TO R28 ROAD,TURN LEFT INTO R28, TURN RIGHT INTO VANDERBIJL STREET, TURN LEFT AND PROCEED OVER THE RAIL-WAY CROSSING,THEN TURN RIGHT AND LEFT THEN PROCEED STRAIGHT AND TURN RIGHT INTO BRIDGES STREET, PROCEED STRAIGHT TO LIBANON MINE TAXI RANK, DROP OFF AND LOAD RETURN USING SAME ROUTE BACK TO BEKKERSDAL
- 7.1.1.2. BEKKERSDAL MAIN TAXI RANK KHOMO-EA-HLABA (Origin), ELISBURG MINE TAXI RANK (Destination) -GPWRDMGWTS0537(1000141001GW00050386)FROM BEKKERSDAL MAIN RANK, LOAD, TURN LEFT INTO KHOMO-EA-HLABA STREET, PROCEED AND TURN LEFT INTO R28,TURN RIGHT INTO N12, PROCEED STRAIGHT UNTIL TURNING RIGHT INTO ROAD PASSING HILLSHAVEN, TURN LEFT INTO ROAD LEADING TO ELISBURG MINE TAXI RANK, DROP OFF AND LOAD AND RETURN BACK TO BEKKERSDAL PASS WESTONARIA
- 7.1.1.3. BEKKERSDAL MAIN TAXI RANK KHOMO-EA-HLABA (Origin), LERATON HOSPITAL TAXI RANK (Destination) -GPWRDMGWTS0531(1000141001H910050388)FROM BEKKERSDAL MAIN RANK, LOAD, TURN LEFT INTO KHOMO-EA-HLABA STREET, TURN LEFT INTO PANYA-PANYA STREET, PROCEED TO THE NORTH WEST EXIT, TURN RIGHT INTO THE ROAD BETWEEN R28 & R558, THEN STRAIGHT AND TURN LEFT INTO R559. THEN STRAIGHT AND PASS A FOURWAY STOP, AND LEFT INTO LERATONG HOSPITAL MAIN TAXI RANK, DROP OFF AND LOAD. AND RETURN SAME ROUTE
- 7.1.1.4. BEKKERSDAL MAIN TAXI RANK KHOMO-EA-HLABA (Origin), VENTERSPOST AND TOWNSHIP PICK UP POINT NEXT TO POST OFFICE (Destination) - GPWRDMGWTS0532(1000141001H100050387)FROM BEKKERSDAL MAIN RANK, LOAD, TURN LEFT INTO KHOMO-EA-HLABA STREET, PROCEED STRAIGHT AND PASS THE R28, TURN RIGHT INTO A ROAD LEADING TO VENTERSPOST, PROCEED AND DROP OFF AT STOP SIGN, TURN RIGHT INTO VENTERSPOST PRIVATE ROAD, PROCEED AND ENTER VENTERSPOST TOWNSHIP TEMPORARY TAXI RANK NEXT TO POST OFFICE, DROP OFF AND LOAD. RETURN BACK THE SAME ROUTE
- 7.1.1.5. BEKKERSDAL MAIN TAXI RANK KHOMO-EA-HLABA (Origin), LENASIA & BARA MAIN TAXI RANK (STATRADE ROUTE MALL) (Destination) - GPWRDMGWTS0521(1000141001H200050390)FROM BEKKERSDAL MAIN RANK, RIGHT INTO KHOMO-EA-HLABA STREET, LOAD, THEN TURN LEFT INTO R28, THEN TURN LEFT INTO N12 LEADING TO JOHANNESBURG, THEN TURN RIGHT INTO R558 LEADING TO LENASIA, THEN TURN LEFT AND PROCEED OVER THE RAILWAY CROSSING, PROCEED TO MAIN RANK TRADE ROUTE MALL, DROP OFF, THEN BACK TO N12 LEADING TO JOHANNESBURG, THEN TURN LEFT INTO OLD POTCHEFSTROOM ROAD, STRAIGHT, PASS PROTEA GARDENS MALL, DROP OFF, PROCEED TO MOROKA POLICE STATION, DROP OFF ALONG THE ROAD, PROCEED TO PIMVILLE, DROP OFF, PROCEED TO BARAGWANATH TAXI RANK, DROP OFF AND LOAD AND RETURN THE SAME ROUTE.
- 7.1.1.6. BEKKERSDAL MAIN TAXI RANK KHOMO-EA-HLABA (Origin), COOKE 1, 2,3 & DOORNKOP MINE TAXI RANK (Destination) - GPWRDMGWTS0530(1000141001HA10050389)FROM BEKKERSDAL MAIN RANK, LOAD, TURN LEFT INTO KHOMO-EA-HLABA STREET, TURN LEFT INTO PANYA-PANYA STREET, THEN PROCEED TOWARDS THE NORTH-WEST, EXIT INTO THE ROAD BETWEEN R28 & R559, THEN TURN RIGHT INTO COOKE 2 MINE RANK, DROP OFF AND LOAD, PROCEED TO COOKE 3 MINE RANK, DROP OFF AND LOAD,PROCEED TO COOKE 1 MINE RANK, DROP OFF AND LOAD,RETURN BACK TO R559, PROCEED AND TURN LEFT INTO R558, PROCEED AND RETURN THE SAME ROUTE TO BEKKERSDAL
- 7.1.1.7. BEKKERSDAL MAIN TAXI RANK KHOMO-EA-HLABA (Origin), WESTERN AREAS MINE MAIN TAXI RANK (Destination) - GPWRDMGWTS0517(1000141001GV00050391)FROM BEKKERSDAL MAIN RANK KHOMO-EA-HLABA STREET, LOAD, TURN LEFT INTO R28 PROCEED, PROCEED PAST SIMUNYE SETTLEMENT, PROCEED TO FOUR WAY STOP, DROP OFF AND LOAD THEN TURN LEFT INTO N12, THEN TURN RIGHT INTO A PRIVATE ROAD 232

LEADING STRAIGHT TO WESTERN AREAS MINE TAXI RANK, DROP OFF AND LOAD AND RETURN THE SAME ROUTE

7.1.1.8. BEKKERSDAL MAIN TAXI RANK KHOMO-EA-HLABA (Origin), WESTONARIA MAIN TAXI RANK (EDWARD STREET) (Destination) - GPWRDMGWTS0505(1000141001GU00050392)FROM BEKKERSDAL MAIN TAXI RANK, LOAD, TURN RIGHT INTO KHOMO-EA-HLABA STREET, PROCEED AND TURN LEFT INTO R28, PROCEED AND TURN RIGHT INTO VAN DER BEIJL STREET. DROP OFF AND PICK UP, PROCEED TO GRINAKER, DROP OFF AND PICK UP, THEN TURN LEFT TO RAILWAY CROSSING, THEN TURN RIGHT INTO INDUSTRIAL AREA INTO DARFCALL STREET, PROCEED AND TURN LEFT INTO EDWARD AVENUE, PROCEED AND TURN RIGHT INTO THE WESTONARIA EDWARD STREET TAXI RANK. DROP OFF AND LOAD.

RETURN THE SAM EROUTE

ALTERNATIVELY: FROM R28, DROP OFF AT REAKAGA ROAD, PROCEED AND TURN BACK INTO EDWARD STREET, PROCEED ON EDWARD AND DROP OFF ALONG THE ROAD, PROCEED UNTIL YOU EBTER THE WESTONARION EDWARD STREET TAXI RANK

RETURN: TURN RIGHT INTO FORBES STREET, TURN LEFT INTO BOTHA STREET, TURN RIGHT INTO EDWARD STREET, AND PROCEED THROUGH THE SAME ROUTE TO BEKKERSDAL MAIN TAXI RANK.

- 7.1.1.9. BEKKERSDAL MAIN TAXI RANK KHOMO-EA-HLABA (Origin), CARLETONVILLE MAIN TAXI RANK (Destination) -GPWRDMGWTS0529(10001410000M10050393)FROM BEKKERSDAL TAXI RANK ON KHOMO-EA-HLABA STREET, LOAD, TURN LEFT INTO R28, PROCEED PAST SIMUNYE SETTLEMENT UNTIL FOURWAY STOP (JOHANNESBURG-POTCHEFSTROOM). TURN RIGHT INTO N12 WEST, PROCEED AND TURN RIGHT INTO R501, PROCEED TO COROBRICK, DROP OFF, PROCEED TO EAST-DRIEFONTEIN ROAD, DROP OFF, PROCEED TO WEST-DRIEFONTEIN ROAD, DROP OFF, PROCEED TO FOURWAY STOP, TURN RIGHT INTO AGNEW ROAD, PROCEED OVER RAILWAY LINE INTO AGATE STREET, PROCEED PASS ANNAN ROAD, THEN TURN INTO ONXY AVENUE, AND THEN TURN LEFT INTO CARLETONVILLE TAXI RANK, DROP OFF AND LOAD AND BACK THE SAME ROUTE
- 7.1.1.1 BEKKERSDAL MAIN TAXI RANK KHOMO-EA-HLABA (Origin), JOHANNESBURG WANDERES MAIN RANK (Destination) - GPWRDMGWTS0524(1000141001H600050394)FROM BEKKERSDAL TAXI RANK, LOAD, PROCEED INTO KHOMO-EA-HLABA STREET, PROCEED PASS BEKKERSDAL WEST CLINIC UNTIL STOP SIGN, TURN RIGHT INTO R28. AT THE FOUR-WAY STOP, TURN LEFT INTO N12, PROCEED PASS ZUURBEKOM GARAGE, DROP OFF AND PICK UP, PROCEED TO LENZ N12 ROBOT, DROP OFF ALONG THE ROAD, PROCEED PASS THE SOWETO TURN-OFF, PROCEED ON N12, TURN LEFT INTO M2 EAST AND THEN TURN INTO RISSIK STREET. TURN RIGHT INTO BREE STREET AND THEN TURN LEFT INTO WANDERERS STREET, PROCEED AND ENTER WANDERES TAXI RANK. DROP OFF AND LOAD AND BACK THE SAME ROUTE.
- 7.1.1.1 BEKKERSDAL MAIN TAXI RANK KHOMO-EA-HLABA (Origin), LEEUDOORN MINE TAXI RANK (Destination) -GPWRDMGWTS0533(1000141001GY00050382)FROM BEKKERSDAL MAIN RANK, LOAD, TURN LEFT INTO KHOMO-EA-HLABA STREET, PROCEED AND TURN LEFT INTO R28, THEN TURN RIGHT INTO N12, TURN LEFT INTO PRIVATE ROAD PASSING GLENHARVIE, THEN TURN RIGHT INTO LEEUDORN MINE TAXI RANK, DROP OFF AND LOAD. AND RETURN SAME ROUTE
- 7.1.1.1 WESTONARIA MAIN TAXI RANK (DAVIES STREET) (Origin), WESTERN AREAS MINE MAIN TAXI RANK (Destination) - GPWRDMGWTS0508(1000141001GV00050381)FROM WESTONARIA DAVIES STREET RANK, LOAD, PROCEED INTO PRESIDENT STREET, PROCEED INTO VAN RIEBECK STREET, PROCEED INTO NEPTUNUS STREET, THEN TURN RIGHT INTO R28, PROCEED AND TURN LEFT INTO N12, THEN TURN RIGHT INTO A PRIVATE ROAD LEADING STRAIGHT TO WESTERN AREAS MINE TAXI RANK, DROP OFF AND LOAD AND RETURN THE SAME ROUTE.
- 7.1.1.1 BEKKERSDAL MAIN TAXI RANK KHOMO-EA-HLABA (Origin), KLOOF MINE TAXI RANK (Destination) -GWRDMGWTS0536(1000141001GX00050384)FROM BEKKERSDAL MAIN RANK, LOAD, TURN LEFT INTO KHOMO-EA-HLABA STREET, PROCEED AND TURN LEFT INTO R28, TURN RIGHT INTO N12, THEN TURN LEFT INTO ROAD PASSING GLENHARVIE, THEN TURN LEFT INTO PRIVATE ROAD LEADING STRAIGHT TO KLOOF MINE TAXI RANK, DROP OFF AND LOAD AND RETURN BACK SAME ROUTE
- 7.1.1.1 BEKKERSDAL MAIN TAXI RANK KHOMO-EA-HLABA (Origin), LIBANON MINE TAXI RANK (Destination) -GPWRDMGWTS0534(1000141001GZ00050383)FROM BEKEKRSDAL MAIN RANK, LOAD, TURN LEFT INTO KHOMO-EA-HLABA STREET, PROCEED AND TURN LEFT INTO R28, TURN RIGHT INTO VANDERBIJL STREET, TURN LEFT AND PROCEED OVER RAILWAY LINE, TURN RIGHT INTO BRIDGES STREET, THEN PROCEED STRAIGHT TO LIBANON MINE TAXI RANK, DROP OFF AND LOAD RETURN USING SAME ROUTE BACK TO BEKKERSDAL

- 7.1.1.1 BEKKERSDAL MAIN TAXI RANK KHOMO-EA-HLABA (Origin), CARLETONVILLE MAIN TAXI RANK (Destination) -GPWRDMGWTS0535(10001410000M10050385)FROM BEKKERSDAL MAIN RANK, LOAD, TURN LEFT INTO KHOMO-EA-HLABA STREET, PROCEED AND TURN LEFT INTO R28, PROCEED TILL FOUR-WAY STOP (JHB-POTCH), TURN RIGHT INTO N12 WEST, PROCEED AND TURN RIGHT INTO R501, PROCEED UNTIL FOUR-WAY STOP, TURN RIGHT INTO ADNEW STREET, PROCEED OVER RAILWAY LINE INTO AGATE STREET, PROCEED ACROSS ANNAN ROAD, PROCEED INTO ONXY AVENUE, THEN TURN LEFT INTO CARLETONVILLE TAXI RANK, DROP OFF AND LOAD AND BACK THE SAME ROUTE
- 7.1.1.1 BEKKERSDAL MAIN TAXI RANK KHOMO-EA-HLABA (Origin), ELISBURG MINE TAXI RANK (Destination) -GPWRDMGWTS0518(1000141001GW00050379)FROM BEKKERSDAL MAIN RANK INTO KHOMO-EA-HLABA STREET, LOAD; PROCEED TO R28 ROAD, TURN LEFT INTO R28, THEN PROCEED STRAIGHT AND CROSS THE FOUR WAY STOP, DROP OFF AND PICK UP, THEN TURN RIGHT INTO A ROAD WHICH PASSES HILLSHAVEN, THEN TURN LEFT INTO A ROAD LEADING TOWARD THE MINE AND TURN LEFT INTO A PRIVATE MINE ROAD LEADING TO ELISBURG MINE RANK AND RETURN THE SAME ROUTE
- 7.1.1.1 BEKKERSDAL MAIN TAXI RANK KHOMO-EA-HLABA (Origin), POORTJIE MAIN TAXI RANK (Destination) -GPWRDMGWTS0516(1000141001H000050380)FROM BEKKERSDAL MAIN RANK KHOMO-EA-HLABA STREET, LOAD, TURN LEFT INTO R28, PROCEED PAST SIMUNYE SETTLEMENT, PROCEED PASS FOUR WAY STOP, PROCEED ALONG R28 TO ENGEN GARAGE, DROP OFF AND PICK UP, THEN PROCEED STRAIGHT ALONG A ROAD LEADING TO VEREENIGING THEN TURN LEFT INTO A ROAD LEADING TO POORTJIE TAXI RANK, DROP OFF AND LOAD AND RETURN THE SAME ROUTE.
- 7.1.1.1 BEKKERSDAL MAIN TAXI RANK KHOMO-EA-HLABA (Origin), KLOOF MINE TAXI RANK (Destination) -GPWRDMGWTS0519(1001H51001GX00050378)FROM BEKKERSDAL MAIN RANK INTO KHOMO-EA-HLABA STREET, LOAD, TURN LEFT INTO R28, PROCEED PAST SIMUNYE SETTLEMENT INTO FOURWAY STOP, THEN TURN RIGHT INTO N12, PROCEED TILL PROTEA, DROP OFF AND LOAD ALONG THE ROAD, PROCEED TILL LIBANON PRIVATE ROAD, DROP OFF AND PICK UP ALONG THE ROAD, PROCEED AND TURN LEFT INTO GLENHARVIE PRIVATE ROAD, PROCEED AND TURN LEFT INTO BARNSKLOOF DRIVE, DROP OFF AND PICK UP NEXT TO TOTAL GARAGE, PROCEED AND DROP OFF ALONG THE ROAD TILL STOP SIGN, THEN TURN LEFT INTO WATERSKLOOF STREET, PROCEED PASSING FOUR-WAY STOP, TURN RIGHT INTO BLOMSKLOOF STREET, DROP OFF AND PICK UP AT SPAR, PROCEED AND TURN RIGHT INTO DEVILLIERS KLOOF STREET, DROP OFF AND PICK UP AT SPAR, PROCEED AND TURN RIGHT INTO DEVILLIERS KLOOF STREET, DROP OFF AND PICK UP TILL T-JUNCTION, TURN LEFT INTO PROTEA STREET, PROCEED AND DROP OFF/PICK UP TILL PINE STREET AND RETURN THE SAME ROUTE, TURN LEFT INTO GLENHARVIE/KLOOF PRIVATE ROAD, PROCEED PASS KLOOF MINE OFFICES, DROP OFF AND PICK UP ALONG THE ROAD, PROCEED TO THREE WAY STOP AND TURN LEFT INTO KLOOF MINE TAXI RANK, DROP OFF AND LOAD AND BACK THE SAME ROUTE.
- 7.1.1.1 BEKKERSDAL MAIN TAXI RANK KHOMO-EA-HLABA (Origin), POORTJIE MAIN TAXI RANK (Destination) -GWRDMGWTS0539(1001H51001H000050377)FROM BEKKERSDAL KHOMO-EA-HLABA TAXI RANK, LOAD, TURN LEFT INTO KHOMO-EA-HLABA STREET, PROCEED AND TURN LEFT INTO R28, PROCEED PASS FOURWAY STOP (JHB-POTCH), PROCEED ON R28 AND ENTER POORTJIE MAIN TAXI RANK, DROP OFF AND LOAD AND BACK USING SAME ROUTE TO BEKKERSDAL VIA WESTONARIA
- 7.1.1.2 BEKKERSDAL MAIN TAXI RANK KHOMO-EA-HLABA (Origin), RANDFONTEIN STATION MAIN TAXI RANK (Destination) - GPWRDMGWTS0525(1000141001G110050398)FROM KHOMO-EA-HLABA STREET, LOAD, TURN RIGHT INTO R28 TO RANDFONTEIN, PROCEED TO PELZVALLEY ROAD, DROP OFF AND PICK UP ALONG THE ROAD, PROCEED TO SEGAETSHO ROAD, DROP OFF AND PICK UP, PROCEED TO NGQONYELA STREET, DROP OFF AND PICK UP, PROCEED TO FOUR WAY STOP, DROP OFF, PROCEED TO RANDFONTEIN MAIN REEF ROAD, TURN LEFT INTO TWEEDE STREET, AND TURN RIGHT INTO VILLAGE STREET, DROP OFF, PROCEED TO SUTHERLAND STREET, TURN LEFT AND ENTER RANDFONTEIN STATION MAIN TAXI RANK, DROP OFF AND LOAD AND RETURN SAME ROUTE.
- 7.1.1.2 WESTONARIA MAIN TAXI RANK (FORGES STREET) (Origin), RANDFONTEIN STATION MAIN TAXI RANK (Destination) - GPWRDMGWTS0501(1001GT1001G110050397)FROM WESTONARIA FORBES STREET MAIN TAXI RANK, LOAD, PROCEED INTO FORBES STREET, PROCEED INTO BOTHA STREET, PROCEED TO EDWARD STREET, PROCEED INTO R28, DROP-OFF AND LOAD NEXT TO SEGAETSHO ROAD, PROCEED TO NGQONYELA STREET, DROP -OFF AND PICK UP, PROCEED TO FOUR WAYS STOP, DROP OFF, PROCEED TO RANDFONTEIN MAIN REEF ROAD AND THEN TURN LEFT INTO TWEEDE STREET, TURN RIGHT INTO VILLAGE STREET, DROP OFF, PROCEED TO SUTHERLAND STREET, TURN RIGHT INTO RANDFONTEIN STATION MAIN TAXI RANK, DROP OFF AND LOAD.

RETURN THE SAME ROUTE

- 7.1.1.2 BEKKERSDAL MAIN TAXI RANK KHOMO-EA-HLABA (Origin), MACHAENENG TAXI RANK (Destination) -GPWRDMGWTS0547(1000141001H800050395)FROM BEKKERSDAL TAXI RANK. LOAD. TURN LEFT INTO KHOMO-EA-HLABA STREET, PROCEED AND TURN LEFT INTO R28 TO VEREENIGING, PROCEED AND PASS THE JHB-POTCH FOUR-WAY STOP. PROCEED ON R28 AND TURN LEFT INTO GOLDEN HIGHWAY, AND TURN RIGHT INTO EVATON. COLLECT HAWKERS FROM THE FOLLOWING ADDRESS - 293 AVENDAL RD, 276 BATES ROAD, 293 WEST ROAD, 380 AVONDAL ROAD, 277 AVONDAL RD BACK THE SAME ROUTE
- 7.1.1.2 WESTONARIA MAIN TAXI RANK (DAVIES STREET) (Origin), LEEUDOORN MINE TAXI RANK (Destination) -GPWRDMGWTS0512(1000VO1001GY00050399)FROM WESTONARIA DAVIES STREET MAIN RANK, LOAD, TURN LEFT INTO PRESIDENT STEIN STREET, PROCEED AND TURN RIGHT INTO VAN BIEBEEK STREET, TURN RIGHT INTO JAN BLIGNAUT ROAD, PROCEED AND JOIN N12 LEADING TO POTCEFSTROOM, THEN TURN LEFT INTO A PRIVATE ROAD, DROP OFF AND LOAD, PROCEED PASS GLENHARVIE, THEN TURN RIGHT INTO A PRIVATE ROAD LEADING TO LEEUDORN MINE TAXI RANK, DROP OFF AND LOAD AND RETURN THE SAME ROUTE
- 7.1.1.2 BEKKERSDAL MAIN TAXI RANK KHOMO-EA-HLABA (Origin), WESTERN AREAS MINE MAIN TAXI RANK (Destination) - GPWRDMGWTS0538(1000VO1001GV00050401)FROM BEKKERSDAL MAIN TAXI RANK, LOAD, TURN LEFT INTO KHOMO-EA-HLABA STREET, TURN LEFT INTO R28, PROCEED PAST SIMUNYE SETTLEMENT, TURN LEFT INTO N12. THEN TURN RIGHT INTO PRIVATE ROAD LEADING TO WESTERN AREAS MINE TAXI RANK. DROP OFF AND LOAD AND RETURN THE SAME ROUTE
- 7.1.1.2 WESTONARIA MAIN TAXI RANK (DAVIES STREET) (Origin), POORTJIE MAIN TAXI RANK (Destination) -GPWRDMGWTS0515(1000VO1001H000050400)FROM WESTONARIA DAVIES STREET RANK, LOAD, PROCEED INTO PRESIDENT STREET, PROCEED INTO NEPTUNUS STREET, THEN TURN RIGHT INTO R28, PROCEED PASS FOUR WAY STOP, ALONG R28 DROP OFF, PROCEED TO ENGEN GARAGE DROP OFF AND PICK UP, PROCEED TO JACHFONTEIN, DROP OFF AND PICK UP, PROCEED AND TURN LEFT INTO A ROAD LEADING TO POORTJIE MAIN RANK, DROP OFF AND LOAD AND RETURN THE SAME ROUTE
- 7.1.1.2 WESTONARIA MAIN TAXI RANK (DAVIES STREET) (Origin), LENASIA & BARA STATION MAIN TAXI RANK (TRADE ROUTE MALL) (Destination) - GPWRDMGWTS0522(1000VO1001H300050403)FROM WESTONARIA DAVIES STREET RANK, LOAD. PROCEED INTO PRESIDENT STREET, PROCEED INTO VAN RIEBEECK STREET, PROCEED INTO NEPUTUNUS STREET, TURN RIGHT INTO R28, THEN LEFT INTO N12, PROCEED TO ZUURBEKOM GARAGE, DROP OFF AND LOAD, PROCEED INTO R558, LEADING TO LENASIA, PROCEED OVER THE RAILWAY CROSSING, PROCEED TO TRADE ROUTE MALL MAIN RANK, DROP OFF BACK, RETURN BACK TO N12 LEADING TO JOHANNESBURG, THEN TURN LEFT INTO OLD POTCHEFSTROOM ROAD, PROCEED TO PROTEA GARDEN MALL, DROP OFF, PROCEED TO MOROKA POLICE STATION, DROP OFF ALONG THE ROAD, PROCEED TO PIMVILLE, DROP OFF ALONG THE ROAD , PROCEED TO BARAGWANATH TAXI RANK, DROP OFF AND LOAD

AND RETURN THE SAME ROUTE

- 7.1.1.2 WESTONARIA MAIN TAXI RANK (DAVIES STREET) (Origin), ELISBURG MINE TAXI RANK (Destination) GPWRDMGWTS0509(1000VO1001GW00050402)FROM WESTONARIA DAVIES STREET RANK, LOAD, PROCEED INTO PRESIDENT STREET, PROCEED INTO VAN RIEBEECK STREET, PROCEED INTO NEPTUNUS STREET, THEN TURN RIGHT INTO R28. PROCEED PASS FOUR WAY STOP, DROP OFF AND PICK UP ALONG R28. PROCEED INTO R28 ROAD LEADING TO VEREENIGING, THEN TURN RIGHT INTO A PRIVATE ROAD PASSING HILLSHAVEN, DROP OFF AND PICK UP, THEN PROCEED INTO D1520 ROAD, TURN LEFT INTO A PRIVATE ROAD LEADING TO ELISBURG MINE TAXI RANK. DROP OFF AND LOAD AND RETURN THE SAME ROUTE.
- 7.1.1.2 WESTONARIA MAIN TAXI RANK (EDWARD STREET) (Origin), COOKE 3 MINE TAXI RANK (Destination) -GPWRDMGWTS0527(1001GU1001HB10050405)FROM WESTONARIA EDWARD STREET MAIN TAXI RANK. LOAD. TURN RIGHT FORBES STREET, PROCEED AND TURN LEFT INTO VAN REEBIEK STREET, TURN LEFT INTO NEPTUNUS STREET, TURN RIGHT INTO R28, TURN LEFT INTO N12, PROCEED PASS SIMUNYE EXT 4, TURN LEFT INTO COOK SECTION PRIVATE RD, PROCEED ACROSS RAILWAY LINE, PROCEED AND ENTER COOK 3 MINE TAXI RANK, DROP OFF AND LOAD. RETURN THE SAME ROUTE
- 7.1.1.2 WESTONARIA MAIN TAXI RANK (DAVIES STREET) (Origin), KLOOF MINE TAXI RANK (Destination) -GPWRDMGWTS0510(1000VO1001GX00050404)FROM WESTONARIA DAVIES STREET TAXI RANK, LOAD, TURN LEFT INTO PRESIDENT STYN STREET, TURN RIGHT INTO VAN RIEBEECK STREET, TURN RIGHT INTO JAN BLIGNAUT STREET, THEN TURN RIGHT INTO N12 LEADING TO POTCHEFSTROOM, THEN TURN LEFT INTO A PRIVATE ROAD, DROP OFF AND PICK UP, TURN LEFT INTO BURNSKLOOF DRIVE, DROP OFF NEXT TO TOTAL 235

GARAGE, PROCEED AND TURN LEFT INTO WATERKLOOF STREET, PROCEED PASS FOURWAY STOP, TURN RIGHT INTO BLOMSKLOOF DRIVE, PROCEED AND DROP OFF AND PICK UP AT SPAR, PROCEED AND TURN RIGHT INTO DE VILLIERSKLOOF STREET, DROP OFF, PROCEED AND TURN LEFT INTO PROTEA AVENUE, DROP OFF, TURN BACK AT PINE STREET AND RETURN ALONG PROTEA AVENUE, TURN LEFT INTO GLENHARVIE ROAD, PROCEED PASS KLOOF MINE MAIN OFFICES, PROCEED AND TURN LEFT NEXT TO THE KLOOF OLD POST OFFICES, PROCEED AND TURN RIGHT INTO THE MINE MAIN GATE, PROCEED INTO THE MINE TAXI RANK, DROP OFF AND LOAD.RETURN THE SAME ROUTE

- 7.1.1.3 WESTONARIA MAIN TAXI RANK (DAVIES STREET) (Origin), VENTERSPOST AND TOWNSHIP PICK UP POINT NEXT TO POST OFFICE (Destination) - GPWRDMGWTS0520(1001GU1001H100050406)FROM WESTONARIA FORBES RANK, LOAD, TURN LEFT INTO FORBES STREET, THEN LEFT INTO CONDRINGTON STREET, THEN RIGHT OVER THE RAILWAY CROSSING, PROCEED AND TURN LEFT INTO VANDERBIJL STREET, PROCEED STRAIGHT TO VENTERPOST MINE, DROP OFF AND LOAD, THEN PROCEED TO VENTERPOST TOWNSHIP, DROP OFF AND LOAD. AND RETURN THE SAME ROUTE.
- 7.1.1.3 WESTONARIA MAIN TAXI RANK (DAVIES STREET) (Origin), RANDFONTEIN STATION MAIN TAXI RANK (Destination) - GPWRDMGWTS0526(1001GT1001G110050407)FROM FORBES STREET TAXI RANK, LOAD, PROCEED INTO FORBES STREET, PROCEED INTO BOTHA STREET, PROCEED UP TO EDWARDS STREET, TURN RIGHT INTO R28, PROCEED TO PEZVALLEY ROAD, DROP OFF, PROCEED TO SEGAETSHO ROAD DROP OFF, PROCEED TO NGQONYELA STREET, DROP OFF, PROCEED TO FOUR-WAY STOP, DROP OFF, PROCEED TO MAIN REEF ROAD IN RANDFONTEIN, TURN LEFT INTO TWEEDE STREET, TURN RIGHT INTO VILLAGE STREET, DROP OFF, PROCEED TO SUTHERLAND STREET, TURN LEFT INTO RANDFONTEIN STATION TAXI RANK, DROP OFF AND LOAD AND RETURN THE SAME ROUTE.
- 7.1.1.3 WESTONARIA MAIN TAXI RANK (DAVIES STREET) (Origin), LIBANON MINE TAXI RANK (Destination) -GPWRDMGWTS0514(1000VO1001GZ00051614)FROM WESTONARIA DAVIES STREET TAXI RANK, LOAD, TURN LEFT INTO PRESIDENT STYN STREET, TURN RIGHT INTO BOTHA STREET WHICH JOINS BRIDGES STREET, THEN PROCEED STRAIGHT TO LIBANON MINE TAXI RANK. DROP OFF AND LOAD. AND RETURN THE SAME ROUTE
- 7.1.1.3 BEKKERSDAL MAIN TAXI RANK KHOMO-EA-HLABA (Origin), LEEUDOORN MINE TAXI RANK (Destination) -GPWRDMGWTS0511(1001H51001GY00051613)FROM BEKKERSDAL MAIN TAXI RANK, LOAD, TURN RIGHT INTO KHOMO-EA-HLABA STREET, PROCEED TO R28 ROAD, TURN LEFT INTO R28, THEN TURN RIGHT INTO N12, LEADING TO POTCHEFSTROOM, THEN TURN LEFT INTO A PRIVATE ROAD, DROP OFF AND LOAD, PROCEED PASS GLENHARVIE, THEN TURN RIGHT INTO A PRIVATE ROAD LEADING TO LEEUDORN MINE TAXI RANK DROP OFF AND LOAD AND RETURN THE SAME ROUTE.
- 7.1.1.3 WESTONARIA MAIN TAXI RANK (DAVIES STREET) (Origin), CARLETONVILLE MAIN TAXI RANK (Destination) -GPWRDMGWTS0528(1000VO10000M10051617)FROM DAVIES STREET TAXI RANK, LOAD, PROCEED INTO ALLEN STREET, TURN RIGHT INTO BOTHA STREET, TURN LEFT INTO LIBANON GOLD MINE PRIVATE ROAD, THEN TURN RIGHT INTO N12 (JOHANNESBURG-POTCHEFSTROOM ROAD), THEN TURN RIGHT INTO R501, PROCEED PASS COROBRICK, DROP OFF, PROCEED TO EAST-DRIEFONTEIN ROAD, DROP OFF, PROCEED TO WEST-DRIEFONTEIN ROAD, DROP OFF, PROCEED TO FOUR WAY STOP, TURN INTO AGNEW STREET, PROCEED OVER RAILWAY LINE INTO AGATE STREET,PROCEED PASS ANNAN ROAD, THEN TURN INTO ONYX AVENUE, THEN TURN LEFT INTO CARLETONVILLE TAXI RANK, DROP OFF AND LOAD. AND BACK SAME ROUTE.

1) AOGPGP0110177 2) Rahlile Hendrietta Mngomyama	3) Room 95 Hostel, Bekkersdal, Westonaria, 1779
5 5310101351086	GREATER WESTONARIA TRANSPORT SERVICES
4) not available New OL	5) 1 x 14 (Seating)
6)	Gazette Number: WR30 (18 Apr 2012)

- 7.1.) Proposed List of Routes
- 7.1.1.) Minibus taxi-type service
- 7.1.1.1. WESTONARIA MAIN TAXI RANK (DAVIES STREET) (Origin), CARLETONVILLE MAIN TAXI RANK (Destination) -GPWRDMGWTS0528(1000VO10000M10051617)FROM DAVIES STREET TAXI RANK, LOAD, PROCEED INTO ALLEN STREET, TURN RIGHT INTO BOTHA STREET, TURN LEFT INTO LIBANON GOLD MINE PRIVATE ROAD, THEN TURN RIGHT INTO N12 (JOHANNESBURG-POTCHEFSTROOM ROAD), THEN TURN RIGHT INTO R501, PROCEED PASS COROBRICK, DROP OFF, PROCEED TO EAST-DRIEFONTEIN ROAD, DROP OFF, PROCEED TO WEST-DRIEFONTEIN ROAD, DROP OFF, PROCEED TO FOUR WAY STOP, TURN INTO AGNEW STREET, PROCEED OVER RAILWAY LINE INTO AGATE STREET,PROCEED PASS ANNAN ROAD, THEN TURN INTO ONYX AVENUE, THEN TURN LEFT INTO CARLETONVILLE TAXI RANK, DROP OFF AND LOAD. AND BACK SAME ROUTE.

- 7.1.1.2. BEKKERSDAL MAIN TAXI RANK KHOMO-EA-HLABA (Origin), LEEUDOORN MINE TAXI RANK (Destination) -GPWRDMGWTS0511(1001H51001GY00051613)FROM BEKKERSDAL MAIN TAXI RANK, LOAD, TURN RIGHT INTO KHOMO-EA-HLABA STREET, PROCEED TO R28 ROAD, TURN LEFT INTO R28, THEN TURN RIGHT INTO N12, LEADING TO POTCHEFSTROOM, THEN TURN LEFT INTO A PRIVATE ROAD, DROP OFF AND LOAD, PROCEED PASS GLENHARVIE, THEN TURN RIGHT INTO A PRIVATE ROAD LEADING TO LEEUDORN MINE TAXI RANK DROP OFF AND LOAD AND RETURN THE SAME ROUTE.
- 7.1.1.3. WESTONARIA MAIN TAXI RANK (DAVIES STREET) (Origin), LIBANON MINE TAXI RANK (Destination) -GPWRDMGWTS0514(1000VO1001GZ00051614)FROM WESTONARIA DAVIES STREET TAXI RANK, LOAD, TURN LEFT INTO PRESIDENT STYN STREET, TURN RIGHT INTO BOTHA STREET WHICH JOINS BRIDGES STREET, THEN PROCEED STRAIGHT TO LIBANON MINE TAXI RANK. DROP OFF AND LOAD. AND RETURN THE SAME ROUTE
- 7.1.1.4. WESTONARIA MAIN TAXI RANK (DAVIES STREET) (Origin), RANDFONTEIN STATION MAIN TAXI RANK (Destination) - GPWRDMGWTS0526(1001GT1001G110050407)FROM FORBES STREET TAXI RANK, LOAD, PROCEED INTO FORBES STREET, PROCEED INTO BOTHA STREET, PROCEED UP TO EDWARDS STREET, TURN RIGHT INTO R28, PROCEED TO PEZVALLEY ROAD, DROP OFF, PROCEED TO SEGAETSHO ROAD DROP OFF, PROCEED TO NGQONYELA STREET, DROP OFF, PROCEED TO FOUR-WAY STOP, DROP OFF, PROCEED TO MAIN REEF ROAD IN RANDFONTEIN, TURN LEFT INTO TWEEDE STREET, TURN RIGHT INTO VILLAGE STREET, DROP OFF, PROCEED TO SUTHERLAND STREET, TURN LEFT INTO RANDFONTEIN STATION TAXI RANK, DROP OFF AND LOAD AND RETURN THE SAME ROUTE.
- 7.1.1.5. WESTONARIA MAIN TAXI RANK (DAVIES STREET) (Origin), VENTERSPOST AND TOWNSHIP PICK UP POINT NEXT TO POST OFFICE (Destination) - GPWRDMGWTS0520(1001GU1001H100050406)FROM WESTONARIA FORBES RANK, LOAD, TURN LEFT INTO FORBES STREET, THEN LEFT INTO CONDRINGTON STREET, THEN RIGHT OVER THE RAILWAY CROSSING, PROCEED AND TURN LEFT INTO VANDERBIJL STREET, PROCEED STRAIGHT TO VENTERPOST MINE, DROP OFF AND LOAD, THEN PROCEED TO VENTERPOST TOWNSHIP, DROP OFF AND LOAD. AND RETURN THE SAME ROUTE.
- 7.1.1.6. WESTONARIA MAIN TAXI RANK (EDWARD STREET) (Origin), COOKE 3 MINE TAXI RANK (Destination) -GPWRDMGWTS0527(1001GU1001HB10050405)FROM WESTONARIA EDWARD STREET MAIN TAXI RANK, LOAD, TURN RIGHT FORBES STREET, PROCEED AND TURN LEFT INTO VAN REEBIEK STREET, TURN LEFT INTO NEPTUNUS STREET, TURN RIGHT INTO R28, TURN LEFT INTO N12, PROCEED PASS SIMUNYE EXT 4, TURN LEFT INTO COOK SECTION PRIVATE RD, PROCEED ACROSS RAILWAY LINE, PROCEED AND ENTER COOK 3 MINE TAXI RANK, DROP OFF AND LOAD. RETURN THE SAME ROUTE
- 7.1.1.7. WESTONARIA MAIN TAXI RANK (DAVIES STREET) (Origin), KLOOF MINE TAXI RANK (Destination) -GPWRDMGWTS0510(1000VO1001GX00050404)FROM WESTONARIA DAVIES STREET TAXI RANK, LOAD, TURN LEFT INTO PRESIDENT STYN STREET, TURN RIGHT INTO VAN RIEBEECK STREET, TURN RIGHT INTO JAN BLIGNAUT STREET, THEN TURN RIGHT INTO N12 LEADING TO POTCHEFSTROOM, THEN TURN LEFT INTO A PRIVATE ROAD, DROP OFF AND PICK UP, TURN LEFT INTO BURNSKLOOF DRIVE, DROP OFF NEXT TO TOTAL GARAGE, PROCEED AND TURN LEFT INTO WATERKLOOF STREET, PROCEED PASS FOURWAY STOP, TURN RIGHT INTO BLOMSKLOOF DRIVE, PROCEED AND DROP OFF AND PICK UP AT SPAR, PROCEED AND TURN RIGHT INTO DE VILLIERSKLOOF STREET, DROP OFF, PROCEED AND TURN LEFT INTO PROTEA AVENUE, DROP OFF, TURN BACK AT PINE STREET AND RETURN ALONG PROTEA AVENUE, TURN LEFT INTO GLENHARVIE ROAD, PROCEED PASS KLOOF MINE MAIN OFFICES, PROCEED AND TURN LEFT NEXT TO THE KLOOF OLD POST OFFICES, PROCEED AND TURN RIGHT INTO THE MINE MAIN GATE, PROCEED INTO THE MINE TAXI RANK, DROP OFF AND LOAD.RETURN THE SAME ROUTE
- 7.1.1.8. WESTONARIA MAIN TAXI RANK (DAVIES STREET) (Origin), LENASIA & BARA STATION MAIN TAXI RANK (TRADE ROUTE MALL) (Destination) GPWRDMGWTS0522(1000VO1001H300050403)FROM WESTONARIA DAVIES STREET RANK, LOAD, PROCEED INTO PRESIDENT STREET, PROCEED INTO VAN RIEBEECK STREET, PROCEED INTO NEPUTUNUS STREET, TURN RIGHT INTO R28, THEN LEFT INTO N12, PROCEED TO ZUURBEKOM GARAGE, DROP OFF AND LOAD, PROCEED INTO R558, LEADING TO LENASIA, PROCEED OVER THE RAILWAY CROSSING, PROCEED TO TRADE ROUTE MALL MAIN RANK, DROP OFF BACK, RETURN BACK TO N12 LEADING TO JOHANNESBURG, THEN TURN LEFT INTO OLD POTCHEFSTROOM ROAD, PROCEED TO PROTEA GARDEN MALL, DROP OFF, PROCEED TO MOROKA POLICE STATION, DROP OFF ALONG THE ROAD, PROCEED TO BARAGWANATH TAXI RANK, DROP OFF AND LOAD.
- 7.1.1.9. WESTONARIA MAIN TAXI RANK (DAVIES STREET) (Origin), ELISBURG MINE TAXI RANK (Destination) -

GPWRDMGWTS0509(1000VO1001GW00050402)FROM WESTONARIA DAVIES STREET RANK, LOAD, PROCEED INTO PRESIDENT STREET, PROCEED INTO VAN RIEBEECK STREET, PROCEED INTO NEPTUNUS STREET, THEN TURN RIGHT INTO R28, PROCEED PASS FOUR WAY STOP, DROP OFF AND PICK UP ALONG R28, PROCEED INTO R28 ROAD LEADING TO VEREENIGING, THEN TURN RIGHT INTO A PRIVATE ROAD PASSING HILLSHAVEN, DROP OFF AND PICK UP, THEN PROCEED INTO D1520 ROAD, TURN LEFT INTO A PRIVATE ROAD LEADING TO ELISBURG MINE TAXI RANK. DROP OFF AND LOAD AND RETURN THE SAME ROUTE.

- 7.1.1.1 WESTONARIA MAIN TAXI RANK (DAVIES STREET) (Origin), POORTJIE MAIN TAXI RANK (Destination) -GPWRDMGWTS0515(1000VO1001H000050400)FROM WESTONARIA DAVIES STREET RANK, LOAD, PROCEED INTO PRESIDENT STREET, PROCEED INTO NEPTUNUS STREET, THEN TURN RIGHT INTO R28, PROCEED PASS FOUR WAY STOP, ALONG R28 DROP OFF, PROCEED TO ENGEN GARAGE DROP OFF AND PICK UP, PROCEED TO JACHFONTEIN, DROP OFF AND PICK UP, PROCEED AND TURN LEFT INTO A ROAD LEADING TO POORTJIE MAIN RANK, DROP OFF AND LOAD AND RETURN THE SAME ROUTE
- 7.1.1.1 BEKKERSDAL MAIN TAXI RANK KHOMO-EA-HLABA (Origin), WESTERN AREAS MINE MAIN TAXI RANK (Destination) - GPWRDMGWTS0538(1000VO1001GV00050401)FROM BEKKERSDAL MAIN TAXI RANK, LOAD, TURN LEFT INTO KHOMO-EA-HLABA STREET, TURN LEFT INTO R28, PROCEED PAST SIMUNYE SETTLEMENT, TURN LEFT INTO N12, THEN TURN RIGHT INTO PRIVATE ROAD LEADING TO WESTERN AREAS MINE TAXI RANK, DROP OFF AND LOAD. AND RETURN THE SAME ROUTE
- 7.1.1.1 WESTONARIA MAIN TAXI RANK (DAVIES STREET) (Origin), LEEUDOORN MINE TAXI RANK (Destination) -GPWRDMGWTS0512(1000VO1001GY00050399)FROM WESTONARIA DAVIES STREET MAIN RANK, LOAD, TURN LEFT INTO PRESIDENT STEIN STREET, PROCEED AND TURN RIGHT INTO VAN BIEBEEK STREET, TURN RIGHT INTO JAN BLIGNAUT ROAD, PROCEED AND JOIN N12 LEADING TO POTCEFSTROOM, THEN TURN LEFT INTO A PRIVATE ROAD, DROP OFF AND LOAD, PROCEED PASS GLENHARVIE, THEN TURN RIGHT INTO A PRIVATE ROAD LEADING TO LEEUDORN MINE TAXI RANK, DROP OFF AND LOAD AND RETURN THE SAME ROUTE
- 7.1.1.1 BEKKERSDAL MAIN TAXI RANK KHOMO-EA-HLABA (Origin), MACHAENENG TAXI RANK (Destination) -GPWRDMGWTS0547(1000141001H800050395)FROM BEKKERSDAL TAXI RANK, LOAD, TURN LEFT INTO KHOMO-EA-HLABA STREET, PROCEED AND TURN LEFT INTO R28 TO VEREENIGING, PROCEED AND PASS THE JHB-POTCH FOUR-WAY STOP. PROCEED ON R28 AND TURN LEFT INTO GOLDEN HIGHWAY, AND TURN RIGHT INTO EVATON. COLLECT HAWKERS FROM THE FOLLOWING ADDRESS – 293 AVENDAL RD, 276 BATES ROAD, 293 WEST ROAD, 380 AVONDAL ROAD, 277 AVONDAL RD BACK THE SAME ROUTE
- 7.1.1.1 WESTONARIA MAIN TAXI RANK (FORGES STREET) (Origin), RANDFONTEIN STATION MAIN TAXI RANK (Destination) - GPWRDMGWTS0501(1001GT1001G110050397)FROM WESTONARIA FORBES STREET MAIN TAXI RANK, LOAD, PROCEED INTO FORBES STREET, PROCEED INTO BOTHA STREET, PROCEED TO EDWARD STREET, PROCEED INTO R28, DROP-OFF AND LOAD NEXT TO SEGAETSHO ROAD, PROCEED TO NGQONYELA STREET, DROP -OFF AND PICK UP, PROCEED TO FOUR WAYS STOP, DROP OFF, PROCEED TO RANDFONTEIN MAIN REEF ROAD AND THEN TURN LEFT INTO TWEEDE STREET, TURN RIGHT INTO VILLAGE STREET, DROP OFF, PROCEED TO SUTHERLAND STREET, TURN RIGHT INTO RANDFONTEIN STATION MAIN TAXI RANK, DROP OFF AND LOAD. RETURN THE SAME ROUTE
- 7.1.1.1 BEKKERSDAL MAIN TAXI RANK KHOMO-EA-HLABA (Origin), RANDFONTEIN STATION MAIN TAXI RANK (Destination) - GPWRDMGWTS0525(1000141001G110050398)FROM KHOMO-EA-HLABA STREET, LOAD, TURN RIGHT INTO R28 TO RANDFONTEIN, PROCEED TO PELZVALLEY ROAD, DROP OFF AND PICK UP ALONG THE ROAD, PROCEED TO SEGAETSHO ROAD, DROP OFF AND PICK UP, PROCEED TO NGQONYELA STREET, DROP OFF AND PICK UP, PROCEED TO FOUR WAY STOP, DROP OFF, PROCEED TO RANDFONTEIN MAIN REEF ROAD, TURN LEFT INTO TWEEDE STREET, AND TURN RIGHT INTO VILLAGE STREET, DROP OFF, PROCEED TO SUTHERLAND STREET, TURN LEFT AND ENTER RANDFONTEIN STATION MAIN TAXI RANK, DROP OFF AND LOAD AND RETURN SAME ROUTE.
- 7.1.1.1 BEKKERSDAL MAIN TAXI RANK KHOMO-EA-HLABA (Origin), KLOOF MINE TAXI RANK (Destination) -GPWRDMGWTS0519(1001H51001GX00050378)FROM BEKKERSDAL MAIN RANK INTO KHOMO-EA-HLABA STREET, LOAD, TURN LEFT INTO R28, PROCEED PAST SIMUNYE SETTLEMENT INTO FOURWAY STOP, THEN TURN RIGHT INTO N12, PROCEED TILL PROTEA, DROP OFF AND LOAD ALONG THE ROAD, PROCEED TILL LIBANON PRIVATE ROAD, DROP OFF AND PICK UP ALONG THE ROAD, PROCEED AND TURN LEFT INTO GLENHARVIE PRIVATE ROAD, PROCEED AND TURN LEFT INTO BARNSKLOOF DRIVE, DROP OFF AND PICK UP NEXT TO TOTAL GARAGE, PROCEED AND DROP OFF ALONG THE ROAD TILL STOP SIGN, THEN TURN LEFT INTO WATERSKLOOF STREET, PROCEED PASSING FOUR-WAY STOP, TURN RIGHT INTO BLOMSKLOOF STREET, DROP OFF AND PICK UP AT SPAR, PROCEED AND TURN RIGHT INTO DEVILLIERS KLOOF STREET, DROP OFF AND PICK UP TILL T-JUNCTION, TURN LEFT INTO PROTEA STREET, PROCEED AND DROP OFF/PICK 238

UP TILL PINE STREET AND RETURN THE SAME ROUTE, TURN LEFT INTO GLENHARVIE/KLOOF PRIVATE ROAD, PROCEED PASS KLOOF MINE OFFICES, DROP OFF AND PICK UP ALONG THE ROAD, PROCEED TO THREE WAY STOP AND TURN LEFT INTO KLOOF MINE TAXI RANK, DROP OFF AND LOAD AND BACK THE SAME ROUTE.

- 7.1.1.1 BEKKERSDAL MAIN TAXI RANK KHOMO-EA-HLABA (Origin), POORTJIE MAIN TAXI RANK (Destination) -GWRDMGWTS0539(1001H51001H000050377)FROM BEKKERSDAL KHOMO-EA-HLABA TAXI RANK, LOAD, TURN LEFT INTO KHOMO-EA-HLABA STREET, PROCEED AND TURN LEFT INTO R28, PROCEED PASS FOURWAY STOP (JHB-POTCH), PROCEED ON R28 AND ENTER POORTJIE MAIN TAXI RANK, DROP OFF AND LOAD AND BACK USING SAME ROUTE TO BEKKERSDAL VIA WESTONARIA
- 7.1.1.1 BEKKERSDAL MAIN TAXI RANK KHOMO-EA-HLABA (Origin), POORTJIE MAIN TAXI RANK (Destination) -GPWRDMGWTS0516(1000141001H000050380)FROM BEKKERSDAL MAIN RANK KHOMO-EA-HLABA STREET, LOAD, TURN LEFT INTO R28, PROCEED PAST SIMUNYE SETTLEMENT, PROCEED PASS FOUR WAY STOP, PROCEED ALONG R28 TO ENGEN GARAGE, DROP OFF AND PICK UP, THEN PROCEED STRAIGHT ALONG A ROAD LEADING TO VEREENIGING THEN TURN LEFT INTO A ROAD LEADING TO POORTJIE TAXI RANK, DROP OFF AND LOAD AND RETURN THE SAME ROUTE.
- 7.1.1.1 BEKKERSDAL MAIN TAXI RANK KHOMO-EA-HLABA (Origin), ELISBURG MINE TAXI RANK (Destination) -GPWRDMGWTS0518(1000141001GW00050379)FROM BEKKERSDAL MAIN RANK INTO KHOMO-EA-HLABA STREET, LOAD; PROCEED TO R28 ROAD, TURN LEFT INTO R28, THEN PROCEED STRAIGHT AND CROSS THE FOUR WAY STOP, DROP OFF AND PICK UP, THEN TURN RIGHT INTO A ROAD WHICH PASSES HILLSHAVEN, THEN TURN LEFT INTO A ROAD LEADING TOWARD THE MINE AND TURN LEFT INTO A PRIVATE MINE ROAD LEADING TO ELISBURG MINE RANK AND RETURN THE SAME ROUTE
- 7.1.1.2 BEKKERSDAL MAIN TAXI RANK KHOMO-EA-HLABA (Origin), CARLETONVILLE MAIN TAXI RANK (Destination) -GPWRDMGWTS0535(10001410000M10050385)FROM BEKKERSDAL MAIN RANK, LOAD, TURN LEFT INTO KHOMO-EA-HLABA STREET, PROCEED AND TURN LEFT INTO R28, PROCEED TILL FOUR-WAY STOP (JHB-POTCH), TURN RIGHT INTO N12 WEST, PROCEED AND TURN RIGHT INTO R501, PROCEED UNTIL FOUR-WAY STOP, TURN RIGHT INTO ADNEW STREET, PROCEED OVER RAILWAY LINE INTO AGATE STREET, PROCEED ACROSS ANNAN ROAD, PROCEED INTO ONXY AVENUE, THEN TURN LEFT INTO CARLETONVILLE TAXI RANK, DROP OFF AND LOAD AND BACK THE SAME ROUTE
- 7.1.1.2 BEKKERSDAL MAIN TAXI RANK KHOMO-EA-HLABA (Origin), LIBANON MINE TAXI RANK (Destination) -GPWRDMGWTS0534(1000141001GZ00050383)FROM BEKEKRSDAL MAIN RANK, LOAD, TURN LEFT INTO KHOMO-EA-HLABA STREET, PROCEED AND TURN LEFT INTO R28, TURN RIGHT INTO VANDERBIJL STREET, TURN LEFT AND PROCEED OVER RAILWAY LINE, TURN RIGHT INTO BRIDGES STREET, THEN PROCEED STRAIGHT TO LIBANON MINE TAXI RANK, DROP OFF AND LOAD RETURN USING SAME ROUTE BACK TO BEKKERSDAL
- 7.1.1.2 BEKKERSDAL MAIN TAXI RANK KHOMO-EA-HLABA (Origin), KLOOF MINE TAXI RANK (Destination) -GWRDMGWTS0536(1000141001GX00050384)FROM BEKKERSDAL MAIN RANK, LOAD, TURN LEFT INTO KHOMO-EA-HLABA STREET, PROCEED AND TURN LEFT INTO R28, TURN RIGHT INTO N12, THEN TURN LEFT INTO ROAD PASSING GLENHARVIE, THEN TURN LEFT INTO PRIVATE ROAD LEADING STRAIGHT TO KLOOF MINE TAXI RANK, DROP OFF AND LOAD AND RETURN BACK SAME ROUTE
- 7.1.1.2 BEKKERSDAL MAIN TAXI RANK KHOMO-EA-HLABA (Origin), LEEUDOORN MINE TAXI RANK (Destination) -GPWRDMGWTS0533(1000141001GY00050382)FROM BEKKERSDAL MAIN RANK, LOAD, TURN LEFT INTO KHOMO-EA-HLABA STREET, PROCEED AND TURN LEFT INTO R28, THEN TURN RIGHT INTO N12, TURN LEFT INTO PRIVATE ROAD PASSING GLENHARVIE, THEN TURN RIGHT INTO LEEUDORN MINE TAXI RANK, DROP OFF AND LOAD. AND RETURN SAME ROUTE
- 7.1.1.2 WESTONARIA MAIN TAXI RANK (DAVIES STREET) (Origin), WESTERN AREAS MINE MAIN TAXI RANK (Destination) - GPWRDMGWTS0508(1000141001GV00050381)FROM WESTONARIA DAVIES STREET RANK, LOAD, PROCEED INTO PRESIDENT STREET, PROCEED INTO VAN RIEBECK STREET, PROCEED INTO NEPTUNUS STREET, THEN TURN RIGHT INTO R28, PROCEED AND TURN LEFT INTO N12, THEN TURN RIGHT INTO A PRIVATE ROAD LEADING STRAIGHT TO WESTERN AREAS MINE TAXI RANK, DROP OFF AND LOAD AND RETURN THE SAME ROUTE.

- 7.1.1.2 BEKKERSDAL MAIN TAXI RANK KHOMO-EA-HLABA (Origin), JOHANNESBURG WANDERES MAIN RANK (Destination) - GPWRDMGWTS0524(1000141001H600050394)FROM BEKKERSDAL TAXI RANK, LOAD, PROCEED INTO KHOMO-EA-HLABA STREET, PROCEED PASS BEKKERSDAL WEST CLINIC UNTIL STOP SIGN, TURN RIGHT INTO R28. AT THE FOUR-WAY STOP, TURN LEFT INTO N12, PROCEED PASS ZUURBEKOM GARAGE, DROP OFF AND PICK UP, PROCEED TO LENZ N12 ROBOT, DROP OFF ALONG THE ROAD, PROCEED PASS THE SOWETO TURN-OFF, PROCEED ON N12, TURN LEFT INTO M2 EAST AND THEN TURN INTO RISSIK STREET. TURN RIGHT INTO BREE STREET AND THEN TURN LEFT INTO WANDERERS STREET, PROCEED AND ENTER WANDERES TAXI RANK. DROP OFF AND LOAD AND BACK THE SAME ROUTE.
- 7.1.1.2 BEKKERSDAL MAIN TAXI RANK KHOMO-EA-HLABA (Origin), CARLETONVILLE MAIN TAXI RANK (Destination) -GPWRDMGWTS0529(10001410000M10050393)FROM BEKKERSDAL TAXI RANK ON KHOMO-EA-HLABA STREET, LOAD, TURN LEFT INTO R28, PROCEED PAST SIMUNYE SETTLEMENT UNTIL FOURWAY STOP (JOHANNESBURG-POTCHEFSTROOM). TURN RIGHT INTO N12 WEST, PROCEED AND TURN RIGHT INTO R501, PROCEED TO COROBRICK, DROP OFF, PROCEED TO EAST-DRIEFONTEIN ROAD, DROP OFF, PROCEED TO WEST-DRIEFONTEIN ROAD, DROP OFF, PROCEED TO FOURWAY STOP, TURN RIGHT INTO AGNEW ROAD, PROCEED OVER RAILWAY LINE INTO AGATE STREET, PROCEED PASS ANNAN ROAD, THEN TURN INTO ONXY AVENUE, AND THEN TURN LEFT INTO CARLETONVILLE TAXI RANK, DROP OFF AND LOAD AND BACK THE SAME ROUTE
- 7.1.1.2 BEKKERSDAL MAIN TAXI RANK KHOMO-EA-HLABA (Origin), WESTONARIA MAIN TAXI RANK (EDWARD STREET) (Destination) - GPWRDMGWTS0505(1000141001GU00050392)FROM BEKKERSDAL MAIN TAXI RANK, LOAD, TURN RIGHT INTO KHOMO-EA-HLABA STREET, PROCEED AND TURN LEFT INTO R28, PROCEED AND TURN RIGHT INTO VAN DER BEIJL STREET. DROP OFF AND PICK UP, PROCEED TO GRINAKER, DROP OFF AND PICK UP, THEN TURN LEFT TO RAILWAY CROSSING, THEN TURN RIGHT INTO INDUSTRIAL AREA INTO DARFCALL STREET, PROCEED AND TURN LEFT INTO EDWARD AVENUE, PROCEED AND TURN RIGHT INTO THE WESTONARIA EDWARD STREET TAXI RANK. DROP OFF AND LOAD.

RETURN THE SAM EROUTE

ALTERNATIVELY: FROM R28. DROP OFF AT REAKAGA ROAD, PROCEED AND TURN BACK INTO EDWARD STREET, PROCEED ON EDWARD AND DROP OFF ALONG THE ROAD, PROCEED UNTIL YOU EBTER THE WESTONARION EDWARD STREET TAXI RANK

RETURN: TURN RIGHT INTO FORBES STREET, TURN LEFT INTO BOTHA STREET, TURN RIGHT INTO EDWARD STREET, AND PROCEED THROUGH THE SAME ROUTE TO BEKKERSDAL MAIN TAXI RANK.

- 7.1.1.2 BEKKERSDAL MAIN TAXI RANK KHOMO-EA-HLABA (Origin), WESTERN AREAS MINE MAIN TAXI RANK (Destination) - GPWRDMGWTS0517(1000141001GV00050391)FROM BEKKERSDAL MAIN RANK KHOMO-EA-HLABA STREET, LOAD, TURN LEFT INTO R28 PROCEED, PROCEED PAST SIMUNYE SETTLEMENT, PROCEED TO FOUR WAY STOP, DROP OFF AND LOAD THEN TURN LEFT INTO N12, THEN TURN RIGHT INTO A PRIVATE ROAD LEADING STRAIGHT TO WESTERN AREAS MINE TAXI RANK, DROP OFF AND LOAD AND RETURN THE SAME ROUTE
- 7.1.1.2 BEKKERSDAL MAIN TAXI RANK KHOMO-EA-HLABA (Origin), COOKE 1, 2,3 & DOORNKOP MINE TAXI RANK (Destination) - GPWRDMGWTS0530(1000141001HA10050389)FROM BEKKERSDAL MAIN RANK, LOAD, TURN LEFT INTO KHOMO-EA-HLABA STREET, TURN LEFT INTO PANYA-PANYA STREET, THEN PROCEED TOWARDS THE NORTH-WEST, EXIT INTO THE ROAD BETWEEN R28 & R559, THEN TURN RIGHT INTO COOKE 2 MINE RANK, DROP OFF AND LOAD, PROCEED TO COOKE 3 MINE RANK, DROP OFF AND LOAD, PROCEED TO COOKE 1 MINE RANK, DROP OFF AND LOAD, RETURN BACK TO R559, PROCEED AND TURN LEFT INTO R558, PROCEED AND RETURN THE SAME ROUTE TO BEKKERSDAL
- 7.1.1.3 BEKKERSDAL MAIN TAXI RANK KHOMO-EA-HLABA (Origin), LENASIA & BARA MAIN TAXI RANK (STATRADE ROUTE MALL) (Destination) - GPWRDMGWTS0521(1000141001H200050390)FROM BEKKERSDAL MAIN RANK, RIGHT INTO KHOMO-EA-HLABA STREET, LOAD, THEN TURN LEFT INTO R28, THEN TURN LEFT INTO N12 LEADING TO JOHANNESBURG, THEN TURN RIGHT INTO R558 LEADING TO LENASIA, THEN TURN LEFT AND PROCEED OVER THE RAILWAY CROSSING, PROCEED TO MAIN RANK TRADE ROUTE MALL, DROP OFF, THEN BACK TO N12 LEADING TO JOHANNESBURG, THEN TURN LEFT INTO OLD POTCHEFSTROOM ROAD STRAIGHT, PASS PROTEA GARDENS MALL, DROP OFF, PROCEED TO MOROKA POLICE STATION, DROP OFF ALONG THE ROAD, PROCEED TO PIMVILLE, DROP OFF, PROCEED TO BARAGWANATH TAXI RANK, DROP OFF AND LOAD AND RETURN THE SAME ROUTE.
- BEKKERSDAL MAIN TAXI RANK KHOMO-EA-HLABA (Origin), VENTERSPOST AND TOWNSHIP PICK UP POINT 7.1.1.3 NEXT TO POST OFFICE (Destination) - GPWRDMGWTS0532(1000141001H100050387)FROM BEKKERSDAL MAIN RANK, LOAD, TURN LEFT INTO KHOMO-EA-HLABA STREET, PROCEED STRAIGHT AND PASS THE R28, TURN RIGHT INTO A ROAD LEADING TO VENTERSPOST, PROCEED AND DROP OFF AT STOP SIGN, TURN RIGHT 240

INTO VENTERSPOST PRIVATE ROAD, PROCEED AND ENTER VENTERSPOST TOWNSHIP TEMPORARY TAXI RANK NEXT TO POST OFFICE, DROP OFF AND LOAD. RETURN BACK THE SAME ROUTE

- 7.1.1.3 BEKKERSDAL MAIN TAXI RANK KHOMO-EA-HLABA (Origin), LERATON HOSPITAL TAXI RANK (Destination) -GPWRDMGWTS0531(1000141001H910050388)FROM BEKKERSDAL MAIN RANK, LOAD, TURN LEFT INTO KHOMO-EA-HLABA STREET, TURN LEFT INTO PANYA-PANYA STREET, PROCEED TO THE NORTH WEST EXIT, TURN RIGHT INTO THE ROAD BETWEEN R28 & R558, THEN STRAIGHT AND TURN LEFT INTO R559. THEN STRAIGHT AND PASS A FOURWAY STOP, AND LEFT INTO LERATONG HOSPITAL MAIN TAXI RANK, DROP OFF AND LOAD. AND RETURN SAME ROUTE
- 7.1.1.3 BEKKERSDAL MAIN TAXI RANK KHOMO-EA-HLABA (Origin), ELISBURG MINE TAXI RANK (Destination) -GPWRDMGWTS0537(1000141001GW00050386)FROM BEKKERSDAL MAIN RANK, LOAD, TURN LEFT INTO KHOMO-EA-HLABA STREET, PROCEED AND TURN LEFT INTO R28,TURN RIGHT INTO N12, PROCEED STRAIGHT UNTIL TURNING RIGHT INTO ROAD PASSING HILLSHAVEN, TURN LEFT INTO ROAD LEADING TO ELISBURG MINE TAXI RANK, DROP OFF AND LOAD AND RETURN BACK TO BEKKERSDAL PASS WESTONARIA
- 7.1.1.3 BEKKERSDAL MAIN TAXI RANK KHOMO-EA-HLABA (Origin), LIBANON MINE TAXI RANK (Destination) -GPWRDMGWTS0513(1001H51001GZ00050376)FROM BEKEKRSDAL MAIN RANK, LOAD, TURN LEFT INTO KHOMO-EA-HLABA STREET, PROCEED TO R28 ROAD,TURN LEFT INTO R28, TURN RIGHT INTO VANDERBIJL STREET, TURN LEFT AND PROCEED OVER THE RAIL-WAY CROSSING,THEN TURN RIGHT AND LEFT THEN PROCEED STRAIGHT AND TURN RIGHT INTO BRIDGES STREET, PROCEED STRAIGHT TO LIBANON MINE TAXI RANK, DROP OFF AND LOAD RETURN USING SAME ROUTE BACK TO BEKKERSDAL

1) AOGPGP0110187 2) PM MNGOMEZULU 5810105617085

4) not available New OL

a) not availablehere of a state of a s

2499 WEDELA TAXI ASSOCIATION 5) 1 x 14 (Seating) Gazette Number: WR30 (18 Apr 2012)

3) 12 STATICE STREET, WEDELA, CARLTONVILLE,

- 7.1.) Proposed List of Routes
- 7.1.1.) Minibus taxi-type service
- 7.1.1.1. ELANDSRAND GOLD MINE TAXI RANK (Origin), FOCHVILLE MAIN TAXI RANK (Destination) -GPWRDMWETA1913(1001HC1001HD00050429)FROM ELANDSRAND D MINE TAXI RANK, PROCEED AND TURN LEFT INTO BLYVOOR ROAD, PROCEED AND TURN LEFT INTO N12, TURN RIGHT INTO ELANDSFONTEIN/FOCHVILLE ROAD, PROCEED AND TURN RIGHT INTO KOKOSI TOWNSHIP, TURN LEFT INTO BEN SHIBURU STREET, PROCEED INTO KOKOSI TAXI RANK, DROP OFF AND LOAD, RETURN BACK INTO ELANDSFONTEIN/FOCHVILLE ROAD, PROCEED TO ZENEX GARAGE DROP OFF AND LOAD, TURN RIGHT INTO STEYN STREET, TURN LEFT INTO SKOOL STREET, PROCEED INTO FOCHVILLE MAIN TAXI RANK, DROP OFF AND LOAD AND BACK THE SAME ROUTE.
- 7.1.1.2. WEDELA MAIN TAXI RANK (Origin), CARLETONVILLE MAIN TAXI RANK (Destination) -GPWRDMWETA1902(10000B10000M00050432)FROM WEDELA MAIN TAXI RANK, LOAD PROCEED TO ELANDSRAND, TURN RIGHT INTO BLYVOOR ROAD, DROP OFF AND LOAD, PROCEED PASS BLYVOOR MINES, TURN RIGHT INTO R501 TURN LEFT INTO DOLOMITE STREET, TURN RIGHT INTO KAOLIN STREET, TURN LEFT AT OLD OK STORE, TURN RIGHT INTO ONYX DRIVE, TURN RIGHT INTO CARLTONVILLE MAIN TAXI RANK, DROP OFF AND LOAD AND BACK THE SAME ROUTE
- 7.1.1.3. ELANDSRAND GOLD MINE TAXI RANK (Origin), CARLETONVILLE MAIN TAXI RANK (Destination) -GPWRDMWETA1903(1001HC10000M00050431)FROM ELANDSRAND TAXI RANK, LOAD, PROCEED AND TURN RIGHT INTO BLYVOOR ROAD, DROP OFF AND LOAD AT BLYVOOR SPAR, PROCEED TO NEW VILLAGE, DROP OFF AND LOAD, PROCEED AND PASS BLYVOOR LAERSKOOL AND POST OFFICE, TURN RIGHT INTO R501 TURN LEFT INTO DOLOMITE STREET, TURN RIGHT INTO KAOLIN STREET, TURN LEFT AT OLD OK STORE, TURN RIGHT INTO ONYX DRIVE, PROCEED AND TURN RIGHT INTO CARLTONVILLE MAIN TAXI RANK, DROP OFF AND LOAD AND BACK THE SAME ROUTE.
- 7.1.1.4. WEDELA MAIN TAXI RANK (Origin), WESTERN DEEP LEVEL MINE TAXI RANK (Destination) -GPWRDMWETA1904(10000B1001HE00050435)FROM WEDELA MAIN TAXI RANK, LOAD, PROCEED TO WESTERN DEEP LEVELS; MPONENG MINE AND SAVUKA MINE, DROP OFF AND LOAD, PROCEED TO EKHAYELIHLE SETTLEMENT, DROP OFF AND LOAD, PROCEED TO TAUTONA MINE DROP OFF AND LOAD.RETURN THE SAME ROUTE.

7.1.1.5. WEDELA MAIN TAXI RANK (Origin), FOCHVILLE MAIN TAXI RANK (Destination) -GPWRDMWETA1912(10000B1001HD00050433)FROM WEDELA MAIN TAXI RANK, LOAD, PROCEED PASS EXT-3, PROCEED AND TURN LEFT INTO BLYVOOR ROAD, TURN LEFT INTO N12, PROCEED AND TURN RIGHT INTO ELANDSFONTEIN, FOCHVILLE ROAD, PROCEED AND TURN RIGHT INTO KOKOSI TOWNSHIP, TURN LEFT INTO BEN SHIBURU STREET AND PROCEED TO KOKOSI TAXI RANK, DROP OFF, TURN BACK INTO ELANDSFONTEIN AND FOCHVILLE ROAD, PROCEED TO ZENEX GARAGE, DROP OFF AND LOAD, TURN RIGHT INTO STEYN STREET, TURN LEFT INTO SKOOL STREET, PROCEED INTO FOCHVILLE MAIN TAXI RANK, DROP OFF AND LOAD.RETURN THE SAME ROUTE.

1) AOGPGP0110187 2) PM MNGOMEZULU 58	10105617085 3) 12 STATICE STREET, WEDELA, CARLTONVILLE,
2	2499 WEDELA TAXI ASSOCIATION
4) not available New OL6)	5) 1 x 14 (Seating) Gazette Number: WR30 (18 Apr 2012)

7.1.) Proposed List of Routes

7.1.1.) Minibus taxi-type service

- 7.1.1.1. WEDELA MAIN TAXI RANK (Origin), WESTERN DEEP LEVEL MINE TAXI RANK (Destination) -GPWRDMWETA1904(10000B1001HE00050435)FROM WEDELA MAIN TAXI RANK, LOAD, PROCEED TO WESTERN DEEP LEVELS; MPONENG MINE AND SAVUKA MINE, DROP OFF AND LOAD, PROCEED TO EKHAYELIHLE SETTLEMENT, DROP OFF AND LOAD, PROCEED TO TAUTONA MINE DROP OFF AND LOAD.RETURN THE SAME ROUTE.
- 7.1.1.2. ELANDSRAND GOLD MINE TAXI RANK (Origin), CARLETONVILLE MAIN TAXI RANK (Destination) -GPWRDMWETA1903(1001HC10000M00050431)FROM ELANDSRAND TAXI RANK, LOAD, PROCEED AND TURN RIGHT INTO BLYVOOR ROAD, DROP OFF AND LOAD AT BLYVOOR SPAR, PROCEED TO NEW VILLAGE, DROP OFF AND LOAD, PROCEED AND PASS BLYVOOR LAERSKOOL AND POST OFFICE, TURN RIGHT INTO R501 TURN LEFT INTO DOLOMITE STREET, TURN RIGHT INTO KAOLIN STREET, TURN LEFT AT OLD OK STORE, TURN RIGHT INTO ONYX DRIVE, PROCEED AND TURN RIGHT INTO CARLTONVILLE MAIN TAXI RANK, DROP OFF AND LOAD AND BACK THE SAME ROUTE.
- 7.1.1.3. WEDELA MAIN TAXI RANK (Origin), FOCHVILLE MAIN TAXI RANK (Destination) -GPWRDMWETA1912(10000B1001HD00050433)FROM WEDELA MAIN TAXI RANK, LOAD, PROCEED PASS EXT-3, PROCEED AND TURN LEFT INTO BLYVOOR ROAD, TURN LEFT INTO N12, PROCEED AND TURN RIGHT INTO ELANDSFONTEIN, FOCHVILLE ROAD, PROCEED AND TURN RIGHT INTO KOKOSI TOWNSHIP, TURN LEFT INTO BEN SHIBURU STREET AND PROCEED TO KOKOSI TAXI RANK, DROP OFF, TURN BACK INTO ELANDSFONTEIN AND FOCHVILLE ROAD, PROCEED TO ZENEX GARAGE, DROP OFF AND LOAD, TURN RIGHT INTO STEYN STREET, TURN LEFT INTO SKOOL STREET, PROCEED INTO FOCHVILLE MAIN TAXI RANK, DROP OFF AND LOAD.RETURN THE SAME ROUTE.
- 7.1.1.4. WEDELA MAIN TAXI RANK (Origin), CARLETONVILLE MAIN TAXI RANK (Destination) -GPWRDMWETA1902(10000B10000M00050432)FROM WEDELA MAIN TAXI RANK, LOAD PROCEED TO ELANDSRAND, TURN RIGHT INTO BLYVOOR ROAD, DROP OFF AND LOAD, PROCEED PASS BLYVOOR MINES, TURN RIGHT INTO R501 TURN LEFT INTO DOLOMITE STREET, TURN RIGHT INTO KAOLIN STREET, TURN LEFT AT OLD OK STORE, TURN RIGHT INTO ONYX DRIVE, TURN RIGHT INTO CARLTONVILLE MAIN TAXI RANK, DROP OFF AND LOAD AND BACK THE SAME ROUTE
- 7.1.1.5. ELANDSRAND GOLD MINE TAXI RANK (Origin), FOCHVILLE MAIN TAXI RANK (Destination) -GPWRDMWETA1913(1001HC1001HD00050429)FROM ELANDSRAND D MINE TAXI RANK, PROCEED AND TURN LEFT INTO BLYVOOR ROAD, PROCEED AND TURN LEFT INTO N12, TURN RIGHT INTO ELANDSFONTEIN/FOCHVILLE ROAD, PROCEED AND TURN RIGHT INTO KOKOSI TOWNSHIP, TURN LEFT INTO BEN SHIBURU STREET, PROCEED INTO KOKOSI TAXI RANK, DROP OFF AND LOAD, RETURN BACK INTO ELANDSFONTEIN/FOCHVILLE ROAD, PROCEED TO ZENEX GARAGE DROP OFF AND LOAD, TURN RIGHT INTO STEYN STREET, TURN LEFT INTO SKOOL STREET, PROCEED INTO FOCHVILLE MAIN TAXI RANK, DROP OFF AND LOAD AND BACK THE SAME ROUTE.

1) AOGPGP0110187 2) PM MNGOMEZULU 5810105617085 3	3) 12 STATICE STREET, WEDELA, CARLTONVILLE, 2499 WEDELA TAXI ASSOCIATION
4) not available New OL	5) 1 x 14 (Seating)
6)	Gazette Number: WR30 (18 Apr 2012)

7.1.) Proposed List of Routes

7.1.1.) Minibus taxi-type service

7.1.1.1. ELANDSRAND GOLD MINE TAXI RANK (Origin), FOCHVILLE MAIN TAXI RANK (Destination) -

GPWRDMWETA1913(1001HC1001HD00050429)FROM ELANDSRAND D MINE TAXI RANK, PROCEED AND TURN LEFT INTO BLYVOOR ROAD, PROCEED AND TURN LEFT INTO N12, TURN RIGHT INTO ELANDSFONTEIN/FOCHVILLE ROAD, PROCEED AND TURN RIGHT INTO KOKOSI TOWNSHIP, TURN LEFT INTO BEN SHIBURU STREET, PROCEED INTO KOKOSI TAXI RANK, DROP OFF AND LOAD, RETURN BACK INTO ELANDSFONTEIN/FOCHVILLE ROAD, PROCEED TO ZENEX GARAGE DROP OFF AND LOAD, TURN RIGHT INTO STEYN STREET, TURN LEFT INTO SKOOL STREET, PROCEED INTO FOCHVILLE MAIN TAXI RANK, DROP OFF AND LOAD AND BACK THE SAME ROUTE.

- 7.1.1.2. ELANDSRAND GOLD MINE TAXI RANK (Origin), CARLETONVILLE MAIN TAXI RANK (Destination) -GPWRDMWETA1903(1001HC10000M00050431)FROM ELANDSRAND TAXI RANK, LOAD, PROCEED AND TURN RIGHT INTO BLYVOOR ROAD, DROP OFF AND LOAD AT BLYVOOR SPAR, PROCEED TO NEW VILLAGE, DROP OFF AND LOAD, PROCEED AND PASS BLYVOOR LAERSKOOL AND POST OFFICE, TURN RIGHT INTO R501 TURN LEFT INTO DOLOMITE STREET, TURN RIGHT INTO KAOLIN STREET, TURN LEFT AT OLD OK STORE, TURN RIGHT INTO ONYX DRIVE, PROCEED AND TURN RIGHT INTO CARLTONVILLE MAIN TAXI RANK, DROP OFF AND LOAD AND BACK THE SAME ROUTE.
- 7.1.1.3. WEDELA MAIN TAXI RANK (Origin), CARLETONVILLE MAIN TAXI RANK (Destination) -GPWRDMWETA1902(10000B10000M00050432)FROM WEDELA MAIN TAXI RANK, LOAD PROCEED TO ELANDSRAND, TURN RIGHT INTO BLYVOOR ROAD, DROP OFF AND LOAD, PROCEED PASS BLYVOOR MINES, TURN RIGHT INTO R501 TURN LEFT INTO DOLOMITE STREET, TURN RIGHT INTO KAOLIN STREET, TURN LEFT AT OLD OK STORE, TURN RIGHT INTO ONYX DRIVE, TURN RIGHT INTO CARLTONVILLE MAIN TAXI RANK, DROP OFF AND LOAD AND BACK THE SAME ROUTE
- 7.1.1.4. WEDELA MAIN TAXI RANK (Origin), FOCHVILLE MAIN TAXI RANK (Destination) -GPWRDMWETA1912(10000B1001HD00050433)FROM WEDELA MAIN TAXI RANK, LOAD, PROCEED PASS EXT-3, PROCEED AND TURN LEFT INTO BLYVOOR ROAD, TURN LEFT INTO N12, PROCEED AND TURN RIGHT INTO ELANDSFONTEIN, FOCHVILLE ROAD, PROCEED AND TURN RIGHT INTO KOKOSI TOWNSHIP, TURN LEFT INTO BEN SHIBURU STREET AND PROCEED TO KOKOSI TAXI RANK, DROP OFF, TURN BACK INTO ELANDSFONTEIN AND FOCHVILLE ROAD, PROCEED TO ZENEX GARAGE, DROP OFF AND LOAD, TURN RIGHT INTO STEYN STREET, TURN LEFT INTO SKOOL STREET, PROCEED INTO FOCHVILLE MAIN TAXI RANK, DROP OFF AND LOAD.RETURN THE SAME ROUTE.
- 7.1.1.5. WEDELA MAIN TAXI RANK (Origin), WESTERN DEEP LEVEL MINE TAXI RANK (Destination) -GPWRDMWETA1904(10000B1001HE00050435)FROM WEDELA MAIN TAXI RANK, LOAD, PROCEED TO WESTERN DEEP LEVELS; MPONENG MINE AND SAVUKA MINE, DROP OFF AND LOAD, PROCEED TO EKHAYELIHLE SETTLEMENT, DROP OFF AND LOAD, PROCEED TO TAUTONA MINE DROP OFF AND LOAD.RETURN THE SAME ROUTE.

1) AOGPGP0110187 2) PM MNGOMEZULU 5810105617085	3) 12 STATICE STREET, WEDELA, CARLTONVILLE,
4	2499 WEDELA TAXI ASSOCIATION
4) not available New OL	5) 1 x 14 (Seating)
6)	Gazette Number: WR30 (18 Apr 2012)

7.1.) Proposed List of Routes

7.1.1.) Minibus taxi-type service

- 7.1.1.1. WEDELA MAIN TAXI RANK (Origin), WESTERN DEEP LEVEL MINE TAXI RANK (Destination) -GPWRDMWETA1904(10000B1001HE00050435)FROM WEDELA MAIN TAXI RANK, LOAD, PROCEED TO WESTERN DEEP LEVELS; MPONENG MINE AND SAVUKA MINE, DROP OFF AND LOAD, PROCEED TO EKHAYELIHLE SETTLEMENT, DROP OFF AND LOAD, PROCEED TO TAUTONA MINE DROP OFF AND LOAD.RETURN THE SAME ROUTE.
- 7.1.1.2. WEDELA MAIN TAXI RANK (Origin), FOCHVILLE MAIN TAXI RANK (Destination) -GPWRDMWETA1912(10000B1001HD00050433)FROM WEDELA MAIN TAXI RANK, LOAD, PROCEED PASS EXT-3, PROCEED AND TURN LEFT INTO BLYVOOR ROAD, TURN LEFT INTO N12, PROCEED AND TURN RIGHT INTO ELANDSFONTEIN, FOCHVILLE ROAD, PROCEED AND TURN RIGHT INTO KOKOSI TOWNSHIP, TURN LEFT INTO BEN SHIBURU STREET AND PROCEED TO KOKOSI TAXI RANK, DROP OFF, TURN BACK INTO ELANDSFONTEIN AND FOCHVILLE ROAD, PROCEED TO ZENEX GARAGE, DROP OFF AND LOAD, TURN RIGHT INTO STEYN STREET, TURN LEFT INTO SKOOL STREET, PROCEED INTO FOCHVILLE MAIN TAXI RANK, DROP OFF AND LOAD.RETURN THE SAME ROUTE.
- 7.1.1.3. WEDELA MAIN TAXI RANK (Origin), CARLETONVILLE MAIN TAXI RANK (Destination) -GPWRDMWETA1902(10000B10000M00050432)FROM WEDELA MAIN TAXI RANK, LOAD PROCEED TO ELANDSRAND, TURN RIGHT INTO BLYVOOR ROAD, DROP OFF AND LOAD, PROCEED PASS BLYVOOR MINES, TURN RIGHT INTO R501 TURN LEFT INTO DOLOMITE STREET, TURN RIGHT INTO KAOLIN STREET, TURN LEFT AT OLD OK STORE, TURN RIGHT INTO ONYX DRIVE, TURN RIGHT INTO CARLTONVILLE MAIN TAXI RANK,

DROP OFF AND LOAD AND BACK THE SAME ROUTE

- 7.1.1.4. ELANDSRAND GOLD MINE TAXI RANK (Origin), CARLETONVILLE MAIN TAXI RANK (Destination) -GPWRDMWETA1903(1001HC10000M00050431)FROM ELANDSRAND TAXI RANK, LOAD, PROCEED AND TURN RIGHT INTO BLYVOOR ROAD, DROP OFF AND LOAD AT BLYVOOR SPAR, PROCEED TO NEW VILLAGE, DROP OFF AND LOAD, PROCEED AND PASS BLYVOOR LAERSKOOL AND POST OFFICE, TURN RIGHT INTO R501 TURN LEFT INTO DOLOMITE STREET, TURN RIGHT INTO KAOLIN STREET, TURN LEFT AT OLD OK STORE, TURN RIGHT INTO ONYX DRIVE, PROCEED AND TURN RIGHT INTO CARLTONVILLE MAIN TAXI RANK, DROP OFF AND LOAD AND BACK THE SAME ROUTE.
- 7.1.1.5. ELANDSRAND GOLD MINE TAXI RANK (Origin), FOCHVILLE MAIN TAXI RANK (Destination) -GPWRDMWETA1913(1001HC1001HD00050429)FROM ELANDSRAND D MINE TAXI RANK, PROCEED AND TURN LEFT INTO BLYVOOR ROAD, PROCEED AND TURN LEFT INTO N12, TURN RIGHT INTO ELANDSFONTEIN/FOCHVILLE ROAD, PROCEED AND TURN RIGHT INTO KOKOSI TOWNSHIP, TURN LEFT INTO BEN SHIBURU STREET, PROCEED INTO KOKOSI TAXI RANK, DROP OFF AND LOAD, RETURN BACK INTO ELANDSFONTEIN/FOCHVILLE ROAD, PROCEED TO ZENEX GARAGE DROP OFF AND LOAD, TURN RIGHT INTO STEYN STREET, TURN LEFT INTO SKOOL STREET, PROCEED INTO FOCHVILLE MAIN TAXI RANK, DROP OFF AND LOAD AND BACK THE SAME ROUTE.

1) AOGPGP0110187 7	2) V VHUROMU 7509245868081	3) 4651 MANDELA STR, WEDELA EXT 3, CARLTONVILLE, 2499 WEDELA TAXI ASSOCIATION
 not available 6) 	New OL	5) 1 x 14 (Seating) Gazette Number: WR30 (18 Apr 2012)

7.1.) Proposed List of Routes

7.1.1.) Minibus taxi-type service

- 7.1.1.1. ELANDSRAND GOLD MINE TAXI RANK (Origin), FOCHVILLE MAIN TAXI RANK (Destination) -GPWRDMWETA1913(1001HC1001HD00050429)FROM ELANDSRAND D MINE TAXI RANK, PROCEED AND TURN LEFT INTO BLYVOOR ROAD, PROCEED AND TURN LEFT INTO N12, TURN RIGHT INTO ELANDSFONTEIN/FOCHVILLE ROAD, PROCEED AND TURN RIGHT INTO KOKOSI TOWNSHIP, TURN LEFT INTO BEN SHIBURU STREET, PROCEED INTO KOKOSI TAXI RANK, DROP OFF AND LOAD, RETURN BACK INTO ELANDSFONTEIN/FOCHVILLE ROAD, PROCEED TO ZENEX GARAGE DROP OFF AND LOAD, TURN RIGHT INTO STEYN STREET, TURN LEFT INTO SKOOL STREET, PROCEED INTO FOCHVILLE MAIN TAXI RANK, DROP OFF AND LOAD AND BACK THE SAME ROUTE.
- 7.1.1.2. ELANDSRAND GOLD MINE TAXI RANK (Origin), CARLETONVILLE MAIN TAXI RANK (Destination) -GPWRDMWETA1903(1001HC10000M00050431)FROM ELANDSRAND TAXI RANK, LOAD, PROCEED AND TURN RIGHT INTO BLYVOOR ROAD, DROP OFF AND LOAD AT BLYVOOR SPAR, PROCEED TO NEW VILLAGE, DROP OFF AND LOAD, PROCEED AND PASS BLYVOOR LAERSKOOL AND POST OFFICE, TURN RIGHT INTO R501 TURN LEFT INTO DOLOMITE STREET, TURN RIGHT INTO KAOLIN STREET, TURN LEFT AT OLD OK STORE, TURN RIGHT INTO ONYX DRIVE, PROCEED AND TURN RIGHT INTO CARLTONVILLE MAIN TAXI RANK, DROP OFF AND LOAD AND BACK THE SAME ROUTE.
- 7.1.1.3. WEDELA MAIN TAXI RANK (Origin), CARLETONVILLE MAIN TAXI RANK (Destination) -GPWRDMWETA1902(10000B10000M00050432)FROM WEDELA MAIN TAXI RANK, LOAD PROCEED TO ELANDSRAND, TURN RIGHT INTO BLYVOOR ROAD, DROP OFF AND LOAD, PROCEED PASS BLYVOOR MINES, TURN RIGHT INTO R501 TURN LEFT INTO DOLOMITE STREET, TURN RIGHT INTO KAOLIN STREET, TURN LEFT AT OLD OK STORE, TURN RIGHT INTO ONYX DRIVE, TURN RIGHT INTO CARLTONVILLE MAIN TAXI RANK, DROP OFF AND LOAD AND BACK THE SAME ROUTE
- 7.1.1.4. WEDELA MAIN TAXI RANK (Origin), FOCHVILLE MAIN TAXI RANK (Destination) -GPWRDMWETA1912(10000B1001HD00050433)FROM WEDELA MAIN TAXI RANK, LOAD, PROCEED PASS EXT-3, PROCEED AND TURN LEFT INTO BLYVOOR ROAD, TURN LEFT INTO N12, PROCEED AND TURN RIGHT INTO ELANDSFONTEIN, FOCHVILLE ROAD, PROCEED AND TURN RIGHT INTO KOKOSI TOWNSHIP, TURN LEFT INTO BEN SHIBURU STREET AND PROCEED TO KOKOSI TAXI RANK, DROP OFF, TURN BACK INTO ELANDSFONTEIN AND FOCHVILLE ROAD, PROCEED TO ZENEX GARAGE, DROP OFF AND LOAD, TURN RIGHT INTO STEYN STREET, TURN LEFT INTO SKOOL STREET, PROCEED INTO FOCHVILLE MAIN TAXI RANK, DROP OFF AND LOAD.RETURN THE SAME ROUTE.
- 7.1.1.5. WEDELA MAIN TAXI RANK (Origin), WESTERN DEEP LEVEL MINE TAXI RANK (Destination) -GPWRDMWETA1904(10000B1001HE00050435)FROM WEDELA MAIN TAXI RANK, LOAD, PROCEED TO WESTERN DEEP LEVELS; MPONENG MINE AND SAVUKA MINE, DROP OFF AND LOAD, PROCEED TO EKHAYELIHLE SETTLEMENT, DROP OFF AND LOAD, PROCEED TO TAUTONA MINE DROP OFF AND LOAD.RETURN THE SAME ROUTE.

6)

- 1) AOGPGP0110187 2) V VHUROMU 7509245868081
- 4) not available New OL

3) 4651 MANDELA STR, WEDELA EXT 3, CARLTONVILLE, 2499 WEDELA TAXI ASSOCIATION
5) 1 x 14 (Seating)

Gazette Number: WR30 (18 Apr 2012)

- 7.1.) Proposed List of Routes
- 7.1.1.) Minibus taxi-type service
- 7.1.1.1. WEDELA MAIN TAXI RANK (Origin), WESTERN DEEP LEVEL MINE TAXI RANK (Destination) -GPWRDMWETA1904(10000B1001HE00050435)FROM WEDELA MAIN TAXI RANK, LOAD, PROCEED TO WESTERN DEEP LEVELS; MPONENG MINE AND SAVUKA MINE, DROP OFF AND LOAD, PROCEED TO EKHAYELIHLE SETTLEMENT, DROP OFF AND LOAD, PROCEED TO TAUTONA MINE DROP OFF AND LOAD.RETURN THE SAME ROUTE.
- 7.1.1.2. WEDELA MAIN TAXI RANK (Origin), FOCHVILLE MAIN TAXI RANK (Destination) -GPWRDMWETA1912(10000B1001HD00050433)FROM WEDELA MAIN TAXI RANK, LOAD, PROCEED PASS EXT-3, PROCEED AND TURN LEFT INTO BLYVOOR ROAD, TURN LEFT INTO N12, PROCEED AND TURN RIGHT INTO ELANDSFONTEIN, FOCHVILLE ROAD, PROCEED AND TURN RIGHT INTO KOKOSI TOWNSHIP, TURN LEFT INTO BEN SHIBURU STREET AND PROCEED TO KOKOSI TAXI RANK, DROP OFF, TURN BACK INTO ELANDSFONTEIN AND FOCHVILLE ROAD, PROCEED TO ZENEX GARAGE, DROP OFF AND LOAD, TURN RIGHT INTO STEYN STREET, TURN LEFT INTO SKOOL STREET, PROCEED INTO FOCHVILLE MAIN TAXI RANK, DROP OFF AND LOAD.RETURN THE SAME ROUTE.
- 7.1.1.3. WEDELA MAIN TAXI RANK (Origin), CARLETONVILLE MAIN TAXI RANK (Destination) -GPWRDMWETA1902(10000B10000M00050432)FROM WEDELA MAIN TAXI RANK, LOAD PROCEED TO ELANDSRAND, TURN RIGHT INTO BLYVOOR ROAD, DROP OFF AND LOAD, PROCEED PASS BLYVOOR MINES, TURN RIGHT INTO R501 TURN LEFT INTO DOLOMITE STREET, TURN RIGHT INTO KAOLIN STREET, TURN LEFT AT OLD OK STORE, TURN RIGHT INTO ONYX DRIVE, TURN RIGHT INTO CARLTONVILLE MAIN TAXI RANK, DROP OFF AND LOAD AND BACK THE SAME ROUTE
- 7.1.1.4. ELANDSRAND GOLD MINE TAXI RANK (Origin), CARLETONVILLE MAIN TAXI RANK (Destination) -GPWRDMWETA1903(1001HC10000M00050431)FROM ELANDSRAND TAXI RANK, LOAD, PROCEED AND TURN RIGHT INTO BLYVOOR ROAD, DROP OFF AND LOAD AT BLYVOOR SPAR, PROCEED TO NEW VILLAGE, DROP OFF AND LOAD, PROCEED AND PASS BLYVOOR LAERSKOOL AND POST OFFICE, TURN RIGHT INTO R501 TURN LEFT INTO DOLOMITE STREET, TURN RIGHT INTO KAOLIN STREET, TURN LEFT AT OLD OK STORE, TURN RIGHT INTO ONYX DRIVE, PROCEED AND TURN RIGHT INTO CARLTONVILLE MAIN TAXI RANK, DROP OFF AND LOAD AND BACK THE SAME ROUTE.
- 7.1.1.5. ELANDSRAND GOLD MINE TAXI RANK (Origin), FOCHVILLE MAIN TAXI RANK (Destination) -GPWRDMWETA1913(1001HC1001HD00050429)FROM ELANDSRAND D MINE TAXI RANK, PROCEED AND TURN LEFT INTO BLYVOOR ROAD, PROCEED AND TURN LEFT INTO N12, TURN RIGHT INTO ELANDSFONTEIN/FOCHVILLE ROAD, PROCEED AND TURN RIGHT INTO KOKOSI TOWNSHIP, TURN LEFT INTO BEN SHIBURU STREET, PROCEED INTO KOKOSI TAXI RANK, DROP OFF AND LOAD, RETURN BACK INTO ELANDSFONTEIN/FOCHVILLE ROAD, PROCEED TO ZENEX GARAGE DROP OFF AND LOAD, TURN RIGHT INTO STEYN STREET, TURN LEFT INTO SKOOL STREET, PROCEED INTO FOCHVILLE MAIN TAXI RANK, DROP OFF AND LOAD AND BACK THE SAME ROUTE.

1) AOGPGP0110188 2) V VHUROMU 7509245868081	3) 4651 MANDELA STR, WEDELA EXT 3,
0	CARLTONVILLE, 2499 WEDELA TAXI ASSOCIATION
4) not available New OL	5) 1 x 14 (Seating)
6)	Gazette Number: WR30 (18 Apr 2012)

- 7.1.) Proposed List of Routes
- 7.1.1.) Minibus taxi-type service
- 7.1.1.1. ELANDSRAND GOLD MINE TAXI RANK (Origin), CARLETONVILLE MAIN TAXI RANK (Destination) -GPWRDMWETA1903(1001HC10000M00050431)FROM ELANDSRAND TAXI RANK, LOAD, PROCEED AND TURN RIGHT INTO BLYVOOR ROAD, DROP OFF AND LOAD AT BLYVOOR SPAR, PROCEED TO NEW VILLAGE, DROP OFF AND LOAD, PROCEED AND PASS BLYVOOR LAERSKOOL AND POST OFFICE, TURN RIGHT INTO R501 TURN LEFT INTO DOLOMITE STREET, TURN RIGHT INTO KAOLIN STREET, TURN LEFT AT OLD OK STORE, TURN RIGHT INTO ONYX DRIVE, PROCEED AND TURN RIGHT INTO CARLTONVILLE MAIN TAXI RANK, DROP OFF AND LOAD AND BACK THE SAME ROUTE.
- 7.1.1.2. WEDELA MAIN TAXI RANK (Origin), CARLETONVILLE MAIN TAXI RANK (Destination) -GPWRDMWETA1902(10000B10000M00050432)FROM WEDELA MAIN TAXI RANK, LOAD PROCEED TO ELANDSRAND, TURN RIGHT INTO BLYVOOR ROAD, DROP OFF AND LOAD, PROCEED PASS BLYVOOR MINES,

TURN RIGHT INTO R501 TURN LEFT INTO DOLOMITE STREET, TURN RIGHT INTO KAOLIN STREET, TURN LEFT AT OLD OK STORE, TURN RIGHT INTO ONYX DRIVE, TURN RIGHT INTO CARLTONVILLE MAIN TAXI RANK, DROP OFF AND LOAD AND BACK THE SAME ROUTE

- 7.1.1.3. WEDELA MAIN TAXI RANK (Origin), FOCHVILLE MAIN TAXI RANK (Destination) -GPWRDMWETA1912(10000B1001HD00050433)FROM WEDELA MAIN TAXI RANK, LOAD, PROCEED PASS EXT-3, PROCEED AND TURN LEFT INTO BLYVOOR ROAD, TURN LEFT INTO N12, PROCEED AND TURN RIGHT INTO ELANDSFONTEIN, FOCHVILLE ROAD, PROCEED AND TURN RIGHT INTO KOKOSI TOWNSHIP, TURN LEFT INTO BEN SHIBURU STREET AND PROCEED TO KOKOSI TAXI RANK, DROP OFF, TURN BACK INTO ELANDSFONTEIN AND FOCHVILLE ROAD, PROCEED TO ZENEX GARAGE, DROP OFF AND LOAD, TURN RIGHT INTO STEYN STREET, TURN LEFT INTO SKOOL STREET, PROCEED INTO FOCHVILLE MAIN TAXI RANK, DROP OFF AND LOAD.RETURN THE SAME ROUTE.
- 7.1.1.4. WEDELA MAIN TAXI RANK (Origin), WESTERN DEEP LEVEL MINE TAXI RANK (Destination) -GPWRDMWETA1904(10000B1001HE00050435)FROM WEDELA MAIN TAXI RANK, LOAD, PROCEED TO WESTERN DEEP LEVELS; MPONENG MINE AND SAVUKA MINE, DROP OFF AND LOAD, PROCEED TO EKHAYELIHLE SETTLEMENT, DROP OFF AND LOAD, PROCEED TO TAUTONA MINE DROP OFF AND LOAD.RETURN THE SAME ROUTE.
- 7.1.1.5. ELANDSRAND GOLD MINE TAXI RANK (Origin), FOCHVILLE MAIN TAXI RANK (Destination) -GPWRDMWETA1913(1001HC1001HD00050429)FROM ELANDSRAND D MINE TAXI RANK, PROCEED AND TURN LEFT INTO BLYVOOR ROAD, PROCEED AND TURN LEFT INTO N12, TURN RIGHT INTO ELANDSFONTEIN/FOCHVILLE ROAD, PROCEED AND TURN RIGHT INTO KOKOSI TOWNSHIP, TURN LEFT INTO BEN SHIBURU STREET, PROCEED INTO KOKOSI TAXI RANK, DROP OFF AND LOAD, RETURN BACK INTO ELANDSFONTEIN/FOCHVILLE ROAD, PROCEED TO ZENEX GARAGE DROP OFF AND LOAD, TURN RIGHT INTO STEYN STREET, TURN LEFT INTO SKOOL STREET, PROCEED INTO FOCHVILLE MAIN TAXI RANK, DROP OFF AND LOAD AND BACK THE SAME ROUTE.

1) AOGPGP0110188 2) NS MBANJWA 7509086128082 5	3) 34HUNTLEY STREET, BEKKERSDAL, WESTONAREA, 1779 GREATER WESTONARIA TRANSPORT SERVICES
4) not available New OL6)	5) 1 x 14 (Seating) Gazette Number: WR30 (18 Apr 2012)

- 7.1.) Proposed List of Routes
- 7.1.1.) Minibus taxi-type service
- 7.1.1.1. WESTONARIA MAIN TAXI RANK (DAVIES STREET) (Origin), RANDFONTEIN STATION MAIN TAXI RANK (Destination) - GPWRDMGWTS0526(1001GT1001G110050407)FROM FORBES STREET TAXI RANK, LOAD, PROCEED INTO FORBES STREET, PROCEED INTO BOTHA STREET, PROCEED UP TO EDWARDS STREET, TURN RIGHT INTO R28, PROCEED TO PEZVALLEY ROAD, DROP OFF, PROCEED TO SEGAETSHO ROAD DROP OFF, PROCEED TO NGQONYELA STREET, DROP OFF, PROCEED TO FOUR-WAY STOP, DROP OFF, PROCEED TO MAIN REEF ROAD IN RANDFONTEIN, TURN LEFT INTO TWEEDE STREET, TURN RIGHT INTO VILLAGE STREET, DROP OFF, PROCEED TO SUTHERLAND STREET, TURN LEFT INTO RANDFONTEIN STATION TAXI RANK, DROP OFF AND LOAD AND RETURN THE SAME ROUTE.
- 7.1.1.2. BEKKERSDAL MAIN TAXI RANK KHOMO-EA-HLABA (Origin), LEEUDOORN MINE TAXI RANK (Destination) -GPWRDMGWTS0511(1001H51001GY00051613)FROM BEKKERSDAL MAIN TAXI RANK, LOAD, TURN RIGHT INTO KHOMO-EA-HLABA STREET, PROCEED TO R28 ROAD, TURN LEFT INTO R28, THEN TURN RIGHT INTO N12, LEADING TO POTCHEFSTROOM, THEN TURN LEFT INTO A PRIVATE ROAD, DROP OFF AND LOAD, PROCEED PASS GLENHARVIE, THEN TURN RIGHT INTO A PRIVATE ROAD LEADING TO LEEUDORN MINE TAXI RANK DROP OFF AND LOAD AND RETURN THE SAME ROUTE.
- 7.1.1.3. WESTONARIA MAIN TAXI RANK (DAVIES STREET) (Origin), LIBANON MINE TAXI RANK (Destination) -GPWRDMGWTS0514(1000VO1001GZ00051614)FROM WESTONARIA DAVIES STREET TAXI RANK, LOAD, TURN LEFT INTO PRESIDENT STYN STREET, TURN RIGHT INTO BOTHA STREET WHICH JOINS BRIDGES STREET, THEN PROCEED STRAIGHT TO LIBANON MINE TAXI RANK. DROP OFF AND LOAD. AND RETURN THE SAME ROUTE
- 7.1.1.4. WESTONARIA MAIN TAXI RANK (DAVIES STREET) (Origin), CARLETONVILLE MAIN TAXI RANK (Destination) -GPWRDMGWTS0528(1000VO10000M10051617)FROM DAVIES STREET TAXI RANK, LOAD, PROCEED INTO ALLEN STREET, TURN RIGHT INTO BOTHA STREET, TURN LEFT INTO LIBANON GOLD MINE PRIVATE ROAD, THEN TURN RIGHT INTO N12 (JOHANNESBURG-POTCHEFSTROOM ROAD), THEN TURN RIGHT INTO R501, PROCEED PASS COROBRICK, DROP OFF, PROCEED TO EAST-DRIEFONTEIN ROAD, DROP OFF, PROCEED TO WEST-DRIEFONTEIN ROAD, DROP OFF, PROCEED TO FOUR WAY STOP, TURN INTO AGNEW STREET, PROCEED OVER RAILWAY LINE INTO AGATE STREET,PROCEED PASS ANNAN ROAD, THEN TURN INTO ONYX AVENUE, THEN TURN LEFT INTO CARLETONVILLE TAXI RANK, DROP OFF AND LOAD.

AND BACK SAME ROUTE.

- 7.1.1.5. BEKKERSDAL MAIN TAXI RANK KHOMO-EA-HLABA (Origin), RANDFONTEIN STATION MAIN TAXI RANK (Destination) - GPWRDMGWTS0525(1000141001G110050398)FROM KHOMO-EA-HLABA STREET, LOAD, TURN RIGHT INTO R28 TO RANDFONTEIN, PROCEED TO PELZVALLEY ROAD, DROP OFF AND PICK UP ALONG THE ROAD, PROCEED TO SEGAETSHO ROAD, DROP OFF AND PICK UP, PROCEED TO NGQONYELA STREET, DROP OFF AND PICK UP, PROCEED TO FOUR WAY STOP, DROP OFF, PROCEED TO RANDFONTEIN MAIN REEF ROAD, TURN LEFT INTO TWEEDE STREET, AND TURN RIGHT INTO VILLAGE STREET, DROP OFF, PROCEED TO SUTHERLAND STREET, TURN LEFT AND ENTER RANDFONTEIN STATION MAIN TAXI RANK, DROP OFF AND LOAD AND RETURN SAME ROUTE.
- 7.1.1.6. BEKKERSDAL MAIN TAXI RANK KHOMO-EA-HLABA (Origin), MACHAENENG TAXI RANK (Destination) -GPWRDMGWTS0547(1000141001H800050395)FROM BEKKERSDAL TAXI RANK, LOAD, TURN LEFT INTO KHOMO-EA-HLABA STREET, PROCEED AND TURN LEFT INTO R28 TO VEREENIGING, PROCEED AND PASS THE JHB-POTCH FOUR-WAY STOP. PROCEED ON R28 AND TURN LEFT INTO GOLDEN HIGHWAY, AND TURN RIGHT INTO EVATON. COLLECT HAWKERS FROM THE FOLLOWING ADDRESS – 293 AVENDAL RD, 276 BATES ROAD, 293 WEST ROAD, 380 AVONDAL ROAD, 277 AVONDAL RD BACK THE SAME ROUTE
- 7.1.1.7. WESTONARIA MAIN TAXI RANK (FORGES STREET) (Origin), RANDFONTEIN STATION MAIN TAXI RANK (Destination) - GPWRDMGWTS0501(1001GT1001G110050397)FROM WESTONARIA FORBES STREET MAIN TAXI RANK, LOAD, PROCEED INTO FORBES STREET, PROCEED INTO BOTHA STREET, PROCEED TO EDWARD STREET, PROCEED INTO R28, DROP-OFF AND LOAD NEXT TO SEGAETSHO ROAD, PROCEED TO NGQONYELA STREET, DROP -OFF AND PICK UP, PROCEED TO FOUR WAYS STOP, DROP OFF, PROCEED TO RANDFONTEIN MAIN REEF ROAD AND THEN TURN LEFT INTO TWEEDE STREET, TURN RIGHT INTO VILLAGE STREET, DROP OFF, PROCEED TO SUTHERLAND STREET, TURN RIGHT INTO RANDFONTEIN STATION MAIN TAXI RANK, DROP OFF AND LOAD. RETURN THE SAME ROUTE
- 7.1.1.8. WESTONARIA MAIN TAXI RANK (DAVIES STREET) (Origin), LEEUDOORN MINE TAXI RANK (Destination) -GPWRDMGWTS0512(1000VO1001GY00050399)FROM WESTONARIA DAVIES STREET MAIN RANK, LOAD, TURN LEFT INTO PRESIDENT STEIN STREET, PROCEED AND TURN RIGHT INTO VAN BIEBEEK STREET, TURN RIGHT INTO JAN BLIGNAUT ROAD, PROCEED AND JOIN N12 LEADING TO POTCEFSTROOM, THEN TURN LEFT INTO A PRIVATE ROAD, DROP OFF AND LOAD, PROCEED PASS GLENHARVIE, THEN TURN RIGHT INTO A PRIVATE ROAD LEADING TO LEEUDORN MINE TAXI RANK, DROP OFF AND LOAD AND RETURN THE SAME ROUTE
- 7.1.1.9. BEKKERSDAL MAIN TAXI RANK KHOMO-EA-HLABA (Origin), WESTERN AREAS MINE MAIN TAXI RANK (Destination) - GPWRDMGWTS0538(1000VO1001GV00050401)FROM BEKKERSDAL MAIN TAXI RANK, LOAD, TURN LEFT INTO KHOMO-EA-HLABA STREET, TURN LEFT INTO R28, PROCEED PAST SIMUNYE SETTLEMENT, TURN LEFT INTO N12, THEN TURN RIGHT INTO PRIVATE ROAD LEADING TO WESTERN AREAS MINE TAXI RANK, DROP OFF AND LOAD. AND RETURN THE SAME ROUTE
- 7.1.1.1 WESTONARIA MAIN TAXI RANK (DAVIES STREET) (Origin), POORTJIE MAIN TAXI RANK (Destination) -GPWRDMGWTS0515(1000VO1001H000050400)FROM WESTONARIA DAVIES STREET RANK, LOAD, PROCEED INTO PRESIDENT STREET, PROCEED INTO NEPTUNUS STREET, THEN TURN RIGHT INTO R28, PROCEED PASS FOUR WAY STOP, ALONG R28 DROP OFF, PROCEED TO ENGEN GARAGE DROP OFF AND PICK UP, PROCEED TO JACHFONTEIN, DROP OFF AND PICK UP, PROCEED AND TURN LEFT INTO A ROAD LEADING TO POORTJIE MAIN RANK, DROP OFF AND LOAD AND RETURN THE SAME ROUTE
- 7.1.1.1 WESTONARIA MAIN TAXI RANK (DAVIES STREET) (Origin), LENASIA & BARA STATION MAIN TAXI RANK (TRADE ROUTE MALL) (Destination) - GPWRDMGWTS0522(1000VO1001H300050403)FROM WESTONARIA DAVIES STREET RANK, LOAD, PROCEED INTO PRESIDENT STREET, PROCEED INTO VAN RIEBEECK STREET, PROCEED INTO NEPUTUNUS STREET, TURN RIGHT INTO R28, THEN LEFT INTO N12, PROCEED TO ZUURBEKOM GARAGE, DROP OFF AND LOAD, PROCEED INTO R558, LEADING TO LENASIA, PROCEED OVER THE RAILWAY CROSSING, PROCEED TO TRADE ROUTE MALL MAIN RANK, DROP OFF BACK, RETURN BACK TO N12 LEADING TO JOHANNESBURG, THEN TURN LEFT INTO OLD POTCHEFSTROOM ROAD, PROCEED TO PROTEA GARDEN MALL, DROP OFF, PROCEED TO MOROKA POLICE STATION, DROP OFF ALONG THE ROAD, PROCEED TO PIMVILLE, DROP OFF ALONG THE ROAD , PROCEED TO BARAGWANATH TAXI RANK, DROP OFF AND LOAD.

AND RETURN THE SAME ROUTE

7.1.1.1 WESTONARIA MAIN TAXI RANK (DAVIES STREET) (Origin), ELISBURG MINE TAXI RANK (Destination) -GPWRDMGWTS0509(1000VO1001GW00050402)FROM WESTONARIA DAVIES STREET RANK, LOAD, PROCEED 247 INTO PRESIDENT STREET, PROCEED INTO VAN RIEBEECK STREET, PROCEED INTO NEPTUNUS STREET, THEN TURN RIGHT INTO R28, PROCEED PASS FOUR WAY STOP, DROP OFF AND PICK UP ALONG R28, PROCEED INTO R28 ROAD LEADING TO VEREENIGING, THEN TURN RIGHT INTO A PRIVATE ROAD PASSING HILLSHAVEN, DROP OFF AND PICK UP, THEN PROCEED INTO D1520 ROAD, TURN LEFT INTO A PRIVATE ROAD LEADING TO ELISBURG MINE TAXI RANK. DROP OFF AND LOAD AND RETURN THE SAME ROUTE.

- 7.1.1.1 WESTONARIA MAIN TAXI RANK (EDWARD STREET) (Origin), COOKE 3 MINE TAXI RANK (Destination) -GPWRDMGWTS0527(1001GU1001HB10050405)FROM WESTONARIA EDWARD STREET MAIN TAXI RANK, LOAD, TURN RIGHT FORBES STREET, PROCEED AND TURN LEFT INTO VAN REEBIEK STREET, TURN LEFT INTO NEPTUNUS STREET, TURN RIGHT INTO R28, TURN LEFT INTO N12, PROCEED PASS SIMUNYE EXT 4, TURN LEFT INTO COOK SECTION PRIVATE RD, PROCEED ACROSS RAILWAY LINE, PROCEED AND ENTER COOK 3 MINE TAXI RANK, DROP OFF AND LOAD. RETURN THE SAME ROUTE
- 7.1.1.1 WESTONARIA MAIN TAXI RANK (DAVIES STREET) (Origin), KLOOF MINE TAXI RANK (Destination) -GPWRDMGWTS0510(1000VO1001GX00050404)FROM WESTONARIA DAVIES STREET TAXI RANK, LOAD, TURN LEFT INTO PRESIDENT STYN STREET, TURN RIGHT INTO VAN RIEBEECK STREET, TURN RIGHT INTO JAN BLIGNAUT STREET, THEN TURN RIGHT INTO N12 LEADING TO POTCHEFSTROOM, THEN TURN LEFT INTO A PRIVATE ROAD, DROP OFF AND PICK UP, TURN LEFT INTO BURNSKLOOF DRIVE, DROP OFF NEXT TO TOTAL GARAGE, PROCEED AND TURN LEFT INTO WATERKLOOF STREET, PROCEED PASS FOURWAY STOP, TURN RIGHT INTO BLOMSKLOOF DRIVE, PROCEED AND DROP OFF AND PICK UP AT SPAR, PROCEED AND TURN RIGHT INTO DE VILLIERSKLOOF STREET, DROP OFF, PROCEED AND TURN LEFT INTO PROTEA AVENUE, DROP OFF, TURN BACK AT PINE STREET AND RETURN ALONG PROTEA AVENUE, TURN LEFT INTO GLENHARVIE ROAD, PROCEED PASS KLOOF MINE MAIN OFFICES, PROCEED AND TURN LEFT NEXT TO THE KLOOF OLD POST OFFICES, PROCEED AND TURN RIGHT INTO THE MINE MAIN GATE, PROCEED INTO THE MINE TAXI RANK, DROP OFF AND LOAD.RETURN THE SAME ROUTE
- 7.1.1.1 WESTONARIA MAIN TAXI RANK (DAVIES STREET) (Origin), VENTERSPOST AND TOWNSHIP PICK UP POINT NEXT TO POST OFFICE (Destination) - GPWRDMGWTS0520(1001GU1001H100050406)FROM WESTONARIA FORBES RANK, LOAD, TURN LEFT INTO FORBES STREET, THEN LEFT INTO CONDRINGTON STREET, THEN RIGHT OVER THE RAILWAY CROSSING, PROCEED AND TURN LEFT INTO VANDERBIJL STREET, PROCEED STRAIGHT TO VENTERPOST MINE, DROP OFF AND LOAD, THEN PROCEED TO VENTERPOST TOWNSHIP, DROP OFF AND LOAD. AND RETURN THE SAME ROUTE.
- 7.1.1.1 BEKKERSDAL MAIN TAXI RANK KHOMO-EA-HLABA (Origin), ELISBURG MINE TAXI RANK (Destination) -GPWRDMGWTS0537(1000141001GW00050386)FROM BEKKERSDAL MAIN RANK, LOAD, TURN LEFT INTO KHOMO-EA-HLABA STREET, PROCEED AND TURN LEFT INTO R28,TURN RIGHT INTO N12, PROCEED STRAIGHT UNTIL TURNING RIGHT INTO ROAD PASSING HILLSHAVEN, TURN LEFT INTO ROAD LEADING TO ELISBURG MINE TAXI RANK, DROP OFF AND LOAD AND RETURN BACK TO BEKKERSDAL PASS WESTONARIA
- 7.1.1.1 BEKKERSDAL MAIN TAXI RANK KHOMO-EA-HLABA (Origin), LERATON HOSPITAL TAXI RANK (Destination) -GPWRDMGWTS0531(1000141001H910050388)FROM BEKKERSDAL MAIN RANK, LOAD, TURN LEFT INTO KHOMO-EA-HLABA STREET, TURN LEFT INTO PANYA-PANYA STREET, PROCEED TO THE NORTH WEST EXIT, TURN RIGHT INTO THE ROAD BETWEEN R28 & R558, THEN STRAIGHT AND TURN LEFT INTO R559. THEN STRAIGHT AND PASS A FOURWAY STOP, AND LEFT INTO LERATONG HOSPITAL MAIN TAXI RANK, DROP OFF AND LOAD. AND RETURN SAME ROUTE
- 7.1.1.1 BEKKERSDAL MAIN TAXI RANK KHOMO-EA-HLABA (Origin), VENTERSPOST AND TOWNSHIP PICK UP POINT NEXT TO POST OFFICE (Destination) - GPWRDMGWTS0532(1000141001H100050387)FROM BEKKERSDAL MAIN RANK, LOAD, TURN LEFT INTO KHOMO-EA-HLABA STREET, PROCEED STRAIGHT AND PASS THE R28, TURN RIGHT INTO A ROAD LEADING TO VENTERSPOST, PROCEED AND DROP OFF AT STOP SIGN, TURN RIGHT INTO VENTERSPOST PRIVATE ROAD, PROCEED AND ENTER VENTERSPOST TOWNSHIP TEMPORARY TAXI RANK NEXT TO POST OFFICE, DROP OFF AND LOAD. RETURN BACK THE SAME ROUTE
- 7.1.1.1 BEKKERSDAL MAIN TAXI RANK KHOMO-EA-HLABA (Origin), LENASIA & BARA MAIN TAXI RANK (STATRADE ROUTE MALL) (Destination) - GPWRDMGWTS0521(1000141001H200050390)FROM BEKKERSDAL MAIN RANK, RIGHT INTO KHOMO-EA-HLABA STREET, LOAD, THEN TURN LEFT INTO R28, THEN TURN LEFT INTO N12 LEADING TO JOHANNESBURG, THEN TURN RIGHT INTO R558 LEADING TO LENASIA, THEN TURN LEFT AND PROCEED OVER THE RAILWAY CROSSING, PROCEED TO MAIN RANK TRADE ROUTE MALL, DROP OFF, THEN BACK TO N12 LEADING TO JOHANNESBURG, THEN TURN LEFT INTO OLD POTCHEFSTROOM ROAD, STRAIGHT, PASS PROTEA GARDENS MALL, DROP OFF, PROCEED TO MOROKA POLICE STATION, DROP OFF 248

ALONG THE ROAD, PROCEED TO PIMVILLE, DROP OFF, PROCEED TO BARAGWANATH TAXI RANK, DROP OFF AND LOAD AND RETURN THE SAME ROUTE.

- 7.1.1.2 BEKKERSDAL MAIN TAXI RANK KHOMO-EA-HLABA (Origin), COOKE 1, 2,3 & DOORNKOP MINE TAXI RANK (Destination) - GPWRDMGWTS0530(1000141001HA10050389)FROM BEKKERSDAL MAIN RANK, LOAD, TURN LEFT INTO KHOMO-EA-HLABA STREET, TURN LEFT INTO PANYA-PANYA STREET, THEN PROCEED TOWARDS THE NORTH-WEST, EXIT INTO THE ROAD BETWEEN R28 & R559, THEN TURN RIGHT INTO COOKE 2 MINE RANK, DROP OFF AND LOAD, PROCEED TO COOKE 3 MINE RANK, DROP OFF AND LOAD,PROCEED TO COOKE 1 MINE RANK, DROP OFF AND LOAD,RETURN BACK TO R559, PROCEED AND TURN LEFT INTO R558, PROCEED AND RETURN THE SAME ROUTE TO BEKKERSDAL
- 7.1.1.2 BEKKERSDAL MAIN TAXI RANK KHOMO-EA-HLABA (Origin), WESTONARIA MAIN TAXI RANK (EDWARD STREET) (Destination) - GPWRDMGWTS0505(1000141001GU00050392)FROM BEKKERSDAL MAIN TAXI RANK, LOAD, TURN RIGHT INTO KHOMO-EA-HLABA STREET, PROCEED AND TURN LEFT INTO R28, PROCEED AND TURN RIGHT INTO VAN DER BEIJL STREET. DROP OFF AND PICK UP, PROCEED TO GRINAKER, DROP OFF AND PICK UP, THEN TURN LEFT TO RAILWAY CROSSING, THEN TURN RIGHT INTO INDUSTRIAL AREA INTO DARFCALL STREET, PROCEED AND TURN LEFT INTO EDWARD AVENUE, PROCEED AND TURN RIGHT INTO THE WESTONARIA EDWARD STREET TAXI RANK. DROP OFF AND LOAD.

RETURN THE SAM EROUTE

ALTERNATIVELY: FROM R28, DROP OFF AT REAKAGA ROAD, PROCEED AND TURN BACK INTO EDWARD STREET, PROCEED ON EDWARD AND DROP OFF ALONG THE ROAD, PROCEED UNTIL YOU EBTER THE WESTONARION EDWARD STREET TAXI RANK

RETURN: TURN RIGHT INTO FORBES STREET, TURN LEFT INTO BOTHA STREET, TURN RIGHT INTO EDWARD STREET, AND PROCEED THROUGH THE SAME ROUTE TO BEKKERSDAL MAIN TAXI RANK.

- 7.1.1.2 BEKKERSDAL MAIN TAXI RANK KHOMO-EA-HLABA (Origin), WESTERN AREAS MINE MAIN TAXI RANK (Destination) - GPWRDMGWTS0517(1000141001GV00050391)FROM BEKKERSDAL MAIN RANK KHOMO-EA-HLABA STREET, LOAD,TURN LEFT INTO R28 PROCEED, PROCEED PAST SIMUNYE SETTLEMENT, PROCEED TO FOUR WAY STOP, DROP OFF AND LOAD THEN TURN LEFT INTO N12, THEN TURN RIGHT INTO A PRIVATE ROAD LEADING STRAIGHT TO WESTERN AREAS MINE TAXI RANK, DROP OFF AND LOAD AND RETURN THE SAME ROUTE
- 7.1.1.2 BEKKERSDAL MAIN TAXI RANK KHOMO-EA-HLABA (Origin), CARLETONVILLE MAIN TAXI RANK (Destination) -GPWRDMGWTS0529(10001410000M10050393)FROM BEKKERSDAL TAXI RANK ON KHOMO-EA-HLABA STREET, LOAD, TURN LEFT INTO R28, PROCEED PAST SIMUNYE SETTLEMENT UNTIL FOURWAY STOP (JOHANNESBURG-POTCHEFSTROOM). TURN RIGHT INTO N12 WEST, PROCEED AND TURN RIGHT INTO R501, PROCEED TO COROBRICK, DROP OFF, PROCEED TO EAST-DRIEFONTEIN ROAD, DROP OFF, PROCEED TO WEST-DRIEFONTEIN ROAD, DROP OFF, PROCEED TO FOURWAY STOP, TURN RIGHT INTO AGNEW ROAD, PROCEED OVER RAILWAY LINE INTO AGATE STREET, PROCEED PASS ANNAN ROAD, THEN TURN INTO ONXY AVENUE, AND THEN TURN LEFT INTO CARLETONVILLE TAXI RANK, DROP OFF AND LOAD AND BACK THE SAME ROUTE
- 7.1.1.2 BEKKERSDAL MAIN TAXI RANK KHOMO-EA-HLABA (Origin), JOHANNESBURG WANDERES MAIN RANK (Destination) - GPWRDMGWTS0524(1000141001H600050394)FROM BEKKERSDAL TAXI RANK, LOAD, PROCEED INTO KHOMO-EA-HLABA STREET, PROCEED PASS BEKKERSDAL WEST CLINIC UNTIL STOP SIGN, TURN RIGHT INTO R28. AT THE FOUR-WAY STOP, TURN LEFT INTO N12, PROCEED PASS ZUURBEKOM GARAGE, DROP OFF AND PICK UP, PROCEED TO LENZ N12 ROBOT, DROP OFF ALONG THE ROAD, PROCEED PASS THE SOWETO TURN-OFF, PROCEED ON N12, TURN LEFT INTO M2 EAST AND THEN TURN INTO RISSIK STREET. TURN RIGHT INTO BREE STREET AND THEN TURN LEFT INTO WANDERERS STREET, PROCEED AND ENTER WANDERES TAXI RANK. DROP OFF AND LOAD AND BACK THE SAME ROUTE.
- 7.1.1.2 BEKKERSDAL MAIN TAXI RANK KHOMO-EA-HLABA (Origin), LEEUDOORN MINE TAXI RANK (Destination) -GPWRDMGWTS0533(1000141001GY00050382)FROM BEKKERSDAL MAIN RANK, LOAD, TURN LEFT INTO KHOMO-EA-HLABA STREET, PROCEED AND TURN LEFT INTO R28, THEN TURN RIGHT INTO N12, TURN LEFT INTO PRIVATE ROAD PASSING GLENHARVIE, THEN TURN RIGHT INTO LEEUDORN MINE TAXI RANK, DROP OFF AND LOAD. AND RETURN SAME ROUTE
- 7.1.1.2 WESTONARIA MAIN TAXI RANK (DAVIES STREET) (Origin), WESTERN AREAS MINE MAIN TAXI RANK (Destination) - GPWRDMGWTS0508(1000141001GV00050381)FROM WESTONARIA DAVIES STREET RANK, LOAD, PROCEED INTO PRESIDENT STREET, PROCEED INTO VAN RIEBECK STREET, PROCEED INTO NEPTUNUS STREET, THEN

TURN RIGHT INTO R28, PROCEED AND TURN LEFT INTO N12, THEN TURN RIGHT INTO A PRIVATE ROAD LEADING STRAIGHT TO WESTERN AREAS MINE TAXI RANK, DROP OFF AND LOAD AND RETURN THE SAME ROUTE.

- 7.1.1.2 BEKKERSDAL MAIN TAXI RANK KHOMO-EA-HLABA (Origin), KLOOF MINE TAXI RANK (Destination) -GWRDMGWTS0536(1000141001GX00050384)FROM BEKKERSDAL MAIN RANK, LOAD, TURN LEFT INTO KHOMO-EA-HLABA STREET, PROCEED AND TURN LEFT INTO R28, TURN RIGHT INTO N12, THEN TURN LEFT INTO ROAD PASSING GLENHARVIE, THEN TURN LEFT INTO PRIVATE ROAD LEADING STRAIGHT TO KLOOF MINE TAXI RANK, DROP OFF AND LOAD AND RETURN BACK SAME ROUTE
- 7.1.1.2 BEKKERSDAL MAIN TAXI RANK KHOMO-EA-HLABA (Origin), LIBANON MINE TAXI RANK (Destination) -GPWRDMGWTS0534(1000141001GZ00050383)FROM BEKEKRSDAL MAIN RANK, LOAD, TURN LEFT INTO KHOMO-EA-HLABA STREET, PROCEED AND TURN LEFT INTO R28, TURN RIGHT INTO VANDERBIJL STREET, TURN LEFT AND PROCEED OVER RAILWAY LINE, TURN RIGHT INTO BRIDGES STREET, THEN PROCEED STRAIGHT TO LIBANON MINE TAXI RANK, DROP OFF AND LOAD RETURN USING SAME ROUTE BACK TO BEKKERSDAL
- 7.1.1.2 BEKKERSDAL MAIN TAXI RANK KHOMO-EA-HLABA (Origin), CARLETONVILLE MAIN TAXI RANK (Destination) -GPWRDMGWTS0535(10001410000M10050385)FROM BEKKERSDAL MAIN RANK, LOAD, TURN LEFT INTO KHOMO-EA-HLABA STREET, PROCEED AND TURN LEFT INTO R28, PROCEED TILL FOUR-WAY STOP (JHB-POTCH), TURN RIGHT INTO N12 WEST, PROCEED AND TURN RIGHT INTO R501, PROCEED UNTIL FOUR-WAY STOP, TURN RIGHT INTO ADNEW STREET, PROCEED OVER RAILWAY LINE INTO AGATE STREET, PROCEED ACROSS ANNAN ROAD, PROCEED INTO ONXY AVENUE, THEN TURN LEFT INTO CARLETONVILLE TAXI RANK, DROP OFF AND LOAD AND BACK THE SAME ROUTE
- 7.1.1.3 BEKKERSDAL MAIN TAXI RANK KHOMO-EA-HLABA (Origin), ELISBURG MINE TAXI RANK (Destination) -GPWRDMGWTS0518(1000141001GW00050379)FROM BEKKERSDAL MAIN RANK INTO KHOMO-EA-HLABA STREET, LOAD; PROCEED TO R28 ROAD, TURN LEFT INTO R28, THEN PROCEED STRAIGHT AND CROSS THE FOUR WAY STOP, DROP OFF AND PICK UP, THEN TURN RIGHT INTO A ROAD WHICH PASSES HILLSHAVEN, THEN TURN LEFT INTO A ROAD LEADING TOWARD THE MINE AND TURN LEFT INTO A PRIVATE MINE ROAD LEADING TO ELISBURG MINE RANK AND RETURN THE SAME ROUTE
- 7.1.1.3 BEKKERSDAL MAIN TAXI RANK KHOMO-EA-HLABA (Origin), POORTJIE MAIN TAXI RANK (Destination) -GPWRDMGWTS0516(1000141001H000050380)FROM BEKKERSDAL MAIN RANK KHOMO-EA-HLABA STREET, LOAD, TURN LEFT INTO R28, PROCEED PAST SIMUNYE SETTLEMENT, PROCEED PASS FOUR WAY STOP, PROCEED ALONG R28 TO ENGEN GARAGE, DROP OFF AND PICK UP, THEN PROCEED STRAIGHT ALONG A ROAD LEADING TO VEREENIGING THEN TURN LEFT INTO A ROAD LEADING TO POORTJIE TAXI RANK, DROP OFF AND LOAD AND RETURN THE SAME ROUTE.
- 7.1.1.3 BEKKERSDAL MAIN TAXI RANK KHOMO-EA-HLABA (Origin), KLOOF MINE TAXI RANK (Destination) -GPWRDMGWTS0519(1001H51001GX00050378)FROM BEKKERSDAL MAIN RANK INTO KHOMO-EA-HLABA STREET, LOAD, TURN LEFT INTO R28, PROCEED PAST SIMUNYE SETTLEMENT INTO FOURWAY STOP, THEN TURN RIGHT INTO N12, PROCEED TILL PROTEA, DROP OFF AND LOAD ALONG THE ROAD, PROCEED TILL LIBANON PRIVATE ROAD, DROP OFF AND PICK UP ALONG THE ROAD, PROCEED AND TURN LEFT INTO GLENHARVIE PRIVATE ROAD, PROCEED AND TURN LEFT INTO BARNSKLOOF DRIVE, DROP OFF AND PICK UP NEXT TO TOTAL GARAGE, PROCEED AND DROP OFF ALONG THE ROAD TILL STOP SIGN, THEN TURN LEFT INTO WATERSKLOOF STREET, PROCEED PASSING FOUR-WAY STOP, TURN RIGHT INTO BLOMSKLOOF STREET, DROP OFF AND PICK UP AT SPAR, PROCEED AND TURN RIGHT INTO DEVILLIERS KLOOF STREET, DROP OFF AND PICK UP TILL T-JUNCTION, TURN LEFT INTO GLENHARVIE/KLOOF PRIVATE ROAD, PROCEED PASS KLOOF MINE OFFICES, DROP OFF AND PICK UP ALONG THE ROAD, PROCEED TO THREE WAY STOP AND TURN LEFT INTO KLOOF MINE TAXI RANK, DROP OFF AND LOAD AND BACK THE SAME ROUTE.
- 7.1.1.3 BEKKERSDAL MAIN TAXI RANK KHOMO-EA-HLABA (Origin), POORTJIE MAIN TAXI RANK (Destination) -GWRDMGWTS0539(1001H51001H000050377)FROM BEKKERSDAL KHOMO-EA-HLABA TAXI RANK, LOAD, TURN LEFT INTO KHOMO-EA-HLABA STREET, PROCEED AND TURN LEFT INTO R28, PROCEED PASS FOURWAY STOP (JHB-POTCH), PROCEED ON R28 AND ENTER POORTJIE MAIN TAXI RANK, DROP OFF AND LOAD AND BACK USING SAME ROUTE TO BEKKERSDAL VIA WESTONARIA
- 7.1.1.3 BEKKERSDAL MAIN TAXI RANK KHOMO-EA-HLABA (Origin), LIBANON MINE TAXI RANK (Destination) -

GPWRDMGWTS0513(1001H51001GZ00050376)FROM BEKEKRSDAL MAIN RANK, LOAD, TURN LEFT INTO KHOMO-EA-HLABA STREET, PROCEED TO R28 ROAD, TURN LEFT INTO R28, TURN RIGHT INTO VANDERBIJL STREET, TURN LEFT AND PROCEED OVER THE RAIL-WAY CROSSING, THEN TURN RIGHT AND LEFT THEN PROCEED STRAIGHT AND TURN RIGHT INTO BRIDGES STREET, PROCEED STRAIGHT TO LIBANON MINE TAXI RANK. DROP OFF AND LOAD

RETURN USING SAME ROUTE BACK TO BEKKERSDAL

1) AOGPGP0110188 2) NS MBANJWA 7509086128082 7	3) 34HUNTLEY STREET, BEKKERSDAL, WESTONAREA, 1779 GREATER WESTONARIA TRANSPORT SERVICES
4) not available New OL6)	5) 1 x 14 (Seating) Gazette Number: WR30 (18 Apr 2012)

7.1.) Proposed List of Routes

7.1.1.) Minibus taxi-type service

- 7.1.1.1. BEKKERSDAL MAIN TAXI RANK KHOMO-EA-HLABA (Origin), LIBANON MINE TAXI RANK (Destination) -GPWRDMGWTS0513(1001H51001GZ00050376)FROM BEKEKRSDAL MAIN RANK, LOAD, TURN LEFT INTO KHOMO-EA-HLABA STREET, PROCEED TO R28 ROAD, TURN LEFT INTO R28, TURN RIGHT INTO VANDERBIJL STREET, TURN LEFT AND PROCEED OVER THE RAIL-WAY CROSSING THEN TURN RIGHT AND LEFT THEN PROCEED STRAIGHT AND TURN RIGHT INTO BRIDGES STREET, PROCEED STRAIGHT TO LIBANON MINE TAXI RANK, DROP OFF AND LOAD RETURN USING SAME ROUTE BACK TO BEKKERSDAL
- 7.1.1.2. BEKKERSDAL MAIN TAXI RANK KHOMO-EA-HLABA (Origin), POORTJIE MAIN TAXI RANK (Destination) -GWRDMGWTS0539(1001H51001H000050377)FROM BEKKERSDAL KHOMO-EA-HLABA TAXI RANK, LOAD, TURN LEFT INTO KHOMO-EA-HLABA STREET, PROCEED AND TURN LEFT INTO R28, PROCEED PASS FOURWAY STOP (JHB-POTCH), PROCEED ON R28 AND ENTER POORTJIE MAIN TAXI RANK, DROP OFF AND LOAD AND BACK USING SAME ROUTE TO BEKKERSDAL VIA WESTONARIA
- 7.1.1.3. BEKKERSDAL MAIN TAXI RANK KHOMO-EA-HLABA (Origin), KLOOF MINE TAXI RANK (Destination) GPWRDMGWTS0519(1001H51001GX00050378)FROM BEKKERSDAL MAIN RANK INTO KHOMO-EA-HLABA STREET, LOAD, TURN LEFT INTO R28, PROCEED PAST SIMUNYE SETTLEMENT INTO FOURWAY STOP, THEN TURN RIGHT INTO N12, PROCEED TILL PROTEA, DROP OFF AND LOAD ALONG THE ROAD, PROCEED TILL LIBANON PRIVATE ROAD, DROP OFF AND PICK UP ALONG THE ROAD, PROCEED AND TURN LEFT INTO GLENHARVIE PRIVATE ROAD, PROCEED AND TURN LEFT INTO BARNSKLOOF DRIVE, DROP OFF AND PICK UP NEXT TO TOTAL GARAGE, PROCEED AND DROP OFF ALONG THE ROAD TILL STOP SIGN, THEN TURN LEFT INTO WATERSKLOOF STREET, PROCEED PASSING FOUR-WAY STOP, TURN RIGHT INTO BLOMSKLOOF STREET, DROP OFF AND PICK UP AT SPAR, PROCEED AND TURN RIGHT INTO DEVILLIERS KLOOF STREET, DROP OFF AND PICK UP TILL T-JUNCTION, TURN LEFT INTO PROTEA STREET, PROCEED AND DROP OFF/PICK UP TILL PINE STREET AND RETURN THE SAME ROUTE, TURN LEFT INTO GLENHARVIE/KLOOF PRIVATE ROAD, PROCEED PASS KLOOF MINE OFFICES, DROP OFF AND PICK UP ALONG THE ROAD, PROCEED TO THREE WAY STOP AND TURN LEFT INTO KLOOF MINE TAXI RANK, DROP OFF AND LOAD AND BACK THE SAME ROUTE.
- 7.1.1.4. BEKKERSDAL MAIN TAXI RANK KHOMO-EA-HLABA (Origin), POORTJIE MAIN TAXI RANK (Destination) -GPWRDMGWTS0516(1000141001H000050380)FROM BEKKERSDAL MAIN RANK KHOMO-EA-HLABA STREET. LOAD, TURN LEFT INTO R28, PROCEED PAST SIMUNYE SETTLEMENT, PROCEED PASS FOUR WAY STOP, PROCEED ALONG R28 TO ENGEN GARAGE, DROP OFF AND PICK UP, THEN PROCEED STRAIGHT ALONG A ROAD LEADING TO VEREENIGING THEN TURN LEFT INTO A ROAD LEADING TO POORTJIE TAXI RANK, DROP OFF AND LOAD AND RETURN THE SAME ROUTE.
- 7.1.1.5. BEKKERSDAL MAIN TAXI RANK KHOMO-EA-HLABA (Origin), ELISBURG MINE TAXI RANK (Destination) -GPWRDMGWTS0518(1000141001GW00050379)FROM BEKKERSDAL MAIN RANK INTO KHOMO-EA-HLABA STREET, LOAD: PROCEED TO R28 ROAD, TURN LEFT INTO R28, THEN PROCEED STRAIGHT AND CROSS THE FOUR WAY STOP, DROP OFF AND PICK UP, THEN TURN RIGHT INTO A ROAD WHICH PASSES HILLSHAVEN, THEN TURN LEFT INTO A ROAD LEADING TOWARD THE MINE AND TURN LEFT INTO A PRIVATE MINE ROAD LEADING TO ELISBURG MINE RANK AND RETURN THE SAME ROUTE
- 7.1.1.6. BEKKERSDAL MAIN TAXI RANK KHOMO-EA-HLABA (Origin), CARLETONVILLE MAIN TAXI RANK (Destination) -GPWRDMGWTS0535(10001410000M10050385)FROM BEKKERSDAL MAIN RANK, LOAD, TURN LEFT INTO

KHOMO-EA-HLABA STREET, PROCEED AND TURN LEFT INTO R28, PROCEED TILL FOUR-WAY STOP (JHB-POTCH), TURN RIGHT INTO N12 WEST, PROCEED AND TURN RIGHT INTO R501, PROCEED UNTIL FOUR-WAY STOP, TURN RIGHT INTO ADNEW STREET, PROCEED OVER RAILWAY LINE INTO AGATE STREET, PROCEED ACROSS ANNAN ROAD, PROCEED INTO ONXY AVENUE, THEN TURN LEFT INTO CARLETONVILLE TAXI RANK, DROP OFF AND LOAD AND BACK THE SAME ROUTE

- 7.1.1.7. BEKKERSDAL MAIN TAXI RANK KHOMO-EA-HLABA (Origin), KLOOF MINE TAXI RANK (Destination) -GWRDMGWTS0536(1000141001GX00050384)FROM BEKKERSDAL MAIN RANK, LOAD, TURN LEFT INTO KHOMO-EA-HLABA STREET, PROCEED AND TURN LEFT INTO R28, TURN RIGHT INTO N12, THEN TURN LEFT INTO ROAD PASSING GLENHARVIE, THEN TURN LEFT INTO PRIVATE ROAD LEADING STRAIGHT TO KLOOF MINE TAXI RANK, DROP OFF AND LOAD AND RETURN BACK SAME ROUTE
- 7.1.1.8. BEKKERSDAL MAIN TAXI RANK KHOMO-EA-HLABA (Origin), LIBANON MINE TAXI RANK (Destination) -GPWRDMGWTS0534(1000141001GZ00050383)FROM BEKEKRSDAL MAIN RANK, LOAD, TURN LEFT INTO KHOMO-EA-HLABA STREET, PROCEED AND TURN LEFT INTO R28, TURN RIGHT INTO VANDERBIJL STREET, TURN LEFT AND PROCEED OVER RAILWAY LINE, TURN RIGHT INTO BRIDGES STREET, THEN PROCEED STRAIGHT TO LIBANON MINE TAXI RANK, DROP OFF AND LOAD RETURN USING SAME ROUTE BACK TO BEKKERSDAL
- 7.1.1.9. WESTONARIA MAIN TAXI RANK (DAVIES STREET) (Origin), WESTERN AREAS MINE MAIN TAXI RANK (Destination) - GPWRDMGWTS0508(1000141001GV00050381)FROM WESTONARIA DAVIES STREET RANK, LOAD, PROCEED INTO PRESIDENT STREET, PROCEED INTO VAN RIEBECK STREET, PROCEED INTO NEPTUNUS STREET, THEN TURN RIGHT INTO R28, PROCEED AND TURN LEFT INTO N12, THEN TURN RIGHT INTO A PRIVATE ROAD LEADING STRAIGHT TO WESTERN AREAS MINE TAXI RANK, DROP OFF AND LOAD AND RETURN THE SAME ROUTE.
- 7.1.1.1 BEKKERSDAL MAIN TAXI RANK KHOMO-EA-HLABA (Origin), LEEUDOORN MINE TAXI RANK (Destination) -GPWRDMGWTS0533(1000141001GY00050382)FROM BEKKERSDAL MAIN RANK, LOAD, TURN LEFT INTO KHOMO-EA-HLABA STREET, PROCEED AND TURN LEFT INTO R28, THEN TURN RIGHT INTO N12, TURN LEFT INTO PRIVATE ROAD PASSING GLENHARVIE, THEN TURN RIGHT INTO LEEUDORN MINE TAXI RANK, DROP OFF AND LOAD AND RETURN SAME ROUTE
- 7.1.1.1 BEKKERSDAL MAIN TAXI RANK KHOMO-EA-HLABA (Origin), JOHANNESBURG WANDERES MAIN RANK (Destination) - GPWRDMGWTS0524(1000141001H600050394)FROM BEKKERSDAL TAXI RANK, LOAD, PROCEED INTO KHOMO-EA-HLABA STREET, PROCEED PASS BEKKERSDAL WEST CLINIC UNTIL STOP SIGN, TURN RIGHT INTO R28. AT THE FOUR-WAY STOP, TURN LEFT INTO N12, PROCEED PASS ZUURBEKOM GARAGE, DROP OFF AND PICK UP, PROCEED TO LENZ N12 ROBOT, DROP OFF ALONG THE ROAD, PROCEED PASS THE SOWETO TURN-OFF, PROCEED ON N12, TURN LEFT INTO M2 EAST AND THEN TURN INTO RISSIK STREET. TURN RIGHT INTO BREE STREET AND THEN TURN LEFT INTO WANDERERS STREET, PROCEED AND ENTER WANDERES TAXI RANK, DROP OFF AND LOAD AND BACK THE SAME ROUTE.
- 7.1.1.1 BEKKERSDAL MAIN TAXI RANK KHOMO-EA-HLABA (Origin), CARLETONVILLE MAIN TAXI RANK (Destination) -GPWRDMGWTS0529(10001410000M10050393)FROM BEKKERSDAL TAXI RANK ON KHOMO-EA-HLABA STREET, LOAD. TURN LEFT INTO R28. PROCEED PAST SIMUNYE SETTLEMENT UNTIL FOURWAY STOP (JOHANNESBURG-POTCHEFSTROOM). TURN RIGHT INTO N12 WEST, PROCEED AND TURN RIGHT INTO R501, PROCEED TO COROBRICK, DROP OFF, PROCEED TO EAST-DRIEFONTEIN ROAD, DROP OFF, PROCEED TO WEST-DRIEFONTEIN ROAD, DROP OFF, PROCEED TO FOURWAY STOP, TURN RIGHT INTO AGNEW ROAD, PROCEED OVER RAILWAY LINE INTO AGATE STREET, PROCEED PASS ANNAN ROAD, THEN TURN INTO ONXY AVENUE, AND THEN TURN LEFT INTO CARLETONVILLE TAXI RANK, DROP OFF AND LOAD AND BACK THE SAME ROUTE
- 7.1.1.1 BEKKERSDAL MAIN TAXI RANK KHOMO-EA-HLABA (Origin), WESTONARIA MAIN TAXI RANK (EDWARD STREET) (Destination) - GPWRDMGWTS0505(1000141001GU00050392)FROM BEKKERSDAL MAIN TAXI RANK, LOAD, TURN RIGHT INTO KHOMO-EA-HLABA STREET, PROCEED AND TURN LEFT INTO R28, PROCEED AND TURN RIGHT INTO VAN DER BEIJL STREET. DROP OFF AND PICK UP, PROCEED TO GRINAKER, DROP OFF AND PICK UP, THEN TURN LEFT TO RAILWAY CROSSING, THEN TURN RIGHT INTO INDUSTRIAL AREA INTO DARFCALL STREET, PROCEED AND TURN LEFT INTO EDWARD AVENUE, PROCEED AND TURN RIGHT INTO THE WESTONARIA EDWARD STREET TAXI RANK. DROP OFF AND LOAD.

RETURN THE SAM EROUTE

ALTERNATIVELY: FROM R28, DROP OFF AT REAKAGA ROAD, PROCEED AND TURN BACK INTO EDWARD

STREET, PROCEED ON EDWARD AND DROP OFF ALONG THE ROAD, PROCEED UNTIL YOU EBTER THE WESTONARION EDWARD STREET TAXI RANK

RETURN: TURN RIGHT INTO FORBES STREET, TURN LEFT INTO BOTHA STREET, TURN RIGHT INTO EDWARD STREET, AND PROCEED THROUGH THE SAME ROUTE TO BEKKERSDAL MAIN TAXI RANK.

- 7.1.1.1 BEKKERSDAL MAIN TAXI RANK KHOMO-EA-HLABA (Origin), WESTERN AREAS MINE MAIN TAXI RANK (Destination) - GPWRDMGWTS0517(1000141001GV00050391)FROM BEKKERSDAL MAIN RANK KHOMO-EA-HLABA STREET, LOAD,TURN LEFT INTO R28 PROCEED, PROCEED PAST SIMUNYE SETTLEMENT, PROCEED TO FOUR WAY STOP, DROP OFF AND LOAD THEN TURN LEFT INTO N12, THEN TURN RIGHT INTO A PRIVATE ROAD LEADING STRAIGHT TO WESTERN AREAS MINE TAXI RANK, DROP OFF AND LOAD AND RETURN THE SAME ROUTE
- 7.1.1.1 BEKKERSDAL MAIN TAXI RANK KHOMO-EA-HLABA (Origin), LENASIA & BARA MAIN TAXI RANK (STATRADE ROUTE MALL) (Destination) - GPWRDMGWTS0521(1000141001H200050390)FROM BEKKERSDAL MAIN RANK, RIGHT INTO KHOMO-EA-HLABA STREET, LOAD, THEN TURN LEFT INTO R28, THEN TURN LEFT INTO N12 LEADING TO JOHANNESBURG, THEN TURN RIGHT INTO R558 LEADING TO LENASIA, THEN TURN LEFT AND PROCEED OVER THE RAILWAY CROSSING, PROCEED TO MAIN RANK TRADE ROUTE MALL, DROP OFF, THEN BACK TO N12 LEADING TO JOHANNESBURG, THEN TURN LEFT INTO OLD POTCHEFSTROOM ROAD, STRAIGHT, PASS PROTEA GARDENS MALL, DROP OFF, PROCEED TO MOROKA POLICE STATION, DROP OFF ALONG THE ROAD, PROCEED TO PIMVILLE, DROP OFF, PROCEED TO BARAGWANATH TAXI RANK, DROP OFF AND LOAD AND RETURN THE SAME ROUTE.
- 7.1.1.1 BEKKERSDAL MAIN TAXI RANK KHOMO-EA-HLABA (Origin), COOKE 1, 2,3 & DOORNKOP MINE TAXI RANK (Destination) - GPWRDMGWTS0530(1000141001HA10050389)FROM BEKKERSDAL MAIN RANK, LOAD, TURN LEFT INTO KHOMO-EA-HLABA STREET, TURN LEFT INTO PANYA-PANYA STREET, THEN PROCEED TOWARDS THE NORTH-WEST, EXIT INTO THE ROAD BETWEEN R28 & R559, THEN TURN RIGHT INTO COOKE 2 MINE RANK, DROP OFF AND LOAD, PROCEED TO COOKE 3 MINE RANK, DROP OFF AND LOAD,PROCEED TO COOKE 1 MINE RANK, DROP OFF AND LOAD,RETURN BACK TO R559, PROCEED AND TURN LEFT INTO R558, PROCEED AND RETURN THE SAME ROUTE TO BEKKERSDAL
- 7.1.1.1 BEKKERSDAL MAIN TAXI RANK KHOMO-EA-HLABA (Origin), VENTERSPOST AND TOWNSHIP PICK UP POINT NEXT TO POST OFFICE (Destination) - GPWRDMGWTS0532(1000141001H100050387)FROM BEKKERSDAL MAIN RANK, LOAD, TURN LEFT INTO KHOMO-EA-HLABA STREET, PROCEED STRAIGHT AND PASS THE R28, TURN RIGHT INTO A ROAD LEADING TO VENTERSPOST, PROCEED AND DROP OFF AT STOP SIGN, TURN RIGHT INTO VENTERSPOST PRIVATE ROAD, PROCEED AND ENTER VENTERSPOST TOWNSHIP TEMPORARY TAXI RANK NEXT TO POST OFFICE, DROP OFF AND LOAD. RETURN BACK THE SAME ROUTE
- 7.1.1.1 BEKKERSDAL MAIN TAXI RANK KHOMO-EA-HLABA (Origin), LERATON HOSPITAL TAXI RANK (Destination) -GPWRDMGWTS0531(1000141001H910050388)FROM BEKKERSDAL MAIN RANK, LOAD, TURN LEFT INTO KHOMO-EA-HLABA STREET, TURN LEFT INTO PANYA-PANYA STREET, PROCEED TO THE NORTH WEST EXIT, TURN RIGHT INTO THE ROAD BETWEEN R28 & R558, THEN STRAIGHT AND TURN LEFT INTO R559. THEN STRAIGHT AND PASS A FOURWAY STOP, AND LEFT INTO LERATONG HOSPITAL MAIN TAXI RANK, DROP OFF AND LOAD. AND RETURN SAME ROUTE
- 7.1.1.1 BEKKERSDAL MAIN TAXI RANK KHOMO-EA-HLABA (Origin), ELISBURG MINE TAXI RANK (Destination) -GPWRDMGWTS0537(1000141001GW00050386)FROM BEKKERSDAL MAIN RANK, LOAD, TURN LEFT INTO KHOMO-EA-HLABA STREET, PROCEED AND TURN LEFT INTO R28,TURN RIGHT INTO N12, PROCEED STRAIGHT UNTIL TURNING RIGHT INTO ROAD PASSING HILLSHAVEN, TURN LEFT INTO ROAD LEADING TO ELISBURG MINE TAXI RANK, DROP OFF AND LOAD AND RETURN BACK TO BEKKERSDAL PASS WESTONARIA
- 7.1.1.2 WESTONARIA MAIN TAXI RANK (DAVIES STREET) (Origin), KLOOF MINE TAXI RANK (Destination) -GPWRDMGWTS0510(1000VO1001GX00050404)FROM WESTONARIA DAVIES STREET TAXI RANK, LOAD, TURN LEFT INTO PRESIDENT STYN STREET, TURN RIGHT INTO VAN RIEBEECK STREET, TURN RIGHT INTO JAN BLIGNAUT STREET, THEN TURN RIGHT INTO N12 LEADING TO POTCHEFSTROOM, THEN TURN LEFT INTO A PRIVATE ROAD, DROP OFF AND PICK UP, TURN LEFT INTO BURNSKLOOF DRIVE, DROP OFF NEXT TO TOTAL GARAGE, PROCEED AND TURN LEFT INTO WATERKLOOF STREET, PROCEED PASS FOURWAY STOP, TURN RIGHT INTO BLOMSKLOOF DRIVE, PROCEED AND DROP OFF AND PICK UP AT SPAR, PROCEED AND TURN RIGHT INTO DE VILLIERSKLOOF STREET, DROP OFF, PROCEED AND TURN LEFT INTO PROTEA AVENUE, DROP OFF, TURN BACK AT PINE STREET AND RETURN ALONG PROTEA AVENUE, TURN LEFT INTO GLENHARVIE ROAD, PROCEED PASS KLOOF MINE MAIN OFFICES, PROCEED AND TURN LEFT NEXT TO THE KLOOF OLD POST OFFICES, PROCEED AND TURN RIGHT INTO THE MINE MAIN GATE, PROCEED INTO THE MINE TAXI RANK, DROP OFF AND LOAD.RETURN THE SAME ROUTE

- 7.1.1.2 WESTONARIA MAIN TAXI RANK (EDWARD STREET) (Origin), COOKE 3 MINE TAXI RANK (Destination) -GPWRDMGWTS0527(1001GU1001HB10050405)FROM WESTONARIA EDWARD STREET MAIN TAXI RANK, LOAD, TURN RIGHT FORBES STREET, PROCEED AND TURN LEFT INTO VAN REEBIEK STREET, TURN LEFT INTO NEPTUNUS STREET, TURN RIGHT INTO R28, TURN LEFT INTO N12, PROCEED PASS SIMUNYE EXT 4, TURN LEFT INTO COOK SECTION PRIVATE RD, PROCEED ACROSS RAILWAY LINE, PROCEED AND ENTER COOK 3 MINE TAXI RANK, DROP OFF AND LOAD. RETURN THE SAME ROUTE
- 7.1.1.2 WESTONARIA MAIN TAXI RANK (DAVIES STREET) (Origin), ELISBURG MINE TAXI RANK (Destination) -GPWRDMGWTS0509(1000VO1001GW00050402)FROM WESTONARIA DAVIES STREET RANK, LOAD, PROCEED INTO PRESIDENT STREET, PROCEED INTO VAN RIEBEECK STREET, PROCEED INTO NEPTUNUS STREET, THEN TURN RIGHT INTO R28, PROCEED PASS FOUR WAY STOP, DROP OFF AND PICK UP ALONG R28, PROCEED INTO R28 ROAD LEADING TO VEREENIGING, THEN TURN RIGHT INTO A PRIVATE ROAD PASSING HILLSHAVEN, DROP OFF AND PICK UP, THEN PROCEED INTO D1520 ROAD, TURN LEFT INTO A PRIVATE ROAD LEADING TO ELISBURG MINE TAXI RANK. DROP OFF AND LOAD AND RETURN THE SAME ROUTE.
- 7.1.1.2 WESTONARIA MAIN TAXI RANK (DAVIES STREET) (Origin), LENASIA & BARA STATION MAIN TAXI RANK (TRADE ROUTE MALL) (Destination) GPWRDMGWTS0522(1000VO1001H300050403)FROM WESTONARIA DAVIES STREET RANK, LOAD, PROCEED INTO PRESIDENT STREET, PROCEED INTO VAN RIEBEECK STREET, PROCEED INTO NEPUTUNUS STREET, TURN RIGHT INTO R28, THEN LEFT INTO N12, PROCEED TO ZUURBEKOM GARAGE, DROP OFF AND LOAD, PROCEED INTO R558, LEADING TO LENASIA, PROCEED OVER THE RAILWAY CROSSING, PROCEED TO TRADE ROUTE MALL MAIN RANK, DROP OFF BACK, RETURN BACK TO N12 LEADING TO JOHANNESBURG, THEN TURN LEFT INTO OLD POTCHEFSTROOM ROAD, PROCEED TO PROTEA GARDEN MALL, DROP OFF, PROCEED TO MOROKA POLICE STATION, DROP OFF ALONG THE ROAD, PROCEED TO BARAGWANATH TAXI RANK, DROP OFF AND LOAD. AND RETURN THE SAME ROUTE
- 7.1.1.2 WESTONARIA MAIN TAXI RANK (DAVIES STREET) (Origin), POORTJIE MAIN TAXI RANK (Destination) -GPWRDMGWTS0515(1000VO1001H000050400)FROM WESTONARIA DAVIES STREET RANK, LOAD, PROCEED INTO PRESIDENT STREET, PROCEED INTO NEPTUNUS STREET, THEN TURN RIGHT INTO R28, PROCEED PASS FOUR WAY STOP, ALONG R28 DROP OFF, PROCEED TO ENGEN GARAGE DROP OFF AND PICK UP, PROCEED TO JACHFONTEIN, DROP OFF AND PICK UP, PROCEED AND TURN LEFT INTO A ROAD LEADING TO POORTJIE MAIN RANK, DROP OFF AND LOAD AND RETURN THE SAME ROUTE
- 7.1.1.2 BEKKERSDAL MAIN TAXI RANK KHOMO-EA-HLABA (Origin), WESTERN AREAS MINE MAIN TAXI RANK (Destination) - GPWRDMGWTS0538(1000VO1001GV00050401)FROM BEKKERSDAL MAIN TAXI RANK, LOAD, TURN LEFT INTO KHOMO-EA-HLABA STREET, TURN LEFT INTO R28, PROCEED PAST SIMUNYE SETTLEMENT, TURN LEFT INTO N12, THEN TURN RIGHT INTO PRIVATE ROAD LEADING TO WESTERN AREAS MINE TAXI RANK, DROP OFF AND LOAD. AND RETURN THE SAME ROUTE
- 7.1.1.2 WESTONARIA MAIN TAXI RANK (FORGES STREET) (Origin), RANDFONTEIN STATION MAIN TAXI RANK (Destination) - GPWRDMGWTS0501(1001GT1001G110050397)FROM WESTONARIA FORBES STREET MAIN TAXI RANK, LOAD, PROCEED INTO FORBES STREET, PROCEED INTO BOTHA STREET, PROCEED TO EDWARD STREET, PROCEED INTO R28, DROP-OFF AND LOAD NEXT TO SEGAETSHO ROAD, PROCEED TO NGQONYELA STREET, DROP -OFF AND PICK UP, PROCEED TO FOUR WAYS STOP, DROP OFF, PROCEED TO RANDFONTEIN MAIN REEF ROAD AND THEN TURN LEFT INTO TWEEDE STREET, TURN RIGHT INTO VILLAGE STREET, DROP OFF, PROCEED TO SUTHERLAND STREET, TURN RIGHT INTO RANDFONTEIN STATION MAIN TAXI RANK, DROP OFF AND LOAD. RETURN THE SAME ROUTE
- 7.1.1.2 BEKKERSDAL MAIN TAXI RANK KHOMO-EA-HLABA (Origin), MACHAENENG TAXI RANK (Destination) -GPWRDMGWTS0547(1000141001H800050395)FROM BEKKERSDAL TAXI RANK, LOAD, TURN LEFT INTO KHOMO-EA-HLABA STREET, PROCEED AND TURN LEFT INTO R28 TO VEREENIGING, PROCEED AND PASS THE JHB-POTCH FOUR-WAY STOP. PROCEED ON R28 AND TURN LEFT INTO GOLDEN HIGHWAY, AND TURN RIGHT INTO EVATON. COLLECT HAWKERS FROM THE FOLLOWING ADDRESS – 293 AVENDAL RD, 276 BATES ROAD, 293 WEST ROAD, 380 AVONDAL ROAD, 277 AVONDAL RD BACK THE SAME ROUTE
- 7.1.1.2 BEKKERSDAL MAIN TAXI RANK KHOMO-EA-HLABA (Origin), RANDFONTEIN STATION MAIN TAXI RANK (Destination) - GPWRDMGWTS0525(1000141001G110050398)FROM KHOMO-EA-HLABA STREET, LOAD, TURN RIGHT INTO R28 TO RANDFONTEIN, PROCEED TO PELZVALLEY ROAD, DROP OFF AND PICK UP ALONG THE 254

ROAD, PROCEED TO SEGAETSHO ROAD, DROP OFF AND PICK UP, PROCEED TO NGQONYELA STREET, DROP OFF AND PICK UP, PROCEED TO FOUR WAY STOP, DROP OFF, PROCEED TO RANDFONTEIN MAIN REEF ROAD, TURN LEFT INTO TWEEDE STREET, AND TURN RIGHT INTO VILLAGE STREET, DROP OFF, PROCEED TO SUTHERLAND STREET, TURN LEFT AND ENTER RANDFONTEIN STATION MAIN TAXI RANK, DROP OFF AND LOAD AND RETURN SAME ROUTE.

- 7.1.1.2 WESTONARIA MAIN TAXI RANK (DAVIES STREET) (Origin), LEEUDOORN MINE TAXI RANK (Destination) -GPWRDMGWTS0512(1000VO1001GY00050399)FROM WESTONARIA DAVIES STREET MAIN RANK, LOAD, TURN LEFT INTO PRESIDENT STEIN STREET, PROCEED AND TURN RIGHT INTO VAN BIEBEEK STREET, TURN RIGHT INTO JAN BLIGNAUT ROAD, PROCEED AND JOIN N12 LEADING TO POTCEFSTROOM, THEN TURN LEFT INTO A PRIVATE ROAD, DROP OFF AND LOAD, PROCEED PASS GLENHARVIE, THEN TURN RIGHT INTO A PRIVATE ROAD LEADING TO LEEUDORN MINE TAXI RANK, DROP OFF AND LOAD AND RETURN THE SAME ROUTE
- 7.1.1.3 WESTONARIA MAIN TAXI RANK (DAVIES STREET) (Origin), CARLETONVILLE MAIN TAXI RANK (Destination) -GPWRDMGWTS0528(1000VO10000M10051617)FROM DAVIES STREET TAXI RANK, LOAD, PROCEED INTO ALLEN STREET, TURN RIGHT INTO BOTHA STREET, TURN LEFT INTO LIBANON GOLD MINE PRIVATE ROAD, THEN TURN RIGHT INTO N12 (JOHANNESBURG-POTCHEFSTROOM ROAD), THEN TURN RIGHT INTO R501, PROCEED PASS COROBRICK, DROP OFF, PROCEED TO EAST-DRIEFONTEIN ROAD, DROP OFF, PROCEED TO WEST-DRIEFONTEIN ROAD, DROP OFF, PROCEED TO FOUR WAY STOP, TURN INTO AGNEW STREET, PROCEED OVER RAILWAY LINE INTO AGATE STREET,PROCEED PASS ANNAN ROAD, THEN TURN INTO ONYX AVENUE, THEN TURN LEFT INTO CARLETONVILLE TAXI RANK, DROP OFF AND LOAD. AND BACK SAME ROUTE.
- 7.1.1.3 BEKKERSDAL MAIN TAXI RANK KHOMO-EA-HLABA (Origin), LEEUDOORN MINE TAXI RANK (Destination) -GPWRDMGWTS0511(1001H51001GY00051613)FROM BEKKERSDAL MAIN TAXI RANK, LOAD, TURN RIGHT INTO KHOMO-EA-HLABA STREET, PROCEED TO R28 ROAD, TURN LEFT INTO R28, THEN TURN RIGHT INTO N12, LEADING TO POTCHEFSTROOM, THEN TURN LEFT INTO A PRIVATE ROAD, DROP OFF AND LOAD, PROCEED PASS GLENHARVIE, THEN TURN RIGHT INTO A PRIVATE ROAD LEADING TO LEEUDORN MINE TAXI RANK DROP OFF AND LOAD AND RETURN THE SAME ROUTE.
- 7.1.1.3 WESTONARIA MAIN TAXI RANK (DAVIES STREET) (Origin), LIBANON MINE TAXI RANK (Destination) -GPWRDMGWTS0514(1000VO1001GZ00051614)FROM WESTONARIA DAVIES STREET TAXI RANK, LOAD, TURN LEFT INTO PRESIDENT STYN STREET, TURN RIGHT INTO BOTHA STREET WHICH JOINS BRIDGES STREET, THEN PROCEED STRAIGHT TO LIBANON MINE TAXI RANK. DROP OFF AND LOAD. AND RETURN THE SAME ROUTE
- 7.1.1.3 WESTONARIA MAIN TAXI RANK (DAVIES STREET) (Origin), RANDFONTEIN STATION MAIN TAXI RANK (Destination) - GPWRDMGWTS0526(1001GT1001G110050407)FROM FORBES STREET TAXI RANK, LOAD, PROCEED INTO FORBES STREET, PROCEED INTO BOTHA STREET, PROCEED UP TO EDWARDS STREET, TURN RIGHT INTO R28, PROCEED TO PEZVALLEY ROAD, DROP OFF, PROCEED TO SEGAETSHO ROAD DROP OFF, PROCEED TO NGQONYELA STREET, DROP OFF, PROCEED TO FOUR-WAY STOP, DROP OFF, PROCEED TO MAIN REEF ROAD IN RANDFONTEIN, TURN LEFT INTO TWEEDE STREET, TURN RIGHT INTO VILLAGE STREET, DROP OFF, PROCEED TO SUTHERLAND STREET, TURN LEFT INTO RANDFONTEIN STATION TAXI RANK, DROP OFF AND LOAD AND RETURN THE SAME ROUTE.
- 7.1.1.3 WESTONARIA MAIN TAXI RANK (DAVIES STREET) (Origin), VENTERSPOST AND TOWNSHIP PICK UP POINT NEXT TO POST OFFICE (Destination) - GPWRDMGWTS0520(1001GU1001H100050406)FROM WESTONARIA FORBES RANK, LOAD, TURN LEFT INTO FORBES STREET, THEN LEFT INTO CONDRINGTON STREET, THEN RIGHT OVER THE RAILWAY CROSSING, PROCEED AND TURN LEFT INTO VANDERBIJL STREET, PROCEED STRAIGHT TO VENTERPOST MINE, DROP OFF AND LOAD, THEN PROCEED TO VENTERPOST TOWNSHIP, DROP OFF AND LOAD. AND RETURN THE SAME ROUTE.

1) AOGPGP0110195 2) CJ TSHABALALA 5505225274086 2	3) 4557 NKOSANA STR, KHUTSONG, CARLTONVILLE, 2499 CARLETONVILLE LOCAL AND LONG DISTANCE TAXI ASSOCIATION
4) not available New OL6)	5) 1 x 15 (Seating) Gazette Number: WR30 (18 Apr 2012)

7.1.) Proposed List of Routes

7.1.1.) Minibus taxi-type service

7.1.1.1. CARLETONVILLE MAIN TAXI RANK (Origin), WESTERN DEEP MINE SHAFT 2,3,9 MINES (Destination) -GPWRDMCALLDTA0203(10000M1001IG00050843)CARLETONVILLE MAIN TAXI RANK, LOAD, TURN LEFT INTO OSMIUM STREET, TURN RIGHT INTO ANNAN ROAD, PROCEED TO CALTON JONES, OFFLOAD AND LOAD, PROCEED 007, OFFLOAD AND LOAD,PROCEED TO R500 TO LESLEY WILLIAM, OFFLOAD AND PICK UP, TURN RIGHT INTO WESTERN DEPP LEVEL BOOM GATE, PROCEED TO MINE SHAFTS 2,3,9 TAXI RANK, DROP OFF AND LOAD, RETURN THE SAME USING ROUTE

- 7.1.1.2. CARLETONVILLE MAIN TAXI RANK (Origin), ELANDSRAND MINE TEMPORARY TAXI RANK (Destination) -GPWRDMCALLDTA0222(10000M1001IH00050844)FROM CARLTONVILLE MAIN TAXI RANK, LOAD TURN RIGHT INTO OSMIUM STREET, TURN LEFT INTO RADIUM STREET, TURN RIGHT INTO KAOLIN STREET, ENTER DOLLOMITE STREET, PROCEED UNTIL T-JUNX, TURN RIGHT INTO POSCHEFSTROOM ROAD, PROCEED UNTILL BLYFOR MINE, PROCEED UNTIL ELANDRAND MINE BOOM GATE, PROCEED AND ENTER THE ELANDSRAND MINE TAXI RANK, DROP OFF AND LOAD, AND RETURN BACK THE SAME ROUTE.
- 7.1.1.3. KHUTSONG MAIN TAXI RANK (Origin), ELANDSRAND GOLD MINE TAXI RANK (Destination) -GPWRDMCALLDTA0223(1001II1001HC00050845)AFROM KHUTSONG TAXI RANK, LOAD, PROCEED STRAIGHT TO FOURWAY AND TURN LEFT INTO WONDERFONTEIN ROAD. AT THE T-JUNCTION, TURN RIGHT TO R500 ROAD, PROCEED OVER THE HIGH-WAY, PROCEED STRAIGHT TO ADA STREET, STRAIGHT TO CARBON STREET. AT THE ROBOT, TURN RIGHT TO ONYX DRIVE AND TURN LEFT INTO REDIUM STREET, AT T-JUNCTION, TURN RIGHT TO KAOLIN STREET, AT THE FOURWAY STOP TURN INTO DOLOMITE. PROCEED STRAIGHT TO T-JUNCTION, TURN RIGHT INTO POTCH & J-BURG ROAD, PROCEED AND TURN LEFT INTO BLYVOOR ROAD, PROCEED TO ELANDSRAND ROAD AND TURN LEFT TO ELANDSRAND GOLD MINE, DROP OFF AND LOAD, AND RETURN BACK SAME ROUTE TO KHUTSONG TAXI RANK.

1) AOGPGP0110195 2) BS MFENYANA 5808185961084 5	3) P O BOX 1739, CARLTONVILLE, CARLTONVILLE, 2500 CARLETONVILLE LOCAL AND LONG DISTANCE TAXI ASSOCIATION
4) not available New OL 6)	5) 1 x 15 (Seating) Gazette Number: WR30 (18 Apr 2012)

7.1.) Proposed List of Routes

- 7.1.1.) Minibus taxi-type service
- 7.1.1.1. CARLETONVILLE MAIN TAXI RANK (Origin), WESTERN DEEP MINE SHAFT 2,3,9 MINES (Destination) -GPWRDMCALLDTA0203(10000M1001IG00050843)CARLETONVILLE MAIN TAXI RANK, LOAD, TURN LEFT INTO OSMIUM STREET, TURN RIGHT INTO ANNAN ROAD, PROCEED TO CALTON JONES, OFFLOAD AND LOAD, PROCEED 007, OFFLOAD AND LOAD,PROCEED TO R500 TO LESLEY WILLIAM, OFFLOAD AND PICK UP, TURN RIGHT INTO WESTERN DEPP LEVEL BOOM GATE, PROCEED TO MINE SHAFTS 2,3,9 TAXI RANK, DROP OFF AND LOAD, RETURN THE SAME USING ROUTE
- 7.1.1.2. CARLETONVILLE MAIN TAXI RANK (Origin), ELANDSRAND MINE TEMPORARY TAXI RANK (Destination) -GPWRDMCALLDTA0222(10000M1001IH00050844)FROM CARLTONVILLE MAIN TAXI RANK, LOAD TURN RIGHT INTO OSMIUM STREET, TURN LEFT INTO RADIUM STREET, TURN RIGHT INTO KAOLIN STREET, ENTER DOLLOMITE STREET, PROCEED UNTIL T-JUNX, TURN RIGHT INTO POSCHEFSTROOM ROAD, PROCEED UNTILL BLYFOR MINE, PROCEED UNTIL ELANDRAND MINE BOOM GATE, PROCEED AND ENTER THE ELANDSRAND MINE TAXI RANK, DROP OFF AND LOAD, AND RETURN BACK THE SAME ROUTE.
- 7.1.1.3. KHUTSONG MAIN TAXI RANK (Origin), ELANDSRAND GOLD MINE TAXI RANK (Destination) -GPWRDMCALLDTA0223(1001II1001HC00050845)AFROM KHUTSONG TAXI RANK, LOAD, PROCEED STRAIGHT TO FOURWAY AND TURN LEFT INTO WONDERFONTEIN ROAD. AT THE T-JUNCTION, TURN RIGHT TO R500 ROAD, PROCEED OVER THE HIGH-WAY, PROCEED STRAIGHT TO ADA STREET, STRAIGHT TO CARBON STREET. AT THE ROBOT, TURN RIGHT TO ONYX DRIVE AND TURN LEFT INTO REDIUM STREET, AT T-JUNCTION, TURN RIGHT TO KAOLIN STREET, AT THE FOURWAY STOP TURN INTO DOLOMITE. PROCEED STRAIGHT TO T-JUNCTION, TURN RIGHT INTO POTCH & J-BURG ROAD, PROCEED AND TURN LEFT INTO BLYVOOR ROAD, PROCEED TO ELANDSRAND ROAD AND TURN LEFT TO ELANDSRAND GOLD MINE, DROP OFF AND LOAD, AND RETURN BACK SAME ROUTE TO KHUTSONG TAXI RANK.

1) AOGPGP0110195 2) TJ HEBE 6110025850083 6	3) 3660, KHUTSONG, CARLTONVILLE, 2499 CARLETONVILLE LOCAL AND LONG DISTANCE TAXI ASSOCIATION
4) not available New OL	5) 1 x 15 (Seating)
6)	Gazette Number: WR30 (18 Apr 2012)
7.1.) Proposed List of Routes	

7.1.1.) Minibus taxi-type service

- 7.1.1.1. KHUTSONG MAIN TAXI RANK (Origin), ELANDSRAND GOLD MINE TAXI RANK (Destination) -GPWRDMCALLDTA0223(1001II1001HC00050845)AFROM KHUTSONG TAXI RANK, LOAD, PROCEED STRAIGHT TO FOURWAY AND TURN LEFT INTO WONDERFONTEIN ROAD. AT THE T-JUNCTION, TURN RIGHT TO R500 ROAD, PROCEED OVER THE HIGH-WAY, PROCEED STRAIGHT TO ADA STREET, STRAIGHT TO CARBON STREET. AT THE ROBOT, TURN RIGHT TO ONYX DRIVE AND TURN LEFT INTO REDIUM STREET, AT T-JUNCTION, TURN RIGHT TO KAOLIN STREET, AT THE FOURWAY STOP TURN INTO DOLOMITE. PROCEED STRAIGHT TO T-JUNCTION, TURN RIGHT INTO POTCH & J-BURG ROAD, PROCEED AND TURN LEFT INTO BLYVOOR ROAD, PROCEED TO ELANDSRAND ROAD AND TURN LEFT TO ELANDSRAND GOLD MINE, DROP OFF AND LOAD, AND RETURN BACK SAME ROUTE TO KHUTSONG TAXI RANK.
- 7.1.1.2. CARLETONVILLE MAIN TAXI RANK (Origin), ELANDSRAND MINE TEMPORARY TAXI RANK (Destination) -GPWRDMCALLDTA0222(10000M1001IH00050844)FROM CARLTONVILLE MAIN TAXI RANK, LOAD TURN RIGHT INTO OSMIUM STREET, TURN LEFT INTO RADIUM STREET, TURN RIGHT INTO KAOLIN STREET, ENTER DOLLOMITE STREET, PROCEED UNTIL T-JUNX, TURN RIGHT INTO POSCHEFSTROOM ROAD, PROCEED UNTILL BLYFOR MINE, PROCEED UNTIL ELANDRAND MINE BOOM GATE, PROCEED AND ENTER THE ELANDSRAND MINE TAXI RANK, DROP OFF AND LOAD, AND RETURN BACK THE SAME ROUTE.
- 7.1.1.3. CARLETONVILLE MAIN TAXI RANK (Origin), WESTERN DEEP MINE SHAFT 2,3,9 MINES (Destination) -GPWRDMCALLDTA0203(10000M1001IG00050843)CARLETONVILLE MAIN TAXI RANK, LOAD, TURN LEFT INTO OSMIUM STREET, TURN RIGHT INTO ANNAN ROAD, PROCEED TO CALTON JONES, OFFLOAD AND LOAD, PROCEED 007, OFFLOAD AND LOAD,PROCEED TO R500 TO LESLEY WILLIAM, OFFLOAD AND PICK UP, TURN RIGHT INTO WESTERN DEPP LEVEL BOOM GATE, PROCEED TO MINE SHAFTS 2,3,9 TAXI RANK, DROP OFF AND LOAD, RETURN THE SAME USING ROUTE

1) AOGPGP0110195 2)	T LESESA 8009115751086
9	

New OL

3) 3-42 AVENUE, BLYVOORUITSIG, CARLTONVILLE, 14 CARLETONVILLE LOCAL AND LONG DISTANCE TAXI ASSOCIATION
5) 1 x 15 (Seating)
Gazette Number: WR30 (18 Apr 2012)

7.1.) Proposed List of Routes

4) not available

6)

- 7.1.1.) Minibus taxi-type service
- 7.1.1.1. CARLETONVILLE MAIN TAXI RANK (Origin), ELANDSRAND MINE TEMPORARY TAXI RANK (Destination) -GPWRDMCALLDTA0222(10000M1001IH00050844)FROM CARLTONVILLE MAIN TAXI RANK, LOAD TURN RIGHT INTO OSMIUM STREET, TURN LEFT INTO RADIUM STREET, TURN RIGHT INTO KAOLIN STREET, ENTER DOLLOMITE STREET, PROCEED UNTIL T-JUNX, TURN RIGHT INTO POSCHEFSTROOM ROAD, PROCEED UNTILL BLYFOR MINE, PROCEED UNTIL ELANDRAND MINE BOOM GATE, PROCEED AND ENTER THE ELANDSRAND MINE TAXI RANK, DROP OFF AND LOAD, AND RETURN BACK THE SAME ROUTE.
- 7.1.1.2. CARLETONVILLE MAIN TAXI RANK (Origin), WESTERN DEEP MINE SHAFT 2,3,9 MINES (Destination) -GPWRDMCALLDTA0203(10000M1001IG00050843)CARLETONVILLE MAIN TAXI RANK, LOAD, TURN LEFT INTO OSMIUM STREET, TURN RIGHT INTO ANNAN ROAD, PROCEED TO CALTON JONES, OFFLOAD AND LOAD, PROCEED 007, OFFLOAD AND LOAD,PROCEED TO R500 TO LESLEY WILLIAM, OFFLOAD AND PICK UP, TURN RIGHT INTO WESTERN DEPP LEVEL BOOM GATE, PROCEED TO MINE SHAFTS 2,3,9 TAXI RANK, DROP OFF AND LOAD, RETURN THE SAME USING ROUTE
- 7.1.1.3. KHUTSONG MAIN TAXI RANK (Origin), ELANDSRAND GOLD MINE TAXI RANK (Destination) -GPWRDMCALLDTA0223(1001II1001HC00050845)AFROM KHUTSONG TAXI RANK, LOAD, PROCEED STRAIGHT TO FOURWAY AND TURN LEFT INTO WONDERFONTEIN ROAD. AT THE T-JUNCTION, TURN RIGHT TO R500 ROAD, PROCEED OVER THE HIGH-WAY, PROCEED STRAIGHT TO ADA STREET, STRAIGHT TO CARBON STREET. AT THE ROBOT, TURN RIGHT TO ONYX DRIVE AND TURN LEFT INTO REDIUM STREET, AT T-JUNCTION, TURN RIGHT TO KAOLIN STREET, AT THE FOURWAY STOP TURN INTO DOLOMITE. PROCEED STRAIGHT TO T-JUNCTION, TURN RIGHT INTO POTCH & J-BURG ROAD, PROCEED AND TURN LEFT INTO BLYVOOR ROAD, PROCEED TO ELANDSRAND ROAD AND TURN LEFT TO ELANDSRAND GOLD MINE, DROP OFF AND LOAD, AND RETURN BACK SAME ROUTE TO KHUTSONG TAXI RANK.

1) AOGPGP0110196 2) T.M KHANTSI 7110205943087 0

^{3) 114} PHOLANI STREET, LETSATSING VILLAGE, CARLTONVILLE, 2499 CARLETONVILLE LOCAL AND LONG DISTANCE TAXI ASSOCIATION

4) not available New OL

6)

5) 1 x 15 (Seating) Gazette Number: WR30 (18 Apr 2012)

7.1.) Proposed List of Routes

- 7.1.1.) Minibus taxi-type service
- 7.1.1.1. KHUTSONG MAIN TAXI RANK (Origin), ELANDSRAND GOLD MINE TAXI RANK (Destination) -GPWRDMCALLDTA0223(1001II1001HC00050845)AFROM KHUTSONG TAXI RANK, LOAD, PROCEED STRAIGHT TO FOURWAY AND TURN LEFT INTO WONDERFONTEIN ROAD. AT THE T-JUNCTION, TURN RIGHT TO R500 ROAD, PROCEED OVER THE HIGH-WAY, PROCEED STRAIGHT TO ADA STREET, STRAIGHT TO CARBON STREET. AT THE ROBOT, TURN RIGHT TO ONYX DRIVE AND TURN LEFT INTO REDIUM STREET, AT T-JUNCTION, TURN RIGHT TO KAOLIN STREET, AT THE FOURWAY STOP TURN INTO DOLOMITE. PROCEED STRAIGHT TO T-JUNCTION, TURN RIGHT INTO POTCH & J-BURG ROAD, PROCEED AND TURN LEFT INTO BLYVOOR ROAD, PROCEED TO ELANDSRAND ROAD AND TURN LEFT TO ELANDSRAND GOLD MINE, DROP OFF AND LOAD, AND RETURN BACK SAME ROUTE TO KHUTSONG TAXI RANK.
- 7.1.1.2. CARLETONVILLE MAIN TAXI RANK (Origin), WESTERN DEEP MINE SHAFT 2,3,9 MINES (Destination) -GPWRDMCALLDTA0203(10000M1001IG00050843)CARLETONVILLE MAIN TAXI RANK, LOAD, TURN LEFT INTO OSMIUM STREET, TURN RIGHT INTO ANNAN ROAD, PROCEED TO CALTON JONES, OFFLOAD AND LOAD, PROCEED 007, OFFLOAD AND LOAD,PROCEED TO R500 TO LESLEY WILLIAM, OFFLOAD AND PICK UP, TURN RIGHT INTO WESTERN DEPP LEVEL BOOM GATE, PROCEED TO MINE SHAFTS 2,3,9 TAXI RANK, DROP OFF AND LOAD, RETURN THE SAME USING ROUTE
- 7.1.1.3. CARLETONVILLE MAIN TAXI RANK (Origin), ELANDSRAND MINE TEMPORARY TAXI RANK (Destination) -GPWRDMCALLDTA0222(10000M1001IH00050844)FROM CARLTONVILLE MAIN TAXI RANK, LOAD TURN RIGHT INTO OSMIUM STREET, TURN LEFT INTO RADIUM STREET, TURN RIGHT INTO KAOLIN STREET, ENTER DOLLOMITE STREET, PROCEED UNTIL T-JUNX, TURN RIGHT INTO POSCHEFSTROOM ROAD, PROCEED UNTILL BLYFOR MINE, PROCEED UNTIL ELANDRAND MINE BOOM GATE, PROCEED AND ENTER THE ELANDSRAND MINE TAXI RANK, DROP OFF AND LOAD, AND RETURN BACK THE SAME ROUTE.

1) AOGPGP0110196 2) PN TSUSI 6403215668088 8	3) 8 KLOOF STR, BLYVOORUITSIG, CARLTONVILLE, 2499 CARLETONVILLE LOCAL AND LONG DISTANCE TAXI ASSOCIATION
4) not available New OL6)	5) 1 x 15 (Seating) Gazette Number: WR30 (18 Apr 2012)

7.1.) Proposed List of Routes

7.1.1.) Minibus taxi-type service

- 7.1.1.1. CARLETONVILLE MAIN TAXI RANK (Origin), ELANDSRAND MINE TEMPORARY TAXI RANK (Destination) -GPWRDMCALLDTA0222(10000M1001IH00050844)FROM CARLTONVILLE MAIN TAXI RANK, LOAD TURN RIGHT INTO OSMIUM STREET, TURN LEFT INTO RADIUM STREET, TURN RIGHT INTO KAOLIN STREET, ENTER DOLLOMITE STREET, PROCEED UNTIL T-JUNX, TURN RIGHT INTO POSCHEFSTROOM ROAD, PROCEED UNTILL BLYFOR MINE, PROCEED UNTIL ELANDRAND MINE BOOM GATE, PROCEED AND ENTER THE ELANDSRAND MINE TAXI RANK, DROP OFF AND LOAD, AND RETURN BACK THE SAME ROUTE.
- 7.1.1.2. CARLETONVILLE MAIN TAXI RANK (Origin), WESTERN DEEP MINE SHAFT 2,3,9 MINES (Destination) -GPWRDMCALLDTA0203(10000M1001IG00050843)CARLETONVILLE MAIN TAXI RANK, LOAD, TURN LEFT INTO OSMIUM STREET, TURN RIGHT INTO ANNAN ROAD, PROCEED TO CALTON JONES, OFFLOAD AND LOAD, PROCEED 007, OFFLOAD AND LOAD,PROCEED TO R500 TO LESLEY WILLIAM, OFFLOAD AND PICK UP, TURN RIGHT INTO WESTERN DEPP LEVEL BOOM GATE, PROCEED TO MINE SHAFTS 2,3,9 TAXI RANK, DROP OFF AND LOAD, RETURN THE SAME USING ROUTE
- 7.1.1.3. KHUTSONG MAIN TAXI RANK (Origin), ELANDSRAND GOLD MINE TAXI RANK (Destination) -GPWRDMCALLDTA0223(1001II1001HC00050845)AFROM KHUTSONG TAXI RANK, LOAD, PROCEED STRAIGHT TO FOURWAY AND TURN LEFT INTO WONDERFONTEIN ROAD. AT THE T-JUNCTION, TURN RIGHT TO R500 ROAD, PROCEED OVER THE HIGH-WAY, PROCEED STRAIGHT TO ADA STREET, STRAIGHT TO CARBON STREET. AT THE ROBOT, TURN RIGHT TO ONYX DRIVE AND TURN LEFT INTO REDIUM STREET, AT T-JUNCTION, TURN RIGHT TO KAOLIN STREET, AT THE FOURWAY STOP TURN INTO DOLOMITE. PROCEED STRAIGHT TO T-JUNCTION, TURN RIGHT INTO POTCH & J-BURG ROAD, PROCEED AND TURN LEFT INTO BLYVOOR ROAD, PROCEED TO ELANDSRAND ROAD AND TURN LEFT TO ELANDSRAND GOLD MINE, DROP OFF AND LOAD, AND RETURN BACK SAME ROUTE TO KHUTSONG TAXI RANK.

- 1) AOGPGP0110199 2) RM NKUMANE 5308135159186 8
- 4) not available New OL
- 6)

3) 5 DLAMINI STRRET, BEKKERSDAL, WESTONARIA, 1780 GREATER WESTONARIA TRANSPORT SERVICES
5) 1 x 14 (Seating)

Gazette Number: WR30 (18 Apr 2012)

- 7.1.) Proposed List of Routes
- 7.1.1.) Minibus taxi-type service
- 7.1.1.1. WESTONARIA MAIN TAXI RANK (DAVIES STREET) (Origin), RANDFONTEIN STATION MAIN TAXI RANK (Destination) - GPWRDMGWTS0526(1001GT1001G110050407)FROM FORBES STREET TAXI RANK, LOAD, PROCEED INTO FORBES STREET, PROCEED INTO BOTHA STREET, PROCEED UP TO EDWARDS STREET, TURN RIGHT INTO R28, PROCEED TO PEZVALLEY ROAD, DROP OFF, PROCEED TO SEGAETSHO ROAD DROP OFF, PROCEED TO NGQONYELA STREET, DROP OFF, PROCEED TO FOUR-WAY STOP, DROP OFF, PROCEED TO MAIN REEF ROAD IN RANDFONTEIN, TURN LEFT INTO TWEEDE STREET, TURN RIGHT INTO VILLAGE STREET, DROP OFF, PROCEED TO SUTHERLAND STREET, TURN LEFT INTO RANDFONTEIN STATION TAXI RANK, DROP OFF AND LOAD AND RETURN THE SAME ROUTE.
- 7.1.1.2. WESTONARIA MAIN TAXI RANK (DAVIES STREET) (Origin), VENTERSPOST AND TOWNSHIP PICK UP POINT NEXT TO POST OFFICE (Destination) - GPWRDMGWTS0520(1001GU1001H100050406)FROM WESTONARIA FORBES RANK, LOAD, TURN LEFT INTO FORBES STREET, THEN LEFT INTO CONDRINGTON STREET, THEN RIGHT OVER THE RAILWAY CROSSING, PROCEED AND TURN LEFT INTO VANDERBIJL STREET, PROCEED STRAIGHT TO VENTERPOST MINE, DROP OFF AND LOAD, THEN PROCEED TO VENTERPOST TOWNSHIP, DROP OFF AND LOAD. AND RETURN THE SAME ROUTE.
- 7.1.1.3. BEKKERSDAL MAIN TAXI RANK KHOMO-EA-HLABA (Origin), LEEUDOORN MINE TAXI RANK (Destination) -GPWRDMGWTS0511(1001H51001GY00051613)FROM BEKKERSDAL MAIN TAXI RANK, LOAD, TURN RIGHT INTO KHOMO-EA-HLABA STREET, PROCEED TO R28 ROAD, TURN LEFT INTO R28, THEN TURN RIGHT INTO N12, LEADING TO POTCHEFSTROOM, THEN TURN LEFT INTO A PRIVATE ROAD, DROP OFF AND LOAD, PROCEED PASS GLENHARVIE, THEN TURN RIGHT INTO A PRIVATE ROAD LEADING TO LEEUDORN MINE TAXI RANK DROP OFF AND LOAD AND RETURN THE SAME ROUTE.
- 7.1.1.4. WESTONARIA MAIN TAXI RANK (DAVIES STREET) (Origin), LIBANON MINE TAXI RANK (Destination) -GPWRDMGWTS0514(1000VO1001GZ00051614)FROM WESTONARIA DAVIES STREET TAXI RANK, LOAD, TURN LEFT INTO PRESIDENT STYN STREET, TURN RIGHT INTO BOTHA STREET WHICH JOINS BRIDGES STREET, THEN PROCEED STRAIGHT TO LIBANON MINE TAXI RANK. DROP OFF AND LOAD. AND RETURN THE SAME ROUTE
- 7.1.1.5. WESTONARIA MAIN TAXI RANK (DAVIES STREET) (Origin), CARLETONVILLE MAIN TAXI RANK (Destination) -GPWRDMGWTS0528(1000VO10000M10051617)FROM DAVIES STREET TAXI RANK, LOAD, PROCEED INTO ALLEN STREET, TURN RIGHT INTO BOTHA STREET, TURN LEFT INTO LIBANON GOLD MINE PRIVATE ROAD, THEN TURN RIGHT INTO N12 (JOHANNESBURG-POTCHEFSTROOM ROAD), THEN TURN RIGHT INTO R501, PROCEED PASS COROBRICK, DROP OFF, PROCEED TO EAST-DRIEFONTEIN ROAD, DROP OFF, PROCEED TO WEST-DRIEFONTEIN ROAD, DROP OFF, PROCEED TO FOUR WAY STOP, TURN INTO AGNEW STREET, PROCEED OVER RAILWAY LINE INTO AGATE STREET,PROCEED PASS ANNAN ROAD, THEN TURN INTO ONYX AVENUE, THEN TURN LEFT INTO CARLETONVILLE TAXI RANK, DROP OFF AND LOAD. AND BACK SAME ROUTE.
- 7.1.1.6. WESTONARIA MAIN TAXI RANK (DAVIES STREET) (Origin), LEEUDOORN MINE TAXI RANK (Destination) -GPWRDMGWTS0512(1000VO1001GY00050399)FROM WESTONARIA DAVIES STREET MAIN RANK, LOAD, TURN LEFT INTO PRESIDENT STEIN STREET, PROCEED AND TURN RIGHT INTO VAN BIEBEEK STREET, TURN RIGHT INTO JAN BLIGNAUT ROAD, PROCEED AND JOIN N12 LEADING TO POTCEFSTROOM, THEN TURN LEFT INTO A PRIVATE ROAD, DROP OFF AND LOAD, PROCEED PASS GLENHARVIE, THEN TURN RIGHT INTO A PRIVATE ROAD LEADING TO LEEUDORN MINE TAXI RANK, DROP OFF AND LOAD AND RETURN THE SAME ROUTE
- 7.1.1.7. BEKKERSDAL MAIN TAXI RANK KHOMO-EA-HLABA (Origin), RANDFONTEIN STATION MAIN TAXI RANK (Destination) - GPWRDMGWTS0525(1000141001G110050398)FROM KHOMO-EA-HLABA STREET, LOAD, TURN RIGHT INTO R28 TO RANDFONTEIN, PROCEED TO PELZVALLEY ROAD, DROP OFF AND PICK UP ALONG THE ROAD, PROCEED TO SEGAETSHO ROAD, DROP OFF AND PICK UP, PROCEED TO NGQONYELA STREET, DROP OFF AND PICK UP, PROCEED TO FOUR WAY STOP, DROP OFF, PROCEED TO RANDFONTEIN MAIN REEF ROAD, TURN LEFT INTO TWEEDE STREET, AND TURN RIGHT INTO VILLAGE STREET, DROP OFF, PROCEED TO SUTHERLAND STREET, TURN LEFT AND ENTER RANDFONTEIN STATION MAIN TAXI RANK, DROP OFF AND LOAD AND RETURN SAME ROUTE.

- 7.1.1.8. WESTONARIA MAIN TAXI RANK (FORGES STREET) (Origin), RANDFONTEIN STATION MAIN TAXI RANK (Destination) - GPWRDMGWTS0501(1001GT1001G110050397)FROM WESTONARIA FORBES STREET MAIN TAXI RANK, LOAD, PROCEED INTO FORBES STREET, PROCEED INTO BOTHA STREET, PROCEED TO EDWARD STREET, PROCEED INTO R28, DROP-OFF AND LOAD NEXT TO SEGAETSHO ROAD, PROCEED TO NGQONYELA STREET, DROP -OFF AND PICK UP, PROCEED TO FOUR WAYS STOP, DROP OFF, PROCEED TO RANDFONTEIN MAIN REEF ROAD AND THEN TURN LEFT INTO TWEEDE STREET, TURN RIGHT INTO VILLAGE STREET, DROP OFF, PROCEED TO SUTHERLAND STREET, TURN RIGHT INTO RANDFONTEIN STATION MAIN TAXI RANK, DROP OFF AND LOAD. RETURN THE SAME ROUTE
- 7.1.1.9. BEKKERSDAL MAIN TAXI RANK KHOMO-EA-HLABA (Origin), MACHAENENG TAXI RANK (Destination) -GPWRDMGWTS0547(1000141001H800050395)FROM BEKKERSDAL TAXI RANK, LOAD, TURN LEFT INTO KHOMO-EA-HLABA STREET, PROCEED AND TURN LEFT INTO R28 TO VEREENIGING, PROCEED AND PASS THE JHB-POTCH FOUR-WAY STOP. PROCEED ON R28 AND TURN LEFT INTO GOLDEN HIGHWAY, AND TURN RIGHT INTO EVATON. COLLECT HAWKERS FROM THE FOLLOWING ADDRESS – 293 AVENDAL RD, 276 BATES ROAD, 293 WEST ROAD, 380 AVONDAL ROAD, 277 AVONDAL RD BACK THE SAME ROUTE
- 7.1.1.1 BEKKERSDAL MAIN TAXI RANK KHOMO-EA-HLABA (Origin), WESTERN AREAS MINE MAIN TAXI RANK (Destination) - GPWRDMGWTS0538(1000VO1001GV00050401)FROM BEKKERSDAL MAIN TAXI RANK, LOAD, TURN LEFT INTO KHOMO-EA-HLABA STREET, TURN LEFT INTO R28, PROCEED PAST SIMUNYE SETTLEMENT, TURN LEFT INTO N12, THEN TURN RIGHT INTO PRIVATE ROAD LEADING TO WESTERN AREAS MINE TAXI RANK, DROP OFF AND LOAD. AND RETURN THE SAME ROUTE
- 7.1.1.1 WESTONARIA MAIN TAXI RANK (DAVIES STREET) (Origin), POORTJIE MAIN TAXI RANK (Destination) -GPWRDMGWTS0515(1000VO1001H000050400)FROM WESTONARIA DAVIES STREET RANK, LOAD, PROCEED INTO PRESIDENT STREET, PROCEED INTO NEPTUNUS STREET, THEN TURN RIGHT INTO R28, PROCEED PASS FOUR WAY STOP, ALONG R28 DROP OFF, PROCEED TO ENGEN GARAGE DROP OFF AND PICK UP, PROCEED TO JACHFONTEIN, DROP OFF AND PICK UP, PROCEED AND TURN LEFT INTO A ROAD LEADING TO POORTJIE MAIN RANK, DROP OFF AND LOAD AND RETURN THE SAME ROUTE
- 7.1.1.1 WESTONARIA MAIN TAXI RANK (DAVIES STREET) (Origin), LENASIA & BARA STATION MAIN TAXI RANK (TRADE ROUTE MALL) (Destination) GPWRDMGWTS0522(1000VO1001H300050403)FROM WESTONARIA DAVIES STREET RANK, LOAD, PROCEED INTO PRESIDENT STREET, PROCEED INTO VAN RIEBEECK STREET, PROCEED INTO NEPUTUNUS STREET, TURN RIGHT INTO R28, THEN LEFT INTO N12, PROCEED TO ZUURBEKOM GARAGE, DROP OFF AND LOAD, PROCEED INTO R558, LEADING TO LENASIA, PROCEED OVER THE RAILWAY CROSSING, PROCEED TO TRADE ROUTE MALL MAIN RANK, DROP OFF BACK, RETURN BACK TO N12 LEADING TO JOHANNESBURG, THEN TURN LEFT INTO OLD POTCHEFSTROOM ROAD, PROCEED TO PROTEA GARDEN MALL, DROP OFF, PROCEED TO MOROKA POLICE STATION, DROP OFF ALONG THE ROAD, PROCEED TO BARAGWANATH TAXI RANK, DROP OFF AND LOAD. AND RETURN THE SAME ROUTE
- 7.1.1.1 WESTONARIA MAIN TAXI RANK (DAVIES STREET) (Origin), ELISBURG MINE TAXI RANK (Destination) -GPWRDMGWTS0509(1000VO1001GW00050402)FROM WESTONARIA DAVIES STREET RANK, LOAD, PROCEED INTO PRESIDENT STREET, PROCEED INTO VAN RIEBEECK STREET, PROCEED INTO NEPTUNUS STREET, THEN TURN RIGHT INTO R28, PROCEED PASS FOUR WAY STOP, DROP OFF AND PICK UP ALONG R28, PROCEED INTO R28 ROAD LEADING TO VEREENIGING, THEN TURN RIGHT INTO A PRIVATE ROAD PASSING HILLSHAVEN, DROP OFF AND PICK UP, THEN PROCEED INTO D1520 ROAD, TURN LEFT INTO A PRIVATE ROAD LEADING TO ELISBURG MINE TAXI RANK. DROP OFF AND LOAD AND RETURN THE SAME ROUTE.
- 7.1.1.1 WESTONARIA MAIN TAXI RANK (EDWARD STREET) (Origin), COOKE 3 MINE TAXI RANK (Destination) -GPWRDMGWTS0527(1001GU1001HB10050405)FROM WESTONARIA EDWARD STREET MAIN TAXI RANK, LOAD, TURN RIGHT FORBES STREET, PROCEED AND TURN LEFT INTO VAN REEBIEK STREET, TURN LEFT INTO NEPTUNUS STREET, TURN RIGHT INTO R28, TURN LEFT INTO N12, PROCEED PASS SIMUNYE EXT 4, TURN LEFT INTO COOK SECTION PRIVATE RD, PROCEED ACROSS RAILWAY LINE, PROCEED AND ENTER COOK 3 MINE TAXI RANK, DROP OFF AND LOAD. RETURN THE SAME ROUTE
- 7.1.1.1 WESTONARIA MAIN TAXI RANK (DAVIES STREET) (Origin), KLOOF MINE TAXI RANK (Destination) -GPWRDMGWTS0510(1000VO1001GX00050404)FROM WESTONARIA DAVIES STREET TAXI RANK, LOAD, TURN LEFT INTO PRESIDENT STYN STREET, TURN RIGHT INTO VAN RIEBEECK STREET, TURN RIGHT INTO JAN BLIGNAUT STREET, THEN TURN RIGHT INTO N12 LEADING TO POTCHEFSTROOM, THEN TURN LEFT INTO A PRIVATE ROAD, DROP OFF AND PICK UP, TURN LEFT INTO BURNSKLOOF DRIVE, DROP OFF NEXT TO TOTAL

GARAGE, PROCEED AND TURN LEFT INTO WATERKLOOF STREET, PROCEED PASS FOURWAY STOP, TURN RIGHT INTO BLOMSKLOOF DRIVE, PROCEED AND DROP OFF AND PICK UP AT SPAR, PROCEED AND TURN RIGHT INTO DE VILLIERSKLOOF STREET, DROP OFF, PROCEED AND TURN LEFT INTO PROTEA AVENUE, DROP OFF, TURN BACK AT PINE STREET AND RETURN ALONG PROTEA AVENUE, TURN LEFT INTO GLENHARVIE ROAD, PROCEED PASS KLOOF MINE MAIN OFFICES, PROCEED AND TURN LEFT NEXT TO THE KLOOF OLD POST OFFICES, PROCEED AND TURN RIGHT INTO THE MINE MAIN GATE, PROCEED INTO THE MINE TAXI RANK, DROP OFF AND LOAD.RETURN THE SAME ROUTE

- 7.1.1.1 BEKKERSDAL MAIN TAXI RANK KHOMO-EA-HLABA (Origin), ELISBURG MINE TAXI RANK (Destination) -GPWRDMGWTS0537(1000141001GW00050386)FROM BEKKERSDAL MAIN RANK, LOAD, TURN LEFT INTO KHOMO-EA-HLABA STREET, PROCEED AND TURN LEFT INTO R28,TURN RIGHT INTO N12, PROCEED STRAIGHT UNTIL TURNING RIGHT INTO ROAD PASSING HILLSHAVEN, TURN LEFT INTO ROAD LEADING TO ELISBURG MINE TAXI RANK, DROP OFF AND LOAD AND RETURN BACK TO BEKKERSDAL PASS WESTONARIA
- 7.1.1.1 BEKKERSDAL MAIN TAXI RANK KHOMO-EA-HLABA (Origin), LERATON HOSPITAL TAXI RANK (Destination) -GPWRDMGWTS0531(1000141001H910050388)FROM BEKKERSDAL MAIN RANK, LOAD, TURN LEFT INTO KHOMO-EA-HLABA STREET, TURN LEFT INTO PANYA-PANYA STREET, PROCEED TO THE NORTH WEST EXIT, TURN RIGHT INTO THE ROAD BETWEEN R28 & R558, THEN STRAIGHT AND TURN LEFT INTO R559. THEN STRAIGHT AND PASS A FOURWAY STOP, AND LEFT INTO LERATONG HOSPITAL MAIN TAXI RANK, DROP OFF AND LOAD. AND RETURN SAME ROUTE
- 7.1.1.1 BEKKERSDAL MAIN TAXI RANK KHOMO-EA-HLABA (Origin), VENTERSPOST AND TOWNSHIP PICK UP POINT NEXT TO POST OFFICE (Destination) - GPWRDMGWTS0532(1000141001H100050387)FROM BEKKERSDAL MAIN RANK, LOAD, TURN LEFT INTO KHOMO-EA-HLABA STREET, PROCEED STRAIGHT AND PASS THE R28, TURN RIGHT INTO A ROAD LEADING TO VENTERSPOST, PROCEED AND DROP OFF AT STOP SIGN, TURN RIGHT INTO VENTERSPOST PRIVATE ROAD, PROCEED AND ENTER VENTERSPOST TOWNSHIP TEMPORARY TAXI RANK NEXT TO POST OFFICE, DROP OFF AND LOAD. RETURN BACK THE SAME ROUTE
- 7.1.1.1 BEKKERSDAL MAIN TAXI RANK KHOMO-EA-HLABA (Origin), LENASIA & BARA MAIN TAXI RANK (STATRADE ROUTE MALL) (Destination) - GPWRDMGWTS0521(1000141001H200050390)FROM BEKKERSDAL MAIN RANK, RIGHT INTO KHOMO-EA-HLABA STREET, LOAD, THEN TURN LEFT INTO R28, THEN TURN LEFT INTO N12 LEADING TO JOHANNESBURG, THEN TURN RIGHT INTO R558 LEADING TO LENASIA, THEN TURN LEFT AND PROCEED OVER THE RAILWAY CROSSING, PROCEED TO MAIN RANK TRADE ROUTE MALL, DROP OFF, THEN BACK TO N12 LEADING TO JOHANNESBURG, THEN TURN LEFT INTO OLD POTCHEFSTROOM ROAD, STRAIGHT, PASS PROTEA GARDENS MALL, DROP OFF, PROCEED TO MOROKA POLICE STATION, DROP OFF ALONG THE ROAD, PROCEED TO PIMVILLE, DROP OFF, PROCEED TO BARAGWANATH TAXI RANK, DROP OFF AND LOAD AND RETURN THE SAME ROUTE.
- 7.1.1.2 BEKKERSDAL MAIN TAXI RANK KHOMO-EA-HLABA (Origin), COOKE 1, 2,3 & DOORNKOP MINE TAXI RANK (Destination) - GPWRDMGWTS0530(1000141001HA10050389)FROM BEKKERSDAL MAIN RANK, LOAD, TURN LEFT INTO KHOMO-EA-HLABA STREET, TURN LEFT INTO PANYA-PANYA STREET, THEN PROCEED TOWARDS THE NORTH-WEST, EXIT INTO THE ROAD BETWEEN R28 & R559, THEN TURN RIGHT INTO COOKE 2 MINE RANK, DROP OFF AND LOAD, PROCEED TO COOKE 3 MINE RANK, DROP OFF AND LOAD,PROCEED TO COOKE 1 MINE RANK, DROP OFF AND LOAD,RETURN BACK TO R559, PROCEED AND TURN LEFT INTO R558, PROCEED AND RETURN THE SAME ROUTE TO BEKKERSDAL
- 7.1.1.2 BEKKERSDAL MAIN TAXI RANK KHOMO-EA-HLABA (Origin), WESTONARIA MAIN TAXI RANK (EDWARD STREET) (Destination) - GPWRDMGWTS0505(1000141001GU00050392)FROM BEKKERSDAL MAIN TAXI RANK, LOAD, TURN RIGHT INTO KHOMO-EA-HLABA STREET, PROCEED AND TURN LEFT INTO R28, PROCEED AND TURN RIGHT INTO VAN DER BEIJL STREET. DROP OFF AND PICK UP, PROCEED TO GRINAKER, DROP OFF AND PICK UP, THEN TURN LEFT TO RAILWAY CROSSING, THEN TURN RIGHT INTO INDUSTRIAL AREA INTO DARFCALL STREET, PROCEED AND TURN LEFT INTO EDWARD AVENUE, PROCEED AND TURN RIGHT INTO THE WESTONARIA EDWARD STREET TAXI RANK. DROP OFF AND LOAD.

RETURN THE SAM EROUTE

ALTERNATIVELY: FROM R28, DROP OFF AT REAKAGA ROAD, PROCEED AND TURN BACK INTO EDWARD STREET, PROCEED ON EDWARD AND DROP OFF ALONG THE ROAD, PROCEED UNTIL YOU EBTER THE WESTONARION EDWARD STREET TAXI RANK

- 7.1.1.2 BEKKERSDAL MAIN TAXI RANK KHOMO-EA-HLABA (Origin), WESTERN AREAS MINE MAIN TAXI RANK (Destination) - GPWRDMGWTS0517(1000141001GV00050391)FROM BEKKERSDAL MAIN RANK KHOMO-EA-HLABA STREET, LOAD, TURN LEFT INTO R28 PROCEED, PROCEED PAST SIMUNYE SETTLEMENT, PROCEED TO FOUR WAY STOP, DROP OFF AND LOAD THEN TURN LEFT INTO N12, THEN TURN RIGHT INTO A PRIVATE ROAD LEADING STRAIGHT TO WESTERN AREAS MINE TAXI RANK, DROP OFF AND LOAD AND RETURN THE SAME ROUTE
- 7.1.1.2 BEKKERSDAL MAIN TAXI RANK KHOMO-EA-HLABA (Origin), CARLETONVILLE MAIN TAXI RANK (Destination) -GPWRDMGWTS0529(10001410000M10050393)FROM BEKKERSDAL TAXI RANK ON KHOMO-EA-HLABA STREET, LOAD, TURN LEFT INTO R28, PROCEED PAST SIMUNYE SETTLEMENT UNTIL FOURWAY STOP (JOHANNESBURG-POTCHEFSTROOM). TURN RIGHT INTO N12 WEST, PROCEED AND TURN RIGHT INTO R501, PROCEED TO COROBRICK, DROP OFF, PROCEED TO EAST-DRIEFONTEIN ROAD, DROP OFF, PROCEED TO WEST-DRIEFONTEIN ROAD, DROP OFF, PROCEED TO FOURWAY STOP, TURN RIGHT INTO AGNEW ROAD, PROCEED OVER RAILWAY LINE INTO AGATE STREET, PROCEED PASS ANNAN ROAD, THEN TURN INTO ONXY AVENUE, AND THEN TURN LEFT INTO CARLETONVILLE TAXI RANK, DROP OFF AND LOAD AND BACK THE SAME ROUTE
- 7.1.1.2 BEKKERSDAL MAIN TAXI RANK KHOMO-EA-HLABA (Origin), JOHANNESBURG WANDERES MAIN RANK (Destination) - GPWRDMGWTS0524(1000141001H600050394)FROM BEKKERSDAL TAXI RANK, LOAD, PROCEED INTO KHOMO-EA-HLABA STREET, PROCEED PASS BEKKERSDAL WEST CLINIC UNTIL STOP SIGN, TURN RIGHT INTO R28. AT THE FOUR-WAY STOP, TURN LEFT INTO N12, PROCEED PASS ZUURBEKOM GARAGE, DROP OFF AND PICK UP, PROCEED TO LENZ N12 ROBOT, DROP OFF ALONG THE ROAD, PROCEED PASS THE SOWETO TURN-OFF, PROCEED ON N12, TURN LEFT INTO M2 EAST AND THEN TURN INTO RISSIK STREET. TURN RIGHT INTO BREE STREET AND THEN TURN LEFT INTO WANDERERS STREET, PROCEED AND ENTER WANDERES TAXI RANK. DROP OFF AND LOAD AND BACK THE SAME ROUTE.
- 7.1.1.2 BEKKERSDAL MAIN TAXI RANK KHOMO-EA-HLABA (Origin), LEEUDOORN MINE TAXI RANK (Destination) -GPWRDMGWTS0533(1000141001GY00050382)FROM BEKKERSDAL MAIN RANK, LOAD, TURN LEFT INTO KHOMO-EA-HLABA STREET, PROCEED AND TURN LEFT INTO R28, THEN TURN RIGHT INTO N12, TURN LEFT INTO PRIVATE ROAD PASSING GLENHARVIE, THEN TURN RIGHT INTO LEEUDORN MINE TAXI RANK, DROP OFF AND LOAD. AND RETURN SAME ROUTE
- 7.1.1.2 WESTONARIA MAIN TAXI RANK (DAVIES STREET) (Origin), WESTERN AREAS MINE MAIN TAXI RANK (Destination) - GPWRDMGWTS0508(1000141001GV00050381)FROM WESTONARIA DAVIES STREET RANK, LOAD, PROCEED INTO PRESIDENT STREET, PROCEED INTO VAN RIEBECK STREET, PROCEED INTO NEPTUNUS STREET, THEN TURN RIGHT INTO R28, PROCEED AND TURN LEFT INTO N12, THEN TURN RIGHT INTO A PRIVATE ROAD LEADING STRAIGHT TO WESTERN AREAS MINE TAXI RANK, DROP OFF AND LOAD AND RETURN THE SAME ROUTE.
- 7.1.1.2 BEKKERSDAL MAIN TAXI RANK KHOMO-EA-HLABA (Origin), KLOOF MINE TAXI RANK (Destination) -GWRDMGWTS0536(1000141001GX00050384)FROM BEKKERSDAL MAIN RANK, LOAD, TURN LEFT INTO KHOMO-EA-HLABA STREET, PROCEED AND TURN LEFT INTO R28, TURN RIGHT INTO N12, THEN TURN LEFT INTO ROAD PASSING GLENHARVIE, THEN TURN LEFT INTO PRIVATE ROAD LEADING STRAIGHT TO KLOOF MINE TAXI RANK, DROP OFF AND LOAD AND RETURN BACK SAME ROUTE
- 7.1.1.2 BEKKERSDAL MAIN TAXI RANK KHOMO-EA-HLABA (Origin), LIBANON MINE TAXI RANK (Destination) -GPWRDMGWTS0534(1000141001GZ00050383)FROM BEKEKRSDAL MAIN RANK, LOAD, TURN LEFT INTO KHOMO-EA-HLABA STREET, PROCEED AND TURN LEFT INTO R28, TURN RIGHT INTO VANDERBIJL STREET, TURN LEFT AND PROCEED OVER RAILWAY LINE, TURN RIGHT INTO BRIDGES STREET, THEN PROCEED STRAIGHT TO LIBANON MINE TAXI RANK, DROP OFF AND LOAD RETURN USING SAME ROUTE BACK TO BEKKERSDAL
- 7.1.1.2 BEKKERSDAL MAIN TAXI RANK KHOMO-EA-HLABA (Origin), CARLETONVILLE MAIN TAXI RANK (Destination) -GPWRDMGWTS0535(10001410000M10050385)FROM BEKKERSDAL MAIN RANK, LOAD, TURN LEFT INTO KHOMO-EA-HLABA STREET, PROCEED AND TURN LEFT INTO R28, PROCEED TILL FOUR-WAY STOP (JHB-POTCH), TURN RIGHT INTO N12 WEST, PROCEED AND TURN RIGHT INTO R501, PROCEED UNTIL FOUR-WAY STOP, TURN RIGHT INTO ADNEW STREET, PROCEED OVER RAILWAY LINE INTO AGATE STREET, PROCEED ACROSS ANNAN ROAD, PROCEED INTO ONXY AVENUE, THEN TURN LEFT INTO CARLETONVILLE TAXI RANK, DROP OFF AND LOAD AND BACK THE SAME ROUTE
- 7.1.1.3 BEKKERSDAL MAIN TAXI RANK KHOMO-EA-HLABA (Origin), ELISBURG MINE TAXI RANK (Destination) -

GPWRDMGWTS0518(1000141001GW00050379)FROM BEKKERSDAL MAIN RANK INTO KHOMO-EA-HLABA STREET, LOAD; PROCEED TO R28 ROAD, TURN LEFT INTO R28, THEN PROCEED STRAIGHT AND CROSS THE FOUR WAY STOP, DROP OFF AND PICK UP, THEN TURN RIGHT INTO A ROAD WHICH PASSES HILLSHAVEN, THEN TURN LEFT INTO A ROAD LEADING TOWARD THE MINE AND TURN LEFT INTO A PRIVATE MINE ROAD LEADING TO ELISBURG MINE RANK AND RETURN THE SAME ROUTE

AND RETURN THE SAME ROUTE

- 7.1.1.3 BEKKERSDAL MAIN TAXI RANK KHOMO-EA-HLABA (Origin), POORTJIE MAIN TAXI RANK (Destination) -GPWRDMGWTS0516(1000141001H000050380)FROM BEKKERSDAL MAIN RANK KHOMO-EA-HLABA STREET, LOAD, TURN LEFT INTO R28, PROCEED PAST SIMUNYE SETTLEMENT, PROCEED PASS FOUR WAY STOP, PROCEED ALONG R28 TO ENGEN GARAGE, DROP OFF AND PICK UP, THEN PROCEED STRAIGHT ALONG A ROAD LEADING TO VEREENIGING THEN TURN LEFT INTO A ROAD LEADING TO POORTJIE TAXI RANK, DROP OFF AND LOAD AND RETURN THE SAME ROUTE.
- 7.1.1.3 BEKKERSDAL MAIN TAXI RANK KHOMO-EA-HLABA (Origin), KLOOF MINE TAXI RANK (Destination) -GPWRDMGWTS0519(1001H51001GX00050378)FROM BEKKERSDAL MAIN RANK INTO KHOMO-EA-HLABA STREET, LOAD, TURN LEFT INTO R28, PROCEED PAST SIMUNYE SETTLEMENT INTO FOURWAY STOP, THEN TURN RIGHT INTO N12, PROCEED TILL PROTEA, DROP OFF AND LOAD ALONG THE ROAD, PROCEED TILL LIBANON PRIVATE ROAD, DROP OFF AND PICK UP ALONG THE ROAD, PROCEED AND TURN LEFT INTO GLENHARVIE PRIVATE ROAD, PROCEED AND TURN LEFT INTO BARNSKLOOF DRIVE, DROP OFF AND PICK UP NEXT TO TOTAL GARAGE, PROCEED AND DROP OFF ALONG THE ROAD TILL STOP SIGN, THEN TURN LEFT INTO WATERSKLOOF STREET, PROCEED PASSING FOUR-WAY STOP, TURN RIGHT INTO BLOMSKLOOF STREET, DROP OFF AND PICK UP AT SPAR, PROCEED AND TURN RIGHT INTO DEVILLIERS KLOOF STREET, DROP OFF AND PICK UP TILL T-JUNCTION, TURN LEFT INTO PROTEA STREET, PROCEED AND DROP OFF/PICK UP TILL PINE STREET AND RETURN THE SAME ROUTE, TURN LEFT INTO GLENHARVIE/KLOOF PRIVATE ROAD, PROCEED PASS KLOOF MINE OFFICES, DROP OFF AND PICK UP ALONG THE ROAD, PROCEED TO THREE WAY STOP AND TURN LEFT INTO KLOOF MINE TAXI RANK, DROP OFF AND LOAD AND BACK THE SAME ROUTE.
- 7.1.1.3 BEKKERSDAL MAIN TAXI RANK KHOMO-EA-HLABA (Origin), POORTJIE MAIN TAXI RANK (Destination) -GWRDMGWTS0539(1001H51001H000050377)FROM BEKKERSDAL KHOMO-EA-HLABA TAXI RANK, LOAD, TURN LEFT INTO KHOMO-EA-HLABA STREET, PROCEED AND TURN LEFT INTO R28, PROCEED PASS FOURWAY STOP (JHB-POTCH), PROCEED ON R28 AND ENTER POORTJIE MAIN TAXI RANK, DROP OFF AND LOAD AND BACK USING SAME ROUTE TO BEKKERSDAL VIA WESTONARIA
- 7.1.1.3 BEKKERSDAL MAIN TAXI RANK KHOMO-EA-HLABA (Origin), LIBANON MINE TAXI RANK (Destination) -GPWRDMGWTS0513(1001H51001GZ00050376)FROM BEKEKRSDAL MAIN RANK, LOAD, TURN LEFT INTO KHOMO-EA-HLABA STREET, PROCEED TO R28 ROAD,TURN LEFT INTO R28, TURN RIGHT INTO VANDERBIJL STREET, TURN LEFT AND PROCEED OVER THE RAIL-WAY CROSSING,THEN TURN RIGHT AND LEFT THEN PROCEED STRAIGHT AND TURN RIGHT INTO BRIDGES STREET, PROCEED STRAIGHT TO LIBANON MINE TAXI RANK, DROP OFF AND LOAD RETURN USING SAME ROUTE BACK TO BEKKERSDAL

1) AOGPGP0110211 2) DP SHEZI 6411125389083	3) P O BOX 1174, BEKKERSDAL, WESTONARIA, 1780			
4	GREATER WESTONARIA TRANSPORT SERVICES			
4) not available New OL6)	5) 1 x 13 (Seating) Gazette Number: WR30 (18 Apr 2012)			

7.1.) Proposed List of Routes

7.1.1.) Minibus taxi-type service

- 7.1.1.1. BEKKERSDAL MAIN TAXI RANK KHOMO-EA-HLABA (Origin), LIBANON MINE TAXI RANK (Destination) -GPWRDMGWTS0513(1001H51001GZ00050376)FROM BEKEKRSDAL MAIN RANK, LOAD, TURN LEFT INTO KHOMO-EA-HLABA STREET, PROCEED TO R28 ROAD, TURN LEFT INTO R28, TURN RIGHT INTO VANDERBIJL STREET, TURN LEFT AND PROCEED OVER THE RAIL-WAY CROSSING, THEN TURN RIGHT AND LEFT THEN PROCEED STRAIGHT AND TURN RIGHT INTO BRIDGES STREET, PROCEED STRAIGHT TO LIBANON MINE TAXI RANK, DROP OFF AND LOAD RETURN USING SAME ROUTE BACK TO BEKKERSDAL
- 7.1.1.2. BEKKERSDAL MAIN TAXI RANK KHOMO-EA-HLABA (Origin), POORTJIE MAIN TAXI RANK (Destination) -GWRDMGWTS0539(1001H51001H000050377)FROM BEKKERSDAL KHOMO-EA-HLABA TAXI RANK, LOAD, TURN LEFT INTO KHOMO-EA-HLABA STREET, PROCEED AND TURN LEFT INTO R28, PROCEED PASS FOURWAY

STOP (JHB-POTCH), PROCEED ON R28 AND ENTER POORTJIE MAIN TAXI RANK, DROP OFF AND LOAD AND BACK USING SAME ROUTE TO BEKKERSDAL VIA WESTONARIA

- 7.1.1.3. BEKKERSDAL MAIN TAXI RANK KHOMO-EA-HLABA (Origin), KLOOF MINE TAXI RANK (Destination) -GPWRDMGWTS0519(1001H51001GX00050378)FROM BEKKERSDAL MAIN RANK INTO KHOMO-EA-HLABA STREET, LOAD, TURN LEFT INTO R28, PROCEED PAST SIMUNYE SETTLEMENT INTO FOURWAY STOP, THEN TURN RIGHT INTO N12, PROCEED TILL PROTEA, DROP OFF AND LOAD ALONG THE ROAD, PROCEED TILL LIBANON PRIVATE ROAD, DROP OFF AND PICK UP ALONG THE ROAD, PROCEED AND TURN LEFT INTO GLENHARVIE PRIVATE ROAD, PROCEED AND TURN LEFT INTO BARNSKLOOF DRIVE, DROP OFF AND PICK UP NEXT TO TOTAL GARAGE, PROCEED AND DROP OFF ALONG THE ROAD TILL STOP SIGN, THEN TURN LEFT INTO WATERSKLOOF STREET, PROCEED PASSING FOUR-WAY STOP, TURN RIGHT INTO BLOMSKLOOF STREET, DROP OFF AND PICK UP AT SPAR, PROCEED AND TURN RIGHT INTO DEVILLIERS KLOOF STREET, DROP OFF AND PICK UP AT SPAR, PROCEED AND TURN RIGHT INTO DEVILLIERS KLOOF STREET, DROP OFF AND PICK UP TILL T-JUNCTION, TURN LEFT INTO PROTEA STREET, PROCEED AND DROP OFF/PICK UP TILL PINE STREET AND RETURN THE SAME ROUTE, TURN LEFT INTO GLENHARVIE/KLOOF PRIVATE ROAD, PROCEED PASS KLOOF MINE OFFICES, DROP OFF AND PICK UP ALONG THE ROAD, PROCEED TO THREE WAY STOP AND TURN LEFT INTO KLOOF MINE TAXI RANK, DROP OFF AND LOAD AND BACK THE SAME ROUTE.
- 7.1.1.4. BEKKERSDAL MAIN TAXI RANK KHOMO-EA-HLABA (Origin), POORTJIE MAIN TAXI RANK (Destination) -GPWRDMGWTS0516(1000141001H000050380)FROM BEKKERSDAL MAIN RANK KHOMO-EA-HLABA STREET, LOAD, TURN LEFT INTO R28, PROCEED PAST SIMUNYE SETTLEMENT, PROCEED PASS FOUR WAY STOP, PROCEED ALONG R28 TO ENGEN GARAGE, DROP OFF AND PICK UP, THEN PROCEED STRAIGHT ALONG A ROAD LEADING TO VEREENIGING THEN TURN LEFT INTO A ROAD LEADING TO POORTJIE TAXI RANK, DROP OFF AND LOAD AND RETURN THE SAME ROUTE.
- 7.1.1.5. BEKKERSDAL MAIN TAXI RANK KHOMO-EA-HLABA (Origin), ELISBURG MINE TAXI RANK (Destination) -GPWRDMGWTS0518(1000141001GW00050379)FROM BEKKERSDAL MAIN RANK INTO KHOMO-EA-HLABA STREET, LOAD; PROCEED TO R28 ROAD, TURN LEFT INTO R28, THEN PROCEED STRAIGHT AND CROSS THE FOUR WAY STOP, DROP OFF AND PICK UP, THEN TURN RIGHT INTO A ROAD WHICH PASSES HILLSHAVEN, THEN TURN LEFT INTO A ROAD LEADING TOWARD THE MINE AND TURN LEFT INTO A PRIVATE MINE ROAD LEADING TO ELISBURG MINE RANK AND RETURN THE SAME ROUTE
- 7.1.1.6. BEKKERSDAL MAIN TAXI RANK KHOMO-EA-HLABA (Origin), CARLETONVILLE MAIN TAXI RANK (Destination) -GPWRDMGWTS0535(10001410000M10050385)FROM BEKKERSDAL MAIN RANK, LOAD, TURN LEFT INTO KHOMO-EA-HLABA STREET, PROCEED AND TURN LEFT INTO R28, PROCEED TILL FOUR-WAY STOP (JHB-POTCH), TURN RIGHT INTO N12 WEST, PROCEED AND TURN RIGHT INTO R501, PROCEED UNTIL FOUR-WAY STOP, TURN RIGHT INTO ADNEW STREET, PROCEED OVER RAILWAY LINE INTO AGATE STREET, PROCEED ACROSS ANNAN ROAD, PROCEED INTO ONXY AVENUE, THEN TURN LEFT INTO CARLETONVILLE TAXI RANK, DROP OFF AND LOAD AND BACK THE SAME ROUTE
- 7.1.1.7. BEKKERSDAL MAIN TAXI RANK KHOMO-EA-HLABA (Origin), LIBANON MINE TAXI RANK (Destination) -GPWRDMGWTS0534(1000141001GZ00050383)FROM BEKEKRSDAL MAIN RANK, LOAD, TURN LEFT INTO KHOMO-EA-HLABA STREET, PROCEED AND TURN LEFT INTO R28, TURN RIGHT INTO VANDERBIJL STREET, TURN LEFT AND PROCEED OVER RAILWAY LINE, TURN RIGHT INTO BRIDGES STREET, THEN PROCEED STRAIGHT TO LIBANON MINE TAXI RANK, DROP OFF AND LOAD RETURN USING SAME ROUTE BACK TO BEKKERSDAL
- 7.1.1.8. BEKKERSDAL MAIN TAXI RANK KHOMO-EA-HLABA (Origin), KLOOF MINE TAXI RANK (Destination) -GWRDMGWTS0536(1000141001GX00050384)FROM BEKKERSDAL MAIN RANK, LOAD, TURN LEFT INTO KHOMO-EA-HLABA STREET, PROCEED AND TURN LEFT INTO R28, TURN RIGHT INTO N12, THEN TURN LEFT INTO ROAD PASSING GLENHARVIE, THEN TURN LEFT INTO PRIVATE ROAD LEADING STRAIGHT TO KLOOF MINE TAXI RANK, DROP OFF AND LOAD AND RETURN BACK SAME ROUTE
- 7.1.1.9. WESTONARIA MAIN TAXI RANK (DAVIES STREET) (Origin), WESTERN AREAS MINE MAIN TAXI RANK (Destination) - GPWRDMGWTS0508(1000141001GV00050381)FROM WESTONARIA DAVIES STREET RANK, LOAD, PROCEED INTO PRESIDENT STREET, PROCEED INTO VAN RIEBECK STREET, PROCEED INTO NEPTUNUS STREET, THEN TURN RIGHT INTO R28, PROCEED AND TURN LEFT INTO N12, THEN TURN RIGHT INTO A PRIVATE ROAD LEADING STRAIGHT TO WESTERN AREAS MINE TAXI RANK, DROP OFF AND LOAD AND RETURN THE SAME ROUTE.
- 7.1.1.1 BEKKERSDAL MAIN TAXI RANK KHOMO-EA-HLABA (Origin), LEEUDOORN MINE TAXI RANK (Destination) -

GPWRDMGWTS0533(1000141001GY00050382)FROM BEKKERSDAL MAIN RANK, LOAD, TURN LEFT INTO KHOMO-EA-HLABA STREET, PROCEED AND TURN LEFT INTO R28, THEN TURN RIGHT INTO N12, TURN LEFT INTO PRIVATE ROAD PASSING GLENHARVIE, THEN TURN RIGHT INTO LEEUDORN MINE TAXI RANK, DROP OFF AND LOAD.

AND RETURN SAME ROUTE

- 7.1.1.1 BEKKERSDAL MAIN TAXI RANK KHOMO-EA-HLABA (Origin), JOHANNESBURG WANDERES MAIN RANK (Destination) - GPWRDMGWTS0524(1000141001H600050394)FROM BEKKERSDAL TAXI RANK, LOAD, PROCEED INTO KHOMO-EA-HLABA STREET, PROCEED PASS BEKKERSDAL WEST CLINIC UNTIL STOP SIGN, TURN RIGHT INTO R28. AT THE FOUR-WAY STOP, TURN LEFT INTO N12, PROCEED PASS ZUURBEKOM GARAGE, DROP OFF AND PICK UP, PROCEED TO LENZ N12 ROBOT, DROP OFF ALONG THE ROAD, PROCEED PASS THE SOWETO TURN-OFF, PROCEED ON N12, TURN LEFT INTO M2 EAST AND THEN TURN INTO RISSIK STREET. TURN RIGHT INTO BREE STREET AND THEN TURN LEFT INTO WANDERERS STREET, PROCEED AND ENTER WANDERES TAXI RANK. DROP OFF AND LOAD AND BACK THE SAME ROUTE.
- 7.1.1.1 BEKKERSDAL MAIN TAXI RANK KHOMO-EA-HLABA (Origin), CARLETONVILLE MAIN TAXI RANK (Destination) -GPWRDMGWTS0529(10001410000M10050393)FROM BEKKERSDAL TAXI RANK ON KHOMO-EA-HLABA STREET, LOAD, TURN LEFT INTO R28, PROCEED PAST SIMUNYE SETTLEMENT UNTIL FOURWAY STOP (JOHANNESBURG-POTCHEFSTROOM). TURN RIGHT INTO N12 WEST, PROCEED AND TURN RIGHT INTO R501, PROCEED TO COROBRICK, DROP OFF, PROCEED TO EAST-DRIEFONTEIN ROAD, DROP OFF, PROCEED TO WEST-DRIEFONTEIN ROAD, DROP OFF, PROCEED TO FOURWAY STOP, TURN RIGHT INTO AGNEW ROAD, PROCEED OVER RAILWAY LINE INTO AGATE STREET, PROCEED PASS ANNAN ROAD, THEN TURN INTO ONXY AVENUE, AND THEN TURN LEFT INTO CARLETONVILLE TAXI RANK, DROP OFF AND LOAD AND BACK THE SAME ROUTE
- 7.1.1.1 BEKKERSDAL MAIN TAXI RANK KHOMO-EA-HLABA (Origin), WESTERN AREAS MINE MAIN TAXI RANK (Destination) - GPWRDMGWTS0517(1000141001GV00050391)FROM BEKKERSDAL MAIN RANK KHOMO-EA-HLABA STREET, LOAD,TURN LEFT INTO R28 PROCEED, PROCEED PAST SIMUNYE SETTLEMENT, PROCEED TO FOUR WAY STOP, DROP OFF AND LOAD THEN TURN LEFT INTO N12, THEN TURN RIGHT INTO A PRIVATE ROAD LEADING STRAIGHT TO WESTERN AREAS MINE TAXI RANK, DROP OFF AND LOAD AND RETURN THE SAME ROUTE
- 7.1.1.1 BEKKERSDAL MAIN TAXI RANK KHOMO-EA-HLABA (Origin), WESTONARIA MAIN TAXI RANK (EDWARD STREET) (Destination) - GPWRDMGWTS0505(1000141001GU00050392)FROM BEKKERSDAL MAIN TAXI RANK, LOAD, TURN RIGHT INTO KHOMO-EA-HLABA STREET, PROCEED AND TURN LEFT INTO R28, PROCEED AND TURN RIGHT INTO VAN DER BEIJL STREET. DROP OFF AND PICK UP, PROCEED TO GRINAKER, DROP OFF AND PICK UP, THEN TURN LEFT TO RAILWAY CROSSING, THEN TURN RIGHT INTO INDUSTRIAL AREA INTO DARFCALL STREET, PROCEED AND TURN LEFT INTO EDWARD AVENUE, PROCEED AND TURN RIGHT INTO THE WESTONARIA EDWARD STREET TAXI RANK. DROP OFF AND LOAD.

RETURN THE SAM EROUTE

ALTERNATIVELY: FROM R28, DROP OFF AT REAKAGA ROAD, PROCEED AND TURN BACK INTO EDWARD STREET, PROCEED ON EDWARD AND DROP OFF ALONG THE ROAD, PROCEED UNTIL YOU EBTER THE WESTONARION EDWARD STREET TAXI RANK

- 7.1.1.1 BEKKERSDAL MAIN TAXI RANK KHOMO-EA-HLABA (Origin), COOKE 1, 2,3 & DOORNKOP MINE TAXI RANK (Destination) - GPWRDMGWTS0530(1000141001HA10050389)FROM BEKKERSDAL MAIN RANK, LOAD, TURN LEFT INTO KHOMO-EA-HLABA STREET, TURN LEFT INTO PANYA-PANYA STREET, THEN PROCEED TOWARDS THE NORTH-WEST, EXIT INTO THE ROAD BETWEEN R28 & R559, THEN TURN RIGHT INTO COOKE 2 MINE RANK, DROP OFF AND LOAD, PROCEED TO COOKE 3 MINE RANK, DROP OFF AND LOAD,PROCEED TO COOKE 1 MINE RANK, DROP OFF AND LOAD,RETURN BACK TO R559, PROCEED AND TURN LEFT INTO R558, PROCEED AND RETURN THE SAME ROUTE TO BEKKERSDAL
- 7.1.1.1 BEKKERSDAL MAIN TAXI RANK KHOMO-EA-HLABA (Origin), LENASIA & BARA MAIN TAXI RANK (STATRADE ROUTE MALL) (Destination) - GPWRDMGWTS0521(1000141001H200050390)FROM BEKKERSDAL MAIN RANK, RIGHT INTO KHOMO-EA-HLABA STREET, LOAD, THEN TURN LEFT INTO R28, THEN TURN LEFT INTO N12 LEADING TO JOHANNESBURG, THEN TURN RIGHT INTO R558 LEADING TO LENASIA, THEN TURN LEFT AND PROCEED OVER THE RAILWAY CROSSING, PROCEED TO MAIN RANK TRADE ROUTE MALL, DROP OFF, THEN BACK TO N12 LEADING TO JOHANNESBURG, THEN TURN LEFT INTO OLD POTCHEFSTROOM ROAD, STRAIGHT, PASS PROTEA GARDENS MALL, DROP OFF, PROCEED TO MOROKA POLICE STATION, DROP OFF ALONG THE ROAD, PROCEED TO PIMVILLE, DROP OFF, PROCEED TO BARAGWANATH TAXI RANK, DROP OFF 265

AND LOAD AND RETURN THE SAME ROUTE.

- 7.1.1.1 BEKKERSDAL MAIN TAXI RANK KHOMO-EA-HLABA (Origin), VENTERSPOST AND TOWNSHIP PICK UP POINT NEXT TO POST OFFICE (Destination) - GPWRDMGWTS0532(1000141001H100050387)FROM BEKKERSDAL MAIN RANK, LOAD, TURN LEFT INTO KHOMO-EA-HLABA STREET, PROCEED STRAIGHT AND PASS THE R28, TURN RIGHT INTO A ROAD LEADING TO VENTERSPOST, PROCEED AND DROP OFF AT STOP SIGN, TURN RIGHT INTO VENTERSPOST PRIVATE ROAD, PROCEED AND ENTER VENTERSPOST TOWNSHIP TEMPORARY TAXI RANK NEXT TO POST OFFICE, DROP OFF AND LOAD. RETURN BACK THE SAME ROUTE
- 7.1.1.1 BEKKERSDAL MAIN TAXI RANK KHOMO-EA-HLABA (Origin), LERATON HOSPITAL TAXI RANK (Destination) -GPWRDMGWTS0531(1000141001H910050388)FROM BEKKERSDAL MAIN RANK, LOAD, TURN LEFT INTO KHOMO-EA-HLABA STREET, TURN LEFT INTO PANYA-PANYA STREET, PROCEED TO THE NORTH WEST EXIT, TURN RIGHT INTO THE ROAD BETWEEN R28 & R558, THEN STRAIGHT AND TURN LEFT INTO R559. THEN STRAIGHT AND PASS A FOURWAY STOP, AND LEFT INTO LERATONG HOSPITAL MAIN TAXI RANK, DROP OFF AND LOAD. AND RETURN SAME ROUTE
- 7.1.1.1 BEKKERSDAL MAIN TAXI RANK KHOMO-EA-HLABA (Origin), ELISBURG MINE TAXI RANK (Destination) -GPWRDMGWTS0537(1000141001GW00050386)FROM BEKKERSDAL MAIN RANK, LOAD, TURN LEFT INTO KHOMO-EA-HLABA STREET, PROCEED AND TURN LEFT INTO R28,TURN RIGHT INTO N12, PROCEED STRAIGHT UNTIL TURNING RIGHT INTO ROAD PASSING HILLSHAVEN, TURN LEFT INTO ROAD LEADING TO ELISBURG MINE TAXI RANK, DROP OFF AND LOAD AND RETURN BACK TO BEKKERSDAL PASS WESTONARIA
- 7.1.1.2 WESTONARIA MAIN TAXI RANK (DAVIES STREET) (Origin), KLOOF MINE TAXI RANK (Destination) -GPWRDMGWTS0510(1000VO1001GX00050404)FROM WESTONARIA DAVIES STREET TAXI RANK, LOAD, TURN LEFT INTO PRESIDENT STYN STREET, TURN RIGHT INTO VAN RIEBEECK STREET, TURN RIGHT INTO JAN BLIGNAUT STREET, THEN TURN RIGHT INTO N12 LEADING TO POTCHEFSTROOM, THEN TURN LEFT INTO A PRIVATE ROAD, DROP OFF AND PICK UP, TURN LEFT INTO BURNSKLOOF DRIVE, DROP OFF NEXT TO TOTAL GARAGE, PROCEED AND TURN LEFT INTO WATERKLOOF STREET, PROCEED PASS FOURWAY STOP, TURN RIGHT INTO BLOMSKLOOF DRIVE, PROCEED AND DROP OFF AND PICK UP AT SPAR, PROCEED AND TURN RIGHT INTO DE VILLIERSKLOOF STREET, DROP OFF, PROCEED AND TURN LEFT INTO PROTEA AVENUE, DROP OFF, TURN BACK AT PINE STREET AND RETURN ALONG PROTEA AVENUE, TURN LEFT INTO GLENHARVIE ROAD, PROCEED PASS KLOOF MINE MAIN OFFICES, PROCEED AND TURN LEFT NEXT TO THE KLOOF OLD POST OFFICES, PROCEED AND TURN RIGHT INTO THE MINE MAIN GATE, PROCEED INTO THE MINE TAXI RANK, DROP OFF AND LOAD.RETURN THE SAME ROUTE
- 7.1.1.2 WESTONARIA MAIN TAXI RANK (EDWARD STREET) (Origin), COOKE 3 MINE TAXI RANK (Destination) -GPWRDMGWTS0527(1001GU1001HB10050405)FROM WESTONARIA EDWARD STREET MAIN TAXI RANK, LOAD, TURN RIGHT FORBES STREET, PROCEED AND TURN LEFT INTO VAN REEBIEK STREET, TURN LEFT INTO NEPTUNUS STREET, TURN RIGHT INTO R28, TURN LEFT INTO N12, PROCEED PASS SIMUNYE EXT 4, TURN LEFT INTO COOK SECTION PRIVATE RD, PROCEED ACROSS RAILWAY LINE, PROCEED AND ENTER COOK 3 MINE TAXI RANK, DROP OFF AND LOAD. RETURN THE SAME ROUTE
- 7.1.1.2 WESTONARIA MAIN TAXI RANK (DAVIES STREET) (Origin), ELISBURG MINE TAXI RANK (Destination) -GPWRDMGWTS0509(1000VO1001GW00050402)FROM WESTONARIA DAVIES STREET RANK, LOAD, PROCEED INTO PRESIDENT STREET, PROCEED INTO VAN RIEBEECK STREET, PROCEED INTO NEPTUNUS STREET, THEN TURN RIGHT INTO R28, PROCEED PASS FOUR WAY STOP, DROP OFF AND PICK UP ALONG R28, PROCEED INTO R28 ROAD LEADING TO VEREENIGING, THEN TURN RIGHT INTO A PRIVATE ROAD PASSING HILLSHAVEN, DROP OFF AND PICK UP, THEN PROCEED INTO D1520 ROAD, TURN LEFT INTO A PRIVATE ROAD LEADING TO ELISBURG MINE TAXI RANK. DROP OFF AND LOAD AND RETURN THE SAME ROUTE.
- 7.1.1.2 WESTONARIA MAIN TAXI RANK (DAVIES STREET) (Origin), LENASIA & BARA STATION MAIN TAXI RANK (TRADE ROUTE MALL) (Destination) GPWRDMGWTS0522(1000VO1001H300050403)FROM WESTONARIA DAVIES STREET RANK, LOAD, PROCEED INTO PRESIDENT STREET, PROCEED INTO VAN RIEBEECK STREET, PROCEED INTO NEPUTUNUS STREET, TURN RIGHT INTO R28, THEN LEFT INTO N12, PROCEED TO ZUURBEKOM GARAGE, DROP OFF AND LOAD, PROCEED INTO R558, LEADING TO LENASIA, PROCEED OVER THE RAILWAY CROSSING, PROCEED TO TRADE ROUTE MALL MAIN RANK, DROP OFF BACK, RETURN BACK TO N12 LEADING TO JOHANNESBURG, THEN TURN LEFT INTO OLD POTCHEFSTROOM ROAD, PROCEED TO PROTEA GARDEN MALL, DROP OFF, PROCEED TO MOROKA POLICE STATION, DROP OFF ALONG THE ROAD, PROCEED TO PIMVILLE, DROP OFF ALONG THE ROAD , PROCEED TO BARAGWANATH TAXI RANK, DROP OFF AND LOAD.

AND RETURN THE SAME ROUTE

- 7.1.1.2 WESTONARIA MAIN TAXI RANK (DAVIES STREET) (Origin), POORTJIE MAIN TAXI RANK (Destination) -GPWRDMGWTS0515(1000VO1001H000050400)FROM WESTONARIA DAVIES STREET RANK, LOAD, PROCEED INTO PRESIDENT STREET, PROCEED INTO NEPTUNUS STREET, THEN TURN RIGHT INTO R28, PROCEED PASS FOUR WAY STOP, ALONG R28 DROP OFF, PROCEED TO ENGEN GARAGE DROP OFF AND PICK UP, PROCEED TO JACHFONTEIN, DROP OFF AND PICK UP, PROCEED AND TURN LEFT INTO A ROAD LEADING TO POORTJIE MAIN RANK, DROP OFF AND LOAD AND RETURN THE SAME ROUTE
- 7.1.1.2 BEKKERSDAL MAIN TAXI RANK KHOMO-EA-HLABA (Origin), WESTERN AREAS MINE MAIN TAXI RANK (Destination) - GPWRDMGWTS0538(1000VO1001GV00050401)FROM BEKKERSDAL MAIN TAXI RANK, LOAD, TURN LEFT INTO KHOMO-EA-HLABA STREET, TURN LEFT INTO R28, PROCEED PAST SIMUNYE SETTLEMENT, TURN LEFT INTO N12, THEN TURN RIGHT INTO PRIVATE ROAD LEADING TO WESTERN AREAS MINE TAXI RANK, DROP OFF AND LOAD. AND RETURN THE SAME ROUTE
- 7.1.1.2 BEKKERSDAL MAIN TAXI RANK KHOMO-EA-HLABA (Origin), MACHAENENG TAXI RANK (Destination) -GPWRDMGWTS0547(1000141001H800050395)FROM BEKKERSDAL TAXI RANK, LOAD, TURN LEFT INTO KHOMO-EA-HLABA STREET, PROCEED AND TURN LEFT INTO R28 TO VEREENIGING, PROCEED AND PASS THE JHB-POTCH FOUR-WAY STOP. PROCEED ON R28 AND TURN LEFT INTO GOLDEN HIGHWAY, AND TURN RIGHT INTO EVATON. COLLECT HAWKERS FROM THE FOLLOWING ADDRESS – 293 AVENDAL RD, 276 BATES ROAD, 293 WEST ROAD, 380 AVONDAL ROAD, 277 AVONDAL RD BACK THE SAME ROUTE
- 7.1.1.2 WESTONARIA MAIN TAXI RANK (FORGES STREET) (Origin), RANDFONTEIN STATION MAIN TAXI RANK (Destination) - GPWRDMGWTS0501(1001GT1001G110050397)FROM WESTONARIA FORBES STREET MAIN TAXI RANK, LOAD, PROCEED INTO FORBES STREET, PROCEED INTO BOTHA STREET, PROCEED TO EDWARD STREET, PROCEED INTO R28, DROP-OFF AND LOAD NEXT TO SEGAETSHO ROAD, PROCEED TO NGQONYELA STREET, DROP -OFF AND PICK UP, PROCEED TO FOUR WAYS STOP, DROP OFF, PROCEED TO RANDFONTEIN MAIN REEF ROAD AND THEN TURN LEFT INTO TWEEDE STREET, TURN RIGHT INTO VILLAGE STREET, DROP OFF, PROCEED TO SUTHERLAND STREET, TURN RIGHT INTO RANDFONTEIN STATION MAIN TAXI RANK, DROP OFF AND LOAD. RETURN THE SAME ROUTE
- 7.1.1.2 BEKKERSDAL MAIN TAXI RANK KHOMO-EA-HLABA (Origin), RANDFONTEIN STATION MAIN TAXI RANK (Destination) - GPWRDMGWTS0525(1000141001G110050398)FROM KHOMO-EA-HLABA STREET, LOAD, TURN RIGHT INTO R28 TO RANDFONTEIN, PROCEED TO PELZVALLEY ROAD, DROP OFF AND PICK UP ALONG THE ROAD, PROCEED TO SEGAETSHO ROAD, DROP OFF AND PICK UP, PROCEED TO NGQONYELA STREET, DROP OFF AND PICK UP, PROCEED TO FOUR WAY STOP, DROP OFF, PROCEED TO RANDFONTEIN MAIN REEF ROAD, TURN LEFT INTO TWEEDE STREET, AND TURN RIGHT INTO VILLAGE STREET, DROP OFF, PROCEED TO SUTHERLAND STREET, TURN LEFT AND ENTER RANDFONTEIN STATION MAIN TAXI RANK, DROP OFF AND LOAD AND RETURN SAME ROUTE.
- 7.1.1.2 WESTONARIA MAIN TAXI RANK (DAVIES STREET) (Origin), LEEUDOORN MINE TAXI RANK (Destination) -GPWRDMGWTS0512(1000VO1001GY00050399)FROM WESTONARIA DAVIES STREET MAIN RANK, LOAD, TURN LEFT INTO PRESIDENT STEIN STREET, PROCEED AND TURN RIGHT INTO VAN BIEBEEK STREET, TURN RIGHT INTO JAN BLIGNAUT ROAD, PROCEED AND JOIN N12 LEADING TO POTCEFSTROOM, THEN TURN LEFT INTO A PRIVATE ROAD, DROP OFF AND LOAD, PROCEED PASS GLENHARVIE, THEN TURN RIGHT INTO A PRIVATE ROAD LEADING TO LEEUDORN MINE TAXI RANK, DROP OFF AND LOAD AND RETURN THE SAME ROUTE
- 7.1.1.3 WESTONARIA MAIN TAXI RANK (DAVIES STREET) (Origin), CARLETONVILLE MAIN TAXI RANK (Destination) -GPWRDMGWTS0528(1000VO10000M10051617)FROM DAVIES STREET TAXI RANK, LOAD, PROCEED INTO ALLEN STREET, TURN RIGHT INTO BOTHA STREET, TURN LEFT INTO LIBANON GOLD MINE PRIVATE ROAD, THEN TURN RIGHT INTO N12 (JOHANNESBURG-POTCHEFSTROOM ROAD), THEN TURN RIGHT INTO R501, PROCEED PASS COROBRICK, DROP OFF, PROCEED TO EAST-DRIEFONTEIN ROAD, DROP OFF, PROCEED TO WEST-DRIEFONTEIN ROAD, DROP OFF, PROCEED TO FOUR WAY STOP, TURN INTO AGNEW STREET, PROCEED OVER RAILWAY LINE INTO AGATE STREET,PROCEED PASS ANNAN ROAD, THEN TURN INTO ONYX AVENUE, THEN TURN LEFT INTO CARLETONVILLE TAXI RANK, DROP OFF AND LOAD. AND BACK SAME ROUTE.
- 7.1.1.3 WESTONARIA MAIN TAXI RANK (DAVIES STREET) (Origin), LIBANON MINE TAXI RANK (Destination) -GPWRDMGWTS0514(1000VO1001GZ00051614)FROM WESTONARIA DAVIES STREET TAXI RANK, LOAD, TURN LEFT INTO PRESIDENT STYN STREET, TURN RIGHT INTO BOTHA STREET WHICH JOINS BRIDGES STREET, THEN PROCEED STRAIGHT TO LIBANON MINE TAXI RANK. DROP OFF AND LOAD. AND RETURN THE SAME ROUTE

- 7.1.1.3 BEKKERSDAL MAIN TAXI RANK KHOMO-EA-HLABA (Origin), LEEUDOORN MINE TAXI RANK (Destination) -GPWRDMGWTS0511(1001H51001GY00051613)FROM BEKKERSDAL MAIN TAXI RANK, LOAD, TURN RIGHT INTO KHOMO-EA-HLABA STREET, PROCEED TO R28 ROAD, TURN LEFT INTO R28, THEN TURN RIGHT INTO N12, LEADING TO POTCHEFSTROOM, THEN TURN LEFT INTO A PRIVATE ROAD, DROP OFF AND LOAD, PROCEED PASS GLENHARVIE, THEN TURN RIGHT INTO A PRIVATE ROAD LEADING TO LEEUDORN MINE TAXI RANK DROP OFF AND LOAD AND RETURN THE SAME ROUTE.
- 7.1.1.3 WESTONARIA MAIN TAXI RANK (DAVIES STREET) (Origin), VENTERSPOST AND TOWNSHIP PICK UP POINT NEXT TO POST OFFICE (Destination) - GPWRDMGWTS0520(1001GU1001H100050406)FROM WESTONARIA FORBES RANK, LOAD, TURN LEFT INTO FORBES STREET, THEN LEFT INTO CONDRINGTON STREET, THEN RIGHT OVER THE RAILWAY CROSSING, PROCEED AND TURN LEFT INTO VANDERBIJL STREET, PROCEED STRAIGHT TO VENTERPOST MINE, DROP OFF AND LOAD, THEN PROCEED TO VENTERPOST TOWNSHIP, DROP OFF AND LOAD. AND RETURN THE SAME ROUTE.
- 7.1.1.3 WESTONARIA MAIN TAXI RANK (DAVIES STREET) (Origin), RANDFONTEIN STATION MAIN TAXI RANK (Destination) - GPWRDMGWTS0526(1001GT1001G110050407)FROM FORBES STREET TAXI RANK, LOAD, PROCEED INTO FORBES STREET, PROCEED INTO BOTHA STREET, PROCEED UP TO EDWARDS STREET, TURN RIGHT INTO R28, PROCEED TO PEZVALLEY ROAD, DROP OFF, PROCEED TO SEGAETSHO ROAD DROP OFF, PROCEED TO NGQONYELA STREET, DROP OFF, PROCEED TO FOUR-WAY STOP, DROP OFF, PROCEED TO MAIN REEF ROAD IN RANDFONTEIN, TURN LEFT INTO TWEEDE STREET, TURN RIGHT INTO VILLAGE STREET, DROP OFF, PROCEED TO SUTHERLAND STREET, TURN LEFT INTO RANDFONTEIN STATION TAXI RANK, DROP OFF AND LOAD AND RETURN THE SAME ROUTE.

1) AOGPGP0110211 2) CA `XINZI 5103145668080 5	3) P 26 SPOKE TOWN, BEKKERSDAL, WESTONARIA, 1780 GREATER WESTONARIA TRANSPORT SERVICES			
4) not available New OL6)	5) 1 x 14 (Seating) Gazette Number: WR30 (18 Apr 2012)			
-/				

7.1.) Proposed List of Routes

- 7.1.1.) Minibus taxi-type service
- 7.1.1.1. WESTONARIA MAIN TAXI RANK (DAVIES STREET) (Origin), RANDFONTEIN STATION MAIN TAXI RANK (Destination) - GPWRDMGWTS0526(1001GT1001G110050407)FROM FORBES STREET TAXI RANK, LOAD, PROCEED INTO FORBES STREET, PROCEED INTO BOTHA STREET, PROCEED UP TO EDWARDS STREET, TURN RIGHT INTO R28, PROCEED TO PEZVALLEY ROAD, DROP OFF, PROCEED TO SEGAETSHO ROAD DROP OFF, PROCEED TO NGQONYELA STREET, DROP OFF, PROCEED TO FOUR-WAY STOP, DROP OFF, PROCEED TO MAIN REEF ROAD IN RANDFONTEIN, TURN LEFT INTO TWEEDE STREET, TURN RIGHT INTO VILLAGE STREET, DROP OFF, PROCEED TO SUTHERLAND STREET, TURN LEFT INTO RANDFONTEIN STATION TAXI RANK, DROP OFF AND LOAD AND RETURN THE SAME ROUTE.
- 7.1.1.2. WESTONARIA MAIN TAXI RANK (DAVIES STREET) (Origin), VENTERSPOST AND TOWNSHIP PICK UP POINT NEXT TO POST OFFICE (Destination) - GPWRDMGWTS0520(1001GU1001H100050406)FROM WESTONARIA FORBES RANK, LOAD, TURN LEFT INTO FORBES STREET, THEN LEFT INTO CONDRINGTON STREET, THEN RIGHT OVER THE RAILWAY CROSSING, PROCEED AND TURN LEFT INTO VANDERBIJL STREET, PROCEED STRAIGHT TO VENTERPOST MINE, DROP OFF AND LOAD, THEN PROCEED TO VENTERPOST TOWNSHIP, DROP OFF AND LOAD. AND RETURN THE SAME ROUTE.
- 7.1.1.3. BEKKERSDAL MAIN TAXI RANK KHOMO-EA-HLABA (Origin), LEEUDOORN MINE TAXI RANK (Destination) -GPWRDMGWTS0511(1001H51001GY00051613)FROM BEKKERSDAL MAIN TAXI RANK, LOAD, TURN RIGHT INTO KHOMO-EA-HLABA STREET, PROCEED TO R28 ROAD, TURN LEFT INTO R28, THEN TURN RIGHT INTO N12, LEADING TO POTCHEFSTROOM, THEN TURN LEFT INTO A PRIVATE ROAD, DROP OFF AND LOAD, PROCEED PASS GLENHARVIE, THEN TURN RIGHT INTO A PRIVATE ROAD LEADING TO LEEUDORN MINE TAXI RANK DROP OFF AND LOAD AND RETURN THE SAME ROUTE.
- 7.1.1.4. WESTONARIA MAIN TAXI RANK (DAVIES STREET) (Origin), LIBANON MINE TAXI RANK (Destination) -GPWRDMGWTS0514(1000VO1001GZ00051614)FROM WESTONARIA DAVIES STREET TAXI RANK, LOAD, TURN LEFT INTO PRESIDENT STYN STREET, TURN RIGHT INTO BOTHA STREET WHICH JOINS BRIDGES STREET, THEN PROCEED STRAIGHT TO LIBANON MINE TAXI RANK. DROP OFF AND LOAD. AND RETURN THE SAME ROUTE
- 7.1.1.5. WESTONARIA MAIN TAXI RANK (DAVIES STREET) (Origin), CARLETONVILLE MAIN TAXI RANK (Destination) -GPWRDMGWTS0528(1000VO10000M10051617)FROM DAVIES STREET TAXI RANK, LOAD, PROCEED INTO

ALLEN STREET, TURN RIGHT INTO BOTHA STREET, TURN LEFT INTO LIBANON GOLD MINE PRIVATE ROAD, THEN TURN RIGHT INTO N12 (JOHANNESBURG-POTCHEFSTROOM ROAD), THEN TURN RIGHT INTO R501, PROCEED PASS COROBRICK, DROP OFF, PROCEED TO EAST-DRIEFONTEIN ROAD, DROP OFF, PROCEED TO WEST-DRIEFONTEIN ROAD, DROP OFF, PROCEED TO FOUR WAY STOP, TURN INTO AGNEW STREET, PROCEED OVER RAILWAY LINE INTO AGATE STREET,PROCEED PASS ANNAN ROAD, THEN TURN INTO ONYX AVENUE, THEN TURN LEFT INTO CARLETONVILLE TAXI RANK, DROP OFF AND LOAD. AND BACK SAME ROUTE.

- 7.1.1.6. WESTONARIA MAIN TAXI RANK (DAVIES STREET) (Origin), LEEUDOORN MINE TAXI RANK (Destination) -GPWRDMGWTS0512(1000VO1001GY00050399)FROM WESTONARIA DAVIES STREET MAIN RANK, LOAD, TURN LEFT INTO PRESIDENT STEIN STREET, PROCEED AND TURN RIGHT INTO VAN BIEBEEK STREET, TURN RIGHT INTO JAN BLIGNAUT ROAD, PROCEED AND JOIN N12 LEADING TO POTCEFSTROOM, THEN TURN LEFT INTO A PRIVATE ROAD, DROP OFF AND LOAD, PROCEED PASS GLENHARVIE, THEN TURN RIGHT INTO A PRIVATE ROAD LEADING TO LEEUDORN MINE TAXI RANK, DROP OFF AND LOAD AND RETURN THE SAME ROUTE
- 7.1.1.7. BEKKERSDAL MAIN TAXI RANK KHOMO-EA-HLABA (Origin), RANDFONTEIN STATION MAIN TAXI RANK (Destination) - GPWRDMGWTS0525(1000141001G110050398)FROM KHOMO-EA-HLABA STREET, LOAD, TURN RIGHT INTO R28 TO RANDFONTEIN, PROCEED TO PELZVALLEY ROAD, DROP OFF AND PICK UP ALONG THE ROAD, PROCEED TO SEGAETSHO ROAD, DROP OFF AND PICK UP, PROCEED TO NGQONYELA STREET, DROP OFF AND PICK UP, PROCEED TO FOUR WAY STOP, DROP OFF, PROCEED TO RANDFONTEIN MAIN REEF ROAD, TURN LEFT INTO TWEEDE STREET, AND TURN RIGHT INTO VILLAGE STREET, DROP OFF, PROCEED TO SUTHERLAND STREET, TURN LEFT AND ENTER RANDFONTEIN STATION MAIN TAXI RANK, DROP OFF AND LOAD AND RETURN SAME ROUTE.
- 7.1.1.8. WESTONARIA MAIN TAXI RANK (FORGES STREET) (Origin), RANDFONTEIN STATION MAIN TAXI RANK (Destination) - GPWRDMGWTS0501(1001GT1001G110050397)FROM WESTONARIA FORBES STREET MAIN TAXI RANK, LOAD, PROCEED INTO FORBES STREET, PROCEED INTO BOTHA STREET, PROCEED TO EDWARD STREET, PROCEED INTO R28, DROP-OFF AND LOAD NEXT TO SEGAETSHO ROAD, PROCEED TO NGQONYELA STREET, DROP -OFF AND PICK UP, PROCEED TO FOUR WAYS STOP, DROP OFF, PROCEED TO RANDFONTEIN MAIN REEF ROAD AND THEN TURN LEFT INTO TWEEDE STREET, TURN RIGHT INTO VILLAGE STREET, DROP OFF, PROCEED TO SUTHERLAND STREET, TURN RIGHT INTO RANDFONTEIN STATION MAIN TAXI RANK, DROP OFF AND LOAD. RETURN THE SAME ROUTE
- 7.1.1.9. BEKKERSDAL MAIN TAXI RANK KHOMO-EA-HLABA (Origin), MACHAENENG TAXI RANK (Destination) -GPWRDMGWTS0547(1000141001H800050395)FROM BEKKERSDAL TAXI RANK, LOAD, TURN LEFT INTO KHOMO-EA-HLABA STREET, PROCEED AND TURN LEFT INTO R28 TO VEREENIGING, PROCEED AND PASS THE JHB-POTCH FOUR-WAY STOP. PROCEED ON R28 AND TURN LEFT INTO GOLDEN HIGHWAY, AND TURN RIGHT INTO EVATON. COLLECT HAWKERS FROM THE FOLLOWING ADDRESS – 293 AVENDAL RD, 276 BATES ROAD, 293 WEST ROAD, 380 AVONDAL ROAD, 277 AVONDAL RD BACK THE SAME ROUTE
- 7.1.1.1 WESTONARIA MAIN TAXI RANK (DAVIES STREET) (Origin), POORTJIE MAIN TAXI RANK (Destination) -GPWRDMGWTS0515(1000VO1001H000050400)FROM WESTONARIA DAVIES STREET RANK, LOAD, PROCEED INTO PRESIDENT STREET, PROCEED INTO NEPTUNUS STREET, THEN TURN RIGHT INTO R28, PROCEED PASS FOUR WAY STOP, ALONG R28 DROP OFF, PROCEED TO ENGEN GARAGE DROP OFF AND PICK UP, PROCEED TO JACHFONTEIN, DROP OFF AND PICK UP, PROCEED AND TURN LEFT INTO A ROAD LEADING TO POORTJIE MAIN RANK, DROP OFF AND LOAD AND RETURN THE SAME ROUTE
- 7.1.1.1 BEKKERSDAL MAIN TAXI RANK KHOMO-EA-HLABA (Origin), WESTERN AREAS MINE MAIN TAXI RANK (Destination) - GPWRDMGWTS0538(1000VO1001GV00050401)FROM BEKKERSDAL MAIN TAXI RANK, LOAD, TURN LEFT INTO KHOMO-EA-HLABA STREET, TURN LEFT INTO R28, PROCEED PAST SIMUNYE SETTLEMENT, TURN LEFT INTO N12, THEN TURN RIGHT INTO PRIVATE ROAD LEADING TO WESTERN AREAS MINE TAXI RANK, DROP OFF AND LOAD. AND RETURN THE SAME ROUTE
- 7.1.1.1 WESTONARIA MAIN TAXI RANK (DAVIES STREET) (Origin), LENASIA & BARA STATION MAIN TAXI RANK (TRADE ROUTE MALL) (Destination) - GPWRDMGWTS0522(1000VO1001H300050403)FROM WESTONARIA DAVIES STREET RANK, LOAD, PROCEED INTO PRESIDENT STREET, PROCEED INTO VAN RIEBEECK STREET, PROCEED INTO NEPUTUNUS STREET, TURN RIGHT INTO R28, THEN LEFT INTO N12, PROCEED TO ZUURBEKOM GARAGE, DROP OFF AND LOAD, PROCEED INTO R558, LEADING TO LENASIA, PROCEED OVER THE RAILWAY CROSSING, PROCEED TO TRADE ROUTE MALL MAIN RANK, DROP OFF BACK, RETURN BACK TO N12 LEADING TO JOHANNESBURG, THEN TURN LEFT INTO OLD POTCHEFSTROOM ROAD, PROCEED TO PROTEA GARDEN MALL, DROP OFF, PROCEED TO MOROKA POLICE STATION, DROP OFF ALONG THE ROAD, PROCEED TO PIMVILLE, DROP OFF ALONG THE ROAD , PROCEED TO BARAGWANATH TAXI RANK, DROP OFF 269

AND LOAD. AND RETURN THE SAME ROUTE

- 7.1.1.1 WESTONARIA MAIN TAXI RANK (DAVIES STREET) (Origin), ELISBURG MINE TAXI RANK (Destination) -GPWRDMGWTS0509(1000VO1001GW00050402)FROM WESTONARIA DAVIES STREET RANK, LOAD, PROCEED INTO PRESIDENT STREET, PROCEED INTO VAN RIEBEECK STREET, PROCEED INTO NEPTUNUS STREET, THEN TURN RIGHT INTO R28, PROCEED PASS FOUR WAY STOP, DROP OFF AND PICK UP ALONG R28, PROCEED INTO R28 ROAD LEADING TO VEREENIGING, THEN TURN RIGHT INTO A PRIVATE ROAD PASSING HILLSHAVEN, DROP OFF AND PICK UP, THEN PROCEED INTO D1520 ROAD, TURN LEFT INTO A PRIVATE ROAD LEADING TO ELISBURG MINE TAXI RANK. DROP OFF AND LOAD AND RETURN THE SAME ROUTE.
- 7.1.1.1 WESTONARIA MAIN TAXI RANK (DAVIES STREET) (Origin), KLOOF MINE TAXI RANK (Destination) -GPWRDMGWTS0510(1000VO1001GX00050404)FROM WESTONARIA DAVIES STREET TAXI RANK, LOAD, TURN LEFT INTO PRESIDENT STYN STREET, TURN RIGHT INTO VAN RIEBEECK STREET, TURN RIGHT INTO JAN BLIGNAUT STREET, THEN TURN RIGHT INTO N12 LEADING TO POTCHEFSTROOM, THEN TURN LEFT INTO A PRIVATE ROAD, DROP OFF AND PICK UP, TURN LEFT INTO BURNSKLOOF DRIVE, DROP OFF NEXT TO TOTAL GARAGE, PROCEED AND TURN LEFT INTO WATERKLOOF STREET, PROCEED PASS FOURWAY STOP, TURN RIGHT INTO BLOMSKLOOF DRIVE, PROCEED AND DROP OFF AND PICK UP AT SPAR, PROCEED AND TURN RIGHT INTO DE VILLIERSKLOOF STREET, DROP OFF, PROCEED AND TURN LEFT INTO PROTEA AVENUE, DROP OFF, TURN BACK AT PINE STREET AND RETURN ALONG PROTEA AVENUE, TURN LEFT INTO GLENHARVIE ROAD, PROCEED PASS KLOOF MINE MAIN OFFICES, PROCEED AND TURN LEFT NEXT TO THE KLOOF OLD POST OFFICES, PROCEED AND TURN RIGHT INTO THE MINE MAIN GATE, PROCEED INTO THE MINE TAXI RANK, DROP OFF AND LOAD.RETURN THE SAME ROUTE
- 7.1.1.1 WESTONARIA MAIN TAXI RANK (EDWARD STREET) (Origin), COOKE 3 MINE TAXI RANK (Destination) -GPWRDMGWTS0527(1001GU1001HB10050405)FROM WESTONARIA EDWARD STREET MAIN TAXI RANK, LOAD, TURN RIGHT FORBES STREET, PROCEED AND TURN LEFT INTO VAN REEBIEK STREET, TURN LEFT INTO NEPTUNUS STREET, TURN RIGHT INTO R28, TURN LEFT INTO N12, PROCEED PASS SIMUNYE EXT 4, TURN LEFT INTO COOK SECTION PRIVATE RD, PROCEED ACROSS RAILWAY LINE, PROCEED AND ENTER COOK 3 MINE TAXI RANK, DROP OFF AND LOAD. RETURN THE SAME ROUTE
- 7.1.1.1 BEKKERSDAL MAIN TAXI RANK KHOMO-EA-HLABA (Origin), ELISBURG MINE TAXI RANK (Destination) -GPWRDMGWTS0537(1000141001GW00050386)FROM BEKKERSDAL MAIN RANK, LOAD, TURN LEFT INTO KHOMO-EA-HLABA STREET, PROCEED AND TURN LEFT INTO R28,TURN RIGHT INTO N12, PROCEED STRAIGHT UNTIL TURNING RIGHT INTO ROAD PASSING HILLSHAVEN, TURN LEFT INTO ROAD LEADING TO ELISBURG MINE TAXI RANK, DROP OFF AND LOAD AND RETURN BACK TO BEKKERSDAL PASS WESTONARIA
- 7.1.1.1 BEKKERSDAL MAIN TAXI RANK KHOMO-EA-HLABA (Origin), LERATON HOSPITAL TAXI RANK (Destination) -GPWRDMGWTS0531(1000141001H910050388)FROM BEKKERSDAL MAIN RANK, LOAD, TURN LEFT INTO KHOMO-EA-HLABA STREET, TURN LEFT INTO PANYA-PANYA STREET, PROCEED TO THE NORTH WEST EXIT, TURN RIGHT INTO THE ROAD BETWEEN R28 & R558, THEN STRAIGHT AND TURN LEFT INTO R559. THEN STRAIGHT AND PASS A FOURWAY STOP, AND LEFT INTO LERATONG HOSPITAL MAIN TAXI RANK, DROP OFF AND LOAD. AND RETURN SAME ROUTE
- 7.1.1.1 BEKKERSDAL MAIN TAXI RANK KHOMO-EA-HLABA (Origin), VENTERSPOST AND TOWNSHIP PICK UP POINT NEXT TO POST OFFICE (Destination) - GPWRDMGWTS0532(1000141001H100050387)FROM BEKKERSDAL MAIN RANK, LOAD, TURN LEFT INTO KHOMO-EA-HLABA STREET, PROCEED STRAIGHT AND PASS THE R28, TURN RIGHT INTO A ROAD LEADING TO VENTERSPOST, PROCEED AND DROP OFF AT STOP SIGN, TURN RIGHT INTO VENTERSPOST PRIVATE ROAD, PROCEED AND ENTER VENTERSPOST TOWNSHIP TEMPORARY TAXI RANK NEXT TO POST OFFICE, DROP OFF AND LOAD. RETURN BACK THE SAME ROUTE
- 7.1.1.1 BEKKERSDAL MAIN TAXI RANK KHOMO-EA-HLABA (Origin), LENASIA & BARA MAIN TAXI RANK (STATRADE ROUTE MALL) (Destination) - GPWRDMGWTS0521(1000141001H200050390)FROM BEKKERSDAL MAIN RANK, RIGHT INTO KHOMO-EA-HLABA STREET, LOAD, THEN TURN LEFT INTO R28, THEN TURN LEFT INTO N12 LEADING TO JOHANNESBURG, THEN TURN RIGHT INTO R558 LEADING TO LENASIA, THEN TURN LEFT AND PROCEED OVER THE RAILWAY CROSSING, PROCEED TO MAIN RANK TRADE ROUTE MALL, DROP OFF, THEN BACK TO N12 LEADING TO JOHANNESBURG, THEN TURN LEFT INTO OLD POTCHEFSTROOM ROAD, STRAIGHT, PASS PROTEA GARDENS MALL, DROP OFF, PROCEED TO MOROKA POLICE STATION, DROP OFF ALONG THE ROAD, PROCEED TO PIMVILLE, DROP OFF, PROCEED TO BARAGWANATH TAXI RANK, DROP OFF AND LOAD AND RETURN THE SAME ROUTE.

- 7.1.1.2 BEKKERSDAL MAIN TAXI RANK KHOMO-EA-HLABA (Origin), COOKE 1, 2,3 & DOORNKOP MINE TAXI RANK (Destination) - GPWRDMGWTS0530(1000141001HA10050389)FROM BEKKERSDAL MAIN RANK, LOAD, TURN LEFT INTO KHOMO-EA-HLABA STREET, TURN LEFT INTO PANYA-PANYA STREET, THEN PROCEED TOWARDS THE NORTH-WEST, EXIT INTO THE ROAD BETWEEN R28 & R559, THEN TURN RIGHT INTO COOKE 2 MINE RANK, DROP OFF AND LOAD, PROCEED TO COOKE 3 MINE RANK, DROP OFF AND LOAD,PROCEED TO COOKE 1 MINE RANK, DROP OFF AND LOAD,RETURN BACK TO R559, PROCEED AND TURN LEFT INTO R558, PROCEED AND RETURN THE SAME ROUTE TO BEKKERSDAL
- 7.1.1.2 BEKKERSDAL MAIN TAXI RANK KHOMO-EA-HLABA (Origin), WESTONARIA MAIN TAXI RANK (EDWARD STREET) (Destination) - GPWRDMGWTS0505(1000141001GU00050392)FROM BEKKERSDAL MAIN TAXI RANK, LOAD, TURN RIGHT INTO KHOMO-EA-HLABA STREET, PROCEED AND TURN LEFT INTO R28, PROCEED AND TURN RIGHT INTO VAN DER BEIJL STREET. DROP OFF AND PICK UP, PROCEED TO GRINAKER, DROP OFF AND PICK UP, THEN TURN LEFT TO RAILWAY CROSSING, THEN TURN RIGHT INTO INDUSTRIAL AREA INTO DARFCALL STREET, PROCEED AND TURN LEFT INTO EDWARD AVENUE, PROCEED AND TURN RIGHT INTO THE WESTONARIA EDWARD STREET TAXI RANK. DROP OFF AND LOAD.

RETURN THE SAM EROUTE

ALTERNATIVELY: FROM R28, DROP OFF AT REAKAGA ROAD, PROCEED AND TURN BACK INTO EDWARD STREET, PROCEED ON EDWARD AND DROP OFF ALONG THE ROAD, PROCEED UNTIL YOU EBTER THE WESTONARION EDWARD STREET TAXI RANK

- 7.1.1.2 BEKKERSDAL MAIN TAXI RANK KHOMO-EA-HLABA (Origin), WESTERN AREAS MINE MAIN TAXI RANK (Destination) - GPWRDMGWTS0517(1000141001GV00050391)FROM BEKKERSDAL MAIN RANK KHOMO-EA-HLABA STREET, LOAD,TURN LEFT INTO R28 PROCEED, PROCEED PAST SIMUNYE SETTLEMENT, PROCEED TO FOUR WAY STOP, DROP OFF AND LOAD THEN TURN LEFT INTO N12, THEN TURN RIGHT INTO A PRIVATE ROAD LEADING STRAIGHT TO WESTERN AREAS MINE TAXI RANK, DROP OFF AND LOAD AND RETURN THE SAME ROUTE
- 7.1.1.2 BEKKERSDAL MAIN TAXI RANK KHOMO-EA-HLABA (Origin), CARLETONVILLE MAIN TAXI RANK (Destination) -GPWRDMGWTS0529(10001410000M10050393)FROM BEKKERSDAL TAXI RANK ON KHOMO-EA-HLABA STREET, LOAD, TURN LEFT INTO R28, PROCEED PAST SIMUNYE SETTLEMENT UNTIL FOURWAY STOP (JOHANNESBURG-POTCHEFSTROOM). TURN RIGHT INTO N12 WEST, PROCEED AND TURN RIGHT INTO R501, PROCEED TO COROBRICK, DROP OFF, PROCEED TO EAST-DRIEFONTEIN ROAD, DROP OFF, PROCEED TO WEST-DRIEFONTEIN ROAD, DROP OFF, PROCEED TO FOURWAY STOP, TURN RIGHT INTO AGNEW ROAD, PROCEED OVER RAILWAY LINE INTO AGATE STREET, PROCEED PASS ANNAN ROAD, THEN TURN INTO ONXY AVENUE, AND THEN TURN LEFT INTO CARLETONVILLE TAXI RANK, DROP OFF AND LOAD AND BACK THE SAME ROUTE
- 7.1.1.2 BEKKERSDAL MAIN TAXI RANK KHOMO-EA-HLABA (Origin), JOHANNESBURG WANDERES MAIN RANK (Destination) - GPWRDMGWTS0524(1000141001H600050394)FROM BEKKERSDAL TAXI RANK, LOAD, PROCEED INTO KHOMO-EA-HLABA STREET, PROCEED PASS BEKKERSDAL WEST CLINIC UNTIL STOP SIGN, TURN RIGHT INTO R28. AT THE FOUR-WAY STOP, TURN LEFT INTO N12, PROCEED PASS ZUURBEKOM GARAGE, DROP OFF AND PICK UP, PROCEED TO LENZ N12 ROBOT, DROP OFF ALONG THE ROAD, PROCEED PASS THE SOWETO TURN-OFF, PROCEED ON N12, TURN LEFT INTO M2 EAST AND THEN TURN INTO RISSIK STREET. TURN RIGHT INTO BREE STREET AND THEN TURN LEFT INTO WANDERERS STREET, PROCEED AND ENTER WANDERES TAXI RANK. DROP OFF AND LOAD AND BACK THE SAME ROUTE.
- 7.1.1.2 BEKKERSDAL MAIN TAXI RANK KHOMO-EA-HLABA (Origin), LEEUDOORN MINE TAXI RANK (Destination) -GPWRDMGWTS0533(1000141001GY00050382)FROM BEKKERSDAL MAIN RANK, LOAD, TURN LEFT INTO KHOMO-EA-HLABA STREET, PROCEED AND TURN LEFT INTO R28, THEN TURN RIGHT INTO N12, TURN LEFT INTO PRIVATE ROAD PASSING GLENHARVIE, THEN TURN RIGHT INTO LEEUDORN MINE TAXI RANK, DROP OFF AND LOAD. AND RETURN SAME ROUTE
- 7.1.1.2 WESTONARIA MAIN TAXI RANK (DAVIES STREET) (Origin), WESTERN AREAS MINE MAIN TAXI RANK (Destination) - GPWRDMGWTS0508(1000141001GV00050381)FROM WESTONARIA DAVIES STREET RANK, LOAD, PROCEED INTO PRESIDENT STREET, PROCEED INTO VAN RIEBECK STREET, PROCEED INTO NEPTUNUS STREET, THEN TURN RIGHT INTO R28, PROCEED AND TURN LEFT INTO N12, THEN TURN RIGHT INTO A PRIVATE ROAD LEADING STRAIGHT TO WESTERN AREAS MINE TAXI RANK, DROP OFF AND LOAD AND RETURN THE SAME ROUTE.

- 7.1.1.2 BEKKERSDAL MAIN TAXI RANK KHOMO-EA-HLABA (Origin), KLOOF MINE TAXI RANK (Destination) -GWRDMGWTS0536(1000141001GX00050384)FROM BEKKERSDAL MAIN RANK, LOAD, TURN LEFT INTO KHOMO-EA-HLABA STREET, PROCEED AND TURN LEFT INTO R28, TURN RIGHT INTO N12, THEN TURN LEFT INTO ROAD PASSING GLENHARVIE, THEN TURN LEFT INTO PRIVATE ROAD LEADING STRAIGHT TO KLOOF MINE TAXI RANK, DROP OFF AND LOAD AND RETURN BACK SAME ROUTE
- 7.1.1.2 BEKKERSDAL MAIN TAXI RANK KHOMO-EA-HLABA (Origin), LIBANON MINE TAXI RANK (Destination) -GPWRDMGWTS0534(1000141001GZ00050383)FROM BEKEKRSDAL MAIN RANK, LOAD, TURN LEFT INTO KHOMO-EA-HLABA STREET, PROCEED AND TURN LEFT INTO R28, TURN RIGHT INTO VANDERBIJL STREET, TURN LEFT AND PROCEED OVER RAILWAY LINE, TURN RIGHT INTO BRIDGES STREET, THEN PROCEED STRAIGHT TO LIBANON MINE TAXI RANK, DROP OFF AND LOAD RETURN USING SAME ROUTE BACK TO BEKKERSDAL
- 7.1.1.2 BEKKERSDAL MAIN TAXI RANK KHOMO-EA-HLABA (Origin), CARLETONVILLE MAIN TAXI RANK (Destination) -GPWRDMGWTS0535(10001410000M10050385)FROM BEKKERSDAL MAIN RANK, LOAD, TURN LEFT INTO KHOMO-EA-HLABA STREET, PROCEED AND TURN LEFT INTO R28, PROCEED TILL FOUR-WAY STOP (JHB-POTCH), TURN RIGHT INTO N12 WEST, PROCEED AND TURN RIGHT INTO R501, PROCEED UNTIL FOUR-WAY STOP, TURN RIGHT INTO ADNEW STREET, PROCEED OVER RAILWAY LINE INTO AGATE STREET, PROCEED ACROSS ANNAN ROAD, PROCEED INTO ONXY AVENUE, THEN TURN LEFT INTO CARLETONVILLE TAXI RANK, DROP OFF AND LOAD AND BACK THE SAME ROUTE
- 7.1.1.3 BEKKERSDAL MAIN TAXI RANK KHOMO-EA-HLABA (Origin), ELISBURG MINE TAXI RANK (Destination) -GPWRDMGWTS0518(1000141001GW00050379)FROM BEKKERSDAL MAIN RANK INTO KHOMO-EA-HLABA STREET, LOAD; PROCEED TO R28 ROAD, TURN LEFT INTO R28, THEN PROCEED STRAIGHT AND CROSS THE FOUR WAY STOP, DROP OFF AND PICK UP, THEN TURN RIGHT INTO A ROAD WHICH PASSES HILLSHAVEN, THEN TURN LEFT INTO A ROAD LEADING TOWARD THE MINE AND TURN LEFT INTO A PRIVATE MINE ROAD LEADING TO ELISBURG MINE RANK AND RETURN THE SAME ROUTE
- 7.1.1.3 BEKKERSDAL MAIN TAXI RANK KHOMO-EA-HLABA (Origin), POORTJIE MAIN TAXI RANK (Destination) -GPWRDMGWTS0516(1000141001H000050380)FROM BEKKERSDAL MAIN RANK KHOMO-EA-HLABA STREET, LOAD, TURN LEFT INTO R28, PROCEED PAST SIMUNYE SETTLEMENT, PROCEED PASS FOUR WAY STOP, PROCEED ALONG R28 TO ENGEN GARAGE, DROP OFF AND PICK UP, THEN PROCEED STRAIGHT ALONG A ROAD LEADING TO VEREENIGING THEN TURN LEFT INTO A ROAD LEADING TO POORTJIE TAXI RANK, DROP OFF AND LOAD AND RETURN THE SAME ROUTE.
- 7.1.1.3 BEKKERSDAL MAIN TAXI RANK KHOMO-EA-HLABA (Origin), KLOOF MINE TAXI RANK (Destination) -GPWRDMGWTS0519(1001H51001GX00050378)FROM BEKKERSDAL MAIN RANK INTO KHOMO-EA-HLABA STREET, LOAD, TURN LEFT INTO R28, PROCEED PAST SIMUNYE SETTLEMENT INTO FOURWAY STOP, THEN TURN RIGHT INTO N12, PROCEED TILL PROTEA, DROP OFF AND LOAD ALONG THE ROAD, PROCEED TILL LIBANON PRIVATE ROAD, DROP OFF AND PICK UP ALONG THE ROAD, PROCEED AND TURN LEFT INTO GLENHARVIE PRIVATE ROAD, PROCEED AND TURN LEFT INTO BARNSKLOOF DRIVE, DROP OFF AND PICK UP NEXT TO TOTAL GARAGE, PROCEED AND DROP OFF ALONG THE ROAD TILL STOP SIGN, THEN TURN LEFT INTO WATERSKLOOF STREET, PROCEED PASSING FOUR-WAY STOP, TURN RIGHT INTO BLOMSKLOOF STREET, DROP OFF AND PICK UP AT SPAR, PROCEED AND TURN RIGHT INTO DEVILLIERS KLOOF STREET, DROP OFF AND PICK UP AT SPAR, PROCEED AND TURN RIGHT INTO DEVILLIERS KLOOF STREET, DROP OFF AND PICK UP TILL T-JUNCTION, TURN LEFT INTO PROTEA STREET, PROCEED AND DROP OFF/PICK UP TILL PINE STREET AND RETURN THE SAME ROUTE, TURN LEFT INTO GLENHARVIE/KLOOF PRIVATE ROAD, PROCEED PASS KLOOF MINE OFFICES, DROP OFF AND PICK UP ALONG THE ROAD, PROCEED TO THREE WAY STOP AND TURN LEFT INTO KLOOF MINE TAXI RANK, DROP OFF AND LOAD AND BACK THE SAME ROUTE.
- 7.1.1.3 BEKKERSDAL MAIN TAXI RANK KHOMO-EA-HLABA (Origin), POORTJIE MAIN TAXI RANK (Destination) -GWRDMGWTS0539(1001H51001H000050377)FROM BEKKERSDAL KHOMO-EA-HLABA TAXI RANK, LOAD, TURN LEFT INTO KHOMO-EA-HLABA STREET, PROCEED AND TURN LEFT INTO R28, PROCEED PASS FOURWAY STOP (JHB-POTCH), PROCEED ON R28 AND ENTER POORTJIE MAIN TAXI RANK, DROP OFF AND LOAD AND BACK USING SAME ROUTE TO BEKKERSDAL VIA WESTONARIA
- 7.1.1.3 BEKKERSDAL MAIN TAXI RANK KHOMO-EA-HLABA (Origin), LIBANON MINE TAXI RANK (Destination) -GPWRDMGWTS0513(1001H51001GZ00050376)FROM BEKEKRSDAL MAIN RANK, LOAD, TURN LEFT INTO KHOMO-EA-HLABA STREET, PROCEED TO R28 ROAD,TURN LEFT INTO R28, TURN RIGHT INTO VANDERBIJL STREET, TURN LEFT AND PROCEED OVER THE RAIL-WAY CROSSING,THEN TURN RIGHT AND LEFT THEN

PROCEED STRAIGHT AND TURN RIGHT INTO BRIDGES STREET, PROCEED STRAIGHT TO LIBANON MINE TAXI RANK, DROP OFF AND LOAD RETURN USING SAME ROUTE BACK TO BEKKERSDAL

1) AOGPGP0110211 2) J DHLAMINI 6512025478080
73) 3541 MOLAPO STREET, BEEKERSDAL,
WESTONARIA, 1779 GREATER WESTONARIA
TRANSPORT SERVICES4) not availableNew OL5) 1 x 13 (Seating)6)Gazette Number:WR30 (18 Apr 2012)

- 7.1.) Proposed List of Routes
- 7.1.1.) Minibus taxi-type service
- 7.1.1.1. BEKKERSDAL MAIN TAXI RANK KHOMO-EA-HLABA (Origin), KLOOF MINE TAXI RANK (Destination) -GPWRDMGWTS0519(1001H51001GX00050378)FROM BEKKERSDAL MAIN RANK INTO KHOMO-EA-HLABA STREET, LOAD, TURN LEFT INTO R28, PROCEED PAST SIMUNYE SETTLEMENT INTO FOURWAY STOP, THEN TURN RIGHT INTO N12, PROCEED TILL PROTEA, DROP OFF AND LOAD ALONG THE ROAD, PROCEED TILL LIBANON PRIVATE ROAD, DROP OFF AND PICK UP ALONG THE ROAD, PROCEED AND TURN LEFT INTO GLENHARVIE PRIVATE ROAD, PROCEED AND TURN LEFT INTO BARNSKLOOF DRIVE, DROP OFF AND PICK UP NEXT TO TOTAL GARAGE, PROCEED AND DROP OFF ALONG THE ROAD TILL STOP SIGN, THEN TURN LEFT INTO WATERSKLOOF STREET, PROCEED PASSING FOUR-WAY STOP, TURN RIGHT INTO BLOMSKLOOF STREET, DROP OFF AND PICK UP AT SPAR, PROCEED AND TURN RIGHT INTO DEVILLIERS KLOOF STREET, DROP OFF AND PICK UP TILL T-JUNCTION, TURN LEFT INTO PROTEA STREET, PROCEED AND DROP OFF/PICK UP TILL PINE STREET AND RETURN THE SAME ROUTE, TURN LEFT INTO GLENHARVIE/KLOOF PRIVATE ROAD, PROCEED PASS KLOOF MINE OFFICES, DROP OFF AND PICK UP ALONG THE ROAD, PROCEED TO THREE WAY STOP AND TURN LEFT INTO KLOOF MINE TAXI RANK, DROP OFF AND LOAD AND BACK THE SAME ROUTE.
- 7.1.1.2. BEKKERSDAL MAIN TAXI RANK KHOMO-EA-HLABA (Origin), LIBANON MINE TAXI RANK (Destination) -GPWRDMGWTS0513(1001H51001GZ00050376)FROM BEKEKRSDAL MAIN RANK, LOAD, TURN LEFT INTO KHOMO-EA-HLABA STREET, PROCEED TO R28 ROAD,TURN LEFT INTO R28, TURN RIGHT INTO VANDERBIJL STREET, TURN LEFT AND PROCEED OVER THE RAIL-WAY CROSSING,THEN TURN RIGHT AND LEFT THEN PROCEED STRAIGHT AND TURN RIGHT INTO BRIDGES STREET, PROCEED STRAIGHT TO LIBANON MINE TAXI RANK, DROP OFF AND LOAD RETURN USING SAME ROUTE BACK TO BEKKERSDAL
- 7.1.1.3. BEKKERSDAL MAIN TAXI RANK KHOMO-EA-HLABA (Origin), POORTJIE MAIN TAXI RANK (Destination) -GWRDMGWTS0539(1001H51001H000050377)FROM BEKKERSDAL KHOMO-EA-HLABA TAXI RANK, LOAD, TURN LEFT INTO KHOMO-EA-HLABA STREET, PROCEED AND TURN LEFT INTO R28, PROCEED PASS FOURWAY STOP (JHB-POTCH), PROCEED ON R28 AND ENTER POORTJIE MAIN TAXI RANK, DROP OFF AND LOAD AND BACK USING SAME ROUTE TO BEKKERSDAL VIA WESTONARIA
- 7.1.1.4. BEKKERSDAL MAIN TAXI RANK KHOMO-EA-HLABA (Origin), ELISBURG MINE TAXI RANK (Destination) -GPWRDMGWTS0518(1000141001GW00050379)FROM BEKKERSDAL MAIN RANK INTO KHOMO-EA-HLABA STREET, LOAD; PROCEED TO R28 ROAD, TURN LEFT INTO R28, THEN PROCEED STRAIGHT AND CROSS THE FOUR WAY STOP, DROP OFF AND PICK UP, THEN TURN RIGHT INTO A ROAD WHICH PASSES HILLSHAVEN, THEN TURN LEFT INTO A ROAD LEADING TOWARD THE MINE AND TURN LEFT INTO A PRIVATE MINE ROAD LEADING TO ELISBURG MINE RANK AND RETURN THE SAME ROUTE
- 7.1.1.5. BEKKERSDAL MAIN TAXI RANK KHOMO-EA-HLABA (Origin), POORTJIE MAIN TAXI RANK (Destination) -GPWRDMGWTS0516(1000141001H000050380)FROM BEKKERSDAL MAIN RANK KHOMO-EA-HLABA STREET, LOAD, TURN LEFT INTO R28, PROCEED PAST SIMUNYE SETTLEMENT, PROCEED PASS FOUR WAY STOP, PROCEED ALONG R28 TO ENGEN GARAGE, DROP OFF AND PICK UP, THEN PROCEED STRAIGHT ALONG A ROAD LEADING TO VEREENIGING THEN TURN LEFT INTO A ROAD LEADING TO POORTJIE TAXI RANK, DROP OFF AND LOAD AND RETURN THE SAME ROUTE.
- 7.1.1.6. BEKKERSDAL MAIN TAXI RANK KHOMO-EA-HLABA (Origin), CARLETONVILLE MAIN TAXI RANK (Destination) -GPWRDMGWTS0535(10001410000M10050385)FROM BEKKERSDAL MAIN RANK, LOAD, TURN LEFT INTO KHOMO-EA-HLABA STREET, PROCEED AND TURN LEFT INTO R28, PROCEED TILL FOUR-WAY STOP (JHB-POTCH), TURN RIGHT INTO N12 WEST, PROCEED AND TURN RIGHT INTO R501, PROCEED UNTIL FOUR-WAY STOP, TURN RIGHT INTO ADNEW STREET, PROCEED OVER RAILWAY LINE INTO AGATE STREET,

PROCEED ACROSS ANNAN ROAD, PROCEED INTO ONXY AVENUE, THEN TURN LEFT INTO CARLETONVILLE TAXI RANK, DROP OFF AND LOAD AND BACK THE SAME ROUTE

- 7.1.1.7. BEKKERSDAL MAIN TAXI RANK KHOMO-EA-HLABA (Origin), KLOOF MINE TAXI RANK (Destination) -GWRDMGWTS0536(1000141001GX00050384)FROM BEKKERSDAL MAIN RANK, LOAD, TURN LEFT INTO KHOMO-EA-HLABA STREET, PROCEED AND TURN LEFT INTO R28, TURN RIGHT INTO N12, THEN TURN LEFT INTO ROAD PASSING GLENHARVIE, THEN TURN LEFT INTO PRIVATE ROAD LEADING STRAIGHT TO KLOOF MINE TAXI RANK, DROP OFF AND LOAD AND RETURN BACK SAME ROUTE
- 7.1.1.8. WESTONARIA MAIN TAXI RANK (DAVIES STREET) (Origin), WESTERN AREAS MINE MAIN TAXI RANK (Destination) - GPWRDMGWTS0508(1000141001GV00050381)FROM WESTONARIA DAVIES STREET RANK, LOAD, PROCEED INTO PRESIDENT STREET, PROCEED INTO VAN RIEBECK STREET, PROCEED INTO NEPTUNUS STREET, THEN TURN RIGHT INTO R28, PROCEED AND TURN LEFT INTO N12, THEN TURN RIGHT INTO A PRIVATE ROAD LEADING STRAIGHT TO WESTERN AREAS MINE TAXI RANK, DROP OFF AND LOAD AND RETURN THE SAME ROUTE.
- 7.1.1.9. BEKKERSDAL MAIN TAXI RANK KHOMO-EA-HLABA (Origin), LIBANON MINE TAXI RANK (Destination) -GPWRDMGWTS0534(1000141001GZ00050383)FROM BEKEKRSDAL MAIN RANK, LOAD, TURN LEFT INTO KHOMO-EA-HLABA STREET, PROCEED AND TURN LEFT INTO R28, TURN RIGHT INTO VANDERBIJL STREET, TURN LEFT AND PROCEED OVER RAILWAY LINE, TURN RIGHT INTO BRIDGES STREET, THEN PROCEED STRAIGHT TO LIBANON MINE TAXI RANK, DROP OFF AND LOAD RETURN USING SAME ROUTE BACK TO BEKKERSDAL
- 7.1.1.1 BEKKERSDAL MAIN TAXI RANK KHOMO-EA-HLABA (Origin), LEEUDOORN MINE TAXI RANK (Destination) -GPWRDMGWTS0533(1000141001GY00050382)FROM BEKKERSDAL MAIN RANK, LOAD, TURN LEFT INTO KHOMO-EA-HLABA STREET, PROCEED AND TURN LEFT INTO R28, THEN TURN RIGHT INTO N12, TURN LEFT INTO PRIVATE ROAD PASSING GLENHARVIE, THEN TURN RIGHT INTO LEEUDORN MINE TAXI RANK, DROP OFF AND LOAD. AND RETURN SAME ROUTE
- 7.1.1.1 BEKKERSDAL MAIN TAXI RANK KHOMO-EA-HLABA (Origin), CARLETONVILLE MAIN TAXI RANK (Destination) -GPWRDMGWTS0529(10001410000M10050393)FROM BEKKERSDAL TAXI RANK ON KHOMO-EA-HLABA STREET, LOAD, TURN LEFT INTO R28, PROCEED PAST SIMUNYE SETTLEMENT UNTIL FOURWAY STOP (JOHANNESBURG-POTCHEFSTROOM). TURN RIGHT INTO N12 WEST, PROCEED AND TURN RIGHT INTO R501, PROCEED TO COROBRICK, DROP OFF, PROCEED TO EAST-DRIEFONTEIN ROAD, DROP OFF, PROCEED TO WEST-DRIEFONTEIN ROAD, DROP OFF, PROCEED TO FOURWAY STOP, TURN RIGHT INTO AGNEW ROAD, PROCEED OVER RAILWAY LINE INTO AGATE STREET, PROCEED PASS ANNAN ROAD, THEN TURN INTO ONXY AVENUE, AND THEN TURN LEFT INTO CARLETONVILLE TAXI RANK, DROP OFF AND LOAD AND BACK THE SAME ROUTE
- 7.1.1.1 BEKKERSDAL MAIN TAXI RANK KHOMO-EA-HLABA (Origin), JOHANNESBURG WANDERES MAIN RANK (Destination) - GPWRDMGWTS0524(1000141001H600050394)FROM BEKKERSDAL TAXI RANK, LOAD, PROCEED INTO KHOMO-EA-HLABA STREET, PROCEED PASS BEKKERSDAL WEST CLINIC UNTIL STOP SIGN, TURN RIGHT INTO R28. AT THE FOUR-WAY STOP, TURN LEFT INTO N12, PROCEED PASS ZUURBEKOM GARAGE, DROP OFF AND PICK UP, PROCEED TO LENZ N12 ROBOT, DROP OFF ALONG THE ROAD, PROCEED PASS THE SOWETO TURN-OFF, PROCEED ON N12, TURN LEFT INTO M2 EAST AND THEN TURN INTO RISSIK STREET. TURN RIGHT INTO BREE STREET AND THEN TURN LEFT INTO WANDERERS STREET, PROCEED AND ENTER WANDERES TAXI RANK. DROP OFF AND LOAD AND BACK THE SAME ROUTE.
- 7.1.1.1 BEKKERSDAL MAIN TAXI RANK KHOMO-EA-HLABA (Origin), MACHAENENG TAXI RANK (Destination) -GPWRDMGWTS0547(1000141001H800050395)FROM BEKKERSDAL TAXI RANK, LOAD, TURN LEFT INTO KHOMO-EA-HLABA STREET, PROCEED AND TURN LEFT INTO R28 TO VEREENIGING, PROCEED AND PASS THE JHB-POTCH FOUR-WAY STOP. PROCEED ON R28 AND TURN LEFT INTO GOLDEN HIGHWAY, AND TURN RIGHT INTO EVATON. COLLECT HAWKERS FROM THE FOLLOWING ADDRESS – 293 AVENDAL RD, 276 BATES ROAD, 293 WEST ROAD, 380 AVONDAL ROAD, 277 AVONDAL RD BACK THE SAME ROUTE
- 7.1.1.1 BEKKERSDAL MAIN TAXI RANK KHOMO-EA-HLABA (Origin), WESTERN AREAS MINE MAIN TAXI RANK (Destination) - GPWRDMGWTS0517(1000141001GV00050391)FROM BEKKERSDAL MAIN RANK KHOMO-EA-HLABA STREET, LOAD, TURN LEFT INTO R28 PROCEED, PROCEED PAST SIMUNYE SETTLEMENT, PROCEED TO FOUR WAY STOP, DROP OFF AND LOAD THEN TURN LEFT INTO N12, THEN TURN RIGHT INTO A PRIVATE ROAD LEADING STRAIGHT TO WESTERN AREAS MINE TAXI RANK, DROP OFF AND LOAD AND RETURN THE SAME ROUTE

7.1.1.1 BEKKERSDAL MAIN TAXI RANK KHOMO-EA-HLABA (Origin), WESTONARIA MAIN TAXI RANK (EDWARD STREET) (Destination) - GPWRDMGWTS0505(1000141001GU00050392)FROM BEKKERSDAL MAIN TAXI RANK, LOAD, TURN RIGHT INTO KHOMO-EA-HLABA STREET, PROCEED AND TURN LEFT INTO R28, PROCEED AND TURN RIGHT INTO VAN DER BEIJL STREET. DROP OFF AND PICK UP, PROCEED TO GRINAKER, DROP OFF AND PICK UP, THEN TURN LEFT TO RAILWAY CROSSING, THEN TURN RIGHT INTO INDUSTRIAL AREA INTO DARFCALL STREET, PROCEED AND TURN LEFT INTO EDWARD AVENUE, PROCEED AND TURN RIGHT INTO THE WESTONARIA EDWARD STREET TAXI RANK. DROP OFF AND LOAD.

RETURN THE SAM EROUTE

ALTERNATIVELY: FROM R28, DROP OFF AT REAKAGA ROAD, PROCEED AND TURN BACK INTO EDWARD STREET, PROCEED ON EDWARD AND DROP OFF ALONG THE ROAD, PROCEED UNTIL YOU EBTER THE WESTONARION EDWARD STREET TAXI RANK

- 7.1.1.1 BEKKERSDAL MAIN TAXI RANK KHOMO-EA-HLABA (Origin), LENASIA & BARA MAIN TAXI RANK (STATRADE ROUTE MALL) (Destination) - GPWRDMGWTS0521(1000141001H200050390)FROM BEKKERSDAL MAIN RANK, RIGHT INTO KHOMO-EA-HLABA STREET, LOAD, THEN TURN LEFT INTO R28, THEN TURN LEFT INTO N12 LEADING TO JOHANNESBURG, THEN TURN RIGHT INTO R558 LEADING TO LENASIA, THEN TURN LEFT AND PROCEED OVER THE RAILWAY CROSSING, PROCEED TO MAIN RANK TRADE ROUTE MALL, DROP OFF, THEN BACK TO N12 LEADING TO JOHANNESBURG, THEN TURN LEFT INTO OLD POTCHEFSTROOM ROAD, STRAIGHT, PASS PROTEA GARDENS MALL, DROP OFF, PROCEED TO MOROKA POLICE STATION, DROP OFF ALONG THE ROAD, PROCEED TO PIMVILLE, DROP OFF, PROCEED TO BARAGWANATH TAXI RANK, DROP OFF AND LOAD AND RETURN THE SAME ROUTE.
- 7.1.1.1 BEKKERSDAL MAIN TAXI RANK KHOMO-EA-HLABA (Origin), LERATON HOSPITAL TAXI RANK (Destination) -GPWRDMGWTS0531(1000141001H910050388)FROM BEKKERSDAL MAIN RANK, LOAD, TURN LEFT INTO KHOMO-EA-HLABA STREET, TURN LEFT INTO PANYA-PANYA STREET, PROCEED TO THE NORTH WEST EXIT, TURN RIGHT INTO THE ROAD BETWEEN R28 & R558, THEN STRAIGHT AND TURN LEFT INTO R559. THEN STRAIGHT AND PASS A FOURWAY STOP, AND LEFT INTO LERATONG HOSPITAL MAIN TAXI RANK, DROP OFF AND LOAD. AND RETURN SAME ROUTE
- 7.1.1.1 BEKKERSDAL MAIN TAXI RANK KHOMO-EA-HLABA (Origin), COOKE 1, 2,3 & DOORNKOP MINE TAXI RANK (Destination) - GPWRDMGWTS0530(1000141001HA10050389)FROM BEKKERSDAL MAIN RANK, LOAD, TURN LEFT INTO KHOMO-EA-HLABA STREET, TURN LEFT INTO PANYA-PANYA STREET, THEN PROCEED TOWARDS THE NORTH-WEST, EXIT INTO THE ROAD BETWEEN R28 & R559, THEN TURN RIGHT INTO COOKE 2 MINE RANK, DROP OFF AND LOAD, PROCEED TO COOKE 3 MINE RANK, DROP OFF AND LOAD,PROCEED TO COOKE 1 MINE RANK, DROP OFF AND LOAD,RETURN BACK TO R559, PROCEED AND TURN LEFT INTO R558, PROCEED AND RETURN THE SAME ROUTE TO BEKKERSDAL
- 7.1.1.1 BEKKERSDAL MAIN TAXI RANK KHOMO-EA-HLABA (Origin), VENTERSPOST AND TOWNSHIP PICK UP POINT NEXT TO POST OFFICE (Destination) - GPWRDMGWTS0532(1000141001H100050387)FROM BEKKERSDAL MAIN RANK, LOAD, TURN LEFT INTO KHOMO-EA-HLABA STREET, PROCEED STRAIGHT AND PASS THE R28, TURN RIGHT INTO A ROAD LEADING TO VENTERSPOST, PROCEED AND DROP OFF AT STOP SIGN, TURN RIGHT INTO VENTERSPOST PRIVATE ROAD, PROCEED AND ENTER VENTERSPOST TOWNSHIP TEMPORARY TAXI RANK NEXT TO POST OFFICE, DROP OFF AND LOAD. RETURN BACK THE SAME ROUTE
- 7.1.1.2 BEKKERSDAL MAIN TAXI RANK KHOMO-EA-HLABA (Origin), ELISBURG MINE TAXI RANK (Destination) -GPWRDMGWTS0537(1000141001GW00050386)FROM BEKKERSDAL MAIN RANK, LOAD, TURN LEFT INTO KHOMO-EA-HLABA STREET, PROCEED AND TURN LEFT INTO R28,TURN RIGHT INTO N12, PROCEED STRAIGHT UNTIL TURNING RIGHT INTO ROAD PASSING HILLSHAVEN, TURN LEFT INTO ROAD LEADING TO ELISBURG MINE TAXI RANK, DROP OFF AND LOAD AND RETURN BACK TO BEKKERSDAL PASS WESTONARIA
- 7.1.1.2 WESTONARIA MAIN TAXI RANK (DAVIES STREET) (Origin), KLOOF MINE TAXI RANK (Destination) -GPWRDMGWTS0510(1000VO1001GX00050404)FROM WESTONARIA DAVIES STREET TAXI RANK, LOAD, TURN LEFT INTO PRESIDENT STYN STREET, TURN RIGHT INTO VAN RIEBEECK STREET, TURN RIGHT INTO JAN BLIGNAUT STREET, THEN TURN RIGHT INTO N12 LEADING TO POTCHEFSTROOM, THEN TURN LEFT INTO A PRIVATE ROAD, DROP OFF AND PICK UP, TURN LEFT INTO BURNSKLOOF DRIVE, DROP OFF NEXT TO TOTAL GARAGE, PROCEED AND TURN LEFT INTO WATERKLOOF STREET, PROCEED PASS FOURWAY STOP, TURN RIGHT INTO BLOMSKLOOF DRIVE, PROCEED AND DROP OFF AND PICK UP AT SPAR, PROCEED AND TURN 275

RIGHT INTO DE VILLIERSKLOOF STREET, DROP OFF, PROCEED AND TURN LEFT INTO PROTEA AVENUE, DROP OFF, TURN BACK AT PINE STREET AND RETURN ALONG PROTEA AVENUE, TURN LEFT INTO GLENHARVIE ROAD, PROCEED PASS KLOOF MINE MAIN OFFICES, PROCEED AND TURN LEFT NEXT TO THE KLOOF OLD POST OFFICES, PROCEED AND TURN RIGHT INTO THE MINE MAIN GATE, PROCEED INTO THE MINE TAXI RANK, DROP OFF AND LOAD.RETURN THE SAME ROUTE

- 7.1.1.2 WESTONARIA MAIN TAXI RANK (DAVIES STREET) (Origin), VENTERSPOST AND TOWNSHIP PICK UP POINT NEXT TO POST OFFICE (Destination) - GPWRDMGWTS0520(1001GU1001H100050406)FROM WESTONARIA FORBES RANK, LOAD, TURN LEFT INTO FORBES STREET, THEN LEFT INTO CONDRINGTON STREET, THEN RIGHT OVER THE RAILWAY CROSSING, PROCEED AND TURN LEFT INTO VANDERBIJL STREET, PROCEED STRAIGHT TO VENTERPOST MINE, DROP OFF AND LOAD, THEN PROCEED TO VENTERPOST TOWNSHIP, DROP OFF AND LOAD. AND RETURN THE SAME ROUTE.
- 7.1.1.2 WESTONARIA MAIN TAXI RANK (EDWARD STREET) (Origin), COOKE 3 MINE TAXI RANK (Destination) -GPWRDMGWTS0527(1001GU1001HB10050405)FROM WESTONARIA EDWARD STREET MAIN TAXI RANK, LOAD, TURN RIGHT FORBES STREET, PROCEED AND TURN LEFT INTO VAN REEBIEK STREET, TURN LEFT INTO NEPTUNUS STREET, TURN RIGHT INTO R28, TURN LEFT INTO N12, PROCEED PASS SIMUNYE EXT 4, TURN LEFT INTO COOK SECTION PRIVATE RD, PROCEED ACROSS RAILWAY LINE, PROCEED AND ENTER COOK 3 MINE TAXI RANK, DROP OFF AND LOAD. RETURN THE SAME ROUTE
- 7.1.1.2 WESTONARIA MAIN TAXI RANK (DAVIES STREET) (Origin), ELISBURG MINE TAXI RANK (Destination) -GPWRDMGWTS0509(1000VO1001GW00050402)FROM WESTONARIA DAVIES STREET RANK, LOAD, PROCEED INTO PRESIDENT STREET, PROCEED INTO VAN RIEBEECK STREET, PROCEED INTO NEPTUNUS STREET, THEN TURN RIGHT INTO R28, PROCEED PASS FOUR WAY STOP, DROP OFF AND PICK UP ALONG R28, PROCEED INTO R28 ROAD LEADING TO VEREENIGING, THEN TURN RIGHT INTO A PRIVATE ROAD PASSING HILLSHAVEN, DROP OFF AND PICK UP, THEN PROCEED INTO D1520 ROAD, TURN LEFT INTO A PRIVATE ROAD LEADING TO ELISBURG MINE TAXI RANK. DROP OFF AND LOAD AND RETURN THE SAME ROUTE.
- 7.1.1.2 BEKKERSDAL MAIN TAXI RANK KHOMO-EA-HLABA (Origin), WESTERN AREAS MINE MAIN TAXI RANK (Destination) - GPWRDMGWTS0538(1000VO1001GV00050401)FROM BEKKERSDAL MAIN TAXI RANK, LOAD, TURN LEFT INTO KHOMO-EA-HLABA STREET, TURN LEFT INTO R28, PROCEED PAST SIMUNYE SETTLEMENT, TURN LEFT INTO N12, THEN TURN RIGHT INTO PRIVATE ROAD LEADING TO WESTERN AREAS MINE TAXI RANK, DROP OFF AND LOAD. AND RETURN THE SAME ROUTE
- 7.1.1.2 WESTONARIA MAIN TAXI RANK (DAVIES STREET) (Origin), LENASIA & BARA STATION MAIN TAXI RANK (TRADE ROUTE MALL) (Destination) - GPWRDMGWTS0522(1000VO1001H300050403)FROM WESTONARIA DAVIES STREET RANK, LOAD, PROCEED INTO PRESIDENT STREET, PROCEED INTO VAN RIEBEECK STREET, PROCEED INTO NEPUTUNUS STREET, TURN RIGHT INTO R28, THEN LEFT INTO N12, PROCEED TO ZUURBEKOM GARAGE, DROP OFF AND LOAD, PROCEED INTO R558, LEADING TO LENASIA, PROCEED OVER THE RAILWAY CROSSING, PROCEED TO TRADE ROUTE MALL MAIN RANK, DROP OFF BACK, RETURN BACK TO N12 LEADING TO JOHANNESBURG, THEN TURN LEFT INTO OLD POTCHEFSTROOM ROAD, PROCEED TO PROTEA GARDEN MALL, DROP OFF, PROCEED TO MOROKA POLICE STATION, DROP OFF ALONG THE ROAD, PROCEED TO PIMVILLE, DROP OFF ALONG THE ROAD , PROCEED TO BARAGWANATH TAXI RANK, DROP OFF AND LOAD. AND RETURN THE SAME ROUTE
- 7.1.1.2 WESTONARIA MAIN TAXI RANK (DAVIES STREET) (Origin), LEEUDOORN MINE TAXI RANK (Destination) -GPWRDMGWTS0512(1000VO1001GY00050399)FROM WESTONARIA DAVIES STREET MAIN RANK, LOAD, TURN LEFT INTO PRESIDENT STEIN STREET, PROCEED AND TURN RIGHT INTO VAN BIEBEEK STREET, TURN RIGHT INTO JAN BLIGNAUT ROAD, PROCEED AND JOIN N12 LEADING TO POTCEFSTROOM, THEN TURN LEFT INTO A PRIVATE ROAD, DROP OFF AND LOAD, PROCEED PASS GLENHARVIE, THEN TURN RIGHT INTO A PRIVATE ROAD LEADING TO LEEUDORN MINE TAXI RANK, DROP OFF AND LOAD AND RETURN THE SAME ROUTE
- 7.1.1.2 WESTONARIA MAIN TAXI RANK (DAVIES STREET) (Origin), POORTJIE MAIN TAXI RANK (Destination) -GPWRDMGWTS0515(1000VO1001H000050400)FROM WESTONARIA DAVIES STREET RANK, LOAD, PROCEED INTO PRESIDENT STREET, PROCEED INTO NEPTUNUS STREET, THEN TURN RIGHT INTO R28, PROCEED PASS FOUR WAY STOP, ALONG R28 DROP OFF, PROCEED TO ENGEN GARAGE DROP OFF AND PICK UP, PROCEED TO JACHFONTEIN, DROP OFF AND PICK UP, PROCEED AND TURN LEFT INTO A ROAD LEADING TO POORTJIE MAIN RANK, DROP OFF AND LOAD AND RETURN THE SAME ROUTE

- 7.1.1.2 WESTONARIA MAIN TAXI RANK (FORGES STREET) (Origin), RANDFONTEIN STATION MAIN TAXI RANK (Destination) - GPWRDMGWTS0501(1001GT1001G110050397)FROM WESTONARIA FORBES STREET MAIN TAXI RANK, LOAD, PROCEED INTO FORBES STREET, PROCEED INTO BOTHA STREET, PROCEED TO EDWARD STREET, PROCEED INTO R28, DROP-OFF AND LOAD NEXT TO SEGAETSHO ROAD, PROCEED TO NGQONYELA STREET, DROP -OFF AND PICK UP, PROCEED TO FOUR WAYS STOP, DROP OFF, PROCEED TO RANDFONTEIN MAIN REEF ROAD AND THEN TURN LEFT INTO TWEEDE STREET, TURN RIGHT INTO VILLAGE STREET, DROP OFF, PROCEED TO SUTHERLAND STREET, TURN RIGHT INTO RANDFONTEIN STATION MAIN TAXI RANK, DROP OFF AND LOAD. RETURN THE SAME ROUTE
- 7.1.1.3 BEKKERSDAL MAIN TAXI RANK KHOMO-EA-HLABA (Origin), RANDFONTEIN STATION MAIN TAXI RANK (Destination) - GPWRDMGWTS0525(1000141001G110050398)FROM KHOMO-EA-HLABA STREET, LOAD, TURN RIGHT INTO R28 TO RANDFONTEIN, PROCEED TO PELZVALLEY ROAD, DROP OFF AND PICK UP ALONG THE ROAD, PROCEED TO SEGAETSHO ROAD, DROP OFF AND PICK UP, PROCEED TO NGQONYELA STREET, DROP OFF AND PICK UP, PROCEED TO FOUR WAY STOP, DROP OFF, PROCEED TO RANDFONTEIN MAIN REEF ROAD, TURN LEFT INTO TWEEDE STREET, AND TURN RIGHT INTO VILLAGE STREET, DROP OFF, PROCEED TO SUTHERLAND STREET, TURN LEFT AND ENTER RANDFONTEIN STATION MAIN TAXI RANK, DROP OFF AND LOAD AND RETURN SAME ROUTE.
- 7.1.1.3 WESTONARIA MAIN TAXI RANK (DAVIES STREET) (Origin), LIBANON MINE TAXI RANK (Destination) -GPWRDMGWTS0514(1000VO1001GZ00051614)FROM WESTONARIA DAVIES STREET TAXI RANK, LOAD, TURN LEFT INTO PRESIDENT STYN STREET, TURN RIGHT INTO BOTHA STREET WHICH JOINS BRIDGES STREET, THEN PROCEED STRAIGHT TO LIBANON MINE TAXI RANK. DROP OFF AND LOAD. AND RETURN THE SAME ROUTE
- 7.1.1.3 WESTONARIA MAIN TAXI RANK (DAVIES STREET) (Origin), CARLETONVILLE MAIN TAXI RANK (Destination) -GPWRDMGWTS0528(1000VO10000M10051617)FROM DAVIES STREET TAXI RANK, LOAD, PROCEED INTO ALLEN STREET, TURN RIGHT INTO BOTHA STREET, TURN LEFT INTO LIBANON GOLD MINE PRIVATE ROAD, THEN TURN RIGHT INTO N12 (JOHANNESBURG-POTCHEFSTROOM ROAD), THEN TURN RIGHT INTO R501, PROCEED PASS COROBRICK, DROP OFF, PROCEED TO EAST-DRIEFONTEIN ROAD, DROP OFF, PROCEED TO WEST-DRIEFONTEIN ROAD, DROP OFF, PROCEED TO FOUR WAY STOP, TURN INTO AGNEW STREET, PROCEED OVER RAILWAY LINE INTO AGATE STREET,PROCEED PASS ANNAN ROAD, THEN TURN INTO ONYX AVENUE, THEN TURN LEFT INTO CARLETONVILLE TAXI RANK, DROP OFF AND LOAD. AND BACK SAME ROUTE.
- 7.1.1.3 BEKKERSDAL MAIN TAXI RANK KHOMO-EA-HLABA (Origin), LEEUDOORN MINE TAXI RANK (Destination) -GPWRDMGWTS0511(1001H51001GY00051613)FROM BEKKERSDAL MAIN TAXI RANK, LOAD, TURN RIGHT INTO KHOMO-EA-HLABA STREET, PROCEED TO R28 ROAD, TURN LEFT INTO R28, THEN TURN RIGHT INTO N12, LEADING TO POTCHEFSTROOM, THEN TURN LEFT INTO A PRIVATE ROAD, DROP OFF AND LOAD, PROCEED PASS GLENHARVIE, THEN TURN RIGHT INTO A PRIVATE ROAD LEADING TO LEEUDORN MINE TAXI RANK DROP OFF AND LOAD AND RETURN THE SAME ROUTE.
- 7.1.1.3 WESTONARIA MAIN TAXI RANK (DAVIES STREET) (Origin), RANDFONTEIN STATION MAIN TAXI RANK (Destination) - GPWRDMGWTS0526(1001GT1001G110050407)FROM FORBES STREET TAXI RANK, LOAD, PROCEED INTO FORBES STREET, PROCEED INTO BOTHA STREET, PROCEED UP TO EDWARDS STREET, TURN RIGHT INTO R28, PROCEED TO PEZVALLEY ROAD, DROP OFF, PROCEED TO SEGAETSHO ROAD DROP OFF, PROCEED TO NGQONYELA STREET, DROP OFF, PROCEED TO FOUR-WAY STOP, DROP OFF, PROCEED TO MAIN REEF ROAD IN RANDFONTEIN, TURN LEFT INTO TWEEDE STREET, TURN RIGHT INTO VILLAGE STREET, DROP OFF, PROCEED TO SUTHERLAND STREET, TURN LEFT INTO RANDFONTEIN STATION TAXI RANK, DROP OFF AND LOAD AND RETURN THE SAME ROUTE.

AOGPGP0110220 2) E MOKATI 5502240312082
 3
 not available New OL

 P O BOX 937, WESTONARIA, CARLTONVILLE, 1780 Poortjie Taxi Association
 1 x 13 (Seating)
 Gazette Number: WR30 (18 Apr 2012)

7.1.) Proposed List of Routes

6)

7.1.1.) Minibus taxi-type service

7.1.1.1. ELSBURG MINE MAIN TAXI RANK (Origin), ZULWINI MINE MAIN TAXI RANK (Destination) -GPWRDMPOTA1501(1001FL1001FM00050222)FROM ELSBURG MINE MAIN TAXI RANK, LOAD, TURN LEFT INTO THE MINE MAIN ROAD, TURN LEFT INTO KLOOF ROAD, TURN LEFT INTO FOCHVILLE ROAD, DROP OFF AND LOAD AT FUNANI STORES, PROCEED ON FOCHVILLE ROAD TO MAKHULU STORES DROP OFF AND LOAD, PROCEED ON FOCHVILLE ROAD TO THUSANANI INFORMAL SETTLEMENT, DROP OFF AND LOAD, PROCEED ON FOCHVILLE ROAD TO JOHANNES PLOT, DROP OFF AND LOAD, PROCEED ON FOCHVILLE ROAD TO MUSIWAWA FARM, DROP OFF AND LOAD, PROCEED ON FOCHVILLE ROAD, AND TURN LEFT INTO R28, PROCEED ON R28 TO BASEL ORE GARAGE, DROP OFF AND LOAD, PROCEED ON R28 AND TURN RIGHT TO ZULWINI MINE MAIN STREET, PROCEED ON THE ZULWINI MINE MAIN STREET TO TAVLAND FARM, DROP OFF AND LOAD, PROCEED ON ZULWINI MINE MAIN ROAD, TURN RIGHT AND PASS ZULWINI MINE MAIN GATE INTO THE ZULWINI MINE MAIN TAXI RANK, DROP OFF AND LOAD. RETURN BACK ON THE SAME ROUTE

- 7.1.1.2. POORTJIE MAIN TAXI RANK (Origin), EVATON SHOPPING COMPLEX MAIN TAXI RANK (Destination) -GPWRDMPOTA1507(1001FN1001FV00050223)FROM POORTJIE MAIN TAXI RANK, LOAD, TURN LEFT INTO POORTJIE MAIN STREET, PROCEED TO THUSA SECHABA SECONDARY SCHOOL, PROCEED INTO MAIN STREET, TURN LEFT INTO R28, PROCEED TO FOCHVILLE AND GRASMERE JUNCTION, PROCEED TO BEVERLY HILLS STREET, DROP OFF AND LOAD AT TOTAL GARAGE, PROCEED TO THE (NEW SHOPPING MALL) DROP OFF AND LOAD, PROCEED AND CROSS GOLDEN HIGHWAY, TURN RIGHT INTO MOSHOESHOE STREET AT FOURWAY STOP, PROCEED TO EVATON SHOPPING COMPLEX, DROP OFF AND LOAD, AND RETURN ON THE SAME ROUTE
- 7.1.1.3. GRASMERE AND FOCHVILLE JUCTION TAXI RANK (Origin), VEREENIGING TAXIDO JUCTION MAIN TAXI RANK (Destination) - GPWRDMPOTA1503A(1001FQ1001FR00050224)FROM GRASMERE AND FOCHVILLE JUNCTION TAXI RANK, LOAD, PROCEED TO BEVERLY HILLS, TURN RIGHT INTO GOLDEN HIGHWAY AT JUNCTION, TURN LEFT INTO BAKONSFIELD ROAD, PROCEED TO SHARPVILLE JUNCTION, DROP OFF, PROCEED TO VEREENIGING TAXIDO JUNCTION MAIN TAXI RANK, DROP OFF AND LOAD. AND BACK THE SAME ROUTE
- 7.1.1.4. POORTJIE MAIN TAXI RANK (Origin), VEREENIGING TAXIDO JUCTION MAIN TAXI RANK (Destination) -GPWRDMPOTA1503(1001FN1001FR00050225)FROM POORTJIE MAIN TAXI RANK, LOAD, TURN LEFT INTO POORTJIE MAIN STREET, PROCEED TO THUSA SECHABA SECONDARY SCHOOL, PROCEED ON MAIN STREET, TURN LEFT INTO R28, PROCEED AND PASS FOCHVILLE AND GRASMERE JUNCTION, PROCEED TO BEVERLY HILLS, TURN RIGHT INTO GOLDEN HIGHWAY AT JUNCTION, TURN LEFT INTO BAKONSFIELD ROAD, PROCEED TO SHARPVILLE JUNCTION, DROP OFF, PROCEED TO VEREENIGING TAXIDO JUNCTION MAIN TAXI RANK, DROP OFF AND LOAD

AND BACK THE SAME ROUTE

- 7.1.1.5. POORTJIE MAIN TAXI RANK (Origin), LENASIA MAIN TAXI RANK (JOHANNESBURG) (Destination) -GPWRDMPOTA1510(1001FN1001FY10050226)FROM POORTJIE MAIN TAXI RANK, LOAD, TURN LEFT INTO POORTJIE MAIN STREET, PROCEED TO THUSA SECHABA SECONDARY SCHOOL, PROCEED TO POORTJIE MAIN STREET, TURN RIGHT INTO R28, PROCEED ON R28, TURN RIGHT INTO LENASIA ROAD (R558), PROCEED TO ELSFONTEIN, DROP OFF AND LOAD, PROCEED TO HILTONIA, DROP OFF AND LOAD, PROCEED TO LAWLEY TOWNSHIP, DROP OFF, PROCEED TO LAWLEY RAIWAY STATION, DROP OFF, PROCEED TO LENASIA ROSE AVENUE MAIN TAXI RANK, DROP OFF AND LOAD.RETURN BACK THE SAME ROUTE
- 7.1.1.6. POORTJIE MAIN TAXI RANK (Origin), BEKKERSDAL MAIN TAXI RANK (Destination) -GPWRDMPOTA1504(1001FN1001FS00050227)FROM POORTJIE MAIN TAXI RANK, LOAD, TURN LEFT INTO POORTJIE MAIN STREET, PROCEED TO THUSA SECHABA SECONDARY SCHOOL, TURN RIGHT INTO R28, PROCEED ON R28 TO JACHTFONTEIN, DROP OFF AND LOAD, PROCEED TO ROOISTAD, DROP OFF AND LOAD, PROCEED TO PAPALALA, DROP OFF AND LOAD, PROCEED TO FOCHTVILLE JUNCTION, DROP OFF AND LOAD, PROCEED BASEL ORE MOTORS, DROP OFF AND LOAD, PROCEED TO HILLSHEAVEN, DROP OFF AND LOAD, PROCEED TO POTCHEFSTROOM FOURWAY STOP, DROP OFF AND LOAD, PROCEED TO SIMUNYE TOWNSHIP, DROP OFF ALONG THE R28 NEXT TO TOWNSHIP GATES 1,2 AND 3, PROCEED INTO NKOM'IYAHLABA JUNCTION AND TURN RIGHT INTO BEKKERSDAL MAIN TAXI RANK, DROP OFF AND LOAD. RETURN BACK THE SAME ROUTE.
- 7.1.1.7. POORTJIE MAIN TAXI RANK (Origin), WESTONARIA MAIN TAXI RANK (DAVIES STREET) (Destination) -GPWRDMPOTA1509(1001FN1000VO10050228)FROM POORTJIE MAIN TAXI RANK, LOAD, TURN LEFT INTO POORTJIE MAIN STREET, PROCEED TO THUSA SECHABA SECONDARY SCHOOL, TURN RIGHT INTO R28, PROCEED ON R28 TO JACHTFONTEIN, DROP OFF AND LOAD, PROCEED TO ROOISTAD, DROP OFF AND LOAD, PROCEED TO PAPALALA, DROP OFF AND LOAD, PROCEED TO FOCHVILLE JUNCTION, DROP OFF AND LOAD, PROCEED TO BASEL ORE MOTORS, DROP OFF AND LOAD, PROCEED TO HILLSHEAVEN, PROCEED TO JOHANNESBURG AND POTCHEFSTROON FOURWAY STOP, DROP OFF AND LOAD, TURN LEFT INTO NEPTNUS STREET, PROCEED TO WARDS MUNICIPALITY OFFICES, PROCEED TO THE TRAFFIC CIRCLE, JOIN VAN REEBEK STREET, PROCEED TO Y-JUNCTION AND JOIN PRESIDENT STREET, PROCEED TO THE FOURAWY STOP, TURN RIGHT INTO DAVIES STREET, TURN LEFT INTO WESTONARIA MAIN TAXI RANK, DROP OFF AND LOAD.

RETURN BACK THE SAME ROUTE

7.1.1.8. POORTJIE MAIN TAXI RANK (Origin), ELSBURG GOLD MINE MAIN TAXI RANK (Destination) -GPWRDMPOTA1508(1001FN1001FW00050230)FROM POORTJIE MAIN TAXI RANK, LOAD, TURN LEFT INTO POORTJIE MAIN STREET, PROCEED TO THUSA SECHABA SECONDARY SCHOOL, TURN RIGHT INTO R28, PROCEED TO JACHTFONTEIN (INFORMAL SETTLEMENT) DROP OFF AND LOAD, PROCEED TO FOCHVILLE JUNCTION, TURN LEFT INTO FOCHTVILLE, DROP OFF AND LOAD, PROCEED TO SPERUPERU (INFORMAL SETTLEMENT) DROP OFF AND LOAD, PROCEED TO FUNANI STORES, DROP OFF AND LOAD, PROCEED ON FOCHVILLE ROAD TO MAKHULU STORES, DROP OFF AND LOAD, TURN RIGHT INTO KLOOF ROAD, PROCEED TO ELSBURG MAIN STREET AND TURN RIGHT, PROCEED TO ELSBURG GOLD MINE MAIN TAXI RANK, DROP OFF AND LOAD. RETURN BACK ON THE SAME ROUTE

- 7.1.1.9. POORTJIE MAIN TAXI RANK (Origin), FOCHVILLE MAIN TAXI RANK (Destination) -GPWRDMPOTA1511(1001FN1001FX10050232)FROM POORTJIE MAIN TAXI RANK, LOAD, TURN LEFT INTO POORTJIE MAIN STREET, PROCEED TO THUSA SECHABA SECONDARY SCHOOL, TURN RIGHT INTO R28, PROCEED TO JACHTFONTEIN (INFORMAL SETTLEMENT), DROP OFF AND LOAD, PROCEED TO FOCHVILLE JUNCTION, PROCEED TO MAKHULU STORES, DROP OFF AND LOAD, TURN LEFT INTO FOCHVILLE, DROP OFF AND LOAD, PROCEED TO ESKOM POWER STATION, DROP AND LOAD, PROCEED AND CROSS PARYS ROAD, PROCEED AND ENTER FOCHVILLE MAIN TAXI RANK, DRO OFF AND LOAD.RETURN BACK THE SAME ROUTE
- 7.1.1.1 POORTJIE MAIN TAXI RANK (Origin), VON BRANDIS STREET TEMPORARY ALLOCATED TAXI RANK (JOHANNESBURG) (Destination) - GPWRDMPOTA1506(1001FN1001FU10050233)FROM POORTJIE MAIN TAXI RANK, TURN LEFT INTO POORTJIE MAIN STREET, PROCEED TO THUSA SECHABA SECONDARY SCHOOL AND TURN RIGHT INTO R28, PROCEED AND TURN RIGHT INTO R558, PROCEED TO ELANDSFONTEIN, DROP OFF AND LOAD, PROCEED TO HILTONIA, DROP OFF AND LOAD, PROCEED TO LAWLEY, DROP OFF, PROCEED TO LAWLEY STATION DROP OFF, PROCEED AND TURN RIGHT INTO R554, PROCEED AND TURN RIGHT INTO TOTAL GARAGE, DROP OFF, PROCEED AND TURN LEFT INTO M10, PROCEED TO THEMBELIHLE INFORMAL SETTLEMENT, DROP OFF, PROCEED TO LENMED CLINIC, DROP OFF, PROCEED TO LENASIA NEW MALL, DROP OFF, PROCEED AND CROSS R558, PROCEED AND TURN RIGHT INTO N12, PROCEED AND PASS ELDORADO PARK, PROCEED AND TURN LEFT INTO BOOYSENS ROAD, PROCEED AND JOIN SAUER STREET, DROP OFF, PROCEED TO ANDERSON STREET, DROP OFF, PROCEED TO COMMISSIONER STREET, DROP OFF, PROCEED AND TURN RIGHT INTO BREE STREET, DROP OFF, PROCEED TO HARRISON STREET, DROP OFF, PROCEED AND TURN RIGHT INTO BREE STREET, DROP OFF, PROCEED TO HARRISON STREET, DROP OFF, PROCEED AND TURN RIGHT INTO BREE STREET, DROP OFF, PROCEED TO HARRISON STREET, DROP OFF, PROCEED AND TURN RIGHT INTO BREE STREET, DROP OFF, PROCEED TO HARRISON STREET, DROP OFF, PROCEED AND TURN RIGHT INTO BREE STREET, DROP OFF, PROCEED TO HARRISON STREET, DROP OFF, PROCEED AND TURN RIGHT INTO BREE STREET, DROP OFF, PROCEED TO HARRISON STREET, DROP OFF, PROCEED AND TURN RIGHT INTO BREE STREET, DROP OFF, PROCEED TO HARRISON STREET, DROP OFF, PROCEED AND TURN RIGHT INTO JEPPE STREET, PROCEED AND TURN LEFT INTO VAN BRANDIS STREET TEMPORARY ALLOCATED TAXI RANK,

RETURN ROUTE:

FORM VON BRANDIS STREET, TURN RIGHT INTO PRICHARDS STREET, PROCEED AND TURN LEFT INTO SIMMONDS STREET, PROCEED AND TURN RIGHT INTO TRAMP STREET, PROCEED INTO M2 SOUTH, PROCEED TO M1 SOUTH, PROCEED AND JOIN N12 TO KIMBERLY, PROCEED AND OFF RAMP INTO M10, TURN LEFT AND PROCEED WITH THE SAME ROUTE BACK TO POORTJIE MAIN TAXI RANK.

- 7.1.1.1 POORTJIE MAIN TAXI RANK (Origin), ZULWINI GOLD MINE MAIN TAXI RANK (Destination) -GPWRDMPOTA1502(1001FN1001FO00050234)FROM POORTJIE MAIN TAXI RANK, LOAD, TURN LEFT INTO POORTJIE MAIN STREET, PROCEED TO THUSA SECHABA SECONDARY SCHOOL, TURN RIGHT INTO R28, PROCEED TO LENASIA JUNCTION, PROCEED TO JACHTFONTEIN, DROP OFF AND LOAD, PROCEED ON R28 TO ROOISTAD (INFORMAL SETTLEMENT) DROP OFF AND LOAD, PROCEED TO PAPALALA (INFORMAL SETTLENT), DROP OFF AND LOAD, PROCEED TO FOCHVILLE JUNCTION, DROP OFF AND LOAD, PROCEED TO BASEL ORE MOTORS, DROP AND LOAD, PROCEED ON R28, TURN RIGHT INTO ZULWINI GOLD MINE MAIN STREET, PROCEED TO TAVLAND, DROP OFF AND LOAD, PROCEED ABOUT AND TURN RIGHT TO ZULWINI GOLD MINE MAIN GATE, PROCEED TO THE ZULWINI GOLD MINE TAXI RANK, DROP OFF AND LOAD.RETURN BACK USING SAME ROUTE
- 7.1.1.1 POORTJIE MAIN TAXI RANK (Origin), KLOOF GOLD MINE MAIN TAXI RANK (Destination) -GPWRDMPOTA1505(1001FN1001FT00050235)FROM POORTJIE MAIN TAXI RANK, LOAD, TURN LEFT INTO POORTJIE MAIN STREET, PROCEED TO THUSA SECHABA SECONDARY SCHOOL, TURN RIGHT INTO R28, PROCEED TO JACHTFONTEIN (INFORMAL SETTLEMENT), DROP OFF AND LOAD, PROCEED TO FOCHVILLE JUNCTION, TURN LEFT INTO FOCHTVILLE, DROP OFF AND LOAD, PROCEED TO ESKOM POWER STATION, DROP AND LOAD, PROCEED TO GLENHAVEN ROAD JUNCTION, DROP OFF AND LOAD, PROCEED ANDTURN RIGHT INTO KLOOF STREET, DROP OFF AND LOAD, PROCEED AND TURN LEFT INTO LEEUDORN MAIN STREET TAXI RANK, DROP OFF, TURN LEFT AT FOURWAY STOP TO MAMPONDO SHOPPING COMPLEX, DROP OFF AND LOAD, PROCEED TO KLOOF MINE MAIN TAXI RANK, DROP OFF AND LOAD. RETURN USING THE SAME ROUTE.

1) AOGPGP0110235	2) N GCALANGOBUTHI 6706105979088	3)	3 BEGONIA STI	REET, WESTONARIA, WESTONA	RIA,
6			1780 GREATER	WESTONARIA TRANSPORT	
			SERVICES		
not available	New OL	5)	1 x 14 (Seating)		
6)		G	azette Number	WR30 (18 Apr 2012)	
					270

- 7.1.) Proposed List of Routes
- 7.1.1.) Minibus taxi-type service
- 7.1.1.1. WESTONARIA MAIN TAXI RANK (DAVIES STREET) (Origin), RANDFONTEIN STATION MAIN TAXI RANK (Destination) - GPWRDMGWTS0526(1001GT1001G110050407)FROM FORBES STREET TAXI RANK, LOAD, PROCEED INTO FORBES STREET, PROCEED INTO BOTHA STREET, PROCEED UP TO EDWARDS STREET, TURN RIGHT INTO R28, PROCEED TO PEZVALLEY ROAD, DROP OFF, PROCEED TO SEGAETSHO ROAD DROP OFF, PROCEED TO NGQONYELA STREET, DROP OFF, PROCEED TO FOUR-WAY STOP, DROP OFF, PROCEED TO MAIN REEF ROAD IN RANDFONTEIN, TURN LEFT INTO TWEEDE STREET, TURN RIGHT INTO VILLAGE STREET, DROP OFF, PROCEED TO SUTHERLAND STREET, TURN LEFT INTO RANDFONTEIN STATION TAXI RANK, DROP OFF AND LOAD AND RETURN THE SAME ROUTE.
- 7.1.1.2. BEKKERSDAL MAIN TAXI RANK KHOMO-EA-HLABA (Origin), LEEUDOORN MINE TAXI RANK (Destination) -GPWRDMGWTS0511(1001H51001GY00051613)FROM BEKKERSDAL MAIN TAXI RANK, LOAD, TURN RIGHT INTO KHOMO-EA-HLABA STREET, PROCEED TO R28 ROAD, TURN LEFT INTO R28, THEN TURN RIGHT INTO N12, LEADING TO POTCHEFSTROOM, THEN TURN LEFT INTO A PRIVATE ROAD, DROP OFF AND LOAD, PROCEED PASS GLENHARVIE, THEN TURN RIGHT INTO A PRIVATE ROAD LEADING TO LEEUDORN MINE TAXI RANK DROP OFF AND LOAD AND RETURN THE SAME ROUTE.
- 7.1.1.3. WESTONARIA MAIN TAXI RANK (DAVIES STREET) (Origin), CARLETONVILLE MAIN TAXI RANK (Destination) -GPWRDMGWTS0528(1000VO10000M10051617)FROM DAVIES STREET TAXI RANK, LOAD, PROCEED INTO ALLEN STREET, TURN RIGHT INTO BOTHA STREET, TURN LEFT INTO LIBANON GOLD MINE PRIVATE ROAD, THEN TURN RIGHT INTO N12 (JOHANNESBURG-POTCHEFSTROOM ROAD), THEN TURN RIGHT INTO R501, PROCEED PASS COROBRICK, DROP OFF, PROCEED TO EAST-DRIEFONTEIN ROAD, DROP OFF, PROCEED TO WEST-DRIEFONTEIN ROAD, DROP OFF, PROCEED TO FOUR WAY STOP, TURN INTO AGNEW STREET, PROCEED OVER RAILWAY LINE INTO AGATE STREET, PROCEED PASS ANNAN ROAD, THEN TURN INTO ONYX AVENUE, THEN TURN LEFT INTO CARLETONVILLE TAXI RANK, DROP OFF AND LOAD. AND BACK SAME ROUTE.
- 7.1.1.4. WESTONARIA MAIN TAXI RANK (DAVIES STREET) (Origin), LIBANON MINE TAXI RANK (Destination) -GPWRDMGWTS0514(1000VO1001GZ00051614)FROM WESTONARIA DAVIES STREET TAXI RANK, LOAD, TURN LEFT INTO PRESIDENT STYN STREET. TURN RIGHT INTO BOTHA STREET WHICH JOINS BRIDGES STREET. THEN PROCEED STRAIGHT TO LIBANON MINE TAXI RANK. DROP OFF AND LOAD. AND RETURN THE SAME ROUTE
- 7.1.1.5. BEKKERSDAL MAIN TAXI RANK KHOMO-EA-HLABA (Origin), RANDFONTEIN STATION MAIN TAXI RANK (Destination) - GPWRDMGWTS0525(1000141001G110050398)FROM KHOMO-EA-HLABA STREET, LOAD, TURN RIGHT INTO R28 TO RANDFONTEIN, PROCEED TO PELZVALLEY ROAD, DROP OFF AND PICK UP ALONG THE ROAD, PROCEED TO SEGAETSHO ROAD, DROP OFF AND PICK UP, PROCEED TO NGQONYELA STREET, DROP OFF AND PICK UP, PROCEED TO FOUR WAY STOP, DROP OFF, PROCEED TO RANDFONTEIN MAIN REEF ROAD, TURN LEFT INTO TWEEDE STREET, AND TURN RIGHT INTO VILLAGE STREET, DROP OFF, PROCEED TO SUTHERLAND STREET, TURN LEFT AND ENTER RANDFONTEIN STATION MAIN TAXI RANK, DROP OFF AND LOAD AND RETURN SAME ROUTE.
- 7.1.1.6. WESTONARIA MAIN TAXI RANK (FORGES STREET) (Origin), RANDFONTEIN STATION MAIN TAXI RANK (Destination) - GPWRDMGWTS0501(1001GT1001G110050397)FROM WESTONARIA FORBES STREET MAIN TAXI RANK, LOAD, PROCEED INTO FORBES STREET, PROCEED INTO BOTHA STREET, PROCEED TO EDWARD STREET, PROCEED INTO R28, DROP-OFF AND LOAD NEXT TO SEGAETSHO ROAD, PROCEED TO NGOONYELA STREET, DROP -OFF AND PICK UP, PROCEED TO FOUR WAYS STOP, DROP OFF, PROCEED TO RANDFONTEIN MAIN REEF ROAD AND THEN TURN LEFT INTO TWEEDE STREET, TURN RIGHT INTO VILLAGE STREET, DROP OFF, PROCEED TO SUTHERLAND STREET, TURN RIGHT INTO RANDFONTEIN STATION MAIN TAXI RANK, DROP OFF AND LOAD. RETURN THE SAME ROUTE
- 7.1.1.7. WESTONARIA MAIN TAXI RANK (DAVIES STREET) (Origin), LEEUDOORN MINE TAXI RANK (Destination) -GPWRDMGWTS0512(1000VO1001GY00050399)FROM WESTONARIA DAVIES STREET MAIN RANK, LOAD, TURN LEFT INTO PRESIDENT STEIN STREET, PROCEED AND TURN RIGHT INTO VAN BIEBEEK STREET, TURN RIGHT INTO JAN BLIGNAUT ROAD, PROCEED AND JOIN N12 LEADING TO POTCEFSTROOM, THEN TURN LEFT INTO A PRIVATE ROAD, DROP OFF AND LOAD, PROCEED PASS GLENHARVIE, THEN TURN RIGHT INTO A PRIVATE ROAD LEADING TO LEEUDORN MINE TAXI RANK, DROP OFF AND LOAD AND RETURN THE SAME ROUTE
- 7.1.1.8. WESTONARIA MAIN TAXI RANK (DAVIES STREET) (Origin), POORTJIE MAIN TAXI RANK (Destination) -GPWRDMGWTS0515(1000VO1001H000050400)FROM WESTONARIA DAVIES STREET RANK, LOAD, PROCEED INTO PRESIDENT STREET, PROCEED INTO NEPTUNUS STREET, THEN TURN RIGHT INTO R28, PROCEED PASS FOUR WAY STOP, ALONG R28 DROP OFF, PROCEED TO ENGEN GARAGE DROP OFF AND PICK UP, PROCEED TO JACHFONTEIN, DROP OFF AND PICK UP, PROCEED AND TURN LEFT INTO A ROAD LEADING TO POORTJIE

MAIN RANK, DROP OFF AND LOAD AND RETURN THE SAME ROUTE

- 7.1.1.9. BEKKERSDAL MAIN TAXI RANK KHOMO-EA-HLABA (Origin), WESTERN AREAS MINE MAIN TAXI RANK (Destination) - GPWRDMGWTS0538(1000VO1001GV00050401)FROM BEKKERSDAL MAIN TAXI RANK, LOAD, TURN LEFT INTO KHOMO-EA-HLABA STREET, TURN LEFT INTO R28, PROCEED PAST SIMUNYE SETTLEMENT, TURN LEFT INTO N12, THEN TURN RIGHT INTO PRIVATE ROAD LEADING TO WESTERN AREAS MINE TAXI RANK, DROP OFF AND LOAD. AND RETURN THE SAME ROUTE
- 7.1.1.1 WESTONARIA MAIN TAXI RANK (DAVIES STREET) (Origin), LENASIA & BARA STATION MAIN TAXI RANK (TRADE ROUTE MALL) (Destination) GPWRDMGWTS0522(1000VO1001H300050403)FROM WESTONARIA DAVIES STREET RANK, LOAD, PROCEED INTO PRESIDENT STREET, PROCEED INTO VAN RIEBEECK STREET, PROCEED INTO NEPUTUNUS STREET, TURN RIGHT INTO R28, THEN LEFT INTO N12, PROCEED TO ZUURBEKOM GARAGE, DROP OFF AND LOAD, PROCEED INTO R558, LEADING TO LENASIA, PROCEED OVER THE RAILWAY CROSSING, PROCEED TO TRADE ROUTE MALL MAIN RANK, DROP OFF BACK, RETURN BACK TO N12 LEADING TO JOHANNESBURG, THEN TURN LEFT INTO OLD POTCHEFSTROOM ROAD, PROCEED TO PROTEA GARDEN MALL, DROP OFF, PROCEED TO MOROKA POLICE STATION, DROP OFF ALONG THE ROAD, PROCEED TO PIMVILLE, DROP OFF ALONG THE ROAD , PROCEED TO BARAGWANATH TAXI RANK, DROP OFF AND LOAD.

AND RETURN THE SAME ROUTE

- 7.1.1.1 WESTONARIA MAIN TAXI RANK (DAVIES STREET) (Origin), ELISBURG MINE TAXI RANK (Destination) -GPWRDMGWTS0509(1000VO1001GW00050402)FROM WESTONARIA DAVIES STREET RANK, LOAD, PROCEED INTO PRESIDENT STREET, PROCEED INTO VAN RIEBEECK STREET, PROCEED INTO NEPTUNUS STREET, THEN TURN RIGHT INTO R28, PROCEED PASS FOUR WAY STOP, DROP OFF AND PICK UP ALONG R28, PROCEED INTO R28 ROAD LEADING TO VEREENIGING, THEN TURN RIGHT INTO A PRIVATE ROAD PASSING HILLSHAVEN, DROP OFF AND PICK UP, THEN PROCEED INTO D1520 ROAD, TURN LEFT INTO A PRIVATE ROAD LEADING TO ELISBURG MINE TAXI RANK. DROP OFF AND LOAD AND RETURN THE SAME ROUTE.
- 7.1.1.1 WESTONARIA MAIN TAXI RANK (EDWARD STREET) (Origin), COOKE 3 MINE TAXI RANK (Destination) -GPWRDMGWTS0527(1001GU1001HB10050405)FROM WESTONARIA EDWARD STREET MAIN TAXI RANK, LOAD, TURN RIGHT FORBES STREET, PROCEED AND TURN LEFT INTO VAN REEBIEK STREET, TURN LEFT INTO NEPTUNUS STREET, TURN RIGHT INTO R28, TURN LEFT INTO N12, PROCEED PASS SIMUNYE EXT 4, TURN LEFT INTO COOK SECTION PRIVATE RD, PROCEED ACROSS RAILWAY LINE, PROCEED AND ENTER COOK 3 MINE TAXI RANK, DROP OFF AND LOAD. RETURN THE SAME ROUTE
- 7.1.1.1 WESTONARIA MAIN TAXI RANK (DAVIES STREET) (Origin), VENTERSPOST AND TOWNSHIP PICK UP POINT NEXT TO POST OFFICE (Destination) - GPWRDMGWTS0520(1001GU1001H100050406)FROM WESTONARIA FORBES RANK, LOAD, TURN LEFT INTO FORBES STREET, THEN LEFT INTO CONDRINGTON STREET, THEN RIGHT OVER THE RAILWAY CROSSING, PROCEED AND TURN LEFT INTO VANDERBIJL STREET, PROCEED STRAIGHT TO VENTERPOST MINE, DROP OFF AND LOAD, THEN PROCEED TO VENTERPOST TOWNSHIP, DROP OFF AND LOAD. AND RETURN THE SAME ROUTE.
- 7.1.1.1 WESTONARIA MAIN TAXI RANK (DAVIES STREET) (Origin), KLOOF MINE TAXI RANK (Destination) -GPWRDMGWTS0510(1000VO1001GX00050404)FROM WESTONARIA DAVIES STREET TAXI RANK, LOAD, TURN LEFT INTO PRESIDENT STYN STREET, TURN RIGHT INTO VAN RIEBEECK STREET, TURN RIGHT INTO JAN BLIGNAUT STREET, THEN TURN RIGHT INTO N12 LEADING TO POTCHEFSTROOM, THEN TURN LEFT INTO A PRIVATE ROAD, DROP OFF AND PICK UP, TURN LEFT INTO BURNSKLOOF DRIVE, DROP OFF NEXT TO TOTAL GARAGE, PROCEED AND TURN LEFT INTO WATERKLOOF STREET, PROCEED PASS FOURWAY STOP, TURN RIGHT INTO BLOMSKLOOF DRIVE, PROCEED AND DROP OFF AND PICK UP AT SPAR, PROCEED AND TURN RIGHT INTO DE VILLIERSKLOOF STREET, DROP OFF, PROCEED AND TURN LEFT INTO PROTEA AVENUE, DROP OFF, TURN BACK AT PINE STREET AND RETURN ALONG PROTEA AVENUE, TURN LEFT INTO GLENHARVIE ROAD, PROCEED PASS KLOOF MINE MAIN OFFICES, PROCEED AND TURN LEFT NEXT TO THE KLOOF OLD POST OFFICES, PROCEED AND TURN RIGHT INTO THE MINE MAIN GATE, PROCEED INTO THE MINE TAXI RANK, DROP OFF AND LOAD.RETURN THE SAME ROUTE
- 7.1.1.1 BEKKERSDAL MAIN TAXI RANK KHOMO-EA-HLABA (Origin), ELISBURG MINE TAXI RANK (Destination) -GPWRDMGWTS0537(1000141001GW00050386)FROM BEKKERSDAL MAIN RANK, LOAD, TURN LEFT INTO KHOMO-EA-HLABA STREET, PROCEED AND TURN LEFT INTO R28,TURN RIGHT INTO N12, PROCEED STRAIGHT UNTIL TURNING RIGHT INTO ROAD PASSING HILLSHAVEN, TURN LEFT INTO ROAD LEADING TO ELISBURG MINE TAXI RANK, DROP OFF AND LOAD AND RETURN BACK TO BEKKERSDAL PASS WESTONARIA

- 7.1.1.1 BEKKERSDAL MAIN TAXI RANK KHOMO-EA-HLABA (Origin), VENTERSPOST AND TOWNSHIP PICK UP POINT NEXT TO POST OFFICE (Destination) - GPWRDMGWTS0532(1000141001H100050387)FROM BEKKERSDAL MAIN RANK, LOAD, TURN LEFT INTO KHOMO-EA-HLABA STREET, PROCEED STRAIGHT AND PASS THE R28, TURN RIGHT INTO A ROAD LEADING TO VENTERSPOST, PROCEED AND DROP OFF AT STOP SIGN, TURN RIGHT INTO VENTERSPOST PRIVATE ROAD, PROCEED AND ENTER VENTERSPOST TOWNSHIP TEMPORARY TAXI RANK NEXT TO POST OFFICE, DROP OFF AND LOAD. RETURN BACK THE SAME ROUTE
- 7.1.1.1 BEKKERSDAL MAIN TAXI RANK KHOMO-EA-HLABA (Origin), COOKE 1, 2,3 & DOORNKOP MINE TAXI RANK (Destination) - GPWRDMGWTS0530(1000141001HA10050389)FROM BEKKERSDAL MAIN RANK, LOAD, TURN LEFT INTO KHOMO-EA-HLABA STREET, TURN LEFT INTO PANYA-PANYA STREET, THEN PROCEED TOWARDS THE NORTH-WEST, EXIT INTO THE ROAD BETWEEN R28 & R559, THEN TURN RIGHT INTO COOKE 2 MINE RANK, DROP OFF AND LOAD, PROCEED TO COOKE 3 MINE RANK, DROP OFF AND LOAD, PROCEED TO COOKE 1 MINE RANK, DROP OFF AND LOAD, RETURN BACK TO R559, PROCEED AND TURN LEFT INTO R558, PROCEED AND RETURN THE SAME ROUTE TO BEKKERSDAL
- 7.1.1.1 BEKKERSDAL MAIN TAXI RANK KHOMO-EA-HLABA (Origin), LERATON HOSPITAL TAXI RANK (Destination) -GPWRDMGWTS0531(1000141001H910050388)FROM BEKKERSDAL MAIN RANK, LOAD, TURN LEFT INTO KHOMO-EA-HLABA STREET, TURN LEFT INTO PANYA-PANYA STREET, PROCEED TO THE NORTH WEST EXIT, TURN RIGHT INTO THE ROAD BETWEEN R28 & R558, THEN STRAIGHT AND TURN LEFT INTO R559. THEN STRAIGHT AND PASS A FOURWAY STOP, AND LEFT INTO LERATONG HOSPITAL MAIN TAXI RANK, DROP OFF AND LOAD. AND RETURN SAME ROUTE
- 7.1.1.1 BEKKERSDAL MAIN TAXI RANK KHOMO-EA-HLABA (Origin), LENASIA & BARA MAIN TAXI RANK (STATRADE ROUTE MALL) (Destination) - GPWRDMGWTS0521(1000141001H200050390)FROM BEKKERSDAL MAIN RANK, RIGHT INTO KHOMO-EA-HLABA STREET, LOAD, THEN TURN LEFT INTO R28, THEN TURN LEFT INTO N12 LEADING TO JOHANNESBURG, THEN TURN RIGHT INTO R558 LEADING TO LENASIA, THEN TURN LEFT AND PROCEED OVER THE RAILWAY CROSSING, PROCEED TO MAIN RANK TRADE ROUTE MALL, DROP OFF, THEN BACK TO N12 LEADING TO JOHANNESBURG, THEN TURN LEFT INTO OLD POTCHEFSTROOM ROAD, STRAIGHT, PASS PROTEA GARDENS MALL, DROP OFF, PROCEED TO MOROKA POLICE STATION, DROP OFF ALONG THE ROAD, PROCEED TO PIMVILLE, DROP OFF, PROCEED TO BARAGWANATH TAXI RANK, DROP OFF AND LOAD AND RETURN THE SAME ROUTE.
- 7.1.1.2 BEKKERSDAL MAIN TAXI RANK KHOMO-EA-HLABA (Origin), WESTONARIA MAIN TAXI RANK (EDWARD STREET) (Destination) - GPWRDMGWTS0505(1000141001GU00050392)FROM BEKKERSDAL MAIN TAXI RANK, LOAD, TURN RIGHT INTO KHOMO-EA-HLABA STREET, PROCEED AND TURN LEFT INTO R28, PROCEED AND TURN RIGHT INTO VAN DER BEIJL STREET. DROP OFF AND PICK UP, PROCEED TO GRINAKER, DROP OFF AND PICK UP, THEN TURN LEFT TO RAILWAY CROSSING, THEN TURN RIGHT INTO INDUSTRIAL AREA INTO DARFCALL STREET, PROCEED AND TURN LEFT INTO EDWARD AVENUE, PROCEED AND TURN RIGHT INTO THE WESTONARIA EDWARD STREET TAXI RANK. DROP OFF AND LOAD.

RETURN THE SAM EROUTE

ALTERNATIVELY: FROM R28, DROP OFF AT REAKAGA ROAD, PROCEED AND TURN BACK INTO EDWARD STREET, PROCEED ON EDWARD AND DROP OFF ALONG THE ROAD, PROCEED UNTIL YOU EBTER THE WESTONARION EDWARD STREET TAXI RANK

- 7.1.1.2 BEKKERSDAL MAIN TAXI RANK KHOMO-EA-HLABA (Origin), WESTERN AREAS MINE MAIN TAXI RANK (Destination) - GPWRDMGWTS0517(1000141001GV00050391)FROM BEKKERSDAL MAIN RANK KHOMO-EA-HLABA STREET, LOAD, TURN LEFT INTO R28 PROCEED, PROCEED PAST SIMUNYE SETTLEMENT, PROCEED TO FOUR WAY STOP, DROP OFF AND LOAD THEN TURN LEFT INTO N12, THEN TURN RIGHT INTO A PRIVATE ROAD LEADING STRAIGHT TO WESTERN AREAS MINE TAXI RANK, DROP OFF AND LOAD AND RETURN THE SAME ROUTE
- 7.1.1.2 BEKKERSDAL MAIN TAXI RANK KHOMO-EA-HLABA (Origin), MACHAENENG TAXI RANK (Destination) -GPWRDMGWTS0547(1000141001H800050395)FROM BEKKERSDAL TAXI RANK, LOAD, TURN LEFT INTO KHOMO-EA-HLABA STREET, PROCEED AND TURN LEFT INTO R28 TO VEREENIGING, PROCEED AND PASS THE JHB-POTCH FOUR-WAY STOP. PROCEED ON R28 AND TURN LEFT INTO GOLDEN HIGHWAY, AND TURN RIGHT INTO EVATON. COLLECT HAWKERS FROM THE FOLLOWING ADDRESS – 293 AVENDAL RD, 276 BATES ROAD, 293 WEST ROAD, 380 AVONDAL ROAD, 277 AVONDAL RD BACK THE SAME ROUTE

- 7.1.1.2 BEKKERSDAL MAIN TAXI RANK KHOMO-EA-HLABA (Origin), JOHANNESBURG WANDERES MAIN RANK (Destination) - GPWRDMGWTS0524(1000141001H600050394)FROM BEKKERSDAL TAXI RANK, LOAD, PROCEED INTO KHOMO-EA-HLABA STREET, PROCEED PASS BEKKERSDAL WEST CLINIC UNTIL STOP SIGN, TURN RIGHT INTO R28. AT THE FOUR-WAY STOP, TURN LEFT INTO N12, PROCEED PASS ZUURBEKOM GARAGE, DROP OFF AND PICK UP, PROCEED TO LENZ N12 ROBOT, DROP OFF ALONG THE ROAD, PROCEED PASS THE SOWETO TURN-OFF, PROCEED ON N12, TURN LEFT INTO M2 EAST AND THEN TURN INTO RISSIK STREET. TURN RIGHT INTO BREE STREET AND THEN TURN LEFT INTO WANDERERS STREET, PROCEED AND ENTER WANDERES TAXI RANK. DROP OFF AND LOAD AND BACK THE SAME ROUTE.
- 7.1.1.2 BEKKERSDAL MAIN TAXI RANK KHOMO-EA-HLABA (Origin), CARLETONVILLE MAIN TAXI RANK (Destination) -GPWRDMGWTS0529(10001410000M10050393)FROM BEKKERSDAL TAXI RANK ON KHOMO-EA-HLABA STREET, LOAD, TURN LEFT INTO R28, PROCEED PAST SIMUNYE SETTLEMENT UNTIL FOURWAY STOP (JOHANNESBURG-POTCHEFSTROOM). TURN RIGHT INTO N12 WEST, PROCEED AND TURN RIGHT INTO R501, PROCEED TO COROBRICK, DROP OFF, PROCEED TO EAST-DRIEFONTEIN ROAD, DROP OFF, PROCEED TO WEST-DRIEFONTEIN ROAD, DROP OFF, PROCEED TO FOURWAY STOP, TURN RIGHT INTO AGNEW ROAD, PROCEED OVER RAILWAY LINE INTO AGATE STREET, PROCEED PASS ANNAN ROAD, THEN TURN INTO ONXY AVENUE, AND THEN TURN LEFT INTO CARLETONVILLE TAXI RANK, DROP OFF AND LOAD AND BACK THE SAME ROUTE
- 7.1.1.2 BEKKERSDAL MAIN TAXI RANK KHOMO-EA-HLABA (Origin), LEEUDOORN MINE TAXI RANK (Destination) -GPWRDMGWTS0533(1000141001GY00050382)FROM BEKKERSDAL MAIN RANK, LOAD, TURN LEFT INTO KHOMO-EA-HLABA STREET, PROCEED AND TURN LEFT INTO R28, THEN TURN RIGHT INTO N12, TURN LEFT INTO PRIVATE ROAD PASSING GLENHARVIE, THEN TURN RIGHT INTO LEEUDORN MINE TAXI RANK, DROP OFF AND LOAD. AND RETURN SAME ROUTE
- 7.1.1.2 BEKKERSDAL MAIN TAXI RANK KHOMO-EA-HLABA (Origin), LIBANON MINE TAXI RANK (Destination) -GPWRDMGWTS0534(1000141001GZ00050383)FROM BEKEKRSDAL MAIN RANK, LOAD, TURN LEFT INTO KHOMO-EA-HLABA STREET, PROCEED AND TURN LEFT INTO R28, TURN RIGHT INTO VANDERBIJL STREET, TURN LEFT AND PROCEED OVER RAILWAY LINE, TURN RIGHT INTO BRIDGES STREET, THEN PROCEED STRAIGHT TO LIBANON MINE TAXI RANK, DROP OFF AND LOAD RETURN USING SAME ROUTE BACK TO BEKKERSDAL
- 7.1.1.2 WESTONARIA MAIN TAXI RANK (DAVIES STREET) (Origin), WESTERN AREAS MINE MAIN TAXI RANK (Destination) - GPWRDMGWTS0508(1000141001GV00050381)FROM WESTONARIA DAVIES STREET RANK, LOAD, PROCEED INTO PRESIDENT STREET, PROCEED INTO VAN RIEBECK STREET, PROCEED INTO NEPTUNUS STREET, THEN TURN RIGHT INTO R28, PROCEED AND TURN LEFT INTO N12, THEN TURN RIGHT INTO A PRIVATE ROAD LEADING STRAIGHT TO WESTERN AREAS MINE TAXI RANK, DROP OFF AND LOAD AND RETURN THE SAME ROUTE.
- 7.1.1.2 BEKKERSDAL MAIN TAXI RANK KHOMO-EA-HLABA (Origin), KLOOF MINE TAXI RANK (Destination) -GWRDMGWTS0536(1000141001GX00050384)FROM BEKKERSDAL MAIN RANK, LOAD, TURN LEFT INTO KHOMO-EA-HLABA STREET, PROCEED AND TURN LEFT INTO R28, TURN RIGHT INTO N12, THEN TURN LEFT INTO ROAD PASSING GLENHARVIE, THEN TURN LEFT INTO PRIVATE ROAD LEADING STRAIGHT TO KLOOF MINE TAXI RANK, DROP OFF AND LOAD AND RETURN BACK SAME ROUTE
- 7.1.1.2 BEKKERSDAL MAIN TAXI RANK KHOMO-EA-HLABA (Origin), CARLETONVILLE MAIN TAXI RANK (Destination) -GPWRDMGWTS0535(10001410000M10050385)FROM BEKKERSDAL MAIN RANK, LOAD, TURN LEFT INTO KHOMO-EA-HLABA STREET, PROCEED AND TURN LEFT INTO R28, PROCEED TILL FOUR-WAY STOP (JHB-POTCH), TURN RIGHT INTO N12 WEST, PROCEED AND TURN RIGHT INTO R501, PROCEED UNTIL FOUR-WAY STOP, TURN RIGHT INTO ADNEW STREET, PROCEED OVER RAILWAY LINE INTO AGATE STREET, PROCEED ACROSS ANNAN ROAD, PROCEED INTO ONXY AVENUE, THEN TURN LEFT INTO CARLETONVILLE TAXI RANK, DROP OFF AND LOAD AND BACK THE SAME ROUTE
- 7.1.1.3 BEKKERSDAL MAIN TAXI RANK KHOMO-EA-HLABA (Origin), POORTJIE MAIN TAXI RANK (Destination) -GPWRDMGWTS0516(1000141001H000050380)FROM BEKKERSDAL MAIN RANK KHOMO-EA-HLABA STREET, LOAD, TURN LEFT INTO R28, PROCEED PAST SIMUNYE SETTLEMENT, PROCEED PASS FOUR WAY STOP, PROCEED ALONG R28 TO ENGEN GARAGE, DROP OFF AND PICK UP, THEN PROCEED STRAIGHT ALONG A ROAD LEADING TO VEREENIGING THEN TURN LEFT INTO A ROAD LEADING TO POORTJIE TAXI RANK, DROP OFF AND LOAD AND RETURN THE SAME ROUTE.

- 7.1.1.3 BEKKERSDAL MAIN TAXI RANK KHOMO-EA-HLABA (Origin), ELISBURG MINE TAXI RANK (Destination) -GPWRDMGWTS0518(1000141001GW00050379)FROM BEKKERSDAL MAIN RANK INTO KHOMO-EA-HLABA STREET, LOAD; PROCEED TO R28 ROAD, TURN LEFT INTO R28, THEN PROCEED STRAIGHT AND CROSS THE FOUR WAY STOP, DROP OFF AND PICK UP, THEN TURN RIGHT INTO A ROAD WHICH PASSES HILLSHAVEN, THEN TURN LEFT INTO A ROAD LEADING TOWARD THE MINE AND TURN LEFT INTO A PRIVATE MINE ROAD LEADING TO ELISBURG MINE RANK AND RETURN THE SAME ROUTE
- 7.1.1.3 BEKKERSDAL MAIN TAXI RANK KHOMO-EA-HLABA (Origin), POORTJIE MAIN TAXI RANK (Destination) -GWRDMGWTS0539(1001H51001H000050377)FROM BEKKERSDAL KHOMO-EA-HLABA TAXI RANK, LOAD, TURN LEFT INTO KHOMO-EA-HLABA STREET, PROCEED AND TURN LEFT INTO R28, PROCEED PASS FOURWAY STOP (JHB-POTCH), PROCEED ON R28 AND ENTER POORTJIE MAIN TAXI RANK, DROP OFF AND LOAD AND BACK USING SAME ROUTE TO BEKKERSDAL VIA WESTONARIA
- 7.1.1.3 BEKKERSDAL MAIN TAXI RANK KHOMO-EA-HLABA (Origin), LIBANON MINE TAXI RANK (Destination) -GPWRDMGWTS0513(1001H51001GZ00050376)FROM BEKEKRSDAL MAIN RANK, LOAD, TURN LEFT INTO KHOMO-EA-HLABA STREET, PROCEED TO R28 ROAD,TURN LEFT INTO R28, TURN RIGHT INTO VANDERBIJL STREET, TURN LEFT AND PROCEED OVER THE RAIL-WAY CROSSING,THEN TURN RIGHT AND LEFT THEN PROCEED STRAIGHT AND TURN RIGHT INTO BRIDGES STREET, PROCEED STRAIGHT TO LIBANON MINE TAXI RANK, DROP OFF AND LOAD RETURN USING SAME ROUTE BACK TO BEKKERSDAL
- 7.1.1.3 BEKKERSDAL MAIN TAXI RANK KHOMO-EA-HLABA (Origin), KLOOF MINE TAXI RANK (Destination) -GPWRDMGWTS0519(1001H51001GX00050378)FROM BEKKERSDAL MAIN RANK INTO KHOMO-EA-HLABA STREET, LOAD, TURN LEFT INTO R28, PROCEED PAST SIMUNYE SETTLEMENT INTO FOURWAY STOP, THEN TURN RIGHT INTO N12, PROCEED TILL PROTEA, DROP OFF AND LOAD ALONG THE ROAD, PROCEED TILL LIBANON PRIVATE ROAD, DROP OFF AND PICK UP ALONG THE ROAD, PROCEED AND TURN LEFT INTO GLENHARVIE PRIVATE ROAD, PROCEED AND TURN LEFT INTO BARNSKLOOF DRIVE, DROP OFF AND PICK UP NEXT TO TOTAL GARAGE, PROCEED AND DROP OFF ALONG THE ROAD TILL STOP SIGN, THEN TURN LEFT INTO WATERSKLOOF STREET, PROCEED PASSING FOUR-WAY STOP, TURN RIGHT INTO BLOMSKLOOF STREET, DROP OFF AND PICK UP AT SPAR, PROCEED AND TURN RIGHT INTO DEVILLIERS KLOOF STREET, DROP OFF AND PICK UP TILL T-JUNCTION, TURN LEFT INTO GLENHARVIE/KLOOF PRIVATE ROAD, PROCEED PASS KLOOF MINE OFFICES, DROP OFF AND PICK UP ALONG THE ROAD, PROCEED TO THREE WAY STOP AND TURN LEFT INTO KLOOF MINE TAXI RANK, DROP OFF AND LOAD AND BACK THE SAME ROUTE.

1) AOGPGP0110275 2) MF MAIEANE 6411220883089
73) 3134 MODISAOTSILE STREET, BEKKESDAL,
WESTONARIA, 1779 GREATER WESTONARIA
TRANSPORT SERVICES4) not availableNew OL5) 1 x 14 (Seating)6)Gazette Number:WR30 (18 Apr 2012)

- 7.1.) Proposed List of Routes
- 7.1.1.) Minibus taxi-type service
- 7.1.1.1. BEKKERSDAL MAIN TAXI RANK KHOMO-EA-HLABA (Origin), POORTJIE MAIN TAXI RANK (Destination) -GWRDMGWTS0539(1001H51001H000050377)FROM BEKKERSDAL KHOMO-EA-HLABA TAXI RANK, LOAD, TURN LEFT INTO KHOMO-EA-HLABA STREET, PROCEED AND TURN LEFT INTO R28, PROCEED PASS FOURWAY STOP (JHB-POTCH), PROCEED ON R28 AND ENTER POORTJIE MAIN TAXI RANK, DROP OFF AND LOAD AND BACK USING SAME ROUTE TO BEKKERSDAL VIA WESTONARIA
- 7.1.1.2. BEKKERSDAL MAIN TAXI RANK KHOMO-EA-HLABA (Origin), KLOOF MINE TAXI RANK (Destination) -GPWRDMGWTS0519(1001H51001GX00050378)FROM BEKKERSDAL MAIN RANK INTO KHOMO-EA-HLABA STREET, LOAD, TURN LEFT INTO R28, PROCEED PAST SIMUNYE SETTLEMENT INTO FOURWAY STOP, THEN TURN RIGHT INTO N12, PROCEED TILL PROTEA, DROP OFF AND LOAD ALONG THE ROAD, PROCEED TILL LIBANON PRIVATE ROAD, DROP OFF AND PICK UP ALONG THE ROAD, PROCEED AND TURN LEFT INTO GLENHARVIE PRIVATE ROAD, PROCEED AND TURN LEFT INTO BARNSKLOOF DRIVE, DROP OFF AND PICK UP NEXT TO TOTAL GARAGE, PROCEED AND DROP OFF ALONG THE ROAD TILL STOP SIGN, THEN TURN LEFT INTO WATERSKLOOF STREET, PROCEED PASSING FOUR-WAY STOP, TURN RIGHT INTO BLOMSKLOOF STREET, DROP OFF AND PICK UP AT SPAR, PROCEED AND TURN RIGHT INTO DEVILLIERS KLOOF STREET, DROP OFF AND PICK UP TILL T-JUNCTION, TURN LEFT INTO PROTEA STREET, PROCEED AND DROP OFF/PICK

UP TILL PINE STREET AND RETURN THE SAME ROUTE, TURN LEFT INTO GLENHARVIE/KLOOF PRIVATE ROAD, PROCEED PASS KLOOF MINE OFFICES, DROP OFF AND PICK UP ALONG THE ROAD, PROCEED TO THREE WAY STOP AND TURN LEFT INTO KLOOF MINE TAXI RANK, DROP OFF AND LOAD AND BACK THE SAME ROUTE.

- 7.1.1.3. BEKKERSDAL MAIN TAXI RANK KHOMO-EA-HLABA (Origin), ELISBURG MINE TAXI RANK (Destination) -GPWRDMGWTS0518(1000141001GW00050379)FROM BEKKERSDAL MAIN RANK INTO KHOMO-EA-HLABA STREET, LOAD; PROCEED TO R28 ROAD, TURN LEFT INTO R28, THEN PROCEED STRAIGHT AND CROSS THE FOUR WAY STOP, DROP OFF AND PICK UP, THEN TURN RIGHT INTO A ROAD WHICH PASSES HILLSHAVEN, THEN TURN LEFT INTO A ROAD LEADING TOWARD THE MINE AND TURN LEFT INTO A PRIVATE MINE ROAD LEADING TO ELISBURG MINE RANK AND RETURN THE SAME ROUTE
- 7.1.1.4. BEKKERSDAL MAIN TAXI RANK KHOMO-EA-HLABA (Origin), POORTJIE MAIN TAXI RANK (Destination) -GPWRDMGWTS0516(1000141001H000050380)FROM BEKKERSDAL MAIN RANK KHOMO-EA-HLABA STREET, LOAD, TURN LEFT INTO R28, PROCEED PAST SIMUNYE SETTLEMENT, PROCEED PASS FOUR WAY STOP, PROCEED ALONG R28 TO ENGEN GARAGE, DROP OFF AND PICK UP, THEN PROCEED STRAIGHT ALONG A ROAD LEADING TO VEREENIGING THEN TURN LEFT INTO A ROAD LEADING TO POORTJIE TAXI RANK, DROP OFF AND LOAD AND RETURN THE SAME ROUTE.
- 7.1.1.5. BEKKERSDAL MAIN TAXI RANK KHOMO-EA-HLABA (Origin), CARLETONVILLE MAIN TAXI RANK (Destination) -GPWRDMGWTS0535(10001410000M10050385)FROM BEKKERSDAL MAIN RANK, LOAD, TURN LEFT INTO KHOMO-EA-HLABA STREET, PROCEED AND TURN LEFT INTO R28, PROCEED TILL FOUR-WAY STOP (JHB-POTCH), TURN RIGHT INTO N12 WEST, PROCEED AND TURN RIGHT INTO R501, PROCEED UNTIL FOUR-WAY STOP, TURN RIGHT INTO ADNEW STREET, PROCEED OVER RAILWAY LINE INTO AGATE STREET, PROCEED ACROSS ANNAN ROAD, PROCEED INTO ONXY AVENUE, THEN TURN LEFT INTO CARLETONVILLE TAXI RANK, DROP OFF AND LOAD AND BACK THE SAME ROUTE
- 7.1.1.6. BEKKERSDAL MAIN TAXI RANK KHOMO-EA-HLABA (Origin), ELISBURG MINE TAXI RANK (Destination) -GPWRDMGWTS0537(1000141001GW00050386)FROM BEKKERSDAL MAIN RANK, LOAD, TURN LEFT INTO KHOMO-EA-HLABA STREET, PROCEED AND TURN LEFT INTO R28,TURN RIGHT INTO N12, PROCEED STRAIGHT UNTIL TURNING RIGHT INTO ROAD PASSING HILLSHAVEN, TURN LEFT INTO ROAD LEADING TO ELISBURG MINE TAXI RANK, DROP OFF AND LOAD AND RETURN BACK TO BEKKERSDAL PASS WESTONARIA
- 7.1.1.7. BEKKERSDAL MAIN TAXI RANK KHOMO-EA-HLABA (Origin), LIBANON MINE TAXI RANK (Destination) -GPWRDMGWTS0534(1000141001GZ00050383)FROM BEKEKRSDAL MAIN RANK, LOAD, TURN LEFT INTO KHOMO-EA-HLABA STREET, PROCEED AND TURN LEFT INTO R28, TURN RIGHT INTO VANDERBIJL STREET, TURN LEFT AND PROCEED OVER RAILWAY LINE, TURN RIGHT INTO BRIDGES STREET, THEN PROCEED STRAIGHT TO LIBANON MINE TAXI RANK, DROP OFF AND LOAD RETURN USING SAME ROUTE BACK TO BEKKERSDAL
- 7.1.1.8. BEKKERSDAL MAIN TAXI RANK KHOMO-EA-HLABA (Origin), KLOOF MINE TAXI RANK (Destination) -GWRDMGWTS0536(1000141001GX00050384)FROM BEKKERSDAL MAIN RANK, LOAD, TURN LEFT INTO KHOMO-EA-HLABA STREET, PROCEED AND TURN LEFT INTO R28, TURN RIGHT INTO N12, THEN TURN LEFT INTO ROAD PASSING GLENHARVIE, THEN TURN LEFT INTO PRIVATE ROAD LEADING STRAIGHT TO KLOOF MINE TAXI RANK, DROP OFF AND LOAD AND RETURN BACK SAME ROUTE
- 7.1.1.9. WESTONARIA MAIN TAXI RANK (DAVIES STREET) (Origin), WESTERN AREAS MINE MAIN TAXI RANK (Destination) - GPWRDMGWTS0508(1000141001GV00050381)FROM WESTONARIA DAVIES STREET RANK, LOAD, PROCEED INTO PRESIDENT STREET, PROCEED INTO VAN RIEBECK STREET, PROCEED INTO NEPTUNUS STREET, THEN TURN RIGHT INTO R28, PROCEED AND TURN LEFT INTO N12, THEN TURN RIGHT INTO A PRIVATE ROAD LEADING STRAIGHT TO WESTERN AREAS MINE TAXI RANK, DROP OFF AND LOAD AND RETURN THE SAME ROUTE.
- 7.1.1.1 BEKKERSDAL MAIN TAXI RANK KHOMO-EA-HLABA (Origin), LEEUDOORN MINE TAXI RANK (Destination) -GPWRDMGWTS0533(1000141001GY00050382)FROM BEKKERSDAL MAIN RANK, LOAD, TURN LEFT INTO KHOMO-EA-HLABA STREET, PROCEED AND TURN LEFT INTO R28, THEN TURN RIGHT INTO N12, TURN LEFT INTO PRIVATE ROAD PASSING GLENHARVIE, THEN TURN RIGHT INTO LEEUDORN MINE TAXI RANK, DROP OFF AND LOAD. AND RETURN SAME ROUTE

- 7.1.1.1 BEKKERSDAL MAIN TAXI RANK KHOMO-EA-HLABA (Origin), CARLETONVILLE MAIN TAXI RANK (Destination) -GPWRDMGWTS0529(10001410000M10050393)FROM BEKKERSDAL TAXI RANK ON KHOMO-EA-HLABA STREET, LOAD, TURN LEFT INTO R28, PROCEED PAST SIMUNYE SETTLEMENT UNTIL FOURWAY STOP (JOHANNESBURG-POTCHEFSTROOM). TURN RIGHT INTO N12 WEST, PROCEED AND TURN RIGHT INTO R501, PROCEED TO COROBRICK, DROP OFF, PROCEED TO EAST-DRIEFONTEIN ROAD, DROP OFF, PROCEED TO WEST-DRIEFONTEIN ROAD, DROP OFF, PROCEED TO FOURWAY STOP, TURN RIGHT INTO AGNEW ROAD, PROCEED OVER RAILWAY LINE INTO AGATE STREET, PROCEED PASS ANNAN ROAD, THEN TURN INTO ONXY AVENUE, AND THEN TURN LEFT INTO CARLETONVILLE TAXI RANK, DROP OFF AND LOAD AND BACK THE SAME ROUTE
- 7.1.1.1 BEKKERSDAL MAIN TAXI RANK KHOMO-EA-HLABA (Origin), JOHANNESBURG WANDERES MAIN RANK (Destination) - GPWRDMGWTS0524(1000141001H600050394)FROM BEKKERSDAL TAXI RANK, LOAD, PROCEED INTO KHOMO-EA-HLABA STREET, PROCEED PASS BEKKERSDAL WEST CLINIC UNTIL STOP SIGN, TURN RIGHT INTO R28. AT THE FOUR-WAY STOP, TURN LEFT INTO N12, PROCEED PASS ZUURBEKOM GARAGE, DROP OFF AND PICK UP, PROCEED TO LENZ N12 ROBOT, DROP OFF ALONG THE ROAD, PROCEED PASS THE SOWETO TURN-OFF, PROCEED ON N12, TURN LEFT INTO M2 EAST AND THEN TURN INTO RISSIK STREET. TURN RIGHT INTO BREE STREET AND THEN TURN LEFT INTO WANDERERS STREET, PROCEED AND ENTER WANDERES TAXI RANK. DROP OFF AND LOAD AND BACK THE SAME ROUTE.
- 7.1.1.1 BEKKERSDAL MAIN TAXI RANK KHOMO-EA-HLABA (Origin), WESTERN AREAS MINE MAIN TAXI RANK (Destination) - GPWRDMGWTS0517(1000141001GV00050391)FROM BEKKERSDAL MAIN RANK KHOMO-EA-HLABA STREET, LOAD, TURN LEFT INTO R28 PROCEED, PROCEED PAST SIMUNYE SETTLEMENT, PROCEED TO FOUR WAY STOP, DROP OFF AND LOAD THEN TURN LEFT INTO N12, THEN TURN RIGHT INTO A PRIVATE ROAD LEADING STRAIGHT TO WESTERN AREAS MINE TAXI RANK, DROP OFF AND LOAD AND RETURN THE SAME ROUTE
- 7.1.1.1 BEKKERSDAL MAIN TAXI RANK KHOMO-EA-HLABA (Origin), WESTONARIA MAIN TAXI RANK (EDWARD STREET) (Destination) - GPWRDMGWTS0505(1000141001GU00050392)FROM BEKKERSDAL MAIN TAXI RANK, LOAD, TURN RIGHT INTO KHOMO-EA-HLABA STREET, PROCEED AND TURN LEFT INTO R28, PROCEED AND TURN RIGHT INTO VAN DER BEIJL STREET. DROP OFF AND PICK UP, PROCEED TO GRINAKER, DROP OFF AND PICK UP, THEN TURN LEFT TO RAILWAY CROSSING, THEN TURN RIGHT INTO INDUSTRIAL AREA INTO DARFCALL STREET, PROCEED AND TURN LEFT INTO EDWARD AVENUE, PROCEED AND TURN RIGHT INTO THE WESTONARIA EDWARD STREET TAXI RANK. DROP OFF AND LOAD.

RETURN THE SAM EROUTE

ALTERNATIVELY: FROM R28, DROP OFF AT REAKAGA ROAD, PROCEED AND TURN BACK INTO EDWARD STREET, PROCEED ON EDWARD AND DROP OFF ALONG THE ROAD, PROCEED UNTIL YOU EBTER THE WESTONARION EDWARD STREET TAXI RANK

- 7.1.1.1 BEKKERSDAL MAIN TAXI RANK KHOMO-EA-HLABA (Origin), COOKE 1, 2,3 & DOORNKOP MINE TAXI RANK (Destination) - GPWRDMGWTS0530(1000141001HA10050389)FROM BEKKERSDAL MAIN RANK, LOAD, TURN LEFT INTO KHOMO-EA-HLABA STREET, TURN LEFT INTO PANYA-PANYA STREET, THEN PROCEED TOWARDS THE NORTH-WEST, EXIT INTO THE ROAD BETWEEN R28 & R559, THEN TURN RIGHT INTO COOKE 2 MINE RANK, DROP OFF AND LOAD, PROCEED TO COOKE 3 MINE RANK, DROP OFF AND LOAD,PROCEED TO COOKE 1 MINE RANK, DROP OFF AND LOAD,RETURN BACK TO R559, PROCEED AND TURN LEFT INTO R558, PROCEED AND RETURN THE SAME ROUTE TO BEKKERSDAL
- 7.1.1.1 BEKKERSDAL MAIN TAXI RANK KHOMO-EA-HLABA (Origin), LENASIA & BARA MAIN TAXI RANK (STATRADE ROUTE MALL) (Destination) - GPWRDMGWTS0521(1000141001H200050390)FROM BEKKERSDAL MAIN RANK, RIGHT INTO KHOMO-EA-HLABA STREET, LOAD, THEN TURN LEFT INTO R28, THEN TURN LEFT INTO N12 LEADING TO JOHANNESBURG, THEN TURN RIGHT INTO R558 LEADING TO LENASIA, THEN TURN LEFT AND PROCEED OVER THE RAILWAY CROSSING, PROCEED TO MAIN RANK TRADE ROUTE MALL, DROP OFF, THEN BACK TO N12 LEADING TO JOHANNESBURG, THEN TURN LEFT INTO OLD POTCHEFSTROOM ROAD, STRAIGHT, PASS PROTEA GARDENS MALL, DROP OFF, PROCEED TO MOROKA POLICE STATION, DROP OFF ALONG THE ROAD, PROCEED TO PIMVILLE, DROP OFF, PROCEED TO BARAGWANATH TAXI RANK, DROP OFF AND LOAD AND RETURN THE SAME ROUTE.
- 7.1.1.1 BEKKERSDAL MAIN TAXI RANK KHOMO-EA-HLABA (Origin), VENTERSPOST AND TOWNSHIP PICK UP POINT NEXT TO POST OFFICE (Destination) - GPWRDMGWTS0532(1000141001H100050387)FROM BEKKERSDAL MAIN RANK, LOAD, TURN LEFT INTO KHOMO-EA-HLABA STREET, PROCEED STRAIGHT AND PASS THE R28, TURN RIGHT INTO A ROAD LEADING TO VENTERSPOST, PROCEED AND DROP OFF AT STOP SIGN, TURN RIGHT 286

INTO VENTERSPOST PRIVATE ROAD, PROCEED AND ENTER VENTERSPOST TOWNSHIP TEMPORARY TAXI RANK NEXT TO POST OFFICE, DROP OFF AND LOAD. RETURN BACK THE SAME ROUTE

- 7.1.1.1 BEKKERSDAL MAIN TAXI RANK KHOMO-EA-HLABA (Origin), LERATON HOSPITAL TAXI RANK (Destination) -GPWRDMGWTS0531(1000141001H910050388)FROM BEKKERSDAL MAIN RANK, LOAD, TURN LEFT INTO KHOMO-EA-HLABA STREET, TURN LEFT INTO PANYA-PANYA STREET, PROCEED TO THE NORTH WEST EXIT, TURN RIGHT INTO THE ROAD BETWEEN R28 & R558, THEN STRAIGHT AND TURN LEFT INTO R559. THEN STRAIGHT AND PASS A FOURWAY STOP, AND LEFT INTO LERATONG HOSPITAL MAIN TAXI RANK, DROP OFF AND LOAD AND RETURN SAME ROUTE
- 7.1.1.1 WESTONARIA MAIN TAXI RANK (DAVIES STREET) (Origin), KLOOF MINE TAXI RANK (Destination) -GPWRDMGWTS0510(1000VO1001GX00050404)FROM WESTONARIA DAVIES STREET TAXI RANK, LOAD, TURN LEFT INTO PRESIDENT STYN STREET, TURN RIGHT INTO VAN RIEBEECK STREET, TURN RIGHT INTO JAN BLIGNAUT STREET, THEN TURN RIGHT INTO N12 LEADING TO POTCHEFSTROOM, THEN TURN LEFT INTO A PRIVATE ROAD, DROP OFF AND PICK UP, TURN LEFT INTO BURNSKLOOF DRIVE, DROP OFF NEXT TO TOTAL GARAGE, PROCEED AND TURN LEFT INTO WATERKLOOF STREET, PROCEED PASS FOURWAY STOP, TURN RIGHT INTO BLOMSKLOOF DRIVE, PROCEED AND DROP OFF AND PICK UP AT SPAR, PROCEED AND TURN RIGHT INTO DE VILLIERSKLOOF STREET, DROP OFF, PROCEED AND TURN LEFT INTO PROTEA AVENUE, DROP OFF, TURN BACK AT PINE STREET AND RETURN ALONG PROTEA AVENUE, TURN LEFT INTO GLENHARVIE ROAD, PROCEED PASS KLOOF MINE MAIN OFFICES, PROCEED AND TURN LEFT NEXT TO THE KLOOF OLD POST OFFICES, PROCEED AND TURN RIGHT INTO THE MINE MAIN GATE, PROCEED INTO THE MINE TAXI RANK, DROP OFF AND LOAD.RETURN THE SAME ROUTE
- 7.1.1.2 WESTONARIA MAIN TAXI RANK (EDWARD STREET) (Origin), COOKE 3 MINE TAXI RANK (Destination) -GPWRDMGWTS0527(1001GU1001HB10050405)FROM WESTONARIA EDWARD STREET MAIN TAXI RANK, LOAD, TURN RIGHT FORBES STREET, PROCEED AND TURN LEFT INTO VAN REEBIEK STREET, TURN LEFT INTO NEPTUNUS STREET, TURN RIGHT INTO R28, TURN LEFT INTO N12, PROCEED PASS SIMUNYE EXT 4, TURN LEFT INTO COOK SECTION PRIVATE RD, PROCEED ACROSS RAILWAY LINE, PROCEED AND ENTER COOK 3 MINE TAXI RANK, DROP OFF AND LOAD. RETURN THE SAME ROUTE
- 7.1.1.2 WESTONARIA MAIN TAXI RANK (DAVIES STREET) (Origin), ELISBURG MINE TAXI RANK (Destination) -GPWRDMGWTS0509(1000VO1001GW00050402)FROM WESTONARIA DAVIES STREET RANK, LOAD, PROCEED INTO PRESIDENT STREET, PROCEED INTO VAN RIEBEECK STREET, PROCEED INTO NEPTUNUS STREET, THEN TURN RIGHT INTO R28, PROCEED PASS FOUR WAY STOP, DROP OFF AND PICK UP ALONG R28 PROCEED INTO R28 ROAD LEADING TO VEREENIGING, THEN TURN RIGHT INTO A PRIVATE ROAD PASSING HILLSHAVEN, DROP OFF AND PICK UP, THEN PROCEED INTO D1520 ROAD, TURN LEFT INTO A PRIVATE ROAD LEADING TO ELISBURG MINE TAXI RANK. DROP OFF AND LOAD AND RETURN THE SAME ROUTE.
- 7.1.1.2 WESTONARIA MAIN TAXI RANK (DAVIES STREET) (Origin), LENASIA & BARA STATION MAIN TAXI RANK (TRADE ROUTE MALL) (Destination) - GPWRDMGWTS0522(1000VO1001H300050403)FROM WESTONARIA DAVIES STREET RANK, LOAD, PROCEED INTO PRESIDENT STREET, PROCEED INTO VAN RIEBEECK STREET, PROCEED INTO NEPUTUNUS STREET, TURN RIGHT INTO R28, THEN LEFT INTO N12, PROCEED TO ZUURBEKOM GARAGE, DROP OFF AND LOAD, PROCEED INTO R558, LEADING TO LENASIA, PROCEED OVER THE RAILWAY CROSSING, PROCEED TO TRADE ROUTE MALL MAIN RANK, DROP OFF BACK, RETURN BACK TO N12 LEADING TO JOHANNESBURG, THEN TURN LEFT INTO OLD POTCHEFSTROOM ROAD, PROCEED TO PROTEA GARDEN MALL, DROP OFF, PROCEED TO MOROKA POLICE STATION, DROP OFF ALONG THE ROAD, PROCEED TO PIMVILLE, DROP OFF ALONG THE ROAD , PROCEED TO BARAGWANATH TAXI RANK, DROP OFF AND LOAD

AND RETURN THE SAME ROUTE

- 7.1.1.2 WESTONARIA MAIN TAXI RANK (DAVIES STREET) (Origin), POORTJIE MAIN TAXI RANK (Destination) -GPWRDMGWTS0515(1000VO1001H000050400)FROM WESTONARIA DAVIES STREET RANK, LOAD, PROCEED INTO PRESIDENT STREET, PROCEED INTO NEPTUNUS STREET, THEN TURN RIGHT INTO R28, PROCEED PASS FOUR WAY STOP, ALONG R28 DROP OFF, PROCEED TO ENGEN GARAGE DROP OFF AND PICK UP, PROCEED TO JACHFONTEIN, DROP OFF AND PICK UP, PROCEED AND TURN LEFT INTO A ROAD LEADING TO POORTJIE MAIN RANK, DROP OFF AND LOAD AND RETURN THE SAME ROUTE
- 7.1.1.2 BEKKERSDAL MAIN TAXI RANK KHOMO-EA-HLABA (Origin), WESTERN AREAS MINE MAIN TAXI RANK (Destination) GPWRDMGWTS0538(1000VO1001GV00050401)FROM BEKKERSDAL MAIN TAXI RANK, LOAD, TURN LEFT INTO KHOMO-EA-HLABA STREET, TURN LEFT INTO R28, PROCEED PAST SIMUNYE SETTLEMENT, TURN LEFT INTO N12, THEN TURN RIGHT INTO PRIVATE ROAD LEADING TO WESTERN AREAS MINE TAXI RANK,

DROP OFF AND LOAD. AND RETURN THE SAME ROUTE

- 7.1.1.2 BEKKERSDAL MAIN TAXI RANK KHOMO-EA-HLABA (Origin), MACHAENENG TAXI RANK (Destination) -GPWRDMGWTS0547(1000141001H800050395)FROM BEKKERSDAL TAXI RANK, LOAD, TURN LEFT INTO KHOMO-EA-HLABA STREET, PROCEED AND TURN LEFT INTO R28 TO VEREENIGING, PROCEED AND PASS THE JHB-POTCH FOUR-WAY STOP. PROCEED ON R28 AND TURN LEFT INTO GOLDEN HIGHWAY, AND TURN RIGHT INTO EVATON. COLLECT HAWKERS FROM THE FOLLOWING ADDRESS – 293 AVENDAL RD, 276 BATES ROAD, 293 WEST ROAD, 380 AVONDAL ROAD, 277 AVONDAL RD BACK THE SAME ROUTE
- 7.1.1.2 WESTONARIA MAIN TAXI RANK (FORGES STREET) (Origin), RANDFONTEIN STATION MAIN TAXI RANK (Destination) - GPWRDMGWTS0501(1001GT1001G110050397)FROM WESTONARIA FORBES STREET MAIN TAXI RANK, LOAD, PROCEED INTO FORBES STREET, PROCEED INTO BOTHA STREET, PROCEED TO EDWARD STREET, PROCEED INTO R28, DROP-OFF AND LOAD NEXT TO SEGAETSHO ROAD, PROCEED TO NGQONYELA STREET, DROP -OFF AND PICK UP, PROCEED TO FOUR WAYS STOP, DROP OFF, PROCEED TO RANDFONTEIN MAIN REEF ROAD AND THEN TURN LEFT INTO TWEEDE STREET, TURN RIGHT INTO VILLAGE STREET, DROP OFF, PROCEED TO SUTHERLAND STREET, TURN RIGHT INTO RANDFONTEIN STATION MAIN TAXI RANK, DROP OFF AND LOAD. RETURN THE SAME ROUTE
- 7.1.1.2 BEKKERSDAL MAIN TAXI RANK KHOMO-EA-HLABA (Origin), RANDFONTEIN STATION MAIN TAXI RANK (Destination) - GPWRDMGWTS0525(1000141001G110050398)FROM KHOMO-EA-HLABA STREET, LOAD, TURN RIGHT INTO R28 TO RANDFONTEIN, PROCEED TO PELZVALLEY ROAD, DROP OFF AND PICK UP ALONG THE ROAD, PROCEED TO SEGAETSHO ROAD, DROP OFF AND PICK UP, PROCEED TO NGQONYELA STREET, DROP OFF AND PICK UP, PROCEED TO FOUR WAY STOP, DROP OFF, PROCEED TO RANDFONTEIN MAIN REEF ROAD, TURN LEFT INTO TWEEDE STREET, AND TURN RIGHT INTO VILLAGE STREET, DROP OFF, PROCEED TO SUTHERLAND STREET, TURN LEFT AND ENTER RANDFONTEIN STATION MAIN TAXI RANK, DROP OFF AND LOAD AND RETURN SAME ROUTE.
- 7.1.1.2 WESTONARIA MAIN TAXI RANK (DAVIES STREET) (Origin), LEEUDOORN MINE TAXI RANK (Destination) -GPWRDMGWTS0512(1000VO1001GY00050399)FROM WESTONARIA DAVIES STREET MAIN RANK, LOAD, TURN LEFT INTO PRESIDENT STEIN STREET, PROCEED AND TURN RIGHT INTO VAN BIEBEEK STREET, TURN RIGHT INTO JAN BLIGNAUT ROAD, PROCEED AND JOIN N12 LEADING TO POTCEFSTROOM, THEN TURN LEFT INTO A PRIVATE ROAD, DROP OFF AND LOAD, PROCEED PASS GLENHARVIE, THEN TURN RIGHT INTO A PRIVATE ROAD LEADING TO LEEUDORN MINE TAXI RANK, DROP OFF AND LOAD AND RETURN THE SAME ROUTE
- 7.1.1.2 WESTONARIA MAIN TAXI RANK (DAVIES STREET) (Origin), LIBANON MINE TAXI RANK (Destination) -GPWRDMGWTS0514(1000VO1001GZ00051614)FROM WESTONARIA DAVIES STREET TAXI RANK, LOAD, TURN LEFT INTO PRESIDENT STYN STREET, TURN RIGHT INTO BOTHA STREET WHICH JOINS BRIDGES STREET, THEN PROCEED STRAIGHT TO LIBANON MINE TAXI RANK. DROP OFF AND LOAD. AND RETURN THE SAME ROUTE
- 7.1.1.3 BEKKERSDAL MAIN TAXI RANK KHOMO-EA-HLABA (Origin), LEEUDOORN MINE TAXI RANK (Destination) -GPWRDMGWTS0511(1001H51001GY00051613)FROM BEKKERSDAL MAIN TAXI RANK, LOAD, TURN RIGHT INTO KHOMO-EA-HLABA STREET, PROCEED TO R28 ROAD, TURN LEFT INTO R28, THEN TURN RIGHT INTO N12, LEADING TO POTCHEFSTROOM, THEN TURN LEFT INTO A PRIVATE ROAD, DROP OFF AND LOAD, PROCEED PASS GLENHARVIE, THEN TURN RIGHT INTO A PRIVATE ROAD LEADING TO LEEUDORN MINE TAXI RANK DROP OFF AND LOAD AND RETURN THE SAME ROUTE.
- 7.1.1.3 WESTONARIA MAIN TAXI RANK (DAVIES STREET) (Origin), VENTERSPOST AND TOWNSHIP PICK UP POINT NEXT TO POST OFFICE (Destination) - GPWRDMGWTS0520(1001GU1001H100050406)FROM WESTONARIA FORBES RANK, LOAD, TURN LEFT INTO FORBES STREET, THEN LEFT INTO CONDRINGTON STREET, THEN RIGHT OVER THE RAILWAY CROSSING, PROCEED AND TURN LEFT INTO VANDERBIJL STREET, PROCEED STRAIGHT TO VENTERPOST MINE, DROP OFF AND LOAD, THEN PROCEED TO VENTERPOST TOWNSHIP, DROP OFF AND LOAD. AND RETURN THE SAME ROUTE.
- 7.1.1.3 WESTONARIA MAIN TAXI RANK (DAVIES STREET) (Origin), RANDFONTEIN STATION MAIN TAXI RANK (Destination) - GPWRDMGWTS0526(1001GT1001G110050407)FROM FORBES STREET TAXI RANK, LOAD, PROCEED INTO FORBES STREET, PROCEED INTO BOTHA STREET, PROCEED UP TO EDWARDS STREET, TURN RIGHT INTO R28, PROCEED TO PEZVALLEY ROAD, DROP OFF, PROCEED TO SEGAETSHO ROAD DROP OFF, PROCEED TO NGQONYELA STREET, DROP OFF, PROCEED TO FOUR-WAY STOP, DROP OFF, PROCEED TO MAIN REEF ROAD IN RANDFONTEIN, TURN LEFT INTO TWEEDE STREET, TURN RIGHT INTO VILLAGE STREET, DROP OFF, PROCEED TO SUTHERLAND STREET, TURN LEFT INTO RANDFONTEIN STATION TAXI RANK, DROP OFF AND LOAD AND RETURN THE SAME ROUTE.

- 7.1.1.3 WESTONARIA MAIN TAXI RANK (DAVIES STREET) (Origin), CARLETONVILLE MAIN TAXI RANK (Destination) -GPWRDMGWTS0528(1000VO10000M10051617)FROM DAVIES STREET TAXI RANK, LOAD, PROCEED INTO ALLEN STREET, TURN RIGHT INTO BOTHA STREET, TURN LEFT INTO LIBANON GOLD MINE PRIVATE ROAD, THEN TURN RIGHT INTO N12 (JOHANNESBURG-POTCHEFSTROOM ROAD), THEN TURN RIGHT INTO R501, PROCEED PASS COROBRICK, DROP OFF, PROCEED TO EAST-DRIEFONTEIN ROAD, DROP OFF, PROCEED TO WEST-DRIEFONTEIN ROAD, DROP OFF, PROCEED TO FOUR WAY STOP, TURN INTO AGNEW STREET, PROCEED OVER RAILWAY LINE INTO AGATE STREET,PROCEED PASS ANNAN ROAD, THEN TURN INTO ONYX AVENUE, THEN TURN LEFT INTO CARLETONVILLE TAXI RANK, DROP OFF AND LOAD. AND BACK SAME ROUTE.
- 7.1.1.3 BEKKERSDAL MAIN TAXI RANK KHOMO-EA-HLABA (Origin), LIBANON MINE TAXI RANK (Destination) -GPWRDMGWTS0513(1001H51001GZ00050376)FROM BEKEKRSDAL MAIN RANK, LOAD, TURN LEFT INTO KHOMO-EA-HLABA STREET, PROCEED TO R28 ROAD, TURN LEFT INTO R28, TURN RIGHT INTO VANDERBIJL STREET, TURN LEFT AND PROCEED OVER THE RAIL-WAY CROSSING, THEN TURN RIGHT AND LEFT THEN PROCEED STRAIGHT AND TURN RIGHT INTO BRIDGES STREET, PROCEED STRAIGHT TO LIBANON MINE TAXI RANK, DROP OFF AND LOAD RETURN USING SAME ROUTE BACK TO BEKKERSDAL

1) AOGPGP0110329 2) CA `XINZI 5103145668080 5	3) P 26 SPOKE TOWN, BEKKERSDAL, WESTONARIA, 1780 GREATER WESTONARIA TRANSPORT SERVICES
4) not available New OL	5) 1 x 13 (Seating)
6)	Gazette Number: WR30 (18 Apr 2012)

7.1.) Proposed List of Routes

7.1.1.) Minibus taxi-type service

- 7.1.1.1. WESTONARIA MAIN TAXI RANK (DAVIES STREET) (Origin), RANDFONTEIN STATION MAIN TAXI RANK (Destination) - GPWRDMGWTS0526(1001GT1001G110050407)FROM FORBES STREET TAXI RANK, LOAD, PROCEED INTO FORBES STREET, PROCEED INTO BOTHA STREET, PROCEED UP TO EDWARDS STREET, TURN RIGHT INTO R28, PROCEED TO PEZVALLEY ROAD, DROP OFF, PROCEED TO SEGAETSHO ROAD DROP OFF, PROCEED TO NGQONYELA STREET, DROP OFF, PROCEED TO FOUR-WAY STOP, DROP OFF, PROCEED TO MAIN REEF ROAD IN RANDFONTEIN, TURN LEFT INTO TWEEDE STREET, TURN RIGHT INTO VILLAGE STREET, DROP OFF, PROCEED TO SUTHERLAND STREET, TURN LEFT INTO RANDFONTEIN STATION TAXI RANK, DROP OFF AND LOAD AND RETURN THE SAME ROUTE.
- 7.1.1.2. BEKKERSDAL MAIN TAXI RANK KHOMO-EA-HLABA (Origin), LEEUDOORN MINE TAXI RANK (Destination) -GPWRDMGWTS0511(1001H51001GY00051613)FROM BEKKERSDAL MAIN TAXI RANK, LOAD, TURN RIGHT INTO KHOMO-EA-HLABA STREET, PROCEED TO R28 ROAD, TURN LEFT INTO R28, THEN TURN RIGHT INTO N12, LEADING TO POTCHEFSTROOM, THEN TURN LEFT INTO A PRIVATE ROAD, DROP OFF AND LOAD, PROCEED PASS GLENHARVIE, THEN TURN RIGHT INTO A PRIVATE ROAD LEADING TO LEEUDORN MINE TAXI RANK DROP OFF AND LOAD AND RETURN THE SAME ROUTE.
- 7.1.1.3. WESTONARIA MAIN TAXI RANK (DAVIES STREET) (Origin), LIBANON MINE TAXI RANK (Destination) -GPWRDMGWTS0514(1000VO1001GZ00051614)FROM WESTONARIA DAVIES STREET TAXI RANK, LOAD, TURN LEFT INTO PRESIDENT STYN STREET, TURN RIGHT INTO BOTHA STREET WHICH JOINS BRIDGES STREET, THEN PROCEED STRAIGHT TO LIBANON MINE TAXI RANK. DROP OFF AND LOAD. AND RETURN THE SAME ROUTE
- 7.1.1.4. WESTONARIA MAIN TAXI RANK (DAVIES STREET) (Origin), CARLETONVILLE MAIN TAXI RANK (Destination) -GPWRDMGWTS0528(1000VO10000M10051617)FROM DAVIES STREET TAXI RANK, LOAD, PROCEED INTO ALLEN STREET, TURN RIGHT INTO BOTHA STREET, TURN LEFT INTO LIBANON GOLD MINE PRIVATE ROAD, THEN TURN RIGHT INTO N12 (JOHANNESBURG-POTCHEFSTROOM ROAD), THEN TURN RIGHT INTO R501, PROCEED PASS COROBRICK, DROP OFF, PROCEED TO EAST-DRIEFONTEIN ROAD, DROP OFF, PROCEED TO WEST-DRIEFONTEIN ROAD, DROP OFF, PROCEED TO FOUR WAY STOP, TURN INTO AGNEW STREET, PROCEED OVER RAILWAY LINE INTO AGATE STREET,PROCEED PASS ANNAN ROAD, THEN TURN INTO ONYX AVENUE, THEN TURN LEFT INTO CARLETONVILLE TAXI RANK, DROP OFF AND LOAD. AND BACK SAME ROUTE.
- 7.1.1.5. BEKKERSDAL MAIN TAXI RANK KHOMO-EA-HLABA (Origin), RANDFONTEIN STATION MAIN TAXI RANK (Destination) - GPWRDMGWTS0525(1000141001G110050398)FROM KHOMO-EA-HLABA STREET, LOAD, TURN RIGHT INTO R28 TO RANDFONTEIN, PROCEED TO PELZVALLEY ROAD, DROP OFF AND PICK UP ALONG THE ROAD, PROCEED TO SEGAETSHO ROAD, DROP OFF AND PICK UP, PROCEED TO NGQONYELA STREET, DROP OFF AND PICK UP, PROCEED TO FOUR WAY STOP, DROP OFF, PROCEED TO RANDFONTEIN MAIN REEF

ROAD, TURN LEFT INTO TWEEDE STREET, AND TURN RIGHT INTO VILLAGE STREET, DROP OFF, PROCEED TO SUTHERLAND STREET, TURN LEFT AND ENTER RANDFONTEIN STATION MAIN TAXI RANK, DROP OFF AND LOAD AND RETURN SAME ROUTE.

- 7.1.1.6. WESTONARIA MAIN TAXI RANK (FORGES STREET) (Origin), RANDFONTEIN STATION MAIN TAXI RANK (Destination) - GPWRDMGWTS0501(1001GT1001G110050397)FROM WESTONARIA FORBES STREET MAIN TAXI RANK, LOAD, PROCEED INTO FORBES STREET, PROCEED INTO BOTHA STREET, PROCEED TO EDWARD STREET, PROCEED INTO R28, DROP-OFF AND LOAD NEXT TO SEGAETSHO ROAD, PROCEED TO NGQONYELA STREET, DROP -OFF AND PICK UP, PROCEED TO FOUR WAYS STOP, DROP OFF, PROCEED TO RANDFONTEIN MAIN REEF ROAD AND THEN TURN LEFT INTO TWEEDE STREET, TURN RIGHT INTO VILLAGE STREET, DROP OFF, PROCEED TO SUTHERLAND STREET, TURN RIGHT INTO RANDFONTEIN STATION MAIN TAXI RANK, DROP OFF AND LOAD. RETURN THE SAME ROUTE
- 7.1.1.7. WESTONARIA MAIN TAXI RANK (DAVIES STREET) (Origin), POORTJIE MAIN TAXI RANK (Destination) -GPWRDMGWTS0515(1000VO1001H000050400)FROM WESTONARIA DAVIES STREET RANK, LOAD, PROCEED INTO PRESIDENT STREET, PROCEED INTO NEPTUNUS STREET, THEN TURN RIGHT INTO R28, PROCEED PASS FOUR WAY STOP, ALONG R28 DROP OFF, PROCEED TO ENGEN GARAGE DROP OFF AND PICK UP, PROCEED TO JACHFONTEIN, DROP OFF AND PICK UP, PROCEED AND TURN LEFT INTO A ROAD LEADING TO POORTJIE MAIN RANK, DROP OFF AND LOAD AND RETURN THE SAME ROUTE
- 7.1.1.8. BEKKERSDAL MAIN TAXI RANK KHOMO-EA-HLABA (Origin), WESTERN AREAS MINE MAIN TAXI RANK (Destination) - GPWRDMGWTS0538(1000VO1001GV00050401)FROM BEKKERSDAL MAIN TAXI RANK, LOAD, TURN LEFT INTO KHOMO-EA-HLABA STREET, TURN LEFT INTO R28, PROCEED PAST SIMUNYE SETTLEMENT, TURN LEFT INTO N12, THEN TURN RIGHT INTO PRIVATE ROAD LEADING TO WESTERN AREAS MINE TAXI RANK, DROP OFF AND LOAD. AND RETURN THE SAME ROUTE
- 7.1.1.9. WESTONARIA MAIN TAXI RANK (DAVIES STREET) (Origin), LEEUDOORN MINE TAXI RANK (Destination) -GPWRDMGWTS0512(1000VO1001GY00050399)FROM WESTONARIA DAVIES STREET MAIN RANK, LOAD, TURN LEFT INTO PRESIDENT STEIN STREET, PROCEED AND TURN RIGHT INTO VAN BIEBEEK STREET, TURN RIGHT INTO JAN BLIGNAUT ROAD, PROCEED AND JOIN N12 LEADING TO POTCEFSTROOM, THEN TURN LEFT INTO A PRIVATE ROAD, DROP OFF AND LOAD, PROCEED PASS GLENHARVIE, THEN TURN RIGHT INTO A PRIVATE ROAD LEADING TO LEEUDORN MINE TAXI RANK, DROP OFF AND LOAD AND RETURN THE SAME ROUTE
- 7.1.1.1 WESTONARIA MAIN TAXI RANK (DAVIES STREET) (Origin), ELISBURG MINE TAXI RANK (Destination) -GPWRDMGWTS0509(1000VO1001GW00050402)FROM WESTONARIA DAVIES STREET RANK, LOAD, PROCEED INTO PRESIDENT STREET, PROCEED INTO VAN RIEBEECK STREET, PROCEED INTO NEPTUNUS STREET, THEN TURN RIGHT INTO R28, PROCEED PASS FOUR WAY STOP, DROP OFF AND PICK UP ALONG R28, PROCEED INTO R28 ROAD LEADING TO VEREENIGING, THEN TURN RIGHT INTO A PRIVATE ROAD PASSING HILLSHAVEN, DROP OFF AND PICK UP, THEN PROCEED INTO D1520 ROAD, TURN LEFT INTO A PRIVATE ROAD LEADING TO ELISBURG MINE TAXI RANK. DROP OFF AND LOAD AND RETURN THE SAME ROUTE.
- 7.1.1.1 WESTONARIA MAIN TAXI RANK (DAVIES STREET) (Origin), LENASIA & BARA STATION MAIN TAXI RANK (TRADE ROUTE MALL) (Destination) GPWRDMGWTS0522(1000VO1001H300050403)FROM WESTONARIA DAVIES STREET RANK, LOAD, PROCEED INTO PRESIDENT STREET, PROCEED INTO VAN RIEBEECK STREET, PROCEED INTO NEPUTUNUS STREET, TURN RIGHT INTO R28, THEN LEFT INTO N12, PROCEED TO ZUURBEKOM GARAGE, DROP OFF AND LOAD, PROCEED INTO R558, LEADING TO LENASIA, PROCEED OVER THE RAILWAY CROSSING, PROCEED TO TRADE ROUTE MALL MAIN RANK, DROP OFF BACK, RETURN BACK TO N12 LEADING TO JOHANNESBURG, THEN TURN LEFT INTO OLD POTCHEFSTROOM ROAD, PROCEED TO PROTEA GARDEN MALL, DROP OFF, PROCEED TO MOROKA POLICE STATION, DROP OFF ALONG THE ROAD, PROCEED TO PIMVILLE, DROP OFF ALONG THE ROAD , PROCEED TO BARAGWANATH TAXI RANK, DROP OFF AND LOAD.

AND RETURN THE SAME ROUTE

7.1.1.1 WESTONARIA MAIN TAXI RANK (EDWARD STREET) (Origin), COOKE 3 MINE TAXI RANK (Destination) -GPWRDMGWTS0527(1001GU1001HB10050405)FROM WESTONARIA EDWARD STREET MAIN TAXI RANK, LOAD, TURN RIGHT FORBES STREET, PROCEED AND TURN LEFT INTO VAN REEBIEK STREET, TURN LEFT INTO NEPTUNUS STREET, TURN RIGHT INTO R28, TURN LEFT INTO N12, PROCEED PASS SIMUNYE EXT 4, TURN LEFT INTO COOK SECTION PRIVATE RD, PROCEED ACROSS RAILWAY LINE, PROCEED AND ENTER COOK 3 MINE TAXI RANK, DROP OFF AND LOAD. RETURN THE SAME ROUTE

- 7.1.1.1 WESTONARIA MAIN TAXI RANK (DAVIES STREET) (Origin), KLOOF MINE TAXI RANK (Destination) -GPWRDMGWTS0510(1000VO1001GX00050404)FROM WESTONARIA DAVIES STREET TAXI RANK, LOAD, TURN LEFT INTO PRESIDENT STYN STREET, TURN RIGHT INTO VAN RIEBEECK STREET, TURN RIGHT INTO JAN BLIGNAUT STREET, THEN TURN RIGHT INTO N12 LEADING TO POTCHEFSTROOM, THEN TURN LEFT INTO A PRIVATE ROAD, DROP OFF AND PICK UP, TURN LEFT INTO BURNSKLOOF DRIVE, DROP OFF NEXT TO TOTAL GARAGE, PROCEED AND TURN LEFT INTO WATERKLOOF STREET, PROCEED PASS FOURWAY STOP, TURN RIGHT INTO BLOMSKLOOF DRIVE, PROCEED AND DROP OFF AND PICK UP AT SPAR, PROCEED AND TURN RIGHT INTO DE VILLIERSKLOOF STREET, DROP OFF, PROCEED AND TURN LEFT INTO PROTEA AVENUE, DROP OFF, TURN BACK AT PINE STREET AND RETURN ALONG PROTEA AVENUE, TURN LEFT INTO GLENHARVIE ROAD, PROCEED PASS KLOOF MINE MAIN OFFICES, PROCEED AND TURN LEFT NEXT TO THE KLOOF OLD POST OFFICES, PROCEED AND TURN RIGHT INTO THE MINE MAIN GATE, PROCEED INTO THE MINE TAXI RANK, DROP OFF AND LOAD.RETURN THE SAME ROUTE
- 7.1.1.1 WESTONARIA MAIN TAXI RANK (DAVIES STREET) (Origin), VENTERSPOST AND TOWNSHIP PICK UP POINT NEXT TO POST OFFICE (Destination) - GPWRDMGWTS0520(1001GU1001H100050406)FROM WESTONARIA FORBES RANK, LOAD, TURN LEFT INTO FORBES STREET, THEN LEFT INTO CONDRINGTON STREET, THEN RIGHT OVER THE RAILWAY CROSSING, PROCEED AND TURN LEFT INTO VANDERBIJL STREET, PROCEED STRAIGHT TO VENTERPOST MINE, DROP OFF AND LOAD, THEN PROCEED TO VENTERPOST TOWNSHIP, DROP OFF AND LOAD. AND RETURN THE SAME ROUTE.
- 7.1.1.1 BEKKERSDAL MAIN TAXI RANK KHOMO-EA-HLABA (Origin), VENTERSPOST AND TOWNSHIP PICK UP POINT NEXT TO POST OFFICE (Destination) - GPWRDMGWTS0532(1000141001H100050387)FROM BEKKERSDAL MAIN RANK, LOAD, TURN LEFT INTO KHOMO-EA-HLABA STREET, PROCEED STRAIGHT AND PASS THE R28, TURN RIGHT INTO A ROAD LEADING TO VENTERSPOST, PROCEED AND DROP OFF AT STOP SIGN, TURN RIGHT INTO VENTERSPOST PRIVATE ROAD, PROCEED AND ENTER VENTERSPOST TOWNSHIP TEMPORARY TAXI RANK NEXT TO POST OFFICE, DROP OFF AND LOAD. RETURN BACK THE SAME ROUTE
- 7.1.1.1 BEKKERSDAL MAIN TAXI RANK KHOMO-EA-HLABA (Origin), ELISBURG MINE TAXI RANK (Destination) -GPWRDMGWTS0537(1000141001GW00050386)FROM BEKKERSDAL MAIN RANK, LOAD, TURN LEFT INTO KHOMO-EA-HLABA STREET, PROCEED AND TURN LEFT INTO R28,TURN RIGHT INTO N12, PROCEED STRAIGHT UNTIL TURNING RIGHT INTO ROAD PASSING HILLSHAVEN, TURN LEFT INTO ROAD LEADING TO ELISBURG MINE TAXI RANK, DROP OFF AND LOAD AND RETURN BACK TO BEKKERSDAL PASS WESTONARIA
- 7.1.1.1 BEKKERSDAL MAIN TAXI RANK KHOMO-EA-HLABA (Origin), LENASIA & BARA MAIN TAXI RANK (STATRADE ROUTE MALL) (Destination) - GPWRDMGWTS0521(1000141001H200050390)FROM BEKKERSDAL MAIN RANK, RIGHT INTO KHOMO-EA-HLABA STREET, LOAD, THEN TURN LEFT INTO R28, THEN TURN LEFT INTO N12 LEADING TO JOHANNESBURG, THEN TURN RIGHT INTO R558 LEADING TO LENASIA, THEN TURN LEFT AND PROCEED OVER THE RAILWAY CROSSING, PROCEED TO MAIN RANK TRADE ROUTE MALL, DROP OFF, THEN BACK TO N12 LEADING TO JOHANNESBURG, THEN TURN LEFT INTO OLD POTCHEFSTROOM ROAD, STRAIGHT, PASS PROTEA GARDENS MALL, DROP OFF, PROCEED TO MOROKA POLICE STATION, DROP OFF ALONG THE ROAD, PROCEED TO PIMVILLE, DROP OFF, PROCEED TO BARAGWANATH TAXI RANK, DROP OFF AND LOAD AND RETURN THE SAME ROUTE.
- 7.1.1.1 BEKKERSDAL MAIN TAXI RANK KHOMO-EA-HLABA (Origin), LERATON HOSPITAL TAXI RANK (Destination) -GPWRDMGWTS0531(1000141001H910050388)FROM BEKKERSDAL MAIN RANK, LOAD, TURN LEFT INTO KHOMO-EA-HLABA STREET, TURN LEFT INTO PANYA-PANYA STREET, PROCEED TO THE NORTH WEST EXIT, TURN RIGHT INTO THE ROAD BETWEEN R28 & R558, THEN STRAIGHT AND TURN LEFT INTO R559. THEN STRAIGHT AND PASS A FOURWAY STOP, AND LEFT INTO LERATONG HOSPITAL MAIN TAXI RANK, DROP OFF AND LOAD. AND RETURN SAME ROUTE
- 7.1.1.1 BEKKERSDAL MAIN TAXI RANK KHOMO-EA-HLABA (Origin), COOKE 1, 2,3 & DOORNKOP MINE TAXI RANK (Destination) - GPWRDMGWTS0530(1000141001HA10050389)FROM BEKKERSDAL MAIN RANK, LOAD, TURN LEFT INTO KHOMO-EA-HLABA STREET, TURN LEFT INTO PANYA-PANYA STREET, THEN PROCEED TOWARDS THE NORTH-WEST, EXIT INTO THE ROAD BETWEEN R28 & R559, THEN TURN RIGHT INTO COOKE 2 MINE RANK, DROP OFF AND LOAD, PROCEED TO COOKE 3 MINE RANK, DROP OFF AND LOAD,PROCEED TO COOKE 1 MINE RANK, DROP OFF AND LOAD,RETURN BACK TO R559, PROCEED AND TURN LEFT INTO R558, PROCEED AND RETURN THE SAME ROUTE TO BEKKERSDAL
- 7.1.1.2 BEKKERSDAL MAIN TAXI RANK KHOMO-EA-HLABA (Origin), WESTERN AREAS MINE MAIN TAXI RANK (Destination) - GPWRDMGWTS0517(1000141001GV00050391)FROM BEKKERSDAL MAIN RANK KHOMO-EA-HLABA STREET, LOAD,TURN LEFT INTO R28 PROCEED, PROCEED PAST SIMUNYE SETTLEMENT, PROCEED TO FOUR 291

WAY STOP, DROP OFF AND LOAD THEN TURN LEFT INTO N12, THEN TURN RIGHT INTO A PRIVATE ROAD LEADING STRAIGHT TO WESTERN AREAS MINE TAXI RANK, DROP OFF AND LOAD AND RETURN THE SAME ROUTE

7.1.1.2 BEKKERSDAL MAIN TAXI RANK KHOMO-EA-HLABA (Origin), WESTONARIA MAIN TAXI RANK (EDWARD STREET) (Destination) - GPWRDMGWTS0505(1000141001GU00050392)FROM BEKKERSDAL MAIN TAXI RANK, LOAD, TURN RIGHT INTO KHOMO-EA-HLABA STREET, PROCEED AND TURN LEFT INTO R28, PROCEED AND TURN RIGHT INTO VAN DER BEIJL STREET. DROP OFF AND PICK UP, PROCEED TO GRINAKER, DROP OFF AND PICK UP, THEN TURN LEFT TO RAILWAY CROSSING, THEN TURN RIGHT INTO INDUSTRIAL AREA INTO DARFCALL STREET, PROCEED AND TURN LEFT INTO EDWARD AVENUE, PROCEED AND TURN RIGHT INTO THE WESTONARIA EDWARD STREET TAXI RANK. DROP OFF AND LOAD.

RETURN THE SAM EROUTE

ALTERNATIVELY: FROM R28, DROP OFF AT REAKAGA ROAD, PROCEED AND TURN BACK INTO EDWARD STREET. PROCEED ON EDWARD AND DROP OFF ALONG THE ROAD, PROCEED UNTIL YOU EBTER THE WESTONARION EDWARD STREET TAXI RANK

- 7.1.1.2 BEKKERSDAL MAIN TAXI RANK KHOMO-EA-HLABA (Origin), CARLETONVILLE MAIN TAXI RANK (Destination) -GPWRDMGWTS0529(10001410000M10050393)FROM BEKKERSDAL TAXI RANK ON KHOMO-EA-HLABA STREET, LOAD, TURN LEFT INTO R28, PROCEED PAST SIMUNYE SETTLEMENT UNTIL FOURWAY STOP (JOHANNESBURG-POTCHEFSTROOM). TURN RIGHT INTO N12 WEST, PROCEED AND TURN RIGHT INTO R501, PROCEED TO COROBRICK, DROP OFF, PROCEED TO EAST-DRIEFONTEIN ROAD, DROP OFF, PROCEED TO WEST-DRIEFONTEIN ROAD, DROP OFF, PROCEED TO FOURWAY STOP, TURN RIGHT INTO AGNEW ROAD, PROCEED OVER RAILWAY LINE INTO AGATE STREET, PROCEED PASS ANNAN ROAD, THEN TURN INTO ONXY AVENUE, AND THEN TURN LEFT INTO CARLETONVILLE TAXI RANK, DROP OFF AND LOAD AND BACK THE SAME ROUTE
- 7.1.1.2 BEKKERSDAL MAIN TAXI RANK KHOMO-EA-HLABA (Origin), JOHANNESBURG WANDERES MAIN RANK (Destination) - GPWRDMGWTS0524(1000141001H600050394)FROM BEKKERSDAL TAXI RANK, LOAD, PROCEED INTO KHOMO-EA-HLABA STREET, PROCEED PASS BEKKERSDAL WEST CLINIC UNTIL STOP SIGN, TURN RIGHT INTO R28. AT THE FOUR-WAY STOP, TURN LEFT INTO N12, PROCEED PASS ZUURBEKOM GARAGE, DROP OFF AND PICK UP, PROCEED TO LENZ N12 ROBOT, DROP OFF ALONG THE ROAD, PROCEED PASS THE SOWETO TURN-OFF, PROCEED ON N12, TURN LEFT INTO M2 EAST AND THEN TURN INTO RISSIK STREET. TURN RIGHT INTO BREE STREET AND THEN TURN LEFT INTO WANDERERS STREET, PROCEED AND ENTER WANDERES TAXI RANK. DROP OFF AND LOAD AND BACK THE SAME ROUTE.
- 7.1.1.2 BEKKERSDAL MAIN TAXI RANK KHOMO-EA-HLABA (Origin), MACHAENENG TAXI RANK (Destination) -GPWRDMGWTS0547(1000141001H800050395)FROM BEKKERSDAL TAXI RANK, LOAD, TURN LEFT INTO KHOMO-EA-HLABA STREET, PROCEED AND TURN LEFT INTO R28 TO VEREENIGING, PROCEED AND PASS THE JHB-POTCH FOUR-WAY STOP. PROCEED ON R28 AND TURN LEFT INTO GOLDEN HIGHWAY, AND TURN RIGHT INTO EVATON. COLLECT HAWKERS FROM THE FOLLOWING ADDRESS - 293 AVENDAL RD, 276 BATES ROAD, 293 WEST ROAD, 380 AVONDAL ROAD, 277 AVONDAL RD BACK THE SAME ROUTE
- 7.1.1.2 WESTONARIA MAIN TAXI RANK (DAVIES STREET) (Origin), WESTERN AREAS MINE MAIN TAXI RANK (Destination) - GPWRDMGWTS0508(1000141001GV00050381)FROM WESTONARIA DAVIES STREET RANK, LOAD, PROCEED INTO PRESIDENT STREET, PROCEED INTO VAN RIEBECK STREET, PROCEED INTO NEPTUNUS STREET, THEN TURN RIGHT INTO R28, PROCEED AND TURN LEFT INTO N12, THEN TURN RIGHT INTO A PRIVATE ROAD LEADING STRAIGHT TO WESTERN AREAS MINE TAXI RANK, DROP OFF AND LOAD AND RETURN THE SAME ROUTE.
- 7.1.1.2 BEKKERSDAL MAIN TAXI RANK KHOMO-EA-HLABA (Origin), LIBANON MINE TAXI RANK (Destination) -GPWRDMGWTS0534(1000141001GZ00050383)FROM BEKEKRSDAL MAIN RANK, LOAD, TURN LEFT INTO KHOMO-EA-HLABA STREET, PROCEED AND TURN LEFT INTO R28, TURN RIGHT INTO VANDERBIJL STREET, TURN LEFT AND PROCEED OVER RAILWAY LINE, TURN RIGHT INTO BRIDGES STREET, THEN PROCEED STRAIGHT TO LIBANON MINE TAXI RANK, DROP OFF AND LOAD RETURN USING SAME ROUTE BACK TO BEKKERSDAL
- 7.1.1.2 BEKKERSDAL MAIN TAXI RANK KHOMO-EA-HLABA (Origin), LEEUDOORN MINE TAXI RANK (Destination) -GPWRDMGWTS0533(1000141001GY00050382)FROM BEKKERSDAL MAIN RANK, LOAD, TURN LEFT INTO KHOMO-EA-HLABA STREET, PROCEED AND TURN LEFT INTO R28, THEN TURN RIGHT INTO N12, TURN LEFT INTO PRIVATE ROAD PASSING GLENHARVIE, THEN TURN RIGHT INTO LEEUDORN MINE TAXI RANK, DROP

OFF AND LOAD. AND RETURN SAME ROUTE

- 7.1.1.2 BEKKERSDAL MAIN TAXI RANK KHOMO-EA-HLABA (Origin), KLOOF MINE TAXI RANK (Destination) -GWRDMGWTS0536(1000141001GX00050384)FROM BEKKERSDAL MAIN RANK, LOAD, TURN LEFT INTO KHOMO-EA-HLABA STREET, PROCEED AND TURN LEFT INTO R28, TURN RIGHT INTO N12, THEN TURN LEFT INTO ROAD PASSING GLENHARVIE, THEN TURN LEFT INTO PRIVATE ROAD LEADING STRAIGHT TO KLOOF MINE TAXI RANK, DROP OFF AND LOAD AND RETURN BACK SAME ROUTE
- 7.1.1.2 BEKKERSDAL MAIN TAXI RANK KHOMO-EA-HLABA (Origin), CARLETONVILLE MAIN TAXI RANK (Destination) -GPWRDMGWTS0535(10001410000M10050385)FROM BEKKERSDAL MAIN RANK, LOAD, TURN LEFT INTO KHOMO-EA-HLABA STREET, PROCEED AND TURN LEFT INTO R28, PROCEED TILL FOUR-WAY STOP (JHB-POTCH), TURN RIGHT INTO N12 WEST, PROCEED AND TURN RIGHT INTO R501, PROCEED UNTIL FOUR-WAY STOP, TURN RIGHT INTO ADNEW STREET, PROCEED OVER RAILWAY LINE INTO AGATE STREET, PROCEED ACROSS ANNAN ROAD, PROCEED INTO ONXY AVENUE, THEN TURN LEFT INTO CARLETONVILLE TAXI RANK, DROP OFF AND LOAD AND BACK THE SAME ROUTE
- 7.1.1.3 BEKKERSDAL MAIN TAXI RANK KHOMO-EA-HLABA (Origin), ELISBURG MINE TAXI RANK (Destination) -GPWRDMGWTS0518(1000141001GW00050379)FROM BEKKERSDAL MAIN RANK INTO KHOMO-EA-HLABA STREET, LOAD; PROCEED TO R28 ROAD, TURN LEFT INTO R28, THEN PROCEED STRAIGHT AND CROSS THE FOUR WAY STOP, DROP OFF AND PICK UP, THEN TURN RIGHT INTO A ROAD WHICH PASSES HILLSHAVEN, THEN TURN LEFT INTO A ROAD LEADING TOWARD THE MINE AND TURN LEFT INTO A PRIVATE MINE ROAD LEADING TO ELISBURG MINE RANK AND RETURN THE SAME ROUTE
- 7.1.1.3 BEKKERSDAL MAIN TAXI RANK KHOMO-EA-HLABA (Origin), POORTJIE MAIN TAXI RANK (Destination) -GPWRDMGWTS0516(1000141001H000050380)FROM BEKKERSDAL MAIN RANK KHOMO-EA-HLABA STREET, LOAD, TURN LEFT INTO R28, PROCEED PAST SIMUNYE SETTLEMENT, PROCEED PASS FOUR WAY STOP, PROCEED ALONG R28 TO ENGEN GARAGE, DROP OFF AND PICK UP, THEN PROCEED STRAIGHT ALONG A ROAD LEADING TO VEREENIGING THEN TURN LEFT INTO A ROAD LEADING TO POORTJIE TAXI RANK, DROP OFF AND LOAD AND RETURN THE SAME ROUTE.
- 7.1.1.3 BEKKERSDAL MAIN TAXI RANK KHOMO-EA-HLABA (Origin), KLOOF MINE TAXI RANK (Destination) -GPWRDMGWTS0519(1001H51001GX00050378)FROM BEKKERSDAL MAIN RANK INTO KHOMO-EA-HLABA STREET, LOAD, TURN LEFT INTO R28, PROCEED PAST SIMUNYE SETTLEMENT INTO FOURWAY STOP, THEN TURN RIGHT INTO N12, PROCEED TILL PROTEA, DROP OFF AND LOAD ALONG THE ROAD, PROCEED TILL LIBANON PRIVATE ROAD, DROP OFF AND PICK UP ALONG THE ROAD, PROCEED AND TURN LEFT INTO GLENHARVIE PRIVATE ROAD, PROCEED AND TURN LEFT INTO BARNSKLOOF DRIVE, DROP OFF AND PICK UP NEXT TO TOTAL GARAGE, PROCEED AND DROP OFF ALONG THE ROAD TILL STOP SIGN, THEN TURN LEFT INTO WATERSKLOOF STREET, PROCEED PASSING FOUR-WAY STOP, TURN RIGHT INTO BLOMSKLOOF STREET, DROP OFF AND PICK UP AT SPAR, PROCEED AND TURN RIGHT INTO DEVILLIERS KLOOF STREET, DROP OFF AND PICK UP AT SPAR, PROCEED AND TURN RIGHT INTO BLOMSKLOOF STREET, DROP OFF AND PICK UP TILL T-JUNCTION, TURN LEFT INTO ROTEA STREET, PROCEED AND DROP OFF/PICK UP TILL PINE STREET AND RETURN THE SAME ROUTE, TURN LEFT INTO GLENHARVIE/KLOOF PRIVATE ROAD, PROCEED PASS KLOOF MINE OFFICES, DROP OFF AND PICK UP ALONG THE ROAD, PROCEED TO THREE WAY STOP AND TURN LEFT INTO KLOOF MINE TAXI RANK, DROP OFF AND LOAD AND BACK THE SAME ROUTE.
- 7.1.1.3 BEKKERSDAL MAIN TAXI RANK KHOMO-EA-HLABA (Origin), LIBANON MINE TAXI RANK (Destination) -GPWRDMGWTS0513(1001H51001GZ00050376)FROM BEKEKRSDAL MAIN RANK, LOAD, TURN LEFT INTO KHOMO-EA-HLABA STREET, PROCEED TO R28 ROAD,TURN LEFT INTO R28, TURN RIGHT INTO VANDERBIJL STREET, TURN LEFT AND PROCEED OVER THE RAIL-WAY CROSSING,THEN TURN RIGHT AND LEFT THEN PROCEED STRAIGHT AND TURN RIGHT INTO BRIDGES STREET, PROCEED STRAIGHT TO LIBANON MINE TAXI RANK, DROP OFF AND LOAD RETURN USING SAME ROUTE BACK TO BEKKERSDAL
- 7.1.1.3 BEKKERSDAL MAIN TAXI RANK KHOMO-EA-HLABA (Origin), POORTJIE MAIN TAXI RANK (Destination) -GWRDMGWTS0539(1001H51001H000050377)FROM BEKKERSDAL KHOMO-EA-HLABA TAXI RANK, LOAD, TURN LEFT INTO KHOMO-EA-HLABA STREET, PROCEED AND TURN LEFT INTO R28, PROCEED PASS FOURWAY STOP (JHB-POTCH), PROCEED ON R28 AND ENTER POORTJIE MAIN TAXI RANK, DROP OFF AND LOAD AND BACK USING SAME ROUTE TO BEKKERSDAL VIA WESTONARIA

- 1) AOGPGP0110346 2) DS MAHLABA 3807030279082
- 3) 1276 SEDUMEDI STREET, KAGISO 2, KRUGERSDORP, 1754 GREATER KRUGERSDORP TAXI ASSOCIATION
 5) 1 x 14 (Seating)
 Gazette Number: WR30 (18 Apr 2012)

- 4) LGPGP015678 Renewal of OL6)
- 7.1.) Proposed List of Routes
- 7.1.1.) Minibus taxi-type service
- 7.1.1.1. KAGISO EXT 12, 13, 14 MAIN TAXI RANK AT GEBA STREET (Origin), Monument Shopping Center Taxi Rank (Krugersdorp) (Destination) - GPWRDMGKTA0417(1001FF1000CW00050132)FROM KAGISO EXT 12, 13, 14 MAIN TAXI RANK AT GEBA STREET, LOAD, TURN RIGHT INTO GEBA STREET, TURN LEFT INTO JACOB STREET, AND TURN RIGHT FRASEN STREET, TURN RIGHT INTO MCLEAN, TURN LEFT INTO ADCOCK STREET, PROCEED PASS MAIN STREET, TURN RIGHT INTO BARRAT STREET, TURN LEFT INTO VOORTREKKER ROAD, PROCEED AND TURN RIGHT INTO MONUMENT SHOPPING COMPLEX MAIN TAXI RANK, DROP OFF AND LOAD, RETURN USING THE SAME ROUTE BACK TO KAGISO EXT 12, 13 AND 14 TAXI RANK AT GEBA STREET.
- 7.1.1.2. Kagiso Ext 12 Main Taxi Rank (Origin), LUIPAARDSVLEI STATION MAIN TAXI RANK (Destination) -GPWRDMGKTA0416(1001FC1000CV00050134)FROM KAGISO EXT.12 MAIN TAXI RANK, LOAD, TURN RIGHT INTO GEBA STREET, PROCEED AND TURN LEFT INTO JACOB STREET, PROCEED AND TURN RIGHT INTO FRANSEN STREET, PROCEED AND TURN RIGHT INTO MACLEAN STREET, PROCEED AND TURN LEFT INTO ADCOCK STREET, PROCEED PASS MAIN REEF ROAD, TURN LEFT INTO BARRAT ROAD, TURN LEFT INTO THE LUIPAARDSVLEI STATION MAIN TAXI RANK, DROP OFF AND LOAD. RETURN USING THE SAME ROUTE BACK TO KAGISO MAIN TAXI RANK
- 7.1.1.3. KAGISO MAIN TAXI RANK (SONOP GARAGE) (Origin), Johannesburg Temporary allocated Taxi Rank (C/o Plein and King George Street) (Destination) GPWRDMGKTA0404(1001F91001F710050136)FROM KAGISO MAIN TAXI RANK, LOAD, TURN RIGHT INTO KAGISO AVENUE, PROCEED AND JOIN TUDOR ROAD. TURN LEFT INTO STATION STREET AND TURN RIGHT INTO WINDSOR ROAD, PROCEED AND TURN LEFT INTO LUIPAARD STREET, TURN RIGHT INTO BARRAT ROAD, PROCEED INTO ONTDEKKERS ROAD, PROCEED INTO SMITH STREET, TURN RIGHT INTO KING GEORGE STREET, TURN RIGHT INTO NOORD STREET, DROP OFF AND LOAD.
- 7.1.1.4. Leratong Hospital Main Taxi Rank (Origin), CHAMDOR DROP OFF AND PICK UP POINT AT FRANSEN STREET (Destination) - GPWRDMGKTA0412(1000CO1001FD00050139)FROM LERATONG HOSPITAL MAIN TAXI RANK, LOAD, TURN LEFT INTO ADCOCK STREET, TURN LEFT INTO MCLEAN STREET, PROCEED AND TURN LEFT INTO FRANSEN STREET, TURN LEFT INTO JACOB STREET AND TURN RIGHT INTO ADCOCK AVENUE, PROCEED AND TURN RIGHT INTO LERATONG HOSPITAL MAIN TAXI RANK.DROP OFF AND PICK UP ALONG THE ROUTE
- 7.1.1.5. KAGISO MAIN TAXI RANK (SONOP GARAGE) (Origin), LERATONG HOSPITAL MAIN TAXI RANK (Destination) -GPWRDMGKTA0410(1001F91001FB00050140)FROM KAGISO SONOP MAIN TAXI RANK, LOAD, TURN RIGHT INTO SEBENZISA STREET, TURN LEFT INTO MOOROSI, TURN LEFT INTO THEMBA STREET, AND TURN LEFT INTO KAGISO AVENUE, AND TURN RIGHT INTO SEBENZISA STREET, AND TURN LEFT INTO GEBA STREET, AND TURN RIGHT INTO JACOB STREET, AND TURN RIGHT INTO ADCOCK STREET, AND ENTER THE LERATONG HOSPITAL MAIN TAXI RANK, DROP OFF AND LOAD AND RETURN USING SAME ROUTE.
- 7.1.1.6. KAGISO MAIN TAXI RANK (SONOP GARAGE) (Origin), KRUGERSDORP MAIN TAXI RANK (Pretoria Street) (Destination) - GPWRDMGKTA0409(1001F91000CD00050142)FROM KAGISO SONOP MAIN TAXI RANK, LOAD, TURN RIGHT INTO KAGISO AVENUE, PROCEED TO KAGISO 1, TURN RIGHT INTO DASTILE STREET, PROCEED AND TURN LEFT INTO AINSLIE AVENUE, PROCEED AND TURN LEFT INTO MACLEAN STREET, PROCEED AND TURN RIGHT INTO TUDOR ROAD, PROCEED AND TURN LEFT INTO STATION ROAD, PROCEED AND TURN LEFT INTO WINSOR ROAD, PROCEED AND TURN RIGHT INTO R28 PAARDEKRAAL ROAD, TURN LEFT INTO COMMISSIONER STREET, TURN RIGHT INTO FOUNTAIN STREET, PROCEED AND TURN RIGHT INTO PRETORIA STREET, PROCEED AND ENTER THE KRUGERSDORP PRETORIA STREET MAIN TAXI RANK, DROP OF AND LOAD.

ALTERNATIVE ROUTE:

FROM CNR SEBENZISA AND KAGISO DRIVE MINI RANK, TURN LEFT INTO SEBENZISA DRIVE, PROCEED AND PASS KAGISO AVENUE, PROCEED AND TURN LEFT INTO MOOROSI STREET, PROCEED AND TURN LEFT INTO THEMBA DRIVE, PROCEED AND TURN LEFT INTO KAGISO AVENUE, PROCEED AND TURN LEFT INTO OTLEGA DRIVE, PROCEED AND TURN RIGHT INTO K13, PROCEED INTO PAARDEKRAAL DRIVE R28, PROCEED AND TURN LEFT INTO LUIPAARD STREET, PROCEED AND TURN RIGHT INTO MARKET STREET, PROCEED AND TURN LEFT INTO COMMISSIONER STREET,PROCEED AND TURN RIGHT INTO FOUNTAIN STREET, PROCEED AND TURN RIGHT INTO FOUNTAIN STREET, PROCEED AND TURN RIGHT INTO PRETORIA STREET, PROCEED AND ENTER THE KRUGERSDORP PRETORIA STREET MAIN TAXI RANK.

RETURN USING SAME ROUTES

- 7.1.1.7. KAGISO MAIN TAXI RANK (SONOP GARAGE) (Origin), LUIPAARDSVLEI STATION MAIN TAXI RANK (Destination) -GPWRDMGKTA0408(1001F91000CV00050143)FROM KAGISO SONOP MAIN TAXI RANK, LOAD, TURN RIGHT INTO KAGISO AVENUE, PROCEED TO KAGISO 1, TURN RIGHT INTO DASTILE STREET, PROCEED AND TURN LEFT INTO AINSLIE AVENUE, PROCEED AND TURN LEFT INTO MACLEAN STREET, PROCEED AND TURN RIGHT INTO TUDOR ROAD, PROCEED AND TURN LEFT INTO STATION ROAD, PROCEED AND TURN RIGHT INTO WINSOR ROAD, PROCEED AND TURN LEFT MAIN REEF ROAD, PROCEED AND TURN RIGHT INTO BARRAT ROAD, PROCEED AND TURN RIGHT INTO THE LUIPAARDSVLEI STATION MAIN TAXI RANK, DROP OFF AND LOAD. RETURN THE SAME ROUTE DROP OFF AND PICK UP ALONG THE ROUTE.
- 7.1.1.8. KAGISO MAIN TAXI RANK (SONOP GARAGE) (Origin), Monument Shopping Center Taxi Rank (Krugersdorp) (Destination) - GPWRDMGKTA0405(1001F91000CW00050144)FROM KAGISO SONOP MAIN TAXI RANK, LOAD, TURN RIGHT INTO KAGISO AVENUE, PROCEED TO KAGISO 1, TURN RIGHT INTO DASTILE STREET, PROCEED AND TURN LEFT INTO AINSLIE AVE, PROCEED AND TURN LEFT INTO MACLEAN STREET, PROCEED AND TURN RIGHT INTO TUDOR ROAD, PROCEED AND TURN LEFT INTO STATION ROAD, PROCEED AND TURN RIGHT INTO WINSOR ROAD, PROCEED AND TURN LEFT MAIN REEF ROAD, PROCEED AND TURN RIGHT INTO WINSOR ROAD, PROCEED AND TURN LEFT MAIN REEF ROAD, PROCEED AND TURN RIGHT INTO BARRAT ROAD, TURN LEFT RESNICK STREET, PROCEED AND TURN LEFT INTO VOORTREKKER ROAD, PROCEED AND TURN RIGHT INTO ATHOS CENTER TEMPORARY ALLOCATED TAXI RANK DROP OFF AND LOAD AND RETURN BACK USING SAME ROUTE.
- 7.1.1.9. KAGISO MAIN TAXI RANK (SONOP GARAGE) (Origin), Westgate Main Taxi Rank (Roodepoort) (Destination) -GPWRDMGKTA0406(1001F91001F810050145)FROM KAGISO SONOP MAIN TAXI RANK, LOAD, TURN RIGHT INTO KAGISO AVENUE, PROCEED INTO TUDOR ROAD, PROCEED AND TURN LEFT INTO STATION STREET, TURN LEFT INTO WINDSOR ROAD, AND TURN LEFT INTO LUIPAARD ROAD, PROCEED AND TURN RIGHT INTO BARRAT ROAD, TURN RIGHT INTO ONTDEKKERS ROAD, PROCEED AND TURN RIGHT INTO BOONEY-DOONE STREET, TURN RIGHT INTO WEST GATE SHOPPING CENTRE MAIN TAXI RANK. DROP OFF AND LOAD.RETURN BACK USING SAME ROUTE DROP OFF AND LOAD AT WILRO GATE AND PRINCESS CROSSING ON FORWARD AND RETURN TRIPS.
- 7.1.1.1 Kagiso Main Taxi Rank (Kagiso) (Origin), Witpoortjie Shopping Center Temporary allocated Taxi Rank (Destination) -GPWRDMGKTA0402(1000CB1001F500050147)FROM KAGISO MAIN TAXI RANK, LOAD, TURN RIGHT INTO SEBENZISA DRIVE, TURN LEFT INTO GEBA STREET, TURN RIGHT INTO ADCOCK STREET, TURN RIGHT INTO SHANON STREET, TURN LEFT INTO BELL STREET, PROCEED AND TURN RIGHT INTO DUBLIN STREET, PROCEED AND TURN RIGHT INTO OLIVER STREET, TURN RIGHT INTO WITPOORTJIE SHOPPING CENTER TEMPORARY ALLOCATED TAXI RANK. DROP OFF AND LOAD AND RETURN BACK USING SAME ROUTE.

1) AOGPGP0110433 2) K MNYAMANA 5601055872089 8	3) 3034 MATHIBE STREET, BEKKERSDAL, WESTONARIA, 1779 GREATER WESTONARIA TRANSPORT SERVICES		
4) not available New OL	5) 1 x 15 (Seating)		
6)	Gazette Number: WR30 (18 Apr 2012)		

7.1.) Proposed List of Routes

7.1.1.) Minibus taxi-type service

- 7.1.1.1. BEKKERSDAL MAIN TAXI RANK KHOMO-EA-HLABA (Origin), POORTJIE MAIN TAXI RANK (Destination) -GWRDMGWTS0539(1001H51001H000050377)FROM BEKKERSDAL KHOMO-EA-HLABA TAXI RANK, LOAD, TURN LEFT INTO KHOMO-EA-HLABA STREET, PROCEED AND TURN LEFT INTO R28, PROCEED PASS FOURWAY STOP (JHB-POTCH), PROCEED ON R28 AND ENTER POORTJIE MAIN TAXI RANK, DROP OFF AND LOAD AND BACK USING SAME ROUTE TO BEKKERSDAL VIA WESTONARIA
- 7.1.1.2. BEKKERSDAL MAIN TAXI RANK KHOMO-EA-HLABA (Origin), LIBANON MINE TAXI RANK (Destination) -GPWRDMGWTS0513(1001H51001GZ00050376)FROM BEKEKRSDAL MAIN RANK, LOAD, TURN LEFT INTO KHOMO-EA-HLABA STREET, PROCEED TO R28 ROAD,TURN LEFT INTO R28, TURN RIGHT INTO VANDERBIJL STREET, TURN LEFT AND PROCEED OVER THE RAIL-WAY CROSSING,THEN TURN RIGHT AND LEFT THEN PROCEED STRAIGHT AND TURN RIGHT INTO BRIDGES STREET, PROCEED STRAIGHT TO LIBANON MINE TAXI RANK, DROP OFF AND LOAD RETURN USING SAME ROUTE BACK TO BEKKERSDAL
- 7.1.1.3. BEKKERSDAL MAIN TAXI RANK KHOMO-EA-HLABA (Origin), KLOOF MINE TAXI RANK (Destination) -GPWRDMGWTS0519(1001H51001GX00050378)FROM BEKKERSDAL MAIN RANK INTO KHOMO-EA-HLABA STREET, LOAD, TURN LEFT INTO R28, PROCEED PAST SIMUNYE SETTLEMENT INTO FOURWAY STOP, THEN TURN RIGHT INTO N12, PROCEED TILL PROTEA, DROP OFF AND LOAD ALONG THE ROAD, PROCEED TILL LIBANON PRIVATE ROAD, DROP OFF AND PICK UP ALONG THE ROAD, PROCEED AND TURN LEFT INTO GLENHARVIE PRIVATE ROAD, PROCEED AND TURN LEFT INTO BARNSKLOOF DRIVE, DROP OFF AND PICK UP

NEXT TO TOTAL GARAGE, PROCEED AND DROP OFF ALONG THE ROAD TILL STOP SIGN, THEN TURN LEFT INTO WATERSKLOOF STREET, PROCEED PASSING FOUR-WAY STOP, TURN RIGHT INTO BLOMSKLOOF STREET, DROP OFF AND PICK UP AT SPAR, PROCEED AND TURN RIGHT INTO DEVILLIERS KLOOF STREET, DROP OFF AND PICK UP TILL T-JUNCTION, TURN LEFT INTO PROTEA STREET, PROCEED AND DROP OFF/PICK UP TILL PINE STREET AND RETURN THE SAME ROUTE, TURN LEFT INTO GLENHARVIE/KLOOF PRIVATE ROAD, PROCEED PASS KLOOF MINE OFFICES, DROP OFF AND PICK UP ALONG THE ROAD, PROCEED TO THREE WAY STOP AND TURN LEFT INTO KLOOF MINE TAXI RANK, DROP OFF AND LOAD AND BACK THE SAME ROUTE.

- 7.1.1.4. BEKKERSDAL MAIN TAXI RANK KHOMO-EA-HLABA (Origin), POORTJIE MAIN TAXI RANK (Destination) -GPWRDMGWTS0516(1000141001H000050380)FROM BEKKERSDAL MAIN RANK KHOMO-EA-HLABA STREET, LOAD, TURN LEFT INTO R28, PROCEED PAST SIMUNYE SETTLEMENT, PROCEED PASS FOUR WAY STOP, PROCEED ALONG R28 TO ENGEN GARAGE, DROP OFF AND PICK UP, THEN PROCEED STRAIGHT ALONG A ROAD LEADING TO VEREENIGING THEN TURN LEFT INTO A ROAD LEADING TO POORTJIE TAXI RANK, DROP OFF AND LOAD AND RETURN THE SAME ROUTE.
- 7.1.1.5. BEKKERSDAL MAIN TAXI RANK KHOMO-EA-HLABA (Origin), ELISBURG MINE TAXI RANK (Destination) -GPWRDMGWTS0518(1000141001GW00050379)FROM BEKKERSDAL MAIN RANK INTO KHOMO-EA-HLABA STREET, LOAD; PROCEED TO R28 ROAD, TURN LEFT INTO R28, THEN PROCEED STRAIGHT AND CROSS THE FOUR WAY STOP, DROP OFF AND PICK UP, THEN TURN RIGHT INTO A ROAD WHICH PASSES HILLSHAVEN, THEN TURN LEFT INTO A ROAD LEADING TOWARD THE MINE AND TURN LEFT INTO A PRIVATE MINE ROAD LEADING TO ELISBURG MINE RANK AND RETURN THE SAME ROUTE
- 7.1.1.6. BEKKERSDAL MAIN TAXI RANK KHOMO-EA-HLABA (Origin), CARLETONVILLE MAIN TAXI RANK (Destination) -GPWRDMGWTS0535(10001410000M10050385)FROM BEKKERSDAL MAIN RANK, LOAD, TURN LEFT INTO KHOMO-EA-HLABA STREET, PROCEED AND TURN LEFT INTO R28, PROCEED TILL FOUR-WAY STOP (JHB-POTCH), TURN RIGHT INTO N12 WEST, PROCEED AND TURN RIGHT INTO R501, PROCEED UNTIL FOUR-WAY STOP, TURN RIGHT INTO ADNEW STREET, PROCEED OVER RAILWAY LINE INTO AGATE STREET, PROCEED ACROSS ANNAN ROAD, PROCEED INTO ONXY AVENUE, THEN TURN LEFT INTO CARLETONVILLE TAXI RANK, DROP OFF AND LOAD AND BACK THE SAME ROUTE
- 7.1.1.7. BEKKERSDAL MAIN TAXI RANK KHOMO-EA-HLABA (Origin), KLOOF MINE TAXI RANK (Destination) -GWRDMGWTS0536(1000141001GX00050384)FROM BEKKERSDAL MAIN RANK, LOAD, TURN LEFT INTO KHOMO-EA-HLABA STREET, PROCEED AND TURN LEFT INTO R28, TURN RIGHT INTO N12, THEN TURN LEFT INTO ROAD PASSING GLENHARVIE, THEN TURN LEFT INTO PRIVATE ROAD LEADING STRAIGHT TO KLOOF MINE TAXI RANK, DROP OFF AND LOAD AND RETURN BACK SAME ROUTE
- 7.1.1.8. BEKKERSDAL MAIN TAXI RANK KHOMO-EA-HLABA (Origin), LEEUDOORN MINE TAXI RANK (Destination) -GPWRDMGWTS0533(1000141001GY00050382)FROM BEKKERSDAL MAIN RANK, LOAD, TURN LEFT INTO KHOMO-EA-HLABA STREET, PROCEED AND TURN LEFT INTO R28, THEN TURN RIGHT INTO N12, TURN LEFT INTO PRIVATE ROAD PASSING GLENHARVIE, THEN TURN RIGHT INTO LEEUDORN MINE TAXI RANK, DROP OFF AND LOAD. AND RETURN SAME ROUTE
- 7.1.1.9. BEKKERSDAL MAIN TAXI RANK KHOMO-EA-HLABA (Origin), LIBANON MINE TAXI RANK (Destination) -GPWRDMGWTS0534(1000141001GZ00050383)FROM BEKEKRSDAL MAIN RANK, LOAD, TURN LEFT INTO KHOMO-EA-HLABA STREET, PROCEED AND TURN LEFT INTO R28, TURN RIGHT INTO VANDERBIJL STREET, TURN LEFT AND PROCEED OVER RAILWAY LINE, TURN RIGHT INTO BRIDGES STREET, THEN PROCEED STRAIGHT TO LIBANON MINE TAXI RANK, DROP OFF AND LOAD RETURN USING SAME ROUTE BACK TO BEKKERSDAL
- 7.1.1.1 WESTONARIA MAIN TAXI RANK (DAVIES STREET) (Origin), WESTERN AREAS MINE MAIN TAXI RANK (Destination) - GPWRDMGWTS0508(1000141001GV00050381)FROM WESTONARIA DAVIES STREET RANK, LOAD, PROCEED INTO PRESIDENT STREET, PROCEED INTO VAN RIEBECK STREET, PROCEED INTO NEPTUNUS STREET, THEN TURN RIGHT INTO R28, PROCEED AND TURN LEFT INTO N12, THEN TURN RIGHT INTO A PRIVATE ROAD LEADING STRAIGHT TO WESTERN AREAS MINE TAXI RANK, DROP OFF AND LOAD AND RETURN THE SAME ROUTE.
- 7.1.1.1 BEKKERSDAL MAIN TAXI RANK KHOMO-EA-HLABA (Origin), MACHAENENG TAXI RANK (Destination) -GPWRDMGWTS0547(1000141001H800050395)FROM BEKKERSDAL TAXI RANK, LOAD, TURN LEFT INTO KHOMO-EA-HLABA STREET, PROCEED AND TURN LEFT INTO R28 TO VEREENIGING, PROCEED AND PASS THE

JHB-POTCH FOUR-WAY STOP. PROCEED ON R28 AND TURN LEFT INTO GOLDEN HIGHWAY, AND TURN RIGHT INTO EVATON. COLLECT HAWKERS FROM THE FOLLOWING ADDRESS – 293 AVENDAL RD, 276 BATES ROAD, 293 WEST ROAD, 380 AVONDAL ROAD, 277 AVONDAL RD BACK THE SAME ROUTE

- 7.1.1.1 BEKKERSDAL MAIN TAXI RANK KHOMO-EA-HLABA (Origin), JOHANNESBURG WANDERES MAIN RANK (Destination) - GPWRDMGWTS0524(1000141001H600050394)FROM BEKKERSDAL TAXI RANK, LOAD, PROCEED INTO KHOMO-EA-HLABA STREET, PROCEED PASS BEKKERSDAL WEST CLINIC UNTIL STOP SIGN, TURN RIGHT INTO R28. AT THE FOUR-WAY STOP, TURN LEFT INTO N12, PROCEED PASS ZUURBEKOM GARAGE, DROP OFF AND PICK UP, PROCEED TO LENZ N12 ROBOT, DROP OFF ALONG THE ROAD, PROCEED PASS THE SOWETO TURN-OFF, PROCEED ON N12, TURN LEFT INTO M2 EAST AND THEN TURN INTO RISSIK STREET. TURN RIGHT INTO BREE STREET AND THEN TURN LEFT INTO WANDERERS STREET, PROCEED AND ENTER WANDERES TAXI RANK. DROP OFF AND LOAD AND BACK THE SAME ROUTE.
- 7.1.1.1 BEKKERSDAL MAIN TAXI RANK KHOMO-EA-HLABA (Origin), CARLETONVILLE MAIN TAXI RANK (Destination) -GPWRDMGWTS0529(10001410000M10050393)FROM BEKKERSDAL TAXI RANK ON KHOMO-EA-HLABA STREET, LOAD, TURN LEFT INTO R28, PROCEED PAST SIMUNYE SETTLEMENT UNTIL FOURWAY STOP (JOHANNESBURG-POTCHEFSTROOM). TURN RIGHT INTO N12 WEST, PROCEED AND TURN RIGHT INTO R501, PROCEED TO COROBRICK, DROP OFF, PROCEED TO EAST-DRIEFONTEIN ROAD, DROP OFF, PROCEED TO WEST-DRIEFONTEIN ROAD, DROP OFF, PROCEED TO FOURWAY STOP, TURN RIGHT INTO AGNEW ROAD, PROCEED OVER RAILWAY LINE INTO AGATE STREET, PROCEED PASS ANNAN ROAD, THEN TURN INTO ONXY AVENUE, AND THEN TURN LEFT INTO CARLETONVILLE TAXI RANK, DROP OFF AND LOAD AND BACK THE SAME ROUTE
- 7.1.1.1 BEKKERSDAL MAIN TAXI RANK KHOMO-EA-HLABA (Origin), WESTONARIA MAIN TAXI RANK (EDWARD STREET) (Destination) - GPWRDMGWTS0505(1000141001GU00050392)FROM BEKKERSDAL MAIN TAXI RANK, LOAD, TURN RIGHT INTO KHOMO-EA-HLABA STREET, PROCEED AND TURN LEFT INTO R28, PROCEED AND TURN RIGHT INTO VAN DER BEIJL STREET. DROP OFF AND PICK UP, PROCEED TO GRINAKER, DROP OFF AND PICK UP, THEN TURN LEFT TO RAILWAY CROSSING, THEN TURN RIGHT INTO INDUSTRIAL AREA INTO DARFCALL STREET, PROCEED AND TURN LEFT INTO EDWARD AVENUE, PROCEED AND TURN RIGHT INTO THE WESTONARIA EDWARD STREET TAXI RANK. DROP OFF AND LOAD.

RETURN THE SAM EROUTE

ALTERNATIVELY: FROM R28, DROP OFF AT REAKAGA ROAD, PROCEED AND TURN BACK INTO EDWARD STREET, PROCEED ON EDWARD AND DROP OFF ALONG THE ROAD, PROCEED UNTIL YOU EBTER THE WESTONARION EDWARD STREET TAXI RANK

RETURN: TURN RIGHT INTO FORBES STREET, TURN LEFT INTO BOTHA STREET, TURN RIGHT INTO EDWARD STREET, AND PROCEED THROUGH THE SAME ROUTE TO BEKKERSDAL MAIN TAXI RANK.

- 7.1.1.1 BEKKERSDAL MAIN TAXI RANK KHOMO-EA-HLABA (Origin), WESTERN AREAS MINE MAIN TAXI RANK (Destination) - GPWRDMGWTS0517(1000141001GV00050391)FROM BEKKERSDAL MAIN RANK KHOMO-EA-HLABA STREET, LOAD,TURN LEFT INTO R28 PROCEED, PROCEED PAST SIMUNYE SETTLEMENT, PROCEED TO FOUR WAY STOP, DROP OFF AND LOAD THEN TURN LEFT INTO N12, THEN TURN RIGHT INTO A PRIVATE ROAD LEADING STRAIGHT TO WESTERN AREAS MINE TAXI RANK, DROP OFF AND LOAD AND RETURN THE SAME ROUTE
- 7.1.1.1 BEKKERSDAL MAIN TAXI RANK KHOMO-EA-HLABA (Origin), LENASIA & BARA MAIN TAXI RANK (STATRADE ROUTE MALL) (Destination) - GPWRDMGWTS0521(1000141001H200050390)FROM BEKKERSDAL MAIN RANK, RIGHT INTO KHOMO-EA-HLABA STREET, LOAD, THEN TURN LEFT INTO R28, THEN TURN LEFT INTO N12 LEADING TO JOHANNESBURG, THEN TURN RIGHT INTO R558 LEADING TO LENASIA, THEN TURN LEFT AND PROCEED OVER THE RAILWAY CROSSING, PROCEED TO MAIN RANK TRADE ROUTE MALL, DROP OFF, THEN BACK TO N12 LEADING TO JOHANNESBURG, THEN TURN LEFT INTO OLD POTCHEFSTROOM ROAD, STRAIGHT, PASS PROTEA GARDENS MALL, DROP OFF, PROCEED TO MOROKA POLICE STATION, DROP OFF ALONG THE ROAD, PROCEED TO PIMVILLE, DROP OFF, PROCEED TO BARAGWANATH TAXI RANK, DROP OFF AND LOAD AND RETURN THE SAME ROUTE.
- 7.1.1.1 BEKKERSDAL MAIN TAXI RANK KHOMO-EA-HLABA (Origin), COOKE 1, 2,3 & DOORNKOP MINE TAXI RANK (Destination) - GPWRDMGWTS0530(1000141001HA10050389)FROM BEKKERSDAL MAIN RANK, LOAD, TURN LEFT INTO KHOMO-EA-HLABA STREET, TURN LEFT INTO PANYA-PANYA STREET, THEN PROCEED TOWARDS THE NORTH-WEST, EXIT INTO THE ROAD BETWEEN R28 & R559, THEN TURN RIGHT INTO COOKE 2 MINE RANK, DROP OFF AND LOAD, PROCEED TO COOKE 3 MINE RANK, DROP OFF AND LOAD,PROCEED TO COOKE 1 MINE RANK, DROP OFF AND LOAD,RETURN BACK TO R559, PROCEED AND TURN LEFT INTO R558, PROCEED AND RETURN THE SAME ROUTE TO BEKKERSDAL

- 7.1.1.1 BEKKERSDAL MAIN TAXI RANK KHOMO-EA-HLABA (Origin), LERATON HOSPITAL TAXI RANK (Destination) -GPWRDMGWTS0531(1000141001H910050388)FROM BEKKERSDAL MAIN RANK, LOAD, TURN LEFT INTO KHOMO-EA-HLABA STREET, TURN LEFT INTO PANYA-PANYA STREET, PROCEED TO THE NORTH WEST EXIT, TURN RIGHT INTO THE ROAD BETWEEN R28 & R558, THEN STRAIGHT AND TURN LEFT INTO R559. THEN STRAIGHT AND PASS A FOURWAY STOP, AND LEFT INTO LERATONG HOSPITAL MAIN TAXI RANK, DROP OFF AND LOAD. AND RETURN SAME ROUTE
- 7.1.1.1 BEKKERSDAL MAIN TAXI RANK KHOMO-EA-HLABA (Origin), ELISBURG MINE TAXI RANK (Destination) -GPWRDMGWTS0537(1000141001GW00050386)FROM BEKKERSDAL MAIN RANK, LOAD, TURN LEFT INTO KHOMO-EA-HLABA STREET, PROCEED AND TURN LEFT INTO R28,TURN RIGHT INTO N12, PROCEED STRAIGHT UNTIL TURNING RIGHT INTO ROAD PASSING HILLSHAVEN, TURN LEFT INTO ROAD LEADING TO ELISBURG MINE TAXI RANK, DROP OFF AND LOAD AND RETURN BACK TO BEKKERSDAL PASS WESTONARIA
- 7.1.1.2 BEKKERSDAL MAIN TAXI RANK KHOMO-EA-HLABA (Origin), VENTERSPOST AND TOWNSHIP PICK UP POINT NEXT TO POST OFFICE (Destination) - GPWRDMGWTS0532(1000141001H100050387)FROM BEKKERSDAL MAIN RANK, LOAD, TURN LEFT INTO KHOMO-EA-HLABA STREET, PROCEED STRAIGHT AND PASS THE R28, TURN RIGHT INTO A ROAD LEADING TO VENTERSPOST, PROCEED AND DROP OFF AT STOP SIGN, TURN RIGHT INTO VENTERSPOST PRIVATE ROAD, PROCEED AND ENTER VENTERSPOST TOWNSHIP TEMPORARY TAXI RANK NEXT TO POST OFFICE, DROP OFF AND LOAD. RETURN BACK THE SAME ROUTE
- 7.1.1.2 WESTONARIA MAIN TAXI RANK (DAVIES STREET) (Origin), VENTERSPOST AND TOWNSHIP PICK UP POINT NEXT TO POST OFFICE (Destination) - GPWRDMGWTS0520(1001GU1001H100050406)FROM WESTONARIA FORBES RANK, LOAD, TURN LEFT INTO FORBES STREET, THEN LEFT INTO CONDRINGTON STREET, THEN RIGHT OVER THE RAILWAY CROSSING, PROCEED AND TURN LEFT INTO VANDERBIJL STREET, PROCEED STRAIGHT TO VENTERPOST MINE, DROP OFF AND LOAD, THEN PROCEED TO VENTERPOST TOWNSHIP, DROP OFF AND LOAD. AND RETURN THE SAME ROUTE.
- 7.1.1.2 WESTONARIA MAIN TAXI RANK (EDWARD STREET) (Origin), COOKE 3 MINE TAXI RANK (Destination) -GPWRDMGWTS0527(1001GU1001HB10050405)FROM WESTONARIA EDWARD STREET MAIN TAXI RANK, LOAD, TURN RIGHT FORBES STREET, PROCEED AND TURN LEFT INTO VAN REEBIEK STREET, TURN LEFT INTO NEPTUNUS STREET, TURN RIGHT INTO R28, TURN LEFT INTO N12, PROCEED PASS SIMUNYE EXT 4, TURN LEFT INTO COOK SECTION PRIVATE RD, PROCEED ACROSS RAILWAY LINE, PROCEED AND ENTER COOK 3 MINE TAXI RANK, DROP OFF AND LOAD. RETURN THE SAME ROUTE
- 7.1.1.2 WESTONARIA MAIN TAXI RANK (DAVIES STREET) (Origin), KLOOF MINE TAXI RANK (Destination) -GPWRDMGWTS0510(1000VO1001GX00050404)FROM WESTONARIA DAVIES STREET TAXI RANK, LOAD, TURN LEFT INTO PRESIDENT STYN STREET, TURN RIGHT INTO VAN RIEBEECK STREET, TURN RIGHT INTO JAN BLIGNAUT STREET, THEN TURN RIGHT INTO N12 LEADING TO POTCHEFSTROOM, THEN TURN LEFT INTO A PRIVATE ROAD, DROP OFF AND PICK UP, TURN LEFT INTO BURNSKLOOF DRIVE, DROP OFF NEXT TO TOTAL GARAGE, PROCEED AND TURN LEFT INTO WATERKLOOF STREET, PROCEED PASS FOURWAY STOP, TURN RIGHT INTO BLOMSKLOOF DRIVE, PROCEED AND DROP OFF AND PICK UP AT SPAR, PROCEED AND TURN RIGHT INTO DE VILLIERSKLOOF STREET, DROP OFF, PROCEED AND TURN LEFT INTO PROTEA AVENUE, DROP OFF, TURN BACK AT PINE STREET AND RETURN ALONG PROTEA AVENUE, TURN LEFT INTO GLENHARVIE ROAD, PROCEED PASS KLOOF MINE MAIN OFFICES, PROCEED AND TURN LEFT INTO KLOOF OLD POST OFFICES, PROCEED AND TURN RIGHT INTO THE MINE MAIN GATE, PROCEED INTO THE MINE TAXI RANK, DROP OFF AND LOAD.RETURN THE SAME ROUTE
- 7.1.1.2 WESTONARIA MAIN TAXI RANK (DAVIES STREET) (Origin), LENASIA & BARA STATION MAIN TAXI RANK (TRADE ROUTE MALL) (Destination) GPWRDMGWTS0522(1000V01001H300050403)FROM WESTONARIA DAVIES STREET RANK, LOAD, PROCEED INTO PRESIDENT STREET, PROCEED INTO VAN RIEBEECK STREET, PROCEED INTO NEPUTUNUS STREET, TURN RIGHT INTO R28, THEN LEFT INTO N12, PROCEED TO ZUURBEKOM GARAGE, DROP OFF AND LOAD, PROCEED INTO R558, LEADING TO LENASIA, PROCEED OVER THE RAILWAY CROSSING, PROCEED TO TRADE ROUTE MALL MAIN RANK, DROP OFF BACK, RETURN BACK TO N12 LEADING TO JOHANNESBURG, THEN TURN LEFT INTO OLD POTCHEFSTROOM ROAD, PROCEED TO PROTEA GARDEN MALL, DROP OFF, PROCEED TO MOROKA POLICE STATION, DROP OFF ALONG THE ROAD, PROCEED TO PIMVILLE, DROP OFF ALONG THE ROAD , PROCEED TO BARAGWANATH TAXI RANK, DROP OFF AND LOAD.

AND RETURN THE SAME ROUTE

- 7.1.1.2 WESTONARIA MAIN TAXI RANK (DAVIES STREET) (Origin), ELISBURG MINE TAXI RANK (Destination) -GPWRDMGWTS0509(1000VO1001GW00050402)FROM WESTONARIA DAVIES STREET RANK, LOAD, PROCEED INTO PRESIDENT STREET, PROCEED INTO VAN RIEBEECK STREET, PROCEED INTO NEPTUNUS STREET, THEN TURN RIGHT INTO R28, PROCEED PASS FOUR WAY STOP, DROP OFF AND PICK UP ALONG R28, PROCEED INTO R28 ROAD LEADING TO VEREENIGING, THEN TURN RIGHT INTO A PRIVATE ROAD PASSING HILLSHAVEN, DROP OFF AND PICK UP, THEN PROCEED INTO D1520 ROAD, TURN LEFT INTO A PRIVATE ROAD LEADING TO ELISBURG MINE TAXI RANK. DROP OFF AND LOAD AND RETURN THE SAME ROUTE.
- 7.1.1.2 BEKKERSDAL MAIN TAXI RANK KHOMO-EA-HLABA (Origin), WESTERN AREAS MINE MAIN TAXI RANK (Destination) - GPWRDMGWTS0538(1000VO1001GV00050401)FROM BEKKERSDAL MAIN TAXI RANK, LOAD, TURN LEFT INTO KHOMO-EA-HLABA STREET, TURN LEFT INTO R28, PROCEED PAST SIMUNYE SETTLEMENT, TURN LEFT INTO N12, THEN TURN RIGHT INTO PRIVATE ROAD LEADING TO WESTERN AREAS MINE TAXI RANK, DROP OFF AND LOAD. AND RETURN THE SAME ROUTE
- 7.1.1.2 WESTONARIA MAIN TAXI RANK (DAVIES STREET) (Origin), LEEUDOORN MINE TAXI RANK (Destination) -GPWRDMGWTS0512(1000VO1001GY00050399)FROM WESTONARIA DAVIES STREET MAIN RANK, LOAD, TURN LEFT INTO PRESIDENT STEIN STREET, PROCEED AND TURN RIGHT INTO VAN BIEBEEK STREET, TURN RIGHT INTO JAN BLIGNAUT ROAD, PROCEED AND JOIN N12 LEADING TO POTCEFSTROOM, THEN TURN LEFT INTO A PRIVATE ROAD, DROP OFF AND LOAD, PROCEED PASS GLENHARVIE, THEN TURN RIGHT INTO A PRIVATE ROAD LEADING TO LEEUDORN MINE TAXI RANK, DROP OFF AND LOAD AND RETURN THE SAME ROUTE
- 7.1.1.2 WESTONARIA MAIN TAXI RANK (DAVIES STREET) (Origin), POORTJIE MAIN TAXI RANK (Destination) -GPWRDMGWTS0515(1000VO1001H000050400)FROM WESTONARIA DAVIES STREET RANK, LOAD, PROCEED INTO PRESIDENT STREET, PROCEED INTO NEPTUNUS STREET, THEN TURN RIGHT INTO R28, PROCEED PASS FOUR WAY STOP, ALONG R28 DROP OFF, PROCEED TO ENGEN GARAGE DROP OFF AND PICK UP, PROCEED TO JACHFONTEIN, DROP OFF AND PICK UP, PROCEED AND TURN LEFT INTO A ROAD LEADING TO POORTJIE MAIN RANK, DROP OFF AND LOAD AND RETURN THE SAME ROUTE
- 7.1.1.2 WESTONARIA MAIN TAXI RANK (FORGES STREET) (Origin), RANDFONTEIN STATION MAIN TAXI RANK (Destination) - GPWRDMGWTS0501(1001GT1001G110050397)FROM WESTONARIA FORBES STREET MAIN TAXI RANK, LOAD, PROCEED INTO FORBES STREET, PROCEED INTO BOTHA STREET, PROCEED TO EDWARD STREET, PROCEED INTO R28, DROP-OFF AND LOAD NEXT TO SEGAETSHO ROAD, PROCEED TO NGQONYELA STREET, DROP -OFF AND PICK UP, PROCEED TO FOUR WAYS STOP, DROP OFF, PROCEED TO RANDFONTEIN MAIN REEF ROAD AND THEN TURN LEFT INTO TWEEDE STREET, TURN RIGHT INTO VILLAGE STREET, DROP OFF, PROCEED TO SUTHERLAND STREET, TURN RIGHT INTO RANDFONTEIN STATION MAIN TAXI RANK, DROP OFF AND LOAD. RETURN THE SAME ROUTE
- 7.1.1.3 BEKKERSDAL MAIN TAXI RANK KHOMO-EA-HLABA (Origin), RANDFONTEIN STATION MAIN TAXI RANK (Destination) - GPWRDMGWTS0525(1000141001G110050398)FROM KHOMO-EA-HLABA STREET, LOAD, TURN RIGHT INTO R28 TO RANDFONTEIN, PROCEED TO PELZVALLEY ROAD, DROP OFF AND PICK UP ALONG THE ROAD, PROCEED TO SEGAETSHO ROAD, DROP OFF AND PICK UP, PROCEED TO NGQONYELA STREET, DROP OFF AND PICK UP, PROCEED TO FOUR WAY STOP, DROP OFF, PROCEED TO RANDFONTEIN MAIN REEF ROAD, TURN LEFT INTO TWEEDE STREET, AND TURN RIGHT INTO VILLAGE STREET, DROP OFF, PROCEED TO SUTHERLAND STREET, TURN LEFT AND ENTER RANDFONTEIN STATION MAIN TAXI RANK, DROP OFF AND LOAD AND RETURN SAME ROUTE.
- 7.1.1.3 WESTONARIA MAIN TAXI RANK (DAVIES STREET) (Origin), LIBANON MINE TAXI RANK (Destination) -GPWRDMGWTS0514(1000VO1001GZ00051614)FROM WESTONARIA DAVIES STREET TAXI RANK, LOAD, TURN LEFT INTO PRESIDENT STYN STREET, TURN RIGHT INTO BOTHA STREET WHICH JOINS BRIDGES STREET, THEN PROCEED STRAIGHT TO LIBANON MINE TAXI RANK. DROP OFF AND LOAD. AND RETURN THE SAME ROUTE
- 7.1.1.3 WESTONARIA MAIN TAXI RANK (DAVIES STREET) (Origin), CARLETONVILLE MAIN TAXI RANK (Destination) -GPWRDMGWTS0528(1000VO10000M10051617)FROM DAVIES STREET TAXI RANK, LOAD, PROCEED INTO ALLEN STREET, TURN RIGHT INTO BOTHA STREET, TURN LEFT INTO LIBANON GOLD MINE PRIVATE ROAD, THEN TURN RIGHT INTO N12 (JOHANNESBURG-POTCHEFSTROOM ROAD), THEN TURN RIGHT INTO R501, PROCEED PASS COROBRICK, DROP OFF, PROCEED TO EAST-DRIEFONTEIN ROAD, DROP OFF, PROCEED TO WEST-DRIEFONTEIN ROAD, DROP OFF, PROCEED TO FOUR WAY STOP, TURN INTO AGNEW STREET, PROCEED OVER RAILWAY LINE INTO AGATE STREET,PROCEED PASS ANNAN ROAD, THEN TURN INTO ONYX AVENUE, THEN TURN LEFT INTO CARLETONVILLE TAXI RANK, DROP OFF AND LOAD. AND BACK SAME ROUTE.

- 7.1.1.3 BEKKERSDAL MAIN TAXI RANK KHOMO-EA-HLABA (Origin), LEEUDOORN MINE TAXI RANK (Destination) -GPWRDMGWTS0511(1001H51001GY00051613)FROM BEKKERSDAL MAIN TAXI RANK, LOAD, TURN RIGHT INTO KHOMO-EA-HLABA STREET, PROCEED TO R28 ROAD, TURN LEFT INTO R28, THEN TURN RIGHT INTO N12, LEADING TO POTCHEFSTROOM, THEN TURN LEFT INTO A PRIVATE ROAD, DROP OFF AND LOAD, PROCEED PASS GLENHARVIE, THEN TURN RIGHT INTO A PRIVATE ROAD LEADING TO LEEUDORN MINE TAXI RANK DROP OFF AND LOAD AND RETURN THE SAME ROUTE.
- 7.1.1.3 WESTONARIA MAIN TAXI RANK (DAVIES STREET) (Origin), RANDFONTEIN STATION MAIN TAXI RANK (Destination) - GPWRDMGWTS0526(1001GT1001G110050407)FROM FORBES STREET TAXI RANK, LOAD, PROCEED INTO FORBES STREET, PROCEED INTO BOTHA STREET, PROCEED UP TO EDWARDS STREET, TURN RIGHT INTO R28, PROCEED TO PEZVALLEY ROAD, DROP OFF, PROCEED TO SEGAETSHO ROAD DROP OFF, PROCEED TO NGQONYELA STREET, DROP OFF, PROCEED TO FOUR-WAY STOP, DROP OFF, PROCEED TO MAIN REEF ROAD IN RANDFONTEIN, TURN LEFT INTO TWEEDE STREET, TURN RIGHT INTO VILLAGE STREET, DROP OFF, PROCEED TO SUTHERLAND STREET, TURN LEFT INTO RANDFONTEIN STATION TAXI RANK, DROP OFF AND LOAD AND RETURN THE SAME ROUTE.

1) AOGPGP0110434 2) K MNYAMANA 5601055872089 6	3) 3034 MATHIBE STREET, BEKKERSDAL, WESTONARIA, 1779 GREATER WESTONARIA TRANSPORT SERVICES
4) not available New OL	5) 1 x 14 (Seating)
6)	Gazette Number: WR30 (18 Apr 2012)

7.1.) Proposed List of Routes

- 7.1.1.) Minibus taxi-type service
- 7.1.1.1. WESTONARIA MAIN TAXI RANK (DAVIES STREET) (Origin), RANDFONTEIN STATION MAIN TAXI RANK (Destination) - GPWRDMGWTS0526(1001GT1001G110050407)FROM FORBES STREET TAXI RANK, LOAD, PROCEED INTO FORBES STREET, PROCEED INTO BOTHA STREET, PROCEED UP TO EDWARDS STREET, TURN RIGHT INTO R28, PROCEED TO PEZVALLEY ROAD, DROP OFF, PROCEED TO SEGAETSHO ROAD DROP OFF, PROCEED TO NGQONYELA STREET, DROP OFF, PROCEED TO FOUR-WAY STOP, DROP OFF, PROCEED TO MAIN REEF ROAD IN RANDFONTEIN, TURN LEFT INTO TWEEDE STREET, TURN RIGHT INTO VILLAGE STREET, DROP OFF, PROCEED TO SUTHERLAND STREET, TURN LEFT INTO RANDFONTEIN STATION TAXI RANK, DROP OFF AND LOAD AND RETURN THE SAME ROUTE.
- 7.1.1.2. BEKKERSDAL MAIN TAXI RANK KHOMO-EA-HLABA (Origin), LEEUDOORN MINE TAXI RANK (Destination) -GPWRDMGWTS0511(1001H51001GY00051613)FROM BEKKERSDAL MAIN TAXI RANK, LOAD, TURN RIGHT INTO KHOMO-EA-HLABA STREET, PROCEED TO R28 ROAD, TURN LEFT INTO R28, THEN TURN RIGHT INTO N12, LEADING TO POTCHEFSTROOM, THEN TURN LEFT INTO A PRIVATE ROAD, DROP OFF AND LOAD, PROCEED PASS GLENHARVIE, THEN TURN RIGHT INTO A PRIVATE ROAD LEADING TO LEEUDORN MINE TAXI RANK DROP OFF AND LOAD AND RETURN THE SAME ROUTE.
- 7.1.1.3. WESTONARIA MAIN TAXI RANK (DAVIES STREET) (Origin), CARLETONVILLE MAIN TAXI RANK (Destination) -GPWRDMGWTS0528(1000VO10000M10051617)FROM DAVIES STREET TAXI RANK, LOAD, PROCEED INTO ALLEN STREET, TURN RIGHT INTO BOTHA STREET, TURN LEFT INTO LIBANON GOLD MINE PRIVATE ROAD, THEN TURN RIGHT INTO N12 (JOHANNESBURG-POTCHEFSTROOM ROAD), THEN TURN RIGHT INTO R501, PROCEED PASS COROBRICK, DROP OFF, PROCEED TO EAST-DRIEFONTEIN ROAD, DROP OFF, PROCEED TO WEST-DRIEFONTEIN ROAD, DROP OFF, PROCEED TO FOUR WAY STOP, TURN INTO AGNEW STREET, PROCEED OVER RAILWAY LINE INTO AGATE STREET,PROCEED PASS ANNAN ROAD, THEN TURN INTO ONYX AVENUE, THEN TURN LEFT INTO CARLETONVILLE TAXI RANK, DROP OFF AND LOAD. AND BACK SAME ROUTE.
- 7.1.1.4. WESTONARIA MAIN TAXI RANK (DAVIES STREET) (Origin), LIBANON MINE TAXI RANK (Destination) -GPWRDMGWTS0514(1000VO1001GZ00051614)FROM WESTONARIA DAVIES STREET TAXI RANK, LOAD, TURN LEFT INTO PRESIDENT STYN STREET, TURN RIGHT INTO BOTHA STREET WHICH JOINS BRIDGES STREET, THEN PROCEED STRAIGHT TO LIBANON MINE TAXI RANK. DROP OFF AND LOAD. AND RETURN THE SAME ROUTE
- 7.1.1.5. BEKKERSDAL MAIN TAXI RANK KHOMO-EA-HLABA (Origin), RANDFONTEIN STATION MAIN TAXI RANK (Destination) - GPWRDMGWTS0525(1000141001G110050398)FROM KHOMO-EA-HLABA STREET, LOAD, TURN RIGHT INTO R28 TO RANDFONTEIN, PROCEED TO PELZVALLEY ROAD, DROP OFF AND PICK UP ALONG THE ROAD, PROCEED TO SEGAETSHO ROAD, DROP OFF AND PICK UP, PROCEED TO NGQONYELA STREET, DROP OFF AND PICK UP, PROCEED TO FOUR WAY STOP, DROP OFF, PROCEED TO RANDFONTEIN MAIN REEF ROAD, TURN LEFT INTO TWEEDE STREET, AND TURN RIGHT INTO VILLAGE STREET, DROP OFF, PROCEED TO SUTHERLAND STREET, TURN LEFT AND ENTER RANDFONTEIN STATION MAIN TAXI RANK, DROP OFF AND LOAD AND RETURN SAME ROUTE.

- 7.1.1.6. WESTONARIA MAIN TAXI RANK (FORGES STREET) (Origin), RANDFONTEIN STATION MAIN TAXI RANK (Destination) - GPWRDMGWTS0501(1001GT1001G110050397)FROM WESTONARIA FORBES STREET MAIN TAXI RANK, LOAD, PROCEED INTO FORBES STREET, PROCEED INTO BOTHA STREET, PROCEED TO EDWARD STREET, PROCEED INTO R28, DROP-OFF AND LOAD NEXT TO SEGAETSHO ROAD, PROCEED TO NGQONYELA STREET, DROP -OFF AND PICK UP, PROCEED TO FOUR WAYS STOP, DROP OFF, PROCEED TO RANDFONTEIN MAIN REEF ROAD AND THEN TURN LEFT INTO TWEEDE STREET, TURN RIGHT INTO VILLAGE STREET, DROP OFF, PROCEED TO SUTHERLAND STREET, TURN RIGHT INTO RANDFONTEIN STATION MAIN TAXI RANK, DROP OFF AND LOAD. RETURN THE SAME ROUTE
- 7.1.1.7. WESTONARIA MAIN TAXI RANK (DAVIES STREET) (Origin), POORTJIE MAIN TAXI RANK (Destination) -GPWRDMGWTS0515(1000VO1001H000050400)FROM WESTONARIA DAVIES STREET RANK, LOAD, PROCEED INTO PRESIDENT STREET, PROCEED INTO NEPTUNUS STREET, THEN TURN RIGHT INTO R28, PROCEED PASS FOUR WAY STOP, ALONG R28 DROP OFF, PROCEED TO ENGEN GARAGE DROP OFF AND PICK UP, PROCEED TO JACHFONTEIN, DROP OFF AND PICK UP, PROCEED AND TURN LEFT INTO A ROAD LEADING TO POORTJIE MAIN RANK, DROP OFF AND LOAD AND RETURN THE SAME ROUTE
- 7.1.1.8. WESTONARIA MAIN TAXI RANK (DAVIES STREET) (Origin), LEEUDOORN MINE TAXI RANK (Destination) -GPWRDMGWTS0512(1000VO1001GY00050399)FROM WESTONARIA DAVIES STREET MAIN RANK, LOAD, TURN LEFT INTO PRESIDENT STEIN STREET, PROCEED AND TURN RIGHT INTO VAN BIEBEEK STREET, TURN RIGHT INTO JAN BLIGNAUT ROAD, PROCEED AND JOIN N12 LEADING TO POTCEFSTROOM, THEN TURN LEFT INTO A PRIVATE ROAD, DROP OFF AND LOAD, PROCEED PASS GLENHARVIE, THEN TURN RIGHT INTO A PRIVATE ROAD LEADING TO LEEUDORN MINE TAXI RANK, DROP OFF AND LOAD AND RETURN THE SAME ROUTE
- 7.1.1.9. BEKKERSDAL MAIN TAXI RANK KHOMO-EA-HLABA (Origin), WESTERN AREAS MINE MAIN TAXI RANK (Destination) - GPWRDMGWTS0538(1000VO1001GV00050401)FROM BEKKERSDAL MAIN TAXI RANK, LOAD, TURN LEFT INTO KHOMO-EA-HLABA STREET, TURN LEFT INTO R28, PROCEED PAST SIMUNYE SETTLEMENT, TURN LEFT INTO N12, THEN TURN RIGHT INTO PRIVATE ROAD LEADING TO WESTERN AREAS MINE TAXI RANK, DROP OFF AND LOAD. AND RETURN THE SAME ROUTE
- 7.1.1.1 WESTONARIA MAIN TAXI RANK (DAVIES STREET) (Origin), ELISBURG MINE TAXI RANK (Destination) -GPWRDMGWTS0509(1000VO1001GW00050402)FROM WESTONARIA DAVIES STREET RANK, LOAD, PROCEED INTO PRESIDENT STREET, PROCEED INTO VAN RIEBEECK STREET, PROCEED INTO NEPTUNUS STREET, THEN TURN RIGHT INTO R28, PROCEED PASS FOUR WAY STOP, DROP OFF AND PICK UP ALONG R28, PROCEED INTO R28 ROAD LEADING TO VEREENIGING, THEN TURN RIGHT INTO A PRIVATE ROAD PASSING HILLSHAVEN, DROP OFF AND PICK UP, THEN PROCEED INTO D1520 ROAD, TURN LEFT INTO A PRIVATE ROAD LEADING TO ELISBURG MINE TAXI RANK. DROP OFF AND LOAD AND RETURN THE SAME ROUTE.
- 7.1.1.1 WESTONARIA MAIN TAXI RANK (DAVIES STREET) (Origin), KLOOF MINE TAXI RANK (Destination) -GPWRDMGWTS0510(1000VO1001GX00050404)FROM WESTONARIA DAVIES STREET TAXI RANK, LOAD, TURN LEFT INTO PRESIDENT STYN STREET, TURN RIGHT INTO VAN RIEBEECK STREET, TURN RIGHT INTO JAN BLIGNAUT STREET, THEN TURN RIGHT INTO N12 LEADING TO POTCHEFSTROOM, THEN TURN LEFT INTO A PRIVATE ROAD, DROP OFF AND PICK UP, TURN LEFT INTO BURNSKLOOF DRIVE, DROP OFF NEXT TO TOTAL GARAGE, PROCEED AND TURN LEFT INTO WATERKLOOF STREET, PROCEED PASS FOURWAY STOP, TURN RIGHT INTO BLOMSKLOOF DRIVE, PROCEED AND DROP OFF AND PICK UP AT SPAR, PROCEED AND TURN RIGHT INTO DE VILLIERSKLOOF STREET, DROP OFF, PROCEED AND TURN LEFT INTO PROTEA AVENUE, DROP OFF, TURN BACK AT PINE STREET AND RETURN ALONG PROTEA AVENUE, TURN LEFT INTO GLENHARVIE ROAD, PROCEED PASS KLOOF MINE MAIN OFFICES, PROCEED AND TURN LEFT NEXT TO THE KLOOF OLD POST OFFICES, PROCEED AND TURN RIGHT INTO THE MINE MAIN GATE, PROCEED INTO THE MINE TAXI RANK, DROP OFF AND LOAD.RETURN THE SAME ROUTE
- 7.1.1.1 WESTONARIA MAIN TAXI RANK (DAVIES STREET) (Origin), LENASIA & BARA STATION MAIN TAXI RANK (TRADE ROUTE MALL) (Destination) GPWRDMGWTS0522(1000VO1001H300050403)FROM WESTONARIA DAVIES STREET RANK, LOAD, PROCEED INTO PRESIDENT STREET, PROCEED INTO VAN RIEBEECK STREET, PROCEED INTO NEPUTUNUS STREET, TURN RIGHT INTO R28, THEN LEFT INTO N12, PROCEED TO ZUURBEKOM GARAGE, DROP OFF AND LOAD, PROCEED INTO R558, LEADING TO LENASIA, PROCEED OVER THE RAILWAY CROSSING, PROCEED TO TRADE ROUTE MALL MAIN RANK, DROP OFF BACK, RETURN BACK TO N12 LEADING TO JOHANNESBURG, THEN TURN LEFT INTO OLD POTCHEFSTROOM ROAD, PROCEED TO PROTEA GARDEN MALL, DROP OFF, PROCEED TO MOROKA POLICE STATION, DROP OFF ALONG THE ROAD, PROCEED TO PIMVILLE, DROP OFF ALONG THE ROAD , PROCEED TO BARAGWANATH TAXI RANK, DROP OFF AND LOAD.

AND RETURN THE SAME ROUTE

- 7.1.1.1 WESTONARIA MAIN TAXI RANK (EDWARD STREET) (Origin), COOKE 3 MINE TAXI RANK (Destination) -GPWRDMGWTS0527(1001GU1001HB10050405)FROM WESTONARIA EDWARD STREET MAIN TAXI RANK, LOAD, TURN RIGHT FORBES STREET, PROCEED AND TURN LEFT INTO VAN REEBIEK STREET, TURN LEFT INTO NEPTUNUS STREET, TURN RIGHT INTO R28, TURN LEFT INTO N12, PROCEED PASS SIMUNYE EXT 4, TURN LEFT INTO COOK SECTION PRIVATE RD, PROCEED ACROSS RAILWAY LINE, PROCEED AND ENTER COOK 3 MINE TAXI RANK, DROP OFF AND LOAD. RETURN THE SAME ROUTE
- 7.1.1.1 WESTONARIA MAIN TAXI RANK (DAVIES STREET) (Origin), VENTERSPOST AND TOWNSHIP PICK UP POINT NEXT TO POST OFFICE (Destination) - GPWRDMGWTS0520(1001GU1001H100050406)FROM WESTONARIA FORBES RANK, LOAD, TURN LEFT INTO FORBES STREET, THEN LEFT INTO CONDRINGTON STREET, THEN RIGHT OVER THE RAILWAY CROSSING, PROCEED AND TURN LEFT INTO VANDERBIJL STREET, PROCEED STRAIGHT TO VENTERPOST MINE, DROP OFF AND LOAD, THEN PROCEED TO VENTERPOST TOWNSHIP, DROP OFF AND LOAD. AND RETURN THE SAME ROUTE.
- 7.1.1.1 BEKKERSDAL MAIN TAXI RANK KHOMO-EA-HLABA (Origin), ELISBURG MINE TAXI RANK (Destination) -GPWRDMGWTS0537(1000141001GW00050386)FROM BEKKERSDAL MAIN RANK, LOAD, TURN LEFT INTO KHOMO-EA-HLABA STREET, PROCEED AND TURN LEFT INTO R28,TURN RIGHT INTO N12, PROCEED STRAIGHT UNTIL TURNING RIGHT INTO ROAD PASSING HILLSHAVEN, TURN LEFT INTO ROAD LEADING TO ELISBURG MINE TAXI RANK, DROP OFF AND LOAD AND RETURN BACK TO BEKKERSDAL PASS WESTONARIA
- 7.1.1.1 BEKKERSDAL MAIN TAXI RANK KHOMO-EA-HLABA (Origin), VENTERSPOST AND TOWNSHIP PICK UP POINT NEXT TO POST OFFICE (Destination) - GPWRDMGWTS0532(1000141001H100050387)FROM BEKKERSDAL MAIN RANK, LOAD, TURN LEFT INTO KHOMO-EA-HLABA STREET, PROCEED STRAIGHT AND PASS THE R28, TURN RIGHT INTO A ROAD LEADING TO VENTERSPOST, PROCEED AND DROP OFF AT STOP SIGN, TURN RIGHT INTO VENTERSPOST PRIVATE ROAD, PROCEED AND ENTER VENTERSPOST TOWNSHIP TEMPORARY TAXI RANK NEXT TO POST OFFICE, DROP OFF AND LOAD. RETURN BACK THE SAME ROUTE
- 7.1.1.1 BEKKERSDAL MAIN TAXI RANK KHOMO-EA-HLABA (Origin), LERATON HOSPITAL TAXI RANK (Destination) -GPWRDMGWTS0531(1000141001H910050388)FROM BEKKERSDAL MAIN RANK, LOAD, TURN LEFT INTO KHOMO-EA-HLABA STREET, TURN LEFT INTO PANYA-PANYA STREET, PROCEED TO THE NORTH WEST EXIT, TURN RIGHT INTO THE ROAD BETWEEN R28 & R558, THEN STRAIGHT AND TURN LEFT INTO R559. THEN STRAIGHT AND PASS A FOURWAY STOP, AND LEFT INTO LERATONG HOSPITAL MAIN TAXI RANK, DROP OFF AND LOAD. AND RETURN SAME ROUTE
- 7.1.1.1 BEKKERSDAL MAIN TAXI RANK KHOMO-EA-HLABA (Origin), COOKE 1, 2,3 & DOORNKOP MINE TAXI RANK (Destination) - GPWRDMGWTS0530(1000141001HA10050389)FROM BEKKERSDAL MAIN RANK, LOAD, TURN LEFT INTO KHOMO-EA-HLABA STREET, TURN LEFT INTO PANYA-PANYA STREET, THEN PROCEED TOWARDS THE NORTH-WEST, EXIT INTO THE ROAD BETWEEN R28 & R559, THEN TURN RIGHT INTO COOKE 2 MINE RANK, DROP OFF AND LOAD, PROCEED TO COOKE 3 MINE RANK, DROP OFF AND LOAD,PROCEED TO COOKE 1 MINE RANK, DROP OFF AND LOAD,RETURN BACK TO R559, PROCEED AND TURN LEFT INTO R558, PROCEED AND RETURN THE SAME ROUTE TO BEKKERSDAL
- 7.1.1.1 BEKKERSDAL MAIN TAXI RANK KHOMO-EA-HLABA (Origin), LENASIA & BARA MAIN TAXI RANK (STATRADE ROUTE MALL) (Destination) - GPWRDMGWTS0521(1000141001H200050390)FROM BEKKERSDAL MAIN RANK, RIGHT INTO KHOMO-EA-HLABA STREET, LOAD, THEN TURN LEFT INTO R28, THEN TURN LEFT INTO N12 LEADING TO JOHANNESBURG, THEN TURN RIGHT INTO R558 LEADING TO LENASIA, THEN TURN LEFT AND PROCEED OVER THE RAILWAY CROSSING, PROCEED TO MAIN RANK TRADE ROUTE MALL, DROP OFF, THEN BACK TO N12 LEADING TO JOHANNESBURG, THEN TURN LEFT INTO OLD POTCHEFSTROOM ROAD, STRAIGHT, PASS PROTEA GARDENS MALL, DROP OFF, PROCEED TO MOROKA POLICE STATION, DROP OFF ALONG THE ROAD, PROCEED TO PIMVILLE, DROP OFF, PROCEED TO BARAGWANATH TAXI RANK, DROP OFF AND LOAD AND RETURN THE SAME ROUTE.
- 7.1.1.2 BEKKERSDAL MAIN TAXI RANK KHOMO-EA-HLABA (Origin), WESTERN AREAS MINE MAIN TAXI RANK (Destination) - GPWRDMGWTS0517(1000141001GV00050391)FROM BEKKERSDAL MAIN RANK KHOMO-EA-HLABA STREET, LOAD,TURN LEFT INTO R28 PROCEED, PROCEED PAST SIMUNYE SETTLEMENT, PROCEED TO FOUR WAY STOP, DROP OFF AND LOAD THEN TURN LEFT INTO N12, THEN TURN RIGHT INTO A PRIVATE ROAD LEADING STRAIGHT TO WESTERN AREAS MINE TAXI RANK, DROP OFF AND LOAD AND RETURN THE SAME ROUTE

- 7.1.1.2 BEKKERSDAL MAIN TAXI RANK KHOMO-EA-HLABA (Origin), CARLETONVILLE MAIN TAXI RANK (Destination) -GPWRDMGWTS0529(10001410000M10050393)FROM BEKKERSDAL TAXI RANK ON KHOMO-EA-HLABA STREET, LOAD, TURN LEFT INTO R28, PROCEED PAST SIMUNYE SETTLEMENT UNTIL FOURWAY STOP (JOHANNESBURG-POTCHEFSTROOM). TURN RIGHT INTO N12 WEST, PROCEED AND TURN RIGHT INTO R501, PROCEED TO COROBRICK, DROP OFF, PROCEED TO EAST-DRIEFONTEIN ROAD, DROP OFF, PROCEED TO WEST-DRIEFONTEIN ROAD, DROP OFF, PROCEED TO FOURWAY STOP, TURN RIGHT INTO AGNEW ROAD, PROCEED OVER RAILWAY LINE INTO AGATE STREET, PROCEED PASS ANNAN ROAD, THEN TURN INTO ONXY AVENUE, AND THEN TURN LEFT INTO CARLETONVILLE TAXI RANK, DROP OFF AND LOAD AND BACK THE SAME ROUTE
- 7.1.1.2 BEKKERSDAL MAIN TAXI RANK KHOMO-EA-HLABA (Origin), WESTONARIA MAIN TAXI RANK (EDWARD STREET) (Destination) - GPWRDMGWTS0505(1000141001GU00050392)FROM BEKKERSDAL MAIN TAXI RANK, LOAD, TURN RIGHT INTO KHOMO-EA-HLABA STREET, PROCEED AND TURN LEFT INTO R28, PROCEED AND TURN RIGHT INTO VAN DER BEIJL STREET. DROP OFF AND PICK UP, PROCEED TO GRINAKER, DROP OFF AND PICK UP, THEN TURN LEFT TO RAILWAY CROSSING, THEN TURN RIGHT INTO INDUSTRIAL AREA INTO DARFCALL STREET, PROCEED AND TURN LEFT INTO EDWARD AVENUE, PROCEED AND TURN RIGHT INTO THE WESTONARIA EDWARD STREET TAXI RANK. DROP OFF AND LOAD.

RETURN THE SAM EROUTE

ALTERNATIVELY: FROM R28, DROP OFF AT REAKAGA ROAD, PROCEED AND TURN BACK INTO EDWARD STREET, PROCEED ON EDWARD AND DROP OFF ALONG THE ROAD, PROCEED UNTIL YOU EBTER THE WESTONARION EDWARD STREET TAXI RANK

RETURN: TURN RIGHT INTO FORBES STREET, TURN LEFT INTO BOTHA STREET, TURN RIGHT INTO EDWARD STREET, AND PROCEED THROUGH THE SAME ROUTE TO BEKKERSDAL MAIN TAXI RANK.

- 7.1.1.2 BEKKERSDAL MAIN TAXI RANK KHOMO-EA-HLABA (Origin), JOHANNESBURG WANDERES MAIN RANK (Destination) - GPWRDMGWTS0524(1000141001H600050394)FROM BEKKERSDAL TAXI RANK, LOAD, PROCEED INTO KHOMO-EA-HLABA STREET, PROCEED PASS BEKKERSDAL WEST CLINIC UNTIL STOP SIGN, TURN RIGHT INTO R28. AT THE FOUR-WAY STOP, TURN LEFT INTO N12, PROCEED PASS ZUURBEKOM GARAGE, DROP OFF AND PICK UP, PROCEED TO LENZ N12 ROBOT, DROP OFF ALONG THE ROAD, PROCEED PASS THE SOWETO TURN-OFF, PROCEED ON N12, TURN LEFT INTO M2 EAST AND THEN TURN INTO RISSIK STREET. TURN RIGHT INTO BREE STREET AND THEN TURN LEFT INTO WANDERERS STREET, PROCEED AND ENTER WANDERES TAXI RANK. DROP OFF AND LOAD AND BACK THE SAME ROUTE.
- 7.1.1.2 BEKKERSDAL MAIN TAXI RANK KHOMO-EA-HLABA (Origin), MACHAENENG TAXI RANK (Destination) -GPWRDMGWTS0547(1000141001H800050395)FROM BEKKERSDAL TAXI RANK, LOAD, TURN LEFT INTO KHOMO-EA-HLABA STREET, PROCEED AND TURN LEFT INTO R28 TO VEREENIGING, PROCEED AND PASS THE JHB-POTCH FOUR-WAY STOP. PROCEED ON R28 AND TURN LEFT INTO GOLDEN HIGHWAY, AND TURN RIGHT INTO EVATON. COLLECT HAWKERS FROM THE FOLLOWING ADDRESS – 293 AVENDAL RD, 276 BATES ROAD, 293 WEST ROAD, 380 AVONDAL ROAD, 277 AVONDAL RD BACK THE SAME ROUTE
- 7.1.1.2 BEKKERSDAL MAIN TAXI RANK KHOMO-EA-HLABA (Origin), LIBANON MINE TAXI RANK (Destination) -GPWRDMGWTS0534(1000141001GZ00050383)FROM BEKEKRSDAL MAIN RANK, LOAD, TURN LEFT INTO KHOMO-EA-HLABA STREET, PROCEED AND TURN LEFT INTO R28, TURN RIGHT INTO VANDERBIJL STREET, TURN LEFT AND PROCEED OVER RAILWAY LINE, TURN RIGHT INTO BRIDGES STREET, THEN PROCEED STRAIGHT TO LIBANON MINE TAXI RANK, DROP OFF AND LOAD RETURN USING SAME ROUTE BACK TO BEKKERSDAL
- 7.1.1.2 BEKKERSDAL MAIN TAXI RANK KHOMO-EA-HLABA (Origin), LEEUDOORN MINE TAXI RANK (Destination) -GPWRDMGWTS0533(1000141001GY00050382)FROM BEKKERSDAL MAIN RANK, LOAD, TURN LEFT INTO KHOMO-EA-HLABA STREET, PROCEED AND TURN LEFT INTO R28, THEN TURN RIGHT INTO N12, TURN LEFT INTO PRIVATE ROAD PASSING GLENHARVIE, THEN TURN RIGHT INTO LEEUDORN MINE TAXI RANK, DROP OFF AND LOAD. AND RETURN SAME ROUTE
- 7.1.1.2 BEKKERSDAL MAIN TAXI RANK KHOMO-EA-HLABA (Origin), CARLETONVILLE MAIN TAXI RANK (Destination) -GPWRDMGWTS0535(10001410000M10050385)FROM BEKKERSDAL MAIN RANK, LOAD, TURN LEFT INTO KHOMO-EA-HLABA STREET, PROCEED AND TURN LEFT INTO R28, PROCEED TILL FOUR-WAY STOP (JHB-POTCH), TURN RIGHT INTO N12 WEST, PROCEED AND TURN RIGHT INTO R501, PROCEED UNTIL FOUR-WAY STOP, TURN RIGHT INTO ADNEW STREET, PROCEED OVER RAILWAY LINE INTO AGATE STREET, PROCEED ACROSS ANNAN ROAD, PROCEED INTO ONXY AVENUE, THEN TURN LEFT INTO CARLETONVILLE TAXI RANK, DROP OFF AND LOAD AND BACK THE SAME ROUTE

- 7.1.1.2 BEKKERSDAL MAIN TAXI RANK KHOMO-EA-HLABA (Origin), KLOOF MINE TAXI RANK (Destination) -GWRDMGWTS0536(1000141001GX00050384)FROM BEKKERSDAL MAIN RANK, LOAD, TURN LEFT INTO KHOMO-EA-HLABA STREET, PROCEED AND TURN LEFT INTO R28, TURN RIGHT INTO N12, THEN TURN LEFT INTO ROAD PASSING GLENHARVIE, THEN TURN LEFT INTO PRIVATE ROAD LEADING STRAIGHT TO KLOOF MINE TAXI RANK, DROP OFF AND LOAD AND RETURN BACK SAME ROUTE
- 7.1.1.2 BEKKERSDAL MAIN TAXI RANK KHOMO-EA-HLABA (Origin), ELISBURG MINE TAXI RANK (Destination) -GPWRDMGWTS0518(1000141001GW00050379)FROM BEKKERSDAL MAIN RANK INTO KHOMO-EA-HLABA STREET, LOAD; PROCEED TO R28 ROAD, TURN LEFT INTO R28, THEN PROCEED STRAIGHT AND CROSS THE FOUR WAY STOP, DROP OFF AND PICK UP, THEN TURN RIGHT INTO A ROAD WHICH PASSES HILLSHAVEN, THEN TURN LEFT INTO A ROAD LEADING TOWARD THE MINE AND TURN LEFT INTO A PRIVATE MINE ROAD LEADING TO ELISBURG MINE RANK AND RETURN THE SAME ROUTE
- 7.1.1.3 BEKKERSDAL MAIN TAXI RANK KHOMO-EA-HLABA (Origin), KLOOF MINE TAXI RANK (Destination) -GPWRDMGWTS0519(1001H51001GX00050378)FROM BEKKERSDAL MAIN RANK INTO KHOMO-EA-HLABA STREET, LOAD, TURN LEFT INTO R28, PROCEED PAST SIMUNYE SETTLEMENT INTO FOURWAY STOP, THEN TURN RIGHT INTO N12, PROCEED TILL PROTEA, DROP OFF AND LOAD ALONG THE ROAD, PROCEED TILL LIBANON PRIVATE ROAD, DROP OFF AND PICK UP ALONG THE ROAD, PROCEED AND TURN LEFT INTO GLENHARVIE PRIVATE ROAD, PROCEED AND TURN LEFT INTO BARNSKLOOF DRIVE, DROP OFF AND PICK UP NEXT TO TOTAL GARAGE, PROCEED AND DROP OFF ALONG THE ROAD TILL STOP SIGN, THEN TURN LEFT INTO WATERSKLOOF STREET, PROCEED PASSING FOUR-WAY STOP, TURN RIGHT INTO BLOMSKLOOF STREET, DROP OFF AND PICK UP AT SPAR, PROCEED AND TURN RIGHT INTO DEVILLIERS KLOOF STREET, DROP OFF AND PICK UP TILL T-JUNCTION, TURN LEFT INTO PROTEA STREET, PROCEED AND DROP OFF/PICK UP TILL PINE STREET AND RETURN THE SAME ROUTE, TURN LEFT INTO GLENHARVIE/KLOOF PRIVATE ROAD, PROCEED PASS KLOOF MINE OFFICES, DROP OFF AND PICK UP ALONG THE ROAD, PROCEED TO THREE WAY STOP AND TURN LEFT INTO KLOOF MINE TAXI RANK, DROP OFF AND LOAD AND BACK THE SAME ROUTE.
- 7.1.1.3 BEKKERSDAL MAIN TAXI RANK KHOMO-EA-HLABA (Origin), POORTJIE MAIN TAXI RANK (Destination) -GPWRDMGWTS0516(1000141001H000050380)FROM BEKKERSDAL MAIN RANK KHOMO-EA-HLABA STREET, LOAD, TURN LEFT INTO R28, PROCEED PAST SIMUNYE SETTLEMENT, PROCEED PASS FOUR WAY STOP, PROCEED ALONG R28 TO ENGEN GARAGE, DROP OFF AND PICK UP, THEN PROCEED STRAIGHT ALONG A ROAD LEADING TO VEREENIGING THEN TURN LEFT INTO A ROAD LEADING TO POORTJIE TAXI RANK, DROP OFF AND LOAD AND RETURN THE SAME ROUTE.
- 7.1.1.3 WESTONARIA MAIN TAXI RANK (DAVIES STREET) (Origin), WESTERN AREAS MINE MAIN TAXI RANK (Destination) - GPWRDMGWTS0508(1000141001GV00050381)FROM WESTONARIA DAVIES STREET RANK, LOAD, PROCEED INTO PRESIDENT STREET, PROCEED INTO VAN RIEBECK STREET, PROCEED INTO NEPTUNUS STREET, THEN TURN RIGHT INTO R28, PROCEED AND TURN LEFT INTO N12, THEN TURN RIGHT INTO A PRIVATE ROAD LEADING STRAIGHT TO WESTERN AREAS MINE TAXI RANK, DROP OFF AND LOAD AND RETURN THE SAME ROUTE.
- 7.1.1.3 BEKKERSDAL MAIN TAXI RANK KHOMO-EA-HLABA (Origin), LIBANON MINE TAXI RANK (Destination) -GPWRDMGWTS0513(1001H51001GZ00050376)FROM BEKEKRSDAL MAIN RANK, LOAD, TURN LEFT INTO KHOMO-EA-HLABA STREET, PROCEED TO R28 ROAD,TURN LEFT INTO R28, TURN RIGHT INTO VANDERBIJL STREET, TURN LEFT AND PROCEED OVER THE RAIL-WAY CROSSING,THEN TURN RIGHT AND LEFT THEN PROCEED STRAIGHT AND TURN RIGHT INTO BRIDGES STREET, PROCEED STRAIGHT TO LIBANON MINE TAXI RANK, DROP OFF AND LOAD RETURN USING SAME ROUTE BACK TO BEKKERSDAL
- 7.1.1.3 BEKKERSDAL MAIN TAXI RANK KHOMO-EA-HLABA (Origin), POORTJIE MAIN TAXI RANK (Destination) -GWRDMGWTS0539(1001H51001H000050377)FROM BEKKERSDAL KHOMO-EA-HLABA TAXI RANK, LOAD, TURN LEFT INTO KHOMO-EA-HLABA STREET, PROCEED AND TURN LEFT INTO R28, PROCEED PASS FOURWAY STOP (JHB-POTCH), PROCEED ON R28 AND ENTER POORTJIE MAIN TAXI RANK, DROP OFF AND LOAD AND BACK USING SAME ROUTE TO BEKKERSDAL VIA WESTONARIA

1) AOGPGP0110439 2) MA MITHANI 4805055930083 4 3) 140 KHOMO - EA - HLABA STR, BEKKERSDAL, WESTONARIA, 1779 GREATER WESTONARIA TRANSPORT SERVICES

- 4) not available New OL
- 6)

5) 1 x 13 (Seating) Gazette Number: WR30 (18 Apr 2012)

- 7.1.) Proposed List of Routes
- 7.1.1.) Minibus taxi-type service
- 7.1.1.1. BEKKERSDAL MAIN TAXI RANK KHOMO-EA-HLABA (Origin), POORTJIE MAIN TAXI RANK (Destination) -GWRDMGWTS0539(1001H51001H000050377)FROM BEKKERSDAL KHOMO-EA-HLABA TAXI RANK, LOAD, TURN LEFT INTO KHOMO-EA-HLABA STREET, PROCEED AND TURN LEFT INTO R28, PROCEED PASS FOURWAY STOP (JHB-POTCH), PROCEED ON R28 AND ENTER POORTJIE MAIN TAXI RANK, DROP OFF AND LOAD AND BACK USING SAME ROUTE TO BEKKERSDAL VIA WESTONARIA
- 7.1.1.2. BEKKERSDAL MAIN TAXI RANK KHOMO-EA-HLABA (Origin), LIBANON MINE TAXI RANK (Destination) -GPWRDMGWTS0513(1001H51001GZ00050376)FROM BEKEKRSDAL MAIN RANK, LOAD, TURN LEFT INTO KHOMO-EA-HLABA STREET, PROCEED TO R28 ROAD,TURN LEFT INTO R28, TURN RIGHT INTO VANDERBIJL STREET, TURN LEFT AND PROCEED OVER THE RAIL-WAY CROSSING,THEN TURN RIGHT AND LEFT THEN PROCEED STRAIGHT AND TURN RIGHT INTO BRIDGES STREET, PROCEED STRAIGHT TO LIBANON MINE TAXI RANK, DROP OFF AND LOAD RETURN USING SAME ROUTE BACK TO BEKKERSDAL
- 7.1.1.3. BEKKERSDAL MAIN TAXI RANK KHOMO-EA-HLABA (Origin), KLOOF MINE TAXI RANK (Destination) -GPWRDMGWTS0519(1001H51001GX00050378)FROM BEKKERSDAL MAIN RANK INTO KHOMO-EA-HLABA STREET, LOAD, TURN LEFT INTO R28, PROCEED PAST SIMUNYE SETTLEMENT INTO FOURWAY STOP, THEN TURN RIGHT INTO N12, PROCEED TILL PROTEA, DROP OFF AND LOAD ALONG THE ROAD, PROCEED TILL LIBANON PRIVATE ROAD, DROP OFF AND PICK UP ALONG THE ROAD, PROCEED AND TURN LEFT INTO GLENHARVIE PRIVATE ROAD, PROCEED AND TURN LEFT INTO BARNSKLOOF DRIVE, DROP OFF AND PICK UP NEXT TO TOTAL GARAGE, PROCEED AND DROP OFF ALONG THE ROAD TILL STOP SIGN, THEN TURN LEFT INTO WATERSKLOOF STREET, PROCEED PASSING FOUR-WAY STOP, TURN RIGHT INTO BLOMSKLOOF STREET, DROP OFF AND PICK UP AT SPAR, PROCEED AND TURN RIGHT INTO DEVILLIERS KLOOF STREET, DROP OFF AND PICK UP TILL T-JUNCTION, TURN LEFT INTO PROTEA STREET, PROCEED AND DROP OFF/PICK UP TILL PINE STREET AND RETURN THE SAME ROUTE, TURN LEFT INTO GLENHARVIE/KLOOF PRIVATE ROAD, PROCEED PASS KLOOF MINE OFFICES, DROP OFF AND PICK UP ALONG THE ROAD, PROCEED TO THREE WAY STOP AND TURN LEFT INTO KLOOF MINE TAXI RANK, DROP OFF AND LOAD AND BACK THE SAME ROUTE.
- 7.1.1.4. BEKKERSDAL MAIN TAXI RANK KHOMO-EA-HLABA (Origin), POORTJIE MAIN TAXI RANK (Destination) -GPWRDMGWTS0516(1000141001H000050380)FROM BEKKERSDAL MAIN RANK KHOMO-EA-HLABA STREET, LOAD, TURN LEFT INTO R28, PROCEED PAST SIMUNYE SETTLEMENT, PROCEED PASS FOUR WAY STOP, PROCEED ALONG R28 TO ENGEN GARAGE, DROP OFF AND PICK UP, THEN PROCEED STRAIGHT ALONG A ROAD LEADING TO VEREENIGING THEN TURN LEFT INTO A ROAD LEADING TO POORTJIE TAXI RANK, DROP OFF AND LOAD AND RETURN THE SAME ROUTE.
- 7.1.1.5. BEKKERSDAL MAIN TAXI RANK KHOMO-EA-HLABA (Origin), ELISBURG MINE TAXI RANK (Destination) -GPWRDMGWTS0518(1000141001GW00050379)FROM BEKKERSDAL MAIN RANK INTO KHOMO-EA-HLABA STREET, LOAD; PROCEED TO R28 ROAD, TURN LEFT INTO R28, THEN PROCEED STRAIGHT AND CROSS THE FOUR WAY STOP, DROP OFF AND PICK UP, THEN TURN RIGHT INTO A ROAD WHICH PASSES HILLSHAVEN, THEN TURN LEFT INTO A ROAD LEADING TOWARD THE MINE AND TURN LEFT INTO A PRIVATE MINE ROAD LEADING TO ELISBURG MINE RANK AND RETURN THE SAME ROUTE
- 7.1.1.6. BEKKERSDAL MAIN TAXI RANK KHOMO-EA-HLABA (Origin), CARLETONVILLE MAIN TAXI RANK (Destination) -GPWRDMGWTS0535(10001410000M10050385)FROM BEKKERSDAL MAIN RANK, LOAD, TURN LEFT INTO KHOMO-EA-HLABA STREET, PROCEED AND TURN LEFT INTO R28, PROCEED TILL FOUR-WAY STOP (JHB-POTCH), TURN RIGHT INTO N12 WEST, PROCEED AND TURN RIGHT INTO R501, PROCEED UNTIL FOUR-WAY STOP, TURN RIGHT INTO ADNEW STREET, PROCEED OVER RAILWAY LINE INTO AGATE STREET, PROCEED ACROSS ANNAN ROAD, PROCEED INTO ONXY AVENUE, THEN TURN LEFT INTO CARLETONVILLE TAXI RANK, DROP OFF AND LOAD AND BACK THE SAME ROUTE
- 7.1.1.7. BEKKERSDAL MAIN TAXI RANK KHOMO-EA-HLABA (Origin), KLOOF MINE TAXI RANK (Destination) -GWRDMGWTS0536(1000141001GX00050384)FROM BEKKERSDAL MAIN RANK, LOAD, TURN LEFT INTO KHOMO-EA-HLABA STREET, PROCEED AND TURN LEFT INTO R28, TURN RIGHT INTO N12, THEN TURN LEFT INTO ROAD PASSING GLENHARVIE, THEN TURN LEFT INTO PRIVATE ROAD LEADING STRAIGHT TO KLOOF MINE TAXI RANK, DROP OFF AND LOAD AND RETURN BACK SAME ROUTE

- 7.1.1.8. BEKKERSDAL MAIN TAXI RANK KHOMO-EA-HLABA (Origin), LEEUDOORN MINE TAXI RANK (Destination) -GPWRDMGWTS0533(1000141001GY00050382)FROM BEKKERSDAL MAIN RANK, LOAD, TURN LEFT INTO KHOMO-EA-HLABA STREET, PROCEED AND TURN LEFT INTO R28, THEN TURN RIGHT INTO N12, TURN LEFT INTO PRIVATE ROAD PASSING GLENHARVIE, THEN TURN RIGHT INTO LEEUDORN MINE TAXI RANK, DROP OFF AND LOAD. AND RETURN SAME ROUTE
- 7.1.1.9. BEKKERSDAL MAIN TAXI RANK KHOMO-EA-HLABA (Origin), LIBANON MINE TAXI RANK (Destination) -GPWRDMGWTS0534(1000141001GZ00050383)FROM BEKEKRSDAL MAIN RANK, LOAD, TURN LEFT INTO KHOMO-EA-HLABA STREET, PROCEED AND TURN LEFT INTO R28, TURN RIGHT INTO VANDERBIJL STREET, TURN LEFT AND PROCEED OVER RAILWAY LINE, TURN RIGHT INTO BRIDGES STREET, THEN PROCEED STRAIGHT TO LIBANON MINE TAXI RANK, DROP OFF AND LOAD RETURN USING SAME ROUTE BACK TO BEKKERSDAL
- 7.1.1.1 WESTONARIA MAIN TAXI RANK (DAVIES STREET) (Origin), WESTERN AREAS MINE MAIN TAXI RANK (Destination) - GPWRDMGWTS0508(1000141001GV00050381)FROM WESTONARIA DAVIES STREET RANK, LOAD, PROCEED INTO PRESIDENT STREET, PROCEED INTO VAN RIEBECK STREET, PROCEED INTO NEPTUNUS STREET, THEN TURN RIGHT INTO R28, PROCEED AND TURN LEFT INTO N12, THEN TURN RIGHT INTO A PRIVATE ROAD LEADING STRAIGHT TO WESTERN AREAS MINE TAXI RANK, DROP OFF AND LOAD AND RETURN THE SAME ROUTE.
- 7.1.1.1 BEKKERSDAL MAIN TAXI RANK KHOMO-EA-HLABA (Origin), MACHAENENG TAXI RANK (Destination) -GPWRDMGWTS0547(1000141001H800050395)FROM BEKKERSDAL TAXI RANK, LOAD, TURN LEFT INTO KHOMO-EA-HLABA STREET, PROCEED AND TURN LEFT INTO R28 TO VEREENIGING, PROCEED AND PASS THE JHB-POTCH FOUR-WAY STOP. PROCEED ON R28 AND TURN LEFT INTO GOLDEN HIGHWAY, AND TURN RIGHT INTO EVATON. COLLECT HAWKERS FROM THE FOLLOWING ADDRESS – 293 AVENDAL RD, 276 BATES ROAD, 293 WEST ROAD, 380 AVONDAL ROAD, 277 AVONDAL RD BACK THE SAME ROUTE
- 7.1.1.1 BEKKERSDAL MAIN TAXI RANK KHOMO-EA-HLABA (Origin), JOHANNESBURG WANDERES MAIN RANK (Destination) - GPWRDMGWTS0524(1000141001H600050394)FROM BEKKERSDAL TAXI RANK, LOAD, PROCEED INTO KHOMO-EA-HLABA STREET, PROCEED PASS BEKKERSDAL WEST CLINIC UNTIL STOP SIGN, TURN RIGHT INTO R28. AT THE FOUR-WAY STOP, TURN LEFT INTO N12, PROCEED PASS ZUURBEKOM GARAGE, DROP OFF AND PICK UP, PROCEED TO LENZ N12 ROBOT, DROP OFF ALONG THE ROAD, PROCEED PASS THE SOWETO TURN-OFF, PROCEED ON N12, TURN LEFT INTO M2 EAST AND THEN TURN INTO RISSIK STREET. TURN RIGHT INTO BREE STREET AND THEN TURN LEFT INTO WANDERERS STREET, PROCEED AND ENTER WANDERES TAXI RANK. DROP OFF AND LOAD AND BACK THE SAME ROUTE.
- 7.1.1.1 BEKKERSDAL MAIN TAXI RANK KHOMO-EA-HLABA (Origin), CARLETONVILLE MAIN TAXI RANK (Destination) -GPWRDMGWTS0529(10001410000M10050393)FROM BEKKERSDAL TAXI RANK ON KHOMO-EA-HLABA STREET, LOAD, TURN LEFT INTO R28, PROCEED PAST SIMUNYE SETTLEMENT UNTIL FOURWAY STOP (JOHANNESBURG-POTCHEFSTROOM). TURN RIGHT INTO N12 WEST, PROCEED AND TURN RIGHT INTO R501, PROCEED TO COROBRICK, DROP OFF, PROCEED TO EAST-DRIEFONTEIN ROAD, DROP OFF, PROCEED TO WEST-DRIEFONTEIN ROAD, DROP OFF, PROCEED TO FOURWAY STOP, TURN RIGHT INTO AGNEW ROAD, PROCEED OVER RAILWAY LINE INTO AGATE STREET, PROCEED PASS ANNAN ROAD, THEN TURN INTO ONXY AVENUE, AND THEN TURN LEFT INTO CARLETONVILLE TAXI RANK, DROP OFF AND LOAD AND BACK THE SAME ROUTE
- 7.1.1.1 BEKKERSDAL MAIN TAXI RANK KHOMO-EA-HLABA (Origin), WESTONARIA MAIN TAXI RANK (EDWARD STREET) (Destination) - GPWRDMGWTS0505(1000141001GU00050392)FROM BEKKERSDAL MAIN TAXI RANK, LOAD, TURN RIGHT INTO KHOMO-EA-HLABA STREET, PROCEED AND TURN LEFT INTO R28, PROCEED AND TURN RIGHT INTO VAN DER BEIJL STREET. DROP OFF AND PICK UP, PROCEED TO GRINAKER, DROP OFF AND PICK UP, THEN TURN LEFT TO RAILWAY CROSSING, THEN TURN RIGHT INTO INDUSTRIAL AREA INTO DARFCALL STREET, PROCEED AND TURN LEFT INTO EDWARD AVENUE, PROCEED AND TURN RIGHT INTO THE WESTONARIA EDWARD STREET TAXI RANK. DROP OFF AND LOAD.

RETURN THE SAM EROUTE

ALTERNATIVELY: FROM R28, DROP OFF AT REAKAGA ROAD, PROCEED AND TURN BACK INTO EDWARD STREET, PROCEED ON EDWARD AND DROP OFF ALONG THE ROAD, PROCEED UNTIL YOU EBTER THE WESTONARION EDWARD STREET TAXI RANK

RETURN: TURN RIGHT INTO FORBES STREET, TURN LEFT INTO BOTHA STREET, TURN RIGHT INTO EDWARD STREET, AND PROCEED THROUGH THE SAME ROUTE TO BEKKERSDAL MAIN TAXI RANK.

- 7.1.1.1 BEKKERSDAL MAIN TAXI RANK KHOMO-EA-HLABA (Origin), WESTERN AREAS MINE MAIN TAXI RANK (Destination) - GPWRDMGWTS0517(1000141001GV00050391)FROM BEKKERSDAL MAIN RANK KHOMO-EA-HLABA STREET, LOAD,TURN LEFT INTO R28 PROCEED, PROCEED PAST SIMUNYE SETTLEMENT, PROCEED TO FOUR WAY STOP, DROP OFF AND LOAD THEN TURN LEFT INTO N12, THEN TURN RIGHT INTO A PRIVATE ROAD LEADING STRAIGHT TO WESTERN AREAS MINE TAXI RANK, DROP OFF AND LOAD AND RETURN THE SAME ROUTE
- 7.1.1.1 BEKKERSDAL MAIN TAXI RANK KHOMO-EA-HLABA (Origin), COOKE 1, 2,3 & DOORNKOP MINE TAXI RANK (Destination) - GPWRDMGWTS0530(1000141001HA10050389)FROM BEKKERSDAL MAIN RANK, LOAD, TURN LEFT INTO KHOMO-EA-HLABA STREET, TURN LEFT INTO PANYA-PANYA STREET, THEN PROCEED TOWARDS THE NORTH-WEST, EXIT INTO THE ROAD BETWEEN R28 & R559, THEN TURN RIGHT INTO COOKE 2 MINE RANK, DROP OFF AND LOAD, PROCEED TO COOKE 3 MINE RANK, DROP OFF AND LOAD, PROCEED TO COOKE 1 MINE RANK, DROP OFF AND LOAD, RETURN BACK TO R559, PROCEED AND TURN LEFT INTO R558, PROCEED AND RETURN THE SAME ROUTE TO BEKKERSDAL
- 7.1.1.1 BEKKERSDAL MAIN TAXI RANK KHOMO-EA-HLABA (Origin), LERATON HOSPITAL TAXI RANK (Destination) -GPWRDMGWTS0531(1000141001H910050388)FROM BEKKERSDAL MAIN RANK, LOAD, TURN LEFT INTO KHOMO-EA-HLABA STREET, TURN LEFT INTO PANYA-PANYA STREET, PROCEED TO THE NORTH WEST EXIT, TURN RIGHT INTO THE ROAD BETWEEN R28 & R558, THEN STRAIGHT AND TURN LEFT INTO R559. THEN STRAIGHT AND PASS A FOURWAY STOP, AND LEFT INTO LERATONG HOSPITAL MAIN TAXI RANK, DROP OFF AND LOAD. AND RETURN SAME ROUTE
- 7.1.1.1 BEKKERSDAL MAIN TAXI RANK KHOMO-EA-HLABA (Origin), LENASIA & BARA MAIN TAXI RANK (STATRADE ROUTE MALL) (Destination) - GPWRDMGWTS0521(1000141001H200050390)FROM BEKKERSDAL MAIN RANK, RIGHT INTO KHOMO-EA-HLABA STREET, LOAD, THEN TURN LEFT INTO R28, THEN TURN LEFT INTO N12 LEADING TO JOHANNESBURG, THEN TURN RIGHT INTO R558 LEADING TO LENASIA, THEN TURN LEFT AND PROCEED OVER THE RAILWAY CROSSING, PROCEED TO MAIN RANK TRADE ROUTE MALL, DROP OFF, THEN BACK TO N12 LEADING TO JOHANNESBURG, THEN TURN LEFT INTO OLD POTCHEFSTROOM ROAD, STRAIGHT, PASS PROTEA GARDENS MALL, DROP OFF, PROCEED TO MOROKA POLICE STATION, DROP OFF ALONG THE ROAD, PROCEED TO PIMVILLE, DROP OFF, PROCEED TO BARAGWANATH TAXI RANK, DROP OFF AND LOAD AND RETURN THE SAME ROUTE.
- 7.1.1.1 BEKKERSDAL MAIN TAXI RANK KHOMO-EA-HLABA (Origin), ELISBURG MINE TAXI RANK (Destination) -GPWRDMGWTS0537(1000141001GW00050386)FROM BEKKERSDAL MAIN RANK, LOAD, TURN LEFT INTO KHOMO-EA-HLABA STREET, PROCEED AND TURN LEFT INTO R28,TURN RIGHT INTO N12, PROCEED STRAIGHT UNTIL TURNING RIGHT INTO ROAD PASSING HILLSHAVEN, TURN LEFT INTO ROAD LEADING TO ELISBURG MINE TAXI RANK, DROP OFF AND LOAD AND RETURN BACK TO BEKKERSDAL PASS WESTONARIA
- 7.1.1.2 BEKKERSDAL MAIN TAXI RANK KHOMO-EA-HLABA (Origin), VENTERSPOST AND TOWNSHIP PICK UP POINT NEXT TO POST OFFICE (Destination) - GPWRDMGWTS0532(1000141001H100050387)FROM BEKKERSDAL MAIN RANK, LOAD, TURN LEFT INTO KHOMO-EA-HLABA STREET, PROCEED STRAIGHT AND PASS THE R28, TURN RIGHT INTO A ROAD LEADING TO VENTERSPOST, PROCEED AND DROP OFF AT STOP SIGN, TURN RIGHT INTO VENTERSPOST PRIVATE ROAD, PROCEED AND ENTER VENTERSPOST TOWNSHIP TEMPORARY TAXI RANK NEXT TO POST OFFICE, DROP OFF AND LOAD. RETURN BACK THE SAME ROUTE
- 7.1.1.2 WESTONARIA MAIN TAXI RANK (EDWARD STREET) (Origin), COOKE 3 MINE TAXI RANK (Destination) -GPWRDMGWTS0527(1001GU1001HB10050405)FROM WESTONARIA EDWARD STREET MAIN TAXI RANK, LOAD, TURN RIGHT FORBES STREET, PROCEED AND TURN LEFT INTO VAN REEBIEK STREET, TURN LEFT INTO NEPTUNUS STREET, TURN RIGHT INTO R28, TURN LEFT INTO N12, PROCEED PASS SIMUNYE EXT 4, TURN LEFT INTO COOK SECTION PRIVATE RD, PROCEED ACROSS RAILWAY LINE, PROCEED AND ENTER COOK 3 MINE TAXI RANK, DROP OFF AND LOAD. RETURN THE SAME ROUTE
- 7.1.1.2 WESTONARIA MAIN TAXI RANK (DAVIES STREET) (Origin), VENTERSPOST AND TOWNSHIP PICK UP POINT NEXT TO POST OFFICE (Destination) - GPWRDMGWTS0520(1001GU1001H100050406)FROM WESTONARIA FORBES RANK, LOAD, TURN LEFT INTO FORBES STREET, THEN LEFT INTO CONDRINGTON STREET, THEN RIGHT OVER THE RAILWAY CROSSING, PROCEED AND TURN LEFT INTO VANDERBIJL STREET, PROCEED STRAIGHT TO VENTERPOST MINE, DROP OFF AND LOAD, THEN PROCEED TO VENTERPOST TOWNSHIP, DROP OFF AND LOAD. AND RETURN THE SAME ROUTE.

- 7.1.1.2 WESTONARIA MAIN TAXI RANK (DAVIES STREET) (Origin), KLOOF MINE TAXI RANK (Destination) -GPWRDMGWTS0510(1000VO1001GX00050404)FROM WESTONARIA DAVIES STREET TAXI RANK, LOAD, TURN LEFT INTO PRESIDENT STYN STREET, TURN RIGHT INTO VAN RIEBEECK STREET, TURN RIGHT INTO JAN BLIGNAUT STREET, THEN TURN RIGHT INTO N12 LEADING TO POTCHEFSTROOM, THEN TURN LEFT INTO A PRIVATE ROAD, DROP OFF AND PICK UP, TURN LEFT INTO BURNSKLOOF DRIVE, DROP OFF NEXT TO TOTAL GARAGE, PROCEED AND TURN LEFT INTO WATERKLOOF STREET, PROCEED PASS FOURWAY STOP, TURN RIGHT INTO BLOMSKLOOF DRIVE, PROCEED AND DROP OFF AND PICK UP AT SPAR, PROCEED AND TURN RIGHT INTO DE VILLIERSKLOOF STREET, DROP OFF, PROCEED AND TURN LEFT INTO PROTEA AVENUE, DROP OFF, TURN BACK AT PINE STREET AND RETURN ALONG PROTEA AVENUE, TURN LEFT INTO GLENHARVIE ROAD, PROCEED PASS KLOOF MINE MAIN OFFICES, PROCEED AND TURN LEFT NEXT TO THE KLOOF OLD POST OFFICES, PROCEED AND TURN RIGHT INTO THE MINE MAIN GATE, PROCEED INTO THE MINE TAXI RANK, DROP OFF AND LOAD.RETURN THE SAME ROUTE
- 7.1.1.2 WESTONARIA MAIN TAXI RANK (DAVIES STREET) (Origin), LENASIA & BARA STATION MAIN TAXI RANK (TRADE ROUTE MALL) (Destination) GPWRDMGWTS0522(1000VO1001H300050403)FROM WESTONARIA DAVIES STREET RANK, LOAD, PROCEED INTO PRESIDENT STREET, PROCEED INTO VAN RIEBEECK STREET, PROCEED INTO NEPUTUNUS STREET, TURN RIGHT INTO R28, THEN LEFT INTO N12, PROCEED TO ZUURBEKOM GARAGE, DROP OFF AND LOAD, PROCEED INTO R558, LEADING TO LENASIA, PROCEED OVER THE RAILWAY CROSSING, PROCEED TO TRADE ROUTE MALL MAIN RANK, DROP OFF BACK, RETURN BACK TO N12 LEADING TO JOHANNESBURG, THEN TURN LEFT INTO OLD POTCHEFSTROOM ROAD, PROCEED TO PROTEA GARDEN MALL, DROP OFF, PROCEED TO MOROKA POLICE STATION, DROP OFF ALONG THE ROAD, PROCEED TO PROCEED TO PIMVILLE, DROP OFF ALONG THE ROAD, PROCEED TO BARAGWANATH TAXI RANK, DROP OFF AND LOAD. AND RETURN THE SAME ROUTE
- 7.1.1.2 BEKKERSDAL MAIN TAXI RANK KHOMO-EA-HLABA (Origin), WESTERN AREAS MINE MAIN TAXI RANK (Destination) - GPWRDMGWTS0538(1000VO1001GV00050401)FROM BEKKERSDAL MAIN TAXI RANK, LOAD, TURN LEFT INTO KHOMO-EA-HLABA STREET, TURN LEFT INTO R28, PROCEED PAST SIMUNYE SETTLEMENT, TURN LEFT INTO N12, THEN TURN RIGHT INTO PRIVATE ROAD LEADING TO WESTERN AREAS MINE TAXI RANK, DROP OFF AND LOAD. AND RETURN THE SAME ROUTE
- 7.1.1.2 WESTONARIA MAIN TAXI RANK (DAVIES STREET) (Origin), ELISBURG MINE TAXI RANK (Destination) -GPWRDMGWTS0509(1000VO1001GW00050402)FROM WESTONARIA DAVIES STREET RANK, LOAD, PROCEED INTO PRESIDENT STREET, PROCEED INTO VAN RIEBEECK STREET, PROCEED INTO NEPTUNUS STREET, THEN TURN RIGHT INTO R28, PROCEED PASS FOUR WAY STOP, DROP OFF AND PICK UP ALONG R28, PROCEED INTO R28 ROAD LEADING TO VEREENIGING, THEN TURN RIGHT INTO A PRIVATE ROAD PASSING HILLSHAVEN, DROP OFF AND PICK UP, THEN PROCEED INTO D1520 ROAD, TURN LEFT INTO A PRIVATE ROAD LEADING TO ELISBURG MINE TAXI RANK. DROP OFF AND LOAD AND RETURN THE SAME ROUTE.
- 7.1.1.2 WESTONARIA MAIN TAXI RANK (DAVIES STREET) (Origin), LEEUDOORN MINE TAXI RANK (Destination) -GPWRDMGWTS0512(1000VO1001GY00050399)FROM WESTONARIA DAVIES STREET MAIN RANK, LOAD, TURN LEFT INTO PRESIDENT STEIN STREET, PROCEED AND TURN RIGHT INTO VAN BIEBEEK STREET, TURN RIGHT INTO JAN BLIGNAUT ROAD, PROCEED AND JOIN N12 LEADING TO POTCEFSTROOM, THEN TURN LEFT INTO A PRIVATE ROAD, DROP OFF AND LOAD, PROCEED PASS GLENHARVIE, THEN TURN RIGHT INTO A PRIVATE ROAD LEADING TO LEEUDORN MINE TAXI RANK, DROP OFF AND LOAD AND RETURN THE SAME ROUTE
- 7.1.1.2 WESTONARIA MAIN TAXI RANK (DAVIES STREET) (Origin), POORTJIE MAIN TAXI RANK (Destination) -GPWRDMGWTS0515(1000VO1001H000050400)FROM WESTONARIA DAVIES STREET RANK, LOAD, PROCEED INTO PRESIDENT STREET, PROCEED INTO NEPTUNUS STREET, THEN TURN RIGHT INTO R28, PROCEED PASS FOUR WAY STOP, ALONG R28 DROP OFF, PROCEED TO ENGEN GARAGE DROP OFF AND PICK UP, PROCEED TO JACHFONTEIN, DROP OFF AND PICK UP, PROCEED AND TURN LEFT INTO A ROAD LEADING TO POORTJIE MAIN RANK, DROP OFF AND LOAD AND RETURN THE SAME ROUTE
- 7.1.1.2 BEKKERSDAL MAIN TAXI RANK KHOMO-EA-HLABA (Origin), RANDFONTEIN STATION MAIN TAXI RANK (Destination) - GPWRDMGWTS0525(1000141001G110050398)FROM KHOMO-EA-HLABA STREET, LOAD, TURN RIGHT INTO R28 TO RANDFONTEIN, PROCEED TO PELZVALLEY ROAD, DROP OFF AND PICK UP ALONG THE ROAD, PROCEED TO SEGAETSHO ROAD, DROP OFF AND PICK UP, PROCEED TO NGQONYELA STREET, DROP OFF AND PICK UP, PROCEED TO FOUR WAY STOP, DROP OFF, PROCEED TO RANDFONTEIN MAIN REEF ROAD, TURN LEFT INTO TWEEDE STREET, AND TURN RIGHT INTO VILLAGE STREET, DROP OFF, PROCEED TO SUTHERLAND STREET, TURN LEFT AND ENTER RANDFONTEIN STATION MAIN TAXI RANK, DROP OFF AND LOAD AND RETURN SAME ROUTE.

- 7.1.1.3 WESTONARIA MAIN TAXI RANK (FORGES STREET) (Origin), RANDFONTEIN STATION MAIN TAXI RANK (Destination) - GPWRDMGWTS0501(1001GT1001G110050397)FROM WESTONARIA FORBES STREET MAIN TAXI RANK, LOAD, PROCEED INTO FORBES STREET, PROCEED INTO BOTHA STREET, PROCEED TO EDWARD STREET, PROCEED INTO R28, DROP-OFF AND LOAD NEXT TO SEGAETSHO ROAD, PROCEED TO NGQONYELA STREET, DROP -OFF AND PICK UP, PROCEED TO FOUR WAYS STOP, DROP OFF, PROCEED TO RANDFONTEIN MAIN REEF ROAD AND THEN TURN LEFT INTO TWEEDE STREET, TURN RIGHT INTO VILLAGE STREET, DROP OFF, PROCEED TO SUTHERLAND STREET, TURN RIGHT INTO RANDFONTEIN STATION MAIN TAXI RANK, DROP OFF AND LOAD. RETURN THE SAME ROUTE
- 7.1.1.3 WESTONARIA MAIN TAXI RANK (DAVIES STREET) (Origin), LIBANON MINE TAXI RANK (Destination) -GPWRDMGWTS0514(1000VO1001GZ00051614)FROM WESTONARIA DAVIES STREET TAXI RANK, LOAD, TURN LEFT INTO PRESIDENT STYN STREET, TURN RIGHT INTO BOTHA STREET WHICH JOINS BRIDGES STREET, THEN PROCEED STRAIGHT TO LIBANON MINE TAXI RANK. DROP OFF AND LOAD. AND RETURN THE SAME ROUTE
- 7.1.1.3 WESTONARIA MAIN TAXI RANK (DAVIES STREET) (Origin), CARLETONVILLE MAIN TAXI RANK (Destination) -GPWRDMGWTS0528(1000VO10000M10051617)FROM DAVIES STREET TAXI RANK, LOAD, PROCEED INTO ALLEN STREET, TURN RIGHT INTO BOTHA STREET, TURN LEFT INTO LIBANON GOLD MINE PRIVATE ROAD, THEN TURN RIGHT INTO N12 (JOHANNESBURG-POTCHEFSTROOM ROAD), THEN TURN RIGHT INTO R501, PROCEED PASS COROBRICK, DROP OFF, PROCEED TO EAST-DRIEFONTEIN ROAD, DROP OFF, PROCEED TO WEST-DRIEFONTEIN ROAD, DROP OFF, PROCEED TO FOUR WAY STOP, TURN INTO AGNEW STREET, PROCEED OVER RAILWAY LINE INTO AGATE STREET,PROCEED PASS ANNAN ROAD, THEN TURN INTO ONYX AVENUE, THEN TURN LEFT INTO CARLETONVILLE TAXI RANK, DROP OFF AND LOAD. AND BACK SAME ROUTE.
- 7.1.1.3 BEKKERSDAL MAIN TAXI RANK KHOMO-EA-HLABA (Origin), LEEUDOORN MINE TAXI RANK (Destination) -GPWRDMGWTS0511(1001H51001GY00051613)FROM BEKKERSDAL MAIN TAXI RANK, LOAD, TURN RIGHT INTO KHOMO-EA-HLABA STREET, PROCEED TO R28 ROAD, TURN LEFT INTO R28, THEN TURN RIGHT INTO N12, LEADING TO POTCHEFSTROOM, THEN TURN LEFT INTO A PRIVATE ROAD, DROP OFF AND LOAD, PROCEED PASS GLENHARVIE, THEN TURN RIGHT INTO A PRIVATE ROAD LEADING TO LEEUDORN MINE TAXI RANK DROP OFF AND LOAD AND RETURN THE SAME ROUTE.
- 7.1.1.3 WESTONARIA MAIN TAXI RANK (DAVIES STREET) (Origin), RANDFONTEIN STATION MAIN TAXI RANK (Destination) - GPWRDMGWTS0526(1001GT1001G110050407)FROM FORBES STREET TAXI RANK, LOAD, PROCEED INTO FORBES STREET, PROCEED INTO BOTHA STREET, PROCEED UP TO EDWARDS STREET, TURN RIGHT INTO R28, PROCEED TO PEZVALLEY ROAD, DROP OFF, PROCEED TO SEGAETSHO ROAD DROP OFF, PROCEED TO NGQONYELA STREET, DROP OFF, PROCEED TO FOUR-WAY STOP, DROP OFF, PROCEED TO MAIN REEF ROAD IN RANDFONTEIN, TURN LEFT INTO TWEEDE STREET, TURN RIGHT INTO VILLAGE STREET, DROP OFF, PROCEED TO SUTHERLAND STREET, TURN LEFT INTO RANDFONTEIN STATION TAXI RANK, DROP OFF AND LOAD AND RETURN THE SAME ROUTE.

1) AOGPGP0110484 2) TS MAMOGWA 6602126152088 8	 2081 LIESBECK, TOEKOMSRUS, TOEKOMSRUS, 1759 Krugersdorp Zeerust Long Distance Transport Association
4) not available New OL	5) 1 x 14 (Seating)
6)	Gazette Number: WR30 (18 Apr 2012)

- 7.1.) Proposed List of Routes
- 7.1.1.) Minibus taxi-type service
- 7.1.1.1. KRUGERSDORP STATION MAIN TAXI RANK (Origin), PARK CITY MAIN TAXI RANK (Johannesburg) (Destination) -GPWRDMKRUZELDTA1002(1000CE1000Z710050501)KRUGERSDORP STATION MAIN TAXI RANK, LOAD, PROCEED AND ENTER MARKET STREET, TURN RIGHT INTO LUIPAARD STREET, PROCEED INTO BARRAT ROAD. TURN RIGHT INTO ONTDEKKERS ROAD, PROCEED AND PASS NEWLANDS AT BRIXTON, PROCEED TO SMIT STREET AND TURN RIGHT INTO WANDERERS STREET TAXI RANK, DROP OFF AND LOAD.

RETURN TRIP

FROM JHB PARK CITY MAIN TAXI RANK, TURN RIGHT INTO WANDERES STREET, TURN RIGHT INTO DE VILLIERS STREET, TURN RIGHT INTO RISSIK STREET, TURN LEFT INTO WOLMARANS STREET, PROCEED STRAIGHT THROUGH TO ONDEKKERS, TURN LEFT INTO VOORTREKKER STREET, PROCEED AND TURN RIGHT INT MAIN ROAD, PROCEED INTO LUIPARD STREET, TURN LEFT INTO MARKET STREET, PROCEED INTO KRUGERSDORP MAIN TAXI RANK, DROP OFF AND LOAD.

PICK-UP POINTS UP TO DE LA REY, ON FORWARD ROUTE. AND DROP OFF AND PICK UP FROM BRIXTON ON RETURN TRIP.

- 7.1.1.2. KRUGERSDORP STATION MAIN TAXI RANK (Origin), ROODEPOORT MAIN TAXI RANK (Destination) -GPWRDMKRUZELDTA1001(1000CE1001HI10050505)KRUGERSDORP STATION MAIN TAXI RANK, LOAD, TURN RIGHT MARKET STREET, TURN RIGHT AT LUIPAARD STREET, PROCEED STRAIGHT INTO BARRAT ROAD, TURN RIGHT INTO ONTDEKKERS ROAD, PASS WITPOORTJIE STATION. TURN RIGHT AT PROGRESS STREET, ENTER MAIN STREET AND TURN LEFT AT STATION STREET, ENTER ROODEPOORT TAXI RANK, DROP OFF AND LOAD AND BACK THE SAME ROUTE.
- 7.1.1.3. KRUGERSDORP STATION MAIN TAXI RANK (Origin), RANDFONTEIN STATION MAIN TAXI RANK (Destination) -GPWRDM(KRUZELDTA)0903(1000CE1001G110121845)KRUGERSDORP STATION MAIN TAXI RANK, LOAD, PROCEED INTO GEORGE NORTON STREET, TURN LEFT INTO MILLS STREET, TURN RIGHT INTO R28, TURN RIGHT AT RAILWAY STREET. PROCEED TO RANDFONTEIN STATION MAIN TAXI RANK, DROP OFF AND LOAD. RETURN USING THE SAME ROUTE.

VARIOUS DROP OFFS AND PICK UPS ALONG THE SAME ROUTE

1) AOGPGP0110515 2) NB MOYO 6508070760083 5	3) AA74 MANDELA SECTION, BEKKERSDAL, WESTONARIA, 1779 GREATER WESTONARIA TRANSPORT SERVICES
4) not available New OL	5) 1 x 14 (Seating)
6)	Gazette Number: WR30 (18 Apr 2012)

- 7.1.) Proposed List of Routes
- 7.1.1.) Minibus taxi-type service
- 7.1.1.1. WESTONARIA MAIN TAXI RANK (DAVIES STREET) (Origin), RANDFONTEIN STATION MAIN TAXI RANK (Destination) - GPWRDMGWTS0526(1001GT1001G110050407)FROM FORBES STREET TAXI RANK, LOAD, PROCEED INTO FORBES STREET, PROCEED INTO BOTHA STREET, PROCEED UP TO EDWARDS STREET, TURN RIGHT INTO R28, PROCEED TO PEZVALLEY ROAD, DROP OFF, PROCEED TO SEGAETSHO ROAD DROP OFF, PROCEED TO NGQONYELA STREET, DROP OFF, PROCEED TO FOUR-WAY STOP, DROP OFF, PROCEED TO MAIN REEF ROAD IN RANDFONTEIN, TURN LEFT INTO TWEEDE STREET, TURN RIGHT INTO VILLAGE STREET, DROP OFF, PROCEED TO SUTHERLAND STREET, TURN LEFT INTO RANDFONTEIN STATION TAXI RANK, DROP OFF AND LOAD AND RETURN THE SAME ROUTE.
- 7.1.1.2. BEKKERSDAL MAIN TAXI RANK KHOMO-EA-HLABA (Origin), LEEUDOORN MINE TAXI RANK (Destination) -GPWRDMGWTS0511(1001H51001GY00051613)FROM BEKKERSDAL MAIN TAXI RANK, LOAD, TURN RIGHT INTO KHOMO-EA-HLABA STREET, PROCEED TO R28 ROAD, TURN LEFT INTO R28, THEN TURN RIGHT INTO N12, LEADING TO POTCHEFSTROOM, THEN TURN LEFT INTO A PRIVATE ROAD, DROP OFF AND LOAD, PROCEED PASS GLENHARVIE, THEN TURN RIGHT INTO A PRIVATE ROAD LEADING TO LEEUDORN MINE TAXI RANK DROP OFF AND LOAD AND RETURN THE SAME ROUTE.
- 7.1.1.3. WESTONARIA MAIN TAXI RANK (DAVIES STREET) (Origin), CARLETONVILLE MAIN TAXI RANK (Destination) -GPWRDMGWTS0528(1000VO10000M10051617)FROM DAVIES STREET TAXI RANK, LOAD, PROCEED INTO ALLEN STREET, TURN RIGHT INTO BOTHA STREET, TURN LEFT INTO LIBANON GOLD MINE PRIVATE ROAD, THEN TURN RIGHT INTO N12 (JOHANNESBURG-POTCHEFSTROOM ROAD), THEN TURN RIGHT INTO R501, PROCEED PASS COROBRICK, DROP OFF, PROCEED TO EAST-DRIEFONTEIN ROAD, DROP OFF, PROCEED TO WEST-DRIEFONTEIN ROAD, DROP OFF, PROCEED TO FOUR WAY STOP, TURN INTO AGNEW STREET, PROCEED OVER RAILWAY LINE INTO AGATE STREET,PROCEED PASS ANNAN ROAD, THEN TURN INTO ONYX AVENUE, THEN TURN LEFT INTO CARLETONVILLE TAXI RANK, DROP OFF AND LOAD. AND BACK SAME ROUTE.
- 7.1.1.4. WESTONARIA MAIN TAXI RANK (DAVIES STREET) (Origin), LIBANON MINE TAXI RANK (Destination) -GPWRDMGWTS0514(1000VO1001GZ00051614)FROM WESTONARIA DAVIES STREET TAXI RANK, LOAD, TURN LEFT INTO PRESIDENT STYN STREET, TURN RIGHT INTO BOTHA STREET WHICH JOINS BRIDGES STREET, THEN PROCEED STRAIGHT TO LIBANON MINE TAXI RANK. DROP OFF AND LOAD. AND RETURN THE SAME ROUTE

7.1.1.5. WESTONARIA MAIN TAXI RANK (FORGES STREET) (Origin), RANDFONTEIN STATION MAIN TAXI RANK (Destination) - GPWRDMGWTS0501(1001GT1001G110050397)FROM WESTONARIA FORBES STREET MAIN TAXI RANK, LOAD, PROCEED INTO FORBES STREET, PROCEED INTO BOTHA STREET, PROCEED TO EDWARD STREET, PROCEED INTO R28, DROP-OFF AND LOAD NEXT TO SEGAETSHO ROAD, PROCEED TO NGQONYELA STREET, DROP -OFF AND PICK UP, PROCEED TO FOUR WAYS STOP, DROP OFF, PROCEED TO RANDFONTEIN MAIN REEF ROAD AND THEN TURN LEFT INTO TWEEDE STREET, TURN RIGHT INTO VILLAGE STREET, DROP OFF, PROCEED TO SUTHERLAND STREET, TURN RIGHT INTO RANDFONTEIN STATION MAIN TAXI RANK, DROP OFF AND LOAD. RETURN THE SAME ROUTE

- 7.1.1.6. BEKKERSDAL MAIN TAXI RANK KHOMO-EA-HLABA (Origin), RANDFONTEIN STATION MAIN TAXI RANK (Destination) - GPWRDMGWTS0525(1000141001G110050398)FROM KHOMO-EA-HLABA STREET, LOAD, TURN RIGHT INTO R28 TO RANDFONTEIN, PROCEED TO PELZVALLEY ROAD, DROP OFF AND PICK UP ALONG THE ROAD, PROCEED TO SEGAETSHO ROAD, DROP OFF AND PICK UP, PROCEED TO NGQONYELA STREET, DROP OFF AND PICK UP, PROCEED TO FOUR WAY STOP, DROP OFF, PROCEED TO RANDFONTEIN MAIN REEF ROAD, TURN LEFT INTO TWEEDE STREET, AND TURN RIGHT INTO VILLAGE STREET, DROP OFF, PROCEED TO SUTHERLAND STREET, TURN LEFT AND ENTER RANDFONTEIN STATION MAIN TAXI RANK, DROP OFF AND LOAD AND RETURN SAME ROUTE.
- 7.1.1.7. WESTONARIA MAIN TAXI RANK (DAVIES STREET) (Origin), POORTJIE MAIN TAXI RANK (Destination) -GPWRDMGWTS0515(1000VO1001H000050400)FROM WESTONARIA DAVIES STREET RANK, LOAD, PROCEED INTO PRESIDENT STREET, PROCEED INTO NEPTUNUS STREET, THEN TURN RIGHT INTO R28, PROCEED PASS FOUR WAY STOP, ALONG R28 DROP OFF, PROCEED TO ENGEN GARAGE DROP OFF AND PICK UP, PROCEED TO JACHFONTEIN, DROP OFF AND PICK UP, PROCEED AND TURN LEFT INTO A ROAD LEADING TO POORTJIE MAIN RANK, DROP OFF AND LOAD AND RETURN THE SAME ROUTE
- 7.1.1.8. BEKKERSDAL MAIN TAXI RANK KHOMO-EA-HLABA (Origin), WESTERN AREAS MINE MAIN TAXI RANK (Destination) - GPWRDMGWTS0538(1000VO1001GV00050401)FROM BEKKERSDAL MAIN TAXI RANK, LOAD, TURN LEFT INTO KHOMO-EA-HLABA STREET, TURN LEFT INTO R28, PROCEED PAST SIMUNYE SETTLEMENT, TURN LEFT INTO N12, THEN TURN RIGHT INTO PRIVATE ROAD LEADING TO WESTERN AREAS MINE TAXI RANK, DROP OFF AND LOAD. AND RETURN THE SAME ROUTE
- 7.1.1.9. WESTONARIA MAIN TAXI RANK (DAVIES STREET) (Origin), LEEUDOORN MINE TAXI RANK (Destination) -GPWRDMGWTS0512(1000VO1001GY00050399)FROM WESTONARIA DAVIES STREET MAIN RANK, LOAD, TURN LEFT INTO PRESIDENT STEIN STREET, PROCEED AND TURN RIGHT INTO VAN BIEBEEK STREET, TURN RIGHT INTO JAN BLIGNAUT ROAD, PROCEED AND JOIN N12 LEADING TO POTCEFSTROOM, THEN TURN LEFT INTO A PRIVATE ROAD, DROP OFF AND LOAD, PROCEED PASS GLENHARVIE, THEN TURN RIGHT INTO A PRIVATE ROAD LEADING TO LEEUDORN MINE TAXI RANK, DROP OFF AND LOAD AND RETURN THE SAME ROUTE
- 7.1.1.1 WESTONARIA MAIN TAXI RANK (DAVIES STREET) (Origin), ELISBURG MINE TAXI RANK (Destination) -GPWRDMGWTS0509(1000VO1001GW00050402)FROM WESTONARIA DAVIES STREET RANK, LOAD, PROCEED INTO PRESIDENT STREET, PROCEED INTO VAN RIEBEECK STREET, PROCEED INTO NEPTUNUS STREET, THEN TURN RIGHT INTO R28, PROCEED PASS FOUR WAY STOP, DROP OFF AND PICK UP ALONG R28, PROCEED INTO R28 ROAD LEADING TO VEREENIGING, THEN TURN RIGHT INTO A PRIVATE ROAD PASSING HILLSHAVEN, DROP OFF AND PICK UP, THEN PROCEED INTO D1520 ROAD, TURN LEFT INTO A PRIVATE ROAD LEADING TO ELISBURG MINE TAXI RANK. DROP OFF AND LOAD AND RETURN THE SAME ROUTE.
- 7.1.1.1 WESTONARIA MAIN TAXI RANK (DAVIES STREET) (Origin), LENASIA & BARA STATION MAIN TAXI RANK (TRADE ROUTE MALL) (Destination) - GPWRDMGWTS0522(1000VO1001H300050403)FROM WESTONARIA DAVIES STREET RANK, LOAD, PROCEED INTO PRESIDENT STREET, PROCEED INTO VAN RIEBEECK STREET, PROCEED INTO NEPUTUNUS STREET, TURN RIGHT INTO R28, THEN LEFT INTO N12, PROCEED TO ZUURBEKOM GARAGE, DROP OFF AND LOAD, PROCEED INTO R558, LEADING TO LENASIA, PROCEED OVER THE RAILWAY CROSSING, PROCEED TO TRADE ROUTE MALL MAIN RANK, DROP OFF BACK, RETURN BACK TO N12 LEADING TO JOHANNESBURG, THEN TURN LEFT INTO OLD POTCHEFSTROOM ROAD, PROCEED TO PROTEA GARDEN MALL, DROP OFF, PROCEED TO MOROKA POLICE STATION, DROP OFF ALONG THE ROAD, PROCEED TO PIMVILLE, DROP OFF ALONG THE ROAD , PROCEED TO BARAGWANATH TAXI RANK, DROP OFF AND LOAD.

AND RETURN THE SAME ROUTE

7.1.1.1 WESTONARIA MAIN TAXI RANK (DAVIES STREET) (Origin), KLOOF MINE TAXI RANK (Destination) -GPWRDMGWTS0510(1000VO1001GX00050404)FROM WESTONARIA DAVIES STREET TAXI RANK, LOAD, TURN LEFT INTO PRESIDENT STYN STREET, TURN RIGHT INTO VAN RIEBEECK STREET, TURN RIGHT INTO JAN BLIGNAUT STREET, THEN TURN RIGHT INTO N12 LEADING TO POTCHEFSTROOM, THEN TURN LEFT INTO A PRIVATE ROAD, DROP OFF AND PICK UP, TURN LEFT INTO BURNSKLOOF DRIVE, DROP OFF NEXT TO TOTAL GARAGE, PROCEED AND TURN LEFT INTO WATERKLOOF STREET, PROCEED PASS FOURWAY STOP, TURN RIGHT INTO BLOMSKLOOF DRIVE, PROCEED AND DROP OFF AND PICK UP AT SPAR, PROCEED AND TURN RIGHT INTO DE VILLIERSKLOOF STREET, DROP OFF, PROCEED AND TURN LEFT INTO PROTEA AVENUE, DROP OFF, TURN BACK AT PINE STREET AND RETURN ALONG PROTEA AVENUE, TURN LEFT INTO GLENHARVIE ROAD, PROCEED PASS KLOOF MINE MAIN OFFICES, PROCEED AND TURN LEFT NEXT TO THE KLOOF OLD POST OFFICES, PROCEED AND TURN RIGHT INTO THE MINE MAIN GATE, PROCEED INTO THE MINE TAXI RANK, DROP OFF AND LOAD.RETURN THE SAME ROUTE

- 7.1.1.1 WESTONARIA MAIN TAXI RANK (DAVIES STREET) (Origin), VENTERSPOST AND TOWNSHIP PICK UP POINT NEXT TO POST OFFICE (Destination) - GPWRDMGWTS0520(1001GU1001H100050406)FROM WESTONARIA FORBES RANK, LOAD, TURN LEFT INTO FORBES STREET, THEN LEFT INTO CONDRINGTON STREET, THEN RIGHT OVER THE RAILWAY CROSSING, PROCEED AND TURN LEFT INTO VANDERBIJL STREET, PROCEED STRAIGHT TO VENTERPOST MINE, DROP OFF AND LOAD, THEN PROCEED TO VENTERPOST TOWNSHIP, DROP OFF AND LOAD. AND RETURN THE SAME ROUTE.
- 7.1.1.1 WESTONARIA MAIN TAXI RANK (EDWARD STREET) (Origin), COOKE 3 MINE TAXI RANK (Destination) -GPWRDMGWTS0527(1001GU1001HB10050405)FROM WESTONARIA EDWARD STREET MAIN TAXI RANK, LOAD, TURN RIGHT FORBES STREET, PROCEED AND TURN LEFT INTO VAN REEBIEK STREET, TURN LEFT INTO NEPTUNUS STREET, TURN RIGHT INTO R28, TURN LEFT INTO N12, PROCEED PASS SIMUNYE EXT 4, TURN LEFT INTO COOK SECTION PRIVATE RD, PROCEED ACROSS RAILWAY LINE, PROCEED AND ENTER COOK 3 MINE TAXI RANK, DROP OFF AND LOAD. RETURN THE SAME ROUTE
- 7.1.1.1 BEKKERSDAL MAIN TAXI RANK KHOMO-EA-HLABA (Origin), VENTERSPOST AND TOWNSHIP PICK UP POINT NEXT TO POST OFFICE (Destination) - GPWRDMGWTS0532(1000141001H100050387)FROM BEKKERSDAL MAIN RANK, LOAD, TURN LEFT INTO KHOMO-EA-HLABA STREET, PROCEED STRAIGHT AND PASS THE R28, TURN RIGHT INTO A ROAD LEADING TO VENTERSPOST, PROCEED AND DROP OFF AT STOP SIGN, TURN RIGHT INTO VENTERSPOST PRIVATE ROAD, PROCEED AND ENTER VENTERSPOST TOWNSHIP TEMPORARY TAXI RANK NEXT TO POST OFFICE, DROP OFF AND LOAD. RETURN BACK THE SAME ROUTE
- 7.1.1.1 BEKKERSDAL MAIN TAXI RANK KHOMO-EA-HLABA (Origin), ELISBURG MINE TAXI RANK (Destination) -GPWRDMGWTS0537(1000141001GW00050386)FROM BEKKERSDAL MAIN RANK, LOAD, TURN LEFT INTO KHOMO-EA-HLABA STREET, PROCEED AND TURN LEFT INTO R28,TURN RIGHT INTO N12, PROCEED STRAIGHT UNTIL TURNING RIGHT INTO ROAD PASSING HILLSHAVEN, TURN LEFT INTO ROAD LEADING TO ELISBURG MINE TAXI RANK, DROP OFF AND LOAD AND RETURN BACK TO BEKKERSDAL PASS WESTONARIA
- 7.1.1.1 BEKKERSDAL MAIN TAXI RANK KHOMO-EA-HLABA (Origin), LENASIA & BARA MAIN TAXI RANK (STATRADE ROUTE MALL) (Destination) - GPWRDMGWTS0521(1000141001H200050390)FROM BEKKERSDAL MAIN RANK, RIGHT INTO KHOMO-EA-HLABA STREET, LOAD, THEN TURN LEFT INTO R28, THEN TURN LEFT INTO N12 LEADING TO JOHANNESBURG, THEN TURN RIGHT INTO R558 LEADING TO LENASIA, THEN TURN LEFT AND PROCEED OVER THE RAILWAY CROSSING, PROCEED TO MAIN RANK TRADE ROUTE MALL, DROP OFF, THEN BACK TO N12 LEADING TO JOHANNESBURG, THEN TURN LEFT INTO OLD POTCHEFSTROOM ROAD, STRAIGHT, PASS PROTEA GARDENS MALL, DROP OFF, PROCEED TO MOROKA POLICE STATION, DROP OFF ALONG THE ROAD, PROCEED TO PIMVILLE, DROP OFF, PROCEED TO BARAGWANATH TAXI RANK, DROP OFF AND LOAD AND RETURN THE SAME ROUTE.
- 7.1.1.1 BEKKERSDAL MAIN TAXI RANK KHOMO-EA-HLABA (Origin), LERATON HOSPITAL TAXI RANK (Destination) -GPWRDMGWTS0531(1000141001H910050388)FROM BEKKERSDAL MAIN RANK, LOAD, TURN LEFT INTO KHOMO-EA-HLABA STREET, TURN LEFT INTO PANYA-PANYA STREET, PROCEED TO THE NORTH WEST EXIT, TURN RIGHT INTO THE ROAD BETWEEN R28 & R558, THEN STRAIGHT AND TURN LEFT INTO R559. THEN STRAIGHT AND PASS A FOURWAY STOP, AND LEFT INTO LERATONG HOSPITAL MAIN TAXI RANK, DROP OFF AND LOAD. AND RETURN SAME ROUTE
- 7.1.1.1 BEKKERSDAL MAIN TAXI RANK KHOMO-EA-HLABA (Origin), COOKE 1, 2,3 & DOORNKOP MINE TAXI RANK (Destination) - GPWRDMGWTS0530(1000141001HA10050389)FROM BEKKERSDAL MAIN RANK, LOAD, TURN LEFT INTO KHOMO-EA-HLABA STREET, TURN LEFT INTO PANYA-PANYA STREET, THEN PROCEED TOWARDS THE NORTH-WEST, EXIT INTO THE ROAD BETWEEN R28 & R559, THEN TURN RIGHT INTO COOKE 2 MINE RANK, DROP OFF AND LOAD, PROCEED TO COOKE 3 MINE RANK, DROP OFF AND LOAD, PROCEED TO COOKE 1 MINE RANK, DROP OFF AND LOAD, RETURN BACK TO R559, PROCEED AND TURN LEFT INTO R558, PROCEED AND RETURN THE SAME ROUTE TO BEKKERSDAL
- 7.1.1.2 BEKKERSDAL MAIN TAXI RANK KHOMO-EA-HLABA (Origin), WESTERN AREAS MINE MAIN TAXI RANK (Destination) - GPWRDMGWTS0517(1000141001GV00050391)FROM BEKKERSDAL MAIN RANK KHOMO-EA-HLABA STREET, LOAD,TURN LEFT INTO R28 PROCEED, PROCEED PAST SIMUNYE SETTLEMENT, PROCEED TO FOUR WAY STOP, DROP OFF AND LOAD THEN TURN LEFT INTO N12, THEN TURN RIGHT INTO A PRIVATE ROAD LEADING STRAIGHT TO WESTERN AREAS MINE TAXI RANK, DROP OFF AND LOAD AND RETURN THE SAME ROUTE

7.1.1.2 BEKKERSDAL MAIN TAXI RANK KHOMO-EA-HLABA (Origin), WESTONARIA MAIN TAXI RANK (EDWARD STREET) (Destination) - GPWRDMGWTS0505(1000141001GU00050392)FROM BEKKERSDAL MAIN TAXI RANK, LOAD, TURN RIGHT INTO KHOMO-EA-HLABA STREET, PROCEED AND TURN LEFT INTO R28, PROCEED AND TURN RIGHT INTO VAN DER BEIJL STREET. DROP OFF AND PICK UP, PROCEED TO GRINAKER, DROP OFF AND PICK UP, THEN TURN LEFT TO RAILWAY CROSSING, THEN TURN RIGHT INTO INDUSTRIAL AREA INTO DARFCALL STREET, PROCEED AND TURN LEFT INTO EDWARD AVENUE, PROCEED AND TURN RIGHT INTO THE WESTONARIA EDWARD STREET TAXI RANK. DROP OFF AND LOAD.

RETURN THE SAM EROUTE

ALTERNATIVELY: FROM R28, DROP OFF AT REAKAGA ROAD, PROCEED AND TURN BACK INTO EDWARD STREET, PROCEED ON EDWARD AND DROP OFF ALONG THE ROAD, PROCEED UNTIL YOU EBTER THE WESTONARION EDWARD STREET TAXI RANK

RETURN: TURN RIGHT INTO FORBES STREET, TURN LEFT INTO BOTHA STREET, TURN RIGHT INTO EDWARD STREET, AND PROCEED THROUGH THE SAME ROUTE TO BEKKERSDAL MAIN TAXI RANK.

- 7.1.1.2 BEKKERSDAL MAIN TAXI RANK KHOMO-EA-HLABA (Origin), CARLETONVILLE MAIN TAXI RANK (Destination) -GPWRDMGWTS0529(10001410000M10050393)FROM BEKKERSDAL TAXI RANK ON KHOMO-EA-HLABA STREET, LOAD, TURN LEFT INTO R28, PROCEED PAST SIMUNYE SETTLEMENT UNTIL FOURWAY STOP (JOHANNESBURG-POTCHEFSTROOM). TURN RIGHT INTO N12 WEST, PROCEED AND TURN RIGHT INTO R501, PROCEED TO COROBRICK, DROP OFF, PROCEED TO EAST-DRIEFONTEIN ROAD, DROP OFF, PROCEED TO WEST-DRIEFONTEIN ROAD, DROP OFF, PROCEED TO FOURWAY STOP, TURN RIGHT INTO AGNEW ROAD, PROCEED OVER RAILWAY LINE INTO AGATE STREET, PROCEED PASS ANNAN ROAD, THEN TURN INTO ONXY AVENUE, AND THEN TURN LEFT INTO CARLETONVILLE TAXI RANK, DROP OFF AND LOAD AND BACK THE SAME ROUTE
- 7.1.1.2 BEKKERSDAL MAIN TAXI RANK KHOMO-EA-HLABA (Origin), JOHANNESBURG WANDERES MAIN RANK (Destination) - GPWRDMGWTS0524(1000141001H600050394)FROM BEKKERSDAL TAXI RANK, LOAD, PROCEED INTO KHOMO-EA-HLABA STREET, PROCEED PASS BEKKERSDAL WEST CLINIC UNTIL STOP SIGN, TURN RIGHT INTO R28. AT THE FOUR-WAY STOP, TURN LEFT INTO N12, PROCEED PASS ZUURBEKOM GARAGE, DROP OFF AND PICK UP, PROCEED TO LENZ N12 ROBOT, DROP OFF ALONG THE ROAD, PROCEED PASS THE SOWETO TURN-OFF, PROCEED ON N12, TURN LEFT INTO M2 EAST AND THEN TURN INTO RISSIK STREET. TURN RIGHT INTO BREE STREET AND THEN TURN LEFT INTO WANDERERS STREET, PROCEED AND ENTER WANDERES TAXI RANK. DROP OFF AND LOAD AND BACK THE SAME ROUTE.
- 7.1.1.2 BEKKERSDAL MAIN TAXI RANK KHOMO-EA-HLABA (Origin), MACHAENENG TAXI RANK (Destination) -GPWRDMGWTS0547(1000141001H800050395)FROM BEKKERSDAL TAXI RANK, LOAD, TURN LEFT INTO KHOMO-EA-HLABA STREET, PROCEED AND TURN LEFT INTO R28 TO VEREENIGING, PROCEED AND PASS THE JHB-POTCH FOUR-WAY STOP. PROCEED ON R28 AND TURN LEFT INTO GOLDEN HIGHWAY, AND TURN RIGHT INTO EVATON. COLLECT HAWKERS FROM THE FOLLOWING ADDRESS – 293 AVENDAL RD, 276 BATES ROAD, 293 WEST ROAD, 380 AVONDAL ROAD, 277 AVONDAL RD BACK THE SAME ROUTE
- 7.1.1.2 WESTONARIA MAIN TAXI RANK (DAVIES STREET) (Origin), WESTERN AREAS MINE MAIN TAXI RANK (Destination) - GPWRDMGWTS0508(1000141001GV00050381)FROM WESTONARIA DAVIES STREET RANK, LOAD, PROCEED INTO PRESIDENT STREET, PROCEED INTO VAN RIEBECK STREET, PROCEED INTO NEPTUNUS STREET, THEN TURN RIGHT INTO R28, PROCEED AND TURN LEFT INTO N12, THEN TURN RIGHT INTO A PRIVATE ROAD LEADING STRAIGHT TO WESTERN AREAS MINE TAXI RANK, DROP OFF AND LOAD AND RETURN THE SAME ROUTE.
- 7.1.1.2 BEKKERSDAL MAIN TAXI RANK KHOMO-EA-HLABA (Origin), LIBANON MINE TAXI RANK (Destination) -GPWRDMGWTS0534(1000141001GZ00050383)FROM BEKEKRSDAL MAIN RANK, LOAD, TURN LEFT INTO KHOMO-EA-HLABA STREET, PROCEED AND TURN LEFT INTO R28, TURN RIGHT INTO VANDERBIJL STREET, TURN LEFT AND PROCEED OVER RAILWAY LINE, TURN RIGHT INTO BRIDGES STREET, THEN PROCEED STRAIGHT TO LIBANON MINE TAXI RANK, DROP OFF AND LOAD RETURN USING SAME ROUTE BACK TO BEKKERSDAL
- 7.1.1.2 BEKKERSDAL MAIN TAXI RANK KHOMO-EA-HLABA (Origin), LEEUDOORN MINE TAXI RANK (Destination) -GPWRDMGWTS0533(1000141001GY00050382)FROM BEKKERSDAL MAIN RANK, LOAD, TURN LEFT INTO KHOMO-EA-HLABA STREET, PROCEED AND TURN LEFT INTO R28, THEN TURN RIGHT INTO N12, TURN LEFT INTO PRIVATE ROAD PASSING GLENHARVIE, THEN TURN RIGHT INTO LEEUDORN MINE TAXI RANK, DROP OFF AND LOAD. AND RETURN SAME ROUTE

- 7.1.1.2 BEKKERSDAL MAIN TAXI RANK KHOMO-EA-HLABA (Origin), KLOOF MINE TAXI RANK (Destination) -GWRDMGWTS0536(1000141001GX00050384)FROM BEKKERSDAL MAIN RANK, LOAD, TURN LEFT INTO KHOMO-EA-HLABA STREET, PROCEED AND TURN LEFT INTO R28, TURN RIGHT INTO N12, THEN TURN LEFT INTO ROAD PASSING GLENHARVIE, THEN TURN LEFT INTO PRIVATE ROAD LEADING STRAIGHT TO KLOOF MINE TAXI RANK, DROP OFF AND LOAD AND RETURN BACK SAME ROUTE
- 7.1.1.2 BEKKERSDAL MAIN TAXI RANK KHOMO-EA-HLABA (Origin), CARLETONVILLE MAIN TAXI RANK (Destination) -GPWRDMGWTS0535(10001410000M10050385)FROM BEKKERSDAL MAIN RANK, LOAD, TURN LEFT INTO KHOMO-EA-HLABA STREET, PROCEED AND TURN LEFT INTO R28, PROCEED TILL FOUR-WAY STOP (JHB-POTCH), TURN RIGHT INTO N12 WEST, PROCEED AND TURN RIGHT INTO R501, PROCEED UNTIL FOUR-WAY STOP, TURN RIGHT INTO ADNEW STREET, PROCEED OVER RAILWAY LINE INTO AGATE STREET, PROCEED ACROSS ANNAN ROAD, PROCEED INTO ONXY AVENUE, THEN TURN LEFT INTO CARLETONVILLE TAXI RANK, DROP OFF AND LOAD AND BACK THE SAME ROUTE
- 7.1.1.3 BEKKERSDAL MAIN TAXI RANK KHOMO-EA-HLABA (Origin), ELISBURG MINE TAXI RANK (Destination) -GPWRDMGWTS0518(1000141001GW00050379)FROM BEKKERSDAL MAIN RANK INTO KHOMO-EA-HLABA STREET, LOAD; PROCEED TO R28 ROAD, TURN LEFT INTO R28, THEN PROCEED STRAIGHT AND CROSS THE FOUR WAY STOP, DROP OFF AND PICK UP, THEN TURN RIGHT INTO A ROAD WHICH PASSES HILLSHAVEN, THEN TURN LEFT INTO A ROAD LEADING TOWARD THE MINE AND TURN LEFT INTO A PRIVATE MINE ROAD LEADING TO ELISBURG MINE RANK AND RETURN THE SAME ROUTE
- 7.1.1.3 BEKKERSDAL MAIN TAXI RANK KHOMO-EA-HLABA (Origin), POORTJIE MAIN TAXI RANK (Destination) -GPWRDMGWTS0516(1000141001H000050380)FROM BEKKERSDAL MAIN RANK KHOMO-EA-HLABA STREET, LOAD, TURN LEFT INTO R28, PROCEED PAST SIMUNYE SETTLEMENT, PROCEED PASS FOUR WAY STOP, PROCEED ALONG R28 TO ENGEN GARAGE, DROP OFF AND PICK UP, THEN PROCEED STRAIGHT ALONG A ROAD LEADING TO VEREENIGING THEN TURN LEFT INTO A ROAD LEADING TO POORTJIE TAXI RANK, DROP OFF AND LOAD AND RETURN THE SAME ROUTE.
- 7.1.1.3 BEKKERSDAL MAIN TAXI RANK KHOMO-EA-HLABA (Origin), KLOOF MINE TAXI RANK (Destination) -GPWRDMGWTS0519(1001H51001GX00050378)FROM BEKKERSDAL MAIN RANK INTO KHOMO-EA-HLABA STREET, LOAD, TURN LEFT INTO R28, PROCEED PAST SIMUNYE SETTLEMENT INTO FOURWAY STOP, THEN TURN RIGHT INTO N12, PROCEED TILL PROTEA, DROP OFF AND LOAD ALONG THE ROAD, PROCEED TILL LIBANON PRIVATE ROAD, DROP OFF AND PICK UP ALONG THE ROAD, PROCEED AND TURN LEFT INTO GLENHARVIE PRIVATE ROAD, PROCEED AND TURN LEFT INTO BARNSKLOOF DRIVE, DROP OFF AND PICK UP NEXT TO TOTAL GARAGE, PROCEED AND DROP OFF ALONG THE ROAD TILL STOP SIGN, THEN TURN LEFT INTO WATERSKLOOF STREET, PROCEED PASSING FOUR-WAY STOP, TURN RIGHT INTO BLOMSKLOOF STREET, DROP OFF AND PICK UP AT SPAR, PROCEED AND TURN RIGHT INTO DEVILLIERS KLOOF STREET, DROP OFF AND PICK UP TILL T-JUNCTION, TURN LEFT INTO GLENHARVIE/KLOOF PRIVATE ROAD, PROCEED PASS KLOOF MINE OFFICES, DROP OFF AND PICK UP ALONG THE ROAD, PROCEED TO THREE WAY STOP AND TURN LEFT INTO KLOOF MINE TAXI RANK, DROP OFF AND LOAD AND BACK THE SAME ROUTE.
- 7.1.1.3 BEKKERSDAL MAIN TAXI RANK KHOMO-EA-HLABA (Origin), LIBANON MINE TAXI RANK (Destination) -GPWRDMGWTS0513(1001H51001GZ00050376)FROM BEKEKRSDAL MAIN RANK, LOAD, TURN LEFT INTO KHOMO-EA-HLABA STREET, PROCEED TO R28 ROAD,TURN LEFT INTO R28, TURN RIGHT INTO VANDERBIJL STREET, TURN LEFT AND PROCEED OVER THE RAIL-WAY CROSSING,THEN TURN RIGHT AND LEFT THEN PROCEED STRAIGHT AND TURN RIGHT INTO BRIDGES STREET, PROCEED STRAIGHT TO LIBANON MINE TAXI RANK, DROP OFF AND LOAD RETURN USING SAME ROUTE BACK TO BEKKERSDAL
- 7.1.1.3 BEKKERSDAL MAIN TAXI RANK KHOMO-EA-HLABA (Origin), POORTJIE MAIN TAXI RANK (Destination) -GWRDMGWTS0539(1001H51001H000050377)FROM BEKKERSDAL KHOMO-EA-HLABA TAXI RANK, LOAD, TURN LEFT INTO KHOMO-EA-HLABA STREET, PROCEED AND TURN LEFT INTO R28, PROCEED PASS FOURWAY STOP (JHB-POTCH), PROCEED ON R28 AND ENTER POORTJIE MAIN TAXI RANK, DROP OFF AND LOAD AND BACK USING SAME ROUTE TO BEKKERSDAL VIA WESTONARIA

1) AOGPGP0110655 2) WN Mmesi 5802045354085 6

4)	not available	New OL
----	---------------	--------

6)

Association 5) 1 x 14 (Seating) Gazette Number: WR30 (18 Apr 2012)

- 7.1.) Proposed List of Routes
- 7.1.1.) Minibus taxi-type service
- 7.1.1.1. MAGALIESBURG MAIN TAXI RANK (Origin), KRUGERSDORP MAIN TAXI RANK (LUIPAARD STREET) (Destination) -GPWRDM(MARUTA)1304(1001GK1000CF00154505)FROM MAGALIESBURG TOWNSHIP FOURWAY STOP ON SCHOEMAN AND RELEBOGILE STREETS, LOAD, PROCEED STRAIGHT INTO SCHOEMAN STREET, TURN LEFT INTO R509, PROCEED TO MAGALIESBURG MAIN TAXI RANK DROP OFF AND LOAD, PROCEED BACK INTO R509, PROCEED TO R24, PROCEED TO ORIENT HILLS DROP OFF AND LOAD, PROCEED TO TARALTON DROP OFF ONLY, PROCEED TO WATERVAL DROP OFF ONLY, PROCEED AND TURN RIGHT INTO LUIPAARD STREET AND TURN RIGHT INTO KRUGERSDORP MAIN TAXI RANK ON LUIPAARD STREET, DROP OFF AND LOAD. RETURN BACK ON SAME ROUTE TO MAGALIESBURG FOURWAY STOP ON SCHOEMAN AND RELEBOGILE STREET
- 7.1.1.2. MAGALIES MAIN TAXI RANK (R24) (Origin), RANDFONTEIN STATION MAIN TAXI RANK (Destination) -GPWRDM(MARUTA)1303(1000C01001G110154503)FROM MAGALIESBURG MAIN TAXI RANK, LOAD, TURN LEFT INTO FIRST STREET, TURN RIGHT INTO R509, PROCEED INTO R24, TURN RIGHT INTO ORIENT RAIL ROAD, PROCEED STRAIGHT TO BRAANDVLEI, PROCEED STRAIGHT TO BOTHA STREET, TURN LEFT INTO LAZAR AVENUE, TURN RIGHT INTO STEP STREET, TURN RIGHT INTO SUTHERLAND STREET, TURN LEFT INTO STATION STREET INTO RANDFONTEIN STATION MAIN TAXI RANK, DROP OFF AND LOAD. RETURN BACK ON SAME ROUTE

1) AOGPGP0110672 2) H.J INGUANE 7108275385189 1	 16807 EXTENSION 12, KAGISO, KRUGERSDORP, 1754 Lusaka United Taxi Association
4) not available New OL	5) 1 x 14 (Seating)
6)	Gazette Number: WR30 (18 Apr 2012)

7.1.) Proposed List of Routes

- 7.1.1.) Minibus taxi-type service
- 7.1.1.1. SWANNEVILLE MAIN TAXI RANK (LUSAKA) (Origin), LERATONG HOSPITAL MAIN TAXI RANK (Destination) -GPWRDMLUTA1203(1001HF1001FB00050487)FROM SWANNEVILLE (LUSAKA) MAIN TAXI RANK, LOAD, TURN RIGHT INTO SAN PIPER STREET, PROCEED TO KAGISO EXT 12, DROP OFF, TURN RIGHT INTO GEBA STREET, PROCEED AND TURN RIGHT INTO MAIN REEF ROAD, TURN LEFT INTO ADCOCK ROAD AND TURN LEFT INTO LERATONG HOSPITAL MAIN TAXI RANK, DROP OFF AND LOAD AND BACK THE SAME ROUTE TO SWANNEVILLE (LUSAKA) MAIN TAXI RANK. ON RETURN TRIP THE DROP POINTS ARE PICK UP POINTS.
- 7.1.1.2. SWANNEVILLE MAIN TAXI RANK (LUSAKA) (Origin), CHAMDOR TEMPORARY ALLOCATED TAXI RANK (@ JACKOB STREET) (Destination) - GPWRDMLUTA1202(1001HF1001HG00050509)FROM SWANNEVILLE MAIN TAXI RANK, LOAD TURN RIGHT INTO SAN PIPER STREET, PROCEED TO KAGISO EXT 12, DROP OFF, TURN RIGHT INTO GEBA STREET, PROCEED TO KAGISO EXTENSION 6, DROP OFF, PROCEED TO KAGISO EAST PARK, DROP OFF, PROCEED TO KAGISO TSAKANI, DROP OFF, TURN LEFT INTO JACOB STREET, TURN RIGHT INTO CHAMDOR (TEMPORARY ALLOCATED TAXI RANK) AT JACOB STREET, DROP OFF AND LOAD.BACK THE SAME ROUTE TO SWANNEVILLE MAIN TAXI RANK
- 7.1.1.3. SWANNEVILLE MAIN TAXI RANK (LUSAKA) (Origin), KRUGERSDORP MAIN TAXI RANK (Pretoria Street) (Destination) - GPWRDMLUTA1201(1001HF1000CD00050510)FROM SWANNEVILLE(LUSAKA) MAIN TAXI RANK, LOAD, TURN RIGHT INTO SAN PIPER ROAD, PROCEED INTO KAGISO AVENUE, PROCEED AND PASS KAGISO EXT12, EXT14, AND EXT 9, TURN LEFT INTO OLD RANDFONTEIN ROAD, PASS KAGISO EXTENSION 6, TURN RIGHT INTO K13, PASS KAGISO EXTENSION 8, PROCEED TO PERDEKRAAL ROAD, TURN LEFT INTO COMMISSIONER STREET, DROP OFF AT BUS STOP OPPOSITE FIRE STATION IN KRUGERDORP, PROCEED INTO COMMISSIONER STREET, DROP OFF AT ACKERMANS STORE DROP OFF POINT, PROCEED INTO COMMISSIONER STREET, TURN RIGHT INTO FOUNTAIN STREET, DROP OFF AT DROP OFF POINT NEXT TO TRAFFIC DEPARTMENT, PROCEED INTO FOUNTAIN STREET, TURN RIGHT INTO PRETORIA STREET INTO KRUGERSDORP PRETORIA STREET MAIN TAXI RANK, DROP OFF; PROCEED INTO PRETORIA STREET, TURN LEFT INTO MARKET STREET, TURN LEFT INTO R28, TURN LEFT INTO KEYWEST SHOPPING MALL, DROP OFF.

RETURN TRIP TO THE KRUGERSDORP PRETORIA STREET MAIN TAXI RANK FROM KEY-WEST MALL TURN RIGHT INTO R28, TURN RIGHT INTO MARKET STREET, TURN RIGHT INTO PRETORIA STREET INTO KRUGERSDORP PRETORIA STREET MAIN TAXI RANK

RETURN TRIP TO SWANNEVILLE LUSAKA MAIN TAXI RANK: LOAD, TURN LEFT INTO PRETORIA STREET, PROCEED INTO FOUNTAIN STREET, TURN LEFT INTO COMMISSIONER STREET, TURN RIGHT INTO

PERDEKRAAL STREET, PROCEED INTO K13, PASS KAGISO EXTENSION 8, TURN LEFT INTO OLD RANDFONTEIN ROAD, TURN RIGHT INTO KAGISO AVENUE, DROP OFF AT EXTENSION 9, 14, 12; PROCEED AND TURN LEFT INTO SAN PIPER STREET, TURN LEFT INTO SWANNEVILLE (LUSAKA) MAIN TAXI RANK.

7.1.1.4. SWANNEVILLE MAIN TAXI RANK (LUSAKA) (Origin), KAGISO MAIN TAXI RANK (SONOP GARAGE) (Destination) -GPWRDMLUTA1204(1001HF1001F900050511)FROM SWANNEVILLE(LUSAKA) MAIN TAXI RANK, LOAD, TURN RIGHT INTO SAN PIPER ROAD, PROCEED INTO KAGISO AVENUE, PROCEED AND PASS KAGISO EXTENSION 12, EXTENSION 14 AND EXTENSION 9, PROCEED INTO KAGISO AVENUE, PROCEED AND TURN AROUND AT NEW SHOP SUPERMARKET, PROCEED TO KAGISO AVENUE, TURN LEFT INTO KAGISO (SONOP GARAGE) MAIN TAXI RANK, DROP OFF AND LOAD. RETURN ROUTE AS FOLLOWS:

TURN RIGHT INTO KAGISO AVENUE, PROCEED TO EXTENSION 9,14,12; PROCEED TO SAN PIPER STREET, TURN LEFT INTO SWANNEVILLE (LUSAKA) MAIN TAXI RANK

ON RETURN TRIPS THEY PICK UP PASSENGERS FROM KAGISO MALL AND BEYOND.

- 7.1.1.5. SWANNEVILLE MAIN TAXI RANK (LUSAKA) (Origin), WESTGATE COMPLEX MAIN TAXI RANK (Destination) -GPWRDMLUTA1206(1001HF1001HH00050513)FROM SWANNEVILLE (LUSAKA) MAIN TAXI RANK, LOAD, TURN RIGHT INTO SAN PIPER ROAD, PROCEED INTO KAGISO AVENUE, PROCEED AND PASS KAGISO EXTENSION 12, TURN RIGHT INTO GEBA STREET, TURN RIGHT TO MAIN REEF ROAD, TURN LEFT INTO ADCOCK STREET, PROCEED TO CHAMDOR, TURN RIGHT INTO MAIN ROAD, PROCEED TO WITPOORTJIE, OFFLOAD; PROCEED INTO MAIN ROAD TO HORIZON STATION, OFFLOAD; PROCEED ON MAIN ROAD, PROCEED TO WILGESPRUIT DRIVE, DROP OFF, PROCEED TO BONNE-DOONE DRIVE, DROP OFF AND PROCEED INTO WESTGATE SHOPPING COMPLEX MAIN TAXI RANK, DROP OFF AND LOAD RETURN ROUTE: SAME ROUTE BACK TO SWANNEVILLE (LUSAKA) MAIN TAXI RANK
- 7.1.1.6. SWANNEVILLE MAIN TAXI RANK (LUSAKA) (Origin), LUIPAARDSVLEI STATION MAIN TAXI RANK (Destination) -GPWRDMLUTA1205(1001HF1000CV00050486)FROM SWANNEVILLE (LUSAKA) MAIN TAXI RANK, LOAD, TURN RIGHT INTO SAN PIPER ROAD, PROCEED INTO KAGISO AVENUE, PROCEED AND PASS KAGISO EXTENSION 12, TURN RIGHT INTO GEBA STREET, PROCEED TO CHAMDOR AND TURN RIGHT INTO FRANSEN STREET, TURN RIGHT INTO MACLEAN STREET, TURN LEFT INTO ADCOCK ROAD, TURN LEFT INTO BARRAT ROAD, TURN LEFT AGAIN INTO LUIPARRDSVLEI STATION MAIN TAXI RANK, DROP OFF AND LOAD.RETURN ROUTE: SAME ROUTE BACK TO SWANNEVILLE (LUSAKA) MAIN TAXI RANK

	RIEBER STREET, KAGISO EXT 12, TY, 1754 Lusaka United Taxi Association
4) not available New OL 5) 1 x 14 (Seatir	ng)
6) Gazette Number	r: WR30 (18 Apr 2012)

7.1.) Proposed List of Routes

7.1.1.) Minibus taxi-type service

- 7.1.1.1. SWANNEVILLE MAIN TAXI RANK (LUSAKA) (Origin), LUIPAARDSVLEI STATION MAIN TAXI RANK (Destination) -GPWRDMLUTA1205(1001HF1000CV00050486)FROM SWANNEVILLE (LUSAKA) MAIN TAXI RANK, LOAD, TURN RIGHT INTO SAN PIPER ROAD, PROCEED INTO KAGISO AVENUE, PROCEED AND PASS KAGISO EXTENSION 12, TURN RIGHT INTO GEBA STREET, PROCEED TO CHAMDOR AND TURN RIGHT INTO FRANSEN STREET, TURN RIGHT INTO MACLEAN STREET, TURN LEFT INTO ADCOCK ROAD, TURN LEFT INTO BARRAT ROAD, TURN LEFT AGAIN INTO LUIPARRDSVLEI STATION MAIN TAXI RANK, DROP OFF AND LOAD.RETURN ROUTE: SAME ROUTE BACK TO SWANNEVILLE (LUSAKA) MAIN TAXI RANK
- 7.1.1.2. SWANNEVILLE MAIN TAXI RANK (LUSAKA) (Origin), WESTGATE COMPLEX MAIN TAXI RANK (Destination) -GPWRDMLUTA1206(1001HF1001HH00050513)FROM SWANNEVILLE (LUSAKA) MAIN TAXI RANK, LOAD, TURN RIGHT INTO SAN PIPER ROAD, PROCEED INTO KAGISO AVENUE, PROCEED AND PASS KAGISO EXTENSION 12, TURN RIGHT INTO GEBA STREET, TURN RIGHT TO MAIN REEF ROAD, TURN LEFT INTO ADCOCK STREET, PROCEED TO CHAMDOR, TURN RIGHT INTO MAIN ROAD, PROCEED TO WITPOORTJIE, OFFLOAD; PROCEED INTO MAIN ROAD TO HORIZON STATION, OFFLOAD; PROCEED ON MAIN ROAD, PROCEED TO WILGESPRUIT DRIVE, DROP OFF, PROCEED TO BONNE-DOONE DRIVE, DROP OFF AND PROCEED INTO WESTGATE SHOPPING COMPLEX MAIN TAXI RANK, DROP OFF AND LOAD RETURN ROUTE: SAME ROUTE BACK TO SWANNEVILLE (LUSAKA) MAIN TAXI RANK
- 7.1.1.3. SWANNEVILLE MAIN TAXI RANK (LUSAKA) (Origin), KAGISO MAIN TAXI RANK (SONOP GARAGE) (Destination) -GPWRDMLUTA1204(1001HF1001F900050511)FROM SWANNEVILLE(LUSAKA) MAIN TAXI RANK, LOAD, TURN RIGHT INTO SAN PIPER ROAD, PROCEED INTO KAGISO AVENUE, PROCEED AND PASS KAGISO EXTENSION 12, EXTENSION 14 AND EXTENSION 9, PROCEED INTO KAGISO AVENUE, PROCEED AND TURN AROUND AT NEW SHOP SUPERMARKET, PROCEED TO KAGISO AVENUE, TURN LEFT INTO KAGISO (SONOP GARAGE) MAIN TAXI RANK, DROP OFF AND LOAD. RETURN ROUTE AS FOLLOWS:

TURN RIGHT INTO KAGISO AVENUE, PROCEED TO EXTENSION 9,14,12; PROCEED TO SAN PIPER STREET, TURN LEFT INTO SWANNEVILLE (LUSAKA) MAIN TAXI RANK

ON RETURN TRIPS THEY PICK UP PASSENGERS FROM KAGISO MALL AND BEYOND.

- 7.1.1.4. SWANNEVILLE MAIN TAXI RANK (LUSAKA) (Origin), LERATONG HOSPITAL MAIN TAXI RANK (Destination) -GPWRDMLUTA1203(1001HF1001FB00050487)FROM SWANNEVILLE (LUSAKA) MAIN TAXI RANK, LOAD, TURN RIGHT INTO SAN PIPER STREET, PROCEED TO KAGISO EXT 12, DROP OFF, TURN RIGHT INTO GEBA STREET, PROCEED AND TURN RIGHT INTO MAIN REEF ROAD, TURN LEFT INTO ADCOCK ROAD AND TURN LEFT INTO LERATONG HOSPITAL MAIN TAXI RANK, DROP OFF AND LOAD AND BACK THE SAME ROUTE TO SWANNEVILLE (LUSAKA) MAIN TAXI RANK. ON RETURN TRIP THE DROP POINTS ARE PICK UP POINTS.
- 7.1.1.5. SWANNEVILLE MAIN TAXI RANK (LUSAKA) (Origin), KRUGERSDORP MAIN TAXI RANK (Pretoria Street) (Destination) - GPWRDMLUTA1201(1001HF1000CD00050510)FROM SWANNEVILLE(LUSAKA) MAIN TAXI RANK, LOAD, TURN RIGHT INTO SAN PIPER ROAD, PROCEED INTO KAGISO AVENUE, PROCEED AND PASS KAGISO EXT12, EXT14, AND EXT 9, TURN LEFT INTO OLD RANDFONTEIN ROAD, PASS KAGISO EXTENSION 6, TURN RIGHT INTO K13, PASS KAGISO EXTENSION 8, PROCEED TO PERDEKRAAL ROAD, TURN LEFT INTO COMMISSIONER STREET, DROP OFF AT BUS STOP OPPOSITE FIRE STATION IN KRUGERDORP, PROCEED INTO COMMISSIONER STREET, DROP OFF AT ACKERMANS STORE DROP OFF POINT, PROCEED INTO COMMISSIONER STREET, TURN RIGHT INTO FOUNTAIN STREET, DROP OFF AT DROP OFF POINT NEXT TO TRAFFIC DEPARTMENT, PROCEED INTO FOUNTAIN STREET, TURN RIGHT INTO PRETORIA STREET INTO KRUGERSDORP PRETORIA STREET MAIN TAXI RANK, DROP OFF; PROCEED INTO PRETORIA STREET, TURN LEFT INTO MARKET STREET, TURN LEFT INTO R28, TURN LEFT INTO KEYWEST SHOPPING MALL, DROP OFF.

RETURN TRIP TO THE KRUGERSDORP PRETORIA STREET MAIN TAXI RANK FROM KEY-WEST MALL TURN RIGHT INTO R28, TURN RIGHT INTO MARKET STREET, TURN RIGHT INTO PRETORIA STREET INTO KRUGERSDORP PRETORIA STREET MAIN TAXI RANK

RETURN TRIP TO SWANNEVILLE LUSAKA MAIN TAXI RANK: LOAD, TURN LEFT INTO PRETORIA STREET, PROCEED INTO FOUNTAIN STREET, TURN LEFT INTO COMMISSIONER STREET, TURN RIGHT INTO PERDEKRAAL STREET, PROCEED INTO K13, PASS KAGISO EXTENSION 8, TURN LEFT INTO OLD RANDFONTEIN ROAD, TURN RIGHT INTO KAGISO AVENUE, DROP OFF AT EXTENSION 9, 14, 12; PROCEED AND TURN LEFT INTO SAN PIPER STREET, TURN LEFT INTO SWANNEVILLE (LUSAKA) MAIN TAXI RANK.

7.1.1.6. SWANNEVILLE MAIN TAXI RANK (LUSAKA) (Origin), CHAMDOR TEMPORARY ALLOCATED TAXI RANK (@ JACKOB STREET) (Destination) - GPWRDMLUTA1202(1001HF1001HG00050509)FROM SWANNEVILLE MAIN TAXI RANK, LOAD TURN RIGHT INTO SAN PIPER STREET, PROCEED TO KAGISO EXT 12, DROP OFF, TURN RIGHT INTO GEBA STREET, PROCEED TO KAGISO EXTENSION 6, DROP OFF, PROCEED TO KAGISO EAST PARK, DROP OFF, PROCEED TO KAGISO TSAKANI, DROP OFF, TURN LEFT INTO JACOB STREET, TURN RIGHT INTO CHAMDOR (TEMPORARY ALLOCATED TAXI RANK) AT JACOB STREET, DROP OFF AND LOAD.BACK THE SAME ROUTE TO SWANNEVILLE MAIN TAXI RANK

1) AOGPGP0110677 2) EH TSHEHLA 6405075813084	 1568 NINETEENGIRLS STREET, SWANEVILLE,
2	KRUDERSDORP, 1739 Lusaka United Taxi Association
4) not available New OL6)	5) 1 x 13 (Seating) Gazette Number: WR30 (18 Apr 2012)

- 7.1.) Proposed List of Routes
- 7.1.1.) Minibus taxi-type service
- 7.1.1.1. SWANNEVILLE MAIN TAXI RANK (LUSAKA) (Origin), LERATONG HOSPITAL MAIN TAXI RANK (Destination) -GPWRDMLUTA1203(1001HF1001FB00050487)FROM SWANNEVILLE (LUSAKA) MAIN TAXI RANK, LOAD, TURN RIGHT INTO SAN PIPER STREET, PROCEED TO KAGISO EXT 12, DROP OFF, TURN RIGHT INTO GEBA STREET, PROCEED AND TURN RIGHT INTO MAIN REEF ROAD, TURN LEFT INTO ADCOCK ROAD AND TURN LEFT INTO LERATONG HOSPITAL MAIN TAXI RANK, DROP OFF AND LOAD AND BACK THE SAME ROUTE TO SWANNEVILLE (LUSAKA) MAIN TAXI RANK. ON RETURN TRIP THE DROP POINTS ARE PICK UP POINTS.
- 7.1.1.2. SWANNEVILLE MAIN TAXI RANK (LUSAKA) (Origin), CHAMDOR TEMPORARY ALLOCATED TAXI RANK (@ JACKOB STREET) (Destination) - GPWRDMLUTA1202(1001HF1001HG00050509)FROM SWANNEVILLE MAIN TAXI RANK, LOAD TURN RIGHT INTO SAN PIPER STREET, PROCEED TO KAGISO EXT 12, DROP OFF, TURN RIGHT INTO GEBA STREET, PROCEED TO KAGISO EXTENSION 6, DROP OFF, PROCEED TO KAGISO EAST PARK, DROP OFF, PROCEED TO KAGISO TSAKANI, DROP OFF, TURN LEFT INTO JACOB STREET, TURN RIGHT INTO CHAMDOR (TEMPORARY ALLOCATED TAXI RANK) AT JACOB STREET, DROP OFF AND LOAD.BACK THE SAME ROUTE TO SWANNEVILLE MAIN TAXI RANK

7.1.1.3. SWANNEVILLE MAIN TAXI RANK (LUSAKA) (Origin), KRUGERSDORP MAIN TAXI RANK (Pretoria Street) (Destination) - GPWRDMLUTA1201(1001HF1000CD00050510)FROM SWANNEVILLE(LUSAKA) MAIN TAXI RANK, LOAD, TURN RIGHT INTO SAN PIPER ROAD, PROCEED INTO KAGISO AVENUE, PROCEED AND PASS KAGISO EXT12, EXT14, AND EXT 9, TURN LEFT INTO OLD RANDFONTEIN ROAD, PASS KAGISO EXTENSION 6, TURN RIGHT INTO K13, PASS KAGISO EXTENSION 8, PROCEED TO PERDEKRAAL ROAD, TURN LEFT INTO COMMISSIONER STREET, DROP OFF AT BUS STOP OPPOSITE FIRE STATION IN KRUGERDORP, PROCEED INTO COMMISSIONER STREET, DROP OFF AT ACKERMANS STORE DROP OFF POINT, PROCEED INTO COMMISSIONER STREET, TURN RIGHT INTO FOUNTAIN STREET, DROP OFF AT DROP OFF POINT NEXT TO TRAFFIC DEPARTMENT, PROCEED INTO FOUNTAIN STREET, TURN RIGHT INTO PRETORIA STREET INTO KRUGERSDORP PRETORIA STREET MAIN TAXI RANK, DROP OFF; PROCEED INTO PRETORIA STREET, TURN LEFT INTO MARKET STREET, TURN LEFT INTO R28, TURN LEFT INTO KEYWEST SHOPPING MALL, DROP OFF.

RETURN TRIP TO THE KRUGERSDORP PRETORIA STREET MAIN TAXI RANK FROM KEY-WEST MALL TURN RIGHT INTO R28, TURN RIGHT INTO MARKET STREET, TURN RIGHT INTO PRETORIA STREET INTO KRUGERSDORP PRETORIA STREET MAIN TAXI RANK

RETURN TRIP TO SWANNEVILLE LUSAKA MAIN TAXI RANK: LOAD, TURN LEFT INTO PRETORIA STREET, PROCEED INTO FOUNTAIN STREET, TURN LEFT INTO COMMISSIONER STREET, TURN RIGHT INTO PERDEKRAAL STREET, PROCEED INTO K13, PASS KAGISO EXTENSION 8, TURN LEFT INTO OLD RANDFONTEIN ROAD, TURN RIGHT INTO KAGISO AVENUE, DROP OFF AT EXTENSION 9, 14, 12; PROCEED AND TURN LEFT INTO SAN PIPER STREET, TURN LEFT INTO SWANNEVILLE (LUSAKA) MAIN TAXI RANK.

7.1.1.4. SWANNEVILLE MAIN TAXI RANK (LUSAKA) (Origin), KAGISO MAIN TAXI RANK (SONOP GARAGE) (Destination) -GPWRDMLUTA1204(1001HF1001F900050511)FROM SWANNEVILLE(LUSAKA) MAIN TAXI RANK, LOAD, TURN RIGHT INTO SAN PIPER ROAD, PROCEED INTO KAGISO AVENUE, PROCEED AND PASS KAGISO EXTENSION 12, EXTENSION 14 AND EXTENSION 9, PROCEED INTO KAGISO AVENUE, PROCEED AND TURN AROUND AT NEW SHOP SUPERMARKET, PROCEED TO KAGISO AVENUE, TURN LEFT INTO KAGISO (SONOP GARAGE) MAIN TAXI RANK, DROP OFF AND LOAD. RETURN ROUTE AS FOLLOWS:

TURN RIGHT INTO KAGISO AVENUE, PROCEED TO EXTENSION 9,14,12; PROCEED TO SAN PIPER STREET, TURN LEFT INTO SWANNEVILLE (LUSAKA) MAIN TAXI RANK

ON RETURN TRIPS THEY PICK UP PASSENGERS FROM KAGISO MALL AND BEYOND.

- 7.1.1.5. SWANNEVILLE MAIN TAXI RANK (LUSAKA) (Origin), WESTGATE COMPLEX MAIN TAXI RANK (Destination) -GPWRDMLUTA1206(1001HF1001HH00050513)FROM SWANNEVILLE (LUSAKA) MAIN TAXI RANK, LOAD, TURN RIGHT INTO SAN PIPER ROAD, PROCEED INTO KAGISO AVENUE, PROCEED AND PASS KAGISO EXTENSION 12, TURN RIGHT INTO GEBA STREET, TURN RIGHT TO MAIN REEF ROAD, TURN LEFT INTO ADCOCK STREET, PROCEED TO CHAMDOR, TURN RIGHT INTO MAIN ROAD, PROCEED TO WITPOORTJIE, OFFLOAD; PROCEED INTO MAIN ROAD TO HORIZON STATION, OFFLOAD; PROCEED ON MAIN ROAD, PROCEED TO WILGESPRUIT DRIVE, DROP OFF, PROCEED TO BONNE-DOONE DRIVE, DROP OFF AND PROCEED INTO WESTGATE SHOPPING COMPLEX MAIN TAXI RANK, DROP OFF AND LOAD RETURN ROUTE: SAME ROUTE BACK TO SWANNEVILLE (LUSAKA) MAIN TAXI RANK
- 7.1.1.6. SWANNEVILLE MAIN TAXI RANK (LUSAKA) (Origin), LUIPAARDSVLEI STATION MAIN TAXI RANK (Destination) -GPWRDMLUTA1205(1001HF1000CV00050486)FROM SWANNEVILLE (LUSAKA) MAIN TAXI RANK, LOAD, TURN RIGHT INTO SAN PIPER ROAD, PROCEED INTO KAGISO AVENUE, PROCEED AND PASS KAGISO EXTENSION 12, TURN RIGHT INTO GEBA STREET, PROCEED TO CHAMDOR AND TURN RIGHT INTO FRANSEN STREET, TURN RIGHT INTO MACLEAN STREET, TURN LEFT INTO ADCOCK ROAD, TURN LEFT INTO BARRAT ROAD, TURN LEFT AGAIN INTO LUIPARRDSVLEI STATION MAIN TAXI RANK, DROP OFF AND LOAD.RETURN ROUTE: SAME ROUTE BACK TO SWANNEVILLE (LUSAKA) MAIN TAXI RANK

1) AOGPGP0110707 2) ROBERT PHIRI 6106105371081 3	 1762 MOGOAI CRESCENT, MUNSIEVILLE EXT 1, KRUGERSDORP, 1739 Magaliesburg Rural Taxi Association
4) not available New OL	5) 1 x 13 (Seating)
6)	Gazette Number: WR30 (18 Apr 2012)

7.1.) Proposed List of Routes

- 7.1.1.) Minibus taxi-type service
- 7.1.1.1. MAGALIESBURG MAIN TAXI RANK (Origin), KRUGERSDORP MAIN TAXI RANK (LUIPAARD STREET) (Destination) -GPWRDM(MARUTA)1304(1001GK1000CF00154505)FROM MAGALIESBURG TOWNSHIP FOURWAY STOP ON SCHOEMAN AND RELEBOGILE STREETS, LOAD, PROCEED STRAIGHT INTO SCHOEMAN STREET, TURN LEFT INTO R509, PROCEED TO MAGALIESBURG MAIN TAXI RANK DROP OFF AND LOAD, PROCEED BACK INTO R509,

PROCEED TO R24, PROCEED TO ORIENT HILLS DROP OFF AND LOAD, PROCEED TO TARALTON DROP OFF ONLY, PROCEED TO WATERVAL DROP OFF ONLY, PROCEED AND TURN RIGHT INTO LUIPAARD STREET AND TURN RIGHT INTO KRUGERSDORP MAIN TAXI RANK ON LUIPAARD STREET, DROP OFF AND LOAD. RETURN BACK ON SAME ROUTE TO MAGALIESBURG FOURWAY STOP ON SCHOEMAN AND RELEBOGILE STREET

7.1.1.2. MAGALIES MAIN TAXI RANK (R24) (Origin), RANDFONTEIN STATION MAIN TAXI RANK (Destination) -GPWRDM(MARUTA)1303(1000C01001G110154503)FROM MAGALIESBURG MAIN TAXI RANK, LOAD, TURN LEFT INTO FIRST STREET, TURN RIGHT INTO R509, PROCEED INTO R24, TURN RIGHT INTO ORIENT RAIL ROAD, PROCEED STRAIGHT TO BRAANDVLEI, PROCEED STRAIGHT TO BOTHA STREET, TURN LEFT INTO LAZAR AVENUE, TURN RIGHT INTO STEP STREET, TURN RIGHT INTO SUTHERLAND STREET, TURN LEFT INTO STATION STREET INTO RANDFONTEIN STATION MAIN TAXI RANK, DROP OFF AND LOAD. RETURN BACK ON SAME ROUTE

1) AOGPGP0110708 2) ROBERT PHIRI 6106105371081 5	 1762 MOGOAI CRESCENT, MUNSIEVILLE EXT 1, KRUGERSDORP, 1739 Magaliesburg Rural Taxi Association
4) not available New OL	5) 1 x 13 (Seating)
6)	Gazette Number: WR30 (18 Apr 2012)

- 7.1.) Proposed List of Routes
- 7.1.1.) Minibus taxi-type service
- 7.1.1.1. MAGALIES MAIN TAXI RANK (R24) (Origin), RANDFONTEIN STATION MAIN TAXI RANK (Destination) -GPWRDM(MARUTA)1303(1000C01001G110154503)FROM MAGALIESBURG MAIN TAXI RANK, LOAD, TURN LEFT INTO FIRST STREET, TURN RIGHT INTO R509, PROCEED INTO R24, TURN RIGHT INTO ORIENT RAIL ROAD, PROCEED STRAIGHT TO BRAANDVLEI, PROCEED STRAIGHT TO BOTHA STREET, TURN LEFT INTO LAZAR AVENUE, TURN RIGHT INTO STEP STREET, TURN RIGHT INTO SUTHERLAND STREET, TURN LEFT INTO STATION STREET INTO RANDFONTEIN STATION MAIN TAXI RANK, DROP OFF AND LOAD. RETURN BACK ON SAME ROUTE
- 7.1.1.2. MAGALIESBURG MAIN TAXI RANK (Origin), KRUGERSDORP MAIN TAXI RANK (LUIPAARD STREET) (Destination) -GPWRDM(MARUTA)1304(1001GK1000CF00154505)FROM MAGALIESBURG TOWNSHIP FOURWAY STOP ON SCHOEMAN AND RELEBOGILE STREETS, LOAD, PROCEED STRAIGHT INTO SCHOEMAN STREET, TURN LEFT INTO R509, PROCEED TO MAGALIESBURG MAIN TAXI RANK DROP OFF AND LOAD, PROCEED BACK INTO R509, PROCEED TO R24, PROCEED TO ORIENT HILLS DROP OFF AND LOAD, PROCEED TO TARALTON DROP OFF ONLY, PROCEED TO WATERVAL DROP OFF ONLY, PROCEED AND TURN RIGHT INTO LUIPAARD STREET AND TURN RIGHT INTO KRUGERSDORP MAIN TAXI RANK ON LUIPAARD STREET, DROP OFF AND LOAD. RETURN BACK ON SAME ROUTE TO MAGALIESBURG FOURWAY STOP ON SCHOEMAN AND RELEBOGILE STREET

1) AOGPGP0110709 2) MP MITHANI 5710085276086 2	3) 186 NZAMA STREET, BEKKERSDAL, WESTONARIA, 1780 GREATER WESTONARIA TRANSPORT SERVICES
4) not available New OL 6)	5) 1 x 13 (Seating) Gazette Number: WR30 (18 Apr 2012)
6)	Gazette Number: WR30 (18 Apr

- 7.1.) Proposed List of Routes
- 7.1.1.) Minibus taxi-type service
- 7.1.1.1. WESTONARIA MAIN TAXI RANK (DAVIES STREET) (Origin), RANDFONTEIN STATION MAIN TAXI RANK (Destination) - GPWRDMGWTS0526(1001GT1001G110050407)FROM FORBES STREET TAXI RANK, LOAD, PROCEED INTO FORBES STREET, PROCEED INTO BOTHA STREET, PROCEED UP TO EDWARDS STREET, TURN RIGHT INTO R28, PROCEED TO PEZVALLEY ROAD, DROP OFF, PROCEED TO SEGAETSHO ROAD DROP OFF, PROCEED TO NGQONYELA STREET, DROP OFF, PROCEED TO FOUR-WAY STOP, DROP OFF, PROCEED TO MAIN REEF ROAD IN RANDFONTEIN, TURN LEFT INTO TWEEDE STREET, TURN RIGHT INTO VILLAGE STREET, DROP OFF, PROCEED TO SUTHERLAND STREET, TURN LEFT INTO RANDFONTEIN STATION TAXI RANK, DROP OFF AND LOAD AND RETURN THE SAME ROUTE.
- 7.1.1.2. WESTONARIA MAIN TAXI RANK (DAVIES STREET) (Origin), LIBANON MINE TAXI RANK (Destination) -GPWRDMGWTS0514(1000VO1001GZ00051614)FROM WESTONARIA DAVIES STREET TAXI RANK, LOAD, TURN LEFT INTO PRESIDENT STYN STREET, TURN RIGHT INTO BOTHA STREET WHICH JOINS BRIDGES STREET, THEN PROCEED STRAIGHT TO LIBANON MINE TAXI RANK. DROP OFF AND LOAD. AND RETURN THE SAME ROUTE
- 7.1.1.3. WESTONARIA MAIN TAXI RANK (DAVIES STREET) (Origin), CARLETONVILLE MAIN TAXI RANK (Destination) -

GPWRDMGWTS0528(1000VO10000M10051617)FROM DAVIES STREET TAXI RANK, LOAD, PROCEED INTO ALLEN STREET, TURN RIGHT INTO BOTHA STREET, TURN LEFT INTO LIBANON GOLD MINE PRIVATE ROAD, THEN TURN RIGHT INTO N12 (JOHANNESBURG-POTCHEFSTROOM ROAD), THEN TURN RIGHT INTO R501, PROCEED PASS COROBRICK, DROP OFF, PROCEED TO EAST-DRIEFONTEIN ROAD, DROP OFF, PROCEED TO WEST-DRIEFONTEIN ROAD, DROP OFF, PROCEED TO FOUR WAY STOP, TURN INTO AGNEW STREET, PROCEED OVER RAILWAY LINE INTO AGATE STREET,PROCEED PASS ANNAN ROAD, THEN TURN INTO ONYX AVENUE, THEN TURN LEFT INTO CARLETONVILLE TAXI RANK, DROP OFF AND LOAD. AND BACK SAME ROUTE.

- 7.1.1.4. BEKKERSDAL MAIN TAXI RANK KHOMO-EA-HLABA (Origin), LEEUDOORN MINE TAXI RANK (Destination) -GPWRDMGWTS0511(1001H51001GY00051613)FROM BEKKERSDAL MAIN TAXI RANK, LOAD, TURN RIGHT INTO KHOMO-EA-HLABA STREET, PROCEED TO R28 ROAD, TURN LEFT INTO R28, THEN TURN RIGHT INTO N12, LEADING TO POTCHEFSTROOM, THEN TURN LEFT INTO A PRIVATE ROAD, DROP OFF AND LOAD, PROCEED PASS GLENHARVIE, THEN TURN RIGHT INTO A PRIVATE ROAD LEADING TO LEEUDORN MINE TAXI RANK DROP OFF AND LOAD AND RETURN THE SAME ROUTE.
- 7.1.1.5. WESTONARIA MAIN TAXI RANK (EDWARD STREET) (Origin), COOKE 3 MINE TAXI RANK (Destination) -GPWRDMGWTS0527(1001GU1001HB10050405)FROM WESTONARIA EDWARD STREET MAIN TAXI RANK, LOAD, TURN RIGHT FORBES STREET, PROCEED AND TURN LEFT INTO VAN REEBIEK STREET, TURN LEFT INTO NEPTUNUS STREET, TURN RIGHT INTO R28, TURN LEFT INTO N12, PROCEED PASS SIMUNYE EXT 4, TURN LEFT INTO COOK SECTION PRIVATE RD, PROCEED ACROSS RAILWAY LINE, PROCEED AND ENTER COOK 3 MINE TAXI RANK, DROP OFF AND LOAD. RETURN THE SAME ROUTE
- 7.1.1.6. WESTONARIA MAIN TAXI RANK (DAVIES STREET) (Origin), VENTERSPOST AND TOWNSHIP PICK UP POINT NEXT TO POST OFFICE (Destination) - GPWRDMGWTS0520(1001GU1001H100050406)FROM WESTONARIA FORBES RANK, LOAD, TURN LEFT INTO FORBES STREET, THEN LEFT INTO CONDRINGTON STREET, THEN RIGHT OVER THE RAILWAY CROSSING, PROCEED AND TURN LEFT INTO VANDERBIJL STREET, PROCEED STRAIGHT TO VENTERPOST MINE, DROP OFF AND LOAD, THEN PROCEED TO VENTERPOST TOWNSHIP, DROP OFF AND LOAD. AND RETURN THE SAME ROUTE.
- 7.1.1.7. WESTONARIA MAIN TAXI RANK (DAVIES STREET) (Origin), KLOOF MINE TAXI RANK (Destination) -GPWRDMGWTS0510(1000VO1001GX00050404)FROM WESTONARIA DAVIES STREET TAXI RANK, LOAD, TURN LEFT INTO PRESIDENT STYN STREET, TURN RIGHT INTO VAN RIEBEECK STREET, TURN RIGHT INTO JAN BLIGNAUT STREET, THEN TURN RIGHT INTO N12 LEADING TO POTCHEFSTROOM, THEN TURN LEFT INTO A PRIVATE ROAD, DROP OFF AND PICK UP, TURN LEFT INTO BURNSKLOOF DRIVE, DROP OFF NEXT TO TOTAL GARAGE, PROCEED AND TURN LEFT INTO WATERKLOOF STREET, PROCEED PASS FOURWAY STOP, TURN RIGHT INTO BLOMSKLOOF DRIVE, PROCEED AND DROP OFF AND PICK UP AT SPAR, PROCEED AND TURN RIGHT INTO DE VILLIERSKLOOF STREET, DROP OFF, PROCEED AND TURN LEFT INTO PROTEA AVENUE, DROP OFF, TURN BACK AT PINE STREET AND RETURN ALONG PROTEA AVENUE, TURN LEFT INTO GLENHARVIE ROAD, PROCEED PASS KLOOF MINE MAIN OFFICES, PROCEED AND TURN LEFT NEXT TO THE KLOOF OLD POST OFFICES, PROCEED AND TURN RIGHT INTO THE MINE MAIN GATE, PROCEED INTO THE MINE TAXI RANK, DROP OFF AND LOAD.RETURN THE SAME ROUTE
- 7.1.1.8. WESTONARIA MAIN TAXI RANK (DAVIES STREET) (Origin), LENASIA & BARA STATION MAIN TAXI RANK (TRADE ROUTE MALL) (Destination) GPWRDMGWTS0522(1000VO1001H300050403)FROM WESTONARIA DAVIES STREET RANK, LOAD, PROCEED INTO PRESIDENT STREET, PROCEED INTO VAN RIEBEECK STREET, PROCEED INTO NEPUTUNUS STREET, TURN RIGHT INTO R28, THEN LEFT INTO N12, PROCEED TO ZUURBEKOM GARAGE, DROP OFF AND LOAD, PROCEED INTO R558, LEADING TO LENASIA, PROCEED OVER THE RAILWAY CROSSING, PROCEED TO TRADE ROUTE MALL MAIN RANK, DROP OFF BACK, RETURN BACK TO N12 LEADING TO JOHANNESBURG, THEN TURN LEFT INTO OLD POTCHEFSTROOM ROAD, PROCEED TO PROTEA GARDEN MALL, DROP OFF, PROCEED TO MOROKA POLICE STATION, DROP OFF ALONG THE ROAD, PROCEED TO PROCEED TO PIMVILLE, DROP OFF ALONG THE ROAD, PROCEED TO BARAGWANATH TAXI RANK, DROP OFF AND LOAD. AND RETURN THE SAME ROUTE
- 7.1.1.9. WESTONARIA MAIN TAXI RANK (DAVIES STREET) (Origin), ELISBURG MINE TAXI RANK (Destination) -GPWRDMGWTS0509(1000VO1001GW00050402)FROM WESTONARIA DAVIES STREET RANK, LOAD, PROCEED INTO PRESIDENT STREET, PROCEED INTO VAN RIEBEECK STREET, PROCEED INTO NEPTUNUS STREET, THEN TURN RIGHT INTO R28, PROCEED PASS FOUR WAY STOP, DROP OFF AND PICK UP ALONG R28, PROCEED INTO R28 ROAD LEADING TO VEREENIGING, THEN TURN RIGHT INTO A PRIVATE ROAD PASSING HILLSHAVEN, DROP OFF AND PICK UP, THEN PROCEED INTO D1520 ROAD, TURN LEFT INTO A PRIVATE ROAD LEADING TO ELISBURG MINE TAXI RANK. DROP OFF AND LOAD AND RETURN THE SAME ROUTE.

- 7.1.1.1 WESTONARIA MAIN TAXI RANK (DAVIES STREET) (Origin), LEEUDOORN MINE TAXI RANK (Destination) -GPWRDMGWTS0512(1000VO1001GY00050399)FROM WESTONARIA DAVIES STREET MAIN RANK, LOAD, TURN LEFT INTO PRESIDENT STEIN STREET, PROCEED AND TURN RIGHT INTO VAN BIEBEEK STREET, TURN RIGHT INTO JAN BLIGNAUT ROAD, PROCEED AND JOIN N12 LEADING TO POTCEFSTROOM, THEN TURN LEFT INTO A PRIVATE ROAD, DROP OFF AND LOAD, PROCEED PASS GLENHARVIE, THEN TURN RIGHT INTO A PRIVATE ROAD LEADING TO LEEUDORN MINE TAXI RANK, DROP OFF AND LOAD AND RETURN THE SAME ROUTE
- 7.1.1.1 WESTONARIA MAIN TAXI RANK (DAVIES STREET) (Origin), POORTJIE MAIN TAXI RANK (Destination) -GPWRDMGWTS0515(1000VO1001H000050400)FROM WESTONARIA DAVIES STREET RANK, LOAD, PROCEED INTO PRESIDENT STREET, PROCEED INTO NEPTUNUS STREET, THEN TURN RIGHT INTO R28, PROCEED PASS FOUR WAY STOP, ALONG R28 DROP OFF, PROCEED TO ENGEN GARAGE DROP OFF AND PICK UP, PROCEED TO JACHFONTEIN, DROP OFF AND PICK UP, PROCEED AND TURN LEFT INTO A ROAD LEADING TO POORTJIE MAIN RANK, DROP OFF AND LOAD AND RETURN THE SAME ROUTE
- 7.1.1.1 BEKKERSDAL MAIN TAXI RANK KHOMO-EA-HLABA (Origin), WESTERN AREAS MINE MAIN TAXI RANK (Destination) - GPWRDMGWTS0538(1000VO1001GV00050401)FROM BEKKERSDAL MAIN TAXI RANK, LOAD, TURN LEFT INTO KHOMO-EA-HLABA STREET, TURN LEFT INTO R28, PROCEED PAST SIMUNYE SETTLEMENT, TURN LEFT INTO N12, THEN TURN RIGHT INTO PRIVATE ROAD LEADING TO WESTERN AREAS MINE TAXI RANK, DROP OFF AND LOAD. AND RETURN THE SAME ROUTE
- 7.1.1.1 BEKKERSDAL MAIN TAXI RANK KHOMO-EA-HLABA (Origin), RANDFONTEIN STATION MAIN TAXI RANK (Destination) - GPWRDMGWTS0525(1000141001G110050398)FROM KHOMO-EA-HLABA STREET, LOAD, TURN RIGHT INTO R28 TO RANDFONTEIN, PROCEED TO PELZVALLEY ROAD, DROP OFF AND PICK UP ALONG THE ROAD, PROCEED TO SEGAETSHO ROAD, DROP OFF AND PICK UP, PROCEED TO NGQONYELA STREET, DROP OFF AND PICK UP, PROCEED TO FOUR WAY STOP, DROP OFF, PROCEED TO RANDFONTEIN MAIN REEF ROAD, TURN LEFT INTO TWEEDE STREET, AND TURN RIGHT INTO VILLAGE STREET, DROP OFF, PROCEED TO SUTHERLAND STREET, TURN LEFT AND ENTER RANDFONTEIN STATION MAIN TAXI RANK, DROP OFF AND LOAD AND RETURN SAME ROUTE.
- 7.1.1.1 WESTONARIA MAIN TAXI RANK (FORGES STREET) (Origin), RANDFONTEIN STATION MAIN TAXI RANK (Destination) - GPWRDMGWTS0501(1001GT1001G110050397)FROM WESTONARIA FORBES STREET MAIN TAXI RANK, LOAD, PROCEED INTO FORBES STREET, PROCEED INTO BOTHA STREET, PROCEED TO EDWARD STREET, PROCEED INTO R28, DROP-OFF AND LOAD NEXT TO SEGAETSHO ROAD, PROCEED TO NGQONYELA STREET, DROP -OFF AND PICK UP, PROCEED TO FOUR WAYS STOP, DROP OFF, PROCEED TO RANDFONTEIN MAIN REEF ROAD AND THEN TURN LEFT INTO TWEEDE STREET, TURN RIGHT INTO VILLAGE STREET, DROP OFF, PROCEED TO SUTHERLAND STREET, TURN RIGHT INTO RANDFONTEIN STATION MAIN TAXI RANK, DROP OFF AND LOAD. RETURN THE SAME ROUTE
- 7.1.1.1 BEKKERSDAL MAIN TAXI RANK KHOMO-EA-HLABA (Origin), POORTJIE MAIN TAXI RANK (Destination) -GWRDMGWTS0539(1001H51001H000050377)FROM BEKKERSDAL KHOMO-EA-HLABA TAXI RANK, LOAD, TURN LEFT INTO KHOMO-EA-HLABA STREET, PROCEED AND TURN LEFT INTO R28, PROCEED PASS FOURWAY STOP (JHB-POTCH), PROCEED ON R28 AND ENTER POORTJIE MAIN TAXI RANK, DROP OFF AND LOAD AND BACK USING SAME ROUTE TO BEKKERSDAL VIA WESTONARIA
- 7.1.1.1 BEKKERSDAL MAIN TAXI RANK KHOMO-EA-HLABA (Origin), LIBANON MINE TAXI RANK (Destination) -GPWRDMGWTS0513(1001H51001GZ00050376)FROM BEKEKRSDAL MAIN RANK, LOAD, TURN LEFT INTO KHOMO-EA-HLABA STREET, PROCEED TO R28 ROAD,TURN LEFT INTO R28, TURN RIGHT INTO VANDERBIJL STREET, TURN LEFT AND PROCEED OVER THE RAIL-WAY CROSSING,THEN TURN RIGHT AND LEFT THEN PROCEED STRAIGHT AND TURN RIGHT INTO BRIDGES STREET, PROCEED STRAIGHT TO LIBANON MINE TAXI RANK, DROP OFF AND LOAD RETURN USING SAME ROUTE BACK TO BEKKERSDAL
- 7.1.1.1 BEKKERSDAL MAIN TAXI RANK KHOMO-EA-HLABA (Origin), KLOOF MINE TAXI RANK (Destination) -GPWRDMGWTS0519(1001H51001GX00050378)FROM BEKKERSDAL MAIN RANK INTO KHOMO-EA-HLABA STREET, LOAD, TURN LEFT INTO R28, PROCEED PAST SIMUNYE SETTLEMENT INTO FOURWAY STOP, THEN TURN RIGHT INTO N12, PROCEED TILL PROTEA, DROP OFF AND LOAD ALONG THE ROAD, PROCEED TILL LIBANON PRIVATE ROAD, DROP OFF AND PICK UP ALONG THE ROAD, PROCEED AND TURN LEFT INTO GLENHARVIE PRIVATE ROAD, PROCEED AND TURN LEFT INTO BARNSKLOOF DRIVE, DROP OFF AND PICK UP NEXT TO TOTAL GARAGE, PROCEED AND DROP OFF ALONG THE ROAD TILL STOP SIGN, THEN TURN LEFT INTO WATERSKLOOF STREET, PROCEED PASSING FOUR-WAY STOP, TURN RIGHT INTO BLOMSKLOOF STREET, DROP OFF AND PICK UP AT SPAR, PROCEED AND TURN RIGHT INTO DEVILLIERS KLOOF STREET,

DROP OFF AND PICK UP TILL T-JUNCTION, TURN LEFT INTO PROTEA STREET, PROCEED AND DROP OFF/PICK UP TILL PINE STREET AND RETURN THE SAME ROUTE, TURN LEFT INTO GLENHARVIE/KLOOF PRIVATE ROAD, PROCEED PASS KLOOF MINE OFFICES, DROP OFF AND PICK UP ALONG THE ROAD, PROCEED TO THREE WAY STOP AND TURN LEFT INTO KLOOF MINE TAXI RANK, DROP OFF AND LOAD AND BACK THE SAME ROUTE.

- 7.1.1.1 BEKKERSDAL MAIN TAXI RANK KHOMO-EA-HLABA (Origin), POORTJIE MAIN TAXI RANK (Destination) -GPWRDMGWTS0516(1000141001H000050380)FROM BEKKERSDAL MAIN RANK KHOMO-EA-HLABA STREET, LOAD, TURN LEFT INTO R28, PROCEED PAST SIMUNYE SETTLEMENT, PROCEED PASS FOUR WAY STOP, PROCEED ALONG R28 TO ENGEN GARAGE, DROP OFF AND PICK UP, THEN PROCEED STRAIGHT ALONG A ROAD LEADING TO VEREENIGING THEN TURN LEFT INTO A ROAD LEADING TO POORTJIE TAXI RANK, DROP OFF AND LOAD AND RETURN THE SAME ROUTE.
- 7.1.1.1 BEKKERSDAL MAIN TAXI RANK KHOMO-EA-HLABA (Origin), ELISBURG MINE TAXI RANK (Destination) -GPWRDMGWTS0518(1000141001GW00050379)FROM BEKKERSDAL MAIN RANK INTO KHOMO-EA-HLABA STREET, LOAD; PROCEED TO R28 ROAD, TURN LEFT INTO R28, THEN PROCEED STRAIGHT AND CROSS THE FOUR WAY STOP, DROP OFF AND PICK UP, THEN TURN RIGHT INTO A ROAD WHICH PASSES HILLSHAVEN, THEN TURN LEFT INTO A ROAD LEADING TOWARD THE MINE AND TURN LEFT INTO A PRIVATE MINE ROAD LEADING TO ELISBURG MINE RANK AND RETURN THE SAME ROUTE
- 7.1.1.2 BEKKERSDAL MAIN TAXI RANK KHOMO-EA-HLABA (Origin), CARLETONVILLE MAIN TAXI RANK (Destination) -GPWRDMGWTS0535(10001410000M10050385)FROM BEKKERSDAL MAIN RANK, LOAD, TURN LEFT INTO KHOMO-EA-HLABA STREET, PROCEED AND TURN LEFT INTO R28, PROCEED TILL FOUR-WAY STOP (JHB-POTCH), TURN RIGHT INTO N12 WEST, PROCEED AND TURN RIGHT INTO R501, PROCEED UNTIL FOUR-WAY STOP, TURN RIGHT INTO ADNEW STREET, PROCEED OVER RAILWAY LINE INTO AGATE STREET, PROCEED ACROSS ANNAN ROAD, PROCEED INTO ONXY AVENUE, THEN TURN LEFT INTO CARLETONVILLE TAXI RANK, DROP OFF AND LOAD AND BACK THE SAME ROUTE
- 7.1.1.2 BEKKERSDAL MAIN TAXI RANK KHOMO-EA-HLABA (Origin), KLOOF MINE TAXI RANK (Destination) -GWRDMGWTS0536(1000141001GX00050384)FROM BEKKERSDAL MAIN RANK, LOAD, TURN LEFT INTO KHOMO-EA-HLABA STREET, PROCEED AND TURN LEFT INTO R28, TURN RIGHT INTO N12, THEN TURN LEFT INTO ROAD PASSING GLENHARVIE, THEN TURN LEFT INTO PRIVATE ROAD LEADING STRAIGHT TO KLOOF MINE TAXI RANK, DROP OFF AND LOAD AND RETURN BACK SAME ROUTE
- 7.1.1.2 BEKKERSDAL MAIN TAXI RANK KHOMO-EA-HLABA (Origin), LEEUDOORN MINE TAXI RANK (Destination) -GPWRDMGWTS0533(1000141001GY00050382)FROM BEKKERSDAL MAIN RANK, LOAD, TURN LEFT INTO KHOMO-EA-HLABA STREET, PROCEED AND TURN LEFT INTO R28, THEN TURN RIGHT INTO N12, TURN LEFT INTO PRIVATE ROAD PASSING GLENHARVIE, THEN TURN RIGHT INTO LEEUDORN MINE TAXI RANK, DROP OFF AND LOAD. AND RETURN SAME ROUTE
- 7.1.1.2 BEKKERSDAL MAIN TAXI RANK KHOMO-EA-HLABA (Origin), LIBANON MINE TAXI RANK (Destination) -GPWRDMGWTS0534(1000141001GZ00050383)FROM BEKEKRSDAL MAIN RANK, LOAD, TURN LEFT INTO KHOMO-EA-HLABA STREET, PROCEED AND TURN LEFT INTO R28, TURN RIGHT INTO VANDERBIJL STREET, TURN LEFT AND PROCEED OVER RAILWAY LINE, TURN RIGHT INTO BRIDGES STREET, THEN PROCEED STRAIGHT TO LIBANON MINE TAXI RANK, DROP OFF AND LOAD RETURN USING SAME ROUTE BACK TO BEKKERSDAL
- 7.1.1.2 WESTONARIA MAIN TAXI RANK (DAVIES STREET) (Origin), WESTERN AREAS MINE MAIN TAXI RANK (Destination) - GPWRDMGWTS0508(1000141001GV00050381)FROM WESTONARIA DAVIES STREET RANK, LOAD, PROCEED INTO PRESIDENT STREET, PROCEED INTO VAN RIEBECK STREET, PROCEED INTO NEPTUNUS STREET, THEN TURN RIGHT INTO R28, PROCEED AND TURN LEFT INTO N12, THEN TURN RIGHT INTO A PRIVATE ROAD LEADING STRAIGHT TO WESTERN AREAS MINE TAXI RANK, DROP OFF AND LOAD AND RETURN THE SAME ROUTE.
- 7.1.1.2 BEKKERSDAL MAIN TAXI RANK KHOMO-EA-HLABA (Origin), MACHAENENG TAXI RANK (Destination) -GPWRDMGWTS0547(1000141001H800050395)FROM BEKKERSDAL TAXI RANK, LOAD, TURN LEFT INTO KHOMO-EA-HLABA STREET, PROCEED AND TURN LEFT INTO R28 TO VEREENIGING, PROCEED AND PASS THE JHB-POTCH FOUR-WAY STOP. PROCEED ON R28 AND TURN LEFT INTO GOLDEN HIGHWAY, AND TURN RIGHT INTO EVATON. COLLECT HAWKERS FROM THE FOLLOWING ADDRESS – 293 AVENDAL RD, 276 BATES ROAD, 293 WEST ROAD, 380 AVONDAL ROAD, 277 AVONDAL RD BACK THE SAME ROUTE

- 7.1.1.2 BEKKERSDAL MAIN TAXI RANK KHOMO-EA-HLABA (Origin), JOHANNESBURG WANDERES MAIN RANK (Destination) - GPWRDMGWTS0524(1000141001H600050394)FROM BEKKERSDAL TAXI RANK, LOAD, PROCEED INTO KHOMO-EA-HLABA STREET, PROCEED PASS BEKKERSDAL WEST CLINIC UNTIL STOP SIGN, TURN RIGHT INTO R28. AT THE FOUR-WAY STOP, TURN LEFT INTO N12, PROCEED PASS ZUURBEKOM GARAGE, DROP OFF AND PICK UP, PROCEED TO LENZ N12 ROBOT, DROP OFF ALONG THE ROAD, PROCEED PASS THE SOWETO TURN-OFF, PROCEED ON N12, TURN LEFT INTO M2 EAST AND THEN TURN INTO RISSIK STREET. TURN RIGHT INTO BREE STREET AND THEN TURN LEFT INTO WANDERERS STREET, PROCEED AND ENTER WANDERES TAXI RANK. DROP OFF AND LOAD AND BACK THE SAME ROUTE.
- 7.1.1.2 BEKKERSDAL MAIN TAXI RANK KHOMO-EA-HLABA (Origin), CARLETONVILLE MAIN TAXI RANK (Destination) -GPWRDMGWTS0529(10001410000M10050393)FROM BEKKERSDAL TAXI RANK ON KHOMO-EA-HLABA STREET, LOAD, TURN LEFT INTO R28, PROCEED PAST SIMUNYE SETTLEMENT UNTIL FOURWAY STOP (JOHANNESBURG-POTCHEFSTROOM). TURN RIGHT INTO N12 WEST, PROCEED AND TURN RIGHT INTO R501, PROCEED TO COROBRICK, DROP OFF, PROCEED TO EAST-DRIEFONTEIN ROAD, DROP OFF, PROCEED TO WEST-DRIEFONTEIN ROAD, DROP OFF, PROCEED TO FOURWAY STOP, TURN RIGHT INTO AGNEW ROAD, PROCEED OVER RAILWAY LINE INTO AGATE STREET, PROCEED PASS ANNAN ROAD, THEN TURN INTO ONXY AVENUE, AND THEN TURN LEFT INTO CARLETONVILLE TAXI RANK, DROP OFF AND LOAD AND BACK THE SAME ROUTE
- 7.1.1.2 BEKKERSDAL MAIN TAXI RANK KHOMO-EA-HLABA (Origin), WESTONARIA MAIN TAXI RANK (EDWARD STREET) (Destination) - GPWRDMGWTS0505(1000141001GU00050392)FROM BEKKERSDAL MAIN TAXI RANK, LOAD, TURN RIGHT INTO KHOMO-EA-HLABA STREET, PROCEED AND TURN LEFT INTO R28, PROCEED AND TURN RIGHT INTO VAN DER BEIJL STREET. DROP OFF AND PICK UP, PROCEED TO GRINAKER, DROP OFF AND PICK UP, THEN TURN LEFT TO RAILWAY CROSSING, THEN TURN RIGHT INTO INDUSTRIAL AREA INTO DARFCALL STREET, PROCEED AND TURN LEFT INTO EDWARD AVENUE, PROCEED AND TURN RIGHT INTO THE WESTONARIA EDWARD STREET TAXI RANK. DROP OFF AND LOAD.

RETURN THE SAM EROUTE


ALTERNATIVELY: FROM R28, DROP OFF AT REAKAGA ROAD, PROCEED AND TURN BACK INTO EDWARD STREET, PROCEED ON EDWARD AND DROP OFF ALONG THE ROAD, PROCEED UNTIL YOU EBTER THE WESTONARION EDWARD STREET TAXI RANK

RETURN: TURN RIGHT INTO FORBES STREET, TURN LEFT INTO BOTHA STREET, TURN RIGHT INTO EDWARD STREET, AND PROCEED THROUGH THE SAME ROUTE TO BEKKERSDAL MAIN TAXI RANK.

- 7.1.1.2 BEKKERSDAL MAIN TAXI RANK KHOMO-EA-HLABA (Origin), WESTERN AREAS MINE MAIN TAXI RANK (Destination) - GPWRDMGWTS0517(1000141001GV00050391)FROM BEKKERSDAL MAIN RANK KHOMO-EA-HLABA STREET, LOAD, TURN LEFT INTO R28 PROCEED, PROCEED PAST SIMUNYE SETTLEMENT, PROCEED TO FOUR WAY STOP, DROP OFF AND LOAD THEN TURN LEFT INTO N12, THEN TURN RIGHT INTO A PRIVATE ROAD LEADING STRAIGHT TO WESTERN AREAS MINE TAXI RANK, DROP OFF AND LOAD AND RETURN THE SAME ROUTE
- 7.1.1.3 BEKKERSDAL MAIN TAXI RANK KHOMO-EA-HLABA (Origin), COOKE 1, 2,3 & DOORNKOP MINE TAXI RANK (Destination) - GPWRDMGWTS0530(1000141001HA10050389)FROM BEKKERSDAL MAIN RANK, LOAD, TURN LEFT INTO KHOMO-EA-HLABA STREET, TURN LEFT INTO PANYA-PANYA STREET, THEN PROCEED TOWARDS THE NORTH-WEST, EXIT INTO THE ROAD BETWEEN R28 & R559, THEN TURN RIGHT INTO COOKE 2 MINE RANK, DROP OFF AND LOAD, PROCEED TO COOKE 3 MINE RANK, DROP OFF AND LOAD,PROCEED TO COOKE 1 MINE RANK, DROP OFF AND LOAD,RETURN BACK TO R559, PROCEED AND TURN LEFT INTO R558, PROCEED AND RETURN THE SAME ROUTE TO BEKKERSDAL
- 7.1.1.3 BEKKERSDAL MAIN TAXI RANK KHOMO-EA-HLABA (Origin), LERATON HOSPITAL TAXI RANK (Destination) -GPWRDMGWTS0531(1000141001H910050388)FROM BEKKERSDAL MAIN RANK, LOAD, TURN LEFT INTO KHOMO-EA-HLABA STREET, TURN LEFT INTO PANYA-PANYA STREET, PROCEED TO THE NORTH WEST EXIT, TURN RIGHT INTO THE ROAD BETWEEN R28 & R558, THEN STRAIGHT AND TURN LEFT INTO R559. THEN STRAIGHT AND PASS A FOURWAY STOP, AND LEFT INTO LERATONG HOSPITAL MAIN TAXI RANK, DROP OFF AND LOAD. AND RETURN SAME ROUTE
- 7.1.1.3 BEKKERSDAL MAIN TAXI RANK KHOMO-EA-HLABA (Origin), LENASIA & BARA MAIN TAXI RANK (STATRADE ROUTE MALL) (Destination) - GPWRDMGWTS0521(1000141001H200050390)FROM BEKKERSDAL MAIN RANK, RIGHT INTO KHOMO-EA-HLABA STREET, LOAD, THEN TURN LEFT INTO R28, THEN TURN LEFT INTO N12 LEADING TO JOHANNESBURG, THEN TURN RIGHT INTO R558 LEADING TO LENASIA, THEN TURN LEFT AND 323

323

CONTINUES ON PAGE 642—PART 5



PROCEED OVER THE RAILWAY CROSSING, PROCEED TO MAIN RANK TRADE ROUTE MALL, DROP OFF, THEN BACK TO N12 LEADING TO JOHANNESBURG, THEN TURN LEFT INTO OLD POTCHEFSTROOM ROAD, STRAIGHT, PASS PROTEA GARDENS MALL, DROP OFF, PROCEED TO MOROKA POLICE STATION, DROP OFF ALONG THE ROAD, PROCEED TO PIMVILLE, DROP OFF, PROCEED TO BARAGWANATH TAXI RANK, DROP OFF AND LOAD AND RETURN THE SAME ROUTE.

- 7.1.1.3 BEKKERSDAL MAIN TAXI RANK KHOMO-EA-HLABA (Origin), ELISBURG MINE TAXI RANK (Destination) -GPWRDMGWTS0537(1000141001GVV00050386)FROM BEKKERSDAL MAIN RANK, LOAD, TURN LEFT INTO KHOMO-EA-HLABA STREET, PROCEED AND TURN LEFT INTO R28,TURN RIGHT INTO N12, PROCEED STRAIGHT UNTIL TURNING RIGHT INTO ROAD PASSING HILLSHAVEN, TURN LEFT INTO ROAD LEADING TO ELISBURG MINE TAXI RANK, DROP OFF AND LOAD AND RETURN BACK TO BEKKERSDAL PASS WESTONARIA
- 7.1.1.3 BEKKERSDAL MAIN TAXI RANK KHOMO-EA-HLABA (Origin), VENTERSPOST AND TOWNSHIP PICK UP POINT NEXT TO POST OFFICE (Destination) - GPWRDMGWTS0532(1000141001H100050387)FROM BEKKERSDAL MAIN RANK, LOAD, TURN LEFT INTO KHOMO-EA-HLABA STREET, PROCEED STRAIGHT AND PASS THE R28, TURN RIGHT INTO A ROAD LEADING TO VENTERSPOST, PROCEED AND DROP OFF AT STOP SIGN, TURN RIGHT INTO VENTERSPOST PRIVATE ROAD, PROCEED AND ENTER VENTERSPOST TOWNSHIP TEMPORARY TAXI RANK NEXT TO POST OFFICE, DROP OFF AND LOAD. RETURN BACK THE SAME ROUTE

1) AOGPGP0110750 2) AL Malatsi 5310315595080	 PO BOX 721, MAGALIESBURG, MAGALIESBUERG,
7	1791 Magaliesburg Rural Taxi Association
4) not available New OL6)	5) 1 x 14 (Seating) Gazette Number: WR30 (18 Apr 2012)

- 7.1.) Proposed List of Routes
- 7.1.1.) Minibus taxi-type service
- 7.1.1.1. MAGALIESBURG MAIN TAXI RANK (Origin), KRUGERSDORP MAIN TAXI RANK (LUIPAARD STREET) (Destination) -GPWRDM(MARUTA)1304(1001GK1000CF00154505)FROM MAGALIESBURG TOWNSHIP FOURWAY STOP ON SCHOEMAN AND RELEBOGILE STREETS, LOAD, PROCEED STRAIGHT INTO SCHOEMAN STREET, TURN LEFT INTO R509, PROCEED TO MAGALIESBURG MAIN TAXI RANK DROP OFF AND LOAD, PROCEED BACK INTO R509, PROCEED TO R24, PROCEED TO ORIENT HILLS DROP OFF AND LOAD, PROCEED TO TARALTON DROP OFF ONLY, PROCEED TO WATERVAL DROP OFF ONLY, PROCEED AND TURN RIGHT INTO LUIPAARD STREET AND. TURN RIGHT INTO KRUGERSDORP MAIN TAXI RANK ON LUIPAARD STREET, DROP OFF AND LOAD. RETURN BACK ON SAME ROUTE TO MAGALIESBURG FOURWAY STOP ON SCHOEMAN AND RELEBOGILE STREET
- 7.1.1.2. MAGALIES MAIN TAXI RANK (R24) (Origin), RANDFONTEIN STATION MAIN TAXI RANK (Destination) -GPWRDM(MARUTA)1303(1000C01001G110154503)FROM MAGALIESBURG MAIN TAXI RANK, LOAD, TURN LEFT INTO FIRST STREET, TURN RIGHT INTO R509, PROCEED INTO R24, TURN RIGHT INTO ORIENT RAIL ROAD, PROCEED STRAIGHT TO BRAANDVLEI, PROCEED STRAIGHT TO BOTHA STREET, TURN LEFT INTO LAZAR AVENUE, TURN RIGHT INTO STEP STREET, TURN RIGHT INTO SUTHERLAND STREET, TURN LEFT INTO STATION STREET INTO RANDFONTEIN STATION MAIN TAXI RANK, DROP OFF AND LOAD. RETURN BACK ON SAME ROUTE

1) AOGPGP0110750 2) FE DHLADHLA 5512215233080 8	 PORTION 33, FARM STEENKOPPIES, MAGALIESBURG, 1791 Magaliesburg Rural Taxi Association
4) not available New OL	5) 1 x 14 (Seating)
6)	Gazette Number: WR30 (18 Apr 2012)

7.1.) Proposed List of Routes

7.1.1.) Minibus taxi-type service

7.1.1.1. MAGALIES MAIN TAXI RANK (R24) (Origin), RANDFONTEIN STATION MAIN TAXI RANK (Destination) -GPWRDM(MARUTA)1303(1000C01001G110154503)FROM MAGALIESBURG MAIN TAXI RANK, LOAD, TURN LEFT INTO FIRST STREET, TURN RIGHT INTO R509, PROCEED INTO R24, TURN RIGHT INTO ORIENT RAIL ROAD, PROCEED STRAIGHT TO BRAANDVLEI, PROCEED STRAIGHT TO BOTHA STREET, TURN LEFT INTO LAZAR AVENUE, TURN RIGHT INTO STEP STREET, TURN RIGHT INTO SUTHERLAND STREET, TURN LEFT INTO STATION STREET INTO RANDFONTEIN STATION MAIN TAXI RANK, DROP OFF AND LOAD. RETURN BACK ON SAME ROUTE

7.1.1.2. MAGALIESBURG MAIN TAXI RANK (Origin), KRUGERSDORP MAIN TAXI RANK (LUIPAARD STREET) (Destination) -

GPWRDM(MARUTA)1304(1001GK1000CF00154505)FROM MAGALIESBURG TOWNSHIP FOURWAY STOP ON SCHOEMAN AND RELEBOGILE STREETS, LOAD, PROCEED STRAIGHT INTO SCHOEMAN STREET, TURN LEFT INTO R509, PROCEED TO MAGALIESBURG MAIN TAXI RANK DROP OFF AND LOAD, PROCEED BACK INTO R509, PROCEED TO R24, PROCEED TO ORIENT HILLS DROP OFF AND LOAD, PROCEED TO TARALTON DROP OFF ONLY, PROCEED TO WATERVAL DROP OFF ONLY, PROCEED AND TURN RIGHT INTO LUIPAARD STREET AND TURN RIGHT INTO KRUGERSDORP MAIN TAXI RANK ON LUIPAARD STREET, DROP OFF AND LOAD. RETURN BACK ON SAME ROUTE TO MAGALIESBURG FOURWAY STOP ON SCHOEMAN AND RELEBOGILE STREET

Association

5) 1 x 14 (Seating)

3) PORTION 33, FARM STEENKOPIES,

Gazette Number: WR30 (18 Apr 2012)

MAGALIESBURG, 1791 Magaliesburg Rural Taxi

1) AOGPGP0110751 2) RS TSHEGANG 5410025683083 2

- 4) not available New OL
- 6)
- 7.1.) Proposed List of Routes
- 7.1.1.) Minibus taxi-type service
- 7.1.1.1. MAGALIESBURG MAIN TAXI RANK (Origin), KRUGERSDORP MAIN TAXI RANK (LUIPAARD STREET) (Destination) -GPWRDM(MARUTA)1304(1001GK1000CF00154505)FROM MAGALIESBURG TOWNSHIP FOURWAY STOP ON SCHOEMAN AND RELEBOGILE STREETS, LOAD, PROCEED STRAIGHT INTO SCHOEMAN STREET, TURN LEFT INTO R509, PROCEED TO MAGALIESBURG MAIN TAXI RANK DROP OFF AND LOAD, PROCEED BACK INTO R509, PROCEED TO R24, PROCEED TO ORIENT HILLS DROP OFF AND LOAD, PROCEED TO TARALTON DROP OFF ONLY, PROCEED TO WATERVAL DROP OFF ONLY, PROCEED AND TURN RIGHT INTO LUIPAARD STREET AND TURN RIGHT INTO KRUGERSDORP MAIN TAXI RANK ON LUIPAARD STREET, DROP OFF AND LOAD. RETURN BACK ON SAME ROUTE TO MAGALIESBURG FOURWAY STOP ON SCHOEMAN AND RELEBOGILE STREET
- 7.1.1.2. MAGALIES MAIN TAXI RANK (R24) (Origin), RANDFONTEIN STATION MAIN TAXI RANK (Destination) -GPWRDM(MARUTA)1303(1000C01001G110154503)FROM MAGALIESBURG MAIN TAXI RANK, LOAD, TURN LEFT INTO FIRST STREET, TURN RIGHT INTO R509, PROCEED INTO R24, TURN RIGHT INTO ORIENT RAIL ROAD, PROCEED STRAIGHT TO BRAANDVLEI, PROCEED STRAIGHT TO BOTHA STREET, TURN LEFT INTO LAZAR AVENUE, TURN RIGHT INTO STEP STREET, TURN RIGHT INTO SUTHERLAND STREET, TURN LEFT INTO STATION STREET INTO RANDFONTEIN STATION MAIN TAXI RANK, DROP OFF AND LOAD. RETURN BACK ON SAME ROUTE

1) AOGPGP0110769 2) Isaac Sithole 7710165211084	 2369 Block 7, Swaneville, Mogale City, 1754 Lusaka
3	United Taxi Association
4) not available New OL	5) 1 x 13 (Seating)
6)	Gazette Number: WR30 (18 Apr 2012)

7.1.) Proposed List of Routes

7.1.1.) Minibus taxi-type service

- 7.1.1.1. SWANNEVILLE MAIN TAXI RANK (LUSAKA) (Origin), LUIPAARDSVLEI STATION MAIN TAXI RANK (Destination) -GPWRDMLUTA1205(1001HF1000CV00050486)FROM SWANNEVILLE (LUSAKA) MAIN TAXI RANK, LOAD, TURN RIGHT INTO SAN PIPER ROAD, PROCEED INTO KAGISO AVENUE, PROCEED AND PASS KAGISO EXTENSION 12, TURN RIGHT INTO GEBA STREET, PROCEED TO CHAMDOR AND TURN RIGHT INTO FRANSEN STREET, TURN RIGHT INTO MACLEAN STREET, TURN LEFT INTO ADCOCK ROAD, TURN LEFT INTO BARRAT ROAD, TURN LEFT AGAIN INTO LUIPARRDSVLEI STATION MAIN TAXI RANK, DROP OFF AND LOAD.RETURN ROUTE: SAME ROUTE BACK TO SWANNEVILLE (LUSAKA) MAIN TAXI RANK
- 7.1.1.2. SWANNEVILLE MAIN TAXI RANK (LUSAKA) (Origin), LERATONG HOSPITAL MAIN TAXI RANK (Destination) -GPWRDMLUTA1203(1001HF1001FB00050487)FROM SWANNEVILLE (LUSAKA) MAIN TAXI RANK, LOAD, TURN RIGHT INTO SAN PIPER STREET, PROCEED TO KAGISO EXT 12, DROP OFF, TURN RIGHT INTO GEBA STREET, PROCEED AND TURN RIGHT INTO MAIN REEF ROAD, TURN LEFT INTO ADCOCK ROAD AND TURN LEFT INTO LERATONG HOSPITAL MAIN TAXI RANK, DROP OFF AND LOAD AND BACK THE SAME ROUTE TO SWANNEVILLE (LUSAKA) MAIN TAXI RANK. ON RETURN TRIP THE DROP POINTS ARE PICK UP POINTS.
- 7.1.1.3. SWANNEVILLE MAIN TAXI RANK (LUSAKA) (Origin), KAGISO MAIN TAXI RANK (SONOP GARAGE) (Destination) -GPWRDMLUTA1204(1001HF1001F900050511)FROM SWANNEVILLE(LUSAKA) MAIN TAXI RANK, LOAD, TURN RIGHT INTO SAN PIPER ROAD, PROCEED INTO KAGISO AVENUE, PROCEED AND PASS KAGISO EXTENSION 12, EXTENSION 14 AND EXTENSION 9, PROCEED INTO KAGISO AVENUE, PROCEED AND TURN AROUND AT NEW SHOP SUPERMARKET, PROCEED TO KAGISO AVENUE, TURN LEFT INTO KAGISO (SONOP GARAGE) MAIN TAXI RANK, DROP OFF AND LOAD.

RETURN ROUTE AS FOLLOWS:

TURN RIGHT INTO KAGISO AVENUE, PROCEED TO EXTENSION 9,14,12; PROCEED TO SAN PIPER STREET, TURN LEFT INTO SWANNEVILLE (LUSAKA) MAIN TAXI RANK

ON RETURN TRIPS THEY PICK UP PASSENGERS FROM KAGISO MALL AND BEYOND.

- 7.1.1.4. SWANNEVILLE MAIN TAXI RANK (LUSAKA) (Origin), WESTGATE COMPLEX MAIN TAXI RANK (Destination) -GPWRDMLUTA1206(1001HF1001HH00050513)FROM SWANNEVILLE (LUSAKA) MAIN TAXI RANK, LOAD, TURN RIGHT INTO SAN PIPER ROAD, PROCEED INTO KAGISO AVENUE, PROCEED AND PASS KAGISO EXTENSION 12, TURN RIGHT INTO GEBA STREET, TURN RIGHT TO MAIN REEF ROAD, TURN LEFT INTO ADCOCK STREET, PROCEED TO CHAMDOR, TURN RIGHT INTO MAIN ROAD, PROCEED TO WITPOORTJIE, OFFLOAD; PROCEED INTO MAIN ROAD TO HORIZON STATION, OFFLOAD; PROCEED ON MAIN ROAD, PROCEED TO WILGESPRUIT DRIVE, DROP OFF, PROCEED TO BONNE-DOONE DRIVE, DROP OFF AND PROCEED INTO WESTGATE SHOPPING COMPLEX MAIN TAXI RANK, DROP OFF AND LOAD RETURN ROUTE: SAME ROUTE BACK TO SWANNEVILLE (LUSAKA) MAIN TAXI RANK
- 7.1.1.5. SWANNEVILLE MAIN TAXI RANK (LUSAKA) (Origin), CHAMDOR TEMPORARY ALLOCATED TAXI RANK (@ JACKOB STREET) (Destination) - GPWRDMLUTA1202(1001HF1001HG00050509)FROM SWANNEVILLE MAIN TAXI RANK, LOAD TURN RIGHT INTO SAN PIPER STREET, PROCEED TO KAGISO EXT 12, DROP OFF, TURN RIGHT INTO GEBA STREET, PROCEED TO KAGISO EXTENSION 6, DROP OFF, PROCEED TO KAGISO EAST PARK, DROP OFF, PROCEED TO KAGISO TSAKANI, DROP OFF, TURN LEFT INTO JACOB STREET, TURN RIGHT INTO CHAMDOR (TEMPORARY ALLOCATED TAXI RANK) AT JACOB STREET, DROP OFF AND LOAD.BACK THE SAME ROUTE TO SWANNEVILLE MAIN TAXI RANK
- 7.1.1.6. SWANNEVILLE MAIN TAXI RANK (LUSAKA) (Origin), KRUGERSDORP MAIN TAXI RANK (Pretoria Street) (Destination) - GPWRDMLUTA1201(1001HF1000CD00050510)FROM SWANNEVILLE(LUSAKA) MAIN TAXI RANK, LOAD, TURN RIGHT INTO SAN PIPER ROAD, PROCEED INTO KAGISO AVENUE, PROCEED AND PASS KAGISO EXT12, EXT14, AND EXT 9, TURN LEFT INTO OLD RANDFONTEIN ROAD, PASS KAGISO EXTENSION 6, TURN RIGHT INTO K13, PASS KAGISO EXTENSION 8, PROCEED TO PERDEKRAAL ROAD, TURN LEFT INTO COMMISSIONER STREET, DROP OFF AT BUS STOP OPPOSITE FIRE STATION IN KRUGERDORP, PROCEED INTO COMMISSIONER STREET, DROP OFF AT ACKERMANS STORE DROP OFF POINT, PROCEED INTO COMMISSIONER STREET, TURN RIGHT INTO FOUNTAIN STREET, DROP OFF AT DROP OFF POINT NEXT TO TRAFFIC DEPARTMENT, PROCEED INTO FOUNTAIN STREET, TURN RIGHT INTO PRETORIA STREET INTO KRUGERSDORP PRETORIA STREET MAIN TAXI RANK, DROP OFF; PROCEED INTO PRETORIA STREET, TURN LEFT INTO MARKET STREET, TURN LEFT INTO R28, TURN LEFT INTO KEYWEST SHOPPING MALL, DROP OFF.

RETURN TRIP TO THE KRUGERSDORP PRETORIA STREET MAIN TAXI RANK FROM KEY-WEST MALL TURN RIGHT INTO R28, TURN RIGHT INTO MARKET STREET, TURN RIGHT INTO PRETORIA STREET INTO KRUGERSDORP PRETORIA STREET MAIN TAXI RANK

RETURN TRIP TO SWANNEVILLE LUSAKA MAIN TAXI RANK: LOAD, TURN LEFT INTO PRETORIA STREET, PROCEED INTO FOUNTAIN STREET, TURN LEFT INTO COMMISSIONER STREET, TURN RIGHT INTO PERDEKRAAL STREET, PROCEED INTO K13, PASS KAGISO EXTENSION 8, TURN LEFT INTO OLD RANDFONTEIN ROAD, TURN RIGHT INTO KAGISO AVENUE, DROP OFF AT EXTENSION 9, 14, 12; PROCEED AND TURN LEFT INTO SAN PIPER STREET, TURN LEFT INTO SWANNEVILLE (LUSAKA) MAIN TAXI RANK.

1) AOGPGP0110795 2) AA HAMEL 7106285472088 6

4) not available New OL

6)

3) 16260 stand, extension 12, kagiso, 1754 Magaliesburg Rural Taxi Association
5) 1 x 13 (Seating)

Gazette Number: WR30 (18 Apr 2012)

- 6)
- 7.1.) Proposed List of Routes
- 7.1.1.) Minibus taxi-type service
- 7.1.1.1. MAGALIESBURG MAIN TAXI RANK (Origin), KRUGERSDORP MAIN TAXI RANK (LUIPAARD STREET) (Destination) -GPWRDM(MARUTA)1304(1001GK1000CF00154505)FROM MAGALIESBURG TOWNSHIP FOURWAY STOP ON SCHOEMAN AND RELEBOGILE STREETS, LOAD, PROCEED STRAIGHT INTO SCHOEMAN STREET, TURN LEFT INTO R509, PROCEED TO MAGALIESBURG MAIN TAXI RANK DROP OFF AND LOAD, PROCEED BACK INTO R509, PROCEED TO R24, PROCEED TO ORIENT HILLS DROP OFF AND LOAD, PROCEED TO TARALTON DROP OFF ONLY, PROCEED TO WATERVAL DROP OFF ONLY, PROCEED AND TURN RIGHT INTO LUIPAARD STREET AND TURN RIGHT INTO KRUGERSDORP MAIN TAXI RANK ON LUIPAARD STREET, DROP OFF AND LOAD. RETURN BACK ON SAME ROUTE TO MAGALIESBURG FOURWAY STOP ON SCHOEMAN AND RELEBOGILE STREET
- 7.1.1.2. MAGALIES MAIN TAXI RANK (R24) (Origin), RANDFONTEIN STATION MAIN TAXI RANK (Destination) -GPWRDM(MARUTA)1303(1000C01001G110154503)FROM MAGALIESBURG MAIN TAXI RANK, LOAD, TURN LEFT

INTO FIRST STREET, TURN RIGHT INTO R509, PROCEED INTO R24, TURN RIGHT INTO ORIENT RAIL ROAD, PROCEED STRAIGHT TO BRAANDVLEI, PROCEED STRAIGHT TO BOTHA STREET, TURN LEFT INTO LAZAR AVENUE, TURN RIGHT INTO STEP STREET, TURN RIGHT INTO SUTHERLAND STREET, TURN LEFT INTO STATION STREET INTO RANDFONTEIN STATION MAIN TAXI RANK, DROP OFF AND LOAD. RETURN BACK ON SAME ROUTE

1) AOGPGP0110813 2) HG MATJEKE 6301195572082 6	3) 5177 RAMASIA STREET, MOHLAKENG, RANDFONTEIN, 1759 KAGISO JHB BARA TRANSPORT SERVICES
4) not available New OL6)	5) 1 x 13 (Seating) Gazette Number: WR30 (18 Apr 2012)

7.1.) Proposed List of Routes

7.1.1.) Minibus taxi-type service

7.1.1.1. SWANNEVILLE (LUSAKA) EXT 2&3 MAIN TAXI RANK (Origin), LERATONG HOSPITAL MAIN TAXI RANK (Destination) - GPWRDMKJBTS0612(1001HF1001FB00053958)FROM SWANNEVILLE (LUSAKA) MAIN TAXI RANK EXT 2 & 3 , TURN RIGHT INTO 3RD, TURN LEFT INTO 1ST AVE, TURN RIGHT INTO R41 MAIN REEF RD, PASS EXT12, PROCEED TO LERATONG HOSPITAL, TURN LEFT INTO ADCOCK, TURN LEFT INTO LERATONG HOSPITAL MAIN TAXI RANK

RETURN ROUTE,

FROM THE LERATON HOSPITAL MAIN TAXI RANK, TURN RIGHT INTO ADCOCK, TURN RIGHT INTO MAIN REEF R41, PROCEED ALONG R41, TURN LEFT INTO 1ST, TURN RIGHT INTO 3RD AVE AND ENTER ENTER SWANNEVILLE (LUSAKA) MAIN TAXI RANK EXT 2 & 3

FORWARD AND RETURN TRIPS DROP OFFS AND PICK UPS ALONG THE ROUTE

7.1.1.2. SWANEVILLE (LUSAKA) TEMPORARY ALLOCATED TAXI RANK AT THE BEGINNING OF SAN PIPER STREET (Origin), ROODEPOORT AT LAPIES TEMPORARY TAXI RANK IN VAN WYK STREET (Destination) -GPWRDMKJBTS0613(1001HF1001HI10053959)FROM SWANNEVILLE TEMPORARY ALLOCATED TAXI RANK AT THE BEGINNING OF SAN PIPER STREET, PROCEED AND TURN RIGHT INTO GEBA STREET, PASS EXT 12 TURN RIGHT INTO MAIN REEF RD R41, PASS WITPOORTJIE INTO ROODEPOORT, TURN LEFT INTO DURBAN DEEP CROSSING INTO GUSTAV RD, TURN LEFT INTO GOUD, JOIN HADEL STREET, TURN RIGHT INTO PRESIDENT SQUARE STREET, JOIN VAN WYK, ENTER TEMPORARY RANK AT CONER VAN WYK AND GOVERNMENT STREETS,

RETURN,

FROM ROODEPOORT AT LAPIES TEMPORARY TAXI RAXI RANK IN VAN WYK STREET TURN RIGHT INTO GOV STREET, TURN RIGHT INTO MARE STREET, TURN LEFT INTO GUSTAV, TURN RIGHT INTO MAIN REEF RD R41, PROCEED ALONG R41, TURN LEFT INTO GEBA STREET, TURN LEFT INTO SAN PIPER AND ENTER SWANNEVILLE TEMPORARY ALLOCATED TAXI RANK AT THE BEGINNING OF SAN PIPER STREET

PICK UPS AND DROP OFFS ON BOTH FORWARD AND RETURN TRIPS ALONG THE ROUTE

7.1.1.3. SWANNEVILLE (LUSAKA) EXT 2&3 MAIN TAXI RANK (Origin), KRUGERSDORP (PRETORIUS STREET) TAXI RANK (Destination) - GPWRDMKJBTS0614(1001HF1000CE00053960)FROM RIETVLEI EXT 1 VIA EXT 2 & 3, TURN RIGHT INTO MAIN REEF ROAD, LEFT INTO K13 TO KRUGERSDORP, PRETORIUS STREET TAXI RANK. SAME IN RETURN

CANCELLED REFER TO ROUTE WRDM0152

- 7.1.1.4. TSEPISONG LOCATION EXT 1 MAIN TAXI RANK (Origin), BARAGWANATH MAIN TAXI RANK (JOHANNESBURG) (Destination) - GPWRDMKJBTS0615(1001HI1001GE00053962)FROM TSEPISONG LOCATION EXT 1 MAIN TAXI RANK, PROCEED TO EXT 2 MAIN RANK PICK UP POINT, PROCEED INTO IMPALA ROAD RIGHT THROUGH UP TO PROTEA GLEN, TURN LEFT INTO BOULEVARD ROAD, PROCEED TO MDLALOSE ROAD, TURN RIGHT INTO NDABA STREET, TURN LEFT INTO M68, PROCEED RIGHT THROUGH UP TO BARAGWANATH HOSPTAL MAIN TAXI RANK. RETURN USING SAME ROUTE DURING THE TRIPS TO BARAGWANATH HOSPITAL MAIN TAXI RANK THERE IS ONLY OFFLOADING AND PICK-UPS ON RETURN TRIPS ONLY.
- 7.1.1.5. TSEPISONG LOCATION EXT 1 MAIN TAXI RANK (Origin), JOHANNESBURG (FRAZER STREET) TEMPORARY ALLOCATED STREET (Destination) - GPWRDMKJBTS0616(1001HI1001RY00053963)FROM TSIPISONG LOCATION

EXT 1 MAIN TAXI RANK, PROCEED TO EXT 2 MAIN RANK PICK UP POINT, PROCEED AND TURN LEFT INTO TO IMPALA RD, TURN RIGHT INTO MAIN REEF RD, PROCEED PASS ROODEPOORT, PASS ROBERTSVILLE, PASS STORMHILL, PASS HIGH GATE SHOPPING CENTER, PROCEED WITH R41 PASS CRISIS, PAS FORDSBURG, PROCEDD PASS JHB CENTRAL POLICE STATION INTO MARKET STREET, TURN LEFT INTO SOUR STREET, PROCEED AND TURN RIGHT INTO BREE STREET, TURN RIGHT INTO FRAZER STREET, ENTER TEMPORARY ALLOCATED TAXI RANK.

RETURN TRIP, TURN RIGHT INTO JEPPE, TURN RIGHT INTO SAUER STREET, STRAIGHT ALONG QUEEN ELIZABERTH BRIDGE, PROCEED AND TURN LEFT INTO WOLMARANS STREET, PROCEED AND TURN RIGHT INTO MI SOUTH, TURN RIGHT INTO M2 WEST ROODEPORT, PROCEED INTO MAIN REEF ROAD. TURN LEFT INTO IMPALA AND RIGHT INTO TSEPISONG LOCATION EXT 2 PICK UP POINT AND PROCEED TO EXT 1 MAIN TAXI RANK.

ON BACKWARD TRIP PICK UP FROM HIGHGATE, FORWARD TRIP ONLY OFFLOAD FROM HIGHGATE TO JHB

7.1.1.6. TSEPISONG LOCATION EXT 1 MAIN TAXI RANK (Origin), LENASIA MAIN TAXI RANK (Destination) -GPWRDMKJBTS0617(1001HI1001HJ00053964)FROM TSEPISONG LOCATION EXT 1 MAIN TAXI RANK, PROCEED TO EXT 2 MAIN RANK PICK UP POINT, ENTER INTO IMPALA ROAD,PROCEED INTO R558, PASS GREEN VILLAGE AND PROTEA GLEN T-JUCTION, TURN LEFT INTO R559, CROSS POTCH ROAD. TURN LEFT INTO R558 TO LENZ/SYFERFONTEIN. PROCEED ON R558 LENS ROAD, CROSS OVER RAIL LINE AND TURN RIGHT INTO LENASIA DRIVE - INTO THE LENASIA STATION MAIN RANK ON THE LEFT. RETURN BACK THE SAME ROUTE

VARIOUS PICK-UPS AND DROP-OFFS ALONG THE ROAD TO AND FROM

7.1.1.7. LERATONG HOSPITAL MAIN TAXI RANK (Origin), JOHANNESBURG PARK CITY MAIN TAXI RANK (Destination) -GPWRDMKJBTS0601(1001H91001KS10053947)DEPART FROM LERATONG HOSPITAL MAIN TAXI RANK, TURN RIGHT INTO ADCOCK STREET, PROCEED TO THE INTERCECTION AND TURN LEFT INTO MAIN REEF ROAD, PROCEED PASS ROODEPOORT, PASS ROBERTSVILLE, PASS STORMHILL, PASS HIGH GATE SHOPPING CENTER, PROCEED WITH R41 PASS CRISIS, PAS FORDSBURG, PROCEDD PASS JHB CENTRAL POLICE STATION INTO MARKET STREET, TURN LEFT INTO SOUR STREET, PROCEED AND TURN RIGHT INTO BREE STREE, PROCEED AND TURN LEFT INTO RISSIK STREET, TURN RIGHT INTO DE VILLIERS STREET, TURN LEFT INTO WANDERES STREET, PROCEED INTO JHB PARK CITY MAIN TAXI RANK.

RETURN TRIP: TURN RIGHT INTO WONDERES STREET, TURN RIGHT INTO DE VILLIERS, TURN RIGHT INTO RISSKIK, PROCEED AND TURN LEFT INTO WOLMARANS STREET, PROCEED AND TURN RIGHT INTO MI SOUTH, TURN RIGHT INTO M2 WEST ROODEPORT, PROCEED INTO MAIN REEF ROAD AND TURN RIGHT INTO ADCOCK STREET AND TURN LEFT INTO LERATONG HOSPITAL MAIN TAXI RANK DURING THE TRIPS, BOTH TO AND FROM THERE ARE DROP OFFS AND LOADS.

7.1.1.8. KRUGERSDORP STATION MAIN TAXI RANK (Origin), JOHANNESBURG PARK CENTRAL TAXI RANK/JACK MINCER (Destination) - GPWRDMKJBTS0602(1000CE1001KS10053948)DEPART FROM KRUGERSDORP STATION MAIN TAXI RANK,TURN RIGHT INTO MARKET STREET, PROCEED AND TURN RIGHT INTO LUIPARD STREET, PROCEED INTO MAIN ROAD, PROCEED AND PASS LUIPARDSVLEI STATION, PROCEED AND TURN RIGHT INTO ONDERKKERS ROAD, PROCEED RIGHT UP TO BRAAMFONTEIN, PROCEED INTO SMITH STREET, TURN RIGHT INTO HARRISON, TURN LEFT INTO DEVILLIERS, TURN LEFT INTO WONDERES AND LEFT INTO JHB PARK CITY MAIN TAXI RANK. BACK THE SAME ROUTE

DURING THE TRIPS, BOTH TO AND FROM THERE ARE DROP OFFS AND PICK-UPS, UP-TO AND AFTER HENDRIEK POTGIETER.

7.1.1.9. SWANNEVILLE (LUSAKA) EXT 2&3 MAIN TAXI RANK (Origin), JOHANNESBURG PARK CITY MAIN TAXI RANK (Destination) - GPWRDMKJBTS0603(1001HF1001KS10053949)DEPART FROM SWANNEVILLE (LUSAKA) EXT 2 AND 3, TURN RIGHT INTO THIRD AVENUE, PROCEED AND TURN LEFT INTO FIRST AVENUE, PROCEED AND TURN RIGHT INTO MAIN REEF ROAD RIGHT THROUGH TO JHB, PROCEED INTO MARKET STREET AND TURN LEFT INTO SOUR STREET, TURN RIGHT INTO BREE STREET AND TURN LEFT INTO RISSIK AND LEFT INTO WANDERES, TURN LEFT INTO THE PARK CITY MAIN TAXI RANK

RETURN TRIP :

FROM JHB PARK CITY MAIN TAXI RANK, TURN RIGHT INTO WANDERERS STREET, TURN RIGHT INTO DE VILIERS, TURN RIGHT INTO RISSIK STREET, PROCEED AND TURN LEFT INTO WOLMARANS STREET, PROCEED AND TURN RIGHT INTO M1 SOUTH, PROCEED AND TURN RIGHT INTO M2 WEST, PROCEED AND TURN LEFT INTO MAIN REEF ROAD STRAIGHT RIGHT THROUGH UNTILL YOU TURN LEFT INTO FIRST AVENUE, TURN RIGHT INTO THIRD AVENUE, TURN LEFT INTO THE SWANNEVILLE (LUSAKA) MAIN TAXI RANK EXT 2 AND 3 DURING THE TRIPS, BOTH TO AND FROM THERE ARE DROP OFFS AND PICK-UPS, UP-TO AND AFTER HIGH GATE SHOPPNG CENTER.

7.1.1.1 SWANEVILLE (LUSAKA) TEMPORARY ALLOCATED TAXI RANK AT THE BEGINNING OF SAN PIPER STREET (Origin), JOHANNESBURG PARK CITY MAIN TAXI RANK (Destination) -GPWRDMKJBTS0604(1001HF1001KS10053950)DEPART FROM SWANEVILLE(LUSAKA) TEMPORARY ALLOCATED TAXI RANK AT THE BEGINNING OF SAN PIPER STREET, PROCEED AND TURN RIGHT INTO GEBA STREET, PROCEED AND TURN RIGHT INTO MAIN REEF ROAD RIGHT THROUGH TO JHB, PROCEED INTO MARKET STREET AND TURN LEFT INTO SAUER STREET, TURN RIGHT INTO BREE STREET AND TURN LEFT INTO RISSIK, TURN RIGHT INTO DE VILLIERS AND LEFT INTO WANDERES, TURN LEFT INTO THE PARK CITY MAIN TAXI RANK

RETURN TRIP :

FROM JHB PARK CITY MAIN TAXI RANK, TURN RIGHT INTO WANDERERS STREET, TURN RIGHT INTO DE VILIERS, TURN RIGHT INTO RISSIK STREET, PROCEED AND TURN LEFT INTO WOLMARANS STREET, PROCEED AND TURN RIGHT INTO M1 SOUTH, PROCEED AND TURN RIGHT INTO M2 WEST, PROCEED AND TURN LEFT INTO MAIN REEF ROAD STRAIGHT RIGHT THROUGH UNTILL YOU TURN LEFT INTO GEBA STREET, TURN LEFT INTO SAN PIPER STREET, PROCEED TO SWANEVILLE (LUSAKA) TEMPORARY ALLOCATED TAXI RANK AT THE BEGINNING OF SAN PIPER STREET.

DURING THE TRIPS, BOTH TO AND FROM THERE ARE DROP OFFS AND PICK-UPS, UP-TO HIGHGATE AND AFTER HIGHGATE ON RETURN TRIPS.

- 7.1.1.1 LERATONG HOSPITAL MAIN TAXI RANK (Origin), BARAGWANATH MAIN TAXI RANK (JOHANNESBURG) (Destination) - GPWRDMKJBTS0605(1001FB1001GE10053951)DEPART FROM LERATONG HOSPITAL MAIN TAXI RANK, TURN RIGHT INTO ADCOCK ROAD, PROCEED INTO IMPALA ROAD RIGHT THROUGH UP TO PROTEA GLEN, TURN LEFT BOULEVARD ROAD, PROCEED TO MDLALOSE ROAD, TURN RIGHT INTO NDABA STREET, TURN LEFT INTO M68, PROCEED RIGHT THROUGH UP TO BARAGWANATH HOSPTAL MAIN TAXI RANK. RETURN USING SAME ROUTE DURING THE TRIPS TO BARAGWANATH HOSPITAL MAIN TAXI RANK THERE IS ONLY OFFLOADING AND PICK-UPS ON RETURN TRIPS ONLY.
- 7.1.1.1 SWANEVILLE (LUSAKA) TEMPORARY ALLOCATED TAXI RANK AT THE BEGINNING OF SAN PIPER STREET (Origin), BARAGWANATH MAIN TAXI RANK (JOHANNESBURG) (Destination) -GPWRDMKJBTS0606(1001HF1001GE10053952)DEPART FROM SWANNEVILLE (LUSAKA) TEMPORARY ALLOCATED TAXI RANK AT THE BEGINNING OF SAN PIPER STREET, PROCEED AND TURN RIGHT INTO MAIN REEF ROAD, PRCEED AND TURN LEFT INTO IMPALA ROAD RIGHT THROUGH UP TO PROTEA GLEN, TURN LEFT INTO BOULEVARD ROAD, PROCEED TO MDLALOSE ROAD, TURN RIGHT INTO INDABA DRIVE, TURN LEFT INTO M68, PROCEED RIGHT THROUGH UP TO BARAGWANATH HOSPTAL MAIN TAXI RANK. RETURN USING SAME ROUTE DURING THE TRIPS TO BARAGWANATH HOSPITAL MAIN TAXI RANK THERE IS ONLY OFFLOADING AND PICK-UPS ON RETURN TRIPS ONLY.
- 7.1.1.1 LERATONG HOSPITAL MAIN TAXI RANK (Origin), LENASIA STATION MAIN TAXI RANK (Destination) -GPWRDMKJBTS0607(1001FB1001HJ10053953)DEPART FROM LERATONG MAIN TAXI RANK, TURN RIGHT INTO ADCOCK ROAD, ENTER INTO IMPALA ROAD, PROCEED INTO R558, PASS GREEN VILLAGE AND PROTEA GLEN T-JUCTION, TURN LEFT INTO R559, CROSS POTCH ROAD. TURN LEFT INTO R558 TO LENZ/SYFERFONTEIN. PROCEED ON R558 LENS ROAD, CROSS OVER RAIL LINE AND TURN RIGHT INTO LENASIA DRIVE - INTO THE LENASIA STATION MAIN RANK ON THE LEFT. VARIOUS PICK-UPS AND DROP-OFFS ALONG THE ROAD TO AND FROM
- 7.1.1.1 SWANEVILLE (LUSAKA) TEMPORARY ALLOCATED TAXI RANK AT THE BEGINNING OF SAN PIPER STREET (Origin), RANDFONTEIN MAIN TAXI RANK (Destination) - GPWRDMKJBTS0608(1001HF1001G510053954)FROM SWANEVILLE MAIN TAXI RANK ROAD PASS EXT 12, ENTER GEBA STREET INTO KAGISO AVENUE, TURN LEFT INTO MAIN REEF ROAD, R41, PROCEED AND TURN RIGHT INTO M13, ALTERNATIVELY STRAIGHT THROUGHT R41 UNTIL YOU ENTER OLD MAIN REEF ROAD, ENTER AZAADVILLE, TURN LEFT INTO TAJ MAHAL, TURN RIGHT INTO AZAADVILE AVE, TURN RIGHT INTO OLD MAIN REEF ROAD, PASS PONGWENI, TURN LEFT INTO MAIN REEF R28, TURN INTO CEMETRY RD, LEFT INTO RAILWAY STREET, TURN RIGHT INTO SUTHERLAND, TURN RIGHT INTO THE STATION MAIN TAXI RANK. RETURN BACK THE SAME ROUTE.

DROP OFF IN AZAADVILLE ON FORWARD TRIP AND PICK UP ON RETURN TRIP.

7.1.1.1 SWANNEVILLE (LUSAKA) EXT 2&3 MAIN TAXI RANK (Origin), RANDFONTEIN STATION MAIN TAXI RANK (Destination) - GPWRDMKJBTS0609(1001HF1001G110053955)FORM SWANNEVILLE (LUSAKA) EXT2 & 3 MAIN TAXI RANK, TURN RIGHT INTO THIRD AVE, TURN LEFT INTO FIRST AVE, TURN LEFT INTO MAIN FEEF RD R41, PROCEED AND TURN LEFT INTO MALGHUM RD, PASS RANDFONTEIN POLICE STATION INTO SUTHERLAND AVE, TURN RIGHT INTO STATION RD INTO MAIN RANK

RETURN ROUTE: FROM THE STATION MAIN RANK TURN LEFT INTPO STATION MAIN RD, ENTER RAILWAY STREET, TURN RIGHT INTO 9TH STREET TURN LEFT INTO MAIN REEF RD R28, TURN RIGHT INTO MAIN REEF RD R41, TURN RIGHT INTO FIRST AVE, TURN RIGHT INTO THIRD AVE AND ENTER THE MAIN RANK

FROM MALGHUM RD DROP OFF ONLY ALONG THE RD ON THE FOWARD TRI, BACK TRIPS PICK-UPS ONLY AS FROM R41

7.1.1.1 SWANNEVILLE (LUSAKA) EXT 2&3 MAIN TAXI RANK (Origin), KRUGERSDORP PRETORIA STREET MAIN TAXI RANK (Destination) - GPWRDMKJBTS0610(1001HF1001GA00053956)FROM SWANNEVILLE (LUSAKA) MAIN TAXI RANK EXT 2 & 3, TURN RIGHT INTO FIRST AVENUE, PROCEED TO THE T-JUNCTION AND TURN RIGHT INTO R41, TURN LEFT INTO M13, PROCEED TO R28 AND TURN LEFT, TURN RIGHT INTO MONUMENT STREET, TURN RIGHT INTO KRUGER STREET, TURN LEFT INTO COMMISSIONER STREET, TURN RIGHT INTO FOUNTAIN STREET AND ENTER THE KRUGERSDORP PRETORIA STREET MAIN TAXI RANK.

RETURN TRIP

FROM KRUGERSDORP PRETORIA STREET MAIN TAXI RANK, TURN LEFT INTO PRETOIA STREET, TURN RIGHT INTO PARDEKRAAL AVENUE, PROCEED TO M13, TURN RIGHT INTO MAIN REEF RD R41, TURN LEFT INTO FIRST AVE, TURN RIGHT INTO THIRD AVE LEADING TO THE SWANNEVILLE (LUSAKA) MAIN TAXI RANK EXT 2 AND 3

FORWAD PICK UP ALONG THE ROUTE TO KRUGERSDORP, ON RETURN TRIP START PICK UP FROM M13.

7.1.1.1 SWANEVILLE (LUSAKA) TEMPORARY ALLOCATED TAXI RANK AT THE BEGINNING OF SAN PIPER STREET (Origin), LERATONG HOSPITAL MAIN TAXI RANK (Destination) -GPWRDMKJBTS0611(1001HF1001FB00053957)FROM SWANEVILLE (LUSAKA) TEMPORARY ALLOCATED TAXI RANKB AT THE BEGINNING OF SAN PIPER STREET, ENTER SAN PIPER, PASS EXT 12, TURN RIGHT GEBA STREET, TURN RIGHT INTO MAIN REEF RD R41, TURN LEFT INTO ADCOCK, TURN LEFT INTO THE LERATONG HOSPITAL MAIN TAXI RANK

FROM, TURN RIGHT INTO ADCOCK, TURN RIGHT INTO MAIN REEF RD R41, TURN LEFT INTO GEBA TREET, TURN LEFT INTO SAN PIPER AND ENTER THE SWANNEVILLVE (LUSAKA) TEMPORARY ALLOCATED MAIN TAXI RANK AT THE BEGINING

LEFT ONTO SWANEVILLE ROAD VIA EXTENSION 12, TURN RIGHT INTO MAIN REEF ROAD R41,TURN LEFT INTO IMPALA ROAD RANK ON THE LEFT SIDE SAME IN RETURN.

PICK UP ON FORWARD TRIP AND RETURN TRIP ALONG THE ROUTE

1) AOGPGP0110814 2) HG MATJEKE 6301195572082 1	3) 5177 RAMASIA STREET, MOHLAKENG, RANDFONTEIN, 1759 KAGISO JHB BARA TRANSPORT SERVICES
4) not available New OL	5) 1 x 13 (Seating)
6)	Gazette Number: WR30 (18 Apr 2012)

7.1.) Proposed List of Routes

- 7.1.1.) Minibus taxi-type service
- 7.1.1.1. SWANEVILLE (LUSAKA) TEMPORARY ALLOCATED TAXI RANK AT THE BEGINNING OF SAN PIPER STREET (Origin), LERATONG HOSPITAL MAIN TAXI RANK (Destination) -GPWRDMKJBTS0611(1001HF1001FB00053957)FROM SWANEVILLE (LUSAKA) TEMPORARY ALLOCATED TAXI RANKB AT THE BEGINNING OF SAN PIPER STREET, ENTER SAN PIPER, PASS EXT 12, TURN RIGHT GEBA STREET, TURN RIGHT INTO MAIN REEF RD R41, TURN LEFT INTO ADCOCK, TURN LEFT INTO THE LERATONG HOSPITAL MAIN TAXI RANK

FROM, TURN RIGHT INTO ADCOCK, TURN RIGHT INTO MAIN REEF RD R41, TURN LEFT INTO GEBA TREET, TURN LEFT INTO SAN PIPER AND ENTER THE SWANNEVILLVE (LUSAKA) TEMPORARY ALLOCATED MAIN TAXI RANK AT THE BEGINING LEFT ONTO SWANEVILLE ROAD VIA EXTENSION 12, TURN RIGHT INTO MAIN REEF ROAD R41,TURN LEFT INTO

LEFT ONTO SWANEVILLE ROAD VIA EXTENSION 12, TURN RIGHT INTO MAIN REEF ROAD R41, TURN LEFT INTO IMPALA ROAD RANK ON THE LEFT SIDE SAME IN RETURN.

PICK UP ON FORWARD TRIP AND RETURN TRIP ALONG THE ROUTE

7.1.1.2. SWANNEVILLE (LUSAKA) EXT 2&3 MAIN TAXI RANK (Origin), LERATONG HOSPITAL MAIN TAXI RANK (Destination) - GPWRDMKJBTS0612(1001HF1001FB00053958)FROM SWANNEVILLE (LUSAKA) MAIN TAXI RANK EXT 2 & 3 , TURN RIGHT INTO 3RD, TURN LEFT INTO 1ST AVE, TURN RIGHT INTO R41 MAIN REEF RD, PASS EXT12, PROCEED TO LERATONG HOSPITAL, TURN LEFT INTO ADCOCK, TURN LEFT INTO LERATONG HOSPITAL MAIN TAXI RANK

RETURN ROUTE,

FROM THE LERATON HOSPITAL MAIN TAXI RANK, TURN RIGHT INTO ADCOCK, TURN RIGHT INTO MAIN REEF R41, PROCEED ALONG R41, TURN LEFT INTO 1ST, TURN RIGHT INTO 3RD AVE AND ENTER ENTER SWANNEVILLE (LUSAKA) MAIN TAXI RANK EXT 2 & 3

FORWARD AND RETURN TRIPS DROP OFFS AND PICK UPS ALONG THE ROUTE

7.1.1.3. SWANNEVILLE (LUSAKA) EXT 2&3 MAIN TAXI RANK (Origin), RANDFONTEIN STATION MAIN TAXI RANK (Destination) - GPWRDMKJBTS0609(1001HF1001G110053955)FORM SWANNEVILLE (LUSAKA) EXT2 & 3 MAIN TAXI RANK, TURN RIGHT INTO THIRD AVE, TURN LEFT INTO FIRST AVE, TURN LEFT INTO MAIN FEEF RD R41, PROCEED AND TURN LEFT INTO MALGHUM RD, PASS RANDFONTEIN POLICE STATION INTO SUTHERLAND AVE, TURN RIGHT INTO STATION RD INTO MAIN RANK

RETURN ROUTE: FROM THE STATION MAIN RANK TURN LEFT INTPO STATION MAIN RD, ENTER RAILWAY STREET, TURN RIGHT INTO 9TH STREET TURN LEFT INTO MAIN REEF RD R28, TURN RIGHT INTO MAIN REEF RD R41, TURN RIGHT INTO FIRST AVE, TURN RIGHT INTO THIRD AVE AND ENTER THE MAIN RANK

FROM MALGHUM RD DROP OFF ONLY ALONG THE RD ON THE FOWARD TRI, BACK TRIPS PICK-UPS ONLY AS FROM R41

7.1.1.4. SWANNEVILLE (LUSAKA) EXT 2&3 MAIN TAXI RANK (Origin), KRUGERSDORP PRETORIA STREET MAIN TAXI RANK (Destination) - GPWRDMKJBTS0610(1001HF1001GA00053956)FROM SWANNEVILLE (LUSAKA) MAIN TAXI RANK EXT 2 & 3, TURN RIGHT INTO FIRST AVENUE, PROCEED TO THE T-JUNCTION AND TURN RIGHT INTO R41, TURN LEFT INTO M13, PROCEED TO R28 AND TURN LEFT, TURN RIGHT INTO MONUMENT STREET, TURN RIGHT INTO KRUGER STREET, TURN LEFT INTO COMMISSIONER STREET, TURN RIGHT INTO FOUNTAIN STREET AND ENTER THE KRUGERSDORP PRETORIA STREET MAIN TAXI RANK.

RETURN TRIP

FROM KRUGERSDORP PRETORIA STREET MAIN TAXI RANK, TURN LEFT INTO PRETOIA STREET, TURN RIGHT INTO PARDEKRAAL AVENUE, PROCEED TO M13, TURN RIGHT INTO MAIN REEF RD R41, TURN LEFT INTO FIRST AVE, TURN RIGHT INTO THIRD AVE LEADING TO THE SWANNEVILLE (LUSAKA) MAIN TAXI RANK EXT 2 AND 3

FORWAD PICK UP ALONG THE ROUTE TO KRUGERSDORP, ON RETURN TRIP START PICK UP FROM M13.

- 7.1.1.5. LERATONG HOSPITAL MAIN TAXI RANK (Origin), LENASIA STATION MAIN TAXI RANK (Destination) -GPWRDMKJBTS0607(1001FB1001HJ10053953)DEPART FROM LERATONG MAIN TAXI RANK, TURN RIGHT INTO ADCOCK ROAD, ENTER INTO IMPALA ROAD, PROCEED INTO R558, PASS GREEN VILLAGE AND PROTEA GLEN T-JUCTION, TURN LEFT INTO R559, CROSS POTCH ROAD. TURN LEFT INTO R558 TO LENZ/SYFERFONTEIN. PROCEED ON R558 LENS ROAD, CROSS OVER RAIL LINE AND TURN RIGHT INTO LENASIA DRIVE - INTO THE LENASIA STATION MAIN RANK ON THE LEFT. VARIOUS PICK-UPS AND DROP-OFFS ALONG THE ROAD TO AND FROM
- 7.1.1.6. SWANEVILLE (LUSAKA) TEMPORARY ALLOCATED TAXI RANK AT THE BEGINNING OF SAN PIPER STREET (Origin), RANDFONTEIN MAIN TAXI RANK (Destination) - GPWRDMKJBTS0608(1001HF1001G510053954)FROM SWANEVILLE MAIN TAXI RANK ROAD PASS EXT 12, ENTER GEBA STREET INTO KAGISO AVENUE, TURN LEFT INTO MAIN REEF ROAD, R41, PROCEED AND TURN RIGHT INTO M13, ALTERNATIVELY STRAIGHT THROUGHT R41 UNTIL YOU ENTER OLD MAIN REEF ROAD, ENTER AZAADVILLE, TURN LEFT INTO TAJ MAHAL, TURN RIGHT INTO AZAADVILE AVE, TURN RIGHT INTO OLD MAIN REEF ROAD, PASS PONGWENI, TURN LEFT INTO MAIN REEF R28, TURN INTO CEMETRY RD, LEFT INTO RAILWAY STREET, TURN RIGHT INTO SUTHERLAND, TURN RIGHT INTO THE STATION MAIN TAXI RANK. RETURN BACK THE SAME ROUTE.

DROP OFF IN AZAADVILLE ON FORWARD TRIP AND PICK UP ON RETURN TRIP.

7.1.1.7. LERATONG HOSPITAL MAIN TAXI RANK (Origin), BARAGWANATH MAIN TAXI RANK (JOHANNESBURG)

(Destination) - GPWRDMKJBTS0605(1001FB1001GE10053951)DEPART FROM LERATONG HOSPITAL MAIN TAXI RANK, TURN RIGHT INTO ADCOCK ROAD, PROCEED INTO IMPALA ROAD RIGHT THROUGH UP TO PROTEA GLEN, TURN LEFT BOULEVARD ROAD, PROCEED TO MDLALOSE ROAD, TURN RIGHT INTO NDABA STREET, TURN LEFT INTO M68. PROCEED RIGHT THROUGH UP TO BARAGWANATH HOSPTAL MAIN TAXI RANK. RETURN USING SAME ROUTE

DURING THE TRIPS TO BARAGWANATH HOSPITAL MAIN TAXI RANK THERE IS ONLY OFFLOADING AND PICK-UPS ON RETURN TRIPS ONLY.

- 7.1.1.8. SWANEVILLE (LUSAKA) TEMPORARY ALLOCATED TAXI RANK AT THE BEGINNING OF SAN PIPER STREET (Origin), BARAGWANATH MAIN TAXI RANK (JOHANNESBURG) (Destination) -GPWRDMKJBTS0606(1001HF1001GE10053952)DEPART FROM SWANNEVILLE (LUSAKA) TEMPORARY ALLOCATED TAXI RANK AT THE BEGINNING OF SAN PIPER STREET, PROCEED AND TURN RIGHT INTO MAIN REEF ROAD, PRCEED AND TURN LEFT INTO IMPALA ROAD RIGHT THROUGH UP TO PROTEA GLEN, TURN LEFT INTO BOULEVARD ROAD, PROCEED TO MDLALOSE ROAD, TURN RIGHT INTO INDABA DRIVE, TURN LEFT INTO M68, PROCEED RIGHT THROUGH UP TO BARAGWANATH HOSPTAL MAIN TAXI RANK. RETURN USING SAME ROUTE DURING THE TRIPS TO BARAGWANATH HOSPITAL MAIN TAXI RANK THERE IS ONLY OFFLOADING AND PICK-UPS ON RETURN TRIPS ONLY.
- 7.1.1.9. SWANNEVILLE (LUSAKA) EXT 2&3 MAIN TAXI RANK (Origin), JOHANNESBURG PARK CITY MAIN TAXI RANK (Destination) - GPWRDMKJBTS0603(1001HF1001KS10053949)DEPART FROM SWANNEVILLE (LUSAKA) EXT 2 AND 3, TURN RIGHT INTO THIRD AVENUE, PROCEED AND TURN LEFT INTO FIRST AVENUE, PROCEED AND TURN RIGHT INTO MAIN REEF ROAD RIGHT THROUGH TO JHB, PROCEED INTO MARKET STREET AND TURN LEFT INTO SOUR STREET, TURN RIGHT INTO BREE STREET AND TURN LEFT INTO RISSIK AND LEFT INTO WANDERES, TURN LEFT INTO THE PARK CITY MAIN TAXI RANK

RETURN TRIP :

FROM JHB PARK CITY MAIN TAXI RANK, TURN RIGHT INTO WANDERERS STREET, TURN RIGHT INTO DE VILIERS, TURN RIGHT INTO RISSIK STREET, PROCEED AND TURN LEFT INTO WOLMARANS STREET, PROCEED AND TURN RIGHT INTO M1 SOUTH, PROCEED AND TURN RIGHT INTO M2 WEST, PROCEED AND TURN LEFT INTO MAIN REEF ROAD STRAIGHT RIGHT THROUGH UNTILL YOU TURN LEFT INTO FIRST AVENUE, TURN RIGHT INTO THIRD AVENUE, TURN LEFT INTO THE SWANNEVILLE (LUSAKA) MAIN TAXI RANK EXT 2 AND 3

DURING THE TRIPS, BOTH TO AND FROM THERE ARE DROP OFFS AND PICK-UPS, UP-TO AND AFTER HIGH GATE SHOPPNG CENTER.

7.1.1.1 SWANEVILLE (LUSAKA) TEMPORARY ALLOCATED TAXI RANK AT THE BEGINNING OF SAN PIPER STREET (Origin), JOHANNESBURG PARK CITY MAIN TAXI RANK (Destination) -GPWRDMKJBTS0604(1001HF1001KS10053950)DEPART FROM SWANEVILLE(LUSAKA) TEMPORARY ALLOCATED TAXI RANK AT THE BEGINNING OF SAN PIPER STREET PROCEED AND TURN RIGHT INTO GEBA STREET, PROCEED AND TURN RIGHT INTO MAIN REEF ROAD RIGHT THROUGH TO JHB, PROCEED INTO MARKET STREET AND TURN LEFT INTO SAUER STREET, TURN RIGHT INTO BREE STREET AND TURN LEFT INTO RISSIK, TURN RIGHT INTO DE VILLIERS AND LEFT INTO WANDERES, TURN LEFT INTO THE PARK CITY MAIN TAXI RANK

RETURN TRIP

FROM JHB PARK CITY MAIN TAXI RANK, TURN RIGHT INTO WANDERERS STREET, TURN RIGHT INTO DE VILIERS, TURN RIGHT INTO RISSIK STREET, PROCEED AND TURN LEFT INTO WOLMARANS STREET, PROCEED AND TURN RIGHT INTO M1 SOUTH, PROCEED AND TURN RIGHT INTO M2 WEST, PROCEED AND TURN LEFT INTO MAIN REEF ROAD STRAIGHT RIGHT THROUGH UNTILL YOU TURN LEFT INTO GEBA STREET, TURN LEFT INTO SAN PIPER STREET, PROCEED TO SWANEVILLE (LUSAKA) TEMPORARY ALLOCATED TAXI RANK AT THE BEGINNING OF SAN PIPER STREET.

DURING THE TRIPS, BOTH TO AND FROM THERE ARE DROP OFFS AND PICK-UPS, UP-TO HIGHGATE AND AFTER HIGHGATE ON RETURN TRIPS.

7.1.1.1 LERATONG HOSPITAL MAIN TAXI RANK (Origin), JOHANNESBURG PARK CITY MAIN TAXI RANK (Destination) -GPWRDMKJBTS0601(1001H91001KS10053947)DEPART FROM LERATONG HOSPITAL MAIN TAXI RANK, TURN RIGHT INTO ADCOCK STREET, PROCEED TO THE INTERCECTION AND TURN LEFT INTO MAIN REEF ROAD, PROCEED PASS ROODEPOORT, PASS ROBERTSVILLE, PASS STORMHILL, PASS HIGH GATE SHOPPING CENTER, PROCEED WITH R41 PASS CRISIS, PAS FORDSBURG, PROCEDD PASS JHB CENTRAL POLICE STATION INTO MARKET STREET, TURN LEFT INTO SOUR STREET, PROCEED AND TURN RIGHT INTO BREE

STREE, PROCEED AND TURN LEFT INTO RISSIK STREET, TURN RIGHT INTO DE VILLIERS STREET, TURN LEFT INTO WANDERES STREET, PROCEED INTO JHB PARK CITY MAIN TAXI RANK.

RETURN TRIP: TURN RIGHT INTO WONDERES STREET, TURN RIGHT INTO DE VILLIERS, TURN RIGHT INTO RISSKIK, PROCEED AND TURN LEFT INTO WOLMARANS STREET, PROCEED AND TURN RIGHT INTO MI SOUTH, TURN RIGHT INTO M2 WEST ROODEPORT, PROCEED INTO MAIN REEF ROAD AND TURN RIGHT INTO ADCOCK STREET AND TURN LEFT INTO LERATONG HOSPITAL MAIN TAXI RANK DURING THE TRIPS, BOTH TO AND FROM THERE ARE DROP OFFS AND LOADS.

7.1.1.1 KRUGERSDORP STATION MAIN TAXI RANK (Origin), JOHANNESBURG PARK CENTRAL TAXI RANK/JACK MINCER (Destination) - GPWRDMKJBTS0602(1000CE1001KS10053948)DEPART FROM KRUGERSDORP STATION MAIN TAXI RANK,TURN RIGHT INTO MARKET STREET, PROCEED AND TURN RIGHT INTO LUIPARD STREET, PROCEED INTO MAIN ROAD, PROCEED AND PASS LUIPARDSVLEI STATION, PROCEED AND TURN RIGHT INTO ONDERKKERS ROAD, PROCEED RIGHT UP TO BRAAMFONTEIN, PROCEED INTO SMITH STREET, TURN RIGHT INTO HARRISON, TURN LEFT INTO DEVILLIERS, TURN LEFT INTO WONDERES AND LEFT INTO JHB PARK CITY MAIN TAXI RANK. BACK THE SAME ROUTE

DURING THE TRIPS, BOTH TO AND FROM THERE ARE DROP OFFS AND PICK-UPS, UP-TO AND AFTER HENDRIEK POTGIETER.

- 7.1.1.1 TSEPISONG LOCATION EXT 1 MAIN TAXI RANK (Origin), BARAGWANATH MAIN TAXI RANK (JOHANNESBURG) (Destination) - GPWRDMKJBTS0615(1001HI1001GE00053962)FROM TSEPISONG LOCATION EXT 1 MAIN TAXI RANK, PROCEED TO EXT 2 MAIN RANK PICK UP POINT, PROCEED INTO IMPALA ROAD RIGHT THROUGH UP TO PROTEA GLEN, TURN LEFT INTO BOULEVARD ROAD, PROCEED TO MDLALOSE ROAD, TURN RIGHT INTO NDABA STREET, TURN LEFT INTO M68, PROCEED RIGHT THROUGH UP TO BARAGWANATH HOSPTAL MAIN TAXI RANK. RETURN USING SAME ROUTE DURING THE TRIPS TO BARAGWANATH HOSPITAL MAIN TAXI RANK THERE IS ONLY OFFLOADING AND PICK-UPS ON RETURN TRIPS ONLY.
- 7.1.1.1 TSEPISONG LOCATION EXT 1 MAIN TAXI RANK (Origin), JOHANNESBURG (FRAZER STREET) TEMPORARY ALLOCATED STREET (Destination) - GPWRDMKJBTS0616(1001HI1001RY00053963)FROM TSIPISONG LOCATION EXT 1 MAIN TAXI RANK, PROCEED TO EXT 2 MAIN RANK PICK UP POINT, PROCEED AND TURN LEFT INTO TO IMPALA RD, TURN RIGHT INTO MAIN REEF RD, PROCEED PASS ROODEPOORT, PASS ROBERTSVILLE, PASS STORMHILL, PASS HIGH GATE SHOPPING CENTER, PROCEED WITH R41 PASS CRISIS, PAS FORDSBURG, PROCEDD PASS JHB CENTRAL POLICE STATION INTO MARKET STREET, TURN LEFT INTO SOUR STREET, PROCEED AND TURN RIGHT INTO BREE STREET, TURN RIGHT INTO FRAZER STREET, ENTER TEMPORARY ALLOCATED TAXI RANK.

RETURN TRIP, TURN RIGHT INTO JEPPE, TURN RIGHT INTO SAUER STREET, STRAIGHT ALONG QUEEN ELIZABERTH BRIDGE, PROCEED AND TURN LEFT INTO WOLMARANS STREET, PROCEED AND TURN RIGHT INTO MI SOUTH, TURN RIGHT INTO M2 WEST ROODEPORT, PROCEED INTO MAIN REEF ROAD. TURN LEFT INTO IMPALA AND RIGHT INTO TSEPISONG LOCATION EXT 2 PICK UP POINT AND PROCEED TO EXT 1 MAIN TAXI RANK.

ON BACKWARD TRIP PICK UP FROM HIGHGATE, FORWARD TRIP ONLY OFFLOAD FROM HIGHGATE TO JHB

7.1.1.1 SWANEVILLE (LUSAKA) TEMPORARY ALLOCATED TAXI RANK AT THE BEGINNING OF SAN PIPER STREET (Origin), ROODEPOORT AT LAPIES TEMPORARY TAXI RANK IN VAN WYK STREET (Destination) -GPWRDMKJBTS0613(1001HF1001HI10053959)FROM SWANNEVILLE TEMPORARY ALLOCATED TAXI RANK AT THE BEGINNING OF SAN PIPER STREET , PROCEED AND TURN RIGHT INTO GEBA STREET, PASS EXT 12 TURN RIGHT INTO MAIN REEF RD R41, PASS WITPOORTJIE INTO ROODEPOORT, TURN LEFT INTO DURBAN DEEP CROSSING INTO GUSTAV RD, TURN LEFT INTO GOUD, JOIN HADEL STREET, TURN RIGHT INTO PRESIDENT SQUARE STREET, JOIN VAN WYK, ENTER TEMPORARY RANK AT CONER VAN WYK AND GOVERNMENT STREETS,

RETURN,

FROM ROODEPOORT AT LAPIES TEMPORARY TAXI RAXI RANK IN VAN WYK STREET TURN RIGHT INTO GOV STREET, TURN RIGHT INTO MARE STREET, TURN LEFT INTO GUSTAV, TURN RIGHT INTO MAIN REEF RD R41, PROCEED ALONG R41, TURN LEFT INTO GEBA STREET, TURN LEFT INTO SAN PIPER AND ENTER SWANNEVILLE TEMPORARY ALLOCATED TAXI RANK AT THE BEGINNING OF SAN PIPER STREET

PICK UPS AND DROP OFFS ON BOTH FORWARD AND RETURN TRIPS ALONG THE ROUTE

7.1.1.1 SWANNEVILLE (LUSAKA) EXT 2&3 MAIN TAXI RANK (Origin), KRUGERSDORP (PRETORIUS STREET) TAXI RANK (Destination) - GPWRDMKJBTS0614(1001HF1000CE00053960)FROM RIETVLEI EXT 1 VIA EXT 2 & 3, TURN RIGHT INTO MAIN REEF ROAD, LEFT INTO K13 TO KRUGERSDORP, PRETORIUS STREET TAXI RANK. SAME IN RETURN

CANCELLED REFER TO ROUTE WRDM0152

7.1.1.1 TSEPISONG LOCATION EXT 1 MAIN TAXI RANK (Origin), LENASIA MAIN TAXI RANK (Destination) -GPWRDMKJBTS0617(1001HI1001HJ00053964)FROM TSEPISONG LOCATION EXT 1 MAIN TAXI RANK, PROCEED TO EXT 2 MAIN RANK PICK UP POINT, ENTER INTO IMPALA ROAD,PROCEED INTO R558, PASS GREEN VILLAGE AND PROTEA GLEN T-JUCTION, TURN LEFT INTO R559, CROSS POTCH ROAD. TURN LEFT INTO R558 TO LENZ/SYFERFONTEIN. PROCEED ON R558 LENS ROAD, CROSS OVER RAIL LINE AND TURN RIGHT INTO LENASIA DRIVE - INTO THE LENASIA STATION MAIN RANK ON THE LEFT. RETURN BACK THE SAME ROUTE

VARIOUS PICK-UPS AND DROP-OFFS ALONG THE ROAD TO AND FROM

- 1) AOGPGP0110821 2) HG MATJEKE 6301195572082
13) 5177 RAMASIA STREET, MOHLAKENG,
RANDFONTEIN, 1759 KAGISO JHB BARA
TRANSPORT SERVICES4) not availableNew OL5) 1 x 13 (Seating)6)Gazette Number:WR30 (18 Apr 2012)
- 7.1.) Proposed List of Routes
- 7.1.1.) Minibus taxi-type service
- 7.1.1.1. SWANNEVILLE (LUSAKA) EXT 2&3 MAIN TAXI RANK (Origin), KRUGERSDORP (PRETORIUS STREET) TAXI RANK (Destination) - GPWRDMKJBTS0614(1001HF1000CE00053960)FROM RIETVLEI EXT 1 VIA EXT 2 & 3, TURN RIGHT INTO MAIN REEF ROAD, LEFT INTO K13 TO KRUGERSDORP, PRETORIUS STREET TAXI RANK. SAME IN RETURN

CANCELLED REFER TO ROUTE WRDM0152

- 7.1.1.2. TSEPISONG LOCATION EXT 1 MAIN TAXI RANK (Origin), BARAGWANATH MAIN TAXI RANK (JOHANNESBURG) (Destination) - GPWRDMKJBTS0615(1001HI1001GE00053962)FROM TSEPISONG LOCATION EXT 1 MAIN TAXI RANK, PROCEED TO EXT 2 MAIN RANK PICK UP POINT, PROCEED INTO IMPALA ROAD RIGHT THROUGH UP TO PROTEA GLEN, TURN LEFT INTO BOULEVARD ROAD, PROCEED TO MDLALOSE ROAD, TURN RIGHT INTO NDABA STREET, TURN LEFT INTO M68, PROCEED RIGHT THROUGH UP TO BARAGWANATH HOSPTAL MAIN TAXI RANK. RETURN USING SAME ROUTE DURING THE TRIPS TO BARAGWANATH HOSPITAL MAIN TAXI RANK THERE IS ONLY OFFLOADING AND PICK-UPS ON RETURN TRIPS ONLY.
- 7.1.1.3. SWANNEVILLE (LUSAKA) EXT 2&3 MAIN TAXI RANK (Origin), LERATONG HOSPITAL MAIN TAXI RANK (Destination) - GPWRDMKJBTS0612(1001HF1001FB00053958)FROM SWANNEVILLE (LUSAKA) MAIN TAXI RANK EXT 2 & 3 , TURN RIGHT INTO 3RD, TURN LEFT INTO 1ST AVE, TURN RIGHT INTO R41 MAIN REEF RD, PASS EXT12, PROCEED TO LERATONG HOSPITAL, TURN LEFT INTO ADCOCK, TURN LEFT INTO LERATONG HOSPITAL MAIN TAXI RANK

RETURN ROUTE, FROM THE LERATON HOSPITAL MAIN TAXI RANK, TURN RIGHT INTO ADCOCK, TURN RIGHT INTO MAIN REEF R41, PROCEED ALONG R41, TURN LEFT INTO 1ST, TURN RIGHT INTO 3RD AVE AND ENTER ENTER SWANNEVILLE (LUSAKA) MAIN TAXI RANK EXT 2 & 3

FORWARD AND RETURN TRIPS DROP OFFS AND PICK UPS ALONG THE ROUTE

7.1.1.4. SWANEVILLE (LUSAKA) TEMPORARY ALLOCATED TAXI RANK AT THE BEGINNING OF SAN PIPER STREET (Origin), ROODEPOORT AT LAPIES TEMPORARY TAXI RANK IN VAN WYK STREET (Destination) -GPWRDMKJBTS0613(1001HF1001HI10053959)FROM SWANNEVILLE TEMPORARY ALLOCATED TAXI RANK AT THE BEGINNING OF SAN PIPER STREET, PROCEED AND TURN RIGHT INTO GEBA STREET, PASS EXT 12 TURN RIGHT INTO MAIN REEF RD R41, PASS WITPOORTJIE INTO ROODEPOORT, TURN LEFT INTO DURBAN DEEP CROSSING INTO GUSTAV RD, TURN LEFT INTO GOUD, JOIN HADEL STREET, TURN RIGHT INTO PRESIDENT SQUARE STREET, JOIN VAN WYK, ENTER TEMPORARY RANK AT CONER VAN WYK AND GOVERNMENT STREETS, RETURN,

FROM ROODEPOORT AT LAPIES TEMPORARY TAXI RAXI RANK IN VAN WYK STREET TURN RIGHT INTO GOV STREET, TURN RIGHT INTO MARE STREET, TURN LEFT INTO GUSTAV, TURN RIGHT INTO MAIN REEF RD R41, PROCEED ALONG R41, TURN LEFT INTO GEBA STREET, TURN LEFT INTO SAN PIPER AND ENTER SWANNEVILLE TEMPORARY ALLOCATED TAXI RANK AT THE BEGINNING OF SAN PIPER STREET

PICK UPS AND DROP OFFS ON BOTH FORWARD AND RETURN TRIPS ALONG THE ROUTE

7.1.1.5. TSEPISONG LOCATION EXT 1 MAIN TAXI RANK (Origin), JOHANNESBURG (FRAZER STREET) TEMPORARY ALLOCATED STREET (Destination) - GPWRDMKJBTS0616(1001HI1001RY00053963)FROM TSIPISONG LOCATION EXT 1 MAIN TAXI RANK, PROCEED TO EXT 2 MAIN RANK PICK UP POINT, PROCEED AND TURN LEFT INTO TO IMPALA RD, TURN RIGHT INTO MAIN REEF RD, PROCEED PASS ROODEPOORT, PASS ROBERTSVILLE, PASS STORMHILL, PASS HIGH GATE SHOPPING CENTER, PROCEED WITH R41 PASS CRISIS, PAS FORDSBURG, PROCEDD PASS JHB CENTRAL POLICE STATION INTO MARKET STREET, TURN LEFT INTO SOUR STREET, PROCEED AND TURN RIGHT INTO BREE STREET, TURN RIGHT INTO FRAZER STREET, ENTER TEMPORARY ALLOCATED TAXI RANK.

RETURN TRIP, TURN RIGHT INTO JEPPE, TURN RIGHT INTO SAUER STREET, STRAIGHT ALONG QUEEN ELIZABERTH BRIDGE, PROCEED AND TURN LEFT INTO WOLMARANS STREET, PROCEED AND TURN RIGHT INTO MI SOUTH, TURN RIGHT INTO M2 WEST ROODEPORT, PROCEED INTO MAIN REEF ROAD. TURN LEFT INTO IMPALA AND RIGHT INTO TSEPISONG LOCATION EXT 2 PICK UP POINT AND PROCEED TO EXT 1 MAIN TAXI RANK.

ON BACKWARD TRIP PICK UP FROM HIGHGATE, FORWARD TRIP ONLY OFFLOAD FROM HIGHGATE TO JHB

7.1.1.6. TSEPISONG LOCATION EXT 1 MAIN TAXI RANK (Origin), LENASIA MAIN TAXI RANK (Destination) -GPWRDMKJBTS0617(1001HI1001HJ00053964)FROM TSEPISONG LOCATION EXT 1 MAIN TAXI RANK, PROCEED TO EXT 2 MAIN RANK PICK UP POINT, ENTER INTO IMPALA ROAD,PROCEED INTO R558, PASS GREEN VILLAGE AND PROTEA GLEN T-JUCTION, TURN LEFT INTO R559, CROSS POTCH ROAD. TURN LEFT INTO R558 TO LENZ/SYFERFONTEIN. PROCEED ON R558 LENS ROAD, CROSS OVER RAIL LINE AND TURN RIGHT INTO LENASIA DRIVE - INTO THE LENASIA STATION MAIN RANK ON THE LEFT. RETURN BACK THE SAME ROUTE

VARIOUS PICK-UPS AND DROP-OFFS ALONG THE ROAD TO AND FROM

7.1.1.7. KRUGERSDORP STATION MAIN TAXI RANK (Origin), JOHANNESBURG PARK CENTRAL TAXI RANK/JACK MINCER (Destination) - GPWRDMKJBTS0602(1000CE1001KS10053948)DEPART FROM KRUGERSDORP STATION MAIN TAXI RANK,TURN RIGHT INTO MARKET STREET, PROCEED AND TURN RIGHT INTO LUIPARD STREET, PROCEED INTO MAIN ROAD, PROCEED AND PASS LUIPARDSVLEI STATION, PROCEED AND TURN RIGHT INTO ONDERKKERS ROAD, PROCEED RIGHT UP TO BRAAMFONTEIN, PROCEED INTO SMITH STREET, TURN RIGHT INTO HARRISON, TURN LEFT INTO DEVILLIERS, TURN LEFT INTO WONDERES AND LEFT INTO JHB PARK CITY MAIN TAXI RANK. BACK THE SAME ROUTE

DURING THE TRIPS, BOTH TO AND FROM THERE ARE DROP OFFS AND PICK-UPS, UP-TO AND AFTER HENDRIEK POTGIETER.

7.1.1.8. SWANNEVILLE (LUSAKA) EXT 2&3 MAIN TAXI RANK (Origin), JOHANNESBURG PARK CITY MAIN TAXI RANK (Destination) - GPWRDMKJBTS0603(1001HF1001KS10053949)DEPART FROM SWANNEVILLE (LUSAKA) EXT 2 AND 3, TURN RIGHT INTO THIRD AVENUE, PROCEED AND TURN LEFT INTO FIRST AVENUE, PROCEED AND TURN RIGHT INTO MAIN REEF ROAD RIGHT THROUGH TO JHB, PROCEED INTO MARKET STREET AND TURN LEFT INTO SOUR STREET, TURN RIGHT INTO BREE STREET AND TURN LEFT INTO RISSIK AND LEFT INTO WANDERES, TURN LEFT INTO THE PARK CITY MAIN TAXI RANK

RETURN TRIP :

FROM JHB PARK CITY MAIN TAXI RANK, TURN RIGHT INTO WANDERERS STREET, TURN RIGHT INTO DE VILIERS, TURN RIGHT INTO RISSIK STREET, PROCEED AND TURN LEFT INTO WOLMARANS STREET, PROCEED AND TURN RIGHT INTO MISSIK STREET, PROCEED AND TURN RIGHT INTO M2 WEST, PROCEED AND TURN LEFT INTO MAIN REEF ROAD STRAIGHT RIGHT THROUGH UNTILL YOU TURN LEFT INTO FIRST AVENUE, TURN RIGHT INTO THIRD AVENUE, TURN LEFT INTO THE SWANNEVILLE (LUSAKA) MAIN TAXI RANK EXT 2 AND 3

DURING THE TRIPS, BOTH TO AND FROM THERE ARE DROP OFFS AND PICK-UPS, UP-TO AND AFTER HIGH GATE SHOPPNG CENTER.

- 7.1.1.9. SWANEVILLE (LUSAKA) TEMPORARY ALLOCATED TAXI RANK AT THE BEGINNING OF SAN PIPER STREET (Origin), BARAGWANATH MAIN TAXI RANK (JOHANNESBURG) (Destination) -GPWRDMKJBTS0606(1001HF1001GE10053952)DEPART FROM SWANNEVILLE (LUSAKA) TEMPORARY ALLOCATED TAXI RANK AT THE BEGINNING OF SAN PIPER STREET, PROCEED AND TURN RIGHT INTO MAIN REEF ROAD, PRCEED AND TURN LEFT INTO IMPALA ROAD RIGHT THROUGH UP TO PROTEA GLEN, TURN LEFT INTO BOULEVARD ROAD, PROCEED TO MDLALOSE ROAD, TURN RIGHT INTO INDABA DRIVE, TURN LEFT INTO M68, PROCEED RIGHT THROUGH UP TO BARAGWANATH HOSPTAL MAIN TAXI RANK. RETURN USING SAME ROUTE DURING THE TRIPS TO BARAGWANATH HOSPITAL MAIN TAXI RANK THERE IS ONLY OFFLOADING AND PICK-UPS ON RETURN TRIPS ONLY.
- 7.1.1.1 LERATONG HOSPITAL MAIN TAXI RANK (Origin), LENASIA STATION MAIN TAXI RANK (Destination) -GPWRDMKJBTS0607(1001FB1001HJ10053953)DEPART FROM LERATONG MAIN TAXI RANK, TURN RIGHT INTO ADCOCK ROAD, ENTER INTO IMPALA ROAD, PROCEED INTO R558, PASS GREEN VILLAGE AND PROTEA GLEN T-JUCTION, TURN LEFT INTO R559, CROSS POTCH ROAD. TURN LEFT INTO R558 TO LENZ/SYFERFONTEIN. PROCEED ON R558 LENS ROAD, CROSS OVER RAIL LINE AND TURN RIGHT INTO LENASIA DRIVE - INTO THE

LENASIA STATION MAIN RANK ON THE LEFT. VARIOUS PICK-UPS AND DROP-OFFS ALONG THE ROAD TO AND FROM

7.1.1.1 SWANEVILLE (LUSAKA) TEMPORARY ALLOCATED TAXI RANK AT THE BEGINNING OF SAN PIPER STREET (Origin), JOHANNESBURG PARK CITY MAIN TAXI RANK (Destination) -GPWRDMKJBTS0604(1001HF1001KS10053950)DEPART FROM SWANEVILLE(LUSAKA) TEMPORARY ALLOCATED TAXI RANK AT THE BEGINNING OF SAN PIPER STREET, PROCEED AND TURN RIGHT INTO GEBA STREET, PROCEED AND TURN RIGHT INTO MAIN REEF ROAD RIGHT THROUGH TO JHB. PROCEED INTO MARKET STREET AND TURN LEFT INTO SAUER STREET, TURN RIGHT INTO BREE STREET AND TURN LEFT INTO RISSIK, TURN RIGHT INTO DE VILLIERS AND LEFT INTO WANDERES, TURN LEFT INTO THE PARK CITY MAIN TAXI RANK

RETURN TRIP :

FROM JHB PARK CITY MAIN TAXI RANK, TURN RIGHT INTO WANDERERS STREET, TURN RIGHT INTO DE VILIERS, TURN RIGHT INTO RISSIK STREET, PROCEED AND TURN LEFT INTO WOLMARANS STREET, PROCEED AND TURN RIGHT INTO M1 SOUTH, PROCEED AND TURN RIGHT INTO M2 WEST, PROCEED AND TURN LEFT INTO MAIN REEF ROAD STRAIGHT RIGHT THROUGH UNTILL YOU TURN LEFT INTO GEBA STREET. TURN LEFT INTO SAN PIPER STREET, PROCEED TO SWANEVILLE (LUSAKA) TEMPORARY ALLOCATED TAXI RANK AT THE BEGINNING OF SAN PIPER STREET.

DURING THE TRIPS, BOTH TO AND FROM THERE ARE DROP OFFS AND PICK-UPS, UP-TO HIGHGATE AND AFTER HIGHGATE ON RETURN TRIPS.

- 7.1.1.1 LERATONG HOSPITAL MAIN TAXI RANK (Origin), BARAGWANATH MAIN TAXI RANK (JOHANNESBURG) (Destination) - GPWRDMKJBTS0605(1001FB1001GE10053951)DEPART FROM LERATONG HOSPITAL MAIN TAXI RANK, TURN RIGHT INTO ADCOCK ROAD, PROCEED INTO IMPALA ROAD RIGHT THROUGH UP TO PROTEA GLEN, TURN LEFT BOULEVARD ROAD, PROCEED TO MDLALOSE ROAD, TURN RIGHT INTO NDABA STREET, TURN LEFT INTO M68, PROCEED RIGHT THROUGH UP TO BARAGWANATH HOSPTAL MAIN TAXI RANK. RETURN USING SAME ROUTE DURING THE TRIPS TO BARAGWANATH HOSPITAL MAIN TAXI RANK THERE IS ONLY OFFLOADING AND PICK-UPS ON RETURN TRIPS ONLY.
- SWANEVILLE (LUSAKA) TEMPORARY ALLOCATED TAXI RANK AT THE BEGINNING OF SAN PIPER STREET 7.1.1.1 (Origin), RANDFONTEIN MAIN TAXI RANK (Destination) - GPWRDMKJBTS0608(1001HF1001G510053954)FROM SWANEVILLE MAIN TAXI RANK ROAD PASS EXT 12. ENTER GEBA STREET INTO KAGISO AVENUE. TURN LEFT INTO MAIN REEF ROAD, R41, PROCEED AND TURN RIGHT INTO M13, ALTERNATIVELY STRAIGHT THROUGHT R41 UNTIL YOU ENTER OLD MAIN REEF ROAD, ENTER AZAADVILLE, TURN LEFT INTO TAJ MAHAL, TURN RIGHT INTO AZAADVILE AVE, TURN RIGHT INTO OLD MAIN REEF ROAD, PASS PONGWENI, TURN LEFT INTO MAIN REEF R28, TURN INTO CEMETRY RD, LEFT INTO RAILWAY STREET, TURN RIGHT INTO SUTHERLAND, TURN RIGHT INTO THE STATION MAIN TAXI RANK. RETURN BACK THE SAME ROUTE.

DROP OFF IN AZAADVILLE ON FORWARD TRIP AND PICK UP ON RETURN TRIP.

7.1.1.1 SWANNEVILLE (LUSAKA) EXT 2&3 MAIN TAXI RANK (Origin), RANDFONTEIN STATION MAIN TAXI RANK (Destination) - GPWRDMKJBTS0609(1001HF1001G110053955)FORM SWANNEVILLE (LUSAKA) EXT2 & 3 MAIN TAXI RANK, TURN RIGHT INTO THIRD AVE, TURN LEFT INTO FIRST AVE, TURN LEFT INTO MAIN FEEF RD R41, PROCEED AND TURN LEFT INTO MALGHUM RD, PASS RANDFONTEIN POLICE STATION INTO SUTHERLAND AVE, TURN RIGHT INTO STATION RD INTO MAIN RANK

RETURN ROUTE: FROM THE STATION MAIN RANK TURN LEFT INTPO STATION MAIN RD, ENTER RAILWAY STREET, TURN RIGHT INTO 9TH STREET TURN LEFT INTO MAIN REEF RD R28, TURN RIGHT INTO MAIN REEF RD R41, TURN RIGHT INTO FIRST AVE, TURN RIGHT INTO THIRD AVE AND ENTER THE MAIN RANK

FROM MALGHUM RD DROP OFF ONLY ALONG THE RD ON THE FOWARD TRI, BACK TRIPS PICK-UPS ONLY AS FROM R41

7.1.1.1 SWANNEVILLE (LUSAKA) EXT 2&3 MAIN TAXI RANK (Origin), KRUGERSDORP PRETORIA STREET MAIN TAXI RANK (Destination) - GPWRDMKJBTS0610(1001HF1001GA00053956)FROM SWANNEVILLE (LUSAKA) MAIN TAXI RANK EXT 2 & 3, TURN RIGHT INTO FIRST AVENUE, PROCEED TO THE T-JUNCTION AND TURN RIGHT INTO R41, TURN LEFT INTO M13, PROCEED TO R28 AND TURN LEFT, TURN RIGHT INTO MONUMENT STREET, TURN RIGHT INTO KRUGER STREET, TURN LEFT INTO COMMISSIONER STREET, TURN RIGHT INTO FOUNTAIN STREET AND ENTER THE KRUGERSDORP PRETORIA STREET MAIN TAXI RANK.

RETURN TRIP

FROM KRUGERSDORP PRETORIA STREET MAIN TAXI RANK, TURN LEFT INTO PRETOIA STREET, TURN RIGHT INTO PARDEKRAAL AVENUE, PROCEED TO M13, TURN RIGHT INTO MAIN REEF RD R41, TURN LEFT INTO FIRST AVE, TURN RIGHT INTO THIRD AVE LEADING TO THE SWANNEVILLE (LUSAKA) MAIN TAXI RANK EXT 2 AND 3

FORWAD PICK UP ALONG THE ROUTE TO KRUGERSDORP, ON RETURN TRIP START PICK UP FROM M13.

7.1.1.1 SWANEVILLE (LUSAKA) TEMPORARY ALLOCATED TAXI RANK AT THE BEGINNING OF SAN PIPER STREET (Origin), LERATONG HOSPITAL MAIN TAXI RANK (Destination) -GPWRDMKJBTS0611(1001HF1001FB00053957)FROM SWANEVILLE (LUSAKA) TEMPORARY ALLOCATED TAXI RANKB AT THE BEGINNING OF SAN PIPER STREET, ENTER SAN PIPER, PASS EXT 12, TURN RIGHT GEBA STREET, TURN RIGHT INTO MAIN REEF RD R41, TURN LEFT INTO ADCOCK, TURN LEFT INTO THE LERATONG HOSPITAL MAIN TAXI RANK

FROM, TURN RIGHT INTO ADCOCK, TURN RIGHT INTO MAIN REEF RD R41, TURN LEFT INTO GEBA TREET, TURN LEFT INTO SAN PIPER AND ENTER THE SWANNEVILLVE (LUSAKA) TEMPORARY ALLOCATED MAIN TAXI RANK AT THE BEGINING

LEFT ONTO SWANEVILLE ROAD VIA EXTENSION 12, TURN RIGHT INTO MAIN REEF ROAD R41, TURN LEFT INTO IMPALA ROAD RANK ON THE LEFT SIDE SAME IN RETURN.

PICK UP ON FORWARD TRIP AND RETURN TRIP ALONG THE ROUTE

7.1.1.1 LERATONG HOSPITAL MAIN TAXI RANK (Origin), JOHANNESBURG PARK CITY MAIN TAXI RANK (Destination) -GPWRDMKJBTS0601(1001H91001KS10053947)DEPART FROM LERATONG HOSPITAL MAIN TAXI RANK, TURN RIGHT INTO ADCOCK STREET, PROCEED TO THE INTERCECTION AND TURN LEFT INTO MAIN REEF ROAD, PROCEED PASS ROODEPOORT, PASS ROBERTSVILLE, PASS STORMHILL, PASS HIGH GATE SHOPPING CENTER, PROCEED WITH R41 PASS CRISIS, PAS FORDSBURG, PROCEED PASS JHB CENTRAL POLICE STATION INTO MARKET STREET, TURN LEFT INTO SOUR STREET, PROCEED AND TURN RIGHT INTO BREE STREE, PROCEED AND TURN LEFT INTO RISSIK STREET, TURN RIGHT INTO DE VILLIERS STREET, TURN LEFT INTO WANDERES STREET, PROCEED INTO JHB PARK CITY MAIN TAXI RANK.

RETURN TRIP: TURN RIGHT INTO WONDERES STREET, TURN RIGHT INTO DE VILLIERS, TURN RIGHT INTO RISSKIK, PROCEED AND TURN LEFT INTO WOLMARANS STREET, PROCEED AND TURN RIGHT INTO MI SOUTH, TURN RIGHT INTO M2 WEST ROODEPORT, PROCEED INTO MAIN REEF ROAD AND TURN RIGHT INTO ADCOCK STREET AND TURN LEFT INTO LERATONG HOSPITAL MAIN TAXI RANK DURING THE TRIPS, BOTH TO AND FROM THERE ARE DROP OFFS AND LOADS.

1) AOGPGP011082 3	1 2) HG MATJEKE 6301195572082	3) 5177 RAMASIA STREET, MOHLAKENG, RANDFONTEIN, 1759 KAGISO JHB BARA TRANSPORT SERVICES
not available	New OL	5) 1 x 13 (Seating)
6)		Gazette Number: WR30 (18 Apr 2012)

7.1.) Proposed List of Routes

7.1.1.) Minibus taxi-type service

7.1.1.1. LERATONG HOSPITAL MAIN TAXI RANK (Origin), JOHANNESBURG PARK CITY MAIN TAXI RANK (Destination) -GPWRDMKJBTS0601(1001H91001KS10053947)DEPART FROM LERATONG HOSPITAL MAIN TAXI RANK, TURN RIGHT INTO ADCOCK STREET, PROCEED TO THE INTERCECTION AND TURN LEFT INTO MAIN REEF ROAD, PROCEED PASS ROODEPOORT, PASS ROBERTSVILLE, PASS STORMHILL, PASS HIGH GATE SHOPPING CENTER, PROCEED WITH R41 PASS CRISIS, PAS FORDSBURG, PROCEDD PASS JHB CENTRAL POLICE STATION INTO MARKET STREET, TURN LEFT INTO SOUR STREET, PROCEED AND TURN RIGHT INTO BREE STREE, PROCEED AND TURN LEFT INTO RISSIK STREET, TURN RIGHT INTO DE VILLIERS STREET, TURN LEFT INTO WANDERES STREET, PROCEED INTO JHB PARK CITY MAIN TAXI RANK.

RETURN TRIP: TURN RIGHT INTO WONDERES STREET, TURN RIGHT INTO DE VILLIERS, TURN RIGHT INTO RISSKIK, PROCEED AND TURN LEFT INTO WOLMARANS STREET, PROCEED AND TURN RIGHT INTO MI SOUTH, TURN RIGHT INTO M2 WEST ROODEPORT, PROCEED INTO MAIN REEF ROAD AND TURN RIGHT INTO ADCOCK STREET AND TURN LEFT INTO LERATONG HOSPITAL MAIN TAXI RANK DURING THE TRIPS, BOTH TO AND FROM THERE ARE DROP OFFS AND LOADS.

7.1.1.2. SWANNEVILLE (LUSAKA) EXT 2&3 MAIN TAXI RANK (Origin), KRUGERSDORP PRETORIA STREET MAIN TAXI RANK (Destination) - GPWRDMKJBTS0610(1001HF1001GA00053956)FROM SWANNEVILLE (LUSAKA) MAIN TAXI RANK EXT 2 & 3, TURN RIGHT INTO FIRST AVENUE, PROCEED TO THE T-JUNCTION AND TURN RIGHT INTO R41, TURN LEFT INTO M13, PROCEED TO R28 AND TURN LEFT, TURN RIGHT INTO MONUMENT STREET, TURN RIGHT INTO KRUGER STREET, TURN LEFT INTO COMMISSIONER STREET, TURN RIGHT INTO FOUNTAIN STREET AND ENTER THE KRUGERSDORP PRETORIA STREET MAIN TAXI RANK.

RETURN TRIP

FROM KRUGERSDORP PRETORIA STREET MAIN TAXI RANK, TURN LEFT INTO PRETOIA STREET, TURN RIGHT INTO PARDEKRAAL AVENUE, PROCEED TO M13, TURN RIGHT INTO MAIN REEF RD R41, TURN LEFT INTO FIRST AVE, TURN RIGHT INTO THIRD AVE LEADING TO THE SWANNEVILLE (LUSAKA) MAIN TAXI RANK EXT 2 AND 3

FORWAD PICK UP ALONG THE ROUTE TO KRUGERSDORP, ON RETURN TRIP START PICK UP FROM M13.

7.1.1.3. SWANNEVILLE (LUSAKA) EXT 2&3 MAIN TAXI RANK (Origin), LERATONG HOSPITAL MAIN TAXI RANK (Destination) - GPWRDMKJBTS0612(1001HF1001FB00053958)FROM SWANNEVILLE (LUSAKA) MAIN TAXI RANK EXT 2 & 3 , TURN RIGHT INTO 3RD, TURN LEFT INTO 1ST AVE, TURN RIGHT INTO R41 MAIN REEF RD, PASS EXT12, PROCEED TO LERATONG HOSPITAL, TURN LEFT INTO ADCOCK, TURN LEFT INTO LERATONG HOSPITAL MAIN TAXI RANK

RETURN ROUTE.

FROM THE LERATON HOSPITAL MAIN TAXI RANK, TURN RIGHT INTO ADCOCK, TURN RIGHT INTO MAIN REEF R41, PROCEED ALONG R41, TURN LEFT INTO 1ST, TURN RIGHT INTO 3RD AVE AND ENTER ENTER SWANNEVILLE (LUSAKA) MAIN TAXI RANK EXT 2 & 3

FORWARD AND RETURN TRIPS DROP OFFS AND PICK UPS ALONG THE ROUTE

7.1.1.4. SWANEVILLE (LUSAKA) TEMPORARY ALLOCATED TAXI RANK AT THE BEGINNING OF SAN PIPER STREET (Origin), LERATONG HOSPITAL MAIN TAXI RANK (Destination) -GPWRDMKJBTS0611(1001HF1001FB00053957)FROM SWANEVILLE (LUSAKA) TEMPORARY ALLOCATED TAXI RANKB AT THE BEGINNING OF SAN PIPER STREET, ENTER SAN PIPER, PASS EXT 12, TURN RIGHT GEBA STREET, TURN RIGHT INTO MAIN REEF RD R41, TURN LEFT INTO ADCOCK, TURN LEFT INTO THE LERATONG HOSPITAL MAIN TAXI RANK

FROM, TURN RIGHT INTO ADCOCK, TURN RIGHT INTO MAIN REEF RD R41, TURN LEFT INTO GEBA TREET, TURN LEFT INTO SAN PIPER AND ENTER THE SWANNEVILLVE (LUSAKA) TEMPORARY ALLOCATED MAIN TAXI RANK AT THE BEGINING LEFT ONTO SWANEVILLE ROAD VIA EXTENSION 12, TURN RIGHT INTO MAIN REEF ROAD R41, TURN LEFT INTO IMPALA ROAD RANK ON THE LEFT SIDE SAME IN RETURN.

PICK UP ON FORWARD TRIP AND RETURN TRIP ALONG THE ROUTE

7.1.1.5. SWANNEVILLE (LUSAKA) EXT 2&3 MAIN TAXI RANK (Origin), RANDFONTEIN STATION MAIN TAXI RANK (Destination) - GPWRDMKJBTS0609(1001HF1001G110053955)FORM SWANNEVILLE (LUSAKA) EXT2 & 3 MAIN TAXI RANK, TURN RIGHT INTO THIRD AVE, TURN LEFT INTO FIRST AVE, TURN LEFT INTO MAIN FEEF RD R41, PROCEED AND TURN LEFT INTO MALGHUM RD, PASS RANDFONTEIN POLICE STATION INTO SUTHERLAND AVE, TURN RIGHT INTO STATION RD INTO MAIN RANK

RETURN ROUTE: FROM THE STATION MAIN RANK TURN LEFT INTPO STATION MAIN RD, ENTER RAILWAY STREET, TURN RIGHT INTO 9TH STREET TURN LEFT INTO MAIN REEF RD R28, TURN RIGHT INTO MAIN REEF

RD R41, TURN RIGHT INTO FIRST AVE, TURN RIGHT INTO THIRD AVE AND ENTER THE MAIN RANK

FROM MALGHUM RD DROP OFF ONLY ALONG THE RD ON THE FOWARD TRI, BACK TRIPS PICK-UPS ONLY AS FROM R41

7.1.1.6. SWANEVILLE (LUSAKA) TEMPORARY ALLOCATED TAXI RANK AT THE BEGINNING OF SAN PIPER STREET (Origin), RANDFONTEIN MAIN TAXI RANK (Destination) - GPWRDMKJBTS0608(1001HF1001G510053954)FROM SWANEVILLE MAIN TAXI RANK ROAD PASS EXT 12, ENTER GEBA STREET INTO KAGISO AVENUE, TURN LEFT INTO MAIN REEF ROAD, R41, PROCEED AND TURN RIGHT INTO M13, ALTERNATIVELY STRAIGHT THROUGHT R41 UNTIL YOU ENTER OLD MAIN REEF ROAD, ENTER AZAADVILLE, TURN LEFT INTO TAJ MAHAL, TURN RIGHT INTO AZAADVILE AVE, TURN RIGHT INTO OLD MAIN REEF ROAD, PASS PONGWENI, TURN LEFT INTO MAIN REEF R28, TURN INTO CEMETRY RD, LEFT INTO RAILWAY STREET, TURN RIGHT INTO SUTHERLAND, TURN RIGHT INTO THE STATION MAIN TAXI RANK. RETURN BACK THE SAME ROUTE.

DROP OFF IN AZAADVILLE ON FORWARD TRIP AND PICK UP ON RETURN TRIP.

- 7.1.1.7. LERATONG HOSPITAL MAIN TAXI RANK (Origin), LENASIA STATION MAIN TAXI RANK (Destination) -GPWRDMKJBTS0607(1001FB1001HJ10053953)DEPART FROM LERATONG MAIN TAXI RANK, TURN RIGHT INTO ADCOCK ROAD, ENTER INTO IMPALA ROAD,PROCEED INTO R558, PASS GREEN VILLAGE AND PROTEA GLEN T-JUCTION, TURN LEFT INTO R559, CROSS POTCH ROAD. TURN LEFT INTO R558 TO LENZ/SYFERFONTEIN. PROCEED ON R558 LENS ROAD, CROSS OVER RAIL LINE AND TURN RIGHT INTO LENASIA DRIVE - INTO THE LENASIA STATION MAIN RANK ON THE LEFT. VARIOUS PICK-UPS AND DROP-OFFS ALONG THE ROAD TO AND FROM
- 7.1.1.8. LERATONG HOSPITAL MAIN TAXI RANK (Origin), BARAGWANATH MAIN TAXI RANK (JOHANNESBURG) (Destination) - GPWRDMKJBTS0605(1001FB1001GE10053951)DEPART FROM LERATONG HOSPITAL MAIN TAXI RANK, TURN RIGHT INTO ADCOCK ROAD, PROCEED INTO IMPALA ROAD RIGHT THROUGH UP TO PROTEA GLEN, TURN LEFT BOULEVARD ROAD, PROCEED TO MDLALOSE ROAD, TURN RIGHT INTO NDABA STREET, TURN LEFT INTO M68, PROCEED RIGHT THROUGH UP TO BARAGWANATH HOSPTAL MAIN TAXI RANK. RETURN USING SAME ROUTE DURING THE TRIPS TO BARAGWANATH HOSPITAL MAIN TAXI RANK THERE IS ONLY OFFLOADING AND PICK-UPS ON RETURN TRIPS ONLY.
- 7.1.1.9. SWANEVILLE (LUSAKA) TEMPORARY ALLOCATED TAXI RANK AT THE BEGINNING OF SAN PIPER STREET (Origin), BARAGWANATH MAIN TAXI RANK (JOHANNESBURG) (Destination) -GPWRDMKJBTS0606(1001HF1001GE10053952)DEPART FROM SWANNEVILLE (LUSAKA) TEMPORARY ALLOCATED TAXI RANK AT THE BEGINNING OF SAN PIPER STREET, PROCEED AND TURN RIGHT INTO MAIN REEF ROAD, PRCEED AND TURN LEFT INTO IMPALA ROAD RIGHT THROUGH UP TO PROTEA GLEN, TURN LEFT INTO BOULEVARD ROAD, PROCEED TO MDLALOSE ROAD, TURN RIGHT INTO INDABA DRIVE, TURN LEFT INTO M68, PROCEED RIGHT THROUGH UP TO BARAGWANATH HOSPTAL MAIN TAXI RANK. RETURN USING SAME ROUTE DURING THE TRIPS TO BARAGWANATH HOSPITAL MAIN TAXI RANK THERE IS ONLY OFFLOADING AND PICK-UPS ON RETURN TRIPS ONLY.
- 7.1.1.1 KRUGERSDORP STATION MAIN TAXI RANK (Origin), JOHANNESBURG PARK CENTRAL TAXI RANK/JACK MINCER (Destination) - GPWRDMKJBTS0602(1000CE1001KS10053948)DEPART FROM KRUGERSDORP STATION MAIN TAXI RANK,TURN RIGHT INTO MARKET STREET, PROCEED AND TURN RIGHT INTO LUIPARD STREET, PROCEED INTO MAIN ROAD, PROCEED AND PASS LUIPARDSVLEI STATION, PROCEED AND TURN RIGHT INTO ONDERKKERS ROAD, PROCEED RIGHT UP TO BRAAMFONTEIN, PROCEED INTO SMITH STREET, TURN RIGHT INTO HARRISON, TURN LEFT INTO DEVILLIERS, TURN LEFT INTO WONDERES AND LEFT INTO JHB PARK CITY MAIN TAXI RANK. BACK THE SAME ROUTE

DURING THE TRIPS, BOTH TO AND FROM THERE ARE DROP OFFS AND PICK-UPS, UP-TO AND AFTER HENDRIEK POTGIETER.

7.1.1.1 SWANEVILLE (LUSAKA) TEMPORARY ALLOCATED TAXI RANK AT THE BEGINNING OF SAN PIPER STREET (Origin), JOHANNESBURG PARK CITY MAIN TAXI RANK (Destination) -GPWRDMKJBTS0604(1001HF1001KS10053950)DEPART FROM SWANEVILLE(LUSAKA) TEMPORARY ALLOCATED TAXI RANK AT THE BEGINNING OF SAN PIPER STREET,PROCEED AND TURN RIGHT INTO GEBA STREET, PROCEED AND TURN RIGHT INTO MAIN REEF ROAD RIGHT THROUGH TO JHB, PROCEED INTO MARKET STREET AND TURN LEFT INTO SAUER STREET, TURN RIGHT INTO BREE STREET AND TURN LEFT INTO RISSIK, TURN RIGHT INTO DE VILLIERS AND LEFT INTO WANDERES, TURN LEFT INTO THE PARK CITY MAIN TAXI RANK **RETURN TRIP** :

FROM JHB PARK CITY MAIN TAXI RANK, TURN RIGHT INTO WANDERERS STREET, TURN RIGHT INTO DE VILIERS, TURN RIGHT INTO RISSIK STREET, PROCEED AND TURN LEFT INTO WOLMARANS STREET, PROCEED AND TURN RIGHT INTO M1 SOUTH, PROCEED AND TURN RIGHT INTO M2 WEST, PROCEED AND TURN LEFT INTO MAIN REEF ROAD STRAIGHT RIGHT THROUGH UNTILL YOU TURN LEFT INTO GEBA STREET, TURN LEFT INTO SAN PIPER STREET, PROCEED TO SWANEVILLE (LUSAKA) TEMPORARY ALLOCATED TAXI RANK AT THE BEGINNING OF SAN PIPER STREET.

DURING THE TRIPS, BOTH TO AND FROM THERE ARE DROP OFFS AND PICK-UPS, UP-TO HIGHGATE AND AFTER HIGHGATE ON RETURN TRIPS.

7.1.1.1 SWANNEVILLE (LUSAKA) EXT 2&3 MAIN TAXI RANK (Origin), JOHANNESBURG PARK CITY MAIN TAXI RANK (Destination) - GPWRDMKJBTS0603(1001HF1001KS10053949)DEPART FROM SWANNEVILLE (LUSAKA) EXT 2 AND 3, TURN RIGHT INTO THIRD AVENUE, PROCEED AND TURN LEFT INTO FIRST AVENUE, PROCEED AND TURN RIGHT INTO MAIN REEF ROAD RIGHT THROUGH TO JHB, PROCEED INTO MARKET STREET AND TURN LEFT INTO SOUR STREET, TURN RIGHT INTO BREE STREET AND TURN LEFT INTO RISSIK AND LEFT INTO WANDERES, TURN LEFT INTO THE PARK CITY MAIN TAXI RANK

RETURN TRIP :

FROM JHB PARK CITY MAIN TAXI RANK, TURN RIGHT INTO WANDERERS STREET, TURN RIGHT INTO DE VILIERS, TURN RIGHT INTO RISSIK STREET, PROCEED AND TURN LEFT INTO WOLMARANS STREET, PROCEED AND TURN RIGHT INTO MISSIK STREET, PROCEED AND TURN RIGHT INTO M2 WEST, PROCEED AND TURN LEFT INTO MAIN REEF ROAD STRAIGHT RIGHT THROUGH UNTILL YOU TURN LEFT INTO FIRST AVENUE, TURN RIGHT INTO THIRD AVENUE, TURN LEFT INTO THE SWANNEVILLE (LUSAKA) MAIN TAXI RANK EXT 2 AND 3

DURING THE TRIPS, BOTH TO AND FROM THERE ARE DROP OFFS AND PICK-UPS, UP-TO AND AFTER HIGH GATE SHOPPNG CENTER.

7.1.1.1 TSEPISONG LOCATION EXT 1 MAIN TAXI RANK (Origin), LENASIA MAIN TAXI RANK (Destination) -GPWRDMKJBTS0617(1001HI1001HJ00053964)FROM TSEPISONG LOCATION EXT 1 MAIN TAXI RANK, PROCEED TO EXT 2 MAIN RANK PICK UP POINT, ENTER INTO IMPALA ROAD,PROCEED INTO R558, PASS GREEN VILLAGE AND PROTEA GLEN T-JUCTION, TURN LEFT INTO R559, CROSS POTCH ROAD. TURN LEFT INTO R558 TO LENZ/SYFERFONTEIN. PROCEED ON R558 LENS ROAD, CROSS OVER RAIL LINE AND TURN RIGHT INTO LENASIA DRIVE - INTO THE LENASIA STATION MAIN RANK ON THE LEFT. RETURN BACK THE SAME ROUTE

VARIOUS PICK-UPS AND DROP-OFFS ALONG THE ROAD TO AND FROM

7.1.1.1 TSEPISONG LOCATION EXT 1 MAIN TAXI RANK (Origin), JOHANNESBURG (FRAZER STREET) TEMPORARY ALLOCATED STREET (Destination) - GPWRDMKJBTS0616(1001HI1001RY00053963)FROM TSIPISONG LOCATION EXT 1 MAIN TAXI RANK, PROCEED TO EXT 2 MAIN RANK PICK UP POINT, PROCEED AND TURN LEFT INTO TO IMPALA RD, TURN RIGHT INTO MAIN REEF RD, PROCEED PASS ROODEPOORT, PASS ROBERTSVILLE, PASS STORMHILL, PASS HIGH GATE SHOPPING CENTER, PROCEED WITH R41 PASS CRISIS, PAS FORDSBURG, PROCEDD PASS JHB CENTRAL POLICE STATION INTO MARKET STREET, TURN LEFT INTO SOUR STREET, PROCEED AND TURN RIGHT INTO BREE STREET, TURN RIGHT INTO FRAZER STREET, ENTER TEMPORARY ALLOCATED TAXI RANK.

RETURN TRIP, TURN RIGHT INTO JEPPE, TURN RIGHT INTO SAUER STREET, STRAIGHT ALONG QUEEN ELIZABERTH BRIDGE, PROCEED AND TURN LEFT INTO WOLMARANS STREET, PROCEED AND TURN RIGHT INTO MI SOUTH, TURN RIGHT INTO M2 WEST ROODEPORT, PROCEED INTO MAIN REEF ROAD. TURN LEFT INTO IMPALA AND RIGHT INTO TSEPISONG LOCATION EXT 2 PICK UP POINT AND PROCEED TO EXT 1 MAIN TAXI RANK.

ON BACKWARD TRIP PICK UP FROM HIGHGATE, FORWARD TRIP ONLY OFFLOAD FROM HIGHGATE TO JHB

7.1.1.1 TSEPISONG LOCATION EXT 1 MAIN TAXI RANK (Origin), BARAGWANATH MAIN TAXI RANK (JOHANNESBURG) (Destination) - GPWRDMKJBTS0615(1001HI1001GE00053962)FROM TSEPISONG LOCATION EXT 1 MAIN TAXI RANK, PROCEED TO EXT 2 MAIN RANK PICK UP POINT, PROCEED INTO IMPALA ROAD RIGHT THROUGH UP TO PROTEA GLEN, TURN LEFT INTO BOULEVARD ROAD, PROCEED TO MDLALOSE ROAD, TURN RIGHT INTO NDABA STREET, TURN LEFT INTO M68, PROCEED RIGHT THROUGH UP TO BARAGWANATH HOSPTAL MAIN TAXI RANK. RETURN USING SAME ROUTE DURING THE TRIPS TO BARAGWANATH HOSPITAL MAIN TAXI RANK THERE IS ONLY OFFLOADING AND PICK-UPS ON RETURN TRIPS ONLY.

7.1.1.1 SWANEVILLE (LUSAKA) TEMPORARY ALLOCATED TAXI RANK AT THE BEGINNING OF SAN PIPER STREET (Origin), ROODEPOORT AT LAPIES TEMPORARY TAXI RANK IN VAN WYK STREET (Destination) -GPWRDMKJBTS0613(1001HF1001HI10053959)FROM SWANNEVILLE TEMPORARY ALLOCATED TAXI RANK AT THE BEGINNING OF SAN PIPER STREET, PROCEED AND TURN RIGHT INTO GEBA STREET, PASS EXT 12 TURN RIGHT INTO MAIN REEF RD R41, PASS WITPOORTJIE INTO ROODEPOORT, TURN LEFT INTO DURBAN DEEP CROSSING INTO GUSTAV RD, TURN LEFT INTO GOUD, JOIN HADEL STREET, TURN RIGHT INTO PRESIDENT SQUARE STREET, JOIN VAN WYK, ENTER TEMPORARY RANK AT CONER VAN WYK AND GOVERNMENT STREETS,

RETURN,

FROM ROODEPOORT AT LAPIES TEMPORARY TAXI RAXI RANK IN VAN WYK STREET TURN RIGHT INTO GOV STREET, TURN RIGHT INTO MARE STREET, TURN LEFT INTO GUSTAV, TURN RIGHT INTO MAIN REEF RD R41, PROCEED ALONG R41, TURN LEFT INTO GEBA STREET, TURN LEFT INTO SAN PIPER AND ENTER SWANNEVILLE TEMPORARY ALLOCATED TAXI RANK AT THE BEGINNING OF SAN PIPER STREET

PICK UPS AND DROP OFFS ON BOTH FORWARD AND RETURN TRIPS ALONG THE ROUTE

7.1.1.1 SWANNEVILLE (LUSAKA) EXT 2&3 MAIN TAXI RANK (Origin), KRUGERSDORP (PRETORIUS STREET) TAXI RANK (Destination) - GPWRDMKJBTS0614(1001HF1000CE00053960)FROM RIETVLEI EXT 1 VIA EXT 2 & 3, TURN RIGHT INTO MAIN REEF ROAD, LEFT INTO K13 TO KRUGERSDORP, PRETORIUS STREET TAXI RANK. SAME IN RETURN

CANCELLED REFER TO ROUTE WRDM0152

1) AOGPGP0199060 2) WN Mmesi 5802045354085	 MOUNTAINRACE ROAD, P.O BOX 81, MAGALIESBURG, 1791 Magaliesburg Rural Taxi Association
4) not available New OL	5) 1 x 14 (Seating)
6)	Gazette Number: WR30 (18 Apr 2012)

- 7.1.) Proposed List of Routes
- 7.1.1.) Minibus taxi-type service
- 7.1.1.1. MAGALIES MAIN TAXI RANK (R24) (Origin), RANDFONTEIN STATION MAIN TAXI RANK (Destination) -GPWRDM(MARUTA)1303(1000C01001G110154503)FROM MAGALIESBURG MAIN TAXI RANK, LOAD, TURN LEFT INTO FIRST STREET, TURN RIGHT INTO R509, PROCEED INTO R24, TURN RIGHT INTO ORIENT RAIL ROAD, PROCEED STRAIGHT TO BRAANDVLEI, PROCEED STRAIGHT TO BOTHA STREET, TURN LEFT INTO LAZAR AVENUE, TURN RIGHT INTO STEP STREET, TURN RIGHT INTO SUTHERLAND STREET, TURN LEFT INTO STATION STREET INTO RANDFONTEIN STATION MAIN TAXI RANK, DROP OFF AND LOAD. RETURN BACK ON SAME ROUTE
- 7.1.1.2. MAGALIESBURG MAIN TAXI RANK (Origin), KRUGERSDORP MAIN TAXI RANK (LUIPAARD STREET) (Destination) -GPWRDM(MARUTA)1304(1001GK1000CF00154505)FROM MAGALIESBURG TOWNSHIP FOURWAY STOP ON SCHOEMAN AND RELEBOGILE STREETS, LOAD, PROCEED STRAIGHT INTO SCHOEMAN STREET, TURN LEFT INTO R509, PROCEED TO MAGALIESBURG MAIN TAXI RANK DROP OFF AND LOAD, PROCEED BACK INTO R509, PROCEED TO R24, PROCEED TO ORIENT HILLS DROP OFF AND LOAD, PROCEED TO TARALTON DROP OFF ONLY, PROCEED TO WATERVAL DROP OFF ONLY, PROCEED AND TURN RIGHT INTO LUIPAARD STREET AND TURN RIGHT INTO KRUGERSDORP MAIN TAXI RANK ON LUIPAARD STREET, DROP OFF AND LOAD. RETURN BACK ON SAME ROUTE TO MAGALIESBURG FOURWAY STOP ON SCHOEMAN AND RELEBOGILE STREET

1) AOGPGP0199062 2) ND MASISI 5809025776088	 House No. 20, Tlhabane, RTB, 0300 Magaliesburg Rural Taxi Association
4) not available New OL	5) 1 x 14 (Seating)
6)	Gazette Number: WR30 (18 Apr 2012)

7.1.) Proposed List of Routes

7.1.1.) Minibus taxi-type service

^{7.1.1.1.} MAGALIESBURG MAIN TAXI RANK (Origin), KRUGERSDORP MAIN TAXI RANK (LUIPAARD STREET) (Destination) -

GPWRDM(MARUTA)1304(1001GK1000CF00154505)FROM MAGALIESBURG TOWNSHIP FOURWAY STOP ON SCHOEMAN AND RELEBOGILE STREETS, LOAD, PROCEED STRAIGHT INTO SCHOEMAN STREET, TURN LEFT INTO R509, PROCEED TO MAGALIESBURG MAIN TAXI RANK DROP OFF AND LOAD, PROCEED BACK INTO R509, PROCEED TO R24, PROCEED TO ORIENT HILLS DROP OFF AND LOAD, PROCEED TO TARALTON DROP OFF ONLY, PROCEED TO WATERVAL DROP OFF ONLY, PROCEED AND TURN RIGHT INTO LUIPAARD STREET AND TURN RIGHT INTO KRUGERSDORP MAIN TAXI RANK ON LUIPAARD STREET, DROP OFF AND LOAD. RETURN BACK ON SAME ROUTE TO MAGALIESBURG FOURWAY STOP ON SCHOEMAN AND RELEBOGILE STREET

7.1.1.2. MAGALIES MAIN TAXI RANK (R24) (Origin), RANDFONTEIN STATION MAIN TAXI RANK (Destination) -GPWRDM(MARUTA)1303(1000C01001G110154503)FROM MAGALIESBURG MAIN TAXI RANK, LOAD, TURN LEFT INTO FIRST STREET, TURN RIGHT INTO R509, PROCEED INTO R24, TURN RIGHT INTO ORIENT RAIL ROAD, PROCEED STRAIGHT TO BRAANDVLEI, PROCEED STRAIGHT TO BOTHA STREET, TURN LEFT INTO LAZAR AVENUE, TURN RIGHT INTO STEP STREET, TURN RIGHT INTO SUTHERLAND STREET, TURN LEFT INTO STATION STREET INTO RANDFONTEIN STATION MAIN TAXI RANK, DROP OFF AND LOAD. RETURN BACK ON SAME ROUTE

1) AOGPGP0199065 2) AL Malatsi 5310315595080	 PO BOX 721, MAGALIESBURG, MAGALIESBUERG, 1791 Magaliesburg Rural Taxi Association
4) not available New OL	5) 1 x 14 (Seating)
6)	Gazette Number: WR30 (18 Apr 2012)

- 7.1.) Proposed List of Routes
- 7.1.1.) Minibus taxi-type service
- 7.1.1.1. MAGALIESBURG MAIN TAXI RANK (Origin), KRUGERSDORP MAIN TAXI RANK (LUIPAARD STREET) (Destination) -GPWRDM(MARUTA)1304(1001GK1000CF00154505)FROM MAGALIESBURG TOWNSHIP FOURWAY STOP ON SCHOEMAN AND RELEBOGILE STREETS, LOAD, PROCEED STRAIGHT INTO SCHOEMAN STREET, TURN LEFT INTO R509, PROCEED TO MAGALIESBURG MAIN TAXI RANK DROP OFF AND LOAD, PROCEED BACK INTO R509, PROCEED TO R24, PROCEED TO ORIENT HILLS DROP OFF AND LOAD, PROCEED TO TARALTON DROP OFF ONLY, PROCEED TO WATERVAL DROP OFF ONLY, PROCEED AND TURN RIGHT INTO LUIPAARD STREET AND TURN RIGHT INTO KRUGERSDORP MAIN TAXI RANK ON LUIPAARD STREET, DROP OFF AND LOAD. RETURN BACK ON SAME ROUTE TO MAGALIESBURG FOURWAY STOP ON SCHOEMAN AND RELEBOGILE STREET
- 7.1.1.2. MAGALIES MAIN TAXI RANK (R24) (Origin), RANDFONTEIN STATION MAIN TAXI RANK (Destination) -GPWRDM(MARUTA)1303(1000C01001G110154503)FROM MAGALIESBURG MAIN TAXI RANK, LOAD, TURN LEFT INTO FIRST STREET, TURN RIGHT INTO R509, PROCEED INTO R24, TURN RIGHT INTO ORIENT RAIL ROAD, PROCEED STRAIGHT TO BRAANDVLEI, PROCEED STRAIGHT TO BOTHA STREET, TURN LEFT INTO LAZAR AVENUE, TURN RIGHT INTO STEP STREET, TURN RIGHT INTO SUTHERLAND STREET, TURN LEFT INTO STATION STREET INTO RANDFONTEIN STATION MAIN TAXI RANK, DROP OFF AND LOAD. RETURN BACK ON SAME ROUTE

1) AOGPGP0199067 2) A MODISE 5606225345080	3) 1413 MADIKIZELA STR, ZENZELA, RANDFONTEIN,
	1759 Magaliesburg Rural Taxi Association
4) not available New OL	5) 1 x 14 (Seating)
6)	Gazette Number: WR30 (18 Apr 2012)

- 7.1.) Proposed List of Routes
- 7.1.1.) Minibus taxi-type service
- 7.1.1.1. MAGALIESBURG MAIN TAXI RANK (Origin), KRUGERSDORP MAIN TAXI RANK (LUIPAARD STREET) (Destination) -GPWRDM(MARUTA)1304(1001GK1000CF00154505)FROM MAGALIESBURG TOWNSHIP FOURWAY STOP ON SCHOEMAN AND RELEBOGILE STREETS, LOAD, PROCEED STRAIGHT INTO SCHOEMAN STREET, TURN LEFT INTO R509, PROCEED TO MAGALIESBURG MAIN TAXI RANK DROP OFF AND LOAD, PROCEED BACK INTO R509, PROCEED TO R24, PROCEED TO ORIENT HILLS DROP OFF AND LOAD, PROCEED TO TARALTON DROP OFF ONLY, PROCEED TO WATERVAL DROP OFF ONLY, PROCEED AND TURN RIGHT INTO LUIPAARD STREET AND TURN RIGHT INTO KRUGERSDORP MAIN TAXI RANK ON LUIPAARD STREET, DROP OFF AND LOAD, RETURN BACK ON SAME ROUTE TO MAGALIESBURG FOURWAY STOP ON SCHOEMAN AND RELEBOGILE STREET
- 7.1.1.2. MAGALIES MAIN TAXI RANK (R24) (Origin), RANDFONTEIN STATION MAIN TAXI RANK (Destination) -GPWRDM(MARUTA)1303(1000C01001G110154503)FROM MAGALIESBURG MAIN TAXI RANK, LOAD, TURN LEFT INTO FIRST STREET, TURN RIGHT INTO R509, PROCEED INTO R24, TURN RIGHT INTO ORIENT RAIL ROAD, PROCEED STRAIGHT TO BRAANDVLEI, PROCEED STRAIGHT TO BOTHA STREET, TURN LEFT INTO LAZAR AVENUE, TURN RIGHT INTO STEP STREET, TURN RIGHT INTO SUTHERLAND STREET, TURN LEFT INTO

STATION STREET INTO RANDFONTEIN STATION MAIN TAXI RANK, DROP OFF AND LOAD. RETURN BACK ON SAME ROUTE

- 1) AOGPGP0199068 2) RS TSHEGANG 5410025683083 3) PORTION 33, FARM STEENKOPIES. MAGALIESBURG, 1791 Magaliesburg Rural Taxi Association 4) not available New OL 5) 1 x 14 (Seating) 6) Gazette Number: WR30 (18 Apr 2012) 7.1.) Proposed List of Routes 7.1.1.) Minibus taxi-type service 7.1.1.1. MAGALIES MAIN TAXI RANK (R24) (Origin), RANDFONTEIN STATION MAIN TAXI RANK (Destination) -GPWRDM(MARUTA)1303(1000C01001G110154503)FROM MAGALIESBURG MAIN TAXI RANK, LOAD, TURN LEFT INTO FIRST STREET, TURN RIGHT INTO R509, PROCEED INTO R24, TURN RIGHT INTO ORIENT RAIL ROAD, PROCEED STRAIGHT TO BRAANDVLEI, PROCEED STRAIGHT TO BOTHA STREET, TURN LEFT INTO LAZAR AVENUE, TURN RIGHT INTO STEP STREET, TURN RIGHT INTO SUTHERLAND STREET, TURN LEFT INTO STATION STREET INTO RANDFONTEIN STATION MAIN TAXI RANK, DROP OFF AND LOAD. RETURN BACK ON SAME ROUTE 7.1.1.2. MAGALIESBURG MAIN TAXI RANK (Origin), KRUGERSDORP MAIN TAXI RANK (LUIPAARD STREET) (Destination) -GPWRDM(MARUTA)1304(1001GK1000CF00154505)FROM MAGALIESBURG TOWNSHIP FOURWAY STOP ON SCHOEMAN AND RELEBOGILE STREETS, LOAD, PROCEED STRAIGHT INTO SCHOEMAN STREET, TURN LEFT INTO R509, PROCEED TO MAGALIESBURG MAIN TAXI RANK DROP OFF AND LOAD, PROCEED BACK INTO R509, PROCEED TO R24, PROCEED TO ORIENT HILLS DROP OFF AND LOAD, PROCEED TO TARALTON DROP OFF ONLY, PROCEED TO WATERVAL DROP OFF ONLY, PROCEED AND TURN RIGHT INTO LUIPAARD STREET AND TURN RIGHT INTO KRUGERSDORP MAIN TAXI RANK ON LUIPAARD STREET, DROP OFF AND LOAD. RETURN BACK ON SAME ROUTE TO MAGALIESBURG FOURWAY STOP ON SCHOEMAN AND RELEBOGILE STREET 1) AOGPGP0199069 2) J.J SHABALALA 7503135447080 3) 262 THEMBALETHU STREET, MAGALIESBURG. RUSTERNBURG, 1991 Magaliesburg Rural Taxi Association 4) not available New OL 5) 1 x 14 (Seating) 6) Gazette Number: WR30 (18 Apr 2012) 7.1.) Proposed List of Routes 7.1.1.) Minibus taxi-type service 7.1.1.1. MAGALIES MAIN TAXI RANK (R24) (Origin), RANDFONTEIN STATION MAIN TAXI RANK (Destination) -GPWRDM(MARUTA)1303(1000C01001G110154503)FROM MAGALIESBURG MAIN TAXI RANK, LOAD, TURN LEFT INTO FIRST STREET, TURN RIGHT INTO R509, PROCEED INTO R24, TURN RIGHT INTO ORIENT RAIL ROAD, PROCEED STRAIGHT TO BRAANDVLEI, PROCEED STRAIGHT TO BOTHA STREET, TURN LEFT INTO LAZAR AVENUE, TURN RIGHT INTO STEP STREET, TURN RIGHT INTO SUTHERLAND STREET, TURN LEFT INTO STATION STREET INTO RANDFONTEIN STATION MAIN TAXI RANK, DROP OFF AND LOAD. RETURN BACK ON SAME ROUTE 7.1.1.2. MAGALIESBURG MAIN TAXI RANK (Origin), KRUGERSDORP MAIN TAXI RANK (LUIPAARD STREET) (Destination) -GPWRDM(MARUTA)1304(1001GK1000CF00154505)FROM MAGALIESBURG TOWNSHIP FOURWAY STOP ON SCHOEMAN AND RELEBOGILE STREETS, LOAD, PROCEED STRAIGHT INTO SCHOEMAN STREET, TURN LEFT INTO R509, PROCEED TO MAGALIESBURG MAIN TAXI RANK DROP OFF AND LOAD, PROCEED BACK INTO R509, PROCEED TO R24, PROCEED TO ORIENT HILLS DROP OFF AND LOAD, PROCEED TO TARALTON DROP OFF ONLY, PROCEED TO WATERVAL DROP OFF ONLY, PROCEED AND TURN RIGHT INTO LUIPAARD STREET AND TURN RIGHT INTO KRUGERSDORP MAIN TAXI RANK ON LUIPAARD STREET, DROP OFF AND LOAD. RETURN BACK ON SAME ROUTE TO MAGALIESBURG FOURWAY STOP ON SCHOEMAN AND RELEBOGILE STREET 1) AOGPGP0199070 2) FE DHLADHLA 5512215233080 3) PORTION 33, FARM STEENKOPPIES,
 - 4) not available New OL
 - 6)

 3) PORTION 33, FARM STEENKOPPIES, MAGALIESBURG, 1791 Magaliesburg Rural Taxi Association
 5) 1 x 14 (Seating)
 Gazette Number: WR30 (18 Apr 2012)

7.1.) Proposed List of Routes

7.1.1.) Minibus taxi-type service

- 7.1.1.1. MAGALIESBURG MAIN TAXI RANK (Origin), KRUGERSDORP MAIN TAXI RANK (LUIPAARD STREET) (Destination) -GPWRDM(MARUTA)1304(1001GK1000CF00154505)FROM MAGALIESBURG TOWNSHIP FOURWAY STOP ON SCHOEMAN AND RELEBOGILE STREETS, LOAD, PROCEED STRAIGHT INTO SCHOEMAN STREET, TURN LEFT INTO R509, PROCEED TO MAGALIESBURG MAIN TAXI RANK DROP OFF AND LOAD, PROCEED BACK INTO R509, PROCEED TO R24, PROCEED TO ORIENT HILLS DROP OFF AND LOAD, PROCEED TO TARALTON DROP OFF ONLY, PROCEED TO WATERVAL DROP OFF ONLY, PROCEED AND TURN RIGHT INTO LUIPAARD STREET AND TURN RIGHT INTO KRUGERSDORP MAIN TAXI RANK ON LUIPAARD STREET, DROP OFF AND LOAD. RETURN BACK ON SAME ROUTE TO MAGALIESBURG FOURWAY STOP ON SCHOEMAN AND RELEBOGILE STREET
- 7.1.1.2. MAGALIES MAIN TAXI RANK (R24) (Origin), RANDFONTEIN STATION MAIN TAXI RANK (Destination) -GPWRDM(MARUTA)1303(1000C01001G110154503)FROM MAGALIESBURG MAIN TAXI RANK, LOAD, TURN LEFT INTO FIRST STREET, TURN RIGHT INTO R509, PROCEED INTO R24, TURN RIGHT INTO ORIENT RAIL ROAD, PROCEED STRAIGHT TO BRAANDVLEI, PROCEED STRAIGHT TO BOTHA STREET, TURN LEFT INTO LAZAR AVENUE, TURN RIGHT INTO STEP STREET, TURN RIGHT INTO SUTHERLAND STREET, TURN LEFT INTO STATION STREET INTO RANDFONTEIN STATION MAIN TAXI RANK, DROP OFF AND LOAD. RETURN BACK ON SAME ROUTE

1) AOGPGP0199411 2) N BHEKIZULU 6711010853089	3) 5892 KHUTSONG, KHUTSONG, CARLETONVILLE, 2499 CARLETONVILLE UNITED TAXI ASSOCIATION
4) LGPGP0112006 Transfer of OL6)	5) 1 x 13 (Seating) Gazette Number: WR30 (18 Apr 2012)

7.1.) Proposed List of Routes

7.1.1.) Minibus taxi-type service

7.1.1.1. CARLETONVILLE MAIN TAXI RANK (Origin), MPONENG MINE TAXI RANK (Western Deep levels South) (Destination) -GPWRDMCUTA0324(10000M1001EZ00049950)FROM CARLTONVILLE MAIN TAXI RANK, TURN RIGHT INTO ONYX DRIVE, TURN RIGHT INTO ANNAN ROAD, PROCEED INTO R500, PROCEED TO WALMASERU SETTLEMENT, DROP OFF AND PICK UP, TURN RIGHT INTO PRIVATE ROAD AND PROCEED TO MPONENG MINE TAXI RANK AND

RETURN THE SAME ROUTE

7.1.1.2. KHUTSONG EXTENSION 3 MAIN TAXI RANK (NXUMALO STREET) (Origin), Carletonville Taxi Rank (EXT 7& 9) (Destination) - GPWRDMCUTA0335(10000E1001EW00049955)FROM KHUTSONG MAIN TAXI RANK ON NXUMALO STREET, TURN LEFT INTO NZWANZWA DRIVE, PROCEED AND TURN RIGHT INTO SOMPANE DRIVE, TURN LEFT INTO WELVERDIEND ROAD, PROCEED AND TURN RIGHT INTO R500, PROCEED AND TURN LEFT AFTER THE BRIDGE INTO STATION STREET, PROCEED AND TURN LEFT INTO PAUL KRUGER STREET, TURN RIGHT INTO ONYX DRIVE, TURN RIGHT INTO CORRONATION STREET, TURN LEFT INTO BLOUBERG STREET, DROP OFF, PICK UP ALL THE WAY

ON RETURN DROP OFF AND PICK UP AT CHECKER'S STORE

AND RETURN ALONG THE SAME ROUTE

1) AOGPGP0199436 2) J Phiri 8208265825084	 7099 Ext 03, Merafong, Carletonville, 2499 CARLETONVILLE UNITED TAXI ASSOCIATION
4) LGPGP0112103 Transfer of OL6)	5) 1 x 13 (Seating) Gazette Number: WR30 (18 Apr 2012)
	Gazelle Number. Witto (10 Apr 2012)

7.1.) Proposed List of Routes

7.1.1.) Minibus taxi-type service

7.1.1.1. KHUTSONG EXTENSION 3 MAIN TAXI RANK (NXUMALO STREET) (Origin), Carletonville Taxi Rank (EXT 7& 9) (Destination) - GPWRDMCUTA0334(10000E1001EW00049954)FROM KHUTSONG MAIN TAXI RANK ON NXUMALO STREET, TURN LEFT INTO NZWANZWA DRIVE, PROCEED AND TURN RIGHT INTO SOMPANE DRIVE, TURN LEFT INTO WELVERDIEND ROAD, PROCEED AND TURN RIGHT INTO R500, PROCEED AND TURN LEFT AFTER THE BRIDGE INTO STATION STREET, PROCEED AND TURN LEFT INTO PAUL KRUGER STREET, TURN RIGHT INTO ONYX DRIVE, TURN RIGHT INTO CORRONATION STREET, TURN LEFT INTO BLOUBERG STREET, DROP OFF AND PICK UP ALL THE WAY

AND RETURN ALONG THE SAME ROUTE

7.1.1.2. KHUTSONG EXTENSION 3 MAIN TAXI RANK (NXUMALO STREET) (Origin), Carletonville Taxi Rank (EXT 7& 9) (Destination) - GPWRDMCUTA0335(10000E1001EW00049955)FROM KHUTSONG MAIN TAXI RANK ON NXUMALO STREET, TURN LEFT INTO NZWANZWA DRIVE, PROCEED AND TURN RIGHT INTO SOMPANE DRIVE, TURN LEFT INTO WELVERDIEND ROAD, PROCEED AND TURN RIGHT INTO R500, PROCEED AND TURN LEFT AFTER THE BRIDGE INTO STATION STREET, PROCEED AND TURN LEFT INTO PAUL KRUGER STREET, TURN RIGHT INTO ONYX DRIVE, TURN RIGHT INTO CORRONATION STREET, TURN LEFT INTO BLOUBERG STREET, DROP OFF, PICK UP ALL THE WAY

ON RETURN DROP OFF AND PICK UP AT CHECKER'S STORE

AND RETURN ALONG THE SAME ROUTE

7.1.1.3. KHUTSONG EXTENSION 3 MAIN TAXI RANK (NXUMALO STREET) (Origin), WELVERDIEND MAIN TAXI RANK (on 10th Avenue) (Destination) - GPWRDMCUTA0336(10000E10000100049953)FROM KHUTSONG MAIN TAXI RANK ON NXUMALO STREET, TURN LEFT INTO NZWANZWA DRIVE, PROCEED AND TURN RIGHT INTO SOMPANE DRIVE, PROCEED AND TURN RIGHT INTO WEVERDIEND ROAD, DROP OFF AND LOAD, PROCEED AND TURN LEFT INTO SEVENTEETH AVENUE, TURN RIGHT INTO TENTH AVENUE, PROCEED AND ENTER THE WELVERDIEND MAIN TAXI RANK ON 10TH AVENUE,

RETURN BACK THE SAME ROUTE

- 7.1.1.4. CARLETONVILLE MAIN TAXI RANK (Origin), DEPAN FARMS AND BRANDVLEI FARMS (Destination) -GPWRDMCUTA0329(10000M1001F100049951)FROM CARLTONVILLE MAIN TAXI RANK, TURN RIGHT ONXY DRIVE, TURN RIGHT INTO ANNAN ROAD, PROCEED INTO STATION STREET, TURN LEFT INTO VAN ZYL STREET, LOAD, TURN LEFT INTO ADA ROAD, PROCEED INTO R500, PROCEED TO DEPAN FARMS, DROP OFF AND LOAD, PROCEED PASS FOURWAY STOP, TURN RIGHT INTO KRUGERSDORP ROAD, PROCEED TO BRANDTVLEI, DROP OFF AND PICK UP AT BRANDTVLEI GARAGE, MAKE A U-TURN AND RETURN BACK THE SAME ROUTE
- 7.1.1.5. CARLETONVILLE MAIN TAXI RANK (Origin), KHUTSONG EXTENSION 3 MAIN TAXI RANK (NXUMALO STREET) (Destination) - GPWRDMCUTA0331(10000M10000E00049948)FROM CARLTONVILLE MAIN TAXI RANK, LOAD, TURN RIGHT INTO ONYX DRIVE, TURN LEFT ANNAN ROAD, TURN LEFT INTO SOUTH STREET, TURN RIGHT INTO ADA STREET, PROCEED AND TURN LEFT INTO WELVERDIEND ROAD, TURN LEFT INTO KHUTSONG SOUTH MAIN TAXI RANK. DROP AND PICK UP, TURN RIGHT INTO SOMPANO STREET, PROCEED AND TURN LEFT INTO MOFOBE STREET, TURN LEFT INTO NXUMALO DRIVE, PROCEED AND TURN RIGHT INTO NZWANZWA DRIVE, TURN LEFT INTO NXUMALO DRIVE, PROCEED INTO KHUTSONG MAIN TAXI RANK ON NXUMALO STREET, DROP OFF AND LOAD,

RETURN THE SAME ROUTE

- 7.1.1.6. CARLETONVILLE MAIN TAXI RANK (Origin), Khutsong South Taxi Rank (Khutsong South) (Destination) -GPWRDMCUTA0303A(10000M10000800049949)FROM CARLTONVILLE MAIN TAXI RANK, LOAD, TURN RIGHT INTO ONYX DRIVE, TURN LEFT INTO ANNAN ROAD, PROCEED AND TURN LEFT INTO SOUTH STREET, TURN RIGHT INTO ADA STREET, PROCEED AND TURN RIGHT INTO OBERHOLZER MAIN TAXI RANK, LOAD AND PROCEED PASS TRAFFIC DEPARTMENT AND JOIN R500, TURN LEFT INTO WELVERDIEND ROAD AND PROCEED TO WATERSEDGE GARAGE, DROP OFF, PROCEED TO LIVING GOLD, DROP OFF AND LOAD, PROCEED AND TURN LEFT INTO KHUTSONG SOUTH MAIN TAXI RANK,DROP OFF AND LOAD ALTERNATE TO ROUTE GPWRDMCUTA0303
- 7.1.1.7. CARLETONVILLE MAIN TAXI RANK (Origin), WELVERDIEND MAIN TAXI RANK (on 10th Avenue) (Destination) -GPWRDMCUTA0304(10000M10000100049945)FROM CARLETONVILLE MAIN TAXI RANK, TURN RIGHT INTO ONYX DRIVE, TURN LEFT INTO ANNAN ROAD, AND TURN LEFT INTO STATION STREET. PROCEED INTO OBERHOLZER MAIN TAXI RANK PICKUP ONLY, AND PROCEED PASS FRIENDLY SUPERMARKET, PROCEED INTO R501, PROCEED PASS WELVERDIEND POLICE STATION, OFFLOAD AND PICK UP, MAKE A U-TURN AT POLICE STATION AND REJOIN R501, TURN LEFT AND CROSS RAIL-LINE INTO 17TH AVENUE, TURN LEFT INTO 10TH AVENUE, TURN RIGHT INTO WELVERDIEND MAIN TAXI RANK AND

RETURN USING SAME ROUTE

7.1.1.8. CARLETONVILLE MAIN TAXI RANK (Origin), Deelkraal Mine Taxi Rank (Deelkraal) (Destination) -GPWRDMCUTA0319(10000M10000700049935)FROM CARLETONVILLE MAIN TAXI RANK, TURN LEFT INTO ONYX DRIVE. PROCEED AND TURN RIGHT INTO N12/ R29, TURN LEFT INTO WELVERDIEND / EANDSRAND DRIVE, PROCEED AND TURN RIGHT INTO DEELKRAAL DRIVE, PROCEED AND TURN LEFT INTO DEELKRAAL VILLAGE, DROP OFF AND PICK UP AND PROCEED INTO DEELKRAAL MINE MAIN TAXI RANK DROP PICKUP

AND BACK SAME ROUTE.

7.1.1.9. CARLETONVILLE MAIN TAXI RANK (Origin), KHUTSONG EXTENSION 3 MAIN TAXI RANK (NXUMALO STREET) (Destination) - GPWRDMCUTA0303(10000M10000E00049932)FROM CARLETONVILLE MAIN TAXI RANK)TURN RIGHT INTO ONYX DRIVE, PROCEED INTO AGATE STR, TURN RIGHT INTO AGNEW ROAD, TURN LEFT INTO N12 TO JOHANNESBURG, TURN RIGHT INTO R558, TURN LEFT AND PROCEED ACROSS RAILWAY LINE INTO LENASIA DRIVE, ENTER LENASIA MAIN TAXI RANK DROP OFF AND PROCEED INTO NERVANE DRIVE, TURN RIGHT INTO N12, TURN LEFT INTO SOUTH GATE SHOPPING MALL MAIN TAXI RANK, DROP OFF ONLY, RETURN TO N12, PROCEED AND TURN LEFT INTO RISSIK STREET, PROCEED AND TURN RIGHT INTO DE VILLIERS STR.. PROCEED AND TURN LEFT INTO WANDERES STREET, PROCEED AND TURN LEFT INTO PARK CITY MAIN TAXI RANK DROP OFF LOAD

5) 1 x 13 (Seating)

3) PO OX 30683, KYALAMI, CARLTONVILLE, 2500 CARLETONVILLE UNITED TAXI ASSOCIATION

Gazette Number: WR30 (18 Apr 2012)

AND BACK SAME ROUTE.

1) AOGPGP0199932 2) S SHAYI 6303255662084

4) LGPGP015553 Renewal of OL

6)

7.1.) Proposed List of Routes

7.1.1.) Minibus taxi-type service

7.1.1.1. CARLETONVILLE MAIN TAXI RANK (Origin), KHUTSONG EXTENSION 3 MAIN TAXI RANK (NXUMALO STREET) (Destination) - GPWRDMCUTA0303(10000M10000E00049932)FROM CARLETONVILLE MAIN TAXI RANK)TURN RIGHT INTO ONYX DRIVE, PROCEED INTO AGATE STR, TURN RIGHT INTO AGNEW ROAD, TURN LEFT INTO N12 TO JOHANNESBURG, TURN RIGHT INTO R558, TURN LEFT AND PROCEED ACROSS RAILWAY LINE INTO LENASIA DRIVE, ENTER LENASIA MAIN TAXI RANK DROP OFF AND PROCEED INTO NERVANE DRIVE, TURN RIGHT INTO N12, TURN LEFT INTO SOUTH GATE SHOPPING MALL MAIN TAXI RANK, DROP OFF ONLY, RETURN TO N12, PROCEED AND TURN LEFT INTO RISSIK STREET, PROCEED AND TURN RIGHT INTO DE VILLIERS STR.. PROCEED AND TURN LEFT INTO WANDERES STREET, PROCEED AND TURN LEFT INTO PARK CITY MAIN TAXI RANK DROP OFF LOAD

AND BACK SAME ROUTE.

7.1.1.2. CARLETONVILLE MAIN TAXI RANK (Origin), KHUTSONG EXTENSION 3 MAIN TAXI RANK (NXUMALO STREET) (Destination) - GPWRDMCUTA0303(10000M10000E00049932)FROM CARLETONVILLE MAIN TAXI RANK)TURN RIGHT INTO ONYX DRIVE, PROCEED INTO AGATE STR, TURN RIGHT INTO AGNEW ROAD, TURN LEFT INTO N12 TO JOHANNESBURG, TURN RIGHT INTO R558, TURN LEFT AND PROCEED ACROSS RAILWAY LINE INTO LENASIA DRIVE, ENTER LENASIA MAIN TAXI RANK DROP OFF AND PROCEED INTO NERVANE DRIVE, TURN RIGHT INTO N12, TURN LEFT INTO SOUTH GATE SHOPPING MALL MAIN TAXI RANK, DROP OFF ONLY, RETURN TO N12, PROCEED AND TURN LEFT INTO RISSIK STREET, PROCEED AND TURN RIGHT INTO DE VILLIERS STR... PROCEED AND TURN LEFT INTO WANDERES STREET, PROCEED AND TURN LEFT INTO PARK CITY MAIN TAXI RANK DROP OFF LOAD

AND BACK SAME ROUTE.

7.1.1.3. CARLETONVILLE MAIN TAXI RANK (Origin), MPONENG MINE TAXI RANK (Western Deep levels South) (Destination) -GPWRDMCUTA0324(10000M1001EZ00049950)FROM CARLTONVILLE MAIN TAXI RANK, TURN RIGHT INTO ONYX DRIVE, TURN RIGHT INTO ANNAN ROAD, PROCEED INTO R500, PROCEED TO WALMASERU SETTLEMENT, DROP OFF AND PICK UP, TURN RIGHT INTO PRIVATE ROAD AND PROCEED TO MPONENG MINE TAXI RANK AND

RETURN THE SAME ROUTE

7.1.1.4. CARLETONVILLE MAIN TAXI RANK (Origin), MPONENG MINE TAXI RANK (Western Deep levels South) (Destination) -GPWRDMCUTA0324(10000M1001EZ00049950)FROM CARLTONVILLE MAIN TAXI RANK, TURN RIGHT INTO ONYX DRIVE, TURN RIGHT INTO ANNAN ROAD, PROCEED INTO R500, PROCEED TO WALMASERU SETTLEMENT, DROP OFF AND PICK UP, TURN RIGHT INTO PRIVATE ROAD AND PROCEED TO MPONENG MINE TAXI RANK AND

RETURN THE SAME ROUTE

346

Printed by and obtainable from the Government Printer, Bosman Street, Private Bag X85, Pretoria, 0001 Gedruk deur en verkrygbaar by die Staatsdrukker, Bosmanstraat, Privaatsak X85, Pretoria, 0001