

IMPORTANT NOTICE

The Government Printing Works will not be held responsible for faxed documents not received due to errors on the fax machine or faxes received which are unclear or incomplete. Please be advised that an "OK" slip, received from a fax machine, will not be accepted as proof that documents were received by the GPW for printing. If documents are faxed to the GPW it will be the sender's responsibility to phone and confirm that the documents were received in good order.

Furthermore the Government Printing Works will also not be held responsible for cancellations and amendments which have not been done on original documents received from clients.

CONTENTS			INHOUD				
No.		Page No.	Gazette No.	No.		Bladsy No.	Koerant No.
Transport, Department of				Vervoer, Departement van			
	Cross Border Road Transport Agency Applications for permits:	:			Oorgrenspadvervoeragentskap aansoek permitte:	-	
	Menlyn	. 3	36341		Menlyn	3	36341
	Applications concerning Operating Licences:				Aansoeke aangaande Bedryfslisensies:		
	Goodwood	. 15	36341		Goodwood	15	36341
	Johannesburg		36341		Johannesburg		36341
	Mmabatho		36341		Mmabatho	411	36341
	Potchefstroom	. 474	36341		Potchefstroom	474	36341
	Rustenburg		36341		Rustenburg		36341
	Vryburg	. 508	36341		Vryburg	508	36341

CROSS-BORDER ROAD TRANSPORT AGENCY

APPLICATIONS FOR PERMITS

Particulars in respect of applications for permits as submitted to the Cross-Border Road Transport Agency, indicating, firstly, the reference number, and then-

- (i) the name of the applicant and the name of the applicant's representative, if applicable;
- (ii) the country of departure, destination and, where applicable, transit;
- (iii) the applicant's postal address or, in the case of a representative applying on behalf of the applicant, the representative's postal address;
- (iv) the number and type of vehicles, including the carrying capacity
 of each vehicle; and
- (v) a full route description

Particulars concerning any existing authorization of the applicant must be available for scrutiny at the offices of the Agency.

In terms of the regulation 3 of the Cross-Border Road Transport Regulations, 1998, if any interested party wants to object to an application being granted, he or she has to do so by putting the reasons therefor in writing and handing over five copies thereof personally, or by posting them by registered post, to the Regulatory Committee, and so handing over or posting one copy thereof to the applicant or his or her representative, within 21 days of the publication in the Gazette.

MENLYN

Address to which representations must be submitted:

The Chief Executive Officer, PO Box 560, Menlyn, 0063 and the respective applicant.

Full particulars in respect of each applicant are open to inspection at the Regulatory Committee, Glen Manor Office Block, Building No 3, Frikkie de Beer Street, Menlyn, Pretoria, 0063.

O.P. 621221(2) NZUZA MJ I.N. 6608125280085(3) Regions: Republic of South Africa/Lesotho (4) C/O JOHANNESBURG FREE STATE LONG DISTANCE TAXI ASSOCIATION (5) New Permit (6) 1 x 22 passenger Midi-Bus (7) JOHANNESBURG - MASERU Taxi Passengers and their personal effects from Park City Taxi Rank in Johannesburg into Breë Street, into Rocky Street, turn right into Sivewright Street, proceed and cross M2 East proceed into Heidelberg Road, turn right into South Rand Road, turn left onto R59 Vereeniging, onto R716, turn right onto R82, turn left onto R57 pass Heilbron, Petrus Steyn turn right into R707 pass Lindley and Arlington at the T-junction turn right into N5 to Senekal drop off proceed and turn left to R707 Marquard drop off turn left into R708 Clocolan proceed drop off turn right into R26 proceed to Ladybrand drop off proceed R26 turn left into N8 proceed to RSA/LESOTHO border post at Maseru Bridge Border Post to Maseru Taxi Rank. Return via the same route in reverse. JOHANNESBURG - FICKSBURG Taxi Passengers and their personal effects from Park City Taxi Rank in Johannesburg into Breë Street, into Rocky Street, turn right into Sivewright Street, proceed and cross M2 East proceed into Heidelberg Road, turn right into South Rand Road, turn left onto R59 Vereeniging, onto R716, turn right onto R82, turn left onto R57 pass Heilbron, Petrus Steyn turn right into R707 pass Lindley, Arlington at the T-junction turn left onto N5 (500m) turn right into R70 pass Rosendal proceed straight, at the T-junction turn right onto R26 (1km) turn left into Einde Straat to the RSA/LESOTHO border at Ficksburg Bridge border post to Maputsoe Taxi Rank. Return via the same route in reverse. JOHANNESBURG - BUTHABUTHE Taxi Passengers and their personal effects from Park City Taxi Rank in Johannesburg into Breë Street, into Rocky Street, turn right into Sivewright Street, proceed and cross M2 East proceed into Heidelberg Road, turn right into South Rand Road, turn left onto R59 Vereeniging, onto R716, turn right onto R82, turn left onto R57 pass Heilbron, Petrus Steyn proceed to four way stop turn right onto R26 proceed to Bethlehem turn left and proceed R26 to Fouriesburg drop off and turn left to the RSA/LESOTHO border at Caledonspoort/Butha-Buthe border post to Butha-Buthe Taxi Rank. Return via the same route in reverse. JOHANNESBURG - VAN ROOYENS Taxi Passengers and their personal effects from Park City Taxi Rank in Johannesburg, turn right into Claim Street proceed into Mooi Street, turn right onto M1 South proceed and off ramp onto N1 South pass Bloemfontein, Kimberly, freeway pass Kroonstad, Ventersburg, Winburg, proceed N1, turn left onto R703, pass Verkeerdevlei proceed straight turn right onto R26 pass Hobhouse, turn left onto R702 straight to the RSA/LESOTHO border at Van Rooyen's Gate border post to Mafeteng Taxi Rank. Return via the same route in reverse.

O.P. 621226(2) NDLOVU ME I.N. 4711025556083(3) Regions: Republic of South Africa/Lesotho (4) C/O JOHANNESBURG FREE STATE LONG DISTANCE TAXI ASSOCIATION (5) New Permit (6) 2 x 16 passenger Micro bus(7) JOHANNESBURG - MASERU Taxi Passengers and their personal effects from Park City Taxi Rank in Johannesburg into Breë Street, into Rocky Street, turn right into Sivewright Street, proceed and cross M2 East proceed into Heidelberg Road, turn right into South Rand Road, turn left onto R59 Vereeniging, onto R716, turn right onto R82, turn left onto R57 pass Heilbron, Petrus Steyn turn right into R707 pass Lindley and Arlington at the T-junction turn right into N5 to Senekal drop off proceed and turn left to R707 Marquard drop off turn left into R708 Clocolan proceed drop off turn right into R26 proceed to Ladybrand drop off proceed R26 turn left into N8 proceed to RSA/LESOTHO border post at Maseru Bridge Border Post to Maseru Taxi Rank. Return via the same route in reverse. JOHANNESBURG - FICKSBURG Taxi Passengers and their personal effects from Park City Taxi Rank in Johannesburg into Breë Street, into Rocky Street, turn right into Sivewright Street, proceed and cross M2 East proceed into Heidelberg Road, turn right into South Rand Road, turn left onto R59 Vereeniging, onto R716, turn right onto R82, turn left onto R57 pass Heilbron, Petrus Steyn turn right into R707 pass Lindley, Arlington at the T-junction turn left onto N5 (500m) turn right into R70 pass Rosendal proceed straight, at the T-junction turn right onto R26 (lkm) turn left into Einde Straat to the RSA/LESOTHO border at Ficksburg Bridge border post to Maputsoe Taxi Rank. Return via the same route in reverse. JOHANNESBURG - BUTHABUTHE Taxi Passengers and their personal effects from Park City Taxi Rank in Johannesburg into Breë Street, into Rocky Street, turn right into Sivewright Street, proceed and cross M2 East proceed into Heidelberg Road, turn right into South Rand Road, turn left onto R59 Vereeniging, onto R716, turn right onto R82, turn left onto R57 pass Heilbron, Petrus Steyn proceed to four way stop turn right onto R26 proceed to Bethlehem turn left and proceed R26 to Fouriesburg drop off and turn left to the RSA/LESOTHO border at Caledonspoort/Butha-Buthe border post to Butha-Buthe Taxi Rank. Return via the same route in reverse. JOHANNESBURG - VAN ROOYENS Taxi Passengers and their personal effects from Park City Taxi Rank in Johannesburg, turn right into Claim Street proceed into Mooi Street, turn right onto M1 South proceed and off ramp onto N1 South pass Bloemfontein, Kimberly, freeway pass Kroonstad, Ventersburg, Winburg, proceed N1, turn left onto R703, pass Verkeerdevlei proceed straight turn right onto R26 pass Hobhouse, turn left onto R702 straight to the RSA/LESOTHO border at Van Rooyen's Gate border post to Mafeteng Taxi Rank. Return via the same route in reverse.

O.P. 621231(2) MOGALE DA I.N. 6409015848085(3) Regions: Republic of South Africa/Lesotho (4) C/O JOHANNESBURG FREE STATE LONG DISTANCE TAXI ASSOCIATION (5) **New Permit** (6) 1 x 23 passenger Midi-Bus 2 x 16 passenger Micro bus(7) JOHANNESBURG - MASERU Taxi Passengers and their personal effects from Park City Taxi Rank in Johannesburg into Breë Street, into Rocky Street, turn right into Sivewright Street, proceed and cross M2 East proceed into Heidelberg Road, turn right into South Rand Road, turn left onto R59 Vereeniging, onto R716, turn right onto R82, turn left onto R57 pass Heilbron, Petrus Steyn turn right into R707 pass Lindley and Arlington at the T-junction turn right into N5 to Senekal drop off proceed and turn left to R707 Marquard drop off turn left into R708 Clocolan proceed drop off turn right into R26 proceed to Ladybrand drop off proceed R26 turn left into N8 proceed to RSA/LESOTHO border post at Maseru Bridge Border Post to Maseru Taxi Rank. Return via the same route in reverse. JOHANNESBURG - FICKSBURG Taxi Passengers and their personal effects from Park City Taxi Rank in Johannesburg into Breë Street, into Rocky Street, turn right into Sivewright Street, proceed and cross M2 East proceed into Heidelberg Road, turn right into South Rand Road, turn left onto R59 Vereeniging, onto R716, turn right onto R82, turn left onto R57 pass Heilbron, Petrus Steyn turn right into R707 pass Lindley, Arlington at the T-junction turn left onto N5 (500m) turn right into R70 pass Rosendal proceed straight, at the T-junction turn right onto R26 (lkm) turn left into Einde Straat to the RSA/LESOTHO border at Ficksburg Bridge border post to Maputsoe Taxi Rank. Return via the same route in reverse. JOHANNESBURG - BUTHABUTHE Taxi Passengers and their personal effects from Park City Taxi Rank in Johannesburg into Breë Street, into Rocky Street, turn right into Sivewright Street, proceed and cross M2 East proceed into Heidelberg Road, turn right into South Rand Road, turn left onto R59 Vereeniging, onto R716, turn right onto R82, turn left onto R57 pass Heilbron, Petrus Steyn proceed to four way stop turn right onto R26 proceed to Bethlehem turn left and proceed R26 to Fouriesburg drop off and turn left to the RSA/LESOTHO border at Caledonspoort/Butha-Buthe border post to Butha-Buthe Taxi Rank. Return via the same route in reverse. JOHANNESBURG - VAN ROOYENS Taxi Passengers and their personal effects from Park City Taxi Rank in Johannesburg, turn right into Claim Street proceed into Mooi Street, turn right onto Ml South proceed and off ramp onto Nl South pass Bloemfontein, Kimberly, freeway pass Kroonstad, Ventersburg, Winburg, proceed Nl, turn left onto R703, pass Verkeerdevlei proceed straight turn right onto R26 pass Hobhouse, turn left onto R702 straight to the RSA/LESOTHO border at Van Rooyen's Gate border post to Mafeteng Taxi Rank. Return via the same route in reverse.

O.P. 621236(2) NKOMONDE M I.N. 5108230597086(3) Regions: Republic of South Africa/Lesotho (4) C/O JOHANNESBURG FREE STATE LONG DISTANCE TAXI ASSOCIATION (5) New Permit (6) 1 x 23 passenger Midi-Bus (7) JOHANNESBURG - MASERU Taxi Passengers and their personal effects from Park City Taxi Rank in Johannesburg into Breë Street, into Rocky Street, turn right into Sivewright Street, proceed and cross M2 East proceed into Heidelberg Road, turn right into South Rand Road, turn left onto R59 Vereeniging, onto R716, turn right onto R82, turn left onto R57 pass Heilbron, Petrus Steyn turn right into R707 pass Lindley and Arlington at the T-junction turn right into N5 to Senekal drop off proceed and turn left to R707 Marquard drop off turn left into R708 Clocolan proceed drop off turn right into R26 proceed to Ladybrand drop off proceed R26 turn left into N8 proceed to RSA/LESOTHO border post at Maseru Bridge Border Post to Maseru Taxi Rank. Return via the same route in reverse. JOHANNESBURG - FICKSBURG Taxi Passengers and their personal effects from Park City Taxi Rank in Johannesburg into Breë Street, into Rocky Street, turn right into Sivewright Street, proceed and cross M2 East proceed into Heidelberg Road, turn right into South Rand Road, turn left onto R59 Vereeniging, onto R716, turn right onto R82, turn left onto R57 pass Heilbron, Petrus Steyn turn right into R707 pass Lindley, Arlington at the T-junction turn left onto N5 (500m) turn right into R70 pass Rosendal proceed straight, at the T-junction turn right onto R26 (lkm) turn left into Einde Straat to the RSA/LESOTHO border at Ficksburg Bridge border post to Maputsoe Taxi Rank. Return via the same route in reverse. JOHANNESBURG - BUTHABUTHE Taxi Passengers and their personal effects from Park City Taxi Rank in Johannesburg into Breë Street, into Rocky Street, turn right into Sivewright Street, proceed and cross M2 East proceed into Heidelberg Road, turn right into South Rand Road, turn left onto R59 Vereeniging, onto R716, turn right onto R82, turn left onto R57 pass Heilbron, Petrus Steyn proceed to four way stop turn right onto R26 proceed to Bethlehem turn left and proceed R26 to Fouriesburg drop off and turn left to the RSA/LESOTHO border at Caledonspoort/Butha-Buthe border post to Butha-Buthe Taxi Rank. Return via the same route in reverse. JOHANNESBURG - VAN ROOYENS Taxi Passengers and their personal effects from Park City Taxi Rank in Johannesburg, turn right into Claim Street proceed into Mooi Street, turn right onto Ml South proceed and off ramp onto Nl South pass Bloemfontein, Kimberly, freeway pass Kroonstad, Ventersburg, Winburg, proceed Nl, turn left onto R703, pass Verkeerdevlei proceed straight turn right onto R26 pass Hobhouse, turn left onto R702 straight to the RSA/LESOTHO border at Van Rooyen's Gate border post to Mafeteng Taxi Rank. Return via the same route in reverse.

O.P. 621244(2) MOHLOBOLI ME I.N. 4901055634088(3) Regions: Republic of South Africa/Lesotho (4) C/O JOHANNESBURG FREE STATE LONG DISTANCE TAXI ASSOCIATION (5) New Permit (6) 1 x 22 passenger Midi-Bus 2 x 16 passenger Micro bus(7) JOHANNESBURG - MASERU Taxi Passengers and their personal effects from Park City Taxi Rank in Johannesburg into Breë Street, into Rocky Street, turn right into Sivewright Street, proceed and cross M2 East proceed into Heidelberg Road, turn right into South Rand Road, turn left onto R59 Vereeniging, onto R716, turn right onto R82, turn left onto R57 pass Heilbron, Petrus Steyn turn right into R707 pass Lindley and Arlington at the T-junction turn right into N5 to Senekal drop off proceed and turn left to R707 Marquard drop off turn left into R708 Clocolan proceed drop off turn right into R26 proceed to Ladybrand drop off proceed R26 turn left into N8 proceed to RSA/LESOTHO border post at Maseru Bridge Border Post to Maseru Taxi Rank. Return via the same route in reverse. JOHANNESBURG - FICKSBURG Taxi Passengers and their personal effects from Park City Taxi Rank in Johannesburg into Breë Street, into Rocky Street, turn right into Sivewright Street, proceed and cross M2 East proceed into Heidelberg Road, turn right into South Rand Road, turn left onto R59 Vereeniging, onto R716, turn right onto R82, turn left onto R57 pass Heilbron, Petrus Steyn turn right into R707 pass Lindley, Arlington at the T-junction turn left onto N5 (500m) turn right into R70 pass Rosendal proceed straight, at the T-junction turn right onto R26 (lkm) turn left into Einde Straat to the RSA/LESOTHO border at Ficksburg Bridge border post to Maputsoe Taxi Rank. Return via the same route in reverse. JOHANNESBURG - BUTHABUTHE Taxi Passengers and their personal effects from Park City Taxi Rank in Johannesburg into Breë Street, into Rocky Street, turn right into Sivewright Street, proceed and cross M2 East proceed into Heidelberg Road, turn right into South Rand Road, turn left onto R59 Vereeniging, onto R716, turn right onto R82, turn left onto R57 pass Heilbron, Petrus Steyn proceed to four way stop turn right onto R26 proceed to Bethlehem turn left and proceed R26 to Fouriesburg drop off and turn left to the RSA/LESOTHO border at Caledonspoort/Butha-Buthe border post to Butha-Buthe Taxi Rank. Return via the same route in reverse. JOHANNESBURG - VAN ROOYENS Taxi Passengers and their personal effects from Park City Taxi Rank in Johannesburg, turn right into Claim Street proceed into Mooi Street, turn right onto M1 South proceed and off ramp onto N1 South pass Bloemfontein, Kimberly, freeway pass Kroonstad, Ventersburg, Winburg, proceed N1, turn left onto R703, pass Verkeerdevlei proceed straight turn right onto R26 pass Hobhouse, turn left onto R702 straight to the RSA/LESOTHO border at Van Rooyen's Gate border post to Mafeteng Taxi Rank. Return via the same route in reverse.

O.P. 621248(2) MAHLAMBI MT I.N. 5201065550088(3) Regions: Republic of South Africa/Lesotho (4) C/O JOHANNESBURG FREE STATE LONG DISTANCE TAXI ASSOCIATION (5) New Permit (6) 3 x 16 passenger Micro bus(7) JOHANNESBURG - MASERU Taxi Passengers and their personal effects from Park City Taxi Rank in Johannesburg into Breë Street, into Rocky Street, turn right into Sivewright Street, proceed and cross M2 East proceed into Heidelberg Road, turn right into South Rand Road, turn left onto R59 Vereeniging, onto R716, turn right onto R82, turn left onto R57 pass Heilbron, Petrus Steyn turn right into R707 pass Lindley and Arlington at the T-junction turn right into N5 to Senekal drop off proceed and turn left to R707 Marquard drop off turn left into R708 Clocolan proceed drop off turn right into R26 proceed to Ladybrand drop off proceed R26 turn left into N8 proceed to RSA/LESOTHO border post at Maseru Bridge Border Post to Maseru Taxi Rank. Return via the same route in reverse. JOHANNESBURG - FICKSBURG Taxi Passengers and their personal effects from Park City Taxi Rank in Johannesburg into Breë Street, into Rocky Street, turn right into Sivewright Street, proceed and cross M2 East proceed into Heidelberg Road, turn right into South Rand Road, turn left onto R59 Vereeniging, onto R716, turn right onto R82, turn left onto R57 pass Heilbron, Petrus Steyn turn right into R707 pass Lindley, Arlington at the T-junction turn left onto N5 (500m) turn right into R70 pass Rosendal proceed straight, at the T-junction turn right onto R26 (lkm) turn left into Einde Straat to the RSA/LESOTHO border at Ficksburg Bridge border post to Maputsoe Taxi Rank. Return via the same route in reverse. JOHANNESBURG - BUTHABUTHE Taxi Passengers and their personal effects from Park City Taxi Rank in Johannesburg into Breë Street, into Rocky Street, turn right into Sivewright Street, proceed and cross M2 East proceed into Heidelberg Road, turn right into South Rand Road, turn left onto R59 Vereeniging, onto R716, turn right onto R82, turn left onto R57 pass Heilbron, Petrus Steyn proceed to four way stop turn right onto R26 proceed to Bethlehem turn left and proceed R26 to Fouriesburg drop off and turn left to the RSA/LESOTHO border at Caledonspoort/Butha-Buthe border post to Butha-Buthe Taxi Rank. Return via the same route in reverse. JOHANNESBURG - VAN ROOYENS Taxi Passengers and their personal effects from Park City Taxi Rank in Johannesburg, turn right into Claim Street proceed into Mooi Street, turn right onto Ml South proceed and off ramp onto Nl South pass Bloemfontein, Kimberly, freeway pass Kroonstad, Ventersburg, Winburg, proceed Nl, turn left onto R703, pass Verkeerdevlei proceed straight turn right onto R26 pass Hobhouse, turn left onto R702 straight to the RSA/LESOTHO border at Van Rooyen's Gate border post to Mafeteng Taxi Rank. Return via the same route in reverse.

O.P. 623799(2) CHRIS LE ROUX TOERE BK T/A CHRIS LE ROUX TOERE I.N. 973195123 (3) Regions: Republic of South Africa - Tourism (4) PO BOX 83516 DOORNPOORT 0017(5) **New Permit** (6) 1 x 70 passenger Bus (Single Deck)(7) Tourists and their personal effects from:

SOUTH AFRICA - SWAZILAND:

Tourists and their personal effects from points within South Africa to points within Swaziland through the RSA/Swaziland border at (see list below); and/or tourists from points within Swaziland to points within South Africa through the Swaziland/RSA border at (see border post list below):

South Africa:	Swaziland:
Mananga/ Border Gate	Mananga / Border Gate
Jeppe's Reef	Matsamo
Josefsdal	Bulembu
Oshoek	Ngwenya
Waverley	Lunatsi
Nerston	Sandlane
Houtkop	
Bothashoop	Gege
Onverwacht	Salitje
Mahamba	Mahamba
Emahlathini	Sicunusa
Golela	Lavumisa

SWAZILAND - MOZAMBIQUE:

Tourists and their personal effects from points within Swaziland to points within Mozambique through the Swaziland/Mozambique border at border post (see list below); and/or tourists and their personal effects from points within Mozambique to points within Swaziland through the Mozambique/Swaziland border at (see border post list below): Swaziland: Lomahasha Mhlumeni Goba Fronteira

MOZAMBIQUE - MALAWI

Tourists and their personal effects from points within Mozambique to points within Malawi through the Mozambique/Malawi border at (see border post list below); and/or tourists and their personal effects from points within Malawi to points within Mozambique through the Malawi/Mozambique border at (see border post list below);

Mozambique:	Malawi:
Ulongwe	Dedza
Zobue	Mwanza
Milange	Mulanje
Mandimba	Chiponde

MOZAMBIQUE - ZIMBABWE

Tourists and their personal effects from points within Mozambique to points within Zimbabwe through the Mozambique/Zimbabwe border at (see border post list below); and/or tourists and their personal effects from points within Zimbabwe to points within Mozambique through the Mozambique/Zimbabwe border at (see border post list below):

Mozambique:	Zimbabwe:
Chicualacuala	Sango
Espungabera	Mount Selinda
Machipanda	Forbes-Mutare
Rotanda	Cashel
Cochemane	Nyamapanda
Mukumbura	Mukumbura
Zomba	Kanyemba

SOUTH AFRICA - MOZAMBIQUE

Tourists and their personal effects from points within South Africa to points within Mozambique through the RSA/Mozambique border at (see border post list below); and/or tourists and their personal effects from points within Mozambique to points within South Africa through the Mozambique/RSA border at (see border post list below): South Africa: Mozambique: Lebombo Ressano Garcia Kosi Bay (Tourist use only)

Giriyondo (Tourist use only) Pafuri (Tourist use only)

SOUTH AFRICA - ZIMBABWE

Tourists and their personal effects from points within South Africa to points within Zimbabwe through the RSA/Zimbabwe border at (see border post list below); and/or tourists and their personal effects from points within Zimbabwe to points within South Africa through the Zimbabwe/RSA border at (see border post list below):

South Africa:	Zimba	abwe:
Beit Bridge	Beit	Bridge

ZIMBABWE - ZAMBIA

Tourists and their personal effects from points within Zimbabwe to points within Zambia through the Zimbabwe/Zambia border at (see border post list below); and/or tourists and their personal effects from points within Zambia to points within Zimbabwe through the Zambia/Zimbabwe border at (see border post list below):

Zimbabwe:	Zambia:		
Victoria Falls	Livingstone		
Kariba	Kariba		
Chirundu	Chirundu		

ZAMBIA - MALAWI

Tourists and their personal effects from points within Zambia to points within Malawi through the Zambia/Malawi border at (see border post list below); and/or tourists and their personal effects from points within Malawi to points within Zambia through the Malawi/Zambia border at (see border post list below):

Zambia :	Malawi:
Chipata	Mchinga
Chitipa	Nyika Plateau

ZIMBABWE - BOTSWANA

Tourists and their personal effects from points within Zimbabwe to points within Botswana through the Zimbabwe/Botswana border at (see border post list below); and/or tourists and their personal effects from points within Botswana to points within Zimbabwe through the Botswana/ Zimbabwe border at (see border post list below): Zimbabwe: Botswana: Kazungula Kazungula Road Pandamatenga Pandamatenga Plumtree Ramokgwebana

SOUTH AFRICA - BOTSWANA

Tourists and their personal effects from points within South Africa to points within Botswana through the RSA/Botswana border at (see border post list below); and/or tourists and their

personal effects from points within Botswana to points within South Africa through the Botswana/RSA border at (see border post list below): South Africa: Botswana: Boshoek Bray Derdepoort Sikwane Gemsbok Groblersbrug Martin's Drift Kopfontein Tlokweng Makgobistad McCarthysrust Middelputs Makopong Platjan Baine's Drift Pontdrift Mashatu Ramatlabama Ramatlabama Skilpadshek Pioneer Gate Stockpoort Parr's Halt Swartkoppiesfontein Ramotswa Zanzibar

BOTSWANA - ZAMBIA

Tourists and their personal effects from points within Botswana to points within Zambia through the Botswana/Zambia border at (see border post list below); and/or tourists and their personal effects from points within Zambia to points within Botswana through the Mozambique/RSA border at (see border post list below): Botswana: Zambia: Kazungula Ferry Kazungula Ferry

BOTSWANA - NAMIBIA

Tourists and their personal effects from points within Botswana to points within Namibia through the Botswana/Namibia border at (see border post list below); and/or tourists and their personal effects from points within Namibia to points within Botswana through the Namibia/Botswana border at (see border post list below):

Botswana:	Namibia:
Ngoma Bridge	Ngoma
Shakawe	Muhembo
Buitepos	Mamuno

NAMIBIA - ZAMBIA

Tourists and their personal effects from points within Namibia to points within Zambia through the Namibia/Zambia border at (see border post list below); and/or tourists and their personal effects from points within Zambia to points within Namibia through the Zambia/Namibia border at (see border post list below): Namibia: Zambia: Katima Mulilo Sesheke

SOUTH AFRICA - NAMIBIA

Tourists and their personal effects from points within South Africa to points within Namibia through the RSA/Namibia border at (see border post list below); and/or tourists and their personal effects from points within Namibia to points within South Africa through the Namibia/RSA border at (see border post list below):

South Africa	Namibia
Klein Menasse	Rietfontein
Nakop	Ariamsvlei
Noenieput	
Onseepkans	Velloorsdrift
Vioolsdrift	Noordoewer
Mata-Mata (Tourist use only)	Welverdiend
Sendelingsdrif (Tourist use o	nly) Sendelingsdrif

SOUTH AFRICA - LESOTHO

Tourists and their personal effects from points within South Africa to points within Lesotho through the RSA/Lesotho border at (see border post list below); and/or tourists and their personal effects from points within Lesotho to points within South Africa through the Lesotho/RSA border at (see border post list below):

The second
Lesotho:
Caledonspoort
Maputsoe
Makhaleen Bridge
Maseru Bridge
Monansta Pass
Ongeluksnek
Peka Bridge
Qacha's Nek
Ramatseliso's Gate

Sepapu's Gate	Sepapu's Gate
Bushman's Nek	Nkonkoana
Tele Bridge	Tele Bridge
Van Rooyen's Gate	Mafeteng

General Conditions: Any tour conducted in terms of this permit and route description must start and/or end within the Republic of South Africa.

O.P. 624162(2) MAHLALELA NP I.N. 5501125280083(3) Regions: Republic of South Africa/Mozambique (4) C/O MALELANE TAXI ASSOCIATION PO BOX 1210 MALELANE 1320(5) **New Permit** (6) 1 x 16 passenger Micro bus (7) Taxi Passengers and their personal effects from Malelane Taxi Rank in Impala Street onto the N4 Highway pass Hectorspruit and Komatipoort to the RSA/Mozambique Border at Lebombo Border Post continue on the N4 pass Moamba to Basha Taxi Rank in Maputo. Return via the same route in reverse. Subject to the condition that on the forward journey passengers may be picked up only from Malelane Taxi Rank in Impala Street and set down at Basha Taxi Rank in Maputo and that on the return journey passengers may be picked up from Basha Taxi Rank in Maputo and set down at Malelane Taxi Rank in Impala Street. No intermediate passengers may be conveyed on the route.

O.P. 624221(2) MAZONGOLO M I.N. 7001205072086(3) Regions: Republic of South Africa/Mozambique (4) C/O SIZWE INTERNATIONAL TRANSPORT ASSOCIATION P O BOX 3440 BRITS 0250(5) **New Permit** (6) 1 x 23 passenger Midi-Bus (7) Taxi Passengers and their personal effects from Brits Taxi Rank onto N1 and proceed onto N4 pass Bronkhorstspruit, Witbank, Middelburg, Belfast, Machadodorp, Watervalboven, Ngodwana, Nelspruit, Malelane, Kaapmuiden, Hectorspruit and Komatipoort to the RSA/Mozambique border at Lebombo/Ressano Garcia border post onto EN4 into EN1 pass Marraquene, Manhica, Palmeira, Macia, Chibuto, Chokwe, Xai-Xai, Nhamavilla, Madendere, Zandamela, Sebhuka, Mavhila, Zavala, Inharrime, Nhaokovonko, Inhambane, Maxixe and Morrumbene to Massinga Taxi Rank in Mozambique. Return via the same route in reverse. Subject to the condition that on the forward journey passengers may be picked up from Brits Taxi Rank and set down at Massinga Taxi Rank and that on the return journey passengers may be picked up from Massinga Taxi Rank and set down at Brits Taxi Rank. No intermediate passengers may be conveyed on the route.

O.P. 624267(2) MACUMBUIA J M I.N. 5501155198080(3) Regions: Republic of South Africa/Mozambique (4) C/O SIZWE INTERNATIONAL TRANSPORT ASSOCIATION P O BOX 1040 BRITS 0250(5) **New Permit** (6) 1 x 15 passenger Micro bus (7) Taxi Passengers and their personal effects from Brits Taxi Rank onto N1 and proceed onto N4 pass Bronkhorstspruit, Witbank, Middelburg, Belfast, Machadodorp, Watervalboven, Ngodwana, Nelspruit, Malelane, Kaapmuiden, Hectorspruit and Komatipoort to the RSA/Mozambique border at Lebombo/Ressano Garcia border post onto EN4 into EN1 pass Marraquene, Manhica, Palmeira, Macia, Chibuto, Chokwe, Xai-Xai, Nhamavilla, Madendere, Zandamela, Sebhuka, Mavhila, Zavala, Inharrime, Nhaokovonko, Inhambane, Maxixe and Morrumbene to Massinga Taxi Rank in Mozambique. Return via the same route in reverse. Subject to the condition that on the forward journey passengers may be picked up from Brits Taxi Rank and set down at Massinga Taxi Rank and that on the return journey passengers may be picked up from Massengers may be picked up from Brits Taxi Rank and set down at Brits Taxi Rank. No intermediate passengers may be conveyed on the route.

O.P. 624328(2) LEPHATSWANE MS I.N. 5704235373083(3) Regions: Republic of South Africa/Lesotho (4) C/O THABA-BOSIU EXPRESS SERVICES (PTY) LTD 1034 LETSOHO STREET KATLEHONG 1832(5) New Permit (6) 1 x 15 passenger Micro bus(7) Taxi passengers and their personal effects from Germiston Taxi Rank into Plantation Road, right into Rand Road, left into Park Road join Jack Street onto the M2 West proceed and on ramp into N3/N12 proceed to R59 pass Vereeniging off ramp into Sharpeville Road, right into R82, left onto R57, left into Heilbron pass Petrus Steyn, Reitz, right onto the R26 to Bethlehem right into Commissioner street onto the R26 to Fouriesburg, left into Robertson Street, left into Reitz Street, right into Caledonspoort Road to the RSA/Lesotho Border at Caledonspoort Border Post to Butha-Buthe Taxi Rank. Return via the same route in reverse. Taxi passengers and their personal effects from Germiston Taxi Rank via Alberton, Kliprivier, Meyerton, Vereeniging, Sasolburg, Heilbron, Petrus Steyn, Lindley, Arlington and Senekal, turn left and then right to Rosendal to the RSA/Lesotho border at Ficksburg border post to Maputsoe Taxi Rank. Return via the same route in reverse. Taxi passengers and their personal effects from Germiston Taxi Rank via Alberton, Kliprivier, Meyerton, Vereeniging, Sasolburg, Heilbron, Petrus Steyn, Lindley, Arlington and Senekal, Marquard, Clocolan and Ladybrand to the RSA/Lesotho border at Maseru Bridge border post to Maseru Taxi Rank. Return via the same route in reverse. Taxi passengers and their personal effects from Germiston Taxi Rank pass Nigel onto N3 pass Heidelberg, Villiers, turn off left on "T"-junction, turn right and proceed to Frankfort, on "T" junction turn right and then left to Tweeling, Reitz, Bethlehem and Fouriesburg via Caledonspoort and Ficksburg to the RSA/Lesotho border at Maseru Bridge border post to Maseru Taxi Rank. Return via the same route in reverse.

O.P. 624343(2) S T MOFOKENG I.N. 6901135787086 T/A S T MOFOKENG TAXI(3) Regions: Republic of South Africa/Lesotho (4) C/O BOTRANSA P O BOX 50330 ZINNIAVILLE 0302(5) **New Permit** (6) 1 x 16 passenger Micro bus(7) Taxi passengers and their personal effects from Rustenburg Taxi Rank into Oliver Tambo Street, right onto the R24, turn right pass Derby, Ventersdorp, turn left pass Potchefstroom, Viljoenskroon, Kroonstad, Steynsrus, Senekal, Rosendal, Ficksburg to the RSA/Lesotho Border at Ficksburg Bridge Border post to Maputsoe Taxi Rank in Lesotho. Return via the same route in reverse. Subject to the condition that on the forward journey passengers may be picked up from Rustenburg Taxi Rank and set down at Maputsoe Taxi Rank in Lesotho and

that on the return journey passengers may be picked up from Maputsoe Taxi Rank in Lesotho and set down at Rustenburg Taxi Rank. No intermediate passengers may be conveyed on the route. Taxi passengers and their personal effects from Rustenburg Taxi Rank into Oliver Tambo Street, right onto the R24, turn right pass Derby, Ventersdorp, turn left pass Potchefstroom, Viljoenskroon, Kroonstad, Steynsrus, Senekal, Marquard, Clocolan, and Ladybrand to the RSA/Lesotho Border at Maseru Bridge Border Post to Maseru Taxi Rank in Lesotho. Return via the same route in reverse. Subject to the condition that on the forward journey passengers may be picked up from Rustenburg Taxi Rank and set down at Maseru Taxi Rank in Lesotho and that on the return journey passengers may be picked up from Maseru Taxi Rank in Lesotho and set down at Rustenburg Taxi Rank. No intermediate passengers may be conveyed on the route. Taxi passengers and their personal effects from Rustenburg Taxi Rank into Oliver Tambo street right onto the R24 to Magaliesburg, Randfontein, Vanderbijlpark, Heilbron, Petrus Steyn, Reitz, Bethlehem, Fouriesburg to the RSA/Lesotho Border at Caledonspoort Border Post to Butha-Buthe Taxi Rank in Lesotho. Return via the same route in reverse. Subject to the condition that on the forward journey passengers may be picked up from Rustenburg Taxi Rank and set down at Butha-Buthe Taxi Rank in Lesotho and that on the return journey passengers may be picked up from Butha-Buthe Taxi Rank in Lesotho and set down at Rustenburg Taxi Rank. No intermediate passengers may be conveyed on the route. Taxi passengers and their personal effects from Rustenburg Taxi Rank into Oliver Tambo Street, right onto the R24, turn right pass Derby, Klerksdorp, Bothaville, Odendaalsrus, Welkom, Bloemfontein, and Wepener to the RSA/Lesotho Border at Van Rooyen's Gate Border Post to Mafeteng Taxi Rank in Lesotho. Return via the same route in reverse. Subject to the condition that on the forward journey passengers may be picked up from Rustenburg Taxi Rank and set down at Mafeteng Taxi Rank in Lesotho and that on the return journey passengers may be picked up from Mafeteng Taxi Rank in Lesotho and set down at Rustenburg Taxi Rank. No intermediate passengers may be conveyed on the route.

O.P. 624410(2) THARAGA GA I.N. 6507080376088(3) Regions: Republic of South Africa/Mozambique (4) C/O GREATER KRUGERSDORP TAXI ASSOCIATION P O BOX 157 KAGISO 2 1754(5) **New Permit** (6) 1 x 16 passenger Micro bus(7) Taxi Passengers and their personal effects from Mogale City, Leratong Taxi Rank Adcock Street, left into R41 onto the M2 onto the N12 pass Benoni, Boksburg onto N4 at Witbank pass Middelburg, Machadodorp, Louis Trichardt, Nelspruit, Kaapmuiden, Malelane, Hectorspruit and Komatipoort to the RSA/Mozambique Border at Lebombo Border Post onto the EN4 pass Maputo onto the EN1 pass Macia, Chokwe and Chibuto to Xai-Xai Taxi Rank and return via the same route in reverse. Subject to the condition that on the forward journey passengers may be picked up only from Leratong Taxi Rank in Mogale City and set down at Xai-Xai Taxi Rank in Mozambique and that on the return journey passengers may be picked up only from Leratong Taxi Rank in Mogale City. No intermediate passengers may be conveyed on the route.

O.P. 624467(2) NGOBENI B I.N. 8408025001089(3) Regions: Republic of South Africa/Mozambique (4) C/O VAAL MAPUTO TAXI ASSOCIATION P O BOX 358 SEBOKENG 1982(5) **New Permit** (6) 1 x 23 passenger Midi-Bus (7) Taxi passengers and their personal effects from Sebokeng Taxi City Rank, turn left into Moshoeshoe Road, turn right into Vereeniging Road and turn right onto Golden Highway, pass Evaton, Palm Springs, Orange Farm, Fine Town, Ennerdale, Lenasia, Zakariya Park, Kliprivier Bridge onto N12 East pass Germiston, Boksburg, Benoni, onto the N4 pass Witbank, Middelburg, Belfast, Machadodorp, Nelspruit, Kaapmuiden, Malelane, Hectorspruit and Komatipoort to the RSA/Mozambique border at Lebombo/Ressano Garcia border post onto EN4 pass Maputo, Macia, Xai-Xai and Chokwe to Massinga Taxi Rank. Return via the same route in reverse. Subject to the condition that on the forward journey passengers will be picked up from Massinga Taxi Rank in Mozambique and that on the return journey passengers will be picked up from Massinga Taxi Rank in Mozambique and set down at Sebokeng Taxi City Rank. No intermediate passengers may be conveyed on the route.

O.P. 624468(2) DLODLO SM I.N. 8402086187085(3) Regions: Republic of South Africa/Mozambique (4) C/O VAAL MAPUTO TAXI ASSOCIATION P O BOX 358 SEBOKENG 1982(5) **New Permit** (6) 1 x 14 passenger Micro bus(7) Taxi passengers and their personal effects from Sebokeng Taxi City Rank, turn left into Moshoeshoe Road, turn right into Vereeniging Road and turn right onto Golden Highway, pass Evaton, Palm Springs, Orange Farm, Fine Town, Ennerdale, Lenasia, Zakariya Park, Kliprivier Bridge onto N12 East pass Germiston, Boksburg, Benoni, onto the N4 pass Witbank, Middelburg, Belfast, Machadodorp, Nelspruit, Kaapmuiden, Malelane, Hectorspruit and Komatipoort to the RSA/Mozambique border at Lebombo/Ressano Garcia border post onto EN4 pass Maputo, Macia, Xai-Xai and Chokwe to Massinga Taxi Rank. Return via the same route in reverse. Subject to the condition that on the forward journey passengers will be picked up from Sebokeng Taxi City Tank and set down at Massinga Taxi Rank in Mozambique and that on the return journey passengers will be picked up from Massinga Taxi Rank in Mozambique and set down at Sebokeng Taxi City Rank. No intermediate passengers may be conveyed on the route.

O.P. 624511(2) GAMAVELSHU TRADING I.N. 200919311023(3) Regions: Republic of South Africa/Mozambique (4) C/O N4 CROSS BORDER TAXI ASSOCIATION P O BOX 5131 EMALAHLENI 1039(5) **New Permit** (6) 1 x 16 passenger Micro bus(7) Taxi passengers and their personal effects from Witbank Taxi Rank, Diederik Street into Oliver Tambo Street onto the N4 pass Middelburg, Belfast Machadodorp, Nelspruit, Malelane and Komatipoort to the RSA/Mozambique Border at Lebombo Border Post continue on the N4 pass Maputo onto the EN4 pass Manhica, Macia, Chibuto, Chokwe, Xai-Xai, Zandamela, Inharrime, Maxixe to Massinga Taxi Rank. Return via the same route in reverse. Subject to the condition that on the forward journey passengers may only be picked up at Witbank Taxi Rank in Diederik Street and set down at Massinga Taxi Rank and on the

return journey passengers may be picked up only at Massinga Taxi Rank and set down at Witbank Taxi Rank in Diederik Street. No intermediate passengers may be conveyed on the route.

O.P. 624665(2) NTULI ZS I.N. 5812155238085(3) Regions: Republic of South Africa/Swaziland (4) C/O PRETORIA UNITED LONG DISTANCE TAXI ORGANISATION PO BOX 24596 INNESDALE 0031(5) New Permit (6) 1 x 19 passenger Midi-Bus (7) Taxi Passengers and their personal effects from Dr Savage Taxi Rank in Pretoria Central, proceed to Prinsloo Street, turn left into Schoeman Street, join the N4, pass Bronkhorstspruit, Witbank, Middelburg to Wonderfontein, turn right to proceed to Carolina, Lochiel to the RSA/Swaziland border at the Oshoek border post to Manzini Taxi Rank. Return via the same route in reverse. Subject to the condition that on the forward journey passengers may be picked up from Dr Savage Taxi Rank in Pretoria and set down at Manzini Taxi Rank and on the return journey passengers may be picked up from Manzini Rank in Swaziland and set down at Dr Savage Taxi Rank in Pretoria. No intermediate passengers may be conveyed on the route.

O.P. 624666(2) MAHLANGU SP I.N. 5904205485087(3) Regions: Republic of South Africa/Swaziland Transit (4) C/O PRETORIA UNITED LONG DISTANCE TAXI ORGANISATION PO BOX 24596 INNESDALE 0031(5) **New Permit** (6) 1 x 23 passenger Midi-Bus (7) Taxi Passengers and their personal effects from Dr Savage Taxi Rank in Pretoria Central, proceed to Prinsloo Street, turn left into Schoeman Street, join the N4, pass Bronkhorstspruit, Witbank, Middelburg to Wonderfontein, turn right to proceed to Carolina, Lochiel to the RSA/Swaziland border at the Oshoek border post to Manzini Taxi Rank. Return via the same route in reverse. Subject to the condition that on the forward journey passengers may be picked up from Dr Savage Taxi Rank in Pretoria and set down at Manzini Taxi Rank and on the return journey passengers may be picked up from Manzini Rank in Swaziland and set down at Dr Savage Taxi Rank in Pretoria. No intermediate passengers may be conveyed on the route.

O.P. 624748(2) MATUSSE AR I.N. 8109271314081(3) Regions: Republic of South Africa/Mozambique (4) C/O TSHWANE CROSS-BORDER TAXI ASSOCIATION PO BOX 576 DENNEBOOM 0160(5) **New Permit** (6) 1 x 16 passenger Micro bus(7) Taxi Passengers and their personal effects from Belle-Ombre Taxi Rank into Boom Street, turn into Schubart Street, into Schoeman Street continue onto the N4 Highway pass Bronkhorstspruit, Witbank, Middelburg, Belfast, Machadodorp, Nelspruit, Kaapmuiden, Malelane, Hectorspruit and Komatipoort to the RSA/Mozambique border at Lebombo/Ressano Garcia border post pass Macia and Xai-Xai to the Massinga Taxi Rank. Return via the same route in reverse. Subject to the condition that on the forward journey passengers may only be picked up from Belle Ombre Taxi Rank and set down at Massinga Taxi Rank in Mozambique and that on the return journey passengers may only be picked up from Massinga Taxi Rank in Mozambique and set down at Belle Ombre Taxi Rank. No intermediate passengers may be conveyed on the route.

O.P. 625163(2) MHLONGO NP I.N. 6011080744080(3) Regions: Republic of South Africa/Mozambique (4) C/O LEBOMBO TAXI ASSOCIATION PO BOX 565 KOMATIPOORT 1340(5) **New Permit** (6) 1 x 16 passenger Micro bus(7) Taxi passengers and their personal effects from Lourens Street Taxi Rank in Komatipoort, turn into Rissik Street, onto N4 through the RSA/Mozambique border at Lebombo/Ressano Garcia border post pass Moamba, Morzal Industrial area, Matola, onto EN1 North pass Palmeira, Macia, Xai-Xai, Zandamela, Morumbene, Maxixe, Inhambane to Massinga Taxi Rank. Return via the same route in reverse. Subject to the condition that on the forward journey passengers will be picked up from Lourens Street Taxi Rank in Komatipoort and set down at Massinga Taxi Rank and that on the return journey passengers will be picked up from Massinga Taxi Rank in Komatipoort. No intermediate passengers may be conveyed on the route.

O.P. 625219(2) NGOEPE TR I.N. 8307015678080(3) Regions: Republic of South Africa/Mozambique (4) C/O SIZWE INTERNATIONAL TRANSPORT ASSOCIATION P O BOX 3440 BRITS 0250(5) **New Permit** (6) 1 x 23 passenger Midi-Bus (7) Taxi Passengers and their personal effects from Brits Taxi Rank onto N1 onto N4 pass Bronkhorstspruit, Witbank, Middelburg, Belfast, Machadodorp, Watervalboven, Ngodwana, Nelspruit, Malelane, Kaapmuiden, Hectorspruit and Komatipoort to the RSA/Mozambique border at Lebombo/Ressano Garcia border post onto EN4 onto EN1 pass Marraquene, Manhica, Palmeira, Macia, Chibuto, Chokwe, Xai-Xai, Nhamavilla, Madendere, Zandamela, Sebhuka, Mavhila, Zavala, Inharrime, Nhaokovonko, Inhambane, Maxixe and Morrumbene to Massinga Taxi Rank in Mozambique. Return via the same route in reverse. Subject to the condition that on the forward journey passengers may only be picked up from Massinga Taxi Rank and that on the return journey passengers may only be picked up from Massinga Taxi Rank and set down at Brits Taxi Rank. No intermediate passengers may be conveyed on the route.

O.P. 625228(2) MGIDI L K I.N. 7205056022088(3) Regions: Republic of South Africa/Mozambique (4) C/O N4 CROSS BORDER TAXI ASSOCIATION P O BOX 5131 EMALAHLENI 1039(5) **New Permit** (6) 1 x 16 passenger Micro bus(7) Taxi passengers and their personal effects from Witbank Taxi Rank, Diederik Street into Oliver Tambo Street onto the N4 pass Middelburg, Belfast Machadodorp, Nelspruit, Malelane and Komatipoort to the RSA/Mozambique Border at Lebombo Border Post continue on the EN4 pass Maputo onto the N1 pass Manhica, Macia, Chibuto, Chokwe, Xai-Xai, Zandamela, Inharrime and Maxixe to Massinga Taxi Rank. Return via the same route in reverse. Subject to the condition that on the forward journey passengers may only be picked up at Witbank Taxi Rank in Diederik Street and set down at Massinga Taxi Rank and on the return journey passengers may be picked up only at Massinga Taxi Rank and set down at Witbank Taxi Rank in Diederik Street. No intermediate passengers may be conveyed on the route.

O.P. 625231(2) MASEMOLA P M I.N. 6909160506081(3) Regions: Republic of South Africa/Mozambique (4) C/O N4 CROSS BORDER TAXI ASSOCIATION P O BOX 5131 EMALAHLENI 1039(5) **New Permit** (6) 1 x 23 passenger Midi-Bus (7) Taxi passengers and their personal effects from Witbank Taxi Rank, Diederik Street into Oliver Tambo Street onto the N4 pass Middelburg, Belfast Machadodorp, Nelspruit, Malelane and Komatipoort to the RSA/Mozambique Border at Lebombo Border Post continue on the EN4 pass Maputo onto the N1 pass Manhica, Macia, Chibuto, Chokwe, Xai-Xai, Zandamela, Inharrime and Maxixe to Massinga Taxi Rank. Return via the same route in reverse. Subject to the condition that on the forward journey passengers may only be picked up at Witbank Taxi Rank in Diederik Street and set down at Massinga Taxi Rank and on the return journey passengers may be picked up only at Massinga Taxi Rank and set down at Witbank Taxi Rank in Diederik Street. No intermediate passengers may be conveyed on the route.

APPLICATIONS CONCERNING OPERATING LICENCES

Particulars in respect of applications concerning operating licences and permits (as submitted to the respective Provincial Regulatory Entities/Operating Licensing Boards or the National Public Transport Regulator) indicating, firstly, the reference number, and then—

- (a) the name of the applicant;
- (b) the place where the applicant conducts his/her/its business or wishes to conduct such business, as well as his/her/its postal address;
- (c) the nature of the application, that is whether it is an application for-
 - (i) the granting of an operating licence;
 - (ii) the granting of additional authority;
 - (iii) the amendment of a route;
 - (iv) the amendment of a time-table;
 - (v) the amendment of tariffs;
 - (vi) the transfer of an operating licence or permit;
 - (vii) the change of the name of the undertaking concerned;
 - (viii) an additional vehicle with existing authorisation; or,
 - (ix) the conversion of a permit to an operating licence (conversion from radius/area based permit to route specific operating licence in case of a minibus taxi-type or scheduled service);

as well as, in the case of an application contemplated in (ii) to (ix)-

- (x) the number of the operating licence or permit concerned.
- (d) the number and type of the vehicle or vehicles, including the passenger carrying capacity of the vehicle or vehicles involved in the application;
- (e) the nature of the public transport or proposed public transport; and
- (f) the points between or the route or routes along or the area or areas within which the public transport is conducted or the proposed public transport is to be conducted,

where any of (a) to (f) above are applicable, are published below in terms of section 59 of the National Land Transport Act, 2009 (Act No. 5 of 2009).

In terms of regulation 17 (4) of the National Land Transport Regulations, 2009, written representations supporting or opposing these applications must be lodged by hand with, or sent by registered post, electronic mail (e-mail) or fax to, the Provincial Regulatory Entity/Operating Licensing Board concerned/Public Transport Regulatory Entity, in quadruplicate and lodged by hand with, or sent by registered post, e-mail or fax to, the applicant at his/her/its advertised address [see (b) above], in single copy, within 21 (twenty-one) days from the date of this publication.

AANSOEKE AANGAANDE BEDRYFSLISENSIES

Besonderhede ten opsigte van aansoeke om bedryfslisensies en permitte (soos by die onderskeie Provinsiale Reguleringsentiteite/Bedryfslisensierade of die Nasionale Openbare Vervoerreguleerder), met aanduiding van, eerstens die verwysingsnommer, en dan-

- (a) die naam van die aansoeker;
- (b) die plek waar die aansoeker sy/haar besigheid dryf of wil dryf, asook sy/haar posadres;
- (c) die aard van die aansoek, dit wil sê of dit 'n aansoek is om-
 - (i) die toestaan van 'n bedryfslisensie;
 - (ii) die toestaan van bykomende magtiging;
 - (iii) die wysiging van 'n roete;

- (iv) die wysiging van 'n tydtafel;
- (v) die wysiging van tariewe;
- (vi) die oordrag van 'n bedryfslisensie of permit;
- (vii) die verandering van die naam van die betrokke onderneming;
- (viii) 'n bykomende voertuig met bestaande magtiging; of
- (ix) die omskakeling van 'n permit in 'n bedryfslisensie (omskakeling van radius/gebiedgebaseerde permit na roetespesifieke bedryfslisensie in die geval van 'n minibus taxitipe of geskeduleerde diens);

asook in die geval van 'n aansoek in (ii) tot (ix) bedoel-

- (x) die nommer van die betrokke bedryfslisensie of permit;
- (d) die getal en tipe voertuig of voertuie, met inbegrip van die passasierdravermoë van die voertuig of voertuie wat by die aansoek betrokke is;
- (e) die aard van die openbare vervoer of voorgenome openbare vervoer; en,
- (f) die punte waartussen, die roete of roetes waaroor, of die gebied of geiede waarbinne die openbare vervoer of voorgestelde openbare vervoer onderneem word of staan te word,

waar enige van (a) tot (f) hierbo van toepassing is, word ingevolge artikel 59 van die Wet op Nasionale Landvervoer, 2009 (Wet No. 5 van 2009), hieronder gepubliseer.

Ingevolge regulasie 17 (4) van die Nasionale Landvervoerregulasies, 2009, moet skriftelike vertoë ter ondersteuning of bestryding van hierdie aansoeke, binne 21 (een-en-twintig) dae vanaf die datum van hierdie publikasie, in viervoud, óf per hand ingedien word by, óf per geregistreerde pos gestuur word aan, die betrokke Provinsiale Reguleringsentiteit/Bedryfslisensieraad of die Nasionale Openbare Vervoerreguleerder en in enkelvoud óf per hand ingedien word óf per geregistreerde pos gestuur word aan die aansoeker by sy gepubliseerde adres [kyk (b) hierbo].

GOODWOOD

Address to which representations must be submitted: The Secretary, Local Road Transportation Board, Private Bag X8, Goodwood, 7460, and the respective applicant.

Adres waarheen vertoë gerig moet word: Die Sekretaris, Plaaslike Padvervoerraad, Privaat Sak X8, Goodwood, 7460, en die betrokke applikant.

Full particulars in respect of each application are open to inspection at the Local Road Transportation Board's Office, 5 Magnolia, Valencia Park, 1201.

Volle besonderhede ten opsigte van elke aansoek lê ter insae by die Plaaslike Padvervoerraad se Kantoor, Magnolia 5, Valencia Park, 1201.

FROM/VAN: 2013/04/12 FROM/VAN: 2013/04/12 TO/TOT: 2013/04/12 TO/TOT: 2013/04/12 OP.8258384. (2) MB ENGELMAN MB ID NO 6310065267186. (3) DISTRIK: SOMERSET WEST. POSADRES: 49 ADAMTAS ROAD, SOMERSET WEST, SOMERSET WEST, 7130. (4) NUWE AANSOEK. (5) 1 X 4 PASSASIERS. (6) DIE VERVOER VAN TOERISTE. (7) MAGTIGING: TOURIST _____ FROM PICK UP POINTS WITHIN A RADIUS OF 50 KILOMETRES FROM PLACE OF BUSINESS SITUATED AT 49 ADAMTAS, SOMERSET WEST TO POINTS WITHIN THE REPUBLIC OF SOUTHAFRICA AND RETURN. OP.8261542. (2) MULLER JOHN LOUIS JL ID NO 5203205133015. (3) DISTRICT: CAPE TOWN. POSTAL ADDRESS: POSBUS 1310, GEORGE, 6530. (4) NEW APPLICATION. (5) 1 X 28 PASSENGERS. (6) THE CONVEYANCE OF PERSONS ON A PARTICULAR BUS ROUTE. (7) AUTHORITY: CHARTER SERVICE _____ FROM POINTS WIH A RADIUS OF 20KM FROM PLACE OF BUSINESS SITUATED AT 19 HAYDENS STREET PACALTSDORP, GEORGE TO POINTS WITHIN THE R.S.A AND RETURN. SCHOLAR SERVICE _____ FROM PICK UP POINTS IN PACALTSDORP TO MUNCIPAL SCHOOLS IN GEORGE AND RETURN. STAFF SERVICE _____ FROM PICK UP POINTS IN PACALTSDORP TO MUNICIPAL HOSPITALS NAMED GENEVA, GEORGE MEDI CLINIC, GEORGE PROVINCIAL HOSPITAL AND OUTENIQUA OLDAGE HOME AND RETURN. OP.8262794. (2) TSOLOANE MOKOPELA ID NO 7603205561081. (3) DISTRICT: CAPE TOWN. POSTAL ADDRESS: 2076 BUSHWASTRAAT, ZONE 4, THEMBALETHU, 6529. (4) NEW APPLICATION. (5) 1 X 14 PASSENGERS. (6) THE CONVEYANCE OF TAXI PASSENGERS. (7) AUTHORITY: 914 GEORGE - PACALTSDORP _____ FROM TAXI RANK AT CRADOCK STREET GEORGE LEFT INTO CRADOCK STREET RIGHT INTO MARK STREET LEFT INTO MEADE STREET RIGHT INTO VICTORIA STREET LEFT INTO YORK STREET TILL INTERSECTION BEACH ROAD LEFT AT MISSION STREET RIGHT FERN STREET LEFT CYCAD STREET LEFT HIBUSCUS STREET PACALTSDORP AND RETURN ALONG THE SAME ROUTE. 915 GEORGE - PACALTSDORP FROM TAXI RANK AT CRADOCK STREET GEORGE LEFT INTO CRADOCK STREET RIGHT INTO MARK STREET LEFT INTO MEADE STREET RIGHT INTO VICTORIA STREET LEFT INTO YORK STREET TILL INTERSECTION BEACH ROAD LEFT INTO PANTHER AVE LEFT INTO ARTILLERY DRIVE RIGHT INTO LYNX AVE LEFT INTO SPRINGBOK AVE LEFT INTO OLYMPIC ROAD RIGHT INTO BEACH ROAD LEFT INTO HEATHER ROAD INTERSECTION ROSE STREET LEFT AT SKOOL STREET RIGHT INTO CYCAD STREET LEFT HIBUSCUS STREET RIGHT PROTEA STREET INTERSECTION HOUTKAPPER AVE VIA TARENTAAL STREET RETURN TO PROTEA STREET INTERSECTION, FERN STREET OR MISSION STREET, PACALTSDORP AND RETURN ALONG THE SAME ROUTE. CHARTER SERVICE _____ FROM POINTS WITHIN GEORGE TO POINTS WITHIN THE REPUBLIC OF SOUTH AFRICA AND RETURN.

OP.8262927. (2) BOOYSEN JOSEPH RICHARD JR ID NO 5604055146082. (3) DISTRICT: CAPE TOWN. POSTAL ADDRESS: KANARIESTRAAT 12, ROSEMOOR, GEORGE,

6530. (4) NEW APPLICATION. (5) 1 X 9 PASSENGERS. (6) THE CONVEYANCE OF TAXI PASSENGERS. (7) AUTHORITY: CHARTER SERVICE: _____ FROM POINTS SITUATED IN THE GEORGE AREA TO PLACES SITUATED WITHIN THE REPUBLIC OF SOUTH AFRICA AND RETURN. OP.8262983. (2) DOM SINDILE EDWARD SE ID NO 5503015814088. (3) DISTRICT: CAPE TOWN. POSTAL ADDRESS: 8957 SISHUBA STREET, KWANOKUTHULA, PLETTENBERG BAY, 6600. (4) NEW APPLICATION. (5) 1 X 15 PASSENGERS. (6) THE CONVEYANCE OF TAXI PASSENGERS. (7) AUTHORITY: 777 KWANOKUTHULA - PLETTENBERG BAY _____ FROM TAXI RANK AT THE CONER OF SKOSANA AND SISHUBU STREETS KWANONKUTHULA, INTO SISHUBU STREET, RIGHT INTO N2, ALONG N2INTO MARINE DRIVE, LEFT INTO SEAWITCH AVE TO THE TAXI RANK IN PLETTENBERG BAY AND RETURN ALONG THE SAME ROUTE. 826 PLETTENBERG BAY - KNYSNA _____ FROM TAXI RANK AT PLETTENBERG BAY INTO HIGH STREET RIGHT INTO MARINE ROAD LEFT INTO N2 LEFT TO MAIN STEET KNYSNA LEFT INTO GREY STREET LEFT INTO NELSON STREET TO TAXI RANK AT KNYSNA AND RETURN ALONG THE SAME ROUTE. OP.8262984. (2) DOM SINDILE EDWARD SE ID NO 5503015814088. (3) DISTRICT: CAPE TOWN. POSTAL ADDRESS: 8957 SISHUBA STREET, KWANOKUTHULA, PLETTENBERG BAY, 6600. (4) NEW APPLICATION. (5) 1 X 15 PASSENGERS. (6) THE CONVEYANCE OF TAXI PASSENGERS. (7) AUTHORITY: 777 KWANOKUTHULA - PLETTENBERG BAY _____ FROM THE TAXI RANK AT CORNER OF SKOSANA AND SISHUBA STREET KWANOKUTHULA INTO SISHUBA STREET, RIGHT INTO N2, ALONG N2, RIGHT INTO MARINE DRIVE, LEFT INTO SEAWICH AVENUE TO TAXI RANK IN PLETTENBERG BAY AND RETURN ALONG SAME ROUTE. 826 PLETTENBERG BAY - KNYSNA _____ FROM TAXI RANK AT PLETTENBERG BAY IN HIGH STREET, RIGHT INTO MARINE DRIVE, LEFT INTO N2 THROUGH INTO MAIN STREET IN KNYSNA, LEFT IN GREY STREET, LEFT INTO NELSON STREET TO THE TAXI IN KNYSNA AND RETURN SAME ROUTE. OP.8262992. (2) LANGEBERG MINI-BUS DIENSTE ID NO 200903924823. (3) DISTRICT: CAPE TOWN. POSTAL ADDRESS: POSBUS 974, HARTENBOS, HARTENBOS, 6520. (4) NEW APPLICATION. (5) 1 X 18 PASSENGERS. (6) THE CONVEYANCE OF TAXI PASSENGERS. (7) AUTHORITY: CHARTER SERVICE: -----FROM PICK UP POINTS IN GEORGE TO POINTS WITHIN THE REPUBLIC OF SOUTH AFRICA AND RETURN. OP.8263001. (2) HENDRICKS ISMAIL I ID NO 6609055084083. (3) DISTRICT: KUILSRIVIER. POSTAL ADDRESS: NO.102 OLYMPIK CRESCENT, SILVERTOWN, ATHLONE, 7764. (4) NEW APPLICATION. (5) 1 X 16 PASSENGERS. (6) THE CONVEYANCE OF TAXI PASSENGERS. (7) AUTHORITY: 115 VOORBRUG DELFT - BELLVILLE ______ FROM TAXI RANK AT VOORBRUG DELFT ALONG MAIN ROAD DELFT, LEFT INTO STELLENBOSCH ARTERIAL, RIGHT INTO ERICA DRIVE, LEFT INTO AKKERBOOM AVE,

RIGHT INTO AMANDEL AVE, RIGHT INTO MODDERDAM ROAD, LEFT INTO BELRAIL ROAD

TO TAXI FACILITY AT BELLVILLE RAILWAY STATION BELLVILLE AND RETURN ALONG THE SAME ROUTE.

133.EINDHOVEN DELFT - BELLVILLE

FROM TAXI RANK AT EINDHOVEN DELFT, ALONG DELFT MAIN ROAD, LEFT AT TRAFFIC SIGNAL, INTO STELLENBOSCH ARTERIAL ROAD, RIGHT AT ERICA DRIVE, LEFT INTO AKKERBOOM AVE, RIGHT IN AMANDEL ROAD, RIGHT INTO MODDERDAM ROAD, LEFT INTO BELRAIL ROAD TO BELLVILLE TAXI RANK AND RETURN ALONG THE SAME ROUTE. 520.THE HAGUE DELFT - BELLVILLE

FROM TAXI RANK AT THE HAGUE DELFT LEFT INTO DELFT MAIN ROAD LEFT INTO STELLENBOSCH ARTERIAL ROAD RIGHT INTO SYMPHONY ROAD CROSS ERICA AVE INTO MODDERDAM ROAD LEFT INTO BELLRAIL ROAD LEFT INTO CHARL MALAN STREET TILL BELLVILLE RAILWAY STATOP BELLVILLE AND RETURN ALONG THE SAME ROUTE. A97.DELFT SOUTH - BELLVILLE

FROM TAXI RANK AT MANGO STREET DELFT SOUTH INTO DELFT MAIN ROAD RIGHT INTO VOORBRUG DRIVE RIGHT INTO DELFT MAIN ROAD LEFT INTO STELLENBOSCH ARTERIAL ROAD RIGHT INTO SYMPHONY ROAD INTO MODDERDAM ROAD LEFT INTO BELLRAIL ROAD LEFT INTO CHARL MALAN STREET TILL TAXI RANK AT BELLVILLE AND RETURN ALONG THE SAME ROUTE.

L18.LEIDEN/DELFT - BELLVILLE

FROM THE TAXI-RANK IN LEIDEN-C/O LEIDEN AVE & BARKA STREET VIA LEIDEN AVE, LEFT INTO DELFT MAIN ROAD, LEFT AT STELLENBOSCH ARTERIAL ROAD, RIGHT INTO SYMPHONY WAY, VIA MODDERDAM ROAD, LEFT AT BELRAIL ROAD, LEFT INTO TRAFFIC CIRCLE INTO TAXI INTERCHANGE BELLVILLE AND BACK VIA THE SAME ROUTE IN THE OPPOSITE DIRECTION.

OP.8263031. (2) TYHOTYHO MASOKA ELWEN ME ID NO 4708125640080. (3) DISTRICT: CAPE TOWN. POSTAL ADDRESS: 125 SIKELELA STREET, KALKFONTEIN, KUILSRIVER, 7580. (4) NEW APPLICATION. (5) 1 X 22 PASSENGERS. (6) THE CONVEYANCE OF OTHER. (7) AUTHORITY: CHARTER SERVICES

FROM PICK UP POINTS WITHIN A RADIUS OF 35 KILOMETRES FROM PLACE OF BUSINESS SITUATED AT 125 SIKELELO STREET KALKFONTEIN KUILSRIVER TO POINTS WITHIN THE REPUBLIC OF SOUTH AFRICA AND RETURN.

OP.8263048. (2) MBUZWA ZWELITSHA ALFRED ZA ID NO 6810166019089. (3) DISTRICT: CAPE TOWN. POSTAL ADDRESS: 6190 PHASE 2, KWANOKUTHULA, PLETTENBERG BAY, 6600. (4) NEW APPLICATION. (5) 1 X 13 PASSENGERS. (6) THE CONVEYANCE OF TAXI PASSENGERS. (7) AUTHORITY: 777 KWANOKUTHULA - PLETTENBERG BAY

FROM TAXI RANK AT THE CONER OF SKOSANA AND SISHUBU STREETS KWANONKUTHULA,INTO SISHUBU STREET, RIGHT INTO N2, ALONG N2INTO MARINE DRIVE,LEFT INTO SEAWITCH AVE TO THE TAXI RANK IN PLETTENBERG BAY AND RETURN ALONG THE SAME ROUTE. 826 PLETTENBERG BAY - KNYSNA

FROM TAXI RANK AT PLETTENBERG BAY INTO HIGH STREET RIGHT INTO MARINE ROAD LEFT INTO N2 LEFT TO MAIN STEET KNYSNA LEFT INTO GREY STREET LEFT INTO NELSON STREET TO TAXI RANK AT KNYSNA AND RETURN ALONG THE SAME ROUTE.

OP.8263056. (2) MARKGRAAF MERVIN SHAUN ID NO 7810235477085. (3) DISTRICT: CAPE TOWN. POSTAL ADDRESS: 39 FONTEIN STRAAT, HORNLEE, KNYSNA, 6570. (4)

NEW APPLICATION. (5) 1 X 16 PASSENGERS. (6) THE CONVEYANCE OF TAXI PASSENGERS. (7) AUTHORITY: 867 KNYSNA - KNYSNA _____ FROM TAXI RANK AT KNYSNA TO POINTS WITHIN THE MUNICIPAL AREA OF KNYSNA AND RETURN. 996 KNYSNA - HORNLEE _____ FROM TAXI RANK AT NELSON STREET KNYSNA RIGHT INTO ST GEORGE STREET LEFT INTO MARKET STREET RIGHT INTO MAIN STREET TO INTERSECTION WITH N2 RIGHT WITH TURN OFF TO HORNLEE LEFT INTO SUNRIDGE STREET LEFT INTO DAVIDSON STREET HORNLEE AND RETURN ALONG THE SAME ROUTE 997 KNYSNA - NEKKIES _____ FROM TAXI RANK AT NELSON STREET KNYSNA RIGHT INTO ST GEORGE STREET LEFT INTO MARKET STREET RIGHT INTO MAIN STREET TO INTERSECTION WITH N2 ALONG THE N2 LEFT WITH TURN OFF TO NEKKIES LEFT INTO UNION ROAD TILL DROP OFF POINT INTO NEKKIES AND RETURN ALONG THE SAME ROUTE. 999 KNYSNA - KEURHOEK _____ FROM TAXI RANK AT NELSON STREET KNYSNA RIGHT INTO ST GEORGE STREET RIGHT INTO GREY STREET LEFT INTO INTERSECTION WITH N2 ALONG N2 FOR 8KM TILL TURN OFF TO KEURHOEK SUBURB AND RETURN ALONG THE SAME ROUTE. OP.8263123. (2) MAINWARING PENELOPE PATRICIA ID NO 5909260262180. (3) DISTRICT: CAPE TOWN. POSTAL ADDRESS: 30 LOERIE STREET, PARADISE, KNYSNA, 6571. (4) NEW APPLICATION. (5) 1 X 9 PASSENGERS. (6) THE CONVEYANCE OF TOURISTS. (7) AUTHORITY: TOURIST SERVICE _____ FROM PICK UP POINTS IN KNYSNA TO TOURIST ATTRACTIONS DESTINATION WITHIN THE WESTERN AND EASTERN CAPE AND RETURN. OP.8263133. (2) MC ILRAE VERA LYNNE ID NO 4410040087089. (3) DISTRICT: CAPE TOWN. POSTAL ADDRESS: 30 LOERIE STREET, PARADISE, KNYSNA, 6570. (4) NEW APPLICATION. (5) 1 X 4 PASSENGERS. (6) THE CONVEYANCE OF TOURISTS. (7) AUTHORITY: TOURIST SERVICE _____ FROM PICK UP POINT IN KNYSNA TO TOURIST ATTRACTIONS IN THE WESTERN AND EASTERN CAPE AND RETURN. OP.8263166. (2) DULA MASIXOLE M ID NO 8402165406083. (3) DISTRICT: WYNBERG. POSTAL ADDRESS: 7514 NZONDELELO STREET, MANDELA PARK, HOUT BAY, 7806. (4) NEW APPLICATION. (5) 1 X 16 PASSENGERS. (6) THE CONVEYANCE OF OTHER. (7) AUTHORITY: SCHOLARS _____ CONVEYANCE OF LEARNERS OF CONSTANTIA PRIMARY SCHOOL, FROM THEIR RESIDENCES TO THE SCHOOL AND RETURN. TIME-TABLE: _____ 06H00 - 08H00AM 12H30 - 14H30

CHARTER SERVICE

FROM PICK UP POINTS WITHIN A RADIUS OF 35 KILOMETERS FROM PLACE OF BUSINESS SITUATED AT 7514 NDZONDELE STREET, MANDELA PARK HOUTBAY TO POINTS WITHIN THE REPUBLIC OF SOUTH AFRICA AND RETURN.

OP.8263188. (2) MQOLO GWENYELA G ID NO 5205155738081. (3) DISTRICT: VREDENBURG. POSTAL ADDRESS: GEORGE KERRIDGE 10417, LOUWVILLE, VREDENBURG, 7385. (4) ADDITIONAL AUTHORITY, PERMIT NO. 519630/8 FROM MQOLO GWENYELA G (14 X PASSENGERS, DISTRICT: VREDENBURG). (5) 1 X 14 PASSENGERS. (6) THE CONVEYANCE OF TAXI PASSENGERS. (7) AUTHORITY:

Permit No. 519630/8 927-VREDENBURG - SALDANHA STEEL

FROM TAXI RANK AT JACOB SADIE STREET VREDENBURG LEFT INTO STEPHEN STREET LEFT INTO SALDANHA ROAD RIGHT INTO MAIN ROAD INTO R45 RIGHT TO RAILWAY HEAD OFFICE LEFT ONTO R27 RIGHT TO LANGEBAAN RIGHT TO SALDANHA STEEL COMPLEX AND RETURN ALONG THE SAME ROUTE. 930-VREDENBURG - DIAZVILLE SALDANHA

FROM TAXI RANK AT JACOB SADIE STREET VREDENBURG LEFT INTO STEPHEN STREET RIGHT INTO SALDANHA ROAD TILL TAXI RANK AT SALDANHA ALONG SALDANHA ROAD RIGHT INTO DIAZ ROAD RIGHT INTO GOODHOPE STREET INTO DAIZVILLE SUBURB LEFT INTO VRAAGOM STREET TILL TAXI RANK VREDENBURG DAIZVILLE AND RETURN ALONG THE SAME ROUTE.

849-VREDENBURG - LANGEBAAN

FROM TAXI RANK AT JACOB SADIE STREET VREDENBURG LEFT INTO STEPHEN STREET LEFT INTO SALNDANHA ROAD RIGHT INTO MAIN STREET TILL R45 RIGHT TO SPOORNET HEAD OFFICE LEFT INTO R27 RIGHT INTO LANGEBAAN RIGHT INTO MAIN ROAD LANGEBAAN AND RETURN ALONG THE SAME ROUTE. 853-VREDENBURG - LOUWVILLE

FROM TAXI RANK AT JACOB SADIE STREET VREDENBURG LEFT INTO STEPHEN STREET LEFT INTO SALDANHA ROAD LEFT INTO KOOTJIESKLOOF STREET INTO BERGSIG STREET INTO VINK STREET INTO KWARTERL STREET INTO NACKERDIEN STREET INTO PETRUS MEYER STREET INTO SUIKERBOS AVE INTO PETUNIA STREET INTO ERICA AVE LOUWVILLE AND RETURN ALONG THE SAME ROUTE.

957-VREDENBURG - CAPE TOWN

FROM TAXI RANK IN VREDENBERG, RIGHT INTO JACOB SADIE STREET, LEFT INTO MARKET STREET, RIGHT INTO MAIN ROAD VREDENBERG, ALONG MAIN ROAD TO THE R27 INTERSECTION, RIGHT INTO THE R27, ALONG THE R27 (WEST COAST ROAD) WHICH BECOMES OTTO DU PLESSIS DRIVE, WHICH BECOMES MARINE DRIVE, LEFT INTO TABLEBAY BOULEVARD, LEFT INTO OSWALD PIROW ROAD, RIGHT INTO TOP DECK CAPE TOWN RAILWAY STATION AND RETURN ALONG THE SAME ROUTE. ADDITIONAL AUTHORITY

J41-VREDENBURG - ENGCOBO

FROM TAXI RANK AT VREDENBURG IN STEPHEN STREET RIGHT INTO MARK STREET INTO MAIN STREET TILL THE R27 CROSSING CROSS R27 TO LANGEBAAN ROAD CROSS HOPEFILED TO MOORREESBURG, RIEBEECK WEST, TULBAGH, CERES, LAINGSBURG, LEEU GAMKA, ABERDEEN, GRAAFF-REINET, CRADOCK, TARKASTAD, QUEENSTOWN, COFIMVABA TO ENGCOBO TO TAXI AND RETURN ALONG THE SAME ROUTE.

L49-SALDANHA - MOUNT FLETCHER _____ FROM SALDANHA TO TAXI RANK AT VREDENBURG RIGHT INTO MARK STREET RIGHT INTOMAIN STREET VREDENBURG TILL R27 CROSSING TO LANGEBAAN ROAD, HOPEFILED, MOORREESBURG, RIBEECKWEST, WOLSLEY TO N1 TO OUWSRIVER, LAINGSBURG, LEEUGAMKA TO BEAUFORT WEST, ABERDEEN, GRAAF REINET, MIDDELBURG, STEYNBURG, MOLTENO, DORDRECHT, INDWE, ELLIOTDALE, UGIE, MACLEAR TO MOUNT FLETCHER TAXI RANK AND RETURN ALONG THE SAME ROUTE. L50-SALDANHA - ELANDS BAY ------FROM SALDANHA TAXI RANK AT VREDENBURG RIGHT INTO MAIN STREET VREDENBURG TILL LAAIPLEK TILL PIKETBERG LEFT ONTO N7 TO CITRUSDAL TO CLANWILLIAM LEFT TO GRAAFWATER, LAMBERTS BAY TO ELANDS BAY AND RETURN ALONG THE SAME ROUTE. OP.8263199. (2) SIDULI MONGI M ID NO 8107275875081. (3) DISTRICT: WYNBERG. POSTAL ADDRESS: F110 TALENI SQUARE, KHAYELITSHA, 7784. (4) NEW APPLICATION. (5) 1 X 15 PASSENGERS. (6) THE CONVEYANCE OF OTHER. (7) AUTHORITY: CHARTER SERVICE _____ FROM PICK UP POINTS WITHIN THE RADIUS OF 35 KILOMETERS RADIUS FRM THE PLACE OF BUSINESS SITAUTED AT F110 TALENI SQUARE, KHAYELITSHA TO PLACES WITHIN THE REPUBLIC OF SOUTH AFRICA AND RETURN. OP.8263239. (2) MBASA MESILANE M ID NO 5112175447083. (3) DISTRICT: VREDENBURG. POSTAL ADDRESS: ERICASTRAAT 64, LAINGVILLE, ST HELENABAAI, 7390. (4) ADDITIONAL AUTHORITY, PERMIT NO. 1655576/5 FROM MBASA MESILANE M (15 X PASSENGERS, DISTRICT: VREDENBURG). (5) 1 X 15 PASSENGERS. (6) THE CONVEYANCE OF TAXI PASSENGERS. (7) AUTHORITY: Permit No. 1655576/5 928 VREDENBURG - ONGEGUND -------FROM TAXI RANK AT JACOB SADIE STREET VREDENBURG LEFT INTO STEPHEN STREET LEFT INTO SALDANHA ROAD LEFT INTO KOOTJIESKLOOF STREET TO LOUWVILLE RIGHT INTO BERGSIG STREET LEFT INTO HOUTKAPPER STREET LEFT INTO VINK STREET TILL SELF BUILD SCHEME SUBURB INTO PETRUS MEYER DRIVE LEFT INTO KOOJIESKLOOF STREET RIGHT INTO SUIKERBOS AVE TILL RAILWAY SUBURB RIGHT INTO PETUNIA STREET TILL NAMAKWA SANDS SUBURB INTO LUPINE STREET RETURN INTO PETUNIA STREET RIGHT INTO ERIKA ROAD RIGHT INTO ANAMONE STREET RIGHT INTO R45 TIGHT TO ONGEGUND SUBURB AND RETURN ALONG THE SAME ROUTE. ADDITIONAL AUTHORITY _____ 957-VREDENBURG - CAPE TOWN _____ FROM TAXI RANK IN VREDENBERG, RIGHT INTO JACOB SADIE STREET, LEFT INTO MARKET STREET, RIGHT INTO MAIN ROAD VREDENBERG, ALONG MAIN ROAD TO THE R27 INTERSECTION, RIGHT INTO THE R27, ALONG THE R27 (WEST COAST ROAD) WHICH BECOMES OTTO DU PLESSIS DRIVE, WHICH BECOMES MARINE DRIVE, LEFT INTO TABLEBAY BOULEVARD, LEFT INTO OSWALD PIROW ROAD, RIGHT INTO TOP DECK CAPE TOWN RAILWAY STATION AND RETURN ALONG THE SAME ROUTE. H90-VREDENBURG - DUFERCO _____ FROM TAXI RANK AT VREDENBURG LEFT INTO STEPHEN STREET RIGHT INTO SALDANHA ROAD LEFT INTO R27 RIGHT INTO OP599 RIGHT INTO KAMP STREET RIGHT INTO PLATINUM STREET STRAIGHT TILL DUFERCO AND RETURN ALONG THE SAME ROUTE. 849-VREDENBURG - LANGEBAAN

FROM TAXI RANK AT JACOB SADIE STREET VREDENBURG LEFT INTO STEPHEN STREET LEFT INTO SALNDANHA ROAD RIGHT INTO MAIN STREET TILL R45 RIGHT TO SPOORNET HEAD OFFICE LEFT INTO R27 RIGHT INTO LANGEBAAN RIGHT INTO MAIN ROAD LANGEBAAN AND RETURN ALONG THE SAME ROUTE. OP.8263244. (2) CENTRAL ROUTE TRADING 27 ID NO 200310388523. (3) DISTRICT: CAPE TOWN. POSTAL ADDRESS: P O BOX 1084, SUN VALLEY, 7985. (4) NEW APPLICATION. (5) 1 X 14 PASSENGERS. (6) THE CONVEYANCE OF OTHER. (7) AUTHORITY: TOURTST _____ FROM PICK-UP POINTS WITHIN A RADIUS OF 35 KILOMETERS FROM PLACE OF BUSINESS SITUATED AT 49 ALBERT ROAD WOODSTOCK TO POINTS WITH THE REPUBLIC OF SOUTH AFRICA AND RETURN ALONG THE SAME ROUTE. OP.8263246. (2) CENTRAL ROUTE TRADING 27 ID NO 200310388523. (3) DISTRICT: CAPE TOWN. POSTAL ADDRESS: P O BOX 1084, SUN VALLEY, 7985. (4) NEW APPLICATION. (5) 1 X 14 PASSENGERS. (6) THE CONVEYANCE OF OTHER. (7) AUTHORITY: TOURIST _____ FROM PICK UP POINTS WITHIN A RADIUS OF 35 KILOMETERS FROM PLACE OF BUSINESS SITUATED AT 49 ALBERT ROAD WOODSTOCK TO POINTS WITHIN THE REPUBLIC OF SOUTH AFRICA AND RETURN ALONG THE SAME ROUTE. OP.8263247. (2) CENTRAL ROUTE TRADING 27 ID NO 200310388523. (3) DISTRICT: CAPE TOWN. POSTAL ADDRESS: P O BOX 1084, SUN VALLEY, 7985. (4) NEW APPLICATION. (5) 1 X 14 PASSENGERS. (6) THE CONVEYANCE OF OTHER. (7) AUTHORITY: TOURIST FROM PICK UP POINTS WITHIN A RADIUS OF 35 KILOMETERS FROM A PLACE OF BUSINESS SITUATED AT 49 ALBERT ROAD WOODSTOCK TO POINTS WITHIN THE REPUBLIC OF SOUTH AFRICA THE SAME ROUTE. OP.8263269. (2) MBUKU NXOBOSHWANA NW ID NO 3202025541086. (3) DISTRICT: WYNBERG. POSTAL ADDRESS: F 341 MVUSO CRESCENT, KHAYELITSHA, 7784. (4) NEW APPLICATION. (5) 1 X 15 PASSENGERS. (6) THE CONVEYANCE OF TAXI PASSENGERS. (7) AUTHORITY: 132.KHAYELITSHA - BELLVILLE FROM TAXI RANK AT KHAYELITSHA, LEFT AT TRAFFIC SIGNAL, LEFT ONTO N2, PROCEED ALONG N2, LEFT AT R300 OFF-RAMP, ALONG R300 TOWARDS BELLVILLE, LEFT AT KUILSRIVER / BELLVILLE OFF-RAMP, LEFT INTO STRAND STREET, WHICH BECOMES VOORTREKKER ROAD BELLVILLE, LEFT INTO MODDERDAM ROAD, RIGHT INTO BELRAIL ROAD TO BELLVILLE TAXI RANK BELLVILLE AND RETURN ALONG THE SAME ROUTE. 537.KHAYELITSHA - EAST LONDON ------FROM THE TREK GARAGE IN LANSDOWNE ROAD KHAYELITSHA, LEFT INTO MEW WAY, LEFT ONTO N2, LEFT ONTO R300, ONTO N1, ALONG N1 UNTIL BEAUFORT WEST, RIGHT INTO R61, ALONG R61 TOWARDS GRAAFF REINETTE, TURN RIGHT TO PORT ELIZABETH, THROUGH JANSENVILLE, SOMERSET EAST, ADELAIDE, FORT BEAUFORT, MADALA, ALICE, KING WILLIAMS TOWN TO EAST LONDON AND RETURN ALONG THE SAME ROUTE. E20.KHAYELITSHA - TSOLO

FROM TAXI RANK AT THE TREK GARAGE KHAYELITSHA, INTO LANSDOWNE ROAD, LEFT

INTO MEW WAY, LEFT ONTO N2, ALONG N2, LEFT ONTO R300 TOWARDS N1, ONTO N1, ALONG N1 TO RICHMOND, RIGHT ONTO R398, ALONG R398 TO MIDDELBURG, ONTO R56, ALONG R56 TO INDWE, RIGHT ONTO R396, ALONG R396 TO TAXI RANK AT TSOLO AND RETURN ALONG THE SAME ROUTE.

E99.KHAYELITSHA - MDANTSANE

FROM THE TREK GARAGE IN LANSDOWNE ROAD KHAYELITSHA, LEFT INTO MEW WAY, LEFT ONTO N2, LEFT ONTO R300, ONTO N1, ALONG N1 TO BEAUFORT WEST, RIGHT INTO R61, ALONG R61 TOWARDS GRAAFF REINETTE, TURN RIGHT TO PORT ELIZABETH, THROUGH JANSENVILLE, SOMERSET EAST, ADELAIDE, FORT BEAUFORT, MADALA, ALICE, KING WILLIAMS TOWN TO MDANTSANE AND RETURN ALONG THE SAME ROUTE SUBJECT TO THE CONDITION THAT ON THE FORWARD JOURNEY NO PASSENGERS ARE PICKED -UPAFTER LEAVING KHAYELITSHA AND ON THE RETURN JOURNEY NO PASSENGERS ARE DROPPED-OFF BEFORE REACHING KHAYELITSHA. F44.KHAYELITSHA - IDUTYWA

FROM TAXI RANK AT TREK GARAGE IN LANSDOWNE ROAD KHAYELITSHA, LEFT INTO MEW WAY, LEFT ONTO N2, ALONG N2 TO R300, ONTO R300 TO N1, ONTO N1 TO WORCESTER, RIGHT ONTO R60 THROUGH ROBERTSON AND ASHTON, RIGHT TO SWELLENDAM, LEFT ONTO N2, ALONG N2 TO COLCHESTER, RIGHT INTO R72 TO EAST LONDON, LEFT ONTO N2 TO IDUTYWA AND RETURN ALONG THE SAME ROUTE. F61.KHAYELITSHA - TELLE BRIDGE

FROM TAXI RANK AT TREK GARAGE IN LANSDOWNE ROAD KHAYELITSHA, LEFT INTO MEW WAY, LEFT ONTO N2, ALONG N2 TO R300, ONTO R300 TO N1, ONTO N1 TO COLESBERG, RIGHT ONTO R58 TO LADY GREY, RIGHT ONTO R393 TO STERKSPRUIT ONTO PALMIET AT TELLE BRIDGE AND RETURN ALONG THE SAME ROUTE. E8.KHAYELITSHA - EAST LONDON

FROM TAXI RANK AT THE TREK GARAGE IN KHAYELITSHA, INTO LANSDOWNE ROAD, LEFT INTO MEW WAY, RIGHT ONTO N2, ALONG N2 TO PORT ELIZABETH, INTO R72, ALONG R72 TO TAXI RANK IN EAST LONDON AND RETURN ALONG THE SAME ROUTE. C38.KHAYELITSHA - QUEENSTOWN

FROM THE TAXI RANK AT THE TREK GARAGE IN LANSDOWNE ROAD KHAYELITSHA, LEFT INTO MEW WAY, LEFT ONTO R300, ONTO N1, ALONG N1 TO BEAUFORT WEST, INTO DONKIN STREET, RIGHT INTO VOORTREKKER STREET, INTO R61, ALONG R61 TO ABERDEEN, LEFT ONTO R57 TO GRAAFF REINET, THEN ALONG THE R61 TO QUEENSTOWN, RIGHT INTO ROBERTSON ROAD, RIGHT INTO CALDERWOOD STREET TO TAXI RANK IN CALDERWOOD STREET QUEENSTOWN AND RETURN ALONG THE SAME ROUTE.

E79.KUWAIT - HARARE

FROM TAXI RANK IN SITE C KUWAIT, LEFT INTO SOLOMON TSHUKU STREET, LEFT INTO MAPHONGWANA AVE, RIGHT INTO LANSDOWNE ROAD, INTO LUZUKO AND DRIFTSAND, INTO OLD FAURE ROAD, BACK INTO LANSDOWNE ROAD, RIGHT INTO MEW WAY, LEFT INTO PAMA ROAD, RIGHT INTO KUSANA ROAD, RIGHT INTO MAKABENI ROAD, LEFT INTO SPINE ROAD, LEFT INTO NTLAZANE ROAD, RIGHT INTO STEVE BIKO ROAD, LEFT INTO BUKWAYO ROAD, RIGHT INTO NCUMO ROAD, RIGHT INTO FUNZA STREET, INTO KUYASA, INTO WALTER SISULU ROAD, INTO MAKAYA OSCAR MPETHA, INTO TAMBO ROAD, INTO BATANDWA NDONDO ROAD TO HARARE AND RETURN ALONG THE SAME ROUTE.

E80.KUWAIT - MAKAZA

FROM TAXI RANK IN SITE C KUWAIT, LEFT INTO SOLOMON TSHUKU STREET, LEFT INTO MAPHONGWANA AVE, RIGHT INTO LANSDOWNE ROAD, INTO LUZUKO AND DRIFTSAND, INTO OLD FAURE ROAD, BACK INTO LANSDOWNE ROAD, RIGHT INTO MEW WAY, LEFT INTO PAMA ROAD, RIGHT INTO KUSANA ROAD, RIGHT INTO MAKABENI _____

ROAD, LEFT INTO SPINE ROAD, INTO LWANDLE DRIVE, INTO ALBERTINA SISULU, INTO MONGEZI ROAD, INTO LAWULO, RIGHT INTO LANSDOWNE ROAD, INTO TUTUAVE, RIGHT INTO LINDELA ROAD TO MAKAZA AND RETURN ALONG THE SAME ROUTE. E81.KUWAIT - MACASSAR

FROM TAXI RANK IN SITE C KUWAIT, RIGHT INTO SOLOMON TSHUKU STREET, LEFT INTO LANSDOWNE ROAD, RIGHT INTO MEW WAY, LEFT INTO PAMA ROAD, LEFT INTO BONGA DRIVE (M45), INTO SULANI DRIVE, INTO NYATHI AVE, INTO LANSDOWNE ROAD, RIGHT INTO FUKUTHA ROAD, INTO CEKECHA ROAD TO MACASSAR AND RETURN ALONG THE SAME ROUTE.

H87.KHAYELITSHA - MBEKWENI VIA KAYAMANDI

FROM KHAYELITSHA TAXI RANK TURN RIGHT INTO HOZA ROAD, LEFT INTO LANSDOWNE ROAD, LEFT INTO MEW WAY, RIGHT INTO N2, LEFT INTO R310 BADEN POWELL DRIVE, RIGHT INTO M12, LEFT INTO ADAM TAS ROAD, LEF TINTO BIRD ROAD R304, LEFT INTO MATSITHANDANE ROAD TO KAYAMANDI TAXI RANKPROCEED TO PAARL,THROUGHTO KAYAMANDI TURN BACK LEFT INTO BIRD ROAD, R304, LEF TINTO N1, LEF TINTO JAN VAN RIEBEECK DRIVE, R301, LEFT INTO OOSBOSCH STREET, RIGHT INTO DROMMEDARIS STREET JOINING MADIKANE STREET, LEFT INTO SUN STREET TO MBEKWENI TAXI RANK AND RETURN VIA THE SAME ROUTE. SUBJECT TO THE CONDITIONS: (A) THAT NO PASSENGERS TO EMBARK IN THE STELLENBOSCH AREAS. (B) NOT MORE THATN FIVE (5) VEHICLES PER DAY ON THIS ROUTE. (C) THIS AUTHORITY IS ONLY VALID ON SATURDAYS AND SUNDAYS

OP.8263270. (2) MBUKU NXOBOSHWANA NW ID NO 3202025541086. (3) DISTRICT: WYNBERG. POSTAL ADDRESS: F 341 MVUSO CRESCENT, KHAYELITSHA, 7784. (4) NEW APPLICATION. (5) 1 X 15 PASSENGERS. (6) THE CONVEYANCE OF TAXI PASSENGERS. (7) AUTHORITY: MINIBUS

132.KHAYELITSHA - BELLVILLE

FROM TAXI RANK AT KHAYELITSHA, LEFT AT TRAFFIC SIGNAL, LEFT ONTO N2, PROCEED ALONG N2, LEFT AT R300 OFF-RAMP, ALONG R300 TOWARDS BELLVILLE, LEFT AT KUILSRIVER / BELLVILLE OFF-RAMP, LEFT INTO STRAND STREET, WHICH BECOMES VOORTREKKER ROAD BELLVILLE, LEFT INTO MODDERDAM ROAD, RIGHT INTO BELRAIL ROAD TO BELLVILLE TAXI RANK BELLVILLE AND RETURN ALONG THE SAME ROUTE.

E79.KUWAIT - HARARE

FROM TAXI RANK IN SITE C KUWAIT, LEFT INTO SOLOMON TSHUKU STREET, LEFT INTO MAPHONGWANA AVE, RIGHT INTO LANSDOWNE ROAD, INTO LUZUKO AND DRIFTSAND, INTO OLD FAURE ROAD, BACK INTO LANSDOWNE ROAD, RIGHT INTO MEW WAY, LEFT INTO PAMA ROAD, RIGHT INTO KUSANA ROAD, RIGHT INTO MAKABENI ROAD, LEFT INTO SPINE ROAD, LEFT INTO NTLAZANE ROAD, RIGHT INTO STEVE BIKO ROAD, LEFT INTO BUKWAYO ROAD, RIGHT INTO NCUMO ROAD, RIGHT INTO FUNZA STREET, INTO KUYASA, INTO WALTER SISULU ROAD, INTO MAKAYA OSCAR MPETHA, INTO TAMBO ROAD, INTO BATANDWA NDONDO ROAD TO HARARE AND RETURN ALONG THE SAME ROUTE. E80.KUWAIT - MAKAZA

FROM TAXI RANK IN SITE C KUWAIT, LEFT INTO SOLOMON TSHUKU STREET, LEFT INTO MAPHONGWANA AVE, RIGHT INTO LANSDOWNE ROAD, INTO LUZUKO AND DRIFTSAND, INTO OLD FAURE ROAD, BACK INTO LANSDOWNE ROAD, RIGHT INTO MEW WAY, LEFT INTO PAMA ROAD, RIGHT INTO KUSANA ROAD, RIGHT INTO MAKABENI ROAD, LEFT INTO SPINE ROAD, INTO LWANDLE DRIVE, INTO ALBERTINA SISULU, INTO MONGEZI ROAD, INTO LAWULO, RIGHT INTO LANSDOWNE ROAD, INTO TUTUAVE, RIGHT INTO LINDELA ROAD TO MAKAZA AND RETURN ALONG THE SAME ROUTE. E81.KUWAIT - MACASSAR _____ FROM TAXI RANK IN SITE C KUWAIT, RIGHT INTO SOLOMON TSHUKU STREET, LEFT INTO LANSDOWNE ROAD, RIGHT INTO MEW WAY, LEFT INTO PAMA ROAD, LEFT INTO BONGA DRIVE (M45), INTO SULANI DRIVE, INTO NYATHI AVE, INTO LANSDOWNE ROAD, RIGHT INTO FUKUTHA ROAD, INTO CEKECHA ROAD TO MACASSAR AND RETURN ALONG THE SAME ROUTE. CHARTER _____ FROM POINTS SITUATED WITHIN THE MAGISTERIAL DISTRICTS OF THE CAPE, KUILRIVER AND WYNBERG TO PLACES SITUATED WITHIN THE REPUBLIC OF SOUTH AFRICA AND RETURN. OP.8263272. (2) STEVENS CLIVE LESLIE ID NO 7309185226089. (3) DISTRICT: SWELLENDAM. POSTAL ADDRESS: 8 MAIN ROAD, BONNIEVALE, 6730. (4) NEW APPLICATION. (5) 1 X 13 PASSENGERS. (6) THE CONVEYANCE OF OTHER. (7) AUTHORITY: 832.BONNIEVALE - BONNIEVALE _____ FROM TAXI RANK AT MAIN STREET BONNIEVALE TO POINTS WITHIN THE MUNICIPALITY OF BONNIEVALE AND RETURN ALONG THE SAME ROUTE. CHARTER _____ FROM PICK UP POINTS WITHIN A RADIUS OF 10 KILOMETRES FROM PLACE OF BUSINESS SITUATED AT HOOF STREET 8, BONNIEVALE TO POINTS WITHIN THE REPUBLIC OF SOUTH AFRICA AND RETURN. OP.8263309. (2) BANGO ZUKILE Z ID NO 7410155680089. (3) DISTRICT: KUILSRIVIER. POSTAL ADDRESS: 15 KAAP STREET, EXT 06, MFULENI, 7100. (4) NEW APPLICATION. (5) 1 X 15 PASSENGERS. (6) THE CONVEYANCE OF OTHER. (7) AUTHORITY: CHARTER FROM PICK UP POINTS WITHIN A RADIUS OF 35 KILOMETRES FROM PLACE OF BUSINESS AT 15 KAAP STREET, EXT 6, MFULENI TO POINTS WITHIN THE REPUBLIC OF SOUTH AFRICA AND RETURN. OP.8263325. (2) NALIKHWEZI TOURS AND TRADING ID NO 200903335723. (3) DISTRICT: WYNBERG. POSTAL ADDRESS: P488 NGACU CRESCENT, SITE B, KHAYELITSHA, 7784. (4) NEW APPLICATION. (5) 1 X 15 PASSENGERS. (6) THE CONVEYANCE OF OTHER. (7) AUTHORITY: CHARTER SERVICE _____ FROM PICK-UP POINTS SITUATED WITHIN A RADIUS OF 30 KILOMETERS FROM PLACE OF BUSINESS SITAUTED AT P488 NGYCU STREET SITE B, KHAYELTISHA TO PLACES WITHIN THE REPUBLIC OF SOUTH AFRICA AND RETURN. OP.8263326. (2) NALIKHWEZI TOURS AND TRADING ID NO 200903335723. (3) DISTRICT: WYNBERG. POSTAL ADDRESS: P488 NGACU CRESCENT, SITE B, KHAYELITSHA, 7784. (4) NEW APPLICATION. (5) 1 X 15 PASSENGERS. (6) THE CONVEYANCE OF OTHER. (7) AUTHORITY: CHARTER SERVICE _____ FROM PICK-UP POINTS SITAUTED WITHIN A RADIUS OF 30KILOMETERS FROM MY PLACE OF BUSINESS SITUATED AT P488 NGUCU STREET SITE B, KHAYELITSHA 7784

TO PLACES WITHIN THE REPUBLIC OF SOUTH AFRICA AND RETURN.

OP.8263327. (2) ANGRA TOURS CC ID NO 200614132223. (3) DISTRICT: BELLVILLE. POSTAL ADDRESS: BELLWATERPARK 22, ANGELIERSTRAAT, KENRIDGE, 7530. (4) NEW APPLICATION. (5) 1 X 19 PASSENGERS. (6) THE CONVEYANCE OF OTHER. (7) AUTHORITY: CHARTER _____ FROM PICK UP POINTS WITHIN A RADIUS OF 35 KILOMETRES FROM PLACE OF BUSINESS SITUATED AT 22 BELLWATERPARK, ANGELIER STREET, KENRIDGE TO POINTS WITHIN THE REPUBLIC OF SOUTH AFRICA AND RETURN. OP.8263336. (2) VUSANI ELTON FIKILE EF ID NO 6408085604089. (3) DISTRICT: CAPE TOWN. POSTAL ADDRESS: P.O. BOX 1070, KNYSNA, 6570. (4) NEW APPLICATION. (5) 1 X 15 PASSENGERS. (6) THE CONVEYANCE OF TAXI PASSENGERS. (7) AUTHORITY: 996 KNYSNA - HORNLEE _____ FROM TAXI RANK AT NELSON STREET KNYSNA RIGHT INTO ST GEORGE STREET LEFT INTO MARKET STREET RIGHT INTO MAIN STREET TO INTERSECTION WITH N2 RIGHT WITH TURN OFF TO HORNLEE LEFT INTO SUNRIDGE STREET LEFT INTO DAVIDSON STREET HORNLEE AND RETURN ALONG THE SAME ROUTE 997 KNYSNA - NEKKIES _____ FROM TAXI RANK AT NELSON STREET KNYSNA RIGHT INTO ST GEORGE STREET LEFT INTO MARKET STREET RIGHT INTO MAIN STREET TO INTERSECTION WITH N2 ALONG THE N2 LEFT WITH TURN OFF TO NEKKIES LEFT INTO UNION ROAD TILL DROP OFF POINT INTO NEKKIES AND RETURN ALONG THE SAME ROUTE. 998 KNYSNA - CONCORDIA (KNYSNA) _____. FROM TAXI RANK AT NELSON STREET KNYSNA RIGHT INTO ST GEORGE STREET RIGHT INTO GREY STREET STRAIGHT PASS WHITE INFORMAL SETTLEMENT TO CONCARDIA (KNYSNA) AND RETURN ALONG THE SAME ROUTE. 999 KNYSNA - KEURHOEK FROM TAXI RANK AT NELSON STREET KNYSNA RIGHT INTO ST GEORGE STREET RIGHT INTO GREY STREET LEFT INTO INTERSECTION WITH N2 ALONG N2 FOR 8KM TILL TURN OFF TO KEURHOEK SUBURB AND RETURN ALONG THE SAME ROUTE. OP.8263337. (2) NYANISILE CHRISTOPHER SIYONA ID NO 6006265361080. (3) DISTRICT: CAPE TOWN. POSTAL ADDRESS: PO BOX 2653, KNYSNA, KNYSNA, 6570. (4) NEW APPLICATION. (5) 1 X 15 PASSENGERS. (6) THE CONVEYANCE OF TAXI PASSENGERS. (7) AUTHORITY: 996 KNYSNA - HORNLEE _____ FROM TAXI RANK AT NELSON STREET KNYSNA RIGHT INTO ST GEORGE STREET LEFT INTO MARKET STREET RIGHT INTO MAIN STREET TO INTERSECTION WITH N2 RIGHT WITH TURN OFF TO HORNLEE LEFT INTO SUNRIDGE STREET LEFT INTO DAVIDSON STREET HORNLEE AND RETURN ALONG THE SAME ROUTE 997 KNYSNA - NEKKIES _____ FROM TAXI RANK AT NELSON STREET KNYSNA RIGHT INTO ST GEORGE STREET LEFT INTO MARKET STREET RIGHT INTO MAIN STREET TO INTERSECTION WITH N2 ALONG THE N2 LEFT WITH TURN OFF TO NEKKIES LEFT INTO UNION ROAD TILL DROP OFF POINT INTO NEKKIES AND RETURN ALONG THE SAME ROUTE. 998 KNYSNA - CONCORDIA (KNYSNA) _____ FROM TAXI RANK AT NELSON STREET KNYSNA RIGHT INTO ST GEORGE STREET RIGHT INTO GREY STREET STRAIGHT PASS WHITE INFORMAL SETTLEMENT TO CONCARDIA (KNYSNA) AND RETURN ALONG THE SAME ROUTE.

999 KNYSNA - KEURHOEK

FROM TAXI RANK AT NELSON STREET KNYSNA RIGHT INTO ST GEORGE STREET RIGHT INTO GREY STREET LEFT INTO INTERSECTION WITH N2 ALONG N2 FOR 8KM TILL TURN OFF TO KEURHOEK SUBURB AND RETURN ALONG THE SAME ROUTE.

OP.8263341. (2) TABU SIMPHIWE S ID NO 6903085837085. (3) DISTRICT: WYNBERG. POSTAL ADDRESS: 32999 FOLOKWE STREET, MACASSAR, KHAYELITSHA, 7784. (4) ADDITIONAL AUTHORITY, PERMIT NO. 1783717/3 FROM TABU SIMPHIWE S (14 X PASSENGERS, DISTRICT: WYNBERG). (5) 1 X 14 PASSENGERS. (6) THE CONVEYANCE OF TAXI PASSENGERS. (7) AUTHORITY: Permit No. 1783717/3

EXISTING AUTHORITY

12 NYANGA - WYNBERG

FROM TAXI RANK AT NYANGA, ALONG EMMS DRIVE, RIGHT INTO LANSDOWNE ROAD TO WETTON CIRCLE, ALONG WETTON ROAD, LEFT INTO MORON ROAD TO TAXI RANK AT WYNBERG AND RETURN AS FOLLOWS: RIGHT INTO CHURCH STREET, RIGHT INTO EGHAM STREET, RIGHT INTO WETTON ROAD, ALONG WETTON ROAD TO WETTON CIRCLE, INTO LANSDOWNE ROAD, INTO EMMS DRIVE TO NYANGA TAXI RANK NYANGA. 13 NYANGA - CLAREMONT

FROM TAXI RANK AT NYANGA, ALONG EMMS DRIVE, RIGHT INTO LANSDOWNE ROAD, RIGHT INTO JAN SMUTS DRIVE, LEFT INTO TURFHALL ROAD, RIGHT INTO PRINCE ARTHUR ROAD, LEFT INTO LANSDOWNE ROAD WHICH BECOMES STANHOPE ROAD, RIGHT INTO STATION ROAD TO TAXI RANK AT CLAREMONT RAILWAY STATION AND RETURN ALONG THE SAME ROUTE.

I76 NYANGA - CLAREMONT VIA GUGULETU

FROM NYANGA TAXI RANK INTO EMMS DRIVE, LEFT INTO NY73, RIGHT INTO NY1, INTO EYONA TAXI RANK, INTO NY1, INTO KLIPFONTEIN ROAD IN GUGULETU, RIGHT INTO NY75, RIGHT INTO NY72, RIGHT INTO LANSDOWNE ROAD, RIGHT INTO JAN SMUTS DRIVE, LEFT INTO TURFHALL ROAD, RIGHT INTO PRINCE ARTHUR ROAD, LEFT INTO LANSDOWNE ROAD, ALONG LANSDOWNE ROAD WHICH BECOMES STANHOPE ROAD, RIGHT INTO STATION ROAD TO TAXI RANK AT RAILWAY STATION CLAREMONT AND RETURN ALONG THE SAME ROUTE.

I77 NYANGA - CLAREMONT VIA GUGULETU

FROM NYANGA TAXI RANK, RIGHT INTO EMMS DRIVE, LEFT INTO TERMINUS ROAD, RIGHT INTO NY78, LEFT INTO NY5, RIGHT INTO NY6, LEFT INTO NY108 BECOMES KLIPFONTEIN ROAD, INTO TAXI RANK INTO KLIPFONTEIN ROAD, LEFT INTO DUINEFONTEIN ROAD, RIGHT INTO TURFHALL ROAD, RIGHT INTO PRINCE ARTHUR ROAD, LEFT INTO LANSDOWNE ROAD, ALONG LANSDOWNE ROAD WHICH BECOMES STANHOPE STREET, RIGHT INTO STATION ROAD, CLAREMONT AT RAILWAY STATION, CLAREMONT AND RETURN ALONG SAME ROUTE. 178 NYANGA - CLAREMONT VIA PHILLIPPI

FROM TAXI RANK IN NYANGA, LEFT INTO EMMS DRIVE, WHICH BECOMES INGULUBE ROAD, INTO PHILLIPPI TAXI RANK INTO INGULUBE ROAD, LEFT INTO LANSDOWNE ROAD, RIGHT INTO JAN SMUTS DRIVE, LEFT INTO TURFHALL ROAD, RIGHT INTO PRINCE ARTHUR ROAD, LEFT INTO LANSDOWNE ROAD, INTO STANHOPE ROAD, RIGHT INTO STATION ROAD, TO TAXI RANK AT CLAREMONT RIALWAY STATION CLAREMONT AND RETURN ALONG THE SAME ROUTE.

I79 NYANGA - CLAREMONT VIA CROSS ROAD

FROM NYANGA TAXI RANK, LEFT INTO EMMS DRIVE, RIGHT INTO SITHANDATHU ROAD, INTO CROSS ROADS INFORMAL TAXI RANK INTO STOCK ROAD, RIGHT INTO LANSDOWNE

ROAD, RIGHT INTO JAN SMUTS DRIVE, LEFT INTO TURFHALL ROAD, RIGHT INTO PRINCE ARTHUR STREET, LEFT INTO LANSDOWNE ROAD, ALONG LANSDOWNE ROAD, LEFT INTO STANHOPE ROAD, RIGHT INTO STATION ROAD TO TAXI RANK IN STATION ROAD, CLAREMONT AND RETURN ALONG THE SAME ROUTE. I60 NYANGA - GUGULETU

FROM NYANGA INTO EMMS DRIVE, LEFT INTO TERMINUS ROAD, RIGHT INTO NY78, LEFT INTO NY5, RIGHT INTO NY6, LEFT INTO NY108, LEFT INTO NY1, LEFT INTO NY3 WHICH BECOMES TERMINUS ROAD, RIGHT INTO TERMINUS ROAD TO NYANGA TAXI RANK.

I61 NYANGA - PHILIPPI - LOWER CROSS ROADS

FROM NYANGA TAXI RANK, LEFT INTO EMMS DRIVE, WHICH BECOMES NQWEBEBE ROAD, RIGHT INTO INGULUBE ROAD, RIGHT INTO SHELVIT ROAD, LEFT INTO GUNFLOWER ROAD TO THE TEMPORAL TAXI RANK NEXT TO THE POLICE STATION AND RETURN. I75 NYANGA - WYNBERG VIA LOWER CROSS ROAD VIA PHILIPPI

FROM NYANGA TAXI RANK, LEFT INTO EMMS DRIVE, LEFT INTO LANSDOWNE ROAD, RIGHT INTO STOCK ROAD, RIGHT INTO GUN FLOWER ROAD, LEFT INTO SHELVIT ROAD, LEFT INTO INGULUBE ROAD, RIGHT INTO NGWEBEBA ROAD, LEFT INTO RUTH FIRST, RIGHT INTO MOWOOD ROAD, LEFT INTO LANSDOWNE ROAD AROUND WETTON CIRCLE, INTO THOMAS ROAD TO THE WYNBERG TAXI RANK AND RETURN. 180 NYANGA - WYNBERG VIA GUGULETU

FROM NYANGA TAXI RANK RIGHT INTO EMMS DRIVE, LEFT INTO TERMINUS ROAD, INTO NY3, RIGHT INTO NY1, RIGHT INTO EYONA RANK, LEFT INTO NY1, INTO LANSDOWNE ROAD, AROUND WETTON CIRCLE, ALONG WETTON ROAD, OVER ROSMEAD AVE, LEFT INTO MOROM ROAD TO TAXI RANK IN WYNBERG AND RETURN AS FOLLOWS: INTO CHURCH STREET, RIGHT INTO EGHAM STREET, RIGHT INTO WETTON ROAD, REST OF ROUTE IS THEN THE SAME AS THE FORWARD JOURNEY. 181 NYANGA - WYNBERG VIA PHILLIPPI

FROM NYANGA TAXI RANK, LEFT INTO EMMS DRIVE WHICH BECOMES INGULUBE ROAD, INTO PHILLIPPI TAXI RANK INTO INGULUBE ROAD, LEFT INTO LANSDOWNE ROAD, AROUND WETTON CIRCLE INTO WETTON ROAD, ALONG WETTON ROAD OVER ROSMEAD AVENUE, LEFT INTO MOROM ROAD, INTO TAXI RANK IN WYNBERG AND RETURN AS FOLLOWS: INTO CHURCH STREET, INTO EGHAM STREET, RIGHT INTO WETTON ROAD, REST OF ROUTE IS THE SAME AS THE FORWARD JOURNEY.

182 NYANGA - WYNBERG VIA CROSS ROADS

FROM NYANGA TAXI RANK, LEFT INTO EMMS DRIVE, RIGHT INTO SITHANDATHU ROAD, LEFT INTO CROSS ROAD INFORMAL TAXI RANK, INTO STOCKS ROAD, RIGHT INTO LANSDOWNE ROAD, TO WETTON CIRCLE, INTO WETTON ROAD, LEFT INTO MOROM ROAD TO TAXI RANK AT WYNBERG AND RETURN AS FOLLOWS: INTO CHURCH STREET INTO EGHAM STREET, RIGHT INTO WETTON ROAD, REST OF ROUTE IS THEN THE SAME AS THE FORWARD JOURNEY.

C12 PHILIPPI - CLAREMONT

FROM PHILLIPI STATION, INTO NGULUBE ROAD, LEFT INTO LANSDOWNE ROAD, RIGHT INTO JAN SMUTS DRIVE, LEFT INTO TURFHALL ROAD, RIGHT INTO PRINCE ARTHUR ROAD, LEFT INTO LANSDOWNE ROAD, INTO STANHOPE ROAD, RIGHT INTO STATION ROAD TO TAXI RANK AT CLAREMONT RAILWAY STATION CLAREMONT AND RETURN ALONG THE SAME ROUTE.

160 CROSS ROADS - WYNBERG

FROM TAXI TERMINUS AT CROSS ROADS INTO STOCK ROAD, INTO LANSDOWNE ROAD TO WETTON CIRCLE, INTO WETTON ROAD, LEFT INTO MOROM ROAD TO TAXI FACILITY AT WYNBERG AND RETURN AS FOLLOWS: INTO CHURCH ROAD, INTO EGHAM ROAD, RIGHT

INTO WETTON ROAD, REST OF ROUTE IS THEN THE SAME AS THE FORWARD JOURNEY. 429 CROSS ROADS - CLAREMONT

FROM TAXI RANK IN CROSS ROADS, INTO LANSDOWNE ROAD, RIGHT INTO JAN SMUTS

DRIVE, LEFT INTO TURFHALL ROAD, RIGHT INTO PRINCE ARTHUR STREET, LEFT INTO LANSDOWNE ROAD, ALONG LANSDOWNE ROAD, LEFT INTO STANHOPE ROAD, RIGHT INTO STATION ROAD TO TAXI RANK IN STATION ROAD CLAREMONT AND RETURN ALONG THE SAME ROUTE.

L41 SAMORA MACHEL - WYNBERG

FROM SAMORA MACHEL INFORMAL TAXI RANK INTO OLIVER TAMBO DRIVE RIGHT INTO VANGUARD DRIVE LEFT INTO LANSDOWNE ROAD AROUND THE CIRCLE INTO WETTON LEFT INTO MAROM ROAD LEFT INTO THOMAS ROAD TO THE WYNBERG TAXI RANK AND RETURN.

L35 LOWER CROSSROADS - WYNBERG

FROM THE TAXI RANK IN QWANGI STREET, TURN RIGHT INTO STOCK ROAD, TURN LEFT INTO LANSDOWNE ROAD TO WETTON CIRCLE ALONG WETTON ROAD, TURN LEFT INTO MORON ROAD TO TAXI RANK AT WYNBERG AND RETURN AS FOLLOWS: RIGHT INTO CHURCH STREET INTO EGHAM STREET, INTO WETTON ROAD ALONG WETTON ROAD TO WETTON CIRCLE INTO LANSDOWNE ROAD, TURN RIGHT INTO EISLEBEN ROAD, TURN LEFT INTO SYMPHONY WAY, TURN RIGHT INTO SPORT ROAD, TURN LEFT INTO NONDLWANA ROAD, TURN RIGHT INTO THEKWANE ROAD, TURN LEFT INTO LANSDOWNE ROAD LEFT TO INDWE STREET, TURN LEFT INTO MYEZO DRIVE, TURN RIGHT INTO LUZUKO DRIVE, INTO NGQWANGI ROAD TO LOWER CROSS ROADS TAXI RANK. L36 PHILIPPI - WYNBERG

FROM PHILLIPI STATION, INTO NGULUBE ROAD, LEFT INTO LANSDOWNE ROAD TO WETTON CIRCLE ALONG WETTON ROAD, LEFT INTO MORON ROAD TO TAXI RANK AT WYNBERG AND RETURN AS FOLLOWS: RIGHT INTO CHURCH STREET, RIGHT INTO EGHAM, RIGHT INTO WETTON ROAD, ALONG WETTON ROAD TO WETTON CIRCLE INTO LANSDOWNE ROAD, RIGHT INTO MONWOOD ROAD, TURN RIGHT TO RUTHFIRST ROAD, TURN RIGHT TO NQWEBEBA STREET, LEFT TO NGULUBE ROAD, TURN LEFT TO NGQWANGI ROAD, TURN LEFT TO NTLOYIYA ROAD, TURN LEFT INTO SYMPHONY WAY, TURN LEFT INTO NGULUBE ROAD TO PHILLIPI TAXI RANK.

K33 JOBURG (CROSS ROADS) - WYNBERG

FROM JOE-BURG TAXI RANK INTO LANSDOWNE ROAD AROUND WETTON CIRCLE INTO WETTON ROAD, LEFT INTO MOROM ROAD, LEFT INTO THOMAS ROAD TO THE WYNBERG TAXI RANK AND RETURN.

5 GUGULETU - CLAREMONT

FROM TAXI RANK AT NY 1 AND KLIPFONTEIN ROAD GUGULETU, RIGHT INTO NY 1, LEFT INTO NY 75, RIGHT INTO NY 72, RIGHT INTO LANSDOWNE ROAD, RIGHT INTO JAN SMUTS DRIVE, LEFT INTO TURFHALL ROAD, RIGHT INTO PRINCE ARTHUR ROAD, LEFT INTO LANSDOWNE ROAD, ALONG LANSDOWNE ROAD WHICH BECOMES STANHOPE ROAD, RIGHT INTO STATION ROAD TO TAXI RANK AT RAILWAY STATION CLAREMONT AND RETURN ALONG THE SAME ROUTE. J15 SAMORA MACHEL - CLAREMONT

FROM SAMORA MACHEL INTO OLIVER TAMBO DRIVE, RIGHT INTO VANGUARD DRIVE, LEFT INTO LANSDOWNE ROAD, RIGHT INTO JAN SMUTS DRIVE, LEFT INTO TURFHALL ROAD, RIGHT INTO PRINCE ARTHUR ROAD, LEFT INTO LANSDOWNE ROAD, RIGHT INTO FIR STREET TO TAXI RANK IN CLAREMONT AND RETURN. J07 JOE-BURG (CROSS ROAD) - CLAREMONT

FROM JOE-BURG TAXI RANK LANSDOWNE ROAD, PROCEED DOWN LANSDOWNE ROAD, TURN RIGHT INTO JAN SMUTS DRIVE, THEN LEFT INTO TURFHALL ROAD, THEN RIGHT INTO

ALONG THE SAME ROUTE.

PRINCE ARTHUR ROAD, THEN LEFT INTO LANSDOWNE ROAD, THEN RIGHT INTO FIR ROAD TO THE CLAREMONT TAXI RANK AND RETURN. A53 NYANGA - UMTATA _____ FROM THE TAXI RANK IN NYANGA, INTO SITHANDDATU DRIVE, LEFT INTO ZWELITSHA DRIVE, LEFT INTO MILLER ROAD, RIGHT INTO OWEN ROAD, RIGHT INTO KLIPFONTEIN ROAD, LEFT INTO QUARRY ROAD, RIGHT INTO SETTLERS WAY (N2), LEFT ONTO R300, RIGHT ONTO N1, ALONG N1 TO BEAUFORT WEST, RIGHT ONTO R61, ALONG R61 TO ABERDEEN, LEFT ONTO R57 TO GRAAF-REINET, RIGHT ONTO R61 TO TAXI RANK IN UMTATA AND RETURN ALONG THE SAME ROUTE. A54 NYANGA - TELLE BRIDGE ------FROM THE TAXI RANK IN NYANGA, INTO SITHANDDATU DRIVE, LEFT INTO ZWELITSHA DRIVE, LEFT INTO MILLER ROAD, RIGHT INTO OWEN ROAD, RIGHT INTO KLIPFONTEIN ROAD, LEFT INTO QUARRY ROAD, RIGHT INTO SETTLERS WAY (N2), LEFT ONTO R300, RIGHT ONTO N1, ALONG N1 TO COLESBERG, RIGHT ONTO R58 TO LADY GREY, RIGHT ONTO R393 TO STERKSPRUIT ONTO PALMIET AT TELLE BRIDGE AND RETURN ALONG THE SAME ROUTE. A55 NYANGA - KING WILLIAMSTOWN _____ FROM THE TAXI RANK IN NYANGA, INTO SITHANDDATU DRIVE, LEFT INTO ZWELITSHA DRIVE, LEFT INTO MILLER ROAD, RIGHT INTO OWEN ROAD, RIGHT INTO KLIPFONTEIN ROAD, LEFT INTO QUARRY ROAD, RIGHT INTO SETTLERS WAY (N2), LEFT ONTO R300, RIGHT ONTO N1, ALONG N1 TO BEAUFORT WEST, RIGHT ONTO R61, ALONG R61 TO ABERDEEN, LEFT ONTO R57 TO GRAAF-REINET, RIGHT ONTO R63 TO KEISKAMMAHOEK, PROCEED ALONG R352 TO TANDALA, LEFT ONTO N2 TO KING WILLIAMS TOWN, RIGHT INTO WELLINGTON STREET TO TAXI RANK IN KING WILLIAMS TOWN AND RETURN ALONG THE SAME ROUTE. A56 NYANGA - EAST LONDON _____ FROM THE TAXI RANK IN NYANGA, INTO SITHANDDATU DRIVE, LEFT INTO ZWELITSHA DRIVE, LEFT INTO MILLER ROAD, RIGHT INTO OWEN ROAD, RIGHT INTO KLIPFONTEIN ROAD, LEFT INTO QUARRY ROAD, RIGHT INTO SETTLERS WAY (N2), ALONG N2 TO EAST LONDON AND RETURN ALONG THE SAME ROUTE. J25 NYANGA - MOUNT FLETCHER _____ FROM NYANGA RANK ONTO VANGUARD DRIVE ONTO N1, PAARL ROUTE VIA MBEKWENI PAARL VIA WORCESTER, LAINGSBURG, BEAUFORT WEST TO GRAAFF-REINET ONTO R61 TO CRADOCK, TARKASTAD, QUEENSTOWN, LADY FRERE ONTO R56 TO ELLIOT, MACLEAR TO MOUNT FLETCHER AND RETURN. M52 NYANGA - ST. MARKS _____ FROM NYANGA RANK VIA PAARL, TOUWSRIVER, LAINGSBURG, BEAUFORT WEST, ABERDEEN, GRAAF REINETT, TARKASTAD, QUEENSTOWN TO ST MARKS AND RETURN. H10 NYANGA - LADY FRERE _____ FROM TAXI RANK AT NYANGA, RIGHT INTO EMMS DRIVE, RIGHT INTO SITHANDATHU STREET, LEFT INTO NTLANGANO STREET, INTO BORCHARDS QUARRY ROAD, LEFT ONTO N2 ONTO R300 ONTO N1, ALONG N1 TO BEAUFORT WEST, IN DONKIN STREET, RIGHT INTO VOORTREKKER STREET, INTO R61, ALONG R61 TO ABERDEEN, LEFT ONTO R57 TO GRAAFF- REINET, INTO KOLLEGE STREET TO CHURCH STREET GRAAFF- REINET, RIGHT TO CALEDON STREET, ALONG R57 THEN ALONG THE R61 TO CRADOCK, INTO MORTIMER STREET, CRADOCK, ALONG R32 TO COOKHOUSE BACK ALONG R32 TO CRADOCK, THEN ALONG R61 TO QUEENSTOWN, RIGHT INTO ROBERTSON ROAD, RIGHT INTO CALDERWOOD STREET TO TAXI RANK IN CALDERWOOD STREET, QUEENSTOWN RIGHT INTO CATHCART ROAD, ALONG R61 TO TAXI RANK IN LADY FRERE AND RETURN 397 GUGULETU - WYNBERG

FROM TAXI RANK IN GUGULETU INTO NY 1, ALONG NY 1 TO LANSDOWNE ROAD, AROUND WETTON CIRCLE, INTO WETTON ROAD, ALONG WETTON ROAD, OVER ROSMEAD AVE, LEFT INTO MORON ROAD TO TAXI RANK IN WYNBERG AND RETURN AS FOLLOWS: INTO CHURCH STREET, RIGHT INTO EGHAM ROAD, RIGHT INTO WETTON ROAD, AROUND WETTON CIRCLE, INTO LANSDOWNE ROAD, INTO NY 1. I62 GUGULETU - NYANGA

FROM EYONA TAXI RANK, INTO NY1 LEFT INTO NY3, RIGHT INTO EMMS DRIVE TO THE NYANGA TAXI RANK AND RETURN. 163 GUGULETU - PHILIPPI - LOWER CROSS ROADS

FROM GUGULETU EYONA TAXI RANK, LEFT INTO NY1, LEFT INTO LANSDOWNE ROAD, RIGHT INTO MOWOOD ROAD, RIGHT INTO RUTH FIRST ROAD, RIGHT INTO NQWEBEBA, RIGHT INTO INGULUBE ROAD RIGHT INTO SHELVIT ROAD, LEFT INTO GUNFLOWER ROAD, TO THE TEMPORAL RANK NEXT TO THE POLICE STATION AND RETURN. ADDITIONAL AUTHORITY

C60 NYANGA - MATATIELE

FROM THE TAXI RANK IN NYANGA, INTO SITHANDDATU DRIVE, LEFT INTO ZWELITSHA DRIVE, LEFT INTO MILLER ROAD, RIGHT INTO OWEN ROAD, RIGHT INTO KLIPFONTEIN ROAD, LEFT INTO QUARRY ROAD, RIGHT INTO SETTLERS WAY (N2), LEFT ONTO R300, RIGHT ONTO N1, ALONG N1 TO HANOVER, LEFT ONTO N10 TO MIDDELBURG, LEFT ONTO R58 TO MATATIELE AND RETURN ALONG THE SAME ROUTE. S91 NYANGA - TSOLO

FROM THE TAXI RANK IN NYANGA, INTO SITHANDATHU AVENUE, LEFT INTO ZWELITSHA DRIVE, LEFT INTO MILLER ROAD, RIGHT INTO OWEN ROAD, RIGHT INTO KLIPFONTEIN ROAD, LEFT INTO BORCHERDS QUARRY ROAD LEFT INTO SETTLERS WAY ONTO N2, LEFT ONTO R300 RIGHT ONTO N1 ALONG THE N1 TO BEAUFORT WEST, RIGHT ONTO R61 LEFT ONTO N9 TO GRAAFF REINET ALONG N9 TO MIDDELBURG RIGHT AT R56 TO STEYNSBURG ALONG R56 TO INDWE VIA MACLEAR ALONG R56 TO TSOLO AND RETURN ALONG THE SAME ROUTE.

T27 NYANGA - TSOLO

FROM THE TAXI RANK IN NYANGA, INTO SITHANDATHU AVENUE, LEFT INTO NTLANGANO CRESCENT, INTO BORCHERDS QUARRY ROAD, RIGHT INTO SETTLERS WAY, LEFT INTO N2, LEFT INTO R300, RIGHT INTO N1 ALONG N1 TO BEAUFORT WEST, RIGHT INTO R61, LEFT INTO N9 TO GRAAFF - REINET ALONG N9 TO MIDDELBURG, LEFT INTO R56 TO STEYNSBURG INTO MOLTENO, INTO DODRECHT, INTO INDWE INTO UGIE INTO MACLEAR TO TSOLO AND RETURN ALONG THE SAME ROUTE. T28 NYANGA - LUSIKISIKI

FROM THE TAXI RANK IN NYANGA, INTO SITHANDATHU AVENUE, LEFT INTO NTLANGANO CRESCENT, INTO BORCHERDS QUARRY ROAD, RIGHT INTO SETTLERS WAY, LEFT INTO N2, LEFT INTO R300, RIGHT INTO N1 ALONG N1 TO BEAUFORT WEST, RIGHT INTO R61, LEFT INTO N9 TO GRAAF-REINET, RIGHT INTO N10 TO CRADCOK, FROM N10 RIGHT INTO R61 TO TARKASTAD RIGHT INTO N6 TO QUEENSTOWN INTO CATHCART RIGHT INTO COFIMVABA INTO ENGCOBO INTO UMTATA, LEFT INTO N2 TO QUMBU, INTO MOUNT AYLIFF, MOUNT FLETCHER INTO FLAGSTAFF TO LUSIKISIKI AND RETURN ALONG THE SAME ROUTE.

T29 NYANGA - PORT ST JOHNS

FROM THE TAXI RANK IN NYANGA, INTO SITHANDATHU AVENUE, LEFT INTO NTLANGANO CRESCENT, INTO BORCHERDS QUARRY ROAD, RIGHT INTO SETTLERS WAY, LEFT INTO N2, LEFT INTO R300, RIGHT INTO N1 ALONG N1 TO BEAUFORT WEST, RIGHT INTO R61, LEFT INTO N9 TO GRAFF-REINET, RIGHT INTO N10 TO CRADOCK, FROM N10 RIGHT INTO R61 TO TARKASTAD RIGHT INTO N6 TO QUEENSTOWN INTO CATHCART ROAD, RIGHT INTO R61 TO COFIMVABA INTO ENGCOBO INTO UMTATA INTO BANDINGVILLE INTO LIBODE VIA NTLAZA TO PORT ST JOHNS AND RETURN ALONG THE SAME ROUTE.

T30 NYANGA - COFFI BAY

FROM THE TAXI RANK IN NYANGA, INTO SITHANDATHU AVENUE, LEFT INTO NTLANGANO CRESCENT, INTO BORCHERS QUARRY ROAD, RIGHT INTO SETTLERS WAY, LEFT INTO R300, RIGHT INTO N1 ALONG N1 TO BEAUFOT WEST, RIGHT INTO R61, LEFT INTO N9 TO GRAAFF-REINET, RIGHT INTO N10 TO CRADOCK, FROM N10 RIGHT INTO R61 TO TARKASTAD RIGHT INTO N6 TO QUEENSTOWN INTO CATHCART ROAD, RIGHT INTO COFIMVABA, INTO ENGCOBO INTO UMTATA LEFT INTO N2 LEFT INTO VIEDGERSVILLE ROAD TO MQUANDULI TO COFFI BAY AND RETURN ALONG THE SAME ROUTE.

T31 NYANGA - BHIZANA

FROM THE TAXI RANK IN NYANGA, INTO SITHANDATHU AVENUE, LEFT INTO NTLANGANO CRESCENT, INTO BORCHERDS QUARRY ROAD, RIGHT INTO SETTLERS WAY, LEFT INTO N2, LEFT INTO R300, RIGHT INTO N1 ALONG N1 TO BEAUFORT WEST, RIGHT INTO R61, LEFT INTO N9 TO GRAAFF-REINET, RIGHT INTO N10 TO CRADOCK, FROM N10 RIGHT INTO R61 TO TARKASTAD RIGHT INTO N6 TO QUEENSTOWN INTO CATHCART ROAD, RIGHT INTO R61, ALONG R61 TO UMTATA, LEFT INTO N2 TO MOUNT AYLIFF RIGHT INTO R61 TO BHIZANA AND RETURN ALONG THE SAME ROUTE. T32 NYANGA - ELLIOTDALE (XHORHA)

FROM THE TAXI RANK IN NYANGA, INTO SITHANDATHU AVENUE, LEFT INTO NTLANGANO CRESCENT, INTO BORCHERDS QUARRY ROAD, RIGHT INTO SETTLERS WAY, LEFT INTO N2, LEFT INTO R300, RIGHT INTO N1 ALONG N1 TO BEAUFORT WEST, RIGHT INTO R61, LEFT INTO N9 TO GRAAFF-REINET, RIGHT INTO N10 TO CRADOCK, FROM N10 RIGHT INTO R61 TO TARKASTAD RIGHT INTO N6 TO QUEENSTOWN INTO CATHCART ROAD, RIGHT INTO R61 TO COFIMVABA RIGHT TO TSOMO INTO NGQAMKHWE TO NDABAKAZI LEFT INTO N2 TO BUTTERWORTH INTO IDUTYWA ALONG N2 RIGHT INTO VIEDGESVILLE INTO MQUANDULI TO ELLIOTDALE AND RETURN ALONG THE SAME ROUTE.

T33 NYANGA - PORT ELIZABETH

FROM THE TAXI RANK IN NYANGA, INTO SITHADATHU AVENUE, LEFT INTO NTLANGANO CRESCENT, INTO BORCHERDS QUARRY ROAD, RIGHT INTO SETTLERS WAY (N2) VIA GRABOUW VIA CALEDON ALONG N2 INTO RIVIERSONDEREND INTO SWELLENDAM INTO RIVERSDALE VIA MOSSEL BAY BACK TO N2 VIA GEORGE BACK TO N2 INTO UITENHAGE TO PORT ELIZABETH AND RETURN ALONG THE SAME ROUTE. T34 NYANGA - EAST LONDON

FROM THE TAXI RANK IN NYANGA, INTO SITHANDATHU AVENUE, LEFT INTO NTLANGANO CRESCENT, INTO BORCHERDS QUARRY ROAD, RIGHT INTO SETTLERS WAY (N2) ALONG N2 TO PORT ELIZABETH INTO GRAHAMSTOWN SETTLERS WAY, BACK TO N2 ALONG N2 INTO PEDDIE INTO KING WILLIAMS TOWN INTO MDANTSANE INTO EAST LONDON AND RETURN ALONG THE SAME ROUTE.

OP.8263343. (2) TABU SIMPHIWE S ID NO 6903085837085. (3) DISTRICT: WYNBERG. POSTAL ADDRESS: 32999 FOLOKWE STREET, MACASSAR, KHAYELITSHA, 7784. (4) ADDITIONAL AUTHORITY, PERMIT NO. 1703237/3 FROM TABU SIMPHIWE S (15 X PASSENGERS, DISTRICT: WYNBERG). (5) 1 X 15 PASSENGERS. (6) THE CONVEYANCE OF TAXI PASSENGERS. (7) AUTHORITY: Permit No. 1703237/3 EXISTING AUTHORITY

K33 JOBURG (CROSS ROADS) - WYNBERG

FROM JOE-BURG TAXI RANK INTO LANSDOWNE ROAD AROUND WETTON CIRCLE INTO WETTON ROAD, LEFT INTO MOROM ROAD, LEFT INTO THOMAS ROAD TO THE WYNBERG TAXI RANK AND RETURN. 12 NYANGA - WYNBERG

FROM TAXI RANK AT NYANGA, ALONG EMMS DRIVE, RIGHT INTO LANSDOWNE ROAD TO WETTON CIRCLE, ALONG WETTON ROAD, LEFT INTO MORON ROAD TO TAXI RANK AT WYNBERG AND RETURN AS FOLLOWS: RIGHT INTO CHURCH STREET, RIGHT INTO EGHAM STREET, RIGHT INTO WETTON ROAD, ALONG WETTON ROAD TO WETTON CIRCLE, INTO LANSDOWNE ROAD, INTO EMMS DRIVE TO NYANGA TAXI RANK NYANGA. 13 NYANGA - CLAREMONT

FROM TAXI RANK AT NYANGA, ALONG EMMS DRIVE, RIGHT INTO LANSDOWNE ROAD, RIGHT INTO JAN SMUTS DRIVE, LEFT INTO TURFHALL ROAD, RIGHT INTO PRINCE ARTHUR ROAD, LEFT INTO LANSDOWNE ROAD WHICH BECOMES STANHOPE ROAD, RIGHT INTO STATION ROAD TO TAXI RANK AT CLAREMONT RAILWAY STATION AND RETURN ALONG THE SAME ROUTE.

175 NYANGA - WYNBERG VIA LOWER CROSS ROAD VIA PHILIPPI

FROM NYANGA TAXI RANK, LEFT INTO EMMS DRIVE, LEFT INTO LANSDOWNE ROAD, RIGHT INTO STOCK ROAD, RIGHT INTO GUN FLOWER ROAD, LEFT INTO SHELVIT ROAD, LEFT INTO INGULUBE ROAD, RIGHT INTO NGWEBEBA ROAD, LEFT INTO RUTH FIRST, RIGHT INTO MOWOOD ROAD, LEFT INTO LANSDOWNE ROAD AROUND WETTON CIRCLE, INTO THOMAS ROAD TO THE WYNBERG TAXI RANK AND RETURN. I76 NYANGA - CLAREMONT VIA GUGULETU

FROM NYANGA TAXI RANK INTO EMMS DRIVE, LEFT INTO NY73, RIGHT INTO NY1, INTO EYONA TAXI RANK, INTO NY1, INTO KLIPFONTEIN ROAD IN GUGULETU, RIGHT INTO NY75, RIGHT INTO NY72, RIGHT INTO LANSDOWNE ROAD, RIGHT INTO JAN SMUTS DRIVE, LEFT INTO TURFHALL ROAD, RIGHT INTO PRINCE ARTHUR ROAD, LEFT INTO LANSDOWNE ROAD, ALONG LANSDOWNE ROAD WHICH BECOMES STANHOPE ROAD, RIGHT INTO STATION ROAD TO TAXI RANK AT RAILWAY STATION CLAREMONT AND RETURN ALONG THE SAME ROUTE.

177 NYANGA - CLAREMONT VIA GUGULETU

FROM NYANGA TAXI RANK, RIGHT INTO EMMS DRIVE, LEFT INTO TERMINUS ROAD, RIGHT INTO NY78, LEFT INTO NY5, RIGHT INTO NY6, LEFT INTO NY108 BECOMES KLIPFONTEIN ROAD, INTO TAXI RANK INTO KLIPFONTEIN ROAD, LEFT INTO DUINEFONTEIN ROAD, RIGHT INTO TURFHALL ROAD, RIGHT INTO PRINCE ARTHUR ROAD, LEFT INTO LANSDOWNE ROAD, ALONG LANSDOWNE ROAD WHICH BECOMES STANHOPE STREET, RIGHT INTO STATION ROAD, CLAREMONT AT RAILWAY STATION, CLAREMONT AND RETURN ALONG SAME ROUTE. 178 NYANGA - CLAREMONT VIA PHILLIPPI

FROM TAXI RANK IN NYANGA, LEFT INTO EMMS DRIVE, WHICH BECOMES INGULUBE ROAD, INTO PHILLIPPI TAXI RANK INTO INGULUBE ROAD, LEFT INTO LANSDOWNE ROAD, RIGHT INTO JAN SMUTS DRIVE, LEFT INTO TURFHALL ROAD, RIGHT INTO PRINCE ARTHUR ROAD, LEFT INTO LANSDOWNE ROAD, INTO STANHOPE ROAD, RIGHT INTO STATION ROAD, TO TAXI RANK AT CLAREMONT RIALWAY STATION CLAREMONT AND RETURN ALONG THE SAME ROUTE.

I79 NYANGA - CLAREMONT VIA CROSS ROAD

FROM NYANGA TAXI RANK, LEFT INTO EMMS DRIVE, RIGHT INTO SITHANDATHU ROAD, INTO CROSS ROADS INFORMAL TAXI RANK INTO STOCK ROAD, RIGHT INTO LANSDOWNE ROAD, RIGHT INTO JAN SMUTS DRIVE, LEFT INTO TURFHALL ROAD, RIGHT INTO PRINCE ARTHUR STREET, LEFT INTO LANSDOWNE ROAD, ALONG LANSDOWNE ROAD, LEFT INTO STANHOPE ROAD, RIGHT INTO STATION ROAD TO TAXI RANK IN STATION ROAD, CLAREMONT AND RETURN ALONG THE SAME ROUTE.

180 NYANGA - WYNBERG VIA GUGULETU

FROM NYANGA TAXI RANK RIGHT INTO EMMS DRIVE, LEFT INTO TERMINUS ROAD, INTO NY3, RIGHT INTO NY1, RIGHT INTO EYONA RANK, LEFT INTO NY1, INTO LANSDOWNE ROAD, AROUND WETTON CIRCLE, ALONG WETTON ROAD, OVER ROSMEAD AVE, LEFT INTO MOROM ROAD TO TAXI RANK IN WYNBERG AND RETURN AS FOLLOWS: INTO CHURCH STREET, RIGHT INTO EGHAM STREET, RIGHT INTO WETTON ROAD, REST OF ROUTE IS THEN THE SAME AS THE FORWARD JOURNEY. 181 NYANGA - WYNBERG VIA PHILLIPPI

FROM NYANGA TAXI RANK, LEFT INTO EMMS DRIVE WHICH BECOMES INGULUBE ROAD, INTO PHILLIPPI TAXI RANK INTO INGULUBE ROAD, LEFT INTO LANSDOWNE ROAD, AROUND WETTON CIRCLE INTO WETTON ROAD, ALONG WETTON ROAD OVER ROSMEAD AVENUE, LEFT INTO MOROM ROAD, INTO TAXI RANK IN WYNBERG AND RETURN AS FOLLOWS: INTO CHURCH STREET, INTO EGHAM STREET, RIGHT INTO WETTON ROAD, REST OF ROUTE IS THE SAME AS THE FORWARD JOURNEY. 182 NYANGA - WYNBERG VIA CROSS ROADS

FROM NYANGA TAXI RANK, LEFT INTO EMMS DRIVE, RIGHT INTO SITHANDATHU ROAD, LEFT INTO CROSS ROAD INFORMAL TAXI RANK, INTO STOCKS ROAD, RIGHT INTO LANSDOWNE ROAD, TO WETTON CIRCLE, INTO WETTON ROAD, LEFT INTO MOROM ROAD TO TAXI RANK AT WYNBERG AND RETURN AS FOLLOWS: INTO CHURCH STREET INTO EGHAM STREET, RIGHT INTO WETTON ROAD, REST OF ROUTE IS THEN THE SAME AS THE FORWARD JOURNEY.

I60 NYANGA - GUGULETU

FROM NYANGA INTO EMMS DRIVE, LEFT INTO TERMINUS ROAD, RIGHT INTO NY78, LEFT INTO NY5, RIGHT INTO NY6, LEFT INTO NY108, LEFT INTO NY1, LEFT INTO NY3 WHICH BECOMES TERMINUS ROAD, RIGHT INTO TERMINUS ROAD TO NYANGA TAXI RANK.

I61 NYANGA - PHILIPPI - LOWER CROSS ROADS

FROM NYANGA TAXI RANK, LEFT INTO EMMS DRIVE, WHICH BECOMES NQWEBEBE ROAD, RIGHT INTO INGULUBE ROAD, RIGHT INTO SHELVIT ROAD, LEFT INTO GUNFLOWER ROAD TO THE TEMPORAL TAXI RANK NEXT TO THE POLICE STATION AND RETURN. A53 NYANGA - UMTATA

FROM THE TAXI RANK IN NYANGA, INTO SITHANDDATU DRIVE, LEFT INTO ZWELITSHA DRIVE, LEFT INTO MILLER ROAD, RIGHT INTO OWEN ROAD, RIGHT INTO KLIPFONTEIN ROAD, LEFT INTO QUARRY ROAD, RIGHT INTO SETTLERS WAY (N2), LEFT ONTO R300, RIGHT ONTO N1, ALONG N1 TO BEAUFORT WEST, RIGHT ONTO R61, ALONG R61 TO ABERDEEN, LEFT ONTO R57 TO GRAAF-REINET, RIGHT ONTO R61 TO TAXI RANK IN UMTATA AND RETURN ALONG THE SAME ROUTE.

A54 NYANGA - TELLE BRIDGE

FROM THE TAXI RANK IN NYANGA, INTO SITHANDDATU DRIVE, LEFT INTO ZWELITSHA DRIVE, LEFT INTO MILLER ROAD, RIGHT INTO OWEN ROAD, RIGHT INTO KLIPFONTEIN ROAD, LEFT INTO QUARRY ROAD, RIGHT INTO SETTLERS WAY (N2), LEFT ONTO R300, RIGHT ONTO N1, ALONG N1 TO COLESBERG, RIGHT ONTO R58 TO LADY GREY, RIGHT ONTO R393 TO STERKSPRUIT ONTO PALMIET AT TELLE BRIDGE AND RETURN ALONG THE SAME ROUTE. A55 NYANGA - KING WILLIAMSTOWN

FROM THE TAXI RANK IN NYANGA, INTO SITHANDDATU DRIVE, LEFT INTO ZWELITSHA

DRIVE, LEFT INTO MILLER ROAD, RIGHT INTO OWEN ROAD, RIGHT INTO KLIPFONTEINROAD, LEFT INTO QUARRY ROAD, RIGHT INTO SETTLERS WAY (N2), LEFT ONTO R300, RIGHT ONTO N1, ALONG N1 TO BEAUFORT WEST, RIGHT ONTO R61, ALONG R61 TO ABERDEEN, LEFT ONTO R57 TO GRAAF-REINET, RIGHT ONTO R63 TO KEISKAMMAHOEK, PROCEED ALONG R352 TO TANDALA, LEFT ONTO N2 TO KING WILLIAMS TOWN, RIGHTINTO WELLINGTON STREET TO TAXI RANK IN KING WILLIAMS TOWN AND RETURN ALONG THE SAME ROUTE. A56 NYANGA - EAST LONDON FROM THE TAXI RANK IN NYANGA, INTO SITHANDDATU DRIVE, LEFT INTO ZWELITSHA DRIVE, LEFT INTO MILLER ROAD, RIGHT INTO OWEN ROAD, RIGHT INTO KLIPFONTEIN ROAD, LEFT INTO QUARRY ROAD, RIGHT INTO SETTLERS WAY (N2), ALONG N2 TO EAST LONDON AND RETURN ALONG THE SAME ROUTE. J15 SAMORA MACHEL - CLAREMONT FROM SAMORA MACHEL INTO OLIVER TAMBO DRIVE, RIGHT INTO VANGUARD DRIVE, LEFT INTO LANSDOWNE ROAD, RIGHT INTO JAN SMUTS DRIVE, LEFT INTO TURFHALL ROAD, RIGHT INTO PRINCE ARTHUR ROAD, LEFT INTO LANSDOWNE ROAD, RIGHT INTO FIR STREET TO TAXI RANK IN CLAREMONT AND RETURN. J7 JOE-BURG (CROSS ROAD) - CLAREMONT _____ FROM JOE-BURG TAXI RANK LANSDOWNE ROAD, PROCEED DOWN LANSDOWNE ROAD, TURN RIGHT INTO JAN SMUTS DRIVE, THEN LEFT INTO TURFHALL ROAD, THEN RIGHT INTO PRINCE ARTHUR ROAD, THEN LEFT INTO LANSDOWNE ROAD, THEN RIGHT INTO FIR ROAD TO THE CLAREMONT TAXI RANK AND RETURN. L41 SAMORA MACHEL - WYNBERG _____ FROM SAMORA MACHEL INFORMAL TAXI RANK INTO OLIVER TAMBO DRIVE RIGHT INTO VANGUARD DRIVE LEFT INTO LANSDOWNE ROAD AROUND THE CIRCLE INTO WETTON LEFT INTO MAROM ROAD LEFT INTO THOMAS ROAD TO THE WYNBERG TAXI RANK AND RETURN. CHARTER SERVICE -----FROM PICK UP POINTS WITHIN A RADIUS OF 25 KILOMETRES FROM PLACE OF BUSINESS SITAUTED AT KHAYELITSHA TO PLACES OF DESTINATION SITUATED WITHIN THE REPUBLIC OF SOUTH AFRICA. ADDITIONAL AUTHORITY _____ C12 PHILIPPI - CLAREMONT _____ FROM PHILLIPI STATION, INTO NGULUBE ROAD, LEFT INTO LANSDOWNE ROAD, RIGHT INTO JAN SMUTS DRIVE, LEFT INTO TURFHALL ROAD, RIGHT INTO PRINCE ARTHUR ROAD, LEFT INTO LANSDOWNE ROAD, INTO STANHOPE ROAD, RIGHT INTO STATION ROAD TO TAXI RANK AT CLAREMONT RAILWAY STATION CLAREMONT AND RETURN ALONG THE SAME ROUTE. C60 NYANGA - MATATIELE _____ FROM THE TAXI RANK IN NYANGA, INTO SITHANDDATU DRIVE, LEFT INTO ZWELITSHA DRIVE, LEFT INTO MILLER ROAD, RIGHT INTO OWEN ROAD, RIGHT INTO KLIPFONTEIN ROAD, LEFT INTO QUARRY ROAD, RIGHT INTO SETTLERS WAY (N2), LEFT ONTO R300, RIGHT ONTO N1, ALONG N1 TO HANOVER, LEFT ONTO N10 TO MIDDELBURG, LEFT ONTO R58 TO MATATIELE AND RETURN ALONG THE SAME ROUTE. I62 GUGULETU - NYANGA _____ FROM EYONA TAXI RANK, INTO NY1 LEFT INTO NY3, RIGHT INTO EMMS DRIVE TO THE NYANGA TAXI RANK AND RETURN. 163 GUGULETU - PHILIPPI - LOWER CROSS ROADS _____

FROM GUGULETU EYONA TAXI RANK, LEFT INTO NY1, LEFT INTO LANSDOWNE ROAD, RIGHT INTO MOWOOD ROAD, RIGHT INTO RUTH FIRST ROAD, RIGHT INTO NQWEBEBA, RIGHT INTO INGULUBE ROAD RIGHT INTO SHELVIT ROAD, LEFT INTO GUNFLOWER ROAD, TO THE TEMPORAL RANK NEXT TO THE POLICE STATION AND RETURN. J25 NYANGA - MOUNT FLETCHER

FROM NYANGA RANK ONTO VANGUARD DRIVE ONTO N1, PAARL ROUTE VIA MBEKWENI PAARL VIA WORCESTER, LAINGSBURG, BEAUFORT WEST TO GRAAFF-REINET ONTO R61 TO CRADOCK, TARKASTAD, QUEENSTOWN, LADY FRERE ONTO R56 TO ELLIOT, MACLEAR TO MOUNT FLETCHER AND RETURN.

H10 NYANGA - LADY FRERE

FROM TAXI RANK AT NYANGA, RIGHT INTO EMMS DRIVE, RIGHT INTO SITHANDATHU STREET, LEFT INTO NTLANGANO STREET, INTO BORCHARDS QUARRY ROAD, LEFT ONTO N2 ONTO R300 ONTO N1, ALONG N1 TO BEAUFORT WEST, IN DONKIN STREET, RIGHT INTO VOORTREKKER STREET, INTO R61, ALONG R61 TO ABERDEEN, LEFT ONTO R57 TO GRAAFF- REINET, INTO KOLLEGE STREET TO CHURCH STREET GRAAFF- REINET, RIGHT TO CALEDON STREET, ALONG R57 THEN ALONG THE R61 TO CRADOCK, INTO MORTIMER STREET, CRADOCK, ALONG R32 TO COOKHOUSE BACK ALONG R32 TO CRADOCK, THEN ALONG R61 TO QUEENSTOWN, RIGHT INTO ROBERTSON ROAD, RIGHT INTO CALDERWOOD STREET TO TAXI RANK IN CALDERWOOD STREET, QUEENSTOWN RIGHT INTO CATHCART ROAD, ALONG R61 TO TAXI RANK IN LADY FRERE AND RETURN ALONG THE SAME ROUTE. M52 NYANGA - ST. MARKS

FROM NYANGA RANK VIA PAARL, TOUWSRIVER, LAINGSBURG, BEAUFORT WEST, ABERDEEN, GRAAF REINETT, TARKASTAD, QUEENSTOWN TO ST MARKS AND RETURN. L34 DELFT - WYNBERG

FROM THE TAXI RANK BETWEEN MANGO ROAD AND DELFT MAIN ROAD, LEFT INTO DELFT MAIN ROAD. TURN LEFT INTO SHEFFIELD ROAD, TURN RIGHT INTO LANSDOWNE ROAD TO WETTON CIRCLE, INTO WETTON ROAD, LEFT INTO MORON ROAD TO TAXI FACILITIES AT WYNBERG AND RETURN ALONG THE SAME ROUTE. L35 LOWER CROSSROADS - WYNBERG

FROM THE TAXI RANK IN QWANGI STREET, TURN RIGHT INTO STOCK ROAD, TURN LEFT INTO LANSDOWNE ROAD TO WETTON CIRCLE ALONG WETTON ROAD, TURN LEFT INTO MORON ROAD TO TAXI RANK AT WYNBERG AND RETURN AS FOLLOWS: RIGHT INTO CHURCH STREET INTO EGHAM STREET, INTO WETTON ROAD ALONG WETTON ROAD TO WETTON CIRCLE INTO LANSDOWNE ROAD, TURN RIGHT INTO EISLEBEN ROAD, TURN LEFT INTO SYMPHONY WAY, TURN RIGHT INTO SPORT ROAD, TURN LEFT INTO NONDLWANA ROAD, TURN RIGHT INTO THEKWANE ROAD, TURN LEFT INTO LANSDOWNE ROAD LEFT TO INDWE STREET, TURN LEFT INTO MYEZO DRIVE, TURN RIGHT INTO LUZUKO DRIVE, INTO NGQWANGI ROAD TO LOWER CROSS ROADS TAXI RANK. L36 PHILIPPI - WYNBERG

FROM PHILLIPI STATION, INTO NGULUBE ROAD, LEFT INTO LANSDOWNE ROAD TO WETTON CIRCLE ALONG WETTON ROAD, LEFT INTO MORON ROAD TO TAXI RANK AT WYNBERG AND RETURN AS FOLLOWS: RIGHT INTO CHURCH STREET, RIGHT INTO EGHAM, RIGHT INTO WETTON ROAD, ALONG WETTON ROAD TO WETTON CIRCLE INTO LANSDOWNE ROAD, RIGHT INTO MONWOOD ROAD, TURN RIGHT TO RUTHFIRST ROAD, TURN RIGHT TO NQWEBEBA STREET, LEFT TO NGULUBE ROAD, TURN LEFT TO NGQWANGI ROAD, TURN LEFT TO NTLOYIYA ROAD, TURN LEFT INTO SYMPHONY WAY, TURN LEFT INTO NGULUBE ROAD TO PHILLIPI TAXI RANK. J98 NYANGA - QUEENSTOWN

FROM TAXI RANK IN NYANGA, INTO SITHANDDATU DRIVE, LEFT INTO ZWELITSHA

DRIVE, LEFT INTO MILLER ROAD, RIGHT INTO OWEN ROAD, RIGHT INTO KLIPFONTEIN ROAD, LEFT INTO QUARRY ROAD, RIGHT INTO SETTLERS WAY (N2), LEFT ONTO R300, RIGHT ONTO N1, ALONG N1 TO BEAUFORT WEST, RIGHT ONTO R61, ALONG R61 TO ABERDEEN, LEFT ONTO R57 TO GRAAFF REINET, RIGHT ONTO R61 TO QUEENSTOWN, RIGHT INTO ROBERTSON ROAD, RIGHT INTO CALDERWOOD STREET TO TAXI RANK IN CALDERWOOD STREET, QUEENSTOWN AND RETURN ALONG THE SAME ROUTE.

S91 NYANGA - TSOLO

FROM THE TAXI RANK IN NYANGA, INTO SITHANDATHU AVENUE, LEFT INTO ZWELITSHA DRIVE, LEFT INTO MILLER ROAD, RIGHT INTO OWEN ROAD, RIGHT INTO KLIPFONTEIN ROAD, LEFT INTO BORCHERDS QUARRY ROAD LEFT INTO SETTLERS WAY ONTO N2, LEFT ONTO R300 RIGHT ONTO N1 ALONG THE N1 TO BEAUFORT WEST, RIGHT ONTO R61 LEFT ONTO N9 TO GRAAFF REINET ALONG N9 TO MIDDELBURG RIGHT AT R56 TO STEYNSBURG ALONG R56 TO INDWE VIA MACLEAR ALONG R56 TO TSOLO AND RETURN ALONG THE SAME ROUTE.

T27 NYANGA - TSOLO

FROM THE TAXI RANK IN NYANGA, INTO SITHANDATHU AVENUE, LEFT INTO NTLANGANO CRESCENT, INTO BORCHERDS QUARRY ROAD, RIGHT INTO SETTLERS WAY, LEFT INTO N2, LEFT INTO R300, RIGHT INTO N1 ALONG N1 TO BEAUFORT WEST, RIGHT INTO R61, LEFT INTO N9 TO GRAAFF - REINET ALONG N9 TO MIDDELBURG, LEFT INTO R56 TO STEYNSBURG INTO MOLTENO, INTO DODRECHT, INTO INDWE INTO UGIE INTO MACLEAR TO TSOLO AND RETURN ALONG THE SAME ROUTE. T28 NYANGA - LUSIKISIKI

FROM THE TAXI RANK IN NYANGA, INTO SITHANDATHU AVENUE, LEFT INTO NTLANGANO CRESCENT, INTO BORCHERDS QUARRY ROAD, RIGHT INTO SETTLERS WAY, LEFT INTO N2, LEFT INTO R300, RIGHT INTO N1 ALONG N1 TO BEAUFORT WEST, RIGHT INTO R61, LEFT INTO N9 TO GRAAF-REINET, RIGHT INTO N10 TO CRADCOK, FROM N10 RIGHT INTO R61 TO TARKASTAD RIGHT INTO N6 TO QUEENSTOWN INTO CATHCART RIGHT INTO COFIMVABA INTO ENGCOBO INTO UMTATA, LEFT INTO N2 TO QUMBU, INTO MOUNT AYLIFF, MOUNT FLETCHER INTO FLAGSTAFF TO LUSIKISIKI AND RETURN ALONG THE SAME ROUTE.

T29 NYANGA - PORT ST JOHNS

FROM THE TAXI RANK IN NYANGA, INTO SITHANDATHU AVENUE, LEFT INTO NTLANGANO CRESCENT, INTO BORCHERDS QUARRY ROAD, RIGHT INTO SETTLERS WAY, LEFT INTO N2, LEFT INTO R300, RIGHT INTO N1 ALONG N1 TO BEAUFORT WEST, RIGHT INTO R61, LEFT INTO N9 TO GRAFF-REINET, RIGHT INTO N10 TO CRADOCK, FROM N10 RIGHT INTO R61 TO TARKASTAD RIGHT INTO N6 TO QUEENSTOWN INTO CATHCART ROAD, RIGHT INTO R61 TO COFIMVABA INTO ENGCOBO INTO UMTATA INTO BANDINGVILLE INTO LIBODE VIA NTLAZA TO PORT ST JOHNS AND RETURN ALONG THE SAME ROUTE.

T30 NYANGA - COFFI BAY

FROM THE TAXI RANK IN NYANGA, INTO SITHANDATHU AVENUE, LEFT INTO NTLANGANO CRESCENT, INTO BORCHERS QUARRY ROAD, RIGHT INTO SETTLERS WAY, LEFT INTO R300, RIGHT INTO N1 ALONG N1 TO BEAUFOT WEST, RIGHT INTO R61, LEFT INTO N9 TO GRAAFF-REINET, RIGHT INTO N10 TO CRADOCK, FROM N10 RIGHT INTO R61 TO TARKASTAD RIGHT INTO N6 TO QUEENSTOWN INTO CATHCART ROAD, RIGHT INTO COFIMVABA, INTO ENGCOBO INTO UMTATA LEFT INTO N2 LEFT INTO VIEDGERSVILLE ROAD TO MQUANDULI TO COFFI BAY AND RETURN ALONG THE SAME ROUTE.

T31 NYANGA - BHIZANA

FROM THE TAXI RANK IN NYANGA, INTO SITHANDATHU AVENUE, LEFT INTO NTLANGANO CRESCENT, INTO BORCHERDS QUARRY ROAD, RIGHT INTO SETTLERS WAY,

LEFT INTO N2, LEFT INTO R300, RIGHT INTO N1 ALONG N1 TO BEAUFORT WEST, RIGHT INTO R61, LEFT INTO N9 TO GRAAFF-REINET, RIGHT INTO N10 TO CRADOCK, FROM N10 RIGHT INTO R61 TO TARKASTAD RIGHT INTO N6 TO QUEENSTOWN INTO CATHCART ROAD, RIGHT INTO R61, ALONG R61 TO UMTATA, LEFT INTO N2 TO MOUNT AYLIFF RIGHT INTO R61 TO BHIZANA AND RETURN ALONG THE SAME ROUTE. T32 NYANGA - ELLIOTDALE (XHORHA)

FROM THE TAXI RANK IN NYANGA, INTO SITHANDATHU AVENUE, LEFT INTO NTLANGANO CRESCENT, INTO BORCHERDS QUARRY ROAD, RIGHT INTO SETTLERS WAY, LEFT INTO N2, LEFT INTO R300, RIGHT INTO N1 ALONG N1 TO BEAUFORT WEST, RIGHT INTO R61, LEFT INTO N9 TO GRAAFF-REINET, RIGHT INTO N10 TO CRADOCK, FROM N10 RIGHT INTO R61 TO TARKASTAD RIGHT INTO N6 TO QUEENSTOWN INTO CATHCART ROAD, RIGHT INTO R61 TO COFIMVABA RIGHT TO TSOMO INTO NGQAMKHWE TO NDABAKAZI LEFT INTO N2 TO BUTTERWORTH INTO IDUTYWA ALONG N2 RIGHT INTO VIEDGESVILLE INTO MQUANDULI TO ELLIOTDALE AND RETURN ALONG THE SAME ROUTE.

T33 NYANGA - PORT ELIZABETH

FROM THE TAXI RANK IN NYANGA, INTO SITHADATHU AVENUE, LEFT INTO NTLANGANO CRESCENT, INTO BORCHERDS QUARRY ROAD, RIGHT INTO SETTLERS WAY (N2) VIA GRABOUW VIA CALEDON ALONG N2 INTO RIVIERSONDEREND INTO SWELLENDAM INTO RIVERSDALE VIA MOSSEL BAY BACK TO N2 VIA GEORGE BACK TO N2 INTO UITENHAGE TO PORT ELIZABETH AND RETURN ALONG THE SAME ROUTE. T34 NYANGA - EAST LONDON

FROM THE TAXI RANK IN NYANGA, INTO SITHANDATHU AVENUE, LEFT INTO NTLANGANO CRESCENT, INTO BORCHERDS QUARRY ROAD, RIGHT INTO SETTLERS WAY (N2) ALONG N2 TO PORT ELIZABETH INTO GRAHAMSTOWN SETTLERS WAY, BACK TO N2 ALONG N2 INTO PEDDIE INTO KING WILLIAMS TOWN INTO MDANTSANE INTO EAST LONDON AND RETURN ALONG THE SAME ROUTE.

5 GUGULETU - CLAREMONT

FROM TAXI RANK AT NY 1 AND KLIPFONTEIN ROAD GUGULETU, RIGHT INTO NY 1, LEFT INTO NY 75, RIGHT INTO NY 72, RIGHT INTO LANSDOWNE ROAD, RIGHT INTO JAN SMUTS DRIVE, LEFT INTO TURFHALL ROAD, RIGHT INTO PRINCE ARTHUR ROAD, LEFT INTO LANSDOWNE ROAD, ALONG LANSDOWNE ROAD WHICH BECOMES STANHOPE ROAD, RIGHT INTO STATION ROAD TO TAXI RANK AT RAILWAY STATION CLAREMONT AND RETURN ALONG THE SAME ROUTE.

160 CROSS ROADS - WYNBERG

FROM TAXI TERMINUS AT CROSS ROADS INTO STOCK ROAD, INTO LANSDOWNE ROAD TO WETTON CIRCLE, INTO WETTON ROAD, LEFT INTO MOROM ROAD TO TAXI FACILITY AT WYNBERG AND RETURN AS FOLLOWS: INTO CHURCH ROAD, INTO EGHAM ROAD, RIGHT INTO WETTON ROAD, REST OF ROUTE IS THEN THE SAME AS THE FORWARD JOURNEY.

OP.8263380. (2) MABUBALO BUSISIWE PORTIA BP ID NO 8210080534081. (3) DISTRICT: KUILSRIVIER. POSTAL ADDRESS: 127 CAMDEBOO CRESCENT, LEIDEN, DELFT, 7100. (4) NEW APPLICATION. (5) 1 X 16 PASSENGERS. (6) THE CONVEYANCE OF OTHER. (7) AUTHORITY: CHARTER

FROM PICK UP POINTS WITHIN A RADIUS OF 30 KILOMETRES FROM PLACE OF BUSINESS SITUATED AT 127 CAMDEBOO CRESCENT, LEIDEN, DELFT TO POINTS WITHIN THE REPUBLIC OF SOUTH AFRICA AND RETURN.

OP.8263381. (2) THOMAS MORRIS M ID NO 4510085116089. (3) DISTRICT: WORCESTER. POSTAL ADDRESS: 136 PARKER STRAAT, PARKERSDAM, WORCESTER,

6850. (4) NEW APPLICATION. (5) 1 X 10 PASSENGERS. (6) THE CONVEYANCE OF OTHER. (7) AUTHORITY: CHARTER _____ FROM PICK UP POINTS WITHIN A RADIUS OF 20 KILOMETRES FROM PLACE OF BUSINESS SITUATED AT 136 PARKER STREET, WORCESTER TO POINTS WITHIN THE REPUBLIC OF SOUTH AFRICA AND RETURN. OP.8263382. (2) MQIKELA NOSIZAKELE ELIZABETH NE ID NO 5305020867089. (3) DISTRICT: WYNBERG. POSTAL ADDRESS: NO A 270 A, SITE C, KHAYELITSHA, 7784. (4) NEW APPLICATION. (5) 1 X 16 PASSENGERS. (6) THE CONVEYANCE OF OTHER. (7) AUTHORITY: CHARTER _ _ _ _ _ _ _ _ _ _ FROM PICK UP POINTS WITHIN A RADIUS OF 30 KILOMETRES FROM PLACE OF BUSINESS SITUATED AT A270A SITE C, KHAYELITSHA TO POINTS WITHIN THE REPUBLIC OF SOUTH AFRICA AND RETURN. OP.8263383. (2) ZUKELO NTSOKOLO OLIVER NO ID NO 7006126268085. (3) DISTRICT: WORCESTER. POSTAL ADDRESS: 526 MASHODI STREET, ZWELETHEMBA, WORCESTER, 6850 C/O KHOLIWE NXHOWA J7 NALEDI CRESCENT, MFULENI. (4) NEW APPLICATION. (5) 1 X 23 PASSENGERS. (6) THE CONVEYANCE OF OTHER. (7) AUTHORITY: CHARTER _____ FROM PLACE OF BUSINESS WITH A RADIUS OF 25 KILOMETRES SITUATED AT 198 MBATHO STREET, ZWELETEMBA, WORCESTER TO POINTS WITHIN THE WESTERN CAPE AND EASTERN CAPE AND RETURN. OP.8263405. (2) MSWESWE XOLANI ZUKO ID NO 8108245463081. (3) DISTRICT: ROBERTSON. POSTAL ADDRESS: E7 KREWE STREET, ZOLANI LOCATION, ASHTON, 6715. (4) ADDITIONAL AUTHORITY, PERMIT NO. 1725547/3 FROM MSWESWE XOLANI ZUKO (15 X PASSENGERS, DISTRICT: ROBERTSON). (5) 1 X 15 PASSENGERS. (6) THE CONVEYANCE OF TAXI PASSENGERS. (7) AUTHORITY: Permit No. 1725547/3 967 ASHTON - MONTAGU _____ FROM TAXI RANK AT ASHTON POST OFFICE INTO MAIN STREET ASHTON THROUGH KOGMANSKLOOF (R62) TO LANG STREET LEFT INTO LANG STREET INTO DU TOIT STREET TO SHOPRITE MONTAGUE AND RETURN ALONG THE SAME ROUTE. 968 ASHTON - ROBERTSON _____ FROM TAXI RANK AT ASHTON POST OFFICE INTO MAIN STREET ASHTON ONTO R60 RIGHT INTO JOHAN DE JONG DRIVE LEFT INTO KERK STREET LEFT INTO REITZ STREET RIGHT INTO HOOP STREET TO SPAR ROBERTSON AND RETURN ALONG THE SAME ROUTE. ADDITIONAL AUTHORITY _____ CHARTER SERVICES _____ FROM PICK-UP POINTS SITUATED WITHIN A RADIUS OF 30 KILOMETERS FROM MY PLACE OF BUSINESS SITUATED AT E7 KREWE STREET ZOLANI 6715 TO PLACES IN THE REPUBLIC OF SOUTH AFRICA AND RETURN. OP.8263410. (2) KHANDZI SIPHIWO WELLINGTON SW ID NO 6206075957081. (3) DISTRICT: WELLINGTON. POSTAL ADDRESS: NTLAZANE STREET 37, NEW REST,

WELLINGTON, 7655. (4) NEW APPLICATION. (5) 1 X 14 PASSENGERS. (6) THE

CONVEYANCE OF OTHER. (7) AUTHORITY:

CHARTER

FROM PICK UP POINTS WITHIN 20 KILOMETRES RADIUS FROM PLACE OF BUSINESS SITUATED AT 37 NTLANE STREET, NEW REST, WELLINGTON TO POINTS WITHIN THE REPUBLIC OF SOUTH AFRICA AND RETURN.

OP.8263415. (2) GOUWS NOMANGESI EUNICE NE ID NO 7001200480086. (3) DISTRICT: CAPE TOWN. POSTAL ADDRESS: 89 JANUARY STREET, KWANONQABA, MOSSEL-BAY, 6500. (4) NEW APPLICATION. (5) 1 X 15 PASSENGERS. (6) THE CONVEYANCE OF TAXI PASSENGERS. (7) AUTHORITY: N2 MOSSELBAY - UMTATA

FROM MOSSELBAY TAXI RANK MAYIXHALE STREET, KWANONQABA RANK, LEFT IN LOUIS FOURIE ROAD, LEFT IN LINK ROAD ON N2 OFFRAMP, VIA GEORGE AIRPORT (MR347), JOIN TR101 VIA BLANCO AND PROCEED WITH N9, UNIONDALE, WILLOWMORE, ABERDEEN, GRAAF-REINETTE, TURN RIGHT TO CRADOCK, TARKASTAD, QUEENSTOWN, COFIMVABA, ENGCOBO, UMTATA AND RETURN SUBJECT TO THE CONDITION THAT NO PASSENGERS ARE TO BE PICKED UP AFTER LEAVING MOSSELBAY AND ON THE RETURN JOURNEY THAT NO PASSENGERS TO BE SET DOWN BEFORE REACHING MOSSELBAY. N1 MOSSELBAY - STERKSPRUIT

FROM MOSSELBAY TAXI RANK MAYIXHALE STREET, KWANONQABA RANK, LEFT IN LOUIS FOURIE ROAD, LEFT IN LINK ROAD ON N2 OFFRAMP, GEORGE AIRPORT (MR347), JOIN TR101 VIA BLANCO AND PROCEED WITH N9, UNIONDALE, WILLOWMORE, ABERDEEN, GRAAF-REINETTE, MIDDELBURG, TURN LEFT JOIN R61, TO STEYNBURG, PROCEED STRAIGHT AND TURN LEFT, BURGERSDORP, ALIWAL NORTH, TURN LEFT, LADY GREY, TURN LEFT TO STERKSPRUIT AND RETURN, SUBJECT TO THE CONDITION THAT NO PASSENGERS ARE TO BE PICKED UP AFTER LEAVING MOSSELBAY AND ON THE RETURN JOURNEY THAT NO PASSENGERS ARE TO BE SET DOWN BEFORE REACHING MOSSELBAY.

OP.8263435. (2) NONKEYIZANA SIMPIWE S ID NO 7608215079081. (3) DISTRICT: WYNBERG. POSTAL ADDRESS: L37 ZONE 26, BLOCK C, LANGA, 7455. (4) NEW APPLICATION. (5) 1 X 15 PASSENGERS. (6) THE CONVEYANCE OF OTHER. (7) AUTHORITY:

CHARTER

FROM THE PICK UP POINTS WITH THE RADIUS OF 50 KILOMETRES FROM THE PLACE OF BUSINESS WHICH IS SITUATED AT NO.L37 ZONE 26, BLOCK C,LANGA TO POINTS WITHIN THE REPUBLIC OF SOUTH AFRICA AND RETURN.

OP.8263438. (2) PHEEHA MOSWATSI FRANS MF ID NO 8203235544089. (3) DISTRICT: WYNBERG. POSTAL ADDRESS: 19758 GXOJANE STREET, BROWNS FARM, PHILIPPI, 7750. (4) NEW APPLICATION. (5) 1 X 15 PASSENGERS. (6) THE CONVEYANCE OF OTHER. (7) AUTHORITY: CHARTER

FROM PICK UP POINTS WITH THE RADIUS OF 50 KILOMETRES FROM THE PLACE IOF BUSINESS WHICH IS SITUATED AT NO.19758 GXOJANE STREET, BROWNS FARM, PHILIPPI TO POINTS WITHIN THE REPUBLIC O SOUTH AFRICA AND RETURN.

OP.8263439. (2) ELJOSA TRAVEL & TOURS CC ID NO 199402675423. (3) DISTRICT: CAPE TOWN. POSTAL ADDRESS: P O BOX 1256, BRACKENFELL, 7561. (4) ADDITIONAL AUTHORITY, PERMIT NO. 1796568/1 FROM ELJOSA TRAVEL & TOURS CC (100 X PASSENGERS, DISTRICT: CAPE TOWN). (5) 1 X 100 PASSENGERS. (6) THE CONVEYANCE OF OTHER. (7) AUTHORITY: Permit No. 1796568/1 EXISTING AUTHORITY

SCHOLAR TRANSPORT

FROM PLACE OF BUSINESS SITUATED IN A RADIUS OF 20 KILOMETRE FROM PLACE OF BUSINESS SITUATED AT 14 VIBER STREET, BRACKENFELL, (PLATTEKLOOF, WELGEMOED, BELLVILLE, DURBANVILLE, SONSTRAAL AND BRACKENFELL) TO RHENISH GIRLS HIGH SCHOOL, BLOEMHOF GIRLS HIGH SCHOOL , PAARL ROOS GIMNASIUM IN STELLENBOSCH AND RETURN AND PAARL GIRLS HIGH, PAARL BOYS, LA ROCHELLE, PAARL GYMNASIUM PRIMARY , PAARL GYMNASIUM HIGH AND RETURN. TIMETABLE _____ PICK UP-06H25 - 07H00 AFTERNOON ------PICK UP- 14H15 - 14H45 RHENISH GIRLS HIGH SCHOOL, BLOEMHOF GIRLS HIGH SCHOOL, PAUL ROOS GYMNASIUM IN STELLENBOSCH PICK UP LATE AFTERNOON:16H45 - 15H45 PAARL GIRLS HIGH, PAARL BAYS HIGH, LA ROCHELLE, PAARL GYMNASIUM PRIMARY AND PAARL GYMNASIUM HIGH DROP OFF EARLY AFTERNOON:14H50 - 15H45 PLATTEKLOOF, WELGEMOED, BELLVILLE, DURBANVILLE, SONSTRAAL AND BRACKENFELL DROP OFF LATE AFTERNOON:17H45 - 18H30 PLATTEKLOOF, WELGEMOED, BELLVILLE, DURBANVILLE, SONSTRAAL AND BRACKENFELL ADDITIONAL AUTHORITY _____ CHARTER _____ FROM POINTS WITHIN THE WESTERN CAPE TO POINTS IN THE REPUBLIC OF SOUTH AFRICA AND RETURN. OP.8263443. (2) SITSHINGA MARIA M ID NO 7208270989082. (3) DISTRICT: WYNBERG. POSTAL ADDRESS: NO 46 ZONE 3, LANGA, 7455. (4) NEW APPLICATION. (5) 1 X 15 PASSENGERS. (6) THE CONVEYANCE OF OTHER. (7) AUTHORITY: CHARTER _____ FROM THE PICK UP POINTS WITHIN THE RADIUS OF 50 KILOMETRES FROM THE PLACE OF BUSINESS WHICH IS SITUATED AT NO.46 ZONE 3, LANGA TO POINTS WITHIN THE REPUBLIC OF SOUTH AFRICA AND RETURN. OP.8263452. (2) JUMBO TOURS CC ID NO 200817920123. (3) DISTRICT: REPUBLIC OF SA. POSTAL ADDRESS: 23 MILE END ROAD, DIEP RIVER, 7945. (4) NEW APPLICATION. (5) 1 X 7 PASSENGERS. (6) THE CONVEYANCE OF OTHER. (7) AUTHORITY: TOURIST _____ FROM PICK UP POINTS IN THE REPUBLIC OF SOUTH AFRICA TO POINTS IN THE REPUBLIC OF SOUTH AFRICA AND RETURN. CHARTER FROM PICK UP POINTS IN THE REPUBLIC OF SOUTH AFRICA TO POINTS IN THE REPUBLIC OF SOUTH AFRICA AND RETURN. OP.8263453. (2) JUMBO TOURS CC ID NO 200817920123. (3) DISTRICT: REPUBLIC OF SA. POSTAL ADDRESS: 23 MILE END ROAD, DIEP RIVER, 7945. (4) NEW APPLICATION. (5) 1 X 4 PASSENGERS. (6) THE CONVEYANCE OF OTHER. (7) AUTHORITY: TOURIST _____

FROM PICK UP POINTS IN THE REPUBLIC OF SOUTH AFRICA TO POINTS IN THE REPUBLIC OF SOUTH AFRICA AND RETURN. CHARTER _____ FROM PICK UP POINTS IN THE REPUBLIC OF SOUTH AFRICA TO POINTS IN THE REPUBLIC OF SOUTH AFRICA AND RETURN. OP.8263454. (2) JUMBO TOURS CC ID NO 200817920123. (3) DISTRICT: REPUBLIC OF SA. POSTAL ADDRESS: 23 MILE END ROAD, DIEP RIVER, 7945. (4) NEW APPLICATION. (5) 1 X 4 PASSENGERS. (6) THE CONVEYANCE OF OTHER. (7) AUTHORITY: TOURIST _____ FROM PICK UP POINTS IN THE REPUBLIC OF SOUTH AFRICA TO POINTS IN THE REPUBLIC OF SOUTH AFRICA AND RETURN. CHARTER _____ FROM PICK UP POINTS IN THE REPUBLIC OF SOUTH AFRICA TO POINTS IN THE REPUBLIC OF SOUTH AFRICA AND RETURN. OP.8263461. (2) JANSEN LYNN L ID NO 7201110258081. (3) DISTRICT: WYNBERG. POSTAL ADDRESS: 22 EDGE ROAD, HIGHLANDS VILLAGE, MITCHELL'S PLAIN, 7785. (4) NEW APPLICATION. (5) 1 X 14 PASSENGERS. (6) THE CONVEYANCE OF OTHER. (7) AUTHORITY: SCHOLARS _____ THE CONVEYANCE OF LEANERS FROM THEIR RESIDENCE SITUATED AT RONDEVLEI, COLORADO, WOODLANDS, LENTEGEUR, BEACONVALLEY, WESTRIDGE, MORGAN VILLAGE, WESTGATE MALL EASTRIDGE TO THEIR RESPECTIVE SCHOOLS, SPINE ROAD HIGH SCHOOL, MITCHELL'S PLAIN PRIMARY, PARKHURST PRIMARY SCHOOL AND RETURN. TIME TABLE ------MORNING:06H00 - 08H15 AFTERNOON: 13H00 - 16H00 OP.8263463. (2) MERT ABRAHAM EDWARD AE ID NO 6711275210082. (3) DISTRICT: BELLVILLE. POSTAL ADDRESS: 15 SUTHERLAND STREET, EXT 7, BELHAR, 7493. (4) NEW APPLICATION. (5) 1 X 11 PASSENGERS. (6) THE CONVEYANCE OF TAXI PASSENGERS. (7) AUTHORITY: 244.BELHAR - BELLVILLE FROM TAXI RANK BELHAR ON THE CNR OR ALABAMA WAY AND HANOVER STREET RIGHT INTO ALABAMA WAY, LEFT INTO BELHAR DRIVE, RIGHT INTO ST. VINCENT DRIVE, RIGHT INTO PROSPECT WAY, LEFT INTO ARUNDEL DRIVE, ACROSS BELHAR DRIVE INTO BLOEMENDAL WAY, RIGHT INTO BATAVIA WAY, LEFT INTO DE MIST STREET, RIGHT INTO ANREITH WAY, LEFT INTO HAARLEM WAY, RIGHT INTO ADAM TAS ROAD, LEFT INTO SONATA WAY, RIGHT INTO SYMPHONY WAY, RIGHT INTO ALABAMA WAY, LEFT INTO BATAVIA WAY, LEFT INTO BUITENGRACHT WAY, LEFT INTO ERICA DRIVE, LEFT INTO CHESTNUT WAY FOLLOW INTO AKKERBOOM WAY, RIGHT INTO AMANDEL ROAD, RIGHT INTO MODDERDAM ROAD, LEFT INTO BELLRAIL WAY, LEFT INTO CHARL MALAN STREET INTO BELLSTAR JUNCTION TAXI RANK BELLVILLE AND RETURN ON THE SAME ROUTE. OP.8263468. (2) SALIE GAMIET ALI GA ID NO 3508295073083. (3) DISTRICT: CAPE TOWN. POSTAL ADDRESS: 206A LONGMARKET STREET, CAPE TOWN, 8000. (4) NEW APPLICATION. (5) 1 X 4 PASSENGERS. (6) THE CONVEYANCE OF OTHER. (7) AUTHORITY: METERED TAXI

******** FROM PICK UP POINTS WITHIN A RADIUS OF 15KM FROM PLACE OF BUSINESS AT 206A LONGMARKET STREET, CAPE TOWN TO POINTS WITHIN A RADIUS OF 35KM AND RETURN. TARIFF: ***** THE FOLLOWING PRESCRIBED TARIFFS AS APPROVED BY THE WESTERN CAPE PROVINCIAL REGULATORY ENTITY MUST BE STRICTLY ADHERED TO BY THE HOLDER OF THIS OPERATING LICENCE: START (FLAG FALL) - R2.00. RATE PER KILOMETRE - R10.00 WAITING RATE PER HOUR - R48.00 (ONLY TO BE CHARGED WHERE THE PASSENGER REQUESTS THE DRIVER/OPERATOR TO WAIT) LUGGAGE - NO CHARGE FOR THE FIRST 25 KILOGRAMS. THEREAFTER 30 CENTS FOR EVERY ADDITIONAL 25 KILOGRAMS OR PART THEREOF. OP.8263477. (2) MAQOLO MONDE JULIUS ID NO 7211065605087. (3) DISTRICT: ROBERTSON. POSTAL ADDRESS: 62 SPOFANE AVE KARPAD, ZOLANI, ASHTON, 6715. (4) NEW APPLICATION. (5) 1 X 15 PASSENGERS. (6) THE CONVEYANCE OF TAXI PASSENGERS. (7) AUTHORITY: 967.ASHTON - MONTAGU _____ FROM TAXI RANK AT ASHTON POST OFFICE INTO MAIN STREET ASHTON THROUGH KOGMANSKLOOF (R62) TO LANG STREET LEFT INTO LANG STREET INTO DU TOIT STREET TO SHOPRITE MONTAGUE AND RETURN ALONG THE SAME ROUTE. 968.ASHTON - ROBERTSON _____ FROM TAXI RANK AT ASHTON POST OFFICE INTO MAIN STREET ASHTON ONTO R60 RIGHT INTO JOHAN DE JONG DRIVE LEFT INTO KERK STREET LEFT INTO REITZ STREET RIGHT INTO HOOP STREET TO SPAR ROBERTSON AND RETURN ALONG THE SAME ROUTE. 969.ASHTON - BONNIEVALE _____ FROM TAXI RANK AT ASHTON POST OFFICE INTO MAIN STREET ASHTON ONTO R60 ALONG R60 AND CROSS HARRY HILL TILL MAIN STREET BONNIEVALE TILL POST OFFICE INTO MAIN STREET BONNIEVALE AND RETURN ALONG THE SAME ROUTE. OP.8263490. (2) MTATI VINCENT MTHOBELI VM ID NO 5802035944085. (3) DISTRICT: WYNBERG. POSTAL ADDRESS: Y473 SITE B, KHAYELITSHA, 7784. (4) NEW APPLICATION. (5) 1 X 14 PASSENGERS. (6) THE CONVEYANCE OF OTHER. (7) AUTHORITY: CHARTER _____ FROM PICK UP POINTS SITUATED WITHIN A RADIUS OF 30 KILOMETRES FROM PLACE OF BUSINESS SITUATED AT Y473, SITE B, KHAYELITSHA TO POINTS WITHIN THE REPUBLIC OF SOUTH AFRICA AND RETURN. OP.8263499. (2) MBUGE BANETE LOUISE BL ID NO 7006265665083. (3) DISTRICT: CERES. POSTAL ADDRESS: 5826 PUMLA AVENUE, NDULI LOCATION, CERES, 6835. (4) NEW APPLICATION. (5) 1 X 14 PASSENGERS. (6) THE CONVEYANCE OF TAXI PASSENGERS. (7) AUTHORITY: C10.CERES - AGTERWITZENBERG VALLEY DISTRICT CERES ______ _____ FROM TAXI RANK AT VOS STREET CERES INTO VOORTREKKER STREET ALONG R46 TO FARMS IN THE AGTERWITZENBERG VALLEY NAMELY SLAGBOOM, STERKWATER, PAARDEKLOOF, WAKKERSTROOM, VASTRAP, OU PLAAS, DOORNKRAAL, DIE EIKE, DE

VLAKTE, ROSENDALFONTEIN, ESPERANTO, KROMFONTEIN, LINDEHOF, DE KEUR, OP DIE BERG, TANDFONTEI, DONKERBOS, RIETFONTEI, SNEEUKOP IN AGTERWITZENBERG VALLEY DISTRICK CERES AND RETURN ALONG THE SAME ROUTE. F7.CERES - CERES

FROM TAXI RANK, VOS STREET, CERES TO POINTS WITHIN THE MUNICIPALITY AREA TO CERES AND RETURN ON SAME ROUTE. H16.NDULI - NIEWEDORP (CERES)

FROM TAXI RANK IN CHRIS HANI ROAD NDULI, LEFT VOORTREKKER, RIGHT VOS STREET INTO NIEUWEDORP TAXI RANK, CERES AND RETURN ALONG THE SAME ROUTE. K1.NDULI - STERKSPRUIT

FROM NDULI TAXI RANK NDULI, TURN RIGHT INTO CHRIS HANI DRIVE, TURN LEFT INTO R46 THEN INTO VOORTREKKER ROAD, CERES, THEN INTO R46, TURN LEFT INTO R301, TURN LEFT INTO R43, TURN LEFT INTO N1 (NEAR WORCESTER), PROCEED WITH N1 THROUGH DE DOORNS, TOUWSRIVER, LAINGSBURG, PRINCE ALBERT, LEEU-GAMKA, VIA BEAUFORT WEST, TURN RIGHT INTO R61, TURN LEFT INTO N9 (NEAR ABERDEEN), PROCEED ON N9 VIA GRAAFF-REINET, PROCEED ON N9 VIA BETHESDAWEG, TURN RIGHT INTO R61 VIA CRADOCK, PROCEED ON R61 THROUGH TARKASTAD, PROCEED ON R61 VIA QUEENSTOWN, TURN LEFT INTO N6 VIA JAMESTOWN, ALIWAL NOORD, TURN RIGHT INTO R58 VIA LADY GREY, TURN LEFT INTO R392 TO STERKSPRUIT, RETURN WITH R392, RIGHT INTO R58 VIA ALIWAL NOORD, PROCEED ON R58 VIA BURGERSDORP, TURN RIGHT AND PROCEED ON R58 VIA VENTERSTAD, PROCEED ON R58 VIA COLESBERG, TURN LEFT ON N1 (NEAR COLESBERG), PROCEED ON N1 VIA HANOVER, RICHMOND, THREE SISTERS, BEAUFORT WEST, LEEU GAMKA, PRINCE ALBERT, LAINGSBURG, TOUWSRIVER, DE DOORNS, TURN RIGHT INTO R43 (NEAR WORCESTER), RIGHT INTO R301, RIGHT INTO R46 THROUGH VOORTREKKER ROAD, CERES, PROCEED ON R46, TURN RIGHT INTO CHRIS HANI DRIVE, NDULI TO THE NDULI TAXI RANK.

OP.8263507. (2) SOLOMON RAYMOND R ID NO 5407045183086. (3) DISTRICT: KUILSRIVIER. POSTAL ADDRESS: NO.1 DURREL STREET, MANDALAY, MITCHELL'S PLAIN, 7785. (4) NEW APPLICATION. (5) 1 X 15 PASSENGERS. (6) THE CONVEYANCE OF TAXI PASSENGERS. (7) AUTHORITY: Q4 SUBURBAN BLISS - WYNBERG

~

FROM SUBURBAN BLISS TAXI RANK RIGHT ONTO DELFT MAIN ROAD, WHICH BECOMES SYMPHONY WAY, RIGHT INTO LANSDOWNE ROAD AROUND WETTON CIRCLE INTO WETTON ROAD, LEFT INTO MOROM ROAD, LEFT INTO THOMAS ROAD TO WYNBERG TAXI RANK AND RETURN ALONG THE SAME ROUTE.

Q5 SUBURBAN BLISS - CLAREMONT

FROM SUBURBAN BLISS TAXI RANK ONTO DELFT MAIN ROAD, WHICH BECOMES SYMPHONY WAY, RIGHT INTO LANSDOWNE ROAD, PROCEED ALONG LANSDOWNE ROAD, TURN RIGHT INTO JAN SMUTS DRIVE, THEN LEFT INTO TURFHALL ROAD, THEN RIGHT INTO PRINCE ARTHUR, THEN LEFT INTO LANSDOWNE, THEN RIGHT INTO FIRST AVENUE TO CLAREMONT TAXI RANK AND RETURN ALONG THE SAME ROUTE.

OP.8263522. (2) WITBOOI GREGORY MICHAEL GM ID NO 7604295248084. (3) DISTRICT: KUILSRIVIER. POSTAL ADDRESS: 40 ROOSENDAL WEG, ROSENDAL, DELFT, 7100. (4) NEW APPLICATION. (5) 1 X 16 PASSENGERS. (6) THE CONVEYANCE OF OTHER. (7) AUTHORITY: STAFF

CONVEYANCE OF EMPLOYEES OF TYDSTROOM CHICKEN FACTORY (DURBANVILLE) FROM THEIR PLACES OF RESIDENCE SITUATED IN DELFT TO TYDSTROOM CHICKEN FACTORY IN DURBANVILLE. TIMETABLE -----MORNING:05H00 - 07H00 AFTERNOON: 14H00 - 17H00

OP.8263529. (2) TSHIKINI MTHANDAZO M ID NO 6001165762081. (3) DISTRICT: STRAND. POSTAL ADDRESS: P.O. BOX 1372, SOMERSET WEST, 7129. (4) NEW APPLICATION. (5) 1 X 15 PASSENGERS. (6) THE CONVEYANCE OF TAXI PASSENGERS. (7) AUTHORITY: 41.LWANDLE - SOMERSET WEST

FROM TAXI RANK AT BELLVILLE RAILWAY STATION, RIGHT INTO CHARL MALAN STREET, RIGHT INTO VOORTREKKER ROAD, LEFT INTO OLD PAARL ROAD PAST BRACKENFELL, NORTHPINE, SCOTTSDENE TO WALLACEDENE TURN-OFF TO TAXI RANK WALLACEDENE AND RETURN ALONG THE SAME ROUTE. 42.LWANDLE - GRABOUW

FROM LWANDLE RIGHT INTO N2, ALONG N2 TO GRABOUW, LEFT INTO OU KAAPSEWEG, INTO MAIN ROAD, LEFT INTO TAXI RANK AT THE PLAIN GRABOUW AND RETURN ALONG THE SAME ROUTE SUBJECT TO THE CONDITION THAT PASSENGERS ARE ONLY DROPPED-OFF IN GRABOUW.

43.LWANDLE - KHAYELITSHA

FROM LWANDLE LEFT INTO N2, ALONG N2, RIGHT INTO VICTORIA STREET, RIGHT INTO ANDRIES PRETORIUS STREET, LEFT INTO CHURCH STREET TO OK BAZAARS SOMERSET WEST AND RETURN VIA THE SAME ROUTE TO THE N2, RIGHT INTO N2, LEFT INTO BADEN POWEL DRIVE, RIGHT INTO BONGO DRIVE TO KHAYELITSHA AND RETURN SUBJECT TO THE CONDITION THAT NO PASSENGERS ARE DROPPED-OFF IN BADEN POWELL DRIVE.

340.LWANDLE - GORDONS BAY

FROM TAXI RANK IN LWANDLE, LEFT INTO VULINDLELA STREET, RIGHT INTO BROADLANDS ROAD, LEFT INTO GORDONS BAY ROAD, ALONG GORDONS BAY ROAD TO FISHERIES GORDONS BAY AND RETURN AS FOLLOWS: LEFT INTO SIR LOWRY'S PASS ROAD, LEFT INTO N2, LEFT INTO VULINDLELA STREET TO LWANDLE TAXI RANK. D23.LWANDLE - GORDONSBAY

FROM TAXI RANK LWANDLE, RIGHT INTO BROADLANS-WAY, LEFT INTO GORDONSBAY-WAY, ALONG GORDONSBAY-WAY TO SPAR SUPERMARK, GORDONSBAY AND RETURN ALONG THE SAME ROUTE.

F47.LWANDLE - LOURENSFORD PLAAS SOMERSET WEST

FROM TAXI RANK,LWANDLE,LEFT INTO N2,LEFT TO TOYOTA GARAGE,LEFT INTO HIGH-WAY STRANG,PASS MEDICITY,RIGHT INTO GORDONSTREET SOMERSET -WSET,LEFT INTO HILLCREST STREET,RIGHT INTO LOURENSFORD FARM,SOMERSET WEST AND RETURN ALONG THE SAME ROUTE.

F65.LWANDLE - SOMERSET WEST VIA MEDI CITY

FROM TAXI RANK LWANDLE,LEFT ONTO N2,LEFT TO THE TOYOTA GARAGE,LEFT INTO HIGH WAY STRANG,PASS MEDI CITY,LEFT INTO ANDRIES PRETORIUS-STREET,RIGHT INTO CHURCH - STREET TO THE TAXI RANK AT SHOPRITE SOMERSET WEST AND RETURN ALONG THE SAME ROUTE.

480.LWANDLE - STRAND

FROM TAXI RANK IN LWANDLE RIGHT INTO BROADLANDS ROAD RIGHT INTO ELFDE STREET LEFT INTO ONVERWACHT STREET RIGHT INTO GORDONSBAAI ROAD RIGHT INTO MAIN ROAD STRAND TO RAILWAY STATION STRAND AND RETURN ALONG THE SAME ROUTE. O22.LWANDLE - HELDERBERG (HELDERVUE)

FROM LWANDLE TAXI RANK RIGHT INTO VULINDELA ROAD, LEFT INTO N2, CARRY ON RIGHT INTO VICTORIA STREET, LEFT INTO ANDRIES PRETORIUS STREET RIGHT INTO CORONATION LANE, LEFT INTO MAIN ROAD, RIGHT INTO OLD STELLENBOSCH ROAD, RIGHT INTO

L85.LWANDLE - SOMERSET WEST VIA DENNEGEUR

FROM LWANDLE TURN RIGHT INTO VULINDLELA ROAD TO N2,GO STRAIGHT TO DIRECTION OF N2 IN DIRECTION THAT LEADS TO DENNEGEUR RESIDENTIAL AREA,FROM RIGHT TURN ON DENNEGEUR N2,TURN RIGHT AGAIN VICTORIA STREET,RIGHT INTO ANDRIES PRETORIUS STREET,LEFT INTO CHURCH ROAD TO SHOPRITE AND RETURN TO LWANDLE ON THE SAME ROUTE. L86.LWANDLE - HELDERVUE(SOMERSET WEST)

FROM LWANDLE TAXI RANK TURN LEFT ON THE N2 TURN LEFT AT TOYOTA GARAGE ON N2,TURN LEFT AGAIN IN MAIN ROAD,STRAND,OVER MEDI CITY TO WALK IN MAIN ROAD,SOMERSET WEST TURN AGAIN RIGHT TO LEFT GARAGE IN OOLD TO HELDERVUE RESIDENTIAL AREA AND RETURN FROM R44,TURN LEFT IN N2 RIGHT INTO VULINDLELA STREET TO TAXI RANK LWANDLE. L88.LWANDLE - SOMERSET MALL VIA NOMZAMO

FROM TAXI RANK LWANDLE, TURN RIGHT INTO NXGOLO STREET, TURN RIGHT AGAIN IN MICHEAL STREET, TURN RIGHT AGAIN IN SIMON STREET, NOMZAMO TURN LEFT AGAIN ON THE N2, TURN AGAIN IN R44, SOMERSET WEST TO SOMERSET WEST MALL AND RETURN TO THE LWANDLE RANK.

M46.LWANLDE - SOMERSET WEST MALL

FROM TAXI RANK LWANDLE TURN LEFT ON THE N2,TURN LEFT AGAIN IN R44 TO SOMERSET WEST MALL AND RETURN. M48.LWANLDE - SOMERSET WEST

FROM TAXI RANK LWANDLE TURN LEFT AT TOYOTA GARAGE ON N2,LEFT INTO MAIN ROAD,STRAND BEYOND MEDI CITY,SOMERSET WEST TO WALK IN MAIN ROAD,SOMERSET WEST LEFT IN CHURCH STREET,SOMERSET WEST TO TAXI RANK SHOPRITE AND BACK. G31.LWANDLE - UMTATA

FROM TAXI RANK LWANDLE, LEFT ON THE N2, RIGHT IN R44 BY BOSCH, RIGHT ON THE N1 PASS PAARL, WORCESTER, TOUWSRIVIER, LAINGSBURG TO BEAUFORT WEST IN BEAUFORT WEST RIGHT IN R61, ALONG R61 TO ABERDEEN, LEFT ON R57, ALONG R57 TO GRAAFF REINET, RIGHT INTO R61 TO CRADOCK, ALONG R61 TO TARKASTAD, QUEENSTOWN TO UMTATA IN MAIN STREET TO TAXI RANK AND BACK TO UMTATA ON THE SAME ROUTE. M58.LWANDLE- IDUTYWA

FROM LWANDLE VIA N2-GRABOUW, BOTRIVIER, CALEDON, RIVIERSONDEREND, SWELLENDAM, HEIDELBERG, ABERTINIA, MOSSELBAAI, GEORGE, KNYSNA, PLETTENBERGBAAI, PORT ELIZABETH, GRAHAMSTAD, KING WILLIAMSTOWN, EAST LONDON, BUTTERWORTH TO IDUTYWA DROP OFF ONLY. N20.LWANDLE - ALICE

FROM LWANDLE VIA R44 TO N1 PASSED WORCESTER, LAINGSBURG, BEAUFORT WEST, GRAAF - REINET, PEARSTON, SOMERSET EAST, COOKHOUSE, ADELAIDE, FORT BEAUFORT TO ALICE AND RETURN ALONG THE SAME ROUTE.

OP.8263544. (2) FRANCKE DAVID D ID NO 6001175068081. (3) DISTRICT: PAARL. POSTAL ADDRESS: 13 POLONAISE STREET, GREENHILLS, PAARL, 7646. (4) NEW APPLICATION. (5) 1 X 15 PASSENGERS. (6) THE CONVEYANCE OF OWN EMPLOYEES. (7) AUTHORITY: STAFF ____ TRANSPORTING OF WORKERS OF SPAR NORTH PAARL AND DBG FROM THEIR RESIDENCES IN PAARL TO THE PLACE OF EMPLOYMENT IN NORTHERN PAARL AND WELLINGTON AND RETURN. TIME TABLE _____ SPAR NORTHERN PAARL 06H00 FIRST PICK UP AND RETURN 21H30 DOUGLAS GREEN WELLINGTON FIRST PICK UP 05H00 AND RETURN 18H00 OP.8263546. (2) PIKINI NOVAKAMANDI KHOLISWA NK ID NO 7303080725089. (3) DISTRICT: CAPE TOWN. POSTAL ADDRESS: NO 4 NCANDA AVENUE, JOE SLOVO PARK, MILNERTON, 7441. (4) NEW APPLICATION. (5) 1 X 15 PASSENGERS. (6) THE CONVEYANCE OF OTHER. (7) AUTHORITY: CHARTER _____ FROM PICK UP POIINTS WITHIN A RADIUS OF 30 KILOMETRES FROM PLACE OF BUSINESS SITUATED AT NO.4 NCANDA AVENUE, JOE SLOVO PARK, MILNERTON TO POINTS WITHIN THE REPUBLIC OF SOUTH AFRICA AND RETURN. OP.8263553. (2) ELJOSA TRAVEL & TOURS CC ID NO 199402675423. (3) DISTRICT: XALANGA. POSTAL ADDRESS: P O BOX 1256, BRACKENFELL, 7561. (4) NEW APPLICATION. (5) 1 X 22 PASSENGERS. (6) THE CONVEYANCE OF OTHER. (7) AUTHORITY: CHARTER _____ FROM POINTS WITHIN THE WESTERN CAPE TO POINTS WITHIN THE REPUBLIC OF SOUTH AFRICA AND RETURN. SCHOLARS ------FROM PLACE OF RESIDENCE TO RHENISH GIRLS HIGH SCHOOL, BLOEMHOF GIRLS HIGH SCHOOL, PAUL ROOS GYMNASIUM IN STELLENBOSCH AND DF MALAN HIGH SCHOOL IN BELLVILLE AND RETURN. TIME TABLE _____ PICK UP 06H25 - 07H10 PICK UP EARLY AFTERNOON 14H15 - 14H45 DF MALAN HIGH SCHOOL IN BELLVILLE DROP OFF EARLY AFTERNOON 15H15 - 15H45 EDGEMEAD, BOTHASIG, MONTE VISTA, PANORAMA, WELGEMOED, BELLVILLE AND DURBANVILLE. PICK UP LATE AFTERNOON 17H15 - 17H45 RHENISH GIRLS HIGH SCHOOL, BLOEMHOF GIRLS HIGH SCHOOL AND PAUL ROOS GYMNASIUM IN STELLENBOSCH. DROP OFF LATE AFTERNOON 18H15 -18H45 PANORAMA, WELGEMOED, BELLVILLE, DURBANVILLE, SONSTRAAL AND BRACKENFELL. OP.8263554. (2) ELJOSA TRAVEL & TOURS CC ID NO 199402675423. (3) DISTRICT: XALANGA. POSTAL ADDRESS: P O BOX 1256, BRACKENFELL, 7561. (4) NEW APPLICATION. (5) 1 X 22 PASSENGERS. (6) THE CONVEYANCE OF OTHER. (7) AUTHORITY: CHARTER _____ FROM POINTS WITHIN THE WESTERN CAPE TO POINTS WITHIN THE REPUBLIC OF SOUTH AFRICA AND RETURN. SCHOLARS _____ FROM PLACE OF RESIDENCE TO RHENISH GIRLS HIGH SCHOOL, BLOEMHOF GIRLS HIGH SCHOOL, PAUL ROOS GYMNASIUM IN STELLENBOSCH AND DF MALAN HIGH SCHOOL IN

BELLVILLE AND RETURN. TIME TABLE PICK UP 06H25 - 07H10 PICK UP EARLY AFTERNOON 14H15 - 14H45 DF MALAN HIGH SCHOOL IN BELLVILLE DROP OFF EARLY AFTERNOON 15H15 - 15H45 EDGEMEAD, BOTHASIG, MONTE VISTA, PANORAMA, WELGEMOED, BELLVILLE AND DURBANVILLE. PICK UP LATE AFTERNOON 17H15 - 17H45 RHENISH GIRLS HIGH SCHOOL, BLOEMHOF GIRLS HIGH SCHOOL AND PAUL ROOS GYMNASIUM IN STELLENBOSCH. DROP OFF LATE AFTERNOON 18H15 -18H45 PANORAMA, WELGEMOED, BELLVILLE, DURBANVILLE, SONSTRAAL AND BRACKENFELL. OP.8263555. (2) ELJOSA BOLAND COACHES ID NO 200711766023. (3) DISTRICT: XALANGA. POSTAL ADDRESS: P O BOX 1256, BRACKENFELL, 7560. (4) NEW APPLICATION. (5) 1 X 22 PASSENGERS. (6) THE CONVEYANCE OF OTHER. (7) AUTHORITY: CHARTER _____ FROM POINTS WITHIN THE WESTERN CAPE TO POINTS WITHIN THE REPUBLIC OF SOUTH AFRICA AND RETURN. SCHOLARS _____ FROM PLACE OF RESIDENCE TO RHENISH GIRLS HIGH SCHOOL, BLOEMHOF GIRLS HIGH SCHOOL, PAUL ROOS GYMNASIUM IN STELLENBOSCH AND DF MALAN HIGH SCHOOL IN BELLVILLE AND RETURN. TIME TABLE _____ PICK UP 06H25 - 07H10 PICK UP EARLY AFTERNOON 14H15 - 14H45 DF MALAN HIGH SCHOOL IN BELLVILLE DROP OFF EARLY AFTERNOON 15H15 - 15H45 EDGEMEAD, BOTHASIG, MONTE VISTA, PANORAMA, WELGEMOED, BELLVILLE AND DURBANVILLE. PICK UP LATE AFTERNOON 17H15 - 17H45 RHENISH GIRLS HIGH SCHOOL, BLOEMHOF GIRLS HIGH SCHOOL AND PAUL ROOS GYMNASIUM IN STELLENBOSCH. DROP OFF LATE AFTERNOON 18H15 -18H45 PANORAMA, WELGEMOED, BELLVILLE, DURBANVILLE, SONSTRAAL AND BRACKENFELL. OP.8263556. (2) ELJOSA BOLAND COACHES ID NO 200711766023. (3) DISTRICT: XALANGA. POSTAL ADDRESS: P O BOX 1256, BRACKENFELL, 7560. (4) NEW APPLICATION. (5) 1 X 22 PASSENGERS. (6) THE CONVEYANCE OF OTHER. (7) AUTHORITY: CHARTER _____ FROM POINTS WITHIN THE WESTERN CAPE TO POINTS WITHIN THE REPUBLIC OF SOUTH AFRICA AND RETURN. SCHOLARS _____ FROM PLACE OF RESIDENCE TO RHENISH GIRLS HIGH SCHOOL, BLOEMHOF GIRLS HIGH SCHOOL, PAUL ROOS GYMNASIUM IN STELLENBOSCH AND DF MALAN HIGH SCHOOL IN BELLVILLE AND RETURN. TIME TABLE _____ PICK UP 06H25 - 07H10, PICK UP EARLY AFTERNOON 14H15 - 14H45 DF MALAN HIGH SCHOOL IN BELLVILLE DROP OFF EARLY AFTERNOON 15H15 - 15H45 EDGEMEAD, BOTHASIG, MONTE VISTA, PANORAMA, WELGEMOED, BELLVILLE AND DURBANVILLE. PICK UP LATE AFTERNOON 17H15 - 17H45 RHENISH GIRLS HIGH SCHOOL, BLOEMHOF

GIRLS HIGH SCHOOL AND PAUL ROOS GYMNASIUM IN STELLENBOSCH. DROP OFF LATE AFTERNOON 18H15 - 18H45 PANORAMA, WELGEMOED, BELLVILLE, DURBANVILLE, SONSTRAAL AND BRACKENFELL. OP.8263569. (2) NOBANDLA MZUVUKILE M ID NO 7701056708080. (3) DISTRICT: MALMESBURY. POSTAL ADDRESS: 2185 NTETHE STREET, ATLANTIS, 7349. (4) NEW APPLICATION. (5) 1 X 15 PASSENGERS. (6) THE CONVEYANCE OF OTHER. (7) AUTHORITY: CHARTER _____ FROM THE PICK UP PIINT WITHIN THE RADIUS OF 50 KILOMETRES FROM PLACE OF BUSINESS SITUATED AT NO.2185 NTETHE STREET, ATLANTIS TO POINTS WITHIN THE REPUBLIC OF SOUTH AFRICA AND RETURN. OP.8263587. (2) ANDIAMO TOURS CC ID NO 200709436723. (3) DISTRICT: BELLVILLE. POSTAL ADDRESS: 5 CORAL CRESCENT, LANGEBERG RIDGE, DURBANVILLE, 7550 C/O MR G J SPEELMAN P O BOX 328, ELSIES RIVER, 7490. (4) NEW APPLICATION. (5) 1 X 13 PASSENGERS. (6) THE CONVEYANCE OF OTHER. (7) AUTHORITY: CHARTER _____ FROM PICK UP POINTS WITHIN A RADIUS OF 30 KILOMETRES FROM PLACE OF BUSINESS SITUATED AT 5 CORAL CRESCENT, LANGEBERG RIDGE, DURBANVILLE TO POINTS WITHIN THE WESTERN CAPE AND RETURN. OP.8263588. (2) DANIELS CEFELINA MONICA CM ID NO 6406030248085. (3) DISTRICT: KUILSRIVIER. POSTAL ADDRESS: 9 RATEL STREET, SAREPTA, KUILSRIVER, 7580 C/O MR G J SPEELMAN P O BOX 328, ELSIES RIVER, 7490. (4) NEW APPLICATION. (5) 1 X 14 PASSENGERS. (6) THE CONVEYANCE OF OTHER. (7) AUTHORITY: SCHOLARS FROM THE LEARNERS PLACES OF RESIDENCE TO THEIR RESPECTIVE SCHOOLS SAREPTA SECONDARY SCHOOL AND KUILSRIVER PRIMARY SCHOOLS IN KUILSRIVER. TIME TABLE _____ MORNING 06H30 - 07H50 AFTERNOON 13H30 - 14H15 15H30 - 16H45 OP.8263589. (2) HOTSPOTS2C CC ID NO 200706504223. (3) DISTRICT: STRAND. POSTAL ADDRESS: 14 OLIVIER STREET, STRAND, 7140. (4) NEW APPLICATION. (5) 1 X 14 PASSENGERS. (6) THE CONVEYANCE OF OTHER. (7) AUTHORITY: CHARTER _____ FROM PICK UP POINTS WITHIN A RADIUS OF 80 KILOMETRES FROM PLACE OF BUSINESS SITUATED AT 14 OLIVIER STREET, STRAND TO POINTS WITHIN THE REPUBLIC OF SOUTH AFRICA AND RETURN. TOURIST _____ FROM PICK UP POINTS WITHIN A RADIUS OF 80 KILOMETRES FROM PLACE OF BUSINESS SITUATED AT 14 OLIVIER STREET, STRAND TO POINTS WITHIN THE REPUBLIC OF SOUTH AFRICA AND RETURN. OP.8263590. (2) HOTSPOTS2C CC ID NO 200706504223. (3) DISTRICT: STRAND. POSTAL ADDRESS: 14 OLIVIER STREET, STRAND, 7140. (4) NEW APPLICATION. (5) 1 X 14 PASSENGERS. (6) THE CONVEYANCE OF OTHER. (7) AUTHORITY:

CHARTER

_____ FROM PICK UP POINTS WITHIN A RADIUS OF 80 KILOMETRES FROM PLACE OF BUSINESS SITUATED AT 14 OLIVIER STREET, STRAND TO POINTS WITHIN THE REPUBLIC OF SOUTH AFRICA AND RETURN. TOURIST -----FROM PICK UP POINTS WITHIN A RADIUS OF 80 KILOMETRES FROM PLACE OF BUSINESS SITUATED AT 14 OLIVIER STREET, STRAND TO POINTS WITHIN THE REPUBLIC OF SOUTH AFRICA AND RETURN. OP.8263591. (2) JACOB ELLIOT MVULENI EM ID NO 6205065801085. (3) DISTRICT: ROBERTSON. POSTAL ADDRESS: MATROOS STREET 495, ASHTON, 6715. (4) NEW APPLICATION. (5) 1 X 15 PASSENGERS. (6) THE CONVEYANCE OF OTHER. (7) AUTHORITY: CHARTER _____ FROM PICK UP POINTS WITHIN A RADIUS OF 30 KILOMETRES FROM PLACE OF BUSINESS SUTAUTED AT 493 MATROOS STREET, ASHTON TO POINTS WITHIN THE REPUBLIC OF SOUTH AFRICA AND RETURN. OP.8263603. (2) SASINAMBO TOURS AND TRAVEL ID NO 200724606123. (3) DISTRICT: CAPE TOWN. POSTAL ADDRESS: P O BOX 668, GANS BAY, 7220. (4) AMENDMEND OF ROUTE, PERMIT NO. 1807602/1 FROM SASINAMBO TOURS AND TRAVEL (10 X PASSENGERS, DISTRICT: CAPE TOWN). (5) 1 X 10 PASSENGERS. (6) THE CONVEYANCE OF OTHER. (7) AUTHORITY: Permit No. 1807602/1 CHARTER SERVICES FROM PICK UP POINTS WITHIN A RADIUS OF 35KM FROM PLACE OF BUSINESS SITUATED AT 35 MARMION ROAD ORANJEZICHT TO POINTS WITHIN THE R.S.A. AND RETURN. TOURIST SERVICES ------FROM PICK UP POINTS WITHIN A RADIUS OF 35KM FROM PLACE OF BUSINESS SITUATED AT 35 MARMION ROAD ORANJEZICHT TO POINTS WITHIN THE R.S.A. AND RETURN. AMENDMENT OF ROUTE _____ CHARTER _____ FROM PICK UP POINTS WITHIN A RADIUS OF 250 KILOMETRES FROM PLACE OF BUSINESS SITUATED IN DE KELDERS TO POINTS WITHIN THE REPUBLIC OF SOUTH AFRICA AND RETURN. TOURIST _____ FROM PICK UP POINTS WITHIN A RADIUS OF 250 KILOMETRES FROM PLACE OF BUSINESS SITUATED AT DE KELDERS TO POINTS WITHIN THE REPUBLIC OF SOUTH AFRICA AND RETURN. OP.8263648. (2) SODLADLA T E TE ID NO 8212216031081. (3) DISTRICT: WYNBERG. POSTAL ADDRESS: 35521 HARARE, KHAYELITSHA, KHAYELITSHA, 7784. (4) NEW APPLICATION. (5) 1 X 22 PASSENGERS. (6) THE CONVEYANCE OF OTHER. (7) AUTHORITY: CHARTER _____ FROM PICK UP POINTS WITHIN A RADIUS OF 35 KILOMETRES FROM PLACE OF BUSINESS SITUATED AT 35521-27 FANA CRESCENT, KHAYELITSHA TO POINTS WITHIN THE REPUBLIC OF SOUTH AFRICA AND RETURN.

OP.8263649. (2) DUMA SERVICE STATION ID NO 200404638923. (3) DISTRICT: WYNBERG. POSTAL ADDRESS: 15 RINGWOOD DRIVE, PARKLANDS, PARKLANDS, 7441. (4) NEW APPLICATION. (5) 1 X 22 PASSENGERS. (6) THE CONVEYANCE OF OTHER. (7) AUTHORITY: CHARTER _____ FROM PICK UP POINTS WITHIN A RADIUS OF 15 KILOMETRES FROM PLACE OF BUSINESS SITUATED AT GUGULETU TO POINTS WITHIN THE REPUBLIC OF SOUTH AFRICA AND RETURN. OP.8263650. (2) BRUINTJIES PETER JACOBUS PJ ID NO 5402285062082. (3) DISTRICT: BELLVILLE. POSTAL ADDRESS: 70 CALEDON STREET, BELLVILLE SOUTH, BELLVILLE SOUTH, 7530. (4) NEW APPLICATION. (5) 1 X 15 PASSENGERS. (6) THE CONVEYANCE OF OTHER. (7) AUTHORITY: CHARTER -----FROM THE PICK UP POINTS WITHIN A RADIUS OF 35 KILOMETRES FROM PLACE OF BUSINESS SITUATED AT 70 CALEDON STREET, BELLVILLE SOUTH TO POINTS WITHIN THE REPUBLIC OF SOUTH AFRICA AND RETURN. OP.8263651. (2) KABAWO TRANSFERS ID NO 2006102223312. (3) DISTRICT: CAPE TOWN. POSTAL ADDRESS: 20 NOBLE ROAD, TYGERHOF, MILNERTON, 7441. (4) NEW APPLICATION. (5) 1 X 4 PASSENGERS. (6) THE CONVEYANCE OF OTHER. (7) AUTHORITY: CHARTER _____ FROM PICK UP POINTS WITHIN A RADIUS OF 20 KILOMETRES FROM PLACE OF BUSINESS SITUATED AT 20 NOBLE ROAD TYGERHOF, MILNERTON TO POINTS WITHIN THE REPUBLIC OF SOUTH AFRICA AND RETURN. OP.8263653. (2) KABAWO TRANSFERS ID NO 2006102223312. (3) DISTRICT: CAPE TOWN. POSTAL ADDRESS: 20 NOBLE ROAD, TYGERHOF, MILNERTON, 7441. (4) NEW APPLICATION. (5) 1 X 4 PASSENGERS. (6) THE CONVEYANCE OF OTHER. (7) AUTHORITY: CHARTER _____ FROM PICK UP POINTS WITHIN A RADIUS OF 20 KILOMETRES FROM PLACE OF BUSINESS SITUATED AT 20 NOBLE ROAD TYGERHOF, MILNERTON TO POINTS WITHIN THE REPUBLIC OF SOUTH AFRICA AND RETURN. OP.8263654. (2) KABAWO TRANSFERS ID NO 2006102223312. (3) DISTRICT: CAPE TOWN. POSTAL ADDRESS: 20 NOBLE ROAD, TYGERHOF, MILNERTON, 7441. (4) NEW APPLICATION. (5) 1 X 4 PASSENGERS. (6) THE CONVEYANCE OF OTHER. (7) AUTHORITY: CHARTER FROM PICK UP POINTS WITHIN A RADIUS OF 20 KILOMETRES FROM PLACE OF BUSINESS SITUATED AT 20 NOBLE ROAD TYGERHOF, MILNERTON TO POINTS WITHIN THE REPUBLIC OF SOUTH AFRICA AND RETURN. OP.8263655. (2) KLAAS SIMON ID NO 6009055690080. (3) DISTRICT: KUILSRIVIER. POSTAL ADDRESS: 3 PONOANE STREET, EXT 4, MFULENI, 7100. (4) NEW APPLICATION. (5) 1 X 7 PASSENGERS. (6) THE CONVEYANCE OF OTHER. (7) AUTHORITY: SCHOLARS _____ FROM THEIR RESIDENCE SITUATED AT MFULENI TO FOREST HIGH SCHOOL, PALM PARK

PRIMARY, HELDERKRUIN PRIMARY AND RETURN. TIMETABLE MORNING: 06H00 - 08H00 AFTERNOON: 12H30 - 16H00 OP.8263656. (2) JOHNSON SARAH JOHANNA ID NO 4503230482084. (3) DISTRICT: BEAUFORT WEST. POSTAL ADDRESS: 7TH AVENUE, 14 HILLSIDE, BEAUFORT WEST, 6970. (4) NEW APPLICATION. (5) 1 X 60 PASSENGERS. (6) THE CONVEYANCE OF OTHER. (7) AUTHORITY: CHARTER _____ FROM PICK UP POINTS WITHIN A RADIUS OF 30 KILOMETRES FROM PLACE OF BUSINESS SITUATED AT 7TH AVENUE, 14 HILLSIDE, BEAUFORT WEST TO POINTS WITHIN THE REPUBLIC OF SOUTH AFRICA AND RETURN. SCHOLARS - - - - - - - -THE CONVEYANCE OF LEARNERS FROM THEIR RESIDENCE SITUATED IN BEAUFORT WEST TO THEIR RESPECTIVE SCHOOLS IN BEUAFORT WEST TESKE MEMORIAL PRIMARY SCHOOL, ST.MATTHEWS PRIMARYSCHOOL, SOUTH CAPE COLLEGE AND RETURN. TIMETABLE _____ MORNING: - 07H00 - 07H30 AFTERNOON: 13H00 - 13H30 TIMETABLE _____ MORNING: 07H40 - 08H20 AFTERNOON: 14H00 - 14H20 TIMETABLE _____ MORNING: 08H30 - 09H00 AFTERNOON: 16H00 - 16H30 OP.8263658. (2) NOPHULULA MSIKELELI M ID NO 7401045990085. (3) DISTRICT: WYNBERG. POSTAL ADDRESS: 40280, MAKHAZA, KHAYELITSHA, 7784. (4) ADDITIONAL AUTHORITY, PERMIT NO. 1806105/1 FROM NOPHULULA MSIKELELI M (15 X PASSENGERS, DISTRICT: WYNBERG). (5) 1 X 15 PASSENGERS. (6) THE CONVEYANCE OF TAXI PASSENGERS. (7) AUTHORITY: Permit No. 1806105/1 F21 KHAYELITSHA - NYANGA FROM TAXI RANK AT SITE C KHAYELITSHA, RIGHT INTO SOLOMON TSHUKU AVE, RIGHT INTO LANSDOWNE ROAD, INTO LUZUKO LOCATION, ACROSS SYMPHONY WAY, CROSS EISLEBEN ROAD, RIGHT INTO EMMS DRIVE, RIGHT INTO TAXI RANK IN NYANGA AND RETURN ALONG THE SAME ROUTE SUBJECT TO THE CONDITION THAT PASSENGERS ARE ONLY DROPPED-OFF IN NYANGA AND NOT PICKED-UP. E79 KUWAIT - HARARE FROM TAXI RANK IN SITE C KUWAIT, LEFT INTO SOLOMON TSHUKU STREET, LEFT INTO MAPHONGWANA AVE, RIGHT INTO LANSDOWNE ROAD, INTO LUZUKO AND DRIFTSAND, INTO OLD FAURE ROAD, BACK INTO LANSDOWNE ROAD, RIGHT INTO MEW WAY, LEFT INTO PAMA ROAD, RIGHT INTO KUSANA ROAD, RIGHT INTO MAKABENI ROAD, LEFT INTO SPINE ROAD, LEFT INTO NTLAZANE ROAD, RIGHT INTO STEVE BIKO ROAD, LEFT INTO BUKWAYO ROAD, RIGHT INTO NCUMO ROAD, RIGHT INTO FUNZA STREET, INTO KUYASA, INTO WALTER SISULU ROAD, INTO MAKAYA OSCAR

MPETHA, INTO TAMBO ROAD, INTO BATANDWA NDONDO ROAD TO HARARE AND RETURN

ALONG THE SAME ROUTE.

****** FROM TAXI RANK IN SITE C KUWAIT, LEFT INTO SOLOMON TSHUKU STREET, LEFT INTO MAPHONGWANA AVE, RIGHT INTO LANSDOWNE ROAD, INTO LUZUKO AND DRIFTSAND, INTO OLD FAURE ROAD, BACK INTO LANSDOWNE ROAD, RIGHT INTO MEW WAY, LEFT INTO PAMA ROAD, RIGHT INTO KUSANA ROAD, RIGHT INTO MAKABENI ROAD, LEFT INTO SPINE ROAD, INTO LWANDLE DRIVE, INTO ALBERTINA SISULU, INTO MONGEZI ROAD, INTO LAWULO, RIGHT INTO LANSDOWNE ROAD, INTO TUTUAVE, RIGHT INTO LINDELA ROAD TO MAKAZA AND RETURN ALONG THE SAME ROUTE. E81 KUWAIT - MACASSAR FROM TAXI RANK IN SITE C KUWAIT, RIGHT INTO SOLOMON TSHUKU STREET, LEFT INTO LANSDOWNE ROAD, RIGHT INTO MEW WAY, LEFT INTO PAMA ROAD, LEFT INTO BONGA DRIVE (M45), INTO SULANI DRIVE, INTO NYATHI AVE, INTO LANSDOWNE ROAD, RIGHT INTO FUKUTHA ROAD, INTO CEKECHA ROAD TO MACASSAR AND RETURN ALONG THE SAME ROUTE. 409 KHAYELITSHA - MFULENI _____ FROM SITE C KHAYELITSHA LEFT INTO LANSDOWNE ROAD TOWARDS ROBOT AT MEW WAY AND LANSDOWNE ROAD LEFT INTO MEW WAY RIGHT INTO OU KAAPSE VLAKTE ROAD LEFT INTO EERSTE RIVER WAY LEFT INTO MAIN ROAD TO MFULENI TAXI RANK MFULENI AND RETURN ALONG THE SAME ROUTE. ADDITIONAL AUTHORITY ------LONG DISTANCE _____ E98.KHAYELITSHA - UMTATA _____ FROM THE TAXI RANK AT THE TREK GARAGE IN LANSDOWNE ROAD KHAYELITSHA, LEFT INTO MEW WAY, LEFT ONTO R300, ONTO N1, ALONG N1 TO BEAUFORT WEST, INTO DONKIN STREET, RIGHT INTO VOORTREKKER STREET, INTO R61, ALONG R61 TO ABERDEEN, LEFT ONTO R57 TO GRAAFF REINET, THEN ALONG THE R61 TO QUEENSTOWN, RIGHT INTO ROBERTSON ROAD, RIGHT INTO CALDERWOOD STREET TO TAXI RANK IN CALDERWOOD STREET QUEENSTOWN, INTO R61 TO TAXI RANK IN UMTATA AND RETURN ALONG THE SAME ROUTE. 060.KHAYELITSHA - MDANTSANE _____ FROM KHAYELITSHA LEFT INTO MEW WAY, LEFT ONTO R300, RIGHT ONTO N1 ALONG N1 TO BEAUFORT WEST RIGHT ONTO R61 TO ABERDEEN, RIGHT ONTO R63 TO KEISKAMMAHOEK, PROCEED ALONG R352 TO TANDALA, LEFT ONTO N2 TO KING WILLIAMS TOWN, RIGHT INTO WELLINGTON STREET TO TAXI RANK IN KING WILLIAMS TOWN, MDANTSANE AND RETURN THE SAME ROUTE. E97.KHAYELITSHA - MDANTSANE ------FROM TAXI RANK AT THE TREK GARAGE IN KHAYELITSHA, INTO LANSDOWNE ROAD, LEFT INTO MEW WAY, RIGHT ONTO N2, ALONG N2 TO PORT ELIZABETH, INTO R72, ALONG R72 TO TAXI RANK IN MDANTSANE AND RETURN ALONG THE SAME ROUTE SUBJECT TO THE CONDITION THAT ON THE FORWARD JOURNEY NO PASSENGERS ARE PICKED -UP AFTER LEAVING KHAYELITSHA AND ON THE RETURN JOURNEY NO

PASSENGERS ARE DROPPED-OFF BEFORE REACHING KHAYELITSHA.

E99.KHAYELITSHA - MDANTSANE

E80 KUWAIT - MAKAZA

FROM THE TREK GARAGE IN LANSDOWNE ROAD KHAYELITSHA, LEFT INTO MEW WAY, LEFT ONTO N2, LEFT ONTO R300, ONTO N1, ALONG N1 TO BEAUFORT WEST, RIGHT INTO R61, ALONG R61 TOWARDS GRAAFF REINETTE, TURN RIGHT TO PORT ELIZABETH, THROUGH JANSENVILLE, SOMERSET EAST, ADELAIDE, FORT BEAUFORT, MADALA, ALICE, KING WILLIAMS TOWN TO MDANTSANE AND RETURN ALONG THE SAME ROUTE SUBJECT TO THE CONDITION THAT ON THE FORWARD JOURNEY NO PASSENGERS ARE PICKED -UP AFTER LEAVING KHAYELITSHA AND ON M51.KHAYELITSHA - MATATIELE

FROM TAXI RANK AT THE TREK GARAGE IN LANSDOWNE ROAD KHAYELITSHA, LEFT INTO MEW-WAY, LEFT ONTO R300, ONTO N1 ALONG N1 TO BEAUFORT WEST, INTO DONKIN STREET, RIGHT INTO VOORTREKKER STREET, INTO R61 TO ABERDEEN, LEFT ONTO R57 TO GRAAF REINET, LEFT ONTO N10 TO MIDDELBURG, LEFT ONTO R58 TO STEYNSBURG, MOLTENO, DORDRECHT, ELLIOT, INDWE, MACLAER, MOUNT FLETCHER STRAIGHT TO MATATIELE AND RETURN THE SAME ROUTE. E20.KHAYELITSHA - TSOLO

FROM TAXI RANK AT THE TREK GARAGE KHAYELITSHA, INTO LANSDOWNE ROAD, LEFT INTO MEW WAY, LEFT ONTO N2, ALONG N2, LEFT ONTO R300 TOWARDS N1, ONTO N1, ALONG N1 TO RICHMOND, RIGHT ONTO R398, ALONG R398 TO MIDDELBURG, ONTO R56, ALONG R56 TO INDWE, RIGHT ONTO R396, ALONG R396 TO TAXI RANK AT TSOLO AND RETURN ALONG THE SAME ROUTE. F61.KHAYELITSHA - TELLE BRIDGE

FROM TAXI RANK AT TREK GARAGE IN LANSDOWNE ROAD KHAYELITSHA, LEFT INTO MEW WAY, LEFT ONTO N2, ALONG N2 TO R300, ONTO R300 TO N1, ONTO N1 TO COLESBERG, RIGHT ONTO R58 TO LADY GREY, RIGHT ONTO R393 TO STERKSPRUIT ONTO PALMIET AT TELLE BRIDGE AND RETURN ALONG THE SAME ROUTE. L80.KHAYELITSHA - WILLOWVALE

FROM TAXI RANK AT THE TREK GARAGE IN LANSDOWNE ROAD KHAYELITSHA, LEFT INTO MEW WAY, LEFT ONTO R300, ONTO N1 ALONG N1 TO BEAUFORT WEST, INTO DONKIN STREET, RIGHT INTO VOORTREKKER STREET, INTO R61, ALONG R61 TO ABERDEEN, LEFT ONTO R57 TO GRAAFF REINET, THEN ALONG THE R61 TO QUEENSTOWN, COFIMVABA, TSOMO, NGQAMAKHWE, BUTTERWORTH, IDUTYWA STRAIGHT TO WILLOWVALE AND RETURN.

KHAYELITSHA - EAST LONDON

FROM KHAYELITSHA, LEFT ONTO R300, ONTO N1, ALONG N1, TO BEAUFORT WEST, RIGHT INTO R61 TOWARDS GRAAF REINET, PEASTON, THROUGH JANSENVILLE, SOMERSET EAST, ADELAIDE, ALICE, FORT BEAUFORT, KING WILLIAMSTOWN, BISHO, MDANTSANE, EAST LONDON AND RETURN THE SAME ROUTE.

C38.KHAYELITSHA - QUEENSTOWN

FROM THE TAXI RANK AT THE TREK GARAGE IN LANSDOWNE ROAD KHAYELITSHA, LEFT INTO MEW WAY, LEFT ONTO R300, ONTO N1, ALONG N1 TO BEAUFORT WEST, INTO DONKIN STREET, RIGHT INTO VOORTREKKER STREET, INTO R61, ALONG R61 TO ABERDEEN, LEFT ONTO R57 TO GRAAFF REINET, THEN ALONG THE R61 TO QUEENSTOWN, RIGHT INTO ROBERTSON ROAD, RIGHT INTO CALDERWOOD STREET TO TAXI RANK IN CALDERWOOD STREET QUEENSTOWN AND RETURN ALONG THE SAME ROUTE.

064.KHAYELITSHA - EAST LONDON

FROM KHAYELITSHA, LEFT INTO MEW WAY, RIGHT ONTO N2, PAST SOMERSET WEST, GRABOUW, CALEDON, SWELLENDAM, RIVERSDALE, GEORGE, KNYSNA, HUMANSDORP, PORT ELIZABETH, GRAHAMSTOWN, FORT BEAUFORT, ALICE, KING WILLIAMS TOWN, MDANTSANE TO EAST LONDON AND RETURN THE SAME ROUTE. F55.KHAYELITSHA - KING WILLIAMSTOWN

FROM TAXI RANK AT THE TREK GARAGE IN KHAYELITSHA, INTO LANSDOWNE ROAD, LEFT INTO MEW WAY, RIGHT ONTO N2, ALONG N2 TO KING WILLIAMSTOWN AND RETURN ALONG THE SAME ROUTE.

L79.KHAYELITSHA - LADY FRERE

FROM TAXI RANK AT THE TREK GARAGE IN LANSDOWNE ROAD KHAYELITSHA, LEFT INTO MEW WAY, LEFT ONTO R300, ONTO N1 ALONG N1 TO BEAUFORT WEST INTO DONKIN STREET, RIGHT INTO VOORTREKKER STREET, INTO R61, ALONG R61 TO ABERDEEN, LEFT ONTO R57 TO GRAAF REINET, THEN ALONG THE R61 TO QUEENSTOWN, STRAIGHT TO LADY FRERE AND RETURN THE SAME ROUTE. E9.KHAYELITSHA - EAST LONDON

FROM TAXI RANK AT THE TREK GARAGE IN KHAYELITSHA, INTO LANSDOWNE ROAD, LEFT INTO MEW WAY, RIGHT ONTO N2, ALONG N2 TO KING WILLIAMS TOWN, ALONG N2 TO THE AMALINDA OFF-RAMP IN EAST LONDON, PROCEED ALONG THE OFF-RAMP TO THE STOP STREET, TURN RIGHT INTO VOORTREKKER ROAD AND PROCEED ALONG VOORTREKKER ROAD WHICH BECOMES AMALINDA MAIN ROAD TO THE FRERE HOSPITAL, TURN RIGHT INTO LENNOX ROAD AND PROCEED TO THE 4 WAY STOP AT THE ORIENTAL PLAZA, PROCEED ALONG MILNER ROAD TO THE STOP STREET, TURN RIGHT INTO ST. JOHN'S ROAD TO THE ROBOT, THEN TURN LEFT INTO NORTH WEST EXPRESS WAY, PROCEED ALONG NORTH WEST EXPRESS WAY WHICH BECOMES BUFFALO STREET, TURN INTO EAST LONDON TAXI CITY RANK AND RETURN.

OP.8263661. (2) ARENDSE NASMIE N ID NO 7902105114086. (3) DISTRICT: WYNBERG. POSTAL ADDRESS: 23 ROOI KRANS STREET, LENTEGEUR, MITCHELL'S PLAIN, 7785. (4) NEW APPLICATION. (5) 1 X 14 PASSENGERS. (6) THE CONVEYANCE OF OTHER. (7) AUTHORITY: STAFF -----TRANSPORTING EMPLOYEES OF RHEINMETAL DENEL MUNITION FROM THEIR RESIDENCES IN MITCHELLS PLAIN TO THEIR PLACE IN SOMERSET AND RETURN. TIME-TABLE: ------MORNINGS: 06:00 - 08:00AM AFTERNOON: 16:00 - 18:30PM

OP.8263662. (2) YAWA MNONELELI M ID NO 6602125860087. (3) DISTRICT: WYNBERG. POSTAL ADDRESS: D233B, KHAYELITSHA, 7784. (4) NEW APPLICATION. (5) 1 X 15 PASSENGERS. (6) THE CONVEYANCE OF TAXI PASSENGERS. (7) AUTHORITY:

F22.KHAYELITSHA - LANGA

FROM TAXI RANK AT SITE C KHAYELITSHA, RIGHT INTO SOLOMON TSHUKU AVE, RIGHT INTO LANSDOWNE ROAD, INTO LUZUKO LOCATION, ACROSS SYMPHONY WAY, CROSS EISLEBEN ROAD, CROSS EMMS DRIVE, RIGHT INTO NY1, INTO VALHALLA DRIVE, LEFT INTO PLAKKIES ROAD TO NETREG RAILWAY STATION/ TAXI RANK, INTO PLAKKIES ROAD, LEFT INTO VALHALLA DRIVE, LEFT INTO JAKKALSVLEI ROAD, RIGHT INTO BONTEHEUWEL AVE, CROSS VANGUARD DRIVE TO LANGA, INTO WASHINGTON STREET, TO TAXI RANK IN WASHINGTON STREET, RIGHT INTO SANDILE AVE TO LANGA RAILWAY STATION AND RETURN ALONG THE SAME ROUTE SUBJECT TO THE CONDITION THAT PASSENGERS ARE ONLY DROPPED-OFF IN LANGA AND NOT PICKED-UP.

F23.KHAYELITSHA - LANGA

FROM TAXI RANK AT SITE C KHAYELITSHA, RIGHT INTO SOLOMON TSHUKU AVE, LEFT INTO LANSDOWNE ROAD, LEFT INTO MEW WAY, LEFT ONTO N2, LEFT INTO BUNGA AVE, RIGHT INTO WASHINGTON STREET, PASS LANGA POLICE STATION, LEFT INTO JUNGLE WALK AVE, VIA LANGA RAILWAY STATION, RIGHT INTO SANDILE AVE, LEFT INTO WASHINGTON STREET TO TAXI RANK IN LANGA AND RETURN ALONG THE SAME ROUTE SUBJECT TO THE CONDITION THAT PASSENGERS ARE ONLY DROPPED-OFF IN LANGA AND NOT PICKED-UP. E79.KUWAIT - HARARE

FROM TAXI RANK IN SITE C KUWAIT, LEFT INTO SOLOMON TSHUKU STREET, LEFT INTO MAPHONGWANA AVE, RIGHT INTO LANSDOWNE ROAD, INTO LUZUKO AND DRIFTSAND, INTO OLD FAURE ROAD, BACK INTO LANSDOWNE ROAD, RIGHT INTO MEW WAY, LEFT INTO PAMA ROAD, RIGHT INTO KUSANA ROAD, RIGHT INTO MAKABENI ROAD, LEFT INTO SPINE ROAD, LEFT INTO NTLAZANE ROAD, RIGHT INTO STEVE BIKO ROAD, LEFT INTO BUKWAYO ROAD, RIGHT INTO NCUMO ROAD, RIGHT INTO FUNZA STREET, INTO KUYASA, INTO WALTER SISULU ROAD, INTO MAKAYA OSCAR MPETHA, INTO TAMBO ROAD, INTO BATANDWA NDONDO ROAD TO HARARE AND RETURN ALONG THE SAME ROUTE. E80.KUWAIT - MAKAZA

FROM TAXI RANK IN SITE C KUWAIT, LEFT INTO SOLOMON TSHUKU STREET, LEFT INTO MAPHONGWANA AVE, RIGHT INTO LANSDOWNE ROAD, INTO LUZUKO AND DRIFTSAND, INTO OLD FAURE ROAD, BACK INTO LANSDOWNE ROAD, RIGHT INTO MEW WAY, LEFT INTO PAMA ROAD, RIGHT INTO KUSANA ROAD, RIGHT INTO MAKABENI ROAD, LEFT INTO SPINE ROAD, INTO LWANDLE DRIVE, INTO ALBERTINA SISULU, INTO MONGEZI ROAD, INTO LAWULO, RIGHT INTO LANSDOWNE ROAD, INTO TUTUAVE, RIGHT INTO LINDELA ROAD TO MAKAZA AND RETURN ALONG THE SAME ROUTE. E81.KUWAIT - MACASSAR

FROM TAXI RANK IN SITE C KUWAIT, RIGHT INTO SOLOMON TSHUKU STREET, LEFT INTO LANSDOWNE ROAD, RIGHT INTO MEW WAY, LEFT INTO PAMA ROAD, LEFT INTO BONGA DRIVE (M45), INTO SULANI DRIVE, INTO NYATHI AVE, INTO LANSDOWNE ROAD, RIGHT INTO FUKUTHA ROAD, INTO CEKECHA ROAD TO MACASSAR AND RETURN ALONG THE SAME ROUTE.

OP.8263664. (2) SWARTZ EBRAHIM E ID NO 6611025039080. (3) DISTRICT: KUILSRIVIER. POSTAL ADDRESS: 65 GROVE STREET, PAROW WEST, 7500. (4) NEW APPLICATION. (5) 1 X 16 PASSENGERS. (6) THE CONVEYANCE OF TAXI PASSENGERS. (7) AUTHORITY: 115.VOORBRUG DELFT - BELLVILLE

FROM TAXI RANK AT VOORBRUG DELFT ALONG MAIN ROAD DELFT, LEFT INTO STELLENBOSCH ARTERIAL, RIGHT INTO ERICA DRIVE, LEFT INTO AKKERBOOM AVE, RIGHT INTO AMANDEL AVE, RIGHT INTO MODDERDAM ROAD, LEFT INTO BELRAIL ROAD TO TAXI FACILITY AT BELLVILLE RAILWAY STATION BELLVILLE AND RETURN ALONG THE SAME ROUTE.

133.EINDHOVEN DELFT - BELLVILLE

FROM TAXI RANK AT EINDHOVEN DELFT, ALONG DELFT MAIN ROAD, LEFT AT TRAFFIC SIGNAL, INTO STELLENBOSCH ARTERIAL ROAD, RIGHT AT ERICA DRIVE, LEFT INTO AKKERBOOM AVE, RIGHT IN AMANDEL ROAD, RIGHT INTO MODDERDAM ROAD, LEFT INTO BELRAIL ROAD TO BELLVILLE TAXI RANK AND RETURN ALONG THE SAME ROUTE. 520.THE HAGUE DELFT - BELLVILLE

FROM TAXI RANK AT THE HAGUE DELFT LEFT INTO DELFT MAIN ROAD LEFT INTO STELLENBOSCH ARTERIAL ROAD RIGHT INTO SYMPHONY ROAD CROSS ERICA AVE INTO MODDERDAM ROAD LEFT INTO BELLRAIL ROAD LEFT INTO CHARL MALAN STREET TILL BELLVILLE RAILWAY STATOP BELLVILLE AND RETURN ALONG THE SAME ROUTE. A97.DELFT SOUTH - BELLVILLE

FROM TAXI RANK AT MANGO STREET DELFT SOUTH INTO DELFT MAIN ROAD RIGHT INTO VOORBRUG DRIVE RIGHT INTO DELFT MAIN ROAD LEFT INTO STELLENBOSCH ARTERIAL ROAD RIGHT INTO SYMPHONY ROAD INTO MODDERDAM ROAD LEFT INTO BELLRAIL ROAD LEFT INTO CHARL MALAN STREET TILL TAXI RANK AT BELLVILLE AND RETURN ALONG THE SAME ROUTE. L18.LEIDEN/DELFT - BELLVILLE

AUTHORITY:

FROM THE TAXI-RANK IN LEIDEN-C/O LEIDEN AVE & BARKA STREET VIA LEIDEN AVE, LEFT INTO DELFT MAIN ROAD, LEFT AT STELLENBOSCH ARTERIAL ROAD, RIGHT INTO SYMPHONY WAY, VIA MODDERDAM ROAD, LEFT AT BELRAIL ROAD, LEFT INTO TRAFFIC CIRCLE INTO TAXI INTERCHANGE BELLVILLE AND BACK VIA THE SAME ROUTE IN THE OPPOSITE DIRECTION. OP.8263665. (2) WILLIAMS WINNIE W ID NO 5812060903088. (3) DISTRICT: KUILSRIVIER. POSTAL ADDRESS: PO BOX 3004, VOORBRUG, DELFT, 7100. (4) NEW APPLICATION. (5) 1 X 16 PASSENGERS. (6) THE CONVEYANCE OF TAXI PASSENGERS. (7) AUTHORITY: L18.LEIDEN/DELFT - BELLVILLE _____ FROM THE TAXI-RANK IN LEIDEN-C/O LEIDEN AVE & BARKA STREET VIA LEIDEN AVE, LEFT INTO DELFT MAIN ROAD, LEFT AT STELLENBOSCH ARTERIAL ROAD, RIGHT INTO SYMPHONY WAY, VIA MODDERDAM ROAD, LEFT AT BELRAIL ROAD, LEFT INTO TRAFFIC CIRCLE INTO TAXI INTERCHANGE BELLVILLE AND BACK VIA THE SAME ROUTE IN THE OPPOSITE DIRECTION. OP.8263666. (2) KENNY NAZEEM N ID NO 6811025095088. (3) DISTRICT: CAPE TOWN. POSTAL ADDRESS: 10 WINSOR CLOSE, MAITLAND, 7405. (4) AMENDMENT OF ROUTE, PERMIT NO. 1805612/0 FROM KENNY NAZEEM N (4 X PASSENGERS, DISTRICT: CAPE TOWN). (5) 1 X 4 PASSENGERS. (6) THE CONVEYANCE OF OTHER. (7) AUTHORITY: Permit No. 1805612/0 METERED TAXI _____ FROM POINTS WITHIN A RADIUS OF 15 KM OF GRAND CENTRAL, CAPE TOWN TO POINTS WITHIN A RADIUS OF 35 KM OF GRAND CENTRAL, CAPE TOWN AND RETURN. (I) START (FLAG FALL)R2,00 (II) FOR EACH KILOMETRER10,00 WAITING TIME (ONLY TO BE CHARGED WHEN THE HIRER REQUESTED THE TAXI TO WAIT) LUGGAGE: FOR THE FIRST 25 KILOGRAMS NO CHARGE FOR EVERY EXTRA 25 KILOGRAMS OR PART THEREOF 30C AMENDMENT OF ROUTE _____ METERED TAXI _____ FROM RANK AT WATERFRONT TO POINTS WITHIN A RADIUS OF 35 KILOMETRES AND RETURN. OP.8263667. (2) MAQUNGO TULANI GORDAN TG ID NO 6512035725082. (3) DISTRICT: WYNBERG. POSTAL ADDRESS: NO 50 JUNGLE WALK, LANGA, LANGA, 7455. (4) NEW APPLICATION. (5) 1 X 15 PASSENGERS. (6) THE CONVEYANCE OF OTHER. (7) AUTHORITY: CHARTER _____ FROM THE PICK UP POINTS WITHIN THE RADIUS OF 50 KILOMETRES FROM PLACE OF BUSINESS WHICH IS SITAUED AT NO.50 JUNGLE WALK, LANGA TO POINTS WITHIN THE REPUBLIC OF SOUTH AFRICA AND RETURN. OP.8263672. (2) JUMBO TOURS CC ID NO 200817920123. (3) DISTRICT: REPUBLIC OF SA. POSTAL ADDRESS: 23 MILE END ROAD, DIEP RIVER, 7945. (4) NEW APPLICATION. (5) 1 X 7 PASSENGERS. (6) THE CONVEYANCE OF OTHER. (7)

TOURIST SERVICE _____ FROM PICK-UP POINTS LOCATED WITHIN THE REPUBLIC OF SOUTH AFRICA TO POINTS OF INTEREST LOCATED IN THE REPUBLIC OF SOUTH AFRICA AND RETURN. CHARTER SERVICE _____ FROM PICK-UP POINTS LOCATED WITHIN THE REPUBLIC OF SOUTH AFRICA TO POINTS OF INTEREST LOCATED IN THE REPUBLIC OF SOUTH AFRICA AND RETURN. OP.8263673. (2) MAKHANDA MLULEKI M ID NO 6905106233087. (3) DISTRICT: MOORREESBURG. POSTAL ADDRESS: FLAMINK SIRKEL 57, MOORREESBURG, 7310. (4) ADDITIONAL AUTHORITY, PERMIT NO. 1807580/0 FROM MAKHANDA MLULEKI M (15 X PASSENGERS, DISTRICT: MOORREESBURG). (5) 1 X 15 PASSENGERS. (6) THE CONVEYANCE OF OTHER. (7) AUTHORITY: Permit No. 1807580/0 C51 MOORREESBURG - LANGKUIL DIST MOORREESBURG _____ FROM THE TAXI RANK AT SENTRAAL STREET, MOORRESSBURG, RIGHT INTO SENTRAAL STREET, RIGHT INTO LONG STREET, LEFT IN DONKERKLOOF, LEFT INTO THE R311, RIGHT ONTO DRINKVLEI ROAD TO THE FOLLOWING FARMS NAMELY DE GUNS, ANNYSKOP, DRINKVLEI, KLIPGAT, NUWERUS, LANGKUIL SITUATED IN THE DISTRICT OF MOORRESSBURG AND RETURN ALONG THE SAME ROUTE. C56 MOORREESBURG - GROOTVLEI DIST MOORREESBURG FROM THE TAXI RANK AT SENTRAAL STREET, MOORREESBURG LEFT INTO SENTRAAL STREET, RIGHT INTO HOOF STREET, LEFT ONTO AFDELINGS ROAD 1171 TO THE FOLLOWING FARMS NAMELY CONSTANTIA, KRUISFONTEIN, BIESIESFONTEIN, WELBEDAAG, BITTERFONTIEN, WINTERSVELD, VISSERSKRAAL, KLIPVLEI, SPRINGERSEKRAAL, MIDDLEPOS LANGKLOOF, IN AFDELINGS ROAD 1173 IN THE DIRECTION OF KOPERFONTEIN TO THE FOLLOWING FARMS NAMELY PAMPOENKRAAL EN GROOTVLEI SITUATED IN THE DISTRICT OF MOORREESBURG AND RETURN ALONG THE SAME ROUTE. A80 MOORREESBURG - MOORREESBURG _____ FROM TAXI RANK AT SENTRAAL STREET MOORREESBURG TO POINTS WITHIN THE MUNICIPAL AREA OF MOORREESBURG AND RETURN ALONG THE SAME ROUTE. CHARTER SERVICE _____ FROM PICK UP POINTS WITHIN THE RADIUS OF 2KM FROM PLACE OF BUSINESS 57 FLAMINK CIRCLE, MOORREESBURG TO POINTS WITHIN THE RSA AND RETURN. ADDITIONAL AUTHORITY _____ SCHOLARS CONVEYANCE OF LEARNERS TO THEIR RESIDENCE IN MOORREESBURG TO THEIR RESPECTIVE SCHOOLS, DOLFYNTJIES BEWAARSKOOL AND LAURIE HUGO PRIMARY SCHOOL AND RETURN. TIME TABLE _____ MORNING: 06H30 - 08H00 AFTERNOON: 12H00 - 16H00 OP.8263674. (2) MAKHANDA MLULEKI M ID NO 6905106233087. (3) DISTRICT:

MOORREESBURG. POSTAL ADDRESS: FLAMINK SIRKEL 57, MOORREESBURG, 7310. (4) ADDITIONAL AUTHORITY, PERMIT NO. 1782874/0 FROM MAKHANDA MLULEKI M (13 X PASSENGERS, DISTRICT: MOORREESBURG). (5) 1 X 13 PASSENGERS. (6) THE CONVEYANCE OF TAXI PASSENGERS. (7) AUTHORITY:

Permit No. 1782874/0 C51 MOORREESBURG - LANGKUIL DIST MOORREESBURG -----FROM TAXI RANK AT SENTRAAL STREET MOORREESBURG RIGHT INTO SENTRAAL STREET RIGHT INTO LANG STREET EFT INTO DONKERKLOOF LEFT INTO R311 RIGHT ONTO DRINKVLEI ROAD TO THE FOLLOWING FARMS NAMELY DE GUNS, ANNYSKOP, DRINKVLEI, KLIPGAT, NUWERUS, LANGKUIL SITUATED WITHIN THE DISTRICT OF MOORREESBURG AND RETURN ALONG THE SAME ROUTE. C56 MOORREESBURG - GROOTVLEI DIST MOORREESBURG _____ FROM TAXI RANK SENTRAAL STREET MOORREESBURG, LEFT INTO SENTRAAL STREET RIGHT INTO MAIN STREET LEFT ONTO SECTION ROAD 1171 TO THE FOLLOWING FARMS NAMELY CONSTATIA, KRUISFONTEIN, BIESIESFONTEIN, WELDEDAAG, BITTERFONTEIN, WINTERSVELD, VISSERSKRAAL, KLIPVLEI, SPRINGERSEKRAAL, MIDDELPOS, LANGKLOOF, ONTO SECTION ROAD 1173 IN THE DIRECTION OF KOPERFONTEIN TILL THE FOLLOWING FARMS PAMPOENKRAAL AND GROOTVLEI SITUATED WITHIN THE DISTRICT OF MOORREESBURG AND RETURN ALONG THE SAME ROUTE. CHARTER _____ FROM PICK UP POINTS WITHIN THE RADIUS OF 2KM FROM P.O.B. FLAMINK SIRKEL 57, MOORREESBURG, TO POINTS WITHIN THE REPUBLIC OF SOUTH AFRICA AND RETURN. ADDITIONAL AUTHORITY ------SCHOLAR _____ THE CONVEYANCE OF LEARNERS FROM THEIR RESIDENCES SITUATED IN MOORRESBURG TO THEIR RESPECTIVE SCHOOLS NAMELY LAURIE HUGO PRIMARY AND DOLFYNTJIES BEWAARSKOOL AND RETURN. TIME TABLE -----MORNINGS 06н30 - 08н00 AFTERNOONS 12H00 - 16H00 OP.8263675. (2) JUMBO TOURS CC ID NO 200817920123. (3) DISTRICT: REPUBLIC OF SA. POSTAL ADDRESS: 23 MILE END ROAD, DIEP RIVER, 7945. (4) NEW APPLICATION. (5) 1 X 7 PASSENGERS. (6) THE CONVEYANCE OF OTHER. (7) AUTHORITY: TOURIST SERVICE -----FROM PICK-UP POINTS LOCATED WITHIN THE REPUBLIC OF SOUTH AFRICA TO POINTS OF INTEREST LOCATED IN THE REPUBLIC OF SOUTH AFRICA AND RETURN. CHARTER SERVICE _____ FROM PICK-UP POINTS LOCATED WITHIN THE REPUBLIC OF SOUTH AFRICA TO POINTS OF INTEREST LOCATED IN THE REPUBLIC OF SOUTH AFRICA AND RETURN. OP.8263678. (2) FRANTZ SAADEKA S ID NO 7607250151086. (3) DISTRICT: WYNBERG. POSTAL ADDRESS: 40 IRONWOOD STREET, BONTEHEUWEL, 7764. (4) NEW APPLICATION. (5) 1 X 15 PASSENGERS. (6) THE CONVEYANCE OF OTHER. (7) AUTHORITY: CHARTER SERVICE _____ FROM PICK-UP POINTS SITUATED WITHIN A RADIUS OF 35 KILOMETERS FROM PLACE OF BUSINESS SITAUTED AT NO.40 IRONWOOD STREET, BONTEHEUWEL TO POINTS WITHIN THE REPUBLIC OF SOUTH AFRICA AND RETURN.

OP.8263684. (2) AUGUS JOHANNES J ID NO 3103225068088. (3) DISTRICT: KUILSRIVIER. POSTAL ADDRESS: SKOOLSTRAAT 1, AUSTINVILLE, BLACKHEATH, 7581. (4) NEW APPLICATION. (5) 1 X 14 PASSENGERS. (6) THE CONVEYANCE OF OTHER. (7) AUTHORITY: SCHOLARS _____ CONVEYANCE OF LEARNERS OF BLACKHEATH PRIMARY SCHOOL AND KUILS RIVER HIGH SCHOOL FROM THEIR RESIDENCES TO THE RESPECTIVES SCHOOLS AND RETURN. TIME TABLE _____ MORNING: 07H00 -07H50 AFTERNOON: 14H30 - 16H00 OP.8263688. (2) PAULS STEVEN PHILIP SP ID NO 7304275106085. (3) DISTRICT: STRAND. POSTAL ADDRESS: P O BOX 4639, GREEN WAYS, STRAND, 7140 C/O MR G J SPEELMAN P O BOX 328, ELSIES RIVER, 7490. (4) NEW APPLICATION. (5) 1 X 7 PASSENGERS. (6) THE CONVEYANCE OF OTHER. (7) AUTHORITY: TOURIST _____ FROM PICK UP POINTS WITHIN A RADIUS OF 50 KILOMETRES FROM PLACE BUSINESS SITUATED AT NO M4 GOLF BEACH, GREENWAYS, STRAND TO POINTS WITHIN THE WESTERN CAPE AND RETURN. OP.8263694. (2) SMITH ALBERT GEORGE AG ID NO 4908205093081. (3) DISTRICT: WYNBERG. POSTAL ADDRESS: 11 BOTHA STREET, BEACON VALLEY, MITCHELL'S PLAIN, 7785. (4) NEW APPLICATION. (5) 1 X 13 PASSENGERS. (6) THE CONVEYANCE OF OTHER. (7) AUTHORITY: SCHOLARS _____ THE CONVEYANCE OF LEARNERS FROM THEIR RESIDENCES IN MITCHELLS PLAIN TO THEIR RESPECTIVE SCHOOLS IN KUILSRIVER AND SOMERSET WEST AND RETURN VIA THE SAME ROUTE. TIME-TABLE _____ MORNING: 07:00 - 08:00AM AFTERNOON: 14:00 - 16:00PM OP.8263698. (2) LAI WING VINCENT KEITH VK ID NO 5709205198089. (3) DISTRICT: WYNBERG. POSTAL ADDRESS: 5 PORTSWOOD ROAD, WYNBERG, 7800. (4) NEW APPLICATION. (5) 1 X 4 PASSENGERS. (6) THE CONVEYANCE OF OTHER. (7) AUTHORITY: TOURIST _____ FROM PICK-UP POINTS WITHIN A RADIUS OF 25 KILOMETERS FROM PLACE OF BUSINESS SITUATED AT NO. 5 PORTSWOOD ROAD WYNBERG TO PLACES WITHIN THE WESTERN CAPE AND RETURN. OP.8263720. (2) W.C.L. TRADING CC ID NO 200007340823. (3) DISTRICT: CAPE TOWN. POSTAL ADDRESS: P.O. BOX 357, WOODSTOCK, 7915. (4) NEW APPLICATION. (5) 1 X 6 PASSENGERS. (6) THE CONVEYANCE OF OTHER. (7) AUTHORITY: METER TAXI _____. FROM PLACE OF BUSINESS AT 1 PLEIN STREET, WOODSTOCK WITH A PICK UP RADIUS OF 35 KILOMETRES TO POINTS WITHIN WOODSTOCK AND RETURN. TARIFFS _____ START (FLAG FALL)R2,00

FOR EACH KILOMETRE.....R10,00 WAITING TIME: FOR EVERY HOUR WAITING TIME......R48,00 (ONLY TO BE CHARGED WHEN THE HIRER REQUEST THE TAXI TO WAIT) LUGGAGE: FOR THE FIRST 25 KILOGRAMS......NO CHARGE OP.8263721. (2) W.C.L. TRADING CC ID NO 200007340823. (3) DISTRICT: CAPE TOWN. POSTAL ADDRESS: P.O. BOX 357, WOODSTOCK, 7915. (4) NEW APPLICATION. (5) 1 X 6 PASSENGERS. (6) THE CONVEYANCE OF OTHER. (7) AUTHORITY: METER TAXI _____ FROM PLACE OF BUSINESS AT 1 PLEIN STREET, WOODSTOCK WITH A PICK UP RADIUS OF 35 KILOMETRES TO POINTS WITHIN WOODSTOCK AND RETURN. TARIFFS _____ START (FLAG FALL)R2,00 FOR EACH KILOMETRE.....R10,00 (ONLY TO BE CHARGED WHEN THE HIRER REQUEST THE TAXI TO WAIT) LUGGAGE: FOR THE FIRST 25 KILOGRAMS.....NO CHARGE OP.8263722. (2) W.C.L. TRADING CC ID NO 200007340823. (3) DISTRICT: CAPE TOWN. POSTAL ADDRESS: P.O. BOX 357, WOODSTOCK, 7915. (4) NEW APPLICATION. (5) 1 X 6 PASSENGERS. (6) THE CONVEYANCE OF OTHER. (7) AUTHORITY: METER TAXI _____ FROM PLACE OF BUSINESS AT 1 PLEIN STREET, WOODSTOCK WITH A PICK UP RADIUS OF 35 KILOMETRES TO POINTS WITHIN WOODSTOCK AND RETURN. TARIFFS START (FLAG FALL)R2,00 FOR EACH KILOMETRE.....R10,00 (ONLY TO BE CHARGED WHEN THE HIRER REQUEST THE TAXI TO WAIT) LUGGAGE: FOR THE FIRST 25 KILOGRAMS......NO CHARGE OP.8263723. (2) W.C.L. TRADING CC ID NO 200007340823. (3) DISTRICT: CAPE TOWN. POSTAL ADDRESS: P.O. BOX 357, WOODSTOCK, 7915. (4) NEW APPLICATION. (5) 1 X 6 PASSENGERS. (6) THE CONVEYANCE OF OTHER. (7) AUTHORITY: METER TAXI _____ FROM PLACE OF BUSINESS AT 1 PLEIN STREET, WOODSTOCK WITH A PICK UP RADIUS OF 35 KILOMETRES TO POINTS WITHIN WOODSTOCK AND RETURN. TARIFFS _____ START (FLAG FALL)R2,00 FOR EACH KILOMETRE.....R10,00 WAITING TIME: FOR EVERY HOUR WAITING TIME......R48,00 (ONLY TO BE CHARGED WHEN THE HIRER REQUEST THE TAXI TO WAIT) LUGGAGE: FOR THE FIRST 25 KILOGRAMS.....NO CHARGE OP.8263724. (2) W.C.L. TRADING CC ID NO 200007340823. (3) DISTRICT: CAPE TOWN. POSTAL ADDRESS: P.O. BOX 357, WOODSTOCK, 7915. (4) NEW APPLICATION.

(5) 1 X 6 PASSENGERS. (6) THE CONVEYANCE OF OTHER. (7) AUTHORITY: METER TAXI

_____ FROM PLACE OF BUSINESS AT 1 PLEIN STREET, WOODSTOCK WITH A PICK UP RADIUS OF 35 KILOMETRES TO POINTS WITHIN WOODSTOCK AND RETURN. TARIFFS _____ START (FLAG FALL)R2,00 FOR EACH KILOMETRE.....R10,00 WAITING TIME: FOR EVERY HOUR WAITING TIME......R48,00 (ONLY TO BE CHARGED WHEN THE HIRER REQUEST THE TAXI TO WAIT) LUGGAGE: FOR THE FIRST 25 KILOGRAMS.....NO CHARGE OP.8263725. (2) W.C.L. TRADING CC ID NO 200007340823. (3) DISTRICT: CAPE TOWN. POSTAL ADDRESS: P.O. BOX 357, WOODSTOCK, 7915. (4) NEW APPLICATION. (5) 1 X 6 PASSENGERS. (6) THE CONVEYANCE OF OTHER. (7) AUTHORITY: METER TAXI _____ FROM PLACE OF BUSINESS AT 1 PLEIN STREET, WOODSTOCK WITH A PICK UP RADIUS OF 35 KILOMETRES TO POINTS WITHIN WOODSTOCK AND RETURN. TARIFFS _____ START (FLAG FALL)R2,00 FOR EACH KILOMETRE.....R10,00 WAITING TIME: FOR EVERY HOUR WAITING TIME......R48,00 (ONLY TO BE CHARGED WHEN THE HIRER REQUEST THE TAXI TO WAIT) LUGGAGE:FOR THE FIRST 25 KILOGRAMS.....NO CHARGE OP.8263726. (2) W.C.L. TRADING CC ID NO 200007340823. (3) DISTRICT: CAPE TOWN. POSTAL ADDRESS: P.O. BOX 357, WOODSTOCK, 7915. (4) NEW APPLICATION. (5) 1 X 6 PASSENGERS. (6) THE CONVEYANCE OF OTHER. (7) AUTHORITY: METER TAXI _____ FROM PLACE OF BUSINESS AT 1 PLEIN STREET, WOODSTOCK WITH A PICK UP RADIUS OF 35 KILOMETRES TO POINTS WITHIN WOODSTOCK AND RETURN. TARIFFS _____ START (FLAG FALL)R2,00 FOR EACH KILOMETRE.....R10,00 (ONLY TO BE CHARGED WHEN THE HIRER REQUEST THE TAXI TO WAIT) LUGGAGE: FOR THE FIRST 25 KILOGRAMS.....NO CHARGE OP.8263727. (2) W.C.L. TRADING CC ID NO 200007340823. (3) DISTRICT: CAPE TOWN. POSTAL ADDRESS: P.O. BOX 357, WOODSTOCK, 7915. (4) NEW APPLICATION. (5) 1 X 6 PASSENGERS. (6) THE CONVEYANCE OF OTHER. (7) AUTHORITY: METER TAXI _____ FROM PLACE OF BUSINESS AT 1 PLEIN STREET, WOODSTOCK WITH A PICK UP RADIUS OF 35 KILOMETRES TO POINTS WITHIN WOODSTOCK AND RETURN. TARIFFS _____ START (FLAG FALL)R2,00 FOR EACH KILOMETRE.....R10,00 WAITING TIME: FOR EVERY HOUR WAITING TIME......R48,00

(ONLY TO BE CHARGED WHEN THE HIRER REQUEST THE TAXI TO WAIT) LUGGAGE: FOR THE FIRST 25 KILOGRAMS.....NO CHARGE OP.8263728. (2) W.C.L. TRADING CC ID NO 200007340823. (3) DISTRICT: CAPE TOWN. POSTAL ADDRESS: P.O. BOX 357, WOODSTOCK, 7915. (4) NEW APPLICATION. (5) 1 X 6 PASSENGERS. (6) THE CONVEYANCE OF OTHER. (7) AUTHORITY: METER TAXI _____ FROM PLACE OF BUSINESS AT 1 PLEIN STREET, WOODSTOCK WITH A PICK UP RADIUS OF 35 KILOMETRES TO POINTS WITHIN WOODSTOCK AND RETURN. TARIFFS _____ START (FLAG FALL)R2,00 FOR EACH KILOMETRE.....R10,00 (ONLY TO BE CHARGED WHEN THE HIRER REQUEST THE TAXI TO WAIT) LUGGAGE: FOR THE FIRST 25 KILOGRAMS.....NO CHARGE OP.8263729. (2) W.C.L. TRADING CC ID NO 200007340823. (3) DISTRICT: CAPE TOWN. POSTAL ADDRESS: P.O. BOX 357, WOODSTOCK, 7915. (4) NEW APPLICATION. (5) 1 X 6 PASSENGERS. (6) THE CONVEYANCE OF OTHER. (7) AUTHORITY: METER TAXI _____ FROM PLACE OF BUSINESS AT 1 PLEIN STREET, WOODSTOCK WITH A PICK UP RADIUS OF 35 KILOMETRES TO POINTS WITHIN WOODSTOCK AND RETURN. TARIFFS _____ START (FLAG FALL)R2,00 FOR EACH KILOMETRE.....R10,00 WAITING TIME: FOR EVERY HOUR WAITING TIME......R48,00 (ONLY TO BE CHARGED WHEN THE HIRER REQUEST THE TAXI TO WAIT) LUGGAGE: FOR THE FIRST 25 KILOGRAMS.....NO CHARGE OP.8263769. (2) W.C.L. TRADING CC ID NO 200007340823. (3) DISTRICT: CAPE TOWN. POSTAL ADDRESS: P.O. BOX 357, WOODSTOCK, 7915. (4) NEW APPLICATION. (5) 1 X 6 PASSENGERS. (6) THE CONVEYANCE OF OTHER. (7) AUTHORITY: METER TAXI _____ FROM PLACE OF BUSINESS AT 1 PLEIN STREET, WOODSTOCK WITH A PICK UP RADIUS OF 35 KILOMETRES TO POINTS WITHIN WOODSTOCK AND RETURN. TARIFFS _____ START (FLAG FALL)R2,00 FOR EACH KILOMETRE.....R10,00 (ONLY TO BE CHARGED WHEN THE HIRER REQUEST THE TAXI TO WAIT) LUGGAGE: FOR THE FIRST 25 KILOGRAMS......NO CHARGE

JOHANNESBURG

Address to which representations must be submitted: The Secretary, Local Road Transportation Board, Private Bag X12, Johannesburg, 2000, and the respective applicant.

Adres waarheen vertoë gerig moet word: Die Sekretaris, Plaaslike Padvervoerraad, Privaat Sak X12, Johannesburg, 2000, en die betrokke applikant.

Full particulars in respect of each application are open to inspection at the Local Road Transportation Board's office.

Volle besonderhede ten opsigte van elke aansoek lê ter insae by die Plaaslike Padvervoerraad se kantoor.

1

26 MARCH 2013

- 1) AOGPGP0113097 2) NF DADASI 7306240966089 0
- 4) LGPGP0123580 Transfer of OL
- 6)
- 7.1.) Proposed List of Routes
- 7.1.1.) Minibus taxi-type service
- 7.1.1.1. DENNEBOOM/MAMELODI EAST TAXI RANK (Origin), MARABASTAD VIA GEZINA/SOUTPAN/CHAMBELIN (Destination) - GPTSHMATA1903A4(1001MY1001ĬF00052052)FROM MAMELODI EAST TAXI RANK, LOAD, TURN LEFT INTO TSAMAYA ROAD, TURN RIGHT INTO CROSS RÓAD, PROCEED INTO LEDWABA STREET, PROCEED INTO SIBANDA STREET, TURN RIGHT INTO TSAMAYA ROAD, PASS DENNEBOOM TAXI RANK, PROCEED TO STORMVEOL ROAD, TURN LEFT INTO SOUTPAN ROAD, PROCEED TO DR SALVAGE ROAD, PROCEED

GPGTSHW 624

ASSOCIATION

5) 1 x 15 (Seating)

3) 29284 SEBATA STREET, MAMELODI EAST EXT4, TSHWANE, 0122 MAMELODI AMALGAMATED TAXI

Gazette Number: GPGTSHW 624 (26 Mar 2013)

RETURN USING SAME ROUTE

7.1.1.2. NELLMAPIUS TAXI RANK (Origin), MARABASTAD\JERUSELEM TAXI RANK (Destination) -GPTSHMATA1904(1000PO1001IF00052069)FROM NELLMAPIUS TOWNSHIP MAIN TAXI RANK, LOAD, PROCEED TO ALWYN STREET, TURN RIGHT INTO OLD PRETORIA STREET, TURN RIGHT INTO HANS STRYDOM, TURN RIGHT INTO N4 WEST, PROCEED TO PRETORIUS STREET, PROCEED AND TURN RIGHT INTO BOSMAN STREET, PROCEED TURN LEFT INTO BLOEDSTREET, PROCEED TURN RIGHT INTO JERUSALEM STREET, PROCEED AND ENTER JERUSALEM TAXI RANK, OFFLOAD AND LOAD.

STRAIGHT INTO BLOED STREET, OFFLOAD AND LOAD, PROCEED AND TURN RIGHT INTO JERUSALEM

STREET, PROCEED AND ENTER MARABASTAD MAIN TAXI RANK, OFFLOAD AND LOAD.

RETURN ROUTE:

FROM JERUSALEM TAXI RANK, LOAD, PROCEED TO BOOM STREET, PROCEED AND TURN RIGHTY INTO ANDRIES STREET, PROCEED AND TUR NLEFT INTO SCHOEMAN STREET, PROCEED TO N2 EAST, PROCEED, TURN HANS STRYDOM STREET, PROCEED AN D TURN LEFT INTO OLD PRETORIA ROAD, PROCEED AND TURN ALWYN STREET, PROCEED AND ENTER NELLMAPIUS TOWN, OFFLAOD AND LOAD ALL THE WAY.

7.1.1.3. NELLMAPIUS MAIN TAXI RANK (Origin), PRINSLOO TEMPORARY ALLOCATED TAXI RANK (Destination) -GPTSHMATA1905(1000PN1000LT00052070)FROM NELLMAPIUS MAIN TAXI RANK, LOAD, PROCEED TO ALWYN STREET, TURN RIGHT INTO OLD PRETORIA ROAD, PROCEED TO CHURCH STREET, PROCEED AND TUR NLEFT IJNTO PRINSLOO STREET, TURN RIGHT INTO PRETORIA STREET, PROCEED AND TURN RIGHT INTO VANDERWALT STREET, PROCEED TO BLOED TAXI RANK, OFFLOAD, PROCEED AND TURN RIGHT INTO BOOM STREET, PROCEED INTO PRINSLOO STREET, AND ENTER PRINSLOO STREET TEMPORARY RANK, OFFLOAD AND LOAD ALL THE WAY.

RETURN ROUTE

FROM PRINSLOO STREET TEMPORARY TAXI RANK, LOAD, PROCEED AND TURN LEFT INTO CHURCH STREET, PROCEED TO OLD PRETORIA ROAD, PROCEED AND TURN LEFT INTO ALWYN STREET, AND ENTER NELLMAPIUS TAXI RANK, OFFLOAD AND LOAD ALL THE WAY.

7.1.1.4. NELLMAPIUS MAIN TAXI RANK (Origin), BOSMAN STATION TAXI RANK (Destination) -GPTSHMATA1906(1000PN10012J00052071)FROM NELLMAPIUS TAXI RANK, LOAD, PROCEED TO ALWYN STREET, TURN LEFT INTO LESEDI STREET, PROCEED TO OLD PRETORIA ROAD, TURN LEFT INTO SIMON VERMOTEN, PROCEED AND TURN RIGHT INTO N4, PROCEED TO PRETORIUS STREET, TURN LEFT INTO PAUL KRUGER STREET, TURN RIGHT INTO SCHIDING STREET, PROCEED TO BOSMAN STATION, OFFLOAD,

RETURN BY TURNING RIGHT INTO JACOB MAREE STREET, TURN RIGHT INTO SCHOEMAN STREET, BACK INTO N4 EAST, PROCEED TURN LEFT INTO SIMON VERMOTEN, PROCEED AND TURN RIGHT INTO OLD PRETORIA ROAD, PROCEED AND ENTER NELLMAPIUS TAXI RANK, OFFLOAD AND LOAD ALL THE WAY.

7.1.1.5. NELLMAPIUS MAIN TAXI RANK (Origin), PRETORIA BLOED STREET MAIN TAXI RANK (Destination) -GPTSHMATA1907(1000PN1001OL00052072)FROM NELLMIPIUS TAXI RANK, LOAD, PROCEED INTO ALWYN STREET, TURN RIGHT INTO OLD PRETORIA ROAD, PROCEED AND TURN LEFT INTO WATERMEYER ROAD, PROCEED AND TURN RIGHT INTO N4 WEST, PROCEED TO PRETORIA STREET, PROCEED AND TURN RIGHT INTO BEATRICE STREET, PROCEEDAND TURN LEFT INTO DR SALVAGE ROAD, PROCEED TO BLOED STREET, OFFLOAD AND LOAD ALL THE WAY.

RETURN ROUTE:

FROM BLOED STREET, LOAD, TURN RIGHT INTO BOOM STREET, PROCEED AND TURN RIGHT INTO PRINSLOO STREET, PROCEED AND TURN RIGHT INOT PRINSLOO STREET, PROCEED AND TURN LEFT INTO WATERMEYER ROAD, PROCEED AND TURN RIGHT INTO PRETORIA ROAD, PROCEED AND TURN LEFT INTO

ALWYN STREET, PROCEED AND ENTER NELLMAPIUS TAXI RANK, OFFLOAD AND LOAD ALL THE WAY.

7.1.1.6. NELLMAPIUS MAIN TAXI RANK (Origin), PRETORIA BLOED STREET MAIN TAXI RANK (Destination) -GPTSHMATA1907A1(1000PN10010L00052073)FROM NELLMIPIUS TAXI RANK, LOAD, PROCEED ALWYN STREET, TURN RIGHT INTO OLD PRETORIA ROAD, PROCEED TRURN RIGHT INTO SILVERTON OAKLAND ROAD, PROCEED TO STORMVOEL ROAD, PROCEED TO MICHAEL BRINK ROAD, PROCEED AND TURN LEFT INTO H.F. VERWOED DRIVE, PROCEED AND TURN RIGHT INTO DOCTOR SAVAGE ROAD, PROCEDD TO BLOED STREET RANK OFFLOAD AND LOAD ALL THE WAY.

RETURN ROUTE:

FROM BLOED STREET TAXI RANK, TURN RIGHT INTO BOOM STREET, PROCEED TO DR SALVAGE ROAD, TURN LEFT INOT VOORTREKKER ROAD, PROCEED TURN RIGHT INTO FREDERIKA STREET, PROCEED AND TURN RIGHT INTO FRATES DRIVE, TURN LEFT INTO MICHAEL BRINK STREET, PROCEED TO STORMVOEL ROAD, PROCEED AND TURN RIGHT INTO SILVERTON AUCKLAND ROAD, PROCEED AND TURN RIGHT INTO PRETORIA ROAD, PROCEED AND TURN LEFT INTO ALWYN ROAD, PROCEED AND ENTER NELLMAPIUS TAXI RANK, OFFLOAD AND LOAD ALL THE WAY.

7.1.1.7. DENNEBOOM STATION MAIN TAXI RANK (Origin), BUFFERZONE/IKAGENG/PHOMOLONG/MAMELODI EXTENSION 6 TEMPORARY ALLOCATED TAXI RANK (Destination) -GPTSHMATA1908(1001MY1000GX00052074)FROM DENNEBOOM STATION MAIN TAXI RANK, LOAD, TURN RIGHT INTO TSAMAYA ROAD PROCEED INTO SERAPENG STREET, PASS MAMELODI DAY HOSPITAL PROCEED, TURN LEFT INTO MOTIMALENYORA STREET, DROP OFF AND LOAD,PROCEED AND TURN RIGHT INTO POLOMETSI STREET, DROP OFF AND LOAD,TURN RIGHT INTO MOLOKOLOKO STREET DROP OFF AND LOAD,PROCEED TURN RIGHT INTO HINTER LAND DRIVE,PROCEED AND PASS HANS STRYDOM ROAD, DROP OFF AND LOAD,PROCEED AND CHANGE INTO MOHWELERENG STREET PROCEED UP TO HANS STRYDOM ROAD DROP OFF AND LOAD.

RETURN BACK USING THE SAME ROUTES LOAD.

7.1.1.8. DENNEBOOM STATION MAIN TAXI RANK (Origin), SHELL GARAGE\PHOMOLONG\EXT 6 TEMPORARY ALLOCATED TAXI RANK (Destination) - GPTSHMATA1909(1001MY1000GX00052075)FROM DENNEBOOM STATION MAIN TAXI RANK, LOAD, TURN RIGHT INTO TSAMAYA ROAD PROCEED AND TURN RIGHT INTO HINTER LAND DRIVE PROCEED AND PASS HANS STRYDOM ROAD, DROP OFF AND LOAD,PROCEED AND CHANGE INTO MOHWELERENG STREET PROCEED UP TO HANS STRYDOM ROAD DROP OFF AND LOAD.

RETURN1:

FROM MAHWELERENG TURN LEFT INTO HANS STRYDOM ROAD, PROCEED TURN RIGHT INTO HINTER LAND DRIVE, PROCEED TURN LEFT INTO TSAMAYA ROAD PROCEED TURN LEFT INTO DENNEBOOM MAIN TAXI RANK, DROP OFF AND LOAD.

- 7.1.1.9. DENNEBOOM STATION MAIN TAXI RANK (Origin), LION BRIDGE\MOTIMALENYORA\EXT 4 TEMPORARY ALLOCATED TAXI RANK (Destination) - GPTSHMATA1910(1001MY1001MY00052076)FROM DENNEBOOM STATION MAIN TAXI RANK .TURN RIGHT INTO TSAMAYA ROAD PROCEED AND TURN RIGHT INTO PHIRI STREET PROCEED TURN LEFT INTO HINTER LAND DRIVE PROCEED AND TURN LEFT INTO BROADWAY DRIVE ,PROCEED AND JOIN PHATUDI STREET,PROCEED TURN LEFT INTO TSAMAYA ROAD ,PROCEED NAD TURN LEFT INTO THE DENNEBOOM MAIN TAXI RANK.DROP OFF AND LOAD.
- 7.1.1.1 DENNEBOOM STATION MAIN TAXI RANK (Origin), PHASE 5\RDP\LUSAKA\EXT11\EXT 5 TEMPORARY ALLOACTED TAXI RANK (Destination) - GPTSHMATA1911(1001MY1205RN00052079)FROM DENNEBOOM STATION MAIN TAXI RANK .TURN RIGHT INTO TSAMAYA ROAD PROCEED AND TURN RIGHT INTO SHILOBANE STREET DROP OFF AND LOAD,PROCEED TURN LEFT INTO HANS STRYDOM ROAD,PROCEED AND TURN RIGHT INTO HECTOR PIETERSON DRIVE DROP OFF AND LOAD.

RETURN BACK USING THE SAME ROUTES.

- 7.1.1.1 DENNEBOOM STATION MAIN TAXI RANK (Origin), MAHUBE\EXT10\EXT17 TEMPORARY ALLOCATED TAXI RANK (Destination) - GPTSHMATA1912(1001MY1000NP00052081)FROM DENNEBOOM STATION MAIN TAXI RANK .TURN RIGHT INTO TSAMAYA ROAD PROCEED AND TURN RIGHT INTO MALULEKE STREET, JOIN HANS STRYDOM,TURN LEFT IN TSAMAYA ROAD PROCEED AND TURN LEFT INTO DENNEBOOM STATION MAIN TAXI RANK.
- 7.1.1.1 DENNEBOOM STATION MAIN TAXI RANK (Origin), SANDS\MASEKO TEMPORARY ALLOCATED TAXI RANK (Destination) GPTSHMATA1913(1001MY138EEQ00052086)FROM DENNEBOOM STATION MAIN TAXI RANK .TURN

RIGHT INTO TSAMAYA ROAD PROCEED AND TURN LEFT INTO DR REBEIRO DRIVE, TURN RIGHT INTO SHABANGU STREET, AND PROCEED PASS MASEKO SHOPPING CENTRE, PROCEED AND JOIN TSOMO STREET, TURN LEFT INTO SIBANDA STREET, DROP OFF AND LOAD PROCEED TO WATERKLOOF STREET.THEN JOIN TSAMAYA ROAD, DROP OFF AND LOAD, THE PROCEED TO DENNEBOOM STATION MAIN TAXI RANK,

RETURN BACK USING THE SAME ROUTES.

7.1.1.1 DENNEBOOM STATION MAIN TAXI RANK (Origin), SANDS\KUBONE TEMPORARY ALLOCATED TAXI RANK (Destination) - GPTSHMATA1914(1001MY138AP600052094)FROM DENNEBOOM STATION MAIN TAXI RANK .TURN LEFT INTO TSAMAYA ROAD ,TURN RIGHT INTO MAKHUBELA STREET,DROP OFF AND LOAD ,JOIN KUBONE STREET,PROCEED INTO H.M PITJE STREET,TURN LEFT INTO TSOMO STREET DROP OFF AND LOAD,PROCEED TO BALEBOGENG CENTRE,DROP OFF AND LOAD.

RETURN BACK USING THE SAME ROUTES.

7.1.1.1 DENNEBOOM STATION MAIN TAXI RANK (Origin), NEW ROAD\B3 TEMPORARY ALLOCATED TAXI RANK (Destination) - GPTSHMATA1915(1001MY13743Y00052095)FROM DENNEBOOM STATION MAIN TAXI RANK LOAD, TURN LEFT INTO TSAMAYA ROAD, TURN RIGHT INTO MAKHUBELA STREET, DROP OFF AND LOAD, TURN LEFT INTO SHABANGU STREET, DROP OFF AND LOAD, TURN RIGHT INTO SIBANDA STREET, DROP OFF AND LOAD, PROCEED AND TURN RIGHT INTO MASEHLE STREET, DROP OFF AND LOAD, TURN RIGHT INTO KUBONE STREET, DROP OFF AND LOAD,

RETURN

FROM KUBONE STREET, PROCEED INTO MAKHUBELA STREET, DROP OFF AND LOAD, PROCEED AND TURN LEFT INTO TSAMAYA ROAD, DROP OFF AND LOAD, TURN RIGHT INTO DENNEBOOM STATION MAIN TAXI RANK.DROP OFF AND LOAD.

7.1.1.1 DENNEBOOM/MAMELODI EAST TAXI RANK (Origin), WATERKLOOF VIA HYPERAMA (INFORMALTAXI RANK) (Destination) - GPTSHMATA1917(1001MY1205O400052097)FROM DENNEBOOM/MAMELODI EAST TAXI RANK LOAD, PROCEED INTO MASAKHANE ROAD, DROP OFF AND LOAD PROCEED AND JOIN WATLOO ROAD, DROP OFF AND LOAD, PROCEED AND JOIN WATER MEYER STREET, DROP OFF AND LOAD, TURN LEFT INTO GLENWOOD ROAD, DROP OFF AND LOAD PROCEED AND TURN RIGHT INTO INGERSOL ROAD DROP OFF AND LOAD, PROCEED AND JOIN LOIS AVENUE DROP OFF AND LOAD, PROCEED STRAIGHT AND TURN RIGHT INTO HYPERAMA SHOPPING CENTRE DROP OFF AND LOAD.

RETURN BACK THE SAME ROUTE TO DENNEBOOM/ MAMELODI EAST TAXI RANK DROP OFF AND LOAD.

7.1.1.1 DENNEBOOM/MAMELODI EAST TAXI RANK (Origin), WATERKLOOF VIA LYNWOOD ROAD (BROOKLYN SHOPPING CENTRE) (Destination) - GPTSHMATA1918(1001MY1205O400052098)FROM DENNEBOOM/MAMELODI EAST TAXI RANK LOAD, PROCEED INTO MASAKHANE ROAD, PROCEED AND JOIN WATLOO ROAD, PROCEED AND JOIN WATER MEYER ROAD DROP OFF AND LOAD, PROCEED AND JOIN LYNBURG STREET DROP OFF AND LOAD, PROCEED AND TURN LEFT INTO GLENWOOD ROAD DROP OFF AND LOAD, TURN RIGHT INTO LYNWOOD ROAD DROP OFF AND LOAD, PROCEED STRAIGHT AND TURN LEFT INTO DUNCAN ROAD DROP OFF AND LOAD, TURN LEFT INTO CROWN STREET DROP OFF AND LOAD, PROCEED AND TURN RIGHT INTO BROOKLYN SHOPPING CENTRE DROP OFF AND LOAD.

RETURN BACK THE SAME ROUTE, DROP OFF AND LOAD.

7.1.1.1 DENNEBOOM/MAMELODI EAST TAXI RANK (Origin), ERASMUS KLOOF TAXI RANK (Destination) -GPTSHMATA1919(1001MY10011Q00052099)FROM DENNEBOOM/MAMELODI EAST TAXI RANK LOAD, PROCEED INTO MASAKHANE ROAD, TURN LEFT INTO SIMON VER MOOTEN ROAD DROP OFF AND LOAD, PROCEED STRAIGHT AND TURN LEFT INTO LYNWOOD ROAD DROP OFF AND LOAD, TURN RIGHT INTO HANS STRYDOM ROAD DROP OFF AND LOAD, PROCEED AND TURN LEFT INTO DELFY STREET DROP OFF AND LOAD, PROCEED AND TURN RIGHT INTO RUBEN STEIN ROAD DROP OFF AND LOAD, PROCEED STRAIGHT INTO ERASMUS KLOOF TAXI RANK DROP OFF AND LOAD.

RETURN BACK THE SAME ROUTE, AND DROPPING OFF AND LOAD.

7.1.1.1 DENNEBOOM/MAMELODI EAST TAXI RANK (Origin), MARABASTAD VIA GEZINA/SOUTPAN/CHAMBELIN (Destination) - GPTSHMATA1903A3(1001MY1001IF00052051)FROM MAMELODI EAST TAXI RANK, LOAD, TURN LEFT INTO TSAMAYA ROAD, TURN RIGHT INTO CROSS ROAD, PROCEED INTO LEDWABA STREET, PROCEED INTO SIBANDA STREET, TURN RIGHT INTO TSAMAYA ROAD, PASS DENNEBOOM TAXI RANK, PROCEED TO STORMVEOL ROAD, PROCEED TO MICHAEL BRINK STREET, TURN LEFT INTO D.F. MALAN, TURN RIGHT INTO H.F VERWOED DRIVE, PROCEED AND TURN RIGHT INTO DR SALVAGE ROAD, PROCEED TURN LEFT INTO BLOED STREET, PROCEED TURN RIGHT INTO JERUSALEM STREET, PROCEED AND ENTER JERUSALEM TAXI RANK, OFFLOAD AND LOAD ALL THE WAY.

RETURN ROUTE:

FROM JERUSALEM TAXI RANK, LOAD, PROCEED TO BOOM STREET, PROCEED AND TURN LEFT INTO DR SALVAGE STREET, PROCEED AND TURN LEFT INTO VOORTREKKER ROAD, PROCEED TURN RIGHT INTO FREDERIKA STREET, PROCEED AND TURN RIGHT INTO FRATES STREET, PROCEED AND TURN LEFT INTO MICHAEL BRINK, PROCEED TO STORMVOEL ROAD, PROCEED AND TURN RIGHT INTO MASAKHANE ROAD, PROCEED INTO TSAMAYA ROAD, TURN LEFT INTO SIBANDA STREET, TURN RIGHT INTO LEDWABA STREET, PROCEED INTO CROSS ROAD, PROCEED AND TURN LEFT INTO TSAMAYA ROAD, PROCEED AND ENTER MAMELODI EAST TAXI RANK, OFFLOAD AND ALL THE WAY.

7.1.1.1 DENNEBOOM/MAMELODI EAST TAXI RANK (Origin), SILVERLAKE TEMORARY ALLOCATED TAXI RANK (Destination) - GPTSHMATA1920A1(1001MY1000MM00052113)FROM DENNEBOOM/MAMELODI EAST TAXI RANK LOAD, PROCEED INTO MASAKHANE ROAD, PROCEED AND JOIN SIMON VER MOOTEN ROAD DROP OFF AND LOAD, PROCEED AND TURN LEFT INTO OLD PRETORIA ROAD DROP OFF AND LOAD, PROCEED AND TURN RIGHT INTO LIBERTAS ROAD DROP OFF AND LOAD, PROCEED AND TURN LEFT INTO STELLENBERG ROAD DROP OFF AND LOAD, PROCEED AND PASS HANSDRIJDOM ROAD, PROCEED INTO TRADE CENTRE DROP OFF AND LOAD.

RETURN BACK THE SAME ROUTE, DROP OFF AND LOAD.

7.1.1.2 DENNEBOOM/MAMELODI EAST TAXI RANK (Origin), CONSTANTIA PARK TEMPORARY ALLOCATED TAXI RANK (Destination) - GPTSHMATA1921(1001MY1205OE00052114)FROM DENNEBOOM/MAMELODI EAST TAXI RANK LOAD, PROCEED AND JOIN MASAKHANE ROAD, PROCEED AND JOIN SIMON VER MOOTEN ROAD DROP OFF AND LOAD, PROCEED AND TURN RIGHT INTO LYNWOOD ROAD DROP OFF AND LOAD, PROCEED AND TURN LEFT INTO GENERAL LOUIS BOTHA AVENUE DROP OFF AND LOAD, PROCEED STRAIGHT AND TURN LEFT INTO ATTER BURY ROAD DROP OFF AND LOAD, PROCEED TURN RIGHT INTO WINDSOR DRIVE DROP OFF AND LOAD, PROCEED AND TURN RIGHT INTO JAQUELINE STREET DROP OFF AND LOAD, PROCEED TURN LEFT INTO SERENE STREET DROP OFF AND LOAD, PROCEED AND TURN LEFT INTO SERENE STREET DROP OFF AND LOAD, PROCEED AND TURN LEFT INTO ISIE SMUTS STREET DROP OFF AND LOAD, PROCEED AND TURN LEFT INTO DUVERNOY STREET DROP OFF AND LOAD, PROCEED STRAIGHT INTO CONSTANTIA PARK TEMPORARY ALLOCATED TAXI RANK DROP OFF AND LOAD.

RETURN BACK THE SAME ROUTE, DROP OFF AND LOAD.

7.1.1.2 DENNEBOOM/MAMELODI EAST TAXI RANK (Origin), ELARDUSPARK VIA MORELETA PARK TEMPORARY ALLOCATED TAXI RANK (Destination) - GPTSHMATA1922(1001MY1205MT00052115)FROM DENNEBOOM/MAMELODI EAST TAXI RANK LOAD, PROCEED AND JOIN MASAKHANE ROAD, PROCEED AND JOIN WATLOO ROAD, PROCEED AND JOIN WATER MEYER STREET DROP OFF AND LOAD, PROCEED AND TURN RIGHT INTO CUSSONIA STREET DROP OFF AND LOAD, PROCEED AND TURN LEFT INTO MEIRING NAUDE STREET DROP OFF AND LOAD, PROCEED AND CROSS LYNWOOD ROAD, PROCEED STRAIGHT INTO N1 SOUTH, PROCEED STRIAGHT AND TURN LEFT INTO DELMAS OFF RAMP, TURN RIGHT INTO ELARDUS PARK SHOPPING CENTRE DROP OFF AND LOAD.

RETURN BACK THE SAME ROUTE, DROP OFF AND LOAD.

7.1.1.2 DENNEBOOM/MAMELODI EAST TAXI RANK (Origin), WOODLOANDS/MORELETA EAST TEMPORARY ALLOCATED TAXI RANK (Destination) - GPTSHMATA1923(1001MY1205MW00052116)FROM DENNEBOOM/MAMELODI EAST TAXI RANK LOAD, PROCEED AND JOIN MASAKHANE ROAD, TURN LEFT INTO SIMON VER MOOTEN ROAD DROP OFF AND LOAD, PROCEED AND TURN LEFT INTO OLD PRETORIA ROAD DROP OFF AND LOAD, PROCEED TURN RIGHT INTO LIBERTAS ROAD DROP OFF AND LOAD, PROCEED TURN RIGHT INTO LIBERTAS ROAD DROP OFF AND LOAD, PROCEED TURN RIGHT INTO LIBERTAS ROAD DROP OFF AND LOAD, PROCEED TURN RIGHT INTO STELLENBERG AVENUE DROP OFF AND LOAD, PROCEED AND TURN RIGHT INTO HANS STRYDOM ROAD DROP OFF AND LOAD, PROCEED AND TURN RIGHT INTO HANS STRYDOM ROAD DROP OFF AND LOAD, PROCEED AND TURN LEFT INTO OLYMPUS DRIVE DROP OFF AND LOAD, PROCEED AND JOIN DEVILLE BOIS MARVIL DRIVE DROP OFF AND LOAD, PROCEED STRAIGHT UPTO OLIVEWOOD CENTRE DROP OFF AND LOAD, PROCEED STRAIGHT UPTO ELARDUS PARK SHOPPING CENTRE DROP OFF AND LOAD.

RETURN BACK THE SAME ROUTE, DROP OFF AND LOAD.

7.1.1.2 DENNEBOOM/MAMELODI EAST TAXI RANK (Origin), ONBEKEND/WELBEKEND TEMPORARY ALLOCATED TAXI RANK (Destination) - GPTSHMATA1924(1001MY1205UD00052118)FROM DENNEBOOM/MAMELODI EAST TAXI RANK LOAD, PROCEED AND JOIN MASAKHANE ROAD, PROCEED AND JOIN SIMON VER MOOTEN ROAD DROP OFF AND LOAD, PROCEED AND TURN LEFT INTO LYWOOD ROAD DROP OFF AND LOAD, PROCEED AND TURN RIGHT INTO HANS STRYDOM ROAD DROP OFF AND LOAD, PROCEED AND TURN LEFT INTO GARSFONTEIN ROAD DROP OFF AND LOAD, PROCEED AND PASS PRETORIA EAST HOSPITAL DROP OFF AND LOAD, PASS WOODLANDS BOULEVARD, MOOIKLOOF, RIETFONTIEN, GROOTFONTEIN, TIERPOORT, PROCEED AND TURN LEFT INTO R25 TO BRONKHORSPRUIT, PROCEED AND TURN LEFT INTO M6(LYNWOOD ROAD) DROP OFF AND LOAD.

RETURN BACK THE SAME ROUTE, DROP OFF AND LOAD.

7.1.1.2 DENNEBOOM/MAMELODI EAST TAXI RANK (Origin), BROOKLYN TAXI RANK (Destination) -

GPTSHMATA1925(1001MY1000L300052119)FROM DENNEBOOM/MAMELODI EAST TAXI RANK LOAD, PROCEED AND JOIN MASAKHANE ROAD, PROCEED AND JOIN SIMON VER MOOTEN ROAD DROP OFF AND LOAD, PROCEED AND TURN RIGHT INTO N4, TO PRETORIA, PROCEED AND TURN LEFT INTO GORDON ROAD DROP OFF AND LOAD, PROCEED AND JOIN DUNCAN ROAD DROP OFF AND LOAD, PROCEED UPTO BROOKLYN SHOPPING CENTRE TAXI RANK DROP OFF AND LOAD.

RETURN ROUTE:

FROM BROOKLYN SHOPPING CENTRE TAXI RANK LOAD, PROCEED INTO DUNCAN STREET, PROCEED AND TURN RIGHT INTO LYNWOOD ROAD DROP OFF AND LOAD, PROCEED AND TURN LEFT INTO LYNBURN ROAD DROP OFF AND LOAD, PROCEED TURN RIGHT INTO WATER MEYER STREET DROP OFF AND LOAD, PROCEED AND JOIN WATLOO ROAD, TURN LEFT INTO ZASM ROAD, PROCEED STRAIGHT INTO DENNEBOOM/MAMELODI EAST TAXI RANK.

7.1.1.2 DENNEBOOM/MAMELODI EAST TAXI RANK (Origin), CENTURION TAXI RANK (Destination) -GPTSHMATA1926(1001MY1001KT00052120)FROM DENNEBOOM/MAMELODI EAST MAIN TAXI RANK, LOAD, PROCEED INTO MASAKHANE ROAD, PROCEED INTO WATLOO ROAD, PROCEED INTO WATERMEYER ROAD, PROCEED AND TURN RIGHT INTO N4 WEST, PROCEED ANDD TURN LEFT INTO N1 SOUTH, PROCEED AND OFFRAMP LEFT INTO JOHN VOSTER DRIVE, PROCEED AND TURN RIGHT INTO LENCHEN AVENUE, TURN LEFT INTO SOUTH STREET, TURN LEFT INTO CENTURION MAIN TAXI RANK, OFFLOAD AND LOAD.

RETURN TRIP.

FROM CENTURION MAIN TAXI RANK, LOAD, TURN RIGHT INTO SOUTH STREET, PROCEED AND TURN RIGHT INTO HEUEEL STREET, PROCEED AND TURN LEFT INTO JOHN VOSTER DRIVE, PROCEED AND TURN LEFT INTO N1 NORTH, PROCEED AND TURN LEFT INTO N4 EAST, PROCEED AND TURN LEFT INTO WATERMEYER ROAD, PROCEED AINTO WATLOO ROAD, TURN LEFT INTO ZASM STREET, PROCEED AND TURN RIGHT INTO MASAKHANE ROAD, PROCEED AND ENTER DENNEBOOM STATION MAIN TAXI RANK, OFFLOAD AND LOAD,

7.1.1.2 DENNEBOOM/MAMELODI EAST TAXI RANK (Origin), MIDRAND/ALEXANDRA/SANDTON CITY (Destination) -GPTSHMATA1927(1001MY1001KO10052121)FROM DENNEBOOM/MAMELODI EAST MAIN TAXI RANK, LOAD, PROCEED INTO MASAKHANE ROAD, PROCEED INTO WATLOO ROAD, PROCEED STRAIGHT INTO WATERMEYER ROAD, PROCEED AND TURN RIGHT INTO N4 WEST, PROCEED AND TURN LEFT N1 SOUTH, PROCEED AND PASS CENTURION, PROCEED TURN LEFT INTO OLD JOHANNESBURG ROAD, PROCEED AND TURN RIGHT INTO BRAKFONTEIN ROAD, PROCEED AND TURN LEFT INTO OLD JOHANNESBURG ROAD. PROCEED AND TURN RIGHT INTO R562 WEST, TURN LEFT INTO NOORDWYK LEYER ROAD, PLROCEED AND TURN LEFT INTO VODACOM BOULEVARD, OFFLOAD ONLY, TURN BACK INTO BOULEVARD ROAD, PROCEED AND TURN LEFT INTO NOORDWYK LEYER ROAD, PROCEED AND TURN LEFT INTO NEW ROAD AVENUE, PROCEED AND TURN RIGHT INTO OLD PRETORIA MAIN ROAD, PROCEED AND TURN LEFT INTO SUID STREET, PROCEED INTO MIDRAND TAXI RANK, OFFLOAD ONLY, TURN RIGHT INTO SUID STREET, TURN LEFT INTO OLD PRETORIA MAIN ROAD, PROCEED AND TURN RIGHT INTO ALLENDALE ROAD, TURN LEFT MI SOUTH, PROCEED AND OFFRAMP LEFT INTO WOODMEAD ROAD, PROCEED AND TURN LEFT INTO WOODMEAD DRIVE, PROCEED AND TURN RIGHT INTO PRETORIA MAIN ROAD, PROCEED AND TURN LEFT INTO WATT AVENUE, PROCEED AND TURN LEFT INTO THIRD AVENUE, PROCEED INTO ALEXANDER MAIN TAXI RANK, OFFLOAD ONLY, PROCEED AND TURN RIGHT INTO THIRD AVENUE, PROCEED AND TURN LEFT INTO OLD PRETORIA MAIN ROAD, PROCEED AND TURN RIGHT INTO M85 (ARTRIGHT DRIVE), PROCEED AND TURN LEFT INTO KATHERINE AVENUE, TURN RIGHT SANDTON CITY MAIN TAXI RANK, OFFLOAD AND LOAD.

RETURN BACK USING SAME ROUTE.

7.1.1.2 DENNEBOOM/MAMELODI EAST TAXI RANK (Origin), HAMMANSKRAAL/KOPANONG MAIN TAXI RANK (Destination) - GPTSHMATA1928(1001MY1001N100052122)FROM DENNEBOOM STATION MAIN TAXI RANK, LOAD, TURN LEFT INTO TSAMAYA ROAD, PROCEED STRAIGHT INTO STORMVOEL STREET, PROCEED AND TURN RIGHT INTO N1 NORTH, PROCEED TURN LEFT AT WALLMANSTHAL OFF RAMP, TURN RIGHT INTO R101 NORTH, PROCEED AND CROSS DOUGLAS ROAD, PROCEED AND TURN LEFT INTO HAMMANSKRAAL/KOPANONG MAIN TAXI RANK. FROM HAMMANSKRAAL KOPANONG MAIN TAXI RANK, LOAD, TURN RIGHT INTO HERMAN STREET, TURN RIGHT INTO R101, TURN LEFT TOWARDS WALLMANSTHAL ROAD, PROCEED AND TURN RIGHT INTO N1 SOUTH, PROCEED AND TURN LEFT INTO STORMVOEL/MAMELODI OFF RAMP, PROCEED AND TURN LEFT STORMVOEL ROAD, PROCEED AND TURN RIGHT INTO MASAKHANE ROAD, TURN RIGHT INTO ZASM STREET, PROCEE INTO DENNEBOOM MAIN TAXI RANK. OFFLOAD AND LOAD

7.1.1.2 DENNEBOOM STATION MAIN TAXI RANK (Origin), EKANGALA TEMPORARY ALLOCATED TAXI RANK (Destination) - GPTSHMATA1929(1001MY1201D410052123)FROM DENNEBOOM STATION LOAD, TURN RIGHT INTO TSAMAYA ROAD, PROCEED AND TURN LEFT INTO BAVIAAN ROAD,PROCEED AND RIGHT INTO CULLINAN ROAD, PROCEED AND PASS CULLINAN SHOPPING CENTRE, PROCEED AND TURN LEFT INTO BRONKORSPRUIT ROAD, PROCEED AND TURN RIGHT INTO EKANGALA TAXI RANK, OFFLOAD AND LOAD.

RETURN SAME ROUTE

7.1.1.2 DENNEBOOM/MAMELODI EAST TAXI RANK (Origin), WONDERBOOM STATION/WONDERPARK/ROSSLYN (Destination) - GPTSHMATA1931(1001MY1000N800052124)FROM DENNEBOOM/MAMELODI EAST TAXI RANK LOAD, INTO TSAMAYA ROAD PROCEED AND JOIN STORMVOEL PROCEED TURN RIGHT INTO N1 TO PIETERSBURG PROCEED TURN LEFT INTO ZAMBESI DRIVE PROCEED PASS KOLONADE, SINOVILLE PROCEED AND TURN RIGHT INTO LAVENDER ROAD, TURN LEFT INTO ONDERSTEPOORT ROAD TURN LEFT INTO M1 TO PRETORIA PROCEED UPTO WONDERBOOM STATION DROP OFF AND LOAD, TURN RIGHT INTO RACHEL DE BEER STREET PROCEED PASS THERESA PARK DROP OFF, PROCEED ON RACHEL DE BEER, PROCEED AND JOIN BRITS ROAD, CROSS OVER (R80) MABOPANE HIGHWAY TURN RIGHT INTO HEINRICH AVENUE TURN RIGHT INTO WONDERPARK SHOPPING CENTRE DROP OFF AND LOAD, FROM WONDERPARK SHOPPING CENTRE TURN LEFT INTO HEINRICH AVENUE TURN LEFT INTO BRITS ROAD PROCEED AND TURN LEFT INTO R80 MABOPANE HIGHWAY PROCEED UNTIL AT ROSSLYN OFF RAMP TURN LEFT INTO BRITS ROAD PROCEED AND JOIN ROSSLYN ROAD INTO ROSSLYN SHOPPING CENTRE DROP OFF AND LOAD,

RETURN BACK SAME ROUTE TO WONDERBOOM STATION, TURN RIGHT INTO ONDERSTEPOORT ROAD PROCEED AND TURN RIGHT INTO LAVENDER ROAD PROCEED AND TURN LEFT INTO ZAMBESI ROAD PROCEED, PASS SINOVILLE, PASS KOLONADE PROCEED AND TURN RIGHT INTO N1 SOUTH PROCEED AND TURN LEFT INTO STORNVOEL / MAMELODI OFF RAMP PROCEED AND TURN LEFT STORMVOEL ROAD TURN RIGHT INTO MASAKHANE ROAD TURN RIGHT INTO ZASM STREET, TURN RIGHT INTO DENNEBOOM STATION DROP OFF.

7.1.1.3 DENNEBOOM/MAMELODI EAST TAXI RANK (Origin), WONDERBOOM STATION/WONDERPARK/ROSSLYN (Destination) - GPTSHMATA1931A1(1001MY1000N900052125)FROM DENNEBOOM/MAMELODI EAST TAXI RANK LOAD, INTO TSAMAYA ROAD PROCEED AND JOIN STORMVOEL PROCEED TURN RIGHT INTO N1 TO PIETERSBURG PROCEED TURN LEFT INTO ZAMBESI DRIVE PROCEED PASS KOLONADE, SINOVILLE PROCEED AND TURN RIGHT INTO LAVENDER ROAD, TURN LEFT INTO ONDERSTEPOORT, PROCEED AND PASS AKASIA, PROCEED AND JOIN BRITS ROAD PROCEED AND JOIN ROSSELYN ROAD, PROCEED STRAIGHT INTO ROSSLYN TAXI RANK DROP OFF AND LOAD.

RETURN BACK THE SAME ROUTE. DROP OFF AND LOAD.

7.1.1.3 DENNEBOOM/MAMELODI EAST TAXI RANK (Origin), TEMBISA OAKMOOR TAXI RANK (Destination) -GPTSHMATA1932(1001MY1001MK10052126)FROM DENNEBOOM/MAMELODI EAST TAXI RANK LOAD, PROCEED AND JOIN MASAKHANE ROAD, PROCEED AND JOIN WATLOO ROAD, PROCEED AND JOIN WATER MEYER ROAD, TURN RIGHT INTO N4 WEST, PROCEED AND TURN LEFT INTO N1 SOUTH, PROCEED TURN LEFT INTO JAN SMUTS OFF RAMP (R21) PROCEED AND TURN LEFT INTO OLIFANTSFONTEIN OFF RAMP, TURN RIGHT OLD KEMPTON PARK ROAD DROP OFF, PROCEED STRAIGHT AND TURN LEFT INTO OLD KEMPTON PARK DROP OFF ROAD, TURN RIGHT INTO TEMBISA SOUTH ROAD DROP OFF, PROCEED AND TURN LEFT INTO BRIAN MAZIBUKO STREET DROP OFF, PROCEED STRAIGHT INTO TEMBISA OAKMOOR TAXI RANK DROP OFF AND LOAD.

RETURN BACK THE SAME ROUTE.

7.1.1.3 DENNEBOOM/MAMELODI EAST TAXI RANK (Origin), TEMBISA OAKMOOR TAXI RANK (Destination) -GPTSHMATA1932A1(1001MY1001MK10052127)FROM DENNEBOOM/MAMELODI EAST TAXI RANK LOAD, PROCEED AND JOIN MASAKHANE ROAD, PROCEED AND JOIN WATLOO ROAD, PROCEED AND JOIN WATER MEYER ROAD, TURN RIGHT INTO N4 WEST, PROCEED AND TURN LEFT INTO N1 SOUTH, PROCEED TURN LEFT INTO BOTHA AVENUE, DROP OFF AT IRENE STATION, PROCEED AND JOIN IRENE ROAD, PROCEED STRAIGHT UNTIL AT OLIFANTS FONTEIN ROAD DROP OFF, PROCEED AND PASS TEMBISA HOSPITAL DROP OFF, PROCEED AND JOIN BRIAN MAZIBUKO STREET, PROCEED STRAIGHT INTO TEMBISA OAKMOOR TAXI RANK DROP OFF AND LOAD. RETURN BACK THE SAME ROUTE.

7.1.1.3 DENNEBOOM/MAMELODI EAST TAXI RANK (Origin), MARABASTAD VIA GEZINA/SOUTPAN/CHAMBELIN (Destination) - GPTSHMATA1903A2(1001MY1001IF00052045)FROM DENNEBOOM TAXI RANK, TURN RIGHT INTO TSAMAYA ROAD, PROCEED TO STORMVOEL ROAD,PROCEED TO MICHAEL BRINK, TURN LEFT INTO CHAMBERLIAN ROAD, PROCEED TURN RIGHT INTO SOUTPAN ROAD,PROCEED TO BLOED STREET, OFFLOAD ONLY, TURN RIGHT INTO JERUSALEM STREET, PROCEED AND ENTER JERUSALEM TAXI RANK, OFFLOAD AND LOAD ALL THE WAY.

RETURN ROUTE:

FROM JERUSALEM TAXI RANK, LOAD, TURN RIGHT INTO BOOM STREET, PROCEED TO DR SALVAGE, PROCEED TO SOUTPAN ROAD, PROCEED AND TURN LEFT INTO SOUTPAN, PROCEED TO STORMVOEL, PROCEED TO MASAKHANE ROAD, PROCEED AND TURN RIGHT INTO ZASM STREET, TURN RIGHT INTO MASAKHANE STREET, PROCEED AND ENTER DENNEBOOM TAXI RANK, OFFLOAD AND LOAD ALL THE WAY

7.1.1.3 DENNEBOOM/MAMELODI EAST TAXI RANK (Origin), MARABASTAD VIA GEZINA/SOUTPAN/CHAMBELIN (Destination) - GPTSHMATA1903A1(1001MY1001IF00052044)FROM DENNEBOOM TAXI RANK, LOAD, TURN LEFT INTO TSAMAYA ROAD, PROCEED TO STORMVOEL, PROCEED AND TURN LEFT INTO SOUTPAN ROAD, PROCEED TO BLOED STREET, OFFLOAD ONLY, TURN RIGHT INTO JERUSALEM STREET, PROCEED AND ENTER JERUSALEM TAXI RANK, OFFLOAD AND LOAD ALL THE WAY.

RETURN ROUTE:

FROM JERUSALEM TAXI RANK, LOAD, TURN RIGHT INTO BOOM STREET, PROCEED TO DR SALVAGE, PROCEED TO SOUTPAN ROAD, PROCEED AND TURN LEFT INTO SOUTPAN, PROCEED INTO MICHAEL BRINK, PROCEED TO STORMVOEL, PROCEED TO MASAKHANE ROAD, PROCEED AND TURN RIGHT INTO ZASM STREET, TURN RIGHT INTO MASAKHANE STREET, PROCEED AND ENTER DENNEBOOM TAXI RANK, OFFLOAD AND LOAD ALL THE WAY.

7.1.1.3 DENNEBOOM/MAMELODI EAST TAXI RANK (Origin), MARABASTAD VIA GEZINA/SOUTPAN/CHAMBELIN (Destination) - GPTSHMATA1903(1001MY1001IF00052042)(A) FROM DENNEBOOM TAXI RANK, LOAD, TURN LEFT INTO TSAMAYA ROAD, PROCEED TO STORMVEOL ROAD, PROCEED TO MICHAEL BRINK STREET, TURN LEFT INTO D.F. MALAN, TURN RIGHT INTO H.F VERWOED DRIVE, PROCEED AND TURN RIGHT INTO DR SALVAGE ROAD, PROCEED TURN LEFT INTO BLOED STREET, PROCEED TURN RIGHT INTO JERUSALEM STREET, PROCEED AND ENTER JERUSALEM TAXI RANK, OFFLOAD AND LOAD ALL THE WAY.

RETURN ROUTE:

FROM JERUSALEM TAXI RANK, LOAD, PROCEED TO BOOM STREET, PROCEED AND TURN LEFT INTO DR SALVAGE STREET, PROCEED AND TURN LEFT INTO VOORTREKKER ROAD, PROCEED TURN RIGHT INTO FREDERIKA STREET, PROCEED AND STURN RIGHT INTO FRATES STREET, PROCED AND TURN LEFT INTO MICHAEL BRIK, PROCEED TO STORMVOEL ROAD, PROCEED AND TURN RIGHT INTO MASAKHANE ROAD, PROCEED AND TURN RIGHT INTO ZASM STREET, TURN RIGHT INTO MASAKHANE STREET, PROCEED AND ENTER DENNEBOOM TAXI RANK, OFFLOAD AND LOAD ALL THE WAY.

7.1.1.3 DENNEBOOM STATION MAIN TAXI RANK (Origin), BOSMAN STATION TAXI RANK (Destination) -GPTSHMATA1902(1001MY1001K100052041)FROM DENNEBOOM STATION MAIN TAXI RANK, LOAD, PROCEED STRAIGHT INTO MASAKHANE ROAD, PROCEED STRAIGHT INTO WATLOO ROAD, PROCEED STRAIGHT INTO WATERMEYER ROAD, PROCEED AND TURN RIGHT INTO N4 WEST, PROCEED STRAIGHT INTO PRETORIUS STREET, PROCEED AND TURN LEFT INTO GORDON ROAD, LOAD AND OFFLOAD, PROCEED AND TURN RIGHT INTO DUNCAN STREET, OFFLOAD ONLY, PROCEED AND TURN RIGHT INTO LYNWOOD ROAD, LOAD AND OFFLOAD, PROCEED AND TURN RIGHT INTO PARK STREET, OFFLOAD, PROCEED AND PASS LOFTUS STADIUM, PROCEED AND TURN LEFT INTO ANDRIES STREET, OFFLOAD PROCEED AND TURN RIGHT INTO BOSMAN STATION MAIN TAXI RANK, LOAD AND OFFLOAD.

RETURN USING SAME ROUTE:

7.1.1.3 DENNEBOOM/MAMELODI MAIN TAXI RANK (Origin), PRETORIA CBD (Destination) -GPTSHMATA1901A1(1001MY1001OL00052038)ALTERNATIVE 1. FROM DENNEBOOM STATION MAIN TAXI RANK, PROCEED AND JOIN PRETORIUS STREET, COLBAYN, PROCEED AND TURN LEFT INTO HEMILTON ROAD, TURN RIGHT IN EASLYN STREET, PROCEED TO SUNNYSIDE, JOIN SKINNER STREET, TURN RIGHT VAN DER WALT STRET, PROCEED INTO BLOED STREET, PROCEED TO BLOED STREET MAIN TAXI RANK, OFFLOAD ONLY,

RETURN ROUTE:

FROM BLOED STREET MAIN TAXI RANK, TURN RIGHT INTO BOOM STREET, TURN RIGHT INTO PRINSLOO

STREET, LOAD, PROCEED AND TURN LEFT INTO SCHOEMAN STREET, PROCEED STRAIGHT INTO N4 EAST, TURN LEFT INTO WATERMEYER STREET, PROCEED STRAIGHT INTO WATLOO ROAD, PROCEED AND TURN LEFT INTO ZASM STREET, PROCEED AND TURN RIGHT INTO MASAKHANE STREET, PROCEED AND ENTER DENNEBOOM STATION MAIN TAXI RANK. OFFLOAD AND LOAD.

7.1.1.3 DENNEBOOM STATION MAIN TAXI RANK (Origin), PRETORIA BLOED STREET MAIN TAXI RANK (Destination) -GPTSHMATA1901(1001MY1001OL00052037)FROM DENNEBOOM/MAMELODI EAST TAXI RANK, LOAD, TURN LEFT INTO TSAMAYA ROAD,PROCEED TO WATLOO ROAD, TURN RIGHT INTO OLD PRETORIA ROAD, PROCEED INTO CHURCH STREET, PROCEED AND TURN LEFT INTO PRINSLOO STREET,TURN RIGHT INTO PRETORIUS STREET, TURN RIGHT INTO VANDER WALT STREET, PROCEED AND TURN RIGHT INTO BLOED STREET TAXI RANK, OFFLOAD AND LOAD. OFFLOAD AND LOAD ALL THE WAY.

RETURN ROUTE:

FROM BLOED STREET MAIN TAXI RANK, LOAD, TURN RIGHT INTO PRINSLOO STREET, PROCEED AND TURN LEFT INTO VERMELEUN STREET, PROCEED INTO CHURCH STREET, PROCEED TO OLD PRETORIA ROAD, PROCEED AND TURN LEFT INTO WATLOO ROAD, TURN INTO ZASM STREET, TURN INTO MASAKHANE ROAD, PROCEED AND ENTER DENNEBOOM/ MAMELODI EAST TAXI RANK, OFFLOAD AND LOAD ALL THE WAY.

7.1.1.3 DENNEBOOM/MAMELODI EAST TAXI RANK (Origin), SILVERLAKE TEMORARY ALLOCATED TAXI RANK (Destination) - GPTSHMATA1920(1001MY1000MM00052112)FROM DENNEBOOM/MAMELODI EAST TAXI RANK LOAD, PROCEED AND JOIN MASAKHANE ROAD, PROCEED AND JOIN SIMON VER MOOTEN ROAD DROP OFF AND LOAD, PROCEED AND TURN LEFT INTO LYNWOOD ROAD DROP OFF AND LOAD, PROCEED AND PASS HANSDRIJDOM ROAD, PROCEED STRAIGHT INTO SILVERLAKE TEMPORARY ALLOCATED TAXI RANK DROP OFF AND LOAD.

RETURN

FROM SILVERLAKE TEMPORARY ALLOCATED TAXI RANK LOAD, PROCEED AND JOIN LYNWOOD ROAD, PROCEED STRAIGHT AND TURN RIGHT INTO SIMON VER MOOTEN ROAD DROP OFF AND LOAD, PROCEED AND JOIN ZASAM STREET DROP OFF AND LOAD, PROCEED AND TURN RIGHT INTO MASAKHANE ROAD, PROCEED INTO DENNEBOOM/MAMELODI EAST TAXI RANK.

7.1.1.4 DENNEBOOM STATION MAIN TAXI RANK (Origin), NELLMAPIUS\EXT1,2,3,4 (Destination) -GPTSHMATA1916(1001MY1001PO00052312)FROM DENNEBOOM STATION MAIN TAXI RANK .TURN LEFT INTO MASAKHANE ROAD,JOIN SIMON VERMOOTEN ROAD,DROP OFF AND LOAD,TURN LEFT INTO PRETORIA ROAD,TURN LEFT INTO LOV DRIVE AVENUE INTO NELLMAPIUS. DROP OFF AND LOAD.

RETURN BACK THE SAME ROUTES.

7.1.1.4 DENNEBOOM/MAMELODI EAST TAXI RANK (Origin), Cullinan (Oak Ave & R513) (Destination) -GPTSH(MATA)1930(1001QA1000Q210120460)FROM DENNEBOOM/ MAMELODI EAST TAXI RANK LOAD, TURN RIGHT INTO TSAMAYA ROAD, PROCEED AND TURN LEFT INTO BAVIAAN ROAD, PROCEED AND RIGHT INTO CULLINAN ROAD, PROCEED STRAIGHT INTO CULLINAN SHOPPING CENTRE DROP OFF AND LOAD, AND RETURN BACK SAME ROUTE TO DENNEBOOM /MAMELODI EAST TAXI RANK.

5) 1 x 22 (Seating)

- 1) AOGPGP0113083 2) BB MALOMA 6707035299084 3
- 3) 191 BUFFER ZONE, MAMELODI EAST, PRETORIA, 0122 MAMELODI AMALGAMATED TAXI ASSOCIATION

Gazette Number: GPGTSHW 624 (26 Mar 2013)

4) LGPGP0141350 Amendment of Route

6)

- 7.1.) Proposed List of Routes
- 7.1.1.) Minibus taxi-type service
- 7.1.1.1. DENNEBOOM STATION MAIN TAXI RANK (Origin), PRETORIA BLOED STREET MAIN TAXI RANK (Destination) -GPTSHMATA1901(1001MY10010L00052037)FROM DENNEBOOM/MAMELODI EAST TAXI RANK, LOAD, TURN LEFT INTO TSAMAYA ROAD,PROCEED TO WATLOO ROAD, TURN RIGHT INTO OLD PRETORIA ROAD, PROCEED INTO CHURCH STREET, PROCEED AND TURN LEFT INTO PRINSLOO STREET,TURN RIGHT INTO PRETORIUS STREET, TURN RIGHT INTO VANDER WALT STREET, PROCEED AND TURN RIGHT INTO BLOED STREET TAXI RANK, OFFLOAD AND LOAD. OFFLOAD AND LOAD ALL THE WAY.

RETURN ROUTE:

FROM BLOED STREET MAIN TAXI RANK, LOAD, TURN RIGHT INTO PRINSLOO STREET, PROCEED AND TURN LEFT INTO VERMELEUN STREET, PROCEED INTO CHURCH STREET, PROCEED TO OLD PRETORIA ROAD, PROCEED AND TURN LEFT INTO WATLOO ROAD, TURN INTO ZASM STREET, TURN INTO MASAKHANE ROAD, PROCEED AND ENTER DENNEBOOM/ MAMELODI EAST TAXI RANK, OFFLOAD AND LOAD ALL THE WAY.

7.1.1.2. DENNEBOOM/MAMELODI MAIN TAXI RANK (Origin), PRETORIA CBD (Destination) -

GPTSHMATA1901A1(1001MY10010L00052038)ALTERNATIVE 1. FROM DENNEBOOM STATION MAIN TAXI RANK, PROCEED AND JOIN PRETORIUS STREET, COLBAYN, PROCEED AND TURN LEFT INTO HEMILTON ROAD, TURN RIGHT IN EASLYN STREET, PROCEED TO SUNNYSIDE, JOIN SKINNER STREET, TURN RIGHT VAN DER WALT STRET, PROCEED INTO BLOED STREET, PROCEED TO BLOED STREET MAIN TAXI RANK, OFFLOAD ONLY,

RETURN ROUTE:

FROM BLOED STREET MAIN TAXI RANK, TURN RIGHT INTO BOOM STREET, TURN RIGHT INTO PRINSLOO STREET, LOAD, PROCEED AND TURN LEFT INTO SCHOEMAN STREET, PROCEED STRAIGHT INTO N4 EAST, TURN LEFT INTO WATERMEYER STREET, PROCEED STRAIGHT INTO WATLOO ROAD, PROCEED AND TURN LEFT INTO ZASM STREET, PROCEED AND TURN RIGHT INTO MASAKHANE STREET, PROCEED AND ENTER DENNEBOOM STATION MAIN TAXI RANK. OFFLOAD AND LOAD.

7.1.1.3. DENNEBOOM STATION MAIN TAXI RANK (Origin), BOSMAN STATION TAXI RANK (Destination) -GPTSHMATA1902(1001MY1001K100052041)FROM DENNEBOOM STATION MAIN TAXI RANK, LOAD, PROCEED STRAIGHT INTO MASAKHANE ROAD, PROCEED STRAIGHT INTO WATLOO ROAD, PROCEED STRAIGHT INTO WATERMEYER ROAD, PROCEED AND TURN RIGHT INTO N4 WEST, PROCEED STRAIGHT INTO PRETORIUS STREET, PROCEED AND TURN LEFT INTO GORDON ROAD, LOAD AND OFFLOAD, PROCEED AND TURN RIGHT INTO DUNCAN STREET, OFFLOAD ONLY, PROCEED AND TURN RIGHT INTO LYNWOOD ROAD, LOAD AND OFFLOAD, PROCEED AND TURN RIGHT INTO PARK STREET, OFFLOAD, PROCEED AND PASS LOFTUS STADIUM, PROCEED AND TURN LEFT INTO ANDRIES STREET OFFLOAD PROCEED AND TURN RIGHT INTO BOSMAN STATION MAIN TAXI RANK, LOAD AND OFFLOAD.

RETURN USING SAME ROUTE:

7.1.1.4. DENNEBOOM/MAMELODI EAST TAXI RANK (Origin), MARABASTAD VIA GEZINA/SOUTPAN/CHAMBELIN (Destination) - GPTSHMATA1903(1001MY1001IF00052042)(A) FROM DENNEBOOM TAXI RANK, LOAD, TURN LEFT INTO TSAMAYA ROAD, PROCEED TO STORMVEOL ROAD, PROCEED TO MICHAEL BRINK STREET, TURN LEFT INTO D.F. MALAN, TURN RIGHT INTO H.F VERWOED DRIVE, PROCEED AND TURN RIGHT INTO DR SALVAGE ROAD, PROCEED TURN LEFT INTO BLOED STREET, PROCEED TURN RIGHT INTO JERUSALEM STREET, PROCEED AND ENTER JERUSALEM TAXI RANK, OFFLOAD AND LOAD ALL THE WAY.

RETURN ROUTE:

FROM JERUSALEM TAXI RANK, LOAD, PROCEED TO BOOM STREET, PROCEED AND TURN LEFT INTO DR SALVAGE STREET, PROCEED AND TURN LEFT INTO VOORTREKKER ROAD, PROCEED TURN RIGHT INTO FREDERIKA STREET, PROCEED AND STURN RIGHT INTO FRATES STREET, PROCED AND TURN LEFT INTO MICHAEL BRIK, PROCEED TO STORMVOEL ROAD, PROCEED AND TURN RIGHT INTO MASAKHANE ROAD, PROCEED AND TURN RIGHT INTO ZASM STREET, TURN RIGHT INTO MASAKHANE STREET, PROCEED AND ENTER DENNEBOOM TAXI RANK, OFFLOAD AND LOAD ALL THE WAY.

7.1.1.5. DENNEBOOM/MAMELODI EAST TAXI RANK (Origin), MARABASTAD VIA GEZINA/SOUTPAN/CHAMBELIN (Destination) - GPTSHMATA1903A1(1001MY1001IF00052044)FROM DENNEBOOM TAXI RANK, LOAD, TURN LEFT INTO TSAMAYA ROAD, PROCEED TO STORMVOEL, PROCEED AND TURN LEFT INTO SOUTPAN ROAD, PROCEED TO BLOED STREET, OFFLOAD ONLY, TURN RIGHT INTO JERUSALEM STREET, PROCEED AND ENTER JERUSALEM TAXI RANK, OFFLOAD AND LOAD ALL THE WAY.

RETURN ROUTE:

FROM JERUSALEM TAXI RANK, LOAD, TURN RIGHT INTO BOOM STREET, PROCEED TO DR SALVAGE, PROCEED TO SOUTPAN ROAD, PROCEED AND TURN LEFT INTO SOUTPAN, PROCEED INTO MICHAEL BRINK, PROCEED TO STORMVOEL, PROCEED TO MASAKHANE ROAD, PROCEED AND TURN RIGHT INTO ZASM STREET, TURN RIGHT INTO MASAKHANE STREET, PROCEED AND ENTER DENNEBOOM TAXI RANK, OFFLOAD AND LOAD ALL THE WAY.

7.1.1.6. DENNEBOOM/MAMELODI EAST TAXI RANK (Origin), MARABASTAD VIA GEZINA/SOUTPAN/CHAMBELIN (Destination) - GPTSHMATA1903A2(1001MY1001IF00052045)FROM DENNEBOOM TAXI RANK, TURN RIGHT INTO TSAMAYA ROAD, PROCEED TO STORMVOEL ROAD,PROCEED TO MICHAEL BRINK, TURN LEFT INTO CHAMBERLIAN ROAD, PROCEED TURN RIGHT INTO SOUTPAN ROAD,PROCEED TO BLOED STREET, OFFLOAD ONLY, TURN RIGHT INTO JERUSALEM STREET, PROCEED AND ENTER JERUSALEM TAXI RANK, OFFLOAD AND LOAD ALL THE WAY.

RETURN ROUTE: FROM JERUSALEM TAXI RANK, LOAD, TURN RIGHT INTO BOOM STREET, PROCEED TO DR SALVAGE, PROCEED TO SOUTPAN ROAD, PROCEED AND TURN LEFT INTO SOUTPAN, PROCEED TO STORMVOEL, PROCEED TO MASAKHANE ROAD, PROCEED AND TURN RIGHT INTO ZASM STREET, TURN RIGHT INTO MASAKHANE STREET, PROCEED AND ENTER DENNEBOOM TAXI RANK, OFFLOAD AND LOAD ALL THE WAY

7.1.1.7. DENNEBOOM STATION MAIN TAXI RANK (Origin), EKANGALA TEMPORARY ALLOCATED TAXI RANK (Destination) - GPTSHMATA1929(1001MY1201D410052123)FROM DENNEBOOM STATION LOAD, TURN RIGHT INTO TSAMAYA ROAD, PROCEED AND TURN LEFT INTO BAVIAAN ROAD,PROCEED AND RIGHT INTO CULLINAN ROAD, PROCEED AND PASS CULLINAN SHOPPING CENTRE, PROCEED AND TURN LEFT INTO BRONKORSPRUIT ROAD, PROCEED AND TURN RIGHT INTO EKANGALA TAXI RANK, OFFLOAD AND LOAD.

RETURN SAME ROUTE

7.1.1.8. DENNEBOOM STATION MAIN TAXI RANK (Origin), DENNILTON MAIN TAXI RANK* (Destination) -GPSTH(MATA)1933 (1001MY10020G00170533)FROM DENNEBOOM/ MAMELODI EAST TAXI RANK LOAD, TURN RIGHT INTO TSAMAYA ROAD, PROCEED AND TURN LEFT INTO BAVIAAN ROAD, PROCEED STRAIGHT AND JOIN MOLOTO, PROCEED AND PASS MOLOTO VILLAGE, PROCEED AND TURN LEFT INTO KWAMHLANGA TAXI RANK, OFF LOAD AND RETURN BACK TO MOLOTO ROAD, PROCEED AND TURN RIGHT INTO DENNILTON ROAD, PROCEED AND OFFF LOAD AT MOTHETSI SHOPPING CENTER, PHILADELPHIA HOSPITAL, TURN RIGHT INTO VERINA ROAD, TURN LEFT INTO DENNILTON TAXI RANK, OFFLOAD AND LOAD.

RETURN BACK SAME ROUTE TO DENNEBOOM /MAMELODI EAST TAXI RANK.

- 7.1.1.9. DENNEBOOM STATION MAIN TAXI RANK (Origin), Gapamadi (Greater Groblersdal Rural) (Destination) -GPSTH(MATA)1934 (1001MY52096L10170534)DENNEBOOM /MAMELODI EAST TAXI RANK. GA-GAPANE MAIN TAXI RANK FROM DENNEBOOM/MAMELODI EAST TAXI RANK, LOAD, TURN LEFT INTO TSAMAYA ROAD, PROCEED STRAIGHT AND JOIN STORMVOEL ROAD, TURN RIGHT INTO N1 NORTH, OFFRAMP INTO TZANEEN ROAD, PROCEED AND PASS PIETERSBURG, TURN RIGHT INTO SOLOMON DALE ROAD, PROCEED AND PASS MOEKETSI RAILWAY STATION, JOIN DUIWELKLOOF ROAD, TURN LEFT INTO MODJADJI DRIVE , TURN LEFT INTO GA-KGAPANE MAIN TAXI RANK. OFF-LOAD AND LOAD. RETURN BACK SAME ROUTE TO DENNEBOOM /MAMELODI EAST TAXI RANK.
- 7.1.1.1 DENNEBOOM/MAMELODI MAIN TAXI RANK (Origin), CENTURION TAXI RANK (Destination) -

GPTSH(MATA)1935(1001P91001KT00170561)ALTERNATIVE: From N1 turn left into Rigel Avenue, turn right into Rigel Avenue proceed straight and turn left into Nepture street proceed and turn left into Orion street and turn right into Muskejaad street proceed turn right into Cliff street proceed into Skilpal street proceed and turn left into Elephant street proceed and turn left into Cliff street.

Proceed and off rand into Delmas Road turn right into Hans strydom proceed and join M10 Sunderland Ridge turn left into Kruger Avenue turn right into Hofmeyer turn left into Botha Avenue proceed and turn right into M19 Cantonment Road.

Proceed and join Rabie proceed and turn left into Jean Avenue proceed and turn right into Hendrick Verwoed Avenue. Proceed and turn left into Embarkment road proceed and turn right into Gordon Hood and turn left into Heuwel Avenue proceed and turn right into Mike Crawford street proceed into Centurion taxi rank. RETURN ROUTE FROM CENTURION TO MAMELODI

Nellmapius to John Voster.

From Centurion main taxi rank proceed and turn right into South street proceed and turn right into Heuwel street proceed and turn left into John Voster proceed and turn left into Nellmapius road proceed straight pass R21 proceed and turn left into Delmas Road proceed and turn right into N1 north proceed and join N4 proceed and turn left into Water Meyer proceed and join Watloo Road proceed and turn right into Tsamaya Road, proceed and turn right into Denneboom main taxi rank.

GPTSH(MATA)1936(1000PH1001TZ00170565)From Silverton station on Moreleta street proceed straight towards west turn right into Dykor street proceed straight, turn left into Stormvoel street proceed straight turn right into Malgas road and turn left into East Lynn taxi rank. Drop off and load all the way.

B. From Silverton station on Moreleta street towards west proceed straight turn right into Cresswell street proceed turn left into koedoespoort street proceed straight into Baviaanspoort road and turn left into Malgas street and turn left into East Lynn taxi tank. Drop off and load all the way.

7.1.1.1 Silverton (Old Pretoria Rd) (Origin), Silverton (Old Pretoria Rd) (Destination) -

GPTSH(MATA)1937(1000PH1000PH00170570)FROM SILVERTON RAILWAY STATION TO AROUND SILVERTON AREA

From Silverton station on Moreleta street towards west proceed straight turn left into Cresswell street proceed turn right into Pretoria Road proceed straight turn left into Cussonia street proceed straight turn left into Onida street proceed join Fakkel street proceed straight turn left into Moreleta street to Silverton station load and off load. Drop off and load all the way.

B. From Silverton station on Moreleta street toward west into Dykor street proceed straight turn left into Pretoria street proceed and turn right into Fakkel street proceed and turn left into President street proceed straight turn left into Van wyk street proceed straight turn left into Jansmyn street proceed and turn right into Fountain street proceed turn left into Moreleta street. Proceed up to Silverton station informal taxi rank, drop off and load all the way.

7.1.1.1 DENNEBOOM\MAMELODI MAIN TAXI RANK (Origin), DE LA REY (Lyttleton Manor) (Destination) -

GPTSH(MATA)1938(1001P91372YD00170574)ALTERNATIVE

From Denneboom – Simon Ver Mooten turn left proceed – drop and load on corner Hans Strydom (M10) and R104 (Bronkhorstpruit) proceed straight drop and load into Mooiplaas A.H. proceed into Pienaarspoort A.H. area drop and load proceed and turn right on R515 (R25) Kempton park.

Proceed into Bapsfontein A.H. Road. Proceed drop & load in Donkerhoek A.H. area proceed drop/load in Boschkop A.H. area proceed drop/load in Kanana informal settlement area.

Proceed and turn left into R25 drop/load on Rietfontein A.H. area proceed drop/load in Dorstfontein A.H. area proceed drop/load in Vaalbank A.H. area. Proceed and turn left into Dela Ray street proceed turn right into Lamhan street informal taxi rank.

Return the same route drop off and load all the way.

RETURN ROUTE

From Onbekend informal taxi rank proceed straight on R25 Bronkhorstpruit Road proceed and pass corner M6 and R25 informal taxi rank proceed on R25 north and turn left into R515 (R25) proceed and turn left into R104 proceed and turn right into Hans Strydom proceed into Mamelodi East taxi rank drop off and load all the way.

7.1.1.1 DENNEBOOM/MAMELODI EAST TAXI RANK (Origin), SOSHANGUVE (SOSHANGUVE) (Destination) -

GPTSH(MATA)1936A(1001QA1000MW00170899)From Denneboom Taxi Rank in Mamelodi via Stormvoel Road into N1 High way join to Bakwena Platinum Road- join Mabopane High Way (R80) – join Commissioner Street- proceed and turn right into Buitekant Street – proceed and turn left into Rietgat Taxi Rank and back to Mamelodi using the same route off loading only.

From Rietgat Taxi rank in Soshanguve- turn right into Buitekant Street- proceed into Commissioner Street – join Mabopane High Way (R80) join Bakwena Platinum Road join N1 High Way into Stormvoel Road turn right into Denneboom Taxi rank off loading only and return back to Soshanguve using the same route. ALTERNATIVE ROUTE

From Denneboom Taxi Rank in Mamelodi turn left into Stormvoel road, proceed with Stormvoel road, turn right into N1 Pietersburg High Way proceed and turn left into Walmanstal R163 road proceed and turn right into Hammanskraal R101 road, turn right into Rooival R101 road proceed and turn right into Soutpans M35 road, proceed and turn left into Soshanguve road and turn right into Commissioner road proceed and turn right into Buitekant Street proceed and turn left into Rietgat Taxi Rank in Soshanguve and return using the same route(back to denneboom taxi rank) in Mamelodi.

- 7.1.1.1 MAMELODI EAST TEMPORARY ALLOCATED TAXI RANK (Origin), ROSSLYN MAIN TAXI RANK (Destination) -GPTSH(MATA)1931A1(10024D1001Q600170903)From Mamelodi East informal Taxi Rank join Baviaan Road proceed and turn left into Zambezi/ cullinan Road proceed, drop and load at Baviaanspoort, kameeldrift, Zambezi Shopping mall, kolonade, Sinoville proceed and turn right into Lavender road, turn left into Onderstepoort, proceed and pass Akasia proceed and join Brits Road proceed and join Rosslyn road proceed and turn left into Rosslyn Shopping Centre proceed and turn left into Rosslyn Taxi Rank drop and load all the way.
- 7.1.1.1 DENNEBOOM/MAMELODI EAST TAXI RANK (Origin), MARABASTAD VIA GEZINA/SOUTPAN/CHAMBELIN (Destination) - GPTSHMATA1903A3(1001MY1001IF00052051)FROM MAMELODI EAST TAXI RANK, LOAD, TURN LEFT INTO TSAMAYA ROAD, TURN RIGHT INTO CROSS ROAD, PROCEED INTO LEDWABA STREET, PROCEED INTO SIBANDA STREET, TURN RIGHT INTO TSAMAYA ROAD, PASS DENNEBOOM TAXI RANK, PROCEED TO STORMVEOL ROAD, PROCEED TO MICHAEL BRINK STREET, TURN LEFT INTO D.F. MALAN, TURN RIGHT INTO H.F VERWOED DRIVE, PROCEED AND TURN RIGHT INTO DR SALVAGE ROAD, PROCEED TURN LEFT INTO BLOED STREET, PROCEED TURN RIGHT INTO JERUSALEM STREET, PROCEED AND ENTER JERUSALEM TAXI RANK, OFFLOAD AND LOAD ALL THE WAY.

RETURN ROUTE:

FROM JERUSALEM TAXI RANK, LOAD, PROCEED TO BOOM STREET, PROCEED AND TURN LEFT INTO DR SALVAGE STREET, PROCEED AND TURN LEFT INTO VOORTREKKER ROAD, PROCEED TURN RIGHT INTO FREDERIKA STREET, PROCEED AND TURN RIGHT INTO FRATES STREET, PROCEED AND TURN LEFT INTO MICHAEL BRINK, PROCEED TO STORMVOEL ROAD, PROCEED AND TURN RIGHT INTO MASAKHANE ROAD, PROCEED INTO TSAMAYA ROAD, TURN LEFT INTO SIBANDA STREET, TURN RIGHT INTO LEDWABA STREET, PROCEED INTO CROSS ROAD, PROCEED AND TURN LEFT INTO TSAMAYA ROAD, PROCEED AND ENTER MAMELODI EAST TAXI RANK, OFFLOAD AND ALL THE WAY.

7.1.1.1 DENNEBOOM/MAMELODI EAST TAXI RANK (Origin), MARABASTAD VIA GEZINA/SOUTPAN/CHAMBELIN (Destination) - GPTSHMATA1903A4(1001MY1001IF00052052)FROM MAMELODI EAST TAXI RANK, LOAD, TURN LEFT INTO TSAMAYA ROAD, TURN RIGHT INTO CROSS ROAD, PROCEED INTO LEDWABA STREET, PROCEED INTO SIBANDA STREET, TURN RIGHT INTO TSAMAYA ROAD, PASS DENNEBOOM TAXI RANK, PROCEED TO STORMVEOL ROAD, TURN LEFT INTO SOUTPAN ROAD, PROCEED TO DR SALVAGE ROAD, PROCEED STRAIGHT INTO BLOED STREET, OFFLOAD AND LOAD, PROCEED AND TURN RIGHT INTO JERUSALEM STREET, PROCEED AND ENTER MARABASTAD MAIN TAXI RANK, OFFLOAD AND LOAD.

RETURN USING SAME ROUTE

7.1.1.1 NELLMAPIUS TAXI RANK (Origin), MARABASTAD\JERUSELEM TAXI RANK (Destination) -GPTSHMATA1904(1000PO1001IF00052069)FROM NELLMAPIUS TOWNSHIP MAIN TAXI RANK, LOAD, PROCEED TO ALWYN STREET, TURN RIGHT INTO OLD PRETORIA STREET, TURN RIGHT INTO HANS STRYDOM, TURN RIGHT INTO N4 WEST, PROCEED TO PRETORIUS STREET, PROCEED AND TURN RIGHT INTO BOSMAN STREET,PROCEED TURN LEFT INTO BLOEDSTREET, PROCEED TURN RIGHT INTO JERUSALEM STREET, PROCEED AND ENTER JERUSALEM TAXI RANK, OFFLOAD AND LOAD.

RETURN ROUTE:

FROM JERUSALEM TAXI RANK, LOAD, PROCEED TO BOOM STREET, PROCEED AND TURN RIGHTY INTO ANDRIES STREET, PROCEED AND TUR NLEFT INTO SCHOEMAN STREET, PROCEED TO N2 EAST, PROCEED, TURN HANS STRYDOM STREET, PROCEED AN D TURN LEFT INTO OLD PRETORIA ROAD, PROCEED AND TURN ALWYN STREET, PROCEED AND ENTER NELLMAPIUS TOWN, OFFLAOD AND LOAD ALL THE WAY.

7.1.1.1 NELLMAPIUS MAIN TAXI RANK (Origin), PRINSLOO TEMPORARY ALLOCATED TAXI RANK (Destination) -GPTSHMATA1905(1000PN1000LT00052070)FROM NELLMAPIUS MAIN TAXI RANK, LOAD, PROCEED TO ALWYN STREET, TURN RIGHT INTO OLD PRETORIA ROAD, PROCEED TO CHURCH STREET, PROCEED AND TUR NLEFT IJNTO PRINSLOO STREET, TURN RIGHT INTO PRETORIA STREET, PROCEED AND TURN RIGHT INTO VANDERWALT STREET, PROCEED TO BLOED TAXI RANK, OFFLOAD, PROCEED AND TURN RIGHT INTO BOOM STREET, PROCEED INTO PRINSLOO STREET, AND ENTER PRINSLOO STREET TEMPORARY RANK, OFFLOAD AND LOAD ALL THE WAY.

RETURN ROUTE:

FROM PRINSLOO STREET TEMPORARY TAXI RANK, LOAD, PROCEED AND TURN LEFT INTO CHURCH STREET, PROCEED TO OLD PRETORIA ROAD, PROCEED AND TURN LEFT INTO ALWYN STREET, AND ENTER NELLMAPIUS TAXI RANK, OFFLOAD AND LOAD ALL THE WAY.

7.1.1.2 NELLMAPIUS MAIN TAXI RANK (Origin), BOSMAN STATION TAXI RANK (Destination) -GPTSHMATA1906(1000PN10012J00052071)FROM NELLMAPIUS TAXI RANK, LOAD, PROCEED TO ALWYN STREET, TURN LEFT INTO LESEDI STREET, PROCEED TO OLD PRETORIA ROAD, TURN LEFT INTO SIMON VERMOTEN, PROCEED AND TURN RIGHT INTO N4, PROCEED TO PRETORIUS STREET, TURN LEFT INTO PAUL KRUGER STREET,TURN RIGHT INTO SCHIDING STREET,PROCEED TO BOSMAN STATION, OFFLOAD,

RETURN BY TURNING RIGHT INTO JACOB MAREE STREET, TURN RIGHT INTO SCHOEMAN STREET, BACK INTO N4 EAST, PROCEED TURN LEFT INTO SIMON VERMOTEN, PROCEED AND TURN RIGHT INTO OLD PRETORIA ROAD, PROCEED AND ENTER NELLMAPIUS TAXI RANK, OFFLOAD AND LOAD ALL THE WAY.

7.1.1.2 NELLMAPIUS MAIN TAXI RANK (Origin), PRETORIA BLOED STREET MAIN TAXI RANK (Destination) -GPTSHMATA1907(1000PN10010L00052072)FROM NELLMIPIUS TAXI RANK, LOAD, PROCEED INTO ALWYN STREET, TURN RIGHT INTO OLD PRETORIA ROAD, PROCEED AND TURN LEFT INTO WATERMEYER ROAD, PROCEED AND TURN RIGHT INTO N4 WEST, PROCEED TO PRETORIA STREET, PROCEED AND TURN RIGHT INTO BEATRICE STREET, PROCEEDAND TURN LEFT INTO DR SALVAGE ROAD, PROCEED TO BLOED STREET, OFFLOAD AND LOAD ALL THE WAY.

RETURN ROUTE:

FROM BLOED STREET, LOAD, TURN RIGHT INTO BOOM STREET, PROCEED AND TURN RIGHT INTO PRINSLOO STREET, PROCEED AND TURN RIGHT INOT PRINSLOO STREET, PROCEED AND TURN LEFT INTO WATERMEYER ROAD, PROCEED AND TURN RIGHT INTO PRETORIA ROAD, PROCEED AND TURN LEFT INTO ALWYN STREET, PROCEED AND ENTER NELLMAPIUS TAXI RANK, OFFLOAD AND LOAD ALL THE WAY.

7.1.1.2 NELLMAPIUS MAIN TAXI RANK (Origin), PRETORIA BLOED STREET MAIN TAXI RANK (Destination) -GPTSHMATA1907A1(1000PN10010L00052073)FROM NELLMIPIUS TAXI RANK, LOAD, PROCEED ALWYN STREET, TURN RIGHT INTO OLD PRETORIA ROAD, PROCEED TRURN RIGHT INTO SILVERTON OAKLAND ROAD, PROCEED TO STORMVOEL ROAD, PROCEED TO MICHAEL BRINK ROAD, PROCEED AND TURN LEFT INTO H.F. VERWOED DRIVE, PROCEED AND TURN RIGHT INTO DOCTOR SAVAGE ROAD, PROCEDD TO BLOED STREET RANK OFFLOAD AND LOAD ALL THE WAY.

RETURN ROUTE:

FROM BLOED STREET TAXI RANK, TURN RIGHT INTO BOOM STREET, PROCEED TO DR SALVAGE ROAD, TURN LEFT INOT VOORTREKKER ROAD, PROCEED TURN RIGHT INTO FREDERIKA STREET, PROCEED AND TURN RIGHT INTO FRATES DRIVE, TURN LEFT INTO MICHAEL BRINK STREET, PROCEED TO STORMVOEL ROAD, PROCEED AND TURN RIGHT INTO SILVERTON AUCKLAND ROAD, PROCEED AND TURN RIGHT INTO PRETORIA ROAD, PROCEED AND TURN LEFT INTO ALWYN ROAD, PROCEED AND ENTER NELLMAPIUS TAXI RANK, OFFLOAD AND LOAD ALL THE WAY.

7.1.1.2 DENNEBOOM STATION MAIN TAXI RANK (Origin), BUFFERZONE/IKAGENG/PHOMOLONG/MAMELODI EXTENSION 6 TEMPORARY ALLOCATED TAXI RANK (Destination) -GPTSHMATA1908(1001MY1000GX00052074)FROM DENNEBOOM STATION MAIN TAXI RANK, LOAD, TURN RIGHT INTO TSAMAYA ROAD PROCEED INTO SERAPENG STREET, PASS MAMELODI DAY HOSPITAL PROCEED ,TURN LEFT INTO MOTIMALENYORA STREET, DROP OFF AND LOAD,PROCEED AND TURN RIGHT INTO POLOMETSI STREET, DROP OFF AND LOAD,TURN RIGHT INTO MOLOKOLOKO STREET DROP OFF AND LOAD ,PROCEED TURN RIGHT INTO HINTER LAND DRIVE,PROCEED AND PASS HANS STRYDOM ROAD, DROP OFF AND LOAD,PROCEED AND CHANGE INTO MOHWELERENG STREET PROCEED UP TO HANS STRYDOM ROAD DROP OFF AND LOAD.

RETURN BACK USING THE SAME ROUTES LOAD.

7.1.1.2 DENNEBOOM STATION MAIN TAXI RANK (Origin), SHELL GARAGE\PHOMOLONG\EXT 6 TEMPORARY ALLOCATED TAXI RANK (Destination) - GPTSHMATA1909(1001MY1000GX00052075)FROM DENNEBOOM STATION MAIN TAXI RANK, LOAD, TURN RIGHT INTO TSAMAYA ROAD PROCEED AND TURN RIGHT INTO HINTER LAND DRIVE PROCEED AND PASS HANS STRYDOM ROAD, DROP OFF AND LOAD,PROCEED AND CHANGE INTO MOHWELERENG STREET PROCEED UP TO HANS STRYDOM ROAD DROP OFF AND LOAD.

RETURN1:

FROM MAHWELERENG TURN LEFT INTO HANS STRYDOM ROAD, PROCEED TURN RIGHT INTO HINTER LAND DRIVE, PROCEED TURN LEFT INTO TSAMAYA ROAD PROCEED TURN LEFT INTO DENNEBOOM MAIN TAXI RANK, DROP OFF AND LOAD.

- 7.1.1.2 DENNEBOOM STATION MAIN TAXI RANK (Origin), LION BRIDGE\MOTIMALENYORA\EXT 4 TEMPORARY ALLOCATED TAXI RANK (Destination) - GPTSHMATA1910(1001MY1001MY00052076)FROM DENNEBOOM STATION MAIN TAXI RANK .TURN RIGHT INTO TSAMAYA ROAD PROCEED AND TURN RIGHT INTO PHIRI STREET PROCEED TURN LEFT INTO HINTER LAND DRIVE PROCEED AND TURN LEFT INTO BROADWAY DRIVE ,PROCEED AND JOIN PHATUDI STREET,PROCEED TURN LEFT INTO TSAMAYA ROAD ,PROCEED NAD TURN LEFT INTO THE DENNEBOOM MAIN TAXI RANK.DROP OFF AND LOAD.
- 7.1.1.2 DENNEBOOM STATION MAIN TAXI RANK (Origin), PHASE 5\RDP\LUSAKA\EXT11\EXT 5 TEMPORARY ALLOACTED TAXI RANK (Destination) - GPTSHMATA1911(1001MY1205RN00052079)FROM DENNEBOOM STATION MAIN TAXI RANK .TURN RIGHT INTO TSAMAYA ROAD PROCEED AND TURN RIGHT INTO SHILOBANE STREET DROP OFF AND LOAD, PROCEED TURN LEFT INTO HANS STRYDOM ROAD, PROCEED AND TURN RIGHT INTO HECTOR PIETERSON DRIVE DROP OFF AND LOAD.

RETURN BACK USING THE SAME ROUTES.

- 7.1.1.2 DENNEBOOM STATION MAIN TAXI RANK (Origin), MAHUBE\EXT10\EXT17 TEMPORARY ALLOCATED TAXI RANK (Destination) - GPTSHMATA1912(1001MY1000NP00052081)FROM DENNEBOOM STATION MAIN TAXI RANK .TURN RIGHT INTO TSAMAYA ROAD PROCEED AND TURN RIGHT INTO MALULEKE STREET, JOIN HANS STRYDOM,TURN LEFT IN TSAMAYA ROAD PROCEED AND TURN LEFT INTO DENNEBOOM STATION MAIN TAXI RANK.
- 7.1.1.2 DENNEBOOM STATION MAIN TAXI RANK (Origin), SANDS\MASEKO TEMPORARY ALLOCATED TAXI RANK (Destination) GPTSHMATA1913(1001MY138EEQ00052086)FROM DENNEBOOM STATION MAIN TAXI RANK .TURN

RIGHT INTO TSAMAYA ROAD PROCEED AND TURN LEFT INTO DR REBEIRO DRIVE, TURN RIGHT INTO SHABANGU STREET, AND PROCEED PASS MASEKO SHOPPING CENTRE, PROCEED AND JOIN TSOMO STREET, TURN LEFT INTO SIBANDA STREET, DROP OFF AND LOAD PROCEED TO WATERKLOOF STREET.THEN JOIN TSAMAYA ROAD, DROP OFF AND LOAD, THE PROCEED TO DENNEBOOM STATION MAIN TAXI RANK,

RETURN BACK USING THE SAME ROUTES.

7.1.1.2 DENNEBOOM STATION MAIN TAXI RANK (Origin), SANDS\KUBONE TEMPORARY ALLOCATED TAXI RANK (Destination) - GPTSHMATA1914(1001MY138AP600052094)FROM DENNEBOOM STATION MAIN TAXI RANK .TURN LEFT INTO TSAMAYA ROAD ,TURN RIGHT INTO MAKHUBELA STREET,DROP OFF AND LOAD ,JOIN KUBONE STREET,PROCEED INTO H.M PITJE STREET,TURN LEFT INTO TSOMO STREET DROP OFF AND LOAD,PROCEED TO BALEBOGENG CENTRE,DROP OFF AND LOAD.

RETURN BACK USING THE SAME ROUTES.

7.1.1.3 DENNEBOOM STATION MAIN TAXI RANK (Origin), NEW ROAD\B3 TEMPORARY ALLOCATED TAXI RANK (Destination) - GPTSHMATA1915(1001MY13743Y00052095)FROM DENNEBOOM STATION MAIN TAXI RANK LOAD, TURN LEFT INTO TSAMAYA ROAD, TURN RIGHT INTO MAKHUBELA STREET, DROP OFF AND LOAD, TURN LEFT INTO SHABANGU STREET, DROP OFF AND LOAD, TURN RIGHT INTO SIBANDA STREET, DROP OFF AND LOAD, PROCEED AND TURN RIGHT INTO MASEHLE STREET, DROP OFF AND LOAD, TURN RIGHT INTO KUBONE STREET, DROP OFF AND LOAD,

RETURN

FROM KUBONE STREET, PROCEED INTO MAKHUBELA STREET, DROP OFF AND LOAD, PROCEED AND TURN LEFT INTO TSAMAYA ROAD, DROP OFF AND LOAD, TURN RIGHT INTO DENNEBOOM STATION MAIN TAXI RANK.DROP OFF AND LOAD.

7.1.1.3 DENNEBOOM/MAMELODI EAST TAXI RANK (Origin), WATERKLOOF VIA HYPERAMA (INFORMALTAXI RANK) (Destination) - GPTSHMATA1917(1001MY1205O400052097)FROM DENNEBOOM/MAMELODI EAST TAXI RANK LOAD, PROCEED INTO MASAKHANE ROAD, DROP OFF AND LOAD PROCEED AND JOIN WATLOO ROAD, DROP OFF AND LOAD, PROCEED AND JOIN WATER MEYER STREET, DROP OFF AND LOAD, TURN LEFT INTO GLENWOOD ROAD, DROP OFF AND LOAD PROCEED AND TURN RIGHT INTO INGERSOL ROAD DROP OFF AND LOAD, PROCEED AND JOIN LOIS AVENUE DROP OFF AND LOAD, PROCEED STRAIGHT AND TURN RIGHT INTO HYPERAMA SHOPPING CENTRE DROP OFF AND LOAD.

RETURN BACK THE SAME ROUTE TO DENNEBOOM/ MAMELODI EAST TAXI RANK DROP OFF AND LOAD.

7.1.1.3 DENNEBOOM/MAMELODI EAST TAXI RANK (Origin), WATERKLOOF VIA LYNWOOD ROAD (BROOKLYN SHOPPING CENTRE) (Destination) - GPTSHMATA1918(1001MY1205O400052098)FROM DENNEBOOM/MAMELODI EAST TAXI RANK LOAD, PROCEED INTO MASAKHANE ROAD, PROCEED AND JOIN WATLOO ROAD, PROCEED AND JOIN WATER MEYER ROAD DROP OFF AND LOAD, PROCEED AND JOIN LYNBURG STREET DROP OFF AND LOAD, PROCEED AND TURN LEFT INTO GLENWOOD ROAD DROP OFF AND LOAD, TURN RIGHT INTO LYNWOOD ROAD DROP OFF AND LOAD, PROCEED STRAIGHT AND TURN LEFT INTO DUNCAN ROAD DROP OFF AND LOAD, TURN LEFT INTO CROWN STREET DROP OFF AND LOAD, PROCEED AND TURN RIGHT INTO BROOKLYN SHOPPING CENTRE DROP OFF AND LOAD.

RETURN BACK THE SAME ROUTE, DROP OFF AND LOAD.

7.1.1.3 DENNEBOOM/MAMELODI EAST TAXI RANK (Origin), ERASMUS KLOOF TAXI RANK (Destination) -GPTSHMATA1919(1001MY10011Q00052099)FROM DENNEBOOM/MAMELODI EAST TAXI RANK LOAD, PROCEED INTO MASAKHANE ROAD, TURN LEFT INTO SIMON VER MOOTEN ROAD DROP OFF AND LOAD, PROCEED STRAIGHT AND TURN LEFT INTO LYNWOOD ROAD DROP OFF AND LOAD, TURN RIGHT INTO HANS STRYDOM ROAD DROP OFF AND LOAD, PROCEED AND TURN LEFT INTO DELFY STREET DROP OFF AND LOAD, PROCEED AND TURN RIGHT INTO RUBEN STEIN ROAD DROP OFF AND LOAD, PROCEED STRAIGHT INTO ERASMUS KLOOF TAXI RANK DROP OFF AND LOAD.

RETURN BACK THE SAME ROUTE, AND DROPPING OFF AND LOAD.

7.1.1.3 DENNEBOOM/MAMELODI EAST TAXI RANK (Origin), SILVERLAKE TEMORARY ALLOCATED TAXI RANK (Destination) - GPTSHMATA1920(1001MY1000MM00052112)FROM DENNEBOOM/MAMELODI EAST TAXI RANK LOAD, PROCEED AND JOIN MASAKHANE ROAD, PROCEED AND JOIN SIMON VER MOOTEN ROAD DROP OFF AND LOAD, PROCEED AND TURN LEFT INTO LYNWOOD ROAD DROP OFF AND LOAD, PROCEED AND PASS HANSDRIJDOM ROAD, PROCEED STRAIGHT INTO SILVERLAKE TEMPORARY ALLOCATED TAXI RANK DROP OFF AND LOAD.

RETURN

FROM SILVERLAKE TEMPORARY ALLOCATED TAXI RANK LOAD, PROCEED AND JOIN LYNWOOD ROAD, PROCEED STRAIGHT AND TURN RIGHT INTO SIMON VER MOOTEN ROAD DROP OFF AND LOAD, PROCEED AND JOIN ZASAM STREET DROP OFF AND LOAD, PROCEED AND TURN RIGHT INTO MASAKHANE ROAD, PROCEED INTO DENNEBOOM/MAMELODI EAST TAXI RANK.

7.1.1.3 DENNEBOOM/MAMELODI EAST TAXI RANK (Origin), SILVERLAKE TEMORARY ALLOCATED TAXI RANK (Destination) - GPTSHMATA1920A1(1001MY1000MM00052113)FROM DENNEBOOM/MAMELODI EAST TAXI RANK LOAD, PROCEED INTO MASAKHANE ROAD, PROCEED AND JOIN SIMON VER MOOTEN ROAD DROP OFF AND LOAD, PROCEED AND TURN LEFT INTO OLD PRETORIA ROAD DROP OFF AND LOAD, PROCEED AND TURN RIGHT INTO LIBERTAS ROAD DROP OFF AND LOAD, PROCEED AND TURN LEFT INTO STELLENBERG ROAD DROP OFF AND LOAD, PROCEED AND PASS HANSDRIJDOM ROAD, PROCEED INTO TRADE CENTRE DROP OFF AND LOAD.

RETURN BACK THE SAME ROUTE, DROP OFF AND LOAD.

7.1.1.3 DENNEBOOM/MAMELODI EAST TAXI RANK (Origin), CONSTANTIA PARK TEMPORARY ALLOCATED TAXI RANK (Destination) - GPTSHMATA1921(1001MY12050E00052114)FROM DENNEBOOM/MAMELODI EAST TAXI RANK LOAD, PROCEED AND JOIN MASAKHANE ROAD, PROCEED AND JOIN SIMON VER MOOTEN ROAD DROP OFF AND LOAD, PROCEED AND TURN RIGHT INTO LYNWOOD ROAD DROP OFF AND LOAD, PROCEED AND TURN LEFT INTO GENERAL LOUIS BOTHA AVENUE DROP OFF AND LOAD, PROCEED STRAIGHT AND TURN LEFT INTO ATTER BURY ROAD DROP OFF AND LOAD, PROCEED TURN RIGHT INTO JAQUELINE STREET DROP OFF AND LOAD, PROCEED TURN LEFT INTO SERENE STREET DROP OFF AND LOAD, PROCEED AND TURN LEFT INTO SERENE STREET DROP OFF AND LOAD, PROCEED TURN STREET DROP OFF AND LOAD, PROCEED TURN STREET DROP OFF AND LOAD, PROCEED AND TURN LEFT INTO SERENE STREET DROP OFF AND LOAD, PROCEED AND TURN LEFT INTO SERENE STREET DROP OFF AND LOAD, PROCEED AND TURN LEFT INTO DUVERNOY STREET DROP OFF AND LOAD, PROCEED AND TURN LEFT INTO CONSTANTIA PARK TEMPORARY ALLOCATED TAXI RANK DROP OFF AND LOAD.

RETURN BACK THE SAME ROUTE, DROP OFF AND LOAD.

7.1.1.3 DENNEBOOM/MAMELODI EAST TAXI RANK (Origin), ELARDUSPARK VIA MORELETA PARK TEMPORARY ALLOCATED TAXI RANK (Destination) - GPTSHMATA1922(1001MY1205MT00052115)FROM DENNEBOOM/MAMELODI EAST TAXI RANK LOAD, PROCEED AND JOIN MASAKHANE ROAD, PROCEED AND JOIN WATLOO ROAD, PROCEED AND JOIN WATER MEYER STREET DROP OFF AND LOAD, PROCEED AND TURN RIGHT INTO CUSSONIA STREET DROP OFF AND LOAD, PROCEED AND TURN LEFT INTO MEIRING NAUDE STREET DROP OFF AND LOAD, PROCEED AND CROSS LYNWOOD ROAD, PROCEED STRAIGHT INTO N1 SOUTH, PROCEED STRIAGHT AND TURN LEFT INTO DELMAS OFF RAMP, TURN RIGHT INTO ELARDUS PARK SHOPPING CENTRE DROP OFF AND LOAD.

RETURN BACK THE SAME ROUTE, DROP OFF AND LOAD.

7.1.1.3 DENNEBOOM/MAMELODI EAST TAXI RANK (Origin), WOODLOANDS/MORELETA EAST TEMPORARY ALLOCATED TAXI RANK (Destination) - GPTSHMATA1923(1001MY1205MW00052116)FROM DENNEBOOM/MAMELODI EAST TAXI RANK LOAD, PROCEED AND JOIN MASAKHANE ROAD, TURN LEFT INTO SIMON VER MOOTEN ROAD DROP OFF AND LOAD, PROCEED AND TURN LEFT INTO OLD PRETORIA ROAD DROP OFF AND LOAD, PROCEED TURN RIGHT INTO LIBERTAS ROAD DROP OFF AND LOAD, PROCEED TURN RIGHT INTO LIBERTAS ROAD DROP OFF AND LOAD, PROCEED TURN RIGHT INTO LIBERTAS ROAD DROP OFF AND LOAD, PROCEED TURN RIGHT INTO LIBERTAS ROAD DROP OFF AND LOAD, PROCEED TURN RIGHT INTO STELLENBERG AVENUE DROP OFF AND LOAD, PROCEED AND TURN LEFT INTO OLYMPUS DRIVE DROP OFF AND LOAD, PROCEED AND JOIN DEVILLE BOIS MARVIL DRIVE DROP OFF AND LOAD, PROCEED AND PROCEED AND TURN LEFT INTO OLYMPUS DRIVE DROP OFF AND LOAD, PROCEED AND SOULEVARD AND GOLF COURT DROP OFF AND LOAD, PROCEED STRAIGHT UPTO OLIVEWOOD CENTRE DROP OFF AND LOAD, PROCEED STRAIGHT UPTO OLIVEWOOD CENTRE DROP OFF AND LOAD, PROCEED STRAIGHT UPTO OLIVEWOOD CENTRE

RETURN BACK THE SAME ROUTE, DROP OFF AND LOAD.

7.1.1.3 DENNEBOOM/MAMELODI EAST TAXI RANK (Origin), ONBEKEND/WELBEKEND TEMPORARY ALLOCATED TAXI RANK (Destination) - GPTSHMATA1924(1001MY1205UD00052118)FROM DENNEBOOM/MAMELODI EAST TAXI RANK LOAD, PROCEED AND JOIN MASAKHANE ROAD, PROCEED AND JOIN SIMON VER MOOTEN ROAD DROP OFF AND LOAD, PROCEED AND TURN LEFT INTO LYWOOD ROAD DROP OFF AND LOAD, PROCEED AND TURN RIGHT INTO HANS STRYDOM ROAD DROP OFF AND LOAD, PROCEED AND TURN LEFT INTO GARSFONTEIN ROAD DROP OFF AND LOAD, PROCEED AND PASS PRETORIA EAST HOSPITAL DROP OFF AND LOAD, PASS WOODLANDS BOULEVARD, MOOIKLOOF, RIETFONTIEN, GROOTFONTEIN, TIERPOORT, PROCEED AND TURN LEFT INTO R25 TO BRONKHORSPRUIT, PROCEED AND TURN LEFT INTO M6(LYNWOOD ROAD) DROP OFF AND LOAD. RETURN BACK THE SAME ROUTE, DROP OFF AND LOAD.

7.1.1.4 DENNEBOOM/MAMELODI EAST TAXI RANK (Origin), BROOKLYN TAXI RANK (Destination) -GPTSHMATA1925(1001MY1000L300052119)FROM DENNEBOOM/MAMELODI EAST TAXI RANK LOAD, PROCEED AND JOIN MASAKHANE ROAD, PROCEED AND JOIN SIMON VER MOOTEN ROAD DROP OFF AND LOAD, PROCEED AND TURN RIGHT INTO N4, TO PRETORIA, PROCEED AND TURN LEFT INTO GORDON ROAD DROP OFF AND LOAD, PROCEED AND JOIN DUNCAN ROAD DROP OFF AND LOAD, PROCEED UPTO BROOKLYN SHOPPING CENTRE TAXI RANK DROP OFF AND LOAD.

RETURN ROUTE:

FROM BROOKLYN SHOPPING CENTRE TAXI RANK LOAD, PROCEED INTO DUNCAN STREET, PROCEED AND TURN RIGHT INTO LYNWOOD ROAD DROP OFF AND LOAD, PROCEED AND TURN LEFT INTO LYNBURN ROAD DROP OFF AND LOAD, PROCEED TURN RIGHT INTO WATER MEYER STREET DROP OFF AND LOAD, PROCEED AND JOIN WATLOO ROAD, TURN LEFT INTO ZASM ROAD, PROCEED STRAIGHT INTO DENNEBOOM/MAMELODI EAST TAXI RANK.

7.1.1.4 DENNEBOOM/MAMELODI EAST TAXI RANK (Origin), CENTURION TAXI RANK (Destination) -GPTSHMATA1926(1001MY1001KT00052120)FROM DENNEBOOM/MAMELODI EAST MAIN TAXI RANK, LOAD, PROCEED INTO MASAKHANE ROAD, PROCEED INTO WATLOO ROAD, PROCEED INTO WATERMEYER ROAD, PROCEED AND TURN RIGHT INTO N4 WEST, PROCEED ANDD TURN LEFT INTO N1 SOUTH, PROCEED AND OFFRAMP LEFT INTO JOHN VOSTER DRIVE, PROCEED AND TURN RIGHT INTO LENCHEN AVENUE, TURN LEFT INTO SOUTH STREET, TURN LEFT INTO CENTURION MAIN TAXI RANK, OFFLOAD AND LOAD.

RETURN TRIP.

FROM CENTURION MAIN TAXI RANK, LOAD, TURN RIGHT INTO SOUTH STREET, PROCEED AND TURN RIGHT INTO HEUEEL STREET, PROCEED AND TURN LEFT INTO JOHN VOSTER DRIVE, PROCEED AND TURN LEFT INTO N1 NORTH, PROCEED AND TURN LEFT INTO N4 EAST, PROCEED AND TURN LEFT INTO WATERMEYER ROAD, PROCEED AINTO WATLOO ROAD, TURN LEFT INTO ZASM STREET, PROCEED AND TURN RIGHT INTO MASAKHANE ROAD, PROCEED AND ENTER DENNEBOOM STATION MAIN TAXI RANK, OFFLOAD AND LOAD,

7.1.1.4 DENNEBOOM/MAMELODI EAST TAXI RANK (Origin), MIDRAND/ALEXANDRA/SANDTON CITY (Destination) GPTSHMATA1927(1001MY1001KO10052121)FROM DENNEBOOM/MAMELODI EAST MAIN TAXI RANK, LOAD, PROCEED INTO MASAKHANE ROAD, PROCEED INTO WATLOO ROAD, PROCEED STRAIGHT INTO WATERMEYER ROAD, PROCEED AND TURN RIGHT INTO N4 WEST, PROCEED AND TURN LEFT N1 SOUTH, PROCEED AND PASS CENTURION, PROCEED TURN LEFT INTO OLD JOHANNESBURG ROAD, PROCEED AND TURN RIGHT INTO BRAKFONTEIN ROAD, PROCEED AND TURN LEFT INTO OLD JOHANNESBURG ROAD, PROCEED AND TURN RIGHT INTO R562 WEST, TURN LEFT INTO NOORDWYK LEYER ROAD, PLROCEED AND TURN LEFT INTO VODACOM BOULEVARD, OFFLOAD ONLY, TURN BACK INTO BOULEVARD ROAD, PROCEED AND TURN LEFT INTO NOORDWYK LEYER ROAD, PROCEED AND TURN LEFT INTO NEW ROAD AVENUE, PROCEED AND TURN RIGHT INTO OLD PRETORIA MAIN ROAD, PROCEED AND TURN LEFT INTO SUID STREET, PROCEED INTO MIDRAND TAXI RANK, OFFLOAD ONLY, TURN RIGHT INTO SUID STREET, TURN LEFT INTO OLD PRETORIA MAIN ROAD, PROCEED AND TURN RIGHT INTO ALLENDALE ROAD, TURN LEFT MI SOUTH. PROCEED AND OFFRAMP LEFT INTO WOODMEAD ROAD, PROCEED AND TURN LEFT INTO WOODMEAD DRIVE, PROCEED AND TURN RIGHT INTO PRETORIA MAIN ROAD, PROCEED AND TURN LEFT INTO WATT AVENUE, PROCEED AND TURN LEFT INTO THIRD AVENUE, PROCEED INTO ALEXANDER MAIN TAXI RANK, OFFLOAD ONLY, PROCEED AND TURN RIGHT INTO THIRD AVENUE, PROCEED AND TURN LEFT INTO OLD PRETORIA MAIN ROAD, PROCEED AND TURN RIGHT INTO M85 (ARTRIGHT DRIVE), PROCEED AND TURN LEFT INTO KATHERINE AVENUE, TURN RIGHT SANDTON CITY MAIN TAXI RANK, OFFLOAD AND LOAD.

RETURN BACK USING SAME ROUTE.

7.1.1.4 DENNEBOOM/MAMELODI EAST TAXI RANK (Origin), HAMMANSKRAAL/KOPANONG MAIN TAXI RANK (Destination) - GPTSHMATA1928(1001MY1001N100052122)FROM DENNEBOOM STATION MAIN TAXI RANK, LOAD, TURN LEFT INTO TSAMAYA ROAD, PROCEED STRAIGHT INTO STORMVOEL STREET, PROCEED AND TURN RIGHT INTO N1 NORTH, PROCEED TURN LEFT AT WALLMANSTHAL OFF RAMP, TURN RIGHT INTO R101 NORTH, PROCEED AND CROSS DOUGLAS ROAD, PROCEED AND TURN LEFT INTO HAMMANSKRAAL/KOPANONG MAIN TAXI RANK.

FROM HAMMANSKRAAL KOPANONG MAIN TAXI RANK, LOAD, TURN RIGHT INTO HERMAN STREET, TURN RIGHT INTO R101, TURN LEFT TOWARDS WALLMANSTHAL ROAD, PROCEED AND TURN RIGHT INTO N1 SOUTH, PROCEED AND TURN LEFT INTO STORMVOEL/MAMELODI OFF RAMP, PROCEED AND TURN LEFT STORMVOEL ROAD, PROCEED AND TURN RIGHT INTO MASAKHANE ROAD, TURN RIGHT INTO ZASM STREET, PROCEE INTO DENNEBOOM MAIN TAXI RANK. OFFLOAD AND LOAD 7.1.1.4 DENNEBOOM/MAMELODI EAST TAXI RANK (Origin), WONDERBOOM STATION/WONDERPARK/ROSSLYN (Destination) - GPTSHMATA1931(1001MY1000N800052124)FROM DENNEBOOM/MAMELODI EAST TAXI RANK LOAD, INTO TSAMAYA ROAD PROCEED AND JOIN STORMVOEL PROCEED TURN RIGHT INTO N1 TO PIETERSBURG PROCEED TURN LEFT INTO ZAMBESI DRIVE PROCEED PASS KOLONADE, SINOVILLE PROCEED AND TURN RIGHT INTO LAVENDER ROAD, TURN LEFT INTO ONDERSTEPOORT ROAD TURN LEFT INTO M1 TO PRETORIA PROCEED UPTO WONDERBOOM STATION DROP OFF AND LOAD, TURN RIGHT INTO RACHEL DE BEER STREET PROCEED PASS THERESA PARK DROP OFF, PROCEED ON RACHEL DE BEER, PROCEED AND JOIN BRITS ROAD, CROSS OVER (R80) MABOPANE HIGHWAY TURN RIGHT INTO HEINRICH AVENUE TURN RIGHT INTO WONDERPARK SHOPPING CENTRE DROP OFF AND LOAD, FROM WONDERPARK SHOPPING CENTRE TURN LEFT INTO HEINRICH AVENUE TURN LEFT INTO BRITS ROAD PROCEED AND TURN LEFT INTO R80 MABOPANE HIGHWAY PROCEED UNTIL AT ROSSLYN OFF RAMP TURN LEFT INTO BRITS ROAD PROCEED AND JOIN ROSSLYN ROAD INTO ROSSLYN SHOPPING CENTRE DROP OFF AND LOAD,

RETURN BACK SAME ROUTE TO WONDERBOOM STATION, TURN RIGHT INTO ONDERSTEPOORT ROAD PROCEED AND TURN RIGHT INTO LAVENDER ROAD PROCEED AND TURN LEFT INTO ZAMBESI ROAD PROCEED, PASS SINOVILLE, PASS KOLONADE PROCEED AND TURN RIGHT INTO N1 SOUTH PROCEED AND TURN LEFT INTO STORNVOEL / MAMELODI OFF RAMP PROCEED AND TURN LEFT STORMVOEL ROAD TURN RIGHT INTO MASAKHANE ROAD TURN RIGHT INTO ZASM STREET, TURN RIGHT INTO DENNEBOOM STATION DROP OFF.

7.1.1.4 DENNEBOOM/MAMELODI EAST TAXI RANK (Origin), WONDERBOOM STATION/WONDERPARK/ROSSLYN (Destination) - GPTSHMATA1931A1(1001MY1000N900052125)FROM DENNEBOOM/MAMELODI EAST TAXI RANK LOAD, INTO TSAMAYA ROAD PROCEED AND JOIN STORMVOEL PROCEED TURN RIGHT INTO N1 TO PIETERSBURG PROCEED TURN LEFT INTO ZAMBESI DRIVE PROCEED PASS KOLONADE, SINOVILLE PROCEED AND TURN RIGHT INTO LAVENDER ROAD, TURN LEFT INTO ONDERSTEPOORT, PROCEED AND PASS AKASIA, PROCEED AND JOIN BRITS ROAD PROCEED AND JOIN ROSSELYN ROAD, PROCEED STRAIGHT INTO ROSSLYN TAXI RANK DROP OFF AND LOAD.

RETURN BACK THE SAME ROUTE. DROP OFF AND LOAD.

7.1.1.4 DENNEBOOM/MAMELODI EAST TAXI RANK (Origin), TEMBISA OAKMOOR TAXI RANK (Destination) -GPTSHMATA1932(1001MY1001MK10052126)FROM DENNEBOOM/MAMELODI EAST TAXI RANK LOAD, PROCEED AND JOIN MASAKHANE ROAD, PROCEED AND JOIN WATLOO ROAD, PROCEED AND JOIN WATER MEYER ROAD, TURN RIGHT INTO N4 WEST, PROCEED AND TURN LEFT INTO N1 SOUTH, PROCEED TURN LEFT INTO JAN SMUTS OFF RAMP (R21) PROCEED AND TURN LEFT INTO OLIFANTSFONTEIN OFF RAMP, TURN RIGHT OLD KEMPTON PARK ROAD DROP OFF, PROCEED STRAIGHT AND TURN LEFT INTO OLD KEMPTON PARK DROP OFF ROAD, TURN RIGHT INTO TEMBISA SOUTH ROAD DROP OFF, PROCEED AND TURN LEFT INTO BRIAN MAZIBUKO STREET DROP OFF, PROCEED STRAIGHT INTO TEMBISA OAKMOOR TAXI RANK DROP OFF AND LOAD.

RETURN BACK THE SAME ROUTE.

7.1.1.4 DENNEBOOM/MAMELODI EAST TAXI RANK (Origin), TEMBISA OAKMOOR TAXI RANK (Destination) -GPTSHMATA1932A1(1001MY1001MK10052127)FROM DENNEBOOM/MAMELODI EAST TAXI RANK LOAD, PROCEED AND JOIN MASAKHANE ROAD, PROCEED AND JOIN WATLOO ROAD, PROCEED AND JOIN WASER MEYER ROAD, TURN RIGHT INTO N4 WEST, PROCEED AND TURN LEFT INTO N1 SOUTH, PROCEED TURN LEFT INTO BOTHA AVENUE, DROP OFF AT IRENE STATION, PROCEED AND JOIN IRENE ROAD, PROCEED STRAIGHT UNTIL AT OLIFANTS FONTEIN ROAD DROP OFF, PROCEED AND PASS TEMBISA HOSPITAL DROP OFF, PROCEED AND JOIN BRIAN MAZIBUKO STREET, PROCEED STRAIGHT INTO TEMBISA OAKMOOR TAXI RANK DROP OFF AND LOAD.

RETURN BACK THE SAME ROUTE.

7.1.1.4 DENNEBOOM STATION MAIN TAXI RANK (Origin), NELLMAPIUS\EXT1,2,3,4 (Destination) -GPTSHMATA1916(1001MY1001PO00052312)FROM DENNEBOOM STATION MAIN TAXI RANK .TURN LEFT INTO MASAKHANE ROAD,JOIN SIMON VERMOOTEN ROAD,DROP OFF AND LOAD,TURN LEFT INTO PRETORIA ROAD,TURN LEFT INTO LOV DRIVE AVENUE INTO NELLMAPIUS. DROP OFF AND LOAD.

RETURN BACK THE SAME ROUTES.

7.1.1.4 DENNEBOOM/MAMELODI EAST TAXI RANK (Origin), Cullinan (Oak Ave & R513) (Destination) -GPTSH(MATA)1930(1001QA1000Q210120460)FROM DENNEBOOM/ MAMELODI EAST TAXI RANK LOAD, TURN RIGHT INTO TSAMAYA ROAD, PROCEED AND TURN LEFT INTO BAVIAAN ROAD, PROCEED AND RIGHT INTO CULLINAN ROAD, PROCEED STRAIGHT INTO CULLINAN SHOPPING CENTRE DROP OFF AND LOAD, AND RETURN BACK SAME ROUTE TO DENNEBOOM /MAMELODI EAST TAXI RANK.

- 7.2.) Current List of Routes
- 7.2.1.) Minibus taxi-type service
- 7.2.1.1. DENNEBOOM STATION MAIN TAXI RANK (Origin), PRETORIA BLOED STREET MAIN TAXI RANK (Destination) -GPTSHMATA1901(1001MY1001OL00052037)FROM DENNEBOOM/MAMELODI EAST TAXI RANK, LOAD, TURN LEFT INTO TSAMAYA ROAD,PROCEED TO WATLOO ROAD, TURN RIGHT INTO OLD PRETORIA ROAD, PROCEED INTO CHURCH STREET, PROCEED AND TURN LEFT INTO PRINSLOO STREET,TURN RIGHT INTO PRETORIUS STREET, TURN RIGHT INTO VANDER WALT STREET, PROCEED AND TURN RIGHT INTO BLOED STREET TAXI RANK, OFFLOAD AND LOAD. OFFLOAD AND LOAD ALL THE WAY.

RETURN ROUTE:

FROM BLOED STREET MAIN TAXI RANK, LOAD, TURN RIGHT INTO PRINSLOO STREET, PROCEED AND TURN LEFT INTO VERMELEUN STREET, PROCEED INTO CHURCH STREET, PROCEED TO OLD PRETORIA ROAD, PROCEED AND TURN LEFT INTO WATLOO ROAD, TURN INTO ZASM STREET, TURN INTO MASAKHANE ROAD, PROCEED AND ENTER DENNEBOOM/ MAMELODI EAST TAXI RANK, OFFLOAD AND LOAD ALL THE WAY.

7.2.1.2. DENNEBOOM\MAMELODI MAIN TAXI RANK (Origin), PRETORIA CBD (Destination) -GPTSHMATA1901A1(1001MY1001OL00052038)ALTERNATIVE 1. FROM DENNEBOOM STATION MAIN TAXI RANK, PROCEED AND JOIN PRETORIUS STREET, COLBAYN, PROCEED AND TURN LEFT INTO HEMILTON ROAD, TURN RIGHT IN EASLYN STREET, PROCEED TO SUNNYSIDE, JOIN SKINNER STREET, TURN RIGHT VAN DER WALT STRET, PROCEED INTO BLOED STREET, PROCEED TO BLOED STREET MAIN TAXI RANK, OFFLOAD ONLY,

RETURN ROUTE:

FROM BLOED STREET MAIN TAXI RANK, TURN RIGHT INTO BOOM STREET, TURN RIGHT INTO PRINSLOO STREET, LOAD, PROCEED AND TURN LEFT INTO SCHOEMAN STREET, PROCEED STRAIGHT INTO N4 EAST, TURN LEFT INTO WATERMEYER STREET, PROCEED STRAIGHT INTO WATLOO ROAD, PROCEED AND TURN LEFT INTO ZASM STREET, PROCEED AND TURN RIGHT INTO MASAKHANE STREET, PROCEED AND ENTER DENNEBOOM STATION MAIN TAXI RANK. OFFLOAD AND LOAD.

7.2.1.3. DENNEBOOM STATION MAIN TAXI RANK (Origin), BOSMAN STATION TAXI RANK (Destination) -GPTSHMATA1902(1001MY1001K100052041)FROM DENNEBOOM STATION MAIN TAXI RANK, LOAD, PROCEED STRAIGHT INTO MASAKHANE ROAD, PROCEED STRAIGHT INTO WATLOO ROAD, PROCEED STRAIGHT INTO WATERMEYER ROAD, PROCEED AND TURN RIGHT INTO N4 WEST, PROCEED STRAIGHT INTO PRETORIUS STREET, PROCEED AND TURN LEFT INTO GORDON ROAD, LOAD AND OFFLOAD, PROCEED AND TURN RIGHT INTO DUNCAN STREET, OFFLOAD ONLY, PROCEED AND TURN RIGHT INTO LYNWOOD ROAD, LOAD AND OFFLOAD, PROCEED AND TURN RIGHT INTO PARK STREET, OFFLOAD, PROCEED AND PASS LOFTUS STADIUM, PROCEED AND TURN LEFT INTO ANDRIES STREET OFFLOAD PROCEED AND TURN RIGHT INTO BOSMAN STATION MAIN TAXI RANK, LOAD AND OFFLOAD.

RETURN USING SAME ROUTE:

 7.2.1.4. DENNEBOOM/MAMELODI EAST TAXI RANK (Origin), MARABASTAD VIA GEZINA/SOUTPAN/CHAMBELIN (Destination) - GPTSHMATA1903(1001MY1001IF00052042)(A)
 FROM DENNEBOOM TAXI RANK, LOAD, TURN LEFT INTO TSAMAYA ROAD, PROCEED TO STORMVEOL ROAD, PROCEED TO MICHAEL BRINK STREET, TURN LEFT INTO D.F. MALAN, TURN RIGHT INTO H.F VERWOED DRIVE, PROCEED AND TURN RIGHT INTO DR SALVAGE ROAD, PROCEED TURN LEFT INTO BLOED STREET, PROCEED TURN RIGHT INTO JERUSALEM STREET, PROCEED AND ENTER JERUSALEM TAXI RANK, OFFLOAD AND LOAD ALL THE WAY.

RETURN ROUTE:

FROM JERUSALEM TAXI RANK, LOAD, PROCEED TO BOOM STREET, PROCEED AND TURN LEFT INTO DR SALVAGE STREET, PROCEED AND TURN LEFT INTO VOORTREKKER ROAD, PROCEED TURN RIGHT INTO FREDERIKA STREET, PROCEED AND STURN RIGHT INTO FRATES STREET, PROCED AND TURN LEFT INTO MICHAEL BRIK, PROCEED TO STORMVOEL ROAD, PROCEED AND TURN RIGHT INTO MASAKHANE ROAD, PROCEED AND TURN RIGHT INTO ZASM STREET, TURN RIGHT INTO MASAKHANE STREET, PROCEED AND ENTER DENNEBOOM TAXI RANK, OFFLOAD AND LOAD ALL THE WAY.

7.2.1.5. DENNEBOOM/MAMELODI EAST TAXI RANK (Origin), MARABASTAD VIA GEZINA/SOUTPAN/CHAMBELIN (Destination) - GPTSHMATA1903A1(1001MY1001IF00052044)FROM DENNEBOOM TAXI RANK, LOAD, TURN LEFT INTO TSAMAYA ROAD, PROCEED TO STORMVOEL, PROCEED AND TURN LEFT INTO SOUTPAN ROAD, PROCEED TO BLOED STREET, OFFLOAD ONLY, TURN RIGHT INTO JERUSALEM STREET, PROCEED AND ENTER JERUSALEM TAXI RANK, OFFLOAD AND LOAD ALL THE WAY.

RETURN ROUTE:

FROM JERUSALEM TAXI RANK, LOAD, TURN RIGHT INTO BOOM STREET, PROCEED TO DR SALVAGE, PROCEED TO SOUTPAN ROAD, PROCEED AND TURN LEFT INTO SOUTPAN, PROCEED INTO MICHAEL BRINK, PROCEED TO STORMVOEL, PROCEED TO MASAKHANE ROAD, PROCEED AND TURN RIGHT INTO ZASM STREET, TURN RIGHT INTO MASAKHANE STREET, PROCEED AND ENTER DENNEBOOM TAXI RANK, OFFLOAD AND LOAD ALL THE WAY.

7.2.1.6. DENNEBOOM/MAMELODI EAST TAXI RANK (Origin), MARABASTAD VIA GEZINA/SOUTPAN/CHAMBELIN (Destination) - GPTSHMATA1903A2(1001MY1001IF00052045)FROM DENNEBOOM TAXI RANK, TURN RIGHT INTO TSAMAYA ROAD, PROCEED TO STORMVOEL ROAD,PROCEED TO MICHAEL BRINK, TURN LEFT INTO CHAMBERLIAN ROAD, PROCEED TURN RIGHT INTO SOUTPAN ROAD,PROCEED TO BLOED STREET, OFFLOAD ONLY, TURN RIGHT INTO JERUSALEM STREET, PROCEED AND ENTER JERUSALEM TAXI RANK, OFFLOAD AND LOAD ALL THE WAY.

RETURN ROUTE:

FROM JERUSALEM TAXI RANK, LOAD, TURN RIGHT INTO BOOM STREET, PROCEED TO DR SALVAGE, PROCEED TO SOUTPAN ROAD, PROCEED AND TURN LEFT INTO SOUTPAN, PROCEED TO STORMVOEL, PROCEED TO MASAKHANE ROAD, PROCEED AND TURN RIGHT INTO ZASM STREET, TURN RIGHT INTO MASAKHANE STREET, PROCEED AND ENTER DENNEBOOM TAXI RANK, OFFLOAD AND LOAD ALL THE WAY

7.2.1.7. DENNEBOOM/MAMELODI EAST TAXI RANK (Origin), MARABASTAD VIA GEZINA/SOUTPAN/CHAMBELIN (Destination) - GPTSHMATA1903A3(1001MY1001IF00052051)FROM MAMELODI EAST TAXI RANK, LOAD, TURN LEFT INTO TSAMAYA ROAD, TURN RIGHT INTO CROSS ROAD, PROCEED INTO LEDWABA STREET, PROCEED INTO SIBANDA STREET, TURN RIGHT INTO TSAMAYA ROAD, PASS DENNEBOOM TAXI RANK, PROCEED TO STORMVEOL ROAD, PROCEED TO MICHAEL BRINK STREET, TURN LEFT INTO D.F. MALAN, TURN RIGHT INTO H.F VERWOED DRIVE, PROCEED AND TURN RIGHT INTO DR SALVAGE ROAD, PROCEED TURN LEFT INTO BLOED STREET, PROCEED TURN RIGHT INTO JERUSALEM STREET, PROCEED AND ENTER JERUSALEM TAXI RANK, OFFLOAD AND LOAD ALL THE WAY.

RETURN ROUTE:

FROM JERUSALEM TAXI RANK, LOAD, PROCEED TO BOOM STREET, PROCEED AND TURN LEFT INTO DR SALVAGE STREET, PROCEED AND TURN LEFT INTO VOORTREKKER ROAD, PROCEED TURN RIGHT INTO FREDERIKA STREET, PROCEED AND TURN RIGHT INTO FRATES STREET, PROCEED AND TURN LEFT INTO MICHAEL BRINK, PROCEED TO STORMVOEL ROAD, PROCEED AND TURN RIGHT INTO MASAKHANE ROAD, PROCEED INTO TSAMAYA ROAD, TURN LEFT INTO SIBANDA STREET, TURN RIGHT INTO LEDWABA STREET, PROCEED INTO CROSS ROAD, PROCEED AND TURN LEFT INTO TSAMAYA ROAD, PROCEED AND ENTER MAMELODI EAST TAXI RANK, OFFLOAD AND ALL THE WAY.

7.2.1.8. DENNEBOOM/MAMELODI EAST TAXI RANK (Origin), MARABASTAD VIA GEZINA/SOUTPAN/CHAMBELIN (Destination) - GPTSHMATA1903A4(1001MY1001IF00052052)FROM MAMELODI EAST TAXI RANK, LOAD, TURN LEFT INTO TSAMAYA ROAD, TURN RIGHT INTO CROSS ROAD, PROCEED INTO LEDWABA STREET, PROCEED INTO SIBANDA STREET, TURN RIGHT INTO TSAMAYA ROAD, PASS DENNEBOOM TAXI RANK, PROCEED TO STORMVEOL ROAD, TURN LEFT INTO SOUTPAN ROAD, PROCEED TO DR SALVAGE ROAD, PROCEED STRAIGHT INTO BLOED STREET, OFFLOAD AND LOAD, PROCEED AND TURN RIGHT INTO JERUSALEM STREET, PROCEED AND ENTER MARABASTAD MAIN TAXI RANK, OFFLOAD AND LOAD.

RETURN USING SAME ROUTE

7.2.1.9. NELLMAPIUS TAXI RANK (Origin), MARABASTAD\JERUSELEM TAXI RANK (Destination) -GPTSHMATA1904(1000PO1001IF00052069)FROM NELLMAPIUS TOWNSHIP MAIN TAXI RANK, LOAD, PROCEED TO ALWYN STREET, TURN RIGHT INTO OLD PRETORIA STREET, TURN RIGHT INTO HANS STRYDOM, TURN RIGHT INTO N4 WEST, PROCEED TO PRETORIUS STREET, PROCEED AND TURN RIGHT INTO BOSMAN STREET, PROCEED TURN LEFT INTO BLOEDSTREET, PROCEED TURN RIGHT INTO JERUSALEM STREET, PROCEED AND ENTER JERUSALEM TAXI RANK, OFFLOAD AND LOAD.

RETURN ROUTE:

FROM JERUSALEM TAXI RANK, LOAD, PROCEED TO BOOM STREET, PROCEED AND TURN RIGHTY INTO ANDRIES STREET, PROCEED AND TUR NLEFT INTO SCHOEMAN STREET, PROCEED TO N2 EAST, PROCEED, TURN HANS STRYDOM STREET, PROCEED AN D TURN LEFT INTO OLD PRETORIA ROAD, PROCEED AND TURN ALWYN STREET, PROCEED AND ENTER NELLMAPIUS TOWN, OFFLAOD AND LOAD ALL THE WAY.

7.2.1.1 NELLMAPIUS MAIN TAXI RANK (Origin), PRINSLOO TEMPORARY ALLOCATED TAXI RANK (Destination) -

GPTSHMATA1905(1000PN1000LT00052070)FROM NELLMAPIUS MAIN TAXI RANK, LOAD, PROCEED TO ALWYN STREET, TURN RIGHT INTO OLD PRETORIA ROAD, PROCEED TO CHURCH STREET, PROCEED AND TUR NLEFT IJNTO PRINSLOO STREET, TURN RIGHT INTO PRETORIA STREET, PROCEED AND TURN RIGHT INTO VANDERWALT STREET, PROCEED TO BLOED TAXI RANK, OFFLOAD, PROCEED AND TURN RIGHT INTO BOOM STREET, PROCEED INTO PRINSLOO STREET, AND ENTER PRINSLOO STREET TEMPORARY RANK, OFFLOAD AND LOAD ALL THE WAY.

RETURN ROUTE:

FROM PRINSLOO STREET TEMPORARY TAXI RANK, LOAD, PROCEED AND TURN LEFT INTO CHURCH STREET, PROCEED TO OLD PRETORIA ROAD, PROCEED AND TURN LEFT INTO ALWYN STREET, AND ENTER NELLMAPIUS TAXI RANK, OFFLOAD AND LOAD ALL THE WAY.

7.2.1.1 NELLMAPIUS MAIN TAXI RANK (Origin), BOSMAN STATION TAXI RANK (Destination) -GPTSHMATA1906(1000PN10012J00052071)FROM NELLMAPIUS TAXI RANK, LOAD, PROCEED TO ALWYN STREET, TURN LEFT INTO LESEDI STREET, PROCEED TO OLD PRETORIA ROAD, TURN LEFT INTO SIMON VERMOTEN, PROCEED AND TURN RIGHT INTO N4, PROCEED TO PRETORIUS STREET, TURN LEFT INTO PAUL KRUGER STREET,TURN RIGHT INTO SCHIDING STREET,PROCEED TO BOSMAN STATION, OFFLOAD,

RETURN BY TURNING RIGHT INTO JACOB MAREE STREET, TURN RIGHT INTO SCHOEMAN STREET, BACK INTO N4 EAST, PROCEED TURN LEFT INTO SIMON VERMOTEN, PROCEED AND TURN RIGHT INTO OLD PRETORIA ROAD, PROCEED AND ENTER NELLMAPIUS TAXI RANK, OFFLOAD AND LOAD ALL THE WAY.

7.2.1.1 NELLMAPIUS MAIN TAXI RANK (Origin), PRETORIA BLOED STREET MAIN TAXI RANK (Destination) -GPTSHMATA1907(1000PN10010L00052072)FROM NELLMIPIUS TAXI RANK, LOAD, PROCEED INTO ALWYN STREET, TURN RIGHT INTO OLD PRETORIA ROAD, PROCEED AND TURN LEFT INTO WATERMEYER ROAD, PROCEED AND TURN RIGHT INTO N4 WEST, PROCEED TO PRETORIA STREET, PROCEED AND TURN RIGHT INTO BEATRICE STREET, PROCEEDAND TURN LEFT INTO DR SALVAGE ROAD, PROCEED TO BLOED STREET, OFFLOAD AND LOAD ALL THE WAY.

RETURN ROUTE:

FROM BLOED STREET, LOAD, TURN RIGHT INTO BOOM STREET, PROCEED AND TURN RIGHT INTO PRINSLOO STREET, PROCEED AND TURN RIGHT INOT PRINSLOO STREET, PROCEED AND TURN LEFT INTO WATERMEYER ROAD, PROCEED AND TURN RIGHT INTO PRETORIA ROAD, PROCEED AND TURN LEFT INTO ALWYN STREET, PROCEED AND ENTER NELLMAPIUS TAXI RANK, OFFLOAD AND LOAD ALL THE WAY.

7.2.1.1 NELLMAPIUS MAIN TAXI RANK (Origin), PRETORIA BLOED STREET MAIN TAXI RANK (Destination) -GPTSHMATA1907A1(1000PN10010L00052073)FROM NELLMIPIUS TAXI RANK, LOAD, PROCEED ALWYN STREET, TURN RIGHT INTO OLD PRETORIA ROAD, PROCEED TRURN RIGHT INTO SILVERTON OAKLAND ROAD, PROCEED TO STORMVOEL ROAD, PROCEED TO MICHAEL BRINK ROAD, PROCEED AND TURN LEFT INTO H.F. VERWOED DRIVE, PROCEED AND TURN RIGHT INTO DOCTOR SAVAGE ROAD, PROCEDD TO BLOED STREET RANK OFFLOAD AND LOAD ALL THE WAY.

RETURN ROUTE:

FROM BLOED STREET TAXI RANK, TURN RIGHT INTO BOOM STREET, PROCEED TO DR SALVAGE ROAD, TURN LEFT INOT VOORTREKKER ROAD, PROCEED TURN RIGHT INTO FREDERIKA STREET, PROCEED AND TURN RIGHT INTO FRATES DRIVE, TURN LEFT INTO MICHAEL BRINK STREET, PROCEED TO STORMVOEL ROAD, PROCEED AND TURN RIGHT INTO SILVERTON AUCKLAND ROAD, PROCEED AND TURN RIGHT INTO PRETORIA ROAD, PROCEED AND TURN LEFT INTO ALWYN ROAD, PROCEED AND ENTER NELLMAPIUS TAXI RANK, OFFLOAD AND LOAD ALL THE WAY.

7.2.1.1 DENNEBOOM STATION MAIN TAXI RANK (Origin), BUFFERZONE/IKAGENG/PHOMOLONG/MAMELODI EXTENSION 6 TEMPORARY ALLOCATED TAXI RANK (Destination) -GPTSHMATA1908(1001MY1000GX00052074)FROM DENNEBOOM STATION MAIN TAXI RANK, LOAD, TURN RIGHT INTO TSAMAYA ROAD PROCEED INTO SERAPENG STREET, PASS MAMELODI DAY HOSPITAL PROCEED, TURN LEFT INTO MOTIMALENYORA STREET, DROP OFF AND LOAD,PROCEED AND TURN RIGHT INTO POLOMETSI STREET, DROP OFF AND LOAD,TURN RIGHT INTO MOLOKOLOKO STREET DROP OFF AND LOAD,PROCEED TURN RIGHT INTO HINTER LAND DRIVE,PROCEED AND PASS HANS STRYDOM ROAD, DROP OFF AND LOAD,PROCEED AND CHANGE INTO MOHWELERENG STREET PROCEED UP TO HANS STRYDOM ROAD DROP OFF AND LOAD.

RETURN BACK USING THE SAME ROUTES LOAD.

7.2.1.1 DENNEBOOM STATION MAIN TAXI RANK (Origin), SHELL GARAGE\PHOMOLONG\EXT 6 TEMPORARY ALLOCATED TAXI RANK (Destination) - GPTSHMATA1909(1001MY1000GX00052075)FROM DENNEBOOM STATION MAIN TAXI RANK, LOAD, TURN RIGHT INTO TSAMAYA ROAD PROCEED AND TURN RIGHT INTO HINTER LAND DRIVE PROCEED AND PASS HANS STRYDOM ROAD, DROP OFF AND LOAD, PROCEED AND CHANGE INTO MOHWELERENG STREET PROCEED UP TO HANS STRYDOM ROAD DROP OFF AND LOAD.

RETURN1:

FROM MAHWELERENG TURN LEFT INTO HANS STRYDOM ROAD, PROCEED TURN RIGHT INTO HINTER LAND DRIVE, PROCEED TURN LEFT INTO TSAMAYA ROAD PROCEED TURN LEFT INTO DENNEBOOM MAIN TAXI RANK, DROP OFF AND LOAD.

- 7.2.1.1 DENNEBOOM STATION MAIN TAXI RANK (Origin), LION BRIDGE\MOTIMALENYORA\EXT 4 TEMPORARY ALLOCATED TAXI RANK (Destination) - GPTSHMATA1910(1001MY1001MY00052076)FROM DENNEBOOM STATION MAIN TAXI RANK .TURN RIGHT INTO TSAMAYA ROAD PROCEED AND TURN RIGHT INTO PHIRI STREET PROCEED TURN LEFT INTO HINTER LAND DRIVE PROCEED AND TURN LEFT INTO BROADWAY DRIVE ,PROCEED AND JOIN PHATUDI STREET,PROCEED TURN LEFT INTO TSAMAYA ROAD ,PROCEED NAD TURN LEFT INTO THE DENNEBOOM MAIN TAXI RANK.DROP OFF AND LOAD.
- 7.2.1.1 DENNEBOOM STATION MAIN TAXI RANK (Origin), PHASE 5\RDP\LUSAKA\EXT11\EXT 5 TEMPORARY ALLOACTED TAXI RANK (Destination) - GPTSHMATA1911(1001MY1205RN00052079)FROM DENNEBOOM STATION MAIN TAXI RANK .TURN RIGHT INTO TSAMAYA ROAD PROCEED AND TURN RIGHT INTO SHILOBANE STREET DROP OFF AND LOAD,PROCEED TURN LEFT INTO HANS STRYDOM ROAD,PROCEED AND TURN RIGHT INTO HECTOR PIETERSON DRIVE DROP OFF AND LOAD.

RETURN BACK USING THE SAME ROUTES.

- 7.2.1.1 DENNEBOOM STATION MAIN TAXI RANK (Origin), MAHUBE\EXT10\EXT17 TEMPORARY ALLOCATED TAXI RANK (Destination) - GPTSHMATA1912(1001MY1000NP00052081)FROM DENNEBOOM STATION MAIN TAXI RANK .TURN RIGHT INTO TSAMAYA ROAD PROCEED AND TURN RIGHT INTO MALULEKE STREET, JOIN HANS STRYDOM,TURN LEFT IN TSAMAYA ROAD PROCEED AND TURN LEFT INTO DENNEBOOM STATION MAIN TAXI RANK.
- 7.2.1.1 DENNEBOOM STATION MAIN TAXI RANK (Origin), SANDS\MASEKO TEMPORARY ALLOCATED TAXI RANK (Destination) - GPTSHMATA1913(1001MY138EEQ00052086)FROM DENNEBOOM STATION MAIN TAXI RANK .TURN RIGHT INTO TSAMAYA ROAD PROCEED AND TURN LEFT INTO DR REBEIRO DRIVE, TURN RIGHT INTO SHABANGU STREET, AND PROCEED PASS MASEKO SHOPPING CENTRE, PROCEED AND JOIN TSOMO STREET, TURN LEFT INTO SIBANDA STREET, DROP OFF AND LOAD PROCEED TO WATERKLOOF STREET.THEN JOIN TSAMAYA ROAD, DROP OFF AND LOAD, THE PROCEED TO DENNEBOOM STATION MAIN TAXI RANK,

RETURN BACK USING THE SAME ROUTES.

7.2.1.2 DENNEBOOM STATION MAIN TAXI RANK (Origin), SANDS\KUBONE TEMPORARY ALLOCATED TAXI RANK (Destination) - GPTSHMATA1914(1001MY138AP600052094)FROM DENNEBOOM STATION MAIN TAXI RANK .TURN LEFT INTO TSAMAYA ROAD ,TURN RIGHT INTO MAKHUBELA STREET,DROP OFF AND LOAD ,JOIN KUBONE STREET,PROCEED INTO H.M PITJE STREET,TURN LEFT INTO TSOMO STREET DROP OFF AND LOAD,PROCEED TO BALEBOGENG CENTRE,DROP OFF AND LOAD.

RETURN BACK USING THE SAME ROUTES.

7.2.1.2 DENNEBOOM STATION MAIN TAXI RANK (Origin), NEW ROAD\B3 TEMPORARY ALLOCATED TAXI RANK (Destination) - GPTSHMATA1915(1001MY13743Y00052095)FROM DENNEBOOM STATION MAIN TAXI RANK LOAD, TURN LEFT INTO TSAMAYA ROAD, TURN RIGHT INTO MAKHUBELA STREET, DROP OFF AND LOAD, TURN LEFT INTO SHABANGU STREET, DROP OFF AND LOAD, TURN RIGHT INTO SIBANDA STREET, DROP OFF AND LOAD, PROCEED AND TURN RIGHT INTO MASEHLE STREET, DROP OFF AND LOAD, TURN RIGHT INTO KUBONE STREET, DROP OFF AND LOAD,

RETURN

FROM KUBONE STREET, PROCEED INTO MAKHUBELA STREET, DROP OFF AND LOAD, PROCEED AND TURN LEFT INTO TSAMAYA ROAD, DROP OFF AND LOAD, TURN RIGHT INTO DENNEBOOM STATION MAIN TAXI RANK.DROP OFF AND LOAD.

7.2.1.2 DENNEBOOM/MAMELODI EAST TAXI RANK (Origin), WATERKLOOF VIA HYPERAMA (INFORMALTAXI RANK) (Destination) - GPTSHMATA1917(1001MY1205O400052097)FROM DENNEBOOM/MAMELODI EAST TAXI RANK LOAD, PROCEED INTO MASAKHANE ROAD, DROP OFF AND LOAD PROCEED AND JOIN WATLOO ROAD, DROP OFF AND LOAD, PROCEED AND JOIN WATER MEYER STREET, DROP OFF AND LOAD, TURN LEFT INTO GLENWOOD ROAD, DROP OFF AND LOAD PROCEED AND TURN RIGHT INTO INGERSOL ROAD DROP OFF AND LOAD, PROCEED AND JOIN LOIS AVENUE DROP OFF AND LOAD, PROCEED STRAIGHT AND TURN RIGHT INTO HYPERAMA SHOPPING CENTRE DROP OFF AND LOAD.

RETURN BACK THE SAME ROUTE TO DENNEBOOM/ MAMELODI EAST TAXI RANK DROP OFF AND LOAD.

7.2.1.2 DENNEBOOM/MAMELODI EAST TAXI RANK (Origin), WATERKLOOF VIA LYNWOOD ROAD (BROOKLYN SHOPPING CENTRE) (Destination) - GPTSHMATA1918(1001MY12050400052098)FROM DENNEBOOM/MAMELODI EAST TAXI RANK LOAD, PROCEED INTO MASAKHANE ROAD, PROCEED AND JOIN WATLOO ROAD, PROCEED AND JOIN WATER MEYER ROAD DROP OFF AND LOAD, PROCEED AND JOIN LYNBURG STREET DROP OFF AND LOAD, PROCEED AND TURN LEFT INTO GLENWOOD ROAD DROP OFF AND LOAD, TURN RIGHT INTO LYNWOOD ROAD DROP OFF AND LOAD, PROCEED STRAIGHT AND TURN LEFT INTO DUNCAN ROAD DROP OFF AND LOAD, TURN LEFT INTO CROWN STREET DROP OFF AND LOAD, PROCEED AND TURN RIGHT INTO BROOKLYN SHOPPING CENTRE DROP OFF AND LOAD.

RETURN BACK THE SAME ROUTE, DROP OFF AND LOAD.

7.2.1.2 DENNEBOOM/MAMELODI EAST TAXI RANK (Origin), ERASMUS KLOOF TAXI RANK (Destination) -GPTSHMATA1919(1001MY10011Q00052099)FROM DENNEBOOM/MAMELODI EAST TAXI RANK LOAD, PROCEED INTO MASAKHANE ROAD, TURN LEFT INTO SIMON VER MOOTEN ROAD DROP OFF AND LOAD, PROCEED STRAIGHT AND TURN LEFT INTO LYNWOOD ROAD DROP OFF AND LOAD, TURN RIGHT INTO HANS STRYDOM ROAD DROP OFF AND LOAD, PROCEED AND TURN LEFT INTO DELFY STREET DROP OFF AND LOAD, PROCEED AND TURN RIGHT INTO RUBEN STEIN ROAD DROP OFF AND LOAD, PROCEED STRAIGHT INTO ERASMUS KLOOF TAXI RANK DROP OFF AND LOAD.

RETURN BACK THE SAME ROUTE, AND DROPPING OFF AND LOAD.

7.2.1.2 DENNEBOOM/MAMELODI EAST TAXI RANK (Origin), SILVERLAKE TEMORARY ALLOCATED TAXI RANK (Destination) - GPTSHMATA1920(1001MY1000MM00052112)FROM DENNEBOOM/MAMELODI EAST TAXI RANK LOAD, PROCEED AND JOIN MASAKHANE ROAD, PROCEED AND JOIN SIMON VER MOOTEN ROAD DROP OFF AND LOAD, PROCEED AND TURN LEFT INTO LYNWOOD ROAD DROP OFF AND LOAD, PROCEED AND PASS HANSDRIJDOM ROAD, PROCEED STRAIGHT INTO SILVERLAKE TEMPORARY ALLOCATED TAXI RANK DROP OFF AND LOAD.

RETURN

FROM SILVERLAKE TEMPORARY ALLOCATED TAXI RANK LOAD, PROCEED AND JOIN LYNWOOD ROAD, PROCEED STRAIGHT AND TURN RIGHT INTO SIMON VER MOOTEN ROAD DROP OFF AND LOAD, PROCEED AND JOIN ZASAM STREET DROP OFF AND LOAD, PROCEED AND TURN RIGHT INTO MASAKHANE ROAD, PROCEED INTO DENNEBOOM/MAMELODI EAST TAXI RANK.

7.2.1.2 DENNEBOOM/MAMELODI EAST TAXI RANK (Origin), SILVERLAKE TEMORARY ALLOCATED TAXI RANK (Destination) - GPTSHMATA1920A1(1001MY1000MM00052113)FROM DENNEBOOM/MAMELODI EAST TAXI RANK LOAD, PROCEED INTO MASAKHANE ROAD, PROCEED AND JOIN SIMON VER MOOTEN ROAD DROP OFF AND LOAD, PROCEED AND TURN LEFT INTO OLD PRETORIA ROAD DROP OFF AND LOAD, PROCEED AND TURN RIGHT INTO LIBERTAS ROAD DROP OFF AND LOAD, PROCEED AND TURN LEFT INTO STELLENBERG ROAD DROP OFF AND LOAD, PROCEED AND PASS HANSDRIJDOM ROAD, PROCEED INTO TRADE CENTRE DROP OFF AND LOAD.

RETURN BACK THE SAME ROUTE, DROP OFF AND LOAD.

7.2.1.2 DENNEBOOM/MAMELODI EAST TAXI RANK (Origin), CONSTANTIA PARK TEMPORARY ALLOCATED TAXI RANK (Destination) - GPTSHMATA1921(1001MY12050E00052114)FROM DENNEBOOM/MAMELODI EAST TAXI RANK LOAD, PROCEED AND JOIN MASAKHANE ROAD, PROCEED AND JOIN SIMON VER MOOTEN ROAD DROP OFF AND LOAD, PROCEED AND TURN RIGHT INTO LYNWOOD ROAD DROP OFF AND LOAD, PROCEED AND TURN LEFT INTO GENERAL LOUIS BOTHA AVENUE DROP OFF AND LOAD, PROCEED STRAIGHT AND TURN LEFT INTO ATTER BURY ROAD DROP OFF AND LOAD, PROCEED TURN RIGHT INTO WINDSOR DRIVE DROP OFF AND LOAD, PROCEED AND TURN RIGHT INTO JAQUELINE STREET DROP OFF AND LOAD, PROCEED TURN LEFT INTO SERENE STREET DROP OFF AND LOAD, PROCEED AND TURN LEFT INTO SERENE STREET DROP OFF AND LOAD, PROCEED AND TURN LEFT INTO ISIE SMUTS STREET DROP OFF AND LOAD, PROCEED AND TURN LEFT INTO DUVERNOY STREET DROP OFF AND LOAD, PROCEED STRAIGHT INTO CONSTANTIA PARK TEMPORARY ALLOCATED TAXI RANK DROP OFF AND LOAD.

RETURN BACK THE SAME ROUTE, DROP OFF AND LOAD.

7.2.1.2 DENNEBOOM/MAMELODI EAST TAXI RANK (Origin), ELARDUSPARK VIA MORELETA PARK TEMPORARY ALLOCATED TAXI RANK (Destination) - GPTSHMATA1922(1001MY1205MT00052115)FROM DENNEBOOM/MAMELODI EAST TAXI RANK LOAD, PROCEED AND JOIN MASAKHANE ROAD, PROCEED AND JOIN WATLOO ROAD, PROCEED AND JOIN WATER MEYER STREET DROP OFF AND LOAD, PROCEED AND TURN RIGHT INTO CUSSONIA STREET DROP OFF AND LOAD, PROCEED AND TURN LEFT INTO MEIRING NAUDE STREET DROP OFF AND LOAD, PROCEED AND CROSS LYNWOOD ROAD, PROCEED STRAIGHT INTO N1 SOUTH, PROCEED STRIAGHT AND TURN LEFT INTO DELMAS OFF RAMP, TURN RIGHT INTO ELARDUS PARK SHOPPING CENTRE DROP OFF AND LOAD.

RETURN BACK THE SAME ROUTE, DROP OFF AND LOAD.

7.2.1.2 DENNEBOOM/MAMELODI EAST TAXI RANK (Origin), WOODLOANDS/MORELETA EAST TEMPORARY ALLOCATED TAXI RANK (Destination) - GPTSHMATA1923(1001MY1205MW00052116)FROM DENNEBOOM/MAMELODI EAST TAXI RANK LOAD, PROCEED AND JOIN MASAKHANE ROAD, TURN LEFT INTO SIMON VER MOOTEN ROAD DROP OFF AND LOAD, PROCEED AND TURN LEFT INTO OLD PRETORIA ROAD DROP OFF AND LOAD, PROCEED TURN RIGHT INTO LIBERTAS ROAD DROP OFF AND LOAD, PROCEED TURN LEFT INTO STELLENBERG AVENUE DROP OFF AND LOAD, PROCEED AND TURN RIGHT INTO HANS STRYDOM ROAD DROP OFF AND LOAD, PROCEED AND TURN LEFT INTO OLYMPUS DRIVE DROP OFF AND LOAD, PROCEED AND JOIN DEVILLE BOIS MARVIL DRIVE DROP OFF AND LOAD, PROCEED AND PROSEED AND TURN LEFT INTO STELLENBERG AVENUE DROP OFF AND LOAD, PROCEED AND PROCEED AND DROP OFF AND LOAD, PROCEED DROP OFF AND LOAD, PROCEED AND TURN LEFT INTO OLYMPUS DRIVE DROP OFF AND LOAD, PROCEED AND JOIN DEVILLE BOIS MARVIL DRIVE DROP OFF AND LOAD, PROCEED STRAIGHT UPTO OLIVEWOOD CENTRE DROP OFF AND LOAD, PROCEED STRAIGHT UPTO ELARDUS PARK SHOPPING CENTRE DROP OFF AND LOAD.

RETURN BACK THE SAME ROUTE, DROP OFF AND LOAD.

7.2.1.3 DENNEBOOM/MAMELODI EAST TAXI RANK (Origin), ONBEKEND/WELBEKEND TEMPORARY ALLOCATED TAXI RANK (Destination) - GPTSHMATA1924(1001MY1205UD00052118)FROM DENNEBOOM/MAMELODI EAST TAXI RANK LOAD, PROCEED AND JOIN MASAKHANE ROAD, PROCEED AND JOIN SIMON VER MOOTEN ROAD DROP OFF AND LOAD, PROCEED AND TURN LEFT INTO LYWOOD ROAD DROP OFF AND LOAD, PROCEED AND TURN RIGHT INTO HANS STRYDOM ROAD DROP OFF AND LOAD, PROCEED AND TURN LEFT INTO GARSFONTEIN ROAD DROP OFF AND LOAD, PROCEED AND PASS PRETORIA EAST HOSPITAL DROP OFF AND LOAD, PASS WOODLANDS BOULEVARD, MOOIKLOOF, RIETFONTIEN, GROOTFONTEIN, TIERPOORT, PROCEED AND TURN LEFT INTO R25 TO BRONKHORSPRUIT, PROCEED AND TURN LEFT INTO M6(LYNWOOD ROAD) DROP OFF AND LOAD.

RETURN BACK THE SAME ROUTE, DROP OFF AND LOAD.

7.2.1.3 DENNEBOOM/MAMELODI EAST TAXI RANK (Origin), BROOKLYN TAXI RANK (Destination) -GPTSHMATA1925(1001MY1000L300052119)FROM DENNEBOOM/MAMELODI EAST TAXI RANK LOAD, PROCEED AND JOIN MASAKHANE ROAD, PROCEED AND JOIN SIMON VER MOOTEN ROAD DROP OFF AND LOAD, PROCEED AND TURN RIGHT INTO N4, TO PRETORIA, PROCEED AND TURN LEFT INTO GORDON ROAD DROP OFF AND LOAD, PROCEED AND JOIN DUNCAN ROAD DROP OFF AND LOAD, PROCEED UPTO BROOKLYN SHOPPING CENTRE TAXI RANK DROP OFF AND LOAD.

RETURN ROUTE:

FROM BROOKLYN SHOPPING CENTRE TAXI RANK LOAD, PROCEED INTO DUNCAN STREET, PROCEED AND TURN RIGHT INTO LYNWOOD ROAD DROP OFF AND LOAD, PROCEED AND TURN LEFT INTO LYNBURN ROAD DROP OFF AND LOAD, PROCEED TURN RIGHT INTO WATER MEYER STREET DROP OFF AND LOAD, PROCEED AND JOIN WATLOO ROAD, TURN LEFT INTO ZASM ROAD, PROCEED STRAIGHT INTO DENNEBOOM/MAMELODI EAST TAXI RANK.

7.2.1.3 DENNEBOOM/MAMELODI EAST TAXI RANK (Origin), CENTURION TAXI RANK (Destination) -GPTSHMATA1926(1001MY1001KT00052120)FROM DENNEBOOM/MAMELODI EAST MAIN TAXI RANK, LOAD, PROCEED INTO MASAKHANE ROAD, PROCEED INTO WATLOO ROAD, PROCEED INTO WATERMEYER ROAD, PROCEED AND TURN RIGHT INTO N4 WEST, PROCEED ANDD TURN LEFT INTO N1 SOUTH, PROCEED AND OFFRAMP LEFT INTO JOHN VOSTER DRIVE, PROCEED AND TURN RIGHT INTO LENCHEN AVENUE, TURN LEFT INTO SOUTH STREET, TURN LEFT INTO CENTURION MAIN TAXI RANK, OFFLOAD AND LOAD.

RETURN TRIP.

FROM CENTURION MAIN TAXI RANK, LOAD, TURN RIGHT INTO SOUTH STREET, PROCEED AND TURN RIGHT INTO HEUEEL STREET, PROCEED AND TURN LEFT INTO JOHN VOSTER DRIVE, PROCEED AND TURN LEFT INTO N1 NORTH, PROCEED AND TURN LEFT INTO N4 EAST, PROCEED AND TURN LEFT INTO WATERMEYER ROAD, PROCEED AINTO WATLOO ROAD, TURN LEFT INTO ZASM STREET, PROCEED AND TURN RIGHT INTO MASAKHANE ROAD, PROCEED AND ENTER DENNEBOOM STATION MAIN TAXI RANK, OFFLOAD AND LOAD, 7.2.1.3 DENNEBOOM/MAMELODI EAST TAXI RANK (Origin), MIDRAND/ALEXANDRA/SANDTON CITY (Destination) -GPTSHMATA1927(1001MY1001KO10052121)FROM DENNEBOOM/MAMELODI EAST MAIN TAXI RANK, LOAD, PROCEED INTO MASAKHANE ROAD, PROCEED INTO WATLOO ROAD, PROCEED STRAIGHT INTO WATERMEYER ROAD, PROCEED AND TURN RIGHT INTO N4 WEST, PROCEED AND TURN LEFT N1 SOUTH, PROCEED AND PASS CENTURION, PROCEED TURN LEFT INTO OLD JOHANNESBURG ROAD, PROCEED AND TURN RIGHT INTO BRAKFONTEIN ROAD, PROCEED AND TURN LEFT INTO OLD JOHANNESBURG ROAD, PROCEED AND TURN RIGHT INTO BRAKFONTEIN ROAD, PROCEED AND TURN LEFT INTO OLD JOHANNESBURG ROAD, PROCEED AND TURN LEFT INTO VODACOM BOULEVARD, OFFLOAD ONLY, TURN BACK INTO BOULEVARD ROAD, PROCEED AND TURN LEFT INTO NOORDWYK LEYER ROAD, PROCEED AND TURN LEFT INTO NEW ROAD AVENUE, PROCEED AND TURN RIGHT INTO OLD PRETORIA MAIN ROAD, PROCEED AND TURN LEFT INTO SUID STREET, PROCEED INTO MIDRAND TAXI RANK, OFFLOAD ONLY, TURN RIGHT INTO SUID STREET, TURN LEFT INTO OLD PRETORIA MAIN ROAD, PROCEED AND TURN RIGHT INTO ALLENDALE ROAD, TURN LEFT INTO SUID STREET, PROCEED AND OFFRAMP LEFT INTO WOODMEAD ROAD, PROCEED AND TURN LEFT INTO WOODMEAD DRIVE, PROCEED AND OFFRAMP LEFT INTO WOODMEAD ROAD, PROCEED AND TURN LEFT INTO WOODMEAD DRIVE, PROCEED AND TURN RIGHT INTO PRETORIA MAIN ROAD, PROCEED AND TURN LEFT INTO WOODMEAD DRIVE, PROCEED AND TURN RIGHT INTO PRETORIA MAIN ROAD, PROCEED AND TURN LEFT INTO WOODMEAD DRIVE, PROCEED AND TURN RIGHT INTO PRETORIA MAIN ROAD, PROCEED AND TURN LEFT INTO WOODMEAD DRIVE, PROCEED AND TURN RIGHT INTO PRETORIA MAIN ROAD, PROCEED AND TURN LEFT INTO WOODMEAD DRIVE, PROCEED AND TURN RIGHT INTO THIRD AVENUE, PROCEED AND TURN LEFT INTO OLD PRETORIA MAIN ROAD, PROCEED AND TURN RIGHT INTO THIRD AVENUE, PROCEED AND TURN LEFT INTO OLD PRETORIA MAIN ROAD, PROCEED AND TURN RIGHT INTO THIRD AVENUE, PROCEED AND TURN LEFT INTO OLD PRETORIA MAIN ROAD, PROCEED AND TURN RIGHT INTO THIRD AVENUE, PROCEED AND TURN LEFT INTO OLD PRETORIA MAIN ROAD, PROCEED AND TURN RIGHT INTO THIRD AVENUE, PROCEED AND TU

RETURN BACK USING SAME ROUTE.

7.2.1.3 DENNEBOOM/MAMELODI EAST TAXI RANK (Origin), HAMMANSKRAAL/KOPANONG MAIN TAXI RANK (Destination) - GPTSHMATA1928(1001MY1001N100052122)FROM DENNEBOOM STATION MAIN TAXI RANK, LOAD, TURN LEFT INTO TSAMAYA ROAD, PROCEED STRAIGHT INTO STORMVOEL STREET, PROCEED AND TURN RIGHT INTO N1 NORTH, PROCEED TURN LEFT AT WALLMANSTHAL OFF RAMP, TURN RIGHT INTO R101 NORTH, PROCEED AND CROSS DOUGLAS ROAD, PROCEED AND TURN LEFT INTO HAMMANSKRAAL/KOPANONG MAIN TAXI RANK.

FROM HAMMANSKRAAL KOPANONG MAIN TAXI RANK, LOAD, TURN RIGHT INTO HERMAN STREET, TURN RIGHT INTO R101, TURN LEFT TOWARDS WALLMANSTHAL ROAD, PROCEED AND TURN RIGHT INTO N1 SOUTH, PROCEED AND TURN LEFT INTO STORMVOEL/MAMELODI OFF RAMP, PROCEED AND TURN LEFT STORMVOEL ROAD, PROCEED AND TURN RIGHT INTO MASAKHANE ROAD, TURN RIGHT INTO ZASM STREET, PROCEE INTO DENNEBOOM MAIN TAXI RANK. OFFLOAD AND LOAD

7.2.1.3 DENNEBOOM/MAMELODI EAST TAXI RANK (Origin), WONDERBOOM STATION/WONDERPARK/ROSSLYN (Destination) - GPTSHMATA1931(1001MY1000N800052124)FROM DENNEBOOM/MAMELODI EAST TAXI RANK LOAD, INTO TSAMAYA ROAD PROCEED AND JOIN STORMVOEL PROCEED TURN RIGHT INTO N1 TO PIETERSBURG PROCEED TURN LEFT INTO ZAMBESI DRIVE PROCEED PASS KOLONADE, SINOVILLE PROCEED AND TURN RIGHT INTO LAVENDER ROAD, TURN LEFT INTO ONDERSTEPOORT ROAD TURN LEFT INTO M1 TO PRETORIA PROCEED UPTO WONDERBOOM STATION DROP OFF AND LOAD, TURN RIGHT INTO RACHEL DE BEER STREET PROCEED PASS THERESA PARK DROP OFF, PROCEED ON RACHEL DE BEER, PROCEED AND JOIN BRITS ROAD, CROSS OVER (R80) MABOPANE HIGHWAY TURN RIGHT INTO HEINRICH AVENUE TURN RIGHT INTO WONDERPARK SHOPPING CENTRE DROP OFF AND LOAD, FROM WONDERPARK SHOPPING CENTRE TURN LEFT INTO HEINRICH AVENUE TURN LEFT INTO BRITS ROAD PROCEED AND TURN LEFT INTO R80 MABOPANE HIGHWAY PROCEED UNTIL AT ROSSLYN OFF RAMP TURN LEFT INTO BRITS ROAD PROCEED AND JOIN ROSSLYN ROAD INTO ROSSLYN SHOPPING CENTRE DROP OFF AND LOAD,

RETURN BACK SAME ROUTE TO WONDERBOOM STATION, TURN RIGHT INTO ONDERSTEPOORT ROAD PROCEED AND TURN RIGHT INTO LAVENDER ROAD PROCEED AND TURN LEFT INTO ZAMBESI ROAD PROCEED, PASS SINOVILLE, PASS KOLONADE PROCEED AND TURN RIGHT INTO N1 SOUTH PROCEED AND TURN LEFT INTO STORNVOEL / MAMELODI OFF RAMP PROCEED AND TURN LEFT STORMVOEL ROAD TURN RIGHT INTO MASAKHANE ROAD TURN RIGHT INTO ZASM STREET, TURN RIGHT INTO DENNEBOOM STATION DROP OFF.

7.2.1.3 DENNEBOOM/MAMELODI EAST TAXI RANK (Origin), WONDERBOOM STATION/WONDERPARK/ROSSLYN (Destination) - GPTSHMATA1931A1(1001MY1000N900052125)FROM DENNEBOOM/MAMELODI EAST TAXI RANK LOAD, INTO TSAMAYA ROAD PROCEED AND JOIN STORMVOEL PROCEED TURN RIGHT INTO N1 TO PIETERSBURG PROCEED TURN LEFT INTO ZAMBESI DRIVE PROCEED PASS KOLONADE, SINOVILLE PROCEED AND TURN RIGHT INTO LAVENDER ROAD, TURN LEFT INTO ONDERSTEPOORT, PROCEED AND PASS AKASIA, PROCEED AND JOIN BRITS ROAD PROCEED AND JOIN ROSSELYN ROAD, PROCEED STRAIGHT INTO ROSSLYN TAXI RANK DROP OFF AND LOAD.

RETURN BACK THE SAME ROUTE. DROP OFF AND LOAD.

7.2.1.3 DENNEBOOM/MAMELODI EAST TAXI RANK (Origin), TEMBISA OAKMOOR TAXI RANK (Destination) -GPTSHMATA1932(1001MY1001MK10052126)FROM DENNEBOOM/MAMELODI EAST TAXI RANK LOAD, PROCEED AND JOIN MASAKHANE ROAD, PROCEED AND JOIN WATLOO ROAD, PROCEED AND JOIN WATER MEYER ROAD, TURN RIGHT INTO N4 WEST, PROCEED AND TURN LEFT INTO N1 SOUTH, PROCEED TURN LEFT INTO JAN SMUTS OFF RAMP (R21) PROCEED AND TURN LEFT INTO OLIFANTSFONTEIN OFF RAMP, TURN RIGHT OLD KEMPTON PARK ROAD DROP OFF, PROCEED STRAIGHT AND TURN LEFT INTO OLD KEMPTON PARK DROP OFF ROAD, TURN RIGHT INTO TEMBISA SOUTH ROAD DROP OFF, PROCEED AND TURN LEFT INTO BRIAN MAZIBUKO STREET DROP OFF, PROCEED STRAIGHT INTO TEMBISA OAKMOOR TAXI RANK DROP OFF AND LOAD.

RETURN BACK THE SAME ROUTE.

7.2.1.3 DENNEBOOM/MAMELODI EAST TAXI RANK (Origin), TEMBISA OAKMOOR TAXI RANK (Destination) -GPTSHMATA1932A1(1001MY1001MK10052127)FROM DENNEBOOM/MAMELODI EAST TAXI RANK LOAD, PROCEED AND JOIN MASAKHANE ROAD, PROCEED AND JOIN WATLOO ROAD, PROCEED AND JOIN WATER MEYER ROAD, TURN RIGHT INTO N4 WEST, PROCEED AND TURN LEFT INTO N1 SOUTH, PROCEED TURN LEFT INTO BOTHA AVENUE, DROP OFF AT IRENE STATION, PROCEED AND JOIN IRENE ROAD, PROCEED STRAIGHT UNTIL AT OLIFANTS FONTEIN ROAD DROP OFF, PROCEED AND PASS TEMBISA HOSPITAL DROP OFF, PROCEED AND JOIN BRIAN MAZIBUKO STREET, PROCEED STRAIGHT INTO TEMBISA OAKMOOR TAXI RANK DROP OFF AND LOAD.

RETURN BACK THE SAME ROUTE.

7.2.1.3 DENNEBOOM STATION MAIN TAXI RANK (Origin), NELLMAPIUS\EXT1,2,3,4 (Destination) -GPTSHMATA1916(1001MY1001PO00052312)FROM DENNEBOOM STATION MAIN TAXI RANK .TURN LEFT INTO MASAKHANE ROAD,JOIN SIMON VERMOOTEN ROAD,DROP OFF AND LOAD,TURN LEFT INTO PRETORIA ROAD,TURN LEFT INTO LOV DRIVE AVENUE INTO NELLMAPIUS. DROP OFF AND LOAD.

RETURN BACK THE SAME ROUTES.

7.2.1.4 DENNEBOOM/MAMELODI EAST TAXI RANK (Origin), Cullinan (Oak Ave & R513) (Destination) -GPTSH(MATA)1930(1001QA1000Q210120460)FROM DENNEBOOM/ MAMELODI EAST TAXI RANK LOAD, TURN RIGHT INTO TSAMAYA ROAD, PROCEED AND TURN LEFT INTO BAVIAAN ROAD, PROCEED AND RIGHT INTO CULLINAN ROAD, PROCEED STRAIGHT INTO CULLINAN SHOPPING CENTRE DROP OFF AND LOAD, AND RETURN BACK SAME ROUTE TO DENNEBOOM /MAMELODI EAST TAXI RANK.

3) 212 DINDKENG STR, MORETELE VIEW, MAMELODI,

0101 MAMELODI AMALGAMATED TAXI

Gazette Number: GPGTSHW 624 (26 Mar 2013)

ASSOCIATION

5) 1 x 15 (Seating)

- 1) AOGPGP0113082 2) T.M NALANE 6809135668083 9
- 4) LGPGP0154105 Amendment of Route
- 6)
- 7.1.) Proposed List of Routes
- 7.1.1.) Minibus taxi-type service

OFF AND LOAD

7.1.1.1. DENNEBOOM STATION MAIN TAXI RANK (Origin), BUFFERZONE/IKAGENG/PHOMOLONG/MAMELODI EXTENSION 6 TEMPORARY ALLOCATED TAXI RANK (Destination) -GPTSHMATA1908(1001MY1000GX00052074)FROM DENNEBOOM STATION MAIN TAXI RANK, LOAD, TURN RIGHT INTO TSAMAYA ROAD PROCEED INTO SERAPENG STREET, PASS MAMELODI DAY HOSPITAL PROCEED ,TURN LEFT INTO MOTIMALENYORA STREET, DROP OFF AND LOAD,PROCEED AND TURN RIGHT INTO POLOMETSI STREET, DROP OFF AND LOAD,TURN RIGHT INTO MOLOKOLOKO STREET DROP OFF AND LOAD ,PROCEED TURN RIGHT INTO HINTER LAND DRIVE,PROCEED AND PASS HANS STRYDOM ROAD, DROP OFF AND LOAD,PROCEED AND CHANGE INTO MOHWELERENG STREET PROCEED UP TO HANS STRYDOM ROAD DROP

RETURN BACK USING THE SAME ROUTES LOAD.

7.1.1.2. DENNEBOOM/MAMELODI EAST TAXI RANK (Origin), SILVERLAKE TEMORARY ALLOCATED TAXI RANK (Destination) - GPTSHMATA1920(1001MY1000MM00052112)FROM DENNEBOOM/MAMELODI EAST TAXI RANK LOAD, PROCEED AND JOIN MASAKHANE ROAD, PROCEED AND JOIN SIMON VER MOOTEN ROAD DROP OFF AND LOAD, PROCEED AND TURN LEFT INTO LYNWOOD ROAD DROP OFF AND LOAD, PROCEED AND PASS HANSDRIJDOM ROAD, PROCEED STRAIGHT INTO SILVERLAKE TEMPORARY ALLOCATED TAXI RANK DROP OFF AND LOAD.

RETURN

FROM SILVERLAKE TEMPORARY ALLOCATED TAXI RANK LOAD, PROCEED AND JOIN LYNWOOD ROAD, PROCEED STRAIGHT AND TURN RIGHT INTO SIMON VER MOOTEN ROAD DROP OFF AND LOAD, PROCEED AND JOIN ZASAM STREET DROP OFF AND LOAD, PROCEED AND TURN RIGHT INTO MASAKHANE ROAD, PROCEED INTO DENNEBOOM/MAMELODI EAST TAXI RANK.

7.1.1.3. DENNEBOOM/MAMELODI EAST TAXI RANK (Origin), CONSTANTIA PARK TEMPORARY ALLOCATED TAXI RANK (Destination) - GPTSHMATA1921(1001MY12050E00052114)FROM DENNEBOOM/MAMELODI EAST TAXI RANK LOAD, PROCEED AND JOIN MASAKHANE ROAD, PROCEED AND JOIN SIMON VER MOOTEN ROAD DROP OFF AND LOAD, PROCEED AND TURN RIGHT INTO LYNWOOD ROAD DROP OFF AND LOAD, PROCEED AND TURN LEFT INTO GENERAL LOUIS BOTHA AVENUE DROP OFF AND LOAD, PROCEED STRAIGHT AND TURN LEFT INTO ATTER BURY ROAD DROP OFF AND LOAD, PROCEED TURN RIGHT INTO WINDSOR DRIVE DROP OFF AND LOAD, PROCEED AND TURN RIGHT INTO JAQUELINE STREET DROP OFF AND LOAD, PROCEED TURN LEFT INTO SERENE STREET DROP OFF AND LOAD, PROCEED AND TURN LEFT INTO SERENE STREET DROP OFF AND LOAD, PROCEED AND TURN LEFT INTO ISIE SMUTS STREET DROP OFF AND LOAD, PROCEED AND TURN LEFT INTO DUVERNOY STREET DROP OFF AND LOAD, PROCEED STRAIGHT INTO CONSTANTIA PARK TEMPORARY ALLOCATED TAXI RANK DROP OFF AND LOAD.

RETURN BACK THE SAME ROUTE, DROP OFF AND LOAD.

7.1.1.4. DENNEBOOM/MAMELODI EAST TAXI RANK (Origin), ELARDUSPARK VIA MORELETA PARK TEMPORARY ALLOCATED TAXI RANK (Destination) - GPTSHMATA1922(1001MY1205MT00052115)FROM DENNEBOOM/MAMELODI EAST TAXI RANK LOAD, PROCEED AND JOIN MASAKHANE ROAD, PROCEED AND JOIN WATLOO ROAD, PROCEED AND JOIN WATER MEYER STREET DROP OFF AND LOAD, PROCEED AND TURN RIGHT INTO CUSSONIA STREET DROP OFF AND LOAD, PROCEED AND TURN LEFT INTO MEIRING NAUDE STREET DROP OFF AND LOAD, PROCEED AND CROSS LYNWOOD ROAD, PROCEED STRAIGHT INTO N1 SOUTH, PROCEED STRIAGHT AND TURN LEFT INTO DELMAS OFF RAMP, TURN RIGHT INTO ELARDUS PARK SHOPPING CENTRE DROP OFF AND LOAD.

RETURN BACK THE SAME ROUTE, DROP OFF AND LOAD.

7.1.1.5. DENNEBOOM/MAMELODI EAST TAXI RANK (Origin), WOODLOANDS/MORELETA EAST TEMPORARY ALLOCATED TAXI RANK (Destination) - GPTSHMATA1923(1001MY1205MW00052116)FROM DENNEBOOM/MAMELODI EAST TAXI RANK LOAD, PROCEED AND JOIN MASAKHANE ROAD, TURN LEFT INTO SIMON VER MOOTEN ROAD DROP OFF AND LOAD, PROCEED AND TURN LEFT INTO OLD PRETORIA ROAD DROP OFF AND LOAD, PROCEED TURN RIGHT INTO LIBERTAS ROAD DROP OFF AND LOAD, PROCEED TURN LEFT INTO STELLENBERG AVENUE DROP OFF AND LOAD, PROCEED AND TURN RIGHT INTO HANS STRYDOM ROAD DROP OFF AND LOAD, PROCEED AND TURN LEFT INTO OLYMPUS DRIVE DROP OFF AND LOAD, PROCEED AND JOIN DEVILLE BOIS MARVIL DRIVE DROP OFF AND LOAD, PROCEED AND PASS WOOD LANDS

1

BOULEVARD AND GOLF COURT DROP OFF AND LOAD, PROCEED STRAIGHT UPTO OLIVEWOOD CENTRE DROP OFF AND LOAD, PROCEED STRAIGHT UPTO ELARDUS PARK SHOPPING CENTRE DROP OFF AND LOAD.

RETURN BACK THE SAME ROUTE, DROP OFF AND LOAD.

7.1.1.6. DENNEBOOM/MAMELODI EAST TAXI RANK (Origin), ONBEKEND/WELBEKEND TEMPORARY ALLOCATED TAXI RANK (Destination) - GPTSHMATA1924(1001MY1205UD00052118)FROM DENNEBOOM/MAMELODI EAST TAXI RANK LOAD, PROCEED AND JOIN MASAKHANE ROAD, PROCEED AND JOIN SIMON VER MOOTEN ROAD DROP OFF AND LOAD, PROCEED AND TURN LEFT INTO LYWOOD ROAD DROP OFF AND LOAD, PROCEED AND TURN RIGHT INTO HANS STRYDOM ROAD DROP OFF AND LOAD, PROCEED AND TURN LEFT INTO GARSFONTEIN ROAD DROP OFF AND LOAD, PROCEED AND PASS PRETORIA EAST HOSPITAL DROP OFF AND LOAD, PASS WOODLANDS BOULEVARD, MOOIKLOOF, RIETFONTIEN, GROOTFONTEIN, TIERPOORT, PROCEED AND TURN LEFT INTO R25 TO BRONKHORSPRUIT, PROCEED AND TURN LEFT INTO M6(LYNWOOD ROAD) DROP OFF AND LOAD.

RETURN BACK THE SAME ROUTE, DROP OFF AND LOAD.

7.1.1.7. DENNEBOOM/MAMELODI EAST TAXI RANK (Origin), BROOKLYN TAXI RANK (Destination) -GPTSHMATA1925(1001MY1000L300052119)FROM DENNEBOOM/MAMELODI EAST TAXI RANK LOAD, PROCEED AND JOIN MASAKHANE ROAD, PROCEED AND JOIN SIMON VER MOOTEN ROAD DROP OFF AND LOAD, PROCEED AND TURN RIGHT INTO N4, TO PRETORIA, PROCEED AND TURN LEFT INTO GORDON ROAD DROP OFF AND LOAD, PROCEED AND JOIN DUNCAN ROAD DROP OFF AND LOAD, PROCEED UPTO BROOKLYN SHOPPING CENTRE TAXI RANK DROP OFF AND LOAD.

RETURN ROUTE:

FROM BROOKLYN SHOPPING CENTRE TAXI RANK LOAD, PROCEED INTO DUNCAN STREET, PROCEED AND TURN RIGHT INTO LYNWOOD ROAD DROP OFF AND LOAD, PROCEED AND TURN LEFT INTO LYNBURN ROAD DROP OFF AND LOAD, PROCEED TURN RIGHT INTO WATER MEYER STREET DROP OFF AND LOAD, PROCEED AND JOIN WATLOO ROAD, TURN LEFT INTO ZASM ROAD, PROCEED STRAIGHT INTO DENNEBOOM/MAMELODI EAST TAXI RANK.

7.1.1.8. DENNEBOOM/MAMELODI EAST TAXI RANK (Origin), CENTURION TAXI RANK (Destination) -GPTSHMATA1926(1001MY1001KT00052120)FROM DENNEBOOM/MAMELODI EAST MAIN TAXI RANK, LOAD, PROCEED INTO MASAKHANE ROAD, PROCEED INTO WATLOO ROAD, PROCEED INTO WATERMEYER ROAD, PROCEED AND TURN RIGHT INTO N4 WEST, PROCEED ANDD TURN LEFT INTO N1 SOUTH, PROCEED AND OFFRAMP LEFT INTO JOHN VOSTER DRIVE, PROCEED AND TURN RIGHT INTO LENCHEN AVENUE, TURN LEFT INTO SOUTH STREET, TURN LEFT INTO CENTURION MAIN TAXI RANK, OFFLOAD AND LOAD.

RETURN TRIP.

FROM CENTURION MAIN TAXI RANK, LOAD, TURN RIGHT INTO SOUTH STREET, PROCEED AND TURN RIGHT INTO HEUEEL STREET, PROCEED AND TURN LEFT INTO JOHN VOSTER DRIVE, PROCEED AND TURN LEFT INTO N1 NORTH, PROCEED AND TURN LEFT INTO N4 EAST, PROCEED AND TURN LEFT INTO WATERMEYER ROAD, PROCEED AINTO WATLOO ROAD, TURN LEFT INTO ZASM STREET, PROCEED AND TURN RIGHT INTO MASAKHANE ROAD, PROCEED AND ENTER DENNEBOOM STATION MAIN TAXI RANK, OFFLOAD AND LOAD,

7.1.1.9. DENNEBOOM/MAMELODI EAST TAXI RANK (Origin), MIDRAND/ALEXANDRA/SANDTON CITY (Destination) -GPTSHMATA1927(1001MY1001KO10052121)FROM DENNEBOOM/MAMELODI EAST MAIN TAXI RANK, LOAD, PROCEED INTO MASAKHANE ROAD, PROCEED INTO WATLOO ROAD, PROCEED STRAIGHT INTO WATERMEYER ROAD, PROCEED AND TURN RIGHT INTO N4 WEST, PROCEED AND TURN LEFT N1 SOUTH, PROCEED AND PASS CENTURION, PROCEED TURN LEFT INTO OLD JOHANNESBURG ROAD, PROCEED AND TURN RIGHT INTO BRAKFONTEIN ROAD. PROCEED AND TURN LEFT INTO OLD JOHANNESBURG ROAD. PROCEED AND TURN RIGHT INTO R562 WEST, TURN LEFT INTO NOORDWYK LEYER ROAD, PLROCEED AND TURN LEFT INTO VODACOM BOULEVARD, OFFLOAD ONLY, TURN BACK INTO BOULEVARD ROAD, PROCEED AND TURN LEFT INTO NOORDWYK LEYER ROAD, PROCEED AND TURN LEFT INTO NEW ROAD AVENUE. PROCEED AND TURN RIGHT INTO OLD PRETORIA MAIN ROAD, PROCEED AND TURN LEFT INTO SUID STREET, PROCEED INTO MIDRAND TAXI RANK, OFFLOAD ONLY, TURN RIGHT INTO SUID STREET, TURN LEFT INTO OLD PRETORIA MAIN ROAD, PROCEED AND TURN RIGHT INTO ALLENDALE ROAD, TURN LEFT MI SOUTH, PROCEED AND OFFRAMP LEFT INTO WOODMEAD ROAD, PROCEED AND TURN LEFT INTO WOODMEAD DRIVE, PROCEED AND TURN RIGHT INTO PRETORIA MAIN ROAD, PROCEED AND TURN LEFT INTO WATT AVENUE, PROCEED AND TURN LEFT INTO THIRD AVENUE, PROCEED INTO ALEXANDER MAIN TAXI RANK, OFFLOAD ONLY, PROCEED AND TURN RIGHT INTO THIRD AVENUE, PROCEED AND TURN LEFT INTO OLD PRETORIA MAIN ROAD, PROCEED AND TURN RIGHT INTO M85 (ARTRIGHT DRIVE), PROCEED AND TURN LEFT INTO KATHERINE AVENUE, TURN RIGHT SANDTON CITY MAIN TAXI RANK, OFFLOAD AND LOAD.

RETURN BACK USING SAME ROUTE.

7.1.1.1 DENNEBOOM/MAMELODI EAST TAXI RANK (Origin), HAMMANSKRAAL/KOPANONG MAIN TAXI RANK (Destination) - GPTSHMATA1928(1001MY1001N100052122)FROM DENNEBOOM STATION MAIN TAXI RANK, LOAD, TURN LEFT INTO TSAMAYA ROAD, PROCEED STRAIGHT INTO STORMVOEL STREET, PROCEED AND TURN RIGHT INTO N1 NORTH, PROCEED TURN LEFT AT WALLMANSTHAL OFF RAMP, TURN RIGHT INTO R101 NORTH, PROCEED AND CROSS DOUGLAS ROAD, PROCEED AND TURN LEFT INTO HAMMANSKRAAL/KOPANONG MAIN TAXI RANK.

FROM HAMMANSKRAAL KOPANONG MAIN TAXI RANK, LOAD, TURN RIGHT INTO HERMAN STREET, TURN RIGHT INTO R101, TURN LEFT TOWARDS WALLMANSTHAL ROAD, PROCEED AND TURN RIGHT INTO N1 SOUTH, PROCEED AND TURN LEFT INTO STORMVOEL/MAMELODI OFF RAMP, PROCEED AND TURN LEFT STORMVOEL ROAD, PROCEED AND TURN RIGHT INTO MASAKHANE ROAD, TURN RIGHT INTO ZASM STREET, PROCEE INTO DENNEBOOM MAIN TAXI RANK. OFFLOAD AND LOAD

7.1.1.1 DENNEBOOM/MAMELODI EAST TAXI RANK (Origin), WONDERBOOM STATION/WONDERPARK/ROSSLYN (Destination) - GPTSHMATA1931(1001MY1000N800052124)FROM DENNEBOOM/MAMELODI EAST TAXI RANK LOAD, INTO TSAMAYA ROAD PROCEED AND JOIN STORMVOEL PROCEED TURN RIGHT INTO N1 TO PIETERSBURG PROCEED TURN LEFT INTO ZAMBESI DRIVE PROCEED PASS KOLONADE, SINOVILLE PROCEED AND TURN RIGHT INTO LAVENDER ROAD, TURN LEFT INTO ONDERSTEPOORT ROAD TURN LEFT INTO M1 TO PRETORIA PROCEED UPTO WONDERBOOM STATION DROP OFF AND LOAD, TURN RIGHT INTO RACHEL DE BEER STREET PROCEED PASS THERESA PARK DROP OFF, PROCEED ON RACHEL DE BEER, PROCEED AND JOIN BRITS ROAD, CROSS OVER (R80) MABOPANE HIGHWAY TURN RIGHT INTO HEINRICH AVENUE TURN RIGHT INTO WONDERPARK SHOPPING CENTRE DROP OFF AND LOAD, FROM WONDERPARK SHOPPING CENTRE TURN LEFT INTO HINRICH AVENUE TURN LEFT INTO BRITS ROAD PROCEED AND TURN LEFT INTO R80 MABOPANE HIGHWAY PROCEED UNTIL AT ROSSLYN OFF RAMP TURN LEFT INTO BRITS ROAD PROCEED AND JOIN ROSSLYN ROAD INTO ROSSLYN SHOPPING CENTRE DROP OFF AND LOAD,

RETURN BACK SAME ROUTE TO WONDERBOOM STATION, TURN RIGHT INTO ONDERSTEPOORT ROAD PROCEED AND TURN RIGHT INTO LAVENDER ROAD PROCEED AND TURN LEFT INTO ZAMBESI ROAD PROCEED, PASS SINOVILLE, PASS KOLONADE PROCEED AND TURN RIGHT INTO N1 SOUTH PROCEED AND TURN LEFT INTO STORNVOEL / MAMELODI OFF RAMP PROCEED AND TURN LEFT STORMVOEL ROAD TURN RIGHT INTO MASAKHANE ROAD TURN RIGHT INTO ZASM STREET, TURN RIGHT INTO DENNEBOOM STATION DROP OFF.

7.1.1.1 DENNEBOOM/MAMELODI EAST TAXI RANK (Origin), MARABASTAD VIA GEZINA/SOUTPAN/CHAMBELIN (Destination) - GPTSHMATA1903A4(1001MY1001IF00052052)FROM MAMELODI EAST TAXI RANK, LOAD, TURN LEFT INTO TSAMAYA ROAD, TURN RIGHT INTO CROSS ROAD, PROCEED INTO LEDWABA STREET, PROCEED INTO SIBANDA STREET, TURN RIGHT INTO TSAMAYA ROAD, PASS DENNEBOOM TAXI RANK, PROCEED TO STORMVEOL ROAD, TURN LEFT INTO SOUTPAN ROAD, PROCEED TO DR SALVAGE ROAD, PROCEED STRAIGHT INTO BLOED STREET, OFFLOAD AND LOAD, PROCEED AND TURN RIGHT INTO JERUSALEM STREET, PROCEED AND ENTER MARABASTAD MAIN TAXI RANK, OFFLOAD AND LOAD.

RETURN USING SAME ROUTE

7.1.1.1 DENNEBOOM/MAMELODI EAST TAXI RANK (Origin), ERASMUS KLOOF TAXI RANK (Destination) -GPTSHMATA1919(1001MY10011Q00052099)FROM DENNEBOOM/MAMELODI EAST TAXI RANK LOAD, PROCEED INTO MASAKHANE ROAD, TURN LEFT INTO SIMON VER MOOTEN ROAD DROP OFF AND LOAD, PROCEED STRAIGHT AND TURN LEFT INTO LYNWOOD ROAD DROP OFF AND LOAD, TURN RIGHT INTO HANS STRYDOM ROAD DROP OFF AND LOAD, PROCEED AND TURN LEFT INTO DELFY STREET DROP OFF AND LOAD, PROCEED AND TURN RIGHT INTO RUBEN STEIN ROAD DROP OFF AND LOAD, PROCEED STRAIGHT INTO ERASMUS KLOOF TAXI RANK DROP OFF AND LOAD.

RETURN BACK THE SAME ROUTE, AND DROPPING OFF AND LOAD.

7.1.1.1 DENNEBOOM STATION MAIN TAXI RANK (Origin), PRETORIA BLOED STREET MAIN TAXI RANK (Destination) -GPTSHMATA1901(1001MY10010L00052037)FROM DENNEBOOM/MAMELODI EAST TAXI RANK, LOAD, TURN LEFT INTO TSAMAYA ROAD,PROCEED TO WATLOO ROAD, TURN RIGHT INTO OLD PRETORIA ROAD, PROCEED INTO CHURCH STREET, PROCEED AND TURN LEFT INTO PRINSLOO STREET,TURN RIGHT INTO PRETORIUS STREET, TURN RIGHT INTO VANDER WALT STREET, PROCEED AND TURN RIGHT INTO BLOED STREET TAXI RANK, OFFLOAD AND LOAD. OFFLOAD AND LOAD ALL THE WAY.

RETURN ROUTE:

FROM BLOED STREET MAIN TAXI RANK, LOAD, TURN RIGHT INTO PRINSLOO STREET, PROCEED AND TURN LEFT INTO VERMELEUN STREET, PROCEED INTO CHURCH STREET, PROCEED TO OLD PRETORIA ROAD, PROCEED AND TURN LEFT INTO WATLOO ROAD, TURN INTO ZASM STREET, TURN INTO MASAKHANE ROAD,

PROCEED AND ENTER DENNEBOOM/ MAMELODI EAST TAXI RANK, OFFLOAD AND LOAD ALL THE WAY.

7.1.1.1 DENNEBOOM\MAMELODI MAIN TAXI RANK (Origin), PRETORIA CBD (Destination) -

GPTSHMATA1901A1(1001MY1001OL00052038)ALTERNATIVE 1. FROM DENNEBOOM STATION MAIN TAXI RANK, PROCEED AND JOIN PRETORIUS STREET, COLBAYN, PROCEED AND TURN LEFT INTO HEMILTON ROAD, TURN RIGHT IN EASLYN STREET, PROCEED TO SUNNYSIDE, JOIN SKINNER STREET, TURN RIGHT VAN DER WALT STRET, PROCEED INTO BLOED STREET, PROCEED TO BLOED STREET MAIN TAXI RANK, OFFLOAD ONLY,

RETURN ROUTE:

FROM BLOED STREET MAIN TAXI RANK, TURN RIGHT INTO BOOM STREET, TURN RIGHT INTO PRINSLOO STREET, LOAD, PROCEED AND TURN LEFT INTO SCHOEMAN STREET, PROCEED STRAIGHT INTO N4 EAST, TURN LEFT INTO WATERMEYER STREET, PROCEED STRAIGHT INTO WATLOO ROAD, PROCEED AND TURN LEFT INTO ZASM STREET, PROCEED AND TURN RIGHT INTO MASAKHANE STREET, PROCEED AND ENTER DENNEBOOM STATION MAIN TAXI RANK. OFFLOAD AND LOAD.

7.1.1.1 DENNEBOOM STATION MAIN TAXI RANK (Origin), BOSMAN STATION TAXI RANK (Destination) -

GPTSHMATA1902(1001MY1001K100052041)FROM DENNEBOOM STATION MAIN TAXI RANK, LOAD, PROCEED STRAIGHT INTO MASAKHANE ROAD, PROCEED STRAIGHT INTO WATLOO ROAD, PROCEED STRAIGHT INTO WATERMEYER ROAD, PROCEED AND TURN RIGHT INTO N4 WEST, PROCEED STRAIGHT INTO PRETORIUS STREET, PROCEED AND TURN LEFT INTO GORDON ROAD, LOAD AND OFFLOAD, PROCEED AND TURN RIGHT INTO DUNCAN STREET, OFFLOAD ONLY, PROCEED AND TURN RIGHT INTO LYNWOOD ROAD, LOAD AND OFFLOAD, PROCEED AND TURN RIGHT INTO PARK STREET, OFFLOAD, PROCEED AND PASS LOFTUS STADIUM, PROCEED AND TURN LEFT INTO ANDRIES STREET OFFLOAD PROCEED AND TURN RIGHT INTO BOSMAN STATION MAIN TAXI RANK, LOAD AND OFFLOAD.

RETURN USING SAME ROUTE:

 7.1.1.1 DENNEBOOM/MAMELODI EAST TAXI RANK (Origin), MARABASTAD VIA GEZINA/SOUTPAN/CHAMBELIN (Destination) - GPTSHMATA1903(1001MY1001IF00052042)(A)
 FROM DENNEBOOM TAXI RANK, LOAD, TURN LEFT INTO TSAMAYA ROAD, PROCEED TO STORMVEOL ROAD, PROCEED TO MICHAEL BRINK STREET, TURN LEFT INTO D.F. MALAN, TURN RIGHT INTO H.F VERWOED DRIVE, PROCEED AND TURN RIGHT INTO DR SALVAGE ROAD, PROCEED TURN LEFT INTO BLOED STREET, PROCEED TURN RIGHT INTO JERUSALEM STREET, PROCEED AND ENTER JERUSALEM TAXI RANK, OFFLOAD AND LOAD ALL THE WAY.

RETURN ROUTE:

FROM JERUSALEM TAXI RANK, LOAD, PROCEED TO BOOM STREET, PROCEED AND TURN LEFT INTO DR SALVAGE STREET, PROCEED AND TURN LEFT INTO VOORTREKKER ROAD, PROCEED TURN RIGHT INTO FREDERIKA STREET, PROCEED AND STURN RIGHT INTO FRATES STREET, PROCED AND TURN LEFT INTO MICHAEL BRIK, PROCEED TO STORMVOEL ROAD, PROCEED AND TURN RIGHT INTO MASAKHANE ROAD, PROCEED AND TURN RIGHT INTO ZASM STREET, TURN RIGHT INTO MASAKHANE STREET, PROCEED AND ENTER DENNEBOOM TAXI RANK, OFFLOAD AND LOAD ALL THE WAY.

7.1.1.1 DENNEBOOM/MAMELODI EAST TAXI RANK (Origin), MARABASTAD VIA GEZINA/SOUTPAN/CHAMBELIN (Destination) - GPTSHMATA1903A1(1001MY1001IF00052044)FROM DENNEBOOM TAXI RANK, LOAD, TURN LEFT INTO TSAMAYA ROAD, PROCEED TO STORMVOEL, PROCEED AND TURN LEFT INTO SOUTPAN ROAD, PROCEED TO BLOED STREET, OFFLOAD ONLY, TURN RIGHT INTO JERUSALEM STREET, PROCEED AND ENTER JERUSALEM TAXI RANK, OFFLOAD AND LOAD ALL THE WAY.

RETURN ROUTE:

FROM JERUSALEM TAXI RANK, LOAD, TURN RIGHT INTO BOOM STREET, PROCEED TO DR SALVAGE, PROCEED TO SOUTPAN ROAD, PROCEED AND TURN LEFT INTO SOUTPAN, PROCEED INTO MICHAEL BRINK, PROCEED TO STORMVOEL, PROCEED TO MASAKHANE ROAD, PROCEED AND TURN RIGHT INTO ZASM STREET, TURN RIGHT INTO MASAKHANE STREET, PROCEED AND ENTER DENNEBOOM TAXI RANK, OFFLOAD AND LOAD ALL THE WAY.

7.1.1.1 DENNEBOOM/MAMELODI EAST TAXI RANK (Origin), MARABASTAD VIA GEZINA/SOUTPAN/CHAMBELIN (Destination) - GPTSHMATA1903A2(1001MY1001IF00052045)FROM DENNEBOOM TAXI RANK, TURN RIGHT INTO TSAMAYA ROAD, PROCEED TO STORMVOEL ROAD,PROCEED TO MICHAEL BRINK, TURN LEFT INTO CHAMBERLIAN ROAD, PROCEED TURN RIGHT INTO SOUTPAN ROAD,PROCEED TO BLOED STREET, OFFLOAD ONLY, TURN RIGHT INTO JERUSALEM STREET, PROCEED AND ENTER JERUSALEM TAXI RANK, OFFLOAD AND LOAD ALL THE WAY.

RETURN ROUTE:

FROM JERUSALEM TAXI RANK, LOAD, TURN RIGHT INTO BOOM STREET, PROCEED TO DR SALVAGE, PROCEED TO SOUTPAN ROAD, PROCEED AND TURN LEFT INTO SOUTPAN, PROCEED TO STORMVOEL,

PROCEED TO MASAKHANE ROAD, PROCEED AND TURN RIGHT INTO ZASM STREET, TURN RIGHT INTO MASAKHANE STREET, PROCEED AND ENTER DENNEBOOM TAXI RANK, OFFLOAD AND LOAD ALL THE WAY

7.1.1.2 DENNEBOOM/MAMELODI EAST TAXI RANK (Origin), MARABASTAD VIA GEZINA/SOUTPAN/CHAMBELIN (Destination) - GPTSHMATA1903A3(1001MY1001IF00052051)FROM MAMELODI EAST TAXI RANK, LOAD, TURN LEFT INTO TSAMAYA ROAD, TURN RIGHT INTO CROSS ROAD, PROCEED INTO LEDWABA STREET, PROCEED INTO SIBANDA STREET, TURN RIGHT INTO TSAMAYA ROAD, PASS DENNEBOOM TAXI RANK, PROCEED TO STORMVEOL ROAD, PROCEED TO MICHAEL BRINK STREET, TURN LEFT INTO D.F. MALAN, TURN RIGHT INTO H.F VERWOED DRIVE, PROCEED AND TURN RIGHT INTO DR SALVAGE ROAD, PROCEED TURN LEFT INTO BLOED STREET, PROCEED TURN RIGHT INTO JERUSALEM STREET, PROCEED AND ENTER JERUSALEM TAXI RANK, OFFLOAD AND LOAD ALL THE WAY.

RETURN ROUTE:

FROM JERUSALEM TAXI RANK, LOAD, PROCEED TO BOOM STREET, PROCEED AND TURN LEFT INTO DR SALVAGE STREET, PROCEED AND TURN LEFT INTO VOORTREKKER ROAD, PROCEED TURN RIGHT INTO FREDERIKA STREET, PROCEED AND TURN RIGHT INTO FRATES STREET, PROCEED AND TURN LEFT INTO MICHAEL BRINK, PROCEED TO STORMVOEL ROAD, PROCEED AND TURN RIGHT INTO MASAKHANE ROAD, PROCEED INTO TSAMAYA ROAD, TURN LEFT INTO SIBANDA STREET, TURN RIGHT INTO LEDWABA STREET, PROCEED INTO CROSS ROAD, PROCEED AND TURN LEFT INTO TSAMAYA ROAD, PROCEED AND ENTER MAMELODI EAST TAXI RANK, OFFLOAD AND ALL THE WAY.

7.1.1.2 DENNEBOOM STATION MAIN TAXI RANK (Origin), SHELL GARAGE\PHOMOLONG\EXT 6 TEMPORARY ALLOCATED TAXI RANK (Destination) - GPTSHMATA1909(1001MY1000GX00052075)FROM DENNEBOOM STATION MAIN TAXI RANK, LOAD, TURN RIGHT INTO TSAMAYA ROAD PROCEED AND TURN RIGHT INTO HINTER LAND DRIVE PROCEED AND PASS HANS STRYDOM ROAD, DROP OFF AND LOAD,PROCEED AND CHANGE INTO MOHWELERENG STREET PROCEED UP TO HANS STRYDOM ROAD DROP OFF AND LOAD.

RETURN1:

FROM MAHWELERENG TURN LEFT INTO HANS STRYDOM ROAD, PROCEED TURN RIGHT INTO HINTER LAND DRIVE, PROCEED TURN LEFT INTO TSAMAYA ROAD PROCEED TURN LEFT INTO DENNEBOOM MAIN TAXI RANK, DROP OFF AND LOAD.

- 7.1.1.2 DENNEBOOM STATION MAIN TAXI RANK (Origin), LION BRIDGE\MOTIMALENYORA\EXT 4 TEMPORARY ALLOCATED TAXI RANK (Destination) - GPTSHMATA1910(1001MY1001MY00052076)FROM DENNEBOOM STATION MAIN TAXI RANK .TURN RIGHT INTO TSAMAYA ROAD PROCEED AND TURN RIGHT INTO PHIRI STREET PROCEED TURN LEFT INTO HINTER LAND DRIVE PROCEED AND TURN LEFT INTO BROADWAY DRIVE ,PROCEED AND JOIN PHATUDI STREET,PROCEED TURN LEFT INTO TSAMAYA ROAD ,PROCEED NAD TURN LEFT INTO THE DENNEBOOM MAIN TAXI RANK.DROP OFF AND LOAD.
- 7.1.1.2 DENNEBOOM STATION MAIN TAXI RANK (Origin), PHASE 5\RDP\LUSAKA\EXT11\EXT 5 TEMPORARY ALLOACTED TAXI RANK (Destination) - GPTSHMATA1911(1001MY1205RN00052079)FROM DENNEBOOM STATION MAIN TAXI RANK .TURN RIGHT INTO TSAMAYA ROAD PROCEED AND TURN RIGHT INTO SHILOBANE STREET DROP OFF AND LOAD,PROCEED TURN LEFT INTO HANS STRYDOM ROAD,PROCEED AND TURN RIGHT INTO HECTOR PIETERSON DRIVE DROP OFF AND LOAD.

RETURN BACK USING THE SAME ROUTES.

- 7.1.1.2 DENNEBOOM STATION MAIN TAXI RANK (Origin), MAHUBE\EXT10\EXT17 TEMPORARY ALLOCATED TAXI RANK (Destination) - GPTSHMATA1912(1001MY1000NP00052081)FROM DENNEBOOM STATION MAIN TAXI RANK .TURN RIGHT INTO TSAMAYA ROAD PROCEED AND TURN RIGHT INTO MALULEKE STREET, JOIN HANS STRYDOM,TURN LEFT IN TSAMAYA ROAD PROCEED AND TURN LEFT INTO DENNEBOOM STATION MAIN TAXI RANK.
- 7.1.1.2 DENNEBOOM STATION MAIN TAXI RANK (Origin), SANDS\MASEKO TEMPORARY ALLOCATED TAXI RANK (Destination) - GPTSHMATA1913(1001MY138EEQ00052086)FROM DENNEBOOM STATION MAIN TAXI RANK .TURN RIGHT INTO TSAMAYA ROAD PROCEED AND TURN LEFT INTO DR REBEIRO DRIVE, TURN RIGHT INTO SHABANGU STREET, AND PROCEED PASS MASEKO SHOPPING CENTRE, PROCEED AND JOIN TSOMO STREET, TURN LEFT INTO SIBANDA STREET, DROP OFF AND LOAD PROCEED TO WATERKLOOF STREET.THEN JOIN TSAMAYA ROAD, DROP OFF AND LOAD, THE PROCEED TO DENNEBOOM STATION MAIN TAXI RANK,

RETURN BACK USING THE SAME ROUTES.

7.1.1.2 DENNEBOOM STATION MAIN TAXI RANK (Origin), SANDS\KUBONE TEMPORARY ALLOCATED TAXI RANK (Destination) - GPTSHMATA1914(1001MY138AP600052094)FROM DENNEBOOM STATION MAIN TAXI RANK .TURN LEFT INTO TSAMAYA ROAD ,TURN RIGHT INTO MAKHUBELA STREET,DROP OFF AND LOAD ,JOIN KUBONE STREET,PROCEED INTO H.M PITJE STREET,TURN LEFT INTO TSOMO STREET DROP OFF AND LOAD,PROCEED TO BALEBOGENG CENTRE,DROP OFF AND LOAD.

RETURN BACK USING THE SAME ROUTES.

7.1.1.2 DENNEBOOM STATION MAIN TAXI RANK (Origin), NEW ROAD\B3 TEMPORARY ALLOCATED TAXI RANK (Destination) - GPTSHMATA1915(1001MY13743Y00052095)FROM DENNEBOOM STATION MAIN TAXI RANK LOAD, TURN LEFT INTO TSAMAYA ROAD, TURN RIGHT INTO MAKHUBELA STREET, DROP OFF AND LOAD, TURN LEFT INTO SHABANGU STREET, DROP OFF AND LOAD, TURN RIGHT INTO SIBANDA STREET, DROP OFF AND LOAD, PROCEED AND TURN RIGHT INTO MASEHLE STREET, DROP OFF AND LOAD, TURN RIGHT INTO KUBONE STREET, DROP OFF AND LOAD,

RETURN

FROM KUBONE STREET, PROCEED INTO MAKHUBELA STREET, DROP OFF AND LOAD, PROCEED AND TURN LEFT INTO TSAMAYA ROAD, DROP OFF AND LOAD, TURN RIGHT INTO DENNEBOOM STATION MAIN TAXI RANK.DROP OFF AND LOAD.

7.1.1.2 DENNEBOOM/MAMELODI EAST TAXI RANK (Origin), WATERKLOOF VIA HYPERAMA (INFORMALTAXI RANK) (Destination) - GPTSHMATA1917(1001MY1205O400052097)FROM DENNEBOOM/MAMELODI EAST TAXI RANK LOAD, PROCEED INTO MASAKHANE ROAD, DROP OFF AND LOAD PROCEED AND JOIN WATLOO ROAD, DROP OFF AND LOAD, PROCEED AND JOIN WATER MEYER STREET, DROP OFF AND LOAD, TURN LEFT INTO GLENWOOD ROAD, DROP OFF AND LOAD PROCEED AND TURN RIGHT INTO INGERSOL ROAD DROP OFF AND LOAD, PROCEED AND JOIN LOIS AVENUE DROP OFF AND LOAD, PROCEED STRAIGHT AND TURN RIGHT INTO HYPERAMA SHOPPING CENTRE DROP OFF AND LOAD.

RETURN BACK THE SAME ROUTE TO DENNEBOOM/ MAMELODI EAST TAXI RANK DROP OFF AND LOAD.

7.1.1.2 DENNEBOOM/MAMELODI EAST TAXI RANK (Origin), WATERKLOOF VIA LYNWOOD ROAD (BROOKLYN SHOPPING CENTRE) (Destination) - GPTSHMATA1918(1001MY1205O400052098)FROM DENNEBOOM/MAMELODI EAST TAXI RANK LOAD, PROCEED INTO MASAKHANE ROAD, PROCEED AND JOIN WATLOO ROAD, PROCEED AND JOIN WATER MEYER ROAD DROP OFF AND LOAD, PROCEED AND JOIN LYNBURG STREET DROP OFF AND LOAD, PROCEED AND TURN LEFT INTO GLENWOOD ROAD DROP OFF AND LOAD, TURN RIGHT INTO LYNWOOD ROAD DROP OFF AND LOAD, PROCEED STRAIGHT AND TURN LEFT INTO DUNCAN ROAD DROP OFF AND LOAD, TURN LEFT INTO CROWN STREET DROP OFF AND LOAD, PROCEED AND TURN RIGHT INTO BROOKLYN SHOPPING CENTRE DROP OFF AND LOAD.

RETURN BACK THE SAME ROUTE, DROP OFF AND LOAD.

7.1.1.3 DENNEBOOM/MAMELODI EAST TAXI RANK (Origin), WONDERBOOM STATION/WONDERPARK/ROSSLYN (Destination) - GPTSHMATA1931A1(1001MY1000N900052125)FROM DENNEBOOM/MAMELODI EAST TAXI RANK LOAD, INTO TSAMAYA ROAD PROCEED AND JOIN STORMVOEL PROCEED TURN RIGHT INTO N1 TO PIETERSBURG PROCEED TURN LEFT INTO ZAMBESI DRIVE PROCEED PASS KOLONADE, SINOVILLE PROCEED AND TURN RIGHT INTO LAVENDER ROAD, TURN LEFT INTO ONDERSTEPOORT, PROCEED AND PASS AKASIA, PROCEED AND JOIN BRITS ROAD PROCEED AND JOIN ROSSELYN ROAD, PROCEED STRAIGHT INTO ROSSLYN TAXI RANK DROP OFF AND LOAD.

RETURN BACK THE SAME ROUTE. DROP OFF AND LOAD.

7.1.1.3 DENNEBOOM/MAMELODI EAST TAXI RANK (Origin), TEMBISA OAKMOOR TAXI RANK (Destination) -GPTSHMATA1932(1001MY1001MK10052126)FROM DENNEBOOM/MAMELODI EAST TAXI RANK LOAD, PROCEED AND JOIN MASAKHANE ROAD, PROCEED AND JOIN WATLOO ROAD, PROCEED AND JOIN WATER MEYER ROAD, TURN RIGHT INTO N4 WEST, PROCEED AND TURN LEFT INTO N1 SOUTH, PROCEED TURN LEFT INTO JAN SMUTS OFF RAMP (R21) PROCEED AND TURN LEFT INTO OLIFANTSFONTEIN OFF RAMP, TURN RIGHT OLD KEMPTON PARK ROAD DROP OFF, PROCEED STRAIGHT AND TURN LEFT INTO OLD KEMPTON PARK DROP OFF ROAD, TURN RIGHT INTO TEMBISA SOUTH ROAD DROP OFF, PROCEED AND TURN LEFT INTO BRIAN MAZIBUKO STREET DROP OFF, PROCEED STRAIGHT INTO TEMBISA OAKMOOR TAXI RANK DROP OFF AND LOAD.

RETURN BACK THE SAME ROUTE.

7.1.1.3 DENNEBOOM STATION MAIN TAXI RANK (Origin), NELLMAPIUS\EXT1,2,3,4 (Destination) -GPTSHMATA1916(1001MY1001PO00052312)FROM DENNEBOOM STATION MAIN TAXI RANK .TURN LEFT INTO MASAKHANE ROAD,JOIN SIMON VERMOOTEN ROAD,DROP OFF AND LOAD,TURN LEFT INTO PRETORIA ROAD,TURN LEFT INTO LOV DRIVE AVENUE INTO NELLMAPIUS. DROP OFF AND LOAD.

RETURN BACK THE SAME ROUTES.

- 7.1.1.3 DENNEBOOM/MAMELODI EAST TAXI RANK (Origin), Cullinan (Oak Ave & R513) (Destination) -GPTSH(MATA)1930(1001QA1000Q210120460)FROM DENNEBOOM/ MAMELODI EAST TAXI RANK LOAD, TURN RIGHT INTO TSAMAYA ROAD, PROCEED AND TURN LEFT INTO BAVIAAN ROAD, PROCEED AND RIGHT INTO CULLINAN ROAD, PROCEED STRAIGHT INTO CULLINAN SHOPPING CENTRE DROP OFF AND LOAD, AND RETURN BACK SAME ROUTE TO DENNEBOOM /MAMELODI EAST TAXI RANK.
- 7.1.1.3 NELLMAPIUS TAXI RANK (Origin), MARABASTAD\JERUSELEM TAXI RANK (Destination) -GPTSHMATA1904(1000PO1001IF00052069)FROM NELLMAPIUS TOWNSHIP MAIN TAXI RANK, LOAD, PROCEED TO ALWYN STREET, TURN RIGHT INTO OLD PRETORIA STREET,TURN RIGHT INTO HANS STRYDOM, TURN RIGHT INTO N4 WEST, PROCEED TO PRETORIUS STREET, PROCEED AND TURN RIGHT INTO BOSMAN STREET,PROCEED TURN LEFT INTO BLOEDSTREET, PROCEED TURN RIGHT INTO JERUSALEM STREET, PROCEED AND ENTER JERUSALEM TAXI RANK, OFFLOAD AND LOAD.

RETURN ROUTE:

FROM JERUSALEM TAXI RANK, LOAD, PROCEED TO BOOM STREET, PROCEED AND TURN RIGHTY INTO ANDRIES STREET, PROCEED AND TUR NLEFT INTO SCHOEMAN STREET, PROCEED TO N2 EAST, PROCEED, TURN HANS STRYDOM STREET, PROCEED AND TURN LEFT INTO OLD PRETORIA ROAD, PROCEED AND TURN ALWYN STREET, PROCEED AND ENTER NELLMAPIUS TOWN, OFFLAOD AND LOAD ALL THE WAY.

7.1.1.3 NELLMAPIUS MAIN TAXI RANK (Origin), PRINSLOO TEMPORARY ALLOCATED TAXI RANK (Destination) -GPTSHMATA1905(1000PN1000LT00052070)FROM NELLMAPIUS MAIN TAXI RANK, LOAD, PROCEED TO ALWYN STREET, TURN RIGHT INTO OLD PRETORIA ROAD, PROCEED TO CHURCH STREET, PROCEED AND TUR NLEFT IJNTO PRINSLOO STREET, TURN RIGHT INTO PRETORIA STREET, PROCEED AND TURN RIGHT INTO VANDERWALT STREET, PROCEED TO BLOED TAXI RANK, OFFLOAD, PROCEED AND TURN RIGHT INTO BOOM STREET, PROCEED INTO PRINSLOO STREET, AND ENTER PRINSLOO STREET TEMPORARY RANK, OFFLOAD AND LOAD ALL THE WAY.

RETURN ROUTE: FROM PRINSLOO STREET TEMPORARY TAXI RANK, LOAD, PROCEED AND TURN LEFT INTO CHURCH STREET,PROCEED TO OLD PRETORIA ROAD, PROCEED AND TURN LEFT INTO ALWYN STREET, AND ENTER NELLMAPIUS TAXI RANK, OFFLOAD AND LOAD ALL THE WAY.

7.1.1.3 NELLMAPIUS MAIN TAXI RANK (Origin), BOSMAN STATION TAXI RANK (Destination) -GPTSHMATA1906(1000PN10012J00052071)FROM NELLMAPIUS TAXI RANK, LOAD, PROCEED TO ALWYN STREET, TURN LEFT INTO LESEDI STREET, PROCEED TO OLD PRETORIA ROAD, TURN LEFT INTO SIMON VERMOTEN, PROCEED AND TURN RIGHT INTO N4, PROCEED TO PRETORIUS STREET, TURN LEFT INTO PAUL KRUGER STREET,TURN RIGHT INTO SCHIDING STREET, PROCEED TO BOSMAN STATION, OFFLOAD,

RETURN BY TURNING RIGHT INTO JACOB MAREE STREET, TURN RIGHT INTO SCHOEMAN STREET, BACK INTO N4 EAST, PROCEED TURN LEFT INTO SIMON VERMOTEN, PROCEED AND TURN RIGHT INTO OLD PRETORIA ROAD, PROCEED AND ENTER NELLMAPIUS TAXI RANK, OFFLOAD AND LOAD ALL THE WAY.

7.1.1.3 NELLMAPIUS MAIN TAXI RANK (Origin), PRETORIA BLOED STREET MAIN TAXI RANK (Destination) -GPTSHMATA1907(1000PN10010L00052072)FROM NELLMIPIUS TAXI RANK, LOAD, PROCEED INTO ALWYN STREET, TURN RIGHT INTO OLD PRETORIA ROAD, PROCEED AND TURN LEFT INTO WATERMEYER ROAD, PROCEED AND TURN RIGHT INTO N4 WEST, PROCEED TO PRETORIA STREET, PROCEED AND TURN RIGHT INTO BEATRICE STREET, PROCEEDAND TURN LEFT INTO DR SALVAGE ROAD, PROCEED TO BLOED STREET, OFFLOAD AND LOAD ALL THE WAY.

RETURN ROUTE:

FROM BLOED STREET, LOAD, TURN RIGHT INTO BOOM STREET, PROCEED AND TURN RIGHT INTO PRINSLOO STREET, PROCEED AND TURN RIGHT INOT PRINSLOO STREET, PROCEED AND TURN LEFT INTO WATERMEYER ROAD, PROCEED AND TURN RIGHT INTO PRETORIA ROAD, PROCEED AND TURN LEFT INTO ALWYN STREET, PROCEED AND ENTER NELLMAPIUS TAXI RANK, OFFLOAD AND LOAD ALL THE WAY. 7.1.1.3 NELLMAPIUS MAIN TAXI RANK (Origin), PRETORIA BLOED STREET MAIN TAXI RANK (Destination) -GPTSHMATA1907A1(1000PN10010L00052073)FROM NELLMIPIUS TAXI RANK, LOAD, PROCEED ALWYN STREET, TURN RIGHT INTO OLD PRETORIA ROAD, PROCEED TRURN RIGHT INTO SILVERTON OAKLAND ROAD, PROCEED TO STORMVOEL ROAD, PROCEED TO MICHAEL BRINK ROAD, PROCEED AND TURN LEFT INTO H.F. VERWOED DRIVE, PROCEED AND TURN RIGHT INTO DOCTOR SAVAGE ROAD, PROCEDD TO BLOED STREET RANK OFFLOAD AND LOAD ALL THE WAY.

RETURN ROUTE:

FROM BLOED STREET TAXI RANK, TURN RIGHT INTO BOOM STREET, PROCEED TO DR SALVAGE ROAD, TURN LEFT INOT VOORTREKKER ROAD, PROCEED TURN RIGHT INTO FREDERIKA STREET, PROCEED AND TURN RIGHT INTO FRATES DRIVE, TURN LEFT INTO MICHAEL BRINK STREET, PROCEED TO STORMVOEL ROAD, PROCEED AND TURN RIGHT INTO SILVERTON AUCKLAND ROAD, PROCEED AND TURN RIGHT INTO PRETORIA ROAD, PROCEED AND TURN LEFT INTO ALWYN ROAD, PROCEED AND ENTER NELLMAPIUS TAXI RANK, OFFLOAD AND LOAD ALL THE WAY.

7.1.1.3 DENNEBOOM/MAMELODI EAST TAXI RANK (Origin), SILVERLAKE TEMORARY ALLOCATED TAXI RANK (Destination) - GPTSHMATA1920A1(1001MY1000MM00052113)FROM DENNEBOOM/MAMELODI EAST TAXI RANK LOAD, PROCEED INTO MASAKHANE ROAD, PROCEED AND JOIN SIMON VER MOOTEN ROAD DROP OFF AND LOAD, PROCEED AND TURN LEFT INTO OLD PRETORIA ROAD DROP OFF AND LOAD, PROCEED AND TURN RIGHT INTO LIBERTAS ROAD DROP OFF AND LOAD, PROCEED AND TURN LEFT INTO STELLENBERG ROAD DROP OFF AND LOAD, PROCEED AND PASS HANSDRIJDOM ROAD, PROCEED INTO TRADE CENTRE DROP OFF AND LOAD.

RETURN BACK THE SAME ROUTE, DROP OFF AND LOAD.

7.1.1.4 DENNEBOOM STATION MAIN TAXI RANK (Origin), EKANGALA TEMPORARY ALLOCATED TAXI RANK (Destination) - GPTSHMATA1929(1001MY1201D410052123)FROM DENNEBOOM STATION LOAD, TURN RIGHT INTO TSAMAYA ROAD, PROCEED AND TURN LEFT INTO BAVIAAN ROAD,PROCEED AND RIGHT INTO CULLINAN ROAD, PROCEED AND PASS CULLINAN SHOPPING CENTRE, PROCEED AND TURN LEFT INTO BRONKORSPRUIT ROAD, PROCEED AND TURN RIGHT INTO EKANGALA TAXI RANK, OFFLOAD AND LOAD.

RETURN SAME ROUTE

7.1.1.4 DENNEBOOM/MAMELODI EAST TAXI RANK (Origin), TEMBISA OAKMOOR TAXI RANK (Destination) -GPTSHMATA1932A1(1001MY1001MK10052127)FROM DENNEBOOM/MAMELODI EAST TAXI RANK LOAD, PROCEED AND JOIN MASAKHANE ROAD, PROCEED AND JOIN WATLOO ROAD, PROCEED AND JOIN WATER MEYER ROAD, TURN RIGHT INTO N4 WEST, PROCEED AND TURN LEFT INTO N1 SOUTH, PROCEED TURN LEFT INTO BOTHA AVENUE, DROP OFF AT IRENE STATION, PROCEED AND JOIN IRENE ROAD, PROCEED STRAIGHT UNTIL AT OLIFANTS FONTEIN ROAD DROP OFF, PROCEED AND PASS TEMBISA HOSPITAL DROP OFF, PROCEED AND JOIN BRIAN MAZIBUKO STREET, PROCEED STRAIGHT INTO TEMBISA OAKMOOR TAXI RANK DROP OFF AND LOAD.

RETURN BACK THE SAME ROUTE.

7.1.1.4 DENNEBOOM STATION MAIN TAXI RANK (Origin), DENNILTON MAIN TAXI RANK* (Destination) -GPSTH(MATA)1933 (1001MY10020G00170533)FROM DENNEBOOM/ MAMELODI EAST TAXI RANK LOAD, TURN RIGHT INTO TSAMAYA ROAD, PROCEED AND TURN LEFT INTO BAVIAAN ROAD, PROCEED STRAIGHT AND JOIN MOLOTO, PROCEED AND PASS MOLOTO VILLAGE, PROCEED AND TURN LEFT INTO KWAMHLANGA TAXI RANK, OFF LOAD AND RETURN BACK TO MOLOTO ROAD, PROCEED AND TURN RIGHT INTO DENNILTON ROAD, PROCEED AND OFFF LOAD AT MOTHETSI SHOPPING CENTER, PHILADELPHIA HOSPITAL, TURN RIGHT INTO VERINA ROAD, TURN LEFT INTO DENNILTON TAXI RANK, OFFLOAD AND LOAD.

RETURN BACK SAME ROUTE TO DENNEBOOM /MAMELODI EAST TAXI RANK.

- 7.1.1.4 DENNEBOOM STATION MAIN TAXI RANK (Origin), Gapamadi (Greater Groblersdal Rural) (Destination) -GPSTH(MATA)1934 (1001MY52096L10170534)DENNEBOOM /MAMELODI EAST TAXI RANK. GA-GAPANE MAIN TAXI RANK FROM DENNEBOOM/MAMELODI EAST TAXI RANK, LOAD, TURN LEFT INTO TSAMAYA ROAD, PROCEED STRAIGHT AND JOIN STORMVOEL ROAD, TURN RIGHT INTO N1 NORTH, OFFRAMP INTO TZANEEN ROAD, PROCEED AND PASS PIETERSBURG, TURN RIGHT INTO SOLOMON DALE ROAD, PROCEED AND PASS MOEKETSI RAILWAY STATION, JOIN DUIWELKLOOF ROAD, TURN LEFT INTO MODJADJI DRIVE, TURN LEFT INTO GA-KGAPANE MAIN TAXI RANK. OFF-LOAD AND LOAD. RETURN BACK SAME ROUTE TO DENNEBOOM /MAMELODI EAST TAXI RANK.
- 7.1.1.4 DENNEBOOM\MAMELODI MAIN TAXI RANK (Origin), CENTURION TAXI RANK (Destination) -GPTSH(MATA)1935(1001P91001KT00170561)ALTERNATIVE: From N1 turn left into Rigel Avenue, turn right into Rigel Avenue proceed straight and turn left into Nepture street proceed and turn left into Orion street and turn right into

Muskejaad street proceed turn right into Cliff street proceed into Skilpal street proceed and turn left into Elephant street proceed and turn left into Cliff street.

Proceed and off rand into Delmas Road turn right into Hans strydom proceed and join M10 Sunderland Ridge turn left into Kruger Avenue turn right into Hofmeyer turn left into Botha Avenue proceed and turn right into M19 Cantonment Road.

Proceed and join Rabie proceed and turn left into Jean Avenue proceed and turn right into Hendrick Verwoed Avenue. Proceed and turn left into Embarkment road proceed and turn right into Gordon Hood and turn left into Heuwel Avenue proceed and turn right into Mike Crawford street proceed into Centurion taxi rank. RETURN ROUTE FROM CENTURION TO MAMELODI

Nellmapius to John Voster.

From Centurion main taxi rank proceed and turn right into South street proceed and turn right into Heuwel street proceed and turn left into John Voster proceed and turn left into Nellmapius road proceed straight pass R21 proceed and turn left into Delmas Road proceed and turn right into N1 north proceed and join N4 proceed and turn left into Water Meyer proceed and join Watloo Road proceed and turn right into Tsamaya Road, proceed and turn right into Denneboom main taxi rank.

7.1.1.4 Silverton (Old Pretoria Rd) (Origin), EASTLYN PLAZA MAIN TAXI RANK (Destination) -

GPTSH(MATA)1936(1000PH1001TZ00170565)From Silverton station on Moreleta street proceed straight towards west turn right into Dykor street proceed straight, turn left into Stormvoel street proceed straight turn right into Malgas road and turn left into East Lynn taxi rank. Drop off and load all the way.

B. From Silverton station on Moreleta street towards west proceed straight turn right into Cresswell street proceed turn left into koedoespoort street proceed straight into Baviaanspoort road and turn left into Malgas street and turn left into East Lynn taxi tank. Drop off and load all the way.

7.1.1.4 Silverton (Old Pretoria Rd) (Origin), Silverton (Old Pretoria Rd) (Destination) -

GPTSH(MATA)1937(1000PH1000PH00170570)FROM SILVERTON RAILWAY STATION TO AROUND SILVERTON AREA

From Silverton station on Moreleta street towards west proceed straight turn left into Cresswell street proceed turn right into Pretoria Road proceed straight turn left into Cussonia street proceed straight turn left into Onida street proceed join Fakkel street proceed straight turn left into Moreleta street to Silverton station load and off load. Drop off and load all the way.

B. From Silverton station on Moreleta street toward west into Dykor street proceed straight turn left into Pretoria street proceed and turn right into Fakkel street proceed and turn left into President street proceed straight turn left into Van wyk street proceed straight turn left into Jansmyn street proceed and turn right into Fountain street proceed turn left into Moreleta street. Proceed up to Silverton station informal taxi rank, drop off and load all the way.

7.1.1.4 DENNEBOOM/MAMELODI MAIN TAXI RANK (Origin), DE LA REY (Lyttleton Manor) (Destination) -

GPTSH(MATA)1938(1001P91372YD00170574)ALTERNATIVE

From Denneboom – Simon Ver Mooten turn left proceed – drop and load on corner Hans Strydom (M10) and R104 (Bronkhorstpruit) proceed straight drop and load into Mooiplaas A.H. proceed into Pienaarspoort A.H. area drop and load proceed and turn right on R515 (R25) Kempton park.

Proceed into Bapsfontein A.H. Road. Proceed drop & load in Donkerhoek A.H. area proceed drop/load in Boschkop A.H. area proceed drop/load in Kanana informal settlement area.

Proceed and turn left into R25 drop/load on Rietfontein A.H. area proceed drop/load in Dorstfontein A.H. area proceed drop/load in Vaalbank A.H. area. Proceed and turn left into Dela Ray street proceed turn right into Lamhan street informal taxi rank.

Return the same route drop off and load all the way.

RETURN ROUTE

From Onbekend informal taxi rank proceed straight on R25 Bronkhorstpruit Road proceed and pass corner M6 and R25 informal taxi rank proceed on R25 north and turn left into R515 (R25) proceed and turn left into R104 proceed and turn right into Hans Strydom proceed into Mamelodi East taxi rank drop off and load all the way.

7.1.1.4 DENNEBOOM/MAMELODI EAST TAXI RANK (Origin), SOSHANGUVE (SOSHANGUVE) (Destination) -

GPTSH(MATA)1936A(1001QA1000MW00170899)From Denneboom Taxi Rank in Mamelodi via Stormvoel Road into N1 High way join to Bakwena Platinum Road- join Mabopane High Way (R80) – join Commissioner Street- proceed and turn right into Buitekant Street – proceed and turn left into Rietgat Taxi Rank and back to Mamelodi using the same route off loading only.

From Rietgat Taxi rank in Soshanguve- turn right into Buitekant Street- proceed into Commissioner Street – join Mabopane High Way (R80) join Bakwena Platinum Road join N1 High Way into Stormvoel Road turn right into Denneboom Taxi rank off loading only and return back to Soshanguve using the same route. ALTERNATIVE ROUTE

From Denneboom Taxi Rank in Mamelodi turn left into Stormvoel road, proceed with Stormvoel road, turn right into N1 Pietersburg High Way proceed and turn left into Walmanstal R163 road proceed and turn right into Hammanskraal R101 road, turn right into Rooival R101 road proceed and turn right into Soutpans M35 road, proceed and turn left into Soshanguve road and turn right into Commissioner road proceed and turn right into Buitekant Street proceed and turn left into Rietgat Taxi Rank in Soshanguve and return using the same route(back to denneboom taxi rank) in Mamelodi.

7.1.1.4 MAMELODI EAST TEMPORARY ALLOCATED TAXI RANK (Origin), ROSSLYN MAIN TAXI RANK (Destination) -GPTSH(MATA)1931A1(10024D1001Q600170903)From Mamelodi East informal Taxi Rank join Baviaan Road proceed and turn left into Zambezi/ cullinan Road proceed, drop and load at Baviaanspoort, kameeldrift, Zambezi Shopping mall, kolonade, Sinoville proceed and turn right into Lavender road, turn left into Onderstepoort, proceed and pass Akasia proceed and join Brits Road proceed and join Rosslyn road proceed and turn left into Rosslyn Shopping Centre proceed and turn left into Rosslyn Taxi Rank drop and load all the way.

- 7.2.) Current List of Routes
- 7.2.1.) Minibus taxi-type service
- 7.2.1.1. DENNEBOOM STATION MAIN TAXI RANK (Origin), PRETORIA BLOED STREET MAIN TAXI RANK (Destination) -GPTSHMATA1901(1001MY1001OL00052037)FROM DENNEBOOM/MAMELODI EAST TAXI RANK, LOAD, TURN LEFT INTO TSAMAYA ROAD,PROCEED TO WATLOO ROAD, TURN RIGHT INTO OLD PRETORIA ROAD, PROCEED INTO CHURCH STREET, PROCEED AND TURN LEFT INTO PRINSLOO STREET,TURN RIGHT INTO PRETORIUS STREET, TURN RIGHT INTO VANDER WALT STREET, PROCEED AND TURN RIGHT INTO BLOED STREET TAXI RANK, OFFLOAD AND LOAD. OFFLOAD AND LOAD ALL THE WAY.

RETURN ROUTE:

FROM BLOED STREET MAIN TAXI RANK, LOAD, TURN RIGHT INTO PRINSLOO STREET, PROCEED AND TURN LEFT INTO VERMELEUN STREET, PROCEED INTO CHURCH STREET, PROCEED TO OLD PRETORIA ROAD, PROCEED AND TURN LEFT INTO WATLOO ROAD, TURN INTO ZASM STREET, TURN INTO MASAKHANE ROAD, PROCEED AND ENTER DENNEBOOM/ MAMELODI EAST TAXI RANK, OFFLOAD AND LOAD ALL THE WAY.

7.2.1.2. DENNEBOOM\MAMELODI MAIN TAXI RANK (Origin), PRETORIA CBD (Destination) - GPTSHMATA1901A1(1001MY1001OL00052038)ALTERNATIVE 1.

FROM DENNEBOOM STATION MAIN TAXI RAŃK, PROCEED AND JOIN PRETORIUS STREET, COLBAYN, PROCEED AND TURN LEFT INTO HEMILTON ROAD, TURN RIGHT IN EASLYN STREET, PROCEED TO SUNNYSIDE, JOIN SKINNER STREET, TURN RIGHT VAN DER WALT STRET, PROCEED INTO BLOED STREET, PROCEED TO BLOED STREET MAIN TAXI RANK, OFFLOAD ONLY,

RETURN ROUTE:

FROM BLOED STREET MAIN TAXI RANK, TURN RIGHT INTO BOOM STREET, TURN RIGHT INTO PRINSLOO STREET, LOAD, PROCEED AND TURN LEFT INTO SCHOEMAN STREET, PROCEED STRAIGHT INTO N4 EAST, TURN LEFT INTO WATERMEYER STREET, PROCEED STRAIGHT INTO WATLOO ROAD, PROCEED AND TURN LEFT INTO ZASM STREET, PROCEED AND TURN RIGHT INTO MASAKHANE STREET, PROCEED AND ENTER DENNEBOOM STATION MAIN TAXI RANK. OFFLOAD AND LOAD.

7.2.1.3. DENNEBOOM STATION MAIN TAXI RANK (Origin), BOSMAN STATION TAXI RANK (Destination) -GPTSHMATA1902(1001MY1001K100052041)FROM DENNEBOOM STATION MAIN TAXI RANK, LOAD, PROCEED STRAIGHT INTO MASAKHANE ROAD, PROCEED STRAIGHT INTO WATLOO ROAD, PROCEED STRAIGHT INTO WATERMEYER ROAD, PROCEED AND TURN RIGHT INTO N4 WEST, PROCEED STRAIGHT INTO PRETORIUS STREET, PROCEED AND TURN LEFT INTO GORDON ROAD, LOAD AND OFFLOAD, PROCEED AND TURN RIGHT INTO DUNCAN STREET, OFFLOAD ONLY, PROCEED AND TURN RIGHT INTO LYNWOOD ROAD, LOAD AND OFFLOAD, PROCEED AND TURN RIGHT INTO PARK STREET, OFFLOAD, PROCEED AND PASS LOFTUS STADIUM, PROCEED AND TURN LEFT INTO ANDRIES STREET OFFLOAD PROCEED AND TURN RIGHT INTO BOSMAN STATION MAIN TAXI RANK, LOAD AND OFFLOAD.

RETURN USING SAME ROUTE:

7.2.1.4. DENNEBOOM/MAMELODI EAST TAXI RANK (Origin), MARABASTAD VIA GEZINA/SOUTPAN/CHAMBELIN (Destination) - GPTSHMATA1903(1001MY1001IF00052042)(A) FROM DENNEBOOM TAXI RANK, LOAD, TURN LEFT INTO TSAMAYA ROAD, PROCEED TO STORMVEOL ROAD, PROCEED TO MICHAEL BRINK STREET, TURN LEFT INTO D.F. MALAN, TURN RIGHT INTO H.F VERWOED DRIVE, PROCEED AND TURN RIGHT INTO DR SALVAGE ROAD, PROCEED TURN LEFT INTO BLOED STREET, PROCEED TURN RIGHT INTO JERUSALEM STREET, PROCEED AND ENTER JERUSALEM TAXI RANK, OFFLOAD AND LOAD ALL THE WAY.

RETURN ROUTE:

FROM JERUSALEM TAXI RANK, LOAD, PROCEED TO BOOM STREET, PROCEED AND TURN LEFT INTO DR SALVAGE STREET, PROCEED AND TURN LEFT INTO VOORTREKKER ROAD, PROCEED TURN RIGHT INTO FREDERIKA STREET, PROCEED AND STURN RIGHT INTO FRATES STREET, PROCED AND TURN LEFT INTO MICHAEL BRIK, PROCEED TO STORMVOEL ROAD, PROCEED AND TURN RIGHT INTO MASAKHANE ROAD, PROCEED AND TURN RIGHT INTO ZASM STREET, TURN RIGHT INTO MASAKHANE STREET, PROCEED AND ENTER DENNEBOOM TAXI RANK, OFFLOAD AND LOAD ALL THE WAY.

7.2.1.5. DENNEBOOM/MAMELODI EAST TAXI RANK (Origin), MARABASTAD VIA GEZINA/SOUTPAN/CHAMBELIN (Destination) - GPTSHMATA1903A1(1001MY1001IF00052044)FROM DENNEBOOM TAXI RANK, LOAD, TURN LEFT INTO TSAMAYA ROAD, PROCEED TO STORMVOEL, PROCEED AND TURN LEFT INTO SOUTPAN ROAD, PROCEED TO BLOED STREET, OFFLOAD ONLY, TURN RIGHT INTO JERUSALEM STREET, PROCEED AND ENTER JERUSALEM TAXI RANK, OFFLOAD AND LOAD ALL THE WAY.

RETURN ROUTE:

FROM JERUSALEM TAXI RANK, LOAD, TURN RIGHT INTO BOOM STREET, PROCEED TO DR SALVAGE, PROCEED TO SOUTPAN ROAD, PROCEED AND TURN LEFT INTO SOUTPAN, PROCEED INTO MICHAEL BRINK, PROCEED TO STORMVOEL, PROCEED TO MASAKHANE ROAD, PROCEED AND TURN RIGHT INTO ZASM STREET, TURN RIGHT INTO MASAKHANE STREET, PROCEED AND ENTER DENNEBOOM TAXI RANK, OFFLOAD AND LOAD ALL THE WAY.

7.2.1.6. DENNEBOOM/MAMELODI EAST TAXI RANK (Origin), MARABASTAD VIA GEZINA/SOUTPAN/CHAMBELIN (Destination) - GPTSHMATA1903A2(1001MY1001IF00052045)FROM DENNEBOOM TAXI RANK, TURN RIGHT INTO TSAMAYA ROAD, PROCEED TO STORMVOEL ROAD,PROCEED TO MICHAEL BRINK, TURN LEFT INTO CHAMBERLIAN ROAD, PROCEED TURN RIGHT INTO SOUTPAN ROAD,PROCEED TO BLOED STREET, OFFLOAD ONLY, TURN RIGHT INTO JERUSALEM STREET, PROCEED AND ENTER JERUSALEM TAXI RANK, OFFLOAD AND LOAD ALL THE WAY.

RETURN ROUTE:

FROM JERUSALEM TAXI RANK, LOAD, TURN RIGHT INTO BOOM STREET, PROCEED TO DR SALVAGE, PROCEED TO SOUTPAN ROAD, PROCEED AND TURN LEFT INTO SOUTPAN, PROCEED TO STORMVOEL, PROCEED TO MASAKHANE ROAD, PROCEED AND TURN RIGHT INTO ZASM STREET, TURN RIGHT INTO MASAKHANE STREET, PROCEED AND ENTER DENNEBOOM TAXI RANK, OFFLOAD AND LOAD ALL THE WAY

7.2.1.7. DENNEBOOM/MAMELODI EAST TAXI RANK (Origin), MARABASTAD VIA GEZINA/SOUTPAN/CHAMBELIN (Destination) - GPTSHMATA1903A3(1001MY1001IF00052051)FROM MAMELODI EAST TAXI RANK, LOAD, TURN LEFT INTO TSAMAYA ROAD, TURN RIGHT INTO CROSS ROAD, PROCEED INTO LEDWABA STREET, PROCEED INTO SIBANDA STREET, TURN RIGHT INTO TSAMAYA ROAD, PASS DENNEBOOM TAXI RANK, PROCEED TO STORMVEOL ROAD, PROCEED TO MICHAEL BRINK STREET, TURN LEFT INTO D.F. MALAN, TURN RIGHT INTO H.F VERWOED DRIVE, PROCEED AND TURN RIGHT INTO DR SALVAGE ROAD, PROCEED TURN LEFT INTO BLOED STREET, PROCEED TURN RIGHT INTO JERUSALEM STREET, PROCEED AND ENTER JERUSALEM TAXI RANK, OFFLOAD AND LOAD ALL THE WAY.

RETURN ROUTE:

FROM JERUSALEM TAXI RANK, LOAD, PROCEED TO BOOM STREET, PROCEED AND TURN LEFT INTO DR SALVAGE STREET, PROCEED AND TURN LEFT INTO VOORTREKKER ROAD, PROCEED TURN RIGHT INTO FREDERIKA STREET, PROCEED AND TURN RIGHT INTO FRATES STREET, PROCEED AND TURN LEFT INTO MICHAEL BRINK, PROCEED TO STORMVOEL ROAD, PROCEED AND TURN RIGHT INTO MASAKHANE ROAD, PROCEED INTO TSAMAYA ROAD, TURN LEFT INTO SIBANDA STREET, TURN RIGHT INTO LEDWABA STREET, PROCEED INTO CROSS ROAD, PROCEED AND TURN LEFT INTO TSAMAYA ROAD, PROCEED AND ENTER MAMELODI EAST TAXI RANK, OFFLOAD AND ALL THE WAY.

7.2.1.8. DENNEBOOM/MAMELODI EAST TAXI RANK (Origin), MARABASTAD VIA GEZINA/SOUTPAN/CHAMBELIN (Destination) - GPTSHMATA1903A4(1001MY1001IF00052052)FROM MAMELODI EAST TAXI RANK, LOAD, TURN LEFT INTO TSAMAYA ROAD, TURN RIGHT INTO CROSS ROAD, PROCEED INTO LEDWABA STREET, PROCEED INTO SIBANDA STREET, TURN RIGHT INTO TSAMAYA ROAD, PASS DENNEBOOM TAXI RANK, PROCEED TO STORMVEOL ROAD, TURN LEFT INTO SOUTPAN ROAD, PROCEED TO DR SALVAGE ROAD, PROCEED STRAIGHT INTO BLOED STREET, OFFLOAD AND LOAD, PROCEED AND TURN RIGHT INTO JERUSALEM STREET, PROCEED AND ENTER MARABASTAD MAIN TAXI RANK, OFFLOAD AND LOAD.

RETURN USING SAME ROUTE

7.2.1.9. NELLMAPIUS TAXI RANK (Origin), MARABASTAD\JERUSELEM TAXI RANK (Destination) -GPTSHMATA1904(1000PO1001IF00052069)FROM NELLMAPIUS TOWNSHIP MAIN TAXI RANK, LOAD, PROCEED TO ALWYN STREET, TURN RIGHT INTO OLD PRETORIA STREET,TURN RIGHT INTO HANS STRYDOM, TURN RIGHT INTO N4 WEST,PROCEED TO PRETORIUS STREET, PROCEED AND TURN RIGHT INTO BOSMAN STREET,PROCEED TURN LEFT INTO BLOEDSTREET, PROCEED TURN RIGHT INTO JERUSALEM STREET, PROCEED AND ENTER JERUSALEM TAXI RANK, OFFLOAD AND LOAD.

RETURN ROUTE:

FROM JERUSALEM TAXI RANK, LOAD, PROCEED TO BOOM STREET, PROCEED AND TURN RIGHTY INTO ANDRIES STREET, PROCEED AND TUR NLEFT INTO SCHOEMAN STREET, PROCEED TO N2 EAST, PROCEED, TURN HANS STRYDOM STREET, PROCEED AND TURN LEFT INTO OLD PRETORIA ROAD, PROCEED AND TURN ALWYN STREET, PROCEED AND ENTER NELLMAPIUS TOWN, OFFLAOD AND LOAD ALL THE WAY.

7.2.1.1 NELLMAPIUS MAIN TAXI RANK (Origin), PRINSLOO TEMPORARY ALLOCATED TAXI RANK (Destination) -

GPTSHMATA1905(1000PN1000LT00052070)FROM NELLMAPIUS MAIN TAXI RANK, LOAD, PROCEED TO ALWYN STREET, TURN RIGHT INTO OLD PRETORIA ROAD, PROCEED TO CHURCH STREET, PROCEED AND TUR NLEFT IJNTO PRINSLOO STREET, TURN RIGHT INTO PRETORIA STREET, PROCEED AND TURN RIGHT INTO VANDERWALT STREET, PROCEED TO BLOED TAXI RANK, OFFLOAD, PROCEED AND TURN RIGHT INTO BOOM STREET, PROCEED INTO PRINSLOO STREET, AND ENTER PRINSLOO STREET TEMPORARY RANK, OFFLOAD AND LOAD ALL THE WAY.

RETURN ROUTE:

FROM PRINSLOO STREET TEMPORARY TAXI RANK, LOAD, PROCEED AND TURN LEFT INTO CHURCH STREET, PROCEED TO OLD PRETORIA ROAD, PROCEED AND TURN LEFT INTO ALWYN STREET, AND ENTER NELLMAPIUS TAXI RANK, OFFLOAD AND LOAD ALL THE WAY.

7.2.1.1 NELLMAPIUS MAIN TAXI RANK (Origin), BOSMAN STATION TAXI RANK (Destination) -GPTSHMATA1906(1000PN10012J00052071)FROM NELLMAPIUS TAXI RANK, LOAD, PROCEED TO ALWYN STREET, TURN LEFT INTO LESEDI STREET, PROCEED TO OLD PRETORIA ROAD, TURN LEFT INTO SIMON VERMOTEN, PROCEED AND TURN RIGHT INTO N4, PROCEED TO PRETORIUS STREET, TURN LEFT INTO PAUL KRUGER STREET,TURN RIGHT INTO SCHIDING STREET,PROCEED TO BOSMAN STATION, OFFLOAD,

RETURN BY TURNING RIGHT INTO JACOB MAREE STREET, TURN RIGHT INTO SCHOEMAN STREET, BACK INTO N4 EAST, PROCEED TURN LEFT INTO SIMON VERMOTEN, PROCEED AND TURN RIGHT INTO OLD PRETORIA ROAD, PROCEED AND ENTER NELLMAPIUS TAXI RANK, OFFLOAD AND LOAD ALL THE WAY.

7.2.1.1 NELLMAPIUS MAIN TAXI RANK (Origin), PRETORIA BLOED STREET MAIN TAXI RANK (Destination) -GPTSHMATA1907(1000PN10010L00052072)FROM NELLMIPIUS TAXI RANK, LOAD, PROCEED INTO ALWYN STREET, TURN RIGHT INTO OLD PRETORIA ROAD, PROCEED AND TURN LEFT INTO WATERMEYER ROAD, PROCEED AND TURN RIGHT INTO N4 WEST, PROCEED TO PRETORIA STREET, PROCEED AND TURN RIGHT INTO BEATRICE STREET, PROCEEDAND TURN LEFT INTO DR SALVAGE ROAD, PROCEED TO BLOED STREET, OFFLOAD AND LOAD ALL THE WAY.

RETURN ROUTE:

FROM BLOED STREET, LOAD, TURN RIGHT INTO BOOM STREET, PROCEED AND TURN RIGHT INTO PRINSLOO STREET, PROCEED AND TURN RIGHT INOT PRINSLOO STREET, PROCEED AND TURN LEFT INTO WATERMEYER ROAD, PROCEED AND TURN RIGHT INTO PRETORIA ROAD, PROCEED AND TURN LEFT INTO ALWYN STREET, PROCEED AND ENTER NELLMAPIUS TAXI RANK, OFFLOAD AND LOAD ALL THE WAY.

7.2.1.1 DENNEBOOM STATION MAIN TAXI RANK (Origin), BUFFERZONE/IKAGENG/PHOMOLONG/MAMELODI EXTENSION 6 TEMPORARY ALLOCATED TAXI RANK (Destination) -GPTSHMATA1908(1001MY1000GX00052074)FROM DENNEBOOM STATION MAIN TAXI RANK, LOAD, TURN RIGHT INTO TSAMAYA ROAD PROCEED INTO SERAPENG STREET, PASS MAMELODI DAY HOSPITAL PROCEED ,TURN LEFT INTO MOTIMALENYORA STREET, DROP OFF AND LOAD,PROCEED AND TURN RIGHT INTO POLOMETSI STREET, DROP OFF AND LOAD,TURN RIGHT INTO MOLOKOLOKO STREET DROP OFF AND LOAD ,PROCEED TURN RIGHT INTO HINTER LAND DRIVE,PROCEED AND PASS HANS STRYDOM ROAD, DROP OFF AND LOAD,PROCEED AND CHANGE INTO MOHWELERENG STREET PROCEED UP TO HANS STRYDOM ROAD DROP OFF AND LOAD.

RETURN BACK USING THE SAME ROUTES LOAD.

7.2.1.1 DENNEBOOM STATION MAIN TAXI RANK (Origin), SHELL GARAGE\PHOMOLONG\EXT 6 TEMPORARY ALLOCATED TAXI RANK (Destination) - GPTSHMATA1909(1001MY1000GX00052075)FROM DENNEBOOM STATION MAIN TAXI RANK, LOAD, TURN RIGHT INTO TSAMAYA ROAD PROCEED AND TURN RIGHT INTO HINTER LAND DRIVE PROCEED AND PASS HANS STRYDOM ROAD, DROP OFF AND LOAD,PROCEED AND CHANGE INTO MOHWELERENG STREET PROCEED UP TO HANS STRYDOM ROAD DROP OFF AND LOAD.

RETURN1:

FROM MAHWELERENG TURN LEFT INTO HANS STRYDOM ROAD, PROCEED TURN RIGHT INTO HINTER LAND DRIVE, PROCEED TURN LEFT INTO TSAMAYA ROAD PROCEED TURN LEFT INTO DENNEBOOM MAIN TAXI RANK, DROP OFF AND LOAD.

7.2.1.1 DENNEBOOM STATION MAIN TAXI RANK (Origin), LION BRIDGE\MOTIMALENYORA\EXT 4 TEMPORARY ALLOCATED TAXI RANK (Destination) - GPTSHMATA1910(1001MY1001MY00052076)FROM DENNEBOOM STATION MAIN TAXI RANK .TURN RIGHT INTO TSAMAYA ROAD PROCEED AND TURN RIGHT INTO PHIRI STREET PROCEED TURN LEFT INTO HINTER LAND DRIVE PROCEED AND TURN LEFT INTO BROADWAY DRIVE ,PROCEED AND JOIN PHATUDI STREET,PROCEED TURN LEFT INTO TSAMAYA ROAD ,PROCEED NAD TURN LEFT INTO THE DENNEBOOM MAIN TAXI RANK.DROP OFF AND LOAD. 7.2.1.1 DENNEBOOM STATION MAIN TAXI RANK (Origin), PHASE 5\RDP\LUSAKA\EXT11\EXT 5 TEMPORARY ALLOACTED TAXI RANK (Destination) - GPTSHMATA1911(1001MY1205RN00052079)FROM DENNEBOOM STATION MAIN TAXI RANK .TURN RIGHT INTO TSAMAYA ROAD PROCEED AND TURN RIGHT INTO SHILOBANE STREET DROP OFF AND LOAD,PROCEED TURN LEFT INTO HANS STRYDOM ROAD,PROCEED AND TURN RIGHT INTO HECTOR PIETERSON DRIVE DROP OFF AND LOAD.

RETURN BACK USING THE SAME ROUTES.

- 7.2.1.1 DENNEBOOM STATION MAIN TAXI RANK (Origin), MAHUBE\EXT10\EXT17 TEMPORARY ALLOCATED TAXI RANK (Destination) - GPTSHMATA1912(1001MY1000NP00052081)FROM DENNEBOOM STATION MAIN TAXI RANK .TURN RIGHT INTO TSAMAYA ROAD PROCEED AND TURN RIGHT INTO MALULEKE STREET, JOIN HANS STRYDOM,TURN LEFT IN TSAMAYA ROAD PROCEED AND TURN LEFT INTO DENNEBOOM STATION MAIN TAXI RANK.
- 7.2.1.1 DENNEBOOM STATION MAIN TAXI RANK (Origin), SANDS\MASEKO TEMPORARY ALLOCATED TAXI RANK (Destination) - GPTSHMATA1913(1001MY138EEQ00052086)FROM DENNEBOOM STATION MAIN TAXI RANK .TURN RIGHT INTO TSAMAYA ROAD PROCEED AND TURN LEFT INTO DR REBEIRO DRIVE, TURN RIGHT INTO SHABANGU STREET, AND PROCEED PASS MASEKO SHOPPING CENTRE, PROCEED AND JOIN TSOMO STREET, TURN LEFT INTO SIBANDA STREET, DROP OFF AND LOAD PROCEED TO WATERKLOOF STREET.THEN JOIN TSAMAYA ROAD, DROP OFF AND LOAD, THE PROCEED TO DENNEBOOM STATION MAIN TAXI RANK,

RETURN BACK USING THE SAME ROUTES.

7.2.1.1 DENNEBOOM STATION MAIN TAXI RANK (Origin), SANDS\KUBONE TEMPORARY ALLOCATED TAXI RANK (Destination) - GPTSHMATA1914(1001MY138AP600052094)FROM DENNEBOOM STATION MAIN TAXI RANK .TURN LEFT INTO TSAMAYA ROAD ,TURN RIGHT INTO MAKHUBELA STREET,DROP OFF AND LOAD ,JOIN KUBONE STREET,PROCEED INTO H.M PITJE STREET,TURN LEFT INTO TSOMO STREET DROP OFF AND LOAD,PROCEED TO BALEBOGENG CENTRE,DROP OFF AND LOAD.

RETURN BACK USING THE SAME ROUTES.

7.2.1.2 DENNEBOOM STATION MAIN TAXI RANK (Origin), NEW ROAD\B3 TEMPORARY ALLOCATED TAXI RANK (Destination) - GPTSHMATA1915(1001MY13743Y00052095)FROM DENNEBOOM STATION MAIN TAXI RANK LOAD, TURN LEFT INTO TSAMAYA ROAD ,TURN RIGHT INTO MAKHUBELA STREET, DROP OFF AND LOAD,TURN LEFT INTO SHABANGU STREET, DROP OFF AND LOAD, TURN RIGHT INTO SIBANDA STREET, DROP OFF AND LOAD, PROCEED AND TURN RIGHT INTO MASEHLE STREET, DROP OFF AND LOAD, TURN RIGHT INTO KUBONE STREET, DROP OFF AND LOAD,

RETURN

FROM KUBONE STREET, PROCEED INTO MAKHUBELA STREET, DROP OFF AND LOAD, PROCEED AND TURN LEFT INTO TSAMAYA ROAD, DROP OFF AND LOAD, TURN RIGHT INTO DENNEBOOM STATION MAIN TAXI RANK.DROP OFF AND LOAD.

7.2.1.2 DENNEBOOM/MAMELODI EAST TAXI RANK (Origin), WATERKLOOF VIA HYPERAMA (INFORMALTAXI RANK) (Destination) - GPTSHMATA1917(1001MY1205O400052097)FROM DENNEBOOM/MAMELODI EAST TAXI RANK LOAD, PROCEED INTO MASAKHANE ROAD, DROP OFF AND LOAD PROCEED AND JOIN WATLOO ROAD, DROP OFF AND LOAD, PROCEED AND JOIN WATER MEYER STREET, DROP OFF AND LOAD, TURN LEFT INTO GLENWOOD ROAD, DROP OFF AND LOAD PROCEED AND TURN RIGHT INTO INGERSOL ROAD DROP OFF AND LOAD, PROCEED AND JOIN LOIS AVENUE DROP OFF AND LOAD, PROCEED STRAIGHT AND TURN RIGHT INTO HYPERAMA SHOPPING CENTRE DROP OFF AND LOAD.

RETURN BACK THE SAME ROUTE TO DENNEBOOM/ MAMELODI EAST TAXI RANK DROP OFF AND LOAD.

7.2.1.2 DENNEBOOM/MAMELODI EAST TAXI RANK (Origin), WATERKLOOF VIA LYNWOOD ROAD (BROOKLYN SHOPPING CENTRE) (Destination) - GPTSHMATA1918(1001MY1205O400052098)FROM DENNEBOOM/MAMELODI EAST TAXI RANK LOAD, PROCEED INTO MASAKHANE ROAD, PROCEED AND JOIN WATLOO ROAD, PROCEED AND JOIN WATER MEYER ROAD DROP OFF AND LOAD, PROCEED AND JOIN LYNBURG STREET DROP OFF AND LOAD, PROCEED AND TURN LEFT INTO GLENWOOD ROAD DROP OFF AND LOAD, TURN RIGHT INTO LYNWOOD ROAD DROP OFF AND LOAD, PROCEED STRAIGHT AND TURN LEFT INTO DUNCAN ROAD DROP OFF AND LOAD, TURN LEFT INTO CROWN STREET DROP OFF AND LOAD, PROCEED AND TURN RIGHT INTO BROOKLYN SHOPPING CENTRE DROP OFF AND LOAD. RETURN BACK THE SAME ROUTE, DROP OFF AND LOAD.

7.2.1.2 DENNEBOOM/MAMELODI EAST TAXI RANK (Origin), ERASMUS KLOOF TAXI RANK (Destination) -GPTSHMATA1919(1001MY10011Q00052099)FROM DENNEBOOM/MAMELODI EAST TAXI RANK LOAD, PROCEED INTO MASAKHANE ROAD, TURN LEFT INTO SIMON VER MOOTEN ROAD DROP OFF AND LOAD, PROCEED STRAIGHT AND TURN LEFT INTO LYNWOOD ROAD DROP OFF AND LOAD, TURN RIGHT INTO HANS STRYDOM ROAD DROP OFF AND LOAD, PROCEED AND TURN LEFT INTO DELFY STREET DROP OFF AND LOAD, PROCEED AND TURN RIGHT INTO RUBEN STEIN ROAD DROP OFF AND LOAD, PROCEED STRAIGHT INTO ERASMUS KLOOF TAXI RANK DROP OFF AND LOAD.

RETURN BACK THE SAME ROUTE, AND DROPPING OFF AND LOAD.

7.2.1.2 DENNEBOOM/MAMELODI EAST TAXI RANK (Origin), SILVERLAKE TEMORARY ALLOCATED TAXI RANK (Destination) - GPTSHMATA1920(1001MY1000MM00052112)FROM DENNEBOOM/MAMELODI EAST TAXI RANK LOAD, PROCEED AND JOIN MASAKHANE ROAD, PROCEED AND JOIN SIMON VER MOOTEN ROAD DROP OFF AND LOAD, PROCEED AND TURN LEFT INTO LYNWOOD ROAD DROP OFF AND LOAD, PROCEED AND PASS HANSDRIJDOM ROAD, PROCEED STRAIGHT INTO SILVERLAKE TEMPORARY ALLOCATED TAXI RANK DROP OFF AND LOAD.

RETURN

FROM SILVERLAKE TEMPORARY ALLOCATED TAXI RANK LOAD, PROCEED AND JOIN LYNWOOD ROAD, PROCEED STRAIGHT AND TURN RIGHT INTO SIMON VER MOOTEN ROAD DROP OFF AND LOAD, PROCEED AND JOIN ZASAM STREET DROP OFF AND LOAD, PROCEED AND TURN RIGHT INTO MASAKHANE ROAD, PROCEED INTO DENNEBOOM/MAMELODI EAST TAXI RANK.

7.2.1.2 DENNEBOOM/MAMELODI EAST TAXI RANK (Origin), CONSTANTIA PARK TEMPORARY ALLOCATED TAXI RANK (Destination) - GPTSHMATA1921(1001MY1205OE00052114)FROM DENNEBOOM/MAMELODI EAST TAXI RANK LOAD, PROCEED AND JOIN MASAKHANE ROAD, PROCEED AND JOIN SIMON VER MOOTEN ROAD DROP OFF AND LOAD, PROCEED AND TURN RIGHT INTO LYNWOOD ROAD DROP OFF AND LOAD, PROCEED AND TURN LEFT INTO GENERAL LOUIS BOTHA AVENUE DROP OFF AND LOAD, PROCEED STRAIGHT AND TURN LEFT INTO ATTER BURY ROAD DROP OFF AND LOAD, PROCEED TURN RIGHT INTO WINDSOR DRIVE DROP OFF AND LOAD, PROCEED AND TURN RIGHT INTO JAQUELINE STREET DROP OFF AND LOAD, PROCEED TURN LEFT INTO SERENE STREET DROP OFF AND LOAD, PROCEED AND TURN LEFT INTO SERENE STREET DROP OFF AND LOAD, PROCEED AND TURN LEFT INTO ISIE SMUTS STREET DROP OFF AND LOAD, PROCEED AND TURN LEFT INTO DUVERNOY STREET DROP OFF AND LOAD, PROCEED STRAIGHT INTO CONSTANTIA PARK TEMPORARY ALLOCATED TAXI RANK DROP OFF AND LOAD.

RETURN BACK THE SAME ROUTE, DROP OFF AND LOAD.

7.2.1.2 DENNEBOOM/MAMELODI EAST TAXI RANK (Origin), ELARDUSPARK VIA MORELETA PARK TEMPORARY ALLOCATED TAXI RANK (Destination) - GPTSHMATA1922(1001MY1205MT00052115)FROM DENNEBOOM/MAMELODI EAST TAXI RANK LOAD, PROCEED AND JOIN MASAKHANE ROAD, PROCEED AND JOIN WATLOO ROAD, PROCEED AND JOIN WATER MEYER STREET DROP OFF AND LOAD, PROCEED AND TURN RIGHT INTO CUSSONIA STREET DROP OFF AND LOAD, PROCEED AND TURN LEFT INTO MEIRING NAUDE STREET DROP OFF AND LOAD, PROCEED AND CROSS LYNWOOD ROAD, PROCEED STRAIGHT INTO N1 SOUTH, PROCEED STRIAGHT AND TURN LEFT INTO DELMAS OFF RAMP, TURN RIGHT INTO ELARDUS PARK SHOPPING CENTRE DROP OFF AND LOAD.

RETURN BACK THE SAME ROUTE, DROP OFF AND LOAD.

7.2.1.2 DENNEBOOM/MAMELODI EAST TAXI RANK (Origin), WOODLOANDS/MORELETA EAST TEMPORARY ALLOCATED TAXI RANK (Destination) - GPTSHMATA1923(1001MY1205MW00052116)FROM DENNEBOOM/MAMELODI EAST TAXI RANK LOAD, PROCEED AND JOIN MASAKHANE ROAD, TURN LEFT INTO SIMON VER MOOTEN ROAD DROP OFF AND LOAD, PROCEED AND TURN LEFT INTO OLD PRETORIA ROAD DROP OFF AND LOAD, PROCEED TURN RIGHT INTO LIBERTAS ROAD DROP OFF AND LOAD, PROCEED TURN LEFT INTO STELLENBERG AVENUE DROP OFF AND LOAD, PROCEED AND TURN RIGHT INTO HANS STRYDOM ROAD DROP OFF AND LOAD, PROCEED AND TURN LEFT INTO OLYMPUS DRIVE DROP OFF AND LOAD, PROCEED AND JOIN DEVILLE BOIS MARVIL DRIVE DROP OFF AND LOAD, PROCEED AND PROSEED AND TURN LEFT INTO BOULEVARD AND GOLF COURT DROP OFF AND LOAD, PROCEED STRAIGHT UPTO OLIVEWOOD CENTRE DROP OFF AND LOAD, PROCEED STRAIGHT UPTO ELARDUS PARK SHOPPING CENTRE DROP OFF AND LOAD.

RETURN BACK THE SAME ROUTE, DROP OFF AND LOAD.

7.2.1.2 DENNEBOOM/MAMELODI EAST TAXI RANK (Origin), ONBEKEND/WELBEKEND TEMPORARY ALLOCATED TAXI 14

RANK (Destination) - GPTSHMATA1924(1001MY1205UD00052118)FROM DENNEBOOM/MAMELODI EAST TAXI RANK LOAD, PROCEED AND JOIN MASAKHANE ROAD, PROCEED AND JOIN SIMON VER MOOTEN ROAD DROP OFF AND LOAD, PROCEED AND TURN LEFT INTO LYWOOD ROAD DROP OFF AND LOAD, PROCEED AND TURN RIGHT INTO HANS STRYDOM ROAD DROP OFF AND LOAD, PROCEED AND TURN LEFT INTO GARSFONTEIN ROAD DROP OFF AND LOAD, PROCEED AND PASS PRETORIA EAST HOSPITAL DROP OFF AND LOAD, PASS WOODLANDS BOULEVARD, MOOIKLOOF, RIETFONTIEN, GROOTFONTEIN, TIERPOORT, PROCEED AND TURN LEFT INTO R25 TO BRONKHORSPRUIT, PROCEED AND TURN LEFT INTO M6(LYNWOOD ROAD) DROP OFF AND LOAD.

RETURN BACK THE SAME ROUTE, DROP OFF AND LOAD.

7.2.1.2 DENNEBOOM/MAMELODI EAST TAXI RANK (Origin), BROOKLYN TAXI RANK (Destination) -GPTSHMATA1925(1001MY1000L300052119)FROM DENNEBOOM/MAMELODI EAST TAXI RANK LOAD, PROCEED AND JOIN MASAKHANE ROAD, PROCEED AND JOIN SIMON VER MOOTEN ROAD DROP OFF AND LOAD, PROCEED AND TURN RIGHT INTO N4, TO PRETORIA, PROCEED AND TURN LEFT INTO GORDON ROAD DROP OFF AND LOAD, PROCEED AND JOIN DUNCAN ROAD DROP OFF AND LOAD, PROCEED UPTO BROOKLYN SHOPPING CENTRE TAXI RANK DROP OFF AND LOAD.

RETURN ROUTE:

FROM BROOKLYN SHOPPING CENTRE TAXI RANK LOAD, PROCEED INTO DUNCAN STREET, PROCEED AND TURN RIGHT INTO LYNWOOD ROAD DROP OFF AND LOAD, PROCEED AND TURN LEFT INTO LYNBURN ROAD DROP OFF AND LOAD, PROCEED TURN RIGHT INTO WATER MEYER STREET DROP OFF AND LOAD, PROCEED AND JOIN WATLOO ROAD, TURN LEFT INTO ZASM ROAD, PROCEED STRAIGHT INTO DENNEBOOM/MAMELODI EAST TAXI RANK.

7.2.1.3 DENNEBOOM/MAMELODI EAST TAXI RANK (Origin), CENTURION TAXI RANK (Destination) -GPTSHMATA1926(1001MY1001KT00052120)FROM DENNEBOOM/MAMELODI EAST MAIN TAXI RANK, LOAD, PROCEED INTO MASAKHANE ROAD, PROCEED INTO WATLOO ROAD, PROCEED INTO WATERMEYER ROAD, PROCEED AND TURN RIGHT INTO N4 WEST, PROCEED ANDD TURN LEFT INTO N1 SOUTH, PROCEED AND OFFRAMP LEFT INTO JOHN VOSTER DRIVE, PROCEED AND TURN RIGHT INTO LENCHEN AVENUE, TURN LEFT INTO SOUTH STREET, TURN LEFT INTO CENTURION MAIN TAXI RANK, OFFLOAD AND LOAD.

RETURN TRIP.

FROM CENTURION MAIN TAXI RANK, LOAD, TURN RIGHT INTO SOUTH STREET, PROCEED AND TURN RIGHT INTO HEUEEL STREET, PROCEED AND TURN LEFT INTO JOHN VOSTER DRIVE, PROCEED AND TURN LEFT INTO N1 NORTH, PROCEED AND TURN LEFT INTO N4 EAST, PROCEED AND TURN LEFT INTO WATERMEYER ROAD, PROCEED AINTO WATLOO ROAD, TURN LEFT INTO ZASM STREET, PROCEED AND TURN RIGHT INTO MASAKHANE ROAD, PROCEED AND ENTER DENNEBOOM STATION MAIN TAXI RANK, OFFLOAD AND LOAD,

7.2.1.3 DENNEBOOM/MAMELODI EAST TAXI RANK (Origin), MIDRAND/ALEXANDRA/SANDTON CITY (Destination) -GPTSHMATA1927(1001MY1001KO10052121)FROM DENNEBOOM/MAMELODI EAST MAIN TAXI RANK, LOAD, PROCEED INTO MASAKHANE ROAD, PROCEED INTO WATLOO ROAD, PROCEED STRAIGHT INTO WATERMEYER ROAD, PROCEED AND TURN RIGHT INTO N4 WEST, PROCEED AND TURN LEFT N1 SOUTH, PROCEED AND PASS CENTURION, PROCEED TURN LEFT INTO OLD JOHANNESBURG ROAD, PROCEED AND TURN RIGHT INTO BRAKFONTEIN ROAD, PROCEED AND TURN LEFT INTO OLD JOHANNESBURG ROAD PROCEED AND TURN RIGHT INTO R562 WEST, TURN LEFT INTO NOORDWYK LEYER ROAD, PLROCEED AND TURN LEFT INTO VODACOM BOULEVARD, OFFLOAD ONLY, TURN BACK INTO BOULEVARD ROAD, PROCEED AND TURN LEFT INTO NOORDWYK LEYER ROAD, PROCEED AND TURN LEFT INTO NEW ROAD AVENUE, PROCEED AND TURN RIGHT INTO OLD PRETORIA MAIN ROAD, PROCEED AND TURN LEFT INTO SUID STREET, PROCEED INTO MIDRAND TAXI RANK, OFFLOAD ONLY, TURN RIGHT INTO SUID STREET, TURN LEFT INTO OLD PRETORIA MAIN ROAD, PROCEED AND TURN RIGHT INTO ALLENDALE ROAD, TURN LEFT MI SOUTH PROCEED AND OFFRAMP LEFT INTO WOODMEAD ROAD, PROCEED AND TURN LEFT INTO WOODMEAD DRIVE, PROCEED AND TURN RIGHT INTO PRETORIA MAIN ROAD, PROCEED AND TURN LEFT INTO WATT AVENUE, PROCEED AND TURN LEFT INTO THIRD AVENUE, PROCEED INTO ALEXANDER MAIN TAXI RANK, OFFLOAD ONLY, PROCEED AND TURN RIGHT INTO THIRD AVENUE, PROCEED AND TURN LEFT INTO OLD PRETORIA MAIN ROAD, PROCEED AND TURN RIGHT INTO M85 (ARTRIGHT DRIVE), PROCEED AND TURN LEFT INTO KATHERINE AVENUE, TURN RIGHT SANDTON CITY MAIN TAXI RANK, OFFLOAD AND LOAD.

RETURN BACK USING SAME ROUTE.

7.2.1.3 DENNEBOOM/MAMELODI EAST TAXI RANK (Origin), HAMMANSKRAAL/KOPANONG MAIN TAXI RANK (Destination) - GPTSHMATA1928(1001MY1001N100052122)FROM DENNEBOOM STATION MAIN TAXI RANK, LOAD, TURN LEFT INTO TSAMAYA ROAD, PROCEED STRAIGHT INTO STORMVOEL STREET, PROCEED AND TURN RIGHT INTO N1 NORTH, PROCEED TURN LEFT AT WALLMANSTHAL OFF RAMP, TURN RIGHT INTO R101 NORTH, PROCEED AND CROSS DOUGLAS ROAD, PROCEED AND TURN LEFT INTO HAMMANSKRAAL/KOPANONG MAIN TAXI RANK.

FROM HAMMANSKRAAL KOPANONG MAIN TAXI RANK, LOAD, TURN RIGHT INTO HERMAN STREET, TURN RIGHT INTO R101, TURN LEFT TOWARDS WALLMANSTHAL ROAD, PROCEED AND TURN RIGHT INTO N1 SOUTH, PROCEED AND TURN LEFT INTO STORMVOEL/MAMELODI OFF RAMP, PROCEED AND TURN LEFT STORMVOEL ROAD, PROCEED AND TURN RIGHT INTO MASAKHANE ROAD, TURN RIGHT INTO ZASM STREET, PROCEE INTO DENNEBOOM MAIN TAXI RANK. OFFLOAD AND LOAD

7.2.1.3 DENNEBOOM/MAMELODI EAST TAXI RANK (Origin), WONDERBOOM STATION/WONDERPARK/ROSSLYN (Destination) - GPTSHMATA1931(1001MY1000N800052124)FROM DENNEBOOM/MAMELODI EAST TAXI RANK LOAD, INTO TSAMAYA ROAD PROCEED AND JOIN STORMVOEL PROCEED TURN RIGHT INTO N1 TO PIETERSBURG PROCEED TURN LEFT INTO ZAMBESI DRIVE PROCEED PASS KOLONADE, SINOVILLE PROCEED AND TURN RIGHT INTO LAVENDER ROAD, TURN LEFT INTO ONDERSTEPOORT ROAD TURN LEFT INTO M1 TO PRETORIA PROCEED UPTO WONDERBOOM STATION DROP OFF AND LOAD, TURN RIGHT INTO RACHEL DE BEER STREET PROCEED PASS THERESA PARK DROP OFF, PROCEED ON RACHEL DE BEER, PROCEED AND JOIN BRITS ROAD, CROSS OVER (R80) MABOPANE HIGHWAY TURN RIGHT INTO HEINRICH AVENUE TURN RIGHT INTO WONDERPARK SHOPPING CENTRE DROP OFF AND LOAD, FROM WONDERPARK SHOPPING CENTRE TURN LEFT INTO HEINRICH AVENUE TURN LEFT INTO BRITS ROAD PROCEED AND TURN LEFT INTO R80 MABOPANE HIGHWAY PROCEED UNTIL AT ROSSLYN OFF RAMP TURN LEFT INTO BRITS ROAD PROCEED AND JOIN ROSSLYN ROAD INTO ROSSLYN SHOPPING CENTRE DROP OFF AND LOAD,

RETURN BACK SAME ROUTE TO WONDERBOOM STATION, TURN RIGHT INTO ONDERSTEPOORT ROAD PROCEED AND TURN RIGHT INTO LAVENDER ROAD PROCEED AND TURN LEFT INTO ZAMBESI ROAD PROCEED, PASS SINOVILLE, PASS KOLONADE PROCEED AND TURN RIGHT INTO N1 SOUTH PROCEED AND TURN LEFT INTO STORNVOEL / MAMELODI OFF RAMP PROCEED AND TURN LEFT STORMVOEL ROAD TURN RIGHT INTO MASAKHANE ROAD TURN RIGHT INTO ZASM STREET, TURN RIGHT INTO DENNEBOOM STATION DROP OFF.

7.2.1.3 DENNEBOOM/MAMELODI EAST TAXI RANK (Origin), WONDERBOOM STATION/WONDERPARK/ROSSLYN (Destination) - GPTSHMATA1931A1(1001MY1000N900052125)FROM DENNEBOOM/MAMELODI EAST TAXI RANK LOAD, INTO TSAMAYA ROAD PROCEED AND JOIN STORMVOEL PROCEED TURN RIGHT INTO N1 TO PIETERSBURG PROCEED TURN LEFT INTO ZAMBESI DRIVE PROCEED PASS KOLONADE, SINOVILLE PROCEED AND TURN RIGHT INTO LAVENDER ROAD, TURN LEFT INTO ONDERSTEPOORT, PROCEED AND PASS AKASIA, PROCEED AND JOIN BRITS ROAD PROCEED AND JOIN ROSSELYN ROAD, PROCEED STRAIGHT INTO ROSSLYN TAXI RANK DROP OFF AND LOAD.

RETURN BACK THE SAME ROUTE. DROP OFF AND LOAD.

7.2.1.3 DENNEBOOM/MAMELODI EAST TAXI RANK (Origin), TEMBISA OAKMOOR TAXI RANK (Destination) -GPTSHMATA1932(1001MY1001MK10052126)FROM DENNEBOOM/MAMELODI EAST TAXI RANK LOAD, PROCEED AND JOIN MASAKHANE ROAD, PROCEED AND JOIN WATLOO ROAD, PROCEED AND JOIN WATER MEYER ROAD, TURN RIGHT INTO N4 WEST, PROCEED AND TURN LEFT INTO N1 SOUTH, PROCEED TURN LEFT INTO JAN SMUTS OFF RAMP (R21) PROCEED AND TURN LEFT INTO OLIFANTSFONTEIN OFF RAMP, TURN RIGHT OLD KEMPTON PARK ROAD DROP OFF, PROCEED STRAIGHT AND TURN LEFT INTO OLD KEMPTON PARK DROP OFF ROAD, TURN RIGHT INTO TEMBISA SOUTH ROAD DROP OFF, PROCEED AND TURN LEFT INTO BRIAN MAZIBUKO STREET DROP OFF, PROCEED STRAIGHT INTO TEMBISA OAKMOOR TAXI RANK DROP OFF AND LOAD.

RETURN BACK THE SAME ROUTE.

7.2.1.3 DENNEBOOM STATION MAIN TAXI RANK (Origin), NELLMAPIUS\EXT1,2,3,4 (Destination) -GPTSHMATA1916(1001MY1001PO00052312)FROM DENNEBOOM STATION MAIN TAXI RANK .TURN LEFT INTO MASAKHANE ROAD,JOIN SIMON VERMOOTEN ROAD,DROP OFF AND LOAD,TURN LEFT INTO PRETORIA ROAD,TURN LEFT INTO LOV DRIVE AVENUE INTO NELLMAPIUS. DROP OFF AND LOAD.

RETURN BACK THE SAME ROUTES.

7.2.1.3 DENNEBOOM/MAMELODI EAST TAXI RANK (Origin), Cullinan (Oak Ave & R513) (Destination) -GPTSH(MATA)1930(1001QA1000Q210120460)FROM DENNEBOOM/ MAMELODI EAST TAXI RANK LOAD, TURN RIGHT INTO TSAMAYA ROAD, PROCEED AND TURN LEFT INTO BAVIAAN ROAD, PROCEED AND RIGHT INTO CULLINAN ROAD, PROCEED STRAIGHT INTO CULLINAN SHOPPING CENTRE DROP OFF AND LOAD, AND RETURN BACK SAME ROUTE TO DENNEBOOM /MAMELODI EAST TAXI RANK. 6)

- 1) AOGPGP0113081 2) OM MMOLA 8301265677082 4
- 4) LGPGP0156483 Transfer of OL

- 3) 6271 BLOCKF4, NEW EERSTERUS, TSHWANE, 0429 SOSHANGUVE LOCAL & LONG DISTANCE TAXI ASSOCIATION
- 5) 1 x 13 (Seating)

Gazette Number: GPGTSHW 624 (26 Mar 2013)

7.1.) Proposed List of Routes

7.1.1.) Minibus taxi-type service

7.1.1.1. RIET-GAT TAXI RANK (MABOPANE) (Origin), PRETORIA BLOED STREET RETAIL PARK MAIN TAXI RANK (Destination) - GPTSH(SOLLDTA)3505.A5(1001KJ1001MX00056709)ALTERNATIVE :A5 FROM RIETGAT MAIN TAXI RANK, LOAD, TURN RIGHT INTO BUITERKANT STREET, PROCEED AND TURN LEFT INTO COMMISIONER STREET, PROCEED STRAIGHT INTO R80, PROCEED AND OFF-RAMP LEFT INTO BREMMER STREET, OFFLOAD, PROCEED AND TURN LEFT INTO MOOT STREET, OFFLOAD, TURN RIGHT INTO DF MALAN ROAD, OFFLOAD, PROCEED AND TURN LEFT INTO BOOM STREET, OFFLOAD, PROCEED AND TURN RIGHT INTO PRINSLO STREET, OFFLOAD, TURN RIGHT INTO BLOED STREET, PROCEED AND TURN RIGHT INTO BLOED STREET MAIN TAXI RANK.

RETURN:

FROM BLOED MAIN TAXI RANK, LOAD, TURN RIGHT INTO BLOED STREET, TURN RIGHT INTO DF MALAN ROAD, TURN LEFT INTO R80, PROCEED STRAIGHT INTO COMMISSIONER STREET, PROCEED AND TURN RIGHT INTO BUITERKANT STREET, PROCEED AND TURN LEFT IINTO RIETGAT MAIN TAXI RANK. DROP OFF.

7.1.1.2. RIET-GAT TAXI RANK (MABOPANE) (Origin), PRETORIA BLOED STREET RETAIL PARK MAIN TAXI RANK (Destination) - GPTSH(SOLLDTA)3507.A1(1001KJ1001MX00056717)ALTERNATIVE: FROM RIETGAT MAIN TAXI RANK, LOAD, TURN RIGHT INTO BUITERKANT STREET, PROCEEED, TURN LEFT INTO COMMISIONER STREET, PROCEED STRAIGHT INTO R80, TURN LEFT INTO MOPANE ROAD, TURN RIGHT INTO SOUTPAN ROAD (M35), OFFLOAD, PROCEED TO ONDERSTERPOORT HOSPITAL, OFFLOAD, TURN LEFT INTO R556, PROCEED AND TURN RIGHT INTO M1, PROCEED AND PASS PRETORIA ROAD, DROP OFF AND LOAD, PROCEED AND TURN RIGHT INTO PAUL KRUGER STREET, DROP OFF AND LOAD, PROCEED AND TURN LEFT INTO VERMEULIN STREET, OFFLOAD, TURN LEFT INTO VAN DER WALT STREET, OFFLOAD, TURN RIGHT INTO BOOM STREET, OFFLOAD, TURN RIGHT INTO PRINSLOO STREET, OFFLOAD, PROCEED AND TURN RIGHT INTO BLOED STREET RETAIL PARK MAIN TAXI RANK, DROP OFF AND LOAD.

RETURN:

FROM BLOED STREET MAIN TAXI RANK, LOAD, TURN RIGHT INTO BLOED STREET, TURN RIGHT INTO PAUL KRUGER STREET, PROCEED STRAIGHT INTO MANSFIELD ROAD OR PAUL KRUGER STREET, PROCEED STRAIGHT INTO DF MALAN ROAD, TURN LEFT INTO R566, TURN RIGHT INTO M35 SOUTPAN ROAD, OFFLOAD, TURN LEFT INTO MOPANE ROAD, OFFLOAD, TURN RIGHT INTO COMMISIONER STREET, OFFLOAD, PROCEED AND TURN RIGHT INTO BUITERKANT STREET OFFLOAD, PROCEED AND TURN LEFT INTO RIETGAT MAIN TAXI RANK.

ALTERNATIVE RETURN:

FROM BLOED STREET MAIN TAXI RANK, LOAD, TURN RIGHT INTO BLOED STREET, TURN RIGHT INTO PAUL KRUGER STREET, PROCEED STRAIGHT INTO MANSFIELD ROAD OR PAULKRUGER STREET, PROCEED STRAIGHT INTO DF MALAN ROAD, TURN LEFT INTO R566, PROCEED STRAIGHT AND TURN LEFT INTO R80, PROCEED STRAIGHT INTO COMMISINER STREET, OFFLOAD, TURN RIGHT INTO BUITERKANT STREET, OFFLOAD, PROCEED AND TURN LEFT INTO RIETGAT MAIN TAXI RANK.

7.1.1.3. RIET-GAT TAXI RANK (MABOPANE) (Origin), PRETORIA BLOED STREET RETAIL PARK MAIN TAXI RANK (Destination) - GPTSH(SOLLDTA)3507.A3(1001KJ1001MX00056719)ALTERNATIVE: FROM RIETGAT MAIN TAXI RANK, LOAD, TURN RIGHT INTO BUITEKANT STREET, PROCEED AND TURN LEFT INTO RUTH FIRST ROAD, PROCEED TO BLOCK UU, WW, LKK, LOAD, PROCEED AND TURN LEFT INTO MUTH FIRST ROAD, PROCEED TO BLOCK UU, WW, LKK, LOAD, PROCEED AND TURN LEFT INTO MALAN, LOAD, TURN RIGHT INTO BLOCK XX, LOAD, TURN RIGHT INTO THAPELO KHUNGWANA FUNERAL PARLOUR, LOAD, TURN RIGHT WITHIN BLOCK XX, AND PROCEED TO WHITE HOUSE, LOAD, PROCEED TO BIG TIME CELL C, LOAD, TURN RIGHT INTO LETLAPENG PASSAGE, LOAD, TURN LEFT NEXT TO MASHIPISANE SHOP, LOAD, TURN RIGHT INTO UMPHOKO STREET, LAOD, TURN RIGHT INTO UMPHAFA STREET, LAOD, TURN LEFT INTO RETHUSASECHABA TUCK SHOP, LOAD, PROCEED TO THANDABANTU TUCK SHOP, LOAD, TURN AT PAULINE TACK SHOP, LOAD, TURN RIGHT INTO M20, TURN LEFT INTO R80, PROCEED AND TURN RIGHT INTO DF MALAN ROAD, TURN LEFT INTO BOOM STREET, OFFLOAD, TURN RIGHT INTO BLOED STREET, OFFLOAD, TURN RIGHT INTO BLOED STREET MAIN TAXI RANK. OFFLOAD AND LOAD.

RETURN:

FROM BLOED STREET MAIN TAXI RANK, LOAD, TURN RIGHT INTO BLOED STREET, TURN RIGHT INTO DF MALAN ROAD, TURN LEFT INTO R80, PROCEED AND TURN LEFT INTO M20 (HEBRON ROAD), TURN LEFT INTO BLOCK XX, OFFLOAD, TURN RIGHT INTO THAPELO KHUNGWANA FUNERAL PARLOUR, OFFLOAD, TURN RIGHT AND PROCEED STRAIGHT TO WHITE HOUSE, OFFLOAD, PROCEED TO BIG TIME CELL C, OFFLOAD, TURN RIGHT AND TURN LEFT INTO LETLAPENG, OFFLOAD, TURN LEFT NEXT TO MASHIPISANE SHOP, OFFLOAD, TURN RIGHT INTO UMPHOKO STREET, OFFLOAD, TURN RIGHT INTO UMPHAFA STREET, OFFLOAD, TURN LEFT AND RIGHT INTO RETHUSASECHABA TUCK SHOP, OFFLOAD, PROCEED TO THANDABANTU TUCK SHOP OFFLOAD, MAKE A U-TURN TURN AT PAULINE TACK SHOP, TURN LEFT INTO M20, PROCEED AND TURN RIGHT INTO BLCKS UU AND WW, PROCEED STRAIGHT INTO BUITEKANT STREET, PROCEED AND CROSS COMMISSIONER STREET, PROCEED AND TURN LEFT INTO RIETGAT MAIN TAXI RANK. OFFLOAD AND LOAD.

7.1.1.4. SOSHANGUVE RIETGAT MAIN TAXI RANK (Origin), SOSHANGUVE BLOCK NN (Destination) -GPTSH(SOLLDTA)3508(10010K10020Z00056720)FROM SOSHANGUVE RIETGAT MAIN TAXI RANK, LOAD, TURN LEFT INTO BUITEKANT STREET, PROCEED AND TURN LEFT INTO MASHAMAITE ROAD, TURN RIGHT INTO BUS DEPOT ROAD, TURN LEFT INTO BLOCK NN, DROP OFF AND LOAD,

RETURN

FROM SOSHANGUVE BLOCK NN, LOAD, TURN RIGHT INTO LUCAS MANGOPE HIGH-WAY, DROP OFF AND LOAD, TURN RIGHT INTO BUITEKANT STREET, TURN RIGHT INTO SOSHANGUVE RIETGAT MAIN TAXI RANK.

7.1.1.5. SOSHANGUVE RIETGAT MAIN TAXI RANK (Origin), SOSHANGUVE APLA SECTION (Destination) -GPTSH(SOLLDTA)3509(10010K10021000056721)FROM RIETGAT MAIN TAXI RANK, LOAD, TURN LEFT INTO BUITEKANT STREET, PROCEED STRAIGHT TO BLOCK IA AND FF, DROP OFF AND LOAD, PROCEED TO BLOCK LL AND GG, DROP OFF AND LOAD, PROCEED TO BLOCK JJ AND HH, DROP OFF AND LOAD, TURN LEFT INTO BLOCK JJ, PROCEED STRAIGHT UNTIL SOSHANGUVE APLA SECTION, DROP OFF AND LOAD,

RETURN BACK USING THE SAME ROUTE

7.1.1.6. RIET-GAT TAXI RANK (MABOPANE) (Origin), SOSHANGUVE BLOCK F, G AND H. (TRANSFER) (Destination) -GPTSH(SOLLDTA)3511(1001KJ10020W00056722)3511 FROM REITGAT MAIN TAXI RANK, LOAD, TURN RIGHT INTO BUITERKANT STREET, DROP OFF AND LOAD, TURN LEFT INTO GARDEN CENTER ROAD, OFFLOAD AND LOAD, PROCEED BETWEEN BLOCK AA AND F, OFFLOAD AND LOAD, TURN LEFT INTO TOTAL GARAGE ROAD, OFFLOAD AND LOAD, TURN RIGHT INTO HALALA ROAD, DROP OFF AND LOAD, PROCEED AND TURN RIGHT INTO COLLEGE ROAD, PROCEED UNTIL TRANSFER, OFFLOAD AND LOAD.

RETURN BACK THE SAME ROUTE

7.1.1.7. RIET-GAT TAXI RANK (MABOPANE) (Origin), SOSHANGUVE BLOCK F, G AND H. (TRANSFER) (Destination) -GPTSH(SOLLDTA)3512(1001KJ10020W00056726)FROM SOSHANGUVE REITGAT MAIN TAXI RANK, LOAD, PROCEED STRAIGHT INTO CARAVAN ROAD, TURN LEFT INTO SOSHANGUVE BLOCK BB, PROCEED ACROSS FOURWAY STOP, PROCEED INTO BLOCK DD, OFFLOAD AND OFFLOAD, PROCEED AND MAKE A U-TURN AT CIRCLE, OFFLOAD AND LOAD.

RETURN USING SAME ROUTE:

3512.A1 ALTERNATIVE:A1

FROM SOSHANGUVE RIETGAT MAIN TAXI RANK, LOAD, PROCEED STRAIGHT INTO CARAVAN ROAD, OFFLOAD AND LOAD, TURN LEFT BETWEEN BLOCK BB AND DD, OFFLOAD AND LOAD, TURN RIGHT INTO BLOCK DD, OFFLOAD AND LOAD, PROCEED AND MAKE AU-TURN AT END OF ROAD CIRCLE, DROP OFF AND LOAD,

RETURN

FROM BLOCK DD END OF ROAD CIRCLE, PROCEED AND TURN RIGHT BETWEEN BLOCK DD AND BB, OFFLOAD AND LOAD, PROCEED AND TURN LEFT INTO MASHAMAITE GARAGE ROAD, OFFLOAD AND LOAD, PROCEED AND TURN LEFT INTO BUITERKANT STREET, PROCEED AND TURN RIGHT INTO RIETGAT MAIN TAXI RANK, OFFLOAD AND LOAD.

7.1.1.8. RIET-GAT TAXI RANK (MABOPANE) (Origin), SOSHANGUVE BLOCK P AND Y (Destination) -GPTSH(SOLLDTA)3513(1001KJ10021200056728)FROM SOSHANGUVE RETGAT MAIN TAXI RANK, LOAD, TURN LEFT INTO BUITEKANT STREET, PROCEED AND TURN RIGHT IN TO MASHAMAITE GARAGE ROAD, OFFLOAD AND LOAD, PROCEED AND TURN RIGHT INTO BLOCK SS, OFFLOAD AND LOAD, PROCEED STRAIGHT AND TURN LEFT INTO BLOCK P, OFFLOAD AND LOAD, PROCEED STRAIGHT INTO BLOCK Y, DROP OFF AND LOAD, TURN LEFT WITHIN BLOCK Y, OFFLOAD AND LOAD,

RETURN

FROM SOSHANGUVE BLOCK Y, LOAD, PROCEED INTO BLOCK P, TURN LEFT INTO MASHAMAITE ROAD, OFFLOAD AND LOAD, TURN LEFT INTO BUITERKANT STREET, OFFLOAD AND LOAD, PROCEED AND TURN RIGHT INTO RIETGAT MAIN TAXI RANK, DROP OFF AND LOAD.

7.1.1.9. RIET-GAT TAXI RANK (MABOPANE) (Origin), SOSHANGUVE BLOCK MM (Destination) -

GPTSH(SOLLDTA)3514(1001KJ10021300056729)FROM SOSHANGUVE RETGAT MAIN TAXI RANK, LOAD, TURN LEFT INTO BUITEKANT STREET, PROCEED AND TURN RIGHT IN TO MASHAMAITE GARAGE ROAD, OFFLOAD AND LOAD, PROCEED AND TURN RIGHT INTO BLOCK SS, OFFLOAD AND LOAD, PROCEED STRAIGHT AND TURN LEFT INTO BLOCK P, OFFLOAD AND LOAD, PROCEED STRAIGHT INTO BLOCK Y, DROP OFF AND LOAD, TURN LEFT WITHIN BLOCK Y, OFFLOAD AND LOAD, PROCEED STRAIGHT AND TURN LEFT AT INTERSECTION, TURN LEFT INTO BLOCK MM, DROP OFF AND LOAD WITHIN BLOCK MM.

RETURN USING SAME ROUTE (OFFLOAD AND LOAD ALL THE WAY)

- 7.1.1.1 RIET-GAT TAXI RANK (MABOPANE) (Origin), SOSHANGUVE BLOCK KK, R, S, X AND P (Destination) -GPTSH(SOLLDTA)3515(1001KJ10021400056731)FROM RIETGAT MAIN TAXI RANK, LOAD, PROCEED AND TURN LEFT INTO BUITEKANT STREET, TURN RIGHT INTO MASHAMAITE ROAD, PROCEED TO BLOCK KK, OFFLOAD AND LOAD, TURN LEFT INTO BLOCK KK, TURN LEFT INTO SOUTPAN ROAD, PROCEED AND TURN RIGHT BETWEEEN BLOCK S AND R, OFFLOAD AND LOAD, PROCEED AND TURN RIGHT BETWEEEN BLOCK R AND X, OFFLOAD AND LOAD, PROCEED AND TURN RIGHT BETWEEEN BLOCK R AND LOAD, PROCEED AND CROSS SOUTPAN ROAD, PROCEED STRAIGHT INTO MASHAMAITE ROAD, TURN LEFT INTO BUITEKANT STREET, OFFLOAD AND LOAD, PROCEED AND TURN RIGHT INTO MASHAMAITE ROAD, TURN LEFT INTO BUITEKANT STREET, OFFLOAD AND LOAD, PROCEED AND TURN RIGHT INTO RIETGAT MAIN TAXI RANK.
- 7.1.1.1 RIET-GAT TAXI RANK (MABOPANE) (Origin), SOSHANGUVE BLOCK X (Destination) -GPTSH(SOLLDTA)3516(1001KJ10021500056733)FROM RIETGAT MAIN TAXI RANK, LOAD, TURN LEFT INTO BUITEKANT STREET, TURN RIGHT INTO MASHAMAITE ROAD, OFFLOAD AND LOAD, PROCEED TO BLOCK KK, OFFLAOD AND LOAD, PROCEED AND TURN LEFT INTO M35, PROCEED AND TURN RIGHT BETWEEN BLOCK S AND R, PROCEED STRAIGHT AND ENTER SOSHANGUVE BLOLCK X, PROCEED AND CIRCULATE WITHIN BLOCK X, OFFLOAD AND LOAD,

RETURN WITH THE SAME ROUTE BACK TO RIETGAT TAXI RANK, OFFLOADING AND LOAD ALL THE WAY.

7.1.1.1 RIET-GAT TAXI RANK (MABOPANE) (Origin), SOSHANGUVE BLOCK S AND W (Destination) -GPTSH(SOLLDTA)3517(1001KJ10021600056734)FROM RIETGAT MAIN TAXI RANK, LOAD, PROCEED AND TURN LEFT INTO BUITEKANT STREET, TURN RIGHT INTO MASHAMAITE ROAD, PROCEED TO KK, OFFLOAD AND LOAD, PROCEED AND TURN LEFT INTO SOUTPAN ROAD (M35), OFFLOAD AND LOAD, TURN RIGHT AND PROCEED BETWEEN BLOCK S AND R, OFFLOAD AND LOAD, TURN LEFT BETWEEN BLOCK S AND W, PROCEED AND TURN RIGHT INTO BLOCK W, OFFLOAD AND LOAD,

RETURN

FROM SOSHANGUVE BLOCK S AND W, LOAD, PROCEED AND TURN RIGHT BETWEEN S AND R, OFFLOAD AND LOAD, PROCEED AND TURN LEFT INTO SOUTPAN ROAD, OFFLOAD AND LOAD, TURN RIGHT INTO MASHAMAITE ROAD, OFFLOAD AND LOAD, TURN RIGHT INTO BUITEKANT ROAD, OFFLOAD AND LOAD, PROCEED AND TURN RIGHT INTO RIETGAT MAIN TAXI RANK, OFFLOAD AND LOAD

7.1.1.1 RIET-GAT TAXI RANK (MABOPANE) (Origin), SOSHANGUVE BLOCK FF, GG AND PP (Destination) -GPTSH(SOLLDTA)3518(1001KJ10021700056735)FROM RIETGAT MAIN TAXI RANK, LOAD, PROCEED AND TURN LEFT INTO BUITEKANT STREET, PROCEED AND TURN RIGHT INTO MASHAMAITE STREET, OFFLOAD AND LOAD, TURN LEFT INTO BLOCK FF, OFFLOAD AND LOAD, PROCEED AND TURN LEFT BETWEEN BLOCK FF AND GG, OFFLOAD AND LAOD, TURN RIGHT INTO BLOCK GG, OFFLOAD AND LOAD, PROCEED AND TURN RIGHT MANGOPE HIGHWAY, PROCEED AND TURN LEFT BETWEEN BLOCK HH AND CHRIS- HANI, OFFLOAD AND LOAD, PROCEED AND TURN RIGHT INTO BLOCK PP, OFFLOAD AND LOAD,

RETURN

FROM SOSHANGUVE CHRIS HANI (BLOCK PP), LOAD, PROCEED TO BLOCK HH, OFFLOAD AND LOAD, TURN LEFT BETWEEN BLOCK HH AND JJ, OFFLOAD AND LOAD, PROCEED STRAIGHT INTO BUITEKANT STREET, OFFLOAD AND LOAD, PROCEED AND TURN RIGHT INTO RIETGAT MAIN TAXI RANK, OFFLOAD AND LOAD.

7.1.1.1 RIET-GAT TAXI RANK (MABOPANE) (Origin), SOSHANGUVE BLOCK T AND V (Destination) -

GPTSH(SOLLDTA)3519(1001KJ10021800056736)FROM RIETGAT MAIN TAXI RANK, LOAD, PROCEED AND TURN LEFT INTO BUITEKANT STREET, PROCEED AND TURN RIGHT INTO MASHAMAITE STREET, PROCEED AND TURN LEFT INTO SOUTPAN ROAD, PROCEED STRAIGHT UNTIL STOOTSKOOL, OFFLOAD AND LOAD, TURN RIGHT INTO HAMMANSKRAAL ROAD, TURN LEFT INTO BLOCK T, OFFLOAD AND LOAD, PROCEED AND TURN RIGHT INTO BLOCK V, OFFLOAD AND LOAD,

RETURN

FROM SOSHANGUVE BLOCK V, PROCEED AND TURN RIGHT INTO HAMMANSKRAAL ROAD, PROCEED AND TURN LEFT INTO BLOCKS W, R, X, Y, P, S, MM, OFFLOAD AND LOD, TURN RIGHT INTO SOUTPAN ROAD, TURN LEFT INTO MASHAMAITE ROAD, PROCEED STRAIGHT AND TURN RIGHT INTO RIETGAT MAIN TAXI RANK,

OFFLOAD AND LOAD, ALL THE WAY.

- 7.1.1.1 RIET-GAT TAXI RANK (MABOPANE) (Origin), SOSHANGUVE EXTENTION 10, 12 AND 13 (Destination) -GPTSH(SOLLDTA)3523.A1(1001KJ10021C00056744)ALTERNATIVE: FROM RIETGAT MAIN TAXI RANK, LOAD, TURN RIGHT INTO BUITERKANT STREET, TURN RIGHT INTO RUTH FIRST STREET, OFFLOAD AND LOAD, TURN LEFT INTO M17, OFFLOAD AND LOAD, PROCEED STRAIGHT BETWEEN BLOCK TT AND EXTENTION 1, OFFLOAD AND LOAD, PROCEED AND TURN LEFT IKNTO HEBRON ROAD, OFFLOAD AND LOAD, TURN LEFT INTO EXTENTION 13 AND 12, DROP OFF AND LOAD, PROCEED AND TURN LEFT INTO EXTENTION 10, DROP OFF AND LOAD, PROCEED AND TURN RIGHT INTO KGETHEGO DAY CARE CENTRE ROAD, OFFLOAD AND LOAD, PROCEED TO AYANDA DAY CARE CENTRE, OFFLOAD AND LOAD, RETURN BACK USING THE SAME ROUTE.
- 7.1.1.1 RIET-GAT TAXI RANK (MABOPANE) (Origin), SOSHANGUVE EXTENTION 1 (Destination) -GPTSH(SOLLDTA)3523.A2(1001KJ10021D00056745)ALTERNATIVE: FROM RIETGAT MAIN TAXI RANK, LOAD, TURN RIGHT INTO BUITERKANT STREET, TURN RIGHT INTO RUTH FIRST ROAD, TURN LEFT INTO M17, TURN RIGHT AT FOURWAY STOP, PROCEED AND ENTER EXTENTION 1, DROP OFF AND LOAD, RETURN:

FROM SOSHANGUVE EXTENSION 1, LOAD, PROCEED STRAIGHT INTO HEBRON ROAD, OFFLOAD AND LOAD, PROCEED AND TURN LEFT INTO M17, PROCEED AND TURN RIGHT INTO RUTH FIRST ROAD, PROCEED AND TURN LEFT INTO BUITEKANT STREET, PROCEED AND TURN LEFT INTO RIETGAT MAIN TAXI RANK,

7.1.1.1 RIET-GAT TAXI RANK (MABOPANE) (Origin), WONDERBOOM STATION MAIN TAXI RANK (Destination) -GPTSH(SOLLDTA)3524(1001KJ1001U300056747)FROM RIETGAT MAIN TAXI RANK, LOAD, TURN RIGHT INTO BUITERKANT STREET, TURN LEFT INTO COMMISIONER STREET, OFF- RAMP INTO R566 (ROSSLYN ROAD), TURN RIGHT INTO WILLEM KRUYWAGEL ROAD, DROP OFF AND LOAD, PROCEED AND TURN LEFT INTO DAAN DEWAT NEL ROAD, OFFLOAD AND LOAD, PROCEED AND TURN LEFT INTO GERRIET MARITZ STREET, OFFLOAD AND LOAD, PROCEED AND TO OK SHOPPING COMPLEX, OFFLOAD AND LOAD, PROCEED INTO GERITZ MARITZ STREET, OFFLOAD AND LOAD, TURN RIGHT INTO KOOS DELAREY STREET, OFFLAOD AND LOAD, TURN LEFT INTO RACHEL- DE BEER STREET, DROP OFF AND LOAD, PROCEED UNTIL WONDERBOOOM STATION MAIN TAXI RANK, DROP OFF AND LOAD.

RETURN:

FROM WONERBOOM MAIN TAXI RANK, LOAD, TURN RIGHT INTO RACHEL DE-BEER STREET, TURN LEFT INTO KOOS DELAREY ROAD, PROCEED AND TURN RIGHT INTO DAAN DE-WET NEL SREET, TURN LEFT INTO WILLEM KRYWAGEL ROAD, TURN RIGHT AND JOIN R566, PROCEED AND ON RAMP LEFT ONTO R80, PROCED INTO COMMISSIONER STREET, OFFLOAD, TURN RIGHT INTO BUITERKANT STREET, OFFLOAD, PROCEED AND TURN LEFT INTO RIETGAT MAIN TAXI RANK, OFFLOAD AND LAOD,

7.1.1.1 RIET-GAT TAXI RANK (MABOPANE) (Origin), SOSHANGUVE BLOCK NN (Destination) -GPTSH(SOLLDTA)3512.A1(1001KJ10020200057152)ALTERNATIVE:A1 FROM SOSHANGUVE RIETGAT MAIN TAXI RANK, LOAD, PROCEED STRAIGHT INTO CARAVAN ROAD, OFFLOAD AND LOAD, TURN LEFT BETWEEN BLOCK BB AND DD, OFFLOAD AND LOAD, TURN RIGHT INTO BLOCK DD, OFFLOAD AND LOAD, PROCEED AND MAKE A U-TURN AT END OF ROAD CIRCLE, DROP OFF AND LOAD,

RETURN

FROM BLOCK DD END OF ROAD CIRCLE, PROCEED AND TURN RIGHT BETWEEN BLOCK DD AND BB, OFFLOAD AND LOAD, PROCEED AND TURN LEFT INTO MASHAMAITE GARAGE ROAD, OFFLOAD AND LOAD, PROCEED AND TURN LEFT INTO BUITERKANT STREET, PROCEED AND TURN RIGHT INTO RIETGAT MAIN TAXI RANK, OFFLOAD AND LOAD.

7.1.1.1 RIET-GAT TAXI RANK (MABOPANE) (Origin), SOSHANGUVE BLOCK T AND V (Destination) -GPTSH(SOLLDTA)3520(1001KJ10021800056737)FROM RIETGAT MAIN TAXI RANK, LOAD, TURN LEFT INTO BUITEKANT STREET, PROCEED AND TURN RIGHT INTO MASHAMAITE ROAD, PROCEED STRAIGHT UNTIL BLOCK DD CROSSROAD, TURN LEFT INTO BLOCK FF OUTLINE, PROCEED AND TURN RIGHT INTO HAMMANSKRAL ROAD, PROCEED AND TURN LEFT INTO BLOCK T, OFFLOAD AND LOAD, PROCEED AND TURN RIGHT INTO BLOCK V, PROCEED AND TURN RIGHT INTO HAMMANSKRAAL ROAD,

RETURN

ROM SOSHANGUVE BLOCK V, PROCEED AND TURN RIGHT INTO HAMMANSKRAAL ROAD, PROCEED AND TURN LEFT INTO BLOCKS W, R, X, Y, P, S, MM, OFFLOAD AND LOD, TURN RIGHT INTO SOUTPAN ROAD, TURN LEFT INTO MASHAMAITE ROAD, PROCEED STRAIGHT AND TURN RIGHT INTO RIETGAT MAIN TAXI RANK, OFFLOAD AND LOAD, ALL THE WAY.

- 7.1.1.2 RIET-GAT TAXI RANK (MABOPANE) (Origin), SOUTPAN TEMPORARY ALLOCATED TAXI RANK (Destination) -GPTSH(SOLLDTA)3521(1001KJ10021900056738)FROM RIETGAT MAIN TAXI RANK, LOAD, PROCEED AND TURN LEFT INTO BUITEKANT STREET, PROCEED AND TURN RIGHT INTO MASHAMAITE ROAD, PROCEED STRAIGHT UNTIL BLOCK DD CROSSROAD, TURN LEFT INTO BLOCK FF OUTLINE, PROCEED AND TURN RIGHT INTO HAMMANSKRAL ROAD, TURN LEFT INTO M35, PROCEED STRAIGHT UNTIL SOUTPAN TRADING STORE, OFFLOAD AND LOAD, TURN RIGHT INTO SOSHANGUVE SOUTPAN SECTION, PROCEED TO SOUTPAN TEMPORARY ALLOCATED TAXI RANK, DROP OFF AND LOAD. RETURN USING SAME ROUTE:
- 7.1.1.2 RIET-GAT TAXI RANK (MABOPANE) (Origin), GA-RANKUWA MAIN TAXI RANK (Destination) -GPTSH(SOLLDTA)3522(1001KJ10021A00056739)FROM RIETGAT MAIN TAXI RANK, LOAD, TURN RIGHT INTO BUITERKANT STREET, PROCEED AND TURN RIGHT INTO COMMISIONER STREET, PROCEED UNTIL WALTER GARAGE, TURN LEFT BETWEEN BLOCK A AND B, DROP OFF ONLY, PROCEED INTO GARANKUWA ZONE 16, PROCEED TO RAMOGODU SECTION, OFFLOAD, TURN LEFT INTO TAILUS STATION, OFFLOAD, PROCEED AND TURN RIGHT INTO HOSPITAL ROAD, OFFLOAD, PROCEED AND TURN LEFT INTO GEORGE MOKHARI HOSPITAL MAIN TAXI RANK, DROP OFF AND LOAD.

RETURN BACK THE SAME ROUTE.

- 7.1.1.2 RIET-GAT TAXI RANK (MABOPANE) (Origin), GA-RANKUWA GEORGE MUKHARI HOSPITAL TAXI RANK (Destination) - GPTSH(SOLLDTA)3522.A1(1001KJ1001ON00056740)ALTERNATIVE: FROM RIETGAT MAIN TAXI RANK, LOAD, TURN RIGHT INTO BUITERKANT STREET, PROCEED AND TURN RIGHT INTO COMMISIONER STREET, PROCEED UNTIL WALTER GARAGE, TURN LEFT BETWEEN BLOCK A AND B, PROCEED UNTIL OLD BUS TERMINUS, TURN LEFT AND PROCEED AND PROCEED AND TURN RIGHT INTO LOVEDAY STREET AT TRAFFIC CIRCLE, TURN LEFT INTO MORULA SUN ROAD, PROCEED TO HEBRON ROAD, DROP OFF ONLY, PROCEED AND TURN LEFT INTO OK SHOPPING CENTRE, DROP OFF ONLY, PROCEED STRAIGHT AND JOIN GEORGE MOKHARI ROAD, PROCEED STRAIGHT AND TURN LEFT INTO GEORGE MOKHARI HOSPITAL MAIN TAXI RANK. DROP OFF AND LOAD, RETURN BACK USING SAME ROUTE.
- 7.1.1.2 RIET-GAT TAXI RANK (MABOPANE) (Origin), Ga-Rankuwa Hospital (Ga-Rankuwa) (Destination) -GPTSH(SOLLDTA)3522.A2(1001KJ1000MP00056741)ALTERNATIVE: FROM REITGAT MAIN TAXI RANK, LOAD, TURN RIGHT INTO BUITERKANT STREET, TURN RIGHT INTO RUTH FIRST ROAD, TURN LEFT INTO M17, PROCEED STRAIGHT AND TURN RIGHT INTO GEORGE MOKHARI ROAD, PROCEED AND TURN RIGHT INTO GEORGE MOKHARI MAIN TAXI RANK ENTER MAIN TAXI RANK, DROP OFF AND LOAD,

RETURN BACK USING THE SAME ROUTE.

7.1.1.2 SOSHANGUVE RIETGAT MAIN TAXI RANK (Origin), SOSHANGUVE BLOCK F, G AND H. (TRANSFER) (Destination) -GPTSH(SOLLDTA)3501(1001OK10020W00056661)FROM RIETGAT MAIN TAXI RANK, LOAD, TURN RIGHT INTO BUITEKANT STREET, TURN LEFT INTO F WEST ROUTE, PROCEED STRAIGHT, TURN LEFT INTO OLD OFFICE ROAD, AT 3 WAY STOP TURN LEFT INTO TOTAL GARAGE ROAD BLOCK F, PROCEED STRAIGHT BETWEEN BLOCK F AND H, PROCEED STRAIGHT PASS FALALA UNTIL ENGEN GARAGE, BLOCK CC. RETURN BACK LOADING AND OFFLOADING, TURN LEFT INTO VILAKAZI ROAD, PROCEED STRAIGHT AND TURN RIGHT INTO COLLEGE ROAD PROCEED STRAIGHT UNTIL TRANSFER, DROP OFF AND LOAD ALONG THE ROUTE.

RETURN BACK THE SAME ROUTE TO RIETGAT MAIN TAXI RANK.

7.1.1.2 SOSHANGUVE RIETGAT MAIN TAXI RANK (Origin), SOSHANGUVE BLOCK F, G AND H. (TRANSFER) (Destination) - GPTSH(SOLLDTA)3501.A1(10010K10020W00056663)ALTERNATIVE :A1

FROM RIETGAT MAIN TAXI RANK, LOAD, PROCEED STRAIGHT INTO CARAVAN ROAD, TURN RIGHT INTO BLOCK AA, DROP OFF AND LOAD, PROCEED INTO NYATHIKAZI ROAD. DROP OFF AND LOAD, PROCEED AND TURN LEFT INTO BUITEKANT STREET, DROP OFF AND LOAD, TURN LEFT INTO F WEST ROAD, DROP OFF AND LOAD, PROCEED STRAIGHT AND TURN LEFT INTO OLD OFFICE ROAD, AT 3 WAY STOP TURN LEFT INTO TOTAL GARAGE ROAD BLOCK F, PROCEED STRAIGHT BETWEEN BLOCK F AND H, PROCEED STRAIGHT PASS FALALA UNTIL ENGEN GARAGE, BLOCK CC. RETURN BACK LOADING AND OFFLOADING, TURN LEFT INTO VILAKAZI ROAD, PROCEED STRAIGHT AND TURN RIGHT INTO COLLEGE ROAD PROCEED STRAIGHT UNTIL TRANSFER, DROP OFF AND LOAD ALONG THE ROUTE.

7.1.1.2 RIET-GAT TAXI RANK (MABOPANE) (Origin), SOSHANGUVE BLOCK K, L AND M ENDING AT CIRCUIT OFFICE (Destination) - GPTSH(SOLLDTA)3501.A3(1001KJ10020X00056672)ALTERNATIVE:3 FROM RIETGAT MAIN TAXI RANK, LOAD, TURN RIGHT INTO BUITERKANT STREET, PROCEED AND TURN RIGHT INTO BLOCK K, DROP OFF AND LOAD, PROCEED STRAIGHT INTO BLOCK M, DROP OFF AND LOAD, PROCEED UNTIL SOSHANGUVE TSHWANE UNIVERSITY OF TECHNOLOGY, DROP OFF AND LOAD, TURN RIGHT

5

INTO T.U.T ROAD, PROCEED UNTIL CIRCUIT OFFICE, DROP OFF AND LOAD.

RETURN:

FROM CIRUIT OFFICE, LOAD, PROCEED STRAIGHT UNTIL T.U.T MAIN GATE, DROP OFF AND LOAD, PROCEED AND TURN RIGHT INTO PHILLIP ROAD, TURN RIGHT INTO BLOCK V V, PROCEED WITHIN BLOCK V V, TURN RIGHT INTO PHILLIP ROAD, PROCEED UNTIL TRANSFER ROAD, DROP OFF AND LOAD, PROCEED STRAIGHT AND RETURN BACK TO RIERGAT MAIN TAXI RANK.

7.1.1.2 RIET-GAT TAXI RANK (MABOPANE) (Origin), SOSHANGUVE BLOCK K, L AND M ENDING AT CIRCUIT OFFICE (Destination) - GPTSH(SOLLDTA)3501.A4(1001KJ10020X00056674)ALTERNATIVE:A4 FROM RIETGAT MAIN TAXI RANK, LOAD, TURN RIGHT INTO BUITERKANT STREET, PROCEED AND TURN RIGHT UNTIL BLOCK K (POWER STATION) PROCEED WITHIN BLOCK K, PROCEED AND PASS MASHIGO FUNERAL UNDERTAKER, PROCEED TURN RIGHT AT KALALA SHOPPING CENTRE (HILTOP), PROCEED STRAIGHT UNTIL T.JUNCTION AND TURN LEFT INTO T.U.T ROAD, TURN RIGHT AND PROCEED TOWARDS T.U.T MAIN GATE, PROCEED AND TURN LEFT INTO PHILLIP ROAD, DROP OFF AND LOAD, TURN RIGHT INTO BLOCK V V, PROCEED WITHIN BLOCK V V, TURN RIGHT INTO PHILLIP ROAD, PROCEED UNTIL TRANSFER ROAD, DROP OFF AND LOAD,

PROCEED STRAIGHT AND RETURN BACK TO RIERGAT MAIN TAXI RANK.

7.1.1.2 RIET-GAT TAXI RANK (MABOPANE) (Origin), ROSSLYN MAIN TAXI RANK (Destination) -GPTSH(SOLLDTA)3502(1001KJ1001Q600056680)NO INFORMATION ON ARTA FORM FROM REITGAT MAIN TAXI RANK, LOAD, TURN RIGHT INTO BUITERKANT STREET, PROCEED AND PASS COMMISIONER STREET, TURN RIGHT INTO RUTH FIRST STREET, TURN LEFT INTO M17, TURN LEFT INTO M20 (HEBRON ROAD), PROCEED AND TURN RIGHT INTO M20 (ROSSLYN ROAD), TURN RIGHT INTO KITSHOFF STREET, DROP OFF ONLY, TURN LEFT INTO PIET RAUTERNBACH STREET, DROP OFF ONLY, TURN LEFT INTO R566, DROP OFF, TURN RIGHT INTO HARDIE MULLER STREET, DROP OFF, PROCEED AND TURN RIGHT INTO FRANCE DU TOIT STREET, DROP OFF, PROCEED UNTIL BMW FACTORY, DROP OFF, TURN RIGHT INTO COR DELFOS STREET, DROP OFF, TURN RIGHT INTO HENDRIC VAN ECK STREET, DROP OFF, PROCEED AND TURN RIGHT INTO ERNEST OPPENHEIMER STREET, DROP OFF, PROCEED AND TURN LEFT INTO HILIUM STREET, DROP OFF, PROCEED AND TURN RIGHT INTO M20 (ROSSLYN ROAD), PROCEED AND TURN RIGHT INTO PIET PRETORIUS STREET, PROCEED AND TURN RIGHT INTO M20 (ROSSLYN ROAD), PROCEED AND TURN RIGHT INTO PIET PRETORIUS STREET, PROCEED AND TURN RIGHT INTO ROSSLYN MAIN TAXI RANK, DROP OFF AND LOAD. RETURN FROM ROSSLYN MAIN TAXI RANK, TURN LEFT INTO PIET PRETORIUS STREET, TURN I FFT INTO M20

FROM ROSSLYN MAIN TAXI RANK, TURN LEFT INTO PIET PRETORIUS STREET, TURN LEFT INTO M20 ROSSLYN ROAD, PROCEED AND TURN LEFT M20 (HEBRON ROAD), TURN RIGHT INTO M17, PROCEED AND TURN RIGHT INTO RUTH FIRST ROAD, TURN LEFT INTO BUITEKANT STREET, PROCEED STRAIGHT TO RIETGAT MAIN TAXI RANK DROP OFF AND LOAD.

7.1.1.2 RIET-GAT TAXI RANK (MABOPANE) (Origin), AKASIA STATION MAIN TAXI RANK (Destination) -GPTSH(SOLLDTA)3503(1001KJ10020Y00056685)FROM RIETGAT MAIN TAXI RANK, LOAD, TURN RIGHT INTO BUITEKANT STREET, PROCEED AND PASS COMMISIONER STREET, TURN RIGHT INTO RUTH FIRST STREET, TURN LEFT INTO M17, TURN LEFT INTO M20 (HEBRON ROAD), PROCEED AND TURN RIGHT INTO M20 (ROSSLYN ROAD), TURN RIGHT INTO PIET PRETORIUS STREET, PROCEED AND TURN LEFT INTO DE-WAAL STREET, TURN RIGHT INTO DOREEN LAAN STREEET, PROCEED AND TURN LEFT INTO FRED OTTO STREET, PROCEED AND ENTER AKASIA STATION MAIN TAXI RANK, DROP OFF AND LOAD.

RETURN USING SAME ROUTE

7.1.1.3 RIET-GAT TAXI RANK (MABOPANE) (Origin), PRETORIA BLOED STREET RETAIL PARK MAIN TAXI RANK (Destination) - GPTSH(SOLLDTA)3505(1001KJ1001MX00056687)FROM RIETGAT MAIN TAXI RANK, LOAD, TURN RIGHT INTO BUITERKANT STREET, PROCEED AND TURN LEFT INTO COMMISIONER STREET, PROCEED STRAIGHT INTO R80, PROCEED STRAIGHT AND TURN RIGHT INTO DF MALAN ROAD, TURN LEFT INTO BOOM STREET, OFFLOAD, TURN RIGH INTO SCHURBAT STREET, DROP OFF ONLY, TURN LEFT INTO VERMEULEN STREET, DROP OFF, TURN LEFT INTO VAN DER- WALT STREET, DROP OFF ONLY, TURN RIGHT INTO BOOM STREET, DROP OFF, TURN RIGHT INTO PRINSLO STREET, TURN RIGHT INTO BLOED STREET, PROCEED AND TURN RIGHT INTO BLOED STREET RETAIL PARK MAIN TAXI RANK. DROP OFF AND LOAD.

RETURN :

FROM BLOED MAIN TAXI RANK, LOAD, TURN RIGHT INTO BLOED STREET, TURN RIGHT INTO DF MALAN ROAD, TURN LEFT INTO R80, PROCEED STRAIGHT INTO COMMISSIONER STREET, PROCEED AND TURN RIGHT INTO BUITERKANT STREET, PROCEED AND TURN LEFT IINTO RIETGAT MAIN TAXI RANK. DROP OFF.

7.1.1.3 RIET-GAT TAXI RANK (MABOPANE) (Origin), PRETORIA BLOED STREET RETAIL PARK MAIN TAXI RANK (Destination) - GPTSH(SOLLDTA)3505.A1(1001KJ1001MX00056690)A1 ALTERNATIVE:A1 FROM RIETGAT MAIN TAXI RANK, LOAD, TURN RIGHT INTO BUITERKANT STREET, PROCEED AND TURN LEFT INTO COMMISIONER STREET, PROCEED STRAIGHT INTO R80, PROCEED STRAIGHT AND TURN RIGHT INTO DF MALAN ROAD, TURN LEFT INTO BOOM STREET, OFFLOAD, TURN RIGHT INTO SCHUBARD STREET, OFFLOAD, TURN LEFT INTO VERMEULEN STREET, OFFLOAD, TURN LEFT INTO DU TOIT STREET, OFFLOAD, PROCEED AND TURN LEFT INTO BLOED STREET, OFFLOAD, PROCEED AND TURN RIGHT INTO BLOED STREET RETAIL PARK MAIN TAXI RANK, DROP OFF AND LOAD.

RETURN :

FROM BLOED MAIN TAXI RANK, LOAD, TURN RIGHT INTO BLOED STREET, TURN RIGHT INTO DF MALAN ROAD, TURN LEFT INTO R80, PROCEED STRAIGHT INTO COMMISSIONER STREET, PROCEED AND TURN RIGHT INTO BUITERKANT STREET, PROCEED AND TURN LEFT IINTO RIETGAT MAIN TAXI RANK. DROP OFF.

7.1.1.3 RIET-GAT TAXI RANK (MABOPANE) (Origin), WONDERPARK SHOPPING COMPLEX TAXI RANK (Destination) -GPTSH(SOLLDTA)3504(1001KJ1001UM00056697)FROM RIETGAT MAIN TAXI RANK, LOAD, TURN RIGHT INTO BUITEKANT STREET, PROCEED AND PASS COMMISIONER STREET, TURN RIGHT INTO RUTH FIRST STREET, TURN LEFT INTO M17, TURN LEFT INTO M20 (HEBRON ROAD), PROCEED AND TURN RIGHT INTO M20 (ROSSLYN ROAD), TURN RIGHT INTO PIET PRETORIUS STREET, PROCEED AND TURN LEFT INTO DE-WAAL STREET, TURN RIGHT INTO DOREEN LAAN STREEET, TURN LEFT INTO FIRST AVENUE, TURN RIGHT INTO REGINALD LAAN STREET, TURN LEFT INTO DALE LAAN, DROP OFF AND LOAD, PROCEED TO AKASIA MUNICIPALITY OFFICES, OFFLOAD AND LOAD, TURN RIGHT INTO HENDRICK STREET, TURN LEFT INTO WONDERPARK SHOPPING COMPLEX, OFFLOAD AND LOAD.

RETURN BACK USING THE SAME ROUTE.

7.1.1.3 RIET-GAT TAXI RANK (MABOPANE) (Origin), PRETORIA BLOED STREET RETAIL PARK MAIN TAXI RANK (Destination) - GPTSH(SOLLDTA)3505.A4(1001KJ1001MX00056702)ALTERNATIVE:A4 FROM RIETGAT MAIN TAXI RANK, LOAD, TURN RIGHT INTO BUITERKANT STREET, PROCEED AND TURN LEFT INTO COMMISIONER STREET, PROCEED STRAIGHT INTO R80, PROCEED AND TURN RIGHT INTO DF MALAN ROAD, TURN LEFT INTO BOOM STREET, OFFLOAD, PROCEED AND TURN RIGHT INTO PAUL KRUGER, OFFOAD, TURNLEFT INTO VERMEULIN STREET, OFFLOAD, TURN LEFT INTO VANDER WALT STREET, OFFLOAD, TURN RIGHT INTO BOOM STREET, OFFLOAD, TURN RIGHT INTO PRINSLO STREET, PROCEED AND TURN RIGHT INTO BLOED STREET RATEIL PARK MAIN TAXI RANK.

RETURN:

FROM BLOED MAIN TAXI RANK, LOAD, TURN RIGHT INTO BLOED STREET, TURN RIGHT INTO DF MALAN ROAD, TURN LEFT INTO R80, PROCEED STRAIGHT INTO COMMISSIONER STREET, PROCEED AND TURN RIGHT INTO BUITERKANT STREET, PROCEED AND TURN LEFT IINTO RIETGAT MAIN TAXI RANK. DROP OFF.

7.1.1.3 RIET-GAT TAXI RANK (MABOPANE) (Origin), BELLE OMBRE STATION MAIN TAXI RANK (Destination) -GPTSH(SOLLDTA)3506.A1(1001KJ1001RA00056715)ALTERNATIVE: FROM RIETGAT MAIN TAXI RANK, LOAD, TURN RIGHT INTO BUITERKANT STREET, PROCEED AND TURN LEFT INTO COMMISIONER STREET, PROCEED STAIGHT INTO R80, OFF RAMP AND TURN LEFT INTO BREMMER STREET, OFFLOAD, PROCEED AND TURN LEFT INTO MOOT STREET, OFFLOAD, TURN RIGHT INTO DF MALAN ROAD, OFFLOAD, PROCEED AND TURN LEFT INTO BOOM STREET, OFFLOAD, PROCEED AND TURN LEFT INTO COWIE STREET, PROCEED AND TURN RIGHT INTO BELLE OMBRE STATION MAIN TAXI RANK, DROP OFF AND LOAD.

RETURN:

FROM BELLE OMBRE MAIN TAXI RANK, LOAD, TURN LEFT INTO COWIE STREET, TURN RIGHT INTO BLOED STREET, PROCEED AND TURN RIGHT INTO DF MALAN ROAD, TURN LEFT INTO MABOPANE HIGH-WAY (R80), PROCEED STAIGHT INTO COMMISIONER STREET, OFFLOAD, PROCEED AND TURN RIGHT INTO BUITERKANT STREET, OFFLOAD, PROCEED AND TURN LEFT INTO RIETGAT MAIN TAXI RANK, DROP OFF AND LOAD.

7.1.1.3 RIET-GAT TAXI RANK (MABOPANE) (Origin), PRETORIA BLOED STREET RETAIL PARK MAIN TAXI RANK (Destination) - GPTSH(SOLLDTA)3507(1001KJ1001MX00056716)FROM RIETGAT MAIN TAXI RANK, LOAD, TURN RIGHT INTO BUITERKANT STREET, PROCEEED AND TURN LEFT INTO COMMISIONER STREET, PROCEED STRAIGHT INTO R80, TURN LEFT INTO MOPANE ROAD, TURN RIGHT INTO SOUTPAN ROAD (M35), OFFLOAD, PROCEEED TO ONDERSTERPOORT HOSPITAL, OFFLOAD, TURN LEFT INTO R566, PROCEED AND TURN RIGHT INTO M1 SOUTH, PROCEED TO PRETORIA ROAD, DROP OFF AND LOAD, PROCEED AND TURN RIGHT INTO PAUL KRUGER STREET, OFFLOAD AND LOAD, TURN LEFT INTO BOOM STREET, OFFLOAD, TURN RIGHT INTO PRINSLOO STREET, OFFLOAD, TURN RIGHT INTO BLOED STREET, PROCEED AND TURN RIGHT INTO STREET MAIN TAXI RANK, DROP OFF AND LOAD.

RETURN:

FROM BLOED STREET MAIN TAXI RANK, LOAD, TURN RIGHT INTO BLOED STREET, TURN RIGHT INTO PAUL

KRUGER STREET, PROCEED STRAIGHT INTO MANSFIELD ROAD OR PAULKRUGER STREET, OFFLOAD, PROCEED AND STRAIGHT INTO DF MALAN ROAD, TURN LEFT INTO R566, TURN RIGHT INTO M35 (SOUTPAN ROAD), OFFLOAD, TURN LEFT INTO MOPANE ROAD, OFFLOAD, TURN RIGHT INTO COMMISIONER STREET, OFFLOAD, PROCEED AND TURN RIGHT INTO BUITERKANT STREET, OFFLOAD, PROCEED AND TURN LEFT INTO RIETGAT MAIN TAXI RANK.

7.1.1.3 RIET-GAT TAXI RANK (MABOPANE) (Origin), SOSHANGUVE BLOCK HH (Destination) -GPTSH(SOLLDTA)3510(1001KJ10021100056710)FROM RIETGAT MAIN TAXI RANK, LOAD, TURN LEFT INTO BUITEKANT STREET, PROCEED TO BLOCK IA TO FF, DROP OFF AND LOAD, PROCEED TO BLOCK LL AND GG, OFFLOAD AND LOAD, PROCEED TO BLOCK JJ AND HH, DROP OFF AND LOAD, TURN RIGHT INTO BLOCK HH, DROP OFF AND LOAD,

RETURN:

FROM SOSHANGUVE BLOCK HH, LOAD, PROCEED AND TURN LEFT INTO LERATO BOTTLE STORE ROAD, OFFLOAD AND LOAD, TURN LEFT INTO BUITEKANT STREET, LOAD AND OFFLOAD, PROCEED AND TURN RIGHT INTO RIETGAT MAIN TAXI RANK.

7.1.1.3 SOSHANGUVE RIETGAT MAIN TAXI RANK (Origin), SOSHANGUVE BLOCK F, G AND H. (TRANSFER) (Destination) -GPTSH(SOLLDTA)3501.A2(10010K10020W00056711)ALTERNATIVE : FROM REITGAT MAIN TAXI RANK, LOAD, TURN RIGHT INTO BUITEKANT STREET, TURN LEFT AT GARDEN CENTRE, PROCEED STRAIGHT AND TURN LEFT INTO TOTAL GARAGE ROAD, PROCEED AND TURN RIGHT INTO HALALA ROAD, TURN RIGHT INTO COLLEGE ROAD. PROCEED STRAIGHT UNTIL TRANSFER, DROP OFF AND LOAD ALONG THE ROUTE.

RETURN BACK THE SAME ROUTE TO RIETGAT MAIN TAXI RANK.

7.1.1.3 RIET-GAT TAXI RANK (MABOPANE) (Origin), PRETORIA BLOED STREET RETAIL PARK MAIN TAXI RANK (Destination) - GPTSH(SOLLDTA)3505.A2(1001KJ1001MX00056712)ALTERNATIVE: FROM RIETGAT MAIN TAXI RANK, LOAD, TURN RIGHT INTO BUITERKANT STREET, PROCEED AND TURN LEFT INTO COMMISIONER STREET, PROCEED STRAIGHT INTO R80, PROCEED STRAIGHT AND TURN RIGHT INTO DF MALAN, TURN LEFT INTO BOOM STREET, DROP OFF, TURN RIGH INTO SCHURBAT STREET, DROP OFF ONLY, TURN LEFT INTO VERMEULEN STREET, DROP OFF, PROCEED STRAIGHT AND TURN LEFT INTO BEATRIX STREET, DROP OFF, TURN RIGHT INTO DR SAVAGE ROAD, DROP OFF, PROCEED AND TURN RIGHT INTO BLOED STREET, DROP OFF, PROCEED AND TURN RIGHT INTO BLOED STREET MAIN TAXI RANK, DROP OFF AND LOAD.

RETURN :

FROM BLOED MAIN TAXI RANK, LOAD, TURN RIGHT INTO BLOED STREET, TURN RIGHT INTO DF MALAN ROAD, TURN LEFT INTO R80, PROCEED STRAIGHT INTO COMMISSIONER STREET, PROCEED AND TURN RIGHT INTO BUITERKANT STREET, PROCEED AND TURN LEFT IINTO RIETGAT MAIN TAXI RANK. DROP OFF.

7.1.1.3 RIET-GAT TAXI RANK (MABOPANE) (Origin), PRETORIA BLOED STREET RETAIL PARK MAIN TAXI RANK (Destination) - GPTSH(SOLLDTA)3505.A3(1001KJ1001MX00056713)ALTERNATIVE : FROM RIETGAT MAIN TAXI RANK, LOAD, TURN RIGHT INTO BUITERKANT STREET, PROCEED AND TURN LEFT INTO COMMISIONER STREET, PROCEED UNTIL R80, PROCEED STRAIGHT AND TURN RIGHT INTO DF MALAN ROAD, TURN LEFT INTO BOOM STREET, OFFLOAD, TURN RIGHT INTO SCHURBAT STREET, DROP OFF ONLY, TURN LEFT INTO VERMEULEN STREET, OFFLOAD, PROCEED AND TURN LEFT INTO BEATRIX STREET, OFFLOAD, PROCEED AND TURN LEFT INTO PROES STREET, OFFLOAD, TURN RIGHT INTO DU TOIT STREET, OFFLOAD, PROCEED STRAIGHT AND JOIN BLOED STREET, TURN RIGHT INTO BLOED STREET MAIN TAXI RANK. DROP OFF AND LOAD.

RETURN :

FROM BLOED MAIN TAXI RANK, LOAD, TURN RIGHT INTO BLOED STREET, TURN RIGHT INTO DF MALAN ROAD, TURN LEFT INTO R80, PROCEED STRAIGHT INTO COMMISSIONER STREET, PROCEED AND TURN RIGHT INTO BUITERKANT STREET, PROCEED AND TURN LEFT IINTO RIETGAT MAIN TAXI RANK. DROP OFF.

7.1.1.4 RIET-GAT TAXI RANK (MABOPANE) (Origin), PRETORIA BELLE OMBRE MAIN TAXI RANK (Destination) -GPTSH(SOLLDTA)3506(1001KJ1001R800056714)FROM RIETGAT MAIN TAXI RANK, LOAD, TURN RIGHT INTO BUITERKANT STREET, PROCEED AND TURN LEFT INTO COMMISIONER STREET, PROCEED STRAIGHT INTO R80, OFF RAMP AND TURN LEFT INTO BREMMER STREET, OFFLOAD, PROCEED AND TURN LEFT INTO MOOT STREET, OFFLOAD, TURN RIGHT INTO DF MALAN ROAD, OFFLOAD, PROCEED AND TURN LEFT INTO BOOM STREET, OFFLOAD, PROCEED AND TURN LEFT INTO PORTGITER STREET, OFFLOAD, PROCEED AND TURN RIGHT INTO BELLE OMBRE PLAZA MAIN TAXI RANK, DROP OFF AND LOAD.

RETURN:

FROM BELLE OMBRE PLAZA MAIN TAXI RANK, LOAD, PROCEED STRAIGHT INTO SCHUBARD STREET, TURN

RIGHT INTO BLOED STREET, PROCEED AND TURN RIGHT INTO DF MALAN ROAD, PROCEED AND TURN LEFT INTO R80, PROCEED STRAIGHT INTO COMMISSIONER STREET, OFFLOAD, PROCEED AND TURN RIGHT INTO BUITERKANT STREET, OFFLOAD, PROCEED AND TURN LEFT INTO RIETGAT MAIN TAXI RANK.

RIET-GAT TAXI RANK (MABOPANE) (Origin), SOSHANGUVE EXTENSION 10 (Destination) -7.1.1.4 GPTSH(SOLLDTA)3523(1001KJ10021B00056742)FROM REITGAT MAIN TAXI RANK, LOAD, TURN RIGHT INTO BUITEKANT STREET, TURN RIGHT INTO RUTH FIRST ROAD, TURN LEFT INTO M17, TURN LEFT INTO BLOCK TT SHOPPING COMPLEX, PROCEED TO REFITLHILEPELE PRIMARY SCHOOL, OFFLOAD AND LOAD, TURN RIGHT INTO COLLEN TAVERN, OFFLOAD AND LOAD, TURN LEFT INTO MADIBA PRIMARY SCHOOL, OFFLOAD AND LOAD, PROCEED AND PASS DITAUNG SECTION NEXT TO ZCC CHURCH, TURN RIGHT INTO EXTENTION 3, OFFLOAD AND LOAD, PROCEED STRAIGHT UNTIL M20 CROSS ROAD, TURN RIGHT INTO KOPANONG RAILWAY STATION, DROP OFF AND LOAD, TURN RIGHT INTO SOSHANGUVE EXTENTION 4, DROP OFF AND LOAD, PROCEED TO PHOMOLONG STATION, OFFLOAD AND LOAD, TURN LEFT INTO M20, PROCEED UNTIL SOSHANGUVE EXTENTION 5, DROP OFF AND LOAD, TURN LEFT INTO SOSHANGUVE EXTENTION 9, DROP OFF AND LOAD, TURN RIGHT INTO EXTENTION 10, DROP OFF AND LOAD, PROCEED STRAIGHT AND PASS TUMISANG DAY CARE CENTRE, PROCEED TO BOIPELO DAY CARE CENTRE, DROP OFF AND LOAD, PROCEED TO KGETHEGO DAY CARE CENTRE, DROP OFF AND LOAD, PROCEED TO AYANDA PRIMARY SCHOOL, OFFLOAD AND LOAD, PROCEED TO NEW SOUTH AFRICA HARDWARE, OFFLOAD AND LOAD, TURN LEFT INTO SOSHANGUVE EXTENTION 2, OFFLOAD AND LOAD, PROCEED AND TURN RIGHT INTO ITUMELENG PRIMARY SCHOOL ROAD, DROP OFF AND LOAD, TURN LEFT INTO SEKHIKHUNI STREET, PROCEED STRAIGHT AND JOIN M17, DROP OFF AND LOAD,

RETURN BACK THE SAME ROUTE

- 1) AOGPGP0113075 2) MR STEYN 7003255888080 5
- 3) 26837 EXTENTION 8, MAMELODI EAST, TSHWANE, 0122 MAMELODI AMALGAMATED TAXI ASSOCIATION

Gazette Number: GPGTSHW 624 (26 Mar 2013)

- 4) LGPGP0154954 Amendment of Route
- 6)
- 7.1.) Proposed List of Routes
- 7.1.1.) Minibus taxi-type service
- 7.1.1.1. DENNEBOOM/MAMELODI EAST TAXI RANK (Origin), MARABASTAD VIA GEZINA/SOUTPAN/CHAMBELIN (Destination) - GPTSHMATA1903(1001MY1001IF00052042)(A) FROM DENNEBOOM TAXI RANK, LOAD, TURN LEFT INTO TSAMAYA ROAD, PROCEED TO STORMVEOL R

FROM DENNEBOOM TAXI RANK, LOAD, TURN LEFT INTO TSAMAYA ROAD, PROCEED TO STORMVEOL ROAD, PROCEED TO MICHAEL BRINK STREET, TURN LEFT INTO D.F. MALAN, TURN RIGHT INTO H.F VERWOED DRIVE, PROCEED AND TURN RIGHT INTO DR SALVAGE ROAD, PROCEED TURN LEFT INTO BLOED STREET, PROCEED TURN RIGHT INTO JERUSALEM STREET, PROCEED AND ENTER JERUSALEM TAXI RANK, OFFLOAD AND LOAD ALL THE WAY.

5) 1 x 15 (Seating)

RETURN ROUTE:

FROM JERUSALEM TAXI RANK, LOAD, PROCEED TO BOOM STREET, PROCEED AND TURN LEFT INTO DR SALVAGE STREET, PROCEED AND TURN LEFT INTO VOORTREKKER ROAD, PROCEED TURN RIGHT INTO FREDERIKA STREET, PROCEED AND STURN RIGHT INTO FRATES STREET, PROCED AND TURN LEFT INTO MICHAEL BRIK, PROCEED TO STORMVOEL ROAD, PROCEED AND TURN RIGHT INTO MASAKHANE ROAD, PROCEED AND TURN RIGHT INTO ZASM STREET, TURN RIGHT INTO MASAKHANE STREET, PROCEED AND ENTER DENNEBOOM TAXI RANK, OFFLOAD AND LOAD ALL THE WAY.

7.1.1.2. DENNEBOOM/MAMELODI EAST TAXI RANK (Origin), MARABASTAD VIA GEZINA/SOUTPAN/CHAMBELIN (Destination) - GPTSHMATA1903A1(1001MY1001IF00052044)FROM DENNEBOOM TAXI RANK, LOAD, TURN LEFT INTO TSAMAYA ROAD, PROCEED TO STORMVOEL, PROCEED AND TURN LEFT INTO SOUTPAN ROAD, PROCEED TO BLOED STREET, OFFLOAD ONLY, TURN RIGHT INTO JERUSALEM STREET, PROCEED AND ENTER JERUSALEM TAXI RANK, OFFLOAD AND LOAD ALL THE WAY.

RETURN ROUTE:

FROM JERUSALEM TAXI RANK, LOAD, TURN RIGHT INTO BOOM STREET, PROCEED TO DR SALVAGE, PROCEED TO SOUTPAN ROAD, PROCEED AND TURN LEFT INTO SOUTPAN, PROCEED INTO MICHAEL BRINK, PROCEED TO STORMVOEL, PROCEED TO MASAKHANE ROAD, PROCEED AND TURN RIGHT INTO ZASM STREET, TURN RIGHT INTO MASAKHANE STREET, PROCEED AND ENTER DENNEBOOM TAXI RANK, OFFLOAD AND LOAD ALL THE WAY.

7.1.1.3. DENNEBOOM/MAMELODI EAST TAXI RANK (Origin), MARABASTAD VIA GEZINA/SOUTPAN/CHAMBELIN (Destination) - GPTSHMATA1903A2(1001MY1001IF00052045)FROM DENNEBOOM TAXI RANK, TURN RIGHT INTO TSAMAYA ROAD, PROCEED TO STORMVOEL ROAD,PROCEED TO MICHAEL BRINK, TURN LEFT INTO CHAMBERLIAN ROAD, PROCEED TURN RIGHT INTO SOUTPAN ROAD,PROCEED TO BLOED STREET, OFFLOAD ONLY, TURN RIGHT INTO JERUSALEM STREET, PROCEED AND ENTER JERUSALEM TAXI RANK, OFFLOAD AND LOAD ALL THE WAY.

RETURN ROUTE:

FROM JERUSALEM TAXI RANK, LOAD, TURN RIGHT INTO BOOM STREET, PROCEED TO DR SALVAGE, PROCEED TO SOUTPAN ROAD, PROCEED AND TURN LEFT INTO SOUTPAN, PROCEED TO STORMVOEL, PROCEED TO MASAKHANE ROAD, PROCEED AND TURN RIGHT INTO ZASM STREET, TURN RIGHT INTO MASAKHANE STREET, PROCEED AND ENTER DENNEBOOM TAXI RANK, OFFLOAD AND LOAD ALL THE WAY

7.1.1.4. DENNEBOOM/MAMELODI EAST TAXI RANK (Origin), MARABASTAD VIA GEZINA/SOUTPAN/CHAMBELIN (Destination) - GPTSHMATA1903A3(1001MY1001IF00052051)FROM MAMELODI EAST TAXI RANK, LOAD, TURN LEFT INTO TSAMAYA ROAD, TURN RIGHT INTO CROSS ROAD, PROCEED INTO LEDWABA STREET, PROCEED INTO SIBANDA STREET, TURN RIGHT INTO TSAMAYA ROAD, PASS DENNEBOOM TAXI RANK, PROCEED TO STORMVEOL ROAD, PROCEED TO MICHAEL BRINK STREET, TURN LEFT INTO D.F. MALAN, TURN RIGHT INTO H.F VERWOED DRIVE, PROCEED AND TURN RIGHT INTO DR SALVAGE ROAD, PROCEED TURN LEFT INTO BLOED STREET, PROCEED TURN RIGHT INTO JERUSALEM STREET, PROCEED AND ENTER JERUSALEM TAXI RANK, OFFLOAD AND LOAD ALL THE WAY.

RETURN ROUTE:

FROM JERUSALEM TAXI RANK, LOAD, PROCEED TO BOOM STREET, PROCEED AND TURN LEFT INTO DR SALVAGE STREET, PROCEED AND TURN LEFT INTO VOORTREKKER ROAD, PROCEED TURN RIGHT INTO FREDERIKA STREET, PROCEED AND TURN RIGHT INTO FRATES STREET, PROCEED AND TURN LEFT INTO MICHAEL BRINK, PROCEED TO STORMVOEL ROAD, PROCEED AND TURN RIGHT INTO MASAKHANE ROAD, PROCEED INTO TSAMAYA ROAD, TURN LEFT INTO SIBANDA STREET, TURN RIGHT INTO LEDWABA STREET, PROCEED INTO CROSS ROAD, PROCEED AND TURN LEFT INTO TSAMAYA ROAD, PROCEED AND ENTER MAMELODI EAST TAXI RANK, OFFLOAD AND ALL THE WAY.

7.1.1.5. DENNEBOOM/MAMELODI EAST TAXI RANK (Origin), MARABASTAD VIA GEZINA/SOUTPAN/CHAMBELIN (Destination) - GPTSHMATA1903A4(1001MY1001IF00052052)FROM MAMELODI EAST TAXI RANK, LOAD, TURN LEFT INTO TSAMAYA ROAD, TURN RIGHT INTO CROSS ROAD, PROCEED INTO LEDWABA STREET, PROCEED INTO SIBANDA STREET, TURN RIGHT INTO TSAMAYA ROAD, PASS DENNEBOOM TAXI RANK, PROCEED TO STORMVEOL ROAD, TURN LEFT INTO SOUTPAN ROAD, PROCEED TO DR SALVAGE ROAD, PROCEED STRAIGHT INTO BLOED STREET, OFFLOAD AND LOAD, PROCEED AND TURN RIGHT INTO JERUSALEM STREET, PROCEED AND ENTER MARABASTAD MAIN TAXI RANK, OFFLOAD AND LOAD.

RETURN USING SAME ROUTE

7.1.1.6. NELLMAPIUS TAXI RANK (Origin), MARABASTAD\JERUSELEM TAXI RANK (Destination) -GPTSHMATA1904(1000PO1001IF00052069)FROM NELLMAPIUS TOWNSHIP MAIN TAXI RANK, LOAD, PROCEED TO ALWYN STREET, TURN RIGHT INTO OLD PRETORIA STREET, TURN RIGHT INTO HANS STRYDOM, TURN RIGHT INTO N4 WEST, PROCEED TO PRETORIUS STREET, PROCEED AND TURN RIGHT INTO BOSMAN STREET, PROCEED TURN LEFT INTO BLOEDSTREET, PROCEED TURN RIGHT INTO JERUSALEM STREET, PROCEED AND ENTER JERUSALEM TAXI RANK, OFFLOAD AND LOAD.

RETURN ROUTE:

FROM JERUSALEM TAXI RANK, LOAD, PROCEED TO BOOM STREET, PROCEED AND TURN RIGHTY INTO ANDRIES STREET, PROCEED AND TUR NLEFT INTO SCHOEMAN STREET, PROCEED TO N2 EAST, PROCEED, TURN HANS STRYDOM STREET, PROCEED AN D TURN LEFT INTO OLD PRETORIA ROAD, PROCEED AND TURN ALWYN STREET, PROCEED AND ENTER NELLMAPIUS TOWN, OFFLAOD AND LOAD ALL THE WAY.

7.1.1.7. NELLMAPIUS MAIN TAXI RANK (Origin), PRINSLOO TEMPORARY ALLOCATED TAXI RANK (Destination) -GPTSHMATA1905(1000PN1000LT00052070)FROM NELLMAPIUS MAIN TAXI RANK, LOAD, PROCEED TO ALWYN STREET, TURN RIGHT INTO OLD PRETORIA ROAD, PROCEED TO CHURCH STREET, PROCEED AND TUR NLEFT IJNTO PRINSLOO STREET, TURN RIGHT INTO PRETORIA STREET, PROCEED AND TURN RIGHT INTO VANDERWALT STREET, PROCEED TO BLOED TAXI RANK, OFFLOAD, PROCEED AND TURN RIGHT INTO BOOM STREET, PROCEED INTO PRINSLOO STREET, AND ENTER PRINSLOO STREET TEMPORARY RANK, OFFLOAD AND LOAD ALL THE WAY.

RETURN ROUTE:

FROM PRINSLOO STREET TEMPORARY TAXI RANK, LOAD, PROCEED AND TURN LEFT INTO CHURCH STREET, PROCEED TO OLD PRETORIA ROAD, PROCEED AND TURN LEFT INTO ALWYN STREET, AND ENTER NELLMAPIUS TAXI RANK, OFFLOAD AND LOAD ALL THE WAY.

7.1.1.8. NELLMAPIUS MAIN TAXI RANK (Origin), BOSMAN STATION TAXI RANK (Destination) -GPTSHMATA1906(1000PN10012J00052071)FROM NELLMAPIUS TAXI RANK, LOAD, PROCEED TO ALWYN STREET, TURN LEFT INTO LESEDI STREET, PROCEED TO OLD PRETORIA ROAD, TURN LEFT INTO SIMON VERMOTEN, PROCEED AND TURN RIGHT INTO N4, PROCEED TO PRETORIUS STREET, TURN LEFT INTO PAUL KRUGER STREET,TURN RIGHT INTO SCHIDING STREET,PROCEED TO BOSMAN STATION, OFFLOAD,

RETURN BY TURNING RIGHT INTO JACOB MAREE STREET, TURN RIGHT INTO SCHOEMAN STREET, BACK INTO N4 EAST, PROCEED TURN LEFT INTO SIMON VERMOTEN, PROCEED AND TURN RIGHT INTO OLD PRETORIA ROAD, PROCEED AND ENTER NELLMAPIUS TAXI RANK, OFFLOAD AND LOAD ALL THE WAY.

7.1.1.9. NELLMAPIUS MAIN TAXI RANK (Origin), PRETORIA BLOED STREET MAIN TAXI RANK (Destination) -GPTSHMATA1907(1000PN10010L00052072)FROM NELLMIPIUS TAXI RANK, LOAD, PROCEED INTO ALWYN STREET, TURN RIGHT INTO OLD PRETORIA ROAD, PROCEED AND TURN LEFT INTO WATERMEYER ROAD, PROCEED AND TURN RIGHT INTO N4 WEST, PROCEED TO PRETORIA STREET, PROCEED AND TURN RIGHT INTO BEATRICE STREET, PROCEEDAND TURN LEFT INTO DR SALVAGE ROAD, PROCEED TO BLOED STREET, OFFLOAD AND LOAD ALL THE WAY.

RETURN ROUTE:

FROM BLOED STREET, LOAD, TURN RIGHT INTO BOOM STREET, PROCEED AND TURN RIGHT INTO PRINSLOO STREET, PROCEED AND TURN RIGHT INOT PRINSLOO STREET, PROCEED AND TURN LEFT INTO WATERMEYER ROAD, PROCEED AND TURN RIGHT INTO PRETORIA ROAD, PROCEED AND TURN LEFT INTO ALWYN STREET, PROCEED AND ENTER NELLMAPIUS TAXI RANK, OFFLOAD AND LOAD ALL THE WAY.

7.1.1.1 NELLMAPIUS MAIN TAXI RANK (Origin), PRETORIA BLOED STREET MAIN TAXI RANK (Destination) -GPTSHMATA1907A1(1000PN10010L00052073)FROM NELLMIPIUS TAXI RANK, LOAD, PROCEED ALWYN STREET, TURN RIGHT INTO OLD PRETORIA ROAD, PROCEED TRURN RIGHT INTO SILVERTON OAKLAND ROAD, PROCEED TO STORMVOEL ROAD, PROCEED TO MICHAEL BRINK ROAD, PROCEED AND TURN LEFT INTO H.F. VERWOED DRIVE, PROCEED AND TURN RIGHT INTO DOCTOR SAVAGE ROAD, PROCEDD TO BLOED STREET RANK OFFLOAD AND LOAD ALL THE WAY.

RETURN ROUTE:

FROM BLOED STREET TAXI RANK, TURN RIGHT INTO BOOM STREET, PROCEED TO DR SALVAGE ROAD, TURN LEFT INOT VOORTREKKER ROAD, PROCEED TURN RIGHT INTO FREDERIKA STREET, PROCEED AND TURN RIGHT INTO FRATES DRIVE, TURN LEFT INTO MICHAEL BRINK STREET, PROCEED TO STORMVOEL ROAD, PROCEED AND TURN RIGHT INTO SILVERTON AUCKLAND ROAD, PROCEED AND TURN RIGHT INTO PRETORIA ROAD, PROCEED AND TURN LEFT INTO ALWYN ROAD, PROCEED AND ENTER NELLMAPIUS TAXI RANK, OFFLOAD AND LOAD ALL THE WAY.

7.1.1.1 DENNEBOOM STATION MAIN TAXI RANK (Origin), BUFFERZONE/IKAGENG/PHOMOLONG/MAMELODI EXTENSION 6 TEMPORARY ALLOCATED TAXI RANK (Destination) -GPTSHMATA1908(1001MY1000GX00052074)FROM DENNEBOOM STATION MAIN TAXI RANK, LOAD, TURN RIGHT INTO TSAMAYA ROAD PROCEED INTO SERAPENG STREET, PASS MAMELODI DAY HOSPITAL PROCEED ,TURN LEFT INTO MOTIMALENYORA STREET, DROP OFF AND LOAD,PROCEED AND TURN RIGHT INTO POLOMETSI STREET, DROP OFF AND LOAD,TURN RIGHT INTO MOLOKOLOKO STREET DROP OFF AND LOAD,PROCEED TURN RIGHT INTO HINTER LAND DRIVE,PROCEED AND PASS HANS STRYDOM ROAD, DROP OFF AND LOAD,PROCEED AND CHANGE INTO MOHWELERENG STREET PROCEED UP TO HANS STRYDOM ROAD DROP OFF AND LOAD.

RETURN BACK USING THE SAME ROUTES LOAD.

- 7.1.1.1 DENNEBOOM STATION MAIN TAXI RANK (Origin), LION BRIDGE\MOTIMALENYORA\EXT 4 TEMPORARY ALLOCATED TAXI RANK (Destination) - GPTSHMATA1910(1001MY1001MY00052076)FROM DENNEBOOM STATION MAIN TAXI RANK .TURN RIGHT INTO TSAMAYA ROAD PROCEED AND TURN RIGHT INTO PHIRI STREET PROCEED TURN LEFT INTO HINTER LAND DRIVE PROCEED AND TURN LEFT INTO BROADWAY DRIVE ,PROCEED AND JOIN PHATUDI STREET,PROCEED TURN LEFT INTO TSAMAYA ROAD ,PROCEED NAD TURN LEFT INTO THE DENNEBOOM MAIN TAXI RANK.DROP OFF AND LOAD.
- 7.1.1.1 DENNEBOOM STATION MAIN TAXI RANK (Origin), PHASE 5\RDP\LUSAKA\EXT1\EXT 5 TEMPORARY ALLOACTED TAXI RANK (Destination) - GPTSHMATA1911(1001MY1205RN00052079)FROM DENNEBOOM STATION MAIN TAXI RANK .TURN RIGHT INTO TSAMAYA ROAD PROCEED AND TURN RIGHT INTO SHILOBANE STREET DROP OFF AND LOAD,PROCEED TURN LEFT INTO HANS STRYDOM ROAD,PROCEED AND TURN RIGHT INTO HECTOR PIETERSON DRIVE DROP OFF AND LOAD.

RETURN BACK USING THE SAME ROUTES.

- 7.1.1.1 DENNEBOOM STATION MAIN TAXI RANK (Origin), MAHUBE\EXT10\EXT17 TEMPORARY ALLOCATED TAXI RANK (Destination) - GPTSHMATA1912(1001MY1000NP00052081)FROM DENNEBOOM STATION MAIN TAXI RANK .TURN RIGHT INTO TSAMAYA ROAD PROCEED AND TURN RIGHT INTO MALULEKE STREET, JOIN HANS STRYDOM,TURN LEFT IN TSAMAYA ROAD PROCEED AND TURN LEFT INTO DENNEBOOM STATION MAIN TAXI RANK.
- 7.1.1.1 DENNEBOOM STATION MAIN TAXI RANK (Origin), SANDS\MASEKO TEMPORARY ALLOCATED TAXI RANK (Destination) - GPTSHMATA1913(1001MY138EEQ00052086)FROM DENNEBOOM STATION MAIN TAXI RANK .TURN RIGHT INTO TSAMAYA ROAD PROCEED AND TURN LEFT INTO DR REBEIRO DRIVE, TURN RIGHT INTO SHABANGU STREET, AND PROCEED PASS MASEKO SHOPPING CENTRE, PROCEED AND JOIN TSOMO STREET, TURN LEFT INTO SIBANDA STREET, DROP OFF AND LOAD PROCEED TO WATERKLOOF STREET.THEN JOIN TSAMAYA ROAD, DROP OFF AND LOAD, THE PROCEED TO DENNEBOOM STATION MAIN TAXI RANK,

RETURN BACK USING THE SAME ROUTES.

7.1.1.1 DENNEBOOM STATION MAIN TAXI RANK (Origin), SHELL GARAGE\PHOMOLONG\EXT 6 TEMPORARY ALLOCATED TAXI RANK (Destination) - GPTSHMATA1909(1001MY1000GX00052075)FROM DENNEBOOM STATION MAIN TAXI RANK, LOAD, TURN RIGHT INTO TSAMAYA ROAD PROCEED AND TURN RIGHT INTO HINTER LAND DRIVE PROCEED AND PASS HANS STRYDOM ROAD, DROP OFF AND LOAD,PROCEED AND CHANGE INTO MOHWELERENG STREET PROCEED UP TO HANS STRYDOM ROAD DROP OFF AND LOAD.

RETURN1:

FROM MAHWELERENG TURN LEFT INTO HANS STRYDOM ROAD, PROCEED TURN RIGHT INTO HINTER LAND

DRIVE, PROCEED TURN LEFT INTO TSAMAYA ROAD PROCEED TURN LEFT INTO DENNEBOOM MAIN TAXI RANK, DROP OFF AND LOAD.

7.1.1.1 DENNEBOOM STATION MAIN TAXI RANK (Origin), SANDS\KUBONE TEMPORARY ALLOCATED TAXI RANK (Destination) - GPTSHMATA1914(1001MY138AP600052094)FROM DENNEBOOM STATION MAIN TAXI RANK .TURN LEFT INTO TSAMAYA ROAD ,TURN RIGHT INTO MAKHUBELA STREET,DROP OFF AND LOAD ,JOIN KUBONE STREET,PROCEED INTO H.M PITJE STREET,TURN LEFT INTO TSOMO STREET DROP OFF AND LOAD,PROCEED TO BALEBOGENG CENTRE,DROP OFF AND LOAD.

RETURN BACK USING THE SAME ROUTES.

7.1.1.1 DENNEBOOM STATION MAIN TAXI RANK (Origin), NEW ROAD\B3 TEMPORARY ALLOCATED TAXI RANK (Destination) - GPTSHMATA1915(1001MY13743Y00052095)FROM DENNEBOOM STATION MAIN TAXI RANK LOAD, TURN LEFT INTO TSAMAYA ROAD, TURN RIGHT INTO MAKHUBELA STREET, DROP OFF AND LOAD, TURN LEFT INTO SHABANGU STREET, DROP OFF AND LOAD, TURN RIGHT INTO SIBANDA STREET, DROP OFF AND LOAD, PROCEED AND TURN RIGHT INTO MASEHLE STREET, DROP OFF AND LOAD, TURN RIGHT INTO KUBONE STREET, DROP OFF AND LOAD,

RETURN

FROM KUBONE STREET, PROCEED INTO MAKHUBELA STREET, DROP OFF AND LOAD, PROCEED AND TURN LEFT INTO TSAMAYA ROAD, DROP OFF AND LOAD, TURN RIGHT INTO DENNEBOOM STATION MAIN TAXI RANK.DROP OFF AND LOAD.

7.1.1.1 DENNEBOOM\MAMELODI MAIN TAXI RANK (Origin), PRETORIA CBD (Destination) -GPTSHMATA1901A1(1001MY1001OL00052038)ALTERNATIVE 1. FROM DENNEBOOM STATION MAIN TAXI RANK, PROCEED AND JOIN PRETORIUS STREET, COLBAYN, PROCEED AND TURN LEFT INTO HEMILTON ROAD, TURN RIGHT IN EASLYN STREET, PROCEED TO SUNNYSIDE, JOIN SKINNER STREET, TURN RIGHT VAN DER WALT STRET, PROCEED INTO BLOED STREET, PROCEED TO BLOED STREET MAIN TAXI RANK, OFFLOAD ONLY,

RETURN ROUTE:

FROM BLOED STREET MAIN TAXI RANK, TURN RIGHT INTO BOOM STREET, TURN RIGHT INTO PRINSLOO STREET, LOAD, PROCEED AND TURN LEFT INTO SCHOEMAN STREET, PROCEED STRAIGHT INTO N4 EAST, TURN LEFT INTO WATERMEYER STREET, PROCEED STRAIGHT INTO WATLOO ROAD, PROCEED AND TURN LEFT INTO ZASM STREET, PROCEED AND TURN RIGHT INTO MASAKHANE STREET, PROCEED AND ENTER DENNEBOOM STATION MAIN TAXI RANK. OFFLOAD AND LOAD.

7.1.1.2 DENNEBOOM STATION MAIN TAXI RANK (Origin), PRETORIA BLOED STREET MAIN TAXI RANK (Destination) -GPTSHMATA1901(1001MY1001OL00052037)FROM DENNEBOOM/MAMELODI EAST TAXI RANK, LOAD, TURN LEFT INTO TSAMAYA ROAD,PROCEED TO WATLOO ROAD, TURN RIGHT INTO OLD PRETORIA ROAD, PROCEED INTO CHURCH STREET, PROCEED AND TURN LEFT INTO PRINSLOO STREET,TURN RIGHT INTO PRETORIUS STREET, TURN RIGHT INTO VANDER WALT STREET, PROCEED AND TURN RIGHT INTO BLOED STREET TAXI RANK, OFFLOAD AND LOAD. OFFLOAD AND LOAD ALL THE WAY.

RETURN ROUTE:

FROM BLOED STREET MAIN TAXI RANK, LOAD, TURN RIGHT INTO PRINSLOO STREET, PROCEED AND TURN LEFT INTO VERMELEUN STREET, PROCEED INTO CHURCH STREET, PROCEED TO OLD PRETORIA ROAD, PROCEED AND TURN LEFT INTO WATLOO ROAD, TURN INTO ZASM STREET, TURN INTO MASAKHANE ROAD, PROCEED AND ENTER DENNEBOOM/ MAMELODI EAST TAXI RANK, OFFLOAD AND LOAD ALL THE WAY.

7.1.1.2 DENNEBOOM/MAMELODI EAST TAXI RANK (Origin), WATERKLOOF VIA HYPERAMA (INFORMALTAXI RANK) (Destination) - GPTSHMATA1917(1001MY1205O400052097)FROM DENNEBOOM/MAMELODI EAST TAXI RANK LOAD, PROCEED INTO MASAKHANE ROAD, DROP OFF AND LOAD PROCEED AND JOIN WATLOO ROAD, DROP OFF AND LOAD, PROCEED AND JOIN WATER MEYER STREET, DROP OFF AND LOAD, TURN LEFT INTO GLENWOOD ROAD, DROP OFF AND LOAD PROCEED AND TURN RIGHT INTO INGERSOL ROAD DROP OFF AND LOAD, PROCEED AND JOIN LOIS AVENUE DROP OFF AND LOAD, PROCEED STRAIGHT AND TURN RIGHT INTO HYPERAMA SHOPPING CENTRE DROP OFF AND LOAD.

RETURN BACK THE SAME ROUTE TO DENNEBOOM/ MAMELODI EAST TAXI RANK DROP OFF AND LOAD.

7.1.1.2 DENNEBOOM/MAMELODI EAST TAXI RANK (Origin), WATERKLOOF VIA LYNWOOD ROAD (BROOKLYN SHOPPING CENTRE) (Destination) - GPTSHMATA1918(1001MY1205O400052098)FROM DENNEBOOM/MAMELODI EAST TAXI RANK LOAD, PROCEED INTO MASAKHANE ROAD, PROCEED AND JOIN WATLOO ROAD, PROCEED AND JOIN WATER MEYER ROAD DROP OFF AND LOAD, PROCEED AND JOIN LYNBURG STREET DROP OFF AND LOAD, PROCEED AND TURN LEFT INTO GLENWOOD ROAD DROP OFF AND LOAD, TURN RIGHT INTO LYNWOOD ROAD DROP OFF AND LOAD, PROCEED STRAIGHT AND TURN LEFT INTO DUNCAN ROAD DROP OFF AND LOAD, TURN LEFT INTO CROWN STREET DROP OFF AND LOAD, PROCEED AND TURN RIGHT INTO BROOKLYN SHOPPING CENTRE DROP OFF AND LOAD.

RETURN BACK THE SAME ROUTE, DROP OFF AND LOAD.

7.1.1.2 DENNEBOOM STATION MAIN TAXI RANK (Origin), BOSMAN STATION TAXI RANK (Destination) -GPTSHMATA1902(1001MY1001K100052041)FROM DENNEBOOM STATION MAIN TAXI RANK, LOAD, PROCEED STRAIGHT INTO MASAKHANE ROAD, PROCEED STRAIGHT INTO WATLOO ROAD, PROCEED STRAIGHT INTO WATERMEYER ROAD, PROCEED AND TURN RIGHT INTO N4 WEST, PROCEED STRAIGHT INTO PRETORIUS STREET, PROCEED AND TURN LEFT INTO GORDON ROAD, LOAD AND OFFLOAD, PROCEED AND TURN RIGHT INTO DUNCAN STREET, OFFLOAD ONLY, PROCEED AND TURN RIGHT INTO LYNWOOD ROAD, LOAD AND OFFLOAD, PROCEED AND TURN RIGHT INTO PARK STREET, OFFLOAD, PROCEED AND PASS LOFTUS STADIUM, PROCEED AND TURN LEFT INTO ANDRIES STREET OFFLOAD PROCEED AND TURN RIGHT INTO BOSMAN STATION MAIN TAXI RANK, LOAD AND OFFLOAD.

RETURN USING SAME ROUTE:

7.1.1.2 DENNEBOOM/MAMELODI EAST TAXI RANK (Origin), ERASMUS KLOOF TAXI RANK (Destination) -GPTSHMATA1919(1001MY10011Q00052099)FROM DENNEBOOM/MAMELODI EAST TAXI RANK LOAD, PROCEED INTO MASAKHANE ROAD, TURN LEFT INTO SIMON VER MOOTEN ROAD DROP OFF AND LOAD, PROCEED STRAIGHT AND TURN LEFT INTO LYNWOOD ROAD DROP OFF AND LOAD, TURN RIGHT INTO HANS STRYDOM ROAD DROP OFF AND LOAD, PROCEED AND TURN LEFT INTO DELFY STREET DROP OFF AND LOAD, PROCEED AND TURN RIGHT INTO RUBEN STEIN ROAD DROP OFF AND LOAD, PROCEED STRAIGHT INTO ERASMUS KLOOF TAXI RANK DROP OFF AND LOAD.

RETURN BACK THE SAME ROUTE, AND DROPPING OFF AND LOAD.

7.1.1.2 DENNEBOOM/MAMELODI EAST TAXI RANK (Origin), SILVERLAKE TEMORARY ALLOCATED TAXI RANK (Destination) - GPTSHMATA1920(1001MY1000MM00052112)FROM DENNEBOOM/MAMELODI EAST TAXI RANK LOAD, PROCEED AND JOIN MASAKHANE ROAD, PROCEED AND JOIN SIMON VER MOOTEN ROAD DROP OFF AND LOAD, PROCEED AND TURN LEFT INTO LYNWOOD ROAD DROP OFF AND LOAD, PROCEED AND PASS HANSDRIJDOM ROAD, PROCEED STRAIGHT INTO SILVERLAKE TEMPORARY ALLOCATED TAXI RANK DROP OFF AND LOAD.

RETURN

FROM SILVERLAKE TEMPORARY ALLOCATED TAXI RANK LOAD, PROCEED AND JOIN LYNWOOD ROAD, PROCEED STRAIGHT AND TURN RIGHT INTO SIMON VER MOOTEN ROAD DROP OFF AND LOAD, PROCEED AND JOIN ZASAM STREET DROP OFF AND LOAD, PROCEED AND TURN RIGHT INTO MASAKHANE ROAD, PROCEED INTO DENNEBOOM/MAMELODI EAST TAXI RANK.

7.1.1.2 DENNEBOOM/MAMELODI EAST TAXI RANK (Origin), SILVERLAKE TEMORARY ALLOCATED TAXI RANK (Destination) - GPTSHMATA1920A1(1001MY1000MM00052113)FROM DENNEBOOM/MAMELODI EAST TAXI RANK LOAD, PROCEED INTO MASAKHANE ROAD, PROCEED AND JOIN SIMON VER MOOTEN ROAD DROP OFF AND LOAD, PROCEED AND TURN LEFT INTO OLD PRETORIA ROAD DROP OFF AND LOAD, PROCEED AND TURN RIGHT INTO LIBERTAS ROAD DROP OFF AND LOAD, PROCEED AND TURN LEFT INTO STELLENBERG ROAD DROP OFF AND LOAD, PROCEED AND PASS HANSDRIJDOM ROAD, PROCEED INTO TRADE CENTRE DROP OFF AND LOAD.

RETURN BACK THE SAME ROUTE, DROP OFF AND LOAD.

7.1.1.2 DENNEBOOM/MAMELODI EAST TAXI RANK (Origin), CONSTANTIA PARK TEMPORARY ALLOCATED TAXI RANK (Destination) - GPTSHMATA1921(1001MY1205OE00052114)FROM DENNEBOOM/MAMELODI EAST TAXI RANK LOAD, PROCEED AND JOIN MASAKHANE ROAD, PROCEED AND JOIN SIMON VER MOOTEN ROAD DROP OFF AND LOAD, PROCEED AND TURN RIGHT INTO LYNWOOD ROAD DROP OFF AND LOAD, PROCEED AND TURN LEFT INTO GENERAL LOUIS BOTHA AVENUE DROP OFF AND LOAD, PROCEED STRAIGHT AND TURN LEFT INTO ATTER BURY ROAD DROP OFF AND LOAD, PROCEED TURN RIGHT INTO JAQUELINE STREET DROP OFF AND LOAD, PROCEED TURN LEFT INTO SERENE STREET DROP OFF AND LOAD, PROCEED AND TURN LEFT INTO SERENE STREET DROP OFF AND LOAD, PROCEED AND TURN LEFT INTO SERENE STREET DROP OFF AND LOAD, PROCEED AND TURN LEFT INTO SERENE STREET DROP OFF AND LOAD, PROCEED AND TURN LEFT INTO SERENE STREET DROP OFF AND LOAD, PROCEED AND TURN LEFT INTO SERENE STREET DROP OFF AND LOAD, PROCEED AND TURN LEFT INTO SERENE STREET DROP OFF AND LOAD, PROCEED AND TURN LEFT INTO SERENE STREET DROP OFF AND LOAD, PROCEED AND TURN LEFT INTO SERENE STREET DROP OFF AND LOAD, PROCEED AND TURN LEFT INTO DUVERNOY STREET DROP OFF AND LOAD, PROCEED AND TURN LEFT INTO DUVERNOY STREET DROP OFF AND LOAD, PROCEED STRAIGHT INTO CONSTANTIA PARK TEMPORARY ALLOCATED TAXI RANK DROP OFF AND LOAD.

RETURN BACK THE SAME ROUTE, DROP OFF AND LOAD.

7.1.1.2 DENNEBOOM/MAMELODI EAST TAXI RANK (Origin), ELARDUSPARK VIA MORELETA PARK TEMPORARY ALLOCATED TAXI RANK (Destination) - GPTSHMATA1922(1001MY1205MT00052115)FROM DENNEBOOM/MAMELODI EAST TAXI RANK LOAD, PROCEED AND JOIN MASAKHANE ROAD, PROCEED AND JOIN WATLOO ROAD, PROCEED AND JOIN WATER MEYER STREET DROP OFF AND LOAD, PROCEED AND TURN RIGHT INTO CUSSONIA STREET DROP OFF AND LOAD, PROCEED AND TURN LEFT INTO MEIRING NAUDE STREET DROP OFF AND LOAD, PROCEED AND CROSS LYNWOOD ROAD, PROCEED STRAIGHT INTO N1 SOUTH, PROCEED STRIAGHT AND TURN LEFT INTO DELMAS OFF RAMP, TURN RIGHT INTO ELARDUS PARK SHOPPING CENTRE DROP OFF AND LOAD.

RETURN BACK THE SAME ROUTE, DROP OFF AND LOAD.

7.1.1.2 DENNEBOOM/MAMELODI EAST TAXI RANK (Origin), WOODLOANDS/MORELETA EAST TEMPORARY ALLOCATED TAXI RANK (Destination) - GPTSHMATA1923(1001MY1205MW00052116)FROM DENNEBOOM/MAMELODI EAST TAXI RANK LOAD, PROCEED AND JOIN MASAKHANE ROAD, TURN LEFT INTO SIMON VER MOOTEN ROAD DROP OFF AND LOAD, PROCEED AND TURN LEFT INTO OLD PRETORIA ROAD DROP OFF AND LOAD, PROCEED TURN RIGHT INTO LIBERTAS ROAD DROP OFF AND LOAD, PROCEED TURN LEFT INTO STELLENBERG AVENUE DROP OFF AND LOAD, PROCEED AND TURN RIGHT INTO HANS STRYDOM ROAD DROP OFF AND LOAD, PROCEED AND TURN LEFT INTO OLYMPUS DRIVE DROP OFF AND LOAD, PROCEED AND JOIN DEVILLE BOIS MARVIL DRIVE DROP OFF AND LOAD, PROCEED AND PROCEED AND PROCEED AND S BOULEVARD AND GOLF COURT DROP OFF AND LOAD, PROCEED STRAIGHT UPTO OLIVEWOOD CENTRE DROP OFF AND LOAD, PROCEED STRAIGHT UPTO ELARDUS PARK SHOPPING CENTRE DROP OFF AND LOAD.

RETURN BACK THE SAME ROUTE, DROP OFF AND LOAD.

7.1.1.3 DENNEBOOM/MAMELODI EAST TAXI RANK (Origin), ONBEKEND/WELBEKEND TEMPORARY ALLOCATED TAXI RANK (Destination) - GPTSHMATA1924(1001MY1205UD00052118)FROM DENNEBOOM/MAMELODI EAST TAXI RANK LOAD, PROCEED AND JOIN MASAKHANE ROAD, PROCEED AND JOIN SIMON VER MOOTEN ROAD DROP OFF AND LOAD, PROCEED AND TURN LEFT INTO LYWOOD ROAD DROP OFF AND LOAD, PROCEED AND TURN RIGHT INTO HANS STRYDOM ROAD DROP OFF AND LOAD, PROCEED AND TURN LEFT INTO GARSFONTEIN ROAD DROP OFF AND LOAD, PROCEED AND PASS PRETORIA EAST HOSPITAL DROP OFF AND LOAD, PASS WOODLANDS BOULEVARD, MOOIKLOOF, RIETFONTIEN, GROOTFONTEIN, TIERPOORT, PROCEED AND TURN LEFT INTO R25 TO BRONKHORSPRUIT, PROCEED AND TURN LEFT INTO M6(LYNWOOD ROAD) DROP OFF AND LOAD.

RETURN BACK THE SAME ROUTE, DROP OFF AND LOAD.

7.1.1.3 DENNEBOOM/MAMELODI EAST TAXI RANK (Origin), BROOKLYN TAXI RANK (Destination) -GPTSHMATA1925(1001MY1000L300052119)FROM DENNEBOOM/MAMELODI EAST TAXI RANK LOAD, PROCEED AND JOIN MASAKHANE ROAD, PROCEED AND JOIN SIMON VER MOOTEN ROAD DROP OFF AND LOAD, PROCEED AND TURN RIGHT INTO N4, TO PRETORIA, PROCEED AND TURN LEFT INTO GORDON ROAD DROP OFF AND LOAD, PROCEED AND JOIN DUNCAN ROAD DROP OFF AND LOAD, PROCEED UPTO BROOKLYN SHOPPING CENTRE TAXI RANK DROP OFF AND LOAD.

RETURN ROUTE:

FROM BROOKLYN SHOPPING CENTRE TAXI RANK LOAD, PROCEED INTO DUNCAN STREET, PROCEED AND TURN RIGHT INTO LYNWOOD ROAD DROP OFF AND LOAD, PROCEED AND TURN LEFT INTO LYNBURN ROAD DROP OFF AND LOAD, PROCEED TURN RIGHT INTO WATER MEYER STREET DROP OFF AND LOAD, PROCEED AND JOIN WATLOO ROAD, TURN LEFT INTO ZASM ROAD, PROCEED STRAIGHT INTO DENNEBOOM/MAMELODI EAST TAXI RANK.

7.1.1.3 DENNEBOOM/MAMELODI EAST TAXI RANK (Origin), CENTURION TAXI RANK (Destination) -GPTSHMATA1926(1001MY1001KT00052120)FROM DENNEBOOM/MAMELODI EAST MAIN TAXI RANK, LOAD, PROCEED INTO MASAKHANE ROAD, PROCEED INTO WATLOO ROAD, PROCEED INTO WATERMEYER ROAD, PROCEED AND TURN RIGHT INTO N4 WEST, PROCEED ANDD TURN LEFT INTO N1 SOUTH, PROCEED AND OFFRAMP LEFT INTO JOHN VOSTER DRIVE, PROCEED AND TURN RIGHT INTO LENCHEN AVENUE, TURN LEFT INTO SOUTH STREET, TURN LEFT INTO CENTURION MAIN TAXI RANK, OFFLOAD AND LOAD.

RETURN TRIP.

FROM CENTURION MAIN TAXI RANK, LOAD, TURN RIGHT INTO SOUTH STREET, PROCEED AND TURN RIGHT INTO HEUEEL STREET, PROCEED AND TURN LEFT INTO JOHN VOSTER DRIVE, PROCEED AND TURN LEFT INTO N1 NORTH, PROCEED AND TURN LEFT INTO N4 EAST, PROCEED AND TURN LEFT INTO WATERMEYER ROAD, PROCEED AINTO WATLOO ROAD, TURN LEFT INTO ZASM STREET, PROCEED AND TURN RIGHT INTO MASAKHANE ROAD, PROCEED AND ENTER DENNEBOOM STATION MAIN TAXI RANK, OFFLOAD AND LOAD, 7.1.1.3 DENNEBOOM/MAMELODI EAST TAXI RANK (Origin), MIDRAND/ALEXANDRA/SANDTON CITY (Destination) -GPTSHMATA1927(1001MY1001KO10052121)FROM DENNEBOOM/MAMELODI EAST MAIN TAXI RANK, LOAD, PROCEED INTO MASAKHANE ROAD, PROCEED INTO WATLOO ROAD, PROCEED STRAIGHT INTO WATERMEYER ROAD, PROCEED AND TURN RIGHT INTO N4 WEST, PROCEED AND TURN LEFT N1 SOUTH, PROCEED AND PASS CENTURION, PROCEED TURN LEFT INTO OLD JOHANNESBURG ROAD, PROCEED AND TURN RIGHT INTO BRAKFONTEIN ROAD, PROCEED AND TURN LEFT INTO OLD JOHANNESBURG ROAD, PROCEED AND TURN RIGHT INTO R562 WEST, TURN LEFT INTO NOORDWYK LEYER ROAD, PLROCEED AND TURN LEFT INTO VODACOM BOULEVARD, OFFLOAD ONLY, TURN BACK INTO BOULEVARD ROAD, PROCEED AND TURN LEFT INTO NOORDWYK LEYER ROAD, PROCEED AND TURN LEFT INTO NEW ROAD AVENUE, PROCEED AND TURN RIGHT INTO OLD PRETORIA MAIN ROAD, PROCEED AND TURN LEFT INTO SUID STREET. PROCEED INTO MIDRAND TAXI RANK, OFFLOAD ONLY, TURN RIGHT INTO SUID STREET, TURN LEFT INTO OLD PRETORIA MAIN ROAD, PROCEED AND TURN RIGHT INTO ALLENDALE ROAD, TURN LEFT MI SOUTH, PROCEED AND OFFRAMP LEFT INTO WOODMEAD ROAD, PROCEED AND TURN LEFT INTO WOODMEAD DRIVE, PROCEED AND TURN RIGHT INTO PRETORIA MAIN ROAD, PROCEED AND TURN LEFT INTO WATT AVENUE. PROCEED AND TURN LEFT INTO THIRD AVENUE, PROCEED INTO ALEXANDER MAIN TAXI RANK, OFFLOAD ONLY, PROCEED AND TURN RIGHT INTO THIRD AVENUE, PROCEED AND TURN LEFT INTO OLD PRETORIA MAIN ROAD, PROCEED AND TURN RIGHT INTO M85 (ARTRIGHT DRIVE), PROCEED AND TURN LEFT INTO KATHERINE AVENUE, TURN RIGHT SANDTON CITY MAIN TAXI RANK, OFFLOAD AND LOAD.

RETURN BACK USING SAME ROUTE.

7.1.1.3 DENNEBOOM/MAMELODI EAST TAXI RANK (Origin), HAMMANSKRAAL/KOPANONG MAIN TAXI RANK (Destination) - GPTSHMATA1928(1001MY1001N100052122)FROM DENNEBOOM STATION MAIN TAXI RANK, LOAD, TURN LEFT INTO TSAMAYA ROAD, PROCEED STRAIGHT INTO STORMVOEL STREET, PROCEED AND TURN RIGHT INTO N1 NORTH, PROCEED TURN LEFT AT WALLMANSTHAL OFF RAMP, TURN RIGHT INTO R101 NORTH, PROCEED AND CROSS DOUGLAS ROAD, PROCEED AND TURN LEFT INTO HAMMANSKRAAL/KOPANONG MAIN TAXI RANK.

FROM HAMMANSKRAAL KOPANONG MAIN TAXI RANK, LOAD, TURN RIGHT INTO HERMAN STREET, TURN RIGHT INTO R101, TURN LEFT TOWARDS WALLMANSTHAL ROAD, PROCEED AND TURN RIGHT INTO N1 SOUTH, PROCEED AND TURN LEFT INTO STORMVOEL/MAMELODI OFF RAMP, PROCEED AND TURN LEFT STORMVOEL ROAD, PROCEED AND TURN RIGHT INTO MASAKHANE ROAD, TURN RIGHT INTO ZASM STREET, PROCEE INTO DENNEBOOM MAIN TAXI RANK. OFFLOAD AND LOAD

7.1.1.3 DENNEBOOM STATION MAIN TAXI RANK (Origin), EKANGALA TEMPORARY ALLOCATED TAXI RANK (Destination) - GPTSHMATA1929(1001MY1201D410052123)FROM DENNEBOOM STATION LOAD, TURN RIGHT INTO TSAMAYA ROAD, PROCEED AND TURN LEFT INTO BAVIAAN ROAD,PROCEED AND RIGHT INTO CULLINAN ROAD, PROCEED AND PASS CULLINAN SHOPPING CENTRE, PROCEED AND TURN LEFT INTO BRONKORSPRUIT ROAD, PROCEED AND TURN RIGHT INTO EKANGALA TAXI RANK, OFFLOAD AND LOAD.

RETURN SAME ROUTE

7.1.1.3 DENNEBOOM/MAMELODI EAST TAXI RANK (Origin), WONDERBOOM STATION/WONDERPARK/ROSSLYN (Destination) - GPTSHMATA1931(1001MY1000N800052124)FROM DENNEBOOM/MAMELODI EAST TAXI RANK LOAD, INTO TSAMAYA ROAD PROCEED AND JOIN STORMVOEL PROCEED TURN RIGHT INTO N1 TO PIETERSBURG PROCEED TURN LEFT INTO ZAMBESI DRIVE PROCEED PASS KOLONADE, SINOVILLE PROCEED AND TURN RIGHT INTO LAVENDER ROAD, TURN LEFT INTO ONDERSTEPOORT ROAD TURN LEFT INTO M1 TO PRETORIA PROCEED UPTO WONDERBOOM STATION DROP OFF AND LOAD, TURN RIGHT INTO RACHEL DE BEER STREET PROCEED PASS THERESA PARK DROP OFF, PROCEED ON RACHEL DE BEER, PROCEED AND JOIN BRITS ROAD, CROSS OVER (R80) MABOPANE HIGHWAY TURN RIGHT INTO HEINRICH AVENUE TURN RIGHT INTO WONDERPARK SHOPPING CENTRE DROP OFF AND LOAD, FROM WONDERPARK SHOPPING CENTRE TURN LEFT INTO HEINRICH AVENUE TURN LEFT INTO BRITS ROAD PROCEED AND TURN LEFT INTO R80 MABOPANE HIGHWAY PROCEED UNTIL AT ROSSLYN OFF RAMP TURN LEFT INTO BRITS ROAD PROCEED AND JOIN ROSSLYN ROAD INTO ROSSLYN SHOPPING CENTRE DROP OFF AND LOAD,

RETURN BACK SAME ROUTE TO WONDERBOOM STATION, TURN RIGHT INTO ONDERSTEPOORT ROAD PROCEED AND TURN RIGHT INTO LAVENDER ROAD PROCEED AND TURN LEFT INTO ZAMBESI ROAD PROCEED, PASS SINOVILLE, PASS KOLONADE PROCEED AND TURN RIGHT INTO N1 SOUTH PROCEED AND TURN LEFT INTO STORNVOEL / MAMELODI OFF RAMP PROCEED AND TURN LEFT STORMVOEL ROAD TURN RIGHT INTO MASAKHANE ROAD TURN RIGHT INTO ZASM STREET, TURN RIGHT INTO DENNEBOOM STATION DROP OFF.

7.1.1.3 DENNEBOOM STATION MAIN TAXI RANK (Origin), NELLMAPIUS\EXT1,2,3,4 (Destination) -GPTSHMATA1916(1001MY1001PO00052312)FROM DENNEBOOM STATION MAIN TAXI RANK .TURN LEFT INTO MASAKHANE ROAD,JOIN SIMON VERMOOTEN ROAD,DROP OFF AND LOAD,TURN LEFT INTO PRETORIA ROAD,TURN LEFT INTO LOV DRIVE AVENUE INTO NELLMAPIUS. DROP OFF AND LOAD. RETURN BACK THE SAME ROUTES.

- 7.1.1.3 DENNEBOOM/MAMELODI EAST TAXI RANK (Origin), Cullinan (Oak Ave & R513) (Destination) -GPTSH(MATA)1930(1001QA1000Q210120460)FROM DENNEBOOM/ MAMELODI EAST TAXI RANK LOAD, TURN RIGHT INTO TSAMAYA ROAD, PROCEED AND TURN LEFT INTO BAVIAAN ROAD, PROCEED AND RIGHT INTO CULLINAN ROAD, PROCEED STRAIGHT INTO CULLINAN SHOPPING CENTRE DROP OFF AND LOAD, AND RETURN BACK SAME ROUTE TO DENNEBOOM /MAMELODI EAST TAXI RANK.
- 7.1.1.3 DENNEBOOM STATION MAIN TAXI RANK (Origin), DENNILTON MAIN TAXI RANK* (Destination) -GPSTH(MATA)1933 (1001MY10020G00170533)FROM DENNEBOOM/ MAMELODI EAST TAXI RANK LOAD, TURN RIGHT INTO TSAMAYA ROAD, PROCEED AND TURN LEFT INTO BAVIAAN ROAD, PROCEED STRAIGHT AND JOIN MOLOTO, PROCEED AND PASS MOLOTO VILLAGE, PROCEED AND TURN LEFT INTO KWAMHLANGA TAXI RANK, OFF LOAD AND RETURN BACK TO MOLOTO ROAD, PROCEED AND TURN RIGHT INTO DENNILTON ROAD, PROCEED AND OFFF LOAD AT MOTHETSI SHOPPING CENTER, PHILADELPHIA HOSPITAL, TURN RIGHT INTO VERINA ROAD, TURN LEFT INTO DENNILTON TAXI RANK, OFFLOAD AND LOAD.

RETURN BACK SAME ROUTE TO DENNEBOOM /MAMELODI EAST TAXI RANK.

- 7.1.1.4 DENNEBOOM STATION MAIN TAXI RANK (Origin), Gapamadi (Greater Groblersdal Rural) (Destination) -GPSTH(MATA)1934 (1001MY52096L10170534)DENNEBOOM /MAMELODI EAST TAXI RANK. GA-GAPANE MAIN TAXI RANK FROM DENNEBOOM/MAMELODI EAST TAXI RANK, LOAD, TURN LEFT INTO TSAMAYA ROAD, PROCEED STRAIGHT AND JOIN STORMVOEL ROAD, TURN RIGHT INTO N1 NORTH, OFFRAMP INTO TZANEEN ROAD, PROCEED AND PASS PIETERSBURG, TURN RIGHT INTO SOLOMON DALE ROAD, PROCEED AND PASS MOEKETSI RAILWAY STATION, JOIN DUIWELKLOOF ROAD, TURN LEFT INTO MODJADJI DRIVE, TURN LEFT INTO GA-KGAPANE MAIN TAXI RANK. OFF-LOAD AND LOAD. RETURN BACK SAME ROUTE TO DENNEBOOM /MAMELODI EAST TAXI RANK.
- 7.1.1.4 DENNEBOOM/MAMELODI MAIN TAXI RANK (Origin), CENTURION TAXI RANK (Destination) -

GPTSH(MATA)1935(1001P91001KT00170561)ALTERNATIVE: From N1 turn left into Rigel Avenue, turn right into Rigel Avenue proceed straight and turn left into Nepture street proceed and turn left into Orion street and turn right into Muskejaad street proceed turn right into Cliff street proceed into Skilpal street proceed and turn left into Elephant street proceed and turn left into Cliff street.

Proceed and off rand into Delmas Road turn right into Hans strydom proceed and join M10 Sunderland Ridge turn left into Kruger Avenue turn right into Hofmeyer turn left into Botha Avenue proceed and turn right into M19 Cantonment Road.

Proceed and join Rabie proceed and turn left into Jean Avenue proceed and turn right into Hendrick Verwoed Avenue. Proceed and turn left into Embarkment road proceed and turn right into Gordon Hood and turn left into Heuwel Avenue proceed and turn right into Mike Crawford street proceed into Centurion taxi rank. RETURN ROUTE FROM CENTURION TO MAMELODI

Nellmapius to John Voster.

From Centurion main taxi rank proceed and turn right into South street proceed and turn right into Heuwel street proceed and turn left into John Voster proceed and turn left into Nellmapius road proceed straight pass R21 proceed and turn left into Delmas Road proceed and turn right into N1 north proceed and join N4 proceed and turn left into Water Meyer proceed and join Watloo Road proceed and turn right into Tsamaya Road, proceed and turn right into Denneboom main taxi rank.

7.1.1.4 Silverton (Old Pretoria Rd) (Origin), EASTLYN PLAZA MAIN TAXI RANK (Destination) -

GPTSH(MATA)1936(1000PH1001TZ00170565)From Silverton station on Moreleta street proceed straight towards west turn right into Dykor street proceed straight, turn left into Stormvoel street proceed straight turn right into Malgas road and turn left into East Lynn taxi rank. Drop off and load all the way.

B. From Silverton station on Moreleta street towards west proceed straight turn right into Cresswell street proceed turn left into koedoespoort street proceed straight into Baviaanspoort road and turn left into Malgas street and turn left into East Lynn taxi tank. Drop off and load all the way.

7.1.1.4 Silverton (Old Pretoria Rd) (Origin), Silverton (Old Pretoria Rd) (Destination) -GPTSH(MATA)1937(1000PH1000PH00170570)FROM SILVERTON RAILWAY STATION TO AROUND SILVERTON AREA

From Silverton station on Moreleta street towards west proceed straight turn left into Cresswell street proceed turn right into Pretoria Road proceed straight turn left into Cussonia street proceed straight turn left into Onida street proceed join Fakkel street proceed straight turn left into Moreleta street to Silverton station load and off load. Drop off and load all the way.

B. From Silverton station on Moreleta street toward west into Dykor street proceed straight turn left into Pretoria street proceed and turn right into Fakkel street proceed and turn left into President street proceed straight turn left into Van wyk street proceed straight turn left into Jansmyn street proceed and turn right into Fountain street proceed turn left into Moreleta street. Proceed up to Silverton station informal taxi rank, drop off and load all the way.

7.1.1.4 DENNEBOOM\MAMELODI MAIN TAXI RANK (Origin), DE LA REY (Lyttleton Manor) (Destination) -

GPTSH(MATA)1938(1001P91372YD00170574)ALTERNATIVE

From Denneboom – Simon Ver Mooten turn left proceed – drop and load on corner Hans Strydom (M10) and R104 (Bronkhorstpruit) proceed straight drop and load into Mooiplaas A.H. proceed into Pienaarspoort A.H. area drop and load proceed and turn right on R515 (R25) Kempton park.

Proceed into Bapsfontein A.H. Road. Proceed drop & load in Donkerhoek A.H. area proceed drop/load in Boschkop A.H. area proceed drop/load in Kanana informal settlement area.

Proceed and turn left into R25 drop/load on Rietfontein A.H. area proceed drop/load in Dorstfontein A.H. area proceed drop/load in Vaalbank A.H. area. Proceed and turn left into Dela Ray street proceed turn right into Lamhan street informal taxi rank.

Return the same route drop off and load all the way.

RETURN ROUTE

From Onbekend informal taxi rank proceed straight on R25 Bronkhorstpruit Road proceed and pass corner M6 and R25 informal taxi rank proceed on R25 north and turn left into R515 (R25) proceed and turn left into R104 proceed and turn right into Hans Strydom proceed into Mamelodi East taxi rank drop off and load all the way.

7.1.1.4 DENNEBOOM/MAMELODI EAST TAXI RANK (Origin), SOSHANGUVE (SOSHANGUVE) (Destination) -

GPTSH(MATA)1936A(1001QA1000MW00170899)From Denneboom Taxi Rank in Mamelodi via Stormvoel Road into N1 High way join to Bakwena Platinum Road- join Mabopane High Way (R80) – join Commissioner Street- proceed and turn right into Buitekant Street – proceed and turn left into Rietgat Taxi Rank and back to Mamelodi using the same route off loading only.

From Rietgat Taxi rank in Soshanguve- turn right into Buitekant Street- proceed into Commissioner Street – join Mabopane High Way (R80) join Bakwena Platinum Road join N1 High Way into Stormvoel Road turn right into Denneboom Taxi rank off loading only and return back to Soshanguve using the same route. ALTERNATIVE ROUTE

From Denneboom Taxi Rank in Mamelodi turn left into Stormvoel road, proceed with Stormvoel road, turn right into N1 Pietersburg High Way proceed and turn left into Walmanstal R163 road proceed and turn right into Hammanskraal R101 road, turn right into Rooival R101 road proceed and turn right into Soutpans M35 road, proceed and turn left into Soshanguve road and turn right into Commissioner road proceed and turn right into Buitekant Street proceed and turn left into Rietgat Taxi Rank in Soshanguve and return using the same route(back to denneboom taxi rank) in Mamelodi.

- 7.1.1.4 MAMELODI EAST TEMPORARY ALLOCATED TAXI RANK (Origin), ROSSLYN MAIN TAXI RANK (Destination) -GPTSH(MATA)1931A1(10024D1001Q600170903)From Mamelodi East informal Taxi Rank join Baviaan Road proceed and turn left into Zambezi/ cullinan Road proceed, drop and load at Baviaanspoort, kameeldrift, Zambezi Shopping mall, kolonade, Sinoville proceed and turn right into Lavender road, turn left into Onderstepoort, proceed and pass Akasia proceed and join Brits Road proceed and join Rosslyn road proceed and turn left into Rosslyn Shopping Centre proceed and turn left into Rosslyn Taxi Rank drop and load all the way.
- 7.1.1.4 DENNEBOOM/MAMELODI EAST TAXI RANK (Origin), WONDERBOOM STATION/WONDERPARK/ROSSLYN (Destination) - GPTSHMATA1931A1(1001MY1000N900052125)FROM DENNEBOOM/MAMELODI EAST TAXI RANK LOAD, INTO TSAMAYA ROAD PROCEED AND JOIN STORMVOEL PROCEED TURN RIGHT INTO N1 TO PIETERSBURG PROCEED TURN LEFT INTO ZAMBESI DRIVE PROCEED PASS KOLONADE, SINOVILLE PROCEED AND TURN RIGHT INTO LAVENDER ROAD, TURN LEFT INTO ONDERSTEPOORT, PROCEED AND PASS AKASIA, PROCEED AND JOIN BRITS ROAD PROCEED AND JOIN ROSSELYN ROAD, PROCEED STRAIGHT INTO ROSSLYN TAXI RANK DROP OFF AND LOAD.

RETURN BACK THE SAME ROUTE. DROP OFF AND LOAD.

7.1.1.4 DENNEBOOM/MAMELODI EAST TAXI RANK (Origin), TEMBISA OAKMOOR TAXI RANK (Destination) -GPTSHMATA1932(1001MY1001MK10052126)FROM DENNEBOOM/MAMELODI EAST TAXI RANK LOAD, PROCEED AND JOIN MASAKHANE ROAD, PROCEED AND JOIN WATLOO ROAD, PROCEED AND JOIN WATER MEYER ROAD, TURN RIGHT INTO N4 WEST, PROCEED AND TURN LEFT INTO N1 SOUTH, PROCEED TURN LEFT INTO JAN SMUTS OFF RAMP (R21) PROCEED AND TURN LEFT INTO OLIFANTSFONTEIN OFF RAMP, TURN RIGHT OLD KEMPTON PARK ROAD DROP OFF, PROCEED STRAIGHT AND TURN LEFT INTO OLD KEMPTON PARK DROP OFF ROAD, TURN RIGHT INTO TEMBISA SOUTH ROAD DROP OFF, PROCEED AND TURN LEFT INTO BRIAN MAZIBUKO STREET DROP OFF, PROCEED STRAIGHT INTO TEMBISA OAKMOOR TAXI RANK DROP OFF AND LOAD.

RETURN BACK THE SAME ROUTE.

7.1.1.4 DENNEBOOM/MAMELODI EAST TAXI RANK (Origin), TEMBISA OAKMOOR TAXI RANK (Destination) -GPTSHMATA1932A1(1001MY1001MK10052127)FROM DENNEBOOM/MAMELODI EAST TAXI RANK LOAD, PROCEED AND JOIN MASAKHANE ROAD, PROCEED AND JOIN WATLOO ROAD, PROCEED AND JOIN WATER MEYER ROAD, TURN RIGHT INTO N4 WEST, PROCEED AND TURN LEFT INTO N1 SOUTH, PROCEED TURN LEFT INTO BOTHA AVENUE, DROP OFF AT IRENE STATION, PROCEED AND JOIN IRENE ROAD, PROCEED STRAIGHT UNTIL AT OLIFANTS FONTEIN ROAD DROP OFF, PROCEED AND PASS TEMBISA HOSPITAL DROP OFF, PROCEED AND JOIN BRIAN MAZIBUKO STREET, PROCEED STRAIGHT INTO TEMBISA OAKMOOR TAXI RANK DROP OFF AND LOAD. RETURN BACK THE SAME ROUTE.

- 7.2.) Current List of Routes
- 7.2.1.) Minibus taxi-type service
- 7.2.1.1. DENNEBOOM STATION MAIN TAXI RANK (Origin), NELLMAPIUS\EXT1,2,3,4 (Destination) -GPTSHMATA1916(1001MY1001PO00052312)FROM DENNEBOOM STATION MAIN TAXI RANK .TURN LEFT INTO MASAKHANE ROAD,JOIN SIMON VERMOOTEN ROAD,DROP OFF AND LOAD,TURN LEFT INTO PRETORIA ROAD,TURN LEFT INTO LOV DRIVE AVENUE INTO NELLMAPIUS. DROP OFF AND LOAD.

RETURN BACK THE SAME ROUTES.

7.2.1.2. DENNEBOOM/MAMELODI EAST TAXI RANK (Origin), TEMBISA OAKMOOR TAXI RANK (Destination) -GPTSHMATA1932(1001MY1001MK10052126)FROM DENNEBOOM/MAMELODI EAST TAXI RANK LOAD, PROCEED AND JOIN MASAKHANE ROAD, PROCEED AND JOIN WATLOO ROAD, PROCEED AND JOIN WATER MEYER ROAD, TURN RIGHT INTO N4 WEST, PROCEED AND TURN LEFT INTO N1 SOUTH, PROCEED TURN LEFT INTO JAN SMUTS OFF RAMP (R21) PROCEED AND TURN LEFT INTO OLIFANTSFONTEIN OFF RAMP, TURN RIGHT OLD KEMPTON PARK ROAD DROP OFF, PROCEED STRAIGHT AND TURN LEFT INTO OLD KEMPTON PARK DROP OFF ROAD, TURN RIGHT INTO TEMBISA SOUTH ROAD DROP OFF, PROCEED AND TURN LEFT INTO BRIAN MAZIBUKO STREET DROP OFF, PROCEED STRAIGHT INTO TEMBISA OAKMOOR TAXI RANK DROP OFF AND LOAD.

RETURN BACK THE SAME ROUTE.

7.2.1.3. DENNEBOOM/MAMELODI EAST TAXI RANK (Origin), WONDERBOOM STATION/WONDERPARK/ROSSLYN (Destination) - GPTSHMATA1931(1001MY1000N800052124)FROM DENNEBOOM/MAMELODI EAST TAXI RANK LOAD, INTO TSAMAYA ROAD PROCEED AND JOIN STORMVOEL PROCEED TURN RIGHT INTO N1 TO PIETERSBURG PROCEED TURN LEFT INTO ZAMBESI DRIVE PROCEED PASS KOLONADE, SINOVILLE PROCEED AND TURN RIGHT INTO LAVENDER ROAD, TURN LEFT INTO ONDERSTEPOORT ROAD TURN LEFT INTO M1 TO PRETORIA PROCEED UPTO WONDERBOOM STATION DROP OFF AND LOAD, TURN RIGHT INTO RACHEL DE BEER STREET PROCEED PASS THERESA PARK DROP OFF, PROCEED ON RACHEL DE BEER, PROCEED AND JOIN BRITS ROAD, CROSS OVER (R80) MABOPANE HIGHWAY TURN RIGHT INTO HEINRICH AVENUE TURN RIGHT INTO WONDERPARK SHOPPING CENTRE DROP OFF AND LOAD, FROM WONDERPARK SHOPPING CENTRE TURN LEFT INTO HEINRICH AVENUE TURN LEFT INTO BRITS ROAD PROCEED AND TURN LEFT INTO R80 MABOPANE HIGHWAY PROCEED UNTIL AT ROSSLYN OFF RAMP TURN LEFT INTO BRITS ROAD PROCEED AND JOIN ROSSLYN ROAD INTO ROSSLYN SHOPPING CENTRE DROP OFF AND LOAD,

RETURN BACK SAME ROUTE TO WONDERBOOM STATION, TURN RIGHT INTO ONDERSTEPOORT ROAD PROCEED AND TURN RIGHT INTO LAVENDER ROAD PROCEED AND TURN LEFT INTO ZAMBESI ROAD PROCEED, PASS SINOVILLE, PASS KOLONADE PROCEED AND TURN RIGHT INTO N1 SOUTH PROCEED AND TURN LEFT INTO STORNVOEL / MAMELODI OFF RAMP PROCEED AND TURN LEFT STORMVOEL ROAD TURN RIGHT INTO MASAKHANE ROAD TURN RIGHT INTO ZASM STREET, TURN RIGHT INTO DENNEBOOM STATION DROP OFF.

7.2.1.4. DENNEBOOM/MAMELODI EAST TAXI RANK (Origin), WONDERBOOM STATION/WONDERPARK/ROSSLYN (Destination) - GPTSHMATA1931A1(1001MY1000N900052125)FROM DENNEBOOM/MAMELODI EAST TAXI RANK LOAD, INTO TSAMAYA ROAD PROCEED AND JOIN STORMVOEL PROCEED TURN RIGHT INTO N1 TO PIETERSBURG PROCEED TURN LEFT INTO ZAMBESI DRIVE PROCEED PASS KOLONADE, SINOVILLE PROCEED AND TURN RIGHT INTO LAVENDER ROAD, TURN LEFT INTO ONDERSTEPOORT, PROCEED AND PASS AKASIA, PROCEED AND JOIN BRITS ROAD PROCEED AND JOIN ROSSELYN ROAD, PROCEED STRAIGHT INTO ROSSLYN TAXI RANK DROP OFF AND LOAD.

RETURN BACK THE SAME ROUTE. DROP OFF AND LOAD.

7.2.1.5. DENNEBOOM/MAMELODI EAST TAXI RANK (Origin), MIDRAND/ALEXANDRA/SANDTON CITY (Destination) -GPTSHMATA1927(1001MY1001KO10052121)FROM DENNEBOOM/MAMELODI EAST MAIN TAXI RANK, LOAD, PROCEED INTO MASAKHANE ROAD, PROCEED INTO WATLOO ROAD, PROCEED STRAIGHT INTO WATERMEYER ROAD, PROCEED AND TURN RIGHT INTO N4 WEST, PROCEED AND TURN LEFT N1 SOUTH, PROCEED AND PASS CENTURION, PROCEED TURN LEFT INTO OLD JOHANNESBURG ROAD, PROCEED AND TURN RIGHT INTO BRAKFONTEIN ROAD, PROCEED AND TURN LEFT INTO OLD JOHANNESBURG ROAD, PROCEED AND TURN RIGHT INTO R562 WEST, TURN LEFT INTO NOORDWYK LEYER ROAD, PLROCEED AND TURN LEFT INTO VODACOM BOULEVARD, OFFLOAD ONLY, TURN BACK INTO BOULEVARD ROAD, PROCEED AND TURN LEFT INTO NOORDWYK LEYER ROAD, PROCEED AND TURN LEFT INTO NEW ROAD AVENUE, PROCEED AND TURN RIGHT INTO OLD PRETORIA MAIN ROAD, PROCEED AND TURN LEFT INTO SUID STREET, PROCEED INTO MIDRAND TAXI RANK, OFFLOAD ONLY, TURN RIGHT INTO SUID STREET, TURN LEFT INTO OLD PRETORIA MAIN ROAD, PROCEED AND TURN RIGHT INTO ALLENDALE ROAD, TURN LEFT MI SOUTH, PROCEED AND OFFRAMP LEFT INTO WOODMEAD ROAD, PROCEED AND TURN LEFT INTO WOODMEAD DRIVE, PROCEED AND OFFRAMP LEFT INTO PRETORIA MAIN ROAD, PROCEED AND TURN LEFT INTO WATT AVENUE, PROCEED AND TURN RIGHT INTO PRETORIA MAIN ROAD, PROCEED AND TURN LEFT INTO WATT AVENUE, PROCEED AND TURN LEFT INTO THIRD AVENUE, PROCEED INTO ALEXANDER MAIN TAXI RANK, OFFLOAD ONLY, PROCEED AND TURN RIGHT INTO THIRD AVENUE, PROCEED AND TURN LEFT INTO OLD PRETORIA MAIN ROAD, PROCEED AND TURN RIGHT INTO M85 (ARTRIGHT DRIVE), PROCEED AND TURN LEFT INTO KATHERINE AVENUE, TURN RIGHT SANDTON CITY MAIN TAXI RANK, OFFLOAD AND LOAD.

RETURN BACK USING SAME ROUTE.

7.2.1.6. DENNEBOOM/MAMELODI EAST TAXI RANK (Origin), HAMMANSKRAAL/KOPANONG MAIN TAXI RANK (Destination) - GPTSHMATA1928(1001MY1001N100052122)FROM DENNEBOOM STATION MAIN TAXI RANK, LOAD, TURN LEFT INTO TSAMAYA ROAD, PROCEED STRAIGHT INTO STORMVOEL STREET, PROCEED AND TURN RIGHT INTO N1 NORTH, PROCEED TURN LEFT AT WALLMANSTHAL OFF RAMP, TURN RIGHT INTO R101 NORTH, PROCEED AND CROSS DOUGLAS ROAD, PROCEED AND TURN LEFT INTO HAMMANSKRAAL/KOPANONG MAIN TAXI RANK.

FROM HAMMANSKRAAL KOPANONG MAIN TAXI RANK, LOAD, TURN RIGHT INTO HERMAN STREET, TURN RIGHT INTO R101, TURN LEFT TOWARDS WALLMANSTHAL ROAD, PROCEED AND TURN RIGHT INTO N1 SOUTH, PROCEED AND TURN LEFT INTO STORMVOEL/MAMELODI OFF RAMP, PROCEED AND TURN LEFT STORMVOEL ROAD, PROCEED AND TURN RIGHT INTO MASAKHANE ROAD, TURN RIGHT INTO ZASM STREET, PROCEE INTO DENNEBOOM MAIN TAXI RANK. OFFLOAD AND LOAD

7.2.1.7. DENNEBOOM/MAMELODI EAST TAXI RANK (Origin), BROOKLYN TAXI RANK (Destination) -GPTSHMATA1925(1001MY1000L300052119)FROM DENNEBOOM/MAMELODI EAST TAXI RANK LOAD, PROCEED AND JOIN MASAKHANE ROAD, PROCEED AND JOIN SIMON VER MOOTEN ROAD DROP OFF AND LOAD, PROCEED AND TURN RIGHT INTO N4, TO PRETORIA, PROCEED AND TURN LEFT INTO GORDON ROAD DROP OFF AND LOAD, PROCEED AND JOIN DUNCAN ROAD DROP OFF AND LOAD, PROCEED UPTO BROOKLYN SHOPPING CENTRE TAXI RANK DROP OFF AND LOAD.

RETURN ROUTE:

FROM BROOKLYN SHOPPING CENTRE TAXI RANK LOAD, PROCEED INTO DUNCAN STREET, PROCEED AND TURN RIGHT INTO LYNWOOD ROAD DROP OFF AND LOAD, PROCEED AND TURN LEFT INTO LYNBURN ROAD DROP OFF AND LOAD, PROCEED TURN RIGHT INTO WATER MEYER STREET DROP OFF AND LOAD, PROCEED AND JOIN WATLOO ROAD, TURN LEFT INTO ZASM ROAD, PROCEED STRAIGHT INTO DENNEBOOM/MAMELODI EAST TAXI RANK.

7.2.1.8. DENNEBOOM/MAMELODI EAST TAXI RANK (Origin), CENTURION TAXI RANK (Destination) -GPTSHMATA1926(1001MY1001KT00052120)FROM DENNEBOOM/MAMELODI EAST MAIN TAXI RANK, LOAD, PROCEED INTO MASAKHANE ROAD, PROCEED INTO WATLOO ROAD, PROCEED INTO WATERMEYER ROAD, PROCEED AND TURN RIGHT INTO N4 WEST, PROCEED ANDD TURN LEFT INTO N1 SOUTH, PROCEED AND OFFRAMP LEFT INTO JOHN VOSTER DRIVE, PROCEED AND TURN RIGHT INTO LENCHEN AVENUE, TURN LEFT INTO SOUTH STREET, TURN LEFT INTO CENTURION MAIN TAXI RANK, OFFLOAD AND LOAD.

RETURN TRIP.

FROM CENTURION MAIN TAXI RANK, LOAD, TURN RIGHT INTO SOUTH STREET, PROCEED AND TURN RIGHT INTO HEUEEL STREET, PROCEED AND TURN LEFT INTO JOHN VOSTER DRIVE, PROCEED AND TURN LEFT INTO N1 NORTH, PROCEED AND TURN LEFT INTO N4 EAST, PROCEED AND TURN LEFT INTO WATERMEYER ROAD, PROCEED AINTO WATLOO ROAD, TURN LEFT INTO ZASM STREET, PROCEED AND TURN RIGHT INTO MASAKHANE ROAD, PROCEED AND ENTER DENNEBOOM STATION MAIN TAXI RANK, OFFLOAD AND LOAD,

7.2.1.9. DENNEBOOM/MAMELODI EAST TAXI RANK (Origin), WOODLOANDS/MORELETA EAST TEMPORARY ALLOCATED TAXI RANK (Destination) - GPTSHMATA1923(1001MY1205MW00052116)FROM DENNEBOOM/MAMELODI EAST TAXI RANK LOAD, PROCEED AND JOIN MASAKHANE ROAD, TURN LEFT INTO SIMON VER MOOTEN ROAD DROP OFF AND LOAD, PROCEED AND TURN LEFT INTO OLD PRETORIA ROAD DROP OFF AND LOAD, PROCEED TURN RIGHT INTO LIBERTAS ROAD DROP OFF AND LOAD, PROCEED TURN LEFT INTO STELLENBERG AVENUE DROP OFF AND LOAD, PROCEED AND TURN RIGHT INTO HANS STRYDOM ROAD DROP OFF AND LOAD, PROCEED AND TURN LEFT INTO OLYMPUS DRIVE DROP OFF AND LOAD, PROCEED AND JOIN DEVILLE BOIS MARVIL DRIVE DROP OFF AND LOAD, PROCEED AND PASS WOOD LANDS BOULEVARD AND GOLF COURT DROP OFF AND LOAD, PROCEED STRAIGHT UPTO OLIVEWOOD CENTRE DROP OFF AND LOAD, PROCEED STRAIGHT UPTO ELARDUS PARK SHOPPING CENTRE DROP OFF AND LOAD.

RETURN BACK THE SAME ROUTE, DROP OFF AND LOAD.

7.2.1.1 DENNEBOOM/MAMELODI EAST TAXI RANK (Origin), ONBEKEND/WELBEKEND TEMPORARY ALLOCATED TAXI RANK (Destination) - GPTSHMATA1924(1001MY1205UD00052118)FROM DENNEBOOM/MAMELODI EAST TAXI RANK LOAD, PROCEED AND JOIN MASAKHANE ROAD, PROCEED AND JOIN SIMON VER MOOTEN ROAD DROP OFF AND LOAD, PROCEED AND TURN LEFT INTO LYWOOD ROAD DROP OFF AND LOAD, PROCEED AND TURN RIGHT INTO HANS STRYDOM ROAD DROP OFF AND LOAD, PROCEED AND TURN LEFT INTO GARSFONTEIN ROAD DROP OFF AND LOAD, PROCEED AND PASS PRETORIA EAST HOSPITAL DROP OFF AND LOAD, PASS WOODLANDS BOULEVARD, MOOIKLOOF, RIETFONTIEN, GROOTFONTEIN, TIERPOORT, PROCEED AND TURN LEFT INTO R25 TO BRONKHORSPRUIT, PROCEED AND TURN LEFT INTO M6(LYNWOOD ROAD) DROP OFF AND LOAD.

RETURN BACK THE SAME ROUTE, DROP OFF AND LOAD.

7.2.1.1 DENNEBOOM/MAMELODI EAST TAXI RANK (Origin), CONSTANTIA PARK TEMPORARY ALLOCATED TAXI RANK (Destination) - GPTSHMATA1921(1001MY1205OE00052114)FROM DENNEBOOM/MAMELODI EAST TAXI RANK LOAD, PROCEED AND JOIN MASAKHANE ROAD, PROCEED AND JOIN SIMON VER MOOTEN ROAD DROP OFF AND LOAD, PROCEED AND TURN RIGHT INTO LYNWOOD ROAD DROP OFF AND LOAD, PROCEED AND TURN LEFT INTO GENERAL LOUIS BOTHA AVENUE DROP OFF AND LOAD, PROCEED STRAIGHT AND TURN LEFT INTO ATTER BURY ROAD DROP OFF AND LOAD, PROCEED TURN RIGHT INTO JAQUELINE STREET DROP OFF AND LOAD, PROCEED TURN LEFT INTO SERENE STREET DROP OFF AND LOAD, PROCEED AND TURN LEFT INTO SERENE STREET DROP OFF AND LOAD, PROCEED AND TURN LEFT INTO SERENE STREET DROP OFF AND LOAD, PROCEED AND TURN LEFT INTO SERENE STREET DROP OFF AND LOAD, PROCEED AND TURN LEFT INTO SERENE STREET DROP OFF AND LOAD, PROCEED AND TURN LEFT INTO SERENE STREET DROP OFF AND LOAD, PROCEED AND TURN LEFT INTO SERENE STREET DROP OFF AND LOAD, PROCEED AND TURN LEFT INTO SERENE STREET DROP OFF AND LOAD, PROCEED AND TURN LEFT INTO SERENE STREET DROP OFF AND LOAD, PROCEED AND TURN LEFT INTO DUVERNOY STREET DROP OFF AND LOAD, PROCEED AND TURN LEFT INTO CONSTANTIA PARK TEMPORARY ALLOCATED TAXI RANK DROP OFF AND LOAD.

RETURN BACK THE SAME ROUTE, DROP OFF AND LOAD.

7.2.1.1 DENNEBOOM/MAMELODI EAST TAXI RANK (Origin), ELARDUSPARK VIA MORELETA PARK TEMPORARY ALLOCATED TAXI RANK (Destination) - GPTSHMATA1922(1001MY1205MT00052115)FROM DENNEBOOM/MAMELODI EAST TAXI RANK LOAD, PROCEED AND JOIN MASAKHANE ROAD, PROCEED AND JOIN WATLOO ROAD, PROCEED AND JOIN WATER MEYER STREET DROP OFF AND LOAD, PROCEED AND TURN RIGHT INTO CUSSONIA STREET DROP OFF AND LOAD, PROCEED AND TURN LEFT INTO MEIRING NAUDE STREET DROP OFF AND LOAD, PROCEED AND CROSS LYNWOOD ROAD, PROCEED STRAIGHT INTO N1 SOUTH, PROCEED STRIAGHT AND TURN LEFT INTO DELMAS OFF RAMP, TURN RIGHT INTO ELARDUS PARK SHOPPING CENTRE DROP OFF AND LOAD.

RETURN BACK THE SAME ROUTE, DROP OFF AND LOAD.

7.2.1.1 DENNEBOOM/MAMELODI EAST TAXI RANK (Origin), SILVERLAKE TEMORARY ALLOCATED TAXI RANK (Destination) - GPTSHMATA1920(1001MY1000MM00052112)FROM DENNEBOOM/MAMELODI EAST TAXI RANK LOAD, PROCEED AND JOIN MASAKHANE ROAD, PROCEED AND JOIN SIMON VER MOOTEN ROAD DROP OFF AND LOAD, PROCEED AND TURN LEFT INTO LYNWOOD ROAD DROP OFF AND LOAD, PROCEED AND PASS HANSDRIJDOM ROAD, PROCEED STRAIGHT INTO SILVERLAKE TEMPORARY ALLOCATED TAXI RANK DROP OFF AND LOAD.

RETURN

FROM SILVERLAKE TEMPORARY ALLOCATED TAXI RANK LOAD, PROCEED AND JOIN LYNWOOD ROAD, PROCEED STRAIGHT AND TURN RIGHT INTO SIMON VER MOOTEN ROAD DROP OFF AND LOAD, PROCEED AND JOIN ZASAM STREET DROP OFF AND LOAD, PROCEED AND TURN RIGHT INTO MASAKHANE ROAD, PROCEED INTO DENNEBOOM/MAMELODI EAST TAXI RANK.

7.2.1.1 DENNEBOOM STATION MAIN TAXI RANK (Origin), BOSMAN STATION TAXI RANK (Destination) -GPTSHMATA1902(1001MY1001K100052041)FROM DENNEBOOM STATION MAIN TAXI RANK, LOAD, PROCEED STRAIGHT INTO MASAKHANE ROAD, PROCEED STRAIGHT INTO WATLOO ROAD, PROCEED STRAIGHT INTO WATERMEYER ROAD, PROCEED AND TURN RIGHT INTO N4 WEST, PROCEED STRAIGHT INTO PRETORIUS STREET, PROCEED AND TURN LEFT INTO GORDON ROAD, LOAD AND OFFLOAD, PROCEED AND TURN RIGHT INTO DUNCAN STREET, OFFLOAD ONLY, PROCEED AND TURN RIGHT INTO LYNWOOD ROAD, LOAD AND OFFLOAD, PROCEED AND TURN RIGHT INTO PARK STREET, OFFLOAD, PROCEED AND PASS LOFTUS STADIUM, PROCEED AND TURN LEFT INTO ANDRIES STREET OFFLOAD PROCEED AND TURN RIGHT INTO BOSMAN STATION MAIN TAXI RANK, LOAD AND OFFLOAD.

RETURN USING SAME ROUTE:

7.2.1.1 DENNEBOOM\MAMELODI MAIN TAXI RANK (Origin), PRETORIA CBD (Destination) -

GPTSHMATA1901A1(1001MY1001OL00052038)ALTERNATIVE 1.

FROM DENNEBOOM STATION MAIN TAXI RANK, PROCEED AND JOIN PRETORIUS STREET, COLBAYN, PROCEED AND TURN LEFT INTO HEMILTON ROAD, TURN RIGHT IN EASLYN STREET, PROCEED TO SUNNYSIDE, JOIN SKINNER STREET, TURN RIGHT VAN DER WALT STRET, PROCEED INTO BLOED STREET, PROCEED TO BLOED STREET MAIN TAXI RANK, OFFLOAD ONLY,

RETURN ROUTE:

FROM BLOED STREET MAIN TAXI RANK, TURN RIGHT INTO BOOM STREET, TURN RIGHT INTO PRINSLOO STREET, LOAD, PROCEED AND TURN LEFT INTO SCHOEMAN STREET, PROCEED STRAIGHT INTO N4 EAST, TURN LEFT INTO WATERMEYER STREET, PROCEED STRAIGHT INTO WATLOO ROAD, PROCEED AND TURN LEFT INTO ZASM STREET, PROCEED AND TURN RIGHT INTO MASAKHANE STREET, PROCEED AND ENTER DENNEBOOM STATION MAIN TAXI RANK. OFFLOAD AND LOAD.

7.2.1.1 DENNEBOOM/MAMELODI EAST TAXI RANK (Origin), WATERKLOOF VIA LYNWOOD ROAD (BROOKLYN SHOPPING CENTRE) (Destination) - GPTSHMATA1918(1001MY12050400052098)FROM DENNEBOOM/MAMELODI EAST TAXI RANK LOAD, PROCEED INTO MASAKHANE ROAD, PROCEED AND JOIN WATLOO ROAD, PROCEED AND JOIN WATER MEYER ROAD DROP OFF AND LOAD, PROCEED AND JOIN LYNBURG STREET DROP OFF AND LOAD, PROCEED AND TURN LEFT INTO GLENWOOD ROAD DROP OFF AND LOAD, TURN RIGHT INTO LYNWOOD ROAD DROP OFF AND LOAD, PROCEED STRAIGHT AND TURN LEFT INTO DUNCAN ROAD DROP OFF AND LOAD, TURN LEFT INTO CROWN STREET DROP OFF AND LOAD, PROCEED AND TURN RIGHT INTO BROOKLYN SHOPPING CENTRE DROP OFF AND LOAD.

RETURN BACK THE SAME ROUTE, DROP OFF AND LOAD.

7.2.1.1 DENNEBOOM/MAMELODI EAST TAXI RANK (Origin), ERASMUS KLOOF TAXI RANK (Destination) -GPTSHMATA1919(1001MY10011Q00052099)FROM DENNEBOOM/MAMELODI EAST TAXI RANK LOAD, PROCEED INTO MASAKHANE ROAD, TURN LEFT INTO SIMON VER MOOTEN ROAD DROP OFF AND LOAD, PROCEED STRAIGHT AND TURN LEFT INTO LYNWOOD ROAD DROP OFF AND LOAD, TURN RIGHT INTO HANS STRYDOM ROAD DROP OFF AND LOAD, PROCEED AND TURN LEFT INTO DELFY STREET DROP OFF AND LOAD, PROCEED AND TURN RIGHT INTO RUBEN STEIN ROAD DROP OFF AND LOAD, PROCEED STRAIGHT INTO ERASMUS KLOOF TAXI RANK DROP OFF AND LOAD.

RETURN BACK THE SAME ROUTE, AND DROPPING OFF AND LOAD.

7.2.1.1 DENNEBOOM STATION MAIN TAXI RANK (Origin), PRETORIA BLOED STREET MAIN TAXI RANK (Destination) -GPTSHMATA1901(1001MY1001OL00052037)FROM DENNEBOOM/MAMELODI EAST TAXI RANK, LOAD, TURN LEFT INTO TSAMAYA ROAD,PROCEED TO WATLOO ROAD, TURN RIGHT INTO OLD PRETORIA ROAD, PROCEED INTO CHURCH STREET, PROCEED AND TURN LEFT INTO PRINSLOO STREET,TURN RIGHT INTO PRETORIUS STREET, TURN RIGHT INTO VANDER WALT STREET, PROCEED AND TURN RIGHT INTO BLOED STREET TAXI RANK, OFFLOAD AND LOAD. OFFLOAD AND LOAD ALL THE WAY.

RETURN ROUTE:

FROM BLOED STREET MAIN TAXI RANK, LOAD, TURN RIGHT INTO PRINSLOO STREET, PROCEED AND TURN LEFT INTO VERMELEUN STREET, PROCEED INTO CHURCH STREET, PROCEED TO OLD PRETORIA ROAD, PROCEED AND TURN LEFT INTO WATLOO ROAD, TURN INTO ZASM STREET, TURN INTO MASAKHANE ROAD, PROCEED AND ENTER DENNEBOOM/ MAMELODI EAST TAXI RANK, OFFLOAD AND LOAD ALL THE WAY.

7.2.1.1 DENNEBOOM STATION MAIN TAXI RANK (Origin), NEW ROAD\B3 TEMPORARY ALLOCATED TAXI RANK (Destination) - GPTSHMATA1915(1001MY13743Y00052095)FROM DENNEBOOM STATION MAIN TAXI RANK LOAD, TURN LEFT INTO TSAMAYA ROAD, TURN RIGHT INTO MAKHUBELA STREET, DROP OFF AND LOAD, TURN LEFT INTO SHABANGU STREET, DROP OFF AND LOAD, TURN RIGHT INTO SIBANDA STREET, DROP OFF AND LOAD, PROCEED AND TURN RIGHT INTO MASEHLE STREET, DROP OFF AND LOAD, TURN RIGHT INTO KUBONE STREET, DROP OFF AND LOAD,

RETURN

FROM KUBONE STREET, PROCEED INTO MAKHUBELA STREET, DROP OFF AND LOAD, PROCEED AND TURN LEFT INTO TSAMAYA ROAD, DROP OFF AND LOAD, TURN RIGHT INTO DENNEBOOM STATION MAIN TAXI RANK.DROP OFF AND LOAD.

7.2.1.2 DENNEBOOM/MAMELODI EAST TAXI RANK (Origin), WATERKLOOF VIA HYPERAMA (INFORMALTAXI RANK) (Destination) - GPTSHMATA1917(1001MY1205O400052097)FROM DENNEBOOM/MAMELODI EAST TAXI RANK LOAD, PROCEED INTO MASAKHANE ROAD, DROP OFF AND LOAD PROCEED AND JOIN WATLOO ROAD, DROP OFF AND LOAD, PROCEED AND JOIN WATER MEYER STREET, DROP OFF AND LOAD, TURN LEFT INTO GLENWOOD ROAD, DROP OFF AND LOAD PROCEED AND TURN RIGHT INTO INGERSOL ROAD DROP OFF AND LOAD, PROCEED AND JOIN LOIS AVENUE DROP OFF AND LOAD, PROCEED STRAIGHT AND TURN RIGHT INTO HYPERAMA SHOPPING CENTRE DROP OFF AND LOAD.

RETURN BACK THE SAME ROUTE TO DENNEBOOM/ MAMELODI EAST TAXI RANK DROP OFF AND LOAD.

7.2.1.2 DENNEBOOM/MAMELODI EAST TAXI RANK (Origin), MARABASTAD VIA GEZINA/SOUTPAN/CHAMBELIN (Destination) - GPTSHMATA1903(1001MY1001IF00052042)(A)

FROM DENNEBOOM TAXI RANK, LOAD, TURN LEFT INTO TSAMAYA ROAD, PROCEED TO STORMVEOL ROAD, PROCEED TO MICHAEL BRINK STREET, TURN LEFT INTO D.F. MALAN, TURN RIGHT INTO H.F VERWOED DRIVE, PROCEED AND TURN RIGHT INTO DR SALVAGE ROAD, PROCEED TURN LEFT INTO BLOED STREET, PROCEED TURN RIGHT INTO JERUSALEM STREET, PROCEED AND ENTER JERUSALEM TAXI RANK, OFFLOAD AND LOAD ALL THE WAY.

RETURN ROUTE:

FROM JERUSALEM TAXI RANK, LOAD, PROCEED TO BOOM STREET, PROCEED AND TURN LEFT INTO DR SALVAGE STREET, PROCEED AND TURN LEFT INTO VOORTREKKER ROAD, PROCEED TURN RIGHT INTO FREDERIKA STREET, PROCEED AND STURN RIGHT INTO FRATES STREET, PROCED AND TURN LEFT INTO MICHAEL BRIK, PROCEED TO STORMVOEL ROAD, PROCEED AND TURN RIGHT INTO MASAKHANE ROAD, PROCEED AND TURN RIGHT INTO ZASM STREET, TURN RIGHT INTO MASAKHANE STREET, PROCEED AND ENTER DENNEBOOM TAXI RANK, OFFLOAD AND LOAD ALL THE WAY.

- 7.2.1.2 DENNEBOOM STATION MAIN TAXI RANK (Origin), LION BRIDGE\MOTIMALENYORA\EXT 4 TEMPORARY ALLOCATED TAXI RANK (Destination) - GPTSHMATA1910(1001MY1001MY00052076)FROM DENNEBOOM STATION MAIN TAXI RANK .TURN RIGHT INTO TSAMAYA ROAD PROCEED AND TURN RIGHT INTO PHIRI STREET PROCEED TURN LEFT INTO HINTER LAND DRIVE PROCEED AND TURN LEFT INTO BROADWAY DRIVE ,PROCEED AND JOIN PHATUDI STREET,PROCEED TURN LEFT INTO TSAMAYA ROAD ,PROCEED NAD TURN LEFT INTO THE DENNEBOOM MAIN TAXI RANK.DROP OFF AND LOAD.
- 7.2.1.2 DENNEBOOM STATION MAIN TAXI RANK (Origin), SANDS\MASEKO TEMPORARY ALLOCATED TAXI RANK (Destination) - GPTSHMATA1913(1001MY138EEQ00052086)FROM DENNEBOOM STATION MAIN TAXI RANK .TURN RIGHT INTO TSAMAYA ROAD PROCEED AND TURN LEFT INTO DR REBEIRO DRIVE, TURN RIGHT INTO SHABANGU STREET, AND PROCEED PASS MASEKO SHOPPING CENTRE, PROCEED AND JOIN TSOMO STREET, TURN LEFT INTO SIBANDA STREET, DROP OFF AND LOAD PROCEED TO WATERKLOOF STREET.THEN JOIN TSAMAYA ROAD, DROP OFF AND LOAD, THE PROCEED TO DENNEBOOM STATION MAIN TAXI RANK,

RETURN BACK USING THE SAME ROUTES.

7.2.1.2 DENNEBOOM STATION MAIN TAXI RANK (Origin), SANDS\KUBONE TEMPORARY ALLOCATED TAXI RANK (Destination) - GPTSHMATA1914(1001MY138AP600052094)FROM DENNEBOOM STATION MAIN TAXI RANK .TURN LEFT INTO TSAMAYA ROAD ,TURN RIGHT INTO MAKHUBELA STREET,DROP OFF AND LOAD ,JOIN KUBONE STREET,PROCEED INTO H.M PITJE STREET,TURN LEFT INTO TSOMO STREET DROP OFF AND LOAD,PROCEED TO BALEBOGENG CENTRE,DROP OFF AND LOAD.

RETURN BACK USING THE SAME ROUTES.

7.2.1.2 DENNEBOOM STATION MAIN TAXI RANK (Origin), PHASE 5\RDP\LUSAKA\EXT1\EXT 5 TEMPORARY ALLOACTED TAXI RANK (Destination) - GPTSHMATA1911(1001MY1205RN00052079)FROM DENNEBOOM STATION MAIN TAXI RANK .TURN RIGHT INTO TSAMAYA ROAD PROCEED AND TURN RIGHT INTO SHILOBANE STREET DROP OFF AND LOAD,PROCEED TURN LEFT INTO HANS STRYDOM ROAD,PROCEED AND TURN RIGHT INTO HECTOR PIETERSON DRIVE DROP OFF AND LOAD.

RETURN BACK USING THE SAME ROUTES.

- 7.2.1.2 DENNEBOOM STATION MAIN TAXI RANK (Origin), MAHUBE\EXT10\EXT17 TEMPORARY ALLOCATED TAXI RANK (Destination) - GPTSHMATA1912(1001MY1000NP00052081)FROM DENNEBOOM STATION MAIN TAXI RANK .TURN RIGHT INTO TSAMAYA ROAD PROCEED AND TURN RIGHT INTO MALULEKE STREET, JOIN HANS STRYDOM,TURN LEFT IN TSAMAYA ROAD PROCEED AND TURN LEFT INTO DENNEBOOM STATION MAIN TAXI RANK.
- 7.2.1.2 DENNEBOOM STATION MAIN TAXI RANK (Origin), BUFFERZONE/IKAGENG/PHOMOLONG/MAMELODI EXTENSION 6 TEMPORARY ALLOCATED TAXI RANK (Destination) -GPTSHMATA1908(1001MY1000GX00052074)FROM DENNEBOOM STATION MAIN TAXI RANK, LOAD, TURN RIGHT INTO TSAMAYA ROAD PROCEED INTO SERAPENG STREET, PASS MAMELODI DAY HOSPITAL PROCEED, TURN

LEFT INTO MOTIMALENYORA STREET, DROP OFF AND LOAD,PROCEED AND TURN RIGHT INTO POLOMETSI STREET, DROP OFF AND LOAD,TURN RIGHT INTO MOLOKOLOKO STREET DROP OFF AND LOAD,PROCEED TURN RIGHT INTO HINTER LAND DRIVE,PROCEED AND PASS HANS STRYDOM ROAD, DROP OFF AND LOAD,PROCEED AND CHANGE INTO MOHWELERENG STREET PROCEED UP TO HANS STRYDOM ROAD DROP OFF AND LOAD.

RETURN BACK USING THE SAME ROUTES LOAD.

7.2.1.2 DENNEBOOM STATION MAIN TAXI RANK (Origin), SHELL GARAGE\PHOMOLONG\EXT 6 TEMPORARY ALLOCATED TAXI RANK (Destination) - GPTSHMATA1909(1001MY1000GX00052075)FROM DENNEBOOM STATION MAIN TAXI RANK, LOAD, TURN RIGHT INTO TSAMAYA ROAD PROCEED AND TURN RIGHT INTO HINTER LAND DRIVE PROCEED AND PASS HANS STRYDOM ROAD, DROP OFF AND LOAD,PROCEED AND CHANGE INTO MOHWELERENG STREET PROCEED UP TO HANS STRYDOM ROAD DROP OFF AND LOAD.

RETURN1:

FROM MAHWELERENG TURN LEFT INTO HANS STRYDOM ROAD, PROCEED TURN RIGHT INTO HINTER LAND DRIVE, PROCEED TURN LEFT INTO TSAMAYA ROAD PROCEED TURN LEFT INTO DENNEBOOM MAIN TAXI RANK, DROP OFF AND LOAD.

7.2.1.2 NELLMAPIUS MAIN TAXI RANK (Origin), BOSMAN STATION TAXI RANK (Destination) -GPTSHMATA1906(1000PN10012J00052071)FROM NELLMAPIUS TAXI RANK, LOAD, PROCEED TO ALWYN STREET, TURN LEFT INTO LESEDI STREET, PROCEED TO OLD PRETORIA ROAD, TURN LEFT INTO SIMON VERMOTEN, PROCEED AND TURN RIGHT INTO N4, PROCEED TO PRETORIUS STREET, TURN LEFT INTO PAUL KRUGER STREET,TURN RIGHT INTO SCHIDING STREET,PROCEED TO BOSMAN STATION, OFFLOAD,

RETURN BY TURNING RIGHT INTO JACOB MAREE STREET, TURN RIGHT INTO SCHOEMAN STREET, BACK INTO N4 EAST, PROCEED TURN LEFT INTO SIMON VERMOTEN, PROCEED AND TURN RIGHT INTO OLD PRETORIA ROAD, PROCEED AND ENTER NELLMAPIUS TAXI RANK, OFFLOAD AND LOAD ALL THE WAY.

7.2.1.3 NELLMAPIUS MAIN TAXI RANK (Origin), PRETORIA BLOED STREET MAIN TAXI RANK (Destination) -GPTSHMATA1907(1000PN10010L00052072)FROM NELLMIPIUS TAXI RANK, LOAD, PROCEED INTO ALWYN STREET, TURN RIGHT INTO OLD PRETORIA ROAD, PROCEED AND TURN LEFT INTO WATERMEYER ROAD, PROCEED AND TURN RIGHT INTO N4 WEST, PROCEED TO PRETORIA STREET, PROCEED AND TURN RIGHT INTO BEATRICE STREET, PROCEEDAND TURN LEFT INTO DR SALVAGE ROAD, PROCEED TO BLOED STREET, OFFLOAD AND LOAD ALL THE WAY.

RETURN ROUTE:

FROM BLOED STREET, LOAD, TURN RIGHT INTO BOOM STREET, PROCEED AND TURN RIGHT INTO PRINSLOO STREET, PROCEED AND TURN RIGHT INOT PRINSLOO STREET, PROCEED AND TURN LEFT INTO WATERMEYER ROAD, PROCEED AND TURN RIGHT INTO PRETORIA ROAD, PROCEED AND TURN LEFT INTO ALWYN STREET, PROCEED AND ENTER NELLMAPIUS TAXI RANK, OFFLOAD AND LOAD ALL THE WAY.

7.2.1.3 NELLMAPIUS TAXI RANK (Origin), MARABASTAD\JERUSELEM TAXI RANK (Destination) -GPTSHMATA1904(1000PO1001IF00052069)FROM NELLMAPIUS TOWNSHIP MAIN TAXI RANK, LOAD, PROCEED TO ALWYN STREET, TURN RIGHT INTO OLD PRETORIA STREET, TURN RIGHT INTO HANS STRYDOM, TURN RIGHT INTO N4 WEST, PROCEED TO PRETORIUS STREET, PROCEED AND TURN RIGHT INTO BOSMAN STREET,PROCEED TURN LEFT INTO BLOEDSTREET, PROCEED TURN RIGHT INTO JERUSALEM STREET, PROCEED AND ENTER JERUSALEM TAXI RANK, OFFLOAD AND LOAD.

RETURN ROUTE:

FROM JERUSALEM TAXI RANK, LOAD, PROCEED TO BOOM STREET, PROCEED AND TURN RIGHTY INTO ANDRIES STREET, PROCEED AND TUR NLEFT INTO SCHOEMAN STREET, PROCEED TO N2 EAST, PROCEED, TURN HANS STRYDOM STREET, PROCEED AN D TURN LEFT INTO OLD PRETORIA ROAD, PROCEED AND TURN ALWYN STREET, PROCEED AND ENTER NELLMAPIUS TOWN, OFFLAOD AND LOAD ALL THE WAY.

7.2.1.3 NELLMAPIUS MAIN TAXI RANK (Origin), PRINSLOO TEMPORARY ALLOCATED TAXI RANK (Destination) -GPTSHMATA1905(1000PN1000LT00052070)FROM NELLMAPIUS MAIN TAXI RANK, LOAD, PROCEED TO ALWYN STREET, TURN RIGHT INTO OLD PRETORIA ROAD, PROCEED TO CHURCH STREET, PROCEED AND TUR NLEFT IJNTO PRINSLOO STREET, TURN RIGHT INTO PRETORIA STREET, PROCEED AND TURN RIGHT INTO VANDERWALT STREET, PROCEED TO BLOED TAXI RANK, OFFLOAD, PROCEED AND TURN RIGHT INTO BOOM STREET, PROCEED INTO PRINSLOO STREET, AND ENTER PRINSLOO STREET TEMPORARY RANK, OFFLOAD AND LOAD ALL THE WAY.

RETURN ROUTE: FROM PRINSLOO STREET TEMPORARY TAXI RANK, LOAD, PROCEED AND TURN LEFT INTO CHURCH STREET, PROCEED TO OLD PRETORIA ROAD, PROCEED AND TURN LEFT INTO ALWYN STREET, AND ENTER NELLMAPIUS TAXI RANK, OFFLOAD AND LOAD ALL THE WAY.

7.2.1.3 DENNEBOOM/MAMELODI EAST TAXI RANK (Origin), MARABASTAD VIA GEZINA/SOUTPAN/CHAMBELIN (Destination) - GPTSHMATA1903A3(1001MY1001IF00052051)FROM MAMELODI EAST TAXI RANK, LOAD, TURN LEFT INTO TSAMAYA ROAD, TURN RIGHT INTO CROSS ROAD, PROCEED INTO LEDWABA STREET, PROCEED INTO SIBANDA STREET, TURN RIGHT INTO TSAMAYA ROAD, PASS DENNEBOOM TAXI RANK, PROCEED TO STORMVEOL ROAD, PROCEED TO MICHAEL BRINK STREET, TURN LEFT INTO D.F. MALAN, TURN RIGHT INTO H.F VERWOED DRIVE, PROCEED AND TURN RIGHT INTO DR SALVAGE ROAD, PROCEED TURN LEFT INTO BLOED STREET, PROCEED TURN RIGHT INTO JERUSALEM STREET, PROCEED AND ENTER JERUSALEM TAXI RANK, OFFLOAD AND LOAD ALL THE WAY.

RETURN ROUTE:

FROM JERUSALEM TAXI RANK, LOAD, PROCEED TO BOOM STREET, PROCEED AND TURN LEFT INTO DR SALVAGE STREET, PROCEED AND TURN LEFT INTO VOORTREKKER ROAD, PROCEED TURN RIGHT INTO FREDERIKA STREET, PROCEED AND TURN RIGHT INTO FRATES STREET, PROCEED AND TURN LEFT INTO MICHAEL BRINK, PROCEED TO STORMVOEL ROAD, PROCEED AND TURN RIGHT INTO MASAKHANE ROAD, PROCEED INTO TSAMAYA ROAD, TURN LEFT INTO SIBANDA STREET, TURN RIGHT INTO LEDWABA STREET, PROCEED INTO CROSS ROAD, PROCEED AND TURN LEFT INTO TSAMAYA ROAD, PROCEED AND ENTER MAMELODI EAST TAXI RANK, OFFLOAD AND ALL THE WAY.

7.2.1.3 DENNEBOOM/MAMELODI EAST TAXI RANK (Origin), MARABASTAD VIA GEZINA/SOUTPAN/CHAMBELIN (Destination) - GPTSHMATA1903A4(1001MY1001IF00052052)FROM MAMELODI EAST TAXI RANK, LOAD, TURN LEFT INTO TSAMAYA ROAD, TURN RIGHT INTO CROSS ROAD, PROCEED INTO LEDWABA STREET, PROCEED INTO SIBANDA STREET, TURN RIGHT INTO TSAMAYA ROAD, PASS DENNEBOOM TAXI RANK, PROCEED TO STORMVEOL ROAD, TURN LEFT INTO SOUTPAN ROAD, PROCEED TO DR SALVAGE ROAD, PROCEED STRAIGHT INTO BLOED STREET, OFFLOAD AND LOAD, PROCEED AND TURN RIGHT INTO JERUSALEM STREET, PROCEED AND ENTER MARABASTAD MAIN TAXI RANK, OFFLOAD AND LOAD.

RETURN USING SAME ROUTE

7.2.1.3 DENNEBOOM/MAMELODI EAST TAXI RANK (Origin), MARABASTAD VIA GEZINA/SOUTPAN/CHAMBELIN (Destination) - GPTSHMATA1903A1(1001MY1001IF00052044)FROM DENNEBOOM TAXI RANK, LOAD, TURN LEFT INTO TSAMAYA ROAD, PROCEED TO STORMVOEL, PROCEED AND TURN LEFT INTO SOUTPAN ROAD, PROCEED TO BLOED STREET, OFFLOAD ONLY, TURN RIGHT INTO JERUSALEM STREET, PROCEED AND ENTER JERUSALEM TAXI RANK, OFFLOAD AND LOAD ALL THE WAY.

RETURN ROUTE:

FROM JERUSALEM TAXI RANK, LOAD, TURN RIGHT INTO BOOM STREET, PROCEED TO DR SALVAGE, PROCEED TO SOUTPAN ROAD, PROCEED AND TURN LEFT INTO SOUTPAN, PROCEED INTO MICHAEL BRINK, PROCEED TO STORMVOEL, PROCEED TO MASAKHANE ROAD, PROCEED AND TURN RIGHT INTO ZASM STREET, TURN RIGHT INTO MASAKHANE STREET, PROCEED AND ENTER DENNEBOOM TAXI RANK, OFFLOAD AND LOAD ALL THE WAY.

7.2.1.3 DENNEBOOM/MAMELODI EAST TAXI RANK (Origin), MARABASTAD VIA GEZINA/SOUTPAN/CHAMBELIN (Destination) - GPTSHMATA1903A2(1001MY1001IF00052045)FROM DENNEBOOM TAXI RANK, TURN RIGHT INTO TSAMAYA ROAD, PROCEED TO STORMVOEL ROAD,PROCEED TO MICHAEL BRINK, TURN LEFT INTO CHAMBERLIAN ROAD, PROCEED TURN RIGHT INTO SOUTPAN ROAD,PROCEED TO BLOED STREET, OFFLOAD ONLY, TURN RIGHT INTO JERUSALEM STREET, PROCEED AND ENTER JERUSALEM TAXI RANK, OFFLOAD AND LOAD ALL THE WAY.

RETURN ROUTE:

FROM JERUSALEM TAXI RANK, LOAD, TURN RIGHT INTO BOOM STREET, PROCEED TO DR SALVAGE, PROCEED TO SOUTPAN ROAD, PROCEED AND TURN LEFT INTO SOUTPAN, PROCEED TO STORMVOEL, PROCEED TO MASAKHANE ROAD, PROCEED AND TURN RIGHT INTO ZASM STREET, TURN RIGHT INTO MASAKHANE STREET, PROCEED AND ENTER DENNEBOOM TAXI RANK, OFFLOAD AND LOAD ALL THE WAY

- 1) AOGPGP0113074 2) WILLIAM MOTSHWENI 50111755310883) 14544 MAMELODI EAST, MAMELODI, PRETORIA, 9 0122 MAMELODI AMALGAMATED TAXI
- 4) LGPGP0154062 Amendment of Route
- ASSOCIATION 5) 1 x 21 (Seating)

+002 Am

Gazette Number: GPGTSHW 624 (26 Mar 2013)

7.1.) Proposed List of Routes

6)

- 7.1.1.) Minibus taxi-type service
- 7.1.1.1. DENNEBOOM STATION MAIN TAXI RANK (Origin), PRETORIA BLOED STREET MAIN TAXI RANK (Destination) -GPTSHMATA1901(1001MY1001OL00052037)FROM DENNEBOOM/MAMELODI EAST TAXI RANK, LOAD, TURN LEFT INTO TSAMAYA ROAD,PROCEED TO WATLOO ROAD, TURN RIGHT INTO OLD PRETORIA ROAD, PROCEED INTO CHURCH STREET, PROCEED AND TURN LEFT INTO PRINSLOO STREET,TURN RIGHT INTO PRETORIUS STREET, TURN RIGHT INTO VANDER WALT STREET, PROCEED AND TURN RIGHT INTO BLOED STREET TAXI RANK, OFFLOAD AND LOAD. OFFLOAD AND LOAD ALL THE WAY.

RETURN ROUTE:

FROM BLOED STREET MAIN TAXI RANK, LOAD, TURN RIGHT INTO PRINSLOO STREET, PROCEED AND TURN LEFT INTO VERMELEUN STREET, PROCEED INTO CHURCH STREET, PROCEED TO OLD PRETORIA ROAD, PROCEED AND TURN LEFT INTO WATLOO ROAD, TURN INTO ZASM STREET, TURN INTO MASAKHANE ROAD, PROCEED AND ENTER DENNEBOOM/ MAMELODI EAST TAXI RANK, OFFLOAD AND LOAD ALL THE WAY.

7.1.1.2. DENNEBOOM MAMELODI MAIN TAXI RANK (Origin), PRETORIA CBD (Destination) -

GPTSHMATA1901A1(1001MY10010L00052038)ALTERNATIVE 1. FROM DENNEBOOM STATION MAIN TAXI RANK, PROCEED AND JOIN PRETORIUS STREET, COLBAYN, PROCEED AND TURN LEFT INTO HEMILTON ROAD, TURN RIGHT IN EASLYN STREET, PROCEED TO SUNNYSIDE, JOIN SKINNER STREET, TURN RIGHT VAN DER WALT STRET, PROCEED INTO BLOED STREET, PROCEED TO BLOED STREET MAIN TAXI RANK, OFFLOAD ONLY,

RETURN ROUTE:

FROM BLOED STREET MAIN TAXI RANK, TURN RIGHT INTO BOOM STREET, TURN RIGHT INTO PRINSLOO STREET, LOAD, PROCEED AND TURN LEFT INTO SCHOEMAN STREET, PROCEED STRAIGHT INTO N4 EAST, TURN LEFT INTO WATERMEYER STREET, PROCEED STRAIGHT INTO WATLOO ROAD, PROCEED AND TURN LEFT INTO ZASM STREET, PROCEED AND TURN RIGHT INTO MASAKHANE STREET, PROCEED AND ENTER DENNEBOOM STATION MAIN TAXI RANK. OFFLOAD AND LOAD.

7.1.1.3. DENNEBOOM STATION MAIN TAXI RANK (Origin), BOSMAN STATION TAXI RANK (Destination) -GPTSHMATA1902(1001MY1001K100052041)FROM DENNEBOOM STATION MAIN TAXI RANK, LOAD, PROCEED STRAIGHT INTO MASAKHANE ROAD, PROCEED STRAIGHT INTO WATLOO ROAD, PROCEED STRAIGHT INTO WATERMEYER ROAD, PROCEED AND TURN RIGHT INTO N4 WEST, PROCEED STRAIGHT INTO PRETORIUS STREET, PROCEED AND TURN LEFT INTO GORDON ROAD, LOAD AND OFFLOAD, PROCEED AND TURN RIGHT INTO DUNCAN STREET, OFFLOAD ONLY, PROCEED AND TURN RIGHT INTO LYNWOOD ROAD, LOAD AND OFFLOAD, PROCEED AND TURN RIGHT INTO PARK STREET, OFFLOAD, PROCEED AND PASS LOFTUS STADIUM, PROCEED AND TURN LEFT INTO ANDRIES STREET OFFLOAD PROCEED AND TURN RIGHT INTO BOSMAN STATION MAIN TAXI RANK, LOAD AND OFFLOAD.

RETURN USING SAME ROUTE:

7.1.1.4. DENNEBOOM/MAMELODI EAST TAXI RANK (Origin), MARABASTAD VIA GEZINA/SOUTPAN/CHAMBELIN (Destination) - GPTSHMATA1903(1001MY1001IF00052042)(A) FROM DENNEBOOM TAXI RANK, LOAD, TURN LEFT INTO TSAMAYA ROAD, PROCEED TO STORMVEOL ROAD, PROCEED TO MICHAEL BRINK STREET, TURN LEFT INTO D.F. MALAN, TURN RIGHT INTO H.F VERWOED DRIVE, PROCEED AND TURN RIGHT INTO DR SALVAGE ROAD, PROCEED TURN LEFT INTO BLOED STREET, PROCEED TURN RIGHT INTO JERUSALEM STREET, PROCEED AND ENTER JERUSALEM TAXI RANK, OFFLOAD AND LOAD ALL THE WAY.

RETURN ROUTE:

FROM JERUSALEM TAXI RANK, LOAD, PROCEED TO BOOM STREET, PROCEED AND TURN LEFT INTO DR SALVAGE STREET, PROCEED AND TURN LEFT INTO VOORTREKKER ROAD, PROCEED TURN RIGHT INTO FREDERIKA STREET, PROCEED AND STURN RIGHT INTO FRATES STREET, PROCED AND TURN LEFT INTO MICHAEL BRIK, PROCEED TO STORMVOEL ROAD, PROCEED AND TURN RIGHT INTO MASAKHANE ROAD, PROCEED AND TURN RIGHT INTO ZASM STREET, TURN RIGHT INTO MASAKHANE STREET, PROCEED AND ENTER DENNEBOOM TAXI RANK, OFFLOAD AND LOAD ALL THE WAY.

7.1.1.5. DENNEBOOM/MAMELODI EAST TAXI RANK (Origin), MARABASTAD VIA GEZINA/SOUTPAN/CHAMBELIN (Destination) - GPTSHMATA1903A1(1001MY1001IF00052044)FROM DENNEBOOM TAXI RANK, LOAD, TURN LEFT INTO TSAMAYA ROAD, PROCEED TO STORMVOEL, PROCEED AND TURN LEFT INTO SOUTPAN ROAD, PROCEED TO BLOED STREET, OFFLOAD ONLY, TURN RIGHT INTO JERUSALEM STREET, PROCEED AND ENTER JERUSALEM TAXI RANK, OFFLOAD AND LOAD ALL THE WAY.

RETURN ROUTE:

FROM JERUSALEM TAXI RANK, LOAD, TURN RIGHT INTO BOOM STREET, PROCEED TO DR SALVAGE, PROCEED TO SOUTPAN ROAD, PROCEED AND TURN LEFT INTO SOUTPAN, PROCEED INTO MICHAEL BRINK, PROCEED TO STORMVOEL, PROCEED TO MASAKHANE ROAD, PROCEED AND TURN RIGHT INTO ZASM STREET, TURN RIGHT INTO MASAKHANE STREET, PROCEED AND ENTER DENNEBOOM TAXI RANK, OFFLOAD AND LOAD ALL THE WAY.

7.1.1.6. DENNEBOOM/MAMELODI EAST TAXI RANK (Origin), MARABASTAD VIA GEZINA/SOUTPAN/CHAMBELIN (Destination) - GPTSHMATA1903A2(1001MY1001IF00052045)FROM DENNEBOOM TAXI RANK, TURN RIGHT INTO TSAMAYA ROAD, PROCEED TO STORMVOEL ROAD,PROCEED TO MICHAEL BRINK, TURN LEFT INTO CHAMBERLIAN ROAD, PROCEED TURN RIGHT INTO SOUTPAN ROAD,PROCEED TO BLOED STREET, OFFLOAD ONLY, TURN RIGHT INTO JERUSALEM STREET, PROCEED AND ENTER JERUSALEM TAXI RANK, OFFLOAD AND LOAD ALL THE WAY.

RETURN ROUTE:

FROM JERUSALEM TAXI RANK, LOAD, TURN RIGHT INTO BOOM STREET, PROCEED TO DR SALVAGE, PROCEED TO SOUTPAN ROAD, PROCEED AND TURN LEFT INTO SOUTPAN, PROCEED TO STORMVOEL, PROCEED TO MASAKHANE ROAD, PROCEED AND TURN RIGHT INTO ZASM STREET, TURN RIGHT INTO MASAKHANE STREET, PROCEED AND ENTER DENNEBOOM TAXI RANK, OFFLOAD AND LOAD ALL THE WAY

7.1.1.7. DENNEBOOM/MAMELODI EAST TAXI RANK (Origin), MARABASTAD VIA GEZINA/SOUTPAN/CHAMBELIN (Destination) - GPTSHMATA1903A3(1001MY1001IF00052051)FROM MAMELODI EAST TAXI RANK, LOAD, TURN LEFT INTO TSAMAYA ROAD, TURN RIGHT INTO CROSS ROAD, PROCEED INTO LEDWABA STREET, PROCEED INTO SIBANDA STREET, TURN RIGHT INTO TSAMAYA ROAD, PASS DENNEBOOM TAXI RANK, PROCEED TO STORMVEOL ROAD, PROCEED TO MICHAEL BRINK STREET, TURN LEFT INTO D.F. MALAN, TURN RIGHT INTO H.F VERWOED DRIVE, PROCEED AND TURN RIGHT INTO DR SALVAGE ROAD, PROCEED TURN LEFT INTO BLOED STREET, PROCEED TURN RIGHT INTO JERUSALEM STREET, PROCEED AND ENTER JERUSALEM TAXI RANK, OFFLOAD AND LOAD ALL THE WAY.

RETURN ROUTE:

FROM JERUSALEM TAXI RANK, LOAD, PROCEED TO BOOM STREET, PROCEED AND TURN LEFT INTO DR SALVAGE STREET, PROCEED AND TURN LEFT INTO VOORTREKKER ROAD, PROCEED TURN RIGHT INTO FREDERIKA STREET, PROCEED AND TURN RIGHT INTO FRATES STREET, PROCEED AND TURN LEFT INTO MICHAEL BRINK, PROCEED TO STORMVOEL ROAD, PROCEED AND TURN RIGHT INTO MASAKHANE ROAD, PROCEED INTO TSAMAYA ROAD, TURN LEFT INTO SIBANDA STREET, TURN RIGHT INTO LEDWABA STREET, PROCEED INTO CROSS ROAD, PROCEED AND TURN LEFT INTO TSAMAYA ROAD, PROCEED AND ENTER MAMELODI EAST TAXI RANK, OFFLOAD AND ALL THE WAY.

7.1.1.8. DENNEBOOM/MAMELODI EAST TAXI RANK (Origin), MARABASTAD VIA GEZINA/SOUTPAN/CHAMBELIN (Destination) - GPTSHMATA1903A4(1001MY1001IF00052052)FROM MAMELODI EAST TAXI RANK, LOAD, TURN LEFT INTO TSAMAYA ROAD, TURN RIGHT INTO CROSS ROAD, PROCEED INTO LEDWABA STREET, PROCEED INTO SIBANDA STREET, TURN RIGHT INTO TSAMAYA ROAD, PASS DENNEBOOM TAXI RANK, PROCEED TO STORMVEOL ROAD, TURN LEFT INTO SOUTPAN ROAD, PROCEED TO DR SALVAGE ROAD, PROCEED STRAIGHT INTO BLOED STREET, OFFLOAD AND LOAD, PROCEED AND TURN RIGHT INTO JERUSALEM STREET, PROCEED AND ENTER MARABASTAD MAIN TAXI RANK, OFFLOAD AND LOAD.

RETURN USING SAME ROUTE

7.1.1.9. NELLMAPIUS TAXI RANK (Origin), MARABASTAD\JERUSELEM TAXI RANK (Destination) -GPTSHMATA1904(1000PO1001IF00052069)FROM NELLMAPIUS TOWNSHIP MAIN TAXI RANK, LOAD, PROCEED TO ALWYN STREET, TURN RIGHT INTO OLD PRETORIA STREET, TURN RIGHT INTO HANS STRYDOM, TURN RIGHT INTO N4 WEST, PROCEED TO PRETORIUS STREET, PROCEED AND TURN RIGHT INTO BOSMAN STREET,PROCEED TURN LEFT INTO BLOEDSTREET, PROCEED TURN RIGHT INTO JERUSALEM STREET, PROCEED AND ENTER JERUSALEM TAXI RANK, OFFLOAD AND LOAD.

RETURN ROUTE:

FROM JERUSALEM TAXI RANK, LOAD, PROCEED TO BOOM STREET, PROCEED AND TURN RIGHTY INTO ANDRIES STREET, PROCEED AND TUR NLEFT INTO SCHOEMAN STREET, PROCEED TO N2 EAST, PROCEED, TURN HANS STRYDOM STREET, PROCEED AND TURN LEFT INTO OLD PRETORIA ROAD, PROCEED AND TURN ALWYN STREET, PROCEED AND ENTER NELLMAPIUS TOWN, OFFLAOD AND LOAD ALL THE WAY.

7.1.1.1 NELLMAPIUS MAIN TAXI RANK (Origin), PRINSLOO TEMPORARY ALLOCATED TAXI RANK (Destination) -

GPTSHMATA1905(1000PN1000LT00052070)FROM NELLMAPIUS MAIN TAXI RANK, LOAD, PROCEED TO ALWYN STREET, TURN RIGHT INTO OLD PRETORIA ROAD, PROCEED TO CHURCH STREET, PROCEED AND TUR NLEFT IJNTO PRINSLOO STREET, TURN RIGHT INTO PRETORIA STREET, PROCEED AND TURN RIGHT INTO VANDERWALT STREET, PROCEED TO BLOED TAXI RANK, OFFLOAD, PROCEED AND TURN RIGHT INTO BOOM STREET, PROCEED INTO PRINSLOO STREET, AND ENTER PRINSLOO STREET TEMPORARY RANK, OFFLOAD AND LOAD ALL THE WAY.

RETURN ROUTE:

FROM PRINSLOO STREET TEMPORARY TAXI RANK, LOAD, PROCEED AND TURN LEFT INTO CHURCH STREET, PROCEED TO OLD PRETORIA ROAD, PROCEED AND TURN LEFT INTO ALWYN STREET, AND ENTER NELLMAPIUS TAXI RANK, OFFLOAD AND LOAD ALL THE WAY.

7.1.1.1 NELLMAPIUS MAIN TAXI RANK (Origin), BOSMAN STATION TAXI RANK (Destination) -GPTSHMATA1906(1000PN10012J00052071)FROM NELLMAPIUS TAXI RANK, LOAD, PROCEED TO ALWYN STREET, TURN LEFT INTO LESEDI STREET, PROCEED TO OLD PRETORIA ROAD, TURN LEFT INTO SIMON VERMOTEN, PROCEED AND TURN RIGHT INTO N4, PROCEED TO PRETORIUS STREET, TURN LEFT INTO PAUL KRUGER STREET,TURN RIGHT INTO SCHIDING STREET,PROCEED TO BOSMAN STATION, OFFLOAD,

RETURN BY TURNING RIGHT INTO JACOB MAREE STREET, TURN RIGHT INTO SCHOEMAN STREET, BACK INTO N4 EAST, PROCEED TURN LEFT INTO SIMON VERMOTEN, PROCEED AND TURN RIGHT INTO OLD PRETORIA ROAD, PROCEED AND ENTER NELLMAPIUS TAXI RANK, OFFLOAD AND LOAD ALL THE WAY.

7.1.1.1 NELLMAPIUS MAIN TAXI RANK (Origin), PRETORIA BLOED STREET MAIN TAXI RANK (Destination) -GPTSHMATA1907(1000PN10010L00052072)FROM NELLMIPIUS TAXI RANK, LOAD, PROCEED INTO ALWYN STREET, TURN RIGHT INTO OLD PRETORIA ROAD, PROCEED AND TURN LEFT INTO WATERMEYER ROAD, PROCEED AND TURN RIGHT INTO N4 WEST, PROCEED TO PRETORIA STREET, PROCEED AND TURN RIGHT INTO BEATRICE STREET, PROCEEDAND TURN LEFT INTO DR SALVAGE ROAD, PROCEED TO BLOED STREET, OFFLOAD AND LOAD ALL THE WAY.

RETURN ROUTE:

FROM BLOED STREET, LOAD, TURN RIGHT INTO BOOM STREET, PROCEED AND TURN RIGHT INTO PRINSLOO STREET, PROCEED AND TURN RIGHT INOT PRINSLOO STREET, PROCEED AND TURN LEFT INTO WATERMEYER ROAD, PROCEED AND TURN RIGHT INTO PRETORIA ROAD, PROCEED AND TURN LEFT INTO ALWYN STREET, PROCEED AND ENTER NELLMAPIUS TAXI RANK, OFFLOAD AND LOAD ALL THE WAY.

7.1.1.1 NELLMAPIUS MAIN TAXI RANK (Origin), PRETORIA BLOED STREET MAIN TAXI RANK (Destination) -GPTSHMATA1907A1(1000PN10010L00052073)FROM NELLMIPIUS TAXI RANK, LOAD, PROCEED ALWYN STREET, TURN RIGHT INTO OLD PRETORIA ROAD, PROCEED TRURN RIGHT INTO SILVERTON OAKLAND ROAD, PROCEED TO STORMVOEL ROAD, PROCEED TO MICHAEL BRINK ROAD, PROCEED AND TURN LEFT INTO H.F. VERWOED DRIVE, PROCEED AND TURN RIGHT INTO DOCTOR SAVAGE ROAD, PROCEDD TO BLOED STREET RANK OFFLOAD AND LOAD ALL THE WAY.

RETURN ROUTE:

FROM BLOED STREET TAXI RANK, TURN RIGHT INTO BOOM STREET, PROCEED TO DR SALVAGE ROAD, TURN LEFT INOT VOORTREKKER ROAD, PROCEED TURN RIGHT INTO FREDERIKA STREET, PROCEED AND TURN RIGHT INTO FRATES DRIVE, TURN LEFT INTO MICHAEL BRINK STREET, PROCEED TO STORMVOEL ROAD, PROCEED AND TURN RIGHT INTO SILVERTON AUCKLAND ROAD, PROCEED AND TURN RIGHT INTO PRETORIA ROAD, PROCEED AND TURN LEFT INTO ALWYN ROAD, PROCEED AND ENTER NELLMAPIUS TAXI RANK, OFFLOAD AND LOAD ALL THE WAY.

7.1.1.1 DENNEBOOM STATION MAIN TAXI RANK (Origin), BUFFERZONE/IKAGENG/PHOMOLONG/MAMELODI EXTENSION 6 TEMPORARY ALLOCATED TAXI RANK (Destination) -GPTSHMATA1908(1001MY1000GX00052074)FROM DENNEBOOM STATION MAIN TAXI RANK, LOAD, TURN RIGHT INTO TSAMAYA ROAD PROCEED INTO SERAPENG STREET, PASS MAMELODI DAY HOSPITAL PROCEED, TURN LEFT INTO MOTIMALENYORA STREET, DROP OFF AND LOAD,PROCEED AND TURN RIGHT INTO POLOMETSI STREET, DROP OFF AND LOAD,TURN RIGHT INTO MOLOKOLOKO STREET DROP OFF AND LOAD,PROCEED TURN RIGHT INTO HINTER LAND DRIVE,PROCEED AND PASS HANS STRYDOM ROAD, DROP OFF AND LOAD,PROCEED AND CHANGE INTO MOHWELERENG STREET PROCEED UP TO HANS STRYDOM ROAD DROP OFF AND LOAD.

RETURN BACK USING THE SAME ROUTES LOAD.

7.1.1.1 DENNEBOOM STATION MAIN TAXI RANK (Origin), SHELL GARAGE\PHOMOLONG\EXT 6 TEMPORARY ALLOCATED TAXI RANK (Destination) - GPTSHMATA1909(1001MY1000GX00052075)FROM DENNEBOOM STATION MAIN TAXI RANK, LOAD, TURN RIGHT INTO TSAMAYA ROAD PROCEED AND TURN RIGHT INTO HINTER LAND DRIVE PROCEED AND PASS HANS STRYDOM ROAD, DROP OFF AND LOAD, PROCEED AND CHANGE INTO MOHWELERENG STREET PROCEED UP TO HANS STRYDOM ROAD DROP OFF AND LOAD.

RETURN1:

FROM MAHWELERENG TURN LEFT INTO HANS STRYDOM ROAD, PROCEED TURN RIGHT INTO HINTER LAND DRIVE, PROCEED TURN LEFT INTO TSAMAYA ROAD PROCEED TURN LEFT INTO DENNEBOOM MAIN TAXI RANK, DROP OFF AND LOAD.

- 7.1.1.1 DENNEBOOM STATION MAIN TAXI RANK (Origin), LION BRIDGE\MOTIMALENYORA\EXT 4 TEMPORARY ALLOCATED TAXI RANK (Destination) - GPTSHMATA1910(1001MY1001MY00052076)FROM DENNEBOOM STATION MAIN TAXI RANK .TURN RIGHT INTO TSAMAYA ROAD PROCEED AND TURN RIGHT INTO PHIRI STREET PROCEED TURN LEFT INTO HINTER LAND DRIVE PROCEED AND TURN LEFT INTO BROADWAY DRIVE ,PROCEED AND JOIN PHATUDI STREET,PROCEED TURN LEFT INTO TSAMAYA ROAD ,PROCEED NAD TURN LEFT INTO THE DENNEBOOM MAIN TAXI RANK.DROP OFF AND LOAD.
- 7.1.1.1 DENNEBOOM STATION MAIN TAXI RANK (Origin), PHASE 5\RDP\LUSAKA\EXT11\EXT 5 TEMPORARY ALLOACTED TAXI RANK (Destination) - GPTSHMATA1911(1001MY1205RN00052079)FROM DENNEBOOM STATION MAIN TAXI RANK .TURN RIGHT INTO TSAMAYA ROAD PROCEED AND TURN RIGHT INTO SHILOBANE STREET DROP OFF AND LOAD,PROCEED TURN LEFT INTO HANS STRYDOM ROAD,PROCEED AND TURN RIGHT INTO HECTOR PIETERSON DRIVE DROP OFF AND LOAD.

RETURN BACK USING THE SAME ROUTES.

- 7.1.1.1 DENNEBOOM STATION MAIN TAXI RANK (Origin), MAHUBE\EXT10\EXT17 TEMPORARY ALLOCATED TAXI RANK (Destination) - GPTSHMATA1912(1001MY1000NP00052081)FROM DENNEBOOM STATION MAIN TAXI RANK .TURN RIGHT INTO TSAMAYA ROAD PROCEED AND TURN RIGHT INTO MALULEKE STREET, JOIN HANS STRYDOM,TURN LEFT IN TSAMAYA ROAD PROCEED AND TURN LEFT INTO DENNEBOOM STATION MAIN TAXI RANK.
- 7.1.1.1 DENNEBOOM STATION MAIN TAXI RANK (Origin), SANDS\MASEKO TEMPORARY ALLOCATED TAXI RANK (Destination) - GPTSHMATA1913(1001MY138EEQ00052086)FROM DENNEBOOM STATION MAIN TAXI RANK .TURN RIGHT INTO TSAMAYA ROAD PROCEED AND TURN LEFT INTO DR REBEIRO DRIVE, TURN RIGHT INTO SHABANGU STREET, AND PROCEED PASS MASEKO SHOPPING CENTRE, PROCEED AND JOIN TSOMO STREET, TURN LEFT INTO SIBANDA STREET, DROP OFF AND LOAD PROCEED TO WATERKLOOF STREET.THEN JOIN TSAMAYA ROAD, DROP OFF AND LOAD, THE PROCEED TO DENNEBOOM STATION MAIN TAXI RANK,

RETURN BACK USING THE SAME ROUTES.

7.1.1.2 DENNEBOOM STATION MAIN TAXI RANK (Origin), SANDS\KUBONE TEMPORARY ALLOCATED TAXI RANK (Destination) - GPTSHMATA1914(1001MY138AP600052094)FROM DENNEBOOM STATION MAIN TAXI RANK .TURN LEFT INTO TSAMAYA ROAD ,TURN RIGHT INTO MAKHUBELA STREET,DROP OFF AND LOAD ,JOIN KUBONE STREET,PROCEED INTO H.M PITJE STREET,TURN LEFT INTO TSOMO STREET DROP OFF AND LOAD,PROCEED TO BALEBOGENG CENTRE,DROP OFF AND LOAD.

RETURN BACK USING THE SAME ROUTES.

7.1.1.2 DENNEBOOM STATION MAIN TAXI RANK (Origin), NEW ROAD\B3 TEMPORARY ALLOCATED TAXI RANK (Destination) - GPTSHMATA1915(1001MY13743Y00052095)FROM DENNEBOOM STATION MAIN TAXI RANK LOAD, TURN LEFT INTO TSAMAYA ROAD, TURN RIGHT INTO MAKHUBELA STREET, DROP OFF AND LOAD,TURN LEFT INTO SHABANGU STREET, DROP OFF AND LOAD, TURN RIGHT INTO SIBANDA STREET, DROP OFF AND LOAD, PROCEED AND TURN RIGHT INTO MASEHLE STREET, DROP OFF AND LOAD, TURN RIGHT INTO KUBONE STREET, DROP OFF AND LOAD,

RETURN

FROM KUBONE STREET, PROCEED INTO MAKHUBELA STREET, DROP OFF AND LOAD, PROCEED AND TURN LEFT INTO TSAMAYA ROAD, DROP OFF AND LOAD, TURN RIGHT INTO DENNEBOOM STATION MAIN TAXI RANK.DROP OFF AND LOAD.

7.1.1.2 DENNEBOOM/MAMELODI EAST TAXI RANK (Origin), WATERKLOOF VIA HYPERAMA (INFORMALTAXI RANK) (Destination) - GPTSHMATA1917(1001MY1205O400052097)FROM DENNEBOOM/MAMELODI EAST TAXI RANK LOAD, PROCEED INTO MASAKHANE ROAD, DROP OFF AND LOAD PROCEED AND JOIN WATLOO ROAD, DROP OFF AND LOAD, PROCEED AND JOIN WATER MEYER STREET, DROP OFF AND LOAD, TURN LEFT INTO GLENWOOD ROAD, DROP OFF AND LOAD PROCEED AND TURN RIGHT INTO INGERSOL ROAD DROP OFF AND LOAD, PROCEED AND JOIN LOIS AVENUE DROP OFF AND LOAD, PROCEED STRAIGHT AND TURN RIGHT INTO HYPERAMA SHOPPING CENTRE DROP OFF AND LOAD.

RETURN BACK THE SAME ROUTE TO DENNEBOOM/ MAMELODI EAST TAXI RANK DROP OFF AND LOAD.

7.1.1.2 DENNEBOOM/MAMELODI EAST TAXI RANK (Origin), WATERKLOOF VIA LYNWOOD ROAD (BROOKLYN SHOPPING CENTRE) (Destination) - GPTSHMATA1918(1001MY12050400052098)FROM DENNEBOOM/MAMELODI EAST TAXI RANK LOAD, PROCEED INTO MASAKHANE ROAD, PROCEED AND JOIN WATLOO ROAD, PROCEED AND JOIN WATER MEYER ROAD DROP OFF AND LOAD, PROCEED AND JOIN LYNBURG STREET DROP OFF AND LOAD, PROCEED AND TURN LEFT INTO GLENWOOD ROAD DROP OFF AND LOAD, TURN RIGHT INTO LYNWOOD ROAD DROP OFF AND LOAD, PROCEED STRAIGHT AND TURN LEFT INTO DUNCAN ROAD DROP OFF AND LOAD, TURN LEFT INTO CROWN STREET DROP OFF AND LOAD, PROCEED AND TURN RIGHT INTO BROOKLYN SHOPPING CENTRE DROP OFF AND LOAD.

RETURN BACK THE SAME ROUTE, DROP OFF AND LOAD.

7.1.1.2 DENNEBOOM/MAMELODI EAST TAXI RANK (Origin), ERASMUS KLOOF TAXI RANK (Destination) -GPTSHMATA1919(1001MY10011Q00052099)FROM DENNEBOOM/MAMELODI EAST TAXI RANK LOAD, PROCEED INTO MASAKHANE ROAD, TURN LEFT INTO SIMON VER MOOTEN ROAD DROP OFF AND LOAD, PROCEED STRAIGHT AND TURN LEFT INTO LYNWOOD ROAD DROP OFF AND LOAD, TURN RIGHT INTO HANS STRYDOM ROAD DROP OFF AND LOAD, PROCEED AND TURN LEFT INTO DELFY STREET DROP OFF AND LOAD, PROCEED AND TURN RIGHT INTO RUBEN STEIN ROAD DROP OFF AND LOAD, PROCEED STRAIGHT INTO ERASMUS KLOOF TAXI RANK DROP OFF AND LOAD.

RETURN BACK THE SAME ROUTE, AND DROPPING OFF AND LOAD.

7.1.1.2 DENNEBOOM/MAMELODI EAST TAXI RANK (Origin), SILVERLAKE TEMORARY ALLOCATED TAXI RANK (Destination) - GPTSHMATA1920(1001MY1000MM00052112)FROM DENNEBOOM/MAMELODI EAST TAXI RANK LOAD, PROCEED AND JOIN MASAKHANE ROAD, PROCEED AND JOIN SIMON VER MOOTEN ROAD DROP OFF AND LOAD, PROCEED AND TURN LEFT INTO LYNWOOD ROAD DROP OFF AND LOAD, PROCEED AND PASS HANSDRIJDOM ROAD, PROCEED STRAIGHT INTO SILVERLAKE TEMPORARY ALLOCATED TAXI RANK DROP OFF AND LOAD.

RETURN

FROM SILVERLAKE TEMPORARY ALLOCATED TAXI RANK LOAD, PROCEED AND JOIN LYNWOOD ROAD, PROCEED STRAIGHT AND TURN RIGHT INTO SIMON VER MOOTEN ROAD DROP OFF AND LOAD, PROCEED AND JOIN ZASAM STREET DROP OFF AND LOAD, PROCEED AND TURN RIGHT INTO MASAKHANE ROAD, PROCEED INTO DENNEBOOM/MAMELODI EAST TAXI RANK.

7.1.1.2 DENNEBOOM/MAMELODI EAST TAXI RANK (Origin), SILVERLAKE TEMORARY ALLOCATED TAXI RANK (Destination) - GPTSHMATA1920A1(1001MY1000MM00052113)FROM DENNEBOOM/MAMELODI EAST TAXI RANK LOAD, PROCEED INTO MASAKHANE ROAD, PROCEED AND JOIN SIMON VER MOOTEN ROAD DROP OFF AND LOAD, PROCEED AND TURN LEFT INTO OLD PRETORIA ROAD DROP OFF AND LOAD, PROCEED AND TURN RIGHT INTO LIBERTAS ROAD DROP OFF AND LOAD, PROCEED AND TURN LEFT INTO STELLENBERG ROAD DROP OFF AND LOAD, PROCEED AND PASS HANSDRIJDOM ROAD, PROCEED INTO TRADE CENTRE DROP OFF AND LOAD.

RETURN BACK THE SAME ROUTE, DROP OFF AND LOAD.

7.1.1.2 DENNEBOOM/MAMELODI EAST TAXI RANK (Origin), CONSTANTIA PARK TEMPORARY ALLOCATED TAXI RANK (Destination) - GPTSHMATA1921(1001MY1205OE00052114)FROM DENNEBOOM/MAMELODI EAST TAXI RANK LOAD, PROCEED AND JOIN MASAKHANE ROAD, PROCEED AND JOIN SIMON VER MOOTEN ROAD DROP OFF AND LOAD, PROCEED AND TURN RIGHT INTO LYNWOOD ROAD DROP OFF AND LOAD, PROCEED AND TURN LEFT INTO GENERAL LOUIS BOTHA AVENUE DROP OFF AND LOAD, PROCEED STRAIGHT AND TURN LEFT INTO ATTER BURY ROAD DROP OFF AND LOAD, PROCEED TURN RIGHT INTO WINDSOR DRIVE DROP OFF AND LOAD, PROCEED AND TURN RIGHT INTO JAQUELINE STREET DROP OFF AND LOAD, PROCEED TURN LEFT INTO SERENE STREET DROP OFF AND LOAD, PROCEED AND TURN LEFT INTO SERENE STREET DROP OFF AND LOAD, PROCEED AND TURN LEFT INTO ISIE SMUTS STREET DROP OFF AND LOAD, PROCEED AND TURN LEFT INTO DUVERNOY STREET DROP OFF AND LOAD, PROCEED STRAIGHT INTO CONSTANTIA PARK TEMPORARY ALLOCATED TAXI RANK DROP OFF AND LOAD.

RETURN BACK THE SAME ROUTE, DROP OFF AND LOAD.

7.1.1.2 DENNEBOOM/MAMELODI EAST TAXI RANK (Origin), ELARDUSPARK VIA MORELETA PARK TEMPORARY ALLOCATED TAXI RANK (Destination) - GPTSHMATA1922(1001MY1205MT00052115)FROM DENNEBOOM/MAMELODI EAST TAXI RANK LOAD, PROCEED AND JOIN MASAKHANE ROAD, PROCEED AND JOIN WATLOO ROAD, PROCEED AND JOIN WATER MEYER STREET DROP OFF AND LOAD, PROCEED AND TURN RIGHT INTO CUSSONIA STREET DROP OFF AND LOAD, PROCEED AND TURN LEFT INTO MEIRING NAUDE STREET DROP OFF AND LOAD, PROCEED AND CROSS LYNWOOD ROAD, PROCEED STRAIGHT INTO N1 SOUTH, PROCEED STRIAGHT AND TURN LEFT INTO DELMAS OFF RAMP, TURN RIGHT INTO ELARDUS PARK SHOPPING CENTRE DROP OFF AND LOAD.

RETURN BACK THE SAME ROUTE, DROP OFF AND LOAD.

7.1.1.2 DENNEBOOM/MAMELODI EAST TAXI RANK (Origin), WOODLOANDS/MORELETA EAST TEMPORARY ALLOCATED TAXI RANK (Destination) - GPTSHMATA1923(1001MY1205MW00052116)FROM DENNEBOOM/MAMELODI EAST TAXI RANK LOAD, PROCEED AND JOIN MASAKHANE ROAD, TURN LEFT INTO SIMON VER MOOTEN ROAD DROP OFF AND LOAD, PROCEED AND TURN LEFT INTO OLD PRETORIA ROAD DROP OFF AND LOAD, PROCEED TURN RIGHT INTO LIBERTAS ROAD DROP OFF AND LOAD, PROCEED TURN RIGHT INTO LIBERTAS ROAD DROP OFF AND LOAD, PROCEED TURN RIGHT INTO LIBERTAS ROAD DROP OFF AND LOAD, PROCEED TURN RIGHT INTO STELLENBERG AVENUE DROP OFF AND LOAD, PROCEED AND TURN RIGHT INTO HANS STRYDOM ROAD DROP OFF AND LOAD, PROCEED AND TURN RIGHT INTO HANS STRYDOM ROAD DROP OFF AND LOAD, PROCEED AND TURN RIGHT INTO HANS STRYDOM ROAD DROP OFF AND LOAD, PROCEED AND TURN RIGHT DROP OFF AND LOAD, PROCEED AND TURN DROP OFF AND LOAD, PROCEED AND TURN DROP OFF AND LOAD, PROCEED AND DROP OFF AND LOAD, PROCEED AND TURN DROP OFF AND LOAD, PROCEED AND PASS WOOD LANDS BOULEVARD AND GOLF COURT DROP OFF AND LOAD, PROCEED STRAIGHT UPTO OLIVEWOOD CENTRE DROP OFF AND LOAD, PROCEED STRAIGHT UPTO OLIVEWOOD CENTRE DROP OFF AND LOAD, PROCEED STRAIGHT UPTO OLIVEWOOD CENTRE DROP OFF AND LOAD, PROCEED STRAIGHT UPTO ELARDUS PARK SHOPPING CENTRE DROP OFF AND LOAD.

RETURN BACK THE SAME ROUTE, DROP OFF AND LOAD.

7.1.1.3 DENNEBOOM/MAMELODI EAST TAXI RANK (Origin), ONBEKEND/WELBEKEND TEMPORARY ALLOCATED TAXI RANK (Destination) - GPTSHMATA1924(1001MY1205UD00052118)FROM DENNEBOOM/MAMELODI EAST TAXI RANK LOAD, PROCEED AND JOIN MASAKHANE ROAD, PROCEED AND JOIN SIMON VER MOOTEN ROAD DROP OFF AND LOAD, PROCEED AND TURN LEFT INTO LYWOOD ROAD DROP OFF AND LOAD, PROCEED AND TURN RIGHT INTO HANS STRYDOM ROAD DROP OFF AND LOAD, PROCEED AND TURN LEFT INTO GARSFONTEIN ROAD DROP OFF AND LOAD, PROCEED AND PASS PRETORIA EAST HOSPITAL DROP OFF AND LOAD, PASS WOODLANDS BOULEVARD, MOOIKLOOF, RIETFONTIEN, GROOTFONTEIN, TIERPOORT, PROCEED AND TURN LEFT INTO R25 TO BRONKHORSPRUIT, PROCEED AND TURN LEFT INTO M6(LYNWOOD ROAD) DROP OFF AND LOAD.

RETURN BACK THE SAME ROUTE, DROP OFF AND LOAD.

7.1.1.3 DENNEBOOM/MAMELODI EAST TAXI RANK (Origin), BROOKLYN TAXI RANK (Destination) -GPTSHMATA1925(1001MY1000L300052119)FROM DENNEBOOM/MAMELODI EAST TAXI RANK LOAD, PROCEED AND JOIN MASAKHANE ROAD, PROCEED AND JOIN SIMON VER MOOTEN ROAD DROP OFF AND LOAD, PROCEED AND TURN RIGHT INTO N4, TO PRETORIA, PROCEED AND TURN LEFT INTO GORDON ROAD DROP OFF AND LOAD, PROCEED AND JOIN DUNCAN ROAD DROP OFF AND LOAD, PROCEED UPTO BROOKLYN SHOPPING CENTRE TAXI RANK DROP OFF AND LOAD.

RETURN ROUTE:

FROM BROOKLYN SHOPPING CENTRE TAXI RANK LOAD, PROCEED INTO DUNCAN STREET, PROCEED AND TURN RIGHT INTO LYNWOOD ROAD DROP OFF AND LOAD, PROCEED AND TURN LEFT INTO LYNBURN ROAD DROP OFF AND LOAD, PROCEED TURN RIGHT INTO WATER MEYER STREET DROP OFF AND LOAD, PROCEED AND JOIN WATLOO ROAD, TURN LEFT INTO ZASM ROAD, PROCEED STRAIGHT INTO DENNEBOOM/MAMELODI EAST TAXI RANK.

7.1.1.3 DENNEBOOM/MAMELODI EAST TAXI RANK (Origin), CENTURION TAXI RANK (Destination) -GPTSHMATA1926(1001MY1001KT00052120)FROM DENNEBOOM/MAMELODI EAST MAIN TAXI RANK, LOAD, PROCEED INTO MASAKHANE ROAD, PROCEED INTO WATLOO ROAD, PROCEED INTO WATERMEYER ROAD, PROCEED AND TURN RIGHT INTO N4 WEST, PROCEED ANDD TURN LEFT INTO N1 SOUTH, PROCEED AND OFFRAMP LEFT INTO JOHN VOSTER DRIVE, PROCEED AND TURN RIGHT INTO LENCHEN AVENUE, TURN LEFT INTO SOUTH STREET, TURN LEFT INTO CENTURION MAIN TAXI RANK, OFFLOAD AND LOAD.

RETURN TRIP.

FROM CENTURION MAIN TAXI RANK, LOAD, TURN RIGHT INTO SOUTH STREET, PROCEED AND TURN RIGHT INTO HEUEEL STREET, PROCEED AND TURN LEFT INTO JOHN VOSTER DRIVE, PROCEED AND TURN LEFT INTO N1 NORTH, PROCEED AND TURN LEFT INTO N4 EAST, PROCEED AND TURN LEFT INTO WATERMEYER ROAD, PROCEED AINTO WATLOO ROAD, TURN LEFT INTO ZASM STREET, PROCEED AND TURN RIGHT INTO MASAKHANE ROAD, PROCEED AND ENTER DENNEBOOM STATION MAIN TAXI RANK, OFFLOAD AND LOAD, 7.1.1.3 DENNEBOOM/MAMELODI EAST TAXI RANK (Origin), MIDRAND/ALEXANDRA/SANDTON CITY (Destination) -GPTSHMATA1927(1001MY1001KO10052121)FROM DENNEBOOM/MAMELODI EAST MAIN TAXI RANK, LOAD, PROCEED INTO MASAKHANE ROAD, PROCEED INTO WATLOO ROAD, PROCEED STRAIGHT INTO WATERMEYER ROAD, PROCEED AND TURN RIGHT INTO N4 WEST, PROCEED AND TURN LEFT N1 SOUTH, PROCEED AND PASS CENTURION, PROCEED TURN LEFT INTO OLD JOHANNESBURG ROAD, PROCEED AND TURN RIGHT INTO BRAKFONTEIN ROAD, PROCEED AND TURN LEFT INTO OLD JOHANNESBURG ROAD. PROCEED AND TURN RIGHT INTO R562 WEST, TURN LEFT INTO NOORDWYK LEYER ROAD, PLROCEED AND TURN LEFT INTO VODACOM BOULEVARD, OFFLOAD ONLY, TURN BACK INTO BOULEVARD ROAD, PROCEED AND TURN LEFT INTO NOORDWYK LEYER ROAD, PROCEED AND TURN LEFT INTO NEW ROAD AVENUE, PROCEED AND TURN RIGHT INTO OLD PRETORIA MAIN ROAD, PROCEED AND TURN LEFT INTO SUID STREET, PROCEED INTO MIDRAND TAXI RANK, OFFLOAD ONLY, TURN RIGHT INTO SUID STREET, TURN LEFT INTO OLD PRETORIA MAIN ROAD, PROCEED AND TURN RIGHT INTO ALLENDALE ROAD, TURN LEFT MI SOUTH, PROCEED AND OFFRAMP LEFT INTO WOODMEAD ROAD, PROCEED AND TURN LEFT INTO WOODMEAD DRIVE. PROCEED AND TURN RIGHT INTO PRETORIA MAIN ROAD, PROCEED AND TURN LEFT INTO WATT AVENUE, PROCEED AND TURN LEFT INTO THIRD AVENUE, PROCEED INTO ALEXANDER MAIN TAXI RANK, OFFLOAD ONLY, PROCEED AND TURN RIGHT INTO THIRD AVENUE, PROCEED AND TURN LEFT INTO OLD PRETORIA MAIN ROAD, PROCEED AND TURN RIGHT INTO M85 (ARTRIGHT DRIVE), PROCEED AND TURN LEFT INTO KATHERINE AVENUE, TURN RIGHT SANDTON CITY MAIN TAXI RANK, OFFLOAD AND LOAD.

RETURN BACK USING SAME ROUTE.

7.1.1.3 DENNEBOOM/MAMELODI EAST TAXI RANK (Origin), HAMMANSKRAAL/KOPANONG MAIN TAXI RANK (Destination) - GPTSHMATA1928(1001MY1001N100052122)FROM DENNEBOOM STATION MAIN TAXI RANK, LOAD, TURN LEFT INTO TSAMAYA ROAD, PROCEED STRAIGHT INTO STORMVOEL STREET, PROCEED AND TURN RIGHT INTO N1 NORTH, PROCEED TURN LEFT AT WALLMANSTHAL OFF RAMP, TURN RIGHT INTO R101 NORTH, PROCEED AND CROSS DOUGLAS ROAD, PROCEED AND TURN LEFT INTO HAMMANSKRAAL/KOPANONG MAIN TAXI RANK.

FROM HAMMANSKRAAL KOPANONG MAIN TAXI RANK, LOAD, TURN RIGHT INTO HERMAN STREET, TURN RIGHT INTO R101, TURN LEFT TOWARDS WALLMANSTHAL ROAD, PROCEED AND TURN RIGHT INTO N1 SOUTH, PROCEED AND TURN LEFT INTO STORMVOEL/MAMELODI OFF RAMP, PROCEED AND TURN LEFT STORMVOEL ROAD, PROCEED AND TURN RIGHT INTO MASAKHANE ROAD, TURN RIGHT INTO ZASM STREET, PROCEE INTO DENNEBOOM MAIN TAXI RANK. OFFLOAD AND LOAD

7.1.1.3 DENNEBOOM STATION MAIN TAXI RANK (Origin), EKANGALA TEMPORARY ALLOCATED TAXI RANK (Destination) - GPTSHMATA1929(1001MY1201D410052123)FROM DENNEBOOM STATION LOAD, TURN RIGHT INTO TSAMAYA ROAD, PROCEED AND TURN LEFT INTO BAVIAAN ROAD,PROCEED AND RIGHT INTO CULLINAN ROAD, PROCEED AND PASS CULLINAN SHOPPING CENTRE, PROCEED AND TURN LEFT INTO BRONKORSPRUIT ROAD, PROCEED AND TURN RIGHT INTO EKANGALA TAXI RANK, OFFLOAD AND LOAD.

RETURN SAME ROUTE

7.1.1.3 DENNEBOOM/MAMELODI EAST TAXI RANK (Origin), WONDERBOOM STATION/WONDERPARK/ROSSLYN (Destination) - GPTSHMATA1931(1001MY1000N800052124)FROM DENNEBOOM/MAMELODI EAST TAXI RANK LOAD, INTO TSAMAYA ROAD PROCEED AND JOIN STORMVOEL PROCEED TURN RIGHT INTO N1 TO PIETERSBURG PROCEED TURN LEFT INTO ZAMBESI DRIVE PROCEED PASS KOLONADE, SINOVILLE PROCEED AND TURN RIGHT INTO LAVENDER ROAD, TURN LEFT INTO ONDERSTEPOORT ROAD TURN LEFT INTO M1 TO PRETORIA PROCEED UPTO WONDERBOOM STATION DROP OFF AND LOAD, TURN RIGHT INTO RACHEL DE BEER STREET PROCEED PASS THERESA PARK DROP OFF, PROCEED ON RACHEL DE BEER, PROCEED AND JOIN BRITS ROAD, CROSS OVER (R80) MABOPANE HIGHWAY TURN RIGHT INTO HEINRICH AVENUE TURN RIGHT INTO WONDERPARK SHOPPING CENTRE DROP OFF AND LOAD, FROM WONDERPARK SHOPPING CENTRE TURN LEFT INTO HEINRICH AVENUE TURN LEFT INTO BRITS ROAD PROCEED AND TURN LEFT INTO R80 MABOPANE HIGHWAY PROCEED UNTIL AT ROSSLYN OFF RAMP TURN LEFT INTO BRITS ROAD PROCEED AND JOIN ROSSLYN ROAD INTO ROSSLYN SHOPPING CENTRE DROP OFF AND LOAD,

RETURN BACK SAME ROUTE TO WONDERBOOM STATION, TURN RIGHT INTO ONDERSTEPOORT ROAD PROCEED AND TURN RIGHT INTO LAVENDER ROAD PROCEED AND TURN LEFT INTO ZAMBESI ROAD PROCEED, PASS SINOVILLE, PASS KOLONADE PROCEED AND TURN RIGHT INTO N1 SOUTH PROCEED AND TURN LEFT INTO STORNVOEL / MAMELODI OFF RAMP PROCEED AND TURN LEFT STORMVOEL ROAD TURN RIGHT INTO MASAKHANE ROAD TURN RIGHT INTO ZASM STREET, TURN RIGHT INTO DENNEBOOM STATION DROP OFF.

7.1.1.3 DENNEBOOM/MAMELODI EAST TAXI RANK (Origin), WONDERBOOM STATION/WONDERPARK/ROSSLYN (Destination) - GPTSHMATA1931A1(1001MY1000N900052125)FROM DENNEBOOM/MAMELODI EAST TAXI RANK LOAD, INTO TSAMAYA ROAD PROCEED AND JOIN STORMVOEL PROCEED TURN RIGHT INTO N1 TO PIETERSBURG PROCEED TURN LEFT INTO ZAMBESI DRIVE PROCEED PASS KOLONADE, SINOVILLE PROCEED AND TURN RIGHT INTO LAVENDER ROAD, TURN LEFT INTO ONDERSTEPOORT, PROCEED AND PASS AKASIA, PROCEED AND JOIN BRITS ROAD PROCEED AND JOIN ROSSELYN ROAD, PROCEED STRAIGHT INTO ROSSLYN TAXI RANK DROP OFF AND LOAD.

RETURN BACK THE SAME ROUTE. DROP OFF AND LOAD.

7.1.1.3 DENNEBOOM STATION MAIN TAXI RANK (Origin), DENNILTON MAIN TAXI RANK* (Destination) -GPSTH(MATA)1933 (1001MY10020G00170533)FROM DENNEBOOM/ MAMELODI EAST TAXI RANK LOAD, TURN RIGHT INTO TSAMAYA ROAD, PROCEED AND TURN LEFT INTO BAVIAAN ROAD, PROCEED STRAIGHT AND JOIN MOLOTO, PROCEED AND PASS MOLOTO VILLAGE, PROCEED AND TURN LEFT INTO KWAMHLANGA TAXI RANK, OFF LOAD AND RETURN BACK TO MOLOTO ROAD, PROCEED AND TURN RIGHT INTO DENNILTON ROAD, PROCEED AND OFFF LOAD AT MOTHETSI SHOPPING CENTER, PHILADELPHIA HOSPITAL, TURN RIGHT INTO VERINA ROAD, TURN LEFT INTO DENNILTON TAXI RANK, OFFLOAD AND LOAD.

RETURN BACK SAME ROUTE TO DENNEBOOM /MAMELODI EAST TAXI RANK.

- 7.1.1.3 DENNEBOOM STATION MAIN TAXI RANK (Origin), Gapamadi (Greater Groblersdal Rural) (Destination) -GPSTH(MATA)1934 (1001MY52096L10170534)DENNEBOOM /MAMELODI EAST TAXI RANK. GA-GAPANE MAIN TAXI RANK FROM DENNEBOOM/MAMELODI EAST TAXI RANK, LOAD, TURN LEFT INTO TSAMAYA ROAD, PROCEED STRAIGHT AND JOIN STORMVOEL ROAD, TURN RIGHT INTO N1 NORTH, OFFRAMP INTO TZANEEN ROAD, PROCEED AND PASS PIETERSBURG, TURN RIGHT INTO SOLOMON DALE ROAD, PROCEED AND PASS MOEKETSI RAILWAY STATION, JOIN DUIWELKLOOF ROAD, TURN LEFT INTO MODJADJI DRIVE, TURN LEFT INTO GA-KGAPANE MAIN TAXI RANK. OFF-LOAD AND LOAD. RETURN BACK SAME ROUTE TO DENNEBOOM /MAMELODI EAST TAXI RANK.
- 7.1.1.4 DENNEBOOM\MAMELODI MAIN TAXI RANK (Origin), CENTURION TAXI RANK (Destination) -GPTSH(MATA)1935(1001P91001KT00170561)ALTERNATIVE: From N1 turn left into Rigel Avenue, turn right into Rigel Avenue proceed straight and turn left into Nepture street proceed and turn left into Orion street and turn right into Muskejaad street proceed turn right into Cliff street proceed into Skilpal street proceed and turn left into Elephant street proceed and turn left into Cliff street.

Proceed and off rand into Delmas Road turn right into Hans strydom proceed and join M10 Sunderland Ridge turn left into Kruger Avenue turn right into Hofmeyer turn left into Botha Avenue proceed and turn right into M19 Cantonment Road.

Proceed and join Rabie proceed and turn left into Jean Avenue proceed and turn right into Hendrick Verwoed Avenue. Proceed and turn left into Embarkment road proceed and turn right into Gordon Hood and turn left into Heuwel Avenue proceed and turn right into Mike Crawford street proceed into Centurion taxi rank. RETURN ROUTE FROM CENTURION TO MAMELODI

Nellmapius to John Voster.

From Centurion main taxi rank proceed and turn right into South street proceed and turn right into Heuwel street proceed and turn left into John Voster proceed and turn left into Nellmapius road proceed straight pass R21 proceed and turn left into Delmas Road proceed and turn right into N1 north proceed and join N4 proceed and turn left into Water Meyer proceed and join Watloo Road proceed and turn right into Tsamaya Road, proceed and turn right into Denneboom main taxi rank.

7.1.1.4 Silverton (Old Pretoria Rd) (Origin), EASTLYN PLAZA MAIN TAXI RANK (Destination) -

GPTSH(MATA)1936(1000PH1001TZ00170565)From Silverton station on Moreleta street proceed straight towards west turn right into Dykor street proceed straight, turn left into Stormvoel street proceed straight turn right into Malgas road and turn left into East Lynn taxi rank. Drop off and load all the way.

B. From Silverton station on Moreleta street towards west proceed straight turn right into Cresswell street proceed turn left into koedoespoort street proceed straight into Baviaanspoort road and turn left into Malgas street and turn left into East Lynn taxi tank. Drop off and load all the way.

7.1.1.4 Silverton (Old Pretoria Rd) (Origin), Silverton (Old Pretoria Rd) (Destination) -

GPTSH(MATA)1937(1000PH1000PH00170570)FROM SILVERTON RAILWAY STATION TO AROUND SILVERTON AREA

From Silverton station on Moreleta street towards west proceed straight turn left into Cresswell street proceed turn right into Pretoria Road proceed straight turn left into Cussonia street proceed straight turn left into Onida street proceed join Fakkel street proceed straight turn left into Moreleta street to Silverton station load and off load. Drop off and load all the way.

B. From Silverton station on Moreleta street toward west into Dykor street proceed straight turn left into Pretoria street proceed and turn right into Fakkel street proceed and turn left into President street proceed straight turn left into Van wyk street proceed straight turn left into Jansmyn street proceed and turn right into Fountain street proceed turn left into Moreleta street. Proceed up to Silverton station informal taxi rank, drop off and load all the way.

7.1.1.4 DENNEBOOM\MAMELODI MAIN TAXI RANK (Origin), DE LA REY (Lyttleton Manor) (Destination) -

GPTSH(MATA)1938(1001P91372YD00170574)ALTERNATIVE

From Denneboom – Simon Ver Mooten turn left proceed – drop and load on corner Hans Strydom (M10) and R104 (Bronkhorstpruit) proceed straight drop and load into Mooiplaas A.H. proceed into Pienaarspoort A.H. area drop and load proceed and turn right on R515 (R25) Kempton park. Proceed into Bapsfontein A.H. Road. Proceed drop & load in Donkerhoek A.H. area proceed drop/load in Boschkop A.H. area proceed drop/load in Kanana informal settlement area.

Proceed and turn left into R25 drop/load on Rietfontein A.H. area proceed drop/load in Dorstfontein A.H. area proceed drop/load in Vaalbank A.H. area. Proceed and turn left into Dela Ray street proceed turn right into Lamhan street informal taxi rank.

Return the same route drop off and load all the way.

RETURN ROUTE

From Onbekend informal taxi rank proceed straight on R25 Bronkhorstpruit Road proceed and pass corner M6 and R25 informal taxi rank proceed on R25 north and turn left into R515 (R25) proceed and turn left into R104 proceed and turn right into Hans Strydom proceed into Mamelodi East taxi rank drop off and load all the way.

7.1.1.4 DENNEBOOM/MAMELODI EAST TAXI RANK (Origin), SOSHANGUVE (SOSHANGUVE) (Destination) -GPTSH(MATA)1936A(1001QA1000MW00170899)From Denneboom Taxi Rank in Mamelodi via Stormvoel Road into N1 High way join to Bakwena Platinum Road- join Mabopane High Way (R80) – join Commissioner Street- proceed and turn right into Buitekant Street – proceed and turn left into Rietgat Taxi Rank and back to Mamelodi using the same route off loading only.

From Rietgat Taxi rank in Soshanguve- turn right into Buitekant Street- proceed into Commissioner Street – join Mabopane High Way (R80) join Bakwena Platinum Road join N1 High Way into Stormvoel Road turn right into Denneboom Taxi rank off loading only and return back to Soshanguve using the same route. ALTERNATIVE ROUTE

From Denneboom Taxi Rank in Mamelodi turn left into Stormvoel road, proceed with Stormvoel road, turn right into N1 Pietersburg High Way proceed and turn left into Walmanstal R163 road proceed and turn right into Hammanskraal R101 road, turn right into Rooival R101 road proceed and turn right into Soutpans M35 road, proceed and turn left into Soshanguve road and turn right into Commissioner road proceed and turn right into Buitekant Street proceed and turn left into Rietgat Taxi Rank in Soshanguve and return using the same route(back to denneboom taxi rank) in Mamelodi.

- 7.1.1.4 MAMELODI EAST TEMPORARY ALLOCATED TAXI RANK (Origin), ROSSLYN MAIN TAXI RANK (Destination) -GPTSH(MATA)1931A1(10024D1001Q600170903)From Mamelodi East informal Taxi Rank join Baviaan Road proceed and turn left into Zambezi/ cullinan Road proceed, drop and load at Baviaanspoort, kameeldrift, Zambezi Shopping mall, kolonade, Sinoville proceed and turn right into Lavender road, turn left into Onderstepoort, proceed and pass Akasia proceed and join Brits Road proceed and join Rosslyn road proceed and turn left into Rosslyn Shopping Centre proceed and turn left into Rosslyn Taxi Rank drop and load all the way.
- 7.1.1.4 DENNEBOOM/MAMELODI EAST TAXI RANK (Origin), TEMBISA OAKMOOR TAXI RANK (Destination) -GPTSHMATA1932(1001MY1001MK10052126)FROM DENNEBOOM/MAMELODI EAST TAXI RANK LOAD, PROCEED AND JOIN MASAKHANE ROAD, PROCEED AND JOIN WATLOO ROAD, PROCEED AND JOIN WATER MEYER ROAD, TURN RIGHT INTO N4 WEST, PROCEED AND TURN LEFT INTO N1 SOUTH, PROCEED TURN LEFT INTO JAN SMUTS OFF RAMP (R21) PROCEED AND TURN LEFT INTO OLIFANTSFONTEIN OFF RAMP, TURN RIGHT OLD KEMPTON PARK ROAD DROP OFF, PROCEED STRAIGHT AND TURN LEFT INTO OLD KEMPTON PARK DROP OFF ROAD, TURN RIGHT INTO TEMBISA SOUTH ROAD DROP OFF, PROCEED AND TURN LEFT INTO BRIAN MAZIBUKO STREET DROP OFF, PROCEED STRAIGHT INTO TEMBISA OAKMOOR TAXI RANK DROP OFF AND LOAD.

RETURN BACK THE SAME ROUTE.

7.1.1.4 DENNEBOOM/MAMELODI EAST TAXI RANK (Origin), TEMBISA OAKMOOR TAXI RANK (Destination) -GPTSHMATA1932A1(1001MY1001MK10052127)FROM DENNEBOOM/MAMELODI EAST TAXI RANK LOAD, PROCEED AND JOIN MASAKHANE ROAD, PROCEED AND JOIN WATLOO ROAD, PROCEED AND JOIN WATER MEYER ROAD, TURN RIGHT INTO N4 WEST, PROCEED AND TURN LEFT INTO N1 SOUTH, PROCEED TURN LEFT INTO BOTHA AVENUE, DROP OFF AT IRENE STATION, PROCEED AND JOIN IRENE ROAD, PROCEED STRAIGHT UNTIL AT OLIFANTS FONTEIN ROAD DROP OFF, PROCEED AND PASS TEMBISA HOSPITAL DROP OFF, PROCEED AND JOIN BRIAN MAZIBUKO STREET, PROCEED STRAIGHT INTO TEMBISA OAKMOOR TAXI RANK DROP OFF AND LOAD.

RETURN BACK THE SAME ROUTE.

7.1.1.4 DENNEBOOM STATION MAIN TAXI RANK (Origin), NELLMAPIUS\EXT1,2,3,4 (Destination) -GPTSHMATA1916(1001MY1001PO00052312)FROM DENNEBOOM STATION MAIN TAXI RANK .TURN LEFT INTO MASAKHANE ROAD,JOIN SIMON VERMOOTEN ROAD,DROP OFF AND LOAD,TURN LEFT INTO PRETORIA ROAD,TURN LEFT INTO LOV DRIVE AVENUE INTO NELLMAPIUS. DROP OFF AND LOAD.

RETURN BACK THE SAME ROUTES.

7.1.1.4 DENNEBOOM/MAMELODI EAST TAXI RANK (Origin), Cullinan (Oak Ave & R513) (Destination) -GPTSH(MATA)1930(1001QA1000Q210120460)FROM DENNEBOOM/ MAMELODI EAST TAXI RANK LOAD, TURN RIGHT INTO TSAMAYA ROAD, PROCEED AND TURN LEFT INTO BAVIAAN ROAD, PROCEED AND RIGHT INTO CULLINAN ROAD, PROCEED STRAIGHT INTO CULLINAN SHOPPING CENTRE DROP OFF AND LOAD, AND RETURN BACK SAME ROUTE TO DENNEBOOM /MAMELODI EAST TAXI RANK.

- 7.2.) Current List of Routes
- 7.2.1.) Minibus taxi-type service
- 7.2.1.1. DENNEBOOM/MAMELODI EAST TAXI RANK (Origin), Cullinan (Oak Ave & R513) (Destination) -GPTSH(MATA)1930(1001QA1000Q210120460)FROM DENNEBOOM/ MAMELODI EAST TAXI RANK LOAD, TURN RIGHT INTO TSAMAYA ROAD, PROCEED AND TURN LEFT INTO BAVIAAN ROAD, PROCEED AND RIGHT INTO CULLINAN ROAD, PROCEED STRAIGHT INTO CULLINAN SHOPPING CENTRE DROP OFF AND LOAD, AND RETURN BACK SAME ROUTE TO DENNEBOOM /MAMELODI EAST TAXI RANK.
- 7.2.1.2. DENNEBOOM STATION MAIN TAXI RANK (Origin), PRETORIA BLOED STREET MAIN TAXI RANK (Destination) -GPTSHMATA1901(1001MY10010L00052037)FROM DENNEBOOM/MAMELODI EAST TAXI RANK, LOAD, TURN LEFT INTO TSAMAYA ROAD,PROCEED TO WATLOO ROAD, TURN RIGHT INTO OLD PRETORIA ROAD, PROCEED INTO CHURCH STREET, PROCEED AND TURN LEFT INTO PRINSLOO STREET,TURN RIGHT INTO PRETORIUS STREET, TURN RIGHT INTO VANDER WALT STREET, PROCEED AND TURN RIGHT INTO BLOED STREET TAXI RANK, OFFLOAD AND LOAD. OFFLOAD AND LOAD ALL THE WAY.

RETURN ROUTE:

FROM BLOED STREET MAIN TAXI RANK, LOAD, TURN RIGHT INTO PRINSLOO STREET, PROCEED AND TURN LEFT INTO VERMELEUN STREET, PROCEED INTO CHURCH STREET, PROCEED TO OLD PRETORIA ROAD, PROCEED AND TURN LEFT INTO WATLOO ROAD, TURN INTO ZASM STREET, TURN INTO MASAKHANE ROAD, PROCEED AND ENTER DENNEBOOM/ MAMELODI EAST TAXI RANK, OFFLOAD AND LOAD ALL THE WAY.

7.2.1.3. DENNEBOOM/MAMELODI EAST TAXI RANK (Origin), TEMBISA OAKMOOR TAXI RANK (Destination) -GPTSHMATA1932A1(1001MY1001MK10052127)FROM DENNEBOOM/MAMELODI EAST TAXI RANK LOAD, PROCEED AND JOIN MASAKHANE ROAD, PROCEED AND JOIN WATLOO ROAD, PROCEED AND JOIN WASER MEYER ROAD, TURN RIGHT INTO N4 WEST, PROCEED AND TURN LEFT INTO N1 SOUTH, PROCEED TURN LEFT INTO BOTHA AVENUE, DROP OFF AT IRENE STATION, PROCEED AND JOIN IRENE ROAD, PROCEED STRAIGHT UNTIL AT OLIFANTS FONTEIN ROAD DROP OFF, PROCEED AND PASS TEMBISA HOSPITAL DROP OFF, PROCEED AND JOIN BRIAN MAZIBUKO STREET, PROCEED STRAIGHT INTO TEMBISA OAKMOOR TAXI RANK DROP OFF AND LOAD.

RETURN BACK THE SAME ROUTE.

7.2.1.4. DENNEBOOM STATION MAIN TAXI RANK (Origin), NELLMAPIUS\EXT1,2,3,4 (Destination) -GPTSHMATA1916(1001MY1001PO00052312)FROM DENNEBOOM STATION MAIN TAXI RANK .TURN LEFT INTO MASAKHANE ROAD,JOIN SIMON VERMOOTEN ROAD,DROP OFF AND LOAD,TURN LEFT INTO PRETORIA ROAD,TURN LEFT INTO LOV DRIVE AVENUE INTO NELLMAPIUS. DROP OFF AND LOAD.

RETURN BACK THE SAME ROUTES.

7.2.1.5. DENNEBOOM/MAMELODI EAST TAXI RANK (Origin), WONDERBOOM STATION/WONDERPARK/ROSSLYN (Destination) - GPTSHMATA1931A1(1001MY1000N900052125)FROM DENNEBOOM/MAMELODI EAST TAXI RANK LOAD, INTO TSAMAYA ROAD PROCEED AND JOIN STORMVOEL PROCEED TURN RIGHT INTO N1 TO PIETERSBURG PROCEED TURN LEFT INTO ZAMBESI DRIVE PROCEED PASS KOLONADE, SINOVILLE PROCEED AND TURN RIGHT INTO LAVENDER ROAD, TURN LEFT INTO ONDERSTEPOORT, PROCEED AND PASS AKASIA, PROCEED AND JOIN BRITS ROAD PROCEED AND JOIN ROSSELYN ROAD, PROCEED STRAIGHT INTO ROSSLYN TAXI RANK DROP OFF AND LOAD.

RETURN BACK THE SAME ROUTE. DROP OFF AND LOAD.

7.2.1.6. DENNEBOOM/MAMELODI EAST TAXI RANK (Origin), TEMBISA OAKMOOR TAXI RANK (Destination) -GPTSHMATA1932(1001MY1001MK10052126)FROM DENNEBOOM/MAMELODI EAST TAXI RANK LOAD, PROCEED AND JOIN MASAKHANE ROAD, PROCEED AND JOIN WATLOO ROAD, PROCEED AND JOIN WATER MEYER ROAD, TURN RIGHT INTO N4 WEST, PROCEED AND TURN LEFT INTO N1 SOUTH, PROCEED TURN LEFT INTO JAN SMUTS OFF RAMP (R21) PROCEED AND TURN LEFT INTO OLIFANTSFONTEIN OFF RAMP, TURN RIGHT OLD KEMPTON PARK ROAD DROP OFF, PROCEED STRAIGHT AND TURN LEFT INTO OLD KEMPTON PARK DROP OFF ROAD, TURN RIGHT INTO TEMBISA SOUTH ROAD DROP OFF, PROCEED AND TURN LEFT INTO BRIAN MAZIBUKO STREET DROP OFF, PROCEED STRAIGHT INTO TEMBISA OAKMOOR TAXI RANK DROP OFF AND LOAD.

RETURN BACK THE SAME ROUTE.

7.2.1.7. DENNEBOOM/MAMELODI EAST TAXI RANK (Origin), WONDERBOOM STATION/WONDERPARK/ROSSLYN (Destination) - GPTSHMATA1931(1001MY1000N800052124)FROM DENNEBOOM/MAMELODI EAST TAXI RANK LOAD, INTO TSAMAYA ROAD PROCEED AND JOIN STORMVOEL PROCEED TURN RIGHT INTO N1 TO PIETERSBURG PROCEED TURN LEFT INTO ZAMBESI DRIVE PROCEED PASS KOLONADE, SINOVILLE PROCEED AND TURN RIGHT INTO LAVENDER ROAD, TURN LEFT INTO ONDERSTEPOORT ROAD TURN LEFT INTO M1 TO PRETORIA PROCEED UPTO WONDERBOOM STATION DROP OFF AND LOAD, TURN RIGHT INTO RACHEL DE BEER STREET PROCEED PASS THERESA PARK DROP OFF, PROCEED ON RACHEL DE BEER, PROCEED AND JOIN BRITS ROAD, CROSS OVER (R80) MABOPANE HIGHWAY TURN RIGHT INTO HEINRICH AVENUE TURN RIGHT INTO WONDERPARK SHOPPING CENTRE DROP OFF AND LOAD, FROM WONDERPARK SHOPPING CENTRE TURN LEFT INTO HEINRICH AVENUE TURN LEFT INTO BRITS ROAD PROCEED AND TURN LEFT INTO R80 MABOPANE HIGHWAY PROCEED UNTIL AT ROSSLYN OFF RAMP TURN LEFT INTO BRITS ROAD PROCEED AND JOIN ROSSLYN ROAD INTO ROSSLYN SHOPPING CENTRE DROP OFF AND LOAD.

RETURN BACK SAME ROUTE TO WONDERBOOM STATION, TURN RIGHT INTO ONDERSTEPOORT ROAD PROCEED AND TURN RIGHT INTO LAVENDER ROAD PROCEED AND TURN LEFT INTO ZAMBESI ROAD PROCEED, PASS SINOVILLE, PASS KOLONADE PROCEED AND TURN RIGHT INTO N1 SOUTH PROCEED AND TURN LEFT INTO STORNVOEL / MAMELODI OFF RAMP PROCEED AND TURN LEFT STORMVOEL ROAD TURN RIGHT INTO MASAKHANE ROAD TURN RIGHT INTO ZASM STREET, TURN RIGHT INTO DENNEBOOM STATION DROP OFF.

7.2.1.8. DENNEBOOM/MAMELODI EAST TAXI RANK (Origin), HAMMANSKRAAL/KOPANONG MAIN TAXI RANK (Destination) - GPTSHMATA1928(1001MY1001N100052122)FROM DENNEBOOM STATION MAIN TAXI RANK, LOAD, TURN LEFT INTO TSAMAYA ROAD, PROCEED STRAIGHT INTO STORMVOEL STREET, PROCEED AND TURN RIGHT INTO N1 NORTH, PROCEED TURN LEFT AT WALLMANSTHAL OFF RAMP, TURN RIGHT INTO R101 NORTH, PROCEED AND CROSS DOUGLAS ROAD, PROCEED AND TURN LEFT INTO HAMMANSKRAAL/KOPANONG MAIN TAXI RANK.

FROM HAMMANSKRAAL KOPANONG MAIN TAXI RANK, LOAD, TURN RIGHT INTO HERMAN STREET, TURN RIGHT INTO R101, TURN LEFT TOWARDS WALLMANSTHAL ROAD, PROCEED AND TURN RIGHT INTO N1 SOUTH, PROCEED AND TURN LEFT INTO STORMVOEL/MAMELODI OFF RAMP, PROCEED AND TURN LEFT STORMVOEL ROAD, PROCEED AND TURN RIGHT INTO MASAKHANE ROAD, TURN RIGHT INTO ZASM STREET, PROCEE INTO DENNEBOOM MAIN TAXI RANK. OFFLOAD AND LOAD

7.2.1.9. DENNEBOOM/MAMELODI EAST TAXI RANK (Origin), CENTURION TAXI RANK (Destination) -GPTSHMATA1926(1001MY1001KT00052120)FROM DENNEBOOM/MAMELODI EAST MAIN TAXI RANK, LOAD, PROCEED INTO MASAKHANE ROAD, PROCEED INTO WATLOO ROAD, PROCEED INTO WATERMEYER ROAD, PROCEED AND TURN RIGHT INTO N4 WEST, PROCEED ANDD TURN LEFT INTO N1 SOUTH, PROCEED AND OFFRAMP LEFT INTO JOHN VOSTER DRIVE, PROCEED AND TURN RIGHT INTO LENCHEN AVENUE, TURN LEFT INTO SOUTH STREET, TURN LEFT INTO CENTURION MAIN TAXI RANK, OFFLOAD AND LOAD.

RETURN TRIP.

FROM CENTURION MAIN TAXI RANK, LOAD, TURN RIGHT INTO SOUTH STREET, PROCEED AND TURN RIGHT INTO HEUEEL STREET, PROCEED AND TURN LEFT INTO JOHN VOSTER DRIVE, PROCEED AND TURN LEFT INTO N1 NORTH, PROCEED AND TURN LEFT INTO N4 EAST, PROCEED AND TURN LEFT INTO WATERMEYER ROAD, PROCEED AINTO WATLOO ROAD, TURN LEFT INTO ZASM STREET, PROCEED AND TURN RIGHT INTO MASAKHANE ROAD, PROCEED AND ENTER DENNEBOOM STATION MAIN TAXI RANK, OFFLOAD AND LOAD,

7.2.1.1 DENNEBOOM/MAMELODI EAST TAXI RANK (Origin), MIDRAND/ALEXANDRA/SANDTON CITY (Destination) -GPTSHMATA1927(1001MY1001KO10052121)FROM DENNEBOOM/MAMELODI EAST MAIN TAXI RANK, LOAD, PROCEED INTO MASAKHANE ROAD, PROCEED INTO WATLOO ROAD, PROCEED STRAIGHT INTO WATERMEYER ROAD, PROCEED AND TURN RIGHT INTO N4 WEST, PROCEED AND TURN LEFT N1 SOUTH, PROCEED AND PASS CENTURION, PROCEED TURN LEFT INTO OLD JOHANNESBURG ROAD, PROCEED AND TURN RIGHT INTO BRAKFONTEIN ROAD, PROCEED AND TURN LEFT INTO OLD JOHANNESBURG ROAD, PROCEED AND TURN RIGHT INTO R562 WEST, TURN LEFT INTO NOORDWYK LEYER ROAD, PLROCEED AND TURN LEFT INTO VODACOM BOULEVARD, OFFLOAD ONLY, TURN BACK INTO BOULEVARD ROAD, PROCEED AND TURN LEFT INTO NOORDWYK LEYER ROAD, PROCEED AND TURN LEFT INTO NEW ROAD AVENUE, PROCEED AND TURN RIGHT INTO OLD PRETORIA MAIN ROAD, PROCEED AND TURN LEFT INTO SUID STREET, PROCEED INTO MIDRAND TAXI RANK, OFFLOAD ONLY, TURN RIGHT INTO SUID STREET, TURN LEFT INTO OLD PRETORIA MAIN ROAD, PROCEED AND TURN RIGHT INTO ALLENDALE ROAD, TURN LEFT INTO SUID STREET, PROCEED AND TORN RIGHT INTO OLD PRETORIA MAIN ROAD, PROCEED AND TURN LEFT INTO SUID STREET, PROCEED AND TAXI RANK, OFFLOAD ONLY, TURN RIGHT INTO SUID STREET, TURN LEFT INTO OLD PRETORIA MAIN ROAD, PROCEED AND TURN RIGHT INTO ALLENDALE ROAD, TURN LEFT INTO SOUTH, PROCEED AND OFFRAMP LEFT INTO WOODMEAD ROAD, PROCEED AND TURN LEFT INTO WOODMEAD DRIVE, PROCEED AND TURN RIGHT INTO PRETORIA MAIN ROAD, PROCEED AND TURN LEFT INTO WATT AVENUE, PROCEED AND TURN LEFT INTO THIRD AVENUE, PROCEED INTO ALEXANDER MAIN TAXI RANK, OFFLOAD ONLY, PROCEED AND TURN RIGHT INTO THIRD AVENUE, PROCEED AND TURN LEFT INTO OLD PRETORIA MAIN ROAD, PROCEED AND TURN RIGHT INTO M85 (ARTRIGHT DRIVE), PROCEED AND TURN LEFT INTO KATHERINE AVENUE, TURN RIGHT SANDTON CITY MAIN TAXI RANK, OFFLOAD AND LOAD.

RETURN BACK USING SAME ROUTE.

7.2.1.1 DENNEBOOM/MAMELODI EAST TAXI RANK (Origin), ONBEKEND/WELBEKEND TEMPORARY ALLOCATED TAXI RANK (Destination) - GPTSHMATA1924(1001MY1205UD00052118)FROM DENNEBOOM/MAMELODI EAST TAXI RANK LOAD, PROCEED AND JOIN MASAKHANE ROAD, PROCEED AND JOIN SIMON VER MOOTEN ROAD DROP OFF AND LOAD, PROCEED AND TURN LEFT INTO LYWOOD ROAD DROP OFF AND LOAD, PROCEED AND TURN RIGHT INTO HANS STRYDOM ROAD DROP OFF AND LOAD, PROCEED AND TURN LEFT INTO GARSFONTEIN ROAD DROP OFF AND LOAD, PROCEED AND PASS PRETORIA EAST HOSPITAL DROP OFF AND LOAD, PASS WOODLANDS BOULEVARD, MOOIKLOOF, RIETFONTIEN, GROOTFONTEIN, TIERPOORT, PROCEED AND TURN LEFT INTO R25 TO BRONKHORSPRUIT, PROCEED AND TURN LEFT INTO M6(LYNWOOD ROAD) DROP OFF AND LOAD.

RETURN BACK THE SAME ROUTE, DROP OFF AND LOAD.

7.2.1.1 DENNEBOOM/MAMELODI EAST TAXI RANK (Origin), BROOKLYN TAXI RANK (Destination) -GPTSHMATA1925(1001MY1000L300052119)FROM DENNEBOOM/MAMELODI EAST TAXI RANK LOAD, PROCEED AND JOIN MASAKHANE ROAD, PROCEED AND JOIN SIMON VER MOOTEN ROAD DROP OFF AND LOAD, PROCEED AND TURN RIGHT INTO N4, TO PRETORIA, PROCEED AND TURN LEFT INTO GORDON ROAD DROP OFF AND LOAD, PROCEED AND JOIN DUNCAN ROAD DROP OFF AND LOAD, PROCEED UPTO BROOKLYN SHOPPING CENTRE TAXI RANK DROP OFF AND LOAD.

RETURN ROUTE:

FROM BROOKLYN SHOPPING CENTRE TAXI RANK LOAD, PROCEED INTO DUNCAN STREET, PROCEED AND TURN RIGHT INTO LYNWOOD ROAD DROP OFF AND LOAD, PROCEED AND TURN LEFT INTO LYNBURN ROAD DROP OFF AND LOAD, PROCEED TURN RIGHT INTO WATER MEYER STREET DROP OFF AND LOAD, PROCEED AND JOIN WATLOO ROAD, TURN LEFT INTO ZASM ROAD, PROCEED STRAIGHT INTO DENNEBOOM/MAMELODI EAST TAXI RANK.

7.2.1.1 DENNEBOOM/MAMELODI EAST TAXI RANK (Origin), ELARDUSPARK VIA MORELETA PARK TEMPORARY ALLOCATED TAXI RANK (Destination) - GPTSHMATA1922(1001MY1205MT00052115)FROM DENNEBOOM/MAMELODI EAST TAXI RANK LOAD, PROCEED AND JOIN MASAKHANE ROAD, PROCEED AND JOIN WATLOO ROAD, PROCEED AND JOIN WATER MEYER STREET DROP OFF AND LOAD, PROCEED AND TURN RIGHT INTO CUSSONIA STREET DROP OFF AND LOAD, PROCEED AND TURN LEFT INTO MEIRING NAUDE STREET DROP OFF AND LOAD, PROCEED AND CROSS LYNWOOD ROAD, PROCEED STRAIGHT INTO N1 SOUTH, PROCEED STRIAGHT AND TURN LEFT INTO DELMAS OFF RAMP, TURN RIGHT INTO ELARDUS PARK SHOPPING CENTRE DROP OFF AND LOAD.

RETURN BACK THE SAME ROUTE, DROP OFF AND LOAD.

7.2.1.1 DENNEBOOM/MAMELODI EAST TAXI RANK (Origin), WOODLOANDS/MORELETA EAST TEMPORARY ALLOCATED TAXI RANK (Destination) - GPTSHMATA1923(1001MY1205MW00052116)FROM DENNEBOOM/MAMELODI EAST TAXI RANK LOAD, PROCEED AND JOIN MASAKHANE ROAD, TURN LEFT INTO SIMON VER MOOTEN ROAD DROP OFF AND LOAD, PROCEED AND TURN LEFT INTO OLD PRETORIA ROAD DROP OFF AND LOAD, PROCEED TURN RIGHT INTO LIBERTAS ROAD DROP OFF AND LOAD, PROCEED TURN RIGHT INTO LIBERTAS ROAD DROP OFF AND LOAD, PROCEED TURN RIGHT INTO LIBERTAS ROAD DROP OFF AND LOAD, PROCEED TURN RIGHT INTO STELLENBERG AVENUE DROP OFF AND LOAD, PROCEED AND TURN RIGHT INTO HANS STRYDOM ROAD DROP OFF AND LOAD, PROCEED AND TURN LEFT INTO OLYMPUS DRIVE DROP OFF AND LOAD, PROCEED AND JOIN DEVILLE BOIS MARVIL DRIVE DROP OFF AND LOAD, PROCEED AND PROCEED AND JOIN DEVILLE BOIS MARVIL DRIVE DROP OFF AND LOAD, PROCEED STRAIGHT UPTO OLIVEWOOD CENTRE DROP OFF AND LOAD, PROCEED STRAIGHT UPTO OLIVEWOOD CENTRE DROP OFF AND LOAD, PROCEED STRAIGHT UPTO OLIVEWOOD CENTRE

RETURN BACK THE SAME ROUTE, DROP OFF AND LOAD.

7.2.1.1 DENNEBOOM/MAMELODI EAST TAXI RANK (Origin), SILVERLAKE TEMORARY ALLOCATED TAXI RANK (Destination) - GPTSHMATA1920A1(1001MY1000MM00052113)FROM DENNEBOOM/MAMELODI EAST TAXI RANK LOAD, PROCEED INTO MASAKHANE ROAD, PROCEED AND JOIN SIMON VER MOOTEN ROAD DROP OFF AND LOAD, PROCEED AND TURN LEFT INTO OLD PRETORIA ROAD DROP OFF AND LOAD, PROCEED AND TURN RIGHT INTO LIBERTAS ROAD DROP OFF AND LOAD, PROCEED AND TURN LEFT INTO STELLENBERG ROAD DROP OFF AND LOAD, PROCEED AND PASS HANSDRIJDOM ROAD, PROCEED INTO TRADE CENTRE DROP OFF AND LOAD. RETURN BACK THE SAME ROUTE, DROP OFF AND LOAD.

7.2.1.1 DENNEBOOM/MAMELODI EAST TAXI RANK (Origin), CONSTANTIA PARK TEMPORARY ALLOCATED TAXI RANK (Destination) - GPTSHMATA1921(1001MY1205OE00052114)FROM DENNEBOOM/MAMELODI EAST TAXI RANK LOAD, PROCEED AND JOIN MASAKHANE ROAD, PROCEED AND JOIN SIMON VER MOOTEN ROAD DROP OFF AND LOAD, PROCEED AND TURN RIGHT INTO LYNWOOD ROAD DROP OFF AND LOAD, PROCEED AND TURN LEFT INTO GENERAL LOUIS BOTHA AVENUE DROP OFF AND LOAD, PROCEED STRAIGHT AND TURN LEFT INTO ATTER BURY ROAD DROP OFF AND LOAD, PROCEED TURN RIGHT INTO WINDSOR DRIVE DROP OFF AND LOAD, PROCEED AND TURN RIGHT INTO JAQUELINE STREET DROP OFF AND LOAD, PROCEED TURN LEFT INTO SERENE STREET DROP OFF AND LOAD, PROCEED AND TURN LEFT INTO SERENE STREET DROP OFF AND LOAD, PROCEED AND TURN LEFT INTO ISIE SMUTS STREET DROP OFF AND LOAD, PROCEED AND TURN LEFT INTO DUVERNOY STREET DROP OFF AND LOAD, PROCEED STRAIGHT INTO CONSTANTIA PARK TEMPORARY ALLOCATED TAXI RANK DROP OFF AND LOAD.

RETURN BACK THE SAME ROUTE, DROP OFF AND LOAD.

7.2.1.1 DENNEBOOM/MAMELODI EAST TAXI RANK (Origin), ERASMUS KLOOF TAXI RANK (Destination) -GPTSHMATA1919(1001MY10011Q00052099)FROM DENNEBOOM/MAMELODI EAST TAXI RANK LOAD, PROCEED INTO MASAKHANE ROAD, TURN LEFT INTO SIMON VER MOOTEN ROAD DROP OFF AND LOAD, PROCEED STRAIGHT AND TURN LEFT INTO LYNWOOD ROAD DROP OFF AND LOAD, TURN RIGHT INTO HANS STRYDOM ROAD DROP OFF AND LOAD, PROCEED AND TURN LEFT INTO DELFY STREET DROP OFF AND LOAD, PROCEED AND TURN RIGHT INTO RUBEN STEIN ROAD DROP OFF AND LOAD, PROCEED STRAIGHT INTO ERASMUS KLOOF TAXI RANK DROP OFF AND LOAD.

RETURN BACK THE SAME ROUTE, AND DROPPING OFF AND LOAD.

7.2.1.1 DENNEBOOM/MAMELODI EAST TAXI RANK (Origin), SILVERLAKE TEMORARY ALLOCATED TAXI RANK (Destination) - GPTSHMATA1920(1001MY1000MM00052112)FROM DENNEBOOM/MAMELODI EAST TAXI RANK LOAD, PROCEED AND JOIN MASAKHANE ROAD, PROCEED AND JOIN SIMON VER MOOTEN ROAD DROP OFF AND LOAD, PROCEED AND TURN LEFT INTO LYNWOOD ROAD DROP OFF AND LOAD, PROCEED AND PASS HANSDRIJDOM ROAD, PROCEED STRAIGHT INTO SILVERLAKE TEMPORARY ALLOCATED TAXI RANK DROP OFF AND LOAD.

RETURN

FROM SILVERLAKE TEMPORARY ALLOCATED TAXI RANK LOAD, PROCEED AND JOIN LYNWOOD ROAD, PROCEED STRAIGHT AND TURN RIGHT INTO SIMON VER MOOTEN ROAD DROP OFF AND LOAD, PROCEED AND JOIN ZASAM STREET DROP OFF AND LOAD, PROCEED AND TURN RIGHT INTO MASAKHANE ROAD, PROCEED INTO DENNEBOOM/MAMELODI EAST TAXI RANK.

7.2.1.1 DENNEBOOM/MAMELODI EAST TAXI RANK (Origin), WATERKLOOF VIA HYPERAMA (INFORMALTAXI RANK) (Destination) - GPTSHMATA1917(1001MY1205O400052097)FROM DENNEBOOM/MAMELODI EAST TAXI RANK LOAD, PROCEED INTO MASAKHANE ROAD, DROP OFF AND LOAD PROCEED AND JOIN WATLOO ROAD, DROP OFF AND LOAD, PROCEED AND JOIN WATER MEYER STREET, DROP OFF AND LOAD, TURN LEFT INTO GLENWOOD ROAD, DROP OFF AND LOAD PROCEED AND TURN RIGHT INTO INGERSOL ROAD DROP OFF AND LOAD, PROCEED AND JOIN LOIS AVENUE DROP OFF AND LOAD, PROCEED STRAIGHT AND TURN RIGHT INTO HYPERAMA SHOPPING CENTRE DROP OFF AND LOAD.

RETURN BACK THE SAME ROUTE TO DENNEBOOM/ MAMELODI EAST TAXI RANK DROP OFF AND LOAD.

7.2.1.2 DENNEBOOM/MAMELODI EAST TAXI RANK (Origin), WATERKLOOF VIA LYNWOOD ROAD (BROOKLYN SHOPPING CENTRE) (Destination) - GPTSHMATA1918(1001MY1205O400052098)FROM DENNEBOOM/MAMELODI EAST TAXI RANK LOAD, PROCEED INTO MASAKHANE ROAD, PROCEED AND JOIN WATLOO ROAD, PROCEED AND JOIN WATER MEYER ROAD DROP OFF AND LOAD, PROCEED AND JOIN LYNBURG STREET DROP OFF AND LOAD, PROCEED AND TURN LEFT INTO GLENWOOD ROAD DROP OFF AND LOAD, TURN RIGHT INTO LYNWOOD ROAD DROP OFF AND LOAD, PROCEED STRAIGHT AND TURN LEFT INTO DUNCAN ROAD DROP OFF AND LOAD, TURN LEFT INTO CROWN STREET DROP OFF AND LOAD, PROCEED AND TURN RIGHT INTO BROOKLYN SHOPPING CENTRE DROP OFF AND LOAD.

RETURN BACK THE SAME ROUTE, DROP OFF AND LOAD.

7.2.1.2 DENNEBOOM STATION MAIN TAXI RANK (Origin), SANDS\KUBONE TEMPORARY ALLOCATED TAXI RANK (Destination) - GPTSHMATA1914(1001MY138AP600052094)FROM DENNEBOOM STATION MAIN TAXI RANK .TURN LEFT INTO TSAMAYA ROAD ,TURN RIGHT INTO MAKHUBELA STREET,DROP OFF AND LOAD ,JOIN KUBONE STREET,PROCEED INTO H.M PITJE STREET,TURN LEFT INTO TSOMO STREET DROP OFF AND LOAD,PROCEED TO BALEBOGENG CENTRE,DROP OFF AND LOAD. RETURN BACK USING THE SAME ROUTES.

7.2.1.2 DENNEBOOM STATION MAIN TAXI RANK (Origin), NEW ROAD\B3 TEMPORARY ALLOCATED TAXI RANK (Destination) - GPTSHMATA1915(1001MY13743Y00052095)FROM DENNEBOOM STATION MAIN TAXI RANK LOAD, TURN LEFT INTO TSAMAYA ROAD, TURN RIGHT INTO MAKHUBELA STREET, DROP OFF AND LOAD, TURN LEFT INTO SHABANGU STREET, DROP OFF AND LOAD, TURN RIGHT INTO SIBANDA STREET, DROP OFF AND LOAD, PROCEED AND TURN RIGHT INTO MASEHLE STREET, DROP OFF AND LOAD, TURN RIGHT INTO KUBONE STREET, DROP OFF AND LOAD,

RETURN

FROM KUBONE STREET, PROCEED INTO MAKHUBELA STREET, DROP OFF AND LOAD, PROCEED AND TURN LEFT INTO TSAMAYA ROAD, DROP OFF AND LOAD, TURN RIGHT INTO DENNEBOOM STATION MAIN TAXI RANK.DROP OFF AND LOAD.

- 7.2.1.2 DENNEBOOM STATION MAIN TAXI RANK (Origin), MAHUBE\EXT10\EXT17 TEMPORARY ALLOCATED TAXI RANK (Destination) - GPTSHMATA1912(1001MY1000NP00052081)FROM DENNEBOOM STATION MAIN TAXI RANK .TURN RIGHT INTO TSAMAYA ROAD PROCEED AND TURN RIGHT INTO MALULEKE STREET, JOIN HANS STRYDOM,TURN LEFT IN TSAMAYA ROAD PROCEED AND TURN LEFT INTO DENNEBOOM STATION MAIN TAXI RANK.
- 7.2.1.2 DENNEBOOM STATION MAIN TAXI RANK (Origin), SANDS\MASEKO TEMPORARY ALLOCATED TAXI RANK (Destination) - GPTSHMATA1913(1001MY138EEQ00052086)FROM DENNEBOOM STATION MAIN TAXI RANK .TURN RIGHT INTO TSAMAYA ROAD PROCEED AND TURN LEFT INTO DR REBEIRO DRIVE, TURN RIGHT INTO SHABANGU STREET, AND PROCEED PASS MASEKO SHOPPING CENTRE, PROCEED AND JOIN TSOMO STREET, TURN LEFT INTO SIBANDA STREET, DROP OFF AND LOAD PROCEED TO WATERKLOOF STREET.THEN JOIN TSAMAYA ROAD, DROP OFF AND LOAD, THE PROCEED TO DENNEBOOM STATION MAIN TAXI RANK,

RETURN BACK USING THE SAME ROUTES.

- 7.2.1.2 DENNEBOOM STATION MAIN TAXI RANK (Origin), LION BRIDGE\MOTIMALENYORA\EXT 4 TEMPORARY ALLOCATED TAXI RANK (Destination) - GPTSHMATA1910(1001MY1001MY00052076)FROM DENNEBOOM STATION MAIN TAXI RANK .TURN RIGHT INTO TSAMAYA ROAD PROCEED AND TURN RIGHT INTO PHIRI STREET PROCEED TURN LEFT INTO HINTER LAND DRIVE PROCEED AND TURN LEFT INTO BROADWAY DRIVE ,PROCEED AND JOIN PHATUDI STREET,PROCEED TURN LEFT INTO TSAMAYA ROAD ,PROCEED NAD TURN LEFT INTO THE DENNEBOOM MAIN TAXI RANK.DROP OFF AND LOAD.
- 7.2.1.2 DENNEBOOM STATION MAIN TAXI RANK (Origin), PHASE 5\RDP\LUSAKA\EXT1\EXT 5 TEMPORARY ALLOACTED TAXI RANK (Destination) - GPTSHMATA1911(1001MY1205RN00052079)FROM DENNEBOOM STATION MAIN TAXI RANK .TURN RIGHT INTO TSAMAYA ROAD PROCEED AND TURN RIGHT INTO SHILOBANE STREET DROP OFF AND LOAD,PROCEED TURN LEFT INTO HANS STRYDOM ROAD,PROCEED AND TURN RIGHT INTO HECTOR PIETERSON DRIVE DROP OFF AND LOAD.

RETURN BACK USING THE SAME ROUTES.

7.2.1.2 DENNEBOOM STATION MAIN TAXI RANK (Origin), BUFFERZONE/IKAGENG/PHOMOLONG/MAMELODI EXTENSION 6 TEMPORARY ALLOCATED TAXI RANK (Destination) -GPTSHMATA1908(1001MY1000GX00052074)FROM DENNEBOOM STATION MAIN TAXI RANK, LOAD, TURN RIGHT INTO TSAMAYA ROAD PROCEED INTO SERAPENG STREET, PASS MAMELODI DAY HOSPITAL PROCEED, TURN LEFT INTO MOTIMALENYORA STREET, DROP OFF AND LOAD,PROCEED AND TURN RIGHT INTO POLOMETSI STREET, DROP OFF AND LOAD,TURN RIGHT INTO MOLOKOLOKO STREET DROP OFF AND LOAD,PROCEED TURN RIGHT INTO HINTER LAND DRIVE,PROCEED AND PASS HANS STRYDOM ROAD, DROP OFF AND LOAD,PROCEED AND CHANGE INTO MOHWELERENG STREET PROCEED UP TO HANS STRYDOM ROAD DROP OFF AND LOAD.

RETURN BACK USING THE SAME ROUTES LOAD.

7.2.1.2 DENNEBOOM STATION MAIN TAXI RANK (Origin), SHELL GARAGE\PHOMOLONG\EXT 6 TEMPORARY ALLOCATED TAXI RANK (Destination) - GPTSHMATA1909(1001MY1000GX00052075)FROM DENNEBOOM STATION MAIN TAXI RANK, LOAD, TURN RIGHT INTO TSAMAYA ROAD PROCEED AND TURN RIGHT INTO HINTER LAND DRIVE PROCEED AND PASS HANS STRYDOM ROAD, DROP OFF AND LOAD,PROCEED AND CHANGE INTO 14 MOHWELERENG STREET PROCEED UP TO HANS STRYDOM ROAD DROP OFF AND LOAD.

RETURN1:

FROM MAHWELERENG TURN LEFT INTO HANS STRYDOM ROAD, PROCEED TURN RIGHT INTO HINTER LAND DRIVE, PROCEED TURN LEFT INTO TSAMAYA ROAD PROCEED TURN LEFT INTO DENNEBOOM MAIN TAXI RANK, DROP OFF AND LOAD.

7.2.1.2 NELLMAPIUS MAIN TAXI RANK (Origin), PRETORIA BLOED STREET MAIN TAXI RANK (Destination) -GPTSHMATA1907(1000PN1001OL00052072)FROM NELLMIPIUS TAXI RANK, LOAD, PROCEED INTO ALWYN STREET, TURN RIGHT INTO OLD PRETORIA ROAD, PROCEED AND TURN LEFT INTO WATERMEYER ROAD, PROCEED AND TURN RIGHT INTO N4 WEST, PROCEED TO PRETORIA STREET, PROCEED AND TURN RIGHT INTO BEATRICE STREET, PROCEEDAND TURN LEFT INTO DR SALVAGE ROAD, PROCEED TO BLOED STREET, OFFLOAD AND LOAD ALL THE WAY.

RETURN ROUTE:

FROM BLOED STREET, LOAD, TURN RIGHT INTO BOOM STREET, PROCEED AND TURN RIGHT INTO PRINSLOO STREET, PROCEED AND TURN RIGHT INOT PRINSLOO STREET, PROCEED AND TURN LEFT INTO WATERMEYER ROAD, PROCEED AND TURN RIGHT INTO PRETORIA ROAD, PROCEED AND TURN LEFT INTO ALWYN STREET, PROCEED AND ENTER NELLMAPIUS TAXI RANK, OFFLOAD AND LOAD ALL THE WAY.

7.2.1.3 NELLMAPIUS MAIN TAXI RANK (Origin), PRETORIA BLOED STREET MAIN TAXI RANK (Destination) -GPTSHMATA1907A1(1000PN10010L00052073)FROM NELLMIPIUS TAXI RANK, LOAD, PROCEED ALWYN STREET, TURN RIGHT INTO OLD PRETORIA ROAD, PROCEED TRURN RIGHT INTO SILVERTON OAKLAND ROAD, PROCEED TO STORMVOEL ROAD, PROCEED TO MICHAEL BRINK ROAD, PROCEED AND TURN LEFT INTO H.F. VERWOED DRIVE, PROCEED AND TURN RIGHT INTO DOCTOR SAVAGE ROAD, PROCEDD TO BLOED STREET RANK OFFLOAD AND LOAD ALL THE WAY.

RETURN ROUTE:

FROM BLOED STREET TAXI RANK, TURN RIGHT INTO BOOM STREET, PROCEED TO DR SALVAGE ROAD, TURN LEFT INOT VOORTREKKER ROAD, PROCEED TURN RIGHT INTO FREDERIKA STREET, PROCEED AND TURN RIGHT INTO FRATES DRIVE, TURN LEFT INTO MICHAEL BRINK STREET, PROCEED TO STORMVOEL ROAD, PROCEED AND TURN RIGHT INTO SILVERTON AUCKLAND ROAD, PROCEED AND TURN RIGHT INTO PRETORIA ROAD, PROCEED AND TURN LEFT INTO ALWYN ROAD, PROCEED AND ENTER NELLMAPIUS TAXI RANK, OFFLOAD AND LOAD ALL THE WAY.

7.2.1.3 NELLMAPIUS MAIN TAXI RANK (Origin), PRINSLOO TEMPORARY ALLOCATED TAXI RANK (Destination) -GPTSHMATA1905(1000PN1000LT00052070)FROM NELLMAPIUS MAIN TAXI RANK, LOAD, PROCEED TO ALWYN STREET, TURN RIGHT INTO OLD PRETORIA ROAD, PROCEED TO CHURCH STREET, PROCEED AND TUR NLEFT IJNTO PRINSLOO STREET, TURN RIGHT INTO PRETORIA STREET, PROCEED AND TURN RIGHT INTO VANDERWALT STREET, PROCEED TO BLOED TAXI RANK, OFFLOAD, PROCEED AND TURN RIGHT INTO BOOM STREET, PROCEED INTO PRINSLOO STREET, AND ENTER PRINSLOO STREET TEMPORARY RANK, OFFLOAD AND LOAD ALL THE WAY.

RETURN ROUTE:

FROM PRINSLOO STREET TEMPORARY TAXI RANK, LOAD, PROCEED AND TURN LEFT INTO CHURCH STREET, PROCEED TO OLD PRETORIA ROAD, PROCEED AND TURN LEFT INTO ALWYN STREET, AND ENTER NELLMAPIUS TAXI RANK, OFFLOAD AND LOAD ALL THE WAY.

7.2.1.3 NELLMAPIUS MAIN TAXI RANK (Origin), BOSMAN STATION TAXI RANK (Destination) -GPTSHMATA1906(1000PN10012J00052071)FROM NELLMAPIUS TAXI RANK, LOAD, PROCEED TO ALWYN STREET, TURN LEFT INTO LESEDI STREET, PROCEED TO OLD PRETORIA ROAD, TURN LEFT INTO SIMON VERMOTEN, PROCEED AND TURN RIGHT INTO N4, PROCEED TO PRETORIUS STREET, TURN LEFT INTO PAUL KRUGER STREET,TURN RIGHT INTO SCHIDING STREET,PROCEED TO BOSMAN STATION, OFFLOAD,

RETURN BY TURNING RIGHT INTO JACOB MAREE STREET, TURN RIGHT INTO SCHOEMAN STREET, BACK INTO N4 EAST, PROCEED TURN LEFT INTO SIMON VERMOTEN, PROCEED AND TURN RIGHT INTO OLD PRETORIA ROAD, PROCEED AND ENTER NELLMAPIUS TAXI RANK, OFFLOAD AND LOAD ALL THE WAY.

7.2.1.3 DENNEBOOM/MAMELODI EAST TAXI RANK (Origin), MARABASTAD VIA GEZINA/SOUTPAN/CHAMBELIN (Destination) - GPTSHMATA1903A4(1001MY1001IF00052052)FROM MAMELODI EAST TAXI RANK, LOAD, TURN LEFT INTO TSAMAYA ROAD, TURN RIGHT INTO CROSS ROAD, PROCEED INTO LEDWABA STREET, PROCEED INTO SIBANDA STREET, TURN RIGHT INTO TSAMAYA ROAD, PASS DENNEBOOM TAXI RANK, PROCEED TO STORMVEOL ROAD, TURN LEFT INTO SOUTPAN ROAD, PROCEED TO DR SALVAGE ROAD, PROCEED STRAIGHT INTO BLOED STREET, OFFLOAD AND LOAD, PROCEED AND TURN RIGHT INTO JERUSALEM STREET, PROCEED AND ENTER MARABASTAD MAIN TAXI RANK, OFFLOAD AND LOAD. RETURN USING SAME ROUTE

7.2.1.3 NELLMAPIUS TAXI RANK (Origin), MARABASTAD\JERUSELEM TAXI RANK (Destination) -GPTSHMATA1904(1000PO1001IF00052069)FROM NELLMAPIUS TOWNSHIP MAIN TAXI RANK, LOAD, PROCEED TO ALWYN STREET, TURN RIGHT INTO OLD PRETORIA STREET, TURN RIGHT INTO HANS STRYDOM, TURN RIGHT INTO N4 WEST, PROCEED TO PRETORIUS STREET, PROCEED AND TURN RIGHT INTO BOSMAN STREET,PROCEED TURN LEFT INTO BLOEDSTREET, PROCEED TURN RIGHT INTO JERUSALEM STREET, PROCEED AND ENTER JERUSALEM TAXI RANK, OFFLOAD AND LOAD.

RETURN ROUTE: FROM JERUSALEM TAXI RANK, LOAD, PROCEED TO BOOM STREET, PROCEED AND TURN RIGHTY INTO ANDRIES STREET, PROCEED AND TUR NLEFT INTO SCHOEMAN STREET, PROCEED TO N2 EAST, PROCEED, TURN HANS STRYDOM STREET, PROCEED AND TURN LEFT INTO OLD PRETORIA ROAD, PROCEED AND TURN ALWYN STREET, PROCEED AND ENTER NELLMAPIUS TOWN, OFFLAOD AND LOAD ALL THE WAY.

7.2.1.3 DENNEBOOM/MAMELODI EAST TAXI RANK (Origin), MARABASTAD VIA GEZINA/SOUTPAN/CHAMBELIN (Destination) - GPTSHMATA1903A2(1001MY1001IF00052045)FROM DENNEBOOM TAXI RANK, TURN RIGHT INTO TSAMAYA ROAD, PROCEED TO STORMVOEL ROAD,PROCEED TO MICHAEL BRINK, TURN LEFT INTO CHAMBERLIAN ROAD, PROCEED TURN RIGHT INTO SOUTPAN ROAD,PROCEED TO BLOED STREET, OFFLOAD ONLY, TURN RIGHT INTO JERUSALEM STREET, PROCEED AND ENTER JERUSALEM TAXI RANK, OFFLOAD AND LOAD ALL THE WAY.

RETURN ROUTE:

FROM JERUSALEM TAXI RANK, LOAD, TURN RIGHT INTO BOOM STREET, PROCEED TO DR SALVAGE, PROCEED TO SOUTPAN ROAD, PROCEED AND TURN LEFT INTO SOUTPAN, PROCEED TO STORMVOEL, PROCEED TO MASAKHANE ROAD, PROCEED AND TURN RIGHT INTO ZASM STREET, TURN RIGHT INTO MASAKHANE STREET, PROCEED AND ENTER DENNEBOOM TAXI RANK, OFFLOAD AND LOAD ALL THE WAY

7.2.1.3 DENNEBOOM/MAMELODI EAST TAXI RANK (Origin), MARABASTAD VIA GEZINA/SOUTPAN/CHAMBELIN (Destination) - GPTSHMATA1903A3(1001MY1001IF00052051)FROM MAMELODI EAST TAXI RANK, LOAD, TURN LEFT INTO TSAMAYA ROAD, TURN RIGHT INTO CROSS ROAD, PROCEED INTO LEDWABA STREET, PROCEED INTO SIBANDA STREET, TURN RIGHT INTO TSAMAYA ROAD, PASS DENNEBOOM TAXI RANK, PROCEED TO STORMVEOL ROAD, PROCEED TO MICHAEL BRINK STREET, TURN LEFT INTO D.F. MALAN, TURN RIGHT INTO H.F VERWOED DRIVE, PROCEED AND TURN RIGHT INTO DR SALVAGE ROAD, PROCEED TURN LEFT INTO BLOED STREET, PROCEED TURN RIGHT INTO JERUSALEM STREET, PROCEED AND ENTER JERUSALEM TAXI RANK, OFFLOAD AND LOAD ALL THE WAY.

RETURN ROUTE:

FROM JERUSALEM TAXI RANK, LOAD, PROCEED TO BOOM STREET, PROCEED AND TURN LEFT INTO DR SALVAGE STREET, PROCEED AND TURN LEFT INTO VOORTREKKER ROAD, PROCEED TURN RIGHT INTO FREDERIKA STREET, PROCEED AND TURN RIGHT INTO FRATES STREET, PROCEED AND TURN LEFT INTO MICHAEL BRINK, PROCEED TO STORMVOEL ROAD, PROCEED AND TURN RIGHT INTO MASAKHANE ROAD, PROCEED INTO TSAMAYA ROAD, TURN LEFT INTO SIBANDA STREET, TURN RIGHT INTO LEDWABA STREET, PROCEED INTO CROSS ROAD, PROCEED AND TURN LEFT INTO TSAMAYA ROAD, PROCEED AND ENTER MAMELODI EAST TAXI RANK, OFFLOAD AND ALL THE WAY.

7.2.1.3 DENNEBOOM/MAMELODI EAST TAXI RANK (Origin), MARABASTAD VIA GEZINA/SOUTPAN/CHAMBELIN (Destination) - GPTSHMATA1903(1001MY1001IF00052042)(A)

FROM DENNEBOOM TAXI RANK, LOAD, TURN LEFT INTO TSAMAYA ROAD, PROCEED TO STORMVEOL ROAD, PROCEED TO MICHAEL BRINK STREET, TURN LEFT INTO D.F. MALAN, TURN RIGHT INTO H.F VERWOED DRIVE, PROCEED AND TURN RIGHT INTO DR SALVAGE ROAD, PROCEED TURN LEFT INTO BLOED STREET, PROCEED TURN RIGHT INTO JERUSALEM STREET, PROCEED AND ENTER JERUSALEM TAXI RANK, OFFLOAD AND LOAD ALL THE WAY.

RETURN ROUTE:

FROM JERUSALEM TAXI RANK, LOAD, PROCEED TO BOOM STREET, PROCEED AND TURN LEFT INTO DR SALVAGE STREET, PROCEED AND TURN LEFT INTO VOORTREKKER ROAD, PROCEED TURN RIGHT INTO FREDERIKA STREET, PROCEED AND STURN RIGHT INTO FRATES STREET, PROCED AND TURN LEFT INTO MICHAEL BRIK, PROCEED TO STORMVOEL ROAD, PROCEED AND TURN RIGHT INTO MASAKHANE ROAD, PROCEED AND TURN RIGHT INTO ZASM STREET, TURN RIGHT INTO MASAKHANE STREET, PROCEED AND ENTER DENNEBOOM TAXI RANK, OFFLOAD AND LOAD ALL THE WAY.

7.2.1.3 DENNEBOOM/MAMELODI EAST TAXI RANK (Origin), MARABASTAD VIA GEZINA/SOUTPAN/CHAMBELIN

(Destination) - GPTSHMATA1903A1(1001MY1001IF00052044)FROM DENNEBOOM TAXI RANK, LOAD, TURN LEFT INTO TSAMAYA ROAD, PROCEED TO STORMVOEL, PROCEED AND TURN LEFT INTO SOUTPAN ROAD, PROCEED TO BLOED STREET, OFFLOAD ONLY, TURN RIGHT INTO JERUSALEM STREET, PROCEED AND ENTER JERUSALEM TAXI RANK, OFFLOAD AND LOAD ALL THE WAY.

RETURN ROUTE:

FROM JERUSALEM TAXI RANK, LOAD, TURN RIGHT INTO BOOM STREET, PROCEED TO DR SALVAGE, PROCEED TO SOUTPAN ROAD, PROCEED AND TURN LEFT INTO SOUTPAN, PROCEED INTO MICHAEL BRINK, PROCEED TO STORMVOEL, PROCEED TO MASAKHANE ROAD, PROCEED AND TURN RIGHT INTO ZASM STREET, TURN RIGHT INTO MASAKHANE STREET, PROCEED AND ENTER DENNEBOOM TAXI RANK, OFFLOAD AND LOAD ALL THE WAY.

7.2.1.3 DENNEBOOM/MAMELODI MAIN TAXI RANK (Origin), PRETORIA CBD (Destination) -GPTSHMATA1901A1(1001MY1001OL00052038)ALTERNATIVE 1. FROM DENNEBOOM STATION MAIN TAXI RANK, PROCEED AND JOIN PRETORIUS STREET, COLBAYN, PROCEED AND TURN LEFT INTO HEMILTON ROAD, TURN RIGHT IN EASLYN STREET, PROCEED TO SUNNYSIDE, JOIN SKINNER STREET, TURN RIGHT VAN DER WALT STRET, PROCEED INTO BLOED STREET, PROCEED TO BLOED STREET MAIN TAXI RANK, OFFLOAD ONLY,

RETURN ROUTE:

FROM BLOED STREET MAIN TAXI RANK, TURN RIGHT INTO BOOM STREET, TURN RIGHT INTO PRINSLOO STREET, LOAD, PROCEED AND TURN LEFT INTO SCHOEMAN STREET, PROCEED STRAIGHT INTO N4 EAST, TURN LEFT INTO WATERMEYER STREET, PROCEED STRAIGHT INTO WATLOO ROAD, PROCEED AND TURN LEFT INTO ZASM STREET, PROCEED AND TURN RIGHT INTO MASAKHANE STREET, PROCEED AND ENTER DENNEBOOM STATION MAIN TAXI RANK. OFFLOAD AND LOAD.

7.2.1.4 DENNEBOOM STATION MAIN TAXI RANK (Origin), BOSMAN STATION TAXI RANK (Destination) -GPTSHMATA1902(1001MY1001K100052041)FROM DENNEBOOM STATION MAIN TAXI RANK, LOAD, PROCEED STRAIGHT INTO MASAKHANE ROAD, PROCEED STRAIGHT INTO WATLOO ROAD, PROCEED STRAIGHT INTO WATERMEYER ROAD, PROCEED AND TURN RIGHT INTO N4 WEST, PROCEED STRAIGHT INTO PRETORIUS STREET, PROCEED AND TURN LEFT INTO GORDON ROAD, LOAD AND OFFLOAD, PROCEED AND TURN RIGHT INTO DUNCAN STREET, OFFLOAD ONLY, PROCEED AND TURN RIGHT INTO LYNWOOD ROAD, LOAD AND OFFLOAD, PROCEED AND TURN RIGHT INTO PARK STREET, OFFLOAD, PROCEED AND PASS LOFTUS STADIUM, PROCEED AND TURN LEFT INTO ANDRIES STREET OFFLOAD PROCEED AND TURN RIGHT INTO BOSMAN STATION MAIN TAXI RANK, LOAD AND OFFLOAD.

RETURN USING SAME ROUTE:

3) 19319 SECTION L, MAMELODI WEST, PRETORIA,

0122 MAMELODI AMALGAMATED TAXI

Gazette Number: GPGTSHW 624 (26 Mar 2013)

ASSOCIATION

5) 1 x 22 (Seating)

- 1) AOGPGP0113074 2) BT MAREDI 5608015761088 7
- 4) LGPGP0137365 Amendment of Route
- 6)
- 7.1.) Proposed List of Routes
- 7.1.1.) Minibus taxi-type service
- 7.1.1.1. NELLMAPIUS MAIN TAXI RANK (Origin), PRETORIA BLOED STREET MAIN TAXI RANK (Destination) -GPTSHMATA1907A1(1000PN10010L00052073)FROM NELLMIPIUS TAXI RANK, LOAD, PROCEED ALWYN STREET, TURN RIGHT INTO OLD PRETORIA ROAD, PROCEED TRURN RIGHT INTO SILVERTON OAKLAND ROAD, PROCEED TO STORMVOEL ROAD, PROCEED TO MICHAEL BRINK ROAD, PROCEED AND TURN LEFT INTO H.F. VERWOED DRIVE, PROCEED AND TURN RIGHT INTO DOCTOR SAVAGE ROAD, PROCEDD TO BLOED STREET RANK OFFLOAD AND LOAD ALL THE WAY.

RETURN ROUTE:

FROM BLOED STREET TAXI RANK, TURN RIGHT INTO BOOM STREET, PROCEED TO DR SALVAGE ROAD, TURN LEFT INOT VOORTREKKER ROAD, PROCEED TURN RIGHT INTO FREDERIKA STREET, PROCEED AND TURN RIGHT INTO FRATES DRIVE, TURN LEFT INTO MICHAEL BRINK STREET, PROCEED TO STORMVOEL ROAD, PROCEED AND TURN RIGHT INTO SILVERTON AUCKLAND ROAD, PROCEED AND TURN RIGHT INTO PRETORIA ROAD, PROCEED AND TURN LEFT INTO ALWYN ROAD, PROCEED AND ENTER NELLMAPIUS TAXI RANK, OFFLOAD AND LOAD ALL THE WAY.

7.1.1.2. DENNEBOOM/MAMELODI EAST TAXI RANK (Origin), SILVERLAKE TEMORARY ALLOCATED TAXI RANK (Destination) - GPTSHMATA1920A1(1001MY1000MM00052113)FROM DENNEBOOM/MAMELODI EAST TAXI RANK LOAD, PROCEED INTO MASAKHANE ROAD, PROCEED AND JOIN SIMON VER MOOTEN ROAD DROP OFF AND LOAD, PROCEED AND TURN LEFT INTO OLD PRETORIA ROAD DROP OFF AND LOAD, PROCEED AND TURN RIGHT INTO LIBERTAS ROAD DROP OFF AND LOAD, PROCEED AND TURN LEFT INTO STELLENBERG ROAD DROP OFF AND LOAD, PROCEED AND PASS HANSDRIJDOM ROAD, PROCEED INTO TRADE CENTRE DROP OFF AND LOAD.

RETURN BACK THE SAME ROUTE, DROP OFF AND LOAD.

7.1.1.3. DENNEBOOM STATION MAIN TAXI RANK (Origin), EKANGALA TEMPORARY ALLOCATED TAXI RANK (Destination) - GPTSHMATA1929(1001MY1201D410052123)FROM DENNEBOOM STATION LOAD, TURN RIGHT INTO TSAMAYA ROAD, PROCEED AND TURN LEFT INTO BAVIAAN ROAD,PROCEED AND RIGHT INTO CULLINAN ROAD, PROCEED AND PASS CULLINAN SHOPPING CENTRE, PROCEED AND TURN LEFT INTO BRONKORSPRUIT ROAD, PROCEED AND TURN RIGHT INTO EKANGALA TAXI RANK, OFFLOAD AND LOAD.

RETURN SAME ROUTE

7.1.1.4. DENNEBOOM/MAMELODI EAST TAXI RANK (Origin), TEMBISA OAKMOOR TAXI RANK (Destination) -GPTSHMATA1932(1001MY1001MK10052126)FROM DENNEBOOM/MAMELODI EAST TAXI RANK LOAD, PROCEED AND JOIN MASAKHANE ROAD, PROCEED AND JOIN WATLOO ROAD, PROCEED AND JOIN WATER MEYER ROAD, TURN RIGHT INTO N4 WEST, PROCEED AND TURN LEFT INTO N1 SOUTH, PROCEED TURN LEFT INTO JAN SMUTS OFF RAMP (R21) PROCEED AND TURN LEFT INTO OLIFANTSFONTEIN OFF RAMP, TURN RIGHT OLD KEMPTON PARK ROAD DROP OFF, PROCEED STRAIGHT AND TURN LEFT INTO OLD KEMPTON PARK DROP OFF ROAD, TURN RIGHT INTO TEMBISA SOUTH ROAD DROP OFF, PROCEED AND TURN LEFT INTO BRIAN MAZIBUKO STREET DROP OFF, PROCEED STRAIGHT INTO TEMBISA OAKMOOR TAXI RANK DROP OFF AND LOAD.

RETURN BACK THE SAME ROUTE.

7.1.1.5. DENNEBOOM/MAMELODI EAST TAXI RANK (Origin), TEMBISA OAKMOOR TAXI RANK (Destination) -GPTSHMATA1932A1(1001MY1001MK10052127)FROM DENNEBOOM/MAMELODI EAST TAXI RANK LOAD, PROCEED AND JOIN MASAKHANE ROAD, PROCEED AND JOIN WATLOO ROAD, PROCEED AND JOIN WATER MEYER ROAD, TURN RIGHT INTO N4 WEST, PROCEED AND TURN LEFT INTO N1 SOUTH, PROCEED TURN LEFT INTO BOTHA AVENUE, DROP OFF AT IRENE STATION, PROCEED AND JOIN IRENE ROAD, PROCEED STRAIGHT UNTIL AT OLIFANTS FONTEIN ROAD DROP OFF, PROCEED AND PASS TEMBISA HOSPITAL DROP OFF, PROCEED AND JOIN BRIAN MAZIBUKO STREET, PROCEED STRAIGHT INTO TEMBISA OAKMOOR TAXI RANK DROP OFF AND LOAD.

RETURN BACK THE SAME ROUTE.

7.1.1.6. DENNEBOOM STATION MAIN TAXI RANK (Origin), DENNILTON MAIN TAXI RANK* (Destination) -GPSTH(MATA)1933 (1001MY10020G00170533)FROM DENNEBOOM/ MAMELODI EAST TAXI RANK LOAD, TURN RIGHT INTO TSAMAYA ROAD, PROCEED AND TURN LEFT INTO BAVIAAN ROAD, PROCEED STRAIGHT AND JOIN MOLOTO, PROCEED AND PASS MOLOTO VILLAGE, PROCEED AND TURN LEFT INTO KWAMHLANGA TAXI RANK, OFF LOAD AND RETURN BACK TO MOLOTO ROAD, PROCEED AND TURN RIGHT INTO DENNILTON ROAD, PROCEED AND OFFF LOAD AT MOTHETSI SHOPPING CENTER, PHILADELPHIA HOSPITAL, TURN RIGHT INTO VERINA ROAD, TURN LEFT INTO DENNILTON TAXI RANK, OFFLOAD AND LOAD.

RETURN BACK SAME ROUTE TO DENNEBOOM /MAMELODI EAST TAXI RANK.

7.1.1.7. DENNEBOOM STATION MAIN TAXI RANK (Origin), Gapamadi (Greater Groblersdal Rural) (Destination) -GPSTH(MATA)1934 (1001MY52096L10170534)DENNEBOOM /MAMELODI EAST TAXI RANK. GA-GAPANE MAIN TAXI RANK FROM DENNEBOOM/MAMELODI EAST TAXI RANK, LOAD, TURN LEFT INTO TSAMAYA ROAD, PROCEED STRAIGHT AND JOIN STORMVOEL ROAD, TURN RIGHT INTO N1 NORTH, OFFRAMP INTO TZANEEN ROAD, PROCEED AND PASS PIETERSBURG, TURN RIGHT INTO SOLOMON DALE ROAD, PROCEED AND PASS MOEKETSI RAILWAY STATION, JOIN DUIWELKLOOF ROAD, TURN LEFT INTO MODJADJI DRIVE, TURN LEFT INTO GA-KGAPANE MAIN TAXI RANK. OFF-LOAD AND LOAD. RETURN BACK SAME ROUTE TO DENNEBOOM /MAMELODI EAST TAXI RANK.

7.1.1.8. DENNEBOOM MAMELODI MAIN TAXI RANK (Origin), CENTURION TAXI RANK (Destination) -

GPTSH(MATA)1935(1001P91001KT00170561)ALTERNATIVE: From N1 turn left into Rigel Avenue, turn right into Rigel Avenue proceed straight and turn left into Nepture street proceed and turn left into Orion street and turn right into Muskejaad street proceed turn right into Cliff street proceed into Skilpal street proceed and turn left into Elephant street proceed and turn left into Cliff street.

Proceed and off rand into Delmas Road turn right into Hans strydom proceed and join M10 Sunderland Ridge turn left into Kruger Avenue turn right into Hofmeyer turn left into Botha Avenue proceed and turn right into M19 Cantonment Road.

Proceed and join Rabie proceed and turn left into Jean Avenue proceed and turn right into Hendrick Verwoed Avenue. Proceed and turn left into Embarkment road proceed and turn right into Gordon Hood and turn left into Heuwel Avenue proceed and turn right into Mike Crawford street proceed into Centurion taxi rank. RETURN ROUTE FROM CENTURION TO MAMELODI

Nellmapius to John Voster.

From Centurion main taxi rank proceed and turn right into South street proceed and turn right into Heuwel street proceed and turn left into John Voster proceed and turn left into Nellmapius road proceed straight pass R21 proceed and turn left into Delmas Road proceed and turn right into N1 north proceed and join N4 proceed and turn left into Denneboom main taxi rank.

7.1.1.9. Silverton (Old Pretoria Rd) (Origin), EASTLYN PLAZA MAIN TAXI RANK (Destination) -

GPTSH(MATA)1936(1000PH1001TZ00170565)From Silverton station on Moreleta street proceed straight towards west turn right into Dykor street proceed straight, turn left into Stormvoel street proceed straight turn right into Malgas road and turn left into East Lynn taxi rank. Drop off and load all the way.

B. From Silverton station on Moreleta street towards west proceed straight turn right into Cresswell street proceed turn left into koedoespoort street proceed straight into Baviaanspoort road and turn left into Malgas street and turn left into East Lynn taxi tank. Drop off and load all the way.

7.1.1.1 Silverton (Old Pretoria Rd) (Origin), Silverton (Old Pretoria Rd) (Destination) -

GPTSH(MATA)1937(1000PH1000PH00170570)FROM SILVERTON RAILWAY STATION TO AROUND SILVERTON AREA

From Silverton station on Moreleta street towards west proceed straight turn left into Cresswell street proceed turn right into Pretoria Road proceed straight turn left into Cussonia street proceed straight turn left into Onida street proceed join Fakkel street proceed straight turn left into Moreleta street to Silverton station load and off load. Drop off and load all the way.

B. From Silverton station on Moreleta street toward west into Dykor street proceed straight turn left into Pretoria street proceed and turn right into Fakkel street proceed and turn left into President street proceed straight turn left into Van wyk street proceed straight turn left into Jansmyn street proceed and turn right into Fountain street proceed turn left into Moreleta street. Proceed up to Silverton station informal taxi rank, drop off and load all the way.

7.1.1.1 DENNEBOOM/MAMELODI MAIN TAXI RANK (Origin), DE LA REY (Lyttleton Manor) (Destination) -

GPTSH(MATA)1938(1001P91372YD00170574)ALTERNATIVE

From Denneboom – Simon Ver Mooten turn left proceed – drop and load on corner Hans Strydom (M10) and R104 (Bronkhorstpruit) proceed straight drop and load into Mooiplaas A.H. proceed into Pienaarspoort A.H. area drop and load proceed and turn right on R515 (R25) Kempton park.

Proceed into Bapsfontein A.H. Road. Proceed drop & load in Donkerhoek A.H. area proceed drop/load in Boschkop A.H. area proceed drop/load in Kanana informal settlement area.

Proceed and turn left into R25 drop/load on Rietfontein A.H. area proceed drop/load in Dorstfontein A.H. area proceed drop/load in Vaalbank A.H. area. Proceed and turn left into Dela Ray street proceed turn right into Lamhan street informal taxi rank.

Return the same route drop off and load all the way.

RETURN ROUTE

From Onbekend informal taxi rank proceed straight on R25 Bronkhorstpruit Road proceed and pass corner M6 and R25 informal taxi rank proceed on R25 north and turn left into R515 (R25) proceed and turn left into R104 proceed and turn right into Hans Strydom proceed into Mamelodi East taxi rank drop off and load all the way.

7.1.1.1 DENNEBOOM/MAMELODI EAST TAXI RANK (Origin), SOSHANGUVE (SOSHANGUVE) (Destination) -GPTSH(MATA)1936A(1001QA1000MW00170899)From Denneboom Taxi Rank in Mamelodi via Stormvoel Road into N1 High way join to Bakwena Platinum Road- join Mabopane High Way (R80) – join Commissioner Street- proceed and turn right into Buitekant Street – proceed and turn left into Rietgat Taxi Rank and back to Mamelodi using the same route off loading only.

From Rietgat Taxi rank in Soshanguve- turn right into Buitekant Street- proceed into Commissioner Street – join Mabopane High Way (R80) join Bakwena Platinum Road join N1 High Way into Stormvoel Road turn right into Denneboom Taxi rank off loading only and return back to Soshanguve using the same route. ALTERNATIVE ROUTE

From Denneboom Taxi Rank in Mamelodi turn left into Stormvoel road, proceed with Stormvoel road, turn right into N1 Pietersburg High Way proceed and turn left into Walmanstal R163 road proceed and turn right into Hammanskraal R101 road, turn right into Rooival R101 road proceed and turn right into Soutpans M35 road, proceed and turn left into Soshanguve road and turn right into Commissioner road proceed and turn right into Buitekant Street proceed and turn left into Rietgat Taxi Rank in Soshanguve and return using the same route(back to denneboom taxi rank) in Mamelodi.

- 7.1.1.1 MAMELODI EAST TEMPORARY ALLOCATED TAXI RANK (Origin), ROSSLYN MAIN TAXI RANK (Destination) -GPTSH(MATA)1931A1(10024D1001Q600170903)From Mamelodi East informal Taxi Rank join Baviaan Road proceed and turn left into Zambezi/ cullinan Road proceed, drop and load at Baviaanspoort, kameeldrift, Zambezi Shopping mall, kolonade, Sinoville proceed and turn right into Lavender road, turn left into Onderstepoort, proceed and pass Akasia proceed and join Brits Road proceed and join Rosslyn road proceed and turn left into Rosslyn Shopping Centre proceed and turn left into Rosslyn Taxi Rank drop and load all the way.
- 7.1.1.1 DENNEBOOM STATION MAIN TAXI RANK (Origin), PRETORIA BLOED STREET MAIN TAXI RANK (Destination) -GPTSHMATA1901(1001MY10010L00052037)FROM DENNEBOOM/MAMELODI EAST TAXI RANK, LOAD, TURN LEFT INTO TSAMAYA ROAD,PROCEED TO WATLOO ROAD, TURN RIGHT INTO OLD PRETORIA ROAD, PROCEED INTO CHURCH STREET, PROCEED AND TURN LEFT INTO PRINSLOO STREET,TURN RIGHT INTO PRETORIUS STREET, TURN RIGHT INTO VANDER WALT STREET, PROCEED AND TURN RIGHT INTO BLOED STREET TAXI RANK, OFFLOAD AND LOAD. OFFLOAD AND LOAD ALL THE WAY.

RETURN ROUTE:

FROM BLOED STREET MAIN TAXI RANK, LOAD, TURN RIGHT INTO PRINSLOO STREET, PROCEED AND TURN LEFT INTO VERMELEUN STREET, PROCEED INTO CHURCH STREET, PROCEED TO OLD PRETORIA ROAD, PROCEED AND TURN LEFT INTO WATLOO ROAD, TURN INTO ZASM STREET, TURN INTO MASAKHANE ROAD, PROCEED AND ENTER DENNEBOOM/ MAMELODI EAST TAXI RANK, OFFLOAD AND LOAD ALL THE WAY.

7.1.1.1 DENNEBOOM\MAMELODI MAIN TAXI RANK (Origin), PRETORIA CBD (Destination) -GPTSHMATA1901A1(1001MY1001OL00052038)ALTERNATIVE 1. FROM DENNEBOOM STATION MAIN TAXI RANK, PROCEED AND JOIN PRETORIUS STREET, COLBAYN, PROCEED AND TURN LEFT INTO HEMILTON ROAD, TURN RIGHT IN EASLYN STREET, PROCEED TO SUNNYSIDE, JOIN SKINNER STREET, TURN RIGHT VAN DER WALT STRET, PROCEED INTO BLOED STREET, PROCEED TO BLOED STREET MAIN TAXI RANK, OFFLOAD ONLY,

RETURN ROUTE:

FROM BLOED STREET MAIN TAXI RANK, TURN RIGHT INTO BOOM STREET, TURN RIGHT INTO PRINSLOO STREET, LOAD, PROCEED AND TURN LEFT INTO SCHOEMAN STREET, PROCEED STRAIGHT INTO N4 EAST, TURN LEFT INTO WATERMEYER STREET, PROCEED STRAIGHT INTO WATLOO ROAD, PROCEED AND TURN LEFT INTO ZASM STREET, PROCEED AND TURN RIGHT INTO MASAKHANE STREET, PROCEED AND ENTER DENNEBOOM STATION MAIN TAXI RANK. OFFLOAD AND LOAD.

7.1.1.1 DENNEBOOM STATION MAIN TAXI RANK (Origin), BOSMAN STATION TAXI RANK (Destination) -GPTSHMATA1902(1001MY1001K100052041)FROM DENNEBOOM STATION MAIN TAXI RANK, LOAD, PROCEED STRAIGHT INTO MASAKHANE ROAD, PROCEED STRAIGHT INTO WATLOO ROAD, PROCEED STRAIGHT INTO WATERMEYER ROAD, PROCEED AND TURN RIGHT INTO N4 WEST, PROCEED STRAIGHT INTO PRETORIUS STREET, PROCEED AND TURN LEFT INTO GORDON ROAD, LOAD AND OFFLOAD, PROCEED AND TURN RIGHT INTO DUNCAN STREET, OFFLOAD ONLY, PROCEED AND TURN RIGHT INTO LYNWOOD ROAD, LOAD AND OFFLOAD, PROCEED AND TURN RIGHT INTO PARK STREET, OFFLOAD, PROCEED AND PASS LOFTUS STADIUM, PROCEED AND TURN LEFT INTO ANDRIES STREET OFFLOAD PROCEED AND TURN RIGHT INTO BOSMAN STATION MAIN TAXI RANK, LOAD AND OFFLOAD.

RETURN USING SAME ROUTE:

7.1.1.1 DENNEBOOM/MAMELODI EAST TAXI RANK (Origin), MARABASTAD VIA GEZINA/SOUTPAN/CHAMBELIN (Destination) - GPTSHMATA1903(1001MY1001IF00052042)(A) FROM DENNEBOOM TAXI RANK, LOAD, TURN LEFT INTO TSAMAYA ROAD, PROCEED TO STORMVEOL ROAD, PROCEED TO MICHAEL BRINK STREET, TURN LEFT INTO D.F. MALAN, TURN RIGHT INTO H.F VERWOED DRIVE, PROCEED AND TURN RIGHT INTO DR SALVAGE ROAD, PROCEED TURN LEFT INTO BLOED STREET, PROCEED TURN RIGHT INTO JERUSALEM STREET, PROCEED AND ENTER JERUSALEM TAXI RANK, OFFLOAD AND LOAD ALL THE WAY.

RETURN ROUTE:

FROM JERUSALEM TAXI RANK, LOAD, PROCEED TO BOOM STREET, PROCEED AND TURN LEFT INTO DR SALVAGE STREET, PROCEED AND TURN LEFT INTO VOORTREKKER ROAD, PROCEED TURN RIGHT INTO FREDERIKA STREET, PROCEED AND STURN RIGHT INTO FRATES STREET, PROCED AND TURN LEFT INTO MICHAEL BRIK, PROCEED TO STORMVOEL ROAD, PROCEED AND TURN RIGHT INTO MASAKHANE ROAD, PROCEED AND TURN RIGHT INTO ZASM STREET, TURN RIGHT INTO MASAKHANE STREET, PROCEED AND ENTER DENNEBOOM TAXI RANK, OFFLOAD AND LOAD ALL THE WAY.

7.1.1.1 DENNEBOOM/MAMELODI EAST TAXI RANK (Origin), MARABASTAD VIA GEZINA/SOUTPAN/CHAMBELIN (Destination) - GPTSHMATA1903A1(1001MY1001IF00052044)FROM DENNEBOOM TAXI RANK, LOAD, TURN LEFT INTO TSAMAYA ROAD, PROCEED TO STORMVOEL, PROCEED AND TURN LEFT INTO SOUTPAN ROAD, PROCEED TO BLOED STREET, OFFLOAD ONLY, TURN RIGHT INTO JERUSALEM STREET, PROCEED AND ENTER JERUSALEM TAXI RANK, OFFLOAD AND LOAD ALL THE WAY.

RETURN ROUTE:

FROM JERUSALEM TAXI RANK, LOAD, TURN RIGHT INTO BOOM STREET, PROCEED TO DR SALVAGE, PROCEED TO SOUTPAN ROAD, PROCEED AND TURN LEFT INTO SOUTPAN, PROCEED INTO MICHAEL BRINK, PROCEED TO STORMVOEL, PROCEED TO MASAKHANE ROAD, PROCEED AND TURN RIGHT INTO ZASM STREET, TURN RIGHT INTO MASAKHANE STREET, PROCEED AND ENTER DENNEBOOM TAXI RANK, OFFLOAD AND LOAD ALL THE WAY.

7.1.1.1 DENNEBOOM/MAMELODI EAST TAXI RANK (Origin), MARABASTAD VIA GEZINA/SOUTPAN/CHAMBELIN (Destination) - GPTSHMATA1903A2(1001MY1001IF00052045)FROM DENNEBOOM TAXI RANK, TURN RIGHT INTO TSAMAYA ROAD, PROCEED TO STORMVOEL ROAD,PROCEED TO MICHAEL BRINK, TURN LEFT INTO CHAMBERLIAN ROAD, PROCEED TURN RIGHT INTO SOUTPAN ROAD,PROCEED TO BLOED STREET, OFFLOAD ONLY, TURN RIGHT INTO JERUSALEM STREET, PROCEED AND ENTER JERUSALEM TAXI RANK, OFFLOAD AND LOAD ALL THE WAY.

RETURN ROUTE:

FROM JERUSALEM TAXI RANK, LOAD, TURN RIGHT INTO BOOM STREET, PROCEED TO DR SALVAGE, PROCEED TO SOUTPAN ROAD, PROCEED AND TURN LEFT INTO SOUTPAN, PROCEED TO STORMVOEL, PROCEED TO MASAKHANE ROAD, PROCEED AND TURN RIGHT INTO ZASM STREET, TURN RIGHT INTO MASAKHANE STREET, PROCEED AND ENTER DENNEBOOM TAXI RANK, OFFLOAD AND LOAD ALL THE WAY

7.1.1.2 DENNEBOOM/MAMELODI EAST TAXI RANK (Origin), MARABASTAD VIA GEZINA/SOUTPAN/CHAMBELIN (Destination) - GPTSHMATA1903A3(1001MY1001IF00052051)FROM MAMELODI EAST TAXI RANK, LOAD, TURN LEFT INTO TSAMAYA ROAD, TURN RIGHT INTO CROSS ROAD, PROCEED INTO LEDWABA STREET, PROCEED INTO SIBANDA STREET, TURN RIGHT INTO TSAMAYA ROAD, PASS DENNEBOOM TAXI RANK, PROCEED TO STORMVEOL ROAD, PROCEED TO MICHAEL BRINK STREET, TURN LEFT INTO D.F. MALAN, TURN RIGHT INTO H.F VERWOED DRIVE, PROCEED AND TURN RIGHT INTO DR SALVAGE ROAD, PROCEED TURN LEFT INTO BLOED STREET, PROCEED TURN RIGHT INTO JERUSALEM STREET, PROCEED AND ENTER JERUSALEM TAXI RANK, OFFLOAD AND LOAD ALL THE WAY.

RETURN ROUTE:

FROM JERUSALEM TAXI RANK, LOAD, PROCEED TO BOOM STREET, PROCEED AND TURN LEFT INTO DR SALVAGE STREET, PROCEED AND TURN LEFT INTO VOORTREKKER ROAD, PROCEED TURN RIGHT INTO FREDERIKA STREET, PROCEED AND TURN RIGHT INTO FRATES STREET, PROCEED AND TURN LEFT INTO MICHAEL BRINK, PROCEED TO STORMVOEL ROAD, PROCEED AND TURN RIGHT INTO MASAKHANE ROAD, PROCEED INTO TSAMAYA ROAD, TURN LEFT INTO SIBANDA STREET, TURN RIGHT INTO LEDWABA STREET, PROCEED INTO CROSS ROAD, PROCEED AND TURN LEFT INTO TSAMAYA ROAD, PROCEED AND ENTER MAMELODI EAST TAXI RANK, OFFLOAD AND ALL THE WAY.

7.1.1.2 DENNEBOOM/MAMELODI EAST TAXI RANK (Origin), MARABASTAD VIA GEZINA/SOUTPAN/CHAMBELIN (Destination) - GPTSHMATA1903A4(1001MY1001IF00052052)FROM MAMELODI EAST TAXI RANK, LOAD, TURN LEFT INTO TSAMAYA ROAD, TURN RIGHT INTO CROSS ROAD, PROCEED INTO LEDWABA STREET, PROCEED INTO SIBANDA STREET, TURN RIGHT INTO TSAMAYA ROAD, PASS DENNEBOOM TAXI RANK, PROCEED TO STORMVEOL ROAD, TURN LEFT INTO SOUTPAN ROAD, PROCEED TO DR SALVAGE ROAD, PROCEED STRAIGHT INTO BLOED STREET, OFFLOAD AND LOAD, PROCEED AND TURN RIGHT INTO JERUSALEM STREET, PROCEED AND ENTER MARABASTAD MAIN TAXI RANK, OFFLOAD AND LOAD.

RETURN USING SAME ROUTE

7.1.1.2 NELLMAPIUS TAXI RANK (Origin), MARABASTAD\JERUSELEM TAXI RANK (Destination) -GPTSHMATA1904(1000PO1001IF00052069)FROM NELLMAPIUS TOWNSHIP MAIN TAXI RANK, LOAD, PROCEED TO ALWYN STREET, TURN RIGHT INTO OLD PRETORIA STREET,TURN RIGHT INTO HANS STRYDOM, TURN RIGHT INTO N4 WEST,PROCEED TO PRETORIUS STREET, PROCEED AND TURN RIGHT INTO BOSMAN STREET,PROCEED TURN LEFT INTO BLOEDSTREET, PROCEED TURN RIGHT INTO JERUSALEM STREET, PROCEED AND ENTER JERUSALEM TAXI RANK, OFFLOAD AND LOAD.

RETURN ROUTE:

FROM JERUSALEM TAXI RANK, LOAD, PROCEED TO BOOM STREET, PROCEED AND TURN RIGHTY INTO ANDRIES STREET, PROCEED AND TUR NLEFT INTO SCHOEMAN STREET, PROCEED TO N2 EAST, PROCEED, TURN HANS STRYDOM STREET, PROCEED AND TURN LEFT INTO OLD PRETORIA ROAD, PROCEED AND TURN ALWYN STREET, PROCEED AND ENTER NELLMAPIUS TOWN, OFFLAOD AND LOAD ALL THE WAY.

7.1.1.2 NELLMAPIUS MAIN TAXI RANK (Origin), PRINSLOO TEMPORARY ALLOCATED TAXI RANK (Destination) -GPTSHMATA1905(1000PN1000LT00052070)FROM NELLMAPIUS MAIN TAXI RANK, LOAD, PROCEED TO ALWYN STREET, TURN RIGHT INTO OLD PRETORIA ROAD, PROCEED TO CHURCH STREET, PROCEED AND TUR NLEFT IJNTO PRINSLOO STREET, TURN RIGHT INTO PRETORIA STREET, PROCEED AND TURN RIGHT INTO VANDERWALT STREET, PROCEED TO BLOED TAXI RANK, OFFLOAD, PROCEED AND TURN RIGHT INTO BOOM STREET, PROCEED INTO PRINSLOO STREET, AND ENTER PRINSLOO STREET TEMPORARY RANK, OFFLOAD AND LOAD ALL THE WAY.

RETURN ROUTE:

FROM PRINSLOO STREET TEMPORARY TAXI RANK, LOAD, PROCEED AND TURN LEFT INTO CHURCH STREET, PROCEED TO OLD PRETORIA ROAD, PROCEED AND TURN LEFT INTO ALWYN STREET, AND ENTER NELLMAPIUS TAXI RANK, OFFLOAD AND LOAD ALL THE WAY.

7.1.1.2 NELLMAPIUS MAIN TAXI RANK (Origin), BOSMAN STATION TAXI RANK (Destination) -GPTSHMATA1906(1000PN10012J00052071)FROM NELLMAPIUS TAXI RANK, LOAD, PROCEED TO ALWYN STREET, TURN LEFT INTO LESEDI STREET, PROCEED TO OLD PRETORIA ROAD, TURN LEFT INTO SIMON VERMOTEN, PROCEED AND TURN RIGHT INTO N4, PROCEED TO PRETORIUS STREET, TURN LEFT INTO PAUL KRUGER STREET,TURN RIGHT INTO SCHIDING STREET,PROCEED TO BOSMAN STATION, OFFLOAD,

RETURN BY TURNING RIGHT INTO JACOB MAREE STREET, TURN RIGHT INTO SCHOEMAN STREET, BACK INTO N4 EAST, PROCEED TURN LEFT INTO SIMON VERMOTEN, PROCEED AND TURN RIGHT INTO OLD PRETORIA ROAD, PROCEED AND ENTER NELLMAPIUS TAXI RANK, OFFLOAD AND LOAD ALL THE WAY.

7.1.1.2 NELLMAPIUS MAIN TAXI RANK (Origin), PRETORIA BLOED STREET MAIN TAXI RANK (Destination) -GPTSHMATA1907(1000PN10010L00052072)FROM NELLMIPIUS TAXI RANK, LOAD, PROCEED INTO ALWYN STREET, TURN RIGHT INTO OLD PRETORIA ROAD, PROCEED AND TURN LEFT INTO WATERMEYER ROAD, PROCEED AND TURN RIGHT INTO N4 WEST, PROCEED TO PRETORIA STREET, PROCEED AND TURN RIGHT INTO BEATRICE STREET, PROCEEDAND TURN LEFT INTO DR SALVAGE ROAD, PROCEED TO BLOED STREET, OFFLOAD AND LOAD ALL THE WAY.

RETURN ROUTE:

FROM BLOED STREET, LOAD, TURN RIGHT INTO BOOM STREET, PROCEED AND TURN RIGHT INTO PRINSLOO STREET, PROCEED AND TURN RIGHT INOT PRINSLOO STREET, PROCEED AND TURN LEFT INTO WATERMEYER ROAD, PROCEED AND TURN RIGHT INTO PRETORIA ROAD, PROCEED AND TURN LEFT INTO ALWYN STREET, PROCEED AND ENTER NELLMAPIUS TAXI RANK, OFFLOAD AND LOAD ALL THE WAY.

7.1.1.2 DENNEBOOM STATION MAIN TAXI RANK (Origin), BUFFERZONE/IKAGENG/PHOMOLONG/MAMELODI EXTENSION 6 TEMPORARY ALLOCATED TAXI RANK (Destination) -GPTSHMATA1908(1001MY1000GX00052074)FROM DENNEBOOM STATION MAIN TAXI RANK, LOAD, TURN RIGHT INTO TSAMAYA ROAD PROCEED INTO SERAPENG STREET, PASS MAMELODI DAY HOSPITAL PROCEED ,TURN LEFT INTO MOTIMALENYORA STREET, DROP OFF AND LOAD,PROCEED AND TURN RIGHT INTO POLOMETSI STREET, DROP OFF AND LOAD,TURN RIGHT INTO MOLOKOLOKO STREET DROP OFF AND LOAD ,PROCEED TURN RIGHT INTO HINTER LAND DRIVE,PROCEED AND PASS HANS STRYDOM ROAD, DROP OFF AND LOAD,PROCEED AND CHANGE INTO MOHWELERENG STREET PROCEED UP TO HANS STRYDOM ROAD DROP OFF AND LOAD.

RETURN BACK USING THE SAME ROUTES LOAD.

7.1.1.2 DENNEBOOM STATION MAIN TAXI RANK (Origin), SHELL GARAGE\PHOMOLONG\EXT 6 TEMPORARY

ALLOCATED TAXI RANK (Destination) - GPTSHMATA1909(1001MY1000GX00052075)FROM DENNEBOOM STATION MAIN TAXI RANK, LOAD, TURN RIGHT INTO TSAMAYA ROAD PROCEED AND TURN RIGHT INTO HINTER LAND DRIVE PROCEED AND PASS HANS STRYDOM ROAD, DROP OFF AND LOAD,PROCEED AND CHANGE INTO MOHWELERENG STREET PROCEED UP TO HANS STRYDOM ROAD DROP OFF AND LOAD.

RETURN1

FROM MAHWELERENG TURN LEFT INTO HANS STRYDOM ROAD, PROCEED TURN RIGHT INTO HINTER LAND DRIVE, PROCEED TURN LEFT INTO TSAMAYA ROAD PROCEED TURN LEFT INTO DENNEBOOM MAIN TAXI RANK, DROP OFF AND LOAD.

- 7.1.1.2 DENNEBOOM STATION MAIN TAXI RANK (Origin), LION BRIDGE\MOTIMALENYORA\EXT 4 TEMPORARY ALLOCATED TAXI RANK (Destination) - GPTSHMATA1910(1001MY1001MY00052076)FROM DENNEBOOM STATION MAIN TAXI RANK .TURN RIGHT INTO TSAMAYA ROAD PROCEED AND TURN RIGHT INTO PHIRI STREET PROCEED TURN LEFT INTO HINTER LAND DRIVE PROCEED AND TURN LEFT INTO BROADWAY DRIVE ,PROCEED AND JOIN PHATUDI STREET,PROCEED TURN LEFT INTO TSAMAYA ROAD ,PROCEED NAD TURN LEFT INTO THE DENNEBOOM MAIN TAXI RANK.DROP OFF AND LOAD.
- 7.1.1.2 DENNEBOOM STATION MAIN TAXI RANK (Origin), PHASE 5\RDP\LUSAKA\EXT1\EXT 5 TEMPORARY ALLOACTED TAXI RANK (Destination) - GPTSHMATA1911(1001MY1205RN00052079)FROM DENNEBOOM STATION MAIN TAXI RANK .TURN RIGHT INTO TSAMAYA ROAD PROCEED AND TURN RIGHT INTO SHILOBANE STREET DROP OFF AND LOAD,PROCEED TURN LEFT INTO HANS STRYDOM ROAD,PROCEED AND TURN RIGHT INTO HECTOR PIETERSON DRIVE DROP OFF AND LOAD.

RETURN BACK USING THE SAME ROUTES.

- 7.1.1.3 DENNEBOOM STATION MAIN TAXI RANK (Origin), MAHUBE\EXT10\EXT17 TEMPORARY ALLOCATED TAXI RANK (Destination) - GPTSHMATA1912(1001MY1000NP00052081)FROM DENNEBOOM STATION MAIN TAXI RANK .TURN RIGHT INTO TSAMAYA ROAD PROCEED AND TURN RIGHT INTO MALULEKE STREET, JOIN HANS STRYDOM,TURN LEFT IN TSAMAYA ROAD PROCEED AND TURN LEFT INTO DENNEBOOM STATION MAIN TAXI RANK.
- 7.1.1.3 DENNEBOOM STATION MAIN TAXI RANK (Origin), SANDS\MASEKO TEMPORARY ALLOCATED TAXI RANK (Destination) - GPTSHMATA1913(1001MY138EEQ00052086)FROM DENNEBOOM STATION MAIN TAXI RANK .TURN RIGHT INTO TSAMAYA ROAD PROCEED AND TURN LEFT INTO DR REBEIRO DRIVE, TURN RIGHT INTO SHABANGU STREET, AND PROCEED PASS MASEKO SHOPPING CENTRE, PROCEED AND JOIN TSOMO STREET, TURN LEFT INTO SIBANDA STREET, DROP OFF AND LOAD PROCEED TO WATERKLOOF STREET.THEN JOIN TSAMAYA ROAD, DROP OFF AND LOAD, THE PROCEED TO DENNEBOOM STATION MAIN TAXI RANK,

RETURN BACK USING THE SAME ROUTES.

7.1.1.3 DENNEBOOM STATION MAIN TAXI RANK (Origin), SANDS\KUBONE TEMPORARY ALLOCATED TAXI RANK (Destination) - GPTSHMATA1914(1001MY138AP600052094)FROM DENNEBOOM STATION MAIN TAXI RANK .TURN LEFT INTO TSAMAYA ROAD ,TURN RIGHT INTO MAKHUBELA STREET,DROP OFF AND LOAD ,JOIN KUBONE STREET,PROCEED INTO H.M PITJE STREET,TURN LEFT INTO TSOMO STREET DROP OFF AND LOAD,PROCEED TO BALEBOGENG CENTRE,DROP OFF AND LOAD.

RETURN BACK USING THE SAME ROUTES.

7.1.1.3 DENNEBOOM STATION MAIN TAXI RANK (Origin), NEW ROAD\B3 TEMPORARY ALLOCATED TAXI RANK (Destination) - GPTSHMATA1915(1001MY13743Y00052095)FROM DENNEBOOM STATION MAIN TAXI RANK LOAD, TURN LEFT INTO TSAMAYA ROAD, TURN RIGHT INTO MAKHUBELA STREET, DROP OFF AND LOAD, TURN LEFT INTO SHABANGU STREET, DROP OFF AND LOAD, TURN RIGHT INTO SIBANDA STREET, DROP OFF AND LOAD, PROCEED AND TURN RIGHT INTO MASEHLE STREET, DROP OFF AND LOAD, TURN RIGHT INTO KUBONE STREET, DROP OFF AND LOAD,

RETURN

FROM KUBONE STREET, PROCEED INTO MAKHUBELA STREET, DROP OFF AND LOAD, PROCEED AND TURN LEFT INTO TSAMAYA ROAD, DROP OFF AND LOAD, TURN RIGHT INTO DENNEBOOM STATION MAIN TAXI RANK.DROP OFF AND LOAD.

7.1.1.3 DENNEBOOM/MAMELODI EAST TAXI RANK (Origin), WATERKLOOF VIA HYPERAMA (INFORMALTAXI RANK)

(Destination) - GPTSHMATA1917(1001MY1205O400052097)FROM DENNEBOOM/MAMELODI EAST TAXI RANK LOAD, PROCEED INTO MASAKHANE ROAD, DROP OFF AND LOAD PROCEED AND JOIN WATLOO ROAD, DROP OFF AND LOAD, PROCEED AND JOIN WATER MEYER STREET, DROP OFF AND LOAD, TURN LEFT INTO GLENWOOD ROAD, DROP OFF AND LOAD PROCEED AND TURN RIGHT INTO INGERSOL ROAD DROP OFF AND LOAD, PROCEED AND JOIN LOIS AVENUE DROP OFF AND LOAD, PROCEED STRAIGHT AND TURN RIGHT INTO HYPERAMA SHOPPING CENTRE DROP OFF AND LOAD.

RETURN BACK THE SAME ROUTE TO DENNEBOOM/ MAMELODI EAST TAXI RANK DROP OFF AND LOAD.

7.1.1.3 DENNEBOOM/MAMELODI EAST TAXI RANK (Origin), WATERKLOOF VIA LYNWOOD ROAD (BROOKLYN SHOPPING CENTRE) (Destination) - GPTSHMATA1918(1001MY1205O400052098)FROM DENNEBOOM/MAMELODI EAST TAXI RANK LOAD, PROCEED INTO MASAKHANE ROAD, PROCEED AND JOIN WATLOO ROAD, PROCEED AND JOIN WATER MEYER ROAD DROP OFF AND LOAD, PROCEED AND JOIN LYNBURG STREET DROP OFF AND LOAD, PROCEED AND TURN LEFT INTO GLENWOOD ROAD DROP OFF AND LOAD, TURN RIGHT INTO LYNWOOD ROAD DROP OFF AND LOAD, PROCEED STRAIGHT AND TURN LEFT INTO DUNCAN ROAD DROP OFF AND LOAD, TURN LEFT INTO CROWN STREET DROP OFF AND LOAD, PROCEED AND TURN RIGHT INTO BROOKLYN SHOPPING CENTRE DROP OFF AND LOAD.

RETURN BACK THE SAME ROUTE, DROP OFF AND LOAD.

7.1.1.3 DENNEBOOM/MAMELODI EAST TAXI RANK (Origin), ERASMUS KLOOF TAXI RANK (Destination) -GPTSHMATA1919(1001MY10011Q00052099)FROM DENNEBOOM/MAMELODI EAST TAXI RANK LOAD, PROCEED INTO MASAKHANE ROAD, TURN LEFT INTO SIMON VER MOOTEN ROAD DROP OFF AND LOAD, PROCEED STRAIGHT AND TURN LEFT INTO LYNWOOD ROAD DROP OFF AND LOAD, TURN RIGHT INTO HANS STRYDOM ROAD DROP OFF AND LOAD, PROCEED AND TURN LEFT INTO DELFY STREET DROP OFF AND LOAD, PROCEED AND TURN RIGHT INTO RUBEN STEIN ROAD DROP OFF AND LOAD, PROCEED STRAIGHT INTO ERASMUS KLOOF TAXI RANK DROP OFF AND LOAD.

RETURN BACK THE SAME ROUTE, AND DROPPING OFF AND LOAD.

7.1.1.3 DENNEBOOM/MAMELODI EAST TAXI RANK (Origin), SILVERLAKE TEMORARY ALLOCATED TAXI RANK (Destination) - GPTSHMATA1920(1001MY1000MM00052112)FROM DENNEBOOM/MAMELODI EAST TAXI RANK LOAD, PROCEED AND JOIN MASAKHANE ROAD, PROCEED AND JOIN SIMON VER MOOTEN ROAD DROP OFF AND LOAD, PROCEED AND TURN LEFT INTO LYNWOOD ROAD DROP OFF AND LOAD, PROCEED AND PASS HANSDRIJDOM ROAD, PROCEED STRAIGHT INTO SILVERLAKE TEMPORARY ALLOCATED TAXI RANK DROP OFF AND LOAD.

RETURN

FROM SILVERLAKE TEMPORARY ALLOCATED TAXI RANK LOAD, PROCEED AND JOIN LYNWOOD ROAD, PROCEED STRAIGHT AND TURN RIGHT INTO SIMON VER MOOTEN ROAD DROP OFF AND LOAD, PROCEED AND JOIN ZASAM STREET DROP OFF AND LOAD, PROCEED AND TURN RIGHT INTO MASAKHANE ROAD, PROCEED INTO DENNEBOOM/MAMELODI EAST TAXI RANK.

7.1.1.3 DENNEBOOM/MAMELODI EAST TAXI RANK (Origin), CONSTANTIA PARK TEMPORARY ALLOCATED TAXI RANK (Destination) - GPTSHMATA1921(1001MY1205OE00052114)FROM DENNEBOOM/MAMELODI EAST TAXI RANK LOAD, PROCEED AND JOIN MASAKHANE ROAD, PROCEED AND JOIN SIMON VER MOOTEN ROAD DROP OFF AND LOAD, PROCEED AND TURN RIGHT INTO LYNWOOD ROAD DROP OFF AND LOAD, PROCEED AND TURN LEFT INTO GENERAL LOUIS BOTHA AVENUE DROP OFF AND LOAD, PROCEED STRAIGHT AND TURN LEFT INTO ATTER BURY ROAD DROP OFF AND LOAD, PROCEED TURN RIGHT INTO WINDSOR DRIVE DROP OFF AND LOAD, PROCEED AND TURN RIGHT INTO JAQUELINE STREET DROP OFF AND LOAD, PROCEED TURN LEFT INTO SERENE STREET DROP OFF AND LOAD, PROCEED AND TURN LEFT INTO SERENE STREET DROP OFF AND LOAD, PROCEED AND TURN LEFT INTO ISIE SMUTS STREET DROP OFF AND LOAD, PROCEED AND TURN LEFT INTO DUVERNOY STREET DROP OFF AND LOAD, PROCEED STRAIGHT INTO CONSTANTIA PARK TEMPORARY ALLOCATED TAXI RANK DROP OFF AND LOAD.

RETURN BACK THE SAME ROUTE, DROP OFF AND LOAD.

7.1.1.3 DENNEBOOM/MAMELODI EAST TAXI RANK (Origin), ELARDUSPARK VIA MORELETA PARK TEMPORARY ALLOCATED TAXI RANK (Destination) - GPTSHMATA1922(1001MY1205MT00052115)FROM DENNEBOOM/MAMELODI EAST TAXI RANK LOAD, PROCEED AND JOIN MASAKHANE ROAD, PROCEED AND JOIN WATLOO ROAD, PROCEED AND JOIN WATER MEYER STREET DROP OFF AND LOAD, PROCEED AND TURN RIGHT INTO CUSSONIA STREET DROP OFF AND LOAD, PROCEED AND TURN LEFT INTO MEIRING NAUDE STREET DROP OFF AND LOAD, PROCEED AND CROSS LYNWOOD ROAD, PROCEED STRAIGHT INTO N1 SOUTH, PROCEED STRIAGHT AND TURN LEFT INTO DELMAS OFF RAMP, TURN RIGHT INTO ELARDUS PARK SHOPPING CENTRE DROP OFF AND LOAD. RETURN BACK THE SAME ROUTE, DROP OFF AND LOAD.

7.1.1.4 DENNEBOOM/MAMELODI EAST TAXI RANK (Origin), WOODLOANDS/MORELETA EAST TEMPORARY ALLOCATED TAXI RANK (Destination) - GPTSHMATA1923(1001MY1205MW00052116)FROM DENNEBOOM/MAMELODI EAST TAXI RANK LOAD, PROCEED AND JOIN MASAKHANE ROAD, TURN LEFT INTO SIMON VER MOOTEN ROAD DROP OFF AND LOAD, PROCEED AND TURN LEFT INTO OLD PRETORIA ROAD DROP OFF AND LOAD, PROCEED TURN RIGHT INTO LIBERTAS ROAD DROP OFF AND LOAD, PROCEED TURN RIGHT INTO LIBERTAS ROAD DROP OFF AND LOAD, PROCEED TURN RIGHT INTO LIBERTAS ROAD DROP OFF AND LOAD, PROCEED TURN RIGHT INTO STELLENBERG AVENUE DROP OFF AND LOAD, PROCEED AND TURN LEFT INTO OLYMPUS DRIVE DROP OFF AND LOAD, PROCEED AND JOIN DEVILLE BOIS MARVIL DRIVE DROP OFF AND LOAD, PROCEED AND PROCEED AND JOIN DEVILLE BOIS MARVIL DRIVE DROP OFF AND LOAD, PROCEED STRAIGHT UPTO OLIVEWOOD CENTRE DROP OFF AND LOAD, PROCEED STRAIGHT UPTO OLIVEWOOD CENTRE DROP OFF AND LOAD, PROCEED STRAIGHT UPTO OLIVEWOOD CENTRE DROP OFF AND LOAD, PROCEED STRAIGHT UPTO OLIVEWOOD CENTRE

RETURN BACK THE SAME ROUTE, DROP OFF AND LOAD.

7.1.1.4 DENNEBOOM/MAMELODI EAST TAXI RANK (Origin), ONBEKEND/WELBEKEND TEMPORARY ALLOCATED TAXI RANK (Destination) - GPTSHMATA1924(1001MY1205UD00052118)FROM DENNEBOOM/MAMELODI EAST TAXI RANK LOAD, PROCEED AND JOIN MASAKHANE ROAD, PROCEED AND JOIN SIMON VER MOOTEN ROAD DROP OFF AND LOAD, PROCEED AND TURN LEFT INTO LYWOOD ROAD DROP OFF AND LOAD, PROCEED AND TURN RIGHT INTO HANS STRYDOM ROAD DROP OFF AND LOAD, PROCEED AND TURN LEFT INTO GARSFONTEIN ROAD DROP OFF AND LOAD, PROCEED AND PASS PRETORIA EAST HOSPITAL DROP OFF AND LOAD, PASS WOODLANDS BOULEVARD, MOOIKLOOF, RIETFONTIEN, GROOTFONTEIN, TIERPOORT, PROCEED AND TURN LEFT INTO R25 TO BRONKHORSPRUIT, PROCEED AND TURN LEFT INTO M6(LYNWOOD ROAD) DROP OFF AND LOAD.

RETURN BACK THE SAME ROUTE, DROP OFF AND LOAD.

7.1.1.4 DENNEBOOM/MAMELODI EAST TAXI RANK (Origin), BROOKLYN TAXI RANK (Destination) -GPTSHMATA1925(1001MY1000L300052119)FROM DENNEBOOM/MAMELODI EAST TAXI RANK LOAD, PROCEED AND JOIN MASAKHANE ROAD, PROCEED AND JOIN SIMON VER MOOTEN ROAD DROP OFF AND LOAD, PROCEED AND TURN RIGHT INTO N4, TO PRETORIA, PROCEED AND TURN LEFT INTO GORDON ROAD DROP OFF AND LOAD, PROCEED AND JOIN DUNCAN ROAD DROP OFF AND LOAD, PROCEED UPTO BROOKLYN SHOPPING CENTRE TAXI RANK DROP OFF AND LOAD.

RETURN ROUTE:

FROM BROOKLYN SHOPPING CENTRE TAXI RANK LOAD, PROCEED INTO DUNCAN STREET, PROCEED AND TURN RIGHT INTO LYNWOOD ROAD DROP OFF AND LOAD, PROCEED AND TURN LEFT INTO LYNBURN ROAD DROP OFF AND LOAD, PROCEED TURN RIGHT INTO WATER MEYER STREET DROP OFF AND LOAD, PROCEED AND JOIN WATLOO ROAD, TURN LEFT INTO ZASM ROAD, PROCEED STRAIGHT INTO DENNEBOOM/MAMELODI EAST TAXI RANK.

7.1.1.4 DENNEBOOM/MAMELODI EAST TAXI RANK (Origin), CENTURION TAXI RANK (Destination) -GPTSHMATA1926(1001MY1001KT00052120)FROM DENNEBOOM/MAMELODI EAST MAIN TAXI RANK, LOAD, PROCEED INTO MASAKHANE ROAD, PROCEED INTO WATLOO ROAD, PROCEED INTO WATERMEYER ROAD, PROCEED AND TURN RIGHT INTO N4 WEST, PROCEED ANDD TURN LEFT INTO N1 SOUTH, PROCEED AND OFFRAMP LEFT INTO JOHN VOSTER DRIVE, PROCEED AND TURN RIGHT INTO LENCHEN AVENUE, TURN LEFT INTO SOUTH STREET, TURN LEFT INTO CENTURION MAIN TAXI RANK, OFFLOAD AND LOAD.

RETURN TRIP.

FROM CENTURION MAIN TAXI RANK, LOAD, TURN RIGHT INTO SOUTH STREET, PROCEED AND TURN RIGHT INTO HEUEEL STREET, PROCEED AND TURN LEFT INTO JOHN VOSTER DRIVE, PROCEED AND TURN LEFT INTO N1 NORTH, PROCEED AND TURN LEFT INTO N4 EAST, PROCEED AND TURN LEFT INTO WATERMEYER ROAD, PROCEED AINTO WATLOO ROAD, TURN LEFT INTO ZASM STREET, PROCEED AND TURN RIGHT INTO MASAKHANE ROAD, PROCEED AND ENTER DENNEBOOM STATION MAIN TAXI RANK, OFFLOAD AND LOAD,

7.1.1.4 DENNEBOOM/MAMELODI EAST TAXI RANK (Origin), MIDRAND/ALEXANDRA/SANDTON CITY (Destination) -GPTSHMATA1927(1001MY1001KO10052121)FROM DENNEBOOM/MAMELODI EAST MAIN TAXI RANK, LOAD, PROCEED INTO MASAKHANE ROAD, PROCEED INTO WATLOO ROAD, PROCEED STRAIGHT INTO WATERMEYER ROAD, PROCEED AND TURN RIGHT INTO N4 WEST, PROCEED AND TURN LEFT N1 SOUTH, PROCEED AND PASS CENTURION, PROCEED TURN LEFT INTO OLD JOHANNESBURG ROAD, PROCEED AND TURN RIGHT INTO BRAKFONTEIN ROAD, PROCEED AND TURN LEFT INTO OLD JOHANNESBURG ROAD, PROCEED AND TURN RIGHT INTO R562 WEST, TURN LEFT INTO NOORDWYK LEYER ROAD, PLROCEED AND TURN LEFT INTO VODACOM BOULEVARD, OFFLOAD ONLY, TURN BACK INTO BOULEVARD ROAD, PROCEED AND TURN LEFT INTO NOORDWYK LEYER ROAD, PROCEED AND TURN LEFT INTO NEW ROAD AVENUE, PROCEED AND TURN RIGHT INTO OLD PRETORIA MAIN ROAD, PROCEED AND TURN LEFT INTO SUID STREET, PROCEED INTO MIDRAND TAXI RANK, OFFLOAD ONLY, TURN RIGHT INTO SUID STREET, TURN LEFT INTO OLD PRETORIA MAIN ROAD, PROCEED AND TURN RIGHT INTO ALLENDALE ROAD, TURN LEFT MI SOUTH, PROCEED AND OFFRAMP LEFT INTO WOODMEAD ROAD, PROCEED AND TURN LEFT INTO WOODMEAD DRIVE, PROCEED AND TURN RIGHT INTO PRETORIA MAIN ROAD, PROCEED AND TURN LEFT INTO WATT AVENUE, PROCEED AND TURN RIGHT INTO PRETORIA MAIN ROAD, PROCEED AND TURN LEFT INTO WATT AVENUE, PROCEED AND TURN LEFT INTO THIRD AVENUE, PROCEED INTO ALEXANDER MAIN TAXI RANK, OFFLOAD ONLY, PROCEED AND TURN RIGHT INTO THIRD AVENUE, PROCEED AND TURN LEFT INTO OLD PRETORIA MAIN ROAD, PROCEED AND TURN RIGHT INTO M85 (ARTRIGHT DRIVE), PROCEED AND TURN LEFT INTO KATHERINE AVENUE, TURN RIGHT SANDTON CITY MAIN TAXI RANK, OFFLOAD AND LOAD.

RETURN BACK USING SAME ROUTE.

7.1.1.4 DENNEBOOM/MAMELODI EAST TAXI RANK (Origin), HAMMANSKRAAL/KOPANONG MAIN TAXI RANK (Destination) - GPTSHMATA1928(1001MY1001N100052122)FROM DENNEBOOM STATION MAIN TAXI RANK, LOAD, TURN LEFT INTO TSAMAYA ROAD, PROCEED STRAIGHT INTO STORMVOEL STREET, PROCEED AND TURN RIGHT INTO N1 NORTH, PROCEED TURN LEFT AT WALLMANSTHAL OFF RAMP, TURN RIGHT INTO R101 NORTH, PROCEED AND CROSS DOUGLAS ROAD, PROCEED AND TURN LEFT INTO HAMMANSKRAAL/KOPANONG MAIN TAXI RANK.

FROM HAMMANSKRAAL KOPANONG MAIN TAXI RANK, LOAD, TURN RIGHT INTO HERMAN STREET, TURN RIGHT INTO R101, TURN LEFT TOWARDS WALLMANSTHAL ROAD, PROCEED AND TURN RIGHT INTO N1 SOUTH, PROCEED AND TURN LEFT INTO STORMVOEL/MAMELODI OFF RAMP, PROCEED AND TURN LEFT STORMVOEL ROAD, PROCEED AND TURN RIGHT INTO MASAKHANE ROAD, TURN RIGHT INTO ZASM STREET, PROCEE INTO DENNEBOOM MAIN TAXI RANK. OFFLOAD AND LOAD

7.1.1.4 DENNEBOOM/MAMELODI EAST TAXI RANK (Origin), WONDERBOOM STATION/WONDERPARK/ROSSLYN (Destination) - GPTSHMATA1931(1001MY1000N800052124)FROM DENNEBOOM/MAMELODI EAST TAXI RANK LOAD, INTO TSAMAYA ROAD PROCEED AND JOIN STORMVOEL PROCEED TURN RIGHT INTO N1 TO PIETERSBURG PROCEED TURN LEFT INTO ZAMBESI DRIVE PROCEED PASS KOLONADE, SINOVILLE PROCEED AND TURN RIGHT INTO LAVENDER ROAD, TURN LEFT INTO ONDERSTEPOORT ROAD TURN LEFT INTO M1 TO PRETORIA PROCEED UPTO WONDERBOOM STATION DROP OFF AND LOAD, TURN RIGHT INTO RACHEL DE BEER STREET PROCEED PASS THERESA PARK DROP OFF, PROCEED ON RACHEL DE BEER, PROCEED AND JOIN BRITS ROAD, CROSS OVER (R80) MABOPANE HIGHWAY TURN RIGHT INTO HEINRICH AVENUE TURN RIGHT INTO WONDERPARK SHOPPING CENTRE DROP OFF AND LOAD, FROM WONDERPARK SHOPPING CENTRE TURN LEFT INTO HEINRICH AVENUE TURN LEFT INTO BRITS ROAD PROCEED AND TURN LEFT INTO R80 MABOPANE HIGHWAY PROCEED UNTIL AT ROSSLYN OFF RAMP TURN LEFT INTO BRITS ROAD PROCEED AND JOIN ROSSLYN ROAD INTO ROSSLYN SHOPPING CENTRE DROP OFF AND LOAD,

RETURN BACK SAME ROUTE TO WONDERBOOM STATION, TURN RIGHT INTO ONDERSTEPOORT ROAD PROCEED AND TURN RIGHT INTO LAVENDER ROAD PROCEED AND TURN LEFT INTO ZAMBESI ROAD PROCEED, PASS SINOVILLE, PASS KOLONADE PROCEED AND TURN RIGHT INTO N1 SOUTH PROCEED AND TURN LEFT INTO STORNVOEL / MAMELODI OFF RAMP PROCEED AND TURN LEFT STORMVOEL ROAD TURN RIGHT INTO MASAKHANE ROAD TURN RIGHT INTO ZASM STREET, TURN RIGHT INTO DENNEBOOM STATION DROP OFF.

7.1.1.4 DENNEBOOM/MAMELODI EAST TAXI RANK (Origin), WONDERBOOM STATION/WONDERPARK/ROSSLYN (Destination) - GPTSHMATA1931A1(1001MY1000N900052125)FROM DENNEBOOM/MAMELODI EAST TAXI RANK LOAD, INTO TSAMAYA ROAD PROCEED AND JOIN STORMVOEL PROCEED TURN RIGHT INTO N1 TO PIETERSBURG PROCEED TURN LEFT INTO ZAMBESI DRIVE PROCEED PASS KOLONADE, SINOVILLE PROCEED AND TURN RIGHT INTO LAVENDER ROAD, TURN LEFT INTO ONDERSTEPOORT, PROCEED AND PASS AKASIA, PROCEED AND JOIN BRITS ROAD PROCEED AND JOIN ROSSELYN ROAD, PROCEED STRAIGHT INTO ROSSLYN TAXI RANK DROP OFF AND LOAD.

RETURN BACK THE SAME ROUTE. DROP OFF AND LOAD.

7.1.1.4 DENNEBOOM STATION MAIN TAXI RANK (Origin), NELLMAPIUS\EXT1,2,3,4 (Destination) -GPTSHMATA1916(1001MY1001PO00052312)FROM DENNEBOOM STATION MAIN TAXI RANK .TURN LEFT INTO MASAKHANE ROAD,JOIN SIMON VERMOOTEN ROAD,DROP OFF AND LOAD,TURN LEFT INTO PRETORIA ROAD,TURN LEFT INTO LOV DRIVE AVENUE INTO NELLMAPIUS. DROP OFF AND LOAD.

RETURN BACK THE SAME ROUTES.

7.1.1.4 DENNEBOOM/MAMELODI EAST TAXI RANK (Origin), Cullinan (Oak Ave & R513) (Destination) -GPTSH(MATA)1930(1001QA1000Q210120460)FROM DENNEBOOM/ MAMELODI EAST TAXI RANK LOAD, TURN RIGHT INTO TSAMAYA ROAD, PROCEED AND TURN LEFT INTO BAVIAAN ROAD, PROCEED AND RIGHT INTO CULLINAN ROAD, PROCEED STRAIGHT INTO CULLINAN SHOPPING CENTRE DROP OFF AND LOAD, AND RETURN BACK SAME ROUTE TO DENNEBOOM /MAMELODI EAST TAXI RANK.

- 7.2.) Current List of Routes
- 7.2.1.) Minibus taxi-type service
- 7.2.1.1. DENNEBOOM STATION MAIN TAXI RANK (Origin), PRETORIA BLOED STREET MAIN TAXI RANK (Destination) -GPTSHMATA1901(1001MY1001OL00052037)FROM DENNEBOOM/MAMELODI EAST TAXI RANK, LOAD, TURN LEFT INTO TSAMAYA ROAD,PROCEED TO WATLOO ROAD, TURN RIGHT INTO OLD PRETORIA ROAD, PROCEED INTO CHURCH STREET, PROCEED AND TURN LEFT INTO PRINSLOO STREET,TURN RIGHT INTO PRETORIUS STREET, TURN RIGHT INTO VANDER WALT STREET, PROCEED AND TURN RIGHT INTO BLOED STREET TAXI RANK, OFFLOAD AND LOAD. OFFLOAD AND LOAD ALL THE WAY.

RETURN ROUTE:

FROM BLOED STREET MAIN TAXI RANK, LOAD, TURN RIGHT INTO PRINSLOO STREET, PROCEED AND TURN LEFT INTO VERMELEUN STREET, PROCEED INTO CHURCH STREET, PROCEED TO OLD PRETORIA ROAD, PROCEED AND TURN LEFT INTO WATLOO ROAD, TURN INTO ZASM STREET, TURN INTO MASAKHANE ROAD, PROCEED AND ENTER DENNEBOOM/ MAMELODI EAST TAXI RANK, OFFLOAD AND LOAD ALL THE WAY.

7.2.1.2. DENNEBOOM\MAMELODI MAIN TAXI RANK (Origin), PRETORIA CBD (Destination) -GPTSHMATA1901A1(1001MY1001OL00052038)ALTERNATIVE 1.

FROM DENNEBOOM STATION MAIN TAXI RANK, PROCEED AND JOIN PRETORIUS STREET, COLBAYN, PROCEED AND TURN LEFT INTO HEMILTON ROAD, TURN RIGHT IN EASLYN STREET, PROCEED TO SUNNYSIDE, JOIN SKINNER STREET, TURN RIGHT VAN DER WALT STRET, PROCEED INTO BLOED STREET, PROCEED TO BLOED STREET MAIN TAXI RANK, OFFLOAD ONLY,

RETURN ROUTE:

FROM BLOED STREET MAIN TAXI RANK, TURN RIGHT INTO BOOM STREET, TURN RIGHT INTO PRINSLOO STREET, LOAD, PROCEED AND TURN LEFT INTO SCHOEMAN STREET, PROCEED STRAIGHT INTO N4 EAST, TURN LEFT INTO WATERMEYER STREET, PROCEED STRAIGHT INTO WATLOO ROAD, PROCEED AND TURN LEFT INTO ZASM STREET, PROCEED AND TURN RIGHT INTO MASAKHANE STREET, PROCEED AND ENTER DENNEBOOM STATION MAIN TAXI RANK. OFFLOAD AND LOAD.

7.2.1.3. DENNEBOOM STATION MAIN TAXI RANK (Origin), BOSMAN STATION TAXI RANK (Destination) -GPTSHMATA1902(1001MY1001K100052041)FROM DENNEBOOM STATION MAIN TAXI RANK, LOAD, PROCEED STRAIGHT INTO MASAKHANE ROAD, PROCEED STRAIGHT INTO WATLOO ROAD, PROCEED STRAIGHT INTO WATERMEYER ROAD, PROCEED AND TURN RIGHT INTO N4 WEST, PROCEED STRAIGHT INTO PRETORIUS STREET, PROCEED AND TURN LEFT INTO GORDON ROAD, LOAD AND OFFLOAD, PROCEED AND TURN RIGHT INTO DUNCAN STREET, OFFLOAD ONLY, PROCEED AND TURN RIGHT INTO LYNWOOD ROAD, LOAD AND OFFLOAD, PROCEED AND TURN RIGHT INTO PARK STREET, OFFLOAD, PROCEED AND PASS LOFTUS STADIUM, PROCEED AND TURN LEFT INTO ANDRIES STREET OFFLOAD PROCEED AND TURN RIGHT INTO BOSMAN STATION MAIN TAXI RANK, LOAD AND OFFLOAD.

RETURN USING SAME ROUTE:

7.2.1.4. DENNEBOOM/MAMELODI EAST TAXI RANK (Origin), MARABASTAD VIA GEZINA/SOUTPAN/CHAMBELIN (Destination) - GPTSHMATA1903(1001MY1001IF00052042)(A) FROM DENNEBOOM TAXI RANK, LOAD, TURN LEFT INTO TSAMAYA ROAD, PROCEED TO STORMVEOL ROAD, PROCEED TO MICHAEL BRINK STREET, TURN LEFT INTO D.F. MALAN, TURN RIGHT INTO H.F VERWOED DRIVE, PROCEED AND TURN RIGHT INTO DR SALVAGE ROAD, PROCEED TURN LEFT INTO BLOED STREET, PROCEED TURN RIGHT INTO JERUSALEM STREET, PROCEED AND ENTER JERUSALEM TAXI RANK, OFFLOAD AND LOAD ALL THE WAY.

RETURN ROUTE:

FROM JERUSALEM TAXI RANK, LOAD, PROCEED TO BOOM STREET, PROCEED AND TURN LEFT INTO DR SALVAGE STREET, PROCEED AND TURN LEFT INTO VOORTREKKER ROAD, PROCEED TURN RIGHT INTO FREDERIKA STREET, PROCEED AND STURN RIGHT INTO FRATES STREET, PROCED AND TURN LEFT INTO MICHAEL BRIK, PROCEED TO STORMVOEL ROAD, PROCEED AND TURN RIGHT INTO MASAKHANE ROAD, PROCEED AND TURN RIGHT INTO ZASM STREET, TURN RIGHT INTO MASAKHANE STREET, PROCEED AND ENTER DENNEBOOM TAXI RANK, OFFLOAD AND LOAD ALL THE WAY.

7.2.1.5. DENNEBOOM/MAMELODI EAST TAXI RANK (Origin), MARABASTAD VIA GEZINA/SOUTPAN/CHAMBELIN (Destination) - GPTSHMATA1903A1(1001MY1001IF00052044)FROM DENNEBOOM TAXI RANK, LOAD, TURN LEFT INTO TSAMAYA ROAD, PROCEED TO STORMVOEL, PROCEED AND TURN LEFT INTO SOUTPAN ROAD, PROCEED TO BLOED STREET, OFFLOAD ONLY, TURN RIGHT INTO JERUSALEM STREET, PROCEED AND ENTER JERUSALEM TAXI RANK, OFFLOAD AND LOAD ALL THE WAY.

RETURN ROUTE:

FROM JERUSALEM TAXI RANK, LOAD, TURN RIGHT INTO BOOM STREET, PROCEED TO DR SALVAGE, PROCEED TO SOUTPAN ROAD, PROCEED AND TURN LEFT INTO SOUTPAN, PROCEED INTO MICHAEL BRINK, PROCEED TO STORMVOEL, PROCEED TO MASAKHANE ROAD, PROCEED AND TURN RIGHT INTO ZASM STREET, TURN RIGHT INTO MASAKHANE STREET, PROCEED AND ENTER DENNEBOOM TAXI RANK, OFFLOAD AND LOAD ALL THE WAY.

7.2.1.6. DENNEBOOM/MAMELODI EAST TAXI RANK (Origin), MARABASTAD VIA GEZINA/SOUTPAN/CHAMBELIN (Destination) - GPTSHMATA1903A2(1001MY1001IF00052045)FROM DENNEBOOM TAXI RANK, TURN RIGHT INTO TSAMAYA ROAD, PROCEED TO STORMVOEL ROAD,PROCEED TO MICHAEL BRINK, TURN LEFT INTO CHAMBERLIAN ROAD, PROCEED TURN RIGHT INTO SOUTPAN ROAD,PROCEED TO BLOED STREET, OFFLOAD ONLY, TURN RIGHT INTO JERUSALEM STREET, PROCEED AND ENTER JERUSALEM TAXI RANK, OFFLOAD AND LOAD ALL THE WAY.

RETURN ROUTE:

FROM JERUSALEM TAXI RANK, LOAD, TURN RIGHT INTO BOOM STREET, PROCEED TO DR SALVAGE, PROCEED TO SOUTPAN ROAD, PROCEED AND TURN LEFT INTO SOUTPAN, PROCEED TO STORMVOEL, PROCEED TO MASAKHANE ROAD, PROCEED AND TURN RIGHT INTO ZASM STREET, TURN RIGHT INTO MASAKHANE STREET, PROCEED AND ENTER DENNEBOOM TAXI RANK, OFFLOAD AND LOAD ALL THE WAY

7.2.1.7. DENNEBOOM/MAMELODI EAST TAXI RANK (Origin), MARABASTAD VIA GEZINA/SOUTPAN/CHAMBELIN (Destination) - GPTSHMATA1903A3(1001MY1001IF00052051)FROM MAMELODI EAST TAXI RANK, LOAD, TURN LEFT INTO TSAMAYA ROAD, TURN RIGHT INTO CROSS ROAD, PROCEED INTO LEDWABA STREET, PROCEED INTO SIBANDA STREET, TURN RIGHT INTO TSAMAYA ROAD, PASS DENNEBOOM TAXI RANK, PROCEED TO STORMVEOL ROAD, PROCEED TO MICHAEL BRINK STREET, TURN LEFT INTO D.F. MALAN, TURN RIGHT INTO H.F VERWOED DRIVE, PROCEED AND TURN RIGHT INTO DR SALVAGE ROAD, PROCEED TURN LEFT INTO BLOED STREET, PROCEED TURN RIGHT INTO JERUSALEM STREET, PROCEED AND ENTER JERUSALEM TAXI RANK, OFFLOAD AND LOAD ALL THE WAY.

RETURN ROUTE:

FROM JERUSALEM TAXI RANK, LOAD, PROCEED TO BOOM STREET, PROCEED AND TURN LEFT INTO DR SALVAGE STREET, PROCEED AND TURN LEFT INTO VOORTREKKER ROAD, PROCEED TURN RIGHT INTO FREDERIKA STREET, PROCEED AND TURN RIGHT INTO FRATES STREET, PROCEED AND TURN LEFT INTO MICHAEL BRINK, PROCEED TO STORMVOEL ROAD, PROCEED AND TURN RIGHT INTO MASAKHANE ROAD, PROCEED INTO TSAMAYA ROAD, TURN LEFT INTO SIBANDA STREET, TURN RIGHT INTO LEDWABA STREET, PROCEED INTO CROSS ROAD, PROCEED AND TURN LEFT INTO TSAMAYA ROAD, PROCEED AND ENTER MAMELODI EAST TAXI RANK, OFFLOAD AND ALL THE WAY.

7.2.1.8. DENNEBOOM/MAMELODI EAST TAXI RANK (Origin), MARABASTAD VIA GEZINA/SOUTPAN/CHAMBELIN (Destination) - GPTSHMATA1903A4(1001MY1001IF00052052)FROM MAMELODI EAST TAXI RANK, LOAD, TURN LEFT INTO TSAMAYA ROAD, TURN RIGHT INTO CROSS ROAD, PROCEED INTO LEDWABA STREET, PROCEED INTO SIBANDA STREET, TURN RIGHT INTO TSAMAYA ROAD, PASS DENNEBOOM TAXI RANK, PROCEED TO STORMVEOL ROAD, TURN LEFT INTO SOUTPAN ROAD, PROCEED TO DR SALVAGE ROAD, PROCEED STRAIGHT INTO BLOED STREET, OFFLOAD AND LOAD, PROCEED AND TURN RIGHT INTO JERUSALEM STREET, PROCEED AND ENTER MARABASTAD MAIN TAXI RANK, OFFLOAD AND LOAD.

RETURN USING SAME ROUTE

7.2.1.9. NELLMAPIUS TAXI RANK (Origin), MARABASTAD\JERUSELEM TAXI RANK (Destination) -GPTSHMATA1904(1000PO1001IF00052069)FROM NELLMAPIUS TOWNSHIP MAIN TAXI RANK, LOAD, PROCEED TO ALWYN STREET, TURN RIGHT INTO OLD PRETORIA STREET, TURN RIGHT INTO HANS STRYDOM, TURN RIGHT INTO N4 WEST, PROCEED TO PRETORIUS STREET, PROCEED AND TURN RIGHT INTO BOSMAN STREET,PROCEED TURN LEFT INTO BLOEDSTREET, PROCEED TURN RIGHT INTO JERUSALEM STREET, PROCEED AND ENTER JERUSALEM TAXI RANK, OFFLOAD AND LOAD.

RETURN ROUTE:

FROM JERUSALEM TAXI RANK, LOAD, PROCEED TO BOOM STREET, PROCEED AND TURN RIGHTY INTO ANDRIES STREET, PROCEED AND TUR NLEFT INTO SCHOEMAN STREET, PROCEED TO N2 EAST, PROCEED, TURN HANS STRYDOM STREET, PROCEED AND TURN LEFT INTO OLD PRETORIA ROAD, PROCEED AND TURN ALWYN STREET, PROCEED AND ENTER NELLMAPIUS TOWN, OFFLAOD AND LOAD ALL THE WAY.

7.2.1.1 NELLMAPIUS MAIN TAXI RANK (Origin), PRINSLOO TEMPORARY ALLOCATED TAXI RANK (Destination) -

GPTSHMATA1905(1000PN1000LT00052070)FROM NELLMAPIUS MAIN TAXI RANK, LOAD, PROCEED TO ALWYN STREET, TURN RIGHT INTO OLD PRETORIA ROAD, PROCEED TO CHURCH STREET, PROCEED AND TUR NLEFT IJNTO PRINSLOO STREET, TURN RIGHT INTO PRETORIA STREET, PROCEED AND TURN RIGHT INTO VANDERWALT STREET, PROCEED TO BLOED TAXI RANK, OFFLOAD, PROCEED AND TURN RIGHT INTO BOOM STREET, PROCEED INTO PRINSLOO STREET, AND ENTER PRINSLOO STREET TEMPORARY RANK, OFFLOAD AND LOAD ALL THE WAY.

RETURN ROUTE:

FROM PRINSLOO STREET TEMPORARY TAXI RANK, LOAD, PROCEED AND TURN LEFT INTO CHURCH STREET, PROCEED TO OLD PRETORIA ROAD, PROCEED AND TURN LEFT INTO ALWYN STREET, AND ENTER NELLMAPIUS TAXI RANK, OFFLOAD AND LOAD ALL THE WAY.

7.2.1.1 NELLMAPIUS MAIN TAXI RANK (Origin), BOSMAN STATION TAXI RANK (Destination) -GPTSHMATA1906(1000PN10012J00052071)FROM NELLMAPIUS TAXI RANK, LOAD, PROCEED TO ALWYN STREET, TURN LEFT INTO LESEDI STREET, PROCEED TO OLD PRETORIA ROAD, TURN LEFT INTO SIMON VERMOTEN, PROCEED AND TURN RIGHT INTO N4, PROCEED TO PRETORIUS STREET, TURN LEFT INTO PAUL KRUGER STREET,TURN RIGHT INTO SCHIDING STREET,PROCEED TO BOSMAN STATION, OFFLOAD,

RETURN BY TURNING RIGHT INTO JACOB MAREE STREET, TURN RIGHT INTO SCHOEMAN STREET, BACK INTO N4 EAST, PROCEED TURN LEFT INTO SIMON VERMOTEN, PROCEED AND TURN RIGHT INTO OLD PRETORIA ROAD, PROCEED AND ENTER NELLMAPIUS TAXI RANK, OFFLOAD AND LOAD ALL THE WAY.

7.2.1.1 NELLMAPIUS MAIN TAXI RANK (Origin), PRETORIA BLOED STREET MAIN TAXI RANK (Destination) -GPTSHMATA1907(1000PN10010L00052072)FROM NELLMIPIUS TAXI RANK, LOAD, PROCEED INTO ALWYN STREET, TURN RIGHT INTO OLD PRETORIA ROAD, PROCEED AND TURN LEFT INTO WATERMEYER ROAD, PROCEED AND TURN RIGHT INTO N4 WEST, PROCEED TO PRETORIA STREET, PROCEED AND TURN RIGHT INTO BEATRICE STREET, PROCEEDAND TURN LEFT INTO DR SALVAGE ROAD, PROCEED TO BLOED STREET, OFFLOAD AND LOAD ALL THE WAY.

RETURN ROUTE:

FROM BLOED STREET, LOAD, TURN RIGHT INTO BOOM STREET, PROCEED AND TURN RIGHT INTO PRINSLOO STREET, PROCEED AND TURN RIGHT INOT PRINSLOO STREET, PROCEED AND TURN LEFT INTO WATERMEYER ROAD, PROCEED AND TURN RIGHT INTO PRETORIA ROAD, PROCEED AND TURN LEFT INTO ALWYN STREET, PROCEED AND ENTER NELLMAPIUS TAXI RANK, OFFLOAD AND LOAD ALL THE WAY.

7.2.1.1 DENNEBOOM STATION MAIN TAXI RANK (Origin), BUFFERZONE/IKAGENG/PHOMOLONG/MAMELODI EXTENSION 6 TEMPORARY ALLOCATED TAXI RANK (Destination) -GPTSHMATA1908(1001MY1000GX00052074)FROM DENNEBOOM STATION MAIN TAXI RANK, LOAD, TURN RIGHT INTO TSAMAYA ROAD PROCEED INTO SERAPENG STREET, PASS MAMELODI DAY HOSPITAL PROCEED ,TURN LEFT INTO MOTIMALENYORA STREET, DROP OFF AND LOAD,PROCEED AND TURN RIGHT INTO POLOMETSI STREET, DROP OFF AND LOAD,TURN RIGHT INTO MOLOKOLOKO STREET DROP OFF AND LOAD ,PROCEED TURN RIGHT INTO HINTER LAND DRIVE,PROCEED AND PASS HANS STRYDOM ROAD, DROP OFF AND LOAD,PROCEED AND CHANGE INTO MOHWELERENG STREET PROCEED UP TO HANS STRYDOM ROAD DROP OFF AND LOAD.

RETURN BACK USING THE SAME ROUTES LOAD.

7.2.1.1 DENNEBOOM STATION MAIN TAXI RANK (Origin), SHELL GARAGE\PHOMOLONG\EXT 6 TEMPORARY ALLOCATED TAXI RANK (Destination) - GPTSHMATA1909(1001MY1000GX00052075)FROM DENNEBOOM STATION MAIN TAXI RANK, LOAD, TURN RIGHT INTO TSAMAYA ROAD PROCEED AND TURN RIGHT INTO HINTER LAND DRIVE PROCEED AND PASS HANS STRYDOM ROAD, DROP OFF AND LOAD,PROCEED AND CHANGE INTO MOHWELERENG STREET PROCEED UP TO HANS STRYDOM ROAD DROP OFF AND LOAD.

RETURN1:

FROM MAHWELERENG TURN LEFT INTO HANS STRYDOM ROAD, PROCEED TURN RIGHT INTO HINTER LAND DRIVE, PROCEED TURN LEFT INTO TSAMAYA ROAD PROCEED TURN LEFT INTO DENNEBOOM MAIN TAXI RANK, DROP OFF AND LOAD.

7.2.1.1 DENNEBOOM STATION MAIN TAXI RANK (Origin), LION BRIDGE\MOTIMALENYORA\EXT 4 TEMPORARY ALLOCATED TAXI RANK (Destination) - GPTSHMATA1910(1001MY1001MY00052076)FROM DENNEBOOM STATION MAIN TAXI RANK .TURN RIGHT INTO TSAMAYA ROAD PROCEED AND TURN RIGHT INTO PHIRI STREET PROCEED TURN LEFT INTO HINTER LAND DRIVE PROCEED AND TURN LEFT INTO BROADWAY DRIVE ,PROCEED AND JOIN PHATUDI STREET,PROCEED TURN LEFT INTO TSAMAYA ROAD ,PROCEED NAD TURN LEFT INTO THE DENNEBOOM MAIN TAXI RANK.DROP OFF AND LOAD. 7.2.1.1 DENNEBOOM STATION MAIN TAXI RANK (Origin), PHASE 5\RDP\LUSAKA\EXT1\EXT 5 TEMPORARY ALLOACTED TAXI RANK (Destination) - GPTSHMATA1911(1001MY1205RN00052079)FROM DENNEBOOM STATION MAIN TAXI RANK .TURN RIGHT INTO TSAMAYA ROAD PROCEED AND TURN RIGHT INTO SHILOBANE STREET DROP OFF AND LOAD,PROCEED TURN LEFT INTO HANS STRYDOM ROAD,PROCEED AND TURN RIGHT INTO HECTOR PIETERSON DRIVE DROP OFF AND LOAD.

RETURN BACK USING THE SAME ROUTES.

- 7.2.1.1 DENNEBOOM STATION MAIN TAXI RANK (Origin), MAHUBE\EXT10\EXT17 TEMPORARY ALLOCATED TAXI RANK (Destination) GPTSHMATA1912(1001MY1000NP00052081)FROM DENNEBOOM STATION MAIN TAXI RANK .TURN RIGHT INTO TSAMAYA ROAD PROCEED AND TURN RIGHT INTO MALULEKE STREET, JOIN HANS STRYDOM,TURN LEFT IN TSAMAYA ROAD PROCEED AND TURN LEFT INTO DENNEBOOM STATION MAIN TAXI RANK.
- 7.2.1.1 DENNEBOOM STATION MAIN TAXI RANK (Origin), SANDS\MASEKO TEMPORARY ALLOCATED TAXI RANK (Destination) - GPTSHMATA1913(1001MY138EEQ00052086)FROM DENNEBOOM STATION MAIN TAXI RANK .TURN RIGHT INTO TSAMAYA ROAD PROCEED AND TURN LEFT INTO DR REBEIRO DRIVE, TURN RIGHT INTO SHABANGU STREET, AND PROCEED PASS MASEKO SHOPPING CENTRE, PROCEED AND JOIN TSOMO STREET, TURN LEFT INTO SIBANDA STREET, DROP OFF AND LOAD PROCEED TO WATERKLOOF STREET.THEN JOIN TSAMAYA ROAD, DROP OFF AND LOAD, THE PROCEED TO DENNEBOOM STATION MAIN TAXI RANK,

RETURN BACK USING THE SAME ROUTES.

7.2.1.1 DENNEBOOM STATION MAIN TAXI RANK (Origin), SANDS\KUBONE TEMPORARY ALLOCATED TAXI RANK (Destination) - GPTSHMATA1914(1001MY138AP600052094)FROM DENNEBOOM STATION MAIN TAXI RANK .TURN LEFT INTO TSAMAYA ROAD ,TURN RIGHT INTO MAKHUBELA STREET,DROP OFF AND LOAD ,JOIN KUBONE STREET,PROCEED INTO H.M PITJE STREET,TURN LEFT INTO TSOMO STREET DROP OFF AND LOAD,PROCEED TO BALEBOGENG CENTRE,DROP OFF AND LOAD.

RETURN BACK USING THE SAME ROUTES.

7.2.1.2 DENNEBOOM STATION MAIN TAXI RANK (Origin), NEW ROAD\B3 TEMPORARY ALLOCATED TAXI RANK (Destination) - GPTSHMATA1915(1001MY13743Y00052095)FROM DENNEBOOM STATION MAIN TAXI RANK LOAD, TURN LEFT INTO TSAMAYA ROAD, TURN RIGHT INTO MAKHUBELA STREET, DROP OFF AND LOAD, TURN LEFT INTO SHABANGU STREET, DROP OFF AND LOAD, TURN RIGHT INTO SIBANDA STREET, DROP OFF AND LOAD, PROCEED AND TURN RIGHT INTO MASEHLE STREET, DROP OFF AND LOAD, TURN RIGHT INTO KUBONE STREET, DROP OFF AND LOAD,

RETURN

FROM KUBONE STREET, PROCEED INTO MAKHUBELA STREET, DROP OFF AND LOAD, PROCEED AND TURN LEFT INTO TSAMAYA ROAD, DROP OFF AND LOAD, TURN RIGHT INTO DENNEBOOM STATION MAIN TAXI RANK.DROP OFF AND LOAD.


7.2.1.2 DENNEBOOM/MAMELODI EAST TAXI RANK (Origin), WATERKLOOF VIA HYPERAMA (INFORMALTAXI RANK) (Destination) - GPTSHMATA1917(1001MY1205O400052097)FROM DENNEBOOM/MAMELODI EAST TAXI RANK LOAD, PROCEED INTO MASAKHANE ROAD, DROP OFF AND LOAD PROCEED AND JOIN WATLOO ROAD, DROP OFF AND LOAD, PROCEED AND JOIN WATER MEYER STREET, DROP OFF AND LOAD, TURN LEFT INTO GLENWOOD ROAD, DROP OFF AND LOAD PROCEED AND TURN RIGHT INTO INGERSOL ROAD DROP OFF AND LOAD, PROCEED AND JOIN LOIS AVENUE DROP OFF AND LOAD, PROCEED STRAIGHT AND TURN RIGHT INTO HYPERAMA SHOPPING CENTRE DROP OFF AND LOAD.

RETURN BACK THE SAME ROUTE TO DENNEBOOM/ MAMELODI EAST TAXI RANK DROP OFF AND LOAD.

7.2.1.2 DENNEBOOM/MAMELODI EAST TAXI RANK (Origin), WATERKLOOF VIA LYNWOOD ROAD (BROOKLYN SHOPPING CENTRE) (Destination) - GPTSHMATA1918(1001MY1205O400052098)FROM DENNEBOOM/MAMELODI EAST TAXI RANK LOAD, PROCEED INTO MASAKHANE ROAD, PROCEED AND JOIN WATLOO ROAD, PROCEED AND JOIN WATER MEYER ROAD DROP OFF AND LOAD, PROCEED AND JOIN LYNBURG STREET DROP OFF AND LOAD, PROCEED AND TURN LEFT INTO GLENWOOD ROAD DROP OFF AND LOAD, TURN RIGHT INTO LYNWOOD ROAD DROP OFF AND LOAD, PROCEED STRAIGHT AND TURN LEFT INTO DUNCAN ROAD DROP OFF AND LOAD, TURN LEFT INTO CROWN STREET DROP OFF AND LOAD, PROCEED AND TURN RIGHT INTO BROOKLYN SHOPPING CENTRE DROP OFF AND LOAD.

13

CONTINUES ON PAGE 162-PART 2



RETURN BACK THE SAME ROUTE, DROP OFF AND LOAD.

7.2.1.2 DENNEBOOM/MAMELODI EAST TAXI RANK (Origin), ERASMUS KLOOF TAXI RANK (Destination) -GPTSHMATA1919(1001MY10011Q00052099)FROM DENNEBOOM/MAMELODI EAST TAXI RANK LOAD, PROCEED INTO MASAKHANE ROAD, TURN LEFT INTO SIMON VER MOOTEN ROAD DROP OFF AND LOAD, PROCEED STRAIGHT AND TURN LEFT INTO LYNWOOD ROAD DROP OFF AND LOAD, TURN RIGHT INTO HANS STRYDOM ROAD DROP OFF AND LOAD, PROCEED AND TURN LEFT INTO DELFY STREET DROP OFF AND LOAD, PROCEED AND TURN RIGHT INTO RUBEN STEIN ROAD DROP OFF AND LOAD, PROCEED STRAIGHT INTO ERASMUS KLOOF TAXI RANK DROP OFF AND LOAD.

RETURN BACK THE SAME ROUTE, AND DROPPING OFF AND LOAD.

7.2.1.2 DENNEBOOM/MAMELODI EAST TAXI RANK (Origin), SILVERLAKE TEMORARY ALLOCATED TAXI RANK (Destination) - GPTSHMATA1920(1001MY1000MM00052112)FROM DENNEBOOM/MAMELODI EAST TAXI RANK LOAD, PROCEED AND JOIN MASAKHANE ROAD, PROCEED AND JOIN SIMON VER MOOTEN ROAD DROP OFF AND LOAD, PROCEED AND TURN LEFT INTO LYNWOOD ROAD DROP OFF AND LOAD, PROCEED AND PASS HANSDRIJDOM ROAD, PROCEED STRAIGHT INTO SILVERLAKE TEMPORARY ALLOCATED TAXI RANK DROP OFF AND LOAD.

RETURN

FROM SILVERLAKE TEMPORARY ALLOCATED TAXI RANK LOAD, PROCEED AND JOIN LYNWOOD ROAD, PROCEED STRAIGHT AND TURN RIGHT INTO SIMON VER MOOTEN ROAD DROP OFF AND LOAD, PROCEED AND JOIN ZASAM STREET DROP OFF AND LOAD, PROCEED AND TURN RIGHT INTO MASAKHANE ROAD, PROCEED INTO DENNEBOOM/MAMELODI EAST TAXI RANK.

7.2.1.2 DENNEBOOM/MAMELODI EAST TAXI RANK (Origin), CONSTANTIA PARK TEMPORARY ALLOCATED TAXI RANK (Destination) - GPTSHMATA1921(1001MY12050E00052114)FROM DENNEBOOM/MAMELODI EAST TAXI RANK LOAD, PROCEED AND JOIN MASAKHANE ROAD, PROCEED AND JOIN SIMON VER MOOTEN ROAD DROP OFF AND LOAD, PROCEED AND TURN RIGHT INTO LYNWOOD ROAD DROP OFF AND LOAD, PROCEED AND TURN LEFT INTO GENERAL LOUIS BOTHA AVENUE DROP OFF AND LOAD, PROCEED STRAIGHT AND TURN LEFT INTO ATTER BURY ROAD DROP OFF AND LOAD, PROCEED TURN RIGHT INTO JAQUELINE STREET DROP OFF AND LOAD, PROCEED TURN LEFT INTO SERENE STREET DROP OFF AND LOAD, PROCEED AND TURN LEFT INTO SERENE STREET DROP OFF AND LOAD, PROCEED TURN STREET DROP OFF AND LOAD, PROCEED TURN STREET DROP OFF AND LOAD, PROCEED AND TURN LEFT INTO SERENE STREET DROP OFF AND LOAD, PROCEED AND TURN LEFT INTO SERENE STREET DROP OFF AND LOAD, PROCEED AND TURN LEFT INTO SERENE STREET DROP OFF AND LOAD, PROCEED AND TURN LEFT INTO SERENE STREET DROP OFF AND LOAD, PROCEED AND TURN LEFT INTO SERENE STREET DROP OFF AND LOAD, PROCEED AND TURN LEFT INTO SERENE STREET DROP OFF AND LOAD, PROCEED AND TURN LEFT INTO DUVERNOY STREET DROP OFF AND LOAD, PROCEED AND TURN LEFT INTO DUVERNOY STREET DROP OFF AND LOAD, PROCEED STRAIGHT INTO CONSTANTIA PARK TEMPORARY ALLOCATED TAXI RANK DROP OFF AND LOAD.

RETURN BACK THE SAME ROUTE, DROP OFF AND LOAD.

7.2.1.2 DENNEBOOM/MAMELODI EAST TAXI RANK (Origin), ELARDUSPARK VIA MORELETA PARK TEMPORARY ALLOCATED TAXI RANK (Destination) - GPTSHMATA1922(1001MY1205MT00052115)FROM DENNEBOOM/MAMELODI EAST TAXI RANK LOAD, PROCEED AND JOIN MASAKHANE ROAD, PROCEED AND JOIN WATLOO ROAD, PROCEED AND JOIN WATER MEYER STREET DROP OFF AND LOAD, PROCEED AND TURN RIGHT INTO CUSSONIA STREET DROP OFF AND LOAD, PROCEED AND TURN LEFT INTO MEIRING NAUDE STREET DROP OFF AND LOAD, PROCEED AND CROSS LYNWOOD ROAD, PROCEED STRAIGHT INTO N1 SOUTH, PROCEED STRIAGHT AND TURN LEFT INTO DELMAS OFF RAMP, TURN RIGHT INTO ELARDUS PARK SHOPPING CENTRE DROP OFF AND LOAD.

RETURN BACK THE SAME ROUTE, DROP OFF AND LOAD.

7.2.1.2 DENNEBOOM/MAMELODI EAST TAXI RANK (Origin), WOODLOANDS/MORELETA EAST TEMPORARY ALLOCATED TAXI RANK (Destination) - GPTSHMATA1923(1001MY1205MW00052116)FROM DENNEBOOM/MAMELODI EAST TAXI RANK LOAD, PROCEED AND JOIN MASAKHANE ROAD, TURN LEFT INTO SIMON VER MOOTEN ROAD DROP OFF AND LOAD, PROCEED AND TURN LEFT INTO OLD PRETORIA ROAD DROP OFF AND LOAD, PROCEED TURN RIGHT INTO LIBERTAS ROAD DROP OFF AND LOAD, PROCEED TURN LEFT INTO STELLENBERG AVENUE DROP OFF AND LOAD, PROCEED AND TURN RIGHT INTO HANS STRYDOM ROAD DROP OFF AND LOAD, PROCEED AND TURN LEFT INTO OLYMPUS DRIVE DROP OFF AND LOAD, PROCEED AND JOIN DEVILLE BOIS MARVIL DRIVE DROP OFF AND LOAD, PROCEED AND PASS WOOD LANDS BOULEVARD AND GOLF COURT DROP OFF AND LOAD, PROCEED STRAIGHT UPTO OLIVEWOOD CENTRE DROP OFF AND LOAD, PROCEED STRAIGHT UPTO ELARDUS PARK SHOPPING CENTRE DROP OFF AND LOAD.

RETURN BACK THE SAME ROUTE, DROP OFF AND LOAD.

7.2.1.2 DENNEBOOM/MAMELODI EAST TAXI RANK (Origin), ONBEKEND/WELBEKEND TEMPORARY ALLOCATED TAXI

RANK (Destination) - GPTSHMATA1924(1001MY1205UD00052118)FROM DENNEBOOM/MAMELODI EAST TAXI RANK LOAD, PROCEED AND JOIN MASAKHANE ROAD, PROCEED AND JOIN SIMON VER MOOTEN ROAD DROP OFF AND LOAD, PROCEED AND TURN LEFT INTO LYWOOD ROAD DROP OFF AND LOAD, PROCEED AND TURN RIGHT INTO HANS STRYDOM ROAD DROP OFF AND LOAD, PROCEED AND TURN LEFT INTO GARSFONTEIN ROAD DROP OFF AND LOAD, PROCEED AND PASS PRETORIA EAST HOSPITAL DROP OFF AND LOAD, PASS WOODLANDS BOULEVARD, MOOIKLOOF, RIETFONTIEN, GROOTFONTEIN, TIERPOORT, PROCEED AND TURN LEFT INTO R25 TO BRONKHORSPRUIT, PROCEED AND TURN LEFT INTO M6(LYNWOOD ROAD) DROP OFF AND LOAD.

RETURN BACK THE SAME ROUTE, DROP OFF AND LOAD.

7.2.1.2 DENNEBOOM/MAMELODI EAST TAXI RANK (Origin), BROOKLYN TAXI RANK (Destination) -

GPTSHMATA1925(1001MY1000L300052119)FROM DENNEBOOM/MAMELODI EAST TAXI RANK LOAD, PROCEED AND JOIN MASAKHANE ROAD, PROCEED AND JOIN SIMON VER MOOTEN ROAD DROP OFF AND LOAD, PROCEED AND TURN RIGHT INTO N4, TO PRETORIA, PROCEED AND TURN LEFT INTO GORDON ROAD DROP OFF AND LOAD, PROCEED AND JOIN DUNCAN ROAD DROP OFF AND LOAD, PROCEED UPTO BROOKLYN SHOPPING CENTRE TAXI RANK DROP OFF AND LOAD.

RETURN ROUTE:

FROM BROOKLYN SHOPPING CENTRE TAXI RANK LOAD, PROCEED INTO DUNCAN STREET, PROCEED AND TURN RIGHT INTO LYNWOOD ROAD DROP OFF AND LOAD, PROCEED AND TURN LEFT INTO LYNBURN ROAD DROP OFF AND LOAD, PROCEED TURN RIGHT INTO WATER MEYER STREET DROP OFF AND LOAD, PROCEED AND JOIN WATLOO ROAD, TURN LEFT INTO ZASM ROAD, PROCEED STRAIGHT INTO DENNEBOOM/MAMELODI EAST TAXI RANK.

7.2.1.3 DENNEBOOM/MAMELODI EAST TAXI RANK (Origin), CENTURION TAXI RANK (Destination) -GPTSHMATA1926(1001MY1001KT00052120)FROM DENNEBOOM/MAMELODI EAST MAIN TAXI RANK, LOAD, PROCEED INTO MASAKHANE ROAD, PROCEED INTO WATLOO ROAD, PROCEED INTO WATERMEYER ROAD, PROCEED AND TURN RIGHT INTO N4 WEST, PROCEED ANDD TURN LEFT INTO N1 SOUTH, PROCEED AND OFFRAMP LEFT INTO JOHN VOSTER DRIVE, PROCEED AND TURN RIGHT INTO LENCHEN AVENUE, TURN LEFT INTO SOUTH STREET, TURN LEFT INTO CENTURION MAIN TAXI RANK, OFFLOAD AND LOAD.

RETURN TRIP.

FROM CENTURION MAIN TAXI RANK, LOAD, TURN RIGHT INTO SOUTH STREET, PROCEED AND TURN RIGHT INTO HEUEEL STREET, PROCEED AND TURN LEFT INTO JOHN VOSTER DRIVE, PROCEED AND TURN LEFT INTO N1 NORTH, PROCEED AND TURN LEFT INTO N4 EAST, PROCEED AND TURN LEFT INTO WATERMEYER ROAD, PROCEED AINTO WATLOO ROAD, TURN LEFT INTO ZASM STREET, PROCEED AND TURN RIGHT INTO MASAKHANE ROAD, PROCEED AND ENTER DENNEBOOM STATION MAIN TAXI RANK, OFFLOAD AND LOAD,

7.2.1.3 DENNEBOOM/MAMELODI EAST TAXI RANK (Origin), MIDRAND/ALEXANDRA/SANDTON CITY (Destination) -GPTSHMATA1927(1001MY1001KO10052121)FROM DENNEBOOM/MAMELODI EAST MAIN TAXI RANK, LOAD, PROCEED INTO MASAKHANE ROAD, PROCEED INTO WATLOO ROAD, PROCEED STRAIGHT INTO WATERMEYER ROAD, PROCEED AND TURN RIGHT INTO N4 WEST, PROCEED AND TURN LEFT N1 SOUTH. PROCEED AND PASS CENTURION, PROCEED TURN LEFT INTO OLD JOHANNESBURG ROAD, PROCEED AND TURN RIGHT INTO BRAKFONTEIN ROAD, PROCEED AND TURN LEFT INTO OLD JOHANNESBURG ROAD PROCEED AND TURN RIGHT INTO R562 WEST, TURN LEFT INTO NOORDWYK LEYER ROAD, PLROCEED AND TURN LEFT INTO VODACOM BOULEVARD, OFFLOAD ONLY, TURN BACK INTO BOULEVARD ROAD, PROCEED AND TURN LEFT INTO NOORDWYK LEYER ROAD, PROCEED AND TURN LEFT INTO NEW ROAD AVENUE PROCEED AND TURN RIGHT INTO OLD PRETORIA MAIN ROAD, PROCEED AND TURN LEFT INTO SUID STREET, PROCEED INTO MIDRAND TAXI RANK, OFFLOAD ONLY, TURN RIGHT INTO SUID STREET, TURN LEFT INTO OLD PRETORIA MAIN ROAD, PROCEED AND TURN RIGHT INTO ALLENDALE ROAD, TURN LEFT MI SOUTH PROCEED AND OFFRAMP LEFT INTO WOODMEAD ROAD, PROCEED AND TURN LEFT INTO WOODMEAD DRIVE, PROCEED AND TURN RIGHT INTO PRETORIA MAIN ROAD, PROCEED AND TURN LEFT INTO WATT AVENUE, PROCEED AND TURN LEFT INTO THIRD AVENUE, PROCEED INTO ALEXANDER MAIN TAXI RANK, OFFLOAD ONLY, PROCEED AND TURN RIGHT INTO THIRD AVENUE, PROCEED AND TURN LEFT INTO OLD PRETORIA MAIN ROAD, PROCEED AND TURN RIGHT INTO M85 (ARTRIGHT DRIVE), PROCEED AND TURN LEFT INTO KATHERINE AVENUE, TURN RIGHT SANDTON CITY MAIN TAXI RANK, OFFLOAD AND LOAD.

RETURN BACK USING SAME ROUTE.

7.2.1.3 DENNEBOOM/MAMELODI EAST TAXI RANK (Origin), HAMMANSKRAAL/KOPANONG MAIN TAXI RANK (Destination) - GPTSHMATA1928(1001MY1001N100052122)FROM DENNEBOOM STATION MAIN TAXI RANK, LOAD, TURN LEFT INTO TSAMAYA ROAD, PROCEED STRAIGHT INTO STORMVOEL STREET, PROCEED AND TURN RIGHT INTO N1 NORTH, PROCEED TURN LEFT AT WALLMANSTHAL OFF RAMP, TURN RIGHT INTO R101 NORTH, PROCEED AND CROSS DOUGLAS ROAD, PROCEED AND TURN LEFT INTO HAMMANSKRAAL/KOPANONG

MAIN TAXI RANK.

FROM HAMMANSKRAAL KOPANONG MAIN TAXI RANK, LOAD, TURN RIGHT INTO HERMAN STREET, TURN RIGHT INTO R101, TURN LEFT TOWARDS WALLMANSTHAL ROAD, PROCEED AND TURN RIGHT INTO N1 SOUTH, PROCEED AND TURN LEFT INTO STORMVOEL/MAMELODI OFF RAMP, PROCEED AND TURN LEFT STORMVOEL ROAD, PROCEED AND TURN RIGHT INTO MASAKHANE ROAD, TURN RIGHT INTO ZASM STREET, PROCEE INTO DENNEBOOM MAIN TAXI RANK. OFFLOAD AND LOAD

7.2.1.3 DENNEBOOM/MAMELODI EAST TAXI RANK (Origin), WONDERBOOM STATION/WONDERPARK/ROSSLYN (Destination) - GPTSHMATA1931(1001MY1000N800052124)FROM DENNEBOOM/MAMELODI EAST TAXI RANK LOAD, INTO TSAMAYA ROAD PROCEED AND JOIN STORMVOEL PROCEED TURN RIGHT INTO N1 TO PIETERSBURG PROCEED TURN LEFT INTO ZAMBESI DRIVE PROCEED PASS KOLONADE, SINOVILLE PROCEED AND TURN RIGHT INTO LAVENDER ROAD, TURN LEFT INTO ONDERSTEPOORT ROAD TURN LEFT INTO M1 TO PRETORIA PROCEED UPTO WONDERBOOM STATION DROP OFF AND LOAD, TURN RIGHT INTO RACHEL DE BEER STREET PROCEED PASS THERESA PARK DROP OFF, PROCEED ON RACHEL DE BEER, PROCEED AND JOIN BRITS ROAD, CROSS OVER (R80) MABOPANE HIGHWAY TURN RIGHT INTO HEINRICH AVENUE TURN RIGHT INTO WONDERPARK SHOPPING CENTRE DROP OFF AND LOAD, FROM WONDERPARK SHOPPING CENTRE TURN LEFT INTO HEINRICH AVENUE TURN LEFT INTO BRITS ROAD PROCEED AND TURN LEFT INTO R80 MABOPANE HIGHWAY PROCEED UNTIL AT ROSSLYN OFF RAMP TURN LEFT INTO BRITS ROAD PROCEED AND JOIN ROSSLYN ROAD INTO ROSSLYN SHOPPING CENTRE DROP OFF AND LOAD,

RETURN BACK SAME ROUTE TO WONDERBOOM STATION, TURN RIGHT INTO ONDERSTEPOORT ROAD PROCEED AND TURN RIGHT INTO LAVENDER ROAD PROCEED AND TURN LEFT INTO ZAMBESI ROAD PROCEED, PASS SINOVILLE, PASS KOLONADE PROCEED AND TURN RIGHT INTO N1 SOUTH PROCEED AND TURN LEFT INTO STORNVOEL / MAMELODI OFF RAMP PROCEED AND TURN LEFT STORMVOEL ROAD TURN RIGHT INTO MASAKHANE ROAD TURN RIGHT INTO ZASM STREET, TURN RIGHT INTO DENNEBOOM STATION DROP OFF.

7.2.1.3 DENNEBOOM/MAMELODI EAST TAXI RANK (Origin), WONDERBOOM STATION/WONDERPARK/ROSSLYN (Destination) - GPTSHMATA1931A1(1001MY1000N900052125)FROM DENNEBOOM/MAMELODI EAST TAXI RANK LOAD, INTO TSAMAYA ROAD PROCEED AND JOIN STORMVOEL PROCEED TURN RIGHT INTO N1 TO PIETERSBURG PROCEED TURN LEFT INTO ZAMBESI DRIVE PROCEED PASS KOLONADE, SINOVILLE PROCEED AND TURN RIGHT INTO LAVENDER ROAD, TURN LEFT INTO ONDERSTEPOORT, PROCEED AND PASS AKASIA, PROCEED AND JOIN BRITS ROAD PROCEED AND JOIN ROSSELYN ROAD, PROCEED STRAIGHT INTO ROSSLYN TAXI RANK DROP OFF AND LOAD.

RETURN BACK THE SAME ROUTE. DROP OFF AND LOAD.

7.2.1.3 DENNEBOOM STATION MAIN TAXI RANK (Origin), NELLMAPIUS\EXT1,2,3,4 (Destination) -GPTSHMATA1916(1001MY1001PO00052312)FROM DENNEBOOM STATION MAIN TAXI RANK .TURN LEFT INTO MASAKHANE ROAD,JOIN SIMON VERMOOTEN ROAD,DROP OFF AND LOAD,TURN LEFT INTO PRETORIA ROAD,TURN LEFT INTO LOV DRIVE AVENUE INTO NELLMAPIUS. DROP OFF AND LOAD.

RETURN BACK THE SAME ROUTES.

7.2.1.3 DENNEBOOM/MAMELODI EAST TAXI RANK (Origin), Cullinan (Oak Ave & R513) (Destination) -GPTSH(MATA)1930(1001QA1000Q210120460)FROM DENNEBOOM/ MAMELODI EAST TAXI RANK LOAD, TURN RIGHT INTO TSAMAYA ROAD, PROCEED AND TURN LEFT INTO BAVIAAN ROAD, PROCEED AND RIGHT INTO CULLINAN ROAD, PROCEED STRAIGHT INTO CULLINAN SHOPPING CENTRE DROP OFF AND LOAD, AND RETURN BACK SAME ROUTE TO DENNEBOOM /MAMELODI EAST TAXI RANK.

- 1) AOGPGP0113058 2) Piet Bafana Masina 6810015613082 4
- 4) LGPGP0160645 Transfer of OL6)

- 3) PO Box 12693, Tramshed, Pretoria, 0126 MAMELODI AMALGAMATED TAXI ASSOCIATION
- 5) 1 x 15 (Seating)
 - Gazette Number: GPGTSHW 624 (26 Mar 2013)

- 7.1.) Proposed List of Routes
- 7.1.1.) Minibus taxi-type service
- 7.1.1.1. DENNEBOOM/MAMELODI EAST TAXI RANK (Origin), MARABASTAD VIA GEZINA/SOUTPAN/CHAMBELIN (Destination) - GPTSHMATA1903A4(1001MY1001IF00052052)FROM MAMELODI EAST TAXI RANK, LOAD, TURN LEFT INTO TSAMAYA ROAD, TURN RIGHT INTO CROSS ROAD, PROCEED INTO LEDWABA STREET, PROCEED INTO SIBANDA STREET, TURN RIGHT INTO TSAMAYA ROAD, PASS DENNEBOOM TAXI RANK, PROCEED TO STORMVEOL ROAD, TURN LEFT INTO SOUTPAN ROAD, PROCEED TO DR SALVAGE ROAD, PROCEED STRAIGHT INTO BLOED STREET, OFFLOAD AND LOAD, PROCEED AND TURN RIGHT INTO JERUSALEM STREET, PROCEED AND ENTER MARABASTAD MAIN TAXI RANK, OFFLOAD AND LOAD.

RETURN USING SAME ROUTE

7.1.1.2. NELLMAPIUS TAXI RANK (Origin), MARABASTAD\JERUSELEM TAXI RANK (Destination) -GPTSHMATA1904(1000PO1001IF00052069)FROM NELLMAPIUS TOWNSHIP MAIN TAXI RANK, LOAD, PROCEED TO ALWYN STREET, TURN RIGHT INTO OLD PRETORIA STREET, TURN RIGHT INTO HANS STRYDOM, TURN RIGHT INTO N4 WEST, PROCEED TO PRETORIUS STREET, PROCEED AND TURN RIGHT INTO BOSMAN STREET,PROCEED TURN LEFT INTO BLOEDSTREET, PROCEED TURN RIGHT INTO JERUSALEM STREET, PROCEED AND ENTER JERUSALEM TAXI RANK, OFFLOAD AND LOAD.

RETURN ROUTE:

FROM JERUSALEM TAXI RANK, LOAD, PROCEED TO BOOM STREET, PROCEED AND TURN RIGHTY INTO ANDRIES STREET, PROCEED AND TUR NLEFT INTO SCHOEMAN STREET, PROCEED TO N2 EAST, PROCEED, TURN HANS STRYDOM STREET, PROCEED AND TURN LEFT INTO OLD PRETORIA ROAD, PROCEED AND TURN ALWYN STREET, PROCEED AND ENTER NELLMAPIUS TOWN, OFFLAOD AND LOAD ALL THE WAY.

7.1.1.3. NELLMAPIUS MAIN TAXI RANK (Origin), PRINSLOO TEMPORARY ALLOCATED TAXI RANK (Destination) -GPTSHMATA1905(1000PN1000LT00052070)FROM NELLMAPIUS MAIN TAXI RANK, LOAD, PROCEED TO ALWYN STREET, TURN RIGHT INTO OLD PRETORIA ROAD, PROCEED TO CHURCH STREET, PROCEED AND TUR NLEFT IJNTO PRINSLOO STREET, TURN RIGHT INTO PRETORIA STREET, PROCEED AND TURN RIGHT INTO VANDERWALT STREET, PROCEED TO BLOED TAXI RANK, OFFLOAD, PROCEED AND TURN RIGHT INTO BOOM STREET, PROCEED INTO PRINSLOO STREET, AND ENTER PRINSLOO STREET TEMPORARY RANK, OFFLOAD AND LOAD ALL THE WAY.

RETURN ROUTE:

FROM PRINSLOO STREET TEMPORARY TAXI RANK, LOAD, PROCEED AND TURN LEFT INTO CHURCH STREET, PROCEED TO OLD PRETORIA ROAD, PROCEED AND TURN LEFT INTO ALWYN STREET, AND ENTER NELLMAPIUS TAXI RANK, OFFLOAD AND LOAD ALL THE WAY.

7.1.1.4. NELLMAPIUS MAIN TAXI RANK (Origin), BOSMAN STATION TAXI RANK (Destination) -GPTSHMATA1906(1000PN10012J00052071)FROM NELLMAPIUS TAXI RANK, LOAD, PROCEED TO ALWYN STREET, TURN LEFT INTO LESEDI STREET, PROCEED TO OLD PRETORIA ROAD, TURN LEFT INTO SIMON VERMOTEN, PROCEED AND TURN RIGHT INTO N4, PROCEED TO PRETORIUS STREET, TURN LEFT INTO PAUL KRUGER STREET,TURN RIGHT INTO SCHIDING STREET,PROCEED TO BOSMAN STATION, OFFLOAD,

RETURN BY TURNING RIGHT INTO JACOB MAREE STREET, TURN RIGHT INTO SCHOEMAN STREET, BACK INTO N4 EAST, PROCEED TURN LEFT INTO SIMON VERMOTEN, PROCEED AND TURN RIGHT INTO OLD PRETORIA ROAD, PROCEED AND ENTER NELLMAPIUS TAXI RANK, OFFLOAD AND LOAD ALL THE WAY.

7.1.1.5. NELLMAPIUS MAIN TAXI RANK (Origin), PRETORIA BLOED STREET MAIN TAXI RANK (Destination) -GPTSHMATA1907(1000PN10010L00052072)FROM NELLMIPIUS TAXI RANK, LOAD, PROCEED INTO ALWYN STREET, TURN RIGHT INTO OLD PRETORIA ROAD, PROCEED AND TURN LEFT INTO WATERMEYER ROAD, PROCEED AND TURN RIGHT INTO N4 WEST, PROCEED TO PRETORIA STREET, PROCEED AND TURN RIGHT INTO BEATRICE STREET, PROCEEDAND TURN LEFT INTO DR SALVAGE ROAD, PROCEED TO BLOED STREET, OFFLOAD AND LOAD ALL THE WAY.

RETURN ROUTE:

FROM BLOED STREET, LOAD, TURN RIGHT INTO BOOM STREET, PROCEED AND TURN RIGHT INTO PRINSLOO STREET, PROCEED AND TURN RIGHT INOT PRINSLOO STREET, PROCEED AND TURN LEFT INTO WATERMEYER ROAD, PROCEED AND TURN RIGHT INTO PRETORIA ROAD, PROCEED AND TURN LEFT INTO ALWYN STREET, PROCEED AND ENTER NELLMAPIUS TAXI RANK, OFFLOAD AND LOAD ALL THE WAY. 7.1.1.6. NELLMAPIUS MAIN TAXI RANK (Origin), PRETORIA BLOED STREET MAIN TAXI RANK (Destination) -GPTSHMATA1907A1(1000PN10010L00052073)FROM NELLMIPIUS TAXI RANK, LOAD, PROCEED ALWYN STREET, TURN RIGHT INTO OLD PRETORIA ROAD, PROCEED TRURN RIGHT INTO SILVERTON OAKLAND ROAD, PROCEED TO STORMVOEL ROAD, PROCEED TO MICHAEL BRINK ROAD, PROCEED AND TURN LEFT INTO H.F. VERWOED DRIVE, PROCEED AND TURN RIGHT INTO DOCTOR SAVAGE ROAD, PROCEDD TO BLOED STREET RANK OFFLOAD AND LOAD ALL THE WAY.

RETURN ROUTE:

FROM BLOED STREET TAXI RANK, TURN RIGHT INTO BOOM STREET, PROCEED TO DR SALVAGE ROAD, TURN LEFT INOT VOORTREKKER ROAD, PROCEED TURN RIGHT INTO FREDERIKA STREET, PROCEED AND TURN RIGHT INTO FRATES DRIVE, TURN LEFT INTO MICHAEL BRINK STREET, PROCEED TO STORMVOEL ROAD, PROCEED AND TURN RIGHT INTO SILVERTON AUCKLAND ROAD, PROCEED AND TURN RIGHT INTO PRETORIA ROAD, PROCEED AND TURN LEFT INTO ALWYN ROAD, PROCEED AND ENTER NELLMAPIUS TAXI RANK, OFFLOAD AND LOAD ALL THE WAY.

7.1.1.7. DENNEBOOM STATION MAIN TAXI RANK (Origin), BUFFERZONE/IKAGENG/PHOMOLONG/MAMELODI EXTENSION 6 TEMPORARY ALLOCATED TAXI RANK (Destination) -GPTSHMATA1908(1001MY1000GX00052074)FROM DENNEBOOM STATION MAIN TAXI RANK, LOAD, TURN RIGHT INTO TSAMAYA ROAD PROCEED INTO SERAPENG STREET, PASS MAMELODI DAY HOSPITAL PROCEED ,TURN LEFT INTO MOTIMALENYORA STREET, DROP OFF AND LOAD,PROCEED AND TURN RIGHT INTO POLOMETSI STREET, DROP OFF AND LOAD,TURN RIGHT INTO MOLOKOLOKO STREET DROP OFF AND LOAD,PROCEED TURN RIGHT INTO HINTER LAND DRIVE,PROCEED AND PASS HANS STRYDOM ROAD, DROP OFF AND LOAD,PROCEED AND CHANGE INTO MOHWELERENG STREET PROCEED UP TO HANS STRYDOM ROAD DROP OFF AND LOAD.

RETURN BACK USING THE SAME ROUTES LOAD.

7.1.1.8. DENNEBOOM STATION MAIN TAXI RANK (Origin), SHELL GARAGE\PHOMOLONG\EXT 6 TEMPORARY ALLOCATED TAXI RANK (Destination) - GPTSHMATA1909(1001MY1000GX00052075)FROM DENNEBOOM STATION MAIN TAXI RANK, LOAD, TURN RIGHT INTO TSAMAYA ROAD PROCEED AND TURN RIGHT INTO HINTER LAND DRIVE PROCEED AND PASS HANS STRYDOM ROAD, DROP OFF AND LOAD,PROCEED AND CHANGE INTO MOHWELERENG STREET PROCEED UP TO HANS STRYDOM ROAD DROP OFF AND LOAD.

RETURN1: FROM MAHWELERENG TURN LEFT INTO HANS STRYDOM ROAD, PROCEED TURN RIGHT INTO HINTER LAND DRIVE, PROCEED TURN LEFT INTO TSAMAYA ROAD PROCEED TURN LEFT INTO DENNEBOOM MAIN TAXI RANK, DROP OFF AND LOAD.

- 7.1.1.9. DENNEBOOM STATION MAIN TAXI RANK (Origin), LION BRIDGE\MOTIMALENYORA\EXT 4 TEMPORARY ALLOCATED TAXI RANK (Destination) - GPTSHMATA1910(1001MY1001MY00052076)FROM DENNEBOOM STATION MAIN TAXI RANK .TURN RIGHT INTO TSAMAYA ROAD PROCEED AND TURN RIGHT INTO PHIRI STREET PROCEED TURN LEFT INTO HINTER LAND DRIVE PROCEED AND TURN LEFT INTO BROADWAY DRIVE ,PROCEED AND JOIN PHATUDI STREET,PROCEED TURN LEFT INTO TSAMAYA ROAD ,PROCEED NAD TURN LEFT INTO THE DENNEBOOM MAIN TAXI RANK.DROP OFF AND LOAD.
- 7.1.1.1 DENNEBOOM STATION MAIN TAXI RANK (Origin), PHASE 5\RDP\LUSAKA\EXT11\EXT 5 TEMPORARY ALLOACTED TAXI RANK (Destination) - GPTSHMATA1911(1001MY1205RN00052079)FROM DENNEBOOM STATION MAIN TAXI RANK .TURN RIGHT INTO TSAMAYA ROAD PROCEED AND TURN RIGHT INTO SHILOBANE STREET DROP OFF AND LOAD, PROCEED TURN LEFT INTO HANS STRYDOM ROAD, PROCEED AND TURN RIGHT INTO HECTOR PIETERSON DRIVE DROP OFF AND LOAD.

RETURN BACK USING THE SAME ROUTES.

- 7.1.1.1 DENNEBOOM STATION MAIN TAXI RANK (Origin), MAHUBE\EXT10\EXT17 TEMPORARY ALLOCATED TAXI RANK (Destination) - GPTSHMATA1912(1001MY1000NP00052081)FROM DENNEBOOM STATION MAIN TAXI RANK .TURN RIGHT INTO TSAMAYA ROAD PROCEED AND TURN RIGHT INTO MALULEKE STREET, JOIN HANS STRYDOM, TURN LEFT IN TSAMAYA ROAD PROCEED AND TURN LEFT INTO DENNEBOOM STATION MAIN TAXI RANK.
- 7.1.1.1 DENNEBOOM STATION MAIN TAXI RANK (Origin), SANDS\MASEKO TEMPORARY ALLOCATED TAXI RANK (Destination) GPTSHMATA1913(1001MY138EEQ00052086)FROM DENNEBOOM STATION MAIN TAXI RANK .TURN RIGHT INTO TSAMAYA ROAD PROCEED AND TURN LEFT INTO DR REBEIRO DRIVE, TURN RIGHT INTO

SHABANGU STREET, AND PROCEED PASS MASEKO SHOPPING CENTRE, PROCEED AND JOIN TSOMO STREET, TURN LEFT INTO SIBANDA STREET, DROP OFF AND LOAD PROCEED TO WATERKLOOF STREET.THEN JOIN TSAMAYA ROAD, DROP OFF AND LOAD, THE PROCEED TO DENNEBOOM STATION MAIN TAXI RANK,

RETURN BACK USING THE SAME ROUTES.

7.1.1.1 DENNEBOOM STATION MAIN TAXI RANK (Origin), SANDS\KUBONE TEMPORARY ALLOCATED TAXI RANK (Destination) - GPTSHMATA1914(1001MY138AP600052094)FROM DENNEBOOM STATION MAIN TAXI RANK _TURN LEFT INTO TSAMAYA ROAD _TURN RIGHT INTO MAKHUBELA STREET,DROP OFF AND LOAD _JOIN KUBONE STREET,PROCEED INTO H.M PITJE STREET,TURN LEFT INTO TSOMO STREET DROP OFF AND LOAD,PROCEED TO BALEBOGENG CENTRE,DROP OFF AND LOAD.

RETURN BACK USING THE SAME ROUTES.

7.1.1.1 DENNEBOOM STATION MAIN TAXI RANK (Origin), NEW ROAD\B3 TEMPORARY ALLOCATED TAXI RANK (Destination) - GPTSHMATA1915(1001MY13743Y00052095)FROM DENNEBOOM STATION MAIN TAXI RANK LOAD, TURN LEFT INTO TSAMAYA ROAD, TURN RIGHT INTO MAKHUBELA STREET, DROP OFF AND LOAD, TURN LEFT INTO SHABANGU STREET, DROP OFF AND LOAD, TURN RIGHT INTO SIBANDA STREET, DROP OFF AND LOAD, PROCEED AND TURN RIGHT INTO MASEHLE STREET, DROP OFF AND LOAD, TURN RIGHT INTO KUBONE STREET, DROP OFF AND LOAD,

RETURN

FROM KUBONE STREET, PROCEED INTO MAKHUBELA STREET, DROP OFF AND LOAD, PROCEED AND TURN LEFT INTO TSAMAYA ROAD, DROP OFF AND LOAD, TURN RIGHT INTO DENNEBOOM STATION MAIN TAXI RANK.DROP OFF AND LOAD.

7.1.1.1 DENNEBOOM/MAMELODI EAST TAXI RANK (Origin), WATERKLOOF VIA HYPERAMA (INFORMALTAXI RANK) (Destination) - GPTSHMATA1917(1001MY1205O400052097)FROM DENNEBOOM/MAMELODI EAST TAXI RANK LOAD, PROCEED INTO MASAKHANE ROAD, DROP OFF AND LOAD PROCEED AND JOIN WATLOO ROAD, DROP OFF AND LOAD, PROCEED AND JOIN WATER MEYER STREET, DROP OFF AND LOAD, TURN LEFT INTO GLENWOOD ROAD, DROP OFF AND LOAD PROCEED AND TURN RIGHT INTO INGERSOL ROAD DROP OFF AND LOAD, PROCEED AND JOIN LOIS AVENUE DROP OFF AND LOAD, PROCEED STRAIGHT AND TURN RIGHT INTO HYPERAMA SHOPPING CENTRE DROP OFF AND LOAD.

RETURN BACK THE SAME ROUTE TO DENNEBOOM/ MAMELODI EAST TAXI RANK DROP OFF AND LOAD.

7.1.1.1 DENNEBOOM/MAMELODI EAST TAXI RANK (Origin), WATERKLOOF VIA LYNWOOD ROAD (BROOKLYN SHOPPING CENTRE) (Destination) - GPTSHMATA1918(1001MY1205O400052098)FROM DENNEBOOM/MAMELODI EAST TAXI RANK LOAD, PROCEED INTO MASAKHANE ROAD, PROCEED AND JOIN WATLOO ROAD, PROCEED AND JOIN WATER MEYER ROAD DROP OFF AND LOAD, PROCEED AND JOIN LYNBURG STREET DROP OFF AND LOAD, PROCEED AND TURN LEFT INTO GLENWOOD ROAD DROP OFF AND LOAD, TURN RIGHT INTO LYNWOOD ROAD DROP OFF AND LOAD, PROCEED STRAIGHT AND TURN LEFT INTO DUNCAN ROAD DROP OFF AND LOAD, TURN LEFT INTO CROWN STREET DROP OFF AND LOAD, PROCEED AND TURN RIGHT INTO BROOKLYN SHOPPING CENTRE DROP OFF AND LOAD.

RETURN BACK THE SAME ROUTE, DROP OFF AND LOAD.

7.1.1.1 DENNEBOOM/MAMELODI EAST TAXI RANK (Origin), ERASMUS KLOOF TAXI RANK (Destination) -GPTSHMATA1919(1001MY10011Q00052099)FROM DENNEBOOM/MAMELODI EAST TAXI RANK LOAD, PROCEED INTO MASAKHANE ROAD, TURN LEFT INTO SIMON VER MOOTEN ROAD DROP OFF AND LOAD, PROCEED STRAIGHT AND TURN LEFT INTO LYNWOOD ROAD DROP OFF AND LOAD, TURN RIGHT INTO HANS STRYDOM ROAD DROP OFF AND LOAD, PROCEED AND TURN LEFT INTO DELFY STREET DROP OFF AND LOAD, PROCEED AND TURN RIGHT INTO RUBEN STEIN ROAD DROP OFF AND LOAD, PROCEED STRAIGHT INTO ERASMUS KLOOF TAXI RANK DROP OFF AND LOAD.

RETURN BACK THE SAME ROUTE, AND DROPPING OFF AND LOAD.

7.1.1.1 DENNEBOOM/MAMELODI EAST TAXI RANK (Origin), MARABASTAD VIA GEZINA/SOUTPAN/CHAMBELIN (Destination) - GPTSHMATA1903A3(1001MY1001IF00052051)FROM MAMELODI EAST TAXI RANK, LOAD, TURN LEFT INTO TSAMAYA ROAD, TURN RIGHT INTO CROSS ROAD, PROCEED INTO LEDWABA STREET, PROCEED INTO SIBANDA STREET, TURN RIGHT INTO TSAMAYA ROAD, PASS DENNEBOOM TAXI RANK, PROCEED TO STORMVEOL ROAD, PROCEED TO MICHAEL BRINK STREET, TURN LEFT INTO D.F. MALAN, TURN RIGHT INTO H.F VERWOED DRIVE, PROCEED AND TURN RIGHT INTO DR SALVAGE ROAD, PROCEED TURN LEFT INTO BLOED STREET, PROCEED TURN RIGHT INTO JERUSALEM STREET, PROCEED AND ENTER JERUSALEM TAXI RANK, OFFLOAD AND LOAD ALL THE WAY.

RETURN ROUTE:

FROM JERUSALEM TAXI RANK, LOAD, PROCEED TO BOOM STREET, PROCEED AND TURN LEFT INTO DR SALVAGE STREET, PROCEED AND TURN LEFT INTO VOORTREKKER ROAD, PROCEED TURN RIGHT INTO FREDERIKA STREET, PROCEED AND TURN RIGHT INTO FRATES STREET, PROCEED AND TURN LEFT INTO MICHAEL BRINK, PROCEED TO STORMVOEL ROAD, PROCEED AND TURN RIGHT INTO MASAKHANE ROAD, PROCEED INTO TSAMAYA ROAD, TURN LEFT INTO SIBANDA STREET, TURN RIGHT INTO LEDWABA STREET, PROCEED INTO CROSS ROAD, PROCEED AND TURN LEFT INTO TSAMAYA ROAD, PROCEED AND ENTER MAMELODI EAST TAXI RANK, OFFLOAD AND ALL THE WAY.

7.1.1.1 DENNEBOOM/MAMELODI EAST TAXI RANK (Origin), SILVERLAKE TEMORARY ALLOCATED TAXI RANK (Destination) - GPTSHMATA1920A1(1001MY1000MM00052113)FROM DENNEBOOM/MAMELODI EAST TAXI RANK LOAD, PROCEED INTO MASAKHANE ROAD, PROCEED AND JOIN SIMON VER MOOTEN ROAD DROP OFF AND LOAD, PROCEED AND TURN LEFT INTO OLD PRETORIA ROAD DROP OFF AND LOAD, PROCEED AND TURN RIGHT INTO LIBERTAS ROAD DROP OFF AND LOAD, PROCEED AND TURN LEFT INTO STELLENBERG ROAD DROP OFF AND LOAD, PROCEED AND PASS HANSDRIJDOM ROAD, PROCEED INTO TRADE CENTRE DROP OFF AND LOAD.

RETURN BACK THE SAME ROUTE, DROP OFF AND LOAD.

7.1.1.2 DENNEBOOM/MAMELODI EAST TAXI RANK (Origin), CONSTANTIA PARK TEMPORARY ALLOCATED TAXI RANK (Destination) - GPTSHMATA1921(1001MY12050E00052114)FROM DENNEBOOM/MAMELODI EAST TAXI RANK LOAD, PROCEED AND JOIN MASAKHANE ROAD, PROCEED AND JOIN SIMON VER MOOTEN ROAD DROP OFF AND LOAD, PROCEED AND TURN RIGHT INTO LYNWOOD ROAD DROP OFF AND LOAD, PROCEED AND TURN LEFT INTO GENERAL LOUIS BOTHA AVENUE DROP OFF AND LOAD, PROCEED STRAIGHT AND TURN LEFT INTO ATTER BURY ROAD DROP OFF AND LOAD, PROCEED TURN RIGHT INTO WINDSOR DRIVE DROP OFF AND LOAD, PROCEED AND TURN RIGHT INTO JAQUELINE STREET DROP OFF AND LOAD, PROCEED TURN LEFT INTO SERENE STREET DROP OFF AND LOAD, PROCEED AND TURN LEFT INTO SERENE STREET DROP OFF AND LOAD, PROCEED AND TURN LEFT INTO ISIE SMUTS STREET DROP OFF AND LOAD, PROCEED AND TURN LEFT INTO DUVERNOY STREET DROP OFF AND LOAD, PROCEED STRAIGHT INTO CONSTANTIA PARK TEMPORARY ALLOCATED TAXI RANK DROP OFF AND LOAD.

RETURN BACK THE SAME ROUTE, DROP OFF AND LOAD.

7.1.1.2 DENNEBOOM/MAMELODI EAST TAXI RANK (Origin), ELARDUSPARK VIA MORELETA PARK TEMPORARY ALLOCATED TAXI RANK (Destination) - GPTSHMATA1922(1001MY1205MT00052115)FROM DENNEBOOM/MAMELODI EAST TAXI RANK LOAD, PROCEED AND JOIN MASAKHANE ROAD, PROCEED AND JOIN WATLOO ROAD, PROCEED AND JOIN WATER MEYER STREET DROP OFF AND LOAD, PROCEED AND TURN RIGHT INTO CUSSONIA STREET DROP OFF AND LOAD, PROCEED AND TURN LEFT INTO MEIRING NAUDE STREET DROP OFF AND LOAD, PROCEED AND CROSS LYNWOOD ROAD, PROCEED STRAIGHT INTO N1 SOUTH, PROCEED STRIAGHT AND TURN LEFT INTO DELMAS OFF RAMP, TURN RIGHT INTO ELARDUS PARK SHOPPING CENTRE DROP OFF AND LOAD.

RETURN BACK THE SAME ROUTE, DROP OFF AND LOAD.

7.1.1.2 DENNEBOOM/MAMELODI EAST TAXI RANK (Origin), WOODLOANDS/MORELETA EAST TEMPORARY ALLOCATED TAXI RANK (Destination) - GPTSHMATA1923(1001MY1205MW00052116)FROM DENNEBOOM/MAMELODI EAST TAXI RANK LOAD, PROCEED AND JOIN MASAKHANE ROAD, TURN LEFT INTO SIMON VER MOOTEN ROAD DROP OFF AND LOAD, PROCEED AND TURN LEFT INTO OLD PRETORIA ROAD DROP OFF AND LOAD, PROCEED TURN RIGHT INTO LIBERTAS ROAD DROP OFF AND LOAD, PROCEED TURN LEFT INTO STELLENBERG AVENUE DROP OFF AND LOAD, PROCEED AND TURN RIGHT INTO HANS STRYDOM ROAD DROP OFF AND LOAD, PROCEED AND TURN LEFT INTO OLYMPUS DRIVE DROP OFF AND LOAD, PROCEED AND JOIN DEVILLE BOIS MARVIL DRIVE DROP OFF AND LOAD, PROCEED AND PROCEED AND PROCEED AND S BOULEVARD AND GOLF COURT DROP OFF AND LOAD, PROCEED STRAIGHT UPTO OLIVEWOOD CENTRE DROP OFF AND LOAD, PROCEED STRAIGHT UPTO ELARDUS PARK SHOPPING CENTRE DROP OFF AND LOAD.

RETURN BACK THE SAME ROUTE, DROP OFF AND LOAD.

7.1.1.2 DENNEBOOM/MAMELODI EAST TAXI RANK (Origin), ONBEKEND/WELBEKEND TEMPORARY ALLOCATED TAXI RANK (Destination) - GPTSHMATA1924(1001MY1205UD00052118)FROM DENNEBOOM/MAMELODI EAST TAXI RANK LOAD, PROCEED AND JOIN MASAKHANE ROAD, PROCEED AND JOIN SIMON VER MOOTEN ROAD DROP OFF AND LOAD, PROCEED AND TURN LEFT INTO LYWOOD ROAD DROP OFF AND LOAD, PROCEED AND TURN RIGHT INTO HANS STRYDOM ROAD DROP OFF AND LOAD, PROCEED AND TURN LEFT INTO GARSFONTEIN ROAD DROP OFF AND LOAD, PROCEED AND PASS PRETORIA EAST HOSPITAL DROP OFF AND LOAD, PASS WOODLANDS BOULEVARD, MOOIKLOOF, RIETFONTIEN, GROOTFONTEIN, TIERPOORT, PROCEED AND TURN LEFT INTO R25 TO BRONKHORSPRUIT, PROCEED AND TURN LEFT INTO M6(LYNWOOD ROAD) DROP OFF AND LOAD.

RETURN BACK THE SAME ROUTE, DROP OFF AND LOAD.

7.1.1.2 DENNEBOOM/MAMELODI EAST TAXI RANK (Origin), BROOKLYN TAXI RANK (Destination) -GPTSHMATA1925(1001MY1000L300052119)FROM DENNEBOOM/MAMELODI EAST TAXI RANK LOAD, PROCEED AND JOIN MASAKHANE ROAD, PROCEED AND JOIN SIMON VER MOOTEN ROAD DROP OFF AND LOAD, PROCEED AND TURN RIGHT INTO N4, TO PRETORIA, PROCEED AND TURN LEFT INTO GORDON ROAD DROP OFF AND LOAD, PROCEED AND JOIN DUNCAN ROAD DROP OFF AND LOAD, PROCEED UPTO BROOKLYN SHOPPING CENTRE TAXI RANK DROP OFF AND LOAD.

RETURN ROUTE:

FROM BROOKLYN SHOPPING CENTRE TAXI RANK LOAD, PROCEED INTO DUNCAN STREET, PROCEED AND TURN RIGHT INTO LYNWOOD ROAD DROP OFF AND LOAD, PROCEED AND TURN LEFT INTO LYNBURN ROAD DROP OFF AND LOAD, PROCEED TURN RIGHT INTO WATER MEYER STREET DROP OFF AND LOAD, PROCEED AND JOIN WATLOO ROAD, TURN LEFT INTO ZASM ROAD, PROCEED STRAIGHT INTO DENNEBOOM/MAMELODI EAST TAXI RANK.

7.1.1.2 DENNEBOOM/MAMELODI EAST TAXI RANK (Origin), CENTURION TAXI RANK (Destination) -GPTSHMATA1926(1001MY1001KT00052120)FROM DENNEBOOM/MAMELODI EAST MAIN TAXI RANK, LOAD, PROCEED INTO MASAKHANE ROAD, PROCEED INTO WATLOO ROAD, PROCEED INTO WATERMEYER ROAD, PROCEED AND TURN RIGHT INTO N4 WEST, PROCEED ANDD TURN LEFT INTO N1 SOUTH, PROCEED AND OFFRAMP LEFT INTO JOHN VOSTER DRIVE, PROCEED AND TURN RIGHT INTO LENCHEN AVENUE, TURN LEFT INTO SOUTH STREET, TURN LEFT INTO CENTURION MAIN TAXI RANK, OFFLOAD AND LOAD.

RETURN TRIP.

FROM CENTURION MAIN TAXI RANK, LOAD, TURN RIGHT INTO SOUTH STREET, PROCEED AND TURN RIGHT INTO HEUEEL STREET, PROCEED AND TURN LEFT INTO JOHN VOSTER DRIVE, PROCEED AND TURN LEFT INTO N1 NORTH, PROCEED AND TURN LEFT INTO N4 EAST, PROCEED AND TURN LEFT INTO WATERMEYER ROAD, PROCEED AINTO WATLOO ROAD, TURN LEFT INTO ZASM STREET, PROCEED AND TURN RIGHT INTO MASAKHANE ROAD, PROCEED AND ENTER DENNEBOOM STATION MAIN TAXI RANK, OFFLOAD AND LOAD,

7.1.1.2 DENNEBOOM/MAMELODI EAST TAXI RANK (Origin), MIDRAND/ALEXANDRA/SANDTON CITY (Destination) -GPTSHMATA1927(1001MY1001KO10052121)FROM DENNEBOOM/MAMELODI EAST MAIN TAXI RANK, LOAD, PROCEED INTO MASAKHANE ROAD, PROCEED INTO WATLOO ROAD, PROCEED STRAIGHT INTO WATERMEYER ROAD, PROCEED AND TURN RIGHT INTO N4 WEST, PROCEED AND TURN LEFT N1 SOUTH, PROCEED AND PASS CENTURION, PROCEED TURN LEFT INTO OLD JOHANNESBURG ROAD, PROCEED AND TURN RIGHT INTO BRAKFONTEIN ROAD, PROCEED AND TURN LEFT INTO OLD JOHANNESBURG ROAD, PROCEED AND TURN RIGHT INTO R562 WEST, TURN LEFT INTO NOORDWYK LEYER ROAD, PLROCEED AND TURN LEFT INTO VODACOM BOULEVARD, OFFLOAD ONLY, TURN BACK INTO BOULEVARD ROAD, PROCEED AND TURN LEFT INTO NOORDWYK LEYER ROAD, PROCEED AND TURN LEFT INTO NEW ROAD AVENUE, PROCEED AND TURN RIGHT INTO OLD PRETORIA MAIN ROAD, PROCEED AND TURN LEFT INTO SUID STREET, PROCEED INTO MIDRAND TAXI RANK, OFFLOAD ONLY, TURN RIGHT INTO SUID STREET, TURN LEFT INTO OLD PRETORIA MAIN ROAD, PROCEED AND TURN RIGHT INTO ALLENDALE ROAD, TURN LEFT MI SOUTH, PROCEED AND OFFRAMP LEFT INTO WOODMEAD ROAD, PROCEED AND TURN LEFT INTO WOODMEAD DRIVE, PROCEED AND TURN RIGHT INTO PRETORIA MAIN ROAD, PROCEED AND TURN LEFT INTO WATT AVENUE. PROCEED AND TURN LEFT INTO THIRD AVENUE, PROCEED INTO ALEXANDER MAIN TAXI RANK, OFFLOAD ONLY, PROCEED AND TURN RIGHT INTO THIRD AVENUE, PROCEED AND TURN LEFT INTO OLD PRETORIA MAIN ROAD, PROCEED AND TURN RIGHT INTO M85 (ARTRIGHT DRIVE), PROCEED AND TURN LEFT INTO KATHERINE AVENUE, TURN RIGHT SANDTON CITY MAIN TAXI RANK, OFFLOAD AND LOAD.

RETURN BACK USING SAME ROUTE.

7.1.1.2 DENNEBOOM/MAMELODI EAST TAXI RANK (Origin), HAMMANSKRAAL/KOPANONG MAIN TAXI RANK (Destination) - GPTSHMATA1928(1001MY1001N100052122)FROM DENNEBOOM STATION MAIN TAXI RANK, LOAD, TURN LEFT INTO TSAMAYA ROAD, PROCEED STRAIGHT INTO STORMVOEL STREET, PROCEED AND TURN RIGHT INTO N1 NORTH, PROCEED TURN LEFT AT WALLMANSTHAL OFF RAMP, TURN RIGHT INTO R101 NORTH, PROCEED AND CROSS DOUGLAS ROAD, PROCEED AND TURN LEFT INTO HAMMANSKRAAL/KOPANONG MAIN TAXI RANK.

FROM HAMMANSKRAAL KOPANONG MAIN TAXI RANK, LOAD, TURN RIGHT INTO HERMAN STREET, TURN

RIGHT INTO R101, TURN LEFT TOWARDS WALLMANSTHAL ROAD, PROCEED AND TURN RIGHT INTO N1 SOUTH, PROCEED AND TURN LEFT INTO STORMVOEL/MAMELODI OFF RAMP, PROCEED AND TURN LEFT STORMVOEL ROAD, PROCEED AND TURN RIGHT INTO MASAKHANE ROAD, TURN RIGHT INTO ZASM STREET, PROCEE INTO DENNEBOOM MAIN TAXI RANK. OFFLOAD AND LOAD

7.1.1.2 DENNEBOOM STATION MAIN TAXI RANK (Origin), EKANGALA TEMPORARY ALLOCATED TAXI RANK (Destination) - GPTSHMATA1929(1001MY1201D410052123)FROM DENNEBOOM STATION LOAD, TURN RIGHT INTO TSAMAYA ROAD, PROCEED AND TURN LEFT INTO BAVIAAN ROAD,PROCEED AND RIGHT INTO CULLINAN ROAD, PROCEED AND PASS CULLINAN SHOPPING CENTRE, PROCEED AND TURN LEFT INTO BRONKORSPRUIT ROAD, PROCEED AND TURN RIGHT INTO EKANGALA TAXI RANK, OFFLOAD AND LOAD.

RETURN SAME ROUTE

7.1.1.2 DENNEBOOM/MAMELODI EAST TAXI RANK (Origin), WONDERBOOM STATION/WONDERPARK/ROSSLYN (Destination) - GPTSHMATA1931(1001MY1000N800052124)FROM DENNEBOOM/MAMELODI EAST TAXI RANK LOAD, INTO TSAMAYA ROAD PROCEED AND JOIN STORMVOEL PROCEED TURN RIGHT INTO N1 TO PIETERSBURG PROCEED TURN LEFT INTO ZAMBESI DRIVE PROCEED PASS KOLONADE, SINOVILLE PROCEED AND TURN RIGHT INTO LAVENDER ROAD, TURN LEFT INTO ONDERSTEPOORT ROAD TURN LEFT INTO M1 TO PRETORIA PROCEED UPTO WONDERBOOM STATION DROP OFF AND LOAD, TURN RIGHT INTO RACHEL DE BEER STREET PROCEED PASS THERESA PARK DROP OFF, PROCEED ON RACHEL DE BEER, PROCEED AND JOIN BRITS ROAD, CROSS OVER (R80) MABOPANE HIGHWAY TURN RIGHT INTO HEINRICH AVENUE TURN RIGHT INTO WONDERPARK SHOPPING CENTRE DROP OFF AND LOAD, FROM WONDERPARK SHOPPING CENTRE TURN LEFT INTO HEINRICH AVENUE TURN LEFT INTO BRITS ROAD PROCEED AND TURN LEFT INTO R80 MABOPANE HIGHWAY PROCEED UNTIL AT ROSSLYN OFF RAMP TURN LEFT INTO BRITS ROAD PROCEED AND JOIN ROSSLYN ROAD INTO ROSSLYN SHOPPING CENTRE DROP OFF AND LOAD,

RETURN BACK SAME ROUTE TO WONDERBOOM STATION, TURN RIGHT INTO ONDERSTEPOORT ROAD PROCEED AND TURN RIGHT INTO LAVENDER ROAD PROCEED AND TURN LEFT INTO ZAMBESI ROAD PROCEED, PASS SINOVILLE, PASS KOLONADE PROCEED AND TURN RIGHT INTO N1 SOUTH PROCEED AND TURN LEFT INTO STORNVOEL / MAMELODI OFF RAMP PROCEED AND TURN LEFT STORMVOEL ROAD TURN RIGHT INTO MASAKHANE ROAD TURN RIGHT INTO ZASM STREET, TURN RIGHT INTO DENNEBOOM STATION DROP OFF.

7.1.1.3 DENNEBOOM/MAMELODI EAST TAXI RANK (Origin), WONDERBOOM STATION/WONDERPARK/ROSSLYN (Destination) - GPTSHMATA1931A1(1001MY1000N900052125)FROM DENNEBOOM/MAMELODI EAST TAXI RANK LOAD, INTO TSAMAYA ROAD PROCEED AND JOIN STORMVOEL PROCEED TURN RIGHT INTO N1 TO PIETERSBURG PROCEED TURN LEFT INTO ZAMBESI DRIVE PROCEED PASS KOLONADE, SINOVILLE PROCEED AND TURN RIGHT INTO LAVENDER ROAD, TURN LEFT INTO ONDERSTEPOORT, PROCEED AND PASS AKASIA, PROCEED AND JOIN BRITS ROAD PROCEED AND JOIN ROSSELYN ROAD, PROCEED STRAIGHT INTO ROSSLYN TAXI RANK DROP OFF AND LOAD.

RETURN BACK THE SAME ROUTE. DROP OFF AND LOAD.

7.1.1.3 DENNEBOOM/MAMELODI EAST TAXI RANK (Origin), TEMBISA OAKMOOR TAXI RANK (Destination) -GPTSHMATA1932(1001MY1001MK10052126)FROM DENNEBOOM/MAMELODI EAST TAXI RANK LOAD, PROCEED AND JOIN MASAKHANE ROAD, PROCEED AND JOIN WATLOO ROAD, PROCEED AND JOIN WATER MEYER ROAD, TURN RIGHT INTO N4 WEST, PROCEED AND TURN LEFT INTO N1 SOUTH, PROCEED TURN LEFT INTO JAN SMUTS OFF RAMP (R21) PROCEED AND TURN LEFT INTO OLIFANTSFONTEIN OFF RAMP, TURN RIGHT OLD KEMPTON PARK ROAD DROP OFF, PROCEED STRAIGHT AND TURN LEFT INTO OLD KEMPTON PARK DROP OFF ROAD, TURN RIGHT INTO TEMBISA SOUTH ROAD DROP OFF, PROCEED AND TURN LEFT INTO BRIAN MAZIBUKO STREET DROP OFF, PROCEED STRAIGHT INTO TEMBISA OAKMOOR TAXI RANK DROP OFF AND LOAD.

RETURN BACK THE SAME ROUTE.

7.1.1.3 DENNEBOOM/MAMELODI EAST TAXI RANK (Origin), TEMBISA OAKMOOR TAXI RANK (Destination) -GPTSHMATA1932A1(1001MY1001MK10052127)FROM DENNEBOOM/MAMELODI EAST TAXI RANK LOAD, PROCEED AND JOIN MASAKHANE ROAD, PROCEED AND JOIN WATLOO ROAD, PROCEED AND JOIN WATER MEYER ROAD, TURN RIGHT INTO N4 WEST, PROCEED AND TURN LEFT INTO N1 SOUTH, PROCEED TURN LEFT INTO BOTHA AVENUE, DROP OFF AT IRENE STATION, PROCEED AND JOIN IRENE ROAD, PROCEED STRAIGHT UNTIL AT OLIFANTS FONTEIN ROAD DROP OFF, PROCEED AND PASS TEMBISA HOSPITAL DROP OFF, PROCEED AND JOIN BRIAN MAZIBUKO STREET, PROCEED STRAIGHT INTO TEMBISA OAKMOOR TAXI RANK DROP OFF AND LOAD. RETURN BACK THE SAME ROUTE.

7.1.1.3 DENNEBOOM/MAMELODI EAST TAXI RANK (Origin), MARABASTAD VIA GEZINA/SOUTPAN/CHAMBELIN (Destination) - GPTSHMATA1903A2(1001MY1001IF00052045)FROM DENNEBOOM TAXI RANK, TURN RIGHT INTO TSAMAYA ROAD, PROCEED TO STORMVOEL ROAD,PROCEED TO MICHAEL BRINK, TURN LEFT INTO CHAMBERLIAN ROAD, PROCEED TURN RIGHT INTO SOUTPAN ROAD,PROCEED TO BLOED STREET, OFFLOAD ONLY, TURN RIGHT INTO JERUSALEM STREET, PROCEED AND ENTER JERUSALEM TAXI RANK, OFFLOAD AND LOAD ALL THE WAY.

RETURN ROUTE:

FROM JERUSALEM TAXI RANK, LOAD, TURN RIGHT INTO BOOM STREET, PROCEED TO DR SALVAGE, PROCEED TO SOUTPAN ROAD, PROCEED AND TURN LEFT INTO SOUTPAN, PROCEED TO STORMVOEL, PROCEED TO MASAKHANE ROAD, PROCEED AND TURN RIGHT INTO ZASM STREET, TURN RIGHT INTO MASAKHANE STREET, PROCEED AND ENTER DENNEBOOM TAXI RANK, OFFLOAD AND LOAD ALL THE WAY

- 7.1.1.3 DENNEBOOM/MAMELODI EAST TAXI RANK (Origin), Cullinan (Oak Ave & R513) (Destination) -GPTSH(MATA)1930(1001QA1000Q210120460)FROM DENNEBOOM/ MAMELODI EAST TAXI RANK LOAD, TURN RIGHT INTO TSAMAYA ROAD, PROCEED AND TURN LEFT INTO BAVIAAN ROAD, PROCEED AND RIGHT INTO CULLINAN ROAD, PROCEED STRAIGHT INTO CULLINAN SHOPPING CENTRE DROP OFF AND LOAD, AND RETURN BACK SAME ROUTE TO DENNEBOOM /MAMELODI EAST TAXI RANK.
- 7.1.1.3 MAMELODI EAST TEMPORARY ALLOCATED TAXI RANK (Origin), ROSSLYN MAIN TAXI RANK (Destination) -GPTSH(MATA)1931A1(10024D1001Q600170903)From Mamelodi East informal Taxi Rank join Baviaan Road proceed and turn left into Zambezi/ cullinan Road proceed, drop and load at Baviaanspoort, kameeldrift, Zambezi Shopping mall, kolonade, Sinoville proceed and turn right into Lavender road, turn left into Onderstepoort, proceed and pass Akasia proceed and join Brits Road proceed and join Rosslyn road proceed and turn left into Rosslyn Shopping Centre proceed and turn left into Rosslyn Taxi Rank drop and load all the way.
- 7.1.1.3 DENNEBOOM/MAMELODI EAST TAXI RANK (Origin), MARABASTAD VIA GEZINA/SOUTPAN/CHAMBELIN (Destination) - GPTSHMATA1903A1(1001MY1001IF00052044)FROM DENNEBOOM TAXI RANK, LOAD, TURN LEFT INTO TSAMAYA ROAD, PROCEED TO STORMVOEL, PROCEED AND TURN LEFT INTO SOUTPAN ROAD, PROCEED TO BLOED STREET, OFFLOAD ONLY, TURN RIGHT INTO JERUSALEM STREET, PROCEED AND ENTER JERUSALEM TAXI RANK, OFFLOAD AND LOAD ALL THE WAY.

RETURN ROUTE:

FROM JERUSALEM TAXI RANK, LOAD, TURN RIGHT INTO BOOM STREET, PROCEED TO DR SALVAGE, PROCEED TO SOUTPAN ROAD, PROCEED AND TURN LEFT INTO SOUTPAN, PROCEED INTO MICHAEL BRINK, PROCEED TO STORMVOEL, PROCEED TO MASAKHANE ROAD, PROCEED AND TURN RIGHT INTO ZASM STREET, TURN RIGHT INTO MASAKHANE STREET, PROCEED AND ENTER DENNEBOOM TAXI RANK, OFFLOAD AND LOAD ALL THE WAY.

 7.1.1.3 DENNEBOOM/MAMELODI EAST TAXI RANK (Origin), MARABASTAD VIA GEZINA/SOUTPAN/CHAMBELIN (Destination) - GPTSHMATA1903(1001MY1001IF00052042)(A)
 FROM DENNEBOOM TAXI RANK, LOAD, TURN LEFT INTO TSAMAYA ROAD, PROCEED TO STORMVEOL ROAD, PROCEED TO MICHAEL BRINK STREET, TURN LEFT INTO D.F. MALAN, TURN RIGHT INTO H.F VERWOED DRIVE, PROCEED AND TURN RIGHT INTO DR SALVAGE ROAD, PROCEED TURN LEFT INTO BLOED STREET, PROCEED TURN RIGHT INTO JERUSALEM STREET, PROCEED AND ENTER JERUSALEM TAXI RANK, OFFLOAD AND LOAD ALL THE WAY.

RETURN ROUTE:

FROM JERUSALEM TAXI RANK, LOAD, PROCEED TO BOOM STREET, PROCEED AND TURN LEFT INTO DR SALVAGE STREET, PROCEED AND TURN LEFT INTO VOORTREKKER ROAD, PROCEED TURN RIGHT INTO FREDERIKA STREET, PROCEED AND STURN RIGHT INTO FRATES STREET, PROCED AND TURN LEFT INTO MICHAEL BRIK, PROCEED TO STORMVOEL ROAD, PROCEED AND TURN RIGHT INTO MASAKHANE ROAD, PROCEED AND TURN RIGHT INTO ZASM STREET, TURN RIGHT INTO MASAKHANE STREET, PROCEED AND ENTER DENNEBOOM TAXI RANK, OFFLOAD AND LOAD ALL THE WAY.

7.1.1.3 DENNEBOOM STATION MAIN TAXI RANK (Origin), BOSMAN STATION TAXI RANK (Destination) -GPTSHMATA1902(1001MY1001K100052041)FROM DENNEBOOM STATION MAIN TAXI RANK, LOAD, PROCEED STRAIGHT INTO MASAKHANE ROAD, PROCEED STRAIGHT INTO WATLOO ROAD, PROCEED STRAIGHT INTO WATERMEYER ROAD, PROCEED AND TURN RIGHT INTO N4 WEST, PROCEED STRAIGHT INTO PRETORIUS STREET, PROCEED AND TURN LEFT INTO GORDON ROAD, LOAD AND OFFLOAD, PROCEED AND TURN RIGHT INTO DUNCAN STREET, OFFLOAD ONLY, PROCEED AND TURN RIGHT INTO LYNWOOD ROAD, LOAD AND OFFLOAD, PROCEED AND TURN RIGHT INTO PARK STREET, OFFLOAD, PROCEED AND PASS LOFTUS STADIUM, PROCEED AND TURN LEFT INTO ANDRIES STREET OFFLOAD PROCEED AND TURN RIGHT INTO BOSMAN STATION MAIN TAXI RANK, LOAD AND OFFLOAD.

RETURN USING SAME ROUTE:

7.1.1.3 DENNEBOOM/MAMELODI MAIN TAXI RANK (Origin), PRETORIA CBD (Destination) -

GPTSHMATA1901A1(1001MY10010L00052038)ALTERNATIVE 1. FROM DENNEBOOM STATION MAIN TAXI RANK, PROCEED AND JOIN PRETORIUS STREET, COLBAYN, PROCEED AND TURN LEFT INTO HEMILTON ROAD, TURN RIGHT IN EASLYN STREET, PROCEED TO SUNNYSIDE, JOIN SKINNER STREET, TURN RIGHT VAN DER WALT STRET, PROCEED INTO BLOED STREET, PROCEED TO BLOED STREET MAIN TAXI RANK, OFFLOAD ONLY.

RETURN ROUTE:

FROM BLOED STREET MAIN TAXI RANK, TURN RIGHT INTO BOOM STREET, TURN RIGHT INTO PRINSLOO STREET, LOAD, PROCEED AND TURN LEFT INTO SCHOEMAN STREET, PROCEED STRAIGHT INTO N4 EAST, TURN LEFT INTO WATERMEYER STREET, PROCEED STRAIGHT INTO WATLOO ROAD, PROCEED AND TURN LEFT INTO ZASM STREET, PROCEED AND TURN RIGHT INTO MASAKHANE STREET, PROCEED AND ENTER DENNEBOOM STATION MAIN TAXI RANK. OFFLOAD AND LOAD.

7.1.1.4 DENNEBOOM STATION MAIN TAXI RANK (Origin), PRETORIA BLOED STREET MAIN TAXI RANK (Destination) -GPTSHMATA1901(1001MY1001OL00052037)FROM DENNEBOOM/MAMELODI EAST TAXI RANK, LOAD, TURN LEFT INTO TSAMAYA ROAD,PROCEED TO WATLOO ROAD, TURN RIGHT INTO OLD PRETORIA ROAD, PROCEED INTO CHURCH STREET, PROCEED AND TURN LEFT INTO PRINSLOO STREET,TURN RIGHT INTO PRETORIUS STREET, TURN RIGHT INTO VANDER WALT STREET, PROCEED AND TURN RIGHT INTO BLOED STREET TAXI RANK, OFFLOAD AND LOAD. OFFLOAD AND LOAD ALL THE WAY.

RETURN ROUTE:

FROM BLOED STREET MAIN TAXI RANK, LOAD, TURN RIGHT INTO PRINSLOO STREET, PROCEED AND TURN LEFT INTO VERMELEUN STREET, PROCEED INTO CHURCH STREET, PROCEED TO OLD PRETORIA ROAD, PROCEED AND TURN LEFT INTO WATLOO ROAD, TURN INTO ZASM STREET, TURN INTO MASAKHANE ROAD, PROCEED AND ENTER DENNEBOOM/ MAMELODI EAST TAXI RANK, OFFLOAD AND LOAD ALL THE WAY.

7.1.1.4 DENNEBOOM/MAMELODI EAST TAXI RANK (Origin), SILVERLAKE TEMORARY ALLOCATED TAXI RANK (Destination) - GPTSHMATA1920(1001MY1000MM00052112)FROM DENNEBOOM/MAMELODI EAST TAXI RANK LOAD, PROCEED AND JOIN MASAKHANE ROAD, PROCEED AND JOIN SIMON VER MOOTEN ROAD DROP OFF AND LOAD, PROCEED AND TURN LEFT INTO LYNWOOD ROAD DROP OFF AND LOAD, PROCEED AND PASS HANSDRIJDOM ROAD, PROCEED STRAIGHT INTO SILVERLAKE TEMPORARY ALLOCATED TAXI RANK DROP OFF AND LOAD.

RETURN

FROM SILVERLAKE TEMPORARY ALLOCATED TAXI RANK LOAD, PROCEED AND JOIN LYNWOOD ROAD, PROCEED STRAIGHT AND TURN RIGHT INTO SIMON VER MOOTEN ROAD DROP OFF AND LOAD, PROCEED AND JOIN ZASAM STREET DROP OFF AND LOAD, PROCEED AND TURN RIGHT INTO MASAKHANE ROAD, PROCEED INTO DENNEBOOM/MAMELODI EAST TAXI RANK.

7.1.1.4 DENNEBOOM STATION MAIN TAXI RANK (Origin), NELLMAPIUS\EXT1,2,3,4 (Destination) -GPTSHMATA1916(1001MY1001PO00052312)FROM DENNEBOOM STATION MAIN TAXI RANK .TURN LEFT INTO MASAKHANE ROAD,JOIN SIMON VERMOOTEN ROAD,DROP OFF AND LOAD,TURN LEFT INTO PRETORIA ROAD,TURN LEFT INTO LOV DRIVE AVENUE INTO NELLMAPIUS. DROP OFF AND LOAD.

RETURN BACK THE SAME ROUTES.

1) AOGPGP0113050 2) E.O MAHLANGU 7408095442081 4

- 4) LGPGP0154643 Amendment of Route
- 6)

- 3) 3341 SECTION K, MAMELODI WEST, PRETORIA, 0122 Mamelodi Local Long Distance Taxi Association
 5) 1 x 13 (Seating)
- Gazette Number: GPGTSHW 624 (26 Mar 2013)

- 7.1.) Proposed List of Routes7.1.1.) Minibus taxi-type service
- 7.1.1.1. DENNEBOOM STATION MAIN TAXI RANK (Origin), BELLE OMBRE MAIN TAXI RANK (Destination) -GPTSH(MALLDTA)2001(1001MY1001R900056743)FROM DENNEBOOM STATION MAIN TAXI RANK, LOAD, TURN LEFT INTO TSAMAYA ROAD, PROCEED INTO STORMVOEL ROAD, PROCEED TO WATLOO STATION, OFFLOAD AND LOAD, PROCEED TO EERSTERUS STATION, OFFLOAD AND LOAD, PROCEED TO EASTLY SHOPPING CENTER, OFFLOAD AND LOAD, PROCEED AND TURN LEFT INTO C.R SWART AVENUE, PROCEED TO KILNER PARK SHOPPING CENTER, OFFLOAD AND LOAD, PROCEED AND TURN RIGHT INTO SOUTPANSBERG ROAD, OFFLOAD AND LOAD, PROCEED TO QUEENSWOOD SHOPPING CENTER, OFFLOAD AND LOAD, PROCEED TO RIETEN DALE OLD AGE HOSPITAL, OFFLOAD AND LOAD, PROCEED STRAIGHT INTO DOCTOR SAVAGE ROAD, TURN RIGHT INTO BLOED STREET, PROCEED TO BLOED STREET TAXI RANK, OFFLOAD, PROCEED AND TURN RIGHT INTO JERUSALEM STREET, OFFLOAD, TURN RIGHT INTO BOOM STREET, OFFLOAD, PROCEED TO MARABASTAD/BELLE OMBRE MAIN TAXI RANK, OFFLOAD AND LOAD, RETURN BACK USING THE SAME ROUTE.
- 7.1.1.2. DENNEBOOM STATION MAIN TAXI RANK (Origin), BELLE OMBRE MAIN TAXI RANK (Destination) -GPTSH(MALLDTA)2001.A1(1001MY1001R900056746)FROM DENNEBOOM STATION MAIN TAXI RANK, LOAD, TURN LEFT INTO TSAMAYA ROAD, PROCEED INTO STORMVOEL ROAD, PROCEED TO WATLOO STATION, OFFLOAD AND LOAD, PROCEED TO EERSTERUS STATION, OFFLOAD AND LOAD, PROCEED TO EASTLY SHOPPING CENTER, OFFLOAD AND LOAD, PROCEED AND TURN LEFT INTO C.R SWART AVENUE, PROCEED INTO MICHEAL BRINK STREET, PROCEED TO VILLERIA, DROP OFF AN DLOAD, PROCEED TO GEZINA, DROP OFF AND LOAD, PROCEED AND TURN LEFT INTO H VERWOERD 9TH AVENUE, DROP OFF AND LOAD, PROCEED RIGHT INTO DOCTOR SAVAGE ROAD, PROCEED TO HF VERWOERD HOSPITAL, DROP OFF AND LOAD, PROCEED AND TURN RIGHT INTO BLOED STREET, PROCEED TO PRINSLOO TAXI RANK, OFFLOAD, ND TURN RIGHT INTO JERUSALEM STREET, PROCEED AND TURN RIGHT INTO BOOM STREET, OFFLOAD, PROCEED TO MARABASTAD/BELLE OMBRE MAIN TAXI RANK, OFFLOAD AND LOAD,

RETURN ROUTE:

FROM MARABASTAD/BELLE OMBRE MAIN TAXI RANK, LOAD, TURN LEFT INTO BOOM STREET, TURN LEFT INTO VOORTEKKER ROAD, PROCEED AND TURN RIGHT INTO FREDERIKA STREET, OFFLOAD AND LOAD, TURN RIGHT INTO FRATES STRET, PROCEED AND TURN LEFT INTO MICHAEL BRINK STREET, OFFLOAD AND LOAD,...CONTINUE USING SAME ROUTE AS TAKEN WHEN COMING TO BELLE OMBRE, ALL THE WAY BACK TO DENNEBOOM STATIO MAIN TAXI RANK.

7.1.1.3. DENNEBOOM STATION MAIN TAXI RANK (Origin), Pretorius & Van Der Waldt (Pretorius & Van Der Waldt) (Destination) - GPTSH(MALLDTA)2002(1001MY1000L800056748)FROM DENNEBOOM STATION MAIN TAXI RANK, LOAD, TURN LEFT INTO MASAKHANE ROAD, PROCEED STRAIGHT INTO WATLOO ROAD, TURN RIGHT INTO PRETORIA STREET, PROCEED TO SILVERTON, OFFLOAD AND LOAD, PROCEED STRAIGHT INTO CHURCH STREET, OFFLOAD AND LOAD, PROCEED AND TURN RIGHT INTO VAN DER WALT STREET, OFFLOAD AND LOAD.

RETURN ROUTE:

FROM PRETORIA VAN DER WALT STREET INFORMAL TAXI, LOAD, TURN RIGHT INTO BOOM STREET, TURN RIGHT INTO PRINSLOO STREET, PROCEED AND TURN LEFT INTO CHURCH STREET,....PROCEED USING THE SAME ROUTE BACK TO DENNEBOOM STATION MAIN TAXI RANK.

7.1.1.4. DENNEBOOM STATION MAIN TAXI RANK (Origin), MAMELODI DENNEBOOM TAXI RANK (Destination) -GPTSH(MALLDTA)2003(1001MY1001KB00056749)FROM DENNEBOOM TAXI RANK LOAD AND PROCEED AND TURN RIGHT INTO TSAMAYA, PROCEED AND TURN RIGHT INTO BUFFERZONE SECTION, OFFLOAD AND LOAD, PROCEED TO IKAGENG SECTION, OFFLOAD AND LOAD, PROCEED TO EXTENTION 6, OFFLOAD AND LOAD ALL THE WAY, PROCEED TO EXTENTION 5, OFFLOAD AND LOAD.

RETURN ROUTE, FROM EXTENTION 5 TO DENNEBOOOM, FROM EXTENTION FIVE LOAD, RETURN USING THE SAME ROUTE, LOADING AND OFFLOADNG ALL THE WAY.

7.1.1.5. DENNEBOOM STATION MAIN TAXI RANK (Origin), MAMELODI DENNEBOOM TAXI RANK (Destination) -GPTSH(MALLDTA)2004(1001MY1001KB00056750)FROM DENNEBOOM TAXI RANK , LOAD AND TURN RIGHT INTO TSAMAYA ROAD , OFFLOAD AND LOAD , PROCEED TO MAHUBE VALLEY , TURN RIGHT INTO BOKAMOSO ROAD , OFFLOAD AND LOAD , PROCEED AND TURN RIGHT INTO HECTOR PETERSON STREET , OFFLOAD AND LOAD , PROCEED AND TURN LEFT INTO TSAMAYA ROAD , OFFLOADN AND LOAD ALONG THE WAY ,AND

1

TURN LEFT INTO DENNEBOOM TAXI RANK, OFFLOAD AND LOAD.

RETURN USING SAME ROUTE

- 7.1.1.6. DENNEBOOM STATION MAIN TAXI RANK (Origin), MAMELODI DENNEBOOM TAXI RANK (Destination) -GPTSH(MALLDTA)2005(1001MY1001KB00056751)FROM DENNEBOOM TAXI RANK TURN RIGHT INTO TSAMAYA ROAD, PROCEED AND TURN RIGHT INTO SHILOVANE STREET, PROCEED AND TURN LEFT INTO HANS STRYDOM STREET, PROCEED AND TURN RIGHT INTO HECTOR PETERSON, PROCEED AND PASS PHASE 5 SECTION, PROCEED TO SECTION 11, OFFLOAD AND LOAD, PROCEED TO SECTION EXTENTION 22, OFFLOAD AND LOAD AFTER TRAFFIC CIRCLE MAKE A U-TURN INTO HECTOR PETERSON AND RETURN USING THE SAME ROUTE.
- 7.1.1.7. DENNEBOOM STATION MAIN TAXI RANK (Origin), MACHIDING MAIN TAXI RANK* (Destination) -GPTSH(MALLDTA)2006.INP(1001MY10021Q00056755)FROM DENNEBOOM STATION MAIN TAXI RANK, LOAD, TURN RIGHT INTO TSAMAYA ROAD, TURN LEFT INTO HANS STRYDOM ROAD, PROCEED STRAIGHT INTO R573, PROCEED AND TURN RIGHT INTO MOLOTO ROAD, PROCEED AND PASS KWA MHLANGA, PROCEED AND TURN RIGHT INTO DENILTON TAXI RANK, OFFLOAD ONLY, PROCEED AND TURN RIGHT INTO MOLOTO ROAD, PROCEED AND TURN LEFT INTO MACHIDING ROAD, PROCEED AND TURN RIGHT INTO MOLOTO ROAD, RIGHT INTO DENILTON TAXI RANK, OFFLOAD ONLY, PROCEED AND TURN RIGHT INTO MACHIDING MAIN TAXI RANK, OFFLOAD AND LOAD.

RETURN BACK USING SAME ROUTE:

7.1.1.8. DENNEBOOM STATION MAIN TAXI RANK (Origin), KWANDEBELE – KWA MHLANGA MAIN TAXI RANK* (Destination) - GPTSH(MALLDTA)2007.INP(1001MY10021R00056758)FROM DENNEBOOM STATION MAIN TAXI RANK, LOAD, TURN RIGHT INTO TSAMAYA ROAD, PROCEED AND TURN LEFT INTO HANS STRYDOM ROAD, PROCEED STRAIGHT R573, PROCEED AND TURN RIGHT INTO MOLOTO ROAD, PROCEED AND TURN LEFT INTO KWA MHLANGA TAXI RANK, OFFLOAD AND LOAD.

RETURN BACK USING SAME ROUTE.

7.1.1.9. DENNEBOOM STATION MAIN TAXI RANK (Origin), FALBANK MAIN TAXI RANK* (Destination) -GPTSH(MALLDTA)2008.INP(1001MY10021S00056759)FROM DENNEBOOM STATION MAIN TAXI RANK, LOAD, TURN RIGHT INTO TSAMAYA ROAD, PROCEED AND TURN LEFT INTO HANS STRYDOM STREET, PROCEED STRAIGHT INTO R573, PROCEED AND TURN RIGHT INTO MOLOTO ROAD, PROCEED TO MOLOTO VILLAGE, OFFLOAD, PROCEED AND TURN INTO R568, PROCEED AND TURN LEFT INTO VALBANK ROAD, PROCEED AND TURN RIGHT INTO VALBANK MAIN TAXI RANK. OFFLOAD AND LOAD.

RETURN BACK USING SAME ROUTE

7.1.1.1 DENNEBOOM STATION MAIN TAXI RANK (Origin), BRONKHORSPRUIT MAIN TAXI RANK (Destination) -GPTSH(MALLDTA)2010.INP(1001MY10020800056761)FROM DENNEBOOM STATION MAIN TAXI RANK, LOAD, TURN LEFT INTO MASAKHANE ROAD, PROCEED STRAIGHT INTO WATLOO ROAD, TURN LEFT INTO CHURCH STREET, PROCEED SILVERTON, PROCEED INTO PRETORIA STREET, LOAD, PROCEED AND TURN LEFT INTO KRUGER STREET, PROCEED AND TURN RIGHT INTO BRONKHOSPRUIT MAIN TAXI RANK, OFFLAOD AND LOAD,

RETURN USING THE SAME ROUTE.

- 7.1.1.1 DENNEBOOM STATION MAIN TAXI RANK (Origin), Monsterloos (Greater Groblersdal Rural) (Destination) -GPTSH(MALLDTA)2011(1001MY520B5S10170127)FROM DENNEBOOM TAXI RANK VIA TSAMAYA ROAD, TURN LEFT AT HANS STRYDJOM ROAD, PROCEED AND JOIN R573 ROAD, TURN RIGHT AT MOLOTO ROAD, PROCEED STRAIGHT PAST KWAMHLANGA, TURN RIGHT AT MOTETI ROAD PAST PHILADELPHIA HOSPITAL. TURN LEFT AT R25 ROAD, PROCEED RIGHT AT R33 ROAD AND PROCEED PAST GROBLERSOAL THROUGH JAN VAN RIEBECK STREET, TURN LEFT AT MOTETEMA ROAD, PROCEED PAST MOTETEMA, PROCEED PAST TAFELKOP, TURN RIGHT AT R759 ROAD PROCEED AND GET INTO MONSERLUS TAXI RANK, OFFLOAD AND LOAD RETURN BACK TO DENNEBOOM TAXI RANK USING THE SAME ROUTE.
- 7.1.1.1 MAMELODI DENNEBOOM TAXI RANK (Origin), Akasia (Northern Pretoria) (Destination) -GPTSH(MALLDTA)2012(1001KB1201GG00170129)MAMELODI TO WONDERPARK FROM MAMELODI EAST TAXI RANK(MAHUBE) TURN RIGHT INTO HANS STRYDJOM, TURN LEFT INTO BAVIAANSPOORT WEG, PROCEED INTO ZAMBESI DRIVE, PROCEED PASS KOLONADE SHOPPING COMPLEX OFFLOADING, PROCEED PASS SINOVILLE. OFFLOAD AND PROCEED PASS WONDERBOOM STATION, OFFLOAD AND TURN LEFT INTO GERITZ MARITZ STREET, PROCEED AND TURN

2

LEFT INTO BRITS ROAD, PROCEED AND TURN RIGHT INTO WONDERPARK SHOPPING CENTRE. OFFLOAD AND LOAD, RETURN BACK TO MAMELODI EAST (MAHUBE) TAXI RANK USING THE SAME ROUTE.

- 7.2.) Current List of Routes
- 7.2.1.) Minibus taxi-type service
- 7.2.1.1. DENNEBOOM STATION MAIN TAXI RANK (Origin), BELLE OMBRE MAIN TAXI RANK (Destination) -GPTSH(MALLDTA)2001(1001MY1001R900056743)FROM DENNEBOOM STATION MAIN TAXI RANK, LOAD, TURN LEFT INTO TSAMAYA ROAD, PROCEED INTO STORMVOEL ROAD, PROCEED TO WATLOO STATION, OFFLOAD AND LOAD, PROCEED TO EERSTERUS STATION, OFFLOAD AND LOAD, PROCEED TO EASTLY SHOPPING CENTER, OFFLOAD AND LOAD, PROCEED AND TURN LEFT INTO C.R SWART AVENUE, PROCEED TO KILNER PARK SHOPPING CENTER, OFFLOAD AND LOAD, PROCEED AND TURN RIGHT INTO SOUTPANSBERG ROAD, OFFLOAD AND LOAD, PROCEED TO QUEENSWOOD SHOPPING CENTER, OFFLOAD AND LOAD, PROCEED TO RIETEN DALE OLD AGE HOSPITAL, OFFLOAD AND LOAD, PROCEED STRAIGHT INTO DOCTOR SAVAGE ROAD, TURN RIGHT INTO BLOED STREET, PROCEED TO BLOED STREET TAXI RANK, OFFLOAD, PROCEED AND TURN RIGHT INTO JERUSALEM STREET, OFFLOAD, TURN RIGHT INTO BOOM STREET, OFFLOAD, PROCEED TO MARABASTAD/BELLE OMBRE MAIN TAXI RANK, OFFLOAD AND LOAD, RETURN BACK USING THE SAME ROUTE.
- 7.2.1.2. DENNEBOOM STATION MAIN TAXI RANK (Origin), BELLE OMBRE MAIN TAXI RANK (Destination) -GPTSH(MALLDTA)2001.A1(1001MY1001R900056746)FROM DENNEBOOM STATION MAIN TAXI RANK, LOAD, TURN LEFT INTO TSAMAYA ROAD, PROCEED INTO STORMVOEL ROAD, PROCEED TO WATLOO STATION, OFFLOAD AND LOAD, PROCEED TO EERSTERUS STATION, OFFLOAD AND LOAD, PROCEED TO EASTLY SHOPPING CENTER, OFFLOAD AND LOAD, PROCEED AND TURN LEFT INTO C.R SWART AVENUE, PROCEED INTO MICHEAL BRINK STREET, PROCEED TO VILLERIA, DROP OFF AN DLOAD, PROCEED TO GEZINA, DROP OFF AND LOAD, PROCEED AND TURN LEFT INTO HVERWOERD 9TH AVENUE, DROP OFF AND LOAD, TURN RIGHT INTO DOCTOR SAVAGE ROAD, PROCEED TO HF VERWOERD HOSPITAL, DROP OFF AND LOAD, PROCEED AND TURN RIGHT INTO BLOED STREET, PROCEED TO PRINSLOO TAXI RANK, OFFLOA, PROCEED AND TURN RIGHT INTO JERUSALEM STREET, PROCEED AND TURN RIGHT INTO BOOM STREET, OFFLOAD, PROCEED TO MARABASTAD/BELLE OMBRE MAIN TAXI RANK, OFFLOAD AND LOAD,

RETURN ROUTE:

FROM MARABASTAD/BELLE OMBRE MAIN TAXI RANK, LOAD, TURN LEFT INTO BOOM STREET, TURN LEFT INTO VOORTEKKER ROAD, PROCEED AND TURN RIGHT INTO FREDERIKA STREET, OFFLOAD AND LOAD, TURN RIGHT INTO FRATES STRET, PROCEED AND TURN LEFT INTO MICHAEL BRINK STREET, OFFLOAD AND LOAD,...CONTINUE USING SAME ROUTE AS TAKEN WHEN COMING TO BELLE OMBRE, ALL THE WAY BACK TO DENNEBOOM STATIO MAIN TAXI RANK.

7.2.1.3. DENNEBOOM STATION MAIN TAXI RANK (Origin), Pretorius & Van Der Waldt (Pretorius & Van Der Waldt) (Destination) - GPTSH(MALLDTA)2002(1001MY1000L800056748)FROM DENNEBOOM STATION MAIN TAXI RANK, LOAD, TURN LEFT INTO MASAKHANE ROAD, PROCEED STRAIGHT INTO WATLOO ROAD, TURN RIGHT INTO PRETORIA STREET, PROCEED TO SILVERTON, OFFLOAD AND LOAD, PROCEED STRAIGHT INTO CHURCH STREET, OFFLOAD AND LOAD, PROCEED AND TURN RIGHT INTO VAN DER WALT STREET, OFFLOAD AND LOAD.

RETURN ROUTE:

FROM PRETORIA VAN DER WALT STREET INFORMAL TAXI, LOAD, TURN RIGHT INTO BOOM STREET, TURN RIGHT INTO PRINSLOO STREET, PROCEED AND TURN LEFT INTO CHURCH STREET,... PROCEED USING THE SAME ROUTE BACK TO DENNEBOOM STATION MAIN TAXI RANK.

7.2.1.4. DENNEBOOM STATION MAIN TAXI RANK (Origin), MAMELODI DENNEBOOM TAXI RANK (Destination) -GPTSH(MALLDTA)2003(1001MY1001KB00056749)FROM DENNEBOOM TAXI RANK LOAD AND PROCEED AND TURN RIGHT INTO TSAMAYA, PROCEED AND TURN RIGHT INTO BUFFERZONE SECTION, OFFLOAD AND LOAD, PROCEED TO IKAGENG SECTION, OFFLOAD AND LOAD, PROCEED TO EXTENTION 6, OFFLOAD AND LOAD ALL THE WAY, PROCEED TO EXTENTION 5, OFFLOAD AND LOAD.

RETURN ROUTE, FROM EXTENTION 5 TO DENNEBOOOM, FROM EXTENTION FIVE LOAD, RETURN USING THE SAME ROUTE, LOADING AND OFFLOADNG ALL THE WAY.

7.2.1.5. DENNEBOOM STATION MAIN TAXI RANK (Origin), MAMELODI DENNEBOOM TAXI RANK (Destination) -GPTSH(MALLDTA)2004(1001MY1001KB00056750)FROM DENNEBOOM TAXI RANK , LOAD AND TURN RIGHT INTO TSAMAYA ROAD , OFFLOAD AND LOAD , PROCEED TO MAHUBE VALLEY , TURN RIGHT INTO BOKAMOSO ROAD , OFFLOAD AND LOAD , PROCEED AND TURN RIGHT INTO HECTOR PETERSON STREET , OFFLOAD AND LOAD , PROCEED AND TURN LEFT INTO TSAMAYA ROAD , OFFLOADN AND LOAD ALONG THE WAY ,AND TURN LEFT INTO DENNEBOOM TAXI RANK , OFFLOAD AND LOAD.

RETURN USING SAME ROUTE

7.2.1.6. DENNEBOOM STATION MAIN TAXI RANK (Origin), MAMELODI DENNEBOOM TAXI RANK (Destination) -GPTSH(MALLDTA)2005(1001MY1001KB00056751)FROM DENNEBOOM TAXI RANK TURN RIGHT INTO TSAMAYA ROAD, PROCEED AND TURN RIGHT INTO SHILOVANE STREET, PROCEED AND TURN LEFT INTO HANS STRYDOM STREET, PROCEED AND TURN RIGHT INTO HECTOR PETERSON, PROCEED AND PASS PHASE 5 SECTION, PROCEED TO SECTION 11, OFFLOAD AND LOAD, PROCEED TO SECTION EXTENTION 22, OFFLOAD AND LOAD AFTER TRAFFIC CIRCLE MAKE A U-TURN INTO HECTOR PETERSON AND RETURN USING THE SAME ROUTE.

1

- 1) AOGPGP0113045 2) NLJ PHALANE 5411175553084
- 4) not available New OL
- 6)

- 7 BLACK WATTLE AVENUE, WIERDA PARK, TSHWANE, 1459 Centurion Taxi Association
 1 x 15 (Seating)
 - Gazette Number: GPGTSHW 624 (26 Mar 2013)

- 0)
- 7.1.) Proposed List of Routes
- 7.1.1.) Minibus taxi-type service
- 7.1.1.1. CENTURION CBD MAIN TAXI RANK (Origin), PRETORIA BLOED STREET RETAIL PARK MAIN TAXI RANK (Destination) - GPTSH(CETA)0801(1001U91001MX00055073)FROM CENTURION CBD MAIN TAXI RANK, LOAD. TURN LEFT INTO SOÙTH STREET, PROCEED AND TURN RIGHT INTO GEHARD STREET, OFFLOAD AND LAOD, PROCEED AND TUN LEFT INTO JEAN AVENUE, OFFLOAD AND LAOD, PROCEED AND TURN RIGHT INTO RABIE STREET, OFFLOAD AND LAOD, PROCEED TO CANTONMENT, OFFLOAD AND LOAD, PROCEED AND TURN NLEFT INTO BOTHA AVENUE, OFFLOAD AND LAOD, PROCEED WITH M18 TO PRETORIA, OFFLOAD AND LOAD, PROCEED TO RAILWAY STREET, PROCEED AND TURN LEFT INTO SCHEIDING STREET, OFFLOAD AND LOAD, PROCEEDANND TUR NRIGHT INTO BOSMAN STREET, OFFFLOAD AND LOAD, PROCEED AND TURN LEFT INTO BLOED STREET, OFFLPOAD AND LOAD, PROCEEDAND TURN RIGHT INTO POTGIETER STREET, OFFLOAD AND LAOD, TURN LEFT INTO BELLE OMBRE STATION, OFFLOAD, TURN LEFT INTO BOOM STREET, TURN LDFT INTO POTGIETER STREET, PROCEEDAND TURN RIGHT INTO BELLE OMBRE TAXI RANK, OFFLOAD AND LOAD, TURN LEFT INTO BOOM STREET, PROCEED AND TURN RIGHT INTO BLOED STREET RETAIL PARK TAXI RANK, OFFLOAD AND LOAD. RETURN BACK TO BLOED STREET, TURN LEFT INTO ANDRIES STREET, LOAD, PROCEED WITH ANDRIES STREET, TURN RIGHT INTO MINAAR, PROCEED AND TURN LEFT INTO PAUL KRUGER STREET, PROCEED TO SCHIEDING STREET, LOAD, PROCEED BACK TO CENTURION CBD MAIN TAXI RANK WITH THE SAME ROUTE. ROUTE A WITHIN THE MUNICIPALITY BOUNDARIES OF CENTURION.
- 7.1.1.2. MARABASTAD/ BELLE OMBRE MAIN TAXI RANK (Origin), PIERRE VAN RYN SHOPPING CENTRE TAXI RANK (Destination) - GPTSH (CETA)0802(1001UA1001UB00055076)FROM MARABASTAD/ BELLE OMBRE, LOAD, TURN LEFT INTO BOOM STREET, TURN LEFT INTO POTGIETER STREET, PROCEED AND TURN RIGHT INTO BELLE OMBRE TAXI RANK, OFFLOAD AND LOAD, TURN LEFT INTO BOOM STREET, PROCEED AND TURN RIGHT INTO BLOED STREET RETAIL PARK TAXI RANK, OFFLOAD AND LOAD. RETURN BACK TO BLOED STREET, TURN LEFT INTO ANDRIES STREET, LOAD, PROCEED WITH ANDRIES STREET, TURN RIGHT INTO MINAAR, PROCEED AND TURN LEFT INTO PAUL KRUGER STREET, PROCEED TO SCHIEDING STREET, PROCED TO ANDRIES STREET, PROCEED TO NELSON MANDELA DRIVE/R21, PROCEED TO MONUMENT PARK, OFFLOAD AND LOAD, TURN LEFT INTO HANS STRIJDOM DRIVE, PROCEED AND TURN RIGHT INTO KIRRIE KLAPPER STREET, OFFLOAD AND LOAD, PROCEED TO PIERRE VAN RYNEVELDT SHOPPING CENTRE,OFFLOAD AND LOAD, PROCEED TO NELMAPIUS DRIVE AND BACK WITH RYNEVELD STREET, TURN RIGHT INTO DAN PIENAAR, OFFLOAD AND LOAD, AND TURN LEFT INTO KIRKNEST AND RETURN BACK TO MARABASTAD/ BELLE OMBRE TAXI RANK.
- 7.1.1.3. MARABASTAD/ BELLE OMBRE MAIN TAXI RANK (Origin), PINE DENE RAILWAY STATION TAXI RANK (Destination) - GPTSH(CETA)0803(1001UA1001UC00055079)FROM MARABASTAD/ BELLE OMBRE TAXI RANK, LOAD, TUR NLEFT ITO BOOM STREET, PROCEED TO BLOED STREET RETAIL PARK TAXI RANK,OFFLOAD AND LOAD, PROCEED AND TURN LEFT INTO ANDRIES STREET TAXI RANK, OFFLOAD AND LAOD, PROCEED AND TURN RIGHT INTO MINAAR STEET, OFFLOAD AND LOAD, TURN LEFT INTO PAUL KRUGER STREET, OFFLOAD AND LOAD, PROCEED AND TURN RIGHT INTO ANDRIES STREET, TURN RIGHT INTO NELSON MANDELA DRIVE, OFFLOAD AND LOAD, PROCEED TO M18, OFFLOAD AT FOUNTAIN, PROCEED TO BOTHA AVENUE, OFFLOAD AND LOAD, PROCEED TO CENTURION STATION TAXI RANK, OFFLOAD AND LOAD,PROCEED TO DOREENKLOOF TAXI RANK, OFFLOAD AND LOAD, PROCEED TO IRENE STATION TAXI RANK, OFFLOAD AND LAOD, PROCEED AND ENTER PINEDENE RAILWAY STATION TAXI RANK, OFFLOAD AND LOAD. RETURN BACK TO MARABASTAD/ BELLE OMBRE TAXI RANK.
- 7.1.1.4. CENTURION CBD MAIN TAXI RANK (Origin), CENTURION STATION TAXI RANK (Destination) -GPTSH(CETA)0804(1001U91001UD00055082)FROM CENTURION CBD MAIN TAXI RANK, LOAD, TURN LEFT INTO SOUTH STREET, TURN RIGHT INTO GEHARD STREET,OFFLOAD AND LAOD, PROCEED TO STATION ROAD,OFFLOAD AND LOAD, PROCEE AND ENTER CENTURION STATION TAXI RANK, OFFLOAD AND LOAD.

RETURN BACK WITH THE SAME ROUTE TO CENTURION CBD MAIN TAXI RANK.

7.1.1.5. CENTURION CBD MAIN TAXI RANK (Origin), CENTURION STATION TAXI RANK (Destination) -GPTSH(CETA)0804-A1(1001U91001UD00055084)ALTERNATIVE A1: FROM CENTURION STATION TAXI RANK, LOAD, TURN LEFT INTO LENCHEN STREET, PROCEED STRAIGHT WITH LENCHEN STREET, OFFLOAD AND LOAD ALL THE WAY, TURN LEDT INTO CLIFTEN STREET, TURN RIGHT INTO STATION ROAD, OFFLOAD AND LOAD, PROCEED STRAIGHT AND ENTER CENTURION STATION TAXI RANK, OFFLOAD AND LOAD. RETURN BACK WITH THE SAME ROUTE TO CENTURION CBD MAIN TAXI RANK.

- 7.1.1.6. CENTURION CBD MAIN TAXI RANK (Origin), R21 BUSINESS PARK (Destination) -GPTSH(CETA)0805(1001U91001UE00055086)FROM CENTURION CBD MAIN TAXI RANK, LOAD, TURN RIGHT INTO SOUTH STREET, LEFT INTO JOHN VORSTER DRIVE, OFFLOAD AND LOAD, PROCED AND TUR NLEFT INTO NELMAPIUS ROAD, OFFLOAD AND LOAD, PROCEED TO IRENE STATION TAXI RANK, OFFLOAD AND LOAD, TURN LEFT INTO NELMAPIUS ROAD, PROCEED STRAIGHT WHILE OFFLOAD AND LOADING ONT THE WAY, TURN LEFT INTO RYNEVELDT STREET, OFFLOAD AND LOAD, PROCEED TO RYNEVELDT SHOPPING CENTRE, OFFLOAD AND LOAD, RETURN BACK BY TURNING LEFT INTO NELMAPIUS STREET, OFFLOADING AND LOADING ALL THE WAY BACK TO CENTURION CBD MAIN TAXI RANK
- 7.1.1.7. CENTURION CBD MAIN TAXI RANK (Origin), OLIVENHOUTBOSCH TAXI RANK (Destination) -GPTSH(CETA)0806(1001U91001QK00055091)FROM CENTURION CBD MAIN TAXI RANK, LOAD, TURN LEFT INTO SOUTH EAST STREET, TURN RIGHT INTO LENCHEN STREET, TUR NLEFT INTO JOHN VORSTER DRIVE, TURN RIGHT INTO N1/KRUGERSDORP FREEWAY, TURN LEFT INTO R55, TURN RIGHT INTO OLIVENHOUTBOSCH EXT. 12 & 13, OFFLOAD AND LOAD, PROCEED AND ENTER OLIVENHOUTBOSCH TAXI RANK, OFFLOAD AND LOAD

RETURN BACK TO OLIVENHOUTBOSCH TAXI RANK WITH THE SAME ROUTE.

7.1.1.8. CENTURION CBD MAIN TAXI RANK (Origin), OLIVENHOUTBOSCH TAXI RANK (Destination) -GPTSH(CETA)0806.A1(1001U91001QK00055092)ALTERNATIVE A1: FROM CENTURION CBD MAIN TAXI RANK, LOAD, TURN LEFT INTO SOUTH EAST STREET, TURN LEFT INTO HENDRICK VERWOED DRIVE, OFFLOAD AND LOAD, PROCEED AND TURN RIGHT INTO WILLEM BOTHA STREET, OFFLOAD AND LOAD, PROCEED TURN LEFT INTO RUIMTE AND ROOIHUSKRAAL, OFFLOAD AND LOAD, PROCEED AND TURN LEFT INTO R55, OFFLOAD AN LOAD, PROCEED TO OLIVENHOUTBOSCH EXT. 12 & 13, OFFLOAD AND LOAD, PROCEED AND ENTER OLIVENHOUTBOSCH TAXI RANK, OFFLOAD AND LOAD.

RETURN BACK TO OLIVENHOUTBOSCH TAXI RANK WITH THE SAME ROUTE.

7.1.1.9. IRENE RAILWAY STATION TAXI RANK (Origin), HIGHVELD /TEKNOPARK (Destination) -GPTSH(CETA)0807(1000KT1001UF00055093)FROM IRENE RAILWAY STATION TAXI RANK, LOAD, TURN LEFT INTO M18, TURN RIGHT INTO NELMAPIUS DRIVE, TURN RIHGT INTO JIHN VORSTER DRIVE, OFFLOAD AND LOAD, TURN LEFT INTO OAK AVENUE, OFFLOAD AND LOAD, PROCEED TO 91 OAK AVENUE, OFFLOAD AND LOAD, RETURN BACK WITH OAK AVENUE, TURN LEFT INTO WITCH HEZEL AVENUE, OFFLOAD AND LOAD, PROCEED TO ECO SHOPPING COMPLEX, OFFLOAD AND LOAD.

RETURN WITH THE SAME ROUTE BACK TO IRENE RAILWAY STATION TAXI RANK.

7.1.1.1 IRENE RAILWAY STATION TAXI RANK (Origin), BRACKFONTEIN INFORMAL TAXI RANK (Destination) -GPTSH(CETA)0808(1000KT1001UG00055094)FROM IRENE RAILWAY STATION TAXI RANK, LOAD, TURN LEFT INTO M18, TURN RIGHT INTO NELMAPIUS DRIVE,OFFLOAD AND LOAD, PROCEED AND TURN LEFT INTO OLD JOHANNESBURG ROAD,OFFLOAD ND LOAD, TURN LEFT INTO BRACKFONTEIN, OFFLOAD AND LOAD, PROCEED AND TURN RIGHTOLIVENHOUTBOSCH M36, OFFLOAD AND LOAD, PROCEED TO CHECKERS WAREHOUSE, OFFLOAD AND LOAD.

RETURN BACK WITH THE SAME ROUTE, OLD JOHANNESBURG ROAD, PROCEED AND PASS NELMAPIUS, PROCEED TO GATEWAY INDUSTRIAL PARK, OFFLOAD AND LOAD, PROCEED STRAIGHT AND ENTER IRENE RAILWAY STATION TAXI RANK.

7.1.1.1 CENTURION CBD MAIN TAXI RANK (Origin), WIERDAPARK MAIN TAXI RANK (Destination) -GPTSH(CETA)0809(1001U91001QL00055095)FROM CENTURION CBD MAIN TAXI RANK, LOAD, TURN LEFT INTO SOUTH EAST STREET, TURN LEFT INTO HENDRICK VERWOED DRIVE, OFFLOAD AND LOAD, PROCEED AND TURN RIGHT INTO WILLEM BOTHA STREET, OFFLOAD AND LOAD, PROCEED TURN LEFT INTO RUIMTE AND ROOIHUSKRAAL, OFFLOAD AND LOAD, PROCEED AND ENTER WIERDA PARK TAXI RANK, OFFLOADA ND LOAD.

RETURN BACK TO CENTURION CBD MAIN TAXI RANK USING THE SAME ROUTE.

1) AOGPGP0113040 2) MOGABUDI TRANSPORT SERVICE C3) PO BOX 782, MASEMOLA, TSHWANE, 1060 3 2003096570/23 MAMELODI AMALGAMATED TAXI ASSOCIATION

4) LGPGP0110570 Amendment of Route

5) 1 x 13 (Seating)

6)

Gazette Number: GPGTSHW 624 (26 Mar 2013)

- 7.1.) Proposed List of Routes
- 7.1.1.) Minibus taxi-type service
- 7.1.1.1. DENNEBOOM STATION MAIN TAXI RANK (Origin), PRETORIA BLOED STREET MAIN TAXI RANK (Destination) -GPTSHMATA1901(1001MY10010L00052037)FROM DENNEBOOM/MAMELODI EAST TAXI RANK. LOAD. TURN LEFT INTO TSAMAYA ROAD, PROCEED TO WATLOO ROAD, TURN RIGHT INTO OLD PRETORIA ROAD, PROCEED INTO CHURCH STREET, PROCEED AND TURN LEFT INTO PRINSLOO STREET, TURN RIGHT INTO PRETORIUS STREET, TURN RIGHT INTO VANDER WALT STREET, PROCEED AND TURN RIGHT INTO BLOED STREET TAXI RANK, OFFLOAD AND LOAD. OFFLOAD AND LOAD ALL THE WAY.

RETURN ROUTE:

FROM BLOED STREET MAIN TAXI RANK, LOAD, TURN RIGHT INTO PRINSLOO STREET, PROCEED AND TURN LEFT INTO VERMELEUN STREET, PROCEED INTO CHURCH STREET, PROCEED TO OLD PRETORIA ROAD, PROCEED AND TURN LEFT INTO WATLOO ROAD, TURN INTO ZASM STREET, TURN INTO MASAKHANE ROAD, PROCEED AND ENTER DENNEBOOM/ MAMELODI EAST TAXI RANK, OFFLOAD AND LOAD ALL THE WAY.

7.1.1.2. DENNEBOOM/MAMELODI MAIN TAXI RANK (Origin), PRETORIA CBD (Destination) -GPTSHMATA1901A1(1001MY1001OL00052038)ALTERNATIVE 1. FROM DENNEBOOM STATION MAIN TAXI RANK, PROCEED AND JOIN PRETORIUS STREET, COLBAYN, PROCEED AND TURN LEFT INTO HEMILTON ROAD, TURN RIGHT IN EASLYN STREET, PROCEED TO SUNNYSIDE, JOIN SKINNER STREET, TURN RIGHT VAN DER WALT STRET, PROCEED INTO BLOED STREET, PROCEED TO BLOED STREET MAIN TAXI RANK, OFFLOAD ONLY,

RETURN ROUTE:

FROM BLOED STREET MAIN TAXI RANK. TURN RIGHT INTO BOOM STREET. TURN RIGHT INTO PRINSLOO STREET, LOAD, PROCEED AND TURN LEFT INTO SCHOEMAN STREET, PROCEED STRAIGHT INTO N4 EAST, TURN LEFT INTO WATERMEYER STREET, PROCEED STRAIGHT INTO WATLOO ROAD, PROCEED AND TURN LEFT INTO ZASM STREET, PROCEED AND TURN RIGHT INTO MASAKHANE STREET, PROCEED AND ENTER DENNEBOOM STATION MAIN TAXI RANK. OFFLOAD AND LOAD.

7.1.1.3. DENNEBOOM STATION MAIN TAXI RANK (Origin), BOSMAN STATION TAXI RANK (Destination) -GPTSHMATA1902(1001MY1001K100052041)FROM DENNEBOOM STATION MAIN TAXI RANK, LOAD, PROCEED STRAIGHT INTO MASAKHANE ROAD, PROCEED STRAIGHT INTO WATLOO ROAD, PROCEED STRAIGHT INTO WATERMEYER ROAD, PROCEED AND TURN RIGHT INTO N4 WEST, PROCEED STRAIGHT INTO PRETORIUS STREET, PROCEED AND TURN LEFT INTO GORDON ROAD, LOAD AND OFFLOAD, PROCEED AND TURN RIGHT INTO DUNCAN STREET, OFFLOAD ONLY, PROCEED AND TURN RIGHT INTO LYNWOOD ROAD, LOAD AND OFFLOAD, PROCEED AND TURN RIGHT INTO PARK STREET, OFFLOAD, PROCEED AND PASS LOFTUS STADIUM, PROCEED AND TURN LEFT INTO ANDRIES STREET OFFLOAD PROCEED AND TURN RIGHT INTO BOSMAN STATION MAIN TAXI RANK, LOAD AND OFFLOAD.

RETURN USING SAME ROUTE:

7.1.1.4. DENNEBOOM/MAMELODI EAST TAXI RANK (Origin), MARABASTAD VIA GEZINA/SOUTPAN/CHAMBELIN (Destination) - GPTSHMATA1903(1001MY1001IF00052042)(A) FROM DENNEBOOM TAXI RANK, LOAD, TURN LEFT INTO TSAMAYA ROAD, PROCEED TO STORMVEOL ROAD, PROCEED TO MICHAEL BRINK STREET, TURN LEFT INTO D.F. MALAN, TURN RIGHT INTO H.F VERWOED DRIVE, PROCEED AND TURN RIGHT INTO DR SALVAGE ROAD, PROCEED TURN LEFT INTO BLOED STREET, PROCEED TURN RIGHT INTO JERUSALEM STREET, PROCEED AND ENTER JERUSALEM TAXI RANK, OFFLOAD AND LOAD ALL THE WAY.

RETURN ROUTE:

FROM JERUSALEM TAXI RANK, LOAD, PROCEED TO BOOM STREET, PROCEED AND TURN LEFT INTO DR SALVAGE STREET, PROCEED AND TURN LEFT INTO VOORTREKKER ROAD, PROCEED TURN RIGHT INTO FREDERIKA STREET, PROCEED AND STURN RIGHT INTO FRATES STREET, PROCED AND TURN LEFT INTO MICHAEL BRIK, PROCEED TO STORMVOEL ROAD, PROCEED AND TURN RIGHT INTO MASAKHANE ROAD, PROCEED AND TURN RIGHT INTO ZASM STREET, TURN RIGHT INTO MASAKHANE STREET, PROCEED AND ENTER DENNEBOOM TAXI RANK, OFFLOAD AND LOAD ALL THE WAY.

7.1.1.5. DENNEBOOM/MAMELODI EAST TAXI RANK (Origin), MARABASTAD VIA GEZINA/SOUTPAN/CHAMBELIN (Destination) - GPTSHMATA1903A1(1001MY1001IF00052044)FROM DENNEBOOM TAXI RANK, LOAD, TURN LEFT INTO TSAMAYA ROAD, PROCEED TO STORMVOEL, PROCEED AND TURN LEFT INTO SOUTPAN ROAD, PROCEED TO BLOED STREET, OFFLOAD ONLY, TURN RIGHT INTO JERUSALEM STREET, PROCEED AND ENTER JERUSALEM TAXI RANK, OFFLOAD AND LOAD ALL THE WAY.

RETURN ROUTE:

FROM JERUSALEM TAXI RANK, LOAD, TURN RIGHT INTO BOOM STREET, PROCEED TO DR SALVAGE, PROCEED TO SOUTPAN ROAD, PROCEED AND TURN LEFT INTO SOUTPAN, PROCEED INTO MICHAEL BRINK, PROCEED TO STORMVOEL, PROCEED TO MASAKHANE ROAD, PROCEED AND TURN RIGHT INTO ZASM STREET, TURN RIGHT INTO MASAKHANE STREET, PROCEED AND ENTER DENNEBOOM TAXI RANK, OFFLOAD AND LOAD ALL THE WAY.

7.1.1.6. DENNEBOOM/MAMELODI EAST TAXI RANK (Origin), MARABASTAD VIA GEZINA/SOUTPAN/CHAMBELIN (Destination) - GPTSHMATA1903A2(1001MY1001IF00052045)FROM DENNEBOOM TAXI RANK, TURN RIGHT INTO TSAMAYA ROAD, PROCEED TO STORMVOEL ROAD,PROCEED TO MICHAEL BRINK, TURN LEFT INTO CHAMBERLIAN ROAD, PROCEED TURN RIGHT INTO SOUTPAN ROAD,PROCEED TO BLOED STREET, OFFLOAD ONLY, TURN RIGHT INTO JERUSALEM STREET, PROCEED AND ENTER JERUSALEM TAXI RANK, OFFLOAD AND LOAD ALL THE WAY.

RETURN ROUTE:

FROM JERUSALEM TAXI RANK, LOAD, TURN RIGHT INTO BOOM STREET, PROCEED TO DR SALVAGE, PROCEED TO SOUTPAN ROAD, PROCEED AND TURN LEFT INTO SOUTPAN, PROCEED TO STORMVOEL, PROCEED TO MASAKHANE ROAD, PROCEED AND TURN RIGHT INTO ZASM STREET, TURN RIGHT INTO MASAKHANE STREET, PROCEED AND ENTER DENNEBOOM TAXI RANK, OFFLOAD AND LOAD ALL THE WAY

7.1.1.7. DENNEBOOM/MAMELODI EAST TAXI RANK (Origin), MARABASTAD VIA GEZINA/SOUTPAN/CHAMBELIN (Destination) - GPTSHMATA1903A3(1001MY1001IF00052051)FROM MAMELODI EAST TAXI RANK, LOAD, TURN LEFT INTO TSAMAYA ROAD, TURN RIGHT INTO CROSS ROAD, PROCEED INTO LEDWABA STREET, PROCEED INTO SIBANDA STREET, TURN RIGHT INTO TSAMAYA ROAD, PASS DENNEBOOM TAXI RANK, PROCEED TO STORMVEOL ROAD, PROCEED TO MICHAEL BRINK STREET, TURN LEFT INTO D.F. MALAN, TURN RIGHT INTO H.F VERWOED DRIVE, PROCEED AND TURN RIGHT INTO DR SALVAGE ROAD, PROCEED TURN LEFT INTO BLOED STREET, PROCEED TURN RIGHT INTO JERUSALEM STREET, PROCEED AND ENTER JERUSALEM TAXI RANK, OFFLOAD AND LOAD ALL THE WAY.

RETURN ROUTE:

FROM JERUSALEM TAXI RANK, LOAD, PROCEED TO BOOM STREET, PROCEED AND TURN LEFT INTO DR SALVAGE STREET, PROCEED AND TURN LEFT INTO VOORTREKKER ROAD, PROCEED TURN RIGHT INTO FREDERIKA STREET, PROCEED AND TURN RIGHT INTO FRATES STREET, PROCEED AND TURN LEFT INTO MICHAEL BRINK, PROCEED TO STORMVOEL ROAD, PROCEED AND TURN RIGHT INTO MASAKHANE ROAD, PROCEED INTO TSAMAYA ROAD, TURN LEFT INTO SIBANDA STREET, TURN RIGHT INTO LEDWABA STREET, PROCEED INTO CROSS ROAD, PROCEED AND TURN LEFT INTO TSAMAYA ROAD, PROCEED AND ENTER MAMELODI EAST TAXI RANK, OFFLOAD AND ALL THE WAY.

7.1.1.8. DENNEBOOM/MAMELODI EAST TAXI RANK (Origin), MARABASTAD VIA GEZINA/SOUTPAN/CHAMBELIN (Destination) - GPTSHMATA1903A4(1001MY1001IF00052052)FROM MAMELODI EAST TAXI RANK, LOAD, TURN LEFT INTO TSAMAYA ROAD, TURN RIGHT INTO CROSS ROAD, PROCEED INTO LEDWABA STREET, PROCEED INTO SIBANDA STREET, TURN RIGHT INTO TSAMAYA ROAD, PASS DENNEBOOM TAXI RANK, PROCEED TO STORMVEOL ROAD, TURN LEFT INTO SOUTPAN ROAD, PROCEED TO DR SALVAGE ROAD, PROCEED STRAIGHT INTO BLOED STREET, OFFLOAD AND LOAD, PROCEED AND TURN RIGHT INTO JERUSALEM STREET, PROCEED AND ENTER MARABASTAD MAIN TAXI RANK, OFFLOAD AND LOAD.

RETURN USING SAME ROUTE

7.1.1.9. NELLMAPIUS TAXI RANK (Origin), MARABASTAD\JERUSELEM TAXI RANK (Destination) -GPTSHMATA1904(1000PO1001IF00052069)FROM NELLMAPIUS TOWNSHIP MAIN TAXI RANK, LOAD, PROCEED TO ALWYN STREET, TURN RIGHT INTO OLD PRETORIA STREET, TURN RIGHT INTO HANS STRYDOM, TURN RIGHT INTO N4 WEST, PROCEED TO PRETORIUS STREET, PROCEED AND TURN RIGHT INTO BOSMAN STREET,PROCEED TURN LEFT INTO BLOEDSTREET, PROCEED TURN RIGHT INTO JERUSALEM STREET, PROCEED AND ENTER JERUSALEM TAXI RANK, OFFLOAD AND LOAD.

RETURN ROUTE:

FROM JERUSALEM TAXI RANK, LOAD, PROCEED TO BOOM STREET, PROCEED AND TURN RIGHTY INTO ANDRIES STREET, PROCEED AND TUR NLEFT INTO SCHOEMAN STREET, PROCEED TO N2 EAST, PROCEED, TURN HANS STRYDOM STREET, PROCEED AN D TURN LEFT INTO OLD PRETORIA ROAD, PROCEED AND TURN ALWYN STREET, PROCEED AND ENTER NELLMAPIUS TOWN, OFFLAOD AND LOAD ALL THE WAY.

7.1.1.1 NELLMAPIUS MAIN TAXI RANK (Origin), PRINSLOO TEMPORARY ALLOCATED TAXI RANK (Destination) -GPTSHMATA1905(1000PN1000LT00052070)FROM NELLMAPIUS MAIN TAXI RANK, LOAD, PROCEED TO ALWYN STREET, TURN RIGHT INTO OLD PRETORIA ROAD, PROCEED TO CHURCH STREET, PROCEED AND TUR NLEFT IJNTO PRINSLOO STREET, TURN RIGHT INTO PRETORIA STREET, PROCEED AND TURN RIGHT INTO VANDERWALT STREET, PROCEED TO BLOED TAXI RANK, OFFLOAD, PROCEED AND TURN RIGHT INTO BOOM STREET, PROCEED INTO PRINSLOO STREET, AND ENTER PRINSLOO STREET TEMPORARY RANK, OFFLOAD AND LOAD ALL THE WAY.

RETURN ROUTE:

FROM PRINSLOO STREET TEMPORARY TAXI RANK, LOAD, PROCEED AND TURN LEFT INTO CHURCH STREET, PROCEED TO OLD PRETORIA ROAD, PROCEED AND TURN LEFT INTO ALWYN STREET, AND ENTER NELLMAPIUS TAXI RANK, OFFLOAD AND LOAD ALL THE WAY.

7.1.1.1 NELLMAPIUS MAIN TAXI RANK (Origin), BOSMAN STATION TAXI RANK (Destination) -GPTSHMATA1906(1000PN10012J00052071)FROM NELLMAPIUS TAXI RANK, LOAD, PROCEED TO ALWYN STREET, TURN LEFT INTO LESEDI STREET, PROCEED TO OLD PRETORIA ROAD, TURN LEFT INTO SIMON VERMOTEN, PROCEED AND TURN RIGHT INTO N4, PROCEED TO PRETORIUS STREET, TURN LEFT INTO PAUL KRUGER STREET,TURN RIGHT INTO SCHIDING STREET,PROCEED TO BOSMAN STATION, OFFLOAD,

RETURN BY TURNING RIGHT INTO JACOB MAREE STREET, TURN RIGHT INTO SCHOEMAN STREET, BACK INTO N4 EAST, PROCEED TURN LEFT INTO SIMON VERMOTEN, PROCEED AND TURN RIGHT INTO OLD PRETORIA ROAD, PROCEED AND ENTER NELLMAPIUS TAXI RANK, OFFLOAD AND LOAD ALL THE WAY.

7.1.1.1 NELLMAPIUS MAIN TAXI RANK (Origin), PRETORIA BLOED STREET MAIN TAXI RANK (Destination) -GPTSHMATA1907(1000PN10010L00052072)FROM NELLMIPIUS TAXI RANK, LOAD, PROCEED INTO ALWYN STREET, TURN RIGHT INTO OLD PRETORIA ROAD, PROCEED AND TURN LEFT INTO WATERMEYER ROAD, PROCEED AND TURN RIGHT INTO N4 WEST, PROCEED TO PRETORIA STREET, PROCEED AND TURN RIGHT INTO BEATRICE STREET, PROCEEDAND TURN LEFT INTO DR SALVAGE ROAD, PROCEED TO BLOED STREET, OFFLOAD AND LOAD ALL THE WAY.

RETURN ROUTE:

FROM BLOED STREET, LOAD, TURN RIGHT INTO BOOM STREET, PROCEED AND TURN RIGHT INTO PRINSLOO STREET, PROCEED AND TURN RIGHT INOT PRINSLOO STREET, PROCEED AND TURN LEFT INTO WATERMEYER ROAD, PROCEED AND TURN RIGHT INTO PRETORIA ROAD, PROCEED AND TURN LEFT INTO ALWYN STREET, PROCEED AND ENTER NELLMAPIUS TAXI RANK, OFFLOAD AND LOAD ALL THE WAY.

7.1.1.1 NELLMAPIUS MAIN TAXI RANK (Origin), PRETORIA BLOED STREET MAIN TAXI RANK (Destination) -GPTSHMATA1907A1(1000PN10010L00052073)FROM NELLMIPIUS TAXI RANK, LOAD, PROCEED ALWYN STREET, TURN RIGHT INTO OLD PRETORIA ROAD, PROCEED TRURN RIGHT INTO SILVERTON OAKLAND ROAD, PROCEED TO STORMVOEL ROAD, PROCEED TO MICHAEL BRINK ROAD, PROCEED AND TURN LEFT INTO H.F. VERWOED DRIVE, PROCEED AND TURN RIGHT INTO DOCTOR SAVAGE ROAD, PROCEDD TO BLOED STREET RANK OFFLOAD AND LOAD ALL THE WAY.

RETURN ROUTE:

FROM BLOED STREET TAXI RANK, TURN RIGHT INTO BOOM STREET, PROCEED TO DR SALVAGE ROAD, TURN LEFT INOT VOORTREKKER ROAD, PROCEED TURN RIGHT INTO FREDERIKA STREET, PROCEED AND TURN RIGHT INTO FRATES DRIVE, TURN LEFT INTO MICHAEL BRINK STREET, PROCEED TO STORMVOEL ROAD, PROCEED AND TURN RIGHT INTO SILVERTON AUCKLAND ROAD, PROCEED AND TURN RIGHT INTO PRETORIA ROAD, PROCEED AND TURN LEFT INTO ALWYN ROAD, PROCEED AND ENTER NELLMAPIUS TAXI RANK, OFFLOAD AND LOAD ALL THE WAY.

7.1.1.1 DENNEBOOM STATION MAIN TAXI RANK (Origin), BUFFERZONE/IKAGENG/PHOMOLONG/MAMELODI EXTENSION 6 TEMPORARY ALLOCATED TAXI RANK (Destination) -GPTSHMATA1908(1001MY1000GX00052074)FROM DENNEBOOM STATION MAIN TAXI RANK, LOAD, TURN RIGHT INTO TSAMAYA ROAD PROCEED INTO SERAPENG STREET, PASS MAMELODI DAY HOSPITAL PROCEED ,TURN LEFT INTO MOTIMALENYORA STREET, DROP OFF AND LOAD,PROCEED AND TURN RIGHT INTO POLOMETSI STREET, DROP OFF AND LOAD,TURN RIGHT INTO MOLOKOLOKO STREET DROP OFF AND LOAD,PROCEED TURN RIGHT INTO HINTER LAND DRIVE,PROCEED AND PASS HANS STRYDOM ROAD, DROP OFF AND LOAD,PROCEED AND CHANGE INTO MOHWELERENG STREET PROCEED UP TO HANS STRYDOM ROAD DROP OFF AND LOAD.

RETURN BACK USING THE SAME ROUTES LOAD.

7.1.1.1 DENNEBOOM STATION MAIN TAXI RANK (Origin), SHELL GARAGE\PHOMOLONG\EXT 6 TEMPORARY ALLOCATED TAXI RANK (Destination) - GPTSHMATA1909(1001MY1000GX00052075)FROM DENNEBOOM STATION MAIN TAXI RANK, LOAD, TURN RIGHT INTO TSAMAYA ROAD PROCEED AND TURN RIGHT INTO HINTER LAND DRIVE PROCEED AND PASS HANS STRYDOM ROAD, DROP OFF AND LOAD,PROCEED AND CHANGE INTO MOHWELERENG STREET PROCEED UP TO HANS STRYDOM ROAD DROP OFF AND LOAD.

RETURN1:

FROM MAHWELERENG TURN LEFT INTO HANS STRYDOM ROAD, PROCEED TURN RIGHT INTO HINTER LAND DRIVE, PROCEED TURN LEFT INTO TSAMAYA ROAD PROCEED TURN LEFT INTO DENNEBOOM MAIN TAXI RANK, DROP OFF AND LOAD.

- 7.1.1.1 DENNEBOOM STATION MAIN TAXI RANK (Origin), LION BRIDGE\MOTIMALENYORA\EXT 4 TEMPORARY ALLOCATED TAXI RANK (Destination) - GPTSHMATA1910(1001MY1001MY00052076)FROM DENNEBOOM STATION MAIN TAXI RANK .TURN RIGHT INTO TSAMAYA ROAD PROCEED AND TURN RIGHT INTO PHIRI STREET PROCEED TURN LEFT INTO HINTER LAND DRIVE PROCEED AND TURN LEFT INTO BROADWAY DRIVE ,PROCEED AND JOIN PHATUDI STREET,PROCEED TURN LEFT INTO TSAMAYA ROAD ,PROCEED NAD TURN LEFT INTO THE DENNEBOOM MAIN TAXI RANK.DROP OFF AND LOAD.
- 7.1.1.1 DENNEBOOM STATION MAIN TAXI RANK (Origin), PHASE 5\RDP\LUSAKA\EXT11\EXT 5 TEMPORARY ALLOACTED TAXI RANK (Destination) - GPTSHMATA1911(1001MY1205RN00052079)FROM DENNEBOOM STATION MAIN TAXI RANK .TURN RIGHT INTO TSAMAYA ROAD PROCEED AND TURN RIGHT INTO SHILOBANE STREET DROP OFF AND LOAD,PROCEED TURN LEFT INTO HANS STRYDOM ROAD,PROCEED AND TURN RIGHT INTO HECTOR PIETERSON DRIVE DROP OFF AND LOAD.

RETURN BACK USING THE SAME ROUTES.

- 7.1.1.1 DENNEBOOM STATION MAIN TAXI RANK (Origin), MAHUBE\EXT10\EXT17 TEMPORARY ALLOCATED TAXI RANK (Destination) - GPTSHMATA1912(1001MY1000NP00052081)FROM DENNEBOOM STATION MAIN TAXI RANK .TURN RIGHT INTO TSAMAYA ROAD PROCEED AND TURN RIGHT INTO MALULEKE STREET, JOIN HANS STRYDOM,TURN LEFT IN TSAMAYA ROAD PROCEED AND TURN LEFT INTO DENNEBOOM STATION MAIN TAXI RANK.
- 7.1.1.1 DENNEBOOM STATION MAIN TAXI RANK (Origin), SANDS\MASEKO TEMPORARY ALLOCATED TAXI RANK (Destination) - GPTSHMATA1913(1001MY138EEQ00052086)FROM DENNEBOOM STATION MAIN TAXI RANK .TURN RIGHT INTO TSAMAYA ROAD PROCEED AND TURN LEFT INTO DR REBEIRO DRIVE, TURN RIGHT INTO SHABANGU STREET, AND PROCEED PASS MASEKO SHOPPING CENTRE, PROCEED AND JOIN TSOMO STREET, TURN LEFT INTO SIBANDA STREET, DROP OFF AND LOAD PROCEED TO WATERKLOOF STREET.THEN JOIN TSAMAYA ROAD, DROP OFF AND LOAD, THE PROCEED TO DENNEBOOM STATION MAIN TAXI RANK,

RETURN BACK USING THE SAME ROUTES.

7.1.1.2 DENNEBOOM STATION MAIN TAXI RANK (Origin), SANDS\KUBONE TEMPORARY ALLOCATED TAXI RANK (Destination) - GPTSHMATA1914(1001MY138AP600052094)FROM DENNEBOOM STATION MAIN TAXI RANK .TURN LEFT INTO TSAMAYA ROAD ,TURN RIGHT INTO MAKHUBELA STREET,DROP OFF AND LOAD ,JOIN KUBONE STREET,PROCEED INTO H.M PITJE STREET,TURN LEFT INTO TSOMO STREET DROP OFF AND LOAD,PROCEED TO BALEBOGENG CENTRE,DROP OFF AND LOAD.

RETURN BACK USING THE SAME ROUTES.

7.1.1.2 DENNEBOOM STATION MAIN TAXI RANK (Origin), NEW ROAD\B3 TEMPORARY ALLOCATED TAXI RANK (Destination) - GPTSHMATA1915(1001MY13743Y00052095)FROM DENNEBOOM STATION MAIN TAXI RANK LOAD, TURN LEFT INTO TSAMAYA ROAD, TURN RIGHT INTO MAKHUBELA STREET, DROP OFF AND LOAD, TURN LEFT INTO SHABANGU STREET, DROP OFF AND LOAD, TURN RIGHT INTO SIBANDA STREET, DROP OFF AND LOAD, PROCEED AND TURN RIGHT INTO MASEHLE STREET, DROP OFF AND LOAD, TURN RIGHT INTO KUBONE STREET, DROP OFF AND LOAD,

RETURN

FROM KUBONE STREET, PROCEED INTO MAKHUBELA STREET, DROP OFF AND LOAD, PROCEED AND TURN LEFT INTO TSAMAYA ROAD, DROP OFF AND LOAD, TURN RIGHT INTO DENNEBOOM STATION MAIN TAXI RANK.DROP OFF AND LOAD.

7.1.1.2 DENNEBOOM/MAMELODI EAST TAXI RANK (Origin), WATERKLOOF VIA HYPERAMA (INFORMALTAXI RANK) (Destination) - GPTSHMATA1917(1001MY1205O400052097)FROM DENNEBOOM/MAMELODI EAST TAXI RANK LOAD, PROCEED INTO MASAKHANE ROAD, DROP OFF AND LOAD PROCEED AND JOIN WATLOO ROAD, DROP OFF AND LOAD, PROCEED AND JOIN WATER MEYER STREET, DROP OFF AND LOAD, TURN LEFT INTO GLENWOOD ROAD, DROP OFF AND LOAD PROCEED AND TURN RIGHT INTO INGERSOL ROAD DROP OFF AND LOAD, PROCEED AND JOIN LOIS AVENUE DROP OFF AND LOAD, PROCEED STRAIGHT AND TURN RIGHT INTO HYPERAMA SHOPPING CENTRE DROP OFF AND LOAD.

RETURN BACK THE SAME ROUTE TO DENNEBOOM/ MAMELODI EAST TAXI RANK DROP OFF AND LOAD.

7.1.1.2 DENNEBOOM/MAMELODI EAST TAXI RANK (Origin), WATERKLOOF VIA LYNWOOD ROAD (BROOKLYN SHOPPING CENTRE) (Destination) - GPTSHMATA1918(1001MY1205O400052098)FROM DENNEBOOM/MAMELODI EAST TAXI RANK LOAD, PROCEED INTO MASAKHANE ROAD, PROCEED AND JOIN WATLOO ROAD, PROCEED AND JOIN WATER MEYER ROAD DROP OFF AND LOAD, PROCEED AND JOIN LYNBURG STREET DROP OFF AND LOAD, PROCEED AND TURN LEFT INTO GLENWOOD ROAD DROP OFF AND LOAD, TURN RIGHT INTO LYNWOOD ROAD DROP OFF AND LOAD, PROCEED STRAIGHT AND TURN LEFT INTO DUNCAN ROAD DROP OFF AND LOAD, TURN LEFT INTO CROWN STREET DROP OFF AND LOAD, PROCEED AND TURN RIGHT INTO BROOKLYN SHOPPING CENTRE DROP OFF AND LOAD.

RETURN BACK THE SAME ROUTE, DROP OFF AND LOAD.

7.1.1.2 DENNEBOOM/MAMELODI EAST TAXI RANK (Origin), ERASMUS KLOOF TAXI RANK (Destination) -GPTSHMATA1919(1001MY10011Q00052099)FROM DENNEBOOM/MAMELODI EAST TAXI RANK LOAD, PROCEED INTO MASAKHANE ROAD, TURN LEFT INTO SIMON VER MOOTEN ROAD DROP OFF AND LOAD, PROCEED STRAIGHT AND TURN LEFT INTO LYNWOOD ROAD DROP OFF AND LOAD, TURN RIGHT INTO HANS STRYDOM ROAD DROP OFF AND LOAD, PROCEED AND TURN LEFT INTO DELFY STREET DROP OFF AND LOAD, PROCEED AND TURN RIGHT INTO RUBEN STEIN ROAD DROP OFF AND LOAD, PROCEED STRAIGHT INTO ERASMUS KLOOF TAXI RANK DROP OFF AND LOAD.

RETURN BACK THE SAME ROUTE, AND DROPPING OFF AND LOAD.

7.1.1.2 DENNEBOOM/MAMELODI EAST TAXI RANK (Origin), SILVERLAKE TEMORARY ALLOCATED TAXI RANK (Destination) - GPTSHMATA1920(1001MY1000MM00052112)FROM DENNEBOOM/MAMELODI EAST TAXI RANK LOAD, PROCEED AND JOIN MASAKHANE ROAD, PROCEED AND JOIN SIMON VER MOOTEN ROAD DROP OFF AND LOAD, PROCEED AND TURN LEFT INTO LYNWOOD ROAD DROP OFF AND LOAD, PROCEED AND PASS HANSDRIJDOM ROAD, PROCEED STRAIGHT INTO SILVERLAKE TEMPORARY ALLOCATED TAXI RANK DROP OFF AND LOAD.

RETURN

FROM SILVERLAKE TEMPORARY ALLOCATED TAXI RANK LOAD, PROCEED AND JOIN LYNWOOD ROAD, PROCEED STRAIGHT AND TURN RIGHT INTO SIMON VER MOOTEN ROAD DROP OFF AND LOAD, PROCEED AND JOIN ZASAM STREET DROP OFF AND LOAD, PROCEED AND TURN RIGHT INTO MASAKHANE ROAD, PROCEED INTO DENNEBOOM/MAMELODI EAST TAXI RANK.

7.1.1.2 DENNEBOOM/MAMELODI EAST TAXI RANK (Origin), SILVERLAKE TEMORARY ALLOCATED TAXI RANK (Destination) - GPTSHMATA1920A1(1001MY1000MM00052113)FROM DENNEBOOM/MAMELODI EAST TAXI RANK LOAD, PROCEED INTO MASAKHANE ROAD, PROCEED AND JOIN SIMON VER MOOTEN ROAD DROP OFF AND LOAD, PROCEED AND TURN LEFT INTO OLD PRETORIA ROAD DROP OFF AND LOAD, PROCEED AND TURN RIGHT INTO LIBERTAS ROAD DROP OFF AND LOAD, PROCEED AND TURN LEFT INTO STELLENBERG ROAD DROP OFF AND LOAD, PROCEED AND PASS HANSDRIJDOM ROAD, PROCEED INTO TRADE CENTRE DROP OFF AND LOAD.

RETURN BACK THE SAME ROUTE, DROP OFF AND LOAD.

7.1.1.2 DENNEBOOM/MAMELODI EAST TAXI RANK (Origin), CONSTANTIA PARK TEMPORARY ALLOCATED TAXI RANK (Destination) - GPTSHMATA1921(1001MY12050E00052114)FROM DENNEBOOM/MAMELODI EAST TAXI RANK LOAD, PROCEED AND JOIN MASAKHANE ROAD, PROCEED AND JOIN SIMON VER MOOTEN ROAD DROP OFF AND LOAD, PROCEED AND TURN RIGHT INTO LYNWOOD ROAD DROP OFF AND LOAD, PROCEED AND TURN LEFT INTO GENERAL LOUIS BOTHA AVENUE DROP OFF AND LOAD, PROCEED STRAIGHT AND TURN LEFT INTO ATTER BURY ROAD DROP OFF AND LOAD, PROCEED TURN RIGHT INTO JAQUELINE STREET DROP OFF AND LOAD, PROCEED TURN LEFT INTO SERENE STREET DROP OFF AND LOAD, PROCEED AND TURN LEFT INTO SERENE STREET DROP OFF AND LOAD, PROCEED AND TURN STREET DROP OFF AND LOAD, PROCEED TURN LEFT INTO STREET DROP OFF AND LOAD, PROCEED AND TURN LEFT INTO STREET DROP OFF AND LOAD, PROCEED AND TURN LEFT INTO STREET DROP OFF AND LOAD, PROCEED AND TURN LEFT INTO STREET DROP OFF AND LOAD, PROCEED AND TURN LEFT INTO STREET DROP OFF AND LOAD, PROCEED AND TURN LEFT INTO STREET DROP OFF AND LOAD, PROCEED AND TURN LEFT INTO DUVERNOY STREET DROP OFF AND LOAD, PROCEED AND TURN LEFT INTO DUVERNOY STREET DROP OFF AND LOAD, PROCEED AND TURN LEFT INTO DUVERNOY STREET DROP OFF AND LOAD, PROCEED AND TURN LEFT INTO DUVERNOY STREET DROP OFF AND LOAD, PROCEED AND TURN LEFT INTO DUVERNOY STREET DROP OFF AND LOAD.

RETURN BACK THE SAME ROUTE, DROP OFF AND LOAD.

7.1.1.2 DENNEBOOM/MAMELODI EAST TAXI RANK (Origin), ELARDUSPARK VIA MORELETA PARK TEMPORARY

ALLOCATED TAXI RANK (Destination) - GPTSHMATA1922(1001MY1205MT00052115)FROM DENNEBOOM/MAMELODI EAST TAXI RANK LOAD, PROCEED AND JOIN MASAKHANE ROAD, PROCEED AND JOIN WATLOO ROAD, PROCEED AND JOIN WATER MEYER STREET DROP OFF AND LOAD, PROCEED AND TURN RIGHT INTO CUSSONIA STREET DROP OFF AND LOAD, PROCEED AND TURN LEFT INTO MEIRING NAUDE STREET DROP OFF AND LOAD, PROCEED AND CROSS LYNWOOD ROAD, PROCEED STRAIGHT INTO N1 SOUTH, PROCEED STRIAGHT AND TURN LEFT INTO DELMAS OFF RAMP, TURN RIGHT INTO ELARDUS PARK SHOPPING CENTRE DROP OFF AND LOAD.

RETURN BACK THE SAME ROUTE, DROP OFF AND LOAD.

7.1.1.2 DENNEBOOM/MAMELODI EAST TAXI RANK (Origin), WOODLOANDS/MORELETA EAST TEMPORARY ALLOCATED TAXI RANK (Destination) - GPTSHMATA1923(1001MY1205MW00052116)FROM DENNEBOOM/MAMELODI EAST TAXI RANK LOAD, PROCEED AND JOIN MASAKHANE ROAD, TURN LEFT INTO SIMON VER MOOTEN ROAD DROP OFF AND LOAD, PROCEED AND TURN LEFT INTO OLD PRETORIA ROAD DROP OFF AND LOAD, PROCEED TURN RIGHT INTO LIBERTAS ROAD DROP OFF AND LOAD, PROCEED TURN RIGHT INTO LIBERTAS ROAD DROP OFF AND LOAD, PROCEED TURN RIGHT INTO LIBERTAS ROAD DROP OFF AND LOAD, PROCEED TURN RIGHT INTO STELLENBERG AVENUE DROP OFF AND LOAD, PROCEED AND TURN RIGHT INTO HANS STRYDOM ROAD DROP OFF AND LOAD, PROCEED AND TURN LEFT INTO OLYMPUS DRIVE DROP OFF AND LOAD, PROCEED AND JOIN DEVILLE BOIS MARVIL DRIVE DROP OFF AND LOAD, PROCEED AND PROCEED AND JOIN DEVILLE BOIS MARVIL DRIVE DROP OFF AND LOAD, PROCEED STRAIGHT UPTO OLIVEWOOD CENTRE DROP OFF AND LOAD, PROCEED STRAIGHT UPTO OLIVEWOOD CENTRE DROP OFF AND LOAD, PROCEED STRAIGHT UPTO OLIVEWOOD CENTRE DROP OFF AND LOAD, PROCEED STRAIGHT UPTO OLIVEWOOD CENTRE DROP OFF AND LOAD, PROCEED STRAIGHT UPTO OLIVEWOOD CENTRE DROP OFF AND LOAD, PROCEED STRAIGHT UPTO OLIVEWOOD CENTRE DROP OFF AND LOAD, PROCEED STRAIGHT UPTO OLIVEWOOD CENTRE DROP OFF AND LOAD, PROCEED STRAIGHT UPTO OLIVEWOOD CENTRE DROP OFF AND LOAD, PROCEED STRAIGHT UPTO OLIVEWOOD CENTRE DROP OFF AND LOAD, PROCEED STRAIGHT UPTO OLIVEWOOD CENTRE DROP OFF AND LOAD, PROCEED STRAIGHT UPTO OLIVEWOOD CENTRE DROP OFF AND LOAD, PROCEED STRAIGHT UPTO OLIVEWOOD CENTRE DROP OFF AND LOAD, PROCEED STRAIGHT UPTO DLOAD, PROCEED STRAIGHT UPTO OLIVEWOOD CENTRE DROP OFF AND LOAD, PROCEED STRAIGHT UPTO OLIVEWOOD CENTRE DROP OFF AND LOAD, PROCEED STRAIGHT UPTO ELARDUS PARK SHOPPING CENTRE DROP OFF AND LOAD.

RETURN BACK THE SAME ROUTE, DROP OFF AND LOAD.

7.1.1.3 DENNEBOOM/MAMELODI EAST TAXI RANK (Origin), ONBEKEND/WELBEKEND TEMPORARY ALLOCATED TAXI RANK (Destination) - GPTSHMATA1924(1001MY1205UD00052118)FROM DENNEBOOM/MAMELODI EAST TAXI RANK LOAD, PROCEED AND JOIN MASAKHANE ROAD, PROCEED AND JOIN SIMON VER MOOTEN ROAD DROP OFF AND LOAD, PROCEED AND TURN LEFT INTO LYWOOD ROAD DROP OFF AND LOAD, PROCEED AND TURN RIGHT INTO HANS STRYDOM ROAD DROP OFF AND LOAD, PROCEED AND TURN LEFT INTO GARSFONTEIN ROAD DROP OFF AND LOAD, PROCEED AND PASS PRETORIA EAST HOSPITAL DROP OFF AND LOAD, PASS WOODLANDS BOULEVARD, MOOIKLOOF, RIETFONTIEN, GROOTFONTEIN, TIERPOORT, PROCEED AND TURN LEFT INTO R25 TO BRONKHORSPRUIT, PROCEED AND TURN LEFT INTO M6(LYNWOOD ROAD) DROP OFF AND LOAD.

RETURN BACK THE SAME ROUTE, DROP OFF AND LOAD.

7.1.1.3 DENNEBOOM/MAMELODI EAST TAXI RANK (Origin), BROOKLYN TAXI RANK (Destination) -GPTSHMATA1925(1001MY1000L300052119)FROM DENNEBOOM/MAMELODI EAST TAXI RANK LOAD, PROCEED AND JOIN MASAKHANE ROAD, PROCEED AND JOIN SIMON VER MOOTEN ROAD DROP OFF AND LOAD, PROCEED AND TURN RIGHT INTO N4, TO PRETORIA, PROCEED AND TURN LEFT INTO GORDON ROAD DROP OFF AND LOAD, PROCEED AND JOIN DUNCAN ROAD DROP OFF AND LOAD, PROCEED UPTO BROOKLYN SHOPPING CENTRE TAXI RANK DROP OFF AND LOAD.

RETURN ROUTE:

FROM BROOKLYN SHOPPING CENTRE TAXI RANK LOAD, PROCEED INTO DUNCAN STREET, PROCEED AND TURN RIGHT INTO LYNWOOD ROAD DROP OFF AND LOAD, PROCEED AND TURN LEFT INTO LYNBURN ROAD DROP OFF AND LOAD, PROCEED TURN RIGHT INTO WATER MEYER STREET DROP OFF AND LOAD, PROCEED AND JOIN WATLOO ROAD, TURN LEFT INTO ZASM ROAD, PROCEED STRAIGHT INTO DENNEBOOM/MAMELODI EAST TAXI RANK.

7.1.1.3 DENNEBOOM/MAMELODI EAST TAXI RANK (Origin), CENTURION TAXI RANK (Destination) -GPTSHMATA1926(1001MY1001KT00052120)FROM DENNEBOOM/MAMELODI EAST MAIN TAXI RANK, LOAD, PROCEED INTO MASAKHANE ROAD, PROCEED INTO WATLOO ROAD, PROCEED INTO WATERMEYER ROAD, PROCEED AND TURN RIGHT INTO N4 WEST, PROCEED ANDD TURN LEFT INTO N1 SOUTH, PROCEED AND OFFRAMP LEFT INTO JOHN VOSTER DRIVE, PROCEED AND TURN RIGHT INTO LENCHEN AVENUE, TURN LEFT INTO SOUTH STREET, TURN LEFT INTO CENTURION MAIN TAXI RANK, OFFLOAD AND LOAD.

RETURN TRIP.

FROM CENTURION MAIN TAXI RANK, LOAD, TURN RIGHT INTO SOUTH STREET, PROCEED AND TURN RIGHT INTO HEUEEL STREET, PROCEED AND TURN LEFT INTO JOHN VOSTER DRIVE, PROCEED AND TURN LEFT INTO N1 NORTH, PROCEED AND TURN LEFT INTO N4 EAST, PROCEED AND TURN LEFT INTO WATERMEYER ROAD, PROCEED AINTO WATLOO ROAD, TURN LEFT INTO ZASM STREET, PROCEED AND TURN RIGHT INTO MASAKHANE ROAD, PROCEED AND ENTER DENNEBOOM STATION MAIN TAXI RANK, OFFLOAD AND LOAD,

7.1.1.3 DENNEBOOM/MAMELODI EAST TAXI RANK (Origin), MIDRAND/ALEXANDRA/SANDTON CITY (Destination) -

GPTSHMATA1927(1001MY1001KO10052121)FROM DENNEBOOM/MAMELODI EAST MAIN TAXI RANK, LOAD, PROCEED INTO MASAKHANE ROAD, PROCEED INTO WATLOO ROAD, PROCEED STRAIGHT INTO WATERMEYER ROAD, PROCEED AND TURN RIGHT INTO N4 WEST, PROCEED AND TURN LEFT N1 SOUTH, PROCEED AND PASS CENTURION, PROCEED TURN LEFT INTO OLD JOHANNESBURG ROAD, PROCEED AND TURN RIGHT INTO BRAKFONTEIN ROAD, PROCEED AND TURN LEFT INTO OLD JOHANNESBURG ROAD, PROCEED AND TURN RIGHT INTO R562 WEST, TURN LEFT INTO NOORDWYK LEYER ROAD, PLROCEED AND TURN LEFT INTO VODACOM BOULEVARD, OFFLOAD ONLY, TURN BACK INTO BOULEVARD ROAD, PROCEED AND TURN LEFT INTO NOORDWYK LEYER ROAD, PROCEED AND TURN LEFT INTO NEW ROAD AVENUE PROCEED AND TURN RIGHT INTO OLD PRETORIA MAIN ROAD, PROCEED AND TURN LEFT INTO SUID STREET, PROCEED INTO MIDRAND TAXI RANK, OFFLOAD ONLY, TURN RIGHT INTO SUID STREET, TURN LEFT INTO OLD PRETORIA MAIN ROAD, PROCEED AND TURN RIGHT INTO ALLENDALE ROAD, TURN LEFT MI SOUTH, PROCEED AND OFFRAMP LEFT INTO WOODMEAD ROAD, PROCEED AND TURN LEFT INTO WOODMEAD DRIVE, PROCEED AND TURN RIGHT INTO PRETORIA MAIN ROAD, PROCEED AND TURN LEFT INTO WATT AVENUE, PROCEED AND TURN LEFT INTO THIRD AVENUE, PROCEED INTO ALEXANDER MAIN TAXI RANK, OFFLOAD ONLY, PROCEED AND TURN RIGHT INTO THIRD AVENUE, PROCEED AND TURN LEFT INTO OLD PRETORIA MAIN ROAD, PROCEED AND TURN RIGHT INTO M85 (ARTRIGHT DRIVE), PROCEED AND TURN LEFT INTO KATHERINE AVENUE, TURN RIGHT SANDTON CITY MAIN TAXI RANK, OFFLOAD AND LOAD.

RETURN BACK USING SAME ROUTE.

7.1.1.3 DENNEBOOM/MAMELODI EAST TAXI RANK (Origin), HAMMANSKRAAL/KOPANONG MAIN TAXI RANK (Destination) - GPTSHMATA1928(1001MY1001N100052122)FROM DENNEBOOM STATION MAIN TAXI RANK, LOAD, TURN LEFT INTO TSAMAYA ROAD, PROCEED STRAIGHT INTO STORMVOEL STREET, PROCEED AND TURN RIGHT INTO N1 NORTH, PROCEED TURN LEFT AT WALLMANSTHAL OFF RAMP, TURN RIGHT INTO R101 NORTH, PROCEED AND CROSS DOUGLAS ROAD, PROCEED AND TURN LEFT INTO HAMMANSKRAAL/KOPANONG MAIN TAXI RANK.

FROM HAMMANSKRAAL KOPANONG MAIN TAXI RANK, LOAD, TURN RIGHT INTO HERMAN STREET, TURN RIGHT INTO R101, TURN LEFT TOWARDS WALLMANSTHAL ROAD, PROCEED AND TURN RIGHT INTO N1 SOUTH, PROCEED AND TURN LEFT INTO STORMVOEL/MAMELODI OFF RAMP, PROCEED AND TURN LEFT STORMVOEL ROAD, PROCEED AND TURN RIGHT INTO MASAKHANE ROAD, TURN RIGHT INTO ZASM STREET, PROCEE INTO DENNEBOOM MAIN TAXI RANK. OFFLOAD AND LOAD

7.1.1.3 DENNEBOOM STATION MAIN TAXI RANK (Origin), EKANGALA TEMPORARY ALLOCATED TAXI RANK (Destination) - GPTSHMATA1929(1001MY1201D410052123)FROM DENNEBOOM STATION LOAD, TURN RIGHT INTO TSAMAYA ROAD, PROCEED AND TURN LEFT INTO BAVIAAN ROAD,PROCEED AND RIGHT INTO CULLINAN ROAD, PROCEED AND PASS CULLINAN SHOPPING CENTRE, PROCEED AND TURN LEFT INTO BRONKORSPRUIT ROAD, PROCEED AND TURN RIGHT INTO EKANGALA TAXI RANK, OFFLOAD AND LOAD.

RETURN SAME ROUTE

7.1.1.3 DENNEBOOM/MAMELODI EAST TAXI RANK (Origin), WONDERBOOM STATION/WONDERPARK/ROSSLYN (Destination) - GPTSHMATA1931(1001MY1000N800052124)FROM DENNEBOOM/MAMELODI EAST TAXI RANK LOAD, INTO TSAMAYA ROAD PROCEED AND JOIN STORMVOEL PROCEED TURN RIGHT INTO N1 TO PIETERSBURG PROCEED TURN LEFT INTO ZAMBESI DRIVE PROCEED PASS KOLONADE, SINOVILLE PROCEED AND TURN RIGHT INTO LAVENDER ROAD, TURN LEFT INTO ONDERSTEPOORT ROAD TURN LEFT INTO M1 TO PRETORIA PROCEED UPTO WONDERBOOM STATION DROP OFF AND LOAD, TURN RIGHT INTO RACHEL DE BEER STREET PROCEED PASS THERESA PARK DROP OFF, PROCEED ON RACHEL DE BEER, PROCEED AND JOIN BRITS ROAD, CROSS OVER (R80) MABOPANE HIGHWAY TURN RIGHT INTO HEINRICH AVENUE TURN RIGHT INTO WONDERPARK SHOPPING CENTRE DROP OFF AND LOAD, FROM WONDERPARK SHOPPING CENTRE TURN LEFT INTO HEINRICH AVENUE TURN LEFT INTO BRITS ROAD PROCEED AND TURN LEFT INTO R80 MABOPANE HIGHWAY PROCEED UNTIL AT ROSSLYN OFF RAMP TURN LEFT INTO BRITS ROAD PROCEED AND JOIN ROSSLYN ROAD INTO ROSSLYN SHOPPING CENTRE DROP OFF AND LOAD,

RETURN BACK SAME ROUTE TO WONDERBOOM STATION, TURN RIGHT INTO ONDERSTEPOORT ROAD PROCEED AND TURN RIGHT INTO LAVENDER ROAD PROCEED AND TURN LEFT INTO ZAMBESI ROAD PROCEED, PASS SINOVILLE, PASS KOLONADE PROCEED AND TURN RIGHT INTO N1 SOUTH PROCEED AND TURN LEFT INTO STORNVOEL / MAMELODI OFF RAMP PROCEED AND TURN LEFT STORMVOEL ROAD TURN RIGHT INTO MASAKHANE ROAD TURN RIGHT INTO ZASM STREET, TURN RIGHT INTO DENNEBOOM STATION DROP OFF.

7.1.1.3 DENNEBOOM/MAMELODI EAST TAXI RANK (Origin), WONDERBOOM STATION/WONDERPARK/ROSSLYN (Destination) - GPTSHMATA1931A1(1001MY1000N900052125)FROM DENNEBOOM/MAMELODI EAST TAXI RANK LOAD, INTO TSAMAYA ROAD PROCEED AND JOIN STORMVOEL PROCEED TURN RIGHT INTO N1 TO PIETERSBURG PROCEED TURN LEFT INTO ZAMBESI DRIVE PROCEED PASS KOLONADE, SINOVILLE PROCEED AND TURN RIGHT INTO LAVENDER ROAD, TURN LEFT INTO ONDERSTEPOORT, PROCEED AND PASS AKASIA, PROCEED AND JOIN BRITS ROAD PROCEED AND JOIN ROSSELYN ROAD, PROCEED STRAIGHT INTO ROSSLYN TAXI RANK DROP OFF AND LOAD.

RETURN BACK THE SAME ROUTE. DROP OFF AND LOAD.

7.1.1.3 DENNEBOOM/MAMELODI EAST TAXI RANK (Origin), TEMBISA OAKMOOR TAXI RANK (Destination) -GPTSHMATA1932(1001MY1001MK10052126)FROM DENNEBOOM/MAMELODI EAST TAXI RANK LOAD, PROCEED AND JOIN MASAKHANE ROAD, PROCEED AND JOIN WATLOO ROAD, PROCEED AND JOIN WATER MEYER ROAD, TURN RIGHT INTO N4 WEST, PROCEED AND TURN LEFT INTO N1 SOUTH, PROCEED TURN LEFT INTO JAN SMUTS OFF RAMP (R21) PROCEED AND TURN LEFT INTO OLIFANTSFONTEIN OFF RAMP, TURN RIGHT OLD KEMPTON PARK ROAD DROP OFF, PROCEED STRAIGHT AND TURN LEFT INTO OLD KEMPTON PARK DROP OFF ROAD, TURN RIGHT INTO TEMBISA SOUTH ROAD DROP OFF, PROCEED AND TURN LEFT INTO BRIAN MAZIBUKO STREET DROP OFF, PROCEED STRAIGHT INTO TEMBISA OAKMOOR TAXI RANK DROP OFF AND LOAD.

RETURN BACK THE SAME ROUTE.

7.1.1.3 DENNEBOOM/MAMELODI EAST TAXI RANK (Origin), TEMBISA OAKMOOR TAXI RANK (Destination) -GPTSHMATA1932A1(1001MY1001MK10052127)FROM DENNEBOOM/MAMELODI EAST TAXI RANK LOAD, PROCEED AND JOIN MASAKHANE ROAD, PROCEED AND JOIN WATLOO ROAD, PROCEED AND JOIN WATER MEYER ROAD, TURN RIGHT INTO N4 WEST, PROCEED AND TURN LEFT INTO N1 SOUTH, PROCEED TURN LEFT INTO BOTHA AVENUE, DROP OFF AT IRENE STATION, PROCEED AND JOIN IRENE ROAD, PROCEED STRAIGHT UNTIL AT OLIFANTS FONTEIN ROAD DROP OFF, PROCEED AND PASS TEMBISA HOSPITAL DROP OFF, PROCEED AND JOIN BRIAN MAZIBUKO STREET, PROCEED STRAIGHT INTO TEMBISA OAKMOOR TAXI RANK DROP OFF AND LOAD.

RETURN BACK THE SAME ROUTE.

7.1.1.4 DENNEBOOM STATION MAIN TAXI RANK (Origin), NELLMAPIUS\EXT1,2,3,4 (Destination) -GPTSHMATA1916(1001MY1001PO00052312)FROM DENNEBOOM STATION MAIN TAXI RANK .TURN LEFT INTO MASAKHANE ROAD,JOIN SIMON VERMOOTEN ROAD,DROP OFF AND LOAD,TURN LEFT INTO PRETORIA ROAD,TURN LEFT INTO LOV DRIVE AVENUE INTO NELLMAPIUS. DROP OFF AND LOAD.

RETURN BACK THE SAME ROUTES.

- 7.1.1.4 DENNEBOOM/MAMELODI EAST TAXI RANK (Origin), Cullinan (Oak Ave & R513) (Destination) -GPTSH(MATA)1930(1001QA1000Q210120460)FROM DENNEBOOM/ MAMELODI EAST TAXI RANK LOAD, TURN RIGHT INTO TSAMAYA ROAD, PROCEED AND TURN LEFT INTO BAVIAAN ROAD, PROCEED AND RIGHT INTO CULLINAN ROAD, PROCEED STRAIGHT INTO CULLINAN SHOPPING CENTRE DROP OFF AND LOAD, AND RETURN BACK SAME ROUTE TO DENNEBOOM /MAMELODI EAST TAXI RANK.
- 7.1.1.4 DENNEBOOM STATION MAIN TAXI RANK (Origin), DENNILTON MAIN TAXI RANK* (Destination) -GPSTH(MATA)1933 (1001MY10020G00170533)FROM DENNEBOOM/ MAMELODI EAST TAXI RANK LOAD, TURN RIGHT INTO TSAMAYA ROAD, PROCEED AND TURN LEFT INTO BAVIAAN ROAD, PROCEED STRAIGHT AND JOIN MOLOTO, PROCEED AND PASS MOLOTO VILLAGE, PROCEED AND TURN LEFT INTO KWAMHLANGA TAXI RANK, OFF LOAD AND RETURN BACK TO MOLOTO ROAD, PROCEED AND TURN RIGHT INTO DENNILTON ROAD, PROCEED AND OFFF LOAD AT MOTHETSI SHOPPING CENTER, PHILADELPHIA HOSPITAL, TURN RIGHT INTO VERINA ROAD, TURN LEFT INTO DENNILTON TAXI RANK, OFFLOAD AND LOAD.

RETURN BACK SAME ROUTE TO DENNEBOOM /MAMELODI EAST TAXI RANK.

- 7.1.1.4 DENNEBOOM STATION MAIN TAXI RANK (Origin), Gapamadi (Greater Groblersdal Rural) (Destination) -GPSTH(MATA)1934 (1001MY52096L10170534)DENNEBOOM /MAMELODI EAST TAXI RANK. GA-GAPANE MAIN TAXI RANK FROM DENNEBOOM/MAMELODI EAST TAXI RANK, LOAD, TURN LEFT INTO TSAMAYA ROAD, PROCEED STRAIGHT AND JOIN STORMVOEL ROAD, TURN RIGHT INTO N1 NORTH, OFFRAMP INTO TZANEEN ROAD, PROCEED AND PASS PIETERSBURG, TURN RIGHT INTO SOLOMON DALE ROAD, PROCEED AND PASS MOEKETSI RAILWAY STATION, JOIN DUIWELKLOOF ROAD, TURN LEFT INTO MODJADJI DRIVE, TURN LEFT INTO GA-KGAPANE MAIN TAXI RANK. OFF-LOAD AND LOAD. RETURN BACK SAME ROUTE TO DENNEBOOM /MAMELODI EAST TAXI RANK.
- 7.1.1.4 DENNEBOOM\MAMELODI MAIN TAXI RANK (Origin), CENTURION TAXI RANK (Destination) -GPTSH(MATA)1935(1001P91001KT00170561)ALTERNATIVE: From N1 turn left into Rigel Avenue, turn right into Rigel Avenue proceed straight and turn left into Nepture street proceed and turn left into Orion street and turn right into Muskejaad street proceed turn right into Cliff street proceed into Skilpal street proceed and turn left into Elephant street

proceed and turn left into Cliff street.

Proceed and off rand into Delmas Road turn right into Hans strydom proceed and join M10 Sunderland Ridge turn left into Kruger Avenue turn right into Hofmeyer turn left into Botha Avenue proceed and turn right into M19 Cantonment Road.

Proceed and join Rabie proceed and turn left into Jean Avenue proceed and turn right into Hendrick Verwoed Avenue. Proceed and turn left into Embarkment road proceed and turn right into Gordon Hood and turn left into Heuwel Avenue proceed and turn right into Mike Crawford street proceed into Centurion taxi rank. RETURN ROUTE FROM CENTURION TO MAMELODI

Nellmapius to John Voster.

From Centurion main taxi rank proceed and turn right into South street proceed and turn right into Heuwel street proceed and turn left into John Voster proceed and turn left into Nellmapius road proceed straight pass R21 proceed and turn left into Delmas Road proceed and turn right into N1 north proceed and join N4 proceed and turn left into Water Meyer proceed and join Watloo Road proceed and turn right into Tsamaya Road, proceed and turn right into Denneboom main taxi rank.

7.1.1.4 Silverton (Old Pretoria Rd) (Origin), EASTLYN PLAZA MAIN TAXI RANK (Destination) -

GPTSH(MATA)1936(1000PH1001TZ00170565)From Silverton station on Moreleta street proceed straight towards west turn right into Dykor street proceed straight, turn left into Stormvoel street proceed straight turn right into Malgas road and turn left into East Lynn taxi rank. Drop off and load all the way. B. From Silverton station on Moreleta street towards west proceed straight turn right into Cresswell street proceed turn

B. From Silverton station on Moreleta street towards west proceed straight turn right into Cresswell street proceed turn left into koedoespoort street proceed straight into Baviaanspoort road and turn left into Malgas street and turn left into East Lynn taxi tank. Drop off and load all the way.

7.1.1.4 Silverton (Old Pretoria Rd) (Origin), Silverton (Old Pretoria Rd) (Destination) -

GPTSH(MATA)1937(1000PH1000PH00170570)FROM SILVERTON RAILWAY STATION TO AROUND SILVERTON AREA

From Silverton station on Moreleta street towards west proceed straight turn left into Cresswell street proceed turn right into Pretoria Road proceed straight turn left into Cussonia street proceed straight turn left into Onida street proceed join Fakkel street proceed straight turn left into Moreleta street to Silverton station load and off load. Drop off and load all the way.

B. From Silverton station on Moreleta street toward west into Dykor street proceed straight turn left into Pretoria street proceed and turn right into Fakkel street proceed and turn left into President street proceed straight turn left into Van wyk street proceed straight turn left into Jansmyn street proceed and turn right into Fountain street proceed turn left into Moreleta street. Proceed up to Silverton station informal taxi rank, drop off and load all the way.

7.1.1.4 DENNEBOOM\MAMELODI MAIN TAXI RANK (Origin), DE LA REY (Lyttleton Manor) (Destination) -

GPTSH(MATA)1938(1001P91372YD00170574)ALTERNATIVE

From Denneboom – Simon Ver Mooten turn left proceed – drop and load on corner Hans Strydom (M10) and R104 (Bronkhorstpruit) proceed straight drop and load into Mooiplaas A.H. proceed into Pienaarspoort A.H. area drop and load proceed and turn right on R515 (R25) Kempton park.

Proceed into Bapsfontein A.H. Road. Proceed drop & load in Donkerhoek A.H. area proceed drop/load in Boschkop A.H. area proceed drop/load in Kanana informal settlement area.

Proceed and turn left into R25 drop/load on Rietfontein A.H. area proceed drop/load in Dorstfontein A.H. area proceed drop/load in Vaalbank A.H. area. Proceed and turn left into Dela Ray street proceed turn right into Lamhan street informal taxi rank.

Return the same route drop off and load all the way.

RETURN ROUTE

From Onbekend informal taxi rank proceed straight on R25 Bronkhorstpruit Road proceed and pass corner M6 and R25 informal taxi rank proceed on R25 north and turn left into R515 (R25) proceed and turn left into R104 proceed and turn right into Hans Strydom proceed into Mamelodi East taxi rank drop off and load all the way.

7.1.1.4 DENNEBOOM/MAMELODI EAST TAXI RANK (Origin), SOSHANGUVE (SOSHANGUVE) (Destination) -

GPTSH(MATA)1936A(1001QA1000MW00170899)From Denneboom Taxi Rank in Mamelodi via Stormvoel Road into N1 High way join to Bakwena Platinum Road- join Mabopane High Way (R80) – join Commissioner Street- proceed and turn right into Buitekant Street – proceed and turn left into Rietgat Taxi Rank and back to Mamelodi using the same route off loading only.

From Rietgat Taxi rank in Soshanguve- turn right into Buitekant Street- proceed into Commissioner Street – join Mabopane High Way (R80) join Bakwena Platinum Road join N1 High Way into Stormvoel Road turn right into Denneboom Taxi rank off loading only and return back to Soshanguve using the same route. ALTERNATIVE ROUTE

From Denneboom Taxi Rank in Mamelodi turn left into Stormvoel road, proceed with Stormvoel road, turn right into N1 Pietersburg High Way proceed and turn left into Walmanstal R163 road proceed and turn right into Hammanskraal R101 road, turn right into Rooival R101 road proceed and turn right into Soutpans M35 road, proceed and turn left into Soshanguve road and turn right into Commissioner road proceed and turn right into Buitekant Street proceed and turn left into Rietgat Taxi Rank in Soshanguve and return using the same route(back to denneboom taxi rank) in Mamelodi.

7.1.1.4 MAMELODI EAST TEMPORARY ALLOCATED TAXI RANK (Origin), ROSSLYN MAIN TAXI RANK (Destination) -GPTSH(MATA)1931A1(10024D1001Q600170903)From Mamelodi East informal Taxi Rank join Baviaan Road proceed and turn left into Zambezi/ cullinan Road proceed, drop and load at Baviaanspoort, kameeldrift, Zambezi Shopping mall, kolonade, Sinoville proceed and turn right into Lavender road, turn left into Onderstepoort, proceed and pass Akasia proceed and join Brits Road proceed and join Rosslyn road proceed and turn left into Rosslyn Shopping Centre proceed and turn left into Rosslyn Taxi Rank drop and load all the way.

- 7.2.) Current List of Routes
- 7.2.1.) Minibus taxi-type service
- 7.2.1.1. DENNEBOOM STATION MAIN TAXI RANK (Origin), PRETORIA BLOED STREET MAIN TAXI RANK (Destination) -GPTSHMATA1901(1001MY10010L00052037)FROM DENNEBOOM/MAMELODI EAST TAXI RANK, LOAD, TURN LEFT INTO TSAMAYA ROAD,PROCEED TO WATLOO ROAD, TURN RIGHT INTO OLD PRETORIA ROAD, PROCEED INTO CHURCH STREET, PROCEED AND TURN LEFT INTO PRINSLOO STREET,TURN RIGHT INTO PRETORIUS STREET, TURN RIGHT INTO VANDER WALT STREET, PROCEED AND TURN RIGHT INTO BLOED STREET TAXI RANK, OFFLOAD AND LOAD. OFFLOAD AND LOAD ALL THE WAY.

RETURN ROUTE:

FROM BLOED STREET MAIN TAXI RANK, LOAD, TURN RIGHT INTO PRINSLOO STREET, PROCEED AND TURN LEFT INTO VERMELEUN STREET, PROCEED INTO CHURCH STREET, PROCEED TO OLD PRETORIA ROAD, PROCEED AND TURN LEFT INTO WATLOO ROAD, TURN INTO ZASM STREET, TURN INTO MASAKHANE ROAD, PROCEED AND ENTER DENNEBOOM/ MAMELODI EAST TAXI RANK, OFFLOAD AND LOAD ALL THE WAY.

7.2.1.2. DENNEBOOM MAMELODI MAIN TAXI RANK (Origin), PRETORIA CBD (Destination) -

GPTSHMATA1901A1(1001MY10010L00052038)ALTERNATIVE 1. FROM DENNEBOOM STATION MAIN TAXI RANK, PROCEED AND JOIN PRETORIUS STREET, COLBAYN, PROCEED AND TURN LEFT INTO HEMILTON ROAD, TURN RIGHT IN EASLYN STREET, PROCEED TO SUNNYSIDE, JOIN SKINNER STREET, TURN RIGHT VAN DER WALT STRET, PROCEED INTO BLOED STREET, PROCEED TO BLOED STREET MAIN TAXI RANK, OFFLOAD ONLY,

RETURN ROUTE:

FROM BLOED STREET MAIN TAXI RANK, TURN RIGHT INTO BOOM STREET, TURN RIGHT INTO PRINSLOO STREET, LOAD, PROCEED AND TURN LEFT INTO SCHOEMAN STREET, PROCEED STRAIGHT INTO N4 EAST, TURN LEFT INTO WATERMEYER STREET, PROCEED STRAIGHT INTO WATLOO ROAD, PROCEED AND TURN LEFT INTO ZASM STREET, PROCEED AND TURN RIGHT INTO MASAKHANE STREET, PROCEED AND ENTER DENNEBOOM STATION MAIN TAXI RANK. OFFLOAD AND LOAD.

7.2.1.3. DENNEBOOM STATION MAIN TAXI RANK (Origin), BOSMAN STATION TAXI RANK (Destination) -GPTSHMATA1902(1001MY1001K100052041)FROM DENNEBOOM STATION MAIN TAXI RANK, LOAD, PROCEED STRAIGHT INTO MASAKHANE ROAD, PROCEED STRAIGHT INTO WATLOO ROAD, PROCEED STRAIGHT INTO WATERMEYER ROAD, PROCEED AND TURN RIGHT INTO N4 WEST, PROCEED STRAIGHT INTO PRETORIUS STREET, PROCEED AND TURN LEFT INTO GORDON ROAD, LOAD AND OFFLOAD, PROCEED AND TURN RIGHT INTO DUNCAN STREET, OFFLOAD ONLY, PROCEED AND TURN RIGHT INTO LYNWOOD ROAD, LOAD AND OFFLOAD, PROCEED AND TURN RIGHT INTO PARK STREET, OFFLOAD, PROCEED AND PASS LOFTUS STADIUM, PROCEED AND TURN LEFT INTO ANDRIES STREET OFFLOAD PROCEED AND TURN RIGHT INTO BOSMAN STATION MAIN TAXI RANK, LOAD AND OFFLOAD.

RETURN USING SAME ROUTE:

7.2.1.4. DENNEBOOM/MAMELODI EAST TAXI RANK (Origin), MARABASTAD VIA GEZINA/SOUTPAN/CHAMBELIN (Destination) - GPTSHMATA1903(1001MY1001IF00052042)(A) FROM DENNEBOOM TAXI RANK, LOAD, TURN LEFT INTO TSAMAYA ROAD, PROCEED TO STORMVEOL ROAD, PROCEED TO MICHAEL BRINK STREET, TURN LEFT INTO D.F. MALAN, TURN RIGHT INTO H.F VERWOED DRIVE, PROCEED AND TURN RIGHT INTO DR SALVAGE ROAD, PROCEED TURN LEFT INTO BLOED STREET, PROCEED TURN RIGHT INTO JERUSALEM STREET, PROCEED AND ENTER JERUSALEM TAXI RANK, OFFLOAD AND LOAD ALL THE WAY.

RETURN ROUTE:

FROM JERUSALEM TAXI RANK, LOAD, PROCEED TO BOOM STREET, PROCEED AND TURN LEFT INTO DR SALVAGE STREET, PROCEED AND TURN LEFT INTO VOORTREKKER ROAD, PROCEED TURN RIGHT INTO FREDERIKA STREET, PROCEED AND STURN RIGHT INTO FRATES STREET, PROCED AND TURN LEFT INTO MICHAEL BRIK, PROCEED TO STORMVOEL ROAD, PROCEED AND TURN RIGHT INTO MASAKHANE ROAD, PROCEED AND TURN RIGHT INTO ZASM STREET, TURN RIGHT INTO MASAKHANE STREET, PROCEED AND ENTER DENNEBOOM TAXI RANK, OFFLOAD AND LOAD ALL THE WAY.

7.2.1.5. DENNEBOOM/MAMELODI EAST TAXI RANK (Origin), MARABASTAD VIA GEZINA/SOUTPAN/CHAMBELIN (Destination) - GPTSHMATA1903A1(1001MY1001IF00052044)FROM DENNEBOOM TAXI RANK, LOAD, TURN LEFT INTO TSAMAYA ROAD, PROCEED TO STORMVOEL, PROCEED AND TURN LEFT INTO SOUTPAN ROAD, PROCEED TO BLOED STREET, OFFLOAD ONLY, TURN RIGHT INTO JERUSALEM STREET, PROCEED AND ENTER JERUSALEM TAXI RANK, OFFLOAD AND LOAD ALL THE WAY. RETURN ROUTE:

FROM JERUSALEM TAXI RANK, LOAD, TURN RIGHT INTO BOOM STREET, PROCEED TO DR SALVAGE, PROCEED TO SOUTPAN ROAD, PROCEED AND TURN LEFT INTO SOUTPAN, PROCEED INTO MICHAEL BRINK, PROCEED TO STORMVOEL, PROCEED TO MASAKHANE ROAD, PROCEED AND TURN RIGHT INTO ZASM STREET, TURN RIGHT INTO MASAKHANE STREET, PROCEED AND ENTER DENNEBOOM TAXI RANK, OFFLOAD AND LOAD ALL THE WAY.

7.2.1.6. DENNEBOOM/MAMELODI EAST TAXI RANK (Origin), MARABASTAD VIA GEZINA/SOUTPAN/CHAMBELIN (Destination) - GPTSHMATA1903A2(1001MY1001IF00052045)FROM DENNEBOOM TAXI RANK, TURN RIGHT INTO TSAMAYA ROAD, PROCEED TO STORMVOEL ROAD,PROCEED TO MICHAEL BRINK, TURN LEFT INTO CHAMBERLIAN ROAD, PROCEED TURN RIGHT INTO SOUTPAN ROAD,PROCEED TO BLOED STREET, OFFLOAD ONLY, TURN RIGHT INTO JERUSALEM STREET, PROCEED AND ENTER JERUSALEM TAXI RANK, OFFLOAD AND LOAD ALL THE WAY.

RETURN ROUTE:

FROM JERUSALEM TAXI RANK, LOAD, TURN RIGHT INTO BOOM STREET, PROCEED TO DR SALVAGE, PROCEED TO SOUTPAN ROAD, PROCEED AND TURN LEFT INTO SOUTPAN, PROCEED TO STORMVOEL, PROCEED TO MASAKHANE ROAD, PROCEED AND TURN RIGHT INTO ZASM STREET, TURN RIGHT INTO MASAKHANE STREET, PROCEED AND ENTER DENNEBOOM TAXI RANK, OFFLOAD AND LOAD ALL THE WAY

7.2.1.7. DENNEBOOM/MAMELODI EAST TAXI RANK (Origin), MARABASTAD VIA GEZINA/SOUTPAN/CHAMBELIN (Destination) - GPTSHMATA1903A3(1001MY1001IF00052051)FROM MAMELODI EAST TAXI RANK, LOAD, TURN LEFT INTO TSAMAYA ROAD, TURN RIGHT INTO CROSS ROAD, PROCEED INTO LEDWABA STREET, PROCEED INTO SIBANDA STREET, TURN RIGHT INTO TSAMAYA ROAD, PASS DENNEBOOM TAXI RANK, PROCEED TO STORMVEOL ROAD, PROCEED TO MICHAEL BRINK STREET, TURN LEFT INTO D.F. MALAN, TURN RIGHT INTO H.F VERWOED DRIVE, PROCEED AND TURN RIGHT INTO DR SALVAGE ROAD, PROCEED TURN LEFT INTO BLOED STREET, PROCEED TURN RIGHT INTO JERUSALEM STREET, PROCEED AND ENTER JERUSALEM TAXI RANK, OFFLOAD AND LOAD ALL THE WAY.

RETURN ROUTE:

FROM JERUSALEM TAXI RANK, LOAD, PROCEED TO BOOM STREET, PROCEED AND TURN LEFT INTO DR SALVAGE STREET, PROCEED AND TURN LEFT INTO VOORTREKKER ROAD, PROCEED TURN RIGHT INTO FREDERIKA STREET, PROCEED AND TURN RIGHT INTO FRATES STREET, PROCEED AND TURN LEFT INTO MICHAEL BRINK, PROCEED TO STORMVOEL ROAD, PROCEED AND TURN RIGHT INTO MASAKHANE ROAD, PROCEED INTO TSAMAYA ROAD, TURN LEFT INTO SIBANDA STREET, TURN RIGHT INTO LEDWABA STREET, PROCEED INTO CROSS ROAD, PROCEED AND TURN LEFT INTO TSAMAYA ROAD, PROCEED AND ENTER MAMELODI EAST TAXI RANK, OFFLOAD AND ALL THE WAY.

7.2.1.8. DENNEBOOM/MAMELODI EAST TAXI RANK (Origin), MARABASTAD VIA GEZINA/SOUTPAN/CHAMBELIN (Destination) - GPTSHMATA1903A4(1001MY1001IF00052052)FROM MAMELODI EAST TAXI RANK, LOAD, TURN LEFT INTO TSAMAYA ROAD, TURN RIGHT INTO CROSS ROAD, PROCEED INTO LEDWABA STREET, PROCEED INTO SIBANDA STREET, TURN RIGHT INTO TSAMAYA ROAD, PASS DENNEBOOM TAXI RANK, PROCEED TO STORMVEOL ROAD, TURN LEFT INTO SOUTPAN ROAD, PROCEED TO DR SALVAGE ROAD, PROCEED STRAIGHT INTO BLOED STREET, OFFLOAD AND LOAD, PROCEED AND TURN RIGHT INTO JERUSALEM STREET, PROCEED AND ENTER MARABASTAD MAIN TAXI RANK, OFFLOAD AND LOAD.

RETURN USING SAME ROUTE

7.2.1.9. NELLMAPIUS TAXI RANK (Origin), MARABASTAD/JERUSELEM TAXI RANK (Destination) -GPTSHMATA1904(1000PO1001IF00052069)FROM NELLMAPIUS TOWNSHIP MAIN TAXI RANK, LOAD, PROCEED TO ALWYN STREET, TURN RIGHT INTO OLD PRETORIA STREET, TURN RIGHT INTO HANS STRYDOM, TURN RIGHT INTO N4 WEST, PROCEED TO PRETORIUS STREET, PROCEED AND TURN RIGHT INTO BOSMAN STREET, PROCEED TURN LEFT INTO BLOEDSTREET, PROCEED TURN RIGHT INTO JERUSALEM STREET, PROCEED AND ENTER JERUSALEM TAXI RANK, OFFLOAD AND LOAD.

RETURN ROUTE:

FROM JERUSALEM TAXI RANK, LOAD, PROCEED TO BOOM STREET, PROCEED AND TURN RIGHTY INTO ANDRIES STREET, PROCEED AND TUR NLEFT INTO SCHOEMAN STREET, PROCEED TO N2 EAST, PROCEED, TURN HANS STRYDOM STREET, PROCEED AN D TURN LEFT INTO OLD PRETORIA ROAD, PROCEED AND TURN ALWYN STREET, PROCEED AND ENTER NELLMAPIUS TOWN, OFFLAOD AND LOAD ALL THE WAY.

7.2.1.1 NELLMAPIUS MAIN TAXI RANK (Origin), PRINSLOO TEMPORARY ALLOCATED TAXI RANK (Destination) -GPTSHMATA1905(1000PN1000LT00052070)FROM NELLMAPIUS MAIN TAXI RANK, LOAD, PROCEED TO ALWYN STREET, TURN RIGHT INTO OLD PRETORIA ROAD, PROCEED TO CHURCH STREET, PROCEED AND TUR NLEFT IJNTO PRINSLOO STREET, TURN RIGHT INTO PRETORIA STREET, PROCEED AND TURN RIGHT INTO VANDERWALT STREET, PROCEED TO BLOED TAXI RANK, OFFLOAD, PROCEED AND TURN RIGHT INTO BOOM STREET, PROCEED INTO PRINSLOO STREET, AND ENTER PRINSLOO STREET TEMPORARY RANK, OFFLOAD AND LOAD ALL THE WAY.

RETURN ROUTE:

FROM PRINSLOO STREET TEMPORARY TAXI RANK, LOAD, PROCEED AND TURN LEFT INTO CHURCH STREET, PROCEED TO OLD PRETORIA ROAD, PROCEED AND TURN LEFT INTO ALWYN STREET, AND ENTER NELLMAPIUS TAXI RANK, OFFLOAD AND LOAD ALL THE WAY.

7.2.1.1 NELLMAPIUS MAIN TAXI RANK (Origin), BOSMAN STATION TAXI RANK (Destination) -GPTSHMATA1906(1000PN10012J00052071)FROM NELLMAPIUS TAXI RANK, LOAD, PROCEED TO ALWYN STREET, TURN LEFT INTO LESEDI STREET, PROCEED TO OLD PRETORIA ROAD, TURN LEFT INTO SIMON VERMOTEN, PROCEED AND TURN RIGHT INTO N4, PROCEED TO PRETORIUS STREET, TURN LEFT INTO PAUL KRUGER STREET,TURN RIGHT INTO SCHIDING STREET,PROCEED TO BOSMAN STATION, OFFLOAD,

RETURN BY TURNING RIGHT INTO JACOB MAREE STREET, TURN RIGHT INTO SCHOEMAN STREET, BACK INTO N4 EAST, PROCEED TURN LEFT INTO SIMON VERMOTEN, PROCEED AND TURN RIGHT INTO OLD PRETORIA ROAD, PROCEED AND ENTER NELLMAPIUS TAXI RANK, OFFLOAD AND LOAD ALL THE WAY.

7.2.1.1 NELLMAPIUS MAIN TAXI RANK (Origin), PRETORIA BLOED STREET MAIN TAXI RANK (Destination) -GPTSHMATA1907(1000PN10010L00052072)FROM NELLMIPIUS TAXI RANK, LOAD, PROCEED INTO ALWYN STREET, TURN RIGHT INTO OLD PRETORIA ROAD, PROCEED AND TURN LEFT INTO WATERMEYER ROAD, PROCEED AND TURN RIGHT INTO N4 WEST, PROCEED TO PRETORIA STREET, PROCEED AND TURN RIGHT INTO BEATRICE STREET, PROCEEDAND TURN LEFT INTO DR SALVAGE ROAD, PROCEED TO BLOED STREET, OFFLOAD AND LOAD ALL THE WAY.

RETURN ROUTE:

FROM BLOED STREET, LOAD, TURN RIGHT INTO BOOM STREET, PROCEED AND TURN RIGHT INTO PRINSLOO STREET, PROCEED AND TURN RIGHT INOT PRINSLOO STREET, PROCEED AND TURN LEFT INTO WATERMEYER ROAD, PROCEED AND TURN RIGHT INTO PRETORIA ROAD, PROCEED AND TURN LEFT INTO ALWYN STREET, PROCEED AND ENTER NELLMAPIUS TAXI RANK, OFFLOAD AND LOAD ALL THE WAY.

7.2.1.1 NELLMAPIUS MAIN TAXI RANK (Origin), PRETORIA BLOED STREET MAIN TAXI RANK (Destination) -GPTSHMATA1907A1(1000PN10010L00052073)FROM NELLMIPIUS TAXI RANK, LOAD, PROCEED ALWYN STREET, TURN RIGHT INTO OLD PRETORIA ROAD, PROCEED TRURN RIGHT INTO SILVERTON OAKLAND ROAD, PROCEED TO STORMVOEL ROAD, PROCEED TO MICHAEL BRINK ROAD, PROCEED AND TURN LEFT INTO H.F. VERWOED DRIVE, PROCEED AND TURN RIGHT INTO DOCTOR SAVAGE ROAD, PROCEDD TO BLOED STREET RANK OFFLOAD AND LOAD ALL THE WAY.

RETURN ROUTE:

FROM BLOED STREET TAXI RANK, TURN RIGHT INTO BOOM STREET, PROCEED TO DR SALVAGE ROAD, TURN LEFT INOT VOORTREKKER ROAD, PROCEED TURN RIGHT INTO FREDERIKA STREET, PROCEED AND TURN RIGHT INTO FRATES DRIVE, TURN LEFT INTO MICHAEL BRINK STREET, PROCEED TO STORMVOEL ROAD, PROCEED AND TURN RIGHT INTO SILVERTON AUCKLAND ROAD, PROCEED AND TURN RIGHT INTO PRETORIA ROAD, PROCEED AND TURN LEFT INTO ALWYN ROAD, PROCEED AND ENTER NELLMAPIUS TAXI RANK, OFFLOAD AND LOAD ALL THE WAY.

7.2.1.1 DENNEBOOM STATION MAIN TAXI RANK (Origin), BUFFERZONE/IKAGENG/PHOMOLONG/MAMELODI EXTENSION 6 TEMPORARY ALLOCATED TAXI RANK (Destination) -GPTSHMATA1908(1001MY1000GX00052074)FROM DENNEBOOM STATION MAIN TAXI RANK, LOAD, TURN RIGHT INTO TSAMAYA ROAD PROCEED INTO SERAPENG STREET, PASS MAMELODI DAY HOSPITAL PROCEED, TURN LEFT INTO MOTIMALENYORA STREET, DROP OFF AND LOAD,PROCEED AND TURN RIGHT INTO POLOMETSI STREET, DROP OFF AND LOAD,TURN RIGHT INTO MOLOKOLOKO STREET DROP OFF AND LOAD,PROCEED TURN RIGHT INTO HINTER LAND DRIVE,PROCEED AND PASS HANS STRYDOM ROAD, DROP OFF AND LOAD,PROCEED AND CHANGE INTO MOHWELERENG STREET PROCEED UP TO HANS STRYDOM ROAD DROP OFF AND LOAD.

RETURN BACK USING THE SAME ROUTES LOAD.

7.2.1.1 DENNEBOOM STATION MAIN TAXI RANK (Origin), SHELL GARAGE\PHOMOLONG\EXT 6 TEMPORARY ALLOCATED TAXI RANK (Destination) - GPTSHMATA1909(1001MY1000GX00052075)FROM DENNEBOOM STATION MAIN TAXI RANK, LOAD, TURN RIGHT INTO TSAMAYA ROAD PROCEED AND TURN RIGHT INTO HINTER LAND DRIVE PROCEED AND PASS HANS STRYDOM ROAD, DROP OFF AND LOAD,PROCEED AND CHANGE INTO MOHWELERENG STREET PROCEED UP TO HANS STRYDOM ROAD DROP OFF AND LOAD.

RETURN1:

FROM MAHWELERENG TURN LEFT INTO HANS STRYDOM ROAD, PROCEED TURN RIGHT INTO HINTER LAND DRIVE, PROCEED TURN LEFT INTO TSAMAYA ROAD PROCEED TURN LEFT INTO DENNEBOOM MAIN TAXI RANK, DROP OFF AND LOAD.

- 7.2.1.1 DENNEBOOM STATION MAIN TAXI RANK (Origin), LION BRIDGE\MOTIMALENYORA\EXT 4 TEMPORARY ALLOCATED TAXI RANK (Destination) - GPTSHMATA1910(1001MY1001MY00052076)FROM DENNEBOOM STATION MAIN TAXI RANK .TURN RIGHT INTO TSAMAYA ROAD PROCEED AND TURN RIGHT INTO PHIRI STREET PROCEED TURN LEFT INTO HINTER LAND DRIVE PROCEED AND TURN LEFT INTO BROADWAY DRIVE ,PROCEED AND JOIN PHATUDI STREET,PROCEED TURN LEFT INTO TSAMAYA ROAD ,PROCEED NAD TURN LEFT INTO THE DENNEBOOM MAIN TAXI RANK.DROP OFF AND LOAD.
- 7.2.1.1 DENNEBOOM STATION MAIN TAXI RANK (Origin), PHASE 5\RDP\LUSAKA\EXT1\EXT 5 TEMPORARY ALLOACTED TAXI RANK (Destination) - GPTSHMATA1911(1001MY1205RN00052079)FROM DENNEBOOM STATION MAIN TAXI RANK .TURN RIGHT INTO TSAMAYA ROAD PROCEED AND TURN RIGHT INTO SHILOBANE STREET DROP OFF AND LOAD,PROCEED TURN LEFT INTO HANS STRYDOM ROAD,PROCEED AND TURN RIGHT INTO HECTOR PIETERSON DRIVE DROP OFF AND LOAD.

RETURN BACK USING THE SAME ROUTES.

- 7.2.1.1 DENNEBOOM STATION MAIN TAXI RANK (Origin), MAHUBE\EXT10\EXT17 TEMPORARY ALLOCATED TAXI RANK (Destination) - GPTSHMATA1912(1001MY1000NP00052081)FROM DENNEBOOM STATION MAIN TAXI RANK .TURN RIGHT INTO TSAMAYA ROAD PROCEED AND TURN RIGHT INTO MALULEKE STREET, JOIN HANS STRYDOM,TURN LEFT IN TSAMAYA ROAD PROCEED AND TURN LEFT INTO DENNEBOOM STATION MAIN TAXI RANK.
- 7.2.1.1 DENNEBOOM STATION MAIN TAXI RANK (Origin), SANDS\MASEKO TEMPORARY ALLOCATED TAXI RANK (Destination) - GPTSHMATA1913(1001MY138EEQ00052086)FROM DENNEBOOM STATION MAIN TAXI RANK .TURN RIGHT INTO TSAMAYA ROAD PROCEED AND TURN LEFT INTO DR REBEIRO DRIVE, TURN RIGHT INTO SHABANGU STREET, AND PROCEED PASS MASEKO SHOPPING CENTRE, PROCEED AND JOIN TSOMO STREET, TURN LEFT INTO SIBANDA STREET, DROP OFF AND LOAD PROCEED TO WATERKLOOF STREET.THEN JOIN TSAMAYA ROAD, DROP OFF AND LOAD, THE PROCEED TO DENNEBOOM STATION MAIN TAXI RANK,

RETURN BACK USING THE SAME ROUTES.

7.2.1.2 DENNEBOOM STATION MAIN TAXI RANK (Origin), SANDS\KUBONE TEMPORARY ALLOCATED TAXI RANK (Destination) - GPTSHMATA1914(1001MY138AP600052094)FROM DENNEBOOM STATION MAIN TAXI RANK .TURN LEFT INTO TSAMAYA ROAD .TURN RIGHT INTO MAKHUBELA STREET,DROP OFF AND LOAD .JOIN KUBONE STREET,PROCEED INTO H.M PITJE STREET,TURN LEFT INTO TSOMO STREET DROP OFF AND LOAD,PROCEED TO BALEBOGENG CENTRE,DROP OFF AND LOAD.

RETURN BACK USING THE SAME ROUTES.

7.2.1.2 DENNEBOOM STATION MAIN TAXI RANK (Origin), NEW ROAD\B3 TEMPORARY ALLOCATED TAXI RANK (Destination) - GPTSHMATA1915(1001MY13743Y00052095)FROM DENNEBOOM STATION MAIN TAXI RANK LOAD, TURN LEFT INTO TSAMAYA ROAD, TURN RIGHT INTO MAKHUBELA STREET, DROP OFF AND LOAD, TURN LEFT INTO SHABANGU STREET, DROP OFF AND LOAD, TURN RIGHT INTO SIBANDA STREET, DROP OFF AND LOAD, PROCEED AND TURN RIGHT INTO MASEHLE STREET, DROP OFF AND LOAD, TURN RIGHT INTO KUBONE STREET, DROP OFF AND LOAD,

RETURN

FROM KUBONE STREET, PROCEED INTO MAKHUBELA STREET, DROP OFF AND LOAD, PROCEED AND TURN LEFT INTO TSAMAYA ROAD, DROP OFF AND LOAD, TURN RIGHT INTO DENNEBOOM STATION MAIN TAXI RANK.DROP OFF AND LOAD.

7.2.1.2 DENNEBOOM/MAMELODI EAST TAXI RANK (Origin), WATERKLOOF VIA HYPERAMA (INFORMALTAXI RANK) (Destination) - GPTSHMATA1917(1001MY1205O400052097)FROM DENNEBOOM/MAMELODI EAST TAXI RANK LOAD, PROCEED INTO MASAKHANE ROAD, DROP OFF AND LOAD PROCEED AND JOIN WATLOO ROAD, DROP OFF AND LOAD, PROCEED AND JOIN WATER MEYER STREET, DROP OFF AND LOAD, TURN LEFT INTO GLENWOOD ROAD, DROP OFF AND LOAD PROCEED AND TURN RIGHT INTO INGERSOL ROAD DROP OFF AND LOAD, PROCEED AND JOIN LOIS AVENUE DROP OFF AND LOAD, PROCEED STRAIGHT AND TURN RIGHT INTO HYPERAMA SHOPPING CENTRE DROP OFF AND LOAD.

RETURN BACK THE SAME ROUTE TO DENNEBOOM/ MAMELODI EAST TAXI RANK DROP OFF AND LOAD.

7.2.1.2 DENNEBOOM/MAMELODI EAST TAXI RANK (Origin), WATERKLOOF VIA LYNWOOD ROAD (BROOKLYN SHOPPING CENTRE) (Destination) - GPTSHMATA1918(1001MY1205O400052098)FROM DENNEBOOM/MAMELODI EAST TAXI RANK LOAD, PROCEED INTO MASAKHANE ROAD, PROCEED AND JOIN WATLOO ROAD, PROCEED AND JOIN WATLOO ROAD, PROCEED AND JOIN WATLOO ROAD, PROCEED AND JOIN WATER MEYER ROAD DROP OFF AND LOAD, PROCEED AND JOIN LYNBURG STREET DROP OFF AND LOAD, PROCEED AND LOAD, PROCEED AND LOAD, TURN RIGHT INTO LYNWOOD ROAD DROP OFF AND LOAD, PROCEED STRAIGHT AND TURN LEFT INTO DUNCAN ROAD DROP OFF AND LOAD, TURN LEFT INTO CROWN STREET DROP OFF AND LOAD, PROCEED AND TURN RIGHT INTO BROOKLYN SHOPPING CENTRE DROP OFF AND LOAD.

RETURN BACK THE SAME ROUTE, DROP OFF AND LOAD.

7.2.1.2 DENNEBOOM/MAMELODI EAST TAXI RANK (Origin), ERASMUS KLOOF TAXI RANK (Destination) -GPTSHMATA1919(1001MY10011Q00052099)FROM DENNEBOOM/MAMELODI EAST TAXI RANK LOAD, PROCEED INTO MASAKHANE ROAD, TURN LEFT INTO SIMON VER MOOTEN ROAD DROP OFF AND LOAD, PROCEED STRAIGHT AND TURN LEFT INTO LYNWOOD ROAD DROP OFF AND LOAD, TURN RIGHT INTO HANS STRYDOM ROAD DROP OFF AND LOAD, PROCEED AND TURN LEFT INTO DELFY STREET DROP OFF AND LOAD, PROCEED AND TURN RIGHT INTO RUBEN STEIN ROAD DROP OFF AND LOAD, PROCEED STRAIGHT INTO ERASMUS KLOOF TAXI RANK DROP OFF AND LOAD.

RETURN BACK THE SAME ROUTE, AND DROPPING OFF AND LOAD.

7.2.1.2 DENNEBOOM/MAMELODI EAST TAXI RANK (Origin), SILVERLAKE TEMORARY ALLOCATED TAXI RANK (Destination) - GPTSHMATA1920(1001MY1000MM00052112)FROM DENNEBOOM/MAMELODI EAST TAXI RANK LOAD, PROCEED AND JOIN MASAKHANE ROAD, PROCEED AND JOIN SIMON VER MOOTEN ROAD DROP OFF AND LOAD, PROCEED AND TURN LEFT INTO LYNWOOD ROAD DROP OFF AND LOAD, PROCEED AND PASS HANSDRIJDOM ROAD, PROCEED STRAIGHT INTO SILVERLAKE TEMPORARY ALLOCATED TAXI RANK DROP OFF AND LOAD.

RETURN

FROM SILVERLAKE TEMPORARY ALLOCATED TAXI RANK LOAD, PROCEED AND JOIN LYNWOOD ROAD, PROCEED STRAIGHT AND TURN RIGHT INTO SIMON VER MOOTEN ROAD DROP OFF AND LOAD, PROCEED AND JOIN ZASAM STREET DROP OFF AND LOAD, PROCEED AND TURN RIGHT INTO MASAKHANE ROAD, PROCEED INTO DENNEBOOM/MAMELODI EAST TAXI RANK.

7.2.1.2 DENNEBOOM/MAMELODI EAST TAXI RANK (Origin), SILVERLAKE TEMORARY ALLOCATED TAXI RANK (Destination) - GPTSHMATA1920A1(1001MY1000MM00052113)FROM DENNEBOOM/MAMELODI EAST TAXI RANK LOAD, PROCEED INTO MASAKHANE ROAD, PROCEED AND JOIN SIMON VER MOOTEN ROAD DROP OFF AND LOAD, PROCEED AND TURN LEFT INTO OLD PRETORIA ROAD DROP OFF AND LOAD, PROCEED AND TURN RIGHT INTO LIBERTAS ROAD DROP OFF AND LOAD, PROCEED AND TURN LEFT INTO STELLENBERG ROAD DROP OFF AND LOAD, PROCEED AND PASS HANSDRIJDOM ROAD, PROCEED INTO TRADE CENTRE DROP OFF AND LOAD.

RETURN BACK THE SAME ROUTE, DROP OFF AND LOAD.

7.2.1.2 DENNEBOOM/MAMELODI EAST TAXI RANK (Origin), CONSTANTIA PARK TEMPORARY ALLOCATED TAXI RANK (Destination) - GPTSHMATA1921(1001MY1205OE00052114)FROM DENNEBOOM/MAMELODI EAST TAXI RANK LOAD, PROCEED AND JOIN MASAKHANE ROAD, PROCEED AND JOIN SIMON VER MOOTEN ROAD DROP OFF AND LOAD, PROCEED AND TURN RIGHT INTO LYNWOOD ROAD DROP OFF AND LOAD, PROCEED AND TURN LEFT INTO GENERAL LOUIS BOTHA AVENUE DROP OFF AND LOAD, PROCEED STRAIGHT AND TURN LEFT INTO ATTER BURY ROAD DROP OFF AND LOAD, PROCEED TURN RIGHT INTO WINDSOR DRIVE DROP OFF AND LOAD, PROCEED AND TURN RIGHT INTO JAQUELINE STREET DROP OFF AND LOAD, PROCEED TURN LEFT INTO SERENE STREET DROP OFF AND LOAD, PROCEED AND TURN LEFT INTO SERENE STREET DROP OFF AND LOAD, PROCEED AND TURN LEFT INTO ISIE SMUTS STREET DROP OFF AND LOAD, PROCEED AND TURN LEFT INTO DUVERNOY STREET DROP OFF AND LOAD, PROCEED STRAIGHT INTO CONSTANTIA PARK TEMPORARY ALLOCATED TAXI RANK DROP OFF AND LOAD.

RETURN BACK THE SAME ROUTE, DROP OFF AND LOAD.

7.2.1.2 DENNEBOOM/MAMELODI EAST TAXI RANK (Origin), ELARDUSPARK VIA MORELETA PARK TEMPORARY

ALLOCATED TAXI RANK (Destination) - GPTSHMATA1922(1001MY1205MT00052115)FROM DENNEBOOM/MAMELODI EAST TAXI RANK LOAD, PROCEED AND JOIN MASAKHANE ROAD, PROCEED AND JOIN WATLOO ROAD, PROCEED AND JOIN WATER MEYER STREET DROP OFF AND LOAD, PROCEED AND TURN RIGHT INTO CUSSONIA STREET DROP OFF AND LOAD, PROCEED AND TURN LEFT INTO MEIRING NAUDE STREET DROP OFF AND LOAD, PROCEED AND CROSS LYNWOOD ROAD, PROCEED STRAIGHT INTO N1 SOUTH, PROCEED STRIAGHT AND TURN LEFT INTO DELMAS OFF RAMP, TURN RIGHT INTO ELARDUS PARK SHOPPING CENTRE DROP OFF AND LOAD.

RETURN BACK THE SAME ROUTE, DROP OFF AND LOAD.

7.2.1.2 DENNEBOOM/MAMELODI EAST TAXI RANK (Origin), WOODLOANDS/MORELETA EAST TEMPORARY ALLOCATED TAXI RANK (Destination) - GPTSHMATA1923(1001MY1205MW00052116)FROM DENNEBOOM/MAMELODI EAST TAXI RANK LOAD, PROCEED AND JOIN MASAKHANE ROAD, TURN LEFT INTO SIMON VER MOOTEN ROAD DROP OFF AND LOAD, PROCEED AND TURN LEFT INTO OLD PRETORIA ROAD DROP OFF AND LOAD, PROCEED TURN RIGHT INTO LIBERTAS ROAD DROP OFF AND LOAD, PROCEED TURN RIGHT INTO LIBERTAS ROAD DROP OFF AND LOAD, PROCEED TURN RIGHT INTO LIBERTAS ROAD DROP OFF AND LOAD, PROCEED TURN RIGHT INTO STELLENBERG AVENUE DROP OFF AND LOAD, PROCEED AND TURN RIGHT INTO HANS STRYDOM ROAD DROP OFF AND LOAD, PROCEED AND TURN LEFT INTO OLYMPUS DRIVE DROP OFF AND LOAD, PROCEED AND JOIN DEVILLE BOIS MARVIL DRIVE DROP OFF AND LOAD, PROCEED STRAIGHT UPTO OLIVEWOOD CENTRE DROP OFF AND GOLF COURT DROP OFF AND LOAD, PROCEED STRAIGHT UPTO OLIVEWOOD CENTRE DROP OFF AND LOAD, PROCEED STRAIGHT UPTO ELARDUS PARK SHOPPING CENTRE DROP OFF AND LOAD.

RETURN BACK THE SAME ROUTE, DROP OFF AND LOAD.

7.2.1.3 DENNEBOOM/MAMELODI EAST TAXI RANK (Origin), ONBEKEND/WELBEKEND TEMPORARY ALLOCATED TAXI RANK (Destination) - GPTSHMATA1924(1001MY1205UD00052118)FROM DENNEBOOM/MAMELODI EAST TAXI RANK LOAD, PROCEED AND JOIN MASAKHANE ROAD, PROCEED AND JOIN SIMON VER MOOTEN ROAD DROP OFF AND LOAD, PROCEED AND TURN LEFT INTO LYWOOD ROAD DROP OFF AND LOAD, PROCEED AND TURN RIGHT INTO HANS STRYDOM ROAD DROP OFF AND LOAD, PROCEED AND TURN LEFT INTO GARSFONTEIN ROAD DROP OFF AND LOAD, PROCEED AND PASS PRETORIA EAST HOSPITAL DROP OFF AND LOAD, PASS WOODLANDS BOULEVARD, MOOIKLOOF, RIETFONTIEN, GROOTFONTEIN, TIERPOORT, PROCEED AND TURN LEFT INTO R25 TO BRONKHORSPRUIT, PROCEED AND TURN LEFT INTO M6(LYNWOOD ROAD) DROP OFF AND LOAD.

RETURN BACK THE SAME ROUTE, DROP OFF AND LOAD.

7.2.1.3 DENNEBOOM/MAMELODI EAST TAXI RANK (Origin), BROOKLYN TAXI RANK (Destination) -GPTSHMATA1925(1001MY1000L300052119)FROM DENNEBOOM/MAMELODI EAST TAXI RANK LOAD, PROCEED AND JOIN MASAKHANE ROAD, PROCEED AND JOIN SIMON VER MOOTEN ROAD DROP OFF AND LOAD, PROCEED AND TURN RIGHT INTO N4, TO PRETORIA, PROCEED AND TURN LEFT INTO GORDON ROAD DROP OFF AND LOAD, PROCEED AND JOIN DUNCAN ROAD DROP OFF AND LOAD, PROCEED UPTO BROOKLYN SHOPPING CENTRE TAXI RANK DROP OFF AND LOAD.

RETURN ROUTE:

FROM BROOKLYN SHOPPING CENTRE TAXI RANK LOAD, PROCEED INTO DUNCAN STREET, PROCEED AND TURN RIGHT INTO LYNWOOD ROAD DROP OFF AND LOAD, PROCEED AND TURN LEFT INTO LYNBURN ROAD DROP OFF AND LOAD, PROCEED TURN RIGHT INTO WATER MEYER STREET DROP OFF AND LOAD, PROCEED AND JOIN WATLOO ROAD, TURN LEFT INTO ZASM ROAD, PROCEED STRAIGHT INTO DENNEBOOM/MAMELODI EAST TAXI RANK.

7.2.1.3 DENNEBOOM/MAMELODI EAST TAXI RANK (Origin), CENTURION TAXI RANK (Destination) -GPTSHMATA1926(1001MY1001KT00052120)FROM DENNEBOOM/MAMELODI EAST MAIN TAXI RANK, LOAD, PROCEED INTO MASAKHANE ROAD, PROCEED INTO WATLOO ROAD, PROCEED INTO WATERMEYER ROAD, PROCEED AND TURN RIGHT INTO N4 WEST, PROCEED ANDD TURN LEFT INTO N1 SOUTH, PROCEED AND OFFRAMP LEFT INTO JOHN VOSTER DRIVE, PROCEED AND TURN RIGHT INTO LENCHEN AVENUE, TURN LEFT INTO SOUTH STREET, TURN LEFT INTO CENTURION MAIN TAXI RANK, OFFLOAD AND LOAD.

RETURN TRIP.

FROM CENTURION MAIN TAXI RANK, LOAD, TURN RIGHT INTO SOUTH STREET, PROCEED AND TURN RIGHT INTO HEUEEL STREET, PROCEED AND TURN LEFT INTO JOHN VOSTER DRIVE, PROCEED AND TURN LEFT INTO N1 NORTH, PROCEED AND TURN LEFT INTO N4 EAST, PROCEED AND TURN LEFT INTO WATERMEYER ROAD, PROCEED AINTO WATLOO ROAD, TURN LEFT INTO ZASM STREET, PROCEED AND TURN RIGHT INTO MASAKHANE ROAD, PROCEED AND ENTER DENNEBOOM STATION MAIN TAXI RANK, OFFLOAD AND LOAD,

7.2.1.3 DENNEBOOM/MAMELODI EAST TAXI RANK (Origin), MIDRAND/ALEXANDRA/SANDTON CITY (Destination) -

GPTSHMATA1927(1001MY1001KO10052121)FROM DENNEBOOM/MAMELODI EAST MAIN TAXI RANK, LOAD, PROCEED INTO MASAKHANE ROAD, PROCEED INTO WATLOO ROAD, PROCEED STRAIGHT INTO WATERMEYER ROAD, PROCEED AND TURN RIGHT INTO N4 WEST, PROCEED AND TURN LEFT N1 SOUTH, PROCEED AND PASS CENTURION, PROCEED TURN LEFT INTO OLD JOHANNESBURG ROAD, PROCEED AND TURN RIGHT INTO BRAKFONTEIN ROAD, PROCEED AND TURN LEFT INTO OLD JOHANNESBURG ROAD, PROCEED AND TURN RIGHT INTO R562 WEST, TURN LEFT INTO NOORDWYK LEYER ROAD, PLROCEED AND TURN LEFT INTO VODACOM BOULEVARD, OFFLOAD ONLY, TURN BACK INTO BOULEVARD ROAD, PROCEED AND TURN LEFT INTO NOORDWYK LEYER ROAD, PROCEED AND TURN LEFT INTO NEW ROAD AVENUE, PROCEED AND TURN RIGHT INTO OLD PRETORIA MAIN ROAD, PROCEED AND TURN LEFT INTO SUID STREET, PROCEED INTO MIDRAND TAXI RANK, OFFLOAD ONLY, TURN RIGHT INTO SUID STREET, TURN LEFT INTO OLD PRETORIA MAIN ROAD, PROCEED AND TURN RIGHT INTO ALLENDALE ROAD, TURN LEFT INTO WOODMEAD ROAD, PROCEED AND TURN LEFT INTO WOODMEAD ROAD, PROCEED AND TURN LEFT INTO WOODMEAD ROAD, PROCEED AND TURN LEFT INTO WOODMEAD DRIVE, PROCEED AND OFFRAMP LEFT INTO PRETORIA MAIN ROAD, PROCEED AND TURN LEFT INTO WATT AVENUE, PROCEED AND TURN RIGHT INTO PRETORIA MAIN ROAD, PROCEED AND TURN LEFT INTO WATT AVENUE, PROCEED AND TURN RIGHT INTO PRETORIA MAIN ROAD, PROCEED AND TURN LEFT INTO WATT AVENUE, PROCEED AND TURN RIGHT INTO THIRD AVENUE, PROCEED AND TURN LEFT INTO WATT AVENUE, PROCEED AND TURN RIGHT INTO THIRD AVENUE, PROCEED AND TURN LEFT INTO OLD PRETORIA MAIN ROAD, PROCEED AND TURN RIGHT INTO THIRD AVENUE, PROCEED AND TURN LEFT INTO OLD PRETORIA MAIN ROAD, PROCEED AND TURN RIGHT INTO THIRD AVENUE, PROCEED AND TURN LEFT INTO OLD PRETORIA MAIN ROAD, PROCEED AND TURN RIGHT INTO THIRD AVENUE, PROCEED AND TURN LEFT INTO OLD PRETORIA MAIN ROAD, PROCEED AND TURN RIGHT INTO THIRD AVENUE, PROCEED AND TURN LEFT INTO OLD PRETORIA MAIN ROAD, PROCEED AND TURN RIGHT INTO THIRD AVENUE, PROCEED AND TURN LEFT INTO OLD PRETORIA

RETURN BACK USING SAME ROUTE.

7.2.1.3 DENNEBOOM/MAMELODI EAST TAXI RANK (Origin), HAMMANSKRAAL/KOPANONG MAIN TAXI RANK (Destination) - GPTSHMATA1928(1001MY1001N100052122)FROM DENNEBOOM STATION MAIN TAXI RANK, LOAD, TURN LEFT INTO TSAMAYA ROAD, PROCEED STRAIGHT INTO STORMVOEL STREET, PROCEED AND TURN RIGHT INTO N1 NORTH, PROCEED TURN LEFT AT WALLMANSTHAL OFF RAMP, TURN RIGHT INTO R101 NORTH, PROCEED AND CROSS DOUGLAS ROAD, PROCEED AND TURN LEFT INTO HAMMANSKRAAL/KOPANONG MAIN TAXI RANK.

FROM HAMMANSKRAAL KOPANONG MAIN TAXI RANK, LOAD, TURN RIGHT INTO HERMAN STREET, TURN RIGHT INTO R101, TURN LEFT TOWARDS WALLMANSTHAL ROAD, PROCEED AND TURN RIGHT INTO N1 SOUTH, PROCEED AND TURN LEFT INTO STORMVOEL/MAMELODI OFF RAMP, PROCEED AND TURN LEFT STORMVOEL ROAD, PROCEED AND TURN RIGHT INTO MASAKHANE ROAD, TURN RIGHT INTO ZASM STREET, PROCEE INTO DENNEBOOM MAIN TAXI RANK. OFFLOAD AND LOAD

7.2.1.3 DENNEBOOM STATION MAIN TAXI RANK (Origin), EKANGALA TEMPORARY ALLOCATED TAXI RANK (Destination) - GPTSHMATA1929(1001MY1201D410052123)FROM DENNEBOOM STATION LOAD, TURN RIGHT INTO TSAMAYA ROAD, PROCEED AND TURN LEFT INTO BAVIAAN ROAD,PROCEED AND RIGHT INTO CULLINAN ROAD, PROCEED AND PASS CULLINAN SHOPPING CENTRE, PROCEED AND TURN LEFT INTO BRONKORSPRUIT ROAD, PROCEED AND TURN RIGHT INTO EKANGALA TAXI RANK, OFFLOAD AND LOAD.

RETURN SAME ROUTE

7.2.1.3 DENNEBOOM/MAMELODI EAST TAXI RANK (Origin), WONDERBOOM STATION/WONDERPARK/ROSSLYN (Destination) - GPTSHMATA1931(1001MY1000N800052124)FROM DENNEBOOM/MAMELODI EAST TAXI RANK LOAD, INTO TSAMAYA ROAD PROCEED AND JOIN STORMVOEL PROCEED TURN RIGHT INTO N1 TO PIETERSBURG PROCEED TURN LEFT INTO ZAMBESI DRIVE PROCEED PASS KOLONADE, SINOVILLE PROCEED AND TURN RIGHT INTO LAVENDER ROAD, TURN LEFT INTO ONDERSTEPOORT ROAD TURN LEFT INTO M1 TO PRETORIA PROCEED UPTO WONDERBOOM STATION DROP OFF AND LOAD, TURN RIGHT INTO RACHEL DE BEER STREET PROCEED PASS THERESA PARK DROP OFF, PROCEED ON RACHEL DE BEER, PROCEED AND JOIN BRITS ROAD, CROSS OVER (R80) MABOPANE HIGHWAY TURN RIGHT INTO HEINRICH AVENUE TURN RIGHT INTO WONDERPARK SHOPPING CENTRE DROP OFF AND LOAD, FROM WONDERPARK SHOPPING CENTRE TURN LEFT INTO HEINRICH AVENUE TURN LEFT INTO BRITS ROAD PROCEED AND TURN LEFT INTO R80 MABOPANE HIGHWAY PROCEED UNTIL AT ROSSLYN OFF RAMP TURN LEFT INTO BRITS ROAD PROCEED AND JOIN ROSSLYN ROAD INTO ROSSLYN SHOPPING CENTRE DROP OFF AND LOAD,

RETURN BACK SAME ROUTE TO WONDERBOOM STATION, TURN RIGHT INTO ONDERSTEPOORT ROAD PROCEED AND TURN RIGHT INTO LAVENDER ROAD PROCEED AND TURN LEFT INTO ZAMBESI ROAD PROCEED, PASS SINOVILLE, PASS KOLONADE PROCEED AND TURN RIGHT INTO N1 SOUTH PROCEED AND TURN LEFT INTO STORNVOEL / MAMELODI OFF RAMP PROCEED AND TURN LEFT STORMVOEL ROAD TURN RIGHT INTO MASAKHANE ROAD TURN RIGHT INTO ZASM STREET, TURN RIGHT INTO DENNEBOOM STATION DROP OFF.

7.2.1.3 DENNEBOOM/MAMELODI EAST TAXI RANK (Origin), WONDERBOOM STATION/WONDERPARK/ROSSLYN (Destination) - GPTSHMATA1931A1(1001MY1000N900052125)FROM DENNEBOOM/MAMELODI EAST TAXI RANK LOAD, INTO TSAMAYA ROAD PROCEED AND JOIN STORMVOEL PROCEED TURN RIGHT INTO N1 TO PIETERSBURG PROCEED TURN LEFT INTO ZAMBESI DRIVE PROCEED PASS KOLONADE, SINOVILLE PROCEED AND TURN RIGHT INTO LAVENDER ROAD, TURN LEFT INTO ONDERSTEPOORT, PROCEED AND PASS AKASIA, PROCEED AND JOIN BRITS ROAD PROCEED AND JOIN ROSSELYN ROAD, PROCEED STRAIGHT INTO ROSSLYN TAXI RANK DROP OFF AND LOAD.

RETURN BACK THE SAME ROUTE. DROP OFF AND LOAD.

7.2.1.3 DENNEBOOM/MAMELODI EAST TAXI RANK (Origin), TEMBISA OAKMOOR TAXI RANK (Destination) -GPTSHMATA1932(1001MY1001MK10052126)FROM DENNEBOOM/MAMELODI EAST TAXI RANK LOAD, PROCEED AND JOIN MASAKHANE ROAD, PROCEED AND JOIN WATLOO ROAD, PROCEED AND JOIN WATER MEYER ROAD, TURN RIGHT INTO N4 WEST, PROCEED AND TURN LEFT INTO N1 SOUTH, PROCEED TURN LEFT INTO JAN SMUTS OFF RAMP (R21) PROCEED AND TURN LEFT INTO OLIFANTSFONTEIN OFF RAMP, TURN RIGHT OLD KEMPTON PARK ROAD DROP OFF, PROCEED STRAIGHT AND TURN LEFT INTO OLD KEMPTON PARK DROP OFF ROAD, TURN RIGHT INTO TEMBISA SOUTH ROAD DROP OFF, PROCEED AND TURN LEFT INTO BRIAN MAZIBUKO STREET DROP OFF, PROCEED STRAIGHT INTO TEMBISA OAKMOOR TAXI RANK DROP OFF AND LOAD.

RETURN BACK THE SAME ROUTE.

7.2.1.3 DENNEBOOM/MAMELODI EAST TAXI RANK (Origin), TEMBISA OAKMOOR TAXI RANK (Destination) -GPTSHMATA1932A1(1001MY1001MK10052127)FROM DENNEBOOM/MAMELODI EAST TAXI RANK LOAD, PROCEED AND JOIN MASAKHANE ROAD, PROCEED AND JOIN WATLOO ROAD, PROCEED AND JOIN WATER MEYER ROAD, TURN RIGHT INTO N4 WEST, PROCEED AND TURN LEFT INTO N1 SOUTH, PROCEED TURN LEFT INTO BOTHA AVENUE, DROP OFF AT IRENE STATION, PROCEED AND JOIN IRENE ROAD, PROCEED STRAIGHT UNTIL AT OLIFANTS FONTEIN ROAD DROP OFF, PROCEED AND PASS TEMBISA HOSPITAL DROP OFF, PROCEED AND JOIN BRIAN MAZIBUKO STREET, PROCEED STRAIGHT INTO TEMBISA OAKMOOR TAXI RANK DROP OFF AND LOAD.

RETURN BACK THE SAME ROUTE.

7.2.1.4 DENNEBOOM STATION MAIN TAXI RANK (Origin), NELLMAPIUS\EXT1,2,3,4 (Destination) -GPTSHMATA1916(1001MY1001PO00052312)FROM DENNEBOOM STATION MAIN TAXI RANK .TURN LEFT INTO MASAKHANE ROAD,JOIN SIMON VERMOOTEN ROAD,DROP OFF AND LOAD,TURN LEFT INTO PRETORIA ROAD,TURN LEFT INTO LOV DRIVE AVENUE INTO NELLMAPIUS. DROP OFF AND LOAD.

RETURN BACK THE SAME ROUTES.

1) AOGPGP0113039 2) MOSETSWA JOYCE LESU 1 5302180764081

4) LGPGP0137431 Transfer of OL

7.1.) Proposed List of Routes7.1.1.) Minibus taxi-type service

- 6)

- 3) 105 BLOCK C, MABOPANE, PRETORIA, 0190 Soshanguve Taxi Owners Association
 5) 1 x 15 (Seating)
- Gazette Number: GPGTSHW 624 (26 Mar 2013)
- 7.1.1.1. SOSHANGUVE RIETGAT MAIN TAXI RANK (Origin), PRETORIA BLOED STREET MAIN TAXI RANK (Destination) -GPTSHSOTOA3601A1(1000MW1001MX00051946)ALTERNATIVE ROUTE:A1 FROM MABOPANE STATION REITGART TAXI RANK, LOAD, TURN LEFT INTO BUITEKANT STREET, TURN RIGHT INTO MASHAMAITE FOURWAY STOP, PROCEED TO BLOCK BB AND FF, LOAD AND OFFLOAD, PROCEED TO BLOCK KK, LOAD AND OFFLOAD, TURN LEFT INTO SOUTPAN ROAD,LOAD AND OFFLOAD, PROCEED AND TURN RIGHT INTO SOSHANGUVE BLOCK T, LOAD AND OFFLOAD, PROCEED TO BLOCK V, LOAD AND OFFLOAD, TURN RIGHT INTO LUCAS MANGOPE HIGHWAY, TURN LEFT INTO BLOCK W AND BLOCK S, PROCEED STRAIGHT BETWEEN BLOCK X AND BLOCK R, LOAD AND OFFLOAD, PROCEED TO BLOCK Y AND BLOCK P, LOAD AND OFFLOAD, TURN RIGHT BETWEEN BLOCK RM AND BLOCK P, LOAD AND OFFLOAD, TURN LEFT INTO M35 (SOUTPAN ROAD), LOAD AND OFFLOAD, PROCEED AND TURN LEFT INTO ROAD, TURN RIGHT INTO LAVENDER STREET, LOAD AND OFFLOAD, TURN RIGHT INTO VOORTREKKER STREET, LOAD AND OFFLOAD, TURN RIGHT INTO DOCTOR SAVAGE ROAD, OFFLOAD AND LOAD, TURN RIGHT INTO PRETORIA BLOED STREET MAIN TAXI RANK. LOAD AND OFFLOAD.

RETURN ROUTE

FROM BLOED STREET MAIN TAXI RANK. LOAD, TURN RIGHT INTO BLOED STREET, TURN RIGHT INTO VAN DER WALT STREET, TURN RIGHT INTO BOOM STREET, TURN LEFT INTO DOCTOR SAVAGE STREET, CONTINUE ON SAME ROUTE AS TAKEN WHEN COMING LOADING AND OFFLOADING FROM THIS POINT.

7.1.1.2. SOSHANGUVE RIETGAT MAIN TAXI RANK (Origin), PRETORIA BLOED STREET MAIN TAXI RANK (Destination) -GPTSHSOTOA3601A4(1000MW1001MX00051945)FROM SOSHANGUVE REIGART MAIN TAXI RANK, LOAD, TURN LEFT INTO BUITEKANT STREET, PROCEED TO BLOCK BB, OFF LOAD AND LOAD, PROCEED TO BLOCK FF, LOAD AND OFF LOAD, PROCEED TO BLOCK NN, OFFLOAD AND LOAD, PROCEED TO BLOCK GG AND LL, OFFLOAD AND LOAD, PROCEED AND PASS MANGOPE HIGHWAY, PROCEED TO BLOCK JJ AND HH, LOAD AND OFFLOAD, PROCEED STRAIGHT BETWEEN APLA AND BLOCK HH, OFFLOAD AND LOAD, PROCEED STRAIGHT ALONGSIDE BLOCK HH AND ACA JOE, OFFLOAD AND LOAD, PROCEED TO KOPANONG POLICE STATION, OFFLOAD AND LOAD, PROCEED STRAIGHT ALONG BLOCK GG, OFFLOAD AND LOAD, PROCEED ALONG BLOCK FF, OFFLOAD AND LOAD, PROCEED ALONG BLOCK BB AND BLOCK DD, OFFLOAD AND LOAD, PROCEED STRAIGHT BETWEEN BLOCK AA AND CC, OFFLOAD AND LOAD, PROCEED TO BLOCK G AND F, OFFLOAD AND LOAD, PROCEED BETWEEN BLOCK F ND H, OFFLOAD AND LOAD, TURN LEFT INTO TOTAL GARAGE, OFF LOAD AND LOAD, TURN LEFT INTO COMMISSIONER STREET, OFFLOAD AND LOAD, PROCEED TO TRANSFER TAXI RANK, OFFLOAD AND LOAD, TURN RIGHT INTO R80, PROCEED AND PASS WONDERPARK SHOPPING COMPLEX, PROCEED AND TURN RIGHT INTO D.F MALAN ROAD, LOAD AND OFFLOD, TURN LEFT INTO BOOM STREET, LOAD AND OFFLOAD, PROCEED AND TURN RIGHT INTO SCHUBBART STREET, LOAD AND OFFLOAD, TURN LEFT INTO VERMUELEN STREET, OFFLOAD AND LOAD, PROCEED STRAIGHT AND TURN LEFT INTO BEATRICE STREET, OFFLOAD AND LOAD, TURN LEFT INTO SOUTSPANBERG ROAD, OFFLOAD AND LOAD, PROCEED INTO DR SALVAGE ROAD TURN RIGHT INTO BLOED STREET, PROCEED AND TURN RIGHT INTO PRETORIA BLOED STREET MAIN TAXI RANK OFF LOAD AND LOAD.

RETURN ROUTE:

FROM PRETORIA BLOED STREETMAIN TAXI RANK, LOAD, TURN RIGHT INTO BLOED STREET, PROCEED AND TURN RIGHT INTO DF MALAN DRIVE, PROCEED ON SAME ROUTE AS TAKEN WHEN COMING, UP TO RIETGAT TAXI RANK.

7.1.1.3. SOSHANGUVE RIETGAT MAIN TAXI RANK (Origin), PRETORIA BLOED STREET MAIN TAXI RANK (Destination) -GPTSHSOTOA3601(1000MW1001FJ00051943)FROM SOSHANGUVE RIETGART MAIN TAXI RANK, LOAD, TURN RIGHT INTO BUITEKANT STREET, PROCEED AND TURN LEFT INTO COMMISSIONER STREET, LOAD, PROCEED INTO R80, PROCEED AND WONDERPARK SHOPPING COMPLEX, PROCEED AND TURN RIGHT INTO D.F MALAN ROAD, LOAD AND OFFLOD, TURN LEFT INTO BOOM STREET, LOAD AND OFFLOAD, PROCEED AND TURN RIGHT INTO SCHUBBART STREET, LOAD AND OFFLOAD, TURN LEFT INTO VERMUELEN STREET, OFFLOAD AND LOAD, TURN LEFT INTO DU TOIT STREET, OFFLOAD AND LOAD, TURN RIGHT INTO BLOED STREET MAIN TAXI RANK. DROP OFF AND LOAD.

RETURN ROUTE

FROM PRETORIA BLOED STREET MAIN TAXI RANK, LOAD, TURN RIGHT INTO BLOED STREET, RIGHT INTO D.F. MALAN, PROCEED ON THE SAME ROUTE AS TAKEN ON FORWARD JOURNEY.

7.1.1.4. SOSHANGUVE RIETGAT MAIN TAXI RANK (Origin), PRETORIA BLOED STREET MAIN TAXI RANK (Destination) - GPTSHSOTOA3601A3(1000MW1001MX00051947)ALTERNATIVE ROUTE: A3

FROM SOSHANGUVE RIETGAT MAIN TAXI RANK, LOAD, TURN RIGHT INTO BUITEKANT STREET, PROCEED AND PASS COMMISSIONER STREET, TURN RIGHT INTO RUTH FIRST STREET, OFFLOAD AND LOAD, TURN LEFT INTO M17, OFFLOAD AND LOAD, PROCEED AND TURN LEFT INTO M20, PROCEED TO BLOCK XX, LOAD AND OFFLOAD, AND TURN LEFT INTO R80, PROCEED AND TURN LEFT INTO BREMMER STREET, OFFLOAD ONLY, TURN LEFT INTO WILHELEM STREET, OFFLOAD ONLY, TURN LEFT INTO CLEREMONT STREET, OFFLOAD ONLY, TURN RIGHT INTO MOET STREET, OFFLOAD, TURN RIGHT INTO D.F MALAN STREET, OFFLOAD, TURN LEFT INTO BOOM STREET, OFFLOAD AND LOAD, PROCEED AND TURN RIGHT INTO BLOE STREET, PROCEED AND TURN RIGHT INTO BLOED STREET MAIN TAXI RANK, OFFLOAD AND LOAD.

RETURN ROUTE:

FORM PRETORIA BLOED STREET MAIN TAXI RANK, LOAD, TURN RIGHT INTO BLOED STREET, TURN RIGHT INTO D.F MALAN STREET,.....PROCEED ON THE SOME ROUTE AS TAKEN WHEN COMING, UP UNTIL SOSHANGUVE REITGAT MAIN TAXI RANK,

7.1.1.5. SOSHANGUVE RIETGAT MAIN TAXI RANK (Origin), PRETORIA BLOED STREET MAIN TAXI RANK (Destination) - GPTSHSOTOA3601A2(1000MW1001MX00051948)ALTERNATIVE ROUTE A2:

FROM SOSHANGUVE RIETGAT MAIN TAXI RANK, LOAD, TURN RIGHT INTO BUITEKANT STREET, PROCEED AND PASS COMMISSIONER STREET, PROCEED ALONG SIDE BLOCK M, OFFLOAD AND LOAD, TURN RIGHT INTO RUTH FIRST, OFFLOAD AND LOAD, TURN LEFT INTO M17 CENTRAL HOUSE ROAD, OFF LOAD AND LOAD, PROCEEDAND TURN LEFT INTO M20 BETWEEN EXT.8 AND 3, PROCEED AND TURN RIGHT INTO M20, BETWEEN EXT 4,5, AND 9, PROCEED STRAIGHT INTO ROSSLYN, PASS R566 INTO DOREEN STREET, OFFLOAD AND LOAD, TURN LEFT INTO FIRST ROAD, TURN RIGHT INTO HENDRICH STREET, PROCEED AND ENTER WONERPARK SHOPPING COMPLEX, OFFLOAD AND LOAD, TURN LEFT INTO HENDRICH STREET, PROCEED AND TURN LEFT INTO R513, PROCEED STRAIGHT INTO PRETORIA NORTH, OFFLOAD AND LOAD, TURN LEFT DAN DE WIT NEL, OFFLOAD AND LOAD, TURN RIGHT INTO GERT MARITZ STREET, LOAD AND OFFLOAD, TURN LEFT INTO EMILY HOPHOUSE STREET, TURN RIGHT PRETORIA NORTH SHOPRITE CHECKERS TEMPORARY ALLOCATED TAXI RANK, OFFLOAD AND LOAD, TURN LEFT INTO FERT MARITZ STREET, TURN RIGHT INTO KOOS DE LA REY STREET, OFFLOAD AND LOAD, TURN LEFT INTO RACHEL DE BEER, PROCEED STRAIGHT INTO WONDERBOOM INFORMAL TAXI RANK, DROP OFF AND LOAD, PROCEED INTO PAUL KRUGER STREET, TURN LEFT INTO BOOM STREET, OFFLOAD ONLY, TURN RIGHT INTO ADRIES STREET, OFFLOAD ONLY, LEFT INTO VERMUELEN, OFFFLOAD ONLY, TURN LEFT INTO VAN DER WALT STREET, OFFLOAD ONLY, TURN RIGHT INTO BOOM STREET, OFFLOAD ONLY, TURN RIGHT INTO BLOED STREET, PROCEED AND TURN RIGHT INTO BLOED STREET TAXI RANK, OFFLOAD AND LOAD,

RETURN ROUTE:

FROM BLOED STREET MAIN TAXI RANK, LOAD, TURN RIGHT INTO BLOED STREET, TURN RIGHT INTO PAUL KRUGER STREET, PROCEED ON SAME ROUTE AS TAKEN WHEN COMING, UP UNTIL SOSHANGUVE REITGAT MAIN TAXI RANK.

- 1) AOGPGP0113039 2) GL Mashego 3703280193083
- 0
- not available New OL
- 6)

 3) 911 BLOCK H, SOSHANGUVE, PTA, 0152 Soshanguve Taxi Owners Association
 5) 1 x 15 (Seating)
 Gazette Number: GPGTSHW 624 (26 Mar 2013)

- 3)
- 7.1.) Proposed List of Routes
- 7.1.1.) Minibus taxi-type service
- 7.1.1.1. SOSHANGUVE RIETGAT MAIN TAXI RANK (Origin), GA-RANKUWA GEORGE MUKHARI HOSPITAL TAXI RANK (Destination) - GPTSHSOTOA3603(1000MW1000MP00051941)FROM SOSHANGUVE TRANSFER TAXI RANK, LOAD, PROCEED INTO COMMISSIONER STREET, PASS BUITEKANT STREET, PROCEED AND TURN LEFT AT WALTER'S GARAGE, LOAD AND OFFLOAD ALL THE WAY, TURN LEFT INTO LOVEDAY STREET, TURN RIGHT IN BETWEEN BLOCK C AND UX, PROCEED AND TURN LEFT INTO LUCAS MANGOPE HIGHWAY, PROCEED STRAIGHT INTO ZONE 16, PROCEED AND TURN LEFT INTO ZONE 1, TURN LEFT INTO GA-RANKUWA GEORGE MUKHARI HOSPITAL TAXI RANK, OFFLOAD AND LOAD.

RETURN BACK USING THE SAME ROUTE......UP UNTIL SOSHANGUVE TRANSFER TEMPORARY TAXI RANK.

7.1.1.2. SOSHANGUVE RIETGAT MAIN TAXI RANK (Origin), GA-RANKUWA GEORGE MUKHARI HOSPITAL TAXI RANK (Destination) - GPTSHSOTOA3604(1000MW1000MP00051942)FROM SOSHANGUVE TRANSFER TAXI RANK, LOAD, TURN RIGHT INTO BUITEKANT STREET, TURN RIGHT INTO RUTH FIRST STREET, LEFT INTO M17, PROCEED STRAIGHT BETWEEN BLOCK TT AND EXT 1, PASS M20, PROCEED STRAIGHT BETWEEN EXT 8 AND 11, AND FUTURE EXT 15, OFFLOAD AND LOAD ALL THE WAY, TURN RIGHT INTO GA-RANKUWA/ GEORGE MUKHARI HOSPITAL TAXI RANK, OFFLOAD AND LOAD.

RETURN BACK THE SAME ROUTE ... UP UNTIL SOSHANGUVE RIETGAT MAIN TAXI RANK.

7.1.1.3. SOSHANGUVE RIETGAT MAIN TAXI RANK (Origin), PRETORIA BLOED STREET MAIN TAXI RANK (Destination) -GPTSHSOTOA3601(1000MW1001FJ00051943)FROM SOSHANGUVE RIETGART MAIN TAXI RANK, LOAD, TURN RIGHT INTO BUITEKANT STREET, PROCEED AND TURN LEFT INTO COMMISSIONER STREET, LOAD, PROCEED INTO R80, PROCEED AND WONDERPARK SHOPPING COMPLEX, PROCEED AND TURN RIGHT INTO D.F MALAN ROAD, LOAD AND OFFLOD, TURN LEFT INTO BOOM STREET, LOAD AND OFFLOAD, PROCEED AND TURN RIGHT INTO SCHUBBART STREET, LOAD AND OFFLOAD, TURN LEFT INTO VERMUELEN STREET, OFFLOAD AND LOAD, TURN LEFT INTO DU TOIT STREET, OFFLOAD AND LOAD, TURN RIGHT INTO BLOED STREET MAIN TAXI RANK. DROP OFF AND LOAD.

RETURN ROUTE

FROM PRETORIA BLOED STREET MAIN TAXI RANK, LOAD, TURN RIGHT INTO BLOED STREET, RIGHT INTO D.F. MALAN, PROCEED ON THE SAME ROUTE AS TAKEN ON FORWARD JOURNEY.

7.1.1.4. SOSHANGUVE RIETGAT MAIN TAXI RANK (Origin), PRETORIA BLOED STREET MAIN TAXI RANK (Destination) -GPTSHSOTOA3601A4(1000MW1001MX00051945)FROM SOSHANGUVE REIGART MAIN TAXI RANK, LOAD, TÜRN LEFT INTO BUITEKANT STREET, PROCEED TO BLOCK BB, OFF LOAD AND LOAD, PROCEED TO BLOCK FF, LOAD AND OFF LOAD, PROCEED TO BLOCK NN, OFFLOAD AND LOAD, PROCEED TO BLOCK GG AND LL, OFFLOAD AND LOAD, PROCEED AND PASS MANGOPE HIGHWAY, PROCEED TO BLOCK JJ AND HH, LOAD AND OFFLOAD, PROCEED STRAIGHT BETWEEN APLA AND BLOCK HH, OFFLOAD AND LOAD, PROCEED STRAIGHT ALONGSIDE BLOCK HH AND ACA JOE, OFFLOAD AND LOAD, PROCEED TO KOPANONG POLICE STATION, OFFLOAD AND LOAD, PROCEED STRAIGHT ALONG BLOCK GG, OFFLOAD AND LOAD, PROCEED ALONG BLOCK FF, OFFLOAD AND LOAD, PROCEED ALONG BLOCK BB AND BLOCK DD, OFFLOAD AND LOAD, PROCEED STRAIGHT BETWEEN BLOCK AA AND CC, OFFLOAD AND LOAD, PROCEED TO BLOCK G AND F, OFFLOAD AND LOAD, PROCEED BETWEEN BLOCK F ND H, OFFLOAD AND LOAD, TURN LEFT INTO TOTAL GARAGE, OFF LOAD AND LOAD, TURN LEFT INTO COMMISSIONER STREET, OFFLOAD AND LOAD, PROCEED TO TRANSFER TAXI RANK, OFFLOAD AND LOAD, TURN RIGHT INTO R80, PROCEED AND PASS WONDERPARK SHOPPING COMPLEX, PROCEED AND TURN RIGHT INTO D.F MALAN ROAD, LOAD AND OFFLOD, TURN LEFT INTO BOOM STREET. LOAD AND OFFLOAD, PROCEED AND TURN RIGHT INTO SCHUBBART STREET, LOAD AND OFFLOAD, TURN LEFT INTO VERMUELEN STREET, OFFLOAD AND LOAD, PROCEED STRAIGHT AND TURN LEFT INTO BEATRICE STREET, OFFLOAD AND LOAD, TURN LEFT INTO SOUTSPANBERG ROAD, OFFLOAD AND LOAD, PROCEED INTO DR SALVAGE ROAD, TURN RIGHT INTO BLOED STREET, PROCEED AND TURN RIGHT INTO PRETORIA BLOED STREET MAIN TAXI RANK OFF LOAD AND LOAD.

RETURN ROUTE:

FROM PRETORIA BLOED STREETMAIN TAXI RANK, LOAD, TURN RIGHT INTO BLOED STREET, PROCEED AND TURN RIGHT INTO DF MALAN DRIVE, PROCEED ON SAME ROUTE AS TAKEN WHEN COMING, UP TO RIETGAT TAXI RANK.

7.1.1.5. SOSHANGUVE RIETGAT MAIN TAXI RANK (Origin), PRETORIA BLOED STREET MAIN TAXI RANK (Destination) - GPTSHSOTOA3601A1(1000MW1001MX00051946)ALTERNATIVE ROUTE:A1

FROM MABOPANE STATION REITGART TAXI RANK, LOAD, TURN LEFT INTO BUITEKANT STREET, TURN RIGHT INTO MASHAMAITE FOURWAY STOP, PROCEED TO BLOCK BB AND FF, LOAD AND OFFLOAD, PROCEED TO BLOCK KK, LOAD AND OFFLOAD, TURN LEFT INTO SOUTPAN ROAD, LOAD AND OFFLOAD, PROCEED AND TURN RIGHT INTO SOSHANGUVE BLOCK T, LOAD AND OFFLOAD, PROCEED TO BLOCK V, LOAD AND OFFLOAD, TURN RIGHT INTO LUCAS MANGOPE HIGHWAY, TURN LEFT INTO BLOCK W AND BLOCK S, PROCEED STRAIGHT BETWEEN BLOCK X AND BLOCK R, LOAD AND OFFLOAD, PROCEED TO BLOCK Y AND BLOCK P, LOAD AND OFFLOAD, TURN RIGHT BETWEEN BLOCK MM AND BLOCK P, LOAD AND OFFLOAD, TURN LEFT INTO M35 (SOUTPAN ROAD), LOAD AND OFFLOAD, PROCEED AND TURN LEFT INTO ROAD, LOAD AND OFFLOAD, TURN RIGHT INTO LAVENDER STREET, LOAD AND OFFLOAD, TURN LEFT INTO VOORTREKKER STREET, LOAD AND OFFLOAD, TURN RIGHT INTO DOCTOR SAVAGE ROAD, OFFLOAD AND LOAD, TURN RIGHT INTO PRETORIA BLOED STREET MAIN TAXI RANK. LOAD AND OFFLOAD.

RETURN ROUTE

FROM BLOED STREET MAIN TAXI RANK. LOAD, TURN RIGHT INTO BLOED STREET, TURN RIGHT INTO VAN DER WALT STREET, TURN RIGHT INTO BOOM STREET, TURN LEFT INTO DOCTOR SAVAGE STREET, CONTINUE ON SAME ROUTE AS TAKEN WHEN COMING LOADING AND OFFLOADING FROM THIS POINT.

7.1.1.6. SOSHANGUVE RIETGAT MAIN TAXI RANK (Origin), PRETORIA BLOED STREET MAIN TAXI RANK (Destination) -GPTSHSOTOA3601A3(1000MW1001MX00051947)ALTERNATIVE ROUTE: A3 FROM SOSHANGUVE RIETGAT MAIN TAXI RANK, LOAD, TURN RIGHT INTO BUITEKANT STREET, PROCEED AND PASS COMMISSIONER STREET, TURN RIGHT INTO RUTH FIRST STREET, OFFLOAD AND LOAD, TURN LEFT INTO M17, OFFLOAD AND LOAD, PROCEED AND TURN LEFT INTO M20, PROCEED TO BLOCK XX, LOAD AND OFFLOAD, AND TURN LEFT INTO R80, PROCEED AND TURN LEFT INTO BREMMER STREET, OFFLOAD ONLY, TURN LEFT INTO WILHELEM STREET, OFFLOAD ONLY, TURN LEFT INTO CLEREMONT STREET, OFFLOAD ONLY, TURN RIGHT INTO MOET STREET, OFFLOAD, TURN RIGHT INTO D.F MALAN STREET, OFFLOAD, TURN LEFT INTO BOOM STREET, OFFLOAD AND LOAD, PROCEED AND TURN RIGHT INTO BLOE STREET, PROCEED AND TURN RIGHT INTO BLOED STREET MAIN TAXI RANK, OFFLOAD AND LOAD.

RETURN ROUTE:

FORM PRETORIA BLOED STREET MAIN TAXI RANK, LOAD, TURN RIGHT INTO BLOED STREET, TURN RIGHT INTO D.F MALAN STREET,.....PROCEED ON THE SOME ROUTE AS TAKEN WHEN COMING, UP UNTIL SOSHANGUVE REITGAT MAIN TAXI RANK,

7.1.1.7. SOSHANGUVE RIETGAT MAIN TAXI RANK (Origin), PRETORIA BLOED STREET MAIN TAXI RANK (Destination) -GPTSHSOTOA3601A2(1000MW1001MX00051948)ALTERNATIVE ROUTE A2: FROM SOSHANGUVE RIETGAT MAIN TAXI RANK, LOAD, TURN RIGHT INTO BUITEKANT STREET, PROCEED AND PASS COMMISSIONER STREET, PROCEED ALONG SIDE BLOCK M, OFFLOAD AND LOAD, TURN RIGHT INTO RUTH FIRST, OFFLOAD AND LOAD, TURN LEFT INTO M17 CENTRAL HOUSE ROAD, OFF LOAD AND LOAD, PROCEEDAND TURN LEFT INTO M20 BETWEEN EXT.8 AND 3, PROCEED AND TURN RIGHT INTO M20, BETWEEN EXT 4.5, AND 9, PROCEED STRAIGHT INTO ROSSLYN, PASS R566 INTO DOREEN STREET, OFFLOAD AND LOAD, TURN LEFT INTO FIRST ROAD, TURN RIGHT INTO HENDRICH STREET, PROCEED AND ENTER WONERPARK SHOPPING COMPLEX, OFFLOAD AND LOAD, TURN LEFT INTO HENDRICH STREET, PROCEED AND TURN LEFT INTO R513, PROCEED STRAIGHT INTO PRETORIA NORTH, OFFLOAD AND LOAD, TURN LEFT DAN DE WIT NEL, OFFLOAD AND LOAD, TURN RIGHT INTO GERT MARITZ STREET, LOAD AND OFFLOAD, TURN LEFT INTO EMILY HOPHOUSE STREET, TURN RIGHT PRETORIA NORTH SHOPRITE CHECKERS TEMPORARY ALLOCATED TAXI RANK, OFFLOAD AND LOAD, TURN LEFT INTO FERT MARITZ STREET, TURN RIGHT INTO KOOS DE LA REY STREET, OFFLOAD AND LOAD, TURN LEFT INTO RACHEL DE BEER, PROCEED STRAIGHT INTO WONDERBOOM INFORMAL TAXI RANK, DROP OFF AND LOAD, PROCEED INTO PAUL KRUGER STREET, TURN LEFT INTO BOOM STREET, OFFLOAD ONLY, TURN RIGHT INTO ADRIES STREET, OFFLOAD ONLY, LEFT INTO VERMUELEN, OFFFLOAD ONLY, TURN LEFT INTO VAN DER WALT STREET, OFFLOAD ONLY, TURN RIGHT INTO BOOM STREET, OFFLOAD ONLY, TURN RIGHT INTO BLOED STREET, PROCEED AND TURN RIGHT INTO BLOED STREET TAXI RANK, OFFLOAD AND LOAD,

RETURN ROUTE: FROM BLOED STREET MAIN TAXI RANK, LOAD, TURN RIGHT INTO BLOED STREET, TURN RIGHT INTO PAUL KRUGER STREET, PROCEED ON SAME ROUTE AS TAKEN WHEN COMING, UP UNTIL SOSHANGUVE REITGAT MAIN TAXI RANK.

7.1.1.8. SOSHANGUVE TRANSFER TEMPORARY TAXI RANK (Origin), WINTERVELD CHECKERS SHOPPING CENTRE (Destination) - GPTSHSOTOA3602(10010M12056F00052053)FROM SOSHANGUVE TRANSFER TEMPORARY TAXI RANK, LOAD, PROCEED STRAIGHT INTO COMMISSIONER STREET, OFFLOAD AND LOAD, PROCEED TO WALTER, OFFLOAD AND LOAD, PROCEED ALONG BLOCK E AND LEWATE POLICE STATION, OFFLOAD AND LOAD, PROCEED TO MAGATOE, OFFLOAD AND LOAD, PROCEED INTO CHECKERS SHOPPING CENTRE, OFFLOAD AND LOAD.

RETURN BACK USING THE SAME ROUTE.

7.1.1.9. SOSHANGUVE RIETGAT MAIN TAXI RANK (Origin), WONDERPARK SHOPPING COMPLEX TAXI RANK (Destination) - GPTSH(SOTOA)3607.A1(10010K1001UM00055570)FROM SOSHANGUVE RIETGAT MAIN TAXI RANK, LOAD, TURN RIGHT INTO BUITEKANT STREET, PROCEED AND PASS COMMISSIONER STREET, PROCEED ALONG SIDE BLOCK M, OFFLOAD AND LOAD, PROCEED STAIGHT BETWENN BLOCK UU AND WW, OFFLOAD AND LOAD. TURN LEFT INTO M20, TURN RIGHT INTO BLOCK XX, PROCEED INTO BLOCK XX INFORMAL TAXI RANK, LOAD AND OFFLOAD, PROCEED AND TURN LEFT INTO M20, TURN LEFT INTO M20 BETWEEN EXT.4,5, AND 9, PROCEED STRAIGHT INTO TURN RIGHT INTO PIET PRETORIUS STREET, TURN RIGHT INTO ROSSLYN TAXI RANK, LOAD AND OFFLOAD, PROCEED AND TURN RIGHT INTO PIET PRETORIUS STREET, TURN LEFT INTO R566, TURN RIGHT INTO DOREEN STREET, OFFLOAD AND LOAD, TURN LEFT INTO FIRST ROAD, TURN RIGHT INTO HENDRICH STREET, PROCEED AND ENTER WONERPARK SHOPPING COMPLEX INFORMAL TAXI RANK. OFFLOAD AND LOAD.

RETURN USING SAME ROUTE

7.1.1.1 SOSHANGUVE RIETGAT MAIN TAXI RANK (Origin), ALL LOCAL OPERATIONS (Destination) -GPTSH(SOTOA)3608(10010K1001UN00055571)FROM ALL SECTIONS OF SOSHNGUVE i.e. BLOCKS AA, BB, CC, DD, FF, GG, HH, JJ, KK, MM, NN, SS, TT, XX, UU, YY, WW, F, G, L, M, N, P, R, S, T, U, V, W, X, Y AND EXTENSIONS 1 – 13 AND ALL FUTURE EXTENSIONS AND RETURN.

- 1) AOGPGP0113035 2) T.E MATHIBELA 6011135617083 6
- 3) 15945 MAMELODI EAST, P.O RETHABILE, PRETORIA, 0122 Mamelodi Local Long Distance Taxi Association
 5) 1 x 15 (Seating)

GPGTSHW 624 (26 Mar 2013)

- 4) LGPGP0132515 Additional Authority
- 6)
- 7.1.) Proposed List of Routes
- 7.1.1.) Minibus taxi-type service
- 7.1.1.1. DENNEBOOM STATION MAIN TAXI RANK (Origin), BELLE OMBRE MAIN TAXI RANK (Destination) -GPTSH(MALLDTA)2001(1001MY1001R900056743)FROM DENNEBOOM STATION MAIN TAXI RANK, LOAD, TURN LEFT INTO TSAMAYA ROAD, PROCEED INTO STORMVOEL ROAD, PROCEED TO WATLOO STATION, OFFLOAD AND LOAD, PROCEED TO EERSTERUS STATION, OFFLOAD AND LOAD, PROCEED TO EASTLY SHOPPING CENTER, OFFLOAD AND LOAD, PROCEED AND TURN LEFT INTO C.R SWART AVENUE, PROCEED TO KILNER PARK SHOPPING CENTER, OFFLOAD AND LOAD, PROCEED AND TURN RIGHT INTO SOUTPANSBERG ROAD, OFFLOAD AND LOAD, PROCEED TO QUEENSWOOD SHOPPING CENTER, OFFLOAD AND LOAD, PROCEED TO RIETEN DALE OLD AGE HOSPITAL, OFFLOAD AND LOAD, PROCEED STRAIGHT INTO DOCTOR SAVAGE ROAD, TURN RIGHT INTO BLOED STREET, PROCEED TO BLOED STREET TAXI RANK, OFFLOAD, PROCEED AND TURN RIGHT INTO JERUSALEM STREET, OFFLOAD, TURN RIGHT INTO BOOM STREET, OFFLOAD, PROCEED TO MARABASTAD/BELLE OMBRE MAIN TAXI RANK, OFFLOAD AND LOAD, RETURN BACK USING THE SAME ROUTE.

Gazette Number:

7.1.1.2. DENNEBOOM STATION MAIN TAXI RANK (Origin), BELLE OMBRE MAIN TAXI RANK (Destination) -GPTSH(MALLDTA)2001.A1(1001MY1001R900056746)FROM DENNEBOOM STATION MAIN TAXI RANK, LOAD, TURN LEFT INTO TSAMAYA ROAD, PROCEED INTO STORMVOEL ROAD, PROCEED TO WATLOO STATION, OFFLOAD AND LOAD, PROCEED TO EERSTERUS STATION, OFFLOAD AND LOAD, PROCEED TO EASTLY SHOPPING CENTER, OFFLOAD AND LOAD, PROCEED AND TURN LEFT INTO C.R SWART AVENUE, PROCEED INTO MICHEAL BRINK STREET, PROCEED TO VILLERIA, DROP OFF AN DLOAD, PROCEED TO GEZINA, DROP OFF AND LOAD, PROCEED AND TURN LEFT INTO HVERWOERD 9TH AVENUE, DROP OFF AND LOAD, TURN RIGHT INTO DOCTOR SAVAGE ROAD, PROCEED TO HF VERWOERD HOSPITAL, DROP OFF AND LOAD, PROCEED AND TURN RIGHT INTO BLOED STREET, PROCEED TO PRINSLOO TAXI RANK, OFFLOAD, AND TURN RIGHT INTO JERUSALEM STREET, PROCEED AND TURN RIGHT INTO BOOM STREET, OFFLOAD, PROCEED TO MARABASTAD/BELLE OMBRE MAIN TAXI RANK, OFFLOAD AND LOAD,

RETURN ROUTE:

FROM MARABASTAD/BELLE OMBRE MAIN TAXI RANK, LOAD, TURN LEFT INTO BOOM STREET, TURN LEFT INTO VOORTEKKER ROAD, PROCEED AND TURN RIGHT INTO FREDERIKA STREET, OFFLOAD AND LOAD, TURN RIGHT INTO FRATES STRET, PROCEED AND TURN LEFT INTO MICHAEL BRINK STREET, OFFLOAD AND LOAD,... CONTINUE USING SAME ROUTE AS TAKEN WHEN COMING TO BELLE OMBRE, ALL THE WAY BACK TO DENNEBOOM STATIO MAIN TAXI RANK.

7.1.1.3. DENNEBOOM STATION MAIN TAXI RANK (Origin), Pretorius & Van Der Waldt (Pretorius & Van Der Waldt) (Destination) - GPTSH(MALLDTA)2002(1001MY1000L800056748)FROM DENNEBOOM STATION MAIN TAXI RANK, LOAD, TURN LEFT INTO MASAKHANE ROAD, PROCEED STRAIGHT INTO WATLOO ROAD, TURN RIGHT INTO PRETORIA STREET, PROCEED TO SILVERTON, OFFLOAD AND LOAD, PROCEED STRAIGHT INTO CHURCH STREET, OFFLOAD AND LOAD, PROCEED AND TURN RIGHT INTO VAN DER WALT STREET, OFFLOAD AND LOAD.

RETURN ROUTE:

FROM PRETORIA VAN DER WALT STREET INFORMAL TAXI, LOAD, TURN RIGHT INTO BOOM STREET, TURN RIGHT INTO PRINSLOO STREET, PROCEED AND TURN LEFT INTO CHURCH STREET,...PROCEED USING THE SAME ROUTE BACK TO DENNEBOOM STATION MAIN TAXI RANK.

7.1.1.4. DENNEBOOM STATION MAIN TAXI RANK (Origin), MAMELODI DENNEBOOM TAXI RANK (Destination) -GPTSH(MALLDTA)2003(1001MY1001KB00056749)FROM DENNEBOOM TAXI RANK LOAD AND PROCEED AND TURN RIGHT INTO TSAMAYA, PROCEED AND TURN RIGHT INTO BUFFERZONE SECTION, OFFLOAD AND LOAD, PROCEED TO IKAGENG SECTION, OFFLOAD AND LOAD, PROCEED TO EXTENTION 6, OFFLOAD AND LOAD ALL THE WAY, PROCEED TO EXTENTION 5, OFFLOAD AND LOAD.

RETURN ROUTE, FROM EXTENTION 5 TO DENNEBOOOM, FROM EXTENTION FIVE LOAD, RETURN USING THE SAME ROUTE, LOADING AND OFFLOADNG ALL THE WAY.

7.1.1.5. DENNEBOOM STATION MAIN TAXI RANK (Origin), MAMELODI DENNEBOOM TAXI RANK (Destination) -GPTSH(MALLDTA)2004(1001MY1001KB00056750)FROM DENNEBOOM TAXI RANK , LOAD AND TURN RIGHT INTO TSAMAYA ROAD , OFFLOAD AND LOAD , PROCEED TO MAHUBE VALLEY , TURN RIGHT INTO BOKAMOSO ROAD , OFFLOAD AND LOAD , PROCEED AND TURN RIGHT INTO HECTOR PETERSON STREET , OFFLOAD AND LOAD , PROCEED AND TURN LEFT INTO TSAMAYA ROAD , OFFLOADN AND LOAD ALONG THE WAY ,AND TURN LEFT INTO DENNEBOOM TAXI RANK , OFFLOAD AND LOAD.

RETURN USING SAME ROUTE

- 7.1.1.6. DENNEBOOM STATION MAIN TAXI RANK (Origin), MAMELODI DENNEBOOM TAXI RANK (Destination) -GPTSH(MALLDTA)2005(1001MY1001KB00056751)FROM DENNEBOOM TAXI RANK TURN RIGHT INTO TSAMAYA ROAD, PROCEED AND TURN RIGHT INTO SHILOVANE STREET, PROCEED AND TURN LEFT INTO HANS STRYDOM STREET, PROCEED AND TURN RIGHT INTO HECTOR PETERSON, PROCEED AND PASS PHASE 5 SECTION, PROCEED TO SECTION 11, OFFLOAD AND LOAD, PROCEED TO SECTION EXTENTION 22, OFFLOAD AND LOAD AFTER TRAFFIC CIRCLE MAKE A U-TURN INTO HECTOR PETERSON AND RETURN USING THE SAME ROUTE.
- 7.1.1.7. DENNEBOOM STATION MAIN TAXI RANK (Origin), MACHIDING MAIN TAXI RANK* (Destination) -GPTSH(MALLDTA)2006.INP(1001MY10021Q00056755)FROM DENNEBOOM STATION MAIN TAXI RANK, LOAD, TURN RIGHT INTO TSAMAYA ROAD, TURN LEFT INTO HANS STRYDOM ROAD, PROCEED STRAIGHT INTO R573, PROCEED AND TURN RIGHT INTO MOLOTO ROAD, PROCEED AND PASS KWA MHLANGA, PROCEED AND TURN RIGHT INTO DENILTON TAXI RANK, OFFLOAD ONLY, PROCEED AND TURN RIGHT INTO MOLOTO ROAD, PROCEED AND TURN LEFT INTO MACHIDING ROAD, PROCEED AND TURN RIGHT INTO MOLOTO ROAD, RIGHT INTO DENILTON TAXI RANK, OFFLOAD ONLY, PROCEED AND TURN RIGHT INTO MACHIDING MAIN TAXI RANK, OFFLOAD AND LOAD.

RETURN BACK USING SAME ROUTE:

7.1.1.8. DENNEBOOM STATION MAIN TAXI RANK (Origin), KWANDEBELE – KWA MHLANGA MAIN TAXI RANK* (Destination) - GPTSH(MALLDTA)2007.INP(1001MY10021R00056758)FROM DENNEBOOM STATION MAIN TAXI RANK, LOAD, TURN RIGHT INTO TSAMAYA ROAD, PROCEED AND TURN LEFT INTO HANS STRYDOM ROAD, PROCEED STRAIGHT R573, PROCEED AND TURN RIGHT INTO MOLOTO ROAD, PROCEED AND TURN LEFT INTO KWA MHLANGA TAXI RANK, OFFLOAD AND LOAD.

RETURN BACK USING SAME ROUTE.

7.1.1.9. DENNEBOOM STATION MAIN TAXI RANK (Origin), FALBANK MAIN TAXI RANK* (Destination) -GPTSH(MALLDTA)2008.INP(1001MY10021S00056759)FROM DENNEBOOM STATION MAIN TAXI RANK, LOAD, TURN RIGHT INTO TSAMAYA ROAD, PROCEED AND TURN LEFT INTO HANS STRYDOM STREET, PROCEED STRAIGHT INTO R573, PROCEED AND TURN RIGHT INTO MOLOTO ROAD, PROCEED TO MOLOTO VILLAGE, OFFLOAD, PROCEED AND TURN INTO R568, PROCEED AND TURN LEFT INTO VALBANK ROAD, PROCEED AND TURN RIGHT INTO VALBANK MAIN TAXI RANK. OFFLOAD AND LOAD.

RETURN BACK USING SAME ROUTE

7.1.1.1 DENNEBOOM STATION MAIN TAXI RANK (Origin), BRONKHORSPRUIT MAIN TAXI RANK (Destination) -GPTSH(MALLDTA)2010.INP(1001MY10020800056761)FROM DENNEBOOM STATION MAIN TAXI RANK, LOAD, TURN LEFT INTO MASAKHANE ROAD, PROCEED STRAIGHT INTO WATLOO ROAD, TURN LEFT INTO CHURCH STREET, PROCEED SILVERTON, PROCEED INTO PRETORIA STREET, LOAD, PROCEED AND TURN LEFT INTO KRUGER STREET, PROCEED AND TURN RIGHT INTO BRONKHOSPRUIT MAIN TAXI RANK, OFFLAOD AND LOAD,

RETURN USING THE SAME ROUTE.

- 7.1.1.1 DENNEBOOM STATION MAIN TAXI RANK (Origin), Monsterloos (Greater Groblersdal Rural) (Destination) -GPTSH(MALLDTA)2011(1001MY520B5S10170127)FROM DENNEBOOM TAXI RANK VIA TSAMAYA ROAD, TURN LEFT AT HANS STRYDJOM ROAD, PROCEED AND JOIN R573 ROAD, TURN RIGHT AT MOLOTO ROAD, PROCEED STRAIGHT PAST KWAMHLANGA, TURN RIGHT AT MOTETI ROAD PAST PHILADELPHIA HOSPITAL. TURN LEFT AT R25 ROAD, PROCEED RIGHT AT R33 ROAD AND PROCEED PAST GROBLERSOAL THROUGH JAN VAN RIEBECK STREET, TURN LEFT AT MOTETEMA ROAD, PROCEED PAST MOTETEMA, PROCEED PAST TAFELKOP, TURN RIGHT AT R759 ROAD PROCEED AND GET INTO MONSERLUS TAXI RANK, OFFLOAD AND LOAD RETURN BACK TO DENNEBOOM TAXI RANK USING THE SAME ROUTE.
- 7.1.1.1 MAMELODI DENNEBOOM TAXI RANK (Origin), Akasia (Northern Pretoria) (Destination) -GPTSH(MALLDTA)2012(1001KB1201GG00170129)MAMELODI TO WONDERPARK FROM MAMELODI EAST TAXI RANK(MAHUBE) TURN RIGHT INTO HANS STRYDJOM, TURN LEFT INTO BAVIAANSPOORT WEG, PROCEED INTO ZAMBESI DRIVE, PROCEED PASS KOLONADE SHOPPING COMPLEX OFFLOADING, PROCEED PASS SINOVILLE. OFFLOAD AND PROCEED PASS

2

WONDERBOOM STATION, OFFLOAD AND TURN LEFT INTO GERITZ MARITZ STREET, PROCEED AND TURN LEFT INTO BRITS ROAD, PROCEED AND TURN RIGHT INTO WONDERPARK SHOPPING CENTRE. OFFLOAD AND LOAD, RETURN BACK TO MAMELODI EAST (MAHUBE) TAXI RANK USING THE SAME ROUTE.

- 7.2.) Current List of Routes
- 7.2.1.) Minibus taxi-type service
- 7.2.1.1. DENNEBOOM STATION MAIN TAXI RANK (Origin), BRONKHORSPRUIT MAIN TAXI RANK (Destination) -GPTSH(MALLDTA)2010.INP(1001MY10020800056761)FROM DENNEBOOM STATION MAIN TAXI RANK, LOAD, TURN LEFT INTO MASAKHANE ROAD, PROCEED STRAIGHT INTO WATLOO ROAD, TURN LEFT INTO CHURCH STREET, PROCEED SILVERTON, PROCEED INTO PRETORIA STREET, LOAD, PROCEED AND TURN LEFT INTO KRUGER STREET, PROCEED AND TURN RIGHT INTO BRONKHOSPRUIT MAIN TAXI RANK, OFFLAOD AND LOAD,

RETURN USING THE SAME ROUTE.

7.2.1.2. DENNEBOOM STATION MAIN TAXI RANK (Origin), KWANDEBELE – KWA MHLANGA MAIN TAXI RANK* (Destination) - GPTSH(MALLDTA)2007.INP(1001MY10021R00056758)FROM DENNEBOOM STATION MAIN TAXI RANK, LOAD, TURN RIGHT INTO TSAMAYA ROAD, PROCEED AND TURN LEFT INTO HANS STRYDOM ROAD, PROCEED STRAIGHT R573, PROCEED AND TURN RIGHT INTO MOLOTO ROAD, PROCEED AND TURN LEFT INTO KWA MHLANGA TAXI RANK, OFFLOAD AND LOAD.

RETURN BACK USING SAME ROUTE.

7.2.1.3. DENNEBOOM STATION MAIN TAXI RANK (Origin), FALBANK MAIN TAXI RANK* (Destination) -GPTSH(MALLDTA)2008.INP(1001MY10021S00056759)FROM DENNEBOOM STATION MAIN TAXI RANK, LOAD, TURN RIGHT INTO TSAMAYA ROAD, PROCEED AND TURN LEFT INTO HANS STRYDOM STREET, PROCEED STRAIGHT INTO R573, PROCEED AND TURN RIGHT INTO MOLOTO ROAD, PROCEED TO MOLOTO VILLAGE, OFFLOAD, PROCEED AND TURN INTO R568, PROCEED AND TURN LEFT INTO VALBANK ROAD, PROCEED AND TURN RIGHT INTO VALBANK MAIN TAXI RANK. OFFLOAD AND LOAD.

RETURN BACK USING SAME ROUTE

7.2.1.4. DENNEBOOM STATION MAIN TAXI RANK (Origin), MACHIDING MAIN TAXI RANK* (Destination) -GPTSH(MALLDTA)2006.INP(1001MY10021Q00056755)FROM DENNEBOOM STATION MAIN TAXI RANK, LOAD, TURN RIGHT INTO TSAMAYA ROAD, TURN LEFT INTO HANS STRYDOM ROAD, PROCEED STRAIGHT INTO R573, PROCEED AND TURN RIGHT INTO MOLOTO ROAD, PROCEED AND PASS KWA MHLANGA, PROCEED AND TURN RIGHT INTO DENILTON TAXI RANK, OFFLOAD ONLY, PROCEED AND TURN RIGHT INTO MOLOTO ROAD, PROCEED AND TURN LEFT INTO MACHIDING ROAD, PROCEED AND TURN RIGHT INTO MOLOTO ROAD, RIGHT INTO DENILTON TAXI RANK, OFFLOAD ONLY, PROCEED AND TURN RIGHT INTO MACHIDING MAIN TAXI RANK, OFFLOAD AND LOAD.

RETURN BACK USING SAME ROUTE:

6)

- 1) AOGPGP0113027 2) SJ MKHWEBANA 7309061000087 0
- 4) LGPGP0116926 Transfer of OL

- 3) 20699 BUFFERZONE, PO RETHABILE, MAMELODI EAST, 0122 MAMELODI AMALGAMATED TAXI ASSOCIATION
- 5) 1 x 14 (Seating)

Gazette Number: GPGTSHW 624 (26 Mar 2013)

- 7.1.) Proposed List of Routes
- 7.1.1.) Minibus taxi-type service
- 7.1.1.1. DENNEBOOM STATION MAIN TAXI RANK (Origin), PRETORIA BLOED STREET MAIN TAXI RANK (Destination) -GPTSHMATA1901(1001MY10010L00052037)FROM DENNEBOOM/MAMELODI EAST TAXI RANK, LOAD, TURN LEFT INTO TSAMAYA ROAD,PROCEED TO WATLOO ROAD, TURN RIGHT INTO OLD PRETORIA ROAD, PROCEED INTO CHURCH STREET, PROCEED AND TURN LEFT INTO PRINSLOO STREET,TURN RIGHT INTO PRETORIUS STREET, TURN RIGHT INTO VANDER WALT STREET, PROCEED AND TURN RIGHT INTO BLOED STREET TAXI RANK, OFFLOAD AND LOAD. OFFLOAD AND LOAD ALL THE WAY.

RETURN ROUTE:

FROM BLOED STREET MAIN TAXI RANK, LOAD, TURN RIGHT INTO PRINSLOO STREET, PROCEED AND TURN LEFT INTO VERMELEUN STREET, PROCEED INTO CHURCH STREET, PROCEED TO OLD PRETORIA ROAD, PROCEED AND TURN LEFT INTO WATLOO ROAD, TURN INTO ZASM STREET, TURN INTO MASAKHANE ROAD, PROCEED AND ENTER DENNEBOOM/ MAMELODI EAST TAXI RANK, OFFLOAD AND LOAD ALL THE WAY.

7.1.1.2. DENNEBOOM/MAMELODI MAIN TAXI RANK (Origin), PRETORIA CBD (Destination) -

GPTSHMATA1901A1(1001MY10010L00052038)ALTERNATIVE 1. FROM DENNEBOOM STATION MAIN TAXI RANK, PROCEED AND JOIN PRETORIUS STREET, COLBAYN, PROCEED AND TURN LEFT INTO HEMILTON ROAD, TURN RIGHT IN EASLYN STREET, PROCEED TO SUNNYSIDE, JOIN SKINNER STREET, TURN RIGHT VAN DER WALT STRET, PROCEED INTO BLOED STREET, PROCEED TO BLOED STREET MAIN TAXI RANK, OFFLOAD ONLY,

RETURN ROUTE:

FROM BLOED STREET MAIN TAXI RANK, TURN RIGHT INTO BOOM STREET, TURN RIGHT INTO PRINSLOO STREET, LOAD, PROCEED AND TURN LEFT INTO SCHOEMAN STREET, PROCEED STRAIGHT INTO N4 EAST, TURN LEFT INTO WATERMEYER STREET, PROCEED STRAIGHT INTO WATLOO ROAD, PROCEED AND TURN LEFT INTO ZASM STREET, PROCEED AND TURN RIGHT INTO MASAKHANE STREET, PROCEED AND ENTER DENNEBOOM STATION MAIN TAXI RANK. OFFLOAD AND LOAD.

7.1.1.3. DENNEBOOM STATION MAIN TAXI RANK (Origin), BOSMAN STATION TAXI RANK (Destination) -GPTSHMATA1902(1001MY1001K100052041)FROM DENNEBOOM STATION MAIN TAXI RANK, LOAD, PROCEED STRAIGHT INTO MASAKHANE ROAD, PROCEED STRAIGHT INTO WATLOO ROAD, PROCEED STRAIGHT INTO WATERMEYER ROAD, PROCEED AND TURN RIGHT INTO N4 WEST, PROCEED STRAIGHT INTO PRETORIUS STREET, PROCEED AND TURN LEFT INTO GORDON ROAD, LOAD AND OFFLOAD, PROCEED AND TURN RIGHT INTO DUNCAN STREET, OFFLOAD ONLY, PROCEED AND TURN RIGHT INTO LYNWOOD ROAD, LOAD AND OFFLOAD, PROCEED AND TURN RIGHT INTO PARK STREET, OFFLOAD, PROCEED AND PASS LOFTUS STADIUM, PROCEED AND TURN LEFT INTO ANDRIES STREET OFFLOAD PROCEED AND TURN RIGHT INTO BOSMAN STATION MAIN TAXI RANK, LOAD AND OFFLOAD.

RETURN USING SAME ROUTE:

7.1.1.4. DENNEBOOM/MAMELODI EAST TAXI RANK (Origin), MARABASTAD VIA GEZINA/SOUTPAN/CHAMBELIN (Destination) - GPTSHMATA1903(1001MY1001IF00052042)(A) FROM DENNEBOOM TAXI RANK, LOAD, TURN LEFT INTO TSAMAYA ROAD, PROCEED TO STORMVEOL ROAD, PROCEED TO MICHAEL BRINK STREET, TURN LEFT INTO D.F. MALAN, TURN RIGHT INTO H.F VERWOED DRIVE, PROCEED AND TURN RIGHT INTO DR SALVAGE ROAD, PROCEED TURN LEFT INTO BLOED STREET, PROCEED TURN RIGHT INTO JERUSALEM STREET, PROCEED AND ENTER JERUSALEM TAXI RANK, OFFLOAD AND LOAD ALL THE WAY.

RETURN ROUTE:

FROM JERUSALEM TAXI RANK, LOAD, PROCEED TO BOOM STREET, PROCEED AND TURN LEFT INTO DR SALVAGE STREET, PROCEED AND TURN LEFT INTO VOORTREKKER ROAD, PROCEED TURN RIGHT INTO FREDERIKA STREET, PROCEED AND STURN RIGHT INTO FRATES STREET, PROCED AND TURN LEFT INTO MICHAEL BRIK, PROCEED TO STORMVOEL ROAD, PROCEED AND TURN RIGHT INTO MASAKHANE ROAD, PROCEED AND TURN RIGHT INTO ZASM STREET, TURN RIGHT INTO MASAKHANE STREET, PROCEED AND ENTER DENNEBOOM TAXI RANK, OFFLOAD AND LOAD ALL THE WAY.

7.1.1.5. DENNEBOOM/MAMELODI EAST TAXI RANK (Origin), MARABASTAD VIA GEZINA/SOUTPAN/CHAMBELIN (Destination) - GPTSHMATA1903A1(1001MY1001IF00052044)FROM DENNEBOOM TAXI RANK, LOAD, TURN LEFT INTO TSAMAYA ROAD, PROCEED TO STORMVOEL, PROCEED AND TURN LEFT INTO SOUTPAN ROAD, PROCEED TO BLOED STREET, OFFLOAD ONLY, TURN RIGHT INTO JERUSALEM STREET, PROCEED AND

1

ENTER JERUSALEM TAXI RANK, OFFLOAD AND LOAD ALL THE WAY.

RETURN ROUTE:

FROM JERUSALEM TAXI RANK, LOAD, TURN RIGHT INTO BOOM STREET, PROCEED TO DR SALVAGE, PROCEED TO SOUTPAN ROAD, PROCEED AND TURN LEFT INTO SOUTPAN, PROCEED INTO MICHAEL BRINK, PROCEED TO STORMVOEL, PROCEED TO MASAKHANE ROAD, PROCEED AND TURN RIGHT INTO ZASM STREET, TURN RIGHT INTO MASAKHANE STREET, PROCEED AND ENTER DENNEBOOM TAXI RANK, OFFLOAD AND LOAD ALL THE WAY.

7.1.1.6. DENNEBOOM/MAMELODI EAST TAXI RANK (Origin), MARABASTAD VIA GEZINA/SOUTPAN/CHAMBELIN (Destination) - GPTSHMATA1903A2(1001MY1001IF00052045)FROM DENNEBOOM TAXI RANK, TURN RIGHT INTO TSAMAYA ROAD, PROCEED TO STORMVOEL ROAD,PROCEED TO MICHAEL BRINK, TURN LEFT INTO CHAMBERLIAN ROAD, PROCEED TURN RIGHT INTO SOUTPAN ROAD,PROCEED TO BLOED STREET, OFFLOAD ONLY, TURN RIGHT INTO JERUSALEM STREET, PROCEED AND ENTER JERUSALEM TAXI RANK, OFFLOAD AND LOAD ALL THE WAY.

RETURN ROUTE:

FROM JERUSALEM TAXI RANK, LOAD, TURN RIGHT INTO BOOM STREET, PROCEED TO DR SALVAGE, PROCEED TO SOUTPAN ROAD, PROCEED AND TURN LEFT INTO SOUTPAN, PROCEED TO STORMVOEL, PROCEED TO MASAKHANE ROAD, PROCEED AND TURN RIGHT INTO ZASM STREET, TURN RIGHT INTO MASAKHANE STREET, PROCEED AND ENTER DENNEBOOM TAXI RANK, OFFLOAD AND LOAD ALL THE WAY

7.1.1.7. DENNEBOOM/MAMELODI EAST TAXI RANK (Origin), MARABASTAD VIA GEZINA/SOUTPAN/CHAMBELIN (Destination) - GPTSHMATA1903A3(1001MY1001IF00052051)FROM MAMELODI EAST TAXI RANK, LOAD, TURN LEFT INTO TSAMAYA ROAD, TURN RIGHT INTO CROSS ROAD, PROCEED INTO LEDWABA STREET, PROCEED INTO SIBANDA STREET, TURN RIGHT INTO TSAMAYA ROAD, PASS DENNEBOOM TAXI RANK, PROCEED TO STORMVEOL ROAD, PROCEED TO MICHAEL BRINK STREET, TURN LEFT INTO D.F. MALAN, TURN RIGHT INTO H.F VERWOED DRIVE, PROCEED AND TURN RIGHT INTO DR SALVAGE ROAD, PROCEED TURN LEFT INTO BLOED STREET, PROCEED TURN RIGHT INTO JERUSALEM STREET, PROCEED AND ENTER JERUSALEM TAXI RANK, OFFLOAD AND LOAD ALL THE WAY.

RETURN ROUTE:

FROM JERUSALEM TAXI RANK, LOAD, PROCEED TO BOOM STREET, PROCEED AND TURN LEFT INTO DR SALVAGE STREET, PROCEED AND TURN LEFT INTO VOORTREKKER ROAD, PROCEED TURN RIGHT INTO FREDERIKA STREET, PROCEED AND TURN RIGHT INTO FRATES STREET, PROCEED AND TURN LEFT INTO MICHAEL BRINK, PROCEED TO STORMVOEL ROAD, PROCEED AND TURN RIGHT INTO MASAKHANE ROAD, PROCEED INTO TSAMAYA ROAD, TURN LEFT INTO SIBANDA STREET, TURN RIGHT INTO LEDWABA STREET, PROCEED INTO CROSS ROAD, PROCEED AND TURN LEFT INTO TSAMAYA ROAD, PROCEED AND ENTER MAMELODI EAST TAXI RANK, OFFLOAD AND ALL THE WAY.

7.1.1.8. DENNEBOOM/MAMELODI EAST TAXI RANK (Origin), MARABASTAD VIA GEZINA/SOUTPAN/CHAMBELIN (Destination) - GPTSHMATA1903A4(1001MY1001IF00052052)FROM MAMELODI EAST TAXI RANK, LOAD, TURN LEFT INTO TSAMAYA ROAD, TURN RIGHT INTO CROSS ROAD, PROCEED INTO LEDWABA STREET, PROCEED INTO SIBANDA STREET, TURN RIGHT INTO TSAMAYA ROAD, PASS DENNEBOOM TAXI RANK, PROCEED TO STORMVEOL ROAD, TURN LEFT INTO SOUTPAN ROAD, PROCEED TO DR SALVAGE ROAD, PROCEED STRAIGHT INTO BLOED STREET, OFFLOAD AND LOAD, PROCEED AND TURN RIGHT INTO JERUSALEM STREET, PROCEED AND ENTER MARABASTAD MAIN TAXI RANK, OFFLOAD AND LOAD.

RETURN USING SAME ROUTE

7.1.1.9. NELLMAPIUS TAXI RANK (Origin), MARABASTAD\JERUSELEM TAXI RANK (Destination) -GPTSHMATA1904(1000PO1001IF00052069)FROM NELLMAPIUS TOWNSHIP MAIN TAXI RANK, LOAD, PROCEED TO ALWYN STREET, TURN RIGHT INTO OLD PRETORIA STREET, TURN RIGHT INTO HANS STRYDOM, TURN RIGHT INTO N4 WEST, PROCEED TO PRETORIUS STREET, PROCEED AND TURN RIGHT INTO BOSMAN STREET, PROCEED TURN LEFT INTO BLOEDSTREET, PROCEED TURN RIGHT INTO JERUSALEM STREET, PROCEED AND ENTER JERUSALEM TAXI RANK, OFFLOAD AND LOAD.

RETURN ROUTE:

FROM JERUSALEM TAXI RANK, LOAD, PROCEED TO BOOM STREET, PROCEED AND TURN RIGHTY INTO ANDRIES STREET, PROCEED AND TUR NLEFT INTO SCHOEMAN STREET, PROCEED TO N2 EAST, PROCEED, TURN HANS STRYDOM STREET, PROCEED AN D TURN LEFT INTO OLD PRETORIA ROAD, PROCEED AND TURN ALWYN STREET, PROCEED AND ENTER NELLMAPIUS TOWN, OFFLAOD AND LOAD ALL THE WAY.

7.1.1.1 NELLMAPIUS MAIN TAXI RANK (Origin), PRINSLOO TEMPORARY ALLOCATED TAXI RANK (Destination) -

GPTSHMATA1905(1000PN1000LT00052070)FROM NELLMAPIUS MAIN TAXI RANK, LOAD, PROCEED TO ALWYN STREET, TURN RIGHT INTO OLD PRETORIA ROAD, PROCEED TO CHURCH STREET, PROCEED AND TUR NLEFT IJNTO PRINSLOO STREET, TURN RIGHT INTO PRETORIA STREET, PROCEED AND TURN RIGHT INTO VANDERWALT STREET, PROCEED TO BLOED TAXI RANK, OFFLOAD, PROCEED AND TURN RIGHT INTO BOOM STREET, PROCEED INTO PRINSLOO STREET, AND ENTER PRINSLOO STREET TEMPORARY RANK, OFFLOAD AND LOAD ALL THE WAY.

RETURN ROUTE:

FROM PRINSLOO STREET TEMPORARY TAXI RANK, LOAD, PROCEED AND TURN LEFT INTO CHURCH STREET, PROCEED TO OLD PRETORIA ROAD, PROCEED AND TURN LEFT INTO ALWYN STREET, AND ENTER NELLMAPIUS TAXI RANK, OFFLOAD AND LOAD ALL THE WAY.

7.1.1.1 NELLMAPIUS MAIN TAXI RANK (Origin), BOSMAN STATION TAXI RANK (Destination) -GPTSHMATA1906(1000PN10012J00052071)FROM NELLMAPIUS TAXI RANK, LOAD, PROCEED TO ALWYN STREET, TURN LEFT INTO LESEDI STREET, PROCEED TO OLD PRETORIA ROAD, TURN LEFT INTO SIMON VERMOTEN, PROCEED AND TURN RIGHT INTO N4, PROCEED TO PRETORIUS STREET, TURN LEFT INTO PAUL KRUGER STREET,TURN RIGHT INTO SCHIDING STREET,PROCEED TO BOSMAN STATION, OFFLOAD,

RETURN BY TURNING RIGHT INTO JACOB MAREE STREET, TURN RIGHT INTO SCHOEMAN STREET, BACK INTO N4 EAST, PROCEED TURN LEFT INTO SIMON VERMOTEN, PROCEED AND TURN RIGHT INTO OLD PRETORIA ROAD, PROCEED AND ENTER NELLMAPIUS TAXI RANK, OFFLOAD AND LOAD ALL THE WAY.

7.1.1.1 NELLMAPIUS MAIN TAXI RANK (Origin), PRETORIA BLOED STREET MAIN TAXI RANK (Destination) -GPTSHMATA1907(1000PN10010L00052072)FROM NELLMIPIUS TAXI RANK, LOAD, PROCEED INTO ALWYN STREET, TURN RIGHT INTO OLD PRETORIA ROAD, PROCEED AND TURN LEFT INTO WATERMEYER ROAD, PROCEED AND TURN RIGHT INTO N4 WEST, PROCEED TO PRETORIA STREET, PROCEED AND TURN RIGHT INTO BEATRICE STREET, PROCEEDAND TURN LEFT INTO DR SALVAGE ROAD, PROCEED TO BLOED STREET, OFFLOAD AND LOAD ALL THE WAY.

RETURN ROUTE:

FROM BLOED STREET, LOAD, TURN RIGHT INTO BOOM STREET, PROCEED AND TURN RIGHT INTO PRINSLOO STREET, PROCEED AND TURN RIGHT INOT PRINSLOO STREET, PROCEED AND TURN LEFT INTO WATERMEYER ROAD, PROCEED AND TURN RIGHT INTO PRETORIA ROAD, PROCEED AND TURN LEFT INTO ALWYN STREET, PROCEED AND ENTER NELLMAPIUS TAXI RANK, OFFLOAD AND LOAD ALL THE WAY.

7.1.1.1 NELLMAPIUS MAIN TAXI RANK (Origin), PRETORIA BLOED STREET MAIN TAXI RANK (Destination) -GPTSHMATA1907A1(1000PN10010L00052073)FROM NELLMIPIUS TAXI RANK, LOAD, PROCEED ALWYN STREET, TURN RIGHT INTO OLD PRETORIA ROAD, PROCEED TRURN RIGHT INTO SILVERTON OAKLAND ROAD, PROCEED TO STORMVOEL ROAD, PROCEED TO MICHAEL BRINK ROAD, PROCEED AND TURN LEFT INTO H.F. VERWOED DRIVE, PROCEED AND TURN RIGHT INTO DOCTOR SAVAGE ROAD, PROCEDD TO BLOED STREET RANK OFFLOAD AND LOAD ALL THE WAY.

RETURN ROUTE:

FROM BLOED STREET TAXI RANK, TURN RIGHT INTO BOOM STREET, PROCEED TO DR SALVAGE ROAD, TURN LEFT INOT VOORTREKKER ROAD, PROCEED TURN RIGHT INTO FREDERIKA STREET, PROCEED AND TURN RIGHT INTO FRATES DRIVE, TURN LEFT INTO MICHAEL BRINK STREET, PROCEED TO STORMVOEL ROAD, PROCEED AND TURN RIGHT INTO SILVERTON AUCKLAND ROAD, PROCEED AND TURN RIGHT INTO PRETORIA ROAD, PROCEED AND TURN LEFT INTO ALWYN ROAD, PROCEED AND ENTER NELLMAPIUS TAXI RANK, OFFLOAD AND LOAD ALL THE WAY.

7.1.1.1 DENNEBOOM STATION MAIN TAXI RANK (Origin), BUFFERZONE/IKAGENG/PHOMOLONG/MAMELODI EXTENSION 6 TEMPORARY ALLOCATED TAXI RANK (Destination) -GPTSHMATA1908(1001MY1000GX00052074)FROM DENNEBOOM STATION MAIN TAXI RANK, LOAD, TURN RIGHT INTO TSAMAYA ROAD PROCEED INTO SERAPENG STREET, PASS MAMELODI DAY HOSPITAL PROCEED ,TURN LEFT INTO MOTIMALENYORA STREET, DROP OFF AND LOAD,PROCEED AND TURN RIGHT INTO POLOMETSI STREET, DROP OFF AND LOAD,TURN RIGHT INTO MOLOKOLOKO STREET DROP OFF AND LOAD ,PROCEED TURN RIGHT INTO HINTER LAND DRIVE,PROCEED AND PASS HANS STRYDOM ROAD, DROP OFF AND LOAD,PROCEED AND CHANGE INTO MOHWELERENG STREET PROCEED UP TO HANS STRYDOM ROAD DROP OFF AND LOAD.

RETURN BACK USING THE SAME ROUTES LOAD.

7.1.1.1 DENNEBOOM STATION MAIN TAXI RANK (Origin), SHELL GARAGE\PHOMOLONG\EXT 6 TEMPORARY ALLOCATED TAXI RANK (Destination) - GPTSHMATA1909(1001MY1000GX00052075)FROM DENNEBOOM STATION MAIN TAXI RANK, LOAD, TURN RIGHT INTO TSAMAYA ROAD PROCEED AND TURN RIGHT INTO HINTER LAND DRIVE PROCEED AND PASS HANS STRYDOM ROAD, DROP OFF AND LOAD, PROCEED AND CHANGE INTO MOHWELERENG STREET PROCEED UP TO HANS STRYDOM ROAD DROP OFF AND LOAD.

RETURN1:

FROM MAHWELERENG TURN LEFT INTO HANS STRYDOM ROAD, PROCEED TURN RIGHT INTO HINTER LAND DRIVE, PROCEED TURN LEFT INTO TSAMAYA ROAD PROCEED TURN LEFT INTO DENNEBOOM MAIN TAXI RANK, DROP OFF AND LOAD.

- 7.1.1.1 DENNEBOOM STATION MAIN TAXI RANK (Origin), LION BRIDGE\MOTIMALENYORA\EXT 4 TEMPORARY ALLOCATED TAXI RANK (Destination) - GPTSHMATA1910(1001MY1001MY00052076)FROM DENNEBOOM STATION MAIN TAXI RANK .TURN RIGHT INTO TSAMAYA ROAD PROCEED AND TURN RIGHT INTO PHIRI STREET PROCEED TURN LEFT INTO HINTER LAND DRIVE PROCEED AND TURN LEFT INTO BROADWAY DRIVE ,PROCEED AND JOIN PHATUDI STREET,PROCEED TURN LEFT INTO TSAMAYA ROAD ,PROCEED NAD TURN LEFT INTO THE DENNEBOOM MAIN TAXI RANK.DROP OFF AND LOAD.
- 7.1.1.1 DENNEBOOM STATION MAIN TAXI RANK (Origin), PHASE 5\RDP\LUSAKA\EXT11\EXT 5 TEMPORARY ALLOACTED TAXI RANK (Destination) - GPTSHMATA1911(1001MY1205RN00052079)FROM DENNEBOOM STATION MAIN TAXI RANK .TURN RIGHT INTO TSAMAYA ROAD PROCEED AND TURN RIGHT INTO SHILOBANE STREET DROP OFF AND LOAD,PROCEED TURN LEFT INTO HANS STRYDOM ROAD,PROCEED AND TURN RIGHT INTO HECTOR PIETERSON DRIVE DROP OFF AND LOAD.

RETURN BACK USING THE SAME ROUTES.

- 7.1.1.1 DENNEBOOM STATION MAIN TAXI RANK (Origin), MAHUBE\EXT10\EXT17 TEMPORARY ALLOCATED TAXI RANK (Destination) - GPTSHMATA1912(1001MY1000NP00052081)FROM DENNEBOOM STATION MAIN TAXI RANK .TURN RIGHT INTO TSAMAYA ROAD PROCEED AND TURN RIGHT INTO MALULEKE STREET, JOIN HANS STRYDOM,TURN LEFT IN TSAMAYA ROAD PROCEED AND TURN LEFT INTO DENNEBOOM STATION MAIN TAXI RANK.
- 7.1.1.1 DENNEBOOM STATION MAIN TAXI RANK (Origin), SANDS\MASEKO TEMPORARY ALLOCATED TAXI RANK (Destination) - GPTSHMATA1913(1001MY138EEQ00052086)FROM DENNEBOOM STATION MAIN TAXI RANK .TURN RIGHT INTO TSAMAYA ROAD PROCEED AND TURN LEFT INTO DR REBEIRO DRIVE, TURN RIGHT INTO SHABANGU STREET, AND PROCEED PASS MASEKO SHOPPING CENTRE, PROCEED AND JOIN TSOMO STREET, TURN LEFT INTO SIBANDA STREET, DROP OFF AND LOAD PROCEED TO WATERKLOOF STREET.THEN JOIN TSAMAYA ROAD, DROP OFF AND LOAD, THE PROCEED TO DENNEBOOM STATION MAIN TAXI RANK,

RETURN BACK USING THE SAME ROUTES.

7.1.1.2 DENNEBOOM STATION MAIN TAXI RANK (Origin), SANDS\KUBONE TEMPORARY ALLOCATED TAXI RANK (Destination) - GPTSHMATA1914(1001MY138AP600052094)FROM DENNEBOOM STATION MAIN TAXI RANK .TURN LEFT INTO TSAMAYA ROAD ,TURN RIGHT INTO MAKHUBELA STREET,DROP OFF AND LOAD ,JOIN KUBONE STREET,PROCEED INTO H.M PITJE STREET,TURN LEFT INTO TSOMO STREET DROP OFF AND LOAD,PROCEED TO BALEBOGENG CENTRE,DROP OFF AND LOAD.

RETURN BACK USING THE SAME ROUTES.

7.1.1.2 DENNEBOOM STATION MAIN TAXI RANK (Origin), NEW ROAD\B3 TEMPORARY ALLOCATED TAXI RANK (Destination) - GPTSHMATA1915(1001MY13743Y00052095)FROM DENNEBOOM STATION MAIN TAXI RANK LOAD, TURN LEFT INTO TSAMAYA ROAD, TURN RIGHT INTO MAKHUBELA STREET, DROP OFF AND LOAD, TURN LEFT INTO SHABANGU STREET, DROP OFF AND LOAD, TURN RIGHT INTO SIBANDA STREET, DROP OFF AND LOAD, PROCEED AND TURN RIGHT INTO MASEHLE STREET, DROP OFF AND LOAD, TURN RIGHT INTO KUBONE STREET, DROP OFF AND LOAD,

RETURN

FROM KUBONE STREET, PROCEED INTO MAKHUBELA STREET, DROP OFF AND LOAD, PROCEED AND TURN LEFT INTO TSAMAYA ROAD, DROP OFF AND LOAD, TURN RIGHT INTO DENNEBOOM STATION MAIN TAXI RANK.DROP OFF AND LOAD.

7.1.1.2 DENNEBOOM/MAMELODI EAST TAXI RANK (Origin), WATERKLOOF VIA HYPERAMA (INFORMALTAXI RANK) (Destination) - GPTSHMATA1917(1001MY1205O400052097)FROM DENNEBOOM/MAMELODI EAST TAXI RANK LOAD, PROCEED INTO MASAKHANE ROAD, DROP OFF AND LOAD PROCEED AND JOIN WATLOO ROAD, DROP OFF AND LOAD, PROCEED AND JOIN WATER MEYER STREET, DROP OFF AND LOAD, TURN LEFT INTO GLENWOOD ROAD, DROP OFF AND LOAD PROCEED AND TURN RIGHT INTO INGERSOL ROAD DROP OFF AND LOAD, PROCEED AND JOIN LOIS AVENUE DROP OFF AND LOAD, PROCEED STRAIGHT AND TURN RIGHT INTO HYPERAMA SHOPPING CENTRE DROP OFF AND LOAD.

RETURN BACK THE SAME ROUTE TO DENNEBOOM/ MAMELODI EAST TAXI RANK DROP OFF AND LOAD.

7.1.1.2 DENNEBOOM/MAMELODI EAST TAXI RANK (Origin), WATERKLOOF VIA LYNWOOD ROAD (BROOKLYN SHOPPING CENTRE) (Destination) - GPTSHMATA1918(1001MY1205O400052098)FROM DENNEBOOM/MAMELODI EAST TAXI RANK LOAD, PROCEED INTO MASAKHANE ROAD, PROCEED AND JOIN WATLOO ROAD, PROCEED AND JOIN WATER MEYER ROAD DROP OFF AND LOAD, PROCEED AND JOIN LYNBURG STREET DROP OFF AND LOAD, PROCEED AND TURN LEFT INTO GLENWOOD ROAD DROP OFF AND LOAD, TURN RIGHT INTO LYNWOOD ROAD DROP OFF AND LOAD, PROCEED STRAIGHT AND TURN LEFT INTO DUNCAN ROAD DROP OFF AND LOAD, TURN LEFT INTO CROWN STREET DROP OFF AND LOAD, PROCEED AND TURN RIGHT INTO BROOKLYN SHOPPING CENTRE DROP OFF AND LOAD.

RETURN BACK THE SAME ROUTE, DROP OFF AND LOAD.

7.1.1.2 DENNEBOOM/MAMELODI EAST TAXI RANK (Origin), ERASMUS KLOOF TAXI RANK (Destination) -GPTSHMATA1919(1001MY10011Q00052099)FROM DENNEBOOM/MAMELODI EAST TAXI RANK LOAD, PROCEED INTO MASAKHANE ROAD, TURN LEFT INTO SIMON VER MOOTEN ROAD DROP OFF AND LOAD, PROCEED STRAIGHT AND TURN LEFT INTO LYNWOOD ROAD DROP OFF AND LOAD, TURN RIGHT INTO HANS STRYDOM ROAD DROP OFF AND LOAD, PROCEED AND TURN LEFT INTO DELFY STREET DROP OFF AND LOAD, PROCEED AND TURN RIGHT INTO RUBEN STEIN ROAD DROP OFF AND LOAD, PROCEED STRAIGHT INTO ERASMUS KLOOF TAXI RANK DROP OFF AND LOAD.

RETURN BACK THE SAME ROUTE, AND DROPPING OFF AND LOAD.

7.1.1.2 DENNEBOOM/MAMELODI EAST TAXI RANK (Origin), SILVERLAKE TEMORARY ALLOCATED TAXI RANK (Destination) - GPTSHMATA1920(1001MY1000MM00052112)FROM DENNEBOOM/MAMELODI EAST TAXI RANK LOAD, PROCEED AND JOIN MASAKHANE ROAD, PROCEED AND JOIN SIMON VER MOOTEN ROAD DROP OFF AND LOAD, PROCEED AND TURN LEFT INTO LYNWOOD ROAD DROP OFF AND LOAD, PROCEED AND PASS HANSDRIJDOM ROAD, PROCEED STRAIGHT INTO SILVERLAKE TEMPORARY ALLOCATED TAXI RANK DROP OFF AND LOAD.

RETURN

FROM SILVERLAKE TEMPORARY ALLOCATED TAXI RANK LOAD, PROCEED AND JOIN LYNWOOD ROAD, PROCEED STRAIGHT AND TURN RIGHT INTO SIMON VER MOOTEN ROAD DROP OFF AND LOAD, PROCEED AND JOIN ZASAM STREET DROP OFF AND LOAD, PROCEED AND TURN RIGHT INTO MASAKHANE ROAD, PROCEED INTO DENNEBOOM/MAMELODI EAST TAXI RANK.

7.1.1.2 DENNEBOOM/MAMELODI EAST TAXI RANK (Origin), SILVERLAKE TEMORARY ALLOCATED TAXI RANK (Destination) - GPTSHMATA1920A1(1001MY1000MM00052113)FROM DENNEBOOM/MAMELODI EAST TAXI RANK LOAD, PROCEED INTO MASAKHANE ROAD, PROCEED AND JOIN SIMON VER MOOTEN ROAD DROP OFF AND LOAD, PROCEED AND TURN LEFT INTO OLD PRETORIA ROAD DROP OFF AND LOAD, PROCEED AND TURN RIGHT INTO LIBERTAS ROAD DROP OFF AND LOAD, PROCEED AND TURN LEFT INTO STELLENBERG ROAD DROP OFF AND LOAD, PROCEED AND PASS HANSDRIJDOM ROAD, PROCEED INTO TRADE CENTRE DROP OFF AND LOAD.

RETURN BACK THE SAME ROUTE, DROP OFF AND LOAD.

7.1.1.2 DENNEBOOM/MAMELODI EAST TAXI RANK (Origin), CONSTANTIA PARK TEMPORARY ALLOCATED TAXI RANK (Destination) - GPTSHMATA1921(1001MY1205OE00052114)FROM DENNEBOOM/MAMELODI EAST TAXI RANK LOAD, PROCEED AND JOIN MASAKHANE ROAD, PROCEED AND JOIN SIMON VER MOOTEN ROAD DROP OFF AND LOAD, PROCEED AND TURN RIGHT INTO LYNWOOD ROAD DROP OFF AND LOAD, PROCEED AND TURN LEFT INTO GENERAL LOUIS BOTHA AVENUE DROP OFF AND LOAD, PROCEED STRAIGHT AND TURN LEFT INTO ATTER BURY ROAD DROP OFF AND LOAD, PROCEED TURN RIGHT INTO WINDSOR DRIVE DROP OFF AND LOAD, PROCEED AND TURN RIGHT INTO JAQUELINE STREET DROP OFF AND LOAD, PROCEED TURN LEFT INTO SERENE STREET DROP OFF AND LOAD, PROCEED AND TURN LEFT INTO SERENE STREET DROP OFF AND LOAD, PROCEED AND TURN LEFT INTO ISIE SMUTS STREET DROP OFF AND LOAD, PROCEED AND TURN LEFT INTO DUVERNOY STREET DROP OFF AND LOAD, PROCEED STRAIGHT INTO CONSTANTIA PARK TEMPORARY ALLOCATED TAXI RANK DROP OFF AND LOAD.

RETURN BACK THE SAME ROUTE, DROP OFF AND LOAD.

7.1.1.2 DENNEBOOM/MAMELODI EAST TAXI RANK (Origin), ELARDUSPARK VIA MORELETA PARK TEMPORARY ALLOCATED TAXI RANK (Destination) - GPTSHMATA1922(1001MY1205MT00052115)FROM DENNEBOOM/MAMELODI EAST TAXI RANK LOAD, PROCEED AND JOIN MASAKHANE ROAD, PROCEED AND JOIN WATLOO ROAD, PROCEED AND JOIN WATER MEYER STREET DROP OFF AND LOAD, PROCEED AND TURN RIGHT INTO CUSSONIA STREET DROP OFF AND LOAD, PROCEED AND TURN LEFT INTO MEIRING NAUDE STREET DROP OFF AND LOAD, PROCEED AND CROSS LYNWOOD ROAD, PROCEED STRAIGHT INTO N1 SOUTH, PROCEED STRIAGHT AND TURN LEFT INTO DELMAS OFF RAMP, TURN RIGHT INTO ELARDUS PARK SHOPPING CENTRE DROP OFF AND LOAD.

RETURN BACK THE SAME ROUTE, DROP OFF AND LOAD.

7.1.1.2 DENNEBOOM/MAMELODI EAST TAXI RANK (Origin), WOODLOANDS/MORELETA EAST TEMPORARY ALLOCATED TAXI RANK (Destination) - GPTSHMATA1923(1001MY1205MW00052116)FROM DENNEBOOM/MAMELODI EAST TAXI RANK LOAD, PROCEED AND JOIN MASAKHANE ROAD, TURN LEFT INTO SIMON VER MOOTEN ROAD DROP OFF AND LOAD, PROCEED AND TURN LEFT INTO OLD PRETORIA ROAD DROP OFF AND LOAD, PROCEED TURN RIGHT INTO LIBERTAS ROAD DROP OFF AND LOAD, PROCEED TURN RIGHT INTO LIBERTAS ROAD DROP OFF AND LOAD, PROCEED TURN RIGHT INTO LIBERTAS ROAD DROP OFF AND LOAD, PROCEED TURN RIGHT INTO STELLENBERG AVENUE DROP OFF AND LOAD, PROCEED AND TURN RIGHT INTO HANS STRYDOM ROAD DROP OFF AND LOAD, PROCEED AND TURN LEFT INTO OLYMPUS DRIVE DROP OFF AND LOAD, PROCEED AND JOIN DEVILLE BOIS MARVIL DRIVE DROP OFF AND LOAD, PROCEED STRAIGHT UPTO OLYMPUS DRIVE DROP OFF AND LOAD, BOULEVARD AND GOLF COURT DROP OFF AND LOAD, PROCEED STRAIGHT UPTO OLIVEWOOD CENTRE DROP OFF AND LOAD, PROCEED STRAIGHT UPTO ELARDUS PARK SHOPPING CENTRE DROP OFF AND LOAD.

RETURN BACK THE SAME ROUTE, DROP OFF AND LOAD.

7.1.1.3 DENNEBOOM/MAMELODI EAST TAXI RANK (Origin), ONBEKEND/WELBEKEND TEMPORARY ALLOCATED TAXI RANK (Destination) - GPTSHMATA1924(1001MY1205UD00052118)FROM DENNEBOOM/MAMELODI EAST TAXI RANK LOAD, PROCEED AND JOIN MASAKHANE ROAD, PROCEED AND JOIN SIMON VER MOOTEN ROAD DROP OFF AND LOAD, PROCEED AND TURN LEFT INTO LYWOOD ROAD DROP OFF AND LOAD, PROCEED AND TURN RIGHT INTO HANS STRYDOM ROAD DROP OFF AND LOAD, PROCEED AND TURN LEFT INTO GARSFONTEIN ROAD DROP OFF AND LOAD, PROCEED AND PASS PRETORIA EAST HOSPITAL DROP OFF AND LOAD, PASS WOODLANDS BOULEVARD, MOOIKLOOF, RIETFONTIEN, GROOTFONTEIN, TIERPOORT, PROCEED AND TURN LEFT INTO R25 TO BRONKHORSPRUIT, PROCEED AND TURN LEFT INTO M6(LYNWOOD ROAD) DROP OFF AND LOAD.

RETURN BACK THE SAME ROUTE, DROP OFF AND LOAD.

7.1.1.3 DENNEBOOM/MAMELODI EAST TAXI RANK (Origin), BROOKLYN TAXI RANK (Destination) -GPTSHMATA1925(1001MY1000L300052119)FROM DENNEBOOM/MAMELODI EAST TAXI RANK LOAD, PROCEED AND JOIN MASAKHANE ROAD, PROCEED AND JOIN SIMON VER MOOTEN ROAD DROP OFF AND LOAD, PROCEED AND TURN RIGHT INTO N4, TO PRETORIA, PROCEED AND TURN LEFT INTO GORDON ROAD DROP OFF AND LOAD, PROCEED AND JOIN DUNCAN ROAD DROP OFF AND LOAD, PROCEED UPTO BROOKLYN SHOPPING CENTRE TAXI RANK DROP OFF AND LOAD.

RETURN ROUTE:

FROM BROOKLYN SHOPPING CENTRE TAXI RANK LOAD, PROCEED INTO DUNCAN STREET, PROCEED AND TURN RIGHT INTO LYNWOOD ROAD DROP OFF AND LOAD, PROCEED AND TURN LEFT INTO LYNBURN ROAD DROP OFF AND LOAD, PROCEED TURN RIGHT INTO WATER MEYER STREET DROP OFF AND LOAD, PROCEED AND JOIN WATLOO ROAD, TURN LEFT INTO ZASM ROAD, PROCEED STRAIGHT INTO DENNEBOOM/MAMELODI EAST TAXI RANK.

7.1.1.3 DENNEBOOM/MAMELODI EAST TAXI RANK (Origin), CENTURION TAXI RANK (Destination) -GPTSHMATA1926(1001MY1001KT00052120)FROM DENNEBOOM/MAMELODI EAST MAIN TAXI RANK, LOAD, PROCEED INTO MASAKHANE ROAD, PROCEED INTO WATLOO ROAD, PROCEED INTO WATERMEYER ROAD, PROCEED AND TURN RIGHT INTO N4 WEST, PROCEED ANDD TURN LEFT INTO N1 SOUTH, PROCEED AND OFFRAMP LEFT INTO JOHN VOSTER DRIVE, PROCEED AND TURN RIGHT INTO LENCHEN AVENUE, TURN LEFT INTO SOUTH STREET, TURN LEFT INTO CENTURION MAIN TAXI RANK, OFFLOAD AND LOAD.

RETURN TRIP.

FROM CENTURION MAIN TAXI RANK, LOAD, TURN RIGHT INTO SOUTH STREET, PROCEED AND TURN RIGHT INTO HEUEEL STREET, PROCEED AND TURN LEFT INTO JOHN VOSTER DRIVE, PROCEED AND TURN LEFT INTO N1 NORTH, PROCEED AND TURN LEFT INTO N4 EAST, PROCEED AND TURN LEFT INTO WATERMEYER ROAD, PROCEED AINTO WATLOO ROAD, TURN LEFT INTO ZASM STREET, PROCEED AND TURN RIGHT INTO MASAKHANE ROAD, PROCEED AND ENTER DENNEBOOM STATION MAIN TAXI RANK, OFFLOAD AND LOAD, 7.1.1.3 DENNEBOOM/MAMELODI EAST TAXI RANK (Origin), MIDRAND/ALEXANDRA/SANDTON CITY (Destination) -GPTSHMATA1927(1001MY1001KO10052121)FROM DENNEBOOM/MAMELODI EAST MAIN TAXI RANK, LOAD, PROCEED INTO MASAKHANE ROAD, PROCEED INTO WATLOO ROAD, PROCEED STRAIGHT INTO WATERMEYER ROAD, PROCEED AND TURN RIGHT INTO N4 WEST, PROCEED AND TURN LEFT N1 SOUTH, PROCEED AND PASS CENTURION, PROCEED TURN LEFT INTO OLD JOHANNESBURG ROAD, PROCEED AND TURN RIGHT INTO BRAKFONTEIN ROAD, PROCEED AND TURN LEFT INTO OLD JOHANNESBURG ROAD, PROCEED AND TURN RIGHT INTO R562 WEST, TURN LEFT INTO NOORDWYK LEYER ROAD, PLROCEED AND TURN LEFT INTO VODACOM BOULEVARD, OFFLOAD ONLY, TURN BACK INTO BOULEVARD ROAD, PROCEED AND TURN LEFT INTO NOORDWYK LEYER ROAD, PROCEED AND TURN LEFT INTO NEW ROAD AVENUE, PROCEED AND TURN RIGHT INTO OLD PRETORIA MAIN ROAD, PROCEED AND TURN LEFT INTO SUID STREET, PROCEED INTO MIDRAND TAXI RANK, OFFLOAD ONLY, TURN RIGHT INTO SUID STREET, TURN LEFT INTO OLD PRETORIA MAIN ROAD, PROCEED AND TURN RIGHT INTO ALLENDALE ROAD, TURN LEFT MI SOUTH, PROCEED AND OFFRAMP LEFT INTO WOODMEAD ROAD, PROCEED AND TURN LEFT INTO WOODMEAD DRIVE, PROCEED AND TURN RIGHT INTO PRETORIA MAIN ROAD, PROCEED AND TURN LEFT INTO WATT AVENUE, PROCEED AND TURN LEFT INTO THIRD AVENUE, PROCEED INTO ALEXANDER MAIN TAXI RANK, OFFLOAD ONLY, PROCEED AND TURN RIGHT INTO THIRD AVENUE, PROCEED AND TURN LEFT INTO OLD PRETORIA MAIN ROAD, PROCEED AND TURN RIGHT INTO M85 (ARTRIGHT DRIVE), PROCEED AND TURN LEFT INTO KATHERINE AVENUE, TURN RIGHT SANDTON CITY MAIN TAXI RANK, OFFLOAD AND LOAD.

RETURN BACK USING SAME ROUTE.

7.1.1.3 DENNEBOOM/MAMELODI EAST TAXI RANK (Origin), HAMMANSKRAAL/KOPANONG MAIN TAXI RANK (Destination) - GPTSHMATA1928(1001MY1001N100052122)FROM DENNEBOOM STATION MAIN TAXI RANK, LOAD, TURN LEFT INTO TSAMAYA ROAD, PROCEED STRAIGHT INTO STORMVOEL STREET, PROCEED AND TURN RIGHT INTO N1 NORTH, PROCEED TURN LEFT AT WALLMANSTHAL OFF RAMP, TURN RIGHT INTO R101 NORTH, PROCEED AND CROSS DOUGLAS ROAD, PROCEED AND TURN LEFT INTO HAMMANSKRAAL/KOPANONG MAIN TAXI RANK.

FROM HAMMANSKRAAL KOPANONG MAIN TAXI RANK, LOAD, TURN RIGHT INTO HERMAN STREET, TURN RIGHT INTO R101, TURN LEFT TOWARDS WALLMANSTHAL ROAD, PROCEED AND TURN RIGHT INTO N1 SOUTH, PROCEED AND TURN LEFT INTO STORMVOEL/MAMELODI OFF RAMP, PROCEED AND TURN LEFT STORMVOEL ROAD, PROCEED AND TURN RIGHT INTO MASAKHANE ROAD, TURN RIGHT INTO ZASM STREET, PROCEE INTO DENNEBOOM MAIN TAXI RANK. OFFLOAD AND LOAD

7.1.1.3 DENNEBOOM STATION MAIN TAXI RANK (Origin), EKANGALA TEMPORARY ALLOCATED TAXI RANK (Destination) - GPTSHMATA1929(1001MY1201D410052123)FROM DENNEBOOM STATION LOAD, TURN RIGHT INTO TSAMAYA ROAD, PROCEED AND TURN LEFT INTO BAVIAAN ROAD,PROCEED AND RIGHT INTO CULLINAN ROAD, PROCEED AND PASS CULLINAN SHOPPING CENTRE, PROCEED AND TURN LEFT INTO BRONKORSPRUIT ROAD, PROCEED AND TURN RIGHT INTO EKANGALA TAXI RANK, OFFLOAD AND LOAD.

RETURN SAME ROUTE

7.1.1.3 DENNEBOOM/MAMELODI EAST TAXI RANK (Origin), WONDERBOOM STATION/WONDERPARK/ROSSLYN (Destination) - GPTSHMATA1931(1001MY1000N800052124)FROM DENNEBOOM/MAMELODI EAST TAXI RANK LOAD, INTO TSAMAYA ROAD PROCEED AND JOIN STORMVOEL PROCEED TURN RIGHT INTO N1 TO PIETERSBURG PROCEED TURN LEFT INTO ZAMBESI DRIVE PROCEED PASS KOLONADE, SINOVILLE PROCEED AND TURN RIGHT INTO LAVENDER ROAD, TURN LEFT INTO ONDERSTEPOORT ROAD TURN LEFT INTO M1 TO PRETORIA PROCEED UPTO WONDERBOOM STATION DROP OFF AND LOAD, TURN RIGHT INTO RACHEL DE BEER STREET PROCEED PASS THERESA PARK DROP OFF, PROCEED ON RACHEL DE BEER, PROCEED AND JOIN BRITS ROAD, CROSS OVER (R80) MABOPANE HIGHWAY TURN RIGHT INTO HEINRICH AVENUE TURN RIGHT INTO WONDERPARK SHOPPING CENTRE DROP OFF AND LOAD, FROM WONDERPARK SHOPPING CENTRE TURN LEFT INTO HEINRICH AVENUE TURN LEFT INTO BRITS ROAD PROCEED AND TURN LEFT INTO R80 MABOPANE HIGHWAY PROCEED UNTIL AT ROSSLYN OFF RAMP TURN LEFT INTO BRITS ROAD PROCEED AND JOIN ROSSLYN ROAD INTO ROSSLYN SHOPPING CENTRE DROP OFF AND LOAD,

RETURN BACK SAME ROUTE TO WONDERBOOM STATION, TURN RIGHT INTO ONDERSTEPOORT ROAD PROCEED AND TURN RIGHT INTO LAVENDER ROAD PROCEED AND TURN LEFT INTO ZAMBESI ROAD PROCEED, PASS SINOVILLE, PASS KOLONADE PROCEED AND TURN RIGHT INTO N1 SOUTH PROCEED AND TURN LEFT INTO STORNVOEL / MAMELODI OFF RAMP PROCEED AND TURN LEFT STORMVOEL ROAD TURN RIGHT INTO MASAKHANE ROAD TURN RIGHT INTO ZASM STREET, TURN RIGHT INTO DENNEBOOM STATION DROP OFF.

7.1.1.3 DENNEBOOM/MAMELODI EAST TAXI RANK (Origin), WONDERBOOM STATION/WONDERPARK/ROSSLYN (Destination) - GPTSHMATA1931A1(1001MY1000N900052125)FROM DENNEBOOM/MAMELODI EAST TAXI RANK LOAD, INTO TSAMAYA ROAD PROCEED AND JOIN STORMVOEL PROCEED TURN RIGHT INTO N1 TO PIETERSBURG PROCEED TURN LEFT INTO ZAMBESI DRIVE PROCEED PASS KOLONADE, SINOVILLE PROCEED 7 AND TURN RIGHT INTO LAVENDER ROAD, TURN LEFT INTO ONDERSTEPOORT, PROCEED AND PASS AKASIA, PROCEED AND JOIN BRITS ROAD PROCEED AND JOIN ROSSELYN ROAD, PROCEED STRAIGHT INTO ROSSLYN TAXI RANK DROP OFF AND LOAD.

RETURN BACK THE SAME ROUTE. DROP OFF AND LOAD.

7.1.1.3 DENNEBOOM/MAMELODI EAST TAXI RANK (Origin), TEMBISA OAKMOOR TAXI RANK (Destination) -GPTSHMATA1932(1001MY1001MK10052126)FROM DENNEBOOM/MAMELODI EAST TAXI RANK LOAD, PROCEED AND JOIN MASAKHANE ROAD, PROCEED AND JOIN WATLOO ROAD, PROCEED AND JOIN WATER MEYER ROAD, TURN RIGHT INTO N4 WEST, PROCEED AND TURN LEFT INTO N1 SOUTH, PROCEED TURN LEFT INTO JAN SMUTS OFF RAMP (R21) PROCEED AND TURN LEFT INTO OLIFANTSFONTEIN OFF RAMP, TURN RIGHT OLD KEMPTON PARK ROAD DROP OFF, PROCEED STRAIGHT AND TURN LEFT INTO OLD KEMPTON PARK DROP OFF ROAD, TURN RIGHT INTO TEMBISA SOUTH ROAD DROP OFF, PROCEED AND TURN LEFT INTO BRIAN MAZIBUKO STREET DROP OFF, PROCEED STRAIGHT INTO TEMBISA OAKMOOR TAXI RANK DROP OFF AND LOAD.

RETURN BACK THE SAME ROUTE.

7.1.1.3 DENNEBOOM/MAMELODI EAST TAXI RANK (Origin), TEMBISA OAKMOOR TAXI RANK (Destination) -GPTSHMATA1932A1(1001MY1001MK10052127)FROM DENNEBOOM/MAMELODI EAST TAXI RANK LOAD, PROCEED AND JOIN MASAKHANE ROAD, PROCEED AND JOIN WATLOO ROAD, PROCEED AND JOIN WATER MEYER ROAD, TURN RIGHT INTO N4 WEST, PROCEED AND TURN LEFT INTO N1 SOUTH, PROCEED TURN LEFT INTO BOTHA AVENUE, DROP OFF AT IRENE STATION, PROCEED AND JOIN IRENE ROAD, PROCEED STRAIGHT UNTIL AT OLIFANTS FONTEIN ROAD DROP OFF, PROCEED AND PASS TEMBISA HOSPITAL DROP OFF, PROCEED AND JOIN BRIAN MAZIBUKO STREET, PROCEED STRAIGHT INTO TEMBISA OAKMOOR TAXI RANK DROP OFF AND LOAD.

RETURN BACK THE SAME ROUTE.

7.1.1.4 DENNEBOOM STATION MAIN TAXI RANK (Origin), NELLMAPIUS\EXT1,2,3,4 (Destination) -GPTSHMATA1916(1001MY1001PO00052312)FROM DENNEBOOM STATION MAIN TAXI RANK .TURN LEFT INTO MASAKHANE ROAD,JOIN SIMON VERMOOTEN ROAD,DROP OFF AND LOAD,TURN LEFT INTO PRETORIA ROAD,TURN LEFT INTO LOV DRIVE AVENUE INTO NELLMAPIUS. DROP OFF AND LOAD.

RETURN BACK THE SAME ROUTES.

5) 1 x 13 (Seating)

- 1) AOGPGP0113020 2) LM SEKHAOLELO 8709290822087 6
- 3) 19963 BUFFALO STR, MAMELODI EAST, TSHWANE, 0122 MAMELODI AMALGAMATED TAXI ASSOCIATION

Gazette Number: GPGTSHW 624 (26 Mar 2013)

4) LGPGP0118330 Amendment of Route

6)

- 7.1.) Proposed List of Routes
- 7.1.1.) Minibus taxi-type service
- 7.1.1.1. DENNEBOOM/MAMELODI EAST TAXI RANK (Origin), Cullinan (Oak Ave & R513) (Destination) -GPTSH(MATA)1930(1001QA1000Q210120460)FROM DENNEBOOM/ MAMELODI EAST TAXI RANK LOAD, TURN RIGHT INTO TSAMAYA ROAD, PROCEED AND TURN LEFT INTO BAVIAAN ROAD, PROCEED AND RIGHT INTO CULLINAN ROAD, PROCEED STRAIGHT INTO CULLINAN SHOPPING CENTRE DROP OFF AND LOAD,AND RETURN BACK SAME ROUTE TO DENNEBOOM /MAMELODI EAST TAXI RANK.
- 7.1.1.2. DENNEBOOM STATION MAIN TAXI RANK (Origin), DENNILTON MAIN TAXI RANK* (Destination) -GPSTH(MATA)1933 (1001MY10020G00170533)FROM DENNEBOOM/ MAMELODI EAST TAXI RANK LOAD, TURN RIGHT INTO TSAMAYA ROAD, PROCEED AND TURN LEFT INTO BAVIAAN ROAD, PROCEED STRAIGHT AND JOIN MOLOTO, PROCEED AND PASS MOLOTO VILLAGE, PROCEED AND TURN LEFT INTO KWAMHLANGA TAXI RANK, OFF LOAD AND RETURN BACK TO MOLOTO ROAD, PROCEED AND TURN RIGHT INTO DENNILTON ROAD, PROCEED AND OFFF LOAD AT MOTHETSI SHOPPING CENTER, PHILADELPHIA HOSPITAL, TURN RIGHT INTO VERINA ROAD, TURN LEFT INTO DENNILTON TAXI RANK, OFFLOAD AND LOAD.

RETURN BACK SAME ROUTE TO DENNEBOOM /MAMELODI EAST TAXI RANK.

- 7.1.1.3. DENNEBOOM STATION MAIN TAXI RANK (Origin), Gapamadi (Greater Groblersdal Rural) (Destination) -GPSTH(MATA)1934 (1001MY52096L10170534)DENNEBOOM /MAMELODI EAST TAXI RANK. GA-GAPANE MAIN TAXI RANK FROM DENNEBOOM/MAMELODI EAST TAXI RANK, LOAD, TURN LEFT INTO TSAMAYA ROAD, PROCEED STRAIGHT AND JOIN STORMVOEL ROAD, TURN RIGHT INTO N1 NORTH, OFFRAMP INTO TZANEEN ROAD, PROCEED AND PASS PIETERSBURG, TURN RIGHT INTO SOLOMON DALE ROAD, PROCEED AND PASS MOEKETSI RAILWAY STATION, JOIN DUIWELKLOOF ROAD, TURN LEFT INTO MODJADJI DRIVE, TURN LEFT INTO GA-KGAPANE MAIN TAXI RANK. OFF-LOAD AND LOAD. RETURN BACK SAME ROUTE TO DENNEBOOM /MAMELODI EAST TAXI RANK.
- 7.1.1.4. DENNEBOOM\MAMELODI MAIN TAXI RANK (Origin), CENTURION TAXI RANK (Destination) -GPTSH(MATA)1935(1001P91001KT00170561)ALTERNATIVE: From N1 turn left into Rigel Avenue, turn right into Rigel Avenue proceed straight and turn left into Nepture street proceed and turn left into Orion street and turn right into Muskejaad street proceed turn right into Cliff street proceed into Skilpal street proceed and turn left into Elephant street

proceed and turn left into Cliff street. Proceed and off rand into Delmas Road turn right into Hans strydom proceed and join M10 Sunderland Ridge turn left into Kruger Avenue turn right into Hofmeyer turn left into Botha Avenue proceed and turn right into M19 Cantonment Road.

Proceed and join Rabie proceed and turn left into Jean Avenue proceed and turn right into Hendrick Verwoed Avenue. Proceed and turn left into Embarkment road proceed and turn right into Gordon Hood and turn left into Heuwel Avenue proceed and turn right into Mike Crawford street proceed into Centurion taxi rank. RETURN ROUTE FROM CENTURION TO MAMELODI

Nellmapius to John Voster.

From Centurion main taxi rank proceed and turn right into South street proceed and turn right into Heuwel street proceed and turn left into John Voster proceed and turn left into Nellmapius road proceed straight pass R21 proceed and turn left into Delmas Road proceed and turn right into N1 north proceed and join N4 proceed and turn left into Water Meyer proceed and join Watloo Road proceed and turn right into Tsamaya Road, proceed and turn right into Denneboom main taxi rank.

7.1.1.5. Silverton (Old Pretoria Rd) (Origin), EASTLYN PLAZA MAIN TAXI RANK (Destination) -

GPTSH(MATA)1936(1000PH1001TZ00170565)From Silverton station on Moreleta street proceed straight towards west turn right into Dykor street proceed straight, turn left into Stormvoel street proceed straight turn right into Malgas road and turn left into East Lynn taxi rank. Drop off and load all the way.

B. From Silverton station on Moreleta street towards west proceed straight turn right into Cresswell street proceed turn left into koedoespoort street proceed straight into Baviaanspoort road and turn left into Malgas street and turn left into East Lynn taxi tank. Drop off and load all the way.

7.1.1.6. Silverton (Old Pretoria Rd) (Origin), Silverton (Old Pretoria Rd) (Destination) -

GPTSH(MATA)1937(1000PH1000PH00170570)FROM SILVERTON RAILWAY STATION TO AROUND SILVERTON AREA

From Silverton station on Moreleta street towards west proceed straight turn left into Cresswell street proceed turn right into Pretoria Road proceed straight turn left into Cussonia street proceed straight turn left into Onida street proceed join Fakkel street proceed straight turn left into Moreleta street to Silverton station load and off load. Drop off and load all the way.

B. From Silverton station on Moreleta street toward west into Dykor street proceed straight turn left into Pretoria street

proceed and turn right into Fakkel street proceed and turn left into President street proceed straight turn left into Van wyk street proceed straight turn left into Jansmyn street proceed and turn right into Fountain street proceed turn left into Moreleta street. Proceed up to Silverton station informal taxi rank, drop off and load all the way.

7.1.1.7. DENNEBOOM\MAMELODI MAIN TAXI RANK (Origin), DE LA REY (Lyttleton Manor) (Destination) -GPTSH(MATA)1938(1001P91372YD00170574)ALTERNATIVE

From Denneboom - Simon Ver Mooten turn left proceed - drop and load on corner Hans Strydom (M10) and R104 (Bronkhorstpruit) proceed straight drop and load into Mooiplaas A.H. proceed into Pienaarspoort A.H. area drop and load proceed and turn right on R515 (R25) Kempton park.

Proceed into Bapsfontein A.H. Road. Proceed drop & load in Donkerhoek A.H. area proceed drop/load in Boschkop A.H. area proceed drop/load in Kanana informal settlement area.

Proceed and turn left into R25 drop/load on Rietfontein A.H. area proceed drop/load in Dorstfontein A.H. area proceed drop/load in Vaalbank A.H. area. Proceed and turn left into Dela Ray street proceed turn right into Lamhan street informal taxi rank.

Return the same route drop off and load all the way.

RETURN ROUTE

From Onbekend informal taxi rank proceed straight on R25 Bronkhorstpruit Road proceed and pass corner M6 and R25 informal taxi rank proceed on R25 north and turn left into R515 (R25) proceed and turn left into R104 proceed and turn right into Hans Strydom proceed into Mamelodi East taxi rank drop off and load all the way.

7.1.1.8. DENNEBOOM/MAMELODI EAST TAXI RANK (Origin), SOSHANGUVE (SOSHANGUVE) (Destination) -

GPTSH(MATA)1936A(1001QA1000MW00170899)From Denneboom Taxi Rank in Mamelodi via Stormvoel Road into N1 High way join to Bakwena Platinum Road- join Mabopane High Way (R80) - join Commissioner Street- proceed and turn right into Buitekant Street - proceed and turn left into Rietgat Taxi Rank and back to Mamelodi using the same route off loading only.

From Rietgat Taxi rank in Soshanguve- turn right into Buitekant Street- proceed into Commissioner Street - join Mabopane High Way (R80) join Bakwena Platinum Road join N1 High Way into Stormvoel Road turn right into Denneboom Taxi rank off loading only and return back to Soshanguve using the same route. ALTERNATIVE ROUTE

From Denneboom Taxi Rank in Mamelodi turn left into Stormvoel road, proceed with Stormvoel road, turn right into N1 Pietersburg High Way proceed and turn left into Walmanstal R163 road proceed and turn right into Hammanskraal R101 road, turn right into Rooival R101 road proceed and turn right into Soutpans M35 road, proceed and turn left into Soshanguve road and turn right into Commissioner road proceed and turn right into Buitekant Street proceed and turn left into Rietgat Taxi Rank in Soshanguve and return using the same route(back to denneboom taxi rank) in Mamelodi,

- 7.1.1.9. MAMELODI EAST TEMPORARY ALLOCATED TAXI RANK (Origin), ROSSLYN MAIN TAXI RANK (Destination) -GPTSH(MATA)1931A1(10024D1001Q600170903)From Mamelodi East informal Taxi Rank join Baviaan Road proceed and turn left into Zambezi/ cullinan Road proceed, drop and load at Baviaanspoort, kameeldrift, Zambezi Shopping mall, kolonade, Sinoville proceed and turn right into Lavender road, turn left into Onderstepoort, proceed and pass Akasia proceed and join Brits Road proceed and join Rosslyn road proceed and turn left into Rosslyn Shopping Centre proceed and turn left into Rosslyn Taxi Rank drop and load all the way.
- 7.1.1.1 DENNEBOOM STATION MAIN TAXI RANK (Origin), PRETORIA BLOED STREET MAIN TAXI RANK (Destination) -GPTSHMATA1901(1001MY10010L00052037)FŘOM DENNEBOOM/MAMELODI EAST TAXI RANK, LOAD, TURN LEFT INTO TSAMAYA ROAD, PROCEED TO WATLOO ROAD, TURN RIGHT INTO OLD PRETORIA ROAD, PROCEED INTO CHURCH STREET, PROCEED AND TURN LEFT INTO PRINSLOO STREET, TURN RIGHT INTO PRETORIUS STREET, TURN RIGHT INTO VANDER WALT STREET, PROCEED AND TURN RIGHT INTO BLOED STREET TAXI RANK, OFFLOAD AND LOAD. OFFLOAD AND LOAD ALL THE WAY.

RETURN ROUTE:

FROM BLOED STREET MAIN TAXI RANK, LOAD, TURN RIGHT INTO PRINSLOO STREET, PROCEED AND TURN LEFT INTO VERMELEUN STREET, PROCEED INTO CHURCH STREET, PROCEED TO OLD PRETORIA ROAD, PROCEED AND TURN LEFT INTO WATLOO ROAD, TURN INTO ZASM STREET, TURN INTO MASAKHANE ROAD, PROCEED AND ENTER DENNEBOOM/ MAMELODI EAST TAXI RANK, OFFLOAD AND LOAD ALL THE WAY.

7.1.1.1 DENNEBOOM\MAMELODI MAIN TAXI RANK (Origin), PRETORIA CBD (Destination) -GPTSHMATA1901A1(1001MY1001OL00052038)ALTERNATIVE 1. FROM DENNEBOOM STATION MAIN TAXI RANK, PROCEED AND JOIN PRETORIUS STREET, COLBAYN, PROCEED AND TURN LEFT INTO HEMILTON ROAD, TURN RIGHT IN EASLYN STREET, PROCEED TO SUNNYSIDE, JOIN SKINNER STREET, TURN RIGHT VAN DER WALT STRET, PROCEED INTO BLOED STREET, PROCEED TO BLOED STREET MAIN TAXI RANK, OFFLOAD ONLY,

RETURN ROUTE

FROM BLOED STREET MAIN TAXI RANK, TURN RIGHT INTO BOOM STREET, TURN RIGHT INTO PRINSLOO STREET, LOAD, PROCEED AND TURN LEFT INTO SCHOEMAN STREET, PROCEED STRAIGHT INTO N4 EAST, TURN LEFT INTO WATERMEYER STREET, PROCEED STRAIGHT INTO WATLOO ROAD, PROCEED AND TURN LEFT INTO ZASM STREET, PROCEED AND TURN RIGHT INTO MASAKHANE STREET, PROCEED AND ENTER DENNEBOOM STATION MAIN TAXI RANK, OFFLOAD AND LOAD.

214 No. 36341

7.1.1.1 DENNEBOOM STATION MAIN TAXI RANK (Origin), BOSMAN STATION TAXI RANK (Destination) -GPTSHMATA1902(1001MY1001K100052041)FROM DENNEBOOM STATION MAIN TAXI RANK, LOAD, PROCEED STRAIGHT INTO MASAKHANE ROAD, PROCEED STRAIGHT INTO WATLOO ROAD, PROCEED STRAIGHT INTO WATERMEYER ROAD, PROCEED AND TURN RIGHT INTO N4 WEST, PROCEED STRAIGHT INTO PRETORIUS STREET, PROCEED AND TURN LEFT INTO GORDON ROAD, LOAD AND OFFLOAD, PROCEED AND TURN RIGHT INTO DUNCAN STREET, OFFLOAD ONLY, PROCEED AND TURN RIGHT INTO LYNWOOD ROAD, LOAD AND OFFLOAD, PROCEED AND TURN RIGHT INTO PARK STREET, OFFLOAD, PROCEED AND PASS LOFTUS STADIUM, PROCEED AND TURN LEFT INTO ANDRIES STREET OFFLOAD PROCEED AND TURN RIGHT INTO BOSMAN STATION MAIN TAXI RANK, LOAD AND OFFLOAD.

RETURN USING SAME ROUTE:

7.1.1.1 DENNEBOOM/MAMELODI EAST TAXI RANK (Origin), MARABASTAD VIA GEZINA/SOUTPAN/CHAMBELIN (Destination) - GPTSHMATA1903(1001MY1001IF00052042)(A) FROM DENNEBOOM TAXI RANK, LOAD, TURN LEFT INTO TSAMAYA ROAD, PROCEED TO STORMVEOL ROAD, PROCEED TO MICHAEL BRINK STREET, TURN LEFT INTO D.F. MALAN, TURN RIGHT INTO H.F VERWOED DRIVE, PROCEED AND TURN RIGHT INTO DR SALVAGE ROAD, PROCEED TURN LEFT INTO BLOED STREET, PROCEED TURN RIGHT INTO JERUSALEM STREET, PROCEED AND ENTER JERUSALEM TAXI RANK, OFFLOAD AND LOAD ALL THE WAY.

RETURN ROUTE:

FROM JERUSALEM TAXI RANK, LOAD, PROCEED TO BOOM STREET, PROCEED AND TURN LEFT INTO DR SALVAGE STREET, PROCEED AND TURN LEFT INTO VOORTREKKER ROAD, PROCEED TURN RIGHT INTO FREDERIKA STREET, PROCEED AND STURN RIGHT INTO FRATES STREET, PROCED AND TURN LEFT INTO MICHAEL BRIK, PROCEED TO STORMVOEL ROAD, PROCEED AND TURN RIGHT INTO MASAKHANE ROAD, PROCEED AND TURN RIGHT INTO ZASM STREET, TURN RIGHT INTO MASAKHANE STREET, PROCEED AND ENTER DENNEBOOM TAXI RANK, OFFLOAD AND LOAD ALL THE WAY.

7.1.1.1 DENNEBOOM/MAMELODI EAST TAXI RANK (Origin), MARABASTAD VIA GEZINA/SOUTPAN/CHAMBELIN (Destination) - GPTSHMATA1903A1(1001MY1001IF00052044)FROM DENNEBOOM TAXI RANK, LOAD, TURN LEFT INTO TSAMAYA ROAD, PROCEED TO STORMVOEL, PROCEED AND TURN LEFT INTO SOUTPAN ROAD, PROCEED TO BLOED STREET, OFFLOAD ONLY, TURN RIGHT INTO JERUSALEM STREET, PROCEED AND ENTER JERUSALEM TAXI RANK, OFFLOAD AND LOAD ALL THE WAY.

RETURN ROUTE:

FROM JERUSALEM TAXI RANK, LOAD, TURN RIGHT INTO BOOM STREET, PROCEED TO DR SALVAGE, PROCEED TO SOUTPAN ROAD, PROCEED AND TURN LEFT INTO SOUTPAN, PROCEED INTO MICHAEL BRINK, PROCEED TO STORMVOEL, PROCEED TO MASAKHANE ROAD, PROCEED AND TURN RIGHT INTO ZASM STREET, TURN RIGHT INTO MASAKHANE STREET, PROCEED AND ENTER DENNEBOOM TAXI RANK, OFFLOAD AND LOAD ALL THE WAY.

7.1.1.1 DENNEBOOM/MAMELODI EAST TAXI RANK (Origin), MARABASTAD VIA GEZINA/SOUTPAN/CHAMBELIN (Destination) - GPTSHMATA1903A2(1001MY1001IF00052045)FROM DENNEBOOM TAXI RANK, TURN RIGHT INTO TSAMAYA ROAD, PROCEED TO STORMVOEL ROAD,PROCEED TO MICHAEL BRINK, TURN LEFT INTO CHAMBERLIAN ROAD, PROCEED TURN RIGHT INTO SOUTPAN ROAD,PROCEED TO BLOED STREET, OFFLOAD ONLY, TURN RIGHT INTO JERUSALEM STREET, PROCEED AND ENTER JERUSALEM TAXI RANK, OFFLOAD AND LOAD ALL THE WAY.

RETURN ROUTE:

FROM JERUSALEM TAXI RANK, LOAD, TURN RIGHT INTO BOOM STREET, PROCEED TO DR SALVAGE, PROCEED TO SOUTPAN ROAD, PROCEED AND TURN LEFT INTO SOUTPAN, PROCEED TO STORMVOEL, PROCEED TO MASAKHANE ROAD, PROCEED AND TURN RIGHT INTO ZASM STREET, TURN RIGHT INTO MASAKHANE STREET, PROCEED AND ENTER DENNEBOOM TAXI RANK, OFFLOAD AND LOAD ALL THE WAY

7.1.1.1 DENNEBOOM/MAMELODI EAST TAXI RANK (Origin), MARABASTAD VIA GEZINA/SOUTPAN/CHAMBELIN (Destination) - GPTSHMATA1903A3(1001MY1001IF00052051)FROM MAMELODI EAST TAXI RANK, LOAD, TURN LEFT INTO TSAMAYA ROAD, TURN RIGHT INTO CROSS ROAD, PROCEED INTO LEDWABA STREET, PROCEED INTO SIBANDA STREET, TURN RIGHT INTO TSAMAYA ROAD, PASS DENNEBOOM TAXI RANK, PROCEED TO STORMVEOL ROAD, PROCEED TO MICHAEL BRINK STREET, TURN LEFT INTO D.F. MALAN, TURN RIGHT INTO H.F VERWOED DRIVE, PROCEED AND TURN RIGHT INTO DR SALVAGE ROAD, PROCEED TURN LEFT INTO BLOED STREET, PROCEED TURN RIGHT INTO JERUSALEM STREET, PROCEED AND ENTER JERUSALEM TAXI RANK, OFFLOAD AND LOAD ALL THE WAY.

RETURN ROUTE:

FROM JERUSALEM TAXI RANK, LOAD, PROCEED TO BOOM STREET, PROCEED AND TURN LEFT INTO DR SALVAGE STREET, PROCEED AND TURN LEFT INTO VOORTREKKER ROAD, PROCEED TURN RIGHT INTO

FREDERIKA STREET, PROCEED AND TURN RIGHT INTO FRATES STREET, PROCEED AND TURN LEFT INTO MICHAEL BRINK, PROCEED TO STORMVOEL ROAD, PROCEED AND TURN RIGHT INTO MASAKHANE ROAD, PROCEED INTO TSAMAYA ROAD, TURN LEFT INTO SIBANDA STREET, TURN RIGHT INTO LEDWABA STREET, PROCEED INTO CROSS ROAD, PROCEED AND TURN LEFT INTO TSAMAYA ROAD, PROCEED AND ENTER MAMELODI EAST TAXI RANK, OFFLOAD AND ALL THE WAY.

7.1.1.1 DENNEBOOM/MAMELODI EAST TAXI RANK (Origin), MARABASTAD VIA GEZINA/SOUTPAN/CHAMBELIN (Destination) - GPTSHMATA1903A4(1001MY1001IF00052052)FROM MAMELODI EAST TAXI RANK, LOAD, TURN LEFT INTO TSAMAYA ROAD, TURN RIGHT INTO CROSS ROAD, PROCEED INTO LEDWABA STREET, PROCEED INTO SIBANDA STREET, TURN RIGHT INTO TSAMAYA ROAD, PASS DENNEBOOM TAXI RANK, PROCEED TO STORMVEOL ROAD, TURN LEFT INTO SOUTPAN ROAD, PROCEED TO DR SALVAGE ROAD, PROCEED STRAIGHT INTO BLOED STREET, OFFLOAD AND LOAD, PROCEED AND TURN RIGHT INTO JERUSALEM STREET, PROCEED AND ENTER MARABASTAD MAIN TAXI RANK, OFFLOAD AND LOAD.

RETURN USING SAME ROUTE

7.1.1.1 NELLMAPIUS TAXI RANK (Origin), MARABASTAD\JERUSELEM TAXI RANK (Destination) -GPTSHMATA1904(1000PO1001IF00052069)FROM NELLMAPIUS TOWNSHIP MAIN TAXI RANK, LOAD, PROCEED TO ALWYN STREET, TURN RIGHT INTO OLD PRETORIA STREET,TURN RIGHT INTO HANS STRYDOM, TURN RIGHT INTO N4 WEST,PROCEED TO PRETORIUS STREET, PROCEED AND TURN RIGHT INTO BOSMAN STREET,PROCEED TURN LEFT INTO BLOEDSTREET, PROCEED TURN RIGHT INTO JERUSALEM STREET, PROCEED AND ENTER JERUSALEM TAXI RANK, OFFLOAD AND LOAD.

RETURN ROUTE:

FROM JERUSALEM TAXI RANK, LOAD, PROCEED TO BOOM STREET, PROCEED AND TURN RIGHTY INTO ANDRIES STREET, PROCEED AND TUR NLEFT INTO SCHOEMAN STREET, PROCEED TO N2 EAST, PROCEED, TURN HANS STRYDOM STREET, PROCEED AND TURN LEFT INTO OLD PRETORIA ROAD, PROCEED AND TURN ALWYN STREET, PROCEED AND ENTER NELLMAPIUS TOWN, OFFLAOD AND LOAD ALL THE WAY.

7.1.1.1 NELLMAPIUS MAIN TAXI RANK (Origin), PRINSLOO TEMPORARY ALLOCATED TAXI RANK (Destination) -GPTSHMATA1905(1000PN1000LT00052070)FROM NELLMAPIUS MAIN TAXI RANK, LOAD, PROCEED TO ALWYN STREET, TURN RIGHT INTO OLD PRETORIA ROAD, PROCEED TO CHURCH STREET, PROCEED AND TUR NLEFT IJNTO PRINSLOO STREET, TURN RIGHT INTO PRETORIA STREET, PROCEED AND TURN RIGHT INTO VANDERWALT STREET, PROCEED TO BLOED TAXI RANK, OFFLOAD, PROCEED AND TURN RIGHT INTO BOOM STREET, PROCEED INTO PRINSLOO STREET, AND ENTER PRINSLOO STREET TEMPORARY RANK, OFFLOAD AND LOAD ALL THE WAY.

RETURN ROUTE:

FROM PRINSLOO STREET TEMPORARY TAXI RANK, LOAD, PROCEED AND TURN LEFT INTO CHURCH STREET, PROCEED TO OLD PRETORIA ROAD, PROCEED AND TURN LEFT INTO ALWYN STREET, AND ENTER NELLMAPIUS TAXI RANK, OFFLOAD AND LOAD ALL THE WAY.

7.1.1.2 NELLMAPIUS MAIN TAXI RANK (Origin), BOSMAN STATION TAXI RANK (Destination) -GPTSHMATA1906(1000PN10012J00052071)FROM NELLMAPIUS TAXI RANK, LOAD, PROCEED TO ALWYN STREET, TURN LEFT INTO LESEDI STREET, PROCEED TO OLD PRETORIA ROAD, TURN LEFT INTO SIMON VERMOTEN, PROCEED AND TURN RIGHT INTO N4, PROCEED TO PRETORIUS STREET, TURN LEFT INTO PAUL KRUGER STREET,TURN RIGHT INTO SCHIDING STREET,PROCEED TO BOSMAN STATION, OFFLOAD,

RETURN BY TURNING RIGHT INTO JACOB MAREE STREET, TURN RIGHT INTO SCHOEMAN STREET, BACK INTO N4 EAST, PROCEED TURN LEFT INTO SIMON VERMOTEN, PROCEED AND TURN RIGHT INTO OLD PRETORIA ROAD, PROCEED AND ENTER NELLMAPIUS TAXI RANK, OFFLOAD AND LOAD ALL THE WAY.

7.1.1.2 NELLMAPIUS MAIN TAXI RANK (Origin), PRETORIA BLOED STREET MAIN TAXI RANK (Destination) -GPTSHMATA1907(1000PN1001OL00052072)FROM NELLMIPIUS TAXI RANK, LOAD, PROCEED INTO ALWYN STREET, TURN RIGHT INTO OLD PRETORIA ROAD, PROCEED AND TURN LEFT INTO WATERMEYER ROAD, PROCEED AND TURN RIGHT INTO N4 WEST, PROCEED TO PRETORIA STREET, PROCEED AND TURN RIGHT INTO BEATRICE STREET, PROCEEDAND TURN LEFT INTO DR SALVAGE ROAD, PROCEED TO BLOED STREET, OFFLOAD AND LOAD ALL THE WAY.

RETURN ROUTE:

FROM BLOED STREET, LOAD, TURN RIGHT INTO BOOM STREET, PROCEED AND TURN RIGHT INTO PRINSLOO STREET, PROCEED AND TURN RIGHT INOT PRINSLOO STREET, PROCEED AND TURN LEFT INTO WATERMEYER ROAD, PROCEED AND TURN RIGHT INTO PRETORIA ROAD, PROCEED AND TURN LEFT INTO ALWYN STREET, PROCEED AND ENTER NELLMAPIUS TAXI RANK, OFFLOAD AND LOAD ALL THE WAY. 7.1.1.2 NELLMAPIUS MAIN TAXI RANK (Origin), PRETORIA BLOED STREET MAIN TAXI RANK (Destination) -GPTSHMATA1907A1(1000PN10010L00052073)FROM NELLMIPIUS TAXI RANK, LOAD, PROCEED ALWYN STREET, TURN RIGHT INTO OLD PRETORIA ROAD, PROCEED TRURN RIGHT INTO SILVERTON OAKLAND ROAD, PROCEED TO STORMVOEL ROAD, PROCEED TO MICHAEL BRINK ROAD, PROCEED AND TURN LEFT INTO H.F. VERWOED DRIVE, PROCEED AND TURN RIGHT INTO DOCTOR SAVAGE ROAD, PROCEDD TO BLOED STREET RANK OFFLOAD AND LOAD ALL THE WAY.

RETURN ROUTE:

FROM BLOED STREET TAXI RANK, TURN RIGHT INTO BOOM STREET, PROCEED TO DR SALVAGE ROAD, TURN LEFT INOT VOORTREKKER ROAD, PROCEED TURN RIGHT INTO FREDERIKA STREET, PROCEED AND TURN RIGHT INTO FRATES DRIVE, TURN LEFT INTO MICHAEL BRINK STREET, PROCEED TO STORMVOEL ROAD, PROCEED AND TURN RIGHT INTO SILVERTON AUCKLAND ROAD, PROCEED AND TURN RIGHT INTO PRETORIA ROAD, PROCEED AND TURN LEFT INTO ALWYN ROAD, PROCEED AND ENTER NELLMAPIUS TAXI RANK, OFFLOAD AND LOAD ALL THE WAY.

7.1.1.2 DENNEBOOM STATION MAIN TAXI RANK (Origin), BUFFERZONE/IKAGENG/PHOMOLONG/MAMELODI EXTENSION 6 TEMPORARY ALLOCATED TAXI RANK (Destination) -GPTSHMATA1908(1001MY1000GX00052074)FROM DENNEBOOM STATION MAIN TAXI RANK, LOAD, TURN RIGHT INTO TSAMAYA ROAD PROCEED INTO SERAPENG STREET, PASS MAMELODI DAY HOSPITAL PROCEED ,TURN LEFT INTO MOTIMALENYORA STREET, DROP OFF AND LOAD,PROCEED AND TURN RIGHT INTO POLOMETSI STREET, DROP OFF AND LOAD,TURN RIGHT INTO MOLOKOLOKO STREET DROP OFF AND LOAD ,PROCEED TURN RIGHT INTO HINTER LAND DRIVE,PROCEED AND PASS HANS STRYDOM ROAD, DROP OFF AND LOAD,PROCEED AND CHANGE INTO MOHWELERENG STREET PROCEED UP TO HANS STRYDOM ROAD DROP OFF AND LOAD.

RETURN BACK USING THE SAME ROUTES LOAD.

7.1.1.2 DENNEBOOM STATION MAIN TAXI RANK (Origin), SHELL GARAGE\PHOMOLONG\EXT 6 TEMPORARY ALLOCATED TAXI RANK (Destination) - GPTSHMATA1909(1001MY1000GX00052075)FROM DENNEBOOM STATION MAIN TAXI RANK, LOAD, TURN RIGHT INTO TSAMAYA ROAD PROCEED AND TURN RIGHT INTO HINTER LAND DRIVE PROCEED AND PASS HANS STRYDOM ROAD, DROP OFF AND LOAD,PROCEED AND CHANGE INTO MOHWELERENG STREET PROCEED UP TO HANS STRYDOM ROAD DROP OFF AND LOAD.

RETURN1:

FROM MAHWELERENG TURN LEFT INTO HANS STRYDOM ROAD, PROCEED TURN RIGHT INTO HINTER LAND DRIVE, PROCEED TURN LEFT INTO TSAMAYA ROAD PROCEED TURN LEFT INTO DENNEBOOM MAIN TAXI RANK, DROP OFF AND LOAD.

7.1.1.2 DENNEBOOM/MAMELODI EAST TAXI RANK (Origin), WATERKLOOF VIA HYPERAMA (INFORMALTAXI RANK) (Destination) - GPTSHMATA1917(1001MY1205O400052097)FROM DENNEBOOM/MAMELODI EAST TAXI RANK LOAD, PROCEED INTO MASAKHANE ROAD, DROP OFF AND LOAD PROCEED AND JOIN WATLOO ROAD, DROP OFF AND LOAD, PROCEED AND JOIN WATER MEYER STREET, DROP OFF AND LOAD, TURN LEFT INTO GLENWOOD ROAD, DROP OFF AND LOAD PROCEED AND TURN RIGHT INTO INGERSOL ROAD DROP OFF AND LOAD, PROCEED AND JOIN LOIS AVENUE DROP OFF AND LOAD, PROCEED STRAIGHT AND TURN RIGHT INTO HYPERAMA SHOPPING CENTRE DROP OFF AND LOAD.

RETURN BACK THE SAME ROUTE TO DENNEBOOM/ MAMELODI EAST TAXI RANK DROP OFF AND LOAD.

7.1.1.2 DENNEBOOM/MAMELODI EAST TAXI RANK (Origin), WATERKLOOF VIA LYNWOOD ROAD (BROOKLYN SHOPPING CENTRE) (Destination) - GPTSHMATA1918(1001MY1205O400052098)FROM DENNEBOOM/MAMELODI EAST TAXI RANK LOAD, PROCEED INTO MASAKHANE ROAD, PROCEED AND JOIN WATLOO ROAD, PROCEED AND JOIN WATER MEYER ROAD DROP OFF AND LOAD, PROCEED AND JOIN LYNBURG STREET DROP OFF AND LOAD, PROCEED AND TURN LEFT INTO GLENWOOD ROAD DROP OFF AND LOAD, TURN RIGHT INTO LYNWOOD ROAD DROP OFF AND LOAD, PROCEED STRAIGHT AND TURN LEFT INTO DUNCAN ROAD DROP OFF AND LOAD, TURN LEFT INTO CROWN STREET DROP OFF AND LOAD, PROCEED AND TURN RIGHT INTO BROOKLYN SHOPPING CENTRE DROP OFF AND LOAD.

RETURN BACK THE SAME ROUTE, DROP OFF AND LOAD.

7.1.1.2 DENNEBOOM/MAMELODI EAST TAXI RANK (Origin), ERASMUS KLOOF TAXI RANK (Destination) -GPTSHMATA1919(1001MY10011Q00052099)FROM DENNEBOOM/MAMELODI EAST TAXI RANK LOAD, PROCEED INTO MASAKHANE ROAD, TURN LEFT INTO SIMON VER MOOTEN ROAD DROP OFF AND LOAD, PROCEED STRAIGHT AND TURN LEFT INTO LYNWOOD ROAD DROP OFF AND LOAD, TURN RIGHT INTO HANS STRYDOM ROAD DROP OFF AND LOAD, PROCEED AND TURN LEFT INTO DELFY STREET DROP OFF AND LOAD, PROCEED AND TURN RIGHT INTO RUBEN STEIN ROAD DROP OFF AND LOAD, PROCEED STRAIGHT INTO ERASMUS KLOOF TAXI RANK DROP OFF AND LOAD.

RETURN BACK THE SAME ROUTE, AND DROPPING OFF AND LOAD.

7.1.1.2 DENNEBOOM/MAMELODI EAST TAXI RANK (Origin), SILVERLAKE TEMORARY ALLOCATED TAXI RANK (Destination) - GPTSHMATA1920(1001MY1000MM00052112)FROM DENNEBOOM/MAMELODI EAST TAXI RANK LOAD, PROCEED AND JOIN MASAKHANE ROAD, PROCEED AND JOIN SIMON VER MOOTEN ROAD DROP OFF AND LOAD, PROCEED AND TURN LEFT INTO LYNWOOD ROAD DROP OFF AND LOAD, PROCEED AND PASS HANSDRIJDOM ROAD, PROCEED STRAIGHT INTO SILVERLAKE TEMPORARY ALLOCATED TAXI RANK DROP OFF AND LOAD.

RETURN

FROM SILVERLAKE TEMPORARY ALLOCATED TAXI RANK LOAD, PROCEED AND JOIN LYNWOOD ROAD, PROCEED STRAIGHT AND TURN RIGHT INTO SIMON VER MOOTEN ROAD DROP OFF AND LOAD, PROCEED AND JOIN ZASAM STREET DROP OFF AND LOAD, PROCEED AND TURN RIGHT INTO MASAKHANE ROAD, PROCEED INTO DENNEBOOM/MAMELODI EAST TAXI RANK.

7.1.1.2 DENNEBOOM/MAMELODI EAST TAXI RANK (Origin), SILVERLAKE TEMORARY ALLOCATED TAXI RANK (Destination) - GPTSHMATA1920A1(1001MY1000MM00052113)FROM DENNEBOOM/MAMELODI EAST TAXI RANK LOAD, PROCEED INTO MASAKHANE ROAD, PROCEED AND JOIN SIMON VER MOOTEN ROAD DROP OFF AND LOAD, PROCEED AND TURN LEFT INTO OLD PRETORIA ROAD DROP OFF AND LOAD, PROCEED AND TURN RIGHT INTO LIBERTAS ROAD DROP OFF AND LOAD, PROCEED AND TURN LEFT INTO STELLENBERG ROAD DROP OFF AND LOAD, PROCEED AND PASS HANSDRIJDOM ROAD, PROCEED INTO TRADE CENTRE DROP OFF AND LOAD.

RETURN BACK THE SAME ROUTE, DROP OFF AND LOAD.

7.1.1.3 DENNEBOOM/MAMELODI EAST TAXI RANK (Origin), CONSTANTIA PARK TEMPORARY ALLOCATED TAXI RANK (Destination) - GPTSHMATA1921(1001MY1205OE00052114)FROM DENNEBOOM/MAMELODI EAST TAXI RANK LOAD, PROCEED AND JOIN MASAKHANE ROAD, PROCEED AND JOIN SIMON VER MOOTEN ROAD DROP OFF AND LOAD, PROCEED AND TURN RIGHT INTO LYNWOOD ROAD DROP OFF AND LOAD, PROCEED AND TURN LEFT INTO GENERAL LOUIS BOTHA AVENUE DROP OFF AND LOAD, PROCEED STRAIGHT AND TURN LEFT INTO ATTER BURY ROAD DROP OFF AND LOAD, PROCEED TURN RIGHT INTO WINDSOR DRIVE DROP OFF AND LOAD, PROCEED AND TURN RIGHT INTO JAQUELINE STREET DROP OFF AND LOAD, PROCEED TURN LEFT INTO SERENE STREET DROP OFF AND LOAD, PROCEED AND TURN LEFT INTO SERENE STREET DROP OFF AND LOAD, PROCEED AND TURN LEFT INTO ISIE SMUTS STREET DROP OFF AND LOAD, PROCEED AND TURN LEFT INTO DUVERNOY STREET DROP OFF AND LOAD, PROCEED STRAIGHT INTO CONSTANTIA PARK TEMPORARY ALLOCATED TAXI RANK DROP OFF AND LOAD.

RETURN BACK THE SAME ROUTE, DROP OFF AND LOAD.

7.1.1.3 DENNEBOOM/MAMELODI EAST TAXI RANK (Origin), ELARDUSPARK VIA MORELETA PARK TEMPORARY ALLOCATED TAXI RANK (Destination) - GPTSHMATA1922(1001MY1205MT00052115)FROM DENNEBOOM/MAMELODI EAST TAXI RANK LOAD, PROCEED AND JOIN MASAKHANE ROAD, PROCEED AND JOIN WATLOO ROAD, PROCEED AND JOIN WATER MEYER STREET DROP OFF AND LOAD, PROCEED AND TURN RIGHT INTO CUSSONIA STREET DROP OFF AND LOAD, PROCEED AND TURN LEFT INTO MEIRING NAUDE STREET DROP OFF AND LOAD, PROCEED AND CROSS LYNWOOD ROAD, PROCEED STRAIGHT INTO N1 SOUTH, PROCEED STRIAGHT AND TURN LEFT INTO DELMAS OFF RAMP, TURN RIGHT INTO ELARDUS PARK SHOPPING CENTRE DROP OFF AND LOAD.

RETURN BACK THE SAME ROUTE, DROP OFF AND LOAD.

7.1.1.3 DENNEBOOM/MAMELODI EAST TAXI RANK (Origin), WOODLOANDS/MORELETA EAST TEMPORARY ALLOCATED TAXI RANK (Destination) - GPTSHMATA1923(1001MY1205MW00052116)FROM DENNEBOOM/MAMELODI EAST TAXI RANK LOAD, PROCEED AND JOIN MASAKHANE ROAD, TURN LEFT INTO SIMON VER MOOTEN ROAD DROP OFF AND LOAD, PROCEED AND TURN LEFT INTO OLD PRETORIA ROAD DROP OFF AND LOAD, PROCEED TURN RIGHT INTO LIBERTAS ROAD DROP OFF AND LOAD, PROCEED TURN LEFT INTO STELLENBERG AVENUE DROP OFF AND LOAD, PROCEED AND TURN RIGHT INTO HANS STRYDOM ROAD DROP OFF AND LOAD, PROCEED AND TURN LEFT INTO OLYMPUS DRIVE DROP OFF AND LOAD, PROCEED AND JOIN DEVILLE BOIS MARVIL DRIVE DROP OFF AND LOAD, PROCEED AND PASS WOOD LANDS BOULEVARD AND GOLF COURT DROP OFF AND LOAD, PROCEED STRAIGHT UPTO OLIVEWOOD CENTRE DROP OFF AND LOAD, PROCEED STRAIGHT UPTO ELARDUS PARK SHOPPING CENTRE DROP OFF AND LOAD.

RETURN BACK THE SAME ROUTE, DROP OFF AND LOAD.

7.1.1.3 DENNEBOOM/MAMELODI EAST TAXI RANK (Origin), ONBEKEND/WELBEKEND TEMPORARY ALLOCATED TAXI RANK (Destination) - GPTSHMATA1924(1001MY1205UD00052118)FROM DENNEBOOM/MAMELODI EAST TAXI RANK LOAD, PROCEED AND JOIN MASAKHANE ROAD, PROCEED AND JOIN SIMON VER MOOTEN ROAD DROP OFF AND LOAD, PROCEED AND TURN LEFT INTO LYWOOD ROAD DROP OFF AND LOAD, PROCEED AND TURN RIGHT INTO HANS STRYDOM ROAD DROP OFF AND LOAD, PROCEED AND TURN LEFT INTO GARSFONTEIN ROAD DROP OFF AND LOAD, PROCEED AND PASS PRETORIA EAST HOSPITAL DROP OFF AND LOAD, PASS WOODLANDS BOULEVARD, MOOIKLOOF, RIETFONTIEN, GROOTFONTEIN, TIERPOORT, PROCEED AND TURN LEFT INTO R25 TO BRONKHORSPRUIT, PROCEED AND TURN LEFT INTO M6(LYNWOOD ROAD) DROP OFF AND LOAD.

RETURN BACK THE SAME ROUTE, DROP OFF AND LOAD.

7.1.1.3 DENNEBOOM/MAMELODI EAST TAXI RANK (Origin), BROOKLYN TAXI RANK (Destination) -GPTSHMATA1925(1001MY1000L300052119)FROM DENNEBOOM/MAMELODI EAST TAXI RANK LOAD, PROCEED AND JOIN MASAKHANE ROAD, PROCEED AND JOIN SIMON VER MOOTEN ROAD DROP OFF AND LOAD, PROCEED AND TURN RIGHT INTO N4, TO PRETORIA, PROCEED AND TURN LEFT INTO GORDON ROAD DROP OFF AND LOAD, PROCEED AND JOIN DUNCAN ROAD DROP OFF AND LOAD, PROCEED UPTO BROOKLYN SHOPPING CENTRE TAXI RANK DROP OFF AND LOAD.

RETURN ROUTE:

FROM BROOKLYN SHOPPING CENTRE TAXI RANK LOAD, PROCEED INTO DUNCAN STREET, PROCEED AND TURN RIGHT INTO LYNWOOD ROAD DROP OFF AND LOAD, PROCEED AND TURN LEFT INTO LYNBURN ROAD DROP OFF AND LOAD, PROCEED TURN RIGHT INTO WATER MEYER STREET DROP OFF AND LOAD, PROCEED AND JOIN WATLOO ROAD, TURN LEFT INTO ZASM ROAD, PROCEED STRAIGHT INTO DENNEBOOM/MAMELODI EAST TAXI RANK.

7.1.1.3 DENNEBOOM/MAMELODI EAST TAXI RANK (Origin), CENTURION TAXI RANK (Destination) -GPTSHMATA1926(1001MY1001KT00052120)FROM DENNEBOOM/MAMELODI EAST MAIN TAXI RANK, LOAD, PROCEED INTO MASAKHANE ROAD, PROCEED INTO WATLOO ROAD, PROCEED INTO WATERMEYER ROAD, PROCEED AND TURN RIGHT INTO N4 WEST, PROCEED ANDD TURN LEFT INTO N1 SOUTH, PROCEED AND OFFRAMP LEFT INTO JOHN VOSTER DRIVE, PROCEED AND TURN RIGHT INTO LENCHEN AVENUE, TURN LEFT INTO SOUTH STREET, TURN LEFT INTO CENTURION MAIN TAXI RANK, OFFLOAD AND LOAD.

RETURN TRIP.

FROM CENTURION MAIN TAXI RANK, LOAD, TURN RIGHT INTO SOUTH STREET, PROCEED AND TURN RIGHT INTO HEUEEL STREET, PROCEED AND TURN LEFT INTO JOHN VOSTER DRIVE, PROCEED AND TURN LEFT INTO N1 NORTH, PROCEED AND TURN LEFT INTO N4 EAST, PROCEED AND TURN LEFT INTO WATERMEYER ROAD, PROCEED AINTO WATLOO ROAD, TURN LEFT INTO ZASM STREET, PROCEED AND TURN RIGHT INTO MASAKHANE ROAD, PROCEED AND ENTER DENNEBOOM STATION MAIN TAXI RANK, OFFLOAD AND LOAD,

7.1.1.3 DENNEBOOM/MAMELODI EAST TAXI RANK (Origin), MIDRAND/ALEXANDRA/SANDTON CITY (Destination) -GPTSHMATA1927(1001MY1001KO10052121)FROM DENNEBOOM/MAMELODI EAST MAIN TAXI RANK, LOAD, PROCEED INTO MASAKHANE ROAD, PROCEED INTO WATLOO ROAD, PROCEED STRAIGHT INTO WATERMEYER ROAD, PROCEED AND TURN RIGHT INTO N4 WEST, PROCEED AND TURN LEFT N1 SOUTH PROCEED AND PASS CENTURION, PROCEED TURN LEFT INTO OLD JOHANNESBURG ROAD, PROCEED AND TURN RIGHT INTO BRAKFONTEIN ROAD, PROCEED AND TURN LEFT INTO OLD JOHANNESBURG ROAD, PROCEED AND TURN RIGHT INTO R562 WEST, TURN LEFT INTO NOORDWYK LEYER ROAD, PLROCEED AND TURN LEFT INTO VODACOM BOULEVARD, OFFLOAD ONLY, TURN BACK INTO BOULEVARD ROAD, PROCEED AND TURN LEFT INTO NOORDWYK LEYER ROAD, PROCEED AND TURN LEFT INTO NEW ROAD AVENUE. PROCEED AND TURN RIGHT INTO OLD PRETORIA MAIN ROAD, PROCEED AND TURN LEFT INTO SUID STREET, PROCEED INTO MIDRAND TAXI RANK, OFFLOAD ONLY, TURN RIGHT INTO SUID STREET, TURN LEFT INTO OLD PRETORIA MAIN ROAD, PROCEED AND TURN RIGHT INTO ALLENDALE ROAD, TURN LEFT MI SOUTH, PROCEED AND OFFRAMP LEFT INTO WOODMEAD ROAD, PROCEED AND TURN LEFT INTO WOODMEAD DRIVE, PROCEED AND TURN RIGHT INTO PRETORIA MAIN ROAD, PROCEED AND TURN LEFT INTO WATT AVENUE, PROCEED AND TURN LEFT INTO THIRD AVENUE, PROCEED INTO ALEXANDER MAIN TAXI RANK, OFFLOAD ONLY, PROCEED AND TURN RIGHT INTO THIRD AVENUE, PROCEED AND TURN LEFT INTO OLD PRETORIA MAIN ROAD, PROCEED AND TURN RIGHT INTO M85 (ARTRIGHT DRIVE), PROCEED AND TURN LEFT INTO KATHERINE AVENUE, TURN RIGHT SANDTON CITY MAIN TAXI RANK, OFFLOAD AND LOAD.

RETURN BACK USING SAME ROUTE.

7.1.1.3 DENNEBOOM/MAMELODI EAST TAXI RANK (Origin), HAMMANSKRAAL/KOPANONG MAIN TAXI RANK (Destination) - GPTSHMATA1928(1001MY1001N100052122)FROM DENNEBOOM STATION MAIN TAXI RANK, LOAD, TURN LEFT INTO TSAMAYA ROAD, PROCEED STRAIGHT INTO STORMVOEL STREET, PROCEED AND TURN RIGHT INTO N1 NORTH, PROCEED TURN LEFT AT WALLMANSTHAL OFF RAMP, TURN RIGHT INTO R101 NORTH, PROCEED AND CROSS DOUGLAS ROAD, PROCEED AND TURN LEFT INTO HAMMANSKRAAL/KOPANONG MAIN TAXI RANK.

FROM HAMMANSKRAAL KOPANONG MAIN TAXI RANK, LOAD, TURN RIGHT INTO HERMAN STREET, TURN RIGHT INTO R101, TURN LEFT TOWARDS WALLMANSTHAL ROAD, PROCEED AND TURN RIGHT INTO N1 SOUTH, PROCEED AND TURN LEFT INTO STORMVOEL/MAMELODI OFF RAMP, PROCEED AND TURN LEFT STORMVOEL ROAD, PROCEED AND TURN RIGHT INTO MASAKHANE ROAD, TURN RIGHT INTO ZASM STREET, PROCEE INTO DENNEBOOM MAIN TAXI RANK. OFFLOAD AND LOAD

7.1.1.3 DENNEBOOM STATION MAIN TAXI RANK (Origin), EKANGALA TEMPORARY ALLOCATED TAXI RANK (Destination) - GPTSHMATA1929(1001MY1201D410052123)FROM DENNEBOOM STATION LOAD, TURN RIGHT INTO TSAMAYA ROAD, PROCEED AND TURN LEFT INTO BAVIAAN ROAD,PROCEED AND RIGHT INTO CULLINAN ROAD, PROCEED AND PASS CULLINAN SHOPPING CENTRE, PROCEED AND TURN LEFT INTO BRONKORSPRUIT ROAD, PROCEED AND TURN RIGHT INTO EKANGALA TAXI RANK, OFFLOAD AND LOAD.

RETURN SAME ROUTE

7.1.1.3 DENNEBOOM/MAMELODI EAST TAXI RANK (Origin), WONDERBOOM STATION/WONDERPARK/ROSSLYN (Destination) - GPTSHMATA1931(1001MY1000N800052124)FROM DENNEBOOM/MAMELODI EAST TAXI RANK LOAD, INTO TSAMAYA ROAD PROCEED AND JOIN STORMVOEL PROCEED TURN RIGHT INTO N1 TO PIETERSBURG PROCEED TURN LEFT INTO ZAMBESI DRIVE PROCEED PASS KOLONADE, SINOVILLE PROCEED AND TURN RIGHT INTO LAVENDER ROAD, TURN LEFT INTO ONDERSTEPOORT ROAD TURN LEFT INTO M1 TO PRETORIA PROCEED UPTO WONDERBOOM STATION DROP OFF AND LOAD, TURN RIGHT INTO RACHEL DE BEER STREET PROCEED PASS THERESA PARK DROP OFF, PROCEED ON RACHEL DE BEER, PROCEED AND JOIN BRITS ROAD, CROSS OVER (R80) MABOPANE HIGHWAY TURN RIGHT INTO HEINRICH AVENUE TURN RIGHT INTO WONDERPARK SHOPPING CENTRE DROP OFF AND LOAD, FROM WONDERPARK SHOPPING CENTRE TURN LEFT INTO HEINRICH AVENUE TURN LEFT INTO BRITS ROAD PROCEED AND TURN LEFT INTO R80 MABOPANE HIGHWAY PROCEED UNTIL AT ROSSLYN OFF RAMP TURN LEFT INTO BRITS ROAD PROCEED AND JOIN ROSSLYN ROAD INTO ROSSLYN SHOPPING CENTRE DROP OFF AND LOAD,

RETURN BACK SAME ROUTE TO WONDERBOOM STATION, TURN RIGHT INTO ONDERSTEPOORT ROAD PROCEED AND TURN RIGHT INTO LAVENDER ROAD PROCEED AND TURN LEFT INTO ZAMBESI ROAD PROCEED, PASS SINOVILLE, PASS KOLONADE PROCEED AND TURN RIGHT INTO N1 SOUTH PROCEED AND TURN LEFT INTO STORNVOEL / MAMELODI OFF RAMP PROCEED AND TURN LEFT STORMVOEL ROAD TURN RIGHT INTO MASAKHANE ROAD TURN RIGHT INTO ZASM STREET, TURN RIGHT INTO DENNEBOOM STATION DROP OFF.

7.1.1.4 DENNEBOOM/MAMELODI EAST TAXI RANK (Origin), WONDERBOOM STATION/WONDERPARK/ROSSLYN (Destination) - GPTSHMATA1931A1(1001MY1000N900052125)FROM DENNEBOOM/MAMELODI EAST TAXI RANK LOAD, INTO TSAMAYA ROAD PROCEED AND JOIN STORMVOEL PROCEED TURN RIGHT INTO N1 TO PIETERSBURG PROCEED TURN LEFT INTO ZAMBESI DRIVE PROCEED PASS KOLONADE, SINOVILLE PROCEED AND TURN RIGHT INTO LAVENDER ROAD, TURN LEFT INTO ONDERSTEPOORT, PROCEED AND PASS AKASIA, PROCEED AND JOIN BRITS ROAD PROCEED AND JOIN ROSSELYN ROAD, PROCEED STRAIGHT INTO ROSSLYN TAXI RANK DROP OFF AND LOAD.

RETURN BACK THE SAME ROUTE. DROP OFF AND LOAD.

7.1.1.4 DENNEBOOM/MAMELODI EAST TAXI RANK (Origin), TEMBISA OAKMOOR TAXI RANK (Destination) -GPTSHMATA1932(1001MY1001MK10052126)FROM DENNEBOOM/MAMELODI EAST TAXI RANK LOAD, PROCEED AND JOIN MASAKHANE ROAD, PROCEED AND JOIN WATLOO ROAD, PROCEED AND JOIN WATER MEYER ROAD, TURN RIGHT INTO N4 WEST, PROCEED AND TURN LEFT INTO N1 SOUTH, PROCEED TURN LEFT INTO JAN SMUTS OFF RAMP (R21) PROCEED AND TURN LEFT INTO OLIFANTSFONTEIN OFF RAMP, TURN RIGHT OLD KEMPTON PARK ROAD DROP OFF, PROCEED STRAIGHT AND TURN LEFT INTO OLD KEMPTON PARK DROP OFF ROAD, TURN RIGHT INTO TEMBISA SOUTH ROAD DROP OFF, PROCEED AND TURN LEFT INTO BRIAN MAZIBUKO STREET DROP OFF, PROCEED STRAIGHT INTO TEMBISA OAKMOOR TAXI RANK DROP OFF AND LOAD.

RETURN BACK THE SAME ROUTE.

7.1.1.4 DENNEBOOM/MAMELODI EAST TAXI RANK (Origin), TEMBISA OAKMOOR TAXI RANK (Destination) -GPTSHMATA1932A1(1001MY1001MK10052127)FROM DENNEBOOM/MAMELODI EAST TAXI RANK LOAD, PROCEED AND JOIN MASAKHANE ROAD, PROCEED AND JOIN WATLOO ROAD, PROCEED AND JOIN WATER MEYER ROAD, TURN RIGHT INTO N4 WEST, PROCEED AND TURN LEFT INTO N1 SOUTH, PROCEED TURN LEFT INTO BOTHA AVENUE, DROP OFF AT IRENE STATION, PROCEED AND JOIN IRENE ROAD, PROCEED STRAIGHT UNTIL AT OLIFANTS FONTEIN ROAD DROP OFF, PROCEED AND PASS TEMBISA HOSPITAL DROP OFF, PROCEED AND JOIN BRIAN MAZIBUKO STREET, PROCEED STRAIGHT INTO TEMBISA OAKMOOR TAXI RANK DROP OFF AND LOAD.

RETURN BACK THE SAME ROUTE.

7.1.1.4 DENNEBOOM STATION MAIN TAXI RANK (Origin), NELLMAPIUS\EXT1,2,3,4 (Destination) -GPTSHMATA1916(1001MY1001PO00052312)FROM DENNEBOOM STATION MAIN TAXI RANK .TURN LEFT INTO MASAKHANE ROAD,JOIN SIMON VERMOOTEN ROAD,DROP OFF AND LOAD,TURN LEFT INTO PRETORIA ROAD,TURN LEFT INTO LOV DRIVE AVENUE INTO NELLMAPIUS. DROP OFF AND LOAD.

RETURN BACK THE SAME ROUTES.

- 7.1.1.4 DENNEBOOM STATION MAIN TAXI RANK (Origin), LION BRIDGE\MOTIMALENYORA\EXT 4 TEMPORARY ALLOCATED TAXI RANK (Destination) - GPTSHMATA1910(1001MY1001MY00052076)FROM DENNEBOOM STATION MAIN TAXI RANK .TURN RIGHT INTO TSAMAYA ROAD PROCEED AND TURN RIGHT INTO PHIRI STREET PROCEED TURN LEFT INTO HINTER LAND DRIVE PROCEED AND TURN LEFT INTO BROADWAY DRIVE ,PROCEED AND JOIN PHATUDI STREET,PROCEED TURN LEFT INTO TSAMAYA ROAD ,PROCEED NAD TURN LEFT INTO THE DENNEBOOM MAIN TAXI RANK.DROP OFF AND LOAD.
- 7.1.1.4 DENNEBOOM STATION MAIN TAXI RANK (Origin), PHASE 5\RDP\LUSAKA\EXT11\EXT 5 TEMPORARY ALLOACTED TAXI RANK (Destination) - GPTSHMATA1911(1001MY1205RN00052079)FROM DENNEBOOM STATION MAIN TAXI RANK .TURN RIGHT INTO TSAMAYA ROAD PROCEED AND TURN RIGHT INTO SHILOBANE STREET DROP OFF AND LOAD,PROCEED TURN LEFT INTO HANS STRYDOM ROAD,PROCEED AND TURN RIGHT INTO HECTOR PIETERSON DRIVE DROP OFF AND LOAD.

RETURN BACK USING THE SAME ROUTES.

- 7.1.1.4 DENNEBOOM STATION MAIN TAXI RANK (Origin), MAHUBE\EXT10\EXT17 TEMPORARY ALLOCATED TAXI RANK (Destination) - GPTSHMATA1912(1001MY1000NP00052081)FROM DENNEBOOM STATION MAIN TAXI RANK .TURN RIGHT INTO TSAMAYA ROAD PROCEED AND TURN RIGHT INTO MALULEKE STREET, JOIN HANS STRYDOM,TURN LEFT IN TSAMAYA ROAD PROCEED AND TURN LEFT INTO DENNEBOOM STATION MAIN TAXI RANK.
- 7.1.1.4 DENNEBOOM STATION MAIN TAXI RANK (Origin), SANDS\MASEKO TEMPORARY ALLOCATED TAXI RANK (Destination) - GPTSHMATA1913(1001MY138EEQ00052086)FROM DENNEBOOM STATION MAIN TAXI RANK .TURN RIGHT INTO TSAMAYA ROAD PROCEED AND TURN LEFT INTO DR REBEIRO DRIVE, TURN RIGHT INTO SHABANGU STREET, AND PROCEED PASS MASEKO SHOPPING CENTRE, PROCEED AND JOIN TSOMO STREET, TURN LEFT INTO SIBANDA STREET, DROP OFF AND LOAD PROCEED TO WATERKLOOF STREET.THEN JOIN TSAMAYA ROAD, DROP OFF AND LOAD, THE PROCEED TO DENNEBOOM STATION MAIN TAXI RANK,

RETURN BACK USING THE SAME ROUTES.

7.1.1.4 DENNEBOOM STATION MAIN TAXI RANK (Origin), SANDS\KUBONE TEMPORARY ALLOCATED TAXI RANK (Destination) - GPTSHMATA1914(1001MY138AP600052094)FROM DENNEBOOM STATION MAIN TAXI RANK .TURN LEFT INTO TSAMAYA ROAD ,TURN RIGHT INTO MAKHUBELA STREET,DROP OFF AND LOAD ,JOIN KUBONE STREET,PROCEED INTO H.M PITJE STREET,TURN LEFT INTO TSOMO STREET DROP OFF AND LOAD,PROCEED TO BALEBOGENG CENTRE,DROP OFF AND LOAD.

RETURN BACK USING THE SAME ROUTES.

7.1.1.4 DENNEBOOM STATION MAIN TAXI RANK (Origin), NEW ROAD\B3 TEMPORARY ALLOCATED TAXI RANK (Destination) - GPTSHMATA1915(1001MY13743Y00052095)FROM DENNEBOOM STATION MAIN TAXI RANK LOAD, TURN LEFT INTO TSAMAYA ROAD ,TURN RIGHT INTO MAKHUBELA STREET, DROP OFF AND LOAD,TURN LEFT INTO SHABANGU STREET, DROP OFF AND LOAD, TURN RIGHT INTO SIBANDA STREET, DROP OFF AND LOAD, PROCEED AND TURN RIGHT INTO MASEHLE STREET, DROP OFF AND LOAD, TURN RIGHT INTO KUBONE STREET, DROP OFF AND LOAD,

RETURN

FROM KUBONE STREET, PROCEED INTO MAKHUBELA STREET, DROP OFF AND LOAD, PROCEED AND TURN LEFT INTO TSAMAYA ROAD, DROP OFF AND LOAD, TURN RIGHT INTO DENNEBOOM STATION MAIN TAXI

RANK.DROP OFF AND LOAD.

- 7.2.) Current List of Routes
- 7.2.1.) Minibus taxi-type service
- 7.2.1.1. DENNEBOOM STATION MAIN TAXI RANK (Origin), PRETORIA BLOED STREET MAIN TAXI RANK (Destination) -GPTSHMATA1901(1001MY1001OL00052037)FROM DENNEBOOM/MAMELODI EAST TAXI RANK, LOAD, TURN LEFT INTO TSAMAYA ROAD,PROCEED TO WATLOO ROAD, TURN RIGHT INTO OLD PRETORIA ROAD, PROCEED INTO CHURCH STREET, PROCEED AND TURN LEFT INTO PRINSLOO STREET,TURN RIGHT INTO PRETORIUS STREET, TURN RIGHT INTO VANDER WALT STREET, PROCEED AND TURN RIGHT INTO BLOED STREET TAXI RANK, OFFLOAD AND LOAD. OFFLOAD AND LOAD ALL THE WAY.

RETURN ROUTE:

FROM BLOED STREET MAIN TAXI RANK, LOAD, TURN RIGHT INTO PRINSLOO STREET, PROCEED AND TURN LEFT INTO VERMELEUN STREET, PROCEED INTO CHURCH STREET, PROCEED TO OLD PRETORIA ROAD, PROCEED AND TURN LEFT INTO WATLOO ROAD, TURN INTO ZASM STREET, TURN INTO MASAKHANE ROAD, PROCEED AND ENTER DENNEBOOM/ MAMELODI EAST TAXI RANK, OFFLOAD AND LOAD ALL THE WAY.

7.2.1.2. DENNEBOOM\MAMELODI MAIN TAXI RANK (Origin), PRETORIA CBD (Destination) -GPTSHMATA1901A1(1001MY1001OL00052038)ALTERNATIVE 1. FROM DENNEBOOM STATION MAIN TAXI RANK, PROCEED AND JOIN PRETORIUS STREET, COLBAYN, PROCEED AND TURN LEFT INTO HEMILTON ROAD, TURN RIGHT IN EASLYN STREET, PROCEED TO SUNNYSIDE, JOIN SKINNER STREET, TURN RIGHT VAN DER WALT STRET, PROCEED INTO BLOED STREET, PROCEED TO BLOED STREET MAIN TAXI RANK, OFFLOAD ONLY,

RETURN ROUTE:

FROM BLOED STREET MAIN TAXI RANK, TURN RIGHT INTO BOOM STREET, TURN RIGHT INTO PRINSLOO STREET, LOAD, PROCEED AND TURN LEFT INTO SCHOEMAN STREET, PROCEED STRAIGHT INTO N4 EAST, TURN LEFT INTO WATERMEYER STREET, PROCEED STRAIGHT INTO WATLOO ROAD, PROCEED AND TURN LEFT INTO ZASM STREET, PROCEED AND TURN RIGHT INTO MASAKHANE STREET, PROCEED AND ENTER DENNEBOOM STATION MAIN TAXI RANK. OFFLOAD AND LOAD.

7.2.1.3. DENNEBOOM STATION MAIN TAXI RANK (Origin), BOSMAN STATION TAXI RANK (Destination) -GPTSHMATA1902(1001MY1001K100052041)FROM DENNEBOOM STATION MAIN TAXI RANK, LOAD, PROCEED STRAIGHT INTO MASAKHANE ROAD, PROCEED STRAIGHT INTO WATLOO ROAD, PROCEED STRAIGHT INTO WATERMEYER ROAD, PROCEED AND TURN RIGHT INTO N4 WEST, PROCEED STRAIGHT INTO PRETORIUS STREET, PROCEED AND TURN LEFT INTO GORDON ROAD, LOAD AND OFFLOAD, PROCEED AND TURN RIGHT INTO DUNCAN STREET, OFFLOAD ONLY, PROCEED AND TURN RIGHT INTO LYNWOOD ROAD, LOAD AND OFFLOAD, PROCEED AND TURN RIGHT INTO PARK STREET, OFFLOAD, PROCEED AND PASS LOFTUS STADIUM, PROCEED AND TURN LEFT INTO ANDRIES STREET OFFLOAD PROCEED AND TURN RIGHT INTO BOSMAN STATION MAIN TAXI RANK, LOAD AND OFFLOAD.

RETURN USING SAME ROUTE:

7.2.1.4. DENNEBOOM/MAMELODI EAST TAXI RANK (Origin), MARABASTAD VIA GEZINA/SOUTPAN/CHAMBELIN (Destination) - GPTSHMATA1903(1001MY1001IF00052042)(A) FROM DENNEBOOM TAXI RANK, LOAD, TURN LEFT INTO TSAMAYA ROAD, PROCEED TO STORMVEOL ROAD, PROCEED TO MICHAEL BRINK STREET, TURN LEFT INTO D.F. MALAN, TURN RIGHT INTO H.F VERWOED DRIVE, PROCEED AND TURN RIGHT INTO DR SALVAGE ROAD, PROCEED TURN LEFT INTO BLOED STREET, PROCEED TURN RIGHT INTO JERUSALEM STREET, PROCEED AND ENTER JERUSALEM TAXI RANK, OFFLOAD AND LOAD ALL THE WAY.

RETURN ROUTE:

FROM JERUSALEM TAXI RANK, LOAD, PROCEED TO BOOM STREET, PROCEED AND TURN LEFT INTO DR SALVAGE STREET, PROCEED AND TURN LEFT INTO VOORTREKKER ROAD, PROCEED TURN RIGHT INTO FREDERIKA STREET, PROCEED AND STURN RIGHT INTO FRATES STREET, PROCED AND TURN LEFT INTO MICHAEL BRIK, PROCEED TO STORMVOEL ROAD, PROCEED AND TURN RIGHT INTO MASAKHANE ROAD, PROCEED AND TURN RIGHT INTO ZASM STREET, TURN RIGHT INTO MASAKHANE STREET, PROCEED AND ENTER DENNEBOOM TAXI RANK, OFFLOAD AND LOAD ALL THE WAY.

7.2.1.5. DENNEBOOM/MAMELODI EAST TAXI RANK (Origin), MARABASTAD VIA GEZINA/SOUTPAN/CHAMBELIN (Destination) - GPTSHMATA1903A1(1001MY1001IF00052044)FROM DENNEBOOM TAXI RANK, LOAD, TURN LEFT INTO TSAMAYA ROAD, PROCEED TO STORMVOEL, PROCEED AND TURN LEFT INTO SOUTPAN ROAD, PROCEED TO BLOED STREET, OFFLOAD ONLY, TURN RIGHT INTO JERUSALEM STREET, PROCEED AND ENTER JERUSALEM TAXI RANK, OFFLOAD AND LOAD ALL THE WAY.

RETURN ROUTE:

FROM JERUSALEM TAXI RANK, LOAD, TURN RIGHT INTO BOOM STREET, PROCEED TO DR SALVAGE, PROCEED TO SOUTPAN ROAD, PROCEED AND TURN LEFT INTO SOUTPAN, PROCEED INTO MICHAEL BRINK, PROCEED TO STORMVOEL, PROCEED TO MASAKHANE ROAD, PROCEED AND TURN RIGHT INTO ZASM STREET, TURN RIGHT INTO MASAKHANE STREET, PROCEED AND ENTER DENNEBOOM TAXI RANK, OFFLOAD AND LOAD ALL THE WAY.

7.2.1.6. DENNEBOOM/MAMELODI EAST TAXI RANK (Origin), MARABASTAD VIA GEZINA/SOUTPAN/CHAMBELIN (Destination) - GPTSHMATA1903A2(1001MY1001IF00052045)FROM DENNEBOOM TAXI RANK, TURN RIGHT INTO TSAMAYA ROAD, PROCEED TO STORMVOEL ROAD,PROCEED TO MICHAEL BRINK, TURN LEFT INTO CHAMBERLIAN ROAD, PROCEED TURN RIGHT INTO SOUTPAN ROAD,PROCEED TO BLOED STREET, OFFLOAD ONLY, TURN RIGHT INTO JERUSALEM STREET, PROCEED AND ENTER JERUSALEM TAXI RANK, OFFLOAD AND LOAD ALL THE WAY.

RETURN ROUTE:

FROM JERUSALEM TAXI RANK, LOAD, TURN RIGHT INTO BOOM STREET, PROCEED TO DR SALVAGE, PROCEED TO SOUTPAN ROAD, PROCEED AND TURN LEFT INTO SOUTPAN, PROCEED TO STORMVOEL, PROCEED TO MASAKHANE ROAD, PROCEED AND TURN RIGHT INTO ZASM STREET, TURN RIGHT INTO MASAKHANE STREET, PROCEED AND ENTER DENNEBOOM TAXI RANK, OFFLOAD AND LOAD ALL THE WAY

7.2.1.7. DENNEBOOM/MAMELODI EAST TAXI RANK (Origin), MARABASTAD VIA GEZINA/SOUTPAN/CHAMBELIN (Destination) - GPTSHMATA1903A3(1001MY1001IF00052051)FROM MAMELODI EAST TAXI RANK, LOAD, TURN LEFT INTO TSAMAYA ROAD, TURN RIGHT INTO CROSS ROAD, PROCEED INTO LEDWABA STREET, PROCEED INTO SIBANDA STREET, TURN RIGHT INTO TSAMAYA ROAD, PASS DENNEBOOM TAXI RANK, PROCEED TO STORMVEOL ROAD, PROCEED TO MICHAEL BRINK STREET, TURN LEFT INTO D.F. MALAN, TURN RIGHT INTO H.F VERWOED DRIVE, PROCEED AND TURN RIGHT INTO DR SALVAGE ROAD, PROCEED TURN LEFT INTO BLOED STREET, PROCEED TURN RIGHT INTO JERUSALEM STREET, PROCEED AND ENTER JERUSALEM TAXI RANK, OFFLOAD AND LOAD ALL THE WAY.

RETURN ROUTE:

FROM JERUSALEM TAXI RANK, LOAD, PROCEED TO BOOM STREET, PROCEED AND TURN LEFT INTO DR SALVAGE STREET, PROCEED AND TURN LEFT INTO VOORTREKKER ROAD, PROCEED TURN RIGHT INTO FREDERIKA STREET, PROCEED AND TURN RIGHT INTO FRATES STREET, PROCEED AND TURN LEFT INTO MICHAEL BRINK, PROCEED TO STORMVOEL ROAD, PROCEED AND TURN RIGHT INTO MASAKHANE ROAD, PROCEED INTO TSAMAYA ROAD, TURN LEFT INTO SIBANDA STREET, TURN RIGHT INTO LEDWABA STREET, PROCEED INTO CROSS ROAD, PROCEED AND TURN LEFT INTO TSAMAYA ROAD, PROCEED AND ENTER MAMELODI EAST TAXI RANK, OFFLOAD AND ALL THE WAY.

7.2.1.8. DENNEBOOM/MAMELODI EAST TAXI RANK (Origin), MARABASTAD VIA GEZINA/SOUTPAN/CHAMBELIN (Destination) - GPTSHMATA1903A4(1001MY1001IF00052052)FROM MAMELODI EAST TAXI RANK, LOAD, TURN LEFT INTO TSAMAYA ROAD, TURN RIGHT INTO CROSS ROAD, PROCEED INTO LEDWABA STREET, PROCEED INTO SIBANDA STREET, TURN RIGHT INTO TSAMAYA ROAD, PASS DENNEBOOM TAXI RANK, PROCEED TO STORMVEOL ROAD, TURN LEFT INTO SOUTPAN ROAD, PROCEED TO DR SALVAGE ROAD, PROCEED STRAIGHT INTO BLOED STREET, OFFLOAD AND LOAD, PROCEED AND TURN RIGHT INTO JERUSALEM STREET, PROCEED AND ENTER MARABASTAD MAIN TAXI RANK, OFFLOAD AND LOAD.

RETURN USING SAME ROUTE

7.2.1.9. NELLMAPIUS TAXI RANK (Origin), MARABASTAD\JERUSELEM TAXI RANK (Destination) -GPTSHMATA1904(1000PO1001IF00052069)FROM NELLMAPIUS TOWNSHIP MAIN TAXI RANK, LOAD, PROCEED TO ALWYN STREET, TURN RIGHT INTO OLD PRETORIA STREET, TURN RIGHT INTO HANS STRYDOM, TURN RIGHT INTO N4 WEST, PROCEED TO PRETORIUS STREET, PROCEED AND TURN RIGHT INTO BOSMAN STREET,PROCEED TURN LEFT INTO BLOEDSTREET, PROCEED TURN RIGHT INTO JERUSALEM STREET, PROCEED AND ENTER JERUSALEM TAXI RANK, OFFLOAD AND LOAD.

RETURN ROUTE:

FROM JERUSALEM TAXI RANK, LOAD, PROCEED TO BOOM STREET, PROCEED AND TURN RIGHTY INTO ANDRIES STREET, PROCEED AND TUR NLEFT INTO SCHOEMAN STREET, PROCEED TO N2 EAST, PROCEED, TURN HANS STRYDOM STREET, PROCEED AN D TURN LEFT INTO OLD PRETORIA ROAD, PROCEED AND TURN ALWYN STREET, PROCEED AND ENTER NELLMAPIUS TOWN, OFFLAOD AND LOAD ALL THE WAY.

7.2.1.1 NELLMAPIUS MAIN TAXI RANK (Origin), PRINSLOO TEMPORARY ALLOCATED TAXI RANK (Destination) -

GPTSHMATA1905(1000PN1000LT00052070)FROM NELLMAPIUS MAIN TAXI RANK, LOAD, PROCEED TO ALWYN STREET, TURN RIGHT INTO OLD PRETORIA ROAD, PROCEED TO CHURCH STREET, PROCEED AND TUR NLEFT IJNTO PRINSLOO STREET, TURN RIGHT INTO PRETORIA STREET, PROCEED AND TURN RIGHT INTO VANDERWALT STREET, PROCEED TO BLOED TAXI RANK, OFFLOAD, PROCEED AND TURN RIGHT INTO BOOM STREET, PROCEED INTO PRINSLOO STREET, AND ENTER PRINSLOO STREET TEMPORARY RANK, OFFLOAD AND LOAD ALL THE WAY.

RETURN ROUTE:

FROM PRINSLOO STREET TEMPORARY TAXI RANK, LOAD, PROCEED AND TURN LEFT INTO CHURCH STREET, PROCEED TO OLD PRETORIA ROAD, PROCEED AND TURN LEFT INTO ALWYN STREET, AND ENTER NELLMAPIUS TAXI RANK, OFFLOAD AND LOAD ALL THE WAY.

7.2.1.1 NELLMAPIUS MAIN TAXI RANK (Origin), BOSMAN STATION TAXI RANK (Destination) -GPTSHMATA1906(1000PN10012J00052071)FROM NELLMAPIUS TAXI RANK, LOAD, PROCEED TO ALWYN STREET, TURN LEFT INTO LESEDI STREET, PROCEED TO OLD PRETORIA ROAD, TURN LEFT INTO SIMON VERMOTEN, PROCEED AND TURN RIGHT INTO N4, PROCEED TO PRETORIUS STREET, TURN LEFT INTO PAUL KRUGER STREET,TURN RIGHT INTO SCHIDING STREET,PROCEED TO BOSMAN STATION, OFFLOAD,

RETURN BY TURNING RIGHT INTO JACOB MAREE STREET, TURN RIGHT INTO SCHOEMAN STREET, BACK INTO N4 EAST, PROCEED TURN LEFT INTO SIMON VERMOTEN, PROCEED AND TURN RIGHT INTO OLD PRETORIA ROAD, PROCEED AND ENTER NELLMAPIUS TAXI RANK, OFFLOAD AND LOAD ALL THE WAY.

7.2.1.1 NELLMAPIUS MAIN TAXI RANK (Origin), PRETORIA BLOED STREET MAIN TAXI RANK (Destination) -GPTSHMATA1907(1000PN10010L00052072)FROM NELLMIPIUS TAXI RANK, LOAD, PROCEED INTO ALWYN STREET, TURN RIGHT INTO OLD PRETORIA ROAD, PROCEED AND TURN LEFT INTO WATERMEYER ROAD, PROCEED AND TURN RIGHT INTO N4 WEST, PROCEED TO PRETORIA STREET, PROCEED AND TURN RIGHT INTO BEATRICE STREET, PROCEEDAND TURN LEFT INTO DR SALVAGE ROAD, PROCEED TO BLOED STREET, OFFLOAD AND LOAD ALL THE WAY.

RETURN ROUTE:

FROM BLOED STREET, LOAD, TURN RIGHT INTO BOOM STREET, PROCEED AND TURN RIGHT INTO PRINSLOO STREET, PROCEED AND TURN RIGHT INOT PRINSLOO STREET, PROCEED AND TURN LEFT INTO WATERMEYER ROAD, PROCEED AND TURN RIGHT INTO PRETORIA ROAD, PROCEED AND TURN LEFT INTO ALWYN STREET, PROCEED AND ENTER NELLMAPIUS TAXI RANK, OFFLOAD AND LOAD ALL THE WAY.

7.2.1.1 NELLMAPIUS MAIN TAXI RANK (Origin), PRETORIA BLOED STREET MAIN TAXI RANK (Destination) -GPTSHMATA1907A1(1000PN10010L00052073)FROM NELLMIPIUS TAXI RANK, LOAD, PROCEED ALWYN STREET, TURN RIGHT INTO OLD PRETORIA ROAD, PROCEED TRURN RIGHT INTO SILVERTON OAKLAND ROAD, PROCEED TO STORMVOEL ROAD, PROCEED TO MICHAEL BRINK ROAD, PROCEED AND TURN LEFT INTO H.F. VERWOED DRIVE, PROCEED AND TURN RIGHT INTO DOCTOR SAVAGE ROAD, PROCEDD TO BLOED STREET RANK OFFLOAD AND LOAD ALL THE WAY.

RETURN ROUTE:

FROM BLOED STREET TAXI RANK, TURN RIGHT INTO BOOM STREET, PROCEED TO DR SALVAGE ROAD, TURN LEFT INOT VOORTREKKER ROAD, PROCEED TURN RIGHT INTO FREDERIKA STREET, PROCEED AND TURN RIGHT INTO FRATES DRIVE, TURN LEFT INTO MICHAEL BRINK STREET, PROCEED TO STORMVOEL ROAD, PROCEED AND TURN RIGHT INTO SILVERTON AUCKLAND ROAD, PROCEED AND TURN RIGHT INTO PRETORIA ROAD, PROCEED AND TURN LEFT INTO ALWYN ROAD, PROCEED AND ENTER NELLMAPIUS TAXI RANK, OFFLOAD AND LOAD ALL THE WAY.

7.2.1.1 DENNEBOOM STATION MAIN TAXI RANK (Origin), BUFFERZONE/IKAGENG/PHOMOLONG/MAMELODI EXTENSION 6 TEMPORARY ALLOCATED TAXI RANK (Destination) -GPTSHMATA1908(1001MY1000GX00052074)FROM DENNEBOOM STATION MAIN TAXI RANK, LOAD, TURN RIGHT INTO TSAMAYA ROAD PROCEED INTO SERAPENG STREET, PASS MAMELODI DAY HOSPITAL PROCEED, TURN LEFT INTO MOTIMALENYORA STREET, DROP OFF AND LOAD,PROCEED AND TURN RIGHT INTO POLOMETSI STREET, DROP OFF AND LOAD,TURN RIGHT INTO MOLOKOLOKO STREET DROP OFF AND LOAD,PROCEED TURN RIGHT INTO HINTER LAND DRIVE,PROCEED AND PASS HANS STRYDOM ROAD, DROP OFF AND LOAD,PROCEED AND CHANGE INTO MOHWELERENG STREET PROCEED UP TO HANS STRYDOM ROAD DROP OFF AND LOAD.

RETURN BACK USING THE SAME ROUTES LOAD.

7.2.1.1 DENNEBOOM STATION MAIN TAXI RANK (Origin), SHELL GARAGE\PHOMOLONG\EXT 6 TEMPORARY ALLOCATED TAXI RANK (Destination) - GPTSHMATA1909(1001MY1000GX00052075)FROM DENNEBOOM STATION MAIN TAXI RANK, LOAD, TURN RIGHT INTO TSAMAYA ROAD PROCEED AND TURN RIGHT INTO HINTER LAND DRIVE PROCEED AND PASS HANS STRYDOM ROAD, DROP OFF AND LOAD, PROCEED AND CHANGE INTO MOHWELERENG STREET PROCEED UP TO HANS STRYDOM ROAD DROP OFF AND LOAD.

RETURN1:

FROM MAHWELERENG TURN LEFT INTO HANS STRYDOM ROAD, PROCEED TURN RIGHT INTO HINTER LAND DRIVE, PROCEED TURN LEFT INTO TSAMAYA ROAD PROCEED TURN LEFT INTO DENNEBOOM MAIN TAXI RANK, DROP OFF AND LOAD.

- 7.2.1.1 DENNEBOOM STATION MAIN TAXI RANK (Origin), LION BRIDGE\MOTIMALENYORA\EXT 4 TEMPORARY ALLOCATED TAXI RANK (Destination) - GPTSHMATA1910(1001MY1001MY00052076)FROM DENNEBOOM STATION MAIN TAXI RANK .TURN RIGHT INTO TSAMAYA ROAD PROCEED AND TURN RIGHT INTO PHIRI STREET PROCEED TURN LEFT INTO HINTER LAND DRIVE PROCEED AND TURN LEFT INTO BROADWAY DRIVE ,PROCEED AND JOIN PHATUDI STREET,PROCEED TURN LEFT INTO TSAMAYA ROAD ,PROCEED NAD TURN LEFT INTO THE DENNEBOOM MAIN TAXI RANK.DROP OFF AND LOAD.
- 7.2.1.1 DENNEBOOM STATION MAIN TAXI RANK (Origin), PHASE 5\RDP\LUSAKA\EXT11\EXT 5 TEMPORARY ALLOACTED TAXI RANK (Destination) - GPTSHMATA1911(1001MY1205RN00052079)FROM DENNEBOOM STATION MAIN TAXI RANK .TURN RIGHT INTO TSAMAYA ROAD PROCEED AND TURN RIGHT INTO SHILOBANE STREET DROP OFF AND LOAD,PROCEED TURN LEFT INTO HANS STRYDOM ROAD,PROCEED AND TURN RIGHT INTO HECTOR PIETERSON DRIVE DROP OFF AND LOAD.

RETURN BACK USING THE SAME ROUTES.

- 7.2.1.1 DENNEBOOM STATION MAIN TAXI RANK (Origin), MAHUBE\EXT10\EXT17 TEMPORARY ALLOCATED TAXI RANK (Destination) - GPTSHMATA1912(1001MY1000NP00052081)FROM DENNEBOOM STATION MAIN TAXI RANK.TURN RIGHT INTO TSAMAYA ROAD PROCEED AND TURN RIGHT INTO MALULEKE STREET, JOIN HANS STRYDOM,TURN LEFT IN TSAMAYA ROAD PROCEED AND TURN LEFT INTO DENNEBOOM STATION MAIN TAXI RANK.
- 7.2.1.1 DENNEBOOM STATION MAIN TAXI RANK (Origin), SANDS\MASEKO TEMPORARY ALLOCATED TAXI RANK (Destination) - GPTSHMATA1913(1001MY138EEQ00052086)FROM DENNEBOOM STATION MAIN TAXI RANK .TURN RIGHT INTO TSAMAYA ROAD PROCEED AND TURN LEFT INTO DR REBEIRO DRIVE, TURN RIGHT INTO SHABANGU STREET, AND PROCEED PASS MASEKO SHOPPING CENTRE, PROCEED AND JOIN TSOMO STREET, TURN LEFT INTO SIBANDA STREET, DROP OFF AND LOAD PROCEED TO WATERKLOOF STREET.THEN JOIN TSAMAYA ROAD, DROP OFF AND LOAD, THE PROCEED TO DENNEBOOM STATION MAIN TAXI RANK,

RETURN BACK USING THE SAME ROUTES.

7.2.1.2 DENNEBOOM STATION MAIN TAXI RANK (Origin), SANDS\KUBONE TEMPORARY ALLOCATED TAXI RANK (Destination) - GPTSHMATA1914(1001MY138AP600052094)FROM DENNEBOOM STATION MAIN TAXI RANK .TURN LEFT INTO TSAMAYA ROAD ,TURN RIGHT INTO MAKHUBELA STREET,DROP OFF AND LOAD ,JOIN KUBONE STREET,PROCEED INTO H.M PITJE STREET,TURN LEFT INTO TSOMO STREET DROP OFF AND LOAD,PROCEED TO BALEBOGENG CENTRE,DROP OFF AND LOAD.

RETURN BACK USING THE SAME ROUTES.

7.2.1.2 DENNEBOOM STATION MAIN TAXI RANK (Origin), NEW ROAD\B3 TEMPORARY ALLOCATED TAXI RANK (Destination) - GPTSHMATA1915(1001MY13743Y00052095)FROM DENNEBOOM STATION MAIN TAXI RANK LOAD, TURN LEFT INTO TSAMAYA ROAD, TURN RIGHT INTO MAKHUBELA STREET, DROP OFF AND LOAD, TURN LEFT INTO SHABANGU STREET, DROP OFF AND LOAD, TURN RIGHT INTO SIBANDA STREET, DROP OFF AND LOAD, PROCEED AND TURN RIGHT INTO MASEHLE STREET, DROP OFF AND LOAD, TURN RIGHT INTO KUBONE STREET, DROP OFF AND LOAD,

RETURN

FROM KUBONE STREET, PROCEED INTO MAKHUBELA STREET, DROP OFF AND LOAD, PROCEED AND TURN LEFT INTO TSAMAYA ROAD, DROP OFF AND LOAD, TURN RIGHT INTO DENNEBOOM STATION MAIN TAXI RANK.DROP OFF AND LOAD.

7.2.1.2 DENNEBOOM/MAMELODI EAST TAXI RANK (Origin), WATERKLOOF VIA HYPERAMA (INFORMALTAXI RANK) (Destination) - GPTSHMATA1917(1001MY1205O400052097)FROM DENNEBOOM/MAMELODI EAST TAXI RANK LOAD, PROCEED INTO MASAKHANE ROAD, DROP OFF AND LOAD PROCEED AND JOIN WATLOO ROAD, DROP OFF AND LOAD, PROCEED AND JOIN WATER MEYER STREET, DROP OFF AND LOAD, TURN LEFT INTO GLENWOOD ROAD, DROP OFF AND LOAD PROCEED AND TURN RIGHT INTO INGERSOL ROAD DROP OFF AND LOAD, PROCEED AND JOIN LOIS AVENUE DROP OFF AND LOAD, PROCEED STRAIGHT AND TURN RIGHT INTO HYPERAMA SHOPPING CENTRE DROP OFF AND LOAD.

RETURN BACK THE SAME ROUTE TO DENNEBOOM/ MAMELODI EAST TAXI RANK DROP OFF AND LOAD.

7.2.1.2 DENNEBOOM/MAMELODI EAST TAXI RANK (Origin), WATERKLOOF VIA LYNWOOD ROAD (BROOKLYN SHOPPING CENTRE) (Destination) - GPTSHMATA1918(1001MY12050400052098)FROM DENNEBOOM/MAMELODI EAST TAXI RANK LOAD, PROCEED INTO MASAKHANE ROAD, PROCEED AND JOIN WATLOO ROAD, PROCEED AND JOIN WATER MEYER ROAD DROP OFF AND LOAD, PROCEED AND JOIN LYNBURG STREET DROP OFF AND LOAD, PROCEED AND TURN LEFT INTO GLENWOOD ROAD DROP OFF AND LOAD, TURN RIGHT INTO LYNWOOD ROAD DROP OFF AND LOAD, PROCEED STRAIGHT AND TURN LEFT INTO DUNCAN ROAD DROP OFF AND LOAD, TURN LEFT INTO CROWN STREET DROP OFF AND LOAD, PROCEED AND TURN RIGHT INTO BROOKLYN SHOPPING CENTRE DROP OFF AND LOAD.

RETURN BACK THE SAME ROUTE, DROP OFF AND LOAD.

7.2.1.2 DENNEBOOM/MAMELODI EAST TAXI RANK (Origin), ERASMUS KLOOF TAXI RANK (Destination) -GPTSHMATA1919(1001MY10011Q00052099)FROM DENNEBOOM/MAMELODI EAST TAXI RANK LOAD, PROCEED INTO MASAKHANE ROAD, TURN LEFT INTO SIMON VER MOOTEN ROAD DROP OFF AND LOAD, PROCEED STRAIGHT AND TURN LEFT INTO LYNWOOD ROAD DROP OFF AND LOAD, TURN RIGHT INTO HANS STRYDOM ROAD DROP OFF AND LOAD, PROCEED AND TURN LEFT INTO DELFY STREET DROP OFF AND LOAD, PROCEED AND TURN RIGHT INTO RUBEN STEIN ROAD DROP OFF AND LOAD, PROCEED STRAIGHT INTO ERASMUS KLOOF TAXI RANK DROP OFF AND LOAD.

RETURN BACK THE SAME ROUTE, AND DROPPING OFF AND LOAD.

7.2.1.2 DENNEBOOM/MAMELODI EAST TAXI RANK (Origin), SILVERLAKE TEMORARY ALLOCATED TAXI RANK (Destination) - GPTSHMATA1920(1001MY1000MM00052112)FROM DENNEBOOM/MAMELODI EAST TAXI RANK LOAD, PROCEED AND JOIN MASAKHANE ROAD, PROCEED AND JOIN SIMON VER MOOTEN ROAD DROP OFF AND LOAD, PROCEED AND TURN LEFT INTO LYNWOOD ROAD DROP OFF AND LOAD, PROCEED AND PASS HANSDRIJDOM ROAD, PROCEED STRAIGHT INTO SILVERLAKE TEMPORARY ALLOCATED TAXI RANK DROP OFF AND LOAD.

RETURN

FROM SILVERLAKE TEMPORARY ALLOCATED TAXI RANK LOAD, PROCEED AND JOIN LYNWOOD ROAD, PROCEED STRAIGHT AND TURN RIGHT INTO SIMON VER MOOTEN ROAD DROP OFF AND LOAD, PROCEED AND JOIN ZASAM STREET DROP OFF AND LOAD, PROCEED AND TURN RIGHT INTO MASAKHANE ROAD, PROCEED INTO DENNEBOOM/MAMELODI EAST TAXI RANK.

7.2.1.2 DENNEBOOM/MAMELODI EAST TAXI RANK (Origin), SILVERLAKE TEMORARY ALLOCATED TAXI RANK (Destination) - GPTSHMATA1920A1(1001MY1000MM00052113)FROM DENNEBOOM/MAMELODI EAST TAXI RANK LOAD, PROCEED INTO MASAKHANE ROAD, PROCEED AND JOIN SIMON VER MOOTEN ROAD DROP OFF AND LOAD, PROCEED AND TURN LEFT INTO OLD PRETORIA ROAD DROP OFF AND LOAD, PROCEED AND TURN RIGHT INTO LIBERTAS ROAD DROP OFF AND LOAD, PROCEED AND TURN LEFT INTO STELLENBERG ROAD DROP OFF AND LOAD, PROCEED AND PASS HANSDRIJDOM ROAD, PROCEED INTO TRADE CENTRE DROP OFF AND LOAD.

RETURN BACK THE SAME ROUTE, DROP OFF AND LOAD.

7.2.1.2 DENNEBOOM/MAMELODI EAST TAXI RANK (Origin), CONSTANTIA PARK TEMPORARY ALLOCATED TAXI RANK (Destination) - GPTSHMATA1921(1001MY1205OE00052114)FROM DENNEBOOM/MAMELODI EAST TAXI RANK LOAD, PROCEED AND JOIN MASAKHANE ROAD, PROCEED AND JOIN SIMON VER MOOTEN ROAD DROP OFF AND LOAD, PROCEED AND TURN RIGHT INTO LYNWOOD ROAD DROP OFF AND LOAD, PROCEED AND TURN LEFT INTO GENERAL LOUIS BOTHA AVENUE DROP OFF AND LOAD, PROCEED STRAIGHT AND TURN LEFT INTO ATTER BURY ROAD DROP OFF AND LOAD, PROCEED TURN RIGHT INTO JAQUELINE STREET DROP OFF AND LOAD, PROCEED TURN LEFT INTO SERENE STREET DROP OFF AND LOAD, PROCEED AND TURN LEFT INTO SERENE STREET DROP OFF AND LOAD, PROCEED AND TURN STREET DROP OFF AND LOAD, PROCEED TURN STREET DROP OFF AND LOAD, PROCEED AND TURN LEFT INTO SERENE STREET DROP OFF AND LOAD, PROCEED AND TURN LEFT INTO SERENE STREET DROP OFF AND LOAD, PROCEED AND TURN LEFT INTO SERENE STREET DROP OFF AND LOAD, PROCEED AND TURN LEFT INTO SERENE STREET DROP OFF AND LOAD, PROCEED AND TURN LEFT INTO SERENE STREET DROP OFF AND LOAD, PROCEED AND TURN LEFT INTO SERENE STREET DROP OFF AND LOAD, PROCEED AND TURN LEFT INTO DUVERNOY STREET DROP OFF AND LOAD, PROCEED AND TURN LEFT INTO DUVERNOY STREET DROP OFF AND LOAD, PROCEED STRAIGHT INTO CONSTANTIA PARK TEMPORARY ALLOCATED TAXI RANK DROP OFF AND LOAD.

RETURN BACK THE SAME ROUTE, DROP OFF AND LOAD.

7.2.1.2 DENNEBOOM/MAMELODI EAST TAXI RANK (Origin), ELARDUSPARK VIA MORELETA PARK TEMPORARY ALLOCATED TAXI RANK (Destination) - GPTSHMATA1922(1001MY1205MT00052115)FROM DENNEBOOM/MAMELODI EAST TAXI RANK LOAD, PROCEED AND JOIN MASAKHANE ROAD, PROCEED AND JOIN WATLOO ROAD, PROCEED AND JOIN WATER MEYER STREET DROP OFF AND LOAD, PROCEED AND TURN RIGHT INTO CUSSONIA STREET DROP OFF AND LOAD, PROCEED AND TURN LEFT INTO MEIRING NAUDE STREET DROP OFF AND LOAD, PROCEED AND CROSS LYNWOOD ROAD, PROCEED STRAIGHT INTO N1 SOUTH, PROCEED STRIAGHT AND TURN LEFT INTO DELMAS OFF RAMP, TURN RIGHT INTO ELARDUS PARK SHOPPING CENTRE DROP OFF AND LOAD.

RETURN BACK THE SAME ROUTE, DROP OFF AND LOAD.

7.2.1.2 DENNEBOOM/MAMELODI EAST TAXI RANK (Origin), WOODLOANDS/MORELETA EAST TEMPORARY ALLOCATED TAXI RANK (Destination) - GPTSHMATA1923(1001MY1205MW00052116)FROM DENNEBOOM/MAMELODI EAST TAXI RANK LOAD, PROCEED AND JOIN MASAKHANE ROAD, TURN LEFT INTO SIMON VER MOOTEN ROAD DROP OFF AND LOAD, PROCEED AND TURN LEFT INTO OLD PRETORIA ROAD DROP OFF AND LOAD, PROCEED TURN RIGHT INTO LIBERTAS ROAD DROP OFF AND LOAD, PROCEED TURN LEFT INTO STELLENBERG AVENUE DROP OFF AND LOAD, PROCEED AND TURN RIGHT INTO HANS STRYDOM ROAD DROP OFF AND LOAD, PROCEED AND TURN LEFT INTO OLYMPUS DRIVE DROP OFF AND LOAD, PROCEED AND JOIN DEVILLE BOIS MARVIL DRIVE DROP OFF AND LOAD, PROCEED AND PROSEED AND PROSEED AND S BOULEVARD AND GOLF COURT DROP OFF AND LOAD, PROCEED STRAIGHT UPTO OLIVEWOOD CENTRE DROP OFF AND LOAD, PROCEED STRAIGHT UPTO ELARDUS PARK SHOPPING CENTRE DROP OFF AND LOAD.

RETURN BACK THE SAME ROUTE, DROP OFF AND LOAD.

7.2.1.3 DENNEBOOM/MAMELODI EAST TAXI RANK (Origin), ONBEKEND/WELBEKEND TEMPORARY ALLOCATED TAXI RANK (Destination) - GPTSHMATA1924(1001MY1205UD00052118)FROM DENNEBOOM/MAMELODI EAST TAXI RANK LOAD, PROCEED AND JOIN MASAKHANE ROAD, PROCEED AND JOIN SIMON VER MOOTEN ROAD DROP OFF AND LOAD, PROCEED AND TURN LEFT INTO LYWOOD ROAD DROP OFF AND LOAD, PROCEED AND TURN RIGHT INTO HANS STRYDOM ROAD DROP OFF AND LOAD, PROCEED AND TURN LEFT INTO GARSFONTEIN ROAD DROP OFF AND LOAD, PROCEED AND PASS PRETORIA EAST HOSPITAL DROP OFF AND LOAD, PASS WOODLANDS BOULEVARD, MOOIKLOOF, RIETFONTIEN, GROOTFONTEIN, TIERPOORT, PROCEED AND TURN LEFT INTO R25 TO BRONKHORSPRUIT, PROCEED AND TURN LEFT INTO M6(LYNWOOD ROAD) DROP OFF AND LOAD.

RETURN BACK THE SAME ROUTE, DROP OFF AND LOAD.

7.2.1.3 DENNEBOOM/MAMELODI EAST TAXI RANK (Origin), BROOKLYN TAXI RANK (Destination) -GPTSHMATA1925(1001MY1000L300052119)FROM DENNEBOOM/MAMELODI EAST TAXI RANK LOAD, PROCEED AND JOIN MASAKHANE ROAD, PROCEED AND JOIN SIMON VER MOOTEN ROAD DROP OFF AND LOAD, PROCEED AND TURN RIGHT INTO N4, TO PRETORIA, PROCEED AND TURN LEFT INTO GORDON ROAD DROP OFF AND LOAD, PROCEED AND JOIN DUNCAN ROAD DROP OFF AND LOAD, PROCEED UPTO BROOKLYN SHOPPING CENTRE TAXI RANK DROP OFF AND LOAD.

RETURN ROUTE:

FROM BROOKLYN SHOPPING CENTRE TAXI RANK LOAD, PROCEED INTO DUNCAN STREET, PROCEED AND TURN RIGHT INTO LYNWOOD ROAD DROP OFF AND LOAD, PROCEED AND TURN LEFT INTO LYNBURN ROAD DROP OFF AND LOAD, PROCEED TURN RIGHT INTO WATER MEYER STREET DROP OFF AND LOAD, PROCEED AND JOIN WATLOO ROAD, TURN LEFT INTO ZASM ROAD, PROCEED STRAIGHT INTO DENNEBOOM/MAMELODI EAST TAXI RANK.

7.2.1.3 DENNEBOOM/MAMELODI EAST TAXI RANK (Origin), CENTURION TAXI RANK (Destination) -GPTSHMATA1926(1001MY1001KT00052120)FROM DENNEBOOM/MAMELODI EAST MAIN TAXI RANK, LOAD, PROCEED INTO MASAKHANE ROAD, PROCEED INTO WATLOO ROAD, PROCEED INTO WATERMEYER ROAD, PROCEED AND TURN RIGHT INTO N4 WEST, PROCEED ANDD TURN LEFT INTO N1 SOUTH, PROCEED AND OFFRAMP LEFT INTO JOHN VOSTER DRIVE, PROCEED AND TURN RIGHT INTO LENCHEN AVENUE, TURN LEFT INTO SOUTH STREET, TURN LEFT INTO CENTURION MAIN TAXI RANK, OFFLOAD AND LOAD.

RETURN TRIP.

FROM CENTURION MAIN TAXI RANK, LOAD, TURN RIGHT INTO SOUTH STREET, PROCEED AND TURN RIGHT INTO HEUEEL STREET, PROCEED AND TURN LEFT INTO JOHN VOSTER DRIVE, PROCEED AND TURN LEFT INTO N1 NORTH, PROCEED AND TURN LEFT INTO N4 EAST, PROCEED AND TURN LEFT INTO WATERMEYER ROAD, PROCEED AINTO WATLOO ROAD, TURN LEFT INTO ZASM STREET, PROCEED AND TURN RIGHT INTO MASAKHANE ROAD, PROCEED AND ENTER DENNEBOOM STATION MAIN TAXI RANK, OFFLOAD AND LOAD, 7.2.1.3 DENNEBOOM/MAMELODI EAST TAXI RANK (Origin), MIDRAND/ALEXANDRA/SANDTON CITY (Destination) - GPTSHMATA1927(1001MY1001KO10052121)FROM DENNEBOOM/MAMELODI EAST MAIN TAXI RANK, LOAD, PROCEED INTO MASAKHANE ROAD, PROCEED INTO WATLOO ROAD, PROCEED STRAIGHT INTO WATERMEYER ROAD, PROCEED AND TURN RIGHT INTO N4 WEST, PROCEED AND TURN LEFT N1 SOUTH, PROCEED AND PASS CENTURION, PROCEED TURN LEFT INTO OLD JOHANNESBURG ROAD, PROCEED AND TURN RIGHT INTO BRAKFONTEIN ROAD, PROCEED AND TURN LEFT INTO OLD JOHANNESBURG ROAD, PROCEED AND TURN RIGHT INTO R562 WEST, TURN LEFT INTO NOORDWYK LEYER ROAD, PLROCEED AND TURN LEFT INTO VODACOM BOULEVARD, OFFLOAD ONLY, TURN BACK INTO BOULEVARD ROAD, PROCEED AND TURN LEFT INTO NOORDWYK LEYER ROAD, PROCEED AND TURN LEFT INTO NEW ROAD AVENUE, PROCEED AND TURN RIGHT INTO OLD PRETORIA MAIN ROAD, PROCEED AND TURN LEFT INTO SUID STREET, PROCEED INTO MIDRAND TAXI RANK, OFFLOAD ONLY, TURN RIGHT INTO SUID STREET, TURN LEFT INTO OLD PRETORIA MAIN ROAD, PROCEED AND TURN RIGHT INTO ALLENDALE ROAD, TURN LEFT MI SOUTH, PROCEED AND OFFRAMP LEFT INTO WOODMEAD ROAD, PROCEED AND TURN LEFT INTO WOODMEAD DRIVE, PROCEED AND TURN RIGHT INTO PRETORIA MAIN ROAD, PROCEED AND TURN LEFT INTO WATT AVENUE, PROCEED AND TURN LEFT INTO THIRD AVENUE, PROCEED INTO ALEXANDER MAIN TAXI RANK, OFFLOAD ONLY, PROCEED AND TURN RIGHT INTO THIRD AVENUE, PROCEED AND TURN LEFT INTO OLD PRETORIA MAIN ROAD, PROCEED AND TURN RIGHT INTO M85 (ARTRIGHT DRIVE), PROCEED AND TURN LEFT INTO KATHERINE AVENUE, TURN RIGHT SANDTON CITY MAIN TAXI RANK, OFFLOAD AND LOAD.

RETURN BACK USING SAME ROUTE.

7.2.1.3 DENNEBOOM/MAMELODI EAST TAXI RANK (Origin), HAMMANSKRAAL/KOPANONG MAIN TAXI RANK (Destination) - GPTSHMATA1928(1001MY1001N100052122)FROM DENNEBOOM STATION MAIN TAXI RANK, LOAD, TURN LEFT INTO TSAMAYA ROAD, PROCEED STRAIGHT INTO STORMVOEL STREET, PROCEED AND TURN RIGHT INTO N1 NORTH, PROCEED TURN LEFT AT WALLMANSTHAL OFF RAMP, TURN RIGHT INTO R101 NORTH, PROCEED AND CROSS DOUGLAS ROAD, PROCEED AND TURN LEFT INTO HAMMANSKRAAL/KOPANONG MAIN TAXI RANK.

FROM HAMMANSKRAAL KOPANONG MAIN TAXI RANK, LOAD, TURN RIGHT INTO HERMAN STREET, TURN RIGHT INTO R101, TURN LEFT TOWARDS WALLMANSTHAL ROAD, PROCEED AND TURN RIGHT INTO N1 SOUTH, PROCEED AND TURN LEFT INTO STORMVOEL/MAMELODI OFF RAMP, PROCEED AND TURN LEFT STORMVOEL ROAD, PROCEED AND TURN RIGHT INTO MASAKHANE ROAD, TURN RIGHT INTO ZASM STREET, PROCEE INTO DENNEBOOM MAIN TAXI RANK. OFFLOAD AND LOAD

7.2.1.3 DENNEBOOM STATION MAIN TAXI RANK (Origin), EKANGALA TEMPORARY ALLOCATED TAXI RANK (Destination) - GPTSHMATA1929(1001MY1201D410052123)FROM DENNEBOOM STATION LOAD, TURN RIGHT INTO TSAMAYA ROAD, PROCEED AND TURN LEFT INTO BAVIAAN ROAD,PROCEED AND RIGHT INTO CULLINAN ROAD, PROCEED AND PASS CULLINAN SHOPPING CENTRE, PROCEED AND TURN LEFT INTO BRONKORSPRUIT ROAD, PROCEED AND TURN RIGHT INTO EKANGALA TAXI RANK, OFFLOAD AND LOAD.

RETURN SAME ROUTE

7.2.1.3 DENNEBOOM/MAMELODI EAST TAXI RANK (Origin), WONDERBOOM STATION/WONDERPARK/ROSSLYN (Destination) - GPTSHMATA1931(1001MY1000N800052124)FROM DENNEBOOM/MAMELODI EAST TAXI RANK LOAD, INTO TSAMAYA ROAD PROCEED AND JOIN STORMVOEL PROCEED TURN RIGHT INTO N1 TO PIETERSBURG PROCEED TURN LEFT INTO ZAMBESI DRIVE PROCEED PASS KOLONADE, SINOVILLE PROCEED AND TURN RIGHT INTO LAVENDER ROAD, TURN LEFT INTO ONDERSTEPOORT ROAD TURN LEFT INTO M1 TO PRETORIA PROCEED UPTO WONDERBOOM STATION DROP OFF AND LOAD, TURN RIGHT INTO RACHEL DE BEER STREET PROCEED PASS THERESA PARK DROP OFF, PROCEED ON RACHEL DE BEER, PROCEED AND JOIN BRITS ROAD, CROSS OVER (R80) MABOPANE HIGHWAY TURN RIGHT INTO HEINRICH AVENUE TURN RIGHT INTO WONDERPARK SHOPPING CENTRE DROP OFF AND LOAD, FROM WONDERPARK SHOPPING CENTRE TURN LEFT INTO HEINRICH AVENUE TURN LEFT INTO BRITS ROAD PROCEED AND TURN LEFT INTO R80 MABOPANE HIGHWAY PROCEED UNTIL AT ROSSLYN OFF RAMP TURN LEFT INTO BRITS ROAD PROCEED AND JOIN ROSSLYN ROAD INTO ROSSLYN SHOPPING CENTRE DROP OFF AND LOAD,

RETURN BACK SAME ROUTE TO WONDERBOOM STATION, TURN RIGHT INTO ONDERSTEPOORT ROAD PROCEED AND TURN RIGHT INTO LAVENDER ROAD PROCEED AND TURN LEFT INTO ZAMBESI ROAD PROCEED, PASS SINOVILLE, PASS KOLONADE PROCEED AND TURN RIGHT INTO N1 SOUTH PROCEED AND TURN LEFT INTO STORNVOEL / MAMELODI OFF RAMP PROCEED AND TURN LEFT STORMVOEL ROAD TURN RIGHT INTO MASAKHANE ROAD TURN RIGHT INTO ZASM STREET, TURN RIGHT INTO DENNEBOOM STATION DROP OFF.

7.2.1.3 DENNEBOOM/MAMELODI EAST TAXI RANK (Origin), WONDERBOOM STATION/WONDERPARK/ROSSLYN (Destination) - GPTSHMATA1931A1(1001MY1000N900052125)FROM DENNEBOOM/MAMELODI EAST TAXI RANK LOAD, INTO TSAMAYA ROAD PROCEED AND JOIN STORMVOEL PROCEED TURN RIGHT INTO N1 TO PIETERSBURG PROCEED TURN LEFT INTO ZAMBESI DRIVE PROCEED PASS KOLONADE, SINOVILLE PROCEED AND TURN RIGHT INTO LAVENDER ROAD, TURN LEFT INTO ONDERSTEPOORT, PROCEED AND PASS AKASIA, PROCEED AND JOIN BRITS ROAD PROCEED AND JOIN ROSSELYN ROAD, PROCEED STRAIGHT INTO ROSSLYN TAXI RANK DROP OFF AND LOAD.

RETURN BACK THE SAME ROUTE. DROP OFF AND LOAD.

7.2.1.3 DENNEBOOM/MAMELODI EAST TAXI RANK (Origin), TEMBISA OAKMOOR TAXI RANK (Destination) -GPTSHMATA1932(1001MY1001MK10052126)FROM DENNEBOOM/MAMELODI EAST TAXI RANK LOAD, PROCEED AND JOIN MASAKHANE ROAD, PROCEED AND JOIN WATLOO ROAD, PROCEED AND JOIN WATER MEYER ROAD, TURN RIGHT INTO N4 WEST, PROCEED AND TURN LEFT INTO N1 SOUTH, PROCEED TURN LEFT INTO JAN SMUTS OFF RAMP (R21) PROCEED AND TURN LEFT INTO OLIFANTSFONTEIN OFF RAMP, TURN RIGHT OLD KEMPTON PARK ROAD DROP OFF, PROCEED STRAIGHT AND TURN LEFT INTO OLD KEMPTON PARK DROP OFF ROAD, TURN RIGHT INTO TEMBISA SOUTH ROAD DROP OFF, PROCEED AND TURN LEFT INTO BRIAN MAZIBUKO STREET DROP OFF, PROCEED STRAIGHT INTO TEMBISA OAKMOOR TAXI RANK DROP OFF AND LOAD.

RETURN BACK THE SAME ROUTE.

7.2.1.3 DENNEBOOM/MAMELODI EAST TAXI RANK (Origin), TEMBISA OAKMOOR TAXI RANK (Destination) -GPTSHMATA1932A1(1001MY1001MK10052127)FROM DENNEBOOM/MAMELODI EAST TAXI RANK LOAD, PROCEED AND JOIN MASAKHANE ROAD, PROCEED AND JOIN WATLOO ROAD, PROCEED AND JOIN WATER MEYER ROAD, TURN RIGHT INTO N4 WEST, PROCEED AND TURN LEFT INTO N1 SOUTH, PROCEED TURN LEFT INTO BOTHA AVENUE, DROP OFF AT IRENE STATION, PROCEED AND JOIN IRENE ROAD, PROCEED STRAIGHT UNTIL AT OLIFANTS FONTEIN ROAD DROP OFF, PROCEED AND PASS TEMBISA HOSPITAL DROP OFF, PROCEED AND JOIN BRIAN MAZIBUKO STREET, PROCEED STRAIGHT INTO TEMBISA OAKMOOR TAXI RANK DROP OFF AND LOAD.

RETURN BACK THE SAME ROUTE.

7.2.1.4 DENNEBOOM STATION MAIN TAXI RANK (Origin), NELLMAPIUS\EXT1,2,3,4 (Destination) -GPTSHMATA1916(1001MY1001PO00052312)FROM DENNEBOOM STATION MAIN TAXI RANK .TURN LEFT INTO MASAKHANE ROAD,JOIN SIMON VERMOOTEN ROAD,DROP OFF AND LOAD,TURN LEFT INTO PRETORIA ROAD,TURN LEFT INTO LOV DRIVE AVENUE INTO NELLMAPIUS. DROP OFF AND LOAD.

RETURN BACK THE SAME ROUTES.

- 1) AOGPGP0113016 2) S.H TLOU 6302200370082 3
- 3) 27 PENKOP CRESCENT, DERDEPOORT PARK, TSHWANE, 0002 Pretoria United Long Distance Taxi Association

Gazette Number: GPGTSHW 624 (26 Mar 2013)

- 4) LGPGP0158496 Replacement of Vehicle
- 6)
- 7.1.) Proposed List of Routes
- 7.1.1.) Minibus taxi-type service
- 7.1.1.1. DR SAVAGE MAIN TAXI RANK. (Origin), Burgersfort Taxi Rank (Destination) -

GPTSH(PULDTA)3102.INP(1001U45000ZA10169524)FROM PRETORIA DOCTOR SAVAGE TAXI RANK ,LOAD TURN RIGHT INTO DOCTOR SAVAGE STREET, PROCEED STRAIGHT INTO PRINSLOO STREET, TURN LEFT INTO SCHOEMAN STREET PROCEED STRAIGHT INTO N4, PROCEED AND OFFRAMP LEFT INTO BETHAL ROAD ,TURN RIGHT INTO VAN RIEBEEK STREET, TURN LEFT INTO MEYER STREET, PROCEED STRAIGHT INTO R555 ,PROCEED AND TURN RIGHT INTO ROSSENEKAAL ROAD PROCEED TO STEELPOORT, OFFLOAD, PROCEED AND TURN RIGHT INTO R37, TURN LEFT INTO BURGESFORD MAIN TAXI RANK

5) 1 x 22 (Seating)

RETURN ROUTE

FROM BUGERSFORT MAIN TAXI RANK, LOAD, TURN RIGHT INTO R37 ROAD, TURN LEFT INTO R555, PROCEED AND TURN RIGHT INTO VAN RIEBEEK STREET, TURN LEFT INTO BETHAL ROAD, TURN RIGHT INTO N4 WEST ,PROCEED STRAIGHT INTO PRETORIUS STREET, TURN RIGHT INTO BEATRIX STREET, TURN LEFT INTO SOUTPANSBERG ROAD PROCEED STRAIGHT INTO DR SAVAGE STREET TURN RIGHT INTO BLOED STREET ,TURN LEFT INTO ANDRIES STREET, TURN RIGHT INTO SCHEDING STREET, OFFLOAD ,PROCEED AND TURN RIGHT INTO BOSMAN STREET, TURN LEFT INTO BLOED STREET TURN ,TURN RIGHT INTO JERUSALEM STREET,OFFLOAD, TURN RIGHT INTO BOOM STREET ,PROCEED AND ENTER DR SAVAGE TAXI RANK,OFFLOAD AND LOAD

7.1.1.2. DR SAVAGE MAIN TAXI RANK. (Origin), Witbank (Destination) -GPTSH(PULDTA)3103.INP(1001U48100MX10169529)FROM PRETORIA DOCTOR SAVAGE TAXI RANK,LOAD .TURN LEFT INTO DU -TOIT STREET, TURN RIGHT INTO MANDELA DRIVE, TURN LEFT INTO SCHOEMAN STREET, PROCEED STRAIGHT INTO N4 EAST, OFFRAMP AND TURN LEFT INTO EDDIE STREET,TURN RIGHT INTO WITBANK MAIN TAXI RANK, OFFLOAD AND LOAD

RETURN ROUTE

FROM WITBANK MAIN TAXI RANK ,LOAD ,TURN LEFT INTO EDDIE STREET ,TURN RIGHT INTO N4 WEST, PROCEED STRAIGHT INTO PRETORIUS STREET,TURN RIGHT INTO BEATRIX STREET ,TURN LEFT INTO SOTPANSBERG ROAD ,PROCEED STRAIGHT INTO DR SAVAGE STREET ,TURN RIGHT INTO DR SAVAGE INFORMAL TAXI RANK, OFFLOAD AND LOAD

7.1.1.3. DR SAVAGE MAIN TAXI RANK. (Origin), Middelburg - MP (Destination) -GPTSH(PULDTA)3104.INP(1001U48100DN10169530)FROM PRETORIA DR SAVAGE TAXI RANK LOAD ,TURN RIGHT INTO SOUTPANSBERG ROAD,TURN RIGHT INTO HAMMILTON STREET ,TURN LEFT INTO SCHOEMAN STREET ,PROCEED STRAIGHT INTO N4 EAST ,OFFRAMP LEFT INTO VAN DYK ROAD ,TURN RIGHT INTO R555,TURN RIGHT INTO VAN RIEBEEK STREET,TURN LEFT INTO MEYER STREET ,TURN RIGHT INTO MIDDLEBURG MAIN TAXI RANK OFFLOAD AND LOAD

RETURN ROUTE

FROM MIDDLEBURG MAI ATXI RANK ,LOAD ,TURN LEFT INTO MEYER STREET ,TURN RIGHT INTO VAN RIEBEEK ROAD ,TURN LEFT INTO R555, TURN LEFT INTO VAN DYK ROAD ,TURN RIGHT INTO N4 WEST PROCEED STRAIGHT INTO PRETORIA STREET TURN RIGHT INTO BEATRIX STREET ,TURN LEFT INTO SOUTPANSBERG ROAD ,PROCEED STRAIGHT INTO DOCTOR SAVAGE STREET ,TURN RIGHT INTO DOCTOR SAVAGE TAXI RANK, OFGFLOAD AND LOAD

- 7.1.1.4. DR SAVAGE MAIN TAXI RANK. (Origin), Kwamahlanga (Destination) -GPTSH(PULDTA)3105.INP(1001U48100BA10169531)FROM PRETORIA DR SAVAGE TAXI RANK,LOAD ,TURN RIGHT INTO SOUTPANSBERG ROAD TURN LEFT INTO C.R SWART ROAD ,PROCEED STRAIGHT AND TURN RIGHT INTO STORMVOEL ROAD ,TURN LEFT INTO BAVIANSPOORT ROAD PROCEED STRAIGHT INTO R573 (MOLOTO ROAD) PROCEED STRAIGHT AND TURN LEFT INTO R568, TURN RIGHT INTO KWA –MHLANGA MAIN TAXI RANK OFFLOAD AND LOAD.RETURN USING THE SAME ROUTE.
- 7.1.1.5. STRUBEN (Pretoria CBD) (Origin), EKANGALA TEMPORARY ALLOCATED TAXI RANK (Destination) -GPTSH(PULDTA)3108.INP(136UMC1001Q110169542)FROM PRETORIA STREUBEN STREET TAXI RANK, LOAD ,PROCEED WITH STREUBEN STREET, TURN RIGHT INTO MANDELA DRIVE, TURN LEFT INTO SCHOEMAN STREET ,PROCEED STRAIGHT INTO N4 EAST , PROCEED AND OFF RAMP LEFT INTO R568 TURN RIGHT INTO CHURCH STREET, TURN LEFT INTO BRONKHOSPRUIT TAXI RANK ,OFFLOAD ONLY , PROCEED AND TURN LEFT INTO BRONKHOSPRUIT INDUSTRIAL ROAD , PROCEED STRAIGHT INTO R568, PROCEED AND TURN RIGHT INTO ENKANGALA TAXI RANK, OFFLOAD AND LOAD

RETURN ROUTE

FROM ENKANGALA MAIN TAXI RANK, LOAD , TURN LEFT INTO R568, TURN RIGHT INTO R513 (CULLINAN ROAD) PROCEED AND TURN LEFT INTO R573, TURN LEFT INTO BAVIANSPOORT ROAD , PROCEED AND TURN RIGHT INTO STORMVOEL ROAD , TURN LEFT INTO C.R SWART ROAD , TURN RIGHT INTO SOUTPANSBERG ROAD , TURN LEFT INTO HAMMILTON STREET , TURN RIGHT INTO VA DER WALT , TURN RIGHT INTO STREUBEN STREET TAXI RANK, OFFLOAD AND LOAD

7.1.1.6. DR SAVAGE MAIN TAXI RANK. (Origin), Marblehall (Destination) -

GPTSH(PULDTA)3107.INP(1001U45100CX10169544)FROM DR SAVAGE MAIN TAXI RANK ,LOAD,TURN RIGHT INTO SOUTPANSBERRG ROAD ,TURN LEFT INTO CR SWART , ROAD,STRAIGHT INTO MOREGLOED CIRCLE ,TURN RIGHT INTO STORMVOEL WEG JOIN BAVIAANSPOORT WEG, JOIN MOLOTO ROAD ,(R573), TURN LEFT INTO R568, PROCEED AND JOIN, R573, TURN LEFT INTO MABLE HALL MAIN TAXI RANK DROP OFF , PROCEED AND TURN LEFT INTO N11 TO MARBLE HALL COMPLEX, TURN LEFT INTO TOMPI SELEKA ROAD, PROCEED STRAIGHT TO PIET GOUWS DAM FOLLOWING TOMPI SELEKA TO MEHLARENG MAIN TAXI RANK TO ZEBEDIELA ROAD R519,, TURN RIGHT INTO MEHLARENG TAXI RANK, OFF-LOAD AND LOAD, BACK TO MABLE HALL TAXI RANK LOAD.

RETURN ROUTE

FROM MABLE HALL MAIN TAXI RANK, LOAD, TURN LEFT INTO CULLINAN ROAD, TURN RIGHT INTO, TSAMAYA ROAD, TURN LEFT INTO DENEBOOM STATION DROP OFF ONLY TURN LEFT INTO STORMVOEL WEG ,TURNLEFT INTO CR SWART ROAD TURN RIGHT INTO SOUTPANSBERG ROAD, JOIN DR SAVAGE STREET, TURN RIGHT INTO BLOED STREET, TURN RIGHT INTO JERUSALEM STREET, DROP OFF ONLY, TURN RIGHT INTO BOOM STREET ENTER DR SAVAGE MAIN TAXI RANK.

7.1.1.7. DR SAVAGE MAIN TAXI RANK. (Origin), Bethal NU (Highveld East Rural) (Destination) -

GPTSH(PULDTA)3109.INP(1001U482025M10169546)FROM DR SAVAGE MAIN TAXI RANK, LOAD, TURN RIGHT INTO DR SAVAGE STREET,TURN RIGHT INTO PRINSLOO STREET, JOIN JAN SMUTS AVENUE, TURN LEFT INTOELANDOS PARK ROAD, PROCEED INTO BABSFONTTEIN ROAD TURN RIGHT INTO DELMAS ROAD, TURN LEFT INTO LESLY ROAD, PASS KNGGROSS STREET, TURN RIGHT INTO BETHAL MAIN TAXI RANK. DROP OFF AND LOAD

RETURN ROUTE

FROM BETHAL MAIN TAXI RANK ,LOAD, TURN RIGHT INTO N17 ,PROCEEED AND TURN RIGHT INTO ERMELO TAXI RANK, OFFLOAD AND LOAD, TURN RIGHT INTO N11 OR TURN LEFT INTO R545, PASS OGIES ROAD, TURN LEFT INTO N4 ,JOIN PRETORIUS STREET, TURN RIGHT INTO BETRIX STREET, TURN LEFT INTO SOUTPANSBERG ROAD , JOIN DR SAVAGE STREET ,TURN RIGHT INTO DR SAVAGE MAIN TAXI RANK DROP OFF AND LOAD

- 7.1.1.8. DR SAVAGE MAIN TAXI RANK. (Origin), Motetema (Greater Groblersdal Rural) (Destination) -GPTSH(PULDTA)3106.INP(1001U45201OA10169547)FROM DR SAVAGE TAXI RANK, LOAD, TURN RIGHT INTO SOUTPANSBERG ROAD, TURN LEFT INTO CR SWART, ROAD, STRAIGHT INTO MOREGLOED CIRCLE, TURN RIGHT INTO STORMVOEL WEG JOIN BAVIAANSPOORT WEG, JOIN MOLOTO ROAD, (R573), TURN RIGHT INTO MOTETI ROAD, DROP OFF AND LOAD, TURN LEFT INTO R25, TURN RIGHT INTO R23, JOIN VANRIEBERG STREET, TURN RIGHT INTO R11, TURN LEFT INTO KLIP STREET, TURN LEFT INTO GROBLERSDAL MAIN TAXI RANK, DROP OFF AND LOAD, TURN RIGHT INTO R33 JOIN MOTETEMA ROAD, TURN RIGHT INTO R579, TURN RIGHT INTO MONSTERLOOS MAIN TAXI RANK, DROP OFF AND LOAD, RETURN BACK USING THE SAME ROUTE
- 7.1.1.9. DR SAVAGE MAIN TAXI RANK. (Origin), Nelspruit NU (Mbombela Rural) (Destination) -GPTSH(PULDTA)3101A.INP(1001U48207R610169198)FROM PRETORIA DR SAVAGE TAXI RANK LOAD, TURN RIGHT INTO PRINSLOO STREET, TURN LEFT INTO SCHOEMAN STREET, PROCEED INTO N4 EAST. OFFRAMP AND TURN RIGHT INTO R33, TURN LEFT INTO R38 PROCEED TP BADPLASS MINERAL SPRING, OFFLOAD ,PROCEEED TO NHLAZATSHE TAXI RANK ,OFFLOAD ,TURN RIGHT INTO R38, TURN RIGHT INTO BARBERTON ROAD ,TURN LEFT INTO OLD PRETORIA ROAD,PROCEED TO ANDREW STREET,PROCEED STRAIGHT INTO NELSPRUIT MAIN TAXI RANK ,OFFLOAD AND LOAD
- 7.1.1.1 DR SAVAGE MAIN TAXI RANK. (Origin), Nelspruit (Destination) -GPTSH(PULDTA)3101.INP(1001U48100F310169195)FROM PRETORIA DR SAVAGE TAXI RANK LOAD, TUTN RIGHT INTO PRINSLOO STREET, TURN LEFT INTO SCHOEMAN STREET, PROCEED INTO N14 EAST, PROCEED AND TURN LEFT INTO R33, TURN RIGHT INTO BELFAST TAXI RANK, OFFFLOAD, TURN LEFT INTO R33, TURN LEFT INTO N4, PROCEED AND STRAIGHT INTO ANDREW STREET PROCEED AND ENTERE NELSPRUIT MAIN TAXI RANK OFFLOAD AND LOAD

RETURN ROUTE

PROCEED WITH THE SAME ROUTE BACK TO PRETORIA, UP UNTIL N4 WEST ,PROCEED STRAIGHT INTO PRETORIUS STREET, TURN RIGHT INTO BEATRIX STREET TURN LEFT INTO SOUTPANSBERG ROAD ,PROCEEED INTO DR SAVAGE STREET ,TURN RIGHT INTO DR SAVAGE INFORMAL TAXI RANK

- 1) AOGPGP0113011 2) RMM KUTU 7203125413081
- 4) LGPGP0161218 Amendment of Route
- 3) 1134 RAMAPHOSA VILLAGE, TEMBA, PRETORIA, 0412 HAMMANSKRAAL TAXI ORGANISATION
 5) 1 x 13 (Seating)
- Gazette Number: GPGTSHW 624 (26 Mar 2013)

7.1.) Proposed List of Routes

6)

- 7.1.1.) Minibus taxi-type service
- 7.1.1.1. PRETORIA BLOED STREET RETAIL PARK MAIN TAXI RANK (Origin), Marapyane (Dr J S Moroka Rural) (Destination) - GPTSHHATO1404INP(1001MX8201M610051891)FROM PRETORIA BLOED STREET RETAIL PARK MAIN TAXI RANK, LOAD, TURN RIGHT INTO BOOM STREET, TURN LEFT INTO DOCTOR SAVAGE ROAD, PROCEED INTO SOUTPAN ROAD, PROCEED AND TURN LEFT INTO C.R SWART ROAD, TURN RIGHT INTO STORMVOEL ROAD, TURN LEFT INTO N1 NORTH, PROCEED AND TURN LEFT INTO WALLMANSTHALL PETROPORT, DROP OFF AND LOAD, PROCEED BACK INTO N1 NORTH, PROCEED AND OFFRAMP LEFT INTO HERMAN STREET, TURN LEFT INTO RUS DE VENTER ROAD, PROCEED AND TURN LEFT INTO PIENAAS RIVIER ROAD, TURN RIGHT INTO PANKOP ROAD, OFFLOAD, PROCEED TO PHAKE 1, OFFLOAD ONLY, PROCEED TO PHAKE 2, OFFLOAD ONLY, PROCEED TO MAMETLAKE, OFFLOAD ONLY, PROCEED AND TURN INTO NOKANENG ROAD, OFFLOAD ONLY, PROCEED TO SEABE, DROP OFF ONLY, PROCEED TO GREENSIDE, OFFLOAD ONLY, PROCEED AND TURN RIGHT INTO MARAPYANE MAIN TAXI RANK. OFFLOAD AND LOAD

RETURN ROUTE:

FROM MARAPYANE MAIN TAXI RANK, LOAD, TURN LEFT INTO MARAPYANE ROAD, PROCEED TO GREENSIDE, LOAD, PROCEED TO SEABE, LOAD, PROCEED TO NOKANENG, LOAD, PROCEED AND TURN RIGHT INTO MAMETHLAKE ROAD, LOAD, PROCEED TO PHAKE 2, LOAD AND OFFLOAD, PROCEED TO PHAKE 1, LOAD AND OFFLOAD, PROCEED TO PANKOP, LOAD AND OFFLOAD, PROCEED AND TURN LEFT INTO PINAS RIVIER ROAD, PROCEED AND TURN RIGHT INTO RUS DE VENTER ROAD, PROCEED AND TURN LEFT INTO PINAS RIVIER ROAD, PROCEED AND TURN RIGHT INTO RUS DE VENTER ROAD, PROCEED AND OFFRAMP INTO WALLMANSTHALL OFFLOAD, PROCEED TO AND TURN LEFT INTO N1 SOUTH, PROCEED AND OFFRAMP INTO WALLMANSTHALL PETROPORT, OFFLOAD AND LOAD, PROCEED BACK ONTO N1 SOUTH, PROCEED AND OFFRAMP RIGHT INTO STORMVOEL ROAD, OFFLOAD ONLY, PROCEED INTO C.R SWART ROAD, TURN RIGHT INTO SOUTPAN ROAD, OFFLOAD ONLY, PROCEED AND TURN LEFT INTO HEMALTON ROAD, OFFLOAD ONLY, TURN RIGHT INTO PROES STREET, OFFLOAD ONLY, TURN RIGHT INTO VAN DER WALT STREET, OFFLOAD ONLY, PROCEED AND TURN LEFT INTO VAN DER WALT STREET, OFFLOAD ONLY, PROCEED AND TURN LEFT INTO NA DER WALT STREET, OFFLOAD ONLY, PROCEED AND TURN LEFT INTO VAN DER WALT STREET, OFFLOAD ONLY, PROCEED AND TURN LEFT INTO VAN DER WALT STREET, OFFLOAD ONLY, PROCEED AND TURN LEFT INTO VAN DER WALT STREET, OFFLOAD ONLY, PROCEED AND TURN LEFT INTO VAN DER WALT STREET, OFFLOAD ONLY, PROCEED AND TURN LEFT INTO WALT STREET, OFFLOAD ONLY, PROCEED AND TURN LEFT INTO WALT STREET, OFFLOAD ONLY, PROCEED AND TURN LEFT INTO WALT STREET, OFFLOAD ONLY, PROCEED AND TURN LEFT INTO WALT STREET, OFFLOAD ONLY, PROCEED AND TURN LEFT INTO WALT STREET, OFFLOAD ONLY, PROCEED AND TURN LEFT INTO WALT STREET, OFFLOAD ONLY, PROCEED AND TURN LEFT INTO WALT STREET, OFFLOAD ONLY, PROCEED AND TURN LEFT INTO WALT STREET, OFFLOAD ONLY, PROCEED AND TURN LEFT INTO WALT STREET, OFFLOAD ONLY, PROCEED AND TURN LEFT INTO WALT STREET, OFFLOAD ONLY, PROCEED AND TURN LEFT INTO WALT STREET, OFFLOAD ONLY, PROCEED AND TURN LEFT INTO WALT STREET, OFFLOAD ONLY, PROCEED AND TURN LEFT INTO WALT STREET, OFFLOAD ONLY, PROCE

7.1.1.2. PRETORIA BLOED STREET RETAIL PARK MAIN TAXI RANK (Origin), Makapanstad Taxi Rank (Destination) -GPTSHHATO1408INP(1001MX60011H10051892)FROM PRETORIA BLOED STREET RETAIL PARK MAIN TAXI RANK, LOAD, TURN RIGHT INTO BLOED STREET, TURN RIGHT INTO PAUL KRUGER STREET, PROCEED AND TURN LEFT INTO ONDERSTEPOORT ROAD, TURN RIGHT INTO SOUTPAN ROAD, PROCEED AND PASS SOSHANGUVE BLOCK XX, PROCEED TO MOTLE VILLAGE OFFLOAD ONLY, PROCEED MOEKA, OFFLOAD, PROCEED TO SWARTDAM, OFFLOAD, TURN LEFT INTO HAMMANSKRAAL ROAD, OFFLOAD, TURN LEFT INTO MAKAPANSTAD TAXI RANK. DROP OFF AND LOAD.

RETURN ROUTE:

FROM MAKAPANSTAD MAIN TAXI RANK, LOAD, TURN RIGHT INTO SWARTDAM ROAD, LOAD, PROCEED TO MOEKA, LOAD, PROCEED TO MOTLE, LOAD, PROCEED AND PASS SOSHANGUVE BLOCK XX, PROCEED AND TURN LEFT INTO ONDERSTEPOORT, OFFLOAD, TURN RIGHT INTO PAUL KRUGER STREET, OFFLOAD, PROCEED AND TURN LEFT INTO BLOED STREET RETAIL PARK MAIN TAXI RANK.LOAD AND OFFLOAD.

7.1.1.3. BLOED STREET TAXI RANK (Origin), Warmbad (Warmbad) (Destination) -

GPTSHHATO1409INP(1001055201KC10051893)FROM PRETORIA BLOED STREET RETAIL PARK MAIN TAXI RANK, LOAD, TURN RIGHT INTO BLOED STREET, PROCEED AND TURN RIGHT INTO PAUL KRUGER STREET, PROCEED AND TURN RIGHT ONDERSTEPOORT ROAD, TURN LEFT INTO R101, PROCEED TO BON ACCORD, LOAD AND OFFLOAD, PROCEED TO PYRAMID, LOAD AND OFFLOAD, PROCEED TO VAFONTEIN, LOAD AND OFFLOAD, PROCEED TO PETRONELLA, LOAD AND OFFLOAD, PROCEED AND PASS HAMMANSKRAAL, PROCEED AND PASS MAROKULUNG VILLAGE, PROCEED AND PASS CAROUSELVILLE, PROCEED TO PIENAARSRIVIER, OFFLOAD, PROCEED TO RADIUM, OFFLOAD, PROCEED TO WARMBAD AND TURN LEFT INTO VOORTREKKER ROAD, TURN LEFT INTO BELLA BELLA MAIN TAXI RANK, OFFLOAD AND LAOD.

RETURN USING SAME ROUTE:

7.1.1.4. PRETORIA BLOED STREET RETAIL PARK MAIN TAXI RANK (Origin), Makapanstad Taxi Rank (Destination) -GPTSHHATO1408A1INP(1001MX60011H10051894)ALTERNATIVE ROUTE: A1 FROM PRETORIA BLOED STREET RETAIL PARK MAIN TAXI RANK, LOAD, TURN RIGHT INTO BLOED STREET, PROCEED AND TURN RIGHT INTO PAUL KRUGER STREET, PROCEED ON PAUL KRUGER/MANSFIELD AVENUE, TURN RIGHT INTO ONDERSTEPOORT ROAD (R566), TURN LEFT INTO R101, PROCEED AND PASS BON ACCORD, PASS PYRAMID, PASS VAFONTEIN, PASS PETRONELLA, PASS HAMMANSKRAAL, TURN LEFT INTO, KUDUBE ROAD, PROCEED AND PASS HAMMANSKRAAL POLICE STATION, PASS KANANA, TURN RIGHT INTO MAKAPANSTAD ROAD, PROCEED AND PASS TEMBA EXTENSION D, PROCEED AND PASS MAJANENG, PROCEED AND PASS BOSPLAAS WEST, OFFLOAD, PROCEED TO DANHOUSE, OFFLOAD, PROCEED DERTIG, OFFLOAD, PROCEED TO LEFATHLENG, OFFLOAD ONLY, PROCEED TO MATHIBESTAD, OFFLOAD, PROCEED TO MAKAPANSTAD, OFFLOAD, PROCEED AND ENTER MAKAPANSTAD MAIN TAXI RANK, OFFLOAD AND LOAD

RETURN USING THE SAME ROUTE.

7.1.1.5. HAMMANSKRAAL MAIN TAXI RANK (Origin), Kwamahlanga (Destination) -GPTSHHATO1410INP(1001N18100BA10051895)FROM HAMMANSKRAAL MAIN TAXI RANK, LOAD, TURN RIGHT INTO DOUGLARENS ROAD, TURN RIGHT INTO HERMAN STREET, TURN LEFT INTO R101, PROCEED INTO PIENAARSRIVIER ROAD, TURN RIGHT INTO RAS DE VENTE ROAD, PROCEED AND TURN RIGHT INTO BRONKHONSPRUIT ROAD, TURN LEFT INTO MOLOTO ROAD, PROCEED AND TURN LEFT INTO KWA-MHLANGA MAIN TAXI RANK, OFFLOAD AND LOAD.

RETURN USING SAME ROUTE

7.1.1.6. HAMMANSKRAAL/(TEMBA CITY) MAIN TAXI RANK (Origin), PRETORIA BLOED STREET RETAIL PARK MAIN TAXI RANK (Destination) - GPTSHHATO1401A2(1000NU1001K100051772)ALTERNATIVE ROUTE: A2 FROM TEMBA CITY\HAMMANSKRAAL MAIN TAXI RANK, LOAD, TURN RIGHT INTO MABOPANE ROAD, PROCEED AND TURN LEFT INTO JUBILEE ROAD, PROCEED INTO KANANA, LOAD ONLY, PROCEED TO MOTSUMI BUSH CAMP, LOAD, TURN RIGHT INTO R101 SOUTH, PROCEED TO PETRONELLA, OFFLOAD AND LOAD, PROCEED TO VASFONTEIN, OFFLOAD AND LOAD, PROCEED TO PYRAMID, OFFLOAD AND LOAD, PROCEED TO BON ACCORD, LOAD AND OFFLOAD, PROCEED INTO LAVENDER ROAD, LOAD AND OFFLOAD, TURN LEFT INTO PAUL KRUGER OR MANSFIELD AVENUE, PROCEED AND TURN LEFT BOOM STREET, TURN RIGHT PRINSLOO STREET, OFFLOAD ONLY, TURN LEFT INTO SCHOEMAN STREET, OFFLOAD ONLY, PROCEED AND TURN LEFT INTO BEATRIX STREET, OFFLOAD ONLY, PROCEED INTO PROES STREET, OFFLOAD, TURN RIGHT DU TOIT STREET, PROCEED INTO BLOED STREET, TURN RIGHT INTO VAN DER WALT STREET, PROCEED AND TURN LEFT INTO BLOED STREET RETAIL PARK MAIN TAXI RANK.OFFLOAD AND LOAD.

RETURN ROUTE:

FROM BLOED STREET RETAI PARK MAIN TAXI RANK, LOAD, TURN RIGHT INTO BLOED STREET, TURN RIGHT INTO PAUL KRUGER STREET/MANSFIELD, PROCEED AND TURN RIGHT INTO ONDERSTEPOORT ROAD, PROCEED AND TURNLEFT INTO R101, OFFLOADING AND LOADING, PROCEED TO BON ACCORD, OFFLOAD AND LOAD, PROCEED TO PYRAMID, OFFLOAD AND LOAD, PROCEED TO VASFONTEIN, OFFLOAD AND LOAD, PROCEED TO PETRONELLA, OFFLOAD AND LOAD, PROCEED AND TURN LEFT INTO MOTSUMI BUSH CAMP ROAD, PROCEED AND TURN RIGHT INOT KANANA ROAD, OFFLOAD ONLY, PROCEED TO JUBILEE ROAD, OFFLOAD, TURN RIGHT INTO MABOPANE ROAD, PROCEED AND TURN LEFT INTO HAMMANSKRAAL/TEMBA CITY MAIN TAXI RANK. OFFLOAD AND LOAD.

7.1.1.7. HAMMANSKRAAL/(TEMBA CITY) MAIN TAXI RANK (Origin), PRETORIA BLOED STREET RETAIL PARK MAIN TAXI RANK (Destination) - GPTSHHATO1401A1(1000NU1001K100051773)ALTERNATIVE: A1 FROM HAMMANSKRAAL/TEMBA CITY MAIN TAXI RANK, LOAD, TURN RIGHT INTO MABOPANE ROAD, PROCEED AND TURN LEFT INTO JUBILEE ROAD, LOAD ONLY, TURN LEFT INTO KUDUBE ROAD, PROCEED AND PASS HAMMANSKRAAL POLICE STATION, TURN RIGHT INTO R101, DO NOT LOAD UP TO DOUGLAS RENS STREET, PROCEED TO PETRONELLA, OFFLOAD AND LOAD, PROCEED TO VASFONTEIN, OFFLOAD AND LOAD, PROCEED TO PETRONELLA, OFFLOAD AND LOAD, PROCEED TO BON ACCORD, OFFLOAD AND LOAD, PROCEED AND TURN LEFT INTO VOORTREKKER ROAD, PROCEED AND INTO HENDRIK VERWOERD ROAD, TURN RIGHT INTO SOUTPAN ROAD, OFFLOAD ONLY, PROCEED INTO BLOED STREET, PROCEED AND TURN RIGHT INTO VAN DER WALT STREET, PROCEED AND TURN LEFT INTO PRETORIA BLOED STREET RETAIL PARK MAIN TAXI RANK, OFFLOAD AND LOAD.

RETURN ROUTE:

FROM PRETORIA BLOED STREET RETAIL PARK MAIN TAXI RANK, LOAD, TURN RIGHT INTO BOOM STREET, PROCEED AND TURN LEFT INTO DOCTOR SAVAGE ROAD, PROCEED INTO SOUTPAN ROAD, TURN LEFT INTO VOORTREKKER ROAD, PROCEED LOADING, PROCEED AND JOIN LAVENDER ROAD, PROCEED INTO R101, OFFLOADING AND LOAD, PROCEED TO BON ACCORD, OFFLOAD AND LOAD, PROCEED TO PYRAMID, OFFLOAD AND LOAD, PROCEED TO VASFONTEIN, OFFLOAD AND LOAD, PROCEED TO PETRONELLA, OFFLOAD AND LOAD, PROCEED AND TURN LEFT INTO DOUGLASRENS ROAD, PROCEED AND TURN LEFT INTO KOPANONG TAXI RANK, OFFLOAD ONLY, PROCEED INTO HERMAN STREET, TURN LEFT INTO R101, PROCEED AND TURN LEFT INTO KOPANONG TAXI RANK, OFFLOAD, OFFLOAD ONLY, PROCEED AND TURN LEFT INTO KOPANONG TAXI RANK, OFFLOAD ONLY, PROCEED AND TURN LEFT INTO KUDUBE ROAD, OFFLOAD ONLY, PROCEED AND TURN LEFT INTO JUBILLE ROAD, OFFLOAD ONLY, TURN RIGHT INTO MABOPANE ROAD, PROCEED AND TURN LEFT INTO TEMBA CITY\ HAMMANSKRAAL MAIN TAXI RANK. DROP OFF AND LOAD.

7.1.1.8. HAMMANSKRAAL MAIN TAXI RANK (Origin), KEKANA GARDENS TEMPORARY ALLOCATED TAXI RANK

(Destination) - GPTSHHATO1405(1000NU1204R300051774)FROM HAMMANSKRAAL MAIN TAXI RANK, LOAD, TURN RIGHT INTO HERMAN STREET, PROCEED AND PASS MANDELA SETTLEMENT, PROCEED AND TURN LEFT INTO RUS DE VENTER ROAD, TURN LEFT INTO KEKANA GARDENS FARM JR90, PORCEED TO DEWITSKRAAL, LOAD AND OFFLOAD.

RETURN USING SAME ROUTE.

7.1.1.9. HAMMANSKRAAL MAIN TAXI RANK (Origin), GERMISTON STATION MAIN TAXI RANK (Destination) -GPTSHHATO1406(1000NU1001MM10051775)FROM HAMMANSKRAAL MAIN TAXI RANK, LOAD, TURN RIGHT INTO HERMAN STREET, PROCEED AND TURN RIGHT INTO N1 SOUTH, PROCEED AND TURN LEFT INTO R21, PROCEED TO KALFONTEIN OLD ROAD, PROCEED TO KAALFONTEIN STATION, OFFLOAD ONLY, PROCEED TO KEMPTON PARK, OFFLOAD ONLY, PROCEED INTO R24, PROCEED TO GERMISTON STATION, DROP OFF AND LOAD.

RETURN USING SAME ROUTE

LOAD ON RETURN ON ALL OFFLOADING POINTS ON FORWARD JOURNEY.

7.1.1.1 HAMMANSKRAAL/(TEMBA CITY) MAIN TAXI RANK (Origin), MENLYN SHOPPING CENTRE MAIN TAXI RANK (Destination) - GPTSHHATO1403(1000NU1000M800051776)FROM HAMMANSKRAAL/ TEMBA CITY MAIN TAXI RANK, LOAD, TURN RIGHT INTO MABOPANE ROAD, PROCEED AND TURN LEFT INTO JUBILEE ROAD, LOAD ONLY, TURN LEFT INTO KUDUBE ROAD, PROCEED AND PASS HAMMANSKRAAL POLICE STATION, TURN RIGHT INTO R101, DO NOT LOAD UP TO DOUGLAS STREET, PROCEED TO PETRONELLA, OFFLOAD AND LOAD, PROCEED TO VASFONTEIN, OFFLOAD AND LOAD, TURN LEFT INTO WALLMANSTHALL ROAD, LOAD AND OFFLOAD, TURN RIGHT INTO N1 SOUTH, PROCEED AND OFFRAMP INTO WALLMANSTHALL PETROPORT, OFFLOAD AND LOAD, PROCEED BACK INTO N1 SOUTH, PROCEED AND TURN LEFT INTO ATTURBURY ROAD, PROCEED AND ENTER MENLYN SHOPPING MALL MAIN TAXI RANK, OFFLOAD LOAD.

RETURN ROUTE:

FROM MENLYN SHOPPING CENTER MAIN TAXI RANK, LOAD, TURN LEFT INTO ATTERBURY, TURN LEFT INTO N1 NORTH, PROCEED AND OFFRAMP LEFT INTO ZAMBEZI ROAD, LOAD AND OFFLOAD, TURN RIGHT INTO R101, OFFLOADING AND LOADING, PROCEED TO BON ACCORD, OFFLOAD AND LOAD, PROCEED TO PYRAMID, OFFLOAD AND LOAD, PROCEED TO VASFONTEIN, OFFLOAD AND LOAD, PROCEED TO PETRONELLA, OFFLOAD AND LOAD, PROCEED AND TURN LEFT INTO DOUGLASRENS ROAD, PROCEED AND TURN LEFT INTO KOPANONG TAXI RANK, OFFLOAD ONLY, PROCEED INTO HERMAN STREET, TURN LEFT INTO R101, PROCEED AND TURN LEFT INTO KUDUBE ROAD, OFFLOAD ONLY, PROCEED AND TURN RIGHT INTO JUBILLE ROAD, OFFLOAD ONLY, TURN RIGHT INTO MABOPANE ROAD, PROCEED AND TURN LEFT INTO HAMMANSKRAAL/TEMBA CITY MAIN TAXI RANK. DROP OFF AND LOAD.

7.1.1.1 HAMMANSKRAAL/(TEMBA CITY) MAIN TAXI RANK (Origin), PRETORIA BLOED STREET RETAIL PARK MAIN TAXI RANK (Destination) - GPTSHHATO1401(1000NU1001K100051777)FROM HAMMANSKRAAL/TEMBA CITY MAIN TAXI RANK, LOAD, TURN LEFT INTO DOUGLASRENS ROAD, PROCEED AND TURN RIGHT INTO R101, PROCEED TO PETRONELLA, OFFLOAD AND LOAD, PROCEED TO VASFONTEIN, OFFLOAD AND LOAD, PROCEED TO PYRAMID, OFFLOAD AND LOAD, PROCEED TO BON ACCORD, LOAD AND OFFLOAD, PROCEED INTO LAVENDER ROAD, LOAD AND OFFLOAD, TURN LEFT INTO PAUL KRUGER OR MANSFIELD AVENUE, PROCEED AND TURN LEFT BOOM STREET, TURN RIGHT ANDRIES STREET, OFFLOAD ONLY, TURN RIGHT SCHEIDING STREET, OFFLOAD ONLY PROCEED TO BOSMAN STATION, OFFLOAD ONLY, PROCEED INTO BOSMAN STREET, TURN RIGHT BOOM STREET, PROCEED AND TURN RIGHT INTO BLOED STREET RETAIL PARK MAIN TAXI RANK.OFFLOAD AND LOAD.

RETURN ROUTE

FROM PRETORIA BLOED STREET RETAIL PARK MAIN TAXI RANK, LOAD, TURN RIGHT INTO BLOED STREET, PROCEED AND TURN RIGHT INTO PAUL KRUGER STREET, PROCEED AND TURN RIGHT INTO ONDERSTEPOORT ROAD (R566), TURN LEFT INTO R101, PROCEED TO BON ACCORD, LOAD AND OFFLOAD, PROCEED TO PYRAMID, OFFLOAD AND LOAD, PROCEED TO PETRONELLA, OFFLOAD AND LOAD, PROCEED AND TURN LEFT INTO DOUGLASRENS ROAD, TURN LEFT INTO KOPANONG TAXI RANK IN HAMMANSKRAAL, OFFLOAD ONLY, PROCEED INTO HERMAN STREET, TURN LEFT INTO R101, PROCEED AND TURN LEFT INTO KOPANONG TAXI RANK IN HAMMANSKRAAL, OFFLOAD ONLY, OFFLOAD ONLY, PROCEED AND TURN LEFT INTO R101, PROCEED AND TURN LEFT INTO KUPUBE AVENUE, OFFLOAD ONLY, PROCEED AND TURN RIGHT INTO JUBILEE ROAD, PROCEED AND TURN RIGHT INTO MABOPANE ROAD, PROCEED AND TURN LEFT TO ENTER TEMBA CITY'HAMMANSKRAAL MAIN TAXI RANK, OFFLOAD AND LOAD.

7.1.1.1 HAMMANSKRAAL/(TEMBA CITY) MAIN TAXI RANK (Origin), DENNEBOOM STATION MAIN TAXI RANK (Destination) - GPTSHHATO1402(1000NU1000PM00051778)FROM HAMMANSKRAAL/TEMBA CITY MAIN TAXI RANK, LOAD, TURN RIGHT INTO MABOPANE ROAD, PROCEED AND TURN LEFT INTO JUBILEE ROAD, LOAD ONLY, TURN LEFT INTO KUDUBE ROAD, PROCEED AND PASS HAMMANSKRAAL POLICE STATION, TURN RIGHT INTO R101, DO NOT LOAD UP TO DOUGLAS STREET, PROCEED TO PETRONELLA, OFFLOAD AND LOAD, PROCEED TO VASFONTEIN, OFFLOAD AND LOAD, TURN LEFT INTO WALLMANSTHALL ROAD, LOAD AND OFFLOAD, TURN RIGHT INTO N1 SOUTH, PROCEED AND OFFRAMP INTO WALLMANSTHALLL PETROPORT, OFFLOAD AND LOAD, PROCEED BACK INTO N1 SOUTH, PROCEED AND OFFRAMP LEFT INTO ZAMBEZI ROAD, TURN RIGHT INTO KOOS DE LAREY ROAD, TURN RIGHT INTO BAVIANSPOORT ROAD OFFLOAD ONLY, PROCEED TO EASTLYN TAXI RANK, OFFLOAD ONLY, AND TURN LEFT INTO STORMVOEL ROAD, PROCEED INTO TSAMAYA ROAD, TURN RIGHT INTO WATLOO ROAD, PROCEED AND TURN RIGHT INTO ZASM STREET, PROCEED AND ENTER INTO DENNEBOOM TAXI RANK, OFFLOAD AND LOAD.

RETURN ROUTE:

FROM DENNEBOOM STATION MAIN TAXI RANK, LOAD, TURN LEFT INTO ZASM ROAD, TURN LEFT INTO WATLOO ROAD AND TURN LEFT INTO TSAMAYA ROAD, PROCEED INTO STORMVOEL ROAD, TURN RIGHT INTO BAVIANSPOORT ROAD, TURN LEFT INTO EASTLYN TAXI RANK, LOAD ONLY, PROCEED AND TURN RIGHT INTO BAVIANSPOORT ROAD, TURN RIGHT INTO STORMVOEL ROAD, TURN RIGHT TOWARDS NI NORTH AND LOAD, PROCEED INTO N1 NORTH, PROCEED AND OFFRAMP INTO WALLMANSTHALL PETROPORT, OFFLOAD AND LOAD, PROCEED BACK ONTO N1 NORTH, PROCEED AND OFFRAMP LEFT INTO WALLMANSTHALL ROAD, TURN RIGHT INTO R101, PROCEED TO VASFONTEIN, OFFLOAD AND LOAD, PROCEED AND TURN LEFT INTO DOUGLASRENS ROAD, PROCEED AND ENTER KOPANONG TAXI RANK, OFFLOAD ONLY, PROCEED INTO HERMAN STREET, TURN LEFT INTO R101, PROCEED AND TURN LEFT INTO HERMAN STREET, TURN LEFT INTO R101, PROCEED AND CONLY, PROCEED AND TURN LEFT INTO R101, PROCEED AND LOAD, PROCEED AND LOAD, PROCEED AND TURN LEFT INTO PROCEED AND LOAD, PROCEED AND LOAD, PROCEED AND TURN LEFT INTO DOUGLASRENS ROAD, PROCEED AND ENTER KOPANONG TAXI RANK, OFFLOAD ONLY, PROCEED INTO HERMAN STREET, TURN LEFT INTO R101, PROCEED AND TURN LEFT INTO HERMAN STREET, TURN LEFT INTO R101, PROCEED AND TURN LEFT INTO TURN RIGHT INTO JUBILEE ROAD, OFFLOAD ONLY, PROCEED AND TURN LEFT INTO TURN RIGHT INTO JUBILEE ROAD, OFFLOAD ONLY, PROCEED AND TURN RIGHT INTO MABOPANE ROAD, OFFLOAD ONLY ALONG THE WAY, PROCEED AND TURN LEFT INTO TEMBA CITY\HAMMANSKRAAL MAIN TAXI RANK.

7.1.1.1 HAMMANSKRAAL(TEMBA CITY/KOPANONG) (Origin), PRETORIA(MARABASTAD/BELLE OMBRE) MAIN TAXI RANK (Destination) - GPTSHHATO1407(1000NU1001K100051779)FROM TEMBA CITY/HAMMANSKRAAL MAIN TAXI RANK, LOAD, TURN LEFT OR RIGHT INTO MABOPANE ROAD, TURN LEFT INTO JUBILEE ROAD, PROCEED OFFLOADING AND LOADING, TURN LEFT KUDUBE ROAD, TURN RIGHT INTO R101, PROCEED TO PETRONELLA, OFFLOAD AND LOAD, PROCEED TO VASFONTEIN, OFFLOAD AND LOAD, PROCEED TO PYRAMID, OFFLOAD AND LOAD, PROCEED TO BON ACCORD, OFFLOAD AND LOAD, PROCEED INTO LAVENDER STREET, TURN RIGHT INTO ONDERSTEPOORT ROAD, TURN LEFT INTO PAUL KRUGER STREET, OFFLOAD ONLY, PROCEED TO WONDERBOOM STATION, OFFLOAD ONLY, PROCEED AND TURN RIGHT INTO DF MALAN DRIVE, OFFLOAD ONLY, PROCEED AND TURN LEFT INTO BOOM STREET, OFFLOAD ONLY, PROCEED AND TURN LEFT INTO POTGITER STREET, PROCEED AND ENTER BELLE OMBRE MAIN TAXI RANK, OFFLOAD AND LOAD.

RETURN ROUTE:

FROM PRETORIA MARABASTAD/BELLE OMBRE MAIN TAXI RANK, LOAD, TURN RIGHT INTO SCHUBART STREET, TURN LEFT INTO BOOM STREET, PROCEED AND TURN LEFT INTO PAUL KRUGER STREET, PROCEED WITH PAUL KRUGER STREET OR MANSFIELD STREET, OFFLOAD AND LOAD, PROCEED AND TURN RIGHT INTO ONDERSTEPOORT ROAD (R566), TURN LEFT INTO R101, LOAD AND OFFLOAD, PROCEED TO BON ACCORD, OFFLOAD AND LOAD, PROCEED TO PYRAMID, OFFLOAD AND LOAD, PROCEED TO VASFONTEIN, OFFLOAD AND LOAD, PROCEED TO PETRONELLA, OFFLOAD AND LOAD, PROCEED AND TURN LEFT INTO DOUGLASRENS STREET, PROCEED AND ENTER KOPANONG TAXI RANK, OFFLOAD ONLY, PROCEED INTO HERMAN STREET, TURN LEFT INTO R101, PROCEED AND TURN LEFT INTO KUDUBE ROAD, OFFLOAD, PROCEED AND TURN RIGHT INTO R101, PROCEED AND TURN LEFT INTO KUDUBE ROAD, OFFLOAD, PROCEED AND TURN RIGHT INTO JUBILLE ROAD, OFFLOAD ONLY, PROCEED OFFLOADING AND TURN RIGHT INTO MABOPANE ROAD, OFFLOAD ONLY, PROCEED AND ENTER HAMMANSKRAAL/TEMBA CITY MAIN TAXI RANK. OFFLOAD AND LOAD.

- 7.2.) Current List of Routes
- 7.2.1.) Minibus taxi-type service
- 7.2.1.1. PRETORIA BLOED STREET RETAIL PARK MAIN TAXI RANK (Origin), Marapyane (Dr J S Moroka Rural) (Destination) - GPTSHHATO1404INP(1001MX8201M610051891)FROM PRETORIA BLOED STREET RETAIL PARK MAIN TAXI RANK, LOAD, TURN RIGHT INTO BOOM STREET, TURN LEFT INTO DOCTOR SAVAGE ROAD, PROCEED INTO SOUTPAN ROAD, PROCEED AND TURN LEFT INTO C.R SWART ROAD, TURN RIGHT INTO STORMVOEL ROAD, TURN LEFT INTO N1 NORTH, PROCEED AND TURN LEFT INTO WALLMANSTHALL PETROPORT, DROP OFF AND LOAD, PROCEED BACK INTO N1 NORTH, PROCEED AND OFFRAMP LEFT INTO HERMAN STREET, TURN LEFT INTO RUS DE VENTER ROAD, PROCEED AND TURN LEFT INTO PIENAAS RIVIER ROAD, TURN RIGHT INTO PANKOP ROAD, OFFLOAD, PROCEED TO PHAKE 1, OFFLOAD ONLY, PROCEED TO PHAKE 2, OFFLOAD ONLY, PROCEED TO MAMETLAKE, OFFLOAD ONLY, PROCEED AND TURN INTO NOKANENG ROAD, OFFLOAD ONLY, PROCEED TO SEABE, DROP OFF ONLY, PROCEED TO GREENSIDE, OFFLOAD ONLY, PROCEED AND TURN RIGHT INTO MARAPYANE MAIN TAXI RANK. OFFLOAD AND LOAD

RETURN ROUTE:

FROM MARAPYANE MAIN TAXI RANK, LOAD, TURN LEFT INTO MARAPYANE ROAD, PROCEED TO GREENSIDE, LOAD, PROCEED TO SEABE, LOAD, PROCEED TO NOKANENG, LOAD, PROCEED AND TURN RIGHT INTO MAMETHLAKE ROAD, LOAD, PROCEED TO PHAKE 2, LOAD AND OFFLOAD, PROCEED TO PHAKE 1, LOAD AND OFFLOAD, PROCEED TO PANKOP, LOAD AND OFFLOAD, PROCEED AND TURN LEFT INTO PINAS RIVIER ROAD, PROCEED AND TURN RIGHT INTO RUS DE VENTER ROAD, PROCEED TO KEKANA GARDENS, LOAD AND OFFLOAD, PROCEED TO AND TURN LEFT INTO N1 SOUTH, PROCEED AND OFFRAMP INTO WALLMANSTHALL PETROPORT, OFFLOAD AND LOAD, PROCEED BACK ONTO N1 SOUTH, PROCEED AND OFFRAMP RIGHT INTO STORMVOEL ROAD, OFFLOAD ONLY, PROCEED INTO C.R. SWART ROAD, TURN RIGHT INTO SOUTPAN ROAD, OFFLOAD ONLY, PROCEED AND TURN LEFT INTO HEMALTON ROAD, OFFLOAD ONLY, TURN RIGHT INTO PROES STREET, OFFLOAD ONLY, TURN RIGHT INTO VAN DER WALT STREET, OFFLOAD ONLY, PROCEED AND TURN LEFT INTO HEMALTON ROAD, OFFLOAD ONLY, PROCEED AND TURN RIGHT INTO VAN DER WALT STREET, OFFLOAD ONLY, PROCEED AND TURN LEFT INTO BLOED STREET RETAIL PARK MAIN TAXI RANK. DROP OFF AND LOAD.

7.2.1.2. PRETORIA BLOED STREET RETAIL PARK MAIN TAXI RANK (Origin), Makapanstad Taxi Rank (Destination) -GPTSHHATO1408INP(1001MX60011H10051892)FROM PRETORIA BLOED STREET RETAIL PARK MAIN TAXI RANK, LOAD, TURN RIGHT INTO BLOED STREET, TURN RIGHT INTO PAUL KRUGER STREET, PROCEED AND TURN LEFT INTO ONDERSTEPOORT ROAD, TURN RIGHT INTO SOUTPAN ROAD, PROCEED AND PASS SOSHANGUVE BLOCK XX, PROCEED TO MOTLE VILLAGE OFFLOAD ONLY, PROCEED MOEKA, OFFLOAD, PROCEED TO SWARTDAM, OFFLOAD, TURN LEFT INTO HAMMANSKRAAL ROAD, OFFLOAD, TURN LEFT INTO MAKAPANSTAD TAXI RANK. DROP OFF AND LOAD.

RETURN ROUTE:

FROM MAKAPANSTAD MAIN TAXI RANK, LOAD, TURN RIGHT INTO SWARTDAM ROAD, LOAD, PROCEED TO MOEKA, LOAD, PROCEED TO MOTLE, LOAD, PROCEED AND PASS SOSHANGUVE BLOCK XX, PROCEED AND TURN LEFT INTO ONDERSTEPOORT, OFFLOAD, TURN RIGHT INTO PAUL KRUGER STREET, OFFLOAD, PROCEED AND TURN LEFT INTO BOOM STREET, PROCEED AND TURN RIGHT INTO BLOED STREET RETAIL PARK MAIN TAXI RANK.LOAD AND OFFLOAD.

7.2.1.3. BLOED STREET TAXI RANK (Origin), Warmbad (Warmbad) (Destination) -GPTSHHATO1409INP(1001055201KC10051893)FROM PRETORIA BLOED STREET RETAIL PARK MAIN TAXI RANK, LOAD, TURN RIGHT INTO BLOED STREET, PROCEED AND TURN RIGHT INTO PAUL KRUGER STREET, PROCEED AND TURN RIGHT ONDERSTEPOORT ROAD, TURN LEFT INTO R101, PROCEED TO BON ACCORD, LOAD AND OFFLOAD, PROCEED TO PYRAMID, LOAD AND OFFLOAD, PROCEED TO VAFONTEIN, LOAD AND OFFLOAD, PROCEED TO PETRONELLA, LOAD AND OFFLOAD, PROCEED AND PASS HAMMANSKRAAL, PROCEED AND PASS MAROKULUNG VILLAGE, PROCEED AND PASS CAROUSELVILLE, PROCEED TO PIENAARSRIVIER, OFFLOAD, PROCEED TO RADIUM, OFFLOAD, PROCEED TO WARMBAD AND TURN LEFT INTO VOORTREKKER ROAD, TURN LEFT INTO BELLA BELLA MAIN TAXI RANK, OFFLOAD AND LAOD.

RETURN USING SAME ROUTE:

7.2.1.4. PRETORIA BLOED STREET RETAIL PARK MAIN TAXI RANK (Origin), Makapanstad Taxi Rank (Destination) -GPTSHHATO1408A1INP(1001MX60011H10051894)ALTERNATIVE ROUTE: A1 FROM PRETORIA BLOED STREET RETAIL PARK MAIN TAXI RANK, LOAD, TURN RIGHT INTO BLOED STREET, PROCEED AND TURN RIGHT INTO PAUL KRUGER STREET, PROCEED ON PAUL KRUGER/MANSFIELD AVENUE, TURN RIGHT INTO ONDERSTEPOORT ROAD (R566), TURN LEFT INTO R101, PROCEED AND PASS BON ACCORD, PASS PYRAMID, PASS VAFONTEIN, PASS PETRONELLA, PASS HAMMANSKRAAL, TURN LEFT INTO, KUDUBE ROAD, PROCEED AND PASS HAMMANSKRAAL POLICE STATION, PASS KANANA, TURN RIGHT INTO MAKAPANSTAD ROAD, PROCEED AND PASS TEMBA EXTENSION D, PROCEED AND PASS MAJANENG, PROCEED AND PASS BOSPLAAS WEST, OFFLOAD, PROCEED TO DANHOUSE, OFFLOAD, PROCEED DERTIG, OFFLOAD, PROCEED TO LEFATHLENG, OFFLOAD ONLY, PROCEED TO MATHIBESTAD, OFFLOAD, PROCEED TO MAKAPANSTAD, OFFLOAD, PROCEED AND ENTER MAKAPANSTAD MAIN TAXI RANK, OFFLOAD AND LOAD

RETURN USING THE SAME ROUTE.

7.2.1.5. HAMMANSKRAAL MAIN TAXI RANK (Origin), Kwamahlanga (Destination) -

GPTSHHATO1410INP(1001N18100BÀ10051895)FROM HAMMANSKRAAL MAIN TAXI RANK, LOAD, TURN RIGHT INTO DOUGLARENS ROAD, TURN RIGHT INTO HERMAN STREET, TURN LEFT INTO R101, PROCEED INTO PIENAARSRIVIER ROAD, TURN RIGHT INTO RAS DE VENTE ROAD, PROCEED AND TURN RIGHT INTO BRONKHONSPRUIT ROAD, TURN LEFT INTO MOLOTO ROAD, PROCEED AND TURN LEFT INTO KWA-MHLANGA MAIN TAXI RANK, OFFLOAD AND LOAD.

RETURN USING SAME ROUTE

- 1) AOGPGP0113005 2) LT MALINGA 7609096242087
- 4) LGPGP0133877 Transfer of OL
- 6)

- 3) 9 WILLEM DE WAAN, PHILLIP NEL, TSHWANE, 0142 Soshanguve Taxi Owners Association
 5) 1 x 15 (Seating)
- Gazette Number: GPGTSHW 624 (26 Mar 2013)

- 7.1.) Proposed List of Routes
- 7.1.1.) Minibus taxi-type service
- 7.1.1.1. SOSHANGUVE RIETGAT MAIN TAXI RANK (Origin), PRETORIA BLOED STREET MAIN TAXI RANK (Destination) -GPTSHSOTOA3601(1000MW1001FJ00051943)FROM SOSHANGUVE RIETGART MAIN TAXI RANK, LOAD, TURN RIGHT INTO BUITEKANT STREET, PROCEED AND TURN LEFT INTO COMMISSIONER STREET, LOAD, PROCEED INTO R80, PROCEED AND WONDERPARK SHOPPING COMPLEX, PROCEED AND TURN RIGHT INTO D.F MALAN ROAD, LOAD AND OFFLOD, TURN LEFT INTO BOOM STREET, LOAD AND OFFLOAD, PROCEED AND TURN RIGHT INTO SCHUBBART STREET, LOAD AND OFFLOAD, TURN LEFT INTO VERMUELEN STREET, OFFLOAD AND LOAD, TURN LEFT INTO DU TOIT STREET, OFFLOAD AND LOAD, TURN RIGHT INTO BLOED STREET MAIN TAXI RANK. DROP OFF AND LOAD.

RETURN ROUTE FROM PRETORIA BLOED STREET MAIN TAXI RANK, LOAD, TURN RIGHT INTO BLOED STREET, RIGHT INTO D.F MALAN, PROCEED ON THE SAME ROUTE AS TAKEN ON FORWARD JOURNEY.

7.1.1.2. SOSHANGUVE RIETGAT MAIN TAXI RANK (Origin), PRETORIA BLOED STREET MAIN TAXI RANK (Destination) -GPTSHSOTOA3601A4(1000MW1001MX00051945)FROM SOSHANGUVE REIGART MAIN TAXI RANK, LOAD, TURN LEFT INTO BUITEKANT STREET, PROCEED TO BLOCK BB, OFF LOAD AND LOAD, PROCEED TO BLOCK FF, LOAD AND OFF LOAD, PROCEED TO BLOCK NN, OFFLOAD AND LOAD, PROCEED TO BLOCK GG AND LL, OFFLOAD AND LOAD, PROCEED AND PASS MANGOPE HIGHWAY, PROCEED TO BLOCK JJ AND HH, LOAD AND OFFLOAD, PROCEED STRAIGHT BETWEEN APLA AND BLOCK HH, OFFLOAD AND LOAD, PROCEED STRAIGHT ALONGSIDE BLOCK HH AND ACA JOE, OFFLOAD AND LOAD, PROCEED TO KOPANONG POLICE STATION, OFFLOAD AND LOAD, PROCEED STRAIGHT ALONG BLOCK GG, OFFLOAD AND LOAD, PROCEED ALONG BLOCK FF, OFFLOAD AND LOAD, PROCEED ALONG BLOCK BB AND BLOCK DD, OFFLOAD AND LOAD, PROCEED STRAIGHT BETWEEN BLOCK AA AND CC, OFFLOAD AND LOAD, PROCEED TO BLOCK G AND F, OFFLOAD AND LOAD PROCEED BETWEEN BLOCK F ND H, OFFLOAD AND LOAD, TURN LEFT INTO TOTAL GARAGE, OFF LOAD AND LOAD, TURN LEFT INTO COMMISSIONER STREET, OFFLOAD AND LOAD, PROCEED TO TRANSFER TAXI RANK OFFLOAD AND LOAD, TURN RIGHT INTO R80, PROCEED AND PASS WONDERPARK SHOPPING COMPLEX, PROCEED AND TURN RIGHT INTO D.F MALAN ROAD, LOAD AND OFFLOD, TURN LEFT INTO BOOM STREET. LOAD AND OFFLOAD, PROCEED AND TURN RIGHT INTO SCHUBBART STREET, LOAD AND OFFLOAD, TURN LEFT INTO VERMUELEN STREET, OFFLOAD AND LOAD, PROCEED STRAIGHT AND TURN LEFT INTO BEATRICE STREET, OFFLOAD AND LOAD, TURN LEFT INTO SOUTSPANBERG ROAD, OFFLOAD AND LOAD, PROCEED INTO DR SALVAGE ROAD, TURN RIGHT INTO BLOED STREET, PROCEED AND TURN RIGHT INTO PRETORIA BLOED STREET MAIN TAXI RANK OFF LOAD AND LOAD.

RETURN ROUTE:

FROM PRETORIA BLOED STREETMAIN TAXI RANK, LOAD, TURN RIGHT INTO BLOED STREET, PROCEED AND TURN RIGHT INTO DF MALAN DRIVE, PROCEED ON SAME ROUTE AS TAKEN WHEN COMING, UP TO RIETGAT TAXI RANK.

7.1.1.3. SOSHANGUVE RIETGAT MAIN TAXI RANK (Origin), PRETORIA BLOED STREET MAIN TAXI RANK (Destination) -GPTSHSOTOA3601A1(1000MW1001MX00051946)ALTERNATIVE ROUTE:A1 FROM MABOPANE STATION REITGART TAXI RANK, LOAD, TURN LEFT INTO BUITEKANT STREET, TURN RIGHT INTO MASHAMAITE FOURWAY STOP, PROCEED TO BLOCK BB AND FF, LOAD AND OFFLOAD, PROCEED TO BLOCK KK, LOAD AND OFFLOAD, TURN LEFT INTO SOUTPAN ROAD,LOAD AND OFFLOAD, PROCEED AND TURN RIGHT INTO SOSHANGUVE BLOCK T, LOAD AND OFFLOAD, PROCEED TO BLOCK V, LOAD AND OFFLOAD, TURN RIGHT INTO LUCAS MANGOPE HIGHWAY, TURN LEFT INTO BLOCK W AND BLOCK S, PROCEED STRAIGHT BETWEEN BLOCK X AND BLOCK R, LOAD AND OFFLOAD, PROCEED TO BLOCK Y AND BLOCK P, LOAD AND OFFLOAD, TURN RIGHT BETWEEN BLOCK MM AND BLOCK P, LOAD AND OFFLOAD, TURN LEFT INTO M35 (SOUTPAN ROAD), LOAD AND OFFLOAD, PROCEED AND TURN LEFT INTO R566, LOAD AND OFFLOAD, TURN RIGHT INTO LAVENDER STREET, LOAD AND OFFLOAD, TURN LEFT INTO VOORTREKKER STREET, LOAD AND OFFLOAD, TURN RIGHT INTO DOCTOR SAVAGE ROAD, OFFLOAD AND LOAD, TURN RIGHT INTO PRETORIA BLOED STREET MAIN TAXI RANK. LOAD AND OFFLOAD.

RETURN ROUTE

FROM BLOED STREET MAIN TAXI RANK. LOAD, TURN RIGHT INTO BLOED STREET, TURN RIGHT INTO VAN DER WALT STREET, TURN RIGHT INTO BOOM STREET, TURN LEFT INTO DOCTOR SAVAGE STREET, CONTINUE ON SAME ROUTE AS TAKEN WHEN COMING LOADING AND OFFLOADING FROM THIS POINT.

7.1.1.4. SOSHANGUVE RIETGAT MAIN TAXI RANK (Origin), PRETORIA BLOED STREET MAIN TAXI RANK (Destination) - GPTSHSOTOA3601A3(1000MW1001MX00051947)ALTERNATIVE ROUTE: A3

FROM SOSHANGUVE RIETGAT MAIN TAXI RANK, LOAD, TURN RIGHT INTO BUITEKANT STREET, PROCEED AND PASS COMMISSIONER STREET, TURN RIGHT INTO RUTH FIRST STREET, OFFLOAD AND LOAD, TURN LEFT INTO M17, OFFLOAD AND LOAD, PROCEED AND TURN LEFT INTO M20, PROCEED TO BLOCK XX, LOAD AND OFFLOAD, AND TURN LEFT INTO R80, PROCEED AND TURN LEFT INTO BREMMER STREET, OFFLOAD ONLY, TURN LEFT INTO WILHELEM STREET, OFFLOAD ONLY, TURN LEFT INTO CLEREMONT STREET, OFFLOAD ONLY, TURN RIGHT INTO MOET STREET, OFFLOAD, TURN RIGHT INTO D.F MALAN STREET, OFFLOAD, TURN LEFT INTO BOOM STREET, OFFLOAD AND LOAD, PROCEED AND TURN RIGHT INTO BLOE STREET, PROCEED AND TURN RIGHT INTO BLOED STREET MAIN TAXI RANK, OFFLOAD AND LOAD.

RETURN ROUTE:

FORM PRETORIA BLOED STREET MAIN TAXI RANK, LOAD, TURN RIGHT INTO BLOED STREET, TURN RIGHT INTO D.F MALAN STREET,.....PROCEED ON THE SOME ROUTE AS TAKEN WHEN COMING, UP UNTIL SOSHANGUVE REITGAT MAIN TAXI RANK,

7.1.1.5. SOSHANGUVE RIETGAT MAIN TAXI RANK (Origin), PRETORIA BLOED STREET MAIN TAXI RANK (Destination) -GPTSHSOTOA3601A2(1000MW1001MX00051948)ALTERNATIVE ROUTE A2:

FROM SOSHANGUVE RIETGAT MAIN TAXI RANK, LOAD, TURN RIGHT INTO BUITEKANT STREET, PROCEED AND PASS COMMISSIONER STREET, PROCEED ALONG SIDE BLOCK M, OFFLOAD AND LOAD, TURN RIGHT INTO RUTH FIRST, OFFLOAD AND LOAD, TURN LEFT INTO M17 CENTRAL HOUSE ROAD, OFF LOAD AND LOAD, PROCEEDAND TURN LEFT INTO M20 BETWEEN EXT.8 AND 3, PROCEED AND TURN RIGHT INTO M20, BETWEEN EXT.4,5, AND 9, PROCEED STRAIGHT INTO ROSSLYN, PASS R566 INTO DOREEN STREET, OFFLOAD AND LOAD, TURN LEFT INTO FIRST ROAD, TURN RIGHT INTO HENDRICH STREET, PROCEED AND ENTER WONERPARK SHOPPING COMPLEX, OFFLOAD AND LOAD, TURN LEFT INTO HENDRICH STREET, PROCEED AND TURN LEFT INTO R513, PROCEED STRAIGHT INTO PRETORIA NORTH, OFFLOAD AND LOAD, TURN LEFT DAN DE WIT NEL, OFFLOAD AND LOAD, TURN RIGHT PRETORIA NORTH, OFFLOAD AND LOAD, TURN LEFT DAN DE WIT NEL, OFFLOAD AND LOAD, TURN RIGHT PRETORIA NORTH SHOPRITE CHECKERS TEMPORARY ALLOCATED TAXI RANK, OFFLOAD AND LOAD, TURN LEFT INTO FERT MARITZ STREET, TURN RIGHT INTO KOOS DE LA REY STREET, OFFLOAD AND LOAD, TURN LEFT INTO FERT MARITZ STREET, TURN RIGHT INTO KOOS DE LA REY STREET, OFFLOAD AND LOAD, TURN LEFT INTO FERT MARITZ STREET, TURN RIGHT INTO KOOS DE LA REY STREET, OFFLOAD AND LOAD, TURN LEFT INTO FERT MARITZ STREET, TURN RIGHT INTO KOOS DE LA REY STREET, OFFLOAD AND LOAD, TURN LEFT INTO FERT MARITZ STREET, OFFLOAD ONLY, LEFT INTO WONDERBOOM INFORMAL TAXI RANK, DROP OFF AND LOAD, PROCEED INTO PAUL KRUGER STREET, TURN LEFT INTO BOOM STREET, OFFLOAD ONLY, TURN RIGHT INTO ADRIES STREET, OFFLOAD ONLY, LEFT INTO VERMUELEN, OFFLOAD ONLY, TURN RIGHT INTO VAN DER WALT STREET, OFFLOAD ONLY, TURN RIGHT INTO BOOM STREET, OFFLOAD ONLY, TURN RIGHT INTO BLOED STREET, OFFLOAD ONLY, TURN RIGHT INTO BLOED STREET TAXI RANK, OFFLOAD AND LOAD,

RETURN ROUTE:

FROM BLOED STREET MAIN TAXI RANK, LOAD, TURN RIGHT INTO BLOED STREET, TURN RIGHT INTO PAUL KRUGER STREET, PROCEED ON SAME ROUTE AS TAKEN WHEN COMING, UP UNTIL SOSHANGUVE REITGAT MAIN TAXI RANK.

- 1) AOGPGP0113004 2) MP MOKONE 4611280210089
- 3) 1936 BLOCK F, SOSHANGUVE, TSHWANE, 0152 Soshanguve Taxi Owners Association

4) LGPGP0114307 Transfer of OL

6)

- 5) 1 x 13 (Seating)
- Gazette Number: GPGTSHW 624 (26 Mar 2013)

- 7.1.) Proposed List of Routes7.1.1.) Minibus taxi-type service
- 7.1.1.1. SOSHANGUVE RIETGAT MAIN TAXI RANK (Origin), PRETORIA BLOED STREET MAIN TAXI RANK (Destination) -GPTSHSOTOA3601(1000MW1001FJ00051943)FROM SOSHANGUVE RIETGART MAIN TAXI RANK, LOAD, TURN RIGHT INTO BUITEKANT STREET, PROCEED AND TURN LEFT INTO COMMISSIONER STREET, LOAD, PROCEED INTO R80, PROCEED AND WONDERPARK SHOPPING COMPLEX, PROCEED AND TURN RIGHT INTO D.F MALAN ROAD, LOAD AND OFFLOD, TURN LEFT INTO BOOM STREET, LOAD AND OFFLOAD, PROCEED AND TURN RIGHT INTO SCHUBBART STREET, LOAD AND OFFLOAD, TURN LEFT INTO VERMUELEN STREET, OFFLOAD AND LOAD, TURN LEFT INTO DU TOIT STREET, OFFLOAD AND LOAD, TURN RIGHT INTO BLOED STREET MAIN TAXI RANK. DROP OFF AND LOAD.

RETURN ROUTE FROM PRETORIA BLOED STREET MAIN TAXI RANK, LOAD, TURN RIGHT INTO BLOED STREET, RIGHT INTO D.F MALAN, PROCEED ON THE SAME ROUTE AS TAKEN ON FORWARD JOURNEY.

7.1.1.2. SOSHANGUVE RIETGAT MAIN TAXI RANK (Origin), PRETORIA BLOED STREET MAIN TAXI RANK (Destination) -GPTSHSOTOA3601A4(1000MW1001MX00051945)FROM SOSHANGUVE REIGART MAIN TAXI RANK, LOAD, TURN LEFT INTO BUITEKANT STREET, PROCEED TO BLOCK BB, OFF LOAD AND LOAD, PROCEED TO BLOCK FF, LOAD AND OFF LOAD, PROCEED TO BLOCK NN, OFFLOAD AND LOAD, PROCEED TO BLOCK GG AND LL, OFFLOAD AND LOAD, PROCEED AND PASS MANGOPE HIGHWAY, PROCEED TO BLOCK JJ AND HH, LOAD AND OFFLOAD, PROCEED STRAIGHT BETWEEN APLA AND BLOCK HH, OFFLOAD AND LOAD, PROCEED STRAIGHT ALONGSIDE BLOCK HH AND ACA JOE, OFFLOAD AND LOAD, PROCEED TO KOPANONG POLICE STATION, OFFLOAD AND LOAD, PROCEED STRAIGHT ALONG BLOCK GG, OFFLOAD AND LOAD, PROCEED ALONG BLOCK FF, OFFLOAD AND LOAD, PROCEED ALONG BLOCK BB AND BLOCK DD, OFFLOAD AND LOAD, PROCEED STRAIGHT BETWEEN BLOCK AA AND CC, OFFLOAD AND LOAD, PROCEED TO BLOCK G AND F, OFFLOAD AND LOAD, PROCEED BETWEEN BLOCK F ND H, OFFLOAD AND LOAD, TURN LEFT INTO TOTAL GARAGE, OFF LOAD AND LOAD, TURN LEFT INTO COMMISSIONER STREET, OFFLOAD AND LOAD, PROCEED TO TRANSFER TAXI RANK, OFFLOAD AND LOAD, TURN RIGHT INTO R80, PROCEED AND PASS WONDERPARK SHOPPING COMPLEX, PROCEED AND TURN RIGHT INTO D.F MALAN ROAD, LOAD AND OFFLOD, TURN LEFT INTO BOOM STREET. LOAD AND OFFLOAD, PROCEED AND TURN RIGHT INTO SCHUBBART STREET, LOAD AND OFFLOAD, TURN LEFT INTO VERMUELEN STREET, OFFLOAD AND LOAD, PROCEED STRAIGHT AND TURN LEFT INTO BEATRICE STREET, OFFLOAD AND LOAD, TURN LEFT INTO SOUTSPANBERG ROAD, OFFLOAD AND LOAD, PROCEED INTO DR SALVAGE ROAD, TURN RIGHT INTO BLOED STREET, PROCEED AND TURN RIGHT INTO PRETORIA BLOED STREET MAIN TAXI RANK OFF LOAD AND LOAD.

RETURN ROUTE:

FROM PRETORIA BLOED STREETMAIN TAXI RANK, LOAD, TURN RIGHT INTO BLOED STREET, PROCEED AND TURN RIGHT INTO DF MALAN DRIVE, PROCEED ON SAME ROUTE AS TAKEN WHEN COMING, UP TO RIETGAT TAXI RANK.

7.1.1.3. SOSHANGUVE RIETGAT MAIN TAXI RANK (Origin), PRETORIA BLOED STREET MAIN TAXI RANK (Destination) -GPTSHSOTOA3601A1(1000MW1001MX00051946)ALTERNATIVE ROUTE:A1 FROM MABOPANE STATION REITGART TAXI RANK, LOAD, TURN LEFT INTO BUITEKANT STREET, TURN RIGHT INTO MASHAMAITE FOURWAY STOP, PROCEED TO BLOCK BB AND FF, LOAD AND OFFLOAD, PROCEED TO BLOCK KK, LOAD AND OFFLOAD, TURN LEFT INTO SOUTPAN ROAD,LOAD AND OFFLOAD, PROCEED AND TURN RIGHT INTO SOSHANGUVE BLOCK T, LOAD AND OFFLOAD, PROCEED TO BLOCK V, LOAD AND OFFLOAD, TURN RIGHT INTO LUCAS MANGOPE HIGHWAY, TURN LEFT INTO BLOCK W AND BLOCK P, LOAD AND OFFLOAD, TURN RIGHT BETWEEN BLOCK R, LOAD AND OFFLOAD, PROCEED TO BLOCK Y AND BLOCK P, LOAD AND OFFLOAD, TURN RIGHT BETWEEN BLOCK MM AND BLOCK P, LOAD AND OFFLOAD, TURN LEFT INTO M35 (SOUTPAN ROAD), LOAD AND OFFLOAD, PROCEED AND TURN LEFT INTO R566, LOAD AND OFFLOAD, TURN RIGHT INTO LAVENDER STREET, LOAD AND OFFLOAD, TURN LEFT INTO VOORTREKKER STREET, LOAD AND OFFLOAD, TURN RIGHT INTO DOCTOR SAVAGE ROAD, OFFLOAD AND LOAD, TURN RIGHT INTO PRETORIA BLOED STREET MAIN TAXI RANK. LOAD AND OFFLOAD.

RETURN ROUTE

FROM BLOED STREET MAIN TAXI RANK. LOAD, TURN RIGHT INTO BLOED STREET, TURN RIGHT INTO VAN DER WALT STREET, TURN RIGHT INTO BOOM STREET, TURN LEFT INTO DOCTOR SAVAGE STREET, CONTINUE ON SAME ROUTE AS TAKEN WHEN COMING LOADING AND OFFLOADING FROM THIS POINT.

7.1.1.4. SOSHANGUVE RIETGAT MAIN TAXI RANK (Origin), PRETORIA BLOED STREET MAIN TAXI RANK (Destination) - GPTSHSOTOA3601A3(1000MW1001MX00051947)ALTERNATIVE ROUTE: A3

FROM SOSHANGUVE RIETGAT MAIN TAXI RANK, LOAD, TURN RIGHT INTO BUITEKANT STREET, PROCEED AND PASS COMMISSIONER STREET, TURN RIGHT INTO RUTH FIRST STREET, OFFLOAD AND LOAD, TURN LEFT INTO M17, OFFLOAD AND LOAD, PROCEED AND TURN LEFT INTO M20, PROCEED TO BLOCK XX, LOAD AND OFFLOAD, AND TURN LEFT INTO R80, PROCEED AND TURN LEFT INTO BREMMER STREET, OFFLOAD ONLY, TURN LEFT INTO WILHELEM STREET, OFFLOAD ONLY, TURN LEFT INTO CLEREMONT STREET, OFFLOAD ONLY, TURN RIGHT INTO MOET STREET, OFFLOAD, TURN RIGHT INTO D.F MALAN STREET, OFFLOAD, TURN LEFT INTO BOOM STREET, OFFLOAD AND LOAD, PROCEED AND TURN RIGHT INTO BLOE STREET, PROCEED AND TURN RIGHT INTO BLOED STREET MAIN TAXI RANK, OFFLOAD AND LOAD.

RETURN ROUTE:

FORM PRETORIA BLOED STREET MAIN TAXI RANK, LOAD, TURN RIGHT INTO BLOED STREET, TURN RIGHT INTO D.F MALAN STREET,.....PROCEED ON THE SOME ROUTE AS TAKEN WHEN COMING, UP UNTIL SOSHANGUVE REITGAT MAIN TAXI RANK,

7.1.1.5. SOSHANGUVE RIETGAT MAIN TAXI RANK (Origin), PRETORIA BLOED STREET MAIN TAXI RANK (Destination) -GPTSHSOTOA3601A2(1000MW1001MX00051948)ALTERNATIVE ROUTE A2:

FROM SOSHANGUVE RIETGAT MAIN TAXI RANK, LOAD, TURN RIGHT INTO BUITEKANT STREET, PROCEED AND PASS COMMISSIONER STREET, PROCEED ALONG SIDE BLOCK M, OFFLOAD AND LOAD, TURN RIGHT INTO RUTH FIRST, OFFLOAD AND LOAD, TURN LEFT INTO M17 CENTRAL HOUSE ROAD, OFF LOAD AND LOAD, PROCEEDAND TURN LEFT INTO M20 BETWEEN EXT.8 AND 3, PROCEED AND TURN RIGHT INTO M20, BETWEEN EXT.4,5, AND 9, PROCEED STRAIGHT INTO ROSSLYN, PASS R566 INTO DOREEN STREET, OFFLOAD AND LOAD, TURN LEFT INTO FIRST ROAD, TURN RIGHT INTO HENDRICH STREET, PROCEED AND ENTER WONERPARK SHOPPING COMPLEX, OFFLOAD AND LOAD, TURN LEFT INTO HENDRICH STREET, PROCEED AND TURN LEFT INTO R513, PROCEED STRAIGHT INTO PRETORIA NORTH, OFFLOAD AND LOAD, TURN LEFT DAN DE WIT NEL, OFFLOAD AND LOAD, TURN RIGHT INTO GERT MARITZ STREET, LOAD AND OFFLOAD, TURN LEFT INTO EMILY HOPHOUSE STREET, TURN RIGHT PRETORIA NORTH SHOPRITE CHECKERS TEMPORARY ALLOCATED TAXI RANK, OFFLOAD AND LOAD, TURN LEFT INTO FERT MARITZ STREET, TURN RIGHT INTO KOOS DE LA REY STREET, OFFLOAD AND LOAD, TURN LEFT INTO FERT MARITZ STREET, TURN RIGHT INTO KOOS DE LA REY STREET, OFFLOAD AND LOAD, TURN LEFT INTO FERT MARITZ STREET, TURN RIGHT INTO KOOS DE LA REY STREET, OFFLOAD AND LOAD, TURN LEFT INTO FERT MARITZ STREET, TURN RIGHT INTO KOOS DE LA REY STREET, OFFLOAD AND LOAD, TURN LEFT INTO FERT MARITZ STREET, OFFLOAD ONLY, LEFT INTO WONDERBOOM INFORMAL TAXI RANK, DROP OFF AND LOAD, PROCEED INTO PAUL KRUGER STREET, TURN LEFT INTO BOOM STREET, OFFLOAD ONLY, TURN RIGHT INTO ADRIES STREET, OFFLOAD ONLY, LEFT INTO VERMUELEN, OFFLOAD ONLY, TURN RIGHT INTO VAN DER WALT STREET, OFFLOAD ONLY, TURN RIGHT INTO BOOM STREET, OFFLOAD ONLY, TURN RIGHT INTO BLOED STREET, OFFLOAD ONLY, TURN RIGHT INTO BLOED STREET TAXI RANK, OFFLOAD AND LOAD,

RETURN ROUTE:

FROM BLOED STREET MAIN TAXI RANK, LOAD, TURN RIGHT INTO BLOED STREET, TURN RIGHT INTO PAUL KRUGER STREET, PROCEED ON SAME ROUTE AS TAKEN WHEN COMING, UP UNTIL SOSHANGUVE REITGAT MAIN TAXI RANK.

6)

- 1) AOGPGP0113002 2) JM NKOGATSE 6501016249089
- 4) LGPGP0136977 Transfer of OL

 STAND NO2007 SECTIOND, MAMELODI, TSHWANE, 0122 BOSEKA BOEJA TAXI ASSOCIATION
 1 x 15 (Seating)

1

Gazette Number: GPGTSHW 624 (26 Mar 2013)

- 7.1.) Proposed List of Routes
- 7.1.1.) Minibus taxi-type service
- 7.1.1.1. DENNEBOOM STATION MAIN TAXI RANK (Origin), GA MASEMOLA TAXI RANK* (Destination) -GPTSH(BBLDTA)0702(1001MY1001Z910056511)FROM DENNEBOOM TAXI RANK TURN RIGHT INTO TSAMAYA ROAD, PROCEED INTO WARDRIFT ROAD, TURN RIGHT INTO MOLOTO ROAD, PROCEED INTO MHLANGA ROAD, PROCEED STRAIGHT TO MOTETI, PASS SIYABUSWA, TURN LEFT AND ENTER MARBLE HALL TAXI RANK, OFFLOAD AND LOAD, TURN LEFT INTO MATLALA ROAD, PROCEED STRAIGHT TO MASEMOLA VILLAGE OFFLOAD AND LOAD

AND RETURN BACK THE SAME ROUTE.

- 7.1.1.2. DENNEBOOM STATION MAIN TAXI RANK (Origin), JANE FURSE MAIN TAXI RANK* (Destination) -GPTSH(BBLDTA)0703(1001MY1001ZA10056512)FROM DENNEBOOM MAIN TAXI RANK, LOAD, TURN RIGHT INTO TSAMAYA ROAD,PROCEED AND ENTER WARDRIFT ROAD, TURN RIGHT INTO MOLOTO ROAD,TURN RIGHT INTO DENNELTON ROAD,TURN LEFT GROBLERSDAL TOWN,PROCEED AND TURN LEFT INTO MONSTERLOSS ROAD, PROCEED AND TURN LEFT INTO NEBO ROAD, PROCEED AND ENTER PHOKWANE AND OFFLOAD AND RETURN AND JOIN NEBO ROAD TO JANEFURSE TAXI RANK. OFFLOAD AND LOAD. RETURN BACK THE SAME ROUTE.
- 7.1.1.3. BOSMAN STATION TAXI RANK (Origin), APEL MAIN TAXI RANK* (Destination) -GPTSH(BBLDTA)0704(1001PF1001Z810056513)FROM BOSMAN MAIN TAXI RANK, LOAD, TURN RIGHT INTO JACOB MAERS STR, TURN LEFT INTO BEETRICE STREET, PROCEED INTO N4, TURN LEFT INTO BRONKHOSPRUIT, PROCEED TO VERENA, DENNELTON TOWN, PROCEED STRAIGHT AND ENTER GROBERSDAL, PROCEED TO MOTETEMA, AND ENTER TAFELKOP AND PROCEED STRAIGHT AND ENTER MONSTERLOSS, TURN LEFT VLEISBOOM, PROCEED TO PHOKWANE, PROCEED TO GLENCOWIE, RIVERSIDE ENTER JANEFURSE TAXI RANK, DROP OFF AND LOAD. RETURN BACK THE SAME ROUTE

- 1) AOGPGP0113001 2) A BANDA 5705155336083
- 3) 1411 EXT 2, MAMELODI GARDENS, PRETORIA, 0122 MAMELODI AMALGAMATED TAXI ASSOCIATION
 5) 1 x 22 (Seating)
- 4) LGPGP0163879 Replacement of Vehicle 6)
- Gazette Number: GPGTSHW 624 (26 Mar 2013)

- 7.1.) Proposed List of Routes
- 7.1.1.) Minibus taxi-type service
- 7.1.1.1. DENNEBOOM/MAMELODI EAST TAXI RANK (Origin), MARABASTAD VIA GEZINA/SOUTPAN/CHAMBELIN (Destination) - GPTSHMATA1903A4(1001MY1001IF00052052)FROM MAMELODI EAST TAXI RANK, LOAD, TURN LEFT INTO TSAMAYA ROAD, TURN RIGHT INTO CROSS ROAD, PROCEED INTO LEDWABA STREET, PROCEED INTO SIBANDA STREET, TURN RIGHT INTO TSAMAYA ROAD, PASS DENNEBOOM TAXI RANK, PROCEED TO STORMVEOL ROAD, TURN LEFT INTO SOUTPAN ROAD, PROCEED TO DR SALVAGE ROAD, PROCEED STRAIGHT INTO BLOED STREET, OFFLOAD AND LOAD, PROCEED AND TURN RIGHT INTO JERUSALEM STREET, PROCEED AND ENTER MARABASTAD MAIN TAXI RANK, OFFLOAD AND LOAD.

RETURN USING SAME ROUTE

7.1.1.2. NELLMAPIUS TAXI RANK (Origin), MARABASTAD\JERUSELEM TAXI RANK (Destination) -GPTSHMATA1904(1000PO1001IF00052069)FROM NELLMAPIUS TOWNSHIP MAIN TAXI RANK, LOAD, PROCEED TO ALWYN STREET, TURN RIGHT INTO OLD PRETORIA STREET, TURN RIGHT INTO HANS STRYDOM, TURN RIGHT INTO N4 WEST, PROCEED TO PRETORIUS STREET, PROCEED AND TURN RIGHT INTO BOSMAN STREET, PROCEED TURN LEFT INTO BLOEDSTREET, PROCEED TURN RIGHT INTO JERUSALEM STREET, PROCEED AND ENTER JERUSALEM TAXI RANK, OFFLOAD AND LOAD.

RETURN ROUTE:

FROM JERUSALEM TAXI RANK, LOAD, PROCEED TO BOOM STREET, PROCEED AND TURN RIGHTY INTO ANDRIES STREET, PROCEED AND TUR NLEFT INTO SCHOEMAN STREET, PROCEED TO N2 EAST, PROCEED, TURN HANS STRYDOM STREET, PROCEED AND TURN LEFT INTO OLD PRETORIA ROAD, PROCEED AND TURN ALWYN STREET, PROCEED AND ENTER NELLMAPIUS TOWN, OFFLAOD AND LOAD ALL THE WAY.

7.1.1.3. NELLMAPIUS MAIN TAXI RANK (Origin), PRINSLOO TEMPORARY ALLOCATED TAXI RANK (Destination) -GPTSHMATA1905(1000PN1000LT00052070)FROM NELLMAPIUS MAIN TAXI RANK, LOAD, PROCEED TO ALWYN STREET, TURN RIGHT INTO OLD PRETORIA ROAD, PROCEED TO CHURCH STREET, PROCEED AND TUR NLEFT IJNTO PRINSLOO STREET, TURN RIGHT INTO PRETORIA STREET, PROCEED AND TURN RIGHT INTO VANDERWALT STREET, PROCEED TO BLOED TAXI RANK, OFFLOAD, PROCEED AND TURN RIGHT INTO BOOM STREET, PROCEED INTO PRINSLOO STREET, AND ENTER PRINSLOO STREET TEMPORARY RANK, OFFLOAD AND LOAD ALL THE WAY.

RETURN ROUTE:

FROM PRINSLOO STREET TEMPORARY TAXI RANK, LOAD, PROCEED AND TURN LEFT INTO CHURCH STREET, PROCEED TO OLD PRETORIA ROAD, PROCEED AND TURN LEFT INTO ALWYN STREET, AND ENTER NELLMAPIUS TAXI RANK, OFFLOAD AND LOAD ALL THE WAY.

7.1.1.4. NELLMAPIUS MAIN TAXI RANK (Origin), BOSMAN STATION TAXI RANK (Destination) -GPTSHMATA1906(1000PN10012J00052071)FROM NELLMAPIUS TAXI RANK, LOAD, PROCEED TO ALWYN STREET, TURN LEFT INTO LESEDI STREET, PROCEED TO OLD PRETORIA ROAD, TURN LEFT INTO SIMON VERMOTEN, PROCEED AND TURN RIGHT INTO N4, PROCEED TO PRETORIUS STREET, TURN LEFT INTO PAUL KRUGER STREET, TURN RIGHT INTO SCHIDING STREET, PROCEED TO BOSMAN STATION, OFFLOAD,

RETURN BY TURNING RIGHT INTO JACOB MAREE STREET, TURN RIGHT INTO SCHOEMAN STREET, BACK INTO N4 EAST, PROCEED TURN LEFT INTO SIMON VERMOTEN, PROCEED AND TURN RIGHT INTO OLD PRETORIA ROAD, PROCEED AND ENTER NELLMAPIUS TAXI RANK, OFFLOAD AND LOAD ALL THE WAY.

7.1.1.5. NELLMAPIUS MAIN TAXI RANK (Origin), PRETORIA BLOED STREET MAIN TAXI RANK (Destination) -GPTSHMATA1907(1000PN10010L00052072)FROM NELLMIPIUS TAXI RANK, LOAD, PROCEED INTO ALWYN STREET, TURN RIGHT INTO OLD PRETORIA ROAD, PROCEED AND TURN LEFT INTO WATERMEYER ROAD, PROCEED AND TURN RIGHT INTO N4 WEST, PROCEED TO PRETORIA STREET, PROCEED AND TURN RIGHT INTO BEATRICE STREET, PROCEEDAND TURN LEFT INTO DR SALVAGE ROAD, PROCEED TO BLOED STREET, OFFLOAD AND LOAD ALL THE WAY.

RETURN ROUTE:

FROM BLOED STREET, LOAD, TURN RIGHT INTO BOOM STREET, PROCEED AND TURN RIGHT INTO PRINSLOO STREET, PROCEED AND TURN RIGHT INOT PRINSLOO STREET, PROCEED AND TURN LEFT INTO WATERMEYER ROAD, PROCEED AND TURN RIGHT INTO PRETORIA ROAD, PROCEED AND TURN LEFT INTO ALWYN STREET, PROCEED AND ENTER NELLMAPIUS TAXI RANK, OFFLOAD AND LOAD ALL THE WAY. 7.1.1.6. NELLMAPIUS MAIN TAXI RANK (Origin), PRETORIA BLOED STREET MAIN TAXI RANK (Destination) -GPTSHMATA1907A1(1000PN10010L00052073)FROM NELLMIPIUS TAXI RANK, LOAD, PROCEED ALWYN STREET, TURN RIGHT INTO OLD PRETORIA ROAD, PROCEED TRURN RIGHT INTO SILVERTON OAKLAND ROAD, PROCEED TO STORMVOEL ROAD, PROCEED TO MICHAEL BRINK ROAD, PROCEED AND TURN LEFT INTO H.F. VERWOED DRIVE, PROCEED AND TURN RIGHT INTO DOCTOR SAVAGE ROAD, PROCEDD TO BLOED STREET RANK OFFLOAD AND LOAD ALL THE WAY.

RETURN ROUTE:

FROM BLOED STREET TAXI RANK, TURN RIGHT INTO BOOM STREET, PROCEED TO DR SALVAGE ROAD, TURN LEFT INOT VOORTREKKER ROAD, PROCEED TURN RIGHT INTO FREDERIKA STREET, PROCEED AND TURN RIGHT INTO FRATES DRIVE, TURN LEFT INTO MICHAEL BRINK STREET, PROCEED TO STORMVOEL ROAD, PROCEED AND TURN RIGHT INTO SILVERTON AUCKLAND ROAD, PROCEED AND TURN RIGHT INTO PRETORIA ROAD, PROCEED AND TURN LEFT INTO ALWYN ROAD, PROCEED AND ENTER NELLMAPIUS TAXI RANK, OFFLOAD AND LOAD ALL THE WAY.

7.1.1.7. DENNEBOOM STATION MAIN TAXI RANK (Origin), BUFFERZONE/IKAGENG/PHOMOLONG/MAMELODI EXTENSION 6 TEMPORARY ALLOCATED TAXI RANK (Destination) -GPTSHMATA1908(1001MY1000GX00052074)FROM DENNEBOOM STATION MAIN TAXI RANK, LOAD, TURN RIGHT INTO TSAMAYA ROAD PROCEED INTO SERAPENG STREET, PASS MAMELODI DAY HOSPITAL PROCEED ,TURN LEFT INTO MOTIMALENYORA STREET, DROP OFF AND LOAD,PROCEED AND TURN RIGHT INTO POLOMETSI STREET, DROP OFF AND LOAD,TURN RIGHT INTO MOLOKOLOKO STREET DROP OFF AND LOAD ,PROCEED TURN RIGHT INTO HINTER LAND DRIVE,PROCEED AND PASS HANS STRYDOM ROAD, DROP OFF AND LOAD,PROCEED AND CHANGE INTO MOHWELERENG STREET PROCEED UP TO HANS STRYDOM ROAD DROP OFF AND LOAD.

RETURN BACK USING THE SAME ROUTES LOAD.

7.1.1.8. DENNEBOOM STATION MAIN TAXI RANK (Origin), SHELL GARAGE\PHOMOLONG\EXT 6 TEMPORARY ALLOCATED TAXI RANK (Destination) - GPTSHMATA1909(1001MY1000GX00052075)FROM DENNEBOOM STATION MAIN TAXI RANK, LOAD, TURN RIGHT INTO TSAMAYA ROAD PROCEED AND TURN RIGHT INTO HINTER LAND DRIVE PROCEED AND PASS HANS STRYDOM ROAD, DROP OFF AND LOAD,PROCEED AND CHANGE INTO MOHWELERENG STREET PROCEED UP TO HANS STRYDOM ROAD DROP OFF AND LOAD.

RETURN1:

FROM MAHWELERENG TURN LEFT INTO HANS STRYDOM ROAD, PROCEED TURN RIGHT INTO HINTER LAND DRIVE, PROCEED TURN LEFT INTO TSAMAYA ROAD PROCEED TURN LEFT INTO DENNEBOOM MAIN TAXI RANK, DROP OFF AND LOAD.

- 7.1.1.9. DENNEBOOM STATION MAIN TAXI RANK (Origin), LION BRIDGE\MOTIMALENYORA\EXT 4 TEMPORARY ALLOCATED TAXI RANK (Destination) - GPTSHMATA1910(1001MY1001MY00052076)FROM DENNEBOOM STATION MAIN TAXI RANK .TURN RIGHT INTO TSAMAYA ROAD PROCEED AND TURN RIGHT INTO PHIRI STREET PROCEED TURN LEFT INTO HINTER LAND DRIVE PROCEED AND TURN LEFT INTO BROADWAY DRIVE ,PROCEED AND JOIN PHATUDI STREET,PROCEED TURN LEFT INTO TSAMAYA ROAD ,PROCEED NAD TURN LEFT INTO THE DENNEBOOM MAIN TAXI RANK.DROP OFF AND LOAD.
- 7.1.1.1 DENNEBOOM STATION MAIN TAXI RANK (Origin), PHASE 5\RDP\LUSAKA\EXT11\EXT 5 TEMPORARY ALLOACTED TAXI RANK (Destination) - GPTSHMATA1911(1001MY1205RN00052079)FROM DENNEBOOM STATION MAIN TAXI RANK .TURN RIGHT INTO TSAMAYA ROAD PROCEED AND TURN RIGHT INTO SHILOBANE STREET DROP OFF AND LOAD,PROCEED TURN LEFT INTO HANS STRYDOM ROAD,PROCEED AND TURN RIGHT INTO HECTOR PIETERSON DRIVE DROP OFF AND LOAD.

RETURN BACK USING THE SAME ROUTES.

- 7.1.1.1 DENNEBOOM STATION MAIN TAXI RANK (Origin), MAHUBE\EXT10\EXT17 TEMPORARY ALLOCATED TAXI RANK (Destination) - GPTSHMATA1912(1001MY1000NP00052081)FROM DENNEBOOM STATION MAIN TAXI RANK .TURN RIGHT INTO TSAMAYA ROAD PROCEED AND TURN RIGHT INTO MALULEKE STREET, JOIN HANS STRYDOM,TURN LEFT IN TSAMAYA ROAD PROCEED AND TURN LEFT INTO DENNEBOOM STATION MAIN TAXI RANK.
- 7.1.1.1 DENNEBOOM STATION MAIN TAXI RANK (Origin), SANDS\MASEKO TEMPORARY ALLOCATED TAXI RANK (Destination) - GPTSHMATA1913(1001MY138EEQ00052086)FROM DENNEBOOM STATION MAIN TAXI RANK .TURN RIGHT INTO TSAMAYA ROAD PROCEED AND TURN LEFT INTO DR REBEIRO DRIVE, TURN RIGHT INTO

SHABANGU STREET, AND PROCEED PASS MASEKO SHOPPING CENTRE, PROCEED AND JOIN TSOMO STREET, TURN LEFT INTO SIBANDA STREET, DROP OFF AND LOAD PROCEED TO WATERKLOOF STREET.THEN JOIN TSAMAYA ROAD, DROP OFF AND LOAD, THE PROCEED TO DENNEBOOM STATION MAIN TAXI RANK,

RETURN BACK USING THE SAME ROUTES.

7.1.1.1 DENNEBOOM STATION MAIN TAXI RANK (Origin), SANDS\KUBONE TEMPORARY ALLOCATED TAXI RANK (Destination) - GPTSHMATA1914(1001MY138AP600052094)FROM DENNEBOOM STATION MAIN TAXI RANK .TURN LEFT INTO TSAMAYA ROAD ,TURN RIGHT INTO MAKHUBELA STREET,DROP OFF AND LOAD ,JOIN KUBONE STREET,PROCEED INTO H.M PITJE STREET,TURN LEFT INTO TSOMO STREET DROP OFF AND LOAD,PROCEED TO BALEBOGENG CENTRE,DROP OFF AND LOAD.

RETURN BACK USING THE SAME ROUTES.

7.1.1.1 DENNEBOOM STATION MAIN TAXI RANK (Origin), NEW ROAD\B3 TEMPORARY ALLOCATED TAXI RANK (Destination) - GPTSHMATA1915(1001MY13743Y00052095)FROM DENNEBOOM STATION MAIN TAXI RANK LOAD, TURN LEFT INTO TSAMAYA ROAD, TURN RIGHT INTO MAKHUBELA STREET, DROP OFF AND LOAD, TURN LEFT INTO SHABANGU STREET, DROP OFF AND LOAD, TURN RIGHT INTO SIBANDA STREET, DROP OFF AND LOAD, PROCEED AND TURN RIGHT INTO MASEHLE STREET, DROP OFF AND LOAD, TURN RIGHT INTO KUBONE STREET, DROP OFF AND LOAD,

RETURN

FROM KUBONE STREET, PROCEED INTO MAKHUBELA STREET, DROP OFF AND LOAD, PROCEED AND TURN LEFT INTO TSAMAYA ROAD, DROP OFF AND LOAD, TURN RIGHT INTO DENNEBOOM STATION MAIN TAXI RANK.DROP OFF AND LOAD.

7.1.1.1 DENNEBOOM/MAMELODI EAST TAXI RANK (Origin), WATERKLOOF VIA HYPERAMA (INFORMALTAXI RANK) (Destination) - GPTSHMATA1917(1001MY1205O400052097)FROM DENNEBOOM/MAMELODI EAST TAXI RANK LOAD, PROCEED INTO MASAKHANE ROAD, DROP OFF AND LOAD PROCEED AND JOIN WATLOO ROAD, DROP OFF AND LOAD, PROCEED AND JOIN WATER MEYER STREET, DROP OFF AND LOAD, TURN LEFT INTO GLENWOOD ROAD, DROP OFF AND LOAD PROCEED AND TURN RIGHT INTO INGERSOL ROAD DROP OFF AND LOAD, PROCEED AND JOIN LOIS AVENUE DROP OFF AND LOAD, PROCEED STRAIGHT AND TURN RIGHT INTO HYPERAMA SHOPPING CENTRE DROP OFF AND LOAD.

RETURN BACK THE SAME ROUTE TO DENNEBOOM/ MAMELODI EAST TAXI RANK DROP OFF AND LOAD.

7.1.1.1 DENNEBOOM/MAMELODI EAST TAXI RANK (Origin), WATERKLOOF VIA LYNWOOD ROAD (BROOKLYN SHOPPING CENTRE) (Destination) - GPTSHMATA1918(1001MY1205O400052098)FROM DENNEBOOM/MAMELODI EAST TAXI RANK LOAD, PROCEED INTO MASAKHANE ROAD, PROCEED AND JOIN WATLOO ROAD, PROCEED AND JOIN WATER MEYER ROAD DROP OFF AND LOAD, PROCEED AND JOIN LYNBURG STREET DROP OFF AND LOAD, PROCEED AND TURN LEFT INTO GLENWOOD ROAD DROP OFF AND LOAD, TURN RIGHT INTO LYNWOOD ROAD DROP OFF AND LOAD, PROCEED STRAIGHT AND TURN LEFT INTO DUNCAN ROAD DROP OFF AND LOAD, TURN LEFT INTO CROWN STREET DROP OFF AND LOAD, PROCEED AND TURN RIGHT INTO BROOKLYN SHOPPING CENTRE DROP OFF AND LOAD.

RETURN BACK THE SAME ROUTE, DROP OFF AND LOAD.

7.1.1.1 DENNEBOOM/MAMELODI EAST TAXI RANK (Origin), ERASMUS KLOOF TAXI RANK (Destination) -GPTSHMATA1919(1001MY10011Q00052099)FROM DENNEBOOM/MAMELODI EAST TAXI RANK LOAD, PROCEED INTO MASAKHANE ROAD, TURN LEFT INTO SIMON VER MOOTEN ROAD DROP OFF AND LOAD, PROCEED STRAIGHT AND TURN LEFT INTO LYNWOOD ROAD DROP OFF AND LOAD, TURN RIGHT INTO HANS STRYDOM ROAD DROP OFF AND LOAD, PROCEED AND TURN LEFT INTO DELFY STREET DROP OFF AND LOAD, PROCEED AND TURN RIGHT INTO RUBEN STEIN ROAD DROP OFF AND LOAD, PROCEED STRAIGHT INTO ERASMUS KLOOF TAXI RANK DROP OFF AND LOAD.

RETURN BACK THE SAME ROUTE, AND DROPPING OFF AND LOAD.

7.1.1.1 DENNEBOOM/MAMELODI EAST TAXI RANK (Origin), MARABASTAD VIA GEZINA/SOUTPAN/CHAMBELIN (Destination) - GPTSHMATA1903A3(1001MY1001IF00052051)FROM MAMELODI EAST TAXI RANK, LOAD, TURN LEFT INTO TSAMAYA ROAD, TURN RIGHT INTO CROSS ROAD, PROCEED INTO LEDWABA STREET, PROCEED INTO SIBANDA STREET, TURN RIGHT INTO TSAMAYA ROAD, PASS DENNEBOOM TAXI RANK, PROCEED TO STORMVEOL ROAD, PROCEED TO MICHAEL BRINK STREET, TURN LEFT INTO D.F. MALAN, TURN RIGHT INTO H.F VERWOED DRIVE, PROCEED AND TURN RIGHT INTO DR SALVAGE ROAD, PROCEED TURN LEFT INTO BLOED STREET, PROCEED TURN RIGHT INTO JERUSALEM STREET, PROCEED AND ENTER JERUSALEM TAXI RANK, OFFLOAD AND LOAD ALL THE WAY.

RETURN ROUTE:

FROM JERUSALEM TAXI RANK, LOAD, PROCEED TO BOOM STREET, PROCEED AND TURN LEFT INTO DR SALVAGE STREET, PROCEED AND TURN LEFT INTO VOORTREKKER ROAD, PROCEED TURN RIGHT INTO FREDERIKA STREET, PROCEED AND TURN RIGHT INTO FRATES STREET, PROCEED AND TURN LEFT INTO MICHAEL BRINK, PROCEED TO STORMVOEL ROAD, PROCEED AND TURN RIGHT INTO MASAKHANE ROAD, PROCEED INTO TSAMAYA ROAD, TURN LEFT INTO SIBANDA STREET, TURN RIGHT INTO LEDWABA STREET, PROCEED INTO CROSS ROAD, PROCEED AND TURN LEFT INTO TSAMAYA ROAD, PROCEED AND ENTER MAMELODI EAST TAXI RANK, OFFLOAD AND ALL THE WAY.

7.1.1.1 DENNEBOOM/MAMELODI EAST TAXI RANK (Origin), SILVERLAKE TEMORARY ALLOCATED TAXI RANK (Destination) - GPTSHMATA1920A1(1001MY1000MM00052113)FROM DENNEBOOM/MAMELODI EAST TAXI RANK LOAD, PROCEED INTO MASAKHANE ROAD, PROCEED AND JOIN SIMON VER MOOTEN ROAD DROP OFF AND LOAD, PROCEED AND TURN LEFT INTO OLD PRETORIA ROAD DROP OFF AND LOAD, PROCEED AND TURN RIGHT INTO LIBERTAS ROAD DROP OFF AND LOAD, PROCEED AND TURN LEFT INTO STELLENBERG ROAD DROP OFF AND LOAD, PROCEED AND PASS HANSDRIJDOM ROAD, PROCEED INTO TRADE CENTRE DROP OFF AND LOAD.

RETURN BACK THE SAME ROUTE, DROP OFF AND LOAD.

7.1.1.2 DENNEBOOM/MAMELODI EAST TAXI RANK (Origin), CONSTANTIA PARK TEMPORARY ALLOCATED TAXI RANK (Destination) - GPTSHMATA1921(1001MY1205OE00052114)FROM DENNEBOOM/MAMELODI EAST TAXI RANK LOAD, PROCEED AND JOIN MASAKHANE ROAD, PROCEED AND JOIN SIMON VER MOOTEN ROAD DROP OFF AND LOAD, PROCEED AND TURN RIGHT INTO LYNWOOD ROAD DROP OFF AND LOAD, PROCEED AND TURN LEFT INTO GENERAL LOUIS BOTHA AVENUE DROP OFF AND LOAD, PROCEED STRAIGHT AND TURN LEFT INTO ATTER BURY ROAD DROP OFF AND LOAD, PROCEED TURN RIGHT INTO WINDSOR DRIVE DROP OFF AND LOAD, PROCEED AND TURN RIGHT INTO JAQUELINE STREET DROP OFF AND LOAD, PROCEED TURN LEFT INTO SERENE STREET DROP OFF AND LOAD, PROCEED AND TURN LEFT INTO SERENE STREET DROP OFF AND LOAD, PROCEED AND TURN LEFT INTO ISIE SMUTS STREET DROP OFF AND LOAD, PROCEED AND TURN LEFT INTO DUVERNOY STREET DROP OFF AND LOAD, PROCEED STRAIGHT INTO CONSTANTIA PARK TEMPORARY ALLOCATED TAXI RANK DROP OFF AND LOAD.

RETURN BACK THE SAME ROUTE, DROP OFF AND LOAD.

7.1.1.2 DENNEBOOM/MAMELODI EAST TAXI RANK (Origin), ELARDUSPARK VIA MORELETA PARK TEMPORARY ALLOCATED TAXI RANK (Destination) - GPTSHMATA1922(1001MY1205MT00052115)FROM DENNEBOOM/MAMELODI EAST TAXI RANK LOAD, PROCEED AND JOIN MASAKHANE ROAD, PROCEED AND JOIN WATLOO ROAD, PROCEED AND JOIN WATER MEYER STREET DROP OFF AND LOAD, PROCEED AND TURN RIGHT INTO CUSSONIA STREET DROP OFF AND LOAD, PROCEED AND TURN LEFT INTO MEIRING NAUDE STREET DROP OFF AND LOAD, PROCEED AND CROSS LYNWOOD ROAD, PROCEED STRAIGHT INTO N1 SOUTH, PROCEED STRIAGHT AND TURN LEFT INTO DELMAS OFF RAMP, TURN RIGHT INTO ELARDUS PARK SHOPPING CENTRE DROP OFF AND LOAD.

RETURN BACK THE SAME ROUTE, DROP OFF AND LOAD.

7.1.1.2 DENNEBOOM/MAMELODI EAST TAXI RANK (Origin), WOODLOANDS/MORELETA EAST TEMPORARY ALLOCATED TAXI RANK (Destination) - GPTSHMATA1923(1001MY1205MW00052116)FROM DENNEBOOM/MAMELODI EAST TAXI RANK LOAD, PROCEED AND JOIN MASAKHANE ROAD, TURN LEFT INTO SIMON VER MOOTEN ROAD DROP OFF AND LOAD, PROCEED AND TURN LEFT INTO OLD PRETORIA ROAD DROP OFF AND LOAD, PROCEED TURN RIGHT INTO LIBERTAS ROAD DROP OFF AND LOAD, PROCEED TURN RIGHT INTO LIBERTAS ROAD DROP OFF AND LOAD, PROCEED TURN RIGHT INTO LIBERTAS ROAD DROP OFF AND LOAD, PROCEED TURN STRYDOM ROAD DROP OFF AND LOAD, PROCEED AND TURN LEFT INTO STELLENBERG AVENUE DROP OFF AND LOAD, PROCEED AND TURN RIGHT INTO HANS STRYDOM ROAD DROP OFF AND LOAD, PROCEED AND TURN LEFT INTO OLYMPUS DRIVE DROP OFF AND LOAD, PROCEED AND JOIN DEVILLE BOIS MARVIL DRIVE DROP OFF AND LOAD, PROCEED STRAIGHT UPTO OLYMOOD CENTRE DROP OFF AND LOAD, PROCEED STRAIGHT UPTO OLYEWOOD CENTRE DROP OFF AND LOAD, PROCEED STRAIGHT UPTO OLYEWOOD CENTRE DROP OFF AND LOAD, PROCEED STRAIGHT UPTO ELARDUS PARK SHOPPING CENTRE DROP OFF AND LOAD.

RETURN BACK THE SAME ROUTE, DROP OFF AND LOAD.

7.1.1.2 DENNEBOOM/MAMELODI EAST TAXI RANK (Origin), ONBEKEND/WELBEKEND TEMPORARY ALLOCATED TAXI RANK (Destination) - GPTSHMATA1924(1001MY1205UD00052118)FROM DENNEBOOM/MAMELODI EAST TAXI RANK LOAD, PROCEED AND JOIN MASAKHANE ROAD, PROCEED AND JOIN SIMON VER MOOTEN ROAD DROP OFF AND LOAD, PROCEED AND TURN LEFT INTO LYWOOD ROAD DROP OFF AND LOAD, PROCEED AND TURN RIGHT INTO HANS STRYDOM ROAD DROP OFF AND LOAD, PROCEED AND TURN LEFT INTO GARSFONTEIN ROAD DROP OFF AND LOAD, PROCEED AND PASS PRETORIA EAST HOSPITAL DROP OFF AND LOAD, PASS WOODLANDS BOULEVARD, MOOIKLOOF, RIETFONTIEN, GROOTFONTEIN, TIERPOORT, PROCEED AND TURN LEFT INTO R25 TO BRONKHORSPRUIT, PROCEED AND TURN LEFT INTO M6(LYNWOOD ROAD) DROP OFF AND LOAD.

RETURN BACK THE SAME ROUTE, DROP OFF AND LOAD.

7.1.1.2 DENNEBOOM/MAMELODI EAST TAXI RANK (Origin), BROOKLYN TAXI RANK (Destination) -

GPTSHMATA1925(1001MY1000L300052119)FROM DENNEBOOM/MAMELODI EAST TAXI RANK LOAD, PROCEED AND JOIN MASAKHANE ROAD, PROCEED AND JOIN SIMON VER MOOTEN ROAD DROP OFF AND LOAD, PROCEED AND TURN RIGHT INTO N4, TO PRETORIA, PROCEED AND TURN LEFT INTO GORDON ROAD DROP OFF AND LOAD, PROCEED AND JOIN DUNCAN ROAD DROP OFF AND LOAD, PROCEED UPTO BROOKLYN SHOPPING CENTRE TAXI RANK DROP OFF AND LOAD.

RETURN ROUTE:

FROM BROOKLYN SHOPPING CENTRE TAXI RANK LOAD, PROCEED INTO DUNCAN STREET, PROCEED AND TURN RIGHT INTO LYNWOOD ROAD DROP OFF AND LOAD, PROCEED AND TURN LEFT INTO LYNBURN ROAD DROP OFF AND LOAD, PROCEED TURN RIGHT INTO WATER MEYER STREET DROP OFF AND LOAD, PROCEED AND JOIN WATLOO ROAD, TURN LEFT INTO ZASM ROAD, PROCEED STRAIGHT INTO DENNEBOOM/MAMELODI EAST TAXI RANK.

7.1.1.2 DENNEBOOM/MAMELODI EAST TAXI RANK (Origin), CENTURION TAXI RANK (Destination) -GPTSHMATA1926(1001MY1001KT00052120)FROM DENNEBOOM/MAMELODI EAST MAIN TAXI RANK, LOAD, PROCEED INTO MASAKHANE ROAD, PROCEED INTO WATLOO ROAD, PROCEED INTO WATERMEYER ROAD, PROCEED AND TURN RIGHT INTO N4 WEST, PROCEED ANDD TURN LEFT INTO N1 SOUTH, PROCEED AND OFFRAMP LEFT INTO JOHN VOSTER DRIVE, PROCEED AND TURN RIGHT INTO LENCHEN AVENUE, TURN LEFT INTO SOUTH STREET, TURN LEFT INTO CENTURION MAIN TAXI RANK, OFFLOAD AND LOAD.

RETURN TRIP.

FROM CENTURION MAIN TAXI RANK, LOAD, TURN RIGHT INTO SOUTH STREET, PROCEED AND TURN RIGHT INTO HEUEEL STREET, PROCEED AND TURN LEFT INTO JOHN VOSTER DRIVE, PROCEED AND TURN LEFT INTO N1 NORTH, PROCEED AND TURN LEFT INTO N4 EAST, PROCEED AND TURN LEFT INTO WATERMEYER ROAD, PROCEED AINTO WATLOO ROAD, TURN LEFT INTO ZASM STREET, PROCEED AND TURN RIGHT INTO MASAKHANE ROAD, PROCEED AND ENTER DENNEBOOM STATION MAIN TAXI RANK, OFFLOAD AND LOAD,

7.1.1.2 DENNEBOOM/MAMELODI EAST TAXI RANK (Origin), MIDRAND/ALEXANDRA/SANDTON CITY (Destination) -GPTSHMATA1927(1001MY1001KO10052121)FROM DENNEBOOM/MAMELODI EAST MAIN TAXI RANK, LOAD, PROCEED INTO MASAKHANE ROAD. PROCEED INTO WATLOO ROAD. PROCEED STRAIGHT INTO WATERMEYER ROAD, PROCEED AND TURN RIGHT INTO N4 WEST, PROCEED AND TURN LEFT N1 SOUTH, PROCEED AND PASS CENTURION, PROCEED TURN LEFT INTO OLD JOHANNESBURG ROAD, PROCEED AND TURN RIGHT INTO BRAKFONTEIN ROAD, PROCEED AND TURN LEFT INTO OLD JOHANNESBURG ROAD, PROCEED AND TURN RIGHT INTO R562 WEST, TURN LEFT INTO NOORDWYK LEYER ROAD, PLROCEED AND TURN LEFT INTO VODACOM BOULEVARD, OFFLOAD ONLY, TURN BACK INTO BOULEVARD ROAD, PROCEED AND TURN LEFT INTO NOORDWYK LEYER ROAD, PROCEED AND TURN LEFT INTO NEW ROAD AVENUE, PROCEED AND TURN RIGHT INTO OLD PRETORIA MAIN ROAD, PROCEED AND TURN LEFT INTO SUID STREET, PROCEED INTO MIDRAND TAXI RANK, OFFLOAD ONLY, TURN RIGHT INTO SUID STREET, TURN LEFT INTO OLD PRETORIA MAIN ROAD, PROCEED AND TURN RIGHT INTO ALLENDALE ROAD, TURN LEFT MI SOUTH, PROCEED AND OFFRAMP LEFT INTO WOODMEAD ROAD, PROCEED AND TURN LEFT INTO WOODMEAD DRIVE, PROCEED AND TURN RIGHT INTO PRETORIA MAIN ROAD, PROCEED AND TURN LEFT INTO WATT AVENUE, PROCEED AND TURN LEFT INTO THIRD AVENUE, PROCEED INTO ALEXANDER MAIN TAXI RANK, OFFLOAD ONLY, PROCEED AND TURN RIGHT INTO THIRD AVENUE, PROCEED AND TURN LEFT INTO OLD PRETORIA MAIN ROAD, PROCEED AND TURN RIGHT INTO M85 (ARTRIGHT DRIVE), PROCEED AND TURN LEFT INTO KATHERINE AVENUE, TURN RIGHT SANDTON CITY MAIN TAXI RANK, OFFLOAD AND LOAD.

RETURN BACK USING SAME ROUTE.

7.1.1.2 DENNEBOOM/MAMELODI EAST TAXI RANK (Origin), HAMMANSKRAAL/KOPANONG MAIN TAXI RANK (Destination) - GPTSHMATA1928(1001MY1001N100052122)FROM DENNEBOOM STATION MAIN TAXI RANK, LOAD, TURN LEFT INTO TSAMAYA ROAD, PROCEED STRAIGHT INTO STORMVOEL STREET, PROCEED AND TURN RIGHT INTO N1 NORTH, PROCEED TURN LEFT AT WALLMANSTHAL OFF RAMP, TURN RIGHT INTO R101 NORTH, PROCEED AND CROSS DOUGLAS ROAD, PROCEED AND TURN LEFT INTO HAMMANSKRAAL/KOPANONG MAIN TAXI RANK.

FROM HAMMANSKRAAL KOPANONG MAIN TAXI RANK, LOAD, TURN RIGHT INTO HERMAN STREET, TURN

RIGHT INTO R101, TURN LEFT TOWARDS WALLMANSTHAL ROAD, PROCEED AND TURN RIGHT INTO N1 SOUTH, PROCEED AND TURN LEFT INTO STORMVOEL/MAMELODI OFF RAMP, PROCEED AND TURN LEFT STORMVOEL ROAD, PROCEED AND TURN RIGHT INTO MASAKHANE ROAD, TURN RIGHT INTO ZASM STREET, PROCEE INTO DENNEBOOM MAIN TAXI RANK. OFFLOAD AND LOAD

7.1.1.2 DENNEBOOM STATION MAIN TAXI RANK (Origin), EKANGALA TEMPORARY ALLOCATED TAXI RANK (Destination) - GPTSHMATA1929(1001MY1201D410052123)FROM DENNEBOOM STATION LOAD, TURN RIGHT INTO TSAMAYA ROAD, PROCEED AND TURN LEFT INTO BAVIAAN ROAD,PROCEED AND RIGHT INTO CULLINAN ROAD, PROCEED AND PASS CULLINAN SHOPPING CENTRE, PROCEED AND TURN LEFT INTO BRONKORSPRUIT ROAD, PROCEED AND TURN RIGHT INTO EKANGALA TAXI RANK, OFFLOAD AND LOAD.

RETURN SAME ROUTE

7.1.1.2 DENNEBOOM/MAMELODI EAST TAXI RANK (Origin), WONDERBOOM STATION/WONDERPARK/ROSSLYN (Destination) - GPTSHMATA1931(1001MY1000N800052124)FROM DENNEBOOM/MAMELODI EAST TAXI RANK LOAD, INTO TSAMAYA ROAD PROCEED AND JOIN STORMVOEL PROCEED TURN RIGHT INTO N1 TO PIETERSBURG PROCEED TURN LEFT INTO ZAMBESI DRIVE PROCEED PASS KOLONADE, SINOVILLE PROCEED AND TURN RIGHT INTO LAVENDER ROAD, TURN LEFT INTO ONDERSTEPOORT ROAD TURN LEFT INTO M1 TO PRETORIA PROCEED UPTO WONDERBOOM STATION DROP OFF AND LOAD, TURN RIGHT INTO RACHEL DE BEER STREET PROCEED PASS THERESA PARK DROP OFF, PROCEED ON RACHEL DE BEER, PROCEED AND JOIN BRITS ROAD, CROSS OVER (R80) MABOPANE HIGHWAY TURN RIGHT INTO HEINRICH AVENUE TURN RIGHT INTO WONDERPARK SHOPPING CENTRE DROP OFF AND LOAD, FROM WONDERPARK SHOPPING CENTRE TURN LEFT INTO HEINRICH AVENUE TURN LEFT INTO BRITS ROAD PROCEED AND TURN LEFT INTO R80 MABOPANE HIGHWAY PROCEED UNTIL AT ROSSLYN OFF RAMP TURN LEFT INTO BRITS ROAD PROCEED AND JOIN ROSSLYN ROAD INTO ROSSLYN SHOPPING CENTRE DROP OFF AND LOAD,

RETURN BACK SAME ROUTE TO WONDERBOOM STATION, TURN RIGHT INTO ONDERSTEPOORT ROAD PROCEED AND TURN RIGHT INTO LAVENDER ROAD PROCEED AND TURN LEFT INTO ZAMBESI ROAD PROCEED, PASS SINOVILLE, PASS KOLONADE PROCEED AND TURN RIGHT INTO N1 SOUTH PROCEED AND TURN LEFT INTO STORNVOEL / MAMELODI OFF RAMP PROCEED AND TURN LEFT STORMVOEL ROAD TURN RIGHT INTO MASAKHANE ROAD TURN RIGHT INTO ZASM STREET, TURN RIGHT INTO DENNEBOOM STATION DROP OFF.

7.1.1.3 DENNEBOOM/MAMELODI EAST TAXI RANK (Origin), WONDERBOOM STATION/WONDERPARK/ROSSLYN (Destination) - GPTSHMATA1931A1(1001MY1000N900052125)FROM DENNEBOOM/MAMELODI EAST TAXI RANK LOAD, INTO TSAMAYA ROAD PROCEED AND JOIN STORMVOEL PROCEED TURN RIGHT INTO N1 TO PIETERSBURG PROCEED TURN LEFT INTO ZAMBESI DRIVE PROCEED PASS KOLONADE, SINOVILLE PROCEED AND TURN RIGHT INTO LAVENDER ROAD, TURN LEFT INTO ONDERSTEPOORT, PROCEED AND PASS AKASIA, PROCEED AND JOIN BRITS ROAD PROCEED AND JOIN ROSSELYN ROAD, PROCEED STRAIGHT INTO ROSSLYN TAXI RANK DROP OFF AND LOAD.

RETURN BACK THE SAME ROUTE. DROP OFF AND LOAD.

7.1.1.3 DENNEBOOM/MAMELODI EAST TAXI RANK (Origin), TEMBISA OAKMOOR TAXI RANK (Destination) -GPTSHMATA1932(1001MY1001MK10052126)FROM DENNEBOOM/MAMELODI EAST TAXI RANK LOAD, PROCEED AND JOIN MASAKHANE ROAD, PROCEED AND JOIN WATLOO ROAD, PROCEED AND JOIN WATER MEYER ROAD, TURN RIGHT INTO N4 WEST, PROCEED AND TURN LEFT INTO N1 SOUTH, PROCEED TURN LEFT INTO JAN SMUTS OFF RAMP (R21) PROCEED AND TURN LEFT INTO OLIFANTSFONTEIN OFF RAMP, TURN RIGHT OLD KEMPTON PARK ROAD DROP OFF, PROCEED STRAIGHT AND TURN LEFT INTO OLD KEMPTON PARK DROP OFF ROAD, TURN RIGHT INTO TEMBISA SOUTH ROAD DROP OFF, PROCEED AND TURN LEFT INTO BRIAN MAZIBUKO STREET DROP OFF, PROCEED STRAIGHT INTO TEMBISA OAKMOOR TAXI RANK DROP OFF AND LOAD.

RETURN BACK THE SAME ROUTE.

7.1.1.3 DENNEBOOM/MAMELODI EAST TAXI RANK (Origin), TEMBISA OAKMOOR TAXI RANK (Destination) -GPTSHMATA1932A1(1001MY1001MK10052127)FROM DENNEBOOM/MAMELODI EAST TAXI RANK LOAD, PROCEED AND JOIN MASAKHANE ROAD, PROCEED AND JOIN WATLOO ROAD, PROCEED AND JOIN WATER MEYER ROAD, TURN RIGHT INTO N4 WEST, PROCEED AND TURN LEFT INTO N1 SOUTH, PROCEED TURN LEFT INTO BOTHA AVENUE, DROP OFF AT IRENE STATION, PROCEED AND JOIN IRENE ROAD, PROCEED STRAIGHT UNTIL AT OLIFANTS FONTEIN ROAD DROP OFF, PROCEED AND PASS TEMBISA HOSPITAL DROP OFF, PROCEED AND JOIN BRIAN MAZIBUKO STREET, PROCEED STRAIGHT INTO TEMBISA OAKMOOR TAXI RANK DROP OFF AND LOAD. RETURN BACK THE SAME ROUTE.

7.1.1.3 DENNEBOOM/MAMELODI EAST TAXI RANK (Origin), MARABASTAD VIA GEZINA/SOUTPAN/CHAMBELIN (Destination) - GPTSHMATA1903A2(1001MY1001IF00052045)FROM DENNEBOOM TAXI RANK, TURN RIGHT INTO TSAMAYA ROAD, PROCEED TO STORMVOEL ROAD, PROCEED TO MICHAEL BRINK, TURN LEFT INTO CHAMBERLIAN ROAD, PROCEED TURN RIGHT INTO SOUTPAN ROAD, PROCEED TO BLOED STREET, OFFLOAD ONLY, TURN RIGHT INTO JERUSALEM STREET, PROCEED AND ENTER JERUSALEM TAXI RANK, OFFLOAD AND LOAD ALL THE WAY.

RETURN ROUTE:

FROM JERUSALEM TAXI RANK, LOAD, TURN RIGHT INTO BOOM STREET, PROCEED TO DR SALVAGE. PROCEED TO SOUTPAN ROAD, PROCEED AND TURN LEFT INTO SOUTPAN, PROCEED TO STORMVOEL, PROCEED TO MASAKHANE ROAD, PROCEED AND TURN RIGHT INTO ZASM STREET, TURN RIGHT INTO MASAKHANE STREET, PROCEED AND ENTER DENNEBOOM TAXI RANK, OFFLOAD AND LOAD ALL THE WAY

- 7.1.1.3 DENNEBOOM/MAMELODI EAST TAXI RANK (Origin), Cullinan (Oak Ave & R513) (Destination) -GPTSH(MATA)1930(1001QA1000Q210120460)FROM DENNEBOOM/ MAMELODI EAST TAXI RANK LOAD, TURN RIGHT INTO TSAMAYA ROAD, PROCEED AND TURN LEFT INTO BAVIAAN ROAD, PROCEED AND RIGHT INTO CULLINAN ROAD, PROCEED STRAIGHT INTO CULLINAN SHOPPING CENTRE DROP OFF AND LOAD, AND RETURN BACK SAME ROUTE TO DENNEBOOM /MAMELODI EAST TAXI RANK.
- 7.1.1.3 DENNEBOOM/MAMELODI EAST TAXI RANK (Origin), MARABASTAD VIA GEZINA/SOUTPAN/CHAMBELIN (Destination) - GPTSHMATA1903A1(1001MY1001IF00052044)FROM DENNEBOOM TAXI RANK, LOAD, TURN LEFT INTO TSAMAYA ROAD, PROCEED TO STORMVOEL, PROCEED AND TURN LEFT INTO SOUTPAN ROAD, PROCEED TO BLOED STREET, OFFLOAD ONLY, TURN RIGHT INTO JERUSALEM STREET, PROCEED AND ENTER JERUSALEM TAXI RANK, OFFLOAD AND LOAD ALL THE WAY.

RETURN ROUTE:

FROM JERUSALEM TAXI RANK, LOAD, TURN RIGHT INTO BOOM STREET, PROCEED TO DR SALVAGE, PROCEED TO SOUTPAN ROAD, PROCEED AND TURN LEFT INTO SOUTPAN, PROCEED INTO MICHAEL BRINK, PROCEED TO STORMVOEL, PROCEED TO MASAKHANE ROAD, PROCEED AND TURN RIGHT INTO ZASM STREET, TURN RIGHT INTO MASAKHANE STREET, PROCEED AND ENTER DENNEBOOM TAXI RANK, OFFLOAD AND LOAD ALL THE WAY.

7.1.1.3 DENNEBOOM/MAMELODI EAST TAXI RANK (Origin), MARABASTAD VIA GEZINA/SOUTPAN/CHAMBELIN (Destination) - GPTSHMATA1903(1001MY1001IF00052042)(A) FROM DENNEBOOM TAXI RANK, LOAD, TURN LEFT INTO TSAMAYA ROAD, PROCEED TO STORMVEOL ROAD, PROCEED TO MICHAEL BRINK STREET, TURN LEFT INTO D.F. MALAN, TURN RIGHT INTO H.F VERWOED DRIVE, PROCEED AND TURN RIGHT INTO DR SALVAGE ROAD, PROCEED TURN LEFT INTO BLOED STREET. PROCEED TURN RIGHT INTO JERUSALEM STREET, PROCEED AND ENTER JERUSALEM TAXI RANK, OFFLOAD AND LOAD ALL THE WAY.

RETURN ROUTE

FROM JERUSALEM TAXI RANK, LOAD, PROCEED TO BOOM STREET, PROCEED AND TURN LEFT INTO DR SALVAGE STREET, PROCEED AND TURN LEFT INTO VOORTREKKER ROAD, PROCEED TURN RIGHT INTO FREDERIKA STREET, PROCEED AND STURN RIGHT INTO FRATES STREET, PROCED AND TURN LEFT INTO MICHAEL BRIK, PROCEED TO STORMVOEL ROAD, PROCEED AND TURN RIGHT INTO MASAKHANE ROAD, PROCEED AND TURN RIGHT INTO ZASM STREET, TURN RIGHT INTO MASAKHANE STREET, PROCEED AND ENTER DENNEBOOM TAXI RANK, OFFLOAD AND LOAD ALL THE WAY.

7.1.1.3 DENNEBOOM/MAMELODI MAIN TAXI RANK (Origin), CENTURION TAXI RANK (Destination) -

GPTSH(MATA)1935(1001P91001KT00170561)ALTERNATIVE: From N1 turn left into Rigel Avenue, turn right into Rigel Avenue proceed straight and turn left into Nepture street proceed and turn left into Orion street and turn right into Muskejaad street proceed turn right into Cliff street proceed into Skilpal street proceed and turn left into Elephant street proceed and turn left into Cliff street.

Proceed and off rand into Delmas Road turn right into Hans strydom proceed and join M10 Sunderland Ridge turn left into Kruger Avenue turn right into Hofmeyer turn left into Botha Avenue proceed and turn right into M19 Cantonment Road.

Proceed and join Rabie proceed and turn left into Jean Avenue proceed and turn right into Hendrick Verwoed Avenue. Proceed and turn left into Embarkment road proceed and turn right into Gordon Hood and turn left into Heuwel Avenue proceed and turn right into Mike Crawford street proceed into Centurion taxi rank. RETURN ROUTE FROM CENTURION TO MAMELODI

Nellmapius to John Voster.

From Centurion main taxi rank proceed and turn right into South street proceed and turn right into Heuwel street proceed and turn left into John Voster proceed and turn left into Nellmapius road proceed straight pass R21 proceed and turn left

into Delmas Road proceed and turn right into N1 north proceed and join N4 proceed and turn left into Water Meyer proceed and join Watloo Road proceed and turn right into Tsamaya Road, proceed and turn right into Denneboom main taxi rank.

7.1.1.3 Silverton (Old Pretoria Rd) (Origin), EASTLYN PLAZA MAIN TAXI RANK (Destination) -

GPTSH(MATA)1936(1000PH1001TZ00170565)From Silverton station on Moreleta street proceed straight towards west turn right into Dykor street proceed straight, turn left into Stormvoel street proceed straight turn right into Malgas road and turn left into East Lynn taxi rank. Drop off and load all the way.

B. From Silverton station on Moreleta street towards west proceed straight turn right into Cresswell street proceed turn left into koedoespoort street proceed straight into Baviaanspoort road and turn left into Malgas street and turn left into East Lynn taxi tank. Drop off and load all the way.

7.1.1.3 Silverton (Old Pretoria Rd) (Origin), Silverton (Old Pretoria Rd) (Destination) -

GPTSH(MATA)1937(1000PH1000PH00170570)FROM SILVERTON RAILWAY STATION TO AROUND SILVERTON AREA

From Silverton station on Moreleta street towards west proceed straight turn left into Cresswell street proceed turn right into Pretoria Road proceed straight turn left into Cussonia street proceed straight turn left into Onida street proceed join Fakkel street proceed straight turn left into Moreleta street to Silverton station load and off load. Drop off and load all the way.

B. From Silverton station on Moreleta street toward west into Dykor street proceed straight turn left into Pretoria street proceed and turn right into Fakkel street proceed and turn left into President street proceed straight turn left into Van wyk street proceed straight turn left into Jansmyn street proceed and turn right into Fountain street proceed turn left into Moreleta street. Proceed up to Silverton station informal taxi rank, drop off and load all the way.

7.1.1.4 DENNEBOOM/MAMELODI MAIN TAXI RANK (Origin), DE LA REY (Lyttleton Manor) (Destination) -

GPTSH(MATA)1938(1001P91372YD00170574)ALTERNATIVE

From Denneboom – Simon Ver Mooten turn left proceed – drop and load on corner Hans Strydom (M10) and R104 (Bronkhorstpruit) proceed straight drop and load into Mooiplaas A.H. proceed into Pienaarspoort A.H. area drop and load proceed and turn right on R515 (R25) Kempton park.

Proceed into Bapsfontein A.H. Road. Proceed drop & load in Donkerhoek A.H. area proceed drop/load in Boschkop A.H. area proceed drop/load in Kanana informal settlement area.

Proceed and turn left into R25 drop/load on Rietfontein A.H. area proceed drop/load in Dorstfontein A.H. area proceed drop/load in Vaalbank A.H. area. Proceed and turn left into Dela Ray street proceed turn right into Lamhan street informal taxi rank.

Return the same route drop off and load all the way.

RETURN ROUTE

From Onbekend informal taxi rank proceed straight on R25 Bronkhorstpruit Road proceed and pass corner M6 and R25 informal taxi rank proceed on R25 north and turn left into R515 (R25) proceed and turn left into R104 proceed and turn right into Hans Strydom proceed into Mamelodi East taxi rank drop off and load all the way.

7.1.1.4 DENNEBOOM STATION MAIN TAXI RANK (Origin), BOSMAN STATION TAXI RANK (Destination) -

GPTSHMATA1902(1001MY1001K100052041)FROM DENNEBOOM STATION MAIN TAXI RANK, LOAD, PROCEED STRAIGHT INTO MASAKHANE ROAD, PROCEED STRAIGHT INTO WATLOO ROAD, PROCEED STRAIGHT INTO WATERMEYER ROAD, PROCEED AND TURN RIGHT INTO N4 WEST, PROCEED STRAIGHT INTO PRETORIUS STREET, PROCEED AND TURN LEFT INTO GORDON ROAD, LOAD AND OFFLOAD, PROCEED AND TURN RIGHT INTO DUNCAN STREET, OFFLOAD ONLY, PROCEED AND TURN RIGHT INTO LYNWOOD ROAD, LOAD AND OFFLOAD, PROCEED AND TURN RIGHT INTO PARK STREET, OFFLOAD, PROCEED AND PASS LOFTUS STADIUM, PROCEED AND TURN LEFT INTO ANDRIES STREET OFFLOAD PROCEED AND TURN RIGHT INTO BOSMAN STATION MAIN TAXI RANK, LOAD AND OFFLOAD.

RETURN USING SAME ROUTE:

7.1.1.4 DENNEBOOM\MAMELODI MAIN TAXI RANK (Origin), PRETORIA CBD (Destination) -

GPTSHMATA1901A1(1001MY1001OL00052038)ALTERNATIVE 1.

FROM DENNEBOOM STATION MAIN TAXI RANK, PROCEED AND JOIN PRETORIUS STREET, COLBAYN, PROCEED AND TURN LEFT INTO HEMILTON ROAD, TURN RIGHT IN EASLYN STREET, PROCEED TO SUNNYSIDE, JOIN SKINNER STREET, TURN RIGHT VAN DER WALT STRET, PROCEED INTO BLOED STREET, PROCEED TO BLOED STREET MAIN TAXI RANK, OFFLOAD ONLY,

RETURN ROUTE:

FROM BLOED STREET MAIN TAXI RANK, TURN RIGHT INTO BOOM STREET, TURN RIGHT INTO PRINSLOO STREET, LOAD, PROCEED AND TURN LEFT INTO SCHOEMAN STREET, PROCEED STRAIGHT INTO N4 EAST, TURN LEFT INTO WATERMEYER STREET, PROCEED STRAIGHT INTO WATLOO ROAD, PROCEED AND TURN LEFT INTO ZASM STREET, PROCEED AND TURN RIGHT INTO MASAKHANE STREET, PROCEED AND ENTER DENNEBOOM STATION MAIN TAXI RANK. OFFLOAD AND LOAD.

7.1.1.4 DENNEBOOM STATION MAIN TAXI RANK (Origin), PRETORIA BLOED STREET MAIN TAXI RANK (Destination) -GPTSHMATA1901(1001MY10010L00052037)FROM DENNEBOOM/MAMELODI EAST TAXI RANK, LOAD, TURN LEFT INTO TSAMAYA ROAD,PROCEED TO WATLOO ROAD, TURN RIGHT INTO OLD PRETORIA ROAD, PROCEED INTO CHURCH STREET, PROCEED AND TURN LEFT INTO PRINSLOO STREET,TURN RIGHT INTO PRETORIUS STREET, TURN RIGHT INTO VANDER WALT STREET, PROCEED AND TURN RIGHT INTO BLOED STREET TAXI RANK, OFFLOAD AND LOAD. OFFLOAD AND LOAD ALL THE WAY.

RETURN ROUTE:

FROM BLOED STREET MAIN TAXI RANK, LOAD, TURN RIGHT INTO PRINSLOO STREET, PROCEED AND TURN LEFT INTO VERMELEUN STREET, PROCEED INTO CHURCH STREET, PROCEED TO OLD PRETORIA ROAD, PROCEED AND TURN LEFT INTO WATLOO ROAD, TURN INTO ZASM STREET, TURN INTO MASAKHANE ROAD, PROCEED AND ENTER DENNEBOOM/ MAMELODI EAST TAXI RANK, OFFLOAD AND LOAD ALL THE WAY.

7.1.1.4 DENNEBOOM/MAMELODI EAST TAXI RANK (Origin), SILVERLAKE TEMORARY ALLOCATED TAXI RANK (Destination) - GPTSHMATA1920(1001MY1000MM00052112)FROM DENNEBOOM/MAMELODI EAST TAXI RANK LOAD, PROCEED AND JOIN MASAKHANE ROAD, PROCEED AND JOIN SIMON VER MOOTEN ROAD DROP OFF AND LOAD, PROCEED AND TURN LEFT INTO LYNWOOD ROAD DROP OFF AND LOAD, PROCEED AND PASS HANSDRIJDOM ROAD, PROCEED STRAIGHT INTO SILVERLAKE TEMPORARY ALLOCATED TAXI RANK DROP OFF AND LOAD.

RETURN

FROM SILVERLAKE TEMPORARY ALLOCATED TAXI RANK LOAD, PROCEED AND JOIN LYNWOOD ROAD, PROCEED STRAIGHT AND TURN RIGHT INTO SIMON VER MOOTEN ROAD DROP OFF AND LOAD, PROCEED AND JOIN ZASAM STREET DROP OFF AND LOAD, PROCEED AND TURN RIGHT INTO MASAKHANE ROAD, PROCEED INTO DENNEBOOM/MAMELODI EAST TAXI RANK.

7.1.1.4 DENNEBOOM STATION MAIN TAXI RANK (Origin), NELLMAPIUS\EXT1,2,3,4 (Destination) -GPTSHMATA1916(1001MY1001PO00052312)FROM DENNEBOOM STATION MAIN TAXI RANK .TURN LEFT INTO MASAKHANE ROAD,JOIN SIMON VERMOOTEN ROAD,DROP OFF AND LOAD,TURN LEFT INTO PRETORIA ROAD,TURN LEFT INTO LOV DRIVE AVENUE INTO NELLMAPIUS. DROP OFF AND LOAD.

RETURN BACK THE SAME ROUTES.

7.1.1.4 DENNEBOOM STATION MAIN TAXI RANK (Origin), DENNILTON MAIN TAXI RANK* (Destination) -GPSTH(MATA)1933 (1001MY10020G00170533)FROM DENNEBOOM/ MAMELODI EAST TAXI RANK LOAD, TURN RIGHT INTO TSAMAYA ROAD, PROCEED AND TURN LEFT INTO BAVIAAN ROAD, PROCEED STRAIGHT AND JOIN MOLOTO, PROCEED AND PASS MOLOTO VILLAGE, PROCEED AND TURN LEFT INTO KWAMHLANGA TAXI RANK, OFF LOAD AND RETURN BACK TO MOLOTO ROAD, PROCEED AND TURN RIGHT INTO DENNILTON ROAD, PROCEED AND OFFF LOAD AT MOTHETSI SHOPPING CENTER, PHILADELPHIA HOSPITAL, TURN RIGHT INTO VERINA ROAD, TURN LEFT INTO DENNILTON TAXI RANK, OFFLOAD AND LOAD.

RETURN BACK SAME ROUTE TO DENNEBOOM /MAMELODI EAST TAXI RANK.

- 7.1.1.4 DENNEBOOM STATION MAIN TAXI RANK (Origin), Gapamadi (Greater Groblersdal Rural) (Destination) -GPSTH(MATA)1934 (1001MY52096L10170534)DENNEBOOM /MAMELODI EAST TAXI RANK. GA-GAPANE MAIN TAXI RANK FROM DENNEBOOM/MAMELODI EAST TAXI RANK, LOAD, TURN LEFT INTO TSAMAYA ROAD, PROCEED STRAIGHT AND JOIN STORMVOEL ROAD, TURN RIGHT INTO N1 NORTH, OFFRAMP INTO TZANEEN ROAD, PROCEED AND PASS PIETERSBURG, TURN RIGHT INTO SOLOMON DALE ROAD, PROCEED AND PASS MOEKETSI RAILWAY STATION, JOIN DUIWELKLOOF ROAD, TURN LEFT INTO MODJADJI DRIVE, TURN LEFT INTO GA-KGAPANE MAIN TAXI RANK. OFF-LOAD AND LOAD. RETURN BACK SAME ROUTE TO DENNEBOOM /MAMELODI EAST TAXI RANK.
- 7.1.1.4 MAMELODI EAST TEMPORARY ALLOCATED TAXI RANK (Origin), ROSSLYN MAIN TAXI RANK (Destination) -GPTSH(MATA)1931A1(10024D1001Q600170903)From Mamelodi East informal Taxi Rank join Baviaan Road proceed and turn left into Zambezi/ cullinan Road proceed, drop and load at Baviaanspoort, kameeldrift, Zambezi Shopping mall, kolonade, Sinoville proceed and turn right into Lavender road, turn left into Onderstepoort, proceed and pass Akasia proceed and join Brits Road proceed and join Rosslyn road proceed and turn left into Rosslyn Shopping Centre proceed and turn left into Rosslyn Taxi Rank drop and load all the way.
- 7.1.1.4 DENNEBOOM/MAMELODI EAST TAXI RANK (Origin), SOSHANGUVE (SOSHANGUVE) (Destination) -GPTSH(MATA)1936A(1001QA1000MW00170899)From Denneboom Taxi Rank in Mamelodi via Stormvoel Road into N1 High way join to Bakwena Platinum Road- join Mabopane High Way (R80) – join Commissioner Street- proceed and turn right into Buitekant Street – proceed and turn left into Rietgat Taxi Rank and back to Mamelodi using the same route off loading only.

From Rietgat Taxi rank in Soshanguve- turn right into Buitekant Street- proceed into Commissioner Street – join Mabopane High Way (R80) join Bakwena Platinum Road join N1 High Way into Stormvoel Road turn right into Denneboom Taxi rank off loading only and return back to Soshanguve using the same route. ALTERNATIVE ROUTE

From Denneboom Taxi Rank in Mamelodi turn left into Stormvoel road, proceed with Stormvoel road, turn right into N1 Pietersburg High Way proceed and turn left into Walmanstal R163 road proceed and turn right into Hammanskraal R101 road, turn right into Rooival R101 road proceed and turn right into Soutpans M35 road, proceed and turn left into

Soshanguve road and turn right into Commissioner road proceed and turn right into Buitekant Street proceed and turn left into Rietgat Taxi Rank in Soshanguve and return using the same route(back to denneboom taxi rank) in Mamelodi.

- 1) AOGPGP01130012) DP MABUNDA 6011175396085 5
- 4) LGPGP0141057 Amendment of Route
- 3) 25721 EXT 7, PEXLEY STREET, MAMELODI, 0122 MAMELODI AMALGAMATED TAXI ASSOCIATION
 5) 1 x 13 (Seating)
- Gazette Number: GPGTSHW 624 (26 Mar 2013)

- 6)
- 7.1.) Proposed List of Routes
- 7.1.1.) Minibus taxi-type service
- 7.1.1.1. DENNEBOOM STATION MAIN TAXI RANK (Origin), PRETORIA BLOED STREET MAIN TAXI RANK (Destination) -GPTSHMATA1901(1001MY1001OL00052037)FROM DENNEBOOM/MAMELODI EAST TAXI RANK, LOAD, TURN LEFT INTO TSAMAYA ROAD,PROCEED TO WATLOO ROAD, TURN RIGHT INTO OLD PRETORIA ROAD, PROCEED INTO CHURCH STREET, PROCEED AND TURN LEFT INTO PRINSLOO STREET,TURN RIGHT INTO PRETORIUS STREET, TURN RIGHT INTO VANDER WALT STREET, PROCEED AND TURN RIGHT INTO BLOED STREET TAXI RANK, OFFLOAD AND LOAD. OFFLOAD AND LOAD ALL THE WAY.

RETURN ROUTE:

FROM BLOED STREET MAIN TAXI RANK, LOAD, TURN RIGHT INTO PRINSLOO STREET, PROCEED AND TURN LEFT INTO VERMELEUN STREET, PROCEED INTO CHURCH STREET, PROCEED TO OLD PRETORIA ROAD, PROCEED AND TURN LEFT INTO WATLOO ROAD, TURN INTO ZASM STREET, TURN INTO MASAKHANE ROAD, PROCEED AND ENTER DENNEBOOM/ MAMELODI EAST TAXI RANK, OFFLOAD AND LOAD ALL THE WAY.

7.1.1.2. DENNEBOOM/MAMELODI MAIN TAXI RANK (Origin), PRETORIA CBD (Destination) -GPTSHMATA1901A1(1001MY1001OL00052038)ALTERNATIVE 1. FROM DENNEBOOM STATION MAIN TAXI RANK, PROCEED AND JOIN PRETORIUS STREET, COLBAYN, PROCEED AND TURN LEFT INTO HEMILTON ROAD, TURN RIGHT IN EASLYN STREET, PROCEED TO SUNNYSIDE, JOIN SKINNER STREET, TURN RIGHT VAN DER WALT STRET, PROCEED INTO BLOED STREET, PROCEED TO BLOED STREET MAIN TAXI RANK, OFFLOAD ONLY,

RETURN ROUTE:

FROM BLOED STREET MAIN TAXI RANK, TURN RIGHT INTO BOOM STREET, TURN RIGHT INTO PRINSLOO STREET, LOAD, PROCEED AND TURN LEFT INTO SCHOEMAN STREET, PROCEED STRAIGHT INTO N4 EAST, TURN LEFT INTO WATERMEYER STREET, PROCEED STRAIGHT INTO WATLOO ROAD, PROCEED AND TURN LEFT INTO ZASM STREET, PROCEED AND TURN RIGHT INTO MASAKHANE STREET, PROCEED AND ENTER DENNEBOOM STATION MAIN TAXI RANK. OFFLOAD AND LOAD.

7.1.1.3. DENNEBOOM STATION MAIN TAXI RANK (Origin), BOSMAN STATION TAXI RANK (Destination) -GPTSHMATA1902(1001MY1001K100052041)FROM DENNEBOOM STATION MAIN TAXI RANK, LOAD, PROCEED STRAIGHT INTO MASAKHANE ROAD, PROCEED STRAIGHT INTO WATLOO ROAD, PROCEED STRAIGHT INTO WATERMEYER ROAD, PROCEED AND TURN RIGHT INTO N4 WEST, PROCEED STRAIGHT INTO PRETORIUS STREET, PROCEED AND TURN LEFT INTO GORDON ROAD, LOAD AND OFFLOAD, PROCEED AND TURN RIGHT INTO DUNCAN STREET, OFFLOAD ONLY, PROCEED AND TURN RIGHT INTO LYNWOOD ROAD, LOAD AND OFFLOAD, PROCEED AND TURN RIGHT INTO PARK STREET, OFFLOAD, PROCEED AND PASS LOFTUS STADIUM, PROCEED AND TURN RIGHT INTO ANDRIES STREET OFFLOAD PROCEED AND TURN RIGHT INTO BOSMAN STATION MAIN TAXI RANK, LOAD AND OFFLOAD.

RETURN USING SAME ROUTE:

 7.1.1.4. DENNEBOOM/MAMELODI EAST TAXI RANK (Origin), MARABASTAD VIA GEZINA/SOUTPAN/CHAMBELIN (Destination) - GPTSHMATA1903(1001MY1001IF00052042)(A)
 FROM DENNEBOOM TAXI RANK, LOAD, TURN LEFT INTO TSAMAYA ROAD, PROCEED TO STORMVEOL ROAD, PROCEED TO MICHAEL BRINK STREET, TURN LEFT INTO D.F. MALAN, TURN RIGHT INTO H.F VERWOED DRIVE, PROCEED AND TURN RIGHT INTO DR SALVAGE ROAD, PROCEED TURN LEFT INTO BLOED STREET, PROCEED TURN RIGHT INTO JERUSALEM STREET, PROCEED AND ENTER JERUSALEM TAXI RANK, OFFLOAD AND LOAD ALL THE WAY.

RETURN ROUTE:

FROM JERUSALEM TAXI RANK, LOAD, PROCEED TO BOOM STREET, PROCEED AND TURN LEFT INTO DR SALVAGE STREET, PROCEED AND TURN LEFT INTO VOORTREKKER ROAD, PROCEED TURN RIGHT INTO FREDERIKA STREET, PROCEED AND STURN RIGHT INTO FRATES STREET, PROCED AND TURN LEFT INTO MICHAEL BRIK, PROCEED TO STORMVOEL ROAD, PROCEED AND TURN RIGHT INTO MASAKHANE ROAD, PROCEED AND TURN RIGHT INTO ZASM STREET, TURN RIGHT INTO MASAKHANE STREET, PROCEED AND ENTER DENNEBOOM TAXI RANK, OFFLOAD AND LOAD ALL THE WAY.

7.1.1.5. DENNEBOOM/MAMELODI EAST TAXI RANK (Origin), MARABASTAD VIA GEZINA/SOUTPAN/CHAMBELIN (Destination) - GPTSHMATA1903A1(1001MY1001IF00052044)FROM DENNEBOOM TAXI RANK, LOAD, TURN LEFT INTO TSAMAYA ROAD, PROCEED TO STORMVOEL, PROCEED AND TURN LEFT INTO SOUTPAN ROAD, PROCEED TO BLOED STREET, OFFLOAD ONLY, TURN RIGHT INTO JERUSALEM STREET, PROCEED AND ENTER JERUSALEM TAXI RANK, OFFLOAD AND LOAD ALL THE WAY. RETURN ROUTE:

FROM JERUSALEM TAXI RANK, LOAD, TURN RIGHT INTO BOOM STREET, PROCEED TO DR SALVAGE, PROCEED TO SOUTPAN ROAD, PROCEED AND TURN LEFT INTO SOUTPAN, PROCEED INTO MICHAEL BRINK, PROCEED TO STORMVOEL, PROCEED TO MASAKHANE ROAD, PROCEED AND TURN RIGHT INTO ZASM STREET, TURN RIGHT INTO MASAKHANE STREET, PROCEED AND ENTER DENNEBOOM TAXI RANK, OFFLOAD AND LOAD ALL THE WAY.

7.1.1.6. DENNEBOOM/MAMELODI EAST TAXI RANK (Origin), MARABASTAD VIA GEZINA/SOUTPAN/CHAMBELIN (Destination) - GPTSHMATA1903A2(1001MY1001IF00052045)FROM DENNEBOOM TAXI RANK, TURN RIGHT INTO TSAMAYA ROAD, PROCEED TO STORMVOEL ROAD,PROCEED TO MICHAEL BRINK, TURN LEFT INTO CHAMBERLIAN ROAD, PROCEED TURN RIGHT INTO SOUTPAN ROAD,PROCEED TO BLOED STREET, OFFLOAD ONLY, TURN RIGHT INTO JERUSALEM STREET, PROCEED AND ENTER JERUSALEM TAXI RANK, OFFLOAD AND LOAD ALL THE WAY.

RETURN ROUTE:

FROM JERUSALEM TAXI RANK, LOAD, TURN RIGHT INTO BOOM STREET, PROCEED TO DR SALVAGE, PROCEED TO SOUTPAN ROAD, PROCEED AND TURN LEFT INTO SOUTPAN, PROCEED TO STORMVOEL, PROCEED TO MASAKHANE ROAD, PROCEED AND TURN RIGHT INTO ZASM STREET, TURN RIGHT INTO MASAKHANE STREET, PROCEED AND ENTER DENNEBOOM TAXI RANK, OFFLOAD AND LOAD ALL THE WAY

7.1.1.7. DENNEBOOM/MAMELODI EAST TAXI RANK (Origin), MARABASTAD VIA GEZINA/SOUTPAN/CHAMBELIN (Destination) - GPTSHMATA1903A3(1001MY1001IF00052051)FROM MAMELODI EAST TAXI RANK, LOAD, TURN LEFT INTO TSAMAYA ROAD, TURN RIGHT INTO CROSS ROAD, PROCEED INTO LEDWABA STREET, PROCEED INTO SIBANDA STREET, TURN RIGHT INTO TSAMAYA ROAD, PASS DENNEBOOM TAXI RANK, PROCEED TO STORMVEOL ROAD, PROCEED TO MICHAEL BRINK STREET, TURN LEFT INTO D.F. MALAN, TURN RIGHT INTO H.F VERWOED DRIVE, PROCEED AND TURN RIGHT INTO DR SALVAGE ROAD, PROCEED TURN LEFT INTO BLOED STREET, PROCEED TURN RIGHT INTO JERUSALEM STREET, PROCEED AND ENTER JERUSALEM TAXI RANK, OFFLOAD AND LOAD ALL THE WAY.

RETURN ROUTE:

FROM JERUSALEM TAXI RANK, LOAD, PROCEED TO BOOM STREET, PROCEED AND TURN LEFT INTO DR SALVAGE STREET, PROCEED AND TURN LEFT INTO VOORTREKKER ROAD, PROCEED TURN RIGHT INTO FREDERIKA STREET, PROCEED AND TURN RIGHT INTO FRATES STREET, PROCEED AND TURN LEFT INTO MICHAEL BRINK, PROCEED TO STORMVOEL ROAD, PROCEED AND TURN RIGHT INTO MASAKHANE ROAD, PROCEED INTO TSAMAYA ROAD, TURN LEFT INTO SIBANDA STREET, TURN RIGHT INTO LEDWABA STREET, PROCEED INTO CROSS ROAD, PROCEED AND TURN LEFT INTO TSAMAYA ROAD, PROCEED AND ENTER MAMELODI EAST TAXI RANK, OFFLOAD AND ALL THE WAY.

7.1.1.8. DENNEBOOM/MAMELODI EAST TAXI RANK (Origin), MARABASTAD VIA GEZINA/SOUTPAN/CHAMBELIN (Destination) - GPTSHMATA1903A4(1001MY1001IF00052052)FROM MAMELODI EAST TAXI RANK, LOAD, TURN LEFT INTO TSAMAYA ROAD, TURN RIGHT INTO CROSS ROAD, PROCEED INTO LEDWABA STREET, PROCEED INTO SIBANDA STREET, TURN RIGHT INTO TSAMAYA ROAD, PASS DENNEBOOM TAXI RANK, PROCEED TO STORMVEOL ROAD, TURN LEFT INTO SOUTPAN ROAD, PROCEED TO DR SALVAGE ROAD, PROCEED STRAIGHT INTO BLOED STREET, OFFLOAD AND LOAD, PROCEED AND TURN RIGHT INTO JERUSALEM STREET, PROCEED AND ENTER MARABASTAD MAIN TAXI RANK, OFFLOAD AND LOAD.

RETURN USING SAME ROUTE

7.1.1.9. NELLMAPIUS TAXI RANK (Origin), MARABASTAD\JERUSELEM TAXI RANK (Destination) -GPTSHMATA1904(1000PO1001IF00052069)FROM NELLMAPIUS TOWNSHIP MAIN TAXI RANK, LOAD, PROCEED TO ALWYN STREET, TURN RIGHT INTO OLD PRETORIA STREET,TURN RIGHT INTO HANS STRYDOM, TURN RIGHT INTO N4 WEST,PROCEED TO PRETORIUS STREET, PROCEED AND TURN RIGHT INTO BOSMAN STREET,PROCEED TURN LEFT INTO BLOEDSTREET, PROCEED TURN RIGHT INTO JERUSALEM STREET, PROCEED AND ENTER JERUSALEM TAXI RANK, OFFLOAD AND LOAD.

RETURN ROUTE:

FROM JERUSALEM TAXI RANK, LOAD, PROCEED TO BOOM STREET, PROCEED AND TURN RIGHTY INTO ANDRIES STREET, PROCEED AND TUR NLEFT INTO SCHOEMAN STREET, PROCEED TO N2 EAST, PROCEED, TURN HANS STRYDOM STREET, PROCEED AN D TURN LEFT INTO OLD PRETORIA ROAD, PROCEED AND TURN ALWYN STREET, PROCEED AND ENTER NELLMAPIUS TOWN, OFFLAOD AND LOAD ALL THE WAY.

7.1.1.1 NELLMAPIUS MAIN TAXI RANK (Origin), PRINSLOO TEMPORARY ALLOCATED TAXI RANK (Destination) -GPTSHMATA1905(1000PN1000LT00052070)FROM NELLMAPIUS MAIN TAXI RANK, LOAD, PROCEED TO ALWYN STREET, TURN RIGHT INTO OLD PRETORIA ROAD, PROCEED TO CHURCH STREET, PROCEED AND TUR NLEFT IJNTO PRINSLOO STREET, TURN RIGHT INTO PRETORIA STREET, PROCEED AND TURN RIGHT INTO VANDERWALT STREET, PROCEED TO BLOED TAXI RANK, OFFLOAD, PROCEED AND TURN RIGHT INTO BOOM STREET, PROCEED INTO PRINSLOO STREET, AND ENTER PRINSLOO STREET TEMPORARY RANK, OFFLOAD AND LOAD ALL THE WAY.

RETURN ROUTE:

FROM PRINSLOO STREET TEMPORARY TAXI RANK, LOAD, PROCEED AND TURN LEFT INTO CHURCH STREET, PROCEED TO OLD PRETORIA ROAD, PROCEED AND TURN LEFT INTO ALWYN STREET, AND ENTER NELLMAPIUS TAXI RANK, OFFLOAD AND LOAD ALL THE WAY.

7.1.1.1 NELLMAPIUS MAIN TAXI RANK (Origin), BOSMAN STATION TAXI RANK (Destination) -GPTSHMATA1906(1000PN10012J00052071)FROM NELLMAPIUS TAXI RANK, LOAD, PROCEED TO ALWYN STREET, TURN LEFT INTO LESEDI STREET, PROCEED TO OLD PRETORIA ROAD, TURN LEFT INTO SIMON VERMOTEN, PROCEED AND TURN RIGHT INTO N4, PROCEED TO PRETORIUS STREET, TURN LEFT INTO PAUL KRUGER STREET,TURN RIGHT INTO SCHIDING STREET,PROCEED TO BOSMAN STATION, OFFLOAD,

RETURN BY TURNING RIGHT INTO JACOB MAREE STREET, TURN RIGHT INTO SCHOEMAN STREET, BACK INTO N4 EAST, PROCEED TURN LEFT INTO SIMON VERMOTEN, PROCEED AND TURN RIGHT INTO OLD PRETORIA ROAD, PROCEED AND ENTER NELLMAPIUS TAXI RANK, OFFLOAD AND LOAD ALL THE WAY.

7.1.1.1 NELLMAPIUS MAIN TAXI RANK (Origin), PRETORIA BLOED STREET MAIN TAXI RANK (Destination) -GPTSHMATA1907(1000PN1001OL00052072)FROM NELLMIPIUS TAXI RANK, LOAD, PROCEED INTO ALWYN STREET, TURN RIGHT INTO OLD PRETORIA ROAD, PROCEED AND TURN LEFT INTO WATERMEYER ROAD, PROCEED AND TURN RIGHT INTO N4 WEST, PROCEED TO PRETORIA STREET, PROCEED AND TURN RIGHT INTO BEATRICE STREET, PROCEEDAND TURN LEFT INTO DR SALVAGE ROAD, PROCEED TO BLOED STREET, OFFLOAD AND LOAD ALL THE WAY.

RETURN ROUTE:

FROM BLOED STREET, LOAD, TURN RIGHT INTO BOOM STREET, PROCEED AND TURN RIGHT INTO PRINSLOO STREET, PROCEED AND TURN RIGHT INOT PRINSLOO STREET, PROCEED AND TURN LEFT INTO WATERMEYER ROAD, PROCEED AND TURN RIGHT INTO PRETORIA ROAD, PROCEED AND TURN LEFT INTO ALWYN STREET, PROCEED AND ENTER NELLMAPIUS TAXI RANK, OFFLOAD AND LOAD ALL THE WAY.

7.1.1.1 NELLMAPIUS MAIN TAXI RANK (Origin), PRETORIA BLOED STREET MAIN TAXI RANK (Destination) -GPTSHMATA1907A1(1000PN10010L00052073)FROM NELLMIPIUS TAXI RANK, LOAD, PROCEED ALWYN STREET, TURN RIGHT INTO OLD PRETORIA ROAD, PROCEED TRURN RIGHT INTO SILVERTON OAKLAND ROAD, PROCEED TO STORMVOEL ROAD, PROCEED TO MICHAEL BRINK ROAD, PROCEED AND TURN LEFT INTO H.F. VERWOED DRIVE, PROCEED AND TURN RIGHT INTO DOCTOR SAVAGE ROAD, PROCEDD TO BLOED STREET RANK OFFLOAD AND LOAD ALL THE WAY.

RETURN ROUTE:

FROM BLOED STREET TAXI RANK, TURN RIGHT INTO BOOM STREET, PROCEED TO DR SALVAGE ROAD, TURN LEFT INOT VOORTREKKER ROAD, PROCEED TURN RIGHT INTO FREDERIKA STREET, PROCEED AND TURN RIGHT INTO FRATES DRIVE, TURN LEFT INTO MICHAEL BRINK STREET, PROCEED TO STORMVOEL ROAD, PROCEED AND TURN RIGHT INTO SILVERTON AUCKLAND ROAD, PROCEED AND TURN RIGHT INTO PRETORIA ROAD, PROCEED AND TURN LEFT INTO ALWYN ROAD, PROCEED AND ENTER NELLMAPIUS TAXI RANK, OFFLOAD AND LOAD ALL THE WAY.

7.1.1.1 DENNEBOOM STATION MAIN TAXI RANK (Origin), BUFFERZONE/IKAGENG/PHOMOLONG/MAMELODI EXTENSION 6 TEMPORARY ALLOCATED TAXI RANK (Destination) -GPTSHMATA1908(1001MY1000GX00052074)FROM DENNEBOOM STATION MAIN TAXI RANK, LOAD, TURN RIGHT INTO TSAMAYA ROAD PROCEED INTO SERAPENG STREET, PASS MAMELODI DAY HOSPITAL PROCEED, TURN LEFT INTO MOTIMALENYORA STREET, DROP OFF AND LOAD,PROCEED AND TURN RIGHT INTO POLOMETSI STREET, DROP OFF AND LOAD,TURN RIGHT INTO MOLOKOLOKO STREET DROP OFF AND LOAD,PROCEED TURN RIGHT INTO HINTER LAND DRIVE,PROCEED AND PASS HANS STRYDOM ROAD, DROP OFF AND LOAD,PROCEED AND CHANGE INTO MOHWELERENG STREET PROCEED UP TO HANS STRYDOM ROAD DROP OFF AND LOAD.

RETURN BACK USING THE SAME ROUTES LOAD.

7.1.1.1 DENNEBOOM STATION MAIN TAXI RANK (Origin), SHELL GARAGE\PHOMOLONG\EXT 6 TEMPORARY ALLOCATED TAXI RANK (Destination) - GPTSHMATA1909(1001MY1000GX00052075)FROM DENNEBOOM STATION MAIN TAXI RANK, LOAD, TURN RIGHT INTO TSAMAYA ROAD PROCEED AND TURN RIGHT INTO HINTER LAND DRIVE PROCEED AND PASS HANS STRYDOM ROAD, DROP OFF AND LOAD,PROCEED AND CHANGE INTO MOHWELERENG STREET PROCEED UP TO HANS STRYDOM ROAD DROP OFF AND LOAD.

RETURN1:

FROM MAHWELERENG TURN LEFT INTO HANS STRYDOM ROAD, PROCEED TURN RIGHT INTO HINTER LAND DRIVE, PROCEED TURN LEFT INTO TSAMAYA ROAD PROCEED TURN LEFT INTO DENNEBOOM MAIN TAXI RANK, DROP OFF AND LOAD.

- 7.1.1.1 DENNEBOOM STATION MAIN TAXI RANK (Origin), LION BRIDGE\MOTIMALENYORA\EXT 4 TEMPORARY ALLOCATED TAXI RANK (Destination) - GPTSHMATA1910(1001MY1001MY00052076)FROM DENNEBOOM STATION MAIN TAXI RANK .TURN RIGHT INTO TSAMAYA ROAD PROCEED AND TURN RIGHT INTO PHIRI STREET PROCEED TURN LEFT INTO HINTER LAND DRIVE PROCEED AND TURN LEFT INTO BROADWAY DRIVE ,PROCEED AND JOIN PHATUDI STREET,PROCEED TURN LEFT INTO TSAMAYA ROAD ,PROCEED NAD TURN LEFT INTO THE DENNEBOOM MAIN TAXI RANK.DROP OFF AND LOAD.
- 7.1.1.1 DENNEBOOM STATION MAIN TAXI RANK (Origin), PHASE 5\RDP\LUSAKA\EXT11\EXT 5 TEMPORARY ALLOACTED TAXI RANK (Destination) - GPTSHMATA1911(1001MY1205RN00052079)FROM DENNEBOOM STATION MAIN TAXI RANK .TURN RIGHT INTO TSAMAYA ROAD PROCEED AND TURN RIGHT INTO SHILOBANE STREET DROP OFF AND LOAD,PROCEED TURN LEFT INTO HANS STRYDOM ROAD,PROCEED AND TURN RIGHT INTO HECTOR PIETERSON DRIVE DROP OFF AND LOAD.

RETURN BACK USING THE SAME ROUTES.

- 7.1.1.1 DENNEBOOM STATION MAIN TAXI RANK (Origin), MAHUBE\EXT10\EXT17 TEMPORARY ALLOCATED TAXI RANK (Destination) - GPTSHMATA1912(1001MY1000NP00052081)FROM DENNEBOOM STATION MAIN TAXI RANK .TURN RIGHT INTO TSAMAYA ROAD PROCEED AND TURN RIGHT INTO MALULEKE STREET, JOIN HANS STRYDOM,TURN LEFT IN TSAMAYA ROAD PROCEED AND TURN LEFT INTO DENNEBOOM STATION MAIN TAXI RANK.
- 7.1.1.1 DENNEBOOM STATION MAIN TAXI RANK (Origin), SANDS\MASEKO TEMPORARY ALLOCATED TAXI RANK (Destination) - GPTSHMATA1913(1001MY138EEQ00052086)FROM DENNEBOOM STATION MAIN TAXI RANK .TURN RIGHT INTO TSAMAYA ROAD PROCEED AND TURN LEFT INTO DR REBEIRO DRIVE, TURN RIGHT INTO SHABANGU STREET, AND PROCEED PASS MASEKO SHOPPING CENTRE, PROCEED AND JOIN TSOMO STREET, TURN LEFT INTO SIBANDA STREET, DROP OFF AND LOAD PROCEED TO WATERKLOOF STREET.THEN JOIN TSAMAYA ROAD, DROP OFF AND LOAD, THE PROCEED TO DENNEBOOM STATION MAIN TAXI RANK,

RETURN BACK USING THE SAME ROUTES.

7.1.1.2 DENNEBOOM STATION MAIN TAXI RANK (Origin), SANDS\KUBONE TEMPORARY ALLOCATED TAXI RANK (Destination) - GPTSHMATA1914(1001MY138AP600052094)FROM DENNEBOOM STATION MAIN TAXI RANK .TURN LEFT INTO TSAMAYA ROAD ,TURN RIGHT INTO MAKHUBELA STREET,DROP OFF AND LOAD ,JOIN KUBONE STREET,PROCEED INTO H.M PITJE STREET,TURN LEFT INTO TSOMO STREET DROP OFF AND LOAD,PROCEED TO BALEBOGENG CENTRE,DROP OFF AND LOAD.

RETURN BACK USING THE SAME ROUTES.

7.1.1.2 DENNEBOOM STATION MAIN TAXI RANK (Origin), NEW ROAD\B3 TEMPORARY ALLOCATED TAXI RANK (Destination) - GPTSHMATA1915(1001MY13743Y00052095)FROM DENNEBOOM STATION MAIN TAXI RANK LOAD, TURN LEFT INTO TSAMAYA ROAD ,TURN RIGHT INTO MAKHUBELA STREET, DROP OFF AND LOAD,TURN LEFT INTO SHABANGU STREET, DROP OFF AND LOAD, TURN RIGHT INTO SIBANDA STREET, DROP OFF AND LOAD, PROCEED AND TURN RIGHT INTO MASEHLE STREET, DROP OFF AND LOAD, TURN RIGHT INTO KUBONE STREET, DROP OFF AND LOAD,

RETURN

FROM KUBONE STREET, PROCEED INTO MAKHUBELA STREET, DROP OFF AND LOAD, PROCEED AND TURN LEFT INTO TSAMAYA ROAD, DROP OFF AND LOAD, TURN RIGHT INTO DENNEBOOM STATION MAIN TAXI RANK.DROP OFF AND LOAD.

7.1.1.2 DENNEBOOM/MAMELODI EAST TAXI RANK (Origin), WATERKLOOF VIA HYPERAMA (INFORMALTAXI RANK) (Destination) - GPTSHMATA1917(1001MY1205O400052097)FROM DENNEBOOM/MAMELODI EAST TAXI RANK LOAD, PROCEED INTO MASAKHANE ROAD, DROP OFF AND LOAD PROCEED AND JOIN WATLOO ROAD, DROP OFF AND LOAD, PROCEED AND JOIN WATER MEYER STREET, DROP OFF AND LOAD, TURN LEFT INTO

4

GLENWOOD ROAD, DROP OFF AND LOAD PROCEED AND TURN RIGHT INTO INGERSOL ROAD DROP OFF AND LOAD, PROCEED AND JOIN LOIS AVENUE DROP OFF AND LOAD, PROCEED STRAIGHT AND TURN RIGHT INTO HYPERAMA SHOPPING CENTRE DROP OFF AND LOAD.

RETURN BACK THE SAME ROUTE TO DENNEBOOM/ MAMELODI EAST TAXI RANK DROP OFF AND LOAD.

7.1.1.2 DENNEBOOM/MAMELODI EAST TAXI RANK (Origin), WATERKLOOF VIA LYNWOOD ROAD (BROOKLYN SHOPPING CENTRE) (Destination) - GPTSHMATA1918(1001MY1205O400052098)FROM DENNEBOOM/MAMELODI EAST TAXI RANK LOAD, PROCEED INTO MASAKHANE ROAD, PROCEED AND JOIN WATLOO ROAD, PROCEED AND JOIN WATER MEYER ROAD DROP OFF AND LOAD, PROCEED AND JOIN LYNBURG STREET DROP OFF AND LOAD, PROCEED AND TURN LEFT INTO GLENWOOD ROAD DROP OFF AND LOAD, TURN RIGHT INTO LYNWOOD ROAD DROP OFF AND LOAD, PROCEED STRAIGHT AND TURN LEFT INTO DUNCAN ROAD DROP OFF AND LOAD, TURN LEFT INTO CROWN STREET DROP OFF AND LOAD, PROCEED AND TURN RIGHT INTO BROOKLYN SHOPPING CENTRE DROP OFF AND LOAD.

RETURN BACK THE SAME ROUTE, DROP OFF AND LOAD.

7.1.1.2 DENNEBOOM/MAMELODI EAST TAXI RANK (Origin), ERASMUS KLOOF TAXI RANK (Destination) -GPTSHMATA1919(1001MY10011Q00052099)FROM DENNEBOOM/MAMELODI EAST TAXI RANK LOAD, PROCEED INTO MASAKHANE ROAD, TURN LEFT INTO SIMON VER MOOTEN ROAD DROP OFF AND LOAD, PROCEED STRAIGHT AND TURN LEFT INTO LYNWOOD ROAD DROP OFF AND LOAD, TURN RIGHT INTO HANS STRYDOM ROAD DROP OFF AND LOAD, PROCEED AND TURN LEFT INTO DELFY STREET DROP OFF AND LOAD, PROCEED AND TURN RIGHT INTO RUBEN STEIN ROAD DROP OFF AND LOAD, PROCEED STRAIGHT INTO ERASMUS KLOOF TAXI RANK DROP OFF AND LOAD.

RETURN BACK THE SAME ROUTE, AND DROPPING OFF AND LOAD.

7.1.1.2 DENNEBOOM/MAMELODI EAST TAXI RANK (Origin), SILVERLAKE TEMORARY ALLOCATED TAXI RANK (Destination) - GPTSHMATA1920(1001MY1000MM00052112)FROM DENNEBOOM/MAMELODI EAST TAXI RANK LOAD, PROCEED AND JOIN MASAKHANE ROAD, PROCEED AND JOIN SIMON VER MOOTEN ROAD DROP OFF AND LOAD, PROCEED AND TURN LEFT INTO LYNWOOD ROAD DROP OFF AND LOAD, PROCEED AND PASS HANSDRIJDOM ROAD, PROCEED STRAIGHT INTO SILVERLAKE TEMPORARY ALLOCATED TAXI RANK DROP OFF AND LOAD.

RETURN

FROM SILVERLAKE TEMPORARY ALLOCATED TAXI RANK LOAD, PROCEED AND JOIN LYNWOOD ROAD, PROCEED STRAIGHT AND TURN RIGHT INTO SIMON VER MOOTEN ROAD DROP OFF AND LOAD, PROCEED AND JOIN ZASAM STREET DROP OFF AND LOAD, PROCEED AND TURN RIGHT INTO MASAKHANE ROAD, PROCEED INTO DENNEBOOM/MAMELODI EAST TAXI RANK.

7.1.1.2 DENNEBOOM/MAMELODI EAST TAXI RANK (Origin), SILVERLAKE TEMORARY ALLOCATED TAXI RANK (Destination) - GPTSHMATA1920A1(1001MY1000MM00052113)FROM DENNEBOOM/MAMELODI EAST TAXI RANK LOAD, PROCEED INTO MASAKHANE ROAD, PROCEED AND JOIN SIMON VER MOOTEN ROAD DROP OFF AND LOAD, PROCEED AND TURN LEFT INTO OLD PRETORIA ROAD DROP OFF AND LOAD, PROCEED AND TURN RIGHT INTO LIBERTAS ROAD DROP OFF AND LOAD, PROCEED AND TURN LEFT INTO STELLENBERG ROAD DROP OFF AND LOAD, PROCEED AND PASS HANSDRIJDOM ROAD, PROCEED INTO TRADE CENTRE DROP OFF AND LOAD.

RETURN BACK THE SAME ROUTE, DROP OFF AND LOAD.

7.1.1.2 DENNEBOOM/MAMELODI EAST TAXI RANK (Origin), CONSTANTIA PARK TEMPORARY ALLOCATED TAXI RANK (Destination) - GPTSHMATA1921(1001MY1205OE00052114)FROM DENNEBOOM/MAMELODI EAST TAXI RANK LOAD, PROCEED AND JOIN MASAKHANE ROAD, PROCEED AND JOIN SIMON VER MOOTEN ROAD DROP OFF AND LOAD, PROCEED AND TURN RIGHT INTO LYNWOOD ROAD DROP OFF AND LOAD, PROCEED AND TURN LEFT INTO GENERAL LOUIS BOTHA AVENUE DROP OFF AND LOAD, PROCEED STRAIGHT AND TURN LEFT INTO ATTER BURY ROAD DROP OFF AND LOAD, PROCEED TURN RIGHT INTO WINDSOR DRIVE DROP OFF AND LOAD, PROCEED AND TURN RIGHT INTO JAQUELINE STREET DROP OFF AND LOAD, PROCEED TURN LEFT INTO SERENE STREET DROP OFF AND LOAD, PROCEED AND TURN LEFT INTO SERENE STREET DROP OFF AND LOAD, PROCEED AND TURN LEFT INTO ISIE SMUTS STREET DROP OFF AND LOAD, PROCEED AND TURN LEFT INTO DUVERNOY STREET DROP OFF AND LOAD, PROCEED STRAIGHT INTO CONSTANTIA PARK TEMPORARY ALLOCATED TAXI RANK DROP OFF AND LOAD.

RETURN BACK THE SAME ROUTE, DROP OFF AND LOAD.

7.1.1.2 DENNEBOOM/MAMELODI EAST TAXI RANK (Origin), ELARDUSPARK VIA MORELETA PARK TEMPORARY

ALLOCATED TAXI RANK (Destination) - GPTSHMATA1922(1001MY1205MT00052115)FROM DENNEBOOM/MAMELODI EAST TAXI RANK LOAD, PROCEED AND JOIN MASAKHANE ROAD, PROCEED AND JOIN WATLOO ROAD, PROCEED AND JOIN WATER MEYER STREET DROP OFF AND LOAD, PROCEED AND TURN RIGHT INTO CUSSONIA STREET DROP OFF AND LOAD, PROCEED AND TURN LEFT INTO MEIRING NAUDE STREET DROP OFF AND LOAD, PROCEED AND CROSS LYNWOOD ROAD, PROCEED STRAIGHT INTO N1 SOUTH, PROCEED STRIAGHT AND TURN LEFT INTO DELMAS OFF RAMP, TURN RIGHT INTO ELARDUS PARK SHOPPING CENTRE DROP OFF AND LOAD.

RETURN BACK THE SAME ROUTE, DROP OFF AND LOAD.

7.1.1.2 DENNEBOOM/MAMELODI EAST TAXI RANK (Origin), WOODLOANDS/MORELETA EAST TEMPORARY ALLOCATED TAXI RANK (Destination) - GPTSHMATA1923(1001MY1205MW00052116)FROM DENNEBOOM/MAMELODI EAST TAXI RANK LOAD, PROCEED AND JOIN MASAKHANE ROAD, TURN LEFT INTO SIMON VER MOOTEN ROAD DROP OFF AND LOAD, PROCEED AND TURN LEFT INTO OLD PRETORIA ROAD DROP OFF AND LOAD, PROCEED TURN RIGHT INTO LIBERTAS ROAD DROP OFF AND LOAD, PROCEED TURN RIGHT INTO LIBERTAS ROAD DROP OFF AND LOAD, PROCEED TURN RIGHT INTO LIBERTAS ROAD DROP OFF AND LOAD, PROCEED TURN RIGHT INTO STELLENBERG AVENUE DROP OFF AND LOAD, PROCEED AND TURN RIGHT INTO HANS STRYDOM ROAD DROP OFF AND LOAD, PROCEED AND TURN LEFT INTO OLYMPUS DRIVE DROP OFF AND LOAD, PROCEED AND JOIN DEVILLE BOIS MARVIL DRIVE DROP OFF AND LOAD, PROCEED AND PASS WOOD LANDS BOULEVARD AND GOLF COURT DROP OFF AND LOAD, PROCEED STRAIGHT UPTO OLIVEWOOD CENTRE DROP OFF AND LOAD, PROCEED STRAIGHT UPTO ELARDUS PARK SHOPPING CENTRE DROP OFF AND LOAD, PROCEED STRAIGHT UPTO ELARDUS PARK SHOPPING CENTRE DROP OFF AND LOAD.

RETURN BACK THE SAME ROUTE, DROP OFF AND LOAD.

7.1.1.3 DENNEBOOM/MAMELODI EAST TAXI RANK (Origin), ONBEKEND/WELBEKEND TEMPORARY ALLOCATED TAXI RANK (Destination) - GPTSHMATA1924(1001MY1205UD00052118)FROM DENNEBOOM/MAMELODI EAST TAXI RANK LOAD, PROCEED AND JOIN MASAKHANE ROAD, PROCEED AND JOIN SIMON VER MOOTEN ROAD DROP OFF AND LOAD, PROCEED AND TURN LEFT INTO LYWOOD ROAD DROP OFF AND LOAD, PROCEED AND TURN RIGHT INTO HANS STRYDOM ROAD DROP OFF AND LOAD, PROCEED AND TURN LEFT INTO GARSFONTEIN ROAD DROP OFF AND LOAD, PROCEED AND PASS PRETORIA EAST HOSPITAL DROP OFF AND LOAD, PASS WOODLANDS BOULEVARD, MOOIKLOOF, RIETFONTIEN, GROOTFONTEIN, TIERPOORT, PROCEED AND TURN LEFT INTO R25 TO BRONKHORSPRUIT, PROCEED AND TURN LEFT INTO M6(LYNWOOD ROAD) DROP OFF AND LOAD.

RETURN BACK THE SAME ROUTE, DROP OFF AND LOAD.

7.1.1.3 DENNEBOOM/MAMELODI EAST TAXI RANK (Origin), BROOKLYN TAXI RANK (Destination) -GPTSHMATA1925(1001MY1000L300052119)FROM DENNEBOOM/MAMELODI EAST TAXI RANK LOAD, PROCEED AND JOIN MASAKHANE ROAD, PROCEED AND JOIN SIMON VER MOOTEN ROAD DROP OFF AND LOAD, PROCEED AND TURN RIGHT INTO N4, TO PRETORIA, PROCEED AND TURN LEFT INTO GORDON ROAD DROP OFF AND LOAD, PROCEED AND JOIN DUNCAN ROAD DROP OFF AND LOAD, PROCEED UPTO BROOKLYN SHOPPING CENTRE TAXI RANK DROP OFF AND LOAD.

RETURN ROUTE:

FROM BROOKLYN SHOPPING CENTRE TAXI RANK LOAD, PROCEED INTO DUNCAN STREET, PROCEED AND TURN RIGHT INTO LYNWOOD ROAD DROP OFF AND LOAD, PROCEED AND TURN LEFT INTO LYNBURN ROAD DROP OFF AND LOAD, PROCEED TURN RIGHT INTO WATER MEYER STREET DROP OFF AND LOAD, PROCEED AND JOIN WATLOO ROAD, TURN LEFT INTO ZASM ROAD, PROCEED STRAIGHT INTO DENNEBOOM/MAMELODI EAST TAXI RANK.

7.1.1.3 DENNEBOOM/MAMELODI EAST TAXI RANK (Origin), CENTURION TAXI RANK (Destination) -GPTSHMATA1926(1001MY1001KT00052120)FROM DENNEBOOM/MAMELODI EAST MAIN TAXI RANK, LOAD, PROCEED INTO MASAKHANE ROAD, PROCEED INTO WATLOO ROAD, PROCEED INTO WATERMEYER ROAD, PROCEED AND TURN RIGHT INTO N4 WEST, PROCEED ANDD TURN LEFT INTO N1 SOUTH, PROCEED AND OFFRAMP LEFT INTO JOHN VOSTER DRIVE, PROCEED AND TURN RIGHT INTO LENCHEN AVENUE, TURN LEFT INTO SOUTH STREET, TURN LEFT INTO CENTURION MAIN TAXI RANK, OFFLOAD AND LOAD.

RETURN TRIP.

FROM CENTURION MAIN TAXI RANK, LOAD, TURN RIGHT INTO SOUTH STREET, PROCEED AND TURN RIGHT INTO HEUEEL STREET, PROCEED AND TURN LEFT INTO JOHN VOSTER DRIVE, PROCEED AND TURN LEFT INTO N1 NORTH, PROCEED AND TURN LEFT INTO N4 EAST, PROCEED AND TURN LEFT INTO WATERMEYER ROAD, PROCEED AINTO WATLOO ROAD, TURN LEFT INTO ZASM STREET, PROCEED AND TURN RIGHT INTO MASAKHANE ROAD, PROCEED AND ENTER DENNEBOOM STATION MAIN TAXI RANK, OFFLOAD AND LOAD,

7.1.1.3 DENNEBOOM/MAMELODI EAST TAXI RANK (Origin), MIDRAND/ALEXANDRA/SANDTON CITY (Destination) -

GPTSHMATA1927(1001MY1001KO10052121)FROM DENNEBOOM/MAMELODI EAST MAIN TAXI RANK, LOAD, PROCEED INTO MASAKHANE ROAD, PROCEED INTO WATLOO ROAD, PROCEED STRAIGHT INTO WATERMEYER ROAD, PROCEED AND TURN RIGHT INTO N4 WEST, PROCEED AND TURN LEFT N1 SOUTH, PROCEED AND PASS CENTURION, PROCEED TURN LEFT INTO OLD JOHANNESBURG ROAD, PROCEED AND TURN RIGHT INTO BRAKFONTEIN ROAD, PROCEED AND TURN LEFT INTO OLD JOHANNESBURG ROAD, PROCEED AND TURN RIGHT INTO R562 WEST, TURN LEFT INTO NOORDWYK LEYER ROAD, PLROCEED AND TURN LEFT INTO VODACOM BOULEVARD, OFFLOAD ONLY, TURN BACK INTO BOULEVARD ROAD, PROCEED AND TURN LEFT INTO NOORDWYK LEYER ROAD, PROCEED AND TURN LEFT INTO NEW ROAD AVENUE PROCEED AND TURN RIGHT INTO OLD PRETORIA MAIN ROAD, PROCEED AND TURN LEFT INTO SUID STREET, PROCEED INTO MIDRAND TAXI RANK, OFFLOAD ONLY, TURN RIGHT INTO SUID STREET, TURN LEFT INTO OLD PRETORIA MAIN ROAD, PROCEED AND TURN RIGHT INTO ALLENDALE ROAD, TURN LEFT MI SOUTH, PROCEED AND OFFRAMP LEFT INTO WOODMEAD ROAD, PROCEED AND TURN LEFT INTO WOODMEAD DRIVE, PROCEED AND TURN RIGHT INTO PRETORIA MAIN ROAD, PROCEED AND TURN LEFT INTO WATT AVENUE, PROCEED AND TURN LEFT INTO THIRD AVENUE, PROCEED INTO ALEXANDER MAIN TAXI RANK, OFFLOAD ONLY, PROCEED AND TURN RIGHT INTO THIRD AVENUE, PROCEED AND TURN LEFT INTO OLD PRETORIA MAIN ROAD, PROCEED AND TURN RIGHT INTO M85 (ARTRIGHT DRIVE), PROCEED AND TURN LEFT INTO KATHERINE AVENUE, TURN RIGHT SANDTON CITY MAIN TAXI RANK, OFFLOAD AND LOAD.

RETURN BACK USING SAME ROUTE.

7.1.1.3 DENNEBOOM/MAMELODI EAST TAXI RANK (Origin), HAMMANSKRAAL/KOPANONG MAIN TAXI RANK (Destination) - GPTSHMATA1928(1001MY1001N100052122)FROM DENNEBOOM STATION MAIN TAXI RANK, LOAD, TURN LEFT INTO TSAMAYA ROAD, PROCEED STRAIGHT INTO STORMVOEL STREET, PROCEED AND TURN RIGHT INTO N1 NORTH, PROCEED TURN LEFT AT WALLMANSTHAL OFF RAMP, TURN RIGHT INTO R101 NORTH, PROCEED AND CROSS DOUGLAS ROAD, PROCEED AND TURN LEFT INTO HAMMANSKRAAL/KOPANONG MAIN TAXI RANK.

FROM HAMMANSKRAAL KOPANONG MAIN TAXI RANK, LOAD, TURN RIGHT INTO HERMAN STREET, TURN RIGHT INTO R101, TURN LEFT TOWARDS WALLMANSTHAL ROAD, PROCEED AND TURN RIGHT INTO N1 SOUTH, PROCEED AND TURN LEFT INTO STORMVOEL/MAMELODI OFF RAMP, PROCEED AND TURN LEFT STORMVOEL ROAD, PROCEED AND TURN RIGHT INTO MASAKHANE ROAD, TURN RIGHT INTO ZASM STREET, PROCEE INTO DENNEBOOM MAIN TAXI RANK. OFFLOAD AND LOAD

7.1.1.3 DENNEBOOM/MAMELODI EAST TAXI RANK (Origin), WONDERBOOM STATION/WONDERPARK/ROSSLYN (Destination) - GPTSHMATA1931(1001MY1000N800052124)FROM DENNEBOOM/MAMELODI EAST TAXI RANK LOAD, INTO TSAMAYA ROAD PROCEED AND JOIN STORMVOEL PROCEED TURN RIGHT INTO N1 TO PIETERSBURG PROCEED TURN LEFT INTO ZAMBESI DRIVE PROCEED PASS KOLONADE, SINOVILLE PROCEED AND TURN RIGHT INTO LAVENDER ROAD, TURN LEFT INTO ONDERSTEPOORT ROAD TURN LEFT INTO M1 TO PRETORIA PROCEED UPTO WONDERBOOM STATION DROP OFF AND LOAD, TURN RIGHT INTO RACHEL DE BEER STREET PROCEED PASS THERESA PARK DROP OFF, PROCEED ON RACHEL DE BEER, PROCEED AND JOIN BRITS ROAD, CROSS OVER (R80) MABOPANE HIGHWAY TURN RIGHT INTO HEINRICH AVENUE TURN RIGHT INTO WONDERPARK SHOPPING CENTRE DROP OFF AND LOAD, FROM WONDERPARK SHOPPING CENTRE TURN LEFT INTO HEINRICH AVENUE TURN LEFT INTO BRITS ROAD PROCEED AND TURN LEFT INTO R80 MABOPANE HIGHWAY PROCEED UNTIL AT ROSSLYN OFF RAMP TURN LEFT INTO BRITS ROAD PROCEED AND JOIN ROSSLYN ROAD INTO ROSSLYN SHOPPING CENTRE DROP OFF AND LOAD,

RETURN BACK SAME ROUTE TO WONDERBOOM STATION, TURN RIGHT INTO ONDERSTEPOORT ROAD PROCEED AND TURN RIGHT INTO LAVENDER ROAD PROCEED AND TURN LEFT INTO ZAMBESI ROAD PROCEED, PASS SINOVILLE, PASS KOLONADE PROCEED AND TURN RIGHT INTO N1 SOUTH PROCEED AND TURN LEFT INTO STORNVOEL / MAMELODI OFF RAMP PROCEED AND TURN LEFT STORMVOEL ROAD TURN RIGHT INTO MASAKHANE ROAD TURN RIGHT INTO ZASM STREET, TURN RIGHT INTO DENNEBOOM STATION DROP OFF.

7.1.1.3 DENNEBOOM/MAMELODI EAST TAXI RANK (Origin), WONDERBOOM STATION/WONDERPARK/ROSSLYN (Destination) - GPTSHMATA1931A1(1001MY1000N900052125)FROM DENNEBOOM/MAMELODI EAST TAXI RANK LOAD, INTO TSAMAYA ROAD PROCEED AND JOIN STORMVOEL PROCEED TURN RIGHT INTO N1 TO PIETERSBURG PROCEED TURN LEFT INTO ZAMBESI DRIVE PROCEED PASS KOLONADE, SINOVILLE PROCEED AND TURN RIGHT INTO LAVENDER ROAD, TURN LEFT INTO ONDERSTEPOORT, PROCEED AND PASS AKASIA, PROCEED AND JOIN BRITS ROAD PROCEED AND JOIN ROSSELYN ROAD, PROCEED STRAIGHT INTO ROSSLYN TAXI RANK DROP OFF AND LOAD.

RETURN BACK THE SAME ROUTE. DROP OFF AND LOAD.

7.1.1.3 DENNEBOOM/MAMELODI EAST TAXI RANK (Origin), TEMBISA OAKMOOR TAXI RANK (Destination) -GPTSHMATA1932(1001MY1001MK10052126)FROM DENNEBOOM/MAMELODI EAST TAXI RANK LOAD, PROCEED AND JOIN MASAKHANE ROAD, PROCEED AND JOIN WATLOO ROAD, PROCEED AND JOIN WATER MEYER ROAD, TURN RIGHT INTO N4 WEST, PROCEED AND TURN LEFT INTO N1 SOUTH, PROCEED TURN LEFT INTO JAN SMUTS OFF RAMP (R21) PROCEED AND TURN LEFT INTO OLIFANTSFONTEIN OFF RAMP, TURN RIGHT OLD KEMPTON PARK ROAD DROP OFF, PROCEED STRAIGHT AND TURN LEFT INTO OLD KEMPTON PARK DROP OFF ROAD, TURN RIGHT INTO TEMBISA SOUTH ROAD DROP OFF, PROCEED AND TURN LEFT INTO BRIAN MAZIBUKO STREET DROP OFF, PROCEED STRAIGHT INTO TEMBISA OAKMOOR TAXI RANK DROP OFF AND LOAD.

RETURN BACK THE SAME ROUTE.

7.1.1.3 DENNEBOOM/MAMELODI EAST TAXI RANK (Origin), TEMBISA OAKMOOR TAXI RANK (Destination) -GPTSHMATA1932A1(1001MY1001MK10052127)FROM DENNEBOOM/MAMELODI EAST TAXI RANK LOAD, PROCEED AND JOIN MASAKHANE ROAD, PROCEED AND JOIN WATLOO ROAD, PROCEED AND JOIN WATER MEYER ROAD, TURN RIGHT INTO N4 WEST, PROCEED AND TURN LEFT INTO N1 SOUTH, PROCEED TURN LEFT INTO BOTHA AVENUE, DROP OFF AT IRENE STATION, PROCEED AND JOIN IRENE ROAD, PROCEED STRAIGHT UNTIL AT OLIFANTS FONTEIN ROAD DROP OFF, PROCEED AND PASS TEMBISA HOSPITAL DROP OFF, PROCEED AND JOIN BRIAN MAZIBUKO STREET, PROCEED STRAIGHT INTO TEMBISA OAKMOOR TAXI RANK DROP OFF AND LOAD.

RETURN BACK THE SAME ROUTE.

7.1.1.3 DENNEBOOM STATION MAIN TAXI RANK (Origin), NELLMAPIUS\EXT1,2,3,4 (Destination) -GPTSHMATA1916(1001MY1001PO00052312)FROM DENNEBOOM STATION MAIN TAXI RANK .TURN LEFT INTO MASAKHANE ROAD,JOIN SIMON VERMOOTEN ROAD,DROP OFF AND LOAD,TURN LEFT INTO PRETORIA ROAD,TURN LEFT INTO LOV DRIVE AVENUE INTO NELLMAPIUS. DROP OFF AND LOAD.

RETURN BACK THE SAME ROUTES.

- 7.1.1.4 DENNEBOOM/MAMELODI EAST TAXI RANK (Origin), Cullinan (Oak Ave & R513) (Destination) -GPTSH(MATA)1930(1001QA1000Q210120460)FROM DENNEBOOM/ MAMELODI EAST TAXI RANK LOAD, TURN RIGHT INTO TSAMAYA ROAD, PROCEED AND TURN LEFT INTO BAVIAAN ROAD, PROCEED AND RIGHT INTO CULLINAN ROAD, PROCEED STRAIGHT INTO CULLINAN SHOPPING CENTRE DROP OFF AND LOAD, AND RETURN BACK SAME ROUTE TO DENNEBOOM /MAMELODI EAST TAXI RANK.
- 7.1.1.4 DENNEBOOM STATION MAIN TAXI RANK (Origin), EKANGALA TEMPORARY ALLOCATED TAXI RANK (Destination) - GPTSHMATA1929(1001MY1201D410052123)FROM DENNEBOOM STATION LOAD, TURN RIGHT INTO TSAMAYA ROAD, PROCEED AND TURN LEFT INTO BAVIAAN ROAD,PROCEED AND RIGHT INTO CULLINAN ROAD, PROCEED AND PASS CULLINAN SHOPPING CENTRE, PROCEED AND TURN LEFT INTO BRONKORSPRUIT ROAD, PROCEED AND TURN RIGHT INTO EKANGALA TAXI RANK, OFFLOAD AND LOAD.

RETURN SAME ROUTE

7.1.1.4 DENNEBOOM STATION MAIN TAXI RANK (Origin), DENNILTON MAIN TAXI RANK* (Destination) -GPSTH(MATA)1933 (1001MY10020G00170533)FROM DENNEBOOM/ MAMELODI EAST TAXI RANK LOAD, TURN RIGHT INTO TSAMAYA ROAD, PROCEED AND TURN LEFT INTO BAVIAAN ROAD, PROCEED STRAIGHT AND JOIN MOLOTO, PROCEED AND PASS MOLOTO VILLAGE, PROCEED AND TURN LEFT INTO KWAMHLANGA TAXI RANK, OFF LOAD AND RETURN BACK TO MOLOTO ROAD, PROCEED AND TURN RIGHT INTO DENNILTON ROAD, PROCEED AND OFFF LOAD AT MOTHETSI SHOPPING CENTER, PHILADELPHIA HOSPITAL, TURN RIGHT INTO VERINA ROAD, TURN LEFT INTO DENNILTON TAXI RANK, OFFLOAD AND LOAD.

RETURN BACK SAME ROUTE TO DENNEBOOM /MAMELODI EAST TAXI RANK.

- 7.1.1.4 DENNEBOOM STATION MAIN TAXI RANK (Origin), Gapamadi (Greater Groblersdal Rural) (Destination) -GPSTH(MATA)1934 (1001MY52096L10170534)DENNEBOOM /MAMELODI EAST TAXI RANK. GA-GAPANE MAIN TAXI RANK FROM DENNEBOOM/MAMELODI EAST TAXI RANK, LOAD, TURN LEFT INTO TSAMAYA ROAD, PROCEED STRAIGHT AND JOIN STORMVOEL ROAD, TURN RIGHT INTO N1 NORTH, OFFRAMP INTO TZANEEN ROAD, PROCEED AND PASS PIETERSBURG, TURN RIGHT INTO SOLOMON DALE ROAD, PROCEED AND PASS MOEKETSI RAILWAY STATION, JOIN DUIWELKLOOF ROAD, TURN LEFT INTO MODJADJI DRIVE, TURN LEFT INTO GA-KGAPANE MAIN TAXI RANK. OFF-LOAD AND LOAD. RETURN BACK SAME ROUTE TO DENNEBOOM /MAMELODI EAST TAXI RANK.
- 7.1.1.4 DENNEBOOM\MAMELODI MAIN TAXI RANK (Origin), CENTURION TAXI RANK (Destination) -GPTSH(MATA)1935(1001P91001KT00170561)ALTERNATIVE: From N1 turn left into Rigel Avenue, turn right into Rigel Avenue proceed straight and turn left into Nepture street proceed and turn left into Orion street and turn right into Muskejaad street proceed turn right into Cliff street proceed into Skilpal street proceed and turn left into Elephant street

proceed and turn left into Cliff street.

. Proceed and off rand into Delmas Road turn right into Hans strydom proceed and join M10 Sunderland Ridge turn left into Kruger Avenue turn right into Hofmeyer turn left into Botha Avenue proceed and turn right into M19 Cantonment Road.

Proceed and join Rabie proceed and turn left into Jean Avenue proceed and turn right into Hendrick Verwoed Avenue. Proceed and turn left into Embarkment road proceed and turn right into Gordon Hood and turn left into Heuwel Avenue proceed and turn right into Mike Crawford street proceed into Centurion taxi rank. RETURN ROUTE FROM CENTURION TO MAMELODI

Nellmapius to John Voster.

Neilmapius to John Voster.

From Centurion main taxi rank proceed and turn right into South street proceed and turn right into Heuwel street proceed and turn left into John Voster proceed and turn left into Nellmapius road proceed straight pass R21 proceed and turn left into Delmas Road proceed and turn right into N1 north proceed and join N4 proceed and turn left into Water Meyer proceed and join Watloo Road proceed and turn right into Tsamaya Road, proceed and turn right into Denneboom main taxi rank.

7.1.1.4 Silverton (Old Pretoria Rd) (Origin), EASTLYN PLAZA MAIN TAXI RANK (Destination) -

GPTSH(MATA)1936(1000PH1001TZ00170565)From Silverton station on Moreleta street proceed straight towards west turn right into Dykor street proceed straight, turn left into Stormvoel street proceed straight turn right into Malgas road and turn left into East Lynn taxi rank. Drop off and load all the way.

B. From Silverton station on Moreleta street towards west proceed straight turn right into Cresswell street proceed turn left into koedoespoort street proceed straight into Baviaanspoort road and turn left into Malgas street and turn left into East Lynn taxi tank. Drop off and load all the way.

7.1.1.4 Silverton (Old Pretoria Rd) (Origin), Silverton (Old Pretoria Rd) (Destination) -

GPTSH(MATA)1937(1000PH1000PH00170570)FROM SILVERTON RAILWAY STATION TO AROUND SILVERTON AREA

From Silverton station on Moreleta street towards west proceed straight turn left into Cresswell street proceed turn right into Pretoria Road proceed straight turn left into Cussonia street proceed straight turn left into Onida street proceed join Fakkel street proceed straight turn left into Moreleta street to Silverton station load and off load. Drop off and load all the way.

B. From Silverton station on Moreleta street toward west into Dykor street proceed straight turn left into Pretoria street proceed and turn right into Fakkel street proceed and turn left into President street proceed straight turn left into Van wyk street proceed straight turn left into Jansmyn street proceed and turn right into Fountain street proceed turn left into Moreleta street. Proceed up to Silverton station informal taxi rank, drop off and load all the way.

7.1.1.4 DENNEBOOM\MAMELODI MAIN TAXI RANK (Origin), DE LA REY (Lyttleton Manor) (Destination) -

GPTSH(MATA)1938(1001P91372YD00170574)ALTERNATIVE

From Denneboom – Simon Ver Mooten turn left proceed – drop and load on corner Hans Strydom (M10) and R104 (Bronkhorstpruit) proceed straight drop and load into Mooiplaas A.H. proceed into Pienaarspoort A.H. area drop and load proceed and turn right on R515 (R25) Kempton park.

Proceed into Bapsfontein A.H. Road. Proceed drop & load in Donkerhoek A.H. area proceed drop/load in Boschkop A.H. area proceed drop/load in Kanana informal settlement area.

Proceed and turn left into R25 drop/load on Rietfontein A.H. area proceed drop/load in Dorstfontein A.H. area proceed drop/load in Vaalbank A.H. area. Proceed and turn left into Dela Ray street proceed turn right into Lamhan street informal taxi rank.

Return the same route drop off and load all the way.

RETURN ROUTE

From Onbekend informal taxi rank proceed straight on R25 Bronkhorstpruit Road proceed and pass corner M6 and R25 informal taxi rank proceed on R25 north and turn left into R515 (R25) proceed and turn left into R104 proceed and turn right into Hans Strydom proceed into Mamelodi East taxi rank drop off and load all the way.

7.1.1.4 DENNEBOOM/MAMELODI EAST TAXI RANK (Origin), SOSHANGUVE (SOSHANGUVE) (Destination) -

GPTSH(MATA)1936A(1001QA1000MW00170899)From Denneboom Taxi Rank in Mamelodi via Stormvoel Road into N1 High way join to Bakwena Platinum Road- join Mabopane High Way (R80) – join Commissioner Street- proceed and turn right into Buitekant Street – proceed and turn left into Rietgat Taxi Rank and back to Mamelodi using the same route off loading only.

From Rietgat Taxi rank in Soshanguve- turn right into Buitekant Street- proceed into Commissioner Street – join Mabopane High Way (R80) join Bakwena Platinum Road join N1 High Way into Stormvoel Road turn right into Denneboom Taxi rank off loading only and return back to Soshanguve using the same route. ALTERNATIVE ROUTE

From Denneboom Taxi Rank in Mamelodi turn left into Stormvoel road, proceed with Stormvoel road, turn right into N1 Pietersburg High Way proceed and turn left into Walmanstal R163 road proceed and turn right into Hammanskraal R101 road, turn right into Rooival R101 road proceed and turn right into Soutpans M35 road, proceed and turn left into Soshanguve road and turn right into Commissioner road proceed and turn right into Buitekant Street proceed and turn left into Rietgat Taxi Rank in Soshanguve and return using the same route(back to denneboom taxi rank) in Mamelodi.

7.1.1.4 MAMELODI EAST TEMPORARY ALLOCATED TAXI RANK (Origin), ROSSLYN MAIN TAXI RANK (Destination) -GPTSH(MATA)1931A1(10024D1001Q600170903)From Mamelodi East informal Taxi Rank join Baviaan Road proceed and turn left into Zambezi/ cullinan Road proceed, drop and load at Baviaanspoort, kameeldrift, Zambezi Shopping mall, kolonade, Sinoville proceed and turn right into Lavender road, turn left into Onderstepoort, proceed and pass Akasia proceed and join Brits Road proceed and join Rosslyn road proceed and turn left into Rosslyn Shopping Centre proceed and turn left into Rosslyn Taxi Rank drop and load all the way.

- 7.2.) Current List of Routes
- 7.2.1.) Minibus taxi-type service
- 7.2.1.1. DENNEBOOM STATION MAIN TAXI RANK (Origin), PRETORIA BLOED STREET MAIN TAXI RANK (Destination) -GPTSHMATA1901(1001MY1001OL00052037)FROM DENNEBOOM/MAMELODI EAST TAXI RANK, LOAD, TURN LEFT INTO TSAMAYA ROAD,PROCEED TO WATLOO ROAD, TURN RIGHT INTO OLD PRETORIA ROAD, PROCEED INTO CHURCH STREET, PROCEED AND TURN LEFT INTO PRINSLOO STREET,TURN RIGHT INTO PRETORIUS STREET, TURN RIGHT INTO VANDER WALT STREET, PROCEED AND TURN RIGHT INTO BLOED STREET TAXI RANK, OFFLOAD AND LOAD. OFFLOAD AND LOAD ALL THE WAY.

RETURN ROUTE:

FROM BLOED STREET MAIN TAXI RANK, LOAD, TURN RIGHT INTO PRINSLOO STREET, PROCEED AND TURN LEFT INTO VERMELEUN STREET, PROCEED INTO CHURCH STREET, PROCEED TO OLD PRETORIA ROAD, PROCEED AND TURN LEFT INTO WATLOO ROAD, TURN INTO ZASM STREET, TURN INTO MASAKHANE ROAD, PROCEED AND ENTER DENNEBOOM/ MAMELODI EAST TAXI RANK, OFFLOAD AND LOAD ALL THE WAY.

7.2.1.2. DENNEBOOM/MAMELODI MAIN TAXI RANK (Origin), PRETORIA CBD (Destination) -GPTSHMATA1901A1(1001MY10010L00052038)ALTERNATIVE 1. FROM DENNEBOOM STATION MAIN TAXI RANK, PROCEED AND JOIN PRETORIUS STREET, COLBAYN, PROCEED AND TURN LEFT INTO HEMILTON ROAD, TURN RIGHT IN EASLYN STREET, PROCEED TO SUNNYSIDE, JOIN SKINNER STREET, TURN RIGHT VAN DER WALT STRET, PROCEED INTO BLOED STREET, PROCEED TO BLOED STREET MAIN TAXI RANK, OFFLOAD ONLY,

RETURN ROUTE:

FROM BLOED STREET MAIN TAXI RANK, TURN RIGHT INTO BOOM STREET, TURN RIGHT INTO PRINSLOO STREET, LOAD, PROCEED AND TURN LEFT INTO SCHOEMAN STREET, PROCEED STRAIGHT INTO N4 EAST, TURN LEFT INTO WATERMEYER STREET, PROCEED STRAIGHT INTO WATLOO ROAD, PROCEED AND TURN LEFT INTO ZASM STREET, PROCEED AND TURN RIGHT INTO MASAKHANE STREET, PROCEED AND ENTER DENNEBOOM STATION MAIN TAXI RANK. OFFLOAD AND LOAD.

7.2.1.3. DENNEBOOM STATION MAIN TAXI RANK (Origin), BOSMAN STATION TAXI RANK (Destination) -GPTSHMATA1902(1001MY1001K100052041)FROM DENNEBOOM STATION MAIN TAXI RANK, LOAD, PROCEED STRAIGHT INTO MASAKHANE ROAD, PROCEED STRAIGHT INTO WATLOO ROAD, PROCEED STRAIGHT INTO WATERMEYER ROAD, PROCEED AND TURN RIGHT INTO N4 WEST, PROCEED STRAIGHT INTO PRETORIUS STREET, PROCEED AND TURN LEFT INTO GORDON ROAD, LOAD AND OFFLOAD, PROCEED AND TURN RIGHT INTO DUNCAN STREET, OFFLOAD ONLY, PROCEED AND TURN RIGHT INTO LYNWOOD ROAD, LOAD AND OFFLOAD, PROCEED AND TURN RIGHT INTO PARK STREET, OFFLOAD, PROCEED AND PASS LOFTUS STADIUM, PROCEED AND TURN LEFT INTO ANDRIES STREET OFFLOAD PROCEED AND TURN RIGHT INTO BOSMAN STATION MAIN TAXI RANK, LOAD AND OFFLOAD.

RETURN USING SAME ROUTE:

7.2.1.4. DENNEBOOM/MAMELODI EAST TAXI RANK (Origin), MARABASTAD VIA GEZINA/SOUTPAN/CHAMBELIN (Destination) - GPTSHMATA1903(1001MY1001IF00052042)(A) FROM DENNEBOOM TAXI RANK, LOAD, TURN LEFT INTO TSAMAYA ROAD, PROCEED TO STORMVEOL ROAD, PROCEED TO MICHAEL BRINK STREET, TURN LEFT INTO D.F. MALAN, TURN RIGHT INTO H.F VERWOED DRIVE, PROCEED AND TURN RIGHT INTO DR SALVAGE ROAD, PROCEED TURN LEFT INTO BLOED STREET, PROCEED TURN RIGHT INTO JERUSALEM STREET, PROCEED AND ENTER JERUSALEM TAXI RANK, OFFLOAD AND LOAD ALL THE WAY.

RETURN ROUTE:

FROM JERUSALEM TAXI RANK, LOAD, PROCEED TO BOOM STREET, PROCEED AND TURN LEFT INTO DR SALVAGE STREET, PROCEED AND TURN LEFT INTO VOORTREKKER ROAD, PROCEED TURN RIGHT INTO FREDERIKA STREET, PROCEED AND STURN RIGHT INTO FRATES STREET, PROCED AND TURN LEFT INTO MICHAEL BRIK, PROCEED TO STORMVOEL ROAD, PROCEED AND TURN RIGHT INTO MASAKHANE ROAD, PROCEED AND TURN RIGHT INTO ZASM STREET, TURN RIGHT INTO MASAKHANE STREET, PROCEED AND ENTER DENNEBOOM TAXI RANK, OFFLOAD AND LOAD ALL THE WAY.

7.2.1.5. DENNEBOOM/MAMELODI EAST TAXI RANK (Origin), MARABASTAD VIA GEZINA/SOUTPAN/CHAMBELIN (Destination) - GPTSHMATA1903A1(1001MY1001IF00052044)FROM DENNEBOOM TAXI RANK, LOAD, TURN LEFT INTO TSAMAYA ROAD, PROCEED TO STORMVOEL, PROCEED AND TURN LEFT INTO SOUTPAN ROAD, PROCEED TO BLOED STREET, OFFLOAD ONLY, TURN RIGHT INTO JERUSALEM STREET, PROCEED AND ENTER JERUSALEM TAXI RANK, OFFLOAD AND LOAD ALL THE WAY. RETURN ROUTE:

FROM JERUSALEM TAXI RANK, LOAD, TURN RIGHT INTO BOOM STREET, PROCEED TO DR SALVAGE, PROCEED TO SOUTPAN ROAD, PROCEED AND TURN LEFT INTO SOUTPAN, PROCEED INTO MICHAEL BRINK, PROCEED TO STORMVOEL, PROCEED TO MASAKHANE ROAD, PROCEED AND TURN RIGHT INTO ZASM STREET, TURN RIGHT INTO MASAKHANE STREET, PROCEED AND ENTER DENNEBOOM TAXI RANK, OFFLOAD AND LOAD ALL THE WAY.

7.2.1.6. DENNEBOOM/MAMELODI EAST TAXI RANK (Origin), MARABASTAD VIA GEZINA/SOUTPAN/CHAMBELIN (Destination) - GPTSHMATA1903A2(1001MY1001IF00052045)FROM DENNEBOOM TAXI RANK, TURN RIGHT INTO TSAMAYA ROAD, PROCEED TO STORMVOEL ROAD,PROCEED TO MICHAEL BRINK, TURN LEFT INTO CHAMBERLIAN ROAD, PROCEED TURN RIGHT INTO SOUTPAN ROAD,PROCEED TO BLOED STREET, OFFLOAD ONLY, TURN RIGHT INTO JERUSALEM STREET, PROCEED AND ENTER JERUSALEM TAXI RANK, OFFLOAD AND LOAD ALL THE WAY.

RETURN ROUTE:

FROM JERUSALEM TAXI RANK, LOAD, TURN RIGHT INTO BOOM STREET, PROCEED TO DR SALVAGE, PROCEED TO SOUTPAN ROAD, PROCEED AND TURN LEFT INTO SOUTPAN, PROCEED TO STORMVOEL, PROCEED TO MASAKHANE ROAD, PROCEED AND TURN RIGHT INTO ZASM STREET, TURN RIGHT INTO MASAKHANE STREET, PROCEED AND ENTER DENNEBOOM TAXI RANK, OFFLOAD AND LOAD ALL THE WAY

7.2.1.7. DENNEBOOM/MAMELODI EAST TAXI RANK (Origin), MARABASTAD VIA GEZINA/SOUTPAN/CHAMBELIN (Destination) - GPTSHMATA1903A3(1001MY1001IF00052051)FROM MAMELODI EAST TAXI RANK, LOAD, TURN LEFT INTO TSAMAYA ROAD, TURN RIGHT INTO CROSS ROAD, PROCEED INTO LEDWABA STREET, PROCEED INTO SIBANDA STREET, TURN RIGHT INTO TSAMAYA ROAD, PASS DENNEBOOM TAXI RANK, PROCEED TO STORMVEOL ROAD, PROCEED TO MICHAEL BRINK STREET, TURN LEFT INTO D.F. MALAN, TURN RIGHT INTO H.F VERWOED DRIVE, PROCEED AND TURN RIGHT INTO DR SALVAGE ROAD, PROCEED TURN LEFT INTO BLOED STREET, PROCEED TURN RIGHT INTO JERUSALEM STREET, PROCEED AND ENTER JERUSALEM TAXI RANK, OFFLOAD AND LOAD ALL THE WAY.

RETURN ROUTE:

FROM JERUSALEM TAXI RANK, LOAD, PROCEED TO BOOM STREET, PROCEED AND TURN LEFT INTO DR SALVAGE STREET, PROCEED AND TURN LEFT INTO VOORTREKKER ROAD, PROCEED TURN RIGHT INTO FREDERIKA STREET, PROCEED AND TURN RIGHT INTO FRATES STREET, PROCEED AND TURN LEFT INTO MICHAEL BRINK, PROCEED TO STORMVOEL ROAD, PROCEED AND TURN RIGHT INTO MASAKHANE ROAD, PROCEED INTO TSAMAYA ROAD, TURN LEFT INTO SIBANDA STREET, TURN RIGHT INTO LEDWABA STREET, PROCEED INTO CROSS ROAD, PROCEED AND TURN LEFT INTO TSAMAYA ROAD, PROCEED AND ENTER MAMELODI EAST TAXI RANK, OFFLOAD AND ALL THE WAY.

7.2.1.8. DENNEBOOM/MAMELODI EAST TAXI RANK (Origin), MARABASTAD VIA GEZINA/SOUTPAN/CHAMBELIN (Destination) - GPTSHMATA1903A4(1001MY1001IF00052052)FROM MAMELODI EAST TAXI RANK, LOAD, TURN LEFT INTO TSAMAYA ROAD, TURN RIGHT INTO CROSS ROAD, PROCEED INTO LEDWABA STREET, PROCEED INTO SIBANDA STREET, TURN RIGHT INTO TSAMAYA ROAD, PASS DENNEBOOM TAXI RANK, PROCEED TO STORMVEOL ROAD, TURN LEFT INTO SOUTPAN ROAD, PROCEED TO DR SALVAGE ROAD, PROCEED STRAIGHT INTO BLOED STREET, OFFLOAD AND LOAD, PROCEED AND TURN RIGHT INTO JERUSALEM STREET, PROCEED AND ENTER MARABASTAD MAIN TAXI RANK, OFFLOAD AND LOAD.

RETURN USING SAME ROUTE

7.2.1.9. NELLMAPIUS TAXI RANK (Origin), MARABASTAD\JERUSELEM TAXI RANK (Destination) -GPTSHMATA1904(1000PO1001IF00052069)FROM NELLMAPIUS TOWNSHIP MAIN TAXI RANK, LOAD, PROCEED TO ALWYN STREET, TURN RIGHT INTO OLD PRETORIA STREET, TURN RIGHT INTO HANS STRYDOM, TURN RIGHT INTO N4 WEST, PROCEED TO PRETORIUS STREET, PROCEED AND TURN RIGHT INTO BOSMAN STREET,PROCEED TURN LEFT INTO BLOEDSTREET, PROCEED TURN RIGHT INTO JERUSALEM STREET, PROCEED AND ENTER JERUSALEM TAXI RANK, OFFLOAD AND LOAD.

RETURN ROUTE:

FROM JERUSALEM TAXI RANK, LOAD, PROCEED TO BOOM STREET, PROCEED AND TURN RIGHTY INTO ANDRIES STREET, PROCEED AND TUR NLEFT INTO SCHOEMAN STREET, PROCEED TO N2 EAST, PROCEED, TURN HANS STRYDOM STREET, PROCEED AND TURN LEFT INTO OLD PRETORIA ROAD, PROCEED AND TURN ALWYN STREET, PROCEED AND ENTER NELLMAPIUS TOWN, OFFLAOD AND LOAD ALL THE WAY.

7.2.1.1 NELLMAPIUS MAIN TAXI RANK (Origin), PRINSLOO TEMPORARY ALLOCATED TAXI RANK (Destination) -GPTSHMATA1905(1000PN1000LT00052070)FROM NELLMAPIUS MAIN TAXI RANK, LOAD, PROCEED TO ALWYN STREET, TURN RIGHT INTO OLD PRETORIA ROAD, PROCEED TO CHURCH STREET, PROCEED AND TUR NLEFT IJNTO PRINSLOO STREET, TURN RIGHT INTO PRETORIA STREET, PROCEED AND TURN RIGHT INTO VANDERWALT STREET, PROCEED TO BLOED TAXI RANK, OFFLOAD, PROCEED AND TURN RIGHT INTO BOOM STREET, PROCEED INTO PRINSLOO STREET, AND ENTER PRINSLOO STREET TEMPORARY RANK, OFFLOAD AND LOAD ALL THE WAY.

RETURN ROUTE:

FROM PRINSLOO STREET TEMPORARY TAXI RANK, LOAD, PROCEED AND TURN LEFT INTO CHURCH STREET, PROCEED TO OLD PRETORIA ROAD, PROCEED AND TURN LEFT INTO ALWYN STREET, AND ENTER NELLMAPIUS TAXI RANK, OFFLOAD AND LOAD ALL THE WAY.

7.2.1.1 NELLMAPIUS MAIN TAXI RANK (Origin), BOSMAN STATION TAXI RANK (Destination) -GPTSHMATA1906(1000PN10012J00052071)FROM NELLMAPIUS TAXI RANK, LOAD, PROCEED TO ALWYN STREET, TURN LEFT INTO LESEDI STREET, PROCEED TO OLD PRETORIA ROAD, TURN LEFT INTO SIMON VERMOTEN, PROCEED AND TURN RIGHT INTO N4, PROCEED TO PRETORIUS STREET, TURN LEFT INTO PAUL KRUGER STREET,TURN RIGHT INTO SCHIDING STREET,PROCEED TO BOSMAN STATION, OFFLOAD,

RETURN BY TURNING RIGHT INTO JACOB MAREE STREET, TURN RIGHT INTO SCHOEMAN STREET, BACK INTO N4 EAST, PROCEED TURN LEFT INTO SIMON VERMOTEN, PROCEED AND TURN RIGHT INTO OLD PRETORIA ROAD, PROCEED AND ENTER NELLMAPIUS TAXI RANK, OFFLOAD AND LOAD ALL THE WAY.

7.2.1.1 NELLMAPIUS MAIN TAXI RANK (Origin), PRETORIA BLOED STREET MAIN TAXI RANK (Destination) -GPTSHMATA1907(1000PN10010L00052072)FROM NELLMIPIUS TAXI RANK, LOAD, PROCEED INTO ALWYN STREET, TURN RIGHT INTO OLD PRETORIA ROAD, PROCEED AND TURN LEFT INTO WATERMEYER ROAD, PROCEED AND TURN RIGHT INTO N4 WEST, PROCEED TO PRETORIA STREET, PROCEED AND TURN RIGHT INTO BEATRICE STREET, PROCEEDAND TURN LEFT INTO DR SALVAGE ROAD, PROCEED TO BLOED STREET, OFFLOAD AND LOAD ALL THE WAY.

RETURN ROUTE:

FROM BLOED STREET, LOAD, TURN RIGHT INTO BOOM STREET, PROCEED AND TURN RIGHT INTO PRINSLOO STREET, PROCEED AND TURN RIGHT INOT PRINSLOO STREET, PROCEED AND TURN LEFT INTO WATERMEYER ROAD, PROCEED AND TURN RIGHT INTO PRETORIA ROAD, PROCEED AND TURN LEFT INTO ALWYN STREET, PROCEED AND ENTER NELLMAPIUS TAXI RANK, OFFLOAD AND LOAD ALL THE WAY.

7.2.1.1 NELLMAPIUS MAIN TAXI RANK (Origin), PRETORIA BLOED STREET MAIN TAXI RANK (Destination) -GPTSHMATA1907A1(1000PN10010L00052073)FROM NELLMIPIUS TAXI RANK, LOAD, PROCEED ALWYN STREET, TURN RIGHT INTO OLD PRETORIA ROAD, PROCEED TRURN RIGHT INTO SILVERTON OAKLAND ROAD, PROCEED TO STORMVOEL ROAD, PROCEED TO MICHAEL BRINK ROAD, PROCEED AND TURN LEFT INTO H.F. VERWOED DRIVE, PROCEED AND TURN RIGHT INTO DOCTOR SAVAGE ROAD, PROCEDD TO BLOED STREET RANK OFFLOAD AND LOAD ALL THE WAY.

RETURN ROUTE:

FROM BLOED STREET TAXI RANK, TURN RIGHT INTO BOOM STREET, PROCEED TO DR SALVAGE ROAD, TURN LEFT INOT VOORTREKKER ROAD, PROCEED TURN RIGHT INTO FREDERIKA STREET, PROCEED AND TURN RIGHT INTO FRATES DRIVE, TURN LEFT INTO MICHAEL BRINK STREET, PROCEED TO STORMVOEL ROAD, PROCEED AND TURN RIGHT INTO SILVERTON AUCKLAND ROAD, PROCEED AND TURN RIGHT INTO PRETORIA ROAD, PROCEED AND TURN LEFT INTO ALWYN ROAD, PROCEED AND ENTER NELLMAPIUS TAXI RANK, OFFLOAD AND LOAD ALL THE WAY.

7.2.1.1 DENNEBOOM STATION MAIN TAXI RANK (Origin), BUFFERZONE/IKAGENG/PHOMOLONG/MAMELODI EXTENSION 6 TEMPORARY ALLOCATED TAXI RANK (Destination) -GPTSHMATA1908(1001MY1000GX00052074)FROM DENNEBOOM STATION MAIN TAXI RANK, LOAD, TURN RIGHT INTO TSAMAYA ROAD PROCEED INTO SERAPENG STREET, PASS MAMELODI DAY HOSPITAL PROCEED, TURN LEFT INTO MOTIMALENYORA STREET, DROP OFF AND LOAD,PROCEED AND TURN RIGHT INTO POLOMETSI STREET, DROP OFF AND LOAD,TURN RIGHT INTO MOLOKOLOKO STREET DROP OFF AND LOAD,PROCEED TURN RIGHT INTO HINTER LAND DRIVE,PROCEED AND PASS HANS STRYDOM ROAD, DROP OFF AND LOAD,PROCEED AND CHANGE INTO MOHWELERENG STREET PROCEED UP TO HANS STRYDOM ROAD DROP OFF AND LOAD.

RETURN BACK USING THE SAME ROUTES LOAD.

7.2.1.1 DENNEBOOM STATION MAIN TAXI RANK (Origin), SHELL GARAGE\PHOMOLONG\EXT 6 TEMPORARY ALLOCATED TAXI RANK (Destination) - GPTSHMATA1909(1001MY1000GX00052075)FROM DENNEBOOM STATION MAIN TAXI RANK, LOAD, TURN RIGHT INTO TSAMAYA ROAD PROCEED AND TURN RIGHT INTO HINTER LAND DRIVE PROCEED AND PASS HANS STRYDOM ROAD, DROP OFF AND LOAD,PROCEED AND CHANGE INTO MOHWELERENG STREET PROCEED UP TO HANS STRYDOM ROAD DROP OFF AND LOAD.

RETURN1:

FROM MAHWELERENG TURN LEFT INTO HANS STRYDOM ROAD, PROCEED TURN RIGHT INTO HINTER LAND DRIVE, PROCEED TURN LEFT INTO TSAMAYA ROAD PROCEED TURN LEFT INTO DENNEBOOM MAIN TAXI RANK, DROP OFF AND LOAD.

- 7.2.1.1 DENNEBOOM STATION MAIN TAXI RANK (Origin), LION BRIDGE\MOTIMALENYORA\EXT 4 TEMPORARY ALLOCATED TAXI RANK (Destination) - GPTSHMATA1910(1001MY1001MY00052076)FROM DENNEBOOM STATION MAIN TAXI RANK .TURN RIGHT INTO TSAMAYA ROAD PROCEED AND TURN RIGHT INTO PHIRI STREET PROCEED TURN LEFT INTO HINTER LAND DRIVE PROCEED AND TURN LEFT INTO BROADWAY DRIVE ,PROCEED AND JOIN PHATUDI STREET,PROCEED TURN LEFT INTO TSAMAYA ROAD ,PROCEED NAD TURN LEFT INTO THE DENNEBOOM MAIN TAXI RANK.DROP OFF AND LOAD.
- 7.2.1.1 DENNEBOOM STATION MAIN TAXI RANK (Origin), PHASE 5\RDP\LUSAKA\EXT11\EXT 5 TEMPORARY ALLOACTED TAXI RANK (Destination) - GPTSHMATA1911(1001MY1205RN00052079)FROM DENNEBOOM STATION MAIN TAXI RANK .TURN RIGHT INTO TSAMAYA ROAD PROCEED AND TURN RIGHT INTO SHILOBANE STREET DROP OFF AND LOAD,PROCEED TURN LEFT INTO HANS STRYDOM ROAD,PROCEED AND TURN RIGHT INTO HECTOR PIETERSON DRIVE DROP OFF AND LOAD.

RETURN BACK USING THE SAME ROUTES.

- 7.2.1.1 DENNEBOOM STATION MAIN TAXI RANK (Origin), MAHUBE\EXT10\EXT17 TEMPORARY ALLOCATED TAXI RANK (Destination) - GPTSHMATA1912(1001MY1000NP00052081)FROM DENNEBOOM STATION MAIN TAXI RANK .TURN RIGHT INTO TSAMAYA ROAD PROCEED AND TURN RIGHT INTO MALULEKE STREET, JOIN HANS STRYDOM,TURN LEFT IN TSAMAYA ROAD PROCEED AND TURN LEFT INTO DENNEBOOM STATION MAIN TAXI RANK.
- 7.2.1.1 DENNEBOOM STATION MAIN TAXI RANK (Origin), SANDS\MASEKO TEMPORARY ALLOCATED TAXI RANK (Destination) - GPTSHMATA1913(1001MY138EEQ00052086)FROM DENNEBOOM STATION MAIN TAXI RANK .TURN RIGHT INTO TSAMAYA ROAD PROCEED AND TURN LEFT INTO DR REBEIRO DRIVE, TURN RIGHT INTO SHABANGU STREET, AND PROCEED PASS MASEKO SHOPPING CENTRE, PROCEED AND JOIN TSOMO STREET, TURN LEFT INTO SIBANDA STREET, DROP OFF AND LOAD PROCEED TO WATERKLOOF STREET.THEN JOIN TSAMAYA ROAD, DROP OFF AND LOAD, THE PROCEED TO DENNEBOOM STATION MAIN TAXI RANK,

RETURN BACK USING THE SAME ROUTES.

7.2.1.2 DENNEBOOM STATION MAIN TAXI RANK (Origin), SANDS\KUBONE TEMPORARY ALLOCATED TAXI RANK (Destination) - GPTSHMATA1914(1001MY138AP600052094)FROM DENNEBOOM STATION MAIN TAXI RANK .TURN LEFT INTO TSAMAYA ROAD ,TURN RIGHT INTO MAKHUBELA STREET,DROP OFF AND LOAD ,JOIN KUBONE STREET,PROCEED INTO H.M PITJE STREET,TURN LEFT INTO TSOMO STREET DROP OFF AND LOAD,PROCEED TO BALEBOGENG CENTRE,DROP OFF AND LOAD.

RETURN BACK USING THE SAME ROUTES.

7.2.1.2 DENNEBOOM STATION MAIN TAXI RANK (Origin), NEW ROAD\B3 TEMPORARY ALLOCATED TAXI RANK (Destination) - GPTSHMATA1915(1001MY13743Y00052095)FROM DENNEBOOM STATION MAIN TAXI RANK LOAD, TURN LEFT INTO TSAMAYA ROAD ,TURN RIGHT INTO MAKHUBELA STREET, DROP OFF AND LOAD,TURN LEFT INTO SHABANGU STREET, DROP OFF AND LOAD, TURN RIGHT INTO SIBANDA STREET, DROP OFF AND LOAD, PROCEED AND TURN RIGHT INTO MASEHLE STREET, DROP OFF AND LOAD, TURN RIGHT INTO KUBONE STREET, DROP OFF AND LOAD,

RETURN

FROM KUBONE STREET, PROCEED INTO MAKHUBELA STREET, DROP OFF AND LOAD, PROCEED AND TURN LEFT INTO TSAMAYA ROAD, DROP OFF AND LOAD, TURN RIGHT INTO DENNEBOOM STATION MAIN TAXI RANK.DROP OFF AND LOAD.

7.2.1.2 DENNEBOOM/MAMELODI EAST TAXI RANK (Origin), WATERKLOOF VIA HYPERAMA (INFORMALTAXI RANK) (Destination) - GPTSHMATA1917(1001MY1205O400052097)FROM DENNEBOOM/MAMELODI EAST TAXI RANK LOAD, PROCEED INTO MASAKHANE ROAD, DROP OFF AND LOAD PROCEED AND JOIN WATLOO ROAD, DROP OFF AND LOAD, PROCEED AND JOIN WATER MEYER STREET, DROP OFF AND LOAD, TURN LEFT INTO

13

GLENWOOD ROAD, DROP OFF AND LOAD PROCEED AND TURN RIGHT INTO INGERSOL ROAD DROP OFF AND LOAD, PROCEED AND JOIN LOIS AVENUE DROP OFF AND LOAD, PROCEED STRAIGHT AND TURN RIGHT INTO HYPERAMA SHOPPING CENTRE DROP OFF AND LOAD.

RETURN BACK THE SAME ROUTE TO DENNEBOOM/ MAMELODI EAST TAXI RANK DROP OFF AND LOAD.

7.2.1.2 DENNEBOOM/MAMELODI EAST TAXI RANK (Origin), WATERKLOOF VIA LYNWOOD ROAD (BROOKLYN SHOPPING CENTRE) (Destination) - GPTSHMATA1918(1001MY12050400052098)FROM DENNEBOOM/MAMELODI EAST TAXI RANK LOAD, PROCEED INTO MASAKHANE ROAD, PROCEED AND JOIN WATLOO ROAD, PROCEED AND JOIN WATER MEYER ROAD DROP OFF AND LOAD, PROCEED AND JOIN LYNBURG STREET DROP OFF AND LOAD, PROCEED AND TURN LEFT INTO GLENWOOD ROAD DROP OFF AND LOAD, TURN RIGHT INTO LYNWOOD ROAD DROP OFF AND LOAD, PROCEED STRAIGHT AND TURN LEFT INTO DUNCAN ROAD DROP OFF AND LOAD, TURN LEFT INTO CROWN STREET DROP OFF AND LOAD, PROCEED AND TURN RIGHT INTO BROOKLYN SHOPPING CENTRE DROP OFF AND LOAD.

RETURN BACK THE SAME ROUTE, DROP OFF AND LOAD.

7.2.1.2 DENNEBOOM/MAMELODI EAST TAXI RANK (Origin), ERASMUS KLOOF TAXI RANK (Destination) -GPTSHMATA1919(1001MY10011Q00052099)FROM DENNEBOOM/MAMELODI EAST TAXI RANK LOAD, PROCEED INTO MASAKHANE ROAD, TURN LEFT INTO SIMON VER MOOTEN ROAD DROP OFF AND LOAD, PROCEED STRAIGHT AND TURN LEFT INTO LYNWOOD ROAD DROP OFF AND LOAD, TURN RIGHT INTO HANS STRYDOM ROAD DROP OFF AND LOAD, PROCEED AND TURN LEFT INTO DELFY STREET DROP OFF AND LOAD, PROCEED AND TURN RIGHT INTO RUBEN STEIN ROAD DROP OFF AND LOAD, PROCEED STRAIGHT INTO ERASMUS KLOOF TAXI RANK DROP OFF AND LOAD.

RETURN BACK THE SAME ROUTE, AND DROPPING OFF AND LOAD.

7.2.1.2 DENNEBOOM/MAMELODI EAST TAXI RANK (Origin), SILVERLAKE TEMORARY ALLOCATED TAXI RANK (Destination) - GPTSHMATA1920(1001MY1000MM00052112)FROM DENNEBOOM/MAMELODI EAST TAXI RANK LOAD, PROCEED AND JOIN MASAKHANE ROAD, PROCEED AND JOIN SIMON VER MOOTEN ROAD DROP OFF AND LOAD, PROCEED AND TURN LEFT INTO LYNWOOD ROAD DROP OFF AND LOAD, PROCEED AND PASS HANSDRIJDOM ROAD, PROCEED STRAIGHT INTO SILVERLAKE TEMPORARY ALLOCATED TAXI RANK DROP OFF AND LOAD.

RETURN

FROM SILVERLAKE TEMPORARY ALLOCATED TAXI RANK LOAD, PROCEED AND JOIN LYNWOOD ROAD, PROCEED STRAIGHT AND TURN RIGHT INTO SIMON VER MOOTEN ROAD DROP OFF AND LOAD, PROCEED AND JOIN ZASAM STREET DROP OFF AND LOAD, PROCEED AND TURN RIGHT INTO MASAKHANE ROAD, PROCEED INTO DENNEBOOM/MAMELODI EAST TAXI RANK.

7.2.1.2 DENNEBOOM/MAMELODI EAST TAXI RANK (Origin), SILVERLAKE TEMORARY ALLOCATED TAXI RANK (Destination) - GPTSHMATA1920A1(1001MY1000MM00052113)FROM DENNEBOOM/MAMELODI EAST TAXI RANK LOAD, PROCEED INTO MASAKHANE ROAD, PROCEED AND JOIN SIMON VER MOOTEN ROAD DROP OFF AND LOAD, PROCEED AND TURN LEFT INTO OLD PRETORIA ROAD DROP OFF AND LOAD, PROCEED AND TURN RIGHT INTO LIBERTAS ROAD DROP OFF AND LOAD, PROCEED AND TURN LEFT INTO STELLENBERG ROAD DROP OFF AND LOAD, PROCEED AND PASS HANSDRIJDOM ROAD, PROCEED INTO TRADE CENTRE DROP OFF AND LOAD.

RETURN BACK THE SAME ROUTE, DROP OFF AND LOAD.

7.2.1.2 DENNEBOOM/MAMELODI EAST TAXI RANK (Origin), CONSTANTIA PARK TEMPORARY ALLOCATED TAXI RANK (Destination) - GPTSHMATA1921(1001MY1205OE00052114)FROM DENNEBOOM/MAMELODI EAST TAXI RANK LOAD, PROCEED AND JOIN MASAKHANE ROAD, PROCEED AND JOIN SIMON VER MOOTEN ROAD DROP OFF AND LOAD, PROCEED AND TURN RIGHT INTO LYNWOOD ROAD DROP OFF AND LOAD, PROCEED AND TURN LEFT INTO GENERAL LOUIS BOTHA AVENUE DROP OFF AND LOAD, PROCEED STRAIGHT AND TURN LEFT INTO ATTER BURY ROAD DROP OFF AND LOAD, PROCEED TURN RIGHT INTO WINDSOR DRIVE DROP OFF AND LOAD, PROCEED AND TURN RIGHT INTO JAQUELINE STREET DROP OFF AND LOAD, PROCEED TURN LEFT INTO SERENE STREET DROP OFF AND LOAD, PROCEED AND TURN LEFT DROP OFF AND LOAD, PROCEED AND TURN LEFT INTO ISIE SMUTS STREET DROP OFF AND LOAD, PROCEED AND TURN LEFT INTO DUVERNOY STREET DROP OFF AND LOAD, PROCEED STRAIGHT INTO CONSTANTIA PARK TEMPORARY ALLOCATED TAXI RANK DROP OFF AND LOAD.

RETURN BACK THE SAME ROUTE, DROP OFF AND LOAD.

7.2.1.2 DENNEBOOM/MAMELODI EAST TAXI RANK (Origin), ELARDUSPARK VIA MORELETA PARK TEMPORARY

ALLOCATED TAXI RANK (Destination) - GPTSHMATA1922(1001MY1205MT00052115)FROM DENNEBOOM/MAMELODI EAST TAXI RANK LOAD, PROCEED AND JOIN MASAKHANE ROAD, PROCEED AND JOIN WATLOO ROAD, PROCEED AND JOIN WATER MEYER STREET DROP OFF AND LOAD, PROCEED AND TURN RIGHT INTO CUSSONIA STREET DROP OFF AND LOAD, PROCEED AND TURN LEFT INTO MEIRING NAUDE STREET DROP OFF AND LOAD, PROCEED AND CROSS LYNWOOD ROAD, PROCEED STRAIGHT INTO N1 SOUTH, PROCEED STRIAGHT AND TURN LEFT INTO DELMAS OFF RAMP, TURN RIGHT INTO ELARDUS PARK SHOPPING CENTRE DROP OFF AND LOAD.

RETURN BACK THE SAME ROUTE, DROP OFF AND LOAD.

7.2.1.2 DENNEBOOM/MAMELODI EAST TAXI RANK (Origin), WOODLOANDS/MORELETA EAST TEMPORARY ALLOCATED TAXI RANK (Destination) - GPTSHMATA1923(1001MY1205MW00052116)FROM DENNEBOOM/MAMELODI EAST TAXI RANK LOAD, PROCEED AND JOIN MASAKHANE ROAD, TURN LEFT INTO SIMON VER MOOTEN ROAD DROP OFF AND LOAD, PROCEED AND TURN LEFT INTO OLD PRETORIA ROAD DROP OFF AND LOAD, PROCEED TURN RIGHT INTO LIBERTAS ROAD DROP OFF AND LOAD, PROCEED TURN RIGHT INTO LIBERTAS ROAD DROP OFF AND LOAD, PROCEED TURN RIGHT INTO LIBERTAS ROAD DROP OFF AND LOAD, PROCEED TURN RIGHT INTO STELLENBERG AVENUE DROP OFF AND LOAD, PROCEED AND TURN RIGHT INTO HANS STRYDOM ROAD DROP OFF AND LOAD, PROCEED AND TURN LEFT INTO OLYMPUS DRIVE DROP OFF AND LOAD, PROCEED AND JOIN DEVILLE BOIS MARVIL DRIVE DROP OFF AND LOAD, PROCEED AND PROSED AND SOULEVARD AND GOLF COURT DROP OFF AND LOAD, PROCEED STRAIGHT UPTO OLIVEWOOD CENTRE DROP OFF AND LOAD, PROCEED STRAIGHT UPTO ELARDUS PARK SHOPPING CENTRE DROP OFF AND LOAD.

RETURN BACK THE SAME ROUTE, DROP OFF AND LOAD.

7.2.1.3 DENNEBOOM/MAMELODI EAST TAXI RANK (Origin), ONBEKEND/WELBEKEND TEMPORARY ALLOCATED TAXI RANK (Destination) - GPTSHMATA1924(1001MY1205UD00052118)FROM DENNEBOOM/MAMELODI EAST TAXI RANK LOAD, PROCEED AND JOIN MASAKHANE ROAD, PROCEED AND JOIN SIMON VER MOOTEN ROAD DROP OFF AND LOAD, PROCEED AND TURN LEFT INTO LYWOOD ROAD DROP OFF AND LOAD, PROCEED AND TURN RIGHT INTO HANS STRYDOM ROAD DROP OFF AND LOAD, PROCEED AND TURN LEFT INTO GARSFONTEIN ROAD DROP OFF AND LOAD, PROCEED AND PASS PRETORIA EAST HOSPITAL DROP OFF AND LOAD, PASS WOODLANDS BOULEVARD, MOOIKLOOF, RIETFONTIEN, GROOTFONTEIN, TIERPOORT, PROCEED AND TURN LEFT INTO R25 TO BRONKHORSPRUIT, PROCEED AND TURN LEFT INTO M6(LYNWOOD ROAD) DROP OFF AND LOAD.

RETURN BACK THE SAME ROUTE, DROP OFF AND LOAD.

7.2.1.3 DENNEBOOM/MAMELODI EAST TAXI RANK (Origin), BROOKLYN TAXI RANK (Destination) -GPTSHMATA1925(1001MY1000L300052119)FROM DENNEBOOM/MAMELODI EAST TAXI RANK LOAD, PROCEED AND JOIN MASAKHANE ROAD, PROCEED AND JOIN SIMON VER MOOTEN ROAD DROP OFF AND LOAD, PROCEED AND TURN RIGHT INTO N4, TO PRETORIA, PROCEED AND TURN LEFT INTO GORDON ROAD DROP OFF AND LOAD, PROCEED AND JOIN DUNCAN ROAD DROP OFF AND LOAD, PROCEED UPTO BROOKLYN SHOPPING CENTRE TAXI RANK DROP OFF AND LOAD.

RETURN ROUTE:

FROM BROOKLYN SHOPPING CENTRE TAXI RANK LOAD, PROCEED INTO DUNCAN STREET, PROCEED AND TURN RIGHT INTO LYNWOOD ROAD DROP OFF AND LOAD, PROCEED AND TURN LEFT INTO LYNBURN ROAD DROP OFF AND LOAD, PROCEED TURN RIGHT INTO WATER MEYER STREET DROP OFF AND LOAD, PROCEED AND JOIN WATLOO ROAD, TURN LEFT INTO ZASM ROAD, PROCEED STRAIGHT INTO DENNEBOOM/MAMELODI EAST TAXI RANK.

7.2.1.3 DENNEBOOM/MAMELODI EAST TAXI RANK (Origin), CENTURION TAXI RANK (Destination) -GPTSHMATA1926(1001MY1001KT00052120)FROM DENNEBOOM/MAMELODI EAST MAIN TAXI RANK, LOAD, PROCEED INTO MASAKHANE ROAD, PROCEED INTO WATLOO ROAD, PROCEED INTO WATERMEYER ROAD, PROCEED AND TURN RIGHT INTO N4 WEST, PROCEED ANDD TURN LEFT INTO N1 SOUTH, PROCEED AND OFFRAMP LEFT INTO JOHN VOSTER DRIVE, PROCEED AND TURN RIGHT INTO LENCHEN AVENUE, TURN LEFT INTO SOUTH STREET, TURN LEFT INTO CENTURION MAIN TAXI RANK, OFFLOAD AND LOAD.

RETURN TRIP.

FROM CENTURION MAIN TAXI RANK, LOAD, TURN RIGHT INTO SOUTH STREET, PROCEED AND TURN RIGHT INTO HEUEEL STREET, PROCEED AND TURN LEFT INTO JOHN VOSTER DRIVE, PROCEED AND TURN LEFT INTO N1 NORTH, PROCEED AND TURN LEFT INTO N4 EAST, PROCEED AND TURN LEFT INTO WATERMEYER ROAD, PROCEED AINTO WATLOO ROAD, TURN LEFT INTO ZASM STREET, PROCEED AND TURN RIGHT INTO MASAKHANE ROAD, PROCEED AND ENTER DENNEBOOM STATION MAIN TAXI RANK, OFFLOAD AND LOAD,

7.2.1.3 DENNEBOOM/MAMELODI EAST TAXI RANK (Origin), MIDRAND/ALEXANDRA/SANDTON CITY (Destination) -

GPTSHMATA1927(1001MY1001KO10052121)FROM DENNEBOOM/MAMELODI EAST MAIN TAXI RANK, LOAD, PROCEED INTO MASAKHANE ROAD, PROCEED INTO WATLOO ROAD, PROCEED STRAIGHT INTO WATERMEYER ROAD, PROCEED AND TURN RIGHT INTO N4 WEST, PROCEED AND TURN LEFT N1 SOUTH, PROCEED AND PASS CENTURION, PROCEED TURN LEFT INTO OLD JOHANNESBURG ROAD, PROCEED AND TURN RIGHT INTO BRAKFONTEIN ROAD, PROCEED AND TURN LEFT INTO OLD JOHANNESBURG ROAD, PROCEED AND TURN RIGHT INTO R562 WEST, TURN LEFT INTO NOORDWYK LEYER ROAD, PLROCEED AND TURN LEFT INTO VODACOM BOULEVARD, OFFLOAD ONLY, TURN BACK INTO BOULEVARD ROAD, PROCEED AND TURN LEFT INTO NOORDWYK LEYER ROAD, PROCEED AND TURN LEFT INTO NEW ROAD AVENUE PROCEED AND TURN RIGHT INTO OLD PRETORIA MAIN ROAD, PROCEED AND TURN LEFT INTO SUID STREET, PROCEED INTO MIDRAND TAXI RANK, OFFLOAD ONLY, TURN RIGHT INTO SUID STREET, TURN LEFT INTO OLD PRETORIA MAIN ROAD, PROCEED AND TURN RIGHT INTO ALLENDALE ROAD, TURN LEFT MI SOUTH, PROCEED AND OFFRAMP LEFT INTO WOODMEAD ROAD, PROCEED AND TURN LEFT INTO WOODMEAD DRIVE, PROCEED AND TURN RIGHT INTO PRETORIA MAIN ROAD, PROCEED AND TURN LEFT INTO WATT AVENUE, PROCEED AND TURN LEFT INTO THIRD AVENUE, PROCEED INTO ALEXANDER MAIN TAXI RANK, OFFLOAD ONLY, PROCEED AND TURN RIGHT INTO THIRD AVENUE, PROCEED AND TURN LEFT INTO OLD PRETORIA MAIN ROAD, PROCEED AND TURN RIGHT INTO M85 (ARTRIGHT DRIVE), PROCEED AND TURN LEFT INTO KATHERINE AVENUE, TURN RIGHT SANDTON CITY MAIN TAXI RANK, OFFLOAD AND LOAD.

RETURN BACK USING SAME ROUTE.

7.2.1.3 DENNEBOOM/MAMELODI EAST TAXI RANK (Origin), HAMMANSKRAAL/KOPANONG MAIN TAXI RANK (Destination) - GPTSHMATA1928(1001MY1001N100052122)FROM DENNEBOOM STATION MAIN TAXI RANK, LOAD, TURN LEFT INTO TSAMAYA ROAD, PROCEED STRAIGHT INTO STORMVOEL STREET, PROCEED AND TURN RIGHT INTO N1 NORTH, PROCEED TURN LEFT AT WALLMANSTHAL OFF RAMP, TURN RIGHT INTO R101 NORTH, PROCEED AND CROSS DOUGLAS ROAD, PROCEED AND TURN LEFT INTO HAMMANSKRAAL/KOPANONG MAIN TAXI RANK.

FROM HAMMANSKRAAL KOPANONG MAIN TAXI RANK, LOAD, TURN RIGHT INTO HERMAN STREET, TURN RIGHT INTO R101, TURN LEFT TOWARDS WALLMANSTHAL ROAD, PROCEED AND TURN RIGHT INTO N1 SOUTH, PROCEED AND TURN LEFT INTO STORMVOEL/MAMELODI OFF RAMP, PROCEED AND TURN LEFT STORMVOEL ROAD, PROCEED AND TURN RIGHT INTO MASAKHANE ROAD, TURN RIGHT INTO ZASM STREET, PROCEE INTO DENNEBOOM MAIN TAXI RANK. OFFLOAD AND LOAD

7.2.1.3 DENNEBOOM/MAMELODI EAST TAXI RANK (Origin), WONDERBOOM STATION/WONDERPARK/ROSSLYN (Destination) - GPTSHMATA1931(1001MY1000N800052124)FROM DENNEBOOM/MAMELODI EAST TAXI RANK LOAD, INTO TSAMAYA ROAD PROCEED AND JOIN STORMVOEL PROCEED TURN RIGHT INTO N1 TO PIETERSBURG PROCEED TURN LEFT INTO ZAMBESI DRIVE PROCEED PASS KOLONADE, SINOVILLE PROCEED AND TURN RIGHT INTO LAVENDER ROAD, TURN LEFT INTO ONDERSTEPOORT ROAD TURN LEFT INTO M1 TO PRETORIA PROCEED UPTO WONDERBOOM STATION DROP OFF AND LOAD, TURN RIGHT INTO RACHEL DE BEER STREET PROCEED PASS THERESA PARK DROP OFF, PROCEED ON RACHEL DE BEER, PROCEED AND JOIN BRITS ROAD, CROSS OVER (R80) MABOPANE HIGHWAY TURN RIGHT INTO HEINRICH AVENUE TURN RIGHT INTO WONDERPARK SHOPPING CENTRE DROP OFF AND LOAD, FROM WONDERPARK SHOPPING CENTRE TURN LEFT INTO HEINRICH AVENUE TURN LEFT INTO BRITS ROAD PROCEED AND TURN LEFT INTO R80 MABOPANE HIGHWAY PROCEED UNTIL AT ROSSLYN OFF RAMP TURN LEFT INTO BRITS ROAD PROCEED AND JOIN ROSSLYN ROAD INTO ROSSLYN SHOPPING CENTRE DROP OFF AND LOAD,

RETURN BACK SAME ROUTE TO WONDERBOOM STATION, TURN RIGHT INTO ONDERSTEPOORT ROAD PROCEED AND TURN RIGHT INTO LAVENDER ROAD PROCEED AND TURN LEFT INTO ZAMBESI ROAD PROCEED, PASS SINOVILLE, PASS KOLONADE PROCEED AND TURN RIGHT INTO N1 SOUTH PROCEED AND TURN LEFT INTO STORNVOEL / MAMELODI OFF RAMP PROCEED AND TURN LEFT STORMVOEL ROAD TURN RIGHT INTO MASAKHANE ROAD TURN RIGHT INTO ZASM STREET, TURN RIGHT INTO DENNEBOOM STATION DROP OFF.

7.2.1.3 DENNEBOOM/MAMELODI EAST TAXI RANK (Origin), WONDERBOOM STATION/WONDERPARK/ROSSLYN (Destination) - GPTSHMATA1931A1(1001MY1000N900052125)FROM DENNEBOOM/MAMELODI EAST TAXI RANK LOAD, INTO TSAMAYA ROAD PROCEED AND JOIN STORMVOEL PROCEED TURN RIGHT INTO N1 TO PIETERSBURG PROCEED TURN LEFT INTO ZAMBESI DRIVE PROCEED PASS KOLONADE, SINOVILLE PROCEED AND TURN RIGHT INTO LAVENDER ROAD, TURN LEFT INTO ONDERSTEPOORT, PROCEED AND PASS AKASIA, PROCEED AND JOIN BRITS ROAD PROCEED AND JOIN ROSSELYN ROAD, PROCEED STRAIGHT INTO ROSSLYN TAXI RANK DROP OFF AND LOAD.

RETURN BACK THE SAME ROUTE. DROP OFF AND LOAD.

7.2.1.3 DENNEBOOM/MAMELODI EAST TAXI RANK (Origin), TEMBISA OAKMOOR TAXI RANK (Destination) -GPTSHMATA1932(1001MY1001MK10052126)FROM DENNEBOOM/MAMELODI EAST TAXI RANK LOAD, PROCEED AND JOIN MASAKHANE ROAD, PROCEED AND JOIN WATLOO ROAD, PROCEED AND JOIN WATER MEYER ROAD, TURN RIGHT INTO N4 WEST, PROCEED AND TURN LEFT INTO N1 SOUTH, PROCEED TURN LEFT INTO JAN SMUTS OFF RAMP (R21) PROCEED AND TURN LEFT INTO OLIFANTSFONTEIN OFF RAMP, TURN RIGHT OLD KEMPTON PARK ROAD DROP OFF, PROCEED STRAIGHT AND TURN LEFT INTO OLD KEMPTON PARK DROP OFF ROAD, TURN RIGHT INTO TEMBISA SOUTH ROAD DROP OFF, PROCEED AND TURN LEFT INTO BRIAN MAZIBUKO STREET DROP OFF, PROCEED STRAIGHT INTO TEMBISA OAKMOOR TAXI RANK DROP OFF AND LOAD.

RETURN BACK THE SAME ROUTE.

7.2.1.3 DENNEBOOM/MAMELODI EAST TAXI RANK (Origin), TEMBISA OAKMOOR TAXI RANK (Destination) -GPTSHMATA1932A1(1001MY1001MK10052127)FROM DENNEBOOM/MAMELODI EAST TAXI RANK LOAD, PROCEED AND JOIN MASAKHANE ROAD, PROCEED AND JOIN WATLOO ROAD, PROCEED AND JOIN WATER MEYER ROAD, TURN RIGHT INTO N4 WEST, PROCEED AND TURN LEFT INTO N1 SOUTH, PROCEED TURN LEFT INTO BOTHA AVENUE, DROP OFF AT IRENE STATION, PROCEED AND JOIN IRENE ROAD, PROCEED STRAIGHT UNTIL AT OLIFANTS FONTEIN ROAD DROP OFF, PROCEED AND PASS TEMBISA HOSPITAL DROP OFF, PROCEED AND JOIN BRIAN MAZIBUKO STREET, PROCEED STRAIGHT INTO TEMBISA OAKMOOR TAXI RANK DROP OFF AND LOAD.

RETURN BACK THE SAME ROUTE.

7.2.1.3 DENNEBOOM STATION MAIN TAXI RANK (Origin), NELLMAPIUS\EXT1,2,3,4 (Destination) -GPTSHMATA1916(1001MY1001PO00052312)FROM DENNEBOOM STATION MAIN TAXI RANK .TURN LEFT INTO MASAKHANE ROAD,JOIN SIMON VERMOOTEN ROAD,DROP OFF AND LOAD,TURN LEFT INTO PRETORIA ROAD,TURN LEFT INTO LOV DRIVE AVENUE INTO NELLMAPIUS. DROP OFF AND LOAD.

RETURN BACK THE SAME ROUTES.

7.2.1.4 DENNEBOOM/MAMELODI EAST TAXI RANK (Origin), Cullinan (Oak Ave & R513) (Destination) -GPTSH(MATA)1930(1001QA1000Q210120460)FROM DENNEBOOM/ MAMELODI EAST TAXI RANK LOAD, TURN RIGHT INTO TSAMAYA ROAD, PROCEED AND TURN LEFT INTO BAVIAAN ROAD, PROCEED AND RIGHT INTO CULLINAN ROAD, PROCEED STRAIGHT INTO CULLINAN SHOPPING CENTRE DROP OFF AND LOAD, AND RETURN BACK SAME ROUTE TO DENNEBOOM /MAMELODI EAST TAXI RANK.

3) PO BOX 1004, MAKAPANSTAD, TSHWANE, 0404 SOSHANGUVE LOCAL & LONG DISTANCE TAXI

Gazette Number: GPGTSHW 624 (26 Mar 2013)

- 1) AOGPGP0112978 2) JN KEKANA 7101315380088 3
- 4) LGPGP0134305 Transfer of OL

6)

- 7.1.) Proposed List of Routes
- 7.1.1.) Minibus taxi-type service
- 7.1.1.1. RIET-GAT TAXI RANK (MABOPANE) (Origin), PRETORIA BLOED STREET RETAIL PARK MAIN TAXI RANK (Destination) - GPTSH(SOLLDTA)3505(1001KJ1001MX00056687)FROM RIETGAT MAIN TAXI RANK, LOAD, TURN RIGHT INTO BUITERKANT STREET, PROCEED AND TURN LEFT INTO COMMISIONER STREET, PROCEED STRAIGHT INTO R80, PROCEED STRAIGHT AND TURN RIGHT INTO DF MALAN ROAD, TURN LEFT INTO BOOM STREET, OFFLOAD, TURN RIGH INTO SCHURBAT STREET, DROP OFF ONLY, TURN LEFT INTO VERMEULEN STREET, DROP OFF, TURN LEFT INTO VAN DER- WALT STREET, DROP OFF ONLY, TURN RIGHT INTO BOOM STREET, DROP OFF, TURN RIGHT INTO PRINSLO STREET, TURN RIGHT INTO BLOED STREET, PROCEED AND TURN RIGHT INTO BLOED STREET RETAIL PARK MAIN TAXI RANK. DROP OFF AND LOAD.

RETURN : FROM BLOED MAIN TAXI RANK, LOAD, TURN RIGHT INTO BLOED STREET, TURN RIGHT INTO DF MALAN ROAD, TURN LEFT INTO R80, PROCEED STRAIGHT INTO COMMISSIONER STREET, PROCEED AND TURN RIGHT INTO BUITERKANT STREET, PROCEED AND TURN LEFT IINTO RIETGAT MAIN TAXI RANK. DROP OFF.

ASSOCIATION

5) 1 x 14 (Seating)

7.1.1.2. RIET-GAT TAXI RANK (MABOPANE) (Origin), PRETORIA BLOED STREET RETAIL PARK MAIN TAXI RANK (Destination) - GPTSH(SOLLDTA)3505.A1(1001KJ1001MX00056690)A1 ALTERNATIVE:A1 FROM RIETGAT MAIN TAXI RANK, LOAD, TURN RIGHT INTO BUITERKANT STREET, PROCEED AND TURN LEFT INTO COMMISIONER STREET, PROCEED STRAIGHT INTO R80, PROCEED STRAIGHT AND TURN RIGHT INTO DF MALAN ROAD, TURN LEFT INTO BOOM STREET, OFFLOAD, TURN RIGHT INTO SCHUBARD STREET, OFFLOAD, TURN LEFT INTO VERMEULEN STREET, OFFLOAD, TURN LEFT INTO DU TOIT STREET, OFFLOAD, PROCEED AND TURN LEFT INTO BLOED STREET, OFFLOAD, PROCEED AND TURN RIGHT INTO BLOED STREET RETAIL PARK MAIN TAXI RANK, DROP OFF AND LOAD.

RETURN :

FROM BLOED MAIN TAXI RANK, LOAD, TURN RIGHT INTO BLOED STREET, TURN RIGHT INTO DF MALAN ROAD, TURN LEFT INTO R80, PROCEED STRAIGHT INTO COMMISSIONER STREET, PROCEED AND TURN RIGHT INTO BUITERKANT STREET, PROCEED AND TURN LEFT IINTO RIETGAT MAIN TAXI RANK. DROP OFF.

7.1.1.3. RIET-GAT TAXI RANK (MABOPANE) (Origin), PRETORIA BLOED STREET RETAIL PARK MAIN TAXI RANK (Destination) - GPTSH(SOLLDTA)3505.A4(1001KJ1001MX00056702)ALTERNATIVE:A4 FROM RIETGAT MAIN TAXI RANK, LOAD, TURN RIGHT INTO BUITERKANT STREET, PROCEED AND TURN LEFT INTO COMMISIONER STREET, PROCEED STRAIGHT INTO R80, PROCEED AND TURN RIGHT INTO DF MALAN ROAD, TURN LEFT INTO BOOM STREET, OFFLOAD, PROCEED AND TURN RIGHT INTO PAUL KRUGER, OFFOAD, TURNLEFT INTO VERMEULIN STREET, OFFLOAD, TURN LEFT INTO VANDER WALT STREET, OFFLOAD, TURN RIGHT INTO BOOM STREET, OFFLOAD, TURN RIGHT INTO PRINSLO STREET, PROCEED AND TURN RIGHT INTO BLOED STREET RATEIL PARK MAIN TAXI RANK.

RETURN:

FROM BLOED MAIN TAXI RANK, LOAD, TURN RIGHT INTO BLOED STREET, TURN RIGHT INTO DF MALAN ROAD, TURN LEFT INTO R80, PROCEED STRAIGHT INTO COMMISSIONER STREET, PROCEED AND TURN RIGHT INTO BUITERKANT STREET, PROCEED AND TURN LEFT IINTO RIETGAT MAIN TAXI RANK. DROP OFF.

7.1.1.4. RIET-GAT TAXI RANK (MABOPANE) (Origin), PRETORIA BLOED STREET RETAIL PARK MAIN TAXI RANK (Destination) - GPTSH(SOLLDTA)3505.A5(1001KJ1001MX00056709)ALTERNATIVE :A5 FROM RIETGAT MAIN TAXI RANK, LOAD, TURN RIGHT INTO BUITERKANT STREET, PROCEED AND TURN LEFT INTO COMMISIONER STREET, PROCEED STRAIGHT INTO R80, PROCEED AND OFF-RAMP LEFT INTO BREMMER STREET, OFFLOAD, PROCEED AND TURN LEFT INTO MOOT STREET, OFFLOAD, TURN RIGHT INTO DF MALAN ROAD, OFFLOAD, PROCEED AND TURN LEFT INTO BOOM STREET, OFFLOAD, PROCEED AND TURN RIGHT INTO PRINSLO STREET, OFFLOAD, TURN RIGHT INTO BLOED STREET, PROCEED AND TURN RIGHT INTO BLOED STREET MAIN TAXI RANK.

RETURN :

FROM BLOED MAIN TAXI RANK, LOAD, TURN RIGHT INTO BLOED STREET, TURN RIGHT INTO DF MALAN ROAD, TURN LEFT INTO R80, PROCEED STRAIGHT INTO COMMISSIONER STREET, PROCEED AND TURN RIGHT INTO BUITERKANT STREET, PROCEED AND TURN LEFT IINTO RIETGAT MAIN TAXI RANK. DROP OFF. 7.1.1.5. RIET-GAT TAXI RANK (MABOPANE) (Origin), PRETORIA BLOED STREET RETAIL PARK MAIN TAXI RANK (Destination) - GPTSH(SOLLDTA)3505.A2(1001KJ1001MX00056712)ALTERNATIVE: FROM RIETGAT MAIN TAXI RANK, LOAD, TURN RIGHT INTO BUITERKANT STREET, PROCEED AND TURN LEFT INTO COMMISIONER STREET, PROCEED STRAIGHT INTO R80, PROCEED STRAIGHT AND TURN RIGHT INTO DF MALAN, TURN LEFT INTO BOOM STREET, DROP OFF, TURN RIGH INTO SCHURBAT STREET, DROP OFF ONLY, TURN LEFT INTO VERMEULEN STREET, DROP OFF, PROCEED STRAIGHT AND TURN LEFT INTO BEATRIX STREET, DROP OFF, TURN RIGHT INTO DR SAVAGE ROAD, DROP OFF, PROCEED AND TURN RIGHT INTO BLOED STREET, DROP OFF, PROCEED AND TURN RIGHT INTO BLOED STREET MAIN TAXI RANK, DROP OFF AND LOAD.

RETURN:

FROM BLOED MAIN TAXI RANK, LOAD, TURN RIGHT INTO BLOED STREET, TURN RIGHT INTO DF MALAN ROAD, TURN LEFT INTO R80, PROCEED STRAIGHT INTO COMMISSIONER STREET, PROCEED AND TURN RIGHT INTO BUITERKANT STREET, PROCEED AND TURN LEFT IINTO RIETGAT MAIN TAXI RANK. DROP OFF.

7.1.1.6. RIET-GAT TAXI RANK (MABOPANE) (Origin), PRETORIA BLOED STREET RETAIL PARK MAIN TAXI RANK (Destination) - GPTSH(SOLLDTA)3505.A3(1001KJ1001MX00056713)ALTERNATIVE : FROM RIETGAT MAIN TAXI RANK, LOAD, TURN RIGHT INTO BUITERKANT STREET, PROCEED AND TURN LEFT INTO COMMISIONER STREET, PROCEED UNTIL R80, PROCEED STRAIGHT AND TURN RIGHT INTO DF MALAN ROAD, TURN LEFT INTO BOOM STREET, OFFLOAD, TURN RIGHT INTO SCHURBAT STREET, DROP OFF ONLY, TURN LEFT INTO VERMEULEN STREET, OFFLOAD, PROCEED AND TURN LEFT INTO BEATRIX STREET, OFFLOAD, PROCEED AND TURN LEFT INTO PROES STREET, OFFLOAD, TURN RIGHT INTO DU TOIT STREET, OFFLOAD, PROCEED STRAIGHT AND JOIN BLOED STREET, TURN RIGHT INTO BLOED STREET MAIN TAXI RANK. DROP OFF AND LOAD.

RETURN :

FROM BLOED MAIN TAXI RANK, LOAD, TURN RIGHT INTO BLOED STREET, TURN RIGHT INTO DF MALAN ROAD, TURN LEFT INTO R80, PROCEED STRAIGHT INTO COMMISSIONER STREET, PROCEED AND TURN RIGHT INTO BUITERKANT STREET, PROCEED AND TURN LEFT IINTO RIETGAT MAIN TAXI RANK. DROP OFF.

7.1.1.7. RIET-GAT TAXI RANK (MABOPANE) (Origin), PRETORIA BELLE OMBRE MAIN TAXI RANK (Destination) -GPTSH(SOLLDTA)3506(1001KJ1001R800056714)FROM RIETGAT MAIN TAXI RANK, LOAD, TURN RIGHT INTO BUITERKANT STREET, PROCEED AND TURN LEFT INTO COMMISIONER STREET, PROCEED STRAIGHT INTO R80, OFF RAMP AND TURN LEFT INTO BREMMER STREET, OFFLOAD, PROCEED AND TURN LEFT INTO MOOT STREET, OFFLOAD, TURN RIGHT INTO DF MALAN ROAD, OFFLOAD, PROCEED AND TURN LEFT INTO BOOM STREET, OFFLOAD, PROCEED AND TURN LEFT INTO PORTGITER STREET, OFFLOAD, PROCEED AND TURN RIGHT INTO BELLE OMBRE PLAZA MAIN TAXI RANK, DROP OFF AND LOAD.

RETURN :

FROM BELLE OMBRE PLAZA MAIN TAXI RANK, LOAD, PROCEED STRAIGHT INTO SCHUBARD STREET, TURN RIGHT INTO BLOED STREET, PROCEED AND TURN RIGHT INTO DF MALAN ROAD, PROCEED AND TURN LEFT INTO R80, PROCEED STRAIGHT INTO COMMISSIONER STREET, OFFLOAD, PROCEED AND TURN RIGHT INTO BUITERKANT STREET, OFFLOAD, PROCEED AND TURN LEFT INTO RIETGAT MAIN TAXI RANK.

7.1.1.8. RIET-GAT TAXI RANK (MABOPANE) (Origin), BELLE OMBRE STATION MAIN TAXI RANK (Destination) -GPTSH(SOLLDTA)3506.A1(1001KJ1001RA00056715)ALTERNATIVE:

FROM RIETGAT MAIN TAXI RANK, LOAD, TURN RIGHT INTO BUITERKANT STREET, PROCEED AND TURN LEFT INTO COMMISIONER STREET, PROCEED STAIGHT INTO R80, OFF RAMP AND TURN LEFT INTO BREMMER STREET, OFFLOAD, PROCEED AND TURN LEFT INTO MOOT STREET, OFFLOAD, TURN RIGHT INTO DF MALAN ROAD, OFFLOAD, PROCEED AND TURN LEFT INTO BOOM STREET, OFFLOAD, PROCEED AND TURN LEFT INTO COWIE STREET, PROCEED AND TURN RIGHT INTO BELLE OMBRE STATION MAIN TAXI RANK, DROP OFF AND LOAD.

RETURN:

FROM BELLE OMBRE MAIN TAXI RANK, LOAD, TURN LEFT INTO COWIE STREET, TURN RIGHT INTO BLOED STREET, PROCEED AND TURN RIGHT INTO DF MALAN ROAD, TURN LEFT INTO MABOPANE HIGH-WAY (R80), PROCEED STAIGHT INTO COMMISIONER STREET, OFFLOAD, PROCEED AND TURN RIGHT INTO BUITERKANT STREET, OFFLOAD, PROCEED AND TURN LEFT INTO RIETGAT MAIN TAXI RANK, DROP OFF AND LOAD.

7.1.1.9. RIET-GAT TAXI RANK (MABOPANE) (Origin), PRETORIA BLOED STREET RETAIL PARK MAIN TAXI RANK (Destination) - GPTSH(SOLLDTA)3507(1001KJ1001MX00056716)FROM RIETGAT MAIN TAXI RANK, LOAD, TURN RIGHT INTO BUITERKANT STREET, PROCEEED AND TURN LEFT INTO COMMISIONER STREET, PROCEED STRAIGHT INTO R80, TURN LEFT INTO MOPANE ROAD, TURN RIGHT INTO SOUTPAN ROAD (M35), OFFLOAD, PROCEEED TO ONDERSTERPOORT HOSPITAL, OFFLOAD, TURN LEFT INTO R566, PROCEED AND TURN RIGHT INTO M1 SOUTH, PROCEED TO PRETORIA ROAD, DROP OFF AND LOAD, PROCEED AND TURN RIGHT INTO PAUL KRUGER STREET, OFFLOAD AND LOAD, TURN LEFT INTO BOOM STREET, OFFLOAD, TURN RIGHT INTO PRINSLOO STREET, OFFLOAD, TURN RIGHT INTO BLOED STREET, PROCEED AND TURN RIGHT INTO BLOED STREET MAIN TAXI RANK, DROP OFF AND LOAD.

RETURN:

FROM BLOED STREET MAIN TAXI RANK, LOAD, TURN RIGHT INTO BLOED STREET, TURN RIGHT INTO PAUL KRUGER STREET, PROCEED STRAIGHT INTO MANSFIELD ROAD OR PAULKRUGER STREET, OFFLOAD, PROCEED AND STRAIGHT INTO DF MALAN ROAD, TURN LEFT INTO R566, TURN RIGHT INTO M35 (SOUTPAN ROAD), OFFLOAD, TURN LEFT INTO MOPANE ROAD, OFFLOAD, TURN RIGHT INTO COMMISIONER STREET, OFFLOAD, PROCEED AND TURN RIGHT INTO BUITERKANT STREET, OFFLOAD, PROCEED AND TURN LEFT INTO RIETGAT MAIN TAXI RANK.

7.1.1.1 RIET-GAT TAXI RANK (MABOPANE) (Origin), PRETORIA BLOED STREET RETAIL PARK MAIN TAXI RANK (Destination) - GPTSH(SOLLDTA)3507.A1(1001KJ1001MX00056717)ALTERNATIVE: FROM RIETGAT MAIN TAXI RANK, LOAD, TURN RIGHT INTO BUITERKANT STREET, PROCEEED, TURN LEFT INTO COMMISIONER STREET, PROCEED STRAIGHT INTO R80, TURN LEFT INTO MOPANE ROAD, TURN RIGHT INTO SOUTPAN ROAD (M35), OFFLOAD, PROCEEED TO ONDERSTERPOORT HOSPITAL, OFFLOAD, TURN LEFT INTO R556, PROCEED AND TURN RIGHT INTO M1, PROCEED AND PASS PRETORIA ROAD, DROP OFF AND LOAD, PROCEED AND TURN RIGHT INTO PAUL KRUGER STREET, DROP OFF AND LOAD, PROCEED AND TURN LEFT INTO VERMEULIN STREET, OFFLOAD, TURN LEFT INTO VAN DER WALT STREET, OFFLOAD, TURN RIGHT INTO BOOM STREET, OFFLOAD, TURN RIGHT INTO PRINSLOO STREET, OFFLOAD, PROCEED AND TURN RIGHT INTO BLOED STREET RETAIL PARK MAIN TAXI RANK, DROP OFF AND LOAD.

RETURN:

FROM BLOED STREET MAIN TAXI RANK, LOAD, TURN RIGHT INTO BLOED STREET, TURN RIGHT INTO PAUL KRUGER STREET, PROCEED STRAIGHT INTO MANSFIELD ROAD OR PAUL KRUGER STREET, PROCEED STRAIGHT INTO DF MALAN ROAD, TURN LEFT INTO R566, TURN RIGHT INTO M35 SOUTPAN ROAD, OFFLOAD, TURN LEFT INTO MOPANE ROAD, OFFLOAD, TURN RIGHT INTO COMMISIONER STREET, OFFLOAD, PROCEED AND TURN RIGHT INTO BUITERKANT STREET OFFLOAD, PROCEED AND TURN LEFT INTO RIETGAT MAIN TAXI RANK.

ALTERNATIVE RETURN:

FROM BLOED STREET MAIN TAXI RANK, LOAD, TURN RIGHT INTO BLOED STREET, TURN RIGHT INTO PAUL KRUGER STREET, PROCEED STRAIGHT INTO MANSFIELD ROAD OR PAULKRUGER STREET, PROCEED STRAIGHT INTO DF MALAN ROAD, TURN LEFT INTO R566, PROCEED STRAIGHT AND TURN LEFT INTO R80, PROCEED STRAIGHT INTO COMMISINER STREET, OFFLOAD, TURN RIGHT INTO BUITERKANT STREET, OFFLOAD, PROCEED AND TURN LEFT INTO RIETGAT MAIN TAXI RANK.

7.1.1.1 RIET-GAT TAXI RANK (MABOPANE) (Origin), PRETORIA BLOED STREET RETAIL PARK MAIN TAXI RANK (Destination) - GPTSH(SOLLDTA)3507.A2(1001KJ1001MX00056718)ALTERNATIVE: FROM RIETGAT MAIN TAXI RANK, LOAD, TURN RIGHT INTO BUITERKANT STREET, PROCEED AND TURN RIGHT INTO RUTH FIRST ROAD, TURN LEFT INTO M17, PROCEED TO EXTENSIONS 10, 11, 12, 13, 14, 16, 17, LOAD, PROCEED AND TURN LEFT INTO MEDUNSA ROAD, LOAD, TURN RIGHT INTO ROSSLYN ROAD, LOAD, PROCEED AND TURN LEFT INTO RANKAKATA ROAD, LOAD, TURN RIGHT INTO VANDER- HOOF ROAD, DROP OFF ONLY, TURN LEFT INTO RANKAKATA ROAD, LOAD, TURN LEFT INTO VANDER- HOOF ROAD, DROP OFF ONLY, TURN LEFT INTO MOOT STREET, OFFLOAD, PROCEED AND TURN RIGHT INTO DF MALAN ROAD, PROCEED AND TURN LEFT INTO BOOM STREET, OFFLOAD, PROCEED AND TURN RIGHT INTO ANDRIES STREET, OFFLOAD, TURN LEFT INTO VERMEULEN STREET, OFFLOAD, TURN LEFT INTO DU TOIT STREET, OFFLOAD, TURN LEFT INTO BLOED STREET, PROCEED AND TURN RIGHT INTO BLOED STREET RETAIL PARK MAIN TAXI RANK. OFFLOAD AND LOAD.

RETURN:

FROM BLOED STREET MAIN TAXI RANK, LOAD, TURN RIGHT INTO BLOED STREEET, TURN RIGHT INTO DF MALAN ROAD, TURN LEFT INTO MOOT STREET, PROCEED TO DASPOORT SHOPPING CENTRE, OFFLOAD AND LOAD, PROCEED STRAIGHT INTO BREMMER ROAD, PROCEED AND TURN LEFT INTO R80 (MABOPANE), PROCEED, OFF-RAMP AND TURN LEFT INTO HEBRON ROAD (M20), OFFLOAD, TURN LEFT INTO M17, OFFLOAD, TURN LEFT INTO EXTENTIONS 10,11,12,13,14,15,16,17, DROP OFF, TURN RIGHT INTO M17, PROCEED AND TURN RIGHT INTO RUTH FIRST ROAD, PROCEED AND TURN LEFT INTO BUITEKANT STREET, PROCEED AND TURN LEFT INTO RIETGAT MAIN TAXI RANK, OFFLOAD AND LOAD.

7.1.1.1 RIET-GAT TAXI RANK (MABOPANE) (Origin), PRETORIA BLOED STREET RETAIL PARK MAIN TAXI RANK (Destination) - GPTSH(SOLLDTA)3507.A3(1001KJ1001MX00056719)ALTERNATIVE: FROM RIETGAT MAIN TAXI RANK, LOAD, TURN RIGHT INTO BUITEKANT STREET, PROCEED AND TURN LEFT INTO RUTH FIRST ROAD, PROCEED TO BLOCK UU, WW, LKK, LOAD, PROCEED AND TURN LEFT INTO M20, LOAD, TURN RIGHT INTO BLOCK XX, LOAD, TURN RIGHT INTO THAPELO KHUNGWANA FUNERAL PARLOUR, LOAD, TURN RIGHT WITHIN BLOCK XX AND PROCEED TO WHITE HOUSE, LOAD, PROCEED TO BIG TIME CELL C, LOAD, TURN RIGHT INTO LETLAPENG PASSAGE, LOAD, TURN LEFT NEXT TO MASHIPISANE SHOP, LOAD, TURN RIGHT INTO UMPHOKO STREET, LAOD, TURN RIGHT INTO UMPHAFA STREET, LAOD, TURN LEFT INTO RETHUSASECHABA TUCK SHOP, LOAD, PROCEED TO THANDABANTU TUCK SHOP, LOAD, TURN AT PAULINE TACK SHOP, LOAD, TURN RIGHT INTO M20, TURN LEFT INTO R80, PROCEED AND TURN RIGHT INTO DF MALAN ROAD, TURN LEFT INTO BOOM STREET, OFFLOAD, TURN RIGHT INTO PRINSLOO STREET, OFFLOAD, TURN RIGHT INTO BLOED STREET, OFFLOAD, PROCEED AND TURN RIGHT INTO BLOED STREET MAIN TAXI RANK. OFFLOAD AND LOAD.

RETURN:

FROM BLOED STREET MAIN TAXI RANK, LOAD, TURN RIGHT INTO BLOED STREET, TURN RIGHT INTO DF MALAN ROAD, TURN LEFT INTO R80, PROCEED AND TURN LEFT INTO M20 (HEBRON ROAD), TURN LEFT INTO BLOCK XX, OFFLOAD, TURN RIGHT INTO THAPELO KHUNGWANA FUNERAL PARLOUR, OFFLOAD, TURN RIGHT AND PROCEED STRAIGHT TO WHITE HOUSE, OFFLOAD, PROCEED TO BIG TIME CELL C, OFFLOAD, TURN RIGHT AND TURN LEFT INTO LETLAPENG, OFFLOAD, TURN LEFT NEXT TO MASHIPISANE SHOP, OFFLOAD, TURN RIGHT INTO UMPHOKO STREET, OFFLOAD, TURN RIGHT INTO UMPHAFA STREET, OFFLOAD, TURN LEFT AND RIGHT INTO RETHUSASECHABA TUCK SHOP, OFFLOAD, PROCEED TO THANDABANTU TUCK SHOP OFFLOAD, MAKE A U-TURN TURN AT PAULINE TACK SHOP, TURN LEFT INTO M20, PROCEED AND TURN RIGHT INTO BLCKS UU AND WW, PROCEED STRAIGHT INTO BUITEKANT STREET, PROCEED AND CROSS COMMISSIONER STREET, PROCEED AND TURN LEFT INTO RIETGAT MAIN TAXI RANK. OFFLOAD AND LOAD.

7.1.1.1 RIET-GAT TAXI RANK (MABOPANE) (Origin), GA-RANKUWA GEORGE MUKHARI HOSPITAL TAXI RANK (Destination) - GPTSH(SOLLDTA)3522.A1(1001KJ1001ON00056740)ALTERNATIVE: FROM RIETGAT MAIN TAXI RANK, LOAD, TURN RIGHT INTO BUITERKANT STREET, PROCEED AND TURN RIGHT INTO COMMISIONER STREET, PROCEED UNTIL WALTER GARAGE, TURN LEFT BETWEEN BLOCK A AND B, PROCEED UNTIL OLD BUS TERMINUS, TURN LEFT AND PROCEED AND PROCEED AND TURN RIGHT INTO LOVEDAY STREET AT TRAFFIC CIRCLE, TURN LEFT INTO MORULA SUN ROAD, PROCEED TO HEBRON ROAD, DROP OFF ONLY, PROCEED AND TURN LEFT INTO OK SHOPPING CENTRE, DROP OFF ONLY, PROCEED STRAIGHT AND JOIN GEORGE MOKHARI ROAD, PROCEED STRAIGHT AND TURN LEFT INTO GEORGE MOKHARI HOSPITAL MAIN TAXI RANK. DROP OFF AND LOAD, RETURN BACK USING SAME ROUTE.

- 1) AOGPGP0112972 2) RD MATABANE 8211220466085 0
- 4) LGPGP0132596 Transfer of OL

7.1.) Proposed List of Routes7.1.1.) Minibus taxi-type service

6)

- 3) 114 CILLIERS STREET, SUNNYISDE, TSHWANE, 0002 Mamelodi Local Long Distance Taxi Association
 5) 1 x 15 (Seating)
- Gazette Number: GPGTSHW 624 (26 Mar 2013)
- 7.1.1.1. DENNEBOOM STATION MAIN TAXI RANK (Origin), BELLE OMBRE MAIN TAXI RANK (Destination) -GPTSH(MALLDTA)2001(1001MY1001R900056743)FROM DENNEBOOM STATION MAIN TAXI RANK, LOAD, TURN LEFT INTO TSAMAYA ROAD, PROCEED INTO STORMVOEL ROAD, PROCEED TO WATLOO STATION, OFFLOAD AND LOAD, PROCEED TO EERSTERUS STATION, OFFLOAD AND LOAD, PROCEED TO EASTLY SHOPPING CENTER, OFFLOAD AND LOAD, PROCEED AND TURN LEFT INTO C.R SWART AVENUE, PROCEED TO KILNER PARK SHOPPING CENTER, OFFLOAD AND LOAD, PROCEED AND TURN RIGHT INTO SOUTPANSBERG ROAD, OFFLOAD AND LOAD, PROCEED TO QUEENSWOOD SHOPPING CENTER, OFFLOAD AND LOAD, PROCEED TO RIETEN DALE OLD AGE HOSPITAL, OFFLOAD AND LOAD, PROCEED STRAIGHT INTO DOCTOR SAVAGE ROAD, TURN RIGHT INTO BLOED STREET, PROCEED TO BLOED STREET TAXI RANK, OFFLOAD, PROCEED AND TURN RIGHT INTO JERUSALEM STREET, OFFLOAD, TURN RIGHT INTO BOOM STREET, OFFLOAD, PROCEED TO MARABASTAD/BELLE OMBRE MAIN TAXI RANK, OFFLOAD AND LOAD, RETURN BACK USING THE SAME ROUTE.
- 7.1.1.2. DENNEBOOM STATION MAIN TAXI RANK (Origin), BELLE OMBRE MAIN TAXI RANK (Destination) -GPTSH(MALLDTA)2001.A1(1001MY1001R900056746)FROM DENNEBOOM STATION MAIN TAXI RANK, LOAD, TURN LEFT INTO TSAMAYA ROAD, PROCEED INTO STORMVOEL ROAD, PROCEED TO WATLOO STATION, OFFLOAD AND LOAD, PROCEED TO EERSTERUS STATION, OFFLOAD AND LOAD, PROCEED TO EASTLY SHOPPING CENTER, OFFLOAD AND LOAD, PROCEED AND TURN LEFT INTO C.R SWART AVENUE, PROCEED INTO MICHEAL BRINK STREET, PROCEED TO VILLERIA, DROP OFF AN DLOAD, PROCEED TO GEZINA, DROP OFF AND LOAD, PROCEED AND TURN LEFT INTO HF VERWOERD 9TH AVENUE, DROP OFF AND LOAD, TURN RIGHT INTO DOCTOR SAVAGE ROAD, PROCEED TO HF VERWOERD HOSPITAL, DROP OFF AND LOAD, PROCEED AND TURN RIGHT INTO BLOED STREET, PROCEED TO PRINSLOO TAXI RANK, OFFLOA, PROCEED AND TURN RIGHT INTO JERUSALEM STREET, PROCEED AND TURN RIGHT INTO BOOM STREET, OFFLOAD, PROCEED TO MARABASTAD/BELLE OMBRE MAIN TAXI RANK, OFFLOAD AND LOAD,

RETURN ROUTE:

FROM MARABASTAD/BELLE OMBRE MAIN TAXI RANK, LOAD, TURN LEFT INTO BOOM STREET, TURN LEFT INTO VOORTEKKER ROAD, PROCEED AND TURN RIGHT INTO FREDERIKA STREET, OFFLOAD AND LOAD, TURN RIGHT INTO FRATES STRET, PROCEED AND TURN LEFT INTO MICHAEL BRINK STREET, OFFLOAD AND LOAD,... CONTINUE USING SAME ROUTE AS TAKEN WHEN COMING TO BELLE OMBRE, ALL THE WAY BACK TO DENNEBOOM STATIO MAIN TAXI RANK.

7.1.1.3. DENNEBOOM STATION MAIN TAXI RANK (Origin), Pretorius & Van Der Waldt (Pretorius & Van Der Waldt) (Destination) - GPTSH(MALLDTA)2002(1001MY1000L800056748)FROM DENNEBOOM STATION MAIN TAXI RANK, LOAD, TURN LEFT INTO MASAKHANE ROAD, PROCEED STRAIGHT INTO WATLOO ROAD, TURN RIGHT INTO PRETORIA STREET, PROCEED TO SILVERTON, OFFLOAD AND LOAD, PROCEED STRAIGHT INTO CHURCH STREET, OFFLOAD AND LOAD, PROCEED AND TURN RIGHT INTO VAN DER WALT STREET, OFFLOAD AND LOAD.

RETURN ROUTE:

FROM PRETORIA VAN DER WALT STREET INFORMAL TAXI, LOAD, TURN RIGHT INTO BOOM STREET, TURN RIGHT INTO PRINSLOO STREET, PROCEED AND TURN LEFT INTO CHURCH STREET,...PROCEED USING THE SAME ROUTE BACK TO DENNEBOOM STATION MAIN TAXI RANK.

7.1.1.4. DENNEBOOM STATION MAIN TAXI RANK (Origin), MAMELODI DENNEBOOM TAXI RANK (Destination) -GPTSH(MALLDTA)2003(1001MY1001KB00056749)FROM DENNEBOOM TAXI RANK LOAD AND PROCEED AND TURN RIGHT INTO TSAMAYA, PROCEED AND TURN RIGHT INTO BUFFERZONE SECTION, OFFLOAD AND LOAD, PROCEED TO IKAGENG SECTION, OFFLOAD AND LOAD, PROCEED TO EXTENTION 6, OFFLOAD AND LOAD ALL THE WAY, PROCEED TO EXTENTION 5, OFFLOAD AND LOAD.

RETURN ROUTE, FROM EXTENTION 5 TO DENNEBOOOM, FROM EXTENTION FIVE LOAD, RETURN USING THE SAME ROUTE, LOADING AND OFFLOADNG ALL THE WAY.

7.1.1.5. DENNEBOOM STATION MAIN TAXI RANK (Origin), MAMELODI DENNEBOOM TAXI RANK (Destination) -GPTSH(MALLDTA)2004(1001MY1001KB00056750)FROM DENNEBOOM TAXI RANK , LOAD AND TURN RIGHT INTO TSAMAYA ROAD , OFFLOAD AND LOAD , PROCEED TO MAHUBE VALLEY , TURN RIGHT INTO BOKAMOSO ROAD , OFFLOAD AND LOAD , PROCEED AND TURN RIGHT INTO HECTOR PETERSON STREET , OFFLOAD AND LOAD , PROCEED AND TURN LEFT INTO TSAMAYA ROAD , OFFLOADN AND LOAD ALONG THE WAY ,AND

1

TURN LEFT INTO DENNEBOOM TAXI RANK, OFFLOAD AND LOAD.

RETURN USING SAME ROUTE

7.1.1.6. DENNEBOOM STATION MAIN TAXI RANK (Origin), MAMELODI DENNEBOOM TAXI RANK (Destination) -GPTSH(MALLDTA)2005(1001MY1001KB00056751)FROM DENNEBOOM TAXI RANK TURN RIGHT INTO TSAMAYA ROAD, PROCEED AND TURN RIGHT INTO SHILOVANE STREET, PROCEED AND TURN LEFT INTO HANS STRYDOM STREET, PROCEED AND TURN RIGHT INTO HECTOR PETERSON, PROCEED AND PASS PHASE 5 SECTION, PROCEED TO SECTION 11, OFFLOAD AND LOAD, PROCEED TO SECTION EXTENTION 22, OFFLOAD AND LOAD AFTER TRAFFIC CIRCLE MAKE A U-TURN INTO HECTOR PETERSON AND RETURN USING THE SAME ROUTE.

Gazette Number:

- 1) AOGPGP0112970 2) BS DIMPE 7910285394089
- 3) 1059 VAN DER HOF ROAD, PRETORIA, TSHWANE, 0120 SIMUNYE TAXI ASSOCIATION
 5) 1 x 22 (Seating)

GPGTSHW 624 (26 Mar 2013)

1

- 4) LGPGP0161690 Transfer of OL
- 6)
- 7.1.) Proposed List of Routes
- 7.1.1.) Minibus taxi-type service
- 7.1.1.1. BELLE OMBRE MAIN TAXI RANK (Origin), Burgersfort Taxi Rank (Destination) -
 - GPTSH(SITA)3401(1001R95000ZA10120851)FROM BELLE OMBRE RANK LOAD, TURN RIGHT INTO SHUBART STREET, TURN LEFT INTO SCHOEMAN STREET AND JOIN N4, PROCEED STRAIGHTAND OFF RAMP IN MIDDLEBURG R35, TURN RIGHT INTO ROSENEKAL OFF LOAD, PROCEED STRAIGHT ON R555, TO STEEL POORT OFF LOAD, TURN RIGHT INTO R37, PROCEED STRAIGHT AND TURN LEFT INTO BURGERSFORT TAXI RANK DROP OFF AND LOAD AND RETURN BACK SAME ROUTE STRAIGHT INTO PRETORUIS STREET TURN LEFT INTO MANDELA STREET AND TURN RIGHT INTO SKINNER STREET, AND TURN RIGHT INTO ANDRIES STREET, TURN RIGHT INTO SCHEIDING STREET, AND TURN RIGHT INTO BOSMAN STREET, OFF LOAD AND TURN LEFT INTO PRETORIUS STREET, TURN RIGHT INTO POTGIETER STREET AND PROCEED STREAIGHT INTO POTGIETER STREET AND PROCEED STRAIGHT INTO BELLE OMBRE TAXI RANK
- 7.1.1.2. BELLE OMBRE MAIN TAXI RANK (Origin), Giyani Taxi Rank (Destination) -GPTSH(SITA)3402(1001R95001EP10120852)FROM GIYANE TAXI RANK LOAD, TURN RIGHT INTO SHIRBART STREET, TURN LEFT INTO SCHOEMAN STREET, JOIN N1 NORTH, PROCEED STRAIGHT INTO BAKWENA PLAZA TOLL GATE, PROCEED STRAIGHT INTO CAROUSEL PLAZA, TURN LEFT INTO R101 IN VAN RENSBURG, PROCEED STRAIGHT INTO PHIPHIRUST, PROCEED ON N1 THROUGH PIETERSBURG, OFF RAMP INTO GROBLERS STREET TURN LEFT INTO MARKET STEET, JOIN N1 STREET TO MATOKS, OFF LOAD AT MASUBELELE TAXI RANK PROCEED STRAIGHT INTO RAMOKGOPA ROAD, OFF RAMP INTO MOEKETSI ROAD, JOIN R81, PROCEED STRAIGHT INTO GIYANE SHELL GARAGE AND PROCEED STRAIGHT INTO GIYANE TAXI RANK OFF LOAD AND LOAD AND RETURN BACK SAME ROUTE UNTIL N1, JOIN N2 NORTH PRETORIA STREET AND TURN LEFT INTO NELSON MANDELA DRIVE, TURN RIGHT INTO SKINNER STREET, TURN LEFT INTO ANDRIES STREET, TURN RIGHT INTO SCHEIDING STREET, TURN RIGH INTO BOSMAN STREET OFF LOAD, TURN LEFT INTO PRETIORIUS STREET, TURN RIGHT INTO POTGIETER STREET, OFF LOAD AT BELLE OMBRE TAXI RANK.
- 7.1.1.3. PRETORIA BLOED STREET MAIN TAXI RANK (Origin), Marapyane (Dr J S Moroka Rural) (Destination) -GPTSH(SITA)3403(10010L8201M610120853)FROM PRETORIA BLOED WEST TAXI RANK LOAD, TURN LEFT INTO VAN DER WALT AND TURN RIGHT INTO BOOM STREET, TURN LEFT INTO DR SALVAGE, PROCEED STRAIGHT INTO SOUTPAN ROAD, TURN LEFT INTO C.R. SWART AVENUE, TURN RIGHT INTO STORMVOEL, TURN LEFT INTO N1 NORTH, OFF RAMP INTO PIENAARS RIVER TURN RIGHT INTO RUST DER VENTER, TURN LEFT INTO PANKOP VILLAGE, OFF LOAD, PROCEED STRAIGHT UNTIL PHAKE VILLAGE, OFF LOAD PROCEED STRAIGHT UNTIL MAMEHLAKE VILLAGE, OFF LOAD PROCEED STRAIGHT UNTIL NOKANENG VILLAGE OFF LOAD, PROCEED UNTIL SIABE VILLAGE OFF LOAD PROCEED STRAIGHT AND TURN RIGHT INTO MARAPIYANE TAXI RANK, OFF LOAD AND LAOD AND RETURN BACK THE SAME ROUT UNTIL PRINSLOO STREET. TURN RIGHT INTO BLOED STREET TURN RIGHT INTO RIET STREET, TURN RIGHTI INTO WALKER STREET TURN INTO SCHEIDING STREET AND PROCEED STRAIGHT INTO BOSMAN STREET OFF LOAD AND TURN LEFT INTO BLOED STREET TURN RIGHT AND TURN RIGHT INTO JERUSALEM STREET OFF LOAD AND TURN RIGHT INTO BOOM STRRET TURN LEFT INTO POTGIETER STREET, PROCEED INTO BELL OMBRE STREET OFF LOAD AND RETURN TO BOOM STREET TURN RIGHT INTO BLOEDWEST TAXI RANK.

- 1) AOGPGP0112969 2) LL MKONENI 4903125314089
- 4) not available New OL
- 6)

- 3) 227 ELSIES RIVER STREET, EERSTERUST, TSHWANE, 0022 Menlyn Taxi Association
 5) 1 x 15 (Seating)
- Gazette Number: GPGTSHW 624 (26 Mar 2013)

- 5)
- 7.1.) Proposed List of Routes
- 7.1.1.) Minibus taxi-type service
- 7.1.1.1. LYNWOODRIDGE SHOPPING CENTRE TAXI RANK (TEMPORARY ALLOCATED RANK) (Origin), BELLE OMBRE MAIN TAXI RANK (Destination) - GPTSHBOTA0601(1000MH1001KK00052437)FROM LYNWOODRIDGE SHOPPING CENTRE MAIN TAXI RANK, LOAD, TURN LEFT INTO KERKNESS STREET, PROCEED AND TURN LEFT INTO FRESIA STREET, TURN LEFT INTO JACOSON DRIVE, TURN RIGHT INTO LYNWOOD ROAD, PROCEED STRAIGHT, OFFLOAD AND LOAD UNTIL EASTWOOD STREET, TURN RIGHT AND LEFT INTO PARK STREET, OFFLOAD AND LOAD, PROCEED AND TURN LEFT INTO NELSON MANDELA DRIVE, PROCEED UNTIL WALKER STREET, TURN RIGHT INTO VANDER WALT STREET,(EXCHANGE PASSENGERS), PROCEED STRAIGHT UNTIL BLOED STREET, OFFLOAD AND LOAD, OTHER PROCEED LEFT WITH VISAGIE STREET, AND TURN RIGHT INTO POTGIETER STREET, TURN LEFT INTO BLOED STREET, TUR NRIGHT INTO JERUSALEM STREET, OFFLOAD AND LOAD, TURN RIGHT INTO BOOM STREET, PROCEED STRAIGHT AND TURN LEFT INTO POTGIETER STREET, PROCEED AND ENTER BELLE OMBRE TAXI RANK,OFFLOAD AND LOAD.

RETURN ROUTE:

FROM BELLE OMBRE MAIN TAXI RANK, LOAD, TURN LEFT INTO BOOM STREET, PROCEED INTO SCHUBAART STREET, LEFT INTO STREUBEN STREET, LOAD, TURN RIGHT INTO DU TOIT STREET, TURN RIGHT INTO NELSON MANDELA DRIVE, PROCEED AND TURN LEFT INTO SCHOEMAN STREET, TURN RIGHT INTO PARK STREET, OFFLOAD AND LOAD, TURN RIGHT INTO BENNET STREET, OFFLOAD AND LOAD, PROCEED AND TURN RIGHT INTO DUNKELD STREET, OFFLOAD AND LOAD, TURN RIGHT INTO DUXBERRY STREET, OFFLOAD AND LOAD, PROCEED AND TURN LEFT INTO LYNWOOD ROAD, OFFLOAD AND LOAD, PROCEED AND TURN RTIGHT INTO M11, TURN LEFT INTO M10, TURN LEFT INTO M6 LYNWOOD ROAD, OFFLOAD AND LOAD, TURN RIGHT INTO JACOBSON DRIVE, TURN RIGHT INTO FRESSIA AND ENTER LYNWOOD SHOPPING CENTRE MAIN TAXI RANK. DROP OFF AND LOAD.

7.1.1.2. LYNWOODRIDGE SHOPPING CENTRE TAXI RANK (TEMPORARY ALLOCATED RANK) (Origin), BOSCHKOP TEMPORARY ALLOCATED TAXI RANK (Destination) - GPTSHBOTA0602(1000MH1000MI00052438)FROM LYNWOOD TEMPORARY ALLOCATED TAXI RANK, LOAD, TURN LEFT TO FREESIE STREET, TURN LEFT INTO JACKOBSON DRIVE, TURN LEFT INTO M6 (LYNNWOOD ROAD), PROCEED STRAIGHT TO ZWAVESPORT, OFFLOAD AND LOAD ALONG THE WAY, PROCEED STRAIGHT TO TIEGERPOORT PLOTS, OFFLOAD AND LOAD, PROCEED AND TURN RIGHT INTO R25, TURN LEFT INTO GTA SHOPPING CENTRE, OFFLOAD AND LOAD,

RETURN ROUTE.

FROM BOSCHKOP TEMPORARY ALLOCATED TAXI RANK, LOAD, PROCEED INTO R25, TURN LEFT TO R515, PROCEED AND TURN LEFT INTO R631, OFFLOAD AND LOAD, PROCEED TO TIERGERPOORT PLOTS, OFFLOAD AND LOAD, PROCEED STRAIGHT TO ZWAVESPORT, OFFLOAD AND LOAD, PROCEED STRAIGHT TO BOSCHKOP POLICE STATION, OFFLOAD AND LOAD, PROCEED STRAIGHT TO MOOIPLAAS, OFFLOAD AND LOAD, PROCEED STRAIGHT TO M6 WAPADRAND, OFFLOAD AND LOAD, PROCEED STRAIGHT TO LYNNWOOD SHOPPING CENTRE, OFFLOAD AND LOAD.

7.1.1.3. LYNNWOOD TEMPORARY ALLOCATED RANK (Origin), MOOIKLOOF TEMPORARY ALLOCATED TAXI RANK (Destination) - GPTSHBOTA0603(1000MH1001MC00052439)FROM LYNNWOOD TEMPORARY ALLOCATED TAXI RANK, LOAD, TURN LEFT INTO FRASIEER STREET, TURN LEFT INTO JACKOBSON DRIVE, TURN LEFT INTO M6 LYNNWOOD ROAD, OFFLOAD AND LOAD, TURN RIGHT INTO M10 (HANS STRYDOM ROAD), OFFLOAD AND LOAD, PROCEED AND TURN LEFT INTO M11, OFFLOAD AND LOAD, PROCEED TO MOOIKLOOF, OFFLOAD AND LOAD. RETURN ROUTE

FROM MOOIKLOOF JOIN M11, PRECEDE STRAIGHT INTO M6 (LYNNWOOD ROAD), OFFLOAD AND ROAD, PROCEED AND TURN RIGHT INTO LYNNWOOD SHOPPING CENTRE.

7.1.1.4. LYNWOODRIDGE SHOPPING CENTRE TAXI RANK (TEMPORARY ALLOCATED RANK) (Origin), SILVERLAKE TEMPORARY ALLOCATED TAXI RANK (Destination) - GPTSHBOTA0604(1000MH1001PS00052440)FROM LYNNWOOD SHOPPING CENTER TEMPORARY ALLOCATED TAXI RANK, LOAD, TURN LEFT INTO FRASIEER STREET, TURN LEFT INTO JACOBSON DRIVE, TURN LEFT INTO M6, OFFLOAD ONLY, TURN LEFT INTO SIMON VERMOOTEN, OFFLOAD AND LOAD, PROCEED AND TURN RIGHT INTO FURROW WEG, OFFLOAD AND LOAD, TURN LEFT VERGELEGEN, TURN RIGHT INTO STELLBURG WEG, OFFLOAD AND LAOD, TURN LEFT INTO HANS STRIJDOM, TURN RIGHT INTO VON BACKSTROM PROCEED AND ENTER SILVER LAKES SHOPPING CENTRE, OFFLOAD AND LOAD.

RETURN ROUTE

FROM SILVERLAKES TURN LEFT INTO M10 (HANS STRYDOM), TURN RIGHT INTO STELLEBURG WEG, TURN LEFT INTO VERGELEGEN, TURN RIGHT INTO FURROW WEG, TURN LEFT INTO SIMON VERMOTEN, TURN RIGHT INTO M6 LYNNWOOD ROAD, OFF-LOAD AND LOAD, PROCEED AND TURN RIGHT INTO JACOBSON ROAD, TURN RIGHT INTO FRASIEER STREET, PROCEED INTO LYNNWOOD SHOPPING CENTRE TEMPORARY ALLOCATED TAXI RANK, OFFLOAD AND LOAD.

7.1.1.5. BELLE OMBRE STATION MAIN TAXI RANK (Origin), GASFONTEIN MAIN TAXI RANK (Destination) -GPTSHMEPTA2302(1001RA1001UI00055451)FROM BELLE-OMBRE STATION MAIN TAXI RANK, LOAD, PROCEED INTO SCHUBART STREET, TURN LEFT INTO STRUBEN STREET, PROCEED AND TURN RIGHT INTO PRINSLOO STREET SUB-RANK, PROCEED WITH PRINSLOO STREET AND TURN LEFT INTO SCHOEMAN STREET, JOIN PARK STREET, LOAD AND OFF-LOAD, TURN RIGHT INTO KIRKNNESS STREET, LOAD AND OFF-LOAD, TURN LEFT INTO LYNWOOD ROAD, LOAD AND OFF-LOAD, PROCEED WITH LYNWOOD ROAD AND TURN RIGHT INTO GLENWOOD, ROAD LOAD AND OFF-LOAD, JOIN JACQUELINE ROAD AND PROCEED TO GARSFONTEIN EXTENSION 10 TAXI RANK, DROP OFF AND LOAD.

RETURN USING SAME ROUTE.

- 7.1.1.6. BELLE OMBRE STATION MAIN TAXI RANK (Origin), FARIE GLEN MAIN TAXI RANK (Destination) -GPTSHMEPTA2303(1001RA1001UJ00055453)FROM BELLE-OMBRE STATION MAIN TAXI RANK, LOAD, PROCEED INTO SCHUBART STREET, TURN LEFT INTO STRUBEN STREET, PROCEED AND TURN RIGHT INTO PRINSLOO STREET SUB-RANK, PROCEED WITH PRINSLOO STREET AND TURN LEFT INTO SCHOEMAN STREET, JOIN PARK STREET, LOAD AND OFF-LOAD, TURN RIGHT INTO KIRKNNESS STREET, LOAD AND OFF-LOAD, TURN LEFT INTO LYNWOOD ROAD, LOAD AND OFF-LOAD, PROCEED WITH LYNWOOD ROAD AND TURN RIGHT INTO ATTERBURY ROAD, OFFLOAD AND LOAD, TURN LEFT INTO CLIFFENDALE ROAD, PROCEED TO OLD FARM ROAD, TURN RIGHT INTO OBERON STREET, LOAD AND OFF-LOAD, TURN LEFT INTO ATTERBURY ROAD, LOAD AND OFF-LOAD, TURN RIGHT INTO HANS STRYDOM DRIVE. PROCEED AND TURN RIGHT INTO ATTEBURY ROAD. SAME ROUTE OPPOSITE TO BELLE-OMBRE USING THE SAME ROUTE UP TO SKINNER STREET. PROCEED WITH SKINNER STREET AND TURN RIGHT INTO VAN DER WALT STREET. PROCEED AND TURN LEFT INTO BLOED STREET. PROCEED AND TURN LEFT INTO JERUSALEM STREET. PROCEED AND TURN RIGHT INTO BELLE-OMBRE STATION MAIN TAXI RANK.
- 7.1.1.7. BELLE OMBRE STATION MAIN TAXI RANK (Origin), CONSTANTIA PARK TAXI RANK (Destination) -GPTSHMEPTA2304(1001RA1001UK00055454)FROM BELLE-OMBRE STATION MAIN TAXI RANK, LOAD, PROCEED INTO SCHUBART STREET, TURN LEFT INTO STRUBEN STREET, PROCEED AND TURN RIGHT INTO TO PRINSLOO STREET SUB-RANK, PROCEED WITH PRINSLOO STREET, TURN LEFT INTO RISSIK STREET, LOAD AND OFF-LOAD, PROCEED WITH RISSIK STREET INTO WALKER STREET, LOAD AND OFF-LOAD, PROCEED TO CHARLES STREET, TURN RIGHT INTO FERHESEN STREET, LOAD AND OFF-LOAD AT BROOKLYN SQUARE, JOIN WATERKLOOF ROAD AND TURN LEFT INTO ALBERT STREET, TURN RIGHT INTO DELY ROAD, LOAD AND OFF-LOAD, PROCEED TO LOIS STREET AND TURN LEFT INTO ROSSLYN STREET, LOAD AND OFF-LOAD, TURN RIGHT AT GEN-LOUIS BOTHA DRIVE, TURN LEFT INTO ISSISMUTS STREET, LOAD AND OFF-LOAD, TURN LEFT INTO GARSFONTEIN ROAD, PROCEED TO DELY ROAD, ENTER CONSTANTIA PARK TAXI RANK, OFFLOAD AND LOAD,

FOLLOW THE SAME ROUTE BACK TO BELLE-OMBRE VIA VAN DER WALT STREET, TURN LEFT INTO BLOED STREET, PROCEED AND JOIN JERUSALEM STREET. PROCEED AND TURN RIGHT INTO BOOM STREET. TURN LEFT INTO POTGIETER STREET, PROCEED INTO BELLE OMBRE STATION MAIN TAXI RANK.

7.1.1.8. BELLE OMBRE STATION MAIN TAXI RANK (Origin), MORELETA PARK TAXI RANK (Destination) -GPTSHMEPTA2305(1001RA1001UL00055456)FROM BELLE-OMBRE STATION MAIN TAXI RANK, LOAD, JOIN SCHUBART STREET, TURN LEFT INTO STRUBEN STREET, PROCEED AND TURN RIGHT INTO TO PRINSLOO STREET SUB-RANK, PROCEED AND TURN LEFT INTO RISSIK STREET, LOAD AND OFF-LOAD PROCEED TO WALKER STREET, LOAD AND OFF-LOAD, PROCEED TO CHARLES STREET, LOAD AND OFF-LOAD, TURN RIGHT INTO ATTERBURY ROAD, LOAD AND OFF-LOAD AT MENLYN CENTRE, TURN RIGHT INTO LOIS STREET, TURN LEFT INTO GARSFONTEIN ROAD, LOAD AND OFF-LOAD, TURN RIGHT INTO RUBENSTEIN ROAD, LOAD AND OFF-LOAD, TURN LEFT INTO WEKKER STREET, LOAD AND OFF-LOAD, TURN RIGHT INTO JACQUES STREET, TURN LEFT INTO RUBENSTEIN ROAD, LOAD AND OFF-LOAD, TURN LEFT INTO HANS STRYDOM STREET, TURN LEFT INTO RUBENSTEIN ROAD, LOAD AND OFF-LOAD, TURN LEFT INTO GARSFONTEIN ROAD, LOAD AND OFF-LOAD, TURN LEFT INTO RUBENSTEIN ROAD, LOAD AND OFF-LOAD, TURN LEFT INTO GARSFONTEIN ROAD, LOAD AND OFF-LOAD, TURN RIGHT INTO JACQUES STREET, TURN LEFT INTO RUBENSTEIN ROAD, LOAD AND OFF-LOAD, TURN LEFT INTO GARSFONTEIN ROAD, TURN CORD AND OFF-LOAD AND OFF-LOAD, TURN LEFT INTO GARSFONTEIN ROAD, TURN CORD AND OFF-LOAD. 7.1.1.9. BELLE OMBRE MAIN TAXI RANK (Origin), WILLOWS SHOPPING COMPLEX INFORMAL TAXI RANK (Destination) -GPTSH(MEPTA)2301(1001R91001R300058565)FROM BELLE OMBRE STATION MAINTAXI RANK, LOAD; PROCEED INTO PRINSLOO STREET SUB-RANK, PROCEED WITH PRINSLOO STREET, TURN LEFT INTO SCHOEMAN STREET, JOIN PARK STREET, LOAD AND OFF-LOAD, PROCEED WITH PARK STREET INTO BURNETT STREET OR TURN RIGHT INTO KIRKNESS STREET, LOAD AND OFF-LOAD, TURN LEFT INTO LYNWOOD STREET, LOAD AND OFF-LOAD, PROCEED WITH LYNWOOD ROAD, TURN RIGHT INTO SIMON VERMOOTEN STREET, TURN RIGHT INTO ROSSOUW STREET OR PROCEED STRAIGHT WITH LYNWOOD ROAD TO WAPADRAND.

THE SAME ROUTE BACK TO BELLE-OMBRE. USING SKINNER STREET, TURN RIGHT INTO VAN DER WALT STREET. PROCEED AND TURN LEFT INTO BLOED STREET. PROCEED INTO JERUSALEM STREET. TURN RIGHT INTO BOOM STREET AND TURN LEFT INTO POTGIETER STREET; PROCEED INTO BELLE-OMBRE STATION MAIN TAXI RANK.

- 1) AOGPGP0112967 2) JM SEPHEU 6007105733082 6
- 3) 1553 MAMELODI GARDENS, MAMELODI, PRETORIA, 0122 MAMELODI AMALGAMATED TAXI ASSOCIATION
 5) 1 x 15 (Seating)

Gazette Number: GPGTSHW 624 (26 Mar 2013)

- 4) LGPGP0111133 Amendment of Route
- 6)
- 7.1.) Proposed List of Routes
- 7.1.1.) Minibus taxi-type service
- 7.1.1.1. DENNEBOOM STATION MAIN TAXI RANK (Origin), PRETORIA BLOED STREET MAIN TAXI RANK (Destination) -GPTSHMATA1901(1001MY1001OL00052037)FROM DENNEBOOM/MAMELODI EAST TAXI RANK, LOAD, TURN LEFT INTO TSAMAYA ROAD,PROCEED TO WATLOO ROAD, TURN RIGHT INTO OLD PRETORIA ROAD, PROCEED INTO CHURCH STREET, PROCEED AND TURN LEFT INTO PRINSLOO STREET,TURN RIGHT INTO PRETORIUS STREET, TURN RIGHT INTO VANDER WALT STREET, PROCEED AND TURN RIGHT INTO BLOED STREET TAXI RANK, OFFLOAD AND LOAD. OFFLOAD AND LOAD ALL THE WAY.

RETURN ROUTE:

FROM BLOED STREET MAIN TAXI RANK, LOAD, TURN RIGHT INTO PRINSLOO STREET, PROCEED AND TURN LEFT INTO VERMELEUN STREET, PROCEED INTO CHURCH STREET, PROCEED TO OLD PRETORIA ROAD, PROCEED AND TURN LEFT INTO WATLOO ROAD, TURN INTO ZASM STREET, TURN INTO MASAKHANE ROAD, PROCEED AND ENTER DENNEBOOM/ MAMELODI EAST TAXI RANK, OFFLOAD AND LOAD ALL THE WAY.

7.1.1.2. DENNEBOOM\MAMELODI MAIN TAXI RANK (Origin), PRETORIA CBD (Destination) -GPTSHMATA1901A1(1001MY10010L00052038)ALTERNATIVE 1.

FROM DENNEBOOM STATION MAIN TAXI RANK, PROCEED AND JOIN PRETORIUS STREET, COLBAYN, PROCEED AND TURN LEFT INTO HEMILTON ROAD, TURN RIGHT IN EASLYN STREET, PROCEED TO SUNNYSIDE, JOIN SKINNER STREET, TURN RIGHT VAN DER WALT STRET, PROCEED INTO BLOED STREET, PROCEED TO BLOED STREET MAIN TAXI RANK, OFFLOAD ONLY,

RETURN ROUTE:

FROM BLOED STREET MAIN TAXI RANK, TURN RIGHT INTO BOOM STREET, TURN RIGHT INTO PRINSLOO STREET, LOAD, PROCEED AND TURN LEFT INTO SCHOEMAN STREET, PROCEED STRAIGHT INTO N4 EAST, TURN LEFT INTO WATERMEYER STREET, PROCEED STRAIGHT INTO WATLOO ROAD, PROCEED AND TURN LEFT INTO ZASM STREET, PROCEED AND TURN RIGHT INTO MASAKHANE STREET, PROCEED AND ENTER DENNEBOOM STATION MAIN TAXI RANK. OFFLOAD AND LOAD.

7.1.1.3. DENNEBOOM STATION MAIN TAXI RANK (Origin), BOSMAN STATION TAXI RANK (Destination) -GPTSHMATA1902(1001MY1001K100052041)FROM DENNEBOOM STATION MAIN TAXI RANK, LOAD, PROCEED STRAIGHT INTO MASAKHANE ROAD, PROCEED STRAIGHT INTO WATLOO ROAD, PROCEED STRAIGHT INTO WATERMEYER ROAD, PROCEED AND TURN RIGHT INTO N4 WEST, PROCEED STRAIGHT INTO PRETORIUS STREET, PROCEED AND TURN LEFT INTO GORDON ROAD, LOAD AND OFFLOAD, PROCEED AND TURN RIGHT INTO DUNCAN STREET, OFFLOAD ONLY, PROCEED AND TURN RIGHT INTO LYNWOOD ROAD, LOAD AND OFFLOAD, PROCEED AND TURN RIGHT INTO PARK STREET, OFFLOAD, PROCEED AND PASS LOFTUS STADIUM, PROCEED AND TURN LEFT INTO ANDRIES STREET OFFLOAD PROCEED AND TURN RIGHT INTO BOSMAN STATION MAIN TAXI RANK, LOAD AND OFFLOAD.

RETURN USING SAME ROUTE:

 7.1.1.4. DENNEBOOM/MAMELODI EAST TAXI RANK (Origin), MARABASTAD VIA GEZINA/SOUTPAN/CHAMBELIN (Destination) - GPTSHMATA1903(1001MY1001IF00052042)(A)
 FROM DENNEBOOM TAXI RANK, LOAD, TURN LEFT INTO TSAMAYA ROAD, PROCEED TO STORMVEOL ROAD, PROCEED TO MICHAEL BRINK STREET, TURN LEFT INTO D.F. MALAN, TURN RIGHT INTO H.F VERWOED DRIVE, PROCEED AND TURN RIGHT INTO DR SALVAGE ROAD, PROCEED TURN LEFT INTO BLOED STREET, PROCEED TURN RIGHT INTO JERUSALEM STREET, PROCEED AND ENTER JERUSALEM TAXI RANK, OFFLOAD AND LOAD ALL THE WAY.

RETURN ROUTE:

FROM JERUSALEM TAXI RANK, LOAD, PROCEED TO BOOM STREET, PROCEED AND TURN LEFT INTO DR SALVAGE STREET, PROCEED AND TURN LEFT INTO VOORTREKKER ROAD, PROCEED TURN RIGHT INTO FREDERIKA STREET, PROCEED AND STURN RIGHT INTO FRATES STREET, PROCED AND TURN LEFT INTO MICHAEL BRIK, PROCEED TO STORMVOEL ROAD, PROCEED AND TURN RIGHT INTO MASAKHANE ROAD, PROCEED AND TURN RIGHT INTO ZASM STREET, TURN RIGHT INTO MASAKHANE STREET, PROCEED AND ENTER DENNEBOOM TAXI RANK, OFFLOAD AND LOAD ALL THE WAY.

7.1.1.5. DENNEBOOM/MAMELODI EAST TAXI RANK (Origin), MARABASTAD VIA GEZINA/SOUTPAN/CHAMBELIN (Destination) - GPTSHMATA1903A1(1001MY1001IF00052044)FROM DENNEBOOM TAXI RANK, LOAD, TURN LEFT INTO TSAMAYA ROAD, PROCEED TO STORMVOEL, PROCEED AND TURN LEFT INTO SOUTPAN ROAD, PROCEED TO BLOED STREET, OFFLOAD ONLY, TURN RIGHT INTO JERUSALEM STREET, PROCEED AND ENTER JERUSALEM TAXI RANK, OFFLOAD AND LOAD ALL THE WAY.

RETURN ROUTE:

FROM JERUSALEM TAXI RANK, LOAD, TURN RIGHT INTO BOOM STREET, PROCEED TO DR SALVAGE, PROCEED TO SOUTPAN ROAD, PROCEED AND TURN LEFT INTO SOUTPAN, PROCEED INTO MICHAEL BRINK, PROCEED TO STORMVOEL, PROCEED TO MASAKHANE ROAD, PROCEED AND TURN RIGHT INTO ZASM STREET, TURN RIGHT INTO MASAKHANE STREET, PROCEED AND ENTER DENNEBOOM TAXI RANK, OFFLOAD AND LOAD ALL THE WAY.

7.1.1.6. DENNEBOOM/MAMELODI EAST TAXI RANK (Origin), MARABASTAD VIA GEZINA/SOUTPAN/CHAMBELIN (Destination) - GPTSHMATA1903A2(1001MY1001IF00052045)FROM DENNEBOOM TAXI RANK, TURN RIGHT INTO TSAMAYA ROAD, PROCEED TO STORMVOEL ROAD,PROCEED TO MICHAEL BRINK, TURN LEFT INTO CHAMBERLIAN ROAD, PROCEED TURN RIGHT INTO SOUTPAN ROAD,PROCEED TO BLOED STREET, OFFLOAD ONLY, TURN RIGHT INTO JERUSALEM STREET, PROCEED AND ENTER JERUSALEM TAXI RANK, OFFLOAD AND LOAD ALL THE WAY.

RETURN ROUTE:

FROM JERUSALEM TAXI RANK, LOAD, TURN RIGHT INTO BOOM STREET, PROCEED TO DR SALVAGE, PROCEED TO SOUTPAN ROAD, PROCEED AND TURN LEFT INTO SOUTPAN, PROCEED TO STORMVOEL, PROCEED TO MASAKHANE ROAD, PROCEED AND TURN RIGHT INTO ZASM STREET, TURN RIGHT INTO MASAKHANE STREET, PROCEED AND ENTER DENNEBOOM TAXI RANK, OFFLOAD AND LOAD ALL THE WAY

7.1.1.7. DENNEBOOM/MAMELODI EAST TAXI RANK (Origin), MARABASTAD VIA GEZINA/SOUTPAN/CHAMBELIN (Destination) - GPTSHMATA1903A3(1001MY1001IF00052051)FROM MAMELODI EAST TAXI RANK, LOAD, TURN LEFT INTO TSAMAYA ROAD, TURN RIGHT INTO CROSS ROAD, PROCEED INTO LEDWABA STREET, PROCEED INTO SIBANDA STREET, TURN RIGHT INTO TSAMAYA ROAD, PASS DENNEBOOM TAXI RANK, PROCEED TO STORMVEOL ROAD, PROCEED TO MICHAEL BRINK STREET, TURN LEFT INTO D.F. MALAN, TURN RIGHT INTO H.F VERWOED DRIVE, PROCEED AND TURN RIGHT INTO DR SALVAGE ROAD, PROCEED TURN LEFT INTO BLOED STREET, PROCEED TURN RIGHT INTO JERUSALEM STREET, PROCEED AND ENTER JERUSALEM TAXI RANK, OFFLOAD AND LOAD ALL THE WAY.

RETURN ROUTE:

FROM JERUSALEM TAXI RANK, LOAD, PROCEED TO BOOM STREET, PROCEED AND TURN LEFT INTO DR SALVAGE STREET, PROCEED AND TURN LEFT INTO VOORTREKKER ROAD, PROCEED TURN RIGHT INTO FREDERIKA STREET, PROCEED AND TURN RIGHT INTO FRATES STREET, PROCEED AND TURN LEFT INTO MICHAEL BRINK, PROCEED TO STORMVOEL ROAD, PROCEED AND TURN RIGHT INTO MASAKHANE ROAD, PROCEED INTO TSAMAYA ROAD, TURN LEFT INTO SIBANDA STREET, TURN RIGHT INTO LEDWABA STREET, PROCEED INTO CROSS ROAD, PROCEED AND TURN LEFT INTO TSAMAYA ROAD, PROCEED AND ENTER MAMELODI EAST TAXI RANK, OFFLOAD AND ALL THE WAY.

7.1.1.8. DENNEBOOM/MAMELODI EAST TAXI RANK (Origin), MARABASTAD VIA GEZINA/SOUTPAN/CHAMBELIN (Destination) - GPTSHMATA1903A4(1001MY1001IF00052052)FROM MAMELODI EAST TAXI RANK, LOAD, TURN LEFT INTO TSAMAYA ROAD, TURN RIGHT INTO CROSS ROAD, PROCEED INTO LEDWABA STREET, PROCEED INTO SIBANDA STREET, TURN RIGHT INTO TSAMAYA ROAD, PASS DENNEBOOM TAXI RANK, PROCEED TO STORMVEOL ROAD, TURN LEFT INTO SOUTPAN ROAD, PROCEED TO DR SALVAGE ROAD, PROCEED STRAIGHT INTO BLOED STREET, OFFLOAD AND LOAD, PROCEED AND TURN RIGHT INTO JERUSALEM STREET, PROCEED AND ENTER MARABASTAD MAIN TAXI RANK, OFFLOAD AND LOAD.

RETURN USING SAME ROUTE

7.1.1.9. NELLMAPIUS TAXI RANK (Origin), MARABASTAD\JERUSELEM TAXI RANK (Destination) -GPTSHMATA1904(1000PO1001IF00052069)FROM NELLMAPIUS TOWNSHIP MAIN TAXI RANK, LOAD, PROCEED TO ALWYN STREET, TURN RIGHT INTO OLD PRETORIA STREET, TURN RIGHT INTO HANS STRYDOM, TURN RIGHT INTO N4 WEST, PROCEED TO PRETORIUS STREET, PROCEED AND TURN RIGHT INTO BOSMAN STREET,PROCEED TURN LEFT INTO BLOEDSTREET, PROCEED TURN RIGHT INTO JERUSALEM STREET, PROCEED AND ENTER JERUSALEM TAXI RANK, OFFLOAD AND LOAD.

RETURN ROUTE:

FROM JERUSALEM TAXI RANK, LOAD, PROCEED TO BOOM STREET, PROCEED AND TURN RIGHTY INTO ANDRIES STREET, PROCEED AND TUR NLEFT INTO SCHOEMAN STREET, PROCEED TO N2 EAST, PROCEED, TURN HANS STRYDOM STREET, PROCEED AND TURN LEFT INTO OLD PRETORIA ROAD, PROCEED AND TURN ALWYN STREET, PROCEED AND ENTER NELLMAPIUS TOWN, OFFLAOD AND LOAD ALL THE WAY.

7.1.1.1 NELLMAPIUS MAIN TAXI RANK (Origin), PRINSLOO TEMPORARY ALLOCATED TAXI RANK (Destination) -

GPTSHMATA1905(1000PN1000LT00052070)FROM NELLMAPIUS MAIN TAXI RANK, LOAD, PROCEED TO ALWYN STREET, TURN RIGHT INTO OLD PRETORIA ROAD, PROCEED TO CHURCH STREET, PROCEED AND TUR NLEFT IJNTO PRINSLOO STREET, TURN RIGHT INTO PRETORIA STREET, PROCEED AND TURN RIGHT INTO VANDERWALT STREET, PROCEED TO BLOED TAXI RANK, OFFLOAD, PROCEED AND TURN RIGHT INTO BOOM STREET, PROCEED INTO PRINSLOO STREET, AND ENTER PRINSLOO STREET TEMPORARY RANK, OFFLOAD AND LOAD ALL THE WAY.

RETURN ROUTE:

FROM PRINSLOO STREET TEMPORARY TAXI RANK, LOAD, PROCEED AND TURN LEFT INTO CHURCH STREET, PROCEED TO OLD PRETORIA ROAD, PROCEED AND TURN LEFT INTO ALWYN STREET, AND ENTER NELLMAPIUS TAXI RANK, OFFLOAD AND LOAD ALL THE WAY.

7.1.1.1 NELLMAPIUS MAIN TAXI RANK (Origin), BOSMAN STATION TAXI RANK (Destination) -GPTSHMATA1906(1000PN10012J00052071)FROM NELLMAPIUS TAXI RANK, LOAD, PROCEED TO ALWYN STREET, TURN LEFT INTO LESEDI STREET, PROCEED TO OLD PRETORIA ROAD, TURN LEFT INTO SIMON VERMOTEN, PROCEED AND TURN RIGHT INTO N4, PROCEED TO PRETORIUS STREET, TURN LEFT INTO PAUL KRUGER STREET,TURN RIGHT INTO SCHIDING STREET,PROCEED TO BOSMAN STATION, OFFLOAD,

RETURN BY TURNING RIGHT INTO JACOB MAREE STREET, TURN RIGHT INTO SCHOEMAN STREET, BACK INTO N4 EAST, PROCEED TURN LEFT INTO SIMON VERMOTEN, PROCEED AND TURN RIGHT INTO OLD PRETORIA ROAD, PROCEED AND ENTER NELLMAPIUS TAXI RANK, OFFLOAD AND LOAD ALL THE WAY.

7.1.1.1 NELLMAPIUS MAIN TAXI RANK (Origin), PRETORIA BLOED STREET MAIN TAXI RANK (Destination) -GPTSHMATA1907(1000PN10010L00052072)FROM NELLMIPIUS TAXI RANK, LOAD, PROCEED INTO ALWYN STREET, TURN RIGHT INTO OLD PRETORIA ROAD, PROCEED AND TURN LEFT INTO WATERMEYER ROAD, PROCEED AND TURN RIGHT INTO N4 WEST, PROCEED TO PRETORIA STREET, PROCEED AND TURN RIGHT INTO BEATRICE STREET, PROCEEDAND TURN LEFT INTO DR SALVAGE ROAD, PROCEED TO BLOED STREET, OFFLOAD AND LOAD ALL THE WAY.

RETURN ROUTE:

FROM BLOED STREET, LOAD, TURN RIGHT INTO BOOM STREET, PROCEED AND TURN RIGHT INTO PRINSLOO STREET, PROCEED AND TURN RIGHT INOT PRINSLOO STREET, PROCEED AND TURN LEFT INTO WATERMEYER ROAD, PROCEED AND TURN RIGHT INTO PRETORIA ROAD, PROCEED AND TURN LEFT INTO ALWYN STREET, PROCEED AND ENTER NELLMAPIUS TAXI RANK, OFFLOAD AND LOAD ALL THE WAY.

7.1.1.1 NELLMAPIUS MAIN TAXI RANK (Origin), PRETORIA BLOED STREET MAIN TAXI RANK (Destination) -GPTSHMATA1907A1(1000PN10010L00052073)FROM NELLMIPIUS TAXI RANK, LOAD, PROCEED ALWYN STREET, TURN RIGHT INTO OLD PRETORIA ROAD, PROCEED TRURN RIGHT INTO SILVERTON OAKLAND ROAD, PROCEED TO STORMVOEL ROAD, PROCEED TO MICHAEL BRINK ROAD, PROCEED AND TURN LEFT INTO H.F. VERWOED DRIVE, PROCEED AND TURN RIGHT INTO DOCTOR SAVAGE ROAD, PROCEDD TO BLOED STREET RANK OFFLOAD AND LOAD ALL THE WAY.

RETURN ROUTE:

FROM BLOED STREET TAXI RANK, TURN RIGHT INTO BOOM STREET, PROCEED TO DR SALVAGE ROAD, TURN LEFT INOT VOORTREKKER ROAD, PROCEED TURN RIGHT INTO FREDERIKA STREET, PROCEED AND TURN RIGHT INTO FRATES DRIVE, TURN LEFT INTO MICHAEL BRINK STREET, PROCEED TO STORMVOEL ROAD, PROCEED AND TURN RIGHT INTO SILVERTON AUCKLAND ROAD, PROCEED AND TURN RIGHT INTO PRETORIA ROAD, PROCEED AND TURN LEFT INTO ALWYN ROAD, PROCEED AND ENTER NELLMAPIUS TAXI RANK, OFFLOAD AND LOAD ALL THE WAY.

7.1.1.1 DENNEBOOM STATION MAIN TAXI RANK (Origin), BUFFERZONE/IKAGENG/PHOMOLONG/MAMELODI EXTENSION 6 TEMPORARY ALLOCATED TAXI RANK (Destination) -GPTSHMATA1908(1001MY1000GX00052074)FROM DENNEBOOM STATION MAIN TAXI RANK, LOAD, TURN RIGHT INTO TSAMAYA ROAD PROCEED INTO SERAPENG STREET, PASS MAMELODI DAY HOSPITAL PROCEED, TURN LEFT INTO MOTIMALENYORA STREET, DROP OFF AND LOAD,PROCEED AND TURN RIGHT INTO POLOMETSI STREET, DROP OFF AND LOAD,TURN RIGHT INTO MOLOKOLOKO STREET DROP OFF AND LOAD,PROCEED TURN RIGHT INTO HINTER LAND DRIVE,PROCEED AND PASS HANS STRYDOM ROAD, DROP OFF AND LOAD,PROCEED AND CHANGE INTO MOHWELERENG STREET PROCEED UP TO HANS STRYDOM ROAD DROP OFF AND LOAD.

RETURN BACK USING THE SAME ROUTES LOAD.

7.1.1.1 DENNEBOOM STATION MAIN TAXI RANK (Origin), SHELL GARAGE\PHOMOLONG\EXT 6 TEMPORARY ALLOCATED TAXI RANK (Destination) - GPTSHMATA1909(1001MY1000GX00052075)FROM DENNEBOOM STATION MAIN TAXI RANK, LOAD, TURN RIGHT INTO TSAMAYA ROAD PROCEED AND TURN RIGHT INTO HINTER LAND DRIVE PROCEED AND PASS HANS STRYDOM ROAD, DROP OFF AND LOAD, PROCEED AND CHANGE INTO MOHWELERENG STREET PROCEED UP TO HANS STRYDOM ROAD DROP OFF AND LOAD.

RETURN1:

FROM MAHWELERENG TURN LEFT INTO HANS STRYDOM ROAD, PROCEED TURN RIGHT INTO HINTER LAND DRIVE, PROCEED TURN LEFT INTO TSAMAYA ROAD PROCEED TURN LEFT INTO DENNEBOOM MAIN TAXI RANK, DROP OFF AND LOAD.

- 7.1.1.1 DENNEBOOM STATION MAIN TAXI RANK (Origin), LION BRIDGE\MOTIMALENYORA\EXT 4 TEMPORARY ALLOCATED TAXI RANK (Destination) - GPTSHMATA1910(1001MY1001MY00052076)FROM DENNEBOOM STATION MAIN TAXI RANK .TURN RIGHT INTO TSAMAYA ROAD PROCEED AND TURN RIGHT INTO PHIRI STREET PROCEED TURN LEFT INTO HINTER LAND DRIVE PROCEED AND TURN LEFT INTO BROADWAY DRIVE ,PROCEED AND JOIN PHATUDI STREET,PROCEED TURN LEFT INTO TSAMAYA ROAD ,PROCEED NAD TURN LEFT INTO THE DENNEBOOM MAIN TAXI RANK.DROP OFF AND LOAD.
- 7.1.1.1 DENNEBOOM STATION MAIN TAXI RANK (Origin), PHASE 5\RDP\LUSAKA\EXT1\EXT 5 TEMPORARY ALLOACTED TAXI RANK (Destination) - GPTSHMATA1911(1001MY1205RN00052079)FROM DENNEBOOM STATION MAIN TAXI RANK .TURN RIGHT INTO TSAMAYA ROAD PROCEED AND TURN RIGHT INTO SHILOBANE STREET DROP OFF AND LOAD,PROCEED TURN LEFT INTO HANS STRYDOM ROAD,PROCEED AND TURN RIGHT INTO HECTOR PIETERSON DRIVE DROP OFF AND LOAD.

RETURN BACK USING THE SAME ROUTES.

- 7.1.1.1 DENNEBOOM STATION MAIN TAXI RANK (Origin), MAHUBE\EXT10\EXT17 TEMPORARY ALLOCATED TAXI RANK (Destination) - GPTSHMATA1912(1001MY1000NP00052081)FROM DENNEBOOM STATION MAIN TAXI RANK .TURN RIGHT INTO TSAMAYA ROAD PROCEED AND TURN RIGHT INTO MALULEKE STREET, JOIN HANS STRYDOM,TURN LEFT IN TSAMAYA ROAD PROCEED AND TURN LEFT INTO DENNEBOOM STATION MAIN TAXI RANK.
- 7.1.1.1 DENNEBOOM STATION MAIN TAXI RANK (Origin), SANDS\MASEKO TEMPORARY ALLOCATED TAXI RANK (Destination) - GPTSHMATA1913(1001MY138EEQ00052086)FROM DENNEBOOM STATION MAIN TAXI RANK .TURN RIGHT INTO TSAMAYA ROAD PROCEED AND TURN LEFT INTO DR REBEIRO DRIVE, TURN RIGHT INTO SHABANGU STREET, AND PROCEED PASS MASEKO SHOPPING CENTRE, PROCEED AND JOIN TSOMO STREET, TURN LEFT INTO SIBANDA STREET, DROP OFF AND LOAD PROCEED TO WATERKLOOF STREET.THEN JOIN TSAMAYA ROAD, DROP OFF AND LOAD, THE PROCEED TO DENNEBOOM STATION MAIN TAXI RANK,

RETURN BACK USING THE SAME ROUTES.

7.1.1.2 DENNEBOOM STATION MAIN TAXI RANK (Origin), SANDS\KUBONE TEMPORARY ALLOCATED TAXI RANK (Destination) - GPTSHMATA1914(1001MY138AP600052094)FROM DENNEBOOM STATION MAIN TAXI RANK .TURN LEFT INTO TSAMAYA ROAD ,TURN RIGHT INTO MAKHUBELA STREET,DROP OFF AND LOAD ,JOIN KUBONE STREET,PROCEED INTO H.M PITJE STREET,TURN LEFT INTO TSOMO STREET DROP OFF AND LOAD,PROCEED TO BALEBOGENG CENTRE,DROP OFF AND LOAD.

RETURN BACK USING THE SAME ROUTES.

7.1.1.2 DENNEBOOM STATION MAIN TAXI RANK (Origin), NEW ROAD\B3 TEMPORARY ALLOCATED TAXI RANK (Destination) - GPTSHMATA1915(1001MY13743Y00052095)FROM DENNEBOOM STATION MAIN TAXI RANK LOAD, TURN LEFT INTO TSAMAYA ROAD, TURN RIGHT INTO MAKHUBELA STREET, DROP OFF AND LOAD, TURN LEFT INTO SHABANGU STREET, DROP OFF AND LOAD, TURN RIGHT INTO SIBANDA STREET, DROP OFF AND LOAD, PROCEED AND TURN RIGHT INTO MASEHLE STREET, DROP OFF AND LOAD, TURN RIGHT INTO KUBONE STREET, DROP OFF AND LOAD,

RETURN

FROM KUBONE STREET, PROCEED INTO MAKHUBELA STREET, DROP OFF AND LOAD, PROCEED AND TURN LEFT INTO TSAMAYA ROAD, DROP OFF AND LOAD, TURN RIGHT INTO DENNEBOOM STATION MAIN TAXI RANK.DROP OFF AND LOAD.

7.1.1.2 DENNEBOOM/MAMELODI EAST TAXI RANK (Origin), WATERKLOOF VIA HYPERAMA (INFORMALTAXI RANK) (Destination) - GPTSHMATA1917(1001MY1205O400052097)FROM DENNEBOOM/MAMELODI EAST TAXI RANK LOAD, PROCEED INTO MASAKHANE ROAD, DROP OFF AND LOAD PROCEED AND JOIN WATLOO ROAD, DROP OFF AND LOAD, PROCEED AND JOIN WATER MEYER STREET, DROP OFF AND LOAD, TURN LEFT INTO GLENWOOD ROAD, DROP OFF AND LOAD PROCEED AND TURN RIGHT INTO INGERSOL ROAD DROP OFF AND LOAD, PROCEED AND JOIN LOIS AVENUE DROP OFF AND LOAD, PROCEED STRAIGHT AND TURN RIGHT INTO HYPERAMA SHOPPING CENTRE DROP OFF AND LOAD.

RETURN BACK THE SAME ROUTE TO DENNEBOOM/ MAMELODI EAST TAXI RANK DROP OFF AND LOAD.

7.1.1.2 DENNEBOOM/MAMELODI EAST TAXI RANK (Origin), WATERKLOOF VIA LYNWOOD ROAD (BROOKLYN SHOPPING CENTRE) (Destination) - GPTSHMATA1918(1001MY1205O400052098)FROM DENNEBOOM/MAMELODI EAST TAXI RANK LOAD, PROCEED INTO MASAKHANE ROAD, PROCEED AND JOIN WATLOO ROAD, PROCEED AND JOIN WATER MEYER ROAD DROP OFF AND LOAD, PROCEED AND JOIN LYNBURG STREET DROP OFF AND LOAD, PROCEED AND TURN LEFT INTO GLENWOOD ROAD DROP OFF AND LOAD, TURN RIGHT INTO LYNWOOD ROAD DROP OFF AND LOAD, PROCEED STRAIGHT AND TURN LEFT INTO DUNCAN ROAD DROP OFF AND LOAD, TURN LEFT INTO CROWN STREET DROP OFF AND LOAD, PROCEED AND TURN RIGHT INTO BROOKLYN SHOPPING CENTRE DROP OFF AND LOAD.

RETURN BACK THE SAME ROUTE, DROP OFF AND LOAD.

7.1.1.2 DENNEBOOM/MAMELODI EAST TAXI RANK (Origin), ERASMUS KLOOF TAXI RANK (Destination) -GPTSHMATA1919(1001MY10011Q00052099)FROM DENNEBOOM/MAMELODI EAST TAXI RANK LOAD, PROCEED INTO MASAKHANE ROAD, TURN LEFT INTO SIMON VER MOOTEN ROAD DROP OFF AND LOAD, PROCEED STRAIGHT AND TURN LEFT INTO LYNWOOD ROAD DROP OFF AND LOAD, TURN RIGHT INTO HANS STRYDOM ROAD DROP OFF AND LOAD, PROCEED AND TURN LEFT INTO DELFY STREET DROP OFF AND LOAD, PROCEED AND TURN RIGHT INTO RUBEN STEIN ROAD DROP OFF AND LOAD, PROCEED STRAIGHT INTO ERASMUS KLOOF TAXI RANK DROP OFF AND LOAD.

RETURN BACK THE SAME ROUTE, AND DROPPING OFF AND LOAD.

7.1.1.2 DENNEBOOM/MAMELODI EAST TAXI RANK (Origin), SILVERLAKE TEMORARY ALLOCATED TAXI RANK (Destination) - GPTSHMATA1920(1001MY1000MM00052112)FROM DENNEBOOM/MAMELODI EAST TAXI RANK LOAD, PROCEED AND JOIN MASAKHANE ROAD, PROCEED AND JOIN SIMON VER MOOTEN ROAD DROP OFF AND LOAD, PROCEED AND TURN LEFT INTO LYNWOOD ROAD DROP OFF AND LOAD, PROCEED AND PASS HANSDRIJDOM ROAD, PROCEED STRAIGHT INTO SILVERLAKE TEMPORARY ALLOCATED TAXI RANK DROP OFF AND LOAD.

RETURN

FROM SILVERLAKE TEMPORARY ALLOCATED TAXI RANK LOAD, PROCEED AND JOIN LYNWOOD ROAD, PROCEED STRAIGHT AND TURN RIGHT INTO SIMON VER MOOTEN ROAD DROP OFF AND LOAD, PROCEED AND JOIN ZASAM STREET DROP OFF AND LOAD, PROCEED AND TURN RIGHT INTO MASAKHANE ROAD, PROCEED INTO DENNEBOOM/MAMELODI EAST TAXI RANK.

7.1.1.2 DENNEBOOM/MAMELODI EAST TAXI RANK (Origin), SILVERLAKE TEMORARY ALLOCATED TAXI RANK (Destination) - GPTSHMATA1920A1(1001MY1000MM00052113)FROM DENNEBOOM/MAMELODI EAST TAXI RANK LOAD, PROCEED INTO MASAKHANE ROAD, PROCEED AND JOIN SIMON VER MOOTEN ROAD DROP OFF AND LOAD, PROCEED AND TURN LEFT INTO OLD PRETORIA ROAD DROP OFF AND LOAD, PROCEED AND TURN RIGHT INTO LIBERTAS ROAD DROP OFF AND LOAD, PROCEED AND TURN LEFT INTO STELLENBERG ROAD DROP OFF AND LOAD, PROCEED AND PASS HANSDRIJDOM ROAD, PROCEED INTO TRADE CENTRE DROP OFF AND LOAD.

RETURN BACK THE SAME ROUTE, DROP OFF AND LOAD.

7.1.1.2 DENNEBOOM/MAMELODI EAST TAXI RANK (Origin), CONSTANTIA PARK TEMPORARY ALLOCATED TAXI RANK (Destination) - GPTSHMATA1921(1001MY1205OE00052114)FROM DENNEBOOM/MAMELODI EAST TAXI RANK LOAD, PROCEED AND JOIN MASAKHANE ROAD, PROCEED AND JOIN SIMON VER MOOTEN ROAD DROP OFF AND LOAD, PROCEED AND TURN RIGHT INTO LYNWOOD ROAD DROP OFF AND LOAD, PROCEED AND TURN LEFT INTO GENERAL LOUIS BOTHA AVENUE DROP OFF AND LOAD, PROCEED STRAIGHT AND TURN LEFT INTO ATTER BURY ROAD DROP OFF AND LOAD, PROCEED TURN RIGHT INTO WINDSOR DRIVE DROP OFF AND LOAD, PROCEED AND TURN RIGHT INTO JAQUELINE STREET DROP OFF AND LOAD, PROCEED TURN LEFT INTO SERENE STREET DROP OFF AND LOAD, PROCEED AND TURN LEFT INTO SERENE STREET DROP OFF AND LOAD, PROCEED AND TURN LEFT INTO ISIE SMUTS STREET DROP OFF AND LOAD, PROCEED AND TURN LEFT INTO DUVERNOY STREET DROP OFF AND LOAD, PROCEED STRAIGHT INTO CONSTANTIA PARK TEMPORARY ALLOCATED TAXI RANK DROP OFF AND LOAD.

RETURN BACK THE SAME ROUTE, DROP OFF AND LOAD.

7.1.1.2 DENNEBOOM/MAMELODI EAST TAXI RANK (Origin), ELARDUSPARK VIA MORELETA PARK TEMPORARY ALLOCATED TAXI RANK (Destination) - GPTSHMATA1922(1001MY1205MT00052115)FROM DENNEBOOM/MAMELODI EAST TAXI RANK LOAD, PROCEED AND JOIN MASAKHANE ROAD, PROCEED AND JOIN WATLOO ROAD, PROCEED AND JOIN WATER MEYER STREET DROP OFF AND LOAD, PROCEED AND TURN RIGHT INTO CUSSONIA STREET DROP OFF AND LOAD, PROCEED AND TURN LEFT INTO MEIRING NAUDE STREET DROP OFF AND LOAD, PROCEED AND CROSS LYNWOOD ROAD, PROCEED STRAIGHT INTO N1 SOUTH, PROCEED STRIAGHT AND TURN LEFT INTO DELMAS OFF RAMP, TURN RIGHT INTO ELARDUS PARK SHOPPING CENTRE DROP OFF AND LOAD.

RETURN BACK THE SAME ROUTE, DROP OFF AND LOAD.

7.1.1.2 DENNEBOOM/MAMELODI EAST TAXI RANK (Origin), WOODLOANDS/MORELETA EAST TEMPORARY ALLOCATED TAXI RANK (Destination) - GPTSHMATA1923(1001MY1205MW00052116)FROM DENNEBOOM/MAMELODI EAST TAXI RANK LOAD, PROCEED AND JOIN MASAKHANE ROAD, TURN LEFT INTO SIMON VER MOOTEN ROAD DROP OFF AND LOAD, PROCEED AND TURN LEFT INTO OLD PRETORIA ROAD DROP OFF AND LOAD, PROCEED AND TURN LEFT INTO OLD PRETORIA ROAD DROP OFF AND LOAD, PROCEED TURN RIGHT INTO LIBERTAS ROAD DROP OFF AND LOAD, PROCEED TURN RIGHT INTO LIBERTAS ROAD DROP OFF AND LOAD, PROCEED TURN STRYDOM ROAD DROP OFF AND LOAD, PROCEED AND TURN LEFT INTO STELLENBERG AVENUE DROP OFF AND LOAD, PROCEED AND TURN RIGHT INTO HANS STRYDOM ROAD DROP OFF AND LOAD, PROCEED AND TURN LEFT INTO OLYMPUS DRIVE DROP OFF AND LOAD, PROCEED AND JOIN DEVILLE BOIS MARVIL DRIVE DROP OFF AND LOAD, PROCEED STRAIGHT UPTO OLYMOOD CENTRE DROP OFF AND GOLF COURT DROP OFF AND LOAD, PROCEED STRAIGHT UPTO OLIVEWOOD CENTRE DROP OFF AND LOAD, PROCEED STRAIGHT UPTO ELARDUS PARK SHOPPING CENTRE DROP OFF AND LOAD.

RETURN BACK THE SAME ROUTE, DROP OFF AND LOAD.

7.1.1.3 DENNEBOOM/MAMELODI EAST TAXI RANK (Origin), ONBEKEND/WELBEKEND TEMPORARY ALLOCATED TAXI RANK (Destination) - GPTSHMATA1924(1001MY1205UD00052118)FROM DENNEBOOM/MAMELODI EAST TAXI RANK LOAD, PROCEED AND JOIN MASAKHANE ROAD, PROCEED AND JOIN SIMON VER MOOTEN ROAD DROP OFF AND LOAD, PROCEED AND TURN LEFT INTO LYWOOD ROAD DROP OFF AND LOAD, PROCEED AND TURN RIGHT INTO HANS STRYDOM ROAD DROP OFF AND LOAD, PROCEED AND TURN LEFT INTO GARSFONTEIN ROAD DROP OFF AND LOAD, PROCEED AND PASS PRETORIA EAST HOSPITAL DROP OFF AND LOAD, PASS WOODLANDS BOULEVARD, MOOIKLOOF, RIETFONTIEN, GROOTFONTEIN, TIERPOORT, PROCEED AND TURN LEFT INTO R25 TO BRONKHORSPRUIT, PROCEED AND TURN LEFT INTO M6(LYNWOOD ROAD) DROP OFF AND LOAD.

RETURN BACK THE SAME ROUTE, DROP OFF AND LOAD.

7.1.1.3 DENNEBOOM/MAMELODI EAST TAXI RANK (Origin), BROOKLYN TAXI RANK (Destination) -GPTSHMATA1925(1001MY1000L300052119)FROM DENNEBOOM/MAMELODI EAST TAXI RANK LOAD, PROCEED AND JOIN MASAKHANE ROAD, PROCEED AND JOIN SIMON VER MOOTEN ROAD DROP OFF AND LOAD, PROCEED AND TURN RIGHT INTO N4, TO PRETORIA, PROCEED AND TURN LEFT INTO GORDON ROAD DROP OFF AND LOAD, PROCEED AND JOIN DUNCAN ROAD DROP OFF AND LOAD, PROCEED UPTO BROOKLYN SHOPPING CENTRE TAXI RANK DROP OFF AND LOAD.

RETURN ROUTE:

FROM BROOKLYN SHOPPING CENTRE TAXI RANK LOAD, PROCEED INTO DUNCAN STREET, PROCEED AND TURN RIGHT INTO LYNWOOD ROAD DROP OFF AND LOAD, PROCEED AND TURN LEFT INTO LYNBURN ROAD DROP OFF AND LOAD, PROCEED TURN RIGHT INTO WATER MEYER STREET DROP OFF AND LOAD, PROCEED AND JOIN WATLOO ROAD, TURN LEFT INTO ZASM ROAD, PROCEED STRAIGHT INTO DENNEBOOM/MAMELODI EAST TAXI RANK.

7.1.1.3 DENNEBOOM/MAMELODI EAST TAXI RANK (Origin), CENTURION TAXI RANK (Destination) -GPTSHMATA1926(1001MY1001KT00052120)FROM DENNEBOOM/MAMELODI EAST MAIN TAXI RANK, LOAD, PROCEED INTO MASAKHANE ROAD, PROCEED INTO WATLOO ROAD, PROCEED INTO WATERMEYER ROAD, PROCEED AND TURN RIGHT INTO N4 WEST, PROCEED ANDD TURN LEFT INTO N1 SOUTH, PROCEED AND OFFRAMP LEFT INTO JOHN VOSTER DRIVE, PROCEED AND TURN RIGHT INTO LENCHEN AVENUE, TURN LEFT INTO SOUTH STREET, TURN LEFT INTO CENTURION MAIN TAXI RANK, OFFLOAD AND LOAD.

RETURN TRIP.

FROM CENTURION MAIN TAXI RANK, LOAD, TURN RIGHT INTO SOUTH STREET, PROCEED AND TURN RIGHT INTO HEUEEL STREET, PROCEED AND TURN LEFT INTO JOHN VOSTER DRIVE, PROCEED AND TURN LEFT INTO N1 NORTH, PROCEED AND TURN LEFT INTO N4 EAST, PROCEED AND TURN LEFT INTO WATERMEYER ROAD, PROCEED AINTO WATLOO ROAD, TURN LEFT INTO ZASM STREET, PROCEED AND TURN RIGHT INTO MASAKHANE ROAD, PROCEED AND ENTER DENNEBOOM STATION MAIN TAXI RANK, OFFLOAD AND LOAD, 7.1.1.3 DENNEBOOM/MAMELODI EAST TAXI RANK (Origin), MIDRAND/ALEXANDRA/SANDTON CITY (Destination) -GPTSHMATA1927(1001MY1001KO10052121)FROM DENNEBOOM/MAMELODI EAST MAIN TAXI RANK, LOAD, PROCEED INTO MASAKHANE ROAD, PROCEED INTO WATLOO ROAD, PROCEED STRAIGHT INTO WATERMEYER ROAD, PROCEED AND TURN RIGHT INTO N4 WEST, PROCEED AND TURN LEFT N1 SOUTH, PROCEED AND PASS CENTURION, PROCEED TURN LEFT INTO OLD JOHANNESBURG ROAD, PROCEED AND TURN RIGHT INTO BRAKFONTEIN ROAD, PROCEED AND TURN LEFT INTO OLD JOHANNESBURG ROAD, PROCEED AND TURN RIGHT INTO R562 WEST, TURN LEFT INTO NOORDWYK LEYER ROAD, PLROCEED AND TURN LEFT INTO VODACOM BOULEVARD, OFFLOAD ONLY, TURN BACK INTO BOULEVARD ROAD, PROCEED AND TURN LEFT INTO NOORDWYK LEYER ROAD, PROCEED AND TURN LEFT INTO NEW ROAD AVENUE, PROCEED AND TURN RIGHT INTO OLD PRETORIA MAIN ROAD, PROCEED AND TURN LEFT INTO SUID STREET. PROCEED INTO MIDRAND TAXI RANK, OFFLOAD ONLY, TURN RIGHT INTO SUID STREET, TURN LEFT INTO OLD PRETORIA MAIN ROAD, PROCEED AND TURN RIGHT INTO ALLENDALE ROAD, TURN LEFT MI SOUTH, PROCEED AND OFFRAMP LEFT INTO WOODMEAD ROAD, PROCEED AND TURN LEFT INTO WOODMEAD DRIVE, PROCEED AND TURN RIGHT INTO PRETORIA MAIN ROAD, PROCEED AND TURN LEFT INTO WATT AVENUE. PROCEED AND TURN LEFT INTO THIRD AVENUE, PROCEED INTO ALEXANDER MAIN TAXI RANK, OFFLOAD ONLY, PROCEED AND TURN RIGHT INTO THIRD AVENUE, PROCEED AND TURN LEFT INTO OLD PRETORIA MAIN ROAD, PROCEED AND TURN RIGHT INTO M85 (ARTRIGHT DRIVE), PROCEED AND TURN LEFT INTO KATHERINE AVENUE, TURN RIGHT SANDTON CITY MAIN TAXI RANK, OFFLOAD AND LOAD.

RETURN BACK USING SAME ROUTE.

7.1.1.3 DENNEBOOM/MAMELODI EAST TAXI RANK (Origin), HAMMANSKRAAL/KOPANONG MAIN TAXI RANK (Destination) - GPTSHMATA1928(1001MY1001N100052122)FROM DENNEBOOM STATION MAIN TAXI RANK, LOAD, TURN LEFT INTO TSAMAYA ROAD, PROCEED STRAIGHT INTO STORMVOEL STREET, PROCEED AND TURN RIGHT INTO N1 NORTH, PROCEED TURN LEFT AT WALLMANSTHAL OFF RAMP, TURN RIGHT INTO R101 NORTH, PROCEED AND CROSS DOUGLAS ROAD, PROCEED AND TURN LEFT INTO HAMMANSKRAAL/KOPANONG MAIN TAXI RANK.

FROM HAMMANSKRAAL KOPANONG MAIN TAXI RANK, LOAD, TURN RIGHT INTO HERMAN STREET, TURN RIGHT INTO R101, TURN LEFT TOWARDS WALLMANSTHAL ROAD, PROCEED AND TURN RIGHT INTO N1 SOUTH, PROCEED AND TURN LEFT INTO STORMVOEL/MAMELODI OFF RAMP, PROCEED AND TURN LEFT STORMVOEL ROAD, PROCEED AND TURN RIGHT INTO MASAKHANE ROAD, TURN RIGHT INTO ZASM STREET, PROCEE INTO DENNEBOOM MAIN TAXI RANK. OFFLOAD AND LOAD

7.1.1.3 DENNEBOOM STATION MAIN TAXI RANK (Origin), EKANGALA TEMPORARY ALLOCATED TAXI RANK (Destination) - GPTSHMATA1929(1001MY1201D410052123)FROM DENNEBOOM STATION LOAD, TURN RIGHT INTO TSAMAYA ROAD, PROCEED AND TURN LEFT INTO BAVIAAN ROAD,PROCEED AND RIGHT INTO CULLINAN ROAD, PROCEED AND PASS CULLINAN SHOPPING CENTRE, PROCEED AND TURN LEFT INTO BRONKORSPRUIT ROAD, PROCEED AND TURN RIGHT INTO EKANGALA TAXI RANK, OFFLOAD AND LOAD.

RETURN SAME ROUTE

7.1.1.3 DENNEBOOM/MAMELODI EAST TAXI RANK (Origin), WONDERBOOM STATION/WONDERPARK/ROSSLYN (Destination) - GPTSHMATA1931(1001MY1000N800052124)FROM DENNEBOOM/MAMELODI EAST TAXI RANK LOAD, INTO TSAMAYA ROAD PROCEED AND JOIN STORMVOEL PROCEED TURN RIGHT INTO N1 TO PIETERSBURG PROCEED TURN LEFT INTO ZAMBESI DRIVE PROCEED PASS KOLONADE, SINOVILLE PROCEED AND TURN RIGHT INTO LAVENDER ROAD, TURN LEFT INTO ONDERSTEPOORT ROAD TURN LEFT INTO M1 TO PRETORIA PROCEED UPTO WONDERBOOM STATION DROP OFF AND LOAD, TURN RIGHT INTO RACHEL DE BEER STREET PROCEED PASS THERESA PARK DROP OFF, PROCEED ON RACHEL DE BEER, PROCEED AND JOIN BRITS ROAD, CROSS OVER (R80) MABOPANE HIGHWAY TURN RIGHT INTO HEINRICH AVENUE TURN RIGHT INTO WONDERPARK SHOPPING CENTRE DROP OFF AND LOAD, FROM WONDERPARK SHOPPING CENTRE TURN LEFT INTO HEINRICH AVENUE TURN LEFT INTO BRITS ROAD PROCEED AND TURN LEFT INTO R80 MABOPANE HIGHWAY PROCEED UNTIL AT ROSSLYN OFF RAMP TURN LEFT INTO BRITS ROAD PROCEED AND JOIN ROSSLYN ROAD INTO ROSSLYN SHOPPING CENTRE DROP OFF AND LOAD,

RETURN BACK SAME ROUTE TO WONDERBOOM STATION, TURN RIGHT INTO ONDERSTEPOORT ROAD PROCEED AND TURN RIGHT INTO LAVENDER ROAD PROCEED AND TURN LEFT INTO ZAMBESI ROAD PROCEED, PASS SINOVILLE, PASS KOLONADE PROCEED AND TURN RIGHT INTO N1 SOUTH PROCEED AND TURN LEFT INTO STORNVOEL / MAMELODI OFF RAMP PROCEED AND TURN LEFT STORMVOEL ROAD TURN RIGHT INTO MASAKHANE ROAD TURN RIGHT INTO ZASM STREET, TURN RIGHT INTO DENNEBOOM STATION DROP OFF.

7.1.1.3 DENNEBOOM/MAMELODI EAST TAXI RANK (Origin), WONDERBOOM STATION/WONDERPARK/ROSSLYN (Destination) - GPTSHMATA1931A1(1001MY1000N900052125)FROM DENNEBOOM/MAMELODI EAST TAXI RANK LOAD, INTO TSAMAYA ROAD PROCEED AND JOIN STORMVOEL PROCEED TURN RIGHT INTO N1 TO PIETERSBURG PROCEED TURN LEFT INTO ZAMBESI DRIVE PROCEED PASS KOLONADE, SINOVILLE PROCEED AND TURN RIGHT INTO LAVENDER ROAD, TURN LEFT INTO ONDERSTEPOORT, PROCEED AND PASS AKASIA, PROCEED AND JOIN BRITS ROAD PROCEED AND JOIN ROSSELYN ROAD, PROCEED STRAIGHT INTO ROSSLYN TAXI RANK DROP OFF AND LOAD.

RETURN BACK THE SAME ROUTE. DROP OFF AND LOAD.

7.1.1.3 DENNEBOOM/MAMELODI EAST TAXI RANK (Origin), TEMBISA OAKMOOR TAXI RANK (Destination) -GPTSHMATA1932(1001MY1001MK10052126)FROM DENNEBOOM/MAMELODI EAST TAXI RANK LOAD, PROCEED AND JOIN MASAKHANE ROAD, PROCEED AND JOIN WATLOO ROAD, PROCEED AND JOIN WATER MEYER ROAD, TURN RIGHT INTO N4 WEST, PROCEED AND TURN LEFT INTO N1 SOUTH, PROCEED TURN LEFT INTO JAN SMUTS OFF RAMP (R21) PROCEED AND TURN LEFT INTO OLIFANTSFONTEIN OFF RAMP, TURN RIGHT OLD KEMPTON PARK ROAD DROP OFF, PROCEED STRAIGHT AND TURN LEFT INTO OLD KEMPTON PARK DROP OFF ROAD, TURN RIGHT INTO TEMBISA SOUTH ROAD DROP OFF, PROCEED AND TURN LEFT INTO BRIAN MAZIBUKO STREET DROP OFF, PROCEED STRAIGHT INTO TEMBISA OAKMOOR TAXI RANK DROP OFF AND LOAD.

RETURN BACK THE SAME ROUTE.

7.1.1.3 DENNEBOOM/MAMELODI EAST TAXI RANK (Origin), TEMBISA OAKMOOR TAXI RANK (Destination) -GPTSHMATA1932A1(1001MY1001MK10052127)FROM DENNEBOOM/MAMELODI EAST TAXI RANK LOAD, PROCEED AND JOIN MASAKHANE ROAD, PROCEED AND JOIN WATLOO ROAD, PROCEED AND JOIN WATER MEYER ROAD, TURN RIGHT INTO N4 WEST, PROCEED AND TURN LEFT INTO N1 SOUTH, PROCEED TURN LEFT INTO BOTHA AVENUE, DROP OFF AT IRENE STATION, PROCEED AND JOIN IRENE ROAD, PROCEED STRAIGHT UNTIL AT OLIFANTS FONTEIN ROAD DROP OFF, PROCEED AND PASS TEMBISA HOSPITAL DROP OFF, PROCEED AND JOIN BRIAN MAZIBUKO STREET, PROCEED STRAIGHT INTO TEMBISA OAKMOOR TAXI RANK DROP OFF AND LOAD.

RETURN BACK THE SAME ROUTE.

7.1.1.4 DENNEBOOM STATION MAIN TAXI RANK (Origin), NELLMAPIUS\EXT1,2,3,4 (Destination) -GPTSHMATA1916(1001MY1001PO00052312)FROM DENNEBOOM STATION MAIN TAXI RANK .TURN LEFT INTO MASAKHANE ROAD,JOIN SIMON VERMOOTEN ROAD,DROP OFF AND LOAD,TURN LEFT INTO PRETORIA ROAD,TURN LEFT INTO LOV DRIVE AVENUE INTO NELLMAPIUS. DROP OFF AND LOAD.

RETURN BACK THE SAME ROUTES.

- 7.1.1.4 DENNEBOOM/MAMELODI EAST TAXI RANK (Origin), Cullinan (Oak Ave & R513) (Destination) -GPTSH(MATA)1930(1001QA1000Q210120460)FROM DENNEBOOM/ MAMELODI EAST TAXI RANK LOAD, TURN RIGHT INTO TSAMAYA ROAD, PROCEED AND TURN LEFT INTO BAVIAAN ROAD, PROCEED AND RIGHT INTO CULLINAN ROAD, PROCEED STRAIGHT INTO CULLINAN SHOPPING CENTRE DROP OFF AND LOAD,AND RETURN BACK SAME ROUTE TO DENNEBOOM /MAMELODI EAST TAXI RANK.
- 7.1.1.4 DENNEBOOM STATION MAIN TAXI RANK (Origin), DENNILTON MAIN TAXI RANK* (Destination) -GPSTH(MATA)1933 (1001MY10020G00170533)FROM DENNEBOOM/ MAMELODI EAST TAXI RANK LOAD, TURN RIGHT INTO TSAMAYA ROAD, PROCEED AND TURN LEFT INTO BAVIAAN ROAD, PROCEED STRAIGHT AND JOIN MOLOTO, PROCEED AND PASS MOLOTO VILLAGE, PROCEED AND TURN LEFT INTO KWAMHLANGA TAXI RANK, OFF LOAD AND RETURN BACK TO MOLOTO ROAD, PROCEED AND TURN RIGHT INTO DENNILTON ROAD, PROCEED AND OFFF LOAD AT MOTHETSI SHOPPING CENTER, PHILADELPHIA HOSPITAL, TURN RIGHT INTO VERINA ROAD, TURN LEFT INTO DENNILTON TAXI RANK, OFFLOAD AND LOAD.

RETURN BACK SAME ROUTE TO DENNEBOOM /MAMELODI EAST TAXI RANK.

- 7.1.1.4 DENNEBOOM STATION MAIN TAXI RANK (Origin), Gapamadi (Greater Groblersdal Rural) (Destination) -GPSTH(MATA)1934 (1001MY52096L10170534)DENNEBOOM /MAMELODI EAST TAXI RANK. GA-GAPANE MAIN TAXI RANK FROM DENNEBOOM/MAMELODI EAST TAXI RANK, LOAD, TURN LEFT INTO TSAMAYA ROAD, PROCEED STRAIGHT AND JOIN STORMVOEL ROAD, TURN RIGHT INTO N1 NORTH, OFFRAMP INTO TZANEEN ROAD, PROCEED AND PASS PIETERSBURG, TURN RIGHT INTO SOLOMON DALE ROAD, PROCEED AND PASS MOEKETSI RAILWAY STATION, JOIN DUIWELKLOOF ROAD, TURN LEFT INTO MODJADJI DRIVE , TURN LEFT INTO GA-KGAPANE MAIN TAXI RANK. OFF-LOAD AND LOAD. RETURN BACK SAME ROUTE TO DENNEBOOM /MAMELODI EAST TAXI RANK.
- 7.1.1.4 DENNEBOOM\MAMELODI MAIN TAXI RANK (Origin), CENTURION TAXI RANK (Destination) -GPTSH(MATA)1935(1001P91001KT00170561)ALTERNATIVE: From N1 turn left into Rigel Avenue, turn right into Rigel Avenue proceed straight and turn left into Nepture street proceed and turn left into Orion street and turn right into

Muskejaad street proceed turn right into Cliff street proceed into Skilpal street proceed and turn left into Elephant street proceed and turn left into Cliff street.

Proceed and off rand into Delmas Road turn right into Hans strydom proceed and join M10 Sunderland Ridge turn left into Kruger Avenue turn right into Hofmeyer turn left into Botha Avenue proceed and turn right into M19 Cantonment Road.

Proceed and join Rabie proceed and turn left into Jean Avenue proceed and turn right into Hendrick Verwoed Avenue. Proceed and turn left into Embarkment road proceed and turn right into Gordon Hood and turn left into Heuwel Avenue proceed and turn right into Mike Crawford street proceed into Centurion taxi rank. RETURN ROUTE FROM CENTURION TO MAMELODI

Nellmapius to John Voster.

From Centurion main taxi rank proceed and turn right into South street proceed and turn right into Heuwel street proceed and turn left into John Voster proceed and turn left into Nellmapius road proceed straight pass R21 proceed and turn left into Delmas Road proceed and turn right into N1 north proceed and join N4 proceed and turn left into Water Meyer proceed and join Watloo Road proceed and turn right into Tsamaya Road, proceed and turn right into Denneboom main taxi rank.

7.1.1.4 Silverton (Old Pretoria Rd) (Origin), EASTLYN PLAZA MAIN TAXI RANK (Destination) -

GPTSH(MATA)1936(1000PH1001TZ00170565)From Silverton station on Moreleta street proceed straight towards west turn right into Dykor street proceed straight, turn left into Stormvoel street proceed straight turn right into Malgas road and turn left into East Lynn taxi rank. Drop off and load all the way.

B. From Silverton station on Moreleta street towards west proceed straight turn right into Cresswell street proceed turn left into koedoespoort street proceed straight into Baviaanspoort road and turn left into Malgas street and turn left into East Lynn taxi tank. Drop off and load all the way.

7.1.1.4 Silverton (Old Pretoria Rd) (Origin), Silverton (Old Pretoria Rd) (Destination) -

GPTSH(MATA)1937(1000PH1000PH00170570)FROM SILVERTON RAILWAY STATION TO AROUND SILVERTON AREA

From Silverton station on Moreleta street towards west proceed straight turn left into Cresswell street proceed turn right into Pretoria Road proceed straight turn left into Cussonia street proceed straight turn left into Onida street proceed join Fakkel street proceed straight turn left into Moreleta street to Silverton station load and off load. Drop off and load all the way.

B. From Silverton station on Moreleta street toward west into Dykor street proceed straight turn left into Pretoria street proceed and turn right into Fakkel street proceed and turn left into President street proceed straight turn left into Van wyk street proceed straight turn left into Jansmyn street proceed and turn right into Fountain street proceed turn left into Moreleta street. Proceed up to Silverton station informal taxi rank, drop off and load all the way.

7.1.1.4 DENNEBOOM\MAMELODI MAIN TAXI RANK (Origin), DE LA REY (Lyttleton Manor) (Destination) -

GPTSH(MATA)1938(1001P91372YD00170574)ALTERNATIVE

From Denneboom – Simon Ver Mooten turn left proceed – drop and load on corner Hans Strydom (M10) and R104 (Bronkhorstpruit) proceed straight drop and load into Mooiplaas A.H. proceed into Pienaarspoort A.H. area drop and load proceed and turn right on R515 (R25) Kempton park.

Proceed into Bapsfontein A.H. Road. Proceed drop & load in Donkerhoek A.H. area proceed drop/load in Boschkop A.H. area proceed drop/load in Kanana informal settlement area.

Proceed and turn left into R25 drop/load on Rietfontein A.H. area proceed drop/load in Dorstfontein A.H. area proceed drop/load in Vaalbank A.H. area. Proceed and turn left into Dela Ray street proceed turn right into Lamhan street informal taxi rank.

Return the same route drop off and load all the way.

RETURN ROUTE

From Onbekend informal taxi rank proceed straight on R25 Bronkhorstpruit Road proceed and pass corner M6 and R25 informal taxi rank proceed on R25 north and turn left into R515 (R25) proceed and turn left into R104 proceed and turn right into Hans Strydom proceed into Mamelodi East taxi rank drop off and load all the way.

7.1.1.4 DENNEBOOM/MAMELODI EAST TAXI RANK (Origin), SOSHANGUVE (SOSHANGUVE) (Destination) -

GPTSH(MATA)1936A(1001QA1000MW00170899)From Denneboom Taxi Rank in Mamelodi via Stormvoel Road into N1 High way join to Bakwena Platinum Road- join Mabopane High Way (R80) – join Commissioner Street- proceed and turn right into Buitekant Street – proceed and turn left into Rietgat Taxi Rank and back to Mamelodi using the same route off loading only.

From Rietgat Taxi rank in Soshanguve- turn right into Buitekant Street- proceed into Commissioner Street – join Mabopane High Way (R80) join Bakwena Platinum Road join N1 High Way into Stormvoel Road turn right into Denneboom Taxi rank off loading only and return back to Soshanguve using the same route. ALTERNATIVE ROUTE

From Denneboom Taxi Rank in Mamelodi turn left into Stormvoel road, proceed with Stormvoel road, turn right into N1 Pietersburg High Way proceed and turn left into Walmanstal R163 road proceed and turn right into Hammanskraal R101 road, turn right into Rooival R101 road proceed and turn right into Soutpans M35 road, proceed and turn left into Soshanguve road and turn right into Commissioner road proceed and turn right into Buitekant Street proceed and turn left into Rietgat Taxi Rank in Soshanguve and return using the same route(back to denneboom taxi rank) in Mamelodi.

7.1.1.4 MAMELODI EAST TEMPORARY ALLOCATED TAXI RANK (Origin), ROSSLYN MAIN TAXI RANK (Destination) -GPTSH(MATA)1931A1(10024D1001Q600170903)From Mamelodi East informal Taxi Rank join Baviaan Road proceed and turn left into Zambezi/ cullinan Road proceed, drop and load at Baviaanspoort, kameeldrift, Zambezi Shopping mall, kolonade, Sinoville proceed and turn right into Lavender road, turn left into Onderstepoort, proceed and pass Akasia proceed and join Brits Road proceed and join Rosslyn road proceed and turn left into Rosslyn Shopping Centre proceed and turn left into Rosslyn Taxi Rank drop and load all the way.

- 7.2.) Current List of Routes
- 7.2.1.) Minibus taxi-type service
- 7.2.1.1. DENNEBOOM STATION MAIN TAXI RANK (Origin), PRETORIA BLOED STREET MAIN TAXI RANK (Destination) -GPTSHMATA1901(1001MY1001OL00052037)FROM DENNEBOOM/MAMELODI EAST TAXI RANK, LOAD, TURN LEFT INTO TSAMAYA ROAD,PROCEED TO WATLOO ROAD, TURN RIGHT INTO OLD PRETORIA ROAD, PROCEED INTO CHURCH STREET, PROCEED AND TURN LEFT INTO PRINSLOO STREET,TURN RIGHT INTO PRETORIUS STREET, TURN RIGHT INTO VANDER WALT STREET, PROCEED AND TURN RIGHT INTO BLOED STREET TAXI RANK, OFFLOAD AND LOAD. OFFLOAD AND LOAD ALL THE WAY.

RETURN ROUTE:

FROM BLOED STREET MAIN TAXI RANK, LOAD, TURN RIGHT INTO PRINSLOO STREET, PROCEED AND TURN LEFT INTO VERMELEUN STREET, PROCEED INTO CHURCH STREET, PROCEED TO OLD PRETORIA ROAD, PROCEED AND TURN LEFT INTO WATLOO ROAD, TURN INTO ZASM STREET, TURN INTO MASAKHANE ROAD, PROCEED AND ENTER DENNEBOOM/ MAMELODI EAST TAXI RANK, OFFLOAD AND LOAD ALL THE WAY.

7.2.1.2. DENNEBOOM\MAMELODI MAIN TAXI RANK (Origin), PRETORIA CBD (Destination) -GPTSHMATA1901A1(1001MY1001OL00052038)ALTERNATIVE 1. FROM DENNEBOOM STATION MAIN TAXI RANK, PROCEED AND JOIN PRETORIUS STREET, COLBAYN, PROCEED AND TURN LEFT INTO HEMILTON ROAD, TURN RIGHT IN EASLYN STREET, PROCEED TO SUNNYSIDE, JOIN SKINNER STREET, TURN RIGHT VAN DER WALT STRET, PROCEED INTO BLOED STREET, PROCEED TO BLOED STREET MAIN TAXI RANK, OFFLOAD ONLY,

RETURN ROUTE:

FROM BLOED STREET MAIN TAXI RANK, TURN RIGHT INTO BOOM STREET, TURN RIGHT INTO PRINSLOO STREET, LOAD, PROCEED AND TURN LEFT INTO SCHOEMAN STREET, PROCEED STRAIGHT INTO N4 EAST, TURN LEFT INTO WATERMEYER STREET, PROCEED STRAIGHT INTO WATLOO ROAD, PROCEED AND TURN LEFT INTO ZASM STREET, PROCEED AND TURN RIGHT INTO MASAKHANE STREET, PROCEED AND ENTER DENNEBOOM STATION MAIN TAXI RANK. OFFLOAD AND LOAD.

7.2.1.3. DENNEBOOM STATION MAIN TAXI RANK (Origin), BOSMAN STATION TAXI RANK (Destination) -GPTSHMATA1902(1001MY1001K100052041)FROM DENNEBOOM STATION MAIN TAXI RANK, LOAD, PROCEED STRAIGHT INTO MASAKHANE ROAD, PROCEED STRAIGHT INTO WATLOO ROAD, PROCEED STRAIGHT INTO WATERMEYER ROAD, PROCEED AND TURN RIGHT INTO N4 WEST, PROCEED STRAIGHT INTO PRETORIUS STREET, PROCEED AND TURN LEFT INTO GORDON ROAD, LOAD AND OFFLOAD, PROCEED AND TURN RIGHT INTO DUNCAN STREET, OFFLOAD ONLY, PROCEED AND TURN RIGHT INTO LYNWOOD ROAD, LOAD AND OFFLOAD, PROCEED AND TURN RIGHT INTO PARK STREET, OFFLOAD, PROCEED AND PASS LOFTUS STADIUM, PROCEED AND TURN LEFT INTO ANDRIES STREET OFFLOAD PROCEED AND TURN RIGHT INTO BOSMAN STATION MAIN TAXI RANK, LOAD AND OFFLOAD.

RETURN USING SAME ROUTE:

7.2.1.4. DENNEBOOM/MAMELODI EAST TAXI RANK (Origin), MARABASTAD VIA GEZINA/SOUTPAN/CHAMBELIN (Destination) - GPTSHMATA1903(1001MY1001IF00052042)(A) FROM DENNEBOOM TAXI RANK, LOAD, TURN LEFT INTO TSAMAYA ROAD, PROCEED TO STORMVEOL ROAD, PROCEED TO MICHAEL BRINK STREET, TURN LEFT INTO D.F. MALAN, TURN RIGHT INTO H.F VERWOED DRIVE, PROCEED AND TURN RIGHT INTO DR SALVAGE ROAD, PROCEED TURN LEFT INTO BLOED STREET, PROCEED TURN RIGHT INTO JERUSALEM STREET, PROCEED AND ENTER JERUSALEM TAXI RANK, OFFLOAD AND LOAD ALL THE WAY.

RETURN ROUTE:

FROM JERUSALEM TAXI RANK, LOAD, PROCEED TO BOOM STREET, PROCEED AND TURN LEFT INTO DR SALVAGE STREET, PROCEED AND TURN LEFT INTO VOORTREKKER ROAD, PROCEED TURN RIGHT INTO FREDERIKA STREET, PROCEED AND STURN RIGHT INTO FRATES STREET, PROCED AND TURN LEFT INTO MICHAEL BRIK, PROCEED TO STORMVOEL ROAD, PROCEED AND TURN RIGHT INTO MASAKHANE ROAD, PROCEED AND TURN RIGHT INTO ZASM STREET, TURN RIGHT INTO MASAKHANE STREET, PROCEED AND ENTER DENNEBOOM TAXI RANK, OFFLOAD AND LOAD ALL THE WAY.

7.2.1.5. DENNEBOOM/MAMELODI EAST TAXI RANK (Origin), MARABASTAD VIA GEZINA/SOUTPAN/CHAMBELIN (Destination) - GPTSHMATA1903A1(1001MY1001IF00052044)FROM DENNEBOOM TAXI RANK, LOAD, TURN LEFT INTO TSAMAYA ROAD, PROCEED TO STORMVOEL, PROCEED AND TURN LEFT INTO SOUTPAN ROAD, PROCEED TO BLOED STREET, OFFLOAD ONLY, TURN RIGHT INTO JERUSALEM STREET, PROCEED AND ENTER JERUSALEM TAXI RANK, OFFLOAD AND LOAD ALL THE WAY.

RETURN ROUTE:

FROM JERUSALEM TAXI RANK, LOAD, TURN RIGHT INTO BOOM STREET, PROCEED TO DR SALVAGE, PROCEED TO SOUTPAN ROAD, PROCEED AND TURN LEFT INTO SOUTPAN, PROCEED INTO MICHAEL BRINK, PROCEED TO STORMVOEL, PROCEED TO MASAKHANE ROAD, PROCEED AND TURN RIGHT INTO ZASM STREET, TURN RIGHT INTO MASAKHANE STREET, PROCEED AND ENTER DENNEBOOM TAXI RANK, OFFLOAD AND LOAD ALL THE WAY.

7.2.1.6. DENNEBOOM/MAMELODI EAST TAXI RANK (Origin), MARABASTAD VIA GEZINA/SOUTPAN/CHAMBELIN (Destination) - GPTSHMATA1903A2(1001MY1001IF00052045)FROM DENNEBOOM TAXI RANK, TURN RIGHT INTO TSAMAYA ROAD, PROCEED TO STORMVOEL ROAD,PROCEED TO MICHAEL BRINK, TURN LEFT INTO CHAMBERLIAN ROAD, PROCEED TURN RIGHT INTO SOUTPAN ROAD,PROCEED TO BLOED STREET, OFFLOAD ONLY, TURN RIGHT INTO JERUSALEM STREET, PROCEED AND ENTER JERUSALEM TAXI RANK, OFFLOAD AND LOAD ALL THE WAY.

RETURN ROUTE:

FROM JERUSALEM TAXI RANK, LOAD, TURN RIGHT INTO BOOM STREET, PROCEED TO DR SALVAGE, PROCEED TO SOUTPAN ROAD, PROCEED AND TURN LEFT INTO SOUTPAN, PROCEED TO STORMVOEL, PROCEED TO MASAKHANE ROAD, PROCEED AND TURN RIGHT INTO ZASM STREET, TURN RIGHT INTO MASAKHANE STREET, PROCEED AND ENTER DENNEBOOM TAXI RANK, OFFLOAD AND LOAD ALL THE WAY

7.2.1.7. DENNEBOOM/MAMELODI EAST TAXI RANK (Origin), MARABASTAD VIA GEZINA/SOUTPAN/CHAMBELIN (Destination) - GPTSHMATA1903A3(1001MY1001IF00052051)FROM MAMELODI EAST TAXI RANK, LOAD, TURN LEFT INTO TSAMAYA ROAD, TURN RIGHT INTO CROSS ROAD, PROCEED INTO LEDWABA STREET, PROCEED INTO SIBANDA STREET, TURN RIGHT INTO TSAMAYA ROAD, PASS DENNEBOOM TAXI RANK, PROCEED TO STORMVEOL ROAD, PROCEED TO MICHAEL BRINK STREET, TURN LEFT INTO D.F. MALAN, TURN RIGHT INTO H.F VERWOED DRIVE, PROCEED AND TURN RIGHT INTO DR SALVAGE ROAD, PROCEED TURN LEFT INTO BLOED STREET, PROCEED TURN RIGHT INTO JERUSALEM STREET, PROCEED AND ENTER JERUSALEM TAXI RANK, OFFLOAD AND LOAD ALL THE WAY.

RETURN ROUTE:

FROM JERUSALEM TAXI RANK, LOAD, PROCEED TO BOOM STREET, PROCEED AND TURN LEFT INTO DR SALVAGE STREET, PROCEED AND TURN LEFT INTO VOORTREKKER ROAD, PROCEED TURN RIGHT INTO FREDERIKA STREET, PROCEED AND TURN RIGHT INTO FRATES STREET, PROCEED AND TURN LEFT INTO MICHAEL BRINK, PROCEED TO STORMVOEL ROAD, PROCEED AND TURN RIGHT INTO MASAKHANE ROAD, PROCEED INTO TSAMAYA ROAD, TURN LEFT INTO SIBANDA STREET, TURN RIGHT INTO LEDWABA STREET, PROCEED INTO CROSS ROAD, PROCEED AND TURN LEFT INTO TSAMAYA ROAD, PROCEED AND ENTER MAMELODI EAST TAXI RANK, OFFLOAD AND ALL THE WAY.

7.2.1.8. DENNEBOOM/MAMELODI EAST TAXI RANK (Origin), MARABASTAD VIA GEZINA/SOUTPAN/CHAMBELIN (Destination) - GPTSHMATA1903A4(1001MY1001IF00052052)FROM MAMELODI EAST TAXI RANK, LOAD, TURN LEFT INTO TSAMAYA ROAD, TURN RIGHT INTO CROSS ROAD, PROCEED INTO LEDWABA STREET, PROCEED INTO SIBANDA STREET, TURN RIGHT INTO TSAMAYA ROAD, PASS DENNEBOOM TAXI RANK, PROCEED TO STORMVEOL ROAD, TURN LEFT INTO SOUTPAN ROAD, PROCEED TO DR SALVAGE ROAD, PROCEED STRAIGHT INTO BLOED STREET, OFFLOAD AND LOAD, PROCEED AND TURN RIGHT INTO JERUSALEM STREET, PROCEED AND ENTER MARABASTAD MAIN TAXI RANK, OFFLOAD AND LOAD.

RETURN USING SAME ROUTE

7.2.1.9. NELLMAPIUS TAXI RANK (Origin), MARABASTAD/JERUSELEM TAXI RANK (Destination) -GPTSHMATA1904(1000PO1001IF00052069)FROM NELLMAPIUS TOWNSHIP MAIN TAXI RANK, LOAD, PROCEED TO ALWYN STREET, TURN RIGHT INTO OLD PRETORIA STREET, TURN RIGHT INTO HANS STRYDOM, TURN RIGHT INTO N4 WEST, PROCEED TO PRETORIUS STREET, PROCEED AND TURN RIGHT INTO BOSMAN STREET, PROCEED TURN LEFT INTO BLOEDSTREET, PROCEED TURN RIGHT INTO JERUSALEM STREET, PROCEED AND ENTER JERUSALEM TAXI RANK, OFFLOAD AND LOAD.

RETURN ROUTE:

FROM JERUSALEM TAXI RANK, LOAD, PROCEED TO BOOM STREET, PROCEED AND TURN RIGHTY INTO ANDRIES STREET, PROCEED AND TUR NLEFT INTO SCHOEMAN STREET, PROCEED TO N2 EAST, PROCEED, TURN HANS STRYDOM STREET, PROCEED AN D TURN LEFT INTO OLD PRETORIA ROAD, PROCEED AND TURN ALWYN STREET, PROCEED AND ENTER NELLMAPIUS TOWN, OFFLAOD AND LOAD ALL THE WAY.

7.2.1.1 NELLMAPIUS MAIN TAXI RANK (Origin), PRINSLOO TEMPORARY ALLOCATED TAXI RANK (Destination) -

GPTSHMATA1905(1000PN1000LT00052070)FROM NELLMAPIUS MAIN TAXI RANK, LOAD, PROCEED TO ALWYN STREET, TURN RIGHT INTO OLD PRETORIA ROAD, PROCEED TO CHURCH STREET, PROCEED AND TUR NLEFT IJNTO PRINSLOO STREET, TURN RIGHT INTO PRETORIA STREET, PROCEED AND TURN RIGHT INTO VANDERWALT STREET, PROCEED TO BLOED TAXI RANK, OFFLOAD, PROCEED AND TURN RIGHT INTO BOOM STREET, PROCEED INTO PRINSLOO STREET, AND ENTER PRINSLOO STREET TEMPORARY RANK, OFFLOAD AND LOAD ALL THE WAY.

RETURN ROUTE:

FROM PRINSLOO STREET TEMPORARY TAXI RANK, LOAD, PROCEED AND TURN LEFT INTO CHURCH STREET, PROCEED TO OLD PRETORIA ROAD, PROCEED AND TURN LEFT INTO ALWYN STREET, AND ENTER NELLMAPIUS TAXI RANK, OFFLOAD AND LOAD ALL THE WAY.

7.2.1.1 NELLMAPIUS MAIN TAXI RANK (Origin), BOSMAN STATION TAXI RANK (Destination) -GPTSHMATA1906(1000PN10012J00052071)FROM NELLMAPIUS TAXI RANK, LOAD, PROCEED TO ALWYN STREET, TURN LEFT INTO LESEDI STREET, PROCEED TO OLD PRETORIA ROAD, TURN LEFT INTO SIMON VERMOTEN, PROCEED AND TURN RIGHT INTO N4, PROCEED TO PRETORIUS STREET, TURN LEFT INTO PAUL KRUGER STREET,TURN RIGHT INTO SCHIDING STREET,PROCEED TO BOSMAN STATION, OFFLOAD,

RETURN BY TURNING RIGHT INTO JACOB MAREE STREET, TURN RIGHT INTO SCHOEMAN STREET, BACK INTO N4 EAST, PROCEED TURN LEFT INTO SIMON VERMOTEN, PROCEED AND TURN RIGHT INTO OLD PRETORIA ROAD, PROCEED AND ENTER NELLMAPIUS TAXI RANK, OFFLOAD AND LOAD ALL THE WAY.

7.2.1.1 NELLMAPIUS MAIN TAXI RANK (Origin), PRETORIA BLOED STREET MAIN TAXI RANK (Destination) -GPTSHMATA1907(1000PN10010L00052072)FROM NELLMIPIUS TAXI RANK, LOAD, PROCEED INTO ALWYN STREET, TURN RIGHT INTO OLD PRETORIA ROAD, PROCEED AND TURN LEFT INTO WATERMEYER ROAD, PROCEED AND TURN RIGHT INTO N4 WEST, PROCEED TO PRETORIA STREET, PROCEED AND TURN RIGHT INTO BEATRICE STREET, PROCEEDAND TURN LEFT INTO DR SALVAGE ROAD, PROCEED TO BLOED STREET, OFFLOAD AND LOAD ALL THE WAY.

RETURN ROUTE:

FROM BLOED STREET, LOAD, TURN RIGHT INTO BOOM STREET, PROCEED AND TURN RIGHT INTO PRINSLOO STREET, PROCEED AND TURN RIGHT INOT PRINSLOO STREET, PROCEED AND TURN LEFT INTO WATERMEYER ROAD, PROCEED AND TURN RIGHT INTO PRETORIA ROAD, PROCEED AND TURN LEFT INTO ALWYN STREET, PROCEED AND ENTER NELLMAPIUS TAXI RANK, OFFLOAD AND LOAD ALL THE WAY.

7.2.1.1 NELLMAPIUS MAIN TAXI RANK (Origin), PRETORIA BLOED STREET MAIN TAXI RANK (Destination) -GPTSHMATA1907A1(1000PN10010L00052073)FROM NELLMIPIUS TAXI RANK, LOAD, PROCEED ALWYN STREET, TURN RIGHT INTO OLD PRETORIA ROAD, PROCEED TRURN RIGHT INTO SILVERTON OAKLAND ROAD, PROCEED TO STORMVOEL ROAD, PROCEED TO MICHAEL BRINK ROAD, PROCEED AND TURN LEFT INTO H.F. VERWOED DRIVE, PROCEED AND TURN RIGHT INTO DOCTOR SAVAGE ROAD, PROCEDD TO BLOED STREET RANK OFFLOAD AND LOAD ALL THE WAY.

RETURN ROUTE:

FROM BLOED STREET TAXI RANK, TURN RIGHT INTO BOOM STREET, PROCEED TO DR SALVAGE ROAD, TURN LEFT INOT VOORTREKKER ROAD, PROCEED TURN RIGHT INTO FREDERIKA STREET, PROCEED AND TURN RIGHT INTO FRATES DRIVE, TURN LEFT INTO MICHAEL BRINK STREET, PROCEED TO STORMVOEL ROAD, PROCEED AND TURN RIGHT INTO SILVERTON AUCKLAND ROAD, PROCEED AND TURN RIGHT INTO PRETORIA ROAD, PROCEED AND TURN LEFT INTO ALWYN ROAD, PROCEED AND ENTER NELLMAPIUS TAXI RANK, OFFLOAD AND LOAD ALL THE WAY.

7.2.1.1 DENNEBOOM STATION MAIN TAXI RANK (Origin), BUFFERZONE/IKAGENG/PHOMOLONG/MAMELODI EXTENSION 6 TEMPORARY ALLOCATED TAXI RANK (Destination) -GPTSHMATA1908(1001MY1000GX00052074)FROM DENNEBOOM STATION MAIN TAXI RANK, LOAD, TURN RIGHT INTO TSAMAYA ROAD PROCEED INTO SERAPENG STREET, PASS MAMELODI DAY HOSPITAL PROCEED, TURN LEFT INTO MOTIMALENYORA STREET, DROP OFF AND LOAD,PROCEED AND TURN RIGHT INTO POLOMETSI STREET, DROP OFF AND LOAD,TURN RIGHT INTO MOLOKOLOKO STREET DROP OFF AND LOAD,PROCEED TURN RIGHT INTO HINTER LAND DRIVE,PROCEED AND PASS HANS STRYDOM ROAD, DROP OFF AND LOAD,PROCEED AND CHANGE INTO MOHWELERENG STREET PROCEED UP TO HANS STRYDOM ROAD DROP OFF AND LOAD.

RETURN BACK USING THE SAME ROUTES LOAD.

7.2.1.1 DENNEBOOM STATION MAIN TAXI RANK (Origin), SHELL GARAGE\PHOMOLONG\EXT 6 TEMPORARY ALLOCATED TAXI RANK (Destination) - GPTSHMATA1909(1001MY1000GX00052075)FROM DENNEBOOM STATION MAIN TAXI RANK, LOAD, TURN RIGHT INTO TSAMAYA ROAD PROCEED AND TURN RIGHT INTO HINTER LAND DRIVE PROCEED AND PASS HANS STRYDOM ROAD, DROP OFF AND LOAD, PROCEED AND CHANGE INTO MOHWELERENG STREET PROCEED UP TO HANS STRYDOM ROAD DROP OFF AND LOAD.

RETURN1:

FROM MAHWELERENG TURN LEFT INTO HANS STRYDOM ROAD, PROCEED TURN RIGHT INTO HINTER LAND DRIVE, PROCEED TURN LEFT INTO TSAMAYA ROAD PROCEED TURN LEFT INTO DENNEBOOM MAIN TAXI RANK, DROP OFF AND LOAD.

- 7.2.1.1 DENNEBOOM STATION MAIN TAXI RANK (Origin), LION BRIDGE\MOTIMALENYORA\EXT 4 TEMPORARY ALLOCATED TAXI RANK (Destination) - GPTSHMATA1910(1001MY1001MY00052076)FROM DENNEBOOM STATION MAIN TAXI RANK .TURN RIGHT INTO TSAMAYA ROAD PROCEED AND TURN RIGHT INTO PHIRI STREET PROCEED TURN LEFT INTO HINTER LAND DRIVE PROCEED AND TURN LEFT INTO BROADWAY DRIVE ,PROCEED AND JOIN PHATUDI STREET,PROCEED TURN LEFT INTO TSAMAYA ROAD ,PROCEED NAD TURN LEFT INTO THE DENNEBOOM MAIN TAXI RANK.DROP OFF AND LOAD.
- 7.2.1.1 DENNEBOOM STATION MAIN TAXI RANK (Origin), PHASE 5\RDP\LUSAKA\EXT11\EXT 5 TEMPORARY ALLOACTED TAXI RANK (Destination) - GPTSHMATA1911(1001MY1205RN00052079)FROM DENNEBOOM STATION MAIN TAXI RANK .TURN RIGHT INTO TSAMAYA ROAD PROCEED AND TURN RIGHT INTO SHILOBANE STREET DROP OFF AND LOAD,PROCEED TURN LEFT INTO HANS STRYDOM ROAD,PROCEED AND TURN RIGHT INTO HECTOR PIETERSON DRIVE DROP OFF AND LOAD.

RETURN BACK USING THE SAME ROUTES.

- 7.2.1.1 DENNEBOOM STATION MAIN TAXI RANK (Origin), MAHUBE\EXT10\EXT17 TEMPORARY ALLOCATED TAXI RANK (Destination) - GPTSHMATA1912(1001MY1000NP00052081)FROM DENNEBOOM STATION MAIN TAXI RANK.TURN RIGHT INTO TSAMAYA ROAD PROCEED AND TURN RIGHT INTO MALULEKE STREET, JOIN HANS STRYDOM,TURN LEFT IN TSAMAYA ROAD PROCEED AND TURN LEFT INTO DENNEBOOM STATION MAIN TAXI RANK.
- 7.2.1.1 DENNEBOOM STATION MAIN TAXI RANK (Origin), SANDS\MASEKO TEMPORARY ALLOCATED TAXI RANK (Destination) - GPTSHMATA1913(1001MY138EEQ00052086)FROM DENNEBOOM STATION MAIN TAXI RANK .TURN RIGHT INTO TSAMAYA ROAD PROCEED AND TURN LEFT INTO DR REBEIRO DRIVE, TURN RIGHT INTO SHABANGU STREET, AND PROCEED PASS MASEKO SHOPPING CENTRE, PROCEED AND JOIN TSOMO STREET, TURN LEFT INTO SIBANDA STREET, DROP OFF AND LOAD PROCEED TO WATERKLOOF STREET.THEN JOIN TSAMAYA ROAD, DROP OFF AND LOAD, THE PROCEED TO DENNEBOOM STATION MAIN TAXI RANK,

RETURN BACK USING THE SAME ROUTES.

7.2.1.2 DENNEBOOM STATION MAIN TAXI RANK (Origin), SANDS\KUBONE TEMPORARY ALLOCATED TAXI RANK (Destination) - GPTSHMATA1914(1001MY138AP600052094)FROM DENNEBOOM STATION MAIN TAXI RANK .TURN LEFT INTO TSAMAYA ROAD ,TURN RIGHT INTO MAKHUBELA STREET,DROP OFF AND LOAD ,JOIN KUBONE STREET,PROCEED INTO H.M PITJE STREET,TURN LEFT INTO TSOMO STREET DROP OFF AND LOAD,PROCEED TO BALEBOGENG CENTRE,DROP OFF AND LOAD.

RETURN BACK USING THE SAME ROUTES.

7.2.1.2 DENNEBOOM STATION MAIN TAXI RANK (Origin), NEW ROAD\B3 TEMPORARY ALLOCATED TAXI RANK (Destination) - GPTSHMATA1915(1001MY13743Y00052095)FROM DENNEBOOM STATION MAIN TAXI RANK LOAD, TURN LEFT INTO TSAMAYA ROAD, TURN RIGHT INTO MAKHUBELA STREET, DROP OFF AND LOAD, TURN LEFT INTO SHABANGU STREET, DROP OFF AND LOAD, TURN RIGHT INTO SIBANDA STREET, DROP OFF AND LOAD, PROCEED AND TURN RIGHT INTO MASEHLE STREET, DROP OFF AND LOAD, TURN RIGHT INTO KUBONE STREET, DROP OFF AND LOAD,

RETURN

FROM KUBONE STREET, PROCEED INTO MAKHUBELA STREET, DROP OFF AND LOAD, PROCEED AND TURN LEFT INTO TSAMAYA ROAD, DROP OFF AND LOAD, TURN RIGHT INTO DENNEBOOM STATION MAIN TAXI RANK.DROP OFF AND LOAD.

7.2.1.2 DENNEBOOM/MAMELODI EAST TAXI RANK (Origin), WATERKLOOF VIA HYPERAMA (INFORMALTAXI RANK) (Destination) - GPTSHMATA1917(1001MY1205O400052097)FROM DENNEBOOM/MAMELODI EAST TAXI RANK LOAD, PROCEED INTO MASAKHANE ROAD, DROP OFF AND LOAD PROCEED AND JOIN WATLOO ROAD, DROP OFF AND LOAD, PROCEED AND JOIN WATER MEYER STREET, DROP OFF AND LOAD, TURN LEFT INTO GLENWOOD ROAD, DROP OFF AND LOAD PROCEED AND TURN RIGHT INTO INGERSOL ROAD DROP OFF AND LOAD, PROCEED AND JOIN LOIS AVENUE DROP OFF AND LOAD, PROCEED STRAIGHT AND TURN RIGHT INTO HYPERAMA SHOPPING CENTRE DROP OFF AND LOAD.

RETURN BACK THE SAME ROUTE TO DENNEBOOM/ MAMELODI EAST TAXI RANK DROP OFF AND LOAD.

7.2.1.2 DENNEBOOM/MAMELODI EAST TAXI RANK (Origin), WATERKLOOF VIA LYNWOOD ROAD (BROOKLYN SHOPPING CENTRE) (Destination) - GPTSHMATA1918(1001MY12050400052098)FROM DENNEBOOM/MAMELODI EAST TAXI RANK LOAD, PROCEED INTO MASAKHANE ROAD, PROCEED AND JOIN WATLOO ROAD, PROCEED AND JOIN WATER MEYER ROAD DROP OFF AND LOAD, PROCEED AND JOIN LYNBURG STREET DROP OFF AND LOAD, PROCEED AND TURN LEFT INTO GLENWOOD ROAD DROP OFF AND LOAD, TURN RIGHT INTO LYNWOOD ROAD DROP OFF AND LOAD, PROCEED STRAIGHT AND TURN LEFT INTO DUNCAN ROAD DROP OFF AND LOAD, TURN LEFT INTO CROWN STREET DROP OFF AND LOAD, PROCEED AND TURN RIGHT INTO BROOKLYN SHOPPING CENTRE DROP OFF AND LOAD.

RETURN BACK THE SAME ROUTE, DROP OFF AND LOAD.

7.2.1.2 DENNEBOOM/MAMELODI EAST TAXI RANK (Origin), ERASMUS KLOOF TAXI RANK (Destination) -GPTSHMATA1919(1001MY10011Q00052099)FROM DENNEBOOM/MAMELODI EAST TAXI RANK LOAD, PROCEED INTO MASAKHANE ROAD, TURN LEFT INTO SIMON VER MOOTEN ROAD DROP OFF AND LOAD, PROCEED STRAIGHT AND TURN LEFT INTO LYNWOOD ROAD DROP OFF AND LOAD, TURN RIGHT INTO HANS STRYDOM ROAD DROP OFF AND LOAD, PROCEED AND TURN LEFT INTO DELFY STREET DROP OFF AND LOAD, PROCEED AND TURN RIGHT INTO RUBEN STEIN ROAD DROP OFF AND LOAD, PROCEED STRAIGHT INTO ERASMUS KLOOF TAXI RANK DROP OFF AND LOAD.

RETURN BACK THE SAME ROUTE, AND DROPPING OFF AND LOAD.

7.2.1.2 DENNEBOOM/MAMELODI EAST TAXI RANK (Origin), SILVERLAKE TEMORARY ALLOCATED TAXI RANK (Destination) - GPTSHMATA1920(1001MY1000MM00052112)FROM DENNEBOOM/MAMELODI EAST TAXI RANK LOAD, PROCEED AND JOIN MASAKHANE ROAD, PROCEED AND JOIN SIMON VER MOOTEN ROAD DROP OFF AND LOAD, PROCEED AND TURN LEFT INTO LYNWOOD ROAD DROP OFF AND LOAD, PROCEED AND PASS HANSDRIJDOM ROAD, PROCEED STRAIGHT INTO SILVERLAKE TEMPORARY ALLOCATED TAXI RANK DROP OFF AND LOAD.

RETURN

FROM SILVERLAKE TEMPORARY ALLOCATED TAXI RANK LOAD, PROCEED AND JOIN LYNWOOD ROAD, PROCEED STRAIGHT AND TURN RIGHT INTO SIMON VER MOOTEN ROAD DROP OFF AND LOAD, PROCEED AND JOIN ZASAM STREET DROP OFF AND LOAD, PROCEED AND TURN RIGHT INTO MASAKHANE ROAD, PROCEED INTO DENNEBOOM/MAMELODI EAST TAXI RANK.

7.2.1.2 DENNEBOOM/MAMELODI EAST TAXI RANK (Origin), SILVERLAKE TEMORARY ALLOCATED TAXI RANK (Destination) - GPTSHMATA1920A1(1001MY1000MM00052113)FROM DENNEBOOM/MAMELODI EAST TAXI RANK LOAD, PROCEED INTO MASAKHANE ROAD, PROCEED AND JOIN SIMON VER MOOTEN ROAD DROP OFF AND LOAD, PROCEED AND TURN LEFT INTO OLD PRETORIA ROAD DROP OFF AND LOAD, PROCEED AND TURN RIGHT INTO LIBERTAS ROAD DROP OFF AND LOAD, PROCEED AND TURN LEFT INTO STELLENBERG ROAD DROP OFF AND LOAD, PROCEED AND PASS HANSDRIJDOM ROAD, PROCEED INTO TRADE CENTRE DROP OFF AND LOAD.

RETURN BACK THE SAME ROUTE, DROP OFF AND LOAD.

7.2.1.2 DENNEBOOM/MAMELODI EAST TAXI RANK (Origin), CONSTANTIA PARK TEMPORARY ALLOCATED TAXI RANK (Destination) - GPTSHMATA1921(1001MY12050E00052114)FROM DENNEBOOM/MAMELODI EAST TAXI RANK LOAD, PROCEED AND JOIN MASAKHANE ROAD, PROCEED AND JOIN SIMON VER MOOTEN ROAD DROP OFF AND LOAD, PROCEED AND TURN RIGHT INTO LYNWOOD ROAD DROP OFF AND LOAD, PROCEED AND TURN LEFT INTO GENERAL LOUIS BOTHA AVENUE DROP OFF AND LOAD, PROCEED STRAIGHT AND TURN LEFT INTO ATTER BURY ROAD DROP OFF AND LOAD, PROCEED TURN RIGHT INTO WINDSOR DRIVE DROP OFF AND LOAD, PROCEED AND TURN RIGHT INTO JAQUELINE STREET DROP OFF AND LOAD, PROCEED TURN LEFT INTO SERENE STREET DROP OFF AND LOAD, PROCEED AND TURN LEFT INTO SERENE STREET DROP OFF AND LOAD, PROCEED AND TURN LEFT INTO ISIE SMUTS STREET DROP OFF AND LOAD, PROCEED AND TURN LEFT INTO DUVERNOY STREET DROP OFF AND LOAD, PROCEED STRAIGHT INTO CONSTANTIA PARK TEMPORARY ALLOCATED TAXI RANK DROP OFF AND LOAD.

RETURN BACK THE SAME ROUTE, DROP OFF AND LOAD.

7.2.1.2 DENNEBOOM/MAMELODI EAST TAXI RANK (Origin), ELARDUSPARK VIA MORELETA PARK TEMPORARY ALLOCATED TAXI RANK (Destination) - GPTSHMATA1922(1001MY1205MT00052115)FROM DENNEBOOM/MAMELODI EAST TAXI RANK LOAD, PROCEED AND JOIN MASAKHANE ROAD, PROCEED AND JOIN WATLOO ROAD, PROCEED AND JOIN WATER MEYER STREET DROP OFF AND LOAD, PROCEED AND TURN RIGHT INTO CUSSONIA STREET DROP OFF AND LOAD, PROCEED AND TURN LEFT INTO MEIRING NAUDE STREET DROP OFF AND LOAD, PROCEED AND CROSS LYNWOOD ROAD, PROCEED STRAIGHT INTO N1 SOUTH, PROCEED STRIAGHT AND TURN LEFT INTO DELMAS OFF RAMP, TURN RIGHT INTO ELARDUS PARK SHOPPING CENTRE DROP OFF AND LOAD.

RETURN BACK THE SAME ROUTE, DROP OFF AND LOAD.

7.2.1.2 DENNEBOOM/MAMELODI EAST TAXI RANK (Origin), WOODLOANDS/MORELETA EAST TEMPORARY ALLOCATED TAXI RANK (Destination) - GPTSHMATA1923(1001MY1205MW00052116)FROM DENNEBOOM/MAMELODI EAST TAXI RANK LOAD, PROCEED AND JOIN MASAKHANE ROAD, TURN LEFT INTO SIMON VER MOOTEN ROAD DROP OFF AND LOAD, PROCEED AND TURN LEFT INTO OLD PRETORIA ROAD DROP OFF AND LOAD, PROCEED AND TURN LEFT INTO OLD PRETORIA ROAD DROP OFF AND LOAD, PROCEED TURN RIGHT INTO LIBERTAS ROAD DROP OFF AND LOAD, PROCEED TURN RIGHT INTO LIBERTAS ROAD DROP OFF AND LOAD, PROCEED TURN STRUDOM ROAD DROP OFF AND LOAD, PROCEED AND TURN LEFT INTO STELLENBERG AVENUE DROP OFF AND LOAD, PROCEED AND TURN RIGHT INTO HANS STRYDOM ROAD DROP OFF AND LOAD, PROCEED AND TURN LEFT INTO OLYMPUS DRIVE DROP OFF AND LOAD, PROCEED AND JOIN DEVILLE BOIS MARVIL DRIVE DROP OFF AND LOAD, PROCEED AND PASS WOOD LANDS BOULEVARD AND GOLF COURT DROP OFF AND LOAD, PROCEED STRAIGHT UPTO OLIVEWOOD CENTRE DROP OFF AND LOAD, PROCEED STRAIGHT UPTO ELARDUS PARK SHOPPING CENTRE DROP OFF AND LOAD.

RETURN BACK THE SAME ROUTE, DROP OFF AND LOAD.

7.2.1.3 DENNEBOOM/MAMELODI EAST TAXI RANK (Origin), ONBEKEND/WELBEKEND TEMPORARY ALLOCATED TAXI RANK (Destination) - GPTSHMATA1924(1001MY1205UD00052118)FROM DENNEBOOM/MAMELODI EAST TAXI RANK LOAD, PROCEED AND JOIN MASAKHANE ROAD, PROCEED AND JOIN SIMON VER MOOTEN ROAD DROP OFF AND LOAD, PROCEED AND TURN LEFT INTO LYWOOD ROAD DROP OFF AND LOAD, PROCEED AND TURN RIGHT INTO HANS STRYDOM ROAD DROP OFF AND LOAD, PROCEED AND TURN LEFT INTO GARSFONTEIN ROAD DROP OFF AND LOAD, PROCEED AND PASS PRETORIA EAST HOSPITAL DROP OFF AND LOAD, PASS WOODLANDS BOULEVARD, MOOIKLOOF, RIETFONTIEN, GROOTFONTEIN, TIERPOORT, PROCEED AND TURN LEFT INTO R25 TO BRONKHORSPRUIT, PROCEED AND TURN LEFT INTO M6(LYNWOOD ROAD) DROP OFF AND LOAD.

RETURN BACK THE SAME ROUTE, DROP OFF AND LOAD.

7.2.1.3 DENNEBOOM/MAMELODI EAST TAXI RANK (Origin), BROOKLYN TAXI RANK (Destination) -GPTSHMATA1925(1001MY1000L300052119)FROM DENNEBOOM/MAMELODI EAST TAXI RANK LOAD, PROCEED AND JOIN MASAKHANE ROAD, PROCEED AND JOIN SIMON VER MOOTEN ROAD DROP OFF AND LOAD, PROCEED AND TURN RIGHT INTO N4, TO PRETORIA, PROCEED AND TURN LEFT INTO GORDON ROAD DROP OFF AND LOAD, PROCEED AND JOIN DUNCAN ROAD DROP OFF AND LOAD, PROCEED UPTO BROOKLYN SHOPPING CENTRE TAXI RANK DROP OFF AND LOAD.

RETURN ROUTE:

FROM BROOKLYN SHOPPING CENTRE TAXI RANK LOAD, PROCEED INTO DUNCAN STREET, PROCEED AND TURN RIGHT INTO LYNWOOD ROAD DROP OFF AND LOAD, PROCEED AND TURN LEFT INTO LYNBURN ROAD DROP OFF AND LOAD, PROCEED TURN RIGHT INTO WATER MEYER STREET DROP OFF AND LOAD, PROCEED AND JOIN WATLOO ROAD, TURN LEFT INTO ZASM ROAD, PROCEED STRAIGHT INTO DENNEBOOM/MAMELODI EAST TAXI RANK.

7.2.1.3 DENNEBOOM/MAMELODI EAST TAXI RANK (Origin), CENTURION TAXI RANK (Destination) -GPTSHMATA1926(1001MY1001KT00052120)FROM DENNEBOOM/MAMELODI EAST MAIN TAXI RANK, LOAD, PROCEED INTO MASAKHANE ROAD, PROCEED INTO WATLOO ROAD, PROCEED INTO WATERMEYER ROAD, PROCEED AND TURN RIGHT INTO N4 WEST, PROCEED ANDD TURN LEFT INTO N1 SOUTH, PROCEED AND OFFRAMP LEFT INTO JOHN VOSTER DRIVE, PROCEED AND TURN RIGHT INTO LENCHEN AVENUE, TURN LEFT INTO SOUTH STREET, TURN LEFT INTO CENTURION MAIN TAXI RANK, OFFLOAD AND LOAD.

RETURN TRIP.

FROM CENTURION MAIN TAXI RANK, LOAD, TURN RIGHT INTO SOUTH STREET, PROCEED AND TURN RIGHT INTO HEUEEL STREET, PROCEED AND TURN LEFT INTO JOHN VOSTER DRIVE, PROCEED AND TURN LEFT INTO N1 NORTH, PROCEED AND TURN LEFT INTO N4 EAST, PROCEED AND TURN LEFT INTO WATERMEYER ROAD, PROCEED AINTO WATLOO ROAD, TURN LEFT INTO ZASM STREET, PROCEED AND TURN RIGHT INTO MASAKHANE ROAD, PROCEED AND ENTER DENNEBOOM STATION MAIN TAXI RANK, OFFLOAD AND LOAD,

7.2.1.3 DENNEBOOM/MAMELODI EAST TAXI RANK (Origin), MIDRAND/ALEXANDRA/SANDTON CITY (Destination) -GPTSHMATA1927(1001MY1001KO10052121)FROM DENNEBOOM/MAMELODI EAST MAIN TAXI RANK, LOAD, PROCEED INTO MASAKHANE ROAD, PROCEED INTO WATLOO ROAD, PROCEED STRAIGHT INTO WATERMEYER ROAD, PROCEED AND TURN RIGHT INTO N4 WEST, PROCEED AND TURN LEFT N1 SOUTH, PROCEED AND PASS CENTURION, PROCEED TURN LEFT INTO OLD JOHANNESBURG ROAD, PROCEED AND TURN RIGHT INTO BRAKFONTEIN ROAD, PROCEED AND TURN LEFT INTO OLD JOHANNESBURG ROAD, PROCEED AND TURN RIGHT INTO R562 WEST, TURN LEFT INTO NOORDWYK LEYER ROAD, PLROCEED AND TURN LEFT INTO VODACOM BOULEVARD, OFFLOAD ONLY, TURN BACK INTO BOULEVARD ROAD, PROCEED AND TURN LEFT INTO NOORDWYK LEYER ROAD, PROCEED AND TURN LEFT INTO NEW ROAD AVENUE, PROCEED AND TURN RIGHT INTO OLD PRETORIA MAIN ROAD, PROCEED AND TURN LEFT INTO SUID STREET. PROCEED INTO MIDRAND TAXI RANK, OFFLOAD ONLY, TURN RIGHT INTO SUID STREET, TURN LEFT INTO OLD PRETORIA MAIN ROAD, PROCEED AND TURN RIGHT INTO ALLENDALE ROAD, TURN LEFT MI SOUTH, PROCEED AND OFFRAMP LEFT INTO WOODMEAD ROAD, PROCEED AND TURN LEFT INTO WOODMEAD DRIVE, PROCEED AND TURN RIGHT INTO PRETORIA MAIN ROAD, PROCEED AND TURN LEFT INTO WATT AVENUE. PROCEED AND TURN LEFT INTO THIRD AVENUE, PROCEED INTO ALEXANDER MAIN TAXI RANK, OFFLOAD ONLY, PROCEED AND TURN RIGHT INTO THIRD AVENUE, PROCEED AND TURN LEFT INTO OLD PRETORIA MAIN ROAD, PROCEED AND TURN RIGHT INTO M85 (ARTRIGHT DRIVE), PROCEED AND TURN LEFT INTO KATHERINE AVENUE, TURN RIGHT SANDTON CITY MAIN TAXI RANK, OFFLOAD AND LOAD.

RETURN BACK USING SAME ROUTE.

7.2.1.3 DENNEBOOM/MAMELODI EAST TAXI RANK (Origin), HAMMANSKRAAL/KOPANONG MAIN TAXI RANK (Destination) - GPTSHMATA1928(1001MY1001N100052122)FROM DENNEBOOM STATION MAIN TAXI RANK, LOAD, TURN LEFT INTO TSAMAYA ROAD, PROCEED STRAIGHT INTO STORMVOEL STREET, PROCEED AND TURN RIGHT INTO N1 NORTH, PROCEED TURN LEFT AT WALLMANSTHAL OFF RAMP, TURN RIGHT INTO R101 NORTH, PROCEED AND CROSS DOUGLAS ROAD, PROCEED AND TURN LEFT INTO HAMMANSKRAAL/KOPANONG MAIN TAXI RANK.

FROM HAMMANSKRAAL KOPANONG MAIN TAXI RANK, LOAD, TURN RIGHT INTO HERMAN STREET, TURN RIGHT INTO R101, TURN LEFT TOWARDS WALLMANSTHAL ROAD, PROCEED AND TURN RIGHT INTO N1 SOUTH, PROCEED AND TURN LEFT INTO STORMVOEL/MAMELODI OFF RAMP, PROCEED AND TURN LEFT STORMVOEL ROAD, PROCEED AND TURN RIGHT INTO MASAKHANE ROAD, TURN RIGHT INTO ZASM STREET, PROCEE INTO DENNEBOOM MAIN TAXI RANK. OFFLOAD AND LOAD

7.2.1.3 DENNEBOOM STATION MAIN TAXI RANK (Origin), EKANGALA TEMPORARY ALLOCATED TAXI RANK (Destination) - GPTSHMATA1929(1001MY1201D410052123)FROM DENNEBOOM STATION LOAD, TURN RIGHT INTO TSAMAYA ROAD, PROCEED AND TURN LEFT INTO BAVIAAN ROAD,PROCEED AND RIGHT INTO CULLINAN ROAD, PROCEED AND PASS CULLINAN SHOPPING CENTRE, PROCEED AND TURN LEFT INTO BRONKORSPRUIT ROAD, PROCEED AND TURN RIGHT INTO EKANGALA TAXI RANK, OFFLOAD AND LOAD.

RETURN SAME ROUTE

7.2.1.3 DENNEBOOM/MAMELODI EAST TAXI RANK (Origin), WONDERBOOM STATION/WONDERPARK/ROSSLYN (Destination) - GPTSHMATA1931(1001MY1000N800052124)FROM DENNEBOOM/MAMELODI EAST TAXI RANK LOAD, INTO TSAMAYA ROAD PROCEED AND JOIN STORMVOEL PROCEED TURN RIGHT INTO N1 TO PIETERSBURG PROCEED TURN LEFT INTO ZAMBESI DRIVE PROCEED PASS KOLONADE, SINOVILLE PROCEED AND TURN RIGHT INTO LAVENDER ROAD, TURN LEFT INTO ONDERSTEPOORT ROAD TURN LEFT INTO M1 TO PRETORIA PROCEED UPTO WONDERBOOM STATION DROP OFF AND LOAD, TURN RIGHT INTO RACHEL DE BEER STREET PROCEED PASS THERESA PARK DROP OFF, PROCEED ON RACHEL DE BEER, PROCEED AND JOIN BRITS ROAD, CROSS OVER (R80) MABOPANE HIGHWAY TURN RIGHT INTO HEINRICH AVENUE TURN RIGHT INTO WONDERPARK SHOPPING CENTRE DROP OFF AND LOAD, FROM WONDERPARK SHOPPING CENTRE TURN LEFT INTO HEINRICH AVENUE TURN LEFT INTO BRITS ROAD PROCEED AND TURN LEFT INTO R80 MABOPANE HIGHWAY PROCEED UNTIL AT ROSSLYN OFF RAMP TURN LEFT INTO BRITS ROAD PROCEED AND JOIN ROSSLYN ROAD INTO ROSSLYN SHOPPING CENTRE DROP OFF AND LOAD,

RETURN BACK SAME ROUTE TO WONDERBOOM STATION, TURN RIGHT INTO ONDERSTEPOORT ROAD PROCEED AND TURN RIGHT INTO LAVENDER ROAD PROCEED AND TURN LEFT INTO ZAMBESI ROAD PROCEED, PASS SINOVILLE, PASS KOLONADE PROCEED AND TURN RIGHT INTO N1 SOUTH PROCEED AND TURN LEFT INTO STORNVOEL / MAMELODI OFF RAMP PROCEED AND TURN LEFT STORMVOEL ROAD TURN RIGHT INTO MASAKHANE ROAD TURN RIGHT INTO ZASM STREET, TURN RIGHT INTO DENNEBOOM STATION DROP OFF.

7.2.1.3 DENNEBOOM/MAMELODI EAST TAXI RANK (Origin), WONDERBOOM STATION/WONDERPARK/ROSSLYN (Destination) - GPTSHMATA1931A1(1001MY1000N900052125)FROM DENNEBOOM/MAMELODI EAST TAXI RANK LOAD, INTO TSAMAYA ROAD PROCEED AND JOIN STORMVOEL PROCEED TURN RIGHT INTO N1 TO PIETERSBURG PROCEED TURN LEFT INTO ZAMBESI DRIVE PROCEED PASS KOLONADE, SINOVILLE PROCEED AND TURN RIGHT INTO LAVENDER ROAD, TURN LEFT INTO ONDERSTEPOORT, PROCEED AND PASS AKASIA, PROCEED AND JOIN BRITS ROAD PROCEED AND JOIN ROSSELYN ROAD, PROCEED STRAIGHT INTO ROSSLYN TAXI RANK DROP OFF AND LOAD.

RETURN BACK THE SAME ROUTE. DROP OFF AND LOAD.

7.2.1.3 DENNEBOOM/MAMELODI EAST TAXI RANK (Origin), TEMBISA OAKMOOR TAXI RANK (Destination) -GPTSHMATA1932(1001MY1001MK10052126)FROM DENNEBOOM/MAMELODI EAST TAXI RANK LOAD, PROCEED AND JOIN MASAKHANE ROAD, PROCEED AND JOIN WATLOO ROAD, PROCEED AND JOIN WATER MEYER ROAD, TURN RIGHT INTO N4 WEST, PROCEED AND TURN LEFT INTO N1 SOUTH, PROCEED TURN LEFT INTO JAN SMUTS OFF RAMP (R21) PROCEED AND TURN LEFT INTO OLIFANTSFONTEIN OFF RAMP, TURN RIGHT OLD KEMPTON PARK ROAD DROP OFF, PROCEED STRAIGHT AND TURN LEFT INTO OLD KEMPTON PARK DROP OFF ROAD, TURN RIGHT INTO TEMBISA SOUTH ROAD DROP OFF, PROCEED AND TURN LEFT INTO BRIAN MAZIBUKO STREET DROP OFF, PROCEED STRAIGHT INTO TEMBISA OAKMOOR TAXI RANK DROP OFF AND LOAD.

RETURN BACK THE SAME ROUTE.

7.2.1.3 DENNEBOOM/MAMELODI EAST TAXI RANK (Origin), TEMBISA OAKMOOR TAXI RANK (Destination) -GPTSHMATA1932A1(1001MY1001MK10052127)FROM DENNEBOOM/MAMELODI EAST TAXI RANK LOAD, PROCEED AND JOIN MASAKHANE ROAD, PROCEED AND JOIN WATLOO ROAD, PROCEED AND JOIN WATER MEYER ROAD, TURN RIGHT INTO N4 WEST, PROCEED AND TURN LEFT INTO N1 SOUTH, PROCEED TURN LEFT INTO BOTHA AVENUE, DROP OFF AT IRENE STATION, PROCEED AND JOIN IRENE ROAD, PROCEED STRAIGHT UNTIL AT OLIFANTS FONTEIN ROAD DROP OFF, PROCEED AND PASS TEMBISA HOSPITAL DROP OFF, PROCEED AND JOIN BRIAN MAZIBUKO STREET, PROCEED STRAIGHT INTO TEMBISA OAKMOOR TAXI RANK DROP OFF AND LOAD.

RETURN BACK THE SAME ROUTE.

7.2.1.4 DENNEBOOM STATION MAIN TAXI RANK (Origin), NELLMAPIUS\EXT1,2,3,4 (Destination) -GPTSHMATA1916(1001MY1001PO00052312)FROM DENNEBOOM STATION MAIN TAXI RANK .TURN LEFT INTO MASAKHANE ROAD,JOIN SIMON VERMOOTEN ROAD,DROP OFF AND LOAD,TURN LEFT INTO PRETORIA ROAD,TURN LEFT INTO LOV DRIVE AVENUE INTO NELLMAPIUS. DROP OFF AND LOAD.

RETURN BACK THE SAME ROUTES.

1) AOGPGP0112949 2) B.W CICERO 4006065148085

New OL

- 3) 95 BALLAKISTAN AVENUE, EERSTERUST, PRETORIA, 0022 EERSTERUST TAXI ASSOCIATION
 5) 1 x 14 (Seating)
- Gazette Number: GPGTSHW 624 (26 Mar 2013)

- 4) not available
 6)
 -)
- 7.1.) Proposed List of Routes

7.1.1.) Minibus taxi-type service

7.1.1.1. EERSTERUST MAIN TAXI RANK (Origin), BLOED STREET RETAIL PARK MAIN TAXI RANK (Destination) -GPTSHEETA0901(1000PP10010L00052147)FROM EERSTERUST MAIN TAXI RANK, LOAD, TURN RIGHT INTO STORMVOEL ROAD, TURN LEFT INTO MOSAIC STREET, TURN LEFT INTO DYKOR STREET, TURN RIGHT INTO PRETORIA STREET, PROCEED INTO CHURCH STREET, TURN LEFT INTO PRINSLOO STREET, TURN RIGHT INTO PRETORIUS STREET, TURN RIGHT INTO VAN DE WALT STREET, PROCEED TO THE BLOED STREET RETAIL PARK MAIN TAXI RANK. DROP OFF AND LOAD PICK UP AND DROP OFF ALL THE WAY

RETURN ROUTE:

FROM BLOED STREET TAXI RANK, LOAD, TURN LEFT INTO ANDRIES STREET, LEFT INTO SCHOEMAN STREET, TURN LEFT INTO VAN DER WALT STREET, PICK UP AT CORNER VAN DE WALT AND CHURCH STREET, PROCEED AND TURN RIGHT INTO VERMEULEN STREET, PROCEED TO CHURCH STREET AND CONTINUE ON THE SAME ROUTE BACK TO EERSTERUST. (PICK UP AND DROP OFF ALL THE WAY)

7.1.1.2. EERSTERUST MAIN TAXI RANK (Origin), BLOED STREET RETAIL PARK MAIN TAXI RANK (Destination) -GPTSHEETA0901A1(1000PP1001MX00052148)ALTERNATIVE A1: FROM EERSTERUST MAIN TAXI RANK, LOAD, PROCEED OVER BRIDGE TO PETROLEUM STREET, TURN RIGHT INTO WATLOO ROAD, TURN RIGHT INTO PRETORIA STREET, PROCEED INTO CHURCH STREET, TURN LEFT INTO PRINSLOO STREET, TURN RIGHT INTO PRETORIUS STREET, TURN RIGHT INTO VAN DE WALT STREET, PROCEED TO THE BLOED STREET RETAIL PARK MAIN TAXI RANK. DROP OFF AND LOAD PICK UP AND DROP OFF ALL THE WAY.

RETURN ROUTE:

FROM BLOED STREET TAXI RANK, LOAD, TURN LEFT INTO ANDRIES STREET, LEFT INTO SCHOEMAN STREET, TURN LEFT INTO VAN DER WALT STREET, PICK UP AT CORNER VAN DE WALT AND CHURCH STREET, PROCEED AND TURN RIGHT INTO VERMEULEN STREET, PROCEED TO CHURCH STREET AND CONTINUE ON THE SAME ROUTE BACK TO EERSTERUST. (PICK UP AND DROP OFF ALL THE WAY)

7.1.1.3. EERSTERUST MAIN TAXI RANK (Origin), BLOED STREET RETAIL PARK MAIN TAXI RANK (Destination) -GPTSHEETA0901A2(1000PP1001MX00052149)ALTERNATIVE A2: FROM EERSTERUST MAIN TAXI RANK, LOAD, PROCEED OVER BRIDGE TO PETROLEUM STREET, TURN RIGHT INTO WATLOO ROAD, TURN RIGHT PRETORIA STREET, PROCEED INTO CHURCH STREET, TURN LEFT INTO END STREET, PROCEED INTO PRETORIUS STREET, TURN RIGHT INTO VAN DE WALT STREET, PROCEED TO THE BLOED STREET MAIN TAXI RANK. PICK UP AND DROP OFF ALONG THE ROUTE ALL THE WAY.

RETURN ROUTE:

FROM BLOED STREET TAXI RANK, LOAD, TURN LEFT INTO ANDRIES STREET, LEFT INTO SCHOEMAN STREET, TURN LEFT INTO VAN DER WALT STREET, PICK UP AT CORNER VAN DE WALT AND CHURCH STREET, TURN LEFT INTO VERMUELEN STREET, PROCEED TO CHURCH STREET, PROCEED TO PRETORIA ROAD, TURN LEFT INTO WATLOO ROAD, TURN LEFT INTO PETROLEUM STREET, PROCEED OVER THE BRIDGE, ENTER THE EERSTERUST TAXI RANK. DROP OFF AND LOAD. PICK UP AND DROP OFF ALL THE WAY.

7.1.1.4. EERSTERUST MAIN TAXI RANK (Origin), BLOED STREET RETAIL PARK MAIN TAXI RANK (Destination) -GPTSHEETA0901A3(1000PP1001MX00052150)ALTERNATIVE: A3 FROM EESTERUST MAIN TAXI RANK, PROCEED OVER BRIDGE INTO PETROLEUM ROAD TURN RIGHT INTO WATLOO ROAD, PROCEED TO WATERMEYER STREET, TURN RIGHT INTO CASSONIA ROAD, PROCEED TO PRETORIA ROAD, TURN RIGHT INTO VAN DER WALT STREET PROCEED TO THE BLOED STREET RETAIL PARK MAIN TAXI RANK. DROP OFF AND LOAD. PICK UP AND DROP OFF ALL THE WAY

RETURN ROUTE:

FROM BLOED STREET RETAIL PARK MAIN TAXI RANK, LOAD, TURN LEFT INTO ANDRIES STREET, TURN LEFT INTO SCHOEMAN STREET, TURN LEFT INTO DUNCAN STREET, TURN RIGHT INTO CHURCH STREET, TURN RIGHT INTO CASSONIA ROAD, TURN LEFT INTO WATERMEYER STREET, PROCEED TO WATLOO STREET, TURN LEFT INTO PETROLEUM STREET, PROCEED OVER THE BRIDGE TO EESTERUS TAXI RANK. DROP OFF ANDIOAD PICK UP AND DROP OFF ALL THE WAY.

7.1.1.5. EERSTERUST MAIN TAXI RANK (Origin), BLOED STREET RETAIL PARK MAIN TAXI RANK (Destination) -GPTSHEETA0901A4(1000PP1001MX00052151)ALTERNATIVE A4: FROM EERSTERUST MAIN TAXI RANK, LOAD, PROCEED OVER BRIDGE INTO PETROLEUM STREET, TURN RIGHT INTO WATLOO ROAD, TURN RIGHT INTO PRETORIA STREET, PROCEED INTO CHURCH STREET, TURN LEFT INTO END STREET, PROCEED INTO PRETORIUS STREET, TURN RIGHT INTO VAN DE WALT STREET. PROCEED TO THE BLOED STREET RETAIL PARK MAIN TAXI RANK PICK UP AND DROP OFF ALONG THE ROUTE ALL THE WAY.

RETURN ROUTE

FROM BLOED STREET RETAIL PARK MAIN TAXI RANK, LOAD, TURN LEFT INTO ANDRIES STREET, TURN LEFT INTO SCHOEMAN STREET, TURN LEFT INTO VEN DER WALT STREET, PICK UP AT CORNER VAN DER WALT AND CHURCH STREET, TURN RIGHT INTO VERMUELEN STREET, TURN RIGHT INTO DU TOIT STREET, TURN LEFT INTO SCHOEMAN STREET, TURN LEFT INTO DUNCAN STREET, TURN RIGHT INTO CHURCH STREET, PROCEED INTO PRETORIA ROAD, TURN LEFT INTO DYKOR ROAD, TURN RIGHT INTO MOSAIC STREET, TURN RIGHT INTO STORMVOEL STREET, PROCEED AND TURN LEFT INTO EERSTERUST MAIN TAXI RANK. DROP OFF AND LOAD

PICK UP AND DROP OFF ALL THE WAY.

7.1.1.6. EERSTERUST MAIN TAXI RANK (Origin), BLOED STREET RETAIL PARK MAIN TAXI RANK (Destination) -GPTSHEETA0901A5(1000PP1001MX00052152)ALTERNATIVE A5: FROM EERSTERUST MAIN TAXI RANK, LOAD, PROCEED OVER BRIDGE TO PETROLEUM STREET, TURN RIGHT INTO WATLOO ROAD, TURN RIGHT PRETORIA STREET, PROCEED TO CHURCH STREET, TURN LEFT INTO DU TOIT STREET, TURN RIGHT INTO PRETORIUS STREET, TURN RIGHT INTO VAN DER WALT STREET, PROCEED TO THE BLOED STREET MAIN TAXI RANK. DROP OFF AND LOAD. PICK UP AND DROP OFF ALL THE WAY

RETURN ROUTE

FROM BLOED STREET MAIN TAXI RANK, LOAD, TURN LEFT INTO ANDRIES STREET, TURN RIGHT INTO SCHOEMAN STREET, TURN LEFT INTO VAN DER WALT STREET, PICK UP AT CORNER VAN DER WALT AND CHURCH STREET, TURN LEFT INTO DYKOR STREET TURN RIGHT INTO MOSAIC STREET, TURN RIGHT INTO STORMVOEL ROAD, PROCEED AND TURN LEFT INTO EERSTERUST MAIN TAXI RANK. DROP OFF AND LOAD. PICK UP AND DROP OFF ALL THE WAY.

7.1.1.7. EERSTERUST MAIN TAXI RANK (Origin), BLOED STREET RETAIL PARK MAIN TAXI RANK (Destination) -GPTSHEETA0901A6(1000PP1001MX00052153)ALTERNATIVE A6: FROM EERSTERUST MAIN TAXI RANK, LOAD, TURN RIGHT INTO STORMVOEL ROAD, PROCEED INTO MICHAEL BRINK STREET, TURN LEFT INTO DF MALAN DRIVE, TURN RIGHT INTO DOCTOR SAVAGE DRIVE, TURN LEFT INTO PRINSLOO STREET, TURN LEFT INTO VERMEULEN STREET, TURN RIGHT INTO DU TOIT STREET, TURN RIGHT INTO PRETORIUS STREET, TURN RIGHT INTO CHURCH STREET, PROCEED AND ENTER BLOED STREET TAXI RANK. DROP OFF AND LOAD. PICK UP AND DROP OFF ALL THE WAY.

RETURN ROUTE:

FROM BLOED STREET TAXI RANK, TURN LEFT INTO ANDRIES, TURN LEFT INTO SCHOEMAN STREET, TURN LEFT INTO VAN DE WALT STREET, PICK UP AT CORNER VAN DE WALT AND CHURCH STREET, PROCEED STRAIGHT INTO BOOM STREET, TURN LEFT INTO DOCTOR SAVAGE, TURN LEFT INTO VOORTREKER STREET, TURN RIGHT INTO FREDERIKA STREET, TURN RIGHT INTO FRATAS STREET, TURN LEFT INTO MICHAEL BRINK STREET, PROCEED TO STORMVOEL ROAD, TURN LEFT INTO EERSTERUST MAIN TAXI RANK. DROP OFF AND LOAD.

7.1.1.8. EERSTERUST MAIN TAXI RANK (Origin), BLOED STREET RETAIL PARK MAIN TAXI RANK (Destination) -GPTSHEETA0901A7(1000PP1001MX00052154)ALTERNATIVE A7: FROM EERSTERUST MAIN TAXI RANK, LOAD, TURN RIGHT INTO STORMVOEL ROAD, PROCEED TO MICHAEL BRINK ROAD, TURN LEFT INTO DF MALAN DRIVE, TURN LEFT INTO SOUTSPANSBERG ROAD, TURN LEFT INTO PRINSLOO STREET, TURN LEFT INTO VERMEULEN STREET, TURN RIGHT INTO DU TOIT STREET, TURN RIGHT INTO PRETORIUS STREET, TURN RIGHT INTO VAN DER WALT STREET, PROCEED AND ENTER BLOED STREET MAIN TAXI RANK. DROP OFF AND LOAD PICK UP AND DROP OFF ALL ALONG THE WAY.

RETURN ROUTE:

FROM BLOED STREET TAXI RANK, TURN LEFT INTO ANDRIES , TURN LEFT INTO SCHOEMAN STREET, TURN LEFT INTO VAN DE WALT STREET, PICK AT CNR VAN DE WALT AND CHURCH STREET, PROCEED STRAIGHT INTO BOOM STREET, PROCEED INTO SOUTPANSBERG ROAD, TURN LEFT AT CORNER SWART STREET, TURN RIGHT INTO STROMVOEL WEG, TURN LEFT INTO EERSTERUST MAIN TAXI RANK.

7.1.1.9. EERSTERUST MAIN TAXI RANK (Origin), BLOED STREET RETAIL PARK MAIN TAXI RANK (Destination) -GPTSHEETA0901A8(1000PP1001MX00052155)ALTERNATIVE A8: FROM EERSTERUST MAIN TAXI RANK, LOAD, TURN RIGHT INTO STORMVOEL ROAD, TURN LEFT INTO C.R. SWART STREET, TURN RIGHT INTO SOUTPANSBERG ROAD, TURN LEFT INTO GORDON ROAD, TURN RIGHT INTO CHURCH STREET, TURN LEFT INTO DU TOIT STREET, TURN RIGHT INTO PRETORIUS STREET, TURN RIGHT INTO VAN DE WALT STREET, PROCEED TO THE BLOED STREET RETAIL PARK MAIN TAXI RANK. DROP OFF AND LOAD PICK UP AND DROP OF ALL THE WAY

RETURN ROUTE

FROM BLOED STREET MAIN TAXI RANK, TURN LEFT INTO ANDRIES STREET, TURN LEFT INTO SCHOEMAN STREET, TURN LEFT INTO VAN DER WALT STREET, PICK UP AT CORNER VAN DE WALT AND CHURCH STREET, TURN RIGHT INTO VERMEULEN STREET, PROCEED INTO CHURCH STREET, TURN LEFT INTO KILNERTON STREET, PROCEED INTO C.R SWART STREET, TURN RIGHT INTO STRORMVOEL ROAD, TURN LEFT INTO EERSTERUST MAIN TAXI RANK. DROP OFF AND LOAD. PICK UP AND DROP OFF ALL THE WAY.

7.1.1.1 EERSTERUST MAIN TAXI RANK (Origin), BLOED STREET RETAIL PARK MAIN TAXI RANK (Destination) -GPTSHEETA0901A9(1000PP1001MX00052156)ALTERNATIVE A9: FROM EERSTERUST MAIN TAXI RANK, LOAD, TURN RIGHT INTO STORMVOEL ROAD, TURN LEFT INTO C.R SWART STREET, TURN RIGHT INTO SOUTPANSBERG ROAD, TURN LEFT INTO HAMILTON STREET, TURN RIGHT INTO CHURCH STREET, TURN LEFT INTO DU TOIT STREET, TURN RIGHT INTO PRETORIUS, TURN RIGHT INTO VAN DER WALT STREET, PROCEED TO THE BLOED STREET RETAIL PARK MAIN TAXI RANK. DROP OFF AND LOAD PICK UP AND DROP OF ALL THE WAY

RETURN ROUTE: FROM BLOED STREET MAIN TAXI RANK, TURN LEFT INTO ANDRIES STREET, TURN LEFT INTO SCHOEMAN STREET, TURN LEFT INTO VAN DER WALT STREET, PICK UP AT CORNER VAN DER WALT AND CHURCH STREET, TURN RIGHT INTO VERMEULEN STREET, TURN LEFT INTO BEATRIX STREET, TURN RIGHT INTO SOUTPANSBERG ROAD, TURN LEFT INTO C.R. SWART STREET, TURN RIGHT INTO STROMVOEL ROAD, PROCEED AND TURN LEFT INTO EERSTERUST MANI TAXI RANK. DROP OFF AND LOAD.

7.1.1.1 EERSTERUST MAIN TAXI RANK (Origin), ROSSLYN MAIN TAXI RANK (Destination) -GPTSHEETA0902(1000PP1000MV00052157)FROM EERSTERUST MAIN TAXI RANK, LOAD, TURN RIGHT INTO STORMVOEL ROAD, TURN RIGHT ONTO N1 HIGHWAY, OFFRAMP INTO ZAMBEZI DRIVE, TURN RIGHT INTO OLD WARMBATHS ROAD, TURN LEFT INTO ONDERSTEPOORT ROAD, PROCEED INTO ROSSLYN MAIN TAXI RANK. DROP OFF AND LOAD PICK UP AND DROP OFF ALL ALONG THE ROUTE

PICK UP AND DROP OFF ALL ALONG THE WAY.

RETURN USING THE SAME ROUTE.

7.1.1.1 EERSTERUST MAIN TAXI RANK (Origin), PRETORIA NORTH SHOPPING CENTRE MAIN TAXI RANK (Destination) -GPTSHEETA0903(1000PP1000MY00052158)FROM EERSTERUST MAIN TAXI RANK, LOAD, TURN RIGHT INTO STORMVOEL ROAD, TURN RIGHT INTO BAVIANSPOORT ROAD, TURN RIGHT INTO DERDEPOORT ROAD, TURN LEFT INTO ZAMBEZI ROAD, TURN RIGHT INTO WARMBATHS ROAD, TURN LEFT INTO ONDERSTEPOORT, TURN LEFT INTO WONDERBOOM ROAD, PROCEED AND TURN RIGHT INTO RACHEL DE BEER ROAD, PROCEED TO SHOPPING CENTER. DROP OFF AND LOAD PICK UP AND DROP OFF ALONG THE ROUTE.

RETURN USING THE SAME ROUTE

7.1.1.1 EERSTERUST MAIN TAXI RANK (Origin), NELMAPIUS STREET MAIN TAXI RANK (Destination) -GPTSHEETA0904(1000PP1001PC00052159)FROM EERSTERUST MAIN TAXI RANK, LOAD, PROCEED OVER BRIDGE INTO PETROLEUM STREET, TURN RIGHT INTO WATLOO ROAD, TURN LEFT INTO PRETORIA STREET, PROCEED STRAIGHT INTO NELMAPIUS STREET MAIN TAXI RANK. DROP OFF AND LOAD. PICK AND DROP OFF ALONG THE ROUTE.

RETURN USING THE SAME ROUTE

- 1) AOGPGP0112947 2) P MAILA 8211285603085
- 3) 16 BLOCK L, SOSHANGUVE, TSHWANE, 0152 Soshanguve Taxi Owners Association
 5) 1 x 15 (Seating)

4) LGPGP019073 Transfer of OL

Gazette Number: GPGTSHW 624 (26 Mar 2013)

- 6)
- 7.1.) Proposed List of Routes
- 7.1.1.) Minibus taxi-type service
- 7.1.1.1. SOSHANGUVE RIETGAT MAIN TAXI RANK (Origin), PRETORIA BLOED STREET MAIN TAXI RANK (Destination) -GPTSHSOTOA3601A2(1000MW1001MX00051948)ALTERNATIVE ROUTE A2: FROM SOSHANGUVE RIETGAT MAIN TAXI RANK, LOAD, TURN RIGHT INTO BUITEKANT STREET, PROCEED AND PASS COMMISSIONER STREET, PROCEED ALONG SIDE BLOCK M, OFFLOAD AND LOAD, TURN RIGHT INTO RUTH FIRST, OFFLOAD AND LOAD, TURN LEFT INTO M17 CENTRAL HOUSE ROAD, OFF LOAD AND LOAD, PROCEEDAND TURN LEFT INTO M20 BETWEEN EXT.8 AND 3, PROCEED AND TURN RIGHT INTO M20, BETWEEN EXT.4,5, AND 9, PROCEED STRAIGHT INTO ROSSLYN, PASS R566 INTO DOREEN STREET, OFFLOAD AND LOAD, TURN LEFT INTO FIRST ROAD, TURN RIGHT INTO HENDRICH STREET, PROCEED AND ENTER WONERPARK SHOPPING COMPLEX, OFFLOAD AND LOAD, TURN LEFT INTO HENDRICH STREET, PROCEED AND TURN LEFT INTO R513, PROCEED STRAIGHT INTO PRETORIA NORTH, OFFLOAD AND LOAD, TURN LEFT DAN DE WIT NEL, OFFLOAD AND LOAD, TURN RIGHT INTO GERT MARITZ STREET, LOAD AND OFFLOAD, TURN LEFT INTO EMILY HOPHOUSE STREET, TURN RIGHT PRETORIA NORTH SHOPRITE CHECKERS TEMPORARY ALLOCATED TAXI RANK, OFFLOAD AND LOAD, TURN LEFT INTO FERT MARITZ STREET, TURN RIGHT INTO KOOS DE LA REY STREET, OFFLOAD AND LOAD, TURN LEFT INTO RACHEL DE BEER, PROCEED STRAIGHT INTO WONDERBOOM INFORMAL TAXI RANK, DROP OFF AND LOAD, PROCEED INTO PAUL KRUGER STREET, TURN LEFT INTO BOOM STREET, OFFLOAD ONLY, TURN RIGHT INTO ADRIES STREET, OFFLOAD ONLY, LEFT INTO VERMUELEN, OFFLOAD ONLY, TURN RIGHT INTO VAN DER WALT STREET, OFFLOAD ONLY, LEFT INTO VERMUELEN, OFFLOAD ONLY, TURN RIGHT INTO BLOED STREET, OFFLOAD ONLY, TURN RIGHT INTO BOOM STREET, OFFLOAD ONLY, TURN RIGHT INTO BLOED STREET, OFFLOAD ONLY, TURN RIGHT INTO VERMUELEN, OFFLOAD ONLY, TURN RIGHT INTO BLOED STREET, PROCEED AND TURN RIGHT INTO BLOED STREET TAXI RANK, OFFLOAD AND LOAD,

RETURN ROUTE:

FROM BLOED STREET MAIN TAXI RANK, LOAD, TURN RIGHT INTO BLOED STREET, TURN RIGHT INTO PAUL KRUGER STREET, PROCEED ON SAME ROUTE AS TAKEN WHEN COMING, UP UNTIL SOSHANGUVE REITGAT MAIN TAXI RANK.

7.1.1.2. SOSHANGUVE RIETGAT MAIN TAXI RANK (Origin), PRETORIA BLOED STREET MAIN TAXI RANK (Destination) -GPTSHSOTOA3601A3(1000MW1001MX00051947)ALTERNATIVE ROUTE: A3 FROM SOSHANGUVE RIETGAT MAIN TAXI RANK, LOAD, TURN RIGHT INTO BUITEKANT STREET, PROCEED AND PASS COMMISSIONER STREET, TURN RIGHT INTO RUTH FIRST STREET, OFFLOAD AND LOAD, TURN LEFT INTO M17, OFFLOAD AND LOAD, PROCEED AND TURN LEFT INTO M20, PROCEED TO BLOCK XX, LOAD AND OFFLOAD, AND TURN LEFT INTO R80, PROCEED AND TURN LEFT INTO BREMMER STREET, OFFLOAD ONLY, TURN LEFT INTO WILHELEM STREET, OFFLOAD ONLY, TURN LEFT INTO CLEREMONT STREET, OFFLOAD ONLY, TURN RIGHT INTO MOET STREET, OFFLOAD, TURN RIGHT INTO D.F MALAN STREET, OFFLOAD, TURN LEFT INTO BOOM STREET, OFFLOAD AND LOAD, PROCEED AND TURN RIGHT INTO BLOE STREET, PROCEED AND TURN RIGHT INTO BLOED STREET MAIN TAXI RANK, OFFLOAD AND LOAD.

RETURN ROUTE:

FORM PRETORIA BLOED STREET MAIN TAXI RANK, LOAD, TURN RIGHT INTO BLOED STREET, TURN RIGHT INTO D.F MALAN STREET,.....PROCEED ON THE SOME ROUTE AS TAKEN WHEN COMING, UP UNTIL SOSHANGUVE REITGAT MAIN TAXI RANK,

7.1.1.3. SOSHANGUVE RIETGAT MAIN TAXI RANK (Origin), PRETORIA BLOED STREET MAIN TAXI RANK (Destination) - GPTSHSOTOA3601A1(1000MW1001MX00051946)ALTERNATIVE ROUTE:A1

FROM MABOPANE STATION REITGART TAXI RANK, LOAD, TURN LEFT INTO BUITEKANT STREET, TURN RIGHT INTO MASHAMAITE FOURWAY STOP, PROCEED TO BLOCK BB AND FF, LOAD AND OFFLOAD, PROCEED TO BLOCK KK, LOAD AND OFFLOAD, TURN LEFT INTO SOUTPAN ROAD,LOAD AND OFFLOAD, PROCEED AND TURN RIGHT INTO SOSHANGUVE BLOCK T, LOAD AND OFFLOAD, PROCEED TO BLOCK V, LOAD AND OFFLOAD, TURN RIGHT INTO LUCAS MANGOPE HIGHWAY, TURN LEFT INTO BLOCK W AND BLOCK S, PROCEED STRAIGHT BETWEEN BLOCK X AND BLOCK R, LOAD AND OFFLOAD, PROCEED TO BLOCK Y AND BLOCK P, LOAD AND OFFLOAD, TURN RIGHT BETWEEN BLOCK R, LOAD AND OFFLOAD, PROCEED TO BLOCK Y AND COFFLOAD, TURN RIGHT INTO LAVENDER STREET, LOAD AND OFFLOAD, TURN LEFT INTO ROORTREKKER STREET, LOAD AND OFFLOAD, TURN RIGHT INTO DOCTOR SAVAGE ROAD, OFFLOAD AND LOAD, TURN RIGHT INTO PRETORIA BLOED STREET MAIN TAXI RANK, LOAD AND OFFLOAD.

RETURN ROUTE

FROM BLOED STREET MAIN TAXI RANK. LOAD, TURN RIGHT INTO BLOED STREET, TURN RIGHT INTO VAN DER WALT STREET, TURN RIGHT INTO BOOM STREET, TURN LEFT INTO DOCTOR SAVAGE STREET, CONTINUE ON SAME ROUTE AS TAKEN WHEN COMING LOADING AND OFFLOADING FROM THIS POINT.

7.1.1.4. SOSHANGUVE RIETGAT MAIN TAXI RANK (Origin), PRETORIA BLOED STREET MAIN TAXI RANK (Destination) -GPTSHSOTOA3601A4(1000MW1001MX00051945)FROM SOSHANGUVE REIGART MAIN TAXI RANK, LOAD, TURN LEFT INTO BUITEKANT STREET, PROCEED TO BLOCK BB, OFF LOAD AND LOAD, PROCEED TO BLOCK FF, LOAD AND OFF LOAD, PROCEED TO BLOCK NN, OFFLOAD AND LOAD, PROCEED TO BLOCK GG AND LL, OFFLOAD AND LOAD, PROCEED AND PASS MANGOPE HIGHWAY, PROCEED TO BLOCK JJ AND HH, LOAD AND OFFLOAD, PROCEED STRAIGHT BETWEEN APLA AND BLOCK HH, OFFLOAD AND LOAD, PROCEED STRAIGHT ALONGSIDE BLOCK HH AND ACA JOE, OFFLOAD AND LOAD, PROCEED TO KOPANONG POLICE STATION, OFFLOAD AND LOAD, PROCEED STRAIGHT ALONG BLOCK GG, OFFLOAD AND LOAD, PROCEED ALONG BLOCK FF, OFFLOAD AND LOAD, PROCEED ALONG BLOCK BB AND BLOCK DD, OFFLOAD AND LOAD, PROCEED STRAIGHT BETWEEN BLOCK AA AND CC, OFFLOAD AND LOAD, PROCEED TO BLOCK G AND F, OFFLOAD AND LOAD. PROCEED BETWEEN BLOCK F ND H, OFFLOAD AND LOAD, TURN LEFT INTO TOTAL GARAGE, OFF LOAD AND LOAD, TURN LEFT INTO COMMISSIONER STREET, OFFLOAD AND LOAD, PROCEED TO TRANSFER TAXI RANK , OFFLOAD AND LOAD, TURN RIGHT INTO R80, PROCEED AND PASS WONDERPARK SHOPPING COMPLEX, PROCEED AND TURN RIGHT INTO D.F MALAN ROAD, LOAD AND OFFLOD, TURN LEFT INTO BOOM STREET, LOAD AND OFFLOAD. PROCEED AND TURN RIGHT INTO SCHUBBART STREET, LOAD AND OFFLOAD, TURN LEFT INTO VERMUELEN STREET, OFFLOAD AND LOAD, PROCEED STRAIGHT AND TURN LEFT INTO BEATRICE STREET, OFFLOAD AND LOAD, TURN LEFT INTO SOUTSPANBERG ROAD, OFFLOAD AND LOAD, PROCEED INTO DR SALVAGE ROAD, TURN RIGHT INTO BLOED STREET, PROCEED AND TURN RIGHT INTO PRETORIA BLOED STREET MAIN TAXI RANK OFF LOAD AND LOAD.

RETURN ROUTE:

FROM PRETORIA BLOED STREETMAIN TAXI RANK, LOAD, TURN RIGHT INTO BLOED STREET, PROCEED AND TURN RIGHT INTO DF MALAN DRIVE, PROCEED ON SAME ROUTE AS TAKEN WHEN COMING, UP TO RIETGAT TAXI RANK.

7.1.1.5. SOSHANGUVE RIETGAT MAIN TAXI RANK (Origin), PRETORIA BLOED STREET MAIN TAXI RANK (Destination) -GPTSHSOTOA3601(1000MW1001FJ00051943)FROM SOSHANGUVE RIETGART MAIN TAXI RANK, LOAD, TURN RIGHT INTO BUITEKANT STREET, PROCEED AND TURN LEFT INTO COMMISSIONER STREET, LOAD, PROCEED INTO R80, PROCEED AND WONDERPARK SHOPPING COMPLEX, PROCEED AND TURN RIGHT INTO D.F MALAN ROAD, LOAD AND OFFLOD, TURN LEFT INTO BOOM STREET, LOAD AND OFFLOAD, PROCEED AND TURN RIGHT INTO SCHUBBART STREET, LOAD AND OFFLOAD, TURN LEFT INTO VERMUELEN STREET, OFFLOAD AND LOAD, TURN LEFT INTO DU TOIT STREET, OFFLOAD AND LOAD, TURN RIGHT INTO BLOED STREET MAIN TAXI RANK. DROP OFF AND LOAD.

RETURN ROUTE

FROM PRETORIA BLOED STREET MAIN TAXI RANK, LOAD, TURN RIGHT INTO BLOED STREET, RIGHT INTO D.F. MALAN, PROCEED ON THE SAME ROUTE AS TAKEN ON FORWARD JOURNEY.

1

- 1) AOGPGP0112947 2) L RAMOSIBUDI 7609270806087 3
- 4) LGPGP0163193 Transfer of OL

- 3) 1992 DAINFERN VALLEY, FOURWAYS, JOHANNESBURG, 2194 ERASMUS AKASIA TAXI ASSOCIATION
- 5) 1 x 15 (Seating)

Gazette Number: GPGTSHW 624 (26 Mar 2013)

7.1.) Proposed List of Routes

6)

- 7.1.1.) Minibus taxi-type service
- 7.1.1.1. ERASMUS MAIN TAXI RANK (Origin), PRETORIA MARABASTAD STATION MAIN TAXI RANK (Destination) -GPTSH(EATA)1102(1001QJ1001QC00168184)FROM ERASMUS MAIN TAXI RANK, LOAD, TURN RIGHT INTO M20, TURN LEFT INTO SEKOKO ROAD, PROCEED AND TURN LEFT INTO M17, TURN LEFT INTO BLOCK TT, PROCEED THROUGH EXTENTIONS 2,3 & 4, TURN LEFT INTO M20. PROCEED STRAIGHT AND CROSS R566 INTERSECTION, PROCEED AND INTO DOREEN AVENUE, TURN LEFT INTO DAN DE WET NEL ROAD, TURN LEFT INTO GERT MARITZ STREET, PROCEED AND TURN RIGHT KOOS DE LA REY STREET, TURN LEFT INTO RACHEL DE BEER STREET, TURN RIGHT INTO PAUL KRUGER STREET, PROCEED AND TURN RIGHT INTO DF MALAN ROAD, TURN LEFT INOT BOOM STREET, TURN LEFT INTO POTGITER STREET, PROCEED AND ENTER PRETORIA MARABASTAD MAIN TAXI RANK.DROP OFF AND LOAD. PASSENGERS TO BE LOADED AND OFFLOADED ALONG THE ROUTE.

RETURN ROUTE:

FROM PRETORIA MARABASTAD MAIN TAXI RANK, LOAD, TURN LEFT INTO BOOM STREET, TURN LEFT INTO PAUL KRUGER STREET, PROCEED AND TURN LEFT INTO RACHEL DE BEER STREET, TURN LEFT INTO BRITS ROAD, TURN RIGHT INTO DOREEN AVENUE, PROCEED STRAIGHT INTO M20, PROCEED AND CROSS M35, PROCEED INTO EXTENTIONS 2 AND 4, PROCEED INTO BLOCK TT, TURN LEFT INTO M17, TURN RIGHT INTO M20, PROCEED AND TURN LEFT INTO ERASMUS MAIN TAXI RANK. DROP OFF AND LOAD PASSENGERS WILL BE PICKED UP ALONG THE ROUTE:

ALTERNATIVE A1

FROM ERASMUS MAIN TAXI RANK, LOAD, TURN RIGHT INTO M20, PROCEED TO ROSSLYN, TURN LEFT INTO R566, TURN RIGHT INTO PAUL KRUGER STREET, TURN LEFT INTO VERMOELEN STREET, TURN LEFT INTO BETRIX STREET, TURN LEFT INTO SOUTPANSBERG STREET, TURN LEFT INTO DOCTOR SAVAGE STREET, TURN RIGHT INTO BLOED STREET, PROCEED AND TURN RIGHT INTO POTGITER, PROCEED AND ENTER INTO PRETORIA MARABASTAD MAIN TAXI RANK. DROP OFF AND LOAD PASSENGERS WILL BE PICKED UP AND DROPPED OFF ALONG THE ROUTE.

RETURN ROUTE:

7.1.1.2. ERASMUS MAIN TAXI RANK (Origin), PRETORIA BLOED STREET MAIN TAXI RANK (Destination) - GPTSH(EATA)1104(1001QJ10010L00168185)

FROM ERASMUS MAIN TAXI RANK, LOAD, TURN RIGHT INTO M20, PROCEED AND CROSS M17 INTERSECTION, TURN RIGHT INTO AYANDA SCHOOL ROAD, PROCEED INTO EXTENTIONS 8, 9 AND 10, PROCEED AND TURN RIGHT INTO M20, TURN LEFT INTO R566, TURN LEFT INTO R80, PROCEED AND TURN LEFT INTO R55, TURN LEFT INTO WILLEM STREET, TURN LEFT INTO CLEREMONT STREET, TURN LEFT INTO MOOT STREET, TURN RIGHT INTO DF MALAN ROAD, TURN LEFT INTO BOOM STREET, TURN RIGHT INTO SCHUBBAT STREET TURN LEFT INTO VERMOELEN STREET, TURN LEFT INTO DU TOIT STREET, TURN LEFT INTO BLOED STREET, PROCEED AND TURN RIGHT INTO PRETORIA BLOED STREET MAIN TAXI RANK. DROP OFF AND LOAD

PASSENGERS WILL BE PICKED UP AND DROPPED OFF ALONG THIS ROUTE EXCEPT ON R80 AND R55 ROADS.

RETURN ROUTE:

FROM PRETORIA BLOED STREET MAIN TAXI RANK, LOAD, TURN RIGHT INTO BLOED STREET, TURN RIGHT INTO PAUL KRUGER STREET, TURN LEFT INTO R566, TURN RIGHT INTO M20, TURN LEFT INTO AYANDA SCHOOL ROAD, TURN LEFT INTO M20, PROCEED AND TURN LEFT INTO ERASMUS MAIN TAXI RANK.

PASSENGERS WILL BE PICKED UP AND DROPPED OFF ALONG THIS ROUTE EXCEPT ON R80 AND R55 ROADS.

ALTERNATIVE RETURN ROUTE:A1

FROM PRETORIA BLOED STREET MAIN TAXI RANK, LOAD, TURN RIGHT INTO BLOED STREET, PROCEED AND TURN RIGHT INTO DF MALAN, TURN LEFT INTO R80, TURN LEFT INTO HEBRON ROAD, PROCEED AND TURN LEFT INTO ERASMUS MAIN TAXI RANK. DROP OFF AND LOAD.

PASSENGERS WILL BE PICKED UP AND DROPPED OFF ALONG THIS ROUTE EXCEPT ON R80 AND R55 ROADS.

7.1.1.3. ERASMUS MAIN TAXI RANK (Origin), Central City(ok) (Central City(ok)) (Destination) -GPTSH(EATA)1106(1001QJ1000N000168192)FROM ERASMUS TAXI RANK TURN LEFT INTO M20, PROCEED AND TURN LEFT INTO M17, PROCEED STRAIGHT AND TURN LEFT INTO CENTRAL CITY TAXI RANK, ALTERNATIVELY PROCEED FROM M20 TO MANGOPE HIGH-WAY, PROCEED STRAIGHT AND TURN RIGHT AT IPELENG TRAFFIC DEPARTMENT, TURN RIGHT INTO M17, TURN RIGHT INTO CENTRAL CITY TAXI RANK, RETURN BACK THE SAME ROUTE.

7.1.1.4. ERASMUS MAIN TAXI RANK (Origin), ROSSLYN MAIN TAXI RANK (Destination) -

GPTSHEATA1103(10011Q1001Q600052226)FROM ERASMUS TAXÌ RANK, LOAD, TURN RIGHT INTO M20, PROCEED AND CROSS M17, PROCEED AND TURN RIGHT INTO KITSHOF STREET, TURN LEFT INTO PIET RAUTEMBACH STREET, TURN LEFT INTO R566, TURN RIGHT INTO HAARDE MULLER STREET, TURN RIGHT INTO WILLIAM HOY STREET, TURN LEFT INTO HENDRIEK VAN DER BIJL STREET, TURN LEFT INTO HENDRIEK VAN ECK STREET, TURN RIGHT INTO HAARDE MULLER STREET, MAKE A U-TURN AT ROSSLYN STATION, BACK ONTO HAARDE MULLER STREET, TURN LEFT INTO HENDRIEK VAN ECK STREET, PROCEED STRAIGHT AND TURN RIGHT INTO ERNEST OPPENHEIMER STREET, TURN RIGHT INTO R566, PROCEED AND TURN LEFT INTO M20, TURN RIGHT INTO FRED OTTO STREET, MAKE A U-TURN AT AKASIA STATION AND REJOIN FRED OTTO STREET, TURN LEFT INTO DEVAAL STREET, PROCEED UNTIL YOU ENTER ROSSLYN TAXI RANK. DROP OFF AND LOAD

PICK UP AND DROP OFF ALONG THE ROUTE

RETURN ROUTE: FROM ROSSLYN TAXI RANK, LOAD, TURN LEFT INTO PIET PRETORIUS STREET, PROCEED AND TURN LEFT INTO M20, PROCEED AND CROSS M17, PROCEED AND TURN LEFT INTO ERUSMUS MAIN TAXI RANK. PICK UP AND DROP OFF PICK UP AND DROP OFF ALONG THE ROUTE

7.1.1.5. ROSSLYN MAIN TAXI RANK (Origin), ERASMUS MAIN TAXI RANK (Destination) -GPTSHEATA1101(1001Q610011Q00052225)FROM ROSSLYN TAXI RANK, LOAD TURN LEFT INTO PIET PRETORIUS STREET, PROCEED AND TURN LEFT INTO M20, PROCEED AND CROSS M17, PROCEED AND TURN LEFT INTO ERUSMUS TAXI RANK. DROP OFF AND LOAD PICK UP AND DROP OFF ALONG THE ROUTE.

RETURN ROUTE:

FROM ERASMUS TAXI RANK, LOAD, TIRN RIGHT INTO M20, PROCEED AND CROSS M17, PROCEED AND TURN RIGHT INTO KITSHOF STREET, TURN LEFT INTO PIET RAUTEMBACH STREET, TURN LEFT INTO R566, TURN RIGHT INTO HAARDE MULLER STREET, TURN RIGHT INTO WILLIAM HOY STREET, TURN LEFT INTO HENDRIEK VAN DER BIJL STREET, TURN LEFT INTO HENDRIEK VAN ECK STREET, TURN RIGHT INTO HAARDE MULLER STREET, MAKE A U-TURN AT ROSSLYN STATION, BACK ONTO HAARDE MULLER STREET, TURN LEFT INTO HENDRIEK VAN ECK STREET, TURN RIGHT INTO HEARDE STREET, TURN LEFT INTO HENDRIEK VAN ECK STREET, TURN RIGHT INTO HAARDE MULLER STREET, TURN AT ROSSLYN STATION, BACK ONTO HAARDE MULLER STREET, TURN LEFT INTO HENDRIEK VAN ECK STREET, TURN STREET, TURN LEFT INTO HENDRIEK VAN ECK STREET, TURN STREET, TURN RIGHT INTO FRED OTTO STREET, TURN RIGHT INTO FRED OTTO STREET, MAKE A U-TURN AT AKASIA STATION AND REJOIN FRED OTTO STREET, TURN LEFT INTO DEVAAL STREET, PROCEED UNTIL YOU ENTER ROSSLYN TAXI RANK. DROP OFF AND LOAD PICK UP AND DROP OFF ALONG THE ROUTE

- 1) AOGPGP0112947 2) MA MAFOGO 7303155639082
- 4) LGPGP0155638 Transfer of OL

- 3) 7139 SECTION U, MAMELODI WEST, TSHWANE, 0122 Mamelodi Local Long Distance Taxi Association
 5) 1 x 13 (Seating)
- Gazette Number: GPGTSHW 624 (26 Mar 2013)

.

6)

- 7.1.) Proposed List of Routes
- 7.1.1.) Minibus taxi-type service
- 7.1.1.1 DENNEBOOM STATION MAIN TAXI RANK (Origin), BELLE OMBRE MAIN TAXI RANK (Destination) -GPTSH(MALLDTA)2001(1001MY1001R900056743)FROM DENNEBOOM STATION MAIN TAXI RANK, LOAD, TURN LEFT INTO TSAMAYA ROAD, PROCEED INTO STORMVOEL ROAD, PROCEED TO WATLOO STATION, OFFLOAD AND LOAD, PROCEED TO EERSTERUS STATION, OFFLOAD AND LOAD, PROCEED TO EASTLY SHOPPING CENTER, OFFLOAD AND LOAD, PROCEED AND TURN LEFT INTO C.R SWART AVENUE, PROCEED TO KILNER PARK SHOPPING CENTER, OFFLOAD AND LOAD, PROCEED AND TURN RIGHT INTO SOUTPANSBERG ROAD, OFFLOAD AND LOAD, PROCEED TO QUEENSWOOD SHOPPING CENTER, OFFLOAD AND LOAD, PROCEED TO RIETEN DALE OLD AGE HOSPITAL, OFFLOAD AND LOAD, PROCEED STRAIGHT INTO DOCTOR SAVAGE ROAD, TURN RIGHT INTO BLOED STREET, PROCEED TO BLOED STREET TAXI RANK, OFFLOAD, PROCEED AND TURN RIGHT INTO JERUSALEM STREET, OFFLOAD, TURN RIGHT INTO BOOM STREET, OFFLOAD, PROCEED TO MARABASTAD/BELLE OMBRE MAIN TAXI RANK, OFFLOAD AND LOAD, RETURN BACK USING THE SAME ROUTE.
- 7.1.1.2. DENNEBOOM STATION MAIN TAXI RANK (Origin), KWANDEBELE KWA MHLANGA MAIN TAXI RANK* (Destination) - GPTSH(MALLDTA)2007.INP(1001MY10021R00056758)FROM DENNEBOOM STATION MAIN TAXI RANK, LOAD, TURN RIGHT INTO TSAMAYA ROAD, PROCEED AND TURN LEFT INTO HANS STRYDOM ROAD, PROCEED STRAIGHT R573, PROCEED AND TURN RIGHT INTO MOLOTO ROAD, PROCEED AND TURN LEFT INTO KWA MHLANGA TAXI RANK, OFFLOAD AND LOAD.

RETURN BACK USING SAME ROUTE.

7.1.1.3. DENNEBOOM STATION MAIN TAXI RANK (Origin), FALBANK MAIN TAXI RANK* (Destination) -GPTSH(MALLDTA)2008.INP(1001MY10021S00056759)FROM DENNEBOOM STATION MAIN TAXI RANK, LOAD, TURN RIGHT INTO TSAMAYA ROAD, PROCEED AND TURN LEFT INTO HANS STRYDOM STREET, PROCEED STRAIGHT INTO R573, PROCEED AND TURN RIGHT INTO MOLOTO ROAD, PROCEED TO MOLOTO VILLAGE, OFFLOAD, PROCEED AND TURN INTO R568, PROCEED AND TURN LEFT INTO VALBANK ROAD, PROCEED AND TURN RIGHT INTO VALBANK MAIN TAXI RANK. OFFLOAD AND LOAD.

RETURN BACK USING SAME ROUTE

7.1.1.4. DENNEBOOM STATION MAIN TAXI RANK (Origin), BELLE OMBRE MAIN TAXI RANK (Destination) -GPTSH(MALLDTA)2001.A1(1001MY1001R900056746)FROM DENNEBOOM STATION MAIN TAXI RANK, LOAD, TURN LEFT INTO TSAMAYA ROAD, PROCEED INTO STORMVOEL ROAD, PROCEED TO WATLOO STATION, OFFLOAD AND LOAD, PROCEED TO EERSTERUS STATION, OFFLOAD AND LOAD, PROCEED TO EASTLY SHOPPING CENTER, OFFLOAD AND LOAD, PROCEED AND TURN LEFT INTO C.R SWART AVENUE, PROCEED INTO MICHEAL BRINK STREET, PROCEED TO VILLERIA, DROP OFF AN DLOAD, PROCEED TO GEZINA, DROP OFF AND LOAD, PROCEED AND TURN LEFT INTO H VERWOERD 9TH AVENUE, DROP OFF AND LOAD, TURN RIGHT INTO DOCTOR SAVAGE ROAD, PROCEED TO HF VERWOERD HOSPITAL, DROP OFF AND LOAD, PROCEED AND TURN RIGHT INTO BLOED STREET, PROCEED TO PRINSLOO TAXI RANK, OFFLOA, PROCEED AND TURN RIGHT INTO JERUSALEM STREET, PROCEED AND TURN RIGHT INTO BOOM STREET, OFFLOAD, PROCEED TO MARABASTAD/BELLE OMBRE MAIN TAXI RANK, OFFLOAD AND LOAD,

RETURN ROUTE:

FROM MARABASTAD/BELLE OMBRE MAIN TAXI RANK, LOAD, TURN LEFT INTO BOOM STREET, TURN LEFT INTO VOORTEKKER ROAD, PROCEED AND TURN RIGHT INTO FREDERIKA STREET, OFFLOAD AND LOAD, TURN RIGHT INTO FRATES STRET, PROCEED AND TURN LEFT INTO MICHAEL BRINK STREET, OFFLOAD AND LOAD,...CONTINUE USING SAME ROUTE AS TAKEN WHEN COMING TO BELLE OMBRE, ALL THE WAY BACK TO DENNEBOOM STATIO MAIN TAXI RANK.

7.1.1.5. DENNEBOOM STATION MAIN TAXI RANK (Origin), Pretorius & Van Der Waldt (Pretorius & Van Der Waldt) (Destination) - GPTSH(MALLDTA)2002(1001MY1000L800056748)FROM DENNEBOOM STATION MAIN TAXI RANK, LOAD, TURN LEFT INTO MASAKHANE ROAD, PROCEED STRAIGHT INTO WATLOO ROAD, TURN RIGHT INTO PRETORIA STREET, PROCEED TO SILVERTON, OFFLOAD AND LOAD, PROCEED STRAIGHT INTO CHURCH STREET, OFFLOAD AND LOAD, PROCEED AND TURN RIGHT INTO VAN DER WALT STREET, OFFLOAD AND LOAD.

RETURN ROUTE:

FROM PRETORIA VAN DER WALT STREET INFORMAL TAXI, LOAD, TURN RIGHT INTO BOOM STREET, TURN

RIGHT INTO PRINSLOO STREET, PROCEED AND TURN LEFT INTO CHURCH STREET,... PROCEED USING THE SAME ROUTE BACK TO DENNEBOOM STATION MAIN TAXI RANK.

7.1.1.6. DENNEBOOM STATION MAIN TAXI RANK (Origin), MAMELODI DENNEBOOM TAXI RANK (Destination) -GPTSH(MALLDTA)2003(1001MY1001KB00056749)FROM DENNEBOOM TAXI RANK LOAD AND PROCEED AND TURN RIGHT INTO TSAMAYA, PROCEED AND TURN RIGHT INTO BUFFERZONE SECTION, OFFLOAD AND LOAD, PROCEED TO IKAGENG SECTION, OFFLOAD AND LOAD, PROCEED TO EXTENTION 6, OFFLOAD AND LOAD ALL THE WAY, PROCEED TO EXTENTION 5, OFFLOAD AND LOAD.

RETURN ROUTE, FROM EXTENTION 5 TO DENNEBOOOM, FROM EXTENTION FIVE LOAD, RETURN USING THE SAME ROUTE, LOADING AND OFFLOADNG ALL THE WAY.

7.1.1.7. DENNEBOOM STATION MAIN TAXI RANK (Origin), MAMELODI DENNEBOOM TAXI RANK (Destination) -GPTSH(MALLDTA)2004(1001MY1001KB00056750)FROM DENNEBOOM TAXI RANK, LOAD AND TURN RIGHT INTO TSAMAYA ROAD, OFFLOAD AND LOAD, PROCEED TO MAHUBE VALLEY, TURN RIGHT INTO BOKAMOSO ROAD, OFFLOAD AND LOAD, PROCEED AND TURN RIGHT INTO HECTOR PETERSON STREET, OFFLOAD AND LOAD, PROCEED AND TURN LEFT INTO TSAMAYA ROAD, OFFLOADN AND LOAD ALONG THE WAY, AND TURN LEFT INTO DENNEBOOM TAXI RANK, OFFLOAD AND LOAD.

RETURN USING SAME ROUTE

- 7.1.1.8. DENNEBOOM STATION MAIN TAXI RANK (Origin), MAMELODI DENNEBOOM TAXI RANK (Destination) -GPTSH(MALLDTA)2005(1001MY1001KB00056751)FROM DENNEBOOM TAXI RANK TURN RIGHT INTO TSAMAYA ROAD, PROCEED AND TURN RIGHT INTO SHILOVANE STREET, PROCEED AND TURN LEFT INTO HANS STRYDOM STREET, PROCEED AND TURN RIGHT INTO HECTOR PETERSON, PROCEED AND PASS PHASE 5 SECTION, PROCEED TO SECTION 11, OFFLOAD AND LOAD, PROCEED TO SECTION EXTENTION 22, OFFLOAD AND LOAD AFTER TRAFFIC CIRCLE MAKE A U-TURN INTO HECTOR PETERSON AND RETURN USING THE SAME ROUTE.
- 7.1.1.9. DENNEBOOM STATION MAIN TAXI RANK (Origin), MACHIDING MAIN TAXI RANK* (Destination) -GPTSH(MALLDTA)2006.INP(1001MY10021Q00056755)FROM DENNEBOOM STATION MAIN TAXI RANK, LOAD, TURN RIGHT INTO TSAMAYA ROAD, TURN LEFT INTO HANS STRYDOM ROAD, PROCEED STRAIGHT INTO R573, PROCEED AND TURN RIGHT INTO MOLOTO ROAD, PROCEED AND PASS KWA MHLANGA, PROCEED AND TURN RIGHT INTO DENILTON TAXI RANK, OFFLOAD ONLY, PROCEED AND TURN RIGHT INTO MOLOTO ROAD, PROCEED AND TURN LEFT INTO MACHIDING ROAD, PROCEED AND TURN RIGHT INTO MOLOTO ROAD, RIGHT INTO DENILTON TAXI RANK, OFFLOAD ONLY, PROCEED AND TURN RIGHT INTO MOLOTO ROAD, PROCEED AND TURN LEFT INTO MACHIDING ROAD, PROCEED AND TURN RIGHT INTO MACHIDING MAIN TAXI RANK, OFFLOAD AND LOAD.

RETURN BACK USING SAME ROUTE:

7.1.1.1 DENNEBOOM STATION MAIN TAXI RANK (Origin), BRONKHORSPRUIT MAIN TAXI RANK (Destination) -GPTSH(MALLDTA)2010.INP(1001MY10020800056761)FROM DENNEBOOM STATION MAIN TAXI RANK, LOAD, TURN LEFT INTO MASAKHANE ROAD, PROCEED STRAIGHT INTO WATLOO ROAD, TURN LEFT INTO CHURCH STREET, PROCEED SILVERTON, PROCEED INTO PRETORIA STREET, LOAD, PROCEED AND TURN LEFT INTO KRUGER STREET, PROCEED AND TURN RIGHT INTO BRONKHOSPRUIT MAIN TAXI RANK, OFFLAOD AND LOAD,

RETURN USING THE SAME ROUTE.

7.1.1.1 MAMELODI DENNEBOOM TAXI RANK (Origin), Akasia (Northern Pretoria) (Destination) -GPTSH(MALLDTA)2012(1001KB1201GG00170129)MAMELODI TO WONDERPARK FROM MAMELODI EAST TAXI RANK(MAHUBE) TURN RIGHT INTO HANS STRYDJOM, TURN LEFT INTO BAVIAANSPOORT WEG, PROCEED INTO ZAMBESI DRIVE, PROCEED PASS KOLONADE SHOPPING COMPLEX OFFLOADING, PROCEED PASS SINOVILLE. OFFLOAD AND PROCEED PASS WONDERBOOM STATION, OFFLOAD AND TURN LEFT INTO GERITZ MARITZ STREET, PROCEED AND TURN LEFT INTO BRITS ROAD, PROCEED AND TURN RIGHT INTO WONDERPARK SHOPPING CENTRE. OFFLOAD AND LOAD, RETURN BACK TO MAMELODI EAST (MAHUBE) TAXI RANK USING THE SAME ROUTE.

1

- 1) AOGPGP0112946 2) ER CHIMBALANGA 6507060329081 7
- 4) LGPGP0125064 Transfer of OL

- 3) 1696 BLOCK G, SOSHANGUVE, PRETORIA, 0152 Pretoria Mabopane Pietersburg Taxi Association
- 5) 1 x 15 (Seating)
- Gazette Number: GPGTSHW 624 (26 Mar 2013)

- 6)
- 7.1.) Proposed List of Routes
- 7.1.1.) Minibus taxi-type service
- 7.1.1.1. Johannesburg South (Origin) GPS03(8100NK52089Y10044180)BOSMAN STATION ZEBEDIELA
- 7.1.1.2. Johannesburg South (Origin) GP0118(8100NK5201KK10044127)BOSMAN (DAIRY MALL TAXI RANK) ELLISRAS
- 7.1.1.3. Johannesburg South (Origin) GP0117(8100NK1205S210044126)BOSMAN (DAIRY MALL TAXI RANK) VEREENIGING
- 7.1.1.4. Johannesburg South (Origin) GP0115(8100NK1205D010044125)BOSMAN (DAIRY MALL TAXI RANK) GERMISTON
- 7.1.1.5. Johannesburg South (Origin) GP0069(8100NK1205EI10044107)BOSMAN TAXI RANK RANDFONTEIN
- 7.1.1.6. Soshanguve (Northern Pretoria) (Origin), Baragwanath (Diepkloof / Meadowlands) (Destination) -GP050B(12055T12059610044153)SOSHANGUVE - BARAGWANATH

- 1) AOGPGP0112905 2) MR KOOPA 5509210783085
- 7
- 4) not available New OL
- 6)

- 3) 51 CHAUKE STREET, SAULSVILLE, PRETORIA, 0008 Atteridgeville Saulsville Taxi Owners Association
 5) 1 x 10 (Seating)
- Gazette Number: GPGTSHW 624 (26 Mar 2013)

- •)
- 7.1.) Proposed List of Routes7.1.1.) Minibus taxi-type service
- 7.1.1.1. MPHALANE MAIN TAXI RANK (Origin), BLOED STREET RETAIL PARK MAIN TAXI RANK (Destination) -GPTSHASTOA0201(1000K01001Q500052573)FROM MPHALANE MAIN TAXI RANK,LOAD,TURN INTO RIGHT INTO MAUNDE STREET,TURN LEFT INTO HLAHLA STREET,TURN RIGHT INTO MAREKA STREET,JOIN SEISO STREET,TURN RIGHT INTO R104, PROCEED ,DROP OFF AND LOAD,TURN LEFT INTO BOOM STREET,TURN LEFT INTO ANDRIES STREET,TURN RIGHT INTO VERMEULIN STREET,TURN LEFT INTO DU-TOIT STREET, ENTER BLOED STREET RETAIL PARK MAIN TAXI RANK.

RETURN:

FROM PRETORIA RETAIL PARK MAIN TAXI RANK,LOAD,TURN LEFT INTO BLOED STREET,TURN LEFT INTO DF MALAN ROAD,TURN RIGHT INTO R104, DROP OFF AND LOAD,PROCEED STRAIGHT,TURN LEFT INTO SEISO STREET,JOIN MAREKA STREET,TURN LEFT INTO HLAHLA STREET, TURN RIGHT MAUNDE STREET,DROP OFF AND LOAD,PROCEED INTO EXTENTION 6,7,17 DROP OFF ONLY,RETURN BACK TO MPHALANE MAIN TAXI RANK.

7.1.1.2. MPHALANE MAIN TAXI RANK (Origin), BLOED STREET RETAIL PARK MAIN TAXI RANK (Destination) -GPTSHASTOA0201A1(1000K01001Q500052574)ALTERNATIVE:A1 FROM MPHALANE MAIN TAXI RANK,LOAD,TURN RIGHT INTO R104,TURN LEFT INTO PAND ROAD,DROP OFF AND LOAD,PROCEED TO LUITUS TURN RIGHT INTO ARCADIAN,OFFRAMP INTO N4 TO KWAGAA PLAZA,JOIN VOM HAGEN STREET,TURN RIGHT DF MALN ,TURN LEFT INTO STRUBEN STREET,TURN RIGHT INTO SHURBAT STREET,TURN LEFT INTO VERMEULIN STREET,TURN LEFT INTO DU-TOIT STREET,ENTER BLOED STREET RETAIL PARK MAIN TAXI RANK.

RETURN:

FROM PRETORIA RETAIL PARK MAIN TAXI RANK,LOAD,TURN LEFT INTO BLOED STREET,TURN LEFT INTO DF MALAN ROAD,TURN LEFT INTO VOM-HAGEN STREET,JOIN N4,OFF-RAMP JOIN ARCADIAN STREET,PROCEED TURN LEFT INTO LAUTUS STREET,PASS LUITUS SECTION JOIN R104,DROP OFF,TURN LEFT INTO MASUPA STREET,ENTRE MPHALANE MAIN TAXI RANK.

7.1.1.3. MPHALANE MAIN TAXI RANK (Origin), VANDERWALT STREET TAXI RANK (Destination) -

GPTSHASTOA0202(1000K01000LC00052575)FROM MPHALANE MAIN TAXI RANK,LOAD,TURN RIGHT INTO MAUNDE STREET,TURN LEFT INTO KWAGGA ROAD,TURN RIGHT INTO SOUTER STREET,DROP OFF AND LOAD,JOIN SCHUMAN STREET,DROP OFF ONLY,PROCEED ,TURN LEFT INTO DU-TOIT STREET,DROP OFF,TURN LEFT INTO PRETORIUS STREET,TURN RIGHT INTO WANDER-WALT STREET, WANDER WALT TAXI RANK.

RETURN:

FROM WANDER- WALT MAIN TAXI RANK,LOAD,TURN LEFT INTO PROES STREET,TURN LEFT INTO SCHURBAT STREET,TURN RIGHT INTO SKINNNER STREET, JOIN MICHEL STREET,DROP OFF AND LOAD,TURN LEFT INTO KWAGGA ROAD,DROP OFF AND LOAD,TURN RIHGT INTO MAUNDE STREET,ENTER MPHALANE MAIN TAXI RANK.

ALTERNATIVE RETURN:

FROM WANDER- WALT MAIN TAXI RANK,LOAD, TURN LEFT INTO PROES STREET,RIGHT INTO DF MALAN ROAD TURN LEFT INTO VOM-HAGEN STREET,JOIN N4 PROCEED INTO KWAGGA PLAZAAR,OFF-RAMP AND JOIN ACADIAN STREET,PROCEED INTO KALAFONG HOSPITAL ,DROP OFF ONLY,TURN RIGHT INTO MORWE STREET,TURN LEFT INTO KOMANE STREET,TURN RIGHT INTO RAMUSHU STREET,DROP OFF ONLY,TURN LEFT INTO SEKHU STREET,TURN RIGHT INTO RAMOKGOPA STREET,ENTER MPHALANE MAIN TAXI RANK.

7.1.1.4. ATTERIDGEVILLE MPHALANE MAIN TAXI RANK (Origin), LAUDIUM MAIN TAXI RANK (Destination) -GPTSHASTOA0203(1000JT1001QF00052576)FROM MPHALANE MAIN TAXI RANK,LOAD,TURN RIGHT INTO MAUNDE STREET,PROCEED STRAIGHT INTO ISCOR TAXI RANK DROP ONLY,ALONG THE ROUTE OF DROP OFF AND LOAD,TURN LEFT INTO KWAGA ROAD,TURN RIGHT INTO TRANSORANGE STREET,DROP OFF AND LOAD,TURN LEFT INTO KWAGA ROAD,TURN RIGHT INTO JEWEL STREET,TURN RIGHT INTO TANGERINE STREET,PROCEED STRAIGHT TO 9TH STREET,ENTER LAUDIUM MAIN TAXI RANK.

RETURN:

FROM LAUDIUM MAIN TAXI RANK,LOAD,TURN LEFT INTO JEWEL STREET,PROCEED AND TURN LEFT INTO KWAGA ROAD,TURN LEFT INTO ISCOR TAXI RANK DROP OFF AND LOAD,TURN RIGHT INTO MAUNDE STREET,DROP OFF ONLY,PROCEED AND DROP OFF INTO BRAZAVILLE,EXTENTION 6,DROP OFF ONLY,EXTERNTION 17, PHOMOLONG DROP OFF ONLY,JOIN MAUNDE STREET, ENTER MPHALANE MAIN TAXI RANK.

- 7.1.1.5. MPHALANE MAIN TAXI RANK (Origin), ISCOR MAIN TAXI RANK (Destination) -GPTSHASTOA0204(1000K01000K900052581)FROM MPHALANE MAIN TAXI RANK, TURN RIGHT INTO MAUNDE STREET, PROCEED STRAIGHT TURN LEFT INTO SEKHU STREET, TURN RIGHT INTO MORWE STREET, TURN LEFT INTO TLOU STREET, TURN RIGHT INTO R104, TURN LEFT INTO CITRON STREET, TURN LEFT INTO MAKHOSONKE STREET, TURN LEFT INTO RUTH FIRST, JOIN CITRON STREET, TURN LEFT INTO TLOU STREET, TURN RIGHT INTO MORWE STREET, TURN LEFT INTO SEKHU STREET, TURN LEFT INTO MAUNDE STREET, TURN RIGHT INTO MORWE STREET, TURN LEFT INTO SEKHU STREET, TURN LEFT INTO MAUNDE STREET, PROCEED STRAIGHT INTO ISCOR MAIN TAXI RANK, RETURN SAME ROUTE
- 7.1.1.6. ATTERIDGEVILLE MPHALANE MAIN TAXI RANK (Origin), SAUSVILLE STATION MAIN TAXI RANK (Destination) -GPTSHASTOA0205(1000JT1000K100052583)FROM ATTRIDGEVILLE MAIN TAXI RANK,LOAD,TURN LEFT INTO MAUNDE STREET,TURN RIGHT INTO MASUPA STREET,PROCEED STRAIGHT,PASS SAULSVILLE STATION,DROP OFF AND LOAD,TURN RIGHT INTO SEKHU STREET,DROP OFF AND LOAD,TURN RIGHT INTO MAUNDE STREET,ENTRE MPHALANE MAIN TAXI RANK.RETURN BACK USING THE SAME ROUTE
- 7.1.1.7. ATTERIDGEVILLE MPHALANE MAIN TAXI RANK (Origin), SAUSVILLE STATION MAIN TAXI RANK (Destination) -GPSHASTOA0205A1(1000JS1000K100052586)ALTERNATIVE:A1 FROM MPHALANE MAIN TAXI RANK ,LOAD, TURN LEFT INTO MAUNDE STREET,PROCEED STRAIGHT INTO PHOMOLONG SECTION,DROP OFF AND LOAD, BRAZAVILLE, DROP OFF AND LOAD MABUNDA SECTION,DROP OFF AND LOAD,EXTENTION 17,DROP OFF AND LOAD,SUPERMAKET DROP OFF AND LOAD,TURN LEFT INTO MOJAJI STREET,TURN LEFT INTO TLHAKOLE STREET,TURN RIGHT INTO CHAUKE STREET, PROCEED TURN LEFT INTO MASUPA STREET,PROCEED STRAIGHT INTO SAUSVILLE STATION.RETUN BACK SAME ROUTE. BACK TO MPHALANE MAIN TAXI RANK.
- 7.1.1.8. MPHALANE MAIN TAXI RANK (Origin), KALAFONG HOSPITAL TAXI RANK (Destination) -GPTSHASTOA0206(1000K01000K300052588)FROM MPHALANE MAIN TAXI RANK, TURN LEFT INTO MAUNDE STREET,TURN LEFT INTO KHOZA STREET,DROP OFF AND LOAD,PROCEED STRAIGHT TO TECHNICAL,DROP OFF AND LOAD,TURN RIGHT INTO KALAFONG MAIN TAXI RANK,RETURN BACK SAME ROUTE TO MPHALANE MAIN TAXI RANK
- 7.1.1.9. MPHALANE MAIN TAXI RANK (Origin), KALAFONG HOSPITAL TAXI RANK (Destination) -GPTSHASTOA0206A1(1000K01000K300052589)ALTERNATIVE A1: FROM MPHALANE MAIN TAXI RANK,LOAD,TURN RIGHT INTO MAUNDE STREET,DROP OFF AND LOAD,TURN LEFT INTO HLAHLA STREET,TURN RIGHT INTO MAREKA STREET,JOIN SEEISO STREET,DFROP OFF AND LOAD,TURN RIGHT INTO KALAFONG HOSPITAL,DROP OFF AND LOAD,RETURN BACK SAME ROUTE TO MPHALANE MAIN TAXI RANK
- 7.1.1.1 MPHALANE MAIN TAXI RANK (Origin), LAUDIUM MAIN TAXI RANK (Destination) -GPTSHASTOA0207(1000K01001QF00052590)FROM MPHALANE MAIN TAXI RANK,LOAD,TURN INTO RIGHT INTO MAUNDE STREET,DROP OFF AND LOAD,TURN RIGHT INTO KWAGA ROAD,TURN RIGHT INTO SCHURINEBERG STREET,ENTRE LADIUM MAIN TAXI RANK

RETURN:

FROM LAUDIUM MAIN TAXI RANK, LOAD, TURN RIGHT INTO SCHURINEBERG STREET, TURN LEFT INTO KWAGA ROAD, TURN LEFT INTO MAUNDE STREET, DROP OFF AND LOAD, PROCEED INTO EXTENTION 6,7, 17, DROP OFF AND LOAD, RETURN BACK TO MPHALANE MAIN TAXI RANK.

- 7.1.1.1 MPHALANE MAIN TAXI RANK (Origin), ATTERIDGEVILLE STATION TAXI RANK (Destination) -GPTSHASTOA0208(1000K01000JT00052592)FROM MPHALANE MAIN TAXI RANK, TURN RIGHT INTO MAUNDE STREET, TURN RIGHT INTO HLAHLA STREER, PROCEED STRAIGHT TURN LEFT INTO LETSWALO STREET, TURN LEFT INTO MADIBA STREET, DROP OFF AND LOAD, TURN RIGHT INTO MAGOMBANE STREET, TURN LEFT INTO MAUNDE STREET, TURN RIGHT INTO HLAHLA STREET, PROCEED STRIAGHT INTO MORWE STREET, TURN RIGHT ENTER ATTRIDGEVILLE STATION, DROP OFF AND LOAD, RETURN BACK SAME ROUTE BACK TO MPHALANE MAIN TAXI RANK.
- 7.1.1.1 MPHALANE MAIN TAXI RANK (Origin), EXTENSION 6,7&17;RAZAVILLE;PHOMOLONG (Destination) -GPTSHASTOA0209(1000K01000GX00052593)FROM MPHALANE MAIN TAXI RANK,TURN LEFT INTO MAUNDE STREET,PROCEED,PASS PHOMOLONG SECTION,DROP OFF AND LOAD,BRAZAVILLE,SUPERMARKET DROP OFF AND LOAD,TURN LEFT INTO MASUPA STREET,TURN RIGHT INTO RAMOKGOPA STREET DROP OFF AND LOAD,TURN LEFT INTO KOMANE STREET,TURN RIGHT INTO MORWE STREET,RETURN BACK SAME ROUTE TO MPHALANE MAIN TAXI RANK.
- 7.1.1.1 MPHALANE MAIN TAXI RANK (Origin), PRETORIA RETAIL PARK MAIN TAXI RANK (Destination) -GPTSHASTOA0210(1000K01001MX00052594)FROM MPHALANE MAIN TAXI RANK,TURN LEFT INTO MASUPA

STREET,TURN RIGHT INTO CHURCH STREET (R104),TURN LEFT INTO DF MALAN ROAD,TURN RIGHT INTO BOOM STREET,TURN LEFT INTO MARABASTARD MAIN TAXI RANK,DROP OFF ONLY,TURN RIGHT INTO ANDRIES STREET,TURN LEFT INTO VERMEULIN STREET,TURN LEFT INTO VANDER-WALT MAIN TAXI RANK.

RETURN:

FROM WANDER- WALT MAIN TAXI RANK, LOAD, TURN LEFT INTO PROED STREET, RIGHT INTO DF MALAN ROAD, OFF-RAMP INTO T.U.T, TURN LEFT INTO VAN-DEMBERG STREET, TURN RIGHT INTO STAATSARTILLERIE STREET, TURN LEFT INTO DUPLESSI STREET, TURN LEFT INTO ALBERTINO STREET, TURN RIGHT INTO MOKEL STREET, TURN LEFT INTO SECHARACHANG STREET, TURN RIGHT INTO N4, OFFRAMP INTO ARCADIAN STREET, TURN LEFT INTO LAUTUS STREET, PROCEED TO LAUTUAS EXTENTION, TURN RIGHT JOIN R104, TURN LEFT INTO MASUPA STREET, TURN RIGHT INTO MAUNDE STREET, JOIN R511, TURN LEFT INTO R512, TURN LEFT INTO R104, PROCEED INTO BROEDERSTROOM TAXI RANK, DROP OFF AND LOAD, PROCEED AND TURN RIGHT INTO MPHALANE MAIN TAXI RANK.

- 1) AOGPGP0112902 2) SR NGOBENE 8303145691085 2
- 4) LGPGP0140061 Transfer of OL

 3) 672 MOTHIBE DRIVE, BRONKHORSPRUIT, TSHWANE, 1024 GREATER BRONKHORSTSPRUIT TAXI ASSOCIATION
 5) 1 x 13 (Seating)

Gazette Number: GPGTSHW 624 (26 Mar 2013)

7.1.) Proposed List of Routes

6)

- 7.1.1.) Minibus taxi-type service
- 7.1.1.1. BRONKHORSPRUIT MAIN TAXI RANK (Origin), Benoni Taxi Rank (Destination) -GPTSH(GBTA)0101(1002081000XP10056562)FROM BRONKHORSPRUIT MAIN TAXI RANK, LOAD, TURN LEFT INTO CHURCH STREET, TURN RIGHT INTO R25, PROCEED STRAIGHT INTO R51, PROCEED INTO SNAKE ROAD, TURN RIGHT INTO VOORTREKKER ROAD, TURN LEFT INTO HARPER STREET, TURN LEFT INTO LIVEPOOL STREET, TURN RIGHT INTO LOTON STREET, TURN RIGHT INTO BENONI STATION ALONG THE ROUTE DROP OFF,

RETURN BACK USING THE SAME ROUTE.

- 7.1.1.2. BRONKHORSPRUIT MAIN TAXI RANK (Origin), KAALFONTEIN MAIN TAXI RANK (Destination) -GPTSH(GBTA)0102(10020810020700056563)FROM BRONKHORSPRUIT MAIN TAXI RANK, LOAD, TURN LEFT INTO CHURCH STREET, TURN RIGHT INTO R25, PROCEED STRAIGHT TOBABSFONTEIN FOR-WAY STOP, TURN RIGHT INTO R50, TURN LEFT INTO R25, PROCEED STRAIGHT INTO OLD PRETORIA ROAD, TURN RIGHT INTO KAALKFONTEIN STATION, DROP OFF AND LOAD. RETURN BACK USING THE SAME ROUTE.
- 7.1.1.3. RETHABISENG MAIN TAXI RANK (Origin), BRONKHORSPRUIT MAIN TAXI RANK (Destination) -GPTSH(GBTA)0103(10020910020800056564)FROM RETHABISENG MAIN TAXI RANK, LOAD, TURN LEFT JOIN R568 DROP OFF AND LOAD,PROCEED STRAIGHT,TURN LEFT JOIN R104,DROP OFF AND LOAD,PROCEED STRAIGHT INTO CATHY STREET,DROP OFF AND LOAD TURN LEFT INTO DELAREY STREET,DROP OFF AND LOAD,TURN LEFT INTO LANHAM STREET,DROP OFF AND LOAD,TURN LEFT INTO SHORT STREET,TURN RIGHT ENTER BRONKHORSPRUIT MAIN TAXI RANK.

RETURN:

FROMBRONKHORSPRUIT MAIN TAXI RANK, LOAD, TURN LEFT JOIN LANHAM STREET, PROCEED STRAIGHT JOIN R513, TURN RIGHT JOIN R568, DROP OFF AND LOAD, PROCEED STRAIGHT AND TURN RIGHT INTO RETHABISENG STREE, PROCEED AND ENTER RETHABISENG MAIN TAXI RANK, DROP OFF AND LOAD.

7.1.1.4. ZITHOBENI MAIN TAXI RANK (Origin), BRONKHORSPRUIT MAIN TAXI RANK (Destination) -GPTSH(GBTA)0104(10020A10020800056566)FROM ZITHOBENI MAIN TAXI RANK, LOAD, TURN LEFT INTO NDALA STREET, TURN RIGHT INTO R2442 TURN RIGHT INTOR513,PROCEED TO LANHAM STREET,DROP OFF AND LOAD, TURN RIGHT INTO CHARLES STREET,TURN LEFT INTO GRUGER STREET DROP OFF AND LOAD,TURN LEFT INTO BOTHA STREET, TURN RIGHT INTO LANHAM DROP OFF AND LOAD, TURN RIGHT INTO DELAREY STREET, DROP OFF AND LOAD, TURN RIGHT INTO CATHY STREET,DROP OFF AND LOAD,TURN LEFT INTO GENERAL LOUISE BOTHA STREET, TURN RIGHT INTO CATHY STREET, TURN LEFT INTO STORM STREET, DROP OFF AND LOAD, TURN RIGHT INTO OVBRO STREET, DROP OFF AND LOAD, TURN LEFT INTO STREET, TURN LEFT INTO NUR RIGHT INTO OVBRO STREET, DROP OFF AND LOAD, TURN LEFT INTO GENERAL LOUISE BOTHA STREET,TURN RIGHT INTO CHURCH STREET, TURN LEFT INTO STORM STREET, DROP OFF AND LOAD, TURN RIGHT INTO OVBRO STREET, DROP OFF AND LOAD, TURN LEFT INTO CHURCH STREET, TURN LEFT INTO KRUGER STREET,TURN RIGHT INTO SHORT STREET, TURN LEFT ENTER BRONKHORSPRUIT MAIN TAXI RANK, DROP OFF AND LOAD,

RETURN:

FROM BRONKHORSPRUIT MAIN TAXI RANK, LOAD, TURN LEFT INTO LANHAM STREET, PROCEED STRAIGHT TURN LEFT INTO R2442, TURN RIGHT INTO MOTHIBE STREET, DROP OFF AND LOAD, RETURN BACK INTO MOTHIBE STREET, TURN RIGHT INTO MBONGANI STREET, TURN LEFT INTO MOLOTO STREET, DROP OFF AND LOAD, TURN LEFT INTO MOTHIBE DRIVE, DROP OFF AND LOAD, TURN RIGHT INTO NDALA STREET, DROP OFF AND LOAD, TURN LEFT INTO ZITHOBENI MAIN TAXI RANK.

7.1.1.5. BRONKHORSPRUIT MAIN TAXI RANK (Origin), CULLINAN MAIN TAXI RANK* (Destination) -GPTSH(GBTA)0105(10020810020F00056567)FROM BRONHORSPRUIT MAIN TAXI RANK, LOAD, TURN RIGHT INTO CHURCH STREET, TURN RIGHT INTO R25, TURN RIGHT INTO R50 DROP OFF AND LOAD, TURN LEFT INTO R25, TURN LEFT INTO OLD PRETORIA ROAD, TURN RIGHT INTO KAALFONTEIN STATION, DROP OFF AND LOAD,

RETURN BACK USING THE SAME ROUTE

7.1.1.6. BRONKHORSPRUIT MAIN TAXI RANK (Origin), PRETORIA MAIN TAXI (Destination) -GPTSH(GBTA)0106(10020810020E00056568)FROM BRONKHORSPRUIT MAIN TAXI RANK, LOAD, TURN RIGHT INTO CHURCH STREET, TURN LEFT INTO KRUGE STREET, TURN RIGHT INTO CHURCH STREETTURN RIGHT INTO BETRIX STREET, TURN LEFT INTO SOUTPAN ROAD, TURN RIGHT INTO PRETORIA DOCTOR SAVAGE MAIN TAXI RANK, DROP OFF AND LOAD.

RETURN:

FROM PRETORIA DOCTOR SAVAGE MAIN TAXI RANK, LOAD, TURN LEFT INTO BLOED STREET, TURN RIGHT INTO NELSON MANDELA DRIVE, TURN LEFT INTO CHURCH STREET, TURN LEFT INTO KRUGER STREET, AND TURN RIGHT INTO SHORT STREET, TURN LEFT ENTER BRONKHORSPRUIT MAIN TAXI TANK.

7.1.1.7. BRONKHORSPRUIT (Origin), GROBLERSDAL TAXI RANK* (Destination) -GPTSH(GBTA)0107(10020C10020D00056569)FROM BRONKHORSPRUIT MAIN TAXI RANK, LOAD, TURN LEFT INTO CHURCH STREET, TURN LEFT INTO R25 PROCEED STRAIGHT, TURN RIGHT INTO R54, JOIN VOORTREKKER STREET, TURN RIGHT INTO KLIP STREET, TURN RIGHT AND ENTER GROBLERSDAL MAIN TAXI RANK, DROP OFF AND LOAD, RETURN

BACK USING THE SAME ROUTE.

7.1.1.8. BRONKHORSPRUIT MAIN TAXI RANK (Origin), DELMAS MAIN TAXI RANK* (Destination) -GPTSH(GBTA)0108(10020810020B00056570)FROM BRONKHORSPRUIT MAIN TAXI RANK LOAD TURN LEFT INTO CHURCH STREET,TURN RIGHT INTO R25, TURN LEFT INTO R42,TURN LEFT INTO VANDER-WALT STREET,TURN LEFT INTO FIRST AVENUE STREET,TURN RIGHT INTO SAREL SELAS STREET,TURN RIGHT INTO DELAMS MAIN TAXI RANK, DROP OFF AND LOAD,

RETURN BACK THE SAME ROUTE.

7.1.1.9. BRONKHORSPRUIT MAIN TAXI RANK (Origin), DENNILTON MAIN TAXI RANK* (Destination) -GPTSH(GBTA)0109(10020810020G00056576)FROM BRONKHORSPRUIT MAIN TAXI RANK, LOAD, TURN LEFT INTO CHURCH STREET, TURN LEFT INTO R25, PROCEED TO SOKHULUMI DROP OFF AND LOAD, PROCEED STRAIGHT INTO VERINA TAXI RANK, DROP OFF ONLY, TURN RIGHT AND ENTER DENNILTON, LOAD AND OFFLOAD.

RETURN BACK THE SAME ROUTE.

7.1.1.1 BRONKHORSPRUIT MAIN TAXI RANK (Origin), KWAMHLANGA MAIN TAXI RANK* (Destination) -GPTSH(GBTA)0110(10020810020H00056577)FROM BRONKHORSPRUITT MAIN TAXI RANK,LOAD TUN LEFT INTO R513,PROCEED STRAIGHT AND TURN RIGHT INTO R568 PROCEED STRAIGHT INTO KWAMHLANGA MAIN TAXI RANK DROP OFF AND LOAD

RETURN BACK USING THE SAME ROUTE.

7.1.1.1 BRONKHORSPRUIT MAIN TAXI RANK (Origin), WITBANK MAIN TAXI RANK* (Destination) -GPTSH(GBTA)0111(10020810020I00056578)FROM BRONKHORSPRUIT MAIN TAXI RANK, LOAD, TURN LEFT INTO CHURCH STREET, TURN RIGHT INTO R25, TURN LEFT JOIN N4 PROCEED STRAIGHT, TURN LEFT INTO EDDIE STREET, TURN RIGHT ENTER WITBANK MAIN TAXI RANK, DROP OFF AND LOAD

RETURN BACK THE SAME ROUTE

- 1) AOGPGP0112797 2) P.M TSHABALALA 6006105930086
- 3) 1107 BLOCK TT, SOSHANGUVE, TSHWANE, 0152 SOSHANGUVE LOCAL & LONG DISTANCE TAXI ASSOCIATION
 5) 1 x 14 (Seating)

GPGTSHW 624 (26 Mar 2013)

- 4) LGPGP0116314 Transfer of OL
- 6)
- 7.1.) Proposed List of Routes

7.1.1.) Minibus taxi-type service

- 7.1.1.1. RIET-GAT TAXI RANK (MABOPANE) (Origin), SOSHANGUVE BLOCK NN (Destination) -
 - GPTSH(SOLLDTA)3512.A1(1001KJ10020Z00057152)ALTERNATIVE:A1 FROM SOSHANGUVE RIETGAT MAIN TAXI RANK, LOAD, PROCEED STRAIGHT INTO CARAVAN ROAD, OFFLOAD AND LOAD, TURN LEFT BETWEEN BLOCK BB AND DD, OFFLOAD AND LOAD, TURN RIGHT INTO BLOCK DD, OFFLOAD AND LOAD, PROCEED AND MAKE A U-TURN AT END OF ROAD CIRCLE, DROP OFF AND LOAD,

RETURN

FROM BLOCK DD END OF ROAD CIRCLE, PROCEED AND TURN RIGHT BETWEEN BLOCK DD AND BB, OFFLOAD AND LOAD, PROCEED AND TURN LEFT INTO MASHAMAITE GARAGE ROAD, OFFLOAD AND LOAD, PROCEED AND TURN LEFT INTO BUITERKANT STREET, PROCEED AND TURN RIGHT INTO RIETGAT MAIN TAXI RANK, OFFLOAD AND LOAD.

Gazette Number:

7.1.1.2. RIET-GAT TAXI RANK (MABOPANE) (Origin), SOSHANGUVE BLOCK K, L AND M ENDING AT CIRCUIT OFFICE (Destination) - GPTSH(SOLLDTA)3501.A4(1001KJ10020X00056674)ALTERNATIVE:A4 FROM RIETGAT MAIN TAXI RANK, LOAD, TURN RIGHT INTO BUITERKANT STREET, PROCEED AND TURN RIGHT UNTIL BLOCK K (POWER STATION) PROCEED WITHIN BLOCK K, PROCEED AND PASS MASHIGO FUNERAL UNDERTAKER, PROCEED TURN RIGHT AT KALALA SHOPPING CENTRE (HILTOP), PROCEED STRAIGHT UNTIL T.JUNCTION AND TURN LEFT INTO T.U.T ROAD, TURN RIGHT AND PROCEED TOWARDS T.U.T MAIN GATE, PROCEED AND TURN LEFT INTO PHILLIP ROAD, DROP OFF AND LOAD, TURN RIGHT INTO BLOCK V V, PROCEED WITHIN BLOCK V V, TURN RIGHT INTO PHILLIP ROAD, PROCEED UNTIL TRANSFER ROAD, DROP OFF AND LOAD,

PROCEED STRAIGHT AND RETURN BACK TO RIERGAT MAIN TAXI RANK.

7.1.1.3. RIET-GAT TAXI RANK (MABOPANE) (Origin), SOSHANGUVE BLOCK K, L AND M ENDING AT CIRCUIT OFFICE (Destination) - GPTSH(SOLLDTA)3501.A3(1001KJ10020X00056672)ALTERNATIVE:3 FROM RIETGAT MAIN TAXI RANK, LOAD, TURN RIGHT INTO BUITERKANT STREET, PROCEED AND TURN RIGHT INTO BLOCK K, DROP OFF AND LOAD, PROCEED STRAIGHT INTO BLOCK M, DROP OFF AND LOAD, PROCEED UNTIL SOSHANGUVE TSHWANE UNIVERSITY OF TECHNOLOGY, DROP OFF AND LOAD, TURN RIGHT INTO T.U.T ROAD, PROCEED UNTIL CIRCUIT OFFICE, DROP OFF AND LOAD.

RETURN:

FROM CIRUIT OFFICE, LOAD, PROCEED STRAIGHT UNTIL T.U.T MAIN GATE, DROP OFF AND LOAD, PROCEED AND TURN RIGHT INTO PHILLIP ROAD, TURN RIGHT INTO BLOCK V V, PROCEED WITHIN BLOCK V V, TURN RIGHT INTO PHILLIP ROAD, PROCEED UNTIL TRANSFER ROAD, DROP OFF AND LOAD, PROCEED STRAIGHT AND RETURN BACK TO RIERGAT MAIN TAXI RANK.

7.1.1.4. RIET-GAT TAXI RANK (MABOPANE) (Origin), ROSSLYN MAIN TAXI RANK (Destination) -GPTSH(SOLLDTA)3502(1001KJ1001Q600056680)NO INFORMATION ON ARTA FORM FROM REITGAT MAIN TAXI RANK, LOAD, TURN RIGHT INTO BUITERKANT STREET, PROCEED AND PASS COMMISIONER STREET, TURN RIGHT INTO RUTH FIRST STREET, TURN LEFT INTO M17, TURN LEFT INTO M20 (HEBRON ROAD), PROCEED AND TURN RIGHT INTO M20 (ROSSLYN ROAD), TURN RIGHT INTO KITSHOFF STREET, DROP OFF ONLY, TURN LEFT INTO PIET RAUTERNBACH STREET, DROP OFF ONLY, TURN LEFT INTO R566, DROP OFF, TURN RIGHT INTO HARDIE MULLER STREET, DROP OFF, PROCEED AND TURN RIGHT INTO FRANCE DU TOIT STREET, DROP OFF, PROCEED UNTIL BMW FACTORY, DROP OFF, TURN RIGHT INTO COR DELFOS STREET, DROP OFF, TURN RIGHT INTO HENDRIC VAN ECK STREET, DROP OFF, PROCEED AND TURN RIGHT INTO ERNEST OPPENHEIMER STREET, DROP OFF, PROCEED AND TURN RIGHT INTO HILIUM STREET, DROP OFF, PROCEED AND TURN RIGHT INTO M20 (ROSSLYN ROAD), PROCEED AND TURN RIGHT INTO PIET PRETORIUS STREET, PROCEED AND TURN RIGHT INTO ROSSLYN MAIN TAXI RANK, DROP OFF AND LOAD. RETURN FROM ROSSLYN MAIN TAXI RANK, TURN LEFT INTO PIET PRETORIUS STREET, TURN LEFT INTO M20

ROM ROSSLYN MAIN TAXI RANK, TURN LEFT INTO PIET PRETORIUS STREET, TURN LEFT INTO M20 ROSSLYN ROAD, PROCEED AND TURN LEFT M20 (HEBRON ROAD), TURN RIGHT INTO M17, PROCEED AND TURN RIGHT INTO RUTH FIRST ROAD, TURN LEFT INTO BUITEKANT STREET, PROCEED STRAIGHT TO RIETGAT MAIN TAXI RANK DROP OFF AND LOAD.

7.1.1.5. RIET-GAT TAXI RANK (MABOPANE) (Origin), AKASIA STATION MAIN TAXI RANK (Destination) -GPTSH(SOLLDTA)3503(1001KJ10020Y00056685)FROM RIETGAT MAIN TAXI RANK, LOAD, TURN RIGHT INTO BUITEKANT STREET, PROCEED AND PASS COMMISIONER STREET, TURN RIGHT INTO RUTH FIRST STREET, TURN LEFT INTO M17, TURN LEFT INTO M20 (HEBRON ROAD), PROCEED AND TURN RIGHT INTO M20 (ROSSLYN ROAD), TURN RIGHT INTO PIET PRETORIUS STREET, PROCEED AND TURN LEFT INTO DE-WAAL STREET, TURN RIGHT INTO DOREEN LAAN STREEET, PROCEED AND TURN LEFT INTO FRED OTTO STREET, PROCEED AND ENTER AKASIA STATION MAIN TAXI RANK, DROP OFF AND LOAD.

RETURN USING SAME ROUTE

7.1.1.6. RIET-GAT TAXI RANK (MABOPANE) (Origin), WONDERBOOM STATION MAIN TAXI RANK (Destination) -GPTSH(SOLLDTA)3524(1001KJ1001U300056747)FROM RIETGAT MAIN TAXI RANK, LOAD, TURN RIGHT INTO BUITERKANT STREET, TURN LEFT INTO COMMISIONER STREET, OFF- RAMP INTO R566 (ROSSLYN ROAD), TURN RIGHT INTO WILLEM KRUYWAGEL ROAD, DROP OFF AND LOAD, PROCEED AND TURN LEFT INTO DAAN DEWAT NEL ROAD, OFFLOAD AND LOAD, PROCEED AND TURN LEFT INTO GERRIET MARITZ STREET, OFFLOAD AND LOAD, PROCEED AND TO OK SHOPPING COMPLEX, OFFLOAD AND LOAD, PROCEED INTO GERITZ MARITZ STREET, OFFLOAD AND LOAD, TURN RIGHT INTO KOOS DELAREY STREET, OFFLAOD AND LOAD, TURN LEFT INTO RACHEL- DE BEER STREET, DROP OFF AND LOAD, PROCEED UNTIL WONDERBOOOM STATION MAIN TAXI RANK, DROP OFF AND LOAD.

RETURN:

FROM WONERBOOM MAIN TAXI RANK, LOAD, TURN RIGHT INTO RACHEL DE-BEER STREET, TURN LEFT INTO KOOS DELAREY ROAD, PROCEED AND TURN RIGHT INTO DAAN DE-WET NEL SREET, TURN LEFT INTO WILLEM KRYWAGEL ROAD, TURN RIGHT AND JOIN R566, PROCEED AND ON RAMP LEFT ONTO R80, PROCED INTO COMMISSIONER STREET, OFFLOAD, TURN RIGHT INTO BUITERKANT STREET, OFFLOAD, PROCEED AND TURN LEFT INTO RIETGAT MAIN TAXI RANK, OFFLOAD AND LAOD,

7.1.1.7. RIET-GAT TAXI RANK (MABOPANE) (Origin), SOSHANGUVE EXTENTION 1 (Destination) -GPTSH(SOLLDTA)3523.A2(1001KJ10021D00056745)ALTERNATIVE: FROM RIETGAT MAIN TAXI RANK, LOAD, TURN RIGHT INTO BUITERKANT STREET, TURN RIGHT INTO RUTH FIRST ROAD, TURN LEFT INTO M17, TURN RIGHT AT FOURWAY STOP, PROCEED AND ENTER EXTENTION 1, DROP OFF AND LOAD, RETURN: FROM SOSHANGUVE EXTENSION 1 LOAD, PROCEED STRAIGHT INTO HEBRON ROAD, OFFI OAD AND LOAD.

FROM SOSHANGUVE EXTENSION 1, LOAD, PROCEED STRAIGHT INTO HEBRON ROAD, OFFLOAD AND LOAD, PROCEED AND TURN LEFT INTO M17, PROCEED AND TURN RIGHT INTO RUTH FIRST ROAD, PROCEED AND TURN LEFT INTO BUITEKANT STREET, PROCEED AND TURN LEFT INTO RIETGAT MAIN TAXI RANK,

- 7.1.1.8. RIET-GAT TAXI RANK (MABOPANE) (Origin), SOSHANGUVE EXTENTION 10, 12 AND 13 (Destination) -GPTSH(SOLLDTA)3523.A1(1001KJ10021C00056744)ALTERNATIVE: FROM RIETGAT MAIN TAXI RANK, LOAD, TURN RIGHT INTO BUITERKANT STREET, TURN RIGHT INTO RUTH FIRST STREET, OFFLOAD AND LOAD, TURN LEFT INTO M17, OFFLOAD AND LOAD, PROCEED STRAIGHT BETWEEN BLOCK TT AND EXTENTION 1, OFFLOAD AND LOAD, PROCEED AND TURN LEFT IKNTO HEBRON ROAD, OFFLOAD AND LOAD, TURN LEFT INTO EXTENTION 13 AND 12, DROP OFF AND LOAD, PROCEED AND TURN LEFT INTO EXTENTION 10, DROP OFF AND LOAD, PROCEED AND TURN RIGHT INTO KGETHEGO DAY CARE CENTRE ROAD, OFFLOAD AND LOAD, PROCEED TO AYANDA DAY CARE CENTRE, OFFLOAD AND LOAD, RETURN BACK USING THE SAME ROUTE.
- 7.1.1.9. RIET-GAT TAXI RANK (MABOPANE) (Origin), SOSHANGUVE EXTENSION 10 (Destination) -GPTSH(SOLLDTA)3523(1001KJ10021B00056742)FROM REITGAT MAIN TAXI RANK, LOAD, TURN RIGHT INTO BUITEKANT STREET, TURN RIGHT INTO RUTH FIRST ROAD, TURN LEFT INTO M17, TURN LEFT INTO BLOCK TT SHOPPING COMPLEX, PROCEED TO REFITLHILEPELE PRIMARY SCHOOL, OFFLOAD AND LOAD, TURN RIGHT INTO COLLEN TAVERN, OFFLOAD AND LOAD, TURN LEFT INTO MADIBA PRIMARY SCHOOL, OFFLOAD AND LOAD, PROCEED AND PASS DITAUNG SECTION NEXT TO ZCC CHURCH, TURN RIGHT INTO KOPANONG RAILWAY STATION, DROP OFF AND LOAD, TURN RIGHT INTO SOSHANGUVE EXTENTION 4, DROP OFF AND LOAD, PROCEED TO PHOMOLONG STATION, OFFLOAD AND LOAD, TURN LEFT INTO M20, PROCEED UNTIL SOSHANGUVE EXTENTION 5, DROP OFF AND LOAD, TURN LEFT INTO SOSHANGUVE EXTENTION 9, DROP OFF AND LOAD, TURN RIGHT INTO EXTENTION 10, DROP OFF AND LOAD, PROCEED STRAIGHT AND PASS TUMISANG DAY CARE CENTRE, PROCEED TO BOIPELO DAY CARE CENTRE, DROP OFF AND LOAD, PROCEED TO KGETHEGO DAY CARE CENTRE, DROP OFF AND LOAD, PROCEED TO AYANDA PRIMARY SCHOOL, OFFLOAD AND LOAD, PROCEED TO NEW SOUTH AFRICA HARDWARE, OFFLOAD AND LOAD, TURN LEFT INTO SOSHANGUVE EXTENTION 2, OFFLOAD AND LOAD, PROCEED TO AYANDA PRIMARY SCHOOL, OFFLOAD AND LOAD, DROP OFF AND LOAD, PROCEED TO AYANDA PRIMARY SCHOOL, OFFLOAD AND LOAD, DROP OFF AND LOAD, PROCEED TO AYANDA PRIMARY SCHOOL, OFFLOAD AND LOAD, DROP OFF AND LOAD, PROCEED AND TURN RIGHT INTO ITUMELENG PRIMARY SCHOOL ROAD, DROP OFF AND LOAD, TURN LEFT INTO SEKHIKHUNI STREET, PROCEED STRAIGHT AND JOIN M17, DROP OFF AND LOAD, TURN LEFT INTO SEKHIKHUNI STREET, PROCEED STRAIGHT AND JOIN M17, DROP OFF AND LOAD,

RETURN BACK THE SAME ROUTE

7.1.1.1 RIET-GAT TAXI RANK (MABOPANE) (Origin), Ga-Rankuwa Hospital (Ga-Rankuwa) (Destination) -

GPTSH(SOLLDTA)3522.A2(1001KJ1000MP00056741)ALTERNATIVE: FROM REITGAT MAIN TAXI RANK, LOAD, TURN RIGHT INTO BUITERKANT STREET, TURN RIGHT INTO RUTH FIRST ROAD, TURN LEFT INTO M17, PROCEED STRAIGHT AND TURN RIGHT INTO GEORGE MOKHARI ROAD, PROCEED AND TURN RIGHT INTO GEORGE MOKHARI MAIN TAXI RANK ENTER MAIN TAXI RANK, DROP OFF AND LOAD,

RETURN BACK USING THE SAME ROUTE.

- 7.1.1.1 RIET-GAT TAXI RANK (MABOPANE) (Origin), GA-RANKUWA GEORGE MUKHARI HOSPITAL TAXI RANK (Destination) - GPTSH(SOLLDTA)3522.A1(1001KJ1001ON00056740)ALTERNATIVE: FROM RIETGAT MAIN TAXI RANK, LOAD, TURN RIGHT INTO BUITERKANT STREET, PROCEED AND TURN RIGHT INTO COMMISIONER STREET, PROCEED UNTIL WALTER GARAGE, TURN LEFT BETWEEN BLOCK A AND B, PROCEED UNTIL OLD BUS TERMINUS, TURN LEFT AND PROCEED AND PROCEED AND TURN RIGHT INTO LOVEDAY STREET AT TRAFFIC CIRCLE, TURN LEFT INTO MORULA SUN ROAD, PROCEED TO HEBRON ROAD, DROP OFF ONLY, PROCEED AND TURN LEFT INTO OK SHOPPING CENTRE, DROP OFF ONLY, PROCEED STRAIGHT AND JOIN GEORGE MOKHARI ROAD, PROCEED STRAIGHT AND TURN LEFT INTO GEORGE MOKHARI HOSPITAL MAIN TAXI RANK. DROP OFF AND LOAD, RETURN BACK USING SAME ROUTE.
- 7.1.1.1 RIET-GAT TAXI RANK (MABOPANE) (Origin), GA-RANKUWA MAIN TAXI RANK (Destination) -GPTSH(SOLLDTA)3522(1001KJ10021A00056739)FROM RIETGAT MAIN TAXI RANK, LOAD, TURN RIGHT INTO BUITERKANT STREET, PROCEED AND TURN RIGHT INTO COMMISIONER STREET, PROCEED UNTIL WALTER GARAGE, TURN LEFT BETWEEN BLOCK A AND B, DROP OFF ONLY, PROCEED INTO GARANKUWA ZONE 16, PROCEED TO RAMOGODU SECTION, OFFLOAD, TURN LEFT INTO TAILUS STATION, OFFLOAD, PROCEED AND TURN RIGHT INTO HOSPITAL ROAD, OFFLOAD, PROCEED AND TURN LEFT INTO GEORGE MOKHARI HOSPITAL MAIN TAXI RANK, DROP OFF AND LOAD.

RETURN BACK THE SAME ROUTE.

- 7.1.1.1 RIET-GAT TAXI RANK (MABOPANE) (Origin), SOUTPAN TEMPORARY ALLOCATED TAXI RANK (Destination) -GPTSH(SOLLDTA)3521(1001KJ10021900056738)FROM RIETGAT MAIN TAXI RANK, LOAD, PROCEED AND TURN LEFT INTO BUITEKANT STREET, PROCEED AND TURN RIGHT INTO MASHAMAITE ROAD, PROCEED STRAIGHT UNTIL BLOCK DD CROSSROAD, TURN LEFT INTO BLOCK FF OUTLINE, PROCEED AND TURN RIGHT INTO HAMMANSKRAL ROAD, TURN LEFT INTO M35, PROCEED STRAIGHT UNTIL SOUTPAN TRADING STORE, OFFLOAD AND LOAD, TURN RIGHT INTO SOSHANGUVE SOUTPAN SECTION, PROCEED TO SOUTPAN TEMPORARY ALLOCATED TAXI RANK, DROP OFF AND LOAD. RETURN USING SAME ROUTE:
- 7.1.1.1 RIET-GAT TAXI RANK (MABOPANE) (Origin), SOSHANGUVE BLOCK T AND V (Destination) -GPTSH(SOLLDTA)3520(1001KJ10021800056737)FROM RIETGAT MAIN TAXI RANK, LOAD, TURN LEFT INTO BUITEKANT STREET, PROCEED AND TURN RIGHT INTO MASHAMAITE ROAD, PROCEED STRAIGHT UNTIL BLOCK DD CROSSROAD, TURN LEFT INTO BLOCK FF OUTLINE, PROCEED AND TURN RIGHT INTO HAMMANSKRAL ROAD, PROCEED AND TURN LEFT INTO BLOCK T, OFFLOAD AND LOAD, PROCEED AND TURN RIGHT INTO BLOCK V, PROCEED AND TURN RIGHT INTO HAMMANSKRAAL ROAD,

RETURN

ROM SOSHANGUVE BLOCK V, PROCEED AND TURN RIGHT INTO HAMMANSKRAAL ROAD, PROCEED AND TURN LEFT INTO BLOCKS W, R, X, Y, P, S, MM, OFFLOAD AND LOD, TURN RIGHT INTO SOUTPAN ROAD, TURN LEFT INTO MASHAMAITE ROAD, PROCEED STRAIGHT AND TURN RIGHT INTO RIETGAT MAIN TAXI RANK, OFFLOAD AND LOAD, ALL THE WAY.

7.1.1.1 RIET-GAT TAXI RANK (MABOPANE) (Origin), SOSHANGUVE BLOCK T AND V (Destination) -GPTSH(SOLLDTA)3519(1001KJ10021800056736)FROM RIETGAT MAIN TAXI RANK, LOAD, PROCEED AND TURN LEFT INTO BUITEKANT STREET, PROCEED AND TURN RIGHT INTO MASHAMAITE STREET, PROCEED AND TURN LEFT INTO SOUTPAN ROAD, PROCEED STRAIGHT UNTIL STOOTSKOOL, OFFLOAD AND LOAD, TURN RIGHT INTO HAMMANSKRAAL ROAD, TURN LEFT INTO BLOCK T, OFFLOAD AND LOAD, PROCEED AND TURN RIGHT INTO BLOCK V, OFFLOAD AND LOAD,

RETURN

FROM SOSHANGUVE BLOCK V, PROCEED AND TURN RIGHT INTO HAMMANSKRAAL ROAD, PROCEED AND TURN LEFT INTO BLOCKS W, R, X, Y, P, S , MM, OFFLOAD AND LOD, TURN RIGHT INTO SOUTPAN ROAD, TURN LEFT INTO MASHAMAITE ROAD, PROCEED STRAIGHT AND TURN RIGHT INTO RIETGAT MAIN TAXI RANK, OFFLOAD AND LOAD, ALL THE WAY.

7.1.1.1 RIET-GAT TAXI RANK (MABOPANE) (Origin), SOSHANGUVE BLOCK FF, GG AND PP (Destination) -GPTSH(SOLLDTA)3518(1001KJ10021700056735)FROM RIETGAT MAIN TAXI RANK, LOAD, PROCEED AND TURN LEFT INTO BUITEKANT STREET, PROCEED AND TURN RIGHT INTO MASHAMAITE STREET, OFFLOAD AND LOAD, TURN LEFT INTO BLOCK FF, OFFLOAD AND LOAD, PROCEED AND TURN LEFT BETWEEN BLOCK FF AND GG, OFFLOAD AND LAOD, TURN RIGHT INTO BLOCK GG, OFFLOAD AND LOAD, PROCEED AND TURN RIGHT MANGOPE HIGHWAY, PROCEED AND TURN LEFT BETWEEN BLOCK HH AND CHRIS- HANI, OFFLOAD AND LOAD, PROCEED AND TURN RIGHT INTO BLOCK PP, OFFLOAD AND LOAD,

RETURN

FROM SOSHANGUVE CHRIS HANI (BLOCK PP), LOAD, PROCEED TO BLOCK HH, OFFLOAD AND LOAD, TURN LEFT BETWEEN BLOCK HH AND JJ, OFFLOAD AND LOAD, PROCEED STRAIGHT INTO BUITEKANT STREET, OFFLOAD AND LOAD, PROCEED AND TURN RIGHT INTO RIETGAT MAIN TAXI RANK, OFFLOAD AND LOAD.

7.1.1.1 RIET-GAT TAXI RANK (MABOPANE) (Origin), SOSHANGUVE BLOCK S AND W (Destination) -GPTSH(SOLLDTA)3517(1001KJ10021600056734)FROM RIETGAT MAIN TAXI RANK, LOAD, PROCEED AND TURN LEFT INTO BUITEKANT STREET, TURN RIGHT INTO MASHAMAITE ROAD, PROCEED TO KK, OFFLOAD AND LOAD, PROCEED AND TURN LEFT INTO SOUTPAN ROAD (M35), OFFLOAD AND LOAD, TURN RIGHT AND PROCEED BETWEEN BLOCK S AND R, OFFLOAD AND LOAD, TURN LEFT BETWEEN BLOCK S AND W, PROCEED AND TURN RIGHT INTO BLOCK W, OFFLOAD AND LOAD,

RETURN

FROM SOSHANGUVE BLOCK S AND W, LOAD, PROCEED AND TURN RIGHT BETWEEN S AND R, OFFLOAD AND LOAD, PROCEED AND TURN LEFT INTO SOUTPAN ROAD, OFFLOAD AND LOAD, TURN RIGHT INTO MASHAMAITE ROAD, OFFLOAD AND LOAD, TURN RIGHT INTO BUITEKANT ROAD, OFFLOAD AND LOAD, PROCEED AND TURN RIGHT INTO RIETGAT MAIN TAXI RANK, OFFLOAD AND LOAD

7.1.1.1 RIET-GAT TAXI RANK (MABOPANE) (Origin), SOSHANGUVE BLOCK X (Destination) -GPTSH(SOLLDTA)3516(1001KJ10021500056733)FROM RIETGAT MAIN TAXI RANK, LOAD, TURN LEFT INTO BUITEKANT STREET, TURN RIGHT INTO MASHAMAITE ROAD, OFFLOAD AND LOAD, PROCEED TO BLOCK KK, OFFLAOD AND LOAD, PROCEED AND TURN LEFT INTO M35, PROCEED AND TURN RIGHT BETWEEN BLOCK S AND R, PROCEED STRAIGHT AND ENTER SOSHANGUVE BLOLCK X, PROCEED AND CIRCULATE WITHIN BLOCK X, OFFLOAD AND LOAD,

RETURN WITH THE SAME ROUTE BACK TO RIETGAT TAXI RANK, OFFLOADING AND LOAD ALL THE WAY.

- 7.1.1.1 RIET-GAT TAXI RANK (MABOPANE) (Origin), SOSHANGUVE BLOCK KK, R, S, X AND P (Destination) -GPTSH(SOLLDTA)3515(1001KJ10021400056731)FROM RIETGAT MAIN TAXI RANK, LOAD, PROCEED AND TURN LEFT INTO BUITEKANT STREET, TURN RIGHT INTO MASHAMAITE ROAD, PROCEED TO BLOCK KK, OFFLOAD AND LOAD, TURN LEFT INTO BLOCK KK, TURN LEFT INTO SOUTPAN ROAD, PROCEED AND TURN RIGHT BETWEEEN BLOCK S AND R, OFFLOAD AND LOAD, PROCEED AND TURN RIGHT BETWEEEN BLOCK R AND X, OFFLOAD AND LOAD, PROCEED AND TURN RIGHT BETWEEEN BLOCK R AND P, OFFLOAD AND LOAD, PROCEED AND CROSS SOUTPAN ROAD, PROCEED STRAIGHT INTO MASHAMAITE ROAD, TURN LEFT INTO BUITEKANT STREET, OFFLOAD AND LOAD, PROCEED AND TURN RIGHT INTO RIETGAT MAIN TAXI RANK.
- 7.1.1.2 RIET-GAT TAXI RANK (MABOPANE) (Origin), SOSHANGUVE BLOCK MM (Destination) -GPTSH(SOLLDTA)3514(1001KJ10021300056729)FROM SOSHANGUVE RETGAT MAIN TAXI RANK, LOAD, TURN LEFT INTO BUITEKANT STREET, PROCEED AND TURN RIGHT IN TO MASHAMAITE GARAGE ROAD, OFFLOAD AND LOAD, PROCEED AND TURN RIGHT INTO BLOCK SS, OFFLOAD AND LOAD, PROCEED STRAIGHT AND TURN LEFT INTO BLOCK P, OFFLOAD AND LOAD, PROCEED STRAIGHT INTO BLOCK Y, DROP OFF AND LOAD, TURN LEFT WITHIN BLOCK Y, OFFLOAD AND LOAD, PROCEED STRAIGHT AND TURN LEFT AT INTERSECTION, TURN LEFT INTO BLOCK MM, DROP OFF AND LOAD WITHIN BLOCK MM.

RETURN USING SAME ROUTE (OFFLOAD AND LOAD ALL THE WAY)

7.1.1.2 RIET-GAT TAXI RANK (MABOPANE) (Origin), SOSHANGUVE BLOCK P AND Y (Destination) -GPTSH(SOLLDTA)3513(1001KJ10021200056728)FROM SOSHANGUVE RETGAT MAIN TAXI RANK, LOAD, TURN LEFT INTO BUITEKANT STREET, PROCEED AND TURN RIGHT IN TO MASHAMAITE GARAGE ROAD, OFFLOAD AND LOAD, PROCEED AND TURN RIGHT INTO BLOCK SS, OFFLOAD AND LOAD, PROCEED STRAIGHT AND TURN LEFT INTO BLOCK P, OFFLOAD AND LOAD, PROCEED STRAIGHT INTO BLOCK Y, DROP OFF AND LOAD, TURN LEFT WITHIN BLOCK Y, OFFLOAD AND LOAD,

RETURN

FROM SOSHANGUVE BLOCK Y, LOAD, PROCEED INTO BLOCK P, TURN LEFT INTO MASHAMAITE ROAD, OFFLOAD AND LOAD, TURN LEFT INTO BUITERKANT STREET, OFFLOAD AND LOAD, PROCEED AND TURN RIGHT INTO RIETGAT MAIN TAXI RANK, DROP OFF AND LOAD.

7.1.1.2 RIET-GAT TAXI RANK (MABOPANE) (Origin), SOSHANGUVE BLOCK F, G AND H. (TRANSFER) (Destination) -GPTSH(SOLLDTA)3512(1001KJ10020W00056726)FROM SOSHANGUVE REITGAT MAIN TAXI RANK, LOAD, PROCEED STRAIGHT INTO CARAVAN ROAD, TURN LEFT INTO SOSHANGUVE BLOCK BB, PROCEED ACROSS FOURWAY STOP, PROCEED INTO BLOCK DD, OFFLOAD AND OFFLOAD, PROCEED AND MAKE A U-TURN AT CIRCLE, OFFLOAD AND LOAD.

RETURN USING SAME ROUTE:

3512.A1 ALTERNATIVE:A1

FROM SOSHANGUVE RIETGAT MAIN TAXI RANK, LOAD, PROCEED STRAIGHT INTO CARAVAN ROAD, OFFLOAD AND LOAD, TURN LEFT BETWEEN BLOCK BB AND DD, OFFLOAD AND LOAD, TURN RIGHT INTO BLOCK DD, OFFLOAD AND LOAD, PROCEED AND MAKE AU-TURN AT END OF ROAD CIRCLE, DROP OFF AND LOAD,

RETURN

FROM BLOCK DD END OF ROAD CIRCLE, PROCEED AND TURN RIGHT BETWEEN BLOCK DD AND BB, OFFLOAD AND LOAD, PROCEED AND TURN LEFT INTO MASHAMAITE GARAGE ROAD, OFFLOAD AND LOAD, PROCEED AND TURN LEFT INTO BUITERKANT STREET, PROCEED AND TURN RIGHT INTO RIETGAT MAIN TAXI RANK, OFFLOAD AND LOAD.

7.1.1.2 RIET-GAT TAXI RANK (MABOPANE) (Origin), SOSHANGUVE BLOCK F, G AND H. (TRANSFER) (Destination) -GPTSH(SOLLDTA)3511(1001KJ10020W00056722)3511 FROM REITGAT MAIN TAXI RANK, LOAD, TURN RIGHT INTO BUITERKANT STREET, DROP OFF AND LOAD, TURN LEFT INTO GARDEN CENTER ROAD, OFFLOAD AND LOAD, PROCEED BETWEEN BLOCK AA AND F, OFFLOAD AND LOAD, TURN LEFT INTO TOTAL GARAGE ROAD, OFFLOAD AND LOAD, TURN RIGHT INTO HALALA ROAD, DROP OFF AND LOAD, PROCEED AND TURN RIGHT INTO COLLEGE ROAD, PROCEED UNTIL TRANSFER, OFFLOAD AND LOAD.

RETURN BACK THE SAME ROUTE

7.1.1.2 RIET-GAT TAXI RANK (MABOPANE) (Origin), WONDERPARK SHOPPING COMPLEX TAXI RANK (Destination) -GPTSH(SOLLDTA)3504(1001KJ1001UM00056697)FROM RIETGAT MAIN TAXI RANK, LOAD, TURN RIGHT INTO BUITEKANT STREET, PROCEED AND PASS COMMISIONER STREET, TURN RIGHT INTO RUTH FIRST STREET, TURN LEFT INTO M17, TURN LEFT INTO M20 (HEBRON ROAD), PROCEED AND TURN RIGHT INTO M20 (ROSSLYN ROAD), TURN RIGHT INTO PIET PRETORIUS STREET, PROCEED AND TURN LEFT INTO DE-WAAL STREET, TURN RIGHT INTO DOREEN LAAN STREEET, TURN LEFT INTO FIRST AVENUE, TURN RIGHT INTO REGINALD LAAN STREET, TURN LEFT INTO DALE LAAN, DROP OFF AND LOAD, PROCEED TO AKASIA MUNICIPALITY OFFICES, OFFLOAD AND LOAD, TURN RIGHT INTO HENDRICK STREET, TURN LEFT INTO WONDERPARK SHOPPING COMPLEX, OFFLOAD AND LOAD.

RETURN BACK USING THE SAME ROUTE.

7.1.1.2 RIET-GAT TAXI RANK (MABOPANE) (Origin), SOSHANGUVE BLOCK HH (Destination) -GPTSH(SOLLDTA)3510(1001KJ10021100056710)FROM RIETGAT MAIN TAXI RANK, LOAD, TURN LEFT INTO BUITEKANT STREET, PROCEED TO BLOCK IA TO FF, DROP OFF AND LOAD, PROCEED TO BLOCK LL AND GG, OFFLOAD AND LOAD, PROCEED TO BLOCK JJ AND HH, DROP OFF AND LOAD, TURN RIGHT INTO BLOCK HH, DROP OFF AND LOAD,

RETURN:

FROM SOSHANGUVE BLOCK HH, LOAD, PROCEED AND TURN LEFT INTO LERATO BOTTLE STORE ROAD, OFFLOAD AND LOAD, TURN LEFT INTO BUITEKANT STREET, LOAD AND OFFLOAD, PROCEED AND TURN RIGHT INTO RIETGAT MAIN TAXI RANK.

7.1.1.2 SOSHANGUVE RIETGAT MAIN TAXI RANK (Origin), SOSHANGUVE BLOCK F, G AND H. (TRANSFER) (Destination) -GPTSH(SOLLDTA)3501.A2(10010K10020W00056711)ALTERNATIVE : FROM REITGAT MAIN TAXI RANK, LOAD, TURN RIGHT INTO BUITEKANT STREET, TURN LEFT AT GARDEN CENTRE, PROCEED STRAIGHT AND TURN LEFT INTO TOTAL GARAGE ROAD, PROCEED AND TURN RIGHT INTO HALALA ROAD, TURN RIGHT INTO COLLEGE ROAD. PROCEED STRAIGHT UNTIL TRANSFER, DROP OFF AND LOAD ALONG THE ROUTE.

RETURN BACK THE SAME ROUTE TO RIETGAT MAIN TAXI RANK.

7.1.1.2 SOSHANGUVE RIETGAT MAIN TAXI RANK (Origin), SOSHANGUVE BLOCK F, G AND H. (TRANSFER) (Destination) - GPTSH(SOLLDTA)3501.A1(1001OK10020W00056663)ALTERNATIVE :A1

FROM RIETGAT MAIN TAXI RANK, LOAD, PROCEED STRAIGHT INTO CARAVAN ROAD, TURN RIGHT INTO BLOCK AA, DROP OFF AND LOAD, PROCEED INTO NYATHIKAZI ROAD. DROP OFF AND LOAD, PROCEED AND TURN LEFT INTO BUITEKANT STREET, DROP OFF AND LOAD, TURN LEFT INTO F WEST ROAD, DROP OFF AND LOAD, PROCEED STRAIGHT AND TURN LEFT INTO OLD OFFICE ROAD, AT 3 WAY STOP TURN LEFT INTO TOTAL GARAGE ROAD BLOCK F, PROCEED STRAIGHT BETWEEN BLOCK F AND H, PROCEED STRAIGHT PASS FALALA UNTIL ENGEN GARAGE, BLOCK CC. RETURN BACK LOADING AND OFFLOADING, TURN LEFT INTO VILAKAZI ROAD, PROCEED STRAIGHT AND TURN RIGHT INTO COLLEGE ROAD PROCEED STRAIGHT UNTIL TRANSFER, DROP OFF AND LOAD ALONG THE ROUTE.

7.1.1.2 SOSHANGUVE RIETGAT MAIN TAXI RANK (Origin), SOSHANGUVE BLOCK F, G AND H. (TRANSFER) (Destination) -GPTSH(SOLLDTA)3501(10010K10020W00056661)FROM RIETGAT MAIN TAXI RANK, LOAD, TURN RIGHT INTO BUITEKANT STREET, TURN LEFT INTO F WEST ROUTE, PROCEED STRAIGHT, TURN LEFT INTO OLD OFFICE ROAD, AT 3 WAY STOP TURN LEFT INTO TOTAL GARAGE ROAD BLOCK F, PROCEED STRAIGHT BETWEEN BLOCK F AND H, PROCEED STRAIGHT PASS FALALA UNTIL ENGEN GARAGE, BLOCK CC. RETURN BACK LOADING AND OFFLOADING, TURN LEFT INTO VILAKAZI ROAD, PROCEED STRAIGHT AND TURN RIGHT INTO COLLEGE ROAD PROCEED STRAIGHT UNTIL TRANSFER, DROP OFF AND LOAD ALONG THE ROUTE.

RETURN BACK THE SAME ROUTE TO RIETGAT MAIN TAXI RANK.

7.1.1.2 SOSHANGUVE RIETGAT MAIN TAXI RANK (Origin), SOSHANGUVE BLOCK NN (Destination) -GPTSH(SOLLDTA)3508(10010K10020Z00056720)FROM SOSHANGUVE RIETGAT MAIN TAXI RANK, LOAD, TURN LEFT INTO BUITEKANT STREET, PROCEED AND TURN LEFT INTO MASHAMAITE ROAD, TURN RIGHT INTO BUS DEPOT ROAD, TURN LEFT INTO BLOCK NN, DROP OFF AND LOAD,

RETURN

FROM SOSHANGUVE BLOCK NN, LOAD, TURN RIGHT INTO LUCAS MANGOPE HIGH-WAY, DROP OFF AND LOAD, TURN RIGHT INTO BUITEKANT STREET, TURN RIGHT INTO SOSHANGUVE RIETGAT MAIN TAXI RANK.

7.1.1.3 SOSHANGUVE RIETGAT MAIN TAXI RANK (Origin), SOSHANGUVE APLA SECTION (Destination) -GPTSH(SOLLDTA)3509(10010K10021000056721)FROM RIETGAT MAIN TAXI RANK, LOAD, TURN LEFT INTO BUITEKANT STREET, PROCEED STRAIGHT TO BLOCK IA AND FF, DROP OFF AND LOAD, PROCEED TO BLOCK LL AND GG, DROP OFF AND LOAD, PROCEED TO BLOCK JJ AND HH, DROP OFF AND LOAD, TURN LEFT INTO BLOCK JJ, PROCEED STRAIGHT UNTIL SOSHANGUVE APLA SECTION, DROP OFF AND LOAD,

RETURN BACK USING THE SAME ROUTE

1

- 1) AOGPGP0112472 2) K.D MATLALA 8908225547088 6
- 4) LGPGP0119713 Transfer of OL

3) 2682 NELILMAPUIS EXT 4, MAMELODI EAST, TSWANE, 0122 MAMELODI AMALGAMATED TAXI ASSOCIATION
5) 1 x 13 (Seating)

Gazette Number: GPGTSHW 624 (26 Mar 2013)

- 6)
- 7.1.) Proposed List of Routes
- 7.1.1.) Minibus taxi-type service
- 7.1.1.1. DENNEBOOM STATION MAIN TAXI RANK (Origin), PRETORIA BLOED STREET MAIN TAXI RANK (Destination) -GPTSHMATA1901(1001MY1001OL00052037)FROM DENNEBOOM/MAMELODI EAST TAXI RANK, LOAD, TURN LEFT INTO TSAMAYA ROAD,PROCEED TO WATLOO ROAD, TURN RIGHT INTO OLD PRETORIA ROAD, PROCEED INTO CHURCH STREET, PROCEED AND TURN LEFT INTO PRINSLOO STREET,TURN RIGHT INTO PRETORIUS STREET, TURN RIGHT INTO VANDER WALT STREET, PROCEED AND TURN RIGHT INTO BLOED STREET TAXI RANK, OFFLOAD AND LOAD. OFFLOAD AND LOAD ALL THE WAY.

RETURN ROUTE:

FROM BLOED STREET MAIN TAXI RANK, LOAD, TURN RIGHT INTO PRINSLOO STREET, PROCEED AND TURN LEFT INTO VERMELEUN STREET, PROCEED INTO CHURCH STREET, PROCEED TO OLD PRETORIA ROAD, PROCEED AND TURN LEFT INTO WATLOO ROAD, TURN INTO ZASM STREET, TURN INTO MASAKHANE ROAD, PROCEED AND ENTER DENNEBOOM/ MAMELODI EAST TAXI RANK, OFFLOAD AND LOAD ALL THE WAY.

7.1.1.2. DENNEBOOM\MAMELODI MAIN TAXI RANK (Origin), PRETORIA CBD (Destination) -

GPTSHMATA1901A1(1001MY10010L00052038)ALTERNATIVE 1. FROM DENNEBOOM STATION MAIN TAXI RANK, PROCEED AND JOIN PRETORIUS STREET, COLBAYN, PROCEED AND TURN LEFT INTO HEMILTON ROAD, TURN RIGHT IN EASLYN STREET, PROCEED TO SUNNYSIDE, JOIN SKINNER STREET, TURN RIGHT VAN DER WALT STRET, PROCEED INTO BLOED STREET, PROCEED TO BLOED STREET MAIN TAXI RANK, OFFLOAD ONLY,

RETURN ROUTE:

FROM BLOED STREET MAIN TAXI RANK, TURN RIGHT INTO BOOM STREET, TURN RIGHT INTO PRINSLOO STREET, LOAD, PROCEED AND TURN LEFT INTO SCHOEMAN STREET, PROCEED STRAIGHT INTO N4 EAST, TURN LEFT INTO WATERMEYER STREET, PROCEED STRAIGHT INTO WATLOO ROAD, PROCEED AND TURN LEFT INTO ZASM STREET, PROCEED AND TURN RIGHT INTO MASAKHANE STREET, PROCEED AND ENTER DENNEBOOM STATION MAIN TAXI RANK. OFFLOAD AND LOAD.

7.1.1.3. DENNEBOOM STATION MAIN TAXI RANK (Origin), BOSMAN STATION TAXI RANK (Destination) -GPTSHMATA1902(1001MY1001K100052041)FROM DENNEBOOM STATION MAIN TAXI RANK, LOAD, PROCEED STRAIGHT INTO MASAKHANE ROAD, PROCEED STRAIGHT INTO WATLOO ROAD, PROCEED STRAIGHT INTO WATERMEYER ROAD, PROCEED AND TURN RIGHT INTO N4 WEST, PROCEED STRAIGHT INTO PRETORIUS STREET, PROCEED AND TURN LEFT INTO GORDON ROAD, LOAD AND OFFLOAD, PROCEED AND TURN RIGHT INTO DUNCAN STREET, OFFLOAD ONLY, PROCEED AND TURN RIGHT INTO LYNWOOD ROAD, LOAD AND OFFLOAD, PROCEED AND TURN RIGHT INTO PARK STREET, OFFLOAD, PROCEED AND PASS LOFTUS STADIUM, PROCEED AND TURN LEFT INTO ANDRIES STREET OFFLOAD PROCEED AND TURN RIGHT INTO BOSMAN STATION MAIN TAXI RANK, LOAD AND OFFLOAD.

RETURN USING SAME ROUTE:

7.1.1.4. DENNEBOOM/MAMELODI EAST TAXI RANK (Origin), MARABASTAD VIA GEZINA/SOUTPAN/CHAMBELIN (Destination) - GPTSHMATA1903(1001MY1001IF00052042)(A) FROM DENNEBOOM TAXI RANK, LOAD, TURN LEFT INTO TSAMAYA ROAD, PROCEED TO STORMVEOL ROAD, PROCEED TO MICHAEL BRINK STREET, TURN LEFT INTO D.F. MALAN, TURN RIGHT INTO H.F VERWOED DRIVE, PROCEED AND TURN RIGHT INTO DR SALVAGE ROAD, PROCEED TURN LEFT INTO BLOED STREET, PROCEED TURN RIGHT INTO JERUSALEM STREET, PROCEED AND ENTER JERUSALEM TAXI RANK, OFFLOAD AND LOAD ALL THE WAY.

RETURN ROUTE:

FROM JERUSALEM TAXI RANK, LOAD, PROCEED TO BOOM STREET, PROCEED AND TURN LEFT INTO DR SALVAGE STREET, PROCEED AND TURN LEFT INTO VOORTREKKER ROAD, PROCEED TURN RIGHT INTO FREDERIKA STREET, PROCEED AND STURN RIGHT INTO FRATES STREET, PROCED AND TURN LEFT INTO MICHAEL BRIK, PROCEED TO STORMVOEL ROAD, PROCEED AND TURN RIGHT INTO MASAKHANE ROAD, PROCEED AND TURN RIGHT INTO ZASM STREET, TURN RIGHT INTO MASAKHANE STREET, PROCEED AND ENTER DENNEBOOM TAXI RANK, OFFLOAD AND LOAD ALL THE WAY.

7.1.1.5. DENNEBOOM/MAMELODI EAST TAXI RANK (Origin), MARABASTAD VIA GEZINA/SOUTPAN/CHAMBELIN (Destination) - GPTSHMATA1903A1(1001MY1001IF00052044)FROM DENNEBOOM TAXI RANK, LOAD, TURN LEFT INTO TSAMAYA ROAD, PROCEED TO STORMVOEL, PROCEED AND TURN LEFT INTO SOUTPAN ROAD, PROCEED TO BLOED STREET, OFFLOAD ONLY, TURN RIGHT INTO JERUSALEM STREET, PROCEED AND ENTER JERUSALEM TAXI RANK, OFFLOAD AND LOAD ALL THE WAY.

RETURN ROUTE:

FROM JERUSALEM TAXI RANK, LOAD, TURN RIGHT INTO BOOM STREET, PROCEED TO DR SALVAGE, PROCEED TO SOUTPAN ROAD, PROCEED AND TURN LEFT INTO SOUTPAN, PROCEED INTO MICHAEL BRINK, PROCEED TO STORMVOEL, PROCEED TO MASAKHANE ROAD, PROCEED AND TURN RIGHT INTO ZASM STREET, TURN RIGHT INTO MASAKHANE STREET, PROCEED AND ENTER DENNEBOOM TAXI RANK, OFFLOAD AND LOAD ALL THE WAY.

7.1.1.6. DENNEBOOM/MAMELODI EAST TAXI RANK (Origin), MARABASTAD VIA GEZINA/SOUTPAN/CHAMBELIN (Destination) - GPTSHMATA1903A2(1001MY1001IF00052045)FROM DENNEBOOM TAXI RANK, TURN RIGHT INTO TSAMAYA ROAD, PROCEED TO STORMVOEL ROAD, PROCEED TO MICHAEL BRINK, TURN LEFT INTO CHAMBERLIAN ROAD, PROCEED TURN RIGHT INTO SOUTPAN ROAD, PROCEED TO BLOED STREET, OFFLOAD ONLY, TURN RIGHT INTO JERUSALEM STREET, PROCEED AND ENTER JERUSALEM TAXI RANK, OFFLOAD AND LOAD ALL THE WAY.

RETURN ROUTE:

FROM JERUSALEM TAXI RANK, LOAD, TURN RIGHT INTO BOOM STREET, PROCEED TO DR SALVAGE, PROCEED TO SOUTPAN ROAD, PROCEED AND TURN LEFT INTO SOUTPAN, PROCEED TO STORMVOEL, PROCEED TO MASAKHANE ROAD, PROCEED AND TURN RIGHT INTO ZASM STREET, TURN RIGHT INTO MASAKHANE STREET, PROCEED AND ENTER DENNEBOOM TAXI RANK, OFFLOAD AND LOAD ALL THE WAY

7.1.1.7. DENNEBOOM/MAMELODI EAST TAXI RANK (Origin), MARABASTAD VIA GEZINA/SOUTPAN/CHAMBELIN (Destination) - GPTSHMATA1903A3(1001MY1001IF00052051)FROM MAMELODI EAST TAXI RANK, LOAD, TURN LEFT INTO TSAMAYA ROAD, TURN RIGHT INTO CROSS ROAD, PROCEED INTO LEDWABA STREET, PROCEED INTO SIBANDA STREET, TURN RIGHT INTO TSAMAYA ROAD, PASS DENNEBOOM TAXI RANK, PROCEED TO STORMVEOL ROAD, PROCEED TO MICHAEL BRINK STREET, TURN LEFT INTO D.F. MALAN, TURN RIGHT INTO H.F VERWOED DRIVE, PROCEED AND TURN RIGHT INTO DR SALVAGE ROAD, PROCEED TURN LEFT INTO BLOED STREET, PROCEED TURN RIGHT INTO JERUSALEM STREET, PROCEED AND ENTER JERUSALEM TAXI RANK, OFFLOAD AND LOAD ALL THE WAY.

RETURN ROUTE:

FROM JERUSALEM TAXI RANK, LOAD, PROCEED TO BOOM STREET, PROCEED AND TURN LEFT INTO DR SALVAGE STREET, PROCEED AND TURN LEFT INTO VOORTREKKER ROAD, PROCEED TURN RIGHT INTO FREDERIKA STREET, PROCEED AND TURN RIGHT INTO FRATES STREET, PROCEED AND TURN LEFT INTO MICHAEL BRINK, PROCEED TO STORMVOEL ROAD, PROCEED AND TURN RIGHT INTO MASAKHANE ROAD, PROCEED INTO TSAMAYA ROAD, TURN LEFT INTO SIBANDA STREET, TURN RIGHT INTO LEDWABA STREET, PROCEED INTO CROSS ROAD, PROCEED AND TURN LEFT INTO TSAMAYA ROAD, PROCEED AND ENTER MAMELODI EAST TAXI RANK, OFFLOAD AND ALL THE WAY.

7.1.1.8. DENNEBOOM/MAMELODI EAST TAXI RANK (Origin), MARABASTAD VIA GEZINA/SOUTPAN/CHAMBELIN (Destination) - GPTSHMATA1903A4(1001MY1001IF00052052)FROM MAMELODI EAST TAXI RANK, LOAD, TURN LEFT INTO TSAMAYA ROAD, TURN RIGHT INTO CROSS ROAD, PROCEED INTO LEDWABA STREET, PROCEED INTO SIBANDA STREET, TURN RIGHT INTO TSAMAYA ROAD, PASS DENNEBOOM TAXI RANK, PROCEED TO STORMVEOL ROAD, TURN LEFT INTO SOUTPAN ROAD, PROCEED TO DR SALVAGE ROAD, PROCEED STRAIGHT INTO BLOED STREET, OFFLOAD AND LOAD, PROCEED AND TURN RIGHT INTO JERUSALEM STREET, PROCEED AND ENTER MARABASTAD MAIN TAXI RANK, OFFLOAD AND LOAD.

RETURN USING SAME ROUTE

7.1.1.9. NELLMAPIUS TAXI RANK (Origin), MARABASTAD\JERUSELEM TAXI RANK (Destination) -GPTSHMATA1904(1000PO1001IF00052069)FROM NELLMAPIUS TOWNSHIP MAIN TAXI RANK, LOAD, PROCEED TO ALWYN STREET, TURN RIGHT INTO OLD PRETORIA STREET, TURN RIGHT INTO HANS STRYDOM, TURN RIGHT INTO N4 WEST, PROCEED TO PRETORIUS STREET, PROCEED AND TURN RIGHT INTO BOSMAN STREET, PROCEED TURN LEFT INTO BLOEDSTREET, PROCEED TURN RIGHT INTO JERUSALEM STREET, PROCEED AND ENTER JERUSALEM TAXI RANK, OFFLOAD AND LOAD.

RETURN ROUTE:

FROM JERUSALEM TAXI RANK, LOAD, PROCEED TO BOOM STREET, PROCEED AND TURN RIGHTY INTO ANDRIES STREET, PROCEED AND TUR NLEFT INTO SCHOEMAN STREET, PROCEED TO N2 EAST, PROCEED, TURN HANS STRYDOM STREET, PROCEED AND TURN LEFT INTO OLD PRETORIA ROAD, PROCEED AND TURN ALWYN STREET, PROCEED AND ENTER NELLMAPIUS TOWN, OFFLAOD AND LOAD ALL THE WAY.

7.1.1.1 NELLMAPIUS MAIN TAXI RANK (Origin), PRINSLOO TEMPORARY ALLOCATED TAXI RANK (Destination) -

GPTSHMATA1905(1000PN1000LT00052070)FROM NELLMAPIUS MAIN TAXI RANK, LOAD, PROCEED TO ALWYN STREET, TURN RIGHT INTO OLD PRETORIA ROAD, PROCEED TO CHURCH STREET, PROCEED AND TUR NLEFT IJNTO PRINSLOO STREET, TURN RIGHT INTO PRETORIA STREET, PROCEED AND TURN RIGHT INTO VANDERWALT STREET, PROCEED TO BLOED TAXI RANK, OFFLOAD, PROCEED AND TURN RIGHT INTO BOOM STREET, PROCEED INTO PRINSLOO STREET, AND ENTER PRINSLOO STREET TEMPORARY RANK, OFFLOAD AND LOAD ALL THE WAY.

RETURN ROUTE:

FROM PRINSLOO STREET TEMPORARY TAXI RANK, LOAD, PROCEED AND TURN LEFT INTO CHURCH STREET, PROCEED TO OLD PRETORIA ROAD, PROCEED AND TURN LEFT INTO ALWYN STREET, AND ENTER NELLMAPIUS TAXI RANK, OFFLOAD AND LOAD ALL THE WAY.

7.1.1.1 NELLMAPIUS MAIN TAXI RANK (Origin), BOSMAN STATION TAXI RANK (Destination) -GPTSHMATA1906(1000PN10012J00052071)FROM NELLMAPIUS TAXI RANK, LOAD, PROCEED TO ALWYN STREET, TURN LEFT INTO LESEDI STREET, PROCEED TO OLD PRETORIA ROAD, TURN LEFT INTO SIMON VERMOTEN, PROCEED AND TURN RIGHT INTO N4, PROCEED TO PRETORIUS STREET, TURN LEFT INTO PAUL KRUGER STREET,TURN RIGHT INTO SCHIDING STREET,PROCEED TO BOSMAN STATION, OFFLOAD,

RETURN BY TURNING RIGHT INTO JACOB MAREE STREET, TURN RIGHT INTO SCHOEMAN STREET, BACK INTO N4 EAST, PROCEED TURN LEFT INTO SIMON VERMOTEN, PROCEED AND TURN RIGHT INTO OLD PRETORIA ROAD, PROCEED AND ENTER NELLMAPIUS TAXI RANK, OFFLOAD AND LOAD ALL THE WAY.

7.1.1.1 NELLMAPIUS MAIN TAXI RANK (Origin), PRETORIA BLOED STREET MAIN TAXI RANK (Destination) -GPTSHMATA1907(1000PN10010L00052072)FROM NELLMIPIUS TAXI RANK, LOAD, PROCEED INTO ALWYN STREET, TURN RIGHT INTO OLD PRETORIA ROAD, PROCEED AND TURN LEFT INTO WATERMEYER ROAD, PROCEED AND TURN RIGHT INTO N4 WEST, PROCEED TO PRETORIA STREET, PROCEED AND TURN RIGHT INTO BEATRICE STREET, PROCEEDAND TURN LEFT INTO DR SALVAGE ROAD, PROCEED TO BLOED STREET, OFFLOAD AND LOAD ALL THE WAY.

RETURN ROUTE:

FROM BLOED STREET, LOAD, TURN RIGHT INTO BOOM STREET, PROCEED AND TURN RIGHT INTO PRINSLOO STREET, PROCEED AND TURN RIGHT INOT PRINSLOO STREET, PROCEED AND TURN LEFT INTO WATERMEYER ROAD, PROCEED AND TURN RIGHT INTO PRETORIA ROAD, PROCEED AND TURN LEFT INTO ALWYN STREET, PROCEED AND ENTER NELLMAPIUS TAXI RANK, OFFLOAD AND LOAD ALL THE WAY.

7.1.1.1 NELLMAPIUS MAIN TAXI RANK (Origin), PRETORIA BLOED STREET MAIN TAXI RANK (Destination) -GPTSHMATA1907A1(1000PN10010L00052073)FROM NELLMIPIUS TAXI RANK, LOAD, PROCEED ALWYN STREET, TURN RIGHT INTO OLD PRETORIA ROAD, PROCEED TRURN RIGHT INTO SILVERTON OAKLAND ROAD, PROCEED TO STORMVOEL ROAD, PROCEED TO MICHAEL BRINK ROAD, PROCEED AND TURN LEFT INTO H.F. VERWOED DRIVE, PROCEED AND TURN RIGHT INTO DOCTOR SAVAGE ROAD, PROCEDD TO BLOED STREET RANK OFFLOAD AND LOAD ALL THE WAY.

RETURN ROUTE:

FROM BLOED STREET TAXI RANK, TURN RIGHT INTO BOOM STREET, PROCEED TO DR SALVAGE ROAD, TURN LEFT INOT VOORTREKKER ROAD, PROCEED TURN RIGHT INTO FREDERIKA STREET, PROCEED AND TURN RIGHT INTO FRATES DRIVE, TURN LEFT INTO MICHAEL BRINK STREET, PROCEED TO STORMVOEL ROAD, PROCEED AND TURN RIGHT INTO SILVERTON AUCKLAND ROAD, PROCEED AND TURN RIGHT INTO PRETORIA ROAD, PROCEED AND TURN LEFT INTO ALWYN ROAD, PROCEED AND ENTER NELLMAPIUS TAXI RANK, OFFLOAD AND LOAD ALL THE WAY.

7.1.1.1 DENNEBOOM STATION MAIN TAXI RANK (Origin), BUFFERZONE/IKAGENG/PHOMOLONG/MAMELODI EXTENSION 6 TEMPORARY ALLOCATED TAXI RANK (Destination) -GPTSHMATA1908(1001MY1000GX00052074)FROM DENNEBOOM STATION MAIN TAXI RANK, LOAD, TURN RIGHT INTO TSAMAYA ROAD PROCEED INTO SERAPENG STREET, PASS MAMELODI DAY HOSPITAL PROCEED, TURN LEFT INTO MOTIMALENYORA STREET, DROP OFF AND LOAD,PROCEED AND TURN RIGHT INTO POLOMETSI STREET, DROP OFF AND LOAD,TURN RIGHT INTO MOLOKOLOKO STREET DROP OFF AND LOAD,PROCEED TURN RIGHT INTO HINTER LAND DRIVE,PROCEED AND PASS HANS STRYDOM ROAD, DROP OFF AND LOAD,PROCEED AND CHANGE INTO MOHWELERENG STREET PROCEED UP TO HANS STRYDOM ROAD DROP OFF AND LOAD.

RETURN BACK USING THE SAME ROUTES LOAD.

7.1.1.1 DENNEBOOM STATION MAIN TAXI RANK (Origin), SHELL GARAGE\PHOMOLONG\EXT 6 TEMPORARY ALLOCATED TAXI RANK (Destination) - GPTSHMATA1909(1001MY1000GX00052075)FROM DENNEBOOM STATION MAIN TAXI RANK, LOAD, TURN RIGHT INTO TSAMAYA ROAD PROCEED AND TURN RIGHT INTO HINTER LAND DRIVE PROCEED AND PASS HANS STRYDOM ROAD, DROP OFF AND LOAD, PROCEED AND CHANGE INTO MOHWELERENG STREET PROCEED UP TO HANS STRYDOM ROAD DROP OFF AND LOAD.

RETURN1:

FROM MAHWELERENG TURN LEFT INTO HANS STRYDOM ROAD, PROCEED TURN RIGHT INTO HINTER LAND DRIVE, PROCEED TURN LEFT INTO TSAMAYA ROAD PROCEED TURN LEFT INTO DENNEBOOM MAIN TAXI RANK, DROP OFF AND LOAD.

- 7.1.1.1 DENNEBOOM STATION MAIN TAXI RANK (Origin), LION BRIDGE\MOTIMALENYORA\EXT 4 TEMPORARY ALLOCATED TAXI RANK (Destination) - GPTSHMATA1910(1001MY1001MY00052076)FROM DENNEBOOM STATION MAIN TAXI RANK .TURN RIGHT INTO TSAMAYA ROAD PROCEED AND TURN RIGHT INTO PHIRI STREET PROCEED TURN LEFT INTO HINTER LAND DRIVE PROCEED AND TURN LEFT INTO BROADWAY DRIVE ,PROCEED AND JOIN PHATUDI STREET,PROCEED TURN LEFT INTO TSAMAYA ROAD ,PROCEED NAD TURN LEFT INTO THE DENNEBOOM MAIN TAXI RANK.DROP OFF AND LOAD.
- 7.1.1.1 DENNEBOOM STATION MAIN TAXI RANK (Origin), PHASE 5\RDP\LUSAKA\EXT11\EXT 5 TEMPORARY ALLOACTED TAXI RANK (Destination) - GPTSHMATA1911(1001MY1205RN00052079)FROM DENNEBOOM STATION MAIN TAXI RANK .TURN RIGHT INTO TSAMAYA ROAD PROCEED AND TURN RIGHT INTO SHILOBANE STREET DROP OFF AND LOAD,PROCEED TURN LEFT INTO HANS STRYDOM ROAD,PROCEED AND TURN RIGHT INTO HECTOR PIETERSON DRIVE DROP OFF AND LOAD.

RETURN BACK USING THE SAME ROUTES.

- 7.1.1.1 DENNEBOOM STATION MAIN TAXI RANK (Origin), MAHUBE\EXT10\EXT17 TEMPORARY ALLOCATED TAXI RANK (Destination) - GPTSHMATA1912(1001MY1000NP00052081)FROM DENNEBOOM STATION MAIN TAXI RANK .TURN RIGHT INTO TSAMAYA ROAD PROCEED AND TURN RIGHT INTO MALULEKE STREET, JOIN HANS STRYDOM,TURN LEFT IN TSAMAYA ROAD PROCEED AND TURN LEFT INTO DENNEBOOM STATION MAIN TAXI RANK.
- 7.1.1.1 DENNEBOOM STATION MAIN TAXI RANK (Origin), SANDS\MASEKO TEMPORARY ALLOCATED TAXI RANK (Destination) - GPTSHMATA1913(1001MY138EEQ00052086)FROM DENNEBOOM STATION MAIN TAXI RANK .TURN RIGHT INTO TSAMAYA ROAD PROCEED AND TURN LEFT INTO DR REBEIRO DRIVE, TURN RIGHT INTO SHABANGU STREET, AND PROCEED PASS MASEKO SHOPPING CENTRE, PROCEED AND JOIN TSOMO STREET, TURN LEFT INTO SIBANDA STREET, DROP OFF AND LOAD PROCEED TO WATERKLOOF STREET.THEN JOIN TSAMAYA ROAD, DROP OFF AND LOAD, THE PROCEED TO DENNEBOOM STATION MAIN TAXI RANK,

RETURN BACK USING THE SAME ROUTES.

7.1.1.2 DENNEBOOM STATION MAIN TAXI RANK (Origin), SANDS\KUBONE TEMPORARY ALLOCATED TAXI RANK (Destination) - GPTSHMATA1914(1001MY138AP600052094)FROM DENNEBOOM STATION MAIN TAXI RANK .TURN LEFT INTO TSAMAYA ROAD ,TURN RIGHT INTO MAKHUBELA STREET,DROP OFF AND LOAD ,JOIN KUBONE STREET,PROCEED INTO H.M PITJE STREET,TURN LEFT INTO TSOMO STREET DROP OFF AND LOAD,PROCEED TO BALEBOGENG CENTRE,DROP OFF AND LOAD.

RETURN BACK USING THE SAME ROUTES.

7.1.1.2 DENNEBOOM STATION MAIN TAXI RANK (Origin), NEW ROAD\B3 TEMPORARY ALLOCATED TAXI RANK (Destination) - GPTSHMATA1915(1001MY13743Y00052095)FROM DENNEBOOM STATION MAIN TAXI RANK LOAD, TURN LEFT INTO TSAMAYA ROAD, TURN RIGHT INTO MAKHUBELA STREET, DROP OFF AND LOAD, TURN LEFT INTO SHABANGU STREET, DROP OFF AND LOAD, TURN RIGHT INTO SIBANDA STREET, DROP OFF AND LOAD, PROCEED AND TURN RIGHT INTO MASEHLE STREET, DROP OFF AND LOAD, TURN RIGHT INTO KUBONE STREET, DROP OFF AND LOAD,


RETURN

FROM KUBONE STREET, PROCEED INTO MAKHUBELA STREET, DROP OFF AND LOAD, PROCEED AND TURN LEFT INTO TSAMAYA ROAD, DROP OFF AND LOAD, TURN RIGHT INTO DENNEBOOM STATION MAIN TAXI RANK.DROP OFF AND LOAD.

7.1.1.2 DENNEBOOM/MAMELODI EAST TAXI RANK (Origin), WATERKLOOF VIA HYPERAMA (INFORMALTAXI RANK) (Destination) - GPTSHMATA1917(1001MY1205O400052097)FROM DENNEBOOM/MAMELODI EAST TAXI RANK LOAD, PROCEED INTO MASAKHANE ROAD, DROP OFF AND LOAD PROCEED AND JOIN WATLOO ROAD, DROP

4





OFF AND LOAD, PROCEED AND JOIN WATER MEYER STREET, DROP OFF AND LOAD, TURN LEFT INTO GLENWOOD ROAD, DROP OFF AND LOAD PROCEED AND TURN RIGHT INTO INGERSOL ROAD DROP OFF AND LOAD, PROCEED AND JOIN LOIS AVENUE DROP OFF AND LOAD, PROCEED STRAIGHT AND TURN RIGHT INTO HYPERAMA SHOPPING CENTRE DROP OFF AND LOAD.

RETURN BACK THE SAME ROUTE TO DENNEBOOM/ MAMELODI EAST TAXI RANK DROP OFF AND LOAD.

7.1.1.2 DENNEBOOM/MAMELODI EAST TAXI RANK (Origin), WATERKLOOF VIA LYNWOOD ROAD (BROOKLYN SHOPPING CENTRE) (Destination) - GPTSHMATA1918(1001MY1205O400052098)FROM DENNEBOOM/MAMELODI EAST TAXI RANK LOAD, PROCEED INTO MASAKHANE ROAD, PROCEED AND JOIN WATLOO ROAD, PROCEED AND JOIN WATER MEYER ROAD DROP OFF AND LOAD, PROCEED AND JOIN LYNBURG STREET DROP OFF AND LOAD, PROCEED AND TURN LEFT INTO GLENWOOD ROAD DROP OFF AND LOAD, TURN RIGHT INTO LYNWOOD ROAD DROP OFF AND LOAD, PROCEED STRAIGHT AND TURN LEFT INTO DUNCAN ROAD DROP OFF AND LOAD, TURN LEFT INTO CROWN STREET DROP OFF AND LOAD, PROCEED AND TURN RIGHT INTO BROOKLYN SHOPPING CENTRE DROP OFF AND LOAD.

RETURN BACK THE SAME ROUTE, DROP OFF AND LOAD.

7.1.1.2 DENNEBOOM/MAMELODI EAST TAXI RANK (Origin), ERASMUS KLOOF TAXI RANK (Destination) -GPTSHMATA1919(1001MY10011Q00052099)FROM DENNEBOOM/MAMELODI EAST TAXI RANK LOAD, PROCEED INTO MASAKHANE ROAD, TURN LEFT INTO SIMON VER MOOTEN ROAD DROP OFF AND LOAD, PROCEED STRAIGHT AND TURN LEFT INTO LYNWOOD ROAD DROP OFF AND LOAD, TURN RIGHT INTO HANS STRYDOM ROAD DROP OFF AND LOAD, PROCEED AND TURN LEFT INTO DELFY STREET DROP OFF AND LOAD, PROCEED AND TURN RIGHT INTO RUBEN STEIN ROAD DROP OFF AND LOAD, PROCEED STRAIGHT INTO ERASMUS KLOOF TAXI RANK DROP OFF AND LOAD.

RETURN BACK THE SAME ROUTE, AND DROPPING OFF AND LOAD.

7.1.1.2 DENNEBOOM/MAMELODI EAST TAXI RANK (Origin), SILVERLAKE TEMORARY ALLOCATED TAXI RANK (Destination) - GPTSHMATA1920(1001MY1000MM00052112)FROM DENNEBOOM/MAMELODI EAST TAXI RANK LOAD, PROCEED AND JOIN MASAKHANE ROAD, PROCEED AND JOIN SIMON VER MOOTEN ROAD DROP OFF AND LOAD, PROCEED AND TURN LEFT INTO LYNWOOD ROAD DROP OFF AND LOAD, PROCEED AND PASS HANSDRIJDOM ROAD, PROCEED STRAIGHT INTO SILVERLAKE TEMPORARY ALLOCATED TAXI RANK DROP OFF AND LOAD.

RETURN

FROM SILVERLAKE TEMPORARY ALLOCATED TAXI RANK LOAD, PROCEED AND JOIN LYNWOOD ROAD, PROCEED STRAIGHT AND TURN RIGHT INTO SIMON VER MOOTEN ROAD DROP OFF AND LOAD, PROCEED AND JOIN ZASAM STREET DROP OFF AND LOAD, PROCEED AND TURN RIGHT INTO MASAKHANE ROAD, PROCEED INTO DENNEBOOM/MAMELODI EAST TAXI RANK.

7.1.1.2 DENNEBOOM/MAMELODI EAST TAXI RANK (Origin), SILVERLAKE TEMORARY ALLOCATED TAXI RANK (Destination) - GPTSHMATA1920A1(1001MY1000MM00052113)FROM DENNEBOOM/MAMELODI EAST TAXI RANK LOAD, PROCEED INTO MASAKHANE ROAD, PROCEED AND JOIN SIMON VER MOOTEN ROAD DROP OFF AND LOAD, PROCEED AND TURN LEFT INTO OLD PRETORIA ROAD DROP OFF AND LOAD, PROCEED AND TURN RIGHT INTO LIBERTAS ROAD DROP OFF AND LOAD, PROCEED AND TURN LEFT INTO STELLENBERG ROAD DROP OFF AND LOAD, PROCEED AND PASS HANSDRIJDOM ROAD, PROCEED INTO TRADE CENTRE DROP OFF AND LOAD.

RETURN BACK THE SAME ROUTE, DROP OFF AND LOAD.

7.1.1.2 DENNEBOOM/MAMELODI EAST TAXI RANK (Origin), CONSTANTIA PARK TEMPORARY ALLOCATED TAXI RANK. (Destination) - GPTSHMATA1921(1001MY1205OE00052114)FROM DENNEBOOM/MAMELODI EAST TAXI RANK LOAD, PROCEED AND JOIN MASAKHANE ROAD, PROCEED AND JOIN SIMON VER MOOTEN ROAD DROP OFF AND LOAD, PROCEED AND TURN RIGHT INTO LYNWOOD ROAD DROP OFF AND LOAD, PROCEED AND TURN LEFT INTO GENERAL LOUIS BOTHA AVENUE DROP OFF AND LOAD, PROCEED STRAIGHT AND TURN LEFT INTO ATTER BURY ROAD DROP OFF AND LOAD, PROCEED TURN RIGHT INTO WINDSOR DRIVE DROP OFF AND LOAD, PROCEED AND TURN RIGHT INTO JAQUELINE STREET DROP OFF AND LOAD, PROCEED TURN LEFT INTO SERENE STREET DROP OFF AND LOAD, PROCEED AND TURN LEFT INTO SERENE STREET DROP OFF AND LOAD, PROCEED AND TURN LEFT INTO ISIE SMUTS STREET DROP OFF AND LOAD, PROCEED AND TURN LEFT INTO DUVERNOY STREET DROP OFF AND LOAD, PROCEED STRAIGHT INTO CONSTANTIA PARK TEMPORARY ALLOCATED TAXI RANK DROP OFF AND LOAD.

RETURN BACK THE SAME ROUTE, DROP OFF AND LOAD.

7.1.1.2 DENNEBOOM/MAMELODI EAST TAXI RANK (Origin), ELARDUSPARK VIA MORELETA PARK TEMPORARY ALLOCATED TAXI RANK (Destination) - GPTSHMATA1922(1001MY1205MT00052115)FROM DENNEBOOM/MAMELODI EAST TAXI RANK LOAD, PROCEED AND JOIN MASAKHANE ROAD, PROCEED AND JOIN WATLOO ROAD, PROCEED AND JOIN WATER MEYER STREET DROP OFF AND LOAD, PROCEED AND TURN RIGHT INTO CUSSONIA STREET DROP OFF AND LOAD, PROCEED AND TURN LEFT INTO MEIRING NAUDE STREET DROP OFF AND LOAD, PROCEED AND CROSS LYNWOOD ROAD, PROCEED STRAIGHT INTO N1 SOUTH, PROCEED STRIAGHT AND TURN LEFT INTO DELMAS OFF RAMP, TURN RIGHT INTO ELARDUS PARK SHOPPING CENTRE DROP OFF AND LOAD.

RETURN BACK THE SAME ROUTE, DROP OFF AND LOAD.

7.1.1.2 DENNEBOOM/MAMELODI EAST TAXI RANK (Origin), WOODLOANDS/MORELETA EAST TEMPORARY ALLOCATED TAXI RANK (Destination) - GPTSHMATA1923(1001MY1205MW00052116)FROM DENNEBOOM/MAMELODI EAST TAXI RANK LOAD, PROCEED AND JOIN MASAKHANE ROAD, TURN LEFT INTO SIMON VER MOOTEN ROAD DROP OFF AND LOAD, PROCEED AND TURN LEFT INTO OLD PRETORIA ROAD DROP OFF AND LOAD, PROCEED AND TURN LEFT INTO OLD PRETORIA ROAD DROP OFF AND LOAD, PROCEED TURN RIGHT INTO LIBERTAS ROAD DROP OFF AND LOAD, PROCEED TURN RIGHT INTO LIBERTAS ROAD DROP OFF AND LOAD, PROCEED TURN STRYDOM ROAD DROP OFF AND LOAD, PROCEED AND TURN LEFT INTO STELLENBERG AVENUE DROP OFF AND LOAD, PROCEED AND TURN RIGHT INTO HANS STRYDOM ROAD DROP OFF AND LOAD, PROCEED AND TURN LEFT INTO OLYMPUS DRIVE DROP OFF AND LOAD, PROCEED AND JOIN DEVILLE BOIS MARVIL DRIVE DROP OFF AND LOAD, PROCEED STRAIGHT UPTO OLIVEWOOD CENTRE DROP OFF AND LOAD, PROCEED STRAIGHT UPTO ELARDUS PARK SHOPPING CENTRE DROP OFF AND LOAD.

RETURN BACK THE SAME ROUTE, DROP OFF AND LOAD.

7.1.1.3 DENNEBOOM/MAMELODI EAST TAXI RANK (Origin), ONBEKEND/WELBEKEND TEMPORARY ALLOCATED TAXI RANK (Destination) - GPTSHMATA1924(1001MY1205UD00052118)FROM DENNEBOOM/MAMELODI EAST TAXI RANK LOAD, PROCEED AND JOIN MASAKHANE ROAD, PROCEED AND JOIN SIMON VER MOOTEN ROAD DROP OFF AND LOAD, PROCEED AND TURN LEFT INTO LYWOOD ROAD DROP OFF AND LOAD, PROCEED AND TURN RIGHT INTO HANS STRYDOM ROAD DROP OFF AND LOAD, PROCEED AND TURN LEFT INTO GARSFONTEIN ROAD DROP OFF AND LOAD, PROCEED AND PASS PRETORIA EAST HOSPITAL DROP OFF AND LOAD, PASS WOODLANDS BOULEVARD, MOOIKLOOF, RIETFONTIEN, GROOTFONTEIN, TIERPOORT, PROCEED AND TURN LEFT INTO R25 TO BRONKHORSPRUIT, PROCEED AND TURN LEFT INTO M6(LYNWOOD ROAD) DROP OFF AND LOAD.

RETURN BACK THE SAME ROUTE, DROP OFF AND LOAD.

7.1.1.3 DENNEBOOM/MAMELODI EAST TAXI RANK (Origin), BROOKLYN TAXI RANK (Destination) -GPTSHMATA1925(1001MY1000L300052119)FROM DENNEBOOM/MAMELODI EAST TAXI RANK LOAD, PROCEED AND JOIN MASAKHANE ROAD, PROCEED AND JOIN SIMON VER MOOTEN ROAD DROP OFF AND LOAD, PROCEED AND TURN RIGHT INTO N4, TO PRETORIA, PROCEED AND TURN LEFT INTO GORDON ROAD DROP OFF AND LOAD, PROCEED AND JOIN DUNCAN ROAD DROP OFF AND LOAD, PROCEED UPTO BROOKLYN SHOPPING CENTRE TAXI RANK DROP OFF AND LOAD.

RETURN ROUTE:

FROM BROOKLYN SHOPPING CENTRE TAXI RANK LOAD, PROCEED INTO DUNCAN STREET, PROCEED AND TURN RIGHT INTO LYNWOOD ROAD DROP OFF AND LOAD, PROCEED AND TURN LEFT INTO LYNBURN ROAD DROP OFF AND LOAD, PROCEED TURN RIGHT INTO WATER MEYER STREET DROP OFF AND LOAD, PROCEED AND JOIN WATLOO ROAD, TURN LEFT INTO ZASM ROAD, PROCEED STRAIGHT INTO DENNEBOOM/MAMELODI EAST TAXI RANK.

7.1.1.3 DENNEBOOM/MAMELODI EAST TAXI RANK (Origin), CENTURION TAXI RANK (Destination) -GPTSHMATA1926(1001MY1001KT00052120)FROM DENNEBOOM/MAMELODI EAST MAIN TAXI RANK, LOAD, PROCEED INTO MASAKHANE ROAD, PROCEED INTO WATLOO ROAD, PROCEED INTO WATERMEYER ROAD, PROCEED AND TURN RIGHT INTO N4 WEST, PROCEED ANDD TURN LEFT INTO N1 SOUTH, PROCEED AND OFFRAMP LEFT INTO JOHN VOSTER DRIVE, PROCEED AND TURN RIGHT INTO LENCHEN AVENUE, TURN LEFT INTO SOUTH STREET, TURN LEFT INTO CENTURION MAIN TAXI RANK, OFFLOAD AND LOAD.

RETURN TRIP.

FROM CENTURION MAIN TAXI RANK, LOAD, TURN RIGHT INTO SOUTH STREET, PROCEED AND TURN RIGHT INTO HEUEEL STREET, PROCEED AND TURN LEFT INTO JOHN VOSTER DRIVE, PROCEED AND TURN LEFT INTO N1 NORTH, PROCEED AND TURN LEFT INTO N4 EAST, PROCEED AND TURN LEFT INTO WATERMEYER ROAD, PROCEED AINTO WATLOO ROAD, TURN LEFT INTO ZASM STREET, PROCEED AND TURN RIGHT INTO MASAKHANE ROAD, PROCEED AND ENTER DENNEBOOM STATION MAIN TAXI RANK, OFFLOAD AND LOAD, 7.1.1.3 DENNEBOOM/MAMELODI EAST TAXI RANK (Origin), MIDRAND/ALEXANDRA/SANDTON CITY (Destination) -GPTSHMATA1927(1001MY1001KO10052121)FROM DENNEBOOM/MAMELODI EAST MAIN TAXI RANK, LOAD, PROCEED INTO MASAKHANE ROAD, PROCEED INTO WATLOO ROAD, PROCEED STRAIGHT INTO WATERMEYER ROAD, PROCEED AND TURN RIGHT INTO N4 WEST, PROCEED AND TURN LEFT N1 SOUTH. PROCEED AND PASS CENTURION, PROCEED TURN LEFT INTO OLD JOHANNESBURG ROAD, PROCEED AND TURN RIGHT INTO BRAKFONTEIN ROAD, PROCEED AND TURN LEFT INTO OLD JOHANNESBURG ROAD. PROCEED AND TURN RIGHT INTO R562 WEST, TURN LEFT INTO NOORDWYK LEYER ROAD, PLROCEED AND TURN LEFT INTO VODACOM BOULEVARD, OFFLOAD ONLY, TURN BACK INTO BOULEVARD ROAD, PROCEED AND TURN LEFT INTO NOORDWYK LEYER ROAD, PROCEED AND TURN LEFT INTO NEW ROAD AVENUE, PROCEED AND TURN RIGHT INTO OLD PRETORIA MAIN ROAD, PROCEED AND TURN LEFT INTO SUID STREET. PROCEED INTO MIDRAND TAXI RANK, OFFLOAD ONLY, TURN RIGHT INTO SUID STREET, TURN LEFT INTO OLD PRETORIA MAIN ROAD, PROCEED AND TURN RIGHT INTO ALLENDALE ROAD, TURN LEFT MI SOUTH, PROCEED AND OFFRAMP LEFT INTO WOODMEAD ROAD, PROCEED AND TURN LEFT INTO WOODMEAD DRIVE, PROCEED AND TURN RIGHT INTO PRETORIA MAIN ROAD, PROCEED AND TURN LEFT INTO WATT AVENUE, PROCEED AND TURN LEFT INTO THIRD AVENUE, PROCEED INTO ALEXANDER MAIN TAXI RANK, OFFLOAD ONLY, PROCEED AND TURN RIGHT INTO THIRD AVENUE, PROCEED AND TURN LEFT INTO OLD PRETORIA MAIN ROAD, PROCEED AND TURN RIGHT INTO M85 (ARTRIGHT DRIVE), PROCEED AND TURN LEFT INTO KATHERINE AVENUE, TURN RIGHT SANDTON CITY MAIN TAXI RANK, OFFLOAD AND LOAD.

RETURN BACK USING SAME ROUTE.

7.1.1.3 DENNEBOOM/MAMELODI EAST TAXI RANK (Origin), HAMMANSKRAAL/KOPANONG MAIN TAXI RANK (Destination) - GPTSHMATA1928(1001MY1001N100052122)FROM DENNEBOOM STATION MAIN TAXI RANK, LOAD, TURN LEFT INTO TSAMAYA ROAD, PROCEED STRAIGHT INTO STORMVOEL STREET, PROCEED AND TURN RIGHT INTO N1 NORTH, PROCEED TURN LEFT AT WALLMANSTHAL OFF RAMP, TURN RIGHT INTO R101 NORTH, PROCEED AND CROSS DOUGLAS ROAD, PROCEED AND TURN LEFT INTO HAMMANSKRAAL/KOPANONG MAIN TAXI RANK.

FROM HAMMANSKRAAL KOPANONG MAIN TAXI RANK, LOAD, TURN RIGHT INTO HERMAN STREET, TURN RIGHT INTO R101, TURN LEFT TOWARDS WALLMANSTHAL ROAD, PROCEED AND TURN RIGHT INTO N1 SOUTH, PROCEED AND TURN LEFT INTO STORMVOEL/MAMELODI OFF RAMP, PROCEED AND TURN LEFT STORMVOEL ROAD, PROCEED AND TURN RIGHT INTO MASAKHANE ROAD, TURN RIGHT INTO ZASM STREET, PROCEE INTO DENNEBOOM MAIN TAXI RANK. OFFLOAD AND LOAD

7.1.1.3 DENNEBOOM/MAMELODI EAST TAXI RANK (Origin), WONDERBOOM STATION/WONDERPARK/ROSSLYN (Destination) - GPTSHMATA1931(1001MY1000N800052124)FROM DENNEBOOM/MAMELODI EAST TAXI RANK LOAD, INTO TSAMAYA ROAD PROCEED AND JOIN STORMVOEL PROCEED TURN RIGHT INTO N1 TO PIETERSBURG PROCEED TURN LEFT INTO ZAMBESI DRIVE PROCEED PASS KOLONADE, SINOVILLE PROCEED AND TURN RIGHT INTO LAVENDER ROAD, TURN LEFT INTO ONDERSTEPOORT ROAD TURN LEFT INTO M1 TO PRETORIA PROCEED UPTO WONDERBOOM STATION DROP OFF AND LOAD, TURN RIGHT INTO RACHEL DE BEER STREET PROCEED PASS THERESA PARK DROP OFF, PROCEED ON RACHEL DE BEER, PROCEED AND JOIN BRITS ROAD, CROSS OVER (R80) MABOPANE HIGHWAY TURN RIGHT INTO HEINRICH AVENUE TURN RIGHT INTO WONDERPARK SHOPPING CENTRE DROP OFF AND LOAD, FROM WONDERPARK SHOPPING CENTRE TURN LEFT INTO HEINRICH AVENUE TURN LEFT INTO BRITS ROAD PROCEED AND TURN LEFT INTO R80 MABOPANE HIGHWAY PROCEED UNTIL AT ROSSLYN OFF RAMP TURN LEFT INTO BRITS ROAD PROCEED AND JOIN ROSSLYN ROAD INTO ROSSLYN SHOPPING CENTRE DROP OFF AND LOAD,

RETURN BACK SAME ROUTE TO WONDERBOOM STATION, TURN RIGHT INTO ONDERSTEPOORT ROAD PROCEED AND TURN RIGHT INTO LAVENDER ROAD PROCEED AND TURN LEFT INTO ZAMBESI ROAD PROCEED, PASS SINOVILLE, PASS KOLONADE PROCEED AND TURN RIGHT INTO N1 SOUTH PROCEED AND TURN LEFT INTO STORNVOEL / MAMELODI OFF RAMP PROCEED AND TURN LEFT STORMVOEL ROAD TURN RIGHT INTO MASAKHANE ROAD TURN RIGHT INTO ZASM STREET, TURN RIGHT INTO DENNEBOOM STATION DROP OFF.

7.1.1.3 DENNEBOOM/MAMELODI EAST TAXI RANK (Origin), WONDERBOOM STATION/WONDERPARK/ROSSLYN (Destination) - GPTSHMATA1931A1(1001MY1000N900052125)FROM DENNEBOOM/MAMELODI EAST TAXI RANK LOAD, INTO TSAMAYA ROAD PROCEED AND JOIN STORMVOEL PROCEED TURN RIGHT INTO N1 TO PIETERSBURG PROCEED TURN LEFT INTO ZAMBESI DRIVE PROCEED PASS KOLONADE, SINOVILLE PROCEED AND TURN RIGHT INTO LAVENDER ROAD, TURN LEFT INTO ONDERSTEPOORT, PROCEED AND PASS AKASIA, PROCEED AND JOIN BRITS ROAD PROCEED AND JOIN ROSSELYN ROAD, PROCEED STRAIGHT INTO ROSSLYN TAXI RANK DROP OFF AND LOAD.

RETURN BACK THE SAME ROUTE. DROP OFF AND LOAD.

7.1.1.3 DENNEBOOM/MAMELODI EAST TAXI RANK (Origin), TEMBISA OAKMOOR TAXI RANK (Destination) -GPTSHMATA1932(1001MY1001MK10052126)FROM DENNEBOOM/MAMELODI EAST TAXI RANK LOAD, PROCEED

7

AND JOIN MASAKHANE ROAD, PROCEED AND JOIN WATLOO ROAD, PROCEED AND JOIN WATER MEYER ROAD, TURN RIGHT INTO N4 WEST, PROCEED AND TURN LEFT INTO N1 SOUTH, PROCEED TURN LEFT INTO JAN SMUTS OFF RAMP (R21) PROCEED AND TURN LEFT INTO OLIFANTSFONTEIN OFF RAMP, TURN RIGHT OLD KEMPTON PARK ROAD DROP OFF, PROCEED STRAIGHT AND TURN LEFT INTO OLD KEMPTON PARK DROP OFF ROAD, TURN RIGHT INTO TEMBISA SOUTH ROAD DROP OFF, PROCEED AND TURN LEFT INTO BRIAN MAZIBUKO STREET DROP OFF, PROCEED STRAIGHT INTO TEMBISA OAKMOOR TAXI RANK DROP OFF AND LOAD.

RETURN BACK THE SAME ROUTE.

7.1.1.3 DENNEBOOM/MAMELODI EAST TAXI RANK (Origin), TEMBISA OAKMOOR TAXI RANK (Destination) -GPTSHMATA1932A1(1001MY1001MK10052127)FROM DENNEBOOM/MAMELODI EAST TAXI RANK LOAD, PROCEED AND JOIN MASAKHANE ROAD, PROCEED AND JOIN WATLOO ROAD, PROCEED AND JOIN WATER MEYER ROAD, TURN RIGHT INTO N4 WEST, PROCEED AND TURN LEFT INTO N1 SOUTH, PROCEED TURN LEFT INTO BOTHA AVENUE, DROP OFF AT IRENE STATION, PROCEED AND JOIN IRENE ROAD, PROCEED STRAIGHT UNTIL AT OLIFANTS FONTEIN ROAD DROP OFF, PROCEED AND PASS TEMBISA HOSPITAL DROP OFF, PROCEED AND JOIN BRIAN MAZIBUKO STREET, PROCEED STRAIGHT INTO TEMBISA OAKMOOR TAXI RANK DROP OFF AND LOAD.

RETURN BACK THE SAME ROUTE.

7.1.1.3 DENNEBOOM STATION MAIN TAXI RANK (Origin), NELLMAPIUS\EXT1,2,3,4 (Destination) -GPTSHMATA1916(1001MY1001PO00052312)FROM DENNEBOOM STATION MAIN TAXI RANK .TURN LEFT INTO MASAKHANE ROAD,JOIN SIMON VERMOOTEN ROAD,DROP OFF AND LOAD,TURN LEFT INTO PRETORIA ROAD,TURN LEFT INTO LOV DRIVE AVENUE INTO NELLMAPIUS. DROP OFF AND LOAD.

RETURN BACK THE SAME ROUTES.

7.1.1.4 DENNEBOOM/MAMELODI EAST TAXI RANK (Origin), Cullinan (Oak Ave & R513) (Destination) -GPTSH(MATA)1930(1001QA1000Q210120460)FROM DENNEBOOM/ MAMELODI EAST TAXI RANK LOAD, TURN RIGHT INTO TSAMAYA ROAD, PROCEED AND TURN LEFT INTO BAVIAAN ROAD, PROCEED AND RIGHT INTO CULLINAN ROAD, PROCEED STRAIGHT INTO CULLINAN SHOPPING CENTRE DROP OFF AND LOAD, AND RETURN BACK SAME ROUTE TO DENNEBOOM /MAMELODI EAST TAXI RANK.

- 1) AOGPGP0112283 2) IV MAHLANGU 6005105664083 1
- 3) 2882 SECTION J, MAMELODI WEST, TSHWANE, 0122 MAMELODI AMALGAMATED TAXI ASSOCIATION

Gazette Number: GPGTSHW 624 (26 Mar 2013)

- 4) LGPGP0153125 Amendment of Route
- 6)
- 7.1.) Proposed List of Routes
- 7.1.1.) Minibus taxi-type service
- 7.1.1.1. DENNEBOOM STATION MAIN TAXI RANK (Origin), PRETORIA BLOED STREET MAIN TAXI RANK (Destination) -GPTSHMATA1901(1001MY1001OL00052037)FROM DENNEBOOM/MAMELODI EAST TAXI RANK, LOAD, TURN LEFT INTO TSAMAYA ROAD,PROCEED TO WATLOO ROAD, TURN RIGHT INTO OLD PRETORIA ROAD, PROCEED INTO CHURCH STREET, PROCEED AND TURN LEFT INTO PRINSLOO STREET,TURN RIGHT INTO PRETORIUS STREET, TURN RIGHT INTO VANDER WALT STREET, PROCEED AND TURN RIGHT INTO BLOED STREET TAXI RANK, OFFLOAD AND LOAD. OFFLOAD AND LOAD ALL THE WAY.

RETURN ROUTE:

FROM BLOED STREET MAIN TAXI RANK, LOAD, TURN RIGHT INTO PRINSLOO STREET, PROCEED AND TURN LEFT INTO VERMELEUN STREET, PROCEED INTO CHURCH STREET, PROCEED TO OLD PRETORIA ROAD, PROCEED AND TURN LEFT INTO WATLOO ROAD, TURN INTO ZASM STREET, TURN INTO MASAKHANE ROAD, PROCEED AND ENTER DENNEBOOM/ MAMELODI EAST TAXI RANK, OFFLOAD AND LOAD ALL THE WAY.

5) 1 x 13 (Seating)

7.1.1.2. DENNEBOOM\MAMELODI MAIN TAXI RANK (Origin), PRETORIA CBD (Destination) -GPTSHMATA1901A1(1001MY1001OL00052038)ALTERNATIVE 1. FROM DENNEBOOM STATION MAIN TAXI RANK, PROCEED AND JOIN PRETORIUS STREET, COLBAYN, PROCEED AND TURN LEFT INTO HEMILTON ROAD, TURN RIGHT IN EASLYN STREET, PROCEED TO SUNNYSIDE, JOIN SKINNER STREET, TURN RIGHT VAN DER WALT STRET, PROCEED INTO BLOED STREET, PROCEED TO BLOED STREET MAIN TAXI RANK, OFFLOAD ONLY,

RETURN ROUTE: FROM BLOED STREET MAIN TAXI RANK, TURN RIGHT INTO BOOM STREET, TURN RIGHT INTO PRINSLOO STREET, LOAD, PROCEED AND TURN LEFT INTO SCHOEMAN STREET, PROCEED STRAIGHT INTO N4 EAST, TURN LEFT INTO WATERMEYER STREET, PROCEED STRAIGHT INTO WATLOO ROAD, PROCEED AND TURN LEFT INTO ZASM STREET, PROCEED AND TURN RIGHT INTO MASAKHANE STREET, PROCEED AND ENTER DENNEBOOM STATION MAIN TAXI RANK. OFFLOAD AND LOAD.

7.1.1.3. DENNEBOOM STATION MAIN TAXI RANK (Origin), BOSMAN STATION TAXI RANK (Destination) -GPTSHMATA1902(1001MY1001K100052041)FROM DENNEBOOM STATION MAIN TAXI RANK, LOAD, PROCEED STRAIGHT INTO MASAKHANE ROAD, PROCEED STRAIGHT INTO WATLOO ROAD, PROCEED STRAIGHT INTO WATERMEYER ROAD, PROCEED AND TURN RIGHT INTO N4 WEST, PROCEED STRAIGHT INTO PRETORIUS STREET, PROCEED AND TURN LEFT INTO GORDON ROAD, LOAD AND OFFLOAD, PROCEED AND TURN RIGHT INTO DUNCAN STREET, OFFLOAD ONLY, PROCEED AND TURN RIGHT INTO LYNWOOD ROAD, LOAD AND OFFLOAD, PROCEED AND TURN RIGHT INTO PARK STREET, OFFLOAD, PROCEED AND PASS LOFTUS STADIUM, PROCEED AND TURN RIGHT INTO ANDRIES STREET OFFLOAD PROCEED AND TURN RIGHT INTO BOSMAN STATION MAIN TAXI RANK, LOAD AND OFFLOAD.

RETURN USING SAME ROUTE:

7.1.1.4. DENNEBOOM/MAMELODI EAST TAXI RANK (Origin), MARABASTAD VIA GEZINA/SOUTPAN/CHAMBELIN (Destination) - GPTSHMATA1903(1001MY1001IF00052042)(A) FROM DENNEBOOM TAXI RANK, LOAD, TURN LEFT INTO TSAMAYA ROAD, PROCEED TO STORMVEOL ROAD, PROCEED TO MICHAEL BRINK STREET, TURN LEFT INTO D.F. MALAN, TURN RIGHT INTO H.F VERWOED DRIVE, PROCEED AND TURN RIGHT INTO DR SALVAGE ROAD, PROCEED TURN LEFT INTO BLOED STREET, PROCEED TURN RIGHT INTO JERUSALEM STREET, PROCEED AND ENTER JERUSALEM TAXI RANK, OFFLOAD AND LOAD ALL THE WAY.

RETURN ROUTE:

FROM JERUSALEM TAXI RANK, LOAD, PROCEED TO BOOM STREET, PROCEED AND TURN LEFT INTO DR SALVAGE STREET, PROCEED AND TURN LEFT INTO VOORTREKKER ROAD, PROCEED TURN RIGHT INTO FREDERIKA STREET, PROCEED AND STURN RIGHT INTO FRATES STREET, PROCED AND TURN LEFT INTO MICHAEL BRIK, PROCEED TO STORMVOEL ROAD, PROCEED AND TURN RIGHT INTO MASAKHANE ROAD, PROCEED AND TURN RIGHT INTO ZASM STREET, TURN RIGHT INTO MASAKHANE STREET, PROCEED AND ENTER DENNEBOOM TAXI RANK, OFFLOAD AND LOAD ALL THE WAY.

7.1.1.5. DENNEBOOM/MAMELODI EAST TAXI RANK (Origin), MARABASTAD VIA GEZINA/SOUTPAN/CHAMBELIN (Destination) - GPTSHMATA1903A1(1001MY1001IF00052044)FROM DENNEBOOM TAXI RANK, LOAD, TURN LEFT INTO TSAMAYA ROAD, PROCEED TO STORMVOEL, PROCEED AND TURN LEFT INTO SOUTPAN ROAD, PROCEED TO BLOED STREET, OFFLOAD ONLY, TURN RIGHT INTO JERUSALEM STREET, PROCEED AND 1 ENTER JERUSALEM TAXI RANK, OFFLOAD AND LOAD ALL THE WAY.

RETURN ROUTE:

FROM JERUSALEM TAXI RANK, LOAD, TURN RIGHT INTO BOOM STREET, PROCEED TO DR SALVAGE, PROCEED TO SOUTPAN ROAD, PROCEED AND TURN LEFT INTO SOUTPAN, PROCEED INTO MICHAEL BRINK, PROCEED TO STORMVOEL, PROCEED TO MASAKHANE ROAD, PROCEED AND TURN RIGHT INTO ZASM STREET, TURN RIGHT INTO MASAKHANE STREET, PROCEED AND ENTER DENNEBOOM TAXI RANK, OFFLOAD AND LOAD ALL THE WAY.

7.1.1.6. DENNEBOOM/MAMELODI EAST TAXI RANK (Origin), MARABASTAD VIA GEZINA/SOUTPAN/CHAMBELIN (Destination) - GPTSHMATA1903A2(1001MY1001IF00052045)FROM DENNEBOOM TAXI RANK, TURN RIGHT INTO TSAMAYA ROAD, PROCEED TO STORMVOEL ROAD,PROCEED TO MICHAEL BRINK, TURN LEFT INTO CHAMBERLIAN ROAD, PROCEED TURN RIGHT INTO SOUTPAN ROAD,PROCEED TO BLOED STREET, OFFLOAD ONLY, TURN RIGHT INTO JERUSALEM STREET, PROCEED AND ENTER JERUSALEM TAXI RANK, OFFLOAD AND LOAD ALL THE WAY.

RETURN ROUTE:

FROM JERUSALEM TAXI RANK, LOAD, TURN RIGHT INTO BOOM STREET, PROCEED TO DR SALVAGE, PROCEED TO SOUTPAN ROAD, PROCEED AND TURN LEFT INTO SOUTPAN, PROCEED TO STORMVOEL, PROCEED TO MASAKHANE ROAD, PROCEED AND TURN RIGHT INTO ZASM STREET, TURN RIGHT INTO MASAKHANE STREET, PROCEED AND ENTER DENNEBOOM TAXI RANK, OFFLOAD AND LOAD ALL THE WAY

7.1.1.7. DENNEBOOM/MAMELODI EAST TAXI RANK (Origin), MARABASTAD VIA GEZINA/SOUTPAN/CHAMBELIN (Destination) - GPTSHMATA1903A3(1001MY1001IF00052051)FROM MAMELODI EAST TAXI RANK, LOAD, TURN LEFT INTO TSAMAYA ROAD, TURN RIGHT INTO CROSS ROAD, PROCEED INTO LEDWABA STREET, PROCEED INTO SIBANDA STREET, TURN RIGHT INTO TSAMAYA ROAD, PASS DENNEBOOM TAXI RANK, PROCEED TO STORMVEOL ROAD, PROCEED TO MICHAEL BRINK STREET, TURN LEFT INTO D.F. MALAN, TURN RIGHT INTO H.F VERWOED DRIVE, PROCEED AND TURN RIGHT INTO DR SALVAGE ROAD, PROCEED TURN LEFT INTO BLOED STREET, PROCEED TURN RIGHT INTO JERUSALEM STREET, PROCEED AND ENTER JERUSALEM TAXI RANK, OFFLOAD AND LOAD ALL THE WAY.

RETURN ROUTE:

FROM JERUSALEM TAXI RANK, LOAD, PROCEED TO BOOM STREET, PROCEED AND TURN LEFT INTO DR SALVAGE STREET, PROCEED AND TURN LEFT INTO VOORTREKKER ROAD, PROCEED TURN RIGHT INTO FREDERIKA STREET, PROCEED AND TURN RIGHT INTO FRATES STREET, PROCEED AND TURN LEFT INTO MICHAEL BRINK, PROCEED TO STORMVOEL ROAD, PROCEED AND TURN RIGHT INTO MASAKHANE ROAD, PROCEED INTO TSAMAYA ROAD, TURN LEFT INTO SIBANDA STREET, TURN RIGHT INTO LEDWABA STREET, PROCEED INTO CROSS ROAD, PROCEED AND TURN LEFT INTO TSAMAYA ROAD, PROCEED AND ENTER MAMELODI EAST TAXI RANK, OFFLOAD AND ALL THE WAY.

7.1.1.8. DENNEBOOM/MAMELODI EAST TAXI RANK (Origin), MARABASTAD VIA GEZINA/SOUTPAN/CHAMBELIN (Destination) - GPTSHMATA1903A4(1001MY1001IF00052052)FROM MAMELODI EAST TAXI RANK, LOAD, TURN LEFT INTO TSAMAYA ROAD, TURN RIGHT INTO CROSS ROAD, PROCEED INTO LEDWABA STREET, PROCEED INTO SIBANDA STREET, TURN RIGHT INTO TSAMAYA ROAD, PASS DENNEBOOM TAXI RANK, PROCEED TO STORMVEOL ROAD, TURN LEFT INTO SOUTPAN ROAD, PROCEED TO DR SALVAGE ROAD, PROCEED STRAIGHT INTO BLOED STREET, OFFLOAD AND LOAD, PROCEED AND TURN RIGHT INTO JERUSALEM STREET, PROCEED AND ENTER MARABASTAD MAIN TAXI RANK, OFFLOAD AND LOAD.

RETURN USING SAME ROUTE

7.1.1.9. NELLMAPIUS TAXI RANK (Origin), MARABASTAD\JERUSELEM TAXI RANK (Destination) -GPTSHMATA1904(1000PO1001IF00052069)FROM NELLMAPIUS TOWNSHIP MAIN TAXI RANK, LOAD, PROCEED TO ALWYN STREET, TURN RIGHT INTO OLD PRETORIA STREET, TURN RIGHT INTO HANS STRYDOM, TURN RIGHT INTO N4 WEST, PROCEED TO PRETORIUS STREET, PROCEED AND TURN RIGHT INTO BOSMAN STREET,PROCEED TURN LEFT INTO BLOEDSTREET, PROCEED TURN RIGHT INTO JERUSALEM STREET, PROCEED AND ENTER JERUSALEM TAXI RANK, OFFLOAD AND LOAD.

RETURN ROUTE:

FROM JERUSALEM TAXI RANK, LOAD, PROCEED TO BOOM STREET, PROCEED AND TURN RIGHTY INTO ANDRIES STREET, PROCEED AND TUR NLEFT INTO SCHOEMAN STREET, PROCEED TO N2 EAST, PROCEED, TURN HANS STRYDOM STREET, PROCEED AND TURN LEFT INTO OLD PRETORIA ROAD, PROCEED AND TURN ALWYN STREET, PROCEED AND ENTER NELLMAPIUS TOWN, OFFLAOD AND LOAD ALL THE WAY.

7.1.1.1 NELLMAPIUS MAIN TAXI RANK (Origin), PRINSLOO TEMPORARY ALLOCATED TAXI RANK (Destination) -

GPTSHMATA1905(1000PN1000LT00052070)FROM NELLMAPIUS MAIN TAXI RANK, LOAD, PROCEED TO ALWYN STREET, TURN RIGHT INTO OLD PRETORIA ROAD, PROCEED TO CHURCH STREET, PROCEED AND TUR NLEFT IJNTO PRINSLOO STREET, TURN RIGHT INTO PRETORIA STREET, PROCEED AND TURN RIGHT INTO VANDERWALT STREET, PROCEED TO BLOED TAXI RANK, OFFLOAD, PROCEED AND TURN RIGHT INTO BOOM STREET, PROCEED INTO PRINSLOO STREET, AND ENTER PRINSLOO STREET TEMPORARY RANK, OFFLOAD AND LOAD ALL THE WAY.

RETURN ROUTE:

FROM PRINSLOO STREET TEMPORARY TAXI RANK, LOAD, PROCEED AND TURN LEFT INTO CHURCH STREET, PROCEED TO OLD PRETORIA ROAD, PROCEED AND TURN LEFT INTO ALWYN STREET, AND ENTER NELLMAPIUS TAXI RANK, OFFLOAD AND LOAD ALL THE WAY.

7.1.1.1 NELLMAPIUS MAIN TAXI RANK (Origin), BOSMAN STATION TAXI RANK (Destination) -GPTSHMATA1906(1000PN10012J00052071)FROM NELLMAPIUS TAXI RANK, LOAD, PROCEED TO ALWYN STREET, TURN LEFT INTO LESEDI STREET, PROCEED TO OLD PRETORIA ROAD, TURN LEFT INTO SIMON VERMOTEN, PROCEED AND TURN RIGHT INTO N4, PROCEED TO PRETORIUS STREET, TURN LEFT INTO PAUL KRUGER STREET,TURN RIGHT INTO SCHIDING STREET,PROCEED TO BOSMAN STATION, OFFLOAD,

RETURN BY TURNING RIGHT INTO JACOB MAREE STREET, TURN RIGHT INTO SCHOEMAN STREET, BACK INTO N4 EAST, PROCEED TURN LEFT INTO SIMON VERMOTEN, PROCEED AND TURN RIGHT INTO OLD PRETORIA ROAD, PROCEED AND ENTER NELLMAPIUS TAXI RANK, OFFLOAD AND LOAD ALL THE WAY.

7.1.1.1 NELLMAPIUS MAIN TAXI RANK (Origin), PRETORIA BLOED STREET MAIN TAXI RANK (Destination) -GPTSHMATA1907(1000PN10010L00052072)FROM NELLMIPIUS TAXI RANK, LOAD, PROCEED INTO ALWYN STREET, TURN RIGHT INTO OLD PRETORIA ROAD, PROCEED AND TURN LEFT INTO WATERMEYER ROAD, PROCEED AND TURN RIGHT INTO N4 WEST, PROCEED TO PRETORIA STREET, PROCEED AND TURN RIGHT INTO BEATRICE STREET, PROCEEDAND TURN LEFT INTO DR SALVAGE ROAD, PROCEED TO BLOED STREET, OFFLOAD AND LOAD ALL THE WAY.

RETURN ROUTE:

FROM BLOED STREET, LOAD, TURN RIGHT INTO BOOM STREET, PROCEED AND TURN RIGHT INTO PRINSLOO STREET, PROCEED AND TURN RIGHT INOT PRINSLOO STREET, PROCEED AND TURN LEFT INTO WATERMEYER ROAD, PROCEED AND TURN RIGHT INTO PRETORIA ROAD, PROCEED AND TURN LEFT INTO ALWYN STREET, PROCEED AND ENTER NELLMAPIUS TAXI RANK, OFFLOAD AND LOAD ALL THE WAY.

7.1.1.1 NELLMAPIUS MAIN TAXI RANK (Origin), PRETORIA BLOED STREET MAIN TAXI RANK (Destination) -GPTSHMATA1907A1(1000PN10010L00052073)FROM NELLMIPIUS TAXI RANK, LOAD, PROCEED ALWYN STREET, TURN RIGHT INTO OLD PRETORIA ROAD, PROCEED TRURN RIGHT INTO SILVERTON OAKLAND ROAD, PROCEED TO STORMVOEL ROAD, PROCEED TO MICHAEL BRINK ROAD, PROCEED AND TURN LEFT INTO H.F. VERWOED DRIVE, PROCEED AND TURN RIGHT INTO DOCTOR SAVAGE ROAD, PROCEDD TO BLOED STREET RANK OFFLOAD AND LOAD ALL THE WAY.

RETURN ROUTE:

FROM BLOED STREET TAXI RANK, TURN RIGHT INTO BOOM STREET, PROCEED TO DR SALVAGE ROAD, TURN LEFT INOT VOORTREKKER ROAD, PROCEED TURN RIGHT INTO FREDERIKA STREET, PROCEED AND TURN RIGHT INTO FRATES DRIVE, TURN LEFT INTO MICHAEL BRINK STREET, PROCEED TO STORMVOEL ROAD, PROCEED AND TURN RIGHT INTO SILVERTON AUCKLAND ROAD, PROCEED AND TURN RIGHT INTO PRETORIA ROAD, PROCEED AND TURN LEFT INTO ALWYN ROAD, PROCEED AND ENTER NELLMAPIUS TAXI RANK, OFFLOAD AND LOAD ALL THE WAY.

7.1.1.1 DENNEBOOM STATION MAIN TAXI RANK (Origin), BUFFERZONE/IKAGENG/PHOMOLONG/MAMELODI EXTENSION 6 TEMPORARY ALLOCATED TAXI RANK (Destination) -GPTSHMATA1908(1001MY1000GX00052074)FROM DENNEBOOM STATION MAIN TAXI RANK, LOAD, TURN RIGHT INTO TSAMAYA ROAD PROCEED INTO SERAPENG STREET, PASS MAMELODI DAY HOSPITAL PROCEED, TURN LEFT INTO MOTIMALENYORA STREET, DROP OFF AND LOAD,PROCEED AND TURN RIGHT INTO POLOMETSI STREET, DROP OFF AND LOAD,TURN RIGHT INTO MOLOKOLOKO STREET DROP OFF AND LOAD,PROCEED TURN RIGHT INTO HINTER LAND DRIVE,PROCEED AND PASS HANS STRYDOM ROAD, DROP OFF AND LOAD,PROCEED AND CHANGE INTO MOHWELERENG STREET PROCEED UP TO HANS STRYDOM ROAD DROP OFF AND LOAD.

RETURN BACK USING THE SAME ROUTES LOAD.

7.1.1.1 DENNEBOOM STATION MAIN TAXI RANK (Origin), SHELL GARAGE\PHOMOLONG\EXT 6 TEMPORARY ALLOCATED TAXI RANK (Destination) - GPTSHMATA1909(1001MY1000GX00052075)FROM DENNEBOOM STATION MAIN TAXI RANK, LOAD, TURN RIGHT INTO TSAMAYA ROAD PROCEED AND TURN RIGHT INTO HINTER LAND DRIVE PROCEED AND PASS HANS STRYDOM ROAD, DROP OFF AND LOAD, PROCEED AND CHANGE INTO MOHWELERENG STREET PROCEED UP TO HANS STRYDOM ROAD DROP OFF AND LOAD.

RETURN1:

FROM MAHWELERENG TURN LEFT INTO HANS STRYDOM ROAD, PROCEED TURN RIGHT INTO HINTER LAND DRIVE, PROCEED TURN LEFT INTO TSAMAYA ROAD PROCEED TURN LEFT INTO DENNEBOOM MAIN TAXI RANK, DROP OFF AND LOAD.

- 7.1.1.1 DENNEBOOM STATION MAIN TAXI RANK (Origin), LION BRIDGE\MOTIMALENYORA\EXT 4 TEMPORARY ALLOCATED TAXI RANK (Destination) - GPTSHMATA1910(1001MY1001MY00052076)FROM DENNEBOOM STATION MAIN TAXI RANK .TURN RIGHT INTO TSAMAYA ROAD PROCEED AND TURN RIGHT INTO PHIRI STREET PROCEED TURN LEFT INTO HINTER LAND DRIVE PROCEED AND TURN LEFT INTO BROADWAY DRIVE ,PROCEED AND JOIN PHATUDI STREET,PROCEED TURN LEFT INTO TSAMAYA ROAD ,PROCEED NAD TURN LEFT INTO THE DENNEBOOM MAIN TAXI RANK.DROP OFF AND LOAD.
- 7.1.1.1 DENNEBOOM STATION MAIN TAXI RANK (Origin), PHASE 5\RDP\LUSAKA\EXT11\EXT 5 TEMPORARY ALLOACTED TAXI RANK (Destination) - GPTSHMATA1911(1001MY1205RN00052079)FROM DENNEBOOM STATION MAIN TAXI RANK .TURN RIGHT INTO TSAMAYA ROAD PROCEED AND TURN RIGHT INTO SHILOBANE STREET DROP OFF AND LOAD,PROCEED TURN LEFT INTO HANS STRYDOM ROAD,PROCEED AND TURN RIGHT INTO HECTOR PIETERSON DRIVE DROP OFF AND LOAD.

RETURN BACK USING THE SAME ROUTES.

- 7.1.1.1 DENNEBOOM STATION MAIN TAXI RANK (Origin), MAHUBE\EXT10\EXT17 TEMPORARY ALLOCATED TAXI RANK (Destination) - GPTSHMATA1912(1001MY1000NP00052081)FROM DENNEBOOM STATION MAIN TAXI RANK .TURN RIGHT INTO TSAMAYA ROAD PROCEED AND TURN RIGHT INTO MALULEKE STREET, JOIN HANS STRYDOM,TURN LEFT IN TSAMAYA ROAD PROCEED AND TURN LEFT INTO DENNEBOOM STATION MAIN TAXI RANK.
- 7.1.1.1 DENNEBOOM STATION MAIN TAXI RANK (Origin), SANDS\MASEKO TEMPORARY ALLOCATED TAXI RANK (Destination) - GPTSHMATA1913(1001MY138EEQ00052086)FROM DENNEBOOM STATION MAIN TAXI RANK .TURN RIGHT INTO TSAMAYA ROAD PROCEED AND TURN LEFT INTO DR REBEIRO DRIVE, TURN RIGHT INTO SHABANGU STREET, AND PROCEED PASS MASEKO SHOPPING CENTRE, PROCEED AND JOIN TSOMO STREET, TURN LEFT INTO SIBANDA STREET, DROP OFF AND LOAD PROCEED TO WATERKLOOF STREET.THEN JOIN TSAMAYA ROAD, DROP OFF AND LOAD, THE PROCEED TO DENNEBOOM STATION MAIN TAXI RANK,

RETURN BACK USING THE SAME ROUTES.

7.1.1.2 DENNEBOOM STATION MAIN TAXI RANK (Origin), SANDS\KUBONE TEMPORARY ALLOCATED TAXI RANK (Destination) - GPTSHMATA1914(1001MY138AP600052094)FROM DENNEBOOM STATION MAIN TAXI RANK. TURN LEFT INTO TSAMAYA ROAD, TURN RIGHT INTO MAKHUBELA STREET, DROP OFF AND LOAD, JOIN KUBONE STREET, PROCEED INTO H.M PITJE STREET, TURN LEFT INTO TSOMO STREET DROP OFF AND LOAD, PROCEED TO BALEBOGENG CENTRE, DROP OFF AND LOAD.

RETURN BACK USING THE SAME ROUTES.

7.1.1.2 DENNEBOOM STATION MAIN TAXI RANK (Origin), NEW ROAD\B3 TEMPORARY ALLOCATED TAXI RANK (Destination) - GPTSHMATA1915(1001MY13743Y00052095)FROM DENNEBOOM STATION MAIN TAXI RANK LOAD, TURN LEFT INTO TSAMAYA ROAD, TURN RIGHT INTO MAKHUBELA STREET, DROP OFF AND LOAD, TURN LEFT INTO SHABANGU STREET, DROP OFF AND LOAD, TURN RIGHT INTO SIBANDA STREET, DROP OFF AND LOAD, PROCEED AND TURN RIGHT INTO MASEHLE STREET, DROP OFF AND LOAD, TURN RIGHT INTO KUBONE STREET, DROP OFF AND LOAD,

RETURN

FROM KUBONE STREET, PROCEED INTO MAKHUBELA STREET, DROP OFF AND LOAD, PROCEED AND TURN LEFT INTO TSAMAYA ROAD, DROP OFF AND LOAD, TURN RIGHT INTO DENNEBOOM STATION MAIN TAXI RANK.DROP OFF AND LOAD.

7.1.1.2 DENNEBOOM/MAMELODI EAST TAXI RANK (Origin), WATERKLOOF VIA HYPERAMA (INFORMALTAXI RANK) (Destination) - GPTSHMATA1917(1001MY1205O400052097)FROM DENNEBOOM/MAMELODI EAST TAXI RANK LOAD, PROCEED INTO MASAKHANE ROAD, DROP OFF AND LOAD PROCEED AND JOIN WATLOO ROAD, DROP OFF AND LOAD, PROCEED AND JOIN WATER MEYER STREET, DROP OFF AND LOAD, TURN LEFT INTO GLENWOOD ROAD, DROP OFF AND LOAD PROCEED AND TURN RIGHT INTO INGERSOL ROAD DROP OFF AND LOAD, PROCEED AND JOIN LOIS AVENUE DROP OFF AND LOAD, PROCEED STRAIGHT AND TURN RIGHT INTO HYPERAMA SHOPPING CENTRE DROP OFF AND LOAD.

RETURN BACK THE SAME ROUTE TO DENNEBOOM/ MAMELODI EAST TAXI RANK DROP OFF AND LOAD.

7.1.1.2 DENNEBOOM/MAMELODI EAST TAXI RANK (Origin), WATERKLOOF VIA LYNWOOD ROAD (BROOKLYN SHOPPING CENTRE) (Destination) - GPTSHMATA1918(1001MY1205O400052098)FROM DENNEBOOM/MAMELODI EAST TAXI RANK LOAD, PROCEED INTO MASAKHANE ROAD, PROCEED AND JOIN WATLOO ROAD, PROCEED AND JOIN WATER MEYER ROAD DROP OFF AND LOAD, PROCEED AND JOIN LYNBURG STREET DROP OFF AND LOAD, PROCEED AND TURN LEFT INTO GLENWOOD ROAD DROP OFF AND LOAD, TURN RIGHT INTO LYNWOOD ROAD DROP OFF AND LOAD, PROCEED STRAIGHT AND TURN LEFT INTO DUNCAN ROAD DROP OFF AND LOAD, TURN LEFT INTO CROWN STREET DROP OFF AND LOAD, PROCEED AND TURN RIGHT INTO BROOKLYN SHOPPING CENTRE DROP OFF AND LOAD.

RETURN BACK THE SAME ROUTE, DROP OFF AND LOAD.

7.1.1.2 DENNEBOOM/MAMELODI EAST TAXI RANK (Origin), ERASMUS KLOOF TAXI RANK (Destination) -GPTSHMATA1919(1001MY10011Q00052099)FROM DENNEBOOM/MAMELODI EAST TAXI RANK LOAD, PROCEED INTO MASAKHANE ROAD, TURN LEFT INTO SIMON VER MOOTEN ROAD DROP OFF AND LOAD, PROCEED STRAIGHT AND TURN LEFT INTO LYNWOOD ROAD DROP OFF AND LOAD, TURN RIGHT INTO HANS STRYDOM ROAD DROP OFF AND LOAD, PROCEED AND TURN LEFT INTO DELFY STREET DROP OFF AND LOAD, PROCEED AND TURN RIGHT INTO RUBEN STEIN ROAD DROP OFF AND LOAD, PROCEED STRAIGHT INTO ERASMUS KLOOF TAXI RANK DROP OFF AND LOAD.

RETURN BACK THE SAME ROUTE, AND DROPPING OFF AND LOAD.

7.1.1.2 DENNEBOOM/MAMELODI EAST TAXI RANK (Origin), SILVERLAKE TEMORARY ALLOCATED TAXI RANK (Destination) - GPTSHMATA1920(1001MY1000MM00052112)FROM DENNEBOOM/MAMELODI EAST TAXI RANK LOAD, PROCEED AND JOIN MASAKHANE ROAD, PROCEED AND JOIN SIMON VER MOOTEN ROAD DROP OFF AND LOAD, PROCEED AND TURN LEFT INTO LYNWOOD ROAD DROP OFF AND LOAD, PROCEED AND PASS HANSDRIJDOM ROAD, PROCEED STRAIGHT INTO SILVERLAKE TEMPORARY ALLOCATED TAXI RANK DROP OFF AND LOAD.

RETURN

FROM SILVERLAKE TEMPORARY ALLOCATED TAXI RANK LOAD, PROCEED AND JOIN LYNWOOD ROAD, PROCEED STRAIGHT AND TURN RIGHT INTO SIMON VER MOOTEN ROAD DROP OFF AND LOAD, PROCEED AND JOIN ZASAM STREET DROP OFF AND LOAD, PROCEED AND TURN RIGHT INTO MASAKHANE ROAD, PROCEED INTO DENNEBOOM/MAMELODI EAST TAXI RANK.

7.1.1.2 DENNEBOOM/MAMELODI EAST TAXI RANK (Origin), SILVERLAKE TEMORARY ALLOCATED TAXI RANK (Destination) - GPTSHMATA1920A1(1001MY1000MM00052113)FROM DENNEBOOM/MAMELODI EAST TAXI RANK LOAD, PROCEED INTO MASAKHANE ROAD, PROCEED AND JOIN SIMON VER MOOTEN ROAD DROP OFF AND LOAD, PROCEED AND TURN LEFT INTO OLD PRETORIA ROAD DROP OFF AND LOAD, PROCEED AND TURN RIGHT INTO LIBERTAS ROAD DROP OFF AND LOAD, PROCEED AND TURN LEFT INTO STELLENBERG ROAD DROP OFF AND LOAD, PROCEED AND PASS HANSDRIJDOM ROAD, PROCEED INTO TRADE CENTRE DROP OFF AND LOAD.

RETURN BACK THE SAME ROUTE, DROP OFF AND LOAD.

7.1.1.2 DENNEBOOM/MAMELODI EAST TAXI RANK (Origin), CONSTANTIA PARK TEMPORARY ALLOCATED TAXI RANK (Destination) - GPTSHMATA1921(1001MY1205OE00052114)FROM DENNEBOOM/MAMELODI EAST TAXI RANK LOAD, PROCEED AND JOIN MASAKHANE ROAD, PROCEED AND JOIN SIMON VER MOOTEN ROAD DROP OFF AND LOAD, PROCEED AND TURN RIGHT INTO LYNWOOD ROAD DROP OFF AND LOAD, PROCEED AND TURN LEFT INTO GENERAL LOUIS BOTHA AVENUE DROP OFF AND LOAD, PROCEED STRAIGHT AND TURN LEFT INTO ATTER BURY ROAD DROP OFF AND LOAD, PROCEED TURN RIGHT INTO WINDSOR DRIVE DROP OFF AND LOAD, PROCEED AND TURN RIGHT INTO JAQUELINE STREET DROP OFF AND LOAD, PROCEED TURN LEFT INTO SERENE STREET DROP OFF AND LOAD, PROCEED AND TURN LEFT INTO SERENE STREET DROP OFF AND LOAD, PROCEED AND TURN LEFT INTO ISIE SMUTS STREET DROP OFF AND LOAD, PROCEED AND TURN LEFT INTO DUVERNOY STREET DROP OFF AND LOAD, PROCEED STRAIGHT INTO CONSTANTIA PARK TEMPORARY ALLOCATED TAXI RANK DROP OFF AND LOAD.

RETURN BACK THE SAME ROUTE, DROP OFF AND LOAD.

7.1.1.2 DENNEBOOM/MAMELODI EAST TAXI RANK (Origin), ELARDUSPARK VIA MORELETA PARK TEMPORARY ALLOCATED TAXI RANK (Destination) - GPTSHMATA1922(1001MY1205MT00052115)FROM DENNEBOOM/MAMELODI EAST TAXI RANK LOAD, PROCEED AND JOIN MASAKHANE ROAD, PROCEED AND JOIN WATLOO ROAD, PROCEED AND JOIN WATER MEYER STREET DROP OFF AND LOAD, PROCEED AND TURN RIGHT INTO CUSSONIA STREET DROP OFF AND LOAD, PROCEED AND TURN LEFT INTO MEIRING NAUDE STREET DROP OFF AND LOAD, PROCEED AND CROSS LYNWOOD ROAD, PROCEED STRAIGHT INTO N1 SOUTH, PROCEED STRIAGHT AND TURN LEFT INTO DELMAS OFF RAMP, TURN RIGHT INTO ELARDUS PARK SHOPPING CENTRE DROP OFF AND LOAD.

RETURN BACK THE SAME ROUTE, DROP OFF AND LOAD.

7.1.1.2 DENNEBOOM/MAMELODI EAST TAXI RANK (Origin), WOODLOANDS/MORELETA EAST TEMPORARY ALLOCATED TAXI RANK (Destination) - GPTSHMATA1923(1001MY1205MW00052116)FROM DENNEBOOM/MAMELODI EAST TAXI RANK LOAD, PROCEED AND JOIN MASAKHANE ROAD, TURN LEFT INTO SIMON VER MOOTEN ROAD DROP OFF AND LOAD, PROCEED AND TURN LEFT INTO OLD PRETORIA ROAD DROP OFF AND LOAD, PROCEED TURN RIGHT INTO LIBERTAS ROAD DROP OFF AND LOAD, PROCEED TURN LEFT INTO STELLENBERG AVENUE DROP OFF AND LOAD, PROCEED AND TURN RIGHT INTO HANS STRYDOM ROAD DROP OFF AND LOAD, PROCEED AND TURN LEFT INTO OLYMPUS DRIVE DROP OFF AND LOAD, PROCEED AND JOIN DEVILLE BOIS MARVIL DRIVE DROP OFF AND LOAD, PROCEED STRAIGHT UPTO OLIVEWOOD CENTRE DROP OFF AND LOAD, PROCEED STRAIGHT UPTO ELARDUS PARK SHOPPING CENTRE DROP OFF AND LOAD.

RETURN BACK THE SAME ROUTE, DROP OFF AND LOAD.

7.1.1.3 DENNEBOOM/MAMELODI EAST TAXI RANK (Origin), ONBEKEND/WELBEKEND TEMPORARY ALLOCATED TAXI RANK (Destination) - GPTSHMATA1924(1001MY1205UD00052118)FROM DENNEBOOM/MAMELODI EAST TAXI RANK LOAD, PROCEED AND JOIN MASAKHANE ROAD, PROCEED AND JOIN SIMON VER MOOTEN ROAD DROP OFF AND LOAD, PROCEED AND TURN LEFT INTO LYWOOD ROAD DROP OFF AND LOAD, PROCEED AND TURN RIGHT INTO HANS STRYDOM ROAD DROP OFF AND LOAD, PROCEED AND TURN LEFT INTO GARSFONTEIN ROAD DROP OFF AND LOAD, PROCEED AND PASS PRETORIA EAST HOSPITAL DROP OFF AND LOAD, PASS WOODLANDS BOULEVARD, MOOIKLOOF, RIETFONTIEN, GROOTFONTEIN, TIERPOORT, PROCEED AND TURN LEFT INTO R25 TO BRONKHORSPRUIT, PROCEED AND TURN LEFT INTO M6(LYNWOOD ROAD) DROP OFF AND LOAD.

RETURN BACK THE SAME ROUTE, DROP OFF AND LOAD.

7.1.1.3 DENNEBOOM/MAMELODI EAST TAXI RANK (Origin), BROOKLYN TAXI RANK (Destination) -GPTSHMATA1925(1001MY1000L300052119)FROM DENNEBOOM/MAMELODI EAST TAXI RANK LOAD, PROCEED AND JOIN MASAKHANE ROAD, PROCEED AND JOIN SIMON VER MOOTEN ROAD DROP OFF AND LOAD, PROCEED AND TURN RIGHT INTO N4, TO PRETORIA, PROCEED AND TURN LEFT INTO GORDON ROAD DROP OFF AND LOAD, PROCEED AND JOIN DUNCAN ROAD DROP OFF AND LOAD, PROCEED UPTO BROOKLYN SHOPPING CENTRE TAXI RANK DROP OFF AND LOAD.

RETURN ROUTE:

FROM BROOKLYN SHOPPING CENTRE TAXI RANK LOAD, PROCEED INTO DUNCAN STREET, PROCEED AND TURN RIGHT INTO LYNWOOD ROAD DROP OFF AND LOAD, PROCEED AND TURN LEFT INTO LYNBURN ROAD DROP OFF AND LOAD, PROCEED TURN RIGHT INTO WATER MEYER STREET DROP OFF AND LOAD, PROCEED AND JOIN WATLOO ROAD, TURN LEFT INTO ZASM ROAD, PROCEED STRAIGHT INTO DENNEBOOM/MAMELODI EAST TAXI RANK.

7.1.1.3 DENNEBOOM/MAMELODI EAST TAXI RANK (Origin), CENTURION TAXI RANK (Destination) -GPTSHMATA1926(1001MY1001KT00052120)FROM DENNEBOOM/MAMELODI EAST MAIN TAXI RANK, LOAD, PROCEED INTO MASAKHANE ROAD, PROCEED INTO WATLOO ROAD, PROCEED INTO WATERMEYER ROAD, PROCEED AND TURN RIGHT INTO N4 WEST, PROCEED ANDD TURN LEFT INTO N1 SOUTH, PROCEED AND OFFRAMP LEFT INTO JOHN VOSTER DRIVE, PROCEED AND TURN RIGHT INTO LENCHEN AVENUE, TURN LEFT INTO SOUTH STREET, TURN LEFT INTO CENTURION MAIN TAXI RANK, OFFLOAD AND LOAD.

RETURN TRIP.

FROM CENTURION MAIN TAXI RANK, LOAD, TURN RIGHT INTO SOUTH STREET, PROCEED AND TURN RIGHT INTO HEUEEL STREET, PROCEED AND TURN LEFT INTO JOHN VOSTER DRIVE, PROCEED AND TURN LEFT INTO N1 NORTH, PROCEED AND TURN LEFT INTO N4 EAST, PROCEED AND TURN LEFT INTO WATERMEYER ROAD, PROCEED AINTO WATLOO ROAD, TURN LEFT INTO ZASM STREET, PROCEED AND TURN RIGHT INTO MASAKHANE ROAD, PROCEED AND ENTER DENNEBOOM STATION MAIN TAXI RANK, OFFLOAD AND LOAD, 7.1.1.3 DENNEBOOM/MAMELODI EAST TAXI RANK (Origin), MIDRAND/ALEXANDRA/SANDTON CITY (Destination) -GPTSHMATA1927(1001MY1001KO10052121)FROM DENNEBOOM/MAMELODI EAST MAIN TAXI RANK, LOAD, PROCEED INTO MASAKHANE ROAD, PROCEED INTO WATLOO ROAD, PROCEED STRAIGHT INTO WATERMEYER ROAD, PROCEED AND TURN RIGHT INTO N4 WEST, PROCEED AND TURN LEFT N1 SOUTH, PROCEED AND PASS CENTURION, PROCEED TURN LEFT INTO OLD JOHANNESBURG ROAD, PROCEED AND TURN RIGHT INTO BRAKFONTEIN ROAD, PROCEED AND TURN LEFT INTO OLD JOHANNESBURG ROAD. PROCEED AND TURN RIGHT INTO R562 WEST, TURN LEFT INTO NOORDWYK LEYER ROAD, PLROCEED AND TURN LEFT INTO VODACOM BOULEVARD, OFFLOAD ONLY, TURN BACK INTO BOULEVARD ROAD, PROCEED AND TURN LEFT INTO NOORDWYK LEYER ROAD, PROCEED AND TURN LEFT INTO NEW ROAD AVENUE PROCEED AND TURN RIGHT INTO OLD PRETORIA MAIN ROAD, PROCEED AND TURN LEFT INTO SUID STREET, PROCEED INTO MIDRAND TAXI RANK, OFFLOAD ONLY, TURN RIGHT INTO SUID STREET, TURN LEFT INTO OLD PRETORIA MAIN ROAD, PROCEED AND TURN RIGHT INTO ALLENDALE ROAD, TURN LEFT MI SOUTH, PROCEED AND OFFRAMP LEFT INTO WOODMEAD ROAD, PROCEED AND TURN LEFT INTO WOODMEAD DRIVE, PROCEED AND TURN RIGHT INTO PRETORIA MAIN ROAD, PROCEED AND TURN LEFT INTO WATT AVENUE, PROCEED AND TURN LEFT INTO THIRD AVENUE, PROCEED INTO ALEXANDER MAIN TAXI RANK, OFFLOAD ONLY, PROCEED AND TURN RIGHT INTO THIRD AVENUE, PROCEED AND TURN LEFT INTO OLD PRETORIA MAIN ROAD, PROCEED AND TURN RIGHT INTO M85 (ARTRIGHT DRIVE), PROCEED AND TURN LEFT INTO KATHERINE AVENUE, TURN RIGHT SANDTON CITY MAIN TAXI RANK, OFFLOAD AND LOAD.

RETURN BACK USING SAME ROUTE.

7.1.1.3 DENNEBOOM/MAMELODI EAST TAXI RANK (Origin), HAMMANSKRAAL/KOPANONG MAIN TAXI RANK (Destination) - GPTSHMATA1928(1001MY1001N100052122)FROM DENNEBOOM STATION MAIN TAXI RANK, LOAD, TURN LEFT INTO TSAMAYA ROAD, PROCEED STRAIGHT INTO STORMVOEL STREET, PROCEED AND TURN RIGHT INTO N1 NORTH, PROCEED TURN LEFT AT WALLMANSTHAL OFF RAMP, TURN RIGHT INTO R101 NORTH, PROCEED AND CROSS DOUGLAS ROAD, PROCEED AND TURN LEFT INTO HAMMANSKRAAL/KOPANONG MAIN TAXI RANK.

FROM HAMMANSKRAAL KOPANONG MAIN TAXI RANK, LOAD, TURN RIGHT INTO HERMAN STREET, TURN RIGHT INTO R101, TURN LEFT TOWARDS WALLMANSTHAL ROAD, PROCEED AND TURN RIGHT INTO N1 SOUTH, PROCEED AND TURN LEFT INTO STORMVOEL/MAMELODI OFF RAMP, PROCEED AND TURN LEFT STORMVOEL ROAD, PROCEED AND TURN RIGHT INTO MASAKHANE ROAD, TURN RIGHT INTO ZASM STREET, PROCEE INTO DENNEBOOM MAIN TAXI RANK. OFFLOAD AND LOAD

7.1.1.3 DENNEBOOM STATION MAIN TAXI RANK (Origin), EKANGALA TEMPORARY ALLOCATED TAXI RANK (Destination) - GPTSHMATA1929(1001MY1201D410052123)FROM DENNEBOOM STATION LOAD, TURN RIGHT INTO TSAMAYA ROAD, PROCEED AND TURN LEFT INTO BAVIAAN ROAD,PROCEED AND RIGHT INTO CULLINAN ROAD, PROCEED AND PASS CULLINAN SHOPPING CENTRE, PROCEED AND TURN LEFT INTO BRONKORSPRUIT ROAD, PROCEED AND TURN RIGHT INTO EKANGALA TAXI RANK, OFFLOAD AND LOAD.

RETURN SAME ROUTE

7.1.1.3 DENNEBOOM/MAMELODI EAST TAXI RANK (Origin), WONDERBOOM STATION/WONDERPARK/ROSSLYN (Destination) - GPTSHMATA1931(1001MY1000N800052124)FROM DENNEBOOM/MAMELODI EAST TAXI RANK LOAD, INTO TSAMAYA ROAD PROCEED AND JOIN STORMVOEL PROCEED TURN RIGHT INTO N1 TO PIETERSBURG PROCEED TURN LEFT INTO ZAMBESI DRIVE PROCEED PASS KOLONADE, SINOVILLE PROCEED AND TURN RIGHT INTO LAVENDER ROAD, TURN LEFT INTO ONDERSTEPOORT ROAD TURN LEFT INTO M1 TO PRETORIA PROCEED UPTO WONDERBOOM STATION DROP OFF AND LOAD, TURN RIGHT INTO RACHEL DE BEER STREET PROCEED PASS THERESA PARK DROP OFF, PROCEED ON RACHEL DE BEER, PROCEED AND JOIN BRITS ROAD, CROSS OVER (R80) MABOPANE HIGHWAY TURN RIGHT INTO HEINRICH AVENUE TURN RIGHT INTO WONDERPARK SHOPPING CENTRE DROP OFF AND LOAD, FROM WONDERPARK SHOPPING CENTRE TURN LEFT INTO HEINRICH AVENUE TURN LEFT INTO BRITS ROAD PROCEED AND TURN LEFT INTO R80 MABOPANE HIGHWAY PROCEED UNTIL AT ROSSLYN OFF RAMP TURN LEFT INTO BRITS ROAD PROCEED AND JOIN ROSSLYN ROAD INTO ROSSLYN SHOPPING CENTRE DROP OFF AND LOAD,

RETURN BACK SAME ROUTE TO WONDERBOOM STATION, TURN RIGHT INTO ONDERSTEPOORT ROAD PROCEED AND TURN RIGHT INTO LAVENDER ROAD PROCEED AND TURN LEFT INTO ZAMBESI ROAD PROCEED, PASS SINOVILLE, PASS KOLONADE PROCEED AND TURN RIGHT INTO N1 SOUTH PROCEED AND TURN LEFT INTO STORNVOEL / MAMELODI OFF RAMP PROCEED AND TURN LEFT STORMVOEL ROAD TURN RIGHT INTO MASAKHANE ROAD TURN RIGHT INTO ZASM STREET, TURN RIGHT INTO DENNEBOOM STATION DROP OFF.

7.1.1.3 DENNEBOOM/MAMELODI EAST TAXI RANK (Origin), WONDERBOOM STATION/WONDERPARK/ROSSLYN (Destination) - GPTSHMATA1931A1(1001MY1000N900052125)FROM DENNEBOOM/MAMELODI EAST TAXI RANK LOAD, INTO TSAMAYA ROAD PROCEED AND JOIN STORMVOEL PROCEED TURN RIGHT INTO N1 TO PIETERSBURG PROCEED TURN LEFT INTO ZAMBESI DRIVE PROCEED PASS KOLONADE, SINOVILLE PROCEED AND TURN RIGHT INTO LAVENDER ROAD, TURN LEFT INTO ONDERSTEPOORT, PROCEED AND PASS AKASIA, PROCEED AND JOIN BRITS ROAD PROCEED AND JOIN ROSSELYN ROAD, PROCEED STRAIGHT INTO ROSSLYN TAXI RANK DROP OFF AND LOAD.

RETURN BACK THE SAME ROUTE. DROP OFF AND LOAD.

7.1.1.3 DENNEBOOM/MAMELODI EAST TAXI RANK (Origin), TEMBISA OAKMOOR TAXI RANK (Destination) -GPTSHMATA1932(1001MY1001MK10052126)FROM DENNEBOOM/MAMELODI EAST TAXI RANK LOAD, PROCEED AND JOIN MASAKHANE ROAD, PROCEED AND JOIN WATLOO ROAD, PROCEED AND JOIN WATER MEYER ROAD, TURN RIGHT INTO N4 WEST, PROCEED AND TURN LEFT INTO N1 SOUTH, PROCEED TURN LEFT INTO JAN SMUTS OFF RAMP (R21) PROCEED AND TURN LEFT INTO OLIFANTSFONTEIN OFF RAMP, TURN RIGHT OLD KEMPTON PARK ROAD DROP OFF, PROCEED STRAIGHT AND TURN LEFT INTO OLD KEMPTON PARK DROP OFF ROAD, TURN RIGHT INTO TEMBISA SOUTH ROAD DROP OFF, PROCEED AND TURN LEFT INTO BRIAN MAZIBUKO STREET DROP OFF, PROCEED STRAIGHT INTO TEMBISA OAKMOOR TAXI RANK DROP OFF AND LOAD.

RETURN BACK THE SAME ROUTE.

7.1.1.3 DENNEBOOM/MAMELODI EAST TAXI RANK (Origin), TEMBISA OAKMOOR TAXI RANK (Destination) -GPTSHMATA1932A1(1001MY1001MK10052127)FROM DENNEBOOM/MAMELODI EAST TAXI RANK LOAD, PROCEED AND JOIN MASAKHANE ROAD, PROCEED AND JOIN WATLOO ROAD, PROCEED AND JOIN WATER MEYER ROAD, TURN RIGHT INTO N4 WEST, PROCEED AND TURN LEFT INTO N1 SOUTH, PROCEED TURN LEFT INTO BOTHA AVENUE, DROP OFF AT IRENE STATION, PROCEED AND JOIN IRENE ROAD, PROCEED STRAIGHT UNTIL AT OLIFANTS FONTEIN ROAD DROP OFF, PROCEED AND PASS TEMBISA HOSPITAL DROP OFF, PROCEED AND JOIN BRIAN MAZIBUKO STREET, PROCEED STRAIGHT INTO TEMBISA OAKMOOR TAXI RANK DROP OFF AND LOAD.

RETURN BACK THE SAME ROUTE.

7.1.1.4 DENNEBOOM STATION MAIN TAXI RANK (Origin), DENNILTON MAIN TAXI RANK* (Destination) -GPSTH(MATA)1933 (1001MY10020G00170533)FROM DENNEBOOM/ MAMELODI EAST TAXI RANK LOAD, TURN RIGHT INTO TSAMAYA ROAD, PROCEED AND TURN LEFT INTO BAVIAAN ROAD, PROCEED STRAIGHT AND JOIN MOLOTO, PROCEED AND PASS MOLOTO VILLAGE, PROCEED AND TURN LEFT INTO KWAMHLANGA TAXI RANK, OFF LOAD AND RETURN BACK TO MOLOTO ROAD, PROCEED AND TURN RIGHT INTO DENNILTON ROAD, PROCEED AND OFFF LOAD AT MOTHETSI SHOPPING CENTER, PHILADELPHIA HOSPITAL, TURN RIGHT INTO VERINA ROAD, TURN LEFT INTO DENNILTON TAXI RANK, OFFLOAD AND LOAD.

RETURN BACK SAME ROUTE TO DENNEBOOM /MAMELODI EAST TAXI RANK.

- 7.1.1.4 DENNEBOOM STATION MAIN TAXI RANK (Origin), Gapamadi (Greater Groblersdal Rural) (Destination) -GPSTH(MATA)1934 (1001MY52096L10170534)DENNEBOOM /MAMELODI EAST TAXI RANK. GA-GAPANE MAIN TAXI RANK FROM DENNEBOOM/MAMELODI EAST TAXI RANK, LOAD, TURN LEFT INTO TSAMAYA ROAD, PROCEED STRAIGHT AND JOIN STORMVOEL ROAD, TURN RIGHT INTO N1 NORTH, OFFRAMP INTO TZANEEN ROAD, PROCEED AND PASS PIETERSBURG, TURN RIGHT INTO SOLOMON DALE ROAD, PROCEED AND PASS MOEKETSI RAILWAY STATION, JOIN DUIWELKLOOF ROAD, TURN LEFT INTO MODJADJI DRIVE, TURN LEFT INTO GA-KGAPANE MAIN TAXI RANK. OFF-LOAD AND LOAD. RETURN BACK SAME ROUTE TO DENNEBOOM /MAMELODI EAST TAXI RANK.
- 7.1.1.4 DENNEBOOM/MAMELODI MAIN TAXI RANK (Origin), CENTURION TAXI RANK (Destination) -

GPTSH(MATA)1935(1001P91001KT00170561)ALTERNATIVE: From N1 turn left into Rigel Avenue, turn right into Rigel Avenue proceed straight and turn left into Nepture street proceed and turn left into Orion street and turn right into Muskejaad street proceed turn right into Cliff street proceed into Skilpal street proceed and turn left into Elephant street proceed and turn left into Cliff street.

Proceed and off rand into Delmas Road turn right into Hans strydom proceed and join M10 Sunderland Ridge turn left into Kruger Avenue turn right into Hofmeyer turn left into Botha Avenue proceed and turn right into M19 Cantonment Road.

Proceed and join Rabie proceed and turn left into Jean Avenue proceed and turn right into Hendrick Verwoed Avenue. Proceed and turn left into Embarkment road proceed and turn right into Gordon Hood and turn left into Heuwel Avenue proceed and turn right into Mike Crawford street proceed into Centurion taxi rank. RETURN ROUTE FROM CENTURION TO MAMELODI

Nellmapius to John Voster.

From Centurion main taxi rank proceed and turn right into South street proceed and turn right into Heuwel street proceed and turn left into John Voster proceed and turn left into Nellmapius road proceed straight pass R21 proceed and turn left into Delmas Road proceed and turn right into N1 north proceed and join N4 proceed and turn left into Water Meyer proceed and join Watloo Road proceed and turn right into Tsamaya Road, proceed and turn right into Denneboom main taxi rank.

7.1.1.4 Silverton (Old Pretoria Rd) (Origin), EASTLYN PLAZA MAIN TAXI RANK (Destination) -

GPTSH(MATA)1936(1000PH1001TZ00170565)From Silverton station on Moreleta street proceed straight towards west turn right into Dykor street proceed straight, turn left into Stormvoel street proceed straight turn right into Malgas road and turn left into East Lynn taxi rank. Drop off and load all the way.

B. From Silverton station on Moreleta street towards west proceed straight turn right into Cresswell street proceed turn left into koedoespoort street proceed straight into Baviaanspoort road and turn left into Malgas street and turn left into East Lynn taxi tank. Drop off and load all the way.

7.1.1.4 Silverton (Old Pretoria Rd) (Origin), Silverton (Old Pretoria Rd) (Destination) -

GPTSH(MATA)1937(1000PH1000PH00170570)FROM SILVERTON RAILWAY STATION TO AROUND SILVERTON AREA

From Silverton station on Moreleta street towards west proceed straight turn left into Cresswell street proceed turn right into Pretoria Road proceed straight turn left into Cussonia street proceed straight turn left into Onida street proceed join Fakkel street proceed straight turn left into Moreleta street to Silverton station load and off load. Drop off and load all the wav

B. From Silverton station on Moreleta street toward west into Dykor street proceed straight turn left into Pretoria street proceed and turn right into Fakkel street proceed and turn left into President street proceed straight turn left into Van wyk street proceed straight turn left into Jansmyn street proceed and turn right into Fountain street proceed turn left into Moreleta street. Proceed up to Silverton station informal taxi rank, drop off and load all the way.

7.1.1.4 DENNEBOOM\MAMELODI MAIN TAXI RANK (Origin), DE LA REY (Lyttleton Manor) (Destination) -GPTSH(MATA)1938(1001P91372YD00170574)ALTERNATIVE

From Denneboom - Simon Ver Mooten turn left proceed - drop and load on corner Hans Strydom (M10) and R104 (Bronkhorstpruit) proceed straight drop and load into Mooiplaas A.H. proceed into Pienaarspoort A.H. area drop and load proceed and turn right on R515 (R25) Kempton park.

Proceed into Bapsfontein A.H. Road. Proceed drop & load in Donkerhoek A.H. area proceed drop/load in Boschkop A.H. area proceed drop/load in Kanana informal settlement area.

Proceed and turn left into R25 drop/load on Rietfontein A.H. area proceed drop/load in Dorstfontein A.H. area proceed drop/load in Vaalbank A.H. area. Proceed and turn left into Dela Ray street proceed turn right into Lamhan street informal taxi rank.

Return the same route drop off and load all the way.

RETURN ROUTE

From Onbekend informal taxi rank proceed straight on R25 Bronkhorstpruit Road proceed and pass corner M6 and R25 informal taxi rank proceed on R25 north and turn left into R515 (R25) proceed and turn left into R104 proceed and turn right into Hans Strydom proceed into Mamelodi East taxi rank drop off and load all the way.

7.1.1.4 DENNEBOOM/MAMELODI EAST TAXI RANK (Origin), SOSHANGUVE (SOSHANGUVE) (Destination) -

GPTSH(MATA)1936A(1001QA1000MW00170899)From Denneboom Taxi Rank in Mamelodi via Stormvoel Road into N1 High way join to Bakwena Platinum Road- join Mabopane High Way (R80) - join Commissioner Street- proceed and turn right into Buitekant Street - proceed and turn left into Rietgat Taxi Rank and back to Mamelodi using the same route off loading only

From Rietgat Taxi rank in Soshanguve- turn right into Buitekant Street- proceed into Commissioner Street - join Mabopane High Way (R80) join Bakwena Platinum Road join N1 High Way into Stormvoel Road turn right into Denneboom Taxi rank off loading only and return back to Soshanguye using the same route. ALTERNATIVE ROUTE

From Denneboom Taxi Rank in Mamelodi turn left into Stormvoel road, proceed with Stormvoel road, turn right into N1 Pietersburg High Way proceed and turn left into Walmanstal R163 road proceed and turn right into Hammanskraal R101 road, turn right into Rooival R101 road proceed and turn right into Soutpans M35 road, proceed and turn left into Soshanguve road and turn right into Commissioner road proceed and turn right into Buitekant Street proceed and turn left into Rietgat Taxi Rank in Soshanguve and return using the same route(back to denneboom taxi rank) in Mamelodi.

- 7.1.1.4 MAMELODI EAST TEMPORARY ALLOCATED TAXI RANK (Origin), ROSSLYN MAIN TAXI RANK (Destination) -GPTSH(MATA)1931A1(10024D1001Q600170903)From Mamelodi East informal Taxi Rank join Baviaan Road proceed and turn left into Zambezi/ cullinan Road proceed, drop and load at Baviaanspoort, kameeldrift, Zambezi Shopping mall, kolonade, Sinoville proceed and turn right into Lavender road, turn left into Onderstepoort, proceed and pass Akasia proceed and join Brits Road proceed and join Rosslyn road proceed and turn left into Rosslyn Shopping Centre proceed and turn left into Rosslyn Taxi Rank drop and load all the way.
- 7.1.1.4 DENNEBOOM STATION MAIN TAXI RANK (Origin), NELLMAPIUS\EXT1,2,3,4 (Destination) -GPTSHMATA1916(1001MY1001PO00052312)FROM DENNEBOOM STATION MAIN TAXI RANK .TURN LEFT INTO MASAKHANE ROAD, JOIN SIMON VERMOOTEN ROAD, DROP OFF AND LOAD, TURN LEFT INTO PRETORIA ROAD, TURN LEFT INTO LOV DRIVE AVENUE INTO NELLMAPIUS. DROP OFF AND LOAD.

RETURN BACK THE SAME ROUTES.

7.1.1.4 DENNEBOOM/MAMELODI EAST TAXI RANK (Origin), Cullinan (Oak Ave & R513) (Destination) -GPTSH(MATA)1930(1001QA1000Q210120460)FROM DENNEBOOM/ MAMELODI EAST TAXI RANK LOAD, TURN RIGHT INTO TSAMAYA ROAD, PROCEED AND TURN LEFT INTO BAVIAAN ROAD, PROCEED AND RIGHT INTO CULLINAN ROAD, PROCEED STRAIGHT INTO CULLINAN SHOPPING CENTRE DROP OFF AND LOAD, AND RETURN BACK SAME ROUTE TO DENNEBOOM /MAMELODI EAST TAXI RANK.

- 7.2.) Current List of Routes
- 7.2.1.) Minibus taxi-type service
- 7.2.1.1. DENNEBOOM/MAMELODI EAST TAXI RANK (Origin), Cullinan (Oak Ave & R513) (Destination) -GPTSH(MATA)1930(1001QA1000Q210120460)FROM DENNEBOOM/ MAMELODI EAST TAXI RANK LOAD, TURN RIGHT INTO TSAMAYA ROAD, PROCEED AND TURN LEFT INTO BAVIAAN ROAD, PROCEED AND RIGHT INTO CULLINAN ROAD, PROCEED STRAIGHT INTO CULLINAN SHOPPING CENTRE DROP OFF AND LOAD, AND RETURN BACK SAME ROUTE TO DENNEBOOM /MAMELODI EAST TAXI RANK.
- 7.2.1.2. DENNEBOOM STATION MAIN TAXI RANK (Origin), PRETORIA BLOED STREET MAIN TAXI RANK (Destination) -GPTSHMATA1901(1001MY1001OL00052037)FROM DENNEBOOM/MAMELODI EAST TAXI RANK, LOAD, TURN LEFT INTO TSAMAYA ROAD,PROCEED TO WATLOO ROAD, TURN RIGHT INTO OLD PRETORIA ROAD, PROCEED INTO CHURCH STREET, PROCEED AND TURN LEFT INTO PRINSLOO STREET,TURN RIGHT INTO PRETORIUS STREET, TURN RIGHT INTO VANDER WALT STREET, PROCEED AND TURN RIGHT INTO BLOED STREET TAXI RANK, OFFLOAD AND LOAD. OFFLOAD AND LOAD ALL THE WAY.

RETURN ROUTE:

FROM BLOED STREET MAIN TAXI RANK, LOAD, TURN RIGHT INTO PRINSLOO STREET, PROCEED AND TURN LEFT INTO VERMELEUN STREET, PROCEED INTO CHURCH STREET, PROCEED TO OLD PRETORIA ROAD, PROCEED AND TURN LEFT INTO WATLOO ROAD, TURN INTO ZASM STREET, TURN INTO MASAKHANE ROAD, PROCEED AND ENTER DENNEBOOM/ MAMELODI EAST TAXI RANK, OFFLOAD AND LOAD ALL THE WAY.

7.2.1.3. DENNEBOOM/MAMELODI EAST TAXI RANK (Origin), TEMBISA OAKMOOR TAXI RANK (Destination) -GPTSHMATA1932A1(1001MY1001MK10052127)FROM DENNEBOOM/MAMELODI EAST TAXI RANK LOAD, PROCEED AND JOIN MASAKHANE ROAD, PROCEED AND JOIN WATLOO ROAD, PROCEED AND JOIN WATER MEYER ROAD, TURN RIGHT INTO N4 WEST, PROCEED AND TURN LEFT INTO N1 SOUTH, PROCEED TURN LEFT INTO BOTHA AVENUE, DROP OFF AT IRENE STATION, PROCEED AND JOIN IRENE ROAD, PROCEED STRAIGHT UNTIL AT OLIFANTS FONTEIN ROAD DROP OFF, PROCEED AND PASS TEMBISA HOSPITAL DROP OFF, PROCEED AND JOIN BRIAN MAZIBUKO STREET, PROCEED STRAIGHT INTO TEMBISA OAKMOOR TAXI RANK DROP OFF AND LOAD.

RETURN BACK THE SAME ROUTE.

7.2.1.4. DENNEBOOM STATION MAIN TAXI RANK (Origin), NELLMAPIUS\EXT1,2,3,4 (Destination) -GPTSHMATA1916(1001MY1001PO00052312)FROM DENNEBOOM STATION MAIN TAXI RANK .TURN LEFT INTO MASAKHANE ROAD,JOIN SIMON VERMOOTEN ROAD,DROP OFF AND LOAD,TURN LEFT INTO PRETORIA ROAD,TURN LEFT INTO LOV DRIVE AVENUE INTO NELLMAPIUS. DROP OFF AND LOAD.

RETURN BACK THE SAME ROUTES.

7.2.1.5. DENNEBOOM/MAMELODI EAST TAXI RANK (Origin), WONDERBOOM STATION/WONDERPARK/ROSSLYN (Destination) - GPTSHMATA1931A1(1001MY1000N900052125)FROM DENNEBOOM/MAMELODI EAST TAXI RANK LOAD, INTO TSAMAYA ROAD PROCEED AND JOIN STORMVOEL PROCEED TURN RIGHT INTO N1 TO PIETERSBURG PROCEED TURN LEFT INTO ZAMBESI DRIVE PROCEED PASS KOLONADE, SINOVILLE PROCEED AND TURN RIGHT INTO LAVENDER ROAD, TURN LEFT INTO ONDERSTEPOORT, PROCEED AND PASS AKASIA, PROCEED AND JOIN BRITS ROAD PROCEED AND JOIN ROSSELYN ROAD, PROCEED STRAIGHT INTO ROSSLYN TAXI RANK DROP OFF AND LOAD.

RETURN BACK THE SAME ROUTE. DROP OFF AND LOAD.

7.2.1.6. DENNEBOOM/MAMELODI EAST TAXI RANK (Origin), TEMBISA OAKMOOR TAXI RANK (Destination) -GPTSHMATA1932(1001MY1001MK10052126)FROM DENNEBOOM/MAMELODI EAST TAXI RANK LOAD, PROCEED AND JOIN MASAKHANE ROAD, PROCEED AND JOIN WATLOO ROAD, PROCEED AND JOIN WATER MEYER ROAD, TURN RIGHT INTO N4 WEST, PROCEED AND TURN LEFT INTO N1 SOUTH, PROCEED TURN LEFT INTO JAN SMUTS OFF RAMP (R21) PROCEED AND TURN LEFT INTO OLIFANTSFONTEIN OFF RAMP, TURN RIGHT OLD KEMPTON PARK ROAD DROP OFF, PROCEED STRAIGHT AND TURN LEFT INTO OLD KEMPTON PARK DROP OFF ROAD, TURN RIGHT INTO TEMBISA SOUTH ROAD DROP OFF, PROCEED AND TURN LEFT INTO BRIAN MAZIBUKO STREET DROP OFF, PROCEED STRAIGHT INTO TEMBISA OAKMOOR TAXI RANK DROP OFF AND LOAD. RETURN BACK THE SAME ROUTE.

7.2.1.7. DENNEBOOM/MAMELODI EAST TAXI RANK (Origin), WONDERBOOM STATION/WONDERPARK/ROSSLYN (Destination) - GPTSHMATA1931(1001MY1000N800052124)FROM DENNEBOOM/MAMELODI EAST TAXI RANK LOAD, INTO TSAMAYA ROAD PROCEED AND JOIN STORMVOEL PROCEED TURN RIGHT INTO N1 TO PIETERSBURG PROCEED TURN LEFT INTO ZAMBESI DRIVE PROCEED PASS KOLONADE, SINOVILLE PROCEED AND TURN RIGHT INTO LAVENDER ROAD, TURN LEFT INTO ONDERSTEPOORT ROAD TURN LEFT INTO M1 TO PRETORIA PROCEED UPTO WONDERBOOM STATION DROP OFF AND LOAD, TURN RIGHT INTO RACHEL DE BEER STREET PROCEED PASS THERESA PARK DROP OFF, PROCEED ON RACHEL DE BEER, PROCEED AND JOIN BRITS ROAD, CROSS OVER (R80) MABOPANE HIGHWAY TURN RIGHT INTO HEINRICH AVENUE TURN RIGHT INTO WONDERPARK SHOPPING CENTRE DROP OFF AND LOAD, FROM WONDERPARK SHOPPING CENTRE TURN LEFT INTO HEINRICH AVENUE TURN LEFT INTO BRITS ROAD PROCEED AND TURN LEFT INTO R80 MABOPANE HIGHWAY PROCEED UNTIL AT ROSSLYN OFF RAMP TURN LEFT INTO BRITS ROAD PROCEED AND JOIN ROSSLYN ROAD INTO ROSSLYN SHOPPING CENTRE DROP OFF AND LOAD,

RETURN BACK SAME ROUTE TO WONDERBOOM STATION, TURN RIGHT INTO ONDERSTEPOORT ROAD PROCEED AND TURN RIGHT INTO LAVENDER ROAD PROCEED AND TURN LEFT INTO ZAMBESI ROAD PROCEED, PASS SINOVILLE, PASS KOLONADE PROCEED AND TURN RIGHT INTO N1 SOUTH PROCEED AND TURN LEFT INTO STORNVOEL / MAMELODI OFF RAMP PROCEED AND TURN LEFT STORMVOEL ROAD TURN RIGHT INTO MASAKHANE ROAD TURN RIGHT INTO ZASM STREET, TURN RIGHT INTO DENNEBOOM STATION DROP OFF.

7.2.1.8. DENNEBOOM/MAMELODI EAST TAXI RANK (Origin), HAMMANSKRAAL/KOPANONG MAIN TAXI RANK (Destination) - GPTSHMATA1928(1001MY1001N100052122)FROM DENNEBOOM STATION MAIN TAXI RANK, LOAD, TURN LEFT INTO TSAMAYA ROAD, PROCEED STRAIGHT INTO STORMVOEL STREET, PROCEED AND TURN RIGHT INTO N1 NORTH, PROCEED TURN LEFT AT WALLMANSTHAL OFF RAMP, TURN RIGHT INTO R101 NORTH, PROCEED AND CROSS DOUGLAS ROAD, PROCEED AND TURN LEFT INTO HAMMANSKRAAL/KOPANONG MAIN TAXI RANK.

FROM HAMMANSKRAAL KOPANONG MAIN TAXI RANK, LOAD, TURN RIGHT INTO HERMAN STREET, TURN RIGHT INTO R101, TURN LEFT TOWARDS WALLMANSTHAL ROAD, PROCEED AND TURN RIGHT INTO N1 SOUTH, PROCEED AND TURN LEFT INTO STORMVOEL/MAMELODI OFF RAMP, PROCEED AND TURN LEFT STORMVOEL ROAD, PROCEED AND TURN RIGHT INTO MASAKHANE ROAD, TURN RIGHT INTO ZASM STREET, PROCEE INTO DENNEBOOM MAIN TAXI RANK. OFFLOAD AND LOAD

7.2.1.9. DENNEBOOM/MAMELODI EAST TAXI RANK (Origin), CENTURION TAXI RANK (Destination) -GPTSHMATA1926(1001MY1001KT00052120)FROM DENNEBOOM/MAMELODI EAST MAIN TAXI RANK, LOAD, PROCEED INTO MASAKHANE ROAD, PROCEED INTO WATLOO ROAD, PROCEED INTO WATERMEYER ROAD, PROCEED AND TURN RIGHT INTO N4 WEST, PROCEED ANDD TURN LEFT INTO N1 SOUTH, PROCEED AND OFFRAMP LEFT INTO JOHN VOSTER DRIVE, PROCEED AND TURN RIGHT INTO LENCHEN AVENUE, TURN LEFT INTO SOUTH STREET, TURN LEFT INTO CENTURION MAIN TAXI RANK, OFFLOAD AND LOAD.

RETURN TRIP.

FROM CENTURION MAIN TAXI RANK, LOAD, TURN RIGHT INTO SOUTH STREET, PROCEED AND TURN RIGHT INTO HEUEEL STREET, PROCEED AND TURN LEFT INTO JOHN VOSTER DRIVE, PROCEED AND TURN LEFT INTO N1 NORTH, PROCEED AND TURN LEFT INTO N4 EAST, PROCEED AND TURN LEFT INTO WATERMEYER ROAD, PROCEED AINTO WATLOO ROAD, TURN LEFT INTO ZASM STREET, PROCEED AND TURN RIGHT INTO MASAKHANE ROAD, PROCEED AND ENTER DENNEBOOM STATION MAIN TAXI RANK, OFFLOAD AND LOAD,

7.2.1.1 DENNEBOOM/MAMELODI EAST TAXI RANK (Origin), MIDRAND/ALEXANDRA/SANDTON CITY (Destination) -GPTSHMATA1927(1001MY1001KO10052121)FROM DENNEBOOM/MAMELODI EAST MAIN TAXI RANK, LOAD, PROCEED INTO MASAKHANE ROAD, PROCEED INTO WATLOO ROAD, PROCEED STRAIGHT INTO WATERMEYER ROAD, PROCEED AND TURN RIGHT INTO N4 WEST, PROCEED AND TURN LEFT N1 SOUTH, PROCEED AND PASS CENTURION, PROCEED TURN LEFT INTO OLD JOHANNESBURG ROAD, PROCEED AND TURN RIGHT INTO BRAKFONTEIN ROAD, PROCEED AND TURN LEFT INTO OLD JOHANNESBURG ROAD, PROCEED AND TURN RIGHT INTO R562 WEST, TURN LEFT INTO NOORDWYK LEYER ROAD, PLROCEED AND TURN LEFT INTO VODACOM BOULEVARD, OFFLOAD ONLY, TURN BACK INTO BOULEVARD ROAD, PROCEED AND TURN LEFT INTO NOORDWYK LEYER ROAD, PROCEED AND TURN LEFT INTO NEW ROAD AVENUE, PROCEED AND TURN RIGHT INTO OLD PRETORIA MAIN ROAD, PROCEED AND TURN LEFT INTO SUID STREET, PROCEED INTO MIDRAND TAXI RANK, OFFLOAD ONLY, TURN RIGHT INTO SUID STREET, TURN LEFT INTO OLD PRETORIA MAIN ROAD, PROCEED AND TURN RIGHT INTO ALLENDALE ROAD, TURN LEFT INTO SUID STREET, PROCEED AND OFFRAMP LEFT INTO WOODMEAD ROAD, PROCEED AND TURN LEFT INTO SUID STREET, TURN LEFT INTO OLD PRETORIA MAIN ROAD, PROCEED AND TURN RIGHT INTO ALLENDALE ROAD, TURN LEFT INTO SUID STREET, PROCEED AND OFFRAMP LEFT INTO WOODMEAD ROAD, PROCEED AND TURN LEFT INTO SUID STREET, PROCEED AND TURN RIGHT INTO WOODMEAD ROAD, PROCEED AND TURN LEFT INTO SUID STREET, PROCEED AND TAXI RANK, OFFLOAD ONLY, TURN RIGHT INTO SUID STREET, TURN LEFT INTO OLD PRETORIA MAIN ROAD, PROCEED AND TURN RIGHT INTO ALLENDALE ROAD, TURN LEFT INTO WOODMEAD DRIVE, PROCEED AND TURN RIGHT INTO PRETORIA MAIN ROAD, PROCEED AND TURN LEFT INTO WATT AVENUE, PROCEED AND TURN LEFT INTO THIRD AVENUE, PROCEED INTO ALEXANDER MAIN TAXI RANK, OFFLOAD ONLY, PROCEED AND TURN RIGHT INTO THIRD AVENUE, PROCEED AND TURN LEFT INTO OLD PRETORIA MAIN ROAD, PROCEED AND TURN RIGHT INTO M85 (ARTRIGHT DRIVE), PROCEED AND TURN LEFT INTO KATHERINE AVENUE, TURN RIGHT SANDTON CITY MAIN TAXI RANK, OFFLOAD AND LOAD.

RETURN BACK USING SAME ROUTE.

7.2.1.1 DENNEBOOM/MAMELODI EAST TAXI RANK (Origin), ONBEKEND/WELBEKEND TEMPORARY ALLOCATED TAXI RANK (Destination) - GPTSHMATA1924(1001MY1205UD00052118)FROM DENNEBOOM/MAMELODI EAST TAXI RANK LOAD, PROCEED AND JOIN MASAKHANE ROAD, PROCEED AND JOIN SIMON VER MOOTEN ROAD DROP OFF AND LOAD, PROCEED AND TURN LEFT INTO LYWOOD ROAD DROP OFF AND LOAD, PROCEED AND TURN RIGHT INTO HANS STRYDOM ROAD DROP OFF AND LOAD, PROCEED AND TURN LEFT INTO GARSFONTEIN ROAD DROP OFF AND LOAD, PROCEED AND PASS PRETORIA EAST HOSPITAL DROP OFF AND LOAD, PASS WOODLANDS BOULEVARD, MOOIKLOOF, RIETFONTIEN, GROOTFONTEIN, TIERPOORT, PROCEED AND TURN LEFT INTO R25 TO BRONKHORSPRUIT, PROCEED AND TURN LEFT INTO M6(LYNWOOD ROAD) DROP OFF AND LOAD.

RETURN BACK THE SAME ROUTE, DROP OFF AND LOAD.

7.2.1.1 DENNEBOOM/MAMELODI EAST TAXI RANK (Origin), BROOKLYN TAXI RANK (Destination) -GPTSHMATA1925(1001MY1000L300052119)FROM DENNEBOOM/MAMELODI EAST TAXI RANK LOAD, PROCEED AND JOIN MASAKHANE ROAD, PROCEED AND JOIN SIMON VER MOOTEN ROAD DROP OFF AND LOAD, PROCEED AND TURN RIGHT INTO N4, TO PRETORIA, PROCEED AND TURN LEFT INTO GORDON ROAD DROP OFF AND LOAD, PROCEED AND JOIN DUNCAN ROAD DROP OFF AND LOAD, PROCEED UPTO BROOKLYN SHOPPING CENTRE TAXI RANK DROP OFF AND LOAD.

RETURN ROUTE:

FROM BROOKLYN SHOPPING CENTRE TAXI RANK LOAD, PROCEED INTO DUNCAN STREET, PROCEED AND TURN RIGHT INTO LYNWOOD ROAD DROP OFF AND LOAD, PROCEED AND TURN LEFT INTO LYNBURN ROAD DROP OFF AND LOAD, PROCEED TURN RIGHT INTO WATER MEYER STREET DROP OFF AND LOAD, PROCEED AND JOIN WATLOO ROAD, TURN LEFT INTO ZASM ROAD, PROCEED STRAIGHT INTO DENNEBOOM/MAMELODI EAST TAXI RANK.

7.2.1.1 DENNEBOOM/MAMELODI EAST TAXI RANK (Origin), ELARDUSPARK VIA MORELETA PARK TEMPORARY ALLOCATED TAXI RANK (Destination) - GPTSHMATA1922(1001MY1205MT00052115)FROM DENNEBOOM/MAMELODI EAST TAXI RANK LOAD, PROCEED AND JOIN MASAKHANE ROAD, PROCEED AND JOIN WATLOO ROAD, PROCEED AND JOIN WATER MEYER STREET DROP OFF AND LOAD, PROCEED AND TURN RIGHT INTO CUSSONIA STREET DROP OFF AND LOAD, PROCEED AND TURN LEFT INTO MEIRING NAUDE STREET DROP OFF AND LOAD, PROCEED AND CROSS LYNWOOD ROAD, PROCEED STRAIGHT INTO N1 SOUTH, PROCEED STRIAGHT AND TURN LEFT INTO DELMAS OFF RAMP, TURN RIGHT INTO ELARDUS PARK SHOPPING CENTRE DROP OFF AND LOAD.

RETURN BACK THE SAME ROUTE, DROP OFF AND LOAD.

7.2.1.1 DENNEBOOM/MAMELODI EAST TAXI RANK (Origin), WOODLOANDS/MORELETA EAST TEMPORARY ALLOCATED TAXI RANK (Destination) - GPTSHMATA1923(1001MY1205MW00052116)FROM DENNEBOOM/MAMELODI EAST TAXI RANK LOAD, PROCEED AND JOIN MASAKHANE ROAD, TURN LEFT INTO SIMON VER MOOTEN ROAD DROP OFF AND LOAD, PROCEED AND TURN LEFT INTO OLD PRETORIA ROAD DROP OFF AND LOAD, PROCEED TURN RIGHT INTO LIBERTAS ROAD DROP OFF AND LOAD, PROCEED TURN LEFT INTO STELLENBERG AVENUE DROP OFF AND LOAD, PROCEED AND TURN RIGHT INTO HANS STRYDOM ROAD DROP OFF AND LOAD, PROCEED AND TURN LEFT INTO OLYMPUS DRIVE DROP OFF AND LOAD, PROCEED AND JOIN DEVILLE BOIS MARVIL DRIVE DROP OFF AND LOAD, PROCEED AND PASS WOOD LANDS BOULEVARD AND GOLF COURT DROP OFF AND LOAD, PROCEED STRAIGHT UPTO OLIVEWOOD CENTRE DROP OFF AND LOAD, PROCEED STRAIGHT UPTO ELARDUS PARK SHOPPING CENTRE DROP OFF AND LOAD.

RETURN BACK THE SAME ROUTE, DROP OFF AND LOAD.

7.2.1.1 DENNEBOOM/MAMELODI EAST TAXI RANK (Origin), CONSTANTIA PARK TEMPORARY ALLOCATED TAXI RANK (Destination) - GPTSHMATA1921(1001MY1205OE00052114)FROM DENNEBOOM/MAMELODI EAST TAXI RANK LOAD, PROCEED AND JOIN MASAKHANE ROAD, PROCEED AND JOIN SIMON VER MOOTEN ROAD DROP OFF AND LOAD, PROCEED AND TURN RIGHT INTO LYNWOOD ROAD DROP OFF AND LOAD, PROCEED AND TURN LEFT INTO GENERAL LOUIS BOTHA AVENUE DROP OFF AND LOAD, PROCEED STRAIGHT AND TURN LEFT INTO ATTER BURY ROAD DROP OFF AND LOAD, PROCEED TURN RIGHT INTO WINDSOR DRIVE DROP OFF AND LOAD, PROCEED AND TURN RIGHT INTO JAQUELINE STREET DROP OFF AND LOAD, PROCEED TURN LEFT INTO SERENE STREET DROP OFF AND LOAD, PROCEED AND TURN LEFT INTO SERENE STREET DROP OFF AND LOAD, PROCEED AND TURN STREET DROP OFF AND LOAD, PROCEED AND TURN LEFT INTO DUVERNOY STREET DROP OFF AND LOAD, PROCEED STRAIGHT INTO CONSTANTIA PARK TEMPORARY ALLOCATED TAXI RANK DROP OFF AND LOAD.

RETURN BACK THE SAME ROUTE, DROP OFF AND LOAD.

7.2.1.1 DENNEBOOM/MAMELODI EAST TAXI RANK (Origin), SILVERLAKE TEMORARY ALLOCATED TAXI RANK (Destination) - GPTSHMATA1920(1001MY1000MM00052112)FROM DENNEBOOM/MAMELODI EAST TAXI RANK LOAD, PROCEED AND JOIN MASAKHANE ROAD, PROCEED AND JOIN SIMON VER MOOTEN ROAD DROP OFF AND LOAD, PROCEED AND TURN LEFT INTO LYNWOOD ROAD DROP OFF AND LOAD, PROCEED AND PASS HANSDRIJDOM ROAD, PROCEED STRAIGHT INTO SILVERLAKE TEMPORARY ALLOCATED TAXI RANK DROP OFF AND LOAD.

RETURN

FROM SILVERLAKE TEMPORARY ALLOCATED TAXI RANK LOAD, PROCEED AND JOIN LYNWOOD ROAD, PROCEED STRAIGHT AND TURN RIGHT INTO SIMON VER MOOTEN ROAD DROP OFF AND LOAD, PROCEED AND JOIN ZASAM STREET DROP OFF AND LOAD, PROCEED AND TURN RIGHT INTO MASAKHANE ROAD, PROCEED INTO DENNEBOOM/MAMELODI EAST TAXI RANK.

7.2.1.1 DENNEBOOM/MAMELODI EAST TAXI RANK (Origin), WATERKLOOF VIA LYNWOOD ROAD (BROOKLYN SHOPPING CENTRE) (Destination) - GPTSHMATA1918(1001MY1205O400052098)FROM DENNEBOOM/MAMELODI EAST TAXI RANK LOAD, PROCEED INTO MASAKHANE ROAD, PROCEED AND JOIN WATLOO ROAD, PROCEED AND JOIN WATER MEYER ROAD DROP OFF AND LOAD, PROCEED AND JOIN LYNBURG STREET DROP OFF AND LOAD, PROCEED AND TURN LEFT INTO GLENWOOD ROAD DROP OFF AND LOAD, TURN RIGHT INTO LYNWOOD ROAD DROP OFF AND LOAD, PROCEED STRAIGHT AND TURN LEFT INTO DUNCAN ROAD DROP OFF AND LOAD, TURN LEFT INTO CROWN STREET DROP OFF AND LOAD, PROCEED AND TURN RIGHT INTO BROOKLYN SHOPPING CENTRE DROP OFF AND LOAD.

RETURN BACK THE SAME ROUTE, DROP OFF AND LOAD.

7.2.1.1 DENNEBOOM/MAMELODI EAST TAXI RANK (Origin), ERASMUS KLOOF TAXI RANK (Destination) -GPTSHMATA1919(1001MY10011Q00052099)FROM DENNEBOOM/MAMELODI EAST TAXI RANK LOAD, PROCEED INTO MASAKHANE ROAD, TURN LEFT INTO SIMON VER MOOTEN ROAD DROP OFF AND LOAD, PROCEED STRAIGHT AND TURN LEFT INTO LYNWOOD ROAD DROP OFF AND LOAD, TURN RIGHT INTO HANS STRYDOM ROAD DROP OFF AND LOAD, PROCEED AND TURN LEFT INTO DELFY STREET DROP OFF AND LOAD, PROCEED AND TURN RIGHT INTO RUBEN STEIN ROAD DROP OFF AND LOAD, PROCEED STRAIGHT INTO ERASMUS KLOOF TAXI RANK DROP OFF AND LOAD.

RETURN BACK THE SAME ROUTE, AND DROPPING OFF AND LOAD.

7.2.1.1 DENNEBOOM STATION MAIN TAXI RANK (Origin), NEW ROAD\B3 TEMPORARY ALLOCATED TAXI RANK (Destination) - GPTSHMATA1915(1001MY13743Y00052095)FROM DENNEBOOM STATION MAIN TAXI RANK LOAD, TURN LEFT INTO TSAMAYA ROAD, TURN RIGHT INTO MAKHUBELA STREET, DROP OFF AND LOAD, TURN LEFT INTO SHABANGU STREET, DROP OFF AND LOAD, TURN RIGHT INTO SIBANDA STREET, DROP OFF AND LOAD, PROCEED AND TURN RIGHT INTO MASEHLE STREET, DROP OFF AND LOAD, TURN RIGHT INTO KUBONE STREET, DROP OFF AND LOAD,

RETURN

FROM KUBONE STREET, PROCEED INTO MAKHUBELA STREET, DROP OFF AND LOAD, PROCEED AND TURN LEFT INTO TSAMAYA ROAD, DROP OFF AND LOAD, TURN RIGHT INTO DENNEBOOM STATION MAIN TAXI RANK.DROP OFF AND LOAD.

7.2.1.2 DENNEBOOM/MAMELODI EAST TAXI RANK (Origin), WATERKLOOF VIA HYPERAMA (INFORMALTAXI RANK) (Destination) - GPTSHMATA1917(1001MY1205O400052097)FROM DENNEBOOM/MAMELODI EAST TAXI RANK LOAD, PROCEED INTO MASAKHANE ROAD, DROP OFF AND LOAD PROCEED AND JOIN WATLOO ROAD, DROP OFF AND LOAD, PROCEED AND JOIN WATER MEYER STREET, DROP OFF AND LOAD, TURN LEFT INTO GLENWOOD ROAD, DROP OFF AND LOAD PROCEED AND TURN RIGHT INTO INGERSOL ROAD DROP OFF AND LOAD, PROCEED AND JOIN LOIS AVENUE DROP OFF AND LOAD, PROCEED STRAIGHT AND TURN RIGHT INTO HYPERAMA SHOPPING CENTRE DROP OFF AND LOAD.

RETURN BACK THE SAME ROUTE TO DENNEBOOM/ MAMELODI EAST TAXI RANK DROP OFF AND LOAD.

7.2.1.2 DENNEBOOM STATION MAIN TAXI RANK (Origin), SANDS\MASEKO TEMPORARY ALLOCATED TAXI RANK (Destination) - GPTSHMATA1913(1001MY138EEQ00052086)FROM DENNEBOOM STATION MAIN TAXI RANK .TURN

13

RIGHT INTO TSAMAYA ROAD PROCEED AND TURN LEFT INTO DR REBEIRO DRIVE, TURN RIGHT INTO SHABANGU STREET, AND PROCEED PASS MASEKO SHOPPING CENTRE, PROCEED AND JOIN TSOMO STREET, TURN LEFT INTO SIBANDA STREET, DROP OFF AND LOAD PROCEED TO WATERKLOOF STREET.THEN JOIN TSAMAYA ROAD, DROP OFF AND LOAD, THE PROCEED TO DENNEBOOM STATION MAIN TAXI RANK,

RETURN BACK USING THE SAME ROUTES.

7.2.1.2 DENNEBOOM STATION MAIN TAXI RANK (Origin), SANDS\KUBONE TEMPORARY ALLOCATED TAXI RANK (Destination) - GPTSHMATA1914(1001MY138AP600052094)FROM DENNEBOOM STATION MAIN TAXI RANK .TURN LEFT INTO TSAMAYA ROAD ,TURN RIGHT INTO MAKHUBELA STREET,DROP OFF AND LOAD ,JOIN KUBONE STREET,PROCEED INTO H.M PITJE STREET,TURN LEFT INTO TSOMO STREET DROP OFF AND LOAD,PROCEED TO BALEBOGENG CENTRE,DROP OFF AND LOAD.

RETURN BACK USING THE SAME ROUTES.

7.2.1.2 DENNEBOOM STATION MAIN TAXI RANK (Origin), PHASE 5\RDP\LUSAKA\EXT11\EXT 5 TEMPORARY ALLOACTED TAXI RANK (Destination) - GPTSHMATA1911(1001MY1205RN00052079)FROM DENNEBOOM STATION MAIN TAXI RANK .TURN RIGHT INTO TSAMAYA ROAD PROCEED AND TURN RIGHT INTO SHILOBANE STREET DROP OFF AND LOAD,PROCEED TURN LEFT INTO HANS STRYDOM ROAD,PROCEED AND TURN RIGHT INTO HECTOR PIETERSON DRIVE DROP OFF AND LOAD.

RETURN BACK USING THE SAME ROUTES.

- 7.2.1.2 DENNEBOOM STATION MAIN TAXI RANK (Origin), MAHUBE\EXT10\EXT17 TEMPORARY ALLOCATED TAXI RANK (Destination) - GPTSHMATA1912(1001MY1000NP00052081)FROM DENNEBOOM STATION MAIN TAXI RANK .TURN RIGHT INTO TSAMAYA ROAD PROCEED AND TURN RIGHT INTO MALULEKE STREET, JOIN HANS STRYDOM,TURN LEFT IN TSAMAYA ROAD PROCEED AND TURN LEFT INTO DENNEBOOM STATION MAIN TAXI RANK.
- 7.2.1.2 DENNEBOOM STATION MAIN TAXI RANK (Origin), SHELL GARAGE\PHOMOLONG\EXT 6 TEMPORARY ALLOCATED TAXI RANK (Destination) - GPTSHMATA1909(1001MY1000GX00052075)FROM DENNEBOOM STATION MAIN TAXI RANK, LOAD, TURN RIGHT INTO TSAMAYA ROAD PROCEED AND TURN RIGHT INTO HINTER LAND DRIVE PROCEED AND PASS HANS STRYDOM ROAD, DROP OFF AND LOAD,PROCEED AND CHANGE INTO MOHWELERENG STREET PROCEED UP TO HANS STRYDOM ROAD DROP OFF AND LOAD.

RETURN1:

FROM MAHWELERENG TURN LEFT INTO HANS STRYDOM ROAD, PROCEED TURN RIGHT INTO HINTER LAND DRIVE, PROCEED TURN LEFT INTO TSAMAYA ROAD PROCEED TURN LEFT INTO DENNEBOOM MAIN TAXI RANK, DROP OFF AND LOAD.

- 7.2.1.2 DENNEBOOM STATION MAIN TAXI RANK (Origin), LION BRIDGE\MOTIMALENYORA\EXT 4 TEMPORARY ALLOCATED TAXI RANK (Destination) - GPTSHMATA1910(1001MY1001MY00052076)FROM DENNEBOOM STATION MAIN TAXI RANK .TURN RIGHT INTO TSAMAYA ROAD PROCEED AND TURN RIGHT INTO PHIRI STREET PROCEED TURN LEFT INTO HINTER LAND DRIVE PROCEED AND TURN LEFT INTO BROADWAY DRIVE ,PROCEED AND JOIN PHATUDI STREET,PROCEED TURN LEFT INTO TSAMAYA ROAD ,PROCEED NAD TURN LEFT INTO THE DENNEBOOM MAIN TAXI RANK.DROP OFF AND LOAD.
- 7.2.1.2 DENNEBOOM STATION MAIN TAXI RANK (Origin), BUFFERZONE/IKAGENG/PHOMOLONG/MAMELODI EXTENSION 6 TEMPORARY ALLOCATED TAXI RANK (Destination) -GPTSHMATA1908(1001MY1000GX00052074)FROM DENNEBOOM STATION MAIN TAXI RANK, LOAD, TURN RIGHT INTO TSAMAYA ROAD PROCEED INTO SERAPENG STREET, PASS MAMELODI DAY HOSPITAL PROCEED, TURN LEFT INTO MOTIMALENYORA STREET, DROP OFF AND LOAD,PROCEED AND TURN RIGHT INTO POLOMETSI STREET, DROP OFF AND LOAD,TURN RIGHT INTO MOLOKOLOKO STREET DROP OFF AND LOAD,PROCEED TURN RIGHT INTO HINTER LAND DRIVE,PROCEED AND PASS HANS STRYDOM ROAD, DROP OFF AND LOAD,PROCEED AND CHANGE INTO MOHWELERENG STREET PROCEED UP TO HANS STRYDOM ROAD DROP OFF AND LOAD.

RETURN BACK USING THE SAME ROUTES LOAD.

7.2.1.2 NELLMAPIUS MAIN TAXI RANK (Origin), PRETORIA BLOED STREET MAIN TAXI RANK (Destination) -GPTSHMATA1907(1000PN10010L00052072)FROM NELLMIPIUS TAXI RANK, LOAD, PROCEED INTO ALWYN STREET, TURN RIGHT INTO OLD PRETORIA ROAD, PROCEED AND TURN LEFT INTO WATERMEYER ROAD, PROCEED AND TURN RIGHT INTO N4 WEST, PROCEED TO PRETORIA STREET, PROCEED AND TURN RIGHT INTO BEATRICE STREET, PROCEEDAND TURN LEFT INTO DR SALVAGE ROAD, PROCEED TO BLOED STREET, OFFLOAD AND LOAD ALL THE WAY.

RETURN ROUTE:

FROM BLOED STREET, LOAD, TURN RIGHT INTO BOOM STREET, PROCEED AND TURN RIGHT INTO PRINSLOO STREET, PROCEED AND TURN RIGHT INOT PRINSLOO STREET, PROCEED AND TURN LEFT INTO WATERMEYER ROAD, PROCEED AND TURN RIGHT INTO PRETORIA ROAD, PROCEED AND TURN LEFT INTO ALWYN STREET, PROCEED AND ENTER NELLMAPIUS TAXI RANK, OFFLOAD AND LOAD ALL THE WAY.

7.2.1.2 NELLMAPIUS MAIN TAXI RANK (Origin), PRINSLOO TEMPORARY ALLOCATED TAXI RANK (Destination) -GPTSHMATA1905(1000PN1000LT00052070)FROM NELLMAPIUS MAIN TAXI RANK, LOAD, PROCEED TO ALWYN STREET, TURN RIGHT INTO OLD PRETORIA ROAD, PROCEED TO CHURCH STREET, PROCEED AND TUR NLEFT IJNTO PRINSLOO STREET, TURN RIGHT INTO PRETORIA STREET, PROCEED AND TURN RIGHT INTO VANDERWALT STREET, PROCEED TO BLOED TAXI RANK, OFFLOAD, PROCEED AND TURN RIGHT INTO BOOM STREET, PROCEED INTO PRINSLOO STREET, AND ENTER PRINSLOO STREET TEMPORARY RANK, OFFLOAD AND LOAD ALL THE WAY.

RETURN ROUTE:

FROM PRINSLOO STREET TEMPORARY TAXI RANK, LOAD, PROCEED AND TURN LEFT INTO CHURCH STREET, PROCEED TO OLD PRETORIA ROAD, PROCEED AND TURN LEFT INTO ALWYN STREET, AND ENTER NELLMAPIUS TAXI RANK, OFFLOAD AND LOAD ALL THE WAY.

7.2.1.3 NELLMAPIUS MAIN TAXI RANK (Origin), BOSMAN STATION TAXI RANK (Destination) -GPTSHMATA1906(1000PN10012J00052071)FROM NELLMAPIUS TAXI RANK, LOAD, PROCEED TO ALWYN STREET, TURN LEFT INTO LESEDI STREET, PROCEED TO OLD PRETORIA ROAD, TURN LEFT INTO SIMON VERMOTEN, PROCEED AND TURN RIGHT INTO N4, PROCEED TO PRETORIUS STREET, TURN LEFT INTO PAUL KRUGER STREET,TURN RIGHT INTO SCHIDING STREET,PROCEED TO BOSMAN STATION, OFFLOAD,

RETURN BY TURNING RIGHT INTO JACOB MAREE STREET, TURN RIGHT INTO SCHOEMAN STREET, BACK INTO N4 EAST, PROCEED TURN LEFT INTO SIMON VERMOTEN, PROCEED AND TURN RIGHT INTO OLD PRETORIA ROAD, PROCEED AND ENTER NELLMAPIUS TAXI RANK, OFFLOAD AND LOAD ALL THE WAY.

7.2.1.3 DENNEBOOM/MAMELODI EAST TAXI RANK (Origin), MARABASTAD VIA GEZINA/SOUTPAN/CHAMBELIN (Destination) - GPTSHMATA1903A4(1001MY1001IF00052052)FROM MAMELODI EAST TAXI RANK, LOAD, TURN LEFT INTO TSAMAYA ROAD, TURN RIGHT INTO CROSS ROAD, PROCEED INTO LEDWABA STREET, PROCEED INTO SIBANDA STREET, TURN RIGHT INTO TSAMAYA ROAD, PASS DENNEBOOM TAXI RANK, PROCEED TO STORMVEOL ROAD, TURN LEFT INTO SOUTPAN ROAD, PROCEED TO DR SALVAGE ROAD, PROCEED STRAIGHT INTO BLOED STREET, OFFLOAD AND LOAD, PROCEED AND TURN RIGHT INTO JERUSALEM STREET, PROCEED AND ENTER MARABASTAD MAIN TAXI RANK, OFFLOAD AND LOAD.

RETURN USING SAME ROUTE

7.2.1.3 NELLMAPIUS TAXI RANK (Origin), MARABASTAD\JERUSELEM TAXI RANK (Destination) -GPTSHMATA1904(1000PO1001IF00052069)FROM NELLMAPIUS TOWNSHIP MAIN TAXI RANK, LOAD, PROCEED TO ALWYN STREET, TURN RIGHT INTO OLD PRETORIA STREET,TURN RIGHT INTO HANS STRYDOM, TURN RIGHT INTO N4 WEST,PROCEED TO PRETORIUS STREET, PROCEED AND TURN RIGHT INTO BOSMAN STREET,PROCEED TURN LEFT INTO BLOEDSTREET, PROCEED TURN RIGHT INTO JERUSALEM STREET, PROCEED AND ENTER JERUSALEM TAXI RANK, OFFLOAD AND LOAD.

RETURN ROUTE:

FROM JERUSALEM TAXI RANK, LOAD, PROCEED TO BOOM STREET, PROCEED AND TURN RIGHTY INTO ANDRIES STREET, PROCEED AND TUR NLEFT INTO SCHOEMAN STREET, PROCEED TO N2 EAST, PROCEED, TURN HANS STRYDOM STREET, PROCEED AN D TURN LEFT INTO OLD PRETORIA ROAD, PROCEED AND TURN ALWYN STREET, PROCEED AND ENTER NELLMAPIUS TOWN, OFFLAOD AND LOAD ALL THE WAY.

7.2.1.3 DENNEBOOM/MAMELODI EAST TAXI RANK (Origin), MARABASTAD VIA GEZINA/SOUTPAN/CHAMBELIN (Destination) - GPTSHMATA1903A2(1001MY1001IF00052045)FROM DENNEBOOM TAXI RANK, TURN RIGHT INTO TSAMAYA ROAD, PROCEED TO STORMVOEL ROAD,PROCEED TO MICHAEL BRINK, TURN LEFT INTO CHAMBERLIAN ROAD, PROCEED TURN RIGHT INTO SOUTPAN ROAD,PROCEED TO BLOED STREET, OFFLOAD ONLY, TURN RIGHT INTO JERUSALEM STREET, PROCEED AND ENTER JERUSALEM TAXI RANK, OFFLOAD AND LOAD ALL THE WAY.

RETURN ROUTE: FROM JERUSALEM TAXI RANK, LOAD, TURN RIGHT INTO BOOM STREET, PROCEED TO DR SALVAGE, PROCEED TO SOUTPAN ROAD, PROCEED AND TURN LEFT INTO SOUTPAN, PROCEED TO STORMVOEL, PROCEED TO MASAKHANE ROAD, PROCEED AND TURN RIGHT INTO ZASM STREET, TURN RIGHT INTO MASAKHANE STREET, PROCEED AND ENTER DENNEBOOM TAXI RANK, OFFLOAD AND LOAD ALL THE WAY

7.2.1.3 DENNEBOOM/MAMELODI EAST TAXI RANK (Origin), MARABASTAD VIA GEZINA/SOUTPAN/CHAMBELIN (Destination) - GPTSHMATA1903A3(1001MY1001IF00052051)FROM MAMELODI EAST TAXI RANK, LOAD, TURN LEFT INTO TSAMAYA ROAD, TURN RIGHT INTO CROSS ROAD, PROCEED INTO LEDWABA STREET, PROCEED INTO SIBANDA STREET, TURN RIGHT INTO TSAMAYA ROAD, PASS DENNEBOOM TAXI RANK, PROCEED TO STORMVEOL ROAD, PROCEED TO MICHAEL BRINK STREET, TURN LEFT INTO D.F. MALAN, TURN RIGHT INTO H.F VERWOED DRIVE, PROCEED AND TURN RIGHT INTO DR SALVAGE ROAD, PROCEED TURN LEFT INTO BLOED STREET, PROCEED TURN RIGHT INTO JERUSALEM STREET, PROCEED AND ENTER JERUSALEM TAXI RANK, OFFLOAD AND LOAD ALL THE WAY.

RETURN ROUTE:

FROM JERUSALEM TAXI RANK, LOAD, PROCEED TO BOOM STREET, PROCEED AND TURN LEFT INTO DR SALVAGE STREET, PROCEED AND TURN LEFT INTO VOORTREKKER ROAD, PROCEED TURN RIGHT INTO FREDERIKA STREET, PROCEED AND TURN RIGHT INTO FRATES STREET, PROCEED AND TURN LEFT INTO MICHAEL BRINK, PROCEED TO STORMVOEL ROAD, PROCEED AND TURN RIGHT INTO MASAKHANE ROAD, PROCEED INTO TSAMAYA ROAD, TURN LEFT INTO SIBANDA STREET, TURN RIGHT INTO LEDWABA STREET, PROCEED INTO CROSS ROAD, PROCEED AND TURN LEFT INTO TSAMAYA ROAD, PROCEED AND ENTER MAMELODI EAST TAXI RANK, OFFLOAD AND ALL THE WAY.

7.2.1.3 DENNEBOOM/MAMELODI EAST TAXI RANK (Origin), MARABASTAD VIA GEZINA/SOUTPAN/CHAMBELIN (Destination) - GPTSHMATA1903(1001MY1001IF00052042)(A) FROM DENNEBOOM TAXI RANK, LOAD, TURN LEFT INTO TSAMAYA ROAD, PROCEED TO STORMVEOL ROAD, PROCEED TO MICHAEL BRINK STREET, TURN LEFT INTO D.F. MALAN, TURN RIGHT INTO H.F VERWOED DRIVE, PROCEED AND TURN RIGHT INTO DR SALVAGE ROAD, PROCEED TURN LEFT INTO BLOED STREET, PROCEED TURN RIGHT INTO JERUSALEM STREET, PROCEED AND ENTER JERUSALEM TAXI RANK, OFFLOAD AND LOAD ALL THE WAY.

RETURN ROUTE:

FROM JERUSALEM TAXI RANK, LOAD, PROCEED TO BOOM STREET, PROCEED AND TURN LEFT INTO DR SALVAGE STREET, PROCEED AND TURN LEFT INTO VOORTREKKER ROAD, PROCEED TURN RIGHT INTO FREDERIKA STREET, PROCEED AND STURN RIGHT INTO FRATES STREET, PROCED AND TURN LEFT INTO MICHAEL BRIK, PROCEED TO STORMVOEL ROAD, PROCEED AND TURN RIGHT INTO MASAKHANE ROAD, PROCEED AND TURN RIGHT INTO ZASM STREET, TURN RIGHT INTO MASAKHANE STREET, PROCEED AND ENTER DENNEBOOM TAXI RANK, OFFLOAD AND LOAD ALL THE WAY.

7.2.1.3 DENNEBOOM/MAMELODI EAST TAXI RANK (Origin), MARABASTAD VIA GEZINA/SOUTPAN/CHAMBELIN (Destination) - GPTSHMATA1903A1(1001MY1001IF00052044)FROM DENNEBOOM TAXI RANK, LOAD, TURN LEFT INTO TSAMAYA ROAD, PROCEED TO STORMVOEL, PROCEED AND TURN LEFT INTO SOUTPAN ROAD, PROCEED TO BLOED STREET, OFFLOAD ONLY, TURN RIGHT INTO JERUSALEM STREET, PROCEED AND ENTER JERUSALEM TAXI RANK, OFFLOAD AND LOAD ALL THE WAY.

RETURN ROUTE:

FROM JERUSALEM TAXI RANK, LOAD, TURN RIGHT INTO BOOM STREET, PROCEED TO DR SALVAGE, PROCEED TO SOUTPAN ROAD, PROCEED AND TURN LEFT INTO SOUTPAN, PROCEED INTO MICHAEL BRINK, PROCEED TO STORMVOEL, PROCEED TO MASAKHANE ROAD, PROCEED AND TURN RIGHT INTO ZASM STREET, TURN RIGHT INTO MASAKHANE STREET, PROCEED AND ENTER DENNEBOOM TAXI RANK, OFFLOAD AND LOAD ALL THE WAY.

7.2.1.3 DENNEBOOM\MAMELODI MAIN TAXI RANK (Origin), PRETORIA CBD (Destination) -GPTSHMATA1901A1(1001MY1001OL00052038)ALTERNATIVE 1. FROM DENNEBOOM STATION MAIN TAXI RANK, PROCEED AND JOIN PRETORIUS STREET, COLBAYN, PROCEED AND TURN LEFT INTO HEMILTON ROAD, TURN RIGHT IN EASLYN STREET, PROCEED TO SUNNYSIDE, JOIN SKINNER STREET, TURN RIGHT VAN DER WALT STRET, PROCEED INTO BLOED STREET, PROCEED TO BLOED STREET MAIN TAXI RANK, OFFLOAD ONLY,

RETURN ROUTE:

FROM BLOED STREET MAIN TAXI RANK, TURN RIGHT INTO BOOM STREET, TURN RIGHT INTO PRINSLOO STREET, LOAD, PROCEED AND TURN LEFT INTO SCHOEMAN STREET, PROCEED STRAIGHT INTO N4 EAST, TURN LEFT INTO WATERMEYER STREET, PROCEED STRAIGHT INTO WATLOO ROAD, PROCEED AND TURN LEFT INTO ZASM STREET, PROCEED AND TURN RIGHT INTO MASAKHANE STREET, PROCEED AND ENTER DENNEBOOM STATION MAIN TAXI RANK. OFFLOAD AND LOAD. 7.2.1.3 DENNEBOOM STATION MAIN TAXI RANK (Origin), BOSMAN STATION TAXI RANK (Destination) -GPTSHMATA1902(1001MY1001K100052041)FROM DENNEBOOM STATION MAIN TAXI RANK, LOAD, PROCEED STRAIGHT INTO MASAKHANE ROAD, PROCEED STRAIGHT INTO WATLOO ROAD, PROCEED STRAIGHT INTO WATERMEYER ROAD, PROCEED AND TURN RIGHT INTO N4 WEST, PROCEED STRAIGHT INTO PRETORIUS STREET, PROCEED AND TURN LEFT INTO GORDON ROAD, LOAD AND OFFLOAD, PROCEED AND TURN RIGHT INTO DUNCAN STREET, OFFLOAD ONLY, PROCEED AND TURN RIGHT INTO LYNWOOD ROAD, LOAD AND OFFLOAD, PROCEED AND TURN RIGHT INTO PARK STREET, OFFLOAD, PROCEED AND PASS LOFTUS STADIUM, PROCEED AND TURN LEFT INTO ANDRIES STREET OFFLOAD PROCEED AND TURN RIGHT INTO BOSMAN STATION MAIN TAXI RANK, LOAD AND OFFLOAD.

RETURN USING SAME ROUTE:

- 1) AOGPGP0112039 2) TH MASHIGO 7309145364087 3
- 4) LGPGP0118427 Amendment of Route
- 3) 25732 PHASE 4, MAMELODI EAST, TSHWANE, 0122 MAMELODI AMALGAMATED TAXI ASSOCIATION
 5) 1 x 15 (Seating)
- Gazette Number: GPGTSHW 624 (26 Mar 2013)

- 6)
- 7.1.) Proposed List of Routes
- 7.1.1.) Minibus taxi-type service
- 7.1.1.1. DENNEBOOM STATION MAIN TAXI RANK (Origin), MAHUBE\EXT10\EXT17 TEMPORARY ALLOCATED TAXI RANK (Destination) - GPTSHMATA1912(1001MY1000NP00052081)FROM DENNEBOOM STATION MAIN TAXI RANK .TURN RIGHT INTO TSAMAYA ROAD PROCEED AND TURN RIGHT INTO MALULEKE STREET, JOIN HANS STRYDOM,TURN LEFT IN TSAMAYA ROAD PROCEED AND TURN LEFT INTO DENNEBOOM STATION MAIN TAXI RANK.
- 7.1.1.2. DENNEBOOM STATION MAIN TAXI RANK (Origin), PRETORIA BLOED STREET MAIN TAXI RANK (Destination) -GPTSHMATA1901(1001MY1001OL00052037)FROM DENNEBOOM/MAMELODI EAST TAXI RANK, LOAD, TURN LEFT INTO TSAMAYA ROAD,PROCEED TO WATLOO ROAD, TURN RIGHT INTO OLD PRETORIA ROAD, PROCEED INTO CHURCH STREET, PROCEED AND TURN LEFT INTO PRINSLOO STREET,TURN RIGHT INTO PRETORIUS STREET, TURN RIGHT INTO VANDER WALT STREET, PROCEED AND TURN RIGHT INTO BLOED STREET TAXI RANK, OFFLOAD AND LOAD. OFFLOAD AND LOAD ALL THE WAY.

RETURN ROUTE:

FROM BLOED STREET MAIN TAXI RANK, LOAD, TURN RIGHT INTO PRINSLOO STREET, PROCEED AND TURN LEFT INTO VERMELEUN STREET, PROCEED INTO CHURCH STREET, PROCEED TO OLD PRETORIA ROAD, PROCEED AND TURN LEFT INTO WATLOO ROAD, TURN INTO ZASM STREET, TURN INTO MASAKHANE ROAD, PROCEED AND ENTER DENNEBOOM/ MAMELODI EAST TAXI RANK, OFFLOAD AND LOAD ALL THE WAY.

7.1.1.3. DENNEBOOM\MAMELODI MAIN TAXI RANK (Origin), PRETORIA CBD (Destination) -GPTSHMATA1901A1(1001MY1001OL00052038)ALTERNATIVE 1. FROM DENNEBOOM STATION MAIN TAXI RANK, PROCEED AND JOIN PRETORIUS STREET, COLBAYN, PROCEED AND TURN LEFT INTO HEMILTON ROAD, TURN RIGHT IN EASLYN STREET, PROCEED TO SUNNYSIDE, JOIN SKINNER STREET, TURN RIGHT VAN DER WALT STRET, PROCEED INTO BLOED STREET, PROCEED TO BLOED STREET MAIN TAXI RANK, OFFLOAD ONLY,

RETURN ROUTE:

FROM BLOED STREET MAIN TAXI RANK, TURN RIGHT INTO BOOM STREET, TURN RIGHT INTO PRINSLOO STREET, LOAD, PROCEED AND TURN LEFT INTO SCHOEMAN STREET, PROCEED STRAIGHT INTO N4 EAST, TURN LEFT INTO WATERMEYER STREET, PROCEED STRAIGHT INTO WATLOO ROAD, PROCEED AND TURN LEFT INTO ZASM STREET, PROCEED AND TURN RIGHT INTO MASAKHANE STREET, PROCEED AND ENTER DENNEBOOM STATION MAIN TAXI RANK. OFFLOAD AND LOAD.

7.1.1.4. DENNEBOOM STATION MAIN TAXI RANK (Origin), BOSMAN STATION TAXI RANK (Destination) -GPTSHMATA1902(1001MY1001K100052041)FROM DENNEBOOM STATION MAIN TAXI RANK, LOAD, PROCEED STRAIGHT INTO MASAKHANE ROAD, PROCEED STRAIGHT INTO WATLOO ROAD, PROCEED STRAIGHT INTO WATERMEYER ROAD, PROCEED AND TURN RIGHT INTO N4 WEST, PROCEED STRAIGHT INTO PRETORIUS STREET, PROCEED AND TURN LEFT INTO GORDON ROAD, LOAD AND OFFLOAD, PROCEED AND TURN RIGHT INTO DUNCAN STREET, OFFLOAD ONLY, PROCEED AND TURN RIGHT INTO LYNWOOD ROAD, LOAD AND OFFLOAD, PROCEED AND TURN RIGHT INTO PARK STREET, OFFLOAD, PROCEED AND TURN RIGHT STADIUM, PROCEED AND TURN LEFT INTO ANDRIES STREET OFFLOAD PROCEED AND TURN RIGHT INTO BOSMAN STATION MAIN TAXI RANK, LOAD AND OFFLOAD.

RETURN USING SAME ROUTE:

7.1.1.5. DENNEBOOM/MAMELODI EAST TAXI RANK (Origin), MARABASTAD VIA GEZINA/SOUTPAN/CHAMBELIN (Destination) - GPTSHMATA1903(1001MY1001IF00052042)(A) FROM DENNEBOOM TAXI RANK, LOAD, TURN LEFT INTO TSAMAYA ROAD, PROCEED TO STORMVEOL ROAD, PROCEED TO MICHAEL BRINK STREET, TURN LEFT INTO D.F. MALAN, TURN RIGHT INTO H.F VERWOED DRIVE, PROCEED AND TURN RIGHT INTO DR SALVAGE ROAD, PROCEED TURN LEFT INTO BLOED STREET, PROCEED TURN RIGHT INTO JERUSALEM STREET, PROCEED AND ENTER JERUSALEM TAXI RANK, OFFLOAD AND LOAD ALL THE WAY.

RETURN ROUTE:

FROM JERUSALEM TAXI RANK, LOAD, PROCEED TO BOOM STREET, PROCEED AND TURN LEFT INTO DR SALVAGE STREET, PROCEED AND TURN LEFT INTO VOORTREKKER ROAD, PROCEED TURN RIGHT INTO FREDERIKA STREET, PROCEED AND STURN RIGHT INTO FRATES STREET, PROCED AND TURN LEFT INTO MICHAEL BRIK, PROCEED TO STORMVOEL ROAD, PROCEED AND TURN RIGHT INTO MASAKHANE ROAD, PROCEED AND TURN RIGHT INTO ZASM STREET, TURN RIGHT INTO MASAKHANE STREET, PROCEED AND ENTER DENNEBOOM TAXI RANK, OFFLOAD AND LOAD ALL THE WAY. 7.1.1.6. DENNEBOOM/MAMELODI EAST TAXI RANK (Origin), MARABASTAD VIA GEZINA/SOUTPAN/CHAMBELIN (Destination) - GPTSHMATA1903A1(1001MY1001IF00052044)FROM DENNEBOOM TAXI RANK, LOAD, TURN LEFT INTO TSAMAYA ROAD, PROCEED TO STORMVOEL, PROCEED AND TURN LEFT INTO SOUTPAN ROAD, PROCEED TO BLOED STREET, OFFLOAD ONLY, TURN RIGHT INTO JERUSALEM STREET, PROCEED AND ENTER JERUSALEM TAXI RANK, OFFLOAD AND LOAD ALL THE WAY.

RETURN ROUTE:

FROM JERUSALEM TAXI RANK, LOAD, TURN RIGHT INTO BOOM STREET, PROCEED TO DR SALVAGE, PROCEED TO SOUTPAN ROAD, PROCEED AND TURN LEFT INTO SOUTPAN, PROCEED INTO MICHAEL BRINK, PROCEED TO STORMVOEL, PROCEED TO MASAKHANE ROAD, PROCEED AND TURN RIGHT INTO ZASM STREET, TURN RIGHT INTO MASAKHANE STREET, PROCEED AND ENTER DENNEBOOM TAXI RANK, OFFLOAD AND LOAD ALL THE WAY.

7.1.1.7. DENNEBOOM/MAMELODI EAST TAXI RANK (Origin), MARABASTAD VIA GEZINA/SOUTPAN/CHAMBELIN (Destination) - GPTSHMATA1903A2(1001MY1001IF00052045)FROM DENNEBOOM TAXI RANK, TURN RIGHT INTO TSAMAYA ROAD, PROCEED TO STORMVOEL ROAD,PROCEED TO MICHAEL BRINK, TURN LEFT INTO CHAMBERLIAN ROAD, PROCEED TURN RIGHT INTO SOUTPAN ROAD,PROCEED TO BLOED STREET, OFFLOAD ONLY, TURN RIGHT INTO JERUSALEM STREET, PROCEED AND ENTER JERUSALEM TAXI RANK, OFFLOAD AND LOAD ALL THE WAY.

RETURN ROUTE:

FROM JERUSALEM TAXI RANK, LOAD, TURN RIGHT INTO BOOM STREET, PROCEED TO DR SALVAGE, PROCEED TO SOUTPAN ROAD, PROCEED AND TURN LEFT INTO SOUTPAN, PROCEED TO STORMVOEL, PROCEED TO MASAKHANE ROAD, PROCEED AND TURN RIGHT INTO ZASM STREET, TURN RIGHT INTO MASAKHANE STREET, PROCEED AND ENTER DENNEBOOM TAXI RANK, OFFLOAD AND LOAD ALL THE WAY

7.1.1.8. DENNEBOOM/MAMELODI EAST TAXI RANK (Origin), MARABASTAD VIA GEZINA/SOUTPAN/CHAMBELIN (Destination) - GPTSHMATA1903A3(1001MY1001IF00052051)FROM MAMELODI EAST TAXI RANK, LOAD, TURN LEFT INTO TSAMAYA ROAD, TURN RIGHT INTO CROSS ROAD, PROCEED INTO LEDWABA STREET, PROCEED INTO SIBANDA STREET, TURN RIGHT INTO TSAMAYA ROAD, PASS DENNEBOOM TAXI RANK, PROCEED TO STORMVEOL ROAD, PROCEED TO MICHAEL BRINK STREET, TURN LEFT INTO D.F. MALAN, TURN RIGHT INTO H.F VERWOED DRIVE, PROCEED AND TURN RIGHT INTO DR SALVAGE ROAD, PROCEED TURN LEFT INTO BLOED STREET, PROCEED TURN RIGHT INTO JERUSALEM STREET, PROCEED AND ENTER JERUSALEM TAXI RANK, OFFLOAD AND LOAD ALL THE WAY.

RETURN ROUTE:

FROM JERUSALEM TAXI RANK, LOAD, PROCEED TO BOOM STREET, PROCEED AND TURN LEFT INTO DR SALVAGE STREET, PROCEED AND TURN LEFT INTO VOORTREKKER ROAD, PROCEED TURN RIGHT INTO FREDERIKA STREET, PROCEED AND TURN RIGHT INTO FRATES STREET, PROCEED AND TURN LEFT INTO MICHAEL BRINK, PROCEED TO STORMVOEL ROAD, PROCEED AND TURN RIGHT INTO MASAKHANE ROAD, PROCEED INTO TSAMAYA ROAD, TURN LEFT INTO SIBANDA STREET, TURN RIGHT INTO LEDWABA STREET, PROCEED INTO CROSS ROAD, PROCEED AND TURN LEFT INTO TSAMAYA ROAD, PROCEED AND ENTER MAMELODI EAST TAXI RANK, OFFLOAD AND ALL THE WAY.

7.1.1.9. DENNEBOOM/MAMELODI EAST TAXI RANK (Origin), MARABASTAD VIA GEZINA/SOUTPAN/CHAMBELIN (Destination) - GPTSHMATA1903A4(1001MY1001IF00052052)FROM MAMELODI EAST TAXI RANK, LOAD, TURN LEFT INTO TSAMAYA ROAD, TURN RIGHT INTO CROSS ROAD, PROCEED INTO LEDWABA STREET, PROCEED INTO SIBANDA STREET, TURN RIGHT INTO TSAMAYA ROAD, PASS DENNEBOOM TAXI RANK, PROCEED TO STORMVEOL ROAD, TURN LEFT INTO SOUTPAN ROAD, PROCEED TO DR SALVAGE ROAD, PROCEED STRAIGHT INTO BLOED STREET, OFFLOAD AND LOAD, PROCEED AND TURN RIGHT INTO JERUSALEM STREET, PROCEED AND ENTER MARABASTAD MAIN TAXI RANK, OFFLOAD AND LOAD.

RETURN USING SAME ROUTE

7.1.1.1 NELLMAPIUS TAXI RANK (Origin), MARABASTAD\JERUSELEM TAXI RANK (Destination) -GPTSHMATA1904(1000PO1001IF00052069)FROM NELLMAPIUS TOWNSHIP MAIN TAXI RANK, LOAD, PROCEED TO ALWYN STREET, TURN RIGHT INTO OLD PRETORIA STREET, TURN RIGHT INTO HANS STRYDOM, TURN RIGHT INTO N4 WEST, PROCEED TO PRETORIUS STREET, PROCEED AND TURN RIGHT INTO BOSMAN STREET,PROCEED TURN LEFT INTO BLOEDSTREET, PROCEED TURN RIGHT INTO JERUSALEM STREET, PROCEED AND ENTER JERUSALEM TAXI RANK, OFFLOAD AND LOAD.

RETURN ROUTE: FROM JERUSALEM TAXI RANK, LOAD, PROCEED TO BOOM STREET, PROCEED AND TURN RIGHTY INTO

ANDRIES STREET, PROCEED AND TUR NLEFT INTO SCHOEMAN STREET, PROCEED TO N2 EAST, PROCEED, TURN HANS STRYDOM STREET, PROCEED AN D TURN LEFT INTO OLD PRETORIA ROAD , PROCEED AND TURN ALWYN STREET, PROCEED AND ENTER NELLMAPIUS TOWN, OFFLAOD AND LOAD ALL THE WAY.

7.1.1.1 NELLMAPIUS MAIN TAXI RANK (Origin), PRINSLOO TEMPORARY ALLOCATED TAXI RANK (Destination) -GPTSHMATA1905(1000PN1000LT00052070)FROM NELLMAPIUS MAIN TAXI RANK, LOAD, PROCEED TO ALWYN STREET, TURN RIGHT INTO OLD PRETORIA ROAD, PROCEED TO CHURCH STREET, PROCEED AND TUR NLEFT IJNTO PRINSLOO STREET, TURN RIGHT INTO PRETORIA STREET, PROCEED AND TURN RIGHT INTO VANDERWALT STREET, PROCEED TO BLOED TAXI RANK, OFFLOAD, PROCEED AND TURN RIGHT INTO BOOM STREET, PROCEED INTO PRINSLOO STREET, AND ENTER PRINSLOO STREET TEMPORARY RANK, OFFLOAD AND LOAD ALL THE WAY.

RETURN ROUTE:

FROM PRINSLOO STREET TEMPORARY TAXI RANK, LOAD, PROCEED AND TURN LEFT INTO CHURCH STREET, PROCEED TO OLD PRETORIA ROAD, PROCEED AND TURN LEFT INTO ALWYN STREET, AND ENTER NELLMAPIUS TAXI RANK, OFFLOAD AND LOAD ALL THE WAY.

7.1.1.1 NELLMAPIUS MAIN TAXI RANK (Origin), BOSMAN STATION TAXI RANK (Destination) -GPTSHMATA1906(1000PN10012J00052071)FROM NELLMAPIUS TAXI RANK, LOAD, PROCEED TO ALWYN STREET, TURN LEFT INTO LESEDI STREET, PROCEED TO OLD PRETORIA ROAD, TURN LEFT INTO SIMON VERMOTEN, PROCEED AND TURN RIGHT INTO N4, PROCEED TO PRETORIUS STREET, TURN LEFT INTO PAUL KRUGER STREET,TURN RIGHT INTO SCHIDING STREET,PROCEED TO BOSMAN STATION, OFFLOAD,

RETURN BY TURNING RIGHT INTO JACOB MAREE STREET, TURN RIGHT INTO SCHOEMAN STREET, BACK INTO N4 EAST, PROCEED TURN LEFT INTO SIMON VERMOTEN, PROCEED AND TURN RIGHT INTO OLD PRETORIA ROAD, PROCEED AND ENTER NELLMAPIUS TAXI RANK, OFFLOAD AND LOAD ALL THE WAY.

7.1.1.1 NELLMAPIUS MAIN TAXI RANK (Origin), PRETORIA BLOED STREET MAIN TAXI RANK (Destination) -GPTSHMATA1907(1000PN10010L00052072)FROM NELLMIPIUS TAXI RANK, LOAD, PROCEED INTO ALWYN STREET, TURN RIGHT INTO OLD PRETORIA ROAD, PROCEED AND TURN LEFT INTO WATERMEYER ROAD, PROCEED AND TURN RIGHT INTO N4 WEST, PROCEED TO PRETORIA STREET, PROCEED AND TURN RIGHT INTO BEATRICE STREET, PROCEEDAND TURN LEFT INTO DR SALVAGE ROAD, PROCEED TO BLOED STREET, OFFLOAD AND LOAD ALL THE WAY.

RETURN ROUTE:

FROM BLOED STREET, LOAD, TURN RIGHT INTO BOOM STREET, PROCEED AND TURN RIGHT INTO PRINSLOO STREET, PROCEED AND TURN RIGHT INOT PRINSLOO STREET, PROCEED AND TURN LEFT INTO WATERMEYER ROAD, PROCEED AND TURN RIGHT INTO PRETORIA ROAD, PROCEED AND TURN LEFT INTO ALWYN STREET, PROCEED AND ENTER NELLMAPIUS TAXI RANK, OFFLOAD AND LOAD ALL THE WAY.

7.1.1.1 NELLMAPIUS MAIN TAXI RANK (Origin), PRETORIA BLOED STREET MAIN TAXI RANK (Destination) -GPTSHMATA1907A1(1000PN10010L00052073)FROM NELLMIPIUS TAXI RANK, LOAD, PROCEED ALWYN STREET, TURN RIGHT INTO OLD PRETORIA ROAD, PROCEED TRURN RIGHT INTO SILVERTON OAKLAND ROAD, PROCEED TO STORMVOEL ROAD, PROCEED TO MICHAEL BRINK ROAD, PROCEED AND TURN LEFT INTO H.F. VERWOED DRIVE, PROCEED AND TURN RIGHT INTO DOCTOR SAVAGE ROAD, PROCEDD TO BLOED STREET RANK OFFLOAD AND LOAD ALL THE WAY.

RETURN ROUTE:

FROM BLOED STREET TAXI RANK, TURN RIGHT INTO BOOM STREET, PROCEED TO DR SALVAGE ROAD, TURN LEFT INOT VOORTREKKER ROAD, PROCEED TURN RIGHT INTO FREDERIKA STREET, PROCEED AND TURN RIGHT INTO FRATES DRIVE, TURN LEFT INTO MICHAEL BRINK STREET, PROCEED TO STORMVOEL ROAD, PROCEED AND TURN RIGHT INTO SILVERTON AUCKLAND ROAD, PROCEED AND TURN RIGHT INTO PRETORIA ROAD, PROCEED AND TURN LEFT INTO ALWYN ROAD, PROCEED AND ENTER NELLMAPIUS TAXI RANK, OFFLOAD AND LOAD ALL THE WAY.

7.1.1.1 DENNEBOOM STATION MAIN TAXI RANK (Origin), BUFFERZONE/IKAGENG/PHOMOLONG/MAMELODI EXTENSION 6 TEMPORARY ALLOCATED TAXI RANK (Destination) -GPTSHMATA1908(1001MY1000GX00052074)FROM DENNEBOOM STATION MAIN TAXI RANK, LOAD, TURN RIGHT INTO TSAMAYA ROAD PROCEED INTO SERAPENG STREET, PASS MAMELODI DAY HOSPITAL PROCEED ,TURN LEFT INTO MOTIMALENYORA STREET, DROP OFF AND LOAD,PROCEED AND TURN RIGHT INTO POLOMETSI STREET, DROP OFF AND LOAD,TURN RIGHT INTO MOLOKOLOKO STREET DROP OFF AND LOAD ,PROCEED TURN RIGHT INTO HINTER LAND DRIVE,PROCEED AND PASS HANS STRYDOM ROAD, DROP OFF AND LOAD,PROCEED AND CHANGE INTO MOHWELERENG STREET PROCEED UP TO HANS STRYDOM ROAD DROP OFF AND LOAD. RETURN BACK USING THE SAME ROUTES LOAD.

7.1.1.1 DENNEBOOM STATION MAIN TAXI RANK (Origin), SHELL GARAGE\PHOMOLONG\EXT 6 TEMPORARY ALLOCATED TAXI RANK (Destination) - GPTSHMATA1909(1001MY1000GX00052075)FROM DENNEBOOM STATION MAIN TAXI RANK, LOAD, TURN RIGHT INTO TSAMAYA ROAD PROCEED AND TURN RIGHT INTO HINTER LAND DRIVE PROCEED AND PASS HANS STRYDOM ROAD, DROP OFF AND LOAD,PROCEED AND CHANGE INTO MOHWELERENG STREET PROCEED UP TO HANS STRYDOM ROAD DROP OFF AND LOAD.

RETURN1:

FROM MAHWELERENG TURN LEFT INTO HANS STRYDOM ROAD, PROCEED TURN RIGHT INTO HINTER LAND DRIVE, PROCEED TURN LEFT INTO TSAMAYA ROAD PROCEED TURN LEFT INTO DENNEBOOM MAIN TAXI RANK, DROP OFF AND LOAD.

- 7.1.1.1 DENNEBOOM STATION MAIN TAXI RANK (Origin), LION BRIDGE\MOTIMALENYORA\EXT 4 TEMPORARY ALLOCATED TAXI RANK (Destination) - GPTSHMATA1910(1001MY1001MY00052076)FROM DENNEBOOM STATION MAIN TAXI RANK .TURN RIGHT INTO TSAMAYA ROAD PROCEED AND TURN RIGHT INTO PHIRI STREET PROCEED TURN LEFT INTO HINTER LAND DRIVE PROCEED AND TURN LEFT INTO BROADWAY DRIVE ,PROCEED AND JOIN PHATUDI STREET,PROCEED TURN LEFT INTO TSAMAYA ROAD ,PROCEED NAD TURN LEFT INTO THE DENNEBOOM MAIN TAXI RANK.DROP OFF AND LOAD.
- 7.1.1.1 DENNEBOOM STATION MAIN TAXI RANK (Origin), PHASE 5\RDP\LUSAKA\EXT11\EXT 5 TEMPORARY ALLOACTED TAXI RANK (Destination) - GPTSHMATA1911(1001MY1205RN00052079)FROM DENNEBOOM STATION MAIN TAXI RANK .TURN RIGHT INTO TSAMAYA ROAD PROCEED AND TURN RIGHT INTO SHILOBANE STREET DROP OFF AND LOAD,PROCEED TURN LEFT INTO HANS STRYDOM ROAD,PROCEED AND TURN RIGHT INTO HECTOR PIETERSON DRIVE DROP OFF AND LOAD.

RETURN BACK USING THE SAME ROUTES.

7.1.1.1 DENNEBOOM STATION MAIN TAXI RANK (Origin), SANDS\MASEKO TEMPORARY ALLOCATED TAXI RANK (Destination) - GPTSHMATA1913(1001MY138EEQ00052086)FROM DENNEBOOM STATION MAIN TAXI RANK .TURN RIGHT INTO TSAMAYA ROAD PROCEED AND TURN LEFT INTO DR REBEIRO DRIVE, TURN RIGHT INTO SHABANGU STREET, AND PROCEED PASS MASEKO SHOPPING CENTRE, PROCEED AND JOIN TSOMO STREET, TURN LEFT INTO SIBANDA STREET, DROP OFF AND LOAD PROCEED TO WATERKLOOF STREET.THEN JOIN TSAMAYA ROAD, DROP OFF AND LOAD, THE PROCEED TO DENNEBOOM STATION MAIN TAXI RANK,

RETURN BACK USING THE SAME ROUTES.

7.1.1.2 DENNEBOOM STATION MAIN TAXI RANK (Origin), SANDS\KUBONE TEMPORARY ALLOCATED TAXI RANK (Destination) - GPTSHMATA1914(1001MY138AP600052094)FROM DENNEBOOM STATION MAIN TAXI RANK .TURN LEFT INTO TSAMAYA ROAD ,TURN RIGHT INTO MAKHUBELA STREET,DROP OFF AND LOAD ,JOIN KUBONE STREET,PROCEED INTO H.M PITJE STREET,TURN LEFT INTO TSOMO STREET DROP OFF AND LOAD,PROCEED TO BALEBOGENG CENTRE,DROP OFF AND LOAD.

RETURN BACK USING THE SAME ROUTES.

7.1.1.2 DENNEBOOM STATION MAIN TAXI RANK (Origin), NEW ROAD\B3 TEMPORARY ALLOCATED TAXI RANK (Destination) - GPTSHMATA1915(1001MY13743Y00052095)FROM DENNEBOOM STATION MAIN TAXI RANK LOAD, TURN LEFT INTO TSAMAYA ROAD, TURN RIGHT INTO MAKHUBELA STREET, DROP OFF AND LOAD, TURN LEFT INTO SHABANGU STREET, DROP OFF AND LOAD, TURN RIGHT INTO SIBANDA STREET, DROP OFF AND LOAD, PROCEED AND TURN RIGHT INTO MASEHLE STREET, DROP OFF AND LOAD, TURN RIGHT INTO KUBONE STREET, DROP OFF AND LOAD,

RETURN

FROM KUBONE STREET, PROCEED INTO MAKHUBELA STREET, DROP OFF AND LOAD, PROCEED AND TURN LEFT INTO TSAMAYA ROAD, DROP OFF AND LOAD, TURN RIGHT INTO DENNEBOOM STATION MAIN TAXI RANK.DROP OFF AND LOAD.

7.1.1.2 DENNEBOOM/MAMELODI EAST TAXI RANK (Origin), WATERKLOOF VIA HYPERAMA (INFORMALTAXI RANK) (Destination) - GPTSHMATA1917(1001MY1205O400052097)FROM DENNEBOOM/MAMELODI EAST TAXI RANK LOAD, PROCEED INTO MASAKHANE ROAD, DROP OFF AND LOAD PROCEED AND JOIN WATLOO ROAD, DROP OFF AND LOAD, PROCEED AND JOIN WATER MEYER STREET, DROP OFF AND LOAD, TURN LEFT INTO

4

GLENWOOD ROAD, DROP OFF AND LOAD PROCEED AND TURN RIGHT INTO INGERSOL ROAD DROP OFF AND LOAD, PROCEED AND JOIN LOIS AVENUE DROP OFF AND LOAD, PROCEED STRAIGHT AND TURN RIGHT INTO HYPERAMA SHOPPING CENTRE DROP OFF AND LOAD.

RETURN BACK THE SAME ROUTE TO DENNEBOOM/ MAMELODI EAST TAXI RANK DROP OFF AND LOAD.

7.1.1.2 DENNEBOOM/MAMELODI EAST TAXI RANK (Origin), WATERKLOOF VIA LYNWOOD ROAD (BROOKLYN SHOPPING CENTRE) (Destination) - GPTSHMATA1918(1001MY1205O400052098)FROM DENNEBOOM/MAMELODI EAST TAXI RANK LOAD, PROCEED INTO MASAKHANE ROAD, PROCEED AND JOIN WATLOO ROAD, PROCEED AND JOIN WATER MEYER ROAD DROP OFF AND LOAD, PROCEED AND JOIN LYNBURG STREET DROP OFF AND LOAD, PROCEED AND TURN LEFT INTO GLENWOOD ROAD DROP OFF AND LOAD, TURN RIGHT INTO LYNWOOD ROAD DROP OFF AND LOAD, PROCEED STRAIGHT AND TURN LEFT INTO DUNCAN ROAD DROP OFF AND LOAD, TURN LEFT INTO CROWN STREET DROP OFF AND LOAD, PROCEED AND TURN RIGHT INTO BROOKLYN SHOPPING CENTRE DROP OFF AND LOAD.

RETURN BACK THE SAME ROUTE, DROP OFF AND LOAD.

7.1.1.2 DENNEBOOM/MAMELODI EAST TAXI RANK (Origin), ERASMUS KLOOF TAXI RANK (Destination) -GPTSHMATA1919(1001MY10011Q00052099)FROM DENNEBOOM/MAMELODI EAST TAXI RANK LOAD, PROCEED INTO MASAKHANE ROAD, TURN LEFT INTO SIMON VER MOOTEN ROAD DROP OFF AND LOAD, PROCEED STRAIGHT AND TURN LEFT INTO LYNWOOD ROAD DROP OFF AND LOAD, TURN RIGHT INTO HANS STRYDOM ROAD DROP OFF AND LOAD, PROCEED AND TURN LEFT INTO DELFY STREET DROP OFF AND LOAD, PROCEED AND TURN RIGHT INTO RUBEN STEIN ROAD DROP OFF AND LOAD, PROCEED STRAIGHT INTO ERASMUS KLOOF TAXI RANK DROP OFF AND LOAD.

RETURN BACK THE SAME ROUTE, AND DROPPING OFF AND LOAD.

7.1.1.2 DENNEBOOM/MAMELODI EAST TAXI RANK (Origin), SILVERLAKE TEMORARY ALLOCATED TAXI RANK (Destination) - GPTSHMATA1920(1001MY1000MM00052112)FROM DENNEBOOM/MAMELODI EAST TAXI RANK LOAD, PROCEED AND JOIN MASAKHANE ROAD, PROCEED AND JOIN SIMON VER MOOTEN ROAD DROP OFF AND LOAD, PROCEED AND TURN LEFT INTO LYNWOOD ROAD DROP OFF AND LOAD, PROCEED AND PASS HANSDRIJDOM ROAD, PROCEED STRAIGHT INTO SILVERLAKE TEMPORARY ALLOCATED TAXI RANK DROP OFF AND LOAD.

RETURN

FROM SILVERLAKE TEMPORARY ALLOCATED TAXI RANK LOAD, PROCEED AND JOIN LYNWOOD ROAD, PROCEED STRAIGHT AND TURN RIGHT INTO SIMON VER MOOTEN ROAD DROP OFF AND LOAD, PROCEED AND JOIN ZASAM STREET DROP OFF AND LOAD, PROCEED AND TURN RIGHT INTO MASAKHANE ROAD, PROCEED INTO DENNEBOOM/MAMELODI EAST TAXI RANK.

7.1.1.2 DENNEBOOM/MAMELODI EAST TAXI RANK (Origin), SILVERLAKE TEMORARY ALLOCATED TAXI RANK (Destination) - GPTSHMATA1920A1(1001MY1000MM00052113)FROM DENNEBOOM/MAMELODI EAST TAXI RANK LOAD, PROCEED INTO MASAKHANE ROAD, PROCEED AND JOIN SIMON VER MOOTEN ROAD DROP OFF AND LOAD, PROCEED AND TURN LEFT INTO OLD PRETORIA ROAD DROP OFF AND LOAD, PROCEED AND TURN RIGHT INTO LIBERTAS ROAD DROP OFF AND LOAD, PROCEED AND TURN LEFT INTO STELLENBERG ROAD DROP OFF AND LOAD, PROCEED AND PASS HANSDRIJDOM ROAD, PROCEED INTO TRADE CENTRE DROP OFF AND LOAD.

RETURN BACK THE SAME ROUTE, DROP OFF AND LOAD.

7.1.1.2 DENNEBOOM/MAMELODI EAST TAXI RANK (Origin), CONSTANTIA PARK TEMPORARY ALLOCATED TAXI RANK (Destination) - GPTSHMATA1921(1001MY1205OE00052114)FROM DENNEBOOM/MAMELODI EAST TAXI RANK LOAD, PROCEED AND JOIN MASAKHANE ROAD, PROCEED AND JOIN SIMON VER MOOTEN ROAD DROP OFF AND LOAD, PROCEED AND TURN RIGHT INTO LYNWOOD ROAD DROP OFF AND LOAD, PROCEED AND TURN LEFT INTO GENERAL LOUIS BOTHA AVENUE DROP OFF AND LOAD, PROCEED STRAIGHT AND TURN LEFT INTO ATTER BURY ROAD DROP OFF AND LOAD, PROCEED TURN RIGHT INTO WINDSOR DRIVE DROP OFF AND LOAD, PROCEED AND TURN RIGHT INTO JAQUELINE STREET DROP OFF AND LOAD, PROCEED TURN LEFT INTO SERENE STREET DROP OFF AND LOAD, PROCEED AND TURN LEFT INTO SERENE STREET DROP OFF AND LOAD, PROCEED AND TURN LEFT INTO ISIE SMUTS STREET DROP OFF AND LOAD, PROCEED AND TURN LEFT INTO DUVERNOY STREET DROP OFF AND LOAD, PROCEED STRAIGHT INTO CONSTANTIA PARK TEMPORARY ALLOCATED TAXI RANK DROP OFF AND LOAD.

RETURN BACK THE SAME ROUTE, DROP OFF AND LOAD.

7.1.1.2 DENNEBOOM/MAMELODI EAST TAXI RANK (Origin), ELARDUSPARK VIA MORELETA PARK TEMPORARY

ALLOCATED TAXI RANK (Destination) - GPTSHMATA1922(1001MY1205MT00052115)FROM DENNEBOOM/MAMELODI EAST TAXI RANK LOAD, PROCEED AND JOIN MASAKHANE ROAD, PROCEED AND JOIN WATLOO ROAD, PROCEED AND JOIN WATER MEYER STREET DROP OFF AND LOAD, PROCEED AND TURN RIGHT INTO CUSSONIA STREET DROP OFF AND LOAD, PROCEED AND TURN LEFT INTO MEIRING NAUDE STREET DROP OFF AND LOAD, PROCEED AND CROSS LYNWOOD ROAD, PROCEED STRAIGHT INTO N1 SOUTH, PROCEED STRIAGHT AND TURN LEFT INTO DELMAS OFF RAMP, TURN RIGHT INTO ELARDUS PARK SHOPPING CENTRE DROP OFF AND LOAD.

RETURN BACK THE SAME ROUTE, DROP OFF AND LOAD.

7.1.1.2 DENNEBOOM/MAMELODI EAST TAXI RANK (Origin), WOODLOANDS/MORELETA EAST TEMPORARY ALLOCATED TAXI RANK (Destination) - GPTSHMATA1923(1001MY1205MW00052116)FROM DENNEBOOM/MAMELODI EAST TAXI RANK LOAD, PROCEED AND JOIN MASAKHANE ROAD, TURN LEFT INTO SIMON VER MOOTEN ROAD DROP OFF AND LOAD, PROCEED AND TURN LEFT INTO OLD PRETORIA ROAD DROP OFF AND LOAD, PROCEED AND TURN LEFT INTO OLD PRETORIA ROAD DROP OFF AND LOAD, PROCEED TURN RIGHT INTO LIBERTAS ROAD DROP OFF AND LOAD, PROCEED TURN RIGHT INTO LIBERTAS ROAD DROP OFF AND LOAD, PROCEED TURN RIGHT INTO LIBERTAS ROAD DROP OFF AND LOAD, PROCEED TURN RIGHT INTO LIBERTAS ROAD DROP OFF AND LOAD, PROCEED TURN RIGHT INTO AND STRYDOM ROAD DROP OFF AND LOAD, PROCEED AND TURN LEFT INTO OLYMPUS DRIVE DROP OFF AND LOAD, PROCEED AND JOIN DEVILLE BOIS MARVIL DRIVE DROP OFF AND LOAD, PROCEED AND PROCEED AND PROSED AND SOULEVARD AND GOLF COURT DROP OFF AND LOAD, PROCEED STRAIGHT UPTO OLIVEWOOD CENTRE DROP OFF AND LOAD, PROCEED STRAIGHT UPTO OLIVEWOOD CENTRE DROP OFF AND LOAD, PROCEED STRAIGHT UPTO OLIVEWOOD CENTRE DROP OFF AND LOAD, PROCEED STRAIGHT UPTO OLIVEWOOD CENTRE DROP OFF AND LOAD, PROCEED STRAIGHT UPTO OLIVEWOOD CENTRE DROP OFF AND LOAD, PROCEED STRAIGHT UPTO OLIVEWOOD CENTRE DROP OFF AND LOAD, PROCEED STRAIGHT UPTO DLOAD, PROCEED STRAIGHT UPTO OLIVEWOOD CENTRE DROP OFF AND LOAD, PROCEED STRAIGHT UPTO OLIVEWOOD CENTRE DROP OFF AND LOAD, PROCEED STRAIGHT UPTO OLIVEWOOD CENTRE DROP OFF AND LOAD, PROCEED STRAIGHT UPTO DLOAD.

RETURN BACK THE SAME ROUTE, DROP OFF AND LOAD.

7.1.1.3 DENNEBOOM/MAMELODI EAST TAXI RANK (Origin), ONBEKEND/WELBEKEND TEMPORARY ALLOCATED TAXI RANK (Destination) - GPTSHMATA1924(1001MY1205UD00052118)FROM DENNEBOOM/MAMELODI EAST TAXI RANK LOAD, PROCEED AND JOIN MASAKHANE ROAD, PROCEED AND JOIN SIMON VER MOOTEN ROAD DROP OFF AND LOAD, PROCEED AND TURN LEFT INTO LYWOOD ROAD DROP OFF AND LOAD, PROCEED AND TURN RIGHT INTO HANS STRYDOM ROAD DROP OFF AND LOAD, PROCEED AND TURN LEFT INTO GARSFONTEIN ROAD DROP OFF AND LOAD, PROCEED AND PASS PRETORIA EAST HOSPITAL DROP OFF AND LOAD, PASS WOODLANDS BOULEVARD, MOOIKLOOF, RIETFONTIEN, GROOTFONTEIN, TIERPOORT, PROCEED AND TURN LEFT INTO R25 TO BRONKHORSPRUIT, PROCEED AND TURN LEFT INTO M6(LYNWOOD ROAD) DROP OFF AND LOAD.

RETURN BACK THE SAME ROUTE, DROP OFF AND LOAD.

7.1.1.3 DENNEBOOM/MAMELODI EAST TAXI RANK (Origin), BROOKLYN TAXI RANK (Destination) -GPTSHMATA1925(1001MY1000L300052119)FROM DENNEBOOM/MAMELODI EAST TAXI RANK LOAD, PROCEED AND JOIN MASAKHANE ROAD, PROCEED AND JOIN SIMON VER MOOTEN ROAD DROP OFF AND LOAD, PROCEED AND TURN RIGHT INTO N4, TO PRETORIA, PROCEED AND TURN LEFT INTO GORDON ROAD DROP OFF AND LOAD, PROCEED AND JOIN DUNCAN ROAD DROP OFF AND LOAD, PROCEED UPTO BROOKLYN SHOPPING CENTRE TAXI RANK DROP OFF AND LOAD.

RETURN ROUTE:

FROM BROOKLYN SHOPPING CENTRE TAXI RANK LOAD, PROCEED INTO DUNCAN STREET, PROCEED AND TURN RIGHT INTO LYNWOOD ROAD DROP OFF AND LOAD, PROCEED AND TURN LEFT INTO LYNBURN ROAD DROP OFF AND LOAD, PROCEED TURN RIGHT INTO WATER MEYER STREET DROP OFF AND LOAD, PROCEED AND JOIN WATLOO ROAD, TURN LEFT INTO ZASM ROAD, PROCEED STRAIGHT INTO DENNEBOOM/MAMELODI EAST TAXI RANK.

7.1.1.3 DENNEBOOM/MAMELODI EAST TAXI RANK (Origin), CENTURION TAXI RANK (Destination) -GPTSHMATA1926(1001MY1001KT00052120)FROM DENNEBOOM/MAMELODI EAST MAIN TAXI RANK, LOAD, PROCEED INTO MASAKHANE ROAD, PROCEED INTO WATLOO ROAD, PROCEED INTO WATERMEYER ROAD, PROCEED AND TURN RIGHT INTO N4 WEST, PROCEED ANDD TURN LEFT INTO N1 SOUTH, PROCEED AND OFFRAMP LEFT INTO JOHN VOSTER DRIVE, PROCEED AND TURN RIGHT INTO LENCHEN AVENUE, TURN LEFT INTO SOUTH STREET, TURN LEFT INTO CENTURION MAIN TAXI RANK, OFFLOAD AND LOAD.

RETURN TRIP.

FROM CENTURION MAIN TAXI RANK, LOAD, TURN RIGHT INTO SOUTH STREET, PROCEED AND TURN RIGHT INTO HEUEEL STREET, PROCEED AND TURN LEFT INTO JOHN VOSTER DRIVE, PROCEED AND TURN LEFT INTO N1 NORTH, PROCEED AND TURN LEFT INTO N4 EAST, PROCEED AND TURN LEFT INTO WATERMEYER ROAD, PROCEED AINTO WATLOO ROAD, TURN LEFT INTO ZASM STREET, PROCEED AND TURN RIGHT INTO MASAKHANE ROAD, PROCEED AND ENTER DENNEBOOM STATION MAIN TAXI RANK, OFFLOAD AND LOAD,

7.1.1.3 DENNEBOOM/MAMELODI EAST TAXI RANK (Origin), MIDRAND/ALEXANDRA/SANDTON CITY (Destination) -

GPTSHMATA1927(1001MY1001KO10052121)FROM DENNEBOOM/MAMELODI EAST MAIN TAXI RANK, LOAD, PROCEED INTO MASAKHANE ROAD, PROCEED INTO WATLOO ROAD, PROCEED STRAIGHT INTO WATERMEYER ROAD, PROCEED AND TURN RIGHT INTO N4 WEST, PROCEED AND TURN LEFT N1 SOUTH. PROCEED AND PASS CENTURION, PROCEED TURN LEFT INTO OLD JOHANNESBURG ROAD, PROCEED AND TURN RIGHT INTO BRAKFONTEIN ROAD, PROCEED AND TURN LEFT INTO OLD JOHANNESBURG ROAD, PROCEED AND TURN RIGHT INTO R562 WEST, TURN LEFT INTO NOORDWYK LEYER ROAD, PLROCEED AND TURN LEFT INTO VODACOM BOULEVARD, OFFLOAD ONLY, TURN BACK INTO BOULEVARD ROAD, PROCEED AND TURN LEFT INTO NOORDWYK LEYER ROAD, PROCEED AND TURN LEFT INTO NEW ROAD AVENUE, PROCEED AND TURN RIGHT INTO OLD PRETORIA MAIN ROAD, PROCEED AND TURN LEFT INTO SUID STREET, PROCEED INTO MIDRAND TAXI RANK, OFFLOAD ONLY, TURN RIGHT INTO SUID STREET, TURN LEFT INTO OLD PRETORIA MAIN ROAD, PROCEED AND TURN RIGHT INTO ALLENDALE ROAD, TURN LEFT MI SOUTH, PROCEED AND OFFRAMP LEFT INTO WOODMEAD ROAD, PROCEED AND TURN LEFT INTO WOODMEAD DRIVE, PROCEED AND TURN RIGHT INTO PRETORIA MAIN ROAD, PROCEED AND TURN LEFT INTO WATT AVENUE, PROCEED AND TURN LEFT INTO THIRD AVENUE, PROCEED INTO ALEXANDER MAIN TAXI RANK, OFFLOAD ONLY, PROCEED AND TURN RIGHT INTO THIRD AVENUE, PROCEED AND TURN LEFT INTO OLD PRETORIA MAIN ROAD, PROCEED AND TURN RIGHT INTO M85 (ARTRIGHT DRIVE), PROCEED AND TURN LEFT INTO KATHERINE AVENUE, TURN RIGHT SANDTON CITY MAIN TAXI RANK, OFFLOAD AND LOAD.

RETURN BACK USING SAME ROUTE.

7.1.1.3 DENNEBOOM/MAMELODI EAST TAXI RANK (Origin), HAMMANSKRAAL/KOPANONG MAIN TAXI RANK (Destination) - GPTSHMATA1928(1001MY1001N100052122)FROM DENNEBOOM STATION MAIN TAXI RANK, LOAD, TURN LEFT INTO TSAMAYA ROAD, PROCEED STRAIGHT INTO STORMVOEL STREET, PROCEED AND TURN RIGHT INTO N1 NORTH, PROCEED TURN LEFT AT WALLMANSTHAL OFF RAMP, TURN RIGHT INTO R101 NORTH, PROCEED AND CROSS DOUGLAS ROAD, PROCEED AND TURN LEFT INTO HAMMANSKRAAL/KOPANONG MAIN TAXI RANK.

FROM HAMMANSKRAAL KOPANONG MAIN TAXI RANK, LOAD, TURN RIGHT INTO HERMAN STREET, TURN RIGHT INTO R101, TURN LEFT TOWARDS WALLMANSTHAL ROAD, PROCEED AND TURN RIGHT INTO N1 SOUTH, PROCEED AND TURN LEFT INTO STORMVOEL/MAMELODI OFF RAMP, PROCEED AND TURN LEFT STORMVOEL ROAD, PROCEED AND TURN RIGHT INTO MASAKHANE ROAD, TURN RIGHT INTO ZASM STREET, PROCEE INTO DENNEBOOM MAIN TAXI RANK. OFFLOAD AND LOAD

7.1.1.3 DENNEBOOM STATION MAIN TAXI RANK (Origin), EKANGALA TEMPORARY ALLOCATED TAXI RANK (Destination) - GPTSHMATA1929(1001MY1201D410052123)FROM DENNEBOOM STATION LOAD, TURN RIGHT INTO TSAMAYA ROAD, PROCEED AND TURN LEFT INTO BAVIAAN ROAD,PROCEED AND RIGHT INTO CULLINAN ROAD, PROCEED AND PASS CULLINAN SHOPPING CENTRE, PROCEED AND TURN LEFT INTO BRONKORSPRUIT ROAD, PROCEED AND TURN RIGHT INTO EKANGALA TAXI RANK, OFFLOAD AND LOAD.

RETURN SAME ROUTE

7.1.1.3 DENNEBOOM/MAMELODI EAST TAXI RANK (Origin), WONDERBOOM STATION/WONDERPARK/ROSSLYN (Destination) - GPTSHMATA1931(1001MY1000N800052124)FROM DENNEBOOM/MAMELODI EAST TAXI RANK LOAD, INTO TSAMAYA ROAD PROCEED AND JOIN STORMVOEL PROCEED TURN RIGHT INTO N1 TO PIETERSBURG PROCEED TURN LEFT INTO ZAMBESI DRIVE PROCEED PASS KOLONADE, SINOVILLE PROCEED AND TURN RIGHT INTO LAVENDER ROAD, TURN LEFT INTO ONDERSTEPOORT ROAD TURN LEFT INTO M1 TO PRETORIA PROCEED UPTO WONDERBOOM STATION DROP OFF AND LOAD, TURN RIGHT INTO RACHEL DE BEER STREET PROCEED PASS THERESA PARK DROP OFF, PROCEED ON RACHEL DE BEER, PROCEED AND JOIN BRITS ROAD, CROSS OVER (R80) MABOPANE HIGHWAY TURN RIGHT INTO HEINRICH AVENUE TURN RIGHT INTO WONDERPARK SHOPPING CENTRE DROP OFF AND LOAD, FROM WONDERPARK SHOPPING CENTRE TURN LEFT INTO HEINRICH AVENUE TURN LEFT INTO BRITS ROAD PROCEED AND TURN LEFT INTO R80 MABOPANE HIGHWAY PROCEED UNTIL AT ROSSLYN OFF RAMP TURN LEFT INTO BRITS ROAD PROCEED AND JOIN ROSSLYN ROAD INTO ROSSLYN SHOPPING CENTRE DROP OFF AND LOAD, AND JOIN ROSSLYN ROAD INTO ROSSLYN SHOPPING CENTRE DROP OFF AND LOAD,

RETURN BACK SAME ROUTE TO WONDERBOOM STATION, TURN RIGHT INTO ONDERSTEPOORT ROAD PROCEED AND TURN RIGHT INTO LAVENDER ROAD PROCEED AND TURN LEFT INTO ZAMBESI ROAD PROCEED, PASS SINOVILLE, PASS KOLONADE PROCEED AND TURN RIGHT INTO N1 SOUTH PROCEED AND TURN LEFT INTO STORNVOEL / MAMELODI OFF RAMP PROCEED AND TURN LEFT STORMVOEL ROAD TURN RIGHT INTO MASAKHANE ROAD TURN RIGHT INTO ZASM STREET, TURN RIGHT INTO DENNEBOOM STATION DROP OFF.

7.1.1.3 DENNEBOOM/MAMELODI EAST TAXI RANK (Origin), WONDERBOOM STATION/WONDERPARK/ROSSLYN (Destination) - GPTSHMATA1931A1(1001MY1000N900052125)FROM DENNEBOOM/MAMELODI EAST TAXI RANK LOAD, INTO TSAMAYA ROAD PROCEED AND JOIN STORMVOEL PROCEED TURN RIGHT INTO N1 TO PIETERSBURG PROCEED TURN LEFT INTO ZAMBESI DRIVE PROCEED PASS KOLONADE, SINOVILLE PROCEED AND TURN RIGHT INTO LAVENDER ROAD, TURN LEFT INTO ONDERSTEPOORT, PROCEED AND PASS AKASIA, PROCEED AND JOIN BRITS ROAD PROCEED AND JOIN ROSSELYN ROAD, PROCEED STRAIGHT INTO ROSSLYN TAXI RANK DROP OFF AND LOAD.

RETURN BACK THE SAME ROUTE. DROP OFF AND LOAD.

7.1.1.3 DENNEBOOM/MAMELODI EAST TAXI RANK (Origin), TEMBISA OAKMOOR TAXI RANK (Destination) -GPTSHMATA1932(1001MY1001MK10052126)FROM DENNEBOOM/MAMELODI EAST TAXI RANK LOAD, PROCEED AND JOIN MASAKHANE ROAD, PROCEED AND JOIN WATLOO ROAD, PROCEED AND JOIN WATER MEYER ROAD, TURN RIGHT INTO N4 WEST, PROCEED AND TURN LEFT INTO N1 SOUTH, PROCEED TURN LEFT INTO JAN SMUTS OFF RAMP (R21) PROCEED AND TURN LEFT INTO OLIFANTSFONTEIN OFF RAMP, TURN RIGHT OLD KEMPTON PARK ROAD DROP OFF, PROCEED STRAIGHT AND TURN LEFT INTO OLD KEMPTON PARK DROP OFF ROAD, TURN RIGHT INTO TEMBISA SOUTH ROAD DROP OFF, PROCEED AND TURN LEFT INTO BRIAN MAZIBUKO STREET DROP OFF, PROCEED STRAIGHT INTO TEMBISA OAKMOOR TAXI RANK DROP OFF AND LOAD.

RETURN BACK THE SAME ROUTE.

7.1.1.3 DENNEBOOM/MAMELODI EAST TAXI RANK (Origin), TEMBISA OAKMOOR TAXI RANK (Destination) -GPTSHMATA1932A1(1001MY1001MK10052127)FROM DENNEBOOM/MAMELODI EAST TAXI RANK LOAD, PROCEED AND JOIN MASAKHANE ROAD, PROCEED AND JOIN WATLOO ROAD, PROCEED AND JOIN WASER MEYER ROAD, TURN RIGHT INTO N4 WEST, PROCEED AND TURN LEFT INTO N1 SOUTH, PROCEED TURN LEFT INTO BOTHA AVENUE, DROP OFF AT IRENE STATION, PROCEED AND JOIN IRENE ROAD, PROCEED STRAIGHT UNTIL AT OLIFANTS FONTEIN ROAD DROP OFF, PROCEED AND PASS TEMBISA HOSPITAL DROP OFF, PROCEED AND JOIN BRIAN MAZIBUKO STREET, PROCEED STRAIGHT INTO TEMBISA OAKMOOR TAXI RANK DROP OFF AND LOAD.

RETURN BACK THE SAME ROUTE.

7.1.1.4 DENNEBOOM STATION MAIN TAXI RANK (Origin), NELLMAPIUS\EXT1,2,3,4 (Destination) -GPTSHMATA1916(1001MY1001PO00052312)FROM DENNEBOOM STATION MAIN TAXI RANK .TURN LEFT INTO MASAKHANE ROAD,JOIN SIMON VERMOOTEN ROAD,DROP OFF AND LOAD,TURN LEFT INTO PRETORIA ROAD,TURN LEFT INTO LOV DRIVE AVENUE INTO NELLMAPIUS. DROP OFF AND LOAD.

RETURN BACK THE SAME ROUTES.

7.1.1.4 DENNEBOOM STATION MAIN TAXI RANK (Origin), DENNILTON MAIN TAXI RANK* (Destination) -GPSTH(MATA)1933 (1001MY10020G00170533)FROM DENNEBOOM/ MAMELODI EAST TAXI RANK LOAD, TURN RIGHT INTO TSAMAYA ROAD, PROCEED AND TURN LEFT INTO BAVIAAN ROAD, PROCEED STRAIGHT AND JOIN MOLOTO, PROCEED AND PASS MOLOTO VILLAGE, PROCEED AND TURN LEFT INTO KWAMHLANGA TAXI RANK, OFF LOAD AND RETURN BACK TO MOLOTO ROAD, PROCEED AND TURN RIGHT INTO DENNILTON ROAD, PROCEED AND OFFF LOAD AT MOTHETSI SHOPPING CENTER, PHILADELPHIA HOSPITAL, TURN RIGHT INTO VERINA ROAD, TURN LEFT INTO DENNILTON TAXI RANK, OFFLOAD AND LOAD.

RETURN BACK SAME ROUTE TO DENNEBOOM /MAMELODI EAST TAXI RANK.

7.1.1.4 DENNEBOOM STATION MAIN TAXI RANK (Origin), Gapamadi (Greater Groblersdal Rural) (Destination) -GPSTH(MATA)1934 (1001MY52096L10170534)DENNEBOOM /MAMELODI EAST TAXI RANK. GA-GAPANE MAIN TAXI RANK FROM DENNEBOOM/MAMELODI EAST TAXI RANK, LOAD, TURN LEFT INTO TSAMAYA ROAD, PROCEED STRAIGHT AND JOIN STORMVOEL ROAD, TURN RIGHT INTO N1 NORTH, OFFRAMP INTO TZANEEN ROAD, PROCEED AND PASS PIETERSBURG, TURN RIGHT INTO SOLOMON DALE ROAD, PROCEED AND PASS MOEKETSI RAILWAY STATION, JOIN DUIWELKLOOF ROAD, TURN LEFT INTO MODJADJI DRIVE, TURN LEFT INTO GA-KGAPANE MAIN TAXI RANK. OFF-LOAD AND LOAD. RETURN BACK SAME ROUTE TO DENNEBOOM /MAMELODI EAST TAXI RANK.

7.1.1.4 DENNEBOOM/MAMELODI MAIN TAXI RANK (Origin), CENTURION TAXI RANK (Destination) -

GPTSH(MATA)1935(1001P91001KT00170561)ALTERNATIVE: From N1 turn left into Rigel Avenue, turn right into Rigel Avenue proceed straight and turn left into Nepture street proceed and turn left into Orion street and turn right into Muskejaad street proceed turn right into Cliff street proceed into Skilpal street proceed and turn left into Elephant street proceed and turn left into Cliff street.

Proceed and off rand into Delmas Road turn right into Hans strydom proceed and join M10 Sunderland Ridge turn left into Kruger Avenue turn right into Hofmeyer turn left into Botha Avenue proceed and turn right into M19 Cantonment Road.

Proceed and join Rabie proceed and turn left into Jean Avenue proceed and turn right into Hendrick Verwoed Avenue. Proceed and turn left into Embarkment road proceed and turn right into Gordon Hood and turn left into Heuwel Avenue proceed and turn right into Mike Crawford street proceed into Centurion taxi rank.

RETURN ROUTE FROM CENTURION TO MAMELODI Nellmapius to John Voster.

From Centurion main taxi rank proceed and turn right into South street proceed and turn right into Heuwel street proceed and turn left into John Voster proceed and turn left into Nellmapius road proceed straight pass R21 proceed and turn left into Delmas Road proceed and turn right into N1 north proceed and join N4 proceed and turn left into Water Meyer proceed and join Watloo Road proceed and turn right into Tsamaya Road, proceed and turn right into Denneboom main taxi rank.

7.1.1.4 Silverton (Old Pretoria Rd) (Origin), EASTLYN PLAZA MAIN TAXI RANK (Destination) -

GPTSH(MATA)1936(1000PH1001TZ00170565)From Silverton station on Moreleta street proceed straight towards west turn right into Dykor street proceed straight, turn left into Stormvoel street proceed straight turn right into Malgas road and turn left into East Lynn taxi rank. Drop off and load all the way.

B. From Silverton station on Moreleta street towards west proceed straight turn right into Cresswell street proceed turn left into koedoespoort street proceed straight into Baviaanspoort road and turn left into Malgas street and turn left into East Lynn taxi tank. Drop off and load all the way.

7.1.1.4 Silverton (Old Pretoria Rd) (Origin), Silverton (Old Pretoria Rd) (Destination) -

GPTSH(MATA)1937(1000PH1000PH00170570)FROM SILVERTON RAILWAY STATION TO AROUND SILVERTON AREA

From Silverton station on Moreleta street towards west proceed straight turn left into Cresswell street proceed turn right into Pretoria Road proceed straight turn left into Cussonia street proceed straight turn left into Onida street proceed join Fakkel street proceed straight turn left into Moreleta street to Silverton station load and off load. Drop off and load all the way.

B. From Silverton station on Moreleta street toward west into Dykor street proceed straight turn left into Pretoria street proceed and turn right into Fakkel street proceed and turn left into President street proceed straight turn left into Van wyk street proceed straight turn left into Jansmyn street proceed and turn right into Fountain street proceed turn left into Moreleta street. Proceed up to Silverton station informal taxi rank, drop off and load all the way.

- 7.1.1.4 DENNEBOOM MAMELODI MAIN TAXI RANK (Origin), DE LA REY (Lyttleton Manor) (Destination) -
 - GPTSH(MATA)1938(1001P91372YD00170574)ALTERNATIVE

From Denneboom – Simon Ver Mooten turn left proceed – drop and load on corner Hans Strydom (M10) and R104 (Bronkhorstpruit) proceed straight drop and load into Mooiplaas A.H. proceed into Pienaarspoort A.H. area drop and load proceed and turn right on R515 (R25) Kempton park.

Proceed into Bapsfontein A.H. Road. Proceed drop & load in Donkerhoek A.H. area proceed drop/load in Boschkop A.H. area proceed drop/load in Kanana informal settlement area.

Proceed and turn left into R25 drop/load on Rietfontein A.H. area proceed drop/load in Dorstfontein A.H. area proceed drop/load in Vaalbank A.H. area. Proceed and turn left into Dela Ray street proceed turn right into Lamhan street informal taxi rank.

Return the same route drop off and load all the way.

RETURN ROUTE

From Onbekend informal taxi rank proceed straight on R25 Bronkhorstpruit Road proceed and pass corner M6 and R25 informal taxi rank proceed on R25 north and turn left into R515 (R25) proceed and turn left into R104 proceed and turn right into Hans Strydom proceed into Mamelodi East taxi rank drop off and load all the way.

7.1.1.4 DENNEBOOM/MAMELODI EAST TAXI RANK (Origin), SOSHANGUVE (SOSHANGUVE) (Destination) -

GPTSH(MATA)1936A(1001QA1000MW00170899)From Denneboom Taxi Rank in Mamelodi via Stormvoel Road into N1 High way join to Bakwena Platinum Road- join Mabopane High Way (R80) – join Commissioner Street- proceed and turn right into Buitekant Street – proceed and turn left into Rietgat Taxi Rank and back to Mamelodi using the same route off loading only.

From Rietgat Taxi rank in Soshanguve- turn right into Buitekant Street- proceed into Commissioner Street – join Mabopane High Way (R80) join Bakwena Platinum Road join N1 High Way into Stormvoel Road turn right into Denneboom Taxi rank off loading only and return back to Soshanguve using the same route. ALTERNATIVE ROUTE

From Denneboom Taxi Rank in Mamelodi turn left into Stormvoel road, proceed with Stormvoel road, turn right into N1 Pietersburg High Way proceed and turn left into Walmanstal R163 road proceed and turn right into Hammanskraal R101 road, turn right into Rooival R101 road proceed and turn right into Soutpans M35 road, proceed and turn left into Soshanguve road and turn right into Commissioner road proceed and turn right into Buitekant Street proceed and turn left into Rietgat Taxi Rank in Soshanguve and return using the same route(back to denneboom taxi rank) in Mamelodi.

7.1.1.4 MAMELODI EAST TEMPORARY ALLOCATED TAXI RANK (Origin), ROSSLYN MAIN TAXI RANK (Destination) -GPTSH(MATA)1931A1(10024D1001Q600170903)From Mamelodi East informal Taxi Rank join Baviaan Road proceed and turn left into Zambezi/ cullinan Road proceed, drop and load at Baviaanspoort, kameeldrift, Zambezi Shopping mall, kolonade, Sinoville proceed and turn right into Lavender road, turn left into Onderstepoort, proceed and pass Akasia proceed and join Brits Road proceed and join Rosslyn road proceed and turn left into Rosslyn Shopping Centre proceed and turn left into Rosslyn Taxi Rank drop and load all the way.

7.1.1.4 DENNEBOOM/MAMELODI EAST TAXI RANK (Origin), Cullinan (Oak Ave & R513) (Destination) -GPTSH(MATA)1930(1001QA1000Q210120460)FROM DENNEBOOM/ MAMELODI EAST TAXI RANK LOAD, TURN RIGHT INTO TSAMAYA ROAD, PROCEED AND TURN LEFT INTO BAVIAAN ROAD, PROCEED AND RIGHT INTO CULLINAN ROAD, PROCEED STRAIGHT INTO CULLINAN SHOPPING CENTRE DROP OFF AND LOAD,AND

RETURN BACK SAME ROUTE TO DENNEBOOM /MAMELODI EAST TAXI RANK.

- 7.2.) Current List of Routes
- 7.2.1.) Minibus taxi-type service
- 7.2.1.1. DENNEBOOM/MAMELODI EAST TAXI RANK (Origin), CONSTANTIA PARK TEMPORARY ALLOCATED TAXI RANK (Destination) - GPTSHMATA1921(1001MY1205OE00052114)FROM DENNEBOOM/MAMELODI EAST TAXI RANK LOAD, PROCEED AND JOIN MASAKHANE ROAD, PROCEED AND JOIN SIMON VER MOOTEN ROAD DROP OFF AND LOAD, PROCEED AND TURN RIGHT INTO LYNWOOD ROAD DROP OFF AND LOAD, PROCEED AND TURN LEFT INTO GENERAL LOUIS BOTHA AVENUE DROP OFF AND LOAD, PROCEED STRAIGHT AND TURN LEFT INTO ATTER BURY ROAD DROP OFF AND LOAD, PROCEED TURN RIGHT INTO WINDSOR DRIVE DROP OFF AND LOAD, PROCEED AND TURN RIGHT INTO JAQUELINE STREET DROP OFF AND LOAD, PROCEED TURN LEFT INTO SERENE STREET DROP OFF AND LOAD, PROCEED AND TURN LEFT INTO SERENE STREET DROP OFF AND LOAD, PROCEED AND TURN LEFT INTO ISIE SMUTS STREET DROP OFF AND LOAD, PROCEED AND TURN LEFT INTO DUVERNOY STREET DROP OFF AND LOAD, PROCEED STRAIGHT INTO CONSTANTIA PARK TEMPORARY ALLOCATED TAXI RANK DROP OFF AND LOAD.

RETURN BACK THE SAME ROUTE, DROP OFF AND LOAD.

7.2.1.2. DENNEBOOM/MAMELODI EAST TAXI RANK (Origin), ELARDUSPARK VIA MORELETA PARK TEMPORARY ALLOCATED TAXI RANK (Destination) - GPTSHMATA1922(1001MY1205MT00052115)FROM DENNEBOOM/MAMELODI EAST TAXI RANK LOAD, PROCEED AND JOIN MASAKHANE ROAD, PROCEED AND JOIN WATLOO ROAD, PROCEED AND JOIN WATER MEYER STREET DROP OFF AND LOAD, PROCEED AND TURN RIGHT INTO CUSSONIA STREET DROP OFF AND LOAD, PROCEED AND TURN LEFT INTO MEIRING NAUDE STREET DROP OFF AND LOAD, PROCEED AND CROSS LYNWOOD ROAD, PROCEED STRAIGHT INTO N1 SOUTH, PROCEED STRIAGHT AND TURN LEFT INTO DELMAS OFF RAMP, TURN RIGHT INTO ELARDUS PARK SHOPPING CENTRE DROP OFF AND LOAD.

RETURN BACK THE SAME ROUTE, DROP OFF AND LOAD.

7.2.1.3. DENNEBOOM/MAMELODI EAST TAXI RANK (Origin), WOODLOANDS/MORELETA EAST TEMPORARY ALLOCATED TAXI RANK (Destination) - GPTSHMATA1923(1001MY1205MW00052116)FROM DENNEBOOM/MAMELODI EAST TAXI RANK LOAD, PROCEED AND JOIN MASAKHANE ROAD, TURN LEFT INTO SIMON VER MOOTEN ROAD DROP OFF AND LOAD, PROCEED AND TURN LEFT INTO OLD PRETORIA ROAD DROP OFF AND LOAD, PROCEED TURN RIGHT INTO LIBERTAS ROAD DROP OFF AND LOAD, PROCEED TURN RIGHT INTO LIBERTAS ROAD DROP OFF AND LOAD, PROCEED TURN RIGHT INTO LIBERTAS ROAD DROP OFF AND LOAD, PROCEED TURN RIGHT INTO STELLENBERG AVENUE DROP OFF AND LOAD, PROCEED AND TURN RIGHT INTO HANS STRYDOM ROAD DROP OFF AND LOAD, PROCEED AND TURN LEFT INTO OLYMPUS DRIVE DROP OFF AND LOAD, PROCEED AND JOIN DEVILLE BOIS MARVIL DRIVE DROP OFF AND LOAD, PROCEED AND PROSEED AND SOULEVARD AND GOLF COURT DROP OFF AND LOAD, PROCEED STRAIGHT UPTO OLIVEWOOD CENTRE DROP OFF AND LOAD, PROCEED STRAIGHT UPTO ELARDUS PARK SHOPPING CENTRE DROP OFF AND LOAD.

RETURN BACK THE SAME ROUTE, DROP OFF AND LOAD.

7.2.1.4. DENNEBOOM/MAMELODI EAST TAXI RANK (Origin), ONBEKEND/WELBEKEND TEMPORARY ALLOCATED TAXI RANK (Destination) - GPTSHMATA1924(1001MY1205UD00052118)FROM DENNEBOOM/MAMELODI EAST TAXI RANK LOAD, PROCEED AND JOIN MASAKHANE ROAD, PROCEED AND JOIN SIMON VER MOOTEN ROAD DROP OFF AND LOAD, PROCEED AND TURN LEFT INTO LYWOOD ROAD DROP OFF AND LOAD, PROCEED AND TURN RIGHT INTO HANS STRYDOM ROAD DROP OFF AND LOAD, PROCEED AND TURN LEFT INTO GARSFONTEIN ROAD DROP OFF AND LOAD, PROCEED AND PASS PRETORIA EAST HOSPITAL DROP OFF AND LOAD, PASS WOODLANDS BOULEVARD, MOOIKLOOF, RIETFONTIEN, GROOTFONTEIN, TIERPOORT, PROCEED AND TURN LEFT INTO R25 TO BRONKHORSPRUIT, PROCEED AND TURN LEFT INTO M6(LYNWOOD ROAD) DROP OFF AND LOAD.

RETURN BACK THE SAME ROUTE, DROP OFF AND LOAD.

7.2.1.5. DENNEBOOM/MAMELODI EAST TAXI RANK (Origin), BROOKLYN TAXI RANK (Destination) -GPTSHMATA1925(1001MY1000L300052119)FROM DENNEBOOM/MAMELODI EAST TAXI RANK LOAD, PROCEED AND JOIN MASAKHANE ROAD, PROCEED AND JOIN SIMON VER MOOTEN ROAD DROP OFF AND LOAD, PROCEED AND TURN RIGHT INTO N4, TO PRETORIA, PROCEED AND TURN LEFT INTO GORDON ROAD DROP OFF AND LOAD, PROCEED AND JOIN DUNCAN ROAD DROP OFF AND LOAD, PROCEED UPTO BROOKLYN SHOPPING CENTRE TAXI RANK DROP OFF AND LOAD.

RETURN ROUTE:

FROM BROOKLYN SHOPPING CENTRE TAXI RANK LOAD, PROCEED INTO DUNCAN STREET, PROCEED AND TURN RIGHT INTO LYNWOOD ROAD DROP OFF AND LOAD, PROCEED AND TURN LEFT INTO LYNBURN ROAD

DROP OFF AND LOAD, PROCEED TURN RIGHT INTO WATER MEYER STREET DROP OFF AND LOAD, PROCEED AND JOIN WATLOO ROAD, TURN LEFT INTO ZASM ROAD, PROCEED STRAIGHT INTO DENNEBOOM/MAMELODI EAST TAXI RANK.

7.2.1.6. DENNEBOOM/MAMELODI EAST TAXI RANK (Origin), CENTURION TAXI RANK (Destination) -

GPTSHMATA1926(1001MY1001KT00052120)FROM DENNEBOOM/MAMELODI EAST MAIN TAXI RANK, LOAD, PROCEED INTO MASAKHANE ROAD, PROCEED INTO WATLOO ROAD, PROCEED INTO WATERMEYER ROAD, PROCEED AND TURN RIGHT INTO N4 WEST, PROCEED ANDD TURN LEFT INTO N1 SOUTH, PROCEED AND OFFRAMP LEFT INTO JOHN VOSTER DRIVE, PROCEED AND TURN RIGHT INTO LENCHEN AVENUE, TURN LEFT INTO SOUTH STREET, TURN LEFT INTO CENTURION MAIN TAXI RANK, OFFLOAD AND LOAD.

RETURN TRIP.

FROM CENTURION MAIN TAXI RANK, LOAD, TURN RIGHT INTO SOUTH STREET, PROCEED AND TURN RIGHT INTO HEUEEL STREET, PROCEED AND TURN LEFT INTO JOHN VOSTER DRIVE, PROCEED AND TURN LEFT INTO N1 NORTH, PROCEED AND TURN LEFT INTO N4 EAST, PROCEED AND TURN LEFT INTO WATERMEYER ROAD, PROCEED AINTO WATLOO ROAD, TURN LEFT INTO ZASM STREET, PROCEED AND TURN RIGHT INTO MASAKHANE ROAD, PROCEED AND ENTER DENNEBOOM STATION MAIN TAXI RANK, OFFLOAD AND LOAD,

7.2.1.7. DENNEBOOM/MAMELODI EAST TAXI RANK (Origin), SILVERLAKE TEMORARY ALLOCATED TAXI RANK (Destination) - GPTSHMATA1920A1(1001MY1000MM00052113)FROM DENNEBOOM/MAMELODI EAST TAXI RANK LOAD, PROCEED INTO MASAKHANE ROAD, PROCEED AND JOIN SIMON VER MOOTEN ROAD DROP OFF AND LOAD, PROCEED AND TURN LEFT INTO OLD PRETORIA ROAD DROP OFF AND LOAD, PROCEED AND TURN RIGHT INTO LIBERTAS ROAD DROP OFF AND LOAD, PROCEED AND TURN LEFT INTO STELLENBERG ROAD DROP OFF AND LOAD, PROCEED AND PASS HANSDRIJDOM ROAD, PROCEED INTO TRADE CENTRE DROP OFF AND LOAD.

RETURN BACK THE SAME ROUTE, DROP OFF AND LOAD.

7.2.1.8. DENNEBOOM/MAMELODI EAST TAXI RANK (Origin), MARABASTAD VIA GEZINA/SOUTPAN/CHAMBELIN (Destination) - GPTSHMATA1903A3(1001MY1001IF00052051)FROM MAMELODI EAST TAXI RANK, LOAD, TURN LEFT INTO TSAMAYA ROAD, TURN RIGHT INTO CROSS ROAD, PROCEED INTO LEDWABA STREET, PROCEED INTO SIBANDA STREET, TURN RIGHT INTO TSAMAYA ROAD, PASS DENNEBOOM TAXI RANK, PROCEED TO STORMVEOL ROAD, PROCEED TO MICHAEL BRINK STREET, TURN LEFT INTO D.F. MALAN, TURN RIGHT INTO H.F VERWOED DRIVE, PROCEED AND TURN RIGHT INTO DR SALVAGE ROAD, PROCEED TURN LEFT INTO BLOED STREET, PROCEED TURN RIGHT INTO JERUSALEM STREET, PROCEED AND ENTER JERUSALEM TAXI RANK, OFFLOAD AND LOAD ALL THE WAY.

RETURN ROUTE:

FROM JERUSALEM TAXI RANK, LOAD, PROCEED TO BOOM STREET, PROCEED AND TURN LEFT INTO DR SALVAGE STREET, PROCEED AND TURN LEFT INTO VOORTREKKER ROAD, PROCEED TURN RIGHT INTO FREDERIKA STREET, PROCEED AND TURN RIGHT INTO FRATES STREET, PROCEED AND TURN LEFT INTO MICHAEL BRINK, PROCEED TO STORMVOEL ROAD, PROCEED AND TURN RIGHT INTO MASAKHANE ROAD, PROCEED INTO TSAMAYA ROAD, TURN LEFT INTO SIBANDA STREET, TURN RIGHT INTO LEDWABA STREET, PROCEED INTO CROSS ROAD, PROCEED AND TURN LEFT INTO TSAMAYA ROAD, PROCEED AND ENTER MAMELODI EAST TAXI RANK, OFFLOAD AND ALL THE WAY.

7.2.1.9. DENNEBOOM/MAMELODI EAST TAXI RANK (Origin), MARABASTAD VIA GEZINA/SOUTPAN/CHAMBELIN (Destination) - GPTSHMATA1903A4(1001MY1001IF00052052)FROM MAMELODI EAST TAXI RANK, LOAD, TURN LEFT INTO TSAMAYA ROAD, TURN RIGHT INTO CROSS ROAD, PROCEED INTO LEDWABA STREET, PROCEED INTO SIBANDA STREET, TURN RIGHT INTO TSAMAYA ROAD, PASS DENNEBOOM TAXI RANK, PROCEED TO STORMVEOL ROAD, TURN LEFT INTO SOUTPAN ROAD, PROCEED TO DR SALVAGE ROAD, PROCEED STRAIGHT INTO BLOED STREET, OFFLOAD AND LOAD, PROCEED AND TURN RIGHT INTO JERUSALEM STREET, PROCEED AND ENTER MARABASTAD MAIN TAXI RANK, OFFLOAD AND LOAD.

RETURN USING SAME ROUTE

7.2.1.1 NELLMAPIUS TAXI RANK (Origin), MARABASTAD\JERUSELEM TAXI RANK (Destination) -GPTSHMATA1904(1000PO1001IF00052069)FROM NELLMAPIUS TOWNSHIP MAIN TAXI RANK, LOAD, PROCEED TO ALWYN STREET, TURN RIGHT INTO OLD PRETORIA STREET,TURN RIGHT INTO HANS STRYDOM, TURN RIGHT INTO N4 WEST,PROCEED TO PRETORIUS STREET, PROCEED AND TURN RIGHT INTO BOSMAN STREET,PROCEED TURN LEFT INTO BLOEDSTREET, PROCEED TURN RIGHT INTO JERUSALEM STREET, PROCEED AND ENTER JERUSALEM TAXI RANK, OFFLOAD AND LOAD. **RETURN ROUTE:**

FROM JERUSALEM TAXI RANK, LOAD, PROCEED TO BOOM STREET, PROCEED AND TURN RIGHTY INTO ANDRIES STREET, PROCEED AND TUR NLEFT INTO SCHOEMAN STREET, PROCEED TO N2 EAST, PROCEED, TURN HANS STRYDOM STREET, PROCEED AN D TURN LEFT INTO OLD PRETORIA ROAD, PROCEED AND TURN ALWYN STREET, PROCEED AND ENTER NELLMAPIUS TOWN, OFFLAOD AND LOAD ALL THE WAY.

7.2.1.1 NELLMAPIUS MAIN TAXI RANK (Origin), PRINSLOO TEMPORARY ALLOCATED TAXI RANK (Destination) -GPTSHMATA1905(1000PN1000LT00052070)FROM NELLMAPIUS MAIN TAXI RANK, LOAD, PROCEED TO ALWYN STREET, TURN RIGHT INTO OLD PRETORIA ROAD, PROCEED TO CHURCH STREET, PROCEED AND TUR NLEFT IJNTO PRINSLOO STREET, TURN RIGHT INTO PRETORIA STREET, PROCEED AND TURN RIGHT INTO VANDERWALT STREET, PROCEED TO BLOED TAXI RANK, OFFLOAD, PROCEED AND TURN RIGHT INTO BOOM STREET, PROCEED INTO PRINSLOO STREET, AND ENTER PRINSLOO STREET TEMPORARY RANK, OFFLOAD AND LOAD ALL THE WAY.

RETURN ROUTE:

FROM PRINSLOO STREET TEMPORARY TAXI RANK, LOAD, PROCEED AND TURN LEFT INTO CHURCH STREET, PROCEED TO OLD PRETORIA ROAD, PROCEED AND TURN LEFT INTO ALWYN STREET, AND ENTER NELLMAPIUS TAXI RANK, OFFLOAD AND LOAD ALL THE WAY.

7.2.1.1 NELLMAPIUS MAIN TAXI RANK (Origin), BOSMAN STATION TAXI RANK (Destination) -GPTSHMATA1906(1000PN10012J00052071)FROM NELLMAPIUS TAXI RANK, LOAD, PROCEED TO ALWYN STREET, TURN LEFT INTO LESEDI STREET, PROCEED TO OLD PRETORIA ROAD, TURN LEFT INTO SIMON VERMOTEN, PROCEED AND TURN RIGHT INTO N4, PROCEED TO PRETORIUS STREET, TURN LEFT INTO PAUL KRUGER STREET,TURN RIGHT INTO SCHIDING STREET,PROCEED TO BOSMAN STATION, OFFLOAD,

RETURN BY TURNING RIGHT INTO JACOB MAREE STREET, TURN RIGHT INTO SCHOEMAN STREET, BACK INTO N4 EAST, PROCEED TURN LEFT INTO SIMON VERMOTEN, PROCEED AND TURN RIGHT INTO OLD PRETORIA ROAD, PROCEED AND ENTER NELLMAPIUS TAXI RANK, OFFLOAD AND LOAD ALL THE WAY.

7.2.1.1 NELLMAPIUS MAIN TAXI RANK (Origin), PRETORIA BLOED STREET MAIN TAXI RANK (Destination) -GPTSHMATA1907(1000PN10010L00052072)FROM NELLMIPIUS TAXI RANK, LOAD, PROCEED INTO ALWYN STREET, TURN RIGHT INTO OLD PRETORIA ROAD, PROCEED AND TURN LEFT INTO WATERMEYER ROAD, PROCEED AND TURN RIGHT INTO N4 WEST, PROCEED TO PRETORIA STREET, PROCEED AND TURN RIGHT INTO BEATRICE STREET, PROCEEDAND TURN LEFT INTO DR SALVAGE ROAD, PROCEED TO BLOED STREET, OFFLOAD AND LOAD ALL THE WAY.

RETURN ROUTE:

FROM BLOED STREET, LOAD, TURN RIGHT INTO BOOM STREET, PROCEED AND TURN RIGHT INTO PRINSLOO STREET, PROCEED AND TURN RIGHT INOT PRINSLOO STREET, PROCEED AND TURN LEFT INTO WATERMEYER ROAD, PROCEED AND TURN RIGHT INTO PRETORIA ROAD, PROCEED AND TURN LEFT INTO ALWYN STREET, PROCEED AND ENTER NELLMAPIUS TAXI RANK, OFFLOAD AND LOAD ALL THE WAY.

7.2.1.1 NELLMAPIUS MAIN TAXI RANK (Origin), PRETORIA BLOED STREET MAIN TAXI RANK (Destination) -GPTSHMATA1907A1(1000PN10010L00052073)FROM NELLMIPIUS TAXI RANK, LOAD, PROCEED ALWYN STREET, TURN RIGHT INTO OLD PRETORIA ROAD, PROCEED TRURN RIGHT INTO SILVERTON OAKLAND ROAD, PROCEED TO STORMVOEL ROAD, PROCEED TO MICHAEL BRINK ROAD, PROCEED AND TURN LEFT INTO H.F. VERWOED DRIVE, PROCEED AND TURN RIGHT INTO DOCTOR SAVAGE ROAD, PROCEDD TO BLOED STREET RANK OFFLOAD AND LOAD ALL THE WAY.

RETURN ROUTE:

FROM BLOED STREET TAXI RANK, TURN RIGHT INTO BOOM STREET, PROCEED TO DR SALVAGE ROAD, TURN LEFT INOT VOORTREKKER ROAD, PROCEED TURN RIGHT INTO FREDERIKA STREET, PROCEED AND TURN RIGHT INTO FRATES DRIVE, TURN LEFT INTO MICHAEL BRINK STREET, PROCEED TO STORMVOEL ROAD, PROCEED AND TURN RIGHT INTO SILVERTON AUCKLAND ROAD, PROCEED AND TURN RIGHT INTO PRETORIA ROAD, PROCEED AND TURN LEFT INTO ALWYN ROAD, PROCEED AND ENTER NELLMAPIUS TAXI RANK, OFFLOAD AND LOAD ALL THE WAY.

7.2.1.1 DENNEBOOM STATION MAIN TAXI RANK (Origin), BUFFERZONE/IKAGENG/PHOMOLONG/MAMELODI EXTENSION 6 TEMPORARY ALLOCATED TAXI RANK (Destination) -GPTSHMATA1908(1001MY1000GX00052074)FROM DENNEBOOM STATION MAIN TAXI RANK, LOAD, TURN RIGHT

INTO TSAMAYA ROAD PROCEED INTO SERAPENG STREET, PASS MAMELODI DAY HOSPITAL PROCEED ,TURN LEFT INTO MOTIMALENYORA STREET, DROP OFF AND LOAD,PROCEED AND TURN RIGHT INTO POLOMETSI STREET, DROP OFF AND LOAD,TURN RIGHT INTO MOLOKOLOKO STREET DROP OFF AND LOAD ,PROCEED TURN RIGHT INTO HINTER LAND DRIVE,PROCEED AND PASS HANS STRYDOM ROAD, DROP OFF AND LOAD, PROCEED AND CHANGE INTO MOHWELERENG STREET PROCEED UP TO HANS STRYDOM ROAD DROP OFF AND LOAD.

RETURN BACK USING THE SAME ROUTES LOAD.

7.2.1.1 DENNEBOOM STATION MAIN TAXI RANK (Origin), SHELL GARAGE\PHOMOLONG\EXT 6 TEMPORARY ALLOCATED TAXI RANK (Destination) - GPTSHMATA1909(1001MY1000GX00052075)FROM DENNEBOOM STATION MAIN TAXI RANK, LOAD, TURN RIGHT INTO TSAMAYA ROAD PROCEED AND TURN RIGHT INTO HINTER LAND DRIVE PROCEED AND PASS HANS STRYDOM ROAD, DROP OFF AND LOAD,PROCEED AND CHANGE INTO MOHWELERENG STREET PROCEED UP TO HANS STRYDOM ROAD DROP OFF AND LOAD.

RETURN1:

FROM MAHWELERENG TURN LEFT INTO HANS STRYDOM ROAD, PROCEED TURN RIGHT INTO HINTER LAND DRIVE, PROCEED TURN LEFT INTO TSAMAYA ROAD PROCEED TURN LEFT INTO DENNEBOOM MAIN TAXI RANK, DROP OFF AND LOAD.

- 7.2.1.1 DENNEBOOM STATION MAIN TAXI RANK (Origin), LION BRIDGE MOTIMALENYORA EXT 4 TEMPORARY ALLOCATED TAXI RANK (Destination) - GPTSHMATA1910(1001MY1001MY00052076)FROM DENNEBOOM STATION MAIN TAXI RANK .TURN RIGHT INTO TSAMAYA ROAD PROCEED AND TURN RIGHT INTO PHIRI STREET PROCEED TURN LEFT INTO HINTER LAND DRIVE PROCEED AND TURN LEFT INTO BROADWAY DRIVE ,PROCEED AND JOIN PHATUDI STREET,PROCEED TURN LEFT INTO TSAMAYA ROAD ,PROCEED NAD TURN LEFT INTO THE DENNEBOOM MAIN TAXI RANK.DROP OFF AND LOAD.
- 7.2.1.1 DENNEBOOM STATION MAIN TAXI RANK (Origin), PHASE 5\RDP\LUSAKA\EXT11\EXT 5 TEMPORARY ALLOACTED TAXI RANK (Destination) - GPTSHMATA1911(1001MY1205RN00052079)FROM DENNEBOOM STATION MAIN TAXI RANK .TURN RIGHT INTO TSAMAYA ROAD PROCEED AND TURN RIGHT INTO SHILOBANE STREET DROP OFF AND LOAD,PROCEED TURN LEFT INTO HANS STRYDOM ROAD,PROCEED AND TURN RIGHT INTO HECTOR PIETERSON DRIVE DROP OFF AND LOAD.

RETURN BACK USING THE SAME ROUTES.

7.2.1.1 DENNEBOOM STATION MAIN TAXI RANK (Origin), SANDS\MASEKO TEMPORARY ALLOCATED TAXI RANK (Destination) - GPTSHMATA1913(1001MY138EEQ00052086)FROM DENNEBOOM STATION MAIN TAXI RANK .TURN RIGHT INTO TSAMAYA ROAD PROCEED AND TURN LEFT INTO DR REBEIRO DRIVE, TURN RIGHT INTO SHABANGU STREET, AND PROCEED PASS MASEKO SHOPPING CENTRE, PROCEED AND JOIN TSOMO STREET, TURN LEFT INTO SIBANDA STREET, DROP OFF AND LOAD PROCEED TO WATERKLOOF STREET.THEN JOIN TSAMAYA ROAD, DROP OFF AND LOAD, THE PROCEED TO DENNEBOOM STATION MAIN TAXI RANK,

RETURN BACK USING THE SAME ROUTES.

7.2.1.2 DENNEBOOM STATION MAIN TAXI RANK (Origin), SANDS\KUBONE TEMPORARY ALLOCATED TAXI RANK (Destination) - GPTSHMATA1914(1001MY138AP600052094)FROM DENNEBOOM STATION MAIN TAXI RANK .TURN LEFT INTO TSAMAYA ROAD ,TURN RIGHT INTO MAKHUBELA STREET,DROP OFF AND LOAD ,JOIN KUBONE STREET,PROCEED INTO H.M PITJE STREET,TURN LEFT INTO TSOMO STREET DROP OFF AND LOAD,PROCEED TO BALEBOGENG CENTRE,DROP OFF AND LOAD.

RETURN BACK USING THE SAME ROUTES.

7.2.1.2 DENNEBOOM STATION MAIN TAXI RANK (Origin), NEW ROAD\B3 TEMPORARY ALLOCATED TAXI RANK (Destination) - GPTSHMATA1915(1001MY13743Y00052095)FROM DENNEBOOM STATION MAIN TAXI RANK LOAD, TURN LEFT INTO TSAMAYA ROAD, TURN RIGHT INTO MAKHUBELA STREET, DROP OFF AND LOAD, TURN LEFT INTO SHABANGU STREET, DROP OFF AND LOAD, TURN RIGHT INTO SIBANDA STREET, DROP OFF AND LOAD, PROCEED AND TURN RIGHT INTO MASEHLE STREET, DROP OFF AND LOAD, TURN RIGHT INTO KUBONE STREET, DROP OFF AND LOAD,

RETURN

FROM KUBONE STREET, PROCEED INTO MAKHUBELA STREET, DROP OFF AND LOAD, PROCEED AND TURN LEFT INTO TSAMAYA ROAD, DROP OFF AND LOAD, TURN RIGHT INTO DENNEBOOM STATION MAIN TAXI RANK.DROP OFF AND LOAD.

7.2.1.2 DENNEBOOM/MAMELODI EAST TAXI RANK (Origin), WATERKLOOF VIA HYPERAMA (INFORMALTAXI RANK) 13 (Destination) - GPTSHMATA1917(1001MY1205O400052097)FROM DENNEBOOM/MAMELODI EAST TAXI RANK LOAD, PROCEED INTO MASAKHANE ROAD, DROP OFF AND LOAD PROCEED AND JOIN WATLOO ROAD, DROP OFF AND LOAD, PROCEED AND JOIN WATER MEYER STREET, DROP OFF AND LOAD, TURN LEFT INTO GLENWOOD ROAD, DROP OFF AND LOAD PROCEED AND TURN RIGHT INTO INGERSOL ROAD DROP OFF AND LOAD, PROCEED AND JOIN LOIS AVENUE DROP OFF AND LOAD, PROCEED STRAIGHT AND TURN RIGHT INTO HYPERAMA SHOPPING CENTRE DROP OFF AND LOAD.

RETURN BACK THE SAME ROUTE TO DENNEBOOM/ MAMELODI EAST TAXI RANK DROP OFF AND LOAD.

7.2.1.2 DENNEBOOM/MAMELODI EAST TAXI RANK (Origin), WATERKLOOF VIA LYNWOOD ROAD (BROOKLYN SHOPPING CENTRE) (Destination) - GPTSHMATA1918(1001MY1205O400052098)FROM DENNEBOOM/MAMELODI EAST TAXI RANK LOAD, PROCEED INTO MASAKHANE ROAD, PROCEED AND JOIN WATLOO ROAD, PROCEED AND JOIN WATER MEYER ROAD DROP OFF AND LOAD, PROCEED AND JOIN LYNBURG STREET DROP OFF AND LOAD, PROCEED AND TURN LEFT INTO GLENWOOD ROAD DROP OFF AND LOAD, TURN RIGHT INTO LYNWOOD ROAD DROP OFF AND LOAD, PROCEED STRAIGHT AND TURN LEFT INTO DUNCAN ROAD DROP OFF AND LOAD, TURN LEFT INTO CROWN STREET DROP OFF AND LOAD, PROCEED AND TURN RIGHT INTO BROOKLYN SHOPPING CENTRE DROP OFF AND LOAD.

RETURN BACK THE SAME ROUTE, DROP OFF AND LOAD.

7.2.1.2 DENNEBOOM/MAMELODI EAST TAXI RANK (Origin), ERASMUS KLOOF TAXI RANK (Destination) -GPTSHMATA1919(1001MY10011Q00052099)FROM DENNEBOOM/MAMELODI EAST TAXI RANK LOAD, PROCEED INTO MASAKHANE ROAD, TURN LEFT INTO SIMON VER MOOTEN ROAD DROP OFF AND LOAD, PROCEED STRAIGHT AND TURN LEFT INTO LYNWOOD ROAD DROP OFF AND LOAD, TURN RIGHT INTO HANS STRYDOM ROAD DROP OFF AND LOAD, PROCEED AND TURN LEFT INTO DELFY STREET DROP OFF AND LOAD, PROCEED AND TURN RIGHT INTO RUBEN STEIN ROAD DROP OFF AND LOAD, PROCEED STRAIGHT INTO ERASMUS KLOOF TAXI RANK DROP OFF AND LOAD.

RETURN BACK THE SAME ROUTE, AND DROPPING OFF AND LOAD.

- 7.2.1.2 DENNEBOOM STATION MAIN TAXI RANK (Origin), MAHUBE\EXT10\EXT17 TEMPORARY ALLOCATED TAXI RANK (Destination) - GPTSHMATA1912(1001MY1000NP00052081)FROM DENNEBOOM STATION MAIN TAXI RANK .TURN RIGHT INTO TSAMAYA ROAD PROCEED AND TURN RIGHT INTO MALULEKE STREET, JOIN HANS STRYDOM,TURN LEFT IN TSAMAYA ROAD PROCEED AND TURN LEFT INTO DENNEBOOM STATION MAIN TAXI RANK.
- 7.2.1.2 DENNEBOOM/MAMELODI EAST TAXI RANK (Origin), MARABASTAD VIA GEZINA/SOUTPAN/CHAMBELIN (Destination) - GPTSHMATA1903A2(1001MY1001IF00052045)FROM DENNEBOOM TAXI RANK, TURN RIGHT INTO TSAMAYA ROAD, PROCEED TO STORMVOEL ROAD,PROCEED TO MICHAEL BRINK, TURN LEFT INTO CHAMBERLIAN ROAD, PROCEED TURN RIGHT INTO SOUTPAN ROAD,PROCEED TO BLOED STREET, OFFLOAD ONLY, TURN RIGHT INTO JERUSALEM STREET, PROCEED AND ENTER JERUSALEM TAXI RANK, OFFLOAD AND LOAD ALL THE WAY.

RETURN ROUTE:

FROM JERUSALEM TAXI RANK, LOAD, TURN RIGHT INTO BOOM STREET, PROCEED TO DR SALVAGE, PROCEED TO SOUTPAN ROAD, PROCEED AND TURN LEFT INTO SOUTPAN, PROCEED TO STORMVOEL, PROCEED TO MASAKHANE ROAD, PROCEED AND TURN RIGHT INTO ZASM STREET, TURN RIGHT INTO MASAKHANE STREET, PROCEED AND ENTER DENNEBOOM TAXI RANK, OFFLOAD AND LOAD ALL THE WAY

7.2.1.2 DENNEBOOM/MAMELODI EAST TAXI RANK (Origin), MARABASTAD VIA GEZINA/SOUTPAN/CHAMBELIN (Destination) - GPTSHMATA1903A1(1001MY1001IF00052044)FROM DENNEBOOM TAXI RANK, LOAD, TURN LEFT INTO TSAMAYA ROAD, PROCEED TO STORMVOEL, PROCEED AND TURN LEFT INTO SOUTPAN ROAD, PROCEED TO BLOED STREET, OFFLOAD ONLY, TURN RIGHT INTO JERUSALEM STREET, PROCEED AND ENTER JERUSALEM TAXI RANK, OFFLOAD AND LOAD ALL THE WAY.

RETURN ROUTE:

FROM JERUSALEM TAXI RANK, LOAD, TURN RIGHT INTO BOOM STREET, PROCEED TO DR SALVAGE, PROCEED TO SOUTPAN ROAD, PROCEED AND TURN LEFT INTO SOUTPAN, PROCEED INTO MICHAEL BRINK, PROCEED TO STORMVOEL, PROCEED TO MASAKHANE ROAD, PROCEED AND TURN RIGHT INTO ZASM STREET, TURN RIGHT INTO MASAKHANE STREET, PROCEED AND ENTER DENNEBOOM TAXI RANK, OFFLOAD AND LOAD ALL THE WAY.

7.2.1.2 DENNEBOOM/MAMELODI EAST TAXI RANK (Origin), MARABASTAD VIA GEZINA/SOUTPAN/CHAMBELIN (Destination) - GPTSHMATA1903(1001MY1001IF00052042)(A) FROM DENNEBOOM TAXI RANK, LOAD, TURN LEFT INTO TSAMAYA ROAD, PROCEED TO STORMVEOL ROAD, PROCEED TO MICHAEL BRINK STREET, TURN LEFT INTO D.F. MALAN, TURN RIGHT INTO H.F VERWOED DRIVE, PROCEED AND TURN RIGHT INTO DR SALVAGE ROAD, PROCEED TURN LEFT INTO BLOED STREET, PROCEED TURN RIGHT INTO JERUSALEM STREET, PROCEED AND ENTER JERUSALEM TAXI RANK, OFFLOAD AND LOAD ALL THE WAY.

RETURN ROUTE:

FROM JERUSALEM TAXI RANK, LOAD, PROCEED TO BOOM STREET, PROCEED AND TURN LEFT INTO DR SALVAGE STREET, PROCEED AND TURN LEFT INTO VOORTREKKER ROAD, PROCEED TURN RIGHT INTO FREDERIKA STREET, PROCEED AND STURN RIGHT INTO FRATES STREET, PROCED AND TURN LEFT INTO MICHAEL BRIK, PROCEED TO STORMVOEL ROAD, PROCEED AND TURN RIGHT INTO MASAKHANE ROAD, PROCEED AND TURN RIGHT INTO ZASM STREET, TURN RIGHT INTO MASAKHANE STREET, PROCEED AND ENTER DENNEBOOM TAXI RANK, OFFLOAD AND LOAD ALL THE WAY.

7.2.1.2 DENNEBOOM STATION MAIN TAXI RANK (Origin), BOSMAN STATION TAXI RANK (Destination) -GPTSHMATA1902(1001MY1001K100052041)FROM DENNEBOOM STATION MAIN TAXI RANK, LOAD, PROCEED STRAIGHT INTO MASAKHANE ROAD, PROCEED STRAIGHT INTO WATLOO ROAD, PROCEED STRAIGHT INTO WATERMEYER ROAD, PROCEED AND TURN RIGHT INTO N4 WEST, PROCEED STRAIGHT INTO PRETORIUS STREET, PROCEED AND TURN LEFT INTO GORDON ROAD, LOAD AND OFFLOAD, PROCEED AND TURN RIGHT INTO DUNCAN STREET, OFFLOAD ONLY, PROCEED AND TURN RIGHT INTO LYNWOOD ROAD, LOAD AND OFFLOAD, PROCEED AND TURN RIGHT INTO PARK STREET, OFFLOAD, PROCEED AND PASS LOFTUS STADIUM, PROCEED AND TURN LEFT INTO ANDRIES STREET OFFLOAD PROCEED AND TURN RIGHT INTO BOSMAN STATION MAIN TAXI RANK, LOAD AND OFFLOAD.

RETURN USING SAME ROUTE:

7.2.1.3 DENNEBOOM\MAMELODI MAIN TAXI RANK (Origin), PRETORIA CBD (Destination) -GPTSHMATA1901A1(1001MY1001OL00052038)ALTERNATIVE 1. FROM DENNEBOOM STATION MAIN TAXI RANK, PROCEED AND JOIN PRETORIUS STREET, COLBAYN, PROCEED AND TURN LEFT INTO HEMILTON ROAD, TURN RIGHT IN EASLYN STREET, PROCEED TO SUNNYSIDE, JOIN SKINNER STREET, TURN RIGHT VAN DER WALT STRET, PROCEED INTO BLOED STREET, PROCEED TO BLOED STREET MAIN TAXI RANK, OFFLOAD ONLY,

RETURN ROUTE:

FROM BLOED STREET MAIN TAXI RANK, TURN RIGHT INTO BOOM STREET, TURN RIGHT INTO PRINSLOO STREET, LOAD, PROCEED AND TURN LEFT INTO SCHOEMAN STREET, PROCEED STRAIGHT INTO N4 EAST, TURN LEFT INTO WATERMEYER STREET, PROCEED STRAIGHT INTO WATLOO ROAD, PROCEED AND TURN LEFT INTO ZASM STREET, PROCEED AND TURN RIGHT INTO MASAKHANE STREET, PROCEED AND ENTER DENNEBOOM STATION MAIN TAXI RANK. OFFLOAD AND LOAD.

7.2.1.3 DENNEBOOM STATION MAIN TAXI RANK (Origin), PRETORIA BLOED STREET MAIN TAXI RANK (Destination) -GPTSHMATA1901(1001MY1001OL00052037)FROM DENNEBOOM/MAMELODI EAST TAXI RANK, LOAD, TURN LEFT INTO TSAMAYA ROAD,PROCEED TO WATLOO ROAD, TURN RIGHT INTO OLD PRETORIA ROAD, PROCEED INTO CHURCH STREET, PROCEED AND TURN LEFT INTO PRINSLOO STREET,TURN RIGHT INTO PRETORIUS STREET, TURN RIGHT INTO VANDER WALT STREET, PROCEED AND TURN RIGHT INTO BLOED STREET TAXI RANK, OFFLOAD AND LOAD. OFFLOAD AND LOAD ALL THE WAY.

RETURN ROUTE:

FROM BLOED STREET MAIN TAXI RANK, LOAD, TURN RIGHT INTO PRINSLOO STREET, PROCEED AND TURN LEFT INTO VERMELEUN STREET, PROCEED INTO CHURCH STREET, PROCEED TO OLD PRETORIA ROAD, PROCEED AND TURN LEFT INTO WATLOO ROAD, TURN INTO ZASM STREET, TURN INTO MASAKHANE ROAD, PROCEED AND ENTER DENNEBOOM/ MAMELODI EAST TAXI RANK, OFFLOAD AND LOAD ALL THE WAY.

7.2.1.3 DENNEBOOM/MAMELODI EAST TAXI RANK (Origin), SILVERLAKE TEMORARY ALLOCATED TAXI RANK (Destination) - GPTSHMATA1920(1001MY1000MM00052112)FROM DENNEBOOM/MAMELODI EAST TAXI RANK LOAD, PROCEED AND JOIN MASAKHANE ROAD, PROCEED AND JOIN SIMON VER MOOTEN ROAD DROP OFF AND LOAD, PROCEED AND TURN LEFT INTO LYNWOOD ROAD DROP OFF AND LOAD, PROCEED AND PASS HANSDRIJDOM ROAD, PROCEED STRAIGHT INTO SILVERLAKE TEMPORARY ALLOCATED TAXI RANK DROP OFF AND LOAD.

RETURN

FROM SILVERLAKE TEMPORARY ALLOCATED TAXI RANK LOAD, PROCEED AND JOIN LYNWOOD ROAD, PROCEED STRAIGHT AND TURN RIGHT INTO SIMON VER MOOTEN ROAD DROP OFF AND LOAD, PROCEED AND JOIN ZASAM STREET DROP OFF AND LOAD, PROCEED AND TURN RIGHT INTO MASAKHANE ROAD, PROCEED INTO DENNEBOOM/MAMELODI EAST TAXI RANK.

7.2.1.3 DENNEBOOM/MAMELODI EAST TAXI RANK (Origin), MIDRAND/ALEXANDRA/SANDTON CITY (Destination) -

GPTSHMATA1927(1001MY1001KO10052121)FROM DENNEBOOM/MAMELODI EAST MAIN TAXI RANK, LOAD, PROCEED INTO MASAKHANE ROAD, PROCEED INTO WATLOO ROAD, PROCEED STRAIGHT INTO WATERMEYER ROAD, PROCEED AND TURN RIGHT INTO N4 WEST, PROCEED AND TURN LEFT N1 SOUTH, PROCEED AND PASS CENTURION, PROCEED TURN LEFT INTO OLD JOHANNESBURG ROAD, PROCEED AND TURN RIGHT INTO BRAKFONTEIN ROAD, PROCEED AND TURN LEFT INTO OLD JOHANNESBURG ROAD, PROCEED AND TURN RIGHT INTO R562 WEST, TURN LEFT INTO NOORDWYK LEYER ROAD, PLROCEED AND TURN LEFT INTO VODACOM BOULEVARD, OFFLOAD ONLY, TURN BACK INTO BOULEVARD ROAD, PROCEED AND TURN LEFT INTO NOORDWYK LEYER ROAD, PROCEED AND TURN LEFT INTO NEW ROAD AVENUE, PROCEED AND TURN RIGHT INTO OLD PRETORIA MAIN ROAD, PROCEED AND TURN LEFT INTO SUID STREET, PROCEED INTO MIDRAND TAXI RANK, OFFLOAD ONLY, TURN RIGHT INTO SUID STREET, TURN LEFT INTO OLD PRETORIA MAIN ROAD, PROCEED AND TURN RIGHT INTO ALLENDALE ROAD, TURN LEFT MI SOUTH, PROCEED AND OFFRAMP LEFT INTO WOODMEAD ROAD, PROCEED AND TURN LEFT INTO WOODMEAD DRIVE, PROCEED AND TURN RIGHT INTO PRETORIA MAIN ROAD, PROCEED AND TURN LEFT INTO WATT AVENUE, PROCEED AND TURN LEFT INTO THIRD AVENUE, PROCEED INTO ALEXANDER MAIN TAXI RANK, OFFLOAD ONLY, PROCEED AND TURN RIGHT INTO THIRD AVENUE, PROCEED AND TURN LEFT INTO OLD PRETORIA MAIN ROAD, PROCEED AND TURN RIGHT INTO M85 (ARTRIGHT DRIVE), PROCEED AND TURN LEFT INTO KATHERINE AVENUE, TURN RIGHT SANDTON CITY MAIN TAXI RANK, OFFLOAD AND LOAD.

RETURN BACK USING SAME ROUTE.

7.2.1.3 DENNEBOOM/MAMELODI EAST TAXI RANK (Origin), HAMMANSKRAAL/KOPANONG MAIN TAXI RANK (Destination) - GPTSHMATA1928(1001MY1001N100052122)FROM DENNEBOOM STATION MAIN TAXI RANK, LOAD, TURN LEFT INTO TSAMAYA ROAD, PROCEED STRAIGHT INTO STORMVOEL STREET, PROCEED AND TURN RIGHT INTO N1 NORTH, PROCEED TURN LEFT AT WALLMANSTHAL OFF RAMP, TURN RIGHT INTO R101 NORTH, PROCEED AND CROSS DOUGLAS ROAD, PROCEED AND TURN LEFT INTO HAMMANSKRAAL/KOPANONG MAIN TAXI RANK.

FROM HAMMANSKRAAL KOPANONG MAIN TAXI RANK, LOAD, TURN RIGHT INTO HERMAN STREET, TURN RIGHT INTO R101, TURN LEFT TOWARDS WALLMANSTHAL ROAD, PROCEED AND TURN RIGHT INTO N1 SOUTH, PROCEED AND TURN LEFT INTO STORMVOEL/MAMELODI OFF RAMP, PROCEED AND TURN LEFT STORMVOEL ROAD, PROCEED AND TURN RIGHT INTO MASAKHANE ROAD, TURN RIGHT INTO ZASM STREET, PROCEE INTO DENNEBOOM MAIN TAXI RANK. OFFLOAD AND LOAD

7.2.1.3 DENNEBOOM STATION MAIN TAXI RANK (Origin), EKANGALA TEMPORARY ALLOCATED TAXI RANK (Destination) - GPTSHMATA1929(1001MY1201D410052123)FROM DENNEBOOM STATION LOAD, TURN RIGHT INTO TSAMAYA ROAD, PROCEED AND TURN LEFT INTO BAVIAAN ROAD,PROCEED AND RIGHT INTO CULLINAN ROAD, PROCEED AND PASS CULLINAN SHOPPING CENTRE, PROCEED AND TURN LEFT INTO BRONKORSPRUIT ROAD, PROCEED AND TURN RIGHT INTO EKANGALA TAXI RANK, OFFLOAD AND LOAD.

RETURN SAME ROUTE

7.2.1.3 DENNEBOOM/MAMELODI EAST TAXI RANK (Origin), WONDERBOOM STATION/WONDERPARK/ROSSLYN (Destination) - GPTSHMATA1931(1001MY1000N800052124)FROM DENNEBOOM/MAMELODI EAST TAXI RANK LOAD, INTO TSAMAYA ROAD PROCEED AND JOIN STORMVOEL PROCEED TURN RIGHT INTO N1 TO PIETERSBURG PROCEED TURN LEFT INTO ZAMBESI DRIVE PROCEED PASS KOLONADE, SINOVILLE PROCEED AND TURN RIGHT INTO LAVENDER ROAD, TURN LEFT INTO ONDERSTEPOORT ROAD TURN LEFT INTO M1 TO PRETORIA PROCEED UPTO WONDERBOOM STATION DROP OFF AND LOAD, TURN RIGHT INTO RACHEL DE BEER STREET PROCEED PASS THERESA PARK DROP OFF, PROCEED ON RACHEL DE BEER, PROCEED AND JOIN BRITS ROAD, CROSS OVER (R80) MABOPANE HIGHWAY TURN RIGHT INTO HEINRICH AVENUE TURN RIGHT INTO WONDERPARK SHOPPING CENTRE DROP OFF AND LOAD, FROM WONDERPARK SHOPPING CENTRE TURN LEFT INTO HEINRICH AVENUE TURN LEFT INTO BRITS ROAD PROCEED AND TURN LEFT INTO R80 MABOPANE HIGHWAY PROCEED UNTIL AT ROSSLYN OFF RAMP TURN LEFT INTO BRITS ROAD PROCEED AND JOIN ROSSLYN ROAD INTO ROSSLYN SHOPPING CENTRE DROP OFF AND LOAD,

RETURN BACK SAME ROUTE TO WONDERBOOM STATION, TURN RIGHT INTO ONDERSTEPOORT ROAD PROCEED AND TURN RIGHT INTO LAVENDER ROAD PROCEED AND TURN LEFT INTO ZAMBESI ROAD PROCEED, PASS SINOVILLE, PASS KOLONADE PROCEED AND TURN RIGHT INTO N1 SOUTH PROCEED AND TURN LEFT INTO STORNVOEL / MAMELODI OFF RAMP PROCEED AND TURN LEFT STORMVOEL ROAD TURN RIGHT INTO MASAKHANE ROAD TURN RIGHT INTO ZASM STREET, TURN RIGHT INTO DENNEBOOM STATION DROP OFF.

7.2.1.3 DENNEBOOM/MAMELODI EAST TAXI RANK (Origin), WONDERBOOM STATION/WONDERPARK/ROSSLYN (Destination) - GPTSHMATA1931A1(1001MY1000N900052125)FROM DENNEBOOM/MAMELODI EAST TAXI RANK LOAD, INTO TSAMAYA ROAD PROCEED AND JOIN STORMVOEL PROCEED TURN RIGHT INTO N1 TO PIETERSBURG PROCEED TURN LEFT INTO ZAMBESI DRIVE PROCEED PASS KOLONADE, SINOVILLE PROCEED AND TURN RIGHT INTO LAVENDER ROAD, TURN LEFT INTO ONDERSTEPOORT, PROCEED AND PASS AKASIA, PROCEED AND JOIN BRITS ROAD PROCEED AND JOIN ROSSELYN ROAD, PROCEED STRAIGHT INTO ROSSLYN TAXI RANK DROP OFF AND LOAD.

RETURN BACK THE SAME ROUTE. DROP OFF AND LOAD.

7.2.1.3 DENNEBOOM/MAMELODI EAST TAXI RANK (Origin), TEMBISA OAKMOOR TAXI RANK (Destination) -GPTSHMATA1932(1001MY1001MK10052126)FROM DENNEBOOM/MAMELODI EAST TAXI RANK LOAD, PROCEED AND JOIN MASAKHANE ROAD, PROCEED AND JOIN WATLOO ROAD, PROCEED AND JOIN WATER MEYER ROAD, TURN RIGHT INTO N4 WEST, PROCEED AND TURN LEFT INTO N1 SOUTH, PROCEED TURN LEFT INTO JAN SMUTS OFF RAMP (R21) PROCEED AND TURN LEFT INTO OLIFANTSFONTEIN OFF RAMP, TURN RIGHT OLD KEMPTON PARK ROAD DROP OFF, PROCEED STRAIGHT AND TURN LEFT INTO OLD KEMPTON PARK DROP OFF ROAD, TURN RIGHT INTO TEMBISA SOUTH ROAD DROP OFF, PROCEED AND TURN LEFT INTO BRIAN MAZIBUKO STREET DROP OFF, PROCEED STRAIGHT INTO TEMBISA OAKMOOR TAXI RANK DROP OFF AND LOAD.

RETURN BACK THE SAME ROUTE.

7.2.1.3 DENNEBOOM/MAMELODI EAST TAXI RANK (Origin), TEMBISA OAKMOOR TAXI RANK (Destination) -GPTSHMATA1932A1(1001MY1001MK10052127)FROM DENNEBOOM/MAMELODI EAST TAXI RANK LOAD, PROCEED AND JOIN MASAKHANE ROAD, PROCEED AND JOIN WATLOO ROAD, PROCEED AND JOIN WATER MEYER ROAD, TURN RIGHT INTO N4 WEST, PROCEED AND TURN LEFT INTO N1 SOUTH, PROCEED TURN LEFT INTO BOTHA AVENUE, DROP OFF AT IRENE STATION, PROCEED AND JOIN IRENE ROAD, PROCEED STRAIGHT UNTIL AT OLIFANTS FONTEIN ROAD DROP OFF, PROCEED AND PASS TEMBISA HOSPITAL DROP OFF, PROCEED AND JOIN BRIAN MAZIBUKO STREET, PROCEED STRAIGHT INTO TEMBISA OAKMOOR TAXI RANK DROP OFF AND LOAD.

RETURN BACK THE SAME ROUTE.

7.2.1.4 DENNEBOOM STATION MAIN TAXI RANK (Origin), NELLMAPIUS\EXT1,2,3,4 (Destination) -GPTSHMATA1916(1001MY1001PO00052312)FROM DENNEBOOM STATION MAIN TAXI RANK .TURN LEFT INTO MASAKHANE ROAD,JOIN SIMON VERMOOTEN ROAD,DROP OFF AND LOAD,TURN LEFT INTO PRETORIA ROAD,TURN LEFT INTO LOV DRIVE AVENUE INTO NELLMAPIUS. DROP OFF AND LOAD.

RETURN BACK THE SAME ROUTES.

- 1) AOGPGP0111718 2) KJ KGAFE 6010165546089 6
- 4) LGPGP0133575 Amendment of Route
- 6)
- 7.1.) Proposed List of Routes
- 7.1.1.) Minibus taxi-type service
- 7.1.1.1. DENNEBOOM/MAMELODI EAST TAXI RANK (Origin), MARABASTAD VIA GEZINA/SOUTPAN/CHAMBELIN (Destination) - GPTSHMATA1903(1001MY1001IF00052042)(A) FROM DENNEBOOM TAXI RANK, LOAD, TURN LEFT INTO TSAMAYA ROAD, PROCEED TO STORMVEOL ROAD, PROCEED TO MICHAEL BRINK STREET, TURN LEFT INTO D.F. MALAN, TURN RIGHT INTO H.F VERWOED DRIVE, PROCEED AND TURN RIGHT INTO DR SALVAGE ROAD, PROCEED TURN LEFT INTO BLOED STREET, PROCEED TURN RIGHT INTO JERUSALEM STREET, PROCEED AND ENTER JERUSALEM TAXI RANK, OFFLOAD AND LOAD ALL THE WAY.

ASSOCIATION

5) 1 x 15 (Seating)

3) 7373 SECTIION V, MAMELODI WEST, PRETORIA,

0122 MAMELODI AMALGAMATED TAXI

Gazette Number: GPGTSHW 624 (26 Mar 2013)

RETURN ROUTE:

FROM JERUSALEM TAXI RANK, LOAD, PROCEED TO BOOM STREET, PROCEED AND TURN LEFT INTO DR SALVAGE STREET, PROCEED AND TURN LEFT INTO VOORTREKKER ROAD, PROCEED TURN RIGHT INTO FREDERIKA STREET, PROCEED AND STURN RIGHT INTO FRATES STREET, PROCED AND TURN LEFT INTO MICHAEL BRIK, PROCEED TO STORMVOEL ROAD, PROCEED AND TURN RIGHT INTO MASAKHANE ROAD, PROCEED AND TURN RIGHT INTO ZASM STREET, TURN RIGHT INTO MASAKHANE STREET, PROCEED AND ENTER DENNEBOOM TAXI RANK, OFFLOAD AND LOAD ALL THE WAY.

7.1.1.2. DENNEBOOM/MAMELODI EAST TAXI RANK (Origin), MARABASTAD VIA GEZINA/SOUTPAN/CHAMBELIN (Destination) - GPTSHMATA1903A1(1001MY1001IF00052044)FROM DENNEBOOM TAXI RANK, LOAD, TURN LEFT INTO TSAMAYA ROAD, PROCEED TO STORMVOEL, PROCEED AND TURN LEFT INTO SOUTPAN ROAD, PROCEED TO BLOED STREET, OFFLOAD ONLY, TURN RIGHT INTO JERUSALEM STREET, PROCEED AND ENTER JERUSALEM TAXI RANK, OFFLOAD AND LOAD ALL THE WAY.

RETURN ROUTE:

FROM JERUSALEM TAXI RANK, LOAD, TURN RIGHT INTO BOOM STREET, PROCEED TO DR SALVAGE, PROCEED TO SOUTPAN ROAD, PROCEED AND TURN LEFT INTO SOUTPAN, PROCEED INTO MICHAEL BRINK, PROCEED TO STORMVOEL, PROCEED TO MASAKHANE ROAD, PROCEED AND TURN RIGHT INTO ZASM STREET, TURN RIGHT INTO MASAKHANE STREET, PROCEED AND ENTER DENNEBOOM TAXI RANK, OFFLOAD AND LOAD ALL THE WAY.

7.1.1.3. DENNEBOOM/MAMELODI EAST TAXI RANK (Origin), MARABASTAD VIA GEZINA/SOUTPAN/CHAMBELIN (Destination) - GPTSHMATA1903A2(1001MY1001IF00052045)FROM DENNEBOOM TAXI RANK, TURN RIGHT INTO TSAMAYA ROAD, PROCEED TO STORMVOEL ROAD,PROCEED TO MICHAEL BRINK, TURN LEFT INTO CHAMBERLIAN ROAD, PROCEED TURN RIGHT INTO SOUTPAN ROAD,PROCEED TO BLOED STREET, OFFLOAD ONLY, TURN RIGHT INTO JERUSALEM STREET, PROCEED AND ENTER JERUSALEM TAXI RANK, OFFLOAD AND LOAD ALL THE WAY.

RETURN ROUTE:

FROM JERUSALEM TAXI RANK, LOAD, TURN RIGHT INTO BOOM STREET, PROCEED TO DR SALVAGE, PROCEED TO SOUTPAN ROAD, PROCEED AND TURN LEFT INTO SOUTPAN, PROCEED TO STORMVOEL, PROCEED TO MASAKHANE ROAD, PROCEED AND TURN RIGHT INTO ZASM STREET, TURN RIGHT INTO MASAKHANE STREET, PROCEED AND ENTER DENNEBOOM TAXI RANK, OFFLOAD AND LOAD ALL THE WAY

7.1.1.4. DENNEBOOM/MAMELODI EAST TAXI RANK (Origin), MARABASTAD VIA GEZINA/SOUTPAN/CHAMBELIN (Destination) - GPTSHMATA1903A3(1001MY1001IF00052051)FROM MAMELODI EAST TAXI RANK, LOAD, TURN LEFT INTO TSAMAYA ROAD, TURN RIGHT INTO CROSS ROAD, PROCEED INTO LEDWABA STREET, PROCEED INTO SIBANDA STREET, TURN RIGHT INTO TSAMAYA ROAD, PASS DENNEBOOM TAXI RANK, PROCEED TO STORMVEOL ROAD, PROCEED TO MICHAEL BRINK STREET, TURN LEFT INTO D.F. MALAN, TURN RIGHT INTO H.F VERWOED DRIVE, PROCEED AND TURN RIGHT INTO DR SALVAGE ROAD, PROCEED TURN LEFT INTO BLOED STREET, PROCEED TURN RIGHT INTO JERUSALEM STREET, PROCEED AND ENTER JERUSALEM TAXI RANK, OFFLOAD AND LOAD ALL THE WAY.

RETURN ROUTE:

FROM JERUSALEM TAXI RANK, LOAD, PROCEED TO BOOM STREET, PROCEED AND TURN LEFT INTO DR SALVAGE STREET, PROCEED AND TURN LEFT INTO VOORTREKKER ROAD, PROCEED TURN RIGHT INTO FREDERIKA STREET, PROCEED AND TURN RIGHT INTO FRATES STREET, PROCEED AND TURN LEFT INTO MICHAEL BRINK, PROCEED TO STORMVOEL ROAD, PROCEED AND TURN RIGHT INTO MASAKHANE ROAD, PROCEED INTO TSAMAYA ROAD, TURN LEFT INTO SIBANDA STREET, TURN RIGHT INTO LEDWABA STREET,

1

PROCEED INTO CROSS ROAD, PROCEED AND TURN LEFT INTO TSAMAYA ROAD, PROCEED AND ENTER MAMELODI EAST TAXI RANK, OFFLOAD AND ALL THE WAY.

7.1.1.5. DENNEBOOM/MAMELODI EAST TAXI RANK (Origin), MARABASTAD VIA GEZINA/SOUTPAN/CHAMBELIN (Destination) - GPTSHMATA1903A4(1001MY1001IF00052052)FROM MAMELODI EAST TAXI RANK, LOAD, TURN LEFT INTO TSAMAYA ROAD, TURN RIGHT INTO CROSS ROAD, PROCEED INTO LEDWABA STREET, PROCEED INTO SIBANDA STREET, TURN RIGHT INTO TSAMAYA ROAD, PASS DENNEBOOM TAXI RANK, PROCEED TO STORMVEOL ROAD, TURN LEFT INTO SOUTPAN ROAD, PROCEED TO DR SALVAGE ROAD, PROCEED STRAIGHT INTO BLOED STREET, OFFLOAD AND LOAD, PROCEED AND TURN RIGHT INTO JERUSALEM STREET, PROCEED AND ENTER MARABASTAD MAIN TAXI RANK, OFFLOAD AND LOAD.

RETURN USING SAME ROUTE

7.1.1.6. NELLMAPIUS TAXI RANK (Origin), MARABASTAD\JERUSELEM TAXI RANK (Destination) -GPTSHMATA1904(1000PO1001IF00052069)FROM NELLMAPIUS TOWNSHIP MAIN TAXI RANK, LOAD, PROCEED TO ALWYN STREET, TURN RIGHT INTO OLD PRETORIA STREET, TURN RIGHT INTO HANS STRYDOM, TURN RIGHT INTO N4 WEST, PROCEED TO PRETORIUS STREET, PROCEED AND TURN RIGHT INTO BOSMAN STREET, PROCEED TURN LEFT INTO BLOEDSTREET, PROCEED TURN RIGHT INTO JERUSALEM STREET, PROCEED AND ENTER JERUSALEM TAXI RANK, OFFLOAD AND LOAD.

RETURN ROUTE:

FROM JERUSALEM TAXI RANK, LOAD, PROCEED TO BOOM STREET, PROCEED AND TURN RIGHTY INTO ANDRIES STREET, PROCEED AND TUR NLEFT INTO SCHOEMAN STREET, PROCEED TO N2 EAST, PROCEED, TURN HANS STRYDOM STREET, PROCEED AN D TURN LEFT INTO OLD PRETORIA ROAD, PROCEED AND TURN ALWYN STREET, PROCEED AND ENTER NELLMAPIUS TOWN, OFFLAOD AND LOAD ALL THE WAY.

7.1.1.7. NELLMAPIUS MAIN TAXI RANK (Origin), PRINSLOO TEMPORARY ALLOCATED TAXI RANK (Destination) -GPTSHMATA1905(1000PN1000LT00052070)FROM NELLMAPIUS MAIN TAXI RANK, LOAD, PROCEED TO ALWYN STREET, TURN RIGHT INTO OLD PRETORIA ROAD, PROCEED TO CHURCH STREET, PROCEED AND TUR NLEFT IJNTO PRINSLOO STREET, TURN RIGHT INTO PRETORIA STREET, PROCEED AND TURN RIGHT INTO VANDERWALT STREET, PROCEED TO BLOED TAXI RANK, OFFLOAD, PROCEED AND TURN RIGHT INTO BOOM STREET, PROCEED INTO PRINSLOO STREET, AND ENTER PRINSLOO STREET TEMPORARY RANK, OFFLOAD AND LOAD ALL THE WAY.

RETURN ROUTE:

FROM PRINSLOO STREET TEMPORARY TAXI RANK, LOAD, PROCEED AND TURN LEFT INTO CHURCH STREET, PROCEED TO OLD PRETORIA ROAD, PROCEED AND TURN LEFT INTO ALWYN STREET, AND ENTER NELLMAPIUS TAXI RANK, OFFLOAD AND LOAD ALL THE WAY.

7.1.1.8. NELLMAPIUS MAIN TAXI RANK (Origin), BOSMAN STATION TAXI RANK (Destination) -GPTSHMATA1906(1000PN10012J00052071)FROM NELLMAPIUS TAXI RANK, LOAD, PROCEED TO ALWYN STREET, TURN LEFT INTO LESEDI STREET, PROCEED TO OLD PRETORIA ROAD, TURN LEFT INTO SIMON VERMOTEN, PROCEED AND TURN RIGHT INTO N4, PROCEED TO PRETORIUS STREET, TURN LEFT INTO PAUL KRUGER STREET,TURN RIGHT INTO SCHIDING STREET,PROCEED TO BOSMAN STATION, OFFLOAD,

RETURN BY TURNING RIGHT INTO JACOB MAREE STREET, TURN RIGHT INTO SCHOEMAN STREET, BACK INTO N4 EAST, PROCEED TURN LEFT INTO SIMON VERMOTEN, PROCEED AND TURN RIGHT INTO OLD PRETORIA ROAD, PROCEED AND ENTER NELLMAPIUS TAXI RANK, OFFLOAD AND LOAD ALL THE WAY.

7.1.1.9. NELLMAPIUS MAIN TAXI RANK (Origin), PRETORIA BLOED STREET MAIN TAXI RANK (Destination) -GPTSHMATA1907(1000PN10010L00052072)FROM NELLMIPIUS TAXI RANK, LOAD, PROCEED INTO ALWYN STREET, TURN RIGHT INTO OLD PRETORIA ROAD, PROCEED AND TURN LEFT INTO WATERMEYER ROAD, PROCEED AND TURN RIGHT INTO N4 WEST, PROCEED TO PRETORIA STREET, PROCEED AND TURN RIGHT INTO BEATRICE STREET, PROCEEDAND TURN LEFT INTO DR SALVAGE ROAD, PROCEED TO BLOED STREET, OFFLOAD AND LOAD ALL THE WAY.

RETURN ROUTE:

FROM BLOED STREET, LOAD, TURN RIGHT INTO BOOM STREET, PROCEED AND TURN RIGHT INTO PRINSLOO STREET, PROCEED AND TURN RIGHT INOT PRINSLOO STREET, PROCEED AND TURN LEFT INTO WATERMEYER ROAD, PROCEED AND TURN RIGHT INTO PRETORIA ROAD, PROCEED AND TURN LEFT INTO ALWYN STREET, PROCEED AND ENTER NELLMAPIUS TAXI RANK, OFFLOAD AND LOAD ALL THE WAY.

7.1.1.1 NELLMAPIUS MAIN TAXI RANK (Origin), PRETORIA BLOED STREET MAIN TAXI RANK (Destination) -GPTSHMATA1907A1(1000PN10010L00052073)FROM NELLMIPIUS TAXI RANK, LOAD, PROCEED ALWYN STREET, TURN RIGHT INTO OLD PRETORIA ROAD, PROCEED TRURN RIGHT INTO SILVERTON OAKLAND ROAD, PROCEED TO STORMVOEL ROAD, PROCEED TO MICHAEL BRINK ROAD, PROCEED AND TURN LEFT INTO H.F. VERWOED DRIVE, PROCEED AND TURN RIGHT INTO DOCTOR SAVAGE ROAD, PROCEDD TO BLOED STREET RANK OFFLOAD AND LOAD ALL THE WAY.

RETURN ROUTE:

FROM BLOED STREET TAXI RANK, TURN RIGHT INTO BOOM STREET, PROCEED TO DR SALVAGE ROAD, TURN LEFT INOT VOORTREKKER ROAD, PROCEED TURN RIGHT INTO FREDERIKA STREET, PROCEED AND TURN RIGHT INTO FRATES DRIVE, TURN LEFT INTO MICHAEL BRINK STREET, PROCEED TO STORMVOEL ROAD, PROCEED AND TURN RIGHT INTO SILVERTON AUCKLAND ROAD, PROCEED AND TURN RIGHT INTO PRETORIA ROAD, PROCEED AND TURN LEFT INTO ALWYN ROAD, PROCEED AND ENTER NELLMAPIUS TAXI RANK, OFFLOAD AND LOAD ALL THE WAY.

7.1.1.1 DENNEBOOM STATION MAIN TAXI RANK (Origin), BUFFERZONE/IKAGENG/PHOMOLONG/MAMELODI EXTENSION 6 TEMPORARY ALLOCATED TAXI RANK (Destination) -GPTSHMATA1908(1001MY1000GX00052074)FROM DENNEBOOM STATION MAIN TAXI RANK, LOAD, TURN RIGHT INTO TSAMAYA ROAD PROCEED INTO SERAPENG STREET, PASS MAMELODI DAY HOSPITAL PROCEED ,TURN LEFT INTO MOTIMALENYORA STREET, DROP OFF AND LOAD,PROCEED AND TURN RIGHT INTO POLOMETSI STREET, DROP OFF AND LOAD,TURN RIGHT INTO MOLOKOLOKO STREET DROP OFF AND LOAD ,PROCEED TURN RIGHT INTO HINTER LAND DRIVE,PROCEED AND PASS HANS STRYDOM ROAD, DROP OFF AND LOAD,PROCEED AND CHANGE INTO MOHWELERENG STREET PROCEED UP TO HANS STRYDOM ROAD DROP OFF AND LOAD.

RETURN BACK USING THE SAME ROUTES LOAD.

7.1.1.1 DENNEBOOM STATION MAIN TAXI RANK (Origin), SHELL GARAGE\PHOMOLONG\EXT 6 TEMPORARY ALLOCATED TAXI RANK (Destination) - GPTSHMATA1909(1001MY1000GX00052075)FROM DENNEBOOM STATION MAIN TAXI RANK, LOAD, TURN RIGHT INTO TSAMAYA ROAD PROCEED AND TURN RIGHT INTO HINTER LAND DRIVE PROCEED AND PASS HANS STRYDOM ROAD, DROP OFF AND LOAD,PROCEED AND CHANGE INTO MOHWELERENG STREET PROCEED UP TO HANS STRYDOM ROAD DROP OFF AND LOAD.

RETURN1:

FROM MAHWELERENG TURN LEFT INTO HANS STRYDOM ROAD, PROCEED TURN RIGHT INTO HINTER LAND DRIVE, PROCEED TURN LEFT INTO TSAMAYA ROAD PROCEED TURN LEFT INTO DENNEBOOM MAIN TAXI RANK, DROP OFF AND LOAD.

- 7.1.1.1 DENNEBOOM STATION MAIN TAXI RANK (Origin), LION BRIDGE\MOTIMALENYORA\EXT 4 TEMPORARY ALLOCATED TAXI RANK (Destination) - GPTSHMATA1910(1001MY1001MY00052076)FROM DENNEBOOM STATION MAIN TAXI RANK .TURN RIGHT INTO TSAMAYA ROAD PROCEED AND TURN RIGHT INTO PHIRI STREET PROCEED TURN LEFT INTO HINTER LAND DRIVE PROCEED AND TURN LEFT INTO BROADWAY DRIVE ,PROCEED AND JOIN PHATUDI STREET,PROCEED TURN LEFT INTO TSAMAYA ROAD ,PROCEED NAD TURN LEFT INTO THE DENNEBOOM MAIN TAXI RANK.DROP OFF AND LOAD.
- 7.1.1.1 DENNEBOOM STATION MAIN TAXI RANK (Origin), PHASE 5\RDP\LUSAKA\EXT11\EXT 5 TEMPORARY ALLOACTED TAXI RANK (Destination) - GPTSHMATA1911(1001MY1205RN00052079)FROM DENNEBOOM STATION MAIN TAXI RANK .TURN RIGHT INTO TSAMAYA ROAD PROCEED AND TURN RIGHT INTO SHILOBANE STREET DROP OFF AND LOAD,PROCEED TURN LEFT INTO HANS STRYDOM ROAD,PROCEED AND TURN RIGHT INTO HECTOR PIETERSON DRIVE DROP OFF AND LOAD.

RETURN BACK USING THE SAME ROUTES.

- 7.1.1.1 DENNEBOOM STATION MAIN TAXI RANK (Origin), MAHUBE\EXT10\EXT17 TEMPORARY ALLOCATED TAXI RANK (Destination) - GPTSHMATA1912(1001MY1000NP00052081)FROM DENNEBOOM STATION MAIN TAXI RANK .TURN RIGHT INTO TSAMAYA ROAD PROCEED AND TURN RIGHT INTO MALULEKE STREET, JOIN HANS STRYDOM,TURN LEFT IN TSAMAYA ROAD PROCEED AND TURN LEFT INTO DENNEBOOM STATION MAIN TAXI RANK.
- 7.1.1.1 DENNEBOOM STATION MAIN TAXI RANK (Origin), SANDS\MASEKO TEMPORARY ALLOCATED TAXI RANK (Destination) - GPTSHMATA1913(1001MY138EEQ00052086)FROM DENNEBOOM STATION MAIN TAXI RANK .TURN RIGHT INTO TSAMAYA ROAD PROCEED AND TURN LEFT INTO DR REBEIRO DRIVE, TURN RIGHT INTO SHABANGU STREET, AND PROCEED PASS MASEKO SHOPPING CENTRE, PROCEED AND JOIN TSOMO STREET, TURN LEFT INTO SIBANDA STREET, DROP OFF AND LOAD PROCEED TO WATERKLOOF STREET.THEN JOIN TSAMAYA ROAD, DROP OFF AND LOAD, THE PROCEED TO DENNEBOOM STATION MAIN TAXI RANK,

RETURN BACK USING THE SAME ROUTES.

7.1.1.1 DENNEBOOM STATION MAIN TAXI RANK (Origin), BOSMAN STATION TAXI RANK (Destination) -GPTSHMATA1902(1001MY1001K100052041)FROM DENNEBOOM STATION MAIN TAXI RANK, LOAD, PROCEED STRAIGHT INTO MASAKHANE ROAD, PROCEED STRAIGHT INTO WATLOO ROAD, PROCEED STRAIGHT INTO WATERMEYER ROAD, PROCEED AND TURN RIGHT INTO N4 WEST, PROCEED STRAIGHT INTO PRETORIUS STREET, PROCEED AND TURN LEFT INTO GORDON ROAD, LOAD AND OFFLOAD, PROCEED AND TURN RIGHT INTO DUNCAN STREET, OFFLOAD ONLY, PROCEED AND TURN RIGHT INTO LYNWOOD ROAD, LOAD AND OFFLOAD, PROCEED AND TURN RIGHT INTO PARK STREET, OFFLOAD, PROCEED AND PASS LOFTUS STADIUM, PROCEED AND TURN LEFT INTO ANDRIES STREET OFFLOAD PROCEED AND TURN RIGHT INTO BOSMAN STATION MAIN TAXI RANK, LOAD AND OFFLOAD.

RETURN USING SAME ROUTE:

7.1.1.1 DENNEBOOM\MAMELODI MAIN TAXI RANK (Origin), PRETORIA CBD (Destination) -GPTSHMATA1901A1(1001MY1001OL00052038)ALTERNATIVE 1. FROM DENNEBOOM STATION MAIN TAXI RANK, PROCEED AND JOIN PRETORIUS STREET, COLBAYN, PROCEED AND TURN LEFT INTO HEMILTON ROAD, TURN RIGHT IN EASLYN STREET, PROCEED TO

PROCEED AND TURN LEFT INTO HEMILTON ROAD, TURN RIGHT IN EASLYN STREET, PROCEED TO SUNNYSIDE, JOIN SKINNER STREET, TURN RIGHT VAN DER WALT STRET, PROCEED INTO BLOED STREET, PROCEED TO BLOED STREET MAIN TAXI RANK, OFFLOAD ONLY,

RETURN ROUTE:

FROM BLOED STREET MAIN TAXI RANK, TURN RIGHT INTO BOOM STREET, TURN RIGHT INTO PRINSLOO STREET, LOAD, PROCEED AND TURN LEFT INTO SCHOEMAN STREET, PROCEED STRAIGHT INTO N4 EAST, TURN LEFT INTO WATERMEYER STREET, PROCEED STRAIGHT INTO WATLOO ROAD, PROCEED AND TURN LEFT INTO ZASM STREET, PROCEED AND TURN RIGHT INTO MASAKHANE STREET, PROCEED AND ENTER DENNEBOOM STATION MAIN TAXI RANK. OFFLOAD AND LOAD.

7.1.1.1 DENNEBOOM STATION MAIN TAXI RANK (Origin), PRETORIA BLOED STREET MAIN TAXI RANK (Destination) -GPTSHMATA1901(1001MY1001OL00052037)FROM DENNEBOOM/MAMELODI EAST TAXI RANK, LOAD, TURN LEFT INTO TSAMAYA ROAD,PROCEED TO WATLOO ROAD, TURN RIGHT INTO OLD PRETORIA ROAD, PROCEED INTO CHURCH STREET, PROCEED AND TURN LEFT INTO PRINSLOO STREET,TURN RIGHT INTO PRETORIUS STREET, TURN RIGHT INTO VANDER WALT STREET, PROCEED AND TURN RIGHT INTO BLOED STREET TAXI RANK, OFFLOAD AND LOAD. OFFLOAD AND LOAD ALL THE WAY.

RETURN ROUTE:

FROM BLOED STREET MAIN TAXI RANK, LOAD, TURN RIGHT INTO PRINSLOO STREET, PROCEED AND TURN LEFT INTO VERMELEUN STREET, PROCEED INTO CHURCH STREET, PROCEED TO OLD PRETORIA ROAD, PROCEED AND TURN LEFT INTO WATLOO ROAD, TURN INTO ZASM STREET, TURN INTO MASAKHANE ROAD, PROCEED AND ENTER DENNEBOOM/ MAMELODI EAST TAXI RANK, OFFLOAD AND LOAD ALL THE WAY.

7.1.1.2 DENNEBOOM STATION MAIN TAXI RANK (Origin), NEW ROAD\B3 TEMPORARY ALLOCATED TAXI RANK (Destination) - GPTSHMATA1915(1001MY13743Y00052095)FROM DENNEBOOM STATION MAIN TAXI RANK LOAD, TURN LEFT INTO TSAMAYA ROAD, TURN RIGHT INTO MAKHUBELA STREET, DROP OFF AND LOAD, TURN LEFT INTO SHABANGU STREET, DROP OFF AND LOAD, TURN RIGHT INTO SIBANDA STREET, DROP OFF AND LOAD, PROCEED AND TURN RIGHT INTO MASEHLE STREET, DROP OFF AND LOAD, TURN RIGHT INTO KUBONE STREET, DROP OFF AND LOAD,

RETURN

FROM KUBONE STREET, PROCEED INTO MAKHUBELA STREET, DROP OFF AND LOAD, PROCEED AND TURN LEFT INTO TSAMAYA ROAD, DROP OFF AND LOAD, TURN RIGHT INTO DENNEBOOM STATION MAIN TAXI RANK.DROP OFF AND LOAD.

7.1.1.2 DENNEBOOM/MAMELODI EAST TAXI RANK (Origin), WATERKLOOF VIA HYPERAMA (INFORMALTAXI RANK) (Destination) - GPTSHMATA1917(1001MY1205O400052097)FROM DENNEBOOM/MAMELODI EAST TAXI RANK LOAD, PROCEED INTO MASAKHANE ROAD, DROP OFF AND LOAD PROCEED AND JOIN WATLOO ROAD, DROP OFF AND LOAD, PROCEED AND JOIN WATER MEYER STREET, DROP OFF AND LOAD, TURN LEFT INTO GLENWOOD ROAD, DROP OFF AND LOAD PROCEED AND TURN RIGHT INTO INGERSOL ROAD DROP OFF AND LOAD, PROCEED AND JOIN LOIS AVENUE DROP OFF AND LOAD, PROCEED STRAIGHT AND TURN RIGHT INTO HYPERAMA SHOPPING CENTRE DROP OFF AND LOAD.

RETURN BACK THE SAME ROUTE TO DENNEBOOM/ MAMELODI EAST TAXI RANK DROP OFF AND LOAD.

7.1.1.2 DENNEBOOM/MAMELODI EAST TAXI RANK (Origin), WATERKLOOF VIA LYNWOOD ROAD (BROOKLYN

SHOPPING CENTRE) (Destination) - GPTSHMATA1918(1001MY1205O400052098)FROM DENNEBOOM/MAMELODI EAST TAXI RANK LOAD, PROCEED INTO MASAKHANE ROAD, PROCEED AND JOIN WATLOO ROAD, PROCEED AND JOIN WATER MEYER ROAD DROP OFF AND LOAD, PROCEED AND JOIN LYNBURG STREET DROP OFF AND LOAD, PROCEED AND TURN LEFT INTO GLENWOOD ROAD DROP OFF AND LOAD, TURN RIGHT INTO LYNWOOD ROAD DROP OFF AND LOAD, PROCEED STRAIGHT AND TURN LEFT INTO DUNCAN ROAD DROP OFF AND LOAD, TURN LEFT INTO CROWN STREET DROP OFF AND LOAD, PROCEED AND TURN LEFT INTO CROWN STREET DROP OFF AND LOAD, PROCEED AND TURN RIGHT INTO BROOKLYN SHOPPING CENTRE DROP OFF AND LOAD.

RETURN BACK THE SAME ROUTE, DROP OFF AND LOAD.

7.1.1.2 DENNEBOOM/MAMELODI EAST TAXI RANK (Origin), ERASMUS KLOOF TAXI RANK (Destination) -GPTSHMATA1919(1001MY10011Q00052099)FROM DENNEBOOM/MAMELODI EAST TAXI RANK LOAD, PROCEED INTO MASAKHANE ROAD, TURN LEFT INTO SIMON VER MOOTEN ROAD DROP OFF AND LOAD, PROCEED STRAIGHT AND TURN LEFT INTO LYNWOOD ROAD DROP OFF AND LOAD, TURN RIGHT INTO HANS STRYDOM ROAD DROP OFF AND LOAD, PROCEED AND TURN LEFT INTO DELFY STREET DROP OFF AND LOAD, PROCEED AND TURN RIGHT INTO RUBEN STEIN ROAD DROP OFF AND LOAD, PROCEED STRAIGHT INTO ERASMUS KLOOF TAXI RANK DROP OFF AND LOAD.

RETURN BACK THE SAME ROUTE, AND DROPPING OFF AND LOAD.

7.1.1.2 DENNEBOOM/MAMELODI EAST TAXI RANK (Origin), SILVERLAKE TEMORARY ALLOCATED TAXI RANK (Destination) - GPTSHMATA1920(1001MY1000MM00052112)FROM DENNEBOOM/MAMELODI EAST TAXI RANK LOAD, PROCEED AND JOIN MASAKHANE ROAD, PROCEED AND JOIN SIMON VER MOOTEN ROAD DROP OFF AND LOAD, PROCEED AND TURN LEFT INTO LYNWOOD ROAD DROP OFF AND LOAD, PROCEED AND PASS HANSDRIJDOM ROAD, PROCEED STRAIGHT INTO SILVERLAKE TEMPORARY ALLOCATED TAXI RANK DROP OFF AND LOAD.

RETURN

FROM SILVERLAKE TEMPORARY ALLOCATED TAXI RANK LOAD, PROCEED AND JOIN LYNWOOD ROAD, PROCEED STRAIGHT AND TURN RIGHT INTO SIMON VER MOOTEN ROAD DROP OFF AND LOAD, PROCEED AND JOIN ZASAM STREET DROP OFF AND LOAD, PROCEED AND TURN RIGHT INTO MASAKHANE ROAD, PROCEED INTO DENNEBOOM/MAMELODI EAST TAXI RANK.

7.1.1.2 DENNEBOOM/MAMELODI EAST TAXI RANK (Origin), SILVERLAKE TEMORARY ALLOCATED TAXI RANK (Destination) - GPTSHMATA1920A1(1001MY1000MM00052113)FROM DENNEBOOM/MAMELODI EAST TAXI RANK LOAD, PROCEED INTO MASAKHANE ROAD, PROCEED AND JOIN SIMON VER MOOTEN ROAD DROP OFF AND LOAD, PROCEED AND TURN LEFT INTO OLD PRETORIA ROAD DROP OFF AND LOAD, PROCEED AND TURN RIGHT INTO LIBERTAS ROAD DROP OFF AND LOAD, PROCEED AND TURN LEFT INTO STELLENBERG ROAD DROP OFF AND LOAD, PROCEED AND PASS HANSDRIJDOM ROAD, PROCEED INTO TRADE CENTRE DROP OFF AND LOAD.

RETURN BACK THE SAME ROUTE, DROP OFF AND LOAD.

7.1.1.2 DENNEBOOM/MAMELODI EAST TAXI RANK (Origin), CONSTANTIA PARK TEMPORARY ALLOCATED TAXI RANK (Destination) - GPTSHMATA1921(1001MY1205OE00052114)FROM DENNEBOOM/MAMELODI EAST TAXI RANK LOAD, PROCEED AND JOIN MASAKHANE ROAD, PROCEED AND JOIN SIMON VER MOOTEN ROAD DROP OFF AND LOAD, PROCEED AND TURN RIGHT INTO LYNWOOD ROAD DROP OFF AND LOAD, PROCEED AND TURN LEFT INTO GENERAL LOUIS BOTHA AVENUE DROP OFF AND LOAD, PROCEED STRAIGHT AND TURN LEFT INTO ATTER BURY ROAD DROP OFF AND LOAD, PROCEED AND TURN RIGHT INTO JAQUELINE STREET DROP OFF AND LOAD, PROCEED TURN LEFT INTO SERENE STREET DROP OFF AND LOAD, PROCEED TURN LEFT INTO SERENE STREET DROP OFF AND LOAD, PROCEED TURN LEFT INTO SERENE STREET DROP OFF AND LOAD, PROCEED TURN STREET DROP OFF AND LOAD, PROCEED TURN STREET DROP OFF AND LOAD, PROCEED AND TURN LEFT INTO SERENE STREET DROP OFF AND LOAD, PROCEED AND TURN LEFT INTO SERENE STREET DROP OFF AND LOAD, PROCEED AND TURN LEFT INTO SERENE STREET DROP OFF AND LOAD, PROCEED AND TURN LEFT INTO SERENE STREET DROP OFF AND LOAD, PROCEED AND TURN LEFT INTO SERENE STREET DROP OFF AND LOAD, PROCEED AND TURN LEFT INTO DUVERNOY STREET DROP OFF AND LOAD, PROCEED AND TURN LEFT INTO CONSTANTIA PARK TEMPORARY ALLOCATED TAXI RANK DROP OFF AND LOAD.

RETURN BACK THE SAME ROUTE, DROP OFF AND LOAD.

7.1.1.2 DENNEBOOM/MAMELODI EAST TAXI RANK (Origin), ELARDUSPARK VIA MORELETA PARK TEMPORARY ALLOCATED TAXI RANK (Destination) - GPTSHMATA1922(1001MY1205MT00052115)FROM DENNEBOOM/MAMELODI EAST TAXI RANK LOAD, PROCEED AND JOIN MASAKHANE ROAD, PROCEED AND JOIN WATLOO ROAD, PROCEED AND JOIN WATER MEYER STREET DROP OFF AND LOAD, PROCEED AND TURN RIGHT INTO CUSSONIA STREET DROP OFF AND LOAD, PROCEED AND TURN LEFT INTO MEIRING NAUDE STREET DROP OFF AND LOAD, PROCEED AND CROSS LYNWOOD ROAD, PROCEED STRAIGHT INTO N1 SOUTH, PROCEED STRIAGHT AND TURN LEFT INTO DELMAS OFF RAMP, TURN RIGHT INTO ELARDUS PARK SHOPPING CENTRE DROP OFF AND LOAD.

RETURN BACK THE SAME ROUTE, DROP OFF AND LOAD.

7.1.1.2 DENNEBOOM/MAMELODI EAST TAXI RANK (Origin), WOODLOANDS/MORELETA EAST TEMPORARY ALLOCATED TAXI RANK (Destination) - GPTSHMATA1923(1001MY1205MW00052116)FROM DENNEBOOM/MAMELODI EAST TAXI RANK LOAD, PROCEED AND JOIN MASAKHANE ROAD, TURN LEFT INTO SIMON VER MOOTEN ROAD DROP OFF AND LOAD, PROCEED AND TURN LEFT INTO OLD PRETORIA ROAD DROP OFF AND LOAD, PROCEED TURN RIGHT INTO LIBERTAS ROAD DROP OFF AND LOAD, PROCEED TURN RIGHT INTO LIBERTAS ROAD DROP OFF AND LOAD, PROCEED TURN RIGHT INTO STELLENBERG AVENUE DROP OFF AND LOAD, PROCEED AND TURN LEFT INTO OLYMPUS DRIVE DROP OFF AND LOAD, PROCEED AND TURN LEFT INTO OLYMPUS DRIVE DROP OFF AND LOAD, PROCEED AND JOIN DEVILLE BOIS MARVIL DRIVE DROP OFF AND LOAD, PROCEED STRAIGHT UPTO OLYEWOOD CENTRE DROP OFF AND GOLF COURT DROP OFF AND LOAD, PROCEED STRAIGHT UPTO OLYEWOOD CENTRE DROP OFF AND LOAD, PROCEED STRAIGHT UPTO ELARDUS PARK SHOPPING CENTRE DROP OFF AND LOAD.

RETURN BACK THE SAME ROUTE, DROP OFF AND LOAD.

7.1.1.2 DENNEBOOM/MAMELODI EAST TAXI RANK (Origin), ONBEKEND/WELBEKEND TEMPORARY ALLOCATED TAXI RANK (Destination) - GPTSHMATA1924(1001MY1205UD00052118)FROM DENNEBOOM/MAMELODI EAST TAXI RANK LOAD, PROCEED AND JOIN MASAKHANE ROAD, PROCEED AND JOIN SIMON VER MOOTEN ROAD DROP OFF AND LOAD, PROCEED AND TURN LEFT INTO LYWOOD ROAD DROP OFF AND LOAD, PROCEED AND TURN RIGHT INTO HANS STRYDOM ROAD DROP OFF AND LOAD, PROCEED AND TURN LEFT INTO GARSFONTEIN ROAD DROP OFF AND LOAD, PROCEED AND PASS PRETORIA EAST HOSPITAL DROP OFF AND LOAD, PASS WOODLANDS BOULEVARD, MOOIKLOOF, RIETFONTIEN, GROOTFONTEIN, TIERPOORT, PROCEED AND TURN LEFT INTO R25 TO BRONKHORSPRUIT, PROCEED AND TURN LEFT INTO M6(LYNWOOD ROAD) DROP OFF AND LOAD.

RETURN BACK THE SAME ROUTE, DROP OFF AND LOAD.

7.1.1.3 DENNEBOOM/MAMELODI EAST TAXI RANK (Origin), BROOKLYN TAXI RANK (Destination) -GPTSHMATA1925(1001MY1000L300052119)FROM DENNEBOOM/MAMELODI EAST TAXI RANK LOAD, PROCEED AND JOIN MASAKHANE ROAD, PROCEED AND JOIN SIMON VER MOOTEN ROAD DROP OFF AND LOAD, PROCEED AND TURN RIGHT INTO N4, TO PRETORIA, PROCEED AND TURN LEFT INTO GORDON ROAD DROP OFF AND LOAD, PROCEED AND JOIN DUNCAN ROAD DROP OFF AND LOAD, PROCEED UPTO BROOKLYN SHOPPING CENTRE TAXI RANK DROP OFF AND LOAD.

RETURN ROUTE:

FROM BROOKLYN SHOPPING CENTRE TAXI RANK LOAD, PROCEED INTO DUNCAN STREET, PROCEED AND TURN RIGHT INTO LYNWOOD ROAD DROP OFF AND LOAD, PROCEED AND TURN LEFT INTO LYNBURN ROAD DROP OFF AND LOAD, PROCEED TURN RIGHT INTO WATER MEYER STREET DROP OFF AND LOAD, PROCEED AND JOIN WATLOO ROAD, TURN LEFT INTO ZASM ROAD, PROCEED STRAIGHT INTO DENNEBOOM/MAMELODI EAST TAXI RANK.

7.1.1.3 DENNEBOOM/MAMELODI EAST TAXI RANK (Origin), CENTURION TAXI RANK (Destination) -GPTSHMATA1926(1001MY1001KT00052120)FROM DENNEBOOM/MAMELODI EAST MAIN TAXI RANK, LOAD, PROCEED INTO MASAKHANE ROAD, PROCEED INTO WATLOO ROAD, PROCEED INTO WATERMEYER ROAD, PROCEED AND TURN RIGHT INTO N4 WEST, PROCEED ANDD TURN LEFT INTO N1 SOUTH, PROCEED AND OFFRAMP LEFT INTO JOHN VOSTER DRIVE, PROCEED AND TURN RIGHT INTO LENCHEN AVENUE, TURN LEFT INTO SOUTH STREET, TURN LEFT INTO CENTURION MAIN TAXI RANK, OFFLOAD AND LOAD.

RETURN TRIP.

FROM CENTURION MAIN TAXI RANK, LOAD, TURN RIGHT INTO SOUTH STREET, PROCEED AND TURN RIGHT INTO HEUEEL STREET, PROCEED AND TURN LEFT INTO JOHN VOSTER DRIVE, PROCEED AND TURN LEFT INTO N1 NORTH, PROCEED AND TURN LEFT INTO N4 EAST, PROCEED AND TURN LEFT INTO WATERMEYER ROAD, PROCEED AINTO WATLOO ROAD, TURN LEFT INTO ZASM STREET, PROCEED AND TURN RIGHT INTO MASAKHANE ROAD, PROCEED AND ENTER DENNEBOOM STATION MAIN TAXI RANK, OFFLOAD AND LOAD,

7.1.1.3 DENNEBOOM/MAMELODI EAST TAXI RANK (Origin), MIDRAND/ALEXANDRA/SANDTON CITY (Destination) -GPTSHMATA1927(1001MY1001KO10052121)FROM DENNEBOOM/MAMELODI EAST MAIN TAXI RANK, LOAD, PROCEED INTO MASAKHANE ROAD, PROCEED INTO WATLOO ROAD, PROCEED STRAIGHT INTO WATERMEYER ROAD, PROCEED AND TURN RIGHT INTO N4 WEST, PROCEED AND TURN LEFT N1 SOUTH, PROCEED AND PASS CENTURION, PROCEED TURN LEFT INTO OLD JOHANNESBURG ROAD, PROCEED AND TURN RIGHT INTO BRAKFONTEIN ROAD, PROCEED AND TURN LEFT INTO OLD JOHANNESBURG ROAD, PROCEED AND TURN RIGHT INTO RASCENT, TURN LEFT INTO NOORDWYK LEYER ROAD, PROCEED AND TURN LEFT INTO VODACOM BOULEVARD, OFFLOAD ONLY, TURN BACK INTO BOULEVARD ROAD, PROCEED AND TURN LEFT INTO NOORDWYK LEYER ROAD, PROCEED AND TURN LEFT INTO NEW ROAD AVENUE, PROCEED AND TURN RIGHT INTO OLD PRETORIA MAIN ROAD, PROCEED AND TURN LEFT INTO SUID STREET, PROCEED INTO MIDRAND TAXI RANK, OFFLOAD ONLY, TURN RIGHT INTO SUID STREET, TURN LEFT INTO OLD PRETORIA MAIN ROAD, PROCEED AND TURN RIGHT INTO ALLENDALE ROAD, TURN LEFT MI SOUTH, PROCEED AND OFFRAMP LEFT INTO WOODMEAD ROAD, PROCEED AND TURN LEFT INTO WOODMEAD DRIVE, PROCEED AND TURN RIGHT INTO PRETORIA MAIN ROAD, PROCEED AND TURN LEFT INTO WATT AVENUE, PROCEED AND TURN RIGHT INTO PRETORIA MAIN ROAD, PROCEED AND TURN LEFT INTO WATT AVENUE, PROCEED AND TURN LEFT INTO THIRD AVENUE, PROCEED INTO ALEXANDER MAIN TAXI RANK, OFFLOAD ONLY, PROCEED AND TURN RIGHT INTO THIRD AVENUE, PROCEED AND TURN LEFT INTO OLD PRETORIA MAIN ROAD, PROCEED AND TURN RIGHT INTO M85 (ARTRIGHT DRIVE), PROCEED AND TURN LEFT INTO KATHERINE AVENUE, TURN RIGHT SANDTON CITY MAIN TAXI RANK, OFFLOAD AND LOAD.

RETURN BACK USING SAME ROUTE.

7.1.1.3 DENNEBOOM/MAMELODI EAST TAXI RANK (Origin), HAMMANSKRAAL/KOPANONG MAIN TAXI RANK (Destination) - GPTSHMATA1928(1001MY1001N100052122)FROM DENNEBOOM STATION MAIN TAXI RANK, LOAD, TURN LEFT INTO TSAMAYA ROAD, PROCEED STRAIGHT INTO STORMVOEL STREET, PROCEED AND TURN RIGHT INTO N1 NORTH, PROCEED TURN LEFT AT WALLMANSTHAL OFF RAMP, TURN RIGHT INTO R101 NORTH, PROCEED AND CROSS DOUGLAS ROAD, PROCEED AND TURN LEFT INTO HAMMANSKRAAL/KOPANONG MAIN TAXI RANK.

FROM HAMMANSKRAAL KOPANONG MAIN TAXI RANK, LOAD, TURN RIGHT INTO HERMAN STREET, TURN RIGHT INTO R101, TURN LEFT TOWARDS WALLMANSTHAL ROAD, PROCEED AND TURN RIGHT INTO N1 SOUTH, PROCEED AND TURN LEFT INTO STORMVOEL/MAMELODI OFF RAMP, PROCEED AND TURN LEFT STORMVOEL ROAD, PROCEED AND TURN RIGHT INTO MASAKHANE ROAD, TURN RIGHT INTO ZASM STREET, PROCEE INTO DENNEBOOM MAIN TAXI RANK. OFFLOAD AND LOAD

7.1.1.3 DENNEBOOM STATION MAIN TAXI RANK (Origin), EKANGALA TEMPORARY ALLOCATED TAXI RANK (Destination) - GPTSHMATA1929(1001MY1201D410052123)FROM DENNEBOOM STATION LOAD, TURN RIGHT INTO TSAMAYA ROAD, PROCEED AND TURN LEFT INTO BAVIAAN ROAD,PROCEED AND RIGHT INTO CULLINAN ROAD, PROCEED AND PASS CULLINAN SHOPPING CENTRE, PROCEED AND TURN LEFT INTO BRONKORSPRUIT ROAD, PROCEED AND TURN RIGHT INTO EKANGALA TAXI RANK, OFFLOAD AND LOAD.

RETURN SAME ROUTE

7.1.1.3 DENNEBOOM/MAMELODI EAST TAXI RANK (Origin), WONDERBOOM STATION/WONDERPARK/ROSSLYN (Destination) - GPTSHMATA1931(1001MY1000N800052124)FROM DENNEBOOM/MAMELODI EAST TAXI RANK LOAD, INTO TSAMAYA ROAD PROCEED AND JOIN STORMVOEL PROCEED TURN RIGHT INTO N1 TO PIETERSBURG PROCEED TURN LEFT INTO ZAMBESI DRIVE PROCEED PASS KOLONADE, SINOVILLE PROCEED AND TURN RIGHT INTO LAVENDER ROAD, TURN LEFT INTO ONDERSTEPOORT ROAD TURN LEFT INTO M1 TO PRETORIA PROCEED UPTO WONDERBOOM STATION DROP OFF AND LOAD, TURN RIGHT INTO RACHEL DE BEER STREET PROCEED PASS THERESA PARK DROP OFF, PROCEED ON RACHEL DE BEER, PROCEED AND JOIN BRITS ROAD, CROSS OVER (R80) MABOPANE HIGHWAY TURN RIGHT INTO HEINRICH AVENUE TURN RIGHT INTO WONDERPARK SHOPPING CENTRE DROP OFF AND LOAD, FROM WONDERPARK SHOPPING CENTRE TURN LEFT INTO HEINRICH AVENUE TURN LEFT INTO BRITS ROAD PROCEED AND TURN LEFT INTO R80 MABOPANE HIGHWAY PROCEED UNTIL AT ROSSLYN OFF RAMP TURN LEFT INTO BRITS ROAD PROCEED AND JOIN ROSSLYN ROAD INTO ROSSLYN SHOPPING CENTRE DROP OFF AND LOAD,

RETURN BACK SAME ROUTE TO WONDERBOOM STATION, TURN RIGHT INTO ONDERSTEPOORT ROAD PROCEED AND TURN RIGHT INTO LAVENDER ROAD PROCEED AND TURN LEFT INTO ZAMBESI ROAD PROCEED, PASS SINOVILLE, PASS KOLONADE PROCEED AND TURN RIGHT INTO N1 SOUTH PROCEED AND TURN LEFT INTO STORNVOEL / MAMELODI OFF RAMP PROCEED AND TURN LEFT STORMVOEL ROAD TURN RIGHT INTO MASAKHANE ROAD TURN RIGHT INTO ZASM STREET, TURN RIGHT INTO DENNEBOOM STATION DROP OFF.

7.1.1.3 DENNEBOOM/MAMELODI EAST TAXI RANK (Origin), WONDERBOOM STATION/WONDERPARK/ROSSLYN (Destination) - GPTSHMATA1931A1(1001MY1000N900052125)FROM DENNEBOOM/MAMELODI EAST TAXI RANK LOAD, INTO TSAMAYA ROAD PROCEED AND JOIN STORMVOEL PROCEED TURN RIGHT INTO N1 TO PIETERSBURG PROCEED TURN LEFT INTO ZAMBESI DRIVE PROCEED PASS KOLONADE, SINOVILLE PROCEED AND TURN RIGHT INTO LAVENDER ROAD, TURN LEFT INTO ONDERSTEPOORT, PROCEED AND PASS AKASIA, PROCEED AND JOIN BRITS ROAD PROCEED AND JOIN ROSSELYN ROAD, PROCEED STRAIGHT INTO ROSSLYN TAXI RANK DROP OFF AND LOAD.

RETURN BACK THE SAME ROUTE. DROP OFF AND LOAD.

7.1.1.3 DENNEBOOM/MAMELODI EAST TAXI RANK (Origin), TEMBISA OAKMOOR TAXI RANK (Destination) -GPTSHMATA1932(1001MY1001MK10052126)FROM DENNEBOOM/MAMELODI EAST TAXI RANK LOAD, PROCEED AND JOIN MASAKHANE ROAD, PROCEED AND JOIN WATLOO ROAD, PROCEED AND JOIN WATER MEYER ROAD, TURN RIGHT INTO N4 WEST, PROCEED AND TURN LEFT INTO N1 SOUTH, PROCEED TURN LEFT INTO JAN SMUTS OFF RAMP (R21) PROCEED AND TURN LEFT INTO OLIFANTSFONTEIN OFF RAMP, TURN RIGHT OLD KEMPTON PARK ROAD DROP OFF, PROCEED STRAIGHT AND TURN LEFT INTO OLD KEMPTON PARK DROP OFF ROAD, TURN RIGHT INTO TEMBISA SOUTH ROAD DROP OFF, PROCEED AND TURN LEFT INTO BRIAN MAZIBUKO STREET DROP OFF, PROCEED STRAIGHT INTO TEMBISA OAKMOOR TAXI RANK DROP OFF AND LOAD.

RETURN BACK THE SAME ROUTE.

7.1.1.3 DENNEBOOM/MAMELODI EAST TAXI RANK (Origin), TEMBISA OAKMOOR TAXI RANK (Destination) -GPTSHMATA1932A1(1001MY1001MK10052127)FROM DENNEBOOM/MAMELODI EAST TAXI RANK LOAD, PROCEED AND JOIN MASAKHANE ROAD, PROCEED AND JOIN WATLOO ROAD, PROCEED AND JOIN WATER MEYER ROAD, TURN RIGHT INTO N4 WEST, PROCEED AND TURN LEFT INTO N1 SOUTH, PROCEED TURN LEFT INTO BOTHA AVENUE, DROP OFF AT IRENE STATION, PROCEED AND JOIN IRENE ROAD, PROCEED STRAIGHT UNTIL AT OLIFANTS FONTEIN ROAD DROP OFF, PROCEED AND PASS TEMBISA HOSPITAL DROP OFF, PROCEED AND JOIN BRIAN MAZIBUKO STREET, PROCEED STRAIGHT INTO TEMBISA OAKMOOR TAXI RANK DROP OFF AND LOAD.

RETURN BACK THE SAME ROUTE.

7.1.1.3 DENNEBOOM STATION MAIN TAXI RANK (Origin), SANDS\KUBONE TEMPORARY ALLOCATED TAXI RANK (Destination) - GPTSHMATA1914(1001MY138AP600052094)FROM DENNEBOOM STATION MAIN TAXI RANK .TURN LEFT INTO TSAMAYA ROAD .TURN RIGHT INTO MAKHUBELA STREET,DROP OFF AND LOAD .JOIN KUBONE STREET,PROCEED INTO H.M PITJE STREET,TURN LEFT INTO TSOMO STREET DROP OFF AND LOAD,PROCEED TO BALEBOGENG CENTRE,DROP OFF AND LOAD.

RETURN BACK USING THE SAME ROUTES.

7.1.1.4 DENNEBOOM STATION MAIN TAXI RANK (Origin), NELLMAPIUS\EXT1,2,3,4 (Destination) -GPTSHMATA1916(1001MY1001PO00052312)FROM DENNEBOOM STATION MAIN TAXI RANK .TURN LEFT INTO MASAKHANE ROAD,JOIN SIMON VERMOOTEN ROAD,DROP OFF AND LOAD,TURN LEFT INTO PRETORIA ROAD,TURN LEFT INTO LOV DRIVE AVENUE INTO NELLMAPIUS. DROP OFF AND LOAD.

RETURN BACK THE SAME ROUTES.

- 7.1.1.4 DENNEBOOM/MAMELODI EAST TAXI RANK (Origin), Cullinan (Oak Ave & R513) (Destination) -GPTSH(MATA)1930(1001QA1000Q210120460)FROM DENNEBOOM/ MAMELODI EAST TAXI RANK LOAD, TURN RIGHT INTO TSAMAYA ROAD, PROCEED AND TURN LEFT INTO BAVIAAN ROAD, PROCEED AND RIGHT INTO CULLINAN ROAD, PROCEED STRAIGHT INTO CULLINAN SHOPPING CENTRE DROP OFF AND LOAD, AND RETURN BACK SAME ROUTE TO DENNEBOOM /MAMELODI EAST TAXI RANK.
- 7.1.1.4 DENNEBOOM STATION MAIN TAXI RANK (Origin), DENNILTON MAIN TAXI RANK* (Destination) -GPSTH(MATA)1933 (1001MY10020G00170533)FROM DENNEBOOM/ MAMELODI EAST TAXI RANK LOAD, TURN RIGHT INTO TSAMAYA ROAD, PROCEED AND TURN LEFT INTO BAVIAAN ROAD, PROCEED STRAIGHT AND JOIN MOLOTO, PROCEED AND PASS MOLOTO VILLAGE, PROCEED AND TURN LEFT INTO KWAMHLANGA TAXI RANK, OFF LOAD AND RETURN BACK TO MOLOTO ROAD, PROCEED AND TURN RIGHT INTO DENNILTON ROAD, PROCEED AND OFFF LOAD AT MOTHETSI SHOPPING CENTER, PHILADELPHIA HOSPITAL, TURN RIGHT INTO VERINA ROAD, TURN LEFT INTO DENNILTON TAXI RANK, OFFLOAD AND LOAD.

RETURN BACK SAME ROUTE TO DENNEBOOM /MAMELODI EAST TAXI RANK.

- 7.1.1.4 DENNEBOOM STATION MAIN TAXI RANK (Origin), Gapamadi (Greater Groblersdal Rural) (Destination) -GPSTH(MATA)1934 (1001MY52096L10170534)DENNEBOOM /MAMELODI EAST TAXI RANK. GA-GAPANE MAIN TAXI RANK FROM DENNEBOOM/MAMELODI EAST TAXI RANK, LOAD, TURN LEFT INTO TSAMAYA ROAD, PROCEED STRAIGHT AND JOIN STORMVOEL ROAD, TURN RIGHT INTO N1 NORTH, OFFRAMP INTO TZANEEN ROAD, PROCEED AND PASS PIETERSBURG, TURN RIGHT INTO SOLOMON DALE ROAD, PROCEED AND PASS MOEKETSI RAILWAY STATION, JOIN DUIWELKLOOF ROAD, TURN LEFT INTO MODJADJI DRIVE , TURN LEFT INTO GA-KGAPANE MAIN TAXI RANK. OFF-LOAD AND LOAD. RETURN BACK SAME ROUTE TO DENNEBOOM /MAMELODI EAST TAXI RANK.
- 7.1.1.4 DENNEBOOM\MAMELODI MAIN TAXI RANK (Origin), CENTURION TAXI RANK (Destination) -GPTSH(MATA)1935(1001P91001KT00170561)ALTERNATIVE: From N1 turn left into Rigel Avenue, turn right into Rigel Avenue proceed straight and turn left into Nepture street proceed and turn left into Orion street and turn right into

Muskejaad street proceed turn right into Cliff street proceed into Skilpal street proceed and turn left into Elephant street proceed and turn left into Cliff street.

Proceed and off rand into Delmas Road turn right into Hans strydom proceed and join M10 Sunderland Ridge turn left into Kruger Avenue turn right into Hofmeyer turn left into Botha Avenue proceed and turn right into M19 Cantonment Road.

Proceed and join Rabie proceed and turn left into Jean Avenue proceed and turn right into Hendrick Verwoed Avenue. Proceed and turn left into Embarkment road proceed and turn right into Gordon Hood and turn left into Heuwel Avenue proceed and turn right into Mike Crawford street proceed into Centurion taxi rank. RETURN ROUTE FROM CENTURION TO MAMELODI

Nellmapius to John Voster.

From Centurion main taxi rank proceed and turn right into South street proceed and turn right into Heuwel street proceed and turn left into John Voster proceed and turn left into Nellmapius road proceed straight pass R21 proceed and turn left into Delmas Road proceed and turn right into N1 north proceed and join N4 proceed and turn left into Water Meyer proceed and join Watloo Road proceed and turn right into Tsamaya Road, proceed and turn right into Denneboom main taxi rank.

7.1.1.4 Silverton (Old Pretoria Rd) (Origin), EASTLYN PLAZA MAIN TAXI RANK (Destination) -

GPTSH(MATA)1936(1000PH1001TZ00170565)From Silverton station on Moreleta street proceed straight towards west turn right into Dykor street proceed straight, turn left into Stormvoel street proceed straight turn right into Malgas road and turn left into East Lynn taxi rank. Drop off and load all the way.

B. From Silverton station on Moreleta street towards west proceed straight turn right into Cresswell street proceed turn left into koedoespoort street proceed straight into Baviaanspoort road and turn left into Malgas street and turn left into East Lynn taxi tank. Drop off and load all the way.

7.1.1.4 Silverton (Old Pretoria Rd) (Origin), Silverton (Old Pretoria Rd) (Destination) -

GPTSH(MATA)1937(1000PH1000PH00170570)FROM SILVERTON RAILWAY STATION TO AROUND SILVERTON AREA

From Silverton station on Moreleta street towards west proceed straight turn left into Cresswell street proceed turn right into Pretoria Road proceed straight turn left into Cussonia street proceed straight turn left into Onida street proceed join Fakkel street proceed straight turn left into Moreleta street to Silverton station load and off load. Drop off and load all the way.

B. From Silverton station on Moreleta street toward west into Dykor street proceed straight turn left into Pretoria street proceed and turn right into Fakkel street proceed and turn left into President street proceed straight turn left into Van wyk street proceed straight turn left into Jansmyn street proceed and turn right into Fountain street proceed turn left into Moreleta street. Proceed up to Silverton station informal taxi rank, drop off and load all the way.

7.1.1.4 DENNEBOOM MAMELODI MAIN TAXI RANK (Origin), DE LA REY (Lyttleton Manor) (Destination) -

GPTSH(MATA)1938(1001P91372YD00170574)ALTERNATIVE

From Denneboom – Simon Ver Mooten turn left proceed – drop and load on corner Hans Strydom (M10) and R104 (Bronkhorstpruit) proceed straight drop and load into Mooiplaas A.H. proceed into Pienaarspoort A.H. area drop and load proceed and turn right on R515 (R25) Kempton park.

Proceed into Bapsfontein A.H. Road. Proceed drop & load in Donkerhoek A.H. area proceed drop/load in Boschkop A.H. area proceed drop/load in Kanana informal settlement area.

Proceed and turn left into R25 drop/load on Rietfontein A.H. area proceed drop/load in Dorstfontein A.H. area proceed drop/load in Vaalbank A.H. area. Proceed and turn left into Dela Ray street proceed turn right into Lamhan street informal taxi rank.

Return the same route drop off and load all the way.

RETURN ROUTE

From Onbekend informal taxi rank proceed straight on R25 Bronkhorstpruit Road proceed and pass corner M6 and R25 informal taxi rank proceed on R25 north and turn left into R515 (R25) proceed and turn left into R104 proceed and turn right into Hans Strydom proceed into Mamelodi East taxi rank drop off and load all the way.

7.1.1.4 DENNEBOOM/MAMELODI EAST TAXI RANK (Origin), SOSHANGUVE (SOSHANGUVE) (Destination) -

GPTSH(MATA)1936A(1001QA1000MW00170899)From Denneboom Taxi Rank in Mamelodi via Stormvoel Road into N1 High way join to Bakwena Platinum Road- join Mabopane High Way (R80) – join Commissioner Street- proceed and turn right into Buitekant Street – proceed and turn left into Rietgat Taxi Rank and back to Mamelodi using the same route off loading only.

From Rietgat Taxi rank in Soshanguve- turn right into Buitekant Street- proceed into Commissioner Street – join Mabopane High Way (R80) join Bakwena Platinum Road join N1 High Way into Stormvoel Road turn right into Denneboom Taxi rank off loading only and return back to Soshanguve using the same route. ALTERNATIVE ROUTE

From Denneboom Taxi Rank in Mamelodi turn left into Stormvoel road, proceed with Stormvoel road, turn right into N1 Pietersburg High Way proceed and turn left into Walmanstal R163 road proceed and turn right into Hammanskraal R101 road, turn right into Rooival R101 road proceed and turn right into Soutpans M35 road, proceed and turn left into Soshanguve road and turn right into Commissioner road proceed and turn right into Buitekant Street proceed and turn left into Rietgat Taxi Rank in Soshanguve and return using the same route(back to denneboom taxi rank) in Mamelodi.

7.1.1.4 MAMELODI EAST TEMPORARY ALLOCATED TAXI RANK (Origin), ROSSLYN MAIN TAXI RANK (Destination) -GPTSH(MATA)1931A1(10024D1001Q600170903)From Mamelodi East informal Taxi Rank join Baviaan Road proceed and turn left into Zambezi/ cullinan Road proceed, drop and load at Baviaanspoort, kameeldrift, Zambezi Shopping mall, kolonade, Sinoville proceed and turn right into Lavender road, turn left into Onderstepoort, proceed and pass Akasia proceed and join Brits Road proceed and join Rosslyn road proceed and turn left into Rosslyn Shopping Centre proceed and turn left into Rosslyn Taxi Rank drop and load all the way.

- 7.2.) Current List of Routes
- 7.2.1.) Minibus taxi-type service
- 7.2.1.1. DENNEBOOM/MAMELODI EAST TAXI RANK (Origin), Cullinan (Oak Ave & R513) (Destination) -GPTSH(MATA)1930(1001QA1000Q210120460)FROM DENNEBOOM/ MAMELODI EAST TAXI RANK LOAD, TURN RIGHT INTO TSAMAYA ROAD, PROCEED AND TURN LEFT INTO BAVIAAN ROAD, PROCEED AND RIGHT INTO CULLINAN ROAD, PROCEED STRAIGHT INTO CULLINAN SHOPPING CENTRE DROP OFF AND LOAD, AND RETURN BACK SAME ROUTE TO DENNEBOOM /MAMELODI EAST TAXI RANK.
- 7.2.1.2. DENNEBOOM/MAMELODI EAST TAXI RANK (Origin), MARABASTAD VIA GEZINA/SOUTPAN/CHAMBELIN (Destination) - GPTSHMATA1903(1001MY1001IF00052042)(A) FROM DENNEBOOM TAXI RANK, LOAD, TURN LEFT INTO TSAMAYA ROAD, PROCEED TO STORMVEOL ROAD, PROCEED TO MICHAEL BRINK STREET, TURN LEFT INTO D.F. MALAN, TURN RIGHT INTO H.F VERWOED DRIVE, PROCEED AND TURN RIGHT INTO DR SALVAGE ROAD, PROCEED TURN LEFT INTO BLOED STREET, PROCEED TURN RIGHT INTO JERUSALEM STREET, PROCEED AND ENTER JERUSALEM TAXI RANK, OFFLOAD AND LOAD ALL THE WAY.

RETURN ROUTE:

FROM JERUSALEM TAXI RANK, LOAD, PROCEED TO BOOM STREET, PROCEED AND TURN LEFT INTO DR SALVAGE STREET, PROCEED AND TURN LEFT INTO VOORTREKKER ROAD, PROCEED TURN RIGHT INTO FREDERIKA STREET, PROCEED AND STURN RIGHT INTO FRATES STREET, PROCED AND TURN LEFT INTO MICHAEL BRIK, PROCEED TO STORMVOEL ROAD, PROCEED AND TURN RIGHT INTO MASAKHANE ROAD, PROCEED AND TURN RIGHT INTO ZASM STREET, TURN RIGHT INTO MASAKHANE STREET, PROCEED AND ENTER DENNEBOOM TAXI RANK, OFFLOAD AND LOAD ALL THE WAY.

7.2.1.3. DENNEBOOM STATION MAIN TAXI RANK (Origin), BOSMAN STATION TAXI RANK (Destination) -GPTSHMATA1902(1001MY1001K100052041)FROM DENNEBOOM STATION MAIN TAXI RANK, LOAD, PROCEED STRAIGHT INTO MASAKHANE ROAD, PROCEED STRAIGHT INTO WATLOO ROAD, PROCEED STRAIGHT INTO WATERMEYER ROAD, PROCEED AND TURN RIGHT INTO N4 WEST, PROCEED STRAIGHT INTO PRETORIUS STREET, PROCEED AND TURN LEFT INTO GORDON ROAD, LOAD AND OFFLOAD, PROCEED AND TURN RIGHT INTO DUNCAN STREET, OFFLOAD ONLY, PROCEED AND TURN RIGHT INTO LYNWOOD ROAD, LOAD AND OFFLOAD, PROCEED AND TURN RIGHT INTO PARK STREET, OFFLOAD, PROCEED AND PASS LOFTUS STADIUM, PROCEED AND TURN LEFT INTO ANDRIES STREET OFFLOAD PROCEED AND TURN RIGHT INTO BOSMAN STATION MAIN TAXI RANK, LOAD AND OFFLOAD.

RETURN USING SAME ROUTE:

7.2.1.4. DENNEBOOM/MAMELODI EAST TAXI RANK (Origin), TEMBISA OAKMOOR TAXI RANK (Destination) -GPTSHMATA1932A1(1001MY1001MK10052127)FROM DENNEBOOM/MAMELODI EAST TAXI RANK LOAD, PROCEED AND JOIN MASAKHANE ROAD, PROCEED AND JOIN WATLOO ROAD, PROCEED AND JOIN WATER MEYER ROAD, TURN RIGHT INTO N4 WEST, PROCEED AND TURN LEFT INTO N1 SOUTH, PROCEED TURN LEFT INTO BOTHA AVENUE, DROP OFF AT IRENE STATION, PROCEED AND JOIN IRENE ROAD, PROCEED STRAIGHT UNTIL AT OLIFANTS FONTEIN ROAD DROP OFF, PROCEED AND PASS TEMBISA HOSPITAL DROP OFF, PROCEED AND JOIN BRIAN MAZIBUKO STREET, PROCEED STRAIGHT INTO TEMBISA OAKMOOR TAXI RANK DROP OFF AND LOAD.

RETURN BACK THE SAME ROUTE.

7.2.1.5. DENNEBOOM STATION MAIN TAXI RANK (Origin), NELLMAPIUS\EXT1,2,3,4 (Destination) -GPTSHMATA1916(1001MY1001PO00052312)FROM DENNEBOOM STATION MAIN TAXI RANK .TURN LEFT INTO MASAKHANE ROAD,JOIN SIMON VERMOOTEN ROAD,DROP OFF AND LOAD,TURN LEFT INTO PRETORIA ROAD,TURN LEFT INTO LOV DRIVE AVENUE INTO NELLMAPIUS. DROP OFF AND LOAD.

RETURN BACK THE SAME ROUTES.

7.2.1.6. DENNEBOOM/MAMELODI EAST TAXI RANK (Origin), WONDERBOOM STATION/WONDERPARK/ROSSLYN (Destination) - GPTSHMATA1931A1(1001MY1000N900052125)FROM DENNEBOOM/MAMELODI EAST TAXI RANK LOAD, INTO TSAMAYA ROAD PROCEED AND JOIN STORMVOEL PROCEED TURN RIGHT INTO N1 TO PIETERSBURG PROCEED TURN LEFT INTO ZAMBESI DRIVE PROCEED PASS KOLONADE, SINOVILLE PROCEED AND TURN RIGHT INTO LAVENDER ROAD, TURN LEFT INTO ONDERSTEPOORT, PROCEED AND PASS AKASIA, PROCEED AND JOIN BRITS ROAD PROCEED AND JOIN ROSSELYN ROAD, PROCEED STRAIGHT INTO ROSSLYN TAXI RANK DROP OFF AND LOAD.

RETURN BACK THE SAME ROUTE. DROP OFF AND LOAD.

7.2.1.7. DENNEBOOM/MAMELODI EAST TAXI RANK (Origin), TEMBISA OAKMOOR TAXI RANK (Destination) -GPTSHMATA1932(1001MY1001MK10052126)FROM DENNEBOOM/MAMELODI EAST TAXI RANK LOAD, PROCEED AND JOIN MASAKHANE ROAD, PROCEED AND JOIN WATLOO ROAD, PROCEED AND JOIN WATER MEYER ROAD, TURN RIGHT INTO N4 WEST, PROCEED AND TURN LEFT INTO N1 SOUTH, PROCEED TURN LEFT INTO JAN SMUTS OFF RAMP (R21) PROCEED AND TURN LEFT INTO OLIFANTSFONTEIN OFF RAMP, TURN RIGHT OLD KEMPTON PARK ROAD DROP OFF, PROCEED STRAIGHT AND TURN LEFT INTO OLD KEMPTON PARK DROP OFF ROAD, TURN RIGHT INTO TEMBISA SOUTH ROAD DROP OFF, PROCEED AND TURN LEFT INTO BRIAN MAZIBUKO STREET DROP OFF, PROCEED STRAIGHT INTO TEMBISA OAKMOOR TAXI RANK DROP OFF AND LOAD.

RETURN BACK THE SAME ROUTE.

7.2.1.8. DENNEBOOM STATION MAIN TAXI RANK (Origin), EKANGALA TEMPORARY ALLOCATED TAXI RANK (Destination) - GPTSHMATA1929(1001MY1201D410052123)FROM DENNEBOOM STATION LOAD, TURN RIGHT INTO TSAMAYA ROAD, PROCEED AND TURN LEFT INTO BAVIAAN ROAD,PROCEED AND RIGHT INTO CULLINAN ROAD, PROCEED AND PASS CULLINAN SHOPPING CENTRE, PROCEED AND TURN LEFT INTO BRONKORSPRUIT ROAD, PROCEED AND TURN RIGHT INTO EKANGALA TAXI RANK, OFFLOAD AND LOAD.

RETURN SAME ROUTE

7.2.1.9. DENNEBOOM/MAMELODI EAST TAXI RANK (Origin), WONDERBOOM STATION/WONDERPARK/ROSSLYN (Destination) - GPTSHMATA1931(1001MY1000N800052124)FROM DENNEBOOM/MAMELODI EAST TAXI RANK LOAD, INTO TSAMAYA ROAD PROCEED AND JOIN STORMVOEL PROCEED TURN RIGHT INTO N1 TO PIETERSBURG PROCEED TURN LEFT INTO ZAMBESI DRIVE PROCEED PASS KOLONADE, SINOVILLE PROCEED AND TURN RIGHT INTO LAVENDER ROAD, TURN LEFT INTO ONDERSTEPOORT ROAD TURN LEFT INTO M1 TO PRETORIA PROCEED UPTO WONDERBOOM STATION DROP OFF AND LOAD, TURN RIGHT INTO RACHEL DE BEER STREET PROCEED PASS THERESA PARK DROP OFF, PROCEED ON RACHEL DE BEER, PROCEED AND JOIN BRITS ROAD, CROSS OVER (R80) MABOPANE HIGHWAY TURN RIGHT INTO HEINRICH AVENUE TURN RIGHT INTO WONDERPARK SHOPPING CENTRE DROP OFF AND LOAD, FROM WONDERPARK SHOPPING CENTRE TURN LEFT INTO HEINRICH AVENUE TURN LEFT INTO BRITS ROAD PROCEED AND TURN LEFT INTO R80 MABOPANE HIGHWAY PROCEED UNTIL AT ROSSLYN OFF RAMP TURN LEFT INTO BRITS ROAD PROCEED AND JOIN ROSSLYN ROAD INTO ROSSLYN SHOPPING CENTRE DROP OFF AND LOAD,

RETURN BACK SAME ROUTE TO WONDERBOOM STATION, TURN RIGHT INTO ONDERSTEPOORT ROAD PROCEED AND TURN RIGHT INTO LAVENDER ROAD PROCEED AND TURN LEFT INTO ZAMBESI ROAD PROCEED, PASS SINOVILLE, PASS KOLONADE PROCEED AND TURN RIGHT INTO N1 SOUTH PROCEED AND TURN LEFT INTO STORNVOEL / MAMELODI OFF RAMP PROCEED AND TURN LEFT STORMVOEL ROAD TURN RIGHT INTO MASAKHANE ROAD TURN RIGHT INTO ZASM STREET, TURN RIGHT INTO DENNEBOOM STATION DROP OFF.

7.2.1.1 DENNEBOOM/MAMELODI EAST TAXI RANK (Origin), MIDRAND/ALEXANDRA/SANDTON CITY (Destination) -GPTSHMATA1927(1001MY1001KO10052121)FROM DENNEBOOM/MAMELODI EAST MAIN TAXI RANK, LOAD, PROCEED INTO MASAKHANE ROAD, PROCEED INTO WATLOO ROAD, PROCEED STRAIGHT INTO WATERMEYER ROAD, PROCEED AND TURN RIGHT INTO N4 WEST, PROCEED AND TURN LEFT N1 SOUTH, PROCEED AND PASS CENTURION, PROCEED TURN LEFT INTO OLD JOHANNESBURG ROAD, PROCEED AND TURN RIGHT INTO BRAKFONTEIN ROAD, PROCEED AND TURN LEFT INTO OLD JOHANNESBURG ROAD, PROCEED AND TURN RIGHT INTO R562 WEST, TURN LEFT INTO NOORDWYK LEYER ROAD, PLROCEED AND TURN LEFT INTO VODACOM BOULEVARD, OFFLOAD ONLY, TURN BACK INTO BOULEVARD ROAD, PROCEED AND TURN LEFT INTO NOORDWYK LEYER ROAD, PROCEED AND TURN LEFT INTO NEW ROAD AVENUE, PROCEED AND TURN RIGHT INTO OLD PRETORIA MAIN ROAD, PROCEED AND TURN LEFT INTO SUID STREET, PROCEED INTO MIDRAND TAXI RANK, OFFLOAD ONLY, TURN RIGHT INTO SUID STREET, TURN LEFT INTO OLD PRETORIA MAIN ROAD, PROCEED AND TURN RIGHT INTO ALLENDALE ROAD, TURN LEFT MI SOUTH, PROCEED AND OFFRAMP LEFT INTO WOODMEAD ROAD, PROCEED AND TURN LEFT INTO WOODMEAD DRIVE, PROCEED AND TURN RIGHT INTO PRETORIA MAIN ROAD, PROCEED AND TURN LEFT INTO WATT AVENUE, PROCEED AND TURN LEFT INTO THIRD AVENUE, PROCEED INTO ALEXANDER MAIN TAXI RANK, OFFLOAD ONLY, PROCEED AND TURN RIGHT INTO THIRD AVENUE, PROCEED AND TURN LEFT INTO OLD PRETORIA MAIN ROAD, PROCEED AND TURN RIGHT INTO M85 (ARTRIGHT DRIVE), PROCEED AND TURN LEFT INTO KATHERINE AVENUE, TURN RIGHT SANDTON CITY MAIN TAXI RANK, OFFLOAD AND LOAD.

RETURN BACK USING SAME ROUTE.

7.2.1.1 DENNEBOOM/MAMELODI EAST TAXI RANK (Origin), HAMMANSKRAAL/KOPANONG MAIN TAXI RANK (Destination) - GPTSHMATA1928(1001MY1001N100052122)FROM DENNEBOOM STATION MAIN TAXI RANK, LOAD, TURN LEFT INTO TSAMAYA ROAD, PROCEED STRAIGHT INTO STORMVOEL STREET, PROCEED AND TURN RIGHT INTO N1 NORTH, PROCEED TURN LEFT AT WALLMANSTHAL OFF RAMP, TURN RIGHT INTO R101 NORTH, PROCEED AND CROSS DOUGLAS ROAD, PROCEED AND TURN LEFT INTO HAMMANSKRAAL/KOPANONG MAIN TAXI RANK.

FROM HAMMANSKRAAL KOPANONG MAIN TAXI RANK, LOAD, TURN RIGHT INTO HERMAN STREET, TURN RIGHT INTO R101, TURN LEFT TOWARDS WALLMANSTHAL ROAD, PROCEED AND TURN RIGHT INTO N1 SOUTH, PROCEED AND TURN LEFT INTO STORMVOEL/MAMELODI OFF RAMP, PROCEED AND TURN LEFT STORMVOEL ROAD, PROCEED AND TURN RIGHT INTO MASAKHANE ROAD, TURN RIGHT INTO ZASM STREET, PROCEE INTO DENNEBOOM MAIN TAXI RANK. OFFLOAD AND LOAD

7.2.1.1 DENNEBOOM/MAMELODI EAST TAXI RANK (Origin), BROOKLYN TAXI RANK (Destination) -GPTSHMATA1925(1001MY1000L300052119)FROM DENNEBOOM/MAMELODI EAST TAXI RANK LOAD, PROCEED AND JOIN MASAKHANE ROAD, PROCEED AND JOIN SIMON VER MOOTEN ROAD DROP OFF AND LOAD, PROCEED AND TURN RIGHT INTO N4, TO PRETORIA, PROCEED AND TURN LEFT INTO GORDON ROAD DROP OFF AND LOAD, PROCEED AND JOIN DUNCAN ROAD DROP OFF AND LOAD, PROCEED UPTO BROOKLYN SHOPPING CENTRE TAXI RANK DROP OFF AND LOAD.

RETURN ROUTE:

FROM BROOKLYN SHOPPING CENTRE TAXI RANK LOAD, PROCEED INTO DUNCAN STREET, PROCEED AND TURN RIGHT INTO LYNWOOD ROAD DROP OFF AND LOAD, PROCEED AND TURN LEFT INTO LYNBURN ROAD DROP OFF AND LOAD, PROCEED TURN RIGHT INTO WATER MEYER STREET DROP OFF AND LOAD, PROCEED AND JOIN WATLOO ROAD, TURN LEFT INTO ZASM ROAD, PROCEED STRAIGHT INTO DENNEBOOM/MAMELODI EAST TAXI RANK.

7.2.1.1 DENNEBOOM/MAMELODI EAST TAXI RANK (Origin), CENTURION TAXI RANK (Destination) -GPTSHMATA1926(1001MY1001KT00052120)FROM DENNEBOOM/MAMELODI EAST MAIN TAXI RANK, LOAD, PROCEED INTO MASAKHANE ROAD, PROCEED INTO WATLOO ROAD, PROCEED INTO WATERMEYER ROAD, PROCEED AND TURN RIGHT INTO N4 WEST, PROCEED ANDD TURN LEFT INTO N1 SOUTH, PROCEED AND OFFRAMP LEFT INTO JOHN VOSTER DRIVE, PROCEED AND TURN RIGHT INTO LENCHEN AVENUE, TURN LEFT INTO SOUTH STREET, TURN LEFT INTO CENTURION MAIN TAXI RANK, OFFLOAD AND LOAD.

RETURN TRIP.

FROM CENTURION MAIN TAXI RANK, LOAD, TURN RIGHT INTO SOUTH STREET, PROCEED AND TURN RIGHT INTO HEUEEL STREET, PROCEED AND TURN LEFT INTO JOHN VOSTER DRIVE, PROCEED AND TURN LEFT INTO N1 NORTH, PROCEED AND TURN LEFT INTO N4 EAST, PROCEED AND TURN LEFT INTO WATERMEYER ROAD, PROCEED AINTO WATLOO ROAD, TURN LEFT INTO ZASM STREET, PROCEED AND TURN RIGHT INTO MASAKHANE ROAD, PROCEED AND ENTER DENNEBOOM STATION MAIN TAXI RANK, OFFLOAD AND LOAD,

7.2.1.1 DENNEBOOM/MAMELODI EAST TAXI RANK (Origin), WOODLOANDS/MORELETA EAST TEMPORARY ALLOCATED TAXI RANK (Destination) - GPTSHMATA1923(1001MY1205MW00052116)FROM DENNEBOOM/MAMELODI EAST TAXI RANK LOAD, PROCEED AND JOIN MASAKHANE ROAD, TURN LEFT INTO SIMON VER MOOTEN ROAD DROP OFF AND LOAD, PROCEED AND TURN LEFT INTO OLD PRETORIA ROAD DROP OFF AND LOAD, PROCEED TURN RIGHT INTO LIBERTAS ROAD DROP OFF AND LOAD, PROCEED TURN RIGHT INTO LIBERTAS ROAD DROP OFF AND LOAD, PROCEED TURN RIGHT INTO LIBERTAS ROAD DROP OFF AND LOAD, PROCEED TURN RIGHT INTO STELLENBERG AVENUE DROP OFF AND LOAD, PROCEED AND TURN RIGHT INTO HANS STRYDOM ROAD DROP OFF AND LOAD, PROCEED AND TURN LEFT INTO OLYMPUS DRIVE DROP OFF AND LOAD, PROCEED AND JOIN DEVILLE BOIS MARVIL DRIVE DROP OFF AND LOAD, PROCEED AND PROSED AND SOULEVARD AND GOLF COURT DROP OFF AND LOAD, PROCEED STRAIGHT UPTO OLIVEWOOD CENTRE DROP OFF AND LOAD, PROCEED STRAIGHT UPTO OLIVEWOOD CENTRE DROP OFF AND LOAD, PROCEED STRAIGHT UPTO OLIVEWOOD CENTRE

RETURN BACK THE SAME ROUTE, DROP OFF AND LOAD.

7.2.1.1 DENNEBOOM/MAMELODI EAST TAXI RANK (Origin), ONBEKEND/WELBEKEND TEMPORARY ALLOCATED TAXI RANK (Destination) - GPTSHMATA1924(1001MY1205UD00052118)FROM DENNEBOOM/MAMELODI EAST TAXI RANK LOAD, PROCEED AND JOIN MASAKHANE ROAD, PROCEED AND JOIN SIMON VER MOOTEN ROAD DROP OFF AND LOAD, PROCEED AND TURN LEFT INTO LYWOOD ROAD DROP OFF AND LOAD, PROCEED AND TURN RIGHT INTO HANS STRYDOM ROAD DROP OFF AND LOAD, PROCEED AND TURN LEFT INTO GARSFONTEIN ROAD DROP OFF AND LOAD, PROCEED AND PASS PRETORIA EAST HOSPITAL DROP OFF AND LOAD, PASS WOODLANDS BOULEVARD, MOOIKLOOF, RIETFONTIEN, GROOTFONTEIN, TIERPOORT, PROCEED AND TURN LEFT INTO R25 TO BRONKHORSPRUIT, PROCEED AND TURN LEFT INTO M6(LYNWOOD ROAD) DROP OFF AND LOAD.

RETURN BACK THE SAME ROUTE, DROP OFF AND LOAD.

7.2.1.1 DENNEBOOM/MAMELODI EAST TAXI RANK (Origin), CONSTANTIA PARK TEMPORARY ALLOCATED TAXI RANK (Destination) - GPTSHMATA1921(1001MY1205OE00052114)FROM DENNEBOOM/MAMELODI EAST TAXI RANK LOAD, PROCEED AND JOIN MASAKHANE ROAD, PROCEED AND JOIN SIMON VER MOOTEN ROAD DROP OFF AND LOAD, PROCEED AND TURN RIGHT INTO LYNWOOD ROAD DROP OFF AND LOAD, PROCEED AND TURN LEFT INTO GENERAL LOUIS BOTHA AVENUE DROP OFF AND LOAD, PROCEED STRAIGHT AND TURN LEFT INTO ATTER BURY ROAD DROP OFF AND LOAD, PROCEED TURN RIGHT INTO WINDSOR DRIVE DROP OFF AND LOAD, PROCEED AND TURN RIGHT INTO JAQUELINE STREET DROP OFF AND LOAD, PROCEED TURN LEFT INTO SERENE STREET DROP OFF AND LOAD, PROCEED AND TURN LEFT INTO SERENE STREET DROP OFF AND LOAD, PROCEED AND TURN LEFT INTO ISIE SMUTS STREET DROP OFF AND LOAD, PROCEED AND TURN LEFT INTO DUVERNOY STREET DROP OFF AND LOAD, PROCEED STRAIGHT INTO CONSTANTIA PARK TEMPORARY ALLOCATED TAXI RANK DROP OFF AND LOAD.

RETURN BACK THE SAME ROUTE, DROP OFF AND LOAD.

7.2.1.1 DENNEBOOM/MAMELODI EAST TAXI RANK (Origin), ELARDUSPARK VIA MORELETA PARK TEMPORARY ALLOCATED TAXI RANK (Destination) - GPTSHMATA1922(1001MY1205MT00052115)FROM DENNEBOOM/MAMELODI EAST TAXI RANK LOAD, PROCEED AND JOIN MASAKHANE ROAD, PROCEED AND JOIN WATLOO ROAD, PROCEED AND JOIN WATER MEYER STREET DROP OFF AND LOAD, PROCEED AND TURN RIGHT INTO CUSSONIA STREET DROP OFF AND LOAD, PROCEED AND TURN LEFT INTO MEIRING NAUDE STREET DROP OFF AND LOAD, PROCEED AND CROSS LYNWOOD ROAD, PROCEED STRAIGHT INTO N1 SOUTH, PROCEED STRIAGHT AND TURN LEFT INTO DELMAS OFF RAMP, TURN RIGHT INTO ELARDUS PARK SHOPPING CENTRE DROP OFF AND LOAD.

RETURN BACK THE SAME ROUTE, DROP OFF AND LOAD.

7.2.1.1 DENNEBOOM/MAMELODI EAST TAXI RANK (Origin), SILVERLAKE TEMORARY ALLOCATED TAXI RANK (Destination) - GPTSHMATA1920(1001MY1000MM00052112)FROM DENNEBOOM/MAMELODI EAST TAXI RANK LOAD, PROCEED AND JOIN MASAKHANE ROAD, PROCEED AND JOIN SIMON VER MOOTEN ROAD DROP OFF AND LOAD, PROCEED AND TURN LEFT INTO LYNWOOD ROAD DROP OFF AND LOAD, PROCEED AND PASS HANSDRIJDOM ROAD, PROCEED STRAIGHT INTO SILVERLAKE TEMPORARY ALLOCATED TAXI RANK DROP OFF AND LOAD.

RETURN

FROM SILVERLAKE TEMPORARY ALLOCATED TAXI RANK LOAD, PROCEED AND JOIN LYNWOOD ROAD, PROCEED STRAIGHT AND TURN RIGHT INTO SIMON VER MOOTEN ROAD DROP OFF AND LOAD, PROCEED AND JOIN ZASAM STREET DROP OFF AND LOAD, PROCEED AND TURN RIGHT INTO MASAKHANE ROAD, PROCEED INTO DENNEBOOM/MAMELODI EAST TAXI RANK.

7.2.1.1 DENNEBOOM/MAMELODI EAST TAXI RANK (Origin), SILVERLAKE TEMORARY ALLOCATED TAXI RANK (Destination) - GPTSHMATA1920A1(1001MY1000MM00052113)FROM DENNEBOOM/MAMELODI EAST TAXI RANK LOAD, PROCEED INTO MASAKHANE ROAD, PROCEED AND JOIN SIMON VER MOOTEN ROAD DROP OFF AND LOAD, PROCEED AND TURN LEFT INTO OLD PRETORIA ROAD DROP OFF AND LOAD, PROCEED AND TURN RIGHT INTO LIBERTAS ROAD DROP OFF AND LOAD, PROCEED AND TURN LEFT INTO STELLENBERG ROAD DROP OFF AND LOAD, PROCEED AND PASS HANSDRIJDOM ROAD, PROCEED INTO TRADE CENTRE DROP OFF AND LOAD.

RETURN BACK THE SAME ROUTE, DROP OFF AND LOAD.

7.2.1.2 DENNEBOOM/MAMELODI EAST TAXI RANK (Origin), WATERKLOOF VIA LYNWOOD ROAD (BROOKLYN SHOPPING CENTRE) (Destination) - GPTSHMATA1918(1001MY1205O400052098)FROM DENNEBOOM/MAMELODI EAST TAXI RANK LOAD, PROCEED INTO MASAKHANE ROAD, PROCEED AND JOIN WATLOO ROAD, PROCEED AND JOIN WATER MEYER ROAD DROP OFF AND LOAD, PROCEED AND JOIN LYNBURG STREET DROP OFF AND LOAD, PROCEED AND TURN LEFT INTO GLENWOOD ROAD DROP OFF AND LOAD, TURN RIGHT INTO LYNWOOD ROAD DROP OFF AND LOAD, PROCEED STRAIGHT AND TURN LEFT INTO DUNCAN ROAD DROP OFF AND LOAD, TURN LEFT INTO CROWN STREET DROP OFF AND LOAD, PROCEED AND TURN RIGHT INTO BROOKLYN SHOPPING CENTRE DROP OFF AND LOAD.

RETURN BACK THE SAME ROUTE, DROP OFF AND LOAD.

7.2.1.2 DENNEBOOM/MAMELODI EAST TAXI RANK (Origin), ERASMUS KLOOF TAXI RANK (Destination) -GPTSHMATA1919(1001MY10011Q00052099)FROM DENNEBOOM/MAMELODI EAST TAXI RANK LOAD, PROCEED INTO MASAKHANE ROAD, TURN LEFT INTO SIMON VER MOOTEN ROAD DROP OFF AND LOAD, PROCEED STRAIGHT AND TURN LEFT INTO LYNWOOD ROAD DROP OFF AND LOAD, TURN RIGHT INTO HANS STRYDOM ROAD DROP OFF AND LOAD, PROCEED AND TURN LEFT INTO DELFY STREET DROP OFF AND LOAD, PROCEED AND TURN RIGHT INTO RUBEN STEIN ROAD DROP OFF AND LOAD, PROCEED STRAIGHT INTO ERASMUS KLOOF TAXI RANK DROP OFF AND LOAD.

RETURN BACK THE SAME ROUTE, AND DROPPING OFF AND LOAD.

7.2.1.2 DENNEBOOM STATION MAIN TAXI RANK (Origin), NEW ROAD\B3 TEMPORARY ALLOCATED TAXI RANK (Destination) - GPTSHMATA1915(1001MY13743Y00052095)FROM DENNEBOOM STATION MAIN TAXI RANK LOAD, TURN LEFT INTO TSAMAYA ROAD, TURN RIGHT INTO MAKHUBELA STREET, DROP OFF AND LOAD, TURN LEFT INTO SHABANGU STREET, DROP OFF AND LOAD, TURN RIGHT INTO SIBANDA STREET, DROP OFF AND LOAD, PROCEED AND TURN RIGHT INTO MASEHLE STREET, DROP OFF AND LOAD, TURN RIGHT INTO KUBONE STREET, DROP OFF AND LOAD,

RETURN

FROM KUBONE STREET, PROCEED INTO MAKHUBELA STREET, DROP OFF AND LOAD, PROCEED AND TURN LEFT INTO TSAMAYA ROAD, DROP OFF AND LOAD, TURN RIGHT INTO DENNEBOOM STATION MAIN TAXI RANK.DROP OFF AND LOAD.

7.2.1.2 DENNEBOOM/MAMELODI EAST TAXI RANK (Origin), WATERKLOOF VIA HYPERAMA (INFORMALTAXI RANK) (Destination) - GPTSHMATA1917(1001MY1205O400052097)FROM DENNEBOOM/MAMELODI EAST TAXI RANK LOAD, PROCEED INTO MASAKHANE ROAD, DROP OFF AND LOAD PROCEED AND JOIN WATLOO ROAD, DROP OFF AND LOAD, PROCEED AND JOIN WATER MEYER STREET, DROP OFF AND LOAD, TURN LEFT INTO GLENWOOD ROAD, DROP OFF AND LOAD PROCEED AND TURN RIGHT INTO INGERSOL ROAD DROP OFF AND LOAD, PROCEED AND JOIN LOIS AVENUE DROP OFF AND LOAD, PROCEED STRAIGHT AND TURN RIGHT INTO HYPERAMA SHOPPING CENTRE DROP OFF AND LOAD.

RETURN BACK THE SAME ROUTE TO DENNEBOOM/ MAMELODI EAST TAXI RANK DROP OFF AND LOAD.

7.2.1.2 DENNEBOOM/MAMELODI MAIN TAXI RANK (Origin), PRETORIA CBD (Destination) -GPTSHMATA1901A1(1001MY1001OL00052038)ALTERNATIVE 1. FROM DENNEBOOM STATION MAIN TAXI RANK, PROCEED AND JOIN PRETORIUS STREET, COLBAYN, PROCEED AND TURN LEFT INTO HEMILTON ROAD, TURN RIGHT IN EASLYN STREET, PROCEED TO SUNNYSIDE, JOIN SKINNER STREET, TURN RIGHT VAN DER WALT STRET, PROCEED INTO BLOED STREET, PROCEED TO BLOED STREET MAIN TAXI RANK, OFFLOAD ONLY,

RETURN ROUTE:

FROM BLOED STREET MAIN TAXI RANK, TURN RIGHT INTO BOOM STREET, TURN RIGHT INTO PRINSLOO STREET, LOAD, PROCEED AND TURN LEFT INTO SCHOEMAN STREET, PROCEED STRAIGHT INTO N4 EAST, TURN LEFT INTO WATERMEYER STREET, PROCEED STRAIGHT INTO WATLOO ROAD, PROCEED AND TURN LEFT INTO ZASM STREET, PROCEED AND TURN RIGHT INTO MASAKHANE STREET, PROCEED AND ENTER DENNEBOOM STATION MAIN TAXI RANK. OFFLOAD AND LOAD.

7.2.1.2 DENNEBOOM STATION MAIN TAXI RANK (Origin), PRETORIA BLOED STREET MAIN TAXI RANK (Destination) -GPTSHMATA1901(1001MY1001OL00052037)FROM DENNEBOOM/MAMELODI EAST TAXI RANK, LOAD, TURN LEFT INTO TSAMAYA ROAD,PROCEED TO WATLOO ROAD, TURN RIGHT INTO OLD PRETORIA ROAD, PROCEED INTO CHURCH STREET, PROCEED AND TURN LEFT INTO PRINSLOO STREET,TURN RIGHT INTO PRETORIUS STREET, TURN RIGHT INTO VANDER WALT STREET, PROCEED AND TURN RIGHT INTO BLOED STREET TAXI RANK, OFFLOAD AND LOAD. OFFLOAD AND LOAD ALL THE WAY.

RETURN ROUTE:

FROM BLOED STREET MAIN TAXI RANK, LOAD, TURN RIGHT INTO PRINSLOO STREET, PROCEED AND TURN LEFT INTO VERMELEUN STREET, PROCEED INTO CHURCH STREET, PROCEED TO OLD PRETORIA ROAD, PROCEED AND TURN LEFT INTO WATLOO ROAD, TURN INTO ZASM STREET, TURN INTO MASAKHANE ROAD, PROCEED AND ENTER DENNEBOOM/ MAMELODI EAST TAXI RANK, OFFLOAD AND LOAD ALL THE WAY.

7.2.1.2 DENNEBOOM STATION MAIN TAXI RANK (Origin), SANDS\MASEKO TEMPORARY ALLOCATED TAXI RANK (Destination) - GPTSHMATA1913(1001MY138EEQ00052086)FROM DENNEBOOM STATION MAIN TAXI RANK .TURN RIGHT INTO TSAMAYA ROAD PROCEED AND TURN LEFT INTO DR REBEIRO DRIVE, TURN RIGHT INTO SHABANGU STREET, AND PROCEED PASS MASEKO SHOPPING CENTRE, PROCEED AND JOIN TSOMO STREET, TURN LEFT INTO SIBANDA STREET, DROP OFF AND LOAD PROCEED TO WATERKLOOF STREET.THEN JOIN TSAMAYA ROAD, DROP OFF AND LOAD, THE PROCEED TO DENNEBOOM STATION MAIN TAXI RANK,

RETURN BACK USING THE SAME ROUTES.

7.2.1.2 DENNEBOOM STATION MAIN TAXI RANK (Origin), SANDS\KUBONE TEMPORARY ALLOCATED TAXI RANK (Destination) - GPTSHMATA1914(1001MY138AP600052094)FROM DENNEBOOM STATION MAIN TAXI RANK .TURN LEFT INTO TSAMAYA ROAD ,TURN RIGHT INTO MAKHUBELA STREET,DROP OFF AND LOAD ,JOIN KUBONE STREET,PROCEED INTO H.M PITJE STREET,TURN LEFT INTO TSOMO STREET DROP OFF AND LOAD,PROCEED TO BALEBOGENG CENTRE,DROP OFF AND LOAD.

RETURN BACK USING THE SAME ROUTES.

7.2.1.2 DENNEBOOM STATION MAIN TAXI RANK (Origin), PHASE 5\RDP\LUSAKA\EXT11\EXT 5 TEMPORARY ALLOACTED TAXI RANK (Destination) - GPTSHMATA1911(1001MY1205RN00052079)FROM DENNEBOOM STATION MAIN TAXI RANK .TURN RIGHT INTO TSAMAYA ROAD PROCEED AND TURN RIGHT INTO SHILOBANE STREET DROP OFF AND LOAD,PROCEED TURN LEFT INTO HANS STRYDOM ROAD,PROCEED AND TURN RIGHT INTO HECTOR PIETERSON DRIVE DROP OFF AND LOAD.

RETURN BACK USING THE SAME ROUTES.

- 7.2.1.2 DENNEBOOM STATION MAIN TAXI RANK (Origin), MAHUBE\EXT10\EXT17 TEMPORARY ALLOCATED TAXI RANK (Destination) - GPTSHMATA1912(1001MY1000NP00052081)FROM DENNEBOOM STATION MAIN TAXI RANK .TURN RIGHT INTO TSAMAYA ROAD PROCEED AND TURN RIGHT INTO MALULEKE STREET, JOIN HANS STRYDOM,TURN LEFT IN TSAMAYA ROAD PROCEED AND TURN LEFT INTO DENNEBOOM STATION MAIN TAXI RANK.
- 7.2.1.3 DENNEBOOM STATION MAIN TAXI RANK (Origin), SHELL GARAGE\PHOMOLONG\EXT 6 TEMPORARY ALLOCATED TAXI RANK (Destination) - GPTSHMATA1909(1001MY1000GX00052075)FROM DENNEBOOM STATION MAIN TAXI RANK, LOAD, TURN RIGHT INTO TSAMAYA ROAD PROCEED AND TURN RIGHT INTO HINTER LAND DRIVE PROCEED AND PASS HANS STRYDOM ROAD, DROP OFF AND LOAD,PROCEED AND CHANGE INTO MOHWELERENG STREET PROCEED UP TO HANS STRYDOM ROAD DROP OFF AND LOAD.

RETURN1: FROM MAHWELERENG TURN LEFT INTO HANS STRYDOM ROAD, PROCEED TURN RIGHT INTO HINTER LAND DRIVE, PROCEED TURN LEFT INTO TSAMAYA ROAD PROCEED TURN LEFT INTO DENNEBOOM MAIN TAXI RANK, DROP OFF AND LOAD.

- 7.2.1.3 DENNEBOOM STATION MAIN TAXI RANK (Origin), LION BRIDGE\MOTIMALENYORA\EXT 4 TEMPORARY ALLOCATED TAXI RANK (Destination) - GPTSHMATA1910(1001MY1001MY00052076)FROM DENNEBOOM STATION MAIN TAXI RANK .TURN RIGHT INTO TSAMAYA ROAD PROCEED AND TURN RIGHT INTO PHIRI STREET PROCEED TURN LEFT INTO HINTER LAND DRIVE PROCEED AND TURN LEFT INTO BROADWAY DRIVE ,PROCEED AND JOIN PHATUDI STREET,PROCEED TURN LEFT INTO TSAMAYA ROAD ,PROCEED NAD TURN LEFT INTO THE DENNEBOOM MAIN TAXI RANK.DROP OFF AND LOAD.
- 7.2.1.3 NELLMAPIUS MAIN TAXI RANK (Origin), PRETORIA BLOED STREET MAIN TAXI RANK (Destination) -GPTSHMATA1907A1(1000PN10010L00052073)FROM NELLMIPIUS TAXI RANK, LOAD, PROCEED ALWYN STREET, TURN RIGHT INTO OLD PRETORIA ROAD, PROCEED TRURN RIGHT INTO SILVERTON OAKLAND ROAD, PROCEED TO STORMVOEL ROAD, PROCEED TO MICHAEL BRINK ROAD, PROCEED AND TURN LEFT INTO H.F. VERWOED DRIVE, PROCEED AND TURN RIGHT INTO DOCTOR SAVAGE ROAD, PROCEDD TO BLOED STREET RANK OFFLOAD AND LOAD ALL THE WAY.

RETURN ROUTE:

FROM BLOED STREET TAXI RANK, TURN RIGHT INTO BOOM STREET, PROCEED TO DR SALVAGE ROAD, TURN LEFT INOT VOORTREKKER ROAD, PROCEED TURN RIGHT INTO FREDERIKA STREET, PROCEED AND TURN RIGHT INTO FRATES DRIVE, TURN LEFT INTO MICHAEL BRINK STREET, PROCEED TO STORMVOEL ROAD, PROCEED AND TURN RIGHT INTO SILVERTON AUCKLAND ROAD, PROCEED AND TURN RIGHT INTO PRETORIA ROAD, PROCEED AND TURN LEFT INTO ALWYN ROAD, PROCEED AND ENTER NELLMAPIUS TAXI RANK, OFFLOAD AND LOAD ALL THE WAY.

7.2.1.3 DENNEBOOM STATION MAIN TAXI RANK (Origin), BUFFERZONE/IKAGENG/PHOMOLONG/MAMELODI EXTENSION 6 TEMPORARY ALLOCATED TAXI RANK (Destination) -GPTSHMATA1908(1001MY1000GX00052074)FROM DENNEBOOM STATION MAIN TAXI RANK, LOAD, TURN RIGHT INTO TSAMAYA ROAD PROCEED INTO SERAPENG STREET, PASS MAMELODI DAY HOSPITAL PROCEED ,TURN LEFT INTO MOTIMALENYORA STREET, DROP OFF AND LOAD,PROCEED AND TURN RIGHT INTO POLOMETSI STREET, DROP OFF AND LOAD,TURN RIGHT INTO MOLOKOLOKO STREET DROP OFF AND LOAD ,PROCEED TURN RIGHT INTO HINTER LAND DRIVE,PROCEED AND PASS HANS STRYDOM ROAD, DROP OFF AND LOAD, PROCEED AND CHANGE INTO MOHWELERENG STREET PROCEED UP TO HANS STRYDOM ROAD DROP OFF AND LOAD.

RETURN BACK USING THE SAME ROUTES LOAD.

7.2.1.3 NELLMAPIUS MAIN TAXI RANK (Origin), BOSMAN STATION TAXI RANK (Destination) -GPTSHMATA1906(1000PN10012J00052071)FROM NELLMAPIUS TAXI RANK, LOAD, PROCEED TO ALWYN STREET, TURN LEFT INTO LESEDI STREET, PROCEED TO OLD PRETORIA ROAD, TURN LEFT INTO SIMON VERMOTEN, PROCEED AND TURN RIGHT INTO N4, PROCEED TO PRETORIUS STREET, TURN LEFT INTO PAUL KRUGER STREET,TURN RIGHT INTO SCHIDING STREET,PROCEED TO BOSMAN STATION, OFFLOAD,

RETURN BY TURNING RIGHT INTO JACOB MAREE STREET, TURN RIGHT INTO SCHOEMAN STREET, BACK INTO N4 EAST, PROCEED TURN LEFT INTO SIMON VERMOTEN, PROCEED AND TURN RIGHT INTO OLD PRETORIA ROAD, PROCEED AND ENTER NELLMAPIUS TAXI RANK, OFFLOAD AND LOAD ALL THE WAY.

7.2.1.3 NELLMAPIUS MAIN TAXI RANK (Origin), PRETORIA BLOED STREET MAIN TAXI RANK (Destination) -GPTSHMATA1907(1000PN10010L00052072)FROM NELLMIPIUS TAXI RANK, LOAD, PROCEED INTO ALWYN STREET, TURN RIGHT INTO OLD PRETORIA ROAD, PROCEED AND TURN LEFT INTO WATERMEYER ROAD, PROCEED AND TURN RIGHT INTO N4 WEST, PROCEED TO PRETORIA STREET, PROCEED AND TURN RIGHT INTO BEATRICE STREET, PROCEEDAND TURN LEFT INTO DR SALVAGE ROAD, PROCEED TO BLOED STREET, OFFLOAD AND LOAD ALL THE WAY.

RETURN ROUTE:

FROM BLOED STREET, LOAD, TURN RIGHT INTO BOOM STREET, PROCEED AND TURN RIGHT INTO PRINSLOO STREET, PROCEED AND TURN RIGHT INOT PRINSLOO STREET, PROCEED AND TURN LEFT INTO WATERMEYER ROAD, PROCEED AND TURN RIGHT INTO PRETORIA ROAD, PROCEED AND TURN LEFT INTO ALWYN STREET, PROCEED AND ENTER NELLMAPIUS TAXI RANK, OFFLOAD AND LOAD ALL THE WAY.

7.2.1.3 NELLMAPIUS TAXI RANK (Origin), MARABASTAD\JERUSELEM TAXI RANK (Destination) -GPTSHMATA1904(1000PO1001IF00052069)FROM NELLMAPIUS TOWNSHIP MAIN TAXI RANK, LOAD, PROCEED TO ALWYN STREET, TURN RIGHT INTO OLD PRETORIA STREET, TURN RIGHT INTO HANS STRYDOM, TURN RIGHT INTO N4 WEST, PROCEED TO PRETORIUS STREET, PROCEED AND TURN RIGHT INTO BOSMAN STREET,PROCEED TURN LEFT INTO BLOEDSTREET, PROCEED TURN RIGHT INTO JERUSALEM STREET, PROCEED AND ENTER JERUSALEM TAXI RANK, OFFLOAD AND LOAD.

RETURN ROUTE:

FROM JERUSALEM TAXI RANK, LOAD, PROCEED TO BOOM STREET, PROCEED AND TURN RIGHTY INTO ANDRIES STREET, PROCEED AND TUR NLEFT INTO SCHOEMAN STREET, PROCEED TO N2 EAST, PROCEED, TURN HANS STRYDOM STREET, PROCEED AN D TURN LEFT INTO OLD PRETORIA ROAD, PROCEED AND TURN ALWYN STREET, PROCEED AND ENTER NELLMAPIUS TOWN, OFFLAOD AND LOAD ALL THE WAY.

7.2.1.3 NELLMAPIUS MAIN TAXI RANK (Origin), PRINSLOO TEMPORARY ALLOCATED TAXI RANK (Destination) -GPTSHMATA1905(1000PN1000LT00052070)FROM NELLMAPIUS MAIN TAXI RANK, LOAD, PROCEED TO ALWYN STREET, TURN RIGHT INTO OLD PRETORIA ROAD, PROCEED TO CHURCH STREET, PROCEED AND TUR NLEFT IJNTO PRINSLOO STREET, TURN RIGHT INTO PRETORIA STREET, PROCEED AND TURN RIGHT INTO VANDERWALT STREET, PROCEED TO BLOED TAXI RANK, OFFLOAD, PROCEED AND TURN RIGHT INTO BOOM STREET, PROCEED INTO PRINSLOO STREET, AND ENTER PRINSLOO STREET TEMPORARY RANK, OFFLOAD AND LOAD ALL THE WAY.

RETURN ROUTE:

FROM PRINSLOO STREET TEMPORARY TAXI RANK, LOAD, PROCEED AND TURN LEFT INTO CHURCH STREET, PROCEED TO OLD PRETORIA ROAD, PROCEED AND TURN LEFT INTO ALWYN STREET, AND ENTER NELLMAPIUS TAXI RANK, OFFLOAD AND LOAD ALL THE WAY.

7.2.1.3 DENNEBOOM/MAMELODI EAST TAXI RANK (Origin), MARABASTAD VIA GEZINA/SOUTPAN/CHAMBELIN (Destination) - GPTSHMATA1903A3(1001MY1001IF00052051)FROM MAMELODI EAST TAXI RANK, LOAD, TURN LEFT INTO TSAMAYA ROAD, TURN RIGHT INTO CROSS ROAD, PROCEED INTO LEDWABA STREET, PROCEED INTO SIBANDA STREET, TURN RIGHT INTO TSAMAYA ROAD, PASS DENNEBOOM TAXI RANK, PROCEED TO STORMVEOL ROAD, PROCEED TO MICHAEL BRINK STREET, TURN LEFT INTO D.F. MALAN, TURN RIGHT INTO H.F VERWOED DRIVE, PROCEED AND TURN RIGHT INTO DR SALVAGE ROAD, PROCEED TURN LEFT INTO BLOED STREET, PROCEED TURN RIGHT INTO JERUSALEM STREET, PROCEED AND ENTER JERUSALEM TAXI RANK, OFFLOAD AND LOAD ALL THE WAY.

RETURN ROUTE:

FROM JERUSALEM TAXI RANK, LOAD, PROCEED TO BOOM STREET, PROCEED AND TURN LEFT INTO DR SALVAGE STREET, PROCEED AND TURN LEFT INTO VOORTREKKER ROAD, PROCEED TURN RIGHT INTO FREDERIKA STREET, PROCEED AND TURN RIGHT INTO FRATES STREET, PROCEED AND TURN LEFT INTO MICHAEL BRINK, PROCEED TO STORMVOEL ROAD, PROCEED AND TURN RIGHT INTO MASAKHANE ROAD, PROCEED INTO TSAMAYA ROAD, TURN LEFT INTO SIBANDA STREET, TURN RIGHT INTO LEDWABA STREET, PROCEED INTO CROSS ROAD, PROCEED AND TURN LEFT INTO TSAMAYA ROAD, PROCEED AND ENTER MAMELODI EAST TAXI RANK, OFFLOAD AND ALL THE WAY.

7.2.1.3 DENNEBOOM/MAMELODI EAST TAXI RANK (Origin), MARABASTAD VIA GEZINA/SOUTPAN/CHAMBELIN (Destination) - GPTSHMATA1903A4(1001MY1001IF00052052)FROM MAMELODI EAST TAXI RANK, LOAD, TURN LEFT INTO TSAMAYA ROAD, TURN RIGHT INTO CROSS ROAD, PROCEED INTO LEDWABA STREET, PROCEED INTO SIBANDA STREET, TURN RIGHT INTO TSAMAYA ROAD, PASS DENNEBOOM TAXI RANK, PROCEED TO STORMVEOL ROAD, TURN LEFT INTO SOUTPAN ROAD, PROCEED TO DR SALVAGE ROAD, PROCEED STRAIGHT INTO BLOED STREET, OFFLOAD AND LOAD, PROCEED AND TURN RIGHT INTO JERUSALEM STREET, PROCEED AND ENTER MARABASTAD MAIN TAXI RANK, OFFLOAD AND LOAD.

RETURN USING SAME ROUTE

7.2.1.4 DENNEBOOM/MAMELODI EAST TAXI RANK (Origin), MARABASTAD VIA GEZINA/SOUTPAN/CHAMBELIN (Destination) - GPTSHMATA1903A1(1001MY1001IF00052044)FROM DENNEBOOM TAXI RANK, LOAD, TURN LEFT INTO TSAMAYA ROAD, PROCEED TO STORMVOEL, PROCEED AND TURN LEFT INTO SOUTPAN ROAD, PROCEED TO BLOED STREET, OFFLOAD ONLY, TURN RIGHT INTO JERUSALEM STREET, PROCEED AND ENTER JERUSALEM TAXI RANK, OFFLOAD AND LOAD ALL THE WAY.

RETURN ROUTE:

FROM JERUSALEM TAXI RANK, LOAD, TURN RIGHT INTO BOOM STREET, PROCEED TO DR SALVAGE, PROCEED TO SOUTPAN ROAD, PROCEED AND TURN LEFT INTO SOUTPAN, PROCEED INTO MICHAEL BRINK, PROCEED TO STORMVOEL, PROCEED TO MASAKHANE ROAD, PROCEED AND TURN RIGHT INTO ZASM STREET, TURN RIGHT INTO MASAKHANE STREET, PROCEED AND ENTER DENNEBOOM TAXI RANK, OFFLOAD AND LOAD ALL THE WAY.

7.2.1.4 DENNEBOOM/MAMELODI EAST TAXI RANK (Origin), MARABASTAD VIA GEZINA/SOUTPAN/CHAMBELIN (Destination) - GPTSHMATA1903A2(1001MY1001IF00052045)FROM DENNEBOOM TAXI RANK, TURN RIGHT INTO TSAMAYA ROAD, PROCEED TO STORMVOEL ROAD,PROCEED TO MICHAEL BRINK, TURN LEFT INTO CHAMBERLIAN ROAD, PROCEED TURN RIGHT INTO SOUTPAN ROAD,PROCEED TO BLOED STREET, OFFLOAD ONLY, TURN RIGHT INTO JERUSALEM STREET, PROCEED AND ENTER JERUSALEM TAXI RANK, OFFLOAD AND LOAD ALL THE WAY.

RETURN ROUTE:

FROM JERUSALEM TAXI RANK, LOAD, TURN RIGHT INTO BOOM STREET, PROCEED TO DR SALVAGE, PROCEED TO SOUTPAN ROAD, PROCEED AND TURN LEFT INTO SOUTPAN, PROCEED TO STORMVOEL, PROCEED TO MASAKHANE ROAD, PROCEED AND TURN RIGHT INTO ZASM STREET, TURN RIGHT INTO MASAKHANE STREET, PROCEED AND ENTER DENNEBOOM TAXI RANK, OFFLOAD AND LOAD ALL THE WAY

to/tot : 2013 to/tot : b184 from/van : 2013 from/van : b184 2013/03/28 2013/03/28 OP.8382157. (2) NOJOZI GF ID NO 4601285505088. (3) DISTRICT: XALANGA. POSTAL ADDRESS: 2769 MOTHABO STREET, VOSLOORUS, BOKSBURG, 1475. (4) NEW APPLICATION. (5) 1 X 10 PASSENGERS. (6) THE CONVEYANCE OF OTHER. (7) AUTHORITY: THE CONVEYANCE OF: EDUCATION SERVICE: NATIONAL ROUTE CODE: BOARD ROUTE CODE: DESTINATION: ORIGIN: FROM 2769 MOTHABO STR VOSLOORUS 5:30AM, DRIVE THEN JUMP 2 STOP SIGNS AND 1 ROBOT TURN LEFT TO WONGA NCIZA PICK UP 5:45AM, DRIVE JUMP 4 STOP SIGNS STRAIGHT TO DUBAZANA STR PICK UP 6:00AM DRIVE JUMP 2 STOP SIGNS AND 1 ROBOT STRAIGHT TO DIBETSO STR PICK UP 6:15AM DRIVE JUMP 3 STOP SIGNS TURN RIGHT TO SEFUDIFUN STR PICK UP 6:25AM.DRIVE THEN JUMP 6 ROBOTS 3 STOP 1 ROBOT TURN LEFT TO STEENBRAS STR PICK UP 6:40AM, DRIVE JUMP 3 STOP SIGNS 2 ROBOTS TURN LEFT TO LOTUS STR PICK UP 6:55AM, DRIVE JUMP 1 STOP SIGNS 2 ROBOTS TURN LEFT TO COWN BISHOP STR PICK UP 7:10AM DRIVE JUMP 2 STOP SIGNS 2 ROBOTS TURN LEFT TO SCHOOL DROP OFF AT BOKSBURG 7:25AM. DROP OFF:CHRISTIAN BROTHERS COLLEGE, ST DOMINICS CATHOLIC SCHOOL FOR GIRLS AFTERNOON:SAME ROUTE IN REVERSE DESCRIPTION: EDUCATION SERVICES IS SPECIFICALLY FOR THE CONVEYANCE OF LEARNERS, STUDENTS, PRE-SCHOOL CHILDREN AND SUPERVISORS BETWEEN PLACES OF RESIDENCE (THEIR) AND EDUCATION, INSTITUTIONS. TIME TABLES: THE SCHEDULES FOR THIS SERVICE IS AS FOLLOWS: DEPARTURE TIMES : BETWEEN 5:30 AND 7:25 AM RETURN TIMES : BETWEEN 5:30 AND 7:25 AM RATURN TIMES : BETWEEN 5:30 AND 7:25 AM RETURN TIMES : BETWEEN 5:30 AND 7:25 AM RETURN TIMES : BETWEEN 5:30 AND 7:25 AM RATURN TIMES : BETWEEN 5:30 AND 7:25 AM RETURN TIMES : BETWEEN 5:30 AND 7:25 AM RETURN TIMES : BETWEEN 5:30 AND 7:25 AM RATURN TIMES : BETWEEN 5:30 AND 7:25 AM RETURN TIMES : BETWEEN 5:30 AND 7:25 AM RATURN TIME.THE AUTHORITY AND CONDITIONS CONTAINED HEREIN MAY BE BE REVIEWED AT ANY TIME.THE AUTHORITY AND CONDITIONS CONTAINED HEREIN MAY BE BE REVIEWED AT ANY TIME.THE AUTHORITY AND CONDITIONS CONTAINED HEREIN MAY BE BE REVIEWED AT ANY TIME.NOTE: THESE CONDITIONS MUST BE DISPLAYED WITHIN THE VEHICLE CHARTER ANY TIME.NOTE: THESE CONDITIONS MUST BE DISPLAYED WITHIN THE VEHICLE CHARTER **DESTINATION:** ANY TIME.NOTE: THESE CONDITIONS MUST BE DISPLAYED WITHIN THE VEHICLE CHARTER TYPE SERVICE THE CONVEYANCE OF:CHARTER TYPE SERVICE: NATIONAL ROUTE CODE: NATIONAL ROUTE CODE: BOARD ROUTE CODE: DESTINATION:TO POINTS WITH A COMMON DESTINATION WITHIN THE BOUNDARIES OF THE REPUBLIC OF SOUTH AFRICA AND BACK TO POINTS WITHIN THE PROVINCE OF GAUTENG DESCRIPTION:TRIPS MUST BE BETWEEN POINTS SITUATED WITHIN THE PROVINCE GAUTENG TO POINTS WITH A COMMON DESTINATION WITHIN THE BOUNARIES OF THE REPUBLIC OF SOUTH AFRICA AND TRANSPORTING THE SAME GROUP BACK TO THE STARTING POINTS WITHIN THE PROVINCE OF GAUTENG. TIME TABLES:PRE-ARRANGED TRIPS SEPUTCE CONDITIONS IMPOSED BY THE BOARD: TIME TABLES: PRE-ARRANGED TRIPS SERVICE CONDITIONS IMPOSED BY THE BOARD: 1. THIS OPERATING LICENCE IS SUBJECT TO ALL THE RELEVANT PROVISIONS OF THE GAUTENG PUBLIC PASSENGER ROAD TRANSPORT ACT OF 2001, THE GAUTENG PUBLIC PASSENGER ROAD TRANSPORT REGULATIONS OF 2002, THE NATIONAL LAND TRANSPORT TRANSITION ACT OF 2000, NATIONAL ROAD TRAFFIC ACT 93 OF 1996, REGULATIONS IN TERMS OF NATIONAL ROAD TRAFFIC ACT, 1996 AND ALL THE RELEVANT LOCAL AUTHORITIES BY LAWS WITHIN THE APPLICANTS AREA OF OPERATION.2.A VALID CERTIFICATE OF FITNESS (COF) MUST BE SUBMITTED TO THE BOARD ON AN ANNUAL BASIS ONE YEAR FROM THE DATE OF ISSUE.3.THE VEHICLE THAT WAS APPROVED FOR THE OPERATIONS MAY NOT BE ALTERED WITHOUT BOARD'S APPROVAL 4.THE PERMIT HOLDER SHALL HAVE PUBLIC PASSENGER LIABILITY INSURANCE IN SUCH AMOUNTS AS DETERMINED BY THE BOARD, WHICH SHALL BE VALID FOR THE DURATION OF THE PERIOD OF THE OPERATING HOLDER SHALL HAVE PUBLIC PASSENGER LIABILITY INSURANCE IN SUCH AMOUNTS AS DETERMINED BY THE BOARD, WHICH SHALL BE VALID FOR THE DURATION OF THE PERIOD OF THE OPERATING LICENCE 5. THE PUBLIC PASSENGER LIABILITY INSURANCE SHALL BE AVAILABLE IN THE VEHICLE FOR INSPECTION AT ALL TIMES 6. THE DISTINGUISHING MARK ISSUED WITH THE OPERATING LICENCE MUST BE DISPLAYED ON THE VEHICLE AT ALL TIMES IN THE MANNER PRESCRIBED.7. THE DRIVER MUST BE IN POSSESION OF A VALID PROFESSIONAL DRIVING PERMIT(PRDP) 8. THIS SERVICE IS FOR THE CONVEYANCE OF GROUP OF PASSENGERS ON PRE-ARRANGED TRIPS INCLUDING SPECIAL EVENTS WITH A CHAUFFER DRIVEN VEHICLE.9.A "SPECIAL EVENT"MEANS A CULTURAL, MARRIAGE, FUNERALS, RELIGIOUS, SPORTING (SUPPORTERS OR PARTICIPANTS), RECREATIONAL EVENT, OR ENTERTAINMENT, CONFERENCE, EXHIBITION OR SHOW, WHICH IS TO OCCUR OR BE HELD ON SPECIFIC DAY OR A NUMBER OF SPECIFIC CONSECUTIVE DAYS AT A PREDETERMINED VENUE OR VENUES; 10. THE VEHICLE MUST BE MARKED IN THE PRISCRIBED MANNER.11. IN THE CASE OF A LONG DISTANCE SERVICE THE HOLDER MUST KEEP IN THE VEHICLE AND COMPLETE A PASSENGER LIST AS PRESCRIBED. (NAME OF PASSENGER, CONTACT PERSON, CONTACT NUMBER AND ADDRESS) 12. THE AUTHORITY AND CONDITIONS CONTAINED HEREIN MAY BE REVIEWED AT ANY TIME.NOTE: THESE CONDITION OP.8382296. (2) MASILO NE ID NO 5712010533086. (3) DISTRICT: XALANGA. POSTAL ADDRESS: 8806 CETSHWAYO STREET, KAGISO 2, KAGISO 2, 1754. (4) NEW APPLICATION. (5) 1 X 9 PASSENGERS. (6) THE CONVEYANCE OF OTHER. (7)

AUTHORITY: THE CONVEYANCE OF:EDUCATION SERVICE: NATIONAL ROUTE CODE: BOARD ROUTE CODE: DESTINATION:

ORIGIN: FROM 8806 CETSWAYO STR KAGISO, TURN LEFT TO JACOB STR TURN LEFT INTO KAGISO AVENUE PICK UP FROM KAGISO AVENUE TURN RIGHT INTO GOVEN MBEKI STOP PICK UP ,MAKE U -TURN TURN LEFT INOT KAGISO AVE, PROCEED STRIAGHT AT ROBOT TURN LEFT INTO NGUNI DRIVE STOP PICK UP .TURN RIGHT INTO OTLEGA DRIVE TURN RIGHT INTO UTLWANONG STR STOP PICK UP DRIVE TURN LEFT TO RANDFONTEIN TURN LEFT INTO SCHOOL YARD WEST GOLD PRIMARY SCHOOL. DROP OFF :WEST GOLD PRIMARY SCHOOL. AFTERNOO: SAME ROUTE IN REVERSE DESCRIPTION: EDUCATION SERVICES IS SPECIFICALLY FOR THE CONVEYANCE OF LEARNERS, STUDENTS, PRE-SCHOOL CHILDREN AND SUPERVISORS BETWEEN PLACES OF RESIDENCE (THEIR) AND EDUCATION, INSTITUTIONS. TIME TABLES: THE SCHEDULES FOR THIS SERVICE IS AS FOLLOWS: DEPARTURE TIMES : BETWEEN 6:00 AND 7:30 AM RETURN TIMES : BETWEEN 6:00 AND 4:00 PM THE AUTHORITY AND CONDITIONS CONTAINED HEREIN MAY BE BE REVIEWED AT ANY TIME.THE AUTHORITY AND CONDITIONS MUST BE DISPLAYED WITHIN THE VEHICLE CHARTER TYPE SERVICE TYPE SERVICE THE CONVEYANCE OF:CHARTER TYPE SERVICE: NATIONAL ROUTE CODE: BOARD ROUTE CODE: DESTINATION:TO POINTS WITH A COMMON DESTINATION WITHIN THE BOUNDARIES OF THE REPUBLIC OF SOUTH AFRICA AND BACK TO POINTS WITHIN THE BOUNDARIES OF GAUTENG DESCRIPTION:TRIPS MUST BE BETWEEN POINTS SITUATED WITHIN THE PROVINCE GAUTENGT TO POINTS WITH A COMMON DESTINATION WITHIN THE BOUNDARIES OF THE REPUBLIC OF SOUTH AFRICA AND BACK TO POINTS WITHIN THE BOUNDARIES OF THE REPUBLIC OF SOUTH AFRICA AND TRANSPORTING THE SAME GROUP BACK TO THE STARTING POINTS WITHIN THE PROVINCE OF GAUTENG. TIME TABLES;PRE-ARRANCED TRIPS SERVICE CONDITIONS IMPOSED BY THE BOARD: 1. THIS OPERATING LICENCE IS SUBJECT TO ALL THE RELEVANT PROVISIONS OF THE GAUTENG PUBLIC PASSENGER ROAD TRANSPORT ACT OF 2001, THE GAUTENG PUBLIC PASSENCER ROAD TRANSPORT REGULATIONS OF 7002, THE NATIONAL LAND TRANSPORT TRANSITION ACT OF 2000, NATIONAL ROAD TRAFFIC ACT, 93 OF 1996, REGULATIONS IN TERMS OF NATIONAL ROAD TRAFFIC ACT, 1996 AND ALL THE RELEVANT LOCAL AUTHORITIES BY LAWS WITHIN THE APPLICANTS AREA OF OPERATION. 2.A VALID CERTIFICATE OF FITNESS (COF) MUST BE SUBMITTED TO THE BOARD ON AN ANNUAL BASIS ONE YEAR FROM THE DATE OF ISSUE 3. THE VEHICLE THAT WAS APPROVED FOR THE OPERATIONS MAY NOT BE ALTERED WITHOUT BOARD'S APPROVAL 4. THE PERMIT HOLDER SHALL HAVE PUBLIC PASSENGER LIABILITY INSURANCE IN SUCH AMOUNTS AS DETERMINED BY THE BOARD, WHICH SHALL HAVE PUBLIC PASSENGER LIABILITY INSURANCE IN SUCH AMOUNTS AS DETERMINED BY THE BOARD, WHICH SHALL HAVE PUBLIC PASSENGER LIABILITY INSURANCE SHALL BE AVAILABLE IN THE VEHICLE FOR INSPECTION AT ALL TIMES 6. THE DISTINGUISHING MARK ISSUED WITH THE OPERATING LICENCE MUST BE DISPLAYED ON THE VEHICLE AT ALL TIMES IN THE MANNER PRESCRIBED.7. THE DURIVER WUST BE IN POSSESION OF A VALID PROFESSIONAL DRIVING PERMIT(PRD) 8. THIS SERVICE IS FOR THE CONVEYANCE OF GROUP OF PASSENGERS ON PRE-ARRANGED THIPS INCLUDING SPECIAL EVENTS WITH A CHAUFFER DRIVEN VEHICLE.9.A "SPECIAL EVENT MEANS A CULTURAL, MARRIAGE, FUNCENCIAL, RELEGINUST SENTITION OR S THE CONVEYANCE OF: CHARTER TYPE SERVICE: NATIONAL ROUTE CODE: OP.8383413. (2) MAPHOROMA MM ID NO 7004165767083. (3) DISTRICT: XALANGA. POSTAL ADDRESS: P O BOX 00046406, ORANGE GROOVE, ORANGE GROOVE, 2119. (4) NEW APPLICATION. (5) 1 X 16 PASSENGERS. (6) THE CONVEYANCE OF OTHER. (7) AUTHORITY: THE CONVEYANCE OF: EDUCATION SERVICE: NATIONAL ROUTE CODE: BOARD ROUTE CODE: DESTINATION: ORIGIN: FROM TWIST AND KAPTEIN STR 6:30AM, TURN LEFT TO TWIST STR TURN RIGHT TO PRETORIA STR PICK UP 7:10AM.JOIN ABEL ROAD DRIVE UNTIL ABEL AND FIVE STR, PICK UP 7:40AM.TURN LEFT TO JOE SLOVO RD, TURN RIGHT TO ROCKEY STR TURN LEFT TO FORTSQUARE STR PICK UP 8:00AM TURN RIGHT TO LOUIS AVE DROP OFF 8:15AM 8:15AM DROP OFF:HOUSE SCHOOL. AFTERNOON:SAME ROUTE IN REVERSE. DESCRIPTION: EDUCATION SERVICES IS SPECIFICALLY FOR THE CONVEYANCE OF LEARNERS, STUDENTS, PRE-SCHOOL CHILDREN AND SUPERVISORS BETWEEN PLACES OF RESIDENCE (THEIR) AND EDUCATION, INSTITUTIONS. TIME TABLES: THE SCHEDULES FOR THIS SERVICE IS AS FOLLOWS: DEPARTURE TIMES : BETWEEN 6:30 AND 8:00 AM

RETURN TIMES : BETWEEN 1:30 AND 3:20 PM THE AUTHORITY AND CONDITIONS CONTAINED HEREIN MAY BE BE REVIEWED AT ANY TIME.THE AUTHORITY AND CONDITIONS CONTAINED HEREIN MAY BE BE REVIEWED AT ANY_TIME.NOTE:THESE CONDITIONS MUST BE DISPLAYED WITHIN THE VEHICLE CHARTER TYPE SERVICE THE CONVEYANCE OF: CHARTER TYPE SERVICE: NATIONAL ROUTE CODE: THE CONVEYANCE OF: CHARTER TYPE SERVICE: NATIONAL ROUTE CODE: BOARD ROUTE CODE: DESTINATION: TO POINTS WITH A COMMON DESTINATION WITHIN THE BOUNDARIES OF THE REPUBLIC OF SOUTH AFRICA AND BACK TO POINTS WITHIN THE PROVINCE OF GAUTENG DESCRIPTION: TRIPS MUST BE BETWEEN POINTS SITUATED WITHIN THE PROVINCE GAUTENG TO POINTS WITH A COMMON DESTINATION WITHIN THE BOUNDARIES OF THE REPUBLIC OF SOUTH AFRICA AND TRANSPORTING THE SAME GROUP BACK TO THE STARTING POINTS WITHIN THE PROVINCE OF GAUTENG. TIME TABLES: PRE-ARRANGED TRIPS SERVICE CONDITIONS IMPOSED BY THE BOARD: 1. THIS OPERATING LICENCE IS SUBJECT TO ALL THE RELEVANT PROVISIONS OF THE GAUTENG PUBLIC PASSENGER ROAD TRANSPORT ACT OF 2001, THE GAUTENG PUBLIC PASSENGER ROAD TRANSPORT REGULATIONS OF 2002, THE NATIONAL LAND TRANSPORT TRANSITION ACT OF 2000, NATIONAL ROAD TRAFFIC ACT 93 OF 1996, REGULATIONS IN TERMS OF NATIONAL ROAD TRAFFIC ACT, 1996 AND ALL THE RELEVANT LOCAL AUTHORITIES BY LAWS WITHIN THE APPLICANTS AREA OF OPERATION.2.A VALID CERTIFICATE OF FITNESS (COF) MUST BE SUBMITTED TO THE BOARD ON AN ANNUAL BASIS ONE YEAR FROM THE DATE OF ISSUE.3.THE VEHICLE THAT WAS APPROVED FOR THE OPERATIONS MAY NOT BE ALTERED WITHOUT BOARD'S APPROVAL 4. THE PERMIT HOLDER SHALL HAVE PUBLIC PASSENGER LIABILITY INSURANCE IN SUCH AMOUNTS AS DETERMINED BY THE BOARD, WHICH SHALL BE VALID FOR THE DURATION OF THE PERIOD OF THE OPERATING WHICH SHALL BE VALID FOR THE DURATION OF THE PERIOD OF THE OPERATING HICH SHALL BE VALID FOR THE DURATION OF THE PERIOD OF THE OPERATING HICH SHALL BE VALID FOR THE DURATION OF THE PERIOD OF THE OPERATING HICH SHALL BE VALID FOR THE DURATION OF THE PERIOD OF THE OPERATING HICH SHALL BE VALID FOR THE DURATION OF THE PERIOD OF THE OPERATING HICH SHALL BE VALID FOR THE DURATION OF THE PERIOD OF THE OPERATING HICH SHALL BE VALID FOR THE DURATION OF THE PERIOD OF THE OPERATING HOLDER SHALL HAVE FUBLIC PASSENGER LIABILITI INSURANCE IN SUCH AMOUNTS AS DETERMINED BY THE BOARD, WHICH SHALL BE VALID FOR THE DURATION OF THE PERIOD OF THE OPERATING LICENCE 5. THE PUBLIC PASSENGER LIABILITY INSURANCE SHALL BE AVAILABLE IN THE VEHICLE FOR INSPECTION AT ALL TIMES 6. THE DISTINGUISHING MARK ISSUED WITH THE OPERATING LICENCE MUST BE DISPLAYED ON THE VEHICLE AT ALL TIMES IN THE MANNER PRESCRIBED.7. THE DRIVER MUST BE IN POSSESION OF A VALID PROFESSIONAL DRIVING PERMIT (PRDP) 8. THIS SERVICE IS FOR THE CONVEYANCE OF GROUP OF PASSENGERS ON PRE-ARRANGED TRIPS INCLUDING SPECIAL EVENTS WITH A CHAUFFER DRIVEN VEHICLE.9.A "SPECIAL EVENT"MEANS A CULTURAL, MARRIAGE, FUNERALS, RELIGIOUS, SPORTING (SUPPORTERS OR PARTICIPANTS), RECREATIONAL EVENT, OR ENTERTAINMENT, CONFERENCE, EXHIBITION OR SHOW, WHICH IS TO OCCUR OR BE HELD ON SPECIFIC DAY OR A NUMBER OF SPECIFIC CONSECUTIVE DAYS AT A PREDETERMINED VENUE OR VENUES; 10. THE VEHICLE MUST BE MARKED IN THE PRISCRIBED MANNER.11. IN THE CASE OF A LONG DISTANCE SERVICE THE HOLDER MUST KEEP IN THE VEHICLE AND COMPLETE A PASSENGER LIST AS PRESCRIBED. (NAME OF PASSENGER, CONTACT PERSON, CONTACT NUMBER AND ADDRESS) 12. THE AUTHORITY AND CONDITIONS CONTAINED HEREIN MAY BE REVIEWED AT ANY TIME.NOTE: THESE CONDITION OP.8386806. (2) BAANYANG T ID NO 8801195515088. POSTAL ADDRESS: 15 BAREND ROAD, BERTON PARK, BERTON PARK, 1459. (4) TRANSFER OF PERMIT, PERMIT NO. 7077404/1 FROM BAANYANG OB (4 X PASSENGERS, DISTRICT: GERMISTON). (7) AUTHORITY AS IN LAST MENTIONED PERMIT(S). OP.8386885. (2) MOGANE C ID NO 6603135399082. (3) DISTRICT: JOHANNESBURG. POSTAL ADDRESS: FRIENDSHIP TOWN, 63 BANANA CRESCENT, COMMERCIA EXT 9, 1682. (4) NEW APPLICATION. (5) 1 X 7 PASSENGERS. (6) THE CONVEYANCE OF OTHER. (7) AUTHORITY: THE CONVEYANCE OF: EDUCATION SERVICE: NATIONAL ROUTE CODE: BOARD ROUTE CODE: BOARD ROUTE CODE: NATIONAL ROUTE CODE: BOARD ROUTE CODE: 8952610 DESTINATION: BUCCLUCK PRIMARY ORIGIN: FROM 63 BANANA CRESCENT COMMERCIA EXT 9 AT 6.20 THEN MODDERTONTEIN ROAD TURN RIGHT LESOTHO STREET KLIPFONTEIN AT 6.30 STRAIGHT TO TANZANIA STREET KLIPFONTEIN AT 6.35 STRAIGHT TO MORETELE STREET KLIPFONTEIN AT 6.40 STRAIGHT TO ALLANDALE ROAD LEFT OLD PRETORIA ROAD RIGHT MAXWELL DRIVE RIGHT WOODMEAD DRIVE LEFT WESTERN SERUCEROAD RIGHT ROOSEVELT ROAD WENDY WOOD SCHOLL PRIMARY LEFT DAHLIA STREET RIGHT MASITONTO STREET LEFT CARNATION ROAD RIGHT LOTUS STREETWNDY WOOD HIGH SCHOOL LEFT CARNATION ROAD LEFT WESTERN SERVICE ROAD LEFT WOODMEAD DRIVE RIGHT OLD PRETORIA ROAD BUCCLUCK DROP OFF: AT WENDY WOOD PRIMARY SCHOOL, BUCCLUCH PRIMARY AFTERNOON: SAME ROUTE IN REVERSE DESCRIPTION: EDUCATION SERVICES IS SPECIFICALLY FOR THE CONVEYANCE OF LEARNERS, STUDENTS, PRE-SCHOOL CHILDREN AND SUPERVISORS BETWEEN PLACES OF RESIDENCE (THEIR) AND EDUCATION, INSTITUTIONS. TIME TABLES: THE SCHEDULES FOR THIS SERVICE IS AS FOLLOWS: DEPARTURE TIMES : BETWEEN 6:30 AND 7:30 AM RETURN TIMES : BETWEEN 6:30 AND 7:30 AM RETURN TIMES : BETWEEN 14.30 AND 16.00PM SERVICE CONDITION IMPOSED BY THE GAUTENG PROVINCIAL REGULATORY ENTITY : 1.THIS OPERTATING LICENCSE IS SUBJECT TO ALL RELEVANT PROVINSIONS OF NATIONAL LAND TRANSPORT ACT 05 OF 2009 ,THE NATIONAL LAND TRANSPORT REGULATIONS OF 2009 THE REGULATIONS F GAUTENG PUBLIC TRANSPORT REGULAORY

ENTITY OF 2011 NATIONAL ROAD TRAFFIC ACT 93 OF 1996, REGULATIONS IN TERMS OF THE NATIONAL ROAD TRAFFIC ACT, 1996 AND ALL THE BY-LAWS RELEVANT TO THE LOCAL AUTHORITIES WHERE THE OPERATOR OPERATES. 2.A VALID CERTIFICATE OF FITNESS COF MUST BE SUBMITTED TO THE BOARD ON ANNUAL BASIS, THAT IS ONE YEAR FROM THE DATE OF ISSUE. 3.THE DISTINGUISHING MARK ISSUED WITH THE OPERATING LICENCE MUST BE DESPLAYED ON THE VEHICLE AT ALL TIMES IN THE MANNER PRESCRIBED. 4.THE OPERATOR IS ALSO ALLOWED TO TRANSPORT INDIVIDUALS OR GROUPS OF PASSENGER (LEARNER AND EDUCATORS) TO AND FROM THEIR EDUCATIONAL INSTITUTION ON UNSCHEDULED TRIPS THAT ARE CONCERNED EXCLUSIVELY WITH EDUCATION RELATED ACTIVITIES INSTITUTION ACTIVITIES ACTIVITIES 5. THE HOLDER OF THIS OPERATING LICENCE MUST HAVE IN THEIR VEHICLE, AT ALL TIMES, A COMPLETED PASSENGER LIST REFLECTING THE NAME, CONTACT PERSON CONTACT NUMBER AND ADDRESS OF EACH PASSENGER 6. THE VEHICLE THAT WAS APPROVED FOR THE OPERATIONS SHALL NOT BE ALTERED WITHOUT THE THE GAUTENG PROVINCIAL REGULATORY ENTITY APPROVAL 7. THE AUTHORITY AND CONDITIONS CONTAINED HEREIN MAY BE REVIEWED AT ANY TIME NOTE : THESE CONDITIONS MUST BE DISPLAYED WITHIN THE VEHICLE AT ALL TIMES CHARTER TYPE SERVICE NATIONAL ROUTE CODE: BOARD ROUTE CODE: BOARD ROUTE CODE: BOARD ROUTE CODE: DESTINATION: TO POINTS WITH A COMMON DESTINATION WITHIN THE BOUNDRIES OF THE REPUBLIC OF SOUTH AFRICA AND BACK TO POINTS WITHIN THE PROVINCE OF GAUTENG ORIGN: FROM POINTS SITUATED WITHIN THE PROVINCE OF GAUTENG DESCRIPTION: TRIPS MUST BE BETWEEN POINTS SITUETED WITHIN THE PROVINCE OF GAUTENG TO POINTS WITH A COMMON DESTINATION WITHIN THE BOUNDRIES OF REPUBLIC OF SOUTH AFRICA AND TRANSPORTING THE SAME GROUP BACK TO THE GROUP BACK TO THE STARTING POINTS WITHIN THE PROVINCE OF GAUTENG TIME TABLES: PRE - ARRANGED TRIPS SERVICE CONDITIONS IMPOSED BY THE: 1. THIS OPERATING LICENSE IS SUBJECT TO ALL RELEVANT PROVISIONS OF THE NATIONAL LAND TRANSPORT ACT 05 OF 2009, THE NATIONAL LAND TRANSPORT RGULATIONS OF 2009 THE REGULATIONS OF GAUTENG PUBLIC TRANSPORT REGULATORY ENTITY OF2011, NATIONAL ROAD TRAFFIC ACT 93 OF 1996 REGUALTIONS IN TERMS OF THE NATIONAL ROAD TRAFFIC ACT 1996 AND ALL THE BY-LAWS RELEVANT TO THE LOCAL WITHIN THE APPLICANT AREA OF OPERATION 2. A VALID CERTIFICATE OF FIITNESS (COF MUST BE SUBMITTED TO THE GAUTENG PROVINCIAL REGULATORY ENTITY ON AN ANNUASL BASIS , THAT IS ONE YEAR FROM THE DATE OF ISSUE . 3. THE VEHICLE THAT WAS APPROVED FOR THE OPERATIONS SHALL NOT BE ALTERED BOARD ROUTE CODE: DATE OF ISSUE . 3.THE VEHICLE THAT WAS APPROVED FOR THE OPERATIONS SHALL NOT BE ALTERED WITHOUT THE APPROVAL OF THE GAUTENG PROVINCIAL REGULATORY ENTITY 4.THE DISTINGUISHING MARK ISSUED WITH THE OPERATING LICENCE MUST BE DISPLAYED ON THEVEHICLE AT ALL TIMES IN THE MANNER PRESCRIBED 5.THIS SERVICE IS FOR THE CONVEYANCE OF GROUPS OF PASSENGERS ON PRE -ARRANGED TRIPS INCLUDING SPECIAL EVENTS WITH A CHAUFFER DRIVEN VEHICLE 6.A "SPECIAL EVENT" MEANS A CULTURAL ,MARRIAGE,FUNERALS ,RELIGIOUS,SPORTING (SUPPORTERS OR PARTICIPANTS),RECREATIONAL EVENT ,OR ANY ENTERTAINMENT,CONFERENCE,EXHIBITION OR SHOW ,WHICH IS TO OCCUR OR BE HELD ON A SPECIFIC DAY OR A NUMBER OF SPECIFIC CONSECUTIVE DAYS AT A PREDETERMINED VENUE OR VENUES . 7.THE VEHICLE MUST BE MARKED IN THE PRESCRIBED MANNER 7.THE VEHICLE MUST BE MARKED IN THE PRESCRIBED MANNER 8.IN THE CASE OF A LONG DISTANCE SREVICE THE HOLDER MUST KEEP IN THE VEHICLE A COMPLETE PASSENGER LIST ASPRESCRIBED NAMELY ,NAME OF PASSENGER OP.8387386. (2) MKHABELA S ID NO 8203115934087. (3) DISTRICT: JOHANNESBURG. POSTAL ADDRESS: F23 NEWTOWN COPE HOUSING, 03MALAN STREET, NEWTOWN, 2001. (4) NEW APPLICATION. (5) 1 X 11 PASSENGERS. (6) THE CONVEYANCE OF OTHER. (7) AUTHORITY: THE CONVEYANCE OF: EDUCATION SERVICE: NATIONAL ROUTE CODE: BOARD ROUTE CODE: DESTINATION: ORIGIN: FROM FORDSPURC CONTACT PERSON CONTACT NUMBER AND ADDRESS 9.THE AUTHORITY AND CONDITION CONTAINED HEREIN MAY BE REVIEWED AT ANY TIME. NOTE:THESE CONDITIONS MUST BE DISPLAYED WITHIN THE VEHICLE DESILINATION: ORIGIN: FROM FORDSBURG MALL PLAZA DRIVE ON BREE STREET PASS BURGESD STREET PASS CENTRAL AVENUE TURN LEFT ON PARK STREETPASS THE TOTAL GARAGEV TURN RIGHT ON THE DE TOIT STREET ARRIVED AT FORSDBURGV ACADEMIC PUBLIC SCHOOL .THEN PROCEED IN DETOITS STREET TURN LEFT ON CENTRAL ROAD PASS SPARE MOTOR SHOP PROCEED TURN LEFT ON QUEENS ROAD TURN RIGHT ON PRINCESS AVENUE ARRIVE AT BAUMAN SCHOOL . DROB OFF. AT BREE BETMARY SCHOOL ARRIVE AT BAUMAN SCHOOL . DROP OFF: AT BREE PRIMARY SCHOOL AFTERNOON:SAME ROUTE IN REVERSE DESCRIPTION: EDUCATION SERVICES IS SPECIFICALLY FOR THE CONVEYANCE OF LEARNERS, STUDENTS, PRE-SCHOOL CHILDREN AND SUPERVISORS BETWEEN PLACES OF RESIDENCE (THEIR) AND EDUCATION, INSTITUTIONS. TIME TABLES: THE SCHEDULES FOR THIS SERVICE IS AS FOLLOWS: DEPARTURE TIMES : BETWEEN 7:30 AND 7:50 AM

RETURN TIMES : BETWEEN 2:30 AND 3:45 PM SERVICE CONDITION IMPOSED BY THE GAUTENG PROVINCIAL REGULATORY ENTITY : 1.THIS OPERTATING LICENCSE IS SUBJECT TO ALL RELEVANT PROVINSIONS OF NATIONAL LAND TRANSPORT ACT 05 OF 2009, THE NATIONAL LAND TRANSPORT REGULATIONS OF 2009 THE REGULATIONS F GAUTENG PUBLIC TRANSPORT REGULAORY ENTITY OF 2011 NATIONAL ROAD TRAFFIC ACT 93 OF 1996, REGULATIONS IN TERMS OF THE NATIONAL ROAD TRAFFIC ACT, 1996 AND ALL THE BY-LAWS RELEVANT TO THE LOCAL AUTHORITIES WHERE THE OPERATOR OPERATES. 2.A VALID CERTIFICATE OF FITNESS COF MUST BE SUBMITTED TO THE BOARD ON ANNUAL BASIS, THAT IS ONE YEAR FROM THE DATE OF ISSUE. 3.THE DISTINGUISHING MARK ISSUED WITH THE OPERATING LICENCE MUST BE DESPLAYED ON THE VEHICLE AT ALL TIMES IN THE MANNER PRESCRIBED. 4.THE OPERATOR IS ALSO ALLOWED TO TRANSPORT INDIVIDUALS OR GROUPS OF PASSENGER (LEARNER AND EDUCATORS)TO AND FROM THEIR EDUCATIONAL INSTITUTION ON UNSCHEDULED TRIPS THAT ARE CONCERNED EXCLUSIVELY WITH EDUCATION RELATED ACTIVITIES INSTITUTION ACTIVITIES 5.THE HOLDER OF THIS OPERATING LICENCE MUST HAVE IN THEIR VEHICLE, AT A TIMES, A COMPLETED PASSENGER LIST REFLECTING THE NAME, CONTACT PERSON CONTACT NUMBER AND ADDRESS OF EACH PASSENGER 6.THE VEHICLE THAT WAS APPROVED FOR THE OPERATIONS SHALL NOT BE ALTERED ,AT ALL WITHOUT THE THE GAUTENG PROVINCIAL REGULATORY ENTITY APPROVAL 7.THE AUTHORITY AND CONDITIONS CONTAINED HEREIN MAY BE REVIEWED AT ANY TIME NOTE :THESE CONDITIONS MUST BE DISPLAYED WITHIN THE VEHICLE AT ALL TIMES CHARTER TYPE SERVICE NATIONAL ROUTE CODE: CHARTER TIPE SERVICE NATIONAL ROUTE CODE: BOARD ROUTE CODE: DESTINATION: TO POINTS WITH A COMMON DESTINATION WITHIN THE BOUNDRIES OF THE REPUBLIC OF SOUTH AFRICA AND BACK TO POINTS WITHIN THE PROVINCE OF GAUTENG ORIGN: FROM POINTS SITUATED WITHIN THE PROVINCE OF GAUTENG DESCRIPTION: TRIPS MUST BE BETWEEN POINTS SITUETED WITHIN THE PROVINCE OF GAUTENG TO POINTS WITH A COMMON DESTINATION WITHIN THE BOUNDRIES OF REPUBLIC OF SOUTH AFRICA AND TRANSPORTING THE SAME GROUP BACK TO THE GROUP BACK TO THE STARTING POINTS WITHIN THE PROVINCE OF GAUTENG TIME TABLES: PRE - ARRANGED TRIPS SERVICE CONDITIONS IMPOSED BY THE: 1.THIS OPERATING LICENSE IS SUBJECT TO ALL RELEVANT PROVISIONS OF THE NATIONAL LAND TRANSPORT ACT 05 OF 2009, THE NATIONAL LAND TRANSPORT REGULATIONS OF 2009 THE REGULATIONS OF GAUTENG PUBLIC TRANSPORT REGULATORY ENTITY OF2011, NATIONAL ROAD TRAFFIC ACT 93 OF 1996 REGUALTIONS IN TERMS OF THE NATIONAL ROAD TRAFFIC ACT 1996 AND ALL THE BY-LAWS RELEVANT TO THE LOCAL WITHIN THE APPLICANT AREA OF OPERATION 2.A VALID CERTIFICATE OF FIITNESS (COF MUST BE SUBMITTED TO THE GAUTENG PROVINCIAL REGULATORY ENTITY ON AN ANNUASL BASIS , THAT IS ONE YEAR FROM THE DATE OF ISSUE . 3.THE VEHICLE THAT WAS APPROVED FOR THE OPERATIONS SHALL NOT BE ALTERED DATE OF ISSUE . 3. THE VEHICLE THAT WAS APPROVED FOR THE OPERATIONS SHALL NOT BE ALTERED WITHOUT THE APPROVAL OF THE GAUTENG PROVINCIAL REGULATORY ENTITY 4. THE DISTINGUISHING MARK ISSUED WITH THE OPERATING LICENCE MUST BE DISPLAYED ON THEVEHICLE AT ALL TIMES IN THE MANNER PRESCRIBED 5. THIS SERVICE IS FOR THE CONVEYANCE OF GROUPS OF PASSENGERS ON PRE -ARRANGED TRIPS INCLUDING SPECIAL EVENTS WITH A CHAUFFER DRIVEN VEHICLE 6. A "SPECIAL EVENT" MEANS A CULTURAL ,MARRIAGE,FUNERALS ,RELIGIOUS,SPORTING (SUPPORTERS OR PARTICIPANTS),RECREATIONAL EVENT ,OR ANY ENTERTAINMENT,CONFERENCE,EXHIBITION OR SHOW ,WHICH IS TO OCCUR OR BE HELD ON A SPECIFIC DAY OR A NUMBER OF SPECIFIC CONSECUTIVE DAYS AT A PREDETERMINED VENUE OR VENUES . 7. THE VEHICLE MUST BE MARKED IN THE PRESCRIBED MANNER 8. IN THE CASE OF A LONG DISTANCE SREVICE THE HOLDER MUST KEEP IN THE VEHICLE A COMPLETE PASSENGER LIST ASPRESCRIBED NAMELY ,NAME OF PASSENGER ,CONTACT PERSON CONTACT NUMBER AND ADDRESS 9. THE AUTHORITY AND CONDITION CONTAINED HEREIN MAY BE REVIEWED AT ANY TIME. NOTE: THESE CONDITIONS MUST BE DISPLAYED WITHIN THE VEHICLE OP.8387641. (2) THE BLAIR ANTHOLL PRE-PRIMARY INV. ID NO 200503183008. (3) DISTRICT: JOHANNESBURG. POSTAL ADDRESS: PORTION 90, FARM LINDLEY, CNR R512 & KROMDRAAI RD, LANSERIA, 1748. (4) NEW APPLICATION. (5) 1 X 60 PASSENGERS. (6) THE CONVEYANCE OF OTHER. (7) AUTHORITY: THE CONVEYANCE OF:EDUCATION SERVICE: NATIONAL ROUTE CODE: DODD ROUTE CODE: BOARD ROUTE CODE: DESTINATION: DESTINATION: ORIGIN: FROM NO CNR R512 AND KROMRAAI ROAD, WE TRAVEL ABOUT 12KM TOWARDS HARTEBEESPOORT DAM ON THE R512 BEFORE TURNING AROUND AND RETURNING TO SCHOOL TRAVEL ON THE R512 TOWAEDS LION PARK YUPTO THABO MBEKI INFORMAL SETTLEMENT TURNING RIGHT ON MULDERSDRIFT ROAD AND TURNING AROUND AT NOOITGEDAGHT PRIMARY RETURNING TO SCHOOL VIA NOOIGEDAGHT ROAD AND EXTENSION OF BEYERS NAUDIER THELAST ROUTE TRAVELS ALONG R512 TO LANSERIA AIRPORT TURNING LEFT TRAVELLING UP TO MALATJIE INFORMAL SETTLEMENT AND BLAIR ATHOLL ESTATE BEFORE TURNING AROUND BLAIR ATHOL SCHOOL

DROP OFF: AT BLAIR ATHOL SCHOOL AFTERNOON: SAME ROUTE IN REVERSE DESCRIPTION: EDUCATION SERVICES IS SPECIFICALLY FOR THE CONVEYANCE OF LEARNERS, STUDENTS, PRE-SCHOOL CHILDREN AND SUPERVISORS BETWEEN PLACES OF RESIDENCE (THEIR) AND EDUCATION, INSTITUTIONS. TIME TABLES: THE SCHEDULES FOR THIS SERVICE IS AS FOLLOWS: DEPARTURE TIMES : BETWEEN 6:30 AND 7:50 AM RETURN TIMES : BETWEEN 2:30 AND 3:45 PM SERVICE CONDITION IMPOSED BY THE GAUTENG PROVINCIAL REGULATORY ENTITY : 1.THIS OPERTATING LICENCSE IS SUBJECT TO ALL RELEVANT PROVINSIONS OF NATIONAL LAND TRANSPORT ACT 05 OF 2009, THE NATIONAL LAND TRANSPORT REGULATIONS OF 2009 THE REGULATIONS F GAUTENG PUBLIC TRANSPORT REGULAORY ENTITY OF 2011 NATIONAL ROAD TRAFFIC ACT 93 OF 1996, REGULATIONS IN TERMS OF THE NATIONAL ROAD TRAFFIC ACT, 1996 AND ALL THE BY-LAWS RELEVANT TO THE LOCAL AUTHORITIES WHERE THE OPERATOR OPERATES. 2.A VALID CERTIFICATE OF FITNESS COF MUST BE SUBMITTED TO THE BOARD ON ANNUAL BASIS, THAT IS ONE YEAR FROM THE DATE OF ISSUE. 3.THE DISTINGUISHING MARK ISSUED WITH THE OPERATING LICENCE MUST BE DESPLAYED ON THE VEHICLE AT ALL TIMES IN THE MANNER PRESCRIBED. 4.THE OPERATOR IS ALSO ALLOWED TO TRANSPORT INDIVIDUALS OR GROUPS OF PASSENGER (LEARNER AND EDUCATORS) TO AND FROM THEIR EDUCATIONAL INSTITUTION ON UNSCHEDUED OF THIS CONCERNED EXCLUSIVELY WITH EDUCATION RELATED ACTIVITIES DROP OFF: AT BLAIR ATHOL SCHOOL INSTITUTION ACTIVITIES ACTIVITIES 5.THE HOLDER OF THIS OPERATING LICENCE MUST HAVE IN THEIR VEHICLE, AT ALL TIMES, A COMPLETED PASSENGER LIST REFLECTING THE NAME, CONTACT PERSON CONTACT NUMBER AND ADDRESS OF EACH PASSENGER 6.THE VEHICLE THAT WAS APPROVED FOR THE OPERATIONS SHALL NOT BE ALTERED WITHOUT THE THE GAUTENG PROVINCIAL REGULATORY ENTITY APPROVAL 7.THE AUTHORITY AND CONDITIONS CONTAINED HEREIN MAY BE REVIEWED AT ANY TIME NOTE : THESE CONDITIONS MUST BE DISPLAYED WITHIN THE VEHICLE AT ALL TIMES CHAPTER TYPE SERVICE CHARTER TYPE SERVICE NATIONAL ROUTE CODE: CHARTER TYPE SERVICE NATIONAL ROUTE CODE: BOARD ROUTE CODE: DESTINATION:TO POINTS WITH A COMMON DESTINATION WITHIN THE BOUNDRIES OF THE REPUBLIC OF SOUTH AFRICA AND BACK TO POINTS WITHIN THE PROVINCE OF GAUTENG ORIGN:FROM POINTS SITUATED WITHIN THE PROVINCE OF GAUTENG DESCRIPTION:TRIPS MUST BE BETWEEN POINTS SITUETED WITHIN THE PROVINCE OF GAUTENG TO POINTS WITH A COMMON DESTINATION WITHIN THE BOUNDRIES OF REPUBLIC OF SOUTH AFRICA AND TRANSPORTING THE SAME GROUP BACK TO THE GROUP BACK TO THE STARTING POINTS WITHIN THE PROVINCE OF GAUTENG TIME TABLES:PRE - ARRANGED TRIPS SERVICE CONDITIONS IMPOSED BY THE: 1.THIS OPERATING LICENSE IS SUBJECT TO ALL RELEVANT PROVISIONS OF THE NATIONAL LAND TRANSPORT ACT 05 OF 2009, THE NATIONAL LAND TRANSPORT REGULATIONS OF 2009 THE REGULATIONS OF GAUTENG PUBLIC TRANSPORT REGULATORY ENTITY OF2011, NATIONAL ROAD TRAFFIC ACT 93 OF 1996 REGUALTIONS IN TERMS OF THE NATIONAL ROAD TRAFFIC ACT 1996 AND ALL THE BY-LAWS RELEVANT TO THE LOCAL WITHIN THE APPLICANT AREA OF OPERATION 2.A VALID CERTIFICATE OF FIITNESS (COF MUST BE SUBMITTED TO THE GAUTENG PROVINCIAL REGULATORY ENTITY ON AN ANNUASL BASIS , THAT IS ONE YEAR FROM THE DATE OF ISSUE . DATE OF ISSUE DATE OF ISSUE . 3.THE VEHICLE THAT WAS APPROVED FOR THE OPERATIONS SHALL NOT BE ALTERED WITHOUT THE APPROVAL OF THE GAUTENG PROVINCIAL REGULATORY ENTITY 4.THE DISTINGUISHING MARK ISSUED WITH THE OPERATING LICENCE MUST BE DISPLAYED ON THEVEHICLE AT ALL TIMES IN THE MANNER PRESCRIBED 5.THIS SERVICE IS FOR THE CONVEYANCE OF GROUPS OF PASSENGERS ON PRE -ARRANGED TRIPS INCLUDING SPECIAL EVENTS WITH A CHAUFFER DRIVEN VEHICLE 6.A "SPECIAL EVENT" MEANS A CULTURAL ,MARRIAGE,FUNERALS ,RELIGIOUS,SPORTING (SUPPORTERS OR PARTICIPANTS),RECREATIONAL EVENT ,OR ANY ENTERTAINMENT,CONFERENCE,EXHIBITION OR SHOW ,WHICH IS TO OCCUR OR BE HELD ON A SPECIFIC DAY OR A NUMBER OF SPECIFIC CONSECUTIVE DAYS AT A PREDETERMINED VENUE OR VENUES . 7.THE VEHICLE MUST BE MARKED IN THE PRESCRIBED MANNER 7.THE VEHICLE MUST BE MARKED IN THE PRESCRIBED MANNER 8.IN THE CASE OF A LONG DISTANCE SREVICE THE HOLDER MUST KEEP IN THE VEHICLE A COMPLETE PASSENGER LIST ASPRESCRIBED NAMELY ,NAME OF PASSENGER ,CONTACT PERSON CONTACT NUMBER AND ADDRESS 9.THE AUTHORITY AND CONDITION CONTAINED HEREIN MAY BE REVIEWED AT ANY TIME. NOTE:THESE CONDITIONS MUST BE DISPLAYED WITHIN THE VEHICLE OP.8389298. (2) MOCHESANE SJ ID NO 5405125608089. (3) DISTRICT JOHANNESBURG. POSTAL ADDRESS: 16490 BRITS STREET, DAVEYTON EXT 2, DAVEYTON, 1520. (4) NEW APPLICATION. (5) 1 X 7 PASSENGERS. (6) THE CONVEYANCE OF OTHER. (7) AUTHORITY: THE CONVEYANCE OF:EDUCATION SERVICE: NATIONAL ROUTE CODE: BOARD ROUTE CODE: (3) DISTRICT:

BOARD ROUTE CODE:

DESTINATION:

ORIGIN: FROM MADUNA STREET AT 6.00 TURN TO RAPULANE STREET AT 06.15 THEN

No. 36341 383

TURN NKWAKETSE STREET AT 06.20 THEN TURN TO MTHIMUNYE STREET EXT 6 AT 6.30,TURN BOMBA STREET AT 06.35 TURN TO PHOSA STREET AT 6.40 PROCEED TO TOWN THEN DROP OFF AT WOUBURN STREET LEE RAND PRIMARY SCHOOL DROP OFF: AT LEE RAND PRIMARY SCHOOL, AFTERNOON:SAME ROUTE IN REVERSE DESCRIPTION: EDUCATION SERVICES IS SPECIFICALLY FOR THE CONVEYANCE OF LEARNERS, STUDENTS, PRE-SCHOOL CHILDREN AND SUPERVISORS BETWEEN PLACES OF RESIDENCE (THEIR) AND EDUCATION, INSTITUTIONS. TIME TABLES: THE SCHEDULES FOR THIS SERVICE IS AS FOLLOWS: DEPARTURE TIMES : BETWEEN 6:00 AND 6:50 AM RETURN TIMES : BETWEEN 6:00 AND 6:50 AM RETURN TIMES : BETWEEN 2:30 AND 3:45 PM SERVICE CONDITION IMPOSED BY THE GAUTENG PROVINCIAL REGULATORY ENTITY : 1.THIS OPERTATING LICENCSE IS SUBJECT TO ALL RELEVANT PROVINSIONS OF NATIONAL LAND TRANSPORT ACT 05 OF 2009, THE NATIONAL LAND TRANSPORT REGULATIONS OF 2009 THE REGULATIONS F GAUTENG PUBLIC TRANSPORT REGULAORY ENTITY OF 2011 NATIONAL ROAD TRAFFIC ACT 93 OF 1996, REGULATIONS IN TERMS OF THE NATIONAL ROAD TRAFFIC ACT, 1996 AND ALL THE BY-LAWS RELEVANT TO THE LOCAL AUTHORITIES WHERE THE OPERATOR OPERATES. 2.A VALID CERTIFICATE OF FITNESS COF MUST BE SUBMITTED TO THE BOARD ON ANNUAL BASIS, THAT IS ONE YEAR FROM THE DATE OF ISSUE. 3.THE DISTINGUISHING MARK ISSUED WITH THE OPERATING LICENCE MUST BE DESPLAYED ON THE VEHICLE AT ALL TIMES IN THE MANNER PRESCRIBED. 4.THE OPERATOR IS ALSO ALLOWED TO TRANSPORT INDIVIDUALS OR GROUPS OF PASSENGER (LEARNER AND EDUCATORS)TO AND FROM THEIR EDUCATIONAL INSTITUTION ON UNSCHEDULED TRIPS THAT ARE CONCERNED EXCLUSIVELY WITH EDUCATION RELATED ACTIVITIES 5.THE HOLDER OF THIS OPERATING LICENCE MUST HAVE IN THEIR VEHICLE , AT ALL TIMES , A COMPLETED PASSENGER LIST REFILECTING THE NAME CONTACT DEDGON INSTITUTION ACTIVITIES 5.THE HOLDER OF THIS OPERATING LICENCE MUST HAVE IN THEIR VEHICLE, AT ALL TIMES, A COMPLETED PASSENGER LIST REFLECTING THE NAME, CONTACT PERSON CONTACT NUMBER AND ADDRESS OF EACH PASSENGER 6.THE VEHICLE THAT WAS APPROVED FOR THE OPERATIONS SHALL NOT BE ALTERED WITHOUT THE THE GAUTENG PROVINCIAL REGULATORY ENTITY APPROVAL 7.THE AUTHORITY AND CONDITIONS CONTAINED HEREIN MAY BE REVIEWED AT ANY TIME NOTE :THESE CONDITIONS MUST BE DISPLAYED WITHIN THE VEHICLE AT ALL TIMES CHARTER TYPE SERVICE NATIONAL ROUTE CODE: CHARIER INFE SERVICE NATIONAL ROUTE CODE: BOARD ROUTE CODE: DESTINATION: TO POINTS WITH A COMMON DESTINATION WITHIN THE BOUNDRIES OF THE REPUBLIC OF SOUTH AFRICA AND BACK TO POINTS WITHIN THE PROVINCE OF GAUTENG ORIGN: FROM POINTS SITUATED WITHIN THE PROVINCE OF GAUTENG DESCRIPTION: TRIPS MUST BE BETWEEN POINTS SITUETED WITHIN THE PROVINCE OF GAUTENG TO POINTS WITH A COMMON DESTINATION WITHIN THE BOUNDRIES OF REPUBLIC OF SOUTH AFRICA AND TRANSPORTING THE SAME GROUP BACK TO THE GROUP BACK TO THE STARTING POINTS WITHIN THE PROVINCE OF GAUTENG TIME TABLES: PRE - ARRANGED TRIPS SERVICE CONDITIONS IMPOSED BY THE: 1.THIS OPERATING LICENSE IS SUBJECT TO ALL RELEVANT PROVISIONS OF THE NATIONAL LAND TRANSPORT ACT 05 OF 2009, THE NATIONAL LAND TRANSPORT REGULATIONS OF 2011, NATIONAL ROAD TRAFFIC ACT 93 OF 1996 REGUALTIONS IN TERMS OF THE NATIONAL ROAD TRAFFIC ACT 1996 AND ALL THE BY-LAWS RELEVANT TO THE LOCAL WITHIN THE APPLICANT AREA OF OPERATION 2.A VALID CERTIFICATE OF FIITNESS (COF MUST BE SUBMITTED TO THE GAUTENG PROVINCIAL REGULATORY ENTITY ON AN ANNUASL BASIS , THAT IS ONE YEAR FROM THE DATE OF ISSUE . NATIONAL ROUTE CODE: DATE OF ISSUE DATE OF ISSUE . 3. THE VEHICLE THAT WAS APPROVED FOR THE OPERATIONS SHALL NOT BE ALTERED WITHOUT THE APPROVAL OF THE GAUTENG PROVINCIAL REGULATORY ENTITY 4. THE DISTINGUISHING MARK ISSUED WITH THE OPERATING LICENCE MUST BE DISPLAYED ON THEVEHICLE AT ALL TIMES IN THE MANNER PRESCRIBED 5. THIS SERVICE IS FOR THE CONVEYANCE OF GROUPS OF PASSENGERS ON PRE -ARRANGED TRIPS INCLUDING SPECIAL EVENTS WITH A CHAUFFER DRIVEN VEHICLE 6. A "SPECIAL EVENT" MEANS A CULTURAL ,MARRIAGE,FUNERALS , RELIGIOUS, SPORTING (SUPPORTERS OR PARTICIPANTS), RECREATIONAL EVENT ,OR ANY ENTERTAINMENT, CONFERENCE, EXHIBITION OR SHOW ,WHICH IS TO OCCUR OR BE HELD ON A SPECIFIC DAY OR A NUMBER OF SPECIFIC CONSECUTIVE DAYS AT A PREDETERMINED VENUE OR VENUES . 7. THE VEHICLE MUST BE MARKED IN THE PRESCRIBED MANNER 8. IN THE CASE OF A LONG DISTANCE SREVICE THE HOLDER MUST KEEP IN THE VEHICLE A COMPLETE PASSENGER LIST ASPRESCRIBED NAMELY ,NAME OF PASSENGER ,CONTACT PERSON CONTACT NUMBER AND ADDRESS , CONTACT PERSON CONTACT NUMBER AND ADDRESS 9.THE AUTHORITY AND CONDITION CONTAINED HEREIN MAY BE REVIEWED AT ANY TIME. NOTE:THESE CONDITIONS MUST BE DISPLAYED WITHIN THE VEHICLE OP.8389607. (2) MOGALAKWE MA ID NO 5503295381089. (3) DISTRICT: JOHANNESBURG. POSTAL ADDRESS: 10636 MATHABA STREET, TSAKANE, TSAKANE, 1550. (4) NEW APPLICATION. (5) 1 X 14 PASSENGERS. (6) THE CONVEYANCE OF OTHER. (7) AUTHORITY: THE CONVEYANCE OF:EDUCATION SERVICE: NATIONAL ROUTE CODE:

BOARD ROUTE CODE:

DESTINATION: ORIGIN: FROM 10636 MATHABA STREET PICK UP AT 6.30AM AND DRIVE SAME STREET MATHABA STREET PICK UP 3140 MATHABA STREET AT 6.35 AM AND PICK UP AT 4164 MATHABA STREET AT 6.38 AM TURN LEFT NGOTSHA STREET ANDTURN RIGHT AT MALANDELA STEERT PICK UP AT 6.41AM 3925 MALANDELA STREET TURN RIGHT AT ZULU STREET AND TURN LEFT AT PHILLIPS MARITZ IN GELUKSDAL AND TURN LEFT JAMES STRACHEN GELUKSDAL AND TURN LEFT JAMES STRACHEN PICK UP 1154A JAMES STRACHEN STREET AT 6.48 AM AND TURN LEFT AT PETERJACOBS STREET PICK UP 1421 PETER JACOBS STREET AT 6.53 AM AND BACK TO JAMESSTRACHEN AND TURN LEFT AND ANDTURN LEFT AT MARGARET STREET PICK UP 1134 A MARGARET STREET AT 6.59 AM AND BACK TO JAMES STRACHEN TURN LEFT GELUKSDAL ROAD AND TURN RIGHT AT NKOSI MAJOLA STREET AND TURN LEFT AT THEMA ROAD AND LEFT AT PRINCE GEORGE AND TURN LEFT AT BOYD STREET TURN RIGHT AT HAPPING STREET AND FIRST DROP OFF BRENHURST PRIMARY SCHOOL AT 7.35 AND TURN RIGHT BOUNDRY STREET TURN LEFT BACK HOME **DESTINATION:** BRENHURST PRIMARY SCHOOL AT 7.35 AND TURN RIGHT BOUNDRY STREET TURN LEFT BEDFORD STREET LAST DROP OFF IS BRAKPAN PRIMARY SCHOOL AT 7.45 AND DRIVE BACK HOME DROP OFF:BRAKPAN PRIMARY SCHOOL AFTERNOON : EDUCATION SERVICES IS SPECIFICALLY FOR THE CONVEYANCE OF LEARNERS, STUDENTS, PRE-SCHOOL CHILDREN AND SUPERVISORS BETWEEN PLACES OF RESIDENCE (THEIR) AND EDUCATION, INSTITUTIONS. TIME TABLES: THE SCHEDULES FOR THIS SERVICE IS AS FOLLOWS: DEPARTURE TIMES : BETWEEN 6:30 AND 7:45 AM RETURN TIMES : BETWEEN 2:30 AND 3:45 PM SERVICE CONDITION IMPOSED BY THE GAUTENG PROVINCIAL REGULATORY ENTITY : 1.THIS OPERTATING LICENCSE IS SUBJECT TO ALL RELEVANT PROVINSIONS OF NATIONAL LAND TRANSPORT ACT 05 OF 2009, THE NATIONAL LAND TRANSPORT REGULATIONS OF 2009 THE REGULATIONS F GAUTENG PUBLIC TRANSPORT REGULAORY ENTITY OF 2011 NATIONAL ROAD TRAFFIC ACT 93 OF 1996, REGULATIONS IN TERMS OF THE NATIONAL ROAD TRAFFIC ACT 93 OF 1996, REGULATIONS IN TERMS OF THE NATIONAL ROAD TRAFFIC ACT 93 OF 1996, REGULATIONS IN TERMS OF THE NATIONAL ROAD TRAFFIC ACT 93 OF 1996, REGULATIONS IN TERMS OF THE NATIONAL ROAD TRAFFIC ACT 93 OF 1996, REGULATIONS IN TERMS OF THE NATIONAL ROAD TRAFFIC ACT 93 OF 1996, REGULATIONS IN TERMS OF THE NATIONAL ROAD TRAFFIC ACT 93 OF 1996, REGULATIONS IN TERMS OF THE NATIONAL ROAD TRAFFIC ACT 93 OF 1996, REGULATIONS IN TERMS OF THE NATIONAL ROAD TRAFFIC ACT 93 OF 1996, REGULATIONS IN TERMS OF THE DISTINGUISHING MARK ISSUED WITH THE DATE OF ISSUE. 3.THE DISTINGUISHING MARK ISSUED WITH THE DATE OF ISSUE. 4. AVALID CERTIFICATE OF FITNESS COF MUST BE SUBMITTED TO THE BOARD ON ANNUAL BASIS, THAT IS ONE YEAR FROM THE DATE OF ISSUE. 4. THE OPERATOR IS ALSO ALLOWED TO TRANSPORT INDIVIDUALS OR GROUPS OF PASSENGER (LEARNER AND EDUCATORS) TO AND FROM THEIR EDUCATIONAL INSTITUTION ON UNSCHEDULED TRIPS THAT ARE CONCERNED EXCLUSIVELY WITH EDUCATION RELATED ACTIVITIES 5 THE HOLDER OF THIS OPERATING LICENCE MUST HAVE IN THER VEHICLE AT ALL INSTITUTION ACTIVITIES ACTIVITIES 5.THE HOLDER OF THIS OPERATING LICENCE MUST HAVE IN THEIR VEHICLE, AT ALL TIMES, A COMPLETED PASSENGER LIST REFLECTING THE NAME, CONTACT PERSON CONTACT NUMBER AND ADDRESS OF EACH PASSENGER 6.THE VEHICLE THAT WAS APPROVED FOR THE OPERATIONS SHALL NOT BE ALTERED WITHOUT THE THE GAUTENG PROVINCIAL REGULATORY ENTITY APPROVAL 7.THE AUTHORITY AND CONDITIONS CONTAINED HEREIN MAY BE REVIEWED AT ANY TIME NOTE :THESE CONDITIONS MUST BE DISPLAYED WITHIN THE VEHICLE AT ALL TIMES CHAPTED TYDE SERVICE CHARTER TYPE SERVICE NATIONAL ROUTE CODE: NATIONAL ROUTE CODE: BOARD ROUTE CODE: DESTINATION: TO POINTS WITH A COMMON DESTINATION WITHIN THE BOUNDRIES OF THE REPUBLIC OF SOUTH AFRICA AND BACK TO POINTS WITHIN THE PROVINCE OF GAUTENG ORIGN: FROM POINTS SITUATED WITHIN THE PROVINCE OF GAUTENG DESCRIPTION: TRIPS MUST BE BETWEEN POINTS SITUETED WITHIN THE PROVINCE OF GAUTENG TO POINTS WITH A COMMON DESTINATION WITHIN THE BOUNDRIES OF REPUBLIC OF SOUTH AFRICA AND TRANSPORTING THE SAME GROUP BACK TO THE GROUP BACK TO THE STARTING POINTS WITHIN THE PROVINCE OF GAUTENG TIME TABLES: PRE - ARRANGED TRIPS SERVICE CONDITIONS IMPOSED BY THE: 1.THIS OPERATING LICENSE IS SUBJECT TO ALL RELEVANT PROVISIONS OF THE NATIONAL LAND TRANSPORT ACT 05 OF 2009, THE NATIONAL LAND TRANSPORT RGULATIONS OF 2009 THE REGULATIONS OF GAUTENG PUBLIC TRANSPORT REGULATORY ENTITY OF2011, NATIONAL ROAD TRAFFIC ACT 93 OF 1996 REGUALTIONS IN TERMS OF THE NATIONAL ROAD TRAFFIC ACT 1996 AND ALL THE BY-LAWS RELEVANT TO THE LOCAL WITHIN THE APPLICANT AREA OF OPERATION 2.A VALID CERTIFICATE OF FIITNESS (COF MUST BE SUBMITTED TO THE GAUTENG PROVINCIAL REGULATORY ENTITY ON AN ANNUASL BASIS , THAT IS ONE YEAR FROM THE DATE OF ISSUE . DATE OF ISSUE DATE OF ISSUE . 3.THE VEHICLE THAT WAS APPROVED FOR THE OPERATIONS SHALL NOT BE ALTERED WITHOUT THE APPROVAL OF THE GAUTENG PROVINCIAL REGULATORY ENTITY 4.THE DISTINGUISHING MARK ISSUED WITH THE OPERATING LICENCE MUST BE DISPLAYED ON THEVEHICLE AT ALL TIMES IN THE MANNER PRESCRIBED 5.THIS SERVICE IS FOR THE CONVEYANCE OF GROUPS OF PASSENGERS ON PRE -ARRANGED TRIPS INCLUDING SPECIAL EVENTS WITH A CHAUFFER DRIVEN VEHICLE 6.A "SPECIAL EVENT" MEANS A CULTURAL ,MARRIAGE,FUNERALS ,RELIGIOUS,SPORTING (SUPPORTERS OR PARTICIPANTS),RECREATIONAL EVENT ,OR ANY ENTERTAINMENT,CONFERENCE,EXHIBITION OR SHOW ,WHICH IS TO OCCUR OR BE HELD ON A SPECIFIC DAY OR A NUMBER OF SPECIFIC CONSECUTIVE DAYS AT A

PREDETERMINED VENUE OR VENUES . 7.THE VEHICLE MUST BE MARKED IN THE PRESCRIBED MANNER 8.IN THE CASE OF A LONG DISTANCE SREVICE THE HOLDER MUST KEEP IN THE VEHICLE A COMPLETE PASSENGER LIST ASPRESCRIBED NAMELY ,NAME OF PASSENGER ,CONTACT PERSON CONTACT NUMBER AND ADDRESS 9.THE AUTHORITY AND CONDITION CONTAINED HEREIN MAY BE REVIEWED AT ANY TIME. NOTE:THESE CONDITIONS MUST BE DISPLAYED WITHIN THE VEHICLE OP.8389609. (2) MASONDO JM ID NO 6004055815084. (3) DISTRICT: JOHANNESBURG. POSTAL ADDRESS: 21779 MOTSOAI STREET, TSAKANE, TSAKANE, 1550. (4) NEW APPLICATION. (5) 1 X 14 PASSENGERS. (6) THE CONVEYANCE OF OTHER. (7) AUTHORITY: THE CONVEYANCE OF: EDUCATION SERVICE: NATIONAL ROUTE CODE: BOARD ROUTE CODE: DESTINATION: DESTINATION: ORIGIN: FROM NO 21779 EXT 11 MOTSOAI STREET AT 6.00 AM THEN TO 24778 SAME STREET THEN TO EXT 8 AT 21884, THEN TURN LEFT AT STOP SIGN THE FIRST CONER HOUSE COLLECT AT 21860 VUTASTREETTHEN FROM VUTA STREET STOP AT TJUNTIAN TO COLLECT AT 21910 ZAMASTREET AND AT 21990 ATZAMA STREET FROM THEN PROCEEDTURN LEFT AT MSHIPA STREET TO COLLECT AT 21614 AND RIGHT AT ZULU STREETTO COLLECT AT 21618 THEN PASS ROBOTS THEN 22618 AND 21894 TURN RIGHT THEN COLLECT AT 21899 GUMEDESTREET THEN APPROCH A BUILIDING AT YOUR LEFT HAND SIDE NDABEZITHA STREET TO COLLECT AT 3149 THEN TURN RIGHT AND THEN LEF THEN LEFT PASS ONE ROBOT TURN LEFT AT NZIMA STREET THEN TURN RIGHT AT THE STOP SIGN ANDCOLLECT AT 545GAMA STREET THEN PASS 3 HOUSES THEN COLLECT AT 565 GAMASTREET PROCEED PASSING 3 STOP SIGNS AND 2 ROBOTS AT THE T JUNCTION AT MY LEFT SIDE TURN AT GELESDALROAD THEN TURN LEFT ATPRINCEGEORGEAVETHE AT MY LEFT SIDE TURN AT GELESDALROAD THEN TURN LEFT ATPRINCEGEORGEAVETHE SCHOOL BRAKPAN PRIMRY SCHOOL SCHOOL BRAKPAN PRIMRY SCHOOL DROP OFF:BRAKPAN PRIMRY SCHOOL AFTERNOO:SAMEROUTE IN REVERSE DESCRIPTION: EDUCATION SERVICES IS SPECIFICALLY FOR THE CONVEYANCE OF LEARNERS, STUDENTS, PRE-SCHOOL CHILDREN AND SUPERVISORS BETWEEN PLACES OF RESIDENCE (THEIR) AND EDUCATION, INSTITUTIONS. TIME TABLES: THE SCHEDULES FOR THIS SERVICE IS AS FOLLOWS: DEPARTURE TIMES : BETWEEN 6000 AND 7:35 AM RETURN TIMES : BETWEEN 2:30 AND 3:45 PM SERVICE CONDITION IMPOSED BY THE GAUTENG PROVINCIAL REGULATORY ENTITY : 1.THIS OPERTATING LICENCSE IS SUBJECT TO ALL RELEVANT PROVINSIONS OF NATIONAL LAND TRANSPORT ACT 05 OF 2009, THE NATIONAL LAND TRANSPORT REGULATIONS OF 2009 THE REGULATIONS F GAUTENG PUBLIC TRANSPORT REGULAORY ENTITY OF 2011 NATIONAL ROAD TRAFFIC ACT 93 OF 1996, REGULATIONS IN TERMS OF THE NATIONAL ROAD TRAFFIC ACT, 1996 AND ALL THE BY-LAWS RELEVANT TO THE LOCAL AUTHORITIES WHERE THE OPERATOR OPERATES. 2.A VALID CERTIFICATE OF FITNESS COF MUST BE SUBMITTED TO THE BOARD ON ANNUAL BASIS, THAT IS ONE YEAR FROM THE DATE OF ISSUE. 3.THE DISTINGUISHING MARK ISSUED WITH THE OPERATING LICENCE MUST BE DESPLAYED ON THE VEHICLE AT ALL TIMES IN THE MANNER PRESCRIBED. 4.THE OPERATOR IS ALSO ALLOWED TO TRANSPORT INDIVIDUALS OR GROUPS OF PASSENGER (LEARNER AND EDUCATORS) TO AND FROM THEIR EDUCATIONAL INSTITUTION ON UNSCHEDULED TRIPS THAT ARE CONCERNED EXCLUSIVELY WITH EDUCATION RELATED ACTIVITIES 5. THE HOUDER OF THIS ODEPRATING LICENCE MUST BE AND THE DATE OF ALL AND DEPRATOR OPERATOR OPERATOR OPERATOR INDIVIDUALS OF GROUPS OF PASSENGER (LEARNER AND EDUCATORS) TO AND FROM THEIR EDUCATIONAL INSTITUTION ON UNSCHEDULED TRIPS THAT ARE CONCERNED EXCLUSIVELY WITH EDUCATION RELATED ACTIVITIES 5. THE HOUDER OF THIS OPERATING LICENCE MUST BE AND ALL AND THE DATE OF THE AND ALL AND THE DATE OF AND ALL AND ALL AND TRIPS THAT ARE CONCERNED EXCLUSIVELY WITH EDUCATION RELATED ACTIVITIES DROP OFF: BRAKPAN PRIMARY SCHOOL INSTITUTION ACTIVITIES ACTIVITIES 5.THE HOLDER OF THIS OPERATING LICENCE MUST HAVE IN THEIR VEHICLE, AT ALL TIMES, A COMPLETED PASSENGER LIST REFLECTING THE NAME, CONTACT PERSON CONTACT NUMBER AND ADDRESS OF EACH PASSENGER 6.THE VEHICLE THAT WAS APPROVED FOR THE OPERATIONS SHALL NOT BE ALTERED WITHOUT THE THE GAUTENG PROVINCIAL REGULATORY ENTITY APPROVAL 7.THE AUTHORITY AND CONDITIONS CONTAINED HEREIN MAY BE REVIEWED AT ANY TIME NOTE :THESE CONDITIONS MUST BE DISPLAYED WITHIN THE VEHICLE AT ALL TIMES CHAPTED TYDE SERVICE CHARTER TYPE SERVICE NATIONAL ROUTE SERVICE NATIONAL ROUTE CODE: BOARD ROUTE CODE: DESTINATION:TO POINTS WITH A COMMON DESTINATION WITHIN THE BOUNDRIES OF THE REPUBLIC OF SOUTH AFRICA AND BACK TO POINTS WITHIN THE PROVINCE OF GAUTENG ORIGN:FROM POINTS SITUATED WITHIN THE PROVINCE OF GAUTENG DESCRIPTION:TRIPS MUST BE BETWEEN POINTS SITUETED WITHIN THE PROVINCE OF GAUTENG TO POINTS WITH A COMMON DESTINATION WITHIN THE BOUNDRIES OF REPUBLIC OF SOUTH AFRICA AND TRANSPORTING THE SAME GROUP BACK TO THE GROUP BACK TO THE STARTING POINTS WITHIN THE PROVINCE OF GAUTENG TIME TABLES:PRE - ARRANGED TRIPS SERVICE CONDITIONS IMPOSED BY THE: 1.THIS OPERATING LICENSE IS SUBJECT TO ALL RELEVANT PROVISIONS OF THE NATIONAL LAND TRANSPORT ACT 05 OF 2009, THE NATIONAL LAND TRANSPORT RGULATIONS OF 2009 THE REGULATIONS OF GAUTENG PUBLIC TRANSPORT REGULATORY ENTITY OF2011, NATIONAL ROAD TRAFFIC ACT 93 OF 1996 REGUALTIONS IN TERMS OF THE NATIONAL ROAD TRAFFIC ACT 1996 AND ALL THE BY-LAWS RELEVANT TO THE LOCAL WITHIN THE APPLICANT AREA OF OPERATION 2.A VALID CERTIFICATE OF FIITNESS (COF MUST BE SUBMITTED TO THE GAUTENG NATIONAL ROUTE CODE:

PROVINCIAL REGULATORY ENTITY ON AN ANNUASL BASIS ,THAT IS ONE YEAR FROM THE DATE OF ISSUE . 3.THE VEHICLE THAT WAS APPROVED FOR THE OPERATIONS SHALL NOT BE ALTERED WITHOUT THE APPROVAL OF THE GAUTENG PROVINCIAL REGULATORY ENTITY 4.THE DISTINGUISHING MARK ISSUED WITH THE OPERATING LICENCE MUST BE DISPLAYED ON THEVEHICLE AT ALL TIMES IN THE MANNER PRESCRIBED 5.THIS SERVICE IS FOR THE CONVEYANCE OF GROUPS OF PASSENGERS ON PRE -ARRANGED TRIPS INCLUDING SPECIAL EVENTS WITH A CHAUFFER DRIVEN VEHICLE 6.A "SPECIAL EVENT" MEANS A CULTURAL ,MARRIAGE,FUNERALS ,RELIGIOUS,SPORTING (SUPPORTERS OR PARTICIPANTS),RECREATIONAL EVENT ,OR ANY ENTERTAINMENT,CONFERENCE,EXHIBITION OR SHOW ,WHICH IS TO OCCUR OR BE HELD ON A SPECIFIC DAY OR A NUMBER OF SPECIFIC CONSECUTIVE DAYS AT A PREDETERMINED VENUE OR VENUES . 7.THE VEHICLE MUST BE MARKED IN THE PRESCRIBED MANNER PROVINCIAL REGULATORY ENTITY ON AN ANNUASL BASIS , THAT IS ONE YEAR FROM THE 7.THE VEHICLE MUST BE MARKED IN THE PRESCRIBED MANNER 8.IN THE CASE OF A LONG DISTANCE SREVICE THE HOLDER MUST KEEP IN THE VEHICLE A COMPLETE PASSENGER LIST ASPRESCRIBED NAMELY ,NAME OF PASSENGER CONTACT PERSON CONTACT NUMBER AND ADDRESS 9.THE AUTHORITY AND CONDITION CONTAINED HEREIN MAY BE REVIEWED AT ANY TIME. NOTE:THESE CONDITIONS MUST BE DISPLAYED WITHIN THE VEHICLE OP.8389610. (2) NOLUDWE NM ID NO 7502275800082. (3) DISTRICT: JOHANNESBURG. POSTAL ADDRESS: 54 SUDWAL AVENUE, LEACHVILLE, EXTENTION, 1541. (4) NEW APPLICATION. (5) 1 X 12 PASSENGERS. (6) THE CONVEYANCE OF TAXI PASSENGERS. (7) AUTHORITY: THE CONVEYANCE OF:EDUCATION SERVICE: NATIONAL ROUTE CODE: BOARD ROUTE CODE: DESTINATION: ORIGIN:FROM 54 SUBJECT BOARD ROUTE CODE: DESTINATION: ORIGIN:FROM 54 SUDWALA AVENUE LEACHVILLE EXT 3 DRIVE JOIN SUDWALAAVENUE 1ST STOP SIGN TURN RIGHT JOIN BLODE STREET DRIVE RIGHT NO 5 SATAGOA STREET 1ST PICK UP TURN AROUND TO JOIN BLAYDE LEFT TURN DRIVE ANDTURN SHORT RIGHT NOS TURN AROUND TO JOIN BLAYDE LEFT TURN DRIVE ANDTURN SHORT LEFT SUDWALA ATV 45 SUDWALA AT NO45 TO PICK UP TURN AROUND SHORT LEFT JOIN SPITSKOP STREETAT NO 40 SPOTSKOP PICK UP TURN AROUND SHORT LEFT JOIN SUDWALA AVE IN STOP SIGN TURN LEFT JOIN BLAYDEAVE 148414 MAKE 4TH LOST PICK UP AND DRIVE VAT LEACRVILLE TURN LEFT JOIN BLAYDEAVE 148414 MAKE 4TH LOST PICK UP AND DRIVE VAT LEACRVILLE TURN LEFT JOIN ROAD FROM WATTEVILLE TO BRAKPAN MAIN ROAD TO BRAKPAN 1ST DROP OFF AT ANZAC SCHOOL AND DROP OFF AT COMMONDO SCHOOL DROP OFF AT BRAKPAN SCHOOL DROP OFF AT BCMANNOND SCHOOL , BRAKPAN SCHOOL AFTERNOON: SAME ROUTE IN REVERSE DESCRIPTION: EDUCATION SERVICES IS SPECIFICALLY FOR THE CONVEYANCE OF LEARNERS, STUDENTS, PRE-SCHOOL CHILDREN AND SUPERVISORS BETWEEN PLACES OF RESIDENCE (THEIR) AND EDUCATION, INSTITUTIONS. TIME TABLES: THE SCHEDULES FOR THIS SERVICE IS AS FOLLOWS: DEPARTURE TIMES : BETWEEN 6:30 AND 7:50 AM RETURN TIMES : BETWEEN 2:30 AND 3:45 PM SERVICE CONDITION IMPOSED BY THE GAUTEMG PROVINCIAL REGULATORY ENTITY : 1. THIS OPERTATING LICENCSE IS SUBJECT TO ALL RELEVANT PROVINSIONS OF NATIONAL LAND TRANSPORT ACT 05 OF 2009 , THE NATIONAL LAND TRANSPORT REGULATIONS OF 2009 THE REGULATIONS F GAUTEMG PUBLIC TRANSPORT REGULAORY ENTITY OF 2011 NATIONAL ROAD TRAFFIC ACT 93 OF 1996 , REGULATIONS IN TERMS 0F THE NATIONAL ROAD TRAFFIC ACT 1906 AND ALL THE BY-LAWS RELEVANT TO THE LOCAL AUTHORITIES WHERE THE OPERATOR OPERATES. 2. A VALID CERTIFICATE OF FITNESS COF MUST BE SUBMITTED TO THE BOARD ON ANNUAL BASIS ,THAT IS ONE YEAR FROM THE DATE OF ISSUE. 3. THE DISTINGUISHING MARK ISSUED WITH THE OPERATING LICENCE MUST BE DESPLAYED ON THE VEHICLE AT ALL TIMES IN THE MANNER PRESCRIBED. 4. THE OPERATOR IS ALSO ALLOWED TO TRANSPORT INDIVIDUALS OR GROUP ACTIVITIES ACTIVITIES 5. THE HOLDER OF THIS OPERATING LICENCE MUST HAVE IN THEIR VEHICLE, AT ALL TIMES, A COMPLETED PASSENGER LIST REFLECTING THE NAME, CONTACT PERSON CONTACT NUMBER AND ADDRESS OF EACH PASSENGER 6. THE VEHICLE THAT WAS APPROVED FOR THE OPERATIONS SHALL NOT BE ALTERED WITHOUT THE THE GAUTENG PROVINCIAL REGULATORY ENTITY APPROVAL 7. THE AUTHORITY AND CONDITIONS CONTAINED HEREIN MAY BE REVIEWED AT ANY TIME NOTE : THESE CONDITIONS MUST BE DISPLAYED WITHIN THE VEHICLE AT ALL TIMES CHADERED THE SEDUICE CHARTER TYPE SERVICE NATIONAL ROUTE CODE: NATIONAL ROUTE CODE: BOARD ROUTE CODE: DESTINATION:TO POINTS WITH A COMMON DESTINATION WITHIN THE BOUNDRIES OF THE REPUBLIC OF SOUTH AFRICA AND BACK TO POINTS WITHIN THE PROVINCE OF GAUTENG ORIGN:FROM POINTS SITUATED WITHIN THE PROVINCE OF GAUTENG DESCRIPTION:TRIPS MUST BE BETWEEN POINTS SITUETED WITHIN THE PROVINCE OF GAUTENG TO POINTS WITH A COMMON DESTINATION WITHIN THE BOUNDRIES OF REPUBLIC OF SOUTH AFRICA AND TRANSPORTING THE SAME GROUP BACK TO THE GROUP BACK TO THE STARTING POINTS WITHIN THE PROVINCE OF GAUTENG

TIME TABLES: PRE - ARRANGED TRIPS SERVICE CONDITIONS IMPOSED BY THE: 1.THIS OPERATING LICENSE IS SUBJECT TO ALL RELEVANT PROVISIONS OF THE NATIONAL LAND TRANSPORT ACT 05 OF 2009, THE NATIONAL LAND TRANSPORT RGULATIONS OF 2009 THE REGULATIONS OF GAUTENG PUBLIC TRANSPORT REGULATORY ENTITY OF2011, NATIONAL ROAD TRAFFIC ACT 93 OF 1996 REGUALTIONS IN TERMS OF THE NATIONAL ROAD TRAFFIC ACT 1996 AND ALL THE BY-LAWS RELEVANT TO THE LOCAL WITHIN THE APPLICANT AREA OF OPERATION 2.A VALID CERTIFICATE OF FIITNESS (COF MUST BE SUBMITTED TO THE GAUTENG PROVINCIAL REGULATORY ENTITY ON AN ANNUASL BASIS, THAT IS ONE YEAR FROM THE DATE OF ISSUE . 3. THE VEHICLE THAT WAS APPROVED FOR THE OPERATIONS SHALL NOT BE ALTERED WITHOUT THE APPROVAL OF THE GAUTENG PROVINCIAL REGULATORY ENTITY 4. THE DISTINGUISHING MARK ISSUED WITH THE OPERATING LICENCE MUST BE DISPLAYED ON THEVEHICLE AT ALL TIMES IN THE MANNER PRESCRIBED 5. THIS SERVICE IS FOR THE CONVEYANCE OF GROUPS OF PASSENGERS ON PRE -ARRANGED TRIPS INCLUDING SPECIAL EVENTS WITH A CHAUFFER DRIVEN VEHICLE 6.A "SPECIAL EVENT" MEANS A CULTURAL ,MARRIAGE,FUNERALS ,RELIGIOUS,SPORTING (SUPPORTERS OR PARTICIPANTS),RECREATIONAL EVENT ,OR ANY ENTERTAINMENT,CONFERENCE,EXHIBITION OR SHOW ,WHICH IS TO OCCUR OR BE HELD ON A SPECIFIC DAY OR A NUMBER OF SPECIFIC CONSECUTIVE DAYS AT A PREDETERMINED VENUE OR VENUES . 7. THE VEHICLE MUST BE MARKED IN THE PRESCRIBED MANNER 8. IN THE CASE OF A LONG DISTANCE SREVICE THE HOLDER MUST KEEP IN THE VEHICLE A COMPLETE PASSENGER LIST ASPRESCRIBED NAMELY ,NAME OF PASSENGER ,CONTACT PERSON CONTACT NUMBER AND ADDRESS 9. THE AUTHORITY AND CONDITION CONTAINED HEREIN MAY BE REVIEWED AT ANY TIME. NOTE:THESE CONDITIONS MUST BE DISPLAYED WITHIN THE VEHICLE DATE OF ISSUE OP.8389861. (2) WAYAHEAD TRAVEL AND TOURS ID NO 200714960223. DISTRICT: JOHANNESBURG. POSTAL ADDRESS: 5256 MOUNT ISA STR, EXT 4, LENASIA SOUTH, 2019. (4) NEW APPLICATION. (5) 1 X 13 PASSENGERS. (CONVEYANCE OF ORGANISED PARTIES. (7) AUTHORITY: THE CONVEYANCE :TOURIST SERVICE NATIONAL ROUTE CODE: BOARD ROUTE CODE: (3) (6) THE BOARD ROUTE CODE: DESTINATION: TO ALL TOURIST ATTRACTIONS WITHIN THE REPUBLIC OF SOUTH AFRICA. ORIGN: FROM POINTS WITHIN GAUTENG. DESCRIPTION: TOURIST AND THEIR PERSONAL EFFECTS FROM POINTS WITHIN GAUTENG DESCRIPTION: TOURIST AND THEIR PERSONAL EFFECTS FROM POINTS WITHIN GAUTENG TO TOURIST ATTRACTION WITHIN THE REPUBLIS OF SOUTH AFRICA AND RETURN. TIME TABLES: ON PRE-ARRANGED TRIPS. SERVICE CONDITIONS IMPOSED BY THE GAUTENG PROVINCIAL REGULATORY ENTITY: 1.THIS OPERATING LICENCE IS SUBJECT TO ALL RELEVENT PROVISIONS OF THE NATIONAL LAND TRANSPORT ACT 05 OF 2009, THE NATIONAL LAND TRANSPORT REGULATIONS OF 2009 THE REGULATIONS OF GAUTENG PUBLIC TRANSPORT REGULATORY ENTITY OF 2011, NATIONAL ROAD TRAFFIC ACT 93 OF 1996, REGULATIONS IN TERMS OF THE NATIONAL ROAD TRAFFIC ACT .1996 AND ALL THE BY-LAWS RELEVANT TO THE LOCAL AUTHORITIES WHERE THE OPERATOR OPERATES. 2.A VALID CERTIFICATE OF FITNESS (COF) MUST BE SUBMITTED TO THE GAUTENG PROVINCIAL REGULATORY ENTITY ON AN ANNUAL BASIS , THAT IS ONE YEAR FROM THE DATE OF ISSUE. 3.THE DISTINGUISHING MARK ISSUED WITH THE OPERATOR DATE OF ISSUE. 3. THE DISTINGUISHING MARK ISSUED WITH THE OPERATING LICENCE MUST BE DISPLAYED ON THE VEHICLE AT ALL TIMES IN THE MANNER PRESCRIBED. 4.NO DAILY SCHEDULED SERVICE OPERATING IN ACCORDANCE WITH A TIMETABLE WILL BE UNDERTAKEN BY THE HOLDER OF THIS OPERATING LICENCE IN TERMS OF THIS AUTHORITY FROM ANY POINT REFERRED TO IN THE SAID AUTHORITY TO ANY OTHER POINT REFERRED TO HEREIN. 5. THE SAME TOURIST SHALL EMBARKING NOT WITHSTANDING THAT THE POINT OF EMBARKING MAY DIFFER FROM THE POINT OF DISEMBARKING. 6. TOURIST TRAVEL AS A GROUP AND THE TOURIST .THE COMPRISING SUCH A GROUP SHALL EMBARK AND DISEMBARK AS A GROUP AT THE SAME POINT OF EMBARKING NOT WITHSTANDING THAT THE POINT OF EMBARKING MAY DIFFER FROM THE POINT OF DISEMBARKING DISEMBARKING. 7.WHEN TOURISTS ARE CONVEYED THE DRIVER OF THE VEHICLE TO WHICH THIS OPERATING LICENCE RELATES OR ANY OTHER PERSON ACCOMPANYING THE TOURISTS, FURNISHES SUCH TOURISTS WITH INFORMATION OR COMMENTS WITH REGARD TO ANY MATTER, SUCH A DRIVER OR ANY OTHER PERSON MUST BE REGISTERED AS A TOURIST GUIDE FOR THE RELEVANT GEOGRAPHICAL AREA IN WHICH THE CONVEYANCE TAKES PLACE OR BE REGISTERD AS A SPECIALIST TOUR GUIDE (SECTION 21 OF THE TOURISTM ACT) TOUR GUIDE APPROPRIATE TO THAT AREA OR RELEVANT MATTER. 8.IN THE CASE OF A VEHICLE TRANSPORTING LESS THAN NINE PASSENGERS THE DRIVER CAN ALSO ACT AS THE TOUR GUIDE PROVIDED THAT HE/SHE IS QUALIFIED TO DO SO DO SO. 9.THE VEHICLE THAT WAS APPROVED FOR THE OPERATIONS SHALL NOT BE ALTERED WITHOUT THE THE GAUTENG PROVINCIAL REGULATORY ENTITY APPROVAL . 10.THE AUTHORITY AND CONDITIONS CONTAINED HEREIN MAY BE REVIEWED AT ANY

NOTE: THESE CONDITIONS MUST BE DISPLAYED WITHIN THE VEHICLE ALL TIMES.

CHARTER TYPE SERVICE THE CONVEYANCE : CHARTER TYPE SERVICE NATIONAL ROUTE CODE: NATIONAL ROUTE CODE: NATIONAL ROUTE CODE: BOARD ROUTE CODE: DESTINATION:TO POINTS WITH A COMMON DESTINATION WITHIN THE BOUNDRIES OF THE REPUBLIC OF SOUTH AFRICA AND BACK TO POINTS WITHIN THE PROVINCE OF GAUTENG TO POINTS WITH A COMMON DESTINATION WITHIN THE BOUNDARIES OF THE REPUBLIC OF SOUTH AFRICA AND TRANSPORTING THE SAME GROUP BACK TO THE STARTING WITHIN THE PROVINCE OF GAUTENG. TIME TABLES:PRE-ARRANGED TRIPS SERVICE CONDITIONS IMPOSED BY THE: 1.THIS OPERATING LICENSE IS SUBJECT TO ALL RELEVANT PROVISIONS OF THE NATIONAL LAND TRANSPORT ACT 05 OF 2009, THE NATIONAL LAND TRANSPORT REGULATIONS OF 2009 THE REGULATIONS OF GAUTENG PUBLIC TRANSPORT REGULATORY ENTITY OF 2011 NATIONAL ROAD TRAFFIC ACT 93 OF 1996, REGULATIONS IN TERMS OF THE NATIONAL ROAD TRAFFIC ACT,1996 AND ALL THE BY-LAWS RELENT TO THE LOCAL WITHIN THE APPLICANTS AREA OF OPERATION. 2.A VALID CERTIFICATE OF FITNESS (COF) MUST BE SUBMITTED TO THE GAUTEN PROVINCIAL REGULATORY ENTITY ON AN ANNUAL BASIS THAT IS ONE YEAR FROM DATE ISSUE . ISSUE ISSUE . 3. THE VEHICLE THAT WAS APPROVED FOR THE OPERATIONS SHALL NOT BE ALTERED WITHOUT THE APPROVAL OF THE GAUTENG PROVINCIAL REGULATORY ENTITY 4. THE DISTINGUISHING MARK ISSUED WITH THE OPERATING LICENCE MUST BE DISPLAYED ON THE VEHICLE AT ALL TIMES IN THE MANNER PRESCRIBED. 5. THIS SERVICE IS FOR THE CONVEYANCE OF GROUPS OF PASSENGERS ON PRE-ARRANGED TRIPS INCLUDING SPECIAL EVENT WITH A CHAUFFER DRIVEN VEHICLE. PRE-ARRANGED TRIPS INCLUDING SPECIAL EVENT WITH A CHAUFFER DRIVEN VEHICLE. 6.A SPECIAL EVENT MEANS A CULTURAL ,MARRIAGE ,FUNERAL, RELIGIOUS, SPORTING (SUPPORTERS OR PARTICIPANTS) RECREATIONAL EVENT , OR ANY ENTERTAINMENT CONFERENCE , EXHIBITION OR SHOW ,WHICH IS AT A PREDETERMINED VENUE OR VENUES 7.THE VEHICLE MUST BE MARKED IN PRESCRIBED MANNER 8.IN THE CASE OF A LONG DISTANCE SERVICE THE HOLDER MUST KEEP IN THE VEHICLE A COMPLETE PASSENGER LIST AS PRESCRIBED,NAMELY,NAME OF PASSENGER , CONTACT PERSON CONTACT NUMBER AND ADDRESS. 9.THE AUTHORITY AND CONDITIONS CONTAINED HEREIN MAY BE REVIEWED AT ANY TIME NOTE:THESE CONDITIONS MUST BE DISPLAYED WITHIN THE VEHICLE AT ALL TIMES OP.8390199. (2) INGONYAMA BUS AND COACH CC ID NO 200810462123. (3) DISTRICT: JOHANNESBURG. POSTAL ADDRESS: 3 BABBITT AVENUE, DERSELEY PARK, SPRINGS, 1559. (4) NEW APPLICATION. (5) 1 X 56 PASSENGERS. (6) THE CONVEYANCE OF PERSONS ON A PARTICULAR BUS ROUTE. (7) AUTHORITY: GAUTENG - PORT ELIZABETH ROUTE ROUTE 1 SPRINGS ENGEN FILLING STATION -BUS ARRIVE FROM DEPOT ROUTE 2 PUTFONTEIN TOTAL FILLING STATION -EXIT STOP WITH LEFT TURN INTO SOUTH MAIN REEF ROAD (M46) SPRINGS -TURN RIGHT INTO PAUL KRUGER ROAD (R51) SPRINGS CONTINUE NORTH WITH PAUL KRUGER/PUTFONTEIN ROAD (R51) TOWARDS PUTFONTEIN CONTINUE WITH KINGSWAY ROAD (R51) INTO PUTFONTEIN -TURN LEFT INTO NEXT STOP (TOTAL FILLING STATION) PUTFONTEIN ROUTE 3 BOKSBURG TOTAL FILLING STATION -EXIT STOP WITH RIGHT TURN INTO KINGSWAY ROAD (R51) PUTFONTEIN -TURN RIGHT INTO PUTFONTEIN ROAD -TURN RIGHT WITH ON-RAMP ONTO N12 WEST FREEWAY -CONTINUE WEST ON N12 FREEWAY TOWARDS BOKSBURG -EXIT THE N12 FREEWAY WITH RIETFONTEIN (R21) OFF-RAMP BOKSBURG -TURN LEFT INTO RIETFONTEIN ROAD (R21) BOKSBURG -TURN LEFT ITO BENTLEY AVENUE BOKSBURG -TURN RIGHT INTO NEXT STOP (TOTAL FILLING STATION) BOKSBURG **ROUTE 4** PRETORIA CBD SASOL FILLING STATION -EXIT STOP WITH LEFT TURN INTO BENTLEY AVENUE BOKSBURG -TURN RIGHT INTO RIETFONTEIN ROAD (R21) BOKSBURG -CONTINUE NORTH WITH THE R21 FREEWAY TOWARDS PRETORIA -CONTINUE WITH NELSON MANDELA BLVD (R21) INTO PRETORIA -EXIT LEFT WITH ELANDSPOORT ROAD (M5) PRETORIA -CONTINUE NORTH WITH STEVE BIKO STREET "MEARS STREET" (M5) INTO PRETORIA CBD -TURN RIGHT INTO RISSIK STREET (M11) PRETORIA -TURN LEFT INTO NEXT STOP (SASOL FILLING STATION) PRETORIA

No. 36341 389

ROUTE 5 CALTEX STAR STOP MIDRAND (SOUTH BOUND) -EXIT STOP WITH RIGHT TURN INTO TROYE STREET (M5) PRETORIA -TURN RIGHT INTO JUSTICE MOHAMMED STREET "WALKER STREET" (M7) PRETORIA TURN LEFT INTO STEVE BIKO STREET "MEARS STREET" (M5) PRETORIA -CONTINUE SOUTH WITH ELANDSPOORT ROAD (R5) PRETORIA -CONTINUE SOUTH WITH CHRISTINA DE WIT AVENUE (M18) PRETORIA -TURN RIGHT INTO EEUFEES ROAD (M7) PRETORIA -TURN LEFT WITH ON-RAMP ONTO THE BEN SCHOEMAN FREEWAY (N14) PRETORIA CONTINUE SOUTH WITH THE BEN SCHOEMAN FREEWAY (N14) -CONTINUE SOUTH WITH THE N1 FREEWAY TOWARDS MIDRAND -CONTINUE SOUTH WITH THE N1 FREEWAY TOWARDS MIDRAND -EXIT THE N1 FREEWAY WITH MIDRAND/M17 OFF-RAMP INTO NEXT STOP (CALTEX STAR STOP) MIDRAND JOHANNESBURG BP FILLING STATION -EXIT STOP WITH ON-RAMP ONTO THE N1 SOUTH FREEWAY MIDRAND -CONTINUE SOUTH ON THE N1 FREEWAY (BEN SCHOEMAN HIGHWAY) TOWARDS JHB -CONTINUE SOUTH ON THE M1 FREEWAY (DE VILLIERS GRAAF MOTORWAY) INTO JHB -EXIT THE M1 FREEWAY WITH JAN SMUTS AVENUE (M27) OFF-RAMP JOHANNESBURG -TURN LEFT INTO EMPIRE ROAD (M17) JOHANNESBURG -TURN RIGHT INTO NEXT STOP (BP FILLING STATION) ROUTE 7 JOHANNESBURG CALTEX FILLING VEREENIGING STATION -EXIT STOP WITH LEFT TURN INTO EMPIRE ROAD (M17) JHB -TURN RIGHT WITH ON-RAMP ONTO THE M1 SOUTH FREEWAY (DE VILLIERS GRAAF MOTORWAY) JOHANNESBURG -CONTINUE SOUTH WITH THE M1 FREEWAY (DE VILLIERS GRAAF MOTORWAY) JOHANNESBURG -CONTINUE SOUTH WITH THE HIT FREEMAL (DE VILLETAN) ON THE MOTORWAY) JOHANNESBURG -CONTINUE EAST ON THE M2 FREEWAY JOHANNESBURG -EXIT WITH THE HEIDELBERG ROAD/M31 SOUTH OFF-RAMP JHB -EXIT WITH THE HEIDELBERG ROAD/M31 SOUTH OFF-RAMP JHB -CONTINUE SOUTH WITH HEIDELBERG ROAD (M31) JOHANNESBURG -EXIT WITH THE SOUTH RAND ROAD (M38) OFF-RAMP JOHANNESBURG -CONTINUE WEST WITH SOUTH RAND ROAD (M38) JOHANNESBURG -TURN LEFT ONTO THE SYBRAND VAN NIEKERK FREEWAY (R59 JHB -CONTINUE SOUTH WITH THE R59 TOWARDS VEREENIGING -EXIT THE R59 FREEWAY WITH VOORTREKKER STREET/R82 OFF-RAMP VEREENIGING -CONTINUE SOUTH WITH VOORTREKKER STREET(R82) INTO VEREENIGING -TURN RIGHT INTO DE VILLIERS AVENUE VEREENIGING -TURN LEFT INTO LESLIE STREET VEREENIGING -TURN LEFT INTO SERVICE LANE TOWARDS VOORTTREKKER STREET VEREENIGING -CONTINUE INTO NEXT STOP (CALTEX FILLING STATION) VEREENIGING **ROUTE 8** SASOLBURG SHELL FILLING STATION -EXIT STOP LEFT TURN INTO RHODES AVENUE VEREENIGING -TURN RIGHT INTO VOORTREKKER STREET (R82) -CONTINUE SOUTH WITH VOORTREKKER STREET (R VEREENIGING (R82) THROUGH VEREENIGING -CONTINUE WITH BARRAGE ROAD (42) TOWARDS THE **R59 FREEWAY** -ENTER WITH ON-RAMP ONTO THE SYBRAND VAN NIEKERK FREEWAY (R59) -CONTINUE SOUTH WITH THE SYBRAND VAN NIEKERK FREEWAY (R59) TOWARDS SASOLBURG -TURN LEFT ONTO DF MALAN ROAD SASOLBURG -TURN LEFT INTO HF VERWOERD ROAD SASOLBURG -TURN LEFT INTO NEXT STOP (SHELL FILLING STATION) SASOLBURG ROUTE 9 -EXIT STOP WITH RIGHT INTO HF VERWOERD ROAD SASOLBURG -TURN RIGHT INTO DF MALAN ROAD SASOLBURG -TURN LEFT ONTO THE R59 NATIONAL ROAD SASOLBURG -CONTINUE SOUTH WITH THE R59 NATIONAL ROAD TOWARDS N1 FREEWAY ENGEN 1 STOP -CONTINUE SOUTH WITH THE RS9 NATIONAL ROAD TOWARDS THE N1 KROONVAAL FREEWAYY -TURN LEFT WITH ON-RAMP ONTO THE N1 KROONVAAL FREEWAY -CONTINUE SOUTH WITH THE N1 FREEWAY TOWARDS KROONSTAD -EXIT N1 FREEWAY WITH OFF-RAMP INTO NEXT STOP (ENGEN 1 STOP) ROUTE 10 KROONST KROONSTAD SHELL ULTRA

CITY -EXIT STOP WITH ON-RAMP ONTO N1 SOUTH FREEWAY -CONTINUE SOUTH WITH THE N1 FREEWAY TOWARDS KROONSTAD -EXIT THE N1 FREEWAY WITH THE R34 ROAD OFF-RAMP -CONTINUE STRAIGHT INTO NEXT STOP (SHELL ULTRA CITY) KROONSTAD ROUTE 11 VENTERSBURG TOTAL PETROPORT -EXIT STOP WITH LEFT TURN INTO THE R34 ROAD -TURN LEFT WITH ON-RAMP ONTO N1 SOUTH FREEWAY -CONTINUE SOUTH WITH THE N1 FREEWAY TOWARDS VENTERSBURG -CONTINUE SOUTH WITH THE NATIONAL ROAD TOWARDS VENTERSBURG -TURN RIGHT INTO VOORTREKKER STREET VENTERSBURG -TURN RIGHT INTO NEXT STOP (TOTAL PETROPORT) VENTERSBURG POUTE 12 ROUTE 12 WINBURG CALTEX FILLING STATION -EXIT STOP WITH LEFT TURN INTO VOORTREKKER STREET VENTERSBURG -TURN RIGHT ONTO THE N1 NATIONAL ROAD VENTERSBURG -CONTINUE SOUTH WITH THE N1 NATIONAL ROAD TOWARDS WINBURG -EXIT THE N1 NATIONAL ROAD WITH THE WINBURG/N5 OFF-RAMP -TURN LEFT INTO THE N5 EAST ROAD -TURN RIGHT INTO THE R5 EAST ROAD -TURN RIGHT INTO THE R709 ROAD WINBURG -CONTINUE WITH DE VILLIERS STREET (R709) INTO WINBU -TURN RIGHT INTO VOORTREKKER STREET (R709) WINBURG -TURN RIGHT INTO NEXT STOP (CALTEX FILLING STATION) INTO WINBURG WINBURG ROUTE 13 N1 FREEWAY SHELL ULTRA CITY -EXIT STOP WITH RIGHT TURN INTO VOORTREKKER STREET (R709) WINBURG -CONTINUE SOUTH WITH THE R709 ROAD TOWARDS THE N1 NATIONAL ROA WINBURG -ENTER WITH ON-RAMP ONTO THE N1 SOUTH NATIONAL ROAD -CONTINUE SOUTH WITH THE N1 NATIONAL ROAD TOWARDS BLOEMFONTEIN -CONTINUE SOUTH WITH THE N1 FREEWAY TOWARDS BLOEMFONTEIN -EXIT THE N1 FREEWAY WITH THE EEUFEES ROAD/R700 OFF-RAMP BLOEMFONTEIN -DRIVE STRAIGHT INTO NEXT STOP (SHELL ULTRA CITY) BLOEMFONTEIN BLOEMFONTEIN SHELL FILLING ROUTE 14 CBD STATION -EXIT STOP WITH TURN INTO EEUFEES ROAD (R700) BLOEMFONTEIN -CONTINUE SOUTH WITH EEUFEES ROAD (R700) INTO BLOEMFONTEIN -CONTINUE SOUTH WITH MILNER ROAD (R700) BLOEMFONTEIN -CONTINUE SOUTH WITH ALIWAL STREET (R700) BLOEMFONTEIN -TURN LEFT INTO ALEXANDRA AVENUE BLOEMFONTEIN -CONTINUE EAST WITH ALEXANDRA AVENUE (N8) THROUGH BLOEMFONTEIN -TURN LEFT ONTO INTO NEXT STOP (SHELL FILLING STATION) BLOEMFONTEIN ROUTE 15 REDDERSBURG CALTEX FILLING STATION -EXIT STOP STRAIGHT INTO MCGREGOR STREET (M16) BLOEMFONTEIN -CONTINUE SOUTH WITH MCGREGOR STREET (M16) THROUGH BLOMFONTEIN BLOMFONTEIN -TURN RIGHT INTO FORT STREET BLOEMFONTEIN -TURN LEFT INTO HARVEY ROAD (M13) BLOEMFONTEIN -TURN LEFT INTO CHURCH STREET (M30) BLOEMFONTEIN -CONTINUE SOUTH WITH CHURCH STREET (M30) TOWARDS THE N6 NATIONAL ROAD -CONTINUE SOUTH WITH THE N6 NATIONAL ROAD TOWARDS DEDDODUDO REDDERSBURG -CONTINUE SOUTH WITH VAN RIEBEECK STREET (N6) INTO REDDERSBURG -TURN RIGHT INTO NEXT STOP (CALTEX) FILLING STATION) REDDERSBURG ROUTE 16 SMITHFIELD CALTEX FILLING STATION -EXIT STOP WITH TURN INTO VAN RIEBEECK STREET (N6) REDDERSBURG REDDERSBURG -CONTINUE SOUTH WITH THE N6 NATIONAL ROAD TOWARDS SMITHFIELD

-CONTINUE WITH VOORTREKKER STREET (N6) INTO SMITHFIELD -TURN RIGHT INTO NEXT STOP (CALTEX FILLING STATION) SMITHFIELD ROUTE 17 ROUXVILLE TOTAL FILLING STATION -EXIT STOP WITH TURN INTO VOORTREKKER STREET (N6) SMITHFIELD -TURN LEFT INTO PRESIDENT HOFFMAN STREET (N6) SMITHFIELD -CONTINUE SOUTH WITH THE N6 NATIONAL ROAD THROUGH SMITHFIELD -CONTINUE SOUTH WITH TH N6 NATIONAL ROAD TOWARDS ROUXVILLE -CONTINUE WITH VOORTREKKER STREET (N6) INTO ROUXY -TURN LEFT INTO NEXT STOP (TOTAL FILLING STATION) INTO ROUXVILLE ROUXVILLE ROUTE 18 SHELL FILLING ALIWAL NORTH STATION -EXIT STOP WITH LEFT TURN INTO VOORTREKKER STREET (N6) ROUXVILLE -CONTINUE WITH VOORTREKKER STREET (N6) THROUGH ROUXVILLE -CONTINUE SOUTH WITH THE N6 NATIONAL ROAD TOWARDS ALIWAL NORTH -CONTINUE WITH BARKLEY STREET (N6) INTO ALIWAL NORTH -TURN LEFT INTO NEXT STOP (SHELL FILLING STATION) ALIWAL NORTH ROUTE 19 JAMESTOWN ENGEN FILLING STATION -EXIT STOP WITH LEFT TURN INTO BARKLEY STREET (N6) ALIWAL NORTH -TURN RIGHT INTO SOMERSET STREET (N6) ALIWAL NORTH -CONTINUE SOUTH WITH SOMERSET STREET (N6) THROUGH ALIWAL NORTH -CONTINUE SOUTH WITH THE N6 NATIONAL ROAD TOWARDS JAMESTOWN CONTINUE WITH THE N6 NATIONAL ROAD INTO JAMESTOWN -TURN LEFT INTO NEXT STOP (ENGEN FILLING STATION) JAMESTOWN ROUTE 20 OUEENSTOWN SASOL FILLING STATION -EXIT STOP WITH LEFTTURN INTO THE N6 NATIONAL ROAD JAMESTOWN -CONTINUE WITH THE N6 NATIONAL ROAD THROUGH JAMESTOWN -CONTINUE WITH THE NO NATIONAL KOAD THROUGH JAMESTOWN -CONTINUE SOUTH WITH THE NO NATIONAL TOWARDS QUEENSTOWNS -CONTINUE SOUTH WITH CATHCART STREET (NO) THROUGH QUEENSTOWN -TURN RIGHT INTO NEXT STOP (SASOL FILLING STATION) QUEENSTOWN SHELL FILLING ROUTE 21 CATHCART STATION -EXIT STOP WITH RIGHT TURN INTO CATHCART STREET (N6) QUEENSTOWN -CONTINUE SOUTH WITH THE N6 NATIONAL ROAD TOWARDS CATHCART -CONTINUE WITH ROBINSON STREET (N6) THROUGH CATHCART -TURN RIGHT INTO NEXT STOP (SHELL FILLING STATION) CATHCART ROUTE 22 STUTTERHEIM SHELL FILLING STATION EXIT STOP WITH RIGHT TURN INTO ROBINSON STREET (N6) CATHCART CONTINUE SOUTH WITH THE N6 NATIONAL ROAD TOWARDS STUTTERHEIM -CONTINUE WITH MACLEAN STREET (N6) THROUGH STUTTERHEIM TURN LEFT INTO NEXT STOP (SHELL FILLING STATION) STUTTERHEIM TOTAL FILLING ROUTE 23 EAST LONDON STATION -EXIT STOP WITH LEFT TURN INTO MACLEAN STREET (N6) STUTTERHEIM -CONTINUE SOUTH WITH THE N6 NATIONAL ROAD TOWARDS EAST LONDON -EXIT THE N6 NATIONAL ROAD WITH ON-RAMP ONTO THE N2 -CONTINUE WEST WITH THE N2 FREEWAY EAST LONDON -EXIT THE N2 FREEWAY WITH MEADOW ROAD OFF-RAMP EAST LONDON -TURN LEFT INTO MEADOW ROAD EAST LONDON -TURN RIGHT INTO WESTERN AVENUE EAST LONDON

-TURN LEFT INTO DEVEREUX AVENUE EAST LONDON -TURN LEFT INTO NEXT STOP (TOTAL FILLING STATION) EAST LONDON ROUTE 24 KING WILLIAMS ENGEN 1 STOP TOWN -EXIT STOP WITH LEFT TURN INTO DEVEREUX STREET EAST LONDON -TURN LEFT INTO BALFOUR ROAD EAST LONDON -TURN LEFT INTO BELL ROAD EAST LONDON -TURN LEFT INTO BELL ROAD EAST LONDON -TURN RIGHT INTO WESTERN AVENUE EAST LONDON -TURN LEFT INTO MEADOW ROAD EAST LONDON -TURN RIGHT WITH ON-RAMP ONTO THE N2 WEST FREEWAY -CONTINUE WEST WITH THE N2 FREEWAY TOWARDS KING WILLIAMS TOWN -CONTINUE WITH ALEXANDRA ROAD (N2) THROUGH KING WILLIAMS TOWN -TURN LEFT INTO CATHCART STREET (N6) KING WILLIAM'S TOWN -TURN RIGHT INTO NEXT STOP (ENGEN 1 STOP) KING WILLIAM;S TOWN ROUTE 25 PEDDIE ENGEN FILLING STATION -EXIT STOP WITH RIGHT TURN INTO CATHCART STREET N2 KING WILLIAM'S TOWN -CONTINUE WEST WITH THE N2 NATIONAL ROAD TOWARDS PEDDIE -TURN_RIGHT INTO NEXT STOP (ENGEN FILLING STATION) PEDDIE ROUTE 26 GRAHAMSTOWN TOTAL FILLING STATION -EXIT STOP WITH RIGHT TURN INTO THE N2 NATIONAL ROAD PEDDIE -CONTINUE WEST WITH THE N2 NATIONAL ROAD TOWARDS GRAHAMSTOWM -EXIT THE N2 NATIONAL ROAD WITH GEORGE STREET OFF-RAMP GRAHAMSTOWN -CONTINUE WITH GEORGE STREET INTO GRAHAMSTOWN -TURN RIGHT INTO BEAUFORT STREET GRAHAMSTOWN -TURN LEFT INTO NEXT STOP (TOTAL FILLING STATION) GRAHAMSTOWN ROUTE 27 UITENHAGE ENGEN FILLING STATION -EXIT STOP WITH SERVICE LANE TOWARDS LINK STREET GRAHAMSTOWN -TURN RIGHT INTO LINK STREET GRAHAMSTOWN -TURN RIGHT INTO PARADICE ROW GRAHAMSTOWN -TURN RIGHT BEAUFORT STREET GRAHAMSTOWN -CONTINUE WITH BEAUFORT STREET THROUGH GRAHAMSTOWN TOWARDS THE N2 -TURN RIGHT ONTO THE N2 WESI NATIONAL ROAD GRAHAMSTOWN -CONTINUE WEST WITH THE N2 NATIONAL ROAD TOWARDS PORT ELIZABETH -EXIT THE N2 FREEWAY WITH SI GEORGES STREET (R335) OFF-RAMP -TURN RIGHT INTO ST GEORGES STREET (R335) -CONTINUE NORTH WITH ST GEORGES STREET (335) THROUGH MOTHERWELLL -TURN LEFT INTO DANIEL PIENAAR STREET (334) MOTHERWELL -CONTINUE WEST WITH DANIEL PIENAAR STREET (R334) TOWARDS UITENHAGE -CONTINUE WITH THOM STREET (R334) INTO UITENHAGE -TURN LEFT INTO GRAAFF-REINET ROAD UITENHAGE -TURN LEFT INTO GRAAFF-REINET ROAD UITENHAGE -TURN LEFT INTO NEXT STOP (ENGEN FILLING STATION) UITENHAGE ROUTE 28 KWADWEST TOTAL TOTAL FILLING STATION -EXIT STOP WITH LEFT TURN INTO GRAAFF-REINET ROAD UITENHAGE -TURN LEFT INTO CALEDON STREET (R367) UITENHAGE -CONTINUE EAST WITH CALEDON STREET (R367) THROUGH UTTENHAGE -CONTINUE WITH UNION AVENUE TOWARDS DESPATCH -TURN RIGHT WITH ON-RAMP ONTO TOFILE STRAAT (R75 -CONTINUE SOUTH WITH TOFILE STREET (R75) TOWARDS (R75) KWADWESI -TURN RIGHT INTO MKHWENKHWE STREET KWADWESI -TURN RIGHT INTO NEXT STOP (TOTAL FILLING STATION) KWADWESI ROUTE 29 PORT ELIZABETH SASOL FILLING STATION

No. 36341 393

-EXIT STOP WITH LEFT TURN INTO MKHWENKHWE STREET -TURN RIGHT INTO TOFILE STREET (R75) KWADWESI -CONTINUE SOUTH WITH TOFILE STREET (R75) KWADWESI -EXIT TOFILE STREET (R57) WITH ON-RAMP ONTO THE WEST FREEWAY PORT ELIZABETH -CONTINUE WEST WITH THE N2 FREEWAY PORT ELIZABETH -EXIT THE N2 FREEWAY WITH DISA AVENUE (M12) OFF-RAMP DODT FLIZABETH PORT ELIZABETH -TURN LEFT INTO DISA AVENUE PORT ELIZABETH -TURN LEFT INTO NEXT STOP (SASOL FILLING STATION) PORT ELIZABETH PORT ELIZABETH - GAUTENG ROUTE PORT ELIZABETH SASOL FILLING ROUTE 1 STATION -BUS ARRIVE FROM DEPOT ROUTE 2 KWADWESI TOTAL FILLING STATION -EXIT STOP WITH LEFT TURN INTO WILLIAM STREET PORT ELIZABETH -TURN RIGHT INTO DISA AVENUE (M12) PORT ELIZABETH -TURN RIGHT WITH ON-RAMP ONTO THE N2 EAST FREEWAY PORT ELIZABETH -EXIT THE N2 EAST FREEWAY WITH TOFILE STREET (R75) OFF-RAMP -CONTINUE NORTH WITH TOFILE STREET (R75) TOWARDS KWADWESI -TURN LEFT INTO MKHWENKHWE STREET KWADWESI -TURN RIGHT INTO NEXT STOP (TOTAL FILLING STATION)KWADWESI ROUTE 3 UITENHAG ENGEN FILLING UTTENHAGE STATION -EXIT STOP WITH LEFT TURN INTO MKHWENKHWE STREET KWADWESI -TURN LEFT INTO TOFILE STREET (R75) KWADWESI -CONTINUE NORTH WITH TOFILE STREET (R75) TOWARDS UITENHAGE -EXIT TOFILE STREET (R75) WITH UNION AVENUE (R367) OFF-RAMP -TURN LEFT INTO UNION AVENUE (R367) -CONTINUE WEST WITH UNION AVENUE (R367) TOWARDS UITENHAGE -CONTINUE WEST WITH CALEDON STREET (R367) THROUGH UITENHAGE -TURN RIGHT INTO GRAAFF-REINETE ROAD UITENHAGE -TURN RIGHT INTO PENFORD AVENUE UITENHAGE -TURN LEFT INTO RUDMAN STREET UITENHAGE -TURN LEFT INTO GIBSON STREET UITENHGE -TURN LEFT INTO GRAAFF-REINETE ROAD UITENHAGE -TURN LEFT INTO NEXT STOP (ENGEN FILLING STATION) UITENHAGE **ROUTE 4** GRAHAMSTOWN TOTAL FILLING STATION -EXIT STOP WITH LEFT TURN INTO GRAAFF-REINETE ROAD UITENHAGE TURN RIGHT INTO HIGH STREET UITENHAGE -TURN RIGHT INTO PARK AVENUE UITENHAGE -TURN RIGHT INTO MOSEL ROAD UITENHAGE -TURN RIGHT INTO GRAAFF-REINETE ROAD UITENHAGE -TURN RIGHT INTO THOM STREET (R334) UITENHAGE -CONTINUE FAST WITH DANIEL DIENAAB CTREET (R3 -CONTINUE EAST WITH DANIEL PIENAAR STREET (R334) TOWARDS MOTHERWELL -TURN RIGHT INTO ST GEORGES STREET (R335) MOTHERWELL -CONTINUE SOUTH WITH ST GEORGES STREET(R335) TOWARDS THE N2 FREEWAY -TURN LEFT WITH ON-RAMP ONTO THE N2 EAST FREEWAY -CONTINUE EAST WITH THE N2 NATIONAL ROAD TOWARDS GRAHAMSTOWN -EXIT THE N2 NATIONAL ROAD WITH BEAUFORT STREET OFF-RAMP GRAHAMSTOWN -CONTINUE WITH BEAUFORT STREET THROUGH GRAHAMSTOWN -TURN LEFT INTO NEXT STOP (TOTAL FILLING STATION) GRAHAMSTOWN ROUTE 5 PEDDIE ENGEN FILLING STATION -EXIT STOP WITH SERVICE LANE TOWARDS LINK STREET GRAHAMSTOWN GRAHAMSTOWN -TURN RIGHT INTO LINK STREET GRAHAMSTOWN -TURN RIGHT INTO PARADISE ROW GRAHAMSTOWN -TURN RIGHT INTO BEAUFORT STREET GRAHAMSTOWN -TURN LEFT INTO GEORGE STREET GRAHAMSTOWN

-CONTINUE WITH GEORGE STREET THROUGH GRAHAMSTOWN TOWARDS THE N2 -TURN LEFT WITH ON-RAMP ONTO THE N2 EAST NATIONAL -CONTINUE EAST WITH THE N2 NATIONAL ROAD TOWARDS PEDDIE -TUN LEFT INTO NEXT STOP (ENGEN FILLING STATION) PEDDIE ROUTE 6 KING WILLIAM'S ENGEN 1 STOP TOWN -EXIT STOP WITH LEFT TURN ONTO THE EAST NATIONAL ROAD PEDDIE -CONTINUE EAST WITH THE N2 NATIONAL ROAD TOWARDS KING WILLIAM'S TOWN -CONTINUE WITH CATHCART STREET (N2) INTO KING WILLIAM'S TOWN TURN LEFT INTO STOP (ENGEN 1 STOP) KING WILLIAM'S TOWN ROUTE 7 EAST LONDON TOTAL FILLING STATION -EXIT STOP WITH LEFT TURN INTO CATHCART STREET (N2) KING WILLIAM'S TOWN -CONTINUE WITH CATHCART STREET (N2) THROUGH KING WILLIAM'S TOWN -TURN RIGHT INTO ALEXANDRA ROAD (N2) KING WILLIAM'S TOWN -CONTINUE EAST WITH THE N2 FREEWAY TOWARDS EAST LONDON -EXIT THE N2 FREEWAY WITH WESTERN AVENUE OFF-RAMP EAST LONDON -TURN RIGHT INTO WESTERN AVENUE EAST LONDON -CONTINUE SOUTH WITH WESTERN AVENUE INTO EAST LONDON -TURN LEFT INTO DEVEREUX STREET EAST LONDON -TURN LEFT INTO NEXT STOP (TOTAL FILLING STATION) EAST LONDON **ROUTE 8** STUTTERHEIM SHELL FILLING STATION -EXIT STOP WITH LEFT TURN INTO DEVEAUX STREET EAST LONDON -TURN LEFT INTO BALFOUR ROAD EAST LONDON -TURN LEFT INTO BELL ROAD EAST LONDON -TURN RIGHT INTO WESTERN AVENUE EAST LONDON -CONTINUE NORTH WITH WESTERN AVENUE TOWARDS THE N2 FREEWAY EAST LONDON TURN RIGHT WITH ON-RAMP ONTO THE N2 EAST FREEWAY EAST LONDON -CONTINUE EAST WITH THE N2 FREEWAY EAST LONDON -EXIT THE N2 FREEWAY WITH THE N6 NATIONAL ROAD OFF-RAMP EAST LONDON -EXIT STOP WITH LEFT TURN INTO DEVEREUX STREET EAST LONDON EAST LONDON -TURN LEFT INTO BALFOUR ROAD EAST LONDON -TURN LEFT INTO BELL ROAD EAST LONDON -TURN RIGHT INTO WESTERN AVENUE EAST LONDON -CONTINUE NORTH WITH WESTERN AVENUE TOWARDS THE N2 FREEWAY EAST LONDON -TURN RIGHT WITH ON-RAMP ONTO THE N2 EAST FREEWAY EAST LONDON -EXIT THE N2 FREEWAY WITH THE N6 NATIONAL ROAD OFF-RAMP EAST LONDON -TURN LEFT ONTO N6 NATIONAL ROAD EAST LONDON -CONTINUE NORTH WITHN6 NATIONAL ROAD TOWARDS STUTTERHEIM STUTTERHEIM -CONTINUE NORTH WITH MACLEAN STREET (N6) INTO STUTTERHEIM -TURN RIGHT INTO NEXT STOP (SHELL FILLING STATION) STUTTERHEIM ROUTE 9 CATHCART SHELL FILLING STATION -EXIT STOP WITH RIGHT TURN INTO MACLEAN STREET (N6) STUTTERHEIM -CONTINUE NORTH WITH MACLEAN STREET (N6) STUTTERHEIM -CONTINUE NORTH WITH THE N6 NATIONAL ROAD TOWARDS CATHCART -CONTINUE WITH ROBINSON STREET (N6) INTO QUEENSTOWN -TURN LEFT INTO NEXT STOP (SHELL FILLING STATION) CATHCART

No. 36341 395

ROUTE 10 QUEENSTOWN SASOL FILLING STATION -EXIT STO WITH LEFT TURN INTO ROBINSON STREET (N6) CATHCART CONTINUE NORTH WITH THE N6 NATIONAL ROAD TOWARDS QUEENSTOWN CONTINUE WITH CATHCART STREET (N6) INTO QUEENSTOWN -TURN LEFT INTO NEXT STOP (SASOL FILLING STATION) QUEENSTOWN ROUTE 11 JAMESTOWN ENGEN FILLING STATION -EXIT STOP WITH LEFT TURN INTO CATHCART STREET (N6) QUEENSTOWN CONTINUE NORTH WITH THE N6 NATIONAL ROAD TOWARDS JAMESTOWN -CONTINUE WITH THE N6 NATIONAL ROAD INTO JAMESTOWN -TURN RIGHT INTO NEXT STOP (ENGEN FILLING STATION) JAMESTOWN ALIWAL NORTH SHELL FILLING ROUTE 12 STATION -EXIT STOP WITH RIGHT TURN INTO THE N6 NATIONAL ROAD JAMESTOWN -CONTINUE NORTH WITH THE N6 NATIONAL ROAD TOWARDS ALIWAL NORTH -CONTINUE NORTH WITH SOMERSET STREET (N6) INTO ALIWAL NORTH -TURN LEFT INTO BARKLEY STREET ALIWAL NORTH -TURN RIGHT INTO NEXT STOP (SHELL FILLING STATION) ALIWAL NORTH DOUBL 13 ROUTE 13 ROUXVILLE TOTAL FILLING STATION -EXIT STOP WITH RIGHT INTO QUEENS TERRACE ALIWAL NORTH -TURN RIGHT INTO BARKLEY STREET ALIWAL NORTH -CONTINUE NORTH WITH THE N6 NATIONAL ROAD TOWARDS ROUXILLE -CONTINUE WITH VOORTREKKER STREET (N6)INTO ROUXVILLE -TURN RIGHT INTO NEXT STOP (TOTAL FILLING STATION) ROUXVILLE ROUTE 14 SMITHFIELD CALTEX FILLING STATION -EXIT STOP WITH RIGHT INTO VOORTREKKER STREET (N6) ROUXVILLE -CONTINUE NORTH WITH THE N6 NATIONAL ROAD TOWARDS SMITHFIELD -CONTINUE WITH RASCHER STREET (N6) INTO SMITHFIELD -TURN RIGHT INTO NEXT STOP (CALTEX FILLING STATION SMITHFIELD CALTEX FILLING ROUTE 15 REDDERSBURG STATION -EXIT STOP WITH LEFT TURN INTO RASCHER STREET SMITHFIELD -TURN LEFT INTO VOORTREKKER STREET (6) SMITHFIELD -CONTINUE NORTH WITH THE N6 NATIONAL ROAD TOWARDS REDDERSBURG -CONTINUE WITH VAN RIEBEECK STREET (N6) INTO REDDERSBURG -TURN LEFT INTO NEXT STOP (CALTEX FILLING STATION) REDDERSBURG ROUTE 16 BLOEMFONTEIN SHELL FILLING STATION -EXIT STOP WITH LEFT TURN ONTO VAN RIEBECK STREET (N6) REDDERSBURG CONTINUE NORTH WITH THE N6 NATIONAL ROAD TOWARDS BLOEMFONTEIN -CONTINUE NORTH WITH CHURCH STREET (30) INTO BLOEMFONTEIN -CONTINUE WITH CHURCH STREET (M30) INTO BLOEMFONTEIN -TURN RIGHT INTO HARVEY STREET (M13) BLOEMFONTEIN -TURN RIGHT INTO FORT STREET BLOEMFONTEIN -TURN LEFT INTO MCGREGOR STREET (M16) BLOEMFONTEIN -DRIVE STRAIGHT INTO NEXT STOP (SHELL FILLING STATION) BLOEMFONTEIN ROUTE 7 -EXIT STOP WITH RIGHT TURN INTO ALEXANDRA AVENUE SHELL. N1 FREEWAY B) BLOEMFONTEIN ULTRA -CONTINUE WEST WITH ALEXANDRA AVENUE THROUGH BLOEMFONTEIN -TURN RIGHT INTO ALIWAL STREET (700) BLOEMFONTEIN

-CONTINUE NORTH WITH MILNER ROAD R700 BLOEMFONTEIN -CONTINUE NORTH WITH EEUFEES ROAD R700 BLOEMFONTEIN TURN LEFT INTO NEXT STOP (SHELL ULTRA CITY) BLOEMFONTEIN ROUTE 18 -EXIT STOP WITH LEFT TURN INTO EEUFEES ROAD BLOEMFONTEIN ROAD BLOEMFONTEIN -CONTINUE WITH ON RAMP ONTO THE N1 NORTH FREEWAY -EXIT THE N1 FREEWAY WITH WINBURG/R709 OFF RAMP WINBURG -TURN RIGHT INTO THE R709 ROAD -CONTINUE NORTH WITH THE R709 ROAD TOWARDS WINBURG -CONTINUE WITH VOORTREKKER STREET (R709) INTO WINBURG -TURN LEFT INTO NEXT STOP (CALTEX FILLING STATION) WINBURG ROUTE 19 -EXIT STOP WITH LEFT TURN VOORTREKKER STREET (R709) WINBURG -TURN LEFT INTO WITH LEFT TURN INTO VOORTREKKER CALTEX FILLING STATION TURN LEFT INTO WITH LEFT TURN INTO VOORTREKKER STREET R709 WINBURG VENTERSBURG TOTAL PETRO -CONTINUE NORTH WITH THE R709 ROAD TOWARDS THE N1 PORT NATIONAL ROAD -TURN RIGHT WITH ON RAMP ONTO N1 NATIONAL ROAD -CONTINUE NORTH WITH THE N1 NATIONAL ROAD TOWARDS VENTERSBURG -TURN LEFT INTO VOORTREKKER STREET ,VENTERSBURG -TURN RIGHT INTO NEXT STOP(TOTAL FILLING STATION)VENTERSBURG -EXIT_STOP_WITH LEFT TURN INTO VOORTEKKER STREET VENTERSBURG -TURN LEFT INTO THE N1 NATIONAL ROAD VENTERSBURG -CONTINUE NORTH WITH THE N1 NATIONAL ROAD TOWARDS KROONSTAD KROO KROONSTAD SHELL ULTRA CITY -CONTINUE NORTH WITH THE N1 NATIONAL ROAD -EXIT THE N1 FREEWAY WITH THE R34 OFF RAMP -TURN RIGHT INTO THE R34 ROAD -TURN RIGHT INTO NEXT STOP (SHELL ULTRA CITY)KROONSTAD ROUTE 20 -EXIT STOP WITH LEFT TURN INTO VOORTREKKER STREET VENTERSBURG -TURN LEFT INTO THE N1 NATIONAL ROAD VENTERSBURG -CONTINUE NORTH WITH THE N1 NATIONAL ROAD TOWARDS KROONSTAD KROONSTAD SHELL ULTR -CONTINUE NORTH WITH THE N1 FREEWAY THROUGH KROONSTAD KROONSTAD -EXIT THE N1 FREEWAY WITH THE R34 OFF RAMP -TURN RIGHT INTO R34 ROAD -TURN RIGHT INTO NEXT STOP SHELL ULTRA CITY ROUTE 21 -EXIT STOP WITH LEFT TURN INTO THE R34 ROAD -TURN RIGHT WITH LEFT TURN INTO THE R34 ROAD -TURN RIGHT WITH ON RAMP ONTO THE N1 FREEWAY -CONTINUE NORTH WITH THE N1 FREEWAY TOWARDS JHB -CONTINUE NORTH WITH THE N1 FREEWAY TOWARDS -CONTINUE NORTH WITH THE N1 FREEWAY TOWARDS ENGEN 1 STOP KROONSTAD JHB -EXIT THE N1 FREEWAY WITH OFF RAMP INTO NEXT STOP ROUTE 22 -EXIT STOP WITH ON RAMP ONTO THE N1 KROONVAAL FREEWAY -CONTINUE NORTH WITH THE N1 KROONVAAL FREEWAY TOWARDS JOHANNESBURG EXIT THE N1 KROONVAAL FREEWAY WITH THE SACOLDURG SASOLBURG SHELL. -EXIT THE N1 KROONVAAL FREEWAY WITH THE SASOLBURG **R59 OFF RAMP** -TURN RIGHT INTO THE R59 NATIONAL ROAD -TURN RIGHT INTO THE R59 NATIONAL ROAD -CONTINUE WITH THE R59 NATIONAL TOWARDS SASOLBURG -TURN RIGHT INTO DF MALAN ROAD SASOLBURG -TURN LEFT INTO HF VERWOERD ROAD SASOLBURG -TURN LEFT INTO NEXT STOP SHELL FILLING STATION SASOL ROUTE 23 -EXIT STOP WITH RIGHT TURN INTO HF VERWOERD ROAD SASOLBURG -TURN RIGHT INTO DF MALAN ROAD SASOLBURG -TURN RIGHT INTO THE R59 NATIOANLA ROAD SASOLBURG -CONTINUE NORTH WITH THE SYBRAND VAN NIEKERK FREEWAY R59 TOWARDS VEREENIGING VEREENIGING CALTEX -EXIT THE SYBRAND VAN NIEKERK FREEWAY R59 WITH BARRAGE ROAD/42 OFF RAMP -CONTINUE WITH BARRAGE ROAD R42 TOWARDS VEREENIGING -CONTINUE WITH VOORTREKKER STREET R82 THROUGH VEREENIGING -TURN LEFT INTO NEXT STOP CALTEX FILLING STATIONN -EXIT STOP WITH LEFT TURN INTO VOORTREKKER STREET R82 VEREENIGING -CONTINUE NORTH WITH VOORTREKKER STREET R82 TOWARDS THE

R 82 TOWARDS THE R59 FREEWAY -TURN RIGHT INTO SOUTH RAND ROAD M38 JHB -TURN LEFT WITH ON RAMP ONTO THE HEIDELBURG ROAD R103 TOWARDS THE M2 FREEWAY -TURN LEFT WITH ON RAMP ONTO THE M2 WEST FREEWAY JHB -CONTINUE NORTH ON THE M1 FREEWAY DE VILLIERS GRAAFF MOTORWAY JHB -EXIT THE M1 FREEWAY WITH EMPIRE ROAD M17 OFF OFF RAMP JHB -TURN RIGHT INTO EMPIRE ROAD M17 JHB JHB CBD BP FILLING STATION ROUTE 25 -EXIT STOP WITH LEFT TURN INTO EMPIRE ROAD M17 JOHANNESBURG -TURN RIGHT INTO JAN SMUTHS AVENUE M27 JHB -TURN LEFT WITH ON RAMP ONTO THE M1 FREEWAY MIDRAND CAL DE VILLIERS GRAAFFMOTORWAY JHB - CONTINUE NORTH ON THE M1 FREEWAY DE VILLIERS GRAAFF MOTORWAY TOWARDS MIDRAND -EXIT WITH MIDRAND M71 OFF RAMP INTO NEXT STOP CALTEX STAR STOP -EXIT STOP WITH RIGHT TURN INTO TROYE STREET M5 DEFTORIA CALTEX STAR -EXIT STOP WITH RIGHT TURN INTO TROYE STREET M5 PRETORIA -CONTINUE NORTH ON THE N1 FREEWAY BEN SCHOEMAN HIGHWAY -CONTINUE NORTH ON THE N14 FREEWAY EXIT THE N14 FREEWAY WITH EEUFEES ROAD M7 OFFRAMP -TURN RIGHT INTO EEUFEES ROAD M7 PRETORIA -LEFT INTO CHRISTINA DE WIT AVENUE M18 PRETORIA PRET -EXIT LEFT WITH WLANDSPOORT ROAD M5 PRETORIA -CONTINUE NORTH WITH STEVE BIKO STREET MEARS STREET M5 INTO PRETORIA CBD -TURN RIGHT INTO RISSIK STREET M11 PRETORIA -TURN LEFT INTO NEXT STOP SASOLFILLING STATION PRETORIA -EXIT STOP WITH RIGHT TURN INTO TROYE STREET M5 PRETORIA PRETORIA CBD SASOL M5 PRETORIA -TURN RIGHT INTO JUSTICE MOHAMMED STREET WALKER STREET M7 PRETORIA -TURN LEFT INTO STEVE BIKO STREET MEARS STREET M5 PRETORIA -CONTINUE SOUTH WITH NELSON MANDELA BLVD R21 TOWARDS BOKSBURG BOKSBURG TOTAL -CONTINUE SOUTH WITH THE R21 FREEWAY TOWARDS BOKSBURG -CONTINUE WITH RIETFONTEIN ROAD R21 INTO BOKBURG -TUN LEFT INTO BENTEL AVENUE BOKSBURG TURN RIGHT INTO NEXT STOP ROUTE 28 -EXIT STOP WITH LEFT TURN INTO BENTEL AVENUE BOKSBURG -TURN RIGHT INTO RIETFONTEIN ROAD R21 BOKSBURG -ENTER WITH ONRAMP ONTO RAMP ONTO THE N12 EAST FREEWAY PUTFONTEIN TOTAL BOKBURG -CONTINUE EAST WITH THE N12 FREEWAY TOWARDS SPRINGS -EXIT THE N12 FREEWAY WITH PUTFONTEIN ROAD OFF RAMP -TURN LEFT INTO PUTFONTEIN ROAD -TURN LEFT INTO KINGSWAY ROAD R51 PUTFONTEIN -TURN LEFT INTO NEXT STOP TOTAL FILLING STATION POUTE 29 ROUTE 29 -EXIT STOP WITH RIGHT TURN INTO KINGSWAY ROAD **R51 PUTFONTEI** -CONTINUE SOUTH WITH KINGS ROAD R51 TOWARDS SPRINGS -CONTINUE WITH PAUL KRUGER ROAD R51 INTO SPRINGS -TURN LEFT INTO SOUTH MAIN REEF ROAD M46 SPRINGS SPRI -TURN RIGHT INTO NEXT STOP ENGEN FILLING STATION -TURN RIGHT INTO NEXT STOP ENGEN FILLING STATION SPRINGS SPRINGS ENGEN FL OP.8390276. (2) MABENA SA ID NO 5106245444088. (3) DISTRICT: JOHANNESBURG. POSTAL ADDRESS: 124 KGASWANE STREET, KWA THEMA, KWA THEMA, 1575. (4) NEW APPLICATION. (5) 1 X 10 PASSENGERS. (6) THE CONVEYANCE OF OTHER. (7) AUTHORITY: THE CONVEYANCE OF: EDUCATION SERVICE: NATIONAL ROUTE CODE: BOARD ROUTE CODE: DESTINATION: DESTINATION: ORIGIN: DEPARTURE TIME 6.15 AM IN THE MORNING FROM 29348 MOLAHLEGI STREET PROCEED STRAIGHT TO SIZANANI STREET TURN LEFT AND FOLLOW THES STREET UNTIL PUSELETSO STREET TURN RIGHT FOLLOW THE STREET UNTIL MAZIBUKO STREET NO 21990 PICK UP AT 6.20 AM PROCEED UNTIL SIZANANI STREET TURN LEFT NO29521 PICK UP AT 6.25 FOLLOW SIZANANI STREET TURN LEFT PUSELETSO STREET PICK UP 21709 AT 6.30 PROCEED AND TURN LEFT TSAKANE ROAD FOLLOW THE STREET PICK UP 219911 AT 6.35 LEHLOHONOLO PROCEEDTURN LEFT MABAKANI STREET 21443 PICK UP PROCEED TURN RIGHT SHAKWANESTREET TURN LEFT PHIRI STREET PICK UP 6.40 20717 FOLLOW PHIRI STREET UNTIL MEOMBELA STREET PICK UP 15048 AT 6.43 AM PROCEED TURN RIGHT THUSI STREET PICK UP 15107 6.45AM FOLLOW THUSI STREET UNTIL TSAKANE ROAD TURN LEFT PROCEED AND TURN LEFT AT 12TH STREET FOLLOW THE STREET UNTIL PRINCE GEORGE STREET TURN LEFT AT 12TH STREET TURN LEFT BOUNDRY STREET TURN LEFT STREET BRAKPAN PRIMARY SCHOOL 7.40 DROP OFF PROCEED TURN LEFT CAVENDISH STREET PROCEED AND TURN LEFT VOOTREKKER STREET TURN AND LEFT ANZAC SCHOOL LAST DROP OFF 7.45 IN AFTERNOON 13.45 DROP OFF: AT BRAKPAN PRIMARY SCHOOL, ANZAC SCHOOL PRIMARY AFTERNONO: SAME ROUTE IN REVERSE DESCRIPTION: EDUCATION SERVICES IS SPECIFICALLY FOR THE CONVEYANCE OF LEARNERS, STUDENTS, PRE-SCHOOL CHILDREN AND SUPERVISORS BETWEEN PLACES OF RESIDENCE (THEIR) AND EDUCATION, INSTITUTIONS. TIME TABLES: THE SCHEDULES FOR THIS SERVICE IS AS FOLLOWS: DEPARTURE TIMES : BETWEEN 6.15 AND 7.45 AM RETURN TIMES : BETWEEN 6.15 AND 7.45 AM RETURN TIMES : BETWEEN 13.45 PM 15.30PM SERVICE CONDITION IMPOSED BY THE GAUTENG PROVINCIAL REGULATORY ENTITY : 1.THIS OPERTATING LICENCSE IS SUBJECT TO ALL RELEVANT PROVINSIONS OF NATIONAL LAND TRANSPORT ACT 05 OF 2009 , THE NATIONAL LAND TRANSPORT REGULATIONS OF 2009 THE REGULATIONS F GAUTENG PUBLIC TRANSPORT REGULACY ENTITY OF 2011 NATIONAL ROAD TRAFFIC ACT 93 OF 1996 , REGULATIONS IN TERMS OF THE NATIONAL ROAD TRAFFIC ACT 1996 AND ALL THE BY-LAWS RELEVANT TO THE LOCAL AUTHORITIES WHERE THE OPERATOR OPERATES. 2.A VALID CERTIFICATE OF FITNESS COF MUST BE SUBMITTED TO THE BOARD ON ANNUAL BASIS, THAT IS ONE YEAR FROM THE DATE OF ISSUE. 3.THE DISTINGUISHING MARK ISSUED WITH THE OPERATING LICENCE MUST BE DESPLAYED ON THE VERT FROM THE DATE OF ISSUE. 3.THE DISTINGUISHING MARK ISSUED WITH THE OPERATING LICENCE MUST BE DESPLAYED ON THE VERT ALL TIMES IN THE MANNER PRESCRIBED. 4.THE OPERATOR IS ALSO ALLOWED TO TRANSPORT HUT EDUCATIONAL INSTITUTION ON UNSCHEDULED TRIPS THAT ARE CONCERNED EXCLUSIVELY WITH EDUCATION RELATED ACTIVITIES 5.THE HOL ACTIVITIES ACTIVITIES 5.THE HOLDER OF THIS OPERATING LICENCE MUST HAVE IN THEIR VEHICLE, AT ALL TIMES, A COMPLETED PASSENGER LIST REFLECTING THE NAME, CONTACT PERSON CONTACT NUMBER AND ADDRESS OF EACH PASSENGER 6.THE VEHICLE THAT WAS APPROVED FOR THE OPERATIONS SHALL NOT BE ALTERED WITHOUT THE THE GAUTENG PROVINCIAL REGULATORY ENTITY APPROVAL 7.THE AUTHORITY AND CONDITIONS CONTAINED HEREIN MAY BE REVIEWED AT ANY TIME NOTE :THESE CONDITIONS MUST BE DISPLAYED WITHIN THE VEHICLE AT ALL TIMES CHAPTED TYDE SEDUICE CHARTER TYPE SERVICE NATIONAL ROUTE CODE: CHARTER TYPE SERVICE NATIONAL ROUTE CODE: BOARD ROUTE CODE: DESTINATION:TO POINTS WITH A COMMON DESTINATION WITHIN THE BOUNDRIES OF THE REPUBLIC OF SOUTH AFRICA AND BACK TO POINTS WITHIN THE PROVINCE OF GAUTENG ORIGN:FROM POINTS SITUATED WITHIN THE PROVINCE OF GAUTENG DESCRIPTION:TRIPS MUST BE BETWEEN POINTS SITUETED WITHIN THE PROVINCE OF GAUTENG TO POINTS WITH A COMMON DESTINATION WITHIN THE BOUNDRIES OF REPUBLIC OF SOUTH AFRICA AND TRANSPORTING THE SAME GROUP BACK TO THE GROUP BACK TO THE STARTING POINTS WITHIN THE PROVINCE OF GAUTENG TIME TABLES:PRE - ARRANGED TRIPS SERVICE CONDITIONS IMPOSED BY THE: 1.THIS OPERATING LICENSE IS SUBJECT TO ALL RELEVANT PROVISIONS OF THE NATIONAL LAND TRANSPORT ACT 05 OF 2009, THE NATIONAL LAND TRANSPORT RGULATIONS OF 2009 THE REGULATIONS OF GAUTENG PUBLIC TRANSPORT REGULATORY ENTITY OF2011, NATIONAL ROAD TRAFFIC ACT 93 OF 1996 REGUALTIONS IN TERMS OF THE NATIONAL ROAD TRAFFIC ACT 1996 AND ALL THE BY-LAWS RELEVANT TO THE LOCAL WITHIN THE APPLICANT AREA OF OPERATION 2.A VALID CERTIFICATE OF FIITNESS (COF MUST BE SUBMITTED TO THE GAUTENG PROVINCIAL REGULATORY ENTITY ON AN ANNUASL BASIS , THAT IS ONE YEAR FROM THE DATE OF ISSUE . DATE OF ISSUE . 3. THE VEHICLE THAT WAS APPROVED FOR THE OPERATIONS SHALL NOT BE ALTERED WITHOUT THE APPROVAL OF THE GAUTENG PROVINCIAL REGULATORY ENTITY 4. THE DISTINGUISHING MARK ISSUED WITH THE OPERATING LICENCE MUST BE DISPLAYED ON THEVEHICLE AT ALL TIMES IN THE MANNER PRESCRIBED 5. THIS SERVICE IS FOR THE CONVEYANCE OF GROUPS OF PASSENGERS ON PRE -ARRANGED TRIPS INCLUDING SPECIAL EVENTS WITH A CHAUFFER DRIVEN VEHICLE 6. A "SPECIAL EVENT" MEANS A CULTURAL ,MARRIAGE,FUNERALS , RELIGIOUS,SPORTING (SUPPORTERS OR PARTICIPANTS), RECREATIONAL EVENT ,OR ANY ENTERTAINMENT,CONFERENCE,EXHIBITION OR SHOW ,WHICH IS TO OCCUR OR BE HELD ON A SPECIFIC DAY OR A NUMBER OF SPECIFIC CONSECUTIVE DAYS AT A PREDETERMINED VENUE OR VENUES . 7. THE VEHICLE MUST BE MARKED IN THE PRESCRIBED MANNER 8. IN THE CASE OF A LONG DISTANCE SREVICE THE HOLDER MUST KEEP IN THE VEHICLE A COMPLETE PASSENGER LIST ASPRESCRIBED NAMELY ,NAME OF PASSENGER ,CONTACT PERSON CONTACT NUMBER AND ADDRESS DATE OF ISSUE , CONTACT PERSON CONTACT NUMBER AND ADDRESS 9.THE AUTHORITY AND CONDITION CONTAINED HEREIN MAY BE REVIEWED AT ANY TIME. NOTE:THESE CONDITIONS MUST BE DISPLAYED WITHIN THE VEHICLE

OP.8390405. (2) MOFOKENG S ID NO 5702035919089. (3) DISTRICT:

JOHANNESBURG. POSTAL ADDRESS: 2519 PHIRI EXTENTION, SOWETO, SOWETO, 186 (4) NEW APPLICATION. (5) 1 X 7 PASSENGERS. (6) THE CONVEYANCE OF OTHER. (7) AUTHORITY: JOHANNESBURG. 1868. THE CONVEYANCE OF: EDUCATION SERVICE: NATIONAL ROUTE CODE: BOARD ROUTE CODE: DESTINATION: ORIGIN:FROM VILAKAZI STREET AT 6.00AM TURN LEFT INTO VILAKAZI STREET TURN INTO VILAKAZI STREET TURN INTO NYAKELE STREET IN NALEDI DRIVE OVER TO BOLANI ROAD IN ZOLA TURNING RIGHT INTO TSHUNYANA STREET IN TLADI IN LEGWALE STREET THROUGH MOLETSANE MAPETLA AND PHIRI INTO MANDLAMPISI IN CHRIS HANI ROAD DRIVING THROUGHTO HARMONY SCHOOL IN LENASIA DROP OFF IS AT 7:30AM AFTERNOON FICK UP STARS AT 300 PM AND LASTR PASSENER DROP OF 4 :00PM DROP OFF: AT HARMONY PRIMARY SCHOOL AFTERNOON: SAME ROUTE IN REVERSE DESCRIPTION: EDUCATION SERVICES IS SPECIFICALLY FOR THE CONVEYANCE OF LEARNERS, STUDENTS, PRE-SCHOOL CHILDREN AND SUPERVISORS BETWEEN PLACES OF RESIDENCE (THEIR) AND EDUCATION, INSTITUTIONS. TIME TABLES: THE SCHEDULES FOR THIS SERVICE IS AS FOLLOWS: DEPARTURE TIMES : BETWEEN 6:00 AND 7:30 AM RETURN TIMES : BETWEEN 3:00 AND 4:00 PM SERVICE CONDITION IMPOSED BY THE GAUTENG PROVINCIAL REGULATORY ENTITY : 1. THIS OPERTATING LICENCSE IS SUBJECT TO ALL RELEVANT PROVINSIONS OF NATIONAL LAND TRANSPORT ACT 05 OF 2009, THE NATIONAL LAND TRANSPORT REGULATIONS OF 2009 THE REGULATIONS F GAUTENG PUBLIC TRANSPORT REGULAORY ENTITY OF 2011 NATIONAL ROAD TRAFFIC ACT, 1996 AND ALL THE BY-LAWS RELEVANT TO THE LOCAL AUTHORITIES WHERE THE OPERATOR OPERATES. 2. A VALID CERTIFICATE OF FITNESS COF MUST BE SUBMITTED TO THE BOARD ON ANNUAL BASIS ,THAT IS ONE YEAR FROM THE DATE OF ISSUE. 3. THE DISTINGUISHING MARK ISSUED WITH THE OPERATING LICENCE MUST BE DESPLAYED ON THE VEHICLE AT ALL TIMES IN THE MANNER PRESCRIBED. 4. THE OPERATOR IS ALSO ALLOWED TO TRANSPORT INDIVIDUALS OR GROUPS OF PASSENGER (LEARNER AND EDUCATORS)TO AND FROM THEIR EDUCATIONAL INSTITUTION ON UNSCHEDULED TRIPS THAT ARE CONCERNED EXCLUSIVELY WITH EDUCATION RELATED ACTIVITIES 5. THE HOLDER OF THIS OPERATING LICENCE MUST HAVE IN THEIR CHICLE ,AT ALL BOARD ROUTE CODE: DESTINATION: ACTIVITIES ACTIVITIES 5.THE HOLDER OF THIS OPERATING LICENCE MUST HAVE IN THEIR VEHICLE, AT ALL TIMES, A COMPLETED PASSENGER LIST REFLECTING THE NAME, CONTACT PERSON CONTACT NUMBER AND ADDRESS OF EACH PASSENGER 6.THE VEHICLE THAT WAS APPROVED FOR THE OPERATIONS SHALL NOT BE ALTERED WITHOUT THE THE GAUTENG PROVINCIAL REGULATORY ENTITY APPROVAL 7.THE AUTHORITY AND CONDITIONS CONTAINED HEREIN MAY BE REVIEWED AT ANY TIME NOTE :THESE CONDITIONS MUST BE DISPLAYED WITHIN THE VEHICLE AT ALL TIMES CHARTER TYPE SERVICE NATIONAL ROUTE CODE: NATIONAL ROUTE CODE: BOARD ROUTE CODE: DESTINATION: TO POINTS WITH A COMMON DESTINATION WITHIN THE BOUNDRIES OF THE REPUBLIC OF SOUTH AFRICA AND BACK TO POINTS WITHIN THE PROVINCE OF GAUTENG ORIGN: FROM POINTS SITUATED WITHIN THE PROVINCE OF GAUTENG DESCRIPTION: TRIPS MUST BE BETWEEN POINTS SITUETED WITHIN THE PROVINCE OF GAUTENG TO POINTS WITH A COMMON DESTINATION WITHIN THE BOUNDRIES OF REPUBLIC OF SOUTH AFRICA AND TRANSPORTING THE SAME GROUP BACK TO THE GROUP BACK TO THE STARTING POINTS WITHIN THE PROVINCE OF GAUTENG TIME TABLES: PRE - ARRANGED TRIPS SERVICE CONDITIONS IMPOSED BY THE: 1.THIS OPERATING LICENSE IS SUBJECT TO ALL RELEVANT PROVISIONS OF THE NATIONAL LAND TRANSPORT ACT 05 OF 2009, THE NATIONAL LAND TRANSPORT REGULATIONS OF 2011, NATIONAL ROAD TRAFFIC ACT 93 OF 1996 REGUALTIONS IN TERMS OF THE NATIONAL ROAD TRAFFIC ACT 1996 AND ALL THE BY-LAWS RELEVANT TO THE LOCAL WITHIN THE APPLICANT AREA OF OPERATION 2.A VALID CERTIFICATE OF FIITNESS (COF MUST BE SUBMITTED TO THE GAUTENG PROVINCIAL REGULATORY ENTITY ON AN ANNUASL BASIS , THAT IS ONE YEAR FROM THE DATE OF ISSUE . NATIONAL ROUTE CODE: DATE OF ISSUE . 3.THE VEHICLE THAT WAS APPROVED FOR THE OPERATIONS SHALL NOT BE ALTERED WITHOUT THE APPROVAL OF THE GAUTENG PROVINCIAL REGULATORY ENTITY 4.THE DISTINGUISHING MARK ISSUED WITH THE OPERATING LICENCE MUST BE DISPLAYED ON THEVEHICLE AT ALL TIMES IN THE MANNER PRESCRIBED 5.THIS SERVICE IS FOR THE CONVEYANCE OF GROUPS OF PASSENGERS ON PRE -ARRANGED TRIPS INCLUDING SPECIAL EVENTS WITH A CHAUFFER DRIVEN VEHICLE 6.A "SPECIAL EVENT" MEANS A CULTURAL ,MARRIAGE,FUNERALS ,RELIGIOUS,SPORTING (SUPPORTERS OR PARTICIPANTS),RECREATIONAL EVENT ,OR ANY ENTERTAINMENT,CONFERENCE,EXHIBITION OR SHOW ,WHICH IS TO OCCUR OR BE HELD ON A SPECIFIC DAY OR A NUMBER OF SPECIFIC CONSECUTIVE DAYS AT A PREDETERMINED VENUE OR VENUES . 7.THE VEHICLE MUST BE MARKED IN THE PRESCRIBED MANNER 8.IN THE CASE OF A LONG DISTANCE SREVICE THE HOLDER MUST KEEP IN THE VEHICLE A COMPLETE PASSENGER LIST ASPRESCRIBED NAMELY ,NAME OF PASSENGER DATE OF ISSUE

,CONTACT PERSON CONTACT NUMBER AND ADDRESS 9.THE AUTHORITY AND CONDITION CONTAINED HEREIN MAY BE REVIEWED AT ANY TIME. NOTE:THESE CONDITIONS MUST BE DISPLAYED WITHIN THE VEHICLE OP.8390406. (2) MOFOKENG S ID NO 5702035919089. (3) DISTRICT: JOHANNESBURG. POSTAL ADDRESS: 2519 PHIRI EXTENTION, SOWETO, SOWETO, 186 (4) NEW APPLICATION. (5) 1 X 8 PASSENGERS. (6) THE CONVEYANCE OF OTHER. (7) AUTHORITY: 1868. THE CONVEYANCE OF: EDUCATION SERVICE: NATIONAL ROUTE CODE: BOARD ROUTE CODE: DESTINATION: ORIGIN: FROM VILAKAZI STREET AT 6.00AM TURN LEFT INTO VILAKAZI STREET TURN INTO VILAKAZI STREET TURN INTO NYAKELE STREET IN NALEDI DRIVE OVER TO BOLANI ROAD IN ZOLA TURNING RIGHT INTO TSHUNYANA STREET IN TLADI IN LEGWALE STREET THROUGH MOLETSANE MAPETLA AND PHIRI INTO MANDLAMPISI IN CHRIS HANI ROAD DRIVING THROUGHTO HARMONY SCHOOL IN LENASIA DROP OFF IS AT 7:30AM AFTERNOON PICK UP STARS AT 300 PM AND LASTR PASSENER DROP OF 4 :00PM DROP OFF: AT HARMONY PRIMARY SCHOOL AFTERNOON:SAME ROUTE IN REVERSE AFTERNOON: SAME ROUTE IN REVERSE DESCRIPTION: EDUCATION SERVICES IS SPECIFICALLY FOR THE CONVEYANCE OF LEARNERS, STUDENTS, PRE-SCHOOL CHILDREN AND SUPERVISORS BETWEEN PLACES OF RESIDENCE (THEIR) AND EDUCATION, INSTITUTIONS. TIME TABLES: THE SCHEDULES FOR THIS SERVICE IS AS FOLLOWS: DEPARTURE TIMES : BETWEEN 6:00 AND 7:30 AM RETURN TIMES : BETWEEN 3:00 AND 4:00 PM SERVICE CONDITION IMPOSED BY THE GAUTENG PROVINCIAL REGULATORY ENTITY : 1.THIS OPERTATING LICENCSE IS SUBJECT TO ALL RELEVANT PROVINSIONS OF NATIONAL LAND TRANSPORT ACT 05 OF 2009, THE NATIONAL LAND TRANSPORT REGULATIONS OF 2009 THE REGULATIONS F GAUTENG PUBLIC TRANSPORT REGULAORY ENTITY OF 2011 NATIONAL ROAD TRAFFIC ACT 93 OF 1996, REGULATIONS IN TERMS OF THE NATIONAL ROAD TRAFFIC ACT,1996 AND ALL THE BY-LAWS RELEVANT TO THE LOCAL AUTHORITIES WHERE THE OPERATOR OPERATES. 2.A VALID CERTIFICATE OF FITNESS COF MUST BE SUBMITTED TO THE BOARD ON ANNUAL BASIS, THAT IS ONE YEAR FROM THE DATE OF ISSUE. 3.THE DISTINGUISHING MARK ISSUED WITH THE OPERATING LICENCE MUST BE DESPLAYED ON THE VEHICLE AT ALL TIMES IN THE MANNER PRESCRIBED. 4.THE OPERATOR IS ALSO ALLOWED TO TRANSPORT INDIVIDUALS OR GROUPS OF PASSENGER (LEARNER AND EDUCATORS) TO AND FROM THEIR EDUCATIONAL INSTITUTION ON UNSCHEDULED TRIPS THAT ARE CONCERNED EXCLUSIVELY WITH EDUCATION RELATED ACTIVITIES 5. ENDING DEFENDENCE INFORMED AND FROM THEIR EDUCATIONAL INSTITUTION ON UNSCHEDULED TRIPS THAT ARE CONCERNED EXCLUSIVELY WITH EDUCATION RELATED ACTIVITIES INSTITUTION ACTIVITIES ACTIVITIES 5.THE HOLDER OF THIS OPERATING LICENCE MUST HAVE IN THEIR VEHICLE, AT ALL TIMES, A COMPLETED PASSENGER LIST REFLECTING THE NAME, CONTACT PERSON CONTACT NUMBER AND ADDRESS OF EACH PASSENGER 6.THE VEHICLE THAT WAS APPROVED FOR THE OPERATIONS SHALL NOT BE ALTERED WITHOUT THE THE GAUTENG PROVINCIAL REGULATORY ENTITY APPROVAL 7.THE AUTHORITY AND CONDITIONS CONTAINED HEREIN MAY BE REVIEWED AT ANY TIME NOTE :THESE CONDITIONS MUST BE DISPLAYED WITHIN THE VEHICLE AT ALL TIMES CHAPTED TYPE SEDUTCE CHARTER TYPE SERVICE CHARTER TYPE SERVICE NATIONAL ROUTE CODE: BOARD ROUTE CODE: DESTINATION:TO POINTS WITH A COMMON DESTINATION WITHIN THE BOUNDRIES OF THE REPUBLIC OF SOUTH AFRICA AND BACK TO POINTS WITHIN THE PROVINCE OF GAUTENG ORIGN:FROM POINTS SITUATED WITHIN THE PROVINCE OF GAUTENG DESCRIPTION:TRIPS MUST BE BETWEEN POINTS SITUETED WITHIN THE PROVINCE OF GAUTENG TO POINTS WITH A COMMON DESTINATION WITHIN THE BOUNDRIES OF REPUBLIC OF SOUTH AFRICA AND TRANSPORTING THE SAME GROUP BACK TO THE GROUP BACK TO THE STARTING POINTS WITHIN THE PROVINCE OF GAUTENG TIME TABLES:PRE - ARRANGED TRIPS SERVICE CONDITIONS IMPOSED BY THE: 1.THIS OPERATING LICENSE IS SUBJECT TO ALL RELEVANT PROVISIONS OF THE NATIONAL LAND TRANSPORT ACT 05 OF 2009, THE NATIONAL LAND TRANSPORT REGULATORY ENTITY OF2011, NATIONAL ROAD TRAFFIC ACT 93 OF 1996 REGUALTIONS IN TERMS OF THE NATIONAL ROAD TRAFFIC ACT 1996 AND ALL THE BY-LAWS RELEVANT TO THE LOCAL WITHIN THE APPLICANT AREA OF OPERATION 2.A VALID CERTIFICATE OF FIITNESS (COF MUST BE SUBMITTED TO THE GAUTENG PROVINCIAL REGULATORY ENTITY ON AN ANNUASL BASIS , THAT IS ONE YEAR FROM THE DATE OF ISSUE . NATIONAL ROUTE CODE: DATE OF ISSUE . 3.THE VEHICLE THAT WAS APPROVED FOR THE OPERATIONS SHALL NOT BE ALTERED WITHOUT THE APPROVAL OF THE GAUTENG PROVINCIAL REGULATORY ENTITY 4.THE DISTINGUISHING MARK ISSUED WITH THE OPERATING LICENCE MUST BE DISPLAYED ON THEVEHICLE AT ALL TIMES IN THE MANNER PRESCRIBED 5.THIS SERVICE IS FOR THE CONVEYANCE OF GROUPS OF PASSENGERS ON PRE -ARRANGED TRIPS INCLUDING SPECIAL EVENTS WITH A CHAUFFER DRIVEN VEHICLE 6.A "SPECIAL EVENT" MEANS A CULTURAL ,MARRIAGE,FUNERALS ,RELIGIOUS,SPORTING (SUPPORTERS OR PARTICIPANTS),RECREATIONAL EVENT, OR ANY ENTERTAINMENT,CONFERENCE,EXHIBITION OR SHOW, WHICH IS TO OCCUR OR BE HELD DATE OF ISSUE

ON A SPECIFIC DAY OR A NUMBER OF SPECIFIC CONSECUTIVE DAYS AT A PREDETERMINED VENUE OR VENUES. 7.THE VEHICLE MUST BE MARKED IN THE PRESCRIBED MANNER 8.IN THE CASE OF A LONG DISTANCE SREVICE THE HOLDER MUST KEEP IN THE VEHICLE A COMPLETE PASSENGER LIST ASPRESCRIBED NAMELY, NAME OF PASSENGER , CONTACT PERSON CONTACT NUMBER AND ADDRESS 9.THE AUTHORITY AND CONDITION CONTAINED HEREIN MAY BE REVIEWED AT ANY TIME. NOTE:THESE CONDITIONS MUST BE DISPLAYED WITHIN THE VEHICLE OP.8391811. (2) ZISOYI COACHES TRADING PROJECTS ID NO 200814932323. (3) DISTRICT: JOHANNESBURG. POSTAL ADDRESS: 27 URANIUM STREET, CARLETONVILLE, CARLETONVILLE, 2499. (4) NEW APPLICATION. (5) 4 X 80 PASSENGERS. (6) THE CONVEYANCE OF PERSONS ON A PARTICULAR BUS ROUTE. (7) AUTHORITY: ROUTE 1BUS NO .1 FROM COLLECTION TO CARLETONVILLE DEPOT FROM KRUGERSDORP AND RANDFONTEIN COLLECTION USING R550 TO STATION STREET, THE BUS TURN LEFT TO JOIN ANNAN ROADUP TO THEBUS STOP NEXTTO ANNAN ROAD IN CARLETONVILLE PARK AREA AND AFTER LOADING PASSENGER IN THE PARK PROCEED UP TO KAOLIN STREET AND TURN LEFT JOINING KOALIN UNTIL AGNEW STREET AND TURN TO THE RIGHT JOINING AGNEW ROAD DRIVE UP TO REINECKE STREET AND TURN TOLEFT JOINING THAT REINECKEST PROCEED BY IT TO ANNAN ROAD AGAIN AND TURN LEFT JOINING ANNAN ROAD AND PROCEED TOJOHANNESBURG ROAD R501 AND TURN LEFT JOINING N12 AS IF IS DRIVING TO JOHANNESBURG BUT TURN LEFT SHORTLY JOINING . TURN TOLEFT JOINING THAT REINECKEST PROCEED BY IT TO ANNAM ROAD AGAIN AND TURN LEFT JOINING THAT REINECKEST PROCEED TOJOHANNESURG ROAD REGI AND TURN LEFT JOINING THAT REINECKEST FROCEED TOJOHANNESURG ROAD REGING BY TURN LEFT JOINING THAT SINE AS IF IS DRIVING TO JOHANNESURG ROAD TURN LEFT GONEW AGAI AND ONTINUE UNTIL HAILAGE STREET AND TURN RIGHT PROCEEDING BY HAULAGE STREET UP TO THE DEPOT WHICH IS IN THAT STREET (HAULAGE STREET)THIS BUS DROP ALL OTHER PASSENGER AND LEFT ONLY ITS ROUTE FASSENGER AND LEFT JOINING HAULAGE STREET PROCEED UP UNTIL AGNEW ROAD AND TURN LEFT JOINING HAD ATTER THAT SORTING START THE ROUTE GET OUT OF THE GATE TURNING LEFT JOINING HAULAGE STREET PROCEED UP UNTIL AGNEW ROAD AND TURN LEFT JOINING PASS AND DO'D EN TO ARIES TO KANNSTAD USING ZIAL AND TURN LEFT JOINING ESP TO FREDEFORD AND PASS FROCEED TO KRONSTAD USING ZIAL AND TURN LEFT AFTER PASSING THE BRIDGE ABOVE NI AND DRIVE A GENTLE CAVE UNTIL JOINING NI SOME METERS TO THE BRIDGE ABOVE NI AND DRIVE A GENTLE CAVE UNTIL JOINING NI SOME METERS TO THE BRIDGE ABOVE NI AND DRIVE A GENTLE CAVE UNTIL JOINING NI SOME METERS TO THE BRIDGE ABOVE NI AND DRIVE A GENTLE CAVE UNTIL JOINING NI SOME METERS TO THE BRIDGE ABOVE NI AND DRIVE A GENTLE CAVE UNTIL JOINING NI SOME METERS TO THE BRIDGE ABOVE NI AND DRIVE A GENTLE CAVE UNTIL JOINING NI SOME METERS TO THE BRIDGE ABOVE NI AND DRIVE A GENTLE CAVE UNTIL SOLARD PROCEED HUE UNTIL ANTIME OF TO REMAINS AND PROCEED TO REDESTING THE BUS STOP AT THE BUS CONTINUE TO ALMAL NORTH AND STOP GIVE 10 MINUTES BREAK AFTER THAT THE BUS CONTINUE TO ALMAL NORTH AND STOP GIVE 10 MINUTES BREAK AFTER THAT THE BUS CONTINUE AGAIN BY NE TO JOHAND STOP GIVE 10 MINUTES BREAK AFTER THAT THE BUS CONTINUE AGAIN BY NG TO JAMES TOWN DROP SOME PASSENGER AND JOIN NG TO TO FORT REAUFORT AND AGAIN AT ALLCE AND PROCEED TO NING WILLERSAN TOWN AT KING WILLIAMS TOWN NOT STARTONN ANT ALLCE AND PROCEED TO NING WILLERS TOWN ANT THAT THE BUS CONTINUE TO ALMAL NORTH AND STOP GIVE 10 MINUTES BREAK AFTER THAT THE BUS CONTINUE ALALASI STOP NER 402 No. 36341 GOVERNMENT GAZETTE, 12 APRIL 2013 ROAD JOINS TO R61 TO BIZANA AFTER DROPPING SOME PASSENGERS AT BIZANA THE BUS COME BACK BY R61 TO FLAGGTAFF AND DROP PASSENGER IN BUS RANK AND CONTINUE TO LUSIKISI BY R61 WHEN THE BUS ARIVED AT LUSIKISIKI DOP OFF PASSENGERS AND TURN FOR RETURN LEG AFTER DRIVENSEST A MOMENT THEY LOAD RETURN LEG PASSENGERS AS POLLOWS CARLETOVILLE FANDFONEIN KRUGERSOFP AND WESTERN AMEA AND COMIN BACK BY THE SAME NOUTE IN OFFOSITE DIRECTION FUTURN LEG PASSENGERS AS POLLOWS CARLETOVILLE FANDFONEIN KRUGERSOFP AND WESTERN AMEA AND COMIN BACK BY THE SAME NOUTE IN OFFOSITE DIRECTION FUTURN LEG PASSENGERS AS POLLOWS CARLETOVILLE FANDFONEIN KRUGERSOFP AND WESTERN AMEA AND COMIN BACK BY THE SAME NOUTE IN OFFOSITE DIRECTION FUTURN LEG PASSENGERS AS POLLOWS CARLETOVILLE FANDFONEIN KRUGERSOFP AND WESTERN AMEA AND COMIN BACK BY THE SAME NOUTE IN OFFOSITE DIRECTION FUTUR DIRECTION ENTRY TRADE TO BE AND ON THE CARLETONYILLE THOSE IN THE DIRECTION. THE BUS DRIVE TRADUGGH UNTIL SHOPTINE SEMTUM WHICH IS SITUATED NEXT TO ONYX ROAD THE BUS STOP IN THAT SUPERNANKET AND GIVE PROPLE A SHORT SUME FOOD WHILE ITS WAITING FOR PEOPLE GOING HOME LATE PASSENGERS FROM SURROUNDINGS OF SHOPRITE ATEXTS AND 9 IN CARLETONYILLE THOSE PEOPLE A RETOON FAR FROM DEPOT NEED TO BE WAITED BY THIS BUS UF TO NEARLY 18H00 AFTRE ALL THE BUS SOLT OUT ONE KAOLIN ST JOINING IT DRIVE TO THE LEFT BY KOALIN STREET AND TURN TO THE LEFT IN ANAN ROAD AND CHECK LEFT OVERS IN THE PARK AND TURN TO ANNAN AFTERCHECKING AND CONTINUE DOWN TO AGNE ROAD THROUGH UF TO HAULAGE WHICH IS THE MAIN ROAD TO DEPOT AND TURN RIGHT GATING IN DEPOT THE BUS SORT OUT ALL PASSENGERS WITH THE OTHER BUSS ASPER ALL OUR COUTES AFTER TO SUMMENT ALL PASSENGERS WITH THE OTHER BUSS AND TURN TO THE LEFT JOINING SHORT HAULAGE WHICH IS THE MAIN ROAD TO DEPOT AND TURN RIGHT AND TURN LEFT JOINING SORT OUT ALL PASSENGERS WITH THE OTHERE BUSS AND TURN TO REPAR AND TURN TO THE ROBOTS AND TURN RIGHT IN THE ROBOT DING THOUGH TO NOT AND AND LEFT JOINING DROP SOME PASSENGERS AT THEIR STOPS THE BUS ARRIVED AT UMTATA DRIVE THROUGH R61 UP TO BUS STOP NEXT TO R61 ANDDROP UMTATA PASSENGERS AND PROCEED TO LIBODE BY R61 DRIVE AND AFTER ARRIVED LIBODE DROP ALL LIBODE PASSENGER IN BUS STOP NEXT TO THE ROAD R61 AND CONTINUED TO PORT ST JOHNES AT THIS TOWN AND LAST DESTINATION THE BUS DROP ALL PASSENGERS IN THE BUS RANK ANDTURN PREPARING FOR RETURN LEG AFTER A WHILE THE BUS LOAD ITSRETURN PASSENGERS GOING TO CARLETONVILLE ,RANDFONTEIN, WESTERN AREAS AND KRUGERSDORP RESPECTIVELY THE BUS USE THE SAME ROUTE IN OPPOSITE COMING BACK ABOVE MENTIONED PLACES. ROUTE NO.4 FROM COLLECTION CARLETONVILLE DEPOT THIS BUS COMING FROM COLLECTION AS PER TIME TABLE GIVEN ENTERING CARLETONVILLE FROM GOLD FIELDS SIDE EAST AND WEST DRIEFONTEIN ,ALL RELATED OTHER RESIDENTIAL AREAS IN THE SAME DIRECTION ARE BEING COLLECTED BY THIS BUS INCLUDING BLYBANK AND VUKUZISETSHE RESIDENCE ,THIS BUS DRIVE THROUGH R501 WHICH IS A JOHANNESBURG ROAD PASSING GOLD FIELDS MINES TO CARLETONVILLE DRIVING IN THIS ROAD UP UNTIL IN ANNAN ROAD AND PICK UP SOME LEFT OVERSPASSENGERS IN THE PARK NEXT TO ANNAN ROAD AND PICK UP SOME LEFT OVERSPASSENGERS IN THE PARK NEXT TO ANNAN ROAD BUT SHORTLY TURN TO RIGHT JOINING HAULAGE STREET TO DEPOT ANDTURN RIGHT GET INSIDE DEPOT AND SORT OUT ALL PASSENGER AND TURN RIGHT GET INSIDE DEPOT AND SORT OUT ALL PASSENGER AND TURN RIGHT GET INSIDE DEPOT AND SORT OUT ALL PASSENGER AND TURN RIGHT GET INSIDE DEPOT AND SORT OUT ALL PASSENGER AND TURN RIGHT GET INSIDE DEPOT AND SORT OUT ALL PASSENGER AND TURN RIGHT GET INSIDE DEPOT AND SORT OUT ALL PASSENGER AND TURN RIGHT GET INSIDE DEPOT AND SORT OUT ALL PASSENGER AND TURN RIGHT GET INSIDE DEPOT AND SORT OUT ALL PASSENGER AND TURN RIGHT GET INSIDE DEPOT AND SORT OUT ALL PASSENCERS TO OTHER BUSES AND GET ITS PASSENGERS AFTER THAT THE BUS. DRIVE OUT OF THE DEPOT TURNING TO THELEFT DRIVE THROUGH HAULAGE STREET TO AGNEW ROAD AND TURN TO THE LEFT DRIVE THROUGH HAULAGE STREET TO ROAD AND TURN TO LEFT JOINING AGNEW ROADUP TO JOHANNESBURG ROAD R501 A

INTERCHANGE TAKE N3 NORTH AND PROCEED TO HEIDELBURG PASS AND CONTINUE TO VILLIERS AND STOP GIVE 15 MINUTES BREAK AFTER ALL PASSENGERS CAME BACK THE BUS CONTINUE TO WEARDEN PASS AND PROCEED TO HARRISMITH CONTINUE TO PIETERMARITZBURG PASS MOOI RIVER AND HOWICK TO PIETERMARITZBURG AND STOP IN THEGARAHE GIVE A BREAK THE PASSENGER FINISH AND COME BACK TO THE BUS AS ALREADY FINISHED TO FILL DIESEL ANDPROCEED JOINING R56 TO MZIMKHULU PASSING IXOPO AND RICHMOND AS WELL AS UMZIMKHULU BY USING R56 TO JOIN N2 TO KOKSTAD AND CONTINUE AFTER TURNING RIGHT IN N2 DRIVE TO KOKSTAD AS N2 DOESNT GET IN KOKSTAD THE BUS TURN RIGHT TO DROP PASSENGERS IN KOKSTAD USING ROAD FROM N2 TO KOKSTADIS JUST ABOUT 2 KILOMETRES THE BUS DROP KOKSTAD PASSENGERS TO BUS RANK AND TURN BACK TO JOIN N2 AGAIN DRIVE TO UMTATA DIRECTION BETWEEN KOKSTAD AND UMTATA IN THE N2 ROAD THERE ARE SOME SMALL TOWNS PASS AND DROP PASSENGERS THEFIRST IS THE MOUNT AYLIFF AND QUMBU WHERE PASSENGERS ARE DROPPED OFF IN BUS STOP NEXT TO N2 AND BUS CONTINUE TO MOUNT FRERE AND DROP PASSENGERS IN BUS STOP NEXT TO N2 AGAIN AND PROCEED TO UMTATA BUT ARRIVED TO UMTATA TURN RIGHT JOINING R396 TO TSOLO ABOUT 6 KILOMETERES FROM N2 TO TSOLO AND DROP PASSENGER AT BUS STOP NEXT TO R396 AND TURN BACK TO N2 TURN RIGHT TO UMTATA DRIVE THROUGH UP TO UMTATA AND DROP ALL PASSENGERS AND TURN FOR RETURN LEG THE DRIVERS TAKE SHORT REST AND LOAD THEIR RETURN LEG CARLETONVILLE WESTERN AREA RANDFONTEII AND KRUGERSDORP USING THE ROUTE ON THE OPPOSITE DIRECTION. OP.8393100. (2) NAIDOO C ID NO 8501015040081. (3) DISTRICT: JOHANNESBURG. POSTAL ADDRESS: 20 CRAWFORD DRIVE, NORSCOT, DOUGLASDAL, FOURWAYS, 2081. (4) NEW APPLICATION. (5) 1 X 7 PASSENGERS. (6) THE CONVEYANCE OF OTHER. (7) AUTHORITY: THE CONVEYANCE OF: EDUCATION SERVICE: NATIONAL ROUTE CODE: BOARD ROUTE CODE: **DESTINATION:** ORIGIN: PICK UP AND DROPS OFF BRYSTON, HIGH, MENROSE PRIMARY, GRASTON PREPARATORY , BRYSTON PARRALEL, MEDWIM. BRYCHEVEN PRIMARY, BRYANDALE PRIMARY ,MICHAEL MOUNT, WALDOLF ST DAVIDS SCHOOL , DROP OFF: AT BRYANSTON HIGH SCHOOL AFTERNOON:SAME ROUTE IN REVERSE DESCRIPTION: EDUCATION SERVICES IS SPECIFICALLY FOR THE CONVEYANCE OF LEARNERS, STUDENTS, PRE-SCHOOL CHILDREN AND SUPERVISORS BETWEEN PLACES OF RESIDENCE (THEIR) AND EDUCATION, INSTITUTIONS. TIME TABLES: THE SCHEDULES FOR THIS SERVICE IS AS FOLLOWS: DEPARTURE TIMES : BETWEEN 7:30 AND 7:50 AM RETURN TIMES : BETWEEN 7:30 AND 7:50 AM RETURN TIMES : BETWEEN 2:30 AND 3:45 PM SERVICE CONDITION IMPOSED BY THE GAUTENG PROVINCIAL REGULATORY ENTITY : 1.THIS OPERTATING LICENCSE IS SUBJECT TO ALL RELEVANT PROVINSIONS OF NATIONAL LAND TRANSPORT ACT 05 OF 2009 , THE NATIONAL LAND TRANSPORT REGULATIONS OF 2009 THE REGULATIONS F GAUTENG PUBLIC TRANSPORT REGULAORY ENTITY OF 2011 NATIONAL ROAD TRAFFIC ACT 93 OF 1996, REGULATIONS IN TERMS OF THE NATIONAL ROAD TRAFFIC ACT, 1996 AND ALL THE BY-LAWS RELEVANT TO THE LOCAL AUTHORITIES WHERE THE OPERATOR OPERATES. 2.A VALID CERTIFICATE OF FITNESS COF MUST BE SUBMITTED TO THE BOARD ON ANNUAL BASIS ,THAT IS ONE YEAR FROM THE DATE OF ISSUE. 3.THE DISTINGUISHING MARK ISSUED WITH THE OPERATING LICENCE MUST BE DESPLAYED ON THE VEHICLE AT ALL TIMES IN THE MANNER PRESCRIBED. 4.THE OPERATOR IS ALSO ALLOWED TO TRANSPORT INDIVIDUALS OR GROUPS OF PASSENGER (LEARNER AND EDUCATORS) TO AND FROM THEIR EDUCATIONAL INSTITUTION ON UNSCHEDULED TRIPS THAT ARE CONCERNED EXCLUSIVELY WITH EDUCATION RELATED ACTIVITIES AFTERNOON: SAME ROUTE IN REVERSE INSTITUTION ACTIVITIES 5.THE HOLDER OF THIS OPERATING LICENCE MUST HAVE IN THEIR VEHICLE ,AT ALL TIMES ,A COMPLETED PASSENGER LIST REFLECTING THE NAME ,CONTACT PERSON CONTACT NUMBER AND ADDRESS OF EACH PASSENGER 6.THE VEHICLE THAT WAS APPROVED FOR THE OPERATIONS SHALL NOT BE ALTERED WITHOUT THE THE GAUTENG PROVINCIAL REGULATORY ENTITY APPROVAL 7.THE AUTHORITY AND CONDITIONS CONTAINED HEREIN MAY BE REVIEWED AT ANY TIME NOTE :THESE CONDITIONS MUST BE DISPLAYED WITHIN THE VEHICLE AT ALL TIMES CHARTER TYPE SERVICE NATIONAL ROUTE CODE: ACTIVITIES NATIONAL ROUTE CODE: BOARD ROUTE CODE: DESTINATION:TO POINTS WITH A COMMON DESTINATION WITHIN THE BOUNDRIES OF THE REPUBLIC OF SOUTH AFRICA AND BACK TO POINTS WITHIN THE PROVINCE OF GAUTENG ORIGN:FROM POINTS SITUATED WITHIN THE PROVINCE OF GAUTENG DESCRIPTION:TRIPS MUST BE BETWEEN POINTS SITUETED WITHIN THE PROVINCE OF GAUTENG TO POINTS WITH A COMMON DESTINATION WITHIN THE BOUNDRIES OF REPUBLIC OF SOUTH AFRICA AND TRANSPORTING THE SAME GROUP BACK TO THE GROUP BACK TO THE STARTING POINTS WITHIN THE PROVINCE OF GAUTENG TIME TABLES:PRE - ARRANGED TRIPS SERVICE CONDITIONS IMPOSED BY THE: 1.THIS OPERATING LICENSE IS SUBJECT TO ALL RELEVANT PROVISIONS OF THE NATIONAL LAND TRANSPORT ACT 05 OF 2009, THE NATIONAL LAND TRANSPORT REGULATIONS OF 2009 THE REGULATIONS OF GAUTENG PUBLIC TRANSPORT REGULATORY NATIONAL ROUTE CODE:

ENTITY OF2011, NATIONAL ROAD TRAFFIC ACT 93 OF 1996 REGUALTIONS IN TERMS OF THE NATIONAL ROAD TRAFFIC ACT 1996 AND ALL THE BY-LAWS RELEVANT TO THE LOCAL WITHIN THE APPLICANT AREA OF OPERATION 2.A VALID CERTIFICATE OF FIITNESS (COF MUST BE SUBMITTED TO THE GAUTENG PROVINCIAL REGULATORY ENTITY ON AN ANNUASL BASIS , THAT IS ONE YEAR FROM THE PROVINCIAL REGULATORY ENTITY ON AN ANNUASL BASIS , THAT IS ONE YEAR FROM THE DATE OF ISSUE . 3.THE VEHICLE THAT WAS APPROVED FOR THE OPERATIONS SHALL NOT BE ALTERED WITHOUT THE APPROVAL OF THE GAUTENG PROVINCIAL REGULATORY ENTITY 4.THE DISTINGUISHING MARK ISSUED WITH THE OPERATING LICENCE MUST BE DISPLAYED ON THEVEHICLE AT ALL TIMES IN THE MANNER PRESCRIBED 5.THIS SERVICE IS FOR THE CONVEYANCE OF GROUPS OF PASSENGERS ON PRE -ARRANGED TRIPS INCLUDING SPECIAL EVENTS WITH A CHAUFFER DRIVEN VEHICLE 6.A "SPECIAL EVENT" MEANS A CULTURAL ,MARRIAGE,FUNERALS ,RELIGIOUS,SPORTING (SUPPORTERS OR PARTICIPANTS),RECREATIONAL EVENT ,OR ANY ENTERTAINMENT,CONFERENCE,EXHIBITION OR SHOW ,WHICH IS TO OCCUR OR BE HELD ON A SPECIFIC DAY OR A NUMBER OF SPECIFIC CONSECUTIVE DAYS AT A PREDETERMINED VENUE OR VENUES . 7.THE VEHICLE MUST BE MARKED IN THE PRESCRIBED MANNER 8.IN THE CASE OF A LONG DISTANCE SREVICE THE HOLDER MUST KEEP IN THE VEHICLE A COMPLETE PASSENGER LIST ASPRESCRIBED NAMELY ,NAME OF PASSENGER ,CONTACT PERSON CONTACT NUMBER AND ADDRESS CONTACT PERSON CONTACT NUMBER AND ADDRESS 9.THE AUTHORITY AND CONDITION CONTAINED HEREIN MAY BE REVIEWED AT ANY TIME. NOTE:THESE CONDITIONS MUST BE DISPLAYED WITHIN THE VEHICLE OP.8393218. (2) RAMATSEBA MJ ID NO 5001145486083. (3) DISTRICT: JOHANNESBURG. POSTAL ADDRESS: BOX 475, GERMISTON, GERMISTON, 1459. (4) NEW APPLICATION. (5) 1 X 14 PASSENGERS. (6) THE CONVEYANCE OF ORGANISED PARTIES. (7) AUTHORITY: THE CONVEYANCE :CHARTER TYPE SERVICE NATIONAL ROUTE CODE: BOARD ROUTE. BOARD ROUTE: DESTINATION : TO POINTS WITH A COMMON DESTINATION WITHIN THE BOUNDRIES OF THE REPUBLIC OF SOUTH AFRICA AND BACK TO POINTS WITHIN THE PROVINCE OF GAUTENG ORIGN: FROM POINTS SITUATED WITHIN THE PROVINCE OF GAUTENG . DESCRIPTION: TRIPS MUST BE BETWEEN POINTS SITUATED WITHIN THE PROVINCE OF GAUTENG TO POINTS WITHIN THE BOUNDARIES OF THE REPUIBLIC OF SOUTH AFRICA AND TRANSPORTING THE SAME GROUP BACK TO THE STARTING POINTS WITHIN THE PROVINCE OF GAUTENG PROVINCE OF GAUTENG TIME TABLE : PRE ARRANGED TRIPS SERVICE CONDITIONS IMPOSED BY THE: 1.THIS OPERATING LICENSE IS SUBJECT TO ALL RELEVANT PROVISIONS OF NATIONAL LAND TRANSPORT ACT 05 OF 2009 THE NATIONAL LAND TRANSPORT REGULATIONS OF 2009 THE REGULATIONS OF GAUTENG PUBLIC TRANSPORT REGULATORY ENTITY OF 2011 NATIONAL ROAD TRAFFIC ACT 93 OF 1996, REGULATIONS IN TERMS OF THE NATIONAL ROAD TRAFFIC ACT 1996 AND ALL THE BY LAWS RELEVANT TO THE LOCAL WITHIN THE APPLICANTS AREA OF OPERATION 3.A VALID CERTIFICATE OF FITNESS (COF) MUST BE SUBMITTED TO THE GAUTENG PROVINCIAL REGULATORY ENTITY ON AN ANNUAL BASIS ,THAT IS YEAR FRROM THE DATE OF ISSUE. 9.A VALLD CERTIFICATE OF FITNESS (COF) MOST BE SUBMITTED TO THE GADIENG PROVINCIAL REGULATORY ENTITY ON AN ANNUAL BASIS , THAT IS YEAR FRROM THE DATE OF ISSUE. 4. THE VEHICLE THAT WAS APPROVED FOR THE OPERATIONS SHALL NOT BE ALTERED WITHOUT THE APPROVAL OF THE GAUTENG PROVINCIAL REGULATORY ENTITY. THE DISTINGUISHING MARK ISSUED WITH THE OPERATING LICENCE MUST BE DISPLAYED ON THE VEHICLE AT ALL TIMES IN THE MANNER PRESCRIBED. 5. THIS SERVICE IS FOR THE CONVEYANCE OF PASSENGERS ON PRE-ARRANGED TRIPS INCLUDING SPECIAL EVENTS WITH A CHAUFFER DRIVEN VEHICLE 6. A"SPECIAL EVENT" MEANS A CULTURAL MARRIAGE, FUNERALS, RELIGIOUS, SPORTING (SUPPORTERS OR PARTICIPANTS), RECREATIONAL EVENT , OR ANY ENTERTAINMENT , CONFERENCE , EXHIBITION OR SHOW, WHICH IS TO OCCUR OR BE HELD ON A SPECIFIC DAY OR A NUMBER OF SPECIFIC CONSECUTIVE DAYS AT A PREDETERMINED VENUE OR VENUES 7. THE VEHICLE MUST BE MARKED IN THE PRESCRIBED MANNER 8. IN THE CASE OF A LONG DISTANCE SERVICE THE HOLDER MUST KEEP IN THE VEHICLE A COMPLETE PASSENGER LIST AS PRESCRIBED NAMELY , NAME OF PASSENGER CONTACT PERSON CONTACT NUMBER AND ADDRESS 9. THE AUTHORITY AND CONDITION CONTAINED HEREIN MAY BE REVIEWED AT ANY TIME NOTE: THESE CONDITIONS MUST BE DISPLAYED WITHIN THE VEHICLE AT ALL TIMES. OP.8393219. (2) MOGANEDI AM ID NO 7303105880083. (3) DISTRICT: JOHANNESBURG. POSTAL ADDRESS: BOX 1046, BENONI, 1519, 1519. (4) NEW APPLICATION. (5) 1 X 14 PASSENGERS. (6) THE CONVEYANCE OF ORGANISED PARTIES. (7) AUTHORITY: THE CONVEYANCE :CHARTER TYPE SERVICE NATIONAL ROUTE CODE: BOARD POUTE. BOARD ROUTE: DESTINATION : TO POINTS WITH A COMMON DESTINATION WITHIN THE BOUNDRIES OF THE REPUBLIC OF SOUTH AFRICA AND BACK TO POINTS WITHIN THE PROVINCE OF GAUTENG .

ORIGN: FROM POINTS SITUATED WITHIN THE PROVINCE OF GAUTENG. DESCRIPTION: TRIPS MUST BE BETWEEN POINTS SITUATED WITHIN THE PROVINCE OF GAUTENG TO POINTS WITHIN THE BOUNDARIES OF THE REPUIBLIC OF SOUTH AFRICA AND TRANSPORTING THE SAME GROUP BACK TO THE STARTING POINTS WITHIN THE PROVINCE OF GAUTENG TIME TABLE :PRE ARRANGED TRIPS SERVICE CONDITIONS IMPOSED BY THE: 1.THIS OPERATING LICENSE IS SUBJECT TO ALL RELEVANT PROVISIONS OF NATIONAL LAND TRANSPORT ACT 05 OF 2009 THE NATIONAL LAND TRANSPORT REGULATIONS OF 2009 THE REGULATIONS OF GAUTENG PUBLIC TRANSPORT REGULATORY ENTITY OF 2011 NATIONAL ROAD TRAFFIC ACT 93 OF 1996, REGULATIONS IN TERMS OF THE NATIONAL ROAD TRAFFIC ACT 1996 AND ALL THE BY LAWS RELEVANT TO THE LOCAL WITHIN THE ADDUCANTS ADEA OF OPERATION APPLICANTS AREA OF OPERATION 3.A VALID CERTIFICATE OF FITNESS (COF) MUST BE SUBMITTED TO THE GAUTENG PROVINCIAL REGULATORY ENTITY ON AN ANNUAL BASIS ,THAT IS YEAR FRROM THE PROVINCIAL REGULATORY ENTITY ON AN ANNUAL BASIS , THAT IS YEAR FRROM THE DATE OF ISSUE. 4. THE VEHICLE THAT WAS APPROVED FOR THE OPERATIONS SHALL NOT BE ALTERED WITHOUT THE APPROVAL OF THE GAUTENG PROVINCIAL REGULATORY ENTITY. THE DISTINGUISHING MARK ISSUED WITH THE OPERATING LICENCE MUST BE DISPLAYED ON THE VEHICLE AT ALL TIMES IN THE MANNER PRESCRIBED. 5. THIS SERVICE IS FOR THE CONVEYANCE OF PASSENGERS ON PRE-ARRANGED TRIPS INCLUDING SPECIAL EVENTS WITH A CHAUFFER DRIVEN VEHICLE 6. A"SPECIAL EVENT" MEANS A CULTURAL MARRIAGE, FUNERALS, RELIGIOUS, SPORTING (SUPPORTERS OR PARTICIPANTS), RECREATIONAL EVENT , OR ANY ENTERTAINMENT , CONFERENCE , EXHIBITION OR SHOW, WHICH IS TO OCCUR OR BE HELD ON A SPECIFIC DAY OR A NUMBER OF SPECIFIC CONSECUTIVE DAYS AT A PREDETERMINED VENUE OR VENUES 7. THE VEHICLE MUST BE MARKED IN THE PRESCRIBED MANNER 8. IN THE CASE OF A LONG DISTANCE SERVICE THE HOLDER MUST KEEP IN THE VEHICLE A COMPLETE PASSENGER LIST AS PRESCRIBED NAMELY , NAME OF PASSENGER CONTACT PERSON CONTACT NUMBER AND ADDRESS 9. THE AUTHORITY AND CONDITION CONTAINED HEREIN MAY BE REVIEWED AT ANY TIME NOTE: THESE CONDITIONS MUST BE DISPLAYED WITHIN THE VEHICLE AT ALL TIMES. OP.8393220. (2) KUNENE SP ID NO 7809285977085. (3) DISTRICT: JOHANNESBURG. POSTAL ADDRESS: BOX 17, GERMISTON, G, 1459. (4) NEW APPLICATION. (5) 1 X 14 PASSENGERS. (6) THE CONVEYANCE OF ORGANISED PARTIES. (7) AUTHORITY: THE CONVEYANCE : CHARTER TYPE SERVICE NATIONAL ROUTE CODE: BOARD ROUTE: DESTINATION : TO POINTS WITH A COMMON DESTINATION WITHIN THE BOUNDRIES OF THE REPUBLIC OF SOUTH AFRICA AND BACK TO POINTS WITHIN THE PROVINCE OF GAUTENG ORIGN: FROM POINTS SITUATED WITHIN THE PROVINCE OF GAUTENG . DESCRIPTION: TRIPS MUST BE BETWEEN POINTS SITUATED WITHIN THE PROVINCE OF GAUTENG TO POINTS WITHIN THE BOUNDARIES OF THE REPUIBLIC OF SOUTH AFRICA AND TRANSPORTING THE SAME GROUP BACK TO THE STARTING POINTS WITHIN THE PROVINCE OF GAUTENG PROVINCE OF GAUTENG TIME TABLE :PRE ARRANGED TRIPS SERVICE CONDITIONS IMPOSED BY THE: 1.THIS OPERATING LICENSE IS SUBJECT TO ALL RELEVANT PROVISIONS OF NATIONAL LAND TRANSPORT ACT 05 OF 2009 THE NATIONAL LAND TRANSPORT REGULATIONS OF 2009 THE REGULATIONS OF GAUTENG PUBLIC TRANSPORT REGULATORY ENTITY OF 2011 NATIONAL ROAD TRAFFIC ACT 93 OF 1996, REGULATIONS IN TERMS OF THE NATIONAL ROAD TRAFFIC ACT 1996 AND ALL THE BY LAWS RELEVANT TO THE LOCAL WITHIN THE APPLICANTS AREA OF OPERATION 3.A VALID CERTIFICATE OF FITNESS (COF) MUST BE SUBMITTED TO THE GAUTENG PROVINCIAL REGULATORY ENTITY ON AN ANNUAL BASIS ,THAT IS YEAR FRROM THE DATE OF ISSUE. DATE OF ISSUE. DATE OF ISSUE. 4.THE VEHICLE THAT WAS APPROVED FOR THE OPERATIONS SHALL NOT BE ALTERED WITHOUT THE APPROVAL OF THE GAUTENG PROVINCIAL REGULATORY ENTITY. THE DISTINGUISHING MARK ISSUED WITH THE OPERATING LICENCE MUST BE DISPLAYED ON THE VEHICLE AT ALL TIMES IN THE MANNER PRESCRIBED. 5.THIS SERVICE IS FOR THE CONVEYANCE OF PASSENGERS ON PRE-ARRANGED TRIN INCLUDING SPECIAL EVENTS WITH A CHAUFFER DRIVEN VEHICLE 6.A"SPECIAL EVENT" MEANS A CULTURAL WARDINGE EUNERALS DELICIOUS SDORTING (SUDDORTEDS OF TRIPS , MARRIAGE, FUNERALS, RELIGIOUS, SPORTING (SUPPORTERS OR ,MARRIAGE,FUNERALS,RELIGIOUS,SPORTING(SUPPORTERS OR PARTICIPANTS),RECREATIONAL EVENT, OR ANY ENTERTAINMENT, CONFERENCE ,EXHIBITION OR SHOW,WHICH IS TO OCCUR OR BE HELD ON A SPECIFIC DAY OR A NUMBER OF SPECIFIC CONSECUTIVE DAYS AT A PREDETERMINED VENUE OR VENUES 7.THE VEHICLE MUST BE MARKED IN THE PRESCRIBED MANNER 8.IN THE CASE OF A LONG DISTANCE SERVICE THE HOLDER MUST KEEP IN THE VEHICLE A COMPLETE PASSENGER LIST AS PRESCRIBED NAMELY,NAME OF PASSENGER CONTACT PERSON CONTACT NUMBER AND ADDRESS 9.THE AUTHORITY AND CONDITION CONTAINED HEREIN MAY BE REVIEWED AT ANY TIME NOTE:THESE CONDITIONS MUST BE DISPLAYED WITHIN THE VEHICLE AT ALL TIMES.

OP.8393221. (2) MDLALA EP ID NO 7408020917082. (3) DISTRICT: JOHANNESBURG. POSTAL ADDRESS: P O BOX 267, ETWATWA, DAVEYTON, 1520. (4) NEW APPLICATION. (5) 1 X 14 PASSENGERS. (6) THE CONVEYANCE OF ORGANISED PARTIES. (7) AUTHORITY: THE CONVEYANCE :CHARTER TYPE SERVICE NATIONAL ROUTE CODE: BOARD ROUTE: DESTINATION : TO POINTS WITH A COMMON DESTINATION WITHIN THE BOUNDRIES OF THE REPUBLIC OF SOUTH AFRICA AND BACK TO POINTS WITHIN THE PROVINCE OF GAUTENG ORIGN: FROM POINTS SITUATED WITHIN THE PROVINCE OF GAUTENG . DESCRIPTION: TRIPS MUST BE BETWEEN POINTS SITUATED WITHIN THE PROVINCE OF GAUTENG TO POINTS WITHIN THE BOUNDARIES OF THE REPUIBLIC OF SOUTH AFRICA AND TRANSPORTING THE SAME GROUP BACK TO THE STARTING POINTS WITHIN THE PROVINCE OF GAUTENG TIME TABLE DER APPANCED TRIPS PROVINCE OF GAUTENG TIME TABLE : PRE ARRANGED TRIPS SERVICE CONDITIONS IMPOSED BY THE: 1.THIS OPERATING LICENSE IS SUBJECT TO ALL RELEVANT PROVISIONS OF NATIONAL LAND TRANSPORT ACT 05 OF 2009 THE NATIONAL LAND TRANSPORT REGULATIONS OF 2009 THE REGULATIONS OF GAUTENG PUBLIC TRANSPORT REGULATORY ENTITY OF 2011 NATIONAL ROAD TRAFFIC ACT 93 OF 1996, REGULATIONS IN TERMS OF THE NATIONAL ROAD TRAFFIC ACT 1996 AND ALL THE BY LAWS RELEVANT TO THE LOCAL WITHIN THE APPLICANTS AREA OF OPERATION 3.A VALID CERTIFICATE OF FITNESS (COF) MUST BE SUBMITTED TO THE GAUTENG PROVINCIAL REGULATORY ENTITY ON AN ANNUAL BASIS , THAT IS YEAR FRROM THE DATE OF ISSUE. 3.A VALUE CERTIFICATE OF FITNEDS (COF, MODI DE SOUMILIE OF TENEDS (COF, MODI DE SOUMILE OF TENED THE PROVINCIAL REGULATORY ENTITY ON AN ANNUAL BASIS , THAT IS YEAR FRROM THE DATE OF ISSUE. 4. THE VEHICLE THAT WAS APPROVED FOR THE OPERATIONS SHALL NOT BE ALTERED WITHOUT THE APPROVAL OF THE GAUTENG PROVINCIAL REGULATORY ENTITY. THE DISTINGUISHING MARK ISSUED WITH THE OPERATING LICENCE MUST BE DISPLAYED ON THE VEHICLE AT ALL TIMES IN THE MANNER PRESCRIBED. 5. THIS SERVICE IS FOR THE CONVEYANCE OF PASSENGERS ON PRE-ARRANGED TRIPS INCLUDING SPECIAL EVENTS WITH A CHAUFFER DRIVEN VEHICLE 6. A"SPECIAL EVENT" MEANS A CULTURAL MARRIAGE, FUNERALS, RELIGIOUS, SPORTING (SUPPORTERS OR PARTICIPANTS), RECREATIONAL EVENT , OR ANY ENTERTAINMENT , CONFERENCE , EXHIBITION OR SHOW, WHICH IS TO OCCUR OR BE HELD ON A SPECIFIC DAY OR A NUMBER OF SPECIFIC CONSECUTIVE DAYS AT A PREDETERMINED VENUE OR VENUES 7. THE VEHICLE MUST BE MARKED IN THE PRESCRIBED MANNER 8. IN THE CASE OF A LONG DISTANCE SERVICE THE HOLDER MUST KEEP IN THE VEHICLE A COMPLETE PASSENGER LIST AS PRESCRIBED NAMELY ,NAME OF PASSENGER CONTACT PERSON CONTACT NUMBER AND ADDRESS 9. THE AUTHORITY AND CONDITION CONTAINED HEREIN MAY BE REVIEWED AT ANY TIME NOTE: THESE CONDITIONS MUST BE DISPLAYED WITHIN THE VEHICLE AT ALL TIMES. OP.8393225. (2) MOTEMA DN ID NO 7609055987086. (3) DISTRICT: JOHANNESBURG. POSTAL ADDRESS: 906/411 ESITHANO SECTION, TEMBISA, TEMBIS 1632. (4) NEW APPLICATION. (5) 1 X 15 PASSENGERS. (6) THE CONVEYANCE OF ORGANISED PARTIES. (7) AUTHORITY: TEMBISA, THE CONVEYANCE : CHARTER TYPE SERVICE NATIONAL ROUTE CODE: BOARD ROUTE: DESTINATION :TO POINTS WITH A COMMON DESTINATION WITHIN THE BOUNDRIES OF THE REPUBLIC OF SOUTH AFRICA AND BACK TO POINTS WITHIN THE PROVINCE OF GAUTENG . ORIGN: FROM POINTS SITUATED WITHIN THE PROVINCE OF GAUTENG . DESCRIPTION: TRIPS MUST BE BETWEEN POINTS SITUATED WITHIN THE PROVINCE OF GAUTENG TO POINTS WITHIN THE BOUNDARIES OF THE REPUIBLIC OF SOUTH AFRICA AND TRANSPORTING THE SAME GROUP BACK TO THE STARTING POINTS WITHIN THE PROVINCE OF GAUTENG TIME TABLE :PRE ARRANGED TRIPS SERVICE CONDITIONS IMPOSED BY THE: 1. THIS OPERATING LICENSE IS SUBJECT TO ALL RELEVANT PROVISIONS OF NATIONAL LAND TRANSPORT ACT 05 OF 2009 THE NATIONAL LAND TRANSPORT REGULATIONS OF 2009 THE REGULATIONS OF GAUTENG PUBLIC TRANSPORT REGULATORY ENTITY OF 2011 NATIONAL ROAD TRAFFIC ACT 93 OF 1996, REGULATIONS IN TERMS OF THE NATIONAL ROAD TRAFFIC ACT 1996 AND ALL THE BY LAWS RELEVANT TO THE LOCAL WITHIN THE APPLICANTS AREA OF OPERATION 3.A VALID CERTIFICATE OF FITNESS (COF) MUST BE SUBMITTED TO THE GAUTENG PROVINCIAL REGULATORY ENTITY ON AN ANNUAL BASIS , THAT IS YEAR FRROM THE DATE OF ISSUE. GAUTENG PROVINCIAL REGULATORY ENTITY ON AN ANNUAL BASIS ,THAT IS YEAR FRROM THE DATE OF ISSUE. 4.THE VEHICLE THAT WAS APPROVED FOR THE OPERATIONS SHALL NOT BE ALTERED WITHOUT THE APPROVAL OF THE GAUTENG PROVINCIAL REGULATORY ENTITY. THE DISTINGUISHING MARK ISSUED WITH THE OPERATING LICENCE MUST BE DISPLAYED ON THE VEHICLE AT ALL TIMES IN THE MANNER PRESCRIBED. 5.THIS SERVICE IS FOR THE CONVEYANCE OF PASSENGERS ON PRE-ARRANGED TRIN INCLUDING SPECIAL EVENTS WITH A CHAUFFER DRIVEN VEHICLE 6.A"SPECIAL EVENT" MEANS A CULTURAL ,MARRIAGE,FUNERALS,RELIGIOUS,SPORTING(SUPPORTERS OR TRIPS

PARTICIPANTS), RECREATIONAL EVENT, OR ANY ENTERTAINMENT, CONFERENCE ,EXHIBITION OR SHOW, WHICH IS TO OCCUR OR BE HELD ON A SPECIFIC DAY OR A NUMBER OF SPECIFIC CONSECUTIVE DAYS AT A PREDETERMINED VENUE OR VENUES 7.THE VEHICLE MUST BE MARKED IN THE PRESCRIBED MANNER 8.IN THE CASE OF A LONG DISTANCE SERVICE THE HOLDER MUST KEEP IN THE VEHICLE A COMPLETE PASSENGER LIST AS PRESCRIBED NAMELY, NAME OF PASSENGER CONTACT PERSON CONTACT NUMBER AND ADDRESS 9.THE AUTHORITY AND CONDITION CONTAINED HEREIN MAY BE REVIEWED AT ANY TIME NOTE:THESE CONDITIONS MUST BE DISPLAYED WITHIN THE VEHICLE AT ALL TIMES. OP.8393231. (2) MUTAVHATSINDI S ID NO 7104190318082. (3) DISTRICT: JOHANNESBURG. POSTAL ADDRESS: 5080B ZONE 5, DIEPKLOOF, SOWETO, 1864. (4) NEW APPLICATION. (5) 1 X 23 PASSENGERS. (6) THE CONVEYANCE OF ORGANISED PARTIES. (7) AUTHORITY: THE CONVEYANCE :CHARTER TYPE SERVICE NATIONAL ROUTE CODE: BOARD ROUTE. (4) BOARD ROUTE: DESTINATION : TO POINTS WITH A COMMON DESTINATION WITHIN THE BOUNDRIES OF THE REPUBLIC OF SOUTH AFRICA AND BACK TO POINTS WITHIN THE PROVINCE OF GAUTENG ORIGN: FROM POINTS SITUATED WITHIN THE PROVINCE OF GAUTENG . DESCRIPTION: TRIPS MUST BE BETWEEN POINTS SITUATED WITHIN THE PROVINCE OF GAUTENG TO POINTS WITHIN THE BOUNDARIES OF THE REPUIBLIC OF SOUTH AFRICA AND TRANSPORTING THE SAME GROUP BACK TO THE STARTING POINTS WITHIN THE PROVINCE OF GAUTENG PROVINCE OF GAUTENG TIME TABLE :PRE ARRANGED TRIPS SERVICE CONDITIONS IMPOSED BY THE: 1.THIS OPERATING LICENSE IS SUBJECT TO ALL RELEVANT PROVISIONS OF NATIONAL LAND TRANSPORT ACT 05 OF 2009 THE NATIONAL LAND TRANSPORT REGULATIONS OF 2009 THE REGULATIONS OF GAUTENG PUBLIC TRANSPORT REGULATORY ENTITY OF 2011 NATIONAL ROAD TRAFFIC ACT 93 OF 1996, REGULATIONS IN TERMS OF THE NATIONAL ROAD TRAFFIC ACT 1996 AND ALL THE BY LAWS RELEVANT TO THE LOCAL WITHIN THE APPLICANTS AREA OF OPERATION 3.A VALID CERTIFICATE OF FITNESS (COF) MUST BE SUBMITTED TO THE GAUTENG PROVINCIAL REGULATORY ENTITY ON AN ANNUAL BASIS , THAT IS YEAR FRROM THE DATE OF ISSUE. PROVINCIAL REGULATORY ENTITY ON AN ANNUAL BASIS ,THAT IS YEAR FRROM THE DATE OF ISSUE. 4.THE VEHICLE THAT WAS APPROVED FOR THE OPERATIONS SHALL NOT BE ALTERED WITHOUT THE APPROVAL OF THE GAUTENG PROVINCIAL REGULATORY ENTITY. THE DISTINGUISHING MARK ISSUED WITH THE OPERATING LICENCE MUST BE DISPLAYED ON THE VEHICLE AT ALL TIMES IN THE MANNER PRESCRIBED. 5.THIS SERVICE IS FOR THE CONVEYANCE OF PASSENGERS ON PRE-ARRANGED TRIPS INCLUDING SPECIAL EVENTS WITH A CHAUFFER DRIVEN VEHICLE 6.A"SPECIAL EVENT" MEANS A CULTURAL MARRIAGE,FUNERALS,RELIGIOUS,SPORTING(SUPPORTERS OR PARTICIPANTS).RECREATIONAL EVENT ,OR ANY ENTERTAINMENT ,CONFERENCE ,MARRIAGE,FUNERALS,RELIGIOUS,SPORTING(SUPPORTERS OR PARTICIPANTS),RECREATIONAL EVENT, OR ANY ENTERTAINMENT, CONFERENCE ,EXHIBITION OR SHOW,WHICH IS TO OCCUR OR BE HELD ON A SPECIFIC DAY OR A NUMBER OF SPECIFIC CONSECUTIVE DAYS AT A PREDETERMINED VENUE OR VENUES 7.THE VEHICLE MUST BE MARKED IN THE PRESCRIBED MANNER 8.IN THE CASE OF A LONG DISTANCE SERVICE THE HOLDER MUST KEEP IN THE VEHICLE A COMPLETE PASSENGER LIST AS PRESCRIBED NAMELY ,NAME OF PASSENGER CONTACT PERSON CONTACT NUMBER AND ADDRESS 9.THE AUTHORITY AND CONDITION CONTAINED HEREIN MAY BE REVIEWED AT ANY TIME NOTE:THESE CONDITIONS MUST BE DISPLAYED WITHIN THE VEHICLE AT ALL TIMES. OP.8393247. (2) HE MOTION-TRANSPORTATION (PTY) LTD ID NO 201300566707. (3) DISTRICT: JOHANNESBURG. POSTAL ADDRESS: 479 EXT 1 NKANYEZI STREET, INTERLAND, TSAKANE, 1550. (4) NEW APPLICATION. (5) 1 X 8 PASSENGERS. (6) THE CONVEYANCE OF ORGANISED PARTIES. (7) AUTHORITY: THE CONVEYANCE :CHARTER TYPE SERVICE NATIONAL ROUTE CODE: BOARD POULTE. NATIONAL ROUTE CODE: BOARD ROUTE: DESTINATION :TO POINTS WITH A COMMON DESTINATION WITHIN THE BOUNDRIES OF THE REPUBLIC OF SOUTH AFRICA AND BACK TO POINTS WITHIN THE PROVINCE OF GAUTENG ORIGN: FROM POINTS SITUATED WITHIN THE PROVINCE OF GAUTENG . DESCRIPTION: TRIPS MUST BE BETWEEN POINTS SITUATED WITHIN THE PROVINCE OF GAUTENG TO POINTS WITHIN THE BOUNDARIES OF THE REPUIBLIC OF SOUTH AFRICA AND TRANSPORTING THE SAME GROUP BACK TO THE STARTING POINTS WITHIN THE AND TRANSPORTING THE SAME GROUP BACK TO THE STARTING POINTS WITHIN THE PROVINCE OF GAUTENG TIME TABLE :PRE ARRANGED TRIPS SERVICE CONDITIONS IMPOSED BY THE: 1.THIS OPERATING LICENSE IS SUBJECT TO ALL RELEVANT PROVISIONS OF NATIONAL LAND TRANSPORT ACT 05 OF 2009 THE NATIONAL LAND TRANSPORT REGULATIONS OF 2009 THE REGULATIONS OF GAUTENG PUBLIC TRANSPORT REGULATORY ENTITY OF 2011 NATIONAL ROAD TRAFFIC ACT 93 OF 1996, REGULATIONS IN TERMS OF THE NATIONAL ROAD TRAFFIC ACT 1996 AND ALL THE BY LAWS RELEVANT TO THE LOCAL WITHIN THE APPLICANTS AREA OF OPERATION 3 A VALUE CEPTIFICATE OF FITNESS (COF) MUST BE SUBMITTED TO THE GAUTENG

3.A VALID CERTIFICATE OF FITNESS (COF) MUST BE SUBMITTED TO THE GAUTENG

PROVINCIAL REGULATORY ENTITY ON AN ANNUAL BASIS , THAT IS YEAR FRROM THE DATE OF ISSUE. DATE OF ISSUE. 4. THE VEHICLE THAT WAS APPROVED FOR THE OPERATIONS SHALL NOT BE ALTERED WITHOUT THE APPROVAL OF THE GAUTENG PROVINCIAL REGULATORY ENTITY. THE DISTINGUISHING MARK ISSUED WITH THE OPERATING LICENCE MUST BE DISPLAYED ON THE VEHICLE AT ALL TIMES IN THE MANNER PRESCRIBED. 5. THIS SERVICE IS FOR THE CONVEYANCE OF PASSENGERS ON PRE-ARRANGED TRIN INCLUDING SPECIAL EVENTS WITH A CHAUFFER DRIVEN VEHICLE 6. A"SPECIAL EVENT" MEANS A CULTURAL MADDIAGE FUNCTIONS SPORTING (SUPPOPTERS OF TRIPS 6.A"SPECIAL EVENT" MEANS A CULTURAL ,MARRIAGE,FUNERALS,RELIGIOUS,SPORTING(SUPPORTERS OR PARTICIPANTS),RECREATIONAL EVENT, OR ANY ENTERTAINMENT, CONFERENCE ,EXHIBITION OR SHOW,WHICH IS TO OCCUR OR BE HELD ON A SPECIFIC DAY OR A NUMBER OF SPECIFIC CONSECUTIVE DAYS AT A PREDETERMINED VENUE OR VENUES 7.THE VEHICLE MUST BE MARKED IN THE PRESCRIBED MANNER 8.IN THE CASE OF A LONG DISTANCE SERVICE THE HOLDER MUST KEEP IN THE VEHICLE A COMPLETE PASSENGER LIST AS PRESCRIBED NAMELY, NAME OF PASSENGER CONTACT PERSON CONTACT NUMBER AND ADDRESS 9.THE AUTHORITY AND CONDITION CONTAINED HEREIN MAY BE REVIEWED AT ANY TIME NOTE:THESE CONDITIONS MUST BE DISPLAYED WITHIN THE VEHICLE AT ALL TIMES. DO SO. DO SO. 9. THE VEHICLE THAT WAS APPROVED FOR THE OPERATIONS SHALL NOT BE ALTERED WITHOUT THE THE GAUTENG PROVINCIAL REGULATORY ENTITY APPROVAL . 10. THE AUTHORITY AND CONDITIONS CONTAINED HEREIN MAY BE REVIEWED AT ANY TIME. NOTE: THESE CONDITIONS MUST BE DISPLAYED WITHIN THE VEHICLE ALL TIMES. OP.8393284. (2) ETSOSENG METER TAXI'S AND TOURS CC ID NO 200302963623. (3) DISTRICT: JOHANNESBURG. POSTAL ADDRESS: 5161 NELSON MANDELA STREET, ETWATWA EXT 7, DAVEYTON, 1500. (4) NEW APPLICATION. (5) 1 X 5 PASSENGERS. (6) THE CONVEYANCE OF OTHER. (7) AUTHORITY: SHUTTLE SERVICES: THE CONVEYANCE OF SHUTTLE SERVICE: NATIONAL ROUTE CODE: BOARD ROUTE CODE: DESTINATION:OR TAMBO INTERNATIONAL & LANSERIA ON PRE-ARRANGED TRIPS: ORIGIN:FROM BEDFORDVIEW, BOKSBURG, BENONI, EDENVALE, GERMISTON, KEMPTON PARK DESCRIPTION:SHUTTLE SERVICE MEANS A PUBLIC PASSENGER ROAD TRANSPORT SERVICE PROVIDED IN (*) THE FOLLOWING AREA: A PREDETERMINED TARIFF OF R300.00 PER ROUTE WHICH IS ADVERTISED AT AS APPROVED BY THE BOARD WILL BE CHARGED. .THE VEHICLE THAT WAS APPROVED FORTHE OPERATIONS MAY NOT BE ALTERED SUCH AS ADDITIONAL SEATING CAPACITY WITHOUT BOARD'S APPROVAL .THE AUTHORITY AND CONDITIONS CONTAINED HEREIN MAY BE REVIEWED AT ANY TIME. NOTE:THESE CONDITIONS MUST BE DISPLAYED WITHIN THE VEHICLE ORTGIN DESTINATION PRICES ZONE 1 BEDFORDVIEW OR TAMBO INTERNATIONAL AIRPORT R360.00 R360.00 BOKSBURG R360.00 BENONI R360.00 EDENVALE GERMISTON R360.00 ZONE 2 BRYANSTON R400.00 CENTURION R400.00 CRESTA R400.00 FOURWAYS R400.000 JHB R400.00 R400.00 RANDBURG OR TAMBO INTERNATIONAL AIRPORT

SANDTON WITKOPPEN ZONE 3 ALLENSNEK BROADACRES DAINFERN LONEHILL MIDRAND NORTH RIDING PRETORIA RANDPACK WELTERREDEN ZONE 4 BRAKPAN FEATHERBROOKE ESTATE FLORIDA HONEYDEW KYALAMI LANSERIA ROODEKRANS ROODEKRANS ROODEKRANS ROODERPOORT RUMSIG SPRINGS WITPOORJIE ZONE5 BRITS RANDFONTEIN SASOLBURG WITBURG NIGEL PARYS

	R400.00
	R400.00
OR TAMBO INTERNATIONAL AIRPORT	R430.00
OR TAMBO INTERNATIONAL AIRPORT	R430.00
ORTAMBO INTERNATIONAL AIRPORT	R430.00
OR TAMBO INTERNATIONAL AIRPORT	R430.00
OR TAMBO INTERNATIONAL AIRPORT	R430.00
OR TAMBO INTERNATIONAL AIRPORT	R430.00
ORTAMBO INTERNATIONAL AIRPORT	R430.00
OR TAMBO INTERNATINAL AIRPORT	R430.00
OR TAMBO INTERNATIONAL AIRPORT	R430.00
OR TAMBO INTERNATIONAL AIRPORT	R460.00
OR TAMBO INTERNATIONAL AIRPORT	R460.00
	R460.00
OR TAMBO INTERNATIONAL AIERPORT	R460.00
OR TAMBO INTERNATIONAL AIRPORT	R460.00
OR TAMBO INTERNATIONAL AIRPORT	R460.00
OR TAMBO INTERNATIONAL AIRPORT	R460.00
ORTAMBO INTERNATIONAL AIRPORT	R460.00
ORTAMBO INTERNATIONAL AIRPORT	R460.00
OR TAMBO INTERNATIONAL AIRPORT	
	R460.00
OR TAMBO INTERNATIONAL AIRPORT	R460.00
OR TAMBO INTERNATIONAL AIRPORT	R935.00
OR TAMBO INTERNATIONAL AIPRORT	R935.00

INDEX

2013/03/22

Appl #	Trade name	Itls	Trans code	Correct	Number
08390461	MASINA	M N	01	No	0001
08390535	HLOPHE	N H	01	No	0002
08390536	MOLO	М	01	No	0003
08390540	RABODIBA	МТ	01	No	0004
08390587	MKELEMBA	ΜE	01	No	0005
08390661	MATODZI TOURS AND CABS CC		01	No	0006
08390922	LEOTO	LS	01	No	0007
08391163	PHEEGA	AM	01	No	0008
08391164	PHEEGA	AM	01	No	0009
08391246	RAPOO	РM	01	No	0010
08391446	MATODZI TOURS AND CABS CC		01	No	0011
08391673	MABUZA	ΤS	01	No	0012
08391827	VISION NEO TRANSPORT		01	No	0013
08391988	MAKHALAVHULA	ΤR	01	No	0014
08392072	MOROANYANE	В	01	No	0015
08392213	MZANZI TRIPS (PTY) LTD		01	No	0016
08392283	PERUMAL	К	01	No	0017

MMABATHO / MAFIKENG

ADRESS TO WHICH REPRESENTATION MUST BE SUBMITTED: THE SECRETARY NORTH WEST OPERATING LICENCE BOARD

CNR TILLARD & CARRINGTON STREET , MONTANA BUILDING

PRIVATE BAG X 2181

MAFIKENG

2745

FULL PARTICULERS IN RESPECT OF EACH APPLICANT ARE OPEN FOR INSPECTION AT THE LOCAL OPERATING LICENCING BOARD.

6)	New OL	Thusano Taxi Association 5) 1 x 12 (Seating) Gazette Number: GNWMAF (03 S	Sep 2012)
7.1.) Proposed List 7.1.1.) Minibus taxi			
BRCNWM	ATHUTA07(6201CF11008Z100 ntersdorp, Randfontein, Kruge	hannesburg South (Destination) - 142864)From Madibogo taxi rank through Delareyvi sdorp, Roodepoort to Park city taxi rank in Johanne	lle, Sannieshof, Biesiesvlei, esburg and back with the
1)AONWN,	/A84775 2) TSOSAN SERVICES 2007/104565	// EXECUTIVE PASSENGER 3) house NO: 5	5530, unit 14, Mmabatho, 2735
 4) not available 6) 	New OL	5) 1 x 13 (Seating) Gazette Number: GNWMAF (03 S	Sep 2012)
7.1.) Proposed List 7.1.1.) Tourist serv			
7.1.1.1. Mafikeng (PLACES S	Origin), Mafikeng (Destination) ITUATED WITHIN THE BOUN	- BRCNWTOURS1(6100OI6100OI00173717)FROI DARIES OF SOUTH AFRICA AND BACK	M MAFIKENG TO ALL
1)AONWN	/A90762 2) MOEKET 6510115578082	SI JOHN MONYAKE 3) P O BOX 2042, MA	HIKENG, MAHIKENG, 2745
 4) not available 6) 	New OL	5) 1 x 14 (Seating) Gazette Number: GNWMAF (03 S	Sep 2012)
	- (D) 1 1		
	-type service	nu (Destination) - BRCNWBOLLDTA042(62053U71	00KM10042776)From
 7.1.1.) Minibus taxi 7.1.1.1. Mafikeng (I Mafikeng to 1) AONWN/A91432 	-type service Mmabatho) (Origin), Thaba Ncl o Thabanchu and back. 	tleng 3) P.O.Box 3285, MMABATHO, MM Bophirima Long and Local Dista	иаватно, 2735
 7.1.1.) Minibus taxi 7.1.1.1. Mafikeng (I Mafikeng to 1) AONWN/A91432 4) not available 	-type service Mmabatho) (Origin), Thaba Ncl o Thabanchu and back. 	tleng 3) P.O.Box 3285, MMABATHO, MM	IABATHO, 2735 ance Taxi Association
 7.1.1.) Minibus taxi 7.1.1.1. Mafikeng (I Mafikeng to 1) AONWN/A91432 4) not available 6) 7.1.) Proposed List 	-type service Mmabatho) (Origin), Thaba Ncl o Thabanchu and back. 	tleng 3) P.O.Box 3285, MMABATHO, MM Bophirima Long and Local Dista 5) 1 x 22 (Seating)	IABATHO, 2735 ance Taxi Association
 7.1.1.) Minibus taxi 7.1.1.1. Mafikeng (I Mafikeng to 1) AONWN/A91432 4) not available 6) 7.1.) Proposed List 7.1.1.) Minibus taxi 7.1.1.1. Mafikeng (I taxi rank tu 	-type service Mmabatho) (Origin), Thaba Ncl o Thabanchu and back. 2) Solomon Kgotlaetsile Kgo 7411105894085 New OL of Routes -type service Mmabatho) (Origin), Pretoria (E	tleng 3) P.O.Box 3285, MMABATHO, MM Bophirima Long and Local Dista 5) 1 x 22 (Seating)	IABATHO, 2735 ance Taxi Association Sep 2012) M10042900)From Mafikeng
 7.1.1.) Minibus taxi 7.1.1.1. Mafikeng (I Mafikeng to 1) AONWN/A91432 4) not available 6) 7.1.) Proposed List 7.1.1.) Minibus taxi 7.1.1.1. Mafikeng (I taxi rank tu proceed to 1) AO 	-type service Mmabatho) (Origin), Thaba Nct o Thabanchu and back. 2) Solomon Kgotlaetsile Kgo 7411105894085 New OL of Routes -type service Mmabatho) (Origin), Pretoria (I rn through Mandela drive proce Bosman satation /Pretoria	tleng 3) P.O.Box 3285, MMABATHO, MM Bophirima Long and Local Dista 5) 1 x 22 (Seating) Gazette Number: GNWMAF (03 S Destination) - BRCNWBOLLDTA058(62053U1100H bed through Lichtenburg R52 Koster R509 proceed blomon Kgotlaetsile Kgotleng 3) P.O.Box 324 Bophirima Long and Local Dista 5) 1 x 22 (Seating)	IABATHO, 2735 ance Taxi Association Sep 2012) M10042900)From Mafikeng through Haartebeesfontein B5, MMABATHO, MMABATHO, 27 ance Taxi Association
 7.1.1.) Minibus taxi 7.1.1.1. Mafikeng (I Mafikeng to 1) AONWN/A91432 4) not available 6) 7.1.) Proposed List 7.1.1.) Minibus taxi 7.1.1.1. Mafikeng (I taxi rank tu proceed to 1) AO 4) not available 	-type service Mmabatho) (Origin), Thaba Ncl o Thabanchu and back. 2) Solomon Kgotlaetsile Kgo 7411105894085 New OL of Routes -type service Mmabatho) (Origin), Pretoria (E rn through Mandela drive proce Bosman satation /Pretoria Bosman satation /Pretoria NWN/A91437 2) S 7411105894085 New OL	tleng 3) P.O.Box 3285, MMABATHO, MM Bophirima Long and Local Dista 5) 1 x 22 (Seating) Gazette Number: GNWMAF (03 S Destination) - BRCNWBOLLDTA058(62053U1100H bed through Lichtenburg R52 Koster R509 proceed blomon Kgotlaetsile Kgotleng 3) P.O.Box 320 Bophirima Long and Local Dista	IABATHO, 2735 ance Taxi Association Sep 2012) M10042900)From Mafikeng through Haartebeesfontein B5, MMABATHO, MMABATHO, 27 ance Taxi Association

1) AONWN/A91455 2) Ronny Kgobata 6410185818080

3) P.o Box 1266, Dinokana, Dinokana, 2868 Kopanang

1

4) not available 6)	New OL	5) 1 x 14 (Seating) Gazette Number: GNWMAF (03 Sep 2012)	
7.1.) Proposed List 7.1.1.) Minibus taxi-t			
Zeerrust tax		Destination) - BRCNWKOBATA 12(62016T11008Z10042791)From Koster, Derby, Magaliesburg, Krugersdorp, Roodepoort, to pute.	
1) AONWN/A93063	2) Tsamayasentle Joseph Tsamai 6310035782082	 PO BOX 3224, Bodibe, Bodibe, 2744 Itsoseng Taxi Association 	
4) not available 6)	New OL	5) 1 x 14 (Seating) Gazette Number: GNWMAF (03 Sep 2012)	
7.1.) Proposed List (7.1.1.) Minibus taxi-1			
discription: F right on Bod Lichtenburg, reach T-Jun along with F again.venter Aandgate jo	From Itsoseng taxi rank proceed along ibe-Thusong main road proceed untill proceed along R503 unit at Lichtenbu ction of Bisiesvlei coligny along with F 47 until reach Ventersdorp town and sdorp-Krugersdorp road,proceed alor in Botha sreet and turn left into Bazar	ination) - BRCNWITSOTA13(6205311100HV10053031)Route Maokeng street and turn left on President Mangope drive and turn you reach Thusong Hospital and turn right on R503 to rg.Turn right into Buiten street R505 proceed along R505 untill you 47 until at Coligny through with R47 through Bodenstein.proceed urn right into Hedrick Potgiter street left into R47 g untill at Brandvlei garage,turn right into Randfontein road up to Evenue through into Tambotie Avenue and reach fourway stop and to Avenue and join station road and turn right into Randfontein taxi rank	
1) AON kopanang		Ben Thobegane 81052154060823) Box 9410, Mokgola, ZEERUST, 2	2865
 4) not available 6) 	New OL	Bahurutshe Taxi Association 5) 1 x 15 (Seating) Gazette Number: GNWMAF (03 Sep 2012)	
7.1.) Proposed List (7.1.1.) Minibus taxi-t			
7.1.1.1. Zeerust (Zee Zeerrust tax	ərust) (Origin), Johannesburg South (Destination) - BRCNWKOBATA 12(62016T11008Z10042791)From Koster, Derby, Magaliesburg, Krugersdorp, Roodepoort, to pute.	
1) AON	WN/A93161 2) AS Kgala	eng 4802165559084 3) P.o Box 312, Zeerust, Zeerust, 2865 Kopa Bahurutshe Taxi Association	anang
4) not available 6)	New OL	5) 1 x 15 (Seating) Gazette Number: GNWMAF (03 Sep 2012)	
7.1.) Proposed List 7.1.1.) Minibus taxi-t			
Zeerrust tax		Destination) - BRCNWKOBATA 12(62016T11008Z10042791)From Koster, Derby, Magaliesburg, Krugersdorp, Roodepoort, to oute.	
1) AONWN/A93168	2) Mokgosi Ben Thobegane 810521	54060823) Box 9410, Mokgola, ZEERUST, 2865 Kopanang Bahurutshe Taxi Association	
 4) not available 6) 	New OL	5) 1 x 15 (Seating) Gazette Number: GNWMAF (03 Sep 2012)	
7.1.) Proposed List (7.1.1.) Minibus taxi-t			

	1) A Kopa	ONWN/A93177 nang	2)	John Oujan Mathe 5308015791082 3) P.o Box 1213, Zeerust, Zeerust, 2865
				Bahurutshe Taxi Association
not av	/ailable	New OL		5) 1 x 15 (Seating)
6)				Gazette Number: GNWMAF (03 Sep 2012)
7.1.1.) N	vinibus ta	ist of Routes axi-type service		
	Zeerrust	(Zeerust) (Origin), . taxi rank, Groot Ma sburg taxi rank and	arico, Swa	burg South (Destination) - BRCNWKOBATA 12(62016T11008Z10042791)From aartruggens, Koster, Derby, Magaliesburg, Krugersdorp, Roodepoort, to h the same route.
	1) A Kopana	ONWN/A93179	2)	Abel Motlhanka Modise 53111257480833) P/Box 23, Zeerust, Zeerust, 2865
				Bahurutshe Taxi Association
4) not av	ailable	New OL		5) 1 x 15 (Seating)
6)				Gazette Number: GNWMAF (03 Sep 2012)
		ist of Routes axi-type service		
	Zeerrust		arico, Swa	burg South (Destination) - BRCNWKOBATA 12(62016T11008Z10042791)From aartruggens, Koster, Derby, Magaliesburg, Krugersdorp, Roodepoort, to h the same route.
	1) AONWN/A9 Dobsonville	93196	2) Ntwayame Edward Tsele 67011457830873) 2612 Andries Molaudi Street,
		Dobsonville	93196	1865 Kopanang Bahurutshe Taxi Association
4) not av		, ·	03196	1865 Kopanang Bahurutshe Taxi Association 5) 1 x 14 (Seating)
4) not av 6)		Dobsonville	93196	1865 Kopanang Bahurutshe Taxi Association
6)	ailable	Dobsonville New OL	93196	1865 Kopanang Bahurutshe Taxi Association 5) 1 x 14 (Seating)
6) 7.1.) Pro	ailable oposed L	Dobsonville	93196	1865 Kopanang Bahurutshe Taxi Association 5) 1 x 14 (Seating)
6) 7.1.) Pro 7.1.1.) M 7.1.1.1.	vailable oposed L Ainibus ta Zeerust (Zeerrust	Dobsonville New OL ist of Routes ixi-type service Zeerust) (Origin), J	Johannesl	1865 Kopanang Bahurutshe Taxi Association 5) 1 x 14 (Seating) Gazette Number: GNWMAF (03 Sep 2012) burg South (Destination) - BRCNWKOBATA 12(62016T11008Z10042791)From
6) 7.1.) Pro 7.1.1.) N 7.1.1.1.	vailable oposed L Ainibus ta Zeerust (Zeerrust Taxi rar	Dobsonville New OL ist of Routes exi-type service (Zeerust) (Origin), c taxi rank, Groot Ma hk and back. 	Johannesl	1865 Kopanang Bahurutshe Taxi Association 5) 1 x 14 (Seating) Gazette Number: GNWMAF (03 Sep 2012) burg South (Destination) - BRCNWKOBATA 12(62016T11008Z10042791)From
6) 7.1.) Pro 7.1.1.) M 7.1.1.1. 	vailable oposed L Ainibus ta Zeerust (Zeerrust Taxi rar 1) A Kopan	Dobsonville New OL ist of Routes exi-type service (Zeerust) (Origin), c taxi rank, Groot Ma hk and back. 	Johannesl arico, Swa	1865 Kopanang Bahurutshe Taxi Association 5) 1 x 14 (Seating) Gazette Number: GNWMAF (03 Sep 2012) burg South (Destination) - BRCNWKOBATA 12(62016T11008Z10042791)From aartruggens, Koster, Derby, Magaliesburg, Krugersdorp, Roodepoort, to Johannesburg Ralph Kerileng Seboka 70050759000863) Box 316, Motswedi, ZEERUST, 2870 Bahurutshe Taxi Association 5) 1 x 15 (Seating)
6) 7.1.) Pro 7.1.1.) M 7.1.1.1. 	vailable oposed L Ainibus ta Zeerust (Zeerrust Taxi rar 1) A Kopan	Dobsonville New OL ist of Routes exi-type service (Zeerust) (Origin), c taxi rank, Groot Ma hk and back. ONWN/A93200 ang	Johannesl arico, Swa	1865 Kopanang Bahurutshe Taxi Association 5) 1 x 14 (Seating) Gazette Number: GNWMAF (03 Sep 2012) burg South (Destination) - BRCNWKOBATA 12(62016T11008Z10042791)From aartruggens, Koster, Derby, Magaliesburg, Krugersdorp, Roodepoort, to Johannesburg Ralph Kerileng Seboka 70050759000863) Box 316, Motswedi, ZEERUST, 2870 Bahurutshe Taxi Association
6) 7.1.) Pro 7.1.1.) M 7.1.1.1. 4) not av 6) 7.1.) Pro	vailable oposed L Ainibus ta Zeerust (Zeerrust Taxi rar 1) A Kopan vailable	Dobsonville New OL ist of Routes exi-type service (Zeerust) (Origin), c taxi rank, Groot Ma hk and back. ONWN/A93200 ang	Johannesl arico, Swa	1865 Kopanang Bahurutshe Taxi Association 5) 1 x 14 (Seating) Gazette Number: GNWMAF (03 Sep 2012) burg South (Destination) - BRCNWKOBATA 12(62016T11008Z10042791)From aartruggens, Koster, Derby, Magaliesburg, Krugersdorp, Roodepoort, to Johannesburg Ralph Kerileng Seboka 70050759000863) Box 316, Motswedi, ZEERUST, 2870 Bahurutshe Taxi Association 5) 1 x 15 (Seating)
6) 7.1.) Pro 7.1.1.) M 7.1.1.1. 4) not av 6) 7.1.) Pro 7.1.1.) M 7.1.1.1.	vailable oposed L Ainibus ta Zeerust (Zeerrust Taxi rar 1) A Kopan vailable oposed L Ainibus ta Zeerust (Zeerust	Dobsonville New OL ist of Routes axi-type service (Zeerust) (Origin), J taxi rank, Groot Ma ak and back. ONWN/A93200 ang New OL ist of Routes ixi-type service Zeerust) (Origin), J	Johannesi arico, Swa 2) Johannesi arico, Swa	1865 Kopanang Bahurutshe Taxi Association 5) 1 x 14 (Seating) Gazette Number: GNWMAF (03 Sep 2012) burg South (Destination) - BRCNWKOBATA 12(62016T11008Z10042791)From aartruggens, Koster, Derby, Magaliesburg, Krugersdorp, Roodepoort, to Johannesburg Ralph Kerileng Seboka 70050759000863) Box 316, Motswedi, ZEERUST, 2870 Bahurutshe Taxi Association 5) 1 x 15 (Seating) Gazette Number: GNWMAF (03 Sep 2012) burg South (Destination) - BRCNWKOBATA 12(62016T11008Z10042791)From aartruggens, Koster, Derby, Magaliesburg, Krugersdorp, Roodepoort, to
6) 7.1.) Pro 7.1.1.) N 7.1.1.1. 4) not av 6) 7.1.) Pro 7.1.1.) N 7.1.1.1.	vailable oposed L Ainibus ta Zeerust (Zeerrust 1) A Kopan vailable oposed L Ainibus ta Zeerust (Zeerrust Johannes	Dobsonville New OL ist of Routes axi-type service (Zeerust) (Origin), J taxi rank, Groot Ma ak and back. 	Johannesi arico, Swa 2) Johannesi arico, Swa	1865 Kopanang Bahurutshe Taxi Association 5) 1 x 14 (Seating) Gazette Number: GNWMAF (03 Sep 2012) burg South (Destination) - BRCNWKOBATA 12(62016T11008Z10042791)From aartruggens, Koster, Derby, Magaliesburg, Krugersdorp, Roodepoort, to Johannesburg Ralph Kerileng Seboka 70050759000863) Box 316, Motswedi, ZEERUST, 2870 Bahurutshe Taxi Association 5) 1 x 15 (Seating) Gazette Number: GNWMAF (03 Sep 2012) burg South (Destination) - BRCNWKOBATA 12(62016T11008Z10042791)From aartruggens, Koster, Derby, Magaliesburg, Krugersdorp, Roodepoort, to
6) 7.1.) Pro 7.1.1.) N 7.1.1.1. 4) not av 6) 7.1.) Pro 7.1.1.) N 7.1.1.1.	vailable oposed L Alinibus ta Zeerust (Zeerrust 1) A Kopan vailable oposed L Alinibus ta Zeerust (Zeerrust Johanne 1) A Kopa	Dobsonville New OL ist of Routes axi-type service Zeerust) (Origin), J taxi rank, Groot Ma k and back. 	Johannesi arico, Swa 2) Johannesi arico, Swa I back with	1865 Kopanang Bahurutshe Taxi Association 5) 1 x 14 (Seating) Gazette Number: GNWMAF (03 Sep 2012) burg South (Destination) - BRCNWKOBATA 12(62016T11008Z10042791)From aartruggens, Koster, Derby, Magaliesburg, Krugersdorp, Roodepoort, to Johannesburg Ralph Kerileng Seboka 70050759000863) Box 316, Motswedi, ZEERUST, 2870 Bahurutshe Taxi Association 5) 1 x 15 (Seating) Gazette Number: GNWMAF (03 Sep 2012) burg South (Destination) - BRCNWKOBATA 12(62016T11008Z10042791)From aartruggens, Koster, Derby, Magaliesburg, Krugersdorp, Roodepoort, to h the same route.

4) not : 6)	available	New OL		5) 1 x 15	(Seating)	Association GNWMAF (0	3 Sep 2012)	
		List of Routes taxi-type service						
7.1.1.1.	Zeerru: Johanr	t (Zeerust) (Origin), J st taxi rank, Groot Ma nesburg taxi rank and	rico, Swaartruggei	ns, Koster, Derby, N	CNWKOB lagaliesbui	ATA 12(6201) rg, Krugersdo	6T11008Z10042 rp, Roodepoort,	791)From to
		1) AONWN/A93 kopanang	3259 2)	John Ditsheko Mo	oitato 80050	015291082 3) Box 415,	Braklaagte, Zeerust,
4) not a 6)	available	New OL		5) 1 x 15	(Seating)	Association GNWMAF (0	3 Sep 2012)	
		List of Routes taxi-type service						
7.1.1.1.	Zeerru	t (Zeerust) (Origin), Jo st taxi rank, Groot Ma lesburg taxi rank and	rico, Swaartruggei	ns, Koster, Derby, N	CNWKOB lagaliesbur	ATA 12(6201) rg, Krugersdo	6T11008Z10042 rp, Roodepoort,	791)From to
anang	1)	AONWN/A93260	2) John [Ditsheko Moitato 800	050152910	182 3) E	lox 415, Braklaa	gte, Zeerust, 2881
4) not a 6)	available	New OL		5) 1 x 15	(Seating)	Association GNWMAF (0	3 Sep 2012)	
	Zeerus Zeerrus	taxi-type service t (Zeerust) (Origin), Jo st taxi rank, Groot Ma lesburg taxi rank and	rico, Swaartrugger	ns, Koster, Derby, N	CNWKOB lagaliesbur	ATA 12(6201) g, Krugersdo	6T11008Z10042 rp, Roodepoort,	791)From to
	1)	AONWN/A93301 2003/05744		TELLA TRADING 6	24CC 3)	PO BO	X 1517, MAFIKE	NG, MAFIKENG, 274
4) not a 6)	available	New OL			(Seating) Number:	GNWMAF (0	3 Sep 2012)	
	Proposed Tourist s	List of Routes service						
7.1.1.1.	Mafiker PLACE	ng (Origin), Mafikeng S SITUATED WITHIN	(Destination) - BR	CNWTOURS1(6100 IES OF SOUTH AF	OI6100OI RICA AND	00173717)FR BACK	OM MAFIKENG	TO ALL
	1)	AONWN/A93302 2003/05744,		TELLA TRADING 6	24 3)	PO BO	x 1517, mafike	NG, MAFIKENG, 27
4) not a 6)	available	New OL			(Seating) lumber:	GNWMAF (0	3 Sep 2012)	
7.1.) F 7.1.1.)	Proposed Tourist s	List of Routes service						
7.1.1.1.	Mafiker PLACE	ng (Origin), Mafikeng S SITUATED WITHIN	I THE BOUNDAR	ES OF SOUTH AFI	016100010 RICA AND	00173717)FR BACK	OM MAFIKENG	TO ALL
1) AON	IWN/A93	304 2) MANTELLA	TRADING 624	3) P O I	BOX 1517		MAFIKENG, 274	45
•	available	2003/05744/ New OL		,	(Seating)	GNWMAF (0	,	
	Proposed Tourist s	List of Routes ervice						
7.1.1.1.	Mafiker PLACE	ng (Origin), Mafikeng S SITUATED WITHIN	(Destination) - BR	CNWTOURS1(6100 ES OF SOUTH AFI	OI6100OI	00173717)FR BACK	OM MAFIKENG	TO ALL
								А

4

4) not a 6)	available	78071955010 New OL	5) 1 x	5 13 (Seating) e Number:	GNWMAF (03 Sep 2012)
		I List of Routes taxi-type service			
7.1.1.1.	BRCN	WMMBSETLKIM(6201	(Origin), Warrenton (Warrenton) (I 559201XI10188908)From Setlagol n ,underbridge to Warrenton and b	e caltex gara	- age ,Stella ,vryburg caltex garage , Taung
	1)	AONWN/A93424	2) Maruping Johannes Dile	ebo 3)	P O BOX, SETLOPO, MAFIKENG, 2745 Bophir
4) not a 6)	available	57111052700 New OL	5) 1 x	g and Loca 14 (Seating) e Number:	
		List of Routes taxi-type service			
	Mafike BRCN	ng (Mmabatho) (Origin WBOLLDTA053(62053 sdorp, Cartonville throu	, Johannesburg South (Destination U11008Z10042862)From Mafikeng Igh Ranfontein to Johannesburg ta	y taxi rank th xi rank and	nrough Thusong, Lichtenburg and Coligny back.
	1) Joha	AONWN/A93454 annesburg	2) AB MEDIRO 510115556		1213 NTLAILANE, DOBSONVILLE,
4) not a 6)	available	New OL		5 14 (Seating) e Number:	
7.1.1.)	Minibus Zeerus SKULF	PAD FONTAIN, LEHUF	UTSHE COMPLEX ,ZEERUST ,G	ROOTMAR	AD(6100N611008Z10185438)FROM ICO, SWAATRUGENS , KOSTER ANNESBURG TAXI RANK AND BACK .
		AONWN/A93537	2) ISAAC GABRIEL MOK		P O BOX 6792, MMABATHO, MMABATHO, 27
4) not a 6)	available	71082853520 New OL	5) 1 x ⁻	I4 (Seating) Number:	
		List of Routes taxi-type service			
	Mafike taxi rar	ng (Mmabatho) (Origin)	a drive proceed through Lichtenbur	3OLLDTA05 rg R52 Koste	8(62053U1100HM10042900)From Mafikeng er R509 proceed through Haartebeesfontein
	1)	AONWN/A93540 64082656200	2) MONGOWE TATHAM N	IKATLO 3)	P O BOX 6792, MMABATHO, MMABATHO, 27
4) not a 6)	available		5) 1 x ⁻	13 (Seating) Number:	GNWMAF (03 Sep 2012)
		List of Routes taxi-type service			
	Mafike	ng (Mmabatho) (Origin)	, Johannesburg South (Destinatior J11008Z10042862)From Mafikeng	n) -	

BRCNWBOLLDTA053(6205 vendersdorp, Cartonville thr 1) AONWN/A93599 Bophirima Long and Local t/ 4) not available New OL 6) 7.1.) Proposed List of Routes 7.1.1.1 Mafikeng (Mmabatho) (Origi BRCNWBOLLDTA053(6205 vendersdorp, Cartonville thr 1) AONWN/A93605 5306155722 4) not available New OL 6) 7.1.) Proposed List of Routes 7.1.1.7 Minibus taxi-type service 7.1.1.1 Zeerust (Zeerust) (Origin), J Zeerrust taxi rank, Groot Ma Johannesburg taxi rank and 1) AONWN/A93627 4) not available New OL 6) 7.1.1 Proposed List of Routes 7.1.1 Proposed List	5) 1 x 15 (Seating) Gazette Number: GNWMAF (03 Sep 2012) in), Johannesburg South (Destination) - 53U11008Z10042862)From Mafikeng taxi rank through Thusong, Lichtenburg and Coligny ough Ranfontein to Johannesburg taxi rank and back. 2) Zacharia Segereisi Mosimane 3) P.O BOX 312, ZEERUST, ZEERUST, 2865 Kopa
Bophirima Long and Local t/ 4) not available New OL 6) 7.1.) Proposed List of Routes 7.1.1.) Minibus taxi-type service 7.1.1.1. Mafikeng (Mmabatho) (Origi BRCNWBOLLDTA053(6205 vendersdorp, Cartonville thro- 1) AONWN/A93605 5306155722 4) not available New OL 6) 7.1.) Proposed List of Routes 7.1.1.1. Zeerust (Zeerust) (Origin), J Zeerrust taxi rank, Groot Ma Johannesburg taxi rank and 1) AONWN/A93627 4) not available New OL 6) 7.1.) Proposed List of Routes 7.1.1. Zeerust (Zeerust) (Origin), J Zeerust taxi rank and 1) AONWN/A93627 4) not available New OL 6) 7.1.) Proposed List of Routes 7.1.1.) Minibus taxi-type service	/a 5) 1 x 15 (Seating) Gazette Number: GNWMAF (03 Sep 2012) in), Johannesburg South (Destination) - 53U11008Z10042862)From Mafikeng taxi rank through Thusong, Lichtenburg and Coligny ough Ranfontein to Johannesburg taxi rank and back. 2) Zacharia Segereisi Mosimane 3) P.O BOX 312, ZEERUST, ZEERUST, 2865 Kopi 2081 Bahurutshe Taxi Association 5) 1 x 13 (Seating)
 7.1.1.) Minibus taxi-type service 7.1.1.1. Mafikeng (Mmabatho) (Origi BRCNWBOLLDTA053(6205 vendersdorp, Cartonville three 1) AONWN/A93605 5306155722 4) not available New OL 6) 7.1.) Proposed List of Routes 7.1.1.1. Zeerust (Zeerust) (Origin), J Zeerrust taxi rank, Groot Ma Johannesburg taxi rank and 1) AONWN/A93627 4) not available New OL 6) 7.1.1. Proposed List of Routes 7.1.1. Dinibus taxi-type service 	 53U11008Z10042862)From Mafikeng taxi rank through Thusong, Lichtenburg and Coligny ough Ranfontein to Johannesburg taxi rank and back. 2) Zacharia Segereisi Mosimane 3) P.O BOX 312, ZEERUST, ZEERUST, 2865 Kop Bahurutshe Taxi Association 5) 1 x 13 (Seating)
5306155722 4) not available New OL 6) 7.1.) Proposed List of Routes 7.1.1.) Minibus taxi-type service 7.1.1.1. Zeerust (Zeerust) (Origin), J Zeerrust taxi rank, Groot Ma Johannesburg taxi rank and 1) AONWN/A93627 4) not available New OL 6) 7.1.) Proposed List of Routes 7.1.1.) Minibus taxi-type service	2081 Bahurutshe Taxi Association 5) 1 x 13 (Seating)
 7.1.1.) Minibus taxi-type service 7.1.1.1. Zeerust (Zeerust) (Origin), J Zeerrust taxi rank, Groot Ma Johannesburg taxi rank and 1) AONWN/A93627 4) not available New OL 6) 7.1.) Proposed List of Routes 7.1.1.) Minibus taxi-type service 	
 4) not available New OL 6) 7.1.) Proposed List of Routes 7.1.1.) Minibus taxi-type service 	lohannesburg South (Destination) - BRCNWKOBATA 12(62016T11008Z10042791)From arico, Swaartruggens, Koster, Derby, Magaliesburg, Krugersdorp, Roodepoort, to back with the same route.
7.1.1.) Minibus taxi-type service	 Richard Morwalla Moje 66030658330843) Box 661, Mokgola, Dinokana, 2869 Kop Bahurutshe Taxi Association 5) 1 x 14 (Seating) Gazette Number: GNWMAF (03 Sep 2012)
7.1.1.1. Zeerust (Zeerust) (Origin), Jo Zeerrust taxi rank, Groot Ma Johannesburg taxi rank and	ohannesburg South (Destination) - BRCNWKOBATA 12(62016T11008Z10042791)From rrico, Swaartruggens, Koster, Derby, Magaliesburg, Krugersdorp, Roodepoort, to back with the same route.
1) AONWN/A93641 2865	2) Ntasi John Motlhoiwa 5109125572085 3) 834 Kalagobe Street, Ikageleng, Zeerus
4) not available New OL 6)	Kopanang Bahurutshe Taxi Association 5) 1 x 15 (Seating) Gazette Number: GNWMAF (03 Sep 2012)
 7.1.) Proposed List of Routes 7.1.1.) Minibus taxi-type service 7.1.1.1. Zeerust (Zeerust) (Origin), R rank, through Rustenburg t 	Roodepoort (Destination) - BRCNWKOBATA24(62016T1100IL10042840)From Zeerust taxi to Roodepoort rank and back.
1) AONWN/A93679	2) Mafole David Lesejane 58031456660893) P.O.Box 4577, Mmabatho, 2745
4) not available New OL 6)	Long and Local Distance Taxi Association 5) 1 x 14 (Seating) Gazette Number: GNWMAF (03 Sep 2012)
 7.1.) Proposed List of Routes 7.1.1.) Minibus taxi-type service 7.1.1.1. Mafikeng (Mmabatho) (Origin BRCNWBOLLDTA053(6205) 	

			and Local Distance Taxi Association
4) not av 6)	vailable	New OL	5) 1 x 15 (Seating) Gazette Number: GNWMAF (03 Sep 2012)
		List of Routes taxi-type service	
7.1.1.1.	Mafiker street a Lazar A	ng taxi rank along ma long Biessiesvlei/ C	gin), Randfontein Rural (Destination) - BRCNWBOLLDTA018(62053U1100HW10042537)From andela drive through robinson street along R52 up to Lichtenburg town turn right into Buiten oligny turn left into R47 through Makokskraal up to Ventersdorp join Botha street turn left into t into Suitherlaan Avenue and turn left into station road and right into Randfontein and back
		AONWN/A93796 _DTA	2) Motsamai Daniel Baleni 63051157030813) Box 1126, Mafikeng, MAFIKENG, 274
4) not av 6)	vailable	New OL	and Local Distance Taxi Association 5) 1 x 15 (Seating) Gazette Number: GNWMAF (03 Sep 2012)
		List of Routes taxi-type service	
7.1.1.1.	Mafiker street a Lazar A	ng taxi rank along ma long Biessiesvlei/ C	gin), Randfontein Rural (Destination) - BRCNWBOLLDTA018(62053U1100HW10042537)From andela drive through robinson street along R52 up to Lichtenburg town turn right into Buiten oligny turn left into R47 through Makokskraal up to Ventersdorp join Botha street turn left into t into Suitherlaan Avenue and turn left into station road and right into Randfontein and back
	1)	AONWN/A93839 760405586	2) Motlogelwa Joseph Montse 3) P.O.Box 837, Delareyville, Delareyville, 2770
4) not av 6)	vailable	New OL	5) 1 x 13 (Seating) Gazette Number: GNWMAF (03 Sep 2012)
		List of Routes taxi-type service	
•	Ganala BRCNV SANNI	agte (Greater Delare VGAN1(6201CU120 ESHOF TURN LEFT	eyville Rural) (Origin), Park Central (Central Region) (Destination) - 05AJ10188385)FROM GANALAAGTE THROUGH KOPELA WITPAN RIGHT INTO 375 TO I INTO N14 PROCEED TO BIISIESVLEI ,COLIGNY ,VENTERSDORP ,TURN RIGHT INTO SDORP AND ROODEPOORT TILL JOHANNESBURG PARK TOWN AND BACK.
	1)	AONWN/A93974 720308606	2) MORGAN MOOKETSI RUELE 3) P O BOX 836, DELAREYVILLE, DELAREYVIL 38080
4) not av 6)	vailable	New OL	5) 1 x 13 (Seating) Gazette Number: GNWMAF (03 Sep 2012)
	•	List of Routes taxi-type service	
	Ganala BRCNV SANNII	agte (Greater Delare VGAN1(6201CU120 ESHOF TURN LEFT	eyville Rural) (Origin), Park Central (Central Region) (Destination) - 95AJ10188385)FROM GANALAAGTE THROUGH KOPELA WITPAN RIGHT INTO 375 TO FINTO N14 PROCEED TO BIISIESVLEI ,COLIGNY ,VENTERSDORP ,TURN RIGHT INTO 8DORP AND ROODEPOORT TILL JOHANNESBURG PARK TOWN AND BACK.
	1)	AONWN/A93977 621105602	2) GAOPALELWE MOSES SEBOKO 3) P O BOX 292, ATAMELANG, 2732 21089
4) not av 6)	vailable	New OL	5) 1 x 13 (Seating) Gazette Number: GNWMAF (03 Sep 2012)
	•	List of Routes taxi-type service	
	Ganala	agte (Greater Delare	eyville Rural) (Origin), Park Central (Central Region) (Destination) - 95AJ10188385)FROM GANALAAGTE THROUGH KOPELA WITPAN RIGHT INTO 375 TO

SANNIESHOF TURN LEFT INTO N14 PROCEED TO BIISIESVLEI ,COLIGNY ,VENTERSDORP ,TURN RIGHT INTO R24 THROUGH KRUGERSDORP AND ROODEPOORT TILL JOHANNESBURG PARK TOWN AND BACK.

4) not available 6)	7203265873086 New OL	5) 1 x 13 (Seating) Gazette Number:	GNWMAF (03 Sep 2012)
7.1.) Proposed 7.1.1.) Minibus t			
7.1.1.1. Ganalaa BRCNW SANNIE	agte (Greater Delareyville F /GAN1(6201CU1205AJ101 SHOF TURN LEFT INTO	ural) (Origin), Park Central (Central Regic 88385)FROM GANALAAGTE THROUGH \14 PROCEED TO BIISIESVLEI ,COLIGN AND ROODEPOORT TILL JOHANNESB	I KOPELA WITPAN RIGHT INTO 375 TO NY ,VENTERSDORP ,TURN RIGHT INTO
,	AONWN/A94069 2) Kopanang	Kesekang David Tshisi 6606256064	0883) 45 Piet Retief, Zeerust, Lehurutshe, 286
4) not available 6)	New OL	Bahurutshe Taxi 5) 1 x 14 (Seating) Gazette Number:	Association GNWMAF (03 Sep 2012)
7.1.) Proposed			
Zeerrus	(Zeerust) (Origin), Johanne	sburg South (Destination) - BRCNWKOB waartruggens, Koster, Derby, Magaliesbur ith the same route	
	AONWN/A94092 2) rsdorp	Tshenyego Ishmael Matshwisa 3)	
4) not available	5102255164088 New OL	1754 Kopanang 5) 1 x 14 (Seating)	Bahurutshe Taxi Association
6)		· · · ·	GNWMAF (03 Sep 2012)
7.1.) Proposed 7.1.) Minibus t			
Zeerrus		sburg South (Destination) - BRCNWKOB, waartruggens, Koster, Derby, Magaliesbur ith the same route.	
,	AONWN/A94093 2) Jgersdorp	Tshenyego Ishmael Matshwisa 3)	3372 THEMBA STREET, KAGISO 2,
4) not available	5102255164088 New OL	1754 Kopanang 5) 1 x 14 (Seating)	Bahurutshe Taxi Association
6)			GNWMAF (03 Sep 2012)
7.1.) Proposed I 7.1.1.) Minibus t			
Zeerrust	(Zeerust) (Origin), Johanne taxi rank, Groot Marico, S sburg taxi rank and back v	sburg South (Destination) - BRCNWKOB, vaartruggens, Koster, Derby, Magaliesbur ith the same route.	ATA 12(62016T11008Z10042791)From g, Krugersdorp, Roodepoort, to
1) AONWN/A941	00 2) Tshenyego Ishmae 5102255164088		TREET, KAGISO 2, KRUGERSDORP, Bahurutshe Taxi Association
 not available 6) 	New OL	5) 1 x 14 (Seating)	GNWMAF (03 Sep 2012)
7.1.) Proposed I 7.1.1.) Minibus t			
7111 700000	(Zoorunt) (Origin) Johanna	sburg South (Destination) - BBCNWKOB	

7.1.1.1. Zeerust (Zeerust) (Origin), Johannesburg South (Destination) - BRCNWKOBATA 12(62016T11008Z10042791)From Zeerrust taxi rank, Groot Marico, Swaartruggens, Koster, Derby, Magaliesburg, Krugersdorp, Roodepoort, to Johannesburg taxi rank and back with the same route.

4) not ava 6)	ailable	New OL	Kopanang Bahurutshe Taxi Association 5) 1 x 14 (Seating) Gazette Number: GNWMAF (03 Sep 2012)
,	•	List of Routes taxi-type service	
Z	Zeerrus	st taxi rank, Groot Ma	Johannesburg South (Destination) - BRCNWKOBATA 12(62016T11008Z10042791)From arico, Swaartruggens, Koster, Derby, Magaliesburg, Krugersdorp, Roodepoort, to I back with the same route.
	1)	AONWN/A94216 650921080	2) Matshidisho Caroline Mooka 3) Box 3162, Mmabatho, Mmabatho, 2745 18089
4) not ava 6)	ailable	New OL	5) 1 x 14 (Seating) Gazette Number: GNWMAF (03 Sep 2012)
,	•	List of Routes taxi-type service	
F	Rank	turn left join Mandela	sburg South (Destination) - BRCNWLDTA12(62053U1205GJ10044829)From Mafikeng Taxi a drive into R52 until in Lichtenburg turn left into Buiten Street into R41 through Vendersdorp , urn right into Wanders street turn left into Park city taxi rank into Johannesburg taxi rank and
1	1)	AONWN/A94217 650921080	2) Matshidisho Caroline Mooka 3) Box 3162, Mmabatho, Mmabatho, 2745 8089
4) not ava 6)	ailable	New OL	5) 1 x 14 (Seating) Gazette Number: GNWMAF (03 Sep 2012)
,		List of Routes taxi-type service	
F	Rank	turn left join Mandela	sburg South (Destination) - BRCNWLDTA12(62053U1205GJ10044829)From Mafikeng Taxi a drive into R52 until in Lichtenburg turn left into Buiten Street into R41 through Vendersdorp , urn right into Wanders street turn left into Park city taxi rank into Johannesburg taxi rank and
1 4) not ava 6)	,	AONWN/A94277 New OL	2) Thabo Juas Mosella 6308205711089 3) Box 3187, Mmabatho, MMABATHO, 2 5) 1 x 14 (Seating) Gazette Number: GNWMAF (03 Sep 2012)
7.1.) Proj 7.1.1.) Mi	posed linibus	List of Routes taxi-type service	
L	_ichten	burg taxi rnak turn le	Origin), Johannesburg South (Destination) - BRCNWLDTA07(62017W11008Z10042993)From ift in buiten str join Coligny road into R41 through Vendersdorp, Krugersdorp, Rooderpoort s str turn left into park city in Johannnesburg taxi rnak and back.
1)	AONWN/A94335 5010225700	2) SetIharesagae Richard PhetIhu 3) P O BOX 839, MAFIKENG, MAFIKENG, 2745 0081
4) not ava 6)	ailable	New OL	5) 1 x 22 (Seating) Gazette Number: GNWMAF (03 Sep 2012)
7.1.) Proj 7.1.1.) To		List of Routes ervice	

7.1.1.1. Mafikeng (Origin), Mafikeng (Destination) - BRCNWTOURS1(6100OI6100OI00173717)FROM MAFIKENG TO ALL PLACES SITUATED WITHIN THE BOUNDARIES OF SOUTH AFRICA AND BACK

4) not available 6)	New OL	Taxi 5) 1 x 14 (Seating) Gazette Number: GNWMAF (03 Sep 2012)
7.1.) Proposed List 7.1.1.) Minibus taxi-		
7.1.1.1. Khunwana BRCNWTU Delaryville, alone throu into sutherr	(Greater Delareyville Ru TA09(6201CK11008Z10 turn left join R47 through gh klerkraal up to Brandy land avenue and join Sta	ral) (Origin), Johannesburg South (Destination) - 042915)From Khunwana, proceed through Mofufutso No 1 & 2 through Atamelang to n Barberspan, Sannieshof, Biesflei, Coligny along R47 at Coligny circle along R47 vlei Garage, turn right into Ranfontein road upto Randgate join van Riebeck turn right ation road and turn right into Ranfontein taxi rank to Roodepoort into Main Reefs road ekker road to Deliver str into Johannesburg taxi rank off load and load and return.
1) AOI Tswaing	NWN/A94347 2)	Patsi George Mose 5402135392085 3) P.O.Box 728, Khunwana, Khunwana, 2
4) not available 6)	New OL	United Taxi 5) 1 x 14 (Seating) Gazette Number: GNWMAF (03 Sep 2012)
7.1.) Proposed List 7.1.1.) Minibus taxi-		
BRCNWTU Delaryville, alone throu into sutherr	TA09(6201CK11008Z10 turn left join R47 through gh klerkraal up to Brandy land avenue and join Sta	ral) (Origin), Johannesburg South (Destination) - 042915)From Khunwana, proceed through Mofufutso No 1 & 2 through Atamelang to n Barberspan, Sannieshof, Biesflei, Coligny along R47 at Coligny circle along R47 /lei Garage, turn right into Ranfontein road upto Randgate join van Riebeck turn right ation road and turn right into Ranfontein taxi rank to Roodepoort into Main Reefs road ekker road to Deliver str into Johannesburg taxi rank off load and load and return.
1) AOI 4) not available 6)	VWN/A94350 2) New OL	Abel Thulo Cebisa 6001215262082 3) House No. 233, Verdwaal, Itsoseng, 27 5) 1 x 14 (Seating) Gazette Number: GNWMAF (03 Sep 2012)
7.1.) Proposed List 7.1.1.) Minibus taxi-		
Bodibe proc	ceed to Itsoseng taxi ran eft Transvaal street right	Carletonville (Destination) - BRCNWBOLLDTA050(62017N11002P10042853)From k through Thusong hospital turn right into R52 proceed and turn right into Buiten into Burger street to Lichtenburg taxi rank to Coligny- Ventersdorp till you reach
1) AOI	 WN/A94379 2) 6411105962081	Mokete Johannes Motapane 3) P.O.Box 663, Mafikeng, Mafikeng, 2745
 4) not available 6) 	New OL	5) 1 x 13 (Seating) Gazette Number: GNWMAF (03 Sep 2012)
7.1.) Proposed List 7.1.1.) Minibus taxi-		
7.1.1.1. Mafikeng (C	Drigin), Kimberley (Destir	nation) - BRCNWMMBKIM(6100OI91009M10188950)From Mafikeng taxi y ,Taung , Harts water ,Warenton to Kimberly and back.
		SKOLOMOTA PETER MOTSHIDISI 3) P O BOX 585,DELAREYVILLE, 2770
1) AOI	WN/A94388 2) 6309235759080	SKOLOWOTATETEN WOTSHIDISI 5) FO BOX 565, DELARETVIELE, 2170

7.1.) Proposed List of Routes 7.1.1.) Minibus taxi-type service

7.1.1.1. Delareyville (Delareyville) (Origin), Randfontein (Destination) - BRCNWTUTA07(6201CP1100HV10042904)From Delareyville taxi rank joined route P34/4 to Biesiesvlei and join D433 then join D147 Coligny joined R47, to Ranfontein Taxi Rank and back.

 4) not available 6) 	820119556 New OL	2083	5) 1 x 14 (Seating) Gazette Number: GNWMAF (03 Sep 2012)
7.1.1.1. Delare Delare	taxi-type service yville (Delareyville) (C	Drigin), Ran route P34/4	ndfontein (Destination) - BRCNWTUTA07(6201CP1100HV10042904)From 4 to Biesiesvlei and join D433 then join D147 Coligny joined R47, to Ranfontein
1) 4) not available 6)	AONWN/A94400 New OL	2)	Fanti Stephens Pitso 5706045911085 3) P O BOX 5279 MMABATHO, 2735 5) 1 x 14 (Seating) Gazette Number: GNWMAF (03 Sep 2012)
7.1.1.1. Mafike	taxi-type service	Destination	n) - BRCNWPRE(6100OI1100HM10188602)FROM MAFIKENG TAXI RANK , N4 AND BACK
1)	AONWN/A94531	2)	Phetogo Samuel Konyane 82052954060833) Box 9098, Zeerust, 2869 Kopanang Bahurutshe Taxi Association
4) not available	New OL		5) 1 x 13 (Seating)
6)			Gazette Number: GNWMAF (03 Sep 2012)
7.1.) Proposed	List of Routes		
7.1.1.) Minibus 7.1.1.1. Zeerus Zeerru	taxi-type service st (Zeerust) (Origin), J	rico, Swaa	rrg South (Destination) - BRCNWKOBATA 12(62016T11008Z10042791)From rtruggens, Koster, Derby, Magaliesburg, Krugersdorp, Roodepoort, to the same route
7.1.1.) Minibus 7.1.1.1. Zeerus Zeerru Johanr 1)	taxi-type service st (Zeerust) (Origin), J st taxi rank, Groot Ma nesburg taxi rank and AONWN/A94535 5108025418	rico, Swaai back with t 2)	rtruggens, Koster, Derby, Magaliesburg, Krugersdorp, Roodepoort, to the same route Kebadilwe Samuel Modise 3) 4203 Zone3, Itsoseng, 2744
7.1.1.) Minibus 7.1.1.1. Zeerus Zeerru Johanr	taxi-type service st (Zeerust) (Origin), J st taxi rank, Groot Ma nesburg taxi rank and AONWN/A94535 5108025418	rico, Swaai back with t 2)	rtruggens, Koster, Derby, Magaliesburg, Krugersdorp, Roodepoort, to the same route
 7.1.1.) Minibus 7.1.1.1. Zeerus Zeerru Johann 1) 4) not available 6) 7.1.) Proposed 	taxi-type service st (Zeerust) (Origin), J st taxi rank, Groot Ma nesburg taxi rank and AONWN/A94535 5108025418 New OL	rico, Swaai back with t 2)	rtruggens, Koster, Derby, Magaliesburg, Krugersdorp, Roodepoort, to the same route Kebadilwe Samuel Modise 3) 4203 Zone3, Itsoseng, 2744 5) 1 x 14 (Seating)
 7.1.1.) Minibus 7.1.1.1. Zeerus Zeerru Johann 1) 4) not available 6) 7.1.) Proposed 7.1.1. Minibus 7.1.1.1. Bodibe Bodibe 	taxi-type service st (Zeerust) (Origin), J st taxi rank, Groot Ma nesburg taxi rank and AONWN/A94535 5108025418 New OL I List of Routes taxi-type service e (Lichtenburg Rural) (rico, Swaa back with t 2) 3084 (Origin), Ra Itsoseng ho	rtruggens, Koster, Derby, Magaliesburg, Krugersdorp, Roodepoort, to the same route Kebadilwe Samuel Modise 3) 4203 Zone3, Itsoseng, 2744 5) 1 x 14 (Seating)
 7.1.1.) Minibus 7.1.1.1. Zeerus Zeerru Johann 1) 4) not available 6) 7.1.1.) Proposed 7.1.1.1. Bodibe Bodibe to Ran 1) 	taxi-type service st (Zeerust) (Origin), J st taxi rank, Groot Ma nesburg taxi rank and AONWN/A94535 5108025418 New OL I List of Routes taxi-type service (Lichtenburg Rural) (taxi rank proceed to dfontein taxi rank and AONWN/A94559 esvlei	rico, Swaai back with t 2) 3084 (Origin), Ra Itsoseng ho back. 2)	rtruggens, Koster, Derby, Magaliesburg, Krugersdorp, Roodepoort, to the same route Kebadilwe Samuel Modise 3) 4203 Zone3, Itsoseng, 2744 5) 1 x 14 (Seating) Gazette Number: GNWMAF (03 Sep 2012) andfontein (Destination) - BRCNWMMBRAND(62017N1100HV10188826)From ospital R52 ,Lichtenburg ,Bisiesvlei/Coligny ,turn left r47 till Ventesdorp ,klerkskraal THABISO PATRICK MOTHOBI 3) HOUSE NO.421, ITEKENG LOCATION,
 7.1.1.) Minibus 7.1.1.1. Zeerus Zeerru Johann 1) 4) not available 6) 7.1.1.) Proposed 7.1.1.1. Bodibe Bodibe to Ran 1) 	taxi-type service st (Zeerust) (Origin), J st taxi rank, Groot Ma nesburg taxi rank and AONWN/A94535 5108025418 New OL I List of Routes taxi-type service e (Lichtenburg Rural) (taxi rank proceed to dfontein taxi rank and AONWN/A94559 esvlei 8304035951	rico, Swaai back with t 2) 3084 (Origin), Ra Itsoseng ho back. 2)	rtruggens, Koster, Derby, Magaliesburg, Krugersdorp, Roodepoort, to the same route Kebadilwe Samuel Modise 3) 4203 Zone3, Itsoseng, 2744 5) 1 x 14 (Seating) Gazette Number: GNWMAF (03 Sep 2012) andfontein (Destination) - BRCNWMMBRAND(62017N1100HV10188826)From ospital R52 ,Lichtenburg ,Bisiesvlei/Coligny ,turn left r47 till Ventesdorp ,klerkskraal
 7.1.1.) Minibus 7.1.1.1. Zeerus Zeerru Johann 1) 4) not available 6) 7.1.1) Proposed 7.1.1.1. Bodibe Bodibe to Ran 1) 4) 4) not available 	taxi-type service st (Zeerust) (Origin), J st taxi rank, Groot Ma nesburg taxi rank and AONWN/A94535 5108025418 New OL I List of Routes taxi-type service e (Lichtenburg Rural) (taxi rank proceed to dfontein taxi rank and AONWN/A94559 sovlei 8304035951 New OL	rico, Swaai back with t 2) 3084 (Origin), Ra Itsoseng ho back. 2)	rtruggens, Koster, Derby, Magaliesburg, Krugersdorp, Roodepoort, to the same route Kebadilwe Samuel Modise 3) 4203 Zone3, Itsoseng, 2744 5) 1 x 14 (Seating) Gazette Number: GNWMAF (03 Sep 2012) andfontein (Destination) - BRCNWMMBRAND(62017N1100HV10188826)From ospital R52 ,Lichtenburg ,Bisiesvlei/Coligny ,turn left r47 till Ventesdorp ,klerkskraal THABISO PATRICK MOTHOBI 3) HOUSE NO.421, ITEKENG LOCATION, 2755 5) 1 x 14 (Seating)

7.1.1.) Minibus taxi-type service

7.1.1.1. Sannieshof (Sannieshof) (Origin), Pretoria (Destination) - BRCNWSANPRE(6201AV1100HM10189352)From Sannieshof ,Biesievlei ,Lichtenburg ,Rustenburg ,to Bossman taxi rank in Pretoria AND BACK.

4) not available 6)	New OL	5) 1 x 13 (Seating) Gazette Number: GNWMAF	⁻ (03 Sep 2012)
7.1.) Proposed Lis 7.1.1.) Minibus tax			
7.1.1.1. Madibogo	51	jin), Johannesburg South (Destination) - 08Z10055041)Route 1	
		nnesburg through Delareyville, Sannieshof, Biesesvi oort, Brixton to Johannesburg Taxi Rank and back w	
Alternative	Route		
		nnesburg Taxi Rank through Delareyville, Ottosdal, H itein, Krugersdorp, Roodepoort, Brixton to Johannes	
Route 2			
From Mad	ibogo Taxi Rank to Vryb	ırg via Setlagole, Stella to Vryburg Taxi Rank and ba	ck with the same route.
Route 3			
	ibogo Taxi Rank to Rusto back with the same rout	enburg through Delareyville, Sannieshof, Lichtenburg e.	, Koster to Rustenburg Taxi
Route 3.1			
	ibogo Taxi Rank to Rusto with the same route.	enburg through Setlagole, Mafikeng, Zeerust, Swartro	uggens, Rustenburg Taxi Rank
1) AC	0NWN/A95136 2) 8206055488089	Ramorakane Ben Nkuyagae 3) P O B	OX 110, MADIBOGO, MADIBOGO, 2773
4) not available 6)	New OL	5) 1 x 14 (Seating) Gazette Number: GNWMAF	- (03 Sep 2012)
7.1.) Proposed Lis			
BRCNWM	(Setla-Kgobi Rural) (Orio ATHUTA07(6201CF110) entersdorp, Randfontein,	in), Johannesburg South (Destination) -)8Z10042864)From Madibogo taxi rank through Dela Krugersdorp, Roodepoort to Park city taxi rank in Jo	areyville, Sannieshof, Biesiesvlei, hannesburg and back with the
1) AC 4) not available 6)	NWN/A95212 2) New OL	Letsholo Petrus Naane 62091959020863) 5) 1 x 14 (Seating) Gazette Number: GNWMAF	60 D, DELANGE STREET, ZEERUST, (03 Sep 2012)
7.1.) Proposed Lis 7.1.1.) Minibus tax			
7.1.1.1. Zeerust (Z Zeerrust ta	eerust) (Origin), Johanne	esburg South (Destination) - BRCNWKOBATA 12(62 waartruggens, Koster, Derby, Magaliesburg, Krugers /ith the same route.	
1) AC	0NWN/A95214 2) 7406061872083	GADIFELE YVONNE NAANE 3) HOUS 2865	E NO.60D, DELANGE STREET, ZEERU
4) not available 6)	New OL	5) 1 x 14 (Seating) Gazette Number: GNWMAF	(03 Sep 2012)
7.1.) Proposed Lis 7.1.1.) Minibus tax			
7.1.1.1. Zeerust (Z Zeerrust ta	eerust) (Origin), Johanne	esburg South (Destination) - BRCNWKOBATA 12(62 waartruggens, Koster, Derby, Magaliesburg, Krugers rith the same route.	

4) LNWN/A500 6)	3 Additional Authority	Long and Local Distance Taxi Association 5) 1 x 13 (Seating) Gazette Number: GNWMAF (03 Sep 2012)
7.1.1.1. Hatch BRCN right ir right ir	taxi-type service et and Carriton Taxi Rank(Mafil WBOLLDTA012(6100CG6100 to Mandela street/R503 Proce	keng) (Origin), Klerksdorp Taxi Rank(Klerksdorp) (Destination) - 9S10042416)From Bradfort Park in Mafikeng turn left through hatchard street then ed through Lichtenburg turn right Buiten street turn left into R503 proceed to Coligny tebeesfontein left into R503 left into R29 turn right into Bishop Desmond Tutu street k same route
7.2.1.1. Hatche BRCN right ir right ir	taxi-type service et and Carriton Taxi Rank(Mafik WBOLLDTA012(6100CG61009 to Mandela street/R503 Proce	keng) (Origin), Klerksdorp Taxi Rank(Klerksdorp) (Destination) - 9S10042416)From Bradfort Park in Mafikeng turn left through hatchard street then 9ed through Lichtenburg turn right Buiten street turn left into R503 proceed to Coligny tebeesfontein left into R503 left into R29 turn right into Bishop Desmond Tutu street < same route
1) 4) not available 6)	AONWN/A95389 2) 8205145349087 New OL	Golekwang Samuel Lebeko 3) Box 1201, Kopela village, Mahikeng, 2745 5) 1 x 14 (Seating) Gazette Number: GNWMAF (03 Sep 2012)
7.1.1.1. Ganal BRCN SANN	taxi-type service aagte (Greater Delareyville Rur WGAN1(6201CU1205AJ10188 ESHOF TURN LEFT INTO N1	al) (Origin), Park Central (Central Region) (Destination) - 385)FROM GANALAAGTE THROUGH KOPELA WITPAN RIGHT INTO 375 TO 4 PROCEED TO BIISIESVLEI ,COLIGNY ,VENTERSDORP ,TURN RIGHT INTO ND ROODEPOORT TILL JOHANNESBURG PARK TOWN AND BACK.
1) 4) not available 6)	AONWN/A96472 2) New OL	Mbuti Phineas Makutle 67030370310883) Box 5533,MMABATHO,2735 5) 1 x 15 (Seating) Gazette Number: GNWMAF (03 Sep 2012)
7.1.1.1. Mafike rank ir	taxi-type service ng (Origin), Durban Metro (Des	stination) - BRCNWMAFDUR(6100OI21004R10188406)FROM Badfordpark taxi urg through Coligny via Klerksdorp proceed through Bethlehema ,Harrismith
1) 4) not available 6)	AONWN/A97109 2) 5508035331088 New OL	Thomanyane John Tselapedi 3) P.O.Box 75, Kraaipan, Kraaipan, 2770 5) 1 x 14 (Seating) Gazette Number: GNWMAF (03 Sep 2012)
7.1.1.1. Khunw BRCN	taxi-type service ana (Greater Delareyville Rura WMMBKHU(6201CK1205AJ10	l) (Origin), Park Central (Central Region) (Destination) - 188844)From Khunwana taxi rank through Weldevrede turn right into Biesiesvlei , to R24 through Krugersdorp and Roodepoort to Johannesburg and back.
1) 4) not available 6)	AONWN/A97869 2) 6902175619080 New OL	Gomolemo Paul Moruapheko 3) Box 312, Kopela, Kopela, 2774 5) 1 x 14 (Seating) Gazette Number: GNWMAF (03 Sep 2012)
7.1.) Proposed 7.1.1.) Minibus 7.1.1.1. Ganala BRCN Sannie	taxi-type service lagte (Greater Delareyville Rur MMMBGANJOH(6201CU1205.	al) (Origin), Park Central (Central Region) (Destination) - AJ10189454)From Ganalaagte through Kopela .Witpan turn right into R375 to to Biesiesvlei ,Coligny , Ventersdorp and turn right into R24 through Krugersdorp

1

 AONWN/A90843 not available 6) 	2) JOHN RAMOGAMI LEREFOLO 6001165306087 New OL	3) P.O.Box 6792, Mmabatho, Mmabatho, 6792 5) 1 x 13 (Seating) Gazette Number: GNWMAF100 (06 Jul 2012)
BRCNWBC vendersdor	type service /Imabatho) (Origin), Johannesburg South (n Mafikeng taxi rank through Thusong, Lichtenburg and Coligny nesburg taxi rank and back.
1) AONWN/A90880	2) ALFRED KEOLEBILE MOSIMANE 6605075952085	3) P O BOX, MOSHANA, ZEERUST, 2880
4) not available 6)	New OL	5) 1 x 14 (Seating) Gazette Number: GNWMAF100 (06 Jul 2012)
7.1.) Proposed List 7.1.1.) Minibus taxi-		
7.1.1.1. Zeerust Run SKULPAD	ral (Origin), Johannesburg South (Destinat FONTAIN, LEHURUTSHE COMPLEX ,ZEI	ion) - BRCNWSKULPAD(6100N611008Z10185438)FROM ERUST ,GROOTMARICO, SWAATRUGENS , KOSTER DEPOORT TO JOHANNESBURG TAXI RANK AND BACK .
1) AONWN/A90881	2) BARATANG ISAAC MOUMAKWA 7212045979089	3) P O BOX 586, ZEERUST, LEHURUTSHE, 2880
 not available 6) 	New OL	5) 1 x 14 (Seating) Gazette Number: GNWMAF100 (06 Jul 2012)
	type service igin), Roodepoort (Destination) - BRCNWK	COBATA42(6100N51100IL10145332)From zeerust taxi rank via urg, krugersdorp to Roodepoort taxi rank and back.
 AONWN/A90884 not available 6) 	2) TS MOTEKE 5302045742082 New OL	3) P.O BOX 133, LERATO, LERATO, 1865 5) 1 x 14 (Seating) Gazette Number: GNWMAF100 (06 Jul 2012)
7.1.) Proposed List 7.1.1.) Minibus taxi-		
Zeerrust tax	erust) (Origin), Johannesburg South (Desti i rank, Groot Marico, Swaartruggens, Kost ırg taxi rank and back with the same route.	ination) - BRCNWKOBATA 12(62016T11008Z10042791)From er, Derby, Magaliesburg, Krugersdorp, Roodepoort, to
1) AON 4) not available 6)	WN/A90893 2) R.P Mokgadi New OL	4907155681085 3) Box 1201, Mahikeng, Mahikeng, 274 5) 1 x 14 (Seating) Gazette Number: GNWMAF100 (06 Jul 2012)
7.1.) Proposed List 7.1.1.) Minibus taxi-		
7.1.1.1. swaartkop (BRCNWZW LEHURUTS	Zeerust Rural) (Origin), Park Central (Cent ARTKOP(620AV81205AJ10185453)FROM	M ZWARTKOPFONTEIN .RIETPAN ,DRIFONTAIN , ROOT MARICO ,ZWARTRUGENS ,KOSTER , MAGALIESBUR

4) not av 6)	/ailable	New OL		5) 1 x 14 (Seating) Gazette Number:	GNWMAF100 (06 Jul 2012)
,	oposed List o Minibus taxi-t				
	BRCNWSKI	LLPAD(62018812 ARICO ,SWARTRI		SKULPAD ,RADIKHU	on) - DU ,LEHURUTSHE COMPLEX ,ZEERUST ERSDORP ,ROODEPOORT .PARK CITY
	1)AONWN/A	66051906990	Baile Christina MOLC 82	•	D BOX 548, MOTSWEDI, MOTSWEDI, 2870
4) not av 6)	allable	New OL		5) 1 x 14 (Seating) Gazette Number:	
	oposed List o Vinibus taxi-t				
	BRCNWSKI	LLPAD(62018812 ARICO ,SWARTRU	igin), Park Central (Cer 05AJ10185349)FROM JGENS ,KOSTER ,DEF	SKULPAD ,RADIKHUI	on) - DU ,LEHURUTSHE COMPLEX ,ZEERUST ERSDORP ,ROODEPOORT .PARK CITY
	1)AONWN/A	A90897 2) 721204597908	BARATANG ISAAC N 89	Moumakwa 3)	P O BOX 586, ZEERUST, LEHURUTSHE, 28
4) not av 6)	ailable	New OL		5) 1 x 14 (Seating) Gazette Number:	GNWMAF100 (06 Jul 2012)
	Zeerrust taxi	i rank, Groot Mario		ter, Derby, Magaliesbu	3ATA 12(62016T11008Z10042791)From Irg, Krugersdorp, Roodepoort, to
•	VN/A90899	2) OAGISENG 580202618808	ISHMAEL MARUMO 80	3) P O BOX 1911,	LEHURUTSHE, LEHIRUTSHE, 2882
 4) not av 6) 	/ailable	New OL		5) 1 x 14 (Seating) Gazette Number:	GNWMAF100 (06 Jul 2012)
,	oposed List o Vinibus taxi-t				
	Zeerrust taxi	i rank, Groot Mario		ter, Derby, Magaliesbu	3ATA 12(62016T11008Z10042791)From Irg, Krugersdorp, Roodepoort, to
4) not av	VN/A90900 <i>v</i> ailable	2) LEBENA JACO New OL	OB SEERO 560226584	5) 1 x 14 (Seating)	
6) 7.1.) Pr	oposed List o	of Routes		Gazene Number.	GNWMAF100 (06 Jul 2012)
,					
7.1.1.)	Minibus taxi-1	type service			

6)	New OL	5) 1 x 14 (Seating) Gazette Number: GNWMAF100 (06 Jul 2012)
7.1.) Proposed List 7.1.1.) Minibus taxi		
BRCNWZV LEHURUT ,KRUGERS	(Zeerust Rural) (Origin), Park Central (Centr VARTKOP(620AV81205AJ10185453)FROM SHE COMPLEX ,ZEERUST TAXIRANK ,GR SDORP ,ROODEPOORT TO JOHANNESBL	ZWARTKOPFONTEIN .RIETPAN ,DRIFONTAIN , OOT MARICO ,ZWARTRUGENS ,KOSTER , MAGALIESBURG IRG TAXI RANK AND BACK.
 AONWN/A90902 not available 6) 	2) NJ Modimoeng 5112295148082 New OL	3) Box 856, Zeerust, Zeerust, 2865 5) 1 x 14 (Seating) Gazette Number: GNWMAF100 (06 Jul 2012)
7.1.) Proposed List 7.1.1.) Minibus taxi		
7.1.1.1. Zeerust (O Groot marie	rigin), Roodepoort (Destination) - BRCNWK(co, swartruggens, Koster, Derby, Magalisbur	DBATA42(6100N51100IL10145332)From zeerust taxi rank via g, krugersdorp to Roodepoort taxi rank and back.
	2) RS DIALE 5805175677084	3) Box 1201, Mahikeng, Mahikeng, 2745
 4) not available 6) 	New OL	5) 1 x 14 (Seating) Gazette Number: GNWMAF100 (06 Jul 2012)
6) 7.1.) Proposed List	of Routes	
6) 7.1.) Proposed List 7.1.1.) Minibus taxi 7.1.1.1. Zeerust (Ze Zeerrust ta	of Routes -type service serust) (Origin), Johannesburg South (Destir	
6) 7.1.) Proposed List 7.1.1.) Minibus taxi 7.1.1.1. Zeerust (Ze Zeerrust ta Johannesb	of Routes -type service eerust) (Origin), Johannesburg South (Destir xi rank, Groot Marico, Swaartruggens, Koste urg taxi rank and back with the same route.	Gazette Number: GNWMAF100 (06 Jul 2012) nation) - BRCNWKOBATA 12(62016T11008Z10042791)From r, Derby, Magaliesburg, Krugersdorp, Roodepoort, to
 6) 7.1.) Proposed List 7.1.1.) Minibus taxi 7.1.1.1. Zeerust (Ze Zeerrust ta Johannesb 1) AONWN/A90905 	of Routes -type service eerust) (Origin), Johannesburg South (Destir xi rank, Groot Marico, Swaartruggens, Koste urg taxi rank and back with the same route. 	Gazette Number: GNWMAF100 (06 Jul 2012) ation) - BRCNWKOBATA 12(62016T11008Z10042791)From r, Derby, Magaliesburg, Krugersdorp, Roodepoort, to 3) P O BOX, LERATO, ZEERUST, 2880
6) 7.1.) Proposed List 7.1.1.) Minibus taxi 7.1.1.1. Zeerust (Ze Zeerrust ta Johannesb	of Routes -type service serust) (Origin), Johannesburg South (Destir xi rank, Groot Marico, Swaartruggens, Koste urg taxi rank and back with the same route. 	Gazette Number: GNWMAF100 (06 Jul 2012) nation) - BRCNWKOBATA 12(62016T11008Z10042791)From r, Derby, Magaliesburg, Krugersdorp, Roodepoort, to
 6) 7.1.) Proposed List 7.1.1.) Minibus taxi 7.1.1.1. Zeerust (Zerust ta Johannesb 1) AONWN/A90905 4) not available 6) 7.1.) Proposed List 	of Routes -type service perust) (Origin), Johannesburg South (Destir xi rank, Groot Marico, Swaartruggens, Koste urg taxi rank and back with the same route. 2) MONTON ELIPHUS LETHOKO 5306035388087 New OL of Routes	Gazette Number: GNWMAF100 (06 Jul 2012) ation) - BRCNWKOBATA 12(62016T11008Z10042791)From r, Derby, Magaliesburg, Krugersdorp, Roodepoort, to 3) P O BOX, LERATO, ZEERUST, 2880 5) 1 x 14 (Seating)
 6) 7.1.) Proposed List 7.1.1.) Minibus taxi 7.1.1.1. Zeerust (Zeerrust ta Johannesb 1) AONWN/A90905 4) not available 6) 7.1.) Proposed List 7.1.1.) Minibus taxi 7.1.1.1. Zeerust (Zeerrust tax 	of Routes -type service berust) (Origin), Johannesburg South (Destir xi rank, Groot Marico, Swaartruggens, Koste urg taxi rank and back with the same route. 2) MONTON ELIPHUS LETHOKO 5306035388087 New OL of Routes -type service berust) (Origin), Johannesburg South (Destin	Gazette Number: GNWMAF100 (06 Jul 2012) ation) - BRCNWKOBATA 12(62016T11008Z10042791)From r, Derby, Magaliesburg, Krugersdorp, Roodepoort, to 3) P O BOX, LERATO, ZEERUST, 2880 5) 1 x 14 (Seating)
 6) 7.1.) Proposed List 7.1.1.) Minibus taxi 7.1.1.1. Zeerust (Zeerrust ta Johannesb 1) AONWN/A90905 4) not available 6) 7.1.) Proposed List 7.1.1.) Minibus taxi 7.1.1.1. Zeerust (Zeerrust tax 	of Routes -type service perust) (Origin), Johannesburg South (Destir xi rank, Groot Marico, Swaartruggens, Koste urg taxi rank and back with the same route. 2) MONTON ELIPHUS LETHOKO 5306035388087 New OL of Routes -type service perust) (Origin), Johannesburg South (Destir xi rank, Groot Marico, Swaartruggens, Koste urg taxi rank and back with the same route.	Gazette Number: GNWMAF100 (06 Jul 2012) (ation) - BRCNWKOBATA 12(62016T11008Z10042791)From r, Derby, Magaliesburg, Krugersdorp, Roodepoort, to 3) P O BOX, LERATO, ZEERUST, 2880 5) 1 x 14 (Seating) Gazette Number: GNWMAF100 (06 Jul 2012) (ation) - BRCNWKOBATA 12(62016T11008Z10042791)From r, Derby, Magaliesburg, Krugersdorp, Roodepoort, to 65176086 3) 6 MOOI STREET, ROODEPOORT STATIO
 6) 7.1.) Proposed List 7.1.1.) Minibus taxi 7.1.1.1. Zeerust (Zeerrust ta Johannesb 1) AONWN/A90905 4) not available 6) 7.1.) Proposed List 7.1.1.) Minibus taxi 7.1.1.1. Zeerust (Zeerrust ta Johannesb 	of Routes -type service perust) (Origin), Johannesburg South (Destir xi rank, Groot Marico, Swaartruggens, Koste urg taxi rank and back with the same route. 2) MONTON ELIPHUS LETHOKO 5306035388087 New OL of Routes -type service perust) (Origin), Johannesburg South (Destir xi rank, Groot Marico, Swaartruggens, Koste urg taxi rank and back with the same route.	Gazette Number: GNWMAF100 (06 Jul 2012) ation) - BRCNWKOBATA 12(62016T11008Z10042791)From r, Derby, Magaliesburg, Krugersdorp, Roodepoort, to 3) P O BOX, LERATO, ZEERUST, 2880 5) 1 x 14 (Seating) Gazette Number: GNWMAF100 (06 Jul 2012) ation) - BRCNWKOBATA 12(62016T11008Z10042791)From r, Derby, Magaliesburg, Krugersdorp, Roodepoort, to
 6) 7.1.) Proposed List 7.1.1.) Minibus taxi 7.1.1.1. Zeerust (Zeerrust ta Johannesb 1) AONWN/A90905 4) not available 6) 7.1.) Proposed List 7.1.1.1. Zeerust (Ze Zeerrust taxi Johannesb 1) AONWN/A9 4) not available 4) not available 	of Routes -type service berust) (Origin), Johannesburg South (Destir xi rank, Groot Marico, Swaartruggens, Koste urg taxi rank and back with the same route. 2) MONTON ELIPHUS LETHOKO 5306035388087 New OL of Routes -type service berust) (Origin), Johannesburg South (Destir xi rank, Groot Marico, Swaartruggens, Koste urg taxi rank and back with the same route. 	Gazette Number: GNWMAF100 (06 Jul 2012) (ation) - BRCNWKOBATA 12(62016T11008Z10042791)From r, Derby, Magaliesburg, Krugersdorp, Roodepoort, to 3) P O BOX, LERATO, ZEERUST, 2880 5) 1 x 14 (Seating) Gazette Number: GNWMAF100 (06 Jul 2012) (ation) - BRCNWKOBATA 12(62016T11008Z10042791)From r, Derby, Magaliesburg, Krugersdorp, Roodepoort, to 65176086 3) 6 MOOI STREET, ROODEPOORT STATIO ROODEPOORT, 1724 5) 1 x 14 (Seating)

4) not a 6)	available	730315654408 New OL	5) 1 x 14 (Seating) Gazette Number: GNWMAF100 (06 Jul 2012)
	Proposed Lis Minibus taxi	t of Routes -type service	
	SWARTKO) PHEK (Zeerust) (O	rigin), Roodepoort (Destination) - BRCNWSWARTKOP(620B2M1100IL10185437)FROM COMPLEX ,ZEERUST ,GROOT MARICO , KOSTER , MAGALIES ,KRUGERSDORP TO
	1)AONWN	/A90973 2) 650821582308	KGOTLANTLE EMMANUEL MABANE 3) P.O BOX 1407, MAFIKENG, MFIKENG, 2745
4) not a 6)	available	New OL	5) 1 x 14 (Seating) Gazette Number: GNWMAF100 (06 Jul 2012)
	Proposed Lis Minibus taxi	t of Routes -type service	
	Mafikeng (MAHIKEN	Mmabatho) (Origin),	Kuruman (Destination) - BRCNWKURUMAN(62053U9100B710184847)FROM UGH LEKOKO VILLAGE ,SETLAGOLE VILLAGE ,STELLA TRHOUGH VRYBURG ACK.
	1) AO Tswaing	NWN/A91024 united	2) Dikgang Ernest Letsholo 32010178650813) P.O.Box 296, Kopela, Kopela, 2770
4) not a 6)	available	New OL	Taxi 5) 1 x 14 (Seating) Gazette Number: GNWMAF100 (06 Jul 2012)
	Proposed Lis Minibus taxi	t of Routes -type service	
7.1.1.1.		e taxi rank joined ro	in), Randfontein (Destination) - BRCNWTUTA07(6201CP1100HV10042904)From ite P34/4 to Biesiesvlei and join D433 then join D147 Coligny joined R47, to Ranfontein
	1)AONWN	/A91032 2)	Roney James Nambela 70102061930803) 1023 Robert Sobukwe Rd, Montshiwa, MAFIKE 2745 Bophirima Long and Local Distance Taxi Association
4) not a 6)	available	New OL	5) 1 x 22 (Seating) Gazette Number: GNWMAF100 (06 Jul 2012)
	Proposed Lis Minibus taxi	t of Routes -type service	
	Mafikeng (BRCNWB	Mmabatho) (Origin), DLLDTA053(62053L	Johannesburg South (Destination) - I11008Z10042862)From Mafikeng taxi rank through Thusong, Lichtenburg and Coligny gh Ranfontein to Johannesburg taxi rank and back.
	1)AONWN	/A91129 2) 621019513808	SESUPO LUCAS SETLHOTLHA 3) Box 1201, Mahikeng, Mahikeng, 2745
4) not a 6)	available	New OL	5) 1 x 13 (Seating) Gazette Number: GNWMAF100 (06 Jul 2012)
,	Proposed List Minibus taxi	t of Routes -type service	
7.1.1.1.	KOPELA (I	Mafikeng Rural) (Ori	gin), Park Central (Central Region) (Destination) -

BRCNWKHUNWANAJOH(620B331205AJ10185432)FROM GANALAAGTE THROUGH KOPELA WITPAN TURN RIGHT INTO R375 TO SANNIESHOF TURN LEFT TO N14 PROCEED TO BIESIESVLEI, COLIGNY, VENTERSDORP AND TURN RIGHT INTO R24 THROUGH KRUGERSDORP AND ROODEPOORT TILL YOU REACH JOHANNESBURG TAXI RANK AND BACK WITH THE SAME ROUTE.

4) not available 6)	6806146142082 New OL	5) 1 x 14 (Seating) Gazette Number:	GNWMAF100 (06 Jul 2012)
7.1.) Proposed List 7.1.1.) Minibus taxi-i			
7.1.1.1. Mafikeng (C RANK ,SET	rigin), Kuruman (Destination) LAGOLE ,STELLA ,VRYBURG	BRCNWMMBKURUMAN(61000 TO KURUMANE AND BACK.	I9100B710185866)FROM MAHIKENG TAXI
1) AONWN/A91186	2) Bogone James Mogokony 6806146142082	vane 3) Private Bag X	2072, Mafikeng, Mafikeng, 2745
 4) not available 6) 	New OL	5) 1 x 14 (Seating) Gazette Number:	GNWMAF100 (06 Jul 2012)
7.1.) Proposed List 7.1.1.) Minibus taxi-1			
	Imabatho) (Origin), Thaba Nch Thabanchu and back.	u (Destination) - BRCNWBOLLDT	A042(62053U7100KM10042776)From
1) AONWN/A91238		6010655830883) P O BOX 684, N	
 not available 6) 	New OL	5) 1 x 14 (Seating) Gazette Number:	GNWMAF100 (06 Jul 2012)
7.1.) Proposed List (7.1.1.) Minibus taxi-t 7.1.1.1. Madibogo (S	ype service Setla-Kgobi Rural) (Origin), Pa	rk Central (Central Region) (Destir	nation) -
BRCNWMA AND BACK.		FROM MADIBOGO ,DELAREYVIL	LE ,RUSTENBURG TON JOHANNESBURG
 AON not available 6) 	WN/A91433 2) So 7411105894085 New OL	Bophirima Long 5) 1 x 22 (Seating)	P.O.Box 3285, MMABATHO, MMABATHO, 2 and Local Distance Taxi Association GNWMAF100 (06 Jul 2012)
7.1.) Proposed List (7.1.1.) Minibus taxi-t			
7.1.1.1. Mafikeng (M Mafikeng to	mabatho) (Origin), Thaba Nch Thabanchu and back.	u (Destination) - BRCNWBOLLDT	A042(62053U7100KM10042776)From
1) AON 4) not available	WN/A91435 2) So 7411105894085 New OL		P.O.Box 3285, MMABATHO, MMABATHO, 2 and Local Distance Taxi Association
6)		Gazette Number:	
7.1.) Proposed List (7.1.1.) Minibus taxi-t	ype service		
Mafikeng to	Thabanchu and back.		A042(62053U7100KM10042776)From
1) AONWN/A91438	7411105894085	Bophirima Long	IMABATHO, MMABATHO, 2735 and Local Distance Taxi Association
 4) not available 6) 	New OL	5) 1 x 22 (Seating) Gazette Number:	GNWMAF100 (06 Jul 2012)
7.1.) Proposed List of 7.1.1.) Minibus taxi-t			
taxi rank turr	mabatho) (Origin), Pretoria (D n through Mandela drive proce Bosman satation /Pretoria	estination) - BRCNWBOLLDTA056 ed through Lichtenburg R52 Koste	8(62053U1100HM10042900)From Mafikeng er R509 proceed through Haartebeesfontein 5

4) not available 6)	74111058940 New OL	85	5) 1 x 22 (Seating)	and Local Distance Taxi Association GNWMAF100 (06 Jul 2012)	
7.1.) Proposed Lis 7.1.1.) Minibus tax					
taxi rank ti		a drive proceed through L		8(62053U1100HM10042900)From Mafikeng er R509 proceed through Haartebeesfontein	
1)AONWN 4) not available 6)	I/A91440 2) New OL	KA Rakate 5609235834	5) 1 x 21 (Seating)	box 6701, Mmabatho, Mmabatho, 2735. GNWMAF100 (06 Jul 2012)	
7.1.) Proposed Lis 7.1.1.) Charter ser					
) (Origin), Mmabath /INCES OF SOUTH		CHARTER6(6100DY	6100DY00185711)FROM MMABATHO TO	
1)AONWN	· · · ·	Kealeboga Page Maka	Bahurutshe Tax		opana
 4) not available 6) 	New OL		5) 1 x 14 (Seating) Gazette Number:	GNWMAF100 (06 Jul 2012)	
7.1.) Proposed Lis 7.1.1.) Minibus tax					
7.1.1.1. Zeerust (Z	eerust) (Origin), Joh	nannesburg South (Destin	ation) - BRCNWKOE	BATA 12(62016T11008Z10042791)From	
		co, Swaartruggens, Koste ack with the same route.	r, Derby, Magaliesbu	rg, Krugersdorp, Roodepoort, to	
1)AONWN 4) not available 6)	I/A91545 2) New OL	Elias Motsumi Maimane	5) 1 x 14 (Seating)	P.O.Box 1201, Mahikeng, Mahikeng, 2745 GNWMAF100 (06 Jul 2012)	5
7.1.) Proposed Lis 7.1.1.) Minibus tax					
7.1.1.1. Mafikeng (BRCNWB	(Mmabatho) (Origin) OLLDTA053(62053	, Johannesburg South (D J11008Z10042862)From gh Ranfontein to Johanne	Mafikeng taxi rank th	rough Thusong, Lichtenburg and Coligny back.	
1)AONWN		PULE ROBERT DISEN) BOX 4577, MAFIKENG, MAFIKENG, 2745	
4) not available 6)	New OL		5) 1 x 14 (Seating) Gazette Number:	GNWMAF100 (06 Jul 2012)	
7.1.) Proposed Lis 7.1.1.) Minibus tax					
MAAHIKE	NG PASS THROUG		BURG ,COLIGNY ,VE	FJOH(6100OI1205AJ10185355)FROM ENTERSDORP ,KLERKSKRAAL , BURG AND BACK.	
1) AONWN/A91730) 2) Motsikwe Isaa	ic Mabepa 560605581508		annieshof, Sannieshof, 2760 Bophirima I Distance Taxi Association	
4) not available 6)	New OL		5) 1 x 14 (Seating) Gazette Number:	GNWMAF100 (06 Jul 2012)	
7.1.) Proposed Lis 7.1.1.) Minibus tax					
7.1.1.1. Mafikeng (Mafikeng t street alon	Mmabatho) (Origin) axi rank along mano g Biessiesvlei/ Colig nue and turn right in	lela drive through robinso ງny turn left into R47 throເ	n street along R52 u Igh Makokskraal up t	DLLDTA018(62053U1100HW10042537)From p to Lichtenburg town turn right into Buiten o Ventersdorp join Botha street turn left into n road and right into Randfontein and back 6	

 AONWN/A91740 not available 6) 	2) Modiri Godfrey New OL	Fleming 79052653420	5) 1 x 14 (Seating)	MABATHO, MMABATHO, 2735 GNWMAF100 (06 Jul 2012)
7.1.) Proposed List 7.1.1.) Minibus taxi-				
Rank turn	left join Mandela dr	ive into R52 until in Lic	htenburg turn left into Bu	8U1205GJ10044829)From Mafikeng Taxi iten Street into R41 through Vendersdorp , axi rank into Johannesburg taxi rank and
1) AONWN/A91756	2) M T Disetlhe 7	407045999083		nabatho, Mmabatho, 2735 Bophirima Distance Taxi Association
 4) not available 6) 	New OL		5) 1 x 14 (Seating)	GNWMAF100 (06 Jul 2012)
7.1.) Proposed List 7.1.1.) Minibus taxi-				
taxi rank tu	/mabatho) (Origin), n through Mandela Bosman satation /P	drive proceed through	BRCNWBOLLDTA058(Lichtenburg R52 Koster	62053U1100HM10042900)From Mafikeng R509 proceed through Haartebeesfontein
1) AOI Mafikeng	NWN/A91879 2745	2) Tsamai Hend	rik Merafe 58100654410	883) HOUSE NO.2106B, MOTLHABENG,
 4) not available 6) 	New OL		5) 1 x 14 (Seating) Gazette Number: G	GNWMAF100 (06 Jul 2012)
7.1.) Proposed List 7.1.1.) Minibus taxi-				
BRADFORI	Drigin), Park Central D PARK TAXI RANH NESBURG PARK C	<pre>K PROCEED TO LICH[®]</pre>	tination) - BRCNWMMBM FENBURG ,PASS COLIC	//FJH(6100OI1205AJ10185831)FROM GNY ,VENTERSDORP ,KRUGERSDORP
 AONWN/A91997 not available 	2) ABRAM LESES New OL	SA 5201106025082	5) 1 x 12 (Seating)	AMELANG, ATAMELANG, 2770
6) 7.1.) Proposed List			Gazelle Number: G	GNWMAF100 (06 Jul 2012)
DELAREYV	(Origin), Johannesl	F ,COLIGHNY ,VENTE	RSDORP ,BRANDEVIL	EYRAN(61004011008Z10185725)FROM LE , KRUGERSDORP ,HOMEYDEW TO
1) AON Bophirima	WN/A92123 a		Seemela 69112357680	843) P.O.Box 1065, Mahikeng, Mahikeng, 2
 4) not available 6) 	New OL		5) 1 x 22 (Seating)	Distance Taxi Association
7.1.) Proposed List 7.1.1.) Minibus taxi- 7.1.1.1. Mafikeng (N	type service	Pretoria (Destination) -	BBCNWBOLLDTA058(62053U1100HM10042900)From Mafikeng

7.1.1.1. Mafikeng (Mmabatho) (Origin), Pretoria (Destination) - BRCNWBOLLDTA058(62053U1100HM10042900)From Mafikeng taxi rank turn through Mandela drive proceed through Lichtenburg R52 Koster R509 proceed through Haartebeesfontein proceed to Bosman satation /Pretoria

4) not available 6)	New OL		Long and Loca 5) 1 x 22 (Seating) Gazette Number:	I Distance Taxi Association GNWMAF100 (06 Jul 2012)
7.1.) Proposed Lis 7.1.1.) Minibus tax				
BRCNWB	OLLDTA053(62053	ugh Ranfontein to Johanne	Mafikeng taxi rank th	rough Thusong, Lichtenburg and Coligny back.
1) AC 4) not available 6)	NWN/A92135 New OL		ANG 5708225271082 5) 1 x 14 (Seating) Gazette Number:	, , , , , , , , , , , , , , , , , , , ,
7.1.) Proposed Lis 7.1.1.) Minibus tax				
BRCNWM	g Rural (Origin), Pa MBGAMOTL(6100 SBURG AND BAC		n) (Destination) - M GAMOTLATLA ,ł	KOSTER ,RUSTENBURG TO
1)AONWN	//A92196 2)	Ada John Motsosi 6808	056118086 3) Bahurutshe Taxi	P.O.BOX 33, Dinokana, 2868 Kopanang Association
4) not available 6)	New OL		5) 1 x 14 (Seating) Gazette Number:	GNWMAF100 (06 Jul 2012)
Zeerrust ta	i-type service eerust) (Origin), Jo axi rank, Groot Mar	hannesburg South (Destin ico, Swaartruggens, Koste pack with the same route.	ation) - BRCNWKOB r, Derby, Magaliesbu	ATA 12(62016T11008Z10042791)From rg, Krugersdorp, Roodepoort, to
1) AONWN/A92273 4) not available 6)	3 2) Goitsemang New OL	lshmael Kadi 7607145654	5) 1 x 14 (Seating)	053, MOSHANA, ZEERUST, 2888 GNWMAF100 (06 Jul 2012)
7.1.) Proposed Lis 7.1.1.) Minibus tax				
7.1.1.1. Zeerust (Z Zeerrust ta	eerust) (Origin), Jo xi rank, Groot Mar	hannesburg South (Destin ico, Swaartruggens, Koste pack with the same route	ation) - BRCNWKOB r, Derby, Magaliesbu	ATA 12(62016T11008Z10042791)From rg, Krugersdorp, Roodepoort, to
1) AONWN/A 4) not available 6)	,	Gilson Mpofu 72101155	551085 3) P.O 5) 1 x 14 (Seating) Gazette Number:	Box 5172, Mmabatho, 2735 GNWMAF100 (06 Jul 2012)
7.1.) Proposed Lis 7.1.1.) Minibus tax				
		Destination) - BRCNWWEL .E ,WESSELSBRON TO W		F10185985)FROM MAHIKENG
	Mmabatho) (Origin o Thabanchu and t		n) - BRCNWBOLLDT.	A042(62053U7100KM10042776)From
7.2.) Current List c 7.2.1.) Minibus tax				
	-,,,,,,,,,,,,,,,,,,,,,,,,,,,,,,,,,,,,,,			

7.2.1.1. Hatchet and Carriton Taxi Rank(Mafikeng) (Origin), Klerksdorp Taxi Rank(Klerksdorp) (Destination) -BRCNWBOLLDTA012(6100CG61009S10042416)From Bradfort Park in Mafikeng turn left through hatchard street then right in to Mandela street/R503 Proceed through Lichtenburg turn right Buiten street turn left into R503 proceed to Coligny right into R503 proceed through Haartebeesfontein left into R503 left into R29 turn right into Bishop Desmond Tutu street and then left into Klerksdorp and back same route

				Long and Lo	cal Distance Taxi Association
4) LNW 6)	N/A2423	9 Additional Autho	ority	5) 1 x 13 (Seatin Gazette Number:	
		List of Routes taxi-type service			
	Mafiken BRCNW	g (Mmabatho) (Origir	3U9100B810042516)	tad Rural (Destination) - From Mafikeng taxi rank	through Lekoko village, Setlagole village Stella
7.1.1.2.	Mafiken rank you route.	g Rural (Origin), Zeer J pass through Buurm	rust (Destination) - B nan, Slurry through o	RCNWBOLLDTA044(61(ttoshop village till you re	00CG6100N510042810)From Mafikeng taxi each Zeerust town and back with the same
7.1.1.3.	Mafiken	g Rural (Origin), Sign g Station Road next t d back along Qugley \$	o Shoprite turn right	into Mandela Drive,proce	DLLDTA009(6100CG62052900042351)From eed to Signall Hill, Lonely Park,were you offload
	1) /	AONWN/A92838	2) KT Mogw		P.O.BOX 783, Lerato, Lerato, 2880 Bophirima Lo
4) LNW 6)	N/A2731	5 Additional Autho	Drity	5) 1 x 13 (Seatin	stance Taxi Association g) GNWMAF100 (06 Jul 2012)
		List of Routes			
•	Zeerust	axi-type service (Zeerust) (Origin), Rເ nk through Groot Mar	ustenburg (Destinatio ico pass through Sw	on) - BRCNWBOLLDTA0 artruggens to Rustenbur	68(62016T6100IN10048069)From Zeerust g Taxi Rank and back.
7.1.1.2.	station r park.fro	oad at mafikeng next	to shoprite store.pro d off and load back a	ceed and turn right to ma long quigley street at go	DLLDTA007(6100CG62052900042378)From andela drive and proceed to signalhill,lonely Ifview in mafikeng and pass through mandela
7.1.1.3.	Stilpad a	at Lehurutshe through	n Radikhudu, Dinoka poort to Johannesbu	na, Welbedacht, Zeerust Irg and back with the san	
	1) /	AONWN/A92839		e 6312126456089 3	P.O.BOX 783, Lerato, Lerato, 2880 Bophirima Lo stance Taxi Association
4) LNW 6)	N/A2860 ⁻	1 Additional Autho	prity	5) 1 x 15 (Seating	
	•	List of Routes axi-type service			
	Zeerust Stilpad a	(Zeerust) (Origin), Jo at Lehurutshe through	Radikhudu, Dinoka	Destination) - BRCNWBC na, Welbedacht, Zeerust rg and back with the san	DLLDTA075(62016T11008Z10048908)From , Groot Marico, Swaartruggens, Koster, Dervie, ne route.
7.1.1.2.	Mafiken -Slurry (g Rural (Origin), Rust 37)- Zeerust (40) Gro	enburg (Destination) otmarico-(31) Swaar	- BRCNWBOLLDTA007 truggens (57) to Rustent	(6100CG6100IN10042457)From Mafikeng purg taxi rank and back
7.1.1.3.	Taxi Ra			n) - BRCNWBOLLDTA0 artruggens to Rustenburg	68(62016T6100IN10048069)From Zeerust g Taxi Rank and back.
7.2.1.)	Minibus t	axi-type service			
	Zeerust Stilpad a	(Zeerust) (Origin), Jo at Lehurutshe through	Radikhudu, Dinoka		DLLDTA075(62016T11008Z10048908)From , Groot Marico, Swaartruggens, Koster, Dervie, ne route.

4) not ava 6)	ailable	New OL		5) 1 x 14 (Seating Gazette Number:		06 Jul 2012)
	posed List linibus taxi-	of Routes type service				
7.1.1.1. Z E	Zeerust (Ori BRCNWMN SWAARTRI	igin), Randburg (Sand IDZEERAND(6100N5 JGGENS , KOSTER ,	1205HG101863 MAGALIESBU) (Destination) - 54)FROM ZEERUST TA RG ,THARANTON ,TO R	ANDBURG AND B	ACK.
1)AONWN// 4) LNWN/	A93038	2) Mamoae Kgakgamatso	BI KEDISALET	SE MARIA 3) P 87 Bophirima Lon	.O. BOX 2884, MA g and Local Dista	FIKENG, MAFIKENG, 2745 nce Taxi Association
6)	/A37230	Additional Authority		5) 1 x 13 (Seating Gazette Number:		06 Jul 2012)
7.1.1.) M 7.1.1.1. M	lafikeng Ru	type service ral (Origin), Zeerust (E	Destination) - BF Slurry through o	RCNWBOLLDTA044(6100 httoshop village till you re	CG6100N5100428 each Zeerust town a	810)From Mafikeng taxi and back with the same
E ti	3RCBOLDT	A63(62053U920AHH to station road and lef	10047047)From t into main stree	(Kimberley) (Destination) Mafikeng taxi rank near t proceed into R27 via Mandalan nd Warrenton proceed un	Spar Supermarket adibe, Setlagole, S	tella and Vryburg proceed
E	BRCNWBO	Imabatho) (Origin), Ku LLDTA028(62053U91 burg town to Kurumar	00B810042516)	stad Rural (Destination) -)From Mafikeng taxi rank	through Lekoko vil	lage, Setlagole village Stella
ti ir	hen right in nto R47 via 1)	to station road and lef Taung, Hartswater, J AONWN/A93061	an Kempdorp ar	et proceed into R27 via Ma nd Warrenton proceed un Kolani Makhakha 7803205	til R29 to Kimberly.	P.O.Box 23255, Mafikeng,, 274
						Bophirima
4) not ava 6)	ailable	New OL		Long and Loo 5) 1 x 14 (Seating Gazette Number:		
	posed List (inibus taxi-t	of Routes ype service				
ta	axi rank turi	Imabatho) (Origin), Pr n through Mandela dri Bosman satation /Prete	ve proceed thro	on) - BRCNWBOLLDTA0 ugh Lichtenburg R52 Kos	58(62053U1100HN ter R509 proceed 1	/10042900)From Mafikeng hrough Haartebeesfontein
1		IWN/A95416 2)	Obed Me	leko Pulenyane 6708095 Bahurutshe Ta		BOX 1141, Zeerust, 2865 Kopana
4) LNWN/. 6)	/A5431	Additional Authority		5) 1 x 18 (Seating Gazette Number:) GNWMAF100 (0	06 Jul 2012)
, i	posed List o inibus taxi-t	of Routes ype service				
Z	eerrust taxi	erust) (Origin), Johanr i rank, Groot Marico, S rg taxi rank and back	Swaartruggens,	Destination) - BRCNWKO Koster, Derby, Magaliesb oute.	BATA 12(62016T1 urg, Krugersdorp, I	1008Z10042791)From Roodepoort, to
				tination) - BRCNWKOBA Ifontein turn left into Zeeri		
•	rent List of I	Routes ype service				

7.2.1.1. Supingstad (Zeerust Rural) (Origin), Zeerust (Destination) - BRCNWKOBATA31(6201F86100N500052190)From Supingstad through Nietvedient, Braklaagte, Leeufontein turn left into Zeerust taxi rank and back.

United Taxi

Gazette Number:

5) 1 x 14 (Seating)

GNWMAF322 (04 Feb 2013)

GNWMAF322 (04 Feb 2013)

5912135773084	
Additional Authority	

4) LNWN/A5951
 6)

7.1.) Proposed List of Routes

7.1.1.) Minibus taxi-type service

- 7.1.1.1. Frisgewaagt (Greater Delareyville Rural) (Origin), Klerksdorp (Destination) -BRCNWTUTA06(6201CE61009S10042903)From Frischgewaagte upto Sannishof T junction turn right through Delaryville, Detoit str turn left to join R504 throgh Ottosdal, Tigane T-junction turn right upto Wolmaranstad, Klersdorp T junction turn left up to Klesdorp taxi rank and back
- 7.1.1.2. Delareyville (Delareyville) (Origin), Randfontein (Destination) BRCNWTUTA07(6201CP1100HV10042904)From Delareyville taxi rank joined route P34/4 to Biesiesvlei and join D433 then join D147 Coligny joined R47, to Ranfontein Taxi Rank and back.
- 7.2.) Current List of Routes

7.2.1.) Minibus taxi-type service

7.2.1.1. Frisgewaagt (Greater Delareyville Rural) (Origin), Klerksdorp (Destination) -

BRCNWTUTA06(6201CE61009S10042903)From Frischgewaagte upto Sannishof T junction turn right through Delaryville, Detoit str turn left to join R504 throgh Ottosdal, Tigane T-junction turn right upto Wolmaranstad, Klersdorp T junction turn left up to Klesdorp taxi rank and back

1) AONWN/A1001602) Beje Johannes Motshidisi 56062553250853) P.O.Box 585, Delareyville, Delareyville, 2770 Tswaing

United Taxi 5) 1 x 15 (Seating)

Gazette Number:

4) LNWN/A5873 Additional Authority

6)

7.1.) Proposed List of Routes

7.1.1.) Minibus taxi-type service

- 7.1.1.1. Atamelang (Greater Delareyville Rural) (Origin), Klerksdorp (Destination) -BRCNWTUTA04(6201CC61009S10042901)Fom Atamelang taxi rank at Delareyville turn right into visser street left into vissagie street right into General Delareyville along voortrekker street along (R507) Hartebeesfontein town T- junction right R503 left R29 main reefs road- park street right turn into Klersdorp taxi rank.
- 7.1.1.2. Delareyville (Delareyville) (Origin), Randfontein (Destination) BRCNWTUTA07(6201CP1100HV10042904)From Delareyville taxi rank joined route P34/4 to Biesiesvlei and join D433 then join D147 Coligny joined R47, to Ranfontein Taxi Rank and back.
- 7.1.1.3. Delareyville (Delareyville) (Origin), Mafikeng (Mmabatho) (Destination) -BRCNWTUTA013(6201CP62053U10042944)From Delareyville taxi rank turn left into D1699 road turn right through Manamolela - Weltevreden T- junction turn left into D171 proceed to turn left into P183 turn right into D408 Gelukspan hospital gate into D40 Bethel crossroad turn left to drive through Majemantsho T- junction turn right to turn left into Mandela drive proceed into Mandela drive to Bradford park taxi rank in Mafikeng and back.
- 7.2.) Current List of Routes
- 7.2.1.) Minibus taxi-type service
- 7.2.1.1. Atamelang (Greater Delareyville Rural) (Origin), Klerksdorp (Destination) -
 - BRCNWTUTA04(6201CC61009S10042901)Fom Atamelang taxi rank at Delareyville turn right into visser street left into vissagie street right into General Delareyville along voortrekker street along (R507) Hartebeesfontein town T- junction right R503 left R29 main reefs road- park street right turn into Klersdorp taxi rank.
- 1) AONWN/A1001632) Beje Johannes Motshidisi 56062553250853) P.O.Box 585, Delareyville, Delareyville, 2770 Tswaing United Taxi

		Childe Taxi	
4) LNWN/A7943	Additional Authority	5) 1 x 13 (Seating)	
6)		Gazette Number:	GNWMAF322 (04 Feb 2013)

-,

7.1.) Proposed List of Routes

7.1.1.) Minibus taxi-type service

BRCNWTUTA013(6201CP62053U10042944) From Delareyville taxi rank turn left into D1699 road turn right through Manamolela - Weltevreden T- junction turn left into D171 proceed to turn left into P183 turn right into D408 Gelukspan hospital gate into D40 Bethel crossroad turn left to drive through Majemantsho T- junction turn right to turn left into Mandela drive proceed into Mandela drive to Bradford park taxi rank in Mafikeng and back.

- 7.1.1.2. Delareyville (Delareyville) (Origin), Randfontein (Destination) BRCNWTUTA07(6201CP1100HV10042904)From Delareyville taxi rank joined route P34/4 to Biesiesvlei and join D433 then join D147 Coligny joined R47, to Ranfontein Taxi Rank and back.
- 7.1.1.3. Delarevville (Delarevville) (Origin), Klerksdorp (Destination) BRCNWTUTA05(6201CP61009S10042902)From Delareyville taxi rank turn right visser str left into vissagie str, right into general delarey str, left into duplessis str proceed along R507 until Ottosdal proceed along voortreek str along R507 through, Haatebeesfontein to Klersdorp park off load and return
- 7.2.) Current List of Routes
- 7.2.1.) Minibus taxi-type service
- 7.2.1.1. Delareyville (Delareyville) (Origin), Klerksdorp (Destination) BRCNWTUTA05(6201CP61009S10042902)From Delareyville taxi rank turn right visser str left into vissagie str, right into general delarey str, left into duplessis str proceed along R507 until Ottosdal proceed along voortreek str along R507 through, Haatebeesfontein to Klersdorp park off load and return

1) AONWN/A1002732) Mvula Alfred Moshiwane 63050558850883) Box 6165, Mmabatho, MMABATHO, 2746 5) 1 x 14 (Seating)

- 4) not available New OL
- 6)

- 7.1.) Proposed List of Routes 7.1.1.) Minibus taxi-type service
- 7.1.1.1. Mafikeng (Origin), Bethlehem (Destination) BRCNWMAFBETL(6100OI71001B10193522) From mafikeng ,klerksdorp kroonstad until you reach Betlehem and back

Gazette Number:

1) AONWN/A1009372) Mbikelelo Piet Koek 7010065346084

4) not available New OL 6)

3) Box 102, Madibogo, MADIBOGO, 2772 Madibogo Thusano Taxi Association 5) 1 x 14 (Seating) Gazette Number: GNWMAF322 (04 Feb 2013)

GNWMAF322 (04 Feb 2013)

7.1.) Proposed List of Routes 7.1.1.) Minibus taxi-type service

7.1.1.1. Madibogo (Setla-Kgobi Rural) (Origin), Johannesburg South (Destination) -BRCNWMATHUTA08(6201CF11008Z10055041)Route 1

> From Madibogo Taxi Rank to Johannesburg through Delareyville, Sannieshof, Biesesvlei, Coligny, Ventersdorp, Randfontein, Krugersdorp, Roodepoort, Brixton to Johannesburg Taxi Rank and back with the same route.

Alternative Route

From Madibogo Taxi Rank to Johannesburg Taxi Rank through Delareyville, Ottosdal, Hartebeesfontein, Klerksdorp, Stilfontein, Potchefstroom, Randfontein, Krugersdorp, Roodepoort, Brixton to Johannesburg Taxi Rank.

Route 2

From Madibogo Taxi Rank to Vryburg via Setlagole, Stella to Vryburg Taxi Rank and back with the same route.

Route 3

From Madibogo Taxi Rank to Rustenburg through Delareyville, Sannieshof, Lichtenburg, Koster to Rustenburg Taxi Ranki and back with the same route.

Route 3.1

From Madibogo Taxi Rank to Rustenburg through Setlagole, Mafikeng, Zeerust, Swartruggens, Rustenburg Taxi Rank

7.1.1.2. Madibogo (Setla-Kgobi Rural) (Origin), Klerksdorp (Destination) - BRCNWMATHUTA02(6201CF62017A10042688)From

Madibogo through Delaryville, Ottosdal, Haartebeesfontein turn right in to main street and left into North street to Klerksdorp Taxi Rank and back. 7.1.1.3. Madibogo (Setla-Kgobi Rural) (Origin), Delareyville (Delareyville) (Destination) -BRCNWMATHUTA05(6201CF6201CP10042740)From Madibogo taxi rank to Delarevville taxi rank and back. 7.1.1.4. Madibogo (Setla-Kgobi Rural) (Origin), Mafikeng (Mmabatho) (Destination) -BRCNWMATHUTA04(6201CF62053U10042691)From Madibogo Taxi Rank through Setlagole join R27 road enter through Main Str turn right into Warren Street to Mafikeng Taxi Rank and Back. 1) AONWN/A1011132) PITSOYAKGOSI SYLVESTER MODIBEDI3) P O BOX 58, MAREETSANE, MAREETSANE, 2715 7311055977080 not available New OL 4) 5) 1 x 13 (Seating) Gazette Number: 6) GNWMAF322 (04 Feb 2013) 7.1.) Proposed List of Routes 7.1.1.) Minibus taxi-type service 7.1.1.1. Mareetsane (Mafikeng Rural) (Origin), PARK ST (Johannesburg CBD) (Destination) -BRCNWMARJOH(62051F136CXX10193518)From Mareetsane, Goedgevonde, Engelrust, Deelpan, Sannieshof, Besisvlei ,Collin ,Ventersdorp ,Bramvlei ,Randfontein , Krugesdorp ,Roodepoort ,Brixton to City park station rank and back. 1) AONWN/A1012782) Sephophe Ephraim Mekgwe 3) House No.9253, Magogoe, Mafikeng, 2745 Seweding 5001045735084 Taxi Association 4) not available New OL 5) 1 x 22 (Seating) Gazette Number: 6) GNWMAF322 (04 Feb 2013) 7.1.) Proposed List of Routes 7.1.1.) Minibus taxi-type service 7.1.1.1. Mafikeng (Mmabatho) (Origin), Johannesburg Other (Johannesburg South) (Destination) -BRCNWSEWETA05(62053U12059J10042945)From Mafikeng taxi rank turn right into Mandela road either to proceed through Rooigrond R503 or Majemantsho, Bethel, Itsoseng when turn right at Thusong to Lichtenburg either to proceed through Koster R56 Magaliesberg or Coligny, Venterdorp N14 then turn right to Krugerdorp, Roodepoort proceeding straight to park City rank and back. 1) AONWN/A1017062) JM Masibi 5611275732088 3) P.O.Box 14, DANVILLE, MAFIKENG, 2745 4) not available New OL 5) 1 x 22 (Seating) 6) Gazette Number: GNWMAF322 (04 Feb 2013) 7.1.) Proposed List of Routes 7.1.1.) Minibus taxi-type service 7.1.1.1. Mafikeng (Mmabatho) (Origin), Pretoria (Destination) - BRCNWBOLLDTA058(62053U1100HM10042900)From Mafikeng taxi rank turn through Mandela drive proceed through Lichtenburg R52 Koster R509 proceed through Haartebeesfontein proceed to Bosman satation /Pretoria 1) AONWN/A1019202) Sicelo Ronnie Maduna 70090556980823) 70 Dr BEYERS NAUDE DRIVE, BURGERSDORP, LICHTENBURG, 2740 5) 1 x 15 (Seating) 4) not available New OL 6) Gazette Number: GNWMAF322 (04 Feb 2013) 7.1.) Proposed List of Routes 7.1.1.) Minibus taxi-type service 7.1.1.1. BODIBE (Mafikeng Rural) (Origin), Pretoria (Destination) - BRCNWBP(620B371100HM10193492)FROM BODIBE ,ITSOSENG, LICHTENBURG, KÓSTER, RÚSTENBURG TO PRETORIA AND BACK. 3

1) AONWN/A1023232) Ikgopoleng Johannes Makgetla 5001016413083

4) LNWN/A31202 Additional Authority 6)

3) Box 24147, MAFIKENG, MAFIKENG, 2745 Bophirima Long and Local Distance Taxi Association 5) 1 x 14 (Seating) Gazette Number: GNWMAF322 (04 Feb 2013)

3) P O BOX 2999, MAHIKENG, MAHIKENG, 2745

3) P O BOX 78, MAREETSANE, MAREETSANE, 2715

GNWMAF322 (04 Feb 2013)

GNWMAF322 (04 Feb 2013)

- 7.1.) Proposed List of Routes
- 7.1.1.) Minibus taxi-type service
- 7.1.1.1. Boikhutso (Lichtenburg) (Origin), Lichtenburg (Destination) BRCNWBOLLDTA040(62017T6100BX00042657)From Boikhutso taxi rank in Khudu str turn left into Buiten Str right in Daniel Str left into Berger Str right into Geritsmartz Str left into Lichtenburg Taxi Rank and back.
- 7.1.1.2. Lichtenburg (Lichtenburg) (Origin), Randfontein (Destination) BRCNWBOLLDTA029(62017W1100HV10042533)From Lichtenburg taxi rank proceed through Coligny R14 to Ventersdorp till you proceed through Randgate to Randfontein and back
- 7.2.) Current List of Routes
- 7.2.1.) Minibus taxi-type service
- 7.2.1.1. Lichtenburg (Lichtenburg) (Origin), Randfontein (Destination) BRCNWBOLLDTA029(62017W1100HV10042533)From Lichtenburg taxi rank proceed through Coligny R14 to Ventersdorp till you proceed through Randgate to Randfontein and back

1) AONWN/A1024192)	OBAKENG KENNETH SERA
	7404305771088
4) not available	lew OL

6)

7.1.) Proposed List of Routes

7.1.1.) Minibus taxi-type service

7.1.1.1. Mafikeng (Origin), Kuruman (Destination) - BRCNWMMBKURUMAN(6100OI9100B710185866)FROM MAHIKENG TAXI RANK , SETLAGOLE , STELLA , VRYBURG TO KURUMANE AND BACK.

5) 1 x 13 (Seating)

Gazette Number:

5) 1 x 13 (Seating)

Gazette Number:

1) AONWN/A10242	82) SEKISANG THOMAS KEIBAKILE
	5212295163089
not available	New OL

6)

7.1.) Proposed List of Routes

7.1.1.) Minibus taxi-type service

7.1.1.1. Mareetsane (Mafikeng Rural) (Origin), Randburg (Sandton / Rosebank) (Destination) -BRCNWKRA-RAND(62051F1205HG10190967)From Mareetsane village ,Sannieshof ,Bissiesvlei ,coligny , Ventersdorp , Braandvlei , Pineheaven , Little force , Witkopel , Radiokop turn right to Randburg and back.

1) AONWN/A102627	2) Gaobotse Piet Lesolle 5504175737085	3) P/Box 757, Mafikeng, Mafikeng, 2745 Seweding Taxi	
		Association	
not available	New OL	5) 1 x 22 (Seating)	
6)		Gazette Number: GNWMAF322 (04 Feb 2013)	

6)

7.1.) Proposed List of Routes

- 7.1.1.) Minibus taxi-type service
- 7.1.1.1. Mafikeng (Mmabatho) (Origin), Johannesburg Other (Johannesburg South) (Destination) -BRCNWSEWETA05(62053U12059J10042945)From Mafikeng taxi rank turn right into Mandela road either to proceed through Rooigrond R503 or Majemantsho, Bethel, Itsoseng when turn right at Thusong to Lichtenburg either to proceed through Koster R56 Magaliesberg or Coligny, Venterdorp N14 then turn right to Krugerdorp, Roodepoort proceeding straight to park City rank and back.

 4) not available 6) 	New OL	United Taxi 5) 1 x 14 (Seating) Gazette Number:	GNWMAF322 (04 Feb 2013)
7.1.) Proposed List 7.1.1.) Minibus taxi			
7.1.1.1. Frisgewaag BRCNWTU throgh Snn	gt (Greater Delareyville Rural) (Origin), Rand JTA03(6201CE1100HV10042916)From Frisg	gewaagde turn left in n right into P13/3 road	- D1699 and turn left into P34/3 AT Delaryville d left through Coligny, Vendersdorp and turn
1) AONWN/A10265	82) Moagiemang Shadrack Moleboge 5204095637081	3) P.O.Box 207, D United Taxi	elareyville, Delareyville, 2770 Tswaing
4) not available 6)	New OL	5) 1 x 14 (Seating) Gazette Number:	GNWMAF322 (04 Feb 2013)
7.1.) Proposed List 7.1.1.) Minibus taxi			
7.1.1.1. Frisgewaad BRCNWTU throgh Snn	gt (Greater Delareyville Rural) (Origin), Rand JTA03(6201CE1100HV10042916)From Frisg	gewaagde turn left in n right into P13/3 roa	- D1699 and turn left into P34/3 AT Delaryville d left through Coligny, Vendersdorp and turn
1) AONWN/A10265	92) Monnapula Andries Bantseke 6203295740082	3) Posbus 750, DE Tswaing United	LAREYVILLE, DELAREYVILLE, 2770 Taxi
 not available 6) 	New OL	5) 1 x 14 (Seating) Gazette Number:	
7.1.) Proposed List 7.1.1.) Minibus taxi			
7.1.1.1. Frisgewaag BRCNWTU throgh Snn	gt (Greater Delareyville Rural) (Origin), Rand JTA03(6201CE1100HV10042916)From Frisg	gewaagde turn left in n right into P13/3 road	- D1699 and turn left into P34/3 AT Delaryville d left through Coligny, Vendersdorp and turn
1) AONWN/A10266	6203295740082	Tswaing United	
 4) not available 6) 	New OL	5) 1 x 14 (Seating) Gazette Number:	
7.1.) Proposed List 7.1.1.) Minibus taxi			
BRCNWTU throgh Snn		gewaagde turn left in n right into P13/3 road	- D1699 and turn left into P34/3 AT Delaryville d left through Coligny, Vendersdorp and turn
1) AONWN/A10345	92) Joseph Rasool 8204026317081	3) P.O.Box 226, Di Bahurutshe Tax	inokana, Dinokana, 2865 Kopanang i Association
4) not available 6)	New OL	5) 1 x 14 (Seating) Gazette Number:	
7.1.) Proposed List 7.1.1.) Minibus taxi			
7.1.1.1. Zeerust (Ze	eerust) (Origin), Johannesburg South (Destir xi rank, Groot Marico, Swaartruggens, Koste	ation) - BRCNWKOE r, Derby, Magaliesbu	BATA 12(62016T11008Z10042791)From Irg, Krugersdorp, Roodepoort, to
			5

1) AONWN/A1034602) Marietjie Rassol 7503260101080

not available New OL

3) P.O.Box 226, Dinokana, Dinokana, 2865 Kopanang Bahurutshe Taxi Association
5) 1 x 14 (Seating)
Gazette Number: GNWMAF322 (04 Feb 2013)

- 6)
- 7.1.) Proposed List of Routes
- 7.1.1.) Minibus taxi-type service
- 7.1.1.1. Zeerust (Zeerust) (Origin), Johannesburg South (Destination) BRCNWKOBATA 12(62016T11008Z10042791)From Zeerrust taxi rank, Groot Marico, Swaartruggens, Koster, Derby, Magaliesburg, Krugersdorp, Roodepoort, to Johannesburg taxi rank and back with the same route.

1) AONWN/A1035952)	lkgopoleng	Johannes Makgetla
	5001016413	3083

4) LNWN/A56843 Additional Authority

al Authority

3) Box 24147, MAFIKENG, MAFIKENG, 2745 Bophirima Long and Local Distance Taxi Association
5) 1 x 14 (Seating)
Gazette Number: GNWMAF322 (04 Feb 2013)

7.1.) Proposed List of Routes

6)

- 7.1.1.) Minibus taxi-type service
- 7.1.1.1. Mafikeng Rural (Origin), Signal Hill (Mmabatho) (Destination) BRCNWBOLLDTA002(6100CG62052900042350)From station road mafikeng next to shoprite store.Proceed and turn right to mandela drive and proceed to signall hill,lonely park.from lonely park you load off back along quickly street at golfview in mafikeng and pass through mandela drive to station road at mafikeng where you off load and load back
- 7.1.1.2. Mafikeng (Mmabatho) (Origin), Randfontein Rural (Destination) BRCNWBOLLDTA018(62053U1100HW10042537)From Mafikeng taxi rank along mandela drive through robinson street along R52 up to Lichtenburg town turn right into Buiten street along Biessiesvlei/ Coligny turn left into R47 through Makokskraal up to Ventersdorp join Botha street turn left into Lazar Avenue and turn right into Suitherlaan Avenue and turn left into station road and right into Randfontein and back with the same route.
- 7.1.1.3. Mafikeng Taxi Rank (Origin), Lichtenburg Taxi Rank(Lichtenburg) (Destination) -BRCNWBOLLDTA79(6000YX6000Z110058128)From Mafikeng taxi rank on Hatched street turn right into Nelson Mandel drive join R52 pass Danville, Rooigrond prison, Thusong Hospital into Lichtenburg turn right into Buiten street left into transvaal street into Lichtenburg taxi rank and back.
- 7.2.) Current List of Routes
- 7.2.1.) Minibus taxi-type service
- 7.2.1.1. Mafikeng Rural (Origin), Signal Hill (Mmabatho) (Destination) BRCNWBOLLDTA002(6100CG62052900042350)From station road mafikeng next to shoprite store.Proceed and turn right to mandela drive and proceed to signall hill,lonely park.from lonely park you load off back along quickly street at golfview in mafikeng and pass through mandela drive to station road at mafikeng where you off load and load back

1) AONWN/A103784	2) Kesekang David	Tshisi 66062560640883) 45 Piet Retief, Zeerust, Lehurutshe, 2865 Kopanang
		Bahurutshe Taxi Association
4) LNWN/A31498	Additional Authority	5) 1 x 14 (Seating)
6)		Gazette Number: GNWMAF322 (04 Feb 2013)

- 7.1.) Proposed List of Routes
- 7.1.1.) Minibus taxi-type service
- 7.1.1.1. Zeerust (Zeerust) (Origin), Johannesburg South (Destination) BRCNWKOBATA 12(62016T11008Z10042791)From Zeerrust taxi rank, Groot Marico, Swaartruggens, Koster, Derby, Magaliesburg, Krugersdorp, Roodepoort, to Johannesburg taxi rank and back with the same route.
- 7.1.1.2. Zeerust (Origin), Mafikeng (Destination) BRCNWKOBATA29(6100N56100OI10050062)From Zeerust taxi rank via Ottoshoop to Mafikeng taxi rank and back.
- 7.1.1.3. Zeerust (Zeerust) (Origin), Rustenburg (Destination) BRCNWKOBATA 17(62016T6100IN10042824)From Zeerust taxi rank Groot Marico, Swaartruggens to Rustenburg taxi rank and back with the same route.

7.2.) Current List of Routes

7.1.) Proposed List of Routes 7.1.1.) Tourist service

7.2.1.) Minibus taxi-type service

7.2.1.1. Zeerust (Zeerust) (Origin), Rustenburg (Destination) - BRCNWKOBATA 17(62016T6100IN10042824)From Zeerust taxi rank Groot Marico, Swaartruggens to Rustenburg taxi rank and back with the same route.

1) AON	WN/A1039002	2) Mpho Thomas Matsemela 47030455350	/ /	el Straat, Kieserville, Lichtenburg, 2740 istrict Taxi Association
4) LNW 6)	N/A26965	Additional Authority	5) 1 x 16 (Seating) Gazette Number:	GNWMAF322 (04 Feb 2013)
,				
	roposed List o Minibus taxi-ty			
7.1.1.1.		(Lichtenburg) (Origin), Mafikeng (Mmabatho A03(62017W62053U10042989)From Lichte		afikeng taxi rank and back
7.1.1.2.	Lichtenburg t	(Lichtenburg) (Origin), Johannesburg South axi rnak turn left in buiten str join Coligny ro It into wandaras str turn left into park city in	ad into R41 through	
•	urrent List of F Minibus taxi-ty			
7.2.1.1.	•	(Lichtenburg) (Origin), Mafikeng (Mmabatho A03(62017W62053U10042989)From Lichte	/ ` /	afikeng taxi rank and back
1) AON	WN/A1039362	2) JOBOVIC SAFARIS(PTY) LTD. JOBOV SAFARIS(PTY) LTD. 2012/160621/07	IC3) POSBUS 48	37, ZEERUST, ZEERUST, 2865
4) not av 6)	vailable	New OL	5) 1 x 18 (Seating) Gazette Number:	GNWMAF322 (04 Feb 2013)
	roposed List o Tourist service			
7.1.1.1.	Zeerust (Orig RSA.	in), Zeerust (Destination) - BRCNWTOURS	3(6100N56100N500	193391)From Zeerust to all provinces of
1) AON	WN/A1040012	2) Galeboe Ernest Lekgetho 47020955400	,	02, Mmabatho, Mmabatho, 2745 Bophirima
4) not av 6)	vailable	New OL	5) 1 x 14 (Seating) Gazette Number:	Distance Taxi Association GNWMAF322 (04 Feb 2013)
, 7.1.) Pr	oposed List o Minibus taxi-ty			
7.1.1.1.	BRCNWBOL	nabatho) (Origin), Kuruman-Mothibistad Ru LDTA028(62053U9100B810042516)From I urg town to Kuruman and back		rough Lekoko village, Setlagole village Stella
1) AON	VN/A1041742	?) Roney James Nambela 7010206193080	3) 1023 Robert Sot 2745	oukwe Rd, Montshiwa, MAFIKENG,
4) not av 6)	/ailable	New OL	5) 1 x 22 (Seating) Gazette Number:	GNWMAF322 (04 Feb 2013)

PLACES SITUATED WITHIN THE BOUNDARIES OF SOUTH AFRICA AND BACK

- 1) AONWN/A1041792) Basimane Bushy Nkgothoe
- 4710035526086

4) LNWN/A24885 Additional Authority6)

_ . . _ .

- 7.1.) Proposed List of Routes 7.1.1.) Minibus taxi-type service
- 7.1.1.1. Mafikeng (Mmabatho) (Origin), Klerksdorp (Destination) BRCNWBOLLDTA014(62053U61009S10042427)From Mafikeng taxi rank turn left through Hatchard street turn right into Mandela drive street R503 proceed through Lichtenburg turn right Buiten street turn left into R503 proceed through Coligny right into R503 proceed Haartebeesfontein left into R29 then right into Park street and then left into Klerksdorp taxi rank.
- 7.1.1.2. Zeerust Rural (Origin), Johannesburg South (Destination) BRCNWBOLLDTA071(6100N611008Z10048877)From Skilpadfontein through Radikhudu, Dinokana, Welbedacht, Zeerust, GrootMarico, Swaartruggens, Koster, Derby Magalis, Krugersdorp, Roodepoort to Johannesburg and back with the same route.
- 7.2.) Current List of Routes
- 7.2.1.) Minibus taxi-type service
- 7.2.1.1. Mafikeng (Mmabatho) (Origin), Klerksdorp (Destination) BRCNWBOLLDTA014(62053U61009S10042427)From Mafikeng taxi rank turn left through Hatchard street turn right into Mandela drive street R503 proceed through Lichtenburg turn right Buiten street turn left into R503 proceed through Coligny right into R503 proceed Haartebeesfontein left into R29 then right into Park street and then left into Klerksdorp taxi rank.
- 1) AONWN/A1042382) P S Matshwisa 7611035392080
- 4) LNWN/A42366 Additional Authority

3) P.O.Box 6238, Witkleigat, Witkleigat, 2882 Kopanang Bahurutshe Taxi Association
5) 1 x 14 (Seating)
Gazette Number: GNWMAF322 (04 Feb 2013)

6)

7.1.) Proposed List of Routes

- 7.1.1.) Minibus taxi-type service
- 7.1.1.1. Zeerust (Zeerust) (Origin), Johannesburg South (Destination) BRCNWKOBATA 12(62016T11008Z10042791)From Zeerrust taxi rank, Groot Marico, Swaartruggens, Koster, Derby, Magaliesburg, Krugersdorp, Roodepoort, to Johannesburg taxi rank and back with the same route.
- 7.1.1.2. Moshana/Witkleigat (Zeerust Rural) (Origin), Zeerust Rural (Destination) -BRCNWKOBATA05(6201F56100N600042662)From Moshana, Rietpan, Driefontein, Borakalalo, Poosedumane, Mmantshe, Mosweu, Ntsweletsoku, Lehurutshe complex, to Zeerust Taxi Rank and Back
- 7.1.1.3. swaartkop (Zeerust Rural) (Origin), lehurutshe complex (Zeerust Rural) (Destination) -BRCNWKOBATA35(620AV8620AV900057145)From swaartkop,Moshana,Driefontein-rietpan, Borakalalo,Poosedumane,Mmantsie to Lehurutshe complex and back.
- 7.2.) Current List of Routes
- 7.2.1.) Minibus taxi-type service
- 7.2.1.1. Moshana/Witkleigat (Zeerust Rural) (Origin), Zeerust Rural (Destination) -BRCNWKOBATA05(6201F56100N600042662)From Moshana, Rietpan, Driefontein, Borakalalo, Poosedumane, Mmantshe, Mosweu, Ntsweletsoku, Lehurutshe complex, to Zeerust Taxi Rank and Back
- 1) AONWN/A1042392) Tshenyego Ishmael Matshwisa
- 5102255164088 4) LNWN/A6464 Additional Authority
- 6)
- 7.1.) Proposed List of Routes

3) 3372 THEMBA STREET, KAGISO 2, KRUGERSDORP, 1754 Kopanang Bahurutshe Taxi Association
5) 1 x 15 (Seating)
Gazette Number: GNWMAF322 (04 Feb 2013) BRCNWKOBATA05(6201F56100N600042662)From Moshana, Rietpan, Driefontein, Borakalalo, Poosedumane,

7.1.1.1. Moshana/Witkleigat (Zeerust Rural) (Origin), Zeerust Rural (Destination) -

Mmantshe, Mosweu, Ntsweletsoku, Lehurutshe complex, to Zeerust Taxi Rank and Back 7.1.1.2. Zeerust (Zeerust) (Origin), Johannesburg South (Destination) - BRCNWKOBATA 12(62016T11008Z10042791)From Zeerrust taxi rank, Groot Marico, Swaartruggens, Koster, Derby, Magaliesburg, Krugersdorp, Roodepoort, to Johannesburg taxi rank and back with the same route. 7.1.1.3. swaartkop (Zeerust Rural) (Origin), lehurutshe complex (Zeerust Rural) (Destination) -BRCNWKOBATA35(620AV8620AV900057145)From swaartkop, Moshana, Driefontein-rietpan, Borakalalo, Poosedumane, Mmantsie to Lehurutshe complex and back. 7.2.) Current List of Routes 7.2.1.) Minibus taxi-type service 7.2.1.1. Moshana/Witkleigat (Zeerust Rural) (Origin), Zeerust Rural (Destination) -BRCNWKOBATA05(6201F56100N600042662)From Moshana, Rietpan, Driefontein, Borakalalo, Poosedumane, Mmantshe, Mosweu, Ntsweletsoku, Lehurutshe complex, to Zeerust Taxi Rank and Back ROTWE TRAVEL AND TOURS 1) AONWN/A1045252) 3) P O BOX 2145, SUPINGSATAD, SUPINGSTAD, 2886 2009/153912/23 4) not available New OL 5) 1 x 9 (Seating) 6) Gazette Number: GNWMAF322 (04 Feb 2013) 7.1.) Proposed List of Routes 7.1.1.) Tourist service 7.1.1.1. Supingstad (Zeerust Rural) (Origin), Supingstad (Zeerust Rural) (Destination) -BRCNWTOURS8(6201F86201F800193541)FROM SUPINGSTAD TO ALL AREAS AROUND SOUTHAFRICA AND BACK 1) AONWN/A1060012) Oscar Moabi Motswakae 73080859680893) P/Box 3382, Swartfontein, Swartfontein, 2888 Kopanang Bahurutshe Taxi Association 4) not available New OL 5) 1 x 15 (Seating) GNWMAF322 (04 Feb 2013) 6) Gazette Number: 7.1.) Proposed List of Routes 7.1.1.) Minibus taxi-type service 7.1.1.1. Zeerust (Zeerust) (Origin), Johannesburg South (Destination) - BRCNWKOBATA 12(62016T11008Z10042791)From Zeerrust taxi rank, Groot Marico, Swaartruggens, Koster, Derby, Magaliesburg, Krugersdorp, Roodepoort, to Johannesburg taxi rank and back with the same route. 1) AONWN/A1063562) LEHLOHONOLO MOSES TSOTETSI 3) 315 TSETSE VILLAGE, MAFIKENG, MAFIKENG, 2745 6902155635080 Bophirima Long and Local Distance Taxi Association New OI 5) 1 x 14 (Seating) 4) not available 6) Gazette Number: GNWMAF322 (04 Feb 2013) 7.1.) Proposed List of Routes 7.1.1.) Minibus taxi-type service 7.1.1.1. Mafikeng (Mmabatho) (Origin), Pretoria (Destination) - BRCNWBOLLDTA058(62053U1100HM10042900)From Mafikeng taxi rank turn through Mandela drive proceed through Lichtenburg R52 Koster R509 proceed through Haartebeesfontein proceed to Bosman satation /Pretoria 1) AONWN/A1063572) LEHLOHONOLO MOSES TSOTETSI 3) 315 TSETSE VILLAGE, MAFIKENG, MAFIKENG, 2745 6902155635080 Bophirima Long and Local Distance Taxi Association 4) not available New OL 5) 1 x 14 (Seating) 6) Gazette Number: GNWMAF322 (04 Feb 2013)

- 7.1.) Proposed List of Routes
- 7.1.1.) Minibus taxi-type service
- 7.1.1.1. Mafikeng (Mmabatho) (Origin), Pretoria (Destination) BRCNWBOLLDTA058(62053U1100HM10042900)From Mafikeng taxi rank turn through Mandela drive proceed through Lichtenburg R52 Koster R509 proceed through Haartebeesfontein proceed to Bosman satation /Pretoria

Association 5) 1 x 22 (Seating)

Association

5) 1 x 22 (Seating)

Gazette Number:

5) 1 x 14 (Seating)

Gazette Number:

3) Box 2151, Mafikeng, MAFIKENG, 2745 Seweding Taxi

3) Box 2151, Mafikeng, MAFIKENG, 2745 Seweding Taxi

3) P.O.Box 135, Zeerust, Zeerust, 2865 Kopanang

Bahurutshe Taxi Association

GNWMAF322 (04 Feb 2013)

GNWMAF322 (04 Feb 2013)

Gazette Number: GNWMAF322 (04 Feb 2013)

1) AONWN/A1070382) Mary Mahole 5608010201080

4) not available New OL6)

- 7.1.) Proposed List of Routes
- 7.1.1.) Minibus taxi-type service

7.1.1.1. Mafikeng (Mmabatho) (Origin), Johannesburg Other (Johannesburg South) (Destination) -BRCNWSEWETA05(62053U12059J10042945)From Mafikeng taxi rank turn right into Mandela road either to proceed through Rooigrond R503 or Majemantsho, Bethel,Itsoseng when turn right at Thusong to Lichtenburg either to proceed through Koster R56 Magaliesberg or Coligny, Venterdorp N14 then turn right to Krugerdorp, Roodepoort proceeding straight to park City rank and back.

- 1) AONWN/A1070392) Mary Mahole 5608010201080
- 4) not available New OL
- 6)

7.1.) Proposed List of Routes

7.1.1.) Minibus taxi-type service

7.1.1.1. Mafikeng (Mmabatho) (Origin), Johannesburg Other (Johannesburg South) (Destination) -BRCNWSEWETA05(62053U12059J10042945)From Mafikeng taxi rank turn right into Mandela road either to proceed through Rooigrond R503 or Majemantsho, Bethel,Itsoseng when turn right at Thusong to Lichtenburg either to proceed through Koster R56 Magaliesberg or Coligny, Venterdorp N14 then turn right to Krugerdorp, Roodepoort proceeding straight to park City rank and back.

- 1) AONWN/A1072492) Patrick Tshukudu 7402286352084
- 4) not available New OL
- 6)

7.1.) Proposed List of Routes

- 7.1.1.) Minibus taxi-type service
- 7.1.1.1. Zeerust (Zeerust) (Origin), Rustenburg (Destination) BRCNWKOBATA 17(62016T6100IN10042824)From Zeerust taxi rank Groot Marico, Swaartruggens to Rustenburg taxi rank and back with the same route.

1) AONWN/A89034	2) - TETELO MINI COACH	LINES & TOURS3) P.O.Box 1728, Mafikeng, Mafikeng, 2745 Bophirima
	Z092277270019	Long and Local Distance Taxi Association
4) LNWN/A23354	Additional Authority	5) 1 x 13 (Seating)
6)		Gazette Number: GNWMAF322 (04 Feb 2013)

7.1.) Proposed List of Routes

- 7.1.1.) Minibus taxi-type service
- 7.1.1.1. Mafikeng (Mmabatho) (Origin), Johannesburg South (Destination) -BRCNWBOLLDTA053(62053U11008Z10042862)From Mafikeng taxi rank through Thusong, Lichtenburg and Coligny vendersdorp, Cartonville through Ranfontein to Johannesburg taxi rank and back.
- 7.1.1.2. Mafikeng (Mmabatho) (Origin), Kimberley Station (Kimberley) (Destination) -BRCBOLDTA63(62053U920AHH10047047)From Mafikeng taxi rank near Spar Supermarket turn left into main street then right into station road and left into main street proceed into R27 via Madibe, Setlagole, Stella and Vryburg proceed

- 7.1.1.3. Mafikeng (Mmabatho) (Origin), Madibogo (Mafikeng Rural) (Destination) -BRCNWBOLLDTA064(62053U6209YA00047812)From Mafikeng taxi rank through Vryburg road passing through Lekoko village, Setlagole village turn left to Madibogo and back with the same route.
- 7.2.) Current List of Routes
- 7.2.1.) Minibus taxi-type service
- 7.2.1.1. Mafikeng (Mmabatho) (Origin), Madibogo (Mafikeng Rural) (Destination) -BRCNWBOLLDTA064(62053U6209YA00047812)From Mafikeng taxi rank through Vryburg road passing through Lekoko village, Setlagole village turn left to Madibogo and back with the same route.
- 7.2.1.2. Mafikeng (Mmabatho) (Origin), Kimberley Station (Kimberley) (Destination) -BRCBOLDTA63(62053U920AHH10047047)From Mafikeng taxi rank near Spar Supermarket turn left into main street then right into station road and left into main street proceed into R27 via Madibe, Setlagole, Stella and Vryburg proceed into R47 via Taung, Hartswater, Jan Kempdorp and Warrenton proceed until R29 to Kimberly.

1) AONWN/A90883	2) POTSHWEU JACOB OLIFANT	3) P O BOX 374, MOTSWEDI, MOTSWEDI, 2870
	8611235587082	
not available	New OL	5) 1 x 14 (Seating)
6)		Gazette Number: GNWMAF322 (04 Feb 2013)

7.1.) Proposed List of Routes

7.1.1.) Minibus taxi-type service

7.1.1.1. Zeerust (Zeerust) (Origin), Johannesburg South (Destination) - BRCNWKOBATA 12(62016T11008Z10042791)From Zeerrust taxi rank, Groot Marico, Swaartruggens, Koster, Derby, Magaliesburg, Krugersdorp, Roodepoort, to Johannesburg taxi rank and back with the same route.

1) AONWN/A95016	2) WILLEM KEALEBOGA PULE 6708075566085	3) P.O.BOX 50, N	TSWELETSOKU, LEFURUTSHE, 2880
4) not available 6)	New OL	5) 1 x 14 (Seating) Gazette Number:	GNWMAF322 (04 Feb 2013)

7.1.) Proposed List of Routes

- 7.1.1.) Minibus taxi-type service
- 7.1.1.1. Zeerust (Zeerust) (Origin), Johannesburg South (Destination) BRCNWKOBATA 12(62016T11008Z10042791)From Zeerrust taxi rank, Groot Marico, Swaartruggens, Koster, Derby, Magaliesburg, Krugersdorp, Roodepoort, to Johannesburg taxi rank and back with the same route.

1) AONWN/A95605	2) Johanna Mapoulo Phawe 590909122608	13) 4037 Unit 12, Peace Crescent Street, MMABATHO,
		2735 Seweding Taxi Association
not available	New OL	5) 1 x 14 (Seating)
6)	(Bazette Number: GNWMAF322 (04 Feb 2013)

7.1.) Proposed List of Routes

7.1.1.) Minibus taxi-type service

7.1.1.1. Mafikeng (Mmabatho) (Origin), Johannesburg Other (Johannesburg South) (Destination) -

BRCNWSEWETA05(62053U12059J10042945)From Mafikeng taxi rank turn right into Mandela road either to proceed through Rooigrond R503 or Majemantsho, Bethel, Itsoseng when turn right at Thusong to Lichtenburg either to proceed through Koster R56 Magaliesberg or Coligny, Venterdorp N14 then turn right to Krugerdorp, Roodepoort proceeding straight to park City rank and back.

1)	AONWN/A95707	2) Ntabo Stephen Modise 51093054120863)	PO BOX 111, SI	kuinsdrift,	Skuinsdrift,	2851	Kopanang
			Bahurutshe Tax	i Associati	on		
4)	not available	New OL	5) 1 x 14 (Seating)				
6)		G	azette Number:	GNWMA	F322 (04 Fe	eb 201	3)

7.1.1.) Minibus taxi-type service

7.1.1.1. Zeerust (Zeerust) (Origin), Johannesburg South (Destination) - BRCNWKOBATA 12(62016T11008Z10042791)From Zeerrust taxi rank, Groot Marico, Swaartruggens, Koster, Derby, Magaliesburg, Krugersdorp, Roodepoort, to Johannesburg taxi rank and back with the same route.

1) AONWN/A95927	2) Clifford Thamsanqa Salemane 6506305804080	3) P/Box 1521, Ma	fikeng, Mafikeng, 2745		
4) not available 6)	New OL	5) 1 x 14 (Seating) Gazette Number:	GNWMAF322 (04 Feb 2013)		
7.1.) Proposed List (7.1.1.) Minibus taxi-1					
BRCNWSE through Roo through Kos	Imabatho) (Origin), Johannesburg Other (Jo ISA05(62053U12059J10042897)From Mafil bigrond R503 or Majemantsho, Bethel,Itsose ter R56 Magaliesberg or Coligny, Venterdor ark City rank and back.	keng taxi rank turn ri ng when turn right at	ght into Mandela road either to proceed t Thusong to Lichtenburg either to proceed		
1) AONWN/A96153	2) Phamokela Gert Miga 4901025343083	3) P.O.Box 459, De United Taxi	elareyville, Delareyville, 2770 Tswaing		
4) not available 6)	New OL	5) 1 x 14 (Seating) Gazette Number:	GNWMAF322 (04 Feb 2013)		
7.1.) Proposed List (7.1.1.) Minibus taxi-t					
7.1.1.1. Delareyville Delareyville Taxi Rank a	(Delareyville) (Origin), Randfontein (Destina taxi rank joined route P34/4 to Biesiesvlei ar nd back.	tion) - BRCNWTUTA nd join D433 then joi	A07(6201CP1100HV10042904)From n D147 Coligny joined R47, to Ranfontein		
1) AONWN/A96192	2) Bojosi Petrus Mohubuke 620429575408	13) Box 32173, Paar Tswaing United			
 4) not available 6) 	New OL	5) 1 x 14 (Seating) Gazette Number:			
7.1.) Proposed List of 7.1.1.) Minibus taxi-t					
7.1.1.1. Delareyville Delareyville Taxi Rank a	(Delareyville) (Origin), Randfontein (Destina taxi rank joined route P34/4 to Biesiesvlei ar nd back.	tion) - BRCNWTUTA nd join D433 then join	A07(6201CP1100HV10042904)From n D147 Coligny joined R47, to Ranfontein		
1) AONWN/A96193	2) Seema Daniel Ntaolang 560402559908	93) Posbus 459, DE Tswaing United			
 4) not available 6) 	New OL	5) 1 x 14 (Seating)	GNWMAF322 (04 Feb 2013)		
	7.1.) Proposed List of Routes 7.1.1.) Minibus taxi-type service				
	(Delareyville) (Origin), Randfontein (Destina taxi rank joined route P34/4 to Biesiesvlei ar nd back.				
1) AONWN/A96194	2) M S Senokwane 5211035318086		elareyville, Delareyville, 2770 Tswaing		
4) not available	New OL	United Taxi 5) 1 x 14 (Seating)			

 7.1.1.1. Delareyville (Delareyville) (Origin), Randfontein (Destination) - BRCNWTUTA07(6201CP1100HV10042904)From Delareyville taxi rank joined route P34/4 to Biesiesvlei and join D433 then join D147 Coligny joined R47, to Ranfontein Taxi Rank and back. 				
1) AONWN/A96195	2) Tseko John Itumeleng 5304265339086	3) PO BOX 408, Delareyille, Delareyville, 2770 Tswaing United Taxi		
4) not available 6)	New OL	5) 1 x 14 (Seating) Gazette Number: GNWMAF322 (04 Feb 2013)		
7.1.) Proposed List 7.1.1.) Minibus taxi-				
		(Lichtenburg) (Destination) - Ing location through N14, Biesvlei, turn left into Lichtenburg ta	xi	
1) AONWN/A96698	2) Morwawagae Eliphus Motshabi 7612265651088	3) 22 Mkhalaphi Str, Zeerust, Zeerest, 2865		
4) not available 6)	New OL	5) 1 x 15 (Seating) Gazette Number: GNWMAF322 (04 Feb 2013)		
7.1.) Proposed List 7.1.1.) Minibus taxi-				
SKULPAD I	FONTAIN, LEHURUTSHE COMPLEX ,ZEEF	n) - BRCNWSKULPAD(6100N611008Z10185438)FROM RUST ,GROOTMARICO, SWAATRUGENS , KOSTER EPOORT TO JOHANNESBURG TAXI RANK AND BACK .		
1) AONWN/A96860	2) ELISA GALETSWANE MPLAMUAGAE 7406110935089	3) P O BOX 608, LETSOPA EXT 1, OTTOSDAL, 2610		
4) not available 6)	New OL	5) 1 x 14 (Seating) Gazette Number: GNWMAF322 (04 Feb 2013)		
7.1.) Proposed List 7.1.1.) Minibus taxi-				
	rigin), Johannesburg South (Destination) - B sburg taxi rank and return.	RCNWBTA12(6100G811008Z10049529)From Ottosdal taxi ra	ank	
1) AONWN/A96863	2) NTUMELANG LOVE MOREMANE 7604095905081	3) P O BOX 404, LETSOPA, OTTOSDAL, 2610		
4) not available 6)	New OL	5) 1 x 13 (Seating) Gazette Number: GNWMAF322 (04 Feb 2013)		
7.1.) Proposed List of Routes7.1.1.) Minibus taxi-type service				
	rigin), Johannesburg South (Destination) - B sburg taxi rank and return.	RCNWBTA12(6100G811008Z10049529)From Ottosdal taxi ra	ınk	
1) AONWN/A96875	2) Kgosietsile Jacob Modisaotsile 7209206039083	3) P O BOX 3718, MAFIKENG, MAFIKENG, 2745		
4) not available 6)	New OL	5) 1 x 14 (Seating) Gazette Number: GNWMAF322 (04 Feb 2013)		

7.1.) Proposed List of Routes 7.1.1.) Minibus taxi-type service

7.1.1.) Minibus taxi-t 7.1.1.1. Mafikeng (O rank{Bradfor		BKIM(6100OI91009M10188950)From Mafikeng taxi er ,Warenton to Kimberly and back.
1) AONWN/A96877	2) Mmoshe Moses Tsaoka 550205579008	33) P.O.Box 109, Radithuso, Radithuso, 2746 Southern Almalgamated Taxi Association
 4) not available 6) 	New OL	5) 1 x 14 (Seating) Gazette Number: GNWMAF322 (04 Feb 2013)
 7.1.) Proposed List of 7.1.1.) Minibus taxi-t 7.1.1.1. Mooifontein BRCNWSAT rank and bac 	ype service (Mafikeng Rural) (Origin), Mafikeng (Mmaba 'A06(6201AL62053U00042983)From Mooifo	tho) (Destination) - ontein, Enelsrust, Groedfontein, Geluksapan to Mafikeng taxi
1) AONWN/A97094	2) JOHN OLEBILE GALEBODIWE 7510135118082	3) HOUSE NO.653, MAREETSANE, MAREETSANE, 2716
 not available 6) 	New OL	5) 1 x 13 (Seating) Gazette Number: GNWMAF322 (04 Feb 2013)
7.1.) Proposed List of 7.1.1.) Minibus taxi-ty		
7.1.1.1. Mareetsane BRCNWKRA	(Mafikeng Rural) (Origin), Randburg (Sandto	areetsane village, Sannieshof, Bissiesvlei, coligny, Ventersdorp,
1) AONWN/A97095	2) WAGENG ABEDNEGO DIRATSAGAE 5206195751084	3) P O BOX 728, KHUNWANA, KHUNWANA, 2745
 4) not available 6) 	New OL	5) 1 x 14 (Seating) Gazette Number: GNWMAF322 (04 Feb 2013)
7.1.) Proposed List of 7.1.1.) Minibus taxi-ty		
7.1.1.1. Khunwana (BRCNWTUT Delaryville, tr alone throug into suthernla	Greater Delareyville Rural) (Origin), Johanne 709(6201CK11008Z10042915)From Khunv urn left join R47 through Barberspan, Sannie h klerkraal up to Brandvlei Garage, turn righ and avenue and join Station road and turn ri	esburg South (Destination) - vana, proceed through Mofufutso No 1 & 2 through Atamelang to eshof, Biesflei, Coligny along R47 at Coligny circle along R47 t into Ranfontein road upto Randgate join van Riebeck turn right ght into Ranfontein taxi rank to Roodepoort into Main Reefs road str into Johannesburg taxi rank off load and load and return.
1) AONWN/A97119 4) not available 6)	2) Abiel Sello Moiloa 7004115605086 New OL	3) Box 1201, Mahikeng, Mahikeng, 2745 5) 1 x 15 (Seating) Gazette Number: GNWMAF322 (04 Feb 2013)
7.1.) Proposed List o 7.1.1.) Minibus taxi-ty		
, Skilpadhek	II (Origin), PARK ST (Johannesburg CBD) (I Radikhudu ,Dinokana,Lehurutshe complex , , Krugersdorp ,Roodepoort to Park city and	Destination) - BRCNWSKUL(6100N6136CXX10193550)From Zeerust ,Grootmarico ,Swaartrugens ,Koster ,Derby back.
1) AONWN/A97404	2) REFILWETSWELELOPELE TRADING 2004/022011/23	MONTSHIWA, 2737
4) not available6)	New OL	5) 1 x 22 (Seating) Gazette Number: GNWMAF322 (04 Feb 2013) 14

7.1.) Proposed List of Routes7.1.1.) Tourist service

7.1.1.) Tourist service	
7.1.1.1. Mafikeng (Origin), Mafikeng (Destination) - BRCNWTOUF PLACES SITUATED WITHIN THE BOUNDARIES OF SO	
1) AONWN/A97723 2) Sicelo Ronnie Maduna 70090556980823)) 70 Dr BEYERS NAUDE DRIVE, BURGERSDORP, LICHTENBURG, 2740
	5) 1 x 14 (Seating) Gazette Number: GNWMAF322 (04 Feb 2013)
7.1.) Proposed List of Routes7.1.1.) Minibus taxi-type service	
7.1.1.1. Bodibe (Lichtenburg Rural) (Origin), Park Central (Central	Region) (Destination) - a through Itsoseng ,Lichtenburg ,Carletonvile to Johannesburg
	3) P. o. Box 281, Khunwana, KHUNWANA, 2748 5) 1 x 13 (Seating)
	Gazette Number: GNWMAF322 (04 Feb 2013)
7.1.) Proposed List of Routes7.1.1.) Minibus taxi-type service	
7.1.1.1. Khunwana (Greater Delareyville Rural) (Origin), Roodepor BRCNWKHUNROOD(6201CK1100IL10190578)From Khu ,Biesiesvlei ,Ottosdal ,Ventersdorp until you reach Roodep	unwana proceed to Delarevville pass through Sannieshof
1) AONWN/A97729 2) GUSTAPH GAOLAOLE TUKISI 6610295580088	3) P O BOX 3360, MMABATHO, MMABATHO, 2735
	5) 1 x 24 (Seating) Gazette Number: GNWMAF322 (04 Feb 2013)
7.1.) Proposed List of Routes 7.1.1.) Minibus taxi-type service	
7.1.1.1. Mafikeng (Mmabatho) (Origin), Johannesburg Other (Joha BRCNWSETSA05(62053U12059J10042897)From Mafike	ng taxi rank turn right into Mandela road either to proceed g when turn right at Thusong to Lichtenburg either to proceed
1) AONWN/A97783 2) ROBERT LEVUNO SIBIDLA 5811015870087	3) P O BOX 17, KRAAIPAN, KRAAIPAN, 2747
4) not available New OL	5) 1 x 13 (Seating) Bazette Number: GNWMAF322 (04 Feb 2013)
7.1.) Proposed List of Routes 7.1.1.) Minibus taxi-type service	
7.1.1.1. Khunwana (Greater Delareyville Rural) (Origin), Roodepoo BRCNWKHUNROOD(6201CK1100IL10190578)From Khu ,Biesiesvlei ,Ottosdal ,Ventersdorp until you reach Roodep	Inwana proceed to Delareyville ,pass through Sannieshof
1) AONWN/A97937 2) Motlogelwa Joseph Montse 3 7604055866083	3) P.O.Box 837, Delareyville, Delareyville, 2770
4) not available New OL	5) 1 x 13 (Seating) Bazette Number: GNWMAF322 (04 Feb 2013)

7.1.) Proposed List of Routes

7.1.1.) Minibus taxi-type service

7.1.1.1. Ganalaagte (Greater Delareyville Rural) (Origin), Messina (Destination) -BRCNWGANMES(6201CU5100DI10190580)From Ganalaagte ,Delareyville ,Sannieshof ,Bisiesvlei ,Koster , Rustenburg ,Beetsekraal ,Thabazimbi ,Belabela ,Nelstroom , Naboomspruit ,Potgietersrus ,Pertersburg to Mesina and back

1) AON	WN/A97939	2) Golekwang Samuel Lebeko 8205145349087	3) Box 1201, Kopel	la village, Mahikeng, 2745
4) not a 6)	vailable	New OL	5) 1 x 13 (Seating) Gazette Number:	GNWMAF322 (04 Feb 2013)
,	roposed List o Minibus taxi-t <u>y</u>			
7.1.1.1.	BRCNWGAN	Greater Delareyville Rural) (Origin), Messin IMES(6201CU5100DI10190580)From Gana ,Thabazimbi ,Belabela ,Nelstroom , Naboor	alaagte ,Delareyville	,Sannieshof ,Bisiesvlei ,Koster , Rustenburg s ,Pertersburg to Mesina and back
1) AON	WN/A97940	2) Gomolemo Paul Moruapheko 6902175619080	3) Box 312, Kopela	i, Kopela, 2774
4) not a 6)	vailable	New OL	5) 1 x 13 (Seating) Gazette Number:	GNWMAF322 (04 Feb 2013)
	roposed List o Minibus taxi-ty			
7.1.1.1.	BRCNWGAN	Greater Delareyville Rural) (Origin), Messin IMES(6201CU5100DI10190580)From Gana ,Thabazimbi ,Belabela ,Nelstroom , Naboor	alaagte ,Delareyville	,Sannieshof ,Bisiesvlei ,Koster , Rustenburg s ,Pertersburg to Mesina and back
1) AON	WN/A98076	2) Disaneng Mbuti Isaac Molojwa 6111205789083		, Delareyville, MADIBOGO, 2770 no Taxi Association
4) not av 6)	vailable	New OL	5) 1 x 14 (Seating) Gazette Number:	GNWMAF322 (04 Feb 2013)
7.1.) Pi 7.1.1.) I	oposed List o Vinibus taxi-ty	f Routes /pe service		
7.1.1.1.		etla-Kgobi Rural) (Origin), Johannesburg Sc HUTA08(6201CF11008Z10055041)Route		
	From Madibo Randfontein,	go Taxi Rank to Johannesburg through Del Krugersdorp, Roodepoort, Brixton to Johan	areyville, Sanniesho nesburg Taxi Rank a	f, Biesesvlei, Coligny, Ventersdorp, and back with the same route.
	Alternative R	oute		
	From Madibo Stilfontein, Po	go Taxi Rank to Johannesburg Taxi Rank ti otchefstroom, Randfontein, Krugersdorp, Ro	hrough Delareyville, podepoort, Brixton to	Ottosdal, Hartebeesfontein, Klerksdorp, Johannesburg Taxi Rank.
	Route 2			
	From Madibo	go Taxi Rank to Vryburg via Setlagole, Stel	la to Vryburg Taxi Ra	ank and back with the same route.

Route 3

From Madibogo Taxi Rank to Rustenburg through Delareyville, Sannieshof, Lichtenburg, Koster to Rustenburg Taxi Ranki and back with the same route.

Route 3.1

From Madibogo Taxi Rank to Rustenburg through Setlagole, Mafikeng, Zeerust, Swartruggens, Rustenburg Taxi Rank and back with the same route.

- 7.1.1.2. Madibogo (Setla-Kgobi Rural) (Origin), Mafikeng (Mmabatho) (Destination) -BRCNWMATHUTA04(6201CF62053U10042691)From Madibogo Taxi Rank through Setlagole join R27 road enter through Main Str turn right into Warren Street to Mafikeng Taxi Rank and Back.
- 7.1.1.3. Madibogo (Setla-Kgobi Rural) (Origin), Delareyville (Delareyville) (Destination) -BRCNWMATHUTA05(6201CF6201CP10042740)From Madibogo taxi rank to Delareyville taxi rank and back.
- 7.1.1.4. Madibogo (Setla-Kgobi Rural) (Origin), Klerksdorp (Destination) BRCNWMATHUTA02(6201CF62017A10042688)From Madibogo through Delaryville, Ottosdal, Haartebeesfontein turn right in to main street and left into North street to Klerksdorp Taxi Rank and back.

1) AONWN/A98077	2) Kgosietsile James Seraamang
	7103315488085

4) not available New OL

6)

3) P.O. BOX86, MADIBOGO, MADIBOGO, 2772 Madibogo Thusano Taxi Association
5) 1 x 14 (Seating) Gazette Number: GNWMAF322 (04 Feb 2013)

- 7.1.) Proposed List of Routes
- 7.1.1.) Minibus taxi-type service
- 7.1.1.1. Madibogo (Setla-Kgobi Rural) (Origin), Delareyville (Delareyville) (Destination) -BRCNWMATHUTA05(6201CF6201CP10042740)From Madibogo taxi rank to Delareyville taxi rank and back.
- 7.1.1.2. Madibogo (Setla-Kgobi Rural) (Origin), Johannesburg South (Destination) -BRCNWMATHUTA08(6201CF11008Z10055041)Route 1

From Madibogo Taxi Rank to Johannesburg through Delareyville, Sannieshof, Biesesvlei, Coligny, Ventersdorp, Randfontein, Krugersdorp, Roodepoort, Brixton to Johannesburg Taxi Rank and back with the same route.

Alternative Route

From Madibogo Taxi Rank to Johannesburg Taxi Rank through Delareyville, Ottosdal, Hartebeesfontein, Klerksdorp, Stilfontein, Potchefstroom, Randfontein, Krugersdorp, Roodepoort, Brixton to Johannesburg Taxi Rank.

Route 2

From Madibogo Taxi Rank to Vryburg via Setlagole, Stella to Vryburg Taxi Rank and back with the same route.

Route 3

From Madibogo Taxi Rank to Rustenburg through Delareyville, Sannieshof, Lichtenburg, Koster to Rustenburg Taxi Ranki and back with the same route.

Route 3.1

From Madibogo Taxi Rank to Rustenburg through Setlagole, Mafikeng, Zeerust, Swartruggens, Rustenburg Taxi Rank and back with the same route.

- 7.1.1.3. Madibogo (Setla-Kgobi Rural) (Origin), Mafikeng (Mmabatho) (Destination) -BRCNWMATHUTA04(6201CF62053U10042691)From Madibogo Taxi Rank through Setlagole join R27 road enter through Main Str turn right into Warren Street to Mafikeng Taxi Rank and Back.
- 7.1.1.4. Madibogo (Setla-Kgobi Rural) (Origin), Klerksdorp (Destination) BRCNWMATHUTA02(6201CF62017A10042688)From Madibogo through Delaryville, Ottosdal, Haartebeesfontein turn right in to main street and left into North street to Klerksdorp Taxi Rank and back.

1) AONWN/A98078	2) Marofola Samuel Mlonyene	3) P O BOX 664, MADIBOGO, MADIBOGO, 2772
	6810205602085	Madibogo Thusano Taxi Association
not available	New OL	5) 1 x 14 (Seating)
6)		Gazette Number: GNWMAF322 (04 Feb 2013)

7.1.) Proposed List of Routes

7.1.1.) Minibus taxi-type service

7.1.1.1. Madibogo (Setla-Kgobi Rural) (Origin), Klerksdorp (Destination) - BRCNWMATHUTA02(6201CF62017A10042688)From Madibogo through Delaryville, Ottosdal, Haartebeesfontein turn right in to main street and left into North street to

- 7.1.1.2. Madibogo (Setla-Kgobi Rural) (Origin), Mafikeng (Mmabatho) (Destination) -BRCNWMATHUTA04(6201CF62053U10042691)From Madibogo Taxi Rank through Setlagole join R27 road enter through Main Str turn right into Warren Street to Mafikeng Taxi Rank and Back.
- 7.1.1.3. Madibogo (Setla-Kgobi Rural) (Origin), Johannesburg South (Destination) -BRCNWMATHUTA08(6201CF11008Z10055041)Route 1

From Madibogo Taxi Rank to Johannesburg through Delareyville, Sannieshof, Biesesvlei, Coligny, Ventersdorp, Randfontein, Krugersdorp, Roodepoort, Brixton to Johannesburg Taxi Rank and back with the same route.

Alternative Route

From Madibogo Taxi Rank to Johannesburg Taxi Rank through Delareyville, Ottosdal, Hartebeesfontein, Klerksdorp, Stilfontein, Potchefstroom, Randfontein, Krugersdorp, Roodepoort, Brixton to Johannesburg Taxi Rank.

Route 2

From Madibogo Taxi Rank to Vryburg via Setlagole, Stella to Vryburg Taxi Rank and back with the same route.

Route 3

From Madibogo Taxi Rank to Rustenburg through Delareyville, Sannieshof, Lichtenburg, Koster to Rustenburg Taxi Ranki and back with the same route.

Route 3.1

From Madibogo Taxi Rank to Rustenburg through Setlagole, Mafikeng, Zeerust, Swartruggens, Rustenburg Taxi Rank and back with the same route.

- 7.1.1.4. Madibogo (Setla-Kgobi Rural) (Origin), Delareyville (Delareyville) (Destination) -BRCNWMATHUTA05(6201CF6201CP10042740)From Madibogo taxi rank to Delareyville taxi rank and back.
- 1) AONWN/A98081 2) Mbikelelo Piet Koek 7010065346084 3) E
- 4) not available New OL6)

3) Box 102, Madibogo, MADIBOGO, 2772 Madibogo Thusano Taxi Association
5) 1 x 14 (Seating) Gazette Number: GNWMAF322 (04 Feb 2013)

- 7.1.) Proposed List of Routes
- 7.1.1.) Minibus taxi-type service
- 7.1.1.1. Madibogo (Setla-Kgobi Rural) (Origin), Delareyville (Delareyville) (Destination) -BRCNWMATHUTA05(6201CF6201CP10042740)From Madibogo taxi rank to Delareyville taxi rank and back.
- 7.1.1.2. Madibogo (Setla-Kgobi Rural) (Origin), Mafikeng (Mmabatho) (Destination) -BRCNWMATHUTA04(6201CF62053U10042691)From Madibogo Taxi Rank through Setlagole join R27 road enter through Main Str turn right into Warren Street to Mafikeng Taxi Rank and Back.
- 7.1.1.3. Madibogo (Setla-Kgobi Rural) (Origin), Johannesburg South (Destination) -BRCNWMATHUTA08(6201CF11008Z10055041)Route 1

From Madibogo Taxi Rank to Johannesburg through Delareyville, Sannieshof, Biesesvlei, Coligny, Ventersdorp, Randfontein, Krugersdorp, Roodepoort, Brixton to Johannesburg Taxi Rank and back with the same route.

Alternative Route

From Madibogo Taxi Rank to Johannesburg Taxi Rank through Delareyville, Ottosdal, Hartebeesfontein, Klerksdorp, Stilfontein, Potchefstroom, Randfontein, Krugersdorp, Roodepoort, Brixton to Johannesburg Taxi Rank.

Route 2

From Madibogo Taxi Rank to Vryburg via Setlagole, Stella to Vryburg Taxi Rank and back with the same route.

Route 3

From Madibogo Taxi Rank to Rustenburg through Delareyville, Sannieshof, Lichtenburg, Koster to Rustenburg Taxi Ranki and back with the same route.

Route 3.1

From Madibogo Taxi Rank to Rustenburg through Setlagole, Mafikeng, Zeerust, Swartruggens, Rustenburg Taxi Rank and back with the same route.

7.1.1.4. Madibogo (Setla-Kgobi Rural) (Origin), Klerksdorp (Destination) - BRCNWMATHUTA02(6201CF62017A10042688)From Madibogo through Delaryville, Ottosdal, Haartebeesfontein turn right in to main street and left into North street to Klerksdorp Taxi Rank and back.

1) AONWN/A98082	2) Marofola Samuel Mlonyene	3) P O BOX 664, MADIBOGO, MADIBOGO, 2772
	6810205602085	Madibogo Thusano Taxi Association
not available	New OL	5) 1 x 14 (Seating)
6)		Gazette Number: GNWMAF322 (04 Feb 2013)

7.1.) Proposed List of Routes

7.1.1.) Minibus taxi-type service

- 7.1.1.1. Madibogo (Setla-Kgobi Rural) (Origin), Klerksdorp (Destination) BRCNWMATHUTA02(6201CF62017A10042688)From Madibogo through Delaryville, Ottosdal, Haartebeesfontein turn right in to main street and left into North street to Klerksdorp Taxi Rank and back.
- 7.1.1.2. Madibogo (Setla-Kgobi Rural) (Origin), Johannesburg South (Destination) -BRCNWMATHUTA08(6201CF11008Z10055041)Route 1

From Madibogo Taxi Rank to Johannesburg through Delareyville, Sannieshof, Biesesvlei, Coligny, Ventersdorp, Randfontein, Krugersdorp, Roodepoort, Brixton to Johannesburg Taxi Rank and back with the same route.

Alternative Route

From Madibogo Taxi Rank to Johannesburg Taxi Rank through Delareyville, Ottosdal, Hartebeesfontein, Klerksdorp, Stilfontein, Potchefstroom, Randfontein, Krugersdorp, Roodepoort, Brixton to Johannesburg Taxi Rank.

Route 2

From Madibogo Taxi Rank to Vryburg via Setlagole, Stella to Vryburg Taxi Rank and back with the same route.

Route 3

From Madibogo Taxi Rank to Rustenburg through Delareyville, Sannieshof, Lichtenburg, Koster to Rustenburg Taxi Ranki and back with the same route.

Route 3.1

From Madibogo Taxi Rank to Rustenburg through Setlagole, Mafikeng, Zeerust, Swartruggens, Rustenburg Taxi Rank and back with the same route.

- 7.1.1.3. Madibogo (Setla-Kgobi Rural) (Origin), Mafikeng (Mmabatho) (Destination) -BRCNWMATHUTA04(6201CF62053U10042691)From Madibogo Taxi Rank through Setlagole join R27 road enter through Main Str turn right into Warren Street to Mafikeng Taxi Rank and Back.
- 7.1.1.4. Madibogo (Setla-Kgobi Rural) (Origin), Delareyville (Delareyville) (Destination) -BRCNWMATHUTA05(6201CF6201CP10042740)From Madibogo taxi rank to Delareyville taxi rank and back.

1) AONWN/A98093	2) Elias Motsumi Maimane 580304558508	323) P.O.Box 1201, Mahikeng, Mahikeng, 2745 Bophirima
		Long and Local Distance Taxi Association
not available	New OL	5) 1 x 15 (Seating)
6)		Gazette Number: GNWMAF322 (04 Feb 2013)

7.1.) Proposed List of Routes

7.1.1.) Minibus taxi-type service

7.1.1.1. Mafikeng (Mmabatho) (Origin), Johannesburg South (Destination) -BRCNWBOLLDTA053(62053U11008Z10042862)From Mafikeng taxi rank through Thusong, Lichtenburg and Coligny vendersdorp, Cartonville through Ranfontein to Johannesburg taxi rank and back.

134 NO.	50541	GOVERNMENT GAZE	11E, 12 AI 11E 20	15
1) AONV	VN/A98422	2) Edward Dipobe Motingwa 61010957770	1823) 2177 Unit 2 Bahurutshe Tax	, Lerato, Lerato, 2880 Kopanang i Association
4) not av	ailable	New OL	5) 1 x 13 (Seating)	
6)			Gazette Number:	GNWMAF322 (04 Feb 2013)
,	oposed List ⁄linibus taxi-			
	Zeerrust tax	erust) (Origin), Johannesburg South (Destin i rank, Groot Marico, Swaartruggens, Koster irg taxi rank and back with the same route.		
1) AONV	VN/A98501	2) Matshidiso Job Serake 7001265765082	3) 1948 Moirwag Khunwana, 2	
4) not av	ailable	New OL	5) 1 x 14 (Seating)	
6)			Gazette Number:	GNWMAF322 (04 Feb 2013)
	oposed List ⁄linibus taxi-			
	BRCNWKH	Greater Delareyville Rural) (Origin), Rooder UNROOD(6201CK1100IL10190578)From K ,Ottosdal ,Ventersdorp until you reach Rood	hunwana proceed to	
1) AONV	VN/A98533	2) Obakeng Matthews Bantsijang	3) P.O.BOX 4627,	MMABATHO, MMABATHO, 2735
4) not av	ailable	7610115532086 New OL	5) 1 x 14 (Seating)	
6)	anabio		Gazette Number:	GNWMAF322 (04 Feb 2013)
7.1.1.) N	oposed List ⁄linibus taxi-	type service		
		Imabatho) (Origin), Thaba Nchu (Destinatior Thabanchu and back.	1) - BRCNWBOLLDT	A042(62053U7100KM10042776)From
1) AONV	VN/A98537	2) Obakeng Matthews Bantsijang	3) P.O.BOX 4627,	MMABATHO, MMABATHO, 2735
4) not av	ailable	7610115532086 New OL	5) 1 x 14 (Seating)	
6)			Gazette Number:	GNWMAF322 (04 Feb 2013)
	oposed List ⁄linibus taxi-i			
7.1.1.1.	Mafikeng (N	Imabatho) (Origin), Thaba Nchu (Destinatior Thabanchu and back.	ı) - BRCNWBOLLDT	A042(62053U7100KM10042776)From
1) AONM	VN/A98539	2) Obakeng Matthews Bantsijang 7610115532086	3) P.O.BOX 4627,	MMABATHO, MMABATHO, 2735
4) not av 6)	ailable	New OL	5) 1 x 14 (Seating) Gazette Number:	GNWMAF322 (04 Feb 2013)
7.1.) Pro	oposed List	of Routes		
7.1.1.) N	/inibus taxi-1	type service		
7.1.1.1.	Mafikeng (O	rigin), City of Cape Town (Destination) - BR	CNWMMBCAPE(61	000I41003510191276)From Mafikeng taxi

7.1.1.1. Mafikeng (Origin), City of Cape Town (Destination) - BRCNWMMBCAPE(6100Ol41003510191276)From Mafikeng taxi rank ,turn left into Main street ,Proceed into R27 via Madibe ,Setlagole and Vryburg proceed with R47 to Taung ,Hartswater ,Jan kemdorp,Warrenton ,proceed into R29 Kimberly ,N12 Victoria west ,three sisters to N1 Beauford wet Worcester ,Belville into Capetown Langa taxi rank and back with the same route.

4) not available	7610115532086 New OL	5) 1 x 14 (Seating)	
6)		Gazette Number:	GNWMAF322 (04 Feb 2013)
7.1.) Proposed List 7.1.1.) Minibus taxi			
	Origin), Randburg (Sandton / Rosebank) (De	estination) -	
	ANDBURG(6100011205HG10187691)FROM		NDBURG AND BACK.
1) AONNAINI/AORREO	0) Make Charlette Malerra 04074000040		
 AONWN/A98862 not available 	2) Mpho Charlotte Maleme 81071806040 New OL	5) 1 x 14 (Seating)	ECTION, DINOKANA, ZEERUST, 2868
6)		Gazette Number:	GNWMAF322 (04 Feb 2013)
7.1.) Proposed List 7.1.1.) Minibus taxi			
7.1.1.1. Zeerust (Ze	erust) (Origin), Johannesburg South (Destir	nation) - BRCNWBOL	LDTA075(62016T11008Z10048908)From
Stilpad at L	ehurutshe through Radikhudu, Dinokana, W ugersdorp, Roodepoort to Johannesburg an	elbedacht, Zeerust, C	Groot Marico, Swaartruggens, Koster, Dervie,
magailo, ra		a baok with the same	
1) AONWN/A98934	2) LENTIKILE JOB DIPHEKO 7108156021085	3) P O BOX 44, KF	AAIPAN, KRAAIPAN, 2747
 4) not available 6) 	New OL	5) 1 x 21 (Seating) Gazette Number:	CNN/MAE200 (04 Eab 0010)
,		Gazelle Number.	GNWMAF322 (04 Feb 2013)
7.1.) Proposed List 7.1.1.) Minibus taxi			
7.1.1.1. Khunwana	(Greater Delareyville Rural) (Origin), Park C	entral (Central Regio	n) (Destination) -
	MBKHU(6201CK1205AJ10188844)From Khi entersdorp and turn right into R24 through Kr		
1) AONWN/A99003	2) THAPELO SOLOMON KGOTLE 5509125669080	3) P O BOX 3477,	BAKOLOBENG, DELAREYVILLE, 2781
4) not available	New OL	5) 1 x 14 (Seating)	
6)		Gazette Number:	GNWMAF322 (04 Feb 2013)
7.1.) Proposed List			
7.1.1.) Minibus taxi-	51		
Delareyville	e (Delareyville) (Origin), Randfontein (Destine taxi rank joined route P34/4 to Biesiesvlei a	and join D433 then joi	n D147 Coligny joined R47, to Ranfontein
Taxi Rank a	and back.		
1) AONWN/A99004	2) Tuni John Motlhaodi 5208155693082	3) P.O.Box 459, De	elareyville, Delareyville, 2770 Tswaing
1) not ovellable	Now OI	United Taxi	
 4) not available 6) 	New OL	5) 1 x 14 (Seating) Gazette Number:	GNWMAF322 (04 Feb 2013)
	of Deutee		
7.1.) Proposed List 7.1.1.) Minibus taxi-			
7.1.1.1. Delareyville	(Delareyville) (Origin), Randfontein (Destina	ation) - BRCNWTUTA	07(6201CP1100HV10042904)From
Delareyville Taxi Rank a	e taxi rank joined route P34/4 to Biesiesvlei a	nd join D433 then joi	n D147 Coligny joined R47, to Ranfontein
TAXI NATIK 2	and back.		
1) AONWN/A99154	2) Beje Johannes Motshidisi 5606255325	0853) P.O.Box 58	5, Delareyville, Delareyville, 2770 Tswaing

1) AONWN/A99154 2) Beje Johannes Motshidisi 56062553250853) P.O.Box 585, Delareyville, Delareyville, 2770 Tswaing United Taxi

6)

Gazette Number: GNWMAF322 (04 Feb 2013)

7.1.) Proposed List of Routes

- 7.1.1.) Minibus taxi-type service
- 7.1.1.1. Delareyville (Delareyville) (Origin), Randfontein (Destination) BRCNWTUTA07(6201CP1100HV10042904)From Delareyville taxi rank joined route P34/4 to Biesiesvlei and join D433 then join D147 Coligny joined R47, to Ranfontein Taxi Rank and back.

1) AONWN/A99165	2) Radinkwetse Andries Pholoholo 5711095304082	3) P.O.Box 7, Atamelang, Atamelang, 2732 Tswaing United Taxi
4) LNWN/A8523 6)	Additional Authority	5) 1 x 13 (Seating) Gazette Number: GNWMAF322 (04 Feb 2013)

7.1.) Proposed List of Routes

- 7.1.1.) Minibus taxi-type service
- 7.1.1.1. Delareyville (Delareyville) (Origin), Randfontein (Destination) BRCNWTUTA07(6201CP1100HV10042904)From Delareyville taxi rank joined route P34/4 to Biesiesvlei and join D433 then join D147 Coligny joined R47, to Ranfontein Taxi Rank and back.
- 7.1.1.2. Atamelang (Greater Delareyville Rural) (Origin), Klerksdorp (Destination) -BRCNWTUTA04(6201CC61009S10042901)Fom Atamelang taxi rank at Delareyville turn right into visser street left into vissagie street right into General Delareyville along voortrekker street along (R507) Hartebeesfontein town T- junction right R503 left R29 main reefs road- park street right turn into Klersdorp taxi rank.
- 7.2.) Current List of Routes

7.2.1.) Minibus taxi-type service

7.2.1.1. Atamelang (Greater Delareyville Rural) (Origin), Klerksdorp (Destination) -

BRCNWTUTA04(6201CC61009S10042901)Forn Atamelang taxi rank at Delareyville turn right into visser street left into vissagie street right into General Delareyville along voortrekker street along (R507) Hartebeesfontein town T- junction - right R503 left R29 main reefs road- park street right turn into Klersdorp taxi rank.

1) AONWN/A99167 2) Morategi David TWALA 58051258230853) P.O. Box 380, ATAMELANG, ATAMELANG, 2732

	Tswaing United Taxi
Additional Authority	5) 1 x 13 (Seating)
	Gazette Number: GNWMAF322 (04 Feb 2013)
	Additional Authority

7.1.) Proposed List of Routes

7.1.1.) Minibus taxi-type service

7.1.1.1. Atamelang (Greater Delareyville Rural) (Origin), Klerksdorp (Destination) -BRCNWTUTA04(6201CC61009S10042901)Fom Atamelang taxi rank at Delareyville turn right into visser street left into vissagie street right into General Delareyville along voortrekker street along (R507) Hartebeesfontein town T- junction -

right R503 left R29 main reefs road- park street right turn into Klersdorp taxi rank.

- 7.1.1.2. Delareyville (Delareyville) (Origin), Randfontein (Destination) BRCNWTUTA07(6201CP1100HV10042904)From Delareyville taxi rank joined route P34/4 to Biesiesvlei and join D433 then join D147 Coligny joined R47, to Ranfontein Taxi Rank and back.
- 7.2.) Current List of Routes
- 7.2.1.) Minibus taxi-type service
- 7.2.1.1. Atamelang (Greater Delareyville Rural) (Origin), Klerksdorp (Destination) -BRCNWTUTA04(6201CC61009S10042901)Fom Atamelang taxi rank at Delareyville turn right into visser street left into vissagie street right into General Delareyville along voortrekker street along (R507) Hartebeesfontein town T- junction right R503 left R29 main reefs road- park street right turn into Klersdorp taxi rank.

1) AONWN/A99172 2) Monnapula Andries Bantseke

3) Posbus 750, DELAREYVILLE, DELAREYVILLE, 2770

4) LNWN/A10696 Additional Authority

5) 1 x 13 (Seating) Gazette Number: GNWMAF322 (04 Feb 2013)

7.1.) Proposed List of Routes

6)

- 7.1.1.) Minibus taxi-type service
- 7.1.1.1. Delareyville (Delareyville) (Origin), Klerksdorp (Destination) BRCNWTUTA05(6201CP61009S10042902)From Delareyville taxi rank turn right visser str left into vissagie str, right into general delarey str, left into duplessis str proceed along R507 until Ottosdal proceed along voortreek str along R507 through, Haatebeesfontein to Klersdorp park off load and return
- 7.1.1.2. Delareyville (Delareyville) (Origin), Randfontein (Destination) BRCNWTUTA07(6201CP1100HV10042904)From Delareyville taxi rank joined route P34/4 to Biesiesvlei and join D433 then join D147 Coligny joined R47, to Ranfontein Taxi Rank and back.
- 7.1.1.3. Frisgewaagt (Greater Delareyville Rural) (Origin), Klerksdorp (Destination) -BRCNWTUTA06(6201CE61009S10042903)From Frischgewaagte upto Sannishof T junction turn right through Delaryville, Detoit str turn left to join R504 throgh Ottosdal, Tigane T-junction turn right upto Wolmaranstad, Klersdorp T junction turn left up to Klesdorp taxi rank and back
- 7.2.) Current List of Routes
- 7.2.1.) Minibus taxi-type service
- 7.2.1.1. Delareyville (Delareyville) (Origin), Klerksdorp (Destination) BRCNWTUTA05(6201CP61009S10042902)From Delareyville taxi rank turn right visser str left into vissagie str, right into general delarey str, left into duplessis str proceed along R507 until Ottosdal proceed along voortreek str along R507 through, Haatebeesfontein to Klersdorp park off load and return
- 7.2.1.2. Frisgewaagt (Greater Delareyville Rural) (Origin), Klerksdorp (Destination) -BRCNWTUTA06(6201CE61009S10042903)From Frischgewaagte upto Sannishof T junction turn right through Delaryville, Detoit str turn left to join R504 throgh Ottosdal, Tigane T-junction turn right upto Wolmaranstad, Klersdorp T junction turn left up to Klesdorp taxi rank and back
- 1) AONWN/A99173 2) David Malo 6502145564083
- 4) LNWN/A10695 Additional Authority6)

3) P O Box 469, Delareyville, Delareyville, 2770 Tswaing United Taxi
5) 1 x 14 (Seating) Gazette Number: GNWMAF322 (04 Feb 2013)

- 7.1.) Proposed List of Routes
- 7.1.1.) Minibus taxi-type service
- 7.1.1.1. Frisgewaagt (Greater Delareyville Rural) (Origin), Klerksdorp (Destination) -BRCNWTUTA06(6201CE61009S10042903)From Frischgewaagte upto Sannishof T junction turn right through Delaryville, Detoit str turn left to join R504 throgh Ottosdal, Tigane T-junction turn right upto Wolmaranstad, Klersdorp T junction turn left up to Klesdorp taxi rank and back
- 7.1.1.2. Delareyville (Delareyville) (Origin), Randfontein (Destination) BRCNWTUTA07(6201CP1100HV10042904)From Delareyville taxi rank joined route P34/4 to Biesiesvlei and join D433 then join D147 Coligny joined R47, to Ranfontein Taxi Rank and back.
- 7.2.) Current List of Routes
- 7.2.1.) Minibus taxi-type service
- 7.2.1.1. Frisgewaagt (Greater Delareyville Rural) (Origin), Klerksdorp (Destination) -BRCNWTUTA06(6201CE61009S10042903)From Frischgewaagte upto Sannishof T junction turn right through Delaryville, Detoit str turn left to join R504 throgh Ottosdal, Tigane T-junction turn right upto Wolmaranstad, Klersdorp T junction turn left up to Klesdorp taxi rank and back
- 1) AONWN/A99174 2) S D Mothabane 5310195177082
- 4) LNWN/A31150 Additional Authority

3) Posbus 434, Atamelang, Atamelang, 2770 Tswaing United Taxi
5) 1 x 13 (Seating) Gazette Number: GNWMAF322 (04 Feb 2013)

23

6)

- 7.1.) Proposed List of Routes
- 7.1.1.) Minibus taxi-type service
- 7.1.1.1. Atamelang (Greater Delareyville Rural) (Origin), Klerksdorp (Destination) -BRCNWTUTA04(6201CC61009S10042901)Fom Atamelang taxi rank at Delareyville turn right into visser street left into vissagie street right into General Delareyville along voortrekker street along (R507) Hartebeesfontein town T- junction right R503 left R29 main reefs road- park street right turn into Klersdorp taxi rank.
- 7.1.1.2. Delareyville (Delareyville) (Origin), Randfontein (Destination) BRCNWTUTA07(6201CP1100HV10042904)From Delareyville taxi rank joined route P34/4 to Biesiesvlei and join D433 then join D147 Coligny joined R47, to Ranfontein Taxi Rank and back.
- 7.2.) Current List of Routes
- 7.2.1.) Minibus taxi-type service
- 7.2.1.1. Atamelang (Greater Delareyville Rural) (Origin), Klerksdorp (Destination) -BRCNWTUTA04(6201CC61009S10042901)Fom Atamelang taxi rank at Delareyville turn right into visser street left into vissagie street right into General Delareyville along voortrekker street along (R507) Hartebeesfontein town T- junction right R503 left R29 main reefs road- park street right turn into Klersdorp taxi rank.
- 1) AONWN/A99175 2) Beker Motlhankane 4808225203084

4) LNWN/A5887 Additional Authority6)

3) P.O.Box 561, Delareyville, Delareyville, 2770 Tswaing United Taxi
5) 1 x 13 (Seating) Gazette Number: GNWMAF322 (04 Feb 2013)

7.1.) Proposed List of Routes

7.1.1.) Minibus taxi-type service

7.1.1.1. Atamelang (Greater Delareyville Rural) (Origin), Klerksdorp (Destination) -BRCNWTUTA04(6201CC61009S10042901)Fom Atamelang taxi rank at Delareyville turn right into visser street left into vissagie street right into General Delareyville along voortrekker street along (R507) Hartebeesfontein town T- junction right R503 left R29 main reefs road- park street right turn into Klersdorp taxi rank.

- 7.1.1.2. Delareyville (Delareyville) (Origin), Randfontein (Destination) BRCNWTUTA07(6201CP1100HV10042904)From Delareyville taxi rank joined route P34/4 to Biesiesvlei and join D433 then join D147 Coligny joined R47, to Ranfontein Taxi Rank and back.
- 7.2.) Current List of Routes
- 7.2.1.) Minibus taxi-type service
- 7.2.1.1. Atamelang (Greater Delareyville Rural) (Origin), Klerksdorp (Destination) -BRCNWTUTA04(6201CC61009S10042901)Fom Atamelang taxi rank at Delareyville turn right into visser street left into vissagie street right into General Delareyville along voortrekker street along (R507) Hartebeesfontein town T- junction right R503 left R29 main reefs road- park street right turn into Klersdorp taxi rank.

1) AONWN/A99800	2) Dick Kleinbooi Morake 53031953400813	3) 211 Moarabi Str, Ikageleng Str, Zeerust, 2868
		Kopanang Bahurutshe Taxi Association
4) LNWN/A11744	Additional Authority	5) 1 x 14 (Seating)
6)		Gazette Number: GNWMAF322 (04 Feb 2013)

7.1.) Proposed List of Routes

7.1.1.) Minibus taxi-type service

- 7.1.1.1. Zeerust (Zeerust) (Origin), Rustenburg (Destination) BRCNWKOBATA 17(62016T6100IN10042824)From Zeerust taxi rank Groot Marico, Swaartruggens to Rustenburg taxi rank and back with the same route.
- 7.1.1.2. Zeerust (Zeerust) (Origin), Johannesburg South (Destination) BRCNWKOBATA 12(62016T11008Z10042791)From Zeerrust taxi rank, Groot Marico, Swaartruggens, Koster, Derby, Magaliesburg, Krugersdorp, Roodepoort, to Johannesburg taxi rank and back with the same route.
- 7.1.1.3. Zeerust (Origin), Mafikeng (Destination) BRCNWKOBATA29(6100N56100OI10050062)From Zeerust taxi rank via Ottoshoop to Mafikeng taxi rank and back.

7.2.) Current List of Routes

7.2.1.) Minibus taxi-type service

7.2.1.1. Zeerust (Zeerust) (Origin), Rustenburg (Destination) - BRCNWKOBATA 17(62016T6100IN10042824)From Zeerust taxi rank Groot Marico, Swaartruggens to Rustenburg taxi rank and back with the same route.

1) AONWN/A99803 2) Annah Momphi Moreosele 5704170808085

4) LNWN/A9813 Additional Authority

6)

6)

6)

7.1.) Proposed List of Routes

7.1.1.) Minibus taxi-type service

7.1.1.1. Zeerust (Zeerust) (Origin), Johannesburg South (Destination) - BRCNWKOBATA 12(62016T11008Z10042791)From Zeerrust taxi rank, Groot Marico, Swaartruggens, Koster, Derby, Magaliesburg, Krugersdorp, Roodepoort, to Johannesburg taxi rank and back with the same route.

- 7.1.1.2. Zeerust (Origin), Mafikeng (Destination) BRCNWKOBATA29(6100N56100OI10050062)From Zeerust taxi rank via Ottoshoop to Mafikeng taxi rank and back.
- 7.1.1.3. Zeerust (Zeerust) (Origin), Rustenburg (Destination) BRCNWKOBATA 17(62016T6100IN10042824)From Zeerust taxi rank Groot Marico, Swaartruggens to Rustenburg taxi rank and back with the same route.
- 7.2.) Current List of Routes

7.2.1.) Minibus taxi-type service

7.2.1.1. Zeerust (Origin), Mafikeng (Destination) - BRCNWKOBATA29(6100N56100OI10050062)From Zeerust taxi rank via Ottoshoop to Mafikeng taxi rank and back.

1) AONWN/A99807	2) Kenewang Lydia Moima 50050308540813) P/Box 405, Dinokana, Dinokana, 2868 Kopanang
	Bahurutshe Taxi Association

4) LNWN/A32311 Additional Authority

5) 1 x 13 (Seating) Gazette Number: GNWMAF322 (04 Feb 2013)

3) 234 Merementsi Str, Ikageleng Str, Zeerust, 2865

GNWMAF322 (04 Feb 2013)

Kopanang Bahurutshe Taxi Association

5) 1 x 16 (Seating)

Gazette Number:

7.1.) Proposed List of Routes

- 7.1.1.) Minibus taxi-type service
- 7.1.1.1. Zeerust (Origin), Mafikeng (Destination) BRCNWKOBATA29(6100N56100OI10050062)From Zeerust taxi rank via Ottoshoop to Mafikeng taxi rank and back.
- 7.1.1.2. Zeerust (Zeerust) (Origin), Johannesburg South (Destination) BRCNWKOBATA 12(62016T11008Z10042791)From Zeerrust taxi rank, Groot Marico, Swaartruggens, Koster, Derby, Magaliesburg, Krugersdorp, Roodepoort, to Johannesburg taxi rank and back with the same route.

7.2.) Current List of Routes

- 7.2.1.) Minibus taxi-type service
- 7.2.1.1. Zeerust (Origin), Mafikeng (Destination) BRCNWKOBATA29(6100N56100OI10050062)From Zeerust taxi rank via Ottoshoop to Mafikeng taxi rank and back.
- 1) AONWN/A99809 2) Thabo Daniel Senne 7103265526082
- 4) LNWN/A31506 Additional Authority

3) P.O.Box 772, Motswedi, Motswedi, 2870 Kopanang Bahurutshe Taxi Association
5) 1 x 13 (Seating)
Gazette Number: GNWMAF322 (04 Feb 2013)

7.1.) Proposed List of Routes

7.1.1.) Minibus taxi-type service

7.1.1.1. Zeerust (Origin), Mafikeng (Destination) - BRCNWKOBATA29(6100N56100OI10050062)From Zeerust taxi rank via

- 7.1.1.2. Zeerust (Zeerust) (Origin), Johannesburg South (Destination) BRCNWKOBATA 12(62016T11008Z10042791)From Zeerrust taxi rank, Groot Marico, Swaartruggens, Koster, Derby, Magaliesburg, Krugersdorp, Roodepoort, to Johannesburg taxi rank and back with the same route.
- 7.1.1.3. Zeerust (Zeerust) (Origin), Rustenburg (Destination) BRCNWKOBATA 17(62016T6100IN10042824)From Zeerust taxi rank Groot Marico, Swaartruggens to Rustenburg taxi rank and back with the same route.
- 7.2.) Current List of Routes
- 7.2.1.) Minibus taxi-type service
- 7.2.1.1. Zeerust (Origin), Mafikeng (Destination) BRCNWKOBATA29(6100N56100OI10050062)From Zeerust taxi rank via Ottoshoop to Mafikeng taxi rank and back.

1) AOI	NWN/A100528	3 2) Dale Nkosinathi Mav	vuka 7101026219088		abane, RTB, 0309 Greater Rustenburg Faxi Association	
4) not a 6)	available	New OL		5) 1 x 22 (Seating) Gazette Number:		
,				Sazelle Number.	Rus141112 (14 Nov 2012)	
•	Proposed List o Minibus taxi-					
7.1.1.1.	BRCNWGR	(Rustenburg) (Origin), R ULDTA01(6204YI110082 to Johannesburg Park S	210045628)From Ru	stenburg Taxi Ranl	k R24, Magaliesburg, Krugersdorp,	
	ROUTE 1				·	
	From Ruster	nburg Taxi Rank R24 Ma	galiesburg, Randfon	ein, Vereeniging T	axi Rank and back.	
	ROUTE 2					
	From Ruster	nburg Taxi Rank N4 Brits	, Pretoria, Bosman S	tation and back.		
	ROUTE 3					
	From Ruster	nburg Taxi Rank N4 turn	to N1 Pietersburg, G	iyani Taxi Rank an	d back.	
	Route 4					
	From Ruster	nburg Taxi Rank N4 to Ne	elspruit Taxi Rank an	d back.		
1) AON	WN/A102634	2) Japhta Vusimuzi Dlar	mini 540605569308 3		BOITEKONG, BOITEKONG, 0308	
4) not a	vailable	New OL) 1 x 14 (Seating)		
6)			G	azette Number:	Rus141112 (14 Nov 2012)	
'	oposed List of Minibus taxi-ty		·			
7.1.1.1.	BRCNWGRU	Rustenburg) (Origin), Ru JLDTA01(6204YI11008Z o Johannesburg Park Sta	10045628)From Rus	tenburg Taxi Rank	R24, Magaliesburg, Krugersdorp,	
	ROUTE 1					
	From Rusten	burg Taxi Rank R24 Mag	aliesburg, Randfonte	ein, Vereeniging Ta	axi Rank and back.	•
	ROUTE 2					
	From Rusten	burg Taxi Rank N4 Brits,	Pretoria, Bosman St	ation and back.		
	ROUTE 3					
	From Rusten	burg Taxi Rank N4 turn t	o N1 Pietersburg, Gi	/ani Taxi Rank and	I back.	
	Route 4					
	From Rusten	ourg Taxi Rank N4 to Ne	lspruit Taxi Rank and	l back.		
1) AONV	VN/A102635 2	2) Japhta Vusimuzi Dlam	nini 540605569308 3)		BOITEKONG, BOITEKONG, 0308 urg Long Distance Taxi Association	
4) not av 6)	ailable	New OL		1 x 14 (Seating)	Rus141112 (14 Nov 2012)	
	posed List of	Routes				
-	/inibus taxi-ty					
		Rustenburg) (Origin), Rus LDTA01(6204YI11008Z1			R24, Magaliesburg, Krugersdorp,	
			·		1	

Roodepoort to Johannesburg Park Station and back with the same route.

ROUTE 1

From Rustenburg Taxi Rank R24 Magaliesburg, Randfontein, Vereeniging Taxi Rank and back.

ROUTE 2

From Rustenburg Taxi Rank N4 Brits, Pretoria, Bosman Station and back.

ROUTE 3

From Rustenburg Taxi Rank N4 turn to N1 Pietersburg, Giyani Taxi Rank and back.

Route 4

From Rustenburg Taxi Rank N4 to Nelspruit Taxi Rank and back.

1) AONWN/A103422 2)	AS Thoboke 5004275681085		, RUSTENBURG, RUSTENBURG, 0300 burg Long Distance Taxi Association
4) not available Ne	w OL	5) 1 x 22 (Seating))
6)		Gazette Number:	Rus141112 (14 Nov 2012)

7.1.) Proposed List of Routes

7.1.1.) Minibus taxi-type service

7.1.1.1. Rustenburg (Rustenburg) (Origin), Rustenburg (Rustenburg) (Destination) -BRCNWGRULDTA01(6204YI11008Z10045628)From Rustenburg Taxi Rank R24, Magaliesburg, Krugersdorp, Roodepoort to Johannesburg Park Station and back with the same route.

ROUTE 1

From Rustenburg Taxi Rank R24 Magaliesburg, Randfontein, Vereeniging Taxi Rank and back.

ROUTE 2

From Rustenburg Taxi Rank N4 Brits, Pretoria, Bosman Station and back.

ROUTE 3

From Rustenburg Taxi Rank N4 turn to N1 Pietersburg, Giyani Taxi Rank and back.

Route 4

From Rustenburg Taxi Rank N4 to Nelspruit Taxi Rank and back.

1) AONWN/A103423 2) AS Thoboke 5004275681085	 POSBUS 7664, RUSTENBURG, RUSTENBURG, 0300 Greater Rustenburg Long Distance Taxi Association
4) not available New OL	5) 1 x 22 (Seating)
6)	Gazette Number: Rus141112 (14 Nov 2012)

(ס

7.1.) Proposed List of Routes

7.1.1.) Minibus taxi-type service

7.1.1.1. Rustenburg (Rustenburg) (Origin), Rustenburg (Rustenburg) (Destination) -BRCNWGRULDTA01(6204YI11008Z10045628)From Rustenburg Taxi Rank R24, Magaliesburg, Krugersdorp, Roodepoort to Johannesburg Park Station and back with the same route.

ROUTE 1

From Rustenburg Taxi Rank R24 Magaliesburg, Randfontein, Vereeniging Taxi Rank and back.

ROUTE 2

From Rustenburg Taxi Rank N4 Brits, Pretoria, Bosman Station and back.

ROUTE 3

From Rustenburg Taxi Rank N4 turn to N1 Pietersburg, Giyani Taxi Rank and back.

Route 4

From Rustenburg Taxi Rank N4 to Nelspruit Taxi Rank and back.

1) AONWN/A91761	2) Joseph Kebareng Kesiilwe 6301018357083	 P.O.Box 7062, Rustenburg, Rustenburg, 0300 Bojanala Kopano Taxi Association
 not available 	New OL	5) 1 x 14 (Seating)
6)		Gazette Number: Rus141112 (14 Nov 2012)
7.1.) Proposed List	of Routes	
7.1.1.) Minibus taxi-		
BRCNWBČ Koster, Li	(Rustenburg) (Origin), Rustenburg (Ruste DAKO01(6204YI1205HG10046324)1. Fror chtenburg and Delareyville or through Mafi the same route.	n Rustenburg Taxi Rank to Vryburg Taxi Rank through
ALTERNAT	IVE	•
Zeerust o 2. From Rus Ventersdo 3. From Rus Welverdie 4. From Rus	stenburg Taxi Rank to Mafikeng through Sv r through Koster, Lichtenburg and back. stenburg Taxi Rank to Klerksdorp through I orp and back with the same route. stenburg Taxi Rank to Carletonville through nd and back with the same route. stenburg Taxi Rank to Mabopane through I a and back with the same route.	Derby,
1) AONWN/A91768	2) Motlhoiwa Saul Malekutu 5812265894	082) Posbus 2898, Rustenburg, Rustenburg, 0300 Bojanala
• •		Kopano Taxi Association
4) not available 6)	New OL	5) 1 x 14 (Seating) Gazette Number: Rus141112 (14 Nov 2012)
7.1.) Proposed List o	f Routes	
7.1.1.) Minibus taxi-t		
7.1.1.1. Rustenburg BRCNWBO Koster, Lic	(Rustenburg) (Origin), Rustenburg (Rusten	Rustenburg Taxi Rank to Vryburg Taxi Rank through
ALTERNATI	VE	
Zeerust or 2. From Rus Ventersdor 3. From Rus Welverdier 4. From Rust	tenburg Taxi Rank to Mafikeng through Sw through Koster, Lichtenburg and back. tenburg Taxi Rank to Klerksdorp through D p and back with the same route. tenburg Taxi Rank to Carletonville through d and back with the same route. tenburg Taxi Rank to Mabopane through D a and back with the same route.	erby, Derby,
1) AONWN/A91769	2) Motihoiwa Saul Malekutu 58122658940	
4) not available	New OL	5) 1 x 14 (Seating)
6)		Gazette Number: Rus141112 (14 Nov 2012)

7.1.) Proposed List of Routes

7.1.1.) Minibus taxi-type service

- 7.1.1.1. Rustenburg (Rustenburg) (Origin), Rustenburg (Rustenburg) (Destination) -
 - BRCNWBOJAK001(6204YI1205HG10046324)1. From Rustenburg Taxi Rank to Vryburg Taxi Rank through Koster, Lichtenburg and Delareyville or through Mafikeng and back with the same route.

ALTERNATIVE

- 1. From Rustenburg Taxi Rank to Mafikeng through Swartruggens,
- Zeerust or through Koster, Lichtenburg and back. 2. From Rustenburg Taxi Rank to Klerksdorp through Derby,
- Ventersdorp and back with the same route.
- 3. From Rustenburg Taxi Rank to Carletonville through Derby, Welverdiend and back with the same route.
- 4. From Rustenburg Taxi Rank to Mabopane through De- Wilde, Garankuwa and back with the same route.

1) AONWN/A91771	2) Kalakgosi Frans skosana 59050458930	83) P.o Box 2614, Rustenburg, RUSTENBURG, 0300	
4) not available	New OL	Bojanala Kopano Taxi Association 5) 1 x 14 (Seating)	
6)		Gazette Number: Rus141112 (14 Nov 2012)	

7.1.) Proposed List of Routes

7.1.1.) Minibus taxi-type service

7.1.1.1. Rustenburg (Rustenburg) (Origin), Rustenburg (Rustenburg) (Destination) -BRCNWBOJAKO01(6204YI1205HG10046324)1. From Rustenburg Taxi Rank to Vryburg Taxi Rank through Koster, Lichtenburg and Delareyville or through Mafikeng and back with the same route.

ALTERNATIVE

- 1. From Rustenburg Taxi Rank to Mafikeng through Swartruggens, Zeerust or through Koster, Lichtenburg and back.
- 2. From Rustenburg Taxi Rank to Klerksdorp through Derby,
- Ventersdorp and back with the same route.
- 3. From Rustenburg Taxi Rank to Carletonville through Derby, Welverdiend and back with the same route.
- 4. From Rustenburg Taxi Rank to Mabopane through De- Wilde, Garankuwa and back with the same route.

1) AONWN/A97455	2) Aaron Green Dlamini 4504275187083	 1349 Kgabo Street, Tihabane, Tihabane, 0309 Bojanala Kopano Taxi Association
4) not available	New OL	5) 1 x 14 (Seating)
6)		Gazette Number: Rus141112 (14 Nov 2012)

7.1.) Proposed List of Routes

7.1.1.) Minibus taxi-type service

7.1.1.1. Rustenburg (Rustenburg) (Origin), Rustenburg (Rustenburg) (Destination) -BRCNWBOJAK001(6204YI1205HG10046324)1. From Rustenburg Taxi Rank to Vryburg Taxi Rank through Koster, Lichtenburg and Delareyville or through Mafikeng and back with the same route.

ALTERNATIVE

- 1. From Rustenburg Taxi Rank to Mafikeng through Swartruggens,
- Zeerust or through Koster, Lichtenburg and back.
- 2. From Rustenburg Taxi Rank to Klerksdorp through Derby,
- Ventersdorp and back with the same route.
- 3. From Rustenburg Taxi Rank to Carletonville through Derby, Welverdiend and back with the same route.
- 4. From Rustenburg Taxi Rank to Mabopane through De- Wilde, Garankuwa and back with the same route.

	3 2) A B Segaole 5110055176087	 5A Napholion, Rustenburg, RTB, 0300 Bojanala Kopano Taxi Association
4) not available 6)	New OL	5) 1 x 14 (Seating) Gazette Number: Rus141112 (14 Nov 2012)
7.1.) Proposed List		
7.1.1.) Minibus tax		
BRCNWB0 Koster, L	g (Rustenburg) (Origin), Rustenburg (Ru DJAKO01(6204YI1205HG10046324)1. F ichtenburg and Delareyville or through N the same route.	rom Rustenburg Taxi Rank to Vryburg Taxi Rank through
ALTERNA	TIVE	
Zeerust c 2. From Ru Ventersd 3. From Ru Welverdie 4. From Ru	stenburg Taxi Rank to Mafikeng through or through Koster, Lichtenburg and back. Istenburg Taxi Rank to Klerksdorp throug orp and back with the same route. Istenburg Taxi Rank to Carletonville thro end and back with the same route. Istenburg Taxi Rank to Mabopane throug va and back with the same route.	gh Derby, ugh Derby,
1) AONIM/N/A97748	2) S Ndlela 6409025522084	3) 172 Mokwena str, Tlhabane, RTB, 0300 Bojanala
.,	·	Kopano Taxi Association
not available	New OL	5) 1 x 14 (Seating)
6)		Gazette Number: Rus141112 (14 Nov 2012)
7.1.1.) Minibus taxi- 7.1.1.1. Rustenburg BRCNWBO	type service (Rustenburg) (Origin), Randburg (Sand	n Rustenburg Taxi Rank to Randburg through R24 or R512
7.1.1.) Minibus taxi- 7.1.1.1. Rustenburg BRCNWBO Magaliesbu	type service (Rustenburg) (Origin), Randburg (Sand JAKO010(6204YI12062J10049823)Fror rg, Krugersdorp, Randburg and back wit	n Rustenburg Taxi Rank to Randburg through R24 or R512 h the same route.
7.1.1.) Minibus taxi- 7.1.1.1. Rustenburg BRCNWBO Magaliesbu	type service (Rustenburg) (Origin), Randburg (Sand JAKO010(6204YI12062J10049823)Fror rg, Krugersdorp, Randburg and back wit	n Rustenburg Taxi Rank to Randburg through R24 or R512 h the same route. 91108# 2107 FOX CAKE, TIHABANE, RUSTENBURG, 0300
7.1.1.) Minibus taxi- 7.1.1.1. Rustenburg BRCNWBO Magaliesbu 1) AONWN/A99093	type service (Rustenburg) (Origin), Randburg (Sand JAKO010(6204YI12062J10049823)Fror rg, Krugersdorp, Randburg and back wit	n Rustenburg Taxi Rank to Randburg through R24 or R512 h the same route.
7.1.1.) Minibus taxi- 7.1.1.1. Rustenburg BRCNWBO Magaliesbu 1) AONWN/A99093	type service (Rustenburg) (Origin), Randburg (Sand JAKO010(6204YI12062J10049823)Fror rg, Krugersdorp, Randburg and back wit 2) Gaboutloelwe Joseph Sito 5702045	n Rustenburg Taxi Rank to Randburg through R24 or R512 h the same route. 91108# 2107 FOX CAKE, TIHABANE, RUSTENBURG, 0300 Bojanala Kopano Taxi Association
7.1.1.) Minibus taxi- 7.1.1.1. Rustenburg BRCNWBO Magaliesbu 1) AONWN/A99093 1) not available 3)	type service (Rustenburg) (Origin), Randburg (Sand JAKO010(6204YI12062J10049823)Fror rg, Krugersdorp, Randburg and back wit 2) Gaboutloelwe Joseph Sito 5702045 New OL	n Rustenburg Taxi Rank to Randburg through R24 or R512 h the same route. 91108# 2107 FOX CAKE, TIHABANE, RUSTENBURG, 0300 Bojanala Kopano Taxi Association 5) 1 x 14 (Seating)
7.1.1.) Minibus taxi- 7.1.1.1. Rustenburg BRCNWBO Magaliesbu) AONWN/A99093 4) not available 5) 7.1.) Proposed List o	type service (Rustenburg) (Origin), Randburg (Sand JAKO010(6204YI12062J10049823)Fror rg, Krugersdorp, Randburg and back wit 2) Gaboutloelwe Joseph Sito 5702045 New OL f Routes	n Rustenburg Taxi Rank to Randburg through R24 or R512 h the same route. 91108# 2107 FOX CAKE, TIHABANE, RUSTENBURG, 0300 Bojanala Kopano Taxi Association 5) 1 x 14 (Seating)
 7.1.1.) Minibus taxi- 7.1.1.1. Rustenburg BRCNWBO Magaliesbu AONWN/A99093 AONWN/A99093 not available 1.1.) Proposed List of .1.1.) Minibus taxi-1 .1.1.1. Rustenburg BRCNWBO Koster, Lic 	type service (Rustenburg) (Origin), Randburg (Sand JAKO010(6204YI12062J10049823)Fror rg, Krugersdorp, Randburg and back wit 2) Gaboutloelwe Joseph Sito 5702045 New OL f Routes type service (Rustenburg) (Origin), Rustenburg (Rus	n Rustenburg Taxi Rank to Randburg through R24 or R512 h the same route. 91108# 2107 FOX CAKE, TIHABANE, RUSTENBURG, 0300 Bojanala Kopano Taxi Association 5) 1 x 14 (Seating) Gazette Number: Rus141112 (14 Nov 2012) tenburg) (Destination) - om Rustenburg Taxi Rank to Vryburg Taxi Rank through
 7.1.1.) Minibus taxi- 7.1.1.1. Rustenburg BRCNWBO Magaliesbu MONWN/A99093 AONWN/A99093 not available not available 7.1.) Proposed List of (.1.1.) Minibus taxi-1 7.1.1.1. Rustenburg BRCNWBO Koster, Lico 	type service (Rustenburg) (Origin), Randburg (Sand JAKO010(6204YI12062J10049823)Fror rg, Krugersdorp, Randburg and back wit 2) Gaboutloelwe Joseph Sito 5702045 New OL f Routes type service (Rustenburg) (Origin), Rustenburg (Rus JAKO01(6204YI1205HG10046324)1. Fr thenburg and Delareyville or through Mathe same route.	n Rustenburg Taxi Rank to Randburg through R24 or R512 h the same route. 91108# 2107 FOX CAKE, TIHABANE, RUSTENBURG, 0300 Bojanala Kopano Taxi Association 5) 1 x 14 (Seating) Gazette Number: Rus141112 (14 Nov 2012) tenburg) (Destination) - om Rustenburg Taxi Rank to Vryburg Taxi Rank through
 7.1.1.) Minibus taxi- 7.1.1.1. Rustenburg BRCNWBO Magaliesbu 7.1.1.1. Rustenburg 1) AONWN/A99093 4) not available 5) 7.1.) Proposed List of 7.1.1.) Minibus taxi-1 7.1.1.1. Rustenburg BRCNWBO Koster, Lic back with 1 ALTERNATI 1. From Rus Zeerust or 2. From Rus Ventersdou 3. From Rus Welverdier 4. From Rus 	type service (Rustenburg) (Origin), Randburg (Sand JAKO010(6204YI12062J10049823)Fror rg, Krugersdorp, Randburg and back wit 2) Gaboutloelwe Joseph Sito 5702045 New OL f Routes type service (Rustenburg) (Origin), Rustenburg (Rus JAKO01(6204YI1205HG10046324)1. Fr thenburg and Delareyville or through Mathe same route.	n Rustenburg Taxi Rank to Randburg through R24 or R512 h the same route. 91108# 2107 FOX CAKE, TIHABANE, RUSTENBURG, 0300 Bojanala Kopano Taxi Association 5) 1 x 14 (Seating) Gazette Number: Rus141112 (14 Nov 2012) tenburg) (Destination) - om Rustenburg Taxi Rank to Vryburg Taxi Rank through afikeng and Swartruggens, n Derby, gh Derby,
BRCNWBO Magaliesbu (Magaliesbu	type service (Rustenburg) (Origin), Randburg (Sand JAKO010(6204YI12062J10049823)Fror rg, Krugersdorp, Randburg and back wit 2) Gaboutloelwe Joseph Sito 5702045 New OL f Routes type service (Rustenburg) (Origin), Rustenburg (Rus JAKO01(6204YI1205HG10046324)1. Fr thenburg and Delareyville or through Ma the same route. VE tenburg Taxi Rank to Mafikeng through through Koster, Lichtenburg and back. tenburg Taxi Rank to Klerksdorp through p and back with the same route. tenburg Taxi Rank to Carletonville through d and back with the same route. tenburg Taxi Rank to Mabopane through	n Rustenburg Taxi Rank to Randburg through R24 or R512 h the same route. 91108# 2107 FOX CAKE, TIHABANE, RUSTENBURG, 0300 Bojanala Kopano Taxi Association 5) 1 x 14 (Seating) Gazette Number: Rus141112 (14 Nov 2012) tenburg) (Destination) - om Rustenburg Taxi Rank to Vryburg Taxi Rank through afikeng and Swartruggens, n Derby, gh Derby,

4) not available New OL

6)

Bojanala Kopano Taxi Association 5) 1 x 14 (Seating) Gazette Number: Rus141112 (14 Nov 2012)

7.1.) Proposed List of Routes

7.1.1.) Minibus taxi-type service

7.1.1.1. Rustenburg (Rustenburg) (Origin), Rustenburg (Rustenburg) (Destination) -BRCNWBOJAKO01(6204YI1205HG10046324)1. From Rustenburg Taxi Rank to Vryburg Taxi Rank through Koster, Lichtenburg and Delareyville or through Mafikeng and back with the same route.

ALTERNATIVE

- 1. From Rustenburg Taxi Rank to Mafikeng through Swartruggens,
- Zeerust or through Koster, Lichtenburg and back. 2. From Rustenburg Taxi Rank to Klerksdorp through Derby,
- Ventersdorp and back with the same route.
- 3. From Rustenburg Taxi Rank to Carletonville through Derby,
- Welverdiend and back with the same route. 4. From Rustenburg Taxi Rank to Mabopane through De- Wilde, Garankuwa and back with the same route.

1) AONWN/A102566 2) Emmanuel Mpho Chaka 7012245310089) P.O.Box 16162, Hartebeesfontein, Hartebeesfontein, 0263 Hartebees Mamotlatsi Ramokoka Taxi Association 4) not available New OL 5) 1 x 14 (Seating) Gazette Number: Rus141112 (14 Nov 2012) 6) 7.1.) Proposed List of Routes 7.1.1.) Minibus taxi-type service 7.1.1.1. Ramokokastad (Mankwe-Madikwe Rural) (Origin), Rustenburg (Destination) -BRCNWHAMARATA09(6201JD6100IN10045950)RAMOKOKASTAD TO BRITS From Ramokokastad Taxi Rank through Bojating, Vaal Kopman, Atlanta Beestekraal, Kammedrift, Klipkop, Rooikopies to Brits and back. RAMOKOKASTAD TO RUSTENBURG From Ramokokastad Taxi Rank through Bojating, Mogwase to Rustenburg Taxi Rank and back. RAMOKOKASTAD TO SWARTKLIP From Ramokokastad Taxi Rank through Mmorogong, Phadi, Northam to Swarklip Taxi Rank and back. RAMOKOKASTAD TO MOGWASE From Ramokokastad Taxi Rank through Bojating to Mogwase Taxi Rank and back. RAMOKOKASTAD TO THABAZIMBI From Ramokokastad through Mmorogong, Phadi, Kodoeskop, AmandaBelt Sections to Thabazimbi Taxi Rank and back. 1) AONWN/A102567 2) Emmanuel Mpho Chaka 70122453100893) P.O.Box 16162, Hartebeesfontein, Hartebeesfontein, 0263 Hartebees Mamotlatsi Ramokoka Taxi Association 4) not available New OL 5) 1 x 14 (Seating) 6) Gazette Number: Rus141112 (14 Nov 2012) 7.1.) Proposed List of Routes 7.1.1.) Minibus taxi-type service 7.1.1.1. Ramokokastad (Mankwe-Madikwe Rural) (Origin), Rustenburg (Destination) -BRCNWHAMARATA09(6201JD6100IN10045950)RAMOKOKASTAD TO BRITS From Ramokokastad Taxi Rank through Bojating, Vaal Kopman, Atlanta Beestekraal, Kammedrift, Klipkop, Rooikopies to Brits and back. RAMOKOKASTAD TO RUSTENBURG From Ramokokastad Taxi Rank through Bojating, Mogwase to Rustenburg Taxi Rank and back. RAMOKOKASTAD TO SWARTKLIP From Ramokokastad Taxi Rank through Mmorogong, Phadi, Northam to Swarklip Taxi Rank and back. RAMOKOKASTAD TO MOGWASE 1

From Ramokokastad Taxi Rank through Bojating to Mogwase Taxi Rank and back.

RAMOKOKASTAD TO THABAZIMBI

From Ramokokastad through Mmorogong, Phadi, Kodoeskop, AmandaBelt Sections to Thabazimbi Taxi Rank and back.

1) AO	NWN/A102568	2) Billy Isaac Botsi 5211275425088		amokoka Stand, Phokeng, 0195 notlatsi Ramokoka Taxi Association		
.,	available	New OL	5) 1 x 14 (Seating			
6)			Gazette Number:	Rus141112 (14 Nov 2012)		
	Proposed List o Minibus taxi-t					
•		tad (Mankwe-Madikwe Rural) (Origin), Rust	tenburg (Destination)	-		
	BRCNWHAN	MARATA09(6201JD6100IN10045950)RAM	OKOKASTAD TO B	RITS		
		kokastad Taxi Rank through Bojating, Vaal Kammedrift, Klipkop, Rooikopies to Brits a				
	RAMOKOKASTAD TO RUSTENBURG					
	From Ramokokastad Taxi Rank through Bojating, Mogwase to Rustenburg Taxi Rank and back.					
	RAMOKOKASTAD TO SWARTKLIP					
	From Ramokokastad Taxi Rank through Mmorogong, Phadi, Northam to Swarklip Taxi Rank and back.					
	RAMOKOKASTAD TO MOGWASE					
	From Ramok	okastad Taxi Rank through Bojating to Mog	gwase Taxi Rank and	l back.		
	RAMOKOKA	STAD TO THABAZIMBI				
	From Ramok	okastad through Mmorogong, Phadi, Kodo	eskop, AmandaBelt :	Sections to Thabazimbi Taxi Rank and back.		
		•				
1) AON	IWN/A102569	2) Billy Isaac Botsi 5211275425088		nokoka Stand, Phokeng, 0195		
		2) Billy Isaac Botsi 5211275425088 New OL	Hartebees Mame 5) 1 x 14 (Seating)	otlatsi Ramokoka Taxi Association		
			Hartebees Mame 5) 1 x 14 (Seating)			
4) not a 6) 7.1.) Pr		New OL Routes	Hartebees Mame 5) 1 x 14 (Seating)	otlatsi Ramokoka Taxi Association		
4) not a 6) 7.1.) Pr 7.1.1.)	available oposed List of Minibus taxi-ty Ramokokasta	New OL Routes	Hartebees Mam 5) 1 x 14 (Seating) Gazette Number: enburg (Destination)	otlatsi Ramokoka Taxi Āssociation Rus141112 (14 Nov 2012)		
4) not a 6) 7.1.) Pr 7.1.1.)	oposed List of Minibus taxi-ty Ramokokasta BRCNWHAM From Ramoko	New OL Routes pe service d (Mankwe-Madikwe Rural) (Origin), Ruste	Hartebees Mam 5) 1 x 14 (Seating) Gazette Number: enburg (Destination) KOKASTAD TO BR Copman,Atlanta	otlatsi Ramokoka Taxi Āssociation Rus141112 (14 Nov 2012)		
4) not a 6) 7.1.) Pr 7.1.1.)	oposed List of Minibus taxi-ty Ramokokasta BRCNWHAM From Ramoko Beestekraal, H	New OL Routes pe service d (Mankwe-Madikwe Rural) (Origin), Ruste ARATA09(6201JD6100IN10045950)RAMC okastad Taxi Rank through Bojating, Vaal K	Hartebees Mam 5) 1 x 14 (Seating) Gazette Number: enburg (Destination) KOKASTAD TO BR Copman,Atlanta	otlatsi Ramokoka Taxi Āssociation Rus141112 (14 Nov 2012)		
4) not a 6) 7.1.) Pr 7.1.1.)	oposed List of Minibus taxi-ty Ramokokasta BRCNWHAM From Ramoko Beestekraal, H	New OL Routes pe service d (Mankwe-Madikwe Rural) (Origin), Ruste ARATA09(6201JD6100IN10045950)RAMC okastad Taxi Rank through Bojating, Vaal K Kammedrift, Klipkop, Rooikopies to Brits an	Hartebees Mam 5) 1 x 14 (Seating) Gazette Number: enburg (Destination) DKOKASTAD TO BR Copman,Atlanta d back.	otlatsi Ramokoka Taxi Association Rus141112 (14 Nov 2012) ITS		
4) not a 6) 7.1.) Pr 7.1.1.)	oposed List of Minibus taxi-ty Ramokokasta BRCNWHAM From Ramoko Beestekraal, H RAMOKOKAS	New OL Routes pe service d (Mankwe-Madikwe Rural) (Origin), Ruste ARATA09(6201JD6100IN10045950)RAMC okastad Taxi Rank through Bojating, Vaal K Kammedrift, Klipkop, Rooikopies to Brits an	Hartebees Mam 5) 1 x 14 (Seating) Gazette Number: enburg (Destination) DKOKASTAD TO BR Copman,Atlanta d back.	otlatsi Ramokoka Taxi Association Rus141112 (14 Nov 2012) ITS		
4) not a 6) 7.1.) Pr 7.1.1.)	oposed List of Minibus taxi-ty Ramokokasta BRCNWHAM From Ramoko Beestekraal, H RAMOKOKAS From Ramoko RAMOKOKAS	New OL Routes pe service d (Mankwe-Madikwe Rural) (Origin), Ruste ARATA09(6201JD6100IN10045950)RAMC okastad Taxi Rank through Bojating, Vaal K Kammedrift, Klipkop, Rooikopies to Brits an STAD TO RUSTENBURG okastad Taxi Rank through Bojating, Mogwa	Hartebees Mam 5) 1 x 14 (Seating) Gazette Number: enburg (Destination) DKOKASTAD TO BR Copman,Atlanta d back. ase to Rustenburg Ta	otlatsi Ramokoka Taxi Association Rus141112 (14 Nov 2012) ITS		
4) not a 6) 7.1.) Pr 7.1.1.)	available oposed List of Minibus taxi-ty Ramokokasta BRCNWHAM From Ramoko Beestekraal, H RAMOKOKAS From Ramoko RAMOKOKAS	New OL Routes pe service d (Mankwe-Madikwe Rural) (Origin), Ruste ARATA09(6201JD6100IN10045950)RAMC okastad Taxi Rank through Bojating, Vaal K Kammedrift, Klipkop, Rooikopies to Brits an STAD TO RUSTENBURG okastad Taxi Rank through Bojating, Mogwa	Hartebees Mam 5) 1 x 14 (Seating) Gazette Number: enburg (Destination) DKOKASTAD TO BR Copman,Atlanta d back. ase to Rustenburg Ta	otlatsi Ramokoka Taxi Association Rus141112 (14 Nov 2012) ITS		
4) not a 6) 7.1.) Pr 7.1.1.)	available oposed List of Minibus taxi-ty Ramokokasta BRCNWHAM From Ramoko Beestekraal, H RAMOKOKAS From Ramoko RAMOKOKAS From Ramoko	New OL Routes pe service d (Mankwe-Madikwe Rural) (Origin), Ruste ARATA09(6201JD6100IN10045950)RAMC okastad Taxi Rank through Bojating, Vaal K Kammedrift, Klipkop, Rooikopies to Brits an STAD TO RUSTENBURG okastad Taxi Rank through Bojating, Mogwa STAD TO SWARTKLIP kastad Taxi Rank through Mmorogong, Ph	Hartebees Mam 5) 1 x 14 (Seating) Gazette Number: anburg (Destination) OKOKASTAD TO BR Copman,Atlanta d back. ase to Rustenburg Ta adi, Northam to Swa	otlatsi Ramokoka Taxi Association Rus141112 (14 Nov 2012) ITS axi Rank and back.		
4) not a 6) 7.1.) Pr 7.1.1.)	available oposed List of Minibus taxi-ty Ramokokasta BRCNWHAM From Ramoko Beestekraal, H RAMOKOKAS From Ramoko RAMOKOKAS From Ramoko RAMOKOKAS	New OL Routes pe service d (Mankwe-Madikwe Rural) (Origin), Ruste ARATA09(6201JD6100IN10045950)RAMC okastad Taxi Rank through Bojating, Vaal K Cammedrift, Klipkop, Rooikopies to Brits an STAD TO RUSTENBURG okastad Taxi Rank through Bojating, Mogwa STAD TO SWARTKLIP kastad Taxi Rank through Mmorogong, Ph ITAD TO MOGWASE	Hartebees Mam 5) 1 x 14 (Seating) Gazette Number: anburg (Destination) OKOKASTAD TO BR Copman,Atlanta d back. ase to Rustenburg Ta adi, Northam to Swa	otlatsi Ramokoka Taxi Association Rus141112 (14 Nov 2012) ITS axi Rank and back.		
4) not a 6) 7.1.) Pr 7.1.1.) 7.1.1.1	available oposed List of Minibus taxi-ty Ramokokasta BRCNWHAM From Ramoko Beestekraal, F RAMOKOKAS From Ramoko RAMOKOKAS From Ramoko RAMOKOKAS	New OL Routes pe service d (Mankwe-Madikwe Rural) (Origin), Ruste ARATA09(6201JD6100IN10045950)RAMC okastad Taxi Rank through Bojating, Vaal K Kammedrift, Klipkop, Rooikopies to Brits an STAD TO RUSTENBURG okastad Taxi Rank through Bojating, Mogwa STAD TO SWARTKLIP kastad Taxi Rank through Mmorogong, Ph STAD TO MOGWASE kastad Taxi Rank through Bojating to Mogw	Hartebees Mam 5) 1 x 14 (Seating) Gazette Number: enburg (Destination) DKOKASTAD TO BR Copman,Atlanta d back. ase to Rustenburg Ta adi, Northam to Swa wase Taxi Rank and	otlatsi Ramokoka Taxi Association Rus141112 (14 Nov 2012) ITS axi Rank and back. rklip Taxi Rank and back. back.		
4) not a 6) 7.1.) Pr 7.1.1.) 7.1.1.1	available oposed List of Minibus taxi-ty Ramokokasta BRCNWHAM From Ramoko Beestekraal, F RAMOKOKAS From Ramoko RAMOKOKAS From Ramoko RAMOKOKAS	New OL Routes pe service d (Mankwe-Madikwe Rural) (Origin), Ruste ARATA09(6201JD6100IN10045950)RAMC okastad Taxi Rank through Bojating, Vaal K Kammedrift, Klipkop, Rooikopies to Brits an STAD TO RUSTENBURG okastad Taxi Rank through Bojating, Mogwa STAD TO SWARTKLIP kastad Taxi Rank through Mmorogong, Ph STAD TO MOGWASE kastad Taxi Rank through Bojating to Mogw TAD TO THABAZIMBI	Hartebees Mam 5) 1 x 14 (Seating) Gazette Number: enburg (Destination) DKOKASTAD TO BR Copman,Atlanta d back. ase to Rustenburg Ta adi, Northam to Swa wase Taxi Rank and	otlatsi Ramokoka Taxi Association Rus141112 (14 Nov 2012) ITS axi Rank and back. rklip Taxi Rank and back. back.		

		70 2) Joseph Ramonate Sello	Hartebees Mamotlatsi Ramokoka Taxi Association
	available	New OL	5) 1 x 14 (Seating)
6)			Gazette Number: Rus141112 (14 Nov 2012)
	Proposed List		
7.1.1.)	Minibus tax	i-type service	
7.1.1.1			I) (Origin), Rustenburg (Destination) - 10045950)RAMOKOKASTAD TO BRITS
	From Ram Beestekraa	okokastad Taxi Rank through al, Kammedrift, Klipkop, Rooik	Bojating, Vaal Kopman,Atlanta opies to Brits and back.
	RAMOKO	ASTAD TO RUSTENBURG	
	From Rame	okokastad Taxi Rank through	Bojating, Mogwase to Rustenburg Taxi Rank and back.
	RAMOKOK	ASTAD TO SWARTKLIP	
	From Ramo	okokastad Taxi Rank through	Mmorogong, Phadi, Northam to Swarklip Taxi Rank and back.
	RAMOKOK	ASTAD TO MOGWASE	
	From Ramo	okokastad Taxi Rank through	Bojating to Mogwase Taxi Rank and back.
	RAMOKOK	ASTAD TO THABAZIMBI	
	From Ramo WN/A102573	okokastad through Mmorogon 3 2) Joseph Ramonate Sello	g, Phadi, Kodoeskop, AmandaBelt Sections to Thabazimbi Taxi Rank and back. 60081757180863) P.O.Box 133, Ramokokastad, Ramokokastad, 0195 Hartebees Mamotlatsi Ramokoka Taxi Association
	From Ramo	okokastad through Mmorogon	60081757180863) P.O.Box 133, Ramokokastad, Ramokokastad, 0195
4) not a 6)	From Ramo WN/A102573	okokastad through Mmorogon 3 2) Joseph Ramonate Sello New OL	60081757180863) P.O.Box 133, Ramokokastad, Ramokokastad, 0195 Hartebees Mamotlatsi Ramokoka Taxi Association 5) 1 x 14 (Seating)
4) nota 6) 7.1.) Pr	From Ramo WN/A102573 vailable	okokastad through Mmorogon 3 2) Joseph Ramonate Sello New OL of Routes	60081757180863) P.O.Box 133, Ramokokastad, Ramokokastad, 0195 Hartebees Mamotlatsi Ramokoka Taxi Association 5) 1 x 14 (Seating)
4) not a 5) 7.1.) Pr 7.1.1.)	From Ramo WN/A102573 vailable oposed List o Minibus taxi-f Ramokokas	okokastad through Mmorogon 3 2) Joseph Ramonate Sello New OL of Routes type service tad (Mankwe-Madikwe Rural)	60081757180863) P.O.Box 133, Ramokokastad, Ramokokastad, 0195 Hartebees Mamotlatsi Ramokoka Taxi Association 5) 1 x 14 (Seating)
4) not a 5) 7.1.) Pr 7.1.1.)	From Ramo WN/A102573 vailable oposed List o Minibus taxi-1 Ramokokas BRCNWHAI From Ramol	okokastad through Mmorogon 3 2) Joseph Ramonate Sello New OL of Routes type service tad (Mankwe-Madikwe Rural) MARATA09(6201JD6100IN10	60081757180863) P.O.Box 133, Ramokokastad, Ramokokastad, 0195 Hartebees Mamotlatsi Ramokoka Taxi Association 5) 1 x 14 (Seating) Gazette Number: Rus141112 (14 Nov 2012) (Origin), Rustenburg (Destination) - 0045950)RAMOKOKASTAD TO BRITS Bojating, Vaal Kopman,Atlanta
4) not a 5) 7.1.) Pr 7.1.1.)	From Ramo WN/A102573 vailable oposed List o Minibus taxi-f Ramokokas BRCNWHAI From Ramol Beestekraal	okokastad through Mmorogon 3 2) Joseph Ramonate Sello New OL of Routes type service tad (Mankwe-Madikwe Rural) MARATA09(6201JD6100IN10 kokastad Taxi Rank through E	60081757180863) P.O.Box 133, Ramokokastad, Ramokokastad, 0195 Hartebees Mamotlatsi Ramokoka Taxi Association 5) 1 x 14 (Seating) Gazette Number: Rus141112 (14 Nov 2012) (Origin), Rustenburg (Destination) - 0045950)RAMOKOKASTAD TO BRITS Bojating, Vaal Kopman,Atlanta
4) not a 5) 7.1.) Pr 7.1.1.)	From Ramo WN/A102573 vailable oposed List o Minibus taxi-1 Ramokokas BRCNWHAI From Ramol Beestekraal, RAMOKOKA	okokastad through Mmorogon 3 2) Joseph Ramonate Sello New OL of Routes type service tad (Mankwe-Madikwe Rural) MARATA09(6201JD6100IN10 kokastad Taxi Rank through E , Kammedrift, Klipkop, Rooiko	60081757180863) P.O.Box 133, Ramokokastad, Ramokokastad, 0195 Hartebees Mamotlatsi Ramokoka Taxi Association 5) 1 x 14 (Seating) Gazette Number: Rus141112 (14 Nov 2012) (Origin), Rustenburg (Destination) - 0045950)RAMOKOKASTAD TO BRITS Bojating, Vaal Kopman,Atlanta
4) not a 5) 7.1.) Pr 7.1.1.)	From Ramo WN/A102573 vailable oposed List o Minibus taxi-t Ramokokas BRCNWHAI From Ramol Beestekraal, RAMOKOKA From Ramol	okokastad through Mmorogon 3 2) Joseph Ramonate Sello New OL of Routes type service tad (Mankwe-Madikwe Rural) MARATA09(6201JD6100IN10 kokastad Taxi Rank through E , Kammedrift, Klipkop, Rooiko	60081757180863) P.O.Box 133, Ramokokastad, Ramokokastad, 0195 Hartebees Mamotlatsi Ramokoka Taxi Association 5) 1 x 14 (Seating) Gazette Number: Rus141112 (14 Nov 2012) (Origin), Rustenburg (Destination) - 0045950)RAMOKOKASTAD TO BRITS Bojating, Vaal Kopman,Atlanta pies to Brits and back.
4) not a 3) 7.1.) Pri 7.1.1.) ∣ 7.1.1.1.	From Ramo WN/A102573 vailable oposed List o Minibus taxi-1 Ramokokas BRCNWHAI From Ramol Beestekraal, RAMOKOKA From Ramol	okokastad through Mmorogon 3 2) Joseph Ramonate Sello New OL of Routes type service tad (Mankwe-Madikwe Rural) MARATA09(6201JD6100IN10 kokastad Taxi Rank through E , Kammedrift, Klipkop, Rooiko ASTAD TO RUSTENBURG kokastad Taxi Rank through E ASTAD TO SWARTKLIP	60081757180863) P.O.Box 133, Ramokokastad, Ramokokastad, 0195 Hartebees Mamotlatsi Ramokoka Taxi Association 5) 1 x 14 (Seating) Gazette Number: Rus141112 (14 Nov 2012) (Origin), Rustenburg (Destination) - 0045950)RAMOKOKASTAD TO BRITS Bojating, Vaal Kopman,Atlanta pies to Brits and back.
4) not a 5) 7.1.) Pri 7.1.1.) ∣ 7.1.1.1.	From Ramo WN/A102573 vailable oposed List o Minibus taxi-f Ramokokas BRCNWHAI From Ramol Beestekraal, RAMOKOKA From Ramok	okokastad through Mmorogon 3 2) Joseph Ramonate Sello New OL of Routes type service tad (Mankwe-Madikwe Rural) MARATA09(6201JD6100IN10 kokastad Taxi Rank through E , Kammedrift, Klipkop, Rooiko ASTAD TO RUSTENBURG kokastad Taxi Rank through E ASTAD TO SWARTKLIP	60081757180863) P.O.Box 133, Ramokokastad, Ramokokastad, 0195 Hartebees Mamotlatsi Ramokoka Taxi Association 5) 1 x 14 (Seating) Gazette Number: Rus141112 (14 Nov 2012) (Origin), Rustenburg (Destination) - 0045950)RAMOKOKASTAD TO BRITS Bojating, Vaal Kopman,Atlanta pies to Brits and back. Bojating, Mogwase to Rustenburg Taxi Rank and back.
4) not a 5) 7.1.) Pri 7.1.1.) ∣ 7.1.1.1.	From Ramo WN/A102573 vailable oposed List o Minibus taxi-f Ramokokas BRCNWHAI From Ramol Beestekraal, RAMOKOKA From Ramol RAMOKOKA	okokastad through Mmorogon 3 2) Joseph Ramonate Sello New OL of Routes type service tad (Mankwe-Madikwe Rural) MARATA09(6201JD6100IN10 kokastad Taxi Rank through E , Kammedrift, Klipkop, Rooiko ASTAD TO RUSTENBURG kokastad Taxi Rank through E ASTAD TO SWARTKLIP kokastad Taxi Rank through M ASTAD TO MOGWASE	60081757180863) P.O.Box 133, Ramokokastad, Ramokokastad, 0195 Hartebees Mamotlatsi Ramokoka Taxi Association 5) 1 x 14 (Seating) Gazette Number: Rus141112 (14 Nov 2012) (Origin), Rustenburg (Destination) - 0045950)RAMOKOKASTAD TO BRITS Bojating, Vaal Kopman,Atlanta pies to Brits and back. Bojating, Mogwase to Rustenburg Taxi Rank and back.
4) not a 3) 7.1.) Pn 7.1.1.) ∣ 7.1.1.1	From Ramo WN/A102573 vailable oposed List o Minibus taxi-1 Ramokokas BRCNWHAI From Ramol Beestekraal, RAMOKOKA From Ramol RAMOKOKA From Ramol RAMOKOKA	okokastad through Mmorogon 3 2) Joseph Ramonate Sello New OL of Routes type service tad (Mankwe-Madikwe Rural) MARATA09(6201JD6100IN10 kokastad Taxi Rank through E , Kammedrift, Klipkop, Rooiko ASTAD TO RUSTENBURG kokastad Taxi Rank through E ASTAD TO SWARTKLIP kokastad Taxi Rank through M ASTAD TO MOGWASE	60081757180863) P.O.Box 133, Ramokokastad, Ramokokastad, 0195 Hartebees Mamotlatsi Ramokoka Taxi Association 5) 1 x 14 (Seating) Gazette Number: Rus141112 (14 Nov 2012) (Origin), Rustenburg (Destination) - 0045950)RAMOKOKASTAD TO BRITS Bojating, Vaal Kopman,Atlanta pies to Brits and back. Bojating, Mogwase to Rustenburg Taxi Rank and back.
4) not a 3) 7.1.) Pr 7.1.1.) ∣ 7.1.1.1	From Ramo WN/A102573 vailable oposed List o Minibus taxi-f Ramokokas BRCNWHAI From Ramok Beestekraal, RAMOKOKA From Ramok RAMOKOKA From Ramok RAMOKOKA	okokastad through Mmorogon 3 2) Joseph Ramonate Sello (New OL of Routes type service tad (Mankwe-Madikwe Rural) MARATA09(6201JD6100IN10 kokastad Taxi Rank through E , Kammedrift, Klipkop, Rooiko ASTAD TO RUSTENBURG kokastad Taxi Rank through E ASTAD TO SWARTKLIP kokastad Taxi Rank through M ASTAD TO MOGWASE kokastad Taxi Rank through B ASTAD TO THABAZIMBI	60081757180863) P.O.Box 133, Ramokokastad, Ramokokastad, 0195 Hartebees Mamotlatsi Ramokoka Taxi Association 5) 1 x 14 (Seating) Gazette Number: Rus141112 (14 Nov 2012) (Origin), Rustenburg (Destination) - 0045950)RAMOKOKASTAD TO BRITS Bojating, Vaal Kopman,Atlanta pies to Brits and back. Bojating, Mogwase to Rustenburg Taxi Rank and back.

4) not available New OL6)

Mamotlatsi Ramokoka Taxi Association 5) 1 x 14 (Seating) Gazette Number: Rus141112 (14 Nov 2012)

3

7.1.) Proposed List of Routes

- 7.1.1.) Minibus taxi-type service
- 7.1.1.1. Ramokokastad (Mankwe-Madikwe Rural) (Origin), Rustenburg (Destination) -BRCNWHAMARATA09(6201JD6100IN10045950)RAMOKOKASTAD TO BRITS

From Ramokokastad Taxi Rank through Bojating, Vaal Kopman,Atlanta Beestekraal, Kammedrift, Klipkop, Rooikopies to Brits and back.

RAMOKOKASTAD TO RUSTENBURG

From Ramokokastad Taxi Rank through Bojating, Mogwase to Rustenburg Taxi Rank and back.

RAMOKOKASTAD TO SWARTKLIP

From Ramokokastad Taxi Rank through Mmorogong, Phadi, Northam to Swarklip Taxi Rank and back.

RAMOKOKASTAD TO MOGWASE

From Ramokokastad Taxi Rank through Bojating to Mogwase Taxi Rank and back.

RAMOKOKASTAD TO THABAZIMBI

From Ramokokastad through Mmorogong, Phadi, Kodoeskop, AmandaBelt Sections to Thabazimbi Taxi Rank and back.

1) AONWN/A10257	6 2) Daniel Molefil Matshaba 5603115592	373) P.O.Box 246, Ramokokastad, RTB, 0380 Hartebees	
,		Mamotlatsi Ramokoka Taxi Association	
not available	New OL	5) 1 x 14 (Seating)	
6)		Gazette Number: Rus141112 (14 Nov 2012)	

7.1.) Proposed List of Routes

7.1.1.) Minibus taxi-type service

7.1.1.1. Ramokokastad (Mankwe-Madikwe Rural) (Origin), Rustenburg (Destination) -BRCNWHAMARATA09(6201JD6100IN10045950)RAMOKOKASTAD TO BRITS

From Ramokokastad Taxi Rank through Bojating, Vaal Kopman, Atlanta Beestekraal, Kammedrift, Klipkop, Rooikopies to Brits and back.

RAMOKOKASTAD TO RUSTENBURG

From Ramokokastad Taxi Rank through Bojating, Mogwase to Rustenburg Taxi Rank and back.

RAMOKOKASTAD TO SWARTKLIP

From Ramokokastad Taxi Rank through Mmorogong, Phadi, Northam to Swarklip Taxi Rank and back.

RAMOKOKASTAD TO MOGWASE

From Ramokokastad Taxi Rank through Bojating to Mogwase Taxi Rank and back.

RAMOKOKASTAD TO THABAZIMBI

From Ramokokastad through Mmorogong, Phadi, Kodoeskop, AmandaBelt Sections to Thabazimbi Taxi Rank and back.

4

 1) AONWN/A102577	2) Willem Koete Tau 3503065269086	3) Box 8, Tsitsing, Ramokoka Taxi	TSING, 0302 Hartebees Mamotlatsi Association
4) not available	New OL	5) 1 x 14 (Seating)	
6)		Gazette Number:	Rus141112 (14 Nov 2012)

7.1.) Proposed List of Routes

7.1.1.) Minibus taxi-type service

7.1.1.1. Ramokokastad (Mankwe-Madikwe Rural) (Origin), Rustenburg (Destination) -BRCNWHAMARATA09(6201JD6100IN10045950)RAMOKOKASTAD TO BRITS From Ramokokastad Taxi Rank through Bojating, Vaal Kopman, Atlanta Beestekraal, Kammedrift, Klipkop, Rooikopies to Brits and back.

RAMOKOKASTAD TO RUSTENBURG

From Ramokokastad Taxi Rank through Bojating, Mogwase to Rustenburg Taxi Rank and back.

RAMOKOKASTAD TO SWARTKLIP

From Ramokokastad Taxi Rank through Mmorogong, Phadi, Northam to Swarklip Taxi Rank and back.

RAMOKOKASTAD TO MOGWASE

From Ramokokastad Taxi Rank through Bojating to Mogwase Taxi Rank and back.

RAMOKOKASTAD TO THABAZIMBI

From Ramokokastad through Mmorogong, Phadi, Kodoeskop, AmandaBelt Sections to Thabazimbi Taxi Rank and back.

1) AONWN/A10257	9 2) Phoko Elias Malatsi 5310065734087	3) P.O.Box 67, Ramokokastad, RTB, 0195 Hartebees
		Mamotlatsi Ramokoka Taxi Association
4) not available	New OL	5) 1 x 14 (Seating)
6)		Gazette Number: Rus141112 (14 Nov 2012)

7.1.) Proposed List of Routes

7.1.1.) Minibus taxi-type service

7.1.1.1. Ramokokastad (Mankwe-Madikwe Rural) (Origin), Rustenburg (Destination) -BRCNWHAMARATA09(6201JD6100IN10045950)RAMOKOKASTAD TO BRITS

From Ramokokastad Taxi Rank through Bojating, Vaal Kopman, Atlanta Beestekraal, Kammedrift, Klipkop, Rooikopies to Brits and back.

RAMOKOKASTAD TO RUSTENBURG

From Ramokokastad Taxi Rank through Bojating, Mogwase to Rustenburg Taxi Rank and back.

RAMOKOKASTAD TO SWARTKLIP

From Ramokokastad Taxi Rank through Mmorogong, Phadi, Northam to Swarklip Taxi Rank and back.

RAMOKOKASTAD TO MOGWASE

From Ramokokastad Taxi Rank through Bojating to Mogwase Taxi Rank and back.

RAMOKOKASTAD TO THABAZIMBI

From Ramokokastad through Mmorogong, Phadi, Kodoeskop, AmandaBelt Sections to Thabazimbi Taxi Rank and back.

 AONWN/A102580 2) Phoko Elias Malatsi 5310065734087 not available New OL 6) 	 3) P.O.Box 67, Ramokokastad, RTB, 0195 Hartebees Mamotlatsi Ramokoka Taxi Association 5) 1 x 14 (Seating) Gazette Number: Rus141112 (14 Nov 2012)
7.1.) Proposed List of Routes	

7.1.1.) Minibus taxi-type service

7.1.1.1. Ramokokastad (Mankwe-Madikwe Rural) (Origin), Rustenburg (Destination) -BRCNWHAMARATA09(6201JD6100IN10045950)RAMOKOKASTAD TO BRITS

From Ramokokastad Taxi Rank through Bojating, Vaal Kopman,Atlanta Beestekraal, Kammedrift, Klipkop, Rooikopies to Brits and back.

RAMOKOKASTAD TO RUSTENBURG

From Ramokokastad Taxi Rank through Bojating, Mogwase to Rustenburg Taxi Rank and back.

RAMOKOKASTAD TO SWARTKLIP

From Ramokokastad Taxi Rank through Mmorogong, Phadi, Northam to Swarklip Taxi Rank and back.

RAMOKOKASTAD TO MOGWASE

From Ramokokastad Taxi Rank through Bojating to Mogwase Taxi Rank and back.

RAMOKOKASTAD TO THABAZIMBI

From Ramokokastad through Mmorogong, Phadi, Kodoeskop, AmandaBelt Sections to Thabazimbi Taxi Rank and back.

1) AONWN/A102582 2) Reuben Sito 6203156218087

4) not available New OL

6)

3) P.O.Box 661, RAMOKOKASTAD, RAMOKOKASTAD, 0195 Hartebees Mamotlatsi Ramokoka Taxi Association
5) 1 x 14 (Seating)
Gazette Number: Rus141112 (14 Nov 2012)

7.1.) Proposed List of Routes

7.1.1.) Minibus taxi-type service

7.1.1.1. Ramokokastad (Mankwe-Madikwe Rural) (Origin), Rustenburg (Destination) -BRCNWHAMARATA09(6201JD6100IN10045950)RAMOKOKASTAD TO BRITS

From Ramokokastad Taxi Rank through Bojating, Vaal Kopman, Atlanta Beestekraal, Kammedrift, Klipkop, Rooikopies to Brits and back.

RAMOKOKASTAD TO RUSTENBURG

From Ramokokastad Taxi Rank through Bojating, Mogwase to Rustenburg Taxi Rank and back.

RAMOKOKASTAD TO SWARTKLIP

From Ramokokastad Taxi Rank through Mmorogong, Phadi, Northam to Swarklip Taxi Rank and back.

RAMOKOKASTAD TO MOGWASE

From Ramokokastad Taxi Rank through Bojating to Mogwase Taxi Rank and back.

RAMOKOKASTAD TO THABAZIMBI

From Ramokokastad through Mmorogong, Phadi, Kodoeskop, AmandaBelt Sections to Thabazimbi Taxi Rank and back.

Gazette Number: Rus141112 (14 Nov 2012)

1) AONWN/A102583	2) Molefi Amon Modisakeng 59040158030	83) Box 173, Mogwase, Mogwase, 0314 Hartebees
		Mamotlatsi Ramokoka Taxi Association
not available	New OL	5) 1 x 14 (Seating)

6)

7.1.) Proposed List of Routes

7.1.1.) Minibus taxi-type service

7.1.1.1. Ramokokastad (Mankwe-Madikwe Rural) (Origin), Rustenburg (Destination) -BRCNWHAMARATA09(6201JD6100IN10045950)RAMOKOKASTAD TO BRITS

From Ramokokastad Taxi Rank through Bojating, Vaal Kopman, Atlanta Beestekraal, Kammedrift, Klipkop, Rooikopies to Brits and back.

RAMOKOKASTAD TO RUSTENBURG

From Ramokokastad Taxi Rank through Bojating, Mogwase to Rustenburg Taxi Rank and back.

RAMOKOKASTAD TO SWARTKLIP

From Ramokokastad Taxi Rank through Mmorogong, Phadi, Northam to Swarklip Taxi Rank and back.

RAMOKOKASTAD TO MOGWASE

From Ramokokastad Taxi Rank through Bojating to Mogwase Taxi Rank and back.

RAMOKOKASTAD TO THABAZIMBI

From Ramokokastad through Mmorogong, Phadi, Kodoeskop, AmandaBelt Sections to Thabazimbi Taxi Rank and back.

1) AONWN/A102585	2) Molefi Amon Modisakeng 59040158030		ase, Mogwase, 0314 Hartebees nokoka Taxi Association
4) not available	New OL	5) 1 x 14 (Seating)	
6)		Gazette Number:	Rus141112 (14 Nov 2012)
7.1.) Proposed List of	fRoutes		
7.1.1.) Minibus taxi-ty	ype service		
	ad (Mankwe-Madikwe Rural) (Origin), Ruste IARATA09(6201JD6100IN10045950)RAM0		
	okastad Taxi Rank through Bojating, Vaal H Kammedrift, Klipkop, Rooikopies to Brits ar		
RAMOKOKA	STAD TO RUSTENBURG		
From Ramok	okastad Taxi Rank through Bojating, Mogw	ase to Rustenburg T	axi Rank and back.
RAMOKOKA	STAD TO SWARTKLIP	. ·	
From Ramok	okastad Taxi Rank through Mmorogong, Ph	adi, Northam to Swa	arklip Taxi Rank and back.
RAMOKOKA	STAD TO MOGWASE		
From Ramok	okastad Taxi Rank through Bojating to Mog	wase Taxi Rank and	back.
RAMOKOKA	STAD TO THABAZIMBI		
From Ramoko	okastad through Mmorogong, Phadi, Kodoe	skop, AmandaBelt S	Sections to Thabazimbi Taxi Rank and back.

POTCHEFSTROOM

Address to which representations must be submitted: The North West Operating Licensing Board, Private Bag X925, Potchefstroom, 2520, and the respective applicant.

Full particulars in respect of each application are open to inspection at the Operating Licensing Board Offices in Potchefstroom, Peter Mokaba Street, Potchefstroom.

1

4) not available	7101125624089 New OL	Jouberton Taxi Operators 5) 1 x 21 (Seating)	
6)		Gazette Number: pot6.12 (12 Jun 2012)	
7.1.) Proposed List 7.1.1.) Minibus taxi-			
	(Origin), Pretoria (Destination) - BRCNWJT(i rank and return.	D23(61009S1100HM10047361)From Klerksdorp taxi rank to	
rank to poin		- BRCNWJTO26(61009S11008Z10047430)From Klerksdorp taxi g via R29 through Potchefstroom far as M1 then via 1 and M2 in	
	(Origin), Rustenburg (Destination) - BRCNW taxi rank and back.	/JTO51(61009S6100IN10136450)From Klerksdorp Taxi rank to)
1) AONWN/A90984	2) Samuel Nteme Van Wyk 56011258840	803)7048 Mabopane Str, Sarafina Ikageng, Potchefstroom, 2531 Codesa/Aksie Taxi Association	
4) LNWN/A14328 6)	Additional Authority	5) 1 x 13 (Seating) Gazette Number: pot6.12 (12 Jun 2012)	
7.1.) Proposed List 7.1.1.) Minibus taxi-			
(Destinatior		a (Via Point 2), Johannesburg South (Via Point 3), Pietersburg 076)From Potchefstroom taxi rank via Johannesburg, Pretoria,	
	om (Origin), Mafikeng (Mmabatho) (Destina om via Ventersdorp, Coligny, Lichtenburg to	ion) - BRCNWCOTA04(6100HJ62053U10047197)From Ikageno Mafikeng taxi rank and return.]
	otchefstroom) (Origin), Potchefstroom (Desti nship to Potchefstroom taxi rank and all ext	nation) - BRCNWCOTA01(6201446100HJ00046918)From entions and return.	
7.2.) Current List of 7.2.1.) Minibus taxi-			
	otchefstroom) (Origin), Potchefstroom (Desti Inship to Potchefstroom taxi rank and all ext	nation) - BRCNWCOTA01(6201446100HJ00046918)From entions and return.	
1) AONWN/A91039	2) VA Naphakade 6610035681089	3) P.O.Box 87, Jouberton, Klerksdorp, 2574 Jouberton Taxi Operators	
4) LNWN/A18697 6)	Additional Authority	5) 1 x 15 (Seating) Gazette Number: pot6.12 (12 Jun 2012)	
7.1.) Proposed List 7.1.1.) Minibus taxi-			
	(Origin), Pretoria (Destination) - BRCNWJT(i rank and return.	D23(61009S1100HM10047361)From Klerksdorp taxi rank to	
	(Origin), Taung Station (Greater Taung Rura taxi rank to Taung station through Wolmara	al) (Destination) - BRCNWJTO08(61009S6209T010046407)From nsstad, Schweizer-Reneke and return.	n
BRCNWTJ	Klerksdorp) (Origin), Klerksdorp Central (Kle D52(6201766204TK00160413)From Jourbe erksdorp Terminus Taxi Rank return.	erksdorp) (Destination) - ton township and all its extensions to Industrial sites, Klerksdorp	

7.1.1.4. Klerksdorp (Origin), Ladybrand (Destination) - BRCNWJTO42(61009S7100BE10052143)From Klerksdorp taxi rank to Ladybrand via Bothaville, Odendaalsrus, Theunissen, Winburg, Marquard, Clocolan, to Ladybrand and return.

- 7.1.1.5. Klerksdorp (Origin), Kimberley (Destination) brcnwnjto048(61009S91009M10058480)From Klerksdorp taxi rank to Christiana, Taung, Kimberley taxi rank and back.
- 7.1.1.6. Klerksdorp (Orkney) (Origin), Rustenburg (Rustenburg) (Destination) BRCNWJTO52(62017A6204YI10129163)From Klerksdorp taxi rank to Rustenburg and back
- 7.2.) Current List of Routes
- 7.2.1.) Minibus taxi-type service
- 7.2.1.1. Klerksdorp (Orkney) (Origin), Rustenburg (Rustenburg) (Destination) BRCNWJTO52(62017A6204YI10129163)From Klerksdorp taxi rank to Rustenburg anb back
- 7.2.1.2. Klerksdorp (Origin), Taung Station (Greater Taung Rural) (Destination) BRCNWJTO08(61009S6209T010046407)From Klerksdorp taxi rank to Taung station through Wolmaransstad, Schweizer-Reneke and return.
- 7.2.1.3. Klerksdorp (Origin), Pretoria (Destination) BRCNWJTO23(61009S1100HM10047361)From Klerksdorp taxi rank to Pretoria taxi rank and return.
- 1) AONWN/A91043 2) VA Naphakade 6610035681089

4) not available New OL6)

3) P.O.Box 87, Jouberton, Klerksdorp, 2574 Jouberton Taxi Operators
5) 1 x 22 (Seating)
Gazette Number: pot6.12 (12 Jun 2012)

7.1.) Proposed List of Routes

- 7.1.1.) Minibus taxi-type service
- 7.1.1.1. Jouberton (Klerksdorp) (Origin), Johannesburg South (Destination) BRCNWJTO12(62017611008Z10046862)From Jouberton township to Johannesburg taxi rank via Randfontein and return.

1) AONWN/A91413	2) Jikase Johannes Kolote 6710025494	0873) 8074 Tidimalo street, Ikageng, Potchefstroom, 2620
		Codesa/Aksie Taxi Association
4) LNWN/A60107	Additional Authority	5) 1 x 13 (Seating)
6)		Gazette Number: pot6.12 (12 Jun 2012)

7.1.) Proposed List of Routes

7.1.1.) Minibus taxi-type service

- 7.1.1.1. Ikageng (Potchefstroom) (Origin), Potchefstroom (Destination) BRCNWCOTA01(6201446100HJ00046918)From Ikageng township to Potchefstroom taxi rank and all extentions and return.
- 7.1.1.2. Potchefstroom (Origin), Park Station Taxi Rank(Johannesburg) (Destination) -BRCNWCOTA03(6100HJ10010Z10046920)From Potchefstroom taxi rank to Johannesburg taxi rank at Parkstasie rank and return.
- 7.1.1.3. Potchefstroom (Origin), Mafikeng (Mmabatho) (Destination) BRCNWCOTA04(6100HJ62053U10047197)From Ikageng Potchefstroom via Ventersdorp, Coligny, Lichtenburg to Mafikeng taxi rank and return.
- 7.1.1.4. Potchefstroom (Origin), Warmbad (Via Point 1), Pretoria (Via Point 2), Johannesburg South (Via Point 3), Pietersburg (Destination) BRCNWCOTA13(6100HJ5100H410048076)From Potchefstroom taxi rank via Johannesburg, Pretoria, Bela-Bela to Pietersburg taxi rank and return.
- 7.2.) Current List of Routes

7.2.1.1. Ikageng (Potchefstroom) (Origin), Potchefstroom (Destination) - BRCNWCOTA01(6201446100HJ00046918)From Ikageng township to Potchefstroom taxi rank and all extentions and return.

1) AONWN/A92217 2) Mhlabunzima Mzamiseni Khoza

3) 15591 Ext. 14, Jouberton, KLERKSDORP, 2574

^{7.2.1.)} Minibus taxi-type service

4) not available 6)	New OL	5) 1 x 13 (Seating) Gazette Number: pot6.12 (12 Jun 2012)	
7.1.) Proposed List 7.1.1.) Minibus taxi-			
	(Origin), Pretoria (Destination) - BRCNWJT(i rank and return.	D23(61009S1100HM10047361)From Klerksdorp taxi rank to	
	(Origin), Rustenburg (Destination) - BRCNV taxi rank and back.	/JTO51(61009S6100IN10136450)From Klerksdorp Taxi rank to	
BRCNWTJ	Klerksdorp) (Origin), Klerksdorp Central (Kle 052(6201766204TK00160413)From Jourbe lerksdorp Terminus Taxi Rank return.	erksdorp) (Destination) - ton township and all its extensions to Industrial sites, Klerksdorp	
1) AONWN/A92221	6505275352088	3) 15591 Ext. 14, Jouberton, KLERKSDORP, 2574 Jouberton Taxi Operators	
4) LNWN/A71665 6)	New OL	5) 1 x 13 (Seating) Gazette Number: pot6.12 (12 Jun 2012)	
7.1.) Proposed List 7.1.1.) Minibus taxi-			
7.1.1.1. Klerksdorp	(Origin), Vryburg (Destination) - BRCNWJT	D09(61009S6100M010046413)From Klerksdorp taxi rank to chweizer-Reneke and R34 to Vryburg and return.	
1) AONWN/A92222	2) Mhlabunzima Mzamiseni Khoza 6505275352088	3) 15591 Ext. 14, Jouberton, KLERKSDORP, 2574 Jouberton Taxi Operators	
4) not available 6)	New OL	5) 1 x 14 (Seating) Gazette Number: pot6.12 (12 Jun 2012)	
7.1.) Proposed List 7.1.1.) Minibus taxi-			
7.1.1.1. Klerksdorp Noordkom 1 and left into	(Origin), Mafikeng Rural (Destination) - BRC taxi rank following R29 turn right into R503,	NWJTO05(61009S6100CG10045978)From Klerksdorp bass Hartebeesfontein and proceed along R503 to Coligny circle ng, pass Thusong hospital, R52 until Mafikeng town, turn left into unce taxi rank, park and off-load and return.	
	(Origin), Pretoria (Destination) - BRCNWJT(i rank and return.	D23(61009S1100HM10047361)From Klerksdorp taxi rank to	
7.1.1.3. Jouberton (Klerksdorp) (Origin), Klerksdorp Central (Klerksdorp) (Destination) - BRCNWTJO52(6201766204TK00160413)From Jourbeton township and all its extensions to Industrial sites, Klerksdorp Suburbs, Klerksdorp Terminus Taxi Rank return.			
1) AONWN/A92274	2) Bakisi Johannes Williams 5810065867	0843) 6 Hammanstraat, Meiringspark, Klerksdorp, 2571 Jouberton Taxi Operators	
4) LNWN/A14206 6)	Additional Authority	5) 1 x 15 (Seating) Gazette Number: pot6.12 (12 Jun 2012)	
7.1.) Proposed List 7.1.1.) Minibus taxi-			
7.1.1.1. Klerksdorp	51	/JTO51(61009S6100IN10136450)From Klerksdorp Taxi rank to	
Ladybrand		JTO42(61009S7100BE10052143)From Klerksdorp taxi rank to Vinburg, Marquard, Clocolan, to Ladybrand and return.	
, denoncy of		3	

- 7.1.1.3. Jouberton (Klerksdorp) (Origin), Klerksdorp (Destination) BRCNWJTO01(62017661009S00045974)From Jouberton township and all extentions through Phelandaba drive join Mercury road into N12 road turn right into Klerksdorp terminus taxi rank into suburbs and return.
- 7.2.) Current List of Routes7.2.1.) Minibus taxi-type service
- 7.2.1.1. Jouberton (Klerksdorp) (Origin), Klerksdorp (Destination) BRCNWJTO01(62017661009S00045974) From Jouberton township and all extentions through Phelandaba drive join Mercury road into N12 road turn right into Klerksdorp terminus taxi rank into suburbs and return.

- 1) AONWN/A1009702) Itumeleng Israel Dintwa 52091756720803) 140 Motsamai Street, Lebaleng Location, Makwassie,
- 4) LNWN/A47239 Additional Authority6)

 140 Motsamai Street, Lebaleng Location, Makwassie, 2650 Mighty Maqwassie Taxi Association
 5) 1 x 13 (Seating)
 Gazette Number: NW/DRKK/002/10/2012 (19 Oct 2012)


- 7.1.) Proposed List of Routes
- 7.1.1.) Minibus taxi-type service
- 7.1.1.1. Makwassie (Origin), Klerksdorp (Destination) BRCNWMMTA12(6100CL61009S10049793)From Makwassie taxi rank via Wolmaransstad to Klerksdorp taxi rank and return.
- 7.1.1.2. Makwassie (Makwassie) (Origin), Wolmaransstad (Wolmaranstad) (Destination) -BRCNWMMTA03(6201BJ6201AP00045601)From Makwassie taxi rank to Wolmaransstad taxi rank and return.
- 7.2.) Current List of Routes
- 7.2.1.) Minibus taxi-type service
- 7.2.1.1. Makwassie (Origin), Klerksdorp (Destination) BRCNWMMTA12(6100CL61009S10049793)From Makwassie taxi rank via Wolmaransstad to Klerksdorp taxi rank and return.

4)	LNWN/A13392	Additional Authority
6)		-

Taxi Operators 5) 1 x 14 (Seating) Gazette Number: pot8.3 (03 Aug 2012)

- 7.1.) Proposed List of Routes
- 7.1.1.) Minibus taxi-type service
- 7.1.1.1. Klerksdorp (Origin), Taung Station (Greater Taung Rural) (Destination) BRCNWJTO08(61009S6209T010046407)From Klerksdorp taxi rank to Taung station through Wolmaransstad, Schweizer-Reneke and return.
- 7.1.1.2. Klerksdorp (Origin), Pretoria (Destination) BRCNWJTO10(61009S1100HM10046414)From Klerksdorp taxi rank to Pretoria Taxi rank via route R29 through Potchefstroom continue on R29 to route N1, then via N1 (bypassing Johannesburg to the Western bypass) to routes R28 into Pretoria, and return via the same route.
- 7.1.1.3. Klerksdorp (Origin), Johannesburg South (Destination) BRCNWJTO15(61009S11008Z10047158)From Klerksdorp taxi rank to Johannesburg taxi rank via Lenasia, Randfontein and return.
- 7.1.1.4. Klerksdorp (Origin), Ladybrand (Destination) BRCNWJTO42(61009S7100BE10052143)From Klerksdorp taxi rank to Ladybrand via Bothaville, Odendaalsrus, Theunissen, Winburg, Marquard, Clocolan, to Ladybrand and return. Authority only valid within the Republic of South Africa.
- 7.1.1.5. Jouberton (Klerksdorp) (Origin), Klerksdorp Central (Klerksdorp) (Destination) -BRCNWTJO52(6201766204TK00160413)From Jourbeton township and all its extensions to Industrial sites, Klerksdorp Suburbs, Klerksdorp Terminus Taxi Rank return.
- 7.2.) Current List of Routes
- 7.2.1.) Minibus taxi-type service
- 7.2.1.1. Jouberton (Klerksdorp) (Origin), Klerksdorp Central (Klerksdorp) (Destination) -BRCNWTJO52(6201766204TK00160413)From Jourbeton township and all its extensions to Industrial sites, Klerksdorp Suburbs, Klerksdorp Terminus Taxi Rank return.
- 7.2.1.2. Klerksdorp (Origin), Taung Station (Greater Taung Rural) (Destination) BRCNWJTO08(61009S6209T010046407)From Klerksdorp taxi rank to Taung station through Wolmaransstad, Schweizer-Reneke and return.

CONTINUES ON PAGE 482—PART 4



not available	lable 1	7408265001089		ong Distance Taxi Association
6)		lew OL	5) 1 x 22 (Seating) Gazette Number:	NW/DRKK/1/11/2012 (02 Nov 2012)
	posed List of inibus taxi-ty			
В	RCNWGOS	ey) (Origin), Umtata NU (King Sabata .DTA19(62017H3202US10164851)F court, Pietermaritzburg,Ixopo,Umzin	rom Orkney taxi rank via	/iljoenskroon, Kroonstad, Bethlehem,
В	RCNWGOS	ey) (Origin), East London (Buffalo Ci DTA11(62017H3204D210164873)F stown, Cartcart Stutterheim to East L	rom Orkney taxi rank to Ea	ast London taxi rank via Bloemfontein, Aliwal
1) AONWI	N/A1006282)	Sephephe Nantael Mafa 6512256	9090843) House 789 Ext 6 Jouberton Taxi C	
4) not avai 6)	ilable f	lew OL	5) 1 x 13 (Seating)	NW/DRKK/1/11/2012 (02 Nov 2012)
	posed List of inibus taxi-ty			1
7.1.1.1, Jo B	ouberton (Ki RCNWTJO5	erksdorp) (Origin), Klerksdorp Centra	l (Klerksdorp) (Destination urbeton township and all i) - s extensions to Industrial sites, Klerksdorp
نبا ا	adybrand via	rigin), Ladybrand (Destination) - BRC Bothaville, Odendaalsrus, Theuniss valid within the Republic of South Af	en, Winburg, Marquard, Cl	E10052143)From Klerksdorp taxi rank to ocolan, to Ladybrand and return.
		Sephephe Nantael Mafa 6512256	Jouberton Taxi C	
 not avai 6) 	ilable I	lew OL	5) 1 x 14 (Seating) Gazette Number:	NW/DRKK/1/11/2012 (02 Nov 2012)
	oosed List of nibus taxi-ty			
		rkney) (Origin), Bloemfontein (Destin om to Bloemfontein taxi rank and bac		7A71001G10058479)From Klerksdorp taxi
10			ж.	
7.1.1.2. Ki La	adybrand via	igin), Ladybrand (Destination) - BRC Bothaville, Odendaalsrus, Theuniss valid within the Republic of South Af	NWJTO42(61009S7100B en, Winburg, Marquard, Cl	E10052143)From Klerksdorp taxi rank to ocolan, to Ladybrand and return.
7.1.1.2. Ki La Ai 7.1.1.3. Ki	adybrand via uthority only lerksdorp (O	Bothaville, Odendaalsrus, Theuniss valid within the Republic of South Af	CNWJTO42(61009S7100B en, Winburg, Marquard, Cl rica. hation) - BRCNWJTO25(61	ocolan, to Ladybrand and return. 009S7100CP10047429)From Klerksdorp
7.1.1.2. Ki La A 7.1.1.3. Ki ta 7.1.1.4. Ki N ar	adybrand via uthority only lerksdorp (O axi rank via C lerksdorp (O loordkom tax nd left into R	Bothaville, Odendaalsrus, Theuniss valid within the Republic of South Af igin), Maluti a Phofung Rural (Destir rkney, Viljoenskroon, Betlehem to Q igin), Mafikeng Rural (Destination) - rank following R29 turn right into R5	CNWJTO42(61009S7100B en, Winburg, Marquard, Cl rica. hation) - BRCNWJTO25(61 wa-Qwa taxi rank and retu BRCNWJTO05(61009S61 503, pass Hartebeesfonteir fikeng, pass Thusong hos	ocolan, to Ladybrand and return. 009S7100CP10047429)From Klerksdorp rn. 00CG10045978)From Klerksdorp and proceed along R503 to Coligny circle pital, R52 until Mafikeng town, turn left into

1)	AONWN/A1016552)	Molwantwa Joseph Tshoaedi	3) P.O.Box 10290,	Jouberton, Klerksdorp, 2570 Jouberton
		5711195315087	Taxi Operators	
4)	not available No	ew OL	5) 1 x 22 (Seating)	
6)			Gazette Number:	NW/DRKK/1/11/2012 (02 Nov 2012)

7.1.) Proposed List of Routes

1

- 7.1.1.1. Klerksdorp (Origin), Johannesburg South (Destination) BRCNWJTO15(61009S11008Z10047158)From Klerksdorp taxi rank to Johannesburg taxi rank via Lenasia, Randfontein and return.
- 7.1.1.2. Klerksdorp (Origin), Pretoria (Destination) BRCNWJTO23(61009S1100HM10047361)From Klerksdorp taxi rank to Pretoria taxi rank and return.

1) AONWN/A1016562) Molwantwa Joseph Tshoaedi	3) P.O.Box 10290, Jouberton, Klerksdorp, 2570 Jouberton
5711195315087 4) LNWN/A27414 Additional Authority 6)	Taxi Operators 5) 1 x 22 (Seating) Gazette Number: NW/DRKK/1/11/2012 (02 Nov 2012)

7.1.) Proposed List of Routes

7.1.1.) Minibus taxi-type service

7.1.1.1. Klerksdorp (Origin), Pretoria (Destination) - BRCNWJTO23(61009S1100HM10047361)From Klerksdorp taxi rank to Pretoria taxi rank and return.

- 7.1.1.2. Jouberton (Klerksdorp) (Origin), Klerksdorp (Destination) BRCNWJTO01(62017661009S00045974)From Jouberton township and all extentions through Phelandaba drive join Mercury road into N12 road turn right into Klerksdorp terminus taxi rank into suburbs and return.
- 7.1.1.3. Klerksdorp (Origin), Johannesburg South (Destination) BRCNWJTO15(61009S11008Z10047158)From Klerksdorp taxi rank to Johannesburg taxi rank via Lenasia, Randfontein and return.

7.2.) Current List of Routes

7.2.1.) Minibus taxi-type service

7.2.1.1. Jouberton (Klerksdorp) (Origin), Klerksdorp (Destination) - BRCNWJTO01(62017661009S00045974)From Jouberton township and all extentions through Phelandaba drive join Mercury road into N12 road turn right into Klerksdorp terminus taxi rank into suburbs and return.

1) AONWN/A1018202) GAONGALELWE JOHN BRADLEY

DIKHUDU 6711285568081 not available New OL

not available
 6)

0)

- 7.1.) Proposed List of Routes
- 7.1.1.) Minibus taxi-type service
- 7.1.1.1. Klerksdorp (Origin), Delareyville (Via Point 1), Vryburg (Destination) BRCNWJTO04(61009S6100M010045977)From Klerksdorp taxi rank to Vryburg taxi rank via Ottosdal, Delareyville and return.
- 7.1.1.2. Klerksdorp (Origin), Mafikeng Rural (Destination) BRCNWJTO05(61009S6100CG10045978)From Klerksdorp Noordkom taxi rank following R29 turn right into R503, pass Hartebeesfontein and proceed along R503 to Coligny circle and left into R47 to Lichtenburg, left into R52 to Mafikeng, pass Thusong hospital, R52 until Mafikeng town, turn left into South street and right into Station street until Long distance taxi rank, park and off-load and return.
- 7.1.1.3. Klerksdorp (Origin), Ladybrand (Destination) BRCNWJTO42(61009S7100BE10052143)From Klerksdorp taxi rank to Ladybrand via Bothaville, Odendaalsrus, Theunissen, Winburg, Marquard, Clocolan, to Ladybrand and return. Authority only valid within the Republic of South Africa.
- 1) AONWN/A1028702) Nzimeni Jack Mooi 5809205357089

4) LNWN/A14873 Additional Authority

6)

3) 10056 Korwe street ext 6, Ikageng, Potchefstroom, 2531 Codesa/Aksie Taxi Association
5) 1 x 13 (Seating)

3) PO BOX 99, KLERKSDORP, KLERKSDORP, 2570

Gazette Number: NW/DRKK/1/11/2012 (02 Nov 2012)

Jouberton Taxi Operators

5) 1 x 13 (Seating)

Gazette Number: NW/DRKK/1/11/2012 (02 Nov 2012)

7.1.) Proposed List of Routes

7.1.1.) Minibus taxi-type service

Potchefstroom taxi rank to Schweizer-Reneke taxi rank and return

- 7.1.1.2. Potchefstroom (Origin), Warmbad (Via Point 1), Pretoria (Via Point 2), Johannesburg South (Via Point 3), Pietersburg (Destination) BRCNWCOTA13(6100HJ5100H410048076)From Potchefstroom taxi rank via Johannesburg, Pretoria, Bela-Bela to Pietersburg taxi rank and return.
- 7.1.1.3. Ikageng (Potchefstroom) (Origin), Potchefstroom (Destination) BRCNWCOTA01(6201446100HJ00046918)From Ikageng township to Potchefstroom taxi rank and all extentions and return.
- 7.2.) Current List of Routes
- 7.2.1.) Minibus taxi-type service
- 7.2.1.1. Ikageng (Potchefstroom) (Origin), Potchefstroom (Destination) BRCNWCOTA01(6201446100HJ00046918)From Ikageng township to Potchefstroom taxi rank and all extentions and return.

7401295378080

4) LNWN/A14222 Amendment of Route 6)

Taxi Operators 5) 1 x 15 (Seating)

Gazette Number: NW/DRKK/01/12 (14 Dec 2012)

7.1.) Proposed List of Routes

7.1.1.) Minibus taxi-type service

- 7.1.1.1. Jouberton (Klerksdorp) (Origin), Klerksdorp (Destination) BRCNWJTO01(62017661009S00045974)From Jouberton township and all extentions through Phelandaba drive join Mercury road into N12 road turn right into Klerksdorp terminus taxi rank into suburbs and return.
- 7.1.1.2. Klerksdorp (Origin), Mafikeng Rural (Destination) BRCNWJTO27(61009S6100CG10047432)From Jouberton Klerksdorp with shortest direct route via Klerksdorp R29, Hartebeesfontein R503 up to Coligny circle left on to the R47 to Thusong hospital, Itsoseng to Lichtenburg via Buitenstreet and left to Mafikeng taxi rank and return.
- 7.1.1.3. Klerksdorp (Origin), Pietersburg (Destination) BRCNWJTO41(61009S5100H410052023)From Jouberton Klerksdorp taxi rank to Pietersburg taxi rank and back.
- 7.1.1.4. Klerksdorp (Origin), Rustenburg (Destination) BRCNWJTO51(61009S6100IN10136450)From Klerksdorp Taxi rank to Rustenburg taxi rank and back.
- 7.2.) Current List of Routes
- 7.2.1.) Minibus taxi-type service
- 7.2.1.1. Klerksdorp (Origin), Mafikeng Rural (Destination) BRCNWJTO05(61009S6100CG10045978)From Klerksdorp Noordkom taxi rank following R29 turn right into R503, pass Hartebeesfontein and proceed along R503 to Coligny circle and left into R47 to Lichtenburg, left into R52 to Mafikeng, pass Thusong hospital, R52 until Mafikeng town, turn left into South street and right into Station street until Long distance taxi rank, park and off-load and return.
- 7.2.1.2. Klerksdorp (Origin), WEST (Johannesburg CBD) (Destination) BRCNWJTO06(61009S1360QX10046405)From Jouberton taxi rank Klerksdorp into Mercury road turn right into R29 towards Klerksdorp along Main Reef Road. Pass Klerksdorp town towards Potchefstroom along Potchefstroom-Klerksdorp town main road R29 through Potgieterstreet at Potchefstroom and to Potchefstroom-Johannesburg main road along R29 till we reach road sign (38) going to Soweto then, left into the old Potchefstroom road to Baragwanath hospital stop and unload and no loading of passengers whose destination is Johannesburg town. Drive up to uncle charles into M1 north dual road to Johannesburg town into M2 west left into Selby then left into West street Johannesburg along West street to old abattoir off-load and park and return from Old abattoir into West street along West street left into Ussher street right into Trump street turn right into West street left into M1 South, then along R29 to Potchefstroom remainder a duplicate of the forward journey.
- 7.2.1.3. Jouberton (Klerksdorp) (Origin), Klerksdorp (Destination) BRCNWJTO01(62017661009S00045974)From Jouberton township and all extentions through Phelandaba drive join Mercury road into N12 road turn right into Klerksdorp terminus taxi rank into suburbs and return.
- 7.2.1.4. Klerksdorp (Origin), Rustenburg (Destination) BRCNWJTO51(61009S6100IN10136450)From Klerksdorp Taxi rank to Rustenburg taxi rank and back.

1) AONWN/A10309	12) Thembile Albert Mkwakwe 6103125567087	 3) 1421 Aqearious Straat, Promosa, Potchfstroom, 2531 Interstate
4) not available 6)	New OL	5) 1 x 14 (Seating) Gazette Number: NW/DRKK/01/12 (14 Dec 2012)

- 7.1.) Proposed List of Routes
- 7.1.1.) Minibus taxi-type service
- 7.1.1.1. Potchefstroom (Origin), Fochville (Via Point 1), Johannesburg South (Via Point 2), Pretoria (Destination) -BRCNWINTERSTATE03(6100HJ1100HM10047041)From Potchefstroom taxi rank right into Riverstreet left into Potgieterstreet N12 proceed to Fochville off load and load at the rank back to the N12 proceed to Johannesburg of ramp at West street right into Prichard and into President street off load passengers proceed to the main rank at the Station to load and off load back to the N1 Braamfontein off ramp and proceed to Pretoria rank Esselensstreet to park and return load back via the same route.
- 7.1.1.2. Potchefstroom (Potchefstroom) (Origin), Taung (Greater Taung Rural) (Destination) brcnwinterstate34(6201456201RE10120087)From Potchefstroom to Klerksdorp, Khuma, Wolmaransstad to Taung. out of the Main rank left into rivierstreet right into Potgieters proceed within the N12 left of ramp of Khuma of load and load back to N12 proceed to Klerksdorp rank for off loading and loading back to N12 proceed to Wolmaransstad off

for the return load with the same route back.

- 7.1.1.3. Potchefstroom (Origin), Mafikeng Rural (Destination) BRCNWINTERSTATE18(6100HJ6100CG10047890)From Potchefstroom taxi rank to Mafikeng taxi rank and return.
- 7.1.1.4. Potchefstroom (Origin), Krugersdorp (Destination) BRCNWINTERSTATE22(6100HJ1100B410047894)From Potchefstroom taxi rank to Krugersdorp taxi rank and return.
- 7.1.1.5. Potchefstroom (Origin), Vereeniging Rural (Destination) BRCNWINTERSTATE23(6100HJ1100AP10047895)From Potchefstroom taxi rank to Vereeniging taxi rank and return.
- 7.1.1.6. Potchefstroom (Origin), Rustenburg (Destination) BRCNWINTERSTATE25(6100HJ6100IN10047897)From Potchefstroom taxi rank via Derby, Koster to Rustenburg taxi rank and return.
- 1) AONWN/A1035142) VA Naphakade 6610035681089

Additional Authority

3) P.O.Box 87, Jouberton, Klerksdorp, 2574 Jouberton Taxi Operators
5) 1 x 21 (Seating)
Gazette Number: NW/DRKK/01/12 (14 Dec 2012)

4) LNWN/A710056)

7.1.) Proposed List of Routes

- 7.1.1.) Minibus taxi-type service
- 7.1.1.1. Klerksdorp (Origin), Ladybrand (Destination) BRCNWJTO42(61009S7100BE10052143)From Klerksdorp taxi rank to Ladybrand via Bothaville, Odendaalsrus, Theunissen, Winburg, Marquard, Clocolan, to Ladybrand and return. Authority only valid within the Republic of South Africa.
- 7.1.1.2. Klerksdorp (Origin), Kimberley (Destination) brcnwjto049(61009S91009M10058481)From Klerksdorp taxi rank to Christiana, Taung and Kimberley taix rank.
- 7.1.1.3. Klerksdorp (Origin), Pretoria (Destination) BRCNWJTO23(61009S1100HM10047361)From Klerksdorp taxi rank to Pretoria taxi rank and return.
- 7.1.1.4. Jouberton (Klerksdorp) (Origin), Klerksdorp Central (Klerksdorp) (Destination) -BRCNWTJO52(6201766204TK00160413)From Jourbeton township and all its extensions to Industrial sites, Klerksdorp Suburbs, Klerksdorp Terminus Taxi Rank return.
- 7.1.1.5. Klerksdorp (Origin), Rustenburg (Destination) BRCNWJTO51(61009S6100IN10136450)From Klerksdorp Taxi rank to Rustenburg taxi rank and back.
- 7.2.) Current List of Routes
- 7.2.1.) Minibus taxi-type service
- 7.2.1.1. Jouberton (Klerksdorp) (Origin), Klerksdorp Central (Klerksdorp) (Destination) -BRCNWTJ052(6201766204TK00160413)From Jourbeton township and all its extensions to Industrial sites, Klerksdorp Suburbs, Klerksdorp Terminus Taxi Rank return.

1) AONWN/A1036542) WILLEM MOSOALA LETSHELEHA	3) X 280 EXT 2, JOUBERTON, KLERKSDORP, 2574
6708125426082	Jouberton Taxi Operators
4) not available New OL	5) 1 x 13 (Seating)
6)	Gazette Number: NW/DRKK/01/12 (14 Dec 2012)

- 7.1.) Proposed List of Routes
- 7.1.1.) Minibus taxi-type service
- 7.1.1.1. Klerksdorp (Origin), Johannesburg South (Destination) BRCNWJTO15(61009S11008Z10047158)From Klerksdorp taxi rank to Johannesburg taxi rank via Lenasia, Randfontein and return.
- 7.1.1.2. Klerksdorp (Origin), Rustenburg (Destination) BRCNWJTO51(61009S6100IN10136450)From Klerksdorp Taxi rank to Rustenburg taxi rank and back.
- 7.1.1.3. Klerksdorp (Origin), Umtata (Destination) BRCNWJTO37(61009S3100Ll10049203)From Klerksdorp Taxi Rank to Umtata Taxi Rank via Bothaville, Odendaalsrus, Theunissen, Brandfort, Bloemfontein, Reddersburg, Smithfield,

7.1.1.4. Klerksdorp (Orkney) (Origin), Bloemfontein (Destination) - brcnwjto047(62017A71001G10058479)From Klerksdorp taxi rank via Welkom to Bloemfontein taxi rank and back.

1) AONWN/A1037252) MPI PIET MANELE 5703125716088

4) not available New OL

6)

3) 341 PHUTI STR, TSWELELANG, WOLMARANSTAD, 2630 Jouberton Taxi Operators
5) 1 x 15 (Seating)
Gazette Number: NW/DRKK/01/12 (14 Dec 2012)

3) 2374 Makgale Street, Khuma Location, Stilfontein, 0100

NW/DRKK/01/12 (14 Dec 2012)

Khuma & Stilfontein United Taxi Ass

5) 1 x 14 (Seating) Gazette Number:

7.1.) Proposed List of Routes

- 7.1.1.) Minibus taxi-type service
- 7.1.1.1. Klerksdorp (Origin), Madibogo (Setla-Kgobi Rural) (Destination) BRCNWJTO45(61009S6201CF10052295)From Klerksdorp taxi rank to Madibogo taxi rank via Delareyville and return.
- 7.1.1.2. Klerksdorp (Origin), Pietersburg (Destination) BRCNWJTO035(61009S5100H410048809)From Klerksdorp taxi rank to Pietersburg taxi rank via Johannesburg, Pretoria and return.
- 7.1.1.3. Klerksdorp (Origin), Taung Station (Greater Taung Rural) (Destination) BRCNWJTO08(61009S6209T010046407)From Klerksdorp taxi rank to Taung station through Wolmaransstad, Schweizer-Reneke and return.

1) AONWN/A103869	92) Nosakhile Ngesi 6110260796082
4) LNWN/A10124 6)	Additional Authority

7.1.) Proposed List of Routes

- 7.1.1.) Minibus taxi-type service
- 7.1.1.1. Khuma (Stilfontein) (Origin), Stilfontein (Stilfontein) (Destination) BRCNWKUSUTA03(6204U56204U400045258)From Khuma taxi rank all extentions Hartebeesfontein street, Zandpan into Umgeni street Spar shopping complex into Stilfontein taxi rank and return.
- 7.1.1.2. Vaal Reefs (Stilfontein) (Origin), Orkney (Destination) BRCNWKUSUTA04(6204U36100G700046494)From Vaal Reefs shafts 8 & 9 through shafts 2,1,3 into R28 to Orkney pass Westvaal Hospital through Vaal Reefs shafts 6 & 7 to Orkney taxi rank and return.
- 7.1.1.3. Khuma (Stilfontein) (Origin), Vaal Reefs (Stilfontein) (Destination) BRCNWKUSUTA05(6204U56204U300046498)From Khuma taxi rank to Vaal Reefs taxi rank and return.
- 7.1.1.4. Khuma (Stilfontein) (Origin), Johannesburg South (Destination) BRCNWKUSUTA09(6204U511008Z10047250)From Khuma taxi rank all extentions left into Harties no 2 - 7 join Zandpan road to Klerksdorp into Voortrekker and Noord street N12 and return.
 From Khuma taxi rank to Johannesburg (west street) taxi rank via Potchefstroom R29 and return.
 MULTI ROUTE
- 7.1.1.5. Vaal Reefs (Stilfontein) (Origin), Bisho (Destination) BRCNWKUSUTA18(6204U33100NQ10052313)From Vaal Reefs taxi rank to Bisho taxi rank via Bloemfontein and return.
- 7.2.) Current List of Routes
- 7.2.1.) Minibus taxi-type service
- 7.2.1.1. Vaal Reefs (Stilfontein) (Origin), Orkney (Destination) BRCNWKUSUTA04(6204U36100G700046494)From Vaal Reefs shafts 8 & 9 through shafts 2,1,3 into R28 to Orkney pass Westvaal Hospital through Vaal Reefs shafts 6 & 7 to Orkney taxi rank and return.

1)	AONWN/A1040602)	Isaac Mmori Motsoeneng 7404076056	0813) 6865 Ext 1	2, Jouberton, Klerksdorp, 2574 Jouberton
			Taxi Operators	
4)	not available N	lew OL	5) 1 x 15 (Seating))
6)			Gazette Number:	NW/DRKK/01/12 (14 Dec 2012)

- 7.1.1.) Minibus taxi-type service
- 7.1.1.1. Klerksdorp (Origin), Umtata (Destination) BRCNWJTO37(61009S3100Ll10049203)From Klerksdorp Taxi Rank to Umtata Taxi Rank via Bothaville, Odendaalsrus, Theunissen, Brandfort, Bloemfontein, Reddersburg, Smithfield, Rouxville, Aliwal North, Lady Grey, Barkley East, Elliot, Ngcobo and return.
- 7.1.1.2. Klerksdorp (Origin), Pietersburg (Destination) BRCNWJTO41(61009S5100H410052023)From Jouberton Klerksdorp taxi rank to Pietersburg taxi rank and back.
- 7.1.1.3. Klerksdorp (Origin), Rustenburg (Destination) BRCNWJTO51(61009S6100IN10136450)From Klerksdorp Taxi rank to Rustenburg taxi rank and back.
- 1) AONWN/A1040622) Isaac Mmori Motsoeneng 74040760560813) 6865 Ext 12, Jouberton, Klerksdorp, 2574 Jouberton

4) not available New OL6)

Taxi Operators 5) 1 x 15 (Seating) Gazette Number: NW/DRKK/01/12 (14 Dec 2012)

3) House No 12154, Jouberton Extention 9, Klersdorp,

NW/DRKK/01/12 (14 Dec 2012)

2574 Klerksdorp and District Taxi Association

.

7.1.) Proposed List of Routes

7.1.1.) Minibus taxi-type service

- 7.1.1.1. Klerksdorp (Orkney) (Origin), Bloemfontein (Destination) brcnwjto047(62017A71001G10058479)From Klerksdorp taxi rank via Welkom to Bloemfontein taxi rank and back.
- 7.1.1.2. Klerksdorp (Origin), Maluti a Phofung Rural (Destination) BRCNWJTO20(61009S7100CP10047219)From Klerksdorp taxi rank via Orkney, Viljoenskroon, Betlhehem to Qwa-Qwa(Maluti a Phofung municipal area) taxi rank and return.
- 7.1.1.3. Klerksdorp (Origin), Kroonstad (Destination) BRCNWJTO07(61009S7100B210046406)From Klerksdorp taxi rank via Leeudoringstad taxi rank to Kroonstad taxi rank and return.
- 1) AONWN/A1042692) Ndabeni Patpick Mjandana 6004265699088

4) not available New OL

4) not available
 6)

,

7.1.) Proposed List of Routes

7.1.1.) Minibus taxi-type service

7.1.1.1. Jouberton (Klerksdorp) (Origin), Klerksdorp (Destination) - BRCNWKDTA01(62017661009S00046436)From Jouberton township and all its extentions to Industrial sites, Klerksdorp Suburbs, Klerksdorp terminus taxi rank and return.

5) 1 x 15 (Seating) Gazette Number:

- 7.1.1.2. Klerksdorp Taxi Rank(Klerksdorp) (Origin), Rustenburg Taxi Rank(Rustenburg) (Destination) -BRCNWKDTA06(6000XZ6000YJ10046441)From Klerksdorp taxi rank to Rustenburg taxi rank and return.
- 7.1.1.3. Jouberton (Klerksdorp) (Origin), Johannesburg South (Destination) BRCNWKDTA10(62017611008Z10047350)From Jouberton via Klerksdorp taxi rank to Johannesburg taxi rank and return.

Additional Authority 5) 1 x 13 (Seating)

Orkney Short & Long Distance Taxi Association 5) 1 x 13 (Seating) Gazette Number: POT10.12 (12 Oct 2012)

3) 13339 Zone 23, Kanana, Orkney, 2620 Greater Orkney

POT10.12 (12 Oct 2012)

Short & Long Distance Taxi Association

5) 1 x 14 (Seating)

Gazette Number:

7.1.) Proposed List of Routes

4) LNWN/A24079

6)

7.1.1.) Minibus taxi-type service

- 7.1.1.1. Kanana (Orkney) (Origin), Orkney (Via Point 1), Klerksdorp (Destination) -BRCNWTHUSAN003(62017961009S00045965)From Kanana township via Orkney taxi rank through R30 Church street to Klerksdorp taxi rank and return.
- 7.1.1.2. Kanana (Orkney) (Origin), Klerksdorp (Orkney) (Destination) BRCNWGOSLDTA07(62017962017A00164819)From Kanana township taxi rank through R30 Church street to Klerksdorp taxi rank back.
- 7.1.1.3. Vaal Reefs (Stilfontein) (Origin), Umtata NU (King Sabata Dalindyebo Rural) (Destination) -BRCNWGOSLDTA43(6204U33202US10164846)From Vaal Reefs taxi rank via Orkney taxi rank, Bothaville, Welkom, Theunissen, Bloemfonein, pass till you reach DeWetsdorp, Wepener, Sterkspruit, Barkley East, Elliot, Engcobo to Umtata taxi rank and return.
- 7.1.1.4. Orkney (Orkney) (Origin), Umtata NU (King Sabata Dalindyebo Rural) (Destination) -BRCNWGOSLDTA19(62017H3202US10164851)From Orkney taxi rank via Viljoenskroon, Kroonstad, Bethlehem, Harrismith,Estcourt, Pietermaritzburg,Ixopo,Umzimkhulu,Kokstad,Mount Frere to Umtata taxi rank and back
- 7.1.1.5. Orkney (Orkney) (Origin), East London (Buffalo City Rural) (Destination) -BRCNWGOSLDTA11(62017H3204D210164873)From Orkney taxi rank to East London taxi rank via Bloemfontein, Aliwal North, Queenstown, Cartcart Stutterheim to East Londen and return.
- 7.2.) Current List of Routes
- 7.2.1.) Minibus taxi-type service
- 7.2.1.1. Kanana (Orkney) (Origin), Klerksdorp (Orkney) (Destination) BRCNWGOSLDTA07(62017962017A00164819)From Kanana township taxi rank through R30 Church street to Klerksdorp taxi rank back.
- 7.2.1.2. Vaal Reefs (Stilfontein) (Origin), Umtata NU (King Sabata Dalindyebo Rural) (Destination) -BRCNWGOSLDTA43(6204U33202US10164846)From Vaal Reefs taxi rank via Orkney taxi rank, Bothaville, Welkom, Theunissen, Bloemfonein, pass till you reach DeWetsdorp, Wepener, Sterkspruit, Barkley East, Elliot,

Engcobo to Umtata taxi rank and return.

- 7.2.1.3. Kanana (Orkney) (Origin), Orkney (Via Point 1), Klerksdorp (Destination) -BRCNWTHUSAN003(62017961009S00045965)From Kanana township via Orkney taxi rank through R30 Church street to Klerksdorp taxi rank and return.
- 1) AONWN/A1001052) Antony Tembinkosi Golozani
- 6906106322086
- 4) LNWN/A11825 Additional Authority

6)

- 7.1.) Proposed List of Routes
- 7.1.1.) Minibus taxi-type service
- 7.1.1.1. Orkney (Orkney) (Origin), East London (Buffalo City Rural) (Destination) -BRCNWGOSLDTA11(62017H3204D210164873)From Orkney taxi rank to East London taxi rank via Bloemfontein, Aliwal North, Queenstown, Cartcart Stutterheim to East Londen and return.
- 7.1.1.2. Orkney (Origin), Vaal Reefs (Stilfontein) (Destination) BRCNWTHUSANO02(6100G76204U300045964)From Orkney taxi rank through Maxlowe road into Macauley road through R502 turn to Vaal Reefs and return.
- 7.2.) Current List of Routes
- 7.2.1.) Minibus taxi-type service
- 7.2.1.1. Orkney (Origin), Vaal Reefs (Stilfontein) (Destination) BRCNWTHUSAN002(6100G76204U300045964)From Orkney taxi rank through Maxlowe road into Macauley road through R502 turn to Vaal Reefs and return.

3) Z8860 Kanana, Kanana, Orkney, 2629 Greater Orkney

Short & Long Distance Taxi Association

Gazette Number: POT10.12 (12 Oct 2012)

3) 11443 Zone 28, Kakana, ORKNEY, 2620 Greater Orkney Short & Long Distance Taxi Association

POT10.12 (12 Oct 2012)

5) 1 x 14 (Seating)

5) 1 x 14 (Seating) Gazette Number:

1)	AONWN/A1001062)	Nkosiphendule Dalindyebo
		6001018067084

4) LNWN/A13833 Additional Authority

6)

- 7.1.) Proposed List of Routes
- 7.1.1.) Minibus taxi-type service
- 7.1.1.1. Orkney (Orkney) (Origin), East London (Buffalo City Rural) (Destination) -BRCNWGOSLDTA11(62017H3204D210164873)From Orkney taxi rank to East London taxi rank via Bloemfontein, Aliwal North, Queenstown, Cartcart Stutterheim to East Londen and return.
- 7.1.1.2. Kanana (Orkney) (Origin), Orkney (Destination) BRCNWORK01(6201796100G700046225) From Kanana taxi rank and all extentions through to Main road R30 and then turn right into R30 turn left into Flecker road turn left into Fitzgerald street through Marlow street into Orkney taxi rank and return.
- 7.2.) Current List of Routes
- 7.2.1.) Minibus taxi-type service
- 7.2.1.1. Kanana (Orkney) (Origin), Orkney (Destination) BRCNWORK01(6201796100G700046225) From Kanana taxi rank and all extentions through to Main road R30 and then turn right into R30 turn left into Flecker road turn left into Fitzgerald street through Marlow street into Orkney taxi rank and return.
- 1) AONWN/A1001072) Zamekhaya Hlazo 7504145648089
- 4) LNWN/A13986 Additional Authority
- 6)

7.1.) Proposed List of Routes

- 7.1.1.) Minibus taxi-type service
- 7.1.1.1. Orkney (Orkney) (Origin), Vaal Reefs (Stilfontein) (Destination) BRCNWORK03(62017H6204U300046234)From Orkney taxi rank turn left to Macaulay street join R502 Main road, turn right to Vaal Reefs
- 7.1.1.2. Orkney (Orkney) (Origin), East London (Buffalo City Rural) (Destination) -BRCNWGOSLDTA11(62017H3204D210164873)From Orkney taxi rank to East London taxi rank via Bloemfontein, Aliwal North, Queenstown, Cartcart Stutterheim to East Londen and return.
- 7.2.) Current List of Routes
- 7.2.1.) Minibus taxi-type service
- 7.2.1.1. Orkney (Orkney) (Origin), Vaal Reefs (Stilfontein) (Destination) BRCNWORK03(62017H6204U300046234) From Orkney taxi rank turn left to Macaulay street join R502 Main road, turn right to Vaal Reefs

1) AONWN/A1001082) Bongani Sydwell Mafuleni 660413	357130823) Z9623 Kanana, Kanana, Orkney, 2620 Greater Orkney		
	Short & Long Distance Taxi Association		
4) LNWN/A10438 Additional Authority	5) 1 x 13 (Seating)		
6)	Gazette Number: POT10.12 (12 Oct 2012)		
7.1.) Proposed List of Routes			

- 7.1.1.) Minibus taxi-type service
- 7.1.1.1. Orkney (Orkney) (Origin), East London (Buffalo City Rural) (Destination) -BRCNWGOSLDTA11(62017H3204D210164873)From Orkney taxi rank to East London taxi rank via Bloemfontein, Aliwal North, Queenstown, Cartcart Stutterheim to East Londen and return.
- 7.1.1.2. Kanana (Orkney) (Origin), Orkney (Destination) BRCNWORK01(6201796100G700046225) From Kanana taxi rank and all extentions through to Main road R30 and then turn right into R30 turn left into Flecker road turn left into Fitzgerald street through Marlow street into Orkney taxi rank and return.
- 7.1.1.3. Orkney (Orkney) (Origin), Umtata NU (King Sabata Dalindyebo Rural) (Destination) -

Harrismith, Estcourt, Pietermaritzburg, Ixopo, Umzimkhulu, Kokstad, Mount Frere to Umtata taxi rank and back

- 7.2.) Current List of Routes
- 7.2.1.) Minibus taxi-type service
- 7.2.1.1. Kanana (Orkney) (Origin), Orkney (Destination) BRCNWORK01(6201796100G700046225) From Kanana taxi rank and all extentions through to Main road R30 and then turn right into R30 turn left into Flecker road turn left into Fitzgerald street through Marlow street into Orkney taxi rank and return.
- 1) AONWN/A1001092) Bongani Yengwa 7005165580087
- 4) LNWN/A27054 Additional Authority 6)

3) z 9256 Kanana, Kanana, Orkney, 2619 Greater Orkney Short & Long Distance Taxi Association 5) 1 x 14 (Seating) Gazette Number: POT10.12 (12 Oct 2012)

3) 11665 Kanana, Kanana, Orkney, 2619 Greater Orkney

3) 11443 Zone 28, Kakana, ORKNEY, 2620 Greater Orkney Short & Long Distance Taxi Association

POT10.12 (12 Oct 2012)

POT10.12 (12 Oct 2012)

Short & Long Distance Taxi Association

5) 1 x 25 (Seating)

5) 1 x 13 (Seating)

Gazette Number:

- 7.1.) Proposed List of Routes
- 7.1.1.) Minibus taxi-type service
- 7.1.1.1. Orkney (Orkney) (Origin), East London (Buffalo City Rural) (Destination) -BRCNWGOSLDTA11(62017H3204D210164873)From Orkney taxi rank to East London taxi rank via Bloemfontein, Aliwal North, Queenstown, Cartcart Stutterheim to East Londen and return.
- 7.1.1.2. Orkney (Orkney) (Origin), Umtata NU (King Sabata Dalindvebo Rural) (Destination) -BRCNWGOSLDTA19(62017H3202US10164851)From Orkney taxi rank via Viljoenskroon, Kroonstad, Bethlehem, Harrismith, Estcourt, Pietermaritzburg, Ixopo, Umzimkhulu, Kokstad, Mount Frere to Umtata taxi rank and back
- 7.1.1.3. Kanana (Orkney) (Origin), Orkney (Destination) BRCNWTHUSANO01 (6201796100G700045962) From Kanana township to R30 Carlyle road, Milton road and Flecker Road through Fitzgerald road to Orkney taxi rank and return.
- 7.2.) Current List of Routes
- 7.2.1.) Minibus taxi-type service
- 7.2.1.1. Kanana (Orkney) (Origin), Orkney (Destination) BRCNWTHUSANO01(6201796100G700045962)From Kanana township to R30 Carlyle road, Milton road and Flecker Road through Fitzgerald road to Orkney taxi rank and return.
- 1) AONWN/A1001102) Bantu Magogela 6007015976086
- 4) not available New OL
- 6)
- 7.1.) Proposed List of Routes
- 7.1.1.) Minibus taxi-type service
- 7.1.1.1. Orkney (Orkney) (Origin), East London (Buffalo City Rural) (Destination) -BRCNWGOSLDTA11(62017H3204D210164873) From Orkney taxi rank to East London taxi rank via Bloemfontein, Aliwal North, Queenstown, Cartcart Stutterheim to East Londen and return.
- 7.1.1.2. Orkney (Orkney) (Origin), Umtata NU (King Sabata Dalindvebo Rural) (Destination) -BRCNWGOSLDTA19(62017H3202US10164851)From Orkney taxi rank via Viljoenskroon, Kroonstad, Bethlehem, Harrismith, Estcourt, Pietermaritzburg, Ixopo, Umzimkhulu, Kokstad, Mount Frere to Umtata taxi rank and back
- 1) AONWN/A1001122) Zamekhaya Hlazo 7504145648089 4) LNWN/A13665 Additional Authority Gazette Number: 6) 7.1.) Proposed List of Routes
- 7.1.1.) Minibus taxi-type service
- 7.1.1.1. Orkney (Orkney) (Origin), Umtata NU (King Sabata Dalindyebo Rural) (Destination) -BRCNWGOSLDTA19(62017H3202US10164851)From Orkney taxi rank via Viljoenskroon, Kroonstad, Bethlehem,

- 7.1.1.2. Orkney (Orkney) (Origin), East London (Buffalo City Rural) (Destination) -BRCNWGOSLDTA11(62017H3204D210164873) From Orkney taxi rank to East London taxi rank via Bloemfontein, Aliwal North, Queenstown, Cartcart Stutterheim to East Londen and return.
- 7.1.1.3. Kanana (Orkney) (Origin), Orkney (Destination) BRCNWORK01(6201796100G700046225) From Kanana taxi rank and all extentions through to Main road R30 and then turn right into R30 turn left into Flecker road turn left into Fitzgerald street through Marlow street into Orkney taxi rank and return.
- 7.2.) Current List of Routes
- 7.2.1.) Minibus taxi-type service
- 7.2.1.1. Kanana (Orkney) (Origin), Orkney (Destination) BRCNWORK01(6201796100G700046225) From Kanana taxi rank and all extentions through to Main road R30 and then turn right into R30 turn left into Flecker road turn left into Fitzgerald street through Marlow street into Orkney taxi rank and return.
- 1) AONWN/A1001132) Nonyani Siyu 5410106369081
- 4) LNWN/A32325 Additional Authority
- 6)
- 7.1.) Proposed List of Routes
- 7.1.1.) Minibus taxi-type service
- 7.1.1.1. Orkney (Orkney) (Origin), East London (Buffalo City Rural) (Destination) -BRCNWGOSLDTA11(62017H3204D210164873) From Orkney taxi rank to East London taxi rank via Bloemfontein, Aliwal North, Queenstown, Cartcart Stutterheim to East Londen and return.
- 7.1.1.2. Orkney (Orkney) (Origin), Umtata NU (King Sabata Dalindyebo Rural) (Destination) -BRCNWGOSLDTA19(62017H3202US10164851)From Orkney taxi rank via Vilioenskroon, Kroonstad, Bethlehem, Harrismith, Estcourt, Pietermaritzburg, Ixopo, Umzimkhulu, Kokstad, Mount Frere to Umtata taxi rank and back
- 7.1.1.3. Orkney (Orkney) (Origin), Vaal Reefs (Stilfontein) (Destination) BRCNWORK04(62017H6204U300046254)From Orkney taxi rank Marlow street turn to Milton avenue and then turn right into Flecker road through to Vaal Reefs taxi rank and return.
- 7.2.) Current List of Routes
- 7.2.1.) Minibus taxi-type service
- 7.2.1.1. Orkney (Orkney) (Origin), Vaal Reefs (Stilfontein) (Destination) BRCNWORK04(62017H6204U300046254) From Orkney taxi rank Marlow street turn to Milton avenue and then turn right into Flecker road through to Vaal Reefs taxi rank and return.
- 1) AONWN/A1001142) Nonyani Siyu 5410106369081
- 4) LNWN/A14428 Additional Authority 6)
- 7.1.) Proposed List of Routes
- 7.1.1.) Minibus taxi-type service
- 7.1.1.1. Kanana (Orkney) (Origin), Klerksdorp (Destination) BRCNWORK02(62017961009S00046229)From Kanana taxi rank and all extentions through to R30 Main road join Church street in Klerksdorp turn left at Plein street to Klerksdorp terminus and return.
- 7.1.1.2. Orkney (Orkney) (Origin), Umtata NU (King Sabata Dalindyebo Rural) (Destination) -BRCNWGOSLDTA19(62017H3202US10164851)From Orkney taxi rank via Viljoenskroon, Kroonstad, Bethlehem, Harrismith, Estcourt, Pietermaritzburg, Ixopo, Umzimkhulu, Kokstad, Mount Frere to Umtata taxi rank and back
- 7.1.1.3. Orkney (Orkney) (Origin), East London (Buffalo City Rural) (Destination) -BRCNWGOSLDTA11(62017H3204D210164873) From Orkney taxi rank to East London taxi rank via Bloemfontein, Aliwal North, Queenstown, Cartcart Stutterheim to East Londen and return.

3) Z 8860 Kanana, Kanana, Orkney, 2621 Greater Orkney

3) Z 8860 Kanana, Kanana, Orkney, 2621 Greater Orkney

POT10.12 (12 Oct 2012)

Short & Long Distance Taxi Association

5) 1 x 15 (Seating)

Gazette Number:

POT10.12 (12 Oct 2012)

Short & Long Distance Taxi Association

5) 1 x 13 (Seating)

Gazette Number:

- 7.2.) Current List of Routes
- 7.2.1.) Minibus taxi-type service
- 7.2.1.1. Kanana (Orkney) (Origin), Klerksdorp (Destination) BRCNWORK02(62017961009S00046229)From Kanana taxi rank and all extentions through to R30 Main road join Church street in Klerksdorp turn left at Plein street to Klerksdorp terminus and return.

3) P O Box 4758, Vaal Reefs, Orkney, 2619 Greater Orkney Short & Long Distance Taxi Association

3) Z 10439 Monokotswai street, Kanana, Orkney, 2620

Gazette Number: POT10.12 (12 Oct 2012)

Greater Orkney Short & Long Distance Taxi Association

Gazette Number: POT10.12 (12 Oct 2012)

- 1) AONWN/A1001152) Godfrey Qasa 6809075657088
- 4) not available New OL
- 6)
- 7.1.) Proposed List of Routes
- 7.1.1.) Minibus taxi-type service
- 7.1.1.1. Orkney (Orkney) (Origin), East London (Buffalo City Rural) (Destination) -BRCNWGOSLDTA11(62017H3204D210164873)From Orkney taxi rank to East London taxi rank via Bloemfontein, Aliwal North, Queenstown, Cartcart Stutterheim to East Londen and return.

5) 1 x 23 (Seating)

5) 1 x 14 (Seating)

- 7.1.1.2. Orkney (Orkney) (Origin), Umtata NU (King Sabata Dalindyebo Rural) (Destination) -BRCNWGOSLDTA19(62017H3202US10164851)From Orkney taxi rank via Viljoenskroon, Kroonstad, Bethlehem, Harrismith, Estcourt, Pietermaritzburg, Ixopo, Umzimkhulu, Kokstad, Mount Frere to Umtata taxi rank and back
- 1) AONWN/A1001162) Thiyekile Justice Mngangwa 5910105208081 4) LNWN/A18585 Additional Authority

6)

7.1.) Proposed List of Routes

7.1.1.) Minibus taxi-type service

7.1.1.1. Orkney (Orkney) (Origin), Umtata NU (King Sabata Dalindyebo Rural) (Destination) -BRCNWGOSLDTA19(62017H3202US10164851)From Orkney taxi rank via Viljoenskroon, Kroonstad, Bethlehem, Harrismith, Estcourt, Pietermaritzburg, Ixopo, Umzimkhulu, Kokstad, Mount Frere to Umtata taxi rank and back

- 7.1.1.2. Kanana (Orkney) (Origin), Orkney (Via Point 1), Klerksdorp (Destination) -BRCNWTHUSANO03(62017961009S00045965)From Kanana township via Orkney taxi rank through R30 Church street to Klerksdorp taxi rank and return.
- 7.1.1.3. Orkney (Orkney) (Origin), East London (Buffalo City Rural) (Destination) -BRCNWGOSLDTA11(62017H3204D210164873)From Orkney taxi rank to East London taxi rank via Bloemfontein, Aliwal North, Queenstown, Cartcart Stutterheim to East Londen and return.
- 7.2.) Current List of Routes
- 7.2.1.) Minibus taxi-type service
- 7.2.1.1. Kanana (Orkney) (Origin), Orkney (Via Point 1), Klerksdorp (Destination) -BRCNWTHUSANO03(62017961009S00045965) From Kanana township via Orkney taxi rank through R30 Church street to Klerksdorp taxi rank and return.
- 1) AONWN/A1001172) Bongani Yengwa 7005165580087 3) z 9256 Kanana, Kanana, Orkney, 2619 Greater Orkney Short & Long Distance Taxi Association 4) LNWN/A71278 5) 1 x 13 (Seating) Additional Authority Gazette Number: POT10.12 (12 Oct 2012) 6)
- 7.1.) Proposed List of Routes
- 7.1.1.) Minibus taxi-type service
- 7.1.1.1. Orkney (Orkney) (Origin), East London (Buffalo City Rural) (Destination) -BRCNWGOSLDTA11(62017H3204D210164873) From Orkney taxi rank to East London taxi rank via Bloemfontein, Aliwal North, Queenstown, Cartcart Stutterheim to East Londen and return.

BRCNWGOSLDTA19(62017H3202US10164851)From Orkney taxi rank via Viljoenskroon, Kroonstad, Bethlehem, Harrismith, Estcourt, Pietermaritzburg, Ixopo, Umzimkhulu, Kokstad, Mount Frere to Umtata taxi rank and back

- 7.1.1.3. Kanana (Orkney) (Origin), Orkney (Orkney) (Destination) BRCNWGOSLDTA08(62017962017H00164823)From Kanana township to R30 Carlyle road, Milton road and Flecker Road through Fitzgerald road to Orkney taxi rank and return.
- 7.2.) Current List of Routes
- 7.2.1.) Minibus taxi-type service
- 7.2.1.1. Kanana (Orkney) (Origin), Orkney (Orkney) (Destination) BRCNWGOSLDTA08(62017962017H00164823)From Kanana township to R30 Carlyle road, Milton road and Flecker Road through Fitzgerald road to Orkney taxi rank and return.
- 1) AONWN/A1001182) PUMZILE Hlokoza 6811075643084
- 4) LNWN/A13819 Additional Authority

3) 211037 KANANA, KANANA, ORKNEY, 2620 Greater Orkney Short & Long Distance Taxi Association
5) 1 x 16 (Seating)
Gazette Number: POT10.12 (12 Oct 2012)

3) 211037 KANANA, KANANA, ORKNEY, 2620 Greater Orkney Short & Long Distance Taxi Association

Gazette Number: POT10.12 (12 Oct 2012)

- 7.1.) Proposed List of Routes
- 7.1.1.) Minibus taxi-type service
- 7.1.1.1. Orkney (Orkney) (Origin), Umtata NU (King Sabata Dalindyebo Rural) (Destination) -BRCNWGOSLDTA19(62017H3202US10164851)From Orkney taxi rank via Viljoenskroon, Kroonstad, Bethlehem, Harrismith,Estcourt, Pietermaritzburg,Ixopo,Umzimkhulu,Kokstad,Mount Frere to Umtata taxi rank and back
- 7.1.1.2. Orkney (Orkney) (Origin), East London (Buffalo City Rural) (Destination) -BRCNWGOSLDTA11(62017H3204D210164873)From Orkney taxi rank to East London taxi rank via Bloemfontein, Aliwal North, Queenstown, Cartcart Stutterheim to East Londen and return.
- 7.1.1.3. Kanana (Orkney) (Origin), Orkney (Destination) BRCNWORK01(6201796100G700046225)From Kanana taxi rank and all extentions through to Main road R30 and then turn right into R30 turn left into Flecker road turn left into Fitzgerald street through Marlow street into Orkney taxi rank and return.
- 7.2.) Current List of Routes
- 7.2.1.) Minibus taxi-type service
- 7.2.1.1. Kanana (Orkney) (Origin), Orkney (Destination) BRCNWORK01(6201796100G700046225)From Kanana taxi rank and all extentions through to Main road R30 and then turn right into R30 turn left into Flecker road turn left into Fitzgerald street through Marlow street into Orkney taxi rank and return.
- 1) AONWN/A1001202) PUMZILE Hlokoza 6811075643084
- 4) LNWN/A14550 Additional Authority
- 6)

6)

7.1.) Proposed List of Routes

- 7.1.1.) Minibus taxi-type service
- 7.1.1.1. Orkney (Origin), Vierfontein (Destination) BRNWORK23(6100G77100AV10057533) from orkney taxi rank turn right to macaulay street ,join R502 main road, turn right to vaal reefs no 8,9 and 11 shaft (Vierfontein) taxi rank and return

5) 1 x 13 (Seating)

- 7.1.1.2. Orkney (Orkney) (Origin), East London (Buffalo City Rural) (Destination) -BRCNWGOSLDTA11(62017H3204D210164873)From Orkney taxi rank to East London taxi rank via Bloemfontein, Aliwal North, Queenstown, Cartcart Stutterheim to East Londen and return.
- 7.1.1.3. Vaal Reefs (Stilfontein) (Origin), Umtata NU (King Sabata Dalindyebo Rural) (Destination) -BRCNWGOSLDTA43(6204U33202US10164846)From Vaal Reefs taxi rank via Orkney taxi rank, Bothaville, Welkom, Theunissen, Bloemfonein, pass till you reach DeWetsdorp, Wepener, Sterkspruit, Barkley East, Elliot, Engcobo to Umtata taxi rank and return.

7.2.1.) Minibus taxi-type service

- 7.2.1.1. Orkney (Origin), Vierfontein (Destination) BRNWORK23(6100G77100AV10057533) from orkney taxi rank turn right to macaulay street ,join R502 main road, turn right to vaal reefs no 8,9 and 11 shaft (Vierfontein) taxi rank and return
- 1) AONWN/A1001222) PUMZILE Hlokoza 6811075643084
- 4) LNWN/A13826 Additional Authority6)

3) 211037 KANANA, KANANA, ORKNEY, 2620 Greater Orkney Short & Long Distance Taxi Association
5) 1 x 15 (Seating)
Gazette Number: POT10.12 (12 Oct 2012)

- 7.1.) Proposed List of Routes
- 7.1.1.) Minibus taxi-type service
- 7.1.1.1. Vaal Reefs (Stilfontein) (Origin), Umtata NU (King Sabata Dalindyebo Rural) (Destination) -BRCNWGOSLDTA46(6204U33202US10164863)From Vaal Reefs taxi rank via Orkney, Bloemfontein, Queenstown to Umtata taxi rank and return.
- 7.1.1.2. Orkney (Orkney) (Origin), Umtata NU (King Sabata Dalindyebo Rural) (Destination) -BRCNWGOSLDTA19(62017H3202US10164851)From Orkney taxi rank via Viljoenskroon, Kroonstad, Bethlehem, Harrismith,Estcourt, Pietermaritzburg,Ixopo,Umzimkhulu,Kokstad,Mount Frere to Umtata taxi rank and back
- 7.1.1.3. Kanana (Orkney) (Origin), Orkney (Destination) BRCNWORK01(6201796100G700046225)From Kanana taxi rank and all extentions through to Main road R30 and then turn right into R30 turn left into Flecker road turn left into Fitzgerald street through Marlow street into Orkney taxi rank and return.
- 7.2.) Current List of Routes
- 7.2.1.) Minibus taxi-type service
- 7.2.1.1. Kanana (Orkney) (Origin), Orkney (Destination) BRCNWORK01(6201796100G700046225)From Kanana taxi rank and all extentions through to Main road R30 and then turn right into R30 turn left into Flecker road turn left into Fitzgerald street through Marlow street into Orkney taxi rank and return.
- 1) AONWN/A1001242) PUMZILE Hlokoza 6811075643084
- 4) LNWN/A13662 Additional Authority

3) 211037 KANANA, KANANA, ORKNEY, 2620 Greater Orkney Short & Long Distance Taxi Association
5) 1 x 13 (Seating)
Gazette Number: POT10.12 (12 Oct 2012)

7.1.) Proposed List of Routes

6)

- 7.1.1.) Minibus taxi-type service
- 7.1.1.1. Kanana (Orkney) (Origin), Klerksdorp (Destination) BRCNWORK02(62017961009S00046229)From Kanana taxi rank and all extentions through to R30 Main road join Church street in Klerksdorp turn left at Plein street to Klerksdorp terminus and return.
- 7.1.1.2. Vaal Reefs (Stilfontein) (Origin), Umtata NU (King Sabata Dalindyebo Rural) (Destination) -BRCNWGOSLDTA43(6204U33202US10164846)From Vaal Reefs taxi rank via Orkney taxi rank, Bothaville, Welkom, Theunissen, Bloemfonein, pass till you reach DeWetsdorp, Wepener, Sterkspruit, Barkley East, Elliot, Engcobo to Umtata taxi rank and return.
- 7.1.1.3. Orkney (Orkney) (Origin), East London (Buffalo City Rural) (Destination) -BRCNWGOSLDTA11(62017H3204D210164873)From Orkney taxi rank to East London taxi rank via Bloemfontein, Aliwal North, Queenstown, Cartcart Stutterheim to East Londen and return.
- 7.2.) Current List of Routes
- 7.2.1.) Minibus taxi-type service
- 7.2.1.1. Kanana (Orkney) (Origin), Klerksdorp (Destination) BRCNWORK02(62017961009S00046229)From Kanana taxi rank and all extentions through to R30 Main road join Church street in Klerksdorp turn left at Plein street to Klerksdorp terminus and return.

4) LNWN/A13660 Additional Authority6)

Orkney Short & Long Distance Taxi Association 5) 1 x 15 (Seating) Gazette Number: POT10.12 (12 Oct 2012)

7.1.) Proposed List of Routes

7.1.1.) Minibus taxi-type service

- 7.1.1.1. Vaal Reefs (Stilfontein) (Origin), Umtata NU (King Sabata Dalindyebo Rural) (Destination) -BRCNWGOSLDTA46(6204U33202US10164863)From Vaal Reefs taxi rank via Orkney, Bloemfontein, Queenstown to Umtata taxi rank and return.
- 7.1.1.2. Orkney (Orkney) (Origin), East London (Buffalo City Rural) (Destination) -BRCNWGOSLDTA11(62017H3204D210164873)From Orkney taxi rank to East London taxi rank via Bloemfontein, Aliwal North, Queenstown, Cartcart Stutterheim to East Londen and return.
- 7.1.1.3. Orkney (Origin), Vierfontein (Destination) BRNWORK23(6100G77100AV10057533) from orkney taxi rank turn right to macaulay street ,join R502 main road, turn right to vaal reefs no 8,9 and 11 shaft (Vierfontein) taxi rank and return
- 7.2.) Current List of Routes
- 7.2.1.) Minibus taxi-type service
- 7.2.1.1. Orkney (Origin), Vierfontein (Destination) BRNWORK23(6100G77100AV10057533) from orkney taxi rank turn right to macaulay street ,join R502 main road, turn right to vaal reefs no 8,9 and 11 shaft (Vierfontein) taxi rank and return
- 1) AONWN/A1001282) K Sizani 7311035397086
- 4) LNWN/A32130 Additional Authority6)

3) 2408 Mokgethi road, Stilfontein, KHUMA, 2551 Greater Stilfontein Taxi Association
5) 1 x 11 (Seating)
Gazette Number: POT10.12 (12 Oct 2012)

- 7.1.) Proposed List of Routes
- 7.1.1.) Minibus taxi-type service
- 7.1.1.1. Khuma (Stilfontein) (Origin), Vaal Reefs (Stilfontein) (Via Point 1), Stilfontein (Destination) -BRCNWGSTA05(6204U56100K700049530)From Khuma via Harties mines no 2,5,6 & 7, Vaal Reefs mines no. 1,2,5 & 8 to Stilfontein taxi rank and return.
- 7.1.1.2. Khuma (Stilfontein) (Origin), Pietersburg (Destination) BRCNWGSTA07(6204U55100H410049714)From Khuma taxi rank into N1, through Potchefstroom, Fochville, Lens, Johannesburg to Makgatho taxi rank at Pietersburg and return.
- 7.1.1.3. Stilfontein (Origin), Potchefstroom (Destination) BRCNWGSTA21(6100K76100HJ10151793)From Khuma taxi rank to Potchefstroom taxi rank and back
- 7.1.1.4. Stilfontein (Stilfontein) (Origin), Klerksdorp (Destination) BRCNWGSTA01(6204U461009S00045488)From Khuma township and Stilfontein through Harties mines no 2,5,6 and 7, Vaal Reefs mines no 1,2,5 and 8, Buffels mines no 1 & 2, join N12 and Zandpan road in to Klerksdorp taxi rank and return.
- 7.1.1.5. Khuma (Stilfontein) (Origin), Butterworth (Destination) BRCNWGSTA04(6204U531002F10047969)From Khuma taxi rank to Butterworth taxi rank and return.
- 7.2.) Current List of Routes
- 7.2.1.) Minibus taxi-type service
- 7.2.1.1. Khuma (Stilfontein) (Origin), Vaal Reefs (Stilfontein) (Via Point 1), Stilfontein (Destination) -BRCNWGSTA05(6204U56100K700049530)From Khuma via Harties mines no 2,5,6 & 7, Vaal Reefs mines no. 1,2,5 & 8 to Stilfontein taxi rank and return.

1) AONWN/A1001	292) Thiyekile Justice Mngangwa	3) Z 10439 Monokots
	5910105208081	Greater Orkney Sho
not available	New OL	5) 1 x 15 (Seating)
6)		Gazette Number PC

3) Z 10439 Monokotswai street, Kanana, Orkney, 2620 Greater Orkney Short & Long Distance Taxi Association
5) 1 x 15 (Seating)
Gazette Number: POT10.12 (12 Oct 2012)

7.1.1.) Minibus taxi-type service

7.1.1.1. Orkney (Orkney) (Origin), East London (Buffalo City Rural) (Destination) -BRCNWGOSLDTA11(62017H3204D210164873)From Orkney taxi rank to East London taxi rank via Bloemfontein, Aliwal North, Queenstown, Cartcart Stutterheim to East Londen and return.

1) AONWN/A1001452) Mzikayise Enoch Mqakelana	3) 7695 EXT1, JOUBERTON, KLERKSDORP, 2574
5812275908088	Jouberton Taxi Operators
4) not available New OL	5) 1 x 22 (Seating)
6)	Gazette Number: POT10.12 (12 Oct 2012)

7.1.) Proposed List of Routes

7.1.1.) Minibus taxi-type service

7.1.1.1. Klerksdorp (Origin), Queenstown (Destination) - BRCNWJTO38(61009S3100HT10051646)From Klerksdorp taxi rank to Queenstown (QOFEMVABA) and back.

7.1.1.2. Klerksdorp (Origin), Umtata (Destination) - BRCNWJTO37(61009S3100LI10049203)From Klerksdorp Taxi Rank to Umtata Taxi Rank via Bothaville, Odendaalsrus, Theunissen, Brandfort, Bloemfontein, Reddersburg, Smithfield, Rouxville, Aliwal North, Lady Grey, Barkley East, Elliot, Ngcobo and return.

1)	AONWN/A1002482) ISHMAEL JIDOS DISEKO 6904015782086	3) 2961 MANGOPE STR., IKAGENG, POTCHEFSTROOM, 2531 Codesa/Aksie Taxi
			Association
4)	not available	New OL	5) 1 x 14 (Seating)
6)			Gazette Number: POT10.12 (12 Oct 2012)

7.1.) Proposed List of Routes

- 7.1.1.) Minibus taxi-type service
- 7.1.1.1. Potchefstroom (Origin), Ventersdorp (Destination) BRCNWCOTA14(6100HJ6100AM10048597)From Potchefstroom taxi rank to Ventersdorp taxi rank and return.
- 7.1.1.2. Potchefstroom (Origin), Rustenburg (Destination) BRCNWCOTA16(6100HJ6100IN10048776)From Potchefstroom taxi rank to Rustenburg taxi rank and return.
- 7.1.1.3. Potchefstroom (Origin), Vereeniging Rural (Destination) BRCNWCOTA11(6100HJ1100AP10048001)From Potchefstroom taxi rank to Vereeniging taxi rank and return
- 7.1.1.4. Potchefstroom (Origin), Warmbad (Via Point 1), Pretoria (Via Point 2), Johannesburg South (Via Point 3), Pietersburg (Destination) BRCNWCOTA13(6100HJ5100H410048076)From Potchefstroom taxi rank via Johannesburg, Pretoria, Bela-Bela to Pietersburg taxi rank and return.
- 7.1.1.5. Potchefstroom (Origin), Mafikeng (Mmabatho) (Destination) BRCNWCOTA04(6100HJ62053U10047197)From Ikageng Potchefstroom via Ventersdorp, Coligny, Lichtenburg to Mafikeng taxi rank and return.
- 7.1.1.6. Potchefstroom (Origin), Carletonville (Destination) BRCNWCOTA05(6100HJ11008Z10047251)From Potchefstroom taxi rank to Carletonville taxi rank and return.
- 7.1.1.7. Potchefstroom (Origin), Klerksdorp (Destination) BRCNWCOTA09(6100HJ61009S10047966)From Potchefstroom taxi rank to Klerksdorp taxi rank and return.
- 7.1.1.8. Potchefstroom (Origin), Schweizer Reneke (Destination) BRCNWCOTA10(6100HJ6100J010047968)From Potchefstroom taxi rank to Schweizer-Reneke taxi rank and return
- 7.1.1.9. Ikageng (Potchefstroom) (Origin), Potchefstroom (Destination) BRCNWCOTA01(6201446100HJ00046918)From Ikageng township to Potchefstroom taxi rank and all extentions and return.
- 7.1.1.1 Potchefstroom (Origin), Park Station Taxi Rank(Johannesburg) (Destination) -BRCNWCOTA03(6100HJ10010Z10046920)From Potchefstroom taxi rank to Johannesburg taxi rank at Parkstasie rank and return.

1) AONWN/A1002502) MOKWENAOTSILE PIET DITHEBE 3) 10898 EXT.7, IKAGENG, POTCHEFSTROOM, 2531

9

4)	not available	New OL
6)		

5) 1 x 14 (Seating) Gazette Number: POT10.12 (12 Oct 2012)

- 7.1.) Proposed List of Routes
- 7.1.1.) Minibus taxi-type service
- 7.1.1.1. Potchefstroom (Origin), Park Station Taxi Rank(Johannesburg) (Destination) -BRCNWCOTA03(6100HJ10010Z10046920)From Potchefstroom taxi rank to Johannesburg taxi rank at Parkstasie rank and return.
- 7.1.1.2. Ikageng (Potchefstroom) (Origin), Potchefstroom (Destination) BRCNWCOTA01(6201446100HJ00046918)From Ikageng township to Potchefstroom taxi rank and all extentions and return.
- 7.1.1.3. Potchefstroom (Origin), Mafikeng (Mmabatho) (Destination) BRCNWCOTA04(6100HJ62053U10047197)From Ikageng Potchefstroom via Ventersdorp, Coligny, Lichtenburg to Mafikeng taxi rank and return.
- 7.1.1.4. Potchefstroom (Origin), Schweizer Reneke (Destination) BRCNWCOTA10(6100HJ6100J010047968)From Potchefstroom taxi rank to Schweizer-Reneke taxi rank and return
- 7.1.1.5. Potchefstroom (Origin), Carletonville (Destination) BRCNWCOTA05(6100HJ11008Z10047251)From Potchefstroom taxi rank to Carletonville taxi rank and return.
- 7.1.1.6. Potchefstroom (Origin), Warmbad (Via Point 1), Pretoria (Via Point 2), Johannesburg South (Via Point 3), Pietersburg (Destination) BRCNWCOTA13(6100HJ5100H410048076)From Potchefstroom taxi rank via Johannesburg, Pretoria, Bela-Bela to Pietersburg taxi rank and return.
- 7.1.1.7. Potchefstroom (Origin), Klerksdorp (Destination) BRCNWCOTA09(6100HJ61009S10047966)From Potchefstroom taxi rank to Klerksdorp taxi rank and return.
- 7.1.1.8. Potchefstroom (Origin), Vereeniging Rural (Destination) BRCNWCOTA11(6100HJ1100AP10048001)From Potchefstroom taxi rank to Vereeniging taxi rank and return
- 7.1.1.9. Potchefstroom (Origin), Rustenburg (Destination) BRCNWCOTA16(6100HJ6100IN10048776)From Potchefstroom taxi rank to Rustenburg taxi rank and return.
- 7.1.1.1 Potchefstroom (Origin), Ventersdorp (Destination) BRCNWCOTA14(6100HJ6100AM10048597)From Potchefstroom taxi rank to Ventersdorp taxi rank and return.

1) AONWN/A1002512)	OUPA	HENDRICK MOGALE
	5801285981086	

4) not available New OL

6)

3) 836 MORALADI STR., IKAGENG, POTCHEFSTROOM, 2531 Codesa/Aksie Taxi Association
5) 1 x 14 (Seating)
Gazette Number: POT10.12 (12 Oct 2012)

- 7.1.) Proposed List of Routes
- 7.1.1.) Minibus taxi-type service
- 7.1.1.1. Potchefstroom (Origin), Ventersdorp (Destination) BRCNWCOTA14(6100HJ6100AM10048597)From Potchefstroom taxi rank to Ventersdorp taxi rank and return.
- 7.1.1.2. Potchefstroom (Origin), Rustenburg (Destination) BRCNWCOTA16(6100HJ6100IN10048776)From Potchefstroom taxi rank to Rustenburg taxi rank and return.
- 7.1.1.3. Potchefstroom (Origin), Vereeniging Rural (Destination) BRCNWCOTA11(6100HJ1100AP10048001)From Potchefstroom taxi rank to Vereeniging taxi rank and return
- 7.1.1.4. Potchefstroom (Origin), Warmbad (Via Point 1), Pretoria (Via Point 2), Johannesburg South (Via Point 3), Pietersburg (Destination) BRCNWCOTA13(6100HJ5100H410048076)From Potchefstroom taxi rank via Johannesburg, Pretoria, Bela-Bela to Pietersburg taxi rank and return.
- 7.1.1.5. Potchefstroom (Origin), Carletonville (Destination) BRCNWCOTA05(6100HJ11008Z10047251)From Potchefstroom taxi rank to Carletonville taxi rank and return.
- 7.1.1.6. Potchefstroom (Origin), Schweizer Reneke (Destination) BRCNWCOTA10(6100HJ6100J010047968)From Potchefstroom taxi rank to Schweizer-Reneke taxi rank and return
- 7.1.1.7. Potchefstroom (Origin), Klerksdorp (Destination) BRCNWCOTA09(6100HJ61009S10047966)From Potchefstroom taxi

- 7.1.1.8. Potchefstroom (Origin), Mafikeng (Mmabatho) (Destination) BRCNWCOTA04(6100HJ62053U10047197)From Ikageng Potchefstroom via Ventersdorp, Coligny, Lichtenburg to Mafikeng taxi rank and return.
- 7.1.1.9. Ikageng (Potchefstroom) (Origin), Potchefstroom (Destination) BRCNWCOTA01(6201446100HJ00046918)From Ikageng township to Potchefstroom taxi rank and all extentions and return.
- 7.1.1.1 Potchefstroom (Origin), Park Station Taxi Rank(Johannesburg) (Destination) -BRCNWCOTA03(6100HJ10010Z10046920)From Potchefstroom taxi rank to Johannesburg taxi rank at Parkstasie rank and return.

1) AON	WN/A1002532)	JOHN MOLALE SEPHIPHI 6711135476089	,	DNG STR., IKAGENG, DOM, 2531 Codesa/Aksie Taxi
			Association	
4) not a	available Ne	ew OL	5) 1 x 14 (Seating)	
6)			Gazette Number:	POT10.12 (12 Oct 2012)

7.1.) Proposed List of Routes

7.1.1.) Minibus taxi-type service

- 7.1.1.1. Ikageng (Potchefstroom) (Origin), Potchefstroom (Destination) BRCNWCOTA01(6201446100HJ00046918)From Ikageng township to Potchefstroom taxi rank and all extentions and return.
- 7.1.1.2. Potchefstroom (Origin), Park Station Taxi Rank(Johannesburg) (Destination) -BRCNWCOTA03(6100HJ10010Z10046920)From Potchefstroom taxi rank to Johannesburg taxi rank at Parkstasie rank and return.
- 7.1.1.3. Potchefstroom (Origin), Mafikeng (Mmabatho) (Destination) BRCNWCOTA04(6100HJ62053U10047197)From Ikageng Potchefstroom via Ventersdorp, Coligny, Lichtenburg to Mafikeng taxi rank and return.
- 7.1.1.4. Potchefstroom (Origin), Klerksdorp (Destination) BRCNWCOTA09(6100HJ61009S10047966)From Potchefstroom taxi rank to Klerksdorp taxi rank and return.
- 7.1.1.5. Potchefstroom (Origin), Schweizer Reneke (Destination) BRCNWCOTA10(6100HJ6100J010047968)From Potchefstroom taxi rank to Schweizer-Reneke taxi rank and return
- 7.1.1.6. Potchefstroom (Origin), Carletonville (Destination) BRCNWCOTA05(6100HJ11008Z10047251)From Potchefstroom taxi rank to Carletonville taxi rank and return.
- 7.1.1.7. Potchefstroom (Origin), Vereeniging Rural (Destination) BRCNWCOTA11(6100HJ1100AP10048001)From Potchefstroom taxi rank to Vereeniging taxi rank and return
- 7.1.1.8. Potchefstroom (Origin), Warmbad (Via Point 1), Pretoria (Via Point 2), Johannesburg South (Via Point 3), Pietersburg (Destination) BRCNWCOTA13(6100HJ5100H410048076)From Potchefstroom taxi rank via Johannesburg, Pretoria, Bela-Bela to Pietersburg taxi rank and return.
- 7.1.1.9. Potchefstroom (Origin), Rustenburg (Destination) BRCNWCOTA16(6100HJ6100IN10048776)From Potchefstroom taxi rank to Rustenburg taxi rank and return.
- 7.1.1.1 Potchefstroom (Origin), Ventersdorp (Destination) BRCNWCOTA14(6100HJ6100AM10048597)From Potchefstroom taxi rank to Ventersdorp taxi rank and return.

1) AONWN/A1002	722) MOSIMANEGAPE JEREMIAH	3
	MOUTAUNG 6002145562088	
not available	New OL	5

4) not available New OL 6) 3) 10898 EXT.7, IKAGENG, POTCHEFSTROOM, 2531 Codesa/Aksie Taxi Association
5) 1 x 13 (Seating)
Gazette Number: POT10.12 (12 Oct 2012)

7.1.) Proposed List of Routes

7.1.1.) Minibus taxi-type service

- 7.1.1.1. Potchefstroom (Origin), Rustenburg (Destination) BRCNWCOTA16(6100HJ6100IN10048776)From Potchefstroom taxi rank to Rustenburg taxi rank and return.
- 7.1.1.2. Potchefstroom (Origin), Ventersdorp (Destination) BRCNWCOTA14(6100HJ6100AM10048597)From Potchefstroom taxi rank to Ventersdorp taxi rank and return.

- 7.1.1.3. Potchefstroom (Origin), Warmbad (Via Point 1), Pretoria (Via Point 2), Johannesburg South (Via Point 3), Pietersburg (Destination) BRCNWCOTA13(6100HJ5100H410048076)From Potchefstroom taxi rank via Johannesburg, Pretoria, Bela-Bela to Pietersburg taxi rank and return.
- 7.1.1.4. Potchefstroom (Origin), Vereeniging Rural (Destination) BRCNWCOTA11(6100HJ1100AP10048001)From Potchefstroom taxi rank to Vereeniging taxi rank and return
- 7.1.1.5. Potchefstroom (Origin), Carletonville (Destination) BRCNW COTA05(6100HJ11008Z10047251)From Potchefstroom taxi rank to Carletonville taxi rank and return.
- 7.1.1.6. Potchefstroom (Origin), Klerksdorp (Destination) BRCNWCOTA09(6100HJ61009S10047966)From Potchefstroom taxi rank to Klerksdorp taxi rank and return.
- 7.1.1.7. Potchefstroom (Origin), Schweizer Reneke (Destination) BRCNWCOTA10(6100HJ6100J010047968)From Potchefstroom taxi rank to Schweizer-Reneke taxi rank and return
- 7.1.1.8. Potchefstroom (Origin), Mafikeng (Mmabatho) (Destination) BRCNWCOTA04(6100HJ62053U10047197)From Ikageng Potchefstroom via Ventersdorp, Coligny, Lichtenburg to Mafikeng taxi rank and return.
- 7.1.1.9. Potchefstroom (Origin), Park Station Taxi Rank(Johannesburg) (Destination) -BRCNW COTA03(6100HJ10010Z10046920)From Potchefstroom taxi rank to Johannesburg taxi rank at Parkstasie rank and return.
- 7.1.1.1 Ikageng (Potchefstroom) (Origin), Potchefstroom (Destination) BRCNWCOTA01(6201446100HJ00046918)From Ikageng township to Potchefstroom taxi rank and all extentions and return.
- 1) AONWN/A1007312) Nala Ronald Ngwenya 77122854980883) 24 Langennove, Orkney, Orkney, 2619 Greater Orkney
- 4) LNWN/A10448 Additional Authority 6)
- Short & Long Distance Taxi Association
 5) 1 x 15 (Seating)
 Gazette Number: POT10.12 (12 Oct 2012)

7.1.) Proposed List of Routes

- 7.1.1.) Minibus taxi-type service
- 7.1.1.1. Kanana (Orkney) (Origin), Orkney (Destination) BRCNWORK01(6201796100G700046225)From Kanana taxi rank and all extentions through to Main road R30 and then turn right into R30 turn left into Flecker road turn left into Fitzgerald street through Marlow street into Orkney taxi rank and return.
- 7.1.1.2. Orkney (Orkney) (Origin), Ficksburg (Ficksburg) (Destination) BRCNWGOSLDTA23(62017H7204V510165032)From Orkney taxi rank to Viljoenskroon, Kroonstad,Steynsrus, Senekal, Rosendal Ficksburg and back
- 7.2.) Current List of Routes
- 7.2.1.) Minibus taxi-type service
- 7.2.1.1. Kanana (Orkney) (Origin), Orkney (Destination) BRCNWORK01(6201796100G700046225)From Kanana taxi rank and all extentions through to Main road R30 and then turn right into R30 turn left into Flecker road turn left into Fitzgerald street through Marlow street into Orkney taxi rank and return.
- 1) AONWN/A1009962) Thembisa Geya 6001012683084

4) not available New OL6)

3) 6816 Ext 12, Jouberton, Klerksdorp, 2574 Jouberton and Noordkom Amalgamated Taxi Association
5) 1 x 14 (Seating)
Gazette Number: POT10.12 (12 Oct 2012)

- 7.1.) Proposed List of Routes
- 7.1.1.) Minibus taxi-type service
- 7.1.1.1. Klerksdorp (Orkney) (Origin), Johannesburg South (Destination) BRCNWJANATA02(62017A11008Z10046425)From Jouberton, Klerksdorp into Mercury road R29 main reef road, turn right into Park street into Voortrekker weg left into Commissioner right into Golfstreet left into Prinsloo street right to R29 pass Potchefstroom through Potgieter street and join R29 till you reach N1, N3, M1 North righ into M2 east left into Selby into Village street left into West Street park at Old Abbatoir and return.

4) not available New OL 6)	and Noordkom Amalgamated Taxi Association 5) 1 x 14 (Seating) Gazette Number: POT10.12 (12 Oct 2012)				
7.1.) Proposed List of Routes 7.1.1.) Minibus taxi-type service					
	NJANATA03(61009S1100HV10046426)From Jazz bar taxi rank, Carletonville and return.				
1) AONWN/A98173 2) KEORAPETSE STANLEY MOKAILA 6005245744084	3) Y102 EXT 4, JOUBERTON, KLERKSDORP, 2574				
4) not available New OL 6)	Klerksdorp and District Taxi Association 5) 1 x 14 (Seating) Gazette Number: POT10.12 (12 Oct 2012)				
7.1.) Proposed List of Routes 7.1.1.) Minibus taxi-type service					
7.1.1.1. Jouberton (Klerksdorp) (Origin), Klerksdorp (Destination) - BRCNWKDTA01(62017661009S00046436)From Jouberton township and all its extentions to Industrial sites, Klerksdorp Suburbs, Klerksdorp terminus taxi rank and return.					
7.1.1.2. Klerksdorp (Origin), Pietersburg (Destination) - BRCNWKDTA17(61009S5100H410053629)From Klerksdorp taxi rank to Pietersburg taxi rank and back .					
7.1.1.3. Klerksdorp Taxi Rank(Klerksdorp) (Origin), Mafikeng Taxi Rank (Destination) - BRCNWKDTA18(6000XZ6000YX10120718)From Klerksdorp taxi rank to Mafikeng taxi rank and back.					
1) AONWN/A98787 2) Joseph July Dladla 8307265322082	3) 9286 Kgotalang, Ikageng, Potchefstroom, 2539				
 4) LNWN/A15512 Additional Authority 6) 	Codesa/Aksie Taxi Association 5) 1 x 14 (Seating) Gazette Number: POT10.12 (12 Oct 2012)				
 7.1.) Proposed List of Routes 7.1.1.) Minibus taxi-type service 7.1.1.1. Ikageng (Potchefstroom) (Origin), Potchefstroom (Destination) - BRCNWCOTA01(6201446100HJ00046918)From 					
Ikageng township to Potchefstroom taxi rank and all ex	tentions and return.				
7.1.1.2. Potchefstroom (Origin), Carletonville (Destination) - BRCNWCOTA05(6100HJ11008Z10047251)From Potchefstroom taxi rank to Carletonville taxi rank and return.					
7.2.) Current List of Routes7.2.1.) Minibus taxi-type service					
7.2.1.1. Potchefstroom (Origin), Carletonville (Destination) - BRCNWCOTA05(6100HJ11008Z10047251)From Potchefstroom taxi rank to Carletonville taxi rank and return.					
1) AONWN/A98788 2) Frans Tshetlha Moreki 7008305443083	33) 9553 Gaabalwe Street, Ikageng, Potchefstroom, 2531				
 4) LNWN/A20262 Additional Authority 6) 	Interstate 5) 1 x 14 (Seating) Gazette Number: POT10.12 (12 Oct 2012)				
7.1.) Proposed List of Routes7.1.1.) Minibus taxi-type service					
7.1.1.1. Potchefstroom (Origin), Taung (Greater Taung Rural) (Destination) - BRCNWINTERSTATE17(6100HJ6201RE10047889)From Potchefstroom taxi rank via Wolmaransstad, Schweizer-Reneke to Taung taxi rank and return.					
7.1.1.2. Potchefstroom (Origin), Johannesburg South (Destination) - BRCNWINTERSTATE26(6100HJ11008Z10047898)From Potchefstroom taxi rank to Johannesburg taxi rank and return.					
	13				

Ikageng and all extentions to:- Industrial site, Miederpark, Paryslane, Von Wieligstreet, Witrand, Bailie Park, N12, Military Camp, Boskop(Naschem) to Potchefstroom terminus and return.

- 7.2.) Current List of Routes
- 7.2.1.) Minibus taxi-type service
- 7.2.1.1. Ikageng (Potchefstroom) (Origin), Potchefstroom (Destination) BRCNWINTERSTATE04(6201446100HJ00047042)From Ikageng and all extentions to:- Industrial site, Miederpark, Paryslane, Von Wieligstreet, Witrand, Bailie Park, N12, Military Camp, Boskop(Naschem) to Potchefstroom terminus and return.

4) LNWN/A16270 Additional Authority 6)

Codesa/Aksie Taxi Association 5) 1 x 14 (Seating) Gazette Number: NW/DRKK/02/01 (15 Feb 2013)

- 7.1.) Proposed List of Routes
- 7.1.1.) Minibus taxi-type service
- 7.1.1.1. Ikageng (Potchefstroom) (Origin), Potchefstroom (Destination) BRCNWCOTA01(6201446100HJ00046918)From Ikageng township to Potchefstroom taxi rank and all extentions and return.
- 7.1.1.2. Potchefstroom (Potchefstroom) (Origin), Viljoenskroon (Viljoenskroon) (Destination) -BRCNWCOTA07(6201457204TZ10047762)From Potchefstroom to Viljoenskoon
- 7.1.1.3. Potchefstroom (Origin), Klerksdorp (Destination) BRCNWCOTA09(6100HJ61009S10047966)From Potchefstroom taxi rank to Klerksdorp taxi rank and return.
- 7.1.1.4. Potchefstroom (Origin), Schweizer Reneke (Destination) BRCNWCOTA10(6100HJ6100J010047968)From Potchefstroom taxi rank to Schweizer-Reneke taxi rank and return
- 7.1.1.5. Potchefstroom (Origin), Park Station Taxi Rank(Johannesburg) (Destination) -BRCNWCOTA03(6100HJ10010Z10046920)From Potchefstroom taxi rank to Johannesburg taxi rank at Parkstasie rank and return.
- 7.1.1.6. Potchefstroom (Origin), Mafikeng (Mmabatho) (Destination) BRCNWCOTA04(6100HJ62053U10047197)From Ikageng Potchefstroom via Ventersdorp, Coligny, Lichtenburg to Mafikeng taxi rank and return.
- 7.1.1.7. Potchefstroom (Origin), Warmbad (Via Point 1), Pretoria (Via Point 2), Johannesburg South (Via Point 3), Pietersburg (Destination) BRCNWCOTA13(6100HJ5100H410048076)From Potchefstroom taxi rank via Johannesburg, Pretoria, Bela-Bela to Pietersburg taxi rank and return.
- 7.1.1.8. Potchefstroom (Origin), Parys (Destination) BRCNWCOTA15(6100HJ7100GJ10048775)From Potchefstroom taxi rank to Parys taxi rank and return.
- 7.1.1.9. Potchefstroom (Origin), Rustenburg (Destination) BRCNWCOTA16(6100HJ6100IN10048776)From Potchefstroom taxi rank to Rustenburg taxi rank and return.
- 7.2.) Current List of Routes
- 7.2.1.) Minibus taxi-type service
- 7.2.1.1. Potchefstroom (Origin), Parys (Destination) BRCNWCOTA15(6100HJ7100GJ10048775)From Potchefstroom taxi rank to Parys taxi rank and return.

Stilfontein Taxi Association

NW/DRKK/02/01 (15 Feb 2013)

5) 1 x 15 (Seating)

Gazette Number:

1) AONWN/A1070142) NCEBA ISAAC NGXIZA 78092856960813) NGX12A, KHUMA, STILFONTEIN, 2551 Greater

4) LNWN/A18742 Additional Authority

6)

7.1.) Proposed List of Routes

- 7.1.1.) Minibus taxi-type service
- 7.1.1.1. Stilfontein (Origin), Rustenburg (Destination) BRCNWGSTA10(6100K76100IN10049717)From Stilfontein taxi rank to Rustenburg taxi rank and return.
- 7.1.1.2. Stilfontein (Stilfontein) (Origin), Klerksdorp (Destination) BRCNWGSTA01(6204U461009S00045488)From Khuma township and Stilfontein through Harties mines no 2,5,6 and 7, Vaal Reefs mines no 1,2,5 and 8, Buffels mines no 1 & 2, join N12 and Zandpan road in to Klerksdorp taxi rank and return.
- 7.1.1.3. Khuma (Stilfontein) (Origin), Butterworth (Destination) BRCNWGSTA04(6204U531002F10047969)From Khuma taxi rank to Butterworth taxi rank and return.
- 7.2.) Current List of Routes
- 7.2.1.) Minibus taxi-type service

township and Stilfontein through Harties mines no 2,5,6 and 7, Vaal Reefs mines no 1,2,5 and 8, Buffels mines no 1 & 2, join N12 and Zandpan road in to Klerksdorp taxi rank and return.

- 1) AONWN/A1073202) Songezile Mjuleni 7811255620083
- 4) LNWN/A15639 Additional Authority

6)

7.1.) Proposed List of Routes 7.1.1.) Minibus taxi-type service

- 7.1.1.1. Stilfontein (Stilfontein) (Origin), Klerksdorp (Destination) BRCNWGSTA01(6204U461009S00045488)From Khuma township and Stilfontein through Harties mines no 2,5,6 and 7, Vaal Reefs mines no 1,2,5 and 8, Buffels mines no 1 & 2, join N12 and Zandpan road in to Klerksdorp taxi rank and return.
- 7.1.1.2. Khuma (Stilfontein) (Origin), Pietersburg (Destination) BRCNWGSTA07(6204U55100H410049714)From Khuma taxi rank into N1, through Potchefstroom, Fochville, Lens, Johannesburg to Makgatho taxi rank at Pietersburg and return.
- 7.1.1.3. Stilfontein (Origin), Rustenburg (Destination) BRCNWGSTA10(6100K76100IN10049717) From Stilfontein taxi rank to Rustenburg taxi rank and return.
- 7.1.1.4. Khuma (Stilfontein) (Origin), Butterworth (Destination) BRCNWGSTA04(6204U531002F10047969)From Khuma taxi rank to Butterworth taxi rank and return.
- 7.2.) Current List of Routes
- 7.2.1.) Minibus taxi-type service
- 7.2.1.1. Stilfontein (Stilfontein) (Origin), Klerksdorp (Destination) BRCNWGSTA01(6204U461009S00045488)From Khuma township and Stilfontein through Harties mines no 2,5,6 and 7, Vaal Reefs mines no 1,2,5 and 8, Buffels mines no 1 & 2, join N12 and Zandpan road in to Klerksdorp taxi rank and return.
- 1) AONWN/A1073912) Zolile Patrick Facu 6006066747081
- 4) LNWN/A14887 Additional Authority 6)

3) 5058 Ext 6, Khuma, Stilfontein, 2550 Khuma & Stilfontein United Taxi Ass 5) 1 x 13 (Seating) Gazette Number: NW/DRKK/02/01 (15 Feb 2013)

- 7.1.) Proposed List of Routes
- 7.1.1.) Minibus taxi-type service
- 7.1.1.1. Khuma (Stilfontein) (Origin), Stilfontein (Stilfontein) (Destination) BRCNWKUSUTA03(6204U56204U400045258) From Khuma taxi rank all extentions Hartebeesfontein street, Zandpan into Umgeni street Spar shopping complex into Stilfontein taxi rank and return.
- 7.1.1.2. Vaal Reefs (Stilfontein) (Origin), Orkney (Destination) BRCNWKUSUTA04(6204U36100G700046494)From Vaal Reefs shafts 8 & 9 through shafts 2,1,3 into R28 to Orkney pass Westvaal Hospital through Vaal Reefs shafts 6 & 7 to Orkney taxi rank and return.
- 7.1.1.3. Khuma (Stilfontein) (Origin), Johannesburg South (Destination) BRCNWKUSUTA09(6204U511008Z10047250)From Khuma taxi rank all extentions left into Harties no 2 - 7 join Zandpan road to Klerksdorp into Voortrekker and Noord street N12 and return. From Khuma taxi rank to Johannesburg (west street) taxi rank via Potchefstroom R29 and return. **MULTI ROUTE**
- 7.1.1.4. Vaal Reefs (Stilfontein) (Origin), Bisho (Destination) BRCNWKUSUTA18(6204U33100NQ10052313) From Vaal Reefs taxi rank to Bisho taxi rank via Bloemfontein and return.
- 7.2.) Current List of Routes
- 7.2.1.) Minibus taxi-type service

3) 5184 Ext 6, Khuma, Stilfontein, 2550 Greater Stilfontein Taxi Association 5) 1 x 21 (Seating) Gazette Number: NW/DRKK/02/01 (15 Feb 2013)

Reefs via Orkney taxi rank to Wepener taxi rank via Bothaville, Odendaalsrus, Theunissen, Brandfort, Bloemfontein, Dewetsdorp to Wepener and return.

- 7.2.1.2. Vaal Reefs (Stilfontein) (Origin), Fouriesburg (Destination) BRCNWKUSUTA16(6204U37100NJ10052310)From Vaal Reefs via Orkney taxi rank to Fouriesburg taxi rank via Viljoenskroon, Kroonstad, Steynsrus, Bethlehem to Fouriesburg and return.
- 7.2.1.3. Khuma (Stilfontein) (Origin), Johannesburg South (Destination) BRCNWKUSUTA09(6204U511008Z10047250)From Khuma taxi rank all extentions left into Harties no 2 - 7 join Zandpan road to Klerksdorp into Voortrekker and Noord street N12 and return.
 From Khuma taxi rank to Johannesburg (west street) taxi rank via Potchefstroom R29 and return.
 MULTI ROUTE
- 7.2.1.4. Vaal Reefs (Stilfontein) (Origin), Khuma (Stilfontein) (Destination) BRCNWKUSUTA07(6204U36204U500046500)From Vaal Reefs no. 8 through shaft 2 turn right into R28 to Buffels turn left into Buffelsdoorn road and righ to Khuma township into Khuma taxi rank and return.
- 7.2.1.5. Khuma (Stilfontein) (Origin), Stilfontein (Stilfontein) (Destination) BRCNWKUSUTA03(6204U56204U400045258)From Khuma taxi rank all extentions Hartebeesfontein street, Zandpan into Umgeni street Spar shopping complex into Stilfontein taxi rank and return.

1) AONWN/A107392	22) Mpenyane Simon Radebe 790416579	20823) 15077 EXT 11, IKAGENG, POTCHEFSTROOM, 2531
		Codesa/Aksie Taxi Association
not available	New OL	5) 1 x 16 (Seating)
6)		Gazette Number: NW/DRKK/02/01 (15 Feb 2013)

- 7.1.) Proposed List of Routes
- 7.1.1.) Minibus taxi-type service
- 7.1.1.1. Potchefstroom (Origin), Carletonville (Destination) BRCNWCOTA05(6100HJ11008Z10047251)From Potchefstroom taxi rank to Carletonville taxi rank and return.
- 7.1.1.2. Ikageng (Potchefstroom) (Origin), Potchefstroom (Destination) BRCNWCOTA01(6201446100HJ00046918)From Ikageng township to Potchefstroom taxi rank and all extentions and return.
- 7.1.1.3. Potchefstroom (Origin), Park Station Taxi Rank(Johannesburg) (Destination) -BRCNWCOTA03(6100HJ10010Z10046920)From Potchefstroom taxi rank to Johannesburg taxi rank at Parkstasie rank and return.
- 7.1.1.4. Potchefstroom (Potchefstroom) (Origin), Viljoenskroon (Viljoenskroon) (Destination) -BRCNWCOTA07(6201457204TZ10047762)From Potchefstroom to Viljoenskoon
- 7.1.1.5. Potchefstroom (Origin), Schweizer Reneke (Destination) BRCNWCOTA10(6100HJ6100J010047968)From Potchefstroom taxi rank to Schweizer-Reneke taxi rank and return
- 1) AONWN/A1073992) Mpenyane Simon Radebe 79041657920823) 15077 EXT 11, IKAGENG, POTCHEFSTROOM, 2531 Codesa/Aksie Taxi Association
- 4) not available New OL6)

5) 1 x 16 (Seating) Gazette Number: NW/DRKK/02/01 (15 Feb 2013)

- 7.1.) Proposed List of Routes
- 7.1.1.) Minibus taxi-type service
- 7.1.1.1. Potchefstroom (Origin), Schweizer Reneke (Destination) BRCNWCOTA10(6100HJ6100J010047968)From Potchefstroom taxi rank to Schweizer-Reneke taxi rank and return
- 7.1.1.2. Potchefstroom (Origin), Park Station Taxi Rank(Johannesburg) (Destination) -BRCNWCOTA03(6100HJ10010Z10046920)From Potchefstroom taxi rank to Johannesburg taxi rank at Parkstasie rank and return.
- 7.1.1.3. Ikageng (Potchefstroom) (Origin), Potchefstroom (Destination) BRCNWCOTA01(6201446100HJ00046918)From Ikageng township to Potchefstroom taxi rank and all extentions and return.
- 7.1.1.4. Potchefstroom (Origin), Carletonville (Destination) BRCNWCOTA05(6100HJ11008Z10047251)From Potchefstroom taxi rank to Carletonville taxi rank and return.

- 7.1.1.5. Potchefstroom (Potchefstroom) (Origin), Viljoenskroon (Viljoenskroon) (Destination) -BRCNWCOTA07(6201457204TZ10047762)From Potchefstroom to Viljoenskoon
- 1) AONWN/A1077232)
 Kholekile Brian Toyo 5503105733081
 3) 4 Sylvesterlaan, Orkney, Orkney, 2620 Greater Orkney Short & Long Distance Taxi Association

 4) LNWN/A13604
 Additional Authority
 5) 1 x 15 (Seating)

 6)
 Gazette Number:
 NW/DRKK/02/01 (15 Feb 2013)

 7.1.)
 Proposed List of Routes
 Short & Long Distance Taxi Association

7.1.1.) Minibus taxi-type service

- 7.1.1.1. Vaal Reefs (Stilfontein) (Origin), Orkney (Orkney) (Destination) BRCNWUTA02(6204U362017H00045731)From Vaal Reefs Gold Mine Umuzimuhle taxi rank to Orkney taxi rank and return.
- 7.1.1.2. Orkney (Orkney) (Origin), East London (Buffalo City Rural) (Destination) -BRCNWGOSLDTA11(62017H3204D210164873)From Orkney taxi rank to East London taxi rank via Bloemfontein, Aliwal North, Queenstown, Cartcart Stutterheim to East Londen and return.
- 7.2.) Current List of Routes
- 7.2.1.) Minibus taxi-type service
- 7.2.1.1. Vaal Reefs (Stilfontein) (Origin), Orkney (Orkney) (Destination) BRCNWUTA02(6204U362017H00045731)From Vaal Reefs Gold Mine Umuzimuhle taxi rank to Orkney taxi rank and return.

WORKS	2002/057378/23
-------	----------------

New OL

4) not available
 6)

Taxi Operators 5) 1 x 21 (Seating) Gazette Number: NW/DRKK/01/02/2013 (01 Feb 2013)

7.1.) Proposed List of Routes

7.1.1.) Minibus taxi-type service

- 7.1.1.1. Klerksdorp (Origin), WEST (Johannesburg CBD) (Destination) BRCNWJTO06(61009S1360QX10046405)From Jouberton taxi rank Klerksdorp into Mercury road turn right into R29 towards Klerksdorp along Main Reef Road. Pass Klerksdorp town towards Potchefstroom along Potchefstroom-Klerksdorp town main road R29 through Potgieterstreet at Potchefstroom and to Potchefstroom-Johannesburg main road along R29 till we reach road sign (38) going to Soweto then, left into the old Potchefstroom road to Baragwanath hospital stop and unload and no loading of passengers whose destination is Johannesburg town. Drive up to uncle charles into M1 north dual road to Johannesburg town into M2 west left into Selby then left into West street Johannesburg along West street to old abattoir off-load and park and return from Old abattoir into West street along West street left into Ussher street right into Trump street turn right into West street left into M1 South, then along R29 to Potchefstroom remainder a duplicate of the forward journey.
- 7.1.1.2. Klerksdorp (Origin), Pretoria (Destination) BRCNWJTO10(61009S1100HM10046414)From Klerksdorp taxi rank to Pretoria Taxi rank via route R29 through Potchefstroom continue on R29 to route N1, then via N1 (bypassing Johannesburg to the Western bypass) to routes R28 into Pretoria, and return via the same route.
- 7.1.1.3. Klerksdorp (Origin), Stilfontein (Stilfontein) (Destination) BRCNWJTO17(61009S6204U400047160)From Klerksdorp taxi rank to Stilfontein taxi rank and return.

VRYBURG

Address to which representations must be submitted: The Secretary Local Operating License Office

P. O Box 13 Vryburg 8600 and the respective applicant.

Adres waarheen vertoe gerig moet word: Die Sekretaris, Plaaslike Padvervoerraad,

P.O Box 13 Vryburg 8600 en die betrokke applicant.

Full particulars in respect of each application are open to inspection at the Operating Licensing Office in Vryburg.

Volle besonderhede ten opsigte van elke aansoek le ter insae by die Plaaslike Padvervoerrand se kantore in Vryburg.

1) AONWN/A94114	2) Serame Ace Macekama 661010570508		chweizer Reneke, SCHWEIZER Schweizer-reneke United Taxi
4) not available 6)	New OL	5) 1 x 15 (Seating)	VRY159 (17 Aug 2012)
7.1.) Proposed List 7.1.1.) Minibus taxi-I			
BRCNWSU	Schweizer Reneke) (Origin), Schweizer Ren TA01(6201C66100J000045197)From Ipeleg al, New town, Schweizer-Reneke Taxi Rank	geng Taxi rank turn ri	ght R504, turn right to Ground Nuts factory
BRCNWSU	Reneke (Schweizer Reneke) (Origin), Johan TA07(6201C912060P10047004)From Schw rg Taxi Rank and back.		
1) AONWN/A94816	2) Nanabi Andries Mseswa 72010158920	833) P.O.Box 337, CH Lekwatemane Ta	
4) not available 6)	New OL	5) 1 x 16 (Seating)	VRY159 (17 Aug 2012)
7.1.) Proposed List (7.1.1.) Minibus taxi-t			
	Christiana) (Origin), Bloemfontein (Destinati a Bloemfontein oor Hertzogville en dealesv		
	7.1.1.2. Christiana (Origin), Christiana NU (Christiana/Bloemhof Rural) (Destination) - BRCNWLETETA04(6100326201BA00046975)From Christiana to Utlwanang and back.		
BRCNWLET Bleomhof, W Potchefstroo	g (Christiana/Bloemhof Rural) (Origin), Bloe TETA06(620AHI61001H00052699)1. From Volmaranstad, Klerksdorp Taxi Rank and ba om to Johannesburg Taxi Rank and back. Ih the same route	Boitumelong to Bloe lick. 3. From Bloem	
1) AONWN/A66859	2) Othusitse Archibold Bareki		et, Huhudi, VRYBURG, 8600 Naledi
4) LNWN/A24290 6)	7602095613085 Additional Authority	Municipality Ta 5) 1 x 15 (Seating) Gazette Number:	
7.1.) Proposed List (7.1.1.) Minibus taxi-t			
	 7.1.1.1. Vryburg Town Rank(Vryburg) (Origin), Pretoria (Destination) - BRCNVTA019(6000Z51100HM10154880)From Vryburg taxi rank to Pretoria and back 		
	vn Rank(Vryburg) (Origin), Tlakgameng (Ka A018(6000Z562015U10155025)From Vrybu		
	gin), Rustenburg (Destination) - BRCNWVF t turn left to Market street, Delaryville, Sann		06100IN10041829)From Vryburg Taxi Rank, htenburg, Koster to Rustenburg Taxi Rank

7.2.) Current List of Routes7.2.1.) Minibus taxi-type service

7.2.1.1. Vryburg (Origin), Rustenburg (Destination) - BRCNWVRYBRGTA01(6100M06100IN10041829)From Vryburg Taxi Rank, Moffat street turn left to Market street, Delaryville, Sannieshof,- Beesvlei- Lichtenburg, Koster to Rustenburg Taxi Rank and back

AONWN/A35990	2) Esau Edeson Maogwe 5012255499089	 P/Box 2641, Vryburg, Vryburg, 8600 Naledi Municipality Taxi Association 		
 4) not available 6) 	New OL	5) 1 x 15 (Seating) Gazette Number: GNWMHK9658 (28 Jan 2013)		
7.1.) Proposed List 7.1.1.) Minibus taxi				
	wn Rank(Vryburg) (Origin), Pretoria (Destina Pretoria and back	tion) - BRCNVTA019(6000Z51100HM10154880)From Vryburg		
AONWN/A37744	2) Tefo George Mokwena 5606266114080)3) House 6448 Sakhile, Pampierstad, Pampierstad, 8566 Redirile Taxi Association		
4) not available 6)	New OL	5) 1 x 13 (Seating) Gazette Number: NWPG900 (01 Jun 2011)		
7.1.) Proposed List 7.1.1.) Minibus taxi				
 7.1.1.1. Pampierstad (Greater Taung Rural) (Origin), Pampierstad (Greater Taung Rural) (Destination) - BRCNWREDITA04(6209T29100M710044939)1.1 From Pampierstad Taxi Rank turn left into Kolong street through Pietstrydom to N18 road turn left into Hartswater Taxi Rank to Taung Taxi Rank and back. 				
through	1.2 From Pampierstad Taxi Rank turn left into Kolong street through Pietstydom to N18 road turn right through Jankemp, Warrenton station, to Kimberley Taxi Rank and back.			
	ampierstad Taxi Rank to Tlapeng, Mocwedir a ii, Mokgareng to Taung Taxi Rank and bacl			
1.4 From P	1.4 From Pampierstad upper Majeakgoro to Mashatara and back			
AONWN/A59408	2) Gaobodiwe Crossby Seleke	3) Private Bag X 1015, Taung, Taung, 8585 Greater		
	5501095676088	Taung United Taxi association		
not available 6)	New OL	5) 1 x 14 (Seating) Gazette Number: NWPG900 (01 Jun 2011)		
7.1.) Proposed List 7.1.1.) Minibus taxi				
BRCNWGT	eater Taung Rural) (Origin), Johannesburg Se UTA89(6201RE11008Z10167859)From Tau Istenburg and return to Taung taxi ran	outh (Destination) - Ing to Johannesburg,Mafikeng,Klerksdorp,Potchefstroom,		
AONWN/A59685	2) Oleda Kelaletse Esau 4003265393082	3) P O BOX 197, Pampierstadt, TAUNG, 8565 Redirile		
4) not available 6)	New OL	Taxi Association 5) 1 x 14 (Seating) Gazette Number: NWPG900 (01 Jun 2011)		
7.1.) Proposed List 7.1.1.) Minibus taxi-				
		Greater Taung Rural) (Destination) - oding village, through Sekhing, loading and off-loading, to		
AONWN/A59407	2) Gaobodiwe Crossby Seleke	3) Private Bag X 1015, Taung, Taung, 8585 Greater		
4) not available 6)	5501095676088 New OL	Taung United Taxi association 5) 1 x 14 (Seating) Gazette Number: NWPG900 (01 Jun 2011)		

7.1.1.) Minibus taxi-type service

7.1.1.1. Taung (Greater Taung Rural) (Origin), Johannesburg South (Destination) -BRCNWGTUTA89(6201RE11008Z10167859)From Taung to Johannesburg,Mafikeng,Klerksdorp,Potchefstroom, Pretoria,Rustenburg and return to Taung taxi ran

AONWN/A60000	2) Gasethaiwe Clemennt Tshabile 5701185850086	3) P.O. BOX 108, Sekhing Village, Pampierstad, 8584 Redirile Taxi Association
4) not available 6)	New OL	5) 1 x 14 (Seating) Gazette Number: NWPG900 (01 Jun 2011)
7.1.) Proposed List (7.1.1.) Minibus taxi-t		
7.1.1.1. Shaleng (Gr BRCNWRT/ 1.1 From Sh Kgomots	ng (Greater Taung Rural) (Origin), Taung Station (Greater Taung Rural) (Destination) - IWRTA09(6201S96209T000044973) om Shaleng Village, Madipelesa Rietfontein,Mmamutla, gomotso, Seoding, Sekhing turn right into Kolong street turn ft into Pampierstad Taxi Rank and back.	
1.2 From Sh West to	aleng Village Madipelesa, Mmamutla thro Kimberley and back.	ough Barkley
	aleng Village, Madipelesa, Gataote, Mma on, via Jankempdorp, Hartswater to Taur k.	
	adipelesa Taxi Rank to Shaleng, Rietfonto n to Jankempdorp Taxi Rank and back. Dinake Johannes Kgwanyape 5501085837088	ein,Seoding, 3) P.O.Box 312, Taung Station, TAUNG, 8580 Redirile Taxi Association
4) not available 6)	New OL	5) 1 x 14 (Seating) Gazette Number: GNWMHK9658 (28 Jan 2013)
7.1.) Proposed List (7.1.1.) Minibus taxi-t		
7.1.1.1. Magogong-E BRCNWREI	Diplankeng (Greater Taung Rural) (Origin DITA01(6201R76209T000044912)1.1 Fro), Taung Station (Greater Taung Rural) (Destination) - om Magogong Village to Taung Taxi Rank and back.
	agogong village Taxi Rank at Modutung, I aana, Maphoitsile village to Taung Taxi Ra	
Modutur	agogong village Taxi Rank at Maphoitsi,G ıg, Diplankeng village to Hartswater Taxi h the same route.	
AONWN/A101596	Daniso Benjamin Sokupha 6402045853084	3) STAND 10175, SUNRISE PARK EXT9, RUSTENBURG DISTR, 0300 Redirile Taxi Association
 4) not available 6) Redirile Taxi Association Pampierstad, 8566 	New OL ciation PO Box 258, Pampierstad, S	5) 1 x 13 (Seating) Gazette Number: GNWMHK9658 (28 Jan 2013)
7.1.) Proposed List of 7.1.1.) Minibus taxi-t		
), Taung Station (Greater Taung Rural) (Destination) - m Magogong Village to Taung Taxi Rank and back.
	igogong village Taxi Rank at Modutung, I Iana, Maphoitsile village to Taung Taxi Ra	
Modutun	igogong village Taxi Rank at Maphoitsi,G ig, Diplankeng village to Hartswater Taxi h the same route.	amoduana, Rank and

AONWN/A102731) Keentseng Hilda Kgampe 55061210420803) Box 3796, Taung Station, Taung, 8580 Greater Taung

4) not available 6)	New OL	5) 1 x 15 (Seating) Gazette Number: GNWMHK9658 (28 Jan 2013)	
7.1.) Proposed List of Routes7.1.1.) Minibus taxi-type service			
BRCNWGT	, Mothanthanyaneng, Graspan through Scha	axi Rank (Destination) - olelema loading and off loading via Khudutlou, Kokomeng, apfontein gravel road into Hartswater taxi rank and back via the	
AONWN/A103176 4) not available 6)	Ntesang Andrew Teledimo 5805256083087 New OL	 3) P.O BOX 229, Molelema Village, Taung, 8580 Greater Taung United Taxi association 5) 1 x 13 (Seating) Gazette Number: GNWMHK9658 (28 Jan 2013) 	
7.1.) Proposed List 7.1.1.) Minibus taxi-			
BRCNWGT	, Mothanthanyaneng, Graspan through Scha	axi Rank (Destination) - olelema loading and off loading via Khudutlou, Kokomeng, apfontein gravel road into Hartswater taxi rank and back via the	
AONWN/A102425	Boitumelo Lawrence Moseki	3) Box 3796, Taung Station, Taung, 8580 Greater Taung 1	
4) not available 6)	8510025774084 New OL	United Taxi association 5) 1 x 15 (Seating) Gazette Number: GNWMHK9658 (28 Jan 2013)	
7.1.) Proposed List 7.1.1.) Minibus taxi			
BRCNWG	, Mothanthanyaneng, Graspan through Sch	axi Rank (Destination) - olelema loading and off loading via Khudutlou, Kokomeng, apfontein gravel road into Hartswater taxi rank and back via the	
AONWN/A82578	2) KJ Selepile 5910095808080	3) P.O.Box 2439, VRYBURG, VRYBURG, 8600 Naledi Municipality Taxi Association	
4) not available 6)	New OL	5) 1 x 15 (Seating) Gazette Number: VRY286 (16 May 2012)	
7.1.) Proposed List 7.1.1.) Minibus taxi			
	wn Rank(Vryburg) (Origin), Pretoria (Destina Pretoria and back	ation) - BRCNVTA019(6000Z51100HM10154880)From Vryburg	
	wn Rank(Vryburg) (Origin), Tlakgameng (Ka A018(6000Z562015U10155025)From Vrybu		
AONWN/A58147	2) Daniel Pela Matobo 4812225579089	3) Posbus 66, Huhudi, Vryburg, 8600 Naledi Municipality Taxi Association	
4) LNWN/A30209 6)	Additional Authority	5) 1 x 14 (Seating) Gazette Number: LNWN25 (29 Jan 2013)	
7.1.) Proposed List 7.1.1.) Minibus taxi	-type service		
taxi rank ,T		ation) - BRCNWVTA06(6100M06201RE10045036)From Vryburg et proceed to N18,Set down at Dryharts village,Dryharts Clinic, aung Marble to Taung Taxi Rank and back.	
7.1.1.2. Vryburg Town Rank(Vryburg) (Origin), Pretoria (Destination) - BRCNVTA019(6000Z51100HM10154880)From Vryburg taxi rank to Pretoria and back			

^{7.1.1.3.} Vryburg (Origin), Vryburg (Destination) - BRCNWVTA01(6100M06100M000041818)From Huhudi Township Segawana

Nelson street, Market street, Warrenweg street, Edwin - Frylinck street Spring bok street, Gemsbok street, proceed Ganyesa road street Molopo street Noord Street Moffat street to Vryburg taxi rank.

7.2.) Current List of Routes

7.2.1.) Minibus taxi-type service

7.2.1.1. Vryburg (Origin), Vryburg (Destination) - BRCNWVTA01(6100M06100M000041818)From Huhudi Township Segawana street Hoofman Galeng street, Mosiapoa street, Oliva-Tambo street, Chris Naidoo street, Mandela Drive, voortreeker, Nelson street, Market street, Warrenweg street, Edwin - Frylinck street Spring bok street, Gemsbok street, proceed Ganyesa road street Molopo street Noord Street Moffat street to Vryburg taxi rank.

AONWN/A61933	2) Lemon Goboitumelo Maseko	3) X 1556 Jouberton, KLERKSDOPR, KLERKSDORP,
	5408185442084	2570 Lekwatemane Taxi Association
4) LNWN/A16610	Additional Authority	5) 1 x 14 (Seating)
6)		Gazette Number: vrypot200 (18 Jul 2011)

7.1.) Proposed List of Routes

7.1.1.) Minibus taxi-type service

- 7.1.1.1. Boitumelong (Christiana/Bloemhof Rural) (Origin), Klerksdorp (Destination) -
- BRCNWLETETA02(620AHI61009S10046612)From Boitumelong taxi rank to Klerksdorp taxi rank and back 7.1.1.2. Boitumelong (Christiana/Bloemhof Rural) (Origin), Bloemhof (Destination) -BRCNWLETETA06(620AHI61001H00052699)1. From Boitumelong to Bloemhof Taxi Rank and back. 2. From Bleomhof, Wolmaranstad, Klerksdorp Taxi Rank and back. 3. From Bloemhof, Wolmaranstad, Klerksdorp, Stilfontein,
 - Potchefstroom to Johannesburg Taxi Rank and back. 4. From Bloemhof Taxi Rank to Kimberly via Christiana, Warrenton and back with the same route.
- 7.2.) Current List of Routes
- 7.2.1.) Minibus taxi-type service
- 7.2.1.1. Boitumelong (Christiana/Bloemhof Rural) (Origin), Klerksdorp (Destination) -BRCNWLETETA02(620AHI61009S10046612)From Boitumelong taxi rank to Klerksdorp taxi rank and back

AONWN/A36020	2) Kebonyethebe Simane Victor Keogatile	3) 1750 Mariri str, Vryburg, Vryburg, 8600 Naledi
	5603045763089	Municipality Taxi Association
not available	New OL	5) 1 x 15 (Seating)
6)		Gazette Number: vrypot200 (18 Jul 2011)

7.1.) Proposed List of Routes

7.1.1.) Minibus taxi-type service

7.1.1.1. Vryburg Town Rank(Vryburg) (Origin), Pretoria (Destination) - BRCNVTA019(6000Z51100HM10154880)From Vryburg taxi rank to Pretoria and back

AONWN/A37357	2) Thebeetsile Adam Motabogi	3) P O Box 413, Pampierstad, Pampierstad, 8570 Redirile
	5506295748082	Taxi Association
not available	New OL	5) 1 x 13 (Seating)
6)		Gazette Number: vrypot200 (18 Jul 2011)

7.1.) Proposed List of Routes

7.1.1.) Minibus taxi-type service

- 7.1.1.1. Shaleng (Greater Taung Rural) (Origin), Taung Station (Greater Taung Rural) (Destination) -BRCNWRTA09(6201S96209T000044973)
 - 1.1 From Shaleng Village, Madipelesa Rietfontein,Mmamutla, Kgomotso, Seoding, Sekhing turn right into Kolong street turn left into Pampierstad Taxi Rank and back.
 - 1.2 From Shaleng Village Madipelesa, Mmamutla through Barkley West to Kimberley and back.
 - 1.3 From Shaleng Village, Madipelesa, Gataote, Mmamutla, Majeng, Warrenton, via Jankempdorp, Hartswater to Taung Taxi Rank and back.
 - 1.4 From Madipelesa Taxi Rank to Shaleng, Rietfontein, Seoding, Ganspan to Jankempdorp Taxi Rank and back.

AONWN/A102357	Tshidiso Hamilton Letlhaku 6403165931080	3) P O Box 92, Pudumoe, Pudumoe, 8584 Greater Taung United Taxi association	
 4) not available 6) 	New OL	5) 1 x 22 (Seating) Gazette Number: LNWN25 (29 Jan 2013)	
7.1.) Proposed List 7.1.1.) Minibus taxi-1			
7.1.1.1. Taung Taxi	Rank (Origin), Bloemfontein (Destination) -	BRCNWGTUTA110(6000RK71001G10191731)From Taung taxi ertzogville, Dealsville to Bloemfontein taxi rank and back.	
AONWN/A69996	2) Piet Michael Motshabi 66061356480	853) P.O.Box 652, Christiana, Christiana, 2680 Lekwatemane Taxi Association	
4) not available 6)	New OL	5) 1 x 13 (Seating) Gazette Number: LNWN25 (29 Jan 2013)	
7.1.) Proposed List 7.1.1.) Minibus taxi-1			
	Drigin), Christiana NU (Christiana/Bloemho FETA04(6100326201BA00046975)From C		
BRCNWLE Bleomhof, V Potchefstroo	Volmaranstad, Klerksdorp Taxi Rank and b	emhof (Destination) - Boitumelong to Bloemhof Taxi Rank and back. 2. From ack. 3. From Bloemhof, Wolmaranstad, Klerksdorp, Stilfontein, 4. From Bloemhof Taxi Rank to Kimberly via Christiana,Warrenton	
AONWN/A59315	2) Tsholofelo Francis Mocwiri	3) P.O.Box 606, Taung, Taung Station, 8580 Greater	
4) LNWN/A42346 6)	7212305662086 Additional Authority	Taung United Taxi association 5) 1 x 14 (Seating) Gazette Number: LNWN25 (29 Jan 2013)	
7.1.) Proposed List 7.1.1.) Minibus taxi-l			
BRCNWTAL	1.1.1. Taung (Greater Taung Rural) (Origin), Hartswater (Hartswater) (Destination) - BRCNWTALLDTA026(6201RE9201R510045607)From Taung taxi rank turn left to road N18 pass Magogong station, Pokwane taxi rank turn back left to D F Malan street to Hartswater taxi rank and back.		
	.1.2. Taung Taxi Rank (Origin), Kimberley Taxi Rank (Destination) - BRCNWGTUTA35(6000RK90011V10166962)From Taung taxi rank,via Hartswater, Jankempsdorp,Warrenton to Kimberly taxi rank and back.		
Taung taxi r		stination) - BRCNWGUTA013(6000RK90011U10166965)From and turn right to DF Malan street, to Hartswater taxi rank to < with the same route.	
7.2.) Current List of 7.2.1.) Minibus taxi-1			
7.2.1.1. Taung (Grea BRCNWTAI	ater Taung Rural) (Origin), Hartswater (Har	n Taung taxi rank turn left to road N18 pass Magogong station,	
1) AONWN/A10153	Tau	D.Box 606 Taung Station 8580 ung United Taxi Asociation 4 (seating)	
4) Additional Author			
	Type Service		
	n) Bloemfontien (Destination) BRCNWGTU	TA110 from Taung taxi rank though Hartswater, Jankemp dorp, Christiana	

- 7.1.1.1 Taung (Origin) Bloemfontien (Destination) BRCNWGTUTA110 from Taung taxi rank though Hartswater, Jankemp dorp, Christiana, Hartsgville to Bloemfontien taxi rank and back.
- 7.1.1.2 Taung (Origin) Hartswater (Destination) from Taung taxi rank turn left to route N18 pass Magogong station, Pokwane taxi rank turn back

Left to DF Malan Street to Hartswatertaxi rank.

- 1) AONWN/A100757 2) James Tebele Mogale 5301045845085 3) P/Box 240, Ganyesa, Ganyesa, 8613 Naledi
- 4) LNWN/A31335 Amendment of Route

3) P/Box 240, Ganyesa, Ganyesa, 8613 Naledi Municipality Taxi Association
5) 1 x 16 (Seating)
Gazette Number: vry244 (05 Feb 2013)

.

7.1.) Proposed List of Routes

6)

- 7.1.1.) Minibus taxi-type service
- 7.1.1.1. Vryburg (Origin), Ganyesa (Kagisano Rural) (Destination) BRCNWVTA08100(6100M062015Q10045107)From Vryburg Taxi rank, vry street, Moffat Str proceed to Market Street, Molopo Street to R314 to Ganyesa Taxi Rank and back with the same route.
- 7.1.1.2. Vryburg (Origin), Mafikeng (Mmabatho) (Destination) BRCNWVTA02(6100M062053U10044991)From Vryburg Taxi Rank,Vry Street, Moffat Street, to N18 to Mafikeng Taxi Rank and back.
- 7.1.1.3. Vryburg (Vryburg) (Origin), Kuruman (Destination) BRCNWVTA012(62015Y9100B710045960)From Vryburg taxi rank vry street, Maffat street turn left to Market street tyurn left Delareyville (N14) to Kuruman taxi rank and back.
- 7.1.1.4. Vryburg Town Rank(Vryburg) (Origin), RANDFONTEIN MAIN TAXI RANK (Destination) BRCNW NAMTA001(6000Z51001G510191292)From Vryburg taxi rank through Delareyville, Sannieshof, Biesiesvlei, Coligny, Ventersdorp, Brandvlei to Randfontein taxi rank and back.
- 7.2.) Current List of Routes

7.2.1.) Minibus taxi-type service

- 7.2.1.1. Vryburg (Vryburg) (Origin), Kuruman (Destination) BRCNWVTA012(62015Y9100B710045960)From Vryburg taxi rank vry street, Maffat street turn left to Market street tyurn left Delareyville (N14) to Kuruman taxi rank and back.
- 7.2.1.2. Vryburg (Origin), Mafikeng (Mmabatho) (Destination) BRCNWVTA02(6100M062053U10044991)From Vryburg Taxi Rank,Vry Street, Moffat Street, to N18 to Mafikeng Taxi Rank and back.
- 7.2.1.3. Vryburg (Origin), Ganyesa (Kagisano Rural) (Destination) BRCNWVTA08100(6100M062015Q10045107)From Vryburg Taxi rank, vry street, Moffat Str proceed to Market Street, Molopo Street to R314 to Ganyesa Taxi Rank and back with the same route.

5908085887080 ot available New OL Proposed List of Routes I.) Minibus taxi-type service I.1. Magogong-Diplankeng (Greater Taung Rural) (Origin) BRCNWREDITA01 (6201R76209T000044912)1.1 Fro 1.2 From Magogong village Taxi Rank at Modutung, E Gamoduana, Maphoitsile village to Taung Taxi Rar	m Magogong Village to Taung Taxi Rank and back. Diplankeng,
Proposed List of Routes 1.) Minibus taxi-type service 1.1. Magogong-Diplankeng (Greater Taung Rural) (Origin) BRCNWREDITA01(6201R76209T000044912)1.1 Fro 1.2 From Magogong village Taxi Rank at Modutung, E	Gazette Number: vry244 (05 Feb 2013) , Taung Station (Greater Taung Rural) (Destination) - m Magogong Village to Taung Taxi Rank and back. Diplankeng,
 Minibus taxi-type service Magogong-Diplankeng (Greater Taung Rural) (Origin) BRCNWREDITA01 (6201R76209T000044912)1.1 Fro 1.2 From Magogong village Taxi Rank at Modutung, E 	n, Taung Station (Greater Taung Rural) (Destination) - m Magogong Village to Taung Taxi Rank and back. Diplankeng,
 Minibus taxi-type service Magogong-Diplankeng (Greater Taung Rural) (Origin) BRCNWREDITA01 (6201R76209T000044912)1.1 Fro 1.2 From Magogong village Taxi Rank at Modutung, E 	m Magogong Village to Taung Taxi Rank and back. Diplankeng,
 Magogong-Diplankeng (Greater Taung Rural) (Origin) BRCNWREDITA01 (6201R76209T000044912)1.1 Fro 1.2 From Magogong village Taxi Rank at Modutung, E 	m Magogong Village to Taung Taxi Rank and back. Diplankeng,
BRCNWREDITA01(6201R76209T000044912)1.1 Fro 1.2 From Magogong village Taxi Rank at Modutung, I	m Magogong Village to Taung Taxi Rank and back. Diplankeng,
	IK AND DACK.
1.3 From Magogong village Taxi Rank at Maphoitsi,G	amoduana
Modutung, Diplankeng village to Hartswater Taxi R	
back with the same route.	
ONWN/A100912 2) Kabelo Zacharia Botlhokwane 5204145711084	3) P.O Dryharts, Dryhards, Taung, 8585 Greater Taung
NWN/A10824 Additional Authority	United Taxi association 5) 1 x 14 (Seating)
Auditional Autionity	, , , , , , , , , , , , , , , , , , , ,
	Gazette Number: vry244 (05 Feb 2013)
Proposed List of Routes	
.) Minibus taxi-type service	
.1. Taung Station (Greater Taung Rural) (Origin), Mafiker	
DITCHWW INCLU IN03(0209100100000001004183011000	taung taxi rank via vryburg, setlagole village throught vryburg road
to mafikeng taxi rank and back	

- 7.1.1.2. Taung Taxi Rank (Origin), Kuruman Taxi Rank (Destination) BRCNWGTUTA113(6000RK90012310191733)From Taung taxi rank through Reivilo, turn to Lykso to Kuruman taxi rank and back.
- 7.1.1.3. Taung Station (Greater Taung Rural) (Origin), Vryburg (Destination) -BRCNWTALLDTA02(6209T06100M010041831)From Taung taxi rank turn right N18 through Pudumoe village,Dryhart village to Vryburg Taxi Rank and back
- 7.2.) Current List of Routes
- 7.2.1.) Minibus taxi-type service
- 7.2.1.1. Taung Station (Greater Taung Rural) (Origin), Vryburg (Destination) -BRCNWTALLDTA02(6209T06100M010041831)From Taung taxi rank turn right N18 through Pudumoe village,Dryhart village to Vryburg Taxi Rank and back
- 7.2.1.2. Taung Station (Greater Taung Rural) (Origin), Mafikeng Rural (Destination) -BRCNWTALLDTA03(6209T06100CG10041830)from taung taxi rank via vryburg, setlagole village throught vryburg road to mafikeng taxi rank and back

1) AONWN/A101193	2) David Dibeco 5907075809088	 P O BOX 249, TAUNG STATION, TAUNG, 8580 Greater Taung United Taxi association
4) not available	New OL	5) 1 x 22 (Seating)
6)		Gazette Number: vry244 (05 Feb 2013)

- 7.1.) Proposed List of Routes
- 7.1.1.) Minibus taxi-type service

7.1.1.1. Taung Taxi Rank (Origin), Bloemfontein (Destination) - BRCNWGTUTA110(6000RK71001G10191731)From Taung taxi rank through Hartswater, Jankemp dorp, Christiana, Hertzogville, Dealsville to Bloemfontein taxi rank and back.

- 7.1.1.2. Taung Taxi Rank (Origin), Pampierstad Taxi Rank (Destination) BRCNWGUTA013(6000RK90011U10166965)From Taung taxi rank turn left to N18 via Magogong station and turn right to DF Malan street, to Hartswater taxi rank to Phokwane taxi rank, to Pampierstad taxi rank and back with the same route.
- 7.1.1.3. Taung Taxi Rank (Origin), Kimberley Taxi Rank (Destination) BRCNWGTUTA35(6000RK90011V10166962)From Taung taxi rank,via Hartswater, Jankempsdorp,Warrenton to Kimberly taxi rank and back.

1) AONWN/A101260 2) Thebeetsile Frank Molusi 390404548108		aung Station, Taung, 8580 Greater axi association
4) LNWN/A6067 A 6)	-) 1 x 16 (Seating	

7.1.) Proposed List of Routes

7.1.1.) Minibus taxi-type service

- 7.1.1.1. Taung Taxi Rank (Origin), Pampierstad Taxi Rank (Destination) BRCNWGUTA013(6000RK90011U10166965)From Taung taxi rank turn left to N18 via Magogong station and turn right to DF Malan street, to Hartswater taxi rank to Phokwane taxi rank, to Pampierstad taxi rank and back with the same route.
- 7.1.1.2. Buxton (Greater Taung Rural) (Origin), Taung Station (Greater Taung Rural) (Destination) -BRCNWCOMATHATA12(6201SQ6209T000045261)From Buxton village to Taung Taxi Rank Network operation via takaneng,Tamankwa, Mocweding, mokasa II ,Mokasa I Lokgeseng village to Taung Taxi Rank and back.
- 7.1.1.3. Taung Taxi Rank (Origin), Kuruman Taxi Rank (Destination) BRCNWGTUTA113(6000RK90012310191733)From Taung taxi rank through Reivilo, turn to Lykso to Kuruman taxi rank and back.

7.2.) Current List of Routes

7.2.1.) Minibus taxi-type service

7.2.1.1. Buxton (Greater Taung Rural) (Origin), Taung Station (Greater Taung Rural) (Destination) -BRCNWCOMATHATA12(6201SQ6209T000045261)From Buxton village to Taung Taxi Rank Network operation via takaneng,Tamankwa, Mocweding, mokasa II ,Mokasa I Lokgeseng village to Taung Taxi Rank and back.

1) AONWN/A10126	3 2) Thebeetsile Frank Molusi 39040454	181082) P.O.Box 623, Taung Station, Taung, 8580 Greater
4) LNWN/A15993	Additional Authority	Taung United Taxi association 5) 1 x 15 (Seating)
5)	/ Ideilional Admonty	Gazette Number: vry244 (05 Feb 2013)
-,		
7.1.) Proposed List	of Routes	
7.1.1.) Minibus tax	i-type service	
BRCNWC	OMATHA16(6201XZ6209T000045374)Fr	ation (Greater Taung Rural) (Destination) - om Mokasa I Village to Taung Taxi Rank, network based operation cweding- Lokgabeng Villages to Taung Taxi Rank and back.
7.2.) Current List of 7.2.1.) Minibus tax		
BRCNWC	OMATHA16(6201XZ6209T000045374)Fr	ation (Greater Taung Rural) (Destination) - om Mokasa I Village to Taung Taxi Rank, network based operation cweding- Lokgabeng Villages to Taung Taxi Rank and back.
I) AONWN/A10127	71 2) Mosadiwapula Lena Seothaeng 5007260290085	 P.O.Box 6095, Dryharts, Taung, 8588 Greater Taung United Taxi association
4) LNWN/A5071	Additional Authority	5) 1 x 22 (Seating)
5)	-	Gazette Number: vry244 (05 Feb 2013)
7.1.) Proposed List 7.1.1.) Minibus tax		
7.1.1.1. Taung Tax Taung taxi	i Rank (Origin), Mafikeng Taxi Rank (Des rank via Vryburg,Setlagole village throug	tination) - BRCNWGTUTA085(6000RK6000YX10179693)From ht Vryburg road to Mafikeng taxi rank and back.
BRCNWG	i Rank (Origin), PRETORIA BOSMAN ST UTA112(6000RK1001K110191732)From stad, Potchefstroom, Randfontein, Kruger	Taung taxi rank through Matsheng, Schweizer reneke,
BRCNWT	tion (Greater Taung Rural) (Origin), Vrybu ALLDTA02(6209T06100M010041831)Fro ryburg Taxi Rank and back	irg (Destination) - m Taung taxi rank turn right N18 through Pudumoe village,Dryhart
7.2.) Current List of		
7.2.1.) Minibus taxi		
BRCNWTA	tion (Greater Taung Rural) (Origin), Vrybu LLDTA02(6209T06100M010041831)From ryburg Taxi Rank and back	rrg (Destination) - m Taung taxi rank turn right N18 through Pudumoe village,Dryhart
) AONWN/A10132	4 2) Kgosietsile Bartholomio Koagetse 5107075618080	 Taung station, Taung, Taung, 8580 Greater Taung United Taxi association
) not available	New OL	5) 1 x 15 (Seating)
5)		Gazette Number: vry244 (05 Feb 2013)
')		
7.1.) Proposed List		
′.1.) Proposed List ′.1.1.) Minibus taxi ′.1.1.1. Taung Tax	-type service i Rank (Origin), Bloemfontein (Destinatior	n) - BRCNWGTUTA110(6000RK71001G10191731)From Taung taxi Hertzogville, Dealsville to Bloemfontein taxi rank and back.
7.1.) Proposed List 7.1.1.) Minibus taxi 7.1.1.1. Taung Tax rank throug	-type service i Rank (Origin), Bloemfontein (Destinatior gh Hartswater, Jankemp dorp, Christiana, 7 2) Mosimaneotsile John Mathaise	Hertzogville, Dealsville to Bloemfontein taxi rank and back. 3) P O Box 5368, Taung, Taung, 8584 Greater Taung
7.1.) Proposed List 7.1.1.) Minibus taxi 7.1.1.1. Taung Tax rank throug	-type service i Rank (Origin), Bloemfontein (Destinatior gh Hartswater, Jankemp dorp, Christiana,	Hertzogville, Dealsville to Bloemfontein taxi rank and back.

- 7.1.) Proposed List of Routes
- 7.1.1.) Minibus taxi-type service
- 7.1.1.1. Taung Taxi Rank (Origin), Bloemfontein (Destination) BRCNWGTUTA110(6000RK71001G10191731)From Taung taxi rank through Hartswater, Jankemp dorp, Christiana, Hertzogville, Dealsville to Bloemfontein taxi rank and back.
- 7.1.1.2. Taung Station (Greater Taung Rural) (Origin), Kimberley Taxi Rank (Destination) -BRCNWCOMATHATA028(6209T090011V10136155)From Taung taxi rank, via Hartswater, Jankempsdorp, Warrenton to Kimberley taxi rank and back
- 7.1.1.3. Taung (Greater Taung Rural) (Origin), Pampierstad (Greater Taung Rural) (Destination) -BRCNWCOMATHATA026(6201RE6209T200051745)From Taung Taxi Rank turn left to N18 via Magogong station and turn right to D.F Malan street, to Hartswater Taxi Rank to Pokwane Taxi Rank, to Pampierstad Taxi Rank and back with the same route.
- 7.2.) Current List of Routes
- 7.2.1.) Minibus taxi-type service
- 7.2.1.1. Taung (Greater Taung Rural) (Origin), Pampierstad (Greater Taung Rural) (Destination) -BRCNWCOMATHATA026(6201RE6209T200051745)From Taung Taxi Rank turn left to N18 via Magogong station and turn right to D.F Malan street, to Hartswater Taxi Rank to Pokwane Taxi Rank, to Pampierstad Taxi Rank and back with the same route.
- 7.2.1.2. Taung Station (Greater Taung Rural) (Origin), Kimberley Taxi Rank (Destination) -BRCNWCOMATHATA028(6209T090011V10136155)From Taung taxi rank, via Hartswater, Jankempsdorp, Warrenton to Kimberley taxi rank and back

1) AONWN/A102359 2) Tshidiso Hamilton Letlhaku 6403165931080	 P O Box 92, Pudumoe, Pudumoe, 8584 Greater Taung United Taxi association 	
4) not available New OL	5) 1 x 22 (Seating)	
6)	Gazette Number: vry244 (05 Feb 2013)	
7.1.) Proposed List of Routes		
7.1.1.) Minibus taxi-type service		
7.1.1.1. Taung Taxi Rank (Origin), PRETORIA BOSMAN STA BRCNWGTUTA350(6000RK1001K110191018)From T	TION TAXI RANK (Destination) - Taung Taxi Rank through Matsheng turn left R506 Schweizer Randfontein ,Krugersdorp to Pretoria Taxi Rank and back.	
1) AONWN/A102972 2) Maniki John Saobone 560418554508	 8 3) 1014 Sehunelo street, Huhudi, Vryburg, 8613 Naledi Municipality Taxi Association 	
4) not available New OL	5) 1 x 14 (Seating)	
6)	Gazette Number: vry244 (05 Feb 2013)	
7.1.) Proposed List of Routes		
7.1.1.) Minibus taxi-type service		
	ITA129(6100M06100M000193548)From Vryburg taxi rank turn into right and left between old military base and provincial hospital to	
7.1.1.2. Vryburg (Origin), Johannesburg North (Roodepoort) (Destination) - BRCNWVTA05(6100M012060P10045027)From Vryburg Taxi Rank Vry Street, Moffat Street, turn right to Market Street, set down Delareyville, Ottosdal,Hartebeesfontein, Klerksdorp, Potchestroom to Johannesburg and back.		
7.1.1.3. Vryburg (Origin), Mafikeng (Mmabatho) (Destination) - Rank,Vry Street, Moffat Street, to N18 to Mafikeng Tax		
1) AONWN/A103163 2) Mosimaneotsile John Mathaise 6010075910086	 P O Box 5368, Taung, Taung, 8584 Greater Taung United Taxi association 	
4) LNWN/A9197 Amendment of Route	5) 1 x 13 (Seating)	
6)	Gazette Number: vry244 (05 Feb 2013)	
	4	

7.1.) Proposed List of Routes

- 7.1.1.) Minibus taxi-type service
- 7.1.1.1. Taung Taxi Rank (Origin), Bloemfontein (Destination) BRCNWGTUTA110(6000RK71001G10191731)From Taung taxi rank through Hartswater, Jankemp dorp, Christiana, Hertzogville, Dealsville to Bloemfontein taxi rank and back.
- 7.1.1.2. Taung Station (Greater Taung Rural) (Origin), Kimberley Taxi Rank (Destination) -BRCNWCOMATHATA028(6209T090011V10136155)From Taung taxi rank, via Hartswater, Jankempsdorp, Warrenton to Kimberley taxi rank and back
- 7.1.1.3. Taung Station (Greater Taung Rural) (Origin), Hartswater (Hartswater) (Destination) -BRCNWCOMATHATA013(6209T09201R510045265)From Taung Taxi Rank turn left to N18 via Magogong Station to Pokwane Taxi Rank and turn left back to the same route and turn left to DF Malan Street to Hartswater Taxi Rank and back.
- 7.1.1.4. Taung (Greater Taung Rural) (Origin), Pampierstad (Greater Taung Rural) (Destination) -BRCNWCOMATHATA026(6201RE6209T200051745)From Taung Taxi Rank turn left to N18 via Magogong station and turn right to D.F Malan street, to Hartswater Taxi Rank to Pokwane Taxi Rank, to Pampierstad Taxi Rank and back with the same route.
- 7.2.) Current List of Routes
- 7.2.1.) Minibus taxi-type service
- 7.2.1.1. Taung (Greater Taung Rural) (Origin), Pampierstad (Greater Taung Rural) (Destination) -BRCNWCOMATHATA026(6201RE6209T200051745)From Taung Taxi Rank turn left to N18 via Magogong station and turn right to D.F Malan street, to Hartswater Taxi Rank to Pokwane Taxi Rank, to Pampierstad Taxi Rank and back with the same route.
- 7.2.1.2. Taung Station (Greater Taung Rural) (Origin), Hartswater (Hartswater) (Destination) -BRCNWCOMATHATA013(6209T09201R510045265)From Taung Taxi Rank turn left to N18 via Magogong Station to Pokwane Taxi Rank and turn left back to the same route and turn left to DF Malan Street to Hartswater Taxi Rank and back.
- 7.2.1.3. Taung Station (Greater Taung Rural) (Origin), Kimberley Taxi Rank (Destination) -BRCNWCOMATHATA028(6209T090011V10136155)From Taung taxi rank, via Hartswater, Jankempsdorp, Warrenton to Kimberley taxi rank and back

1) AONWN/A10316 4) LNWN/A6169 6)	5 2) Mosimaneotsile John Mathaise 6010075910086 Amendment of Route	 3) P O Box 5368, Taung, Taung, 8584 Greater Taung United Taxi association 5) 1 x 15 (Seating) Gazette Number: vry244 (05 Feb 2013)

7.1.) Proposed List of Routes

- 7.1.1.) Minibus taxi-type service
- 7.1.1.1. Taung Station (Greater Taung Rural) (Origin), Hartswater (Hartswater) (Destination) -BRCNWCOMATHATA013(6209T09201R510045265)From Taung Taxi Rank turn left to N18 via Magogong Station to Pokwane Taxi Rank and turn left back to the same route and turn left to DF Malan Street to Hartswater Taxi Rank and back.
- 7.1.1.2. Taung Station (Greater Taung Rural) (Origin), Kimberley Taxi Rank (Destination) -BRCNWCOMATHATA028(6209T090011V10136155)From Taung taxi rank, via Hartswater, Jankempsdorp, Warrenton to Kimberley taxi rank and back
- 7.1.1.3. Taung Taxi Rank (Origin), Bloemfontein (Destination) BRCNWGTUTA110(6000RK71001G10191731)From Taung taxi rank through Hartswater, Jankemp dorp, Christiana, Hertzogville, Dealsville to Bloemfontein taxi rank and back.
- 7.1.1.4. Taung (Greater Taung Rural) (Origin), Pampierstad (Greater Taung Rural) (Destination) -BRCNWCOMATHATA026(6201RE6209T200051745)From Taung Taxi Rank turn left to N18 via Magogong station and turn right to D.F Malan street, to Hartswater Taxi Rank to Pokwane Taxi Rank, to Pampierstad Taxi Rank and back with the same route.
- 7.2.) Current List of Routes
- 7.2.1.) Minibus taxi-type service

- 7.2.1.1. Taung (Greater Taung Rural) (Origin), Pampierstad (Greater Taung Rural) (Destination) -BRCNWCOMATHATA026(6201RE6209T200051745)From Taung Taxi Rank turn left to N18 via Magogong station and turn right to D.F Malan street, to Hartswater Taxi Rank to Pokwane Taxi Rank, to Pampierstad Taxi Rank and back with the same route.
- 7.2.1.2. Taung Station (Greater Taung Rural) (Origin), Hartswater (Hartswater) (Destination) -BRCNWCOMATHATA013(6209T09201R510045265)From Taung Taxi Rank turn left to N18 via Magogong Station to Pokwane Taxi Rank and turn left back to the same route and turn left to DF Malan Street to Hartswater Taxi Rank and back.
- 7.2.1.3. Taung Station (Greater Taung Rural) (Origin), Kimberley Taxi Rank (Destination) -BRCNWCOMATHATA028(6209T090011V10136155)From Taung taxi rank, via Hartswater, Jankempsdorp, Warrenton to Kimberley taxi rank and back

1) AONWN/A103245 2) Gaonakgosi Edwin Motsage	3) P O Box 882, Taung Station, Taung, 9700 Greater
8109155667083	Taung United Taxi association
4) not available New OL	5) 1 x 15 (Seating)
6)	Gazette Number: vry244 (05 Feb 2013)

7.1.) Proposed List of Routes

7.1.1.) Minibus taxi-type service

7.1.1.1. Taung Taxi Rank (Origin), Kimberley Taxi Rank (Destination) - BRCNWGTUTA35(6000RK90011V10166962)From Taung taxi rank,via Hartswater, Jankempsdorp,Warrenton to Kimberly taxi rank and back.

1) AONWN/A103246 2) Gaonakgosi Edwin Motsage	 P O Box 882, Taung Station, Taung, 9700 Greater
8109155667083	Taung United Taxi association
4) not available New OL	5) 1 x 15 (Seating)
6)	Gazette Number: vry244 (05 Feb 2013)

7.1.) Proposed List of Routes

7.1.1.) Minibus taxi-type service

7.1.1.1. Taung Taxi Rank (Origin), Bloemfontein (Destination) - BRCNWGTUTA110(6000RK71001G10191731)From Taung taxi rank through Hartswater, Jankemp dorp, Christiana, Hertzogville, Dealsville to Bloemfontein taxi rank and back.

1) AONWN/A103473 2) Mogomutsiemang Sam Chubisi 5711165839082	 P.O Box 5209, Taung, Taung, 8585 Greater Taung United Taxi association
4) LNWN/A6266 Additional Authority	5) 1 x 13 (Seating)
6)	Gazette Number: vry244 (05 Feb 2013)
7.1.) Proposed List of Routes	
7.1.1.) Minibus taxi-type service	
7.1.1.1. Taung Taxi Rank (Origin), Kuruman Taxi Rank (Destin Taung taxi rank through Reivilo, turn to Lykso to Kurun	
7.1.1.2. Taung Station (Greater Taung Rural) (Origin), Vryburg BRCNWTALLDTA02(6209T06100M010041831)From village to Vryburg Taxi Rank and back	(Destination) - Taung taxi rank turn right N18 through Pudumoe village,Dryhart
7.1.1.3. Reivilo (Reiveilo) (Origin), Taung Taxi Rank (Destination taxi rank Taung taxi rank and back	on) - BRCNWGTUTA108(6201Sl6000RK00191730)From Reivilo
7.2.) Current List of Routes	
7.2.1.) Minibus taxi-type service	
7.2.1.1 Taung Station (Greater Taung Bural) (Origin) Viriburg	(Destination) -

7.2.1.1. Laung Station (Greater Taung Rural) (Origin), Vryburg (Destination) -BRCNWTALLDTA02(6209T06100M010041831)From Taung taxi rank turn right N18 through Pudumoe village,Dryhart village to Vryburg Taxi Rank and back

1) AONWN/A104488 2) Moisakame Johnson Bogosi 6706235790082	 P.O.Box 2439, Vryburg, Vryburg, 8600 Naledi Municipality Taxi Association
4) not available New OL 6)	5) 1 x 15 (Seating)
0)	Gazette Number: vry244 (05 Feb 2013)
7.1.) Proposed List of Routes 7.1.1.) Minibus taxi-type service	
7.1.1.1. Vryburg Town Rank(Vryburg) (Origin), Tlakgameng (K BRCNWVTA018(6000Z562015U10155025)From Vryb	agisano Rural) (Destination) - urg taxi rank to Tlaakgameng and back.
7.1.1.2. Vryburg Town Rank(Vryburg) (Origin), Moria City (Pole BRCNWNAMTA002(6000Z5520Al810191293)From V Biesiesvlei,Coligny, Ventersdorp, Krugersdorp, join N1 Moria and back.	okwane Rural) (Destination) - ryburg taxi rank through Delareyville, Sannieshof, Pretoria, Hammanskraal, Warmbath, Potgietersrus, Pietersburg to
7.1.1.3. Vryburg (Origin), Mafikeng (Mmabatho) (Destination) - Rank,Vry Street, Moffat Street, to N18 to Mafikeng Tax	BRCNWVTA02(6100M062053U10044991)From Vryburg Taxi ki Rank and back.
1) AONWN/A104490 2) Moisakame Johnson Bogosi	3) P.O.Box 2439, Vryburg, Vryburg, 8600 Naledi
6706235790082 4) not available New OL	Municipality Taxi Association
4) not available New OL 6)	5) 1 x 15 (Seating) Gazette Number: vry244 (05 Feb 2013)
7.1.) Proposed List of Routes7.1.1.) Minibus taxi-type service	
7.1.1.1. Vryburg (Vryburg) (Origin), Kuruman (Destination) - BF vry street, Maffat street turn left to Market street tyurn I	RCNWVTA012(62015Y9100B710045960)From Vryburg taxi rank eft Delareyville (N14) to Kuruman taxi rank and back.
	ation) - BRCNWVTA04(6100M062015K10045015)From Vryburg opo Street through Ganyesa(R314) to Morokweng and Back .
	TA129(6100M06100M000193548)From Vryburg taxi rank turn into right and left between old military base and provincial hospital to
1) AONWN/A104715 2) Kelebogile Philomena Motihale 6509091194088	3) POBox 472, Taung, Taung, 8580 Greater Taung United Taxi association
4) not available New OL 6)	5) 1 x 15 (Seating) Gazette Number: vry244 (05 Feb 2013)
3)	Gazette Number. Viy244 (05 Feb 2015)
7.1.) Proposed List of Routes7.1.1.) Minibus taxi-type service	
7.1.1.1. Taung Taxi Rank (Origin), Randfontein (Destination) -	
Taung taxi rank via Manthestad proceed to Matshneg t	to road R506 to Schweizer Reneke, turn right to R504 to
Wolmaranstad turn left to N12 to Klerksdorp.	-
R504 to Wolmaranstad turn left N12 Klerksdorp. Potch	ed to Matsheng to road R506 to Schweizer Reneke, turn rigght to efformed to efformed by the standard standard to efformed by the standard stand
1) AONWN/A104745 2) Tilodi Francis Gasekoma 4909295486	08 8) P.O Box 2176, Taun g Station, Taung, 8585 Greater Taung United Taxi association
4) not available New OL	5) 1 x 21 (Seating)
6)	Gazette Number: vry244 (05 Feb 2013)
7.1.) Proposed List of Routes	
7.1.1.) Minibus taxi-type service	
7.1.1.1. Taung Taxi Rank (Origin), PRETORIA BOSMAN STAT	
BRCNWGTUTA350(6000RK1001K110191018)From T	aung Taxi Rank through Matsheng turn left R506 Schweizer
-reneke ,vvoimaranstao,Pocheistroom,vvestern Area,h	Randfontein ,Krugersdorp to Pretoria Taxi Rank and back.

1) AONWN/A105155 2) THOLE SHADRECK SHWABANE 6812285998086	3) N/A, N/A, N/A, 8600
4) not available New OL 6)	5) 1 x 13 (Seating) Gazette Number: vry244 (05 Feb 2013)
7.1.) Proposed List of Routes	
7.1.1.) Minibus taxi-type service	
 7.1.1.1. Vryburg (Origin), Kuruman (Destination) - BRCNWOTH KURUMAN AND BACK. 	ER156(6100M09100B710193540)FROM VRYBURG TO
1) AONWN/A106316 2) KABELO PIET MOOI 6602065664085	
4) not available New OL 6)	5) 1 x 13 (Seating) Gazette Number: vry244 (05 Feb 2013)
7.1.) Proposed List of Routes 7.1.1.) Unscheduled service	
7.1.1.1. Christiana (Origin), Hartswater (Destination) - BRCNWC HARSWATER AND BACK.	DTHER127(61003291007B10193553)CHRISTIANA TO
7.1.1.2. Christiana (Origin), Kimberley (Destination) - BRCNWO KIMBERELY.	THER267(61003291009M10193554)FROM CHRISTIANA TO
7.1.1.3. Christiana (Origin), Hammanskraal (Hammanskraal) (D	estination) - BRCNWOTHER145(6100321204R310193552)from
Utiwanang to Hammanskraal and back	
1) AONWN/A107227 2) Dimpho Vincent Mosilabele	3) Box 273, Ganyesa, Ganyesa, 8613 Kagisano Taxi
8202185498080 4) LNWN/A23329 Additional Authority	Association 5) 1 x 13 (Seating)
6)	Gazette Number: vry244 (05 Feb 2013)
7.1.) Proposed List of Routes7.1.1.) Minibus taxi-type service	
7.1.1.1. Ganyesa (Kagisano Rural) (Origin), Vryburg (Destinatio Ganyesa taxi rank along R379 to Vryburg taxi rank and	
7.1.1.2. Morokweng (Kagisano Rural) (Origin), Rustenburg (Det Morokweng taxi rank along R378 - 379 to Vryburg R55 Rustenburg taxi rank and back with the same route.	stination) - BRCNWKAGISANO4(62015K6100IN10044974)From Delareyville, Sannieshof via R47 Lichtenburg R52 Koster R52
7.2.) Current List of Routes7.2.1.) Minibus taxi-type service	
7.2.1.1. Morokweng (Kagisano Rural) (Origin), Rustenburg (Des	stination) - BRCNWKAGISANO4(62015K6100IN10044974)From Delareyville, Sannieshof via R47 Lichtenburg R52 Koster R52
7.2.1.2. Ganyesa (Kagisano Rural) (Origin), Vryburg (Destinatio Ganyesa taxi rank along R379 to Vryburg taxi rank and	
1) AONWN/A107486 2) Otlhogiseng Andy Mosiane	3) Box 166, Morokweng, Morokweng, 8614 Kagisano Taxi
6512275780086 4) not available New OL	Association 5) 1 x 15 (Seating)
	Gazette Number: vry244 (05 Feb 2013)
7.1.) Proposed List of Routes7.1.1.) Minibus taxi-type service	
7.1.1.1. Morokweng (Kagisano Rural) (Origin), Vryburg (Destina	ation) - BRCNWKAGISANO5(62015K6100M010044976)From
Morokweng taxi rank to Vryburg taxi rank.	2

7.1.1.2. Morokweng (Kagisano Rural) (Origin), Johannesburg South (Destination) -

BRCKAGISANOTASS08(62015K11008Z10047046) From Morokweng Taxi Rank to Johannesburg Taxi Rank route from Morokweng Taxi Rank along R379, R378, Ganyesa Taxi Rank, Vryburg into N14 through Delareyville turn right into R507 through Ottosdal into R507 through Hartebeesfontein right into Klerksdorp R29 into Potchefstroom and R29 to Johannesburg Taxi Rank and back with the same route. Route number R379, R378 - N14, R507 and R29.

7.1.1.3. Morokweng (Kagisano Rural) (Origin), Rustenburg (Destination) - BRCNWKAGISANO4(62015K6100IN10044974)From Morokweng taxi rank along R378 - 379 to Vryburg R55 Delareyville, Sannieshof via R47 Lichtenburg R52 Koster R52 Rustenburg taxi rank and back with the same route.

1) AONWN/A107937 2) Udisang Johannes Motshegoa	 P.O.Box 7777, TAUNG STATION, TAUNG STATION,
6510175606088	0000 Greater Taung United Taxi association
4) LNWN/A9226 Additional Authority6)	5) 1 x 21 (Seating) Gazette Number: vry244 (05 Feb 2013)

7.1.) Proposed List of Routes

7.1.1.) Minibus taxi-type service

- 7.1.1.1. Taung Station (Greater Taung Rural) (Origin), Hartswater (Hartswater) (Destination) -BRCNWCOMATHATA013(6209T09201R510045265)From Taung Taxi Rank turn left to N18 via Magogong Station to Pokwane Taxi Rank and turn left back to the same route and turn left to DF Malan Street to Hartswater Taxi Rank and back.
- 7.1.1.2. Taung Taxi Rank (Origin), Pampierstad Taxi Rank (Destination) BRCNWGUTA013(6000RK90011U10166965)From Taung taxi rank turn left to N18 via Magogong station and turn right to DF Malan street, to Hartswater taxi rank to Phokwane taxi rank, to Pampierstad taxi rank and back with the same route.
- 7.1.1.3. Taung Taxi Rank (Origin), Kimberley Taxi Rank (Destination) BRCNWGTUTA35(6000RK90011V10166962)From Taung taxi rank,via Hartswater, Jankempsdorp,Warrenton to Kimberly taxi rank and back.
- 7.2.) Current List of Routes
- 7.2.1.) Minibus taxi-type service
- 7.2.1.1. Taung Station (Greater Taung Rural) (Origin), Hartswater (Hartswater) (Destination) -BRCNWCOMATHATA013(6209T09201R510045265)From Taung Taxi Rank turn left to N18 via Magogong Station to Pokwane Taxi Rank and turn left back to the same route and turn left to DF Malan Street to Hartswater Taxi Rank and back.

Gazette Number: vry244 (05 Feb 2013)

1) AONWN/A107939	9 2) LETLHOGONOLO TH	HOMAS MOLWANB) P O Box 535, Tlakgameng, Tlakgame	eng, 8613
	6912295616080	Kagisano Taxi Association	-
4) LNWN/A60874	Additional Authority	5) 1 x 14 (Seating)	

6)

7.1.) Proposed List of Routes

7.1.1.) Minibus taxi-type service

- 7.1.1.1. Ganyesa (Kagisano Rural) (Origin), PRETORIA BOSMAN STATION MAIN TAXI RANK (Destination) -BRCNWKAG028(62015Q1001SX10191306)From Ganyesa taxi rank through Vryburg, Delareyville, Sanieshof, Lichtenburg, Koster, Rustenburg, Brits to Pretoria taxi rank and back.
- 7.1.1.2. Ganyesa (Kagisano Rural) (Origin), Johannesburg South (Destination) -BRCNWKAGISANO7(62015Q11008Z10044983)From Ganyesa to Johannesburg taxi rank and back.
- 7.1.1.3. Tlakgameng (Kagisano Rural) (Origin), Vryburg (Vryburg) (Destination) -BRCNWKAGISANO8(62015U62015Y10049156)From Tlakgameng - Ganyesa taxi rank to Vryburg taxi rank and back with the same route.
- 7.2.) Current List of Routes

7.2.1.) Minibus taxi-type service

7.2.1.1. Ganyesa (Kagisano Rural) (Origin), Johannesburg South (Destination) -BRCNWKAGISANO7(62015Q11008Z10044983)From Ganyesa to Johannesburg taxi rank and back. ···-

1) AONWN/A107994 2) Gaoagwe George Baingwai 5402125487085	 1266, Mosiapoo, Vryburg, 8600 Naledi Municipality Taxi Association
4) not available New OL 6)	5) 1 x 15 (Seating) Gazette Number: vry244 (05 Feb 2013)
7.1.) Proposed List of Routes	- 、 ,
7.1.1.) Minibus taxi-type service	
	AMTA129(6100M06100M000193548)From Vryburg taxi rank turn into Irn right and left between old military base and provincial hospital to
7.1.1.2. Vryburg Town Rank(Vryburg) (Origin), Devondale (BRCNWNAMTA133(6000Z5620BGL00193566)From and turn to Devondale and back.	Vryburg) (Destination) - m Vryburg taxi rank turn left into Moffat street and proceed with R49
	BRCNWVTA012(62015Y9100B710045960)From Vryburg taxi rank rn left Delareyville (N14) to Kuruman taxi rank and back.
1) AONWN/A36148 2) DS Setintane 6408106068082	 Box 212, Tlakgameng, TLAKGAMENG, 8613 Kagisano Taxi Association
 not available New OL 6) 	5) 1 x 14 (Seating) Gazette Number: vry244 (05 Feb 2013)
7.1.) Proposed List of Routes	· · · · · · · · · · · · · · · · · · ·
7.1.1.) Minibus taxi-type service	
	(Destination) - BRCNWKAGISANO4(62015K6100IN10044974)From R55 Delareyville, Sannieshof via R47 Lichtenburg R52 Koster R52
7.1.1.2. Ganyesa (Kagisano Rural) (Origin), PRETORIA BO BRCNWKAG028(62015Q1001SX10191306)From G Lichtenburg, Koster, Rustenburg, Brits to Pretoria ta	Ganyesa taxi rank through Vryburg, Delareyville, Sanieshof,
7.1.1.3. Ganyesa (Kagisano Rural) (Origin), Johannesburg & BRCNWKAGISANO01(62015Q11008Z10044969)F R55 Ottosdal via R29 Klerksdorp via R29 Johannes	rom Ganyesa taxi rank along R379 Vryburg via R55 Delareyville via
1) AONWN/A36149 2) DS Setintane 6408106068082	 Box 212, Tlakgameng, TLAKGAMENG, 8613 Kagisano Taxi Association
4) not available New OL	5) 1 x 14 (Seating)
6)	Gazette Number: vry244 (05 Feb 2013)
7.1.) Proposed List of Routes 7.1.1.) Minibus taxi-type service	
7.1.1.1. Tlakgameng (Kagisano Rural) (Origin), Kimberley (E BRCNWKAGISANO021(62015U91009M10170609) rank and back.	Destination) -)From Tlakgameng taxi rank via Vryburg, Warrenton to Kimberly taxi
7.1.1.2. Tlakgameng (Kagisano Rural) (Origin), Rustenburg BRCNWKAGISANO010(62015U6000YJ10146051)/	Taxi Rank(Rustenburg) (Destination) - From Tlakgameng taxi rank to Rustenburg taxi rank and back
7.1.1.3. Tlakgameng (Kagisano Rural) (Origin), Johannesbu BRCNWKAGISANO020(62015U11008Z10170608) Randfontein to Johannesburg taxi rank and back.	urg South (Destination) - From Tlakgameng taxi rank via Vryburg, Biesiesvlei, Coligny,
1) AONWN/A36150 2) Poloka Benjamin Gomolemo 6502085908084	3) Box 92, Tlakgameng, TLAKGAMENG, 8616 Kagisano Taxi Association
4) not available New OL	5) 1 x 14 (Seating)
6)	Gazette Number: vry244 (05 Feb 2013) 10

7.1.) Proposed List of Routes

- 7.1.1.) Minibus taxi-type service
- 7.1.1.1. Tlakgameng (Kagisano Rural) (Origin), Rustenburg Taxi Rank(Rustenburg) (Destination) -BRCNWKAGISANO010(62015U6000YJ10146051)From Tlakgameng taxi rank to Rustenburg taxi rank and back
- 7.1.1.2. Ganyesa (Kagisano Rural) (Origin), PRETORIA BOSMAN STATION MAIN TAXI RANK (Destination) -BRCNWKAG028(62015Q1001SX10191306)From Ganyesa taxi rank through Vryburg, Delareyville, Sanieshof, Lichtenburg, Koster, Rustenburg, Brits to Pretoria taxi rank and back.
- 7.1.1.3. Tlakgameng (Kagisano Rural) (Origin), Johannesburg South (Destination) -BRCNWKAGISANO020(62015U11008Z10170608)From Tlakgameng taxi rank via Vryburg, Biesiesvlei, Coligny, Randfontein to Johannesburg taxi rank and back.

1) AONWN/A36340	2) Lencwe Ernest Lencwe 730409560008	853) P.O Box 2801, Taung Station, Taung, 8585 Greater
		Taung United Taxi association
not available	New OL	5) 1 x 15 (Seating)
6)		Gazette Number: vry244 (05 Feb 2013)

7.1.) Proposed List of Routes

- 7.1.1.) Minibus taxi-type service
- 7.1.1.1. Taung Taxi Rank (Origin), Kimberley Taxi Rank (Destination) BRCNWGTUTA35(6000RK90011V10166962)From Taung taxi rank,via Hartswater, Jankempsdorp,Warrenton to Kimberly taxi rank and back.
- 7.1.1.2. Taung Taxi Rank (Origin), Pampierstad Taxi Rank (Destination) BRCNWGUTA013(6000RK90011U10166965)From Taung taxi rank turn left to N18 via Magogong station and turn right to DF Malan street, to Hartswater taxi rank to Phokwane taxi rank, to Pampierstad taxi rank and back with the same route.
- 7.1.1.3. Taung Taxi Rank (Origin), Bloemfontein (Destination) BRCNWGTUTA110(6000RK71001G10191731)From Taung taxi rank through Hartswater, Jankemp dorp, Christiana, Hertzogville, Dealsville to Bloemfontein taxi rank and back.

1) AONWN/A62368	2) Modisaotsile Isaac Tshelwane 5711065526086	 P.O.Box 2439, Vryburg, Vryburg, 8600 Naledi Municipality Taxi Association
4) LNWN/A6778	Additional Authority	5) 1 x 14 (Seating)
6)		Gazette Number: vry244 (05 Feb 2013)
7.1.) Proposed List o	f Routes	
7.1.1.) Minibus taxi-t	ype service	
	gin), Mafikeng (Mmabatho) (Destination reet, Moffat Street, to N18 to Mafikeng T) - BRCNWVTA02(6100M062053U10044991)From Vryburg Taxi axi Rank and back.
		BRCNWVTA012(62015Y9100B710045960)From Vryburg taxi rank n left Delareyville (N14) to Kuruman taxi rank and back.

- 7.1.1.3. Vryburg (Vryburg) (Origin), Cassel (Segonyana Rural) (Destination) BRCNWVTA07(62015Y620AFV10045091)From Vryburg taxi rank Vry Street, moffat, turn to Market Str turn left to Kuruman turn right to Moshaweng via Friesland, via Louwna turn right to Ganyesa road straight to Cassel.
- 7.2.) Current List of Routes
- 7.2.1.) Minibus taxi-type service
- 7.2.1.1. Vryburg (Vryburg) (Origin), Cassel (Segonyana Rural) (Destination) BRCNWVTA07(62015Y620AFV10045091)From Vryburg taxi rank Vry Street, moffat, turn to Market Str turn left to Kuruman turn right to Moshaweng via Friesland, via Louwna turn right to Ganyesa road straight to Cassel.

1)	AONWN/A73795	2) Stephen Simane Molelekwa 6107235779086	 P O Box 282, Pampierstad, Pampierstad, 8566 Red Taxi Association 	irile
4) 6)	not available	New OL	5) 1 x 14 (Seating) Gazette Number: vry244 (05 Feb 2013)	

through F		rstad (Greater Taung Rural) (Destination) - om Pampierstad Taxi Rank turn left into Kolong street swater
through f	ampierstad Taxi Rank turn left into Kolong Pietstydom to N18 road turn right through on station, to Kimberley Taxi Rank and bac	Jankemp,
	ampierstad Taxi Rank to Tlapeng, Mocwe i, Mokgareng to Taung Taxi Rank and bao	
1.4 From Pa	ampierstad upper Majeakgoro to Mashata	ira and back.
	2) Moatlhodi Patrick Monchonyane 6209295961081	3) Box 56, Tlakgameng, TLAKGAMENG, 8613 Kagisano Taxi Association
4) not available 6)	New OL	5) 1 x 14 (Seating) Gazette Number: vry244 (05 Feb 2013)
7.1.) Proposed List (7.1.1.) Minibus taxi-		
7.1.1.1. Ganyesa (k BRCNWKA	(agisano Rural) (Origin), PRETORIA BOS	MAN STATION MAIN TAXI RANK (Destination) - anyesa taxi rank through Vryburg, Delareyville, Sanieshof, ii rank and back.
7.1.1.2. Tlakgamen BRCNWKA	g (Kagisano Rural) (Origin), Rustenburg T GISANO010(62015U6000YJ10146051)Fi	axi Rank(Rustenburg) (Destination) - rom Tlakgameng taxi rank to Rustenburg taxi rank and back
7.1.1.3. Tlakgamen BRCNWKA with the sar		ourg) (Destination) - m Tlakgameng - Ganyesa taxi rank to Vryburg taxi rank and back
1) AONWN/A82005	2) Nthutang Oneboy Mosimaneeng 4109165420089	 Box 11, Ganyesa, Ganyesa, 8613 Kagisano Taxi Association
4) not available	New OL	5) 1 x 14 (Seating) Gazette Number: vry244 (05 Feb 2013)
6)		
6) 7.1.) Proposed List (7.1.1.) Minibus taxi- 7.1.1.1. Tlakgameng	type service g (Kagisano Rural) (Origin), Vryburg (Vryb GISANO8(62015U62015Y10049156)Fror	ourg) (Destination) - n Tlakgameng - Ganyesa taxi rank to Vryburg taxi rank and back
6) 7.1.) Proposed List (7.1.1.) Minibus taxi- 7.1.1.1. Tlakgameng BRCNWKA with the sar 7.1.1.2. Stella (Nale	type service g (Kagisano Rural) (Origin), Vryburg (Vryb GISANO8(62015U62015Y10049156)Fror ne route. di Rural) (Origin), Tlakgameng (Kagisano	n Tlakgameng - Ganyesa taxi rank to Vryburg taxi rank and back
6) 7.1.) Proposed List (7.1.1.) Minibus taxi- 7.1.1.1. Tlakgamen BRCNWKA with the sar 7.1.1.2. Stella (Nale BRCNWKA 7.1.1.3. Ganyesa (K	type service g (Kagisano Rural) (Origin), Vryburg (Vryb GISANO8(62015U62015Y10049156)Fror ne route. di Rural) (Origin), Tlakgameng (Kagisano GISANO019(62016362015U10169994)Fr	n Tlakgameng - Ganyesa taxi rank to Vryburg taxi rank and back Rural) (Destination) - rom Stell taxi rank to Tlakgameng taxi rank and back. con) (Destination) - BRCNWKAG029(62015Q92010510191307)From
6) 7.1.) Proposed List (7.1.1.) Minibus taxi- BRCNWKA with the sar 7.1.1.2. Stella (Nale BRCNWKA 7.1.1.3. Ganyesa (K Ganyesa ta	type service g (Kagisano Rural) (Origin), Vryburg (Vryb GISANO8(62015U62015Y10049156)Fror ne route. di Rural) (Origin), Tlakgameng (Kagisano GISANO019(62016362015U10169994)Fr agisano Rural) (Origin), Upington (Upingt	n Tlakgameng - Ganyesa taxi rank to Vryburg taxi rank and back Rural) (Destination) - rom Stell taxi rank to Tlakgameng taxi rank and back. ron) (Destination) - BRCNWKAG029(62015Q92010510191307)From tshoek to Upington taxi rank and back. 3) 1227 Bakry Str, Huhudi str, Vryburg, 8601 Naledi
6) 7.1.) Proposed List (7.1.1.) Minibus taxi- BRCNWKA with the sar 7.1.1.2. Stella (Nale BRCNWKA 7.1.1.3. Ganyesa (K Ganyesa ta	type service g (Kagisano Rural) (Origin), Vryburg (Vryb GISANO8(62015U62015Y10049156)Fror ne route. di Rural) (Origin), Tlakgameng (Kagisano GISANO019(62016362015U10169994)Fr agisano Rural) (Origin), Upington (Upingt xi rank through Vryburg, Kuruman, Olifant 2) Onkabetse Mac Donald Tshikane	 n Tlakgameng - Ganyesa taxi rank to Vryburg taxi rank and back Rural) (Destination) - rom Stell taxi rank to Tlakgameng taxi rank and back. con) (Destination) - BRCNWKAG029(62015Q92010510191307)From tshoek to Upington taxi rank and back. 3) 1227 Bakry Str, Huhudi str, Vryburg, 8601 Naledi Municipality Taxi Association 5) 1 x 14 (Seating)
 For the second state of the second st	type service g (Kagisano Rural) (Origin), Vryburg (Vryb GISANO8(62015U62015Y10049156)Fror ne route. di Rural) (Origin), Tlakgameng (Kagisano GISANO019(62016362015U10169994)Fr agisano Rural) (Origin), Upington (Upingt xi rank through Vryburg, Kuruman, Olifant 2) Onkabetse Mac Donald Tshikane 7605185337085 New OL	n Tlakgameng - Ganyesa taxi rank to Vryburg taxi rank and back Rural) (Destination) - rom Stell taxi rank to Tlakgameng taxi rank and back. ron) (Destination) - BRCNWKAG029(62015Q92010510191307)From tshoek to Upington taxi rank and back. 3) 1227 Bakry Str, Huhudi str, Vryburg, 8601 Naledi Municipality Taxi Association
 For the second state of the second st	type service g (Kagisano Rural) (Origin), Vryburg (Vryb GISANO8(62015U62015Y10049156)Fror ne route. di Rural) (Origin), Tlakgameng (Kagisano GISANO019(62016362015U10169994)Fr agisano Rural) (Origin), Upington (Upingt xi rank through Vryburg, Kuruman, Olifant 2) Onkabetse Mac Donald Tshikane 7605185337085 New OL	 n Tlakgameng - Ganyesa taxi rank to Vryburg taxi rank and back Rural) (Destination) - rom Stell taxi rank to Tlakgameng taxi rank and back. con) (Destination) - BRCNWKAG029(62015Q92010510191307)From tshoek to Upington taxi rank and back. 3) 1227 Bakry Str, Huhudi str, Vryburg, 8601 Naledi Municipality Taxi Association 5) 1 x 14 (Seating)

and back

- 7.1.1.2. Vryburg (Origin), Vryburg (Destination) BRCNWVTA01(6100M06100M000041818)From Huhudi Township Segawana street Hoofman Galeng street, Mosiapoa street, Oliva-Tambo street, Chris Naidoo street, Mandela Drive, voortreeker, Nelson street, Market street, Warrenweg street, Edwin Frylinck street Spring bok street, Gemsbok street, proceed Ganyesa road street Molopo street Noord Street Moffat street to Vryburg taxi rank.
- 7.1.1.3. Vryburg Town Rank(Vryburg) (Origin), Pretoria (Destination) BRCNVTA019(6000Z51100HM10154880)From Vryburg taxi rank to Pretoria and back

1) AONWN/A82126 2) Olebogeng Patric Tshikane 7012185593082	 3) 1227 Bakry Str, Huhudi, Vryburg, 8601 Naledi Municipality Taxi Association
4) not available New OL	5) 1 x 14 (Seating)
6)	Gazette Number: vry244 (05 Feb 2013)
7.1.) Proposed List of Routes	

7.1.1.) Minibus taxi-type service

- 7.1.1.1. Vryburg (Vryburg) (Origin), Kuruman (Destination) BRCNWVTA012(62015Y9100B710045960)From Vryburg taxi rank vry street, Maffat street turn left to Market street tyurn left Delarevville (N14) to Kuruman taxi rank and back.
- 7.1.1.2. Vryburg (Origin), Vryburg (Destination) BRCNWVTA01(6100M06100M000041818)From Huhudi Township Segawana street Hoofman Galeng street, Mosiapoa street, Oliva-Tambo street, Chris Naidoo street, Mandela Drive, voortreeker, Nelson street, Market street, Warrenweg street, Edwin Frylinck street Spring bok street, Gemsbok street, proceed Ganyesa road street Molopo street Noord Street Moffat street to Vryburg taxi rank.
- 7.1.1.3. Vryburg (Origin), Rustenburg (Destination) BRCNWVRYBRGTA01(6100M06100IN10041829)From Vryburg Taxi Rank, Moffat street turn left to Market street, Delaryville, Sannieshof,- Beesvlei- Lichtenburg, Koster to Rustenburg Taxi Rank and back

1) AONWN/A82581	 Oubooi Simon Nthomeletsa 5804035524081 	 4702 Fulani, Vryburg, Vryburg, 8600 Naledi Municipality Taxi Association
not available	New OL	5) 1 x 14 (Seating)
6)		Gazette Number: vry244 (05 Feb 2013)

7.1.) Proposed List of Routes

7.1.1.) Minibus taxi-type service

- 7.1.1.1. Vryburg (Origin), Vryburg (Destination) BRCNWVTA01(6100M06100M000041818)From Huhudi Township Segawana street Hoofman Galeng street, Mosiapoa street, Oliva-Tambo street, Chris Naidoo street, Mandela Drive, voortreeker, Nelson street, Market street, Warrenweg street, Edwin Frylinck street Spring bok street, Gemsbok street, proceed Ganyesa road street Molopo street Noord Street Moffat street to Vryburg taxi rank.
- 7.1.1.2. Vryburg Town Rank(Vryburg) (Origin), Tlakgameng (Kagisano Rural) (Destination) -BRCNWVTA018(6000Z562015U10155025)From Vryburg taxi rank to Tlaakgameng and back.
- 7.1.1.3. Vryburg Town Rank(Vryburg) (Origin), Pretoria (Destination) BRCNVTA019(6000Z51100HM10154880)From Vryburg taxi rank to Pretoria and back

1) AONWN/A82932	2) A Mooko 6102045779087	 P.O BOC\X 1650, VRYBURG, VRYBURG, 8600 Naledi Municipality Taxi Association
4) not available 6)	New OL	5) 1 x 15 (Seating) Gazette Number: vry244 (05 Feb 2013)
7.1.) Proposed List	of Pouton	

7.1.) Proposed List of Routes

7.1.1.) Minibus taxi-type service

- 7.1.1.1. Vryburg Town Rank(Vryburg) (Origin), Pretoria (Destination) BRCNVTA019(6000Z51100HM10154880)From Vryburg taxi rank to Pretoria and back
- 7.1.1.2. Vryburg (Origin), Mafikeng (Mmabatho) (Destination) BRCNWVTA02(6100M062053U10044991)From Vryburg Taxi Rank,Vry Street, Moffat Street, to N18 to Mafikeng Taxi Rank and back.
- 7.1.1.3. Vryburg Town Rank(Vryburg) (Origin), Kimberley Taxi Rank (Destination) -

BRCNWNAMTA003(6000Z590011V10191294)From Vryburg taxi rank through Dryharts, Pudimoe, Taung, Jankemp-dorp, Warrenton to Kimberly taxi rank and back.

1) AONWN/A82934	2) A Mooko 6102045779087	 P.O BOC\X 1650, VRYBURG, VRYBURG, 8600 Naledi Municipality Taxi Association
4) not available	New OL	5) 1 x 15 (Seating)
6)		Gazette Number: vry244 (05 Feb 2013)
7.1.) Proposed List of	of Routes	
7.1.1.) Minibus taxi-	type service	
	vn Rank(Vryburg) (Origin), Dithakwaneng (N A021(6000Z5620B3N00156436)From Vrybu	
Vryburg Tax		stination) - BRCNWVTA05(6100M012060P10045027)From Market Street, set down Delareyville, Ottosdal,Hartebeesfontein,
 1) AONWN/A82962	2) Aron Monnaotsile Mokgothu 7306175677081	 3) 1639 Magopela Str, Huhudi, Vryburg, 8601 Naledi Municipality Taxi Association
4) not available	New OL	5) 1 x 15 (Seating)
6)		Gazette Number: vry244 (05 Feb 2013)
7.1.) Proposed List c 7.1.1.) Minibus taxi-i		
	vn Rank(Vryburg) (Origin), Tlakgameng (Ka	nisano Bural) (Destination) -
	A018(6000Z562015U10155025)From Vrybu	
street Hoofn Nelson stree	nan Galeng street, Mosiapoa street, Oliva-T	(6100M06100M000041818)From Huhudi Township Segawana ambo street, Chris Naidoo street,Mandela Drive, voortreeker, Frylinck street Spring bok street, Gemsbok street, proceed street to Vryburg taxi rank.
		CNWVTA012(62015Y9100B710045960)From Vryburg taxi rank ft Delareyville (N14) to Kuruman taxi rank and back.
 1) AONWN/A83062	2) Job Othusitse Segami 6111116040089	 P.O.BOX 75, Heunaar, Heunaar, 8611 Kagisano Taxi Association
4) not available	New OL	5) 1 x 14 (Seating)
6)		Gazette Number: vry244 (05 Feb 2013)
7.1.) Proposed List c 7.1.1.) Minibus taxi-t		
	agisano Rural) (Origin), Heuningvlei (Kurum GISANO015(62015Q920AN910170265)Fro	an Area) (Destination) - n Ganyesa taxi rank via route R379 to Heuningvlei taxi rank and
7.1.1.2. Ganyesa (K	agisano Rural) (Origin), Pietersburg (Destin ki rank via Vryburg, R47, R375, Krugersdorp	ation) - BRCNWKAGISANO014(62015Q5100H410169943)From , R28,N1 to Pietersburg (Moria) and back.
	agisano Rural) (Origin), Kimberley (Destinat ki rank via Vryburg, Warrenton to Kimberly t	ion) - BRCNWKAGISANO018(62015Q91009M10170273)From axi rank and back.
 1) AONWN/A83065	2) Job Othusitse Segami 6111116040089	 P.O.BOX 75, Heunaar, Heunaar, 8611 Kagisano Taxi Association
4) not available 6)	New OL	5) 1 x 14 (Seating) Gazette Number: vry244 (05 Feb 2013)

7.1.) Proposed List of Routes

7.1.1.) Minibus taxi-type service

- 7.1.1.1. Morokweng (Kagisano Rural) (Origin), Rustenburg (Destination) BRCNWKAGISANO4(62015K6100IN10044974)From Morokweng taxi rank along R378 - 379 to Vryburg R55 Delareyville, Sannieshof via R47 Lichtenburg R52 Koster R52 Rustenburg taxi rank and back with the same route.
- 7.1.1.2. Morokweng (Kagisano Rural) (Origin), Johannesburg South (Destination) -BRCKAGISANOTASS08(62015K11008Z10047046)From Morokweng Taxi Rank to Johannesburg Taxi Rank route from Morokweng Taxi Rank along R379, R378, Ganyesa Taxi Rank, Vryburg into N14 through Delareyville turn right into R507 through Ottosdal into R507 through Hartebeesfontein right into Klerksdorp R29 into Potchefstroom and R29 to Johannesburg Taxi Rank and back with the same route. Route number R379, R378 - N14, R507 and R29.
- 7.1.1.3. Madibeng (Kagisano Rural) (Origin), Vryburg (Destination) BRCNWKAGISANO09(62010Y6100M010051524)From Madibeng General Dealer situated in Madibeng through gravel road proceed to the following villages, Perth, Tsilwane, Shalaneng, Heuningvlei, Bona-Bona, Morokweng into national road R1 proceed through Ganyesa village until at Vryburg, Turn left into market street until Vryburg Taxi Rank.

1) AONWN/A83071 2	2) OLEBOGENG RONALD MOTLHABANI 7706165560082		GABOUTLWELE STREET, HUHUDI RYBURG, 8601 Naledi Municipality Taxi
4) not available	New OL	5) 1 x 15 (Seating)	
6)			vry244 (05 Feb 2013)
7 4) December of Link of L	Devide a		
7.1.) Proposed List of I			
7.1.1.) Minibus taxi-typ			
7.1.1.1. Vryburg (Vryb vry street, Ma	urg) (Origin), Kuruman (Destination) - BR0 ffat street turn left to Market street tyurn le	CNWVTA012(62015 ft Delareyville (N14)	Y9100B710045960)From Vryburg taxi rank to Kuruman taxi rank and back.
	Rank(Vryburg) (Origin), Pretoria (Destina etoria and back	tion) - BRCNVTA019	9(6000Z51100HM10154880)From Vryburg
Huhudi towns	urg) (Origin), Randfontein (Randfontein) (D hip join Voortrekker street, Moffat street, V o Randfontein taxi rank and back.	Destination) - BRCNV ryburg taxi rank, De	VVTA011(62015Z1205El10045959)From lareyville, Sannieshof, Coligny, Ventersdorp,
 4) AONIMANIA 00075 -			
1) AONWN/A83075 2	2) Matlala David Lenkopane 54042953530	Municipality Ta	
4) not available	New OL	5) 1 x 15 (Seating)	
6)			vry244 (05 Feb 2013)
7.1.) Proposed List of I			
7.1.1.) Minibus taxi-typ	De service		
	Rank(Vryburg) (Origin), Pretoria (Destina etoria and back	tion) - BRCNVTA019	9(6000Z51100HM10154880)From Vryburg
			06100IN10041829)From Vryburg Taxi Rank, htenburg, Koster to Rustenburg Taxi Rank
 1) A ON 10 10 00000 0	N. 140 14		
1) AUNVIN/A83083 2	?) KS Kupi 6003075242089	 Box 122, Morok Association 	weng, VRYBURG, 8613 Kagisano Taxi
4) not available N	New OL	5) 1 x 14 (Seating)	
6)			vry244 (05 Feb 2013)
7.1.) Proposed List of F	Poutos		
7.1.1.) Minibus taxi-typ			
, ,		_	
7.1.1.1. Ganyesa (Kag Ganyesa taxi i	jisano Rural) (Origin), Upington (Upington) rank through Vryburg, Kuruman, Olifantsho	(Destination) - BRC bek to Upington taxi	NWKAG029(62015Q92010510191307)From rank and back.
7.1.1.2. Ganyesa (Kag	isano Rural) (Origin), Pietersburg (Destina	ation) - BRCNWKAG	ISANO014(62015Q5100H410169943)From

7.1.1.2. Ganyesa (Kagisano Rural) (Origin), Pietersburg (Destination) - BRCNWKAGISAN0014(62015Q5100H410169943)From Ganyesa taxi rank via Vryburg, R47, R375, Krugersdorp, R28,N1 to Pietersburg (Moria) and back. ----

7.1.1.3. Morokweng (Kagisano Rural) (Origin), Vryburg (Destination) - BRCNWKAGISANO5(62015K6100M010044976)From Morokweng taxi rank to Vryburg taxi rank.

	1) AONWN/A83284	2) Gaoagwe George Baingwai 5402125487085	 1266, Mosiapoo, Vryburg, 8600 Naledi Municipality Taxi Association
	not available	New OL	5) 1 x 15 (Seating)
	6)		Gazette Number: vry244 (05 Feb 2013)
	7.1.) Proposed List c	of Routes	
	7.1.1.) Minibus taxi-		
	7.1.1.1. Vryburg Tov BRCNWVT	vn Rank(Vryburg) (Origin), Dithakwaneng (I 4021(6000Z5620B3N00156436)From Vrybl	Naledi Rural) (Destination) - Jrg taxi rank to Dithakwaneng and back.
	7.1.1.2. Vryburg (Or Taxi Rank, V	igin), Morokweng (Kagisano Rural) (Destina √ry Street,Moffat Street,Market Street, Molc	ation) - BRCNWVTA04(6100M062015K10045015)From Vryburg po Street through Ganyesa(R314) to Morokweng and Back .
	7.1.1.3. Vryburg (Vry vry street, M	yburg) (Origin), Kuruman (Destination) - BR laffat street turn left to Market street tyurn le	CNWVTA012(62015Y9100B710045960)From Vryburg taxi rank oft Delareyville (N14) to Kuruman taxi rank and back.
••••••	1) AONWN/A84499	2) Othusitse Archibold Bareki	3) 2612 Dikole Street, Huhudi, VRYBURG, 8600 Naledi
		7602095613085	Municipality Taxi Association
	4) not available	New OL	5) 1 x 22 (Seating)
	6)		Gazette Number: vry244 (05 Feb 2013)
	7.1.) Proposed List o	of Routes	
	7.1.1.) Minibus taxi-t	type service	
		ry street, Moffat Str proceed to Market Stree	on) - BRCNWVTA08100(6100M062015Q10045107)From Vryburg et, Molopo Street to R314 to Ganyesa Taxi Rank and back with the
	7.1.1.2. Vryburg (Ori and return.	igin), Kuruman (Destination) - BRCNWVTA	013(6100M09100B710048890)From Vryburg taxi rank to Cassel
			A03(6100M061009S10045006)From Vryburg Taxi Rank through htein, R29 to Klerksdorp Taxi Rank and back.
	1) AONWN/A87891	2) Mpho Augustin Morolong 89041358290	288) House no 1, Viljoen straat, Louwna, 8600 Kagisano Taxi Association
	4) not available	New OL	5) 1 x 14 (Seating)
	6)		Gazette Number: vry244 (05 Feb 2013)
	7.1.) Proposed List o		
	7.1.1.) Minibus taxi-t		
	• •	agisano Rural) (Origin), Kimberley (Destina ki rank via Vryburg, Warrenton to Kimberly t	tion) - BRCNWKAGISANO018(62015Q91009M10170273)From axi rank and back.
		agisano Rural) (Origin), Pietersburg (Destin ki rank via Vryburg, R47, R375, Krugersdorp	ation) - BRCNWKAGISANO014(62015Q5100H410169943)From o, R28,N1 to Pietersburg (Moria) and back.
	7.1.1.3. Ganyesa (Ka Ganyesa tax	agisano Rural) (Origin), Upington (Upington ki rank through Vryburg, Kuruman, Olifantsh) (Destination) - BRCNWKAG029(62015Q92010510191307)From loek to Upington taxi rank and back.
	1) AONWN/A99024	2) Segole John Balebi 4409305475088	 PO Box 628, Ganyesa, Ganyesa, 8613 Kagisano Taxi Association
	4) not available	New OL	5) 1 x 14 (Seating)
	6)		Gazette Number: vry244 (05 Feb 2013)

7.1.) Proposed List of Routes

7.1.1.) Minibus taxi-type service

7.1.1.1. Ganyesa (Kagisano Rural) (Origin), Upington (Upington) (Destination) - BRCNWKAG029(62015Q92010510191307)From Ganyesa taxi rank through Vryburg, Kuruman, Olifantshoek to Upington taxi rank and back. 7.1.1.2. Ganyesa (Kagisano Rural) (Origin), Vryburg (Destination) - BRCNWKAGISANO2(62015Q6100M010044971)From Ganyesa taxi rank along R379 to Vryburg taxi rank and back. 7.1.1.3. Madinonyane (Kagisano Rural) (Origin), Rustenburg (Destination) -BRCNWKAGISANO6(6201UE6100IN10044980)From Madinonyana village (Ganyesa)taxi rank via R379 to Rustenburg via Vryburg along R47 Delareyville, Sannieshof via R47, Lichtenburg via R52, Koster and R52 to Rustenburg and back. 1) AONWN/A99236 2) Mpho Abel Monchonyane 67061358700839 P.O.Box 7282, Taung Station, Taung, 8584 Greater Taung United Taxi association 4) not available New OL 5) 1 x 14 (Seating) 6) Gazette Number: vry244 (05 Feb 2013) 7.1.) Proposed List of Routes 7.1.1.) Minibus taxi-type service 7.1.1.1. Taung Taxi Rank (Origin), Randfontein (Destination) - BRCNWGTUTA06(6000RK1100HV10166571)Route 1: From Taung taxi rank via Manthestad proceed to Matshneg to road R506 to Schweizer Reneke, turn right to R504 to Wolmaranstad turn left to N12 to Klerksdorp. Route 2. From Taung taxi rank via Manthestad proceed to Matsheng to road R506 to Schweizer Reneke, turn rigght to R504 to Wolmaranstad turn left N12 Klerksdorp, Potchefstroom, Carletonville, Finsburg to Randfontein and back 1) AONWN/A99237 2) Mpho Abel Monchonyane 6706135870083) P.O.Box 7282, Taung Station, Taung, 8584 Greater Taung United Taxi association 4) not available New OL 5) 1 x 22 (Seating) 6) Gazette Number: vry244 (05 Feb 2013) 7.1.) Proposed List of Routes 7.1.1.) Minibus taxi-type service 7.1.1.1. Taung Taxi Rank (Origin), Randfontein (Destination) - BRCNWGTUTA06(6000RK1100HV10166571)Route 1: From Taung taxi rank via Manthestad proceed to Matshneg to road R506 to Schweizer Reneke, turn right to R504 to Wolmaranstad turn left to N12 to Klerksdorp. Route 2. From Taung taxi rank via Manthestad proceed to Matsheng to road R506 to Schweizer Reneke, turn rigght to R504 to Wolmaranstad turn left N12 Klerksdorp, Potchefstroom, Carletonville, Finsburg to Randfontein and back 1) AONWN/A99321 2) Oagiseng Joel Mocwagolo 3) P.O. BOX 7499, Magogong, MAGOGONG, 8584 4706055378085 Redirile Taxi Association 5) 1 x 15 (Seating) 4) not available New OL 6) Gazette Number: vry244 (05 Feb 2013) 7.1.) Proposed List of Routes 7.1.1.) Minibus taxi-type service 7.1.1.1. Magogong-Diplankeng (Greater Taung Rural) (Origin), Taung Station (Greater Taung Rural) (Destination) -BRCNWREDITA01 (6201 R76209T000044912) 1.1 From Magogong Village to Taung Taxi Rank and back. 1.2 From Magogong village Taxi Rank at Modutung, Diplankeng, Gamoduana, Maphoitsile village to Taung Taxi Rank and back. 1.3 From Magogong village Taxi Rank at Maphoitsi, Gamoduana, Modutung, Diplankeng village to Hartswater Taxi Rank and back with the same route.

RUSTENBURG

Address to which representations must be submitted: Transport, Roads & Community Safety, Private Bag X82063, Rustenburg, 0300, and the respective applicant.

Adres waarheen vertoë gerig moet word: Vervoer, Paaie & Gemeenskaapsveiligheid, Privaat Sak X82063, Rustenburg, 0300, en die betrokke applikant.

Full particulars in respect of each application are open to inspection at the Local Road Transportation Board's office.

Volle besonderhede ten opsigte van elke aansoek lê ter insae by die Plaaslike Padvervoerraad se kantoor.

TLHABANE O.L ADMINSTRATION OFFICE

3505 MOTSATSI STREET

TLHABANE RUSTENBURG

APPLICATION FOR NEW ADDITIONAL ROUTES: BOTRANSA TAXI ASSOCIATION

1. BOROLELO BOARD ROUTE CODE: BRCNWBOTRANS01

1. From Swartruggens through Zeerust to Mahikeng taxi rank and back.

2. From Swartruggens to Mazista and back.

TRANSFREESTATE: BOARD ROUTE CODE: BRCNWBOTRANS02

1. From Rustenburg taxi rank to QwaQwa, Fouriesburg, Ficksburg, Ladybrand to RSA /Lesotho bridge and back.

2. From Rustenburg taxi Zinniaville to Bloemfontein, Vanroyen, Sterkspruit, O.R Tambo , Umtata, Eastlondon, Libode, Port st Johns, Mcandule, to Xora taxi rank and back.

ALTERNATIVE ROUTE:

From Rustenburg Zinniaville through N3 to Pietermaritzburg, Kockstad, Matatiele, Lusikisiki, Port st Jonhs and back.

2. APPLICATION FOR NEW ADDITIONAL ROUTES: GREATER RUSTENBURG LONG DISTANCE TAXI ASSOCIATION.BRCNWGRULDTA01

1. From Rustenburg taxi rank through N4, N1 to N4 Witbank, Middleburg, Stoffburg, Steelpoort to Burgersfort main taxi rank and back.

2. From Rustenburg taxi rank through N4 Moloto road, Kwa Mhlanga, Globelsdaal to Janefurse taxi rank and back.

3. From Rustenburg taxi rank throughModimolle, N1, Polokwane through Tzaneen taxi rank to Phalaborwa taxi rank and back.

4. From Rustenburg taxi rank to Lebowa kgomo taxi rank through Roundtan, Zebediele and back.

5. From Rustenburg taxi rank through N4, N1 Witbank, Middleburg, Nelspruit to Thulamahashe taxi rank and back.

6. From Rustenburg taxi rank through R510, R101 Bela- Bela route, Mokopane, N1 Polokwane, Giyani and Mesina (Thohoyandou) taxi rank and back.

3. APPLICATION FOR NEW ADDITIONAL ROUTES: BOJANALA KOPANO TAXI ASSOCIATION.

Route 1. From Rustenburg taxi rank, proceed straight to R510, Mogwase, Northam turn right to R511 proceed to Brits road turn left to Thabazimbi, turn right to R511 to Bela- Bela, Modimolle, Mokgopong, Mokopane, Polokwane old road, Polokwane turn left R71, proceed to Mooketsi tum right to R81 Maphalle, Dzingdzingi, Mphambo, Malamulele taxi rank and back.

ALTERNATIVE

From Rustenburg taxi rank turn left and right to Oliver Thambo drive proceed to N4, Brits, Rosslyn, turn left to N1, old Hammanskraal proceed straight to Piennarsriver turn right to N1 Kraanskop tollgate, Polokwane, Mall of the North, Mooeketsi to Malamulele taxi rank and back.

ROUTE 2. From Rustenburg taxi through Makhado, Elim, Tshakhuma, Thoho-ya-ndou, to Sibasa rank rank and back.

From Rustenburg taxi rank, N1, Makhado, Ndzele, Mussina taxi rank and back.

ROUTE 3. From Rustenburg taxi rank through Northam, Polokwane, Boyne to Tzaneen taxi rank and back.

From Rustenburg taxi rank, N1, Settlers, Marble hall, to Lebowa-kgomo taxi rank and back.

4. APPLICATION FOR NEW ADDITIONAL ROUTE: BLESKOP TAXI ASSOCIATION

(1) ORIGIN: WONDERKOP

DESTINATION: LADYBRAND

Route description: From Wonderkop / Marikana taxi rank through new man shaft , Bop mine, Karee mine, Middlleskraal hostel, Samancor, Mooinooi, Potchefstroom, Viljoenskroen, Kroonstad, Steynsrus, Senegal, Clocolan, to Lady brand town and back.

(2) ORIGIN: WONDERKOP /MARIKANA

DESTINATION: MARABASTAD

Route description: From Wonderkop / Marikana through middle kraal hostel, Bop mine, through Bapong village turn left into N4 proceed to Pretoria Marabastad taxi rank and back.

(3) ORIGIN: WONDERKOP / MARIKANA

DESTINATION: MAHIKENG

Route description: From Wonderkop taxi rank into N4 via Swartruggens, through Zeerust to Mahikeng taxi rank and back.

ALTERNATIVE ROUTE:

From Wonderkop taxi rank into N4 via Koster, Lichtenburg, Rooigrond prison, Danville to Mafikeng taxi rank and back.

(4) ORIGIN: WONDERKOP

DESTINATION: JOHANNESBURG

Route description: From Wonderkop / Marikana taxi rank through middles kraal hostel, Bop mine, via Bapong village into N4, off ramp into Haarteesport dam, turn R511 to Diepsloot, turn into Olifantfontein to Moorwyk, turn left into N11. Proceed straight through N1 to Johannesburg Park station and back with the same route.

(5) ORIGIN: WONDERKOP

DESTINATION: Burgersfort and Janefurse

Route description: From Wonderkop / Marikana through middle kraal hostel into N4 highway through Pretoria into N4 through Witbank and through Middleburg to Burgersfort and Janefurse taxi rank and back.

(6) ORIGIN: WONDERKOP

DESTINATION: UMTHATHA

ROUTE DESCRIPTION: From Wonderkop /Marikana taxi rank, through Newman shaft, Bop mine, K4, Karee mine, middleskraal hostel, Samancor, Mooinooi, into n4 off ramp left to Haartebeespoort dam on R511 to Diepsloot, turn left into R511 to Olifantfontein to Moorwyk, turn left N1. Proceed straight through N1; turn left into N3 to Durban through De Hoek toll plaza, Villiers toll,Tugela toll plaza, Mooi river toll plaza via Pietermaritzburg, Richmond, r56 Ixopo, Umzimkhulu, Harding, Bizana to Matatiela and back with the same route.

From Wonderkop/ Marikana taxi rank through Lonmin mines turn right into N4, proceed straight to Haartebeespoort dam, turn left into R511 to Diepsloot, turn left into R511 to Olifantfontein to Moorwyk, turn left into N1. Proceed straight through N1, turn left into N3 to Durban through De Hoek toll plaza, Villires toll plaza, Tugela plaza, Mooi rivier toll plaza, turn left via under-burg to N2, Bulkier Kokstad, Mount Ayliff, Mount Free, Qumbu, Tsolo, to Umthatha and back.

From Wonderkop taxi rank through Lonmin mines turn right into N4, turn left at kroondal left on old Pretoria old main road, right towards, left on R24 to R30, through Ventersdorp, Klerksdorp,Orkney, Bothaville, Welkom,Bloemfontein, Umthata, Mqanduli, Ellitdale, Idutwa to Lebode and back.

(7) ORIGIN: WONDERKOP

DESTINATION: MESSINA

From Wonderkop / Marikana taxi rank into N4 towards N1 pass Hammanskraal, Warmbath, Modimolle, Mokopane, Pietersburg, Giyani, Malamulela, Makhado, Beitbridge, to Messina taxi rank and back.

(8) ORIGIN: WONDERKOP

DESTINATION: PHALABORWA

Route description: From Wonderkop / Marikana taxi rank into N4 towards N1 pass Hammanskraal,Warmbath,Modimolle,Mokopane, Thohoyandou, Sibasa,Havina,Thulamahashi to Phalaborwa taxi rank and back.

(9) ORIGIN: WONDERKOP

DESTINATION: STERKSPRUIT

Route description: From Wonderkop / Marikana taxi rank to Derby, Ventersdorp, Klerksdorp, Bothaville, Wekom, Theneseyn, Brandfort, Bloemfontein, Dewsdrop, Zastron to Sterspruit taxi rank and back.

1) AONWN/A100972 2) AS Thoboke 5004275681085	Rustenburg United Local Long Distance Taxi
4) not available New OL	Association 5) 1 x 14 (Seating)
4) not available New OL6)	Gazette Number: RUS2013 (19 Feb 2013)
7.1.) Proposed List of Routes 7.1.1.) Minibus taxi-type service	
7.1.1.1. Rustenburg (Rustenburg) (Origin), Rustenbur	a (Rustenburg) (Destination) -
BRCNWRULLDTA017(6204YI6204YI000562 From Rustenburg Taxi Rank through Venters	64)Route 1
Route 2 From Rustenburg Taxi Rank through Koster,	Lichtenburg to Mafikeng Taxi Rank.
Alternative From Rustenburg Taxi Rank through N4 route	e Swartruggens, Zeerust to Mafikeng Taxi Rank and back.
Davida 2	
Route 3 From Rustenburg Taxi Rank through Northan	n, Warm bath, Neilstroom, Portgietersrus to Ellisras Taxi Rank and back.
1) AONWN/A102806 2) NOMALAKIA TRAVEL&TOU	JRS 3) PO BOX 21187, PROTEA PARK, RUSTENBURG,
200809816923	0305
4) not available New OL	5) 1 x 8 (Seating)
6)	Gazette Number: RUS2013 (19 Feb 2013)
7.1.) Proposed List of Routes	
7.1.1.) Tourist service	
1) AONWN/A103377 2) NOMALAKIA TRAVEL&TOU	
200809816923 4) not available New OL	0305 5) 1 x 8 (Seating)
6)	Gazette Number: RUS2013 (19 Feb 2013)
7.1.) Proposed List of Routes	
7.1.1.) Tourist service	
	g (Rustenburg) (Destination) - 3609)FROM 9 GHWARRIE AVENUE, GEELHOUTPARK EXT 4. N THE REPUBLIC OF SOUTH AFRICA AND BACK.
1) AONWN/A103684 2) SHIMANE JANKIE SELALON 5707175889083	AE 3) P. O. BOX 6649, RUSTENBURG, RUSTENBURG, 0300
4) not available New OL	5) 1 x 13 (Seating)
6)	Gazette Number: RUS2013 (19 Feb 2013)
7.1.) Proposed List of Routes	
7.1.1.) Tourist service	- (Rustachur) (Restinction)
7.1.1.1. Rustenburg (Rustenburg) (Origin), Rustenburg BRCNWTOURSSELA1(6204YI6204YI001936 TO ALL PROVINCES WITHIN THE REPUBLI	10)FROM 244 NAKEDI STREET, PAARDEKRAAL EXT 1 RUSTENBURG
1) AONWN/A108145 2) TRANSPORT HIRE IKETLEN AFRIKA 2013/012805/07	IG MO 3) 14 Makgatho Street, Tihabane West, Rustenburg, 0299
4) not available New OL	5) 1 x 8 (Seating)
6)	Gazette Number: RUS2013 (19 Feb 2013)
	1

	brcnwtoursa	(Rustenburg) (Origin), Rustenburg (Rusten frica1(6204YI6204YI00193606)FROM 14 M NCES WITHIN THE REPUBLIC OF SOUTH	AKGATHO STREE	
I) AON	WN/A108146	2) TRANSPORT HIRE IKETLENG MO AFRIKA 2013/012805/07	3) 14 Makgatho St	reet, Tihabane West, Rustenburg, 0299
I) not a	vailable	New OL	5) 1 x 13 (Seating)	
5)			Gazette Number:	RUS2013 (19 Feb 2013)
(.1.) Pr	oposed List o	fRoutes		
	Tourist servic			
'.1.1.1.	brcnwtoursa	(Rustenburg) (Origin), Rustenburg (Rusten frica1(6204YI6204YI00193606)FROM 14 M NCES WITHIN THE REPUBLIC OF SOUTH	AKGATHO STREET	
) AON	WN/A108147	2) Tours CC Lamo Tours 200616056023	3) 26 WATERBER RUSTENBUGR	RY AVE, PROTEA PARK, , 0299
) not a	vailable	New OL	5) 1 x 22 (Seating)	
i)			Gazette Number:	RUS2013 (19 Feb 2013)
.1.1.1.	BRCNWTO	(Rustenburg) (Origin), Rustenburg (Rustenl JRSLAMO1(6204YI6204YI00193608)FROM DVINCES WITHIN THE REPUBLIC OF SOU	I 26 WATERBERRY	AVENUE, PROTEA PARK RUSTENBURG ACK
) AONI	WN/A98259	2) Albanus Matlotleng Ramotshela Motsor 5405235738081		
	WN/A98259 vailable			ng Distance Taxi Association
) not a		5405235738081	United Local Loc 5) 1 x 14 (Seating)	ng Distance Taxi Association
) not av)	vailable	5405235738081 New OL	United Local Loc 5) 1 x 14 (Seating)	ng Distance Taxi Association
) not av) (.1.) Pro		5405235738081 New OL f Routes	United Local Loc 5) 1 x 14 (Seating)	ng Distance Taxi Association
) not av) (.1.) Pro (.1.1.)	vailable oposed List o Minibus taxi-t Rustenburg BRCNWRUI	5405235738081 New OL f Routes	United Local Loc 5) 1 x 14 (Seating) Gazette Number: burg) (Destination) - 1	ng Distance Taxi Association RUS2013 (19 Feb 2013)
) not av) .1.) Pro .1.1.)	vailable oposed List o Minibus taxi-t Rustenburg BRCNWRUL From Ruster Route 2	5405235738081 New OL f Routes ype service (Rustenburg) (Origin), Rustenburg (Rustent LDTA017(6204Y16204Y100056264)Route	United Local Loc 5) 1 x 14 (Seating) Gazette Number: burg) (Destination) - 1 rksdorp Taxi Rank a	ng Distance Taxi Association RUS2013 (19 Feb 2013) nd back.
) not av) .1.) Pro .1.1.)	vailable oposed List o Minibus taxi-t Rustenburg BRCNWRUI From Ruster Route 2 From Ruster Alternative	5405235738081 New OL f Routes ype service (Rustenburg) (Origin), Rustenburg (Rustent _LDTA017(6204YI6204YI00056264)Route -burg Taxi Rank through Ventersdorp to Kle	United Local Loc 5) 1 x 14 (Seating) Gazette Number: ourg) (Destination) - 1 erksdorp Taxi Rank a g to Mafikeng Taxi R	ng Distance Taxi Association RUS2013 (19 Feb 2013) nd back. ank.

Printed by and obtainable from the Government Printer, Bosman Street, Private Bag X85, Pretoria, 0001 Publications: Tel: (012) 334-4508, 334-4509, 334-4510 Advertisements: Tel: (012) 334-4673, 334-4674, 334-4504 Subscriptions: Tel: (012) 334-4735, 334-4736, 334-4737 Cape Town Branch: Tel: (021) 465-7531 Gedruk deur en verkrygbaar by die Staatsdrukker, Bosmanstraat, Privaatsak X85, Pretoria, 0001 Publikasies: Tel: (012) 334-4508, 334-4509, 334-4510 Advertensies: Tel: (012) 334-4673, 334-4674, 334-4504 Subskripsies: Tel: (012) 334-4735, 334-4736, 334-4737 Kaapstad-tak: Tel: (021) 465-7531